

JOB NO.: TCS00975/18

CEDD CONTRACT AGREEMENT NO. EDO/04/2018 - ENVIRONMENTAL TEAM FOR CROSS BAY LINK, TSEUNG KWAN O

MONTHLY ENVIRONMENTAL MONITORING & AUDITING REPORT OF THE PROJECT – DECEMBER 2018

PREPARED FOR
CIVIL ENGINEERING AND DEVELOPMENT DEPARTMENT
(CEDD)

Date Reference No. Prepared By Certified By

18 February 2019 TCS00975/18/600/R0096v4

Martin Li (Environmental Consultant)

Tam Tak Wing (Environmental Team Leader)

Version	Date	Remarks
1	7 January 2019	First Submission
2	14 January 2019	Amended against IEC's comment
3	14 January 2019	Amended against IEC's comment
4	18 February 2019	4 th Revision



Acuity Sustainability Consulting Limited – Nature & Technologies (HK) Limited Joint Venture



Our ref: ASCL-2018009

AECOM Asia Company Limited 8/F., Grand Central Plaza, Tower 2 138 Shatin Rural Committee Road Shatin, New Territories, Hong Kong

Attention: Mr. Conrad NG

25 February 2019

Dear Sir,

Contract No. NE/2017/07
Cross Bay Link, Tseung Kwan O – Main Bridge and Associated Works
Monthly EM&A Report for December 2018

I refer to the email of ET concerning the Monthly EM&A Report for December 2018 (Version 4) with Ref. No. TCS00975/18/600/R0096v4. We have no further comment on it and verify the captioned according to section 1.9 of Environmental Permit with No. EP-459-2013.

Yours faithfully,

K.

Li Wai Ming Kevin Independent Environmental Checker

cc. Mr. Tam (ETL)
Simon Wong (CEDD)



EXECUTIVE SUMMARY

- ES01 Civil Engineering and Development Department (hereafter referred as "CEDD") is the Project Proponent and the Permit Holder of the Project Cross Bay Link, Tseung Kwan O (hereinafter referred as "the Project") which is a Designated Project to be implemented under Environmental Permit number EP-459/2013 (hereinafter referred as "the EP-459/2013" or "the EP").
- ES02 AUES was awarded the CEDD Contract Agreement No. EDO/04/2018 Environmental Team for Cross Bay Link, Tseung Kwan O (hereinafter called "the Service Contract"). The Services under the Service Contract is to provide environmental monitoring and audit (EM&A) services for the Works Contracts pursuant to the requirement of Environmental Team (ET) under the Approved EM&A Manual to ensure that the environmental performance of the Works Contracts comply with the requirement specified in the EM&A Manual and EIA Report of Agreement No. CE 43/2008 (HY) Cross Bay Link, Tseung Kwan O Investigation and other relevant statutory requirements.
- ES03 To facilitate management, the proposed Works of the project was divided into two Civil Engineering and Development Department (CEDD) Works contracts included *Contract 1* (*Contract No. NE/2017/07*) and *Contract 2* (*Contract No. NE/2017/08*). The date for commencement of Contract 1 was 3rd December 2018 and the major construction work has not been commenced yet in the reporting period. The date for commencement of Contract 2 is 17th January 2019.
- According to the Approved Environmental Monitoring & Audit (EM&A) Manual, air quality, noise and water quality monitoring are required to be conducted during the construction phase of the Project. As part of the EM&A programme, baseline monitoring shall undertake before the Project construction work commencement to determine the ambient environment condition. The baseline air quality, background noise and water quality monitoring has been carried out between 21st September 2018 and 13th November 2018 at the designated and interim locations. The baseline monitoring report under the EP-459/2013 has been compiled by the ET and verified by Independent Environmental Checker (hereinafter the "IEC") prior submitted to EPD on 19th November 2018 for endorsement.
- ES05 This is the 1^{st} Monthly EM&A report presenting the monitoring results and inspection findings for the reporting period from 3^{rd} to 31^{st} December 2018 (hereinafter 'the Reporting Period').

ENVIRONMENTAL MONITORING AND AUDIT ACTIVITIES

ES06 Environmental monitoring activities under the EM&A program in this Reporting Period are summarized in the following table.



Table ES-4 Summary Environmental Monitoring Activities Undertaken in the Reporting Period

Issues	Environn	Sessions	
Air Quality	1-Hour TSF		15
Air Quality	24-Hr TSP	6	
Construction Noise	Leq (30min	4	
Water Quality	Marine Wat	13	
T (A 11:	G 1	ET Regular Environmental Site Inspection	4
Inspection / Audit	Contract 1	Joint site audit with Project Consultant and IEC	1

Note 1 Total sessions are counted by monitoring days

BREACH OF ACTION AND LIMIT (A/L) LEVELS

ES07 No air quality and construction noise monitoring exceedance is recorded in this Reporting Period. For water quality monitoring, four (4) Action Level and two (2) Limit Level exceedance were recorded for Suspended Solids in the reporting period. NOEs were issued to notify EPD, AFCD, WSD, IEC, the Contractor and the Project Consultant. The statistics of environmental exceedance, NOE issued and investigation of exceedance are summarized in the following table.

Table ES-5 Summary Environmental Monitoring Parameter Exceedance in the Reporting Period

Environmental	Monitoring	Action	Limit Level	Event & Action			
Issues	Monitoring Parameters	Level		NOE Issued	Investigation	Corrective Actions	
Air Ovolity	1-Hour TSP	0	0	0			
Air Quality	24-Hr TSP	0	0	0			
Construction Noise	Leq _{30min} Daytime	0	0	0		1	
Water Ovellter	DO	0	0	0			
Water Quality (Marine Water)	Turbidity	0	0	0	Refer to ES.09	NA	
(water)	SS	4	2	6	and ES.10	INA	

Note: NOE – Notification of Exceedance

ES08 As advised by the Contractor of Contract 1, no pile excavation for the bridge pier foundations undertaken in the reporting period undertaken during the monitoring days on 3 and 5 December 2018. As water quality mitigation measures, silt curtains were properly implemented and maintained at locations in accordance with EP's condition. No abnormal and turbid discharge made from the construction site was observed during the course of marine water sampling. It is considered that the exceedances of suspended solid recorded in this period were unlikely caused by the Project. Nevertheless, the Contractor was reminded to check the implementation of silt curtain regularly to ensure no seepage of muddy water into the marine water body.

ES09 For exceedance recorded on 19, 29 and 31 December 2018, the investigation is underway by ET and the investigation findings will be presented in next Monthly EM&A Report.

ENVIRONMENTAL COMPLAINT

ES10 No environmental complaint was recorded in this Reporting Period for the Project. The statistics of environmental complaint are summarized in the following table.

Table ES-6 Summary Environmental Complaint Records in the Reporting Period

	Environi	Related with the			
Reporting Period	Frequency	Cumulative	Complaint	Works	
	requericy	Cumulative	Nature	Contract(s)	
1 – 31 December 2018	0	0	NA	NA	



NOTIFICATION OF SUMMONS AND SUCCESSFUL PROSECUTIONS

ES11 No environmental summons or prosecutions was received in this Reporting Period for the Project. The statistics of environmental summons or prosecutions are summarized in the following tables.

Table ES-7 Summary Environmental Summons Records in the Reporting Period

	Environ	Related with		
Reporting Period	Frequency	Cumulative	Nature	the Works Contract(s)
1 – 31 December 2018	0	0	NA	NA

Table ES-8 Summary Environmental Prosecutions Records in the Reporting Period

	Environi	Related with		
Reporting Period	Frequency	Cumulative	Nature	the Works Contract(s)
				Contract(s)
1 – 31 December 2018	0	0	NA	NA

REPORTING CHANGE

ES12 Since this is first monthly EM&A report for the Project, no reporting change was therefore made.

SITE INSPECTION BY EXTERNAL PARTIES

ES13 No site inspection was undertaken by external parties i.e. EPD or AFCD within the Reporting Period.

FUTURE KEY ISSUES

- ES14 Due to the coming month is dry and windy season for Hong Kong, the Contractor was reminded that all the works to undertaking must be fulfill environmental statutory requirement, especially construction dust come from working sites of the Project.
- ES15 In regards to the marine works, special attention should be paid on excavation works for the bridge pier foundations underway in which water quality mitigation measures such as erection of silt curtain should be properly implemented and maintained.



Table of Contents

1.	INTRODUCTION							
	1.1	PROJECT BACKGROUND	3					
	1.2	REPORT STRUCTURE	3					
2.		T ORGANIZATION AND CONSTRUCTION PROGRESS AND SUBMISSION	5					
	2.1	PROJECT ORGANIZATION	5					
	2.2	CONSTRUCTION PROGRESS	6					
	2.3	SUMMARY OF ENVIRONMENTAL SUBMISSIONS	7					
3.	SUMMARY OF ENVIRONMENTAL MONITORING PROGRAMMES AND							
	REQUIREMENTS							
	3.1	GENERAL MONITORING PARAMETERS	9					
	3.2 3.3	MONITORING PARAMETERS MONITORING LOCATIONS	9 9					
	3.4	MONITORING ECCATIONS MONITORING FREQUENCY AND PERIOD	10					
	3.5	MONITORING FREQUENCY AND FERIOD MONITORING EQUIPMENT	11					
	3.6	MONITORING PROCEDURES	12					
	3.7	DETERMINATION OF ACTION/LIMIT (A/L) LEVELS	15					
	3.8	DATA MANAGEMENT AND DATA QA/QC CONTROL	16					
4.	AIR OHA	LITY MONITORING	17					
٦.	4.1	GENERAL	17					
	4.2	RESULTS OF AIR QUALITY MONITORING IN THE REPORTING MONTH	17					
5.	CONSTR	UCTION NOISE MONITORING	18					
٥.	5.1	GENERAL	18					
	5.2	RESULTS OF NOISE MONITORING	18					
6.	WATED (QUALITY MONITORING	19					
0.	6.1	GENERAL	19					
	6.2	RESULTS OF WATER QUALITY MONITORING	19					
7.	WASTEN	MANAGEMENT	23					
7.	7.1	GENERAL WASTE MANAGEMENT	23					
	7.2	RECORDS OF WASTE QUANTITIES	23					
0								
8.	8.1	PECTION REQUIREMENTS	24 24					
	8.2	FINDINGS / DEFICIENCIES DURING THE REPORTING MONTH	24					
_								
9.		LL GAS MONITORING	25					
	9.1 9.2	GENERAL REQUIREMENT LIMIT LEVELS AND EVENT AND ACTION PLAN	25 25					
	9.2	LANDFILL GAS MONITORING	25 25					
10.		NMENTAL COMPLAINT AND NON-COMPLIANCE	26					
	10.1	ENVIRONMENTAL COMPLAINT, SUMMONS AND PROSECUTION	26					
11.		ENTATION STATUS OF MITIGATION MEASURES	27					
	11.1	GENERAL REQUIREMENTS	27					
	11.2	TENTATIVE CONSTRUCTION ACTIVITIES IN THE COMING MONTH	27					
	11.3	IMPACT FORECAST	28					
12.		USIONS AND RECOMMENDATIONS	29					
	12.1	CONCLUSIONS	29					
	12.2	RECOMMENDATIONS	29					



LIST OF TABLES

TABLE 2-1	DOCUMENTS SUBMISSION UNDER ENVIRONMENTAL PERMIT REQUIREMENT
TABLE 2-2	STATUS OF ENVIRONMENTAL LICENSES AND PERMITS OF THE PROJECT WORKS
TABLE 3-1	SUMMARY OF EM&A REQUIREMENTS
TABLE 3-2	DESIGNATED AIR QUALITY MONITORING LOCATION RECOMMENDED IN EM&A MANUAL
TABLE 3-3	Designated Construction Noise Monitoring Location recommended in EM&A Manual
TABLE 3-4	INTERIM ALTERNATIVE LOCATION FOR AIR QUALITY AND NOISE MONITORING
TABLE 3-5	LOCATION OF WATER QUALITY MONITORING STATION
TABLE 3-6	AIR QUALITY MONITORING EQUIPMENT
TABLE 3-7	CONSTRUCTION NOISE MONITORING EQUIPMENT
TABLE 3-8	WATER MONITORING EQUIPMENT
TABLE 3-9	TESTING METHOD AND REPORTING LIMIT OF THE CHEMICAL ANALYSIS
TABLE 3-10	ACTION AND LIMIT LEVELS FOR AIR QUALITY
TABLE 3-11	ACTION AND LIMIT LEVELS FOR CONSTRUCTION NOISE
TABLE 3-12	ACTION AND LIMIT LEVELS FOR WATER QUALITY
TABLE 4-1	1-HOUR AND 24-HOUR TSP AIR QUALITY IMPACT MONITORING RESULTS
TABLE 5-1	CONSTRUCTION NOISE IMPACT MONITORING RESULTS
TABLE 6-1	RESULT SUMMARY OF DEPTH AVERAGE (SURFACE & MIDDLE LAYER) OF DO (MG/L)
TABLE 6-2	RESULT SUMMARY OF BOTTOM DEPTH OF DO (MG/L)
TABLE 6-3	RESULT SUMMARY OF DEPTH AVERAGE OF TURBIDITY (NTU)
TABLE 6-4	RESULT SUMMARY OF DEPTH AVERAGE OF SUSPENDED SOLID (MG/L)
TABLE 6-5	SUMMARY OF WATER QUALITY EXCEEDANCE
TABLE 7-1	SUMMARY OF QUANTITIES OF INERT C&D MATERIALS
TABLE 7-2	SUMMARY OF QUANTITIES OF C&D WASTES
TABLE 8-1	SITE OBSERVATIONS OF CONTRACT 1
Table 9-1	ACTIONS IN THE EVENT OF LANDFILL GAS BEING DETECTED IN EXCAVATIONS
TABLE 10-1	STATISTICAL SUMMARY OF ENVIRONMENTAL COMPLAINTS
TABLE 10-2	STATISTICAL SUMMARY OF ENVIRONMENTAL SUMMONS
TABLE 10-3	STATISTICAL SUMMARY OF ENVIRONMENTAL PROSECUTION
TABLE 11-1	ENVIRONMENTAL MITIGATION MEASURES IN THE REPORTING MONTH

LIST OF APPENDICES

APPENDIX A	PROJECT LAYOUT PLAN
APPENDIX B	PROJECT ORGANIZATION CHART & CONTACT DETAILS OF KEY PERSONNEL FOR THE PROJECT
APPENDIX C	3-MONTH ROLLING CONSTRUCTION PROGRAM
APPENDIX D	MONITORING LOCATION (AIR QUALITY, NOISE AND WATER QUALITY)
APPENDIX E	EVENT AND ACTION PLAN
APPENDIX F	IMPACT MONITORING SCHEDULE OF THE REPORTING MONTH AND COMING MONTH
APPENDIX G	CALIBRATION CERTIFICATES OF EQUIPMENT AND THE ACCREDITATION LABORATORY CERTIFICATE
APPENDIX H	DATABASE OF MONITORING RESULTS
APPENDIX I	GRAPHICAL PLOTS OF MONITORING RESULTS
APPENDIX J	METEOROLOGICAL DATA
APPENDIX K	WASTE FLOW TABLE
APPENDIX L	IMPLEMENTATION SCHEDULE FOR ENVIRONMENTAL MITIGATION MEASURES (ISEMM)



1. INTRODUCTION

1.1 PROJECT BACKGROUND

- 1.1.1 Civil Engineering and Development Department (hereafter referred as "CEDD") is the Project Proponent and the Permit Holder of the Project Cross Bay Link, Tseung Kwan O (hereinafter referred as "the Project") which is a Designated Project to be implemented under Environmental Permit number EP-459/2013 (hereinafter referred as "the EP-459/2013" or "the EP").
- 1.1.2 AUES was awarded the CEDD Contract Agreement No. EDO/04/2018 Environmental Team for Cross Bay Link, Tseung Kwan O (hereinafter called "the Service Contract"). The Services under the Service Contract is to provide environmental monitoring and audit (EM&A) services for the Works Contracts pursuant to the requirement of Environmental Team (ET) under the Approved EM&A Manual to ensure that the environmental performance of the Works Contracts comply with the requirement specified in the EM&A Manual and EIA Report of Agreement No. CE 43/2008 (HY) Cross Bay Link, Tseung Kwan O Investigation and other relevant statutory requirements.
- 1.1.3 To facilitate management, the proposed Works of *Cross Bay Link, Tseung Kwan O* (hereinafter called "the Project") was divided into two Civil Engineering and Development Department (CEDD) Works contracts included *Contract 1 (Contract No. NE/2017/07)* and *Contract 2 (Contract No. NE/2017/08)*. The details of each contract Works are summarized below and the delineation of each contract is shown in *Appendix A*.

Contract 1 (Contract No. NE/2017/07)

- (i) 400m section of marine viaducts of steel deck sections including the Eternal Arch Bridge;
- (ii) 600m section of marine viaducts of concrete deck sections;
- (iii) An E&M Plantroom and associated building services; and
- (iv) E&M provisions.

Contract 2 (Contract No. NE/2017/08)

- (i) Elevated deck structures along Road D9;
- (ii) A 210m section of cycle track and footpath ramp bridge;
- (iii) A 630m section of noise semi-enclosure covering the entire length of Road D9, and;
- (iv) Lift, staircase, modification of existing seawall along Road D9, landscaping and miscellaneous works.
- 1.1.4 The date for commencement of Contract 1 was 3rd December 2018 and the major construction work has not been commenced yet in the reporting period. The date for commencement of Contract 2 is 17th January 2019.
- 1.1.5 As part of the EM&A programme, baseline monitoring shall undertake before the Project construction work commencement to determine the ambient environmental condition. The baseline air quality, background noise and water quality monitoring has been carried out between 21st September 2018 and 13th November 2018 at the designated and interim locations. The baseline monitoring report under the EP-459/2013 has been compiled by the ET and verified by Independent Environmental Checker (hereinafter the "IEC") prior submitted to EPD on 19th November 2018 for endorsement.
- 1.1.6 This is the 1^{st} Monthly EM&A report presenting the monitoring results and inspection findings for the reporting period from 3^{rd} to 31^{st} December 2018 (hereinafter 'the Reporting Period').

1.2 REPORT STRUCTURE

1.2.1 The Environmental Monitoring and Audit (EM&A) Monthly Report is structured into the following sections:-

Section 1 Introduction

Section 2 Project Organization and Construction Progress

Section 3 Summary of Impact Monitoring Requirements



Section 4	Air Quality Monitoring
Section 5	Construction Noise Monitoring
Section 6	Water Quality Monitoring
Section 7	Waste Management
Section 8	Site Inspections
Section 9	Landfill Gas Monitoring
Section 10	Environmental Complaints and Non-Compliance
Section 11	Implementation Status of Mitigation Measures
Section 12	Conclusions and Recommendations



2. PROJECT ORGANIZATION AND CONSTRUCTION PROGRESS AND SUBMISSION

2.1 PROJECT ORGANIZATION

2.1.1 The project organization is shown in *Appendix B*. The responsibilities of respective parties are:

The Project Consultant

- 2.1.2 The Project Consultant (hereinafter "the Consultant") is responsible for overseeing the construction works and for ensuring that the works are undertaken by the Contractor in accordance with the specification and contract requirements. The duties and responsibilities of the Consultant with respect to EM&A are:
 - Monitor the Contractors' compliance with contract specifications, including the implementation and operation of the environmental mitigation measures and their effectiveness
 - Monitor Contractors', ET's and IEC's compliance with the requirements in the Environmental Permit (EP) and EM&A Manual
 - Facilitate ET's implementation of the EM&A programme
 - Participate in joint site inspection by the ET and IEC
 - Oversee the implementation of the agreed Event / Action Plan in the event of any exceedance
 - Adhere to the procedures for carrying out complaint investigation

The Contractor(s) of Works Contract(s)

- 2.1.3 There will be one contractor for each individual works contract. The Contractor(s) should report to the Consultant. The duties and responsibilities of the Contractor are:
 - Comply with the relevant contract conditions and specifications on environmental protection
 - Participate in the site inspections by the ET and IEC, and undertake any corrective actions
 - Provide information / advice to the ET regarding works programme and activities which may contribute to the generation of adverse environmental impacts
 - Submit proposals on mitigation measures in case of exceedances of Action and Limit levels in accordance with the Event / Action Plans
 - Implement measures to reduce impact where Action and Limit levels are exceeded
 - Adhere to the procedures for carrying out complaint investigation

Environmental Team (ET)

- 2.1.4 ET shall not be in any way an associated body of the Contractor(s) and employed by the Permit Holder (i.e., CEDD) to conduct the EM&A programme. The ET should be managed by the ET Leader. The ET Leader shall be a person who has at least 7 years' experience in EM&A and has relevant professional qualifications. Suitable qualified staff should be included in the ET, and resources for the implementation of the EM&A programme should be allocated in time under the Contract(s), to enable fulfillment of the Project's EM&A requirements as specified in the EM&A Manual during construction of the Project. ET shall report to the Project Proponent and the duties shall include:
 - Conduct baseline monitoring, impact monitoring and post-construction monitoring and the associated in-situ and laboratory tests to monitor various environmental parameters as required in the EM&A Manual and the EP
 - Analyze the environmental monitoring and audit data, review the success of EM&A
 programme and the adequacy of mitigation measures implemented, confirm the validity of
 the EIA predictions and identify any adverse environmental impacts arising
 - Carry out regular site inspection to investigate and audit the Contractors' site practice, equipment/plant and work methodologies with respect to pollution control and environmental mitigation, and effect proactive action to pre-empt problems
 - Monitor compliance with conditions in the EP, environmental protection, pollution prevention and control regulations and contract specifications



- Audit environmental conditions on site
- Report on the environmental monitoring and audit results to EPD, the Consultant, the IEC and Contractor(s) or their delegated representatives
- Recommend suitable mitigation measures to the Contractor in the case of exceedance of Action and Limit levels in accordance with the Event and Action Plans
- Liaise with the IEC on all environmental performance matters and timely submit all relevant EM&A proforma for approval by IEC
- Advise the Contractor(s) on environmental improvement, awareness, enhancement measures etc., on site
- Adhere to the procedures for carrying out complaint investigation
- Set up a dedicated web site where the project information, all environmental monitoring and audit data and reports described in Condition 5.2 of the EP, and all finalized submissions and plans required under the EP are to be placed for public inspection
- Upload the environmental monitoring results to the dedicated web site in accordance with requirements of the EP and EM&A Manual
- To carry out the Operational Phase Landfill Gas monitoring during effluent drainage system maintenance for one year

<u>Independent Environmental Checker (IEC)</u>

- 2.1.5 IEC will be employed for this Project. The Independent Environmental Checker (IEC) should not be in any way an associated body of the Contractor(s) or the ET for the Project. The IEC should be employed by the Permit Holder (i.e., CEDD) prior to the commencement of the construction of the Project. The IEC should have at least 7 years' experience in EM&A and have relevant professional qualifications. The duty of IEC should be:
 - Provide proactive advice to the Project Consultant and the Project Proponent on EM&A
 matters related to the project, independent from the management of construction works, but
 empowered to audit the environmental performance of construction
 - Review and audit all aspects of the EM&A programme implemented by the ET
 - Review and verify the monitoring data and all submissions in connection with the EP and EM&A Manual submitted by the ET
 - Arrange and conduct regular, at least monthly site inspections of the works during construction phase, and ad hoc inspections if significant environmental problems are identified
 - Check compliance with the agreed Event / Action Plan in the event of any exceedance
 - Check compliance with the procedures for carrying out complaint investigation
 - Check the effectiveness of corrective measures
 - Feedback audit results to ET by signing off relevant EM&A proforma
 - Check that the mitigation measures are effectively implemented
 - Report the works conducted, the findings, recommendation and improvement of the site inspections, after reviewing ET's and Contractor's works, and advices to the Project Consultant and Project Proponent on a monthly basis

2.2 CONSTRUCTION PROGRESS

2.2.1 3-month rolling construction program of the each Works Contract is enclosed in *Appendix C*; and the major construction activities undertaken in the Reporting Period is presented in below sub-sections.

Contract 1 (Contract No. NE/2017/07)

- 2.2.2 The major construction activities of Contract 1 undertaken in this Reporting Period are:-
 - Site Clearance Work at Works Area A
 - Site Office Setup at Works Area A
 - Pre-drilling works at Portion 2

Contract 2 (Contract No. NE/2017/08)

2.2.3 The major construction activities of Contract 2 are still yet to commencement while site preparation was undertaken in this Reporting Period.



2.3 SUMMARY OF ENVIRONMENTAL SUBMISSIONS

2.3.1 To according with the EP stipulation, the required documents list below shall be to submit to EPD for retention:

 Table 2-1
 Documents Submission under Environmental Permit Requirement

EP condition	Submission to EPD	Requirement	Situation
1.11	construction of the	prior to the	• Contract 2 notified EPD on 12
2.3	the Community Liaison Group (CLG), the membership, the terms of reference and the contact details	the commencement of construction of the Project	
2.4	Organization of Main	No later than 2 weeks before the commencement of construction of the Project	Contract 1 was submitted to EPD on 2 October 2018
2.5	(WMP)	before commencement of construction of the Project	 WMP of Contract 1 was submitted to EPD in 11 October 2018 WMP of Contract 2 was submitted to EPD in 14 December 2018
2.6	Plan (LSMP)	before commencement of construction of the Project	
2.7	Landfill Gas Hazards Assessment (QLGHA)		QLGHA of the Project was submitted to EPD on 1 November 2018

- 2.3.2 Upon completed baseline monitoring, a Baseline Monitoring Report was verified by IEC on 19 November 2018 and submitted to EPD on that day for endorsement.
- 2.3.3 The notification of Project dedicated web site to EPD will be made within 6 weeks to the commencement of construction of the Project.
- 2.3.4 Summary of the relevant permits, licenses, and/or notifications on environmental protection for the Project are presented in *Table 2-2*.

Table 2-2 Status of Environmental Licenses and Permits of the Project Works

			License/Permit Status				
			Permit no./	Valid Period			
Item	Description	Contract	Account no./ Ref. no.	From	То	Status	
1	Notification pursuant to Air pollution Control (Construction Dust) Regulation	1	435471	11 July 2018	12 November 2018	Notified on 11 July 2018	
2	Chemical Waste Producer Registration	1	5213-839-C 1232-19	28 August 2018	N/A		



License			License/	Permit Statu	s	
			Permit no./	Valid	Period	
Item	Description	Contract	Account no./ Ref. no.	From	То	Status
3	Water Pollution Control Ordinance - Discharge License		435897	1	1	Application submitted on 24 July 2018
		1	438585	1	1	Application submitted on 23 October 2018
4	Waste Disposal Regulation - Billing Account for Disposal of Construction Waste	1	7031412	24 July 2018	N/A	
5	Sediment Disposal Permit	1				
6	Construction Noise Permit	1	439218			Application submitted on 9 November 2018



3. SUMMARY OF ENVIRONMENTAL MONITORING PROGRAMMES AND REQUIREMENTS

3.1 GENERAL

3.1.1 The Environmental Monitoring and Audit Programmes and requirements are set out in the Approved EM&A manual. Environmental issues such as air quality, construction noise and water quality were identified as the key issues during the construction phase of the Project. A summary of EM&A programmes and requirements are presented in the sub-sections below.

3.2 MONITORING PARAMETERS

3.2.1 Monitoring parameters of air quality, noise and water quality are summarized in *Table 3-1*.

Table 3-1 Summary of EM&A Requirements

Environmental Issue	Parameters			
Air Quality	1-hour TSP by Real-Time Portable Dust Meter; and 24-hour TSP by High Volume Air Sampler			
Noise	Leq (30min) in six consecutive Leq(5 min) between 07:00-19:00 on normal weekdays Supplementary information for data auditing, statistical results such as L ₁₀ and L ₉₀ shall also be obtained for reference.			
Water Quality	 In-situ measurement – Dissolved Oxygen (DO) concentration (mg/L) & saturation (%), pH, Salinity (mg/L), Temperature (°C) and Turbidity (NTU); and Laboratory analysis – SS (mg/L) 			

3.3 MONITORING LOCATIONS

Air Quality and Construction Noise

3.3.1 According to the Approved EM&A Manual Section 5.4 and Section 6.3, three (3) representative air sensitive receivers (ASR) and four (4) representative noise sensitive receivers were designated as monitoring stations. The designated air quality and noise monitoring locations are listed in *Table 3-2* and *Table 3-3*, and illustrated in *Appendix D*.

Table 3-2 Designated Air Quality Monitoring Location recommended in EM&A Manual

ID	Location in the EM&A Manual	Currently Situation
AM1	Tung Wah Group of Hospitals Aided Primary School & Secondary School	Not yet construct
AM2	Lohas Park Stage 2 (Planned Development in Area 86)	Under Construction
AM3	Lohas Park Stage 3 (Planned Development in Area 86)	Under Construction

Table 3-3 Designated Construction Noise Monitoring Location recommended by EM&A Manual

ID	Location	Currently Situation
CNMS-1	Lohas Park Stage 1(Planned Development in Area 86, Package 5) (Southeast facade)	Under Construction
CNMS-2	Lohas Park Stage 1 (Planned Development in Area 86, Package 6) (Southeast facade)	Under Construction
CNMS-3	Lohas Park Stage 3 (Planned Development in Area 86,Package 11) (West facade)	Under Construction
CNMS-4 Tung Wah Group of Hospitals Aided Primary School & Secondary School (Southwest facade)		Not yet construct

3.3.2 As observed and confirmed by ET and IEC during the joint site visit on 29th August 2018, the designated air quality and noise monitoring locations are under construction or yet to construct. It is considered that these designated locations are not appropriate to perform air quality and noise monitoring. In this regard, alternative locations were proposed as interim arrangement to carry out air quality and noise monitoring before occupation of the designated monitoring location. A letter enclosed with the alternative location proposal and IEC verification (Our Ref: TCS00975/18/300/L0038) was sent to EPD on 19th October 2018 and the proposal was agreed by



EPD. Therefore, air quality and construction noise impact monitoring would be performed at the recommendation alternative locations until the designated sensitive receivers occupied and granted the premises.

3.3.3 The agreed alternative monitoring location for impact air quality and noise monitoring are summarized in Table 3-4 and illustrated in *Appendix D*.

Table 3-4 Interim alternative location for air quality and noise monitoring

Location ID	Monitoring Parameter	Location
AM4 1-Hour TSP Air Quality Podium of		Podium of Lohas Park Phase 2A (Le Prestige)
AM5	24-Hour TSP Air Quality	Boundary of Site Office near Junction of Wan Po Road and Wan O Road
CNMS-5	Noise (L _{eq} , L ₁₀ & L ₉₀)	Podium of Lohas Park Phase 2A (Le Prestige)

Remark: Since 24-Hour TSP Air Quality monitoring is not granted at AM4 Lohas Park Phase 2A, the 24-Hour TSP monitoring was therefore proposed at AM5 which is located at the boundary of the project site office.

Water Quality

3.3.4 According to Table 7.1 of the approved EM&A Manual Section 7.4, two Control Stations (C3 & C4), six (6) sensitive receivers (CC1, CC2, CC3, CC4, CC13 & SWI1) and one (1) Gradient station (I1) are recommended to perform water quality monitoring. Details and coordinate of these water quality monitoring stations are described in *Table 3-5* and the locations is shown in *Appendix D*.

Table 3-5 Location of Water Quality Monitoring Station

Ctation	Coord	linates	Description
Station	Easting	Northing	Description
CC1	843201	816416	Sensitive Receiver – Coral Sites at Chiu Keng Wan
CC2	844076	817091	Sensitive Receiver – Coral Sites at Junk Bay
CC3	844606	817941	Sensitive Receiver – Coral Sites at Junk Island
CC4	845444	815595	Sensitive Receiver – Coral Sites at Fat Tong Chau West
CC13	844200	817495	Sensitive Receiver – Coral Sites at Junk Bay near Chiu Keng Wan
SWI1	845512	817442	Sensitive Receiver – Tseung Kwan O Salt Water Intake
C3	843821	816211	Control Station (Ebb Tide) – within Junk Bay
C4	844621	815770	Control Station (Flood Tide) – within Junk Bay
I1	844602	817675	Gradient Station – in between Lam Tin Tunnel (LTT) and CBL

3.4 MONITORING FREQUENCY AND PERIOD

3.4.1 To according with the approved *EM&A Manual*, impact monitoring requirements are presented as follows.

Air Quality Monitoring

- 3.4.2 Air quality impact monitoring frequency is as follows:
 - Once every 6 days of 24-hour TSP and 3 times of 1-hour TSP monitoring; during course of works throughout the construction period

Construction Noise Monitoring

- 3.4.3 Construction noise monitoring frequency is as follows:
 - One set of Leq_(30min) measurements in a weekly basis between 07:00 and 19:00 hours on normal weekdays during course of works as throughout the construction period

Water Quality (Marine Water) Monitoring

- 3.4.4 Marine water impact monitoring frequency is as follows:
 - Three days a week, at mid ebb and mid flood tides during course of pile excavation works for the bridge pier foundations underway. Moreover, the intervals between 2 consecutive sets of monitoring day shall not be less than 36 hours.



3.5 MONITORING EQUIPMENT

Air Quality Monitoring

3.5.1 The 24-hour and 1-hour TSP levels shall be measured by following the standard high volume sampling method as set out in the *Title 40 of the Code of Federal Regulations, Chapter 1 (Part 50)*, Appendix *B*. If the ET proposes to use a direct reading dust meter to measure 1-hour TSP levels, it shall submit sufficient information to the IEC to prove that the instrument is capable of achieving a comparable results to the HVS. The instrument should be calibrated regularly, and the 1-hour sampling shall be determined on yearly basis by the HVS to check the validity and accuracy of the results measured by direct reading method. The filter paper of 24-hour TSP measurement shall be determined by HOKLAS accredited laboratory. The equipment used for air quality monitoring is listed in *Table 3-6*.

Table 3-6 Air Quality Monitoring Equipment

Equipment		Model
24-hour TSP	High Volume Air Sampler	TISCH High Volume Air Sampler, HVS Model TE-5170
	Calibration Kit	TISCH Model TE-5025A
1- hour TSP	Portable Dust Meter	Laser Dust Monitor Sibata LD-3B Laser Dust Monitor (S/N: 3Y6501)

Noise Monitoring

3.5.2 Sound level meter in compliance with the International Electrotechnical Commission Publications 651: 1979 (Type 1) and 804: 1985 (Type 1) specifications shall be used for carrying out the noise monitoring. The sound level meter shall be checked using an acoustic calibrator. The wind speed shall be checked with a portable wind speed meter capable of measuring the wind speed in ms⁻¹. Noise equipment will be used for impact monitoring is listed in *Table 3-7*.

Table 3-7 Construction Noise Monitoring Equipment

Equipment	Model
Integrating Sound Level Meter	B&K Type 2238
Calibrator	B&K Type 4231
Portable Wind Speed Indicator	Anemometer AZ Instrument 8908

Water Quality Monitoring

- 3.5.3 For water quality monitoring, the equipment should fulfill the requirement under the Approved *EM&A Manual Section 7.2*. The requirement is summarized below:
 - Dissolved Oxygen and Temperature Measuring Equipment The instrument should be a portable, weatherproof dissolved oxygen measuring instrument completed with cable, sensor, comprehensive operation manuals, and should be operable from a DC power source. It should be capable of measuring: dissolved oxygen levels in the range of 0-20 mg/L and 0-200% saturation; and a temperature of 0-45 degrees Celsius. It should have a membrane electrode with automatic temperature compensation complete with a cable of not less than 35 m in length. Sufficient stocks of spare electrodes and cable should be available for replacement where necessary.
 - **Turbidity Measurement Equipment** The instrument shall be a portable, weatherproof turbidity-measuring instrument complete with comprehensive operation manual. The equipment shall use a DC power source. It shall have a photoelectric sensor capable of measuring turbidity between 0-1000 NTU.
 - *Salinity Measurement Instrument* A portable salinometer capable of measuring salinity in the range of 0-40 ppm should be provided for measuring salinity of the water at each monitoring location.
 - Water Depth Detector A portable, battery-operated echo sounder should be used for the determination of water depth at each designated monitoring station. A detector affixed to the bottom of the works boat, if the same vessel is to be used throughout the monitoring programme, is preferred.
 - Positioning Device hand-held or boat-fixed type digital Global Positioning System (GPS) with way point bearing indication or other equipment instrument of similar accuracy, should



- be provided and used during water quality monitoring to ensure the monitoring vessel is at the correct location before taking measurements.
- Water Sampling Equipment A water sampler, consisting of a transparent PVC or glass cylinder of not less than two liters, which can be effectively sealed with cups at both ends, should be used. The water sampler should have a positive latching system to keep it open and prevent premature closure until released by a messenger when the sampler is at the selected water depth.
- 3.5.4 Equipment used for water quality impact monitoring is listed in *Table 3-8*.

Table 3-8 Water Monitoring Equipment

Equipment	Model	
A Digital Global Positioning System	GPS12 Garmin	
Water Depth Detector	Eagle Sonar CUDA 300	
Water Sampler	A 2-litre transparent PVC cylinder with latex cups at both ends	
Thermometer & DO meter	YSI ProDSS Digital Sampling System Water Quality Meter/YSI Professional Plus Water Quality Meter	
pH meter	YSI ProDSS Digital Sampling System Water Quality Meter/YSI Professional Plus Water Quality Meter	
Turbidimeter	YSI ProDSS Digital Sampling System Water Quality Meter/ Hach 2100Q Portable Turbidimeter	
Salinometer	YSI ProDSS Digital Sampling System Water Quality Meter/YSI Professional Plus Water Quality Meter	
Sample Container	High density polythene bottles (provided by laboratory)	
Storage Container 'Willow' 33-litter plastic cool box with Ice pad		

3.6 MONITORING PROCEDURES

Air Quality

1-hour TSP

- 3.6.1 The 1-hour TSP monitor was a brand named "Sibata LD-3 Laser Dust monitor Particle Mass Profiler & Counter" which is a portable, battery-operated laser photometer. The 1-hour TSP meter provides a real time 1-hour TSP measurement based on 90° light scattering. The 1-hour TSP monitor consists of the following:
 - (a.) A pump to draw sample aerosol through the optic chamber where TSP is measured;
 - (b.) A sheath air system to isolate the aerosol in the chamber to keep the optics clean for maximum reliability; and
 - (c.) A built-in data logger compatible with Windows based program to facilitate data collection, analysis and reporting.

24-hour TSP

- 3.6.2 The equipment used for 24-hour TSP measurement is TISCH, Model TE-5170 TSP High Volume Air Sampler, which complied with *EPA Code of Federal Regulation, Appendix B to Part 50*. The High Volume Air Sampler (HVS) consists of the following:
 - (a.) An anodized aluminum shelter;
 - (b.) A 8"x10" stainless steel filter holder;
 - (c.) A blower motor assembly;
 - (d.) A continuous flow/pressure recorder;
 - (e.) A motor speed-voltage control/elapsed time indicator;
 - (f.) A 7-day mechanical timer, and
 - (g.) A power supply of 220v/50 Hz
- 3.6.3 For HVS for 24-hour TSP monitoring, the HVS is mounted in a metallic cage with a top for protection and also it is sat on the existing ground or the roof of building. The flow rate of the HVS between 0.6m³/min and 1.7m³/min will be properly set in accordance with the manufacturer's instruction to within the range recommended in *EPA Code of Federal Regulation, Appendix B to Part 50*. Glass Fiber Filter 8" x 10" of TE-653 will be used for



24-Hour TSP monitoring and would be supplied by laboratory. The general procedures of sampling are described as below:-

- A horizontal platform with appropriate support to secure the samples against gusty wind should be provided;
- No two samplers should be placed less than 2 meters apart;
- The distance between the sampler and an obstacle, such as building, must be at least twice the height that the obstacle protrudes above the sample;
- A minimum of 2 meters of separation from any supporting structure, measured horizontally is required;
- Before placing any filter media at the HVS, the power supply will be checked to ensure the sampler work properly;
- The filter paper will be set to align on the screen of HVS to ensure that the gasket formed an air tight seal on the outer edges of the filter. Then filter holder frame will be tightened to the filter hold with swing bolts. The holding pressure should be sufficient to avoid air leakage at the edge.
- The mechanical timer will be set for a sampling period of 24 hours (00:00 mid-night to 00:00 mid-night next day). Information will be recorded on the field data sheet, which would be included the sampling data, starting time, the weather condition at current and the filter paper ID with the initial weight;
- After sampling, the filter paper will be collected and transfer from the filter holder of the HVS to a sealed envelope and sent to a local HOKLAS accredited laboratory for quantifying.
- 3.6.4 All the sampled 24-hour TSP filters will be kept in normal air conditioned room conditions, i.e. 70% HR (Relative Humidity) and 25°C, for six months prior to disposal.
- 3.6.5 The HVS used for 24-hour TSP monitoring will be calibrated in two months interval for in accordance with the manufacturer's instruction using the NIST-certified standard calibrator (Tisch Calibration Kit Model TE-5025A) to establish a relationship between the follow recorder meter reading in cfm (cubic feet per minute) and the standard flow rate, Qstd, in m³/min. Motor brushes of HVS will be regularly replaced. The calibration certificates of the air quality monitoring equipment used for the impact monitoring and the HOKLAS accredited certificate of laboratory was provided in Appendix G.

Noise Monitoring

- 3.6.6 As referred to in the Technical Memorandum (TM) issued under the NCO, sound level meters in compliance with the International Electrotechnical Commission Publications 651:1979 (Type 1) and 804:1985 (Type 1) specifications shall be used for carrying out the noise monitoring. Immediately prior to and following each noise measurement the accuracy of the sound level meter shall be checked using an acoustic calibrator generating a known sound pressure level at a known frequency. Measurements may be accepted as valid only if the calibration levels from before and after the noise measurement agree to within 1.0 dB.
- 3.6.7 All noise measurements will be performed with the meter set to FAST response and on the A-weighted equivalent continuous sound pressure level (Leq). Leq_(30 min) in six consecutive Leq_(5 min) measurements will be used as the monitoring parameter for the time period between 07:00-19:00 hours on weekdays throughout the construction period.
- 3.6.8 The sound level meter will be mounted on a tripod at a height of 1.2 m and placed at the assessment point and oriented such that the microphone is pointed to the site with the microphone facing perpendicular to the line of sight. The windshield will be fitted for all measurements. Where a measurement is to be carried out at a building, the assessment point would normally be at a position 1 m from the exterior of the building façade. Where a measurement is to be made for noise being received at a place other than a building, the assessment point would be at a position 1.2 m above the ground in a free-field situation, i.e. at least 3.5 m away from reflective surfaces such as adjacent buildings or walls.



- 3.6.9 Immediately prior to and following each noise measurement the accuracy of the sound level meter will be checked using an acoustic calibrator generating a known sound pressure level at a known frequency. Measurements will be accepted as valid only if the calibration level from before and after the noise measurement agrees to within 1.0 dB.
- 3.6.10 Noise measurements will not be made in fog, rain, wind with a steady speed exceeding 5m/s or wind with gusts exceeding 10m/s. The wind speed will be checked with a portable wind speed meter capable of measuring the wind speed in m/s.
- 3.6.11 The sound level meter and calibrator are calibrated and certified by a laboratory accredited under HOKLAS or any other international accreditation scheme at yearly basis. The calibration certificates of noise monitoring equipment used for the impact monitoring was provided in Appendix G.

Marine Water Quality

- 3.6.12 Marine water quality monitoring would be conducted at all designated locations in accordance with Table 7.1 of the approved EM&A Manual. The procedures of water sampling, in-situ measurement and chemical analysis are described as below:
 - A Global Positioning System (GPS) will be used to ensure that the correct location was selected prior to sample collection. A portable, battery-operated echo sounder was used for the determination of water depth at each designated monitoring station.
 - The marine water sampler will be lowered into the water body at a predetermined depth. The trigger system of the sampler is activated with a messenger and opening ends of the sampler are closed accordingly then the sample of water is collected.
 - During the sampling, the sampling container will be rinsed to use a portion of the marine water sample before the water sample is transferred to the container. Upon sampling completion, the container will be sealed with a screw cap.
 - Before the sampling process, general information such as the date and time of sampling, weather condition and tidal condition as well as the personnel responsible for the monitoring will be recorded on the monitoring field data sheet.
 - In-situ measurement including water temperature, turbidity, dissolved oxygen, salinity, pH and water depth will be recorded at the identified monitoring station and depth. At each station, marine water samples will be collected at three depths: 1m below water surface, 1m above sea bottom and at mid-depth when the water depth exceeds 6m. Samples at 1m below water surface and 1m above sea bottom will be collected when the water depth is between 3m and 6m. And sample at mid-depth will be taken when the water depth is below 3m.
 - For the in-situ measurement, two consecutive measurements of sampling depth, temperature, dissolved oxygen, salinity, turbidity and pH concentration will be measured at the sea. The YSI ProDSS Multifunctional Meter will be retrieved out of the water after the first measurement and then re-deployed for the second measurement. Where the difference in the value between the first and second readings of each set is more than 25% of the value of the first reading, the reading is discarded and further readings is taken.
 - Marine water sample will be collected by using a water sampler. The high-density polythene bottles will be filled after the water sample collected from the sea. Before the water sample being fills into the sampling bottles, the sampling bottles will be pre-rinsed with the same water sample. The sampling bottles will then be packed in cool-boxes (cooled at 4°C without being frozen), and delivered to HOKLAS accredited laboratory for the chemical analysis as followed APHA Standard Methods for the Examination of Water and Wastewater 19ed 2540D, unless otherwise specified.
- 3.6.13 Before each round of monitoring, the dissolved oxygen probe will be calibrated by wet bulb method; a zero check in distilled water will be performed with the turbidity and salinity probes. The turbidity probe also will be checked with a standard solution of known NTU and known value of the pH standard solution were used to check the accuracy of pH value before each monitoring day. Moreover, all in-situ measurement equipment used marine water monitoring will be calibrated at three months interval.



Laboratory Analysis

3.6.14 All water samples included the duplicate samples, was tested with chemical analysis as specified in the EM&A Manual by a HOKALS accredited laboratory - ALS Technichem (HK) Pty Ltd. The chemicals analysis method and reporting limit show *Table 3-9*.

Table 3-9 Testing Method and Reporting Limit of the Chemical Analysis

Parameter	ALS Method Code	In-house Method Reference (1)	Reporting Limit
Total Suspended Solids	EA025	APHA 2540D	1 mg/L

Note:

- 1. The exact method shall depend on the laboratory accredited method. APHA = Standard Methods for the Examination of Water and Wastewater by the American Public Health Association.
- 3.6.15 The determination works will start within 24 hours after collection of the water samples or within the holding time as advised by the laboratory.

Meteorological Information

- 3.6.16 The meteorological information including wind direction, wind speed, humidity and temperature etc. of impact monitoring is extracted from the closest Tseung Kwan O Hong Kong Observatory Station. Moreover, the data of rainfall and air pressure would be extracted from King's Park Station.
- 3.6.17 For marine water quality monitoring, tidal information would be referred to tide gauge at Tai Miu Wan.

3.7 DETERMINATION OF ACTION/LIMIT (A/L) LEVELS

3.7.1 The baseline results form the basis for determining the environmental acceptance criteria for the impact monitoring. A summary of the Action/Limit (A/L) Levels for air quality, construction noise and water quality are shown in *Tables 3-10*, *3-11* and *3-12* respectively.

Table 3-10 Action & Limit Levels of Air Quality (1-Hour & 24-Hr TSP)

Monitoring Station	Action Level (μg /m³)		Limit Level (μg/m³)	
Within ing Station	1-Hour TSP	24-Hr TSP	1-Hour TSP	24-Hr TSP
AM4	278	NA	500	NA
AM5	NA	190	NA	260
Note: 1-Hour & 24-Hr TSP of Action Level = (Average Baseline Results × 1.3 + Limit level)/2				

Table 3-11 Action and Limit Levels for Construction Noise, dB(A)

Monitoring Location	Action Level Limit Level (Leq30min)			
g	Time Period: 0700-1900 hours on normal weekdays			
CNMS-5	When one or more documented complaints are received	75 dB(A)		

Remarks:

- 1. Construction noise monitoring will be resumed at the designated locations CNMS-1, CNMS-2, CNMS-3 and CNMS4 once they are available and permission are granted;
- 2. The designated locations CNMS-1, CNMS-2 and CNMS-3 are located at residential building which are still under construction, Limit Level of 75dB(A) will be adopted until they are occupied;
- 3. The designated location CNMS-4 is located at planned school and still not yet to construction. When the school occupied and operated, Limit Level of 70dB(A) should be adopted and should be reduced to 65dB(A) during examination period; and
- 4. If construction works are required during restricted hours, the conditions stipulated in the construction noise permit issued by the Noise Control Authority shall be followed.



Table 3-12 Action and Limit Levels for Water Quality

Manitanina		Depth Average of SS (mg/L)							
Monitoring Station	A a4:	on Level		imit Level					
Station	Acu		L						
CC1	7.8	OR 120% of upstream control	9.3	OR 130% of upstream control					
CC2	9.0	station at the same	9.2	station at the same					
CC3	8.2	tide of the same day (Control Station C3	9.0	tide of the same day (Control Station C3					
CC4	13.8	at Ebb tide and Control Station C4 at	15.4	at Ebb tide and Control Station C4 at					
CC13	8.9	Flood tide), whichever is higher	10.3	Flood tide), whichever is higher					
SWI1	8	mg/L		10 mg/L					
		Dissolved Oxy	gen (mg/L)						
Monitoring	Depth Average of S	Surface and Mid-depth	g (g/	Bottom					
Location	Action Level	Limit Level	Action Leve	l Limit Level					
CC1	5.8	5.7	5.3	5.2					
CC2	5.8	5.7	5.3	5.1					
CC3	5.5	5.4	4.9	4.7					
CC4	5.7	5.7	5.5	5.4					
CC13	5.6	5.5	5.3	5.2					
SWI1	5.4	4.8	5.1	5.0					
Monitoring		Depth Average of T	Turbidity (NTU	()					
Location	Actio	on Level	•	imit Level					
CC1	5.8	OR 120% of	6.0	OR 130% of					
CC2	4.6	upstream control station at the same	5.5	upstream control station at the same					
CC3	4.8	tide of the same day	5.4	tide of the same day					
CC4	6.1	(Control Station C3 at Ebb tide and	7.1	(Control Station C3 at Ebb tide and					
CC13	6.0	Control Station C4 at Flood tide),	6.3	Control Station C4 at Flood tide),					
SWI1	6.1	whichever is higher	7.1	whichever is higher					

3.7.2 Should non-compliance of the environmental quality criteria occurs, remedial actions will be triggered according to the Event and Action Plan which presented in *Appendix E*.

3.8 DATA MANAGEMENT AND DATA QA/QC CONTROL

- 3.8.1 All monitoring data will be handled by the ET's in-house data recording and management system. The monitoring data recorded in the equipment will be downloaded directly from the equipment at the end of each monitoring day. The downloaded monitoring data will input into a computerized database properly maintained by the ET. The laboratory results will be input directly into the computerized database and checked by personnel other than those who input the data.
- 3.8.2 For monitoring parameters that require laboratory analysis, the local laboratory shall follow the QA/QC requirements as set out under the HOKLAS scheme for the relevant laboratory tests.



4. AIR QUALITY MONITORING

4.1 GENERAL

- 4.1.1 In the Reporting Period, 1-Hour TSP and 24-Hr TSP of air quality monitoring were respectively performed at interim alternative monitoring locations AM4 and AM5. The air quality monitoring schedule is presented in *Appendix F*.
- 4.1.2 Valid calibration certificates of monitoring equipment are shown in *Appendix G* and the monitoring results are summarized in the following sub-sections

4.2 RESULTS OF AIR QUALITY MONITORING IN THE REPORTING MONTH

4.2.1 During the Reporting Period, *15* sessions of 1-hour TSP and *6* sessions of 24-hours TSP monitoring were carried out and the monitoring results are summarized in *Table 4-1*. The detailed 24-hour TSP monitoring data are presented in *Appendix H* and the relevant graphical plots are shown in *Appendix I*.

Table 4-1 1-Hour and 24-Hour TSP Air Quality Impact Monitoring Results

AN	И5	AM4							
24-Hr TS	$P(\mu g/m^3)$		1-H	m^3)	3)				
Date	Meas. Result	Date	Start Time	1st Meas.	2 nd Meas.	3 rd Meas.			
3-Dec-18	162	4-Dec-18	9:30	52	51	49			
8-Dec-18	163	10-Dec-18	9:01	39	42	40			
14-Dec-18	141	15-Dec-18	9:22	61	57	55			
20-Dec-18	160	21-Dec-18	9:32	93	109	96			
24-Dec-18	116	27-Dec-18	9:28	54	53	50			
29-Dec-18	115								

- 4.2.2 As shown in *Table 4-1*, all the 1-hour TSP and 24-hour TSP monitoring results were below the Action / Limit Levels. No Notification of Exceedance (NOE) was issued in this Reporting Period.
- 4.2.3 The meteorological data during impact monitoring period is summarized in *Appendix J*.



5. CONSTRUCTION NOISE MONITORING

5.1 GENERAL

- 5.1.1 In the Reporting Period, construction noise quality monitoring was performed at interim alternative monitoring location **CNMS-5**. The noise quality monitoring schedule is presented in *Appendix F*.
- 5.1.2 Valid calibration certificates of monitoring equipment is shown in *Appendix G* and the construction noise monitoring results are summarized in the following sub-sections

5.2 RESULTS OF NOISE MONITORING

5.2.1 5 sessions of construction noise monitoring were performed at the interim alternative location in the reporting period. The noise monitoring results at interim alternative location is summarized in *Table 5-1*. The detailed noise monitoring data are presented in *Appendix H* and the relevant graphical plots are shown in *Appendix I*.

Table 5-1 Construction Noise Impact Monitoring Results

Doto	Time of	Time of	Measurement	Result (dB(A))
Date	Starting	Finishing	$L_{ m eq30min}$	Façade Correction
4-Dec-18	13:15	13:45	64.6	NA
10-Dec-18	10:21	10:51	69.3	NA
21-Dec-18	9:39	10:09	58.0	NA
27-Dec-18	9:36	10:06	60.5	NA

5.2.2 As shown in *Table 5-1*, all the measured results were below 75dB(A) of the acceptance criteria. Furthermore, no complaint on construction noise was registered, indicating no exceedance of Action Level. No non-compliance was therefore found during the Reporting Period.



6. WATER QUALITY MONITORING

6.1 GENERAL

- 6.1.1 The water quality monitoring schedule is presented in Appendix F and the monitoring results are summarized in the following sub-sections.
- 6.1.2 Valid calibration certificates of monitoring equipment and the laboratory accredited certificate is shown in *Appendix G*. The water quality monitoring results are summarized in the following sub-sections.

6.2 RESULTS OF WATER QUALITY MONITORING

6.2.1 In this Reporting Period, a total of *13* sampling days were performed for marine water monitoring at the nine designated locations. Monitoring results of 3 key parameters: dissolved oxygen (DO), turbidity and suspended solids are summarized in *Tables 6-1* to *6-4*.

Table 6-1 Results Summary of Depth Average (Surface & Middle Layer) of DO (mg/L)

Tidal	Sampling date	CC1	CC2	CC3	CC4	CC13	SWI1	С3	C4	I 1
	3-Dec-18	7.1	7.2	7.4	7.1	6.9	7.1	6.7	6.8	7.2
	5-Dec-18	7.0	7.1	7.0	7.0	6.9	6.4	6.9	7.0	6.9
	7-Dec-18	6.7	6.7	6.7	6.7	6.4	6.3	6.7	6.7	6.6
	10-Dec-18	6.6	6.7	6.7	6.8	6.7	6.5	6.8	6.7	6.6
	12-Dec-18	7.3	7.2	7.2	7.3	7.3	7.0	7.3	7.2	7.1
	15-Dec-18	7.5	7.4	7.3	7.1	7.5	7.1	7.3	7.2	7.4
Mid-Ebb	17-Dec-18	7.1	7.3	6.9	7.3	7.0	6.8	7.1	7.1	7.0
	19-Dec-18	7.1	7.3	7.2	7.2	7.3	7.2	7.1	7.2	7.1
	21-Dec-18	7.2	7.2	7.1	7.0	7.0	7.0	7.0	7.1	7.2
	24-Dec-18	6.8	6.8	6.7	6.6	6.7	6.7	6.9	6.9	6.8
	27-Dec-18	6.8	6.8	7.0	6.7	6.8	6.7	6.9	6.8	6.8
	29-Dec-18	7.2	7.2	7.2	7.4	7.1	6.8	7.4	7.4	6.9
	31-Dec-18	7.3	7.3	7.1	7.4	7.3	6.9	7.3	7.4	7.3
	3-Dec-18	7.4	7.4	7.4	7.2	7.1	7.1	7.0	6.8	7.4
	5-Dec-18	7.1	7.2	7.0	7.2	7.0	6.8	6.9	6.9	7.0
	7-Dec-18	6.7	6.7	6.7	6.7	6.6	6.1	6.6	6.8	6.7
	10-Dec-18	6.6	6.7	6.6	6.8	6.5	6.7	6.6	6.7	6.6
	12-Dec-18	7.3	7.1	7.0	7.1	7.3	6.9	7.2	7.2	7.2
	15-Dec-18	7.3	7.3	7.2	7.4	7.2	7.3	7.1	7.2	7.3
Mid-Flood	17-Dec-18	7.1	7.3	7.1	7.4	7.1	7.1	7.3	7.2	6.8
	19-Dec-18	7.3	7.4	7.3	7.3	7.3	7.5	7.1	7.3	7.5
	21-Dec-18	7.3	7.2	7.3	7.0	7.1	7.2	7.0	7.0	7.3
	24-Dec-18	6.7	6.7	6.7	6.6	6.6	6.7	6.7	6.8	6.7
	27-Dec-18	6.7	6.6	6.7	6.7	6.8	6.8	6.8	6.8	6.8
	29-Dec-18	7.4	7.3	7.1	7.3	6.9	6.8	7.1	7.4	6.9
	31-Dec-18	7.3	7.3	7.2	7.7	7.2	7.3	7.4	7.4	7.3

Table 6-2 Results Summary of Bottom Depth of DO (mg/L)

Tidal	Sampling date	CC1	CC2	CC3	CC4	CC13	SWI1	С3	C4	I1
	3-Dec-18	7.0	6.9	6.9	NA	6.9	7.1	6.9	6.9	6.9
	5-Dec-18	7.0	6.9	6.9	NA	6.9	6.2	6.9	6.9	6.7
	7-Dec-18	6.6	6.6	6.5	NA	6.7	6.5	6.7	6.7	6.6
Mid Ebb	10-Dec-18	6.5	6.7	6.4	NA	6.6	6.4	6.7	6.7	6.5
Mid-Ebb	12-Dec-18	7.2	7.1	7.0	NA	7.3	7.0	7.2	7.2	6.9
	15-Dec-18	7.4	7.2	7.0	NA	7.1	7.0	7.1	7.1	7.0
	17-Dec-18	6.9	7.0	6.7	NA	6.9	6.7	7.1	7.0	6.9
	19-Dec-18	7.2	7.3	7.2	NA	7.2	7.1	7.1	7.1	7.2



Tidal	Sampling date	CC1	CC2	CC3	CC4	CC13	SWI1	С3	C4	I1
	21-Dec-18	7.0	7.0	7.1	NA	7.0	7.0	7.0	7.1	6.9
	24-Dec-18	6.9	6.9	6.7	NA	6.7	6.6	7.0	6.9	6.7
	27-Dec-18	6.8	6.8	6.5	NA	6.7	6.7	6.9	6.9	6.4
	29-Dec-18	7.2	7.0	6.9	NA	6.9	6.8	7.2	7.2	6.9
	31-Dec-18	7.3	7.2	7.1	NA	7.2	6.9	7.3	7.3	7.1
	3-Dec-18	7.2	6.9	6.8	NA	7.0	7.3	6.9	6.8	7.1
	5-Dec-18	7.0	7.1	6.8	NA	7.0	7.0	6.8	7.0	6.9
	7-Dec-18	6.7	6.6	6.4	NA	6.6	6.1	6.7	6.7	6.6
	10-Dec-18	6.5	6.6	6.5	NA	6.3	6.6	6.5	6.7	6.5
	12-Dec-18	7.2	7.0	6.9	NA	7.2	6.8	7.1	7.1	7.1
	15-Dec-18	7.2	7.1	7.1	NA	7.0	7.1	6.9	7.0	7.1
Mid-Flood	17-Dec-18	7.0	7.1	6.9	NA	7.0	7.1	7.0	7.1	6.7
	19-Dec-18	7.3	7.3	7.3	NA	7.3	7.6	7.0	7.1	7.4
	21-Dec-18	7.2	7.0	7.3	NA	7.0	7.1	6.9	7.0	7.1
	24-Dec-18	6.7	6.6	6.6	NA	6.6	6.7	6.9	7.0	6.7
	27-Dec-18	6.7	6.7	6.5	NA	6.7	6.7	6.8	6.9	6.7
	29-Dec-18	7.1	7.0	7.0	NA	6.9	6.8	7.1	7.2	6.9
	31-Dec-18	7.3	7.3	7.1	NA	7.2	7.2	7.2	7.3	7.1

Remark: No Dissolved Oxygen (Bottom) monitoring data available for CC4 due to the water depth measured at CC4 during the monitoring days were less than 3 meters.

Table 6-3 Results Summary of Depth Average of Turbidity (NTU)

Tidal	Sampling date	CC1	CC2	CC3	CC4	CC13	SWI1	C3	C4	I1
	3-Dec-18	1.3	1.9	1.4	1.3	2.0	1.2	2.2	2.0	1.6
	5-Dec-18	1.3	1.6	1.8	2.2	1.8	2.0	1.8	1.7	2.1
	7-Dec-18	1.9	1.9	1.8	2.0	2.1	1.8	1.9	1.9	2.5
	10-Dec-18	2.0	2.3	2.2	2.2	2.3	2.1	2.0	2.2	2.1
	12-Dec-18	1.5	1.8	2.4	2.2	1.7	2.1	2.2	2.1	2.8
	15-Dec-18	1.4	1.8	2.2	2.4	2.3	2.2	2.2	2.2	2.1
Mid-Ebb	17-Dec-18	1.8	1.9	1.9	2.0	1.9	1.8	1.9	2.3	2.0
	19-Dec-18	2.1	1.7	2.2	1.9	2.2	2.4	2.2	2.2	2.3
	21-Dec-18	1.9	1.7	2.1	2.0	2.3	1.6	2.2	2.2	2.2
	24-Dec-18	2.2	2.1	1.8	2.0	2.3	1.8	2.3	2.3	2.1
	27-Dec-18	1.7	1.8	2.0	2.3	2.3	1.5	2.0	2.1	1.9
	29-Dec-18	2.2	3.0	3.3	2.7	3.1	3.0	2.9	3.2	3.2
	31-Dec-18	1.9	2.0	2.8	2.3	2.8	2.8	2.5	2.8	3.4
	3-Dec-18	1.4	1.9	1.8	1.9	4.4	1.3	2.4	3.0	1.1
	5-Dec-18	1.3	1.2	1.5	1.5	1.6	2.0	1.7	2.6	1.9
	7-Dec-18	1.5	1.8	2.0	2.0	1.6	1.7	1.8	2.1	1.9
	10-Dec-18	2.0	2.4	2.1	1.9	1.7	2.1	2.3	2.5	2.3
	12-Dec-18	1.6	2.3	2.4	2.1	1.7	2.2	2.1	2.3	1.9
	15-Dec-18	1.7	2.1	2.4	2.5	2.4	2.1	2.4	2.3	2.2
Mid-Flood	17-Dec-18	1.6	1.9	1.8	2.3	2.2	2.0	2.1	2.1	3.0
	19-Dec-18	1.9	1.8	2.2	2.3	2.4	2.2	2.1	2.2	2.0
	21-Dec-18	1.5	1.8	1.7	1.6	2.0	1.6	2.1	2.0	1.9
	24-Dec-18	2.3	1.6	1.8	1.7	2.1	1.8	2.4	2.6	1.9
	27-Dec-18	1.6	1.8	2.3	2.3	1.7	1.8	2.3	2.3	1.6
	29-Dec-18	1.9	2.5	2.5	3.1	3.2	2.9	2.9	2.9	3.8
	31-Dec-18	1.8	1.9	2.5	2.6	2.8	2.5	2.4	2.4	3.3



Table 6-4 Results Summary of Depth Average of Suspended Solids (mg/L)

	Sampling	~~1	~~*	~~*	~~.	~~1	~	~-	~ .	
Tidal	date	CC1	CC2	CC3	CC4	CC13	SWI1	C3	C4	I1
	3-Dec-18	2.9	3.3	2.4	2.2	5.2	3.7	4.4	4.1	3.4
	5-Dec-18	2.6	2.1	1.9	3.4	4.1	4.4	3.8	3.8	2.2
	7-Dec-18	2.6	2.9	1.5	4.3	1.9	3.3	2.5	2.9	1.3
	10-Dec-18	6.5	7.4	6.2	7.4	8.3	7.3	7.1	8.3	5.8
	12-Dec-18	7.6	5.9	3.7	4.4	5.5	6.2	8.7	6.8	7.6
	15-Dec-18	3.2	3.3	1.7	4.9	3.5	3.9	3.7	3.3	3.1
Mid-Ebb	17-Dec-18	2.8	4.2	1.6	3.8	3.4	2.6	2.6	3.6	2.3
	19-Dec-18	7.7	6.5	5.3	9.2	9.4	<u>12.3</u>	8.8	7.0	6.4
	21-Dec-18	5.8	5.2	6.4	3.1	4.2	5.1	4.7	2.7	3.4
	24-Dec-18	4.6	4.6	2.7	3.8	4.9	3.1	4.0	3.9	2.5
	27-Dec-18	3.4	3.9	4.6	5.4	5.9	2.3	2.6	3.8	4.7
	29-Dec-18	4.7	6.2	6.1	9.2	7.6	8.9	5.6	5.0	6.4
	31-Dec-18	3.9	4.4	7.2	3.6	5.8	7.4	5.6	5.1	4.4
	3-Dec-18	2.6	3.0	3.4	7.7	<u>15.4</u>	5.5	4.1	7.8	3.1
	5-Dec-18	2.4	1.7	2.9	4.4	4.3	9.1	3.4	3.8	3.0
	7-Dec-18	2.4	2.8	2.1	3.4	2.9	4.4	2.6	2.9	2.3
	10-Dec-18	7.3	8.9	6.6	7.4	8.3	6.6	7.7	8.2	6.5
	12-Dec-18	5.1	4.8	5.5	9.8	6.0	6.7	3.7	3.5	6.9
	15-Dec-18	4.8	4.9	3.6	3.3	5.0	4.7	3.1	3.6	3.6
Mid-Flood	17-Dec-18	2.4	2.8	2.6	3.0	3.3	3.0	2.5	3.7	4.1
	19-Dec-18	6.3	5.5	5.7	6.0	7.1	8.2	6.0	7.5	9.7
	21-Dec-18	3.0	4.1	4.1	3.9	4.6	3.8	4.4	4.3	4.5
	24-Dec-18	5.0	3.7	4.8	3.8	5.1	4.8	3.5	4.1	3.8
	27-Dec-18	7.0	6.2	4.1	7.0	4.5	3.8	5.5	6.9	5.0
	29-Dec-18	7.5	5.8	3.0	6.0	4.0	7.0	2.8	2.5	3.6
	31-Dec-18	4.2	4.3	4.6	3.5	6.4	8.1	3.4	4.7	4.0

Remark: Italic and bold value indicated Action Level exceedance
Underlined and bold value indicated Limit Level exceedance

- 6.2.2 During the Reporting Period, field measurements showed that temperatures of marine water were within 18.7°C to 23.2°C; the salinity concentrations within 32.9 to 35.3 ppt and pH values within 8.12 to 8.40.
- 6.2.3 The monitoring results including in-situ measurements and laboratory testing results are provided in *Appendix I*. The graphical plots are shown in *Appendix I*.
- 6.2.4 A summary of exceedances for the four parameters: dissolved oxygen (DO), turbidity and suspended solids (SS) are shown in *Table 6-5*.

 Table 6-5
 Summary of Water Quality Exceedance

Station	(Ave of	O f Top & depth)	DO (Bottom Depth)		Turbidity (Depth Ave)		SS (Depth Ave)		Total Exceedance for the Station	
	AL	LL	AL	LL	AL	LL	AL	LL	AL	LL
CC1	0	0	0	0	0	0	0	0	0	0
CC2	0	0	0	0	0	0	0	0	0	0
CC3	0	0	0	0	0	0	0	0	0	0
CC4	0	0	NA	NA	0	0	0	0	0	0
CC13	0	0	0	0	0	0	0	1	0	1
SWI1	0	0	0	0	0	0	4	1	4	1
No of Exceedance	0	0	0	0	0	0	4	2	4	2



- 6.2.5 In this Reporting Period, a total of four (4) Action Level and two (2) Limit Level exceedances of Suspended Solids recorded.
- 6.2.6 Upon confirmation of the monitoring result, Notification of Exceedances (NOEs) have been issued to relevant parties. Investigation for the cause of exceedance was carried out by ET subsequently.
- As advised by the Contractor of Contract 1, no pile excavation for the bridge pier foundations undertaken in the reporting period undertaken during the monitoring days on 3 and 5 December 2018. As water quality mitigation measures, silt curtains were properly implemented and maintained at locations in accordance with EP's condition. No abnormal and turbid discharge made from the construction site was observed during the course of marine water sampling. It is considered that the exceedances of turbidity and suspended solid recorded in this period were unlikely caused by the Project. Nevertheless, the Contractor was reminded to check the implementation of silt curtain regularly to ensure no seepage of muddy water into the marine water body.
- 6.2.8 For exceedance recorded on 19, 29 and 31 December 2018, the investigation is underway by ET and the investigation findings will be presented in next Reporting Period.



7. WASTE MANAGEMENT

7.1 GENERAL WASTE MANAGEMENT

7.1.1 Waste management would be carried out by an on-site Environmental Officer or an Environmental Consultant from time to time.

7.2 RECORDS OF WASTE QUANTITIES

- 7.2.1 All types of waste arising from the construction work are classified into the following:
 - Construction & Demolition (C&D) Material;
 - Chemical Waste; and
 - General Refuse
- 7.2.2 According to the information provided by Contractor of Contract 1, waste disposal was made in the Reporting period are summarized in *Tables 7-1* and *7-2*.

Table 7-1 Summary of Quantities of Inert C&D Materials

Type of Weste	Contract 1			
Type of Waste	Quantity	Disposal Location		
C&D Materials (Inert) ('000m ³)	0	-		
Reused in this Contract (Inert) ('000m ³)	0	-		
Reused in other Projects (Inert) ('000m ³)	0	-		
Disposal as Public Fill (Inert) ('000m ³)	0.276	TKO 137		

Table 7-2 Summary of Quantities of C&D Wastes

Time of Wests	Contract 1			
Type of Waste	Quantity	Disposal Location		
Recycled Metal ('000kg)	0	-		
Recycled Paper / Cardboard Packing ('000kg)	0	-		
Recycled Plastic ('000kg)	0	-		
Chemical Wastes ('000kg)	0	-		
General Refuses ('000m ³)	0.004	NENT		

- 7.2.3 The Monthly Summary Waste Flow Table of the Contracts 1 are shown in *Appendix K*.
- 7.2.4 Since the Works of Contract 2 has not been commenced, no waste was generated in the Reporting Month.



8. SITE INSPECTION

8.1 REQUIREMENTS

8.1.1 According to the approved EM&A Manual, the environmental site inspection shall be formulation by ET Leader. Weekly environmental site inspections should carry out to confirm the environmental performance.

8.2 FINDINGS / DEFICIENCIES DURING THE REPORTING MONTH Contract 1

- 8.2.1 In this Reporting Month, weekly joint site inspection to evaluate site environmental performance for the *Contract 1* was carried out by the Project Consultant, ET and the Contractor on 6, 14, 19 & 27 December 2018. Moreover, the Independent Environmental Checker (IEC) perform monthly site inspection was on 6 December 2018. During site inspections, no non-compliance was noted.
- 8.2.2 The findings / deficiencies of *Contract 1* that observed during the weekly site inspection are listed in *Table 8-1* and the site layout plan was provided in **Appendix A**.

Table 8-1 Site Observations of the Contract 1

Date	Findings / Deficiencies	Follow-Up Status
6 December 2018	No environmental issue was observed during the site inspection	• Nil
14 December 2018	Observation: • Earth bund should be provided for the site exit to prevent wheel washing water over-flow into the public area. (Site Exit of Works Area A)	Nil Automatic wheel washing facilities had been installed and the wheel washing area was set back to the exit to prevent wheel washing water overflow into the public area. (Rectified on 19 December 2019)
19 December 2018	No environmental issue was observed during the site inspection	• Nil
27 December 2018	No environmental issue was observed during the site inspection	• Nil

Contract 2

8.2.1 In the Reporting Period, no weekly site inspection was arranged for *Contract 2* since the Works of Contract 2 has not been commenced.



9. LANDFILL GAS MONITORING

9.1 GENERAL REQUIREMENT

- 9.1.1 Pursuant to Section 13 of the Project's EM&A Manual, Landfill gas monitoring shall perform during construction activities within the 250m Consultation Zone of Tseung Kwan O Stage II & III Landfill. For landfill gas monitoring requirements, pre entry and routine measurement shall be undertaken in accordance with the *Factories and Industrial Undertaking (Confined Spaces) Regulation*.
- 9.1.2 According to Environmental Mitigation Implementation Schedule (EMIS) S14.7.6, portable monitoring equipment can be used to conduct landfill gas monitoring. Moreover, the frequency and areas to be monitored should be set down prior to commencement of the works either by the Safety Officer or by an appropriately qualified person.

9.2 LIMIT LEVELS AND EVENT AND ACTION PLAN

9.2.1 In event of the trigger levels specified in Table 14.6 of the EIA report being exceeded, a person, such as the Safety Officer, shall be nominated, with deputies, to be responsible for dealing with any emergency which may occur due to LFG. In an emergency situation the nominated person, or his deputies, shall have the necessary authority and shall ensure that the confined space is evacuated and the necessary works implemented for reducing the concentrations of gas. The Limit levels and relevant Action Plans for landfill gas detected in utilities and any on-site areas following construction is listed in *Table 9-1*.

 Table 9-1
 Actions in the Event of Landfill Gas Being Detected in Excavations

Parameter	Limit Level	Actions	
Methane	>10% LEL (i.e.	Post "No Smoking" signs	
	>0.5% by volume)	Prohibit hot works	
		• Ventilate to restore methane to <10% LEL	
	>20% LEL (i.e.	Stop excavation works	
	>1% by volume)	Evacuate personnel/prohibit entry	
		• Increase ventilation to restore methane to <10% LEL	
	>0.5%	 Ventilate to restore carbon dioxide to <0.5% 	
Carbon	>1.5%	Stop excavation works	
dioxide		Evacuate personnel/prohibit entry	
		• Increase ventilation to restore carbon dioxide to <0.5%	
	<19% Ventilation to restore oxygen >19%		
Oxygen	<18%	Stop excavation works	
		Evacuate personnel/prohibit entry	
		 Increase ventilation to restore oxygen to >19% 	

9.2.2 In the event of the trigger levels specified in Table 9-1 being exceeded, the Safety Officer shall be responsible for dealing with any emergency which may occur due to landfill gas.

9.3 LANDFILL GAS MONITORING

9.3.1 Since the major construction activities under the Project were not yet commenced within the 250m Consultation Zone of Tseung Kwan O Stage II & III Landfill, no landfill gas monitoring was undertaken by the Contractors in the Reporting Period.



10. ENVIRONMENTAL COMPLAINT AND NON-COMPLIANCE

10.1 Environmental Complaint, Summons and Prosecution

10.1.1 In the Reporting Period, no environmental complaint, summons and prosecution under the EM&A Programme was lodged for the project. The statistical summary table of environmental complaint is presented in *Tables 10-1*, *10-2* and *10-3*.

Table 10-1 Statistical Summary of Environmental Complaints

Donouting Dowlad	Contract	Environmental Complaint Statistics		
Reporting Period	no.	Frequency	Cumulative	Complaint Nature
1 – 31 December 2018	1	0	0	NA

Table 10-2 Statistical Summary of Environmental Summons

Donouting Donied	Contract	Environmental Summons Statistics		
Reporting Period	no.	Frequency	Cumulative	Summons Nature
1 – 31 December 2018	1	0	0	NA

Table 10-3 Statistical Summary of Environmental Prosecution

Donouting Donied	Contract	Environmental Prosecution Statistics		
Reporting Period	no.	Frequency	Cumulative	Prosecution Nature
1 – 31 December 2018	1	0	0	NA



11. IMPLEMENTATION STATUS OF MITIGATION MEASURES

11.1 GENERAL REQUIREMENTS

- 11.1.1 The environmental mitigation measures that recommended in the Implementation Schedule for Environmental Mitigation Measures (ISEMM) in the approved EM&A Manual covered the issues of dust, noise, water and waste and they are summarized presented in *Appendix L*.
- 11.1.2 The Contractors had been implementing the required environmental mitigation measures according to the Environmental Monitoring and Audit Manual subject to the site condition. Environmental mitigation measures generally implemented by the Contractors in this Reporting Month are summarized in *Table 11-1*.

Table 11-1 Environmental Mitigation Measures in the Reporting Month

1 able 11-1	Environmental Mitigation Measures in the Reporting Month		
Issues	Environmental Mitigation Measures		
Construction Noise	 Regularly to maintain all plants, so only the good condition plants were used on-site; If possible, all mobile plants onsite operation has located far from NSRs; When machines and plants (such as trucks) were not in using, it was switched off; Wherever possible, plant was prevented oriented directly the nearby NSRs; Provided quiet powered mechanical equipment to use onsite; Weekly noise monitoring was conducted to ensure construction noise meet the criteria. 		
Air Quality	 Stockpile of dusty material was covered entirely with impervious sheeting or sprayed with water so as to maintain the entire surface wet; The construction plants regularly maintained to avoid the emissions of black smoke; The construction plants switched off when it not in use; Water spraying on haul road and dry site area was provided regularly; Where a vehicle leaving the works site is carrying a load of dusty materials, the load has covered entirely with clean impervious sheeting; and Before any vehicle leaving the works site, wheel watering has been performed. 		
Water Quality	 Debris and refuse generated on-site collected daily; Oils and fuels were stored in designated areas; The chemical waste storage as sealed area provided; Site hoarding with sealed foot were provided surrounding the boundary of working site to prevent wastewater or site surface water runoff get into public areas; and Portable chemical toilets were provided on-site. A licensed contractor was regularly disposal and maintenance of these facilities. Silt curtain was installed and maintained in accordance with EP condition 		
Waste and Chemical Management	 Excavated material reused on site as far as possible to minimize off-site disposal. Scrap metals or abandoned equipment should be recycled if possible; Waste arising kept to a minimum and be handled, transported and disposed of in a suitable manner; Disposal of C&D wastes to any designated public filling facility and/or landfill followed a trip ticket system; and Chemical waste handled in accordance with the Code of Practice on the Packaging, Handling and Storage of Chemical Wastes. 		
General	 The site is generally kept tidy and clean. Mosquito control is performed to prevent mosquito breeding on site. 		

11.2 TENTATIVE CONSTRUCTION ACTIVITIES IN THE COMING MONTH

11.2.1 Tentative construction activities to be undertaken in **January 2019** should be included:-

Contract 1

- Site Clearance Work at Works Area A
- Setup of Site Office at Works Area A
- Pre-drilling Works at Portion 2
- Piling Works at Portion 2



11.3 IMPACT FORECAST

- 11.3.1 Potential environmental impacts arising from the works of the Contracts 1 include:
 - Construction waste
 - Air quality
 - Construction noise
 - Water quality
- 11.3.2 Environmental mitigation measures will be properly implemented and maintained as per the Mitigation Implementation Schedule in **Appendix L** to ensure site environmental performance is acceptable.



12. CONCLUSIONS AND RECOMMENDATIONS

12.1 CONCLUSIONS

- 12.1.1 This is the monthly EM&A report as presented the monitoring results and inspection findings for the reporting period from 3rd to 31st December 2018.
- 12.1.2 In this Reporting Period, no construction noise monitoring results that triggered the Limit Level was recorded. No Notification on Exceedance (NOE) or the associated corrective actions were therefore issued. Moreover, no noise complaint (which is an Action Level exceedance) was received by the Project Consultant, EPD and the Contractors.
- 12.1.3 In this Reporting Period, no 1-Hour TSP or 24-Hr TSP air quality monitoring exceedance was recorded. No NOE or the associated corrective actions were therefore issued.
- 12.1.4 For water quality monitoring, four (4) Action Level and two (2) Limit Level exceedance were recorded for Suspended Solids in the reporting period. Based on the Contractor's information, no pile excavation for the bridge pier foundations undertaken in the reporting period and consider that the exceedances recorded on 3 and 5 December 2018 are unlikely caused by the Project. Furthermore, the investigation for exceedances recorded on 19, 29 and 31 December 2018 are still underway by ET and the investigation result will be presented in next Monthly EM&A Report.
- 12.1.5 No documented complaint, notification of summons or prosecution were received and recorded for the Project.

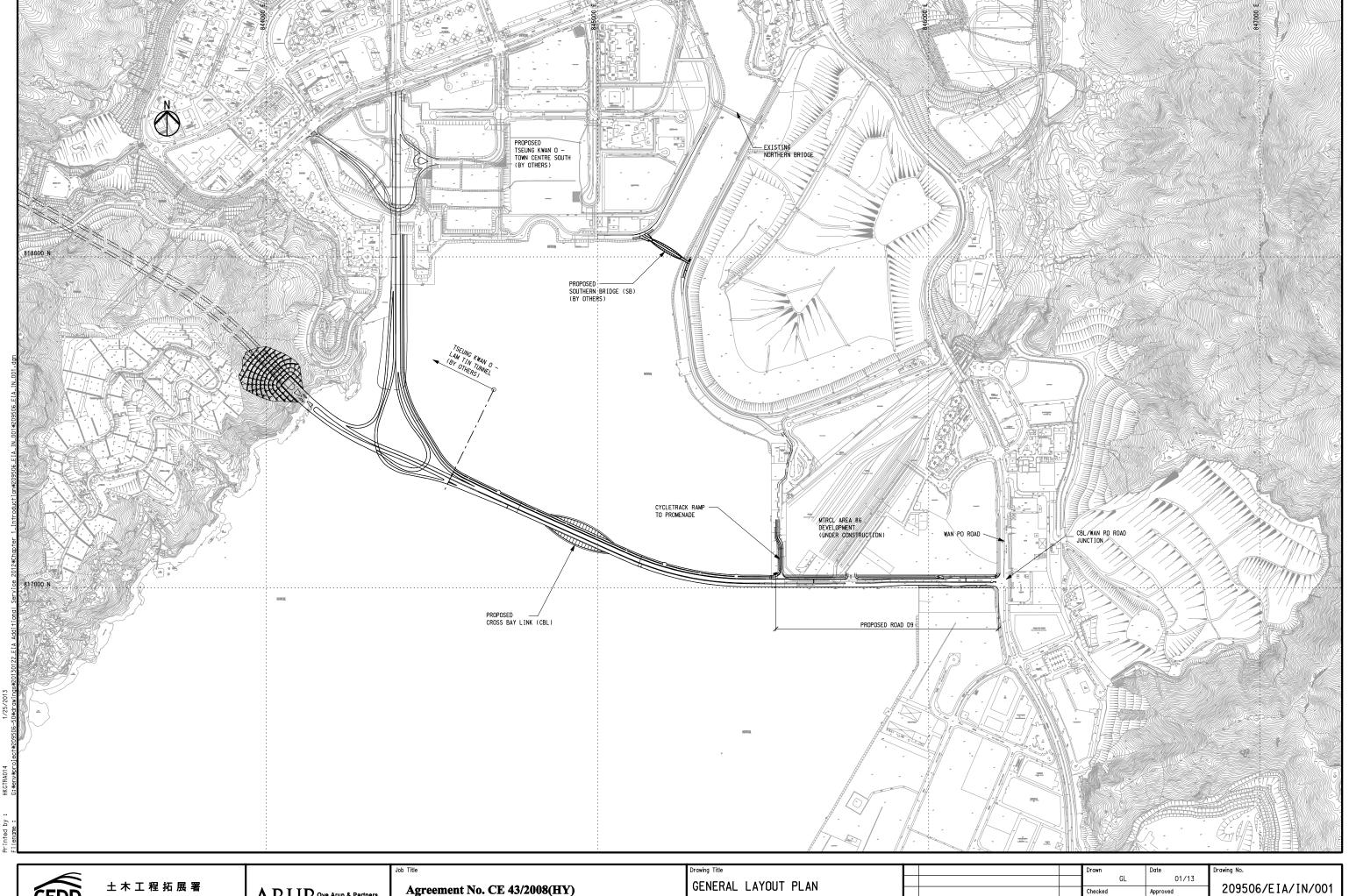
12.2 RECOMMENDATIONS

- 12.2.1 Due to the coming month is dry and windy season for Hong Kong, the Contractor was reminded that all the works to undertaking must be fulfill environmental statuary requirement, especially construction dust come from working sites of the Project.
- 12.2.2 In regards to the marine works, special attention should be paid on excavation works for the bridge pier foundations underway in which water quality mitigation measures such as erection of silt curtain should be properly implemented and maintained.



Appendix A

Project Layout Plan



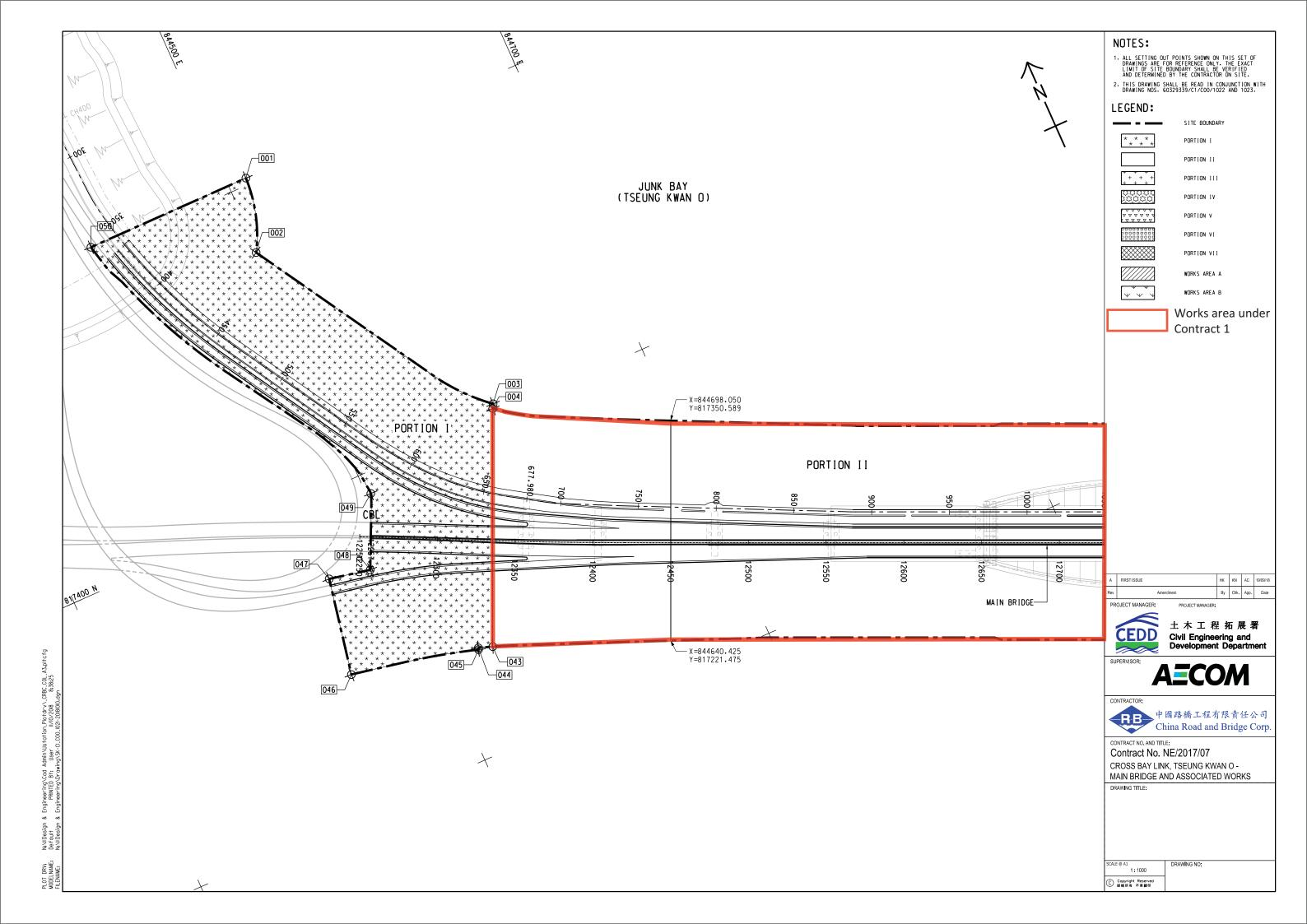
Civil Engineering and Development Department

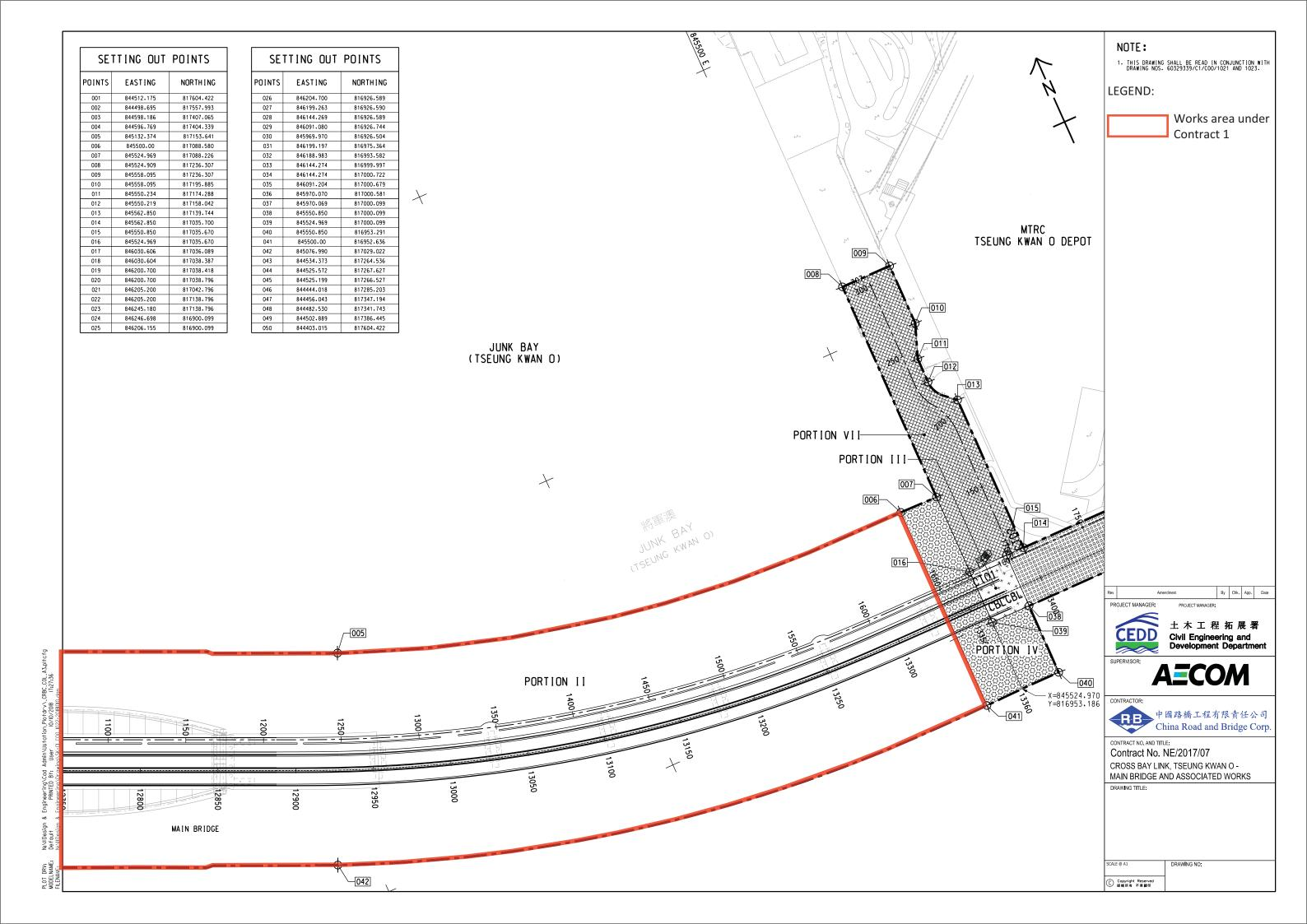
ARUP Ove Arup & Partners Hong Kong Limited

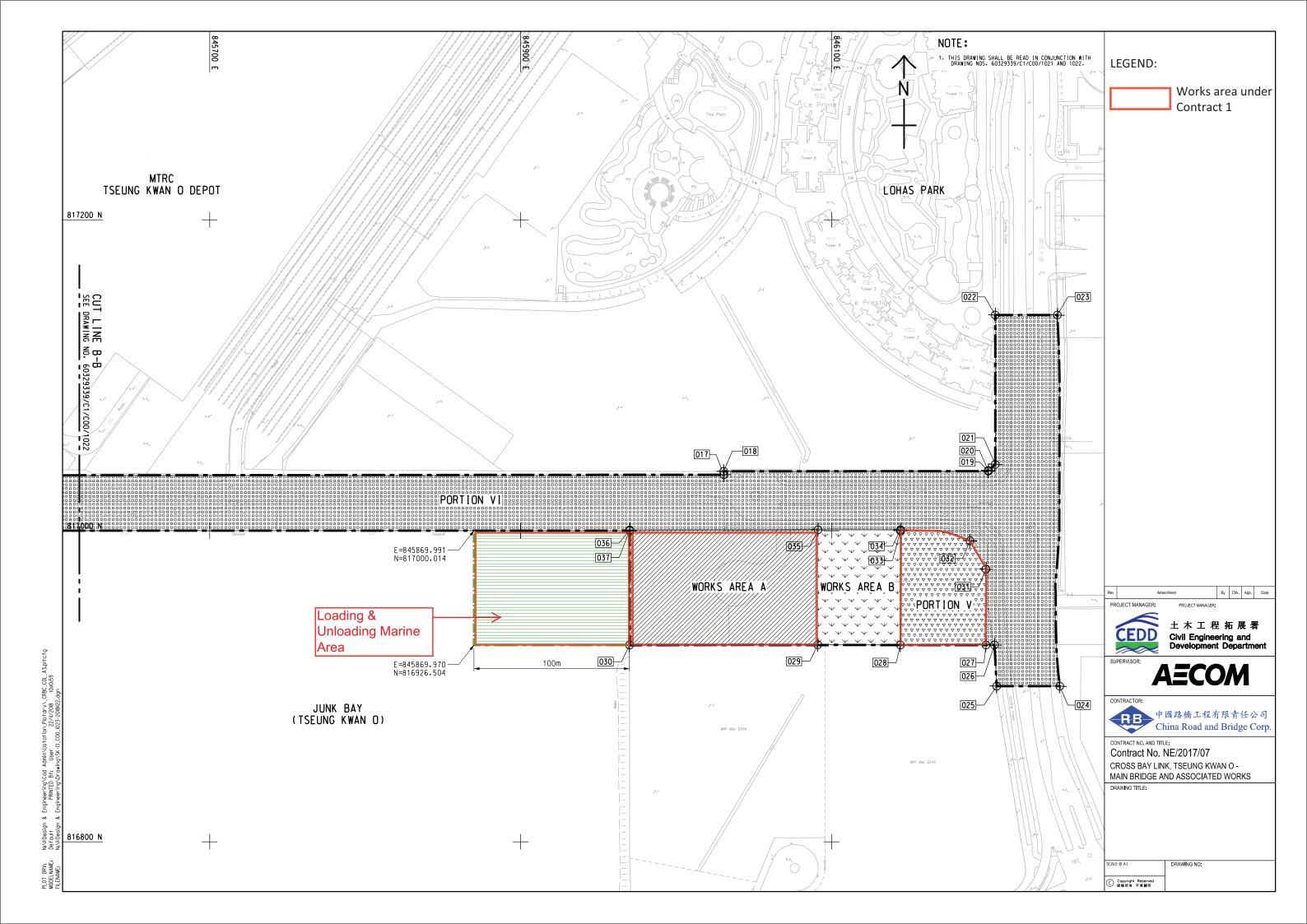
Agreement No. CE 43/2008(HY) Cross Bay Link, Tseung Kwan O – Investigation

B SECOND ISSUE A FIRST ISSUE Scale 1:5000 on A1 & 1:10000 on A3

FINAL







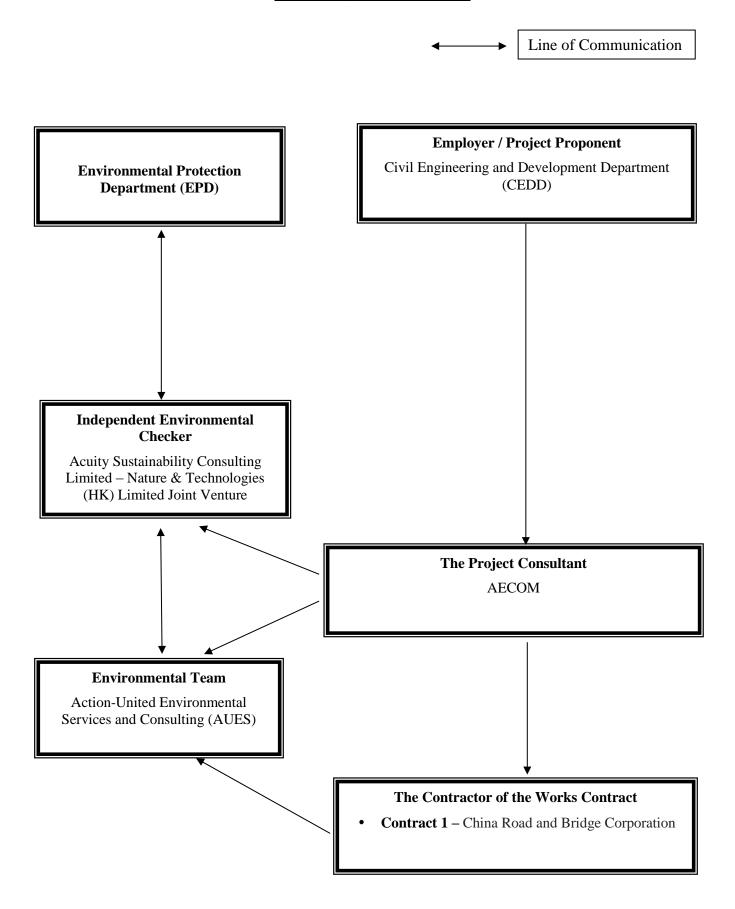


Appendix B

Project Organization Chart & Contact Details of Key Personnel for the Project



Project Organization Structure





Contact Details of Key Personnel for the Project

Organization	Project Role	Name of Key Staff	Tel No.	Fax No.
CEDD	Project Proponent	CK Lam	2301 1398	2714 5174
CEDD	Project Proponent	Simon Wong	2301 1398	2714 5174
AECOM	Senior Resident Engineer	Jackie Chan	3595 8045	3596 6118
AECOM	Resident Engineer	Kingman Chan	3595 8045	3596 6118
ASC – N&T JV	Independent Environmental Checker	Kevin Li	2698 6833	2698 9383
ASC – N&T JV	Principal Environmental Consultant	Pan Fong	2698 6833	2698 9383
ASC – N&T JV	Senior Environmental Consultant	Tandy Tse	2698 6833	2698 9383
AUES	Environmental Team Leader	T. W. Tam	2959 6059	2959 6079
AUES	Environmental Consultant	Ben Tam	2959 6059	2959 6079
AUES	Environmental Consultant	Martin Li	2959 6059	2959 6079
CRBC	Site Agent	Raymond Cheng	6026 5971	2283 1689
CRBC	Environmental Officer	Kanny Cho	6381 8171	2283 1689
CRBC	Environmental Supervisor	Lila Lui	9790 5433	2283 1689

Legend:

CEDD (Employer) - Civil Engineering and Development Department

AECOM (Project Consultant) – AECOM Asia Co. Ltd.

ASC – N&T JV (IEC) – Acuity Sustainability Consulting Limited – Nature & Technologies (HK) Limited Joint Venture

AUES (ET) – Action-United Environmental Services & Consulting

CRBC (the Main-Contractor the Works Contract 1) – China Road and Bridge Corporation



Appendix C

3-Month Rolling Construction Programme

Data Date: 08-Dec-18 Contract No. NE/2017/07 Cross Bay Link, Tseng Kwan O - Main Bridge and Associated Works 中國路橋工程有阻責任公司 Page: 1 Cross Bay Link, Tseung Kwan O Main Bridge and Associated Works 10-Feb-22 **Executive Summary Programme** ESP Section 2 of Works-All Works within Portion II,III,IV and VI ESP10920 CBL Main Bridge and Marine Viaduct 1219 1161 17-Sep-18 A 24-Sep-18 10-Feb-22 24-Jan-22 4 76% 0 ESP10940 286 44.41% 0 Pre-drilling Works 159 17-Sep-18 A 453 24-Sep-18 15-May-19 06-Jul-19 721 ESP10960 Piling Works 714 23-Nov-18 A 0.97% 0 27-Sep-18 20-Nov-20 22-Oct-20 ESP Section 5 of the Works-All Works within Portion V (CBL E&M Plantroom) ESP11260 Structural Works 197 197 26-Jan-19 09-Jan-19 10-Aug-19 23-Inl-19 0% 0 854 29-Jun-18 A Preliminaries, Contractor's Design & Method Statement Submission & Approval 1000 09-Apr-21 24-Mar-21 414 346 13-Aug-18 A 13-Sep-18 18-Nov-19 31-Oct-19 443 16.43% 0 Temporary Works Design Method Statement Submission for Major Construction Works ESP10420 718 636 27-Aug-18 A 01-Sep-18 03-Sep-20 18-Aug-20 11.42% 0 ESP10440 Contractor's Design Submission and Approval 917 854 13-Aug-18 A 24-Mar-21 192 6.87% 0 20-Sep-18 09-Apr-21 ESP10460 Alternative Design Submission and Approval 300 300 28-Jan-19 28-Jan-19 23-Nov-19 23-Nov-19 111 0% 0 ESP10480 843 63 19 22% 0 General Submission 681 29-Jun-18 A 29-Jun-18 18-Oct-20 18-Oct-20 17.22% 0 ESP10500 Project Manager's Acceptance of Subcontractors 662 548 23-Aug-18 A 16-Aug-18 07-Jun-20 07-Jun-20 119 Preliminarie ESP10520 213 59 07-Sep-18 A 12-Jul-18 04-Feb-19 09-Feb-19 72.3% Preliminaries Precasting of Precast Shell 761 761 08-Dec-18 08-Nov-18 07-Dec-20 57 0% 06-Jan-21 ESP10620 Fabrication of Precast Box Girde 642 628 10-Nov-18 A 10-Jul-20 235 2.18% 0 08-Oct-18 26-Aug-20 ESP10640 Fabrication of Steel Arch Bridge and Side Spans 469 469 18-Jan-19 30-Dec-18 30-Apr-20 14-Apr-20 -2 0% 0 253 13-Aug-18 A reliminaries, Contractor's Design & Method Statement Submission & Approval 27-Ang-19 17-Ang-19 **Temporary Works Design** 141 13-Aug-18 A 13-Sep-18 21-May-19 01-May-19 Design of temporary working platform for marine piling works (incl. 21 days TRA) 27-Sep-18 Design of temporary working platform for marine piling works (incl. 21 days TRA) 32 6 17-Nov-18 A 14-Dec-18 08-Nov-18 81.25% 21 Formwork design for V-shaped pier and crossbeam construction TDS2010 Formwork design for V-shaped pier and crossbeam construction (incl. 21 days TRA) 39 15-Dec-18 29-Jan-19 0% 21 TDS2020 Temporary falsework design for V-shaped pier and crossbeam construction (incl. 21 days TRA) 56 56 30-Jan-19 22-Jan-19 04-Apr-19 27-Mar-19 141 0% 21 Steel mould design for precast box girder (incl. 21 days TRA) 48 47 87.5% 21 TDS2060 Steel mould design for precast box girder (incl. 21 days TRA) 6 10-Nov-18 A 24-Sep-18 14-Dec-18 27-Nov-18 Design of lifting frame for full-spa 63 TDS2080 63 15-Dec-18 373 Design of lifting frame for full-span lifting of precast box girder (incl. 35 days TRA) 28-Nov-18 26-Feb-19 08-Feb-19 0% 35 127 Construction engineering for superstructure of steel are TDS2120 53 13-Aug-18 A -2 58.27% 21 Construction engineering for superstructure of steel arch bridge (incl. 21 days TRA) 13-Sep-18 07-Feb-19 07-Feb-19 TDS2140 141 141 08-Dec-18 19-Nov-18 01-May-19 294 0% 35 Design of temporary works for superstructure of steel bridge (incl. 35 days TRA) 21-May-19 Method Statement Submission for Major Construction Works 184 30-Oct-18 A 27-Sep-18 Method statement submission for marine piling works (incl. 21 days TRA) 100% 21 MDS1030 Method statement submission for marine piling works (incl. 21 days TRA) 40 0 17-Nov-18 A 27-Sep-18 03-Dec-18 A 26-Nov-18 Method statement submission for fabrication of precast shell (incl. 35 days TRA) MDS1040 Method statement submission for fabrication of precast shell (incl. 35 days TRA) 0 30-Oct-18 A 01-Oct-18 100% 35 04-Dec-18 A 10-Dec-18 Method statement submission for E&M plant room (incl. 21 days TRA MDS1050 42 42 08-Dec-18 0% 21 Method statement submission for E&M plant room (incl. 21 days TRA) 21-Nov-18 25-Jan-19 08-Jan-19 MDS1090 Method statement submission for installation of precast shell (incl. 35 days TRA) 61 06-Apr-19 04-Mar-19 15-Jun-19 13-May-19 138 0% 35 77 77 07-Jan-19 MDS1110 Method statement submission for fabrication of steel deck (incl. 21 days TRA) 22-Dec-18 05-Apr-19 21-Mar-19 0% 21 MDS1130 Method statement submission for fabrication of arch ribs (incl. 21 days TRA) 70 70 07-Jan-19 22-Dec-18 28-Mar-19 13-Mar-19 23 0% 21 MDS1135 Method statement submission for geometry control (incl. 21 days TRA) 67 67 07-Jan-19 19-Dec-18 25-Mar-19 06-Mar-19 26 0% 21 MDS1170 Method statement submission for delivery of precast box girder (incl. 35 days TRA) 61 61 08-Apr-19 21-Feb-19 17-Jun-19 02-May-19 278 0% 35 81 0% 35 MDS1210 Method statement submission for installation of precast box girder (incl. 35 days TRA) 81 08-Apr-19 21-Feb-19 10-Jul-19 25-May-19 438 217 13-Aug-18 A Contractor's Design Submission and Approval 20-Sep-18 17-Aug-19 27-Aug-19 Design of left in precast shell with stainless steel reinforcement (incl. 21 days TRA) Design of left in precast shell with stainless steel reinforcement (incl. 21 days TRA) 82.09% 21 67 12 13-Aug-18 A 20-Sep-18 06-Dec-18 CDS1160 Design of Electrical system for the E&M plant room (incl. 21 days TRA) 127 127 08-Dec-18 26-Nov-18 04-May-19 46 0% 21 22-Apr-19 CDS1200 Design of Structural health monitoring system (incl. 35 days TRA) 172 172 30-Jan-19 08-Feb-19 17-Aug-19 27-Aug-19 0% 35 66 28-Jan-19 28-Jan-19 13-Apr-19 Alternative Design Submission and Approval 13-Apr-19 Design memorandum for bridge deck (incl. 35 days TRA) 66 0% 35 ADS1000 66 28-Jan-19 28-Jan-19 13-Apr-19 13-Apr-19 140 08-Nov-18 A 09-Aug-18 26-Apr-19 10-Apr-19 Preliminaries, Submission, Subcontracting and Procument 140 10-Nov-18 A General Subm 140 24-Sep-18 26-Apr-19 10-Apr-19 83

Steel main bridge shop drawings submission and approval (incl. 7 days TRA) Submit the details of proposed precasting yard for box girder (incl. 7 days TRA) P-GS1700 Submit the details of proposed precasting yard for box girder (incl. 7 days TRA) 14 14 10-Nov-18 A 24-Sep-18 21-Dec-18 07-Oct-18 209 0% 7 Submit the details of proposed steel work fabrication yard (incl. 14 days TRA) P-GS1720 Submit the details of proposed steel work fabrication yard (incl. 14 days TRA) 21 21 28-Dec-18 09-Dec-18 17-Jan-19 29-Dec-18 37 0% 14 Approval of MDN for pre-drilling and piling works within Western side of Portion II Approval of MDN for pre-drilling and piling works within Western side of Portion II 14 0 10-Nov-18 A 100% 0 P-GS1820 26-Nov-18 A Project Manager's Acceptance of Subcontractors P-SP1040 ICE for E&M Works 0 08-Dec-18 25-Nov-18 54 0% 0 -12 Public Relation Service P-SP1240 0 Public Relation Service 08-Dec-18 10-Sep-18 64 0% 0 Physical Model CBL Bridge 0 P-SP1280 Physical Model CBL Bridge 08-Dec-18 14-Sep-18 0% P-SP1320 16-Nov-18 A 26-Sep-18 100% Marine bored piles State Design, supply and installation of SHMS P-SP1340 Design, supply and installation of SHMS 26-Dec-18 0% 26-Dec-18 Fabrication of precast box girder P-SP1380 08-Dec-18 23-Sep-18 55 0% 0 Fabrication of precast box girde Transportation and installation of precast box girder P-SP1400 Transportation and installation of precast box girder 08-Dec-18 23-Oct-18 325 0% 0 Fabrication of steel side spans and steel arch bridge P-SP1420 -2 Fabrication of steel side spans and steel arch bridge 08-Dec-18 18-Nov-18 0% 0 P-SP1440 Transportation and installation of steel side spans and steel arch bridge Transportation and installation of steel side spans and steel arch bridge 20-Jan-19 01-Jan-19 333 0% 0 Date Revision Checked Approved Remaining Level of Effort
 Remaining Work Milestone **CRBC** Monthly updated on 8 Dec 2018 Primary Baseline Critical Remaining Work Summary **Three Month Rolling Programme** \Diamond ♦ Baseline Milestone Actual Work

Data Date: 08-Dec-18 Contract No. NE/2017/07 Cross Bay Link, Tseng Kwan O - Main Bridge and Associated Works 中國路橋工程有阻責任公司 Page: 2 CHINA ROAD AND BRIDGE CORPORATION 06 13 20 27 03 10 17 24 03 10 17 24 § P-SP1500 R.C. structure for pilecap, pier and in-situ deck 05-Jan-19 03-Dec-18 ◆ Prestressing, bearing and movement joints P-SP1520 0 02-Feb-19 31-Dec-18 335 0% 0 Prestressing, bearing and movement joints * Waterproofing Works P-SP1540 Waterproofing Works 0 14-Jan-19 14-Jan-19 107 0% 0 Civil and structure works for E&M plantroon 0 P-SP1720 Civil and structure works for E&M plantroom 08-Dec-18 14-Sep-18 102 0% 0 P-SP1740 ◆ Architectural works for E&M plantroom Architectural works for E&M plantroom 0 136 24-Jan-19 01-Nov-18 0% 0 P-SP1760 Building services for E&M plantroom Building services for E&M plantroon 0 08-Dec-18 22-Nov-18 242 0% 0 Design & Erection of project manager's site office Design & Erection of project manager's site office P-P11120 47 09-Nov-18 A 01-Sep-18 04-Feb-19* 15-Jan-19 0% 0 Design & Erection of contractor's site office P-P11140 47 0% 0 47 09-Nov-18 A 01-Sep-18 04-Feb-19* 15-Jan-19 Design & Erection of contractor's site office 47 Design & Erection of Community liasion centre P-P11160 Design & Erection of Community liasion centre 47 08-Dec-18 01-Sep-18 04-Feb-19* 09-Feb-19 0% 0 Setup Temporary loading/unloading points P-P11180 60 12 08-Nov-18 A 80% 0 Setup Temporary loading/unloading points 09-Aug-18 21-Dec-18 20-Oct-18 Physical Model for the marine viaducts of Cross Bay Link P-P11220 Physical Model for the marine viaducts of Cross Bay Link 47 47 08-Dec-18 15-Sep-18 04-Feb-19* 27-Nov-18 0% 0 Precasting & Fabrication Works 196 10-Nov-18 A 08-Oct-18 21-Jun-19 02-Jun-19 **Fabrication of Precast Shell and Precast Segments** 192 08-Dec-18 08-Nov-18 17-Jun-19 18-May-19 192 08-Dec-18 Precast Shell Setting up precasting yard for precast shell (incl. 35 days TRA) Setting up precasting yard for pre P-PS1020 81 08-Dec-18 08-Nov-18 26-Feb-19 27-Jan-19 0% 35 P-PS3080 Fabrication of Precast shell for pile cap of Marine viaduct and main bridge(1st batch 4 nos) (incl. 35 111 111 27-Feb-19 57 0% 35 28-Jan-19 17-Jun-19 18-May-19 **Fabrication of Precast Box Girder** 143 10-Nov-18 A 08-Oct-18 13-May-19 27-Mar-19 P-BG1375 Setting up precasting yard for box girder (incl. 14 days TRA) 170 142 10-Nov-18 A 08-Oct-18 12-May-19 26-Mar-19 209 16.47% 14 P-BG1376 Procurement and delivery of prestress tendons & anchorage (incl. 35 days TRA) 81 81 22-Feb-19 235 06-Jan-19 13-May-19 27-Mar-19 0% 35 155 18-Jan-19 Fabrication of Steel Arch Bridge and Side Spans 155 30-Dec-18 02-Jun-19 21-Jun-19 Setting up steel work fabrication yard 60 60 18-Jan-19 30-Dec-18 27-Feb-19 P-PF1050 Procurement and delivery of steel material (incl. 35 days TRA) 125 125 17-Feb-19 29-Jan-19 21-Jun-19 02-Jun-19 55 0% 35 197 15-Oct-18 A 25-May-19 197 197 15-Oct-18 A **CBL Main Bridge and Marine Viaduct** 27-Sep-18 22-Jun-19 25-May-19 256 Pre-drilling Works 128 15-Oct-18 A 22-Oct-18 Pre-drilling Works for W2 (55m length,4m socket) - rig No.1 S2-PD2040 Pre-drilling Works for W2 (55m length,4m socket) - rig No.1 24 16 28-Nov-18 A 22-Oct-18 28-Dec-18 17-Nov-18 33.33% 0 Pre-drilling Works for W3 (57m length,4m socket) - rig No.1 24 S2-PD2060 Pre-drilling Works for W3 (57m length,4m socket) - rig No.1 24 29-Dec-18 54 0% 0 19-Nov-18 26-Jan-19 15-Dec-18 S2-PD2080 Pre-drilling Works for W1 (56-57m length,4m socket) - rig No.1 64 64 28-Jan-19 17-Dec-18 07-Mar-19 55 0% 0 16-Apr-19 24 S2-PD2100 Pre-drilling Works for W4 (52m length,4m socket) - rig No.1 24 17-Apr-19 08-Mar-19 20-May-19 04-Apr-19 191 0% 0 Pre-drilling Works for E2 (51m length,4m socket) - rig No.2 S2-PD2140 Pre-drilling Works for E2 (51m length,4m socket) - rig No.2 24 24 08-Dec-18 17-Nov-18 0% 0 22-Oct-18 08-Jan-19 Pre-drilling Works for E3 (52m length 4m socket) - rig No.2 S2-PD2160 Pre-drilling Works for E3 (52m length,4m socket) - rig No.2 24 16 03-Nov-18 A 19-Nov-18 15-Dec-18 51 33.33% 0 26-Jan-19 Pre-drilling Works for El S2-PD2180 Pre-drilling Works for E1 (54-55m length,4m socket) - rig No.2 64 16 15-Oct-18 A 17-Dec-18 18-Feb-19 07-Mar-19 100 75% 0 S2-PD2200 Pre-drilling Works for E4 (51m length.4m socket) - rig No.2 24 0 23-Oct-18 A 08-Mar-19 100% 0 24-Nov-18 A 04-Apr-19 S2-PD2220 Pre-drilling Works for E5 (57m length,4m socket) - rig No.2 24 285 24 19-Feb-19 06-Apr-19 18-Mar-19 08-May-19 0% 0 Procurement and delivery of steel casing Procurement and delivery of steel casing S2-PW1010 50 8 23-Nov-18 A 27-Sep-18 15-Dec-18 25-Dec-18 30 84% 0 S2-PW1020 Mobilization of piling plant 24 Mobilization of piling plant 1 17-Nov-18 A 95.83% 0 18-Nov-18 29-Dec-18 11-Dec-18 9 Piling platform installation Piling platform installation S2-PW2000 3 14-Jan-19 12-Dec-18 16-Jan-19 14-Dec-18 0% 0 60 S2-PW2020 60 17-Jan-19 30-Mar-19 01-Mar-19 0% 0 Installation of bored piles(6 nos) 15-Dec-18 S2-PW2040 Sonic Test, interface core and full core for bored pile 21 26-Mar-19 21 01-Apr-19 02-Mar-19 24-Apr-19 183 0% 0 Pier W3 S2-PW2120 Piling platform installation 4 26-Mar-19 25-Feb-19 28-Feb-19 S2-PW2140 Installation of bored piles(6 nos) 60 60 01-Apr-19 02-Mar-19 22-Jun-19 21-May-19 0% 0 Piling platform installation S2-PW2360 Piling platform installation 3 3 10-Jan-19 14-Dec-18 12-Jan-19 17-Dec-18 63 0% 0 60 S2-PW2380 Installation of bored piles(6 nos) 60 30-Mar-19 07-Mar-19 21-Jun-19 25-May-19 0% 0 Piling platform installation Piling platform installation S2-PW2300 3 29-Dec-18 10-Dec-18 02-Jan-19 12-Dec-18 0% 0 S2-PW2320 66 Installation of bored piles(6 nos) 66 09-Jan-19 13-Dec-18 29-Mar-19 06-Mar-19 0% 0 21 S2-PW2340 Sonic Test, interface core and full core for bored pile 21 30-Mar-19 07-Mar-19 23-Apr-19 30-Mar-19 195 0% 0 S2-PW2420 Piling platform installation 3 01-Apr-19 08-Mar-19 03-Apr-19 11-Mar-19 0% 0 ks-All Works within Portion V (CBL E&M Plantroom Installation of Sheet Pile S5-PR1995 Installation of Sheet Pile 15 15 26-Jan-19 09-Jan-19 15-Feb-19 25-Jan-19 42 0% 0 Excavation works S5-PR2000 Excavation works 15 15 16-Feb-19 26-Jan-19 05-Mar-19 15-Feb-19 42 0% S5-PR2040 120 120 06-Mar-19 23-Jul-19 42 Structural woks 16-Feb-19 10-Aug-19 0% 0 Date Revision Checked Approved Remaining Level of Effort Remaining Work Milestone **CRBC** 08-Dec-18 Monthly updated on 8 Dec 2018

Three Month Rolling Programme

Primary Baseline

Actual Work

 \Diamond

Critical Remaining Work

♦ Baseline Milestone

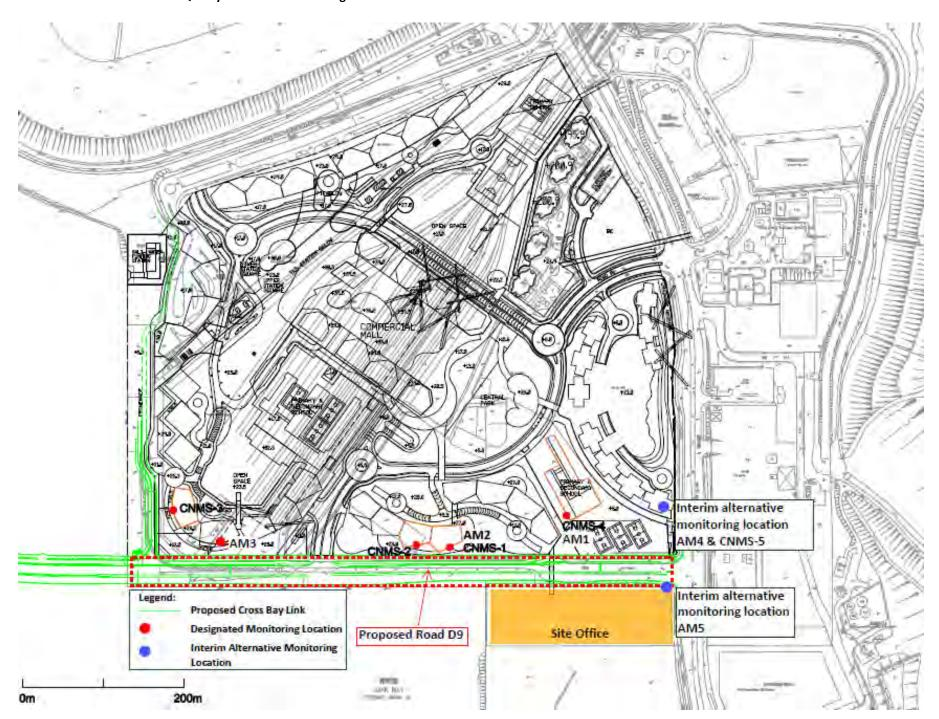
Summary

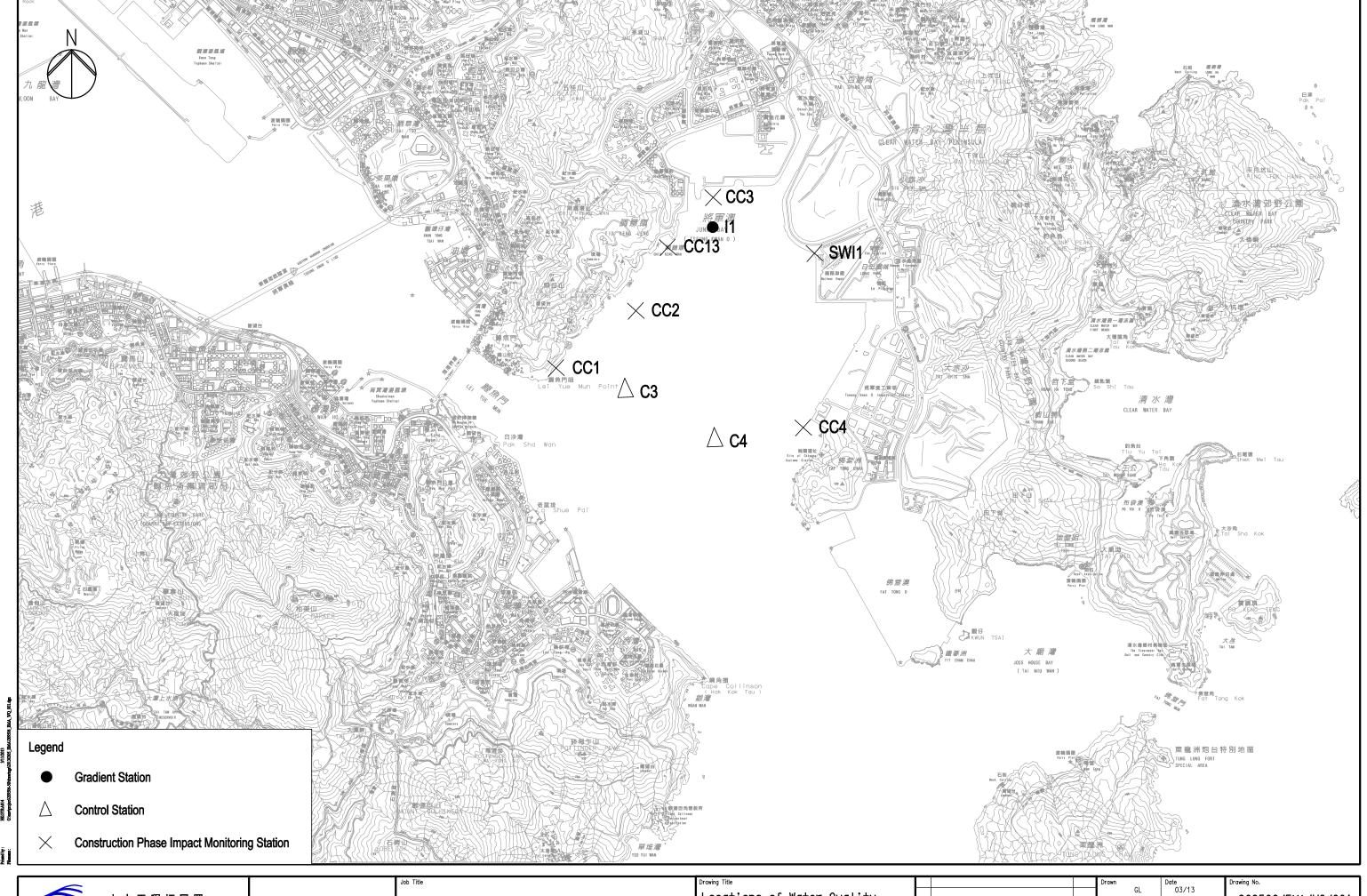


Appendix D

Monitoring Location (Air Quality, Noise and Water Quality)









土木工程拓展署
Civil Engineering and
Development Department

ARUP Ove Arup & Partners Hong Kong Limited

Agreement No. CE 43/2008(HY)
Cross Bay Link, Tseung Kwan O - Investigation

Locations of Water Quality Monitoring Stations

			Drawn		Date	Drawing No.	
				GL	03/13	200500 /544 /W	0./004
С	THIRD ISSUE	03/13	Checked		Approved	209506/EMA/W	u/001
В	SECOND ISSUE	01/13		JP	\$1		
Α	FIRST ISSUE	03/11	Scale	4.	70000 (47)	Status	Rev.
lev.	Description	Date		1 :	30000 (A3)	FINAL	·



Appendix E

Event and Action Plan

CEDD Contract Agreement No. EDO/04/2018 - Environmental Team for Cross Bay Link, Tseung Kwan O Event and Action Plan for Air Quality Monitoring



	ACTION								
EVENT	Environmental Team (ET)	Independent Environmental Checker (IEC)	Project Consultant	Contractor					
ACTION LEVEL	ACTION LEVEL								
Exceedance for one sample	I. Identify source, investigate the causes of exceedance and propose remedial measures; Inform IEC and Project Consultant; Repeat measurement to confirm finding; Increase monitoring frequency to daily.	 Check monitoring data submitted by ET; Check Contractor's working method. 	1. Notify Contractor.	Rectify any unacceptable practice; Amend working methods if appropriate.					
Exceedance for	1. Identify source;	1. Check monitoring data	1. Confirm receipt of	1. Submit proposals for					
two or more consecutive samples	 Inform IEC and Project Consultant; Advise the Project Consultant on the effectiveness of the proposed remedial measures; Repeat measurements to confirm findings; Increase monitoring frequency to daily; Discuss with IEC and Contractor on remedial actions required; If exceedance continues, arrange meeting with IEC and Project Consultant; If exceedance stops, cease additional monitoring. 	submitted by ET; 2. Check Contractor's working method; 3. Discuss with ET and Contractor on possible remedial measures; 4. Advise the ET on the effectiveness of the proposed remedial measures; 5. Supervise Implementation of remedial measures.	notification of exceedance in writing; 2. Notify Contractor; 3. Ensure remedial measures properly implemented.	remedial actions to IEC within 3 working days of notification; 2. Implement the agreed proposals; 3. Amend proposal if appropriate.					

CEDD Contract Agreement No. EDO/04/2018 - Environmental Team for Cross Bay Link, Tseung Kwan O Event and Action Plan for Air Quality Monitoring



	ACTION						
EVENT	Environmental Team (ET)	Independent Environmental Checker (IEC)	Project Consultant	Contractor			
LIMIT LEVEL							
Exceedance for one sample	1. Identify source, investigate the causes of exceedance and propose remedial measures; 2. Inform Project Consultant, Contractor, IEC and EPD; 3. Repeat measurement to confirm finding; 4. Increase monitoring frequency to daily; 5. Assess effectiveness of Contractor's remedial actions and keep IEC, EPD and Project Consultant informed of the results.	1. Check monitoring data submitted by ET; 2. Check Contractor's working method; 3. Discuss with ET and Contractor on possible remedial measures; 4. Advise the Project Consultant on the effectiveness of the proposed remedial measures; 5. Supervise implementation of remedial measures.	Confirm receipt of notification of failure in writing; Notify Contractor; Ensure remedial measures properly implemented.	1. Take immediate action to avoid further exceedance; 2. Submit proposals for remedial actions to IEC within 3 working days of notification; Implement the agreed proposals; 4. Amend proposal if appropriate.			

CEDD Contract Agreement No. EDO/04/2018 - Environmental Team for Cross Bay Link, Tseung Kwan O Event and Action Plan for Air Quality Monitoring



	ACTION						
EVENT	Environmental Team (ET)	Independent Environmental Checker (IEC)	Project Consultant	Contractor			
LIMIT LEVEL							
Exceedance for	1. Notify IEC, Project Consultant,	1. Discuss amongst Project	1. Confirm receipt of	1. Take immediate action to			
two or more	Contractor and	Consultant, ET, and	notification of exceedance in	avoid further exceedance;			
consecutive	EPD;	Contractor on the potential	writing;	2. Submit proposals for			
samples	2. Identify source;	remedial actions;	2. Notify Contractor;	remedial actions to IEC			
	3. Repeat measurement to confirm	2. Review Contractor's	3. In consultation with the	within 3 working days of			
	findings;	remedial actions whenever	IEC, agree with the	notification;			
	4. Increase monitoring frequency to	necessary to assure their	Contractor on the remedial	3. Implement the agreed			
	daily;	effectiveness and advise	measures to be implemented;	proposals;			
	5. Carry out analysis of Contractor's	the Project Consultant	4. Ensure remedial measures	4. Resubmit proposals if			
	working procedures to determine	accordingly;	properly implemented;	problem still not under			
	possible mitigation to be implemented;	3. Supervise the	5. If exceedance continues,	control;			
	6. Arrange meeting with IEC and	implementation of remedial	consider what portion of the	5. Stop the relevant portion			
	Project Consultant to discuss the	measures.	work is responsible and	of works as determined by			
	remedial actions		instruct the Contractor to	the Project Consultant until			
	to be taken;		stop that portion of work	the exceedance is abated.			
	7. Assess effectiveness of Contractor's		until the exceedance is				
	remedial actions and keep IEC, EPD		abated.				
	and Project Consultant informed of the						
	results;						
	8. If exceedance stops, cease additional						
	monitoring.						

CEDD Contract Agreement No. EDO/04/2018 Environmental Team for Cross Bay Link, Tseung Kwan O Event and Action Plan for Construction Noise Monitoring



	ACTION				
EVENT	Environmental Team (ET)	Independent Environmental Checker (IEC)	Project Consultant	Contractor	
Action Level	 Notify IEC and contractor; Carry out investigation; Report the results of investigation to the IEC, Project Consultant and Contractor; Discuss with the Contractor and formulate remedial measures; Increase monitoring frequency to check mitigation effectiveness. 	1. Review the analysed results submitted by the ET; 2. Review the proposed remedial measures by the Contractor and advise the Project Consultant accordingly; 3. Supervise the implementation of remedial measures.	1. Confirm receipt of notification of exceedance in writing; 2. Notify Contractor; 3. Require Contractor to propose remedial measures for the analysed noise problem; 4. Ensure remedial measures are properly implemented	Submit noise mitigation proposals to IEC; Implement noise mitigation proposals.	
Limit Level	1. Identify source; 2. Inform IEC, Project Consultant, EPD and Contractor; 3. Repeat measurements to confirm findings; 4. Increase monitoring frequency; 5. Carry out analysis of Contractor's working procedures to determine possible mitigation to be implemented; 6. Inform IEC, Project Consultant and EPD the causes and actions taken for the exceedances; 7. Assess effectiveness of Contractor's remedial actions and keep IEC, EPD and Project Consultant informed of the results; 8. If exceedance stops, cease additional monitoring.	1. Discuss amongst Project Consultant, ET, and Contractor on the potential remedial actions; 2. Review Contractors remedial actions whenever necessary to assure their effectiveness and advise the Project Consultant accordingly; 3. Supervise the implementation of remedial measures.	1. Confirm receipt of notification of exceedance in writing; 2. Notify Contractor; 3. Require Contractor to propose remedial measures for the analysed noise problem; 4. Ensure remedial measures properly implemented; 5. If exceedance continues, consider what portion of the work is responsible and instruct the Contractor to stop that portion of work until the exceedance is abated.	1. Take immediate action to avoid further exceedance; 2. Submit proposals for remedial actions to IEC within 3 working days of notification; 3. Implement the agreed proposals; 4. Resubmit proposals if problem still not under control; 5. Stop the relevant portion of works as determined by the Project Consultant until the exceedance is abated.	

CEDD Contract Agreement No. EDO/04/2018 Environmental Team for Cross Bay Link, Tseung Kwan O Event and Action Plan for Marine Water Quality Monitoring



		ACTION		
EVENT	Environmental Team (ET)	Independent Environmental Checker (IEC)	Project Consultant	Contractor
Action level being exceeded by one sampling day at water sensitive receiver(s)	1. Identify the source(s) of impact by comparing the results with those collected at the gradient stations and the control stations as appropriate; 2. If exceedance is found to be caused by the marine works, repeat <i>in-situ</i> measurement to confirm findings; 3. Inform IEC and contractor; 4. Check monitoring data, all plant, equipment and Contractor's working methods; 5. If exceedance occurs at WSD salt water intake, inform WSD; 6. Discuss mitigation measures with IEC and Contractor; 7. Repeat measurement on next day of exceedance.	1. Discuss mitigation measures with ET and Contractor; 2. Review proposal on mitigation measures submitted by Contractor and advise the Project Consultant accordingly; 3. Assess the effectiveness of the implemented mitigation measures.	Discuss proposed mitigation measures with IEC; Make agreement on the mitigation proposal.	1. Inform the Project Consultant and confirm notification of the non- compliance in writing; 2. Rectify unacceptable practice; 3. Check all plant and equipment; 4. Amend working methods if appropriate; 5. Discuss with ET and IEC and propose mitigation measures to IEC and Project Consultant; 6. Implement the agree mitigation measures.
Action level being exceeded by two or more consecutive sampling days at water sensitive receiver(s)	1. Identify the source(s) of impact by comparing the results with those collected at the gradient stations and the control stations as appropriate; 2. If exceedance is found to be caused by the marine works, repeat <i>in-situ</i> measurement to confirm findings; 3. Inform IEC and contractor; 4. Check monitoring data, all plant, equipment and Contractor's working methods; 5. Discuss mitigation measures with IEC, and Contractor; 6. Ensure mitigation measures are	1. Discuss mitigation measures with ET and Contractor; 2. Review proposal on mitigation measures submitted by Contractor and advise the Project Consultant accordingly; 3. Assess the effectiveness of the implemented mitigation measures.	Discuss proposed mitigation measures with IEC; Make agreement on the mitigation proposal; Assess the effectiveness of the implemented mitigation measures.	1. Inform the Project Consultant and confirm notification of the noncompliance in writing; 2. Rectify unacceptable practice; 3. Check all plant and equipment and consider changes of working methods; 4. Discuss with ET, IEC and Project Consultant and propose mitigation measures to IEC and Project Consultant within 3 working

CEDD Contract Agreement No. EDO/04/2018 Environmental Team for Cross Bay Link, Tseung Kwan O Event and Action Plan for Marine Water Quality Monitoring



	ACTION				
EVENT	Environmental Team (ET)	Independent Environmental Checker (IEC)	Project Consultant	Contractor	
	implemented; 7. Prepare to increase the monitoring frequency to daily; 8. If exceedance occurs at WSD salt water intake, inform WSD; 9. Repeat measurement on next day of exceedance. 1. Identify the source(s) of impact by	1.Discuss mitigation	Discuss proposed	days; 5. Implement the agreed mitigation measures. 1. Inform the Project	
being exceeded by one sampling day at water sensitive receiver(s)	comparing the results with those collected at the gradient stations and the control stations as appropriate; 2. If exceedance is found to be caused by the marine works, repeat <i>in-situ</i> measurement to confirm findings; 3. Inform IEC, contractor and EPD 4. Check monitoring data, all plant, equipment and Contractor's working methods; 5. Discuss mitigation measures with IEC, ER and Contractor; 6. Ensure mitigation measures are implemented; 7. If exceedance occurs at WSD salt water intake, inform WSD. 8. ET should contact AFCD if the limit level is exceeded by one sampling day or two or more consecutive sampling days at water sensitive receiver(s).	measures with ET and Contractor; 2. Review proposal on mitigation measures submitted by Contractor and advise the Project Consultant accordingly; 3. Assess the effectiveness of the implemented mitigation measures.	mitigation measures with IEC, ET and Contractor; 2. Request Contractor to critically review the working methods; 3. Make agreement on the mitigation measures to be implemented; 4. Assess the effectiveness of the implemented mitigation measures.	Consultant and confirm notification of the noncompliance in writing; 2. Rectify unacceptable practice; 3. Check all plant and equipment and consider changes of working methods; 4. Discuss with ET, IEC and Project Consultant and submit proposal of mitigation measures to IEC and Project Consultant within 3 working days of notification; 5. Implement the agreed mitigation measures.	
Limit level being exceeded	1. Identify the source(s) of impact by comparing the results with those collected at the gradient stations and the	Discuss mitigation measures with ET and Contractor;	1. Discuss proposed mitigation measures with IEC, ET and Contractor;	1. Inform the Project Consultant and confirm notification of the	

CEDD Contract Agreement No. EDO/04/2018 Environmental Team for Cross Bay Link, Tseung Kwan O Event and Action Plan for Marine Water Quality Monitoring



EVENT	Environmental Team (ET)	Independent Environmental Checker (IEC)	Project Consultant	Contractor
consecutive	control stations as appropriate;	2. Review proposal on	2. Request Contractor to	noncompliance in writing;
sampling days at	2. If exceedance is found to be caused	mitigation measures	critically review the	2. Rectify unacceptable
water sensitive	by the marine works, repeat <i>in-situ</i>	submitted by Contractor	working methods;	practice;
receiver(s)	measurement to confirm findings;	and advise the Project	3. Make agreement on the	3. Check all plant and
	3. Inform IEC, contractor and EPD;	Consultant	mitigation measures to be	equipment and consider
	4. Check monitoring data, all plant,	accordingly;	implemented;	changes of working methods;
	equipment and Contractor's working	3. Assess the effectiveness of	4. Assess the effectiveness	4. Discuss with ET, IEC and
	methods;	the implemented mitigation	of the implemented	Project Consultant and
	5. Discuss mitigation measures with	measures.	mitigation measures;	submit proposal of mitigation
	IEC, and Contractor;		5. Consider and instruct, if	measures to IEC and Project
	6. Ensure mitigation measures are		necessary, the Contractor	Consultant within 3 working
	implemented;		to slow down or to stop all	days of notification;
	7. Prepare to increase the monitoring		or part of the marine work	5. Implement the agreed
	frequency to daily;		until no exceedance of	mitigation measures;
	8. If exceedance occurs at WSD salt		Limit level.	6. As directed by the
	water intake, inform WSD;			Engineer, to slow down or to
	9. Repeat measurement on next day of			stop all or part of the
	exceedance.			construction activities.



Appendix F

Impact Monitoring Schedule of the Reporting Month and Coming Month



Impact Monitoring Schedule for Reporting Period – December 2018

D-4-		Noise Monitoring	Air Quality	Monitoring	W A O PA
]	Date	(L _{eq} 30min)	1-Hour TSP	24-Hour TSP	Water Quality
Sat	1-Dec-18	_			
Sun	2-Dec-18				
Mon	3-Dec-18			✓	✓
Tue	4-Dec-18	✓	✓		
Wed	5-Dec-18				✓
Thu	6-Dec-18				
Fri	7-Dec-18				✓
Sat	8-Dec-18			✓	
Sun	9-Dec-18				
Mon	10-Dec-18	✓	✓		✓
Tue	11-Dec-18				
Wed	12-Dec-18				✓
Thu	13-Dec-18				
Fri	14-Dec-18			✓	
Sat	15-Dec-18		✓		✓
Sun	16-Dec-18				
Mon	17-Dec-18				✓
Tue	18-Dec-18				
Wed	19-Dec-18				✓
Thu	20-Dec-18			✓	
Fri	21-Dec-18	✓	✓		✓
Sat	22-Dec-18				
Sun	23-Dec-18				
Mon	24-Dec-18			✓	✓
Tue	25-Dec-18				
Wed	26-Dec-18				
Thu	27-Dec-18	✓	✓		✓
Fri	28-Dec-18				
Sat	29-Dec-18			✓	✓
Sun	30-Dec-18				
Mon	31-Dec-18				✓
	✓	Monitoring Day			
		Sunday or Public Ho	oliday		

Marine Water Quality Monitoring Schedule

Scheduled Monitoring Day		Tides of Ta	i Miu Wan	Proposed Sampling Time (#)	
		Mid-Ebb	Mid-Flood	Mid-Ebb	Mid-Flood
3-Dec-18	Mon	09:09*	15:33	08:00 - 10:54*	13:48 – 17:18
5-Dec-18	Wed	10:55	16:43	09:10 - 12:40	14:58 - 18:28
7-Dec-18	Fri	12:22	17:44	10:37 - 14:07	15:59 – 19:29
10-Dec-18	Mon	14:07	08:57*	12:22 – 15:52	08:00 - 10:42*
12-Dec-18	Wed	15:23	10:31	13:38 - 17:08	08:46 - 12:16
15-Dec-18	Sat	18:55*	13:17	16:30 - 20:40*	11:32 - 15:02
17-Dec-18	Mon	06:51*	14:26	08:00 - 09:30*	12:41 – 16:11
19-Dec-18	Wed	09:09*	15:26	08:00 - 10:54*	13:41 – 17:11
21-Dec-18	Fri	10:56	16:34	09:11 - 12:41	14:49 – 18:19
24-Dec-18	Mon	13:15	07:59*	11:30 - 15:00	08:00 - 09:44*
27-Dec-18	Thu	15:53	10:34	14:08 – 17:38	08:49 - 12:19
29-Dec-18	Sat	18:05	12:22	16:20 – 19:50	10:37 – 14:07
31-Dec-18	Mon	07:34*	14:04	08:00 - 09:19*	12:19 – 15:49

Remark: The water quality sampling will be undertaken within a three and half hour window of 1.75 hour before and 1.75 hour after mid flood and mid-ebb tides.

(*) Due to safety reason, the sampling time will be started at 08:00 or 16:30



Impact Monitoring Schedule for coming month – January 2019

Date		Noise Monitoring	Air Quali	ity Monitoring	Woton OnoR4
	Date	(Leq30min)	1-Hour TSP	24-Hour TSP	Water Quality
Tue	1-Jan-19				
Wed	2-Jan-19	✓	✓		✓
Thu	3-Jan-19			✓	
Fri	4-Jan-19				✓
Sat	5-Jan-19				
Sun	6-Jan-19				
Mon	7-Jan-19	✓	✓		✓
Tue	8-Jan-19				
Wed	9-Jan-19			✓	✓
Thu	10-Jan-19				
Fri	11-Jan-19				✓
Sat	12-Jan-19		✓		
Sun	13-Jan-19				
Mon	14-Jan-19				✓
Tue	15-Jan-19			✓	
Wed	16-Jan-19				✓
Thu	17-Jan-19				
Fri	18-Jan-19	✓	✓		✓
Sat	19-Jan-19				
Sun	20-Jan-19				
Mon	21-Jan-19			✓	✓
Tue	22-Jan-19				
Wed	23-Jan-19				✓
Thu	24-Jan-19	✓	✓		
Fri	25-Jan-19				✓
Sat	26-Jan-19			✓	
Sun	27-Jan-19				
Mon	28-Jan-19				✓
Tue	29-Jan-19				
Wed	30-Jan-19	✓	✓		✓
Thu	31-Jan-19				
	✓	Monitoring Day			
		Sunday or Public Hol	iday		

Marine Water Quality Monitoring Schedule

Schodulad Manita	ning Dov	Tides of Ta	i Miu Wan	Proposed San	npling Time (#)
Scheduled Monitoring Day		Mid-Ebb	Mid-Flood	Mid-Ebb	Mid-Flood
2-Jan-19	Wed	09:41	15:29	08:00 - 11:26*	13:44 – 17:14
4-Jan-19	Fri	11:23	16:41	09:38 - 13:08	14:56 – 18:26
7-Jan-19	Mon	13:14	08:03*	11:29 – 14:59	08:00 - 09:48*
9-Jan-19	Wed	14:26	09:13*	12:41 – 16:11	08:00 - 10:58*
11-Jan-19	Fri	15:52	10:26	14:07 - 17:37	08:41 - 12:11
14-Jan-19	Mon	18:52*	12:28	16:30 - 20:37*	10:43 - 14:13
16-Jan-19	Wed	07:14*	13:47	08:00 - 09:20*	12:02 - 15:32
18-Jan-19	Fri	09:38*	15:13	08:00 - 11:23*	13:18 – 16:58
21-Jan-19	Mon	12:20	17:44	10:35 - 14:05	15:59 – 19:29
23-Jan-19	Wed	13:56	08:30*	12:11 – 15:41	08:00 - 10:15*
25-Jan-19	Fri	15:35	09:58	13:50 - 17:20	08:13 - 11:43
28-Jan-19	Mon	18:52*	12:17	16:30 - 20:37*	10:32 - 14:02
30-Jan-19	Wed	08:08*	13:57	08:00 - 09:53*	12:12 – 15:42

Remark: The water quality sampling will be undertaken within a three and half hour window of 1.75 hour before and 1.75 hour after mid flood and mid-ebb tides.

(*) Due to safety reason, the sampling time will be started at 08:00 or 16:30



Appendix G

Calibration Certificates of Equipment and Accreditation Laboratory Certificate



Hong Kong Accreditation Service 香港認可處

Certificate of Accreditation

認可證書

This is to certify that 特此證明

ALS TECHNICHEM (HK) PTY LIMITED

11/F., Chung Shun Knitting Centre, 1-3 Wing Yip Street, Kwai Chung, New Territories, Hong Kong 香港新界葵涌永業街1-3號忠信針織中心11樓

has been accepted by the HKAS Executive, on the recommendation of the Accreditation Advisory Board, as a 為香港認可處執行機關根據認可諮詢委員會建議而接受的

HOKLAS Accredited Laboratory

「香港實驗所認可計劃」認可實驗所

This laboratory meets the requirements of ISO / IEC 17025: 2005 - General requirements for the competence 此實驗所符合ISO / IEC 17025: 2005 -《測試及校正實驗所能力的通用規定》所訂的要求, of testing and calibration laboratories and it has been accredited for performing specific tests or calibrations as 獲認可進行載於香港實驗所認可計劃《認可實驗所名冊》內下述測試類別中的指定 listed in the HOKLAS Directory of Accredited Laboratories within the test category of 測試或校正工作

Environmental Testing

環境測試

This laboratory is accredited in accordance with the recognised International Standard ISO / IEC 17025: 2005. 本實驗所乃根據公認的國際標準 ISO / IEC 17025 : 2005 獲得認可。 This accreditation demonstrates technical competence for a defined scope and the operation of a laboratory 這項認可資格演示在指定範疇所需的技術能力及實驗所質量管理體系的運作 quality management system (see joint IAF-ILAC-ISO Communiqué). (見國際認可論壇,國際實驗所認可合作組織及國際標準化組織的聯合公報)。

The common seal of the Hong Kong Accreditation Service is affixed hereto by the authority of the HKAS Executive 香港認可處根據認可處執行機關的權限在此蓋上通用印章

CHAN Sing Sing, Terence, Executive Administrator

執行幹事 陳成城 Issue Date: 5 May 2009

簽發日期:二零零九年五月五日

註冊號碼:

Registration Number: HOKLAS 066

Date of First Registration: 15 September 1995

首次註冊日期:一九九五年九月十五日

TSP SAMPLER CALIBRATION CALCULATION SPREADSHEET

Location: Junction of Wan Po Road and Wan O Road

Date of Calibration: 29-Oct-18

Location ID: AM5

Next Calibration Date: 29-Dec-18

Name and Model: TISCH HVS Model TE-5170

Technician: Ho

CONDITIONS

Sea Level Pressure (hPa) Temperature (°C)

1015.1
25.2

Corrected Pressure (mm Hg)
Temperature (K)

701.323 298

CALIBRATION ORIFICE

Make->	TISCH
Model->	5025A
Serial # ->	1612

Qstd Slope -> Qstd Intercept ->

2.02017 -0.03691

CALIBRATION

Plate	H20 (L)	H2O (R)	H20	Qstd	I	IC	LINEAR
No.	(in)	(in)	(in)	(m3/min)	(chart)	corrected	REGRESSION
18	4.50	4.50	9.0	1.504	60	60.01	Slope = 30.1480
13	3.30	3.30	6.6	1.291	56	56.01	Intercept = 16.0309
10	2.60	2.60	5.2	1.148	52	52.01	Corr. coeff. = 0.9909
7	1.50	1.50	3.0	0.876	42	42.01	
5	1.30	1.30	2.6	0.817	40	40.01	

Calculations:

Qstd = 1/m[Sqrt(H20(Pa/Pstd)(Tstd/Ta))-b]

IC = I[Sqrt(Pa/Pstd)(Tstd/Ta)]

Qstd = standard flow rate

IC = corrected chart respones

I = actual chart response

m = calibrator Qstd slope

b = calibrator Qstd intercept

Ta = actual temperature during calibration (deg K

Pstd = actual pressure during calibration (mm Hg

For subsequent calculation of sampler flow:

1/m((I)[Sqrt(298/Tav)(Pav/760)]-b)

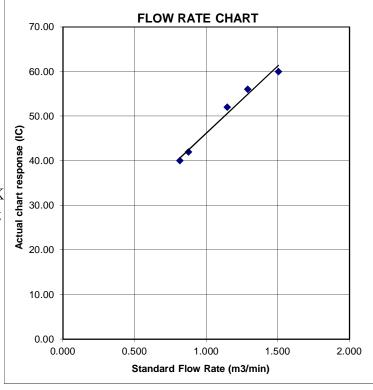
m = sampler slope

b = sampler intercept

I = chart response

Tav = daily average temperature

Pav = daily average pressure



TSP SAMPLER CALIBRATION CALCULATION SPREADSHEET

Location: Junction of Wan Po Road and Wan O Road

Date of Calibration: 27-Dec-18

Location ID: AM5

Next Calibration Date: 27-Feb-19

Name and Model: TISCH HVS Model TE-5170

Technician: Ho

CONDITIONS

Sea Level Pressure (hPa)
Temperature (°C)

1016.6 20.6

Corrected Pressure (mm Hg)
Temperature (K)

762.45 294

CALIBRATION ORIFICE

Make->	TISCH
Model->	
Serial # ->	1612

Qstd Slope -> Qstd Intercept ->

2.02017 -0.03691

CALIBRATION

Plate	H20 (L)	H2O (R)	H20	Ostd	I	IC	LINEAR
No.	(in)	(in)	(in)	(m3/min)	(chart)	corrected	REGRESSION
18	4.40	4.40	8.8	1.500	59	59.98	Slope = 29.0238
13	3.30	3.30	6.6	1.302	55	55.91	Intercept = 17.2225
10	2.40	2.40	4.8	1.113	49	49.81	Corr. coeff. = 0.9966
7	1.60	1.60	3.2	0.912	43	43.71	
5	1.30	1.30	2.6	0.824	40	40.66	

Calculations:

Qstd = 1/m[Sqrt(H20(Pa/Pstd)(Tstd/Ta))-b]

IC = I[Sqrt(Pa/Pstd)(Tstd/Ta)]

Qstd = standard flow rate

IC = corrected chart respones

I = actual chart response

m = calibrator Qstd slope

b = calibrator Qstd intercept

Ta = actual temperature during calibration (deg K

Pstd = actual pressure during calibration (mm Hg

For subsequent calculation of sampler flow:

1/m((I)[Sqrt(298/Tav)(Pav/760)]-b)

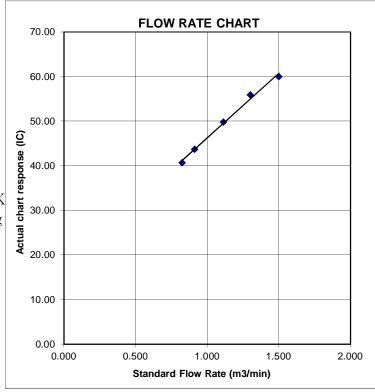
m = sampler slope

b = sampler intercept

I = chart response

Tay = daily average temperature

Pav = daily average pressure





RECALIBRATION DUE DATE:

February 13, 2019

Certificate of Calibration

Calibration Certification Information

Cal. Date: February 13, 2018

Rootsmeter S/N: 438320

Ta: 293

°K

Operator: Jim Tisch

Calibration Model #: TE-5025A

Calibrator S/N: 1612

Pa: 763.3 mm Hg

Run	Vol. Init (m3)	Vol. Final (m3)	ΔVol. (m3)	ΔTime (min)	ΔP (mm Hg)	ΔH (in H2O)
1	1	2	1	1.3970	3.2	2.00
2	3	4	1	1.0000	6.3	4.00
3	5	6	1	0.8900	7.9	5.00
4	7	8	1	0.8440	8.7	5.50
5	9	10	1	0.7010	12.6	8.00

		Data Tabulat	ion		
Vstd (m3)	Qstd (x-axis)	$\sqrt{\Delta H(\frac{Pa}{Pstd})(\frac{Tstd}{Ta})}$ (y-axis)	Va	Qa (x-axis)	$\sqrt{\Delta H \Big(Ta/Pa \Big)}$ (y-axis)
1.0172	0.7281	1.4293	0.9958	0.7128	0.8762
1.0130	1.0130	2.0213	0.9917	0.9917	1.2392
1.0109	1.1358	2.2599	0.9896	1.1120	1.3854
1.0098	1.1964	2.3702	0.9886	1.1713	1.4530
1.0046	1.4331	2.8586	0.9835	1.4030	1.7524
	m=	2.02017		m=	1.26500
QSTD	b=	-0.03691	QA	b=	-0.02263
70.0	r=	0.99988	~.	r=	0.99988

Calculation	ons
Vstd= ΔVol((Pa-ΔP)/Pstd)(Tstd/Ta)	Va= ΔVol((Pa-ΔP)/Pa)
Qstd= Vstd/ΔTime	Qa= Va/ΔTime
For subsequent flow ra	ate calculations:
Qstd= $1/m \left(\sqrt{\Delta H \left(\frac{Pa}{Pstd} \right) \left(\frac{Tstd}{Ta} \right)} - b \right)$	$Qa = 1/m \left(\left(\sqrt{\Delta H \left(Ta/Pa \right)} \right) - b \right)$

	Standard Conditions
Tstd:	298.15 °K
Pstd:	760 mm Hg
	Key
ΔH: calibrator	manometer reading (in H2O)
ΔP: rootsmete	er manometer reading (mm Hg)
Ta: actual abs	olute temperature (°K)
Pa: actual bar	ometric pressure (mm Hg)
b: intercept	
m: slope	

RECALIBRATION

US EPA recommends annual recalibration per 1998
40 Code of Federal Regulations Part 50 to 51,
Appendix B to Part 50, Reference Method for the
Determination of Suspended Particulate Matter in
the Atmosphere, 9.2.17, page 30

ALS Technichem (HK) Pty Ltd

ALS Laboratory Group





SUB-CONTRACTING REPORT

CONTACT : MR BEN TAM WORK ORDER : HK1825888

CLIENT : ACTION UNITED ENVIRONMENT SERVICES AND

CONSULTING

ADDRESS : RM A 20/F., GOLD KING IND BLDG, NO. 35-41 TAI LIN PAI ROAD, SUB-BATCH : 1

KWAI CHUNG, N.T. HONG KONG DATE RECEIVED : 12-APR-2018

PROJECT : ---- DATE OF ISSUE : 19-APR-2018

CLIENT ORDER : ----

General Comments

Sample(s) were received in ambient condition.

Sample(s) analysed and reported on an as received basis.

Calibration was subcontracted to and analysed by Action United Enviro Services.

Signatories

This document has been signed by those names that appear on this report and are the authorised signatories

Signatories

Position

Richard Fung

General Manager



WORK ORDER SUB-BATCH

: HK1825888

PROJECT

CLIENT

1 ACTION UNITED ENVIRONMENT SERVICES AND CONSULTING : ----



ALS Lab	Client's Sample ID	Sample Type	Sample Date	External Lab Report No.	
HK1825888-001	S/N: 3Y6501	Equipments	12-Apr-2018	S/N: 3Y6501	

Equipment Verification Report (TSP)

Equipment Calibrated:

Type: Laser Dust monitor

Manufacturer: Sibata LD-3B

Serial No. 3Y6501

Equipment Ref: EQ111

Job Order HK1825888

Standard Equipment:

Standard Equipment: Higher Volume Sampler

Location & Location ID: AUES office (calibration room)

Equipment Ref: HVS 018

Last Calibration Date: 27 February 2018

Equipment Verification Results:

Calibration Date: 12 & 13 March 2018

Hour	Time	Mean Temp °C	Mean Pressure (hPa)	Concentration in mg/m³ (Standard Equipment)	Total Count (Calibrated Equipment)	Count/Minute (Total Count/60min)
2hr07min	9:50 ~ 11:57	19.6	1019.0	0.073	4211	33.3
2hr14min	12:05 ~ 14:19	19.6	1019.0	0.075	4313	32.1
2hr17min	9:50 ~ 12:07	20.9	1016.7	0.075	4771	34.7

Sensitivity Adjustment Scale Setting (Before Calibration) 657 (CPM)

Sensitivity Adjustment Scale Setting (After Calibration) 656 (CPM)

Linear Regression of Y or X

 Slope (K-factor):
 0.0022

 Correlation Coefficient (R)
 0.9979

 Date of Issue
 15 March 2018

Remarks:

- 1. Strong Correlation (R>0.8)
- 2. Factor 0.0022 should be apply for TSP monitoring

0.09 0.08 0.07 0.06 0.05 0.00 0.03 0.02 0.01 0 10 20 30 40

Operator : Martin Li Signature : _____ Date : ____ 15 March 2018

QC Reviewer: _____Ben Tam____ Signature: ______ Date: ____15 March 2018

^{*}If R<0.5, repair or re-verification is required for the equipment

TSP SAMPLER CALIBRATION CALCULATION SPREADSHEET

Location: Gold King Industrial Building, Kwai Chung Date of Calibration: 27-Feb-18
Location ID: Calibration Room Next Calibration Date: 27-May-18

CONDITIONS

Sea Level Pressure (hPa) 1017.3 Corrected Pressure (mm Hg) 762.975
Temperature (°C) 19.1 Temperature (K) 292

CALIBRATION ORIFICE

Make->TISCHQstd Slope ->2.11965Model->5025AQstd Intercept ->-0.02696Calibration Date->28-Feb-17Expiry Date->28-Feb-18

CALIBRATION

Plate	H20 (L)H2O (R)		H20	Qstd	I	IC	LINEAR
No.	(in)	(in)	(in)	(m3/min)	(chart) corrected		REGRESSION
18	6.2	6.2	12.4	1.694	52	52.63	Slope = 39.8525
13	5.1	5.1	10.2	1.538	46	46.55	Intercept = -14.3322
10	3.9	3.9	7.8	1.346	40	40.48	Corr. coeff. = 0.9974
8	2.6	2.6	5.2	1.101	30	30.36	
5	1.7	1.7	3.4	0.893	20	20.24	

Calculations:

Qstd = 1/m[Sqrt(H20(Pa/Pstd)(Tstd/Ta))-b]

IC = I[Sqrt(Pa/Pstd)(Tstd/Ta)]

Ostd = standard flow rate

IC = corrected chart respones

I = actual chart response

m = calibrator Ostd slope

b = calibrator Qstd intercept

Ta = actual temperature during calibration (deg K)

Pstd = actual pressure during calibration (mm Hg)

For subsequent calculation of sampler flow:

1/m((I)[Sqrt(298/Tav)(Pav/760)]-b)

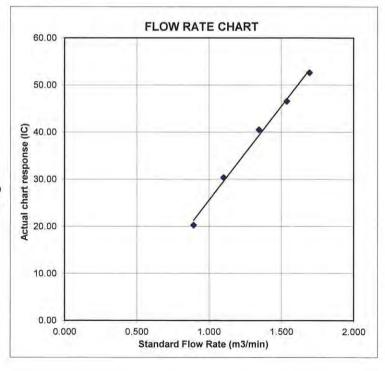
m = sampler slope


b = sampler intercept

I = chart response

Tav = daily average temperature

Pav = daily average pressure





輝創工程有限公司

Sun Creation Engineering Limited

Calibration & Testing Laboratory

Certificate of Calibration 校正證書

Certificate No.: C183086

證書編號

ITEM TESTED / 送檢項目 (Job No. / 序引編號: IC18-0867)

Date of Receipt / 收件日期: 29 May 2018

Description / 儀器名稱

Integrating Sound Level Meter (EQ009)

Manufacturer / 製造商

Brüel & Kjær

Model No. / 型號 Serial No. / 編號

2238 2285722

Supplied By / 委託者

Action-United Environmental Services and Consulting

Unit A, 20/F., Gold King Industrial Building, 35-41 Tai Lin Pai Road, Kwai Chung, N.T.

TEST CONDITIONS/測試條件

Temperature / 温度 : (23 ± 2)°C

Relative Humidity / 相對濕度 :

 $(50 \pm 25)\%$

TEST SPECIFICATIONS / 測試規節

Calibration check

Line Voltage / 電壓 :

DATE OF TEST / 測試日期

10 June 2018

TEST RESULTS / 測試結果

The results apply to the particular unit-under-test only.

The results do not exceed manufacturer's specification.

The results are detailed in the subsequent page(s).

The test equipment used for calibration are traceable to National Standards via:

- The Government of The Hong Kong Special Administrative Region Standard & Calibration Laboratory
- Agilent Technologies / Keysight Technologies
- Rohde & Schwarz Laboratory, Germany
- Fluke Everett Service Center, USA

Tested By 測試

K C Lee Engineer

Certified By 核證

H C Chan

Date of Issue

11 June 2018

Engineer

The test equipment used for calibration are traceable to the Nation Standards as specified in this certificate. This certificate shall not be reproduced except in full, without the prior written approval of this laboratory

本證書所載校正用之測試器材均可溯源至國際標準。局部複印本證書需先獲本實驗所書面批准。



輝創工程有限公司

Sun Creation Engineering Limited

Calibration & Testing Laboratory

Certificate of Calibration 校正證書

Certificate No.: C183086

證書編號

1. The unit-under-test (UUT) was allowed to stabilize in the laboratory for over 12 hours, and switched on to warm up for over 10 minutes before the commencement of the test.

- 2. Self-calibration using laboratory acoustic calibrator was performed before the test from 6.1.1.2 to 6.4.
- 3. The results presented are the mean of 3 measurements at each calibration point.
- 4. Test equipment:

Equipment ID

Description

Certificate No.

CL280 CL281 40 MHz Arbitrary Waveform Generator Multifunction Acoustic Calibrator C180024 PA160023

5. Test procedure: MA101N.

- 6. Results:
- 6.1 Sound Pressure Level
- 6.1.1 Reference Sound Pressure Level

6.1.1.1 Before Self-calibration

	UUT	Setting	Applied	d Value	UUT	
Range (dB)	Parameter	Frequency Weighting	Time Weighting	Level (dB)	Freq. (kHz)	Reading (dB)
50 - 130	L_{AFP}	A	F	94.00	1	94.1

6.1.1.2 After Self-calibration

	UUT	Setting		Applie	d Value	UUT	IEC 60651	
Range (dB)	Parameter	Frequency Weighting	Time Weighting	Level (dB)	Freq. (kHz)	Reading (dB)	Type 1 Spec. (dB)	
50 - 130	LAFP	Α	F	94.00	1	94.0	± 0.7	

6.1.2 Linearity

	UU	Γ Setting	Applie	UUT		
Range (dB)	Parameter	Frequency Weighting	Time Weighting	Level (dB)	Freq. (kHz)	Reading (dB)
50 - 130	LAFP	A	F	94.00	1	94.0 (Ref.)
	100			104.00		104.0
				114.00		114.0

IEC 60651 Type 1 Spec. : \pm 0.4 dB per 10 dB step and \pm 0.7 dB for overall different.

The test equipment used for calibration are traceable to the Nation Standards as specified in this certificate. This certificate shall not be reproduced except in full, without the prior written approval of this laboratory.

本證書所載校正用之測試器材均可溯源至國際標準。局部複印本證書需先獲本實驗所書面批准。



Certificate of Calibration 校正證書

Certificate No.: C183086

證書編號

6.2 Time Weighting

6.2.1 Continuous Signal

UUT Setting				Applie	d Value	UUT	IEC 60651
Range (dB)	Parameter	Frequency Weighting	Time Weighting	Level (dB)	Freq. (kHz)	Reading (dB)	Type 1 Spec. (dB)
50 - 130	LAFP	A	F	94.00	1	94.0	Ref.
	L _{ASP}		S			94.1	± 0.1
	LAIP		1			94.1	± 0.1

6.2.2 Tone Burst Signal (2 kHz)

	UUT	Setting	Z	App	lied Value	UUT	IEC 60651	
Range (dB)	Parameter	Frequency Weighting	Time Weighting	Level (dB)	Burst Duration	Reading (dB)	Type 1 Spec. (dB)	
30 - 110	L _{AFP}	A	F	106.0	Continuous	106.0	Ref.	
	L _{AFMax}				200 ms	104.9	-1.0 ± 1.0	
	L _{ASP}		S		Continuous	106.0	Ref.	
	L _{ASMax}				500 ms	102.0	-4.1 ± 1.0	

6.3 Frequency Weighting

6.3.1 A-Weighting

	UUT	Setting		Appli	ed Value	UUT	IEC 60651
Range (dB)	Parameter			Level (dB)	Freq.	Reading (dB)	Type 1 Spec. (dB)
50 - 130	LAFP	A	F	94.00	31.5 Hz	54.5	-39.4 ± 1.5
		100			63 Hz	67.8	-26.2 ± 1.5
					125 Hz	77.8	-16.1 ± 1.0
					250 Hz	85.3	-8.6 ± 1.0
					500 Hz	90.8	-3.2 ± 1.0
					1 kHz	94.0	Ref.
			1		2 kHz	95.2	$+1.2 \pm 1.0$
					4 kHz	95.0	$+1.0 \pm 1.0$
					8 kHz	92.8	-1.1 (+1.5; -3.0)
					12.5 kHz	89.7	-4.3 (+3.0 ; -6.0)

The test equipment used for calibration are traceable to the Nation Standards as specified in this certificate. This certificate shall not be reproduced except in full, without the prior written approval of this laboratory.

本證書所載校正用之測試器材均可溯源至國際標準。局部複印本證書需先獲本實驗所書面批准。



Certificate of Calibration 校正證書

Certificate No.: C183086

證書編號

6.3.2 C-Weighting

	UUT	Setting		Appli	ed Value	UUT	IEC 60651
Range (dB)	Parameter	Frequency Weighting	Time Weighting	Level (dB)	Freq.	Reading (dB)	Type 1 Spec. (dB)
50 - 130	L _{CFP}	C	F	94.00	31.5 Hz	90.9	-3.0 ± 1.5
					63 Hz	93.1	-0.8 ± 1.5
					125 Hz	93.8	-0.2 ± 1.0
		259	250 Hz	94.0	0.0 ± 1.0		
					500 Hz	94.0	0.0 ± 1.0
					I kHz	94.0	Ref.
					2 kHz	93.8	-0.2 ± 1.0
					4 kHz	93.1	-0.8 ± 1.0
					8 kHz	90.9	-3.0 (+1.5; -3.0)
					12.5 kHz	87.7	-6.2 (+3.0 : -6.0)

6.4 Time Averaging

	UUT	Setting		A	UUT	IEC 60804				
Range (dB)	Parameter	Frequency Weighting	Integrating Time	Frequency (kHz)	Burst Duration (ms)	Burst Duty Factor	Burst Level (dB)	Equivalent Level (dB)	Reading (dB)	Type 1 Spec. (dB)
30 - 110	LAcq	A	A 10 sec.	4	1	1/10	110.0	100	99,9	± 0.5
200						$1/10^{2}$		90	90.0	± 0.5
		1	60 sec.			1/103		80	79.0	±1.0
			5 min.			1/104		70	69.1	±1.0

Remarks: - UUT Microphone Model No.: 4188 & S/N: 2658547

- Mfr's Spec. : IEC 60651 Type 1 & IEC 60804 Type 1

- Uncertainties of Applied Value: 94 dB : 31.5 Hz - 125 Hz : ± 0.35 dB

250 Hz - 500 Hz : $\pm 0.30 \text{ dB}$ 1 kHz : $\pm 0.20 \text{ dB}$ 2 kHz - 4 kHz : $\pm 0.35 \text{ dB}$ 8 kHz : $\pm 0.35 \text{ dB}$ 12.5 kHz : $\pm 0.30 \text{ dB}$

12.5 kHz : \pm 0.70 dB 104 dB : 1 kHz : \pm 0.10 dB (Ref. 94 dB)

- The uncertainties are for a confidence probability of not less than 95 %.

Note:


Only the original copy or the laboratory's certified true copy is valid.

The values given in this Certificate only relate to the values measured at the time of the test and any uncertainties quoted will not include allowance for the equipment long term drift, variations with environment changes, vibration and shock during transportation, overloading, mis-handling, or the capability of any other laboratory to repeat the measurement. Sun Creation Engineering Limited shall not be liable for any loss or damage resulting from the use of the equipment.

The test equipment used for calibration are traceable to the Nation Standards as specified in this certificate. This certificate shall not be reproduced except in full, without the prior written approval of this laboratory.

本證書所載校正用之測試器材均可溯源至國際標準。局部複印本證書需先獲本實驗所書面批准。

Sun Creation Engineering Limited – Calibration & Testing Laboratory c/o 4/F, 1 Hing On Lane, Tuen Mun, New Territories, Hong Kong 輝創工程有限公司 — 校正及檢測實驗所 c/o 香港新界屯門興安里一號四樓



輝創工程有限公司

Sun Creation Engineering Limited

Calibration & Testing Laboratory

Certificate of Calibration 校正證書

Certificate No.: C182470

證書編號

ITEM TESTED / 送檢項目 (Job No. / 序引編號: IC18-0867)

Date of Receipt / 收件日期: 26 April 2018

Description / 儀器名稱

Acoustical Calibrator (EQ082)

Manufacturer / 製造商

Brüel & Kjær

Model No. / 型號

4231

Serial No. / 編號

2713428

Supplied By / 委託者

Action-United Environmental Services and Consulting

Unit A, 20/F., Gold King Industrial Building, 35-41 Tai Lin Pai Road, Kwai Chung, N.T.

TEST CONDITIONS / 測試條件

Temperature / 温度 : (23 ± 2)°C

Line Voltage / 電壓 :

Relative Humidity / 相對濕度 : (50 ± 25)%

TEST SPECIFICATIONS / 測試規節

Calibration check

DATE OF TEST / 測試日期

12 May 2018

TEST RESULTS / 測試結果

The results apply to the particular unit-under-test only.

The results do not exceed manufacturer's specification.

The results are detailed in the subsequent page(s).

The test equipment used for calibration are traceable to National Standards via:

- The Government of The Hong Kong Special Administrative Region Standard & Calibration Laboratory
- Agilent Technologies / Keysight Technologies
- Rohde & Schwarz Laboratory, Germany
- Fluke Everett Service Center, USA

Tested By

測試

HT Wong

Technical Officer

Certified By

K C Lee

Date of Issue : 簽發日期

15 May 2018

核證

Engineer

The test equipment used for calibration are traceable to the Nation Slandards as specified in this certificate. This certificate shall not be reproduced except in full, without the prior written approval of this laboratory

本證書所載校正用之測試器材均可溯源至國際標準。局部複印本證書需先獲本實驗所書面批准。

Certificate of Calibration 校正證書

Certificate No.: C182470

證書編號

- The unit-under-test (UUT) was allowed to stabilize in the laboratory for over 12 hours before the commencement of the test.
- 2. The results presented are the mean of 3 measurements at each calibration point.
- 3. Test equipment:

Equipment ID CL130 CL281 TST150A

Description Universal Counter Multifunction Acoustic Calibrator Measuring Amplifier

Certificate No. C173864 PA160023

C181288

- 4. Test procedure: MA100N.
- 5. Results:

Sound Level Accuracy 5.1

UUT Nominal Value	Measured Value (dB)	Mfr's Spec. (dB)	Uncertainty of Measured Value (dB)
94 dB, 1 kHz	94.0	± 0.2	± 0.2
114 dB, 1 kHz	114.1		

5.2 Frequency Accuracy

UUT Nominal Value	Measured Value	Mfr's	Uncertainty of Measured Value
(kHz)	(kHz)	Spec.	(Hz)
1	1.000 0	1 kHz ± 0.1 %	± 0.1

Remark: The uncertainties are for a confidence probability of not less than 95 %.

Note:

Only the original copy or the laboratory's certified true copy is valid.

The values given in this Certificate only relate to the values measured at the time of the test and any uncertainties quoted will not include allowance for the equipment long term drift, variations with environment changes, vibration and shock during transportation, overloading, mis-handling, or the capability of any other laboratory to repeat the measurement. Sun Creation Engineering Limited shall not be liable for any loss or damage resulting from the use of the equipment.

Website/網址: www.suncreation.com

The test equipment used for calibration are traceable to the Nation Standards as specified in this certificate. This certificate shall not be reproduced except in full, without the prior written approval of this laboratory

本證書所載校正用之測試器材均可溯源至國際標準。局部複印本證書需先獲本實驗所書面批准。



ALS Technichem (HK) Pty Ltd

11/F, Chung Shun Knitting Centre 1-3 Wing Yip Street, Kwai Chung N.T., Hong Kong

T: +852 2610 1044 | F: +852 2610 2021

REPORT OF EQUIPMENT PERFORMANCE CHECK/CALIBRATION

CONTACT: HK1848018 MR BEN TAM WORK ORDER:

CLIENT: ACTION UNITED ENVIRONMENT SERVICES AND

CONSULTING

RM A 20/F., GOLD KING IND BLDG, ADDRESS: SUB-BATCH:

> NO. 35-41 TAI LIN PAI ROAD, HONG KONG LABORATORY: KWAI CHUNG. DATE RECEIVED: 05-Sep-2018 N.T., HONG KONG. DATE OF ISSUE: 11-Sep-2018

COMMENTS

The performance of the equipment stated in this report is checked with independent reference material and results compared against a calibrated secondary source.

The "Tolerance Limit" quoted is the acceptance criteria applicable for similar equipment used by the ALS Hong Kong laboratory or quoted from relevant international standards.

The "Next Calibration Date" is recommended according to best practice principle as practised by the ALS Hong Kong laboratory or quoted from relevant international standards.

Conductivity, Dissolved Oxygen, pH Value, Salinity and Temperature Scope of Test:

Multifunctional Meter Equipment Type:

Brand Name: YSI

Professional Plus Model No.: Serial No.: 10G101946

Equipment No.:

Date of Calibration: 11 September, 2018

NOTES

This is the Final Report and supersedes any preliminary report with this batch number.

Results apply to sample(s) as submitted. All pages of this report have been checked and approved for release.

Mr Chan Siu Ming, Vico Manager - Inorganic

Ma Shi

This report may not be reproduced except with prior written approval from ALS Technichem (HK) Pty Ltd.

WORK ORDER: HK1848018

SUB-BATCH: 0

DATE OF ISSUE: 11-Sep-2018

CLIENT: ACTION UNITED ENVIRONMENT SERVICES AND CONSULTING

Equipment Type: Multifunctional Meter

Brand Name: YSI

Model No.: Professional Plus Serial No.: 10G101946

Equipment No.: --

Date of Calibration: 11 September, 2018 Date of Next Calibration: 11 December, 2018

PARAMETERS:

Conductivity Method Ref: APHA (21st edition), 2510B

Expected Reading (µS/cm)	Displayed Reading (μS/cm)	Tolerance (%)
146.9	158.8	+8.1
6667	6387	-4.2
12890	12700	-1.5
58670	57251	-2.4
	Tolerance Limit (%)	±10.0

Dissolved Oxygen

Method Ref: APHA (21st edition), 4500-O: G

Expected Reading (mg/L)	Displayed Reading (mg/L)	Tolerance (mg/L)
3.21	3.04	-0.17
5.42	5.56	+0.14
7.85	7.80	-0.05
	Tolerance Limit (mg/L)	±0.20

pH Value Method Ref: APHA (21st edition), 4500H:B

Expected Reading (pH unit)	Displayed Reading (pH unit)	Tolerance (pH unit)
4.0	4.07	+0.07
7.0	7.09	+0.09
10.0	9.94	-0.06
	Tolerance Limit (pH unit)	±0.20

Remark: "Displayed Reading" presents the figures shown on item under calibration / checking regardless of equipment precision or significant figures.

Mr Chan Siu Ming, Vico Manager - Inorganic

Ma Sign

WORK ORDER: HK1848018

SUB-BATCH: 0

DATE OF ISSUE: 11-Sep-2018

CLIENT: ACTION UNITED ENVIRONMENT SERVICES AND CONSULTING

Equipment Type: Multifunctional Meter

Brand Name: YSI

Model No.: Professional Plus Serial No.: 10G101946

Equipment No.: --

Date of Calibration: 11 September, 2018 Date of Next Calibration: 11 December, 2018

PARAMETERS:

Salinity Method Ref: APHA (21st edition), 2520B

Expected Reading (ppt)	Displayed Reading (ppt)	Tolerance (%)
0	0.00	
10	9.94	-0.6
20	19.38	-3.1
30	30.19	+0.6
	Tolerance Limit (%)	±10.0

Temperature

Method Ref: Section 6 of International Accreditation New Zealand Technical

Guide No. 3 Second edition March 2008: Working Thermometer Calibration Procedure.

Expected Reading (°C)	Displayed Reading (°C)	Tolerance (°C)
13.3	14.1	+0.8
24.0	25.0	+1.0
37.2	37.1	-0.1
	Tolerance Limit (°C)	±2.0

Remark: "Displayed Reading" presents the figures shown on item under calibration / checking regardless of equipment precision or significant figures.

Mr Chan Siu Ming, Vico

Manager - Inorganic



ALS Technichem (HK) Pty Ltd

11/F, Chung Shun Knitting Centre 1-3 Wing Yip Street, Kwai Chung N.T., Hong Kong

T: +852 2610 1044 | F: +852 2610 2021

REPORT OF EQUIPMENT PERFORMANCE CHECK/CALIBRATION

CONTACT: MR BEN TAM

WORK ORDER:

HK1861699

CLIENT:

ACTION UNITED ENVIRONMENT SERVICES AND

CONSULTING

C. DM A 20

ADDRESS: RM A 20/F., GOLD KING IND BLDG,

SUB-BATCH: LABORATORY:

HONG KONG

NO. 35-41 TAI LIN PAI ROAD, KWAI CHUNG.

DATE RECEIVED:

26-N_ov-2018

N.T., HONG KONG.

DATE OF ISSUE:

04-Dec-2018

COMMENTS

The performance of the equipment stated in this report is checked with independent reference material and results compared against a calibrated secondary source.

The "Tolerance Limit" quoted is the acceptance criteria applicable for similar equipment used by the ALS Hong Kong laboratory or quoted from relevant international standards.

The "Next Calibration Date" is recommended according to best practice principle as practised by the ALS Hong Kong laboratory or quoted from relevant international standards.

Scope of Test:

Turbidity

Equipment Type:

Turbidimeter

Brand Name:

Hach

Model No.:

21000

Serial No.:

11030C008499

Equipment No.:

Date of Calibration:

30 November, 2018

NOTES

This is the Final Report and supersedes any preliminary report with this batch number.

Results apply to sample (s) as submitted. All pages of this report have been checked and approved for release.

Mr Chan Siu Ming, Vico Manager - Inorganic

Ma Si

This report may not be reproduced except with prior written approval from ALS Technichem (HK) Pty Ltd.

WORK ORDER:

HK1861699

SUB-BATCH:

0

DATE OF ISSUE:

04-Dec-2018

CLIENT:

ACTION UNITED ENVIRONMENT SERVICES AND CONSULTING

Equipment Type:

Turbidimeter

Brand Name:

Hach

Model No.:

21000

Serial No.:

11030C008499

Equipment No.:

--

Date of Calibration:

30 November, 2018

Date of Next Calibration:

28 February, 2019

PARAMETERS:

Turbidity

Method Ref. APHA (21st edition), 2130B

Expected Reading (NTU)	Displayed Reading (NTU)	Tolerance (%)
0	0.18	
4	4.28	+7.0
40	40.70	+1.8
80	81.4	+1.8
	Tolerance Limit (%)	±10.0

 R_{emark} : "Displayed Reading" presents the figures shown on item under calibration / checking regardless

of equipment precision or significant figures.

Man Ship

Mr Chan Siu Ming, Vico Manager - Inorganic



ALS Technichem (HK) Pty Ltd

11/F, Chung Shun Knitting Centre 1-3 Wing Yip Street, Kwai Chung N.T., Hong Kong T: +852 2610 1044 | F: +852 2610 2021

REPORT OF EQUIPMENT PERFORMANCE CHECK/CALIBRATION

CONTACT: MR BEN TAM WORK ORDER: HK1860886

CLIENT: ACTION UNITED ENVIRONMENT SERVICES AND

CONSULTING

ADDRESS: RM A 20/F., GOLD KING IND BLDG, SUB-BATCH: C

NO. 35-41 TAI LIN PAI ROAD, LABORATORY: HONG KONG KWAI CHUNG, DATE RECEIVED: 21-Nov-2018 N.T., HONG KONG. DATE OF ISSUE: 27-Dec-2018

COMMENTS

The performance of the equipment stated in this report is checked with independent reference material and results compared against a calibrated secondary source.

The "Tolerance Limit" quoted is the acceptance criteria applicable for similar equipment used by the ALS Hong Kong laboratory or quoted from relevant international standards.

The "Next Calibration Date" is recommended according to best practice principle as practised by the ALS Hong Kong laboratory or quoted from relevant international standards.

Scope of Test: Conductivity, Dissolved Oxygen, pH Value, Turbidity, Salinity and Temperature

Equipment Type: Multifunctional Meter

Brand Name: YSI

Model No.: Professional DSS

Serial No.: 15H102620/15H103928

Equipment No.: EQW018

Date of Calibration: 28 November, 2018

NOTES

This is the Final Report and supersedes any preliminary report with this batch number.

Results apply to sample(s) as submitted. All pages of this report have been checked and approved for release.

Mr Chan Siu Ming, Vico Manager - Inorganic

Ma Si

 $This\ report\ may\ not\ be\ reproduced\ except\ with\ prior\ written\ approval\ from\ ALS\ Technichem\ (HK)\ Pty\ Ltd.$

WORK ORDER: HK1860886

SUB-BATCH: C

DATE OF ISSUE: 27-Dec-2018

CLIENT: ACTION UNITED ENVIRONMENT SERVICES AND CONSULTING

Equipment Type: Multifunctional Meter

Brand Name: YSI

Model No.: Professional DSS

Serial No.: 15H102620/ 15H103928

Equipment No.: EQW018

Date of Calibration: 28 November, 2018 Date of Next Calibration: 28 February, 2019

PARAMETERS:

Conductivity Method Ref: APHA (21st edition), 2510B

Expected Reading (µS/cm)	Displayed Reading (μS/cm)	Tolerance (%)
146.9	159.8	+8.8
6667	6492	-2.6
12890	12526	-2.8
58670	55801	-4.9
	Tolerance Limit (%)	±10.0

Dissolved Oxygen

Method Ref: APHA (21st edition), 4500-O: G

Expected Reading (mg/L)	Displayed Reading (mg/L)	Tolerance (mg/L)
3.17	3.05	-0.12
5.95	5.92	-0.03
8.19	8.29	+0.10
	Tolerance Limit (mg/L)	±0.20

pH Value Method Ref: APHA (21st edition), 4500H:B

Expected Reading (pH unit)	Displayed Reading (pH unit)	Tolerance (pH unit)
4.0	4.10	+0.10
7.0	7.13	+0.13
10.0	9.99	-0.01
	Tolerance Limit (pH unit)	±0.20

Remark: "Displayed Reading" presents the figures shown on item under calibration / checking regardless of equipment precision or significant figures.

Mr Chan Siu Ming, Vico Manager - Inorganic

WORK ORDER: HK1860886

SUB-BATCH: 0

DATE OF ISSUE: 27-Dec-2018

CLIENT: ACTION UNITED ENVIRONMENT SERVICES AND CONSULTING

Equipment Type: Multifunctional Meter

Brand Name: YSI

Model No.: Professional DSS

Serial No.: 15H102620/ 15H103928

Equipment No.: EQW018

Date of Calibration: 28 November, 2018 Date of Next Calibration: 28 February, 2019

PARAMETERS:

Salinity Method Ref: APHA (21st edition), 2520B

Expected Reading (ppt)	Displayed Reading (ppt)	Tolerance (%)
0	0.01	
10	10.23	+2.3
20	21.02	+5.1
30	29.83	-0.6
	Tolerance Limit (%)	±10.0

Temperature

Method Ref: Section 6 of International Accreditation New Zealand Technical

Guide No. 3 Second edition March 2008: Working Thermometer Calibration Procedure.

Expected Reading (°C)	Displayed Reading (°C)	Tolerance (°C)
10.0	11.2	+1.2
22.0	21.7	-0.3
41.0	40.8	-0.2
	Tolerance Limit (°C)	±2.0

Remark: "Displayed Reading" presents the figures shown on item under calibration / checking regardless of equipment precision or significant figures.

Mr Chan Siu Ming, Vico Manager - Inorganic

Ma Ay

WORK ORDER: HK1860886

SUB-BATCH: 0

DATE OF ISSUE: 27-Dec-2018

CLIENT: ACTION UNITED ENVIRONMENT SERVICES AND CONSULTING

Equipment Type: Multifunctional Meter

Brand Name: YSI

Model No.: Professional DSS

Serial No.: 15H102620/ 15H103928

Equipment No.: EQW018

Date of Calibration: 05 December, 2018 Date of Next Calibration: 05 March, 2019

PARAMETERS:

Turbidity Method Ref: APHA (21st edition), 2130B

Expected Reading (NTU)	Displayed Reading (NTU)	Tolerance (%)
0	0.14	- -
4	3.60	-10.0
40	41.49	+3.7
80	74.42	-7.O
400	426.8	+6.7
800	803.89	+0.5
	Tolerance Limit (%)	±10.0

Remark: "Displayed Reading" presents the figures shown on item under calibration / checking regardless of equipment precision or significant figures.

Mr Chan Siu Ming, Vico Manager - Inorganic



Appendix H

Database of Monitoring Results



24-hour TSP	P Monitoring	Data for A	M5												
DATE	SAMPLE NUMBER	ELA	APSED TIN	ИE	СНА	RT REA	DING	AVG TEMP	AVG AIR PRESS	STANDARD FLOW RATE	AIR VOLUME	FILTER WI	EIGHT (g)	DUST WEIGHT COLLECTED	24-hr TSP
	NUMBER	INITIAL	FINAL	(min)	MIN	MAX	AVG	(℃)	(hPa)	(m³/min)	(std m ³)	INITIAL	FINAL	(g)	(μg/m³)
3-Dec-18	22676	14011.51	14035.57	1443.60	43	43	43.0	23.7	1016.5	0.90	1299	2.7300	2.9410	0.2110	162
8-Dec-18	23431	14035.57	14059.72	1449.00	38	38	38.0	18.0	1021.6	0.75	1085	2.7109	2.8880	0.1771	163
14-Dec-18	23437	14059.72	14084.04	1459.20	50	50	50.0	16.8	1025.3	1.16	1693	2.6915	2.9305	0.2390	141
20-Dec-18	23439	14084.04	14108.21	1450.20	42	42	42.0	17.3	1021.1	0.89	1284	2.7036	2.9094	0.2058	160
24-Dec-18	23468	14108.21	14132.56	1461.00	42	43	42.5	17.1	1020.6	0.90	1318	2.6669	2.8194	0.1525	116
29-Dec-18	23491	14132.56	14157.04	1468.80	48	48	48.0	14.0	1026.1	1.10	1619	2.6676	2.8535	0.1859	115

Noise Measu	iremen	t Result	ts (dB)	of CNM	S5															
	Stant	1st	Leq (5n	nin)	2nd	Leq (5)	min)	3rd	Leq (51	nin)	4th	Leq (5r	nin)	5th	Leq (5r	nin)	6th	Leq (5r	nin)	
Date	Start Time	Leq,	L10,	L90,	Leq,	L10,	L90,	Leq,	L10,	L90,	Leq,	L10,	L90,	Leq,	L10,	L90,	Leq,	L10,	L90,	Leq30min, dB(A)
	Time	dB(A)	dB(A)	dB(A)	dB(A)	dB(A)	dB(A)	dB(A)	dB(A)	dB(A)	dB(A)	dB(A)	dB(A)	dB(A)	dB(A)	dB(A)	dB(A)	dB(A)	dB(A)	
4-Dec-18	13:15	63.2	64.8	60.9	65.6	68.0	62.1	64.0	65.7	60.5	64.6	66.5	62.0	65.2	67.6	61.7	64.6	66.9	61.3	64.6
10-Dec-18	10:21	68.9	72.5	58.5	69.4	72.5	69.0	69.4	73.0	60.5	70.0	73.5	60.5	68.6	72.0	61.0	69.6	73.0	61.0	69.3
21-Dec-18	9:39	58.2	61.5	47.5	55.6	59.0	47.5	62.5	62.5	49.5	55.4	59.0	48.0	55.6	59.0	47.5	54.4	58.0	47.5	58.0
27-Dec-18	9:36	61.4	63.5	58.0	60.7	62.0	58.0	60.3	61.5	57.5	60.1	61.5	58.0	59.9	61.5	58.0	60.3	61.5	58.0	60.5

mpling Date:	3.Dec 10			шри		r Quality M		9					
			Co-oro	linates	Water	Sampling	Temp	DO	DO	Turbidity	Salinity	pН	SS
Date / Time	Location	Tide*	East	North	Depth m	Depth m	С	Conc mg/L	Saturation %	NTU	ppt	unit	mg/
						1.00	22.7 22.7	7.17 7.09	100.5 99.5	1.07 1.11	33.05 33.07	8.27 8.27	2.7
9:58	CC1	ME	843194	816407	7.1	3.55	22.7	7.04	98.8	1.35	33.11	8.28	3.5
						6.10	22.7 22.7	7.04	98.8 98.3	1.35 1.51	33.11 33.13	8.28 8.28	2.8
						1.00	22.7 22.7	6.95 7.21	97.5 101.3	1.61	33.15 33.07	8.28 8.29	2.3
							22.7	7.2 7.17	101.1 100.5	0.99 1.14	33.07 33.09	8.29 8.29	2.6
10:11	CC2	ME	844076	817112	11.3	5.65	22.7	7.14 6.93	100.3 97.2	1.13	33.09 33.26	8.29 8.29	3.6
						10.30	22.6	6.85	96.1	3.98	33.27	8.29	3.6
						1.00	22.8 22.8	7.43 7.44	104.4 104.5	0.85	32.98 32.97	8.29 8.3	2.5
10:36	CC3	ME	844584	817928	8.7	4.35	22.7	7.34 7.22	103 101.3	0.95 1.02	33.05 33.07	8.3 8.29	2.8
						7.70	22.7 22.7	6.92 6.78	97.1 95.2	2.12	33.14 33.14	8.28 8.28	2.3
						1.00	22.1	0.78	93.2	2.3	33.14	0.20	2
9:23	CC4	ME	845429	815603	2.3	1.15	22.7	7.05	99	1.29	33.17	8.26	1.9
9.23	CC4	IVIL	043429	815005	2.3		22.7	7.05	98.9	1.37	33.17	8.26	2.5
						1.30	22.7	6.06	97.6	1.71	33.03	0.20	,
						1.00	22.7	6.96 6.91	96.9	1.97	33.06	8.28 8.28	3.7
10:17	CC13	ME	844183	817483	7.3	3.65	22.7	6.95 6.96	97.5 97.6	1.25 1.4	33.15 33.15	8.29 8.29	4.8
						6.30	22.7	6.92	97.1 97	2.94 2.94	33.18 33.19	8.29 8.29	7.3 7.6
						1.00	22.7	7.07	99.1 99.2	1.2	32.89 32.9	8.17	3.1
9:13	SWI1	ME	854498	817432	4.3	2.15	22.1	7.08	99.2	1.17	32.9	8.18	3.5
						3.30	22.6	7.05	98.8	1.25	32.99	8.21	4.3
							22.6 22.7	7.06 6.7	98.9 93.8	1.22 2.17	32.99 32.91	8.22 8.24	3.6 5.2
						1.00	22.7	6.66	93.4	2.11	32.91	8.24	5.6
9:49	C3	ME	843825	816190	15	7.50	22.6 22.6	6.79 6.8	95.2 95.4	2.29 2.58	33.18 33.18	8.27 8.27	4.1
						14.00	22.6 22.6	6.86	96.3 96.3	2.04	33.21 33.22	8.28 8.28	3.5
						1.00	22.7 22.7	6.81 6.75	95.5 94.6	1.81 1.76	32.96 32.93	8.25 8.25	3.8 4.3
9:33	C4	ME	844653	815747	17.2	8.60	22.7	6.77	94.9	1.97	33.02	8.25	2.4
						16.20	22.7 22.6	6.78	95 96.8	1.94 2.05	33.02 33.19	8.25 8.27	2.5
							22.6 22.8	6.94 7.29	97.4 102.3	2.22 1.01	33.2 32.99	8.28 8.3	5.9
						1.00	22.8 22.7	7.29 7.2	102.4 101	1.08 0.99	33 33.07	8.3 8.3	5.7
10:29	I1	ME	844608	817679	9.3	4.65	22.7	7.17	100.5	0.9	33.07	8.29	3.1
						8.30	22.6 22.6	6.88 6.84	96.5 95.9	2.9 2.76	33.23 33.22	8.29 8.29	1.5
						1.00	23.2	7.42	105	0.85	32.95	8.3	4.2
						1.00	23.2	7.45 7.4	105.4 104.5	0.9 1.2	32.95 33.01	8.3 8.3	3.8
14:17	CC1	MF	843196	816406	9	4.50	23	7.39	104.2	1.16	33.01	8.3	1.6
						8.00	22.9 22.7	7.27	102.4 99.7	2.3	33.11 33.21	8.3 8.29	2.2
						1.00	22.8	7.55 7.61	106 107.3	0.85	33.06 32.88	8.31 8.31	3.5
14:25	CC2	MF	844073	817067	12	6.00	22.7 22.7	7.29 7.27	102.3 102	1.45 1.38	33.13 33.13	8.3 8.3	3.6
						11.00	22.6	6.87	96.4	3.69	33.22	8.29	1.9
						1.00	22.6	6.88 7.75	96.6 109.3	3.29 0.81	33.2 32.94	8.29 8.32	1.3
	999		044505	0.5052			23 22.7	7.88	111 99.8	0.82 1.91	32.95 33.16	8.33 8.3	3.5
14:46	CC3	MF	844597	817952	8.9	4.45	22.7	7.03 6.82	98.7 95.7	1.91 2.72	33.15 33.25	8.29 8.29	3.8
						7.90	22.6	6.81	95.6	2.92	33.25	8.29	4.5
						1.00							
13:55	CC4	MF	845432	815610	2.2	1.10	22.9	7.19 7.2	101.2 101.5	1.9 1.84	32.96 32.88	8.28 8.27	7.3
						1.20							
						1.00	22.7	7.07	99.3	5.19	33.06	8.29	20.
14:31	CC13	MF	844173	817487	7.6	3.80	22.7	7.07	99.2 99.3	5.22 4.49	33.06 33.07	8.29 8.29	21. 14.
	2013		/3	227.107	7.5		22.7 22.7	7.07 7.03	99.3 98.6	4.53 3.53	33.07 33.1	8.29 8.29	14. 10.
						6.60	22.7	6.96 7.02	97.7 99	3.64 0.68	33.12 32.98	8.29 8.38	10.
						1.00	22.9	7.02	101.7	0.74	33.03	8.36	2.9
13:49	SWI1	MF	845493	817431	3.7	1.85							
						2.70	22.8 22.8	7.31 7.23	102.8 101.7	1.55 2.03	33.08 33.1	8.33 8.32	8.4
						1.00	22.8	7	98.4	2.38	32.95	8.26	4.8
14:10	C3	MF	843831	816226	15.1	7.55	22.7	7.14 6.9	100.2 96.8	2.19	33.01 33.14	8.27 8.27	5 4
				5.5550			22.6 22.6	6.85 6.84	96.1 95.9	2.3 2.7	33.16 33.22	8.27 8.28	3.2
						14.10	22.6	6.89	96.6	2.99	33.26	8.28	3.0
						1.00	23 23	6.78 6.74	95.5 95	3.37 3.4	32.75 32.74	8.23 8.23	11. 12
14:02	C4	MF	844622	815784	15.4	7.70	22.6 22.6	6.78 6.78	95 95.1	2.63 2.56	33.01 33.02	8.24 8.25	6.3
						14.40	22.6 22.6	6.81	95.4 96.3	2.89	33.14 33.22	8.25 8.26	5.5
													D.:
						1.00	23.2	7.37	104.4	0.72	32.89	8.3	4.3
14:29	T1	Vac.	944604	917474	0.5	1.00							
14:38	II	MF	844604	817676	9.5	1.00 4.75 8.50	23.2 23.2	7.37 7.4	104.4 104.7	0.72 0.7	32.89 32.89	8.3 8.3	4.3 3.7

ımpling Date	5-Dec-18					· Quality M							
Date / Time	Location	Tide*	Co-oro	linates	Water Depth	Sampling Depth	Temp	DO Conc	DO Saturation	Turbidity	Salinity	pН	SS
Date / Time	Location	Tiue	East	North	m	m	ື	mg/L	%	NTU	ppt	unit	mg/L
						1.00	22.8 22.8	7.08	99.5 98.9	1.25 1.26	32.94 32.97	8.25 8.26	2.9
11:48	CC1	ME	843206	816403	9.1	4.55	22.8 22.8	6.97 6.96	98 97.8	1.34 1.41	33.02 33.03	8.27 8.27	3 2.8
						8.10	22.7	6.95	97.6	1.36	33.16	8.29	2.5
						1.00	22.8 22.8	6.95 7.12	97.6 100.1	1.32 1.26	33.02 32.97	8.28 8.27	2.6
							22.8 22.8	7.1	99.8 99.1	1.27	32.98 32.99	8.28 8.29	2.6
11:58	CC2	ME	844073	817106	11.5	5.75	22.8	7.05	99.2	1.27	32.98	8.29	2.5
						10.50	22.7 22.7	6.91	97.1 97	2.18 2.28	33.16 33.16	8.3 8.3	1.8
						1.00	22.9 22.9	7.08	99.6 99.4	1.19 1.14	32.84 32.87	8.26 8.26	1.1
12:19	CC3	ME	844609	817937	8.8	4.40	22.9	6.96	98	1.64	32.99	8.29	2.5
						7.80	22.9 22.7	6.98 6.88	98.3 96.6	1.55 2.6	32.98 33.14	8.29 8.3	2.2 1.7
							22.7	6.88	96.6	2.59	33.15	8.3	1.4
						1.00	22.0	7.01	00.5	2.24	22.06	0.2	2.0
11:23	CC4	ME	845434	815601	1.4	0.70	22.8	7.01 6.96	98.5 97.8	2.24	33.06 33.06	8.2 8.26	3.8
						0.40							
						1.00	22.8	6.96	97.8	1.95	32.93	8.28	4.5
12:04	CC13	ME	844191	817464	7.4	3.70	22.8 22.8	6.89	96.9 97	1.84	32.94 32.99	8.28 8.29	5.3 4.2
12.04	CC13	AVIIC	077171	01/404	7.4		22.8 22.8	6.9 6.87	97 96.6	1.67 1.88	32.99 33.05	8.29 8.3	2.8 4.5
						6.40	22.8	6.87	96.5	1.92	33.05	8.3	3.2
						1.00	22.8 22.8	6.42	90.3 88.5	2.04	32.97 32.98	7.99 8.13	5.1 4.5
11:13	SWI1	ME	845503	817427	3	1.50							
						2.00	22.8	6.24	87.7	2.09	33.08	8.16	4.9
							22.8 22.8	6.22	87.4 97.4	1.83 2.03	33.08 32.9	8.18 8.23	3.1
						1.00	22.8 22.8	6.82 6.84	95.8 96.1	2.05 1.77	32.9 33.06	8.24 8.27	3.9 3.7
11:40	C3	ME	843828	816215	15.4	7.70	22.8	6.84	96.1	1.75	33.06	8.28	3.1
						14.40	22.8	6.86	96.3 96.5	1.6 1.66	33.09 33.09	8.28 8.28	4.1
						1.00	22.8 22.8	7.07	99.3	1.71	32.94 32.93	8.23	3.6
11:29	C4	ME	844602	815777	16.3	8.15	22.8	6.98	98.1 97	1.68	32.94	8.24 8.25	3.8
11.27	0.		011002	015///	10.5		22.8 22.8	6.93	97 97.3	1.68 1.82	32.95 33.08	8.25 8.25	3.6 4.7
						15.30	22.8	6.96	97.8	1.78	33.09	8.27	3.8
						1.00	22.9	6.96 6.95	97.8 97.8	1.26 1.22	32.83 32.86	8.26 8.27	1.6
12:13	11	ME	844580	817671	8.9	4.45	22.9 22.8	6.91	97.1 96.5	1.54 1.6	32.88 32.89	8.28 8.28	2.9
						7.90	22.9	6.7	94.2	3.6	32.99	8.28	1.2
								6.66	93.7	3.49	32.99	8.28	2.7
						1.00	22.6	7.2 7.14	100.7 100.3	1.28 1.28	33.13 32.94	8.28 8.28	2.5 1.5
15:36	CC1	MF	843203	816420	6.1	3.05	22.8 22.8	7.07	99.3	1.38	32.94	8.28	2.2
						5.10	22.8	7.05 7.01	99 98.6	1.23	32.94 32.94	8.28 8.28	3.6
							22.8 22.8	6.99 7.22	98.2 101.4	1.27	32.95 32.89	8.28 8.29	2.6
						1.00	22.8	7.21	101.3	1.1	32.89	8.3	1.9
15:43	CC2	MF	844082	817111	11.9	5.95	22.8 22.8	7.16 7.15	100.6 100.5	1.15	32.95 32.95	8.3 8.3	2.3 <1.0
						10.90	22.8	7.05	99.1 99.1	1.36	32.97 32.97	8.29 8.29	1.2
						1.00	22.9	7.16	100.7	1.13	32.78	8.27	1.7
16:06	CC3	MF	844599	817933	9.3	4.65	22.9 22.8	7.16 6.8	100.6 95.6	1.17	32.82 33.13	8.27 8.28	2.9
10.00	ccs	IVII	844399	817933	9.3		22.8	6.75	94.8 95.6	1.57 1.76	33.09 33.18	8.29 8.29	2
						8.30	22.7	6.81	95.7	1.73	33.18	8.3	3.8
						1.00							
15:13	CC4	MF	845427	815597	2.4	1.20	22.8 22.8	7.19 7.19	101 100.9	1.47 1.52	33.01 33.02	8.3 8.3	4.9 3.8
						1.40	22.0	7.17	100.7	1.02	55.02	0.5	5.0
						1.00	22.8	6.98	98	1.92	32.88	8.28	5.2
			0	01	_		22.8 22.8	6.92 7.04	97.1 99	2.03 1.35	32.87 32.96	8.29 8.29	3.9 2.8
15:53	CC13	MF	844184	817486	7.9	3.95	22.8	7.08	99.5	1.29	32.96	8.29	4
	<u> </u>					6.90	22.8 22.8	7.07 6.98	99.4 98.1	1.48	32.97 32.98	8.29 8.29	4.3 5.3
						1.00	22.8 22.8	6.75 6.83	94.9 96	1.91 1.93	33.05 33.05	8.29 8.3	6
15:02	SWI1	MF	845509	817428	3.3	1.65	22.0	3.03	70	1./3		0.3	
				20			22.8	6.96	97.9	2.04	33.05	8.31	13.2
						2.30	22.8	6.96 6.96	97.8 97.8	2.08	33.05 32.89	8.31 8.26	11.1
						1.00	22.8	6.91	97	1.47	32.9	8.26	4.4
15:26	C3	MF	843798	816220	15.4	7.70	22.8 22.8	6.77	95.1 95	1.74 1.76	33.03 33.03	8.29 8.28	3 4.1
						14.40	22.8	6.76	94.9	1.89	33.05	8.28	1.9
						1.00	22.8	6.76 6.97	97.9	1.89 1.45	33.04 32.85	8.28 8.27	3.8
							22.8 22.8	6.9 6.94	97 97.5	1.43	32.86 33.06	8.27 8.29	2.8
15:19	C4	MF	844632	815767	16.2	8.10	22.8	6.95	97.7	1.51	33.03	8.29	3.6
					<u> </u>	15.20	22.7 22.7	6.98	98 98	4.73 4.84	33.26 33.26	8.32 8.32	4.8 4.9
_							22.9	7.14	100.4	1.18	32.78	8.28	2.6
						1.00	22.0	7 1 2	100.2	1 25	32 92	8 26	
15:59	11	MF	844604	847680	9.8	4.90	22.9 22.8 22.8	7.13 6.98 6.87	98.2 96.6	1.25 1.73 2.08	32.82 32.96 32.99	8.28 8.29 8.29	1.5 4.1 3.3

	7-Dec-19												
mpling Date	/-Dec-18		Co-or	dinates	Water	Sampling	Temp	DO	DO	Turbidity	Salinity	nН	SS
Date / Time	Location	Tide*	East	dinates North	Depth m	Depth m	С	Conc mg/L	Saturation %	Turbidity NTU		pH unit	mg/
			East	North	111	1.00	22.3	6.76	95.1	1.98	ppt 35.01	8.27	2.7
13:11	CC1	ME	843206	816423	7.8	3.90	22.3 22.3	6.73	94.8 94	1.77 1.85	35.02 35.03	8.28 8.28	2.6
15:11	CCI	NIE	643200	810423	7.0		22.3	6.65 6.64	93.8 93.6	1.76 1.94	35.03 35.05	8.28 8.28	2.2
						6.80	22.3	6.64	93.6	1.97	35.05	8.29	3.2
						1.00	22.3 22.3	6.76 6.74	95.2 94.8	1.58 1.61	34.92 34.92	8.27 8.27	2.8
13:20	CC2	ME	844086	817095	12	6.00	22.3	6.68	94.1 93.4	1.69 1.72	34.95 34.97	8.27 8.28	2.1
						11.00	22.4 22.4	6.63	93.6 93.8	2.4 2.66	35.1 35.13	8.3 8.3	3.6 4.1
						1.00	22.3	6.72	94.5	1.49	34.78	8.25	<1.
12.27	cca.	ME	044631	017040	9		22.3	6.62	94.3 93.2	1.47 1.74	34.78 34.88	8.25 8.25	<1.
13:37	CC3	ME	844621	817940	9	4.50	22.3 22.3	6.59 6.5	92.8 91.7	1.8	34.9 34.97	8.25 8.26	1.2
						8.00	22.4	6.44	90.9	2.22	35.01	8.26	2.3
						1.00							
12:45	CC4	ME	845426	815592	1.5	0.75	22.3 22.3	6.69	94.3 93.8	1.94 1.99	35.06 35.06	8.28 8.28	4.:
						0.50	22.3	0.05	93.8	1.99	33.00	0.20	4.1
						1.00	22.3	6.41	90.3	1.82	34.9	8.26	2
							22.3	6.41	90.3 90.6	1.83 1.85	34.9 34.93	8.26 8.27	1.3
13:27	CC13	ME	844176	817481	7.6	3.80	22.3	6.48	91.3	1.89	34.97	8.27	1.5
						6.60	22.4	6.65	93.9 93.9	2.44	35.11 35.11	8.28 8.28	2.4
						1.00	22.4 22.4	6.25	88.1 89	1.89 1.95	34.83 34.86	8.25 8.25	2.3
12:37	SWII	ME	845499	817435	3.8	1.90	22,7	0.51	07	1.95	34.00	0.23	
						2.80	22.4	6.43	90.6	1.84	34.88	8.26	4.8
							22.4	6.47	91.2 95.4	1.69	34.88 35.01	8.26 8.27	3.5
						1.00	22.3	6.75	95.2	1.79	35.01	8.27	2.3
13:03	C3	ME	843830	816207	15.2	7.60	22.3	6.69	94.4 94.3	1.79 1.8	35.05 35.05	8.28 8.28	2.
						14.20	22.4 22.4	6.71	94.7 94.7	2.15 2.24	35.13 35.13	8.29 8.29	2.
						1.00	22.3	6.77	95.3	1.86	34.9	8.28	3.
12:51	C4	ME	844615	815779	16.1	8.05	22.3	6.72	94.6 95.1	1.86 1.89	34.96 35.02	8.28 8.29	3.4
12.31	C4	IVIL	044013	813779	10.1		22.3 22.4	6.72	94.8 95.2	1.88 2.02	35.04 35.18	8.29 8.31	2.:
						15.10	22.4	6.75	95.3	2.08	35.17	8.31	1.
						1.00	22.2	6.8	95.5 95	1.44 1.46	34.71 34.76	8.25 8.25	<1. 1.2
13:32	11	ME	844608	817682	9.8	4.90	22.3	6.47	91.2 90.5	2.82 2.96	34.91 34.91	8.26 8.27	1.0
						8.80	22.4	6.49	91.6	3.01	35.07	8.28	<1.
							22.4	6.61	93.3	3.04	35.11	8.28	1.
						1.00	22.3	6.65	93.6 93.6	1.49 1.5	34.98 34.97	8.27 8.28	2.3
16:34	CC1	MF	843199	816416	8.3	4.15	22.3	6.65	93.6	1.56	34.98	8.28	2.5
						7.30	22.3	6.65	93.7 93.7	1.58 1.57	34.98 34.99	8.28 8.28	3.3
							22.3	6.66	93.8 95.6	1.57 1.55	34.98 34.87	8.29 8.27	2.3
						1.00	22.2	6.73	94.7 94.3	1.6 1.5	34.91 34.98	8.27 8.27	2.9
16:42	CC2	MF	844075	817091	12.3	6.15	22.3	6.69	94.3	1.37	35	8.28	2.0
						11.30	22.4	6.61	93.4 93.2	2.26	35.09 35.09	8.3 8.3	3.5
						1.00	22.2	6.81	95.7 95	1.64 1.69	34.74 34.76	8.25 8.25	2.2
17:00	CC3	MF	844598	817948	9.3	4.65	22.3	6.65	93.6	1.79	34.9	8.25	2.:
							22.3	6.59	92.9 90.9	1.79 2.57	34.96 35.04	8.25 8.26	1. 2.
						8.30	22.3	6.41	90.4	2.76	35.06	8.26	2.
						1.00							
16:16	CC4	MF	845426	815605	2.2	1.10	22.2	6.73	94.7 94.6	1.97 2.02	35.03 35.04	8.28 8.28	3.8
						1.20							
						1.00	22.2	6.56	92.2	1.42	34.86	8.26	2.5
16:49	CC13	MF	844184	817484	8.1	4.05	22.2	6.49	91.3 93.2	1.36 1.57	34.87 34.95	8.26 8.27	2.0
10.17	0013		0.7104	01/101	5.1		22.3	6.61	93 92.5	1.79 1.79	34.94 34.97	8.27 8.28	2.4
						7.10	22.3 22.3	6.55	92.4	1.91	34.98	8.28 8.23	4.:
						1.00	22.3	6.11	86.1 86.2	1.81 1.95	35.06 35.06	8.23	4.
16:09	SWI1	MF	845500	817421	3.9	1.95							
						2.90	22.3 22.3	6.13	86.5 86.9	1.58 1.5	35.06 35.06	8.25 8.25	3.1
						1.00	22.3	6.64	93.5	1.6	34.98	8.27	3
16.20	C3	MT	843824	912210	16		22.3	6.62	93.3 93.2	1.65 1.71	34.98 35	8.27 8.28	2.3
16:28	C3	MF	043824	816210	16	8.00	22.3 22.3	6.62 6.64	93.4 93.6	1.63 1.84	35.01 35.02	8.28 8.29	3.0
						15.00	22.3	6.66	94	2.18	35.06	8.29	2.
						1.00	22.2	6.81	95.8 95.7	1.51 1.48	34.95 34.96	8.28 8.28	2.
16:21	C4	MF	844608	815770	16.7	8.35	22.3	6.73	94.9	1.43	35.02	8.29	3.:
						15.70	22.3	6.68	94.8 94.4	1.37 3.33	35.04 35.2	8.29 8.31	3.:
							22.4 22.2	6.68	94.3 95.6	3.32 1.73	35.19 34.8	8.31 8.25	2.
						1.00	22.2	6.75	94.9	1.8	34.82	8.25	1.9
16:54	I1	MF	844612	817681	10	5.00	22.3 22.3	6.68	94 94	1.57 1.51	34.93 34.92	8.26 8.27	2.8
	•		1	ı	1	9.00	22.3	6.66	93.8	2.17	35.01	8.28	1.0

mpling Date	10-Dec-18	3											
			Co-oro	linates	Water	Sampling	Temp	DO	DO	Turbidity	Salinity	pН	SS
Date / Time	Location	Tide*	East	North	Depth m	Depth m	°	Conc mg/L	Saturation %	NTU	ppt	unit	mg/l
						1.00	21.5 21.5	6.67 6.61	92.7 91.9	1.98 1.91	35.08 35.09	8.28 8.28	5.8 6.4
12:36	CC1	ME	843197	816419	8.9	4.45	21.6	6.58	91.5	1.95	35.09	8.29	6.1
						7.90	21.6 21.6	6.57 6.54	91.4 91.1	1.97 2.12	35.09 35.09	8.29 8.3	6.5 7.1
							21.6 21.6	6.52	90.7 95.1	2.08	35.09 35.1	8.3 8.29	6.9
						1.00	21.7 21.7	6.66 6.62	92.8 92.3	2.04	35.12 35.14	8.3 8.31	6.4 7
12:45	CC2	ME	844071	817089	12.9	6.45	21.7	6.62	92.3	2.23	35.14	8.32	8
						11.90	21.6 21.6	6.65 6.65	92.5 92.5	2.74 2.82	35.19 35.19	8.33 8.33	8 8.2
						1.00	21.6 21.6	6.76 6.72	94.1 93.6	1.84	35.05 35.06	8.3 8.3	5.8 4.6
13:07	CC3	ME	844615	817940	9.4	4.70	21.6 21.6	6.64 6.55	92.5 91.3	2.21	35.08 35.1	8.3 8.3	6.1
						8.40	21.6	6.41	89.3	2.25	35.09	8.3	6.3
						1.00	21.6	6.39	89.1	2.46	35.09	8.3	7.7
							21.5	6.86	95.2	2.26	35.05	8.29	7.2
13:23	CC4	ME	845422	816595	2.7	1.35	21.5	6.77	94	2.09	35.05	8.29	7.6
						1.70							
						1.00	21.5	6.76 6.72	93.9 93.4	2.23	35.06 35.06	8.29 8.29	6.7
12:54	CC13	ME	844187	817483	8	4.00	21.5 21.6	6.62	92.1 91.9	2.06	35.08 35.09	8.29 8.29	8.8 9.1
						7.00	21.6	6.57	91.5 91.4	2.54	35.09 35.09	8.3	8.9 9.7
						1.00	21.4	6.57	91.2	2.15	35.06	8.27	7.6
13:15	SWI1	ME	845501	817432	4.9		21.4	6.48	90	2	35.07	8.27	7.5
15:15	SWII	NIE	643301	617432	4.9	2.45	21.5	6.45	89.6	2.04	35.07	8.28	7.6
						3.90	21.5	6.44	89.4 95.9	2.03	35.07	8.28 8.3	6.4
						1.00	21.5 21.5	6.9 6.79	94.5	1.87 1.91	35.1 35.13	8.3	6.8
12:30	C3	ME	843824	816200	16.1	8.05	21.6 21.6	6.68	93 93.2	1.88	35.16 35.16	8.32 8.32	7.1 7.7
						15.10	21.6 21.6	6.67 6.66	92.9 92.8	2.12	35.18 35.18	8.33 8.33	7.1 7.1
						1.00	21.6	6.71	93.4	2.16	35.15	8.3	6.8
12:22	C4	ME	844604	815769	16.5		21.6	6.7 6.67	93.3 93	2.14	35.15 35.17	8.31 8.33	8.4 9.4
12:22	C4	NIE	044004	813709	10.5	8.25	21.6 21.6	6.68	93 93	2.13	35.17 35.19	8.33 8.34	8.3 7.8
						15.50	21.6	6.7	93.3	2.51	35.2	8.34	9.1
						1.00	21.5 21.5	6.67 6.63	92.7 92.1	1.94 1.87	35.03 35.05	8.29 8.29	4.4 5
13:01	I1	ME	844593	817693	10.3	5.15	21.6	6.56 6.57	91.4 91.5	2.11 1.99	35.08 35.08	8.3 8.3	6.2
						9.30	21.6 21.6	6.53 6.53	91.1 91	2.24 2.15	35.11 35.11	8.31 8.31	6.6
						1.00	21.6 21.6	6.59 6.57	91.7 91.4	1.94 2.07	35.07 35.07	8.28 8.29	7.5 7.8
9:58	CC1	MF	843209	816427	7.9	3.95	21.6 21.6	6.55 6.55	91.1 91.1	2.02	35.08 35.08	8.3 8.3	7.6 6.4
						6.90	21.6 21.6	6.54 6.54	91 91	2.03 1.93	35.08 35.08	8.31 8.31	6.7 7.6
						1.00	21.5	6.87	95.6	2.14	35.1	8.28	9.1
10:08	CC2	ME	944060	917106	12.6		21.5	6.84	95.2 92.4	2.24 2.58	35.11 35.14	8.28 8.29	9.3 8.4
10:08	CC2	MF	844069	817106	12.6	6.30	21.7	6.62	92.3 92	2.4	35.14 35.14	8.29 8.3	9.2 8.9
						11.60	21.7	6.59	91.9	2.5	35.13	8.3	8.4
						1.00	21.7 21.7	6.6 6.59	92.1 91.8	1.74 1.79	35.1 35.1	8.29 8.29	5.6 5.9
10:31	CC3	MF	844604	817948	9.2	4.60	21.6	6.57 6.57	91.6 91.6	1.9 1.87	35.09 35.09	8.3 8.31	6.2 7.7
						8.20	21.6 21.6	6.5	90.5 90.5	2.5	35.1 35.1	8.3	7.2
						1.00	21.0	0.5	90.3	2.09	33.1	8.3	/.1
9:36	CC4	MF	845426	815590	1.7	0.85	21.5	6.84	95	1.91	35.05	8.24	6.9
7.50	CC4	1411	045420	013370	1.7		21.5	6.76	94	1.91	35.04	8.24	7.9
						0.70	21.5	6.67	92.6	1.96	35.07	8.28	8.7
						1.00	21.5	6.52	90.6	1.99	35.06	8.28	7.6
10:14	CC13	MF	844198	817472	7.8	3.90	21.5 21.5	6.41	89.2 88.9	1.76	35.08 35.07	8.28 8.28	7.9 8.7
						6.80	21.5 21.5	6.33	88 88.1	1.5	35.08 35.08	8.28 8.28	8.1 8.9
						1.00	21.4	6.82	94.6	2.1	35.07	8.25	6.9
9:28	SWI1	MF	845497	817432	3.6	1.80	21.4	6.66	92.5	2.07	35.08	8.24	6.2
							21.5	6.57	91.3	2.19	35.09	8.23	6.1
						2.60	21.5	6.55	90.9	2.22	35.1 35.1	8.23 8.29	7.1
						1.00	21.7	6.59	91.9	2.23	35.09	8.3	7.8
9:52	C3	MF	843814	816190	15.9	7.95	21.7 21.7	6.57 6.55	91.7 91.4	2.38 2.41	35.1 35.09	8.31 8.31	7.2 6.7
						14.90	21.7	6.54 6.54	91.3 91.2	2.4	35.1 35.1	8.31 8.31	8.7
						1.00	21.6	6.78	94.3	2.16	35.13	8.25	9.3
9:42	C4	MF	844637	815790	15.7	7.85	21.6 21.6	6.62 6.6	92.3 92	2.14	35.12 35.13	8.27 8.29	8.3 7.6
7.44	- (4	WIT	04403/	013/90	13./		21.6 21.5	6.61 6.71	92.1 93.4	2.12 3.32	35.14 35.21	8.3 8.32	7.7 8.1
						14.70	21.5	6.72	93.4	3.28	35.2	8.33	8
						1.00	21.4	6.67	92.5 91.8	1.59 1.56	34.92 34.88	8.28 8.28	4.6 5.9
10:25	11	MF	844616	817654	9.9	4.95	21.5	6.61	91.9 91.6	2.57	35.04	8.29	6.2
							21.7	6.57		2.6	35.11	8.29	

mpling Date	: 12-Dec-18	3			1								
Date / Time	Location	Tide*	Co-ore	dinates	Water Depth	Sampling Depth	Temp	DO Conc	DO Saturation	Turbidity	Salinity	pН	SS
			East	North	m	m	<u>ዮ</u> 21	mg/L 7.29	% 100.5	NTU 1.57	ppt 35.19	unit 8.35	mg/l 7.6
						1.00	21.1	7.28	100.4	1.58	35.2	8.35	7
14:10	CC1	ME	843206	816421	6.4	3.20	21.1	7.26 7.28	100.2 100.5	1.55	35.2 35.2	8.36 8.37	7.8
						5.40	21.1	7.24 7.25	100 100.1	1.54 1.49	35.2 35.2	8.37 8.37	8.2 8.2
						1.00	20.9	7.27 7.28	100 100.2	1.59 1.53	35.12 35.15	8.34 8.34	7.2 6.9
14:17	CC2	ME	844068	817096	12.2	6.10	21	7.2	99.2	1.71	35.17	8.36	5
						11.20	21	7.19 7.12	99 98.2	1.74 2.07	35.17 35.18	8.36 8.36	5.3
							21.1	7.1	97.8 100.7	2.1	35.18 35.11	8.36 8.34	4.9
						1.00	21.2	7.23 7.07	99.9 97.7	2.14 2.53	35.13 35.17	8.34 8.34	3.3 4.4
14:38	CC3	ME	844593	817933	9.4	4.70	21.2	7.06	97.5	2.49	35.17	8.34	3.6
						8.40	21.2	7.02 6.99	97 96.6	2.75 2.57	35.19 35.19	8.35 8.34	3.6
						1.00							
13:48	CC4	ME	845436	815612	2.9	1.45	20.9	7.36 7.28	101.2 100.4	2.13	35.19 35.21	8.35 8.36	4.3 4.5
						1.90	21	7.20	100.4	2.21	33.21	0.50	7
						1.00	20.9	7.3	100.4	1.72	35.12	8.34	6.4
							20.9	7.29 7.29	100.4 100.5	1.67 1.75	35.13 35.19	8.35 8.35	6.1 5.5
14:22	CC13	ME	844179	817481	7.8	3.90	21 21	7.29 7.29	100.5 100.6	1.67 1.72	35.19 35.19	8.36	5.7 4.8
						6.80	21	7.3	100.6	1.64	35.19	8.36 8.36	4.4
						1.00	20.8	6.98 6.97	95.9 95.8	2.16 2.19	35.1 35.11	8.37 8.37	6.7
13:40	SWI1	ME	845501	817434	3.9	1.95							
						2.90	20.9	6.97	95.8	2.04	35.1	8.37	5.7
						1.00	20.9	6.96 7.36	95.7 101.4	2.14	35.11 35.23	8.37 8.34	6.3 8.6
							21.1	7.32 7.22	100.9 99.6	2.13	35.23 35.24	8.34 8.35	8.9 9.2
14:03	C3	ME	843821	816202	15.6	7.80	21.1	7.19	99.2	2.1	35.24	8.35	8.9
						14.60	21.1	7.16 7.15	98.8 98.8	2.32	35.24 35.23	8.36 8.36	7.9 8.4
						1.00	21	7.27 7.24	100.2 99.9	1.97 1.95	35.22 35.25	8.36 8.37	5.9 5.3
13:56	C4	ME	844564	815783	16.9	8.45	21.1	7.21	99.4 99.4	2.09	35.25	8.37	6.1
						15.90	21.1	7.2 7.2	99.3	2.13	35.25 35.25	8.37 8.37	6.8 8.2
							21.1 21.2	7.19 7.13	99.3 98.6	2.17	35.25 35.11	8.37 8.34	8.5 6.6
						1.00	21.2 21.2	7.09 7.03	98 97.2	2.42 2.98	35.11 35.15	8.34 8.35	6.9 7.8
14:29	I1	ME	844604	817679	10	5.00	21.2	7.02	97.1	2.9	35.15	8.35	7.7
						9.00	21.2	6.93 6.94	95.8 95.9	2.95 3.07	35.18 35.18	8.35 8.35	8.5 8.3
						1.00	21	7.42	102.3	1.52	35.19	8.33	3.9
11.04	CCI	ME	942106	016422	6.4		21.1	7.29 7.22	100.6 99.7	1.63	35.21 35.21	8.33 8.34	3.1 5.5
11:04	CC1	MF	843196	816423	6.4	3.20	21.1	7.2 7.19	99.5 99.3	1.58 1.6	35.21 35.21	8.34 8.35	5.6 6.2
						5.40	21.1	7.18	99.2	1.58	35.21	8.35	6.4
						1.00	21.2	7.2 7.15	99.5 98.8	2.39	35.08 35.1	8.31 8.32	3.4
11:12	CC2	MF	844092	817083	12.2	6.10	21.2	6.97 6.97	96.4 96.4	2.03	35.15 35.15	8.34 8.34	4.5
						11.20	21.2	6.98	96.5	2.62	35.2 35.2	8.35	6.5
						1.00	21.1	6.99 7.15	96.6 98.7	2.44	34.99	8.35 8.33	6.6
11.25	003	ME	844500	017047	0.4		21.2	7.11 6.91	98.2 95.6	2.28	34.99 35.14	8.33 8.33	6.8 5.2
11:35	CC3	MF	844590	817947	9.4	4.70	21.2 21.1	6.89 6.86	95.3 94.7	2.71 2.32	35.14 35.17	8.33 8.34	5.8 4.2
						8.40	21.1	6.91	95.4	2.27	35.18	8.34	4.1
						1.00							
10:42	CC4	MF	845429	815603	1.2	0.60	20.9	7.13	98.2 97.7	1.99 2.22	35.18 35.18	8.28 8.29	9.5 10
						0.20							
	1					1.00	21	7.29	100.4	1.62	35.2	8.33	4.8
11:19	CC13	MF	844171	817481	7.9	3.95	21	7.27 7.24	100.3 99.9	1.6 1.67	35.19 35.2	8.33 8.34	4.1 6.1
/	5015	.411	J 171/1	517701	1.3		21.1	7.23 7.19	99.8 99.2	1.63 1.74	35.2 35.2	8.35 8.35	6.1 7.2
						6.90	21	7.13	98.3 95.2	1.83	35.2	8.35	7.4
						1.00	21	6.91 6.85	94.3	2.18	35.14 35.14	8.22 8.24	5.9 6
10:34	SWI1	MF	845495	817433	3.4	1.70							
						2.40	21 21	6.84 6.83	94.2 94.2	2.29 2.18	35.15 35.15	8.27 8.27	7.9
						1.00	21.1	7.22	99.6	2	35.19	8.32	3.1
10:58	C3	MF	843820	816201	15.4	7.70	21.1	7.17 7.12	99 98.4	1.98 2.04	35.21 35.21	8.32 8.35	3.2
10.56		1411	073020	010201	13.4		21.1	7.12 7.11	98.3 98.3	2.04	35.21 35.21	8.35 8.35	3.5 4.7
	ļ					14.40	21.1	7.1	98.2	2.24	35.21	8.35	4
						1.00	21.1	7.38 7.21	101.7 99.5	2.22	35.24 35.25	8.3 8.32	3.4
10:49	C4	MF	844610	815778	15.9	7.95	21.1	7.17 7.17	99 99	2.31	35.25 35.25	8.35 8.36	3.9
						14.90	21.1	7.13	98.5	2.21	35.24	8.37	3.8
					1	1.00	21.1	7.12 7.28	98.4 100.3	2.3 1.94	35.24 35.15	8.37 8.34	7.2
11.27	<u></u>	,	0445	0.5.	0.5		21	7.24 7.08	99.8 97.7	2.02	35.16 35.18	8.34 8.34	7.4 6.9
11:27	I1	MF	844606	817679	9.9	4.95	21	7.08	97.7	1.79	35.18	8.34	6.8
					1		21.1	7.07	97.5	1.77	35.18	8.34	6.6

mpling Date:	15-Dec-1	R		Impu		Quality M	TOINTOIN	g Kesure					
			Co-ore	linates	Water	Sampling	Temp	DO	DO	Turbidity	Salinity	pН	SS
Date / Time	Location	Tide*	East	North	Depth m	Depth m	°C	Conc mg/L	Saturation %	NTU	ppt	unit	mg/l
						1.00	20.8 20.8	7.44 7.46	102.1 102.3	1.45 1.4	35.11 35.11	8.36 8.36	3.3
17:03	CC1	ME	843207	816418	8.3	4.15	20.8	7.47	102.6	1.4	35.12	8.36	2.9
						7.30	20.8	7.47 7.43	102.6 101.9	1.47	35.12 35.13	8.36 8.36	2.5 3.7
						1.00	20.7	7.41 7.46	101.6 101.9	1.48	35.13 35.11	8.36 8.35	3.7
							20.6 20.5	7.46 7.37	102 100.7	1.62	35.12 35.15	8.35 8.35	4.9 2.4
17:11	CC2	ME	844088	817083	12.6	6.30	20.5	7.32	100 97.9	1.8	35.16	8.35	1.6
						11.60	20.4	7.18 7.18	97.9	1.92	35.16 35.16	8.35 8.35	3.2
						1.00	20.8	7.43 7.43	101.8 101.9	1.78	35.04 35.05	8.35 8.36	2.3
17:32	CC3	ME	844611	817936	9.7	4.85	20.5	7.08 7.08	96.7 96.7	2.56 2.53	35.16 35.15	8.35 8.34	1.4
						8.70	20.4	7.05 7.04	96.1 96	2.33 2.27	35.16 35.17	8.35 8.35	1.1
						1.00	20.4	7.04	90	2.21	33.17	0.33	2,2
16:41	CC4	ME	845437	815613	2.3	1.15	20.4	7.14	97.4	2.38	35.16	8.33	4
10.41	CC4	IVIL	045457	015015	2.3		20.4	7.13	97.2	2.38	35.16	8.33	5.8
						1.30	20.7	7.46	102.2	2.21	35.14	8.36	3.5
						1.00	20.7	7.47	102.4	2.25	35.14	8.36	3.9
17:18	CC13	ME	844195	817467	8.1	4.05	20.7	7.47 7.44	102.5 101.9	2.15 2.25	35.15 35.15	8.36 8.36	3.4 2.8
						7.10	20.5	7.19 7.1	98.2 96.8	2.45 2.48	35.16 35.16	8.35 8.35	4.4
						1.00	20.6	7.07 7.06	96.7 96.5	2.02	35.11 35.11	8.38 8.37	3.1
16:32	SWII	ME	845506	817431	3.2	1.60	20.0	7.00	90.3	2.12	33.11	0.37	4.1
						2.20	20.6	7.03	96.1	2.28	35.13	8.34	3.6
							20.6	7.03 7.37	96.1 100.8	2.35	35.14 35.17	8.34 8.34	4.8
						1.00	20.6	7.35	100.7	2.09	35.17	8.34	4.4
16:57	C3	ME	843815	816205	15.8	7.90	20.6	7.29 7.29	99.7 99.6	2.14	35.18 35.18	8.34 8.34	3.2 4.8
						14.80	20.4	7.13	97.3 96.4	2.35 2.45	35.17 35.17	8.34 8.34	2.5
						1.00	20.6	7.31 7.31	100.1 100.1	2.07	35.17 35.18	8.34 8.34	3.5 4.1
16:49	C4	ME	844619	815779	16.6	8.30	20.5	7.14	97.6	2.08	35.19	8.33	3.7
						15.60	20.5	7.13 7.07	97.3 96.5	2.12	35.19 35.18	8.33 8.33	3.7 2.6
							20.4	7.03 7.4	95.8 101.3	2.29 1.68	35.18 35.04	8.33 8.35	2.1
						1.00	20.7 20.6	7.4 7.38	101.4 101	1.69 1.83	35.06 35.09	8.35 8.35	3.5
17:25	I1	ME	844598	817686	10.2	5.10	20.6	7.34	100.4	1.94	35.11	8.35	2.9
						9.20	20.4	7.06	96.1 95.8	2.87	35.17 35.17	8.34 8.34	3.2 2.6
						1.00	20.7	7.33	100.4	1.58	35.11	8.35	3.8
							20.7 20.7	7.33 7.32	100.5 100.3	1.61	35.12 35.14	8.35 8.35	2.7 5.6
12:08	CC1	MF	843197	816414	8.3	4.15	20.7	7.33	100.4	1.57	35.14	8.35	4.9
						7.30	20.5	7.25 7.2	99.1 98.3	1.74	35.15 35.17	8.35 8.34	5.2 6.3
						1.00	20.5	7.32	100.1 100.1	1.74	35.12 35.12	8.34 8.34	4.6 5.3
12:17	CC2	MF	844073	817109	12	6.00	20.5 20.4	7.31 7.3	99.8 99.6	1.7 1.75	35.16 35.16	8.35 8.35	4.4 5.2
						11.00	20.4	7.19	98	2.87	35.17	8.35	4
						1.00	20.4	7.09	96.7 98.7	2.9	35.18 35.05	8.34 8.34	3.3
12.26	cc2	ME	044615	017041	0.5		20.5	7.22 7.16	98.7 97.8	2.21	35.05 35.15	8.34 8.34	2.5
12:36	CC3	MF	844615	817941	9.5	4.75	20.5 20.5	7.15 7.06	97.6 96.4	2.6 2.56	35.15 35.16	8.34 8.34	3.1 4.6
						8.50	20.3	7.04	96	2.48	35.16	8.34	4.2
						1.00							
11:42	CC4	MF	845439	815611	2.3	1.15	20.5	7.4	101 100.7	2.46	35.16 35.17	8.32 8.32	3.7 2.9
						1.30							
						1.00	20.5	7.2	98.3	2.17	35.06	8.34	4.1
12:21	CC13	MF	844192	817465	8	4.00	20.5	7.18 7.14	98.1 97.4	2.03	35.07 35.15	8.34 8.34	6.2
	2013		/2	227.00			20.4	7.12 6.99	97.1 95.3	2.22	35.16 35.16	8.34 8.34	4.8 5.2
						7.00	20.4	6.98 7.32	95.1 99.4	3.06	35.16 35.58	8.34 8.34	5.3
						1.00	20.1	7.24	98.9	2.2	35.19	8.34	4.8
11:34	SWI1	MF	845503	817433	3.4	1.70							
						2.40	20.5 20.5	7.12 7.11	97.3 97.1	2.13 2.15	35.19 35.19	8.35 8.35	3.7 5.3
						1.00	20.8	7.25	99.5	2.09	35.16	8.34	2.1
12:01	C3	MF	843814	816205	17.4	8.70	20.8	7.25 6.94	99.4 94.6	2.09	35.16 35.19	8.34 8.33	3.4
				5.5205			20.4	6.93 6.87	94.5 93.6	2.35 2.79	35.19 35.18	8.33 8.32	3.9
						16.40	20.4	6.87	93.7	2.79	35.18	8.32	4.6
						1.00	20.6	7.24	99.1 99.1	2.08	35.19 35.2	8.34 8.34	2.6
	C4	MF	844610	815778	16	8.00	20.4	7.1 7.1	96.9 96.8	2.19	35.2 35.2	8.33 8.33	4.4 3.3
11:51				İ	l		20.3	6.96	94.7	2.54	35.19	8.32	3.2
11:51			l			15.00							43
11:51						15.00	20.3 20.8	6.96 7.28	94.7 99.8	2.55 2.06	35.19 35.01	8.32 8.34	3.6
	T1	ME	844610	817692	10.1	1.00	20.3	6.96 7.28 7.27 7.25	94.7 99.8 99.7 99.1	2.55 2.06 1.98 2.11	35.19	8.32	4.3 3.6 3.9 4.3
11:51	II	MF	844610	817683	10.1		20.3 20.8 20.8	6.96 7.28 7.27	94.7 99.8 99.7	2.55 2.06 1.98	35.19 35.01 35	8.32 8.34 8.34	3.6

mnling Data	17.Dec.19	R											
npling Date:			Co-ore	linates	Water	Sampling	Temp	DO	DO	Turbidity	Salinity	pН	SS
Date / Time	Location	Tide*	East	North	Depth m	Depth m	°C	Conc mg/L	Saturation %	NTU	ppt	unit	mg/
						1.00	20.2	7.26 7.15	98.7 97.2	1.71 1.76	35.12 35.12	8.33 8.33	2.9
8:34	CC1	ME	843206	816411	8.1	4.05	20.3	6.95 6.94	94.6 94.4	1.86	35.12 35.12	8.33 8.33	2.8
						7.10	20.3	6.91	94	1.89	35.12	8.34	2.6
						1.00	20.3	6.9 7.49	93.9 101.7	1.84 1.92	35.12 35.13	8.34 8.31	2.8 4.6
							20.2	7.42 7.17	100.8 97.6	1.86	35.14 35.14	8.31 8.32	4.3
8:41	CC2	ME	844077	817100	11.5	5.75	20.3	7.13 7.02	97 95.5	1.98	35.14 35.14	8.32	4.1
						10.50	20.3	7.01	95.4	1.82	35.13	8.35 8.35	4.1
						1.00	20.4	7.14 7.1	97.3 96.8	1.68	35.15 35.17	8.34 8.34	1.2
9:03	CC3	ME	844609	817933	8.8	4.40	20.5	6.71	91.6 91.5	1.84	35.17 35.17	8.34 8.34	1.7
						7.80	20.5	6.66	90.9	2.07	35.17	8.34	1.7
						1.00	20.5	6.66	90.9	2.01	35.17	8.34	1.6
8:11	CC4	ME	845444	815609	2.3	1.15	20.1	7.34	99.4	2.03	35.15	8.32	3.6
0.11	CC4	IVIL	843444	813009	2.3		20.1	7.28	98.7	2.04	35.16	8.32	3.9
						1.30	20.2	7.0	07.0	1.05	25.14	0.22	2.4
						1.00	20.2	7.2 7.08	97.8 96.2	1.85 1.85	35.14 35.13	8.32 8.32	3.4
8:49	CC13	ME	844198	817461	7.4	3.70	20.3	6.98	94.9 93.9	1.91	35.14 35.15	8.32 8.32	3.4
						6.40	20.3	6.86 6.85	93.3 93.2	1.86 1.82	35.15 35.15	8.32 8.32	3.3
						1.00	20.3	6.84	93	1.81	35.12	8.37	2.9
8:02	SWII	ME	845496	817435	5.1	2.55	20.3	6.79	92.3	1.78	35.12	8.35	2.4
0.02	5.111		0.5.70	017133	5.1		20.3	6.66	90.5	1.88	35.12	8.34	2.7
						4.10	20.3	6.64 7.2	90.3 97.8	1.81 1.78	35.12 35.12	8.34 8.33	2.3
						1.00	20.3	7.14	97	1.66	35.11	8.33	2.4
8:27	C3	ME	843832	816216	15.2	7.60	20.3	7.11 7.07	96.7 96.3	1.89 1.94	35.11 35.13	8.34 8.35	2.8
						14.20	20.3	7.07	96.3 96.4	1.93 1.95	35.13 35.15	8.35 8.36	2.8
						1.00	20.2 20.3	7.25 7.13	98.5 96.9	2.3 2.34	35.13 35.15	8.33 8.33	3.3
8:19	C4	ME	844629	815773	16.3	8.15	20.3	7.03	95.6	2.3	35.16	8.35	3.6
						15.30	20.3	7.02	95.5 95.2	2.35 2.28	35.16 35.15	8.35 8.36	3.8
							20.3	7.12	95.2 96.4	2.34 1.68	35.15 34.77	8.36 8.34	4.1
						1.00	20.2	7.07	95.8 94.8	1.66	34.79 35.09	8.34	2.4
8:55	I1	ME	844601	817691	9.4	4.70	20.4	6.96 6.94	94.5	2.16	35.14	8.33 8.33	2.3
						8.40	20.4	6.89 6.87	93.9 93.7	2.24	35.14 35.14	8.33 8.34	2.2
							20.3	7.28	99.1	1.6	35.13	8.33	2
						1.00	20.4	7.24	98.6	1.58	35.13	8.33	2.1
13:13	CC1	MF	843213	816424	8	4.00	20.3	7.02 7.02	95.6 95.5	1.55 1.61	35.13 35.13	8.33 8.33	2.7
						7.00	20.3	7.01	95.4 95.2	1.66	35.13 35.13	8.33 8.33	2.7
						1.00	20.3	7.37 7.31	100.3 99.4	1.75	35.1 35.12	8.31 8.32	3.2
13:21	CC2	MF	844071	817104	11.5	5.75	20.4	7.21	98.3	1.9	35.14	8.33	2.3
						10.50	20.4	7.19 7.14	97.9 97.3	1.91	35.14 35.14	8.33 8.34	2.7
							20.3	7.15 7.18	97.4 98.3	1.89	35.14 35.05	8.34 8.33	1.4
						1.00	20.7 20.5	7.14 7.02	97.9 96	1.71 1.71	35.06 35.14	8.33 8.33	1.3
13:45	CC3	MF	844607	817937	9.2	4.60	20.5	7.01	95.7	1.77	35.15	8.33	2.5
						8.20	20.4	6.89	94.1 94	2.03	35.14 35.14	8.33 8.33	4.1 3.8
						1.00							
12:49	CC4	MF	845440	815603	16	8.00	20.5 20.5	7.42 7.4	101.4 101.1	2.26	35.15 35.16	8.37 8.37	2.8
						15.00	20.3	7	101.1	2.33	33.10	0.57	J.2
						1.00	20.4	7.12	97.1	1.84	35.13	8.32	2.9
12.20	GGIA	ME	044205	017501	7.0		20.4	7.07	96.4 96.3	1.8 2.2	35.13 35.13	8.32 8.33	3.2
13:29	CC13	MF	844205	817501	7.2	3.60	20.4	7.06 7.05	96.3 96.1	2.12 2.54	35.13 35.13	8.33	3.1
						6.20	20.4	7.03	95.8	2.55	35.13	8.33 8.34	3.4
						1.00	20.7	7.09 7.11	97.1 97.1	1.94 2.03	34.89 34.96	8.4 8.4	3.1
12:42	SWI1	MF	845502	817435	3.6	1.80							
						2.60	20.4	7.13 7.12	97.1 97	2.07	35.12 35.13	8.39	3 2.9
						1.00	20.4	7.41	101	1.69	35.14	8.39 8.33	2.3
13:06	C3	MF	842815	816195	15.4	7.70	20.4	7.39 7.29	100.8 99.3	1.69 1.92	35.14 35.13	8.33 8.33	2.0
15.00	CJ	.vii	072013	010193	13.4		20.4	7.26 7.02	98.8 95.5	1.92 2.76	35.13 35.15	8.33 8.33	2.4
						14.40	20.3	7.01	95.3	2.75	35.15	8.33	2.5
						1.00	20.3	7.25 7.25	98.6 98.5	1.93 1.95	35.14 35.14	8.34 8.34	2.9
12:57	C4	MF	844632	815769	15.9	7.95	20.3	7.14 7.13	97 97	1.92	35.15 35.15	8.35 8.34	3.4
						14.90	20.3	7.11	96.7	2.39	35.14	8.34	4.6
						1.00	20.3	7.12 6.82	96.7 93.2	2.41	35.14 34.98	8.34 8.33	3.8
						/	20.6	6.8	93	2.99 3.28	35	8.33	3.5
12.26	7.1	ME	944507	017/02	0.5	475	20.5	6.79	92.7	3.20	35.1	8.33	4.1
13:36	11	MF	844597	817693	9.5	4.75 8.50	20.5 20.5 20.5	6.79 6.77 6.74	92.7 92.4 92	3.25 2.94	35.11 35.13	8.33 8.33	4.1

		N .											
	19-Dec-18		Co-ore	linates	Water	Sampling	Temp	DO	DO	Turbidity	Salinity	pН	SS
Date / Time	Location	Tide*	East	North	Depth m	Depth m	ີເ	Conc mg/L	Saturation %	NTU	ppt	unit	mg/
						1.00	20.1	7.09 7.08	96.1 96	1.98 1.96	35.11 35.11	8.32 8.32	5.6
10:09	CC1	ME	843214	816425	7.8	3.90	20.1	7.07 7.07	95.8 95.8	2.04 2.12	35.11 35.11	8.32 8.32	9.3 8
						6.80	20.1	7.05	95.6	2.13	35.11	8.32	8.9
						1.00	20.1 19.9	7.34 7.36	99.5 99.5	2.14 1.63	35.11 35.11	8.35 8.32	8.9 7.1
10.15	992		044067	017101			20 20	7.34	99.3 98.7	1.59 1.72	35.11 35.11	8.32 8.33	6.6
10:17	CC2	ME	844067	817101	11.5	5.75	20 20	7.29 7.27	98.6 98.3	1.7 1.7	35.11 35.11	8.33 8.34	6.5
						10.50	20	7.26	98.2	1.68	35.12	8.34	5.3
						1.00	20.1	7.2 7.21	97.6 97.7	1.93	35.03 35.04	8.33 8.33	4.6
10:39	CC3	ME	844608	817947	9	4.50	20.1	7.22	97.9 98	2.26 2.21	35.12 35.12	8.34 8.34	5.6
						8.00	20 20	7.22 7.22	97.8 97.8	2.52 2.56	35.14 35.14	8.34 8.34	5.7
						1.00	20	1.22	97.8	2.30	33.14	0.34	٠,٠
9:43	CC4	ME	845442	815612	2.4	1.20	20.1	7.22	97.8	1.92	35.12	8.3	9.5
7.43	CC4	IVIL	045442	013012	2.4		20.1	7.21	97.7	1.89	35.12	8.3	8.8
						1.40	20	7.28	98.5	2.05	35.11	8.34	10.
						1.00	20	7.27	98.4	2.04	35.11	8.34	9.7
10:24	CC13	ME	844197	817465	8.8	4.40	20 20	7.24	97.9 97.9	2.33 2.28	35.13 35.13	8.34 8.34	10 8.7
						7.80	20 20	7.21 7.21	97.6 97.6	2.27 2.23	35.13 35.13	8.34 8.34	9.7
						1.00	20	7.22 7.21	97.6 97.6	2.29	35.11	8.3	12.
9:34	SWII	ME	845501	817433	4	2.00	20	7.21	97.0	2.33	35.11	8.3	13.
						3.00	20	7.14	96.5	2.51	35.12	8.3	12
							20.1	7.13 7.15	96.5 96.9	2.51 2.07	35.12 35.11	8.3 8.33	10. 9.5
						1.00	20.1	7.13	96.7	2.04	35.11	8.33	10.
10:02	C3	ME	843808	816211	15	7.50	20.1	7.1 7.1	96.2 96.2	2.22 2.19	35.12 35.12	8.32 8.32	7.3 8.5
						14.00	20.1	7.08	96 95.9	2.45 2.41	35.12 35.12	8.32 8.32	8.1
						1.00	20 20.1	7.22 7.22	97.8 97.7	2.1	35.13 35.14	8.31 8.31	7.3
9:51	C4	ME	844612	815767	16.4	8.20	20.1	7.14	96.7	2.12	35.14	8.32	6.8
						15.40	20.1	7.14 7.11	96.8 96.3	2.12	35.14 35.15	8.32 8.32	5 7.€
							20.1	7.11	96.3 95.8	2.32 2.47	35.15 34.89	8.32 8.33	9.5 7.1
						1.00	20.1	7.04 7.19	95.3 97.4	2.44 1.95	34.88 35.1	8.33 8.34	6.6
10:31	11	ME	844591	817680	9.6	4.80	20.1	7.2	97.6	1.93	35.1	8.34	6.7
						8.60	20 20	7.21 7.21	97.7 97.6	2.45 2.61	35.13 35.14	8.34 8.34	5.8
						1.00	20.1	7.34	99.5	1.79	35.11	8.35	6.3
						1.00	20.1	7.34 7.32	99.4 99.2	1.84 1.83	35.11 35.11	8.35 8.34	6.5 5.2
14:13	CC1	MF	843206	816423	6.1	3.05	20.1	7.32	99.2	1.85	35.11	8.34	6.2
						5.10	20.1	7.27	98.6 98.5	2.2	35.11 35.11	8.34 8.34	7.1 6.7
						1.00	20 20	7.44	100.7 100.7	1.73	35.06 35.06	8.34 8.34	5.2
14:19	CC2	MF	844090	817086	12.2	6.10	20	7.38 7.37	99.8 99.7	1.81	35.1 35.1	8.34 8.34	5.3
						11.20	20	7.3	98.8	1.77	35.11	8.34	5.7
						1.00	20.4	7.29	98.6 100.2	1.79 1.83	35.11 34.71	8.34 8.35	5.5 6.4
14.40	993		044500	015011			20.4	7.26	98.6 98.1	1.82 2.13	34.53 34.97	8.34 8.34	6.8 5.3
14:40	CC3	MF	844600	817944	9.1	4.55	20.2	7.27	98.7 99.3	2.2	35.08 35.13	8.34 8.35	4.8
						8.10	20.1	7.28	98.7	2.84	35.13	8.35	5.
						1.00							
13:51	CC4	MF	845439	815613	2.6	1.30	20.2	7.3 7.28	99.1 98.9	2.24 2.31	35.14 35.14	8.35 8.35	5.8
						1.60							
						1.00	20.1	7.37	99.7	2.13	35	8.35	5.0
14:27	CC13	MF	844190	817475	7.8		20.1	7.36 7.28	99.7 98.5	2.14 2.46	35 35.07	8.35 8.34	7.4
17.4/	CC13	.vii	074170	011413	7.0	3.90	20 20	7.25 7.25	98.2 98.1	2.44 2.52	35.08 35.1	8.34 8.34	8.2
						6.80	20	7.25	98.1	2.47	35.11	8.34	8
						1.00	20.1	7.51 7.53	101.7 102.1	2.22 2.17	35.12 35.12	8.39 8.39	6.8 5.7
13:43	SWI1	MF	845498	817436	3.8	1.90							
						2.80	20 20	7.59 7.61	102.8 103.1	2.29 2.25	35.12 35.12	8.38 8.38	10. 9.
						1.00	20.2	7.13	96.7	2	35.11	8.33	4.9
14:07	C3	MF	843820	816192	15.8	7.90	20.2	7.12	96.6 96.2	1.99 2.07	35.11 35.11	8.33 8.33	5.5
1.07		.411	073020	010172	15.0		20.1	7.08	96.1 94.9	2.06	35.11 35.12	8.33 8.33	6.4 7.4
						14.80	20.1	7	94.9	2.31	35.12	8.33	6.5
						1.00	20.2	7.31 7.31	99.4 99.4	2.08	35.11 35.11	8.35 8.35	6.0
13:59	C4	MF	844621	815763	16.5	8.25	20.2	7.26 7.2	98.6 97.7	2.08	35.11 35.11	8.34 8.34	7 8.4
						15.50	20.1	7.08	95.9	2.42	35.14	8.33	7.9
						1.00	20.1	7.07	95.8 102.4	1.88	35.14 35.03	8.33 8.36	8.1
14.24		ME	944600	017770	10.1		20.2	7.54 7.53	102.4 102.2	1.91 1.98	35.03 35.07	8.36 8.36	9.8
14:34	11	MF	844608	817668	10.1	5.05	20.2	7.51	102	1.98	35.08	8.36	10.
			1	İ	1	9.10	20.1	7.41	100.5 100.2	2.08	35.11	8.36	8.1

ampling Date	21-Dec-18	3		шрас	. water	Quality M	omtorin	g result					
			Co-ore	linates	Water	Sampling	Temp	DO	DO	Turbidity	Salinity	pН	SS
Date / Time	Location	Tide*	East	North	Depth m	Depth m	°	Conc mg/L	Saturation %	NTU	ppt	unit	mg/L
						1.00	20.3	7.2 7.2	98 97.9	1.71 1.69	35.05 35.05	8.32 8.32	3.9
12:01	CC1	ME	843211	816420	6.8	3.40	20.2	7.13	96.9	1.97	35.06	8.32	5.8
						5.80	20.2	7.08 7.01	96.1 95.1	2.05	35.06 35.07	8.31 8.31	5.9 7.6
							20.2	7.01 7.17	95.1 97.8	2.08 1.51	35.07 35	8.31 8.32	7.9 4.4
						1.00	20.5 20.4	7.18 7.15	97.9 97.4	1.54 1.68	35 35.01	8.32 8.32	3.9 5.2
12:10 CC2	CC2	ME	844067	817117	11.3	5.65	20.3	7.13	97	1.69	35.01	8.32	5.4
						10.30	20.2	7.01 6.99	95.1 94.9	1.9 1.93	35.04 35.04	8.31 8.31	6.2 5.8
						1.00	20.4	7.13 7.14	97 97.1	2.11	34.95 34.95	8.32 8.32	4.7
12:33	CC3	ME	844620	817936	9.1	4.55	20.2	7.03 7.02	95.5 95.4	1.99	35.01 35.01	8.31 8.31	6.9 7.2
						8.10	20.1	7.12	96.6	2.24	35.08	8.32	7
						1.00	20.1	7.13	96.7	2.15	35.08	8.32	7.4
							20.3	6.98	94.9	1.94	35	8.28	3
11:35	CC4	ME	845444	815608	2.4	1.20	20.3	6.97	94.8	1.98	35	8.28	3.2
						1.40							
						1.00	20.4	7	95.4 95.3	2.07	34.91 34.95	8.31 8.31	2.2
12:17	CC13	ME	844194	817469	7.8	3.90	20.3	7	95.1 95	2.33	35.01 35.01	8.31 8.31	3.5
						6.80	20.2	6.98	94.8	2.44	35.02	8.31	3.6 6.5
							20.2	6.97	94.6 95	2.48 1.57	35.03 34.98	8.31 8.22	6.8 5.2
	SWII					1.00	20.3	6.99	95.1	1.61	34.99	8.23	4.7
11:27		ME	845492	817428	3.5	1.75							
						2.50	20.3	6.98 6.98	94.9 94.9	1.64	34.99 34.99	8.25 8.26	5.2
						1.00	20.3	6.98 6.97	94.8 94.8	2.07	35.03 35.03	8.31 8.31	4.2
11:52	C3	ME	843826	816192	15.9	7.95	20.2	6.95	94.3	2.1	35.05	8.3	4.8
						14.90	20.2	6.95	94.3 94.9	2.1	35.06 35.09	8.3 8.3	4.7 5.1
							20.1 20.4	7 7.11	94.9 96.9	2.36 1.94	35.09 35.04	8.3 8.3	5.2 1.3
						1.00	20.4	7.12	97	1.92	35.04	8.3	1.2
11:44	C4	ME	844632	815763	16	8.00	20.2	7.05 7.04	95.7 95.5	2.17 2.15	35.07 35.07	8.3 8.3	2.5
						15.00	20.1	7.07	95.8	2.39	35.1	8.3	4.4
				817684	9.5	1.00	20.1	7.07 7.18	95.8 98.1	2.39 1.9	35.1 34.84	8.3 8.33	4.2 2.3
12:25							20.6	7.2 7.18	98.4 97.7	1.98 1.77	34.84 34.97	8.33 8.32	2.6
	I1	ME	844588			4.75	20.3	7.16	97.4	1.86	35.02	8.32	3.2
						8.50	20.2	6.88	93.8 93.4	2.9 3.04	35.04 35.05	8.32 8.31	4.5 4.4
						1.00	20.8	7.26	99.5	1.45	35	8.33	2.6
						1.00	20.8	7.27 7.27	99.7 99.5	1.47 1.45	35 35	8.33 8.33	2.5
15:25	CC1	MF	843206	816422	6.4	3.20	20.7	7.26	99.4	1.43	35	8.33	3.5
						5.40	20.7	7.21	98.7 98.5	1.59 1.64	35.01 35.02	8.32 8.32	3.3
						1.00	20.6	7.22 7.22	98.6 98.6	1.43	34.91 34.91	8.32 8.32	3.4
15:34	CC2	MF	844075	817094	11.8	5.90	20.4	7.17	97.5	1.85	34.99	8.32	3.9
						10.80	20.3	7.14	97.1 95	1.58 2.28	35.02 35.09	8.32 8.31	4.2 5.2
							20.1	7.32	95 100	2.37 1.73	35.09 34.92	8.31 8.34	5.1 2.9
						1.00	20.6	7.32	100	1.74	34.92	8.34	2.8
15:56	CC3	MF	844607	817944	9.2	4.60	20.4	7.32 7.33	99.7 99.7	1.65	34.99 35	8.33 8.33	3.9
						8.20	20.2	7.29	99 98.1	1.69 1.74	35.03 35.04	8.33 8.33	5.7
						1.00	20.2	7.23	70.1	1.7	33.01	0.55	5.5
15:00	CC4	MF	845439	815615	2.9	1.45	20.3	7.04	95.8	1.59	35.06	8.32	3.8
15.00		.411	U 15737	013013	2.9		20.3	7.05	95.8	1.63	35.06	8.32	3.9
						1.90	20.4	7.11	06.7	102	24.00	9.22	7
						1.00	20.4	7.11	96.7 96.6	1.83	34.98 34.98	8.32 8.32	4.3
15:41	CC13	MF	844207	817459	8.3	4.15	20.3	7.04	95.6 95.4	2.04	35.02 35.02	8.32 8.32	4.9 4.7
						7.30	20.2	6.96	94.5	2.11	35.06	8.31	4.8
						1.00	20.2	6.96 7.16	94.5 97.6	2.15 1.43	35.06 35	8.31 8.39	5.1 3.6
		,	0.7	01			20.4	7.16	97.6	1.47	35	8.38	3.9
14:51	SWII	MF	845495	817431	4	2.00	20.2	7.00	053	124	25	0.24	2.5
						3.00	20.3	7.08	96.3 95.8	1.76 1.74	35 35.01	8.34 8.33	3.7 4
						1.00	20.7	7.12 7.09	97.3 96.8	1.85 1.79	34.83 34.89	8.32 8.32	3.7
15:17	C3	MF	843814	816206	12.5	6.25	20.2	6.97	94.6	1.91	35.04	8.31	3.9
•						11.50	20.2	6.95 6.91	94.4 93.8	1.94 2.58	35.05 35.07	8.31 8.3	4.1 5.6
							20.2	6.91 7.09	93.7	2.64	35.07 35.03	8.3	5.2 3.2
						1.00	20.5	7.1	96.8 96.9	1.63 1.59	35.03	8.31 8.31	3.8
15:08	C4	MF	844618	815792	16.3	8.15	20.3	7.01 6.98	95.3 94.8	1.81	35.04 35.05	8.31 8.31	4.2
						15.30	20.2	6.99	94.8	2.39	35.08	8.3	4.9
	1						20.2	6.99 7.31	94.8 100.1	2.43 1.61	35.08 34.93	8.3 8.33	2.9
													3.4
						1.00	20.7	7.34	100.5	1.58	34.93 34.97	8.33	
15:49	11	MF	844608	817662	10.1	5.05		7.34 7.31 7.25 7.1	99.8 98.8 96.4	1.58 1.74 1.81 2.22	34.93 34.97 35 35.06	8.33 8.33 8.32	4.4 4.5 5.6

mpling Date	24-Dec-18	3				Quality M							
Date / Time	Location	Tide*	Co-ore	dinates	Water Depth	Sampling Depth	Temp	DO Conc	DO Saturation	Turbidity	Salinity	pН	SS
Date / Time	Location	11de*	East	North	m	Deptn m	౮	mg/L	%	NTU	ppt	unit	mg/l
						1.00	20.1	6.82	92.4 92.3	2.21	34.97 34.97	8.29 8.29	5 5.7
12:27	CC1	ME	843212	816416	8.6	4.30	20.1	6.83	92.6 92.6	2.03	34.99 34.99	8.3 8.3	4.1
						7.60	20.1	6.88	93.1	2.26	35.02	8.31	4.3
							20.1	6.88	93.1 91.8	2.25 1.61	35.02 34.86	8.31 8.28	4.5 4
						1.00	20.2	6.76 6.74	91.6 91.4	1.66 1.91	34.86 34.96	8.28 8.3	4.2 4.9
12:34	CC2	ME	844080	817069	10.9	5.45	20.2	6.75	91.5	1.81	34.96	8.3	4.4
						9.90	20	6.88	93.1	2.89 2.88	35.04 35.04	8.31 8.32	4.8 5.5
						1.00	20.2	6.79	92	1.56	34.76	8.28	2.8
13:00	CC3	ME	844600	817945	9.4	4.70	20.2	6.78	91.8 90.4	1.56 1.76	34.77 34.9	8.28 8.28	3.3 2.5
15:00	ccs	NIE	844000	617943	9.4		20.3	6.66	90.4 90.2	1.73 2.23	34.9 34.99	8.28 8.29	2.3
						8.40	20.2	6.65	90.3	2.21	34.99	8.29	2.7
						1.00							
12:38	CC4	ME	845438	815609	2.8	1.40	20.2	6.64 6.64	90 90.1	1.96 2.04	34.89 34.89	8.29 8.29	3.8
						1.80	20.2	0.04	90.1	2.04	34.69	8.29	3.0
							20.2	6.71	91	2.08	34.88	8.31	1.4
						1.00	20.2	6.72	91.1	2.06	34.88	8.31	2.1
12:41	CC13	ME	844185	817472	8.5	4.25	20.2	6.64	90 90	2.13 2.25	34.88 34.88	8.3 8.3	5.9 5.9
						7.50	20.2	6.7	90.9	2.65 2.63	34.94 34.94	8.3 8.3	7.1
						1.00	20.2	6.71	90.9	1.7	34.88	8.27	2.3
12:31	SWII	ME	845497	817431	4		20.2	6.68	90.6	1.65	34.88	8.28	2.9
12:31	SWII	ME	843497	81/431	4	2.00	20.2	6.61	90.1	1.00	24.00	0.20	3.1
						3.00	20.2	6.64	89.9	1.98 2.03	34.88 34.89	8.28 8.28	3.9
						1.00	20.1	6.92	93.7 93.4	1.88 1.89	34.98 34.99	8.3 8.3	4.6
12:09	C3	ME	843819	816210	15.8	7.90	20.1	6.92	93.7	2.34	35.04	8.31	4.2
						14.80	20.1	6.92	93.7 94.1	2.36 2.55	35.04 35.07	8.31 8.32	3.8
							20.1	6.95 6.91	94.1 93.6	2.63 1.99	35.07 35	8.32 8.3	3.3
						1.00	20.1	6.89	93.2	1.95	35.01	8.3	3.5
12:00	C4	ME	844610	815770	16.2	8.10	20.1	6.89	93.3 93.3	2.15 2.24	35.03 35.03	8.32 8.32	3.8
						15.20	20.1	6.91	93.6 93.6	2.67	35.05	8.32	4.3
				817672		1.00	20.1	6.91 6.9	93.4	2.67 1.5	35.06 34.71	8.32 8.28	2.4
							20.1	6.84	92.5 90.7	1.52 2.57	34.73 34.93	8.28 8.29	2.4
12:49	11	ME	844585	817672	10	5.00	20.2	6.68	90.6	2.61	34.93	8.29	2.3
						9.00	20.2	6.71	90.9 91	2.08	35.03 35.03	8.3 8.3	2.8
							20.2	6.76	91.6	2.12	34.86	8.29	4.6
						1.00	20.2	6.75	91.4	2.07	34.86	8.29	4.1
8:38	CC1	MF	843206	816419	5.6	2.80	20.2	6.71	91 90.9	2.3 2.4	34.88 34.88	8.29 8.29	4.1
						4.60	20.2	6.67	90.5 90.5	2.35 2.36	34.91 34.91	8.29 8.29	6.8
						1.00	20.2	6.67	90.5	1.53	34.89	8.27	3.6
0.44	cca	ME	044065	817098	11.9		20.2	6.67	90.5 90.1	1.5 1.6	34.89 34.9	8.27 8.28	4.3 3.6
8:44	CC2	MF	844065	817098	11.9	5.95	20.3	6.64	90.1	1.58	34.9	8.28	3.7
						10.90	20.3	6.63	90.1 90	1.62 1.62	34.9 34.9	8.29 8.29	3.1
						1.00	20.2	6.67	90.4 90.4	1.65 1.67	34.76 34.76	8.28 8.28	4.3
9:09	CC3	MF	844600	817953	9.3	4.65	20.2	6.67	90.4	1.88	34.87	8.28	4.2
							20.2	6.67	90.4 90.2	1.87 1.89	34.88 34.93	8.28 8.29	4.6 5.6
						8.30	20.2	6.64	90.2	1.9	34.93	8.29	5
						1.00							
8:14	CC4	MF	845438	815605	2.8	1.40	20.3	6.56	89.1 88.9	1.71	34.88 34.88	8.27 8.28	3.8
						1.80							
						1.00	20.2	6.66	90.4	1.94	34.89	8.28	5.5
							20.2	6.66	90.4 90.1	1.92 1.99	34.89 34.89	8.28 8.28	5.6
8:52	CC13	MF	844174	817481	8.2	4.10	20.3	6.63	90	2.01	34.89	8.28	5.2
						7.20	20.2	6.63	90 90	2.4	34.9 34.9	8.29 8.29	3.9 4.7
						1.00	20.2	6.68	90.5 90.6	1.74	34.9 34.91	8.3 8.3	5.1
8:07	SWII	MF	845505	817423	4.8	2.40	20.2	0.00	70.0	1.0	J7.71	U.J	5.3
		-					20.2	6.66	90.3	1.77	34.91	8.3	4.3
						3.80	20.2	6.66	90.3	1.77	34.91	8.3	4.6
						1.00	20.3	6.67	90.6 90.5	1.67 1.71	34.91 34.91	8.28 8.28	3.5
8:30	C3	MF	843811	816193	15.7	7.85	20.2	6.66	90.4 90.5	1.78	34.93 34.93	8.29 8.29	3.9
						14.70	20	6.92	93.6	3.76	35.05	8.32	3.2
							20.2	6.93 6.78	93.8 91.8	3.47 1.87	35.05 34.96	8.32 8.3	2.8
						1.00	20.2	6.77	91.7	1.84	34.96	8.3	4.5
8:21	C4	MF	844634	815769	15.4	7.70	20.1	6.85	92.9 92.9	2.34 2.23	35.01 35	8.32 8.32	3.7 4.4
0.21	1					14.40	20	6.97 6.97	94.2 94.3	3.82 3.61	35.07 35.07	8.32 8.32	4.2
0.21						11.10	20						
0.21						1.00	20.1	6.76	91.5	1.55	34.76	8.26	
	T1	МГ	9,44500	917277	0.0	1.00							3.7 3.4 3.4
9:01	I1	MF	844592	817677	9.9		20.1	6.76 6.72	91.5 90.9	1.55 1.6	34.76 34.76	8.26 8.26	3.4

mping Date	27-Dec-1	8											
Date / Time	Location		Co-ore	dinates	Water Depth	Sampling Depth	Temp	DO Conc	DO Saturation	Turbidity	Salinity	pН	SS
Date / Time	Location	Tiuc	East	North	m	m	°C	mg/L	%	NTU	ppt	unit	mg/l
						1.00	20.3	6.85 6.83	93.2 92.9	1.54 1.52	34.99 35	8.3 8.3	4.5 4.5
14:42	CC1	ME	843200	816412	8.2	4.10	20.3	6.79 6.79	92.3 92.2	1.69	35.01 35.03	8.3 8.3	3.1
						7.20	20.2	6.77	92 91.9	1.84	35.04 35.04	8.3 8.3	2.7
	1					1.00	20.5	6.86	93.5	1.4	34.92	8.28	2.9
14.50	cca	ME	044075	017006	12.5		20.5	6.82	93 91.8	1.36 1.66	34.92 34.98	8.28 8.28	2.9
14:50 CG	CC2	ME	844075	817086	12.5	6.25	20.3	6.74	91.6 92	1.81 2.23	35 35.07	8.28	4.2
						11.50	20.2	6.78 6.77	91.8	2.29	35.09	8.29 8.29	4.9
						1.00	20.6	7.05 7.03	96.2 95.9	1.33	34.84 34.84	8.31 8.31	4.4
15:14	CC3	ME	844607	817927	9.3	4.65	20.4	6.9	93.9 93.7	1.41	34.92 34.94	8.31	4.1
						8.30	20.3	6.89 6.47	87.9	1.4 3.21	35.07	8.3 8.3	4.8
							20.2	6.45	87.5	3.08	35.08	8.29	5
						1.00	20.2	67	91.1	2.28	24.04	8.29	
14:18	CC4	ME	845431	815597	2.4	1.20	20.3	6.7 6.68	90.9	2.28	34.94 34.95	8.29	5.5
						1.40							
						1.00	20.4	6.91	94.1	2.23	34.93	8.29	6.1
14:56	CC13	ME	844185	817473	8.2	4.10	20.4	6.89 6.74	93.8 91.7	2.22	34.93 34.95	8.29 8.29	5.4
14.50	CCIS	IVIL	044103	017473	0.2		20.4	6.74	91.8 90.5	2.18 2.47	34.95 35	8.29 8.29	5.4 6.1
						7.20	20.3	6.65	90.4	2.46	35.01	8.29	6.7
						1.00	20.5	6.71	91.4 91.6	1.52 1.49	34.9 34.9	8.29 8.29	1.9
14:10	SWI1	ME	845500	817434	3.6	1.80							
						2.60	20.4	6.69	91.1	1.6	34.9	8.29	2.5
						1.00	20.4	6.69	91.1 94.7	1.58	34.9 35.03	8.29 8.3	2.7
							20.3	6.93 6.87	94.3 93.2	1.6 1.93	35 35.09	8.3 8.31	2.5
14:34	C3	ME	843840	816219	15.4	7.70	20.1	6.88	93.4	2.07	35.12	8.31	2.6
						14.40	20.1	6.91	93.7 93.7	2.37 2.47	35.14 35.14	8.32 8.32	2.1 4.4 4.4 4.4 4.4 4.4 4.4 5.5 5.5 5.5 5.5
						1.00	20.5 20.4	6.85 6.83	93.4 93	1.85 1.88	34.98 34.97	8.31 8.3	3.8
14:25	C4	ME	844605	815756	16.6	8.30	20.2	6.8	92.4	2.13	35.05	8.3	4.1
11.25			011005	013730	10.0		20.2	6.83	92.7 93.3	2.15	35.08 35.12	8.31 8.31	4.3 4.1 4
						15.60	20.1	6.91	93.6	2.43	35.14	8.32	3.4
				817685	10.2	1.00	20.7	6.88 6.87	94 94	1.25 1.26	34.84 34.84	8.29 8.29	3.4
15:04	11	ME	844601			5.10	20.3	6.77 6.76	92 91.8	1.66 1.67	34.99 34.99	8.3 8.3	4.6
						9.20	20.2	6.44	87.4	2.87	35.1	8.29	5.7
							20.2	6.43	87.2	2.85	35.1	8.29	5.6
						1.00	20.3	6.75 6.74	91.8 91.6	1.46 1.47	34.89 34.9	8.27 8.27	8.1
11:36	CC1	MF	843209	816412	8.5	4.25	20.3	6.71	91.2	1.6	34.92	8.27	7.3
							20.3	6.71	91.2 91	1.6 1.57	34.92 34.93	8.27 8.28	7.1
	ļ					7.50	20.3	6.69 6.71	90.9 91.2	1.62	34.93 34.85	8.28 8.26	5.7
						1.00	20.4	6.65	90.5	1.4	34.86	8.26	6.5
11:42	CC2	MF	844096	817090	12.3	6.15	20.3	6.59	89.5 89.5	1.88	34.93 34.94	8.26 8.27	6.3 5.5
						11.30	20.2	6.69	90.8 90.8	1.98	35.01 35.01	8.28 8.29	5.9
						1.00	20.4	6.83	93	1.53	34.95	8.3	3.8
12.02	999	MF	844603	817933	0.2		20.4	6.78	92.2 90.6	1.58 2.19	34.95 35.04	8.29 8.3	3.1
12:03	CC3				9.3	4.65	20.2	6.67	90.5	2.23	35.04	8.3	4.5
						8.30	20.2	6.54 6.48	88.7 87.9	3.21 3.23	35.1 35.1	8.29 8.29	4.7
						1.00							
11:10	CC4	MF	845434	815606	1.6	0.80	20.3	6.72 6.71	91.2 91.2	2.29 2.34	34.96 34.96	8.26	7.1
						0.60	20.3	0.71	91.2	2.34	34.90	8.26	0.0
	 						20.3	6.88	93.4	1.55	34.84	8.29	5
			844174			1.00	20.3	6.87	93.2	1.51	34.86 34.96	8.29	5.3
11:48	CC13	MF		817475	7.6	3.80	20.3	6.78 6.78	92.2 92.1	1.63 1.66	34.96	8.29 8.29	4.5
						6.60	20.3	6.74 6.74	91.6 91.5	1.93 1.94	34.99 34.99	8.29 8.29	4.3
						1.00	20.3	6.78	92.1	1.7	34.89	8.27	4.6
11:03	SWI1	MF	845505	817432	4.1	2.05	20.3	6.75	91.7	1.68	34.9	8.27	4.6
11.05	5,111	.411	0.000	011732	7.1		20.3	6.71	91.2	1.91	34.94	8.24	3
	ļ					3.10	20.3	6.71	91.1	1.9	34.93	8.24	3.1
						1.00	20.3	6.74 6.71	91.6 91.2	1.68	34.94 34.94	8.27 8.27	5 4.3
11:24	C3	MF	843819	816208	15.6	7.80	20.1	6.82 6.84	92.5 92.8	2.52 2.48	35.12 35.12	8.29 8.29	5.5 5.1
						14.60	20.1	6.84	92.8	2.77	35.11	8.3	6.3
	-						20.1	6.84	92.7 91.6	2.91 1.9	35.11 34.95	8.3 8.27	6.6 7.4
						1.00	20.3	6.72	91.2	1.88	34.95	8.27	6.8
11:17	C4	MF	844620	815764	16.2	8.10	20.1	6.83	92.6 93.6	2.26 2.15	35.1 35.09	8.28 8.29	7.3
						15.20	20.1	6.94 6.95	94.1 94.2	2.78 2.9	35.11 35.11	8.3 8.3	6.5
	i –					1.00	20.4	6.79	92.4	1.41	34.79	8.29	6.9
11.54	**	MT	9/4500	917675	10		20.4	6.79 6.77	92.4 92	1.4 1.42	34.79 34.88	8.29 8.29	5.7 4.2
11:54	II	MF	844586	817665	10	5.00	20.3	6.76	91.9	1.44	34.9	8.29	4.1
	I					9.00	20.2	6.72	91.2 91.1	2.01	35.02 35.03	8.29 8.29	4.5

	129. Hec- 11	8											
	29-Dec-18		Co-ore	linates	Water	Sampling	Temp	DO	DO	Turbidity	Salinity	pН	SS
Date / Time	Location	Tide*	East	North	Depth m	Depth m	°C	Conc mg/L	Saturation %	NTU	ppt	unit	mg/I
						1.00	19.7 19.7	7.32 7.28	98.4 97.9	2.22 2.17	35.08 35.08	8.34 8.34	4.4
16:56	CC1	ME	843202	816418	8.5	4.25	19.7 19.7	7.2 7.16	96.9 96.4	2.19	35.09 35.1	8.34 8.34	5 4.7
						7.50	19.7	7.19	96.8	2.18	35.09	8.36	5.3
						1.00	19.7 19.6	7.14 7.28	96.1 97.8	2.24 1.95	35.1 35.03	8.36 8.33	4.6 5.5
							19.6 19.7	7.21 7.07	96.8 95.1	1.94 2.72	35.04 35.09	8.33 8.33	6 5.8
17:03	CC2	ME	844068	817083	13.1	6.55	19.7 19.7	7.05	94.8 94.2	3.07 4.34	35.1	8.33	5.9 7.3
						12.10	19.7	7	94.2	4.21	35.12 35.12	8.36 8.36	6.6
						1.00	19.6 19.6	7.43 7.33	99.7 98.4	2.53 2.5	35.05 35.04	8.32 8.32	5.3
17:27	CC3	ME	844600	817954	9.8	4.90	19.7 19.7	7.01	94.3 94.2	2.72	35.09 35.09	8.33 8.34	5.8 6.3
						8.80	19.7	6.94	93.5	4.49	35.1	8.35	6.7
						1.00	19.7	6.94	93.4	4.67	35.1	8.35	7.5
16.21	004	ME	045424	015507	2.5		19.6	7.44	99.9	2.77	35.02	8.34	8.9
16:31	CC4	ME	845434	815597	2.5	1.25	19.6	7.37	99	2.7	35.03	8.34	9.5
						1.50							
						1.00	19.7 19.7	7.31 7.23	98.3 97.2	2.36	35.02 35.02	8.32 8.32	5.7
17:11	CC13	ME	844190	817474	8.8	4.40	19.8 19.8	6.96 6.94	93.9 93.6	3.36 3.34	35.1 35.1	8.33	7.8
						7.80	19.8	6.92	93.3	3.56	35.1	8.33	9.2
						1.00	19.8 19.7	6.91	93.2 91.9	3.6 2.73	35.1 35.1	8.34 8.35	8.34 9.8 8.35 8.7 8.34 9.2 8.35 8.9 8.35 8.6 8.35 4.4
							19.7	6.83	91.8	2.74	35.1	8.34	9.2
16:23	SWI1	ME	845501	817437	3.5	1.75	10.7	6.02	01.0	2.14	25.11	0.05	0.0
						2.50	19.7 19.7	6.82 6.82	91.8 91.8	3.14 3.2	35.11 35.11		8.6 4.4 4.5 6.4
						1.00	19.6 19.6	7.47 7.43	100.3 99.7	2.61	35.12 35.12		
16:48	C3	ME	843816	816211	16.2	8.10	19.6	7.28	97.8	2.84	35.14	8.36	6.4
						15.20	19.6 19.6	7.26 7.24	97.5 97.2	2.89 3.28	35.14 35.15	8.36 8.37	6.7
						19.6 19.5	7.23 7.52	97.2 100.9	3.36 2.85	35.15 35.13	8.37 8.35	5.9 4.6	
						1.00	19.5	7.48	100.4	2.89	35.13	8.35	5.3
16:40	C4	ME	844616	815768	17.3	8.65	19.6 19.6	7.25 7.24	97.4 97.3	3.27 3.22	35.15 35.15	8.36 8.36	5.2 4.7
						16.30	19.6 19.6	7.22 7.22	97.1 97	3.36 3.48	35.14 35.15	8.37 8.37	4.6 5.4
				817679		1.00	19.8	6.94	93.5	2.52	35.05	8.35	4.8
17:20	**	ME	844601		10.6		19.8 19.8	6.95	93.6 93.4	2.45 3.06	35.05 35.08	8.35 8.36	4.8 5.7
17:20	11	ME	844001	81/6/9	10.6	5.30	19.8 19.8	6.92 6.9	93.3 93.1	3.18 4.01	35.08 35.1	8.36 8.36	6.2 8.9
						9.60	19.8	6.9	93	4.14	35.1	8.36	8.1
						1.00	19.7	7.47	100.4	1.65	35.01	8.35	8
							19.6 19.7	7.42 7.27	99.7 97.8	1.6 1.94	35.04 35.09	8.35 8.34	7.9 7
13:18	CC1	ME	843206	816421	7.4	3.70	19.7	7.24	97.4	1.94	35.1	8.34	7.4
						6.40	19.7 19.7	7.15 7.14	96.3 96.1	2.2	35.1 35.1	8.34 8.34	7.5
						1.00	19.5 19.6	7.52 7.44	100.9 99.8	2.08	35.03 35.05	8.31 8.31	6.3
13:24	CC2	ME	844074	817085	12.5	6.25	19.7	7.08	95.2	2.5	35.11	8.31	6.3
							19.7 19.7	7.05 6.96	94.9 93.7	2.59 2.95	35.12 35.12	8.31 8.33	6.2 4.9
						11.50	19.7 19.8	6.96 7.28	93.7 98.2	2.94 2.34	35.12 35.03	8.33 8.31	5 2.3
						1.00	19.8	7.22	97.2	2.33	35.03	8.31	2.7
13:47	CC3	ME	844614	817940	9.5	4.75	19.8 19.8	7.05 7.01	95 94.5	2.57 2.58	35.07 35.09	8.32 8.32	3.2
						8.50	19.8 19.8	6.97 6.96	93.8 93.8	2.71 2.67	35.1 35.1	8.32 8.32	3.1
						1.00	19.8	0.90	93.8	2.07	33.1	0.32	3.1
12:51	CC4	ME	845435	815602	2.3	1.15	19.7	7.28	98	3.07	35.07	8.27	6.1
12:31	CC4	NIE	643433	813002	2.3		19.7	7.28	98	3.05	35.06	8.28	5.8
						1.30							
						1.00	19.9 19.9	6.93	93.5 93.6	2.5 2.42	34.97 34.97	8.32 8.32	3.5
13:32	CC13	ME	844202	817468	8.3	4.15	19.9 19.9	6.92 6.91	93.4 93.3	2.97 3.13	35.01 35.03	8.33 8.33	3.8 4.5
						7.30	19.8	6.9	93	3.95	35.08	8.34	4.5
						1.00	19.8 19.8	6.9 6.81	93 91.7	4.01 2.81	35.09 35.12	8.34 8.22	4.9 7.3
							19.8	6.81	91.7	2.84	35.12	8.22	7.7
12:43	SWI1	ME	845501	817428	4.4	2.20					27.		
						3.40	19.8 19.8	6.79 6.78	91.4 91.4	2.98 3.02	35.12 35.12	8.23 8.23	6.4
						1.00	19.8 19.8	7.05 7.05	95.1 95.1	2.61	35.08 35.08	8.33 8.33	2.1
13:10	C3	ME	843820	816100	16.1	8.05	19.8	7.05	95	2.9	35.11	8.34	2.6
							19.8 19.7	7.05 7.07	95.1 95.2	2.96 2.91	35.11 35.13	8.34 8.35	3.1
						15.10	19.7 19.7	7.07 7.57	95.2 101.8	3.16 2.68	35.13 35.07	8.35 8.25	3.3
						1.00	19.7	7.49	100.8	2.71	35.09	8.26	2.3
13:01	C4	ME	844620	816774	16.3	8.15	19.7 19.7	7.19 7.19	96.7 96.7	2.65	35.14 35.14	8.29 8.3	2.6
						15.30	19.6	7.22	97	3.23	35.16	8.34	2.2
						1.00	19.6 19.9	7.23 6.9	97.1 93.2	3.19 2.49	35.16 35	8.34 8.35	2.8 4.4
		,	04:	01	,		19.9 19.9	6.9 6.87	93.2 92.6	2.55 3.76	35.01 35.06	8.35 8.35	4.7 3.1
13:40	11	ME	844618	817667	10.2	5.10	19.8	6.86	92.5	3.98	35.07	8.35	3.1
	1		l		1	9.20	19.8 19.8	6.93	93.4 93.4	4.92 4.89	35.11 35.11	8.36	2.9 3.2

ampling Date	31-Dec-19	3		•	t mate	Quality IV	onitorin	g Kesuit					
			Co-ore	linates	Water	Sampling	Temp	DO	DO C-tti	Turbidity	Salinity	pН	SS
Date / Time	Location	Tide*	East	North	Depth m	Depth m	ື່	Conc mg/L	Saturation %	NTU	ppt	unit	mg/L
						1.00	18.8 18.8	7.32 7.27	96.8 96.3	1.96 1.91	35.13 35.14	8.35 8.35	4.6 4.6
8:30	CC1	ME	843200	816419	6.6	3.30	18.9 18.9	7.26 7.26	96.3 96.2	1.91 1.85	35.14 35.14	8.36 8.36	3.7
						5.60	18.9	7.26	96.2	1.98	35.14	8.36	3.9
						1.00	18.9 18.8	7.26 7.34	96.2 97.1	1.97 1.78	35.14 35.13	8.36 8.34	3.3 5.2
							18.8 18.8	7.33 7.27	96.9 96.3	1.74	35.13 35.14	8.34 8.36	4.8 5
8:36	CC2	ME	844082	817096	11.7	5.85	18.8	7.26	96.2	2.04	35.14	8.36	4.5
						10.70	18.8 18.8	7.25 7.24	96 95.9	2.18	35.14 35.13	8.36 8.37	3.4
						1.00	19.1 19.1	7.14 7.16	95 95.2	2.84	35.11 35.12	8.34 8.35	9 8.9
9:01	CC3	ME	844610	817930	9.4	4.70	19	7.15	95	2.51	35.12	8.35	7.2
				0.7.7.0		8.40	19 19	7.14 7.14	95 94.9	2.43 2.88	35.13 35.12	8.35 8.35	7.3 5.1
							19	7.14	94.8	3.11	35.13	8.35	5.7
						1.00	10.7	7.04	07.2	2.20	25.16	0.25	
8:08	CC4	ME	845428	815599	2.8	1.40	18.7 18.7	7.36 7.35	97.2 97.1	2.28	35.16 35.17	8.35 8.36	3.2
						1.80							
						1.00	18.8	7.41	98	2.3	35.1	8.33	4.1
0.42	CC12	ME	044170	017476	7.0		18.8 18.8	7.33 7.25	96.9 96	2.33 3.23	35.11 35.13	8.33 8.35	3.8 4.8
8:43	CC13	ME	844179	817476	7.9	3.95	18.8 18.8	7.24 7.23	95.9 95.8	3.19 2.92	35.13 35.13	8.35 8.35	3.8
						6.90	18.8	7.23	95.7	2.85	35.13	8.36	9.5
_						1.00	18.9 18.9	6.85	90.7 90.7	2.8 2.83	35.07 35.08	8.34 8.33	7.5 7.5
8:01	SWI1	ME	845493	817431	4.9	2.45	1017	0.00	, , , , ,			0.00	7.10
						3.90	18.9	6.87	91	2.84	35.09	8.34	7.3
							18.9 18.9	6.87 7.39	91.1 97.9	2.79 1.91	35.09 35.13	8.34 8.35	7.4 5.2
						1.00	18.9	7.36	97.6	1.89	35.13	8.35	5.6
8:23	C3	ME	843821	816201	15.6	7.80	18.9 18.9	7.28 7.28	96.6 96.5	2.03	35.15 35.15	8.36 8.37	5.5 5.3
						14.60	18.8 18.8	7.26 7.25	96.2 96	3.48 3.41	35.14 35.14	8.37 8.37	6.1 5.8
							18.7	7.48	98.8	2.85	35.17	8.35	5
			044620	815776	16.1		18.7 18.8	7.42 7.34	98.1 97.1	2.8	35.17 35.18	8.35 8.37	5.6 5.1
8:16	C4	ME	844628			16.1	18.8	7.34	97.1	2.95	35.18	8.38	6.1
							18.8 18.8	7.32 7.32	96.9 96.9	2.7	35.17 35.17	8.38 8.38	4.6 4.1
					9.9	1.00	19.1 19.1	7.43 7.39	98.9 98.4	2.35 2.35	35.08 35.09	8.34 8.34	4.9 5.2
8:50	I1	ME	844610	817677		4.95	19.1	7.15	95.2	2.49	35.13	8.34	4.7
							19.1 19	7.15 7.1	95.1 94.3	2.51 5.34	35.13 35.13	8.34 8.36	3.9
						8.90	19	7.11	94.3	5.59	35.13	8.36	3.6
<u>J</u>						1.00	18.9	7.32	97	1.74	35.14	8.36	3.8
12.47	CCI	ME	0.42210	816410	7.4		18.9 18.9	7.31 7.31	97 97	1.66	35.14 35.14	8.36 8.36	4.3
12:47	CC1	ME	843210	816419	7.4	3.70	18.9 18.9	7.32 7.32	97 97	1.69 1.85	35.14 35.14	8.36 8.36	4.7
						6.40	18.9	7.32	97	1.9	35.14	0.30	4.1
									97.7			8.36	
12:53						1.00	18.8	7.38	97.4	1.99 2.01	35.09	8.35	3.5
	CC2	ME	844080	817072	12.1	1.00 6.05	18.8 18.8 18.8	7.36 7.32	97.4 96.9	2.01	35.09 35.1 35.13	8.35 8.35 8.36	4 3.8
	CC2	ME	844080	817072	12.1	6.05	18.8 18.8	7.36	97.4	2.01	35.09 35.1	8.35 8.35	4
	CC2	ME	844080	817072	12.1	6.05	18.8 18.8 18.8 18.8 18.8	7.36 7.32 7.31 7.29 7.29	97.4 96.9 96.8 96.5 96.5	2.01 2 1.89 1.86 1.79	35.09 35.1 35.13 35.14 35.13 35.13	8.35 8.35 8.36 8.36 8.36 8.36	4 3.8 4.6 5.1 4.8
	CC2	ME	844080	817072	12.1	6.05	18.8 18.8 18.8 18.8 18.8 19.2 19.2	7.36 7.32 7.31 7.29 7.29 7.31 7.23	97.4 96.9 96.8 96.5 96.5 97.2 96.3	2.01 2 1.89 1.86 1.79 2.34 2.35	35.09 35.1 35.13 35.14 35.13 35.13 34.89 34.94	8.35 8.36 8.36 8.36 8.36 8.32 8.33	4 3.8 4.6 5.1 4.8 5.1 4.7
13:16	CC2	ME ME	844080 844610	817072 817946	9.2	6.05	18.8 18.8 18.8 18.8 18.8 18.8 19.2	7.36 7.32 7.31 7.29 7.29 7.31	97.4 96.9 96.8 96.5 96.5 97.2	2.01 2 1.89 1.86 1.79 2.34	35.09 35.1 35.13 35.14 35.13 35.13 34.89	8.35 8.36 8.36 8.36 8.36 8.36 8.32	4 3.8 4.6 5.1 4.8 5.1
13:16						6.05 11.10 1.00	18.8 18.8 18.8 18.8 18.8 19.2 19.2 19.1 19.1	7.36 7.32 7.31 7.29 7.29 7.31 7.23 7.17 7.16 7.13	97.4 96.9 96.8 96.5 96.5 97.2 96.3 95.4 95.2 94.6	2.01 2 1.89 1.86 1.79 2.34 2.35 2.47 2.5 2.67	35.09 35.1 35.13 35.14 35.13 35.13 34.89 34.94 35.05 35.07 35.11	8.35 8.36 8.36 8.36 8.36 8.32 8.33 8.33 8.33 8.33	4 3.8 4.6 5.1 4.8 5.1 4.7 4.5 4.6
13:16						6.05 11.10 1.00 4.60 8.20	18.8 18.8 18.8 18.8 18.8 19.2 19.2 19.1 19.1	7.36 7.32 7.31 7.29 7.29 7.31 7.23 7.17 7.16	97.4 96.9 96.8 96.5 96.5 97.2 96.3 95.4 95.2	2.01 2 1.89 1.86 1.79 2.34 2.35 2.47 2.5	35.09 35.1 35.13 35.14 35.13 35.13 34.89 34.94 35.05 35.07	8.35 8.35 8.36 8.36 8.36 8.36 8.32 8.33 8.33 8.33	4 3.8 4.6 5.1 4.8 5.1 4.7 4.5 4.6
	CC3	ME	844610	817946	9.2	6.05 11.10 1.00 4.60 8.20 1.00	18.8 18.8 18.8 18.8 18.8 19.2 19.2 19.1 19.1	7.36 7.32 7.31 7.29 7.29 7.31 7.23 7.17 7.16 7.13	97.4 96.9 96.8 96.5 96.5 97.2 96.3 95.4 95.2 94.6	2.01 2 1.89 1.86 1.79 2.34 2.35 2.47 2.5 2.67	35.09 35.1 35.13 35.14 35.13 35.13 34.89 34.94 35.05 35.07 35.11	8.35 8.36 8.36 8.36 8.36 8.32 8.33 8.33 8.33 8.33	4 3.8 4.6 5.1 4.8 5.1 4.7 4.5 4.6 4
13:16						6.05 11.10 1.00 4.60 8.20 1.00	18.8 18.8 18.8 18.8 18.8 19.2 19.2 19.1 19.1	7.36 7.32 7.31 7.29 7.29 7.31 7.23 7.17 7.16 7.13 7.11	97.4 96.9 96.8 96.5 96.5 97.2 96.3 95.4 95.2 94.6	2.01 2 1.89 1.86 1.79 2.34 2.35 2.47 2.5 2.67	35.09 35.1 35.13 35.14 35.13 35.13 34.89 34.94 35.05 35.07 35.11	8.35 8.36 8.36 8.36 8.36 8.32 8.33 8.33 8.33 8.34	4 3.8 4.6 5.1 4.8 5.1 4.7 4.5 4.6 4
	CC3	ME	844610	817946	9.2	6.05 11.10 1.00 4.60 8.20 1.00	18.8 18.8 18.8 18.8 18.8 19.2 19.1 19.1 19.1 19.1 19.1 19.1 19.1	7.36 7.32 7.31 7.29 7.31 7.23 7.17 7.16 7.13 7.11	97.4 96.9 96.8 96.5 96.5 96.5 96.3 95.4 95.2 94.6 94.4	2.01 2 1.89 1.86 1.79 2.34 2.35 2.47 2.5 2.67 2.67	35.09 35.1 35.13 35.14 35.13 35.13 34.94 35.05 35.07 35.11 35.11 35.16 35.17	8.35 8.36 8.36 8.36 8.36 8.33 8.33 8.33 8.33	4 3.8 4.6 5.1 4.8 5.1 4.7 4.5 4.6 4 4.7
	CC3	ME	844610	817946	9.2	6.05 11.10 1.00 4.60 8.20 1.00	18.8 18.8 18.8 18.8 18.8 19.2 19.1 19.1 19 19 18.7 18.7	7.36 7.32 7.31 7.29 7.29 7.23 7.17 7.16 7.13 7.11	97.4 96.9 96.8 96.5 96.5 97.2 96.3 95.4 95.2 94.6 94.4 101.1 100.9	2.01 2 1.89 1.86 1.79 2.34 2.35 2.47 2.5 2.67 2.67	35.09 35.1 35.13 35.13 35.13 35.13 35.13 34.89 34.94 35.05 35.07 35.11 35.11 35.11	8.35 8.36 8.36 8.36 8.36 8.32 8.33 8.33 8.33 8.34 8.34	4 3.8 4.6 5.1 4.8 5.1 4.7 4.5 4.6 4 4.7
	CC3	ME	844610	817946	9.2	6.05 11.10 1.00 4.60 8.20 1.00 1.15	18.8 18.8 18.8 18.8 18.8 19.2 19.1 19.1 19.1 19.1 19.1 19.1 19.1 19.1 19.1 19.1 19.1 19.1	7.36 7.32 7.31 7.29 7.29 7.31 7.23 7.17 7.16 7.13 7.11 7.66 7.64	97.4 96.9 96.8 96.5 96.5 96.5 97.2 96.3 95.4 95.2 94.6 94.4 101.1 100.9 96.1 96.1 96.1	2.01 2 1.89 1.86 1.79 2.34 2.35 2.47 2.5 2.67 2.67 2.62 2.64 2.43 2.43 2.43	35.09 35.13 35.13 35.14 35.13 35.13 34.89 34.94 35.05 35.07 35.11 35.11 35.11 35.12 35.12	8.35 8.36 8.36 8.36 8.36 8.32 8.33 8.33 8.34 8.34 8.36 8.36 8.36	4 3.8 4.6 5.1 4.8 5.1 4.7 4.5 4.6 4 4.7 3.5 3.4
12:27	CC3	ME ME	844610 845434	817946 815605	9.2	6.05 11.10 1.00 4.60 8.20 1.00 1.15 1.30	18.8 18.8 18.8 18.8 18.8 19.2 19.1 19.1 19 19 18.7 18.7	7.36 7.32 7.31 7.29 7.29 7.31 7.23 7.17 7.16 7.16 7.66 7.64 7.25 7.25 7.23 7.21	97.4 96.9 96.8 96.5 96.5 96.3 95.4 95.2 94.6 94.4	2.01 2 1.89 1.86 1.79 2.34 2.35 2.47 2.5 2.67 2.67 2.62 2.64	35.09 35.13 35.14 35.13 35.14 35.13 34.89 34.94 35.05 35.07 35.11 35.11 35.11 35.12 35.12 35.12 35.13 35.13 35.13	8.35 8.36 8.36 8.36 8.36 8.33 8.33 8.33 8.33	4 3.8 4.6 5.1 4.8 5.1 4.7 4.5 4.6 4 4.7 3.5 3.4
12:27	CC3	ME ME	844610 845434	817946 815605	9.2	6.05 11.10 1.00 4.60 8.20 1.00 1.15 1.30 1.00 4.00 7.00	18.8 18.8 18.8 18.8 18.8 19.2 19.2 19.1 19.1 19 19 18.7 18.7 18.7 18.9 18.9 18.9 18.9 18.9	7.36 7.32 7.31 7.29 7.29 7.29 7.23 7.17 7.16 7.66 7.64 7.25 7.23 7.21 7.23 7.21 7.25 7.23 7.21 7.22	97.4 97.4 96.8 96.8 96.5 96.5 97.2 96.3 95.4 95.4 94.6 94.4 101.1 100.9 96.1 96.1 96.9 95.9 95.9	2.01 2 1.89 1.86 1.79 2.34 2.35 2.47 2.5 2.67 2.67 2.62 2.64 2.43 2.43 2.43 2.43 2.43 2.43 2.43 2.4	35.09 35.13 35.13 35.14 35.13 34.89 34.94 35.07 35.11 35.11 35.11 35.11 35.12 35.12 35.12 35.13 35.13 35.14 35.14	8.35 8.36 8.36 8.36 8.32 8.33 8.33 8.34 8.34 8.34 8.36 8.35 8.35 8.35 8.35 8.35 8.35 8.35	4 3.8 4.6 5.1 4.8 5.1 4.7 4.5 4.6 4 4.7 3.5 3.4 6.4 6.3 6.9 6.1 5.9 6.7
12:27	CC3	ME ME	844610 845434	817946 815605	9.2	6.05 11.10 1.00 4.60 8.20 1.00 1.15 1.30	18.8 18.8 18.8 18.8 18.8 18.8 19.2 19.2 19.1 19 19 19 18.7 18.7 18.9 18.9 18.9 18.9	7.36 7.32 7.31 7.29 7.29 7.31 7.23 7.17 7.16 7.16 7.66 7.64 7.25 7.25 7.23 7.21	97.4 96.9 96.8 96.5 96.5 97.2 96.3 95.4 95.2 94.6 94.4 101.1 100.9 96.1 96.1 95.9 95.9	2.01 2 1.89 1.86 1.79 2.34 2.35 2.47 2.5 2.67 2.67 2.62 2.64 2.43 2.95 2.95 2.95 2.95	35.09 35.13 35.14 35.13 35.14 35.13 34.89 34.94 35.05 35.07 35.11 35.11 35.11 35.12 35.12 35.12 35.13 35.13 35.13	8.35 8.36 8.36 8.36 8.32 8.33 8.33 8.33 8.34 8.34 8.34 8.36 8.36 8.36 8.35 8.35 8.35 8.35 8.35	4 3.8 4.6 5.1 4.8 5.1 4.7 4.5 4.6 4 4.7 3.5 3.4 6.4 6.3 6.9 6.1 5.9
12:27	CC3	ME ME	844610 845434	817946 815605	9.2	6.05 11.10 1.00 4.60 8.20 1.00 1.15 1.30 1.00 4.00 7.00	18.8 18.8 18.8 18.8 18.8 19.2 19.1 19.1 19 19 18.7 18.7 18.9 18.9 18.9 18.9 18.9 18.9	7.36 7.32 7.31 7.29 7.29 7.31 7.23 7.17 7.16 7.13 7.11 7.66 7.64 7.25 7.25 7.23 7.21 7.22 7.27	97.4 96.9 96.8 96.5 96.5 96.5 96.5 97.2 96.3 95.4 95.2 94.4 101.1 100.9 96.1 96.1 96.5 96.5 96.5 96.5 96.5 96.5 96.5 96.5 96.5 96.5 96.5 96.5 96.5 96.5 96.5 96.5 96.5 96.5 96.5 96.5 96.5 96.5 96.5 96.5 96.5 96.5 96.5 96.5 96.5 96.5 96.5 96.5 96.5 96.5 96.5 96.5 96.5 96.5 96.5 96.5 96.5 96.5 96.5 96.5 96.5 96.5 96.5 96.5 96.5 96.5 96.5 96.5 96.5 96.5 96.5 96.5 96.5 96.5 96.5 96.5 96.5 96.5 96.5 96.5 96.5 96.5 96.5 96.5 96.5 96.5 96.5 96.5 96.5 96.5 96.5 96.5 96.5 96.5 96.5 96.5 96.5 96.5 96.5 96.5 96.5 96.5 96.5 96.5 96.5 96.5 96.5 96.5 96.5 96.5 96.5 96.5 96.5 96.5 96.5 96.5 96.5 96.5 96.5 96.5 96.5 96.5 96.5 96.5 96.5 96.5 96.5 96.5 96.5 96.5 96.5 96.5 96.5 96.5 96.5 96.5 96.5 96.5 96.5 96.5 96.5 96.5 96.5 96.5 96.5 96.5 96.5 96.5 96.5 96.5 96.5 96.5 96.5 96.5 96.5 96.5 96.5 96.5 96.5 96.5 96.5 96.5 96.5 96.5 96.5 96.5 96.5 96.5 96.5 96.5 96.5 96.5 96.5 96.5 96.5 96.5 96.5 96.5 96.5 96.5 96.5 96.5 96.5 96.5 96.5 96.5 96.5 96.5 96.5 96.5 96.5 96.5 96.5 96.5 96.5 96.5 96.5 96.5 96.5 96.5 96.5 96.5 96.5 96.5 96.5 96.5 96.5 96.5 96.5 96.5 96.5 96.5 96.5 96.5 96.5 96.5 96.5 96.5 96.5 96.5 96.5 96.5 96.5 96.5 96.5 96.5 96.5 96.5 96.5 96.5 96.5 96.5 96.5 96.5 96.5 96.5 96.5 96.5 96.5 96.5 96.5 96.5 96.5 96.5 96.5 96.5 96.5 96.5 96.5 96.5 96.5 96.5 96.5 96.5 96.5 96.5 96.5 96.5 96.5 96.5 96.5 96.5 96.5 96.5 96.5 96.5 96.5 96.5 96.5 96.5 96.5 96.5 96.5 96.5 96.5 96.5 96.5 96.5 96.5 96.5 96.5 96.5 96.5 96.5 96.5 96.5 96.5 96.5 96.5 96.5 96.5 96.5 96.5 96.5 96.5 96.5 96.5 96.5 96.5 96.5 96.5 96.5 96.5 96.5 96.5 96.5 96.5 96.5 96.5 96.5 96.5 96.5 96.5 96.5 96.5 96.5 96.5 96.5 96.5 96.5 96.5 96.5 96.5 96.5 96.5 96.5 96.5 96.5 96.5 96.5 96.5 96.5 96.5 96.5 96.5 96.5 96.5 96.5 96.5 96.5 96.5	2.01 2 1.89 1.86 1.79 2.34 2.35 2.47 2.5 2.67 2.62 2.64 2.43 2.43 2.43 2.95 3.07 3.07	35.09 35.13 35.13 35.14 35.13 34.89 34.94 35.05 35.07 35.11 35.16 35.17 35.12 35.12 35.12 35.13 35.14 35.14 35.13	8.35 8.36 8.36 8.36 8.36 8.33 8.33 8.33 8.33	4 3.8 4.6 5.1 4.8 5.1 4.7 4.5 4.6 4 4.7 3.5 3.4 6.4 6.3 6.9 6.1 5.9 7
12:27	CC3	ME ME	844610 845434 844198	817946 815605 817496	9.2	6.05 11.10 1.00 4.60 8.20 1.00 1.15 1.30 1.00 4.00 7.00	18.8 18.8 18.8 18.8 18.8 19.2 19.2 19.1 19 19 19 18.7 18.7 18.9 18.9 18.9 18.9 18.9	7.36 7.32 7.31 7.29 7.31 7.29 7.31 7.17 7.16 7.13 7.11 7.66 7.64 7.25 7.23 7.23 7.23 7.27 7.26	97.4 97.4 96.8 96.8 96.5 96.5 97.2 96.3 95.4 95.2 94.6 94.4 101.1 100.9 96.1 96.1 96.1 96.9 95.9 95.9	2.01 2 1.89 1.86 1.79 2.34 2.35 2.47 2.5 2.67 2.67 2.62 2.64 2.95 2.95 2.95 2.95 2.95 2.95 2.95 2.95	35.09 35.1 35.13 35.13 35.13 35.13 35.13 34.89 34.94 35.05 35.07 35.11 35.11 35.11 35.12 35.12 35.12 35.12 35.13 35.13 35.14 35.09 35.09	8.35 8.36 8.36 8.36 8.36 8.32 8.33 8.33 8.33 8.34 8.34 8.34 8.36 8.36 8.35 8.35 8.35 8.35 8.35 8.35 8.35 8.35	4 3.8 4.6 5.1 4.7 4.5 5.1 4.7 4.5 3.5 3.4 6.3 6.9 6.9 6.1 5.9 6.7 10.5 9.6
12:27	CC3	ME ME	844610 845434 844198	817946 815605 817496	9.2	6.05 11.10 1.00 4.60 8.20 1.00 1.15 1.30 1.00 4.00 7.00 1.00 2.45 3.90	18.8 18.8 18.8 18.8 18.8 18.8 19.2 19.1 19.1 19.1 19.1 19.1 19.1 19.1 19.1 19.1 19.1 19.1 19.1 19.1 19.1 19.1 19.1 19.1 19.1 19.1 19.1 19.1 19.1 19.1 19.1 19.1 19.1 19.1 19.1 19.1 19.1 19.1 19.1 19.1 19.1 19.1 19.1 19.1 19.1 19.1 19.1 19.1 19.1 19.1 19.1 19.1 19.1 19.1 19.1 19.1 19.1 19.1 19.1 19.1 19.1 19.1 19.1 19.1 19.1 19.1 19.1 19.1 19.1 19.1 19.1 19.1 19.1 19.1 19.1 19.1 19.1 19.1 19.1 19.1 19.1 19.1 19.1 19.1 19.1 19.1 19.1 19.1 19.1 19.1 19.1 19.1 19.1 19.1 19.1 19.1 19.1 19.1 19.1 19.1 19.1 19.1 19.1 19.1 19.1 19.1 19.1 19.1 19.1 19.1 19.1 19.1 19.1 19.1 19.1 19.1 19.1 19.1 19.1 19.1 19.1 19.1 19.1 19.1 19.1 19.1 19.1 19.1 19.1 19.1 19.1 19.1 19.1 19.1 19.1 19.1 19.1 19.1 19.1 19.1 19.1 19.1 19.1 19.1 19.1 19.1 19.1 19.1 19.1 19.1 19.1 19.1 19.1 19.1 19.1 19.1 19.1 19.1 19.1 19.1 19.1 19.1 19.1 19.1 19.1 19.1 19.1 19.1 19.1 19.1 19.1 19.1 19.1 19.1 19.1 19.1 19.1 19.1 19.1 19.1 19.1 19.1 19.1 19.1 19.1 19.1 19.1 19.1 19.1 19.1 19.1 19.1 19.1 19.1 19.1 19.1 19.1 19.1 19.1 19.1 19.1 19.1 19.1 19.1 19.1 19.1 19.1 19.1 19.1 19.1 19.1 19.1 19.1 19.1 19.1 19.1 19.1 19.1 19.1 19.1 19.1 19.1 19.1 19.1 19.1 19.1 19.1 19.1 19.1 19.1 19.1 19.1 19.1 19.1 19.1 19.1 19.1 19.1 19.1 19.1 19.1 19.1 19.1 19.1 19.1 19.1 19.1 19.1 19.1 19.1 19.1 19.1 19.1 19.1 19.1 19.1 19.1 19.1 19.1 19.1 19.1 19.1 19.1 19.1 19.1 19.1 19.1 19.1 19.1 19.1 19.1 19.1 19.1 19.1 19.1 19.1 19.1 19.1 19.1 19.1 19.1 19.1 19.1 19.1 19.1 19.1 19.1 19.1 19.1 19.1 19.1 19.1 19.1 19.1 19.1 19.1 19.1 19.1 19.1 19.1 19.1 19.1 19.1 19.1 19.1 19.1 19.1 19.1 19.1 19.1 19.1 19.1 19.1 19.1 19.1 19.1 19.1 19.1 19.1 19.1 19.1 19.1 19.1 19.1 19.1 19.1 19.1 19.1 19.1 19.1 19.1 19.1 19.1 19.1 19.1 19.1 19.1 19.1 19.1 19.1 19.1	7.36 7.31 7.29 7.31 7.29 7.31 7.17 7.16 7.13 7.11 7.66 7.64 7.25 7.25 7.23 7.21 7.22 7.27 7.26 7.27 7.27	97.4 96.9 96.8 96.5 96.5 96.5 97.2 95.4 95.4 95.2 94.4 101.1 100.9 96.1 96.1 96.1 96.9 95.9 95.9 95.9 95.9 95.9 95.9 95.9 96.9 96.9	2.01 2 1.89 1.86 1.79 2.34 2.35 2.47 2.5 2.67 2.67 2.67 2.62 2.64 2.95 2.95 2.95 2.95 2.95 2.95 2.95 2.95	35.09 35.1 35.13 35.13 35.13 35.13 35.13 34.89 34.94 35.05 35.07 35.11 35.11 35.11 35.12 35.12 35.12 35.12 35.13 35.13 35.13 35.13 35.13 35.13 35.13 35.13 35.13 35.13 35.13 35.13 35.13 35.13	8.35 8.36 8.36 8.36 8.32 8.33 8.33 8.33 8.34 8.34 8.36 8.36 8.36 8.36 8.36 8.36 8.36 8.36	4 3.8 4.6 5.1 4.7 4.5 5.1 4.7 4.5 4.6 4 4.7 3.5 3.4 6.3 6.9 6.1 5.9 6.7 10.5 9.6 9.6 9.6 9.6 9.6 9.6 9.6 9.6 9.6 9.6
12:27 13:01 12:20	CC3 CC4 CC13	ME ME ME	844610 845434 844198 845497	817946 815605 817496	9.2	6.05 11.10 1.00 4.60 8.20 1.00 1.15 1.30 1.00 4.00 7.00 1.00 2.45 3.90 1.00	18.8 18.8 18.8 18.8 18.8 19.2 19.1 19.1 19.1 19.1 19.1 19.1 18.7 18.7 18.9 18.9 18.9 18.9 18.9 18.9 18.9 18.9 18.9 18.9	7.36 7.32 7.31 7.29 7.31 7.23 7.17 7.16 7.13 7.11 7.16 7.64 7.25 7.25 7.23 7.21 7.27 7.26	97.4 96.9 96.8 96.5 96.5 96.5 96.5 96.3 95.4 95.2 94.4 101.1 100.9 96.1 96.1 96.1 96.9 96.9 96.9 96.9 96.9 96.9 96.9 96.9 96.9 96.9 96.9 96.9 96.9 96.9 96.9 96.9 96.9 96.9 96.9 96.9 96.9 96.9 96.9 96.9 96.9 96.9 96.9 96.9 96.9 96.9 96.9 96.9 96.9 96.9 96.9 96.9 96.9 96.9 96.9 96.9 96.9 96.9 96.9 96.9 96.9 96.9 96.9 96.9 96.9 96.9 96.9 96.9 96.9 96.9 96.9 96.9 96.9 96.9 96.9 96.9 96.9 96.9 96.9 96.9 96.9 96.9 96.9 96.9 96.9 96.9 96.9 96.9 96.9 96.9 96.9 96.9 96.9 96.9 96.9 96.9 96.9 96.9 96.9 96.9 96.9 96.9 96.9 96.9 96.9 96.9 96.9 96.9 96.9 96.9 96.9 96.9 96.9 96.9 96.9 96.9 96.9 96.9 96.9 96.9 96.9 96.9 96.9 96.9 96.9 96.9 96.9 96.9 96.9 96.9 96.9 96.9 96.9 96.9 96.9 96.9 96.9 96.9 96.9 96.9 96.9 96.9 96.9 96.9 96.9 96.9 96.9 96.9 96.9 96.9 96.9 96.9 96.9 96.9 96.9 96.9 96.9 96.9 96.9 96.9 96.9 96.9 96.9 96.9 96.9 96.9 96.9 96.9 96.9 96.9 96.9 96.9 96.9 96.9 96.9 96.9 96.9 96.9 96.9 96.9 96.9 96.9 96.9 96.9 96.9 96.9 96.9 96.9 96.9 96.9 96.9 96.9 96.9 96.9 96.9 96.9 96.9 96.9 96.9 96.9 96.9 96.9 96.9 96.9 96.9 96.9 96.9 96.9 96.9 96.9 96.9 96.9 96.9 96.9 96.9 96.9 96.9 96.9 96.9 96.9 96.9 96.9 96.9 96.9 96.9 96.9 96.9 96.9 96.9 96.9 96.9 96.9 96.9 96.9 96.9 96.9 96.9 96.9 96.9 96.9 96.9 96.9 96.9 96.9 96.9 96.9 96.9 96.9 96.9 96.9 96.9 96.9 96.9 96.9 96.9 96.9 96.9 96.9 96.9 96.9 96.9 96.9 96.9 96.9 96.9 96.9 96.9 96.9 96.9 96.9 96.9 96.9 96.9 96.9 96.9 96.9 96.9 96.9 96.9 96.9 96.9 96.9 96.9 96.9 96.9 96.9 96.9 96.9 96.9 96.9 96.9 96.9 96.9 96.9 96.9 96.9 96.9 96.9 96.9 96.9 96.9 96.9 96.9 96.9 96.9 96.9 96.9 96.9 96.9 96.9 96.9 96.9 96.9 96.9 96.9 96.9 96.9 96.9 96.9 96.9 96.9 96.9 96.9 96.9 96.9 96.9 96.9 96.9 96.9 96.9 96.9 96.9 96.9 96.9 96.9 96.9 96.9 96.9 96.9 96.9 96.9	2.01 2 1.89 1.86 1.79 2.34 2.35 2.47 2.5 2.67 2.67 2.62 2.64 2.43 2.95 2.95 3.07 3.06 2.14 2.81 2.81 2.86 2.11	35.09 35.1 35.13 35.13 35.13 35.13 35.13 34.89 34.94 35.05 35.11 35.11 35.11 35.11 35.11 35.12 35.12 35.12 35.13 35.14 35.09 35.09 35.09	8.35 8.36 8.36 8.36 8.36 8.33 8.33 8.33 8.34 8.34 8.34 8.36 8.36 8.36 8.36 8.36 8.36 8.36 8.36	4 3.8 4.6 5.1 4.7 4.5 4.6 4 4.7 4.7 4.7 10.5 9.6 6.1 5.9 6.4 4.3 1.3 7.3 7.6 6.4 6.3 3.7 10.5 9.6 6.4 3.1 3.7 3.7 10.5 9.6 6.4 3.1 3.7 3.7 10.5 9.6 6.4 6.4 3.1 3.7 3.7 10.5 9.6 6.4 6.4 3.1 3.7 3.7 10.5 9.6 6.4 6.4 3.1 3.7 3.7 10.5 9.6 6.4 6.4 3.1 3.7 3.7 10.5 9.6 6.4 6.4 3.1 3.7 3.7 10.5 9.6 6.4 6.4 3.1 3.7 3.7 10.5 9.6 6.4 6.4 3.1 3.7 10.5 9.6 6.4 6.4 3.1 3.7 10.5 9.6 6.4 6.4 3.1 3.7 10.5 9.6 6.4 6.4 3.1 3.7 10.5 9.6 6.4 6.4 3.1 3.7 10.5 9.6 6.4 6.4 3.1 3.7 10.5 9.6 6.4 6.4 6.4 6.4 6.4 6.4 6.4 6.4 6.4 6
12:27	CC3	ME ME	844610 845434 844198	817946 815605 817496	9.2	6.05 11.10 1.00 4.60 8.20 1.00 1.15 1.30 1.00 4.00 7.00 1.00 2.45 3.90	18.8 18.8 18.8 18.8 18.8 18.8 18.9 19.2 19.1 19 19 18.7 18.7 18.9 18.9 18.9 18.9 18.9 18.9 18.9 18.9 18.9 18.9 18.9 18.9 18.9 18.9 18.9 18.9 18.9 18.9 18.9 18.9 18.9 18.9 18.9 18.9 18.9 18.9 18.9 18.9 18.9 18.9 18.9 18.9 18.9 18.9 18.9 18.9 18.9 18.9 18.9 18.9 18.9 18.9 18.9 18.9 18.9 18.9 18.9 18.9 18.9 18.9 18.9 18.9 18.9 18.9 18.9 18.9 18.9 18.9 18.9 18.9 18.9 18.9 18.9 18.9 18.9 18.9 18.9 18.9 18.9 18.9 18.9 18.9 18.9 18.9 18.9 18.9 18.9 18.9 18.9 18.9 18.9 18.9 18.9 18.9 18.9 18.9 18.9 18.9 18.9 18.9 18.9 18.9 18.9 18.9 18.9 18.9 18.9 18.9 18.9 18.9 18.9 18.9 18.9 18.9 18.9 18.9 18.9 18.9 18.9 18.9 18.9 18.9 18.9 18.9 18.9 18.9 18.9 18.9 18.9 18.9 18.9 18.9 18.9 18.9 18.9 18.9 18.9 18.9 18.9 18.9 18.9 18.9 18.9 18.9 18.9 18.9 18.9 18.9 18.9 18.9 18.9 18.9 18.9 18.9 18.9 18.9 18.9 18.9 18.9 18.9 18.9 18.9 18.9 18.9 18.9 18.9 18.9 18.9 18.9 18.9 18.9 18.9 18.9 18.9 18.9 18.9 18.9 18.9 18.9 18.9 18.9 18.9 18.9 18.9 18.9 18.9 18.9 18.9 18.9 18.9 18.9 18.9 18.9 18.9 18.9 18.9 18.9 18.9 18.9 18.9 18.9 18.9 18.9 18.9 18.9 18.9 18.9 18.9 18.9 18.9 18.9 18.9 18.9 18.9 18.9 18.9 18.9 18.9 18.9 18.9 18.9 18.9 18.9 18.9 18.9 18.9 18.9 18.9 18.9 18.9 18.9 18.9 18.9 18.9 18.9 18.9 18.9 18.9 18.9 18.9 18.9 18.9 18.9 18.9 18.9 18.9 18.9 18.9 18.9 18.9 18.9 18.9 18.9 18.9 18.9 18.9 18.9 18.9 18.9 18.9 18.9 18.9 18.9 18.9 18.9 18.9 18.9 18.9 18.9 18.9 18.9 18.9 18.9 18.9 18.9 18.9 18.9 18.9 18.9 18.9 18.9 18.9 18.9 18.9 18.9 18.9 18.9 18.9 18.9 18.9 18.9 18.9 18.9 18.9 18.9 18.9 18.9 18.9 18.9 18.9 18.9 18.9 18.9 18.9 18.9 18.9 18.9 18.9 18.9 18.9 18.9 18.9 18.9 18.9 18.9 18.9 18.9 18.9 18.9 18.9 18.9 18.9 18.9 18.9 18.9 18.9 18.9 18.9 18.9 18.9 18.9 18.9 18.9 18.9 18.9 18.9 18.9 18.9 18.9	7.36 7.32 7.31 7.29 7.31 7.29 7.31 7.17 7.16 7.13 7.11 7.16 7.64 7.25 7.25 7.23 7.23 7.21 7.27 7.26	97.4 96.9 96.8 96.5 96.5 96.5 96.5 96.3 95.4 95.4 94.4 101.1 100.9 96.1 96.1 96.1 96.9 95.9 95.9 95.9 95.9 95.9 95.9 96.9 96.9 96.9 96.9 96.9 96.9 96.9 96.9 96.9 96.9 96.9 96.9 96.9 96.9 96.9 96.9 96.9 96.9 96.9 96.9 96.9 96.9 96.9 96.9 96.9 96.9 96.9 96.9 96.9 96.9 96.9 96.9 96.9 96.9 96.9 96.9 96.9 96.9 96.9 96.9 96.9 96.9 96.9 96.9 96.9 96.9 96.9 96.9 96.9 96.9 96.9 96.9 96.9 96.9 96.9 96.9 96.9 96.9 96.9 96.9 96.9 96.9 96.9 96.9 96.9 96.9 96.9 96.9 96.9 96.9 96.9 96.9 96.9 96.9 96.9 96.9 96.9 96.9 96.9 96.9 96.9 96.9 96.9 96.9 96.9 96.9 96.9 96.9 96.9 96.9 96.9 96.9 96.9 96.9 96.9 96.9 96.9 96.9 96.9 96.9 96.9 96.9 96.9 96.9 96.9 96.9 96.9 96.9 96.9 96.9 96.9 96.9 96.9 96.9 96.9 96.9 96.9 96.9 96.9 96.9 96.9 96.9 96.9 96.9 96.9 96.9 96.9 96.9 96.9 96.9 96.9 96.9 96.9 96.9 96.9 96.9 96.9 96.9 96.9 96.9 96.9 96.9 96.9 96.9 96.9 96.9 96.9 96.9 96.9 96.9 96.9 96.9 96.9 96.9 96.9 96.9 96.9 96.9 96.9 96.9 96.9 96.9 96.9 96.9 96.9 96.9 96.9 96.9 96.9 96.9 96.9 96.9 96.9 96.9 96.9 96.9 96.9 96.9 96.9 96.9 96.9 96.9 96.9 96.9 96.9 96.9 96.9 96.9 96.9 96.9 96.9 96.9 96.9 96.9 96.9 96.9 96.9 96.9 96.9 96.9 96.9 96.9 96.9 96.9 96.9 96.9 96.9 96.9 96.9 96.9 96.9 96.9 96.9 96.9 96.9 96.9 96.9 96.9 96.9 96.9 96.9 96.9 96.9 96.9 96.9 96.9 96.9 96.9 96.9 96.9 96.9 96.9 96.9 96.9 96.9 96.9 96.9 96.9 96.9 96.9 96.9 96.9 96.9 96.9 96.9 96.9 96.9 96.9 96.9 96.9 96.9 96.9 96.9 96.9 96.9 96.9 96.9 96.9 96.9 96.9 96.9 96.9 96.9 96.9 96.9 96.9 96.9 96.9 96.9 96.9 96.9 96.9 96.9 96.9 96.9 96.9 96.9 96.9 96.9 96.9 96.9 96.9 96.9 96.9 96.9 96.9 96.9 96.9 96.9 96.9 96.9 96.9 96.9 96.9 96.9 96.9 96.9 96.9 96.9 96.9 96.9 96.9 96.9 96.9 96.9 96.9 96.9 96.9 96.9 96.9 96.9 96.9 96.9 96.9 96.9 96.9 96.9 96.9	2.01 2 1.89 1.86 1.79 2.34 2.35 2.47 2.5 2.67 2.67 2.62 2.64 2.43 2.95 2.95 3.07 3.07 3.07 3.07 3.14 2.14 2.15 2.25 3.17 2.25 3.17 3.17 3.17 3.17 3.17 3.17 3.17 3.17 3.17 3.17 3.17 3.17 3.17 3.17 3.17 3.17 3.17 3.17 3.17 3.17 3.17 3.17 3.17 3.17 3.17 3.17 3.17 3.17 3.17 3.17 3.17 3.17 3.17 3.17 3.17 3.17 3.17 3.17 3.17 3.17 3.17 3.17 3.17 3.17 3.17 3.17 3.17 3.17 3.17 3.17 3.17 3.17 3.17 3.17 3.17 3.17 3.17 3.17 3.17 3.17 3.17 3.17 3.17 3.17 3.17 3.17 3.17 3.17 3.17 3.17 3.17 3.17 3.17 3.17 3.17 3.17 3.17 3.17 3.17 3.17 3.17 3.17 3.17 3.17 3.17 3.17 3.17 3.17 3.17 3.17 3.17 3.17 3.17 3.17 3.17 3.17 3.17 3.17 3.17 3.17 3.17 3.17 3.17 3.17 3.17 3.17 3.17 3.17 3.17 3.17 3.17 3.17 3.17 3.17 3.17 3.17 3.17 3.17 3.17 3.17 3.17 3.17 3.17 3.17 3.17 3.17 3.17 3.17 3.17 3.17 3.17 3.17 3.17 3.17 3.17 3.17 3.17 3.17 3.17 3.17 3.17 3.17 3.17 3.17 3.17 3.17 3.17 3.17 3.17 3.17 3.17 3.17 3.17 3.17 3.17 3.17 3.17 3.17 3.17 3.17 3.17 3.17 3.17 3.17 3.17 3.17 3.17 3.17 3.17 3.17 3.17 3.17 3.17 3.17 3.17 3.17 3.17 3.17 3.17 3.17 3.17 3.17 3.17 3.17 3.17 3.17 3.17 3.17 3.17 3.17 3.17 3.17 3.17 3.17 3.17 3.17 3.17 3.17 3.17 3.17 3.17 3.17 3.17 3.17 3.17 3.17 3.17 3.17 3.17 3.17 3.17 3.17 3.17 3.17 3.17 3.17 3.17 3.17 3.17 3.17 3.17 3.17 3.17 3.17 3.17 3.17 3.17 3.17 3.17 3.17 3.17 3.17 3.17 3.17 3.17 3.17 3.17 3.17 3.17 3.17 3.17 3.17 3.17 3.17 3.17 3.17 3.17 3.17 3.17 3.17 3.17 3.17 3.17 3.17 3.17 3.17 3.17 3.17 3.17 3.17 3.17 3.17 3.17 3.17 3.17 3.17 3.17 3.17 3.17 3.17 3.17 3.17 3.17 3.17 3.17 3.17 3.17 3.17 3.17 3.17 3.17 3.17 3.17 3.17 3.17 3.17 3.17 3.17 3.17 3.17 3.17 3.17 3.17 3.17 3.17 3.17 3.17 3.17 3.17 3.17 3.17 3.17 3.17 3.17 3.17 3.17 3.17 3.17 3.17 3.17 3.17 3.17 3.17 3.17 3.17 3.17	35.09 35.1 35.13 35.13 35.13 35.13 35.13 34.89 34.94 35.05 35.11 35.11 35.11 35.11 35.11 35.12 35.12 35.12 35.13 35.14 35.09 35.09 35.09	8.35 8.36 8.36 8.36 8.36 8.33 8.33 8.33 8.33	4 3.8 4.6 5.1 4.8 5.1 4.7 4.5 4.6 4.6 4.7 4.7 4.5 5.1 5.9 6.7 10.5 9.6 6.7 10.5 9.6 6.7 3.7 3.7 3.7 3.7 3.7 3.7 3.7 3.7 3.7 3
12:27 13:01 12:20	CC3 CC4 CC13	ME ME ME	844610 845434 844198 845497	817946 815605 817496	9.2	6.05 11.10 1.00 4.60 8.20 1.00 1.15 1.30 1.00 4.00 7.00 1.00 2.45 3.90 1.00	18.8 18.8 18.8 18.8 18.8 19.2 19.1 19.1 19.1 19.1 19.1 18.7 18.7 18.9 18.9 18.9 18.9 18.9 18.9 18.9 18.9 18.9 18.9 18.9	7.36 7.37 7.31 7.29 7.31 7.29 7.31 7.17 7.16 7.13 7.11 7.66 7.64 7.25 7.23 7.23 7.23 7.21 7.22 7.25 7.25 7.25 7.25 7.25 7.25 7.25 7.25 7.27 7.26 7.27 7.28 7.29 7.29 7.31 7.41 7.41 7.42 7.43 7.43 7.44 7.45 7.45 7.45 7.45 7.45 7.45 7.45 7.45 7.45 7.45 7.45 7.45 7.45 7.45 7.45 7.45 7.45 7.45 7.45 7.45 7.45 7.45 7.45 7.45 7.45 7.45 7.45 7.45 7.45 7.45 7.45 7.45 7.45 7.45 7.45 7.45 7.45 7.45 7.45 7.45 7.45 7.45 7.45 7.45 7.45 7.45 7.45 7.45 7.45 7.45 7.45 7.45 7.45 7.45 7.45 7.45 7.45 7.45 7.45 7.45 7.45 7.45 7.45 7.45 7.45 7.45 7.45 7.45 7.45 7.45 7.45 7.45 7.45 7.45 7.45 7.45 7.45 7.45 7.45 7.45 7.45 7.45 7.45 7.45 7.45 7.45 7.45 7.45 7.45 7.45 7.45 7.45 7.45 7.45 7.45 7.45 7.45 7.45 7.45 7.45 7.45 7.45 7.45 7.45 7.45 7.45 7.45 7.45 7.45 7.45 7.45 7.45 7.45 7.45 7.45 7.45 7.45 7.45 7.45 7.45 7.45 7.45 7.45 7.45 7.45 7.45 7.45 7.45 7.45 7.45 7.45 7.45 7.45 7.45 7.45 7.45 7.45 7.45 7.45 7.45 7.45 7.45 7.45 7.45 7.45 7.45 7.45 7.45 7.45 7.45 7.45 7.45 7.45 7.45 7.45 7.45 7.45 7.45 7.45 7.45 7.45 7.45 7.45 7.45 7.45 7.45 7.45 7.45 7.45 7.45 7.45 7.45 7.45 7.45 7.45 7.45 7.45 7.45 7.45 7.45 7.45 7.45 7.45 7.45 7.45 7.45 7.45 7.45 7.45 7.45 7.45 7.45 7.45 7.45 7.45 7.45 7.45 7.45 7.45 7.45 7.45 7.45 7.45 7.45 7.45 7.45 7.45 7.45 7.45 7.45 7.45 7.45 7.45 7.45 7.45 7.45 7.45 7.45 7.45 7.45 7.45 7.45 7.45 7.45 7.45 7.45 7.45 7.45 7.45 7.45 7.45 7.45 7.45 7.45 7.45 7.45 7.45 7.45 7.45 7.45 7.45 7.45 7.45 7.45 7.45 7.45 7.45 7.45 7.45 7.45 7.45 7.45 7.45 7.45 7.45 7.45 7.45 7.45 7.45 7.45 7.45 7.45 7.45 7.45 7.45 7.45 7.45 7.45 7.45 7.45 7.45 7.45 7.45 7.45 7.45 7.45 7.45 7.45 7.45 7.45 7.45 7.45 7.45 7.45 7.45 7.45 7.45 7.45 7.45 7.45 7.45 7.45 7.45 7.45 7.45 7.45 7.45 7.45 7.45 7.45 7.45	97.4 96.9 96.8 96.5 96.5 96.5 97.2 96.3 95.4 95.2 94.6 94.4 101.1 100.9 96.1 96.1 96.1 96.5 96.5 95.2 94.6 94.4 95.2 94.6 94.4 95.2 94.6 94.7 95.9 95.9 95.9 95.9 95.9 95.9 95.9 96.9 96.9 96.9 96.9 96.9 96.9 96.9 96.9 96.9 96.9 96.9 96.9 96.9 96.9 96.9 96.9 96.9 96.9 96.9 96.9 96.9 96.9 96.9 96.9 96.9 96.9 96.9 96.9 96.9 96.9 96.9 96.9 96.9 96.9 96.9 96.9 96.9 96.9 96.9 96.9 96.9 96.9 96.9 96.9 96.9 96.9 96.9 96.9 96.9 96.9 96.9 96.9 96.9 96.9 96.9 96.9 96.9 96.9 96.9 96.9 96.9 96.9 96.9 96.9 96.9 96.9 96.9 96.9 96.9 96.9 96.9 96.9 96.9 96.9 96.9 96.9 96.9 96.9 96.9 96.9 96.9 96.9 96.9 96.9 96.9 96.9 96.9 96.9 96.9 96.9 96.9 96.9 96.9 96.9 96.9 96.9 96.9 96.9 96.9 96.9 96.9 96.9 96.9 96.9 96.9 96.9 96.9 96.9 96.9 96.9 96.9 96.9 96.9 96.9 96.9 96.9 96.9 96.9 96.9 96.9 96.9 96.9 96.9 96.9 96.9 96.9 96.9 96.9 96.9 96.9 96.9 96.9 96.9 96.9 96.9 96.9 96.9 96.9 96.9 96.9 96.9 96.9 96.9 96.9 96.9 96.9 96.9 96.9 96.9 96.9 96.9 96.9 96.9 96.9 96.9 96.9 96.9 96.9 96.9 96.9 96.9 96.9 96.9 96.9 96.9 96.9 96.9 96.9 96.9 96.9 96.9 96.9 96.9 96.9 96.9 96.9 96.9 96.9 96.9 96.9 96.9 96.9 96.9 96.9 96.9 96.9 96.9 96.9 96.9 96.9 96.9 96.9 96.9 96.9 96.9 96.9 96.9 96.9 96.9 96.9 96.9 96.9 96.9 96.9 96.9 96.9 96.9 96.9 96.9 96.9 96.9 96.9 96.9 96.9 96.9 96.9 96.9 96.9 96.9 96.9 96.9 96.9 96.9 96.9 96.9 96.9 96.9 96.9 96.9 96.9 96.9 96.9 96.9 96.9 96.9 96.9 96.9 96.9 96.9 96.9 96.9 96.9 96.9 96.9 96.9 96.9 96.9 96.9 96.9 96.9 96.9 96.9 96.9 96.9 96.9 96.9 96.9 96.9 96.9 96.9 96.9 96.9 96.9 96.9 96.9 96.9 96.9 96.9 96.9 96.9 96.9 96.9 96.9 96.9 96.9 96.9 96.9 96.9 96.9 96.9 96.9 96.9 96.9 96.9 96.9 96.9 96.9 96.9 96.9 96.9 96.9 96.9 96.9 96.9 96.9 96.9 96.9 96.9 96.9 96.9 96.9 96.9 96.9 96.9 96.9 96.9	2.01 2.1,89 1.86 1.79 2.34 2.35 2.47 2.5 2.67 2.67 2.62 2.64 2.43 2.43 2.43 2.95 2.95 3.07 3.06 2.03 2.14 2.11 2.12 2.81 2.81 2.81 2.81 2.81 2.81 2.81 2.81 2.81 2.81 2.81 2.81 2.81 2.81 2.81 2.81 2.81 2.81 2.81 2.81 2.81 2.81 2.81 2.81 2.81 2.81 2.81 2.81 2.81 2.81 2.81 2.81 2.81 2.81 2.81 2.81 2.81 2.81 2.81 2.81 2.81 2.81 2.81 2.81 2.81 2.81 2.81 2.81 2.81 2.81 2.81 2.81 2.81 2.81 2.81 2.81 2.81 2.81 2.81 2.81 2.81 2.81 2.81 2.81 2.81 2.81 2.81 2.81 2.81 2.81 2.81 2.81 2.81 2.81 2.81 2.81 2.81 2.82 2.82 2.83 2.84 2.84 2.84 2.84 2.84 2.84 2.84 2.84 2.84 2.84 2.84 2.84 2.84 2.84 2.84 2.84 2.84 2.84 2.84 2.84 2.84 2.84 2.84 2.84 2.84 2.84 2.84 2.84 2.84 2.84 2.84 2.84 2.84 2.84 2.84 2.84 2.84 2.84 2.84 2.84 2.84 2.84 2.84 2.84 2.84 2.84 2.84 2.84 2.84 2.84 2.84 2.84 2.84 2.84 2.84 2.84 2.84 2.84 2.84 2.84 2.84 2.84 2.84 2.84 2.84 2.84 2.84 2.84 2.84 2.84 2.84 2.84 2.84 2.84 2.84 2.84 2.84 2.84 2.84 2.84 2.84 2.84 2.84 2.84 2.84 2.84 2.84 2.84 2.84 2.84 2.84 2.84 2.84 2.84 2.84 2.84 2.84 2.84 2.84 2.84 2.84 2.84 2.84 2.84 2.84 2.84 2.84 2.84 2.84 2.84 2.84 2.84 2.84 2.84 2.84 2.84 2.84 2.84 2.84 2.84 2.84 2.84 2.84 2.84 2.84 2.84 2.84 2.84 2.84 2.84 2.84 2.84 2.84 2.84 2.84 2.84 2.84 2.84 2.84 2.84 2.84 2.84 2.84 2.84 2.84 2.84 2.84 2.84 2.84 2.84 2.84 2.84 2.84 2.84 2.84 2.84 2.84 2.84 2.84 2.84 2.84 2.84 2.84 2.84 2.84 2.84 2.84 2.84 2.84 2.84 2.84 2.84 2.84 2.84 2.84 2.84 2.84 2.84 2.84 2.84 2.84 2.84 2.84 2.84 2.84 2.84 2.84 2.84 2.84 2.84 2.84 2.84 2.84 2.84 2.84 2.84 2.84 2.84 2.84 2.84 2.84 2.84 2.84 2.84 2.84 2.84 2.84 2.84 2.84 2.84 2.84 2.84 2.84 2.84 2.84 2.84 2.84 2.84 2.84 2.84 2.84 2.84 2.84 2.84 2.84 2.84 2.84 2.84 2.84 2.84 2.84 2.84 2.84 2.84 2.84 2.84 2.84 2.84	35.09 35.1 35.13 35.13 35.13 35.13 35.13 34.89 34.94 35.05 35.07 35.11 35.11 35.17 35.12 35.12 35.12 35.13 35.13 35.13 35.13 35.13 35.13 35.13 35.13 35.13 35.13 35.13 35.13 35.14	8.35 8.36 8.36 8.36 8.36 8.32 8.33 8.33 8.33 8.34 8.34 8.36 8.36 8.36 8.36 8.36 8.36 8.36 8.37 8.38 8.38 8.38 8.38 8.38 8.35 8.35 8.36 8.36 8.36 8.36 8.36 8.36 8.36 8.36	4 3.8 4.6 5.1 4.7 4.5 4.6 4.7 4.7 4.7 4.5 5.9 6.7 10.5 5.9 6.4 3.1 3.7 3.3 3.7 3.7 3.7 3.7 3.7 3.7 3.7 3.7
12:27 13:01 12:20	CC3 CC4 CC13	ME ME ME	844610 845434 844198 845497	817946 815605 817496	9.2	6.05 11.10 1.00 4.60 8.20 1.00 1.15 1.30 1.00 4.00 7.00 1.00 2.45 3.90 1.00 7.75	18.8 18.8 18.8 18.8 18.8 19.2 19.1 19.1 19.1 19.1 19.1 19.1 18.7 18.7 18.9 18.9 18.9 18.9 18.9 18.9 18.9 18.9 18.9 18.9 18.9 18.9 18.9 18.9	7.36 7.32 7.31 7.29 7.31 7.29 7.31 7.17 7.16 7.13 7.11 7.11 7.16 7.66 7.64 7.25 7.23 7.21 7.23 7.21 7.22 7.22 7.22 7.22 7.24 7.25 7.21 7.22 7.22 7.24 7.25 7.21 7.22 7.22 7.24 7.25 7.21 7.22 7.22 7.22 7.22 7.23 7.24 7.25 7.26 7.27 7.28 7.29 7.29 7.29 7.21 7.22 7.23 7.24 7.25 7.26 7.27 7.27 7.28 7.29 7.29 7.29 7.29 7.21 7.21 7.22 7.22 7.22 7.22 7.22 7.22	97.4 96.9 96.8 96.5 96.5 96.5 96.5 96.5 96.3 95.4 95.2 94.4 94.4 101.1 100.9 96.1 96.1 96.1 96.9 95.9 95.6 95.6 96.5 96.8 96.9 96.8 96.9 96.9 96.9 96.9 96.9 96.9 96.9 96.9 96.9 96.9 96.9 96.9 96.9 96.9 96.9 96.9 96.9 96.9 96.9 96.9 96.9 96.9 96.9 96.9 96.9 96.9 96.9 96.9 96.9 96.9 96.9 96.9 96.9 96.9 96.9 96.9 96.9 96.9 96.9 96.9 96.9 96.9 96.9 96.9 96.9 96.9 96.9 96.9 96.9 96.9 96.9 96.9 96.9 96.9 96.9 96.9 96.9 96.9 96.9 96.9 96.9 96.9 96.9 96.9 96.9 96.9 96.9 96.9 96.9 96.9 96.9 96.9 96.9 96.9 96.9 96.9 96.9 96.9 96.9 96.9 96.9 96.9 96.9 96.9 96.9 96.9 96.9 96.9 96.9 96.9 96.9 96.9 96.9 96.9 96.9 96.9 96.9 96.9 96.9 96.9 96.9 96.9 96.9 96.9 96.9 96.9 96.9 96.9 96.9 96.9 96.9 96.9 96.9 96.9 96.9 96.9 96.9 96.9 96.9 96.9 96.9 96.9 96.9 96.9 96.9 96.9 96.9 96.9 96.9 96.9 96.9 96.9 96.9 96.9 96.9 96.9 96.9 96.9 96.9 96.9 96.9 96.9 96.9 96.9 96.9 96.9 96.9 96.9 96.9 96.9 96.9 96.9 96.9 96.9 96.9 96.9 96.9 96.9 96.9 96.9 96.9 96.9 96.9 96.9 96.9 96.9 96.9 96.9 96.9 96.9 96.9 96.9 96.9 96.9 96.9 96.9 96.9 96.9 96.9 96.9 96.9 96.9 96.9 96.9 96.9 96.9 96.9 96.9 96.9 96.9 96.9 96.9 96.9 96.9 96.9 96.9 96.9 96.9 96.9 96.9 96.9 96.9 96.9 96.9 96.9 96.9 96.9 96.9 96.9 96.9 96.9 96.9 96.9 96.9 96.9 96.9 96.9 96.9 96.9 96.9 96.9 96.9 96.9 96.9 96.9 96.9 96.9 96.9 96.9 96.9 96.9 96.9 96.9 96.9 96.9 96.9 96.9 96.9 96.9 96.9 96.9 96.9 96.9 96.9 96.9 96.9 96.9 96.9 96.9 96.9 96.9 96.9 96.9 96.9 96.9 96.9 96.9 96.9 96.9 96.9 96.9 96.9 96.9 96.9 96.9 96.9 96.9 96.9 96.9 96.9 96.9 96.9 96.9 96.9 96.9 96.9 96.9 96.9 96.9 96.9 96.9 96.9 96.9 96.9 96.9 96.9 96.9 96.9 96.9 96.9 96.9 96.9 96.9 96.9 96.9 96.9 96.9 96.9 96.9 96.9 96.9 96.9 96.9 96.9 96.9 96.9 96.9 96.9 96.9 96.9 96.9 96.9 96.9 96.9 96.9	2.01 2 1.89 1.86 1.79 2.34 2.35 2.47 2.5 2.67 2.67 2.62 2.64 2.43 2.95 2.95 2.95 2.95 2.91 3.06 2.14 2.81 2.86 2.11 2.12 2.26 2.27 2.88 2.88 2.83 2.02	35.09 35.1 35.13 35.13 35.13 35.13 35.13 35.13 34.89 34.94 35.05 35.11 35.11 35.11 35.11 35.11 35.12 35.12 35.12 35.12 35.13 35.14 35.09 35.09	8.35 8.36 8.36 8.36 8.36 8.32 8.33 8.33 8.33 8.34 8.34 8.36 8.36 8.36 8.36 8.36 8.36 8.36 8.36	4.3.8 4.6 5.1 4.8 5.1 4.7 4.5 4.4 4.7 4.7 4.5 3.5 3.4 6.4 6.3 6.9 6.1 5.9 9.6 7 10.5 9.6 9.6 9.6 9.6 9.6 9.6 9.6 9.6 9.6 9.6
12:27 13:01 12:20	CC3 CC4 CC13 SWII	ME ME ME	844610 845434 844198 845497	817946 815605 817496 817433	9.2 2.3 8 4.9	6.05 11.10 1.00 4.60 8.20 1.00 1.15 1.30 1.00 4.00 7.00 1.00 2.45 3.90 1.00 7.75 14.50 1.00	18.8 18.8 18.8 18.8 18.8 18.8 19.2 19.1 19.1 19.1 19.1 19.1 19.1 19.1 19.1 19.1 19.1 19.1 19.1 19.1 19.1 19.1 19.1 19.1 19.1 19.1 19.1 19.1 19.1 19.1 19.1 19.1 19.1 19.1 19.1 19.1 19.1 19.1 19.1 19.1 19.1 19.1 19.1 19.1 19.1 19.1 19.1 19.1 19.1 19.1 19.1 19.1 19.1 19.1 19.1 19.1 19.1 19.1 19.1 19.1 19.1 19.1 19.1 19.1 19.1 19.1 19.1 19.1 19.1 19.1 19.1 19.1 19.1 19.1 19.1 19.1 19.1 19.1 19.1 19.1 19.1 19.1 19.1 19.1 19.1 19.1 19.1 19.1 19.1 19.1 19.1 19.1 19.1 19.1 19.1 19.1 19.1 19.1 19.1 19.1 19.1 19.1 19.1 19.1 19.1 19.1 19.1 19.1 19.1 19.1 19.1 19.1 19.1 19.1 19.1 19.1 19.1 19.1 19.1 19.1 19.1 19.1 19.1 19.1 19.1 19.1 19.1 19.1 19.1 19.1 19.1 19.1 19.1 19.1 19.1 19.1 19.1 19.1 19.1 19.1 19.1 19.1 19.1 19.1 19.1 19.1 19.1 19.1 19.1 19.1 19.1 19.1 19.1 19.1 19.1 19.1 19.1 19.1 19.1 19.1 19.1 19.1 19.1 19.1 19.1 19.1 19.1 19.1 19.1 19.1 19.1 19.1 19.1 19.1 19.1 19.1 19.1 19.1 19.1 19.1 19.1 19.1 19.1 19.1 19.1 19.1 19.1 19.1 19.1 19.1 19.1 19.1 19.1 19.1 19.1 19.1 19.1 19.1 19.1 19.1 19.1 19.1 19.1 19.1 19.1 19.1 19.1 19.1 19.1 19.1 19.1 19.1 19.1 19.1 19.1 19.1 19.1 19.1 19.1 19.1 19.1 19.1 19.1 19.1 19.1 19.1 19.1 19.1 19.1 19.1 19.1 19.1 19.1 19.1 19.1 19.1 19.1 19.1 19.1 19.1 19.1 19.1 19.1 19.1 19.1 19.1 19.1 19.1 19.1 19.1 19.1 19.1 19.1 19.1 19.1 19.1 19.1 19.1 19.1 19.1 19.1 19.1 19.1 19.1 19.1 19.1 19.1 19.1 19.1 19.1 19.1 19.1 19.1 19.1 19.1 19.1 19.1 19.1 19.1 19.1 19.1 19.1 19.1 19.1 19.1 19.1 19.1 19.1 19.1 19.1 19.1 19.1 19.1 19.1 19.1 19.1 19.1 19.1 19.1 19.1 19.1 19.1 19.1 19.1 19.1 19.1 19.1 19.1 19.1 19.1 19.1 19.1 19.1 19.1 19.1 19.1 19.1 19.1 19.1 19.1 19.1 19.1 19.1 19.1 19.1 19.1 19.1 19.1 19.1 19.1 19.1 19.1 19.1 19.1 19.1 19.1 19.1 19.1 19.1 19.1 19.1	7.36 7.32 7.31 7.29 7.31 7.29 7.31 7.17 7.16 7.13 7.11 7.16 7.64 7.25 7.25 7.23 7.21 7.22 7.23 7.21 7.22 7.24 7.25 7.25 7.23 7.21 7.25 7.25 7.23 7.21 7.27 7.26 7.27 7.26 7.27 7.26 7.27 7.27	97.4 96.9 96.8 96.5 96.5 96.5 96.5 96.3 95.4 95.2 94.4 101.1 100.9 96.1 96.1 96.1 96.9 96.9 96.9 96.9 96.9 96.9 96.9 96.9 96.9 96.9 96.9 96.9 96.9 96.9 96.9 96.9 96.9 96.9 96.9 96.9 96.9 96.9 96.9 96.9 96.9 96.9 96.9 96.9 96.9 96.9 96.9 96.9 96.9 96.9 96.9 96.9 96.9 96.9 96.9 96.9 96.9 96.9 96.9 96.9 96.9 96.9 96.9 96.9 96.9 96.9 96.9 96.9 96.9 96.9 96.9 96.9 96.9 96.9 96.9 96.9 96.9 96.9 96.9 96.9 96.9 96.9 96.9 96.9 96.9 96.9 96.9 96.9 96.9 96.9 96.9 96.9 96.9 96.9 96.9 96.9 96.9 96.9 96.9 96.9 96.9 96.9 96.9 96.9 96.9 96.9 96.9 96.9 96.9 96.9 96.9 96.9 96.9 96.9 96.9 96.9 96.9 96.9 96.9 96.9 96.9 96.9 96.9 96.9 96.9 96.9 96.9 96.9 96.9 96.9 96.9 96.9 96.9 96.9 96.9 96.9 96.9 96.9 96.9 96.9 96.9 96.9 96.9 96.9 96.9 96.9 96.9 96.9 96.9 96.9 96.9 96.9 96.9 96.9 96.9 96.9 96.9 96.9 96.9 96.9 96.9 96.9 96.9 96.9 96.9 96.9 96.9 96.9 96.9 96.9 96.9 96.9 96.9 96.9 96.9 96.9 96.9 96.9 96.9 96.9 96.9 96.9 96.9 96.9 96.9 96.9 96.9 96.9 96.9 96.9 96.9 96.9 96.9 96.9 96.9 96.9 96.9 96.9 96.9 96.9 96.9 96.9 96.9 96.9 96.9 96.9 96.9 96.9 96.9 96.9 96.9 96.9 96.9 96.9 96.9 96.9 96.9 96.9 96.9 96.9 96.9 96.9 96.9 96.9 96.9 96.9 96.9 96.9 96.9 96.9 96.9 96.9 96.9 96.9 96.9 96.9 96.9 96.9 96.9 96.9 96.9 96.9 96.9 96.9 96.9 96.9 96.9 96.9 96.9 96.9 96.9 96.9 96.9 96.9 96.9 96.9 96.9 96.9 96.9 96.9 96.9 96.9 96.9 96.9 96.9 96.9 96.9 96.9 96.9 96.9 96.9 96.9 96.9 96.9 96.9 96.9 96.9 96.9 96.9 96.9 96.9 96.9 96.9 96.9 96.9 96.9 96.9 96.9 96.9 96.9 96.9 96.9 96.9 96.9 96.9 96.9 96.9 96.9 96.9 96.9 96.9 96.9 96.9 96.9 96.9 96.9 96.9 96.9 96.9 96.9 96.9 96.9 96.9 96.9 96.9 96.9 96.9 96.9 96.9 96.9 96.9 96.9 96.9 96.9 96.9 96.9 96.9 96.9 96.9 96.9 96.9 96.9 96.9 96.9 96.9 96.9 96.9 96.9 96.9 96.9 96.9	2.01 2 1.89 1.86 1.79 2.34 2.35 2.47 2.5 2.67 2.67 2.62 2.64 2.43 2.43 2.43 2.43 2.43 2.43 2.43 2.43 2.43 2.45 2.5 2.64 2.64 2.7 2.64 2.7 2.65 2.67 2.67 2.67 2.67 2.67 2.62 2.64 2.7 2.95 2.95 2.95 2.95 2.95 2.95 2.95 2.95 2.95 2.95 2.95 2.95 2.95 2.95 2.95 2.95 2.95 2.95 2.95 2.95 2.95 2.95 2.95 2.95 2.95 2.95 2.95 2.95 2.95 2.95 2.95 2.95 2.95 2.95 2.95 2.95 2.95 2.95 2.95 2.95 2.95 2.95 2.95 2.95 2.95 2.95 2.95 2.95 2.95 2.95 2.95 2.95 2.95 2.95 2.95 2.95 2.95 2.95 2.95 2.95 2.95 2.95 2.95 2.95 2.95 2.95 2.95 2.95 2.95 2.95 2.95 2.95 2.95 2.95 2.95 2.95 2.95 2.95 2.95 2.95 2.95 2.95 2.95 2.95 2.95 2.95 2.95 2.95 2.95 2.95 2.95 2.95 2.95 2.95 2.95 2.95 2.95 2.95 2.95 2.95 2.95 2.95 2.95 2.95 2.95 2.95 2.95 2.95 2.95 2.95 2.95 2.95 2.95 2.95 2.95 2.95 2.95 2.95 2.95 2.95 2.95 2.95 2.95 2.95 2.95 2.95 2.95 2.95 2.95 2.95 2.95 2.95 2.95 2.95 2.95 2.95 2.95 2.95 2.95 2.95 2.95 2.95 2.95 2.95 2.95 2.95 2.95 2.95 2.95 2.95 2.95 2.95 2.95 2.95 2.95 2.95 2.95 2.95 2.95 2.95 2.95 2.95 2.95 2.95 2.95 2.95 2.95 2.95 2.95 2.95 2.95 2.95 2.95 2.95 2.95 2.95 2.95 2.95 2.95 2.95 2.95 2.95 2.95 2.95 2.95 2.95 2.95 2.95 2.95 2.95 2.95 2.95 2.95 2.95 2.95 2.95 2.95 2.95 2.95 2.95 2.95 2.95 2.95 2.95 2.95 2.95 2.95 2.95 2.95 2.95 2.95 2.95 2.95 2.95 2.95 2.95 2.95 2.95 2.95 2.95 2.95 2.95 2.95 2.95 2.95 2.95 2.95 2.95 2.95 2.95 2.95 2.95 2.95 2.95 2.95 2.95 2.95 2.95 2.95 2.95 2.95 2.95 2.95 2.95 2.95 2.95 2.95 2.95 2.95 2.95 2.95 2.95 2.95 2.95 2.95 2.95 2.95 2.95 2.95 2.95 2.95 2.95 2.95 2.95 2.95 2.95 2.95 2.95 2.95 2.95 2.95 2.95 2.95 2.95 2.95 2.95 2.95 2.95 2.95 2.95 2.95 2.95 2.95 2.95 2.95 2.95 2.95 2.95 2.95 2.95 2.95 2.95 2.95 2.95 2.95 2.95 2.95 2.95 2.95 2.95 2.95 2.95 2.95 2.95 2.	35.09 35.1 35.13 35.13 35.13 35.13 35.13 35.13 34.89 34.94 35.07 35.11 35.11 35.11 35.11 35.12 35.12 35.12 35.12 35.13 35.14 35.09 35.09 35.09 35.10 35.14 35.14 35.14 35.14 35.14 35.14 35.14 35.14 35.14 35.14 35.14 35.14 35.14 35.14 35.14 35.14 35.14 35.14 35.14 35.14 35.14 35.14 35.14 35.14 35.14 35.14 35.14 35.14 35.14 35.14 35.14 35.14 35.14 35.14 35.14 35.14 35.14 35.14 35.14 35.14 35.14 35.14 35.14 35.14 35.14 35.14 35.14 35.14 35.14 35.14 35.14 35.14 35.14 35.14 35.14 35.14 35.14 35.14 35.14 35.14 35.14 35.14 35.14 35.14 35.14 35.14 35.14 35.14 35.14 35.14 35.14 35.14 35.14 35.14 35.14 35.14 35.14 35.14 35.14 35.14 35.14 35.14 35.14 35.14 35.14 35.14 35.14 35.14 35.14 35.14 35.14 35.14 35.14 35.14 35.14 35.14 35.14 35.14 35.14 35.14 35.14 35.14 35.14 35.14 35.14 35.14 35.14 35.14 35.14 35.14 35.14 35.14 35.14 35.14 35.14 35.14 35.14 35.14 35.14 35.14 35.14 35.14 35.14 35.14 35.14 35.14 35.14 35.14 35.14 35.14 35.14 35.14 35.14 35.14 35.14 35.14 35.14 35.14 35.14 35.14 35.14 35.14 35.14 35.14 35.14 35.14 35.14 35.14 35.14 35.14 35.14 35.14 35.14 35.14 35.14 35.14 35.14 35.14 35.14 35.14 35.14 35.14 35.14 35.14 35.14 35.14 35.14	8.35 8.36 8.36 8.36 8.36 8.33 8.33 8.33 8.33	4.3.8.4.6.5.1.4.7.4.7.4.7.6.4.6.3.3.4.4.7.4.7.4.7.4.7.4.7.4.7.4.7.4.7.4
12:27 13:01 12:20	CC3 CC4 CC13	ME ME ME	844610 845434 844198 845497	817946 815605 817496	9.2	6.05 11.10 1.00 4.60 8.20 1.00 1.15 1.30 1.00 4.00 7.00 1.00 2.45 3.90 1.00 7.75 14.50 1.00 8.60	18.8 18.8 18.8 18.8 18.8 19.2 19.1 19.1 19.1 19.1 19.1 19.1 18.7 18.7 18.9 18.9 18.9 18.9 18.9 18.9 18.9 18.9 18.9 18.9 18.9 18.9 18.9 18.9 18.9 18.9 18.9 18.9 18.9 18.9 18.9 18.9 18.9 18.9 18.9 18.9 18.9 18.9 18.9 18.9 18.9 18.9 18.9 18.9 18.9 18.9 18.9 18.9 18.9 18.9 18.9 18.9 18.9 18.9 18.9 18.9 18.9 18.9 18.9 18.9 18.9 18.9 18.9 18.9 18.9 18.9 18.9 18.9 18.9 18.9 18.9 18.9 18.9 18.9 18.9 18.9 18.9 18.9 18.9 18.9 18.9 18.9 18.9 18.9 18.9 18.9 18.9 18.9 18.9 18.9 18.9 18.9 18.9 18.9 18.9 18.9 18.9 18.9 18.9 18.9 18.9 18.9 18.9 18.9 18.9 18.9 18.9 18.9 18.9 18.9 18.9 18.9 18.9 18.9 18.9 18.9 18.9 18.9 18.9 18.9 18.9 18.9 18.9 18.9 18.9 18.9 18.9 18.9 18.9 18.9 18.9 18.9 18.9 18.9 18.9 18.9 18.9 18.9 18.9 18.9 18.9 18.9 18.9 18.9 18.9 18.8 18.8 18.8 18.8 18.8 18.8 18.8 18.8 18.8 18.8 18.8 18.8 18.8 18.8 18.8 18.8 18.8 18.8 18.8 18.8 18.8 18.8 18.8 18.8 18.8 18.8 18.8 18.8 18.8 18.8 18.8 18.8 18.8 18.8 18.8 18.8 18.8 18.8 18.8 18.8 18.8 18.8 18.8 18.8 18.8 18.8 18.8 18.8 18.8 18.8 18.8 18.8 18.8 18.8 18.8 18.8 18.8 18.8 18.8 18.8 18.8 18.8 18.8 18.8 18.8 18.8 18.8 18.8 18.8 18.8 18.8 18.8 18.8 18.8 18.8 18.8 18.8 18.8 18.8 18.8 18.8 18.8 18.8 18.8 18.8 18.8 18.8 18.8 18.8 18.8 18.8 18.8 18.8 18.8 18.8 18.8 18.8 18.8 18.8 18.8 18.8 18.8 18.8 18.8 18.8 18.8 18.8 18.8 18.8 18.8 18.8 18.8 18.8 18.8 18.8 18.8 18.8 18.8 18.8 18.8 18.8 18.8 18.8 18.8 18.8 18.8 18.8 18.8 18.8 18.8 18.8 18.8 18.8 18.8 18.8 18.8 18.8 18.8 18.8 18.8 18.8 18.8 18.8 18.8 18.8 18.8 18.8 18.8 18.8 18.8 18.8 18.8 18.8 18.8 18.8 18.8 18.8 18.8 18.8 18.8 18.8 18.8 18.8 18.8 18.8 18.8 18.8 18.8 18.8 18.8 18.8 18.8 18.8 18.8 18.8 18.8 18.8 18.8 18.8 18.8 18.8 18.8 18.8 18.8 18.8 18.8 18.8 18.8 18.8 18.8 18.8 18.8	7.36 7.37 7.31 7.29 7.31 7.29 7.31 7.17 7.16 7.13 7.11 7.66 7.64 7.25 7.23 7.23 7.23 7.23 7.23 7.24 7.25 7.25 7.26 7.27 7.26 7.27 7.26 7.27 7.26 7.27 7.26 7.27 7.28 7.28 7.28 7.29 7.29 7.29 7.29 7.29 7.20 7.21 7.22 7.23 7.21 7.22 7.24 7.25 7.27 7.26 7.27 7.26 7.27 7.28 7.29 7.29 7.21 7.22 7.23 7.21 7.22 7.24 7.25 7.27 7.26 7.27 7.26 7.27 7.28 7.29 7.29 7.21 7.22 7.23 7.21 7.22 7.23 7.21 7.22 7.25 7.21 7.22 7.25 7.21 7.22 7.25 7.21 7.22 7.25 7.21 7.22 7.25 7.21 7.22 7.25 7.27 7.28 7.29 7.29 7.29 7.29 7.29 7.29 7.29 7.21 7.22 7.25 7.21 7.22 7.25 7.27 7.26 7.27 7.28 7.29 7.29 7.29 7.29 7.29 7.29 7.29 7.29 7.29 7.29 7.29 7.29 7.29 7.29 7.29 7.29 7.29 7.29 7.29 7.29 7.29 7.29 7.29 7.29 7.29 7.29 7.29 7.29 7.29 7.29 7.29 7.29 7.45 7.45 7.41 7.45 7.41 7.33 7.33 7.33 7.33 7.41 7.45 7.41 7.33 7.33 7.33 7.33 7.41 7.45 7.41 7.33 7.33 7.33 7.33 7.33 7.33 7.44 7.45 7.41 7.33 7.33 7.33 7.33 7.33 7.33 7.33 7.34 7.45 7.41 7.33 7.33 7.33 7.33 7.33 7.34 7.45 7.41 7.33 7.33 7.33 7.33 7.33 7.34 7.45 7.45 7.41 7.33 7.33 7.33 7.33 7.34 7.45 7.45 7.45 7.45 7.45 7.45 7.45 7.45 7.45 7.45 7.45 7.45 7.45 7.45 7.45 7.45 7.45 7.45 7.45 7.45 7.45 7.45 7.45 7.45 7.45 7.45 7.45 7.45 7.45 7.45 7.45 7.45 7.45 7.45 7.45 7.45 7.45 7.45 7.45 7.45 7.45 7.45 7.45 7.45 7.45 7.45 7.45 7.45 7.45 7.45 7.45 7.45 7.45 7.45 7.45 7.45 7.45 7.45 7.45 7.45 7.45 7.45 7.45 7.45 7.45 7.45 7.45 7.45 7.45 7.45 7.45 7.45 7.45 7.45 7.45 7.45 7.45 7.45 7.45 7.45 7.45 7.45 7.45 7.45 7.45 7.45 7.45 7.45 7.45 7.45 7.45 7.45 7.45 7.45 7.45 7.45 7.45 7.45 7.45 7.45 7.45 7.45 7.45 7.45 7.45 7.45 7.45 7.45 7.45 7.45 7.45 7.45 7.45 7.45 7.45 7.45 7.45 7.45 7.45 7.45 7.45 7.45 7.45 7.45 7.45 7.45 7.45 7.45 7.45 7.45 7.45 7.45 7.45 7.45 7.45	97.4 96.9 96.8 96.5 96.5 96.5 96.5 96.3 95.4 95.2 94.6 94.4 101.1 100.9 96.1 96.1 96.1 96.1 96.5 96.9 95.9 95.9 95.9 95.9 95.9 95.9 95.9 95.9 95.9 95.9 95.9 95.9 96.9 96.9 96.1 96.1 96.1 96.1 96.1 96.1 96.1 96.1 96.1 96.2 96.3 96.3 96.3 96.3 96.3 96.3 96.3 96.3 96.3 96.3 96.3 96.3 96.3 96.3 96.3 96.3 96.3 96.3 96.3 96.3 96.3 96.3 96.3 96.3 96.3 96.3 96.3 96.3 96.3 96.3 96.3 96.3 96.3 96.3 96.3 96.3 96.3 96.3 96.3 96.3 96.3 96.3 96.3 96.3 96.3 96.3 96.3 96.3 96.3 96.3 96.3 96.3 96.3 96.3 96.3 96.3 96.3 96.3 96.3 96.3 96.3 96.3 96.3 96.3 96.3 96.3 96.3 96.3 96.3 96.3 96.3 96.3 96.3 96.3 96.3 96.3 96.3 96.3 96.3 96.3 96.3 96.3 96.3 96.3 96.3 96.3 96.3 96.3 96.3 96.3 96.3 96.3 96.3 96.3 96.3 96.3 96.3 96.3 96.3 96.3 96.3 96.3 96.3 96.3 96.3 96.3 96.3 96.3 96.3 96.3 96.3 96.3 96.3 96.3 96.3 96.3 96.3 96.3 96.3 96.3 96.3 96.3 96.3 96.3 96.3 96.3 96.3 96.3 96.3 96.3 96.3 96.3 96.3 96.3 96.3 96.3 96.3 96.3 96.3 96.3 96.3 96.3 96.3 96.3 96.3 96.3 96.3 96.3 96.3 96.3 96.3 96.3 96.3 96.3 96.3 96.3 96.3 96.3 96.3 96.3 96.3 96.3 96.3 96.3 96.3 96.3 96.3 96.3 96.3 96.3 96.3 96.3 96.3 96.3 96.3 96.3 96.3 96.3 96.3 96.3 96.3 96.3 96.3 96.3 96.3 96.3 96.3 96.3 96.3 96.3 96.3 96.3 96.3 96.3 96.3 96.3 96.3 96.3 96.3 96.3 96.3 96.3 96.3 96.3 96.3 96.3 96.3 96.3 96.3 96.3 96.3 96.3 96.3 96.3 96.3 96.3 96.3 96.3 96.3 96.3 96.3 96.3 96.3 96.3 96.3 96.3 96.3 96.3 96.3 96.3 96.3 96.3 96.3 96.3 96.3 96.3 96.3 96.3 96.3 96.3 96.3 96.3 96.3 96.3 96.3 96.3 96.3 96.3 96.3 96.3 96.3 96.3 96.3 96.3 96.3 96.3 96.3 96.3 96.3 96.3 96.3 96.3 96.3 96.3 96.3 96.3 96.3 96.3 96.3 96.3 96.3 96.3 96.3 96.3 96.3 96.3 96.3 96.3 96.3 96.3 96.3 96.3 96.3 96.3 96.3 96.3 96.3 96.3 96.3 96.3 96.3 96.3 96.3 96.3 96.3 96.3 96.3	2.01 2.01 1.89 1.86 1.79 2.34 2.35 2.47 2.5 2.67 2.67 2.62 2.64 2.43 2.95 2.95 2.95 2.95 2.95 2.95 2.95 2.95 2.95 2.95 2.95 2.95 2.95 2.95 2.95 2.95 2.95 2.95 2.95 2.95 2.95 2.95 2.95 2.95 2.95 2.95 2.95 2.95 2.95 2.95 2.95 2.95 2.95 2.95 2.95 2.95 2.95 2.95 2.95 2.95 2.95 2.95 2.95 2.95 2.95 2.95 2.95 2.95 2.95 2.95 2.95 2.95 2.95 2.95 2.95 2.95 2.95 2.95 2.95 2.95 2.95 2.95 2.95 2.95 2.95 2.95 2.95 2.95 2.95 2.95 2.95 2.95 2.95 2.95 2.95 2.95 2.95 2.95 2.95 2.95 2.95 2.95 2.95 2.95 2.95 2.95 2.95 2.95 2.95 2.95 2.95 2.95 2.95 2.95 2.95 2.95 2.95 2.95 2.95 2.95 2.95 2.95 2.95 2.95 2.95 2.95 2.95 2.95 2.95 2.95 2.95 2.95 2.95 2.95 2.95 2.95 2.95 2.95 2.95 2.95 2.95 2.95 2.95 2.95 2.95 2.95 2.95 2.95 2.95 2.95 2.95 2.95 2.95 2.95 2.95 2.95 2.95 2.95 2.95 2.95 2.95 2.95 2.95 2.95 2.95 2.95 2.95 2.95 2.95 2.95 2.95 2.95 2.95 2.95 2.95 2.95 2.95 2.95 2.95 2.95 2.95 2.95 2.95 2.95 2.95 2.95 2.95 2.95 2.95 2.95 2.95 2.95 2.95 2.95 2.95 2.95 2.95 2.95 2.95 2.95 2.95 2.95 2.95 2.95 2.95 2.95 2.95 2.95 2.95 2.95 2.95 2.95 2.95 2.95 2.95 2.95 2.95 2.95 2.95 2.95 2.95 2.95 2.95 2.95 2.95 2.95 2.95 2.95 2.95 2.95 2.95 2.95 2.95 2.95 2.95 2.95 2.95 2.95 2.95 2.95 2.95 2.95 2.95 2.95 2.95 2.95 2.95 2.95 2.95 2.95 2.95 2.95 2.95 2.95 2.95 2.95 2.95 2.95 2.95 2.95 2.95 2.95 2.95 2.95 2.95 2.95 2.95 2.95 2.95 2.95 2.95 2.95 2.95 2.95 2.95 2.95 2.95 2.95 2.95 2.95 2.95 2.95 2.95 2.95 2.95 2.95 2.95 2.95 2.95 2.95 2.95 2.95 2.95 2.95 2.95 2.95 2.95 2.95 2.95 2.95 2.95 2.95 2.95 2.95 2.95 2.95 2.95 2.95 2.95 2.95 2.95 2.95 2.95 2.95 2.95 2.95 2.95 2.95 2.95 2.95 2.95 2.95 2.95 2.95 2.95 2.95 2.95 2.95 2.95 2.95 2.95 2.95 2.95 2.95 2.95 2.95 2.95 2.95 2.95 2.95 2.95 2.95 2.95 2.95 2.95 2.95 2.95 2	35.09 35.1 35.13 35.13 35.13 35.13 35.13 35.13 34.89 34.94 35.05 35.07 35.11 35.11 35.11 35.12 35.12 35.12 35.12 35.13 35.13 35.13 35.13 35.14 35.14 35.14 35.14 35.14 35.15 35.17	8.35 8.36 8.36 8.36 8.33 8.33 8.33 8.33 8.34 8.34 8.36 8.36 8.36 8.36 8.36 8.36 8.36 8.37 8.35 8.35 8.35 8.35 8.35 8.35 8.35 8.37 8.37 8.37 8.37 8.37 8.37 8.37 8.37	4.3.8.4.6.6.3.1.4.7.4.5.5.1.6.4.6.4.7.4.5.3.5.4.6.6.3.3.4.6.9.6.1.3.7.7.0.5.9.6.7.3.3.3.3.3.3.3.3.3.3.3.3.3.3.3.3.3.3
12:27 13:01 12:20	CC3 CC4 CC13 SWII	ME ME ME	844610 845434 844198 845497	817946 815605 817496 817433	9.2 2.3 8 4.9	6.05 11.10 1.00 4.60 8.20 1.00 1.15 1.30 1.00 4.00 7.00 1.00 2.45 3.90 1.00 7.75 14.50 1.00	18.8 18.8 18.8 18.8 18.8 19.2 19.1 19.1 19.1 19.1 19.1 19.1 18.7 18.7 18.9 18.9 18.9 18.9 18.9 18.9 18.9 18.9 18.9 18.9 18.9 18.9 18.9 18.9 18.9 18.9 18.9 18.9 18.9 18.9 18.9 18.9 18.9 18.9 18.9 18.9 18.9 18.9 18.9 18.9 18.9 18.9 18.9 18.9 18.9 18.9 18.9 18.9 18.9 18.9 18.9 18.9 18.9 18.9 18.9 18.9 18.9 18.9 18.9 18.9 18.9 18.9 18.9 18.9 18.9 18.9 18.9 18.9 18.9 18.9 18.9 18.9 18.9 18.9 18.9 18.9 18.9 18.9 18.9 18.9 18.9 18.9 18.9 18.9 18.9 18.9 18.9 18.9 18.9 18.9 18.9 18.9 18.9 18.9 18.9 18.9 18.9 18.9 18.9 18.9 18.9 18.9 18.9 18.9 18.9 18.9 18.9 18.9 18.9 18.9 18.9 18.9 18.9 18.9 18.9 18.9 18.9 18.9 18.9 18.9 18.9 18.9 18.9 18.9 18.9 18.9 18.9 18.9 18.9 18.9 18.9 18.9 18.9 18.9 18.9 18.9 18.9 18.8 18.8 18.8 18.8 18.8 18.8 18.8 18.8 18.8 18.8 18.8 18.8 18.8 18.8 18.8 18.8 18.8 18.8 18.8 18.8 18.8 18.8 18.8 18.8 18.8 18.8 18.8 18.8 18.8 18.8 18.8 18.8 18.8 18.8 18.8 18.8 18.8 18.8 18.8 18.8 18.8 18.8 18.8 18.8 18.8 18.8 18.8 18.8 18.8 18.8 18.8 18.8 18.8 18.8 18.8 18.8 18.8 18.8 18.8 18.8 18.8 18.8 18.8 18.8 18.8 18.8 18.8 18.8 18.8 18.8 18.8 18.8 18.8 18.8 18.8 18.8 18.8 18.8 18.8 18.8 18.8 18.8 18.8 18.8 18.8 18.8 18.8 18.8 18.8 18.8 18.8 18.8 18.8 18.8 18.8 18.8 18.8 18.8 18.8 18.8 18.8 18.8 18.8 18.8 18.8 18.8 18.8 18.8 18.8 18.8 18.8 18.8 18.8 18.8 18.8 18.8 18.8 18.8 18.8 18.8 18.8 18.8 18.8 18.8 18.8 18.8 18.8 18.8 18.8 18.8 18.8 18.8 18.8 18.8 18.8 18.8 18.8 18.8 18.8 18.8 18.8 18.8 18.8 18.8 18.8 18.8 18.8 18.8 18.8 18.8 18.8 18.8 18.8 18.8 18.8 18.8 18.8 18.8 18.8 18.8 18.8 18.8 18.8 18.8 18.8 18.8 18.8 18.8 18.8 18.8 18.8 18.8 18.8 18.8 18.8 18.8 18.8 18.8 18.8 18.8 18.8 18.8 18.8 18.8 18.8 18.8 18.8 18.8 18.8 18.8 18.8 18.8 18.8 18.8 18.8 18.8 18.8 18.8 18.8 18.8	7.36 7.32 7.31 7.29 7.31 7.29 7.31 7.17 7.16 7.66 7.64 7.25 7.23 7.23 7.21 7.22 7.25 7.21 7.22 7.25 7.21 7.25 7.21 7.22 7.27 7.26 7.27 7.26 7.27 7.26 7.27 7.27 7.28 7.29 7.29 7.29 7.21 7.22 7.21 7.22 7.23 7.21 7.22 7.25 7.21 7.22 7.25 7.21 7.22 7.25 7.21 7.22 7.25 7.21 7.22 7.25 7.21 7.22 7.25 7.21 7.22 7.25 7.21 7.22 7.25 7.21 7.22 7.25 7.21 7.22 7.25 7.21 7.22 7.25 7.21 7.22 7.25 7.21 7.22 7.23 7.23 7.21 7.22 7.25 7.21 7.25 7.27 7.26 7.27 7.26 7.27 7.28 7.29 7.29 7.21 7.21 7.22 7.23 7.23 7.23 7.24 7.25 7.27 7.26 7.27 7.27 7.26 7.27 7.28 7.29 7.29 7.21 7.29 7.21 7.21 7.22 7.23 7.23 7.24 7.25 7.27 7.26 7.27 7.26 7.27 7.27 7.26 7.27 7.27 7.27 7.28 7.29 7.29 7.29 7.29 7.29 7.29 7.29 7.21 7.27 7.26 7.27 7.27 7.27 7.28 7.29 7.29 7.29 7.29 7.41 7.45 7.41 7.45 7.41 7.33 7.33 7.33 7.33 7.33 7.33 7.33 7.33 7.33 7.33 7.33 7.33 7.33 7.33 7.33 7.33 7.33 7.29 7.29	97.4 96.9 96.8 96.5 96.5 96.5 96.5 96.3 95.4 95.2 94.6 94.4 101.1 100.9 96.1 96.1 96.1 96.1 96.2 96.3 96.3 96.3 96.3 96.3 96.3 96.3 96.3 96.3 96.3 96.3 96.3 96.3 96.3 96.3 96.3 96.3 96.3 96.3 96.3 96.3 96.3 96.3 96.3 96.3 96.3 96.3 96.3 96.3 96.3 96.3 96.3 96.3 96.3 96.3 96.3 96.3 96.3 96.3 96.3 96.3 96.3 96.3 96.3 96.3 96.3 96.3 96.3 96.3 96.3 96.3 96.3 96.3 96.3 96.3 96.3 96.3 96.3 96.3 96.3 96.3 96.3 96.3 96.3 96.3 96.3 96.3 96.3 96.3 96.3 96.3 96.3 96.3 96.3 96.3 96.3 96.3 96.3 96.3 96.3 96.3 96.3 96.3 96.3 96.3 96.3 96.3 96.3 96.3 96.3 96.3 96.3 96.3 96.3 96.3 96.3 96.3 96.3 96.3 96.3 96.3 96.3 96.3 96.3 96.3 96.3 96.3 96.3 96.3 96.3 96.3 96.3 96.3 96.3 96.3 96.3 96.3 96.3 96.3 96.3 96.3 96.3 96.5 96.5 96.5 96.5 96.5 96.5 96.5 96.5 96.5 96.5 96.5 96.5 96.5 96.5 96.5 96.5 96.5 96.5 96.5 96.5 96.5 96.5 96.5 96.5 96.5 96.5 96.5 96.5 96.5 96.5 96.5 96.5 96.5 96.5 96.5 96.5 96.5 96.5 96.5 96.5 96.5 96.5 96.5 96.5 96.5 96.5 96.5 96.5 96.5 96.5 96.5 96.5 96.5 96.5 96.5 96.5 96.5 96.5 96.5 96.5 96.5 96.5 96.5 96.5 96.5 96.5 96.5 96.5 96.5 96.5 96.5 96.5 96.5 96.5 96.5 96.5 96.5 96.5 96.5 96.5 96.5 96.5 96.5 96.5 96.5 96.5 96.5 96.5 96.5 96.5 96.5 96.5 96.5 96.5 96.5 96.5 96.5 96.5 96.5 96.5 96.5 96.5 96.5 96.5 96.5 96.5 96.5 96.5 96.5 96.5 96.5	2.01 2 1.89 1.86 1.79 2.34 2.35 2.47 2.5 2.67 2.67 2.62 2.64 2.43 2.95 2.95 2.95 2.95 2.95 2.95 2.95 2.97 2.06 2.07 2.06 2.07 2.07 2.08 2.09 2.09 2.09 2.09 2.09 2.09 2.09 2.09 2.09 2.09 2.09 2.09 2.09 2.09 2.09 2.09 2.09 2.09 2.09 2.09 2.09 2.09 2.09 2.09 2.09 2.09 2.09 2.09 2.09 2.09 2.09 2.09 2.09 2.09 2.09 2.09 2.09 2.09 2.09 2.09 2.09 2.09 2.09 2.09 2.09 2.09 2.09 2.09 2.09 2.09 2.09 2.09 2.09 2.09 2.09 2.09 2.09 2.09 2.09 2.09 2.09 2.09 2.09 2.09 2.09 2.09 2.09 2.09 2.09 2.09 2.09 2.09 2.09 2.09 2.09 2.09 2.09 2.09 2.09 2.09 2.09 2.09 2.09 2.09 2.09 2.09 2.09 2.09 2.09 2.09 2.09 2.09 2.09 2.09 2.09 2.09 2.09 2.09 2.09 2.09 2.09 2.09 2.09 2.09 2.09 2.09 2.09 2.09 2.09 2.09 2.09 2.09 2.09 2.09 2.09 2.09 2.09 2.09 2.09 2.09 2.09 2.09 2.09 2.09 2.09 2.09 2.09 2.09 2.09 2.09 2.09 2.09 2.09 2.09 2.09 2.09 2.09 2.09 2.09 2.09 2.09 2.09 2.09 2.09 2.09 2.09 2.09 2.09 2.09 2.09 2.09 2.09 2.09 2.09 2.09 2.09 2.09 2.09 2.09 2.09 2.09 2.09 2.09 2.09 2.09 2.09 2.09 2.09 2.09 2.09 2.09 2.09 2.09 2.09 2.09 2.09 2.09 2.09 2.09 2.09 2.09 2.09 2.09 2.09 2.09 2.09 2.09 2.09 2.09 2.09 2.09 2.09 2.09 2.09 2.09 2.09 2.09 2.09 2.09 2.09 2.09 2.09 2.09 2.09 2.09 2.09 2.09 2.09 2.09 2.09 2.09 2.09 2.09 2.09 2.09 2.09 2.09 2.09 2.09 2.09 2.09 2.09 2.09 2.09 2.09 2.09 2.09 2.09 2.09 2.09 2.09 2.09 2.09 2.09 2.09 2.09 2.09 2.09 2.09 2.09 2.09 2.09 2.09 2.09 2.09 2.09 2.09 2.09 2.09 2.09 2.09 2.09 2.09 2.09 2.09 2.09 2.09 2.09 2.09 2.09 2.09 2.09 2.09 2.09 2.09 2.09 2.09 2.09 2.09 2.09 2.09 2.09 2.09 2.09 2.09 2.09 2.09 2.09 2.09 2.09 2.09 2.09 2.09 2.09 2.09 2.09 2.09 2.09 2.09 2.09 2.09 2.09 2.09 2.09 2.09 2.09 2.09 2.09 2.09 2.09 2.09 2.09 2.09 2.09 2.09 2.09 2.09 2.09 2.09 2.09 2.09 2.09 2.09 2.09	35.09 35.1 35.13 35.13 35.13 35.13 35.13 35.13 35.13 35.13 35.11 35.11 35.11 35.11 35.11 35.11 35.12 35.12 35.12 35.12 35.13 35.14 35.14 35.14 35.14 35.14 35.14 35.14 35.14 35.14 35.14 35.14 35.14 35.14 35.14 35.14 35.14 35.14 35.14 35.14 35.14 35.14 35.14 35.14 35.14 35.14 35.14 35.14 35.14 35.14 35.14 35.14 35.14 35.14 35.14 35.14 35.14 35.14 35.14 35.14 35.14 35.14 35.14 35.14 35.14 35.14 35.14 35.14 35.14 35.14 35.14 35.14 35.14 35.14 35.14 35.16 35.17	8.35 8.36 8.36 8.36 8.33 8.33 8.33 8.33 8.34 8.34 8.36 8.36 8.36 8.36 8.36 8.36 8.36 8.36	4.3.8.4.6.4.5.1.4.5.5.1.3.3.3.3.3.3.3.3.3.4.4.4.4.8.4.7.3.3.5.9.6.4.5.4.6.3.3.3.3.3.3.3.3.3.3.3.3.3.3.3.3.3.3
12:27 13:01 12:20	CC3 CC4 CC13 SWII	ME ME ME	844610 845434 844198 845497	817946 815605 817496 817433	9.2 2.3 8 4.9	6.05 11.10 1.00 4.60 8.20 1.00 1.15 1.30 1.00 4.00 7.00 1.00 2.45 3.90 1.00 7.75 14.50 1.00 8.60	18.8 18.8 18.8 18.8 18.8 18.8 19.2 19.2 19.1 19 19 19 19 18.7 18.7 18.9 18.9 18.9 18.9 18.9 18.9 18.9 18.9 18.9 18.9 18.9 18.9 18.9 18.9 18.9 18.9 18.9 18.9 18.9 18.9 18.9 18.9 18.9 18.9 18.9 18.9 18.9 18.9 18.9 18.9 18.9 18.9 18.9 18.9 18.9 18.9 18.9 18.9 18.9 18.9 18.9 18.9 18.9 18.9 18.9 18.9 18.9 18.9 18.9 18.9 18.9 18.9 18.9 18.9 18.9 18.9 18.9 18.9 18.9 18.9 18.9 18.9 18.9 18.9 18.9 18.9 18.9 18.9 18.9 18.9 18.9 18.9 18.9 18.9 18.9 18.9 18.9 18.9 18.9 18.9 18.9 18.9 18.9 18.9 18.9 18.9 18.9 18.9 18.9 18.9 18.9 18.9 18.9 18.9 18.9 18.9 18.9 18.9 18.9 18.9 18.9 18.9 18.9 18.9 18.9 18.9 18.9 18.9 18.9 18.9 18.9 18.9 18.9 18.9 18.9 18.9 18.9 18.9 18.9 18.9 18.9 18.9 18.9 18.9 18.9 18.9 18.9 18.9 18.9 18.8 18.8 18.8 18.8 18.8 18.8 18.8 18.8 18.8 18.8 18.8 18.8 18.8 18.8 18.8 18.8 18.8 18.8 18.8 18.8 18.8 18.8 18.8 18.8 18.8 18.8 18.8 18.8 18.8 18.8 18.8 18.8 18.8 18.8 18.8 18.8 18.8 18.8 18.8 18.8 18.8 18.8 18.8 18.8 18.8 18.8 18.8 18.8 18.8 18.8 18.8 18.8 18.8 18.8 18.8 18.8 18.8 18.8 18.8 18.8 18.8 18.8 18.8 18.8 18.8 18.8 18.8 18.8 18.8 18.8 18.8 18.8 18.8 18.8 18.8 18.8 18.8 18.8 18.8 18.8 18.8 18.8 18.8 18.8 18.8 18.8 18.8 18.8 18.8 18.8 18.8 18.8 18.8 18.8 18.8 18.8 18.8 18.8 18.8 18.8 18.8 18.8 18.8 18.8 18.8 18.8 18.8 18.8 18.8 18.8 18.8 18.8 18.8 18.8 18.8 18.8 18.8 18.8 18.8 18.8 18.8 18.8 18.8 18.8 18.8 18.8 18.8 18.8 18.8 18.8 18.8 18.8 18.8 18.8 18.8 18.8 18.8 18.8 18.8 18.8 18.8 18.8 18.8 18.8 18.8 18.8 18.8 18.8 18.8 18.8 18.8 18.8 18.8 18.8 18.8 18.8 18.8 18.8 18.8 18.8 18.8 18.8 18.8 18.8 18.8 18.8 18.8 18.8 18.8 18.8 18.8 18.8 18.8 18.8 18.8 18.8 18.8 18.8 18.8 18.8 18.8 18.8 18.8 18.8 18.8 18.8 18.8 18.8 18.8 18.8 18.8 18.8 18.8 18.8 18.8 18.8 18.8 18.8 18	7.36 7.32 7.31 7.29 7.31 7.29 7.31 7.17 7.16 7.13 7.11 7.16 7.64 7.25 7.25 7.23 7.23 7.21 7.22 7.27 7.26 7.27 7.26 7.27 7.26 7.27 7.26 7.27 7.27	97.4 96.9 96.8 96.5 96.5 96.5 96.5 96.5 96.3 95.4 95.4 94.4 101.1 100.9 96.1 96.1 96.1 96.1 96.9 95.9 95.6 96.4 96.2 96.3 96.3 96.3 96.3 96.3 96.3 96.3 96.3 96.3 96.3 96.3 96.3 96.3 96.3 96.3 96.3 96.3 96.3 96.3 96.3 96.3 96.3 96.3 96.3 96.3 96.3 96.3 96.3 96.3 96.3 96.3 96.3 96.3 96.3 96.3 96.3 96.3 96.3 96.3 96.3 96.3 96.3 96.3 96.3 96.3 96.3 96.3 96.3 96.3 96.3 96.3 96.3 96.3 96.3 96.3 96.3 96.3 96.3 96.3 96.3 96.3 96.3 96.3 96.3 96.3 96.3 96.3 96.3 96.3 96.3 96.3 96.3 96.3 96.3 96.3 96.3 96.3 96.3 96.3 96.3 96.3 96.3 96.3 96.3 96.3 96.3 96.3 96.3 96.3 96.3 96.3 96.3 96.3 96.3 96.3 96.3 96.3 96.3 96.3 96.3 96.3 96.3 96.3 96.3 96.3 96.3 96.3 96.3 96.3 96.3 96.3 96.3 96.3 96.3 96.3 96.3 96.3 96.3 96.3 96.3 96.3 96.3 96.3 96.3 96.3 96.3 96.3 96.3 96.3 96.3 96.3 96.3 96.3 96.3 96.3 96.3 96.3 96.3 96.3 96.3 96.3 96.3 96.3 96.3 96.3 96.3 96.3 96.3 96.3 96.3 96.3 96.3 96.3 96.3 96.3 96.3 96.3 96.3 96.3 96.3 96.3 96.3 96.3 96.3 96.3 96.3 96.3 96.3 96.3 96.3 96.3 96.3 96.3 96.3 96.3 96.3 96.3 96.3 96.3 96.3 96.3 96.3 96.3 96.3 96.3 96.3 96.3 96.3 96.3 96.3 96.3 96.3 96.3 96.3 96.3 96.3 96.3 96.3 96.3 96.3 96.3 96.3 96.3 96.3 96.3 96.3 96.3 96.3 96.3 96.3 96.3 96.3 96.3 96.3 96.3 96.3 96.3 96.3 96.3 96.3 96.3 96.3 96.3 96.3 96.3 96.3 96.3 96.3 96.3 96.3 96.3 96.3 96.3 96.3 96.3 96.3 96.3 96.3 96.3 96.3 96.3 96.3 96.3 96.3 96.3 96.3 96.3 96.3 96.3 96.3 96.3 96.3 96.3 96.3 96.3 96.3 96.3 96.3 96.3 96.3 96.3 96.3 96.3 96.3 96.3 96.3 96.3 96.3 96.3 96.3 96.3 96.3 96.3 96.3 96.3 96.3 96.3 96.3 96.3 96.3 96.3 96.3 96.3 96.3 96.3 96.3 96.3 96.3 96.3 96.3 96.3 96.3 96.3 96.3 96.3 96.3 96.3 96.3 96.3 96.3 96.3 96.3 96.3 96.3 96.3 96.3 96.3 96.3 96.3 96.3 96.3 96.3 96.3 96.3 96.3 96.3 96.3 96.3	2.01 2 1.89 1.86 1.79 2.34 2.35 2.47 2.5 2.67 2.67 2.67 2.60 2.62 2.64 2.43 2.95 2.95 3.07 3.07 2.14 2.86 2.11 2.86 2.11 2.12 2.60 2.27 2.68	35.09 35.1 35.13 35.13 35.13 35.13 35.13 34.89 34.94 35.05 35.07 35.11 35.11 35.11 35.12 35.12 35.12 35.13 35.14 35.09 35.09 35.09 35.09 35.13 35.14 35.14 35.14 35.14 35.14 35.14 35.14 35.14 35.14 35.14 35.14 35.14 35.14 35.14 35.14 35.14 35.14 35.14 35.14 35.14 35.14 35.14 35.14 35.14 35.14 35.14 35.14 35.14 35.14 35.14 35.14 35.14 35.14 35.14 35.14 35.14 35.14 35.14 35.14 35.14 35.14 35.14 35.14 35.14 35.14 35.14 35.14 35.14 35.14 35.14 35.14 35.14 35.14 35.14 35.14 35.14 35.14 35.14 35.14 35.14 35.14 35.14 35.14 35.14 35.14 35.14 35.14 35.14 35.14 35.14 35.14 35.14 35.14 35.14 35.14 35.14 35.14 35.14 35.14 35.14 35.14 35.14 35.14 35.14 35.14 35.14 35.14 35.14 35.14 35.14 35.14 35.14 35.14 35.14 35.14 35.14 35.14 35.14 35.14 35.14 35.14 35.14 35.14 35.14 35.14 35.14 35.14 35.14 35.14 35.14 35.14 35.14 35.14 35.14 35.14 35.14 35.14 35.14 35.14 35.14 35.14 35.14 35.14 35.14 35.14 35.14 35.14 35.14 35.14 35.14 35.14 35.14 35.14 35.14 35.14 35.14 35.14 35.14 35.14 35.14 35.14 35.14 35.14 35.14 35.14 35.14 35.14 35.14 35.14 35.14 35.14 35.14 35.14 35.14 35.14 35.14 35.14 35.14 35.16 35.17 35.16 35.17 35.16	8.35 8.36 8.36 8.36 8.36 8.33 8.33 8.33 8.33	4.5 3.8 4.6 5.1 4.7 4.5 4.6 4.7 4.5 3.5 3.4 4.7 6.4 4.7 6.3 6.9 6.1 6.9 6.1 6.7 7.0 6.7 7.0 6.7 7.0 6.7 7.0 6.7 7.0 7.0 7.0 7.0 7.0 7.0 7.0 7
12:27 13:01 12:20	CC3 CC4 CC13 SWII	ME ME ME	844610 845434 844198 845497	817946 815605 817496 817433	9.2 2.3 8 4.9	6.05 11.10 1.00 4.60 8.20 1.00 1.15 1.30 1.00 4.00 7.00 1.00 2.45 3.90 1.00 7.75 14.50 1.00 8.60 16.20	18.8 18.8 18.8 18.8 18.8 18.8 19.2 19.1 19.1 19.1 19.1 19.1 19.1 19.1 19.1 19.1 19.1 19.1 19.1 19.1 19.1 19.1 19.1 19.1 19.1 19.1 19.1 19.1 19.1 19.1 19.1 19.1 19.1 19.1 19.1 19.1 19.1 19.1 19.1 19.1 19.1 19.1 19.1 19.1 19.1 19.1 19.1 19.1 19.1 19.1 19.1 19.1 19.1 19.1 19.1 19.1 19.1 19.1 19.1 19.1 19.1 19.1 19.1 19.1 19.1 19.1 19.1 19.1 19.1 19.1 19.1 19.1 19.1 19.1 19.1 19.1 19.1 19.1 19.1 19.1 19.1 19.1 19.1 19.1 19.1 19.1 19.1 19.1 19.1 19.1 19.1 19.1 19.1 19.1 19.1 19.1 19.1 19.1 19.1 19.1 19.1 19.1 19.1 19.1 19.1 19.1 19.1 19.1 19.1 19.1 19.1 19.1 19.1 19.1 19.1 19.1 19.1 19.1 19.1 19.1 19.1 19.1 19.1 19.1 19.1 19.1 19.1 19.1 19.1 19.1 19.1 19.1 19.1 19.1 19.1 19.1 19.1 19.1 19.1 19.1 19.1 19.1 19.1 19.1 19.1 19.1 19.1 19.1 19.1 19.1 19.1 19.1 19.1 19.1 19.1 19.1 19.1 19.1 19.1 19.1 19.1 19.1 19.1 19.1 19.1 19.1 19.1 19.1 19.1 19.1 19.1 19.1 19.1 19.1 19.1 19.1 19.1 19.1 19.1 19.1 19.1 19.1 19.1 19.1 19.1 19.1 19.1 19.1 19.1 19.1 19.1 19.1 19.1 19.1 19.1 19.1 19.1 19.1 19.1 19.1 19.1 19.1 19.1 19.1 19.1 19.1 19.1 19.1 19.1 19.1 19.1 19.1 19.1 19.1 19.1 19.1 19.1 19.1 19.1 19.1 19.1 19.1 19.1 19.1 19.1 19.1 19.1 19.1 19.1 19.1 19.1 19.1 19.1 19.1 19.1 19.1 19.1 19.1 19.1 19.1 19.1 19.1 19.1 19.1 19.1 19.1 19.1 19.1 19.1 19.1 19.1 19.1 19.1 19.1 19.1 19.1 19.1 19.1 19.1 19.1 19.1 19.1 19.1 19.1 19.1 19.1 19.1 19.1 19.1 19.1 19.1 19.1 19.1 19.1 19.1 19.1 19.1 19.1 19.1 19.1 19.1 19.1 19.1 19.1 19.1 19.1 19.1 19.1 19.1 19.1 19.1 19.1 19.1 19.1 19.1 19.1 19.1 19.1 19.1 19.1 19.1 19.1 19.1 19.1 19.1 19.1 19.1 19.1 19.1 19.1 19.1 19.1 19.1 19.1 19.1 19.1 19.1 19.1 19.1 19.1 19.1 19.1 19.1 19.1 19.1 19.1 19.1 19.1 19.1 19.1 19.1 19.1 19.1 19.1 19.1 19.1 19.1 19.1 19.1 19.1 19.1	7.36 7.37 7.31 7.29 7.31 7.29 7.31 7.17 7.16 7.13 7.11 7.66 7.64 7.25 7.23 7.23 7.23 7.23 7.23 7.23 7.23 7.27 7.26 7.25 7.25 7.25 7.27 7.26 7.27 7.27 7.28 7.28 7.28 7.28 7.28 7.29 7.29 7.29 7.29 7.29 7.29 7.29 7.29 7.20 7.21 7.22 7.25 7.25 7.25 7.25 7.25 7.25 7.25 7.27 7.28 7.29 7.29 7.29 7.29 7.29 7.29 7.29 7.29 7.20 7.20 7.21 7.22 7.25 7.25 7.26 7.27 7.28 7.28 7.28 7.28 7.28 7.29 7.29 7.29 7.29 7.29 7.29 7.29 7.29 7.29 7.29 7.29 7.29 7.29 7.29 7.29 7.29 7.29 7.29 7.29 7.29 7.29 7.29 7.29 7.29 7.29 7.29 7.29 7.29 7.29 7.29 7.29 7.29 7.29 7.29 7.29 7.29 7.29 7.29 7.29 7.29 7.29 7.29 7.29 7.29 7.29 7.29 7.29 7.29 7.29 7.29 7.29 7.29 7.29 7.29 7.29 7.29 7.29 7.29 7.29 7.29 7.29 7.29 7.29 7.29 7.29 7.29 7.29 7.29 7.29 7.29 7.29 7.29 7.29 7.29 7.29 7.29 7.29 7.29 7.29 7.29 7.29 7.29 7.29 7.29 7.29 7.29 7.29 7.29 7.29 7.29 7.29 7.29 7.29 7.29 7.29 7.29 7.29 7.29 7.29 7.29 7.29	97.4 96.9 96.8 96.5 96.5 96.5 97.2 95.4 95.2 94.4 94.1 101.1 100.9 96.1 96.1 96.1 96.1 96.9 95.9 95.9 95.9 95.9 95.9 95.9 95.9 96.9 96.9 96.9 97.9 98.8 98.3 96.3 94.8 98.5 98.5 98.5 98.5 98.5 98.5 98.5 98.5 98.5 98.5 98.5 98.5 98.5 98.5 98.5 98.5 98.5 98.5 98.5 98.5 98.5 98.5 98.5 98.5 98.5 98.5 98.5 98.5 98.5 98.5 98.5 98.5 98.5 98.5 98.5 98.5 98.5 98.5 98.5 98.5 98.5 98.5 98.5 98.5 98.5 98.5 98.5 98.5 98.5 98.5 98.5 98.5 98.5 98.5 98.5 98.5 98.5 98.5 98.5 98.5 98.5 98.5 98.5 98.5 98.5 98.5 98.5 98.5 98.5 98.5 98.5 98.5 98.5 98.5 98.5 98.5 98.5 98.5 98.5 98.5 98.5 98.5 98.5 98.5 98.5 98.5 98.5 98.5 98.5 98.5 98.5 98.5 98.5 98.5 98.5 98.5 98.5 98.5 98.5 98.5 98.5 98.5 98.5 98.5 98.5 98.5 98.5 98.5 98.5 98.5 98.5 98.5 98.5 98.5 98.5 98.5 98.5 98.5 98.5 98.5 98.5 98.5 98.5 98.5 98.5 98.5 98.5 98.5 98.5 98.5 98.5 98.5 98.5 98.5 98.5 98.5 98.5 98.5 98.5 98.5 98.5 98.5 98.5 98.5 98.5 98.5 98.5 98.5 98.5 98.5 98.5 98.5 98.5 98.5 98.5 98.5 98.5 98.5 98.5 98.5 98.5 98.5 98.5 98.5 98.5 98.5 98.5 98.5 98.5 98.5 98.5 98.5 98.5 98.5 98.5 98.5 98.5 98.5 98.5 98.5 98.5 98.5 98.5 98.5 98.5 98.5 98.5 98.5 98.5 98.5 98.5 98.5 98.5 98.5 98.5 98.5 98.5 98.5 98.5 98.5 98.5 98.5 98.5 98.5 98.5 98.5 98.5 98.5 98.5 98.5 98.5 98.5 98.5 98.5 98.5 98.5 98.5 98.5 98.5 98.5 98.5 98.5 98.5 98.5 98.5 98.5 98.5 98.5 98.5 98.5 98.5 98.5 98.5 98.5 98.5 98.5 98.5 98.5 98.5 98.5 98.5 98.5 98.5 98.5 98.5 98.5 98.5 98.5 98.5 98.5 98.5 98.5 98.5 98.5 98.5 98.5 98.5 98.5 98.5 98.5 98.5 98.5 98.5 98.5 98.5 98.5 98.5 98.5 98.5 98.5 98.5 98.5 98.5 98.5 98.5 98.5 98.5 98.5 98.5 98.5 98.5 98.5 98.5 98.5 98.5 98.5 98.5 98.5 98.5 98.5 98.5 98.5 98.5 98.5 98.5 98.5 98.5 98.5 98.5 98.5 98.5 98.5 98.5 98.5 98.5 98.5 98.5 98.5	2.01 2 1.89 1.86 1.79 2.34 2.35 2.47 2.5 2.67 2.67 2.62 2.64 2.43 2.43 2.43 2.43 2.43 2.43 2.43 2.43 2.43 2.43 2.43 2.43 2.43 2.43 2.43 2.43 2.43 2.43 2.44 2.5 2.64 2.64 2.64 2.65 2.67 2.64 2.67 2.64 2.67 2.67 2.67 2.67 2.67 2.68 2.69 2.95 2.95 2.95 2.95 2.95 2.95 2.95 2.95 2.95 2.95 2.95 2.95 2.95 2.95 2.95 2.95 2.95 2.95 2.95 2.95 2.95 2.95 2.95 2.95 2.95 2.95 2.95 2.95 2.95 2.95 2.95 2.95 2.95 2.95 2.95 2.95 2.95 2.95 2.95 2.95 2.95 2.95 2.95 2.95 2.95 2.95 2.95 2.95 2.95 2.95 2.95 2.95 2.95 2.95 2.95 2.95 2.95 2.95 2.95 2.95 2.95 2.95 2.95 2.95 2.95 2.95 2.95 2.95 2.95 2.95 2.95 2.95 2.95 2.95 2.95 2.95 2.95 2.95 2.95 2.95 2.95 2.95 2.95 2.95 2.95 2.95 2.95 2.95 2.95 2.95 2.95 2.95 2.95 2.95 2.95 2.95 2.95 2.95 2.95 2.95 2.95 2.95 2.95 2.95 2.95 2.95 2.95 2.95 2.95 2.95 2.95 2.95 2.95 2.95 2.95 2.95 2.95 2.95 2.95 2.95 2.95 2.95 2.95 2.95 2.95 2.95 2.95 2.95 2.95 2.95 2.95 2.95 2.95 2.95 2.95 2.95 2.95 2.95 2.95 2.95 2.95 2.95 2.95 2.95 2.95 2.95 2.95 2.95 2.95 2.95 2.95 2.95 2.95 2.95 2.95 2.95 2.95 2.95 2.95 2.95 2.95 2.95 2.95 2.95 2.95 2.95 2.95 2.95 2.95 2.95 2.95 2.95 2.95 2.95 2.95 2.95 2.95 2.95 2.95 2.95 2.95 2.95 2.95 2.95 2.95 2.95 2.95 2.95 2.95 2.95 2.95 2.95 2.95 2.95 2.95 2.95 2.95 2.95 2.95 2.95 2.95 2.95 2.95 2.95 2.95 2.95 2.95 2.95 2.95 2.95 2.95 2.95 2.95 2.95 2.95 2.95 2.95 2.95 2.95 2.95 2.95 2.95 2.95 2.95 2.95 2.95 2.95 2.95 2.95 2.95 2.95 2.95 2.95 2.95 2.95 2.95 2.95 2.95 2.95 2.95 2.95 2.95 2.95 2.95 2.95 2.95 2.95 2.95 2.95 2.95 2.95 2.95 2.95 2.95 2.95 2.95 2.95 2.95 2.95 2.95 2.95 2.95 2.95 2.95 2.95 2.95 2.95 2.95 2.95 2.95 2.95 2.95 2.95 2.95 2.95 2.95 2.95 2.95 2.95 2.95 2.95 2.95 2.95 2.95 2.95 2.95 2.95 2.95 2.95 2.95 2.95 2.95 2.95 2.95	35.09 35.1 35.13 35.13 35.13 35.13 35.13 35.13 34.89 34.94 35.05 35.07 35.11 35.16 35.17 35.12 35.12 35.12 35.13 35.14 35.14 35.14 35.15 35.17 35.14 35.14 35.14 35.15 35.17	8.35 8.36 8.36 8.36 8.33 8.33 8.33 8.33 8.34 8.36 8.36 8.36 8.36 8.36 8.36 8.37 8.35 8.35 8.35 8.35 8.35 8.35 8.35 8.35	4 3.8 4.6 5.1 4.7 4.7 4.7 4.5 5.5 5.5 5.9 5.9 6.4 4.8 3.7 4.8 4.8 3.7 4.8 4.8 3.7 4.8 4.8 3.7 4.8 4.8 4.8 4.8 3.7 4.8 4.8 4.8 4.8 4.8 4.8 4.8 4.8 4.8 4.8

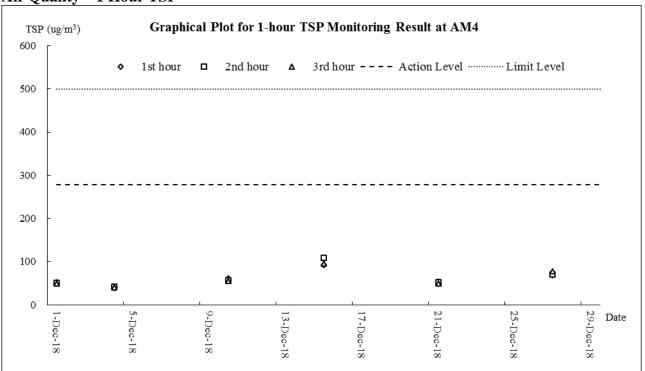


Appendix I

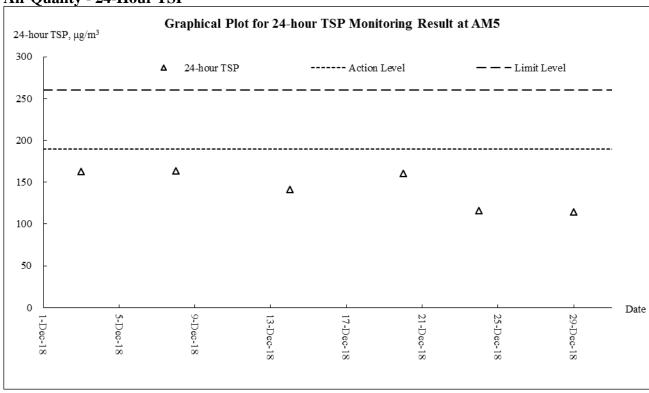
Graphical Plots of Monitoring Results



Air Quality – 1 Hour TSP

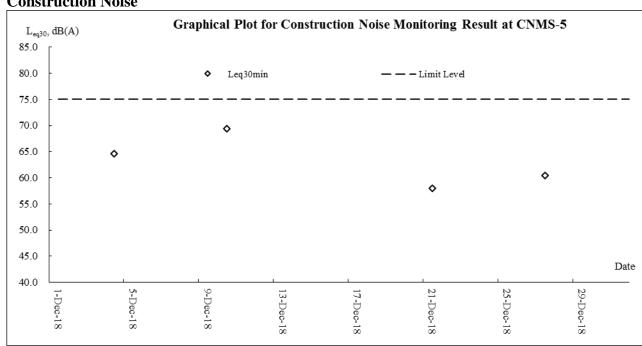


Air Quality - 24-Hour TSP



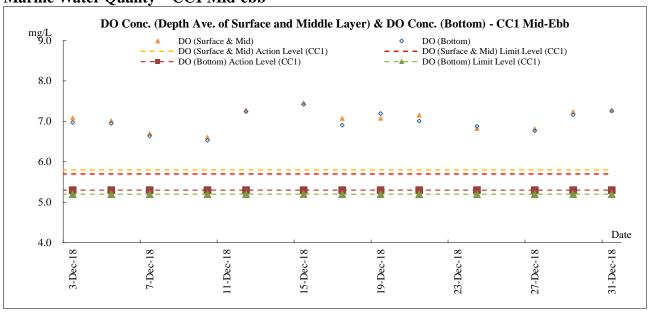


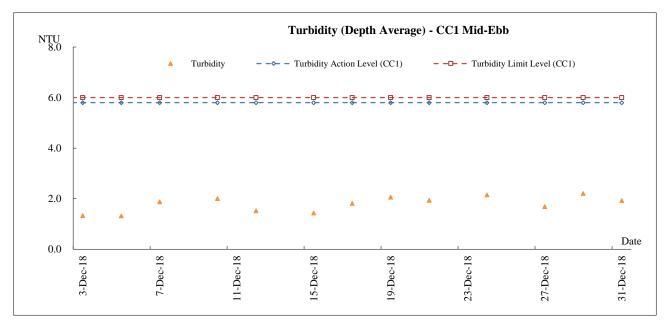
Construction Noise

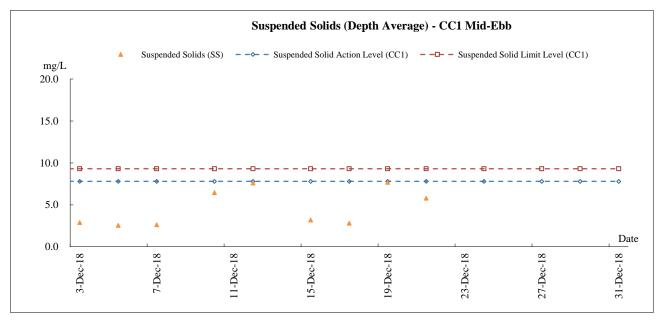




Marine Water Quality - CC1 Mid-ebb

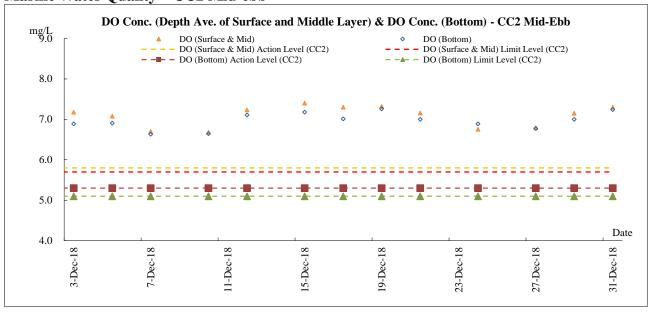


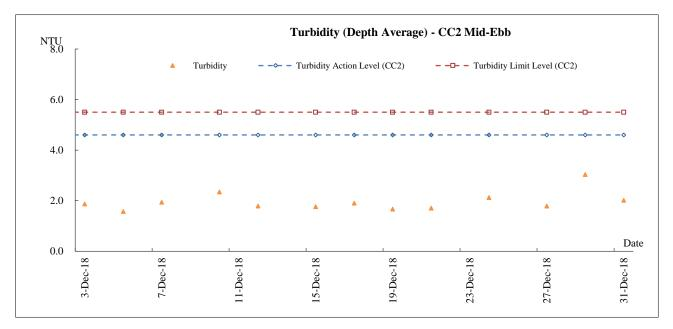


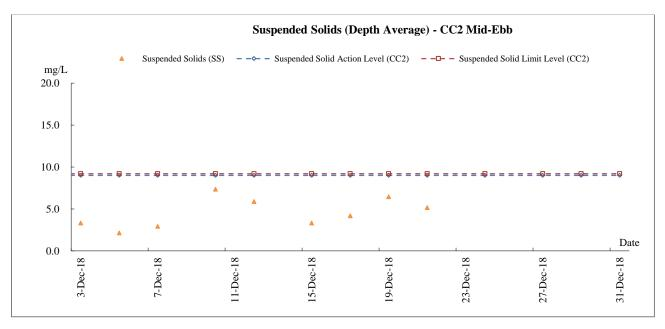




Marine Water Quality - CC2 Mid-ebb

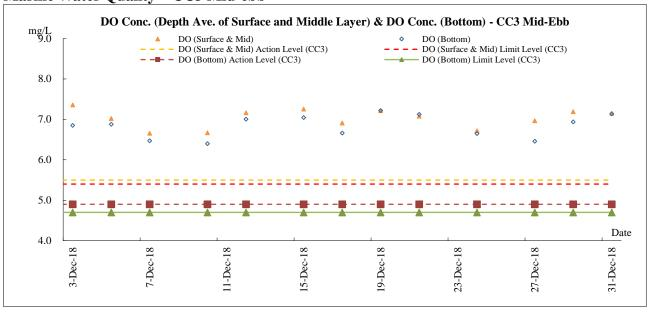


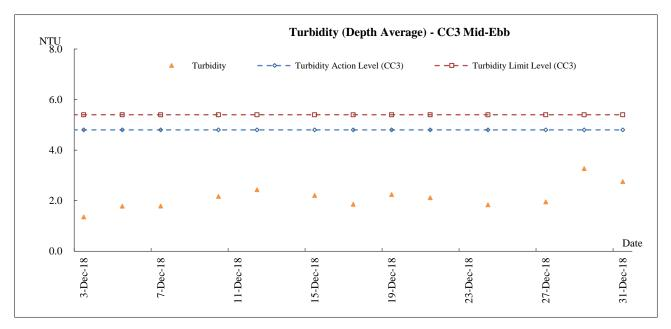


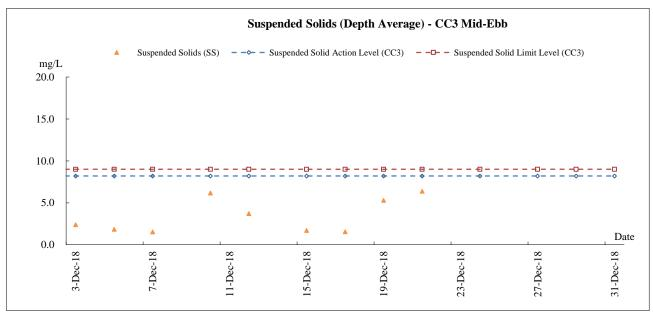




Marine Water Quality - CC3 Mid-ebb

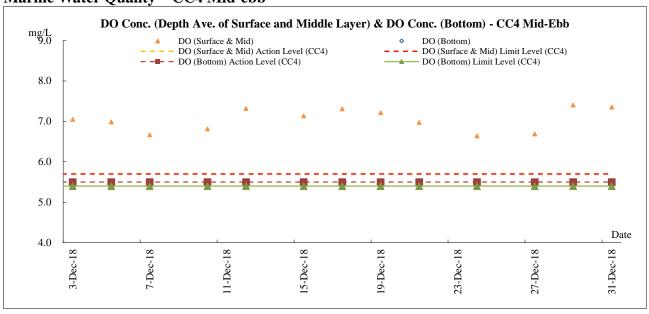


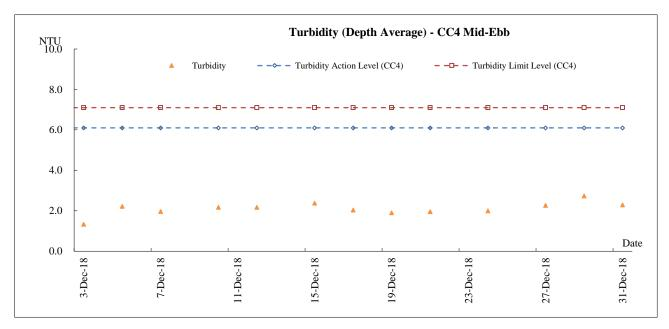


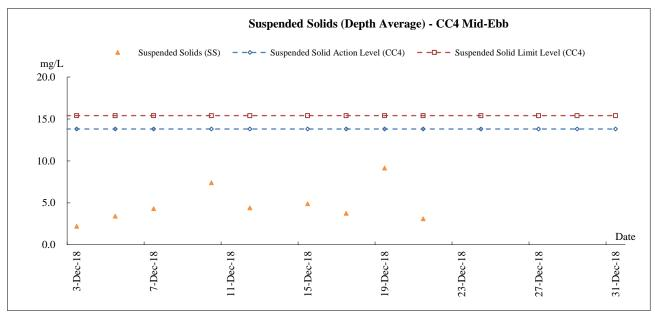




Marine Water Quality - CC4 Mid-ebb

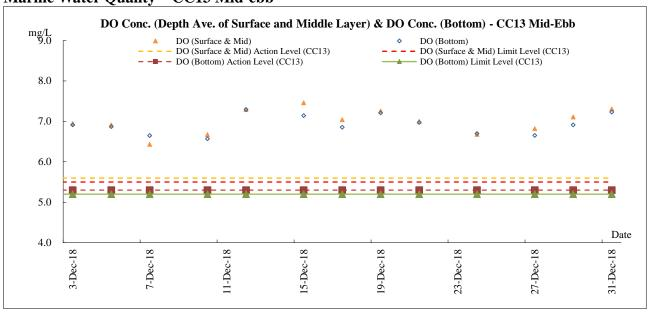


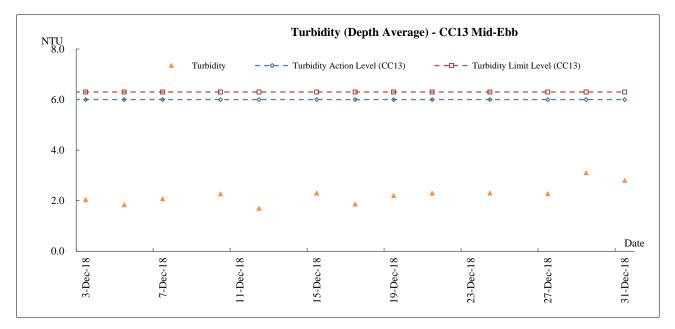


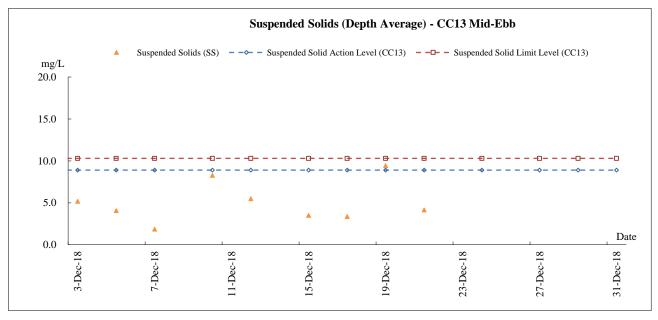




Marine Water Quality - CC13 Mid-ebb

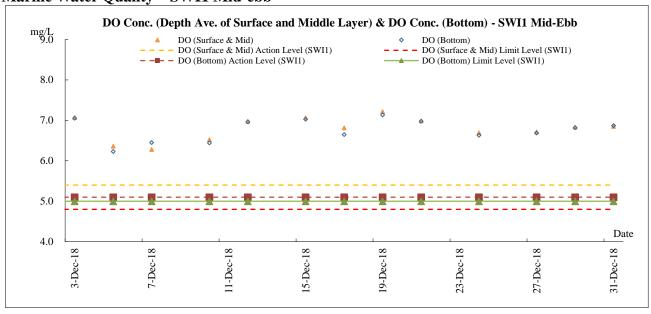


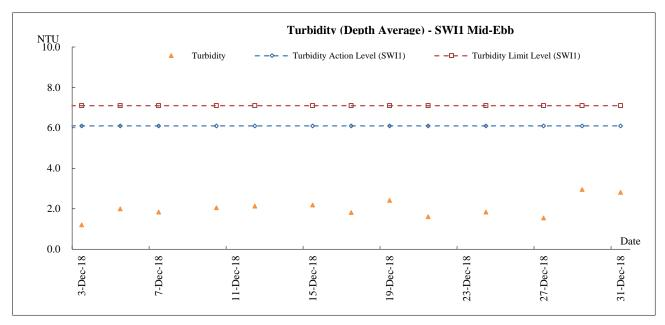


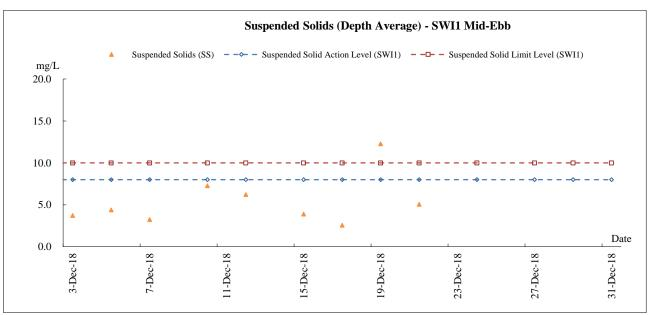




Marine Water Quality - SWI1 Mid-ebb

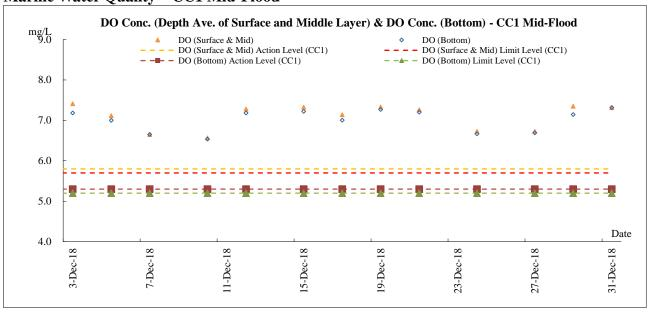


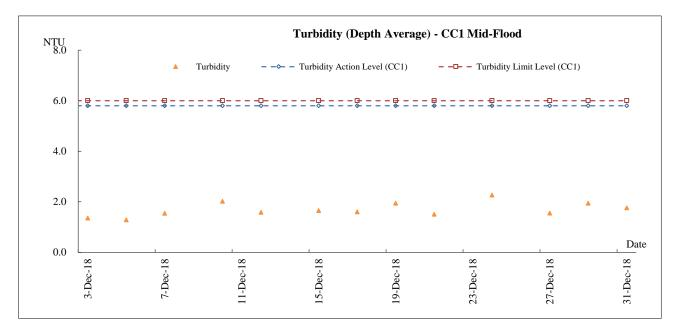


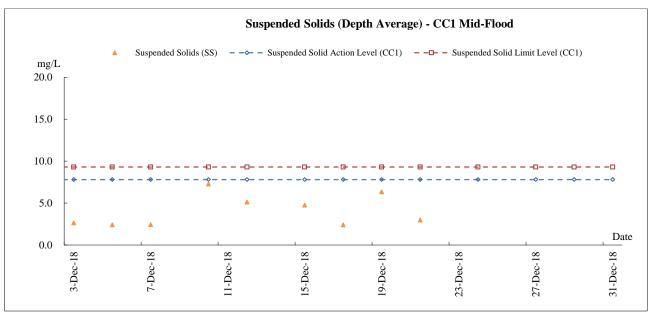




Marine Water Quality - CC1 Mid-Flood

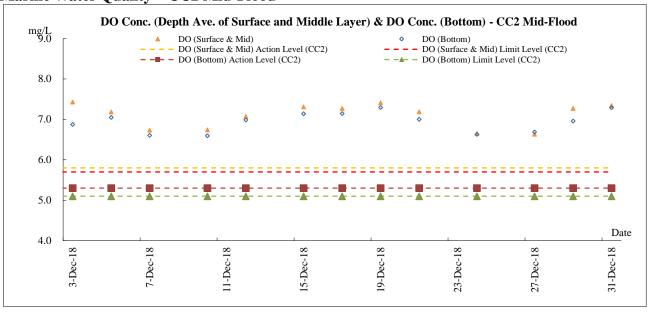


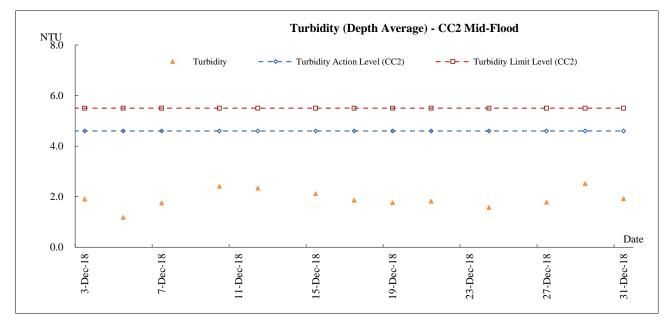


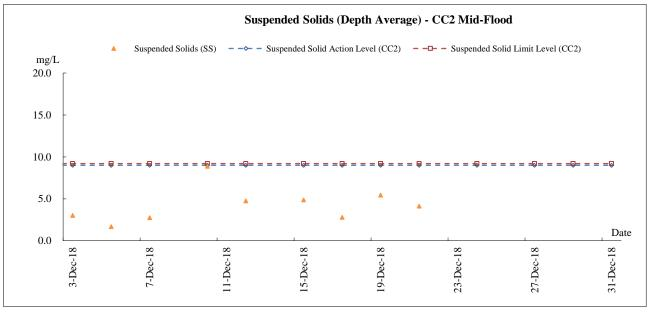




Marine Water Quality - CC2 Mid-Flood

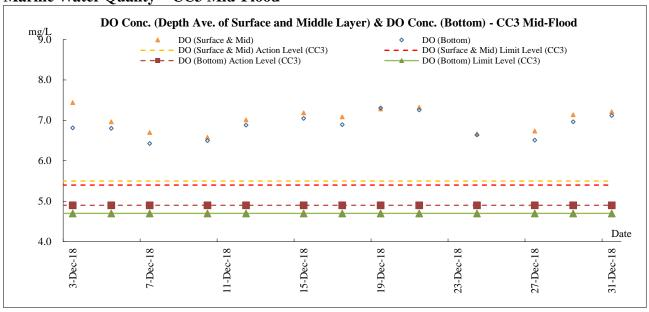


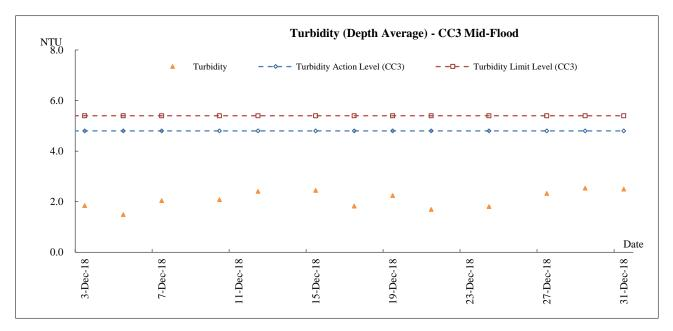


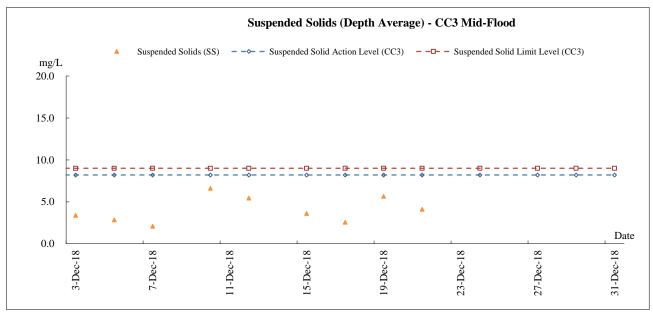




Marine Water Quality - CC3 Mid-Flood

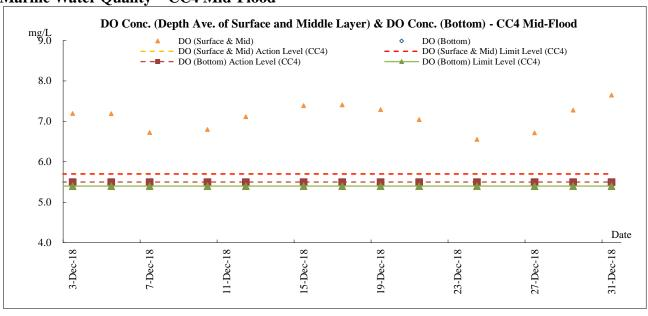


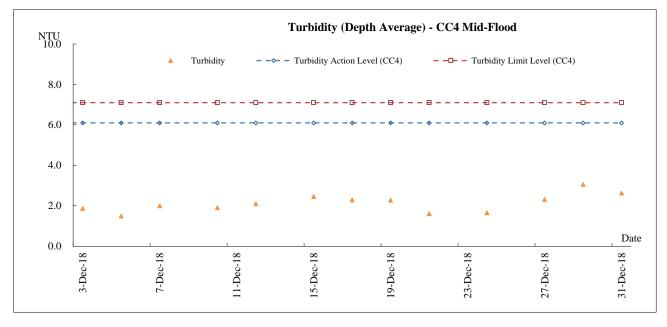


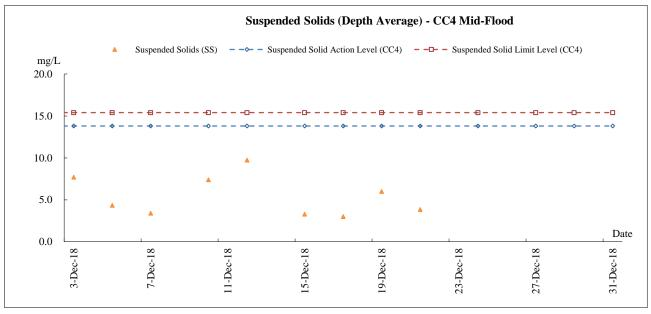




Marine Water Quality - CC4 Mid-Flood

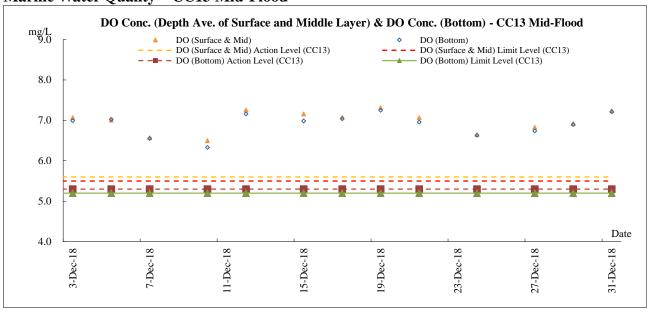


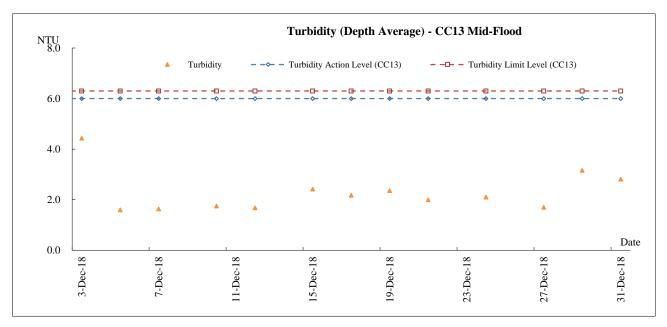


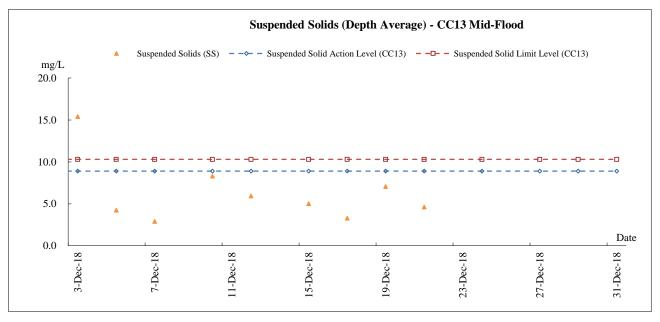




Marine Water Quality - CC13 Mid-Flood

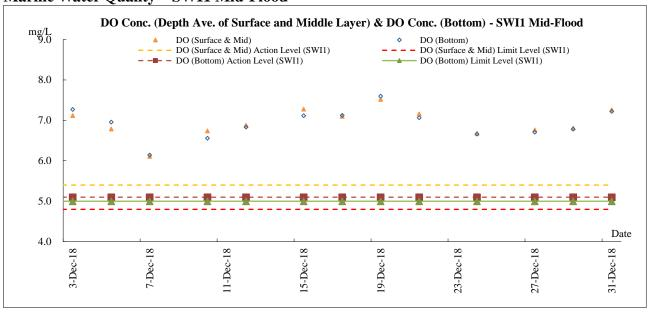


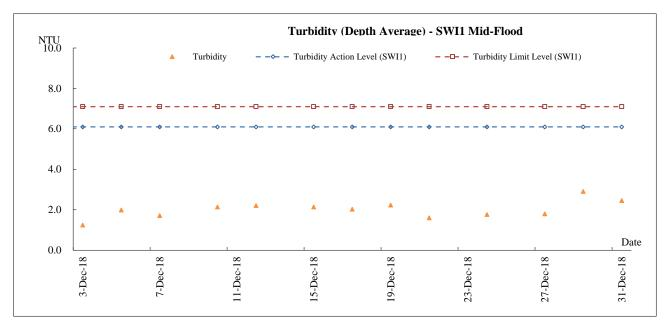


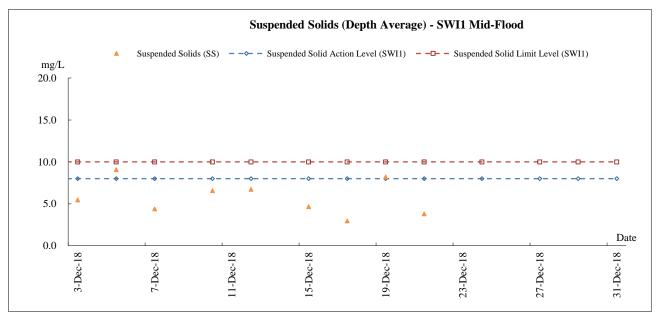




Marine Water Quality - SWI1 Mid-Flood









Appendix J

Meteorological Data



				T	seung Kv	wan O Sta	tion
Date		Weather	Total Rainfall (mm)	Mean Air Temp. (°C)	Wind Speed (km/h)	Mean Relative Humidit y (%)	Wind Direction (degree)
1-Dec-18	Sat	Light winds, strengthening gradually from the east tomorrow.	0	22.1	6.4	81.6	N/NE
2-Dec-18	Sun	Mainly cloudy with light rain and mist tonight.	0	22.1	6.5	82.5	N/NE
3-Dec-18	Mon	Sunny periods. Light rain and mist tonight. Moderate easterly winds.	0	23.6	7.1	77.5	N/NE
4-Dec-18	Tue	Light winds, strengthening gradually from the east tomorrow.	0	24.5	5.6	78.2	E/NE
5-Dec-18	Wed	Cloudy with one or two light rain patches. Moderate to fresh easterly winds,	Trace	22.6	7.5	87.5	E/NE
6-Dec-18	Thu	Mainly cloudy with light rain and mist tonight.	0.1	22.8	6.4	86	N/NE
7-Dec-18	Fri	Sunny periods. Light rain and mist tonight. Moderate easterly winds.	1	19	7	82	N/NE
8-Dec-18	Sat	Light winds, strengthening gradually from the east tomorrow.	0	17	7.1	80.1	N/NE
9-Dec-18	Sun	Cloudy with one or two light rain patches. Moderate to fresh easterly winds,	Trace	16.3	7.6	82.1	E/NE
10-Dec-18	Mon	Cool in the morning and at night. Moderate to fresh northerly winds	0.2	16.2	7	79.5	E/NE
11-Dec-18	Tue	Bright periods. occasionally strong offshore later.		18.5	6.5	70.5	E/NE
12-Dec-18	Wed	Warm with sunny periods in the next couple of days.	0	14.2	10.5	71	NE
13-Dec-18	Thu	Bright periods. occasionally strong offshore later.	0	15.5	8.5	65	NE
14-Dec-18	Fri	Moderate to fresh east to northeasterly winds	0	15.9	6.5	71.7	E/NE
15-Dec-18	Sat	Cloudy and cool with one or two light rain patches.	0	19			
16-Dec-18	Sun	Cool in the morning and at night. Moderate to fresh northerly winds	Trace	19.1	8.3	68.7	N/NW
17-Dec-18	Mon	Fine and dry. Moderate north to northeasterly winds.	0	17.1	7.9	51	E/NE
18-Dec-18	Tue	Sunny periods. Moderate easterly winds.	0	16.3	7.9	57.5	E/NE
19-Dec-18	Wed	Sunny periods. Moderate easterly winds.	0	19.1	7.5	74.5	N/NE
20-Dec-18	Thu	Warm with sunny periods in the next couple of days.	0	21.4	5.5	83	N/NE
21-Dec-18	Fri	Bright periods. occasionally strong offshore later.	0	22.6	6.6	85	E/NE
22-Dec-18	Sat	Moderate to fresh east to northeasterly winds	0	22.4	4.6	70.5	E/NE
23-Dec-18	Sun	Cloudy and cool with one or two light rain patches.	10.5	18.9	8	90.5	N/NE
24-Dec-18	Mon	Cool in the morning and at night. Moderate to fresh northerly winds	0.1	17	7	86.2	E/NE
25-Dec-18	Tue	Fine and dry. Moderate north to northeasterly winds.	0	19.3	6.3	81.6	W/NW
26-Dec-18	Wed	Sunny periods. Moderate easterly winds.	0	20.6	5.4	80.7	W/NW
27-Dec-18	Thu	Sunny periods. Moderate easterly winds.	Trace	20.4	6.6	78	E/NE
28-Dec-18	Fri	Warm with sunny periods in the next couple of days.	Trace	17.8	8.6	69.7	N/NE
29-Dec-18	Sat	occasionally strong offshore later.	Trace	13.1	8.3	68.1	E/NE
30-Dec-18	Sun	Moderate to fresh east to northeasterly winds	Trace	13	9.4	61	E/NE
31-Dec-18	Mon	Cloudy and cool with one or two light rain patches.	0	13.8	8	64	E/NE



Appendix K

Waste Flow Table

Monthly Summary Waste Flow Table for 2018 (year)

Name of Person completing the record: Kanny Cho (EO)

Project: Cross Bay Link, TKO, Main Bridge and Associated Works

Contract No.: NE/2017/07

	•	Actual Quantit	ies of Inert C&l	D Materials Ge	nerated Monthly		Ac	tual Quantities	of C&D Waste	s Generated Mo	nthly
Month	Total Quantity Generated	Hard Rock and Large Broken Concrete	Reused in the Contract	Reused in other Projects	Disposed as Public Fill	Imported Fill	Metals	Paper/ cardboard packaging	Plastics (see Note 3)	Chemical Waste	Others, e.g. general refuse
	(in '000m ³)	(in '000m ³)	(in '000m ³)	(in '000m ³)	(in '000m ³)	(in '000m ³)	(in '000 kg)	(in '000kg)	(in '000kg)	(in '000kg)	(in '000 m ³)
Jan											
Feb											
Mar											
Apr											
May											
Jun											
Sub-total	0.000	0.000	0.000	0.000	0.000	0.000	0.000	0.000	0.000	0.000	0.000
Jul	0.000	0.000	0.000	0.000	0.000	0.000	0.000	0.000	0.000	0.000	0.000
Aug	0.000	0.000	0.000	0.000	0.000	0.000	0.000	0.000	0.000	0.000	0.837
Sep	0.000	0.000	0.000	0.000	0.000	0.000	0.000	0.000	0.000	0.000	0.305
Oct	0.000	0.000	0.000	0.000	0.000	0.000	0.000	0.065	0.000	0.000	0.008
Nov	0.000	0.000	0.000	0.000	0.000	0.320	0.000	0.000	0.000	0.000	0.009
Dec	0.000	0.000	0.000	0.000	0.276	0.000	0.000	0.000	0.000	0.000	0.004
Total	0.000	0.000	0.000	0.000	0.276	0.320	0.000	0.065	0.000	0.000	1.164

Note:

^{1.} For non-inert portion of C&D material, assume the density of 1 m³ general refuse is equal to 200 kg.

^{2.} For inert portion of C&D material, assume 6 m³ per each full-filled dump truck.



Appendix L

Implementation Schedule for Environmental Mitigation Measures



		Objectives of the		Implementation		Requirements	
EIA Ref	Environmental Protection Measures/ Mitigation Measures	Recommended Measures & Main Concerns to Address	Location/ Timing	Agent	Stage	and/or Standards to be Achieved	
Dust Impa	ct (Contraction Phase)						
S5.5.5.1	Regular watering under good site practice shall be adopted. In accordance with the "Control of Open Fugitive Dust Sources" (USEPA AP-42), watering once per hour on exposed worksites and haul road is recommended to achieve dust removal efficiency of 91.7%.	Good construction site practices to control the dust impact on the nearby sensitive receivers to within the relevant criteria	All construction sites	Contractor	Construction stage	 APCO (Cap. 311); and Air Pollution Control (Construction Dust) Regulation 	
S5.5.5.3	 The following dust suppression measures shall also be incorporated by the Contractor to control the dust nuisance throughout the construction phase: Any excavated or stockpiled dusty material shall be covered entirely by impervious sheeting or sprayed with water to maintain the entire surface wet and then removed or backfilled or reinstated where practicable within 24 hours of the excavation or unloading; Any dusty materials remaining after a stockpile is removed shall be wetted with water and cleared from the surface of roads; A stockpile of dusty material shall not extend beyond the pedestrian barriers, fencing or traffic cones; The load of dusty materials on a vehicle leaving a construction site shall be covered entirely by impervious sheeting to ensure that the dusty materials do not leak from the vehicle; Where practicable, vehicle washing facilities with high pressure water jet shall be provided at every discernible or designated vehicle exit point. The area where vehicle washing takes place and the road section between the washing facilities and the exit point shall be paved with concrete, bituminous materials or hardcores; When there are open excavation and reinstatement works, hoarding of not less than 2.4m high shall be provided as far as practicable along the site boundary with provision for public crossing. Good site practice shall also be adopted by the Contractor to ensure the conditions of the hoardings are properly maintained throughout the construction period; The portion of any road leading to the construction site that is within 30m of a vehicle entrance or exit shall be kept clear 	Good construction site practices to control the dust impact on the nearby sensitive receivers to within the relevant criteria	All construction sites	Contractor	Construction stage	APCO (Cap. 311); and Air Pollution Control (Construction Dust) Regulation	



		Objectives of the		Implementation		Requirements	
EIA Ref	Environmental Protection Measures/ Mitigation Measures	Recommended Measures & Main Concerns to Address	Location/ Timing	Agent	Stage	and/or Standards to be Achieved	
	 of dusty materials; Surfaces where any pneumatic or power driven drilling, cutting, polishing or other mechanical breaking operation takes place shall be sprayed with water or a dust suppression chemical continuously; Any area that involves demolition activities shall be sprayed with water or a dust suppression chemical immediately prior to, during and immediately after the activities so as to maintain the entire surface wet; Where a scaffolding is erected around the perimeter of a building under construction, effective dust screens, sheeting or netting shall be provided to enclose the scaffolding from the ground floor level of the building, or a canopy should be provided from the first floor level up to the highest level of the scaffolding; Any skip hoist for material transport shall be totally enclosed by impervious sheeting; Exposed earth shall be properly treated by compaction, turfing, hydroseeding, vegetation planting or sealing with latex, vinyl, bitumen, shortcrete or other suitable surface stabiliser within six months after the last construction activity on the construction site or part of the construction site where the exposed earth lies. 					De richie veu	
S5.5.5.4	For the barging facilities at the site compound, the following good site practice is required: • All road surfaces within the barging facilities shall be paved. • Vehicles should pass through designated wheel wash facilities. • Continuous water spray shall be installed at the loading point.	Good construction site practices to control the dust impact on the nearby sensitive receivers to within the relevant criteria	Site compound	Contractor	Construction stage	APCO (Cap. 311); and Air Pollution Control (Construction Dust) Regulation	
\$5.5.5.5	An audit and monitoring programme during the construction phase should be implemented by the Contractor to ensure that the construction dust impacts are controlled to within the HKAQO. Detailed requirements for the audit and monitoring programmes are given separately in the EM&A manual.	Monitor the 1-Hour and 24-Hr TSP levels at the representative dust monitoring stations to ensure compliance with relevant criteria throughout the construction period	Selected representative dust monitoring station (Drawing no. 209506/EMA/AIR/001)	Contractor	Construction stage	 APCO (Cap. 311); and Air Pollution Control (Construction Dust) Regulation 	



		Objectives of the		Implen	nentation	Requirements
EIA Ref	Environmental Protection Measures/ Mitigation Measures	Recommended Measures & Main Concerns to Address	Location/ Timing	Agent	Stage	and/or Standards to be Achieved
S6.6.4.3	 Good site practice and noise management techniques: Only well-maintained plant shall be operated on-site and the plant shall be serviced regularly during the construction programme; Machines and plant (such as trucks, cranes) that are in intermittent use shall be shut down between work periods or throttled down to a minimum; Plant known to emit noise strongly in one direction, where possible, shall be orientated so that the noise is directed away from nearby NSRs; Silencers or mufflers on construction equipment shall be properly fitted and maintained during the construction works; Mobile plant shall be sited as far away from NSRs as possible and practicable; and Material stockpiles, site office and other structures shall be effectively utilised, where practicable, to screen noise from on-site construction activities. 	To minimize construction noise impact arising from the Project on the affected NSRs	All construction sites	Contractor	Construction stage	• Annex 5, TM-EIAO
S6.6.4.5-6		Reduce noise levels of plant items	All construction sites	Contractor	Construction stage	• Annex 5, TM-EIAO
S6.6.4.7	Install site hoarding at the site boundaries between noisy construction activities and NSRs	Reduce the construction noise levels at low-level zone of NSRs through partial screening	All construction sites	Contractor	Construction stage	• Annex 5, TM-EIAO
S6.6.4.8-11	Use of temporary or movable noise barriers and full enclosure for relatively fixed plant source	Screen the noisy plant items to be used at all construction sites	For plant items listed in Table 6.7 and Appendix 6.1 of the EIA report at all construction sites	Contractor	Construction stage	• Annex 5, TM-EIAO
	Implement a noise monitoring programme under the EM&A manual	Monitor the construction noise levels at the selected representative locations	Selected representative noise monitoring stations (Drawing no. 209506/EMA/NS/001 & 209506/EMA/NS/002)	Contractor	Construction stage	• Annex 5, TM-EIAO
S6.7.3.1	Partial enclosures along Road D9 and application of low noise surfacing material along CBL and Road D9	To minimize road traffic noise impact arising from the CBL and Road D9 on the affected NSRs	CBL and Road D9 (Drawing no. 209506/EMA/NS/003)	CEDD/ Contractor	During operational stage	• Annex 5, TM-EIAO



		Objectives of the		Implen	nentation	Requirements
EIA Ref	Environmental Protection Measures/ Mitigation Measures	Recommended Measures &	Location/ Timing	Agent	Stage	and/or Standards to
Water Ove	lity Impact (Contraction Phase)	Main Concerns to Address				be Achieved
\$8.6.4.3	lity Impact (Contraction Phase) Marine Piling and Pile Excavation Works Marine piling and	To control potential	During marine piling	Contractor	Construction	TM-EIAO; and
36.0.4.3	pile excavation works shall be undertaken in such a manner as	impacts from marine piling	and pile excavation	Contractor	stage	• WPCO
	to minimize re-suspension of sediments. Standard good	and pile excavation works	works		stage	WICO
	practice measures shall be implemented, including the	and pile excavation works	WOLKS			
	following requirements:					
	• All marine piling and pile excavation works shall be					
	conducted within a floating single silt curtain.					
	• Mechanical closed grabs (with a size of5m3) shall be					
	designed and maintained to avoid spillage and should seal					
	tightly while being lifted.					
	Barges shall have tight fitting seals to their bottom openings					
	to prevent leakage of material.					
	• Any pipe leakages shall be repaired quickly. Plant should not					
	be operated with leaking pipes.					
	Loading of barges shall be controlled to prevent splashing of					
	dredged material to the surrounding water. Barges shall not					
	be filled to a level which will cause overflow of materials or					
	pollution of water during loading or transportation.					
	• Excess material shall be cleaned from the decks and exposed					
	fittings of barges before the vessel is moved.					
	Adequate freeboard shall be maintained on barges to reduce					
	the likelihood of decks being washed by wave action.					
	• All vessels shall be sized such that adequate clearance is					
	maintained between vessels and the sea bed at all states of					
	the tide to ensure that undue turbidity is not generated by turbulence from vessel movement or propeller wash.					
	The works shall not cause foam, oil, grease, litter or other					
	objectionable matter to be present in the water within and					
	adjacent to the works site.					
S8.6.4.4	Construction Site Runoff	Control potential water	All construction sites	Contractor	Construction	TM-EIAO; and
50.0.7.7	In accordance with the Practice Note for Professional Persons	quality impacts from	The constituction sites	Contractor	stage	• WPCO
	on Construction Site Drainage, Environmental Protection	construction site run-off				
	Department, 1994 (ProPECC PN 1/94), construction phase					
	mitigation measures, where appropriate, shall include the					
	following:					
	• The design of efficient silt removal facilities shall be based					
	on the guidelines in Appendix A1 of ProPECC PN 1/94. The					



		Objectives of the		Implementation		Requirements	
EIA Ref	Environmental Protection Measures/ Mitigation Measures	Recommended Measures & Main Concerns to Address	Location/ Timing	Agent	Stage	and/or Standards to be Achieved	
	detailed design of the sand/silt traps shall be undertaken by the contractor prior to the commencement of construction; Open stockpiles of construction materials (for example, aggregates, sand and fill material) of more than 50m3 shall be covered with tarpaulin or similar fabric during rainstorms. Measures shall be taken to prevent the washing away of construction materials, soil, silt or debris into any marine water bodies; All vehicles and plant shall be cleaned before leaving a construction site to ensure no earth, mud, debris and the like is deposited by them on roads. An adequately designed and sited wheel washing facilities shall be provided at every construction site exit where practicable. Wash-water shall have sand and silt settled out and removed at least on a weekly basis to ensure the continued efficiency of the process. The section of access road leading to, and exiting from, the wheel-wash bay to the public road shall be paved with sufficient backfall toward the wheel-wash bay to prevent vehicle tracking of soil and silty water to public roads and drains; Construction solid waste, debris and rubbish on site shall be collected, handled and disposed of properly to avoid water quality impacts; All fuel tanks and storage areas shall be provided with locks and sited on sealed areas, within bunds of a capacity equal to 110% of the storage capacity of the largest tank to prevent spilled fuel oils from reaching water sensitive receivers nearby; and Regular environmental audit on the construction site shall be carried out in order to prevent any malpractices. Notices shall be posted at conspicuous locations to remind the workers not to discharge any sewage or wastewater into the meander, wetlands and fish ponds.						
S8.6.4.6	 Sewage from workforce Portable chemical toilets and sewage holding tanks shall be provided for handling the construction sewage generated by the workforce; A licensed contractor shall be employed to provide 	Control potential water quality impacts from sewage	All construction sites	Contractor	Construction stage	• TM-EIAO; and • WPCO	



	Environmental Protection Measures/ Mitigation Measures	Objectives of the		Impler	nentation	Requirements
EIA Ref		Recommended Measures & Main Concerns to Address	Location/ Timing	Agent	Stage	and/or Standards to be Achieved
	appropriate and adequate portable toilets and be responsible for appropriate disposal and maintenance.					
	Monitoring Implement a marine water quality monitoring programme under the EM&A on level of suspended solids (SS) / turbidity and dissolved oxygen (DO) shall be carried out.	Control potential water quality impacts from marine piling and pile excavation works	Selected monitoring stations (Drawing no. 209506/EMA/WQ/001)	Contractor	Construction station	TM-EIAO; and WPCO
S8.7.3.2	Operational phase – Runoff from road surface Proper drainage systems with silt traps and oil interceptors shall be installed, maintained and cleaned at regular intervals.	Control potential water quality impacts from road surface runoff	CBL and Road D9	Contractor	Construction and operational stage	TM-EIAO; and WPCO
Waste Mai	nagement (Contraction Phase)					
\$9.5.2	 Good Site Practices Recommendations for good site practices: Nomination of an approved personnel to be responsible for the implementation of good site practices, arrangements for collection and effective deposal to an appropriate facility of all wastes generated at the site; Training of site personnel in proper waste management and chemical handling procedures; Provision of sufficient waste disposal points and regular collection for disposal; Separation of chemical wastes for special handling and appropriate treatment at the Chemical Waste Treatment Centre; Regular cleaning and maintenance programme for drainage systems, sumps and oil interceptors; and Implementation of a recording system for the amount of wastes generated/recycled and disposal sites. 	Good site practices which ensure waste generated during construction phase is properly managed	All construction sites	Contractor	Construction stage	 Waste Disposal Ordinance (Cap. 54); ETWB TCW No. 19/2005



		Objectives of the		Implen	nentation	Requirements
EIA Ref	Environmental Protection Measures/ Mitigation Measures	Recommended Measures &	Location/ Timing	Agent	Stage	and/or Standards to
50.5.4	W. A. D. J. A. M. S. S. S.	Main Concerns to Address	A 11		_	be Achieved
S9.5.4	 Waste Reduction Measures Recommendations for achieving waste reduction include: On-site reuse of any material excavated as far as practicable; Segregation and storage of different types of waste in different containers, skips or stockpiles to enhance reuse or recycling of material and their proper disposal; Collection of aluminum cans and waste paper by individual collectors during construction should be encouraged. Separately labelled recycling bins should also be provided to segregate these wastes from other general refuse by the workforce; Recycling of any unused chemicals and those with remaining functional capacity as far as possible; Prevention of the potential damage or contamination to the construction materials though proper storage and good site practices; Planning and stocking of construction materials should be made carefully to minimize amount of waste generated avoid unnecessary generation of waste; and Training on the importance of appropriate waste management procedures, including waste reduction, reuse and recycling should be provided to workers. 	To reduce amount of waste generated during construction phase	All construction sites	Contractor	Construction stage	 Waste Disposal Ordinance (Cap. 54); ETWB TCW No. 19/2005
S9.5.5-6	 Storage, Collection and Transportation of Waste Recommendations for proper storage include: Waste such as soil should be handled and stored well to ensure secure containment; Stockpiling area should be provided with covers and water spraying system to prevent materials from being washed away and to reduce wind-blown litter; and Different locations should be designated to stockpile each material to enhance reuse. With respect to the collection and transportation of waste from the construction works, the following is recommended: Remove waste in a timely manner; Employ trucks with cover or enclosed containers for waste transportations; Obtain relevant waste disposal permits from the appropriate 	To reduce the environmental implications of improper storage	All construction sites	Contractor	Construction stage	 Waste Disposal Ordinance (Cap. 54); ETWB TCW No. 19/2005



		Objectives of the		Implementation		Requirements	
EIA Ref	Environmental Protection Measures/ Mitigation Measures	Recommended Measures & Main Concerns to Address	Location/ Timing	Agent	Stage	and/or Standards to be Achieved	
	authorities; andDisposal of waste should be done at licensed waste disposal facilities.						
S9.5.8-11	 C&D Materials The following mitigation measures shall be implemented in handling the waste: Maintain temporary stockpiles and reuse excavated fill material for backfilling and reinstatement; Carry out on-site sorting; Make provisions in the Contract documents to allow and promote the use of recycled aggregates where appropriate; Implement a trip-ticket system for each works contract to ensure that the disposal of C&D materials are properly documented and verified; Disposal of the C&D materials onto any sensitive locations such as agricultural lands, etc. should be avoided. The Contractor shall propose the final disposal sites to the Project Proponent and get its approval before implementation; Standard formwork or pre-fabrication order to minimise the arising of C&D materials. The use of more durable formwork or plastic facing for the construction works should be considered. Metal hoarding should be used to enhance the possibility of recycling. The purchasing of construction materials will be carefully planned in order to avoid over ordering and wastage; and The Contractor should recycle as much of the C&D materials as possible on-site. Public fill and C&D waste should be segregated and stored in different containers or skips to enhance reuse or recycling of materials and their proper disposal. Where practicable, concrete and masonry can be crushed and used as fill. Steel reinforcement bar can be used by scrap steel mills. Different areas of the sites should be considered for such segregation and storage. 	Good site practice to minimize the waste generation and recycle the C&D materials as far as practicable so as to reduce the amount for final disposal	All construction sites	Contractor	Construction stage	 Waste Disposal Ordinance (Cap. 54); ETWB TCW No. 19/2005 ETWB TCW No. 06/2010 	
\$9.5.13	Excavated Marine Sediments During transportation and disposal of the excavated marine sediments, the following measures shall be taken to minimize potential environmental impacts: • Bottom opening of barges should be fitted with tight fitting	To minimize potential impacts on water quality	All construction sites where applicable	Contractor	Construction stage	• ETWBTC (Works) No. 34/2002	



		Objectives of the		Implen	nentation	Requirements	
EIA Ref	Environmental Protection Measures/ Mitigation Measures	Recommended Measures & Main Concerns to Address	Location/ Timing	Agent	Stage	and/or Standards to be Achieved	
	 seals to prevent leakage of material. Excess material should be cleaned from the decks and exposed fittings of barges and hopper dredgers before the vessel is moved; Monitoring of the barge loading should be conducted to ensure that loss of material does not take place during transportation; Transport barges or vessels should be equipped with automatic self-monitoring devices as specified by the DEP; and Barges should not be filled to a level that would cause the overflow of materials or sediment-laden water during loading or transportation. 						
S9.5.14-17	For those processes which generate chemical waste, the Contractor shall identify any alternatives that generate reduced quantities or even no chemical waste, or less dangerous types of chemical waste.	To ensure proper management of chemical waste	All construction sites	Contractor	Construction stage	• Waste Disposal (Chemical Waste) (General) Regulation;	
	If chemical waste is produced at the construction site, the Contractor is required to register with EPD as chemical waste producers. Chemical waste shall be handled in accordance with the Code of Practice on the Packaging, Handling and Storage of Chemical Wastes as follows. Containers used for storage of chemical wastes shall: • Be suitable for the substance they are holding, resistant to					 Code of Practice on the Packaging, Labelling and Storage of Chemical Waste 	
	corrosion, maintained in a good condition, and securely closed;						
	 Have a capacity of less than 450 L unless the specification have been approved by EPD; and Display a label in English and Chinese in accordance with 						
	instructions prescribed in Schedule 2 of the Regulations. The storage area for chemical wastes shall:						
	 Be clearly labelled and used solely for the storage of chemical wastes; Be enclosed on at least 3 sides; 						
	• Have an impermeable floor and bunding of capacity to accommodate 110% of the volume of the largest container or 20% by volume of the chemical waste stored in the area, whichever is greatest;						



		Objectives of the		Implen	nentation	Requirements	
EIA Ref	Environmental Protection Measures/ Mitigation Measures	Recommended Measures & Main Concerns to Address	Location/ Timing	Agent	Stage	and/or Standards to be Achieved	
	 Have adequate ventilation; Be covered to prevent rainfall entering (water collected within the bund must be tested and disposed as chemical waste, if necessary); and Be arranged so that incompatible materials are adequately separated. Disposal of chemical waste shall: Be via a licensed waste collector; and Be to a facility licensed to receive chemical waste, such as the CWTC which also offers a chemical waste collection service and can supply the necessary storage containers; or Be to a re-user of the waste, under approval from EPD. 	Main Concerns to Address				De Acmeved	
S9.5.18	Sewage An adequate number of portable toilets shall be provided for the on-site construction workers. Any waste shall be transferred to a sewage treatment works by a licensed collector.	Proper handling of sewage from worker to avoid odour, pest and litter impacts	All construction sites	Contractor	Construction stage	• Waste Disposal Ordinance (Cap. 54)	
S9.5.19	General Refuse General refuse generated on-site shall be stored in enclosed bins or compaction units separately from construction and chemical wastes. Recycling bins shall also be provided to encourage recycling. A reputable waste collector shall be employed by the Contractor to remove general refuse from the site on a daily basis separately from the construction and chemical wastes. Burning of refuse on construction sites is prohibited by law.	Minimize production of general refuse and avoid odour, pest and litter impacts	All construction sites	Contractor	Construction stage	• Waste Disposal Ordinance (Cap. 54)	
S10.7.2.4	Good Site Practices – The integrity and effectiveness of all silt curtains shall be regularly inspected. Effluent monitoring should be incorporated to make sure that the discharged effluent from construction sites meets the relevant effluent discharge guidelines.	To minimize potential impacts on water quality and protect marine communities within Junk Bay	All construction sites	Contractor	Construction stage	TM-EIAO; and WPCO	
\$10.7.2.5	Site runoff control – For works on land, standard site runoff control measures will be established and strictly enforced to ensure that discharge of contaminated or silt-laden runoff into marine waters is minimized.	To minimize potential impacts on water quality and protect marine communities within Junk Bay	All construction sites	Contractor	Construction stage	TM-EIAO; and WPCO	
S10.9.1.1	The marine water quality monitoring programme recommended in Chapter 8 of this EIA report and this EMIS would also serve to protect the marine communities inside Junk Bay.	To minimize potential impacts on water quality and protect marine	Selected monitoring stations (Drawing no. 209506/EMA/WQ/001)	Contractor	Construction stage	TM-EIAO; and WPCO	



		Objectives of the		Implementation		Requirements
EIA Ref	Environmental Protection Measures/ Mitigation Measures	Recommended Measures & Main Concerns to Address	Location/ Timing	Agent	Stage	and/or Standards to be Achieved
		communities within Junk Bay				
S11.6.2.2	Good Site Practices: – The integrity and effectiveness of all silt curtains should be regularly inspected. Effluent monitoring shall be incorporated to make sure that the discharged effluent from construction sites meets the relevant effluent discharge guidelines.	To minimize potential impacts on water quality and protect fishery resources	All construction sites	Contractor	Construction stage	• TM-EIAO; and • WPCO
S11.6.2.3	Site runoff control - For works on land, standard site runoff control measures will be established and strictly enforced to ensure that discharge of contaminated or silt-laden runoff is minimized.	To minimize potential impacts on water quality and protect fishery resources	All construction sites	Contractor	Construction stage	• TM-EIAO; and • WPCO
S11.8.1.1	The marine water quality monitoring programme recommended in Chapter 8 of this EIA report and this EMIS would also serve to protect the fishery resources.	To minimize potential impacts on water quality and protect fishery resources	Selected monitoring stations (Drawing no. 209506/EMA/WQ/001)	Contractor	Construction stage	• TM-EIAO; and • WPCO
Landscape	and Visual					
S13.8.1.2	 The following mitigation measures should be implemented in the construction stage CM1 – The construction area and contractor's temporary works areas should be minimized to avoid impacts on adjacent landscape. CM2 – Reduction of construction period to practical minimum. CM3 – Topsoil, where identified, should be stripped and stored for re-use in the construction of the soft landscape works, where the soil material meets acceptable criteria and where practical. The Contract Specification shall include storage and reuse of topsoil as appropriate. CM4 – Existing trees on boundary of the Project Area shall be carefully protected during construction. Detailed Tree Protection Specification shall be provided in the Contract Specification. Under this specification, the Contractor shall be required to submit, for approval, a detailed working method statement for the protection of trees prior to undertaking any works adjacent to all retained trees, including trees in contractor's works areas. (Tree protection measures will be detailed at Tree Removal Application stage). 	Minimize effects of landscape and visual impacts	Work site/during construction	Funded and implemented by CEDD		



	Environmental Protection Measures/ Mitigation Measures	Objectives of the		Implen	nentation	Requirements
EIA Ref		Recommended Measures & Main Concerns to Address	Location/ Timing	Agent	Stage	and/or Standards to be Achieved
	 CM5 – Trees unavoidably affected by the works shall be transplanted where practical. Trees should be transplanted straight to their final receptor site and not held in a temporary nursery. A detailed Tree Transplanting Specification shall be provided in the Contract Specification, if applicable. Sufficient time for necessary tree root and crown preparation periods shall be allowed in the project programme. CM6 – Advance screen planting to proposed roads and associated structures. CM7 – hydroseeding or sheeting of soil stockpiles with visually unobtrusive material (in earth tone). CM8 – Screening of construction works by hoardings/noise barriers around works area in visually unobtrusive colours, to screen Works. CM9 – Control night-time lighting and glare by hooding all lights. CM10 – Ensure no run-off into water body adjacent to the Project Area. CM11 – Avoidance of excessive height and bulk of 					
S13.8.1.2	buildings and structures OM1 – Compensatory tree planting for all felled trees shall be provided to the satisfaction of relevant Government departments. Required numbers and locations of compensatory trees shall be determined and agreed separately with Government during the Tree Felling Application process under ETWBTC 3/2006.	Minimize effects of landscape and visual impacts	Within the site boundary of the proposed works	Funded and implemented by CEDD. Maintained by CEDD and LCSD.	construction and operational	
S13.8.1.2	 The following mitigation measures should be implemented in the operational stage: OM2 – A continuous belt of screen planting along the roads. Planting of the belt of trees shall be carried out as advance works ahead of other site formation and building works. OM3 – Maximise soft landscape of the site, where space permits, roadside berms /slope treatment works should be created. OM4 – During detailed design, refine structure layout to create a planting strips along the roads to enhance greenery. OM5 – Use appropriate (visually unobtrusive and 	Minimize effects of landscape and visual impacts	CBL and Road D9/during construction and operation	Funded and implemented by CEDD. Maintained by CEDD and LCSD.	construction and operational	



		Objectives of the		Implementation		Requirements
EIA Ref	Environmental Protection Measures/ Mitigation Measures	Recommended Measures & Main Concerns to Address	Location/ Timing	Agent	Stage	and/or Standards to be Achieved
	 non-reflective) building materials and colours, and aesthetic design in built structures. OM6 – Streetscape elements (e.g. paving, signage, street furniture, lighting etc.) shall be sensitively designed in a manner that responds to the local context, and minimizes potential negative landscape and visual impacts. Lighting units should be directional and minimize unnecessary light spill. OM7 – Avoidance of excessive height and bulk of buildings and structures 					
Landfill G						
S14.7.5	 Precautionary measures The following guidance has been extracted from the EPD's Landfill Gas Hazard Assessment Guidance Note Guidance to ensure a robust and comprehensive set of measures to protect workers are provided. During all works, safety procedures shall be implemented to minimize the risks of fires and explosions, asphyxiation of workers (especially in confined space) and toxicity effects resulting from contact with contaminated soils and groundwater. Safety officers who are specifically trained with regard to LFG and leachate related hazards and the appropriate actions to take in adverse circumstances shall be present on all worksites throughout the works. All personnel who work on site and all visitors to the site shall be made aware of the possibility of ignition of gas in the vicinity of the works, the possible presence of contaminated water and the need to avoid physical contact with it. Those staff who work in, or have responsibility for "at risk" areas, including all excavation workers, supervisors and engineers working within the consultation zone, shall receive appropriate training on working in areas susceptible to LFG hazards. Enhanced personal hygiene practices including washing thoroughly after working and eating only in "clean" areas shall be adopted where contact may have been made with 	Health and safety of the workers	Construction sites within 250m Consultation Zone (Drawing no. 209506/EMA/LFG/001)	Contractor	Construction stage	• Landfill Gas Hazard Assessment Guidance Note (EPD/TR8/97)



		Objectives of the		Implementation		Requirements
EIA Ref	Environmental Protection Measures/ Mitigation Measures	Recommended Measures & Main Concerns to Address	Location/ Timing	Agent	Stage	and/or Standards to be Achieved
	 leachate. Ground level construction plant shall be fitted with vertical exhausts at least 0.6m above ground level and with spark arrestors. During piping assembly or ducting construction, all valves/seals shall be closed immediately after installation. As construction progresses, all valves/seals should be closed as installed to prevent the migration of gases through the pipeline/conduit. All piping /ducting shall be capped at the end of each working day. Mobile offices, equipment stores, mess rooms etc. shall be located on an area which has been proven to be gas free (by survey with portable gas detectors) and ongoing monitoring shall be carried out to ensure that these areas remain gas free. Alternatively, such buildings shall be raised clear of the ground. If buildings are raised clear of the ground, the minimum, clear separation distance (as measured from the highest point on the ground surface to the underside of the lowest floor joist) shall be 500mm. However, in this case, it is highly recommended that all the site offices, equipment stores and mess rooms should be located outside the 250m Consultation Zone. Smoking and naked flames shall be prohibited within confined spaces. "No Smoking" and "No Naked Flame" notices in Chinese and English shall be posted prominently around the construction site. Safety notices shall be posted warning of the potential hazards. Welding, flame-cutting or other hot works may only be carried out in confined spaces when controlled by a "permit to work" procedure, properly authorized by the Safety Office. The permit to work procedure shall set down clearly the requirements for continuous monitoring of methane, carbon dioxide and oxygen throughout the period during which the hot works are in progress. The procedure shall also require the presence of an appropriately qualified person who shall be responsible for reviewing the gas measurements as they are made, and who shall have executive responsibility for suspending the wor	Main Concerns to Address		Agent	Stage	be Achieved



		Objectives of the		Implementation		Requirements	
EIA Ref	Environmental Protection Measures/ Mitigation Measures	Recommended Measures & Main Concerns to Address	Location/ Timing	Agent	Stage	and/or Standards to be Achieved	
	 unacceptable or hazardous conditions. Only those workers who are appropriately trained and fully aware of the potentially hazardous conditions which may arise shall be permitted to carry out hot works in confined areas. During the construction works, adequate fire extinguishers and breathing apparatus sets shall be made available on site and appropriate training given in their use. 						
S14.7.6	 Landfill gas monitoring The following monitoring shall be undertaken when construction works are carried out in confined space within the 250m Consultation Zone: The works area shall be monitored for methane, carbon dioxide and oxygen using appropriately calibrated portable gas detection equipment. The monitoring requirements and procedures specified in Paragraphs 8.23 to 8.28 of EPD's Guidance Note shall be followed. The monitoring frequency and areas to be monitored shall be set down prior to commencement of the works. Depending on the results of the measurements, actions required will vary. As a minimum these shall encompass the actions specified in Table 14.6 of the EIA report. When portable monitoring equipment is used, the frequency and areas to be monitored should be set down prior to commencement of the works either by the Safety Officer or by an appropriately qualified person. All measurements shall be made with the monitoring tube located not more than 10mm from the surface. A standard form, detailing the location, time of monitoring and equipment used together with the gas concentrations measured, shall be used when undertaking manual monitoring to ensure that all relevant data are recorded. If methane (flammable gas) or carbon dioxide concentrations are in excess of the trigger levels or that of oxygen is below the level specified in the Emergency Management in the 	Health and safety of the workers	Confined space of construction sites within 250m Consultation Zone	Contractor	Construction stage	Landfill Gas Hazard Assessment Guidance Note (EPD/TR8/97)	
S14.7.8-9	following section, then evacuation shall be initiated. Emergency management	Health and safety of the	Confined space of	Contractor	Construction	• Landfill Gas	
	In the event of the trigger levels specified in Table 14.6 of the EIA report being exceeded, a person, such as the Safety	workers	construction sites within 250m Consultation Zone		stage	Hazard Assessment	



		Objectives of the		Implementation		Requirements
EIA Ref	Environmental Protection Measures/ Mitigation Measures	Recommended Measures & Main Concerns to Address	Location/ Timing	Agent	Stage	and/or Standards to be Achieved
	Officer, shall be nominated, with deputies, to be responsible for dealing with any emergency which may occur due to LFG.					Guidance Note (EPD/TR8/97)
	In an emergency situation the nominated person, or his deputies, shall have the necessary authority and shall ensure that the confined space is evacuated and the necessary works implemented for reducing the concentrations of gas.					
S14.7.16	 Protection measures – Operational phase An assumed presence of landfill gas shall be adopted at all times by maintenance workers; all maintenance workers inspecting any manhole shall be fully trained in the issue of LFG hazard; any manhole which is large enough to permit to access to personnel shall be subject to entry safety procedure; Code of Practice on Safety and Health at Work in Confined Spaces shall be followed to ensures compliance with the Factories and Industrial Undertakings (Confined Spaces) Regulations of the Factories and Industrial Undertakings Ordinance; a strictly regulated "work permit procedure" shall be implemented and the relevant safety procedures must be rigidly followed; and Adequate communication with maintenance staff shall be maintained with respect to LFG. 	Health and safety of the workers	Utility maintenance areas within 250m Consultation Zone/during operational period	Utility companies	Operational stage	Landfill Gas Hazard Assessment Guidance Note (EPD/TR8/97); and Code of Practice on Safety and Health at Work in Confined Space
S14.7.17	General recommended precautionary & protection measures – Operational phase LGF surveillance exercise shall be undertaken by the utility companies at the utility manholes/inspection chambers. The surveillance exercise shall be undertaken for the duration of the site occupancy, or until such time that EPD agree that surveillance is no longer required and this shall be based on all the available monitoring data for methane, carbon dioxide and oxygen.	Health and safety of the workers	Utility maintenance areas within 250m Consultation Zone/during operational period	Utility companies	Operational stage	 Landfill Gas Hazard Assessment Guidance Note (EPD/TR8/97); and Code of Practice on Safety and Health at Work in Confined Space