

JOB NO.: TCS00975/18

CEDD CONTRACT AGREEMENT NO. EDO/04/2018 - ENVIRONMENTAL TEAM FOR CROSS BAY LINK, TSEUNG KWAN O

MONTHLY ENVIRONMENTAL MONITORING & AUDITING REPORT OF THE PROJECT – JUNE 2021

PREPARED FOR
CIVIL ENGINEERING AND DEVELOPMENT DEPARTMENT
(CEDD)

Date Reference No. Prepared By Certified By

14 July 2021 TCS00975/18/600/R0553v2

Martin Li Tam Tak Wing (Environmental Consultant) (Environmental Team Leader)

Version	Date	Remarks			
1	9 July 2021	First Submission			
2	14 July 2021	Amended as per IEC's comment			



Acuity Sustainability Consulting Limited – Nature & Technologies (HK) Limited Joint Venture



Our ref: PL-202107030

AECOM Asia Company Limited 8/F., Grand Central Plaza, Tower 2 138 Shatin Rural Committee Road Shatin, New Territories, Hong Kong

Attention: Mr. Conrad NG

15 July 2021

Dear Sir,

Contract No. NE/2017/07 & NE/2017/08 Cross Bay Link, Tseung Kwan O Monthly EM&A Report for June 2021

I refer to the email of the ET concerning the Monthly EM&A Report for June 2021 (Version 2) with Ref. No. TCS00975/18/600/R0553v2. We have no adverse comment on it and verify the captioned according to Conditions 1.9 and 4.4 of Environmental Permit with No. EP-459-2013.

Yours faithfully,

Li Wai Ming Kevin

Independent Environmental Checker

cc. Mr. T.W. TAM (ETL)

Ms. Sheri S.Y. LEUNG (CEDD)



EXECUTIVE SUMMARY

- ES01 Civil Engineering and Development Department (hereafter referred as "CEDD") is the Project Proponent and the Permit Holder of the Project Cross Bay Link, Tseung Kwan O (hereinafter referred as "the Project") which is a Designated Project to be implemented under Environmental Permit number EP-459/2013 (hereinafter referred as "the EP-459/2013" or "the EP").
- AUES was awarded the CEDD Contract Agreement No. EDO/04/2018 Environmental Team for Cross Bay Link, Tseung Kwan O (hereinafter called "the Service Contract"). The Services under the Service Contract is to provide environmental monitoring and audit (EM&A) services for the Works Contracts pursuant to the requirement of Environmental Team (ET) under the Approved EM&A Manual to ensure that the environmental performance of the Works Contracts comply with the requirement specified in the EM&A Manual and EIA Report of Agreement No. CE 43/2008 (HY) Cross Bay Link, Tseung Kwan O Investigation and other relevant statutory requirements.
- ES03 To facilitate management, the proposed Works of the project was divided into two Civil Engineering and Development Department (CEDD) Works contracts included *Contract 1 (Contract No. NE/2017/07)* and *Contract 2 (Contract No. NE/2017/08)*. The date for commencement of Contract 1 was 3rd December 2018 while the date for commencement of Contract 2 was 17th January 2019.
- ES04 According to the Approved Environmental Monitoring & Audit (EM&A) Manual, air quality, noise and water quality monitoring are required to be conducted during the construction phase of the Project. As part of the EM&A programme, baseline monitoring shall undertake before the Project construction work commencement to determine the ambient environment condition. The baseline air quality, background noise and water quality monitoring has been carried out between 21st September 2018 and 13th November 2018 at the designated and interim locations. The baseline monitoring report under the EP-459/2013 has been compiled by the ET and verified by Independent Environmental Checker (hereinafter the "IEC") prior submitted to EPD on 19th November 2018 for endorsement.
- ES05 This is the 31^{st} Monthly EM&A report presenting the monitoring results and inspection findings for the reporting period from I^{st} to 30^{th} June 2021 (hereinafter 'the Reporting Period').

CONSTRUCTION WORKS CONDUCTED AT THE REPORTING MONTH

- ES06 The major construction activities of Contract 1 (Contract No. NE/2017/07) undertaken in this Reporting Period are:-
 - Predrilling, Pilling Work at Portion I
 - Precast Pier and box girder installation at Portion II
 - Stage Concrete for pile caps at portion II
 - ABWF works, E&M Work and External Work at Portion V Plant Room Building
 - Load-out and Transportation of Steel Main Bridge
 - Load-out and Transportation of Floating-in of Steel Bridge Side Span
- ES07 The major construction activities of Contract 2 (Contract No. NE/2017/08) undertaken in this Reporting Period are:-
 - Excavation (Portion III,VI)
 - Drainage Installation (Portion VI)
 - Footing construction(Portion VI)
 - Excavation & RC works (Superstructure) (Portion III)
 - RC construction for U-trough(Portion III)
 - Seawall modification
 - ELS & manhole construction at SMH012 &SMH011, lift shaft
 - Noise barrier installation(Portion VI)
 - Backfilling (Portion VI)



ENVIRONMENTAL MONITORING AND AUDIT ACTIVITIES

ES08 Environmental monitoring activities under the EM&A program in this Reporting Period are summarized in the following table.

Table ES-4 Summary Environmental Monitoring Activities Undertaken in the Reporting Period

Issues	Enviro	Sessions	
Air Quality	1-Hour TSF	30	
All Quality	24-Hr TSP		5
	Leq (30min		15
Construction Noise		Evening ^(Note 1)	6
	Leq (5min)	6	
Water Quality	Marine Wat	0	
	Contract 1	ET Regular Environmental Site Inspection	5
Inspection / Audit		Joint site audit with Project Consultant and IEC	1
mspection / Addit	G 4 42	ET Regular Environmental Site Inspection	5
	Contract 2	Joint site audit with Project Consultant and IEC	1

Note 1 Total sessions are counted by every 3 consecutive Leq5min

BREACH OF ACTION AND LIMIT (A/L) LEVELS

ES09 No air quality monitoring exceedance was recorded in this Reporting Period. For construction noise monitoring, **two (2)** noise complaints (which triggered Action Level), **four (4)** sessions of evening construction noise monitoring limit level exceedances and **six (6)** sessions of night time construction noise monitoring limit level exceedances were recorded in this Reporting Period. The statistics of environmental exceedance and investigation of exceedance are summarized in the following table.

Table ES-5 Summary Environmental Monitoring Parameter Exceedance in the Reporting Period

Engineenmentel	Monitonina	A ation	Limit	Event & Action		
Environmental Issues	Parameters Parameters	Action Limit Level Level		Investigation Results	Corrective Actions	
Air Quality	1-Hour TSP	0	0			
	24-Hr TSP	0	0			
	Leq _{30min} Daytime	2	0	Project Related	Refer to ES10	
Construction Noise	Leq _{5min} Evening	0	4	Not Project Related		
	Leq _{5min} Night	0	6	Not Project Related		
Water Onelity	DO	0	0			
Water Quality (Marine Water)	Turbidity	0	0			
(Marine Water)	SS	0	0			

ES10 Investigation were carried out for the noise complaints. The noise complaint of Contract 2 is considered project related and the contractor was reminded to avoid any unnecessary activity during restricted hour in order to reduce noise impact to public. The noise complaint of Contract 1 is also considered project related, however, it is allowed to operate the tug boat according to the issued CNP and the Contactor has strictly followed the CNP requirement.

Note 2 Total sessions are counted by monitoring days

Note 3 Since the marine construction works that requires marine water quality monitoring as stated in the EM&A Manual were completed, the impact water quality monitoring was ceased with effect from 1 May 2020.



ENVIRONMENTAL COMPLAINT

ES11 In the reporting period, four environmental complaints were recorded for the Project. The statistics of environmental complaint are summarized in the following table.

Table ES-6 Summary Environmental Complaint Records in the Reporting Period

Reporting	Contract	Enviro	Related with the		
Period		Frequency	Cumulative	Complaint Nature	Works Contract(s)
		2	18	Noise	Project Related.
1-30 June				Light	Under Investigation.
2021		2	13	Noise	Project Related
		2		Water	Under Investigation

NOTIFICATION OF SUMMONS AND SUCCESSFUL PROSECUTIONS

ES12 No environmental summons or prosecutions was received in this Reporting Period for the Project. The statistics of environmental summons or prosecutions are summarized in the following tables.

Table ES-7 Summary Environmental Summons Records in the Reporting Period

Ī	Reporting	Contract	Enviro	Related with the		
	Period	Contract	Frequency	Cumulative	Complaint Nature	Works Contract(s)
	1 – 30 June	1	0	0	NA	NA
	2021	2	0	0	NA	NA

Table ES-8 Summary Environmental Prosecutions Records in the Reporting Period

Reporting	Contract	Environ	Related with the		
Period		Frequency	Cumulative	Complaint Nature	Works Contract(s)
1 – 30 June	1	0	0	NA	NA
2021	2	0	0	NA	NA

REPORTING CHANGE

ES13 There is no reporting change made for this monthly report.

SITE INSPECTION BY EXTERNAL PARTIES

ES14 No site inspection was undertaken by AFCD within the Reporting Period. EPD inspection was undertaken on 30 June 2021.

FUTURE KEY ISSUES

- ES15 Due to wet season has approached, the Contractor was reminded that all the works being undertaken must fulfill environmental statutory requirements and to paid attention to water quality mitigation measures to prevent surface runoff into nearby water bodies or public areas.
- ES16 Construction noise would be the key environmental issue as Lohas Park Phase 4 & 6 were already available for resident occupation. The noise mitigation measures such as use of quiet plants and installation of temporary noise barrier at the construction noise predominate area should be fully implemented in accordance with the EM&A requirement.



Table of Contents

1.	INTRODUCTION						
	1.1 PROJECT BACKGROUND	4					
	1.2 REPORT STRUCTURE	4					
2.	PROJECT ORGANIZATION AND CONSTRUCTION PROGRESS AND SUBMISSION	6					
	2.1 PROJECT ORGANIZATION	6					
	2.2 CONSTRUCTION PROGRESS	7					
	2.3 SUMMARY OF ENVIRONMENTAL SUBMISSIONS	8					
3.	SUMMARY OF ENVIRONMENTAL MONITORING PROGRAMMES AND						
	REQUIREMENTS	10					
	3.1 GENERAL	10					
	3.2 MONITORING PARAMETERS	10					
	3.3 MONITORING LOCATIONS	10					
	3.4 MONITORING FREQUENCY AND PERIOD	11					
	3.5 MONITORING EQUIPMENT 3.6 MONITORING EQUIPMENT	12 13					
	 3.6 MONITORING PROCEDURES 3.7 DETERMINATION OF ACTION/LIMIT (A/L) LEVELS 	16					
	 3.7 DETERMINATION OF ACTION/LIMIT (A/L) LEVELS 3.8 DATA MANAGEMENT AND DATA QA/QC CONTROL 	18					
4.	AIR QUALITY MONITORING	19					
	4.1 GENERAL	19					
	4.2 RESULTS OF AIR QUALITY MONITORING IN THE REPORTING MONTH	19					
5.	CONSTRUCTION NOISE MONITORING	20					
	5.1 GENERAL	20					
	5.2 RESULTS OF NOISE MONITORING	20					
6.	WATER QUALITY MONITORING	22					
	6.1 GENERAL	22					
7.	WASTE MANAGEMENT	23					
	7.1 GENERAL WASTE MANAGEMENT	23					
	7.2 RECORDS OF WASTE QUANTITIES	23					
8.	SITE INSPECTION	24					
	8.1 REQUIREMENTS	24					
	8.2 FINDINGS / DEFICIENCIES DURING THE REPORTING MONTH	24					
	8.3 IMPLEMENTATION STATUS OF SURFACE RUNOFF MITIGATION MEASURES	25					
9.	LANDFILL GAS MONITORING	26					
	9.1 GENERAL REQUIREMENT	26					
	9.2 LIMIT LEVELS AND EVENT AND ACTION PLAN	26					
	9.3 LANDFILL GAS MONITORING	26					
10.	ENVIRONMENTAL COMPLAINT AND NON-COMPLIANCE	28					
	10.1 Environmental Complaint, Summons and Prosecution	28					
11.	IMPLEMENTATION STATUS OF MITIGATION MEASURES	30					
_•	11.1 GENERAL REQUIREMENTS	30					
	11.2 TENTATIVE CONSTRUCTION ACTIVITIES IN THE COMING MONTH	30					
	11.3 IMPACT FORECAST	31					
12.	CONCLUSIONS AND RECOMMENDATIONS	32					
	12.1 CONCLUSIONS	32					
	12.2 RECOMMENDATIONS	32					



LIST OF TABLES

TABLE 2-1	DOCUMENTS SUBMISSION UNDER ENVIRONMENTAL PERMIT REQUIREMENT
TABLE 2-2	STATUS OF ENVIRONMENTAL LICENSES AND PERMITS OF THE PROJECT WORKS (CONTRACT 1)
TABLE 2-3	STATUS OF ENVIRONMENTAL LICENSES AND PERMITS OF THE PROJECT WORKS (CONTRACT 2)
TABLE 3-1	SUMMARY OF EM&A REQUIREMENTS
TABLE 3-2	DESIGNATED AIR QUALITY MONITORING LOCATION RECOMMENDED IN EM&A MANUAL
TABLE 3-3	DESIGNATED CONSTRUCTION NOISE MONITORING LOCATION RECOMMENDED IN EM&A MANUAL
TABLE 3-4	DESIGNATED AND INTERIM ALTERNATIVE LOCATION FOR AIR QUALITY AND NOISE MONITORING IN THE REPORTING PERIOD
TABLE 3-5	LOCATION OF WATER QUALITY MONITORING STATION
TABLE 3-6	AIR QUALITY MONITORING EQUIPMENT
TABLE 3-7	CONSTRUCTION NOISE MONITORING EQUIPMENT
TABLE 3-8	WATER MONITORING EQUIPMENT
TABLE 3-9	TESTING METHOD AND REPORTING LIMIT OF THE CHEMICAL ANALYSIS
TABLE 3-10	ACTION AND LIMIT LEVELS FOR AIR QUALITY
TABLE 3-11	ACTION AND LIMIT LEVELS FOR CONSTRUCTION NOISE
TABLE 3-12	ACTION AND LIMIT LEVELS FOR WATER QUALITY
TABLE 4-1	1-Hour TSP Air Quality Impact Monitoring results for AM4 and 24-Hour TSP Air Quality Impact Monitoring results for AM5 $$
TABLE 4-2	1-HOUR TSP AIR QUALITY IMPACT MONITORING RESULTS FOR AM2
TABLE 5-1	DAYTIME CONSTRUCTION NOISE IMPACT MONITORING RESULTS AT CNMS-1
TABLE 5-2	DAYTIME CONSTRUCTION NOISE IMPACT MONITORING RESULTS AT CNMS-2
TABLE 5-3	DAYTIME CONSTRUCTION NOISE IMPACT MONITORING RESULTS AT CNMS-5
Table 5-4	EVENING CONSTRUCTION NOISE IMPACT MONITORING RESULTS AT CNMS-1
TABLE 5-5	EVENING CONSTRUCTION NOISE IMPACT MONITORING RESULTS AT CNMS-2
TABLE 5-6	EVENING CONSTRUCTION NOISE IMPACT MONITORING RESULTS AT CNMS-5
Table 5-7	NIGHTTIME CONSTRUCTION NOISE IMPACT MONITORING RESULTS AT CNMS-1
Table 5-8	NIGHTTIME CONSTRUCTION NOISE IMPACT MONITORING RESULTS AT CNMS-2
Table 5-9	NIGHTTIME CONSTRUCTION NOISE IMPACT MONITORING RESULTS AT CNMS-5
Table 7-1	SUMMARY OF QUANTITIES OF INERT C&D MATERIALS
Table 7-2	SUMMARY OF QUANTITIES OF C&D WASTES
TABLE 8-1	SITE OBSERVATIONS OF CONTRACT 1
TABLE 8-2	SITE OBSERVATIONS OF CONTRACT 1
TABLE 9-1	ACTIONS IN THE EVENT OF LANDFILL GAS BEING DETECTED IN EXCAVATIONS
TABLE 9-2	SUMMARY OF LANDFILL GAS MEASUREMENT RESULTS
Table 10-1	STATISTICAL SUMMARY OF ENVIRONMENTAL COMPLAINTS
TABLE 10-2	STATISTICAL SUMMARY OF ENVIRONMENTAL SUMMONS
TABLE 10-3	STATISTICAL SUMMARY OF ENVIRONMENTAL PROSECUTION
Table 11-1	ENVIRONMENTAL MITIGATION MEASURES IN THE REPORTING MONTH

LIST OF APPENDICES

APPENDIX A	PROJECT LAYOUT PLAN
APPENDIX B	PROJECT ORGANIZATION CHART & CONTACT DETAILS OF KEY PERSONNEL
APPENDIX C	3-MONTH ROLLING CONSTRUCTION PROGRAM
APPENDIX D	MONITORING LOCATION (AIR QUALITY, NOISE AND WATER QUALITY)
APPENDIX E	EVENT AND ACTION PLAN
APPENDIX F	IMPACT MONITORING SCHEDULE OF THE REPORTING MONTH AND COMING MONTH
APPENDIX G	CALIBRATION CERTIFICATES OF EQUIPMENT AND THE ACCREDITATION LABORATORY CERTIFICATE
APPENDIX H	DATABASE OF MONITORING RESULTS
APPENDIX I	GRAPHICAL PLOTS OF MONITORING RESULTS
APPENDIX J	METEOROLOGICAL DATA

CEDD Contract Agreement No. EDO/04/2018 -Environmental Team for Cross Bay Link, Tseung Kwan O Monthly Environmental Monitoring & Audit Report – June 2021



APPENDIX K WASTE FLOW TABLE

APPENDIX L

APPENDIX M

IMPLEMENTATION RECORD OF WATER MITIGATION MEASURES IN THE REPORTING MONTH

IMPLEMENTATION SCHEDULE FOR ENVIRONMENTAL MITIGATION MEASURES (ISEMM)



1. INTRODUCTION

1.1 PROJECT BACKGROUND

- 1.1.1 Civil Engineering and Development Department (hereafter referred as "CEDD") is the Project Proponent and the Permit Holder of the Project Cross Bay Link, Tseung Kwan O (hereinafter referred as "the Project") which is a Designated Project to be implemented under Environmental Permit number EP-459/2013 (hereinafter referred as "the EP-459/2013" or "the EP").
- 1.1.2 AUES was awarded the CEDD Contract Agreement No. EDO/04/2018 Environmental Team for Cross Bay Link, Tseung Kwan O (hereinafter called "the Service Contract"). The Services under the Service Contract is to provide environmental monitoring and audit (EM&A) services for the Works Contracts pursuant to the requirement of Environmental Team (ET) under the Approved EM&A Manual to ensure that the environmental performance of the Works Contracts comply with the requirement specified in the EM&A Manual and EIA Report of Agreement No. CE 43/2008 (HY) Cross Bay Link, Tseung Kwan O Investigation and other relevant statutory requirements.
- 1.1.3 To facilitate management, the proposed Works of *Cross Bay Link, Tseung Kwan O* (hereinafter called "the Project") was divided into two Civil Engineering and Development Department (CEDD) Works contracts included *Contract 1 (Contract No. NE/2017/07)* and *Contract 2 (Contract No. NE/2017/08)*. The details of each contract Works are summarized below and the delineation of each contract is shown in *Appendix A*.

Contract 1 (Contract No. NE/2017/07)

- (i) 400m section of marine viaducts of steel deck sections including the Eternal Arch Bridge;
- (ii) 600m section of marine viaducts of concrete deck sections;
- (iii) An E&M Plantroom and associated building services; and
- (iv) E&M provisions.

Contract 2 (Contract No. NE/2017/08)

- (i) Elevated deck structures along Road D9;
- (ii) A 210m section of cycle track and footpath ramp bridge;
- (iii) A 630m section of noise semi-enclosure covering the entire length of Road D9, and;
- (iv) Lift, staircase, modification of existing seawall along Road D9, landscaping and miscellaneous works.
- 1.1.4 The date for commencement of Contract 1 is 3^{rd} December 2018 while the date for commencement of Contract 2 is 17^{th} January 2019.
- 1.1.5 As part of the EM&A programme, baseline monitoring shall be undertaken before the Project construction work commencement to determine the ambient environmental condition. The baseline air quality, background noise and water quality monitoring has been carried out between 21st September 2018 and 13th November 2018 at the designated and interim locations. The baseline monitoring report under the EP-459/2013 has been compiled by the ET and verified by Independent Environmental Checker (hereinafter the "IEC") prior submitted to EPD on 19th November 2018 for endorsement.
- 1.1.6 This is the 31^{st} Monthly EM&A report presenting the monitoring results and inspection findings for the reporting period from I^{st} to 30^{th} *June 2021* (hereinafter 'the Reporting Period').

1.2 REPORT STRUCTURE

1.2.1 The Environmental Monitoring and Audit (EM&A) Monthly Report is structured into the following sections:-

Section 1 Introduction

Section 2 Project Organization and Construction Progress

Section 3 Summary of Impact Monitoring Requirements

Section 4 Air Quality Monitoring

Section 5 Construction Noise Monitoring



Water Quality Monitoring
Waste Management
Site Inspections
Landfill Gas Monitoring
Environmental Complaints and Non-Compliance
Implementation Status of Mitigation Measures
Conclusions and Recommendations



2. PROJECT ORGANIZATION AND CONSTRUCTION PROGRESS AND SUBMISSION

2.1 PROJECT ORGANIZATION

2.1.1 The project organization is shown in *Appendix B*. The responsibilities of respective parties are:

The Project Consultant

- 2.1.2 The Project Consultant (hereinafter "the Consultant") is responsible for overseeing the construction works and for ensuring that the works are undertaken by the Contractor in accordance with the specification and contract requirements. The duties and responsibilities of the Consultant with respect to EM&A are:
 - Monitor the Contractors' compliance with contract specifications, including the implementation and operation of the environmental mitigation measures and their effectiveness
 - Monitor Contractors', ET's and IEC's compliance with the requirements in the Environmental Permit (EP) and EM&A Manual
 - Facilitate ET's implementation of the EM&A programme
 - Participate in joint site inspection by the ET and IEC
 - Oversee the implementation of the agreed Event / Action Plan in the event of any exceedance
 - Adhere to the procedures for carrying out complaint investigation

The Contractor(s) of Works Contract(s)

- 2.1.3 There will be one contractor for each individual works contract. The Contractor(s) should report to the Consultant. The duties and responsibilities of the Contractor are:
 - Comply with the relevant contract conditions and specifications on environmental protection
 - Participate in the site inspections by the ET and IEC, and undertake any corrective actions
 - Provide information / advice to the ET regarding works programme and activities which may contribute to the generation of adverse environmental impacts
 - Submit proposals on mitigation measures in case of exceedances of Action and Limit levels in accordance with the Event / Action Plans
 - Implement measures to reduce impact where Action and Limit levels are exceeded
 - Adhere to the procedures for carrying out complaint investigation

Environmental Team (ET)

- 2.1.4 ET shall not be in any way an associated body of the Contractor(s) and employed by the Permit Holder (i.e., CEDD) to conduct the EM&A programme. The ET should be managed by the ET Leader. The ET Leader shall be a person who has at least 7 years' experience in EM&A and has relevant professional qualifications. Suitable qualified staff should be included in the ET, and resources for the implementation of the EM&A programme should be allocated in time under the Contract(s), to enable fulfillment of the Project's EM&A requirements as specified in the EM&A Manual during construction of the Project. ET shall report to the Project Proponent and the duties shall include:
 - Conduct baseline monitoring, impact monitoring and post-construction monitoring and the associated in-situ and laboratory tests to monitor various environmental parameters as required in the EM&A Manual and the EP
 - Analyze the environmental monitoring and audit data, review the success of EM&A
 programme and the adequacy of mitigation measures implemented, confirm the validity of
 the EIA predictions and identify any adverse environmental impacts arising
 - Carry out regular site inspection to investigate and audit the Contractors' site practice, equipment/plant and work methodologies with respect to pollution control and environmental mitigation, and effect proactive action to pre-empt problems
 - Monitor compliance with conditions in the EP, environmental protection, pollution prevention and control regulations and contract specifications
 - Audit environmental conditions on site



- Report on the environmental monitoring and audit results to EPD, the Consultant, the IEC and Contractor(s) or their delegated representatives
- Recommend suitable mitigation measures to the Contractor in the case of exceedance of Action and Limit levels in accordance with the Event and Action Plans
- Liaise with the IEC on all environmental performance matters and timely submit all relevant EM&A proforma for approval by IEC
- Advise the Contractor(s) on environmental improvement, awareness, enhancement measures etc., on site
- Adhere to the procedures for carrying out complaint investigation
- Set up a dedicated web site where the project information, all environmental monitoring and audit data and reports described in Condition 5.2 of the EP, and all finalized submissions and plans required under the EP are to be placed for public inspection
- Upload the environmental monitoring results to the dedicated web site in accordance with requirements of the EP and EM&A Manual
- To carry out the Operational Phase Landfill Gas monitoring during effluent drainage system maintenance for one year

Independent Environmental Checker (IEC)

- 2.1.5 IEC will be employed for this Project. The Independent Environmental Checker (IEC) should not be in any way an associated body of the Contractor(s) or the ET for the Project. The IEC should be employed by the Permit Holder (i.e., CEDD) prior to the commencement of the construction of the Project. The IEC should have at least 7 years' experience in EM&A and have relevant professional qualifications. The duty of IEC should be:
 - Provide proactive advice to the Project Consultant and the Project Proponent on EM&A matters related to the project, independent from the management of construction works, but empowered to audit the environmental performance of construction
 - Review and audit all aspects of the EM&A programme implemented by the ET
 - Review and verify the monitoring data and all submissions in connection with the EP and EM&A Manual submitted by the ET
 - Arrange and conduct regular, at least monthly site inspections of the works during construction phase, and ad hoc inspections if significant environmental problems are identified
 - Check compliance with the agreed Event / Action Plan in the event of any exceedance
 - Check compliance with the procedures for carrying out complaint investigation
 - Check the effectiveness of corrective measures
 - Feedback audit results to ET by signing off relevant EM&A proforma
 - Check that the mitigation measures are effectively implemented
 - Report the works conducted, the findings, recommendation and improvement of the site inspections, after reviewing ET's and Contractor's works, and advices to the Project Consultant and Project Proponent on a monthly basis

2.2 CONSTRUCTION PROGRESS

3-month rolling construction program of the each Works Contract is enclosed in *Appendix C*; and the major construction activities undertaken in the Reporting Period is presented in below sub-sections.

Contract 1 (Contract No. NE/2017/07)

- 2.2.2 The major construction activities of Contract 1 undertaken in this Reporting Period are:-
 - Predrilling, Pilling Work at Portion I
 - Precast Pier and box girder installation at Portion II
 - Stage Concrete for pile caps at portion II
 - ABWF works, E&M Work and External Work at Portion V Plant Room Building
 - Load-out and Transportation of Steel Main Bridge
 - Load-out and Transportation of Floating-in of Steel Bridge Side Span

Contract 2 (Contract No. NE/2017/08)



- 2.2.3 The major construction activities of Contract 2 undertaken in this Reporting Period are:-
 - Excavation (Portion III,VI)
 - Drainage Installation (Portion VI)
 - Footing construction(Portion VI)
 - Excavation & RC works (Superstructure) (Portion III)
 - RC construction for U-trough(Portion III)
 - Seawall modification
 - ELS & manhole construction at SMH012 &SMH011, lift shaft
 - Noise barrier installation(Portion VI)
 - Backfilling (Portion VI)

2.3 SUMMARY OF ENVIRONMENTAL SUBMISSIONS

2.3.1 The required documents list below shall be to submit to EPD for retention:

 Table 2-1
 Documents Submission under Environmental Permit Requirement

EP condition	Submission to EPD	Requirement	Situation
1.11		no later than 1 month prior to the commencement of construction of the Project	 Contract 1 notified EPD on 19 Oct 2018 Contract 2 notified EPD on 12 Dec 2018
2.3	the Community Liaison	commencement of construction of the Project	 CLG setting has submitted to EPD on 9 Oct 2018
2.4	Organization of Main	No later than 2 weeks before the commencement of construction of the Project	 Management Organization of Contract 1 was submitted to EPD on 2 October 2018 Management Organization of Contract 2 was submitted to EPD on 12 December 2018
2.5	Waste Management Plan (WMP)	No later than 1 month before commencement of construction of the Project	 WMP of Contract 1 was submitted to EPD in 11 October 2018 WMP of Contract 2 was submitted to EPD in 14 December 2018
2.6	Landscape Mitigation Plan (LSMP)	No later than 1 month before commencement of construction of the Project	 LSMP was submitted on 1 Nov 2018
2.7	Landfill Gas Hazards	No later than 1 month before commencement of construction of the Project	 QLGHA of the Project was submitted to EPD on 1 November 2018

- 2.3.2 Upon completed baseline monitoring, a Baseline Monitoring Report was verified by IEC on 19 November 2018 and submitted to EPD on that day for endorsement.
- 2.3.3 The notification of Project dedicated web site to EPD was made on 9 January 2019 (http://www.envcbltko.hk/).
- 2.3.4 Summary of the relevant permits, licenses, and/or notifications on environmental protection for the Project are presented in *Table 2-2*.



Table 2-2 Status of Environmental Licenses and Permits of the Project Works (Contract 1)

			License/Per	mit Status	
Item	Description	Permit no./	Valid 1	Period	
Ittili	Description	Account no./ Ref. no.	From	То	Status
1	Notification pursuant to Air pollution Control (Construction Dust) Regulation				Notified on 11 July 2018
2	Chemical Waste Producer Registration	5213-839-C1232 -19	28 Aug 2018	N/A	
3	Water Pollution Control Ordinance - Discharge	WT00032842-20 18	1 Mar 2019	31 Mar 2024	Valid until 31 March 2024
	License	WT00034178-20 19	15 Jul 2019	31 Jul 2024	Valid until 31 July 2024
4	Billing Account for Disposal of Construction Waste	7031412	24 Jul 2018	N/A	
5	Construction Noise Permit	GW-RE0575-21	9 Jun 2021	8 Aug 2021	Valid until 8 Aug 2021

Remark: Evening work and night work was carried out from 14 to 20 June 2021 and 28 to 30 June 2021 for Contract 1

Table 2-3 Status of Environmental Licenses and Permits of the Project Works (Contract 2)

		License/Permit Status			
Item	Description	Permit no./	Valid Period		
		Account no./ Ref. no.	From	То	Status
1	Notification pursuant to Air pollution Control (Construction Dust) Regulation		1		Notified on 31 October 2018
2	Chemical Waste Producer Registration	5213-839-B2500 -04	22 Nov 2018	N/A	
3	Water Pollution Control Ordinance - Discharge License	WT00034244-20 19	8 Jul 2019	31 Jul 2024	Valid until 31 July 2024
4	Billing Account for Disposal of Construction Waste	7032702	8 Nov 2018	N/A	
5	Construction Noise Permit	GW-RE0453-21	14 May 2021	13 Nov 2021	Valid until 13 Nov 2021

Remark: No evening work and night work was carried out for Contract 2



3. SUMMARY OF ENVIRONMENTAL MONITORING PROGRAMMES AND REQUIREMENTS

3.1 GENERAL

3.1.1 The Environmental Monitoring and Audit Programmes and requirements are set out in the Approved EM&A manual. Environmental issues such as air quality, construction noise and water quality were identified as the key issues during the construction phase of the Project. A summary of EM&A programmes and requirements are presented in the sub-sections below.

3.2 MONITORING PARAMETERS

3.2.1 Monitoring parameters of air quality, noise and water quality are summarized in *Table 3-1*.

Table 3-1 Summary of EM&A Requirements

Environmental Issue	Parameters			
Air Quality	1-hour TSP by Real-Time Portable Dust Meter; and 24-hour TSP by High Volume Air Sampler			
Noise	 Leq (30min) in six consecutive Leq(5 min) between 07:00-19:00 on normal weekdays Supplementary information for data auditing, statistical results such as L₁₀ and L₉₀ shall also be obtained for reference. 			
Water Quality	 In-situ measurement – Dissolved Oxygen (DO) concentration (mg/L) & saturation (%), pH, Salinity (mg/L), Temperature (°C) and Turbidity (NTU); and Laboratory analysis – SS (mg/L) 			

3.3 MONITORING LOCATIONS

Air Quality and Construction Noise

3.3.1 According to the Approved EM&A Manual Section 5.4 and Section 6.3, three (3) representative air sensitive receivers (ASR) and four (4) representative noise sensitive receivers were designated as monitoring stations. The designated air quality and noise monitoring locations are listed in *Table 3-2* and *Table 3-3*, and illustrated in *Appendix D*.

Table 3-2 Designated Air Quality Monitoring Location recommended in EM&A Manual

ID	Location in the EM&A Manual	Currently Situation
AM1	Tung Wah Group of Hospitals Aided Primary School & Secondary School	Not yet construct
AM2	Lohas Park Stage 2 (Planned Development in Area 86)	Available for resident occupation in February 2021
AM3	Lohas Park Stage 3 (Planned Development in Area 86)	Under Construction

Table 3-3 Designated Construction Noise Monitoring Location recommended by EM&A Manual

ID	Location	Currently Situation	
CNMS-1	Lohas Park Stage 1(Planned Development in Area 86, Package 4) (Southeast facade)	Available for resident occupation in November 2019	
CNMS-2	Lohas Park Stage 1 (Planned Development in Area 86, Package 6) (Southeast facade)	Available for resident occupation in February 2021	
CNMS-3	Lohas Park Stage 3 (Planned Development in Area 86,Package 11) (West facade)	Under Construction	
CNMS-4	Tung Wah Group of Hospitals Aided Primary School & Secondary School (Southwest facade)	Not yet construct	

3.3.2 As observed and confirmed by ET and IEC during the joint site visit on 29th August 2018, the designated air quality and noise monitoring locations are under construction or yet to construct. It is considered that these designated locations are not appropriate to perform air quality and noise monitoring. In this regard, alternative locations were proposed as interim arrangement to carry out



air quality and noise monitoring before occupation of the designated monitoring location. A letter enclosed with the alternative location proposal and IEC verification (Our Ref: TCS00975/18/300/L0038) was sent to EPD on 19th October 2018 and the proposal was agreed by EPD. Therefore, air quality and construction noise impact monitoring would be performed at the agreed alternative locations until the designated sensitive receivers occupied and granted the premises.

- 3.3.3 1-Hour TSP air quality and construction noise monitoring was commenced in February 2021 regarding the handover of residential units o purchases for LP6. However, the installation of High Volume Sampler (HVS) for 24-Hour TSP is still pending approval from LP6 property management team. Therefore, the 24-Hour TSP will be commenced once the approval was obtained from LP6 property management team.
- 3.3.4 The designated and interim alternative monitoring location for impact air quality and noise monitoring in the Reporting Period are summarized in Table 3-4 and illustrated in *Appendix D*.

Table 3-4 Designated and interim alternative location for air quality and noise monitoring in the Reporting Period

Location ID	Monitoring Parameter	Location
AM2	1-Hour TSP Air Quality	Lohas Park Phase 6
AM4	1-Hour TSP Air Quality	Podium of Lohas Park Phase 2A (Le Prestige)
AM5	24-Hour TSP Air Quality	Boundary of Site Office near Junction of Wan Po Road and Wan O Road
CNMS-1	Noise (L _{eq} , L ₁₀ & L ₉₀)	Podium of Lohas Park Package 4
CNMS-2	Noise (L _{eq} , L ₁₀ & L ₉₀)	Lohas Park Package 6
CNMS-5	Noise (L _{eq} , L ₁₀ & L ₉₀)	Podium of Lohas Park Phase 2A (Le Prestige)

Remark: Since 24-Hour TSP Air Quality monitoring is not granted at AM4 Lohas Park Phase 2A, the 24-Hour TSP monitoring was therefore proposed at AM5 which is located at the boundary of the project site office.

Water Quality

3.3.5 According to Table 7.1 of the approved EM&A Manual Section 7.4, two Control Stations (C3 & C4), six (6) sensitive receivers (CC1, CC2, CC3, CC4, CC13 & SWI1) and one (1) Gradient station (I1) are recommended to perform water quality monitoring. Details and coordinate of these water quality monitoring stations are described in *Table 3-5* and the locations is shown in *Appendix D*.

Table 3-5 Location of Water Quality Monitoring Station

Station	Coord	linates	Description
Station	Easting	Northing	Description
CC1	843201	816416	Sensitive Receiver – Coral Sites at Chiu Keng Wan
CC2	844076	817091	Sensitive Receiver – Coral Sites at Junk Bay
CC3	844606	817941	Sensitive Receiver – Coral Sites at Junk Island
CC4	845444	815595	Sensitive Receiver – Coral Sites at Fat Tong Chau West
CC13	844200	817495	Sensitive Receiver – Coral Sites at Junk Bay near Chiu Keng Wan
SWI1	845512	817442	Sensitive Receiver – Tseung Kwan O Salt Water Intake
C3	843821	816211	Control Station (Ebb Tide) – within Junk Bay
C4	844621	815770	Control Station (Flood Tide) – within Junk Bay
I1	844602	817675	Gradient Station – in between Lam Tin Tunnel (LTT) and CBL

3.4 MONITORING FREQUENCY AND PERIOD

3.4.1 To according with the approved *EM&A Manual*, impact monitoring requirements are presented as follows.

Air Quality Monitoring

- 3.4.2 Air quality impact monitoring frequency is as follows:
 - Once every 6 days of 24-hour TSP and 3 times of 1-hour TSP monitoring; during course of works throughout the construction period



Construction Noise Monitoring

- 3.4.3 Construction noise monitoring frequency is as follows:
 - One set of Leq_(30min) measurements in a weekly basis between 07:00 and 19:00 hours on normal weekdays during course of works as throughout the construction period
 - If construction works are extended to include works during the hours of 1900-0700, additional weekly impact monitoring shall be carried out during evening and night-time works. Applicable permits under the NCO shall be obtained by the Contractor.

Water Quality (Marine Water) Monitoring

- 3.4.4 Marine water impact monitoring frequency is as follows:
 - Three days a week, at mid ebb and mid flood tides during course of pile excavation works for the bridge pier foundations underway. Moreover, the intervals between 2 consecutive sets of monitoring day shall not be less than 36 hours.

3.5 MONITORING EQUIPMENT

Air Quality Monitoring

3.5.1 The 24-hour and 1-hour TSP levels shall be measured by following the standard high volume sampling method as set out in the *Title 40 of the Code of Federal Regulations, Chapter 1 (Part 50)*, Appendix *B*. If the ET proposes to use a direct reading dust meter to measure 1-hour TSP levels, it shall submit sufficient information to the IEC to prove that the instrument is capable of achieving a comparable results to the HVS. The instrument should be calibrated regularly, and the 1-hour sampling shall be determined on yearly basis by the HVS to check the validity and accuracy of the results measured by direct reading method. The filter paper of 24-hour TSP measurement shall be determined by HOKLAS accredited laboratory. The equipment used for air quality monitoring is listed in *Table 3-6*.

Table 3-6 Air Quality Monitoring Equipment

Equipment		Model
24-hour TSP	High Volume Air Sampler	TISCH High Volume Air Sampler, HVS Model TE-5170
	Calibration Kit	TISCH Model TE-5025A (S/N: 1612)
1- hour TSP	Portable Dust Meter	Laser Dust Monitor Sibata LD-3B Laser Dust Monitor (S/N: 3Y6503 & 366410)

Noise Monitoring

3.5.2 Sound level meter in compliance with the International Electrotechnical Commission Publications 651: 1979 (Type 1) and 804: 1985 (Type 1) specifications shall be used for carrying out the noise monitoring. The sound level meter shall be checked using an acoustic calibrator. The wind speed shall be checked with a portable wind speed meter capable of measuring the wind speed in ms⁻¹. Noise equipment will be used for impact monitoring is listed in *Table 3-7*.

Table 3-7 Construction Noise Monitoring Equipment

Equipment	Model
Integrating Sound Level Meter	Rion NL-52 (S/N:00142581)
Calibrator	Rion NC-74 (S/N:34246492)
Portable Wind Speed Indicator	Anemometer AZ Instrument 8908

Water Quality Monitoring

- 3.5.3 For water quality monitoring, the equipment should fulfill the requirement under the Approved *EM&A Manual Section 7.2*. The requirement is summarized below:
 - Dissolved Oxygen and Temperature Measuring Equipment The instrument should be a portable, weatherproof dissolved oxygen measuring instrument completed with cable, sensor, comprehensive operation manuals, and should be operable from a DC power source. It should be capable of measuring: dissolved oxygen levels in the range of 0-20 mg/L and 0-200% saturation; and a temperature of 0-45 degrees Celsius. It should have a membrane



- electrode with automatic temperature compensation complete with a cable of not less than 35 m in length. Sufficient stocks of spare electrodes and cable should be available for replacement where necessary.
- *Turbidity Measurement Equipment* The instrument shall be a portable, weatherproof turbidity-measuring instrument complete with comprehensive operation manual. The equipment shall use a DC power source. It shall have a photoelectric sensor capable of measuring turbidity between 0-1000 NTU.
- *Salinity Measurement Instrument* A portable salinometer capable of measuring salinity in the range of 0-40 ppt should be provided for measuring salinity of the water at each monitoring location.
- Water Depth Detector A portable, battery-operated echo sounder should be used for the determination of water depth at each designated monitoring station. A detector affixed to the bottom of the works boat, if the same vessel is to be used throughout the monitoring programme, is preferred.
- **Positioning Device** hand-held or boat-fixed type digital Global Positioning System (GPS) with way point bearing indication or other equipment instrument of similar accuracy, should be provided and used during water quality monitoring to ensure the monitoring vessel is at the correct location before taking measurements.
- Water Sampling Equipment A water sampler, consisting of a transparent PVC or glass cylinder of not less than two liters, which can be effectively sealed with cups at both ends, should be used. The water sampler should have a positive latching system to keep it open and prevent premature closure until released by a messenger when the sampler is at the selected water depth.
- 3.5.4 Equipment used for water quality impact monitoring is listed in *Table 3-8*.

Table 3-8 Water Monitoring Equipment

Equipment	Model	
A Digital Global Positioning System	GPS12 Garmin	
Water Depth Detector	Eagle Sonar CUDA 300	
Water Sampler	A 2-litre transparent PVC cylinder with latex cups at both ends	
Thermometer & DO meter	YSI ProDSS Digital Sampling System Water Quality Meter	
pH meter		
Turbidimeter	131 F10D33 Digital Sampling System water Quanty Meter	
Salinometer		
Sample Container	High density polythene bottles (provided by laboratory)	
Storage Container	'Willow' 33-litter plastic cool box with Ice pad	

3.6 MONITORING PROCEDURES Air Quality

1-hour TSP

- 3.6.1 The 1-hour TSP monitor was a brand named "Sibata LD-3 Laser Dust monitor Particle Mass Profiler & Counter" which is a portable, battery-operated laser photometer. The 1-hour TSP meter provides a real time 1-hour TSP measurement based on 90° light scattering. The 1-hour TSP monitor consists of the following:
 - (a.) A pump to draw sample aerosol through the optic chamber where TSP is measured;
 - (b.) A sheath air system to isolate the aerosol in the chamber to keep the optics clean for maximum reliability; and
 - (c.) A built-in data logger compatible with Windows based program to facilitate data collection, analysis and reporting.

24-hour TSP

- 3.6.2 The equipment used for 24-hour TSP measurement is TISCH, Model TE-5170 TSP High Volume Air Sampler, which complied with *EPA Code of Federal Regulation, Appendix B to Part 50*. The High Volume Air Sampler (HVS) consists of the following:
 - (a.) An anodized aluminum shelter;



- (b.) A 8"x10" stainless steel filter holder:
- (c.) A blower motor assembly;
- (d.) A continuous flow/pressure recorder;
- (e.) A motor speed-voltage control/elapsed time indicator;
- (f.) A 7-day mechanical timer, and
- (g.) A power supply of 220v/50 Hz
- 3.6.3 For HVS for 24-hour TSP monitoring, the HVS is mounted in a metallic cage with a top for protection and also it is sat on the existing ground or the roof of building. The flow rate of the HVS between $0.6\text{m}^3/\text{min}$ and $1.7\text{m}^3/\text{min}$ will be properly set in accordance with the manufacturer's instruction to within the range recommended in *EPA Code of Federal Regulation, Appendix B to Part 50*. Glass Fiber Filter 8" x 10" of TE-653 will be used for 24-Hour TSP monitoring and would be supplied by laboratory. The general procedures of sampling are described as below:-
 - A horizontal platform with appropriate support to secure the samples against gusty wind should be provided;
 - No two samplers should be placed less than 2 meters apart;
 - The distance between the sampler and an obstacle, such as building, must be at least twice the height that the obstacle protrudes above the sample;
 - A minimum of 2 meters of separation from any supporting structure, measured horizontally is required;
 - Before placing any filter media at the HVS, the power supply will be checked to ensure the sampler work properly;
 - The filter paper will be set to align on the screen of HVS to ensure that the gasket formed an air tight seal on the outer edges of the filter. Then filter holder frame will be tightened to the filter hold with swing bolts. The holding pressure should be sufficient to avoid air leakage at the edge.
 - The mechanical timer will be set for a sampling period of 24 hours (00:00 mid-night to 00:00 mid-night next day). Information will be recorded on the field data sheet, which would be included the sampling data, starting time, the weather condition at current and the filter paper ID with the initial weight;
 - After sampling, the filter paper will be collected and transfer from the filter holder of the HVS to a sealed envelope and sent to a local HOKLAS accredited laboratory for quantifying.
- 3.6.4 All the sampled 24-hour TSP filters will be kept in normal air conditioned room conditions, i.e. 70% HR (Relative Humidity) and 25°C, for six months prior to disposal.
- 3.6.5 The HVS used for 24-hour TSP monitoring will be calibrated in two months interval for in accordance with the manufacturer's instruction using the NIST-certified standard calibrator (Tisch Calibration Kit Model TE-5025A) to establish a relationship between the follow recorder meter reading in cfm (cubic feet per minute) and the standard flow rate, Qstd, in m³/min. Motor brushes of HVS will be regularly replaced. The calibration certificates of the air quality monitoring equipment used for the impact monitoring and the HOKLAS accredited certificate of laboratory was provided in Appendix G.

Noise Monitoring

- 3.6.6 As referred to in the Technical Memorandum (TM) issued under the NCO, sound level meters in compliance with the International Electrotechnical Commission Publications 651:1979 (Type 1) and 804:1985 (Type 1) specifications shall be used for carrying out the noise monitoring. Immediately prior to and following each noise measurement the accuracy of the sound level meter shall be checked using an acoustic calibrator generating a known sound pressure level at a known frequency. Measurements may be accepted as valid only if the calibration levels from before and after the noise measurement agree to within 1.0 dB.
- 3.6.7 All noise measurements will be performed with the meter set to FAST response and on the



A-weighted equivalent continuous sound pressure level (Leq). Leq $_{(30 \text{ min})}$ in six consecutive Leq $_{(5 \text{ min})}$ measurements will be used as the monitoring parameter for the time period between 07:00-19:00 hours on weekdays throughout the construction period.

- 3.6.8 The sound level meter will be mounted on a tripod at a height of 1.2 m and placed at the assessment point and oriented such that the microphone is pointed to the site with the microphone facing perpendicular to the line of sight. The windshield will be fitted for all measurements. Where a measurement is to be carried out at a building, the assessment point would normally be at a position 1 m from the exterior of the building façade. Where a measurement is to be made for noise being received at a place other than a building, the assessment point would be at a position 1.2 m above the ground in a free-field situation, i.e. at least 3.5 m away from reflective surfaces such as adjacent buildings or walls.
- 3.6.9 Immediately prior to and following each noise measurement the accuracy of the sound level meter will be checked using an acoustic calibrator generating a known sound pressure level at a known frequency. Measurements will be accepted as valid only if the calibration level from before and after the noise measurement agrees to within 1.0 dB.
- 3.6.10 Noise measurements will not be made in fog, rain, wind with a steady speed exceeding 5m/s or wind with gusts exceeding 10m/s. The wind speed will be checked with a portable wind speed meter capable of measuring the wind speed in m/s.
- 3.6.11 The sound level meter and calibrator are calibrated and certified by a laboratory accredited under HOKLAS or any other international accreditation scheme at yearly basis. The calibration certificates of noise monitoring equipment used for the impact monitoring was provided in Appendix G.

Marine Water Quality

- 3.6.12 Marine water quality monitoring would be conducted at all designated locations in accordance with Table 7.1 of the approved EM&A Manual. The procedures of water sampling, in-situ measurement and chemical analysis are described as below:
 - A Global Positioning System (GPS) will be used to ensure that the correct location was selected prior to sample collection. A portable, battery-operated echo sounder was used for the determination of water depth at each designated monitoring station.
 - The marine water sampler will be lowered into the water body at a predetermined depth. The trigger system of the sampler is activated with a messenger and opening ends of the sampler are closed accordingly then the sample of water is collected.
 - During the sampling, the sampling container will be rinsed to use a portion of the marine water sample before the water sample is transferred to the container. Upon sampling completion, the container will be sealed with a screw cap.
 - Before the sampling process, general information such as the date and time of sampling, weather condition and tidal condition as well as the personnel responsible for the monitoring will be recorded on the monitoring field data sheet.
 - In-situ measurement including water temperature, turbidity, dissolved oxygen, salinity, pH and water depth will be recorded at the identified monitoring station and depth. At each station, marine water samples will be collected at three depths: 1m below water surface, 1m above sea bottom and at mid-depth when the water depth exceeds 6m. Samples at 1m below water surface and 1m above sea bottom will be collected when the water depth is between 3m and 6m. And sample at mid-depth will be taken when the water depth is below 3m.
 - For the in-situ measurement, two consecutive measurements of sampling depth, temperature, dissolved oxygen, salinity, turbidity and pH concentration will be measured at the sea. The YSI ProDSS Multifunctional Meter will be retrieved out of the water after the first measurement and then re-deployed for the second measurement. Where the difference in the value between the first and second readings of each set is more than 25% of the value of the first reading, the reading is discarded and further readings is taken.
 - Marine water sample will be collected by using a water sampler. The high-density polythene



bottles will be filled after the water sample collected from the sea. Before the water sample being fills into the sampling bottles, the sampling bottles will be pre-rinsed with the same water sample. The sampling bottles will then be packed in cool-boxes (cooled at 4°C without being frozen), and delivered to HOKLAS accredited laboratory for the chemical analysis as followed APHA *Standard Methods for the Examination of Water and Wastewater* 19ed 2540D, unless otherwise specified.

3.6.13 Before each round of monitoring, the dissolved oxygen probe will be calibrated by wet bulb method; a zero check in distilled water will be performed with the turbidity and salinity probes. The turbidity probe also will be checked with a standard solution of known NTU and known value of the pH standard solution were used to check the accuracy of pH value before each monitoring day. Moreover, all in-situ measurement equipment used marine water monitoring will be calibrated at three months interval.

Laboratory Analysis

3.6.14 All water samples included the duplicate samples, was tested with chemical analysis as specified in the EM&A Manual by a HOKALS accredited laboratory - ALS Technichem (HK) Pty Ltd. The chemicals analysis method and reporting limit show *Table 3-9*.

Table 3-9 Testing Method and Reporting Limit of the Chemical Analysis

Parameter	ALS Method Code	In-house Method Reference (1)	Reporting Limit
Total Suspended Solids	EA025	APHA 2540D	1 mg/L

Note:

- 1. The exact method shall depend on the laboratory accredited method. APHA = Standard Methods for the Examination of Water and Wastewater by the American Public Health Association.
- 3.6.15 The determination works will start within 24 hours after collection of the water samples or within the holding time as advised by the laboratory.

Meteorological Information

- 3.6.16 The meteorological information including wind direction, wind speed, humidity and temperature etc. of impact monitoring is extracted from the closest Tseung Kwan O Hong Kong Observatory Station. Moreover, the data of rainfall and air pressure would be extracted from King's Park Station.
- 3.6.17 For marine water quality monitoring, tidal information would be referred to tide gauge at Tai Miu Wan.

3.7 DETERMINATION OF ACTION/LIMIT (A/L) LEVELS

3.7.1 The baseline results form the basis for determining the environmental acceptance criteria for the impact monitoring. A summary of the Action/Limit (A/L) Levels for air quality, construction noise and water quality are shown in *Tables 3-10*, *3-11* and *3-12* respectively.

Table 3-10 Action & Limit Levels of Air Quality (1-Hour & 24-Hr TSP)

Manitanina Station	Action Level (μg /m³)		Limit Level (μg/m³)	
Monitoring Station	1-Hour TSP	24-Hr TSP	1-Hour TSP	24-Hr TSP
AM2	278	NA	500	NA
AM4	278	NA	500	NA
AM5	NA	190	NA	260
Note: 1-Hour & 24-Hr TSP of Action Level = $(Average\ Baseline\ Results \times 1.3 + Limit\ level)/2$				



Table 3-11 Action and Limit Levels for Construction Noise, dB(A)

Monitoring Location	Action Level	Limit Level	
	Time Period: 0700-1900 hours on normal weekdays (Leq30min)		
CNMS-1	When one or more documented complaints are received	75 dB(A)	
CNMS-2 CNMS-5	Time Period: 1900-2300 ho	urs on all days (Leq15min)	
	When one or more documented complaints are received	55 dB(A)	

Remarks:

- 1. Construction noise monitoring will be resumed at the designated locations CNMS-2, CNMS-3 and CNMS4 once they are available and permission are granted;
- 2. The designated locations CNMS-2 and CNMS-3 are located at residential building which are still under construction, Limit Level of 75dB(A) will be adopted until they are occupied;
- 3. The designated location CNMS-4 is located at planned school and still not yet to construction. When the school occupied and operated, Limit Level of 70dB(A) should be adopted and should be reduced to 65dB(A) during examination period; and
- 4. If construction works are required during restricted hours, the conditions stipulated in the construction noise permit issued by the Noise Control Authority shall be followed.

Table 3-12 Action and Limit Levels for Water Quality

1 able 5-12	Action and Limit Levels for Water Quanty				
Monitoring		Depth Average	of SS (mg/L)		
Station	Actio	on Level	L	imit Level	
CC1	7.8	OR 120% of	9.3	OR 130% of	
CC2	9.0	upstream control station at the same	9.2	upstream control station at the same	
CC3	8.2	tide of the same day (Control Station C3	9.0	tide of the same day (Control Station C3	
CC4	13.8	at Ebb tide and Control Station C4 at	15.4	at Ebb tide and Control Station C4 at	
CC13	8.9	Flood tide), whichever is higher	10.3	Flood tide), whichever is higher	
SWI1	8	mg/L		10 mg/L	
		Dissolved Oxy	gen (mg/L)		
Monitoring	Depth Average of Surface and Mid-depth		<u> </u>	Bottom	
Location	Action Level	Limit Level	Action Leve	el Limit Level	
CC1	5.8	5.7	5.3	5.2	
CC2	5.8	5.7	5.3	5.1	
CC3	5.5	5.4	4.9	4.7	
CC4	5.7	5.7	5.5	5.4	
CC13	5.6	5.5	5.3	5.2	
SWI1	5.4	4.8	5.1	5.0	
Monitoring		Depth Average of T	Turbidity (NTU	J)	
Location	Actio	on Level		imit Level	
CC1	5.8	OR 120% of	6.0	OR 130% of	
CC2	4.6	upstream control station at the same	5.5	upstream control station at the same	
CC3	4.8	tide of the same day (Control Station C3	5.4	tide of the same day (Control Station C3	
CC4	6.1	at Ebb tide and	7.1	at Ebb tide and	
CC13	6.0	Control Station C4 at Flood tide),	6.3	Control Station C4 at Flood tide),	
SWI1	6.1	whichever is higher	7.1	whichever is higher	



3.7.2 Should non-compliance of the environmental quality criteria occurs, remedial actions will be triggered according to the Event and Action Plan which presented in *Appendix E*.

3.8 DATA MANAGEMENT AND DATA QA/QC CONTROL

- 3.8.1 All monitoring data will be handled by the ET's in-house data recording and management system. The monitoring data recorded in the equipment will be downloaded directly from the equipment at the end of each monitoring day. The downloaded monitoring data will input into a computerized database properly maintained by the ET. The laboratory results will be input directly into the computerized database and checked by personnel other than those who input the data.
- 3.8.2 For monitoring parameters that require laboratory analysis, the local laboratory shall follow the QA/QC requirements as set out under the HOKLAS scheme for the relevant laboratory tests.



4. AIR QUALITY MONITORING

4.1 GENERAL

- 4.1.1 As notified that Lohas Park Package 6 was available for resident occupation in late January 2021, air quality monitoring at designated monitoring location AM2 was therefore commenced in February 2021. Since the installation of High Volume Sampler for 24-Hour TSP monitoring is under review by Property Management Team of Lohas Park Package 6, the 24-Hour TSP at designated monitoring location AM2 will be commenced once approval was obtained.
- 4.1.2 In the Reporting Period, 1-Hour TSP monitoring was performed at designated monitoring location AM2 and interim alternative monitoring locations AM4, and 24-Hr TSP of air quality monitoring was performed at interim alternative monitoring locations AM5. The air quality monitoring schedule is presented in *Appendix F*.
- 4.1.3 Valid calibration certificates of monitoring equipment are shown in *Appendix G* and the monitoring results are summarized in the following sub-sections

4.2 RESULTS OF AIR QUALITY MONITORING IN THE REPORTING MONTH

4.2.1 During the Reporting Period, *30* sessions of 1-hour TSP and *5* sessions of 24-hours TSP monitoring were carried out and the monitoring results are summarized in *Table 4-1* and *Table 4-2*. The detailed 24-hour TSP monitoring data are presented in *Appendix H* and the relevant graphical plots are shown in *Appendix I*.

Table 4-1

1-Hour TSP Air Quality Impact Monitoring Results for AM4 and 24-Hour TSP Air Quality Impact Monitoring Results for AM5

AN	M5	AM4				
24-Hr TS	P (μg/m ³)	1-Hour TSP (μg/m³)				
Date	Meas. Result	Date	Start Time	1st Meas.	2 nd Meas.	3 rd Meas.
3-Jun-21	47	4-Jun-21	9:14	86	77	75
9-Jun-21	74	10-Jun-21	13:06	76	83	70
15-Jun-21	43	16-Jun-21	13:21	64	67	72
21-Jun-21	52	22-Jun-21	13:19	83	67	78
26-Jun-21	57	28-Jun-21	9:19	77	83	79
Average	55	Aver	•		76	
(Range)	(43 - 74)	(Ran	ige)		(64 - 86)	

Table 4-2 1-Hour TSP Air Quality Impact Monitoring Results for AM2

	AM2			
		1-Hour TSP	$\rho(\mu g/m^3)$	
Date	Start Time	1st Meas.	2 nd Meas.	3 rd Meas.
4-Jun-21	9:27	78	89	73
10-Jun-21	13:18	68	78	83
16-Jun-21	14:16	59	61	65
22-Jun-21	13:07	84	70	77
28-Jun-21	9:08	75	89	78
Average 75 (Range) (59 – 89)				

- 4.2.2 As shown in *Table 4-1* and *Table 4-2*, all the 1-hour TSP and 24-hour TSP monitoring results were below the Action / Limit Levels. No Notification of Exceedance (NOE) was issued in this Reporting Period.
- 4.2.3 The meteorological data during impact monitoring period is summarized in *Appendix J*.



5. CONSTRUCTION NOISE MONITORING

5.1 GENERAL

- 5.1.1 As notified that Lohas Park Package 6 was available for resident occupation in late January 2021, construction noise monitoring at designated monitoring location CNMS-2 was therefore commenced in February 2021.
- 5.1.2 In the Reporting Period, construction noise quality monitoring was performed at designated monitoring location **CNMS-1 & CNMS-2**, and interim alternative monitoring location **CNMS-5**. The construction noise monitoring schedule is presented in *Appendix F*.
- 5.1.3 Valid calibration certificates of monitoring equipment is shown in *Appendix G* and the construction noise monitoring results are summarized in the following sub-sections:

5.2 RESULTS OF NOISE MONITORING

5.2.1 **15** sessions of daytime construction noise monitoring were performed at both the designated monitoring location CNMS-1 & CNMS-2 and the interim alternative location CNMS-5 in the reporting period. The daytime noise monitoring results are summarized in **Table 5-1** to **Table 5-3**. The detailed noise monitoring data are presented in **Appendix H** and the relevant graphical plots are shown in **Appendix I**.

Table 5-1 Daytime Construction Noise Impact Monitoring Results at CNMS-1

Doto	Date Time		ent Result (dB(A))
Date	Time	Leq30min	Façade Correction
4-Jun-21	9:27	69.1	NA
10-Jun-21	14:46	72.2	NA
16-Jun-21	15:09	67.4	NA
22-Jun-21	13:14	66.8	NA
28-Jun-21	10:48	68.4	NA

Table 5-2 Daytime Construction Noise Impact Monitoring Results at CNMS-2

Date	Time	Measuremen	nt Result (dB(A))
Date	Time	L _{eq30min}	Façade Correction
4-Jun-21	10:13	71.5	NA
10-Jun-21	13:57	68.0	NA
16-Jun-21	13:18	72.0	NA
22-Jun-21	13:59	70.8	NA
28-Jun-21	10:08	66.0	NA

Table 5-3 Daytime Construction Noise Impact Monitoring Results at CNMS-5

Date	Time	Measureme	nt Result (dB(A))
Date	Time	L _{eq30min}	Façade Correction
4-Jun-21	10:54	66.3	NA
10-Jun-21	13:19	65.8	NA
16-Jun-21	14:15	66.1	NA
22-Jun-21	14:49	68.5	NA
28-Jun-21	9:24	68.4	NA

- 5.2.2 As shown in *Table 5-1* to *Table 5-3*, all the measured results were below 75dB(A) of the acceptance criteria. No adverse weather condition which may affect the monitoring result was encountered during the course of noise monitoring in the reporting period.
- 5.2.3 In the reporting period, evening marine work was scheduled by Contractor of Contract 1 at Portion II from 14 20 and 28 30 June 2021. 6 session of weekly evening construction noise monitoring were performed at both the designated monitoring location CNMS-1, CNMS-2 and the interim alternative location CNMS-5 in the reporting period. The evening noise monitoring results at interim alternative location is summarized in *Table 5-4* to *Table 5-6*. The detailed noise monitoring data are presented in *Appendix H*.



Table 5-4 Evening Construction Noise Impact Monitoring Results at CNMS-1

Date Start Time	Start Time	1st Leq (5min)	2nd Leq (5min)	3rd Leq (5min)
Date	Start Time	Leq, dB(A)	Leq, dB(A)	Leq, dB(A)
18-Jun-21	20:55	56.3	57.3	56.4
29-Jun-21	20:43	54.8	55.1	55.8

Table 5-5 Evening Construction Noise Impact Monitoring Results at CNMS-2

Date Start Time	1st Leq (5min)	2nd Leq (5min)	3rd Leq (5min)	
Date	Start Time	Leq, dB(A)	Leq, dB(A)	Leq, dB(A)
18-Jun-21	21:18	51.6	50.8	52.1
29-Jun-21	20:18	52.0	51.7	53.5

Table 5-6 Evening Construction Noise Impact Monitoring Results at CNMS-5

Data	Ctant Time	1st Leq (5min)	2nd Leq (5min)	3rd Leq (5min)
Date	Start Time	Leq, dB(A)	Leq, dB(A)	Leq, dB(A)
18-Jun-21	20:25	59.5	58.8	58.6
29-Jun-21	19:49	60.6	60.5	60.2

- 5.2.4 According to Table 5-4 to Table 5-6, **four (4)** sessions of evening noise monitoring results triggered the Limit Level (55 dB(A)) in the reporting period and investigations were undertaken by ET accordingly.
- 5.2.5 For the evening noise monitoring exceedances recorded at CNMS-1 and CNMS-5 on 18 & 29 June 2021, since the marine work at Junk Bay were ceased before the evening noise monitoring event, the exceedances recorded were considered unlikely due to the Project.
- 5.2.6 In the reporting period, nighttime marine work was scheduled by Contractor of Contract 1 at Portion II from 14 20 and 28 30 June 2021. 6 session of weekly nighttime construction noise monitoring were performed at both the designated monitoring location CNMS-1, CNMS-2 and the interim alternative location CNMS-5 in the reporting period. The evening noise monitoring results at interim alternative location is summarized in *Table 5-7* to *Table 5-9*. The detailed noise monitoring data are presented in *Appendix H*.

Table 5-7 Night time Construction Noise Impact Monitoring Results at CNMS-1

Date	Start Time	1st Leq (5min)	2nd Leq (5min)	3rd Leq (5min)
Date	Start Time	Leq, dB(A)	Leq, dB(A)	Leq, dB(A)
18-Jun-21	23:26	53.5	53.9	53.1
29-Jun-21	23:25	54.1	53.3	53.5

Table 5-8 Night time Construction Noise Impact Monitoring Results at CNMS-2

Data Start Time	1st Leq (5min)	2nd Leq (5min)	3rd Leq (5min)	
Date	Start Time	Leq, dB(A)	Leq, dB(A)	Leq, dB(A)
18-Jun-21	23:45	50.1	51.8	50.6
29-Jun-21	23:43	51.2	51.6	51.3

Table 5-9 Night time Construction Noise Impact Monitoring Results at CNMS-5

Date Start Time	1st Leq (5min)	2nd Leq (5min)	3rd Leq (5min)	
Date	Start Time	Leq, dB(A)	Leq, dB(A)	Leq, dB(A)
18-Jun-21	23:00	55.6	55.9	56.1
29-Jun-21	23:01	56.3	55.9	55.8

- According to Table 5-7 to Table 5-9, **six** (6) sessions of evening noise monitoring results triggered the Limit Level (40 dB(A)) in the reporting period and investigations were undertaken by ET accordingly.
- 5.2.8 For the nighttime noise monitoring exceedances recorded at CNMS-1, CNMS-2 and CNMS-5 on 18 & 29 June 2021, since the marine work at Junk Bay were ceased before the night time noise monitoring event, the exceedances recorded were considered unlikely due to the Project.



6. WATER QUALITY MONITORING

6.1 GENERAL

- 6.1.1 According to the approved EM&A Manual Section 7.6.1, the impact marine water quality monitoring work shall be carried out during the CBL piling and pile excavation works (marine construction activity) of the Project. Impact marine water quality monitoring was commenced in December 2018 when CBL piling and pile excavation works started.
- As confirmed, all the marine piling and piling excavation work were completed in January 2020 and all pile cap installation work was completed in mid-March 2020. Due to the marine construction works that requires marine water quality monitoring as stated in the EM&A Manual were completed, the impact water quality monitoring was ceased with effect from 1 May 2020 and IEC has no particular comment on this arrangement.
- 6.1.3 No impact water quality monitoring was therefore carried out in the reporting period.



7. WASTE MANAGEMENT

7.1 GENERAL WASTE MANAGEMENT

7.1.1 Waste management would be carried out by an on-site Environmental Officer or an Environmental Consultant from time to time.

7.2 RECORDS OF WASTE QUANTITIES

- 7.2.1 All types of waste arising from the construction work are classified into the following:
 - Construction & Demolition (C&D) Material;
 - Chemical Waste; and
 - General Refuse
- 7.2.2 According to the information provided by Contractor of Contract 1 and Contract 2, waste disposal was made in the Reporting period are summarized in *Tables 7-1* and *7-2*.

Table 7-1 Summary of Quantities of Inert C&D Materials

	Cont	ract 1	Contract 2	
Type of Waste	Quantity	Disposal Location	Quantity	Disposal Location
Total C&D Materials (Inert) ('000m ³)	1.170	-	0.287	-
Reused in this Contract (Inert) ('000m ³)	0	-	0	-
Reused in other Projects (Inert) ('000m ³)	0	ı	0	-
Disposal as Public Fill (Inert) ('000m ³)	1.170	TKO 137	0.287	TKO 137
Imported Fill ('000m ³)	0	-	0	-

Table 7-2 Summary of Quantities of C&D Wastes

	Cont	ract 1	Cont	ract 2
Type of Waste	Quantity	Disposal Location	Quantity	Disposal Location
Recycled Metal ('000kg)	0	-	0.002	Collected by licensed collector
Recycled Paper / Cardboard Packing ('000kg)	0.210	Collected by paper recycling company	0.150	Collected by paper recycling company
Recycled Plastic ('000kg)	0	-	0.030	Collected by licensed collector
Chemical Wastes ('000kg)	0	-	0	-
General Refuses ('000m³)	0.437	NENT	0.009	NENT

7.2.3 The Monthly Summary Waste Flow Table of the Contracts 1 and Contract 2 are shown in *Appendix K*.



8. SITE INSPECTION

8.1 REQUIREMENTS

8.1.1 According to the approved EM&A Manual, the environmental site inspection shall be formulation by ET Leader. Weekly environmental site inspections should carry out to confirm the environmental performance.

8.2 FINDINGS / DEFICIENCIES DURING THE REPORTING MONTH Contract 1

- 8.2.1 In this Reporting Month, weekly joint site inspection to evaluate site environmental performance for the *Contract 1* was carried out by the Project Consultant, ET and the Contractor on 2, 8, 16, 23 & 30 June 2021. Moreover, the Independent Environmental Checker (IEC) monthly site inspection was conducted on 8 June 2021.
- 8.2.2 The findings / deficiencies of *Contract 1* that observed during the weekly site inspection are listed in *Table 8-1* and the site layout plan was provided in **Appendix A**.

Table 8-1 Site Observations of the Contract 1 (Contract No. NE/2017/07)

Date	Findings / Deficiencies	Follow-Up Status
2 June 2021	Observation: • Drip tray should be provided for chemical storage on-site. (Portion II – W5)	Chemical storage on-site was removed.
8 June 2021	No adverse environmental issue was observed.	• NA
16 June 2021	Observation: NRMM label should be displayed for NRMM using on-site. (Portion II – Steel Bridge)	NRMM label was displayed for NRMM using on-site.
23 June 2021	Observation: • Soil and debris cumulated at the barge loading point should be cleaned. (Works Area A)	Soil and debris cumulated at the barge loading point was cleaned.
30 June 2021	Observation: • Drip tray should be provided for chemical storage on-site. (Portion II – E7 Box Girder)	Chemical storage on-site was removed.

Contract 2

- 8.2.3 In this Reporting Month, weekly joint site inspection to evaluate site environmental performance for the *Contract 2* were carried out by the Project Consultant, ET and the Contractor on 2, 9, 16, 23 & 30 June 2021. Moreover, the Independent Environmental Checker (IEC) monthly site inspection was conducted on 9 June 2021.
- 8.2.4 The findings / deficiencies of *Contract 2* that observed during the weekly site inspection are listed in *Table 8-2* and the site layout plan was provided in *Appendix A*.

Table 8-2 Site Observations of the Contract 2 (Contract No. NE/2017/08)

Date	Findings / Deficiencies	Follow-Up Status		
2 June 2021	No adverse environmental issue was observed.	•	NA	
9 June 2021	Observation: Drip tray should be provided for chemical storage on site. (Portion VII) C&D waste cumulated on-site should be cleaned more frequently. (Works		The chemical containers have been removed. C&D waste was removed.	



Date	Findings / Deficiencies	Follow-Up Status
	Area B)	
16 June 2021	No adverse environmental issue was observed.	• NA
23 June 2021	 Observation: Hole under the drip tray should be plugged properly. Moverover, oil stain on-ground should be cleaned. (Portion VI) Proper maintenance should be provided for the silt-curtain. (Portion 	 The hole under the drip tray has been plugged. The silt-curtain has been properly maintened.
30 June 2021	No adverse environmental issue was observed.	• NA

8.3 IMPLEMENTATION STATUS OF SURFACE RUNOFF MITIGATION MEASURES

8.3.1 During the inspection of the reporting month, implementation of surface runoff mitigation measures were observed in both Contracts. The surface runoff mitigation measures observed during the weekly site inspection of Contract 1 and Contract 2 are summarized below and the photo recorded was provided in **Appendix L**.

Contract 1 (Contract No. NE/2017/07)

- 8.3.2 The surface runoff mitigation measures of Contract 1 implemented in this Reporting Period are:-
 - Treatment facilities was installed at site to treat the site generated water prior discharge.

Contract 2 (Contract No. NE/2017/08)

- 8.3.3 The surface runoff mitigation measures of Contract 2 implemented in this Reporting Period are:-
 - Treatment facilities was installed at site to treat the site generated water prior discharge.
- 8.3.4 Overall, the surface runoff mitigation measures of Contract 1 and Contract 2 observed during the inspection of the reporting period are efficient.



9. LANDFILL GAS MONITORING

9.1 GENERAL REQUIREMENT

- 9.1.1 Pursuant to Section 13 of the Project's EM&A Manual, landfill gas monitoring shall perform during excavation work within the 250m Consultation Zone of Tseung Kwan O Stage II & III Landfill. For landfill gas monitoring requirements, pre entry and routine measurement shall be undertaken in accordance with the *Factories and Industrial Undertaking (Confined Spaces) Regulation*.
- 9.1.2 According to Environmental Mitigation Implementation Schedule (EMIS) S14.7.6, portable monitoring equipment can be used to conduct landfill gas monitoring. Moreover, the frequency and areas to be monitored should be set down prior to commencement of the works either by the Safety Officer or by an appropriately qualified person.

9.2 LIMIT LEVELS AND EVENT AND ACTION PLAN

9.2.1 In event of the trigger levels specified in Table 14.6 of the EIA report being exceeded, a person, such as the Safety Officer, shall be nominated, with deputies, to be responsible for dealing with any emergency which may occur due to LFG. In an emergency situation the nominated person, or his deputies, shall have the necessary authority and shall ensure that the confined space is evacuated and the necessary works implemented for reducing the concentrations of gas. The Limit levels and relevant Action Plans for landfill gas detected in utilities and any on-site areas following construction is listed in *Table 9-1*.

Table 9-1 Actions in the Event of Landfill Gas Being Detected in Excavations

Parameter	Limit Level	Actions	
	>10% LEL (i.e.	Post "No Smoking" signs	
>0.5% by volume)		Prohibit hot works	
Methane		• Ventilate to restore methane to <10% LEL	
Methane	>20% LEL (i.e.	Stop excavation works	
	>1% by volume)	Evacuate personnel/prohibit entry	
		• Increase ventilation to restore methane to <10% LEL	
	>0.5%	• Ventilate to restore carbon dioxide to <0.5%	
Carbon	>1.5%	Stop excavation works	
dioxide		Evacuate personnel/prohibit entry	
		• Increase ventilation to restore carbon dioxide to <0.5%	
	<19%	Ventilation to restore oxygen >19%	
Ovygon	<18%	Stop excavation works	
Oxygen		Evacuate personnel/prohibit entry	
		• Increase ventilation to restore oxygen to >19%	

9.2.2 In the event of the trigger levels specified in Table 9-1 being exceeded, the Safety Officer shall be responsible for dealing with any emergency which may occur due to landfill gas.

9.3 LANDFILL GAS MONITORING

- 9.3.1 In the Reporting Period, landfill gas monitoring was conducted at the zone Wan O Road which excavation work of Contract 2 was carried out. A Crowcon gas detector was used for the landfill gas monitoring and the valid calibration certificate is presented in **Appendix G**.
- 9.3.2 There were a total of **25** days monitoring were carried by the Safety Officer or an approved and qualified persons. The results of landfill gas measurement are summarized in **Table 9-2**. Moreover, database of monitoring result is attached in **Appendix H**.



Table 9-2 Summary of Landfill Gas Measurement Results

Landfill Gas	Action Lovel	Limit Level	Detectable	at LMR
Parameter	Action Level	Limit Level	Min	Max
Methane	>10% LEL (>0.5% v/v)	>20% LEL (>1% v/v)	0.0%	0.0%
Oxygen	<19%	<18%	20.6%	20.8%
Carbon Dioxide	>0.5%	>1.5%	0.0%	0.0%

9.3.3 The measurement results shown that slightly methane and Carbon Dioxide concentration were detected, oxygen concentration measured was over 19.0 %. No exceedance was triggered and therefore no corrective action was required accordingly.



10. ENVIRONMENTAL COMPLAINT AND NON-COMPLIANCE

10.1 ENVIRONMENTAL COMPLAINT, SUMMONS AND PROSECUTION

10.1.1 In the Reporting Period, four environmental complaints were received for the Project. Besides, no summons and prosecution under the EM&A Programme was lodged for the project. Investigation for the complaints was undertaken by the ET and presented below.

Complaint received on 11 June 2021

- 10.1.2 A complaint was received by ER regarding the noise nuisance caused by the construction vehicles on 6 June 2021 at around 00:40 and 11 June 2021 at around 00:19.
- 10.1.3 As advised by the Contractor of Contract 2, no construction activity was carried out during the restricted hours on 6 and 11 June 2021. However, there were two vehicles entered Contract 2 site area at Wan O Road for parking without permission during the complaint period.
- 10.1.4 In order to avoid similar incident in the future, the Contractor of Contract 2 has provided the measures, such as provided a specific tool box talk to the security company and his on-site guards regarding the site entering procedure for both people and vehicles especially during restricted hours; A warning letter was issued to the security company and sub-contractor to prevent the reoccurrence of this incident in future and Instructed security guards and sub-contractors not to arrange their vehicle entering the site during restricted hours.
- 10.1.5 The Investigation conducted by the ET revealed that the complaint is related to the Project. The Contractor was reminded to avoid any unnecessary activity during restricted hour in order to reduce noise impact to the public.

Complaint received on 30 June 2021

- 10.1.6 A complaint was received by 1823 regarding the operation of work barge at Junk Bay on Sunday 27 June 2021 at around 9:00.
- 10.1.7 As advised by the Contractor of Contract 1, relocation of crane barge at Junk Bay from W5 to E7 which is within the working area 2 and 3 of the issued CNP. According to the issued CNP GW-RE0575-21, tug boat is allowed to operate in working area 2 and 3 between 0900 2200 hours during general holiday (including Sunday). Besides, during the relocation of crane barge by tug boat, there is no other operation at the working areas and on the crane barge which requires PME and may create noise nuisance during the complaint period. It is confirmed by RSS that only one group of powered mechanical equipment stated in the issued CNP.
- 10.1.8 The Investigation conducted by the ET revealed that the complaint is related to Contract 1 of the Project. However, it is allowed to operate the tug boat on Sunday 0900 2200 hours according to the issued CNP and the Contractor has strictly followed the CNP requirement.

Complaint received on 26 June 2021

10.1.9 A complaint was received by 1823 regarding about the muddy water observed construction site at Road D9 waterfront at 26 June 2021. The complaint is under investigation and will be reported in next reporting period.

Complaint received on 25 June 2021

10.1.10 A complaint was received by 1823 regarding the operation of work barge and light pollution on 25 June 2021 at 00:01. The complaint is under investigation and will be reported in next reporting period.



10.1.11 The statistical summary table of environmental complaint is presented in *Tables 10-1*, *10-2* and *10-3*.

Table 10-1 Statistical Summary of Environmental Complaints

Reporting	Contract	Environmental Complaint Statistics			Related with the
Period	Contract	Frequency	Cumulative	Complaint Nature	Works Contract(s)
	1	2	18	Noise	Project Related.
1 – 30 June	1	2	10	Light	Under Investigation.
2021	2	2	13	Noise	Project Related
	2	2 2	13	Water	Under Investigation

Table 10-2 Statistical Summary of Environmental Summons

Donouting Dowled	Contract	Environmental Summons Statistics		
Reporting Period	Contract	Frequency	Cumulative	Summons Nature
1 – 30 June 2021	1	0	0	NA
1 – 30 June 2021	2	0	0	NA

Table 10-3 Statistical Summary of Environmental Prosecution

Donostino Donied Contro		Environmental Prosecution Statistics			
Reporting Period	Contract	Frequency	Cumulative	Prosecution Nature	
1 – 30 June 2021	1	0	0	NA	
1 – 30 June 2021	2	0	0	NA	



11. IMPLEMENTATION STATUS OF MITIGATION MEASURES

11.1 GENERAL REQUIREMENTS

- 11.1.1 The environmental mitigation measures that recommended in the Implementation Schedule for Environmental Mitigation Measures (ISEMM) in the approved EM&A Manual covered the issues of dust, noise, water and waste and they are summarized presented in *Appendix M*.
- 11.1.2 The Contractors had been implementing the required environmental mitigation measures according to the Environmental Monitoring and Audit Manual subject to the site condition. Environmental mitigation measures generally implemented by the Contractors in this Reporting Month are summarized in *Table 11-1* and photo record of water mitigation measure was provided in **Appendix L**.

Table 11-1	Environmental Mitigation Measures in the Reporting Month
Issues	Environmental Mitigation Measures
Construction Noise	• Regularly to maintain all plants, so only the good condition plants were used on-site;
	 If possible, all mobile plants onsite operation has located far from NSRs; When machines and plants (such as trucks) were not in using, it was switched off; Wherever possible, plant was prevented oriented directly the nearby NSRs; Provided quiet powered mechanical equipment to use onsite; Weekly noise monitoring was conducted to ensure construction noise meet the criteria.
Air Quality	• Stockpile of dusty material was covered entirely with impervious sheeting or sprayed with water so as to maintain the entire surface wet;
	 The construction plants regularly maintained to avoid the emissions of black smoke;
	The construction plants switched off when it not in use;
	Water spraying on haul road and dry site area was provided regularly;
	• Where a vehicle leaving the works site is carrying a load of dusty materials, the load has covered entirely with clean impervious sheeting; and
	Before any vehicle leaving the works site, wheel watering has been performed.
Water Quality	Debris and refuse generated on-site collected daily;
	Oils and fuels were stored in designated areas;
	The chemical waste storage as sealed area provided;
	• Site hoarding with sealed foot were provided surrounding the boundary of working site to prevent wastewater or site surface water runoff get into public areas; and
	• Portable chemical toilets were provided on-site. A licensed contractor was regularly disposal and maintenance of these facilities.
	Silt curtain was installed and maintained in accordance with EP condition
Waste and	• Excavated material reused on site as far as possible to minimize off-site disposal.
Chemical	Scrap metals or abandoned equipment should be recycled if possible;
Management	• Waste arising kept to a minimum and be handled, transported and disposed of in a suitable manner;
	• Disposal of C&D wastes to any designated public filling facility and/or landfill
	followed a trip ticket system; and
	 Chemical waste handled in accordance with the Code of Practice on the Packaging, Handling and Storage of Chemical Wastes.
General	The site is generally kept tidy and clean.Mosquito control is performed to prevent mosquito breeding on site.

11.2 TENTATIVE CONSTRUCTION ACTIVITIES IN THE COMING MONTH

11.2.1 Tentative construction activities to be undertaken in July 2021 should be included:-

Contract 1

- · Construction Cast in-situ diaphragm, installation of second Batch of Precast Deck and side span within Portion II, III, IV and VI
- E&M installation work and external work within Portion V
- Pre-Drilling, Bored Piling, Pile Cap Construction and Pier construction within Portion I



Contract 2

- Excavation (Portion III,VI)
- Drainage Installation (Portion VI)
- Footing construction(Portion VI)
- Excavation & RC works (Superstructure) (Portion III)
- RC construction for U-trough(Portion III)
- Seawall modification
- ELS & manhole construction at SMH012 &SMH011, lift shaft
- Noise barrier installation(Portion VI)
- Backfilling (Portion VI)

11.3 IMPACT FORECAST

- 11.3.1 Potential environmental impacts arising from the works of the Contracts 1 and Contract 2 include:
 - Construction waste
 - Air quality
 - Construction noise
 - Water quality
- 11.3.2 Environmental mitigation measures shall be properly implemented and maintained as per the Mitigation Implementation Schedule in **Appendix M** to ensure site environmental performance is acceptable.



12. CONCLUSIONS AND RECOMMENDATIONS

12.1 CONCLUSIONS

- 12.1.1 This is the monthly EM&A report as presented the monitoring results and inspection findings for the reporting period from I^{st} to 30^{th} *June 2021*.
- 12.1.2 In the Reporting Period, two (2) construction noise action level exceedance was recorded, and four (4) session of evening construction noise and six (6) session of night time monitoring results triggered the Limit Level. Investigations were undertaken by ET. The evening and night time construction noise limit level exceedances triggered are unlikely caused by the Project. The daytime construction noise action level exceedances triggered was Project related.
- 12.1.3 In this Reporting Period, no 1-Hour TSP or 24-Hr TSP air quality monitoring exceedance was recorded. No NOE or the associated corrective actions were therefore issued.
- 12.1.4 In the Reporting Period, four (4) environmental complaints were recorded for the Project with respect to the construction noise, water quality and light nuisance arising from the Project. Investigations for the noise complaints were undertaken by ET and indicated that two noise complaint was Project related and the Contractor was reminded to implement the noise mitigation measures as far as practicable to reduce noise impact to the public. The water quality and light complaints are still under investigation by ET and will be reported in next reporting period.

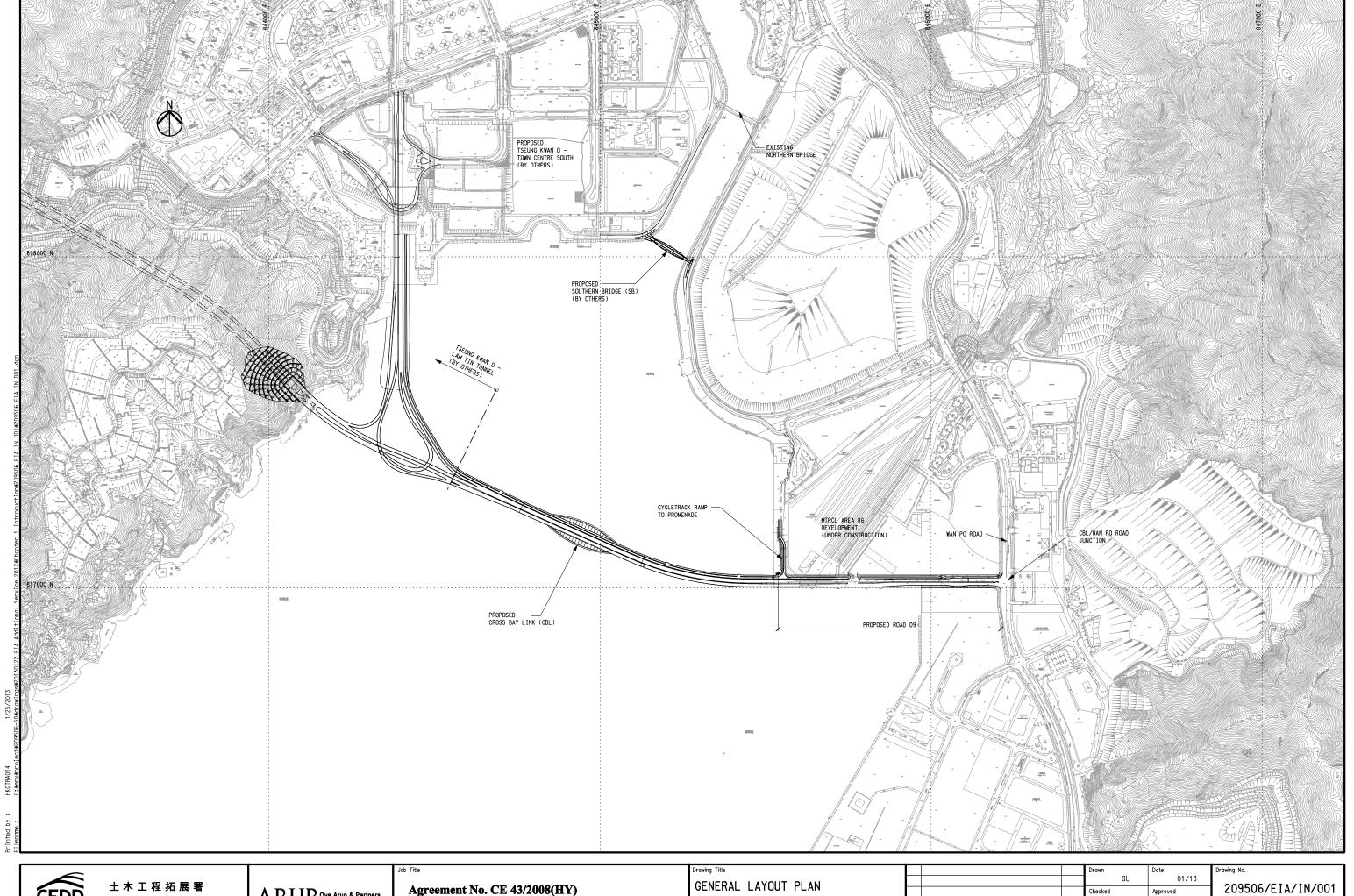
12.2 RECOMMENDATIONS

- 12.2.1 Due to wet season has approached, the Contractor was reminded that all the works being undertaken must fulfill environmental statutory requirements and to paid attention to water quality mitigation measures to prevent surface runoff into nearby water bodies or public areas.
- 12.2.2 Construction noise would be the key environmental issue as Lohas Park Phase 4 & 6 were already available for resident occupation. The noise mitigation measures such as use of quiet plants and installation of temporary noise barrier at the construction noise predominate area should be fully implemented in accordance with the EM&A requirement.



Appendix A

Project Layout Plan

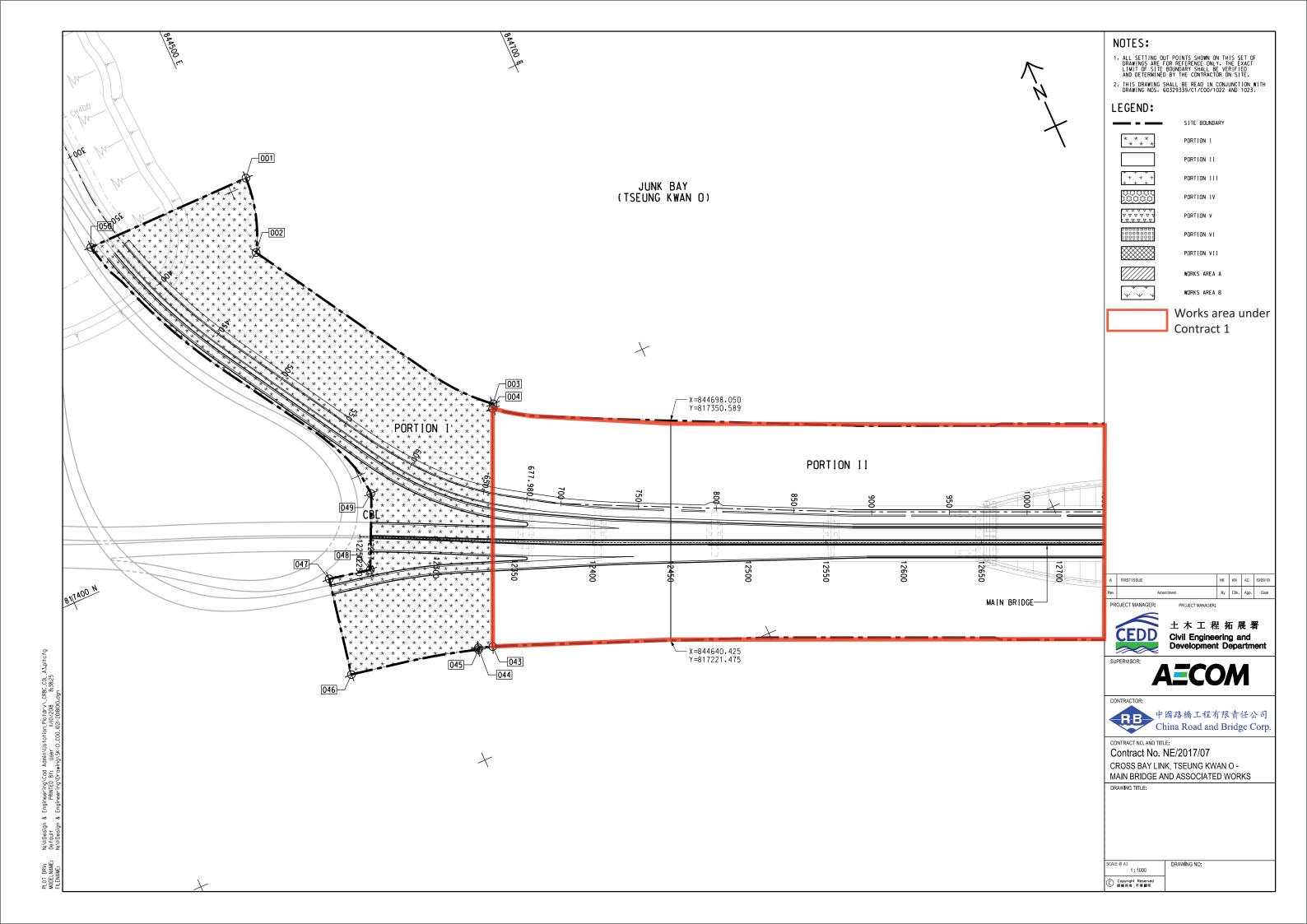


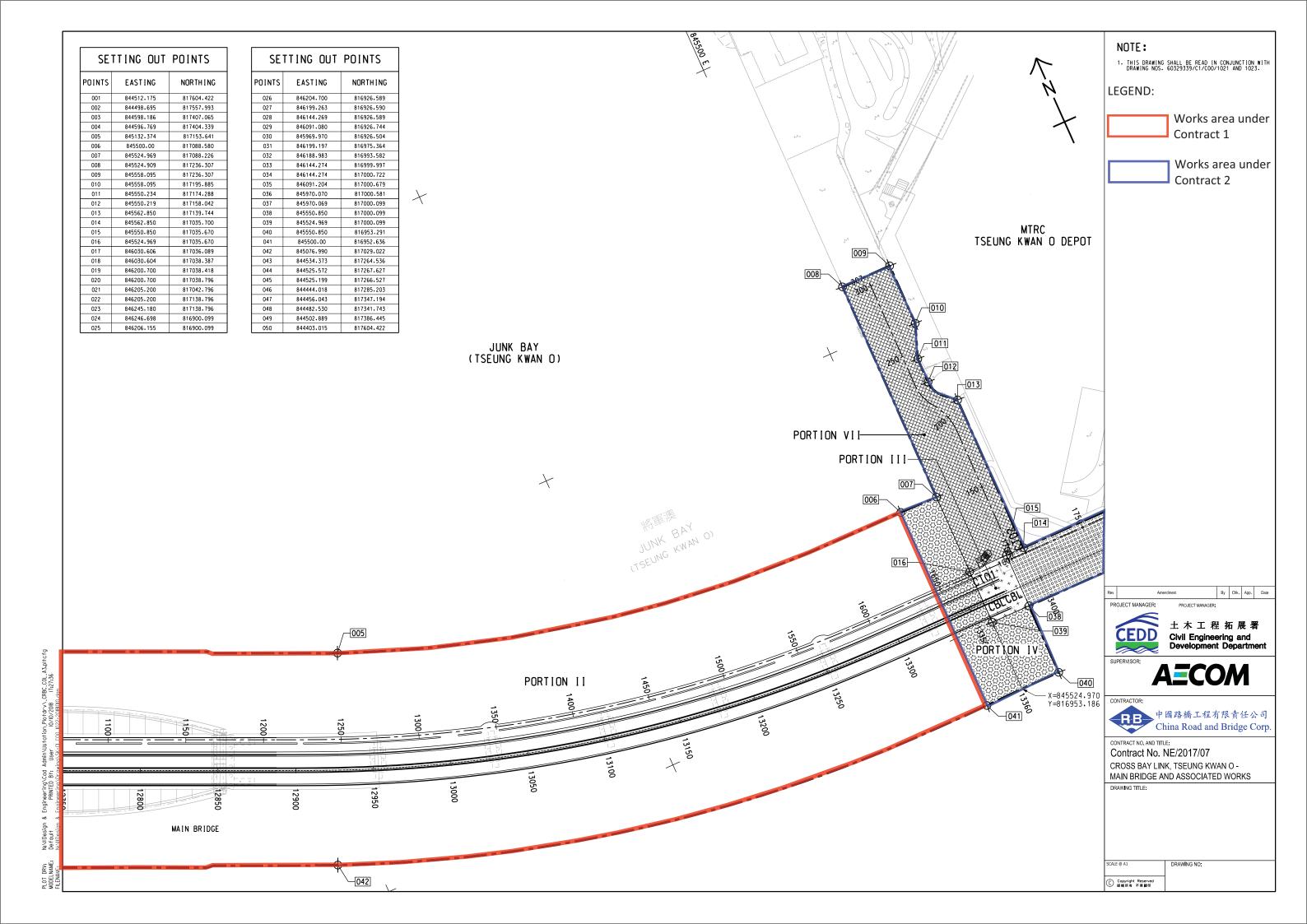
Civil Engineering and Development Department

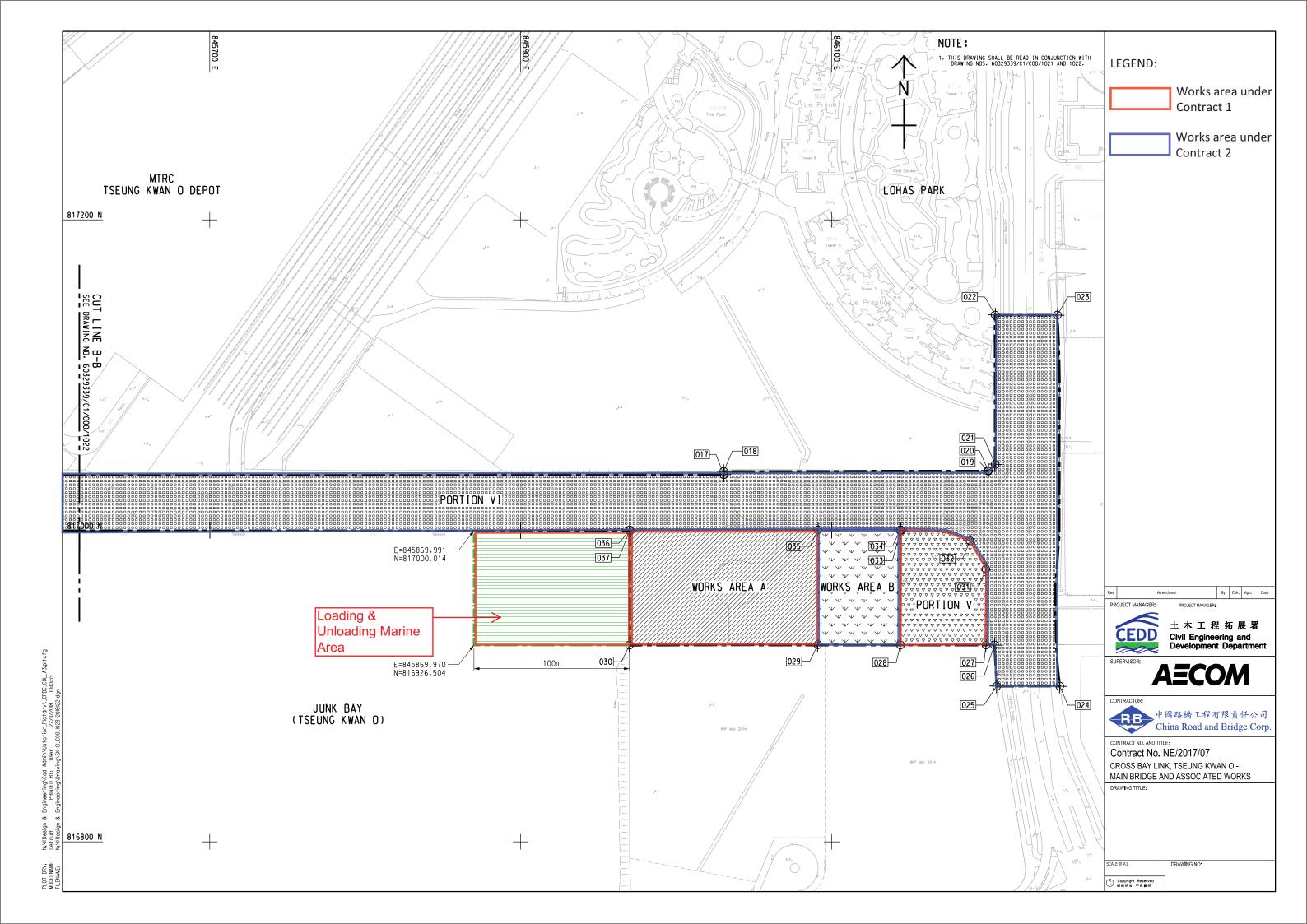
ARUP Ove Arup & Partners Hong Kong Limited

Agreement No. CE 43/2008(HY) Cross Bay Link, Tseung Kwan O – Investigation

B SECOND ISSUE A FIRST ISSUE Scale 1:5000 on A1 & 1:10000 on A3 FINAL







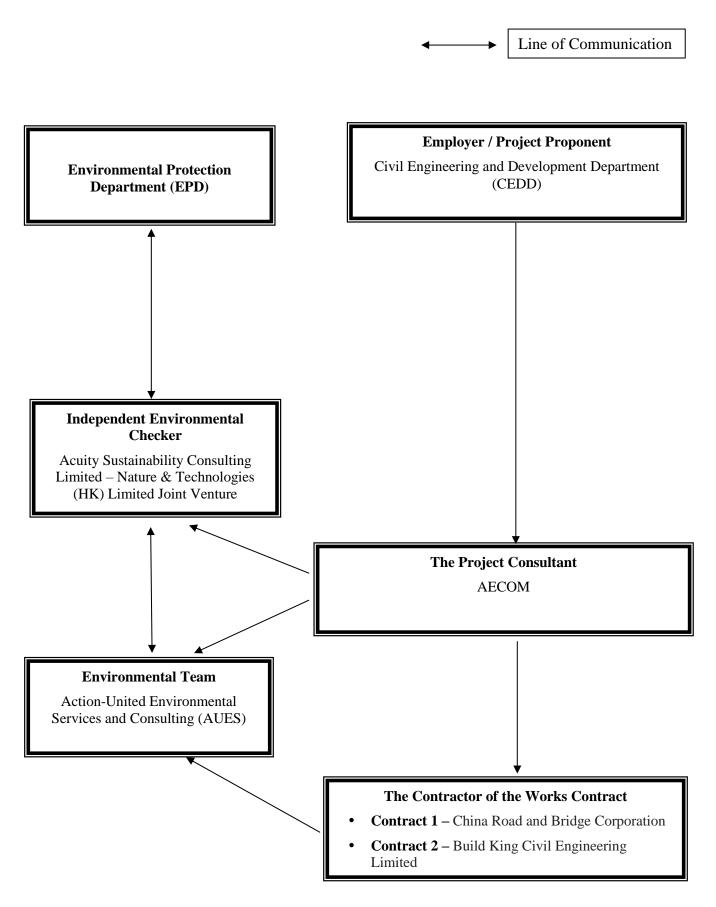


Appendix B

Project Organization Chart & Contact Details of Key Personnel for the Project



Project Organization Structure





Contact Details of Key Personnel for the Project

Organization	Project Role	Name of Key Staff	Tel No.	Fax No.
CEDD	Project Proponent	CK Lam	2301 1398	2714 5174
CEDD	Project Proponent	Sheri Leung	2301 1398	2714 5174
AECOM	Senior Resident Engineer	Jackie Chan	3595 8045	3596 6118
AECOM	Resident Engineer	Kingman Chan	3595 8045	3596 6118
ASC – N&T JV	Independent Environmental Checker	Kevin Li	2698 6833	2698 9383
ASC – N&T JV	Senior Environmental Consultant	Tandy Tse	2698 6833	2698 9383
AUES	Environmental Team Leader	T. W. Tam	2959 6059	2959 6079
AUES	Environmental Consultant	Ben Tam	2959 6059	2959 6079
AUES	Environmental Consultant	Martin Li	2959 6059	2959 6079
CRBC	Site Agent	Raymond Suen	9779 8871	2283 1689
CRBC	Environmental Officer	Calvin So	9724 6254	2283 1689
CRBC	Environmental Supervisor	Lila Lui	9790 5433	2283 1689
Build King	Site Agent	Stephen Leung	9071 7657	TBA
Build King	Environmental Officer	Michael Lam	6476 4299	TBA
Build King	Environmental Supervisor	Kenneth Hung	6170 9304	TBA

Legend:

CEDD (Employer) - Civil Engineering and Development Department

AECOM (Project Consultant) – AECOM Asia Co. Ltd.

ASC – N&T JV (IEC) – Acuity Sustainability Consulting Limited – Nature & Technologies (HK) Limited Joint Venture

AUES (ET) – Action-United Environmental Services & Consulting

CRBC (the Main Contractor of the Works Contract 1) – China Road and Bridge Corporation

Build King (the Main Contractor of the Works Contract 2) - Build King Civil Engineering Limited



Appendix C

3-Month Rolling Construction Programme



Contract 1

Data Date:08-Jun-21 Contract No. NE/2017/07 Cross Bay Link, Tseng Kwan O - Main Bridge and Associated Works Sheet 1 of 5 Cross Bay Link, Tseung Kwan O Main Bridge and Associated Works ▼ Contractual Key Dates and Section of the Works 12-Jul-21 Contractual Key Dates and Section of the Works ▼ Contractual Key Dates **Contractual Key Dates** 12-Jul-21 12-Jul-21 12-Inl-21 12-Inl-21 * Key Date 2- Completion of all Works in Bridges in Portion II of the Site necessary for installation and T&C of Key Date 2- Completion of all Works in Bridges in Portion II of the Site necessary for installation and T&C of 12-Jul-21* 12-Jul-21 KDS1240 0 0 0% 0 Access To Portion I (For Pile Holes: 5B,9B) ** Assume on 2021/06/09 PAD1030 Access To Portion I (For Pile Holes: 5B,9B) ** Assume on 2021/06/09 09-Jun-21* 09-Jun-21 -145 0% 0 0 0 0 0% 0 PAD1110 Access to Portion VI 0 13-Aug-21* 13-Aug-21 ies, Contractor's Design & Method Statement Submission & Approval 24-Apr-20 A 01-May-21 Contractor's Design Submission and Approval 24-Apr-20 A 01-May-21 26-Sep-21 26-Sep-21 Design of Functional lighting system, road lighting system, etc (incl. 7 days T Design of Functional lighting system,road lighting system,etc (incl. 7 days TRA) 05-Aug-21 85.57% 7 24-Apr-20 A 01-May-21 21-Jun-21 Design of cycle rack (incl. 14 days TRA) 111 111 08-Jun-21 08-Jun-21 26-Sep-21 26-Sep-21 -58 0% Precasting & Fabrication Works 366 200 09-Dec-20 A 09-Jan-2 **Fabrication of Precast Shell and Precast Segments** Precast Shell 240 75 09-Dec-20 A 09-Jan-21 Precast Shell ▼ TKOI Fabrication of Precast shell for n 09-Jan-21 Fabrication of Precast shell for pile cap of TKO entrustment work (total 17nos) 09-Dec-20 A 21-Aug-21 P-PF1180 Fabrication and Pre-stressing of Precast segments for TKOI Viaduct (total 326nos) (incl. 21 days TRA) 200 05-Jan-21 A 09-Apr-21 24-Dec-21 09-Jan-22 -55 27.54% 16 12-Oct-21 12-Oct-2 Section 1 of the Works-All Works within Portion I of the Site (Entrusted Works of TKOI Viaduct) 22-Apr-2 **Bored Piling Works** 174 127 28-Apr-21 A 22-Apr-21 12-Oct-21 12-Oct-21 Bored Piling Construction Group 1 - 2 Nos. Bored Piling Rig Bored Piling Construction for Pile 5B (Bridge \$400) - 1no.Piling Rig S1-BP-10010 Piling Platform Erection for Bored Pile 5B 5 25-Jun-21 25-Jun-21 30-Jun-21 30-Jun-21 -145 0% 0 Bored Piling Construction for Pile 5B - Bridge S400 (2 Piles) - 1 Piling Rig 0 S1-BP-10020 Bored Piling Construction for Pile 5B - Bridge S400 (2 Piles) - 1 Piling Rig 20 20 30-Jun-21 30-Jun-21 20-Jul-21 20-Jul-21 -145 0% Piling Platform dismantle from Pile 5B and relocate to Pile 5C 7 -145 0 S1-BP-10030 Piling Platform dismantle from Pile 5B and relocate to Pile 5C 7 20-Jul-21 20-Jul-21 27-Jul-21 27-Jul-21 0% Group 1 Bored Pile Test and Dismantle All Platform 12-Oct-21 12-Oct-21 -116 ■ Bored Piling Construction for Pile 9B (Bridge CT) - Ino.Piling Rig Piling Platform Erection for Bored Pile 9B Piling Platform Erection for Bored Pile 9E 25-Jun-21 25-Jun-21 30-Jun-21 30-Jun-21 Bored Piling Construction for Pile 9B - Bridge CT (2Piles) - 1 Piling Rig S1-BP-10050 Bored Piling Construction for Pile 9B - Bridge CT (2Piles) - 1 Piling Rig 20 -145 0% 0 20 30-Jun-21 30-Jun-21 20-Jul-21 20-Jul-21 Piling Platform dismantle from Pile 9B and relocate to Pile 9C 0 Piling Platform dismantle from Pile 9B and relocate to Pile 9C 20-Jul-21 20-Jul-21 27-Jul-21 -145 0% S1-BP-10060 27-Jul-21 Bored Piling Construction for Pile 5C (Bridge S400 Bored Piling Construction for Pile 5C - Bridge S400 (2 Piles) S1-BP-10070 Bored Piling Construction for Pile 5C - Bridge S400 (2 Piles) - 1 Piling Rig 20 20 27-Jul-21 27-Jul-21 16-Aug-21 16-Aug-21 -145 0% Piling Platform dismantle from Pile 5C and relocate 0 S1-BP-10080 Piling Platform dismantle from Pile 5C and relocate to Pile 5H 16-Aug-21 16-Aug-21 23-Aug-21 23-Aug-21 -145 0% ▼ Bored Piling Construction for Pile 9C (Bridge CT) Bored Piling Construction for Pile 9C - Bridge CT (2 Piles) -Bored Piling Construction for Pile 9C - Bridge CT (2 Piles) - 1 Piling Rig 27-Jul-21 16-Aug-21 16-Aug-21 -145 Piling Platform dismantle from Pile 9C and reloc Piling Platform dismantle from Pile 9C and relocate to Pile 9H 16-Aug-21 16-Aug-21 23-Aug-21 23-Aug-21 -145 tion for Pile 5H (Bridge S400) - 1no.Piling Rig 05-May-21 nantle from Pile 5H and relocate to Pile 1L Piling Platform dismantle from Pile 5H and relocate to Pile 1L 7 0 05-May-21 A S1-BP-10120 08-May-21 A 12-May-21 100% 3 ction for Pile 9H (Bridge CT) - 1no.Piling Rig Piling Platform dismantle from Pile 9H and relocate to Pile 2L Piling Platform dismantle from Pile 9H and relocate to Pile 2L 24-Jul-21 S1-BP-10140 05-May-21 A 08-May-21 A 31-Jul-21 100% 83 Bored Piling Construction for Pile 1L (Bridge ML) - Ino. Piling Rig Bored Piling Construction for Pile 1L - Bridge ML (3Piles) - 1 Piling Rig 10-May-21 A 10-May-21 01-Jun-21 A 09-Jun-21 100% Bored Piling Construction for Pile 1L - Bridge ML (3Piles) - 1 Piling Rig Piling Platform Dismantle for Pile 11 Piling Platform Dismantle for Pile 1L 0 02-Jun-21 A 02-Jun-21 08-Jun-21 A 09-Jun-21 100% 1 Bored Piling Cons Bored Piling Constr Bored Piling Construction for Pile 2L - Bridge S200 (2Piles) - 1 Machine 04-Jun-21 A 24-Aug-21 08-Sep-21 20% 13-Sep-21 20 16 -116 Piling Platform dis Piling Platform dismantle from 2L and relocate to 2K (2Piles) 08-Sep-21 -116 0% 08-Sep-21 15-Sep-21 15-Sep-21 Bored Piling Construction Group 2 - 2 Nos. Bored Piling Rig ▼ Bored Piling Constru d Piling Construction for Pile 5D (Bridge S400) - Ino.Piling Rig Bored Piling Construction for Pile 5D - Bridge S400 (2 Piles) - 1 Piling Rig Bored Piling Construction for Pile 5D - Bridge S400 (2 Piles) - 1 Piling Rig 28-Apr-21 A 23-May-21 14-May-21 A 12-Jun-21 100% 28 ling Platform dismantle from Pile 5D and relocate to Pile 5E Piling Platform dismantle from Pile 5D and relocate to Pile 5E 15-May-21 A 15-May-21 100% 20-May-21 A 22-May-21 ▼ Bored Pile Test Group 2 Bored Pile Test and Dismantle All Platform — Group 2 Bored Pil 04-Jun-21 A 08-Jun-21 12-Sep-21 16-Sep-21 -100 3.25% Piling Construction for Pile 9D (Bridge CT) - 1no.Piling Rig Bored Piling Construction for Pile 9D - Bridge CT (2 Piles) - 1 Piling Rig nstruction for Pile 9D - Bridge CT (2 Piles) - 1 Piling Rig S1-BP-10260 28-Apr-21 A 22-Apr-21 12-May-21 A 12-May-21 100% -1 0 g Platform dismante from Pile 9D and relocate to Pile 9E Piling Platform dismantle from Pile 9D and relocate to Pile 9E 13-May-21 A 13-May-21 100% 0 20-May-21 A 20-May-21 Bored Piling Construction for Pile 5E (Bridge S400) - Ino. Piling Rig Bored Piling Construction for Pile 5E - Bridge S400 (2 Piles) - 1 Piling Rig Bored Piling Construction for Pile 5E - Bridge S400 (2 Piles) - 1 Piling Rig 20 0 21-May-21 A 21-May-21 05-Jun-21 A 10-Jun-21 100% Checked Approved Remaining Level of Effort Remaining Work ◆ Milestone **CRBC** 08-Jun-21 Monthly updated on 08 June 2021 Primary Baseline Summary Critical Remaining Work **Three Month Rolling Programme** Actual Work Baseline Milestone

Data Date :08-Ju Sheet 2of 5	n-21		ct No.	NE/2017/0	07 Cross l	Bay Link,	Tseng Kw	van O	- Main B	ridge and A	Associate	ed Work	S	Land May		F-1-1-W-
S1-BP-10290	Piling Platform dismantle from Pile 5E and relocate to Pile 5F	Original Duration	Remaining Duraid	07-Jun-21 A	07-Jun-21	30-Jun-21	14-Jun-21	-86	28.57%	-16	30 0	6 13	20 27 04 11 18 25 Piling Platform dismantle from Pile 5E		29 05	12 19 26
	Istruction for Pile 9E (Bridge CT) - 1no.Piling Rig	45	4	21-May-21 A	21-May-21	29-Jun-21	05-Jul-21	-85		6			Bored Piling Construction for Pile 9E (B			
S1-BP-10300	Bored Piling Construction for Pile 9E - Bridge S400 (2 Piles) - 1 Piling Rig	20	0	21-May-21 A	21-May-21	04-Jun-21 A	10-Jun-21	0.5	100%	5		 Bored Piling C 	onstruction for Pile 9E - Bridge S400 (2 Piles) - 1 Pil			
S1-BP-10310	Piling Platform dismantle from Pile 9E and relocate to Pile 9F	7	4	05-Jun-21 A	28-Jun-21	29-Jun-21	05-Jul-21	-85	42.86%	6	-		Piling Platform dismantle from P	ile 9E and relocate to Pile 9F		
Bored Piling Cor S1-BP-10360	Istruction for Pile 5G (Bridge S400) - 1no.Piling Rig Bored Piling Construction for Pile 5G - Bridge S400 (2 Piles) - 1 Piling Rig	27 20	27 20	30-Jun-21 30-Jun-21	30-Jun-21 30-Jun-21	27-Jul-21 20-Jul-21	27-Jul-21 20-Jul-21	-45 -45	0%	0			:	ored Piling Construction for Pile 5G (Bridge Construction for Pile 5G - Bridge S400 (
S1-BP-10370	Piling Platform dismantle from 5G	7	7	20-Jul-21	20-Jul-21	27-Jul-21	27-Jul-21	-45	0%	0				ling Platform dismantle from 5G	211163) 111111	
	Introduction for Pile 9G (Bridge CT) - 1no.Piling Rig	27	27	29-Jun-21	29-Jun-21	26-Jul-21	26-Jul-21	-58	070	0				ed Piling Construction for Pile 9G (Bridge	CT) - Ino.Pilii	ng Rig
S1-BP-10380	Bored Piling Construction for Pile 9G - Bridge CT (2 Piles) - 1 Piling Rig	20	20	29-Jun-21	29-Jun-21	19-Jul-21	19-Jul-21	-58	0%	0			:	Construction for Pile 9G - Bridge CT (2 P	1.1	
S1-BP-10390	Piling Platform dismantle from 9G	7	7	19-Jul-21	19-Jul-21	26-Jul-21	26-Jul-21	-58	0%	0			Pili	ng Platform dismantle from 9G		
Pile Cap Constru		84 28	84 28	30-Jun-21	30-Jun-21	22-Sep-21	22-Sep-21	-88		0			·			Pile Cap Pile Cap Co
Pile Cap Constru	ction Group 1 - 2 Construction Teams ction for Pile Cap 5B (Bridge S400) - 1 Construction Team	28	28	23-Aug-21 23-Aug-21	23-Aug-21 23-Aug-21	20-Sep-21 20-Sep-21	20-Sep-21 20-Sep-21	-133 -145		0						▼ Pile Cap Co
S1-PC-10010	Precast Shell Preparation Work For Pile Cap 5B (1 Pile Cap) - 1 Construction Team	14	14	23-Aug-21	23-Aug-21	06-Sep-21	06-Sep-21	-145	0%	0					Pre	ecast Shell Preparation Work
S1-PC-10020	Precast Shell Installation and Pile Head Trimming for Pile Cap 5B (1 Pile Cap) - 1 Construction Team	14	14	06-Sep-21	06-Sep-21	20-Sep-21	20-Sep-21	-145	0%	0						Precast Shel
S1-PC-10040	Precast Shell Preparation Work For Pile Cap 9B (1 Pile Cap) - 1 Construction Team	28 14	28 14	23-Aug-21 23-Aug-21	23-Aug-21 23-Aug-21	20-Sep-21 06-Sep-21	20-Sep-21 06-Sep-21	-145 -145	0%	0					Pre	ecast Shell Preparation Work
S1-PC-10050	Precast Shell Installation and Pile Head Trimming For Pile Cap 9B (1 Pile Cap) - 1 Construction Team	14	14	06-Sep-21	06-Sep-21	20-Sep-21	20-Sep-21	-145	0%	0						Precast Shel
	ction for Pile Cap 5C (Bridge S400) - 1 Construction Team	14	14	06-Sep-21	06-Sep-21	20-Sep-21	20-Sep-21	-133		0					_	Pile Cap Co
S1-PC-10070	Precast Shell Preparation Work For Pile Cap 5C (1 Pile Cap) - 1 Construction Team	14	14	06-Sep-21	06-Sep-21	20-Sep-21	20-Sep-21	-133	0%	0					_	Precast Shel
S1-PC-10100	Precast Shell Preparation Work For Pile Cap 9C (1 Pile Cap) - 1 Construction Team	14 14	14 14	06-Sep-21 06-Sep-21	06-Sep-21 06-Sep-21	20-Sep-21 20-Sep-21	20-Sep-21 20-Sep-21	-133 -133	0%	0					_	Pile Cap Co Precast Shel
	ction Group 2 - 2 Construction Teams	84	84	30-Jun-21	30-Jun-21	22-Sep-21	22-Sep-21	-88		0			· ·	<u> </u>		Pile Cap
Pile Cap Constru S1-PC-10310	ction for Pile Cap 5D (Bridge S400) - 1 Construction Team Precast Shell Preparation Work For Pile Cap 5D (1 Pile Cap) - 1 Construction Team	35 14	35 14	30-Jun-21 30-Jun-21	30-Jun-21 30-Jun-21	04-Aug-21 14-Jul-21	04-Aug-21 14-Jul-21	-86 -86	0%	0			Precast Shell Prepar	Pile Cap Construction for Pile Car ation Work For Pile Cap 5D (1 Pile Cap)		
S1-PC-10320	Precast Shell Installation and Pile Head Trimming For Pile Cap 5D (1 Pile Cap) - 1 Construction Team	14	14	14-Jul-21	14-Jul-21	28-Jul-21	28-Jul-21	-86	0%	0				Precast Shell Installation and Pile Head Tri	nming For Pile	e Cap 5D (1 Pile Cap) - 1 Co
S1-PC-10330	Rebar Fixing and Pile Cap Concreting For Pile Cap 5D (1 Pile Cap) - 1 Construction Team	7	7	28-Jul-21	28-Jul-21	04-Aug-21	04-Aug-21	-86	0%	0			-	Rebar Fixing and Pile Cap Concr	eting For Pile C	Cap 5D (1 Pile Cap) - 1 Con
	ction for Pile Cap 9D (Bridge CT) - 1 Construction Team	35	35	30-Jun-21	30-Jun-21	04-Aug-21	04-Aug-21	-86		0				Pile Cap Construction for Pile Ca		
S1-PC-10340	Precast Shell Preparation Work For Pile Cap 9D (1 Pile Cap) - 1 Construction Team	14	14	30-Jun-21	30-Jun-21	14-Jul-21	14-Jul-21	-86	0%	0				ation Work For Pile Cap 9D (1 Pile Cap)		
S1-PC-10350	Precast Shell Installation and Pile Head Trimming For Pile Cap 9D (1 Pile Cap) - 1 Construction Team	14	14	14-Jul-21	14-Jul-21	28-Jul-21	28-Jul-21	-86	0%	0				Precast Shell Installation and Pile Head Tri		1 (1)
S1-PC-10360	Rebar Fixing and Pile Cap Concreting For Pile Cap 9D (1 Pile Cap) - 1 Construction Team	25	7	28-Jul-21	28-Jul-21 14-Jul-21	04-Aug-21	04-Aug-21	-86 -79	0%	0						e Cap 5E (Bridge S400) - 1
S1-PC-10370	ction for Pile Cap 5E (Bridge S400) - 1 Construction Team Precast Shell Preparation Work For Pile Cap 5E (1 Pile Cap) - 1 Construction Team	35 14	14	14-Jul-21 14-Jul-21	14-Jul-21 14-Jul-21	18-Aug-21 28-Jul-21	18-Aug-21 28-Jul-21	-79	0%	0				Precast Shell Preparation Work For Pile Ca		
S1-PC-10380	Precast Shell Installation and Pile Head Trimming For Pile Cap 5E (1 Pile Cap) - 1 Construction Team	14	14	28-Jul-21	28-Jul-21	11-Aug-21	11-Aug-21	-79	0%	0			-	Precast Shell Installation	and Pile Head	1 Trimming For Pile Cap 5E
S1-PC-10390	Rebar Fixing and Pile Cap Concreting For Pile Cap 5E (1 Pile Cap) - 1 Construction Team	7	7	11-Aug-21	11-Aug-21	18-Aug-21	18-Aug-21	-79	0%	0				Rebar Fixing a	and Pile Cap Co	oncreting For Pile Cap 5E (1
Pile Cap Constru S1-PC-10400	ction for Pile Cap 9E (Bridge CT) - 1 Construction Team Precast Shell Preparation Work For Pile Cap 9E (1 Pile Cap) - 1 Construction Team	35 14	35 14	14-Jul-21 14-Jul-21	14-Jul-21 14-Jul-21	18-Aug-21 28-Jul-21	18-Aug-21 28-Jul-21	-79 -79		0				Pricast Shell Preparation Work For Pile Cap	:	e Cap 9E (Bridge CT) - 1 Co ap) - 1 Construction Team
S1-PC-10410	Precast Shell Installation and Pile Head Trimming For Pile Cap 9E (1 Pile Cap) - 1 Construction Team	14	14	28-Jul-21	28-Jul-21	11-Aug-21	11-Aug-21	-79	0%	0						Trimming For Pile Cap 9E
S1-PC-10420	Rebar Fixing and Pile Cap Concreting For Pile Cap 9E (1 Pile Cap) - 1 Construction Team	7	7	11-Aug-21	11-Aug-21	18-Aug-21	18-Aug-21	-79	0%	0						oncreting For Pile Cap 9E (1
	iction for Pile Cap 5G (Bridge S400) - 1 Construction Team	28	28	25-Aug-21	25-Aug-21	22-Sep-21	22-Sep-21	-88		0				-		▼ Pile Cap
S1-PC-10430	Precast Shell Preparation Work For Pile Cap 5G (1 Pile Cap) - 1 Construction Team	14	14	25-Aug-21	25-Aug-21	08-Sep-21	08-Sep-21	-88	0%	0					1	Precast Shell Preparation Wo
S1-PC-10440	Precast Shell Installation and Pile Head Trimming For Pile Cap 5G (1 Pile Cap) - 1 Construction Team	14	14	08-Sep-21	08-Sep-21	22-Sep-21	22-Sep-21	-88	0%	0					_	Precast S
Pile Cap Constru S1-PC-10460	ction for Pile Cap 9G (Bridge CT) - 1 Construction Team Precast Shell Preparation Work For Pile Cap 9G (1 Pile Cap) - 1 Construction Team	28 14	28 14	25-Aug-21 25-Aug-21	25-Aug-21 25-Aug-21	22-Sep-21 08-Sep-21	22-Sep-21 08-Sep-21	-88 -88	0%	0						Pile Cap Precast Shell Preparation Wo
S1-PC-10470	Precast Shell Installation and Pile Head Trimming For Pile Cap 9G (1 Pile Cap) - 1 Construction Team	14	14	08-Sep-21	08-Sep-21	22-Sep-21	22-Sep-21	-88	0%	0					-	Precast S
Pier Construction	1	49	49	04-Aug-21	04-Aug-21	22-Sep-21	22-Sep-21	-86		0				·		▼ Pier Cons
_	n Group 2 - 2 Construction Teams on for Pier 5D (8.936m) (Bridge S400) - 1 Construction Team	49 21	49 21	04-Aug-21 04-Aug-21	04-Aug-21 04-Aug-21	22-Sep-21 25-Aug-21	22-Sep-21 25-Aug-21	-86 -86		0				Pier	Construction f	Pier Con or Pier 5D (8.936m) (Bridge
S1-PP-10210	Section 1 Pier 5D (2.936m)- Bridge S400 - 1 Construction Team	9	9	04-Aug-21	04-Aug-21	13-Aug-21	13-Aug-21	-86	0%	0						e S400 - 1 Construction Team
S1-PP-10220	Section 2 Pier 5D (3.5m)- Bridge S400 - 1 Construction Team	12	12	13-Aug-21	13-Aug-21	25-Aug-21	25-Aug-21	-86	0%	0				Sect	ion 2 Pier 5D ((3.5m)- Bridge S400 - 1 Cor
Pier Construction S1-PP-10230	n for Pier 9D (10,338m) (Bridge CT) - 1 Construction Team Section 1 Pier 9D (4.5m)- Bridge CT - 1 Construction Team	21	21	04-Aug-21	04-Aug-21	25-Aug-21	25-Aug-21	-86 86	09/	0						for Pier 9D (10.338m) (Bridge T - 1 Construction Team
S1-PP-10230 S1-PP-10240	Section 1 Pier 9D (4.5m)- Bridge CT - 1 Construction Team Section 2 Pier 9D (3.5m)- Bridge CT - 1 Construction Team	12	12	04-Aug-21 13-Aug-21	04-Aug-21 13-Aug-21	13-Aug-21 25-Aug-21	13-Aug-21 25-Aug-21	-86 -86	0%	0						(3.5m)- Bridge CT - 1 Cons
	on for Pier 5E (10.536m) (Bridge S400) - 1 Construction Team	28	28	25-Aug-21	25-Aug-21	22-Sep-21	22-Sep-21	-86	070	0						Pier Con
S1-PP-10250	Section 1 Pier 5E (6m)- Bridge S400 - 1 Construction Team	9	9	25-Aug-21	25-Aug-21	03-Sep-21	03-Sep-21	-86	0%	0					Section	1 Pier 5E (6m)- Bridge S4
S1-PP-10260	Section 2 Pier 5E (1.036m)- Bridge S400 - 1 Construction Team	7	7	03-Sep-21	03-Sep-21	10-Sep-21	10-Sep-21	-86	0%	0						Section 2 Pier 5E (1.036)
		4										Date	Revision	Che	ecked	Approved
Remaini Primary I	ng Level of Effort Remaining Work ♦ Milest Baseline Critical Remaining Work ▼ Sumn						CRBC				08-Ju		Monthly updated on 08 June 2021	- One		, pp10100
Actual W	Ğ	nary			Thr	ee Month	Rolling P	rograi	mme							
	· · · · · · · · · · · · · · · · · · ·															

Data Date :08-Jun Sheet 3of 5	-21	Contrac	t No.	NE/2017/0	07 Cross l	Bay Link,	Tseng Kw	an O	- Main	ı Brid	lge and	d Associ	iateo	d Works				
civity ID	ActivityName	Original Duration	Remaining Durati	on Start	Planned+Start	Finish	Planned+Finish	Total Float	Activity% Complete	TRA /	ariance+-+Finish+Da	23 30	- A	June 2021	July2021	August 2021 01 08 15 22	20 05	September 2021 12 19 26
S1-PP-10270	Section 3 Pier 5E (3.5m)- Bridge S400 - 1 Construction Team	12	12	10-Sep-21	10-Sep-21	22-Sep-21	22-Sep-21	-86	0%		0	25 30	1	13 20 21	0+ 11 10 23	01 06 15 22	25 00	Section 3
	for Pier 9E (13.538m) (Bridge CT) - 1 Construction Team	28	28	25-Aug-21	25-Aug-21	22-Sep-21	22-Sep-21	-86			0					_		Pier Con
S1-PP-10280	Section 1 Pier 9E (6m)- Bridge CT - 1 Construction Team	9	9	25-Aug-21	25-Aug-21	03-Sep-21	03-Sep-21	-86	0%		0					_		on 1 Pier 9E (6m)- Bridge CT
S1-PP-10290	Section 2 Pier 9E (4.038m)- Bridge CT - 1 Construction Team	7	7	03-Sep-21	03-Sep-21	10-Sep-21	10-Sep-21	-86	0%		0							Section 2 Pier 9E (4.038r
S1-PP-10300	Section 3 Pier 9E (3.5m)- Bridge CT - 1 Construction Team	12	12	10-Sep-21	10-Sep-21	22-Sep-21	22-Sep-21	-86	0%		0							Section 3
	t Diaphragm Construction	26	26	25-Aug-21	25-Aug-21	20-Sep-21	20-Sep-21	-84			0					_		Pier Head S
Pier Head Segmen	t Diaphragn Construction Group 2 - 2 Construction Teams Pier Head Segment Diaphragm for Pier 5D, 9D(2 Diaphragms) - 2 Construction Teams	26	26 26	25-Aug-21 25-Aug-21	25-Aug-21 25-Aug-21	20-Sep-21 20-Sep-21	20-Sep-21 20-Sep-21	-84 -84	0%		0							Pier Head S Pier Head S
		16	16	09-Jun-21	09-Jun-21	25-Jun-21	25-Jun-21	-145	0,0		0		-	Pre-drilling	Works			
Pre-drilling Works Pre -Drilling Consti	ruction Group 1 - 4 Nos. Pre-Drilling Rigs	16		09-Jun-21	09-Jun-21	25-Jun-21	25-Jun-21	-145			0		-	: ~	g Construction Group 1 - 4 Nos. Pro	e-Drilling Rigs		
	er 5B (Bridge S400)- 2 Nos. Drilling Rigs	16		09-Jun-21	09-Jun-21	25-Jun-21	25-Jun-21	-145	00/		0	ļ	_	· ·	g for Pier 5B (Bridge S400)- 2 No Orilling Rig Mobilisation for Pre - D	,		
S1-PD-10010	Platform Erection and Pre-Drilling Rig Mobilisation for Pre - Drilling Work For Pile 5B	4	4	09-Jun-21	09-Jun-21	13-Jun-21	13-Jun-21	-145	0%		0		- -					
S1-PD-10020	Pre-Drilling for Pile 5B (2 holes) Bridge S400 - 2 Drilling Rigs	7	7	13-Jun-21	13-Jun-21	20-Jun-21	20-Jun-21	-145	0%		0				e 5B (2 holes) Bridge S400 - 2 Dri			
S1-PD-10030	Dismantle Platform and Pre-Drilling Rig from Pile 5B and Relocate to Pile 5C	5	5	20-Jun-21	20-Jun-21	25-Jun-21	25-Jun-21	-145	0%		0				Platform and Pre-Drilling Rig from			
Pre -Drilling for Pi S1-PD-10040	er 9B (Bridge CT) - 2 Nos. Drilling Rigs Platform Erection and Pre-Drilling Rig Mobilisation for Pre - Drilling Work For Pile 9B	16 4	16 4	09-Jun-21 09-Jun-21	09-Jun-21 09-Jun-21	25-Jun-21 13-Jun-21	25-Jun-21 13-Jun-21	-145 -145	0%		0			· · · · · · · · · · · · · · · · · · ·	g for Pier 9B (Bridge CT) - 2 Nos. Drilling Rig Mobilisation for Pre - D			
S1-PD-10050	Pre-Drilling for Pile 9B (2 holes) Bridge CT - 2 Drilling Rigs	7	7	13-Jun-21	13-Jun-21	20-Jun-21	20-Jun-21	-145	0%		0	-			e 9B (2 holes) Bridge CT - 2 Drilli			
															Platform and Pre-Drilling Rig from			
S1-PD-10060	Dismantle Platform and Pre-Drilling Rig from Pile 9B and Relocate to Pile 9C	5	5	20-Jun-21	20-Jun-21	25-Jun-21	25-Jun-21	-145	0%		0			Dismanue	radomi and Fie-Drilling Rig Irom	File 9B and Relocate to File 9C		
	-All Works within Portion II,III,IV and VI and Marine Viaduct	373 373	162 162	03-Sep-20 A 03-Sep-20 A	09-Nov-20 09-Nov-20	16-Nov-21	16-Nov-21 16-Nov-21	598 598			0							
Steel-Concrete Tra		25	25	05-Aug-21	05-Aug-21	02-Sep-21	02-Sep-21	-73			0					-	Steel-C	Concrete Transition Zone
S2-SC2000	Construction of steel-concrete transition zone between west side span steel deck and concrete deck	18	18	05-Aug-21	05-Aug-21	25-Aug-21	25-Aug-21	-78	0%	0	0					(Construction of ste	eel-concrete transition zone be
S2-SC2020	Construction of steel-concrete transition zone between east side span steel deck and concrete deck	18	18	05-Aug-21	05-Aug-21	25-Aug-21	25-Aug-21	-73	0%	0	0						Construction of ste	eel-concrete transition zone be
S2-SC2040	Installation of tendon and prestressing at transition zone	7	7	26-Aug-21	26-Aug-21	02-Sep-21	02-Sep-21	-73	0%	0	0					•	: Installat	tion of tendon and prestressing
Street Furniture, Pa	rapet and Sign Gantry	88	88	30-Jun-21	30-Jun-21	13-Oct-21	13-Oct-21	-78			0			-				
S2-SF2000	Installation of parapet, balustrade, isolation panels and weatherproof pillar box	56	56	30-Jun-21	30-Jun-21	03-Sep-21	03-Sep-21	-78	0%	0	0						Install	lation of parapet, balustrade,is
S2-SF2020	Installation of traffic signs and sign gantry for TCSS	32	32	29-Jul-21	29-Jul-21	03-Sep-21	03-Sep-21	-78	0%	0	0	1				:	Install	lation of traffic signs and sign
S2-SF2030	Remaining civil provision works for TCSS	32	32	04-Sep-21	04-Sep-21	13-Oct-21	13-Oct-21	-78	0%	0	0							
Assocaited, E&M V	Vorks for CBL Main Bridge and Marine Viaduct	61	61	03-Sep-21	03-Sep-21	16-Nov-21	16-Nov-21	-65			0						-	
Assocaited, E&M I S2-AW2020	Installation and T&C Installation of under bridge mobile gantry	61 60	61 60	03-Sep-21 04-Sep-21	03-Sep-21 04-Sep-21	16-Nov-21 16-Nov-21	16-Nov-21 16-Nov-21	-65 -65	0%	0	0							
										0	0							
S2-AW2040	Installation of arch inspection cradle	60	60	04-Sep-21	04-Sep-21	16-Nov-21	16-Nov-21	-65	0%	0								
S2-AW2190	Installation of SHMS	48	48	03-Sep-21	03-Sep-21	01-Nov-21	01-Nov-21	-73	0%	0	0							
S2-AW2195	Installation of Fireman	48	48	03-Sep-21	03-Sep-21	01-Nov-21	01-Nov-21	-73	0%	0	0							
Pier (Precast Pier u	ınder CSD) crane barge 4000 Tons	54 54	5	16-Mar-21 A 16-Mar-21 A	09-Apr-21 09-Apr-21	12-Jun-21 12-Jun-21	12-Jun-21 12-Jun-21	-58 -58			0			Pier (Precast Pier under CSD Pier Erection with crane barg				
Pier W5		54	5	16-Mar-21 A	09-Apr-21	12-Jun-21	12-Jun-21	-58			0			Pier W5				
S2-PR3330	In-situ concrete infill for cross beam -W5	10	0	16-Mar-21 A	09-Apr-21	04-Jun-21 A	20-Apr-21		100%	0	-36		In-situ c	concrete infill for cross beam -W5				
S2-PR3340	Installation of temp. Bearing/jacking system -W5	5	5	08-Jun-21	08-Jun-21	12-Jun-21	12-Jun-21	-58	0%	0	0			Installation of temp. Bearing	jacking system -W5			
Concrete Bridge D	ecks ion of Precast Girder for Marine Viaduct	273	103	03-Sep-20 A	09-Nov-20	09-Oct-21	09-Oct-21	514			0							
	of East Side of Precast Girder	187 187	103 56	20-Oct-20 A 20-Oct-20 A	24-Feb-21 24-Feb-21	09-Oct-21 09-Oct-21	09-Oct-21 09-Oct-21	-34			0						<u> </u>	
S2-CB2950	Construction of in-situ diaphragm at Pier E3 ,Pier E4,Pier E5,Pier E6	160	4	20-Oct-20 A	24-Feb-21	07-Aug-21	06-Sep-21	-34	97.5%	0	25						C	onstruction of in-situ diaphrag
S2-CB2960	Prestressing East E2-EA	26	26	09-Aug-21	09-Aug-21	07-Sep-21	07-Sep-21	-34	0%	0	0						I	Prestressing East E2-EA
S2-CB2965	Installation of Permanent Bearing and fine-tuning East EA to E2	26	26	08-Sep-21	08-Sep-21	09-Oct-21	09-Oct-21	-34	0%	0	0						•	
S2-CB2970	Movement joint installation	26	26	09-Aug-21	09-Aug-21	07-Sep-21	07-Sep-21	-23	0%	0	0						1	Movement joint installation
S2-CB2980	Construction of longitudinal stitch East	20	20	08-Sep-21	08-Sep-21	02-Oct-21	02-Oct-21	-34	0%	0	0	-					-	
Remaining Works	of West Side of Precast Girder	80	80	03-Jul-21	03-Jul-21	06-Oct-21	06-Oct-21	-31			0			-				
S2-CB2722	Construction of in-situ diaphragm at Pier W3 and Pier W4	28	28	03-Jul-21	03-Jul-21	04-Aug-21	04-Aug-21	-31	0%	0	0			-		Construction of in-situ diaphr	agm at Pier W3 ar	nd Pier W4
S2-CB2725	Prestressing West W2-W5	26	26	05-Aug-21	05-Aug-21	03-Sep-21	03-Sep-21	-31	0%	0	0						Prestre	essing West W2-W5
S2-CB2726	Installation of Permanent Bearing and fine-tuning East E2 to E5	26	26	04-Sep-21	04-Sep-21	06-Oct-21	06-Oct-21	-31	0%	0	0						_	
S2-CB2727	Construction of longitudinal stitch West W2-W5	20	20	04-Sep-21	04-Sep-21	28-Sep-21	28-Sep-21	-31	0%	0	0	1						(
	ete Deck Installaiton	82	57	18-May-21 A	08-May-21	14-Aug-21	14-Aug-21	560			0		+			2nd Batch Conc	crete Deck Installa	aiton
SE7-A S2-CB2320	Preparation Work, Roll Out and Delivery of Precast Box Girder Span E7 - Abut. EA(South Deck)	22 11	22 11	19-Jun-21 19-Jun-21	19-Jun-21 19-Jun-21	15-Jul-21 02-Jul-21	15-Jul-21 02-Jul-21	-72 -72	0%	0	0			P	SE7-A reparation Work, Roll Out and Deliv	very of Precast Box Girder Span E7 - A		Deck)
S2-CB2330	Erection of precast girder for span E7 - Abutment EA(South Deck)	1	1	03-Jul-21	03-Jul-21	03-Jul-21	03-Jul-21	-72	0%	0	0	-		I.	Erection of precast girder for span E	7 Abutment EA(South Deck)		
12 032550	1 0 1	•	-								-				_			
Domainin	a Lovel of Effort Demaining West	lilestone	Τ				~ ~ ~					I		Date	Revision		Checked	Approved
							CRBC					to	08-Jur		dated on 08 June 2021		· · ·	.,,
Primary B Actual Wo		ummary			Thr	ee Month	Rolling P	rogra	mme									
Actual WC	ANY A DOZEIII IE IAIIEZIOI IE																	

Data Date:08-Jun-21 Contract No. NE/2017/07 Cross Bay Link, Tseng Kwan O - Main Bridge and Associated Works Sheet 4of 5 Remove Supporting Beam and Delivery Barge Return to Factory S2-CB2340 05-Inl-21 05-Inl-21 15-Inl-21 15-Inl-21 Preparation Work, Roll Out and Delivery of Precast Box Girder Span E3 - E4 (North Deck) Preparation Work, Roll Out and Delivery of Precast Box Girder Span E3 - E4 (North Deck) S2-CB2350 11 05-Jul-21 05-Jul-21 16-Jul-21 16-Jul-21 -71 0% Erection of Precast Girder for Span E3 - E4 (North Deck) 17-Jul-21 17-Jul-21 17-Jul-21 17-Jul-21 -71 Erection of Precast Girder for Span E3 - E4 (North Deck) S2-CB2360 0% Remove Supporting Beam and Delivery Barge Return to Factory 10 S2-CB2370 Remove Supporting Beam and Delivery Barge Return to Factory 10 19_InL21 19-Jul-21 29-Inl-21 29-Jul-21 -71 0% 20-Inl-21 13-Aug-21 31-Jul-21 Preparation Work, Roll Out and Delivery of Precast Box Girder Span E2 - E3(Nort Preparation Work, Roll Out and Delivery of Precast Box Girder Span E2 - E3(North Deck) S2-CB2410 20-Jul-21 20-Jul-21 31-Jul-21 ■ Erection of Precast Girder for Span E2 - E3(North Deck) -71 S2-CB2420 Erection of Precast Girder for Span E2 - E3(North Deck) 02-Aug-21 02-Aug-21 02-Aug-21 02-Aug-21 Remove Supporting Beam and Delivery Barge Return to Factory 10 561 0% S2-CB2430 Remove Supporting Beam and Delivery Barge Return to Factory 10 03-Aug-21 03-Aug-21 13-Aug-21 13-Aug-21 21-Inl-21 Preparation Work, Roll Out and Delivery of Precast Box Girder Span E2 - E3 (South Deck) Preparation Work, Roll Out and Delivery of Precast Box Girder Span E2 - E3 (S S2-CB2440 11 21-Jul-21 21-Jul-21 02-Aug-21 02-Aug-21 -72 Erection of Precast Girder for Span E2 - E3 (South Deck) S2-CB2450 Erection of Precast Girder for Span E2 - E3 (South Deck) -72 0% 0 03-Aug-21 03-Aug-21 03-Aug-21 03-Aug-21 Remove Supporting Beam and Delivery Barge Return to Factor 10 S2-CB2460 Remove Supporting Beam and Delivery Barge Return to Factory 10 04-Aug-21 04-Aug-21 14-Aug-21 14-Aug-21 560 0% Preparation Work, Roll Out and Delivery of Precast Box Girder Span W2 - W3 (North Deck) Preparation Work, Roll Out and Delivery of Precast Box Girder Span W2 - W3 (North Deck) S2-CB2470 18-May-21 A 08-May-21 21-May-21 11 03-Jun-21 A -11 -2 Erection of Precast Girder for Span W2 - W3 (North Deck) Erection of Precast Girder for Span W2 - W3 (North Deck) 07-Jun-21 A 100% S2-CB2480 04-Jun-21 A 04-Jun-21 04-Jun-21 Remove Supporting Beam and Delivery Barge Return to Factory 10 -68 70% S2-CB2490 Remove Supporting Beam and Delivery Barge Return to Factory 08-Jun-21 A 08-Jun-21 10-Jun-21 19-Jun-21 Preparation Work, Roll Out and Delivery of Precast Box Girder Span W2 - W3 (South Deck) Preparation Work, Roll Out and Delivery of Precast Box Girder Span W2 - W3 (South Deck) S2-CB2500 -72 08-Jun-21 A 08-Jun-21 16-Jun-21 21-Jun-21 ■ Erection of Precast Girder for Span W2 - W3 (South Deck) S2-CB2510 Erection of Precast Girder for Span W2 - W3 (South Deck) 17-Jun-21 17-Jun-21 17-Jun-21 17-Jun-21 -72 Remove Supporting Beam and Delivery Barge Return to Factory S2-CB2520 Remove Supporting Beam and Delivery Barge Return to Factory 10 10 18-Jun-21 18-Jun-21 29-Jun-21 29-Jun-21 -72 0% 12-Jul-21 Preparation Work, Roll Out and Delivery of Precast Box Girder Span W4 - W5 (South Deck) S2-CB2530 Preparation Work, Roll Out and Delivery of Precast Box Girder Span W4 - W5 (South Deck) 16-Jun-21 28-Jun-21 28-Jun-21 16-Jun-21 Erection of Precast Girder for Span W4 - W5 (South Deck) S2-CB2540 Erection of Precast Girder for Span W4 - W5 (South Deck) -70 29-Jun-21 29-Jun-21 29-Jun-21 29-Jun-21 10 -69 Remove Supporting Beam and Delivery Barge Return to Factory S2-CB2550 Remove Supporting Beam and Delivery Barge Return to Factory 12-Jul-21 12-Jul-21 0% 10 30-Jun-21 30-Jun-21 06-Inl-21 S2-CB2380 Preparation Work, Roll Out and Delivery of Precast Box Girder Span E3 - E4 (South Deck) Preparation Work, Roll Out and Delivery of Precast Box Girder Span E3 - E4 (South Deck) 06-Jul-21 17-Jul-21 17-Jul-21 06-Jul-21 ■ Erection of Precast Girder for Span E3 - E4 (South Deck) S2-CB2390 Erection of Precast Girder for Span E3 - E4 (South Deck) 19-Jul-21 19-Jul-21 19-Jul-21 19-Jul-21 -72 10 Remove Supporting Beam and Delivery Barge Return to Factory -72 S2-CB2400 Remove Supporting Beam and Delivery Barge Return to Factory 10 20-Jul-21 20-Jul-21 30-Jul-21 30-Jul-21 0% ▼ Crane Barge Mobilisation For 2nd Batch Concrete Deck Installation 03-Inn-21 A 3-Inn-21 A 28-May-21 28-May-21 on of crane barge (~5000T) for 2nd batch of concrete Deck Installation ** Assume 28/05/2021 28-May-21 S2-CB3000 Mobilization of crane barge (~5000T) for 2nd batch of concrete Deck Installation ** Assume 28/05/2021 03-Jun-21 A Preparation Work, Roll Out and Delivery of Precast Box Girder Span W4 - W5 (North Deck) S2-CB2290 Preparation Work, Roll Out and Delivery of Precast Box Girder Span W4 - W5 (North Deck) 18-Jun-2 0% Erection of Precast Girder for Span W4 - W5 (North Deck) 02-Jul-21 02-Jul-21 02-Jul-21 02-Jul-21 -71 Erection of Precast Girder for Span W4 - W5 (North Deck) Remove Supporting Beam and Delivery Barge Return to Factory 10 03-Jul-21 14-Jul-21 -71 0% Remove Supporting Beam and Delivery Barge Return to Factory Procurement and delivery of fabricated movement joints Procurement and delivery of fabricated movement joints 180 20-Oct-20 A 09-Nov-20 23-Jul-21 19-Jun-21 78.89% 38 S2-CB2488 Procurement and delivery of bituminous materials 180 93 03-Sep-20 A 02-Jan-21 27-Sep-21 -49 48.33% 0 11-Aug-21 08-May-21 03-Sep-21 ▼ Main Span (Steel) and Arch Ribs Frection of Steel Arch Bridge ning of Main Steel Arch Bridge S2-MS2060 Positioning of Main Steel Arch Bridge 10 04-May-21 A 08-May-21 14-May-21 A 20-May-21 100% Crane Barge Return to Factory for Side Span Transportation 22-May-21 100% ne Barge Return to Factory for Side Span Transportation S2-MS2061 15-May-21 A 15-May-21 22-May-21 A S2-MS2062 Installation of Permanent Bearing on E1 and W1 & fine-tuning Steel Arch Bridge 26 Installation of Permanent Bearing on E1 and W1 & fine-tuning Steel Arch Bridge 15-May-21 A 15-May-21 16-Jun-21 16-Jun-21 nent of hanger cable force S2-MS2073 15 15-May-21 Adjustment of hanger cable force 15-May-21 A 02-Jun-21 A 02-Jun-21 S2-MS2077 Removal of Temporary Work/ Equipment 30 30 17-Jun-21 17-Jun-21 22-Jul-21 22-Jul-21 -28 0% ■ Side Span Deck(Steel) West Side Span Deck Positioning of West Side Span Deck Positioning of West Side Span Deck 15-Jun-21 S2-SS2080 15-Jun-21 19-Jun-21 19-Jun-21 38 Weld Connection Side Span and Main Span Weld Connection Side Span and Main Span 38 -78 0% S2-SS2100 21-Jun-21 21-Jun-21 04-Aug-21 04-Aug-21 Removal of Temporary Works S2-SS2240 Removal of Temporary Works 26 03-Sep-21 03-Sep-21 -65 0% 05-Aug-21 05-Aug-21 ▼ East Side Span Deck Fast Side Span Deck Positioning of East Side Span Deck S2-SS2180 Positioning of East Side Span Deck 08-Jun-21 A 08-Jun-21 12-Jun-21 12-Jun-21 -78 Weld Connection Side Span and Main Span Weld Connection Side Span and Main Span 26 -61 0% S2-SS2200 26 21-Jun-21 21-Inn-21 21-Inl-21 21-Inl-21 Removal of Temporary Works S2-SS2220 Removal of Temporary Works 26 26 22-Jul-21 22-Jul-21 20-Aug-21 20-Aug-21 -53 0% Sea Transportation of Side Spar Sea Transportation of Side Spa 23-May-21 A 23-May-21 Date Revision Checked Approved Remaining Level of Effort Remaining Work ◆ Milestone **CRBC** 08-Jun-21 Monthly updated on 08 June 2021 Primary Baseline Summary Critical Remaining Work **Three Month Rolling Programme** ♦ Baseline Milestone Actual Work


	ActivityName	Original Duration	Remaining Duratio	n Start	Planned+Start	Finish	Planned+Finish	Total Float	Activity% Complete	TRA /	ariance+-+Finish+D	H-Dal
S2-SS2020	Load-Out East and West Side Span Steel Bridge To Delivery Barge	6	0	23-May-21 A	23-May-21	28-May-21 A	28-May-21		100%	0	0	Load-Out East and West Side Span Steel Bridge To Delivery Barge
S2-SS2040	Delivery the East and West Side Span Steel Bridge from Factory to Hong Kong	10	0	29-May-21 A	29-May-21	07-Jun-21 A	07-Jun-21		100%	2.7	0	Delivery the East and West Side Span Steel Bridge from Factory to Hong Kong
E&M Works in Po	ortion VI	30	30	13-Aug-21	13-Aug-21	16-Sep-21	16-Sep-21	29			0	▼ E&M W
S2-EW2000	100A TPN isolator, road lighting	30	30	13-Aug-21	13-Aug-21	16-Sep-21	16-Sep-21	29	0%	0	0	100ATI
ection 5 of the W	Vorks-All Works within Portion V (CBL E&M Plantroom)	339	118	30-Jul-20 A	07-Sep-20	28-Oct-21	28-Oct-21	14			0	
Remianing Work	,	339	118	30-Jul-20 A	07-Sep-20	28-Oct-21	28-Oct-21	14			0	
S5-PR2120	External works (inclluding lanscaping)	90	45	30-Jul-20 A	07-Sep-20	31-Jul-21	23-Dec-20	64	50%	0	-176	External works (inclluding lanscaping)
S5-PR2200	Water works, pluming and drainage works	60	23	30-Jul-20 A	24-Dec-20	27-Aug-21	10-Mar-21	64	61.67%	0	-139	Water works, pluming and drainage
S5-PR2290	Cable Installation Work After Access Permitted (Portion VI)	63	63	13-Aug-21	13-Aug-21	28-Oct-21	28-Oct-21	14	0%	0	0	
	, , ,			_	_				070	U I		
Major Services Sy	•	295	100	28-Sep-20 A 02-Oct-20 A	09-Oct-20 09-Mar-21	06-Oct-21 06-Oct-21	06-Oct-21 06-Oct-21	32			0	
Electrical System UPS Room	<u> </u>	173 100		08-Jun-21	09-iviai-21 08-Jun-21	06-Oct-21	06-Oct-21 06-Oct-21	32 29				
S5-PR2580	UPS Installation (Including E&M Work)	100	100	08-Jun-21	08-Jun-21	06-Oct-21	06-Oct-21	29	0%	0	0	
Generator Room	1	171	98	02-Oct-20 A	09-Mar-21	04-Oct-21	04-Oct-21	34			0	
S5-PR2500	Generator Installation (Including E&M Work)	90	50	02-Oct-20 A	09-Mar-21	06-Aug-21	28-Jun-21	34	44.44%	0	-33	Generator Installation (Including E&M Work)
S5-PR2540	Generator SAT	3	3	07-Aug-21	07-Aug-21	10-Aug-21	10-Aug-21	34	0%	0	0	Generator SAT
S5-PR2545	Testing and Commisioning	45	45	11-Aug-21	11-Aug-21	04-Oct-21	04-Oct-21	34	0%	0	0	
										Ů		▼ Fire Services System
Fire Services Syst Statutory Inspect		80	7	20-Jan-21 A 20-Jan-21 A	09-Mar-21 09-Mar-21	16-Jun-21 16-Jun-21	16-Jun-21 16-Jun-21	125 125			0	Statutory Inspection
S5-PR2800	WSD Inspection	14	7	21-Jan-21 A	09-Mar-21	16-Jun-21	24-Mar-21	125	50%	0	-66	WSD Inspection
S5-PR2820	FSD Inspection	14	0	20-Jan-21 A	09-Mar-21	11-May-21 A	24-Mar-21		100%	0	-37	
S5-PR3020	Accomplish of FS Work	0	0			16-Jun-21	16-Jun-21	125	0%	0	0	★ Accomplish of FS Work
	Accomplish of 13 work							123	078	U		
MVAC System Installation of MV	VAC System	271 271	76 76	28-Sep-20 A 28-Sep-20 A	09-Oct-20 09-Oct-20	06-Sep-21 06-Sep-21	06-Sep-21 06-Sep-21	56 56			0	✓ MVAC System ✓ Installation of MVAC
S5-PR2840	MVAC Installation Work	70	58	28-Sep-20 A	09-Oct-20	16-Aug-21	02-Jan-21	56	17.14%	0	-183	MVAC Installation Work
S5-PR2900	MVAC Testing and Commissioning	18	18	17-Aug-21	17-Aug-21	06-Sep-21	06-Sep-21	56	0%	0	0	MVAC Testing and Co
S5-PR2920	Accomplish of MVAC Installation	0						56		0	0	★ Accomplish of MVAC
S5-PR2920	Accomplish of MVAC installation	U	0			06-Sep-21	06-Sep-21	30	0%	0	U	Accomplish of the vac

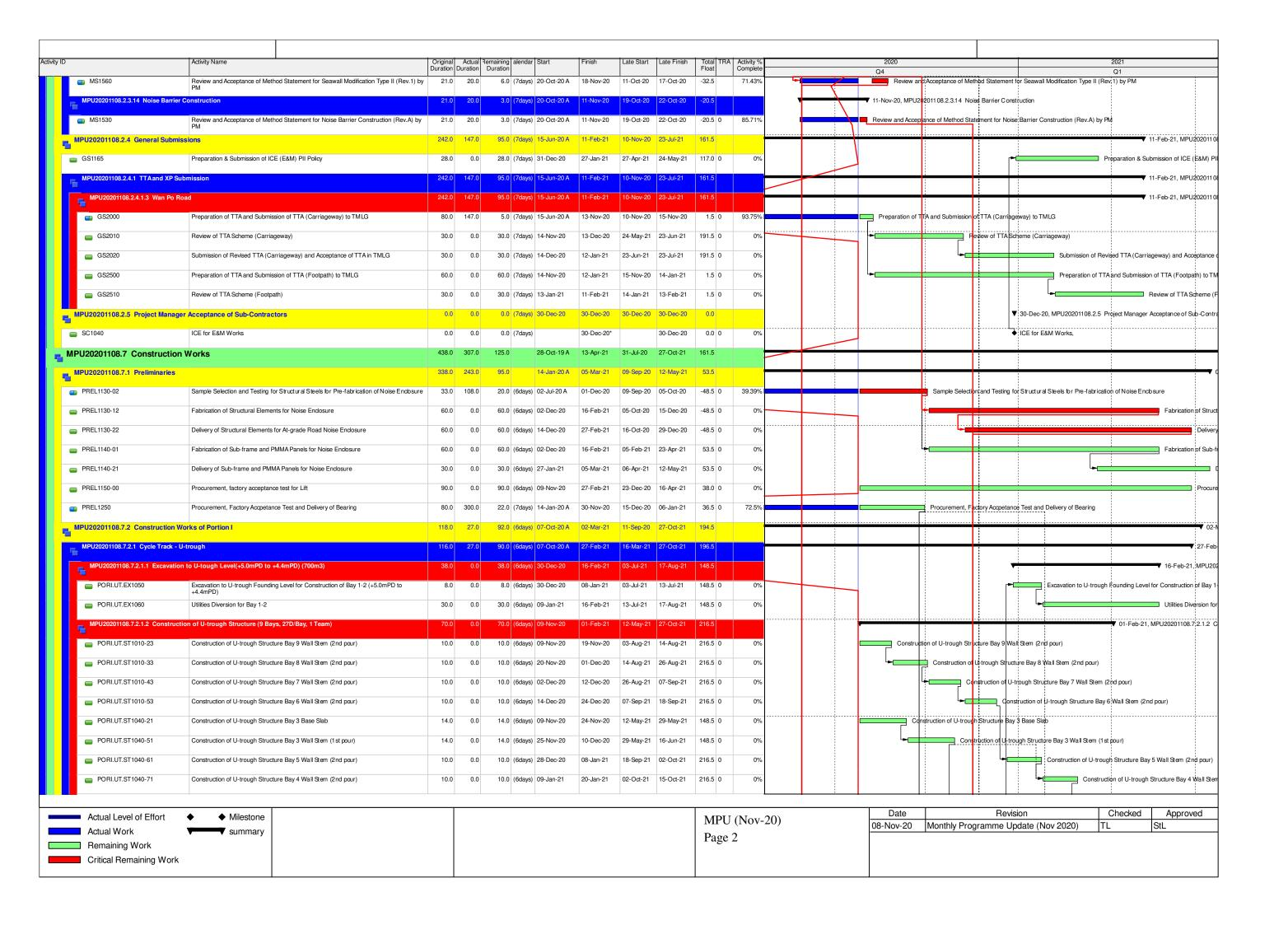
CRBC
Three Month Rolling Programme

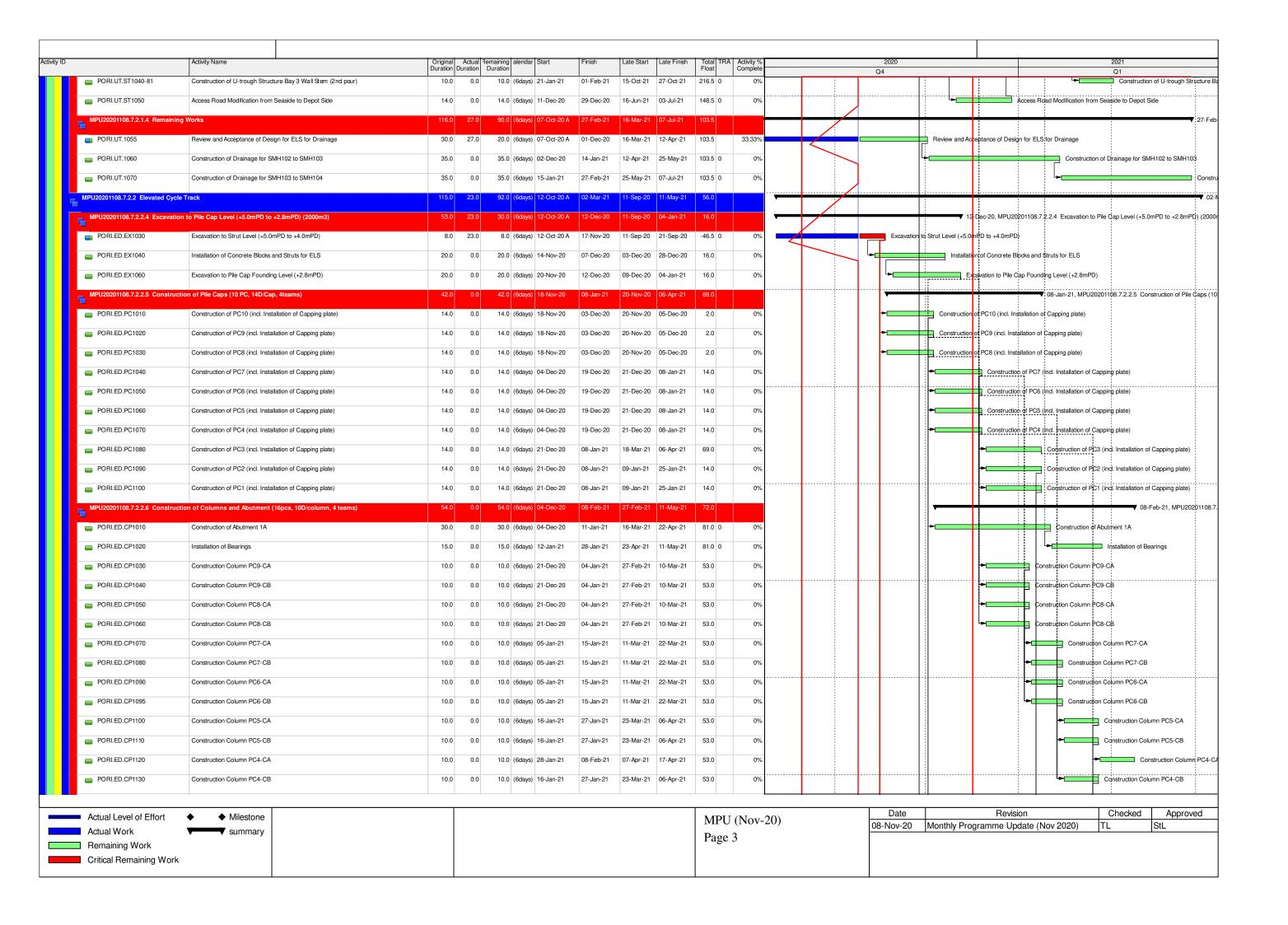
Date	Revision	Checked	Approved
08-Jun-21	Monthly updated on 08 June 2021		

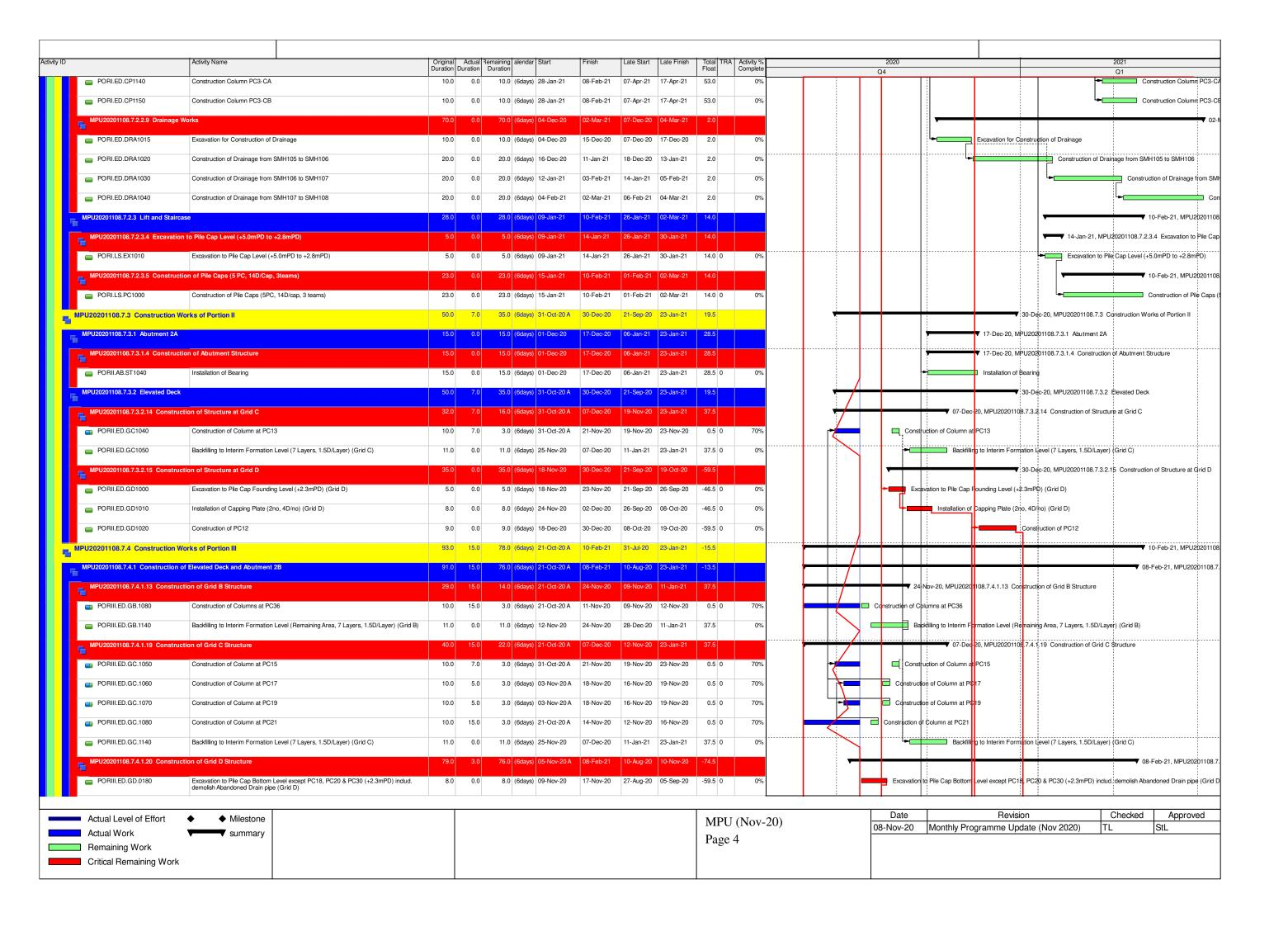


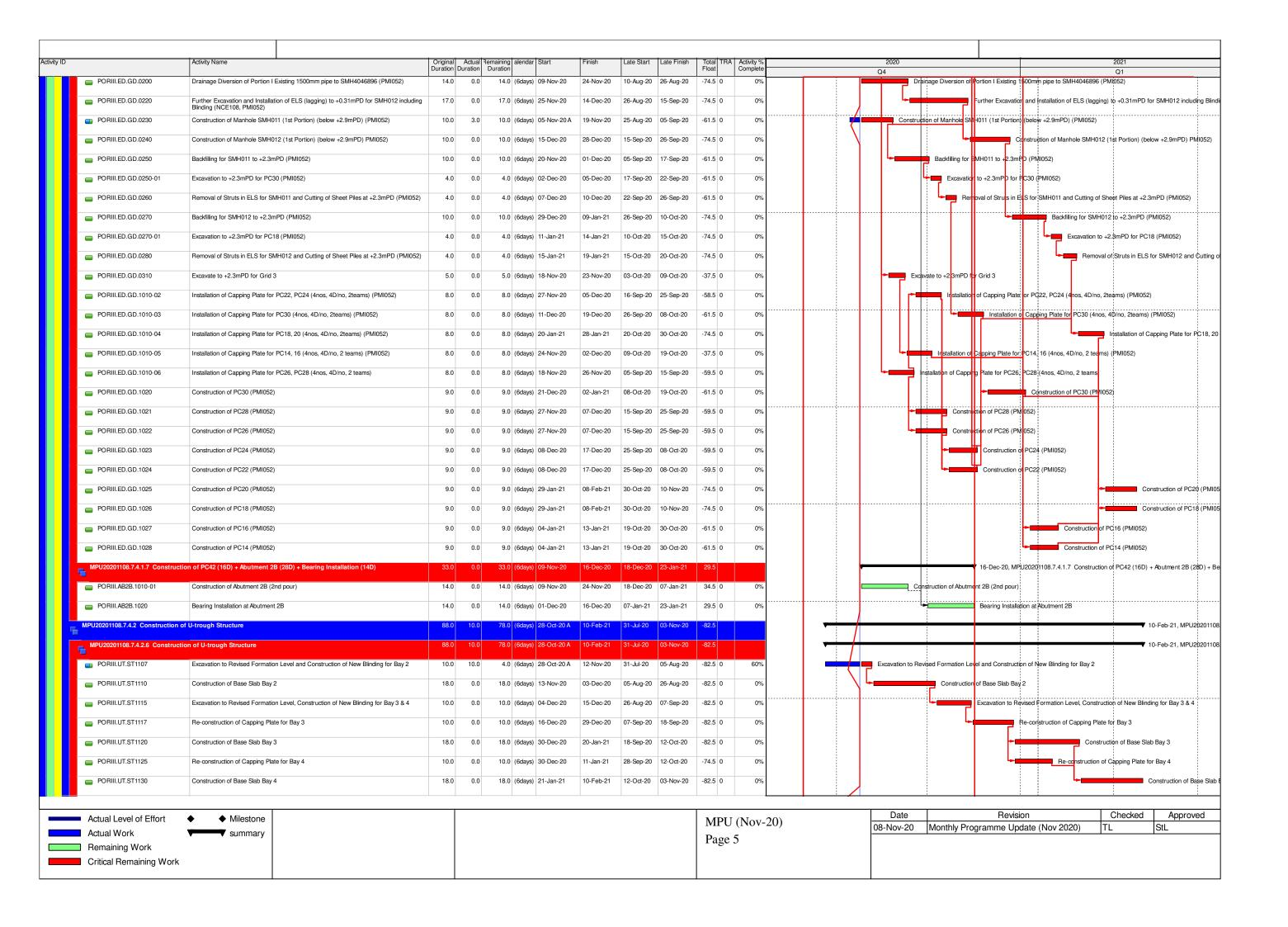
Contract 2

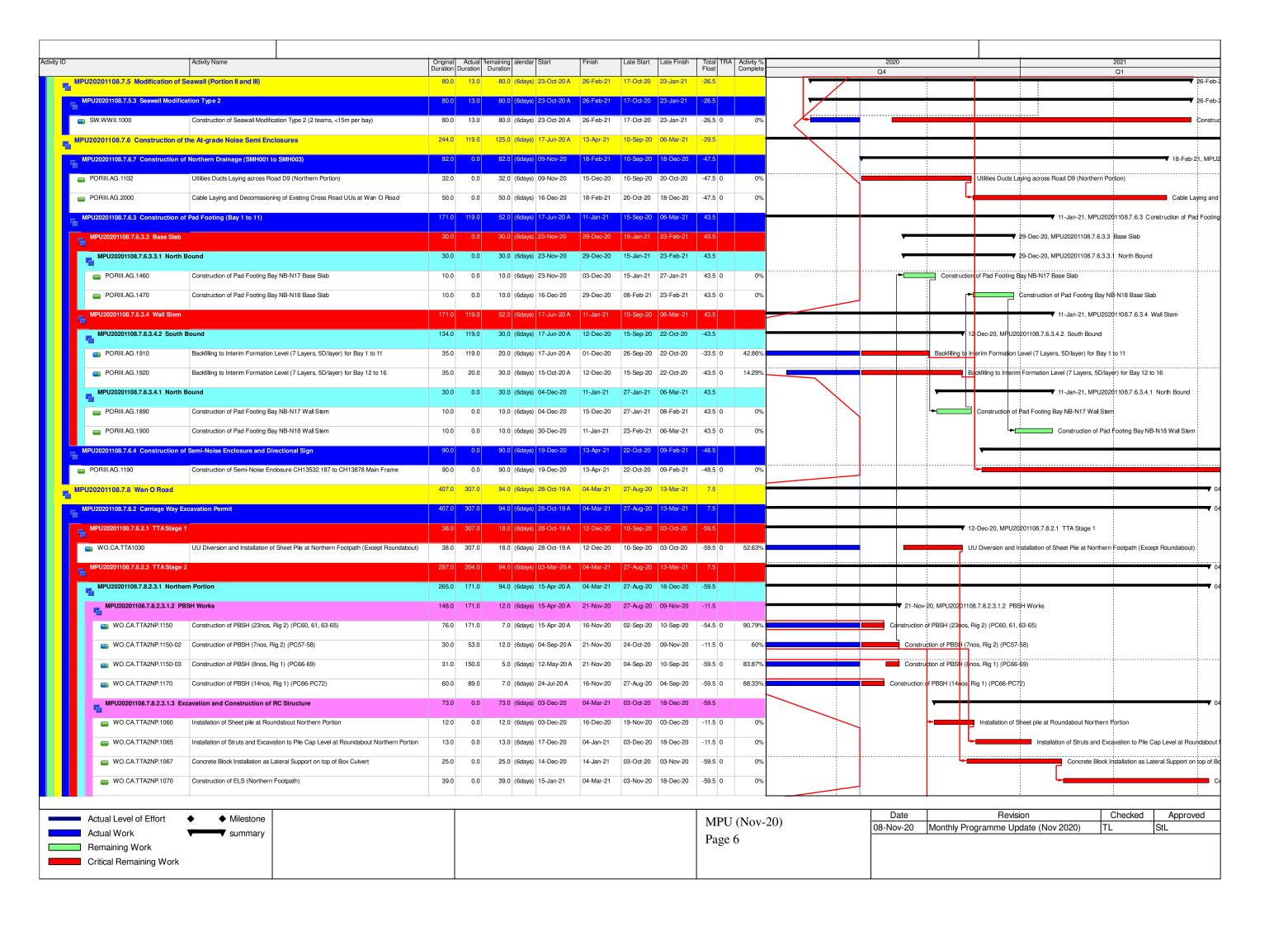


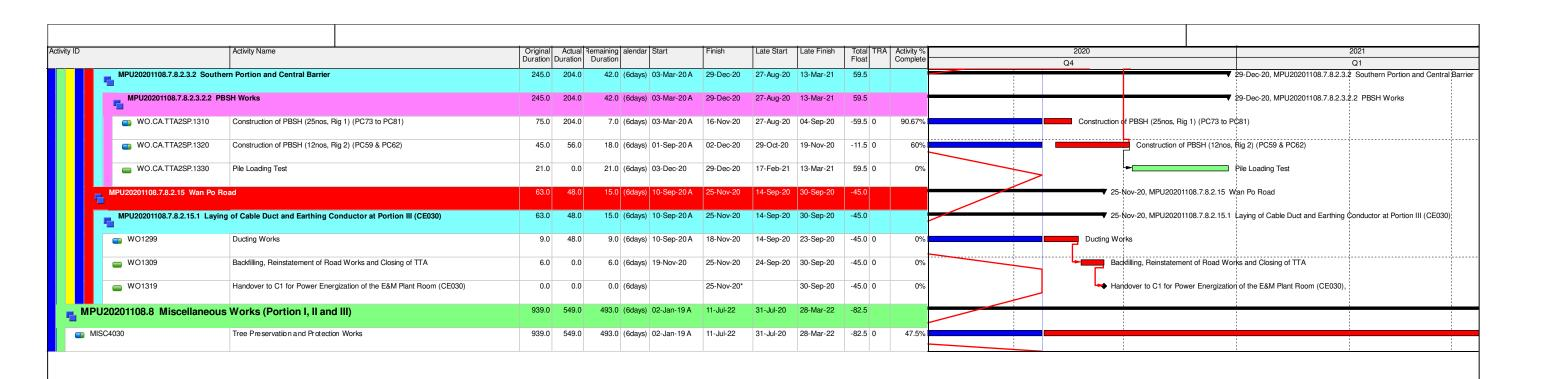










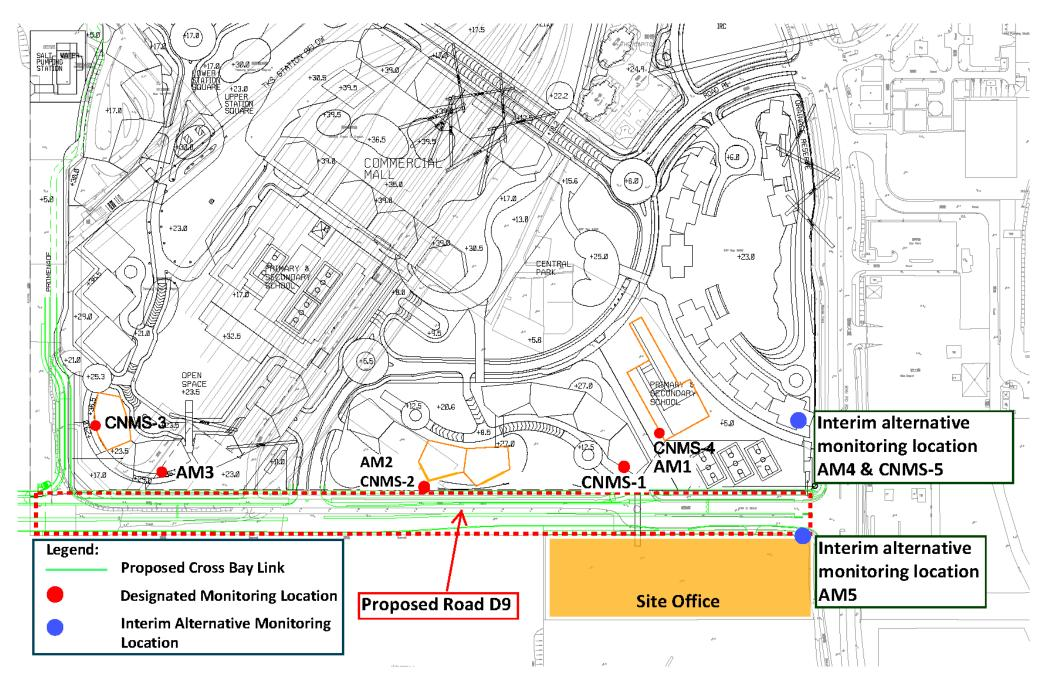


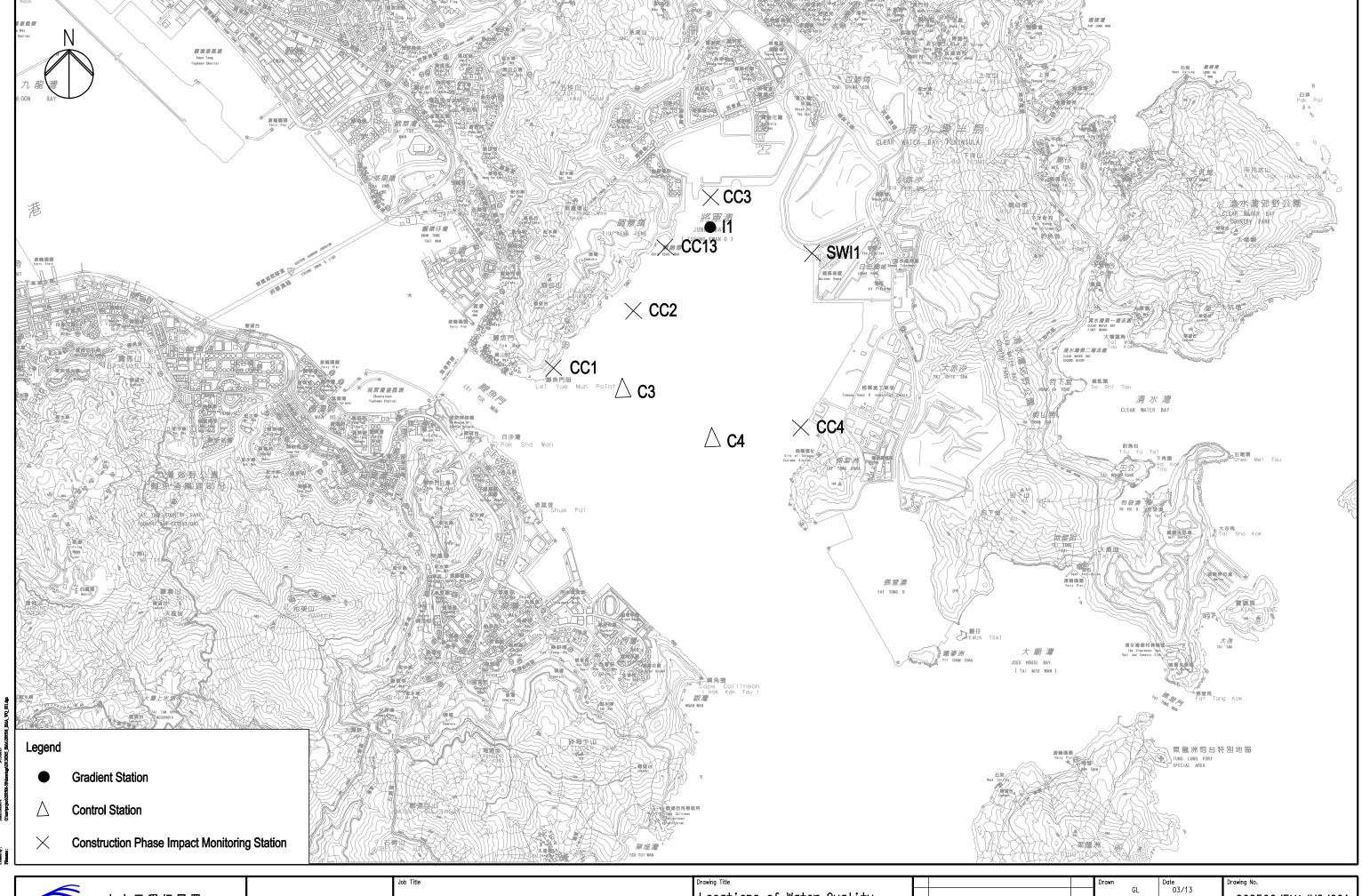


Appendix D

Monitoring Location (Air Quality, Noise and Water Quality)









土木工程拓展署
Civil Engineering and
Development Department

ARUP Ove Arup & Partners Hong Kong Limited

Agreement No. CE 43/2008(HY)
Cross Bay Link, Tseung Kwan O - Investigation

Locations of Water Quality Monitoring Stations

			Drawn		Date	Drawing No.			
				GL	03/13	209506/EMA/WQ/0		104	
С	THIRD ISSUE	03/13	Checked		Approved	ZUSSU6/EMA/W	u/U	ן וע	
3	SECOND ISSUE	01/13		JP	SI				
4	FIRST ISSUE	03/11	Scale	1.	70000 (47)	Status	Rev.	۲ ا	
ev.	Description	Date		11	:30000 (A3)	FINAL		J	



Appendix E

Event and Action Plan

CEDD Contract Agreement No. EDO/04/2018 - Environmental Team for Cross Bay Link, Tseung Kwan O Event and Action Plan for Air Quality Monitoring



		ACTION		
EVENT	Environmental Team (ET)	Independent Environmental Checker (IEC)	Project Consultant	Contractor
ACTION LEVEL				
Exceedance for one sample	 Identify source, investigate the causes of exceedance and propose remedial measures; Inform IEC and Project Consultant; Repeat measurement to confirm finding; Increase monitoring frequency to daily. 	Check monitoring data submitted by ET; Check Contractor's working method.	1. Notify Contractor.	Rectify any unacceptable practice; Amend working methods if appropriate.
Exceedance for	1. Identify source;	Check monitoring data	1. Confirm receipt of	1. Submit proposals for
two or more consecutive samples	 Inform IEC and Project Consultant; Advise the Project Consultant on the effectiveness of the proposed remedial measures; Repeat measurements to confirm findings; Increase monitoring frequency to daily; Discuss with IEC and Contractor on remedial actions required; If exceedance continues, arrange meeting with IEC and Project Consultant; If exceedance stops, cease additional monitoring. 	submitted by ET; 2. Check Contractor's working method; 3. Discuss with ET and Contractor on possible remedial measures; 4. Advise the ET on the effectiveness of the proposed remedial measures; 5. Supervise Implementation of remedial measures.	notification of exceedance in writing; 2. Notify Contractor; 3. Ensure remedial measures properly implemented.	remedial actions to IEC within 3 working days of notification; 2. Implement the agreed proposals; 3. Amend proposal if appropriate.

CEDD Contract Agreement No. EDO/04/2018 - Environmental Team for Cross Bay Link, Tseung Kwan O Event and Action Plan for Air Quality Monitoring



		ACTION		
EVENT	Environmental Team (ET)	Independent Environmental Checker (IEC)	Project Consultant	Contractor
LIMIT LEVEL				
Exceedance for one sample	I. Identify source, investigate the causes of exceedance and propose remedial measures; Inform Project Consultant, Contractor, IEC and EPD; Repeat measurement to confirm finding; Increase monitoring frequency to daily; Assess effectiveness of Contractor's remedial actions and keep IEC, EPD and Project Consultant informed of the results.	1. Check monitoring data submitted by ET; 2. Check Contractor's working method; 3. Discuss with ET and Contractor on possible remedial measures; 4. Advise the Project Consultant on the effectiveness of the proposed remedial measures; 5. Supervise implementation of remedial measures.	Confirm receipt of notification of failure in writing; Notify Contractor; Ensure remedial measures properly implemented.	1. Take immediate action to avoid further exceedance; 2. Submit proposals for remedial actions to IEC within 3 working days of notification; Implement the agreed proposals; 4. Amend proposal if appropriate.

CEDD Contract Agreement No. EDO/04/2018 Environmental Team for Cross Bay Link, Tseung Kwan O Event and Action Plan for Air Quality Monitoring



		ACTION		
EVENT	Environmental Team (ET)	Independent Environmental Checker (IEC)	Project Consultant	Contractor
LIMIT LEVEL		. , ,		
Exceedance for two or more consecutive samples	1. Notify IEC, Project Consultant, Contractor and EPD; 2. Identify source; 3. Repeat measurement to confirm findings; 4. Increase monitoring frequency to daily; 5. Carry out analysis of Contractor's working procedures to determine possible mitigation to be implemented; 6. Arrange meeting with IEC and Project Consultant to discuss the remedial actions to be taken; 7. Assess effectiveness of Contractor's remedial actions and keep IEC, EPD and Project Consultant informed of the results; 8. If exceedance stops, cease additional monitoring.	1. Discuss amongst Project Consultant, ET, and Contractor on the potential remedial actions; 2. Review Contractor's remedial actions whenever necessary to assure their effectiveness and advise the Project Consultant accordingly; 3. Supervise the implementation of remedial measures.	1. Confirm receipt of notification of exceedance in writing; 2. Notify Contractor; 3. In consultation with the IEC, agree with the Contractor on the remedial measures to be implemented; 4. Ensure remedial measures properly implemented; 5. If exceedance continues, consider what portion of the work is responsible and instruct the Contractor to stop that portion of work until the exceedance is abated.	1. Take immediate action to avoid further exceedance; 2. Submit proposals for remedial actions to IEC within 3 working days of notification; 3. Implement the agreed proposals; 4. Resubmit proposals if problem still not under control; 5. Stop the relevant portion of works as determined by the Project Consultant until the exceedance is abated.

CEDD Contract Agreement No. EDO/04/2018 Environmental Team for Cross Bay Link, Tseung Kwan O Event and Action Plan for Construction Noise Monitoring



		ACTION		
EVENT	Environmental Team (ET)	Independent Environmental Checker (IEC)	Project Consultant	Contractor
Action Level	 Notify IEC and contractor; Carry out investigation; Report the results of investigation to the IEC, Project Consultant and Contractor; Discuss with the Contractor and formulate remedial measures; Increase monitoring frequency to check mitigation effectiveness. 	1. Review the analysed results submitted by the ET; 2. Review the proposed remedial measures by the Contractor and advise the Project Consultant accordingly; 3. Supervise the implementation of remedial measures.	Confirm receipt of notification of exceedance in writing; 2. Notify Contractor; Require Contractor to propose remedial measures for the analysed noise problem; Ensure remedial measures are properly implemented	Submit noise mitigation proposals to IEC; Implement noise mitigation proposals.
Limit Level	1. Identify source; 2. Inform IEC, Project Consultant, EPD and Contractor; 3. Repeat measurements to confirm findings; 4. Increase monitoring frequency; 5. Carry out analysis of Contractor's working procedures to determine possible mitigation to be implemented; 6. Inform IEC, Project Consultant and EPD the causes and actions taken for the exceedances; 7. Assess effectiveness of Contractor's remedial actions and keep IEC, EPD and Project Consultant informed of the results; 8. If exceedance stops, cease additional monitoring.	1. Discuss amongst Project Consultant, ET, and Contractor on the potential remedial actions; 2. Review Contractors remedial actions whenever necessary to assure their effectiveness and advise the Project Consultant accordingly; 3. Supervise the implementation of remedial measures.	1. Confirm receipt of notification of exceedance in writing; 2. Notify Contractor; 3. Require Contractor to propose remedial measures for the analysed noise problem; 4. Ensure remedial measures properly implemented; 5. If exceedance continues, consider what portion of the work is responsible and instruct the Contractor to stop that portion of work until the exceedance is abated.	1. Take immediate action to avoid further exceedance; 2. Submit proposals for remedial actions to IEC within 3 working days of notification; 3. Implement the agreed proposals; 4. Resubmit proposals if problem still not under control; 5. Stop the relevant portion of works as determined by the Project Consultant until the exceedance is abated.

CEDD Contract Agreement No. EDO/04/2018 Environmental Team for Cross Bay Link, Tseung Kwan O Event and Action Plan for Marine Water Quality Monitoring



		ACTION		
EVENT	Environmental Team (ET)	Independent Environmental Checker (IEC)	Project Consultant	Contractor
Action level being exceeded by one sampling day at water sensitive receiver(s)	1. Identify the source(s) of impact by comparing the results with those collected at the gradient stations and the control stations as appropriate; 2. If exceedance is found to be caused by the marine works, repeat <i>in-situ</i> measurement to confirm findings; 3. Inform IEC and contractor; 4. Check monitoring data, all plant, equipment and Contractor's working methods; 5. If exceedance occurs at WSD salt water intake, inform WSD; 6. Discuss mitigation measures with IEC and Contractor; 7. Repeat measurement on next day of exceedance.	1. Discuss mitigation measures with ET and Contractor; 2. Review proposal on mitigation measures submitted by Contractor and advise the Project Consultant accordingly; 3. Assess the effectiveness of the implemented mitigation measures.	Discuss proposed mitigation measures with IEC; Make agreement on the mitigation proposal.	1. Inform the Project Consultant and confirm notification of the non- compliance in writing; 2. Rectify unacceptable practice; 3. Check all plant and equipment; 4. Amend working methods if appropriate; 5. Discuss with ET and IEC and propose mitigation measures to IEC and Project Consultant; 6. Implement the agree mitigation measures.
Action level being exceeded by two or more consecutive sampling days at water sensitive receiver(s)	1. Identify the source(s) of impact by comparing the results with those collected at the gradient stations and the control stations as appropriate; 2. If exceedance is found to be caused by the marine works, repeat <i>in-situ</i> measurement to confirm findings; 3. Inform IEC and contractor; 4. Check monitoring data, all plant, equipment and Contractor's working methods; 5. Discuss mitigation measures with IEC, and Contractor; 6. Ensure mitigation measures are	1. Discuss mitigation measures with ET and Contractor; 2. Review proposal on mitigation measures submitted by Contractor and advise the Project Consultant accordingly; 3. Assess the effectiveness of the implemented mitigation measures.	1. Discuss proposed mitigation measures with IEC; 2. Make agreement on the mitigation proposal; 3. Assess the effectiveness of the implemented mitigation measures.	1. Inform the Project Consultant and confirm notification of the noncompliance in writing; 2. Rectify unacceptable practice; 3. Check all plant and equipment and consider changes of working methods; 4. Discuss with ET, IEC and Project Consultant and propose mitigation measures to IEC and Project Consultant within 3 working

CEDD Contract Agreement No. EDO/04/2018 Environmental Team for Cross Bay Link, Tseung Kwan O Event and Action Plan for Marine Water Quality Monitoring



	ACTION				
EVENT	Environmental Team (ET)	Independent Environmental Checker (IEC)	Project Consultant	Contractor	
	implemented; 7. Prepare to increase the monitoring frequency to daily; 8. If exceedance occurs at WSD salt water intake, inform WSD; 9. Repeat measurement on next day of exceedance.			days; 5. Implement the agreed mitigation measures.	
Limit level being exceeded by one sampling day at water sensitive receiver(s)	1. Identify the source(s) of impact by comparing the results with those collected at the gradient stations and the control stations as appropriate; 2. If exceedance is found to be caused by the marine works, repeat <i>in-situ</i> measurement to confirm findings; 3. Inform IEC, contractor and EPD 4. Check monitoring data, all plant, equipment and Contractor's working methods; 5. Discuss mitigation measures with IEC, ER and Contractor; 6. Ensure mitigation measures are implemented; 7. If exceedance occurs at WSD salt water intake, inform WSD. 8. ET should contact AFCD if the limit level is exceeded by one sampling day or two or more consecutive sampling days at water sensitive receiver(s).	1.Discuss mitigation measures with ET and Contractor; 2. Review proposal on mitigation measures submitted by Contractor and advise the Project Consultant accordingly; 3. Assess the effectiveness of the implemented mitigation measures.	1. Discuss proposed mitigation measures with IEC, ET and Contractor; 2. Request Contractor to critically review the working methods; 3. Make agreement on the mitigation measures to be implemented; 4. Assess the effectiveness of the implemented mitigation measures.	1. Inform the Project Consultant and confirm notification of the noncompliance in writing; 2. Rectify unacceptable practice; 3. Check all plant and equipment and consider changes of working methods; 4. Discuss with ET, IEC and Project Consultant and submit proposal of mitigation measures to IEC and Project Consultant within 3 working days of notification; 5. Implement the agreed mitigation measures.	
Limit level	1. Identify the source(s) of impact by	1. Discuss mitigation	1. Discuss proposed	1. Inform the Project	
being exceeded	comparing the results with those	measures with ET and	mitigation measures with	Consultant and confirm	
by two or more	collected at the gradient stations and the	Contractor;	IEC, ET and Contractor;	notification of the	

CEDD Contract Agreement No. EDO/04/2018 Environmental Team for Cross Bay Link, Tseung Kwan O Event and Action Plan for Marine Water Quality Monitoring



	ACTION				
EVENT	Environmental Team (ET)	Independent Environmental Checker (IEC)	Project Consultant	Contractor	
consecutive	control stations as appropriate;	2. Review proposal on	2. Request Contractor to	noncompliance in writing;	
sampling days at	2. If exceedance is found to be caused	mitigation measures	critically review the	2. Rectify unacceptable	
water sensitive	by the marine works, repeat <i>in-situ</i>	submitted by Contractor	working methods;	practice;	
receiver(s)	measurement to confirm findings;	and advise the Project	3. Make agreement on the	3. Check all plant and	
	3. Inform IEC, contractor and EPD;	Consultant	mitigation measures to be	equipment and consider	
	4. Check monitoring data, all plant,	accordingly;	implemented;	changes of working methods;	
	equipment and Contractor's working	3. Assess the effectiveness of	4. Assess the effectiveness	4. Discuss with ET, IEC and	
	methods;	the implemented mitigation	of the implemented	Project Consultant and	
	5. Discuss mitigation measures with	measures.	mitigation measures;	submit proposal of mitigation	
	IEC, and Contractor;		5. Consider and instruct, if	measures to IEC and Project	
	6. Ensure mitigation measures are		necessary, the Contractor	Consultant within 3 working	
	implemented;		to slow down or to stop all	days of notification;	
	7. Prepare to increase the monitoring		or part of the marine work	5. Implement the agreed	
	frequency to daily;		until no exceedance of	mitigation measures;	
	8. If exceedance occurs at WSD salt		Limit level.	6. As directed by the	
	water intake, inform WSD;			Engineer, to slow down or to	
	9. Repeat measurement on next day of			stop all or part of the	
	exceedance.			construction activities.	



Appendix F

Impact Monitoring Schedule of the Reporting Month and Coming Month



Impact Monitoring Schedule for the reporting month – June 2021

		Noise Monitoring	Air Quality	Monitoring
	Date	(Leq30min)	1-Hour TSP	24-Hour TSP*
Tue	1-Jun-21			
Wed	2-Jun-21			
Thu	3-Jun-21			✓
Fri	4-Jun-21	✓	✓	
Sat	5-Jun-21			
Sun	6-Jun-21			
Mon	7-Jun-21			
Tue	8-Jun-21			
Wed	9-Jun-21			✓
Thu	10-Jun-21	✓	✓	
Fri	11-Jun-21			
Sat	12-Jun-21			
Sun	13-Jun-21			
Mon	14-Jun-21			
Tue	15-Jun-21			✓
Wed	16-Jun-21	✓	✓	
Thu	17-Jun-21			
Fri	18-Jun-21			
Sat	19-Jun-21			
Sun	20-Jun-21			
Mon	21-Jun-21			✓
Tue	22-Jun-21	✓	✓	
Wed	23-Jun-21			
Thu	24-Jun-21			
Fri	25-Jun-21			
Sat	26-Jun-21			✓
Sun	27-Jun-21			
Mon	28-Jun-21	✓	✓	
Tue	29-Jun-21			
Wed	30-Jun-21			

^{*24-}Hour TSP at AM2 will be commenced once approval of High Volume Sample (HVS) installation at LP6 was obtained.

✓	Monitoring Day
	Sunday or Public Holiday



Impact Monitoring Schedule for coming month – July 2021

		Schedule for coming month - Noise Monitoring		y Monitoring
	Date	(Leq30min)	1-Hour TSP	24-Hour TSP*
Thu	1-Jul-21			
Fri	2-Jul-21			✓
Sat	3-Jul-21		✓	
Sun	4-Jul-21			
Mon	5-Jul-21			
Tue	6-Jul-21			
Wed	7-Jul-21			✓
Thu	8-Jul-21	✓	✓	
Fri	9-Jul-21			
Sat	10-Jul-21			
Sun	11-Jul-21			
Mon	12-Jul-21			
Tue	13-Jul-21			✓
Wed	14-Jul-21	✓	✓	
Thu	15-Jul-21			
Fri	16-Jul-21			
Sat	17-Jul-21			
Sun	18-Jul-21			
Mon	19-Jul-21			✓
Tue	20-Jul-21	✓	✓	
Wed	21-Jul-21			
Thu	22-Jul-21			
Fri	23-Jul-21			
Sat	24-Jul-21			✓
Sun	25-Jul-21			
Mon	26-Jul-21	✓	✓	
Tue	27-Jul-21			
Wed	28-Jul-21			
Thu	29-Jul-21			
Fri	30-Jul-21			✓
Sat	31-Jul-21		✓	

^{*24-}Hour TSP at AM2 will be commenced once approval of High Volume Sample (HVS) installation at LP6 was obtained.

✓	Monitoring Day
	Sunday or Public Holiday



Appendix G

Calibration Certificates of Equipment and Accreditation Laboratory Certificate

TSP SAMPLER CALIBRATION CALCULATION SPREADSHEET

Location: Junction of Wan Po Road and Wan O Road

Date of Calibration: 28-Apr-21

Location ID: AM5

Next Calibration Date: 28-Jun-21

Name and Model: TISCH HVS Model TE-5170

Technician: Ho

CONDITIONS

Sea Level Pressure (hPa)
Temperature (°C)

1014.6 24.4

Corrected Pressure (mm Hg)
Temperature (K)

760.95 297

CALIBRATION ORIFICE

Make-> TISCH
Model-> 5025A
Serial # -> 1941

Qstd Slope -> Qstd Intercept ->

2.10574 -0.00985

CALIBRATION

Plate	H20 (L)	H2O (R)	H20	Qstd	I	IC	LINEAR
No.	(in)	(in)	(in)	(m3/min)	(chart)	corrected	REGRESSION
18	6.00	6.00	12.0	1.652	57	57.15	Slope = 24.2222
13	3.90	3.90	7.8	1.333	51	51.13	Intercept = 17.9272
10	2.60	2.60	5.2	1.089	45	45.12	Corr. coeff. = 0.9955
7	1.90	1.90	3.8	0.932	40	40.11	
5	1.30	1.30	2.6	0.772	36	36.10	

Calculations:

Qstd = 1/m[Sqrt(H20(Pa/Pstd)(Tstd/Ta))-b]

IC = I[Sqrt(Pa/Pstd)(Tstd/Ta)]

Qstd = standard flow rate

IC = corrected chart respones

I = actual chart response

m = calibrator Qstd slope

b = calibrator Qstd intercept

Ta = actual temperature during calibration (deg K

Pstd = actual pressure during calibration (mm Hg

For subsequent calculation of sampler flow:

1/m((I)[Sqrt(298/Tav)(Pav/760)]-b)

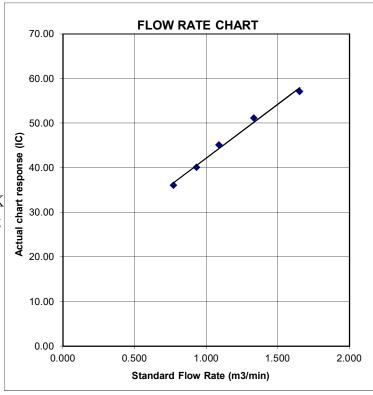
m = sampler slope

b = sampler intercept

I = chart response

Tav = daily average temperature

Pav = daily average pressure





RECALIBRATION DUE DATE:

January 19, 2022

Pertificate d

Calibration Certification Information

Cal. Date: January 19, 2021

Run

Rootsmeter S/N: 438320

Ta: 294 Pa: 755.1 °K

mm Hg

Operator: Jim Tisch

Calibration Model #: TE-5025A

Calibrator S/N: 1941

Vol. Init (m3)	Vol. Final (m3)	ΔVol. (m3)	ΔTime (min)	ΔP (mm Hg)	ΔH (in H2O)
1	2	1	1.4830	3.2	2.00
3	4	1	1.0420	6.4	4.00
5	6	1	0.9290	8.0	5.00
7	8	1	0.8840	8.8	5.50
9	10	1	0.7340	12.9	8.00

		Data Tabulat	tion		
Vstd (m3)	Qstd (x-axis)	$\sqrt{\Delta H \left(\frac{Pa}{Pstd}\right) \left(\frac{Tstd}{Ta}\right)}$ (y-axis)	Va	Qa (x-axis)	$\sqrt{\Delta H \Big(Ta/Pa \Big)}$ (y-axis)
1.0029	0.6762	1.4192	0.9958	0.6715	0.8824
0.9986	0.9583	2.0071	0.9915	0.9516	1.2479
0.9965	1.0726	2.2440	0.9894	1.0650	1.3952
0.9954	1.1260	2.3535	0.9883	1.1180	1.4633
0.9899	1.3487	2.8385	0.9829	1.3391	1.7648
5,50-57	m=	2.10574		m=	1.31858
QSTD	b=	-0.00985	QA	b=	-0.00612
	r=	0.99992		r=	0.99992


	Calculation	ns
Vstd=	ΔVol((Pa-ΔP)/Pstd)(Tstd/Ta)	Va= ΔVol((Pa-ΔP)/Pa)
Qstd=	Vstd/∆Time	Qa= Va/ΔTime
	For subsequent flow rat	te calculations:
Qstd=	$1/m\left(\left(\sqrt{\Delta H\left(\frac{Pa}{Pstd}\left(\frac{Tstd}{Ta}\right)\right)}-b\right)$	$Qa = 1/m \left(\left(\sqrt{\Delta H \left(Ta/Pa \right)} \right) - b \right)$

	Standard Conditions
Tstd:	298.15 °K
Pstd:	760 mm Hg
	Key
ΔH: calibrator	manometer reading (in H2O)
ΔP: rootsmete	er manometer reading (mm Hg)
Ta: actual abs	olute temperature (°K)
Pa: actual bar	ometric pressure (mm Hg)
b: intercept	
m: slope	

RECALIBRATION

US EPA recommends annual recalibration per 1998 40 Code of Federal Regulations Part 50 to 51, Appendix B to Part 50, Reference Method for the Determination of Suspended Particulate Matter in the Atmosphere, 9.2.17, page 30

FAX: (513)467-9009



Sun Creation Engineering Limited

Calibration & Testing Laboratory

Certificate of Calibration 校正證書

Certificate No. : C204290

證書編號

ITEM TESTED / 送檢項目 (Job No. / 序引編號: IC20-1324)

Date of Receipt / 收件日期: 30 July 2020

Description / 儀器名稱

Sound Calibrator (EQ083)

Manufacturer / 製造商

Rion NC-74

Model No. / 型號 Serial No./編號

34246492

Supplied By / 委託者

Action-United Environmental Services and Consulting

Unit A, 20/F., Gold King Industrial Building, 35-41 Tai Lin Pai Road, Kwai Chung, N.T.

TEST CONDITIONS / 測試條件

Temperature / 溫度 : $(23 \pm 2)^{\circ}C$ Relative Humidity / 相對濕度: $(50 \pm 25)\%$

Line Voltage / 電壓

TEST SPECIFICATIONS / 測試規範

Calibration check

DATE OF TEST / 測試日期 2 August 2020

TEST RESULTS / 測試結果

The results apply to the particular unit-under-test only.

The results do not exceed manufacturer's specification.

The results are detailed in the subsequent page(s).

The test equipment used for calibration are traceable to National Standards via:

- The Government of The Hong Kong Special Administrative Region Standard & Calibration Laboratory
- The Bruel & Kjaer Calibration Laboratory, Denmark
- Agilent Technologies / Keysight Technologies
- Fluke Everett Service Center, USA

Tested By 測試

H T Wong Assistant Engineer

Certified By 核證

written approval of this laborator

K C Lee Engineer Date of Issue 簽發日期

3 August 2020

The test equipment used for calibration is traceable to the National Standards as specified in this certificate. This certificate shall not be reproduced except in full, without the prior

本證書所載校正用之測試器材均可測源至國際標準。局部初印本證書需先獲本實驗所書而批准。



Certificate of Calibration 校正證書

Certificate No.: C204290

證書編號

1. The unit-under-test (UUT) was allowed to stabilize in the laboratory for over 12 hours before the commencement of the test.

2. The results presented are the mean of 3 measurements at each calibration point.

3. Test equipment:

Equipment IDDescriptionCertificate No.CL130Universal CounterC203952CL281Multifunction Acoustic CalibratorCDK1806821TST150AMeasuring AmplifierC201309

Test procedure : MA100N.

5. Results:

5.1 Sound Level Accuracy

UUT	Measured Value	Mfr's Spec.	Uncertainty of Measured Value (dB)
Nominal Value	(dB)	(dB)	
94 dB, 1 kHz	94.0	± 0.3	± 0.2

5.2 Frequency Accuracy

UUT Nominal Value	Measured Value	Mfr's	Uncertainty of Measured Value
(kHz)	(kHz)	Spec.	(Hz)
1	1.002	1 kHz ± 1 %	±1.

Remark: The uncertainties are for a confidence probability of not less than 95 %.

Note:

Only the original copy or the laboratory's certified true copy is valid.

The values given in this Certificate only relate to the values measured at the time of the test and any uncertainties quoted will not include allowance for the equipment long term drift, variations with environment changes, vibration and shock during transportation, overloading, mis-handling, or the capability of any other laboratory to repeat the measurement. Sun Creation Engineering Limited shall not be liable for any loss or damage resulting from the use of the equipment.

The test equipment used for calibration is traceable to the National Standards as specified in this certificate. This certificate shall not be reproduced except in full, without the prior written approval of this laboratory.

本證書所載校正用之測試器材均可溯源至國際標準。局部複印本證書需先獲本實驗所書而批准。



Sun Creation Engineering Limited

Calibration & Testing Laboratory

Certificate of Calibration

Certificate No. : C205469

證書編號

校正證書

ITEM TESTED / 送檢項目 (Job No. / 序引編號: IC20-1324) Date of Receipt / 收件日期: 22 September 2020

Description / 儀器名稱 Sound Level Meter (EQ015)

Manufacturer / 製造商 Rion Model No. / 型號 NL-52 Serial No. / 編號 00142581

Supplied By / 委託者 Action-United Environmental Services and Consulting

> Unit A, 20/F., Gold King Industrial Building, 35-41 Tai Lin Pai Road, Kwai Chung, N.T.

TEST CONDITIONS / 測試條件

Temperature / 温度 : $(23 \pm 2)^{\circ}C$ Relative Humidity / 相對濕度: $(50 \pm 25)\%$

Line Voltage / 電壓

TEST SPECIFICATIONS / 測試規範

Calibration

DATE OF TEST / 測試日期 29 September 2020

TEST RESULTS / 測試結果

The results apply to the particular unit-under-test only.

The results do not exceed manufacturer's specification. (after adjustment)

The results are detailed in the subsequent page(s).

The test equipment used for calibration are traceable to National Standards via:

- The Government of The Hong Kong Special Administrative Region Standard & Calibration Laboratory

- Agilent Technologies / Keysight Technologies

- Fluke Everett Service Center, USA

- The Bruel & Kjaer Calibration Laboratory, Denmark

Tested By

測試

K P Cheuk Assistant Engineer

Certified By

核證

Engineer

Date of Issue 簽發日期

30 September 2020

The test equipment used for calibration is traceable to the National Standards as specified in this certificate. This certificate shall not be reproduced except in full, without the prior written approval of this laboratory

本證書所載校正用之測試器材均可溯源至國際標準。局部複印本證書需先獲本實驗所書面批准。



Sun Creation Engineering Limited

Calibration & Testing Laboratory

Certificate of Calibration 校正證書

Certificate No.:

C205469

證書編號

1. The unit-under-test (UUT) was allowed to stabilize in the laboratory for over 12 hours, and switched on to warm up for over 10 minutes before the commencement of the test.

2. Self-calibration using the internal standard (After Adjustment) was performed before the test 6.1.1.2 to 6.3.2.

3. The results presented are the mean of 3 measurements at each calibration point.

4. Test equipment:

Equipment ID

Description

Certificate No.

CL280 CL281

40 MHz Arbitrary Waveform Generator

C200258

Multifunction Acoustic Calibrator

CDK1806821

5. Test procedure: MA101N.

6. Results:

6.1 Sound Pressure Level

6.1.1 Reference Sound Pressure Level

6.1.1.1 Before Adjustment

	UUT Setting			Applie	d Value	UUT	IEC 61672
Range (dB)	Function	Frequency Weighting	Time Weighting	Level (dB)	Freq. (kHz)	Reading (dB)	Class 1 Spec. (dB)
30 - 130	L_{A}	A	Fast	94.00	1	* 92.4	± 1.1

^{*} Out of IEC 61672 Class 1 Spec.

6.1.1.2 After Adjustment

	UUT	Setting		Applie	d Value	UUT	IEC 61672
Range (dB)	Function	Frequency Weighting	Time Weighting	Level (dB)	Freq. (kHz)	Reading (dB)	Class 1 Spec. (dB)
30 - 130	L _A	A	Fast	94.00	1	94.0	± 1.1

6.1.2 Linearity

Tel/電話: (852) 2927 2606

	UU'	T Setting		Applie	d Value	UUT
Range (dB)	Function	Frequency Weighting	Time Weighting	Level (dB)	Freq. (kHz)	Reading (dB)
30 - 130	L_{A}	A	Fast	94.00	1	94.0 (Ref.)
				104.00		104.0
				114.00		114.2

IEC 61672 Class 1 Spec. : \pm 0.6 dB per 10 dB step and \pm 1.1 dB for overall different.

The test equipment used for calibration is traceable to the National Standards as specified in this certificate. This certificate shall not be reproduced except in full, without the prior written approval of this laboratory.

E-mail/III II: callab/a/suncreation.com

本證書所載校正用之測試器材均可溯源至國際標準。局部複印本證書需先獲本實驗所書面批准。

Sun Creation Engineering Limited – Calibration & Testing Laboratory c/o 4/F, 1 Hing On Lane, Tuen Mun, New Territories, Hong Kong 輝創工程有限公司 - 校正及檢測實驗所 c/o 香港新界屯門興安里一號四樓

Fax/傳真: (852) 2744 8986



Sun Creation Engineering Limited

Calibration & Testing Laboratory

Certificate of Calibration 校正證書

Certificate No.: C205469

證書編號

Time Weighting 6.2

UUT Setting			Applied Value		UUT	IEC 61672	
Range (dB)	Function	Frequency Weighting	Time Weighting	Level (dB)	Freq. (kHz)	Reading (dB)	Class 1 Spec. (dB)
30 - 130	L_A	A	Fast	94.00	1	94.0	Ref.
			Slow			94.0	± 0.3

6.3 Frequency Weighting

6.3.1 A-Weighting

	UUT	Setting		Appl	ied Value	UUT	IEC 61672
Range (dB)	Function	Frequency Weighting	Time Weighting	Level (dB)	Freq.	Reading (dB)	Class 1 Spec. (dB)
30 - 130	L _A	A	Fast	94.00	63 Hz	67.7	-26.2 ± 1.5
	1				125 Hz	77.8	-16.1 ± 1.5
					250 Hz	85.3	-8.6 ± 1.4
					500 Hz	90.7	-3.2 ± 1.4
					1 kHz	94.0	Ref.
					2 kHz	95.2	$+1.2 \pm 1.6$
					4 kHz	95.0	$+1.0 \pm 1.6$
					8 kHz	93.0	-1.1 (+2.1; -3.1)
					12.5 kHz	89.6	-4.3 (+3.0 ; -6.0)

6.3.2 C-Weighting

	UUT	Setting		Appl	ied Value	UUT	IEC 61672
Range (dB)	Function	Frequency Weighting	Time Weighting	Level (dB)	Freq.	Reading (dB)	Class 1 Spec. (dB)
30 - 130	L_{C}	C	Fast	94.00	63 Hz	93.1	-0.8 ± 1.5
					125 Hz	93.8	-0.2 ± 1.5
					250 Hz	94.0	0.0 ± 1.4
					500 Hz	94.0	0.0 ± 1.4
					1 kHz	94.0	Ref.
					2 kHz	93.8	-0.2 ± 1.6
					4 kHz	93.2	-0.8 ± 1.6
					8 kHz	91.1	-3.0 (+2.1; -3.1)
					12.5 kHz	87.6	-6.2 (+3.0 ; -6.0)

The test equipment used for calibration is traceable to the National Standards as specified in this certificate. This certificate shall not be reproduced except in full, without the prior written approval of this laboratory

本證書所載校正用之測試器材均可溯源至國際標準。局部複印本證書需先獲本實驗所書面批准。



Sun Creation Engineering Limited

Calibration & Testing Laboratory

Certificate of Calibration 校正證書

Certificate No.: C205469

證書編號

Remarks: - UUT Microphone Model No.: UC-59 & S/N: 15585

- Mfr's Spec. : IEC 61672 Class 1

- Uncertainties of Applied Value : 94 dB : 63 Hz - 125 Hz : \pm 0.35 dB

104 dB : 1 kHz : ± 0.10 dB (Ref. 94 dB) 114 dB : 1 kHz : ± 0.10 dB (Ref. 94 dB)

- The uncertainties are for a confidence probability of not less than 95 %.

Note:

Only the original copy or the laboratory's certified true copy is valid.

The values given in this Certificate only relate to the values measured at the time of the test and any uncertainties quoted will not include allowance for the equipment long term drift, variations with environment changes, vibration and shock during transportation, overloading, mis-handling, or the capability of any other laboratory to repeat the measurement. Sun Creation Engineering Limited shall not be liable for any loss or damage resulting from the use of the equipment.

The test equipment used for calibration is traceable to the National Standards as specified in this certificate. This certificate shall not be reproduced except in full, without the prior written approval of this laboratory.

本證書所載校正用之測試器材均可溯源至國際標準。局部複印本證書需先獲本實驗所書面批准。

ALS Technichem (HK) Pty Ltd

ALS Laboratory Group

ANALYTICAL CHEMISTRY & TESTING SERVICES



SUB-CONTRACTING REPORT

HK2102511 : MR BEN TAM WORK ORDER CONTACT

CLIENT : ACTION UNITED ENVIRONMENT

SERVICES AND CONSULTING

: RM A 20/F., GOLD KING IND BLDG, NO. 35-41 **ADDRESS** SUB-BATCH : 1

> DATE RECEIVED : 15-JAN-2021 TAI LIN PAI ROAD, KWAI CHUNG, N.T. HONG DATE OF ISSUE : 26-JAN-2021

KONG

PROJECT NO. OF SAMPLES: 1

CLIENT ORDER

General Comments

Samples(s) was/ were submitted by client. Sample(s) arrived laboratory in ambient condition. The result(s) related only to the item(s) tested.

- Sample information (Project name, Sample ID, Sampling date/time, etc.) is provided by client.
- Calibration was subcontracted to and analysed by Action United Environmental Services & Consulting.

Signatories

This document has been signed by those names that appear on this report and are the authorised signatories

Sianatories Position

Richard Fung Managing Director

This is the Final Report and supersedes any preliminary report with this batch number.

All pages of this report have been checked and approved for release.

: HK2102511 WORK ORDER

SUB-BATCH

: 1 : ACTION UNITED ENVIRONMENT SERVICES AND CONSULTING CLIENT

PROJECT



ALS Lab	Client's Sample ID	Sample	Sample Date	External Lab Report No.
ID		Туре		
HK2102511-001	S/N: 3Y6503	AIR	15-Jan-2021	S/N: 3Y6503

Equipment Verification Report (TSP)

Equipment Calibrated:

Type: Laser Dust monitor

Manufacturer: Sibata LD-3B

Serial No. 3Y6503

Equipment Ref: EQ112

Job Order HK2102511

Standard Equipment:

Standard Equipment: Higher Volume Sampler

Location & Location ID: AUES office (calibration room)

Equipment Ref: HVS 018

Last Calibration Date: 8 October 2020

Equipment Verification Results:

Testing Date: 31 December 2020

Hour	Time	Mean Temp °C	Mean Pressure (hPa)	Concentration in mg/m³ (Standard Equipment)	Total Count (Calibrated Equipment)	Count/Minute (Total Count/60min)
2hr01min	09:16 ~ 11:17	10.9	1027.0	0.058	3127	25.8
2hr01min	11:19 ~ 11:20	10.9	1027.0	0.027	1347	11.1
2hr01min	11:22 ~ 13:23	10.9	1027.0	0.026	1298	10.8

0.07

0.06

0.05

Sensitivity Adjustment Scale Setting (Before Calibration) 655 (CPM)

Sensitivity Adjustment Scale Setting (After Calibration) 655 (CPM)

Linear Regression of Y or X

Slope (K-factor): 0.0022

Correlation Coefficient 0.9985

Date of Issue 8 January 2021

Remarks:

- 1. Strong Correlation (R>0.8)
- 2. Factor 0.0022 should be apply for TSP monitoring

*If R<0.5, repair or re-verification is required for the equipment

0.03		-	-	y = 0.002	240.00	40
0.02	-	/		R ² =	0.997	15
0.01	/					
0		_				
0	5	10	15	20	25	30

Operator : Fai So Signature : Date : 8 January 2021

QC Reviewer : Ben Tam Signature : Date : 8 January 2021

TSP SAMPLER CALIBRATION CALCULATION SPREADSHEET

Location: Gold King Industrial Building, Kwai Chung Date of Calibration: 8-Oct-20
Location ID: Calibration Room Next Calibration Date: 8-Jan-21

CONDITIONS

Sea Level Pressure (hPa)
Temperature (°C)

1015.2 25.5 Corrected Pressure (mm Hg)
Temperature (K)

761.4 299

CALIBRATION ORIFICE

Make-> TISCH
Model-> 5025A
Calibration Date-> 7-Feb-20

Qstd Slope ->
Qstd Intercept ->
Expiry Date->

2.03014 -0.04616 7-Feb-21

CALIBRATION

Plate	H20 (L)	H2O (R)	H20	Qstd	I	IC	LINEAR
No.	(in)	(in)	(in)	(m3/min)	(chart)	corrected	REGRESSION
18	6.4	6.4	12.8	1.785	56	56.00	Slope = 38.0056
13	5.1	5.1	10.2	1.596	49	49.00	Intercept = -11.6655
10	4	4	8.0	1.416	42	42.00	Corr. coeff. = 0.9991
8	2.5	2.5	5.0	1.124	32	32.00	
5	1.5	1.5	3.0	0.876	21	21.00	

Calculations:

Qstd = 1/m[Sqrt(H20(Pa/Pstd)(Tstd/Ta))-b]

IC = I[Sqrt(Pa/Pstd)(Tstd/Ta)]

Qstd = standard flow rate

IC = corrected chart response

I = actual chart response

m = calibrator Qstd slope

b = calibrator Qstd intercept

Ta = actual temperature during calibration (deg K)

Pstd = actual pressure during calibration (mm Hg)

For subsequent calculation of sampler flow:

1/m((I)[Sqrt(298/Tav)(Pav/760)]-b)

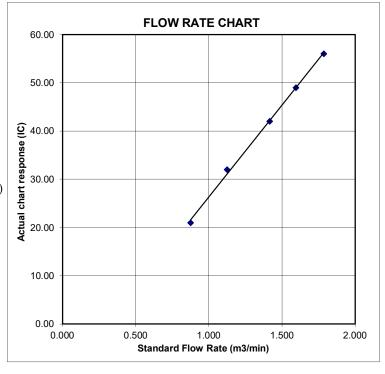
m = sampler slope

b = sampler intercept

I = chart response

Tav = daily average temperature

Pav = daily average pressure





RECALIBRATION DUE DATE:

February 7, 2021

Pertificate o alibration

Calibration Certification Information

Cal. Date: February 7, 2020 Rootsmeter S/N: 438320

Ta: 295

°K

Operator: Jim Tisch Pa: 745.5

mm Hg

Calibration Model #: TE-5025A

Calibrator S/N: 1612

Run	Vol. Init (m3)	Vol. Final (m3)	ΔVol. (m3)	ΔTime (min)	ΔP (mm Hg)	ΔH (in H2O)
1	1	2	1	1.3730	3.2	2.00
2	3	4	1	0.9820	6.4	4.00
3	5	6	1	0.8780	8.0	5.00
4	7	8	1	0.8340	8.8	5.50
5	9	10	1	0.6900	12.8	8.00

		Data Tabulat	ion		
Vstd (m3)	Qstd (x-axis)	$\sqrt{\Delta H \left(\frac{Pa}{Pstd}\right) \left(\frac{Tstd}{Ta}\right)}$ (y-axis)	Va	Qa (x-axis)	$\sqrt{\Delta H \Big(Ta/Pa \Big)}$ (y-axis)
0.9866	0.7186	1.4078	0.9957	0.7252	0.8896
0.9824	1.0004	1.9909	0.9914	1.0096	1.2581
0.9802	1.1165	2.2259	0.9893	1.1267	1.4066
0.9792	1.1741	2.3345	0.9882	1.1849	1.4753
0.9739	1.4114	2.8155	0.9828	1.4244	1.7792
	m=	2.03014		m=	1.27124
QSTD	b=	-0.04616	QA	b=	-0.02917
	r=	0.99995		r=	0.99995

	Calculation	ns	
Vstd=	ΔVol((Pa-ΔP)/Pstd)(Tstd/Ta)	Va=	ΔVol((Pa-ΔP)/Pa)
Qstd=	Vstd/∆Time	Qa= Va/ΔTime	
	For subsequent flow ra	te calculatio	ns:
Qstd=	$1/m\left(\left(\sqrt{\Delta H\left(\frac{Pa}{Pstd}\right)\left(\frac{Tstd}{Ta}\right)}\right)-b\right)$	Qa=	$1/m\left(\left(\sqrt{\Delta H\left(Ta/Pa\right)}\right)-b\right)$

	Standard Conditions
Tstd:	298.15 °K
Pstd:	760 mm Hg
	Key
ΔH: calibrator	manometer reading (in H2O)
ΔP: rootsmete	er manometer reading (mm Hg)
Ta: actual abs	olute temperature (°K)
Pa: actual bar	ometric pressure (mm Hg)
b: intercept	
m: slope	

RECALIBRATION

US EPA recommends annual recalibration per 1998 40 Code of Federal Regulations Part 50 to 51, Appendix B to Part 50, Reference Method for the Determination of Suspended Particulate Matter in the Atmosphere, 9.2.17, page 30

Tisch Environmental, Inc. 145 South Miami Avenue Village of Cleves, OH 45002 www.tisch-env.com

TOLL FREE: (877)263-7610

FAX: (513)467-9009

ALS Technichem (HK) Pty Ltd

ALS Laboratory Group

ANALYTICAL CHEMISTRY & TESTING SERVICES



SUB-CONTRACTING REPORT

CONTACT : MR BEN TAM WORK ORDER : HK2102507

CLIENT : ACTION UNITED ENVIRONMENT

SERVICES AND CONSULTING

ADDRESS : RM A 20/F., GOLD KING IND BLDG, NO. 35-41 SUB-BATCH : 1

TAI LIN PAI ROAD, KWAI CHUNG, N.T. HONG

DATE RECEIVED : 15-JAN-2021

DATE OF ISSUE : 26-JAN-2021

KONG

PROJECT : NO. OF SAMPLES : 1

CLIENT ORDER :---

General Comments

 Samples(s) was/ were submitted by client. Sample(s) arrived laboratory in ambient condition. The result(s) related only to the item(s) tested.

• Sample information (Project name, Sample ID, Sampling date/time, etc.) is provided by client.

• Calibration was subcontracted to and analysed by Action United Environmental Services & Consulting.

Signatories

This document has been signed by those names that appear on this report and are the authorised signatories

Signatories Position

Richard Fung Managing Director

This is the Final Report and supersedes any preliminary report with this batch number.

All pages of this report have been checked and approved for release.

: HK2102507 WORK ORDER

SUB-BATCH

: 1 : ACTION UNITED ENVIRONMENT SERVICES AND CONSULTING CLIENT

PROJECT



ALS Lab	Client's Sample ID	Sample Type	Sample Date	External Lab Report No.
HK2102507-001	S/N: 366410	AIR	15-Jan-2021	S/N: 366410

Equipment Verification Report (TSP)

Equipment Calibrated:

Laser Dust monitor Type:

Manufacturer: Sibata LD-3B

366410 Serial No.

Equipment Ref: EQ110

Job Order HK2102507

Standard Equipment:

Standard Equipment: Higher Volume Sampler

Location & Location ID: AUES office (calibration room)

Equipment Ref: HVS 018

Last Calibration Date: 8 October 2020

Equipment Verification Results:

Testing Date: 31 December 2020

Hour	Time	Mean Temp °C	Mean Pressure (hPa)	Concentration in mg/m³ (Standard Equipment)	Total Count (Calibrated Equipment)	Count/Minute (Total Count/60min)
2hr01min	09:16 ~ 11:17	10.9	1027.0	0.058	3158	26.1
2hr01min	11:19 ~ 11:20	10.9	1027.0	0.027	1608	13.3
2hr01min	11:22 ~ 13:23	10.9	1027.0	0.026	1107	9.2

Sensitivity Adjustment Scale Setting (Before Calibration) 674 (CPM) Sensitivity Adjustment Scale Setting (After Calibration) 674 (CPM)

Linear Regression of Y or X

Slope (K-factor): 0.0022 **Correlation Coefficient** 0.9895

Date of Issue 8 January 2021

Remarks:

- Strong Correlation (R>0.8) 1.
- Factor 0.0022 should be apply for TSP monitoring

*If R<0.5, repair or re-verification is required for the equipment

0.07						
0.06					A	
0.05				-/		_
0.04			-/			-
0.03			6			
0.02		1	<u>F</u>	y = 0.002		116
0.02	/			R2 =	0.9791	
	1					
0.01	/					
0.01		- 0				-

Date : 8 January 2021

Date : 8 January 2021 Operator: _____ Fai So Signature:

Ben Tam Signature :

TSP SAMPLER CALIBRATION CALCULATION SPREADSHEET

Location: Gold King Industrial Building, Kwai Chung Date of Calibration: 8-Oct-20
Location ID: Calibration Room Next Calibration Date: 8-Jan-21

CONDITIONS

Sea Level Pressure (hPa)
Temperature (°C)

1015.2 25.5 Corrected Pressure (mm Hg)
Temperature (K)

761.4 299

CALIBRATION ORIFICE

Make-> TISCH
Model-> 5025A
Calibration Date-> 7-Feb-20

Qstd Slope ->
Qstd Intercept ->
Expiry Date->

2.03014 -0.04616 7-Feb-21

CALIBRATION

Plate	H20 (L)	L)H2O (R) H20		Qstd I		IC	LINEAR
No.	(in)	(in)	(in)	(m3/min)	(chart)	corrected	REGRESSION
18	6.4	6.4	12.8	1.785	56	56.00	Slope = 38.0056
13	5.1	5.1	10.2	1.596	49	49.00	Intercept = -11.6655
10	4	4	8.0	1.416	42	42.00	Corr. coeff. = 0.9991
8	2.5	2.5	5.0	1.124	32	32.00	
5	1.5	1.5	3.0	0.876	21	21.00	

Calculations:

Qstd = 1/m[Sqrt(H20(Pa/Pstd)(Tstd/Ta))-b]

IC = I[Sqrt(Pa/Pstd)(Tstd/Ta)]

Qstd = standard flow rate

IC = corrected chart response

I = actual chart response

m = calibrator Qstd slope

b = calibrator Qstd intercept

Ta = actual temperature during calibration (deg K)

Pstd = actual pressure during calibration (mm Hg)

For subsequent calculation of sampler flow:

1/m((I)[Sqrt(298/Tav)(Pav/760)]-b)


m = sampler slope

b = sampler intercept

I = chart response

Tav = daily average temperature

Pav = daily average pressure





RECALIBRATION DUE DATE:

February 7, 2021

Pertificate o alibration

Calibration Certification Information

Cal. Date: February 7, 2020 Rootsmeter S/N: 438320

Ta: 295

°K

Operator: Jim Tisch Pa: 745.5

mm Hg

Calibration Model #: TE-5025A

Calibrator S/N: 1612

Run	Vol. Init (m3)	Vol. Final (m3)	ΔVol. (m3)	ΔTime (min)	ΔP (mm Hg)	ΔH (in H2O)
1	1	2	1	1.3730	3.2	2.00
2	3	4	1	0.9820	6.4	4.00
3	5	6	1	0.8780	8.0	5.00
4	7	8	1	0.8340	8.8	5.50
5	9	10	1	0.6900	12.8	8.00

		Data Tabulat	ion		
Vstd (m3)	Qstd (x-axis)	$\sqrt{\Delta H \left(\frac{Pa}{Pstd}\right) \left(\frac{Tstd}{Ta}\right)}$ (y-axis)	Va	Qa (x-axis)	$\sqrt{\Delta H \Big(Ta/Pa \Big)}$ (y-axis)
0.9866	0.7186	1.4078	0.9957	0.7252	0.8896
0.9824	1.0004	1.9909	0.9914	1.0096	1.2581
0.9802	1.1165	2.2259	0.9893	1.1267	1.4066
0.9792	1.1741	2.3345	0.9882	1.1849	1.4753
0.9739	1.4114	2.8155	0.9828	1.4244	1.7792
	m=	2.03014		m=	1.27124
QSTD	b=	-0.04616	QA	b=	-0.02917
	r=	0.99995		r=	0.99995

	Calculation	ns			
Vstd=	ΔVol((Pa-ΔP)/Pstd)(Tstd/Ta)	Va=	ΔVol((Pa-ΔP)/Pa)		
Qstd=	Vstd/∆Time	Qa= Va/ΔTime			
	For subsequent flow ra	te calculatio	ns:		
Qstd=	$1/m\left(\left(\sqrt{\Delta H\left(\frac{Pa}{Pstd}\right)\left(\frac{Tstd}{Ta}\right)}\right)-b\right)$	Qa=	$1/m\left(\left(\sqrt{\Delta H\left(Ta/Pa\right)}\right)-b\right)$		

	Standard Conditions
Tstd:	298.15 °K
Pstd:	760 mm Hg
	Key
ΔH: calibrator	manometer reading (in H2O)
ΔP: rootsmete	er manometer reading (mm Hg)
Ta: actual abs	olute temperature (°K)
Pa: actual bar	ometric pressure (mm Hg)
b: intercept	
m: slope	

RECALIBRATION

US EPA recommends annual recalibration per 1998 40 Code of Federal Regulations Part 50 to 51, Appendix B to Part 50, Reference Method for the Determination of Suspended Particulate Matter in the Atmosphere, 9.2.17, page 30

Tisch Environmental, Inc. 145 South Miami Avenue Village of Cleves, OH 45002 www.tisch-env.com

TOLL FREE: (877)263-7610

FAX: (513)467-9009



Calibration Certificate

Number: CCP/80000

Customer:

Hong Kong Landfill Restoration Group Limited

Contact Person:

Mr. Stanley Cheng

Detector Model:

RKI Eagle

Serial Number:

E094106

Sensor Type	Calibration gas & concentration	Fresh air reading	Span Set to	Gas Mfg. Co. Cylinder / Lot No.
CH4	50% vol	0% vol	50% vol	SPANTECH / M70/05/2020-1 to 6
СН4	50% LEL	0% LEL	50% LEL	SPANTECH / M63/05/2020-1 to 6
O2	18% vol	20.9% vol	18% vol	SPANTECH / M63/05/2020-1 to 6
CO2	30% vol	0% vol	30% vol	SPANTECH / AG3431-7-1

Next Calibration Date: 30th July 2021

Remarks: Instrument PASSED - fit for service.

Authorized Signature

Technical Department

Date: 31st July 2020

FireMark Hong Kong Limited
Flat A, 11/F., Hop Hing Industrial Building, 704 Castle Peak Road, Lai Chi Kok,
Kowloon, Hong Kong
Tel: (852) 2751 8871 Fax: (852) 2751 8806



Appendix H

Database of Monitoring Results



24-hour TSP	• Monitoring	Data for A	M5												
DATE	SAMPLE	ELAPSED TIME		CHART READING			AVG TEMP	AVG AIR PRESS	STANDARD FLOW RATE	AIR VOLUME	FILTER WEIGHT (g)		DUST WEIGHT COLLECTED	24-nr 15P	
	NUMBER	INITIAL	FINAL	(min)	MIN	MAX	AVG	(℃)	(hPa)	(m³/min)	(std m ³)	INITIAL	FINAL	(g)	$(\mu g/m^3)$
3-Jun-21	27122	17968.88	17992.88	1440.00	46	47	46.5	30.3	1006.3	1.16	1665	2.6634	2.7424	0.0790	47
9-Jun-21	27244	17992.88	18016.88	1440.00	46	47	46.5	29.9	1007.2	1.16	1668	2.6510	2.7747	0.1237	74
15-Jun-21	27249	18016.88	18040.88	1440.00	46	48	47.0	29.6	1004.4	1.18	1695	2.6784	2.7507	0.0723	43
21-Jun-21	27267	18040.88	18064.88	1440.00	44	46	45.0	30.4	1003.1	1.09	1572	2.6509	2.7321	0.0812	52
26-Jun-21	27287	18064.88	18088.88	1440.00	44	47	45.5	27.9	1007.2	1.12	1618	2.6736	2.7836	0.1100	68

		1ct	Leg (5n	nin)	2nd	Leg (51	min)	3rd	Leq (51	min)	1th	Leg (5n	nin)	5th	Leq (5r	nin)	6th	Leq (5n	nin)	
Date	Start	Leq,	Leq (311 L10.	L90,	Leq,	Leq (31	L90,	Leq,	Leq (31	L90,	Leq,	Ltq (311	L90,	Leq,	Leq (31	L90,	Leq,	Leq (31	L90.	Leq30min, dB(A)
Date	Time		dB(A)	dB(A)	dB(A)	dB(A)	dB(A)	dB(A)	dB(A)	dB(A)	dB(A)	dB(A)	dB(A)	dB(A)	dB(A)	dB(A)		dB(A)	dB(A)	Leq50mm, ub(A)
4-Jun-21	9:27	70.9	76.0	60.0	73.5	76.5	65.0	68.6	69.0	57.5	60.8	63.0	55.5	65.3	70.0	57.0	63.2	66.5	55.5	69.1
10-Jun-21	14:46	71.5	57.5	68.1	72.5	54.0	66.9	71.5	56.0	67.9	72.5	56.5	67.2	71.0	55.5	69.2	73.5	58.5	67.9	72.2
16-Jun-21	15:09	71.3	74.2	63.9	64.5	66.6	61.6	66.7	69.4	62.1	66.1	68.2	61.6	65.3	67.1	60.1	66.2	68.7	61.7	67.4
22-Jun-21	13:14	67.1	67.5	65.0	67.6	69.0	66.0	67.0	67.5	66.0	66.4	67.5	65.0	66.0	66.5	65.0	66.2	67.5	65.0	66.8
28-Jun-21	10:48	66.0	66.5	65.5	67.4	68.5	65.5	68.2	68.5	67.5	68.1	68.5	67.5	68.5	68.5	68.0	70.6	71.0	69.0	68.4
Daytime Noise Measurement Results (dB) at CNMS2																				
	G ₄ 4	1st	Leq (5n	nin)	2nd	Leq (51	min)	3rd	Leq (51	min)	4th	Leq (5n	nin)	5th	Leq (5r	nin)	6th	6th Leq (5min)		
Date	Start Time	Leq,	L10,	L90,	Leq,	L10,	L90,	Leq,	L10,	L90,	Leq,	L10,	L90,	Leq,	L10,	L90,	Leq,	L10,	L90,	Leq30min, dB(A)
4.7. 01	10.10	dB(A)	dB(A)	dB(A)	dB(A)	dB(A)	dB(A)	dB(A)	dB(A)	1	dB(A)	dB(A)	dB(A)	1 /	dB(A)	` ′	dB(A)	dB(A)	dB(A)	71.5
4-Jun-21	10:13	71.7	73.0	69.5	71.1	72.0	69.5	70.9	72.5	69.0	71.4	71.5	69.0	70.7	72.0	68.0	72.8	73.0	68.5	71.5
10-Jun-21	13:57	68.2	70.2	65.3	70.2	72.7	66.3	68.5	69.8	67.2	66.7	67.7	65.6	65.7	66.8	64.3	67.1	68.3	65.8	68.0
16-Jun-21	13:18	67.5	71.4	60.8	77.4	77.6	62.3	70.5	73.9	61.4	67.8	72.9	60.8	68.2	73.2	61.7	70.4	75.4	62.1	72.0
22-Jun-21	13:59	70.9	74.0	65.5	72.5	75.0	64.5	70.1	72.5 67.8	65.0	70.9	74.0	64.0	71.2	74.0	66.0	67.8	70.5	64.5	70.8
28-Jun-21	10:08	66.2	68.2	63.3	68.2	70.7	64.3	66.5	07.8	65.2	64.7	65.7	63.6	63.7	64.8	62.3	65.1	66.3	63.8	66.0
Daytime No	ise Mea						• `		T (5	• `	4.7	T /5	• `	5.0	T (5	• `	60	T (=	• `	
Date	Start		Leq (5n			Leq (51			Leq (51			Leq (5n			Leq (5r			Leq (5n		I a = 20i JD(A)
Date	Time	Leq, dB(A)	L10, dB(A)	L90, dB(A)	Leq, dB(A)	L10, dB(A)	L90, dB(A)	Leq, dB(A)	L10, dB(A)	L90, dB(A)	Leq, dB(A)	L10, dB(A)	L90, dB(A)	Leq, dB(A)	L10, dB(A)	L90, dB(A)	Leq, dB(A)	L10, dB(A)	L90, dB(A)	Leq30min, dB(A)
4-Jun-21	10:54	64.5	67.4	59.7	66.0	68.3	61.2	66.7	69.2	60.5	65.7	68.2	59.2	66.4	68.7	60.7	67.6	69.5	61.0	66.3
10-Jun-21	13:19	64.3	67.0	62.0	65.6	69.0	63.0	67.3	70.0	64.5	64.9	67.5	62.0	62.6	65.5	61.0	67.8	70.5	63.5	65.8
16-Jun-21	14:15	64.6	67.2	60.2	68.5	69.9	61.5	65.2	67.5	60.6	66.9	68.8	61.9	64.5	67.3	60.9	65.5	68.0	61.0	66.1
22-Jun-21	14:49	73.4	77.0	62.5	64.9	66.5	62.5	62.9	65.0	60.5	63.1	66.0	61.0	64.2	67.0	61.5	70.4	74.0	63.0	68.5
	9:24	67.1	68.0	66.0	67.3	68.5	65.5	67.1	68.0	65.5	70.2	71.5	67.5	69.5	70.5	68.5	67.9	69.0	66.5	68.4



Evening No	ise Mea	surement Results	s (dB) at CNMS1								
Date	Start		1st Leq (5min)		2nd Leq (5min)			3rd Leq (5min)			
	Time	Leq, dB(A)	L10, dB(A)	L90, dB(A)	Leq, dB(A)	L10, dB(A)	L90, dB(A)	Leq, dB(A)	L10, dB(A)	L90, dB(A)	
18-Jun-21	20:55	56.3	57.3	55.4	57.3	59.2	55.0	56.4	57.5	55.3	
29-Jun-21	20:43	54.8	55.5	54.1	55.1	55.9	54.3	55.8	56.9	54.7	
Evening No	ise Mea	surement Results	s (dB) at CNMS2								
	Start	1st Leq (5min)			2nd Leq (5min)			3rd Leq (5min)			
Date	Time	Leq, dB(A)	L10, dB(A)	L90, dB(A)	Leq, dB(A)	L10, dB(A)	L90, dB(A)	Leq, dB(A)	L10, dB(A)	L90, dB(A) S	
18-Jun-21	21:18	51.6	52.5	50.6	50.8	51.4	50.2	52.1	54.3	50.5	
29-Jun-21	20:18	52.0	53.5	50.8	51.7	52.4	51.0	53.5	54.1	51.3	
Evening No	ise Mea	surement Results	s (dB) at CNMS5								
	Start	1st Leq (5min)			2nd Leq (5min)			3rd Leq (5min)			
Date	Time	Leq, dB(A)	L10, dB(A)	L90, dB(A)	Leq, dB(A)	L10, dB(A)	L90, dB(A)	Leq, dB(A)	L10, dB(A)	L90, dB(A)	
18-Jun-21	20:25	59.5	61.9	56.5	58.8	61.0	56.5	58.6	60.6	56.6	
29-Jun-21	19:49	60.6	62.8	58.1	60.5	63.0	57.7	60.2	62.6	57.7	

Nighttime Noise Measurement Results (dB) at CNMS1											
	Start	1st Leq (5min)			2nd Leq (5min)			3rd Leq (5min)			
Date	Time	Leq, dB(A)	L10, dB(A)	L90, dB(A)	Leq, dB(A)	L10, dB(A)	L90, dB(A)	Leq, dB(A)	L10, dB(A)	L90, dB(A)	
18-Jun-21	23:26	53.5	55.3	52.5	53.9	55.0	52.6	53.1	54.5	51.3	
29-Jun-21	23:25	54.1	56.2	51.2	53.3	55.4	51.3	53.5	55.1	51.0	
Nighttime N	Nighttime Noise Measurement Results (dB) at CNMS2										
	Start	1st Leq (5min)			2nd Leq (5min)			3rd Leq (5min)			
Date	Time	Leq, dB(A)	L10, dB(A)	L90, dB(A)	Leq, dB(A)	L10, dB(A)	L90, dB(A)	Leq, dB(A)	L10, dB(A)	L90, dB(A)	
18-Jun-21	23:45	50.1	51.9	48.2	51.8	52.4	49.0	50.6	51.2	48.3	
29-Jun-21	23:43	51.2	52.1	47.9	51.6	52.9	48.0	51.3	52.5	47.7	
Nighttime N	loise Me	asurement Resu	lts (dB) at CNMS	5							
	Start		1st Leq (5min)		2nd Leq (5min)			3rd Leq (5min)			
Date	Time	Leq, dB(A)	L10, dB(A)	L90, dB(A)	Leq, dB(A)	L10, dB(A)	L90, dB(A)	Leq, dB(A)	L10, dB(A)	L90, dB(A)	
18-Jun-21	23:00	55.6	57.4	52.5	55.9	57.5	52.0	56.1	57.9	52.2	
29-Jun-21	23:01	56.3	57.5	53.2	55.9	57.6	52.1	55.8	56.9	52.4	

Landfill Gas Monitoring Results (Wan O Road)

	Landfill Gas Monitoring Results (Wan O Road)													
Monitoring	Date		TP:	Weather	Tommonotume (°C)		ethane (%)	T		xygen (%)	T,	Carbon Dioxide (%)		
Location			weatner	Temperature (°C)	Measurement Result	Action Level	Limit Level	Measurement Result	Action Level	Limit Level	Measurement Result	Action Level	Limit Level	
	6/1/2021	8:30	Sunny	27	0	10	20	20.6	19	18	0	0.5	1.	
	6/1/2021	14:00		32	0	10	20	20.6	19	18	0	0.5	1.	
	6/2/2021	8:30	Sunny	28	0	10	20	20.7	19	18	0	0.5	1.	
	6/2/2021	14:00	_	31	0	10	20	20.6	19	18	0	0.5	1.	
	6/3/2021	8:30	Sunny	27	0	10	20	20.7	19	18	0	0.5	1.	
	6/3/2021	14:00	Cloudy	31	0	10	20	20.6	19	18	0	0.5	1.:	
	6/4/2021	8:30		28	0	10	20	20.8	19	18	0	0.5	1.	
	6/4/2021	14:00	Sunny	33	0	10	20	20.7	19	18	0	0.5	1.	
	6/5/2021	8:30		26	0	10	20	20.6	19	18	0	0.5	1.	
	6/5/2021	14:00		31	0	10	20	20.6	19	18	0	0.5	1.	
	6/7/2021	8:30	Cloudy	25 30	0	10	20	20.7	19	18	0	0.5	1.:	
	6/7/2021	14:00				10	20	20.6	19	18	0	0.5	1.:	
	6/8/2021 6/8/2021	8:30	Rain	26 32	0	10	20	20.7	19	18	0	0.5	1.5	
	6/9/2021	14:00		26	0	10	20	20.6	19	18	0	0.5 0.5	1.5	
	6/9/2021	8:30 14:00	Rain	31	0	10 10	20	20.7	19 19	18 18	0	0.5	1.5	
	6/9/2021	8:30		25	0	10	20	20.6		18	0	0.5	1.5	
	6/10/2021	14:00	Sunnv	32	0			20.8	19		0			
	6/11/2021	8:30		29	0	10 10	20	20.8	19 19	18 18	0	0.5	1.5	
	6/11/2021	14:00	Cloudy	31	0	10	20	20.7	19	18	0	0.5	1.5	
	6/12/2021	8:30	n	27	0	10	20	20.7	19	18	0	0.5	1.5	
	6/12/2021	14:00	Cloudy	30	0	10	20	20.6	19	18	0	0.5	1.5	
	15/6/2021	8:30	n	25	0	10	20	20.6	19	18	0	0.5	1.5	
	15/6/2021	14:00		31	0	10	20	20.8	19	18	0	0.5	1	
	16/6/2021	8:30)	26	0	10	20	20.6	19	18	0	0.5	1.4	
Wan O Road	16/6/2021	14:00	Cloudy	32	0	10	20	20.7	19	18	0	0.5	1.5	
	17/6/2021	8:30	1	27	0	10	20	20.7	19	18	0	0.5	1.5	
	17/6/2021	14:00	Cloudy	32	0	10	20	20.6	19	18	0	0.5	1.5	
	18/6/2021	8:30		26	0	10	20	20.8	19	18	0	0.5	1.4	
	18/6/2021	14:00) Cloudy	31	0	10	20	20.7	19	18	0	0.5	1.4	
	19/6/2021	8:30		26	0	10	20	20.6	19	18	0	0.5	1.4	
	19/6/2021	14:00		31	0	10	20	20.6	19	18	0	0.5	1.5	
	21/6/2021	8:30		26	0	10	20	20.6	19	18	0	0.5	1.5	
	21/6/2021	14:00	Rain	31	0	10	20	20.7	19	18	0	0.5	1.5	
	22/6/2021	8:30		25	0	10	20	20,6	19	18	0	0.5	1.5	
	22/6/2021	14:00	Rain	31	0	10	20	20,6	19	18	0	0.5	1.5	
	23/6/2021	8:30	ъ.	26	0	10	20	20,6	19	18	0	0.5	1.5	
	23/6/2021	14:00	Rain	32	0	10	20	20.8	19	18	0	0.5	1.5	
	24/6/2021	8:30	Dain	29	0	10	20	20.6	19	18	0	0.5	1.5	
	24/6/2021	14:00	Rain	34	0	10	20	20.7	19	18	0	0.5	1.5	
	25/6/2021	8:30	Claud	27	0	10	20	20.6	19	18	0	0.5	1.:	
	25/6/2021	14:00	Cloudy	34	0	10	20	20.7	19	18	0	0.5	1.5	
	26/6/2021	8:30	Rain	27	0	10	20	20.6	19	18	0	0.5	1.:	
	26/6/2021	14:00	Kam	32	0	10	20	20.6	19	18	0	0.5	1.:	
	28/6/2021						D1 1	Deinstein						
	28/6/2021						Black	Rainstorm						
	29/6/2021	8:30	Rain	28	0	10	20	20.7	19	18	0	0.5	1.	
	29/6/2021	14:00	Kain	32	0	10	20	20.6	19	18	0	0.5	1.	
	30/6/2021	8:30	Cloud	27	0	10	20	20.7	19	18	0	0.5	1.:	
	30/6/2021	14:00	Cloudy	31	0	10	20	20.6	19	18	0	0.5	1.:	

Remark:

Parameter	Criteria	Measurement
Owner	Action Level	< 19%
Oxygen	Limit Level	< 18%
Methane	Action Level	> 10% LEL (> 0.5% v/v)
Methane	Limit Level	> 20% LEL (>1% v/v)
Carbon	Action Level	> 0.5%
Dioxide	Limit Level	> 1.5%





Appendix I

Graphical Plots of Monitoring Results




Air Quality - 1 Hour TSP





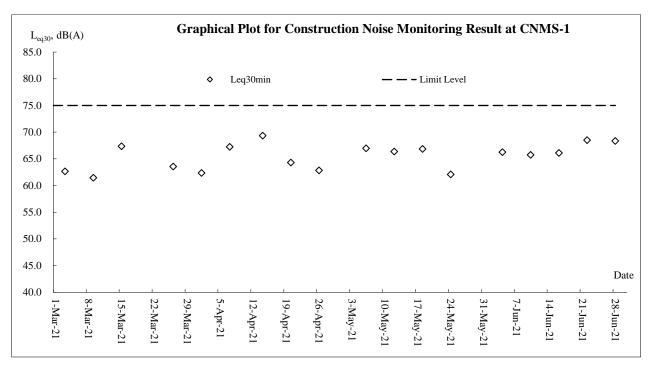


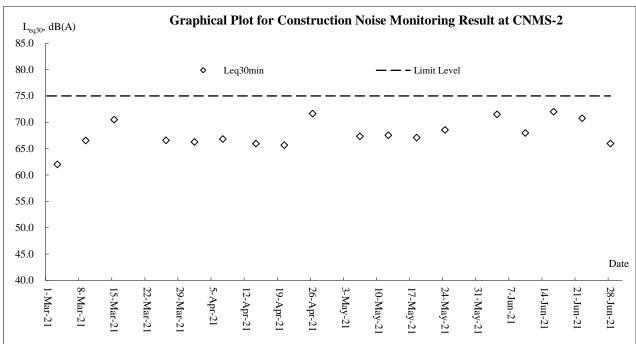
Air Quality - 24-Hour TSP



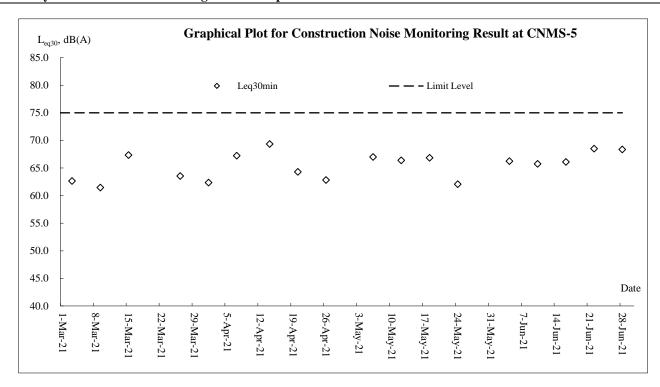


Construction Noise











Appendix J

Meteorological Data



				Tseung Kwan O Station					
Date		Weather	Total Rainfall (mm)	Mean Air Temp. (°C)	Wind Speed (km/h)	Mean Relative Humidity (%)	Wind Direction (degree)		
1-Jun-21	Tue	isolated thunderstorms.		25.5	4	89.7	N/NE		
2-Jun-21	Wed	Moderate southerly winds.	2.4	26.9	2	85.5	S/SE		
3-Jun-21	Thu	Mainly fine. Very hot	0	29.4	2.5	76.7	S		
4-Jun-21	Fri	Moderate north to northwesterly winds.	7.5	28	6	79.2	S/SW		
5-Jun-21	Sat	Sunny periods and isolated showers in the afternoon.	Trace	27.4	4.5	81.5	E/NE		
6-Jun-21	Sun	Mainly cloudy tonight.	Trace	26.9	5	71.2	E/NE		
7-Jun-21	Mon	Moderate easterly winds, occasionally fresh offshore.	Trace	27.2	8.5	79.7	N/NE		
8-Jun-21	Tue	Mainly cloudy with a few showers and isolated thunderstorms.	0.9	28.6	6.7	75	N/NE		
9-Jun-21	Wed	Moderate east to southeasterly winds.	48.6	27.2	6.2	86	N/NE		
10-Jun-21	Thu	Moderate southerly winds.	29.4	27.5	8.7	80	E/NE		
11-Jun-21	Fri	Mainly fine. Very hot	31.2	28.5	8	81.2	E/NE		
12-Jun-21	Sat	Sunny periods in the afternoon.	30.3	27.1	10.5	77	E/NE		
13-Jun-21	Sun	Moderate southwesterly winds.	2.8	27.1	11.7	78.5	E/NE		
14-Jun-21	Mon	Mainly cloudy tonight.	0.3	28.6	6.2	80.7	S		
15-Jun-21	Tue	Sunny periods in the afternoon.	6.2	29	6.2	79.0	S/SW		
16-Jun-21	Wed	Very hot with isolated showers.	0	30	6.2	73	S/SW		
17-Jun-21	Thu	Mainly fine. Very hot	9.6	30.3	7	72.5	S/SW		
18-Jun-21	Fri	Mainly fine. Very hot	3.9	30.6	8.5	75	S/SW		
19-Jun-21	Sat	Very hot with sunny periods during the day.	Trace	30.7	7.7	77.7	S/SW		
20-Jun-21	Sun	Mainly cloudy with a few showers.	0	30.5	7	73	S/SW		
21-Jun-21	Mon	Moderate southwesterly winds, fresh offshore	1.2	29.3	7	81.5	S/SW		
22-Jun-21	Tue	Moderate southwesterly winds, fresh offshore	75.3	Mainte nance	6.2	Maintenan ce	SW		
23-Jun-21	Wed	Moderate east to southeasterly winds.	66.4	25.9	3.7	Maintenan ce	W/SW		
24-Jun-21	Thu	Moderate southerly winds.	20.8	Mainte nance	1.2	Maintenan ce	N/NE		
25-Jun-21	Fri	Mainly fine. Very hot	6.8	Mainte nance	N/L	Maintenan ce	N/L		
26-Jun-21	Sat	Sunny periods in the afternoon.	61.3	27.4	2.5	79.5	S/SW		
27-Jun-21	Sun	Moderate southwesterly winds.	5.8	28.5	4	88.5	S/SW		
28-Jun-21	Mon	Mainly cloudy tonight.	166.5	26.4	3.7	92	S/SW		
29-Jun-21	Tue	Sunny periods in the afternoon.	4.6	28.9	4.5	86.2	S/SW		
30-Jun-21	Wed	Very hot with isolated showers.	0.4	30.3	5	78	S		



Appendix K

Waste Flow Table



Contract 1

Monthly Summary Waste Flow Table for <u>2021</u> (year)

Name of Person completing the record: <u>Calvin So (EO)</u>

Project: Cross Bay Link, TKO, Main Bridge and Associated Works

Contract No.: NE/2017/07

J	OSS Day Link, T.	•			nerated Monthly		Act	tual Quantities	of C&D Waste	s Generated Mo	nthly
Month	Total Quantity Generated	Hard Rock and Large Broken Concrete	Reused in the Contract	Reused in other Projects	Disposed as Public Fill	Imported Fill	Metals	Paper/ cardboard packaging	Plastics (see Note 3)	Chemical Waste	Others, e.g. general refuse
	(in '000m ³)	(in '000m ³)	(in '000m ³)	(in '000m ³)	(in '000m ³)	(in '000m ³)	(in '000 kg)	(in '000kg)	(in '000kg)	(in '000kg)	(in '000 m ³)
Jan	0.132	0.000	0.000	0.000	0.132	0.000	0.000	0.113	0.000	0.000	0.399
Feb	0.108	0.000	0.000	0.000	0.108	0.000	0.000	0.186	0.000	0.000	0.351
Mar	0.060	0.000	0.000	0.000	0.060	0.000	0.000	0.099	0.000	0.000	0.512
Apr	0.018	0.000	0.000	0.000	0.018	0.000	0.000	0.121	0.000	0.000	0.283
May	0.576	0.000	0.000	0.000	0.576	0.000	0.000	0.103	0.000	0.000	0.278
Jun	1.170	0.000	0.000	0.000	1.170	0.000	0.000	0.210	0.000	0.000	0.437
Sub-total	2.064	0.000	0.000	0.000	2.064	0.000	0.000	0.832	0.000	0.000	2.259
Jul	0.000	0.000	0.000	0.000	0.000	0.000	0.000	0.000	0.000	0.000	0.000
Aug	0.000	0.000	0.000	0.000	0.000	0.000	0.000	0.000	0.000	0.000	0.000
Sep	0.000	0.000	0.000	0.000	0.000	0.000	0.000	0.000	0.000	0.000	0.000
Oct	0.000	0.000	0.000	0.000	0.000	0.000	0.000	0.000	0.000	0.000	0.000
Nov	0.000	0.000	0.000	0.000	0.000	0.000	0.000	0.000	0.000	0.000	0.000
Dec	0.000	0.000	0.000	0.000	0.000	0.000	0.000	0.000	0.000	0.000	0.000
Total	2.064	0.000	0.000	0.000	2.064	0.000	0.000	0.832	0.000	0.000	2.259

Note:

- 1. For non-inert portion of C&D material, assume the density of 1 m³ general refuse is equal to 200 kg.
- 2. For inert portion of C&D material, assume 6 m³ per each full-filled dump truck.
- 3. All values are round off to the third decimal places.



Contract 2

Monthly Summary Waste Flow Table for 2021 Year

		Actual Quan	tities of Inert C&I	Materials Genera	ted Monthly			Actual Quantities	of C&D Wastes G	Senerated Monthly	
Month	Total Quantity Generated	Hard Rock and Large Borken Concrete	Reused in the Contract	Reused in other Projects	Disposal as Public Fill	Imported Fill	Metals	Paper / Cardboard Packaging	Plastics (See note 3)	Chemical Waste	Other, e.g. general refuse
	[in '000m ³]	[in '000m ³]	[in '000m ³]	[in '000m ³]	[in '000m ³]	[in '000m ³]	[in '000kg]	[in '000kg]	[in '000kg]	[in '000kg]	[in '000m ³]
Jan	1.685	0.000	0.000	0.000	1.685	0.744	0.005	0.050	0.020	0.000	0.032
Feb	0.244	0.000	0.000	0.000	0.244	0.307	0.005	0.050	0.020	0.000	0.011
Mar	2.449	0.000	0.000	0.000	2.449	0.000	0.006	0.070	0.030	0.000	0.026
Apr	2.634	0.000	0.000	0.000	2.634	0.000	0.006	0.050	0.020	0.000	0.026
May	0.390	0.000	0.000	0.000	0.390	0.000	0.003	0.100	0.020	0.000	0.044
June	0.287	0.000	0.000	0.000	0.287	0.000	0.002	0.150	0.030	0.000	0.009
SUB- TOTAL	7.689	0.000	0.000	0.000	7.689	1.051	0.027	0.470	0.140	0.000	0.147
Jul											
Aug											
Sep											
Oct											
Nov									·		
Dec											
TOTAL	7.689	0.000	0.000	0.000	7.689	1.051	0.027	0.470	0.140	0.000	0.147

Note: Conversion to 1000m³ for general refuse is weight in 1000kg multiply by 0.002

Conversion to 1000m³ for Inert C&D is weight in 1000kg multiply by 0.0005 Plastics refer to plastic bottles / containers, plastic sheets / foam from packaging material Plastics refer to plastic bottles / containers, plastic sheets / foam from packaging material

Assume the loaded volume of a dump truck for internal inert waste transfer is 17.9 m³



Appendix L

Implementation Record of Water Mitigation Measures in the Reporting Month

Water Quality Mitigation Measures under NE/2017/07 (Contract 1)



Treatment facilities was installed at site to treat the site generated water prior discharge.

Water Quality Mitigation Measures under NE/2017/08 (Contract 2)



Treatment facilities was installed at site to treat the site generated water prior discharge.



Appendix M

Implementation Schedule for Environmental Mitigation Measures



		Objectives of the		Implementation		Requirements	
EIA Ref	Environmental Protection Measures/ Mitigation Measures	Recommended Measures &	Location/ Timing	Agent	Stage	and/or Standards to	
		Main Concerns to Address		8	in any	be Achieved	
	ct (Contraction Phase)			Τ ~	T	1777 (7 44)	
S5.5.5.1	Regular watering under good site practice shall be adopted. In accordance with the "Control of Open Fugitive Dust Sources" (USEPA AP-42), watering once per hour on exposed worksites and haul road is recommended to achieve dust removal efficiency of 91.7%.	Good construction site practices to control the dust impact on the nearby sensitive receivers to within the relevant criteria	All construction sites	Contractor	Construction	APCO (Cap. 311); and Air Pollution Control (Construction Dust) Regulation	
\$5.5.5.3	 The following dust suppression measures shall also be incorporated by the Contractor to control the dust nuisance throughout the construction phase: Any excavated or stockpiled dusty material shall be covered entirely by impervious sheeting or sprayed with water to maintain the entire surface wet and then removed or backfilled or reinstated where practicable within 24 hours of the excavation or unloading; Any dusty materials remaining after a stockpile is removed shall be wetted with water and cleared from the surface of roads; A stockpile of dusty material shall not extend beyond the pedestrian barriers, fencing or traffic cones; The load of dusty materials on a vehicle leaving a construction site shall be covered entirely by impervious sheeting to ensure that the dusty materials do not leak from the vehicle; Where practicable, vehicle washing facilities with high pressure water jet shall be provided at every discernible or designated vehicle exit point. The area where vehicle washing takes place and the road section between the washing facilities and the exit point shall be paved with concrete, bituminous materials or hardcores; When there are open excavation and reinstatement works, hoarding of not less than 2.4m high shall be provided as far as practicable along the site boundary with provision for public crossing. Good site practice shall also be adopted by the Contractor to ensure the conditions of the hoardings are properly maintained throughout the construction period; The portion of any road leading to the construction site that is within 30m of a vehicle entrance or exit shall be kept clear 	Good construction site practices to control the dust impact on the nearby sensitive receivers to within the relevant criteria	All construction sites	Contractor	Construction stage	APCO (Cap. 311); and Air Pollution Control (Construction Dust) Regulation	



		Objectives of the	T (57)	Implementation		Requirements	
EIA Ref	Environmental Protection Measures/ Mitigation Measures	Recommended Measures & Main Concerns to Address	Location/ Timing	Agent	Stage	and/or Standards to be Achieved	
	 of dusty materials; Surfaces where any pneumatic or power driven drilling, cutting, polishing or other mechanical breaking operation takes place shall be sprayed with water or a dust suppression chemical continuously; Any area that involves demolition activities shall be sprayed with water or a dust suppression chemical immediately prior to, during and immediately after the activities so as to maintain the entire surface wet; Where a scaffolding is erected around the perimeter of a building under construction, effective dust screens, sheeting or netting shall be provided to enclose the scaffolding from the ground floor level of the building, or a canopy should be provided from the first floor level up to the highest level of the scaffolding; Any skip hoist for material transport shall be totally enclosed by impervious sheeting; Exposed earth shall be properly treated by compaction, turfing, hydroseeding, vegetation planting or sealing with latex, vinyl, bitumen, shortcrete or other suitable surface stabiliser within six months after the last construction activity on the construction site or part of the construction site where the exposed earth lies. 						
\$5.5.5.4	For the barging facilities at the site compound, the following good site practice is required: • All road surfaces within the barging facilities shall be paved. • Vehicles should pass through designated wheel wash facilities. • Continuous water spray shall be installed at the loading point.	Good construction site practices to control the dust impact on the nearby sensitive receivers to within the relevant criteria	Site compound	Contractor	Construction stage	 APCO (Cap. 311); and Air Pollution Control (Construction Dust) Regulation 	
\$5.5.5.5	An audit and monitoring programme during the construction phase should be implemented by the Contractor to ensure that the construction dust impacts are controlled to within the HKAQO. Detailed requirements for the audit and monitoring programmes are given separately in the EM&A manual.	Monitor the 1-Hour and 24-Hr TSP levels at the representative dust monitoring stations to ensure compliance with relevant criteria throughout the construction period	Selected representative dust monitoring station (Drawing no. 209506/EMA/AIR/001)	Contractor	Construction stage	 APCO (Cap. 311); and Air Pollution Control (Construction Dust) Regulation 	



		Objectives of the		Impler	nentation	Requirements	
EIA Ref	Environmental Protection Measures/ Mitigation Measures	Recommended Measures & Main Concerns to Address	Location/ Timing	Agent	Stage	and/or Standards to be Achieved	
S6.6.4.3	 Good site practice and noise management techniques: Only well-maintained plant shall be operated on-site and the plant shall be serviced regularly during the construction programme; Machines and plant (such as trucks, cranes) that are in intermittent use shall be shut down between work periods or throttled down to a minimum; Plant known to emit noise strongly in one direction, where possible, shall be orientated so that the noise is directed away from nearby NSRs; Silencers or mufflers on construction equipment shall be properly fitted and maintained during the construction works; Mobile plant shall be sited as far away from NSRs as possible and practicable; and Material stockpiles, site office and other structures shall be effectively utilised, where practicable, to screen noise from on-site construction activities. 	To minimize construction noise impact arising from the Project on the affected NSRs	All construction sites	Contractor	Construction stage	• Annex 5, TM-EIAO	
S6.6.4.5-6		Reduce noise levels of plant items	All construction sites	Contractor	Construction stage	• Annex 5, TM-EIAO	
S6.6.4.7	Install site hoarding at the site boundaries between noisy construction activities and NSRs	Reduce the construction noise levels at low-level zone of NSRs through partial screening	All construction sites	Contractor	Construction stage	• Annex 5, TM-EIAO	
S6.6.4.8-11	Use of temporary or movable noise barriers and full enclosure for relatively fixed plant source	Screen the noisy plant items to be used at all construction sites	For plant items listed in Table 6.7 and Appendix 6.1 of the EIA report at all construction sites	Contractor	Construction stage	• Annex 5, TM-EIAO	
	Implement a noise monitoring programme under the EM&A manual	Monitor the construction noise levels at the selected representative locations	Selected representative noise monitoring stations (Drawing no. 209506/EMA/NS/001 & 209506/EMA/NS/002)	Contractor	Construction stage	• Annex 5, TM-EIAO	
S6.7.3.1	Partial enclosures along Road D9 and application of low noise surfacing material along CBL and Road D9	To minimize road traffic noise impact arising from the CBL and Road D9 on the affected NSRs	CBL and Road D9 (Drawing no. 209506/EMA/NS/003)	CEDD/ Contractor	During operational stage	• Annex 5, TM-EIAO	



		Objectives of the		Implen	nentation	Requirements
EIA Ref	Environmental Protection Measures/ Mitigation Measures	Recommended Measures &	Location/ Timing	Agent	Stage	and/or Standards to
		Main Concerns to Address		rigent	Buge	be Achieved
	lity Impact (Contraction Phase)			T =:		
S8.6.4.3	Marine Piling and Pile Excavation Works Marine piling and	To control potential	During marine piling	Contractor	Construction	• TM-EIAO; and
	pile excavation works shall be undertaken in such a manner as	impacts from marine piling			stage	• WPCO
	to minimize re-suspension of sediments. Standard good	and pile excavation works	works			
	practice measures shall be implemented, including the					
	following requirements:					
	• All marine piling and pile excavation works shall be					
	conducted within a floating single silt curtain.					
	• Mechanical closed grabs (with a size of5m3) shall be					
	designed and maintained to avoid spillage and should seal tightly while being lifted.					
	Barges shall have tight fitting seals to their bottom openings					
	to prevent leakage of material.					
	• Any pipe leakages shall be repaired quickly. Plant should not					
	be operated with leaking pipes.					
	• Loading of barges shall be controlled to prevent splashing of					
	dredged material to the surrounding water. Barges shall not					
	be filled to a level which will cause overflow of materials or					
	pollution of water during loading or transportation.					
	• Excess material shall be cleaned from the decks and exposed					
	fittings of barges before the vessel is moved.					
	Adequate freeboard shall be maintained on barges to reduce					
	the likelihood of decks being washed by wave action.					
	• All vessels shall be sized such that adequate clearance is					
	maintained between vessels and the sea bed at all states of					
	the tide to ensure that undue turbidity is not generated by turbulence from vessel movement or propeller wash.					
	The works shall not cause foam, oil, grease, litter or other					
	objectionable matter to be present in the water within and					
	adjacent to the works site.					
S8.6.4.4	Construction Site Runoff	Control potential water	All construction sites	Contractor	Construction	TM-EIAO; and
50.0.1.1	In accordance with the Practice Note for Professional Persons	quality impacts from			stage	• WPCO
	on Construction Site Drainage, Environmental Protection	construction site run-off				
	Department, 1994 (ProPECC PN 1/94), construction phase					
	mitigation measures, where appropriate, shall include the					
	following:					
	• The design of efficient silt removal facilities shall be based					
	on the guidelines in Appendix A1 of ProPECC PN 1/94. The					



		Objectives of the	Location/ Timing	Implementation		Requirements	
EIA Ref	Environmental Protection Measures/ Mitigation Measures	Recommended Measures & Main Concerns to Address		Agent	Stage	and/or Standards to be Achieved	
	detailed design of the sand/silt traps shall be undertaken by the contractor prior to the commencement of construction; Open stockpiles of construction materials (for example, aggregates, sand and fill material) of more than 50m3 shall be covered with tarpaulin or similar fabric during rainstorms. Measures shall be taken to prevent the washing away of construction materials, soil, silt or debris into any marine water bodies; All vehicles and plant shall be cleaned before leaving a construction site to ensure no earth, mud, debris and the like is deposited by them on roads. An adequately designed and sited wheel washing facilities shall be provided at every construction site exit where practicable. Wash-water shall have sand and silt settled out and removed at least on a weekly basis to ensure the continued efficiency of the process. The section of access road leading to, and exiting from, the wheel-wash bay to the public road shall be paved with sufficient backfall toward the wheel-wash bay to prevent vehicle tracking of soil and silty water to public roads and drains; Construction solid waste, debris and rubbish on site shall be collected, handled and disposed of properly to avoid water quality impacts; All fuel tanks and storage areas shall be provided with locks and sited on sealed areas, within bunds of a capacity equal to 110% of the storage capacity of the largest tank to prevent spilled fuel oils from reaching water sensitive receivers nearby; and Regular environmental audit on the construction site shall be carried out in order to prevent any malpractices. Notices shall be posted at conspicuous locations to remind the workers not to discharge any sewage or wastewater into the						
S8.6.4.6	meander, wetlands and fish ponds. Sewage from workforce • Portable chemical toilets and sewage holding tanks shall be provided for handling the construction sewage generated by	Control potential water quality impacts from sewage	All construction sites	Contractor	Construction stage	TM-EIAO; and WPCO	
	the workforce; • A licensed contractor shall be employed to provide	scwage					



		Objectives of the		Impler	nentation	Requirements	
EIA Ref	Environmental Protection Measures/ Mitigation Measures	Recommended Measures & Main Concerns to Address	Location/ Timing	Agent	Stage	and/or Standards to be Achieved	
	appropriate and adequate portable toilets and be responsible for appropriate disposal and maintenance.						
	Monitoring Implement a marine water quality monitoring programme under the EM&A on level of suspended solids (SS) / turbidity and dissolved oxygen (DO) shall be carried out.	Control potential water quality impacts from marine piling and pile excavation works	Selected monitoring stations (Drawing no. 209506/EMA/WQ/001)	Contractor	Construction station	• TM-EIAO; and • WPCO	
S8.7.3.2	Operational phase – Runoff from road surface Proper drainage systems with silt traps and oil interceptors shall be installed, maintained and cleaned at regular intervals.	Control potential water quality impacts from road surface runoff	CBL and Road D9	Contractor	Construction and operational stage	• TM-EIAO; and • WPCO	
Waste Mai	nagement (Contraction Phase)						
89.5.2	 Good Site Practices Recommendations for good site practices: Nomination of an approved personnel to be responsible for the implementation of good site practices, arrangements for collection and effective deposal to an appropriate facility of all wastes generated at the site; Training of site personnel in proper waste management and chemical handling procedures; Provision of sufficient waste disposal points and regular collection for disposal; Separation of chemical wastes for special handling and appropriate treatment at the Chemical Waste Treatment Centre; Regular cleaning and maintenance programme for drainage systems, sumps and oil interceptors; and Implementation of a recording system for the amount of wastes generated/recycled and disposal sites. 	Good site practices which ensure waste generated during construction phase is properly managed	All construction sites	Contractor	Construction stage	 Waste Disposal Ordinance (Cap. 54); ETWB TCW No. 19/2005 	



		Objectives of the		Impler	nentation	Requirements	
EIA Ref	Environmental Protection Measures/ Mitigation Measures	Recommended Measures & Main Concerns to Address	Location/ Timing	Agent	Stage	and/or Standards to be Achieved	
S9.5.4	 Waste Reduction Measures Recommendations for achieving waste reduction include: On-site reuse of any material excavated as far as practicable; Segregation and storage of different types of waste in different containers, skips or stockpiles to enhance reuse or recycling of material and their proper disposal; Collection of aluminum cans and waste paper by individual collectors during construction should be encouraged. Separately labelled recycling bins should also be provided to segregate these wastes from other general refuse by the workforce; Recycling of any unused chemicals and those with remaining functional capacity as far as possible; Prevention of the potential damage or contamination to the construction materials though proper storage and good site practices; Planning and stocking of construction materials should be made carefully to minimize amount of waste generated avoid unnecessary generation of waste; and Training on the importance of appropriate waste management procedures, including waste reduction, reuse and recycling should be provided to workers. 	To reduce amount of waste generated during construction phase	All construction sites	Contractor	Construction stage	Waste Disposal Ordinance (Cap. 54); ETWB TCW No. 19/2005	
S9.5.5-6	 Storage, Collection and Transportation of Waste Recommendations for proper storage include: Waste such as soil should be handled and stored well to ensure secure containment; Stockpiling area should be provided with covers and water spraying system to prevent materials from being washed away and to reduce wind-blown litter; and Different locations should be designated to stockpile each material to enhance reuse. With respect to the collection and transportation of waste from the construction works, the following is recommended: Remove waste in a timely manner; Employ trucks with cover or enclosed containers for waste transportations; Obtain relevant waste disposal permits from the appropriate 	To reduce the environmental implications of improper storage	All construction sites	Contractor	Construction stage	 Waste Disposal Ordinance (Cap. 54); ETWB TCW No. 19/2005 	



		Objectives of the		Implementation		Requirements	
EIA Ref	Environmental Protection Measures/ Mitigation Measures	Recommended Measures & Main Concerns to Address	Location/ Timing	Agent	Stage	and/or Standards to be Achieved	
	authorities; andDisposal of waste should be done at licensed waste disposal facilities.						
S9.5.8-11	 C&D Materials The following mitigation measures shall be implemented in handling the waste: Maintain temporary stockpiles and reuse excavated fill material for backfilling and reinstatement; Carry out on-site sorting; Make provisions in the Contract documents to allow and promote the use of recycled aggregates where appropriate; Implement a trip-ticket system for each works contract to ensure that the disposal of C&D materials are properly documented and verified; Disposal of the C&D materials onto any sensitive locations such as agricultural lands, etc. should be avoided. The Contractor shall propose the final disposal sites to the Project Proponent and get its approval before implementation; Standard formwork or pre-fabrication order to minimise the arising of C&D materials. The use of more durable formwork or plastic facing for the construction works should be considered. Metal hoarding should be used to enhance the possibility of recycling. The purchasing of construction materials will be carefully planned in order to avoid over ordering and wastage; and The Contractor should recycle as much of the C&D materials as possible on-site. Public fill and C&D waste should be segregated and stored in different containers or skips to enhance reuse or recycling of materials and their proper disposal. Where practicable, concrete and masonry can be crushed and used as fill. Steel reinforcement bar can be used by scrap steel mills. Different areas of the sites should be considered for such segregation and storage. 	Good site practice to minimize the waste generation and recycle the C&D materials as far as practicable so as to reduce the amount for final disposal	All construction sites	Contractor	Construction stage	 Waste Disposal Ordinance (Cap. 54); ETWB TCW No. 19/2005 ETWB TCW No. 06/2010 	
\$9.5.13	Excavated Marine Sediments During transportation and disposal of the excavated marine sediments, the following measures shall be taken to minimize potential environmental impacts: • Bottom opening of barges should be fitted with tight fitting	To minimize potential impacts on water quality	All construction sites where applicable	Contractor	Construction stage	• ETWBTC (Works) No. 34/2002	



		Objectives of the		Impler	nentation	Requirements	
EIA Ref	Environmental Protection Measures/ Mitigation Measures	Recommended Measures & Main Concerns to Address	Location/ Timing	Agent	Stage	and/or Standards to be Achieved	
	 seals to prevent leakage of material. Excess material should be cleaned from the decks and exposed fittings of barges and hopper dredgers before the vessel is moved; Monitoring of the barge loading should be conducted to ensure that loss of material does not take place during transportation; Transport barges or vessels should be equipped with automatic self-monitoring devices as specified by the DEP; and Barges should not be filled to a level that would cause the overflow of materials or sediment-laden water during loading or transportation. 						
S9.5.14-17	For those processes which generate chemical waste, the Contractor shall identify any alternatives that generate reduced quantities or even no chemical waste, or less dangerous types of chemical waste.	To ensure proper management of chemical waste	All construction sites	Contractor	Construction stage	• Waste Disposal (Chemical Waste) (General) Regulation;	
	If chemical waste is produced at the construction site, the Contractor is required to register with EPD as chemical waste producers. Chemical waste shall be handled in accordance with the Code of Practice on the Packaging, Handling and Storage of Chemical Wastes as follows. Containers used for storage of chemical wastes shall:					Code of Practice on the Packaging, Labelling and Storage of Chemical Waste	
	 Be suitable for the substance they are holding, resistant to corrosion, maintained in a good condition, and securely closed; 						
	 Have a capacity of less than 450 L unless the specification have been approved by EPD; and Display a label in English and Chinese in accordance with 						
	instructions prescribed in Schedule 2 of the Regulations. The storage area for chemical wastes shall:						
	 Be clearly labelled and used solely for the storage of chemical wastes; Be enclosed on at least 3 sides; 						
	• Have an impermeable floor and bunding of capacity to accommodate 110% of the volume of the largest container or 20% by volume of the chemical waste stored in the area, whichever is greatest;						



		Objectives of the		Impler	nentation	Requirements	
EIA Ref	Environmental Protection Measures/ Mitigation Measures	Recommended Measures & Main Concerns to Address	Location/ Timing	Agent	Stage	and/or Standards to be Achieved	
	 Have adequate ventilation; Be covered to prevent rainfall entering (water collected within the bund must be tested and disposed as chemical waste, if necessary); and Be arranged so that incompatible materials are adequately separated. Disposal of chemical waste shall: Be via a licensed waste collector; and Be to a facility licensed to receive chemical waste, such as the CWTC which also offers a chemical waste collection service and can supply the necessary storage containers; or 	Main Concerns to Address				be Achieved	
S9.5.18	Be to a re-user of the waste, under approval from EPD. Sewage An adequate number of portable toilets shall be provided for the on-site construction workers. Any waste shall be transferred to a sewage treatment works by a licensed collector.	Proper handling of sewage from worker to avoid odour, pest and litter impacts	All construction sites	Contractor	Construction stage	• Waste Disposal Ordinance (Cap. 54)	
S9.5.19	General Refuse General refuse generated on-site shall be stored in enclosed bins or compaction units separately from construction and chemical wastes. Recycling bins shall also be provided to encourage recycling. A reputable waste collector shall be employed by the Contractor to remove general refuse from the site on a daily basis separately from the construction and chemical wastes. Burning of refuse on construction sites is prohibited by law.	Minimize production of general refuse and avoid odour, pest and litter impacts	All construction sites	Contractor	Construction stage	• Waste Disposal Ordinance (Cap. 54)	
S10.7.2.4	Good Site Practices – The integrity and effectiveness of all silt curtains shall be regularly inspected. Effluent monitoring should be incorporated to make sure that the discharged effluent from construction sites meets the relevant effluent discharge guidelines.	To minimize potential impacts on water quality and protect marine communities within Junk Bay	All construction sites	Contractor	Construction stage	TM-EIAO; and WPCO	
\$10.7.2.5	Site runoff control – For works on land, standard site runoff control measures will be established and strictly enforced to ensure that discharge of contaminated or silt-laden runoff into marine waters is minimized.	To minimize potential impacts on water quality and protect marine communities within Junk Bay	All construction sites	Contractor	Construction stage	TM-EIAO; and WPCO	
S10.9.1.1	The marine water quality monitoring programme recommended in Chapter 8 of this EIA report and this EMIS would also serve to protect the marine communities inside Junk Bay.	To minimize potential impacts on water quality and protect marine	Selected monitoring stations (Drawing no. 209506/EMA/WQ/001)	Contractor	Construction stage	TM-EIAO; and WPCO	



		Objectives of the		Impler	nentation	Requirements	
EIA Ref	Environmental Protection Measures/ Mitigation Measures	Recommended Measures & Main Concerns to Address	Location/ Timing	Agent	Stage	and/or Standards to be Achieved	
		communities within Junk Bay					
S11.6.2.2	Good Site Practices: – The integrity and effectiveness of all silt curtains should be regularly inspected. Effluent monitoring shall be incorporated to make sure that the discharged effluent from construction sites meets the relevant effluent discharge guidelines.	To minimize potential impacts on water quality and protect fishery resources	All construction sites	Contractor	Construction stage	• TM-EIAO; and • WPCO	
S11.6.2.3	Site runoff control - For works on land, standard site runoff control measures will be established and strictly enforced to ensure that discharge of contaminated or silt-laden runoff is minimized.	To minimize potential impacts on water quality and protect fishery resources	All construction sites	Contractor	Construction stage	• TM-EIAO; and • WPCO	
S11.8.1.1	The marine water quality monitoring programme recommended in Chapter 8 of this EIA report and this EMIS would also serve to protect the fishery resources.	To minimize potential impacts on water quality and protect fishery resources	Selected monitoring stations (Drawing no. 209506/EMA/WQ/001)	Contractor	Construction stage	• TM-EIAO; and • WPCO	
Landscape	and Visual						
S13.8.1.2	 The following mitigation measures should be implemented in the construction stage CM1 – The construction area and contractor's temporary works areas should be minimized to avoid impacts on adjacent landscape. CM2 – Reduction of construction period to practical minimum. CM3 – Topsoil, where identified, should be stripped and stored for re-use in the construction of the soft landscape works, where the soil material meets acceptable criteria and where practical. The Contract Specification shall include storage and reuse of topsoil as appropriate. CM4 – Existing trees on boundary of the Project Area shall be carefully protected during construction. Detailed Tree Protection Specification shall be provided in the Contract Specification. Under this specification, the Contractor shall be required to submit, for approval, a detailed working method statement for the protection of trees prior to undertaking any works adjacent to all retained trees, including trees in contractor's works areas. (Tree protection measures will be detailed at Tree Removal Application stage). 	Minimize effects of landscape and visual impacts	Work site/during construction	Funded and implemented by CEDD			



	Environmental Protection Measures/ Mitigation Measures	Objectives of the		Implementation		Requirements
EIA Ref		Recommended Measures & Main Concerns to Address	Location/ Timing	Agent	Stage	and/or Standards to be Achieved
	 CM5 – Trees unavoidably affected by the works shall be transplanted where practical. Trees should be transplanted straight to their final receptor site and not held in a temporary nursery. A detailed Tree Transplanting Specification shall be provided in the Contract Specification, if applicable. Sufficient time for necessary tree root and crown preparation periods shall be allowed in the project programme. CM6 – Advance screen planting to proposed roads and associated structures. CM7 – hydroseeding or sheeting of soil stockpiles with visually unobtrusive material (in earth tone). CM8 – Screening of construction works by hoardings/noise barriers around works area in visually unobtrusive colours, to screen Works. CM9 – Control night-time lighting and glare by hooding all lights. CM10 – Ensure no run-off into water body adjacent to the Project Area. CM11 – Avoidance of excessive height and bulk of 					
S13.8.1.2	buildings and structures OM1 – Compensatory tree planting for all felled trees shall be provided to the satisfaction of relevant Government departments. Required numbers and locations of compensatory trees shall be determined and agreed separately with Government during the Tree Felling Application process under ETWBTC 3/2006.	Minimize effects of landscape and visual impacts	Within the site boundary of the proposed works	Funded and implemented by CEDD. Maintained by CEDD and LCSD.	construction and operational stages	
S13.8.1.2	 The following mitigation measures should be implemented in the operational stage: OM2 – A continuous belt of screen planting along the roads. Planting of the belt of trees shall be carried out as advance works ahead of other site formation and building works. OM3 – Maximise soft landscape of the site, where space permits, roadside berms /slope treatment works should be created. OM4 – During detailed design, refine structure layout to create a planting strips along the roads to enhance greenery. OM5 – Use appropriate (visually unobtrusive and 	Minimize effects of landscape and visual impacts	CBL and Road D9/during construction and operation	Funded and implemented by CEDD. Maintained by CEDD and LCSD.	construction and operational	



EIA Ref	Environmental Protection Measures/ Mitigation Measures	Objectives of the		Implementation		Requirements
		Recommended Measures & Main Concerns to Address	Location/ Timing	Agent	Stage	and/or Standards to be Achieved
	non-reflective) building materials and colours, and aesthetic design in built structures. • OM6 – Streetscape elements (e.g. paving, signage, street furniture, lighting etc.) shall be sensitively designed in a manner that responds to the local context, and minimizes potential negative landscape and visual impacts. Lighting units should be directional and minimize unnecessary light spill. • OM7 – Avoidance of excessive height and bulk of buildings and structures					
Landfill G	as					
S14.7.5	 Precautionary measures The following guidance has been extracted from the EPD's Landfill Gas Hazard Assessment Guidance Note Guidance to ensure a robust and comprehensive set of measures to protect workers are provided. During all works, safety procedures shall be implemented to minimize the risks of fires and explosions, asphyxiation of workers (especially in confined space) and toxicity effects resulting from contact with contaminated soils and groundwater. Safety officers who are specifically trained with regard to LFG and leachate related hazards and the appropriate actions to take in adverse circumstances shall be present on all worksites throughout the works. All personnel who work on site and all visitors to the site shall be made aware of the possibility of ignition of gas in the vicinity of the works, the possible presence of contaminated water and the need to avoid physical contact with it. Those staff who work in, or have responsibility for "at risk" areas, including all excavation workers, supervisors and engineers working within the consultation zone, shall receive appropriate training on working in areas susceptible to LFG hazards. Enhanced personal hygiene practices including washing thoroughly after working and eating only in "clean" areas shall be adopted where contact may have been made with 	Health and safety of the workers	Construction sites within 250m Consultation Zone (Drawing no. 209506/EMA/LFG/001)	Contractor	Construction stage	• Landfill Gas Hazard Assessment Guidance Note (EPD/TR8/97)



	Environmental Protection Measures/ Mitigation Measures	Objectives of the	Location/ Timing	Implementation		Requirements
EIA Ref		Recommended Measures & Main Concerns to Address		Agent	Stage	and/or Standards to be Achieved
	 Ground level construction plant shall be fitted with vertical exhausts at least 0.6m above ground level and with spark arrestors. During piping assembly or ducting construction, all valves/seals shall be closed immediately after installation. As construction progresses, all valves/seals should be closed as installed to prevent the migration of gases through the pipeline/conduit. All piping /ducting shall be capped at the end of each working day. Mobile offices, equipment stores, mess rooms etc. shall be located on an area which has been proven to be gas free (by survey with portable gas detectors) and ongoing monitoring shall be carried out to ensure that these areas remain gas free. Alternatively, such buildings shall be raised clear of the ground. If buildings are raised clear of the ground, the minimum, clear separation distance (as measured from the highest point on the ground surface to the underside of the lowest floor joist) shall be 500mm. However, in this case, it is highly recommended that all the site offices, equipment stores and mess rooms should be located outside the 250m Consultation Zone. Smoking and naked flames shall be prohibited within confined spaces. "No Smoking" and "No Naked Flame" notices in Chinese and English shall be posted prominently around the construction site. Safety notices shall be posted warning of the potential hazards. Welding, flame-cutting or other hot works may only be carried out in confined spaces when controlled by a "permit to work" procedure, properly authorized by the Safety Office. The permit to work procedure shall set down clearly the requirements for continuous monitoring of methane, carbon dioxide and oxygen throughout the period during which the hot works are in progress. The procedure shall also require the presence of an appropriately qualified person who shall be responsible for reviewing the gas measurements as they are made, and who shall have executive responsibility for suspending the work in the event of<!--</td--><td></td><td></td><td></td><td></td><td>De Achieved</td>					De Achieved



EIA Ref	Environmental Protection Measures/ Mitigation Measures	Objectives of the		Implementation		Requirements
		Recommended Measures & Main Concerns to Address	Location/ Timing	Agent	Stage	and/or Standards to be Achieved
	 unacceptable or hazardous conditions. Only those workers who are appropriately trained and fully aware of the potentially hazardous conditions which may arise shall be permitted to carry out hot works in confined areas. During the construction works, adequate fire extinguishers and breathing apparatus sets shall be made available on site and appropriate training given in their use. 					
S14.7.6	 Landfill gas monitoring The following monitoring shall be undertaken when construction works are carried out in confined space within the 250m Consultation Zone: The works area shall be monitored for methane, carbon dioxide and oxygen using appropriately calibrated portable gas detection equipment. The monitoring requirements and procedures specified in Paragraphs 8.23 to 8.28 of EPD's Guidance Note shall be followed. The monitoring frequency and areas to be monitored shall be set down prior to commencement of the works. Depending on the results of the measurements, actions required will vary. As a minimum these shall encompass the actions specified in Table 14.6 of the EIA report. When portable monitoring equipment is used, the frequency and areas to be monitored should be set down prior to commencement of the works either by the Safety Officer or by an appropriately qualified person. All measurements shall be made with the monitoring tube located not more than 10mm from the surface. A standard form, detailing the location, time of monitoring and equipment used together with the gas concentrations measured, shall be used when undertaking manual monitoring to ensure that all relevant data are recorded. If methane (flammable gas) or carbon dioxide concentrations are in excess of the trigger levels or that of oxygen is below the level specified in the Emergency Management in the 	Health and safety of the workers	Confined space of construction sites within 250m Consultation Zone	Contractor	Construction stage	• Landfill Gas Hazard Assessment Guidance Note (EPD/TR8/97)
S14.7.8-9	following section, then evacuation shall be initiated. Emergency management	Health and safety of the	Confined space of	Contractor	Construction	• Landfill Gas
	In the event of the trigger levels specified in Table 14.6 of the EIA report being exceeded, a person, such as the Safety	workers	construction sites within 250m Consultation Zone		stage	Hazard Assessment



EIA Ref	Environmental Protection Measures/ Mitigation Measures	Objectives of the	Location/ Timing	Implementation		Requirements
		Recommended Measures & Main Concerns to Address		Agent	Stage	and/or Standards to be Achieved
	Officer, shall be nominated, with deputies, to be responsible for dealing with any emergency which may occur due to LFG.					Guidance Note (EPD/TR8/97)
	In an emergency situation the nominated person, or his deputies, shall have the necessary authority and shall ensure that the confined space is evacuated and the necessary works implemented for reducing the concentrations of gas.					
S14.7.16	 Protection measures – Operational phase An assumed presence of landfill gas shall be adopted at all times by maintenance workers; all maintenance workers inspecting any manhole shall be fully trained in the issue of LFG hazard; any manhole which is large enough to permit to access to personnel shall be subject to entry safety procedure; Code of Practice on Safety and Health at Work in Confined Spaces shall be followed to ensures compliance with the Factories and Industrial Undertakings (Confined Spaces) Regulations of the Factories and Industrial Undertakings Ordinance; a strictly regulated "work permit procedure" shall be implemented and the relevant safety procedures must be rigidly followed; and Adequate communication with maintenance staff shall be maintained with respect to LFG. 	Health and safety of the workers	Utility maintenance areas within 250m Consultation Zone/during operational period	Utility companies	Operational stage	Landfill Gas Hazard Assessment Guidance Note (EPD/TR8/97); and Code of Practice on Safety and Health at Work in Confined Space
S14.7.17	General recommended precautionary & protection measures – Operational phase LGF surveillance exercise shall be undertaken by the utility companies at the utility manholes/inspection chambers. The surveillance exercise shall be undertaken for the duration of the site occupancy, or until such time that EPD agree that surveillance is no longer required and this shall be based on all the available monitoring data for methane, carbon dioxide and oxygen.	Health and safety of the workers	Utility maintenance areas within 250m Consultation Zone/during operational period	Utility companies	Operational stage	 Landfill Gas Hazard Assessment Guidance Note (EPD/TR8/97); and Code of Practice on Safety and Health at Work in Confined Space