

JOB NO.: TCS00694/13

AGREEMENT NO. CE 45/2008 (CE) LIANTANG/ HEUNG YUEN WAI BOUNDARY CONTROL POINT AND ASSOCIATED WORKS

MONTHLY ENVIRONMENTAL MONITORING AND AUDIT REPORT (NO.78) – JANUARY 2020

PREPARED FOR
CIVIL ENGINEERING AND DEVELOPMENT DEPARTMENT
(CEDD)

Date Reference No. Prepared By Certified By

13 February 2020 TCS00694/13/600/R2332v2

Nicola Hon Tam Tak Wing (Environmental Consultant) (Environmental Team Leader)

Version	Date	Remarks
1	7 February 2020	First Submission
2	13 February 2020	Amended against IEC's comment on 11 February 2020



local people global experience

Our ref:

7076192/L25641/AW/MCC/rw

14 February 2020

AECOM 8/F, Grand Central Plaza, Tower 2 138 Shatin Rural Committee Road Shatin, N.T.

By Email & Post

Attention: Mr Owen NG

Dear Sir

Agreement No. CE 45/2008 (CE)
Liantang/Heung Yuen Wai Boundary Control Point and Associated Works
Independent Environmental Checker – Investigation
Monthly EM&A Report (No. 78) – January 2020

With reference to the Monthly EM&A Report No. 78 for January 2020 (Version 2) certified by the ET Leader, please note that we have no adverse comment on the captioned submission. We herewith verify the captioned submission in accordance with Condition 5.4 of the Environmental Permit No. EP-404/2011/D.

Thank you for your attention and please do not hesitate to contact the undersigned on tel. 3995-8120 or by email to antony.wong@smec.com; or our Mr Arthur CHIU on tel. 3995-8144 or by email to arthur.chiu@smec.com.

Yours faithfully

Antony WONG

Independent Environmental Checker

CC	CEDD/BCP		Mr LU Pei Yu / Mr William CHEUNG	by fax: 3547 1659
	ArchSD	-	Mr William WL CHENG	by fax: 2804 6805

AECOM Mr Pat LAM / Mr Julian LING by email Ronald Lu Mr Peter YAM / Mr Justin CHEUNG by email **CW** by email Mr Ken LUN DHK Mr Alan KAM by email **CCKJV** Mr Vincent CHAN by email KRSJV Mr Matthew TSANG by email Leighton by email Mr Ray HO

Siemens - Mr Patrick LEUNG by email
AUES - Mr TW TAM by email

SMEC ASIA LIMITED

27/F Ford Glory Plaza
37-39 Wing Hong Street
Cheung Sha Wan, Kowloon, Hong Kong
T +852 3995 8100 F +852 3995 8101 E hongkong@smec.com
www.smec.com









EXECUTIVE SUMMARY

ES01 This is the **78**th monthly EM&A report presenting the monitoring results and inspection findings for the reporting period from **1 to 31 January 2020** (hereinafter 'the Reporting Period').

ENVIRONMENTAL MONITORING AND AUDIT ACTIVITIES

- ES02 To facilitate the project management and implementation, Liantang/Heung Yuen Wai Boundary Control Point and Associated Works of the Project is divided to seven CEDD contracts including Contract 2 (CV/2012/08), Contract 3 (CV/2012/09), Contract 4 (NE/2014/02), Contract 5 (CV/2013/03), Contract 6 (CV/2013/08) and Contract 7 (NE/2014/03) and an ArshSD contract (Contract SS C505).
- ES03 In the Reporting Period, the major construction works under Liantang/ Heung Yuen Wai Boundary Control Point and Associated Works of the Project included Contract 2, Contract 3, Contract 4, Contract 6, Contract 7 and Contract SS C505. Environmental monitoring activities under the EM&A programme in the Reporting Period are summarized in the following table.

Environmental	Environmental Monitoring	Reporting Period		
Aspect	Parameters / Inspection	Number of Monitoring Locations to undertake	Total Occasions	
Air Quality	1-hour TSP	9	150	
Air Quality	24-hour TSP	9	54	
Construction Noise	L _{eq(30min)} Daytime	10	45	
		WM1 & WM1-C	13 Scheduled & 0 extra	
		WM2A(a) & WM2A-Cx	13 Scheduled & 0 extra	
Water Quality	Water in-situ measurement and/or sampling	WM2B & WM2B-C	13 Scheduled & 0 extra (*)	
	and/or sampling	WM3x &WM3-C	13 Scheduled & 0 extra (*)	
		WM4, WM4-CA &WM4-CB	13 Scheduled & 0 extra	
Ecology	Woodland compensationi) General Health condition of planted speciesii) Survival of planted species	9 Quadrats and transect	0	
	Wetland compensation i) Site inspection	Contract 6 [^]	4	
		Contract 2 [^]	4	
		Contract 3 [^]	4	
	IEC, ET, the Contractor and	Contract 4 [^]	4	
Inspection / Audit	RE joint site Environmental	Contract 6 [^]	4	
Audit	Inspection and Auditing	Contract 7 [^]	4	
		Contract SS C505 (#)	4	

Remark: (#) IEC only joined one (1) event of site inspection for Contract SS C505.

(*)Water sampling was unable to carry out at WM2B, WM2B-C and WM3-C in the Reporting Period due to shallow water (water depth under 150mm).

(^)In response to the Government's appeal on special work arrangement and minimize the spread of the novel coronavirus, all the Resident Site Staff (RSS) of the project would work at home from 29 January 2020 to 2 February 2020. Moreover, the Contractors were instructed to restrict site works and there would not have major construction activities/continue site closure during the concerned period. Due to the abovementioned arrangement, the environmental site inspection by Environmental Team in this week was affected and has to be cancelled.

ACTION AND LIMIT (A/L) LEVELS EXCEEDANCE

ES04 In the Reporting Period, no exceedance was recorded for construction noise, air quality and water quality monitoring. The summary of exceedance in the Reporting Period is shown below.



				Event & Action			
Environmental Aspect	Monitoring Parameters	Action Level	Limit Level	NOE Issued	Investigation Result	Project related exceedance	Corrective Actions
Air Quality	1-hour TSP	0	0	0			
All Quality	24-hour TSP	0	0	0			
Construction Noise	L _{eq(30min)} Daytime	0	0	0			
	DO	0	0	0			
Water Quality	Turbidity	0	0	0			
	SS	0	0	0			

ENVIRONMENTAL COMPLAINT

ES05 In this Reporting Period, one environmental complaint regarding some abnormal sewage with milky-white color was found at Heung Yuen Wai Sewage treatment plant related to Contract SS C505. The environmental complaint was under investigated by ET and will be reported in next reporting month.

NOTIFICATION OF SUMMONS AND SUCCESSFUL PROSECUTIONS

ES06 No environmental summons and prosecutions were recorded in the Reporting Period.

REPORTING CHANGE

ES07 No reporting change was recorded in the Reporting period.

SITE INSPECTION

- ES08 In this Reporting Period, joint site inspection to evaluate the site environmental performance at *Contract 2* has been carried out by the RE, IEC, ET and the Contractor on **3, 10, 17 and 24 January 2020**. No non-compliance was noted during the site inspection.
- ES09 In the Reporting Period, joint site inspection to evaluate the site environmental performance at *Contract 3* has been carried out by the RE, IEC, ET and the Contractor on **2**, **9**, **17** and **22 January 2020**. No non-compliance was noted during the site inspection.
- ES10 In the Reporting Period, joint site inspection to evaluate the site environmental performance at Contract 4 has been carried out by the RE, IEC, ET and the Contractor on 3, 10, 13 and 24 January 2020. No non-compliance was noted.
- ES11 In the Reporting Period, joint site inspection to evaluate the site environmental performance at *Contract 6* has been carried out by the RE, IEC, ET and the Contractor on **2**, **9**, **16 and 23**January 2020. No non-compliance was noted during the site inspection.
- ES12 In the Reporting Period, joint site inspection for Contract 7 to evaluate the site environmental performance has been carried out by the RE, IEC, ET and the Contractor on 2, 9, 17 and 21 January 2020. No non-compliance was noted during the site inspection.
- ES13 In the Reporting Period, joint site inspection to evaluate the site environmental performance at *Contract SS C505* has been carried out by the RE, ET and the Contractor on **8, 16, 22 and 30 January 2020** in which IEC joined the site inspection on **16 January 2020**. No non-compliance was noted during the site inspection.



FUTURE KEY ISSUES

- ES14 During the dry season, the Contractors should fully implement the air quality mitigation measures to reduce construction dust emission, particularly in the construction area which located adjacent to villages.
- ES15 Preventive measures for muddy water or other water pollutants from site surface flow to local stream such as Kong Yiu Channel, Ma Wat Channel, Ping Yuen River, Kwan Tei River or public area should be properly maintained. The Contractors should paid special attention on water quality mitigation measures and fully implement according ISEMM of the EM&A Manual.
- ES16 In addition, all effluent discharge shall be ensure to fulfill Technical Memorandum of Effluent Discharged into Drainage and Sewerage Systems, inland and Coastal Waters criteria or discharge permits stipulation.
- ES17 Construction noise would be a key environmental issue during construction work of the Project. Noise mitigation measures such as using quiet plants should be implemented in accordance with the EM&A requirement.



Table of Contents

2.1 CONSTRUCTION CONTRACT PACKAGING 3 2.2 PROJECT ORGANIZATION 5 5 2.4 CONSTRUCTION PROGRESS 7 7 2.4 CONSTRUCTION PROGRESS 7 7 2.4 CONSTRUCTION PROGRESS 7 7 2.5 SUMMARY OF ENVIRONMENTAL SUBMISSIONS 9 3 SUMMARY OF IMPACT MONITORING REQUIREMENTS 11 3.1 GENERAL 11 3.2 MONITORING PARAMETERS 11 3.2 MONITORING PARAMETERS 11 3.3 MONITORING EQUIPMENT 11 4 MONITORING REQUIREMENTS 11 3.4 MONITORING REQUIPMENT 14 4 MONITORING REQUIPMENT 14 4 MONITORING REQUIPMENT 16 3.7 EQUIPMENT CALIBRATION 18 3.8 DERIVATION OF ACTION/LIMIT (A/L) LEVELS 18 3.9 DATA MANAGEMENT AND DATA QA/QC CONTROL 19 4 AIR QUALITY MONITORING RESULTS 20 4.1 GENERAL 20 4.1 GENERAL 20 4.2 AIR QUALITY MONITORING RESULTS 20 5.1 GENERAL 23 5.2 NOISE MONITORING RESULTS 23 5.2 NOISE MONITORING RESULTS 24 6.2 RESULTS OF WATER QUALITY MONITORING 26 7.1 MONITORING ON WOODLAND COMPENSATION 26 7.2 MONITORING ON WOODLAND COMPENSATION 26 7.2 MONITORING ON WOODLAND COMPENSATION 26 7.2 MONITORING ON WOTLAND COMPENSATION 26 7.2 MONITORING ON WETLAND COMPENSATION 26 7.2 MONITORING ON WOTLAND COMPENSATION 26 7.2 MONITORING ON WOTLAND COMPENSATION 26 7.2 MONITORING ON WOTLAND COMPENSATION 26 7.2 MONITORING ON WETLAND COMPENSATION 26 7.2 MONITORING ON WETLAND COMPENSATION 27 8.2 RECORDS OF WASTE QUANTITIES 27 9.1 REQUIREMENTS 3.4 11.1 GENERAL WASTE MANAGEMENT 3.5 11.1 MONITORING ON WOTLAND NON-COMPLIANCE 31 11.1 GENERAL REQUIREMENTS 34 11.1 GENERAL REQUIREMENTS 34 11.1 GENERAL REQUIR	1	INTRODUCTION	1
2			1
2.1 CONSTRUCTION CONTRACT PACKAGING 3 2.2 PROJECT ORGANIZATION 5 5.2 3 CONCURRENT PROJECTS 7 7 2.4 CONSTRUCTION PROGRESS 7 7 2.4 CONSTRUCTION PROGRESS 7 7 2.5 SUMMARY OF ENVIRONMENTAL SUBMISSIONS 9 3 SUMMARY OF IMPACT MONITORING REQUIREMENTS 11 3.1 GENERAL 11 3.2 MONITORING PARAMETERS 11 3.3 MONITORING PARAMETERS 11 3.4 MONITORING PARAMETERS 11 3.5 MONITORING PREQUIREMENT 14 3.6 MONITORING REQUIREMENT 14 3.6 MONITORING REQUIREMENT 14 3.6 MONITORING REQUIREMENT 14 3.6 MONITORING METHODOLOGY 16 3.7 EQUIPMENT CALIBRATION 18 3.9 DATA MANAGEMENT AND DATA QA/QC CONTROL 19 4 AIR QUALITY MONITORING 20 4.1 GENERAL 20 4.2 AIR QUALITY MONITORING RESULTS 20 25 CONSTRUCTION NOISE MONITORING 23 5.2 NOISE MONITORING RESULTS 23 5.2 NOISE MONITORING 24 6.2 RESULTS OF WATER QUALITY MONITORING 24 6.2 RESULTS OF WATER QUALITY MONITORING 24 6.1 GENERAL 24 6.2 RESULTS OF WATER QUALITY MONITORING 24 6.2 RESULTS OF WATER QUALITY MONITORING 26 7.2 MONITORING ON WOODLAND COMPENSATION 26 7.2 MONITORING ON WOODLAND COMPENSATION 26 7.2 MONITORING ON WETLAND COMPENSATION 27 8.2 RECORDS OF WASTE QUANTITIES 27 8.1 GENERAL WASTE MANAGEMENT 27 8.2 RECORDS OF WASTE QUANTITIES 31 11.1 GENERAL REQUIREMENTS 31 11.1 GENERAL REQUIREMENTS 31 11.1 GENERAL REQUIREMENTS 34 11.1 GENERAL REQUIREMENTS		1.2 REPORT STRUCTURE	1
2.1 CONSTRUCTION CONTRACT PACKAGING 3 2.2 PROJECT ORGANIZATION 5 5.2 3 CONCURRENT PROJECTS 7 7 2.4 CONSTRUCTION PROGRESS 7 7 2.4 CONSTRUCTION PROGRESS 7 7 2.5 SUMMARY OF ENVIRONMENTAL SUBMISSIONS 9 3 SUMMARY OF IMPACT MONITORING REQUIREMENTS 11 3.1 GENERAL 11 3.2 MONITORING PARAMETERS 11 3.3 MONITORING PARAMETERS 11 3.4 MONITORING PARAMETERS 11 3.5 MONITORING PREQUIREMENT 14 3.6 MONITORING REQUIREMENT 14 3.6 MONITORING REQUIREMENT 14 3.6 MONITORING REQUIREMENT 14 3.6 MONITORING METHODOLOGY 16 3.7 EQUIPMENT CALIBRATION 18 3.9 DATA MANAGEMENT AND DATA QA/QC CONTROL 19 4 AIR QUALITY MONITORING 20 4.1 GENERAL 20 4.2 AIR QUALITY MONITORING RESULTS 20 25 CONSTRUCTION NOISE MONITORING 23 5.2 NOISE MONITORING RESULTS 23 5.2 NOISE MONITORING 24 6.2 RESULTS OF WATER QUALITY MONITORING 24 6.2 RESULTS OF WATER QUALITY MONITORING 24 6.1 GENERAL 24 6.2 RESULTS OF WATER QUALITY MONITORING 24 6.2 RESULTS OF WATER QUALITY MONITORING 26 7.2 MONITORING ON WOODLAND COMPENSATION 26 7.2 MONITORING ON WOODLAND COMPENSATION 26 7.2 MONITORING ON WETLAND COMPENSATION 27 8.2 RECORDS OF WASTE QUANTITIES 27 8.1 GENERAL WASTE MANAGEMENT 27 8.2 RECORDS OF WASTE QUANTITIES 31 11.1 GENERAL REQUIREMENTS 31 11.1 GENERAL REQUIREMENTS 31 11.1 GENERAL REQUIREMENTS 34 11.1 GENERAL REQUIREMENTS	2	PROJECT ORGANIZATION AND CONSTRUCTION PROGRESS	3
2.2 PROJECT ORGANIZATION 5 2.3 CONCURRENT PROJECTS 7 2.4 CONSTRUCTION PROGRESS 7 2.5 SUMMARY OF ENVIRONMENTAL SUBMISSIONS 9 3 SUMMARY OF IMPACT MONITORING REQUIREMENTS 11 3.1 GENERAL 11 3.1 GENERAL 11 3.2 MONITORING PARAMETERS 11 3.3 MONITORING PARAMETERS 11 3.4 MONITORING PREQUENCY AND PERIOD 13 3.5 MONITORING REQUENCY AND PERIOD 13 3.6 MONITORING METHODOLOGY 16 3.7 EQUIPMENT CALIBRATION 18 3.8 DERIVATION OF ACTION/LIMIT (A/L.) LEVELS 18 3.9 DATA MANAGEMENT AND DATA QA/QC CONTROL 19 4 AIR QUALITY MONITORING 20 4.1 GENERAL 20 4.2 AIR QUALITY MONITORING RESULTS 23 5.1 GENERAL 23 5.1 GENERAL 24 6.1 GE			3
2.4 CONSTRUCTION PROGRESS 2.5 SUMMARY OF ENVIRONMENTAL SUBMISSIONS 9 3 SUMMARY OF IMPACT MONITORING REQUIREMENTS 11 3.1 GENERAL 3.2 MONITORING PREQUENCY 3.3 MONITORING PREQUENCY AND PERIOD 13 3.4 MONITORING FREQUENCY AND PERIOD 13 3.5 MONITORING GUIPMENT 14 3.6 MONITORING METHODOLOGY 16 3.7 EQUIPMENT CALIBRATION 18 3.8 DERIVATION OF ACTION/LIMIT (A/L.) LEVELS 18 3.9 DATA MANAGEMENT AND DATA QA/QC CONTROL 19 4 AIR QUALITY MONITORING 4.1 GENERAL 4.2 AIR QUALITY MONITORING RESULTS 20 5.1 GENERAL 21 5.2 NOISE MONITORING RESULTS 22 5.1 GENERAL 23 5.2 NOISE MONITORING 24 6.1 GENERAL 25 6.2 RESULTS OF WATER QUALITY MONITORING 24 6.1 GENERAL 25 6.2 RESULTS OF WATER QUALITY MONITORING 26 7.1 MONITORING ON WOODLAND COMPENSATION 26 7.2 MONITORING ON WETLAND COMPENSATION 26 8 WASTE MANAGEMENT 27 8.1 GENERAL WASTE MANAGEMENT 27 8.2 RECORDS OF WASTE QUANTITIES 27 9 SITE INSPECTION 28 9.1 REQUIREMENTS 29 9.2 FINDINGS / DEFICIENCIES DURING THE REPORTING MONTH 28 9.2 FINDINGS / DEFICIENCIES DURING THE REPORTING MONTH 28 10.1 ENVIRONMENTAL COMPLAINT AND NON-COMPLIANCE 31 10.1 ENVIRONMENTAL COMPLAINT AND NON-COMPLIANCE 31 11.1 GENERAL REQUIREMENTS 32 34 11.1 GENERAL REQUIREMENTS 35 11.2 TENTATIVE CONSTRUCTION ACTIVITIES IN THE COMING MONTH 35 11.3 KEY ISSUES FOR THE COMING MONTH 35 11.1 GENERAL REQUIREMENTS 36 11.2 CONCLUSIONS 37 12.1 CONCLUSIONS 37 12.1 CONCLUSIONS		2.2 PROJECT ORGANIZATION	5
2.5 SUMMARY OF ENVIRONMENTAL SUBMISSIONS 3 SUMMARY OF IMPACT MONITORING REQUIREMENTS 3.1 GENERAL 3.2 MONITORING PARAMETERS 3.3 MONITORING PARAMETERS 3.4 MONITORING FREQUENCY AND PERIOD 3.5 MONITORING EQUIPMENT 3.6 MONITORING EQUIPMENT 3.6 MONITORING EQUIPMENT 3.7 EQUIPMENT CALIBRATION 3.8 DERIVATION OF ACTION/LIMIT (A/L.) LEVELS 3.9 DATA MANAGEMENT AND DATA QA/QC CONTROL 4 AIR QUALITY MONITORING 4.1 GENERAL 2.0 4.2 AIR QUALITY MONITORING ESULTS 5 CONSTRUCTION NOISE MONITORING 5.1 GENERAL 2.3 5.2 NOISE MONITORING 6.1 GENERAL 6.2 RESULTS OF WATER QUALITY MONITORING 6.1 GENERAL 6.2 RESULTS OF WATER QUALITY MONITORING 7.1 MONITORING 7.1 MONITORING ON WOODLAND COMPENSATION 2.6 WASTE MANAGEMENT 8.1 GENERAL 3.2 RECOLOGY MONITORING ON WOODLAND COMPENSATION 2.6 WASTE MANAGEMENT 8.1 GENERAL 3.2 RECORDS OF WASTE QUANTITIES 2.7 PRICE OF WASTE MANAGEMENT 3.1 REQUIREMENTS 3.2 RECORDS OF WASTE MANAGEMENT 3.2 RECORDS OF WASTE MANAGEMENT 3.3 REQUIREMENTS 3.4 GENERAL WASTE MANAGEMENT 3.5 REQUIREMENTS 3.6 WASTE INSPECTION 3.7 REQUIREMENTS 3.8 PRICE OF THE REPORTING MONTH 3.9 SITE INSPECTION 3.1 EQUIREMENTS 3.2 RECORDS OF WASTE MANAGEMENT 3.3 REQUIREMENTS 3.4 REQUIREMENTS 3.5 REQUIREMENTS 3.6 WASTE INSPECTION 3.7 REQUIREMENTS 3.8 REQUIREMENTS 3.9 SITE INSPECTION 3.1 MOLIFORING AND NON-COMPLIANCE 3.1 OLL ENVIRONMENTAL COMPLAINT AND NON-COMPLIANCE 3.1 GENERAL REQUIREMENTS 3.2 RECONCLUSIONS AND RECOMMENDATIONS 3.5 LOOKLUSIONS AND RECOMMENDATIONS 3.7 LOOKLUSIONS AND RECOMMENDATIONS 3.7 LOOKLUSIONS 3.7 LOOKLUS		2.3 CONCURRENT PROJECTS	7
3 SUMMARY OF IMPACT MONITORING REQUIREMENTS 1		2.4 CONSTRUCTION PROGRESS	7
3.1 GENERAL 11 3.2 MONITORING PARAMETERS 11 3.3 MONITORING LOCATIONS 11 3.4 MONITORING FREQUENCY AND PERIOD 13 3.5 MONITORING EQUIPMENT 14 3.6 MONITORING METHODOLOGY 16 3.7 EQUIPMENT CALIBRATION 18 3.8 DERIVATION OF ACTION/LIMIT (A/L) LEVELS 18 3.9 DATA MANAGEMENT AND DATA QA/QC CONTROL 19 4 AIR QUALITY MONITORING 20 4.1 GENERAL 20 4.2 AIR QUALITY MONITORING RESULTS 20 5.1 GENERAL 23 5.1 GENERAL 23 5.1 GENERAL 23 5.1 GENERAL 24 6.2 RESULTS 23 6 WATER QUALITY MONITORING 24 6.1 GENERAL 24 6.2 RESULTS OF WATER QUALITY MONITORING 26 7.1 MONITORING ON WOODLAND COMPENSATION 26 7.2 RECORDS OF WASTE QUANTITIES 27 8.1 GENERAL WASTE MANAGEMENT 27 8.2 RECORDS OF WASTE QUANTITIES 27 8.2 RECORDS OF WASTE QUANTITIES 27 8.1 GENERAL WASTE MANAGEMENT 27 8.2 RECORDS OF WASTE QUANTITIES 27 8.1 GENERAL WASTE MANAGEMENT 27 8.2 RECORDS OF WASTE QUANTITIES 28 70 70 70 70 70 70 70 7		2.5 SUMMARY OF ENVIRONMENTAL SUBMISSIONS	9
3.1 GENERAL 11 3.2 MONITORING PARAMETERS 11 3.3 MONITORING LOCATIONS 11 3.4 MONITORING FREQUENCY AND PERIOD 13 3.5 MONITORING EQUIPMENT 14 3.6 MONITORING METHODOLOGY 16 3.7 EQUIPMENT CALIBRATION 18 3.8 DERIVATION OF ACTION/LIMIT (A/L) LEVELS 18 3.9 DATA MANAGEMENT AND DATA QA/QC CONTROL 19 4 AIR QUALITY MONITORING 20 4.1 GENERAL 20 4.2 AIR QUALITY MONITORING RESULTS 20 5.1 GENERAL 23 5.1 GENERAL 23 5.1 GENERAL 23 5.1 GENERAL 24 6.2 RESULTS 23 6 WATER QUALITY MONITORING 24 6.1 GENERAL 24 6.2 RESULTS OF WATER QUALITY MONITORING 26 7.1 MONITORING ON WOODLAND COMPENSATION 26 7.2 RECORDS OF WASTE QUANTITIES 27 8.1 GENERAL WASTE MANAGEMENT 27 8.2 RECORDS OF WASTE QUANTITIES 27 8.2 RECORDS OF WASTE QUANTITIES 27 8.1 GENERAL WASTE MANAGEMENT 27 8.2 RECORDS OF WASTE QUANTITIES 27 8.1 GENERAL WASTE MANAGEMENT 27 8.2 RECORDS OF WASTE QUANTITIES 28 70 70 70 70 70 70 70 7	3	SUMMARY OF IMPACT MONITORING REQUIREMENTS	11
3.3 MONITORING LOCATIONS 11 3.4 MONITORING FREQUENCY AND PERIOD 13 3.5 MONITORING FREQUENCY AND PERIOD 14 3.6 MONITORING METHODOLOGY 16 3.7 EQUIPMENT CALIBRATION 18 3.8 DERIVATION OF ACTION/LIMIT (A/L) LEVELS 18 3.9 DATA MANAGEMENT AND DATA QA/QC CONTROL 19 4 AIR QUALITY MONITORING 20 4.1 GENERAL 20 4.2 AIR QUALITY MONITORING 21 4.2 AIR QUALITY MONITORING 22 4.2 AIR QUALITY MONITORING 23 5.1 GENERAL 23 5.2 NOISE MONITORING 23 5.1 GENERAL 24 6.2 RESULTS 6 WATER QUALITY MONITORING 24 6.1 GENERAL 24 6.2 RESULTS OF WATER QUALITY MONITORING 24 6.2 RESULTS OF WATER QUALITY MONITORING 24 6.2 RESULTS OF WATER QUALITY MONITORING 26 7.1 MONITORING 26 7.2 MONITORING 27 8.1 GENERAL 27 8.1 GENERAL 27 8.2 RECORDS OF WASTE MANAGEMENT 27 8.2 RECORDS OF WASTE QUANTITIES 27 7.2 FINDINGS / DEFICIENCIES DURING THE REPORTING MONTH 28 7.2 FINDINGS / DEFICIENCIES DURING THE REPORTING MONTH 28 7.2 FINDINGS / DEFICIENCIES DURING THE REPORTING MONTH 28 7.2 TENTATIVE CONSTRUCTION ACTIVITIES IN THE COMING MONTH 35 11.3 KEY ISSUES FOR THE COMING MONTH 35 11.3 KEY ISSUES FOR THE COMING MONTH 35 11.3 KEY ISSUES FOR THE COMING MONTH 35 11.1 CONCLUSIONS AND RECOMMENDATIONS 37 12.1 CONCLUSIONS AND RECOMMENDATIONS 37 12.1 CONCLUSIONS AND RECOMMENDATIONS 37 12.1 CONCLUSIONS 37 37 37 37 37 37 37 3			
3.4 MONITORING FREQUENCY AND PERIOD 13 3.5 MONITORING EQUIPMENT 14 16 16 16 16 16 16 16		3.2 MONITORING PARAMETERS	11
3.5 MONITORING EQUIPMENT 14 3.6 MONITORING METHODOLOGY 16 3.7 EQUIPMENT CALIBRATION 18 3.8 DERIVATION OF ACTION/LIMIT (A/L) LEVELS 18 3.9 DATA MANAGEMENT AND DATA QA/QC CONTROL 19 4 AIR QUALITY MONITORING 20 4.1 GENERAL 20 4.2 AIR QUALITY MONITORING 22 4.2 AIR QUALITY MONITORING 23 5.1 GENERAL 23 5.2 NOISE MONITORING 23 5.1 GENERAL 23 5.2 NOISE MONITORING 24 6.1 GENERAL 24 6.2 RESULTS 6 WATER QUALITY MONITORING 24 6.2 RESULTS OF WATER QUALITY MONITORING 24 6.2 RESULTS OF WATER QUALITY MONITORING 24 6.2 RESULTS OF WATER QUALITY MONITORING 26 7.1 MONITORING ON WOODLAND COMPENSATION 26 7.2 MONITORING ON WETLAND COMPENSATION 26 MONITORING ON WETLAND COMPENSATION 26 7.2 MONITORING ON WETLAND COMPENSATION 26 MONITORING ON WETLAND COMPENSATION 27 8.2 RECORDS OF WASTE QUANTITIES 27 8.2 RECORDS OF WASTE QUANTITIES 27 8.1 GENERAL WASTE MANAGEMENT 27 8.2 RECORDS OF WASTE QUANTITIES 27 9.1 REQUIREMENTS 28 9.2 FINDINGS / DEFICIENCIES DURING THE REPORTING MONTH 28 10.1 ENVIRONMENTAL COMPLAINT AND NON-COMPLIANCE 31 10.1 ENVIRONMENTAL COMPLAINT, SUMMONS AND PROSECUTIONS 31 11 IMPLEMENTATION STATUS OF MITIGATION MEASURES 34 11.1 GENERAL REQUIREMENTS 34 11.2 TENTATIVE OF MITIGATION MEASURES 34 11.2 TENTATIVE OF MITIGATION MEASURES 34 11.1 GENERAL REQUIREMENTS 34 11.2 TENTATIVE CONSTRUCTION ACTIVITIES IN THE COMING MONTH 35 11.3 KEY ISSUES FOR THE COMING MONTH 35 11.3 CONCLUSIONS AND RECOMMENDATIONS 37 12.1 CONCLUSIONS 37 12.1 CONCLUSIONS 37 12.1 CONCLUSIONS 37 12.1 CONCLUSIONS 37 37 12.1 CONCLUSIONS 37 37 37 37 37 37 37 3		3.3 MONITORING LOCATIONS	11
3.6 MONITORING NETHODOLOGY 3.7 EQUIPMENT CALIBRATION 18 3.8 DERIVATION OF ACTION/LIMIT (A/L) LEVELS 3.9 DATA MANAGEMENT AND DATA QA/QC CONTROL 19 4 AIR QUALITY MONITORING 20 4.1 GENERAL 20 4.2 AIR QUALITY MONITORING RESULTS 20 5 CONSTRUCTION NOISE MONITORING 23 5.1 GENERAL 23 5.2 NOISE MONITORING 23 5.1 GENERAL 24 6.2 RESULTS OF WATER QUALITY MONITORING 26 7.1 MONITORING ON WOODLAND COMPENSATION 26 7.2 MONITORING ON WETLAND COMPENSATION 26 7.2 MONITORING ON WETLAND COMPENSATION 26 27 8.1 GENERAL WASTE MANAGEMENT 27 8.2 RECORDS OF WASTE QUANTITIES 27 27 27 27 27 27 27 2		3.4 MONITORING FREQUENCY AND PERIOD	13
3.7 EQUIPMENT CALIBRATION 18 3.8 DERIVATION OF ACTION/LIMIT (A/L) LEVELS 18 3.9 DATA MANAGEMENT AND DATA QA/QC CONTROL 19 4 AIR QUALITY MONITORING 20 4.1 GENERAL 20 4.2 AIR QUALITY MONITORING RESULTS 20 5 CONSTRUCTION NOISE MONITORING 23 5.1 GENERAL 23 5.2 NOISE MONITORING RESULTS 23 6 WATER QUALITY MONITORING RESULTS 23 6.1 GENERAL 24 6.2 RESULTS OF WATER QUALITY MONITORING 24 6.1 GENERAL 24 6.2 RESULTS OF WATER QUALITY MONITORING 24 6.2 RESULTS OF WATER QUALITY MONITORING 26 7.1 MONITORING ON WOODLAND COMPENSATION 26 7.2 MONITORING ON WETLAND COMPENSATION 26 7.2 7.2 7.3 7.3 7.3 7.3 7.3 7.4 7.4 7.5 7		3.5 MONITORING EQUIPMENT	14
3.8 DERIVATION OF ACTION/LIMIT (A/L) LEVELS 18 3.9 DATA MANAGEMENT AND DATA QA/QC CONTROL 19 19 4 AIR QUALITY MONITORING 20 4.1 GENERAL 20 4.2 AIR QUALITY MONITORING RESULTS 20 5 CONSTRUCTION NOISE MONITORING 23 5.1 GENERAL 23 5.2 NOISE MONITORING 24 6.1 GENERAL 24 6.2 RESULTS OF WATER QUALITY MONITORING 24 6.1 GENERAL 24 6.2 RESULTS OF WATER QUALITY MONITORING 24 6.2 RESULTS OF WATER QUALITY MONITORING 26 7.1 MONITORING 26 7.2 MONITORING 26 7.2 MONITORING ON WEDILAND COMPENSATION 26 7.2 MONITORING ON WETLAND COMPENSATION 26 7.2 MONITORING ON WETLAND COMPENSATION 26 7.2 RECORDS OF WASTE MANAGEMENT 27 8.1 GENERAL WASTE MANAGEMENT 27 8.2 RECORDS OF WASTE QUANTITIES 27 9 SITE INSPECTION 28 9.2 FINDINGS / DEFICIENCIES DURING THE REPORTING MONTH 28 10.1 ENVIRONMENTAL COMPLAINT AND NON-COMPLIANCE 31 10.1 ENVIRONMENTAL COMPLAINT, SUMMONS AND PROSECUTIONS 31 11.1 GENERAL REQUIREMENTS 34 11.1 GENERAL REQUIREMENTS 34 11.2 TENTATIVE CONSTRUCTION ACTIVITIES IN THE COMING MONTH 35 11.3 KEY ISSUES FOR THE COMING MONTH 35 11.3 KEY ISSUES		3.6 MONITORING METHODOLOGY	16
3.9 DATA MANAGEMENT AND DATA QA/QC CONTROL 19		3.7 EQUIPMENT CALIBRATION	
4 AIR QUALITY MONITORING 20 4.1 GENERAL 20 4.2 AIR QUALITY MONITORING RESULTS 20 5 CONSTRUCTION NOISE MONITORING 23 5.1 GENERAL 23 5.2 NOISE MONITORING RESULTS 23 6 WATER QUALITY MONITORING 24 6.1 GENERAL 24 6.2 RESULTS OF WATER QUALITY MONITORING 26 7.1 MONITORING 26 7.1 MONITORING ON WOODLAND COMPENSATION 26 7.2 MONITORING ON WEILAND COMPENSATION 26 8 WASTE MANAGEMENT 27 8.1 GENERAL WASTE MANAGEMENT 27 8.2 RECORDS OF WASTE QUANTITIES 27 9 SITE INSPECTION 28 9.1 REQUIREMENTS 28 9.2 FINDINGS / DEFICIENCIES DURING THE REPORTING MONTH 28 10.1 ENVIRONMENTAL COMPLAINT AND NON-COMPLIANCE 31 10.1 ENVIRONMENTAL COMPLAINT, SUMMONS AND PROSECUTIONS 31 11 IMPLEMENTATION STATUS OF MITIGATION MEASURES 34 <td></td> <td>` '</td> <td></td>		` '	
4.1 GENERAL 4.2 AIR QUALITY MONITORING RESULTS 5 CONSTRUCTION NOISE MONITORING 5.1 GENERAL 5.2 NOISE MONITORING RESULTS 6 WATER QUALITY MONITORING 6.1 GENERAL 6.2 RESULTS OF WATER QUALITY MONITORING 7.1 MONITORING 7.1 MONITORING 7.2 MONITORING 7.2 MONITORING 7.2 MONITORING 7.2 MONITORING 7.1 SECOLOGY MONITORING 7.2 MONITORING 7.2 MONITORING ON WETLAND COMPENSATION 7.2 MONITORING ON WETLAND COMPENSATION 7.2 MONITORING ON WETLAND COMPENSATION 7.3 SITE INSPECTION 7.4 REQUIREMENTS 7.5 SITE INSPECTION 7.6 SITE INSPECTION 7.7 REQUIREMENTS 7.8 P.1 REQUIREMENTS 7.9 SITE INSPECTION 7.0 ENVIRONMENTAL COMPLAINT AND NON-COMPLIANCE 7.1 INPLEMENTATION STATUS OF MITIGATION MEASURES 7.1 IMPLEMENTATION STATUS OF MITIGATION MEASURES 7.1 IMPLEMENTATIVE CONSTRUCTION ACTIVITIES IN THE COMING MONTH 7.5 STATE INSPECTION THE COMING MONTH 7.6 ENVIRONMENTAL CONSTRUCTION ACTIVITIES IN THE COMING MONTH 7.7 STATUS OF MITIGATION MEASURES 7.8 SATURD AND RECOMMENDATIONS 7.9 STATE INSPECTION SATURES 7.9 SITE INSPECTION SATURES SATURED SA		3.9 DATA MANAGEMENT AND DATA QA/QC CONTROL	19
4.1 GENERAL 4.2 AIR QUALITY MONITORING RESULTS 5 CONSTRUCTION NOISE MONITORING 5.1 GENERAL 5.2 NOISE MONITORING 6.1 GENERAL 6.2 RESULTS OF WATER QUALITY MONITORING 7.1 MONITORING 7.1 MONITORING 7.1 MONITORING 7.2 MONITORING 7.2 MONITORING 7.2 MONITORING 7.1 MONITORING 7.2 MONITORING 7.2 MONITORING 7.1 SECOLOGY MONITORING 7.2 MONITORING 7.2 MONITORING 7.2 MONITORING 7.3 MONITORING ON WEELAND COMPENSATION 7.4 SOME MANAGEMENT 7.5 RECORDS OF WASTE QUANTITIES 8.1 GENERAL WASTE MANAGEMENT 8.2 RECORDS OF WASTE QUANTITIES 9.1 REQUIREMENTS 9.2 FINDINGS / DEFICIENCIES DURING THE REPORTING MONTH 28 10 ENVIRONMENTAL COMPLAINT AND NON-COMPLIANCE 11 IMPLEMENTATION STATUS OF MITIGATION MEASURES 11.1 GENERAL REQUIREMENTS 11.1 GENERAL REQUIREMENTS 11.1 GENERAL REQUIREMENTS 11.1 SEVIRONMENTAL COMPLAINT, SUMMONS AND PROSECUTIONS 11.1 IMPLEMENTATION STATUS OF MITIGATION MEASURES 11.1 GENERAL REQUIREMENTS 11.2 TENTATIVE CONSTRUCTION ACTIVITIES IN THE COMING MONTH 15 CONCLUSIONS AND RECOMMENDATIONS 16 CONCLUSIONS AND RECOMMENDATIONS 17 (CONCLUSIONS AND RECOMMENDATIONS 17 (CONCLUSIONS AND RECOMMENDATIONS 18 (CONCLUSIONS AND RECOMMENDATIONS 17 (CONCLUSIONS AND RECOMMENDATIONS 18 (CONCLUSIONS AND RECOMMENDATIONS 18 (CONCLUSIONS AND RECOMMENDATIONS 19 (CONC	4	AIR QUALITY MONITORING	20
4.2 AIR QUALITY MONITORING RESULTS 23 5. CONSTRUCTION NOISE MONITORING 23 5.1 GENERAL 23 5.2 NOISE MONITORING RESULTS 23 6 WATER QUALITY MONITORING 24 6.1 GENERAL 24 6.2 RESULTS OF WATER QUALITY MONITORING 24 7 ECOLOGY MONITORING 26 7.1 MONITORING ON WOODLAND COMPENSATION 26 7.2 MONITORING ON WETLAND COMPENSATION 26 8 WASTE MANAGEMENT 27 8.1 GENERAL WASTE MANAGEMENT 27 8.2 RECORDS OF WASTE QUANTITIES 27 9 SITE INSPECTION 28 9.1 REQUIREMENTS 28 9.2 FINDINGS / DEFICIENCIES DURING THE REPORTING MONTH 28 10.1 ENVIRONMENTAL COMPLAINT AND NON-COMPLIANCE 31 10.1 ENVIRONMENTAL COMPLAINT, SUMMONS AND PROSECUTIONS 31 11 IMPLEMENTATION STATUS OF MITIGATION MEASURES 34 11.2 TENTATIVE CONSTRUCTION ACTIVITIES IN THE COMING MONTH 35 12.1 CO	-		
5.1 GENERAL 23 5.2 NOISE MONITORING RESULTS 23 6 WATER QUALITY MONITORING 24 6.1 GENERAL 24 6.2 RESULTS OF WATER QUALITY MONITORING 24 7 ECOLOGY MONITORING 26 7.1 MONITORING ON WOODLAND COMPENSATION 26 7.2 MONITORING ON WETLAND COMPENSATION 26 8 WASTE MANAGEMENT 27 8.1 GENERAL WASTE MANAGEMENT 27 8.2 RECORDS OF WASTE QUANTITIES 27 9 SITE INSPECTION 28 9.1 REQUIREMENTS 28 9.2 FINDINGS / DEFICIENCIES DURING THE REPORTING MONTH 28 10 ENVIRONMENTAL COMPLAINT AND NON-COMPLIANCE 31 10.1 ENVIRONMENTAL COMPLAINT, SUMMONS AND PROSECUTIONS 31 11 IMPLEMENTATION STATUS OF MITIGATION MEASURES 34 11.2 TENTATIVE CONSTRUCTION ACTIVITIES IN THE COMING MONTH 35 12 CONCLUSIONS AND RECOMMENDATIONS 37 12.1 CONCLUSIONS 37		4.2 AIR QUALITY MONITORING RESULTS	
5.1 GENERAL 23 5.2 NOISE MONITORING RESULTS 23 6 WATER QUALITY MONITORING 24 6.1 GENERAL 24 6.2 RESULTS OF WATER QUALITY MONITORING 24 7 ECOLOGY MONITORING 26 7.1 MONITORING ON WOODLAND COMPENSATION 26 7.2 MONITORING ON WETLAND COMPENSATION 26 8 WASTE MANAGEMENT 27 8.1 GENERAL WASTE MANAGEMENT 27 8.2 RECORDS OF WASTE QUANTITIES 27 9 SITE INSPECTION 28 9.1 REQUIREMENTS 28 9.2 FINDINGS / DEFICIENCIES DURING THE REPORTING MONTH 28 10 ENVIRONMENTAL COMPLAINT AND NON-COMPLIANCE 31 10.1 ENVIRONMENTAL COMPLAINT, SUMMONS AND PROSECUTIONS 31 11 IMPLEMENTATION STATUS OF MITIGATION MEASURES 34 11.2 TENTATIVE CONSTRUCTION ACTIVITIES IN THE COMING MONTH 35 12 CONCLUSIONS AND RECOMMENDATIONS 37 12.1 CONCLUSIONS 37	_	CONCEDICTION NOISE MONITODING	22
5.2 NOISE MONITORING RESULTS 23 6 WATER QUALITY MONITORING 24 6.1 GENERAL 24 6.2 RESULTS OF WATER QUALITY MONITORING 24 7 ECOLOGY MONITORING 26 7.1 MONITORING ON WOODLAND COMPENSATION 26 7.2 MONITORING ON WETLAND COMPENSATION 26 8 WASTE MANAGEMENT 27 8.1 GENERAL WASTE MANAGEMENT 27 8.2 RECORDS OF WASTE QUANTITIES 27 9 SITE INSPECTION 28 9.1 REQUIREMENTS 28 9.2 FINDINGS / DEFICIENCIES DURING THE REPORTING MONTH 28 10 ENVIRONMENTAL COMPLAINT AND NON-COMPLIANCE 31 10.1 ENVIRONMENTAL COMPLAINT, SUMMONS AND PROSECUTIONS 31 11 IMPLEMENTATION STATUS OF MITIGATION MEASURES 34 11.2 TENTATIVE CONSTRUCTION ACTIVITIES IN THE COMING MONTH 35 12 CONCLUSIONS AND RECOMMENDATIONS 37 12.1 CONCLUSIONS 37	3		
6 WATER QUALITY MONITORING 24 6.1 GENERAL 24 6.2 RESULTS OF WATER QUALITY MONITORING 24 7 ECOLOGY MONITORING 26 7.1 MONITORING ON WOODLAND COMPENSATION 26 7.2 MONITORING ON WETLAND COMPENSATION 26 8 WASTE MANAGEMENT 27 8.1 GENERAL WASTE MANAGEMENT 27 8.2 RECORDS OF WASTE QUANTITIES 27 9 SITE INSPECTION 28 9.1 REQUIREMENTS 28 9.2 FINDINGS / DEFICIENCIES DURING THE REPORTING MONTH 28 10 ENVIRONMENTAL COMPLAINT AND NON-COMPLIANCE 31 10.1 ENVIRONMENTAL COMPLAINT, SUMMONS AND PROSECUTIONS 31 11 IMPLEMENTATION STATUS OF MITIGATION MEASURES 34 11.2 TENTATIVE CONSTRUCTION ACTIVITIES IN THE COMING MONTH 35 12 CONCLUSIONS AND RECOMMENDATIONS 37 12.1 CONCLUSIONS 37			
6.1 GENERAL 24 6.2 RESULTS OF WATER QUALITY MONITORING 24 7 ECOLOGY MONITORING 26 7.1 MONITORING ON WOODLAND COMPENSATION 26 7.2 MONITORING ON WETLAND COMPENSATION 26 8 WASTE MANAGEMENT 27 8.1 GENERAL WASTE MANAGEMENT 27 8.2 RECORDS OF WASTE QUANTITIES 27 9 SITE INSPECTION 28 9.1 REQUIREMENTS 28 9.2 FINDINGS / DEFICIENCIES DURING THE REPORTING MONTH 28 10 ENVIRONMENTAL COMPLAINT AND NON-COMPLIANCE 31 10.1 ENVIRONMENTAL COMPLAINT, SUMMONS AND PROSECUTIONS 31 11 IMPLEMENTATION STATUS OF MITIGATION MEASURES 34 11.1 GENERAL REQUIREMENTS 34 11.2 TENTATIVE CONSTRUCTION ACTIVITIES IN THE COMING MONTH 35 12 CONCLUSIONS AND RECOMMENDATIONS 37 12.1 CONCLUSIONS 37	_		
6.2 RESULTS OF WATER QUALITY MONITORING 24 7 ECOLOGY MONITORING 26 7.1 MONITORING ON WOODLAND COMPENSATION 26 7.2 MONITORING ON WETLAND COMPENSATION 26 8 WASTE MANAGEMENT 27 8.1 GENERAL WASTE MANAGEMENT 27 8.2 RECORDS OF WASTE QUANTITIES 27 9 SITE INSPECTION 28 9.1 REQUIREMENTS 28 9.2 FINDINGS / DEFICIENCIES DURING THE REPORTING MONTH 28 10 ENVIRONMENTAL COMPLAINT AND NON-COMPLIANCE 31 10.1 ENVIRONMENTAL COMPLAINT, SUMMONS AND PROSECUTIONS 31 11 IMPLEMENTATION STATUS OF MITIGATION MEASURES 34 11.1 GENERAL REQUIREMENTS 34 11.2 TENTATIVE CONSTRUCTION ACTIVITIES IN THE COMING MONTH 35 12 CONCLUSIONS AND RECOMMENDATIONS 37 12.1 CONCLUSIONS 37	6		
7 ECOLOGY MONITORING 26 7.1 MONITORING ON WOODLAND COMPENSATION 26 7.2 MONITORING ON WETLAND COMPENSATION 26 8 WASTE MANAGEMENT 27 8.1 GENERAL WASTE MANAGEMENT 27 8.2 RECORDS OF WASTE QUANTITIES 27 9 SITE INSPECTION 28 9.1 REQUIREMENTS 28 9.2 FINDINGS / DEFICIENCIES DURING THE REPORTING MONTH 28 10 ENVIRONMENTAL COMPLAINT AND NON-COMPLIANCE 31 10.1 ENVIRONMENTAL COMPLAINT, SUMMONS AND PROSECUTIONS 31 11 IMPLEMENTATION STATUS OF MITIGATION MEASURES 34 11.1 GENERAL REQUIREMENTS 34 11.2 TENTATIVE CONSTRUCTION ACTIVITIES IN THE COMING MONTH 35 12 CONCLUSIONS AND RECOMMENDATIONS 37 12.1 CONCLUSIONS 37			
7.1 MONITORING ON WOODLAND COMPENSATION 26 7.2 MONITORING ON WETLAND COMPENSATION 26 8 WASTE MANAGEMENT 27 8.1 GENERAL WASTE MANAGEMENT 27 8.2 RECORDS OF WASTE QUANTITIES 27 9 SITE INSPECTION 28 9.1 REQUIREMENTS 28 9.2 FINDINGS / DEFICIENCIES DURING THE REPORTING MONTH 28 10 ENVIRONMENTAL COMPLAINT AND NON-COMPLIANCE 31 10.1 ENVIRONMENTAL COMPLAINT, SUMMONS AND PROSECUTIONS 31 11 IMPLEMENTATION STATUS OF MITIGATION MEASURES 34 11.1 GENERAL REQUIREMENTS 34 11.2 TENTATIVE CONSTRUCTION ACTIVITIES IN THE COMING MONTH 35 11.3 KEY ISSUES FOR THE COMING MONTH 35 12 CONCLUSIONS AND RECOMMENDATIONS 37 12.1 CONCLUSIONS 37		6.2 RESULTS OF WATER QUALITY MONITORING	24
7.2 MONITORING ON WETLAND COMPENSATION 26 8 WASTE MANAGEMENT 27 8.1 GENERAL WASTE MANAGEMENT 27 8.2 RECORDS OF WASTE QUANTITIES 27 9 SITE INSPECTION 28 9.1 REQUIREMENTS 28 9.2 FINDINGS / DEFICIENCIES DURING THE REPORTING MONTH 28 10 ENVIRONMENTAL COMPLAINT AND NON-COMPLIANCE 31 10.1 ENVIRONMENTAL COMPLAINT, SUMMONS AND PROSECUTIONS 31 11 IMPLEMENTATION STATUS OF MITIGATION MEASURES 34 11.1 GENERAL REQUIREMENTS 34 11.2 TENTATIVE CONSTRUCTION ACTIVITIES IN THE COMING MONTH 35 11.3 KEY ISSUES FOR THE COMING MONTH 35 12 CONCLUSIONS AND RECOMMENDATIONS 37 12.1 CONCLUSIONS 37	7	ECOLOGY MONITORING	26
8 WASTE MANAGEMENT 27 8.1 GENERAL WASTE MANAGEMENT 27 8.2 RECORDS OF WASTE QUANTITIES 27 9 SITE INSPECTION 28 9.1 REQUIREMENTS 28 9.2 FINDINGS / DEFICIENCIES DURING THE REPORTING MONTH 28 10 ENVIRONMENTAL COMPLAINT AND NON-COMPLIANCE 31 10.1 ENVIRONMENTAL COMPLAINT, SUMMONS AND PROSECUTIONS 31 11 IMPLEMENTATION STATUS OF MITIGATION MEASURES 34 11.1 GENERAL REQUIREMENTS 34 11.2 TENTATIVE CONSTRUCTION ACTIVITIES IN THE COMING MONTH 35 11.3 KEY ISSUES FOR THE COMING MONTH 35 12 CONCLUSIONS AND RECOMMENDATIONS 37 12.1 CONCLUSIONS 37		7.1 MONITORING ON WOODLAND COMPENSATION	26
8.1 GENERAL WASTE MANAGEMENT 27 8.2 RECORDS OF WASTE QUANTITIES 27 9 SITE INSPECTION 28 9.1 REQUIREMENTS 28 9.2 FINDINGS / DEFICIENCIES DURING THE REPORTING MONTH 28 10 ENVIRONMENTAL COMPLAINT AND NON-COMPLIANCE 31 10.1 ENVIRONMENTAL COMPLAINT, SUMMONS AND PROSECUTIONS 31 11 IMPLEMENTATION STATUS OF MITIGATION MEASURES 34 11.1 GENERAL REQUIREMENTS 34 11.2 TENTATIVE CONSTRUCTION ACTIVITIES IN THE COMING MONTH 35 11.3 KEY ISSUES FOR THE COMING MONTH 35 12 CONCLUSIONS AND RECOMMENDATIONS 37 12.1 CONCLUSIONS 37		7.2 MONITORING ON WETLAND COMPENSATION	26
8.1 GENERAL WASTE MANAGEMENT 27 8.2 RECORDS OF WASTE QUANTITIES 27 9 SITE INSPECTION 28 9.1 REQUIREMENTS 28 9.2 FINDINGS / DEFICIENCIES DURING THE REPORTING MONTH 28 10 ENVIRONMENTAL COMPLAINT AND NON-COMPLIANCE 31 10.1 ENVIRONMENTAL COMPLAINT, SUMMONS AND PROSECUTIONS 31 11 IMPLEMENTATION STATUS OF MITIGATION MEASURES 34 11.1 GENERAL REQUIREMENTS 34 11.2 TENTATIVE CONSTRUCTION ACTIVITIES IN THE COMING MONTH 35 11.3 KEY ISSUES FOR THE COMING MONTH 35 12 CONCLUSIONS AND RECOMMENDATIONS 37 12.1 CONCLUSIONS 37	8	WASTE MANAGEMENT	27
8.2 RECORDS OF WASTE QUANTITIES 27 9 SITE INSPECTION 28 9.1 REQUIREMENTS 28 9.2 FINDINGS / DEFICIENCIES DURING THE REPORTING MONTH 28 10 ENVIRONMENTAL COMPLAINT AND NON-COMPLIANCE 31 10.1 ENVIRONMENTAL COMPLAINT, SUMMONS AND PROSECUTIONS 31 11 IMPLEMENTATION STATUS OF MITIGATION MEASURES 34 11.1 GENERAL REQUIREMENTS 34 11.2 TENTATIVE CONSTRUCTION ACTIVITIES IN THE COMING MONTH 35 11.3 KEY ISSUES FOR THE COMING MONTH 35 12 CONCLUSIONS AND RECOMMENDATIONS 37 12.1 CONCLUSIONS 37			
9.1 REQUIREMENTS 9.2 FINDINGS / DEFICIENCIES DURING THE REPORTING MONTH 28 10 ENVIRONMENTAL COMPLAINT AND NON-COMPLIANCE 10.1 ENVIRONMENTAL COMPLAINT, SUMMONS AND PROSECUTIONS 31 11 IMPLEMENTATION STATUS OF MITIGATION MEASURES 11.1 GENERAL REQUIREMENTS 11.2 TENTATIVE CONSTRUCTION ACTIVITIES IN THE COMING MONTH 11.3 KEY ISSUES FOR THE COMING MONTH 35 11.4 CONCLUSIONS AND RECOMMENDATIONS 12.1 CONCLUSIONS 37			
9.1 REQUIREMENTS 9.2 FINDINGS / DEFICIENCIES DURING THE REPORTING MONTH 28 10 ENVIRONMENTAL COMPLAINT AND NON-COMPLIANCE 10.1 ENVIRONMENTAL COMPLAINT, SUMMONS AND PROSECUTIONS 31 11 IMPLEMENTATION STATUS OF MITIGATION MEASURES 11.1 GENERAL REQUIREMENTS 11.2 TENTATIVE CONSTRUCTION ACTIVITIES IN THE COMING MONTH 11.3 KEY ISSUES FOR THE COMING MONTH 35 11.4 CONCLUSIONS AND RECOMMENDATIONS 12.1 CONCLUSIONS 37	0	CITE INCDECTION	20
9.2 FINDINGS / DEFICIENCIES DURING THE REPORTING MONTH 28 10 ENVIRONMENTAL COMPLAINT AND NON-COMPLIANCE 10.1 ENVIRONMENTAL COMPLAINT, SUMMONS AND PROSECUTIONS 31 11 IMPLEMENTATION STATUS OF MITIGATION MEASURES 11.1 GENERAL REQUIREMENTS 11.2 TENTATIVE CONSTRUCTION ACTIVITIES IN THE COMING MONTH 11.3 KEY ISSUES FOR THE COMING MONTH 11.4 CONCLUSIONS AND RECOMMENDATIONS 12.1 CONCLUSIONS 37	9		
10 ENVIRONMENTAL COMPLAINT AND NON-COMPLIANCE 10.1 ENVIRONMENTAL COMPLAINT, SUMMONS AND PROSECUTIONS 31 11 IMPLEMENTATION STATUS OF MITIGATION MEASURES 11.1 GENERAL REQUIREMENTS 11.2 TENTATIVE CONSTRUCTION ACTIVITIES IN THE COMING MONTH 35 11.3 KEY ISSUES FOR THE COMING MONTH 35 12 CONCLUSIONS AND RECOMMENDATIONS 12.1 CONCLUSIONS 37			
10.1 ENVIRONMENTAL COMPLAINT, SUMMONS AND PROSECUTIONS 11 IMPLEMENTATION STATUS OF MITIGATION MEASURES 11.1 GENERAL REQUIREMENTS 11.2 TENTATIVE CONSTRUCTION ACTIVITIES IN THE COMING MONTH 11.3 KEY ISSUES FOR THE COMING MONTH 12 CONCLUSIONS AND RECOMMENDATIONS 12.1 CONCLUSIONS 31 22 CONCLUSIONS 33 34 35 36 37			
11 IMPLEMENTATION STATUS OF MITIGATION MEASURES 11.1 GENERAL REQUIREMENTS 11.2 TENTATIVE CONSTRUCTION ACTIVITIES IN THE COMING MONTH 11.3 KEY ISSUES FOR THE COMING MONTH 12 CONCLUSIONS AND RECOMMENDATIONS 12.1 CONCLUSIONS 37	10		
11.1 GENERAL REQUIREMENTS 11.2 TENTATIVE CONSTRUCTION ACTIVITIES IN THE COMING MONTH 35 11.3 KEY ISSUES FOR THE COMING MONTH 35 12 CONCLUSIONS AND RECOMMENDATIONS 12.1 CONCLUSIONS 37		10.1 ENVIRONMENTAL COMPLAINT, SUMMONS AND PROSECUTIONS	31
11.2 TENTATIVE CONSTRUCTION ACTIVITIES IN THE COMING MONTH 11.3 KEY ISSUES FOR THE COMING MONTH 35 12 CONCLUSIONS AND RECOMMENDATIONS 12.1 CONCLUSIONS 37	11	IMPLEMENTATION STATUS OF MITIGATION MEASURES	34
11.3 KEY ISSUES FOR THE COMING MONTH 35 12 CONCLUSIONS AND RECOMMENDATIONS 12.1 CONCLUSIONS 37		11.1 GENERAL REQUIREMENTS	34
12 CONCLUSIONS AND RECOMMENDATIONS 12.1 CONCLUSIONS 37		11.2 TENTATIVE CONSTRUCTION ACTIVITIES IN THE COMING MONTH	35
12.1 CONCLUSIONS 37		11.3 KEY ISSUES FOR THE COMING MONTH	35
12.1 CONCLUSIONS 37	12	CONCLUSIONS AND RECOMMENDATIONS	37



LIST OF TABLES

TABLE 2-1	STATUS OF ENVIRONMENTAL LICENSES AND PERMITS OF THE CONTRACTS
TABLE 3-1	SUMMARY OF EM&A REQUIREMENTS
TABLE 3-2	IMPACT MONITORING STATIONS - AIR QUALITY
TABLE 3-3	IMPACT MONITORING STATIONS - CONSTRUCTION NOISE
TABLE 3-4	IMPACT MONITORING STATIONS - WATER QUALITY
TABLE 3-5	AIR QUALITY MONITORING EQUIPMENT
Table 3-6	CONSTRUCTION NOISE MONITORING EQUIPMENT
Table 3-7	WATER QUALITY MONITORING EQUIPMENT
TABLE 3-8	ACTION AND LIMIT LEVELS FOR AIR QUALITY MONITORING
Table 3-9	ACTION AND LIMIT LEVELS FOR CONSTRUCTION NOISE
TABLE 3-10	ACTION AND LIMIT LEVELS FOR WATER QUALITY
TABLE 4-1	SUMMARY OF 24-HOUR AND 1-HOUR TSP MONITORING RESULTS – AM1C
TABLE 4-2	SUMMARY OF 24-HOUR AND 1-HOUR TSP MONITORING RESULTS – AM2
TABLE 4-3	SUMMARY OF 24-HOUR AND 1-HOUR TSP MONITORING RESULTS – AM3
TABLE 4-4	SUMMARY OF 24-HOUR AND 1-HOUR TSP MONITORING RESULTS – AM4B
TABLE 4-5	SUMMARY OF 24-HOUR AND 1-HOUR TSP MONITORING RESULTS – AM5A
Table 4-6	SUMMARY OF 24-HOUR AND 1-HOUR TSP MONITORING RESULTS – AM6
Table 4-7	SUMMARY OF 24-HOUR AND 1-HOUR TSP MONITORING RESULTS – AM7B
TABLE 4-8	SUMMARY OF 24-HOUR AND 1-HOUR TSP MONITORING RESULTS – AM8
TABLE 4-9	SUMMARY OF 24-HOUR AND 1-HOUR TSP MONITORING RESULTS – AM9B
TABLE 5-1	SUMMARY OF CONSTRUCTION NOISE MONITORING RESULTS
TABLE 5-2	SUMMARY OF CONSTRUCTION NOISE MONITORING RESULTS
Table 6-1	WATER QUALITY MONITORING RESULTS ASSOCIATED OF CONTRACTS 2 AND 3
TABLE 6-2	Water Quality Monitoring Results Associated of Contracts $6\mathrm{And}$ SS C505
TABLE 6-3	WATER QUALITY MONITORING RESULTS ASSOCIATED ONLY CONTRACT 6
Table 6-4	WATER QUALITY MONITORING RESULTS ASSOCIATED CONTRACTS 2 AND 6
Table 6-5	ACTION AND LIMIT (A/L) LEVELS EXCEEDANCE RECORDED
Table 8-1	SUMMARY OF QUANTITIES OF INERT C&D MATERIALS FOR THE PROJECT
TABLE 8-2	SUMMARY OF QUANTITIES OF C&D WASTES FOR THE PROJECT
Table 9-1	SITE OBSERVATIONS FOR CONTRACT 2
Table 9-2	SITE OBSERVATIONS FOR CONTRACT 3
TABLE 9-3	SITE OBSERVATIONS FOR CONTRACT 4
Table 9-4	SITE OBSERVATIONS FOR CONTRACT 6
Table 9-5	SITE OBSERVATIONS FOR CONTRACT SS C505
Table 9-6	SITE OBSERVATIONS FOR CONTRACT 7
Table 10-1	STATISTICAL SUMMARY OF ENVIRONMENTAL COMPLAINTS
TABLE 10-2	STATISTICAL SUMMARY OF ENVIRONMENTAL SUMMONS
TABLE 10-3	STATISTICAL SUMMARY OF ENVIRONMENTAL PROSECUTIONS
TABLE 11-1	ENVIRONMENTAL MITIGATION MEASURES



LIST OF APPENDICES

APPENDIX A	LAYOUT PLAN OF THE PROJECT
APPENDIX B	ORGANIZATION CHART
APPENDIX C	3-MONTH ROLLING CONSTRUCTION PROGRAM
APPENDIX D	DESIGNATED MONITORING LOCATIONS AS RECOMMENDED IN THE APPROVED EM&A MANUAL
APPENDIX E	MONITORING LOCATIONS FOR IMPACT MONITORING
APPENDIX F	CALIBRATION CERTIFICATE OF MONITORING EQUIPMENT AND HOKLAS-ACCREDITATION CERTIFICATE OF THE TESTING LABORATORY
APPENDIX G	EVENT AND ACTION PLAN
APPENDIX H	IMPACT MONITORING SCHEDULE
APPENDIX I	DATABASE OF MONITORING RESULT
APPENDIX J	GRAPHICAL PLOTS FOR MONITORING RESULT
APPENDIX K	METEOROLOGICAL DATA
APPENDIX L	PHOTOGRAPHIC RECORD FOR SITE INSPECTION AT WETLAND COMPENSATION AREA
APPENDIX M	WASTE FLOW TABLE
APPENDIX N	IMPLEMENTATION SCHEDULE FOR ENVIRONMENTAL MITIGATION MEASURES
APPENDIX O	IMPLEMENTATION STATUS OF MITIGATION MEASURES FOR OPERATION PHASE
APPENDIX P	IMPLEMENTATION STATUS OF WATER QUALITY MITIGATION MEASURES



1 INTRODUCTION

1.1 PROJECT BACKGROUND

- 1.1.1 Civil Engineering and Development Department is the Project Proponent and the Permit Holder of Agreement No. CE 45/2008 (CE) Liantang / Heung Yuen Wai Boundary Control Point and Associated Works, which is a Designated Project to be implemented under Environmental Permit number EP-404/2011/D granted on 20 January 2017.
- 1.1.2 The Project consists of two main components: Construction of a Boundary Control Point (hereinafter referred as "BCP"); and Construction of a connecting road alignment. Layout plan of the Project is shown in *Appendix A*.
- 1.1.3 The proposed BCP is located at the boundary with Shenzhen near the existing Chuk Yuen Village, comprising a main passenger building with passenger and cargo processing facilities and the associated customs, transport and ancillary facilities. The connecting road alignment consists of six main sections:
 - 1) Lin Ma Hang to Frontier Closed Area (FCA) Boundary this section comprises at-grade and viaducts and includes the improvement works at Lin Ma Hang Road;
 - 2) Ping Yeung to Wo Keng Shan this section stretches from the Frontier Closed Area Boundary to the tunnel portal at Cheung Shan and comprises at-grade and viaducts including an interchange at Ping Yeung;
 - 3) North Tunnel this section comprises the tunnel segment at Cheung Shan and includes a ventilation building at the portals on either end of the tunnel;
 - 4) Sha Tau Kok Road this section stretches from the tunnel portal at Wo Keng Shan to the tunnel portal south of Loi Tung and comprises at-grade and viaducts including an interchange at Sha Tau Kok and an administration building;
 - 5) South Tunnel this section comprises a tunnel segment that stretches from Loi Tung to Fanling and includes a ventilation building at the portals on either end of the tunnel as well as a ventilation building in the middle of the tunnel near Lau Shui Heung;
 - 6) Fanling this section comprises the at-grade, viaducts and interchange connection to the existing Fanling Highway.
- 1.1.4 Action-United Environmental Services & Consulting has been commissioned as an Independent ET to implement the relevant EM&A program in accordance with the approved EM&A Manual, as well as the associated duties. As part of the EM&A program, the baseline monitoring has carried out between 13 June 2013 and 12 July 2013 for all parameters including air quality, noise and water quality before construction work commencement. The Baseline Monitoring Report summarized the key findings and the rationale behind determining a set of Action and Limit Levels (A/L Levels) from the baseline data. Also, the Project baseline monitoring report which verified by the IEC has been submitted to EPD on 16 July 2013 for endorsement. The major construction works of the Project was commenced on 16 August 2013 in accordance with the EP Section 5.3 stipulation.
- 1.1.5 This is **78**th monthly EM&A report presenting the monitoring results and inspection findings for reporting period from **1** to **31 January 2020**.

1.2 REPORT STRUCTURE

1.2.1 The Monthly Environmental Monitoring and Audit (EM&A) Report is structured into the following sections:-

Section 1 Introduction

Section 2 Project Organization and Construction Progress

Section 3 Summary of Impact Monitoring Requirements

Section 4 Air Quality Monitoring

Section 5 Construction Noise Monitoring

Section 6 Water Quality Monitoring

Agreement No. CE 45/2008 (CE) Liantang/Heung Yuen Wai Boundary Control Point and Associated Works Monthly Environmental Monitoring & Audit Report (No.78) – January 2020



Section 7	Ecology Monitoring
Section 8	Waste Management
Section 9	Site Inspections
Section 10	Environmental Complaints and Non-Compliance
Section 11	Implementation Status of Mitigation Measures
Section 12	Conclusions and Recommendations



2 PROJECT ORGANIZATION AND CONSTRUCTION PROGRESS

2.1 CONSTRUCTION CONTRACT PACKAGING

- 2.1.1 To facilitate the project management and implementation, the Project would be divided by the following contracts:
 - Contract 2 (CV/2012/08)
 - Contract 3 (CV/2012/09)
 - Contract 4 (NE/2014/02)
 - Contract 5 (CV/2013/03)
 - Contract 6 (CV/2013/08)
 - Contract 7 (NE/2014/03)
 - ArchSD Contract No. SS C505
- 2.1.2 The details of each contracts is summarized below and the delineation of each contracts is shown in *Appendix A*.

Contract 2 (CV/2012/08)

- 2.1.3 Contract 2 has awarded in December 2013 and construction work was commenced on 19 May 2014. Major Scope of Work of the Contract 2 is listed below:
 - construction of an approximately 5.2km long dual two-lane connecting road (with about 0.4km of at-grade road and 4.8km of tunnel) connecting the Fanling Interchange with the proposed Sha Tau Kok Interchange;
 - construction of a ventilation adit tunnel and the mid-ventilation building;
 - construction of the north and south portal buildings of the Lung Shan Tunnel and their associated slope works;
 - provision and installation of ventilation system, E&M works and building services works for Lung Shan tunnel and Cheung Shan tunnel and their portal buildings;
 - construction of Tunnel Administration Building adjacent to Wo Keng Shan Road and the associated E&M and building services works; and
 - construction of associated footpath, slopes, retaining structures, drainage, sewerage, waterworks, landscaping works and other ancillary works.

Contract 3 (CV/2012/09)

- 2.1.4 Contract 3 was awarded in July 2013 and construction work was commenced on 5 November 2013. Major Scope of Work of the Contract 3 is listed below:
 - construction of four link roads connecting the existing Fanling Highway and the south portal of the Lung Shan Tunnel;
 - realignment of the existing Tai Wo Service Road West and Tai Wo Service Road East;
 - widening of the existing Fanling Highway (HyD's entrustment works);
 - demolishing existing Kiu Tau vehicular bridge and Kiu Tau footbridge and reconstruction of the existing Kiu Tau Footbridge (HyD's entrustment works); and
 - construction of associated footpath, slopes, retaining structures, drainage, sewerage, waterworks, landscaping works and other ancillary works.

Contract 4 (NE/2014/02)

- 2.1.5 Contract 4 has awarded in mid-April 2016 and construction work was commenced on 2 May 2017. The scope of work of the Contract 4 includes:
 - design, supply, delivery, installation, testing and commissioning of a traffic control and surveillance system for the connecting road linking up the Liantang / Heung Yuen Wai Boundary Control Point and the existing Fanling Highway.



Contract 5 (CV/2013/03)

- 2.1.6 Contract 5 has awarded in April 2013 and construction work was commenced in August 2013. Major Scope of Work of the Contract 5 is listed below:
 - site formation of about 23 hectares of land for the development of the BCP;
 - construction of an approximately 1.6 km long perimeter road at the BCP including a 175m long depressed road;
 - associated diversion/modification works at existing local roads and junctions including Lin Ma Hang Road;
 - construction of pedestrian subway linking the BCP to Lin Ma Hang Road;
 - provision of resite area with supporting infrastructure for reprovisioning of the affected village houses; and
 - construction of associated footpath, slopes, retaining structures, drainage, sewerage, waterworks, landscaping works and other ancillary works.

Contract 6 (CV/2013/08)

- 2.1.7 Contract 6 has awarded in June 2015 and construction work was commenced on 23 October 2015. Major Scope of Work of the Contract 6 would be included below:
 - construction of an approximately 4.6km long dual two-lane connecting road (with about 0.6km of at-grade road, 3.3km of viaduct and 0.7km of tunnel) connecting the BCP with the proposed Sha Tau Kok Road Interchange and the associated ventilation buildings;
 - associated diversion/modification works at access roads to the resite of Chuk Yuen Village;
 - provision of sewage collection, treatment and disposal facilities for the BCP and the resite of Chuk Yuen Village;
 - construction of a pedestrian subway linking the BCP to Lin Ma Hang Road;
 - provisioning of the affected facilities including Wo Keng Shan Road garden; and
 - construction of associated footpath, slopes, retaining structures, drainage, sewerage, waterworks, landscaping works and other ancillary works.

Contract 7 (NE/2014/03)

- 2.1.8 Contract 7 has awarded in December 2015 and the construction works of Contract 7 was commenced on 15 February 2016. Major Scope of Work of the Contract 7 would be included below:
 - construction of the Hong Kong Special Administrative Region (HKSAR) portion of four vehicular bridge
 - construction of one pedestrian bridge crossing Shenzhen (SZ) River (cross boundary bridges)

ArchSD Contract No. SS C505

- 2.1.9 SS C505 has awarded in July 2015 and construction work was commenced on 1 September 2015. Major Scope of Work of the SS C505 would be included below:
 - passenger-related facilities including processing kiosks and examination facilities for private cars and coaches, passenger clearance building and halls, the interior fitting works for the pedestrian bridge crossing Shenzhen River, etc.;
 - cargo processing facilities including kiosks for clearance of goods vehicles, customs inspection platforms, X-ray building, etc.;
 - accommodation for the facilities inside of the Government departments providing services in connection with the BCP:
 - transport-related facilities inside the BCP including road networks, public transport interchange, transport drop-off and pick-up areas, vehicle holding areas and associated road furniture etc;
 - a public carpark; and



• other ancillary facilities such as sewerage and drainage, building services provisions and electronic systems, associated environmental mitigation measure and landscape works.

2.2 PROJECT ORGANIZATION

2.2.1 The project organization is shown in *Appendix B*. The responsibilities of respective parties are:

Civil Engineering and Development Department (CEDD)

2.2.2 CEDD is the Project Proponent and the Permit Holder of the EP of the development of the Project and will assume overall responsibility for the project. An Independent Environmental Checker (IEC) shall be employed by CEDD to audit the results of the EM&A works carried out by the ET.

Architectural Services Department (ArchSD)

2.2.3 ArchSD acts as the works agent for Development Bureau (DEVB), for Contract SS C505 Liantang/ Heung Yuen Wai Boundary Control Point (BCP) – BCP Buildings and Associated Facilities.

Environmental Protection Department (EPD)

2.2.4 EPD is the statutory enforcement body for environmental protection matters in Hong Kong.

Ronald Lu & Partners (Hong Kong) Ltd (The Architect)

- 2.2.5 Ronald Lu & Partners (Hong Kong) Ltd is appointed by ArchSD as an Architect for Contract SS C505 Liantang/ Heung Yuen Wai Boundary Control Point (BCP) BCP Buildings and Associated Facilities. It responsible for overseeing the construction works of Contract SS C505 and for ensuring that the works are undertaken by the Contractor in accordance with the specification and contract requirements. The duties and responsibilities of the Architect with respect to EM&A are:
 - Monitor the Contractors' compliance with contract specifications, including the implementation and operation of the environmental mitigation measures and their effectiveness
 - Monitor Contractors' and ET's compliance with the requirements in the Environmental Permit (EP) and EM&A Manual
 - Facilitate ET's implementation of the EM&A programme
 - Participate in joint site inspection by the ET and IEC
 - Oversee the implementation of the agreed Event / Action Plan in the event of any exceedance
 - Adhere to the procedures for carrying out complaint investigation
 - Liaison with DSD, Engineer/Engineer's Representative, ET, IEC and the Contractor of the "Construction of the DSD's Regulation of Shenzhen River Stage 4 (RSR 4)" Project discussing regarding the cumulative impact issues.

Engineer or Engineers Representative (ER)

- 2.2.6 The ER is responsible for overseeing the construction works and for ensuring that the works are undertaken by the Contractor in accordance with the specification and contract requirements. The duties and responsibilities of the ER with respect to EM&A are:
 - Monitor the Contractors' compliance with contract specifications, including the implementation and operation of the environmental mitigation measures and their effectiveness
 - Monitor Contractors's, ET's and IEC's compliance with the requirements in the Environmental Permit (EP) and EM&A Manual
 - Facilitate ET's implementation of the EM&A programme
 - Participate in joint site inspection by the ET and IEC
 - Oversee the implementation of the agreed Event / Action Plan in the event of any exceedance



- Adhere to the procedures for carrying out complaint investigation
- Liaison with DSD, Engineer/Engineer's Representative, ET, IEC and the Contractor of the "Construction of the DSD's Regulation of Shenzhen River Stage 4 (RSR 4)" Project discussing regarding the cumulative impact issues.

The Contractor(s)

- 2.2.7 There will be one contractor for each individual works contract. Once the contractors are appointed, EPD, ET and IEC will be notified the details of the contractor.
- 2.2.8 The Contractor for Contracts under CEDD should report to the ER. For ArchSD Contract, the Contractor should report to the Architect or Architect's Representative (AR). The duties and responsibilities of the Contractor are:
 - Comply with the relevant contract conditions and specifications on environmental protection
 - Employ an Environmental Team (ET) to undertake monitoring, laboratory analysis and reporting of EM &A Facilitate ET's monitoring and site inspection activities
 - Participate in the site inspections by the ET and IEC, and undertake any corrective actions
 - Provide information / advice to the ET regarding works programme and activities which may contribute to the generation of adverse environmental impacts
 - Submit proposals on mitigation measures in case of exceedances of Action and Limit levels in accordance with the Event / Action Plans
 - Implement measures to reduce impact where Action and Limit levels are exceeded
 - Adhere to the procedures for carrying out complaint investigation

Environmental Team (ET)

- 2.2.9 Once the ET is appointed, the EPD, CEDD, ER, Architect and IEC will be notified the details of the ET.
- 2.2.10 The ET shall not be in any way an associated body of the Contractor(s), and shall be employed by the Project Proponent/Contractor to conduct the EM&A programme. The ET should be managed by the ET Leader. The ET Leader shall be a person who has at least 7 years' experience in EM&A and has relevant professional qualifications. Suitably qualified staff should be included in the ET, and resources for the implementation of the EM&A programme should be allocated in time under the Contract(s), to enable fulfillment of the Project's EM&A requirements as specified in the EM&A Manual during construction of the Project. The ET shall report to the Project Proponent and the duties shall include:
 - Monitor and audit various environmental parameters as required in this EM&A Manual
 - Analyse the environmental monitoring and audit data, review the success of EM&A
 programme and the adequacy of mitigation measures implemented, confirm the validity of
 the EIA predictions and identify any adverse environmental impacts arising
 - Carry out regular site inspection to investigate and audit the Contractors' site practice, equipment/plant and work methodologies with respect to pollution control and environmental mitigation, and effect proactive action to pre-empt problems
 - Monitor compliance with conditions in the EP, environmental protection, pollution prevention and control regulations and contract specifications
 - Audit environmental conditions on site
 - Report on the environmental monitoring and audit results to EPD, the ER, the Architect, the IEC and Contractor or their delegated representatives
 - Recommend suitable mitigation measures to the Contractor in the case of exceedance of Action and Limit levels in accordance with the Event and Action Plans
 - Liaise with the IEC on all environmental performance matters and timely submit all relevant EM&A proforma for approval by IEC
 - Advise the Contractor(s) on environmental improvement, awareness, enhancement measures etc., on site
 - Adhere to the procedures for carrying out complaint investigation



• Liaison with the client departments, Engineer/Engineer's Representative, ET, IEC and the Contractor(s) of the concurrent projects as listed under Section 2.3 below regarding the cumulative impact issues.

Independent Environmental Checker (IEC)

- 2.2.11 One IEC will be employed for this Project. Once the IEC is appointed, EPD, ER, the Architect and ET will be notified the details of the IEC.
- 2.2.12 The Independent Environmental Checker (IEC) should not be in any way an associated body of the Contractor or the ET for the Project. The IEC should be employed by the Permit Holder (i.e., CEDD) prior to the commencement of the construction of the Project. The IEC should have at least 10 years' experience in EM&A and have relevant professional qualifications. The appointment of IEC should be subject to the approval of EPD. The IEC should:
 - Provide proactive advice to the ER and the Project Proponent on EM&A matters related to the project, independent from the management of construction works, but empowered to audit the environmental performance of construction
 - Review and audit all aspects of the EM&A programme implemented by the ET
 - Review and verify the monitoring data and all submissions in connection with the EP and EM&A Manual submitted by the ET
 - Arrange and conduct regular, at least monthly site inspections of the works during construction phase, and ad hoc inspections if significant environmental problems are identified
 - Check compliance with the agreed Event / Action Plan in the event of any exceedance
 - Check compliance with the procedures for carrying out complaint investigation
 - Check the effectiveness of corrective measures
 - Feedback audit results to ET by signing off relevant EM&A proforma
 - Check that the mitigation measures are effectively implemented
 - Verify the log-book(s) mentioned in Condition 2.2 of the EP, notify the Director by fax, within one working day of receipt of notification from the ET Leader of each and every occurrence, change of circumstances or non-compliance with the EIA Report and/or the EP, which might affect the monitoring or control of adverse environmental impacts from the Project
 - Report the works conducted, the findings, recommendation and improvement of the site inspections, after reviewing ET's and Contractor's works, and advices to the ER and Project Proponent on a monthly basis
 - Liaison with the client departments, Engineer/Engineer's Representative, the Architect, ET, IEC and the Contractor of the concurrent projects as listed under Section 2.3 below regarding the cumulative impact issues.

2.3 CONCURRENT PROJECTS

- 2.3.1 The concurrent construction works that may be carried out include, but not limited to, the following:
 - (a) Regulation of Shenzhen River Stage IV;
 - (b) Widening of Fanling Highway Tai Hang to Wo Hop Shek Interchange Contract No. HY/2012/06;
 - (c) Construction of BCP facilities in Shenzhen.

2.4 CONSTRUCTION PROGRESS

2.4.1 In the Reporting Period, the major construction activity conducted under the Project is located in Contracts 2, 3, 6, 7 and SS C505 and they are summarized in below. Moreover, 3-month rolling construction program for all the current contracts is enclosed in *Appendix C*.



Contract 2 (CV/2012/08)

2.4.2 The contract commenced in May 2014. In this Reporting Period, construction activities conducted are listed below:

North Portal	 Landscaping works Defect rectification for the establishment period.
South Portal	 Landscaping works Defect rectification for the establishment period.

Contract 3 (CV/2012/09)

- 2.4.3 The Contract commenced in November 2013. In this Reporting Period, construction activities conducted are listed below:
 - Cable detection
 - Road pavement works
 - Landscaping works

Contract 4 (NE/2014/02)

- 2.4.4 The Contract was awarded in mid-April 2016 and the construction work was commenced on 2 May 2017. In this Reporting Period, construction activities conducted are listed below:
 - OPT & DLP of control room, TCSS & PA
 - Cabling, TCSS & FVMS installation

Contract 5 (CV/2013/03)

2.4.5 The construction works under Contract 5 was substantially completed on 31 August 2016.

Contract 6 (CV/2013/08)

- 2.4.6 Contract 6 has awarded in June 2015 and construction work was commenced on 23 October 2015. In this Reporting Period, construction activities conducted are listed below:
 - Water Pipe Connection Work
 - Road Construction
 - Landscaping
 - Wetland construction

Contract 7 (NE/2014/03)

- 2.4.7 Contract 7 has awarded in December 2015 and construction work was commenced on 15 February 2016. In this Reporting Period, construction activities conducted are listed below:
 - General Cleaning
 - Defect rectification

Contract SS C505

- 2.4.8 Contract SS C505 has awarded in July 2015 and construction work was commenced on 1 September 2015. In this Reporting Period, construction activities conducted are listed below:
 - Building no. 4, 5, 7, 10-14, 16-18, 26, 32-35, 37-40 constructions, integrated ABWF & MEP Works
 - Building no. 20 PTB structure works, ABWF Works & MEP Installation
 - Building no. 20 PTB External Works including Building 21-24
 - Bridge C Integrated ABWF & MEP Installation Works (C7 Portion)
 - Bridge 1 to 5 Phase 3 road and finishes works
 - External Works Water Meter Room Connection (Inbound & outbound)
 - External Utilities Works DSD inspection
 - External Road & Pavement Works for inbound Phase 1 FS inspection (concrete pavement) & for Phase 2 FS inspection
 - External Landscape Inbound & Outbound Area
 - Testing & Commissioning Phase 1, 2 & 3



• FS Inspection Phase 2 - 3

2.5 SUMMARY OF ENVIRONMENTAL SUBMISSIONS

- 2.5.1 In according to the EP, the required documents have submitted to EPD which listed in below:
 - Project Layout Plans of Contracts 2, 3, 4, 5, 6, 7 and SS C505
 - Landscape Plan
 - Topsoil Management Plan
 - Environmental Monitoring and Audit Programme
 - Baseline Monitoring Report (TCS00690/13/600/R0030v3) for the Project
 - Waste Management Plan of the Contracts 2, 3, 4, 5, 6, 7 and SS C505
 - Contamination Assessment Plan (CAP) and Contamination Assessment Report (CAR) for Po Kat Tsai, Loi Tung and the workshops in Fanling
 - Vegetation Survey Report
 - Woodland Compensation Plan
 - Habitat Creation and Management Plan
 - Wetland Compensation Plan
- 2.5.2 Summary of the relevant permits, licenses, and/or notifications on environmental protection for the Project of each contracts are presented in *Table 2-1*.

Table 2-1 Status of Environmental Licenses and Permits of the Contracts

		License/Permit Status					
Item	Description	Ref. no.	Effective Date	Expiry Date			
	Contract 2						
1	Air pollution Control (Construction Dust) Regulation	Ref No.: 368864	31 Dec 2013	Till Contract ends			
2	Chemical Waste Producer Registration	North Portal Waste Producers Number: No.5213-652-D2523-01	25 Mar 2014	Till Contract ends			
		Mid-Vent Portal Waste Producers Number: No.5213-634-D2524-01	25 Mar 2014	Till Contract ends			
		South Portal Waste Producers Number: No.5213-634-D2526-01	9 Apr 2014	Till Contract ends			
3	Waste Disposal Regulation - Billing Account for Disposal of Construction Waste	Account No. 7019105	8 Jan 2014	Till Contract ends			
		Contract 3					
1	Air pollution Control (Construction Dust) Regulation	Ref. No: 362101	17 Jul 2013	Till Contract ends			
2	Chemical Waste Producer Registration	Waste Producers Number: No.:5113-634-C3817-01	7 Oct 2013	Till Contract ends			
3	Water Pollution Control Ordinance - Discharge License	No.:WT00032188 – 2018	20 Sep 2018	31 Aug 2023			
4	Waste Disposal Regulation - Billing Account for Disposal of Construction Waste	Account No. 7017914	2 Aug 2013	Till Contract ends			
		Contract 6					
1	Air pollution Control (Construction Dust) Regulation	Ref. No: 390614	29 Jun 2015	Till the end of Contract			



		License/Permit Status			
Item	Description	Ref. no.	Effective Date	Expiry Date	
2	Chemical Waste Producer Registration	Waste Producers Number No.: 5213-652-C3969-01	31 Aug 2015	Till the end of Contract	
3	Waste Disposal Regulation - Billing Account for Disposal of Construction Waste	Account No. 7022707	9 Jul 2015	Till the end of Contract	
4	Water Pollution Control Ordinance - Discharge License	No.:WT00024574-2016	31 May 2016	31 May 2021	
		No.:WT00024576-2016	31 May 2016	31 May 2021	
		No.:WT00024742-2016	14 June 2016	30 June 2021	
		No.:WT00024746-2016	14 June 2016	30 June 2021	
1	Air pollution Control	Contract SS C505 Ref. No: 390974	13 Jul 2015	Till the end of	
1	(Construction Dust) Regulation	Kel. No. 390974	13 Jul 2015	Contract	
2	Chemical Waste Producer Registration	Waste Producer No.: 5213-642-L1048-07	16 Sep 2015	Till the end of Contract	
3	Water Pollution Control Ordinance - Discharge License	No.: WT00024865-2016	8 Jul 2016	30 Nov 2020	
4	Waste Disposal Regulation - Billing Account for Disposal of Construction Waste	Account No. 7022831	23 Jul 2015	Till the end of Contract	
5	Construction Noise Permit	GW-RN0781-19	9 Nov 2019	8 Feb 2020	
		GW-RN0828-19	18 Nov 2019	17 Jan 2020	
		Contract 7	I		
1	Air pollution Control (Construction Dust) Regulation	Ref. No: 397015	21 Dec 2015	Till the end of Contract	
2	Chemical Waste Producer Registration	Waste Producer No.: 5214-641-K3202-01	24 Mar 2016	Till the end of Contract	
3	Water Pollution Control Ordinance - Discharge License	No.: WT00024422-2016	10 May 2016	31 May 2021	
4	Waste Disposal Regulation - Billing Account for Disposal of Construction Waste	Account No. 7024129	21 Jan 2016	Till the end of Contract	
		Contract 4			
1	Air pollution Control (Construction Dust) Regulation	Ref. No. 405353	22 July 2016	Till the end of Contract	
2	Waste Disposal Regulation - Billing Account for Disposal of Construction Waste	Account No. 7024973	13 May 2016	Till the end of Contract	



3 SUMMARY OF IMPACT MONITORING REQUIREMENTS

3.1 GENERAL

- 3.1.1 The Environmental Monitoring and Audit requirements are set out in the Approved EM&A manual. Environmental issues such as air quality, construction noise and water quality were identified as the key issues during the construction phase of the Project.
- 3.1.2 A summary of construction phase EM&A requirements are presented in the sub-sections below.

3.2 MONITORING PARAMETERS

- 3.2.1 The EM&A program of construction phase monitoring shall cover the following environmental issues:
 - Air quality;
 - Construction noise; and
 - Water quality
- 3.2.2 A summary of the monitoring parameters is presented in *Table 3-1*.

Table 3-1 Summary of EM&A Requirements

Environmental Issue	Parameters
Air Quality	1-hour TSP by Real-Time Portable Dust Meter; and
Air Quality	• 24-hour TSP by High Volume Air Sampler.
	• L _{eq(30min)} in normal working days (Monday to Saturday) 07:00-19:00
	except public holiday; and
Noise	• 3 sets of consecutive L _{eq(5min)} on restricted hours i.e. 19:00 to 07:00
Noise	next day, and whole day of public holiday or Sunday
	Supplementary information for data auditing, statistical results such
	as L_{10} and L_{90} shall also be obtained for reference.
	In-situ Measurements
	 Dissolved Oxygen Concentration (mg/L);
	Dissolved Oxygen Saturation (%);
	Turbidity (NTU);
Water Quality	pH unit;
·	Water depth (m); and
	Temperature (°C).
	Laboratory Analysis
	Suspended Solids (mg/L)

3.3 MONITORING LOCATIONS

3.3.1 The designated monitoring locations as recommended in the *EM&A Manual* are shown in *Appendix D*. As the access to some of the designated monitoring locations was questionable due to safety reason or denied by the landlords, alternative locations therefore have had proposed. The latest alternative monitoring locations has been updated in the revised EM&A Programme (Rev.7) which approved by EPD on 7 April 2017. Besides, in view of Location AM1b was demolished and returned to the landlord on 27 April 2018, alterative location AM1c was proposed by ET and approved by EPD on 26 November 2018. *Table 3-2, Table 3-3 and Table 3-4* listed the air quality, construction noise and water quality monitoring locations for the Project and a map showing these monitoring stations is presented in *Appendix E*.

Table 3-2 Impact Monitoring Stations - Air Quality

Station ID	Description	Works Area	Related to the Work Contract
AM1c (*)	Open area of Tsung Yuen Ha Village	BCP	SS C505
	No. 63		Contract 7
AM2	Village House near Lin Ma Hang Road	LMH to Frontier	Contract 6
		Closed Area	



Station ID	Description	Works Area	Related to the Work Contract
AM3	Ta Kwu Ling Fire Service Station of Ta	LMH to Frontier	Contract 6
	Kwu Ling Village.	Closed Area	
AM4b^	House no. 10B1 Nga Yiu Ha Village	LMH to Frontier	Contract 6
		Closed Area	
AM5a^	Ping Yeung Village House	Ping Yeung to Contract 6	
		Wo Keng Shan	
AM6	Wo Keng Shan Village House	Ping Yeung to	Contract 6
		Wo Keng Shan	
AM7b@	Loi Tung Village House	Sha Tau Kok	Contract 2
		Road	Contract 6
AM8	Po Kat Tsai Village No. 4	Po Kat Tsai	Contract 2
AM9b#	Nam Wa Po Village House No. 80	Fanling	Contract 3

[#] Proposal for the change of air quality monitoring location from AM9a to AM9b was submitted to EPD on 4 Nov 2013 after verified by the IEC and it was approved by EPD (EPD's ref.: (15) in EP 2/N7/A/52 Pt.10 dated 8 Nov 2013).

Table 3-3 Impact Monitoring Stations - Construction Noise

Station ID	Description	Works Area	Related to the Work Contract
NM1	Tsung Yuen Ha Village House No. 63	ВСР	SS C505
INIVII	Tsung Tuen Ha vinage House No. 03	DCI	Contract 7
NM2a#	Village House near Lin Ma Hang	Lin Ma Hang to	Contract 6
ΠΝΙΣάπ	Road	Frontier Closed Area	
NM3	Ping Yeung Village House (facade	Ping Yeung to Wo	Contract 6
INIVIS	facing northeast)	Keng Shan	
NM4	Wo Keng Shan Village House	Ping Yeung to Wo	Contract 6
11114		Keng Shan	
NM5	Village House, Loi Tung	Sha Tau Kok Road	Contract 2,
INIVIS	vinage frouse, Lor rung	Sha Tau Kok Koau	Contract 6
NM6	Tai Tong Wu Village House 2	Sha Tau Kok Road	Contract 2,
INIVIO	Tai Tong wu vinage House 2	Sha Tau Kok Koau	Contract 6
NM7	Po Kat Tsai Village	Po Kat Tsai	Contract 2
NIMO	Village House Tong Hong	Eanling	Contract 2
NM8	Village House, Tong Hang	Fanling	Contract 3
NM9	Village House, Kiu Tau Village	Fanling	Contract 3
NM10	Nam Wa Po Village House No. 80	Fanling	Contract 3

[#] Proposal for the change of construction noise monitoring location from NM2 to NM2a was verified by the IEC on 6 May 2016 and was effective on 9 May 2016.

Table 3-4 Impact Monitoring Stations - Water Quality

Station ID	Coordinates of Designated Alternative Location		_	Nature of the location	Related to the Work	
		Easting	Northing		Contract	
WM1	Downstream	Downstream 833 679 845 421		Alternative location located at	SS C505	
VV IVI I	of Kong Yiu	633 079	043 421	upstream 51m of the	Contract 6	

[@] Proposal for the change of air quality monitoring location from AM7a to AM7b was submitted to EPD on 4 June 2014 after verified by the IEC. It was approved by EPD (EPD's ref.: (7) in EP 2/N7/A/52 Pt.12 dated 9 Jun 2014).

[^] Proposal for change of air quality monitoring locations was enclosed in the updated EM&A Programme which approval by EPD on 29 Mar 2016. Besides, Location AM1b was temporary suspended (24-hour TSP monitoring) since 27 April 2018 as the rented land was demolished and returned to the landlord.

^{*} Revised proposal for alterative location AM1c was submitted to EPD on 31 October 2018 after verified by the IEC and it was approved by EPD (EPD's ref.: () in Ax (1) to EP 2/N7/A/52 Pt.26 dated 26 November 2018).



Station ID	Coordinates of Designated Description / Alternative Location Nature of the location		Nature of the location	Related to the Work	
		Easting	Northing		Contract
	Channel			designated location	
WM1- Control	Upstream of Kong Yiu Channel	834 185	845 917	NA	SS C505 Contract 6
WM2A	Downstream of River Ganges	834 204	844 471	Alternative location located at upstream 81m of the designated location	Contract 6
WM2A(a)*	Downstream of River Ganges	834 191	844 474	Alternative location located at upstream 70m of the designated location	Contract 6
WM2A- Controlx#	Upstream of River Ganges	835 377	844 188	Alternative location located at upstream 160m of the designated location	Contract 6
WM2B	Downstream of River Ganges	835 433	843 397	NA	Contract 6
WM2B- Control	Upstream of River Ganges	835 835	843 351	Alternative location located at downstream 31m of the designated location	Contract 6
WM3x#	Downstream of River Indus	836 206	842 270	Alternative location located at downstream 180m of the designated location	Contract 2 Contract 6
WM3- Control	Upstream of River Indus	836 763	842 400	Alternative location located at downstream 26m of the designated location	Contract 2 Contract 6
WM4	Downstream of Ma Wat Channel	833 850	838 338	Alternative location located at upstream 11m of the designated location	Contract 2 Contract 3
WM4– Control A	Kau Lung Hang Stream	834 028	837 695	Alternative location located at downstream 28m of the designated location	Contract 2 Contract 3
WM4– Control B	Upstream of Ma Wat Channel	833760	837395	Alternative location located at upstream 15m of the designated location	Contract 2 Contract 3

Note: EPD has approved the revised EM&A Programme (Rev.7) which proposed that (1) if the measured water depth of the monitoring station is lower than 150 mm, alternative location based on the criteria were selected to perform water monitoring; and (2) If no suitable alternative location could be found within 15m far from the original location, the sampling at that location will be cancelled since sampling at too far from the designated location could not make a representative sample in accordance with the updated EM&A Programme (Rev. 07) (Section 4.1.4) (EPD ref.: () in EP2/N7/A/52 Ax(1) Pt.20 dated 7 April 2017)

- (*) Proposal for the change of water monitoring location from WM2A to WM2A(a) was verified by the IEC and it was approved by EPD. (EPD's ref. (10) in EP 2/N7/A/52 Pt.19)
- (#) Proposal for the change of water quality monitoring location (WM3x and WM2A-Cx was included in the EM&A Programme Rev .05 which approved by EPD on 29 March 2016 (EPD ref.: (3) in EP2/N7/A/52 Ax(1) Pt.19)

3.4 MONITORING FREQUENCY AND PERIOD

The requirements of impact monitoring are stipulated in *Sections 2.1.6*, *3.1.5* and *4.1.6* of the approved *EM&A Manual* and presented as follows.

Air Quality Monitoring

- 3.4.1 Frequency of impact air quality monitoring is as follows:
 - 1-hour TSP 3 times every six days during course of works
 - 24-hour TSP Once every 6 days during course of works.

Noise Monitoring



3.4.2 One set of $L_{eq(30min)}$ as 6 consecutive $L_{eq(5min)}$ between 0700-1900 hours on normal weekdays and once every week during course of works. If construction work necessary to carry out at other time periods, i.e. restricted time period (19:00 to 07:00 the next morning and whole day on public holidays) (hereinafter referred as "the restricted hours"), additional weekly impact monitoring for $L_{eq(5min)}$ measurement shall be employed during respective restricted hours periods.. Supplementary information for data auditing, statistical results such as L_{10} and L_{90} shall also be obtained for reference.

Water Quality Monitoring

3.4.3 The water quality monitoring frequency shall be 3 days per week during course of works. The interval between two sets of monitoring shall not be less than 36 hours.

3.5 MONITORING EQUIPMENT

Air Quality Monitoring

- 3.5.1 The 24-hour and 1-hour TSP levels shall be measured by following the standard high volume sampling method as set out in the *Title 40 of the Code of Federal Regulations, Chapter 1 (Part 50), Appendix B*. If the ET proposes to use a direct reading dust meter to measure 1-hour TSP levels, it shall submit sufficient information to the IEC to approve.
- 3.5.2 The filter paper of 24-hour TSP measurement shall be determined by HOKLAS accredited laboratory.
- 3.5.3 All equipment to be used for air quality monitoring is listed in *Table 3-5*.

Table 3-5 Air Quality Monitoring Equipment

Equipment Model					
24-Hr TSP					
High Volume Air Sampler	TISCH High Volume Air Sampler, HVS Model TE-5170*				
Calibration Kit	TISCH Model TE-5025A*				
	1-Hour TSP				
Portable Dust Meter	Sibata LD-3B Laser Dust monitor Particle Mass Profiler &				
Fortable Dust Weter	Counter*				

^{*} Instrument was used in the Reporting Period and the calibration certificate could be referred in Appendix F.

Wind Data Monitoring Equipment

- 3.5.4 According to the approved EM&A Manual, wind data monitoring equipment shall also be provided and set up for logging wind speed and wind direction near the dust monitoring locations. The equipment installation location shall be proposed by the ET and agreed with the IEC. For installation and operation of wind data monitoring equipment, the following points shall be observed:
 - 1) The wind sensors should be installed 10 m above ground so that they are clear of obstructions or turbulence caused by buildings.
 - 2) The wind data should be captured by a data logger. The data shall be downloaded for analysis at least once a month.
 - 3) The wind data monitoring equipment should be re-calibrated at least once every six months.
 - 4) Wind direction should be divided into 16 sectors of 22.5 degrees each.
- 3.5.5 ET has liaised with the landlords of the successful granted HVS installation premises. However, the owners rejected to provide premises for wind data monitoring equipment installation.
- 3.5.6 Under this situation, the ET proposed alternative methods to obtain representative wind data. Meteorological information as extracted from "the Hong Kong Observatory Ta Kwu Ling Station" is alternative method to obtain representative wind data. For Ta Kwu Ling Station, it is located



nearby the Project site. Moreover, this station is located at 15m above mean sea level while its anemometer is located at 13m above the existing ground which in compliance with the general setting up requirement. Furthermore, this station also can be to provide the humidity, rainfall, and air pressure and temperature etc. meteorological information. In Hong Kong of a lot development projects, weather information extracted from Hong Kong Observatory is common alternative method if weather station installation not allowed.

Noise Monitoring

- 3.5.7 Sound level meter in compliance with the International Electrotechnical Commission Publications 651: 1979 (Type 1) and 804: 1985 (Type 1) specifications shall be used for carrying out the noise monitoring. The sound level meter shall be checked using an acoustic calibrator. The wind speed shall be checked with a portable wind speed meter capable of measuring the wind speed in m/s.
- 3.5.8 Noise monitoring equipment to be used for monitoring is listed in *Table 3-6*.

Table 3-6 Construction Noise Monitoring Equipment

Equipment	Model
Integrating Sound Level Meter	B&K Type 2238* and Rion NL-52*
Calibrator	Rion NC-74*
Portable Wind Speed Indicator	Testo Anemometer

^{*} Instrument was used in the Reporting Period and the calibration certificate could be referred in Appendix F.

3.5.9 Sound level meters listed above comply with the *International Electrotechnical Commission Publications 651: 1979 (Type 1)* and *804: 1985 (Type 1)* specifications, as recommended in TM issued under the NCO. The acoustic calibrator and sound level meter to be used in the impact monitoring will be calibrated yearly.

Water Quality Monitoring

- 3.5.10 DO and water temperature should be measured in-situ by a DO/temperature meter. The instrument should be portable and weatherproof using a DC power source. It should have a membrane electrode with automatic temperature compensation complete with a cable. The equipment should be capable of measuring:
 - a DO level in the range of 0-20 mg/l and 0-200% saturation; and
 - a temperature of between 0 and 45 degree Celsius.
- 3.5.11 A portable pH meter capable of measuring a range between 0.0 and 14.0 should be provided to measure pH under the specified conditions accordingly to the APHA Standard Methods.
- 3.5.12 The instrument should be portable and weatherproof using a DC power source. It should have a photoelectric sensor capable of measuring turbidity between 0-1000 NTU.
- 3.5.13 A portable, battery-operated echo sounder or tape measure will be used for the determination of water depth at each designated monitoring station as appropriate.
- 3.5.14 A water sampler e.g. Kahlsico Water Sampler, which is a transparent PVC cylinder with capacity not less than 2 litres, will be used for water sampling if water depth over than 0.5m. For sampling from very shallow water depths e.g. <0.5 m, water sample collection will be directly from water surface below 100mm use sampling plastic bottle to avoid inclusion of bottom sediment or humus. Moreover, Teflon/stainless steel bailer or self-made sampling buckets maybe used for water sampling. The equipment used for sampling will be depended the sampling location and depth situations.
- 3.5.15 Water samples for laboratory measurement of SS will be collected in high density polythene bottles, packed in ice (cooled to 4 °C without being frozen), and delivered to the laboratory in the



same day as the samples were collected.

- 3.5.16 Analysis of suspended solids should be carried out in a HOKLAS or other accredited laboratory. Water samples of about 1L should be collected at the monitoring stations for carrying out the laboratory suspended solids determination. The SS determination work should start within 24 hours after collection of the water samples. The SS analyses should follow the *APHA Standard Methods 2540D* with Limit of Reporting of 2 mg/L.
- 3.5.17 Water quality monitoring equipment used in the impact monitoring is listed in *Table 3-7*. Suspended solids (SS) analysis is carried out by a local HOKLAS-accredited laboratory, namely *ALS Technichem (HK) Pty Ltd*.

Table 3-7 Water Quality Monitoring Equipment

Equipment	Model
Water Depth Detector	Eagle Sonar or tape measures
Water Sampler	A 2-litre transparent PVC cylinder with latex cups at both ends or teflon/stainless steel bailer or self-made sampling bucket
Thermometer & DO meter	YSI Professional Plus /YSI PRO20 Handheld Dissolved Oxygen Instrument*/ YSI 550A Multifunctional Meter/ YSI Professional DSS
pH meter	YSI Professional Plus / AZ8685 pH pen-style meter*/ YSI 6820/650MDS/ YSI Professional DSS
Turbidimeter	Hach 2100Q*/ YSI 6820/ 650MDS/ YSI Professional DSS
Sample Container	High density polythene bottles (provided by laboratory)
Storage Container	'Willow' 33-liter plastic cool box with Ice pad

^{*} Instrument was used in the Reporting Period and the calibration certificate could be referred in Appendix F.

3.6 MONITORING METHODOLOGY

1-hour TSP Monitoring

- 3.6.1 The 1-hour TSP monitor was a brand named "Sibata LD-3B Laser Dust monitor Particle Mass Profiler & Counter" which is a portable, battery-operated laser photometer. The 1-hour TSP meter provides a real time 1-hour TSP measurement based on 90° light scattering. The 1-hour TSP monitor consists of the following:
 - (a.) A pump to draw sample aerosol through the optic chamber where TSP is measured;
 - (b.) A sheath air system to isolate the aerosol in the chamber to keep the optics clean for maximum reliability; and
 - (c.) A built-in data logger compatible with Windows based program to facilitate data collection, analysis and reporting.
- 3.6.2 The 1-hour TSP meter is used within the valid period as follow manufacturer's Operation and Service Manual.

24-hour TSP Monitoring

- 3.6.3 The equipment used for 24-hour TSP measurement is Tisch Environmental, Inc. Model TE-5170 TSP high volume air sampling system, which complied with *EPA Code of Federal Regulation, Appendix B to Part 50*. The High Volume Air Sampler (HVS) consists of the following:
 - (a.) An anodized aluminum shelter;
 - (b.) A 8"x10" stainless steel filter holder;
 - (c.) A blower motor assembly;
 - (d.) A continuous flow/pressure recorder;
 - (e.) A motor speed-voltage control/elapsed time indicator;
 - (f.) A 7-day mechanical timer, and
 - (g.) A power supply of 220v/50 Hz



- 3.6.4 The HVS is operated and calibrated on a regular basis in accordance with the manufacturer's instruction using Tisch Calibration Kit Model TE-5025A. Calibration would carry out in two month interval.
- 3.6.5 24-hour TSP is collected by the ET on filters of HVS and quantified by a local HOKLAS accredited laboratory, ALS Technichem (HK) Pty Ltd (ALS), upon receipt of the samples. The ET keep all the sampled 24-hour TSP filters in normal air conditioned room conditions, i.e. 70% RH (Relative Humidity) and 25°C, for six months prior to disposal.

Noise Monitoring

- Noise measurements were taken in terms of the A-weighted equivalent sound pressure level (L_{eq}) measured in decibels dB(A). Supplementary statistical results (L_{10} and L_{90}) were also obtained for reference.
- 3.6.7 During the monitoring, all noise measurements would be performed with the meter set to FAST response and on the A-weighted equivalent continuous sound pressure level (Leq). Leq_(30min) in six consecutive Leq_(5min) measurements will use as the monitoring parameter for the time period between 0700-1900 hours on weekdays; Leq_(5min) measurements would be used as monitoring parameter for other time periods (e.g. during restricted hours), if necessary.
- 3.6.8 Prior of noise measurement, the accuracy of the sound level meter is checked using an acoustic calibrator generating a known sound pressure level at a known frequency. The checking is performed before and after the noise measurement.

Water Quality

3.6.9 Water quality monitoring is conducted at the designated or alternative locations. The sampling procedures with the in-situ monitoring are presented as below:

Sampling Procedure

- 3.6.10 A Digital Global Positioning System (GPS) is used to identify the designated monitoring stations prior to water sampling. A portable, battery-operated echo sounder or tape measurement is used for the determination of water depth at each station. At each station, water sample would be collected from 0.1m below water surface or the water surface to prevent the river bed sediment for stirring.
- 3.6.11 If the water level of a monitoring station is too shallow when sampling, sediment would be disturbed which affecting the accuracy of water quality monitoring. In order to avoid disturbing sediment, depth limits should be set up for the water sampling for the ease of reference. When the measured water depth of the monitoring station (both control and impact stations) is lower than 150mm, water monitoring would not be to perform at that monitoring location. Instead, the monitoring location will be moved to a temporary alternative location monitoring location based on the criteria below:-
 - (a) the alternative location should be either upstream or downstream of the original location and at the same the river/drain channel
 - (b) the alternative location should be within 15m far from the original location
 - (c) if no suitable alternative location could be found within 15m far from the original location, the sampling at that location will be cancelled since sampling at too far from the designated location could not make a representative sample.
- 3.6.12 The sample container will be rinsed with a portion of the water sample. The water sample then will be transferred to the high-density polythene bottles as provided by the laboratory, labeled with a unique sample number and sealed with a screw cap.
- 3.6.13 Before sampling, general information such as the date and time of sampling, weather condition as well as the personnel responsible for the monitoring would be recorded on the field data sheet.



3.6.14 A 'Willow' 33-liter plastic cool box packed with ice will be used to preserve the water samples prior to arrival at the laboratory for chemical determination. The water temperature of the cool box is maintained at a temperature as close to 4°C as possible without being frozen. Samples collected are delivered to the laboratory upon collection.

In-situ Measurement

- 3.6.15 YSI PRO20 Handheld Dissolved Oxygen Instrument is used for water in-situ measures, which automates the measurements and data logging of temperature, dissolved oxygen and dissolved oxygen saturation.
- 3.6.16 A portable AZ Model 8685 is used for in-situ pH measurement. The pH meter is capable of measuring pH in the range of 0 14 and readable to 0.1.
- 3.6.17 A portable Hach 2100Q Turbidimeter is used for in-situ turbidity measurement. The turbidity meter is capable of measuring turbidity in the range of 0 1000 NTU.
- 3.6.18 All in-situ measurement equipment are calibrated by HOKLAS accredited laboratory of three month interval.

Laboratory Analysis

3.6.19 All water samples analyzed Suspended Solids (SS) will be carried out by a local HOKLAS-accredited testing laboratory (ALS Technichem (HK) Pty Ltd HOKLAS registration no. 66). SS determination using *APHA Standard Methods 2540D* as specified in the *EM&A Manual* will start within 48 hours of water sample receipt.

3.7 EQUIPMENT CALIBRATION

- 3.7.1 Calibration of the HVS is performed upon installation and thereafter at bimonthly intervals in accordance with the manufacturer's instruction using the certified standard calibrator (TISCH Model TE-5025A). Moreover, the Calibration Kit would be calibrated annually. The calibration data are properly documented and the records are maintained by ET for future reference.
- 3.7.2 The 1-hour TSP meter was calibrated by the supplier prior to purchase. Zero response of the equipment would be checked before and after each monitoring event. Annually calibration with the High Volume Sampler (HVS) in same condition would be undertaken by the Laboratory.
- 3.7.3 The sound level meter and calibrator are calibrated and certified by a laboratory accredited under HOKLAS or any other international accreditation scheme at yearly basis.
- 3.7.4 All water quality monitoring equipment would be calibrated by HOKLAS accredited laboratory of three month intervals.
- 3.7.5 The calibration certificates of all monitoring equipment used for the impact monitoring program in the Reporting Period and the HOKLAS accredited certificate of laboratory are attached in *Appendix F*.

3.8 DERIVATION OF ACTION/LIMIT (A/L) LEVELS

3.8.1 The baseline results form the basis for determining the environmental acceptance criteria for the impact monitoring. According to the approved Environmental Monitoring and Audit Manual, the air quality, construction noise and water quality criteria were set up, namely Action and Limit levels are listed in *Tables 3-8*, *3-9* and *3-10*.

Table 3-8 Action and Limit Levels for Air Quality Monitoring

Manitaring Station	Action Level (μg /m³)		Limit Level (μg/m³)	
Monitoring Station	1-hour TSP	24-hour TSP	1-hour TSP	24-hour TSP
AM1c	265	143	500	260



Monitoring Station	Action 1	Level (μg/m³)	Limit Level (μg/m³)	
Momitoring Station	1-hour TSP	24-hour TSP	1-hour TSP	24-hour TSP
AM2	268	149		
AM3	269	145		
AM4b	267	148		
AM5a	268	143		
AM6	269	148		
AM7b	275	156		
AM8	269	144		
AM9b	271	151		

Table 3-9 Action and Limit Levels for Construction Noise

Monitoring Location	Action Level	Limit Level in dB(A)		
Withintoning Location	Time Period: 0700-1900 hours on normal weekdays			
NM1, NM2a, NM3, NM4, NM5, NM6, NM7, NM8, NM9, NM10	When one or more documented complaints are received	75 dB(A) ^{Note 1 & Note 2}		

Note 1: Acceptable Noise Levels for school should be reduced to 70 dB(A) and 65 dB(A) during examination period.

Note 2: If works are to be carried out during restricted hours, the conditions stipulated in the construction noise permit issued by the NCA have to be followed.

Table 3-10 Action and Limit Levels for Water Quality

Parameter	Performance	Monitoring Location				
	criteria	WM1	WM2A(a)	WM2B	WM3x	WM4
DO	Action Level	(*)4.23	(**)4.00	(*)4.74	(**)4.00	(*)4.14
(mg/L)	Limit Level	^(#) 4.19	(**)4.00	(#)4.60	(**)4.00	(#)4.08
Turbidity	A ation I aval	51.3	24.9	11.4	13.4	35.2
	Action Level	AND	120% of upstream control station of the same day			
(NTU)	Limit Level	67.6	33.8	12.3	14.0	38.4
		AND	130% of upstream control station of the same day			
	A -4: I1	54.5	14.6	11.8	12.6	39.4
CC (/T)	Action Level	AND	120% of upstream control station of the same day			
SS (mg/L)	I imit I arral	64.9	17.3	12.4	12.9	45.5
	Limit Level	AND	130% of ups	tream control s	tation of the s	ame day

Remarks:

3.8.2 Should non-compliance of the environmental quality criteria occurs, remedial actions will be triggered according to the Event and Action Plan which presented in *Appendix G*.

3.9 DATA MANAGEMENT AND DATA QA/QC CONTROL

- 3.9.1 All monitoring data will be handled by the ET's in-house data recording and management system. The monitoring data recorded in the equipment will be downloaded directly from the equipment at the end of each monitoring day. The downloaded monitoring data will input into a computerized database maintained by the ET. The laboratory results will be input directly into the computerized database and checked by personnel other than those who input the data.
- 3.9.2 For monitoring parameters that require laboratory analysis, the local laboratory shall follow the QA/QC requirements as set out under the HOKLAS scheme for the relevant laboratory tests.

^(*) The Proposed <u>Action Level</u> of Dissolved Oxygen is adopted to be used 5%-ile of baseline data

^(**) The Proposed <u>Action & Limit Level</u> of Dissolved Oxygen is used 4mg/L

^(#) The Proposed <u>Limit Level</u> of Dissolved Oxygen is adopted to be used 1%-ile of baseline data



4 AIR QUALITY MONITORING

4.1 GENERAL

- 4.1.1 In the Reporting Period, construction works under the project have been commenced in Contracts 2, 3, 4, 6, 7 and Contract SS C505. Hence, air quality monitoring was performed at all designated locations.
- 4.1.2 The air quality monitoring schedule is presented in *Appendix H* and the monitoring results are summarized in the following sub-sections.

4.2 AIR QUALITY MONITORING RESULTS

4.2.1 In the Reporting Period, a total of *150* events of 1-hour TSP and *54* events 24-hours TSP monitoring were carried out and the monitoring results are summarized in *Tables 4-1 to 4-9*. The detailed 24-hour TSP monitoring data are presented in *Appendix I* and the relevant graphical plots are shown in *Appendix J*.

Table 4-1 Summary of 24-hour and 1-hour TSP Monitoring Results – AM1c

	24-hour	1-hour TSP (µg/m³)					
Date	TSP (μg/m³)	Date	Start Time	1 st reading	2 nd reading	3 rd reading	
4-Jan-20	42	6-Jan-20	13:24	80	92	95	
10-Jan-20	50	11-Jan-20	13:41	89	93	98	
16-Jan-20	57	17-Jan-20	13:17	62	67	72	
22-Jan-20	49	23-Jan-20	15:46	70	66	74	
24-Jan-20	11	29-Jan-20	9:17	81	74	63	
30-Jan-20	18						
Average (Range)	38 (11 – 57)	Avera (Rang	•		78 (62 – 98)	_	

Table 4-2 Summary of 24-hour and 1-hour TSP Monitoring Results – AM2

	24-hour TSP		1-hour TSP (μg/m³)					
Date	$(\mu g/m^3)$	Date	Start Time	1st reading	2 nd reading	3 rd reading		
4-Jan-20	124	6-Jan-20	13:19	103	109	117		
10-Jan-20	130	11-Jan-20	13:30	95	102	113		
16-Jan-20	134	17-Jan-20	13:22	117	108	107		
22-Jan-20	91	23-Jan-20	12:35	65	70	76		
24-Jan-20	66	29-Jan-20	9:22	76	70	66		
30-Jan-20	69							
Average	102	Averag	ge		93			
(Range)	(66 - 134)	(Range	e)		(65 - 117)			

Table 4-3 Summary of 24-hour and 1-hour TSP Monitoring Results – AM3

	24-hour	1-hour TSP (μg/m³)					
Date	TSP (μg/m³)	Date	Start Time	1 st reading	2 nd reading	3 rd reading	
4-Jan-20	43	6-Jan-20	13:16	87	93	102	
10-Jan-20	69	11-Jan-20	13:23	91	97	105	
16-Jan-20	34	17-Jan-20	13:26	66	73	78	
22-Jan-20	55	23-Jan-20	9:11	71	78	87	
24-Jan-20	32	29-Jan-20	9:34	98	86	70	
30-Jan-20	43						
Average	46	Avera	ige		85		



	24-hour	1-hour TSP (μg/m³)				
Date	TSP (µg/m³)	Date	Start Time	1 st reading	2 nd reading	3 rd reading
(Range)	(32-69)	(Rang	ge)		(66 - 105)	

Table 4-4 Summary of 24-hour and 1-hour TSP Monitoring Results – AM4b

	24-hour		1	-hour TSP (με	g/m ³)	
Date	$TSP \\ (\mu g/m^3)$	Date	Start Time	1 st reading	2 nd reading	3 rd reading
2-Jan-20	45	3-Jan-20	9:33	75	83	91
8-Jan-20	68	9-Jan-20	9:17	73	79	82
14-Jan-20	67	15-Jan-20	9:27	73	69	82
20-Jan-20	54	20-Jan-20	10:12	60	64	69
23-Jan-20	63	24-Jan-20	9:41	83	74	68
29-Jan-20	19	30-Jan-20	10:47	77	68	63
Average	53	Avera	ige		74	
(Range)	(19 - 68)	(Rang	ge)		(60 - 91)	

Table 4-5 Summary of 24-hour and 1-hour TSP Monitoring Results – AM5a

	24-hour		1-hour TSP (μg/m³)					
Date	TSP (µg/m³)	Date	Start Time	1 st reading	2 nd reading	3 rd reading		
2-Jan-20	116	3-Jan-20	9:30	93	97	106		
8-Jan-20	118	9-Jan-20	9:11	93	99	104		
14-Jan-20	118	15-Jan-20	9:24	84	89	95		
20-Jan-20	112	20-Jan-20	10:06	79	87	91		
23-Jan-20	94	24-Jan-20	9:47	74	83	60		
29-Jan-20	28	30-Jan-20	10:45	84	71	77		
Average	98	Average		87				
(Range)	(28 - 118)	(Rang	ge)		(60 - 106)			

Table 4-6 Summary of 24-hour and 1-hour TSP Monitoring Results – AM6

	24-hour	1-hour TSP (μg/m³)					
Date	TSP (μg/m³)	Date	Start Time	1 st reading	2 nd reading	3 rd reading	
2-Jan-20	117	3-Jan-20	9:22	100	106	109	
8-Jan-20	117	9-Jan-20	13:21	114	121	128	
14-Jan-20	97	15-Jan-20	9:16	95	99	108	
20-Jan-20	122	20-Jan-20	14:03	90	97	103	
23-Jan-20	114	24-Jan-20	9:59	88	73	68	
29-Jan-20	71	30-Jan-20	10:53	74	88	63	
Average	106	Average		96			
(Range)	(71 - 122)	(Rang	ge)		(63 - 128)		

Table 4-7 Summary of 24-hour and 1-hour TSP Monitoring Results – AM7b

	24-hour		1	-hour TSP (μg	g/m ³)	
Date	TSP (µg/m³)	Date	Start Time	1 st reading	2 nd reading	3 rd reading
2-Jan-20	36	3-Jan-20	12:23	96	104	111
8-Jan-20	48	9-Jan-20	9:04	83	86	81
14-Jan-20	52	15-Jan-20	12:53	86	97	92



	24-hour	1-hour TSP (μg/m³)					
Date	TSP (μg/m³)	Date	Start Time	1 st reading	2 nd reading	3 rd reading	
20-Jan-20	44	20-Jan-20	12:00	91	85	71	
23-Jan-20	55	24-Jan-20	9:40	86	74	77	
29-Jan-20	23	31-Jan-20	9:39	61	67	70	
Average (Range)	43 (23 – 55)	Avera (Rang	•		84 (61–111)		

Table 4-8 Summary of 24-hour and 1-hour TSP Monitoring Results – AM8

	24-hour	1-hour TSP (µg/m³)					
Date	TSP (µg/m³)	Date	Start Time	1 st reading	2 nd reading	3 rd reading	
2-Jan-20	67	3-Jan-20	12:33	87	91	95	
8-Jan-20	57	9-Jan-20	12:48	69	74	75	
14-Jan-20	57	15-Jan-20	13:04	82	85	80	
20-Jan-20	48	20-Jan-20	12:10	71	68	61	
23-Jan-20	67	24-Jan-20	10:04	65	74	69	
29-Jan-20	19	31-Jan-20	13:26	65	68	72	
Average (Range)	53 (19 – 67)	Avera (Rang	_		75 (61 – 95)		

Table 4-9 Summary of 24-hour and 1-hour TSP Monitoring Results – AM9b

	24-hour		1	-hour TSP (µg	g/m ³)	
Date	$TSP (\mu g/m^3)$	Date	Start Time	1 st reading	2 nd reading	3 rd reading
4-Jan-20	55	6-Jan-20	9:13	67	66	67
10-Jan-20	71	11-Jan-20	9:33	62	63	69
16-Jan-20	77	17-Jan-20	9:11	74	56	61
22-Jan-20	41	23-Jan-20	13:03	57	60	62
24-Jan-20	30	29-Jan-20	13:11	64	71	51
30-Jan-20	21	-				
Average	49	Avera	ige		63	
(Range)	(21 - 77)	(Rang	ge)		(51 - 74)	

- 4.2.2 As shown in *Tables 4-1 to 4-9*, all the 1-hour and 24-hour TSP monitoring results were below the Action/Limit Levels. No Notification of Exceedance (NOE) was issued in this Reporting Period.
- 4.2.3 The meteorological data during the impact monitoring days are summarized in *Appendix K*.



5 CONSTRUCTION NOISE MONITORING

5.1 GENERAL

- 5.1.1 In the Reporting Period, construction works under the project have been commenced in Contracts 2, 3, 4, 6, 7 and Contract SS C505 and noise monitoring was performed at all designated locations.
- 5.1.2 The noise monitoring schedule is presented in Appendix H and the monitoring results are summarized in the following sub-sections.

5.2 Noise Monitoring Results

In the Reporting Period, a total of **45** events noise measurements were carried out at the designated locations. The sound level meter was set in 1m from the exterior of the building façade including noise monitoring locations NM1, NM3, NM4, NM5, NM6, NM7, NM8 and NM9. Therefore, no façade correction (+3 dB(A)) is added according to acoustical principles and EPD guidelines. However, free-field status were performed at NM2a and NM10 and façade correction (+3 dB(A)) has added according to the requirement in this month. The noise monitoring results at the designated locations are summarized in *Tables 5-1 and 5-2*. The detailed noise monitoring data are presented in *Appendix I* and the relevant graphical plots are shown in *Appendix J*.

Table 5-1 Summary of Construction Noise Monitoring Results

Construction Noise Level (L _{eq30min}), dB(A)								
Date	NM1	NM2a(*)	NM8	NM9	NM10 ^(*)			
6-Jan-20	51	69	57	63	63			
17-Jan-20	54	66	61	62	64			
23-Jan-20	56	65	57	63	60			
29-Jan-20	60	66	60	62	64			
Limit Level	Limit Level 75 dB(A)							

Remarks

Table 5-2 Summary of Construction Noise Monitoring Results

	Construction Noise Level (L _{eq30min}), dB(A)								
Date	NM3	NM4	NM5	NM6	NM7				
3-Jan-20	59	63	51	58	53				
9-Jan-20	57	64	54	56	52				
15-Jan-20	56	62	54	59	50				
20-Jan-20	56	66	56	59	56				
30-Jan-20	60	66	51	57	50				
Limit Level			75 dB(A)						

5.2.2 As shown in *Tables 5-1 and 5-2*, no construction noise measurement results that exceeded the Limit Level were recorded. Moreover, no valid noise complaint (which triggered Action Level exceedance) was recorded in the Reporting Period.

^(*) façade correction (+3 dB(A) is added according to acoustical principles and EPD guidelines



6 WATER QUALITY MONITORING

6.1 GENERAL

6.1.1 In the Reporting Period, construction works under the project has been commenced in Contracts 2, 3, 4, 6, 7 and Contract SS C505 and water quality monitoring was performed at all designated locations. The water quality monitoring schedule is presented in *Appendix H*. The monitoring results are summarized in the following sub-sections.

6.2 RESULTS OF WATER QUALITY MONITORING

- 6.2.1 In the Reporting Period, a total of **thirteen (13)** sampling days were scheduled to carry out for all designated locations with their control stations.
- 6.2.2 The key monitoring parameters including Dissolved Oxygen, Turbidity and Suspended Solids are summarized in *Tables 6-1 to 6-5*. Breaches of water quality monitoring criteria are shown in *Table 6-6*. Detailed monitoring database including in-situ measurements and laboratory analysis data are shown in *Appendix I* and the relevant graphical plot are shown in *Appendix J*.

Table 6-1 Water Quality Monitoring Results Associated of Contracts 2 and 3

Date	Diss	Dissolved Oxygen (mg/L)			Turbidity (NTU)	,	Suspended Solids (mg/L)			
	WM4	WM4-CA	WM4-CB	WM4	WM4-CA	WM4-CB	WM4	WM4-CA	WM4-CB	
2-Jan-20	7.2	7.8	9.7	2.9	1.3	5.8	3.5	<2	9.0	
4-Jan-20	7.4	8.0	8.6	3.0	1.1	5.7	2.0	<2	14.5	
6-Jan-20	7.2	8.0	8.6	3.0	1.1	5.3	3.5	<2	7.5	
8-Jan-20	6.5	7.4	9.2	3.6	1.5	9.6	4.0	<2	9.5	
10-Jan-20	6.7	6.9	8.3	3.2	2.9	12.3	4.0	7.0	21.0	
13-Jan-20	6.5	7.7	9.9	2.8	1.0	5.5	4.0	<2	8.0	
15-Jan-20	6.6	6.8	9.3	3.5	2.2	8.0	5.5	<2	8.0	
17-Jan-20	8.6	8.5	9.3	2.4	0.9	4.4	6.5	3.0	8.5	
20-Jan-20	6.3	7.7	9.0	5.3	2.5	6.5	6.0	2.0	8.5	
22-Jan-20	6.0	6.6	8.3	5.9	1.7	6.4	7.5	<2	6.5	
24-Jan-20	8.2	8.4	10.1	3.1	2.2	3.4	2.5	3.0	3.5	
29-Jan-20	8.2	8.5	9.9	2.6	2.2	3.2	2.0	3.0	5.5	
31-Jan-20	8.0	8.4	9.3	3.7	1.3	5.0	2.0	<2	6.5	

Table 6-2 Water Quality Monitoring Results Associated of Contracts 6 and SS C505

Date		Dissolved Oxygen (mg/L)		oidity ΓU)	Suspended Solids (mg/L)		
	WM1	WM1-C	WM1	WM1-C	WM1	WM1-C	
2-Jan-20	8.2	9.4	3.2	5.7	4.0	6.5	
4-Jan-20	7.9	8.9	4.7	4.5	2.5	4.0	
6-Jan-20	7.8	9.0	4.4	4.5	3.0	2.0	
8-Jan-20	4.9	6.3	7.4	6.3	11.5	4.0	
10-Jan-20	5.9	8.1	12.8	5.7	6.5	4.5	
13-Jan-20	7.3	9.5	4.6	4.1	6.0	3.5	
15-Jan-20	7.6	9.0	5.0	3.2	4.0	2.0	
17-Jan-20	6.8	7.9	4.6	6.3	5.0	5.0	
20-Jan-20	7.7	9.0	7.1	5.0	6.0	4.0	
22-Jan-20	7.1	8.2	6.8	6.0	8.0	7.5	
24-Jan-20	7.0	7.6	13.0	8.1	5.0	3.5	
29-Jan-20	6.7	7.6	12.1	7.6	6.0	5.0	
31-Jan-20	6.6	7.0	4.3	6.0	2.0	4.0	



Table 6-3 Water Quality Monitoring Results Associated only Contract 6

	Γ		d Oxyge g/L)	en		Turbi (NT	•		Suspended Solids (mg/L)				
Date	WM2 A(a)	WM2 A- Cx	WM2 B	WM2 B- C	WM2A(a)	WM2 A- Cx	WM2 B	WM2 B- C	WM2 A(a)	WM2A - Cx	WM2 B	WM 2B- C	
2-Jan-20	6.2	8.7	*	*	15.3	7.4	*	*	11.5	3.5	*	*	
4-Jan-20	6.3	8.8	*	*	6.7	4.7	*	*	3.5	<2	*	*	
6-Jan-20	6.3	8.8	*	*	6.3	4.5	*	*	4.5	2.0	*	*	
8-Jan-20	3.7	6.9	*	*	5.7	11.5	*	*	4.0	3.0	*	*	
10-Jan-20	4.9	6.9	*	*	7.6	11.3	*	*	4.5	2.5	*	*	
13-Jan-20	5.0	6.4	*	*	5.6	8.9	*	*	4.0	3.0	*	*	
15-Jan-20	5.2	7.3	*	*	7.3	6.9	*	*	3.0	2.0	*	*	
17-Jan-20	4.7	7.8	*	*	6.0	4.9	*	*	5.5	<2	*	*	
20-Jan-20	5.3	7.6	*	*	4.5	4.9	*	*	3.5	<2	*	*	
22-Jan-20	4.8	7.1	*	*	6.2	8.7	*	*	4.0	<2	*	*	
24-Jan-20	6.2	10.1	*	*	11.7	3.8	*	*	7.5	2.0	*	*	
29-Jan-20	6.3	11.1	*	*	10.9	3.5	*	*	8.0	2.5	*	*	
31-Jan-20	7.1	8.3	*	*	5.4	6.7	*	*	3.0	2.0	*	*	

Remarks: * water sampling was unable to carry out at WM2B and WM2B-C due to shallow water (water depth under 150mm)

Table 6-4 Water Quality Monitoring Results Associated Contracts 2 and 6

Date		d Oxygen g/L)		oidity TU)	Suspended Solids (mg/L)		
	WM3x	WM3-C	WM3x	WM3-C	WM3x	WM3-C	
2-Jan-20	8.7	*	2.7	*	4.5	*	
4-Jan-20	8.8	*	2.8	*	<2	*	
6-Jan-20	8.8	*	2.8	*	4.5	*	
8-Jan-20	7.5	*	2.0	*	2.0	*	
10-Jan-20	7.4	*	2.6	*	<2	*	
13-Jan-20	8.0	*	3.4	*	2.0	*	
15-Jan-20	8.9	*	3.1	*	7.5	*	
17-Jan-20	8.6	*	8.7	*	8.5	*	
20-Jan-20	8.6	*	8.4	*	10.0	*	
22-Jan-20	8.1	*	7.2	*	7.5	*	
24-Jan-20	7.1	*	3.9	*	3.0	*	
29-Jan-20	7.1	*	3.2	*	6.5	*	
31-Jan-20	9.8	*	5.8	*	7.0	*	

Remarks: * water sampling was unable to carry out at WM3-C due to shallow water (water depth under 150mm)

Table 6-5 Action and Limit (A/L) Levels Exceedance Recorded

Location		olved vgen	Turk	oidity	_	ended ids		otal edance	•	t Related edance
	AL	LL	\mathbf{AL}	LL	AL	LL	AL	LL	AL	LL
WM1	0	0	0	0	0	0	0	0	0	0
WM2A(a)	0	0	0	0	0	0	0	0	0	0
WM2B	0	0	0	0	0	0	0	0	0	0
WM3x	0	0	0	0	0	0	0	0	0	0
WM4	0	0	0	0	0	0	0	0	0	0
No of Exceedance	0	0	0	0	0	0	0	0	0	0

6.2.3 In this Reporting Period, no exceedance was recorded for water quality monitoring. No corrective measure was therefore required.



7 ECOLOGY MONITORING

7.1 MONITORING ON WOODLAND COMPENSATION

- 7.1.1 According to the approved Woodland Compensation Plan (WCP), ecological monitoring for woodland compensation shall be conducted at bi-monthly interval for the first year and the monitoring frequency would be reduced to quarterly from the second year.
- 7.1.2 As Stage 2 of the enhancement planting work was undertaken in August 2019 has covered all of the 9 monitoring quadrats, the monitoring frequency should have increased from quarterly to bi-monthly interval for the first year of enhancement planting.
- 7.1.3 The bi-monthly ecological monitoring for period of November 2019 to December 2019 had carried out on 16th and 17th December 2019 by transects inspection and quadrat monitoring. The bi-monthly Ecological Monitoring Report was verified by IEC on 18 January 2020 and it has been submitted as a stand-alone copy to supplement the EM&A Report on 18 January 2020.

7.2 MONITORING ON WETLAND COMPENSATION

- 7.2.1 According to the approved Habitat Creation and Management Plan (HCMP), the proposed Wetland Compensation Area (WCA) near the Ping Yeung Interchange adjacent to the section of Ping Yuen River was adopted. Ecological monitoring at implementation and establishment periods of WCA will be conducted to cover the ecological attributes. Implementation of the wetland will commence within the construction phase after completion of the construction works at Ping Yeung Section. Monitoring on the WCA will be conducted in implementation and establishment stages.
- 7.2.2 Site inspection for the construction of WCA was conducted by ET as part of the weekly inspection of Contract 6 on 2, 9, 16 and 23 January 2020. It was observed that excavation of proposed pond was carried out in the WCA. No non-compliance observed during the site inspection. The findings / deficiencies observed during site inspection could be referred to *Table 9-4 Site Observations for Contract 6*.
- 7.2.3 The photographic record for site inspection of WCA is presented in *Appendix L*.



8 WASTE MANAGEMENT

8.1 GENERAL WASTE MANAGEMENT

8.1.1 Waste management was carried out in accordance with the Waste Management Plan (WMP) for each contract.

8.2 RECORDS OF WASTE QUANTITIES

- 8.2.1 All types of waste arising from the construction work are classified into the following:
 - Construction & Demolition (C&D) Material;
 - Chemical Waste;
 - General Refuse; and
 - Excavated Soil.
- 8.2.2 The quantities of waste for disposal in this Reporting Period are summarized in *Tables 8-1* and 8-2 and the Monthly Summary Waste Flow Table is shown in *Appendix M*. Whenever possible, materials were reused on-site as far as practicable.

Table 8-1 Summary of Quantities of Inert C&D Materials for the Project

	v c							· ·					
Type of	Cor	ntract 2	Con	tract 3	Con	tract 4	Cont	ract 6	C	ontract 7	Contrac	et SS C505	
Waste	Qty.	Disposal location	Qty.	Disposal location	Qty.	Disposal location	Qty.	Disposal location	Qty.	Disposal location	Qty.	Disposal location	Total Qty.
C&D Materials (Inert) (in '000m ³)	0.0130		0.280		0		10.280		0		0.072		10.645
Reused in this Contract (Inert) (in '000 m ³)	0		0		0		0		0		0		0
Reused in other Contracts/ Projects (Inert) (in '000 m³)	0		0		0		0	ŀ	0	1	0	1	0
Disposal as Public Fill (Inert) (in '000 m ³)	0.0130	Tuen Mun 38	0.280	Tuen Mun 38	0		10.280	Tuen Mun 38	0		0.072	TKO 137	10.645

Table 8-2 Summary of Quantities of C&D Wastes for the Project

	Cont	tract 2	Cont	tract 3	Cont	ract 4	Con	tract 6	Contr	act 7	Contract	SS C505	Total
Type of Waste	Qty.	Disposal location	Qty.	Disposal location	Qty.	Disposal location	Qty.	Disposal location	Qty.	Disposal location	Qty.	Disposal location	Quantity
Recycled Metal ('000kg) #	0	-	0	-	0		0	-1	0		0		0
Recycled Paper / Cardboard Packing ('000kg) #	0		0	-	0	-	0		0	-	0		0
Recycled Plastic ('000kg) #	0		0	-	0	-	0		0	-	0		0
Chemical Wastes ('000kg) #	0		0	-	0		0		0		0		0
General Refuses ('000m³)	0.0208	NENT	0.015	NENT	0		0.3774	NENT	0.1	NENT	0.475	NENT	0.9882

Remark #: Unit of recycled metal, recycled paper/ cardboard packing and recycled plastic under Contract 3 was in ('000m³) while the unit of chemical wastes for Contract 3 was in ('m³).



9 SITE INSPECTION

9.1 REQUIREMENTS

- 9.1.1 According to the approved EM&A Manual, the environmental site inspection shall be formulation by ET Leader. Weekly environmental site inspections should carry out to confirm the environmental performance.
- 9.1.2 In response to the Government's appeal on special work arrangement and minimize the spread of the novel coronavirus, all the Resident Site Staff (RSS) of the project would work at home from 29 January 2020 to 2 February 2020. Moreover, the Contractors were instructed to restrict site works and there would not have major construction activities/continue site closure during the concerned period. Due to the abovementioned arrangement, the environmental site inspection by Environmental Team in this week was affected and has to be cancelled (Exception of Contract SS C505).

9.2 FINDINGS / DEFICIENCIES DURING THE REPORTING MONTH

Contract 2

- 9.2.1 In the Reporting Period, joint site inspection for Contract 2 to evaluate the site environmental performance has been carried out by the RE, IEC, ET and the Contractor on 3, 10, 17 and 24 January 2020. No non-compliance was noted.
- 9.2.2 The findings / deficiencies of *Contract 2* that observed during the weekly site inspection are listed in *Table 9-1*.

Table 9-1 Site Observations for Contract 2

Date	Findings / Deficiencies	Follow-Up Status
3 January 2020	No adverse environmental issue was observed.	• NA
10 January 2020	The Contractor was reminded to maintain good housekeeping on site.	Not required for reminder.
17 January 2020	• The Contractor was reminded to remove silt in the channel.	Not required for reminder.
24 January 2020	No adverse environmental issue was observed.	• NA

Contract 3

- 9.2.3 In the Reporting Period, joint site inspection for Contract 3 to evaluate the site environmental performance has been carried out by the RE, IEC, ET and the Contractor on 2, 9, 17 and 22 January 2020. No non-compliance was noted.
- 9.2.4 The findings / deficiencies of *Contract 3* that observed during the weekly site inspection are listed in *Table 9-2*.

Table 9-2 Site Observations for Contract 3

Date	Findings / Deficiencies	Follow-Up Status				
2 January 2020	 Free standing chemical container was observed at TWSRW. The contractor should provide drip tray underneath to prevent land contamination. The Contractor was reminded to ensure no muddy trail present on the site exit. 	 Chemical container was removed. Not required for reminder. 				
9 January 2020	Muddy tail was observed at TWSRE&W. The Contractor should clean the muddy trail and provide proper wheel washing facility at site exit.	Muddy trail was cleaned.				



Date	Findings / Deficiencies	Follow-Up Status		
	 Open stockpile was observed at TWSRW. The Contractor should cover it with tarpaulin sheets to prevent dust emission. The Contractor was reminded to provide water spraying on the haul road. 	To be followed.Not required for reminder.		
17 January 2020	• The Contractor was reminded to wash the wheel thoroughly before leaving the site.	Not required for reminder.		
22 January 2020	• The Contractor was reminded to ensure no muddy trail present on the exit.	Not required for reminder.		

- 9.2.5 In the Reporting Period, joint site inspection for Contract 4 to evaluate the site environmental performance has been carried out by the RE, IEC, ET and the Contractor on 3, 10, 13 and 24 January 2020. No non-compliance was noted.
- 9.2.6 The findings / deficiencies of *Contract 4* that observed during the weekly site inspection are listed in *Table 9-3*.

Table 9-3 Site Observations for Contract 4

Date	Findings / Deficiencies	Follow-Up Status
3 January 2020	No adverse environmental issue was observed.	• NA
10 January 2020	No adverse environmental issue was observed.	• NA
13 January 2020	No adverse environmental issue was observed.	• NA
24 January 2020	No adverse environmental issue was observed.	• NA

Contract 6

- 9.2.7 In the Reporting Period, joint site inspection for Contract 6 to evaluate the site environmental performance has been carried out by the RE, IEC, ET and the Contractor on **2**, **9**, **16 and 23**January 2020. No non-compliance was noted.
- 9.2.8 The findings / deficiencies of *Contract 6* that observed during the weekly site inspection are listed in *Table 9-4*.

Table 9-4 Site Observations for Contract 6

Date	Findings / Deficiencies	Follow-Up Status
2 January 2020	 Free standing chemical containers were observed at WCA. The Contractor should place drip tray underneath to prevent land contamination. Muddy trail was observed at LMH road. The Contractor should clean the trail and maintain the wheel washing facility in good condition. 	 Chemical containers were removed. Muddy trail was removed.
9 January 2020	No adverse environmental issue was observed.	• NA
16 January 2020	No adverse environmental issue was observed.	• NA
23 January 2020	No adverse environmental issue was observed.	• NA

Contract SS C505

9.2.9 In the Reporting Period, joint site inspection for Contract SS C505 to evaluate the site environmental performance has been carried out by the RE, ET and the Contractor on **8**, **16**, **22**



and 30 January 2020 in which IEC joined the site inspection on 16 January 2020. No non-compliance was noted.

9.2.10 The findings / deficiencies of *Contract SS C505* that observed during the weekly site inspection are listed in *Table 9-5*.

Table 9-5 Site Observations for Contract SS C505

Date	Findings / Deficiencies	Follow-Up Status
8 January 2020	• No adverse environmental issue was observed.	• NA
16 January 2020	 No adverse environmental issue was observed. 	• NA
22 January 2020	 Accumulation of construction waste was observed at PTB 2/F. The Contractor should dispose it regularly to prevent accumulate. 	Construction waste was disposed properly.
30 January 2020	 No adverse environmental issue was observed. 	• NA

Contract 7

- 9.2.11 In the Reporting Period, joint site inspection for Contract 7 to evaluate the site environmental performance has been carried out by the RE, IEC, ET and the Contractor on 2, 9, 17 and 21 January 2020. No non-compliance was noted.
- 9.2.12 The findings / deficiencies of *Contract* 7 that observed during the weekly site inspection are listed in *Table 9-6*.

Table 9-6 Site Observations for Contract 7

Date	Findings / Deficiencies	Follow-Up Status
2 January 2020	No adverse environmental issue was observed.	• NA
9 January 2020	No adverse environmental issue was observed.	• NA
17 January 2020	No adverse environmental issue was observed.	• NA
21 January 2020	No adverse environmental issue was observed.	• NA

9.2.13 General housekeeping such as daily site tidiness and cleanliness should be maintained for all Contracts. Furthermore, the Contractors were reminded to implement Waste Management Plan of the Project.



10 ENVIRONMENTAL COMPLAINT AND NON-COMPLIANCE

10.1 ENVIRONMENTAL COMPLAINT, SUMMONS AND PROSECUTIONS

- 10.1.1 In the Reporting Period, one environmental complaint regarding some abnormal sewage with milky-white color was found at Heung Yuen Wai Sewage treatment plant related to Contract SS C505. The environmental complaint was under investigated by ET and will be reported in next reporting month.
- 10.1.2 No summons and prosecution under the EM&A Programme was lodged for all Contracts.
- 10.1.3 The statistical summary of environmental complaint is presented in *Tables 10-1*, *10-2* and *10-3*.

Table 10-1 Statistical Summary of Environmental Complaints

Reporting	Contract	Env	Project related		
Period	No	Frequency	Cumulative	Cumulative Complaint Nature	
19 May 2014 – 31 December 2019	Contract 2	0	38	 (19)Water Quality (10) Dust (6) Noise (1) dust & noise (1) waste management (1) Water quality and dust 	(7) water quality (3) dust (1) noise
06 Nov 2013 – 31 December 2019	Contract 3	0	10	 (3) Dust (3) Water quality (2) Noise (2) site cleanliness (dust & water quality) 	(1) site cleanliness (dust & water quality)
16 Aug 2013 – 31 December 2019	Contract 4	0	0	NA	NA
16 Aug 2013 – 31 December 2019	Contract 6	0	45	 (24) Water Quality (12) Dust (3) Noise (1) Nuisance (1) Noise and dust (3) Water quality and dust (1) Water quality and noise 	(8) water quality (3) dust (1) nuisance (1) water quality and dust (1) water quality and noise
15 Feb 2016 – 31 December 2019	Contract 7	0	4	(1) Noise(3) Water quality and dust	(1) water quality and dust
16 Aug 2013 – 31 December 2019	SS C505	0	7	 (1) Noise (2) dust (3) Water quality and dust (1) Water quality 	(1) water quality and dust
1 – 31 January 2020	Contract 2	0	38	 (19)Water Quality (10) Dust (6) Noise (1) dust & noise (1) waste management (1) Water quality and dust 	NA
	Contract 3	0	10	 (3) Dust (3) Water quality (2) Noise (2) site cleanliness (dust & water quality) 	NA



Reporting	Contract	Env	vironmental Co	mplaint Statistics	Project related
Period	No	Frequency	Cumulative	Complaint Nature	complaint
	Contract 4	0	0	NA	NA
	Contract 6	0	45	 (24) Water Quality (12) Dust (3) Noise (1) Nuisance (1) Noise and dust (3) Water quality and dust (1) Water quality and noise 	NA
	Contract 7	0	4	• (1) Noise • (3) Water quality and dust	NA
	SS C505	1	8	 (1) Noise (2) dust (3) Water quality and dust (2) Water quality 	Under investigated by ET.

 Table 10-2
 Statistical Summary of Environmental Summons

D 4' D 1	C 4 AN		Environmenta	ronmental Summons Statistics	
Reporting Period	Contract No	Frequency	Cumulative	Complaint Nature	
19 May 2014 – 31 December 2019	Contract 2	0	1	contravening the Water Pollution Control (General) Regulations	
06 Nov 2013 – 31 December 2019	Contract 3	0	0	NA	
16 Aug 2013 – 31 December 2019	Contract 5	0	0	NA	
16 Aug 2013 – 31 December 2019	Contract 6	0	0	NA	
15 Feb 2016 – 31 December 2019	Contract 7	0	0	NA	
16 Aug 2013 – 31 December 2019	SS C505	0	0	NA	
	Contract 2	0	1	NA	
1 – 31 January 2020	Contract 3	0	0	NA	
	Contract 4	0	0	NA	
	Contract 6	0	0	NA	
	Contract 7	0	0	NA	
	SS C505	0	0	NA	

Table 10-3 Statistical Summary of Environmental Prosecutions

Domontino Dominal	Contract No	Environmental Prosecutions Statistics		
Reporting Period	Contract No	Frequency	Cumulative	Complaint Nature
19 May 2014 – 31 December 2019	Contract 2	0	1	contravening the Water Pollution Control (General) Regulations
06 Nov 2013 – 31 December 2019	Contract 3	0	0	NA
16 Aug 2013 – 31 December 2019	Contract 5	0	0	NA
16 Aug 2013 – 31 December 2019	Contract 6	0	0	NA
15 Feb 2016 – 31 December 2019	Contract 7	0	0	NA
16 Aug 2013 – 31 December 2019	SS C505	0	0	NA



Domontino Donio d	Contract No	Environmental Prosecutions Statistics			
Reporting Period		Frequency	Cumulative	Complaint Nature	
	Contract 2	0	1	NA	
1 – 31 January 2020	Contract 3	0	0	NA	
	Contract 4	0	0	NA	
	Contract 6	0	0	NA	
	Contract 7	0	0	NA	
	SS C505	0	0	NA	



11 IMPLEMENTATION STATUS OF MITIGATION MEASURES

11.1 GENERAL REQUIREMENTS

11.1.1 The environmental mitigation measures that recommended in the Implementation Schedule for Environmental Mitigation Measures (ISEMM) in the approved EM&A Manual covered the issues of dust, noise, water and waste and they are summarized presented in *Appendix N*.

Implementation of Mitigation Measures during Construction Phase

All contracts under the Project shall be implementing the required environmental mitigation measures according to the approved EM&A Manual as subject to the site condition. Environmental mitigation measures generally implemented by Contracts 2, 3, 4, 6, 7 and Contract SS C505 in this Reporting Period are summarized in *Table 11-1*.

Table 11-1 Environmental Mitigation Measures

Issues	Environmental Mitigation Measures						
Water	• Wastewater to be treated by the wastewater treatment facilities i.e.						
Quality	sedimentation tank or similar facility before discharge.						
Air Quality	Maintain damp / wet surface on access road						
	Low vehicular speed within the works areas.						
	All vehicles must use wheel washing facility before off site						
	Sprayed water during breaking works						
	• A cleaning truck was regularly performed on the public road to prevent						
	fugitive dust emission						
Noise	• Restrain operation time of plants from 07:00 to 19:00 on any working day						
	except for Public Holiday and Sunday.						
	Keep good maintenance of plants						
	Place noisy plants away from residence or school						
	Provide noise barriers or hoarding to enclose the noisy plants or works						
	Shut down the plants when not in used.						
Waste and	On-site sorting prior to disposal						
Chemical	Follow requirements and procedures of the "Trip-ticket System"						
Management	· · · · · · · · · · · · · · · · · · ·						
Č	• Collect the unused fresh concrete at designated locations in the sites for						
	subsequent disposal						
General	The site was generally kept tidy and clean.						

Implementation of Mitigation Measures during Operation Phase

- 11.1.3 The Heung Yuen Wai (HYW) Highway and connecting roads under the Project was opened on 26 May 2019. Since partial commencement of operation is the same as the commencement of operation for the entire project from EIAO perspective. All relevant requirements as stipulated in the EP and the approved EIA report (including the EM&A Manual) for the commencement of operation of the Project shall be strictly complied with.
- In general, the recommended mitigation measures for operation stage of HYW Highway and connecting roads under the Project have been implemented. The implementation status of mitigation measures for operation phase in the Reporting Period are summarized in *Appendix O*.
- 11.1.5 For more details about the implementation status of mitigation measures for operation phase with photo illustration, an Environmental Monitoring and Audit report on the implementation of the mitigation measures for operation stage of the Project will be disposed to EPD not later than three months after the commencement of operation of the Project under EP-404/2011/D condition 5.5. The abovementioned report was submitted to EPD on 23 August 2019.
- 11.1.6 Pursuant to EM&A Manual Section 10.2, the implementation of landscape mitigation measures during establishment period shall be audited by a qualified landscape architect of the ET, to



ensure compliance with the aims of proposed measures. Site inspection should be undertaken at least once per month. The checklist for the implementation status is shown in *Appendix O*.

11.2 TENTATIVE CONSTRUCTION ACTIVITIES IN THE COMING MONTH

11.2.1 As advised by the ER, the construction works under Contract 5 was substantially completed on 31 August 2016. Construction activities for other Contracts in the coming month are listed below:

Contract 2

North Portal	•	Landscaping works		
	•	Defect rectification for the establishment period.		
South Portal	•	Landscaping works		
	•	Defect rectification for the establishment period.		

Contract 3

- Cable detection
- Road pavement works
- Landscaping works

Contract 4

Cabling, TCSS&FVMS installation

Contract 6

- Water Pipe Connection Work
- Road Construction
- Landscaping
- Wetland construction

Contract 7

- General cleaning
- Defect rectification
- Street Lighting Ducting at Bridge B&D

Contract SS C505

- Building no. 4, 5, 10, 11, 17, 32-35, 37 constructions, integrated ABWF & MEP Works
- Building no. 20 PTB structure works, ABWF Works & MEP Installation
- Building no. 20 PTB External Works including Building 21-24
- Bridge 1 Phase 3 road and finishes works
- External Utilities Works DSD inspection
- External Road & Pavement Works for inbound Phase 1 FS inspection (concrete pavement) & for Phase 2 FS inspection
- External Landscape Inbound & Outbound Area
- Testing & Commissioning Phase 1, 2 & 3
- FS Inspection Phase 2 3

11.3 KEY ISSUES FOR THE COMING MONTH

- 11.3.1 Key issues to be considered in the coming month for Contracts 2, 3, 4, 6, 7 and SS C505 include:
 - Implementation of control measures for rainstorm;
 - Regular clearance of stagnant water during wet season;
 - Implementation of dust suppression measures at all times;
 - Potential wastewater quality impact due to surface runoff;
 - Potential fugitive dust quality impact due from the dry/loose/exposure soil surface/dusty material:
 - Disposal of empty engine oil containers within site area;
 - Ensure dust suppression measures are implemented properly;
 - Sediment catch-pits and silt removal facilities should be regularly maintained;

Agreement No. CE 45/2008 (CE) Liantang/Heung Yuen Wai Boundary Control Point and Associated Works Monthly Environmental Monitoring & Audit Report (No.78) – January 2020



- Management of chemical wastes;
- Discharge of site effluent to the nearby wetland, stockpiling or disposal of materials, and any dredging or construction area at this area are prohibited;
- Follow-up of improvement on general waste management issues; and
- Implementation of construction noise preventative control measures
- 11.3.2 The project (except for the BCP building complex) was commenced on 26 May 2019. All relevant requirements as stipulated in the EP and the approved EIA report (including the EM&A Manual) for the commencement of operation of the Project shall be strictly complied with.
- Although the rainy season has pass, the contractors should pay special attention on water quality mitigation measures and fully implement according to the ISEMM of the EM&A Manual, in particular to prevent muddy water or other water pollutants from site surface overflow to public area should be properly maintained. The statuses of implemented water quality mitigation measures for the project are shown in *Appendix P*.



12 CONCLUSIONS AND RECOMMENDATIONS

12.1 CONCLUSIONS

- 12.1.1 This is the **78**th monthly EM&A report presenting the monitoring results and inspection findings for the Reporting Period from **1** to **31 January 2020**.
- 12.1.2 The project (except for the BCP building complex) was commenced on 26 May 2019. In view of the partial commencement of operation to be considered as the same as the commencement of operation for the entire project, all relevant requirements as stipulated in the EP and the approved EIA report (including the EM&A Manual) for the commencement of operation of the Project shall be strictly complied with. The implementation status of mitigation measures for operation phase in the Reporting Period will be presented in the Report.
- 12.1.3 For air quality monitoring, no 1-hour TSP and 24-hour TSP monitoring results triggered the Action /Limit Level was recorded.
- 12.1.4 In the Reporting Period, no construction noise measurement results that exceeded the Limit Level were recorded. Moreover, no valid noise complaint (which triggered an Action Level) exceedance was recorded.
- 12.1.5 No exceedance was recorded in water quality monitoring and no corrective measure was required.
- 12.1.6 Construction of WCA was commenced on 11 November 2019. Site inspection for the construction of WCA was conducted by ET as part of the weekly inspection of Contract 6 on 2, 9, 16 and 23 January 2020. It was observed that excavation of proposed pond was carried out in the WCA. No non-compliance observed during the site inspection.
- 12.1.7 In this Reporting Period, one environmental complaint regarding some abnormal sewage with milky-white color was found at Heung Yuen Wai Sewage treatment plant related to Contract SS C505. The environmental complaint was under investigated by ET and will be reported in next reporting month. No summons and prosecution under the EM&A Programme was lodged in the Reporting Period.
- During the Reporting Period, weekly joint site inspection by the RE, IEC, ET with the relevant Main-contractor were carried out for Contracts 2, 3, 4, 6 and 7 in accordance with the EM&A Manual stipulation. For Contract SS C505, weekly joint site inspection was carried out by the RE, IEC, ET and main-contractor whereas IEC performed monthly site inspection. No non-compliance observed during the site inspection.

12.2 RECOMMENDATIONS

- During dry season and in consideration of construction sites under the Project are located adjacent to villages, the Contractors should fully implement air quality mitigation measures to reduce construction dust emission.
- Moreover, preventive measures for muddy water or other water pollutants from site surface flow to local stream such as Kong Yiu Channel, Ma Wat Channel, Ping Yuen River, Kwan Tei River or public area should be properly maintained. The Contractors should paid special attention on water quality mitigation measures and fully implement according ISEMM of the EM&A Manual.
- 12.2.3 In addition, all effluent discharge shall be ensure to fulfill Technical Memorandum of Effluent Discharged into Drainage and Sewerage Systems, inland and Coastal Waters criteria or discharge permits stipulation.
- 12.2.4 Construction noise would be a key environmental issue during construction work of the Project. Noise mitigation measures such as using quiet plants should be implemented in accordance with the EM&A requirement.

Agreement No. CE 45/2008 (CE) Liantang/Heung Yuen Wai Boundary Control Point and Associated Works Monthly Environmental Monitoring & Audit Report (No.78) – January 2020

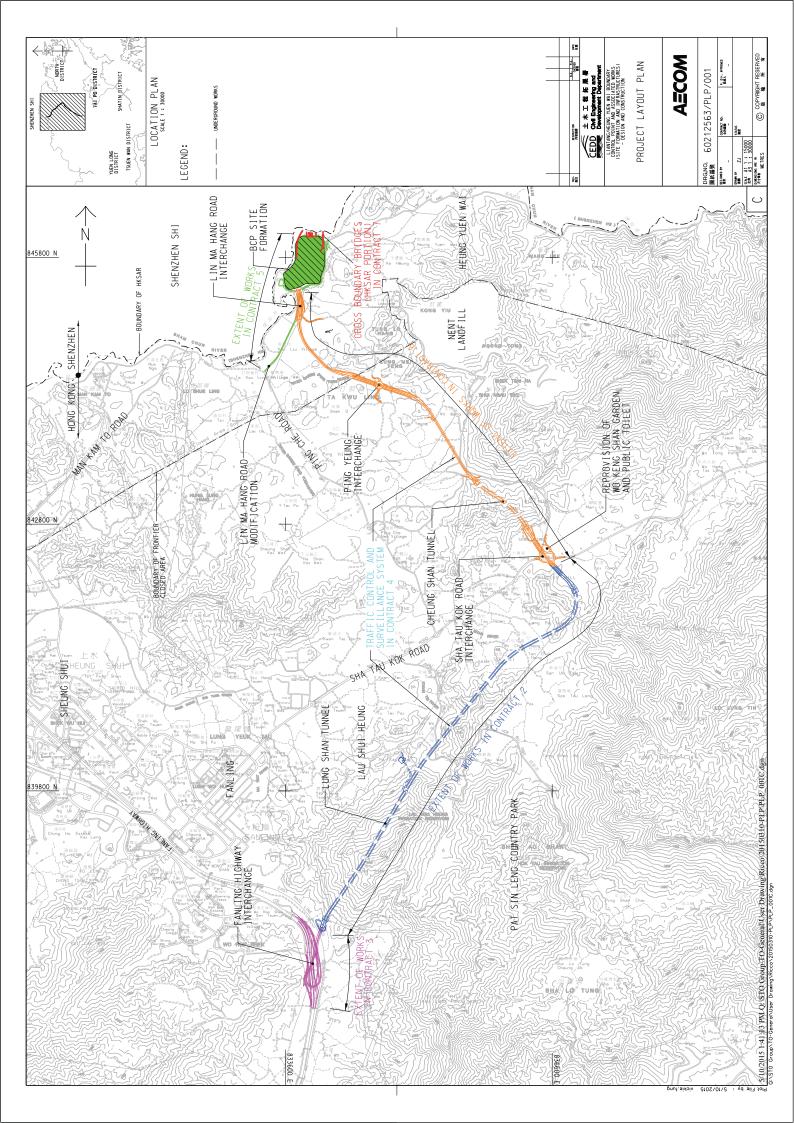


12.2.5 Furthermore, daily cleaning and weekly tidiness shall be properly performed and maintained. In addition, mosquito control should be kept to prevent mosquito breeding on site.



Appendix A

Layout plan of the Project

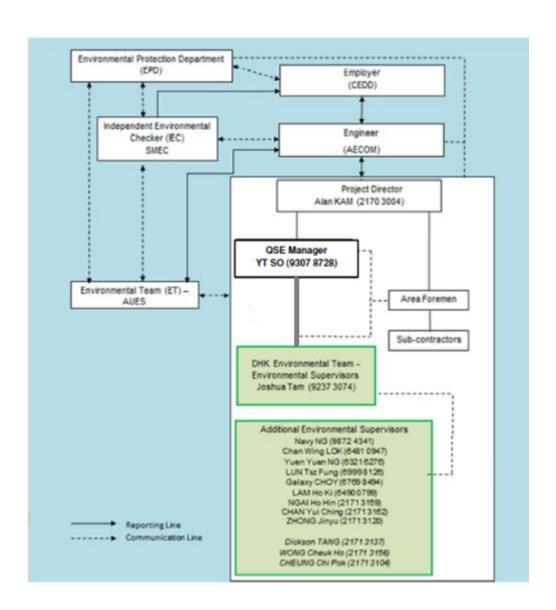




Appendix B

Organization Chart





Environmental Management Organization for Contract 2 - (CV/2012/08)



Contact Details of Key Personnel for Contract 2 - CV/2012/08

Organization	Project Role	Name of Key Staff Tel No Fax		Fax No.
AECOM	Engineer's Representative	Edwin Ching	2171 3301	2171 3498
SMEC	Independent Environmental Checker	Antony Wong	3995 8120	3995 8101
DHK	Project Director	Alan Kam	2170 3004	2171 3299
DHK	QSE Manager	Y. T. So	9307 8728	2171 3299
DHK	Environmental Officer	TBA	TBA	TBA
DHK	Environmental Supervisor	Joshua Tam	9237 3074	2171 3299
AUES	Environmental Team Leader	T. W. Tam	2959 6059	2959 6079
AUES	Environmental Consultant	Nicola Hon	2959 6059	2959 6079
AUES	Environmental Consultant	Ben Tam	2959 6059	2959 6079

Legend:

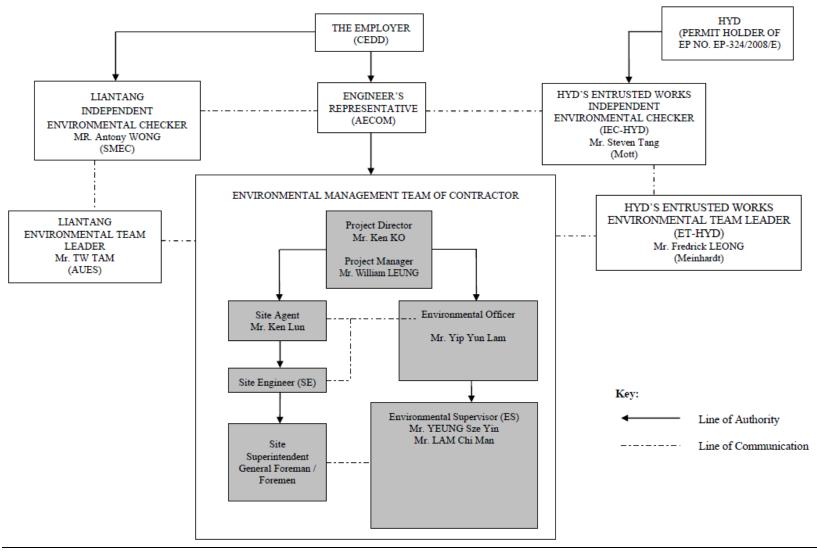
CEDD (Employer) – Civil Engineering and Development Department

AECOM (Engineer) – AECOM Asia Co. Ltd.

 $DHK (Main\ Contractor) - Dragages\ Hong\ Kong\ Ltd.$

SMEC (IEC) – SMEC Asia Limited





Environmental Management Organization for Contract 3 - CV/2012/09



Contact Details of Key Personnel for Contract 3 - CV/2012/09

Organization	Project Role	Name of Key Staff	Tel No	Fax No.
AECOM	Engineer's Representative	Alan Lee	2171 3303	2171 3498
SMEC	Independent Environmental Checker	Antony Wong	3995 8120	3995 8101
Chun Wo	Project Director	Ken Ko	3758 8735	2638 7077
Chun Wo	Project Manager	William Leung	2638 6136	2638 7077
Chun Wo	Site Agent	Ken Lun	2638 6144	2638 7077
Chun Wo	Environmental Officer	Yip Yun Lam	2638 6151	2638 7077
Chun Wo	Environmental Supervisor	YEUNG Sze yin	2638 6125	2638 7077
AUES	Environmental Team Leader	T. W. Tam	2959 6059	2959 6079
AUES	Environmental Consultant	Nicola Hon	2959 6059	2959 6079
AUES	Environmental Consultant	Ben Tam	2959 6059	2959 6079

Legend:

CEDD (Employer) – Civil Engineering and Development Department

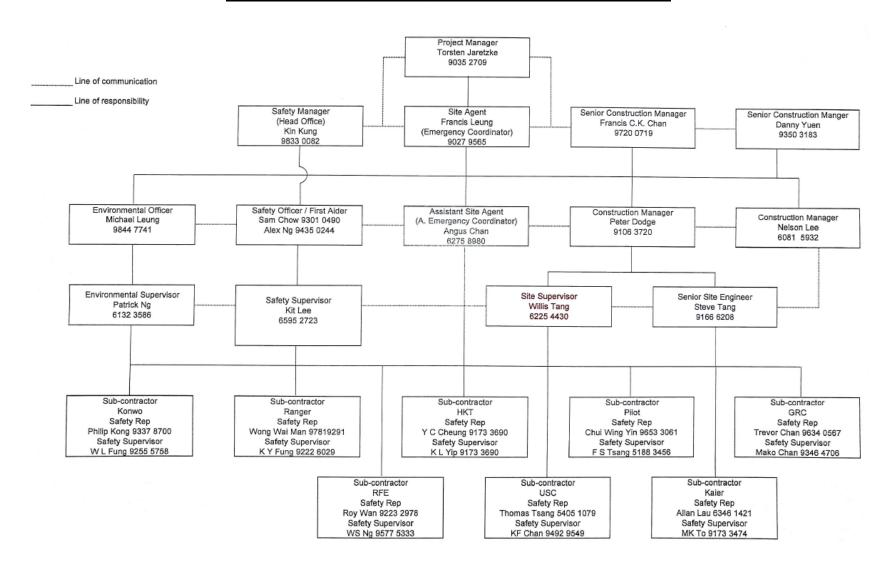
AECOM (Engineer) – AECOM Asia Co. Ltd.

Chun Wo (Main Contractor) – Chun Wo Construction Ltd.

SMEC (IEC) – SMEC Asia Limited



Environmental Management Organization for Contract 4 - NE/2014/02



Contact Details of Key Personnel for Contract 4 - NE/2014/02

Organization	Project Role	Name of Key Staff	Tel No	Fax No.
AECOM	Engineer's Representative	Leo Lai	2171 3310	2171 3498
SMEC	Independent Environmental Checker	Antony Wong	3995 8120	3995 8101
Siemens	Project Manager	Torsetn Jaretzke	9444 5577	
Siemens	Site Agent	Francis C K Chan	-1	
Siemens	Environmental Officer	Michael Leung	9844 7741	
Siemens	Environmental Supervisors	Eric Lee	9092 3356	
AUES	Environmental Team Leader	T. W. Tam	2959 6059	2959 6079
AUES	Environmental Consultant	Nicola Hon	2959 6059	2959 6079
AUES	Environmental Consultant	Ben Tam	2959 6059	2959 6079

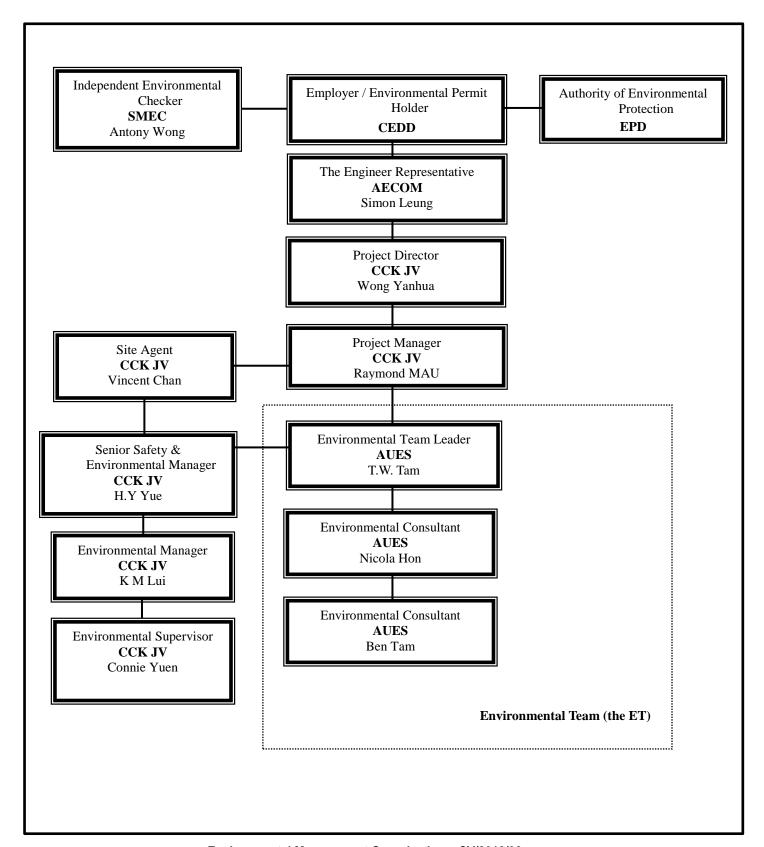
Legend:

CEDD (Employer) – Civil Engineering and Development Department

AECOM (Engineer) – AECOM Asia Co. Ltd.

Siemens (Main Contractor) – Siemens Ltd.

SMEC (IEC) – SMEC Asia Limited



Environmental Management Organization – CV/2013/08

Contact Details of Key Personnel for Contract 6 - CV/2013/08

Organization	Project Role	Name of Key Staff	Tel No.	Fax No.
AECOM	Engineer's Representative	Owen Ng	2251 0688	2251 0698
SMEC	Independent Environmental Checker	Antony Wong	3995 8120	3995 8101
CCK JV	Project Director	Wang Yanhua	6190 4212	
CCK JV	Project Manager	Raymond Mau Sai-Wai	9011 5340	
CCK JV	Site Agent	Vincent Chan	9655 9404	
CCK JV	Senior Safety & Environmental Manager	H.Y. Yue	9185 8186	
CCK JV	Environmental Manager	K M Lui	5113 8223	
AUES	Environmental Team Leader	TW Tam	2959 6059	2959 6079
AUES	Environmental Consultant	Ben Tam	2959 6059	2959 6079
AUES	Environmental Consultant	Nicola Hon	2959 6059	2959 6079

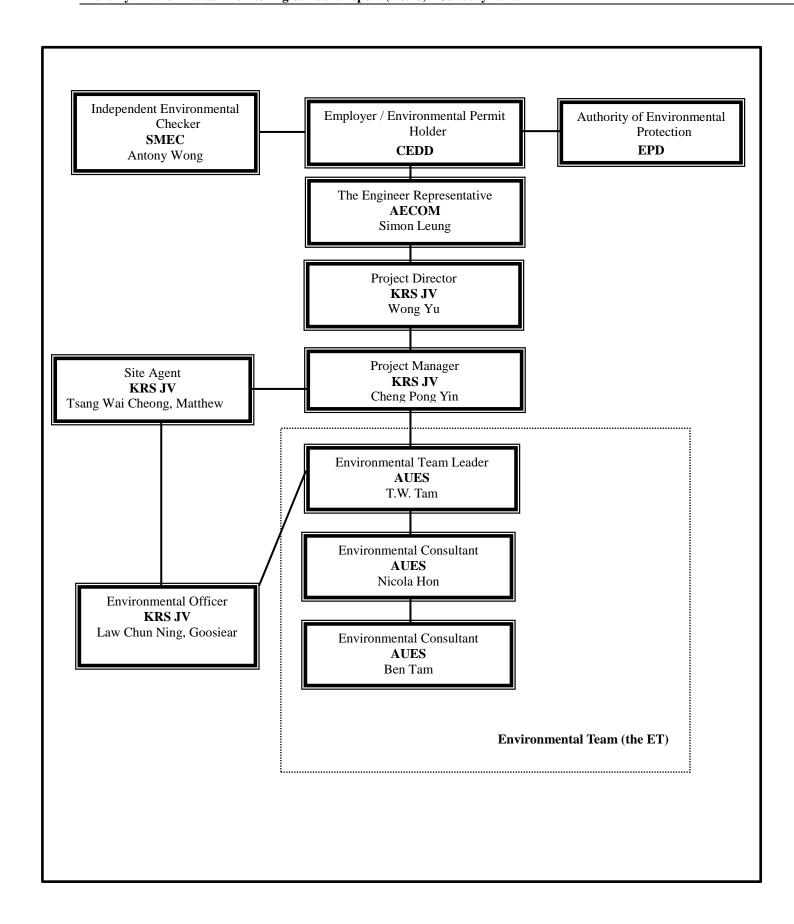
Legend:

CEDD (Employer) – Civil Engineering and Development Department

AECOM (Engineer) – AECOM Asia Co. Ltd.

CCK JV (Main Contractor) – CRBE-CEC-Kaden Joint Venture

SMEC (IEC) – SMEC Asia Limited



Environmental Management Organization –NE/2014/03

Contact Details of Key Personnel for Contract 7 - NE/2014/03

Organization	Project Role	Name of Key Staff	Tel No.	Fax No.
AECOM	Engineer's Representative	Kelvin lee	2251 0609	2251 0698
SMEC	Independent Environmental Checker	Antony Wong	3995 8120	3995 8101
KRSJV	Project Director	Wong Yu	2682 6691	2682 2783
KRSJV	Project Manager	Cheng Pong Yin	9023 4821	2682 2783
KRSJV	Site Agent	Tsang Wai Cheong, Matthew	9705 7536	2682 2783
KRSJV	Environmental Officer	Law Chun Ning, Goosiear	9625 2381	2682 2783
AUES	Environmental Team Leader	TW Tam	2959 6059	2959 6079
AUES	Environmental Consultant	Ben Tam	2959 6059	2959 6079
AUES	Environmental Consultant	Nicola Hon	2959 6059	2959 6079

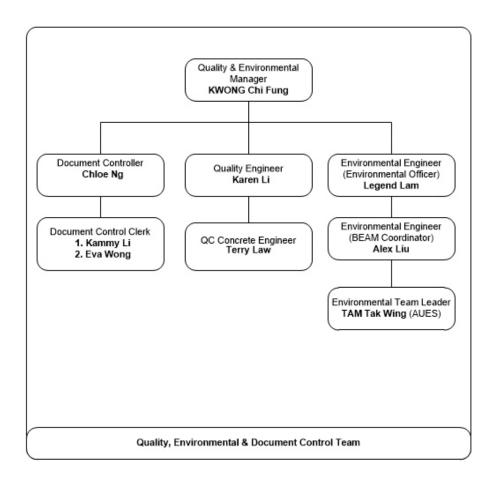
Legend:

CEDD (Employer) – Civil Engineering and Development Department

AECOM (Engineer) – AECOM Asia Co. Ltd.

KRS JV (Main Contractor) –Kwan On-Richwell-SCG Joint Venture

SMEC (IEC) – SMEC Asia Limited



Environmental Management Organization for Contract SS C505

Contact Details of Key Personnel for Contract SS C505

Organization	Project Role	Name of Key Staff	Tel No.	Fax No.
ArchSD	Works agent for the Development Bureau (DEVB)	Mr. William Cheng	2867 3904	2804 6805
Ronald Lu & Partners	Architect/ Architect's Representative	Mr. Justin Cheung	3189 9272	2834 5442
SMEC	Independent Environmental Checker	Mr. Antony Wong	3995 8120	3995 8101
Leighton	Operation Manager	Mr. Antony Zervaas	2823 1433	2529 8784
Leighton	Project Director	Mr. Steven Wong	2858 1519	2858 1899
Leighton	Site Agent	Mr. Ray Ho	2858 1519	2858 1899
Leighton	Environmental Officer	Mr. Legend Lam	3973 1003	-
Leighton	Assistant Environmental Officer	Mr. Alex Liu	3973 0818	-
AUES	Environmental Team Leader	Mr. T. W. Tam	2959 6059	2959 6079
AUES	Environmental Consultant	Ms. Nicola Hon	2959 6059	2959 6079
AUES	Environmental Consultant	Mr. Ben Tam	2959 6059	2959 6079

Legend:

ArchSD (Project Proponent) –Architectural Services Department

Ronald Lu & Partners (Architect/ Architect's Representative) –Ronald Lu & Partners (Hong Kong) Ltd

Leighton (Main Contractor) – Leighton Contractors (Asia) Limited

SMEC (IEC) – SMEC Asia Limited

Appendix C

3-month rolling construction program

Liantang / Heung Yuen Wai Boundary Control Point and Associated Works

CEDD Contract No: CV/2012/08

Main Contractor: Dragages Hong Kong Ltd



Tentative Three Months (Jan, Feb&Mar 2020) Construction Rolling Programme

Item	Construction Activites
1	North Portal, South Portal
	Landscaping work Defect rectification for the establishment period.
	Defect rectification for the establishment period.

Liantang / Heung Yuen Wai Boundary Control Point and Associated Works

CEDD Contract No: CV/2012/09

Main Contractor: Chun Wo Construction Ltd



Tentative Three Months (January 2020, February 2020 and March 2020) Construction Rolling Programme

Item	Construction Activites
1	Cable detection
2	Road pavement works
3	Landscaping works

Liantang / Heung Yuen Wai Boundary Control Point and Associated Works

CEDD Contract No: NE/2014/02 Main Contractor: Siemens Ltd.



Tentative Three Months (Jan, Feb&Mar 2020,) Construction Rolling Programme

Item	Construction Activites
1	OPT & DLP of control room, TCSS & PA
2	Cabling, TCSS & FVMS installation at Fanling highway
	<u> </u>

Liantang / Heung Yuen Wai Boundary Control Point and Associated Works

CEDD Contract No: CV/2013/08

Main Contractor: CRBE-CEC-Kaden Joint Venture



Tentative Three Months (Jan, Feb& Mar 2020) Construction Rolling Progam

Item	Construction Activites
1	Water Pipe Connection Work
2	Road Construction
3	Landscaping
4	Wetland Construction

Liantang / Heung Yuen Wai Boundary Control Point and Associated Works

CEDD Contract No: NE/2014/03

Main Contractor: Kwan On-Richwell-SCG Joint Venture



Tentative Three Months (Jan, Feb&Mar 2020) Construction Rolling Programme

Item	Construction Activites
1	General Cleaning
2	Defect Rectification
3	Street Lighting Ducting at Bridge B&D

Agreement No. CE 45/2008 (CE)
Liantang/Heung Yuen Wai Boundary Control Point and Associated Works
Monthly Environmental Monitoring & Audit Report (No.78) – January 2020

Contract SS C505

ArchSD Contract No: SSC505
Main Contractor: Leighton

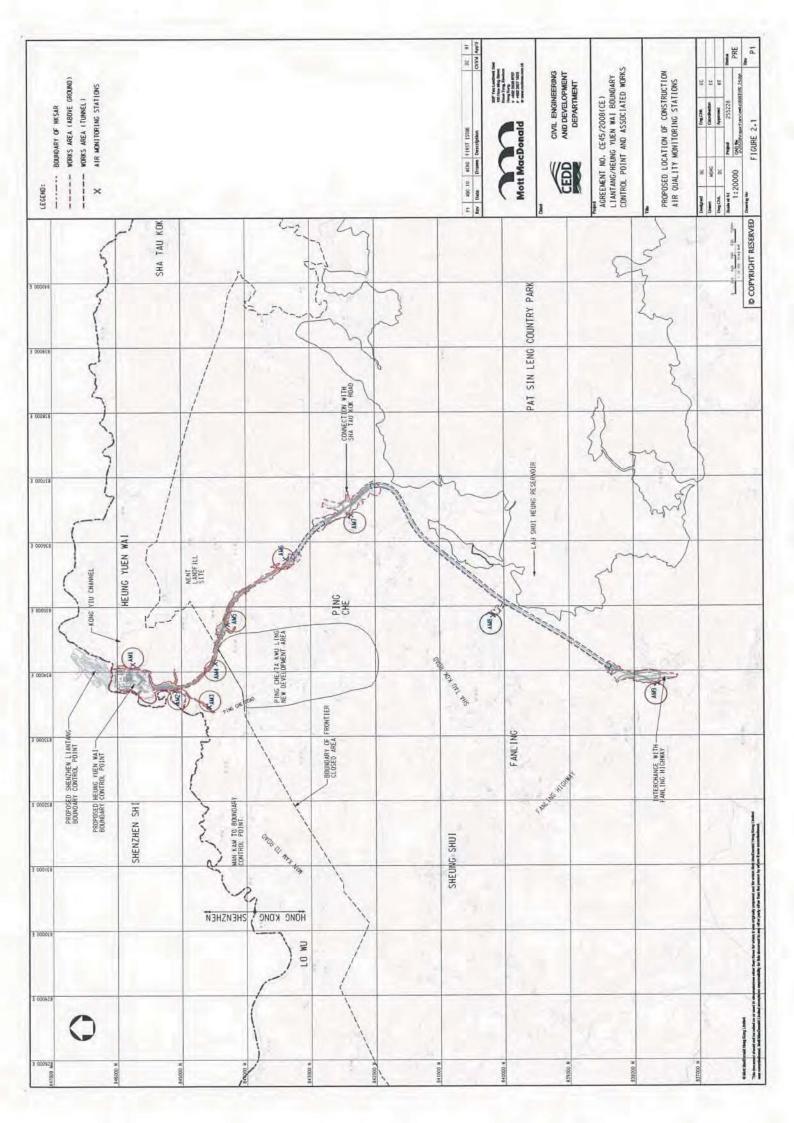


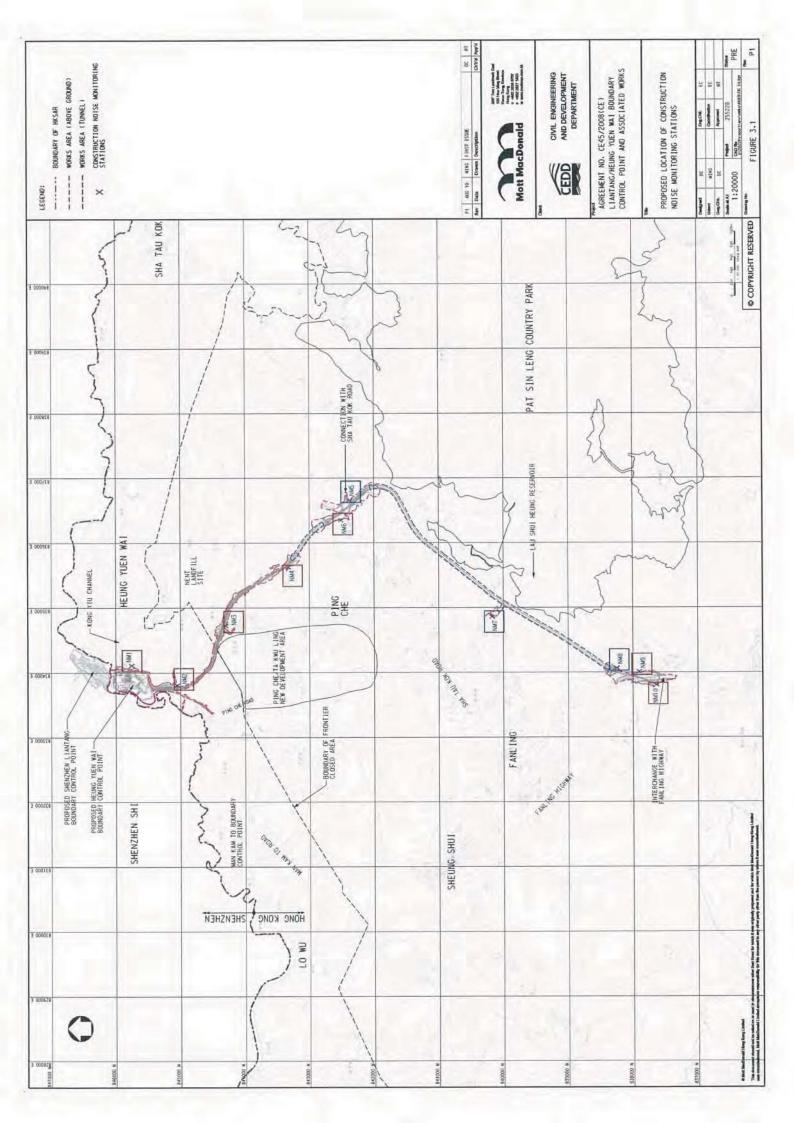
Tentative Three Months (January, Feburary&March 2020) Construction Rolling Progam

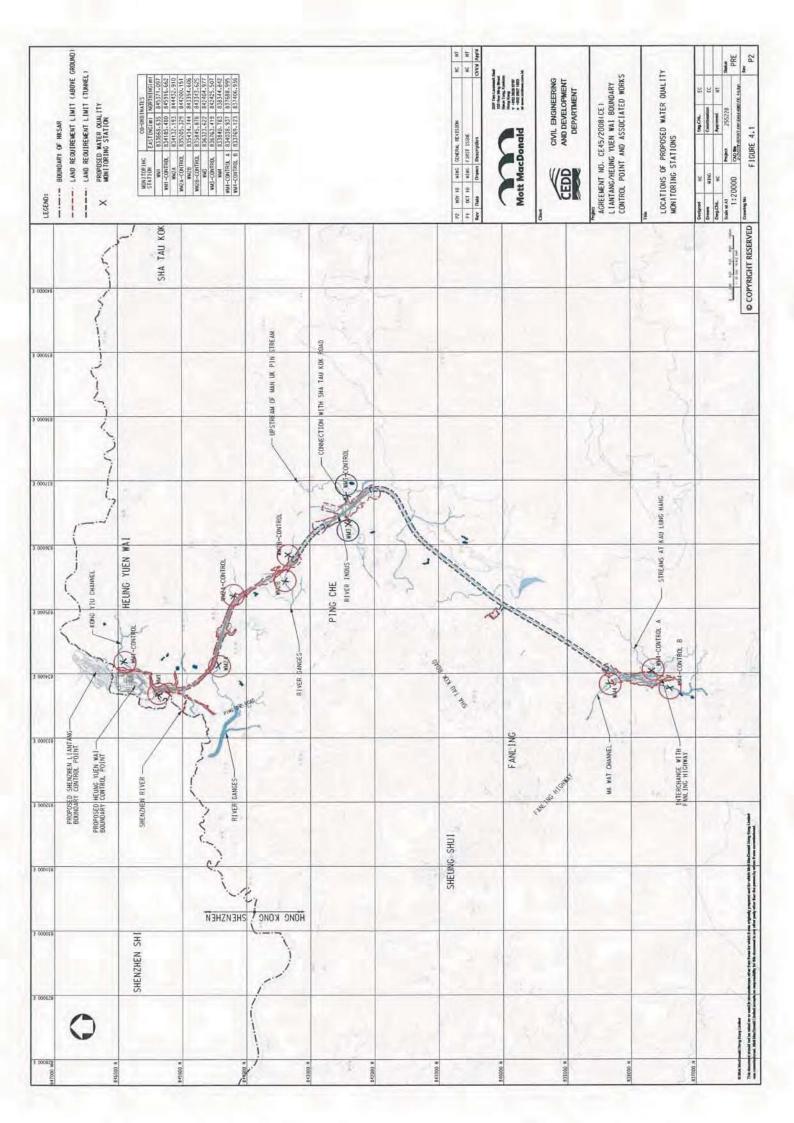
Item	Construction Activites									
1	Passenger Terminal Building (PTB) Structure Works - G/F Fence Wall and On Grade Slab									
2	PTB - ABWF Works & MEP Installation - Front/Back of House Area, External Staircases, Hall Block External Façade, Southern Entrance Construction & EAC Doors									
3	PTB - External Works incl. Building 21-24, M/F External Wall (Ewall), Roof & Upper Roof Roofing Works, Podium Coach Canopy, 21&22 (C&PC KIOSKS) & 23&24 (PC Examination Building & MXRVSS), Podium Open Area & Ambulance Canopy / Glazed Canopy									
4	Bridge C Integrated ABWF and MEP Installation Works (C7 Portion) - Arrival & Departure Hall, Staircases, Test & Commissioning									
5	Bldg 4 - Cargo Examination Building (Inbound) - Integrated ABWF & MEP Works									
6	Bldg 5 - Cargo Examination Building (Outbound) - Integrated ABWF & MEP Works									
7	Bldg 7 - Fixed X-ray Vehicle Inspection System (FXRVIS) Buildings (Outbound) Phase 2 - Integrated ABWF & MEP Works									
8	Bldg 10 - GV Kiosk (Inbound) Phase 2 - Integrated ABWF and MEP Works									
9	Bldg 11 - GV Kiosk (Outbound) Phase 2 - Integrated ABWF & MEP Works									
10	Bldg 12 - Public Toilets (Inbound) Phase 2 - Integrated ABWF and MEP Works									
11	Bldg 13 - Public Toilets (Outbound) Phase 2 - Integrated ABWF and MEP Works									
12	Bldg 14 - Disinsection Facilities (Inbound) - Integrated ABWF & MEP Works									
13	Bldg 16 - Weigh Station Phase 2 - Integrated ABWF and MEP Works									
14	Bldg 17 - EUVSS & Monitoring Room Phase 2 - Integrated ABWF & MEP Works									
15	Bldg 18 - Refuse Collection Point Phase 2 - Integrated ABWF and MEP Works									
16	Bldg 26 - Traffic Control Office (Outbound) Phase 2 - Integrated ABWF and MEP Works									
17	Bldg 32/33/34/35 - Steel Canopy 1 to 4 Phase 2 - Integrated ABWF and MEP Works									
18	Bldg 37/38/39/40 - Elevated Walkways (E1, E2, E3 & E4) Phase 2 - ABWF and BS Works									
19	Vehicular Bridges 1 - 5 Phase 3 - Road and Finishes Works									
20	External Works - Water Meter Room Connection (inbound & outbound)									
21	External Utilities Works - DSD inspection									
22	External Road & Pavement Works - For Inbound - Phase 1 FS inspection (concrete pavement) & For Phase 2 FS inspection									
23	External Landscape - Inbound & Outbound area									
24	Testing & Commissioning (T&C) and FSD/SCCU Inspection Phase 1 - HKPF T&C Phase 2 - Inbound & Outbound Small Buildings Group T&C, FS Inspection, SCCU Inspection Phase 3 - EVA & PTB T&C, FS Inspection, SCCU Inspection									

Appendix D

Designated Monitoring Locations as Recommended in the Approved EM&A Manual

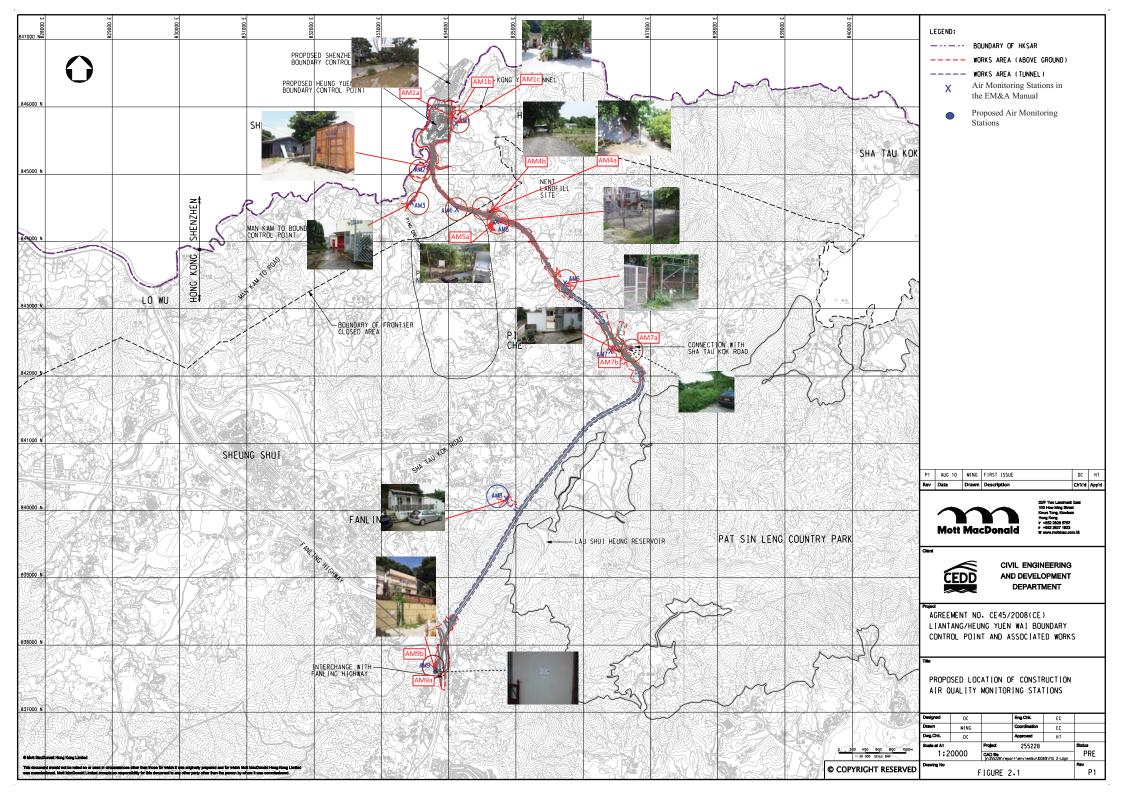


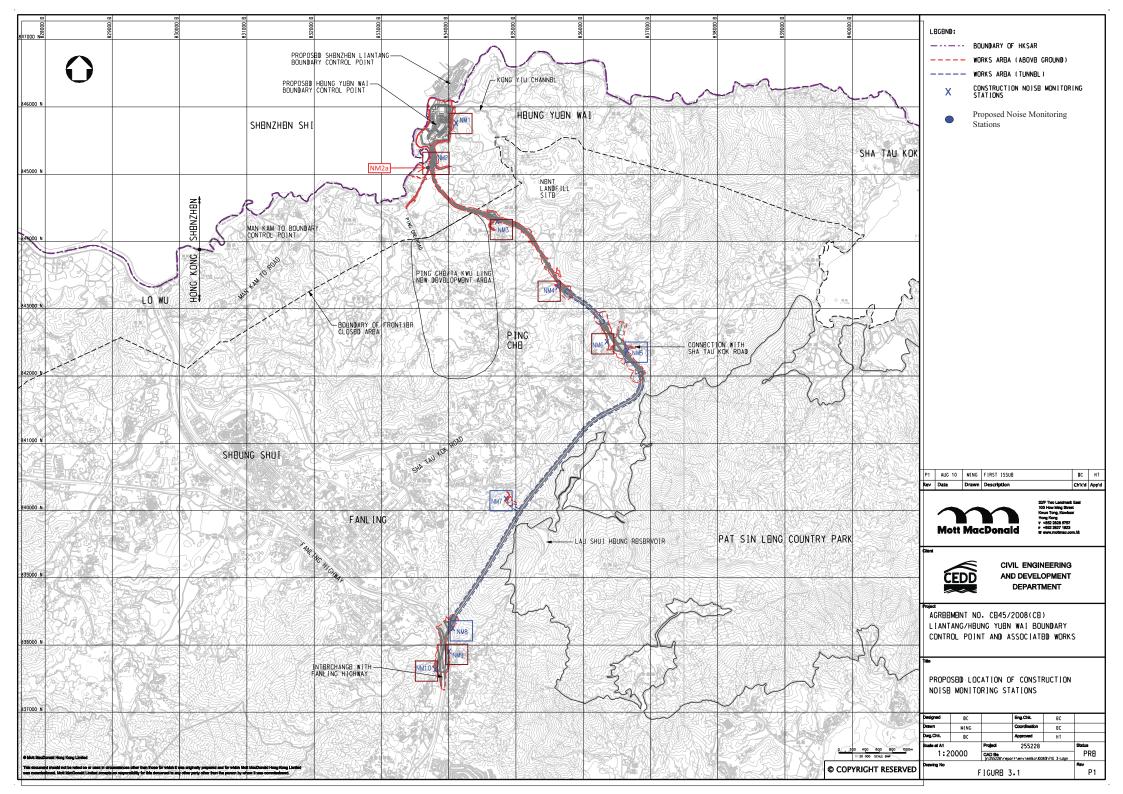


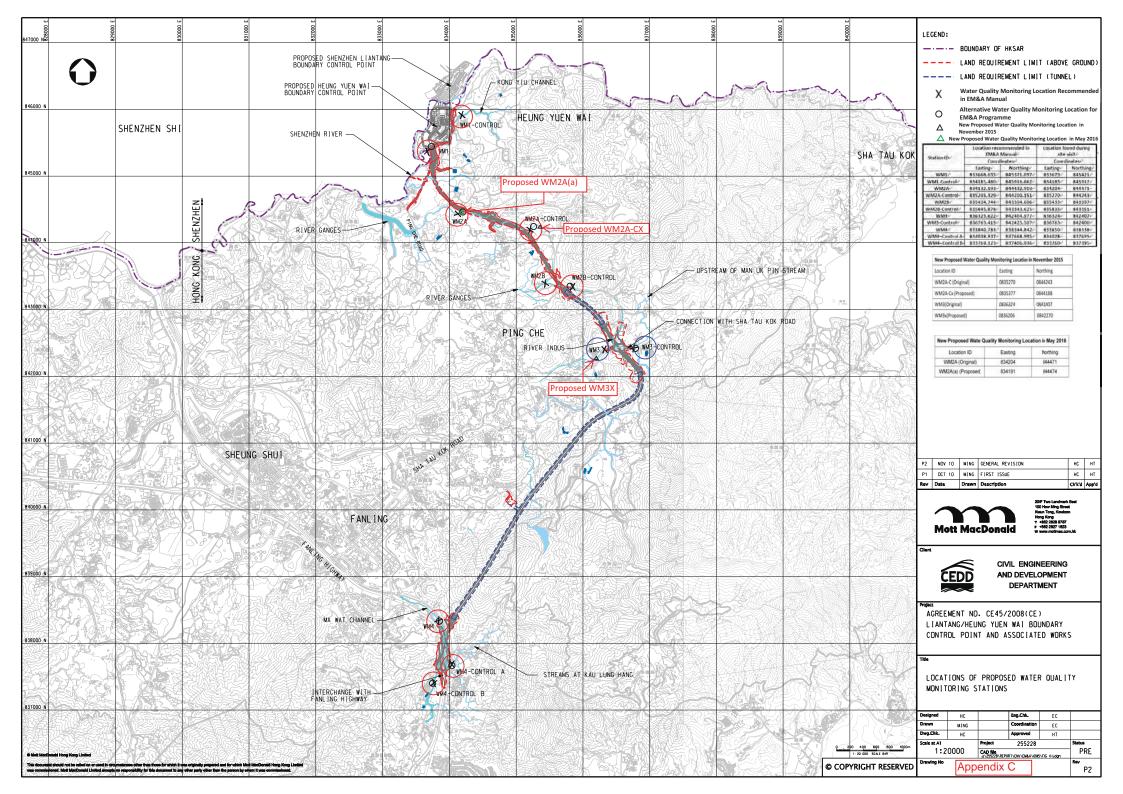


Appendix E

Monitoring Locations for Impact Monitoring







Appendix F

Calibration Certificate of Monitoring Equipment and HOKLAS-accreditation Certificate of the Testing Laboratory

Location : Open area at Tsung Yuen Ha Village

Location ID : AM1c

Date of Calibration: 28/11/2019

Next Calibration Date: 28/1/2020

Technician: Eric

CONDITIONS

Sea Level Pressure (hPa) Temperature (°C) 1021.9 20.3 Corrected Pressure (mm Hg)
Temperature (K)

766.425 293

CALIBRATION ORIFICE

Make-> TISCH
Model-> 5025A
Serial # -> 1941

Qstd Slope -> Qstd Intercept ->

2.0968 -0.00065

CALIBRATION

ı								
	Plate	H20 (L)	H2O (R)	H20	Qstd	Ι	IC	LINEAR
ı	No.	(in)	(in)	(in)	(m3/min)	(chart)	corrected	REGRESSION
	18	6	6	12.0	1.673	50	50.61	Slope = 33.6219
	13	4.7	4.7	9.4	1.480	44	44.54	Intercept = -5.7589
	10	3.9	3.9	7.8	1.349	38	38.46	Corr. coeff. = 0.9982
	7	2.4	2.4	4.8	1.058	30	30.37	
	5	1.5	1.5	3.0	0.836	22	22.27	

Calculations:

Qstd = 1/m[Sqrt(H20(Pa/Pstd)(Tstd/Ta))-b]

IC = I[Sqrt(Pa/Pstd)(Tstd/Ta)]

Qstd = standard flow rate

IC = corrected chart respones

I = actual chart response

m = calibrator Qstd slope

b = calibrator Qstd intercept

Ta = actual temperature during calibration (deg K)

Pstd = actual pressure during calibration (mm Hg)

For subsequent calculation of sampler flow:

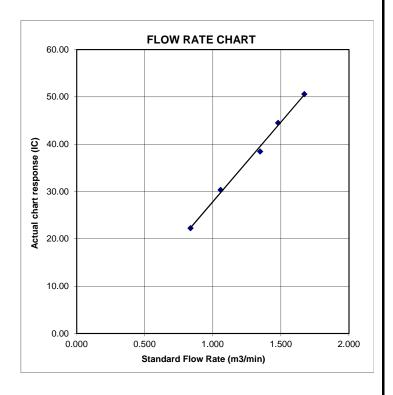
1/m((I)[Sqrt(298/Tav)(Pav/760)]-b)

m = sampler slope

b = sampler intercept

I = chart response

Tav = daily average temperature



Location : Open area at Tsung Yuen Ha Village

Location ID : AM1c

Date of Calibration: 29/1/2020

Next Calibration Date: 29/3/2020

Technician: Eric

CONDITIONS

Sea Level Pressure (hPa) Temperature (°C) 1020.6 13.8 Corrected Pressure (mm Hg)
Temperature (K)

765.45 287

CALIBRATION ORIFICE

Make-> TISCH
Model-> 5025A
Serial # -> 1941

Qstd Slope -> Qstd Intercept ->

2.0968 -0.00065

CALIBRATION

Plate	H20 (L)	H2O (R)	H20	Qstd	I	IC	LINEAR
No.	(in)	(in)	(in)	(m3/min)	(chart)	corrected	REGRESSION
18	6	6	12.0	1.690	50	51.15	Slope = 33.4113
13	4.6	4.6	9.2	1.480	44	45.01	Intercept = -5.2905
10	3.9	3.9	7.8	1.363	38	38.87	Corr. coeff. = 0.9963
7	2.3	2.3	4.6	1.047	30	30.69	
5	1.5	1.5	3.0	0.845	22	22.51	

Calculations:

Qstd = 1/m[Sqrt(H20(Pa/Pstd)(Tstd/Ta))-b]

IC = I[Sqrt(Pa/Pstd)(Tstd/Ta)]

Qstd = standard flow rate

IC = corrected chart respones

I = actual chart response

m = calibrator Qstd slope

b = calibrator Qstd intercept

Ta = actual temperature during calibration (deg K)

Pstd = actual pressure during calibration (mm Hg)

For subsequent calculation of sampler flow:

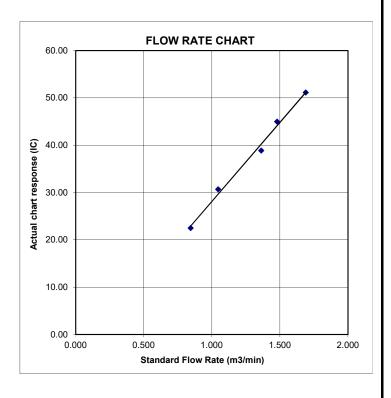
1/m((I)[Sqrt(298/Tav)(Pav/760)]-b)

m = sampler slope

b = sampler intercept

I = chart response

Tav = daily average temperature



Location: Village House near Lin Ma Hang Road Date of Calibration: 4/12/2019
Location ID: AM2 Next Calibration Date: 4/2/2020

Technician:

Eric

CONDITIONS

Sea Level Pressure (hPa) 1022.9 Corrected Pressure (mm Hg) 767.175
Temperature (°C) 17.5 Temperature (K) 291

CALIBRATION ORIFICE

Make-> TISCH
Model-> 5025A
Serial # -> 1941

Qstd Slope -> Qstd Intercept -> 2.0968 -0.00065

CALIBRATION

Plate	H20 (L)	H2O (R)	H20	Qstd	Ι	IC	LINEAR
No.	(in)	(in)	(in)	(m3/min)	(chart)	corrected	REGRESSION
18	5	5	10.0	1.535	54	54.95	Slope = 35.4037
13	4.2	4.2	8.4	1.407	48	48.84	Intercept = -0.0173
10	3.4	3.4	6.8	1.266	44	44.77	Corr. coeff. = 0.9980
7	2.2	2.2	4.4	1.018	36	36.63	
5	1.4	1.4	2.8	0.812	28	28.49	

Calculations:

Qstd = 1/m[Sqrt(H20(Pa/Pstd)(Tstd/Ta))-b]

IC = I[Sqrt(Pa/Pstd)(Tstd/Ta)]

Ostd = standard flow rate

IC = corrected chart respones

I = actual chart response

m = calibrator Qstd slope

b = calibrator Qstd intercept

Ta = actual temperature during calibration (deg K)

Pstd = actual pressure during calibration (mm Hg)

For subsequent calculation of sampler flow:

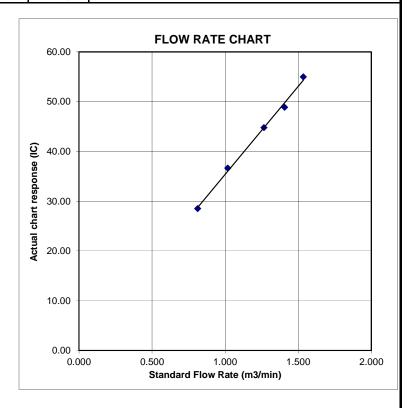
1/m((I)[Sqrt(298/Tav)(Pav/760)]-b)

m = sampler slope

b = sampler intercept

I = chart response

Tav = daily average temperature



Location: Ta Kwu Ling Fire Service Station

Date of Calibration: 4/12/2019

Location ID: AM3

Next Calibration Date: 4/2/2020

Technician: Eric

CONDITIONS

Sea Level Pressure (hPa) 1022.9 Corrected Pressure (mm Hg) 767.175
Temperature (°C) 17.5 Temperature (K) 291

CALIBRATION ORIFICE

Make-> TISCH
Model-> 5025A
Serial # -> 1941

Qstd Slope -> Qstd Intercept ->

2.0968 -0.00065

CALIBRATION

Plate	H20 (L)	H2O (R)	H20	Qstd	I	IC	LINEAR
No.	(in)	(in)	(in)	(m3/min)	(chart)	corrected	REGRESSION
18	6.2	6.2	12.4	1.709	56	56.99	Slope = 35.6068
13	5	5	10.0	1.535	48	48.84	Intercept = -4.7382
10	4.1	4.1	8.2	1.390	44	44.77	Corr. coeff. = 0.9983
7	2.6	2.6	5.2	1.107	34	34.60	
5	1.6	1.6	3.2	0.868	26	26.46	

Calculations:

Qstd = 1/m[Sqrt(H20(Pa/Pstd)(Tstd/Ta))-b]

IC = I[Sqrt(Pa/Pstd)(Tstd/Ta)]

Qstd = standard flow rate

IC = corrected chart respones

I = actual chart response

m = calibrator Qstd slope

b = calibrator Qstd intercept

Ta = actual temperature during calibration (deg K)

Pstd = actual pressure during calibration (mm Hg)

For subsequent calculation of sampler flow:

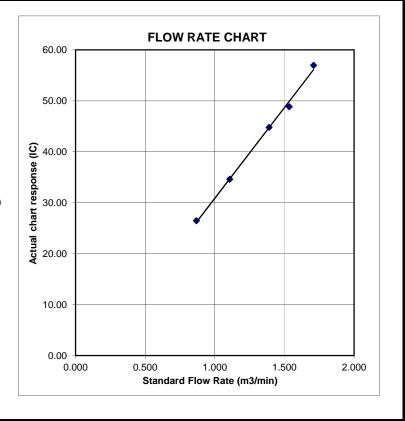
1/m((I)[Sqrt(298/Tav)(Pav/760)]-b)

m = sampler slope

b = sampler intercept

I = chart response

Tav = daily average temperature



Location: Nga Yiu Ha VillageDate of Calibration:4/12/2019Location ID: AM4bNext Calibration Date:4/2/2020

Technician: Eric

CONDITIONS

Sea Level Pressure (hPa) 1022.9 Corrected Pressure (mm Hg) 767.175
Temperature (°C) 17.5 Temperature (K) 291

CALIBRATION ORIFICE

Make-> TISCH
Model-> 5025A
Serial # -> 1941

Qstd Slope -> Qstd Intercept ->

2.0968 -0.00065

CALIBRATION

Plate	H20 (L)	H2O (R)	H20	Qstd	I	IC	LINEAR
No.	(in)	(in)	(in)	(m3/min)	(chart)	corrected	REGRESSION
18	6	6	12.0	1.681	56	56.99	Slope = 30.3437
13	5	5	10.0	1.535	50	50.88	Intercept = 5.1436
10	3.7	3.7	7.4	1.320	44	44.77	Corr. coeff. = 0.9979
7	2.2	2.2	4.4	1.018	36	36.63	
5	1.5	1.5	3.0	0.841	30	30.53	

Calculations:

Qstd = 1/m[Sqrt(H20(Pa/Pstd)(Tstd/Ta))-b]

IC = I[Sqrt(Pa/Pstd)(Tstd/Ta)]

Qstd = standard flow rate

IC = corrected chart respones

I = actual chart response

m = calibrator Qstd slope

b = calibrator Qstd intercept

Ta = actual temperature during calibration (deg K)

Pstd = actual pressure during calibration (mm Hg)

For subsequent calculation of sampler flow:

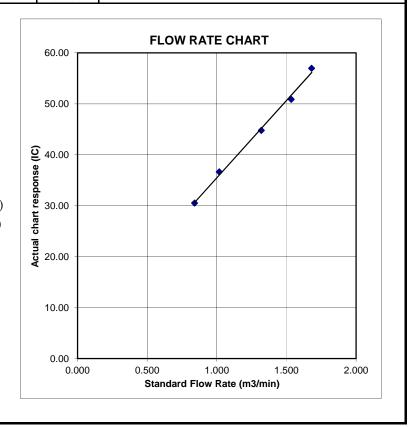
1/m((I)[Sqrt(298/Tav)(Pav/760)]-b)

m = sampler slope

b = sampler intercept

I = chart response

Tav = daily average temperature



Location : Ping Yeung Village HouseDate of Calibration:4/12/2019Location ID : AM5aNext Calibration Date:4/2/2020

Technician: Eric

CONDITIONS

Sea Level Pressure (hPa) 1022.9 Corrected Pressure (mm Hg) 767.175
Temperature (°C) 17.5 Temperature (K) 291

CALIBRATION ORIFICE

Make-> TISCH
Model-> 5025A
Serial # -> 1941

Qstd Slope -> Qstd Intercept ->

2.0968 -0.00065

CALIBRATION

Plat	e F	120 (L)	H2O (R)	H20	Qstd	Ţ	IC	LINEAR
No		(in)	(in)	(in)	(m3/min)	(chart)	corrected	REGRESSION
18		5.6	5.6	11.2	1.624	52	52.92	Slope = 36.8413
13		4.4	4.4	8.8	1.440	46	46.81	Intercept = -6.0415
10		3.2	3.2	6.4	1.228	40	40.70	Corr. coeff. = 0.9943
7	,	2.2	2.2	4.4	1.018	32	32.56	Con. cocn. – 0.5515
5		1.4	1.4	2.8	0.812	22	22.39	

Calculations:

Qstd = 1/m[Sqrt(H20(Pa/Pstd)(Tstd/Ta))-b]

IC = I[Sqrt(Pa/Pstd)(Tstd/Ta)]

Qstd = standard flow rate

IC = corrected chart respones

I = actual chart response

m = calibrator Qstd slope

b = calibrator Qstd intercept

Ta = actual temperature during calibration (deg K)

Pstd = actual pressure during calibration (mm Hg)

For subsequent calculation of sampler flow:

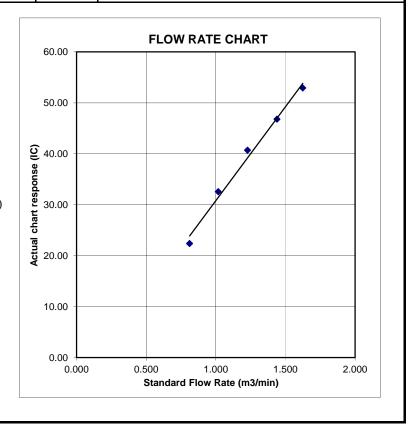
1/m((I)[Sqrt(298/Tav)(Pav/760)]-b)

m = sampler slope

b = sampler intercept

I = chart response

Tav = daily average temperature



Location: Wo Keng Shan Village HouseDate of Calibration:4/12/2019Location ID: AM6Next Calibration Date:4/2/2020

Technician:

CONDITIONS

Sea Level Pressure (hPa) Temperature (°C) 1022.9 17.5

Corrected Pressure (mm Hg)
Temperature (K)

<u>767.175</u> 291

Eric

CALIBRATION ORIFICE

Make-> TISCH
Model-> 5025A
Serial # -> 1941

Qstd Slope -> Qstd Intercept ->

2.0968 -0.00065

CALIBRATION

Plate	H20 (L)	H2O (R)	H20	Qstd	Ι	IC	LINEAR
No.	(in)	(in)	(in)	(m3/min)	(chart)	corrected	REGRESSION
18	5.3	5.3	10.6	1.580	53	53.93	Slope = 31.1567
13	4.4	4.4	8.8	1.440	48	48.84	Intercept = 4.2847
10	3.5	3.5	7.0	1.284	43	43.76	Corr. coeff. = 0.9988
7	2.2	2.2	4.4	1.018	36	36.63	
5	1.3	1.3	2.6	0.783	28	28.49	

Calculations:

Qstd = 1/m[Sqrt(H20(Pa/Pstd)(Tstd/Ta))-b]

IC = I[Sqrt(Pa/Pstd)(Tstd/Ta)]

Qstd = standard flow rate

IC = corrected chart respones

I = actual chart response

m = calibrator Qstd slope

b = calibrator Qstd intercept

Ta = actual temperature during calibration (deg K)

Pstd = actual pressure during calibration (mm Hg)

For subsequent calculation of sampler flow:

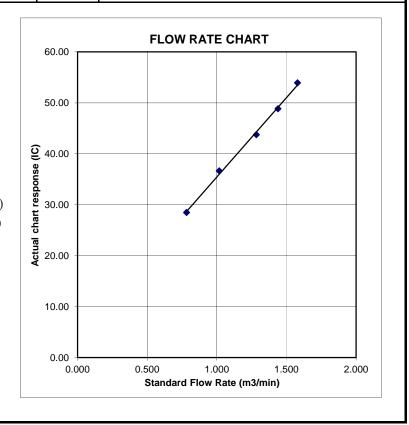
1/m((I)[Sqrt(298/Tav)(Pav/760)]-b)

m = sampler slope

b = sampler intercept

I = chart response

Tav = daily average temperature



Location: Village House of Loi Tung Village

Date of Calibration: 4/12/2019

Location ID: AM7b

Next Calibration Date: 4/2/2020

Technician: Eric

CONDITIONS

Sea Level Pressure (hPa) Temperature (°C) 1022.9 17.5

Corrected Pressure (mm Hg)
Temperature (K)

767.175 291

CALIBRATION ORIFICE

Make-> TISCH
Model-> 5025A
Serial # -> 1941

Qstd Slope -> Qstd Intercept ->

2.0968 -0.00065

CALIBRATION

Plate	H20 (L)	H2O (R)	H20	Qstd	I	IC	LINEAR
No.	(in)	(in)	(in)	(m3/min)	(chart)	corrected	REGRESSION
18	5.9	5.9	11.8	1.667	60	61.06	Slope = 39.4799
13	4.6	4.6	9.2	1.472	52	52.92	Intercept = -4.7568
10	3.6	3.6	7.2	1.303	46	46.81	Corr. coeff. = 0.9984
7	2.2	2.2	4.4	1.018	36	36.63	
5	1.4	1.4	2.8	0.812	26	26.46	

Calculations:

Qstd = 1/m[Sqrt(H20(Pa/Pstd)(Tstd/Ta))-b]

IC = I[Sqrt(Pa/Pstd)(Tstd/Ta)]

Ostd = standard flow rate

IC = corrected chart respones

I = actual chart response

m = calibrator Qstd slope

b = calibrator Qstd intercept

Ta = actual temperature during calibration (deg K)

Pstd = actual pressure during calibration (mm Hg)

For subsequent calculation of sampler flow:

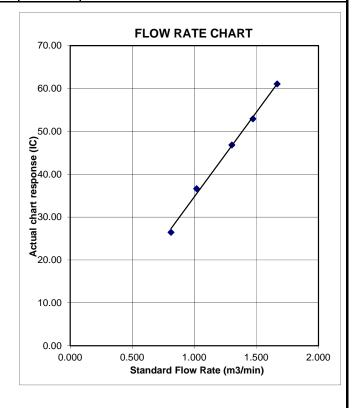
1/m((I)[Sqrt(298/Tav)(Pav/760)]-b)

m = sampler slope

b = sampler intercept

I = chart response

Tay = daily average temperature



Location: Po Kat Tsai Village No. 4 Date of Calibration: 4/12/2019 Location ID: AM8 Next Calibration Date: 4/2/2020

Technician: Eric

CONDITIONS

Sea Level Pressure (hPa) 1022.9 Corrected Pressure (mm Hg)

Temperature (°C) Temperature (K)

CALIBRATION ORIFICE

Make-> TISCH Model-> 5025A Serial # -> 1941

Qstd Slope -> Qstd Intercept -> 2.0968 -0.00065

CALIBRATION

P	Plate	H20 (L)	H2O (R)	H20	Qstd	I	IC	LINEAR
	No.	(in)	(in)	(in)	(m3/min)	(chart)	corrected	REGRESSION
	18	6.3	6.3	12.6	1.723	54	54.95	Slope = 38.4398
	13	4.8	4.8	9.6	1.504	48	48.84	Intercept = -9.9989
	10	3.9	3.9	7.8	1.356	42	42.74	Corr. coeff. = 0.9974
	7	2.3	2.3	4.6	1.041	30	30.53	
	5	1.4	1.4	2.8	0.812	20	20.35	

Calculations:

Qstd = 1/m[Sqrt(H20(Pa/Pstd)(Tstd/Ta))-b]

IC = I[Sqrt(Pa/Pstd)(Tstd/Ta)]

Ostd = standard flow rate

IC = corrected chart respones

I = actual chart response

m = calibrator Qstd slope

b = calibrator Qstd intercept

Ta = actual temperature during calibration (deg K)

Pstd = actual pressure during calibration (mm Hg)

For subsequent calculation of sampler flow:

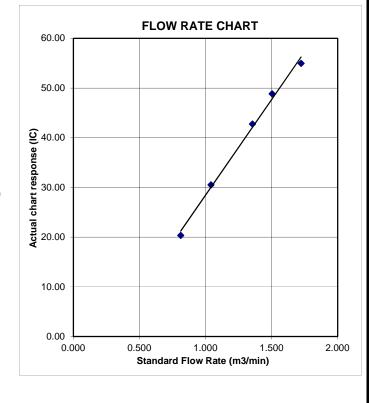
1/m((I)[Sqrt(298/Tav)(Pav/760)]-b)

m = sampler slope

b = sampler intercept

I = chart response

Tav = daily average temperature



Location: Nam Wa Po Village House No. 80

Date of Calibration: 4/12/2019
Location ID: AM9b

Next Calibration Date: 4/2/2020
Technician: Eric

CONDITIONS

Sea Level Pressure (hPa) Temperature (°C) 1022.9 17.5

Corrected Pressure (mm Hg)
Temperature (K)

767.175 291

CALIBRATION ORIFICE

Make-> TISCH
Model-> 5025A
Serial # -> 1941

Qstd Slope -> Qstd Intercept -> 2.0968 -0.00065

CALIBRATION

Plate	H20 (L)	H2O (R)	H20	Qstd	I	IC	LINEAR
No.	(in)	(in)	(in)	(m3/min)	(chart)	corrected	REGRESSION
18	6.5	6.5	13.0	1.750	54	54.95	Slope = 27.8047
13	4.9	4.9	9.8	1.520	49	49.86	Intercept = 7.0253
10	3.8	3.8	7.6	1.338	44	44.77	Corr. coeff. = 0.9987
7	2.1	2.1	4.2	0.995	34	34.60	
5	1.3	1.3	2.6	0.783	28	28.49	

Calculations:

Qstd = 1/m[Sqrt(H20(Pa/Pstd)(Tstd/Ta))-b]

IC = I[Sqrt(Pa/Pstd)(Tstd/Ta)]

Qstd = standard flow rate

IC = corrected chart respones

I = actual chart response

m = calibrator Qstd slope

b = calibrator Qstd intercept

Ta = actual temperature during calibration (deg K)

Pstd = actual pressure during calibration (mm Hg)

For subsequent calculation of sampler flow:

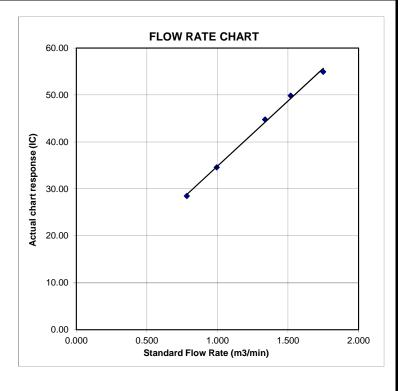
1/m((I)[Sqrt(298/Tav)(Pav/760)]-b)

m = sampler slope

b = sampler intercept

I = chart response

Tav = daily average temperature





RECALIBRATION DUE DATE:

February 5, 2020

Certificate of Calibration

Calibration Certification Information

Cal. Date: February 5, 2019

Rootsmeter S/N: 438320

Ta: 293
Pa: 753.1

°K

Operator: Jim Tisch

......

mm Hg

Calibration Model #:

TE-5025A

Calibrator S/N: 1941

1	Run	Vol. Init (m3)	Vol. Final (m3)	ΔVol. (m3)	ΔTime (min)	ΔP (mm Hg)	ΔH (in H2O)
	1	1	2	1	1.4830	3.2	2.00
	2	3	4	1	1.0430	6.4	4.00
Γ	3	5	6	1	0.9300	7.9	5.00
	4	7	8	1	0.8870	8.7	5.50
	5	9	10	1	0.7320	12.7	8.00

	Data Tabulation						
Vstd	Qstd	$\sqrt{\Delta H \left(\frac{Pa}{Pstd}\right) \left(\frac{Tstd}{Ta}\right)}$		Qa	$\sqrt{\Delta H (Ta/Pa)}$		
(m3)	(x-axis)	(y-axis)	Va	(x-axis)	(y-axis)		
1.0036	0.6767	1.4197	0.9958	0.6714	0.8821		
0.9993	0.9581	2.0078	0.9915	0.9506	1.2475		
0.9973	1.0723	2.2448	0.9895	1.0640	1.3947		
0.9962	1.1231	2.3544	0.9884	1.1144	1.4628		
0.9908	1.3536	2.8395	0.9831	1.3431	1.7642		
	m=	2.09680		m=	1.31298		
QSTD	b=	-0.00065	QA	b=	-0.00040		
	r=	0.99999		e r=	0.99999		

	Calculations					
Vstd=	ΔVol((Pa-ΔP)/Pstd)(Tstd/Ta)	Va=	ΔVol((Pa-ΔP)/Pa)			
Qstd=	Vstd/ΔTime	Qa=	Va/ΔTime			
	For subsequent flow rate calculations:					
Qstd=	$1/m\left(\left(\sqrt{\Delta H\left(\frac{Pa}{Pstd}\right)\left(\frac{Tstd}{Ta}\right)}\right)-b\right)$	Qa=	$1/m\left(\left(\sqrt{\Delta H(Ta/Pa)}\right)-b\right)$			

Standard Conditions						
	Tstd: 298.15 °K					
Pstd:	760 mm Hg					
	Key					
ΔH: calibrate	or manometer reading (in H2O)					
	ter manometer reading (mm Hg)					
	Ta: actual absolute temperature (°K)					
Pa: actual barometric pressure (mm Hg)						
b: intercept						
m: slope						

RECALIBRATION

US EPA recommends annual recalibration per 1998
40 Code of Federal Regulations Part 50 to 51,
Appendix B to Part 50, Reference Method for the
Determination of Suspended Particulate Matter in
the Atmosphere, 9.2.17, page 30

Tisch Environmental, Inc. 145 South Miami Avenue Village of Cleves, OH 45002 www.tisch-env.com

TOLL FREE: (877)263-7610

FAX: (513)467-9009

ALS Technichem (HK) Pty Ltd

ALS Laboratory Group

ANALYTICAL CHEMISTRY & TESTING SERVICES



SUB-CONTRACTING REPORT

HK1912136 WORK ORDER CONTACT : MR BEN TAM

CLIENT : ACTION UNITED ENVIRONMENT SERVICES AND

CONSULTING

: RM A 20/F., GOLD KING IND BLDG, NO. 35-41 TAI LIN PAI ROAD, SUB-BATCH **ADDRESS**

> : 20-MAR-2019 DATE RECEIVED KWAI CHUNG, N.T. HONG KONG

: 22-MAR-2019 DATE OF ISSUE

PROJECT NO. OF SAMPLES : 1

CLIENT ORDER

General Comments

Sample(s) were received in ambient condition.

Sample(s) analysed and reported on an as received basis.

Calibration was subcontracted to and analysed by Action United Enviro Services.

Signatories

This document has been signed by those names that appear on this report and are the authorised signatories

Signatories Position

Richard Fung

General Manager

This is the Final Report and supersedes any preliminary report with this batch number.

Results apply to sample(s) as submitted. All pages of this report have been checked and approved for release.

: HK1912136 WORK ORDER

SUB-BATCH

: 1 : ACTION UNITED ENVIRONMENT SERVICES AND CONSULTING CLIENT

PROJECT



7	ALS Lab	Client's Sample ID	Sample	Sample Date	External Lab Report No.
Ш	D		Type		
F	HK1912136-001	S/N: 456659	AIR	20-Mar-2019	S/N: 456659

Equipment Verification Report (TSP)

Equipment Calibrated:

Type: Laser Dust monitor

Manufacturer: Sibata LD-3B

Serial No. 456659

Equipment Ref: EQ116

Job Order HK1912136

Standard Equipment:

Standard Equipment: Higher Volume Sampler

Location & Location ID: AUES office (calibration room)

Equipment Ref: HVS 018

Last Calibration Date: 12 February 2019

Equipment Verification Results:

Calibration Date: 11 March 2019

Hour	Time	Mean Temp °C	Mean Pressure (hPa)	Concentration in mg/m³ (Standard Equipment)	Total Count (Calibrated Equipment)	Count/Minute (Total Count/60min)
2hr00min	09:21 ~ 11:21	18.4	1014.9	0.021	3011	25.1
2hr00min	11:30 ~ 13:30	18.4	1014.9	0.025	3546	29.6
2hr00min	13:40 ~ 15:40	18.4	1014.9	0.032	4101	34.2

Sensitivity Adjustment Scale Setting (Before Calibration) 726

Sensitivity Adjustment Scale Setting (After Calibration) 724

Linear Regression of Y or X

Slope (K-factor): 0.0009

Correlation Coefficient (R) 0.9950

Date of Issue 18 March 2019

Remarks:

- 1. **Strong** Correlation (R>0.8)
- 2. Factor 0.0009 should be apply for TSP monitoring

*If R<0.5, repair or re-verification is required for the equipment

0.035				
0.03				<u> </u>
0.025			_	
0.02			^	
0.015			= 0.0009x - 0.0	0005
0.01		,	R ² = 0.9901	
0.005	-/-			
0 🔷		T		
0	10	20	30	40

(CPM)

(CPM)

Operator : Fai So Signature : Date : 18 March 2019

QC Reviewer : Ben Tam Signature : Date : 18 March 2019

Location: Gold King Industrial Building, Kwai Chung Date of Calibration: 12-Feb-19

Location ID: Calibration Room Next Calibration Date: 12-May-19

CONDITIONS

Sea Level Pressure (hPa)
Temperature (°C)

1024.2 19.0 Corrected Pressure (mm Hg)
Temperature (K)

768.15 292

CALIBRATION ORIFICE

Make-> TISCH
Model-> 5025A
Calibration Date-> 13-Feb-18

Qstd Slope -> Qstd Intercept -> Expiry Date-> 2.02017 -0.03691 13-Feb-19

CALIBRATION

Plate	H20 (L)	H2O (R)	H20	Qstd	I	IC	LINEAR
No.	(in)	(in)	(in)	(m3/min)	(chart)	corrected	REGRESSION
18	4	7.7	11.7	1.738	60	60.94	Slope = 35.5369
13	2.8	6.9	9.7	1.584	52	52.81	Intercept = -1.8924
10	1.9	5.4	7.3	1.377	46	46.72	Corr. coeff. = 0.9951
8	0.6	4	4.6	1.097	38	38.59	
5	-0.4	3.1	2.7	0.844	27	27.42	

Calculations:

Qstd = 1/m[Sqrt(H20(Pa/Pstd)(Tstd/Ta))-b]

IC = I[Sqrt(Pa/Pstd)(Tstd/Ta)]

Qstd = standard flow rate

IC = corrected chart response

I = actual chart response

m = calibrator Qstd slope

b = calibrator Qstd intercept

Ta = actual temperature during calibration (deg K)

Pstd = actual pressure during calibration (mm Hg)

For subsequent calculation of sampler flow:

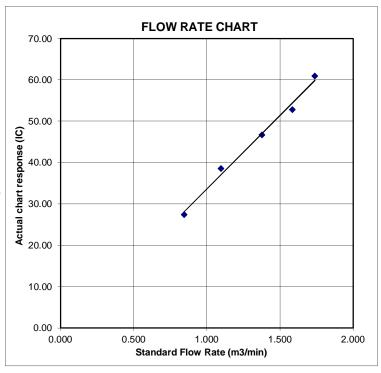
1/m((I)[Sqrt(298/Tav)(Pav/760)]-b)

m = sampler slope

b = sampler intercept

I = chart response

Tav = daily average temperature





RECALIBRATION DUE DATE:

February 13, 2019

Certificate of Calibration

Calibration Certification Information

Cal. Date: February 13, 2018

Rootsmeter S/N: 438320

°K

Operator: Jim Tisch

Ta: 293 **Pa:** 763.3

mm Hg

Calibration Model #: TE-5025A

Calibrator S/N: 1612

Run	Vol. Init (m3)	Vol. Final (m3)	ΔVol. (m3)	ΔTime (min)	ΔP (mm Hg)	ΔH (in H2O)
1	1	2	1	1.3970	3.2	2.00
2	3	4	1	1.0000	6.3	4.00
3	5	6	1	0.8900	7.9	5.00
4	7	8	1	0.8440	8.7	5.50
5	9	10	1	0.7010	12.6	8.00

	Data Tabulation						
Vstd	Qstd	$\sqrt{\Delta H \left(\frac{Pa}{Pstd}\right) \left(\frac{Tstd}{Ta}\right)}$		Qa	$\sqrt{\Delta H \Big(Ta/Pa \Big)}$		
(m3)	(x-axis)	(y-axis)	Va	(x-axis)	(y-axis)		
1.0172	0.7281	1.4293	0.9958	0.7128	0.8762		
1.0130	1.0130	2.0213	0.9917	0.9917	1.2392		
1.0109	1.1358	2.2599	0.9896	1.1120	1.3854		
1.0098	1.1964	2.3702	0.9886	1.1713	1.4530		
1.0046	1.4331	2.8586	0.9835	1.4030	1.7524		
	m=	2.02017		m=	1.26500		
QSTD	b=	-0.03691	QA	b=	-0.02263		
	r=	0.99988		r=	0.99988		

Calculations						
Vstd=	ΔVoI((Pa-ΔP)/Pstd)(Tstd/Ta)	Va=	ΔVol((Pa-ΔP)/Pa)			
Qstd=	Vstd/ΔTime	Qa=	Va/ΔTime			
For subsequent flow rate calculations:						
Qstd=	$1/m\left(\left(\sqrt{\Delta H\left(\frac{Pa}{Pstd}\right)\left(\frac{Tstd}{Ta}\right)}\right)-b\right)$	Qa=	$1/m\left(\left(\sqrt{\Delta H\left(Ta/Pa\right)}\right)-b\right)$			

Standard Conditions					
Tstd: 298.15 °K					
Pstd:	760 mm Hg				
	Key				
	or manometer reading (in H2O)				
ΔP: rootsme	ΔP: rootsmeter manometer reading (mm Hg)				
Ta: actual absolute temperature (°K)					
Pa: actual barometric pressure (mm Hg)					
b: intercept					
m: slope					

RECALIBRATION

US EPA recommends annual recalibration per 1998 40 Code of Federal Regulations Part 50 to 51, Appendix B to Part 50, Reference Method for the Determination of Suspended Particulate Matter in the Atmosphere, 9.2.17, page 30

Tisch Environmental, Inc. 145 South Miami Avenue Village of Cleves, OH 45002 www.tisch-env.cor

TOLL FREE: (877)263-761(

FAX: (513)467-900

ALS Technichem (HK) Pty Ltd

ALS Laboratory Group

ANALYTICAL CHEMISTRY & TESTING SERVICES



SUB-CONTRACTING REPORT

CONTACT : MR BEN TAM WORK ORDER : HK1912133

CLIENT : ACTION UNITED ENVIRONMENT SERVICES AND

CONSULTING

ADDRESS : RM A 20/F., GOLD KING IND BLDG, NO. 35-41 TAI LIN PAI ROAD, SUB-BATCH :

KWAI CHUNG, N.T. HONG KONG

DATE RECEIVED : 20-MAR-2019

DATE OF ISSUE : 22-MAR-2019

PROJECT : ---- NO. OF SAMPLES : 1

CLIENT ORDER : -

General Comments

Sample(s) were received in ambient condition.

• Sample(s) analysed and reported on an as received basis.

Calibration was subcontracted to and analysed by Action United Enviro Services.

Signatories

This document has been signed by those names that appear on this report and are the authorised signatories

Signatories Position

Richard Fung

General Manager

This is the Final Report and supersedes any preliminary report with this batch number.

Results apply to sample(s) as submitted. All pages of this report have been checked and approved for release.

: HK1912133 WORK ORDER

SUB-BATCH

: 1 : ACTION UNITED ENVIRONMENT SERVICES AND CONSULTING CLIENT

PROJECT



ALS Lab	Client's Sample ID		Sample Date	External Lab Report No.
ID		Туре		
HK1912133-001	S/N: 3Y6501	AIR	20-Mar-2019	3Y6501

Equipment Verification Report (TSP)

Equipment Calibrated:

Type: Laser Dust monitor

Manufacturer: Sibata LD-3B

Serial No. 3Y6501

Equipment Ref: EQ111

Job Order HK1912133

Standard Equipment:

Standard Equipment: Higher Volume Sampler

Location & Location ID: AUES office (calibration room)

Equipment Ref: HVS 018

Last Calibration Date: 12 February 2019

Equipment Verification Results:

Calibration Date: 11 March 2019

Hour	Time	Mean Temp °C	Mean Pressure (hPa)	Concentration in mg/m³ (Standard Equipment)	Total Count (Calibrated Equipment)	Count/Minute (Total Count/60min)
2hr00min	09:21 ~ 11:21	18.4	1014.9	0.021	3650	30.4
2hr00min	11:30 ~ 13:30	18.4	1014.9	0.025	4111	34.3
2hr00min	13:40 ~ 15:40	18.4	1014.9	0.032	4611	38.4

Sensitivity Adjustment Scale Setting (Before Calibration) 657 (CPM)

Sensitivity Adjustment Scale Setting (After Calibration) 656 (CPM)

Linear Regression of Y or X

Slope (K-factor): 0.0008

Correlation Coefficient (R) 0.9881

Date of Issue <u>18 March 2019</u>

Remarks:

- 1. **Strong** Correlation (R>0.8)
- 2. Factor 0.0008 should be apply for TSP monitoring

*If R<0.5, repair or re-verification is required for the equipment

0.035						
0.03					<u> </u>	
0.025						
0.02	-			<u> </u>		
0.015			$-\!\!/-$			
0.01		$-\!\!/$	y :	$= 0.0008x - R^2 = 0.9$		
0.005						
0	—	1	-			
	0	10	20	30	40	50

QC Reviewer : Ben Tam Signature : Date : 18 March 2019

Location: Gold King Industrial Building, Kwai Chung Date of Calibration: 12-Feb-19

Location ID: Calibration Room Next Calibration Date: 12-May-19

CONDITIONS

Sea Level Pressure (hPa)
Temperature (°C)

1024.2 19.0 Corrected Pressure (mm Hg)
Temperature (K)

768.15 292

CALIBRATION ORIFICE

Make-> TISCH
Model-> 5025A
Calibration Date-> 13-Feb-18

Qstd Slope -> Qstd Intercept -> Expiry Date-> 2.02017 -0.03691 13-Feb-19

CALIBRATION

Plate	H20 (L)	H2O (R)	H20	Qstd	I	IC	LINEAR
No.	(in)	(in)	(in)	(m3/min)	(chart)	corrected	REGRESSION
18	4	7.7	11.7	1.738	60	60.94	Slope = 35.5369
13	2.8	6.9	9.7	1.584	52	52.81	Intercept = -1.8924
10	1.9	5.4	7.3	1.377	46	46.72	Corr. coeff. = 0.9951
8	0.6	4	4.6	1.097	38	38.59	
5	-0.4	3.1	2.7	0.844	27	27.42	

Calculations:

Qstd = 1/m[Sqrt(H20(Pa/Pstd)(Tstd/Ta))-b]

IC = I[Sqrt(Pa/Pstd)(Tstd/Ta)]

Qstd = standard flow rate

IC = corrected chart response

I = actual chart response

m = calibrator Qstd slope

b = calibrator Qstd intercept

Ta = actual temperature during calibration (deg K)

Pstd = actual pressure during calibration (mm Hg)

For subsequent calculation of sampler flow:


1/m((I)[Sqrt(298/Tav)(Pav/760)]-b)

m = sampler slope

b = sampler intercept

I = chart response

Tav = daily average temperature





RECALIBRATION DUE DATE:

February 13, 2019

Certificate of Calibration

Calibration Certification Information

Cal. Date: February 13, 2018

Rootsmeter S/N: 438320

°K

Operator: Jim Tisch

Ta: 293 **Pa:** 763.3

mm Hg

Calibration Model #: TE-5025A

Calibrator S/N: 1612

Run	Vol. Init (m3)	Vol. Final (m3)	ΔVol. (m3)	ΔTime (min)	ΔP (mm Hg)	ΔH (in H2O)
1	1	2	1	1.3970	3.2	2.00
2	3	4	1	1.0000	6.3	4.00
3	5	6	1	0.8900	7.9	5.00
4	7	8	1	0.8440	8.7	5.50
5	9	10	1	0.7010	12.6	8.00

	Data Tabulation									
Vstd	Qstd	$\sqrt{\Delta H \left(\frac{Pa}{Pstd}\right) \left(\frac{Tstd}{Ta}\right)}$		Qa	$\sqrt{\Delta H \Big(Ta/Pa \Big)}$					
(m3)	(x-axis)	(y-axis)	Va	(x-axis)	(y-axis)					
1.0172	0.7281	1.4293	0.9958	0.7128	0.8762					
1.0130	1.0130	2.0213	0.9917	0.9917	1.2392					
1.0109	1.1358	2.2599	0.9896	1.1120	1.3854					
1.0098	1.1964	2.3702	0.9886	1.1713	1.4530					
1.0046	1.4331	2.8586	0.9835	1.4030	1.7524					
	m=	2.02017		m=	1.26500					
QSTD	b=	-0.03691	QA	b=	-0.02263					
	r=	0.99988		r=	0.99988					

	Calculations							
Vstd=	ΔVoI((Pa-ΔP)/Pstd)(Tstd/Ta)	Va=	ΔVol((Pa-ΔP)/Pa)					
Qstd=	Vstd/ΔTime	Qa=	Va/ΔTime					
	For subsequent flow ra	te calculatio	ns:					
Qstd=	$1/m\left(\left(\sqrt{\Delta H\left(\frac{Pa}{Pstd}\right)\left(\frac{Tstd}{Ta}\right)}\right)-b\right)$	Qa=	$1/m\left(\left(\sqrt{\Delta H\left(Ta/Pa\right)}\right)-b\right)$					

Standard Conditions							
Tstd:	298.15 °K						
Pstd:	760 mm Hg						
	Key						
	or manometer reading (in H2O)						
ΔP: rootsme	ter manometer reading (mm Hg)						
	osolute temperature (°K)						
Pa: actual barometric pressure (mm Hg)							
b: intercept							
m: slope							

RECALIBRATION

US EPA recommends annual recalibration per 1998 40 Code of Federal Regulations Part 50 to 51, Appendix B to Part 50, Reference Method for the Determination of Suspended Particulate Matter in the Atmosphere, 9.2.17, page 30

Tisch Environmental, Inc. 145 South Miami Avenue Village of Cleves, OH 45002 www.tisch-env.cor

TOLL FREE: (877)263-761(

FAX: (513)467-900

ALS Technichem (HK) Pty Ltd

ALS Laboratory Group

ANALYTICAL CHEMISTRY & TESTING SERVICES



SUB-CONTRACTING REPORT

HK1912131 WORK ORDER CONTACT : MR BEN TAM

CLIENT : ACTION UNITED ENVIRONMENT SERVICES AND

CONSULTING

: RM A 20/F., GOLD KING IND BLDG, NO. 35-41 TAI LIN PAI ROAD, SUB-BATCH **ADDRESS**

> : 20-MAR-2019 DATE RECEIVED KWAI CHUNG, N.T. HONG KONG

: 22-MAR-2019 DATE OF ISSUE

PROJECT NO. OF SAMPLES : 1

CLIENT ORDER

General Comments

Sample(s) were received in ambient condition.

Sample(s) analysed and reported on an as received basis.

Calibration was subcontracted to and analysed by Action United Enviro Services.

Signatories

This document has been signed by those names that appear on this report and are the authorised signatories

Signatories Position

Richard Fung General Manager

This is the Final Report and supersedes any preliminary report with this batch number.

Results apply to sample(s) as submitted. All pages of this report have been checked and approved for release.

: HK1912131 WORK ORDER

SUB-BATCH

: 1 : ACTION UNITED ENVIRONMENT SERVICES AND CONSULTING CLIENT

PROJECT



ALS Lab	Client's Sample ID	Sample	Sample Date	External Lab Report No.
ID		Туре		
HK1912131-001	S/N: 366418	AIR	20-Mar-2019	366418

Equipment Verification Report (TSP)

Equipment Calibrated:

Type: Laser Dust monitor

Manufacturer: Sibata LD-3B

Serial No. 366418

Equipment Ref: EQ108

Job Order HK1912131

Standard Equipment:

Standard Equipment: Higher Volume Sampler

Location & Location ID: AUES office (calibration room)

Equipment Ref: HVS 018

Last Calibration Date: 12 February 2019

Equipment Verification Results:

Calibration Date: 11 March 2019

Hour	Time	Mean Temp °C	Mean Pressure (hPa)	Concentration in mg/m³ (Standard Equipment)	Total Count (Calibrated Equipment)	Count/Minute (Total Count/60min)
2hr00min	09:21 ~ 11:21	18.4	1014.9	0.021	2811	23.4
2hr00min	11:30 ~ 13:30	18.4	1014.9	0.025	3012	25.1
2hr00min	13:40 ~ 15:40	18.4	1014.9	0.032	3345	27.9

Sensitivity Adjustment Scale Setting (Before Calibration)
Sensitivity Adjustment Scale Setting (After Calibration)

685 (CPM) 685 (CPM)

Linear Regression of Y or X

 Slope (K-factor):
 0.0011

 Correlation Coefficient (R)
 0.9804

Date of Issue 18 March 2019

Remarks:

- 1. **Strong** Correlation (R>0.8)
- 2. Factor 0.0011 should be apply for TSP monitoring

*If R<0.5, repair or re-verification is required for the equipment

0.035							
0.03							
0.025						<u> </u>	
0.02					$-\!\!/$	•	
0.015				$-\!\!/$			
0.01			$-\!\!/$			0011x - 0 2 = 0.961	
0.005		$-\!\!/$					
0	•	1	-	-	-		
	0	5	10	15	20	25	30

Operator : Fai So Signature : Date : 18 March 2019

QC Reviewer : Ben Tam Signature : Date : 18 March 2019

Location: Gold King Industrial Building, Kwai Chung Date of Calibration: 12-Feb-19

Location ID: Calibration Room Next Calibration Date: 12-May-19

CONDITIONS

Sea Level Pressure (hPa)
Temperature (°C)

1024.2 19.0 Corrected Pressure (mm Hg)
Temperature (K)

768.15 292

CALIBRATION ORIFICE

Make-> TISCH
Model-> 5025A
Calibration Date-> 13-Feb-18

Qstd Slope -> Qstd Intercept -> Expiry Date-> 2.02017 -0.03691 13-Feb-19

CALIBRATION

Plate	H20 (L)	H2O (R)	H20	Qstd	I	IC	LINEAR
No.	(in)	(in)	(in)	(m3/min)	(chart)	corrected	REGRESSION
18	4	7.7	11.7	1.738	60	60.94	Slope = 35.5369
13	2.8	6.9	9.7	1.584	52	52.81	Intercept = -1.8924
10	1.9	5.4	7.3	1.377	46	46.72	Corr. coeff. = 0.9951
8	0.6	4	4.6	1.097	38	38.59	
5	-0.4	3.1	2.7	0.844	27	27.42	

Calculations:

Qstd = 1/m[Sqrt(H20(Pa/Pstd)(Tstd/Ta))-b]

IC = I[Sqrt(Pa/Pstd)(Tstd/Ta)]

Qstd = standard flow rate

IC = corrected chart response

I = actual chart response

m = calibrator Qstd slope

b = calibrator Qstd intercept

Ta = actual temperature during calibration (deg K)

Pstd = actual pressure during calibration (mm Hg)

For subsequent calculation of sampler flow:


1/m((I)[Sqrt(298/Tav)(Pav/760)]-b)

m = sampler slope

b = sampler intercept

I = chart response

Tav = daily average temperature





RECALIBRATION DUE DATE:

February 13, 2019

Pertificate d alibration

Calibration Certification Information

Cal. Date: February 13, 2018

Calibration Model #: TE-5025A

Rootsmeter S/N: 438320

Ta: 293

°K

Operator: Jim Tisch

Calibrator S/N: 1612

Pa: 763.3 mm Hg

	Run	Vol. Init (m3)	Vol. Final (m3)	ΔVol. (m3)	ΔTime (min)	ΔP (mm Hg)	ΔH (in H2O)
Г	1	1	2	1	1.3970	3.2	2.00
Г	2	3	4	1	1.0000	6.3	4.00
Г	3	5	6	1	0.8900	7.9	5.00
Г	4	7	8	1	0.8440	8.7	5.50
	5	9	10	1	0.7010	12.6	8.00

	Data Tabulation								
Vstd	Qstd	$\sqrt{\Delta H \left(\frac{Pa}{Pstd}\right) \left(\frac{Tstd}{Ta}\right)}$		Qa	√∆H(Ta/Pa)				
(m3)	(x-axis)	(y-axis)	Va	(x-axis)	(y-axis)				
1.0172	0.7281	1.4293	0.9958	0.7128	0.8762				
1.0130	1.0130	2.0213	0.9917	0.9917	1.2392				
1.0109	1.1358	2.2599	0.9896	1.1120	1.3854				
1.0098	1.1964	2.3702	0.9886	1.1713	1.4530				
1.0046	1.4331	2.8586	0.9835	1.4030	1.7524				
	m= 2.02017			m=	1.26500				
QSTD	b=	-0.03691	QA	b=	-0.02263				
	r=	0.99988		r=	0.99988				

Calculations							
Vstd=	ΔVoI((Pa-ΔP)/Pstd)(Tstd/Ta)	Va=	ΔVol((Pa-ΔP)/Pa)				
Qstd=	Vstd/ΔTime	Qa=	Va/ΔTime				
For subsequent flow rate calculations:							
Qstd=	$1/m\left(\left(\sqrt{\Delta H\left(\frac{Pa}{Pstd}\right)\left(\frac{Tstd}{Ta}\right)}\right)-b\right)$	Qa=	$1/m\left(\left(\sqrt{\Delta H(Ta/Pa)}\right)-b\right)$				

Standard Conditions						
Tstd: 298.15 °κ						
Pstd:	760 mm Hg					
	Key					
	or manometer reading (in H2O)					
ΔP: rootsme	ter manometer reading (mm Hg)					
Ta: actual absolute temperature (°K)						
Pa: actual barometric pressure (mm Hg)						
b: intercept						
m: slope						

RECALIBRATION

US EPA recommends annual recalibration per 1998 40 Code of Federal Regulations Part 50 to 51, Appendix B to Part 50, Reference Method for the Determination of Suspended Particulate Matter in the Atmosphere, 9.2.17, page 30

Tisch Environmental, Inc. 145 South Miami Avenue Village of Cleves, OH 45002 www.tisch-env.cor

TOLL FREE: (877)263-7610

FAX: (513)467-900

ALS Technichem (HK) Pty Ltd

ALS Laboratory Group

ANALYTICAL CHEMISTRY & TESTING SERVICES



SUB-CONTRACTING REPORT

HK1912129 WORK ORDER CONTACT : MR BEN TAM

CLIENT : ACTION UNITED ENVIRONMENT SERVICES AND

CONSULTING

: RM A 20/F., GOLD KING IND BLDG, NO. 35-41 TAI LIN PAI ROAD, **ADDRESS** SUB-BATCH

> : 20-MAR-2019 DATE RECEIVED KWAI CHUNG, N.T. HONG KONG

: 22-MAR-2019 DATE OF ISSUE

PROJECT NO. OF SAMPLES : 1

CLIENT ORDER

General Comments

Sample(s) were received in ambient condition.

Sample(s) analysed and reported on an as received basis.

Calibration was subcontracted to and analysed by Action United Enviro Services.

Signatories

This document has been signed by those names that appear on this report and are the authorised signatories

Signatories Position

Richard Fung General Manager

This is the Final Report and supersedes any preliminary report with this batch number.

Results apply to sample(s) as submitted. All pages of this report have been checked and approved for release.

: HK1912129 WORK ORDER

SUB-BATCH

: 1 : ACTION UNITED ENVIRONMENT SERVICES AND CONSULTING CLIENT

PROJECT



ALS Lab	Client's Sample ID	Sample	Sample Date	External Lab Report No.
ID		Type		
HK1912129-001	S/N: 366407	AIR	20-Mar-2019	366407

Equipment Verification Report (TSP)

Equipment Calibrated:

Type: Laser Dust monitor

Manufacturer: Sibata LD-3B

Serial No. 366407

Equipment Ref: EQ107

Job Order HK1912129

Standard Equipment:

Standard Equipment: Higher Volume Sampler

Location & Location ID: AUES office (calibration room)

Equipment Ref: HVS 018

Last Calibration Date: 12 February 2019

Equipment Verification Results:

Testing Date: 11 March 2019

Hour	Time	Mean Temp °C	Mean Pressure (hPa)	Concentration in mg/m³ (Standard Equipment)	Total Count (Calibrated Equipment)	Count/Minute (Total Count/60min)
2hr00min	09:21 ~ 11:21	18.4	1014.9	0.021	2514	21.0
2hr00min	11:30 ~ 13:30	18.4	1014.9	0.025	2861	23.8
2hr00min	13:40 ~ 15:40	18.4	1014.9	0.032	3211	26.8

Sensitivity Adjustment Scale Setting (Before Calibration) 565 (CPM)

Sensitivity Adjustment Scale Setting (After Calibration) 566 (CPM)

Linear Regression of Y or X

Slope (K-factor): 0.0011

Correlation Coefficient (R) 0.9891

Date of Issue 18 March 2019

Remarks:

- 1. **Strong** Correlation (R>0.8)
- 2. Factor 0.0011 should be apply for TSP monitoring

*If R<0.5, repair or re-verification is required for the equipment

0.035							
0.03	_						
0.025						^	
0.02					/ •		
0.015				$/\!\!-$	0.00	44 00	
0.01			$-\!\!\!/-$			0.011x - 0.0 0.9784	
0.005		$-\!\!\!/$					
0	•		-				
	0	5	10	15	20	25	30

Operator : Fai So Signature : Date : 18 March 2019

QC Reviewer : Ben Tam Signature : Date : 18 March 2019

TSP SAMPLER CALIBRATION CALCULATION SPREADSHEET

Location: Gold King Industrial Building, Kwai Chung

Date of Calibration: 12-Feb-19

Location ID: Calibration Room Next Calibration Date: 12-May-19

CONDITIONS

Sea Level Pressure (hPa)
Temperature (°C)

1024.2 19.0

Corrected Pressure (mm Hg)
Temperature (K)

768.15 292

CALIBRATION ORIFICE

Make->	TISCH
Model->	5025A
Calibration Date->	13-Feb-18

Qstd Slope -> Qstd Intercept -> Expiry Date-> 2.02017 -0.03691 13-Feb-19

CALIBRATION

L								
I	Plate	H20 (L)	H2O (R)	H20	Qstd	I	IC	LINEAR
L	No.	(in)	(in)	(in)	(m3/min)	(chart)	corrected	REGRESSION
	18	4	7.7	11.7	1.738	60	60.94	Slope = 35.5369
	13	2.8	6.9	9.7	1.584	52	52.81	Intercept = -1.8924
	10	1.9	5.4	7.3	1.377	46	46.72	Corr. coeff. = 0.9951
	8	0.6	4	4.6	1.097	38	38.59	
	5	-0.4	3.1	2.7	0.844	27	27.42	

Calculations:

Qstd = 1/m[Sqrt(H20(Pa/Pstd)(Tstd/Ta))-b]

IC = I[Sqrt(Pa/Pstd)(Tstd/Ta)]

Qstd = standard flow rate

IC = corrected chart response

I = actual chart response

m = calibrator Qstd slope

b = calibrator Qstd intercept

Ta = actual temperature during calibration (deg K)

Pstd = actual pressure during calibration (mm Hg)

For subsequent calculation of sampler flow:

1/m((I)[Sqrt(298/Tav)(Pav/760)]-b)

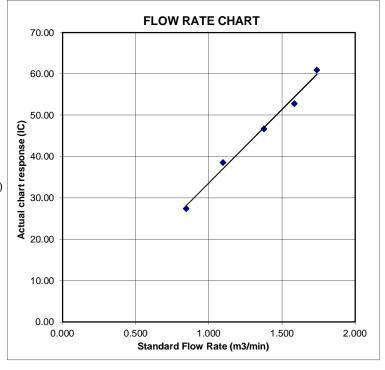
m = sampler slope

b = sampler intercept

I = chart response

Tav = daily average temperature

Pav = daily average pressure





RECALIBRATION DUE DATE:

February 13, 2019

Pertificate d alibration

Calibration Certification Information

Cal. Date: February 13, 2018

Calibration Model #: TE-5025A

Rootsmeter S/N: 438320

Ta: 293

°K

Operator: Jim Tisch

Calibrator S/N: 1612

Pa: 763.3 mm Hg

	Run	Vol. Init (m3)	Vol. Final (m3)	ΔVol. (m3)	ΔTime (min)	ΔP (mm Hg)	ΔH (in H2O)
Г	1	1	2	1	1.3970	3.2	2.00
Г	2	3	4	1	1.0000	6.3	4.00
Г	3	5	6	1	0.8900	7.9	5.00
Г	4	7	8	1	0.8440	8.7	5.50
	5	9	10	1	0.7010	12.6	8.00

	Data Tabulation								
Vstd	Qstd	$\sqrt{\Delta H \left(\frac{Pa}{Pstd}\right) \left(\frac{Tstd}{Ta}\right)}$		Qa	√∆H(Ta/Pa)				
(m3)	(x-axis)	(y-axis)	Va	(x-axis)	(y-axis)				
1.0172	0.7281	1.4293	0.9958	0.7128	0.8762				
1.0130	1.0130	2.0213	0.9917	0.9917	1.2392				
1.0109	1.1358	2.2599	0.9896	1.1120	1.3854				
1.0098	1.1964	2.3702	0.9886	1.1713	1.4530				
1.0046	1.4331	2.8586	0.9835	1.4030	1.7524				
	m= 2.02017			m=	1.26500				
QSTD	b=	-0.03691	QA	b=	-0.02263				
	r=	0.99988		r=	0.99988				

Calculations							
Vstd=	ΔVoI((Pa-ΔP)/Pstd)(Tstd/Ta)	Va=	ΔVol((Pa-ΔP)/Pa)				
Qstd=	Vstd/ΔTime	Qa=	Va/ΔTime				
For subsequent flow rate calculations:							
Qstd=	$1/m\left(\left(\sqrt{\Delta H\left(\frac{Pa}{Pstd}\right)\left(\frac{Tstd}{Ta}\right)}\right)-b\right)$	Qa=	$1/m\left(\left(\sqrt{\Delta H(Ta/Pa)}\right)-b\right)$				

Standard Conditions							
Tstd:	298.15 °K						
Pstd:	760 mm Hg						
	Key						
ΔH: calibrator manometer reading (in H2O)							
ΔP: rootsme	ter manometer reading (mm Hg)						
1	osolute temperature (°K)						
	arometric pressure (mm Hg)						
b: intercept							
m: slope							

RECALIBRATION

US EPA recommends annual recalibration per 1998 40 Code of Federal Regulations Part 50 to 51, Appendix B to Part 50, Reference Method for the Determination of Suspended Particulate Matter in the Atmosphere, 9.2.17, page 30

Tisch Environmental, Inc. 145 South Miami Avenue Village of Cleves, OH 45002 www.tisch-env.cor

TOLL FREE: (877)263-7610

FAX: (513)467-900



Sun Creation Engineering Limited

Calibration & Testing Laboratory

Certificate of Calibration 校正證書

Certificate No.: C193785

證書編號

ITEM TESTED / 送檢項目 (Job No. / 序引編號: IC19-1098)

Date of Receipt / 收件日期: 5 July 2019

Description / 儀器名稱

Sound Level Meter (EO013)

Manufacturer / 製造商

Rion NL-52

Model No. / 型號 Serial No. / 編號

00921191

Supplied By / 委託者

Action-United Environmental Services and Consulting

Unit A, 20/F., Gold King Industrial Building, 35-41 Tai Lin Pai Road, Kwai Chung, N.T.

TEST CONDITIONS / 測試條件

Temperature / 温度 : $(23 \pm 2)^{\circ}$ C

Relative Humidity / 相對濕度 :

 $(50 \pm 25)\%$

Line Voltage / 電壓

TEST SPECIFICATIONS / 測試規範

Calibration

DATE OF TEST / 測試日期

17 July 2019

TEST RESULTS / 測試結果

The results apply to the particular unit-under-test only.

The results do not exceed manufacturer's specification. (after adjustment)

The results are detailed in the subsequent page(s).

The test equipment used for calibration are traceable to National Standards via:

- The Government of The Hong Kong Special Administrative Region Standard & Calibration Laboratory
- The Bruel & Kjaer Calibration Laboratory, Denmark
- Agilent Technologies / Keysight Technologies
- Fluke Everett Service Center, USA

Tested By

測試

K P Cheuk

Assistant Engineer

Certified By 核證

written approval of this laborator

Q Lee Engineer Date of Issue 簽發日期

22 July 2019

The test equipment used for calibration are traceable to the Nation Standards as specified in this certificate. This certificate shall not be reproduced except in full, without the prior



Sun Creation Engineering Limited

Calibration & Testing Laboratory

Certificate of Calibration 校正證書

Certificate No.: C193785

證書編號

1. The unit-under-test (UUT) was allowed to stabilize in the laboratory for over 12 hours, and switched on to warm up for over 10 minutes before the commencement of the test.

2. Self-calibration using the internal standard (After Adjustment) was performed before the test 6.1.1.2 to 6.3.2.

3. The results presented are the mean of 3 measurements at each calibration point.

4. Test equipment:

Equipment ID

Description

Certificate No.

CL280 CL281

40 MHz Arbitrary Waveform Generator Multifunction Acoustic Calibrator

C190176

CDK1806821

5. Test procedure: MA101N.

6. Results:

6.1 Sound Pressure Level

Reference Sound Pressure Level 6.1.1

6.1.1.1 Before Adjustment

	UUT Setting					UUT	IEC 61672
Range	Range Function Frequency Time				Freq.	Reading	Class 1 Spec.
(dB)	(dB) Weighting Weighting				(kHz)	(dB)	(dB)
30 - 130						* 92.8	± 1.1

^{*} Out of IEC 61672 Class 1 Spec.

6.1.1.2 After Adjustment

		Applie	d Value	UUT	IEC 61672		
Range Function Frequency Time				Level	Freq.	Reading	Class 1 Spec.
(dB) Weighting Weighting			(dB)	(kHz)	(dB)	(dB)	
30 - 130					1	94.0	± 1.1

6.1.2 Linearity

	UU	Γ Setting	Applied	d Value	UUT	
Range	Function	Frequency	Time	Level	Freq.	Reading
(dB)		Weighting	Weighting	(dB)	(kHz)	(dB)
30 - 130	L_{A}	A	Fast	94.00	1	94.0 (Ref.)
				104.00		104.0
				114.00		114.0

IEC 61672 Class 1 Spec. : \pm 0.6 dB per 10 dB step and \pm 1.1 dB for overall different.

The test equipment used for calibration are traceable to the Nation Standards as specified in this certificate. This certificate shall not be reproduced except in full, without the prior written approval of this laboratory

本證書所載校正用之測試器材均可溯源至國際標準。局部複印本證書需先獲本實驗所書面批准。

Sun Creation Engineering Limited - Calibration & Testing Laboratory c/o 4/F, 1 Hing On Lane, Tuen Mun, New Territories, Hong Kong 輝創工程有限公司 一 校正及檢測實驗所 c/o 香港新界屯門興安里一號四樓



Sun Creation Engineering Limited

Calibration & Testing Laboratory

Certificate of Calibration 校正證書

Certificate No.: C193785

證書編號

6.2 Time Weighting

	UUT Setting				Applied Value		IEC 61672
Range	Function	Frequency Time		Level	Freq.	Reading	Class 1 Spec.
(dB)		Weighting	Weighting	(dB)	(kHz)	(dB)	(dB)
30 - 130	L_{A}	A	Fast	94.00	1	94.0	Ref.
	Slow				94.0	± 0.3	

6.3 Frequency Weighting

6.3.1 A-Weighting

A- Weighting	- weighting									
	UUT	Setting		Applied Value		UUT	IEC 61672			
Range	Function	Frequency	Time	Level	Freq.	Reading	Class 1 Spec.			
(dB)		Weighting	Weighting	(dB)		(dB)	(dB)			
30 - 130	L_A	A	Fast	94.00	63 Hz	67.8	-26.2 ± 1.5			
					125 Hz	77.8	-16.1 ± 1.5			
					250 Hz	85.4	-8.6 ± 1.4			
					500 Hz	90.8	-3.2 ± 1.4			
					1 kHz	94.0	Ref.			
					2 kHz	95.3	$+1.2 \pm 1.6$			
					4 kHz	95.1	$+1.0 \pm 1.6$			
					8 kHz	93.0	-1.1 (+2.1; -3.1)			
					12.5 kHz	89.6	-4.3 (+3.0 ; -6.0)			

6.3.2 C-Weighting

	UUT	Setting		Applied Value		UUT	IEC 61672
Range	Function	Frequency	Time	Level	Freq.	Reading	Class 1 Spec.
(dB)		Weighting	Weighting	(dB)		(dB)	(dB)
30 - 130	L_{C}	C	Fast	94.00	63 Hz	93.2	-0.8 ± 1.5
					125 Hz	93.8	-0.2 ± 1.5
					250 Hz	94.0	0.0 ± 1.4
					500 Hz	94.1	0.0 ± 1.4
					1 kHz	94.0	Ref.
					2 kHz	93.9	-0.2 ± 1.6
					4 kHz	93.3	-0.8 ± 1.6
					8 kHz	91.1	-3.0 (+2.1; -3.1)
					12.5 kHz	87.7	-6.2 (+3.0 ; -6.0)

The test equipment used for calibration are traceable to the Nation Standards as specified in this certificate. This certificate shall not be reproduced except in full, without the prior written approval of this laboratory



Sun Creation Engineering Limited

Calibration & Testing Laboratory

Certificate of Calibration 校正證書

Certificate No.: C193785

證書編號

Remarks: - UUT Microphone Model No.: UC-59 & S/N: 12910

- Mfr's Spec. : IEC 61672 Class 1

- Uncertainties of Applied Value : 94 dB : 63 Hz - 125 Hz : \pm 0.35 dB

104 dB : 1 kHz : ± 0.10 dB (Ref. 94 dB) 114 dB : 1 kHz : ± 0.10 dB (Ref. 94 dB)

- The uncertainties are for a confidence probability of not less than 95 %.

Note:

Only the original copy or the laboratory's certified true copy is valid.

The values given in this Certificate only relate to the values measured at the time of the test and any uncertainties quoted will not include allowance for the equipment long term drift, variations with environment changes, vibration and shock during transportation, overloading, mis-handling, or the capability of any other laboratory to repeat the measurement. Sun Creation Engineering Limited shall not be liable for any loss or damage resulting from the use of the equipment.

The test equipment used for calibration are traceable to the Nation Standards as specified in this certificate. This certificate shall not be reproduced except in full, without the prior written approval of this laboratory.



Sun Creation Engineering Limited

Calibration & Testing Laboratory

Certificate of Calibration 校正證書

Certificate No.:

C193752

證書編號

ITEM TESTED / 送檢項目 (Job No. / 序引編號: IC19-1098)

Date of Receipt / 收件日期: 9 July 2019

Description / 儀器名稱

Sound Calibrator (EO086)

Manufacturer / 製造商

Rion NC-74

Model No. / 型號

34657230

Serial No. / 編號 Supplied By / 委託者

Action-United Environmental Services and Consulting

Unit A, 20/F., Gold King Industrial Building, 35-41 Tai Lin Pai Road, Kwai Chung, N.T.

TEST CONDITIONS / 測試條件

Temperature / 温度 : $(23 \pm 2)^{\circ}$ C Relative Humidity / 相對濕度 :

 $(50 \pm 25)\%$

Line Voltage / 電壓

TEST SPECIFICATIONS / 測試規節

Calibration check

DATE OF TEST / 測試日期

16 July 2019

TEST RESULTS / 測試結果

The results apply to the particular unit-under-test only.

The results do not exceed manufacturer's specification.

The results are detailed in the subsequent page(s).

The test equipment used for calibration are traceable to National Standards via:

- The Government of The Hong Kong Special Administrative Region Standard & Calibration Laboratory
- The Bruel & Kjaer Calibration Laboratory, Denmark
- Agilent Technologies / Keysight Technologies

- Fluke Everett Service Center, USA

Tested By

測試

K P Cheuk

Assistant Engineer

Certified By 核證

C Lee

Date of Issue 簽發日期

22 July 2019

Engineer

The test equipment used for calibration are traceable to the Nation Standards as specified in this certificate. This certificate shall not be reproduced except in full, without the prior written approval of this laboratory



Sun Creation Engineering Limited

Calibration & Testing Laboratory

Certificate of Calibration 校正證書

Certificate No.: C193752

證書編號

1. The unit-under-test (UUT) was allowed to stabilize in the laboratory for over 12 hours before the commencement of the test.

2. The results presented are the mean of 3 measurements at each calibration point.

3. Test equipment:

> Equipment ID CL130 CL281 TST150A

<u>Description</u> Universal Counter Multifunction Acoustic Calibrator Measuring Amplifier

Certificate No. C183775 CDK1806821 C181288

4. Test procedure: MA100N.

5. Results:

5.1 Sound Level Accuracy

UUT	Measured Value	Mfr's Spec.	Uncertainty of Measured Value
Nominal Value	(dB)	(dB)	(dB)
94 dB, 1 kHz	94.1	± 0.3	± 0.2

Frequency Accuracy 5.2

UUT Nominal Value	Measured Value	Mfr's	Uncertainty of Measured Value
(kHz)	(kHz)	Spec.	(Hz)
1	1.002	1 kHz ± 1 %	± 1

Remark: The uncertainties are for a confidence probability of not less than 95 %.

Only the original copy or the laboratory's certified true copy is valid.

The values given in this Certificate only relate to the values measured at the time of the test and any uncertainties quoted will not include allowance for the equipment long term drift, variations with environment changes, vibration and shock during transportation, overloading, mis-handling, or the capability of any other laboratory to repeat the measurement. Sun Creation Engineering Limited shall not be liable for any loss or damage resulting from the use of the equipment.

The test equipment used for calibration are traceable to the Nation Standards as specified in this certificate. This certificate shall not be reproduced except in full, without the prior written approval of this laboratory



Sun Creation Engineering Limited

Calibration & Testing Laboratory

Certificate of Calibration 校正證書

Certificate No.: C193172

證書編號

ITEM TESTED / 送檢項目 (Job No. / 序引編號: IC19-1098)

Date of Receipt / 收件日期: 18 June 2019

Description / 儀器名稱

Integrating Sound Level Meter (EO009)

Manufacturer / 製造商

Brüel & Kiær

Model No. / 型號

2238

Serial No. / 編號

2285722

Supplied By / 委託者

Action-United Environmental Services and Consulting

Unit A, 20/F., Gold King Industrial Building, 35-41 Tai Lin Pai Road, Kwai Chung, N.T.

TEST CONDITIONS / 測試條件

Temperature / 溫度 :

 $(23 \pm 2)^{\circ}$ C

Relative Humidity / 相對濕度 :

 $(50 \pm 25)\%$

Line Voltage / 電壓

TEST SPECIFICATIONS / 測試規範

Calibration check

DATE OF TEST / 測試日期

19 June 2019

TEST RESULTS / 測試結果

The results apply to the particular unit-under-test only.

The results do not exceed manufacturer's specification.

The results are detailed in the subsequent page(s).

The test equipment used for calibration are traceable to National Standards via:

- The Government of The Hong Kong Special Administrative Region Standard & Calibration Laboratory
- The Bruel & Kjaer Calibration Laboratory, Denmark
- Agilent Technologies / Keysight Technologies
- Fluke Everett Service Center, USA

Tested By

測試

K P Cheuk

Assistant Engineer

Certified By 核證

K C Lee Engineer Date of Issue 簽發日期

20 June 2019

The test equipment used for calibration are traceable to the Nation Standards as specified in this certificate. This certificate shall not be reproduced except in full, without the prior written approval of this laborator

本證書所載校正用之測試器材均可溯源至國際標準。局部複印本證書需先獲本實驗所書面批准。

Sun Creation Engineering Limited - Calibration & Testing Laboratory c/o 4/F, 1 Hing On Lane, Tuen Mun, New Territories, Hong Kong 輝創工程有限公司 一 校正及檢測實驗所 c/o 香港新界屯門興安里一號四樓



Sun Creation Engineering Limited

Calibration & Testing Laboratory

Certificate of Calibration 校正證書

Certificate No.: C193172

證書編號

1. The unit-under-test (UUT) was allowed to stabilize in the laboratory for over 12 hours, and switched on to warm up for over 10 minutes before the commencement of the test.

- 2. Self-calibration using laboratory acoustic calibrator was performed before the test from 6.1.1.2 to 6.4.
- 3. The results presented are the mean of 3 measurements at each calibration point.
- 4. Test equipment:

Equipment ID

Description

Certificate No.

CL280 CL281

40 MHz Arbitrary Waveform Generator

C190176

Multifunction Acoustic Calibrator

CDK1806821

- 5. Test procedure: MA101N.
- 6. Results:
- 6.1 Sound Pressure Level
- 6.1.1 Reference Sound Pressure Level

6.1.1.1 Before Self-calibration

	UUTS	Setting	Applied	Value	UUT	
Range					Freq.	Reading
(dB)	(dB) Weighting Weighting				(kHz)	(dB)
52 - 132	L_{AFP}	A	F	94.00	1	94.3

6.1.1.2 After Self-calibration

UUT Setting				Applied	d Value	UUT	IEC 60651
Range Parameter Frequency Time				Level	Freq.	Reading	Type 1 Spec.
(dB)	(dB) Weighting Weighting				(kHz)	(dB)	(dB)
52 - 132	L_{AFP}	A	F	94.00	1	94.0	± 0.7

6.1.2 Linearity

	UU	Γ Setting	Applied	d Value	UUT	
Range	Parameter	Frequency	Time	Level	Freq.	Reading
(dB)		Weighting	Weighting	(dB)	(kHz)	(dB)
52 - 132	L_{AFP}	A	F	94.00	1	94.0 (Ref.)
				104.00		104.0
TT 0 (0 (1))				114.00		113.9

IEC 60651 Type 1 Spec. : \pm 0.4 dB per 10 dB step and \pm 0.7 dB for overall different.

The test equipment used for calibration are traceable to the Nation Standards as specified in this certificate. This certificate shall not be reproduced except in full, without the prior written approval of this laboratory.



Sun Creation Engineering Limited

Calibration & Testing Laboratory

Certificate of Calibration 校正證書

Certificate No.: C193172

證書編號

6.2 Time Weighting

6.2.1 Continuous Signal

UUT Setting				Applied Value		UUT	IEC 60651		
Range Parameter Frequency Time		Time	Level	Freq.	Reading	Type 1 Spec.			
(dB) Weighting		Weighting	(dB)	(dB) (kHz)		(dB)			
52 - 132	52 - 132 L _{AFP} A F 94.00		94.00	1	94.0	Ref.			
	L_{ASP}		S			94.0	± 0.1		
	L_{AIP}		I			94.1	± 0.1		

6.2.2 Tone Burst Signal (2 kHz)

UUT Setting					Applied Value		IEC 60651
Range	Parameter	Frequency	Time	Level	Burst	Reading	Type 1 Spec.
(dB)		Weighting	Weighting	(dB)	Duration	(dB)	(dB)
32 - 112	L_{AFP}	A	F	106.0	Continuous	106.0	Ref.
	L_{AFMax}				200 ms	105.0	-1.0 ± 1.0
	L_{ASP}		S		Continuous	106.0	Ref.
	L _{ASMax}				500 ms	102.0	-4.1 ± 1.0

6.3 Frequency Weighting

6.3.1 A-Weighting

		Setting		Appl	ied Value	UUT	IEC 60651
Range	Parameter	Frequency	Time	Level	Freq.	Reading	Type 1 Spec.
(dB)		Weighting	Weighting	(dB)		(dB)	(dB)
52 - 132	L_{AFP}	A	F	94.00	31.5 Hz	54.5	-39.4 ± 1.5
					63 Hz	67.8	-26.2 ± 1.5
					125 Hz	77.8	-16.1 ± 1.0
					250 Hz	85.3	-8.6 ± 1.0
					500 Hz	90.7	-3.2 ± 1.0
					1 kHz	94.0	Ref.
					2 kHz	95.2	$+1.2 \pm 1.0$
					4 kHz	94.9	$+1.0 \pm 1.0$
					8 kHz	92.8	-1.1 (+1.5; -3.0)
					12.5 kHz	89.7	-4.3 (+3.0 ; -6.0)

The test equipment used for calibration are traceable to the Nation Standards as specified in this certificate. This certificate shall not be reproduced except in full, without the prior written approval of this laboratory.



Sun Creation Engineering Limited

Calibration & Testing Laboratory

Certificate of Calibration 校正證書

Certificate No.: C193172

證書編號

6.3.2 C-Weighting

	UUT	Setting		Appl	ied Value	UUT	IEC 60651
Range	Parameter	Frequency	Time	Level	Freq.	Reading	Type 1 Spec.
(dB)		Weighting	Weighting	(dB)	-	(dB)	(dB)
52 - 132	L_{CFP}	С	F	94.00	31.5 Hz	90.9	-3.0 ± 1.5
					63 Hz	93.2	-0.8 ± 1.5
					125 Hz	93.8	-0.2 ± 1.0
					250 Hz	94.0	0.0 ± 1.0
					500 Hz	94.0	0.0 ± 1.0
					1 kHz	94.0	Ref.
					2 kHz	93.8	-0.2 ± 1.0
					4 kHz	93.1	-0.8 ± 1.0
					8 kHz	90.9	-3.0 (+1.5 ; -3.0)
					12.5 kHz	87.8	-6.2 (+3.0 ; -6.0)

6.4 Time Averaging

UUT Setting			Applied Value					UUT	IEC 60804	
Range	Parameter	Frequency	Integrating	Frequency	Burst	Burst	Burst	Equivalent	Reading	Type 1
(dB)		Weighting	Time	(kHz)	Duration	Duty	Level	Level	(dB)	Spec.
					(ms)	Factor	(dB)	(dB)		(dB)
32 - 112	L_{Aeq}	A	10 sec.	4	1	1/10	110.0	100	99.9	± 0.5
						1/10 ²		90	89.8	± 0.5
			60 sec.			$1/10^{3}$		80	79.1	± 1.0
			5 min.			1/10 ⁴		70	69.1	± 1.0

Remarks: - UUT Microphone Model No.: 4188 & S/N: 2812706

- Mfr's Spec. : IEC 60651 Type 1 & IEC 60804 Type 1

- Uncertainties of Applied Value : 94 dB : 31.5 Hz - 125 Hz : \pm 0.35 dB

250 Hz - 500 Hz : ± 0.30 dB 1 kHz : ± 0.20 dB 2 kHz - 4 kHz : ± 0.35 dB 8 kHz : ± 0.45 dB

12.5 kHz : ± 0.70 dB

- The uncertainties are for a confidence probability of not less than 95 %.

Note:

Only the original copy or the laboratory's certified true copy is valid.

The values given in this Certificate only relate to the values measured at the time of the test and any uncertainties quoted will not include allowance for the equipment long term drift, variations with environment changes, vibration and shock during transportation, overloading, mis-handling, or the capability of any other laboratory to repeat the measurement. Sun Creation Engineering Limited shall not be liable for any loss or damage resulting from the use of the equipment.

The test equipment used for calibration are traceable to the Nation Standards as specified in this certificate. This certificate shall not be reproduced except in full, without the prior written approval of this laboratory.

本證書所載校正用之測試器材均可溯源至國際標準。局部複印本證書需先獲本實驗所書面批准。

Sun Creation Engineering Limited – Calibration & Testing Laboratory c/o 4/F, 1 Hing On Lane, Tuen Mun, New Territories, Hong Kong 輝創工程有限公司 — 校正及檢測實驗所 c/o 香港新界屯門興安里一號四樓



ALS Technichem (HK) Pty Ltd

11/F, Chung Shun Knitting Centre 1-3 Wing Yip Street, Kwai Chung N.T., Hong Kong T: +852 2610 1044 | F: +852 2610 2021

REPORT OF EQUIPMENT PERFORMANCE CHECK/CALIBRATION

CONTACT: BEN TAM WORK ORDER: HK1946527

CLIENT: ACTION UNITED ENVIRONMENT SERVICES AND

CONSULTING

ADDRESS: RM A 20/F., GOLD KING IND BLDG, SUB-BATCH: (

NO. 35-41 TAI LIN PAI ROAD,

KWAI CHUNG, N.T. HONG KONG

DATE RECEIVED: 30-Oct-2019

DATE OF ISSUE: 06-Nov-2019

COMMENTS

Equipment information (Brand name, Model No., Serial No. and Equipment No.) is provided by client. The performance of the equipment stated in this report is checked with independent reference material and results compared against a calibrated secondary source.

The "Tolerance Limit" quoted is the acceptance criteria applicable for similar equipment used by the ALS Hong Kong laboratory or quoted from relevant international standards.

The "Next Calibration Date" is recommended according to best practice principle as practised by the ALS Hong Kong laboratory or quoted from relevant international standards.

Scope of Test: Dissolved Oxygen and Temperature

Equipment Type: Dissolved Oxygen Meter

Brand Name/ Model No.: YSI Pro 20
Serial No./ Equipment No.: 12C100570
Date of Calibration: 05-Nov-2019

NOTES

This is the Final Report and supersedes any preliminary report with this batch number.

Results apply to sample(s) as submitted. All pages of this report have been checked and approved for release.

Ms. Lin Wai Yu, Iris

Assistant Manager - Inorganic

This report may not be reproduced except with prior written approval from ALS Technichem (HK) Pty Ltd.

REPORT OF EQUIPMENT PERFORMANCE CHECK/CALIBRATION

WORK ORDER: HK1946527

SUB-BATCH: 0

DATE OF ISSUE: 06-Nov-2019

CLIENT: ACTION UNITED ENVIRONMENT SERVICES AND CONSULTING

Equipment Type: Dissolved Oxygen Meter

Brand Name/ Model No.:

YSI Pro 20

Serial No./

12C100570

Equipment No.: 05-Nov-2019

Date of Next Calibration: 05-Feb-2020

PARAMETERS:

Dissolved Oxygen Method Ref: APHA (21st edition), 4500-O: G

Expected Reading (mg/L)	Displayed Reading (mg/L)	Tolerance (mg/L)
7.90	7.92	+0.02
6.02	5.94	-0.08
5.10	5.23	+0.13
	Tolerance Limit (mg/L)	±0.20

Temperature

Method Ref: Section 6 of International Accreditation New Zealand Technical

Guide No. 3 Second edition March 2008: Working Thermometer Calibration Procedure.

Expected Reading (°C)	Displayed Reading (°C)	Tolerance (°C)
9.0	10.1	+1.1
25.0	23.9	-1.1
39.0	38.1	-0.9
	Tolerance Limit (°C)	±2.0

Remark: "Displayed Reading" presents the figures shown on item under calibration / checking regardless of equipment precision or significant figures.

16.3

Ms. Lin Wai Yu, Iris

Assistant Manager - Inorganic



ALS Technichem (HK) Pty Ltd

11/F, Chung Shun Knitting Centre 1-3 Wing Yip Street, Kwai Chung N.T., Hong Kong T: +852 2610 1044 | F: +852 2610 2021

REPORT OF EQUIPMENT PERFORMANCE CHECK/CALIBRATION

CONTACT: BEN TAM WORK ORDER: HK1946533

CLIENT: ACTION UNITED ENVIRONMENT SERVICES AND

CONSULTING

ADDRESS: RM A 20/F., GOLD KING IND BLDG, SUB-BATCH:

NO. 35-41 TAI LIN PAI ROAD,

KWAI CHUNG, N.T. HONG KONG

DATE RECEIVED: 30-Oct-2019

DATE OF ISSUE: 06-Nov-2019

COMMENTS

Equipment information (Brand name, Model No., Serial No. and Equipment No.) is provided by client. The performance of the equipment stated in this report is checked with independent reference material and results compared against a calibrated secondary source.

The "Tolerance Limit" quoted is the acceptance criteria applicable for similar equipment used by the ALS Hong Kong laboratory or quoted from relevant international standards.

The "Next Calibration Date" is recommended according to best practice principle as practised by the ALS Hong Kong laboratory or quoted from relevant international standards.

Scope of Test: Turbidity

Equipment Type: Turbidimeter

Brand Name/ Model No.: 2100Q

Serial No./ Equipment No.: 12060C018266 Date of Calibration: 05-Nov-2019

NOTES

This is the Final Report and supersedes any preliminary report with this batch number.

Results apply to sample(s) as submitted. All pages of this report have been checked and approved for release.

Ms. Lin Wai Yu, Iris

Assistant Manager - Inorganic

This report may not be reproduced except with prior written approval from ALS Technichem (HK) Pty Ltd.

REPORT OF EQUIPMENT PERFORMANCE CHECK/CALIBRATION

WORK ORDER: HK1946533

SUB-BATCH: 0

DATE OF ISSUE: 06-Nov-2019

CLIENT: ACTION UNITED ENVIRONMENT SERVICES AND CONSULTING

Equipment Type: Turbidimeter

Brand Name/ Model No.:

2100Q

Serial No./ Equipment No.:

12060C018266

Date of Calibration: 05-Nov-2019

Date of Next Calibration: 05-Feb-2020

PARAMETERS:

Turbidity Method Ref: APHA (21st edition), 2130B

Expected Reading (NTU)	Displayed Reading (NTU)	Tolerance (%)
0	0.33	
4	4.37	+9.3
40	44.0	+10.0
80	78.9	-1.4
400	430	+7.5
800	727	-9.1
	Tolerance Limit (%)	±10.0

Remark: "Displayed Reading" presents the figures shown on item under calibration / checking regardless of equipment precision or significant figures.

N:5

Ms. Lin Wai Yu, Iris

Assistant Manager - Inorganic



ALS Technichem (HK) Pty Ltd

11/F, Chung Shun Knitting Centre 1-3 Wing Yip Street, Kwai Chung N.T., Hong Kong T: +852 2610 1044 | F: +852 2610 2021

REPORT OF EQUIPMENT PERFORMANCE CHECK/CALIBRATION

CONTACT: MR BEN TAM WORK ORDER: HK1951767

CLIENT: ACTION UNITED ENVIRONMENT SERVICES AND

CONSULTING

ADDRESS: RM A 20/F., GOLD KING IND BLDG, SUB-BATCH: (

NO. 35-41 TAI LIN PAI ROAD,

KWAI CHUNG, N.T. HONG KONG

DATE RECEIVED: 06-Dec-2019

DATE OF ISSUE: 13-Dec-2019

COMMENTS

Equipment information (Brand name, Model No., Serial No. and Equipment No.) is provided by client. The performance of the equipment stated in this report is checked with independent reference material and results compared against a calibrated secondary source.

The "Tolerance Limit" quoted is the acceptance criteria applicable for similar equipment used by the ALS Hong Kong laboratory or quoted from relevant international standards.

The "Next Calibration Date" is recommended according to best practice principle as practised by the ALS Hong Kong laboratory or quoted from relevant international standards.

Scope of Test: pH Value and Temperature

Equipment Type: pH meter
Brand Name/ Model No.: AZ 8685
Serial No./ Equipment No.: 1246609
Date of Calibration: 13-Dec-2019

NOTES

This is the Final Report and supersedes any preliminary report with this batch number.

Results apply to sample(s) as submitted. All pages of this report have been checked and approved for release.

Ms. Lin Wai Yu, Iris

Assistant Manager - Inorganic

This report may not be reproduced except with prior written approval from ALS Technichem (HK) Pty Ltd.

REPORT OF EQUIPMENT PERFORMANCE CHECK/CALIBRATION

WORK ORDER: HK1951767

SUB-BATCH:

DATE OF ISSUE: 13-Dec-2019

CLIENT: ACTION UNITED ENVIRONMENT SERVICES AND CONSULTING

Equipment Type: pH meter Brand Name/ AZ 8685

Model No.:

Serial No./ 1246609 Equipment No.:

Date of Calibration: Date of Next Calibration: 13-Dec-2019 13-Mar-2020

PARAMETERS:

pH Value Method Ref: APHA (21st edition), 4500H:B

,		
Expected Reading (pH unit)	Displayed Reading (pH unit)	Tolerance (pH unit)
4.0	4.1	+0.10
7.0	6.8	-0.20
10.0	10.0	+0.00
	Tolerance Limit (pH unit)	±0.20

Temperature Method Ref: Section 6 of International Accreditation New Zealand Technical

Guide No. 3 Second edition March 2008: Working Thermometer Calibration Procedure.

	· ·	
Expected Reading (°C)	Displayed Reading (°C)	Tolerance (°C)
12.0	12.5	+0.5
21.5	21.0	-0.5
41.5	40.5	-1.0
	Tolerance Limit (°C)	±2.0

Remark: "Displayed Reading" presents the figures shown on item under calibration / checking regardless of equipment precision or significant figures.

Ms. Lin Wai Yu, Iris

Assistant Manager - Inorganic



Hong Kong Accreditation Service 香港認可處

Certificate of Accreditation

認可證書

This is to certify that 特此證明

ALS TECHNICHEM (HK) PTY LIMITED

11/F., Chung Shun Knitting Centre, 1-3 Wing Yip Street, Kwai Chung, New Territories, Hong Kong 香港新界葵涌永業街1-3號忠信針織中心11樓

has been accepted by the HKAS Executive, on the recommendation of the Accreditation Advisory Board, as a 為香港認可處執行機關根據認可諮詢委員會建議而接受的

HOKLAS Accredited Laboratory

「香港實驗所認可計劃」認可實驗所

This laboratory meets the requirements of ISO / IEC 17025: 2005 – General requirements for the competence 此實驗所符合ISO / IEC 17025: 2005 -《測試及校正實驗所能力的通用規定》所訂的要求, of testing and calibration laboratories and it has been accredited for performing specific tests or calibrations as 獲認可進行載於香港實驗所認可計劃《認可實驗所名冊》內下述測試類別中的指定 listed in the HOKLAS Directory of Accredited Laboratories within the test category of 測試或校正工作

Environmental Testing

環境測試

This laboratory is accredited in accordance with the recognised International Standard ISO / IEC 17025: 2005. 本實驗所乃根據公認的國際標準 ISO / IEC 17025 : 2005 獲得認可。 This accreditation demonstrates technical competence for a defined scope and the operation of a laboratory 這項認可資格演示在指定範疇所需的技術能力及實驗所質量管理體系的運作 quality management system (see joint IAF-ILAC-ISO Communiqué). (見國際認可論壇、國際實驗所認可合作組織及國際標準化組織的聯合公報)。

The common seal of the Hong Kong Accreditation Service is affixed hereto by the authority of the HKAS Executive 香港認可處根據認可處執行機關的權限在此蓋上通用印章

CHAN Sing Sing, Terence, Executive Administrator

執行幹事 陳成城 Issue Date: 5 May 2009

簽發日期:二零零九年五月五日

註冊號碼:

Registration Number: HIKLAS 066

Date of First Registration: 15 September 1995 首次註冊日期:一九九五年九月十五日

Appendix G

Event and Action Plan

Event and Action Plan for Air Quality

Event	ET		IEC	ER	Action Contractor
Action Level			ILO	Ln	Contractor
Exceedance for one sample	I. Identify source, investigate the causes of exceedance and propose remedial measures; Inform IEC and ER; Repeat measurement to confirm finding; Increase monitoring frequency to daily.	Check monitoring d submitted by ET; Check Contractor's working method.	ata 1. Notify Contr	unac pract 2. An meth	octify any ceptable ice; nend working ods if opriate.
Exceedance for two or more consecutive samples	1. Identify source; 2. Inform IEC and ER; 3. Advise the ER on the effectiveness of the proposed remedial measures; 4. Repeat measurements to confirm findings; 5. Increase monitoring frequency to daily; 6. Discuss with IEC and Contractor on remedial actions required; 7. If exceedance continues, arrange meeting with IEC and ER; 8. If exceedance stops, cease additional monitoring.	1. Check monitoring d submitted by ET; 2. Check Contractor's working method; 3. Discuss with ET an Contractor on possible remedial measures; 4. Advise the ET on the effectiveness of the proposed remedial measures; 5. Monitor the implementation of remeasures.	notification of fin writing; 2. Notify Control 3. Ensure rem measures proj implemented.	failure for re within actor; days edial 2. Im perly agree 3. An	ibmit proposals imedial to ER in 3 working of notification; plement the ed proposals; nend proposal if ppropriate.
1. Exceedance for one sample	I. Identify source, investigate the causes of exceedance and propose remedial measures; Inform ER, Contractor and EPD; Repeat measurement to confirm finding; Increase monitoring frequency to daily; Assess effectiveness of Contractor's remedial actions and keep IEC, EPD and ER informed of the results.	Check monitoring of submitted by ET; Check Contractor's working method; Discuss with ET an Contractor on possible remedial measures; Advise the ER on the proposed remedial measures; Monitor theimplementation of remedial measures.	notification of in writing; 2. Notify Control d 3. Ensure rem measures pro implemented.	failure action further actor; exception for respect to IEI working 3. Imagree 4. An	ke immediate n to avoid er edance; ibmit proposals medial actions C within 3 ing days of cation; plement the ed proposals; nend proposal if opriate.
Exceedance for two or more consecutive samples	1. Notify IEC, ER, Contractor and EPD; 2. Identify source; 3. Repeat measurement to confirm findings; 4. Increase monitoring frequency to daily; 5. Carry out analysis of Contractor's working procedures to determine possible mitigation to be implemented; 6. Arrange meeting with IEC	1. Check monitoring of submitted by ET; 2. Check Contractor's working method; 3. Discuss amongst ET, and Contractor or the potential remedial actions; 4. Review Contractor' remedial actions whenever necessary the assure their effectiveness and adventions.	notification of in writing; 2. Notify Control R, 3. In consolidate with the IEC, a with the Control the remediate measures to be implemented; 0. 4. Ensure remeasures profits	failure action further actor; 2. Su ation for reagree to IEI actor working al notifice 3. Impagree action agree action agree action 4. Re	ke immediate n to avoid er exceedance; ibmit proposals medial actions C within 3 ing days of cation; plement the ed proposals; submit osals if problem ot
remed 7. Ass Contraction and E the re 8. If e	dial actions to be taken; 5. Mo sess effectiveness of imple actor's remedial meas is and keep IEC, EPD R informed of	R accordingly; nitor the mentation of remedial ures.	5. If exceedance continues, consider what portion of the work is responsible and instruct the Contractor to stop that portion of work until the exceedance is abated.	under contro 5. Stop the re portion of we determined b ER until the exceedance abated.	elevant orks as by the

Event and Action Plan for Construction Noise

Action Level	1. Notify ER, IEC and Contractor; 2. Carry out investigation; 3. Report the results of investigation to the IEC, ER and Contractor; 4. Discuss with the IEC and Contractor on remedial measures required; 5. Increase monitoring frequency to check mitigation effectiveness. 1. Inform IEC, ER.	1. Review the investigation results submitted by the ET; 2. Review the proposed remedial measures by the Contractor and advise the ER accordingly; 3. Advise the ER on the effectiveness of the proposed remedial measures.	1. Confirm receipt of notification of failure in writing; 2. Notify Contractor; 3. In consolidation with the IEC, agree with the Contractor on the remedial measures to be implemented; 4. Supervise the implementation of remedial measures. 1. Confirm receipt of	Action Contractor 1. Submit noise mitigation proposals to IEC and ER; 2. Implement noise mitigation proposals.
Limit	1. Inform IEC, EH, Contractor and EPD; 2. Repeat measurements to confirm findings; 3. Increase monitoring frequency; 4. Identify source and investigate the cause of exceedance; 5. Carry out analysis of Contractor's working procedures; 6. Discuss with the IEC, Contractor and ER on remedial measures required; 7. Assess effectiveness of Contractor's remedial actions and keep IEC, EPD and ER informed of the results; 8. If exceedance stops, cease additional monitoring.	Discuss amongst ER, ET, and Contractor on the potential remedial actions; Review Contractor's remedial actions whenever necessary to assure their effectiveness and advise the ER accordingly.	1. Confirm receipt of notification of failure in writing: 2. Notify Contractor; 3. In consolidation with the IEC, agree with the Contractor on the remedial measures to be implemented; 4. Supervise the implementation of remedial measures; 5. If exceedance continues, consider stopping the Contractor to continue working on that portion of work which causes the exceedance until the exceedance is abated.	action to avoid further exceedance: 2. Submit proposals for remedial actions to IEC and ER within 3 working days of notification; 3. Implement the agreed proposals; 4. Submit further proposal if problem still not under control; 5. Stop the relevant portion of works as instructed by the ER until the exceedance is abated.

Event and Action Plan for Water Quality

EVENT				ACTION
Action level being exceeded by one sampling day	1. Repeat in-situ measurement to confirm findings; 2. Identify reasons for non-compliance and sources of impact; 3. Inform IEC and Contractor; 4. Check monitoring data, all plant, equipment and Contractor's working methods; 5. Discuss mitigation measures with IEC and Contractor; 6. Repeat measurement on next day of exceedance.	1. Discuss with ET and Contractor on the mitigation measures; 2. Review proposals on mitigation measures submitted by Contractor and advise the ER accordingly; 3. Assess the effectiveness of the implemented mitigation measures	1. Discuss with IEC on the proposed mitigation measures; 2. Make agreement on the mitigation measures to be implemented; 3. Assess the effectiveness of the implemented mitigation measures	CONTRACTOR 1. Inform the ER and confirm notification of the noncompliance in writing; 2. Rectify unacceptable practice; 3. Check all plant and equipment; 4. Consider changes of working methods; 5. Discuss with ET and IEC and propose mitigation measures to IEC and ER; 6. Implement the agreed mitigation measures.
Action Level being exceeded by more than two consecutive sampling days	1. Repeat in-situ measurement to confirm findings; 2. Identify reasons for non-compliance and sources of impact; 3. Inform IEC and Contractor; 4. Check monitoring data, all plant, equipment and Contractor's working methode: 5. Discuss mitigation measures with IEC and Contractor; 6. Ensure mitigation measures are implemented; 7. Prepare to increase the monitoring frequency to daily; 8. Repeat measurement on next day of exceedance.	Discuss with ET and Contractor on the mitigation measures; Review proposals on mitigation measures submitted by Contractor and advise the ER accordingly; Assess the effectiveness of the implemented mitigation measures	Discuss with IEC on the proposed mitigation measures; Make agreement on the mitigation measures to be implemented; Assess the effectiveness of the implemented mitigation measures	Inform the ER and confirm notification of the non-compliance in writing; Rectify unacceptable practice; Check all plant and equipment; Consider changes of working methods; Discuss with ET and IEC and propose mitigation measures to IEC and ER within 2 working days. Implement the agreed mitigation measures.
Limit Level being exceeded by one sampling day	1. Repeat in-situ measurement to confirm findings; 2. Identify reasons for non-compliance and sources of impact; 3. Inform IEC, Contractor and EPD; 4. Check monitoring data, all plant, equipment and Contractor's working methods; 5. Discuss mitigation measures with IEC, ER and Contractor; 6. Ensure mitigation measures are implemented; 7. Increase the monitoring frequency to daily until no exceedance of Limit Level.	Discuss with ET and Contractor on the mitigation measures; Review proposals on mitigation measures submitted by Contractor and advise the ER accordingly; Assess the effectiveness of the implemented mitigation measures	Discuss with IEC, ET and Contractor on the proposed mitigation measures; Request Contractor to critically review the working methods; Make agreement on the mitigation measures to be implemented; Assess the effectiveness of the implemented mitigation measures	1. Inform the ER and confirm notification of the non-compliance in writing; 2. Rectify unacceptable practice; 3. Check all plant and equipment; 4. Consider changes of working methods; 5. Discuss with ET, IEC and ER and propose mitigation measures to IEC and ER within 3 working days; 6. Implement the agreed mitigation measures.
Limit level being exceeded by more than one consecutive sampling days	1. Repeat in-situ measurement to confirm findings; 2. Identify reasons for non-compliance and sources of impact; 3. Inform IEC, Contractor and EPD; 4. Check monitoring data, all plant, equipment and Contractor's working methods; 5. Discuss mitigation measures with IEC, ER and Contractor; 6. Ensure mitigation measures are implemented; 7. Increase the monitoring frequency to daily until no exceedance of Limit Level for two consecutive days.	Discuss with ET and Contractor on the mitigation measures; Review proposals on mitigation measures submitted by Contractor and advise the ER accordingly; Assess the effectiveness of the implemented mitigation measures.	Discuss with IEC, ET and Contractor on the proposed mitigation measures; Request Contractor to critically review the working methods; Make agreement on the mitigation measures to be implemented; Assess the effectiveness of the implemented mitigation measures; Consider and instruct, if necessary, the Contractor to slow down or to stop all or part of the construction activities until no exceedance of Limit Level.	1. Inform the ER and confirm notification of the non-compliance in writing; 2. Rectify unacceptable practice; 3. Check all plant and equipment; 4. Consider changes of working methods; 5. Discuss with ET, IEC and ER and propose mitigation measures to IEC and ER within 3 working days; 6. Implement the agreed mitigation measures; 7. As directed by the ER, to slow down or to stop all or part of the construction activities.

Appendix H

Impact Monitoring Schedule

Impact Monitoring Schedule for Reporting Period – January 2020

	Date	Dust Mo	onitoring	Noise Menitorina	Water Orolity
	Date	1-hour TSP	24-hour TSP	Noise Monitoring	Water Quality
Wed	1-Jan-20				
Thu	2-Jan-20		AM4b, AM5, AM6, AM7b & AM8		All Water Quality Monitoring Locations
Fri	3-Jan-20	AM4b, AM5, AM6, AM7b & AM8		NM3, NM4, NM5, NM6 & NM7	
Sat	4-Jan-20		AM1c, AM2, AM3 & AM9b		All Water Quality Monitoring Locations
Sun	5-Jan-20				
Mon	6-Jan-20	AM1c, AM2, AM3 & AM9b		NM1, NM2a, NM8, NM9 & NM10	All Water Quality Monitoring Locations
Tue	7-Jan-20				
Wed	8-Jan-20		AM4b, AM5, AM6, AM7b & AM8		All Water Quality Monitoring Locations
Thu	9-Jan-20	AM4b, AM5, AM6, AM7b & AM8		NM3, NM4, NM5, NM6 & NM7	
Fri	10-Jan-20		AM1c, AM2, AM3 & AM9b		All Water Quality Monitoring Locations
Sat	11-Jan-20	AM1c, AM2, AM3 & AM9b			
Sun	12-Jan-20				
Mon	13-Jan-20				All Water Quality Monitoring Locations
Tue	14-Jan-20		AM4b, AM5, AM6, AM7b & AM8		
Wed	15-Jan-20	AM4b, AM5, AM6, AM7b & AM8		NM3, NM4, NM5, NM6 & NM7	All Water Quality Monitoring Locations
Thu	16-Jan-20		AM1c, AM2, AM3 & AM9b		
Fri	17-Jan-20	AM1c, AM2, AM3 & AM9b		NM1, NM2a, NM8, NM9 & NM10	All Water Quality Monitoring Locations
Sat	18-Jan-20				
Sun	19-Jan-20				
Mon	20-Jan-20	AM4b, AM5, AM6, AM7b & AM8	AM4b, AM5, AM6, AM7b & AM8	NM3, NM4, NM5, NM6 & NM7	All Water Quality Monitoring Locations
Tue	21-Jan-20				
Wed	22-Jan-20		AM1c, AM2, AM3 & AM9b		All Water Quality Monitoring Locations
Thu	23-Jan-20	AM1c, AM2, AM3 & AM9b	AM4b, AM5, AM6, AM7b & AM8	NM1, NM2a, NM8, NM9 & NM10	
Fri	24-Jan-20	AM4b, AM5, AM6, AM7b & AM8	AM1c, AM2, AM3 & AM9b		All Water Quality Monitoring Locations
Sat	25-Jan-20				
Sun	26-Jan-20				
Mon Tue	27-Jan-20 28-Jan-20				
Wed	29-Jan-20	AM1c, AM2, AM3 &	AM4b, AM5, AM6,	NM1, NM2a, NM8,	All Water Quality Monitoring
Thu	30-Jan-20	AM9b AM4b, AM5, AM6,	AM7b & AM8 AM4b, AM5, AM6,	NM9 & NM10 NM3, NM4, NM5,	Locations
Fri	31-Jan-20	AM7b & AM8	AM7b & AM8	NM6 & NM7	All Water Quality Monitoring Locations

Monitoring Day
Sunday or Public Holiday

Impact Monitoring Schedule for next Reporting Period – February 2020

	Date	Dust Mo	onitoring	Noise Monitoring	Water Quality
	Date	1-hour TSP	24-hour TSP	Noise Wolfton	water Quanty
Sat	1-Feb-20				
Sun	2-Feb-20				
Mon	3-Feb-20	AM1c, AM2, AM3 & AM9b	AM4b, AM5, AM6, AM7b & AM8	NM1, NM2a, NM8, NM9 & NM10	All Water Quality Monitoring Locations
Tue	4-Feb-20	AM4b, AM5, AM6, AM7b & AM8		NM3, NM4, NM5, NM6 & NM7	
Wed	5-Feb-20		AM1c, AM2, AM3 & AM9b		All Water Quality Monitoring Locations
Thu	6-Feb-20				
Fri	7-Feb-20				All Water Quality Monitoring Locations
Sat	8-Feb-20	AM1c, AM2, AM3 & AM9b	AM4b, AM5, AM6, AM7b & AM8		
Sun	9-Feb-20				
Mon	10-Feb-20	AM4b, AM5, AM6, AM7b & AM8		NM3, NM4, NM5, NM6 & NM7	All Water Quality Monitoring Locations
Tue	11-Feb-20		AM1c, AM2, AM3 & AM9b		
Wed	12-Feb-20				All Water Quality Monitoring Locations
Thu	13-Feb-20				
Fri	14-Feb-20	AM1c, AM2, AM3 & AM9b	AM4b, AM5, AM6, AM7b & AM8	NM1, NM2a, NM8, NM9 & NM10	All Water Quality Monitoring Locations
Sat	15-Feb-20	AM4b, AM5, AM6, AM7b & AM8			
Sun	16-Feb-20				
Mon	17-Feb-20		AM1c, AM2, AM3 & AM9b		All Water Quality Monitoring Locations
Tue	18-Feb-20				
Wed	19-Feb-20				All Water Quality Monitoring Locations
Thu	20-Feb-20	AM1c, AM2, AM3 & AM9b	AM4b, AM5, AM6, AM7b & AM8	NM1, NM2a, NM8, NM9 & NM10	
Fri	21-Feb-20	AM4b, AM5, AM6, AM7b & AM8		NM3, NM4, NM5, NM6 & NM7	All Water Quality Monitoring Locations
Sat	22-Feb-20		AM1c, AM2, AM3 & AM9b		
Sun	23-Feb-20				
Mon	24-Feb-20				All Water Quality Monitoring Locations
Tue	25-Feb-20				
Wed	26-Feb-20	AM1c, AM2, AM3 & AM9b	AM4b, AM5, AM6, AM7b & AM8	NM1, NM2a, NM8, NM9 & NM10	All Water Quality Monitoring Locations
Thu	27-Feb-20	AM4b, AM5, AM6, AM7b & AM8		NM3, NM4, NM5, NM6 & NM7	
Fri	28-Feb-20		AM1c, AM2, AM3 & AM9b		All Water Quality Monitoring Locations
Sat	29-Feb-20				

Monitoring Day	
Sunday or Public Holiday	

Appendix I

Database of Monitoring Result



24-hour TSP Monitoring Data

DATE	SAMPLE	EL	APSED TIM	1E	CHAR			AVG TEMP	AVG AIR PRESS	STANDARD FLOW RATE	AIR VOLUME		g)	DUST WEIGHT COLLECTED	24-HR TSP
	NUMBER	INITIAL	FINAL	(min)	MIN	MAX	AVG	(℃)	(hPa)	(m³/min)	(std m ³)	INITIAL	FINAL	(g)	$(\mu g/m^3)$
AM1c – Ope	n Area, Tsu	ng Yuen H	la Village N	0.63											
4-Jan-20	25165	16985.14	17009.15	1440.60	30	31	30.5	17	1020.3	1.09	1576	2.7759	2.8418	0.0659	42
10-Jan-20	25241	17009.15	17033.15	1440.00	30	31	30.5	16.8	1020.2	1.09	1576	2.755	2.834	0.0790	50
16-Jan-20	25248	17033.15	17057.15	1440.00	30	31	30.5	19.8	1017.7	1.09	1567	2.7488	2.838	0.0892	57
22-Jan-20	25256	17057.15	17081.15	1440.00	32	32	32.0	15	1020.1	1.14	1645	2.7568	2.8369	0.0801	49
24-Jan-20	25313	17081.15	17105.15	1440.00	28	28	28.0	15.7	1020.1	1.07	1544	2.8050	2.8221	0.0171	11
30-Jan-20	25304	17105.15	17129.15	1440.00	32	32	32.0	16.1	1020.4	1.13	1633	2.8097	2.8388	0.0291	18
AM2 - Villag	e House ne	ar Lin Ma	Hang Road												
4-Jan-20	25166	12600.20	12624.17	1438.20	31	32	31.5	17	1020.3	0.91	1302	2.7880	2.9490	0.1610	124
10-Jan-20	25242	12624.17	12648.35	1450.80	52	52	52.0	16.8	1020.2	1.49	2169	2.7752	3.0577	0.2825	130
16-Jan-20	25250	12648.35	12672.71	1461.60	52	52	52.0	19.8	1017.7	1.49	2171	2.7744	3.0660	0.2916	134
22-Jan-20	25257	12672.71	12697.04	1459.80	50	50	50.0	15	1020.1	1.44	2105	2.7760	2.9675	0.1915	91
24-Jan-20	25314	12697.04	12721.53	1469.40	30	30	30.0	21.5	1018.1	0.85	1256	2.8290	2.9118	0.0828	66
30-Jan-20	25282	12721.53	12745.53	1440.00	32	32	32.0	15.1	1020.4	0.92	1329	2.7938	2.8849	0.0911	69
AM3 - Ta Kv	wu Ling Fir	e Service S	tation of Ta	Kwu Lin	g Villag	ge	-						•		
4-Jan-20	25167	16319.4	16343.4	1440.00	31	32	31.5	17	1020.3	1.03	1487	2.7666	2.8303	0.0637	43
10-Jan-20	25190	16343.4	16367.4	1440.00	31	32	31.5	16.8	1020.2	1.03	1488	2.77	2.873	0.1030	69
16-Jan-20	25249	16367.4	16391.4	1440.00	32	32	32	19.8	1017.7	1.04	1500	2.792	2.8431	0.0511	34
22-Jan-20	25258	16391.4	16415.38	1438.80	30	30	30	15	1020.1	0.99	1429	2.7643	2.8432	0.0789	55
24-Jan-20	25312	16415.38	16439.42	1442.40	30	31	30.5	15.7	1020.1	1.01	1451	2.8507	2.8975	0.0468	32
30-Jan-20	25281	16439.42	16463.42	1440.00	31	30	30.5	16.1	1020.4	1.01	1448	2.8234	2.885	0.0616	43
AM4b - Hous	se no. 10B1	Nga Yiu H	a Village												
2-Jan-20	25182	15711.90	15735.90	1440.00	38	38	38.0	18.3	1025.2	1.10	1591	2.7692	2.8409	0.0717	45
8-Jan-20	25178	15735.90	15759.91	1440.60	37	38	37.5	16.8	1020.5	1.09	1568	2.7683	2.8745	0.1062	68
14-Jan-20	25245	15759.91	15783.91	1440.00	38	38	38.0	19	1019	1.10	1583	2.7393	2.8455	0.1062	67
20-Jan-20	25217	15783.91	15807.91	1440.00	37	38	37.5	16.3	1019.5	1.09	1568	2.7624	2.8469	0.0845	54
23-Jan-20	25285	15807.91	15831.91	1440.00	37	37	37.0	21.9	1017.2	1.06	1524	2.8214	2.9178	0.0964	63
29-Jan-20	25287	15831.91	15855.91	1440.00	37	37	37.0	13.8	1020.6	1.08	1552	2.7889	2.8189	0.0300	19
AM5a - Ping	Yeung Vill	age House													
2-Jan-20	25181	14537.05	14560.87	1429.20	23	23	23.0	18.3	1025.2	0.80	1142	2.7811	2.9133	0.1322	116
8-Jan-20	25179	14560.87	14584.63	1425.60	28	28	28.0	16.8	1020.5	0.94	1336	2.7602	2.9179	0.1577	118
14-Jan-20	25246	14584.63	14608.45	1429.20	30	30	30.0	19	1019	0.99	1413	2.7402	2.9072	0.1670	118
20-Jan-20	25218	14608.45	14632.33	1432.80	23	24	23.5	16.3	1019.5	0.81	1165	2.8045	2.9350	0.1305	112
23-Jan-20	25284	14632.33	14656.04	1422.60	23	24	23.5	21.9	1017.2	0.81	1147	2.8039	2.9117	0.1078	94



DATE	SAMPLE NUMBER		APSED TIM	1E			ADING	AVG TEMP	AVG AIR PRESS	STANDARD FLOW RATE	AIR VOLUME	FILTER (g)	DUST WEIGHT COLLECTED	24-HR TSP (μg/m³)
	NOWIDER	INITIAL	FINAL	(min)	MIN	MAX	AVG	(°C)	(hPa)	(m³/min)	(std m ³)	INITIAL	FINAL	(g)	(μg/III)
29-Jan-20	25288	14656.04	14679.76	1423.20	23	24	23.5	13.8	1020.6	0.82	1162	2.7804	2.8128	0.0324	28
AM6 - Wo K	eng Shan V	illage Hou	se												
2-Jan-20	25172	12157.08	12181.08	1440.00	30	30	30.0	18.3	1025.2	0.84	1213	2.7747	2.9166	0.1419	117
8-Jan-20	25175	12181.08	12205.08	1440.00	48	48	48.0	21.9	1018.5	1.42	2038	2.7790	3.0179	0.2389	117
14-Jan-20	25216	12205.08	12229.08	1440.00	44	44	44.0	19.0	1019.0	1.29	1862	2.7863	2.9669	0.1806	97
20-Jan-20	25219	12229.08	12253.08	1440.00	30	31	30.5	16.3	1019.5	0.86	1237	2.7817	2.9327	0.1510	122
23-Jan-20	25260	12253.08	12277.08	1440.00	30	31	30.5	21.9	1017.2	0.85	1222	2.7677	2.9066	0.1389	114
29-Jan-20	25286	12277.08	12301.08	1440.00	30	31	30.5	13.8	1020.6	0.86	1244	2.7920	2.8803	0.0883	71
AM7b - Loi 7	Tung Villag	e House													
2-Jan-20	25173	21177.99	21201.99	1440.00	38	38	38	18.3	1025.2	1.10	1584	2.7637	2.8212	0.0575	36
8-Jan-20	25178	21201.99	21225.99	1440.00	38	40	39	21.9	1018.5	1.12	1607	2.7618	2.8393	0.0775	48
14-Jan-20	25227	21225.99	21249.99	1440.00	38	38	38	19	1019	1.10	1578	2.8041	2.8867	0.0826	52
20-Jan-20	25251	21249.99	21274.00	1440.60	37	38	37.5	16.3	1019.5	1.09	1567	2.7871	2.8567	0.0696	44
23-Jan-20	25259	21274.00	21298.00	1440.00	37	38	37.5	21.9	1017.2	1.08	1551	2.7952	2.88	0.0848	55
29-Jan-20	25289	21298.00	21322.01	1440.60	37	37	37	13.8	1020.6	1.08	1555	2.7696	2.8055	0.0359	23
AM8 - Po Ka	t Tsai Villa	ge No. 4													
2-Jan-20	25177	15100.45	15124.45	1440.00	31	31	31.0	18.3	1025.2	1.08	1556	2.7675	2.8719	0.1044	67
8-Jan-20	25220	15124.45	15148.45	1440.00	30	32	31.0	21.9	1018.5	1.07	1545	2.8012	2.8888	0.0876	57
14-Jan-20	25247	15148.45	15172.45	1440.00	31	31	31.0	19	1019	1.08	1551	2.7515	2.8392	0.0877	57
20-Jan-20	25187	15172.45	15196.46	1440.60	31	32	31.5	16.3	1019.5	1.09	1577	2.742	2.8181	0.0761	48
23-Jan-20	25252	15196.46	15220.46	1440.00	31	32	31.5	21.9	1017.2	1.09	1563	2.7658	2.8707	0.1049	67
29-Jan-20	25274	15220.46	15244.47	1440.60	31	32	31.5	15.8	1020.6	1.10	1578	2.7949	2.8253	0.0304	19
AM9b - Nam	wa Po Vil	lage House	No. 80												
4-Jan-20	25127	22472.43	22496.44	1440.60	22	24	23	19.2	1020.9	0.59	844	2.7805	2.8273	0.0468	55
10-Jan-20	25213	22496.44	22520.43	1439.40	22	24	23	19.9	1016.4	0.58	839	2.7867	2.8466	0.0599	71
16-Jan-20	25228	22520.43	22544.43	1440.00	22	24	23	19.8	1017.7	0.58	840	2.7603	2.8247	0.0644	77
22-Jan-20	25129	22544.43	22568.44	1440.60	24	26	25	20.5	1019.1	0.66	945	2.7814	2.8197	0.0383	41
24-Jan-20	25235	22568.44	22592.44	1440.00	24	26	25	21.5	1018.1	0.65	942	2.7572	2.7852	0.0280	30
30-Jan-20	25298	22592.44	22616.44	1440.00	24	26	25	16.1	1020.4	0.66	955	2.7405	2.7609	0.0204	21



Construction Noise Monitoring Results, dB(A)

Date	Start Time	1 st Leq _{5min}	L10	L90	2 nd Leq _{5min}	L10	L90	3 nd Leq _{5min}	L10	L90	4 th Leq _{5min}	L10	L90	5 th Leq _{5min}	L10	L90	6 th Leq _{5min}	L10	L90	Leq30	façade correction
NM1 - Tsung	Yuen Ha	a Village l	House N	No. 63				_			-			_			_				
6-Jan-20	14:37	50.5	53.2	46	49.1	51.7	45.9	50.9	53.8	46.2	51.6	54.6	47.5	51.6	54.9	47.1	50.2	53.6	46.3	51	NA
17-Jan-20	14:54	53.9	56.9	49.6	53.4	55.6	48.3	53.9	54.5	47.9	55.5	55.6	48.9	54.6	55.1	48.8	51.4	53.4	47.7	54	NA
23-Jan-20	9:33	53.5	52.6	45	56.9	55.8	47	54.8	53.1	46.3	57.4	57	45.2	54.9	54.9	47.3	56.9	56.4	47.3	56	NA
29-Jan-20	10:14	59.4	61.5	56.0	60.7	62.5	55.5	59.1	61.0	55.0	58.6	60.5	55.0	59.8	61.0	56.0	60.4	62.5	57.0	60	NA
NM2a - Villag	e House	near Lin	Ma Ha	ng Road	l																
6-Jan-20	13:48	70.5	65.8	52.7	65.9	67	52.5	59.3	63.3	52	64.2	68.4	54	60.5	64.8	53.7	62.5	66.8	54.5	66	69
17-Jan-20	14:12	66.8	65.5	56.5	61.2	64.5	54.4	62.7	65.6	56.9	60.7	64.5	55.6	61.5	65.4	55.5	62.5	64.1	54.3	63	66
23-Jan-20	10:30	62.4	63.6	57.6	62.8	66.4	56.2	62.3	65.1	57.1	63.3	66.4	57.2	61.1	62.7	58.1	61.3	62.6	56.6	62	65
29-Jan-20	11:10	63.2	65.7	56.6	60.4	63.1	56.7	62.5	64.4	59.5	64.7	67.4	61.7	62.2	65.3	58.3	63.2	65.7	59.6	63	66
NM3 - Ping Ye	eung Vil																				
3-Jan-20	10:43	60.7	62.0	52.4	57.2	60.6	51.7	58.7	60.4	51.0	61.5	62.0	52.5	55.4	60.8	51.6	56.6	59.7	51.2	59	NA
9-Jan-20	10:18	56.7	57.8	47.7	60.7	59.2	47.0	51.8	52.1	48.2	56.6	59.0	48.9	53.8	56.9	47.2	55.7	58.3	48.7	57	NA
15-Jan-20	10:51	58.9	57.1	46.9	51.5	53.5	46.9	55.6	55.3	47.9	56.6	56.0	47.4	52.6	53.0	46.5	54.2	55.5	46.7	56	NA
20-Jan-20	10:26	55.2	54.4	47.5	53.7	53.7	47.8	55.0	53.9	48.0	59.6	54.0	48.6	55.5	53.8	47.1	54.7	53.6	47.0	56	NA
30-Jan-20	10:47	61.4	62.7	59.3	60.8	61.2	58.6	59.3	60.2	58.3	58.3	59.6	56.9	57.8	59.0	56.5	58.3	59.7	56.5	60	NA
NM4 - Wo Kei																					
3-Jan-20	11:35	59.9	62.3	48.9	63.5	65.0	50.4	62.3	63.1	50.7	64.6	65.4	48.0	61.4	63.0	50.9	64.7	64.4	49.9	63	NA
9-Jan-20	13:19	61.1	60.2	52.6	64.5	63.4	54.6	62.4	60.7	53.9	65.0	64.6	52.8	62.5	62.5	54.9	64.5	64.0	54.9	64	NA
15-Jan-20	11:44	62.8	61.9	49.9	60.4	62.9	48.6	55.2	60.1	48.1	60.8	63.7	49.7	62.5	65.2	50.2	65.6	66.2	50.0	62	NA
20-Jan-20	14:06	66.3	62.9	50.6	64.6	63.8	51.1	61.2	60.6	50.8	68.9	66.4	50.5	65.6	63.9	50.4	62.7	61.9	50.7	66	NA
30-Jan-20	11:27	66.9	67.8	51.7	68.7	70.7	52.8	63.3	61.6	49.4	68.0	65.8	50.1	62.1	63.9	50.8	62.9	62.9	50.9	66	NA
NM5– Ping Ye																	1			T	
3-Jan-20	13:34	48.5	51.5	44.5	49.1	51.9	44.2	52.1	55.7	45.6	51.5	54.8	44.2	52.7	55.1	47.6	50.5	53.2	49.0	51	NA
9-Jan-20	9:18	55.4	58.5	48.5	53.7	55.3	50.6	52.9	54.6	50.5	54.3	57.0	59.0	52.3	54.6	59.4	53.1	55.7	49.6	54	NA
15-Jan-20	13:53	55.1	58.3	49.6	55.6	59.1	50.0	55.0	59.2	49.6	54.5	58.5	48.9	51.6	56.7	47.0	51.0	55.7	47.3	54	NA
20-Jan-20	13:50	57.3	59.9	50.0	55.6	58.5	49.6	55.3	57.9	47.3	56.6	59.4	48.2	57.2	59.9	51.9	56.5	59.3	49.7	56	NA
30-Jan-20	9:48	50.5	53.5	44.6	50.2	52.7	44.4	51.5	53.1	46.1	48.7	51.7	44.7	49.6	51.1	44.2	52.5	54.1	45.6	51	NA
NM6 – Tai Tor				10.0	1 1			T T		10.1				700			10.1				
3-Jan-20	14:13	56.8	59.1	49.3	56.6	59.5	50.1	57.5	60.1	49.1	57.2	61.0	51.1	59.3	62.4	52.5	60.1	63.0	52.4	58	NA
9-Jan-20	10:17	56.3	62.9	52.6	57.8	60.5	52.5	54.3	55.2	52.3	56.6	62.5	50.3	54.6	59.6	48.6	55.7	61.4	52.8	56	NA
15-Jan-20	14:31	58.8	61.4	53.9	59.2	62.9	53.2	58.5	62.8	52.1	60.1	64.7	53.4	58.4	62.8	53.5	59.7	63.8	53.6	59	NA NA
20-Jan-20	13:15	58.3	60.6	52.3	60.6	64.8	54.0	58.4	62.9	52.5	58.4	63.8	53.8	59.7	64.9	54.7	60.1	65.2	54.5	59	NA
30-Jan-20	10:27	54.9	56.6	46.5	56.5	58.0	49.3	56.8	58.2	48.3	57.8	59.4	47.0	56.1	58.3	45.0	57.4	59.3	46.0	57	NA
NM7 – Po Kat			50 O I	40.1	1 500 1		10.0	I 50 6 1	50.0	41.0		52.2	40.6	50.4	50 6	12.5	52.4	~ 4 <	41.6		374
3-Jan-20	15:03	56.9	60.0	43.1	52.2	54.3	42.3	50.6	50.0	41.0	51.4	52.2	40.0	52.4	53.6	42.5	53.4	54.6	41.6	53	NA
9-Jan-20	13:10	53.7	61.3	50.1	52.3	53.4	44.3	51.7	50.1	42.2	53.5	55.6	48.8	51.0	52.0	46.0	51.5	52.4	48.8	52	NA
15-Jan-20	15:24	45.6	46.2	40.2	47.6	48.4	40.3	49.5	49.5	40.3	50.5	50.4	41.5	53.5	55.6	42.6	51.1	51.3	41.9	50	NA
20-Jan-20	14:45	54.2	53.7	49.2	56.7	60.5	49.5	55.5	57.6	49.4	55.9	56.2	45.1	56.5	59.5	50.3	54.7	62.3	51.1	56	NA

Agreement No. CE 45/2008 (CE) Liantang/Heung Yuen Wai Boundary Control Point and Associated Works Monthly Environmental Monitoring & Audit Report (No.78) – January 2020



Date	Start Time	1 st Leq _{5min}	L10	L90	2 nd Leq _{5min}	L10	L90	3 nd Leq _{5min}	L10	L90	4 th Leq _{5min}	L10	L90	5 th Leq _{5min}	L10	L90	6 th Leq _{5min}	L10	L90	Leq30	façade correction
30-Jan-20	13:28	50.3	51.4	39.4	51.0	50.1	40.2	52.4	52.7	40.4	50.0	51.0	40.7	49.6	50.0	39.1	48.6	49.1	39.7	50	NA
NM8 - Village	House,	Tong Hai	ng																		
6-Jan-20	9:10	56	50.5	47	58.6	63	50.5	57.4	63	53.5	55.5	61.7	46.7	57.7	60	54	58.2	63.3	50.2	57	NA
17-Jan-20	9:47	62.3	64.7	53.4	59.3	63.3	52.7	56.8	60.5	52.5	59.4	61.4	56.7	62.8	65.2	55.7	61.1	65.5	54.1	61	NA
23-Jan-20	14:49	57.4	54.6	51	55.5	57.1	52.5	56.7	55	50	58.6	63.4	54.1	56.1	57.5	51.5	56.3	59.7	50.3	57	NA
29-Jan-20	13:15	59.7	62.8	51.3	62.2	68.1	51.4	60.3	65.5	52.1	59.5	66.7	51.4	58.7	65.5	51.7	61.4	67.4	52	60	NA
NM9 - Village	House,	Kiu Tau '	Village																		
6-Jan-20	9:58	64.5	67.5	60	62.1	64.3	59.2	63.2	65.1	58.6	64.4	67.6	58.5	61.3	64.5	58.9	62.4	65.9	58.4	63	NA
17-Jan-20	10:33	62.5	66.6	58.3	61.2	62.6	60.1	62.8	64.8	60.6	61.5	62.6	59.1	63.4	67.2	60.3	61.1	62.7	59.6	62	NA
23-Jan-20	13:58	62.2	63.6	60.6	64.5	67.5	60	62.6	63.1	59.5	63.5	64.5	60.8	61.3	64.5	58.9	62.3	64.3	58.9	63	NA
29-Jan-20	14:08	60.6	62.3	57.9	61.3	64.0	57.0	62.2	64.0	59.5	63.0	58.0	62.0	62.3	64.5	58.5	61.2	62.4	56.4	62	NA
NM10 - Nam '	Wa Po V	illage Ho	use No.	. 80																	
6-Jan-20	11:00	59.2	62.5	57.6	60.5	61.2	57.9	61.7	62.6	60.7	58.7	59.8	57.7	60.3	62	57.9	59.1	60	57.7	60	63
17-Jan-20	11:24	61.9	63.3	59.6	58.5	61.0	59.4	61.4	64.2	59.9	59.6	62.4	58.8	60.6	63.0	58.9	61.5	64.0	59.2	61	64
23-Jan-20	13:04	58.6	59.6	53.4	55.1	57.2	53.1	55.7	58.9	54.6	57.7	59	56.1	55.8	57.2	54.1	56.3	57.5	51	57	60
29-Jan-20	14:57	61.7	62.0	58.6	60.4	62.3	58.2	61.5	62.0	59.3	61.7	62.5	59.1	61.3	61.6	58.0	60.0	61.8	57.2	61	64



Water Quality Monitoring Data for Contract 6 and SS C505

Date	2-Jan-20															
Location	Time	Depth (m)	Temp	(oC)	DO (r	ng/L)	DO	(%)	Turbidi	ty (NTU)	р	Н	SS(mg/L)		
\\\\\\\\\\\\\\\\\\\\\\\\\\\\\\\\\\\\\\	10.25	0.25	18.3	10.2	9.36	0.4	99.0	00.1	4.5	5.7	8.2	0.2	6	6.5		
WM1-C	10:25	0.25	18.3	18.3	9.36	9.4	99.1	99.1	6.9	5./	8.2	8.2	7	6.5		
14/541	10.10	0.20	18.6	10.6	8.15	0.2	86.8	06.0	3.2	2.2	8.1	0.1	4	4.0		
WM1	10:10	10:10	10:10	0.28	18.6	18.6	8.17	8.2	86.8	86.8	3.1	3.2	8.1	8.1	4	4.0

Date	4-Jan-20													
Location	Time	Depth (m)	Temp	(oC)	D0 (r	ng/L)	DO	(%)	Turbidi	ty (NTU)	р	Н	SS((mg/L)
WM1-C	13:45	0.25	19.9	19.9	8.86	8.9	100.1	100.2	4.3	4.5	8.2	8.2	4	4.0
VVIVII-C	13:45	0.25	19.9	19.9	8.88	0.9	100.3	100.2	4.7	4.5	8.2	0.2	4	4.0
14/5/1	12,20	0.25	19.8	19.8	7.88	7.9	88.3	88.2	4.8	4.7	8.1	0.1	3	2 5
WM1	13:30	0.25	19.8	19.0	7.86	7.9	88.1	00.2	4.7	4.7	8.1	8.1	2	2.5

Date	6-Jan-20													
Location	Time	Depth (m)	Temp	(oC)	DO (r	ng/L)	DO	(%)	Turbidi	ty (NTU)	р	Н	SS(mg/L)
WM1-C	11:25	0.26	21.1	21.1	8.96	9.0	100.8	101.0	4.2	<i>1</i> E	8.2	8.2	2	2.0
MINIT-C	11:25	0.26	21.1	21.1	8.98	9.0	101.1	101.0	4.8	4.5	8.2	8.2	2	2.0
\A/N/1	11,05	0.25	21	21.0	7.83	7.8	88.0	00.2	4.5	1.1	8	8.0	3	2.0
WM1	11:05	0.25	21	21.0	7.85	7.0	88.5	88.3	4.2	4.4	8	0.0	3	3.0

Date	8-Jan-20													
Location	Time	Depth (m)	Temp (oC)		DO (mg/L)		DO (%)		Turbidity (NTU)		рН		SS(mg/L)	
WM1-C	11:45	0.28	25	25.0	6.31	6.3	75.7	75.8	6.1	6.3	8.2	8.2	4	4.0
			25		6.32		75.9		6.6		8.2		4	
WM1	11:25	0.30	26.9	26.9	4.9	4.9	60.1	60.3	7.6	7.4	8.1	8.1	12	11.5
			26.9		4.92		60.4	00.5	7.2		8.1		11	

Date	10-Jan-20													
Location	Time	Depth (m)	Temp (oC)		DO (mg/L)		DO (%)		Turbidity (NTU)		pН		SS(mg/L)	
WM1-C	11:25	0.25	20.3	20.3	8.09	8.1	90.3	90.4	5.9	5.7	8	8.0	4	4.5
			20.3		8.13		90.5		5.5		8		5	
WM1	11:05	0.23	20.7	- /II / -	5.75	5.9	64.3	65.4	13.6	12.8	7.7	77	7	6.5
			20.7		5.99		66.4		11.9		7.7	/./	6	



Date	13-Jan-20													
Location	Time	Depth (m)	Temp	(oC)	D0 (r	ng/L)	DO	(%)	Turbidi	ty (NTU)	р	Н	SS((mg/L)
WM1-C	13:45	0.20	19.1	19.1	9.5	9.5	102.2	102.4	4.0	4.1	8	8.0	4	2 5
WINIT-C	15:45	0.28	19.1	19.1	9.53	9.5	102.5	102.4	4.2	4.1	8	0.0	3	3.5
WM1	13:30	0.24	19.3	19.3	7.25	7.2	78.8	78.9	4.6	16	7.7	77	6	6.0
AAIAIT	13:30	0.24	19.3	19.3	7.26	7.3	78.9	70.9	4.6	4.6	7.7	/./	6	0.0

Date	15-Jan-20													
Location	Time	Depth (m)	Temp	(oC)	DO (r	ng/L)	DO ((%)	Turbidi	ty (NTU)	р	Н	SS(mg/L)
WM1 C	12:35	0.20	20.6	20.6	9.03	9.0	101.2	101 1	3.3	2.7	8.1	0.1	2	2.0
WM1-C	12:35	0.28	20.6	20.6	8.97	9.0	100.9	101.1	3.2	3.2	8.1	8.1	2	2.0
WM1	12:15	0.23	21.4	21.4	7.64	7.6	86.8	86.7	5.1	5.0	7.7	77	4	4.0
VVIVII	12:15	0.23	21.4	21.4	7.61	7.6	86.6	00.7	4.9	5.0	7.7	/./	4	4.0

Date	17-Jan-20													
Location	Time	Depth (m)	Temp	(oC)	D0 (r	ng/L)	DO	(%)	Turbidi	ty (NTU)	р	Н	SS(mg/L)
\\\\\1 C	11.00	0.20	18.6	10.6	7.92	7.0	83.2	02.2	6.4	6.2	8.2	0.7	5	г 0
WM1-C	11:00	0.28	18.6	18.6	7.93	7.9	83.3	83.3	6.3	6.3	8.2	8.2	5	5.0
WM1	10.45	0.22	18.3	10.2	6.82	6.0	72.1	71.0	4.9	4.6	7.8	7.8	5	г о
AAIAIT	10:45	0.23	18.3	18.3	6.79	6.8	71.7	71.9	4.3	4.6	7.8	7.8	5	5.0

Date	20-Jan-20													
Location	Time	Depth (m)	Temp	(oC)	D0 (r	ng/L)	DO	(%)	Turbidi	ty (NTU)	р	Н	SS(mg/L)
\\\\\\\\\\\\\\\\\\\\\\\\\\\\\\\\\\\\\\	14.25	0.20	19	10.0	8.96	0.0	96.5	06.7	4.7	Γ.0	8.4	0.4	4	4.0
WM1-C	14:35	0.30	19	19.0	8.99	9.0	96.8	96.7	5.3	5.0	8.4	8.4	4	4.0
14/5/1	14.15	0.26	19.6	10.6	7.73	77	84.6	04.7	6.4	7.1	8.1	0.1	6	6.0
WM1	14:15	0.26	19.6	19.6	7.75	7.7	84.7	84.7	7.8	7.1	8.1	8.1	6	6.0

Date	22-Jan-20													
Location	Time	Depth (m)	Temp	(oC)	DO (n	ng/L)	DO	(%)	Turbidi	ty (NTU)	р	Н	SS(mg/L)
WM1-C	10.25	0.20	21.2	21.2	8.17	0.2	92.2	02.2	6.0	6.0	8.3	0.2	7	7.5
MINIT-C	10:25	0.30	21.2	21.2	8.17	8.2	92.3	92.3	6.0	6.0	8.3	8.3	8	7.5
14/541	10.05	0.26	21.3	21.2	7.15	7.1	80.7	80.6	7.0	6.0	8.1	0.1	8	0.0
WM1	10:05	0.26	21.3	21.3	7.13	7.1	80.5	0.00	6.7	6.8	8.1	8.1	8	8.0



Date	24-Jan-20													
Location	Time	Depth (m)	Temp	(oC)	DO (n	ng/L)	DO	(%)	Turbidi	ty (NTU)	р	Н	SS(mg/L)
\\\\\\\\\\\\\\\\\\\\\\\\\\\\\\\\\\\\\\	12.45	0.27	13.3	12.2	7.58	7.6	72.2	72.2	8.1	0.1	8.3	0.2	4	2.5
WM1-C	13:45	0.27	13.3	13.3	7.59	7.6	72.3	72.3	8.1	8.1	8.3	8.3	3	3.5
WM1	13:30	0.25	14.1	1/1 1	6.95	7.0	66.9	67.0	12.8	13.0	8.2	8.2	5	5.0
AAIAIT	15:50	0.25	14.1	14.1	6.96	7.0	67.0	67.0	13.1	15.0	8.2	0.2	5	5.0

Date	29-Jan-20													
Location	Time	Depth (m)	Temp	(oC)	D0 (r	ng/L)	DO	(%)	Turbidi	ty (NTU)	р	Н	SS((mg/L)
WM1-C	11,15	0.20	13.2	12.2	7.56	7.6	72.0	72.4	7.8	7.6	8.3	0.2	5	ΕO
WIVII-C	11:15	0.30	13.2	13.2	7.66	7.6	72.8	/2.4	7.3	7.6	8.3	8.3	5	5.0
WM1	11:00	0.25	14	14.0	6.75	6.7	66.2	66.1	12.3	12.1	8.1	8.1	6	6.0
NAIAIT	11:00	0.25	14	14.0	6.72	0.7	66.0	00.1	11.8	12.1	8.1	0.1	6	0.0

Date	31-Jan-20													
Location	Time	Depth (m)	Temp	(oC)	DO (r	ng/L)	DO	(%)	Turbidi	ty (NTU)	р	Н	SS(mg/L)
\\\\\\\\\\\\\\\\\\\\\\\\\\\\\\\\\\\\\\	11.45	0.26	18.4	10.4	6.86	7.0	71.0	72.2	5.9	6.0	8.4	0.4	4	4.0
WM1-C	11:45	0.26	18.4	18.4	7.22	7.0	73.6	72.3	6.1	6.0	8.4	8.4	4	4.0
WM1	11:30	0.20	21.4	21.4	6.6	6.6	70.3	70.7	4.4	4.2	8.2	8.2	2	2.0
AAIAIT	11:30	0.28	21.4	21.4	6.68	0.0	71.1	/0./	4.3	4.3	8.2	0.2	2	2.0

Water Quality Monitoring Data for Contract 2 and 3

Date	2-Jan-20													
Location	Time	Depth (m)	Temp	(oC)	DO (n	ng/L)	DO	(%)	Turbidi	ity (NTU)	р	Н	SS(mg/L)
WM4-CA	13:20	0.13	21.3	21.3	7.78	7.8	87.9	88.2	1.3	1 2	8.2	8.2	<2	-2
WIM4-CA	13.20	0.13	21.3	21.3	7.82	7.0	88.5	00.2	1.3	1.3	8.2	0.2	<2	<2
WM4-CB	12,40	0.27	21.6	21.6	9.66	9.7	107.7	107.6	5.6	FO	8	0.0	9	0.0
WIM4-CD	13:40	0.27	21.6	21.0	9.65	9.7	107.5	107.6	5.9	5.8	8	8.0	9	9.0
14/54/4	12.00	0.20	20.9	20.9	7.19	7.2	80.4	00.7	3.5	2.0	8.1	0.1	4	2.5
WM4	13:00	0.20	20.9	20.9	7.22	7.2	80.9	80.7	2.4	2.9	8.1	8.1	3	3.5

Date	4-Jan-20													
Location	Time	Depth (m)	Temp	(oC)	DO (n	ng/L)	DO	(%)	Turbid	ity (NTU)	р	Н	SS(mg/L)
\\/\\\\ C\	15.15	0.12	21.8	21.0	7.96	0.0	89.5	90.6	1.1	1 1	8.1	0.1	<2	٠,٦
WM4-CA	15:15	0.13	21.8	21.8	7.98	8.0	89.7	89.6	1.1	1.1	8.1	8.1	<2	<2



I	WM4 CD	15.25	0.25	22	22.0	8.58	0.6	99.5	00.6	5.7	F 7	8.1	0.1	15	14.5
	WM4-CB	15:35	0.25	22	22.0	8.59	8.6	99.6	99.6	5.7	5./	8.1	8.1	14	14.5
	14/54/4	15.05	0.20	21.6	21.6	7.38	7.4	84.0	04.1	3.1	2.0	8	0.0	2	2.0
	WM4	15:05	0.20	21.6	21.0	7.38	7.4	84.1	84.1	2.9	3.0	8	8.0	2	2.0

Date	6-Jan-20													
Location	Time	Depth (m)	Temp	(oC)	DO (n	ng/L)	DO	(%)	Turbidi	ity (NTU)	р	Н	SS(mg/L)
WM4-CA	14:10	0.12	22.1	22.1	7.99	8.0	89.7	90.9	1.1	1 1	8.1	0 1	<2	-2
WM4-CA	14:10	0.13	22.1	22.1	8	0.0	89.9	89.8	1.0	1.1	8.1	8.1	<2	<2
WM4 CD	14.25	0.25	22.5	ר ב	8.56	0.6	99.3	00.2	5.5	гэ	8	0.0	7	7.5
WM4-CB	14:35	0.25	22.5	22.5	8.55	8.6	99.2	99.3	5.0	5.3	8	8.0	8	7.5
14/54/4	12.50	0.20	22	22.0	7.16	7.2	81.8	02.0	3.0	2.0	7.9	7.0	4	2.5
WM4	13:50	0.20	22	22.0	7.18	7.2	82.2	82.0	3.1	3.0	7.9	7.9	3	3.5

Date	8-Jan-20													
Location	Time	Depth (m)	Temp	(oC)	DO (n	ng/L)	DO	(%)	Turbid	ity (NTU)	р	Н	SS(mg/L)
WM4-CA	14:25	0.13	20.4	20.4	7.39	7.4	81.9	82.0	1.5	1 5	8.2	8.2	<2	-2
WIM4-CA	14:25	0.13	20.4	20.4	7.41	7.4	82.1	02.0	1.5	1.5	8.2	0.2	<2	<2
WM4-CB	14:40	0.26	21.1	21.1	9.2	9.2	103.1	103.2	10.0	9.6	8.1	8.1	10	9.5
WIM4-CD	14:40	0.26	21.1	21.1	9.21	9.2	103.2	103.2	9.2	9.0	8.1	0.1	9	9.5
14/544	14.10	0.20	22.1	22.1	6.49	6 5	73.6	72.6	3.6	2.6	8.3	0.2	4	4.0
WM4	14:10	0.20	22.1	22.1	6.49	6.5	73.5	73.6	3.6	3.6	8.3	8.3	4	4.0

Date	10-Jan-20													
Location	Time	Depth (m)	Temp	(oC)	DO (n	ng/L)	DO	(%)	Turbid	ity (NTU)	р	Н	SS(mg/L)
WM4-CA	14:15	0.13	21.1	21.1	6.85	6.9	76.9	77.0	3.0	2.9	8	8.0	7	7.0
WIM4-CA	14:15	0.13	21.1	21.1	6.87	0.9	77.1	//.0	2.8	2.9	8	0.0	7	7.0
WM4-CB	14:35	0.26	21.7	21.7	8.26	8.3	94.5	94.7	13.0	12.2	7.9	7.9	22	21.0
WIM4-CB	14:35	0.26	21.7	21./	8.3	8.3	94.9	94.7	11.6	12.3	7.9	7.9	20	21.0
WM4	14:00	0.20	21.4	21.4	6.73	6.7	76.0	76.1	3.1	2.7	7.9	7.9	4	4.0
VVI*I '1	14:00	0.20	21.4	21.4	6.74	0.7	76.1	/0.1	3.3	3.2	7.9	7.9	4	4.0

Date	13-Jan-20													
Location	Time	Depth (m)	Temp	(oC)	DO (n	ng/L)	DO	(%)	Turbidi	ity (NTU)	р	Н	SS(mg/L)
WM4-CA	15:20	0.12	19.7	19.7	7.71	77	84.5	84.6	1.1	1.0	8	8.0	<2	٠,٦
WIM-CA	15.20	0.13	19.7	19./	7.72	7.7	84.6	04.0	1.0	1.0	8	0.0	<2	<2



WM4 CB	15.25	0.25	20.8	20.8	9.91	9.9	110.5	110 E	5.7		7.9	7.0	8	
WM4-CB	15.55	0.25	20.8	20.6	9.9	9.9	110.4	110.5	5.3	5.5	7.9	7.9	8	8.0
\A/N44	15.05	0.20	20.7	20.7	6.53	6.5	72.5	72.6	3.0	2.0	7.9	7.0	4	4.0
WM4	15:05	0.20	20.7	20.7	6.54	0.5	72.6	/2.0	2.7	2.8	7.9	7.9	4	4.0

Date	15-Jan-20													
Location	Time	Depth (m)	Temp	(oC)	DO (n	ng/L)	DO	(%)	Turbid	ity (NTU)	р	Н	SS(mg/L)
WM4-CA	15:10	0.13	21	21.0	6.78	6.8	76.2	76.5	2.2	2.2	8.1	0.1	<2	-2
WM4-CA	15:10	0.13	21	21.0	6.84	0.0	76.8	/0.5	2.2	2.2	8.1	8.1	<2	<2
WM4 CD	15.20	0.27	23.3	22.2	9.3	0.2	108.4	100 F	8.9	0.0	7.8	7.0	8	0.0
WM4-CB	15:30	0.27	23.3	23.3	9.31	9.3	108.5	108.5	7.1	8.0	7.8	7.8	8	8.0
14/14/	14.55	0.20	21.8	21.0	6.57	6.6	74.8	7F 1	3.3	2 5	7.8	7.0	5	
WM4	14:55	0.20	21.8	21.8	6.61	6.6	75.3	75.1	3.6	3.5	7.8	7.8	6	5.5

Date	17-Jan-20													
Location	Time	Depth (m)	Temp	(oC)	DO (n	ng/L)	DO	(%)	Turbid	ity (NTU)	р	Н	SS(mg/L)
WM4-CA	14:20	0.13	19.1	19.1	8.36	8.5	93.0	94.2	1.0	0.9	8	8.0	<2	3.0
WM4-CA	14.20	0.13	19.1	19.1	8.62	0.5	95.3	94.2	0.8	0.9	8	0.0	3	3.0
WM4-CB	14:40	0.25	18.9	18.9	9.3	9.3	102.1	102.2	3.5	1.1	7.8	7.8	9	8.5
WIM4-CD	14.40	0.25	18.9	10.9	9.31	9.5	102.2	102.2	5.4	4.4	7.8	7.0	8	6.5
\A/N44	14.05	0.20	19.1	10.1	8.55	8.6	93.2	02.2	2.8	2.4	7.8	7.0	7	6.5
WM4	14:05	0.20	19.1	19.1	8.57	0.0	93.3	93.3	1.9	2.4	7.8	7.8	6	6.5

Date	20-Jan-20													
Location	Time	Depth (m)	Temp	(oC)	DO (n	ng/L)	DO	(%)	Turbid	ity (NTU)	р	Н	SS(mg/L)
WM4-CA	11:25	0.13	20.6	20.6	7.74	77	86.0	86.1	2.6	2.5	8.5	8.5	2	2.0
WIM4-CA	11:25	0.13	20.6	20.0	7.75	/./	86.2	00.1	2.5	2.5	8.5	0.5	2	2.0
WM4-CB	11.10	0.26	21.8	21.0	9.05	9.0	103.3	103.3	6.4	6.5	8.4	8.4	9	0 5
WIM4-CD	11:10	0.26	21.8	21.8	9.04	9.0	103.2	105.5	6.6	6.5	8.4	0.4	8	8.5
14/14/	11,40	0.20	21	21.0	6.3	6.3	70.5	70.6	5.5	5.3	8.4	0.4	6	6.0
WM4	11:40	0.20	21	21.0	6.31	0.3	70.6	70.6	5.2	5.5	8.4	8.4	6	6.0

Date	22-Jan-20													
Location	Time	Depth (m)	Temp	(oC)	DO (n	ng/L)	DO	(%)	Turbidi	ity (NTU)	р	Н	SS(mg/L)
WM4-CA	13:30	0.12	21.8	21.0	6.58	6.6	75.2	75.5	1.8	1 7	8.5	0 E	<2	-2
WW4-CA	13.30	0.13	21.8	21.0	6.63	0.0	75.7	/5.5	1.7	1./	8.5	0.5	<2	<2



WM4 CB	13.50	0.27	24.5	24 5	8.33	0.2	99.2	00.1	6.6	6.4	8.2	0.2	7	6.5
WM4-CB	13:30	0.27	24.5	24.5	8.31	0.5	99.0	99.1	6.3	0.4	8.2	0.2	6	0.5
10/04/4	12.10	0.20	22.9	22.0	5.99	6.0	69.6	60.5	5.7	г 0	8.2	0.7	7	7.5
WM4	13:10	0.20	22.9	22.9	5.96	6.0	69.4	69.5	6.0	5.9	8.2	8.2	8	7.5

Date	24-Jan-20													
Location	Time	Depth (m)	Temp	(oC)	DO (n	ng/L)	DO	(%)	Turbid	ity (NTU)	р	Н	SS(mg/L)
WM4-CA	15,10	0.12	17.4	17.4	8.39	8.4	87.1	87.3	2.4	2.2	8.2	8.2	3	2.0
WM4-CA	15:10	0.13	17.4	17.4	8.41	0.4	87.4	67.3	2.0	2.2	8.2	0.2	3	3.0
WM4-CB	15.20	0.20	15.5	155	10	10 1	100.2	100.2	3.4	2.4	8	0.0	4	2 -
WIM4-CD	15:30	0.28	15.5	15.5	10.2	10.1	100.4	100.3	3.5	3.4	8	8.0	3	3.5
\A/N44	15.00	0.20	15.7	1 - 7	8.17	0.7	81.5	01.6	3.1	2.1	8.2	0.2	3	2.5
WM4	15:00	0.20	15.7	15.7	8.2	8.2	81.7	81.6	3.1	3.1	8.2	8.2	2	2.5

Date	29-Jan-20													
Location	Time	Depth (m)	Temp	(oC)	DO (n	ng/L)	DO	(%)	Turbid	ity (NTU)	р	Н	SS(mg/L)
WM4-CA	13:50	0.13	17.3	17.3	8.36	8.5	86.9	87.9	2.1	2.2	8.2	8.2	3	3.0
WM4-CA	13:50	0.13	17.3	17.3	8.64	0.5	88.8	67.9	2.3	2.2	8.2	0.2	3	3.0
WM4-CB	14:10	0.26	15.5	15.5	9.92	9.9	99.2	99.3	3.2	3.2	8	8.0	5	5.5
WIM4-CD	14:10	0.26	15.5	15.5	9.94	9.9	99.4	99.3	3.2	3.2	8	0.0	6	5.5
WM4	12,20	0.20	15.6	15.6	8.14	8.2	80.9	01 1	2.5	2.6	8.3	0.2	2	2.0
VVI ^V I ⁴	13:30	0.20	15.6	15.6	8.19	0.2	81.3	81.1	2.7	2.6	8.3	8.3	<2	2.0

Date	31-Jan-20													
Location	Time	Depth (m)	Temp	(oC)	DO (n	ng/L)	DO	(%)	Turbid	ity (NTU)	р	Н	SS(mg/L)
WM4-CA	14:20	0.13	16.9	16.9	8.35	8.4	86.6	87.0	1.2	1 2	8.6	8.6	<2	٠,٦
WIM4-CA	14.20	0.13	16.9	10.9	8.43	0.4	87.3	67.0	1.4	1.3	8.6	0.0	<2	<2
WM4-CB	14:45	0.25	18.7	10.7	9.29	0.2	99.7	00.7	5.3	г о	8.3	8.3	6	6.5
WM4-CB	14:45	0.25	18.7	18.7	9.28	9.3	99.6	99.7	4.7	5.0	8.3	8.3	7	6.5
WM4	14:00	0.20	16.3	16.3	7.98	8.0	81.4	01.6	3.8	2.7	8.6	8.6	<2	2.0
VV I*I *I	14:00	0.20	16.3	10.3	8.02	0.0	81.8	81.6	3.6	3.7	8.6	0.0	2	2.0



Water Quality Monitoring Data for Contract 6

Date	2-Jan-20													
Location	Time	Depth (m)	Temp	(oC)	DO (r	ng/L)	DO	(%)	Turbio	dity (NTU)	р	Н	SS(ı	mg/L)
WM2A-C	11:00	0.25	18.6	18.6	8.69	8.7	92.8	93.1	7.3	7.4	8.20	8.2	3	3.5
WIMZA-C	11:00	0.25	18.6	10.0	8.74	0.7	93.4	95.1	7.4	7.4	8.20	0.2	4	3.5
WM2A	10.45	0.15	20.7	20.7	6.16	6.3	65.7	66.2	15.7	15.0	8.20	0.7	12	11 5
WIMZA	10:45	0.15	20.7	20.7	6.21	6.2	66.7	66.2	14.9	15.3	8.20	8.2	11	11.5

Date	4-Jan-20													
Location	Time	Depth (m)	Temp	(oC)	DO (r	ng/L)	DO	(%)	Turbio	dity (NTU)	р	Н	SS(ı	mg/L)
WM2A-C	14:20	0.25	20	20.0	8.8	8.8	101.7	101.8	4.6	4 7	8.00	8.0	<2	ر.
WMZA-C	14.20	0.25	20	20.0	8.82	0.0	101.8	101.6	4.7	4.7	8.00	6.0	<2	<2
WM2A	14:00	0.15	20.3	20.3	6.29	6.2	69.5	69.8	6.7	6.7	8.20	8.2	3	2 E
VVIYIZA	14:00	0.15	20.3	20.3	6.39	6.3	70.1	09.8	6.8	6.7	8.20	0.2	4	3.5

Date	6-Jan-20													
Location	Time	Depth (m)	Temp	(oC)	DO (r	ng/L)	DO	(%)	Turbio	lity (NTU)	р	Н	SS(r	mg/L)
WM2A-C	12:00	0.25	20.2	20.2	8.83	8.8	102.1	102.1	4.6	4.5	8.00	8.0	2	2.0
WIMZA-C	12:00	0.25	20.2	20.2	8.82	0.0	102.1	102.1	4.4	4.5	8.00	0.0	2	2.0
WM2A	11.45	0.15	20.3	20.3	6.28	6.2	69.3	70.2	6.3	6.2	8.00	0.0	4	4 5
VVIVIZA	11:45	0.15	20.3	20.3	6.41	6.3	71.3	70.3	6.3	6.3	8.00	8.0	5	4.5

Date	8-Jan-20													
Location	Time	Depth (m)	Temp	(oC)	DO (r	ng/L)	DO	(%)	Turbio	dity (NTU)	р	Н	SS(ı	ng/L)
WM2A-C	12:25	0.28	20.5	20.5	6.88	6.9	76.3	76.4	11.7	11 5	8.30	0.2	3	2.0
WMZA-C	12:25	0.26	20.5	20.5	6.89	0.9	76.5	70.4	11.2	11.5	8.30	8.3	3	3.0
\A/\A/2 A	12.05	0.15	22.1	22.1	3.67	2 7	41.4	41.6	5.7	F 7	8.20	0.7	4	4.0
WM2A	12:05	0.15	22.1	22.1	3.69	3./	41.7	41.6	5.7	5./	8.20	8.2	4	4.0

Date	10-Jan-20													
Location	Time	Depth (m)	Temp	(oC)	DO (r	ng/L)	DO	(%)	Turbio	lity (NTU)	р	Н	SS(ı	mg/L)
WM2A-C	12:10	0.25	20.9	20.9	6.91	6.9	76.8	76.9	11.2	11 2	8.20	8.2	3	2.5
WIMZA-C	12.10	0.25	20.9	20.9	6.92	0.9	76.9	70.9	11.4	11.3	8.20	0.2	2	2.5
WM2A	11.50	0.15	21.1	21.1	4.93	4.0	55.4	FFF	7.5	7.6	8.00	0.0	5	4.5
WIMZA	11:50	0.15	21.1	21.1	4.94	4.9	55.5	55.5	7.7	7.6	8.00	8.0	4	4.5



Date	13-Jan-20													
Location	Time	Depth (m)	Temp	(oC)	DO (r	ng/L)	DO	(%)	Turbio	lity (NTU)	р	Н	SS(r	ng/L)
WM2A-C	14:20	0.25	19.1	19.1	6.44	6.4	72.6	72.7	8.8	8.9	8.00	8.0	3	3.0
WMZA-C	14:20	0.25	19.1	19.1	6.45	0.4	72.7	/2./	9.1	0.9	8.00	0.0	3	3.0
WM2A	14.05	0.15	19.1	10.1	5.02	ΕΛ	54.1	E4 2	5.7	ГС	8.00	0.0	4	4.0
VVI⁴IZA	14:05	0.15	19.1	19.1	5.03	5.0	54.2	54.2	5.6	5.6	8.00	8.0	4	4.0

Date	15-Jan-20													
Location	Time	Depth (m)	Temp	(oC)	DO (r	ng/L)	DO	(%)	Turbio	dity (NTU)	pl	Н	SS(ı	mg/L)
WM2A-C	14:00	0.25	20.1	20.1	7.31	7.2	80.0	80.1	6.6	6.9	8.00	8.0	2	2.0
WMZA-C	14:00	0.25	20.1	20.1	7.3	7.5	80.1	00.1	7.2	0.9	8.00	0.0	2	2.0
\A/\A/2 A	12.45	0.15	19.7	10.7	5.18	5.2	56.4	F6 7	7.2	7.2	8.00	0.0	3	2.0
WM2A	13:45	0.15	19.7	19.7	5.21	5.2	56.9	56.7	7.3	7.3	8.00	8.0	3	3.0

Date	17-Jan-20													
Location	Time	Depth (m)	Temp	(oC)	DO (r	ng/L)	DO	(%)	Turbio	dity (NTU)	р	Н	SS(ı	mg/L)
WM2A-C	11:40	0.28	18.6	18.6	7.78	7.8	82.6	82.8	4.8	4.0	7.90	7.9	<2	-2
WIMZA-C	11:40	0.20	18.6	10.0	7.83	7.0	82.9	02.0	5.0	4.9	7.90	7.9	<2	<2
\A/\A/\	11.20	0.15	19	10.0	4.67	47	50.2	FO 4	6.0	6.0	8.00	0	5	
WM2A	11:20	0.15	19	19.0	4.7	4.7	50.6	50.4	6.0	6.0	8.00	8.0	6	5.5

Date	20-Jan-20													
Location	Time	Depth (m)	Temp	(oC)	1) OD	ng/L)	DO	(%)	Turbio	lity (NTU)	pl	Н	SS(r	mg/L)
WM2A-C	13:35	0.26	18.9	18.9	7.58	7.6	81.6	81.7	4.8	4.0	8.00	8.0	<2	-2
WIMZA-C	13:35	0.20	18.9	10.9	7.61	7.6	81.8	01.7	5.1	4.9	8.00	6.0	<2	<2
WM2A	12.55	0.15	18.8	10.0	5.31	ГЭ	57.7	F7 0	4.3	4 5	8.40	0.4	3	2 5
WIMZA	13:55	0.15	18.8	18.8	5.32	5.5	57.8	57.8	4.6	4.5	8.40	8.4	4	3.5

Date	22-Jan-20													
Location	Time	Depth (m)	Temp	(oC)	DO (r	ng/L)	DO	(%)	Turbio	lity (NTU)	р	Н	SS(ı	mg/L)
WM2A-C	11:10	0.30	20.6 20.6	20.6	7.12 7.11	7.1	79.2 79.2	79.2	8.7 8.7	8.7	8.50 8.50	8.5	<2 <2	<2
WM2A	10:50	0.15	20.7 20.7	20.7	4.81 4.82	4.8	54.3 54.4	54.4	6.3 6.2	6.2	8.40 8.40	8.4	4	4.0



Date	24-Jan-20													
Location	Time	Depth (m)	Temp	(oC)	DO (r	ng/L)	DO	(%)	Turbic	lity (NTU)	pl	Н	SS(r	mg/L)
WM2A-C	1/1/15	0.28	13.6	12.6	10.13	10.1	106.6	106.7	3.8	3.8	8.00	8.0	<2	2.0
WIMZA-C	14:15	0.26	13.6	13.6	10.15	10.1	106.8	100.7	3.9	3.0	8.00	0.0	2	2.0
WM2A	14:00	0.15	14.5	14 5	6.17	6.3	60.6	60.7	11.8	11 7	8.40	0.4	8	7.5
VVI*IZA	14:00	0.15	14.5	14.5	6.18	6.2	60.8	00.7	11.5	11.7	8.40	8.4	7	7.5

Date	29-Jan-20													
Location	Time	Depth (m)	Temp	(oC)	DO (r	ng/L)	DO	(%)	Turbio	dity (NTU)	pl	Н	SS(ı	ng/L)
WM2A-C	11:50	0.26	13.5	13.5	11.13	11.1	107.4	107.3	3.6	3.5	7.80	7.8	2	2.5
WMZA-C	11.50	0.20	13.5	15.5	11.12	11.1	107.1	107.5	3.3	3.5	7.80	7.0	3	2.5
WM2A	11.25	0.15	14.4	111	6.27	6.2	60.3	60.4	10.8	10.0	8.60	0.6	8	0.0
VVI⁴IZA	11:35	0.15	14.4	14.4	6.29	6.3	60.5	60.4	10.9	10.9	8.60	8.6	8	8.0

Date	31-Jan-20													
Location	Time	Depth (m)	Temp	(oC)	1) OD	ng/L)	DO	(%)	Turbio	lity (NTU)	р	Н	SS(r	ng/L)
WM2A-C	12:25	0.25	14	14.0	8.27	8.3	80.2	80.4	6.9	6.7	8.80	8.8	2	2.0
WMZA-C	12:25	0.25	14	14.0	8.3	0.5	80.6	6U. 4	6.5	6.7	8.80	0.0	<2	2.0
\\/\\12\	12.05	0.15	14.7	147	7.19	7.1	70.2		5.4	Г 4	8.60	٥	3	0.0
WM2A	12:05	0.15	14.7	14.7	7.03	/.1	69.3	69.8	5.3	5.4	8.60	8.6	3	3.0

Water Quality Monitoring Data for Contract 2 and 6

Date	2-Jan-20													
Location	Time	Depth (m)	Temp	(oC)	DO (n	ng/L)	DO	(%)	Turbidit	y (NTU)	р	Н	SS(ı	mg/L)
WM3-c	11:15	0.00												
WM3	11:30	0.15	19.2	10.2	8.71	0.7	94.3	04.5	2.7	2.7	8.2	0.2	4	4 5
VVIVIS	11.30	0.15	19.2	19.2	8.73	8.7	94.7	94.5	2.7	2./	8.2	8.2	5	4.5

Date	4-Jan-20							
Location	Time	Depth (m)	Temp (oC)	DO (mg/L)	DO (%)	Turbidity (NTU)	рН	SS(mg/L)
WM3-c	14:35	0.00						



WM2	14.45	0.15	19.4	10 4	8.77	0 0	94.6	04.7	2.8	2.8	8.2	0.2	<2	
WM3	14:45	0.15	19.4	19.4	8.78	8.8	94.7	94.7	2.8	2.0	8.2	0.2	<2	<2

Date	6-Jan-20													
Location	Time	Depth (m)	Temp	(oC)	DO (n	ng/L)	DO	(%)	Turbidit	y (NTU)	р	Н	SS(mg/L)
WM3-c	12:20	0.00												
14/142	12.25	0.15	22.1	22.1	8.75	0.0	94.5	04.6	2.8	2.0	8.2	0.2	5	4 -
WM3	12:35	0.15	22.1	22.1	8.76	8.8	94.6	94.6	2.8	2.8	8.2	8.2	4	4.5

Date	8-Jan-20													
Location	Time	Depth (m)	Temp	(oC)	DO (n	ng/L)	DO	(%)	Turbidit	y (NTU)	р	Н	SS(ı	mg/L)
WM3-c	12:45	0.00												
WM3	12:55	0.15	20.7	20.7	7.45	7 5	83.0	83.2	2.1	2.0	8.2	8.2	2	2.0
VVIVIS	12.55	0.15	20.7	20.7	7.48	7.5	83.3	63.2	1.9	2.0	8.2	0.2	2	2.0

Date	10-Jan-20													
Location	Time	Depth (m)	Temp	(oC)	DO (n	ng/L)	DO	(%)	Turbidit	y (NTU)	р	Н	SS(mg/L)
WM3-c	12:35	0.00												
WM3	12:50	0.15	20.2 20.2	20.2	7.43 7.44	7.4	82.9 83.0	83.0	2.6 2.7	2.6	8.2 8.2	8.2	<2 <2	<2

Date	13-Jan-20													
Location	Time	Depth (m)	Temp	(oC)	DO (r	ng/L)	DO ((%)	Turbidit	y (NTU)	p	Н	SS(ı	mg/L)
WM3-c	14:35	0.00										-		
WM3	14:45	0.15	20.2	20.2	7.93	8.0	87.6	87.9	3.5	3.4	8	9.0	2	2.0
CIVIVV	14:43	0.15	20.2	20.2	7.98	0.0	88.1	67.9	3.3	3.4	8	8.0	2	2.0

Date	15-Jan-20							
Location	Time	Depth (m)	Temp (oC)	DO (mg/L)	DO (%)	Turbidity (NTU)	рН	SS(mg/L)
WM3-c	14:15	0.00						



14/142	14:30	0.13	20.5	20.5	8.86	9.0	98.3	00.5	3.1	2.1	8	0.0	7	7.5
WM3	14:30	0.13	20.5	20.5	8.9	8.9	98.6	98.5	3.2	3.1	8	8.0	8	7.5

Date	17-Jan-20													
Location	Time	Depth (m)	Temp	(oC)	DO (n	ng/L)	DO	(%)	Turbidit	y (NTU)	р	Н	SS(I	mg/L)
WM3-c	11:55	0.00												
14/142	12.05	0.15	19	10.0	8.61	0.6	92.9	02.1	8.3	0.7	8	0.0	9	0.5
WM3	12:05	0.15	19	19.0	8.65	8.6	93.3	93.1	9.1	8.7	8	8.0	8	8.5

Date	20-Jan-20													
Location	Time	Depth (m)	Temp	(oC)	DO (n	ng/L)	DO	(%)	Turbidit	y (NTU)	р	Н	SS(mg/L)
WM3-c	13:00	0.00												
WM3	12,15	0.15	19.3	10.2	8.59	0.6	92.6	02.7	8.1	0.4	8	8.0	10	10.0
VVIVIS	13:15	0.15	19.3	19.3	8.6	8.6	92.7	92.7	8.8	8.4	8	0.0	10	10.0

Date	22-Jan-20													
Location	Time	Depth (m)	Temp	(oC)	DO (n	ng/L)	DO ((%)	Turbidit	y (NTU)	р	Н	SS(ı	mg/L)
WM3-c	11:30	0.00												
14/142	11.45	0.12	22.1	22.1	8.06	0.1	92.6	02.6	7.9	7.2	8.4	0.4	7	7.5
WM3	11:45	0.13	22.1	22.1	8.05	8.1	92.5	92.6	6.5	7.2	8.4	8.4	8	/.5

Date	24-Jan-20													
Location	Time	Depth (m)	Temp	(oC)	DO (r	ng/L)	DO	(%)	Turbidit	y (NTU)	р	Н	SS(I	mg/L)
WM3-c	14:35	0.00												
WM3	14:45	0.12	14.2	14.2	7.08	7.1	68.0	68.1	3.7	3.9	8	8.0	3	2.0
VVIVIS	14:45	0.13	14.2	14.2	7.09	7.1	68.1	00.1	4.0	3.9	8	0.0	3	3.0

Date	29-Jan-20													
Location	Time	Depth (m)	Temp	(oC)	DO (r	ng/L)	DO	(%)	Turbidit	y (NTU)	р	Н	SS(ı	ng/L)
WM3-c	12:05	0.00												
WM3	12:20	0.13	14.1	14.1	7.05	7.1	67.7	67.8	3.3	3.2	8	8.0	10	6.5

Agreement No. CE 45/2008 (CE)
Liantang/Heung Yuen Wai Boundary Control Point and Associated Works
Monthly Environmental Monitoring & Audit Report (No.78) – January 2020



|--|--|

Date	31-Jan-20													
Location	Time	Depth (m)	Temp	(oC)	DO (n	ng/L)	DO ((%)	Turbidit	y (NTU)	р	Н	SS(I	mg/L)
WM3-c	12:45	0.00												
WM3	12:55	0.15	16.2	16.2	9.68	9.8	98.7	99.5	5.9	5.8	8.5	8.5	7	7.0
VV1V1.5	12:55	0.15	16.2	10.2	9.88	9.8	100.3	99.5	5.6	5.8	8.5	0.5	7	7.0

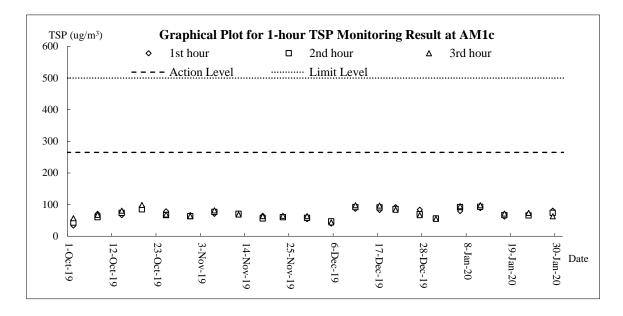


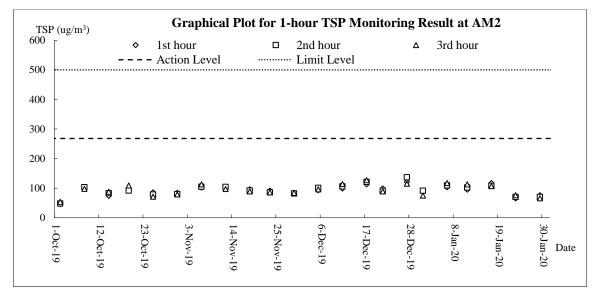
Appendix J

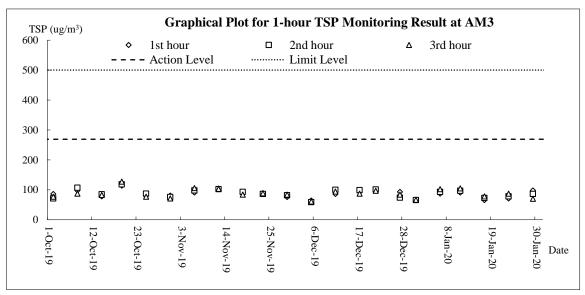
Graphical Plots for Monitoring Result



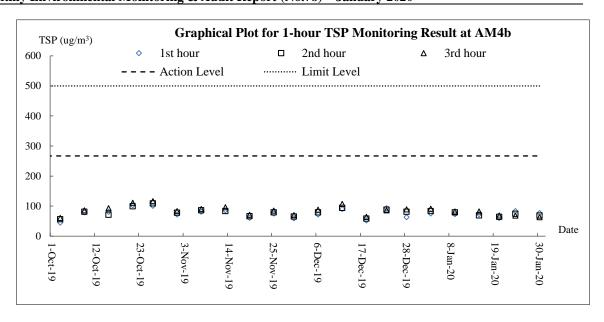
Air Quality - 1-hour TSP

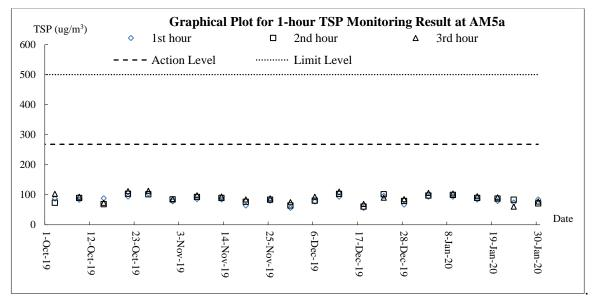


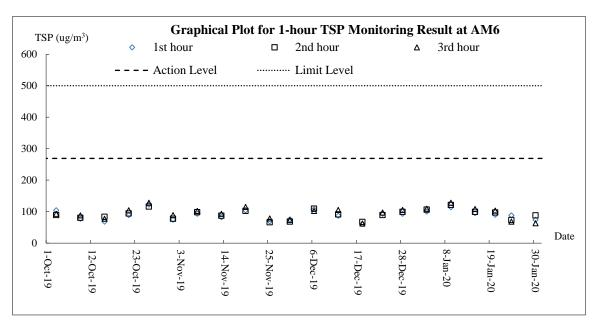




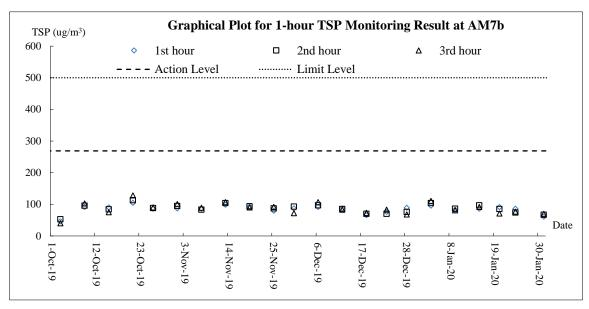


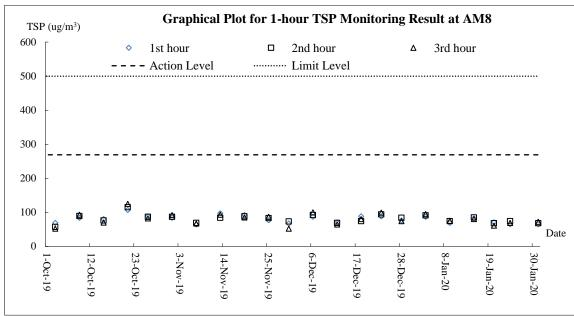


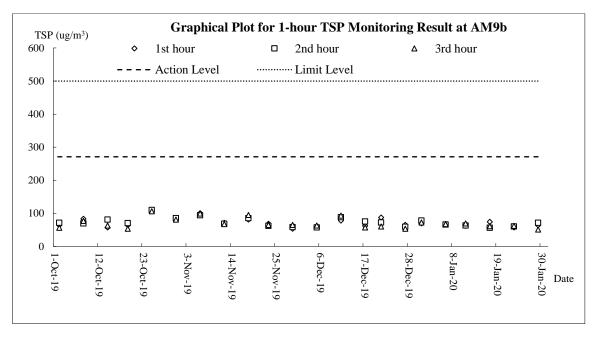






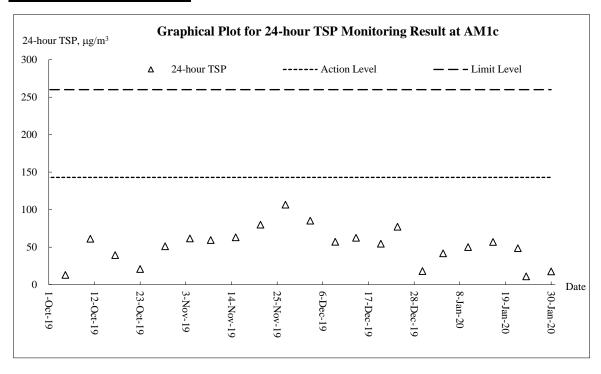


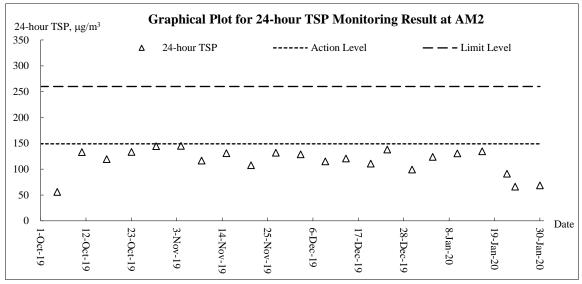


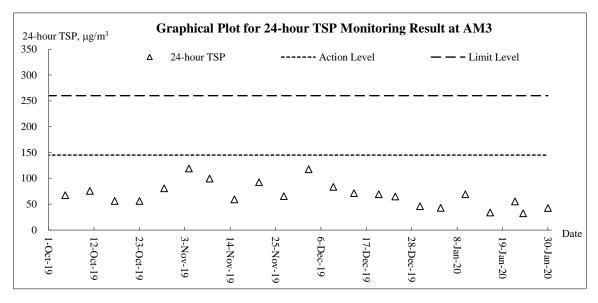





Air Quality - 24-hour TSP









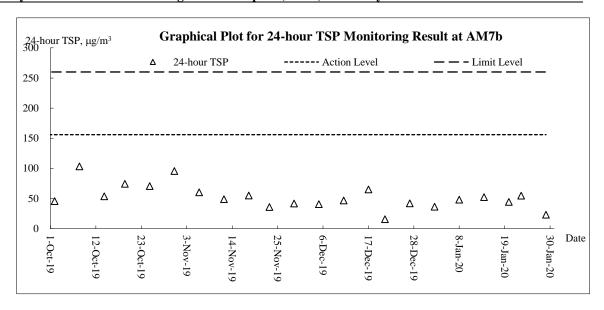





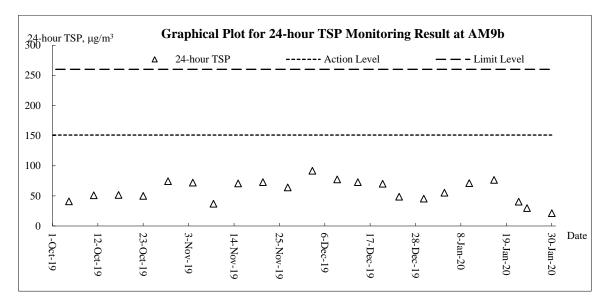






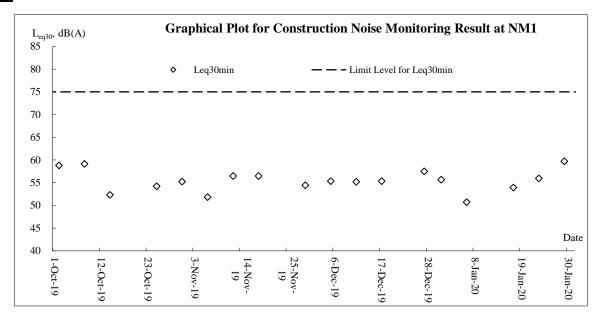


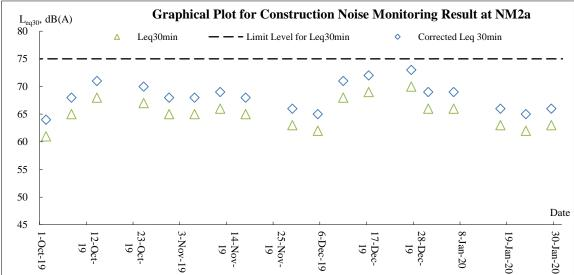


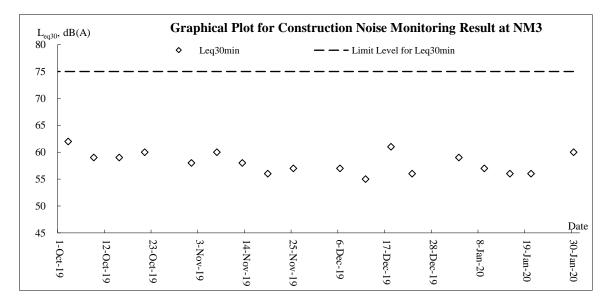




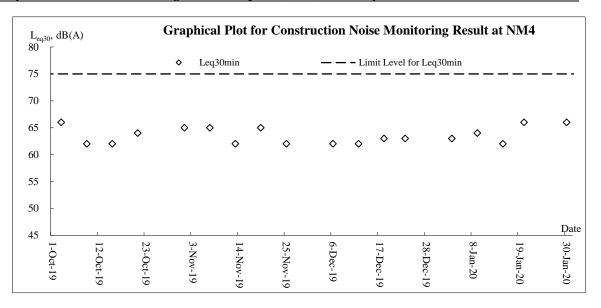
Noise

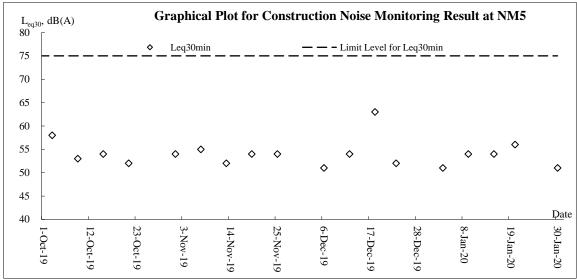


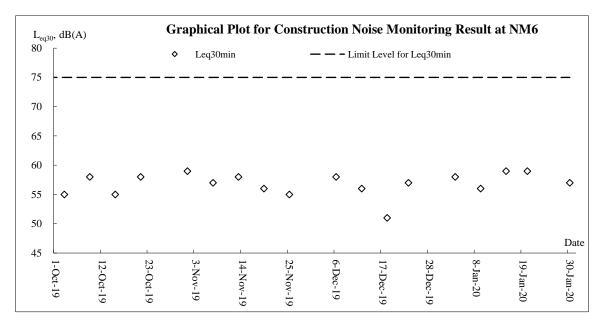




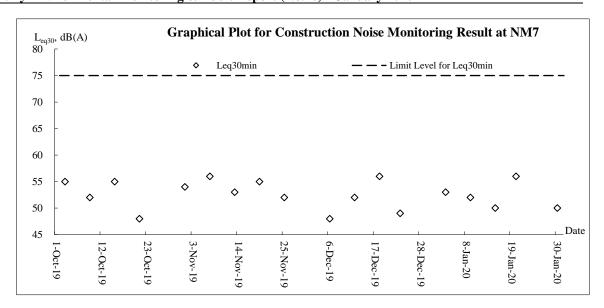


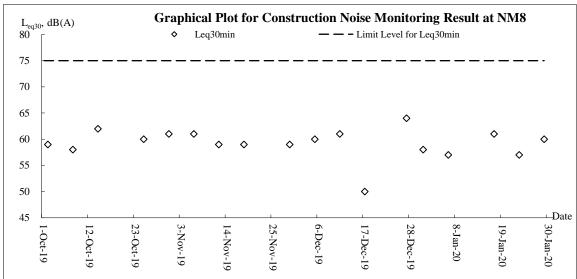


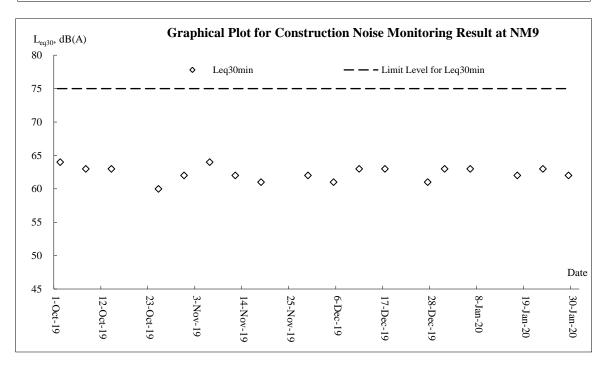




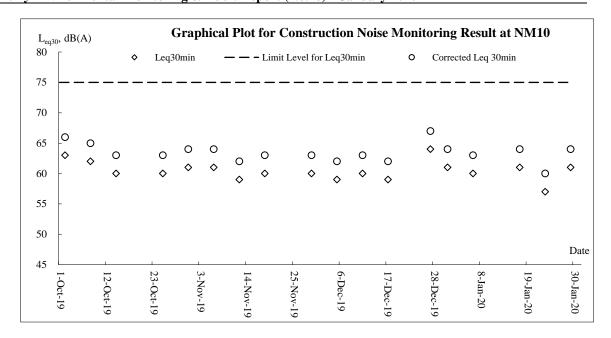






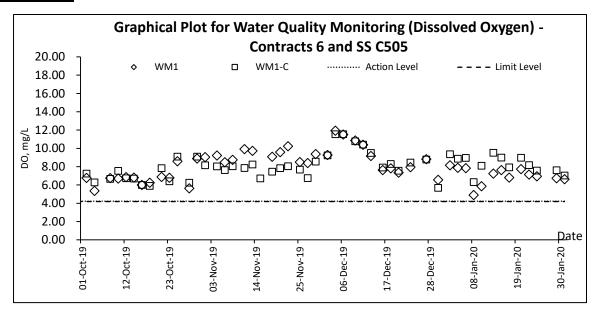


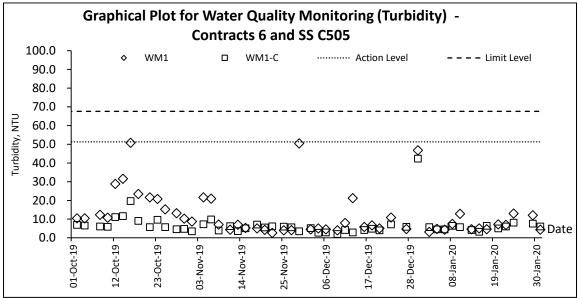


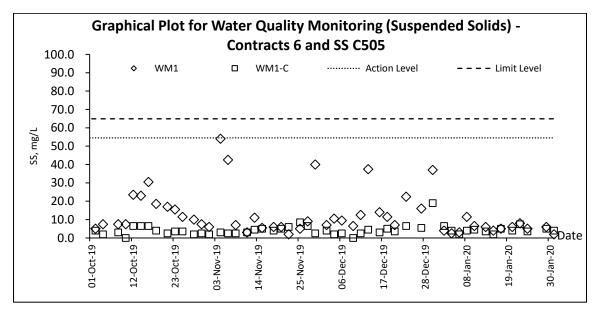




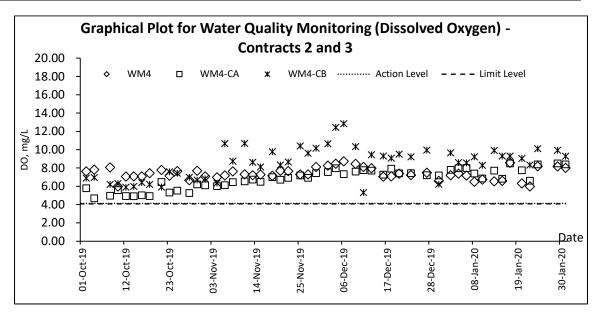
Water Quality

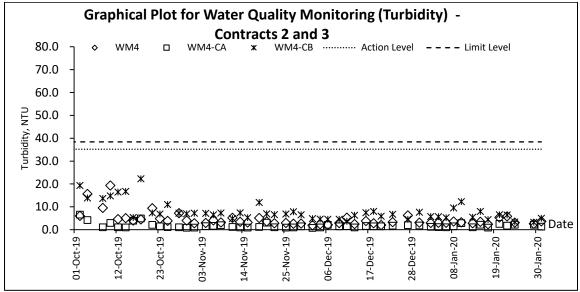


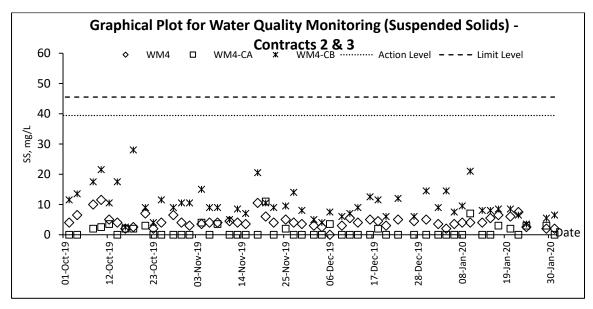




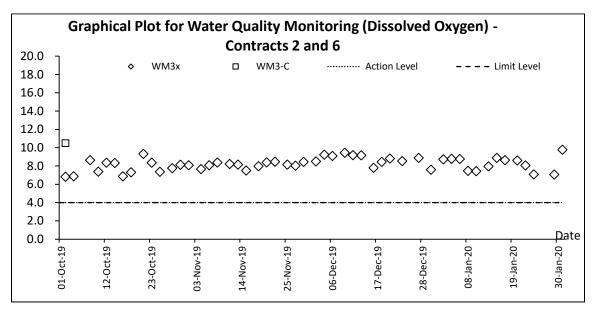


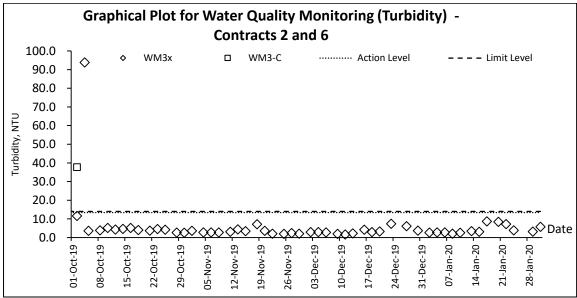


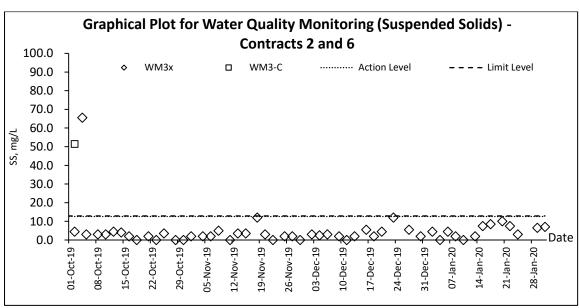




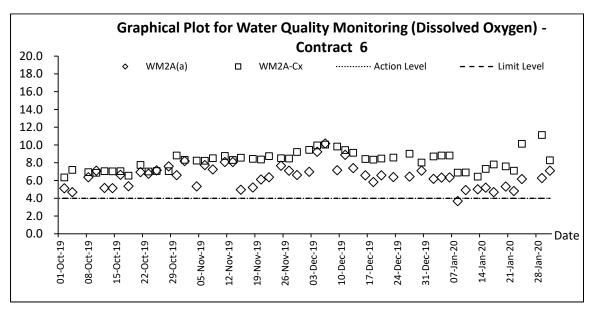


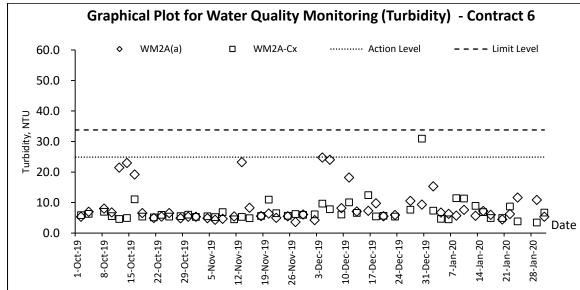


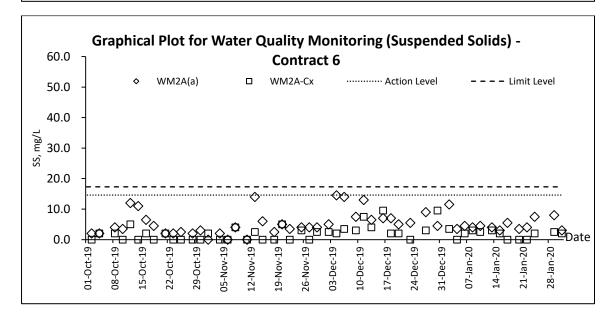














Appendix K

Meteorological Data



				,	Ta Kwu	Ling Station	ı
Date	:	Weather	Total Rainfall (mm)	Mean Air Temp. (°C)	Wind Speed (km/h)	Mean Relative Humidity (%)	Wind Direction
1-Jan-20	Wed	Moderate northerly winds, fresh offshore.	Trace	17.2	6	76.5	E/SE
2-Jan-20	Thu	Mainly fine and dry.	0	16.4	6	76	E/SE
3-Jan-20	Fri	Moderate to fresh northerly winds,	0	19.2	7	75	Е
4-Jan-20	Sat	Moderate northerly winds, fresh offshore.	0	19	10.5	71.5	Е
5-Jan-20	Sun	Mainly fine and dry.	0	20.8	10	69.7	Е
6-Jan-20	Mon	Mainly fine and dry.	0	23.1	6	75.5	W/NW
7-Jan-20	Tue	Moderate northerly winds, fresh offshore.	Trace	22.7	9.5	71.5	W/NW
8-Jan-20	Wed	Mainly fine and dry.	0	21.9	9.7	68.5	E/SE
9-Jan-20	Thu	Moderate to fresh northerly winds,	0	19.5	8.4	73.5	E/SE
10-Jan-20	Fri	Moderate northerly winds, fresh offshore.	0	20.9	8.5	72.5	Е
11-Jan-20	Sat	Mainly fine and dry.	0	22.3	7.5	71	Е
12-Jan-20	Sun	Very dry during the day. Moderate to fresh northerly winds,	Trace	22	3	62.7	E/SE
13-Jan-20	Mon	Cloudy with a few rain patches.	0	18	7	67.5	N
14-Jan-20	Tue	Mainly fine and dry.	0	19.7	10	64.7	Е
15-Jan-20	Wed	Moderate to fresh northerly winds,	0.1	20.3	11	71.5	Е
16-Jan-20	Thu	Mainly fine and dry.	Trace	21.2	11.2	75.5	N
17-Jan-20	Fri	Moderate to fresh northerly winds,	0	16.8	9.5	68	N
18-Jan-20	Sat	Mainly fine and dry.	0	16.8	10	65	N/NW
19-Jan-20	Sun	Coastal mist tonight. Light winds.	0	16.4	7	68.7	N/NW
20-Jan-20	Mon	Mainly cloudy. Sunny periods in the afternoon	0	17.7	11	67.5	N/NW
21-Jan-20	Tue	Coastal mist tonight. Light winds.	0	17	9	79.5	Е
22-Jan-20	Wed	Mainly cloudy. Sunny periods in the afternoon	Trace	22	6.3	73.7	Е
23-Jan-20	Thu	Moderate to fresh northerly winds,	0	23.6	7.5	76.5	Е
24-Jan-20	Fri	Moderate northeasterly winds, occasionally fresh offshore.	Trace	22.7	6	75.2	Е
25-Jan-20	Sat	Moderate northerly winds, fresh offshore.	2.1	20.3	7.5	69.5	Е
26-Jan-20	Sun	Mainly fine and dry.	12.3	15	8	71	Е
27-Jan-20	Mon	Moderate to fresh northerly winds,	0.2	12.2	10.5	68.2	N/NE
28-Jan-20	Tue	Moderate northerly winds, fresh offshore.	0.1	12	10.5	62.5	N
29-Jan-20	Wed	Mainly fine and dry.	0	12.4	13.4	48.5	N
30-Jan-20	Thu	Very dry during the day. Moderate to fresh northerly winds,	0	12.3	11.2	51	N/NE
31-Jan-20	Fri	Cloudy with a few rain patches.	0	11.7	10.7	49.7	N/NE



Appendix L

Photographic record for Site Inspection at Wetland Compensation Area

Project: Agreement No. CE 45/2008 (CE) - Liantang/Heung Yuen Wai

Boundary Control Point and Associated Works

Title Site Inspection for Wetland Compensation Area

Date: 2 January 2020

Time: 0930

Environmental EP- 404/2011/D

Permit

PART A:	GENERAL INFORMATION	J
EANTA.	GENERAL IN CIVINATION	•

Weather: Sunny ☑ Fine □ Cloudy □ Rainy □ Temperature: 19 °C

Humidity: High ☐ Moderate ☐ Low ☑

Wind: Strong □ Breeze ☑ Light □ Calm □



Photo 1
Overveiw of Wetalnd Compensation Area (WCA)






Photo 3
Wastewater treatment facility was implemented at WCA.

Project: Agreement No. CE 45/2008 (CE) - Liantang/Heung Yuen Wai

Boundary Control Point and Associated Works
Site Inspection for Wetland Compensation Area

Date: 9 January 2020

Time: 0930

Environmental EP- 404/2011/D

Permit

Title

PART A:	GENERAL INFORMATION
1 711 7.	OLIVEINAL IIVI ONIVIATION

Weather: Sunny ☑ Fine □ Cloudy □ Rainy □ Temperature: 21 °C

Humidity: High ☐ Moderate ☐ Low ☑

Wind: Strong □ Breeze ☑ Light □ Calm □



Photo 1
Overveiw of Wetalnd Compensation Area (WCA)





Photo 3
Wastewater treatment facility was implemented at WCA.

Agreement No. CE 45/2008 (CE) - Liantang/Heung Yuen Wai Project:

Boundary Control Point and Associated Works Site Inspection for Wetland Compensation Area

Title

Date: 16 January 2020 Time:

EP- 404/2011/D **Environmental**

Permit

PART A:	ENERAL INFORMATION
---------	--------------------

0C Weather: Sunny $\sqrt{}$ Fine Cloudy Rainy Temperature: 23

☑ Humidity: High Moderate Low

 $\sqrt{}$ Wind: Strong Breeze Light Calm



Photo 1 Overveiw of Wetalnd Compensation Area (WCA)



Excavation of proposed pond was observed at WCA.



The water quaility of the stream adjacent to the site was clear.

Project: Agreement No. CE 45/2008 (CE) - Liantang/Heung Yuen Wai

Boundary Control Point and Associated Works

Title Site Inspection for Wetland Compensation Area

Date: 23 January 2020

Time: 0930 Environmental EP- 404/2011/D

Permit

PART A: GENERAL INFORMATION

Weather: Sunny ☑ Fine □ Cloudy □ Rainy □ Temperature: 24 °C

Humidity: High ☐ Moderate ☐ Low ☑

Wind: Strong □ Breeze □ Light ☑ Calm □



Photo 1
Overveiw of Wetalnd Compensation Area (WCA)



Photo 2
Excavation of proposed pond was observed at WCA.



Photo 3
Exportation of soil at proposed pond was observed at WCA.



Appendix M

Waste Flow Table



Name of Department : <u>CEDD</u> Contract No.: <u>CV/2012/08</u>

Monthly Summary Waste Flow Table for <u>2020</u> (year)

		Actual Quar	ntities of Inert C&D	Materials Generate	d Monthly			Actual Quantitie	s of C&D Wastes Ge	enerated Monthly	
Month	Total Quantities Generated	Hard Rock and Large Broken Concrete	Reused in the Contract	Reused in other Projects	Disposed as Public Fill	Imported Fill	Metal	Paper/ Cardboard Packaging	Plastic (See Note 3)	Chemical Waste	Other, e.g. general Refuse
	(in '000m3)	(in '000m3)	(in '000m3)	(in '000m3)	(in '000m3)	(in '000m3)	(in '000kg)	(in '000kg)	(in '000kg)	(in '000kg)	(in '000m3)
Jan	0.0130	0.0130	0	0	0.0130	0	0	0	0	0	0.0208
Feb											
Mar											
Apr											
May											
June											
Jul											
Aug											
Sept											
Oct											
Nov											
Dec											
Total											

Notes:

- (1) Assume the density of C&D material is 2.2 tonnes/m3 and General refuses is 1.6 tonnes/m3.
- (2) The waste flow table shall also include C&D materials that are specified in the Contract to be imported for use at the Sites.
- (3) Plastic refer to plastic bottle/containers, plastic sheets/foam from packaging materials.

Name of Department: CEDD Contract No.: CV/2012/09

Monthly Summary Waste Flow Table for 2020 (year)

	Actua		of Inert C&D	Materials G	enerated Mo	onthly	Actual	Quantities o	f C&D Wastes	Generated	Monthly
		Hard Rock									
Month	Total	and Large	Reused in	Reused in	Disposed			Paper/			Others, e.g.
WOILLI	Quantity	Broken	the	other	as Public	Imported		cardboard		Chemical	general
	Generated	Concrete	Contract	Projects	Fill	Fill	Metals	packaging	Plastics	Waste	refuse
	(in '000m ³)	(in m³)	(in '000m ³)								
Jan	0.280	0.000	0.000	0.000	0.280	0.000	0.000	0.000	0.000	0.000	0.015
Feb											
Mar											
Apr											
May											
Jun											
Sub-total	0.280	0.000	0.000	0.000	0.280	0.000	0.000	0.000	0.000	0.000	0.015
Jul											
Aug											
Sep											
Oct											
Nov											
Dec											
Total	0.280	0.000	0.000	0.000	0.280	0.000	0.000	0.000	0.000	0.000	0.015

Note:

- 1. Assume the density of soil fill is 2 ton/m³.
- 2. Assume the density of rock and broken concrete is 2.5 ton/m³.
- 3. Assume each truck of C&D wastes is 5m³.
- 4. The inert C&D materials except slurry and bentonite are disposed at Tuen Mun 38.
- 5. The slurry and bentonite are disposed at Tseung Kwun O 137.
- 6. The non-inert C&D wastes are disposed at NENT.
- 7. Assume the density of metal is 7,850 kg/m³.
- 8. Assume the density of plastic is 941 kg/m³.
- 9. Assume the density of paper is 800 kg/m³.

Name of Department: CEDD Contract No.: NE/2014/02

Monthly Summary Waste Flow Table for 2016- 2020

		Actu	al Quantities of Inert C&I	Materials Generated M	onthly			Actual Quantit	Plastics (see Note 3) (in '000kg) (in '00kg) (in '0		
Month	Total Quantity Generated	Hard Rock and Large Broken Concrete	Reused in the Contract	Reused in other Projects	Disposed as Public Fill	Imported Fill	Metals	Paper/ cardboard packaging		Chemical Waste	Others, e.g. general refuse
	(in '000m ³)	(in '000m ³)	(in '000m ³)	(in '000m ³)	(in '000m ³)	(in '000m ³)	(in '000 kg)	(in '000kg)	(in '000kg)	(in '000kg)	(in '000m ³)
2016	0.000	0.000	0.000	0.000	0.000	0.000	0.000	0.000	0.000	0.000	0.000
2017	0.000	0.000	0.000	0.000	0.000	0.000	0.000	0.000	0.000	0.000	0.000
2018	0.000	0.000	0.000	0.000	0.000	0.000	0.250	0.049	0.000	0.000	0.030
2019	0.000	0.000	0.000	0.000	0.000	0.000	0.000	0.000	0.000	0.000	0.030
Jan-20	0.000	0.000	0.000	0.000	0.000	0.000	0.000	0.000	0.000	0.000	0.000
Feb-20											
Mar-20											
Apr-20											
May-20											
Jun-20											
Jul-20											
Aug-20											
Sep-20											
Oct-20											
Nov-20											
Dec-20											
Total	0.000	0.000	0.000	0.000	0.000	0.000	0.250	0.049	0.000	0.000	0.060

	Forecast of Tot	al Quantities of C&D Ma	terials to be Generated fro	om the Contract*						
Total Quantity Generated	Hard Rock and Large Broken Concrete	Reused in the Contract	Reused in other Projects	Disposed as Public Fill	Imported Fill	Metals	Paper/ cardboard packaging	Plastics (see Note 3)	Chemical Waste	Others, e.g. general refuse
(in '000m ³)	(in '000m ³)						(in '000kg)	(in '000kg)	(in '000kg)	(in '000m ³)
0.500 0.000 0.000 0.000 0.500 0.000						0.500	0.200	0.000	0.000	0.200

Notes:

- (1) The performance targets are given in PS Clause 1.84(14).
- (2) The waste flow table shall also include C&D materials that are specified in the Contract to be imported for use at the Sites.
- $(3)\ Plastics\ refer\ to\ plastic\ bottles/containers,\ plastic\ sheets/foam\ from\ packaging\ materials.$
- (4) Estimate 6m3 capacity per dump truck

Monthly Summary Waste Flow Table for <u>2020</u> (year)

Name of Person completing the record: K.M. Lui (EO)

Project: Liangtang / Heung Yuen Wai Boundary Control Point Site Formation and Infrastructure Works – Contract 6 Contract No.: CV/2013/08

					enerated Month				of C&D Waste	es Generated M	
Month	Total Quantity Generated	Hard Rock and Large Broken Concrete	Reused in the Contract	Reused in other Projects	Disposed as Public Fill	Imported Fill	Metals	Paper/ cardboard packaging	Plastics (see Note 3)	Chemical Waste	Others, e.g. general refuse
	(in '000m ³)	(in '000m ³)	(in '000m ³)	(in '000m ³)	(in '000m ³)	(in '000m ³)	(in '000 kg)	(in '000kg)	(in '000kg)	(in '000kg)	(in '000 m ³)
Jan	10.280	0	0	0	10.280	0	0	0	0	0	0.377
Feb	0	0	0	0	0	0	0	0	0	0	0
Mar	0	0	0	0	0	0	0	0	0	0	0
Apr	0	0	0	0	0	0	0	0	0	0	0
May	0	0	0	0	0	0	0	0	0	0	0
Jun	0	0	0	0	0	0	0	0	0	0	0
Sub-total	10.280	0.000	0.000	0.000	10.280	0.000	0.000	0.000	0.000	0.000	0.377
Jul	0	0	0	0	0	0	0	0	0	0	0
Aug	0	0	0	0	0	0	0	0	0	0	0
Sep	0	0	0	0	0	0	0	0	0	0	0
Oct	0	0	0	0	0	0	0	0	0	0	0
Nov	0	0	0	0	0	0	0	0	0	0	0
Dec	0	0	0	0	0	0	0	0	0	0	0
Total	10.280	0.000	0.000	0.000	10.280	0.000	0.000	0.000	0.000	0.000	0.377

Notes:

- (1) The waste flow table shall also include C&D materials that are specified in the Contract to be imported for use at the Site.
- (2) Plastics refer to plastic bottles/containers, plastic sheets/ foam from packaging materials.
- (3) Broken concrete for recycling into aggregates.

MONTHLY SUMMARY WASTE FLOW TABLE

Name of Depart	tment: CEDD		
Contract Title:	Liantang/ Heung Yuen Wai Boundary Control Point Site Formation and Infrastructure Works – Contract 7	Contract No.:	NE/2014/03

Monthly Summary Waste Flow Table for <u>2020</u> (year)

		Actual Quan	tities of Inert C&I	O Materials Genera	ted Monthly		Act	ual Quantities of No	(see Note 3)	stes Generated Mor	nthly
Month	Total Quantity Generated	Hard Rock and Large Broken Concrete	Reused in the Contract	Reused in other Projects	Disposed as Public Fill	Imported Fill	Metals	Paper/cardboard packaging		Chemical Waste	Others, e.g. general refuse
	(in '000m ³)	(in '000m3)	(in '000m3)	(in '000m3)	(in '000m3)	(in '000m3)	(in '000kg)	(in '000kg)	(in '000kg)	(in '000kg)	(in '000m3)
Jan	0	0	0	0	0	0	0	0	0	0	0.1
Feb											
Mar											
Apr											
May											
June											
Sub-total	0	0	0	0	0	0	0	0	0	0	0.1
July											
Aug											
Sept											
Oct											
Nov											
Dec											
Total	0	0	0	0	0	0	0	0	0	0	0.100

Notes: (1) The waste flow table shall also include C&D materials that are specified in the Contract to be imported for use at the Site. (2) Plastics refer to plastic bottles/containers, plastic sheets/foam from packaging material.

Architectural Services Department	Form No. D/OI.03/09.002

Contract No. / Works Order No.: - SSC505

Monthly Summary Waste Flow Table for 2020 [year] [to be submitted not later than the 15th day of each month following reporting month]

(All quantities shall be rounded off to 3 decimal places.)

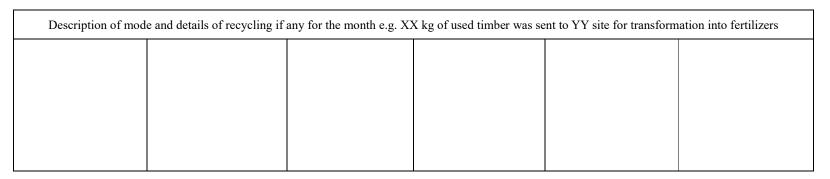
		Actual Quantities of In-	ert Construction Waste Ger	nerated Monthly	
Month	(a)=(b)+(c)+(d)+(e) Total Quantity Generated	(b) Broken Concrete (see Note 4)	(c) Reused in the Contract	(d) Reused in other Projects	(e) Disposed of as Public Fill
	(in '000m ³)	(in '000m ³)	(in '000m ³)	(in '000m ³)	(in '000m ³)
Jan	0.072	0.000	0.000	0.000	0.072
Feb					
Mar					
Apr					
May					
Jun					
Sub-total	0.072	0.000	0.000	0.000	0.072
Jul					
Aug					
Sep					
Oct					
Nov					
Dec	_				_
Total	0.072	0.000	0.000	0.000	0.072

Architectural Services Department

Form No. D/OI.03/09.002

					Actual Qua	ntities of Nor	n-inert Constr	uction Waste	Generated M	onthly			
Month	Tim	lber	Metals						ecyclable see Page 3)	General Refuse disposed of at Landfill			
	(in '000kg)		(in '0	00kg)	(in '0	00kg)	(in '0	00kg)	(in '0	00kg)	(in '000kg) (in '0		(in '000m ³)
	generated	recycled	generated	recycled	generated	recycled	generated	recycled	generated	recycled	generated	recycled	generated
Jan	0.000	0.000	0.000	0.000	0.000	0.000	0.000	0.000	0.000	0.000	0.000	0.000	0.475
Feb													
Mar													
Apr													
May													
Jun													
Sub-total	0.000	0.000	0.000	0.000	0.000	0.000	0.000	0.000	0.000	0.000	0.000	0.000	0.475
Jul													
Aug													
Sep													
Oct													
Nov													
Dec													
Total	0.000	0.000	0.000	0.000	0.000	0.000	0.000	0.000	0.000	0.000	0.000	0.000	0.475

Architectural Services Department Form No. D/OI.03/09.002



Notes:

- (1) The performance targets are given in the Particular Specification on Environmental Management Plan.
- (2) The waste flow table shall also include construction waste that are specified in the Contract to be imported for use at the site.
- (3) Plastics refer to plastic bottles/containers, plastic sheets/foam from packaging material.
- (4) Broken concrete for recycling into aggregates.
- (5) If necessary, use the conversion factor: 1 full load of dumping truck being equivalent to 6.5 m³ by volume.

Architectural Services Department

Form No. D/OI.03/09.002

	Forecast of Total Quantities of C&D Materials to be Generated from the Contract										
Total Quantity Generated	Broken Concrete	Reused in the Contract	Reused in other Projects	Disposed of as Public Fill	Imported Fill	Metals	Paper/cardboard packaging	Plastics	Chemical Waste	General refuse	
(in '000m ³)	(in '000m ³)	(in '000m ³)	(in '000m ³)	(in '000m ³)	(in '000m ³)	(in '000 kg)	(in '000 kg)	(in '000 kg)	(in '000 kg)	(in '000 m ³)	
317.197	14.807	49.327	0.000	189.811	63.450	20,496.376	26.096	24.723	5.000	45.039	



Appendix N

Implementation Schedule for Environmental Mitigation Measures



EIA Ref.	EM&A Ref.	Recommended Mitigation Measures	Objectives of the Recommended Measure	Who to implement the	Location of the measure	When to implement the	What requirements or standards for the measure to	
	nei.		& Main Concerns to address	measure?	illeasure	measure?	achieve?	
Air Quali	ty Impact (Construction)						
3.6.1.1	2.1	 General Dust Control Measures The following dust suppression measures should be implemented: Frequent water spraying for active construction areas (4 times per day for active areas in Po Kak Tsai and 8 times per day for all other active areas), including areas with heavy construction and slope cutting activities 80% of stockpile areas should be covered by impervious sheets Speed of trucks within the site should be controlled to about 10 km/hr All haul roads within the site should be paved to avoid dust 	To minimize adverse dust emission generated from various construction activities of the works sites	Contractor	Construction Works Sites	During Construction	EIA Recommendation and Air Pollution Control (Construction Dust) Regulation	
		emission due to vehicular movement						
3.6.1.2	2.1	Best Practice for Dust Control The relevant best practices for dust control as stipulated in the Air Pollution Control (Construction Dust) Regulation should be adopted to further reduce the construction dust impacts of the Project. These best practices include: Good site management	To minimize adverse dust emission generated from various construction activities of the works sites	Contractor	Construction Works Sites	During Construction	EIA Recommendation and Air Pollution Control (Construction Dust) Regulation	
		 The Contractor should maintain high standard of housekeeping to prevent emission of fugitive dust. Loading, unloading, handling and storage of raw materials, wastes or by-products should be carried out in a manner so as to minimize the release of visible dust emission. 						
		 Any piles of materials accumulated on or around the work areas should be cleaned up regularly. Cleaning, repair and maintenance of all plant facilities within the work areas should be carried out in a manner minimizing generation of fugitive dust emissions. 						
		 The material should be handled properly to prevent fugitive dust emission before cleaning. Disturbed Parts of the Roads Each and every main temporary access should be paved with 						



LITVITOTITIC	intai mom	toring and Addit Mandai					
EIA Ref.	EM&A Ref.	Recommended Mitigation Measures	Objectives of the Recommended Measure & Main Concerns to address	Who to implement the	Location of the measure	When to implement the measure?	What requirements or standards for the measure to achieve?

concrete, bituminous hardcore materials or metal plates and kept clear of dusty materials; or

 Unpaved parts of the road should be sprayed with water or a dust suppression chemical so as to keep the entire road surface wet.

Exposed Earth

Exposed earth should be properly treated by compaction, hydroseeding, vegetation planting or seating with latex, vinyl, bitumen within six months after the last construction activity on the site or part of the site where the exposed earth lies.

Loading, Unloading or Transfer of Dusty Materials

 All dusty materials should be sprayed with water immediately prior to any loading or transfer operation so as to keep the dusty material wet.

Debris Handlina

- Any debris should be covered entirely by impervious sheeting or stored in a debris collection area sheltered on the top and the three sides.
- Before debris is dumped into a chute, water should be sprayed so that it remains wet when it is dumped.

Transport of Dusty Materials

 Vehicle used for transporting dusty materials/spoils should be covered with tarpaulin or similar material. The cover should extend over the edges of the sides and tailboards.

Wheel washing

Vehicle wheel washing facilities should be provided at each construction site exit. Immediately before leaving the construction site, every vehicle should be washed to remove any dusty materials from its body and wheels.

Use of vehicles

- Immediately before leaving the construction site, every vehicle should be washed to remove any dusty materials from its body and wheels.
- Where a vehicle leaving the construction site is carrying a load of dusty materials, the load should be covered entirely by clean impervious sheeting to ensure that the dusty materials do not leak from the vehicle.



EIA Ref.	EM&A Ref.	Recommended Mitigation Measures	Objectives of the Recommended Measure & Main Concerns to address	Who to implement the measure?	Location of the measure	When to implement the measure?	What requirements or standards for the measure to achieve?
		Site hoarding Where a site boundary adjoins a road, street, service lane or other area accessible to the public, hoarding of not less than 2.4m high from ground level should be provided along the entire length of that portion of the site boundary except for a site entrance or exit. Blasting The areas within 30m from the blasting area should be wetted with water prior to blasting.					
Air Qualit	ty Impact (Operation)					
3.5.2.2	2.2	 The following odour containment and control measures will be provided for the proposed sewage treatment work at the BCP site: The treatment work will be totally enclosed. Negative pressure ventilation will be provided within the enclosure to avoid any fugitive odorous emission from the treatment work. Further odour containment will be achieved by covering or confining the sewage channels, sewage tanks, and equipment with potential odour emission. Proper mixing will be provided at the equalization and sludge holding tanks to prevent sewage septicity. Chemical or biological deodorisation facilities with a minimum odour removal efficiency of 90% will be provided to treat potential odorous emissions from the treatment plant including sewage channels / tanks, filter press and screening facilities so as to minimize any potential odour impact to the nearby ASRs. 	To minimize potential odour impact from operation of the proposed sewage treatment work at BCP	DSD	BCP	Operation Phase	EIA recommendation
Noise Imp	pact (Cons	truction)					
4.4.1.4	3.1	Adoption of Quieter PME Use of the recommended quieter PME such as those given in the BS5228: Part 1:2009 and presented in Table 4.14 , which can be found in Hong Kong.	To minimize the construction air-borne noise impact	Contractors	Construction Work Sites	During Construction	EIA recommendation, EIAO and Noise Control Ordinance (NCO)



EIA Ref.	EM&A Ref.	Recommended Mitigation Measures	Objectives of the Recommended Measure & Main Concerns to address	Who to implement the measure?	Location of the measure	When to implement the measure?	What requirements or standards for the measure to achieve?
4.4.1.4	3.1	Use of Movable Noise Barrier The use of movable barrier for certain PME can further alleviate the construction noise impacts. In general, a 5 dB(A) reduction for movable PME and 10 dB(A) for stationary PME can be achieved depending on the actual design of the movable noise barrier. The Contractor shall be responsible for design of the movable noise barrier with due consideration given to the size of the PME and the requirement for intercepting the line of sight between the NSRs and PME. Barrier material with surface mass in excess of 7 kg/m² is recommended to achieve the predicted screening effect.	To minimize the construction airborne noise impact	Contractors	Construction Work Sites	During Construction	EIA recommendation, EIAO and NCO
4.4.1.4	3.1	Use of Noise Enclosure/ Acoustic Shed The use of noise enclosure or acoustic shed is to cover stationary PME such as air compressor and concrete pump. With the adoption of the noise enclosure, the PME could be completely screened, and noise reduction of 15 dB(A) can be achieved according to the GW-TM.	To minimize the construction airborne noise impact	Contractors	Construction Work Sites	During Construction	EIA recommendation, EIAO and NCO
4.4.1.4	3.1	Use of Noise Insulating Fabric Noise insulating fabric can be adopted for certain PME (e.g. drill rig, pilling auger etc). The insulating fabric should be lapped such that there are no openings or gaps on the joints. Technical data from manufacturers state that by using the Fabric, a noise reduction of over 10 dB(A) can be achieved on noise level.	To minimize the construction airborne noise impact	Contractors	Construction Work Sites	During Construction	EIA recommendation, EIAO and NCO



EIA Ref.	EM&A Ref.	Recommended Mitigation Measures	Objectives of the Recommended Measure	Who to implement the	Location of the measure	When to implement the	What requirements or standards for the measure to
	nei.		& Main Concerns to address	measure?	ilicasuic	measure?	achieve?
4.4.1.4	3.1	Good Site Practice	To minimize the	Contractors	Construction	During	EIA recommendation
		The good site practices listed below should be followed during each phase of construction:	construction air- borne noise impact		Work Sites	Construction	EIAO and NCO
		 Only well-maintained plant should be operated on-site and plant should be serviced regularly during the construction programme; 					
		 Silencers or mufflers on construction equipment should be utilized and should be properly maintained during the construction programme; 					
		• Mobile plant, if any, should be sited as far from NSRs as possible;					
		 Machines and plant (such as trucks) that may be in intermittent use should be shut down between work periods or should be throttled down to a minimum; 					
		 Plant known to emit noise strongly in one direction should, wherever possible, be orientated so that the noise is directed away from the nearby NSRs; and 					
		 Material stockpiles and other structures should be effectively utilized, wherever practicable, in screening noise from on-site construction activities. 					
Noise Im	pact (Oper	ation)					
		Road Traffic Noise					
Table 4.42 and Figure 4.20.1	3.2	Erection of noise barrier/ enclosure along the viaduct section.	To minimize the road traffic noise along the connecting road of BCP	Contractor	Loi Tung and Fanling Highway Interchange	Before Operation	EIAO and NCO
4.20.4							
		Fixed Plant Noise					
Table 4.46	3.2	Specification of the maximum allowable sound power levels of the proposed fixed plants during daytime and night-time.	To minimize the fixed plant noise impact	Managing Authority of the buildings / Contractor	BCP, Administration Building and all ventilation buildings	Before Operation	EIA recommendation EIAO and NCO



EIA Ref.	EM&A Ref.	Recommended Mitigation Measures	Objectives of the Recommended Measure & Main Concerns	Who to implement the measure?	Location of the measure	When to implement the measure?	What requirements or standards for the measure to achieve?
			to address	measure?			acmeve?
4.5.2.4	3.2	 The following noise reduction measures shall be considered as far as practicable during operation: Choose quieter plant such as those which have been effectively silenced; Include noise levels specification when ordering new plant (including chillier and E/M equipment); Locate fixed plant/louver away from any NSRs as far as practicable; Locate fixed plant in walled plant rooms or in specially designed enclosures; Locate noisy machines in a basement or a completely separate building; Install direct noise mitigation measures including silencers, acoustic louvers and acoustic enclosure where necessary; and Develop and implement a regularly scheduled plant maintenance programme so that equipment is properly operated and serviced in order to maintain a controlled level of noise. 	To minimize the fixed plant noise impact	Managing Authority of the buildings / Contractor	BCP, Administration Building and all ventilation buildings	Before Operation	EIAO and NCO
Water Qu	uality Impac	et (Construction)					
	4.1	Construction site runoff and drainage The site practices outlined in ProPECC Note PN 1/94 should be followed as far as practicable in order to minimise surface runoff and the chance of erosion. The following measures are recommended to protect water quality and when properly implemented should be sufficient to adequately control site discharges so as to avoid water quality impacts:	To control site runoff and drainage; prevent high sediment loading from reaching the nearby	Contractor	Construction Works Sites	Construction Phase	Practice Note for Professional Persons on Construction Site Drainage (ProPECC Note PN 1/94)
		At the start of site establishment, perimeter cut-off drains to direct off-site water around the site should be constructed with internal drainage works and erosion and sedimentation control facilities implemented. Channels (both temporary and permanent drainage pipes and culverts), earth bunds or sand bag barriers should be provided on site to direct stormwater to silt removal facilities. The design of the temporary on-site drainage system should be undertaken by the Contractor prior to the commencement of construction.	watercourses				
		The dikes or embankments for flood protection should be implemented around the boundaries of earthwork areas.					



EIA Ref. EM&A Ref.

Recommended Mitigation Measures

Objectives of the Recommended Measure & Main Concerns to address

Who to implement the measure?

Location of the measure

When to implement the measure?

What requirements or standards for the measure to achieve?

Temporary ditches should be provided to facilitate the runoff discharge into stormwater drainage system through a sediment/silt trap. The sediment/silt traps should be incorporated in the permanent drainage channels to enhance deposition rates, if practical.

- Sand/silt removal facilities such as sand/silt traps and sediment basins should be provided to remove sand/silt particles from runoff to meet the requirements of the TM standards under the WPCO. The design of efficient silt removal facilities should be based on the guidelines in Appendix A1 of ProPECC Note PN 1/94. Sizes may vary depending upon the flow rate. The detailed design of the sand/silt traps should be undertaken by the Contractor prior to the commencement of construction.
- All drainage facilities and erosion and sediment control structures should be regularly inspected and maintained to ensure proper and efficient operation at all times and particularly during rainstorms. Deposited silt and grit should be regularly removed, at the onset of and after each rainstorm to ensure that these facilities are functioning properly at all times.
- Measures should be taken to minimize the ingress of site drainage into excavations. If excavation of trenches in wet periods is necessary, they should be dug and backfilled in short sections wherever practicable. Water pumped out from foundation excavations should be discharged into storm drains via silt removal facilities.
- If surface excavation works cannot be avoided during the wet season (April to September), temporarily exposed slope/soil surfaces should be covered by tarpaulin or other means, as far as practicable, and temporary access roads should be protected by crushed stone or gravel, as excavation proceeds. Interception channels should be provided (e.g. along the crest/edge of the excavation) to prevent storm runoff from washing across exposed soil surfaces. Arrangements should always be in place to ensure that adequate surface protection measures can be safely carried out well before the arrival of a rainstorm. Other measures that need to be implemented before, during and after rainstorms are summarized in ProPECC Note PN 1/94.
- The overall slope of the site should be kept to a minimum to reduce



EIA Ref.	EM&A	Recommended Mitigation Measures	Objectives of the Recommended Measure	Who to implement	Location of the	When to implement the	What requirements or standards for the
	Ref.		& Main Concerns to address	the measure?	measure	measure?	measure to achieve?
		the erosive potential of surface water flows.	·				
		All vehicles and plant should be cleaned before leaving a construction site to ensure no earth, mud, debris and the like is deposited by them on roads. An adequately designed and sited wheel washing facility should be provided at construction site exit where practicable. Wash-water should have sand and silt settled out and removed regularly to ensure the continued efficiency of the process. The section of access road leading to, and exiting from, the wheel-wash bay to the public road should be paved with sufficient backfall toward the wheel-wash bay to prevent vehicle tracking of soil and silty water to public roads and drains.					
		Open stockpiles of construction materials or construction wastes on-site should be covered with tarpaulin or similar fabric during rainstorms. Measures should be taken to prevent the washing away of construction materials, soil, silt or debris into any drainage system.					
		Manholes (including newly constructed ones) should be adequately covered and temporarily sealed so as to prevent silt, construction materials or debris being washed into the drainage system and stormwater runoff being directed into foul sewers.					
		■ Precautions should be taken at any time of the year when rainstorms are likely. Actions should be taken when a rainstorm is imminent or forecasted and actions to be taken during or after rainstorms are summarized in Appendix A2 of ProPECC Note PN 1/94. Particular attention should be paid to the control of silty surface runoff during storm events, especially for areas located near steep slopes.					
		■ Bentonite slurries used in piling or slurry walling should be reconditioned and reused wherever practicable. Temporary enclosed storage locations should be provided on-site for any unused bentonite that needs to be transported away after all the related construction activities are completed. The requirements in ProPECC Note PN 1/94 should be adhered to in the handling and disposal of bentonite slurries.					
5.6.1.1	4.1	Good site practices for works within water gathering grounds	To minimize water	Contractor	Construction	Construction	ProPECC Note PN
		The following conditions should be complied, if there is any works to be carried out within the water gathering grounds:	quality impacts to the water gathering grounds		Works Sites within the water gathering	Phase	1/94



Objectives of the What requirements Who to Recommended When to **Recommended Mitigation Measures** EM&A implement Location of the or standards for the Measure EIA Ref. implement the Ref. the measure measure to measure? & Main Concerns measure? achieve? to address grounds

- Adequate measures should be implemented to ensure no pollution or siltation occurs to the catchwaters and catchments.
- No earth, building materials, oil or fuel, soil, toxic materials or any materials that may possibly cause contamination to water gathering grounds are allowed to be stockpiled on site.
- All surplus spoil should be removed from water gathering grounds as soon as possible.
- Temporary drains with silt traps should be constructed at the site boundary before the commencement of any earthworks.
- Regular cleaning of silt traps should be carried out to ensure proper operation at all time.
- All excavated or filled surfaces which have the risk of erosion should always be protected form erosion.
- Facilities for washing the wheels of vehicles before leaving the site should be provided.
- Any construction plant which causes pollution to catchwaters or catchments due to the leakage of oil or fuel should be removed off site immediately.
- No maintenance activities which may generate chemical wastes should be undertaken in the water gathering grounds. Vehicle maintenance should be confined to designated paved areas only and any spillages should be cleared up immediately using absorbents and waste oils should be collected in designated tanks prior to disposal off site. All storm water run-off from these areas should be discharged via oil/petrol separators and sand/silt removal traps.
- Any soil contaminated with fuel leaked from plant should be removed off site and the voids arising from removal of contaminated soil should be replaced by suitable material approved by the Director of Water Supplies.
- Provision of temporary toilet facilities and use of chemicals or insecticide of any kind are subject to the approval of the Director of Water Supplies.
- Drainage plans should be submitted for approval by the Director of



5.6.1.2 4.			Measure & Main Concerns to address	implement the measure?	Location of the measure	When to implement the measure?	What requirements or standards for the measure to achieve?
5.6.1.2 4.		Water Supplies.					
5.6.1.2 4.		An unimpeded access through the waterworks access road should always be maintained.					
5.6.1.2 4.		 Earthworks near catchwaters or streamcourses should only be carried out in dry season between October and March, 					
5.6.1.2 4.		Advance notice must be given before the commencement of works on site quoting WSD's approval letter reference.					
	l.1	Good site practices of general construction activities	To minimize water	Contractor	All construction	Construction	EIA Recommendation
		Construction solid waste, debris and refuse generated on-site should be collected, handled and disposed of properly to avoid entering any nearby stormwater drain. Stockpiles of cement and other construction materials should be kept covered when not being used.	quality impacts		works sites	phase	
		Oils and fuels should only be stored in designated areas which have pollution prevention facilities. To prevent spillage of fuels and solvents to any nearby stormwater drain, all fuel tanks and storage areas should be provided with locks and be sited on sealed areas, within bunds of a capacity equal to 110% of the storage capacity of the largest tank. The bund should be drained of rainwater after a rain event.					
5.6.1.3 4.	l.1	Sewage effluent from construction workforce		Contractor	All construction	Construction	EIA Recommendation
		Temporary sanitary facilities, such as portable chemical toilets, should be employed on-site where necessary to handle sewage from the workforce. A licensed contractor should be employed to provide appropriate and adequate portable toilets and be responsible for appropriate disposal and maintenance.	quality impacts		works sites with on-site sanitary facilities	phase	and Water Pollution Control Ordinance (WPCO)
5.6.1.4 4.	l.1	Hydrogeological Impact	To minimize water	Contractor	Construction	Construction	EIA Recommendation
		Grout injection works would be conducted before blasting, for sealing a limited area around the tunnel with a grout of a suitable strength for controlling the potential groundwater inflows. The pre-injection grouting method would be supplemented by post-injection grouting where necessary to further enhance the groundwater inflow control. On-site treatment for the groundwater ingress pumped out would be required to remove any contamination by grouting materials before discharge off-site.	quality impacts		works sites of the drill and blast tunnel	phase	and WPCO
Nater Qualit	ity Impac	t (Operation)					
·							



EIA Ref.	EM&A Ref.	Recommended Mitigation Measures	Objectives of the Recommended Measure	Who to implement the	Location of the measure	When to implement the	What requirements or standards for the measure to
			& Main Concerns to address	measure?		measure?	achieve?
Sewage a	and Sewera	age Treatment Impact (Construction)					
6.7	5	The sewage generated by the on-site workforce should be collected in chemical toilets and disposed of off-site by a licensed waste collector.	To minimize water quality impacts	Contractor	All construction works sites with on-site sanitary facilities	Construction phase	EIA recommendation and WPCO
Sewage a	and Sewera	age Treatment Impact (Operation)					
6.6.3	5	Sewage generated by the BCP and Chuk Yuen Village Resite will be collected and treated by the proposed on-site sewage treatment facility using Membrane Bioreactor treatment with a portion of the treated wastewater reused for irrigation and flushing within the BCP.	To minimize water quality impacts	DSD	BCP	Operation phase	EIA recommendation and WPCO
6.5.3	5	Sewage generated from the Administration Building will be discharged to the existing local sewerage system.	To minimize water quality impacts	DSD	Administration Building	Operation phase	EIA recommendation and WPCO
Waste M	anagement	Implication (Construction)					
7.6.1.1	6	Good Site Practices Adverse impacts related to waste management such as potential hazard, air, odour, noise, wastewater discharge and public transport as mentioned in section 3.4.7.2 (ii)(c) of the Study Brief are not expected to arise, provided that good site practices are strictly followed. Recommendations for good site practices during the construction activities include:	To minimize adverse environmental impact	Contractor	Construction works sites (general)	Construction Phase	EIA recommendation Waste Disposal Ordinance; Waste Disposal (Chemical Wastes) (General) Regulation; and ETWB TC(W) No.
		Nomination of an approved person, such as a site manager, to be responsible for good site practices, arrangements for collection and effective disposal to an appropriate facility, of all wastes generated at the site					19/2005, Environmental Management on Construction Site
		 Training of site personnel in proper waste management and chemical handling procedures 					
		 Provision of sufficient waste disposal points and regular collection of waste 					
		 Dust suppression measures as required under the Air Pollution Control (Construction Dust) Regulation should be followed as far as practicable. Appropriate measures to minimise windblown litter and dust/odour during transportation of waste by covering trucks or in enclosed containers 					
		 General refuse shall be removed away immediately for disposal. As 					



Environme	ental Mon	itoring and Audit Manual					
EIA Ref.	EM&A Ref.	Recommended Mitigation Measures	Objectives of the Recommended Measure & Main Concerns to address	Who to implement the measure?	Location of the measure	When to implement the measure?	What requirements or standards for the measure to achieve?
		such odour is not anticipated to be an issue to distant sensitive receivers	'				
		Provision of wheel washing facilities before the trucks leaving the works area so as to minimise dust introduction from public road					
		 Covers and water spraying system should be provided for the stockpiled C&D material to prevent dust impact or being washed away 					
		 Designate different locations for storage of C&D material to enhance reuse 					
		Well planned programme for transportation of C&D material to lessen the off-site traffic impact. Well planned delivery programme for offsite disposal and imported filling material such that adverse noise impact from transporting of C&D material is not anticipated					
		■ Site practices outlined in ProPECC PN 1/94 "Construction Site Drainage" should be adopted as far as practicable, such as cleaning and maintenance of drainage systems regularly					
		 Provision of cover for the stockpile material, sand bag or earth bund as barrier to prevent material from washing away and entering the drains 					
7.6.1.2	6	Waste Reduction Measures	To reduce the	Contractor	Construction	Construction	EIA recommendation
		Good management and control can prevent the generation of a significant amount of waste. Waste reduction is best achieved at the planning and design stage, as well as by ensuring the implementation of good site practices. Recommendations to achieve waste reduction include:	quantity of wastes		works sites (General)	Phase	and Waste Disposal Ordinance
		 Segregation and storage of different types of waste in different containers, skips or stockpiles to enhance reuse or recycling of materials and their proper disposal 					
		Encourage collection of aluminium cans by providing separate labelled bins to enable this waste to be segregated from other general refuse generated by the work force					
		 Proper storage and site practices to minimise the potential for damage or contamination of construction materials 					
		■ Plan and stock construction materials carefully to minimise amount					



EIA Ref.	EM&A Ref.	Recommended Mitigation Measures	Objectives of the Recommended Measure	Who to implement the	Location of the measure	When to implement the	What requirements or standards for the measure to
	nei.		& Main Concerns to address	measure?	illeasure	measure?	achieve?
		of waste generated and avoid unnecessary generation of waste					
		In addition to the above measures, specific mitigation measures are recommended below for the identified waste arising to minimise environmental impacts during handling, transportation and disposal of these wastes.					
7.6.1.3	6	C&D Materials	To minimize	Contractor	Construction	Construction	EIA recommendation;
7.0.1.3		In order to minimise impacts resulting from collection and transportation of C&D material for off-site disposal, the excavated materials should be reused on-site as backfilling material as far as practicable. The surplus rock and other inert C&D material would be disposed of at the Government's Public Fill Reception Facilities (PFRFs) at Tuen Mun Area 38 for beneficial use by other projects in the HKSAR as the last resort. C&D waste generated from general site clearance and tree felling works would require disposal to the designated landfill site. Other mitigation requirements are listed below:	impacts resulting from C&D material		Works Sites (General)	Phase	Waste Disposal Ordinance; and ETWB TCW No. 31/2004
		 A Waste Management Plan should be prepared and implemented in accordance with ETWB TC(W) No. 19/2005 Environmental Management on Construction Site; and 					
		In order to monitor the disposal of C&D material and solid wastes at public filling facilities and landfills, and to control fly-tipping, a trip-ticket system (e.g. ETWB TCW No. 31/2004) should be included.					
7.6.1.4	6	General refuse General refuse should be stored in enclosed bins or compaction units separated from other C&D material. A reputable waste collector is to be employed by the Contractor to remove general refuse from the site separately. Preferably an enclosed and covered area should be provided to reduce the occurrence of 'wind blown' litter.	To minimize impacts resulting from collection and transportation of general refuse for off-site disposal	Contractor	Construction works sites (General)	Construction phase	Waste Disposal Ordinance and Public Health and Municipal Services Ordinance - Public Cleansing and Prevention of Nuisances Regulation
7.6.1.5	6	Chemical waste If chemical wastes are produced at the construction site, the Contractor will be required to register with the EPD as a chemical waste producer and to follow the guidelines stated in the Code of Practice on the Packaging, Labelling and Storage of Chemical Wastes. Good quality containers compatible with the chemical wastes should be used, and incompatible chemicals should be stored separately. Appropriate labels should be securely attached on each chemical waste container indicating the corresponding chemical characteristics of the chemical	To minimize impacts resulting from collection and transportation of chemical waste for off-site disposal	Contractor	Construction works sites (General)	Construction phase	Waste Disposal (Chemical Waste) (General) Regulation and Code of Practice on the Packaging, Labelling and Storage of Chemical Wastes



Appendix O

Implementation Status of Mitigation Measures for Operation Phase



EP/EIA Ref.	Recommended Mitigation Measures	Objectives of the Recommended Measures & Main	Who to implement the	Location of the measures	When to implement the measures?	Implementation Status	Remarks
		Concern to Address	measures?				
	ty Impact (Operation)	T		1	T		
EP	The sewage treatment plant installed for	To minimize potential	DSD	Sewage	Operation Phase	Implemented	STP was implemented at
C3.11/	the Project shall be installed at the	odour impact from		Treatment Plant			BCP and it was handover
3.5.2.2	location shown in Figure 3 of the EP	operation of the proposed sewage		(STP) at BCP			to DSD on 29 July 2019 for operation.
	The plant shall be designed with the	treatment work at BCP					
	following odour containment and control						
	measures :						
	1. Negative Pressure Ventilation					Implemented	The STP was enclosed
	(a) The treatment plant shall be totally						with negative pressure
	enclosed with negative pressure						ventilation and the tanks
	ventilation to avoid odorous						are connected to
	emission from the treatment works.						deodorisation facilities.
	The tanks will be connected to						
	deodorisation facilities designed for a						
	minimum removal of 90% directly to eliminate odour problem.						
	2. Total Containment of Sewage					Implemented	
	Channels					Implemented	The sundengers of cossesses
I	(a) air-tight cover shall be installed to						The underground sewage
	sewage channels, sewage tanks, and						tank, sewage channel and
	equipment with potential odour						potential odour emission
	emission and the trapped gases shall						with air tight cover and
•	be collected by air handling						were connected to
	equipment for containing and						deodorisation facilities.
	directing odorous gases to						
	deodorisation facilities.						



EP/EIA Ref.	Recommended Mitigation Measures	Objectives of the Recommended Measures & Main Concern to Address	Who to implement the measures?	Location of the measures	When to implement the measures?	Implementation Status	Remarks
	 (b) Gravity sewer, equalization and sludge holding tanks shall be designed with suitable sewer distance and retention time to prevent sewage septicity. 3. <u>Deodorisation</u> (a) Deodorisation facilities at the sewage treatment plant shall be designed with a minimum odour removal efficiency of 90%. 					Implemented	The deodorisation facilities was monitored by control room to ensure odour removal efficiency of 90%.
Noise Imp	act (Operation)						cificiency of 50%.
	Road Traffic Noise						
EP C3.5 / Table 4.42 and Figure 4.20.1 to 4.20.4	Erection of noise barrier/ enclosure along the viaduct section. - To mitigate the traffic noise impact arising from the operation of the Project, the noise mitigation measures shall be implemented in accordance with Fig 4, 5, 6 and 7 attached to the EP, or otherwise approved by the Director subject to the submission of a Noise Mitigation Plan by the Permit Holder to cater for the final layout and design of the Project.	To minimize the road traffic noise along the connecting road of BCP	Contractor	Loi Tung and Fanling Highway Interchange	Before Operation	Implemented	Noise barriers were installed in accordance with the Noise Mitigation Plan.
	Fixed Plant Noise						
Table	Specification of the maximum allowable	To minimize the fixed	Managing	ВСР,	Before Operation	BCP not yet	



EP/EIA Ref.	Recommended Mitigation Measures	Objectives of the Recommended Measures & Main Concern to Address	Who to implement the measures?	Location of the measures	When to implement the measures?	Implementation Status	Remarks
4.46	sound power levels of the proposed fixed plants during daytime and night-time.	plant noise impact	Authority of the buildings / Contractor	Administration Building (Admin bldg.) and all ventilation buildings		commenced Implemented in Admin bldg. and all ventilation buildings	
4.6.2	Commissioning test should be conducted for all major fixed noise sources to ensure compliance of the operational for all major fixed noise sources before operation.	To minimize the fixed plant noise impact	Managing Authority of the buildings / Contractor	BCP, Administration Building and all ventilation buildings	Before Operation	BCP not yet commenced Implemented in Admin bldg. and all ventilation buildings	
4.5.2.4	The following noise reduction measures shall be considered as far as practicable during operation: Choose quieter plant such as those which have been effectively silenced; Include noise levels specification when ordering new plant (including chillier and E/M equipment); Locate fixed plant/louver away from any NSRs as far as practicable;	To minimize the fixed plant noise impact	Managing Authority of the buildings / Contractor	BCP, Administration Building and all ventilation buildings	Before Operation	BCP not yet commenced Implemented in Admin bldg. and all ventilation buildings BCP not yet commenced Implemented in Admin bldg. and all ventilation buildings BCP not yet commenced Implemented in Admin bldg. and all ventilation buildings BCP not yet commenced Implemented in Admin bldg. and all ventilation	



EP/EIA Ref.	Recommended Mitigation Measures	Objectives of the Recommended Measures & Main Concern to Address	Who to implement the measures?	Location of the measures	When to implement the measures?	Implementation Status	Remarks
	Locate fixed plant in walled plant rooms or in specially designed enclosures;					BCP not yet commenced Implemented in Admin bldg. and all ventilation buildings	
	Locate noisy machines in a basement or a completely separate building;					BCP not yet commenced Implemented in Admin bldg. and all ventilation buildings	
	Install direct noise mitigation measures including silencers, acoustic louvers and acoustic enclosure where necessary; and;					BCP not yet commenced Implemented in Admin bldg. and all ventilation buildings	
	Develop and implement a regularly scheduled plant maintenance programme so that equipment is properly operated and serviced in order to maintain a controlled level of noise.					BCP not yet commenced Implemented in Admin bldg. and all ventilation buildings	
Sewage ar	 nd Sewerage Treatment Impact (Operation	<u>)</u>					
6.6.3	Sewage generated by the BCP and Chuk Yuen Village Resite will be collected and treated by the proposed on-site sewage	To minimize water quality impacts	DSD	ВСР	Operation phase	Implemented	STP was implemented at BCP and it was handover to DSD on 29 July 2019



EP/EIA Ref.	Recommended Mitigation Measures	Objectives of the Recommended Measures & Main Concern to Address	Who to implement the measures?	Location of the measures	When to implement the measures?	Implementation Status	Remarks
	treatment facility using Membrane Bioreactor treatment with a portion of the treated wastewater reused for irrigation and flushing within the BCP.						for operation.
6.5.3	Sewage generated from the Administration Building will be discharged to the existing local sewerage system.	To minimize water quality impacts	DSD	Administration Building	Operation phase	Implemented	
Waste Ma	nagement (Operation Phase)						
7.6.2.1	General refuse General refuse should be collected on daily basis and delivered to the refuse collection point accordingly. A reputable waste collector should be employed to remove general refuse regularly to avoid odour nuisance or pest and vermin problem. Recycling containers are recommended to be provided to encourage recycling of aluminium cans and waste paper.	To minimize impacts resulting from collection and transportation of general refuse for off-site disposal	Managing Authority of the BCP	BCP and its Associated facilities	Operation phase	BCP not yet commenced.	NA



EP/EIA Ref.	Recommended Mitigation Measures	Objectives of the Recommended Measures & Main Concern to Address	Who to implement the measures?	Location of the measures	When to implement the measures?	Implementation Status	Remarks
7.6.2.2	Register with the EPD as a chemical waste producer should be made and guidelines stated in the Code of Practice on the Packaging, Labelling and Storage of Chemical Wastes should be followed. Good quality containers compatible with the chemical wastes should be used, and incompatible chemicals should be stored separately. Appropriate labels should be securely attached on each chemical waste container indicating the corresponding chemical characteristics of the chemical waste, such as explosive, flammable, oxidizing, irritant, toxic, harmful, corrosive, etc. Licensed collector should be deployed to transport and dispose of the chemical wastes, to the licensed Chemical Waste Treatment Centre, or licensed facilities, in accordance with the Waste Disposal (Chemical Waste) (General) Regulation.	To minimize impacts resulting from collection and transportation of chemical waste for off-site disposal	Managing Authority of the BCP	BCP and its associated facilities	Operation phase	BCP not yet commenced.	NA



EP/EIA Ref.	Recommended Mitigation Measures	Objectives of the Recommended Measures & Main Concern to Address	Who to implement the measures?	Location of the measures	When to implement the measures?	Implementation Status	Remarks
Ecological			ı	•	1	Γ	T
9.8	Mitigation to Anthropogenic Disturbance Buffer planting shall be provided for screening the proposed structures and associated facilities.	To screen the Proposed structures and associated facilities.	Contractors	Contractors	In proximity to proposed new development structures and associated facilities.	Refer to OM4 below	N/A
9.8	 Mitigation to Habitat Fragmentation Landscape fragmentation should be kept to a minimum and key wildlife routes preserved as far as possible (i.e. OM1 of EM&A Manual Chapter 10). Provision of landscape plantings (i.e. OM3-7 of EM&A Manual Chapter 10) 	To minimize the obstruction on wildlife movement	Contractors	All viaduct sections	Operation phase	Refer to OM1 below. Refer to OM3 to 7 below.	N/A
EP C3.6	All measures recommended in the Vegetation Survey Report, updated Woodland Compensation Plan and the Habitat Creation and Management Plan approved under Condition 2.8, 2.9 and 2.10 of this Permit respectively shall be fully implemented and thereafter maintained.	N/A	N/A	N/A	Operation phase	Implemented.	
EP C3.7	To reduce collisions from birds, the design of noise barriers shall avoid/minimize the use of transparent / reflective materials or adopt bird-friendly design on such surfaces.	To avoid bird mortality due to collision with noise barrier	Contractor	Locations with erection of noise barrier	During detailed design and construction phases	Implemented in Designed, construction phase and operation phase	The steel works of noise barrier was painted in different tone of mat finished green and avoid use of transparent / reflective materials.



EP/EIA Ref.	Recommended Mitigation Measures	Objectives of the Recommended Measures & Main Concern to Address	Who to implement the measures?	Location of the measures	When to implement the measures?	Implementation Status	Remarks
3.8	(OM1) Detailed Design Considerations Detailed design of development components should aim to reduce landscape footprint and visibility of structures. The area allowed for any development components should be reduced to a practical minimum.	To reduce architectural footprint on the land and minimize visibility of structures.	Detailed designer/ Consultants	Proposed new development structures.	During Detailed Design & Construction/ Operation Phase	Implemented in Designed and construction phase	The detail landscape design of the project is divided into 3 packages as described in the Landscape Plan.
3.8	(OM2) Aesthetically Pleasing Design The form, textures, finishes and colours of the proposed development components should be compatible with the existing surroundings. Light earthy tone colours such as shades of green, shades of grey, shades of brown and off-white may be utilised where technically feasible to reduce the visibility of the development components, including all roadwork, buildings and noise barriers etc. To further improve visual amenity, natural building materials such as stone and timber, should be preferably adopted for architectural features, where technically feasible.	To reduce visibility of structures and increase their compatibility with the surrounding	Detailed designer/ Consultants	Proposed new development structures.	During Detailed Design & Construction/ Operation Phase	Implemented in Designed and construction. Implement in operation phase.	
3.8	(OM3) Compensatory Planting All compensatory planting of trees is to be carried out in accordance with ETWB TCW No. 03/2006.	To compensate for loss of trees and some shrubs due to the Project.	Contractors	Proposed new development structures.	During Construction/ Operation Phase	Implemented	
3.8	(OM4) Buffer Tree Planting Tree planting shall be provided to screen the proposed structures and associated	To screen the proposed structures and associated facilities	Contractors	In proximity to proposed new development	During Construction/ Operation Phase	Implemented	



EP/EIA Ref.	Recommended Mitigation Measures	Objectives of the Recommended Measures & Main Concern to Address	Who to implement the measures?	Location of the measures	When to implement the measures?	Implementation Status	Remarks
	facilities. In addition, the compensatory shrub and ground cover planting detailed in OM4 will provide screening and improve compatibility with the surrounding environment.	including roads.		structures and associated facilities.			
3.8	(OM5) Aesthetic Improvement Planting - Viaduct Structure Planters will be provided for trailer planting to soften the hard, straight edges of the viaduct. Where space allows for planters, climbers are proposed to cover vertical, hard surfaces of the piers.	To soften the hard edges on the viaduct and maximize greening opportunity.	Contractors	Viaduct Structure.	During Construction/ Operation Phase	Implemented	
3.8	(OM6) Aesthetic Improvement Planting – under Viaduct Shade tolerant plant will be planted, where light is insufficient, to improve value of areas under viaducts.	To soften the hard edges on the viaduct and maximize greening opportunity.	Contractors	Viaduct Structure.	During Construction/ Operation Phase	Implemented	
3.8	(OM7) Landscaped Slope Where existing hillside slopes are anticipated to be modified (eg cut slope at the portals of the tunnel sections and embankments along the alignment) the final slope surface will be landscaped by hydroseeding, tree or shrub planting where slope gradient allows.	To prevent soil erosion and reduce visible impact of man-made slopes.	Contractors	Construction Site Works.	During Construction/ Operation Phase	Implemented	
3.8	(OM8) Green Roof Green roofing should be established on proposed buildings to reduce exposure to untreated concrete surfaces and mitigate visual impact to VSRs at high levels.	To reduce exposure to untreated concrete surfaces, reduce visual impact to VSRs at high levels and	Contractors	Proposed new buildings.	During Construction/ Operation Phase	Implemented	



EP/EIA Ref.	Recommended Mitigation Measures	Objectives of the Recommended Measures & Main Concern to Address	Who to implement the measures?	Location of the measures	When to implement the measures?	Implementation Status	Remarks
		maximize greening opportunity.					
3.8	(OM9) Vertical Greening Vertical planting should be established to soften the hard, vertical surfaces of the proposed development components. These components will include walls of administration and ventilation buildings, retaining walls and road abutments.	To reduce visible impact of proposed new structures and facilities and maximize greening opportunity.	Contractors	Proposed new development structures.	During Construction/ Operation Phase	Implemented	
3.8	(OM10) Roadside Amenity Planting Roadside amenity planting should be provided, to enhance the landscape and visual quality of the existing and proposed transport routes and car parks.	To soften edges of the proposed engineer structures and associated facilities and enhance the landscape and visual quality of the existing and proposed road.	Contractors	Proposed new development structures.	During Construction/ Operation Phase	Implemented	
3.8	(OM11) Reinstatement Certain areas unavoidably disturbed by the Project will be reprovisioned.	Particularly aimed at temporarily disturbed areas, to reduce long term impact on landscape.	Contractors	Construction Site Works.	During Construction/ Operation Phase	Implemented	
3.8	(OM12) Light Control Street and night time lighting glare will be controlled to minimize glare impact to adjacent VSRs during the operation stage.	To minimize glare impact to adjacent VSRs.	Contractors	Lit areas around proposed new development buildings and along roads.	During Operation Phase	Implemented	
3.8	(OM13) Reprovisioned LCSD Garden The Open Space of Wo Keng Shan public garden falls within the Project Site and	To compensate for loss of Open Space due to the Project.	Contractors	Contractors Near existing Wo Keng Shan	During Construction/ Operation Phase	Implemented	



EP/EIA	Recommended Mitigation Measures	Objectives of the	Who to	Location of the	When to implement	Implementation	Remarks
Ref.		Recommended	implement	measures	the measures?	Status	
		Measures & Main	the				
		Concern to Address	measures?				
	will be reprovisioned to reprovide the			public garden,			
	amenities of the garden on a one to one			subject to			
	basis.			confirmation by			
				CEDD and			
				LCSD			



CE 45/2008 (CE) Liantang/ Heung Yuen Wai Boundary Control Point and Associated Works - RLA service

Landscape Site Audit Checklist

Site Audit based on Mitigation Measures set out in Landscape Plan [Version: 4th Submission of Landscape Plan (Rev.03)] in accordance with Permit Conditions of Environmental Permit No. EP-404/2011/D.

Cover Period: January, 2020

Inspection Date: $\underline{2020/02/06, 10:30 \text{ AM}}$ Temperature: $\underline{16-19}$ °C
Weather Condition*: Sunny Cloudy Rainy

Humidity*: High/Moderate/ Low Wind*: Calm/ Light Breeze/ Strong

(*mark as appropriate)

Measure	Operation Phase Audit	Carried Out/ Partially Carried Out	Not Yet Carried Out	Remarks (Ref. No.)
OM1	Detailed Design Considerations Detailed design of development components should reduce landscape footprint and visibility of structures. The area allowed for any development components should be reduced to a	✓	carried out	(ner. No.)
OM2	practical minimum. Aesthetically Pleasing Design The form, textures, finishes and colours of the proposed development components should be compatible with the existing surroundings. Light earthy tone colours such as shades of green, shades of grey, shades of brown and off-white may be utilised where technically feasible to reduce the visibility of the development components, including all roadwork, buildings and noise barriers etc. To further improve visual amenity, natural building materials such as stone and timber, should be preferably	~		
ОМЗ	adopted for architectural features, where technically feasible. Compensatory Planting All compensatory planting of trees is to be carried out in accordance with ETWB TCW No. 3/2006. Woodland compensation, Wetland, tree, shrub and ground cover planting will be incorporated.	~		
OM4	Buffer Tree Planting Tree planting shall be provided to screen the proposed structures and associated facilities. In addition, the compensatory shrub and ground cover planting detailed in OM3 will provide screening and improve compatibility with the surrounding environment.	~		Remarks A
OM5	Aesthetic Improvement Planting - Viaduct Structure Planters will be provided for trailer planting to soften the hard, straight edges of the viaduct. Where space allows for planters, climbers are proposed to cover vertical, hard surfaces of the piers.	~		
ОМ6	Aesthetic Improvement Planting - Under Viaduct Shade tolerant plants will be planted, where light is insufficient, to improve aesthetic value of areas under viaducts.		>	Remarks B
ОМ7	Landscape Slope Where existing hillside slopes are anticipated to be modified (e.g. cut slope at the portals of the tunnel sections and embankments along the alignment) the final slope surface will be landscaped by hydroseeding, tree or shrub planting where slope gradient allows.	~		Remarks C



CE 45/2008 (CE) Liantang/ Heung Yuen Wai Boundary Control Point and Associated Works - RLA service

	Green Roof		
OM8	Green roofing should be established on proposed buildings to		
	reduce exposure to untreated concrete surfaces and mitigate	•	
	visual impact to VSRs at high levels.		
	Vertical Greening	✓	
ОМ9	Vertical planting should be established to soften the hard,	•	
	vertical surfaces of the proposed development components.		
	These components will include walls of administration and		
	ventilation buildings, retaining walls and road abutments.		
	Roadside Amenity Planting		Remarks A
OM10	Roadside amenity planting should be provided to enhance the		
	landscape and visual quality of the existing and proposed	•	
	transport routes and car parks.		
OM11	Reinstatement	✓	Remarks E
	Certain areas unavoidably affected by the Project will be	•	
	reprovisioned.		
OM12	Light Control	✓	
	Street and night time lighting glare will be controlled to minimize	Ť	
	glare impact to adjacent VSRs during the operation stage.		
	Reprovision of LCSD Garden	✓	Remarks D
OM13	The Open Space of Wo Keng Shan public garden falls within the	Ţ Ţ	
	Project Site and will be reprovisioned to reprovide the amenities		
	of the garden on a one to one basis.		

Enclosed 1. Appendix A: Site Inspection Photos & Locations, JAN 2020



CE 45/2008 (CE) Liantang/ Heung Yuen Wai Boundary Control Point and Associated Works - RLA service

Inspection Date: <u>2020/02/06</u>		
	Remarks No.:	Α
Remarks/ Recommendations for Contractor:		
OM4: Buffer Tree Planting was found in photos 005A (Landscap	oe Master Plan drawings no.	
60212563/LM/005/B) while amenity shrubs planting is still miss	sing, contractor to provide imp	lementation
programme for the mitigation works.		
Buffer trees planting was found in photo 009C (Landscape Mast	er Plan drawings no. 6021256.	3/LM/009/D),
however, it seems that the soil quality is low, contractor is reco	mmended to carry out proper	maintenance.
Also, amenity shrubs planting is still missing, contractor to prov mitigation works.	ide implementation programm	ne for the
In photo 001B (Landscape Master Plan drawings no. 60212563/	/LM/001/C),	Amenity Planting
was found at the edge of planters, which was still sand pile duri	ng last inspection. However, tr	ashes were all
over the planting area. Contactor is recommended to provide m	nulching to cover the top soil, a	and remove the
garbage. Also, irrigation system in this area was installed and th	e quality of shrub planting has	improved.
In photo 009D (Landscape Master Plan drawings no. 60212563/		-
found missing in the roundabout. In photo 009E (Landscape Ma	=	
OM4: Buffer Tree Planting and OM10: Roadside Amenity Plant	ting were found missing, contr	actor to provide
implementation programme for the mitigation works.		
	Remarks No.:	В
Remarks/ Recommendations for Contractor:		
Incomplete OM6: Aesthetic Improvement Planting - Under Via		
inspection, please refer to photos 005C, 009A and 012A in Land	•	
60212563/LM/005/B, 60212563/LM/009/D and 60212563/LM/		•
were still under construction, and no amenity plantings were fo provide implementation programme for the mitigation works.	ound at the inspection day. Cor	tractor to
	Remarks No.:	С
		-

Remarks/ Recommendations for Contractor:

Incomplete OM7: Landscape Slope was inspected in Dec, 2019 inspection, please refer to photo 006A and 007A & 007B in Landscape Master Plan drawings no. 60212563/LM/006/B and 60212563/LM/007/C (in Appendix A).

Photo 006A and 007B shows no plantings on the berm planters (OM2&OM7) at the two sides of both Cheung Shan Tunnel South & North Ventilation Building. And woodland mix planting on slope (OM3&OM7) was found incomplete in photo 007A which a significant area is observed with bare soil.



CE 45/2008 (CE) Liantang/ Heung Yuen Wai Boundary Control Point and Associated Works - RLA service

Remarks No.:D
emarks/ Recommendations for Contractor:
M13: Reprovision of LCSD Garden was inspected in Jab, 2020 inspection, please refer to photo 005D in
andscape Master Plan drawings no. 60212563/LM/005/B (in Appendix A). The Wo Keng Shan Garden was
nder construction, site formation works, drainage works, leisure facilities and fence installation were being
arried out. For the compensatory planting in the Eastern part of the garden, OM10: Roadside Amenity
lanting was found in this inspection, while OM4: Buffer Tree Planting is still missing, contractor to provide
nplementation programme for the mitigation works.
Remarks No.:E
emarks/ Recommendations for Contractor:
ncomplete Proposed Seating was inspected in Jan, 2020 inspection, please refer to photo 009B in Landscape
Master Plan drawings no. 60212563/LM/009/D (in Appendix A). Contractor to provide implementation
rogramme for the mitigation works.
photo 009F (Landscape Master Plan drawings no. 60212563/LM/009/D), the tributary of Ping Yuen River
vas almost dried up, contractor please investigate and rectify to restore the waterflow.

ET's Representative –
Registered Landscape Architect

Signature

Name

Date

Feb. 2020



CE 45/2008 (CE) Liantang/ Heung Yuen Wai Boundary Control Point and Associated Works - RLA service

APPENDIX A

SITE INSPECTION PHOTOS & LOCATIONS, JAN 2020



Areas Reserved for Local Village Areas

001 B



Shrubs and/or Groundcover Planting (OM10)



Irrigation System



Shrubs and/or Groundcover Planting on Slope (OM10) Buffer Trees Planting with Amenity Shrubs Planting (OM3 & 4)

001 D

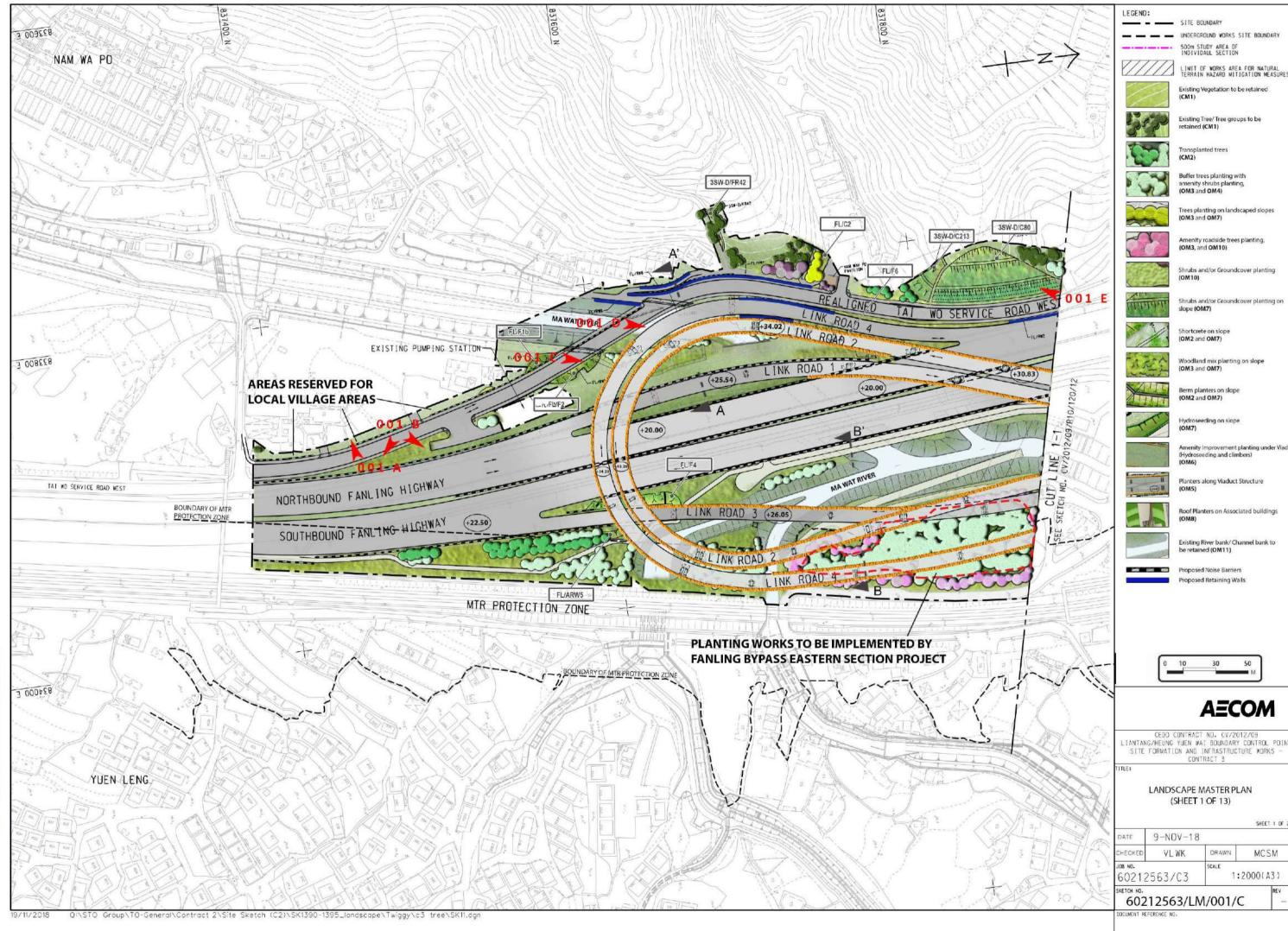
Existing River Bank/ Channel Bank to be Retained (OM11)




001 E

Shrubs and/or Groundcover Planting on Slope (OM10)





MCSM





Tree Planting on Landscape Slope (OM3 & OM7)

Amenity Roadside Trees Planting (OM3 & OM10)

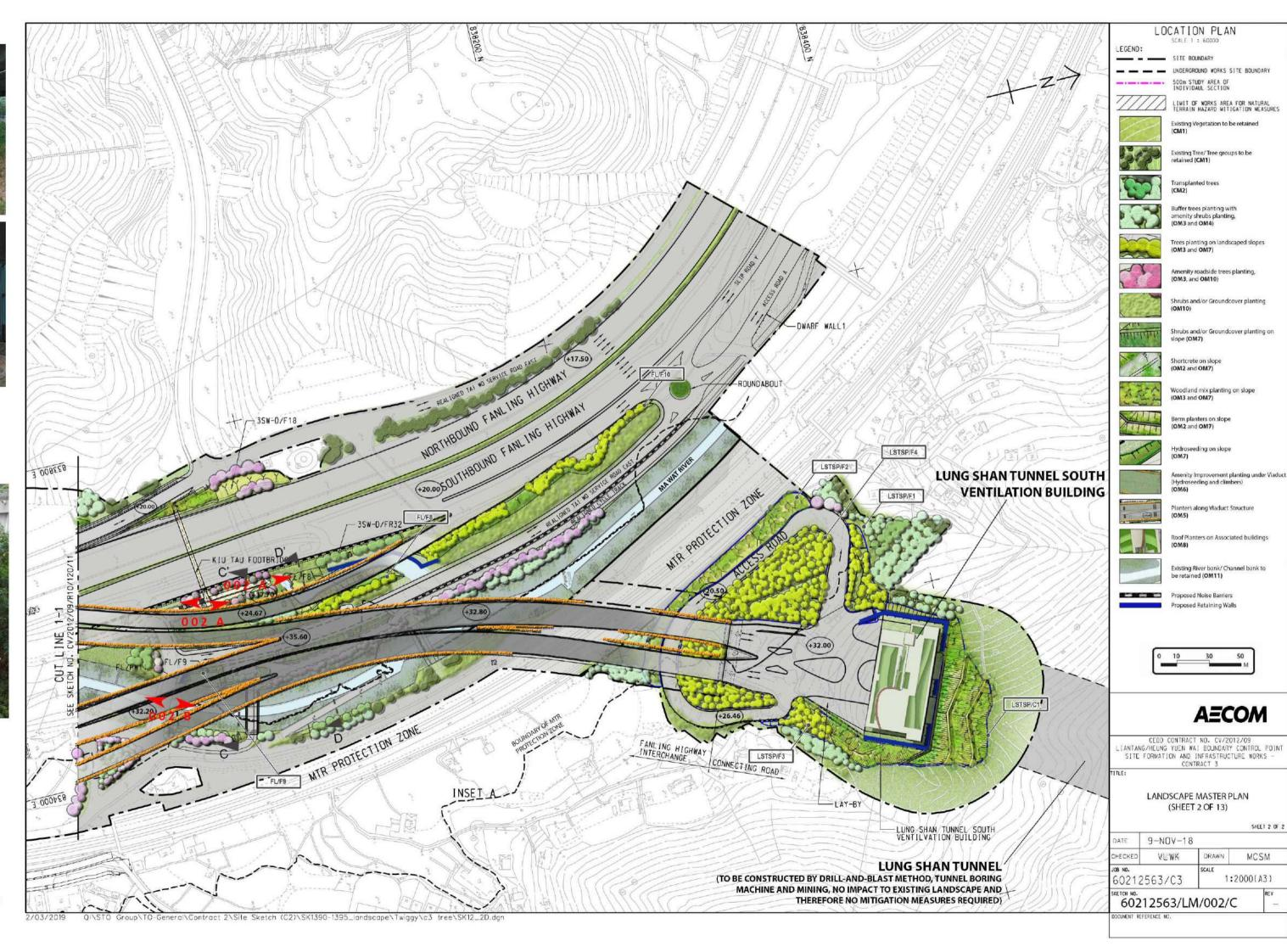
Shrubs and/ or Groundcover Planting (OM10)

002 B





Existing River Bank/ Channel Bank to be Retained (OM11)







Buffer Trees Planting with Amenity Shrubs Planting (OM3 & 4)
Tree Planting on Landscape Slope (OM3 & 7)

005 B



Existing River Bank/ Channel Bank to be Retained (OM11)

005 C





Amenity Improvement Planting under Viaduct (Hydroseeding and Climbers) (OM6)

005 D



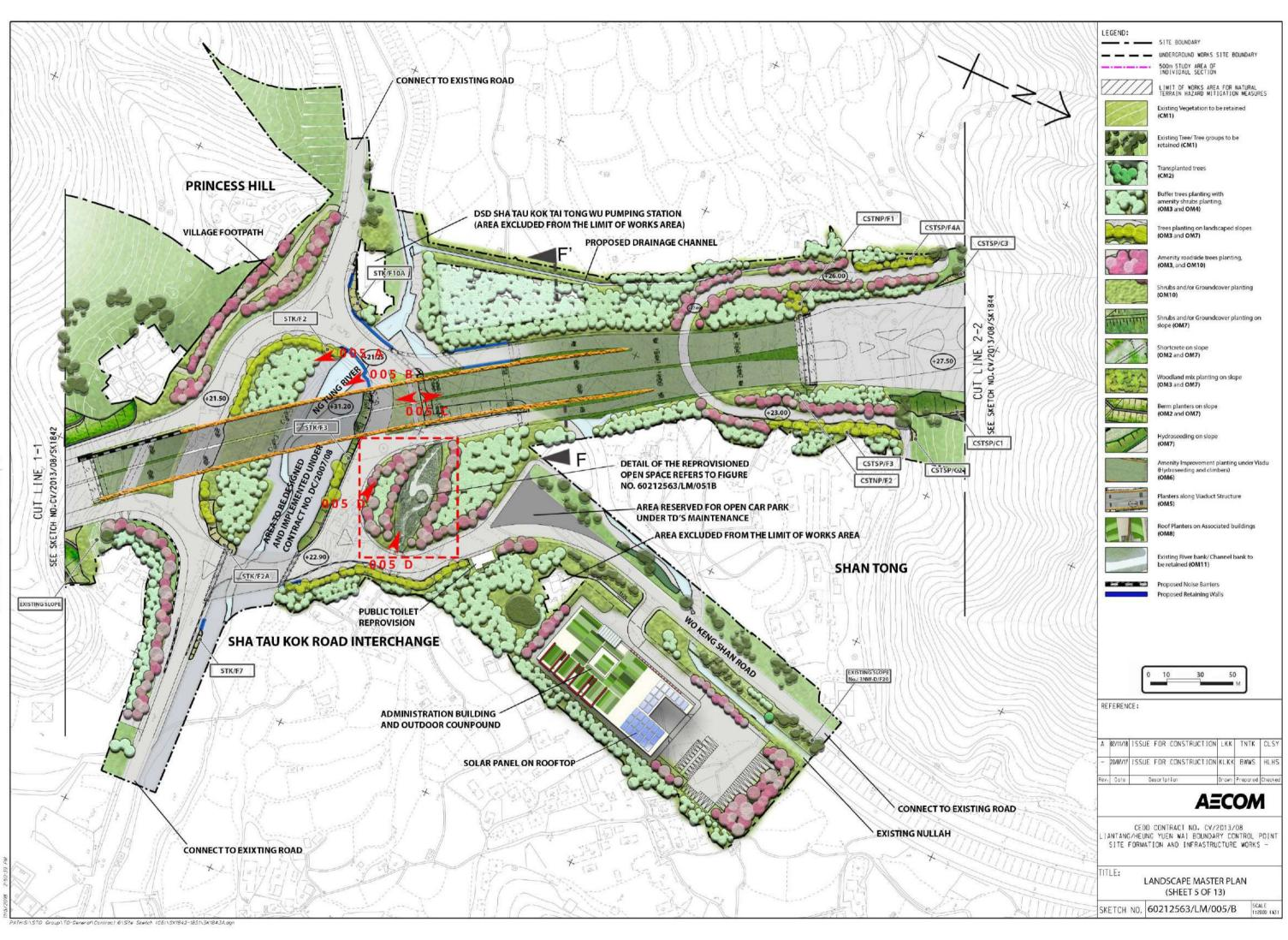




Wo Keng Shan Garden

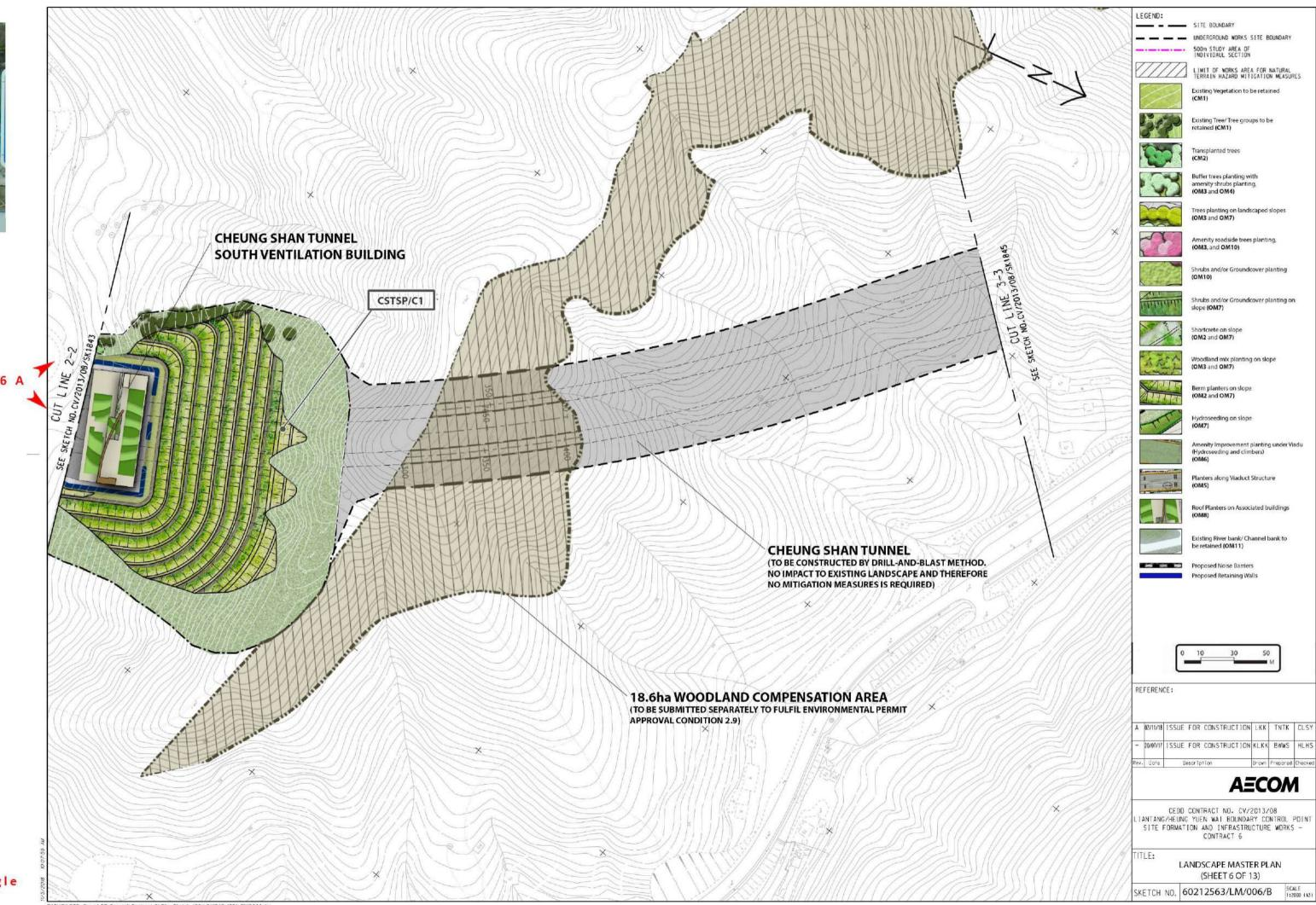
Buffer Trees Planting with Amenity Shrubs Planting (OM3 & 4)
Amenity Roadside Trees Planting (OM3 & OM10)







Berm Planter on Slope (OM2 & 7)



AECOM

View Angle

007 A

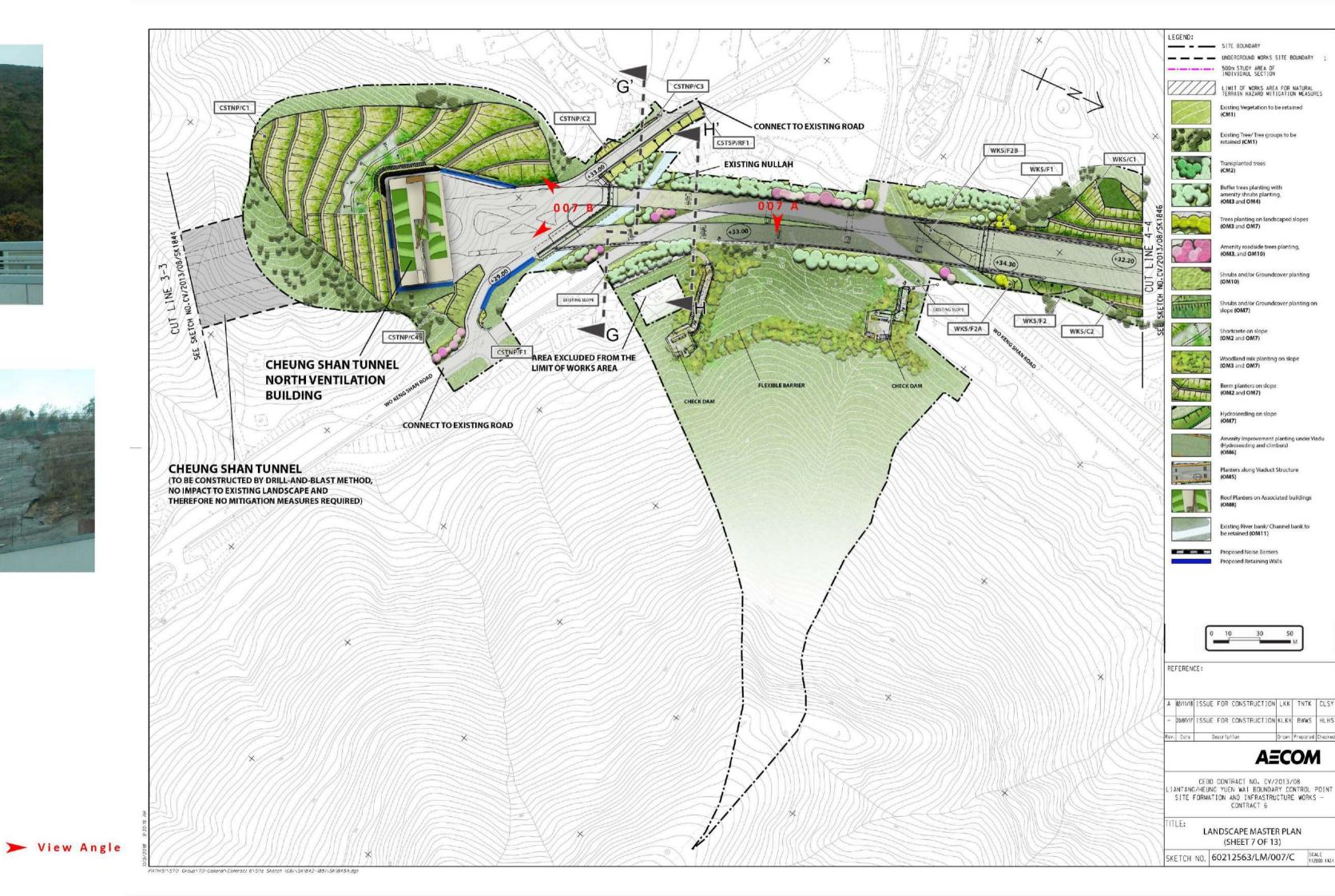


Woodland Mix Planting on Slope (OM3 & 7)
Flexible Barrier

007 B



Berm Planters on Slope (OM2 & 7)
Shrubs and/or Groundcover Planting on Slope (OM7)



Amenity Improvement Planting under Viaduct (Hydroseeding and Climbers) (OM6)

Proposed Seating

009 C



Buffer Trees Planting with Amenity Shrubs Planting (OM3 & 4) Amenity Roadside Trees Planting (OM3 & OM10)

009 D



Amenity Roadside Trees Planting (OM3 & OM10)

009 E

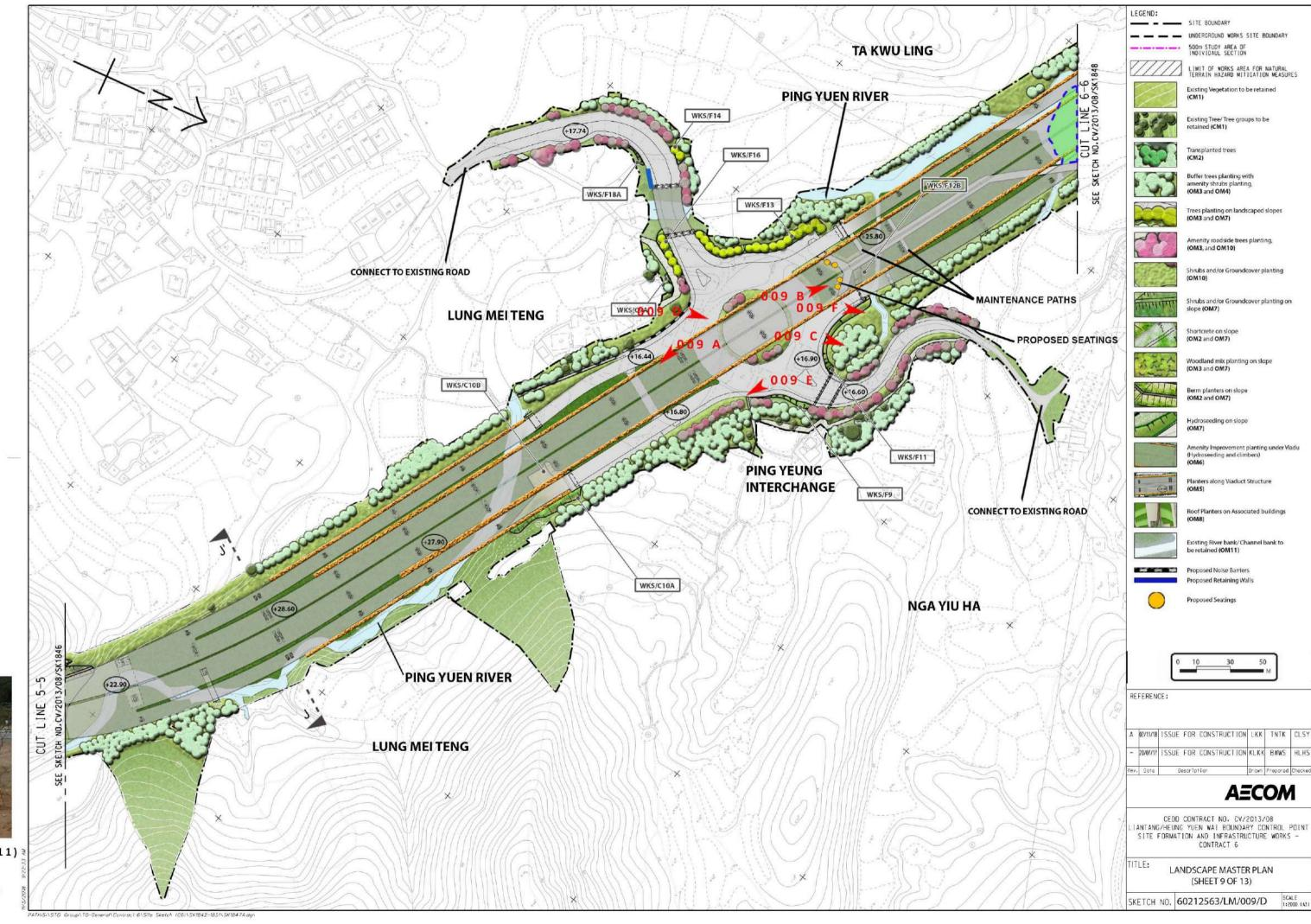
009 F



Existing River Bank/ Channel Bank to be Retained (OM11) Buffer Trees Planting with

Amenity Shrubs Planting (OM3 & 4)

Amenity Roadside Trees Planting (OM3 & 10) View Angle



LIMIT OF WORKS AREA FOR NATURAL TERRAIN HAZARD MITIGATION MEASURES

Existing Tree/ Tree groups to be retained (CM1)

amenity shrubs planting, (OM3 and OM4)

(OM3 and OM7)

rees planting on landscaped slopes

Shrubs and/or Groundcover planting on

Amenity roadside trees planting, (OM3, and OM10)

Woodland mix planting on slope (OM3 and OM7)

lanters along Viaduct Structure

AECOM

CONTRACT 6

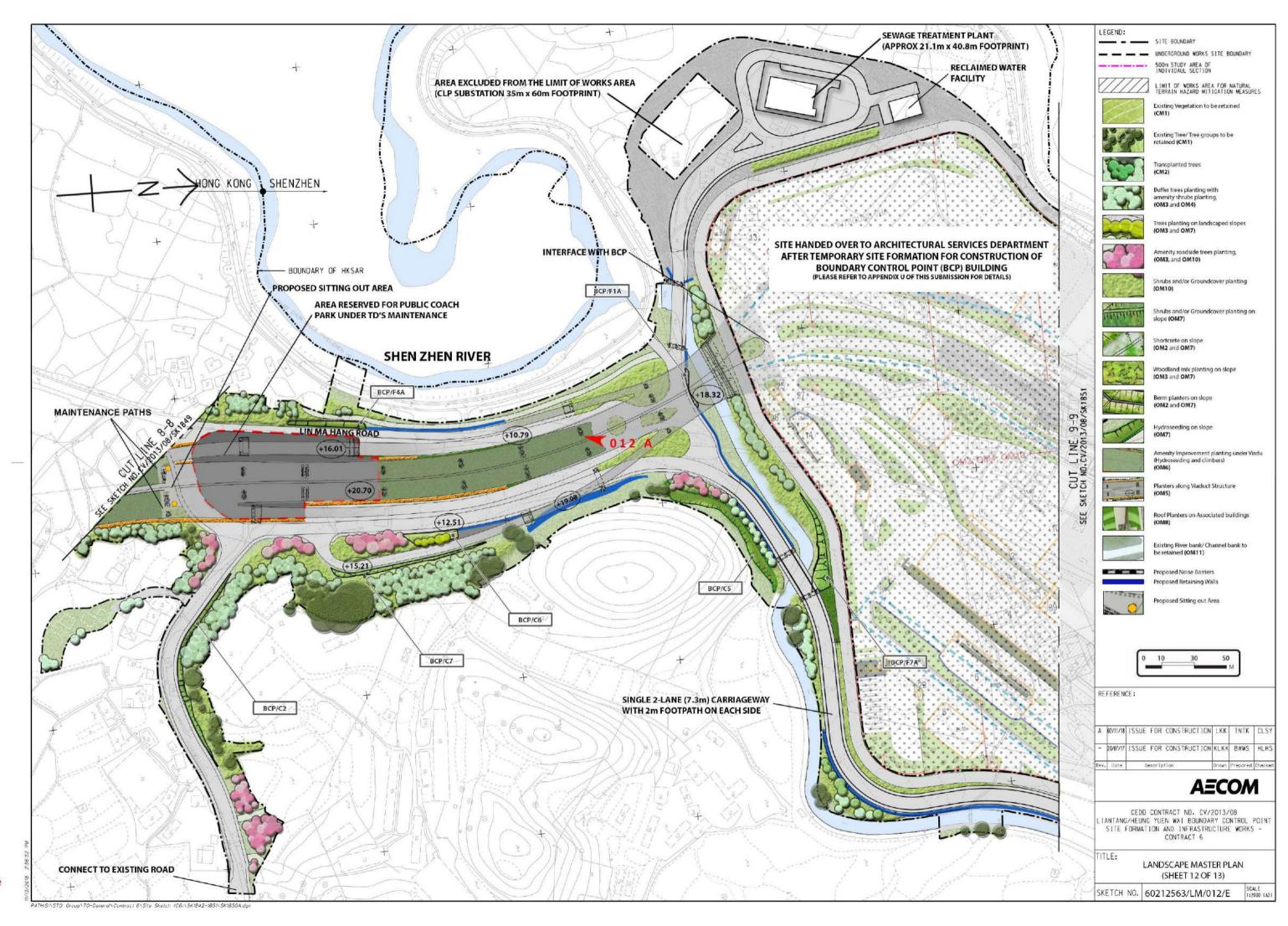
(SHEET 9 OF 13)

be retained (OM11) Proposed Noise Barriers Proposed Retaining Walls

(OM2 and OM7)



Amenity Improvement Planting under Viaduct (Hydroseeding and Climbers) (OM6)







Appendix P

Implementation Status of Water Quality mitigation Measures

NA

AUES

Summary	of site	Inspec	tion Record										
Project:			t No. CE 45/200 Control Point				en Wai	Checklist	No: CE45/	<u> 2008-(2</u>	<u>')-20200103</u>	<u>3</u>	
Project Contract No Date: Time: Environmer Permit	0. / 0. 3 09	ontract 2 Contract January 930 P- 404/20	2020	Contrac	it 4 / Contrac t	t 5 / Coni	tract 6	Inspected IEC ER ET Contracto	SMEC AECC AUES)M			
PART A:	GEN	ERAL INF	ORMATION										
Weather:	Sunny	\square	Fine		Cloudy		Rainy	□ Ter	nperature:	19	°C		
Humidity:	High		Moderate		Low								
Wind:	Strong		Breeze		Light	Calm							
Observati	ion/ Iss	ues/ Re	eminder Red										
- No adv	erse en	vironmet	al issue was d										
Status of	Water	Quality	Mitigation	Measu	res:								
3	Status of Water Quality Mitigation Measures: No wastewater flowing from the site to public road was observed.												
Photo rec	orded	for the	Recification										

AUES

Summary of site Inspection Record Project: Agreement No. CE 45/2008 (CE) - Liantang/Heung Yuen Wai Checklist No: CE45/2008-(2)-20200110 **Boundary Control Point and Associated Works Project** Contract 2 / Contract 3 / Contract 4 / Contract 5 / Contract 6 Inspected by: IEC Contract No. / Contract 7 SMEC Date: 10 January 2020 ER AECOM Time: 0930 ET AUES Environmental EP-404/2011/D Contractor Dragages **Permit** PART A: **GENERAL INFORMATION** Rainy 0C Weather: Sunny Fine Cloudy Temperature: 21 Humidity: High Moderate Low Wind: Breeze Strong Light Calm **Observation/ Issues/ Reminder Recorded on Site:** No adverse environmetal issue was observed. The Contractor was reminded to maintain good housekeeping on site. Status of Water Quality Mitigation Measures: Hydroseeding was applied on the exposed work area. Photo recorded for the Recification

NA

AUES

Project:		Agreement	No. CE 45/20	08 (CE)			en Wai	Ch	ecklist No	: CE45/2	2008-(2	·)-20200	<u>117</u>	
Project Contract No Date: Time: Environmer Permit). ,	-	2020				t ract 6	IEC ER ET		SMEC AECO AUES Draga	M			
PART A:	GEI	NERAL INF	ORMATION											
Weather:	Sunn	у 🗆	Fine		Cloudy		Rainy		Tempe	rature:	17	^{0}C		
Humidity:	High		Moderate		Low	\square								
Wind:	Stron	g 🗆	Breeze	V	Light	Calm								
Observat	ion/ Is	sues/ Re	minder Red	corde										
- The Co														
Status of Water Quality Mitigation Measures: Hydroseeding was applied on the exposed work area.														
,														
Photo rec	ordec	d for the I	Recification	1										
NA														

AUES

Summary of site Inspection Record Project: Agreement No. CE 45/2008 (CE) - Liantang/Heung Yuen Wai Checklist No: CE45/2008-(2)-20200124 **Boundary Control Point and Associated Works Project** Contract 2 / Contract 3 / Contract 4 / Contract 5 / Contract 6 Inspected by: Contract No. / Contract 7 IEC SMEC Date: 24 January 2020 ER AECOM Time: 1000 ET AUES Environmental EP-404/2011/D Contractor Dragages **Permit** PART A: **GENERAL INFORMATION** Cloudy Rainy 0C Weather: Sunny Fine Temperature: 23 Humidity: High Moderate Low Wind: Light Calm Strong Breeze **Observation/ Issues/ Reminder Recorded on Site:** No adverse environmetal issue was observed. Status of Water Quality Mitigation Measures: Hydroseeding was applied on the exposed work area. Photo recorded for the Recification NA

AUES

Project: Agreement No. CE 45/2008 (CE) - Liantang/Heung Yuen Wai Checklist No: CE45/2008-(3)-20200102

Boundary Control Point and Associated Works

Project Contract 2 / Contract 3 / Contract 4 / Contract 5 / Contract 6

Contract No. / Contract 7
Date: 2 January 2020

Time: 1400

Environmental EP- 404/2011/D

Permit

PART A: **GENERAL INFORMATION** $\sqrt{}$ 0C Weather: Sunny Fine Cloudy Rainy Temperature: 19 ☑ Humidity: High Moderate Low \square Wind: Strong Breeze Light Calm

Observation / Issues/ Reminder Recorded on Site:

- Free standing chemical container was observed at TWSRW. The contractor should provide drip tray underneath to prevent land containation.
- The Contractor was reminded to ensure no muddy trail present on the site exit.

Status of Water Quality Mitigation Measures:



Hydroseeding was applied on the exposed work area.

Photo recorded for the Recification



Chemical container was removed.

AUES

Project: Agreement No. CE 45/2008 (CE) - Liantang/Heung Yuen Wai Checklist No: CE45/2008-(3)-20200109

Boundary Control Point and Associated Works

Project Contract 2 / Contract 3 / Contract 4 / Contract 5 / Contract 6

Contract No. / Contract 7
Date: 9 January 2020

Time: 1400

Environmental EP- 404/2011/D

Permit

PART A:	GENE	RAL IN	FORMATION						
Weather:	Sunny		Fine	Cloudy		Rainy	Temperature:	21	0C
Humidity:	High		Moderate	Low	\square				
Wind:	Strong		Breeze	Light		Calm			

Observation / Issues/ Reminder Recorded on Site:

- Muddy tail was observed at TWSRE&W. The Contractor should clean the muddy trail and provide proper wheel
 washing facility at site exit.
- Open stockpile was observed at TWSRW. The Contractor should cover it with tarpaulin sheets to prevent dust emission.
- The Contractor was reminded to provide water spraying on the haul road.

Status of Water Quality Mitigation Measures:



Hydroseeding was applied on the exposed work area.

Photo recorded for the Recification





Muddy trail was clean.

AUES



To be followed.

AUES

Inspected by:

SMEC

AUES

AECOM

Chun Ma

IEC

ER

ET

Project: Agreement No. CE 45/2008 (CE) - Liantang/Heung Yuen Wai Checklist No: CE45/2008-(3)-20200117

Boundary Control Point and Associated Works

Project Contract 2 / Contract 3 / Contract 4 / Contract 5 / Contract 6

Contract No. / Contract 7
Date: 17 January 2020

Time: 1400

Environmental EP- 404/2011/D

Permit	illai Er	404/20	71170					CO	Illiactor Churry	VVO		
PART A:	GENE	RAL IN	FORMATION									
Weather:	Sunny		Fine		Cloudy		Rainy		Temperature:	19	°C	
Humidity:	High		Moderate		Low	\square						
Wind:	Strong		Breeze	\square	Light		Calm					

Observation / Issues/ Reminder Recorded on Site:

- Open stockpile was obseved at TWSRW. The Contractor should cover it with tarpaulin sheets to reduce dust impact.
- The Contractor was reminded to wash the wheel thoroughly before leaving the site.

Status of Water Quality Mitigation Measures:



Work area was hard paved and no adverse water impact was observed.

Photo recorded for the Recification



To be followed.

Photo recorded for the Recification

NA

AUES

Project: Agreement No. CE 45/2008 (CE) - Liantang/Heung Yuen Wai Checklist No: CE45/2008-(3)-20200122 **Boundary Control Point and Associated Works Project** Contract 2 / Contract 3 / Contract 4 / Contract 5 / Contract 6 Inspected by: Contract No. / Contract 7 IEC SMEC Date: 22 January 2020 ER AECOM Time: 0945 ET AUES Environmental EP-404/2011/D Contractor Chun Wo **Permit** PART A: **GENERAL INFORMATION** 22 0C Weather: Sunny Fine Cloudy Rainy Temperature: Humidity: High Moderate Low \square Wind: Strong Breeze Light Calm Observation / Issues/ Reminder Recorded on Site: No adverse environmental issue was observed. The Contractor was reminded to ensure no muddy trail present on the exit. **Status of Water Quality Mitigation Measures:** Hydroseeding was applied on the exposed work area.

N/A

AUES

Project: Agreement No. CE 45/2008 (CE) - Liantang/Heung Yuen Wai Checklist No: CE45/2008-(4)-20200103 **Boundary Control Point and Associated Works Project** Contract 2 / Contract 3 / Contract 4 / Contract 5 / Contract 6 Inspected by: Contract No. / Contract 7 IEC SMEC Date: 3 January 2020 ER AECOM Time: 1030 ET AUES Environmental EP-404/2011/D Contractor **SIEMENS Permit** PART A: **GENERAL INFORMATION** Weather: Fine Cloudy Rainy 19 0C Sunny Temperature: **Humidity:** High Moderate Low $\sqrt{}$ Wind: Strong Breeze Light Calm **Observation / Issues/ Reminder Recorded on Site:** No adverse environmental issue was observed. **Status of Water Quality Mitigation Measures:** The site office was hard paved and no adverse water quality impact was observed. Photo recorded for the Recification

N/A

Project:			nt No. CE 45/20 Control Point				en Wai	Ch	ecklist No	: CE45/2	2008-(4)-20200110	!	
Project Contract No Date: Time: Environmer Permit		_	2 / Contract 3 / t-7 ry 2020				tract 6	IEC ER ET		SMEC AECO AUES SIEME	М			
PART A:	GE	NERAL IN	IFORMATION										_	
Weather:	Sun	ny 🗹	Fine		Cloudy		Rainy		Tempe	rature:	21	°C		
Humidity:	High	n 🗆	Moderate		Low	\square								
Wind:	Stro	ng 🗆	Breeze	Ø	Light		Calm							
Observet	Observation / Issues/ Reminder Recorded on Site:													
			nental issue						_					
- No au	verse	GIIVIIOIII	nentai issue i	vas u	oseiveu.									
Status of	Wate	er Quality	y Mitigation	Meası	ıres:									
The site o	ffice	was hard	paved and n	o adve	erse water qu	uality in	npact wa	s obse	erved.					
Photo rec	orde	ed for the	Recification	1									_	

AUES

Summar	y of site	: Inspe	ction Record	d							A	OES)
Project:			nt No. CE 45/20 Control Point				en Wai	Che	cklist No	: <u>CE45/2</u>	2008-(4)-20200113	
Project Contract N Date: Time: Environme Permit	lo. /- 11 1	_	2 / Contract 3 / ± 7 y 2020				tract-6	IEC ER ET	pected by	SMEC AECO AUES SIEME	M		
PART A:	GEN	ERAL IN	FORMATION										
Weather: Humidity:	Sunny High	◩	Fine Moderate		Cloudy Low		Rainy		Tempe	erature:	19	₀ C	
Wind:	Strong		Breeze	Ø	Light		Calm						
			Reminder Reneate v										
Status of Water Quality Mitigation Measures:													
The site office was hard paved and no adverse water quality impact was observed.													
Photo re	corded	for the	Recification										

N/A

AUES

Project:	Agr	eement	No. CE 45/200 Control Point a	8 (CE)			en Wai	Che	ecklist No	: <u>CE45/2</u>	2008-(4)-20200124	
Project Contract No. Date: Time: Environmental Permit	/ C c 24 . 103	ontract January	2020	Contrad	ct 4 / Contract	: 5 / Con	tract-6	IEC ER ET	pected by	SMEC AECO AUES SIEME	M		
PART A:	ENE	RAL INF	ORMATION										
Weather: Su	ınny		Fine		Cloudy	\square	Rainy		Tempe	rature:	24	₀ C	
Humidity: Hi	gh		Moderate		Low	\square							
Wind: St	rong		Breeze		Light	Ø	Calm						
Observation	/ Iss	ues/ R	eminder Re	corde	d on Site:								
- No advers	se en	vironm	ental issue v	vas ob	served.								
Status of Water Quality Mitigation Measures: The site office was hard paved and no adverse water quality impact was observed.													
Photo record	led fo	or the	Recification	<u> </u>									
N/A													

AUES

10Project: Agreement No. CE 45/2008 (CE) - Liantang/Heung Yuen Wai

Boundary Control Point and Associated Works

Project Contract 2 / Contract 3 / Contract 4 / Contract 5 / Contract 6

Contract No. / Contract 7
Date: 2 January 2020

Time: 0930

Environmental EP- 404/2011/D

Permit

Inspected by:

IEC SMEC AECOM

ET AUES

Contractor CRBC-CEC-Kaden JV

Checklist No: CE45/2008-(6)-20200102

PART A:	GENER	RAL IN	FORMATION							
Weather:	Sunny	$\overline{\mathbf{Q}}$	Fine	Cloudy		Rainy	Temperature:	19	0C	
*********	• • • • • • • • • • • • • • • • • • • •	_		0.00.00			· oporataror	. •	•	
Humidity:	High		Moderate	Low	$\overline{\mathbf{A}}$					
<u> </u>										
Wind:	Strong		Breeze	Liaht		Calm				

Observation / Issues/ Reminder Recorded on Site:

- Free standing chemical containers were observed at WCA. The Contractor should place drip tray underneath to prevent land contamination.
- Muddy trail was observed at LMH road. The Contractor should clean the trail and maintain the wheel washing facility in good condition.

Status of Water Quality Mitigation Measures:



Wastewater treatment facility was implemented

Photo recorded for the Recification



Chemical containers were removed.



Muddy trail was removed.

N/A

AUES

10Project: Agreement No. CE 45/2008 (CE) - Liantang/Heung Yuen Wai Checklist No: CE45/2008-(6)-20200109 **Boundary Control Point and Associated Works Project** Contract 2 / Contract 3 / Contract 4 / Contract 5 / Contract 6 Inspected by: / Contract 7 IEC Contract No. **SMEC** Date: 9 January 2020 ER AECOM Time: 0930 ET AUES Environmental EP-404/2011/D Contractor CRBC-CEC-Kaden JV **Permit** PART A: **GENERAL INFORMATION** Weather: Cloudy 0C Sunny Fine Rainy Temperature: 21 $\overline{\mathbf{A}}$ **Humidity:** High Moderate Low Wind: Strong Breeze Light Calm **Observation / Issues/ Reminder Recorded on Site:** No adverse environmental issue was observed. **Status of Water Quality Mitigation Measures:** No wastewater flowing from the site to public road was observed. Photo recorded for the Recification

The water quality of the stream adjacent to the site was clear.

Photo recorded for the Recification

N/A

10Project: Agreement No. CE 45/2008 (CE) - Liantang/Heung Yuen Wai Checklist No: CE45/2008-(6)-20200116 **Boundary Control Point and Associated Works Project** Contract 2 / Contract 3 / Contract 4 / Contract 5 / Contract 6 Inspected by: / Contract 7 IEC Contract No. **SMEC** Date: 16 January 2020 ER AECOM Time: 1400 ET AUES Environmental EP-404/2011/D Contractor CRBC-CEC-Kaden JV **Permit** PART A: **GENERAL INFORMATION** Weather: Cloudy Rainy 0C Sunny Fine Temperature: 23 $\sqrt{}$ **Humidity:** High Moderate Low Light \square Calm Wind: Strong Breeze **Observation / Issues/ Reminder Recorded on Site:** No adverse environmental issue was observed. **Status of Water Quality Mitigation Measures:**

N/A

AUES

10Project: Agreement No. CE 45/2008 (CE) - Liantang/Heung Yuen Wai Checklist No: CE45/2008-(6)-20200123 **Boundary Control Point and Associated Works Project** Contract 2 / Contract 3 / Contract 4 / Contract 5 / Contract 6 Inspected by: / Contract 7 IEC Contract No. **SMEC** Date: 23 January 2020 ER AECOM Time: ET AUES 0930 Environmental EP-404/2011/D Contractor CRBC-CEC-Kaden JV **Permit** PART A: **GENERAL INFORMATION** Weather: Cloudy 0C Sunny Fine Rainy Temperature: 24 $\overline{\mathbf{A}}$ **Humidity:** High Moderate Low \square Wind: Strong Breeze Light Calm **Observation / Issues/ Reminder Recorded on Site:** No adverse environmental issue was observed. Status of Water Quality Mitigation Measures: No wastewater flowing from the site to public road was observed. Photo recorded for the Recification

AUES

Project:				No. CE 45/200 Control Point a			n Wai	Che	cklist No:	CE45/20	008-(7))-20200	<u>102</u>	
Project Contract No Date: Time: Environmen Permit		/ C c 2 Ja 104	<i>ntract</i> : inuary 2	2020	Sontrac	t 4 / Contract	5 / Cont	ract 6	IEC ER ET	ected by:	SMEC AECOI AUES KRSJV			
PART A:	G	ENE	RAL INF	ORMATION										
Weather:	Sur	nny		Fine		Cloudy		Rainy		Tempe	rature:	19	0C	
Humidity:	Hig	h		Moderate		Low								
Wind:	Str	ong		Breeze		Light		Calm						
Observati	ion /	Iss	ues/ R	eminder Re	corde	d on Site:								
- No adv	verse	e en	vironm	nental issue v	vas ob	served.								
Status of	Wat	er G	uality	Mitigation I	Measu	res:								
Status of Water Quality Mitigation Measures: Work area was hard paved and no adverse water impact was observed.														
Photo roo	ord	od f	or the	Recification	\									
Filoto rec	ora	eu I	or trie	Recilication	1									
N/A														

AHES

Summary of	site Inspe	ction Record				IOLO	,							
Project:		t No. CE 45/200 Control Point a				n Wai	Checklist N	o: CE45/2	008-(7)-20200109				
Project Contract No. Date: Time: Environmental Permit	Contract 1 / Contract 9 January 1030 EP- 404/20	2020	Contrac	t 4 / Contract	5 / Cont	ract 6	Inspected b IEC ER ET Contractor	y: SMEC AECO AUES KRSJ	M					
PART A: G	ENERAL IN	FORMATION												
Weather: Su	nny 🗹	Fine		Cloudy		Rainy	□ Temp	erature:	21	οС				
<u>Humidity:</u> Hig	gh 🗆	Moderate		Low										
Wind: Str	ong 🗆	Breeze	Ø	Light		Calm								
Observation / Issues/ Reminder Recorded on Site: - No adverse environmental issue was observed.														
Photo record	ed for the	Recification	1											
N/A														

AUFS

Summary	of site	Inspe	ction Record											
Project:			t No. CE 45/200 Control Point a				n Wai	Chec	klist No:	CE45/20	008-(7))-20200117	-	
Project Contract No Date: Time: Environmer Permit	0. / <i>C</i> 0 17 093	o <i>ntract</i> January	y 2020	Contrac	et 4 / Contract	5 / Cont	ract 6	IEC ER ET	ected by:	SMEC AECOI AUES KRSJV				
PART A:	GENE	RAL IN	FORMATION											
Weather:	Sunny	\square	Fine		Cloudy		Rainy		Tempe	rature:	19	0C		
Humidity:	High		Moderate		Low									
Wind:	Strong		Breeze		Light		Calm							
Observat	ion / Iss	ues/ F	Reminder Re	corde	d on Site:									
- No ad	verse er	vironn	nental issue v	vas ob	served.									
Status of	Water 0	Quality	/ Mitigation I	Measu	ıres:									
Work area	Status of Water Quality Mitigation Measures: Work area was hard paved and no adverse water impact was observed.													
Dhatair		1 - ·	Dealfier!											
Photo re	corded t	or the	Recification	1										
N/A														

AHES

Summary of site Inspection Record								AULS					
Project: Agreement No. CE 45/2008 (CE) - Liantang/Heung Yuen Wai Boundary Control Point and Associated Works							Checklist No: CE45/2008-(7)-20200121						
Project Contract No. Date: Time: Environmental Permit	Contract 2 / Contract 3 / Contract 4 / Contract 5 / Contract 6 / Contract 7 21 January 2020 1430 EP- 404/2011/D						IEC ER ET	ER		SMEC AECOM AUES KRSJV			
PART A:	SENERAL INF	FORMATION											
Weather: Su	inny 🗹	Fine		Cloudy		Rainy		Tempe	rature:	21	°C		
Humidity: Hi	gh 🗆	Moderate		Low	\square								
Wind: St	rong 🗆	Breeze		Light		Calm							
Observation	/ Issues/ R	eminder Re	corde	d on Site:									
		nental issue v											
110 001010													
01.1		B. 81/41											
Status of Wa	ter Quality	Mitigation	weasu	ires:									
Work area wa	s hard pave	ed and no ac	dverse	water impa	ct was o	bbserved	l.						
Photo record	led for the	Recification	1										
N/A													

Summary of site Inspection Record ArchSD Contract No: SS C505 Construction of Liantang/Heung Yuen Wai Boundary Control Point (BCP) – Checklist No: SSC505- 20200108 Project: Inspected by: BCP Buildings and Associated Facilities **IEC** Date: 8 January 2020 AR ArchSD Time: 1000 ΕT AUES **Environmental** EP- 404/2011/D EO Leighton **Permit** Contractor Leighton PART A: **GENERAL INFORMATION** $\sqrt{}$ ^{0}C Weather: Sunny Fine Cloudy Rainy Temperature: 22 **Humidity:** High Moderate Low Wind: Strong Breeze Light Calm **Observations/ Issues/ Reminder Recorded on Site:** No adverse environmental issue was observed. **Status of Water Quality Mitigation Measures:**



Work area was hard paved and no adverse water impact was observed.

Photo recorded for the Recification					
NA					

ArchSD Contract No: SS C505 Construction of Liantang/Heung Yuen Wai Boundary Control Point (BCP) – Project: Checklist No: SSC505- 20200116 Inspected by: BCP Buildings and Associated Facilities **IEC SMEC** Date: 16 January 2020 AR ArchSD Time: 1000 ΕT AUES **Environmental** EP- 404/2011/D EO Leighton **Permit** Contractor Leighton PART A: **GENERAL INFORMATION** $\sqrt{}$ ^{0}C Weather: Sunny Fine Cloudy Rainy Temperature: 21 \square **Humidity:** High Moderate Low Wind: Strong Breeze Light Calm **Observations/ Issues/ Reminder Recorded on Site:** No adverse environmental issue was observed. Status of Water Quality Mitigation Measures:



Work area was hard paved and no adverse water impact was observed.

Photo recorded for the Recification	
NA	

ArchSD Contract No: SS C505 Construction of Liantang/Heung Yuen Wai Boundary Control Point (BCP) – Project: Checklist No: SSC505- 20200122

BCP Buildings and Associated Facilities

Date: 22 January 2020

Time: 1400

Environmental EP- 404/2011/D

Strong

Permit

Wind:

Inspected by:

IEC

Calm

AR ArchSD ΕT AUES EO

Leighton Contractor Leighton

PART A: **GENERAL INFORMATION** ^{0}C Weather: Sunny Fine Cloudy Temperature: 23 Rainy Humidity: \square High Moderate Low

Light

Observations/ Issues/ Reminder Recorded on Site:

Breeze

Accumulation of construction waste was observed at PTB 2/F. The Contractor should dispose it regularly to prevent accumulate.

Status of Water Quality Mitigation Measures:



Work area was hard paved and no adverse water impact was observed.

Photo recorded for the Recification



Construction waste was disposed properly.

ArchSD Contract No: SS C505 Construction of Liantang/Heung Yuen Wai Boundary Control Point (BCP) – Checklist No: SSC505- 20200130 Project: Inspected by: BCP Buildings and Associated Facilities **IEC** Date: 30 January 2020 AR ArchSD Time: ΕT AUES 1430 **Environmental** EP- 404/2011/D EO Leighton **Permit** Contractor Leighton PART A: **GENERAL INFORMATION** $\sqrt{}$ ^{0}C Weather: Sunny Fine Cloudy Rainy Temperature: 18 \square **Humidity:** High Moderate Low $\sqrt{}$ Wind: Strong Breeze Light Calm **Observations/ Issues/ Reminder Recorded on Site:** No adverse environmental issue was observed. **Status of Water Quality Mitigation Measures:**



Work area was hard paved and no adverse water impact was observed.

Photo recorded for the Recification					
N/A.					