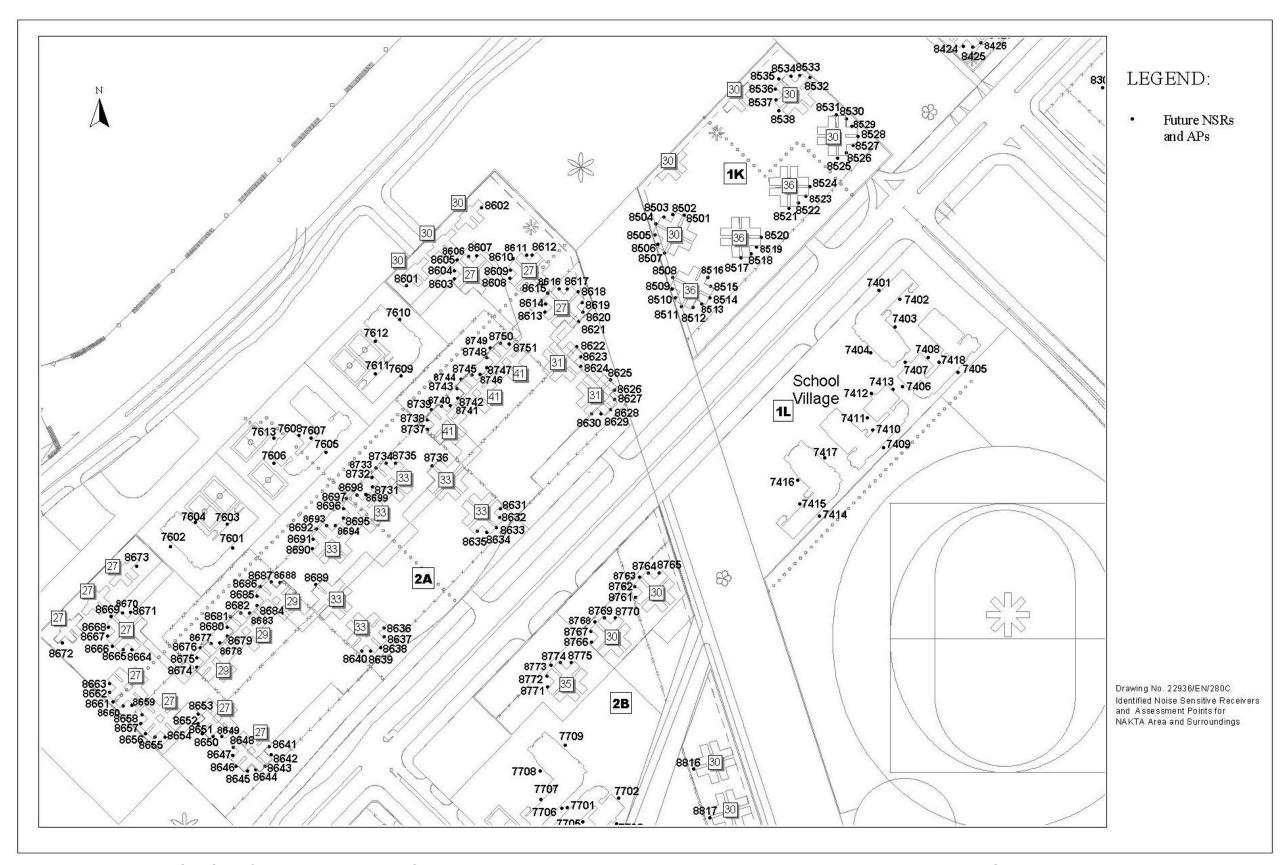
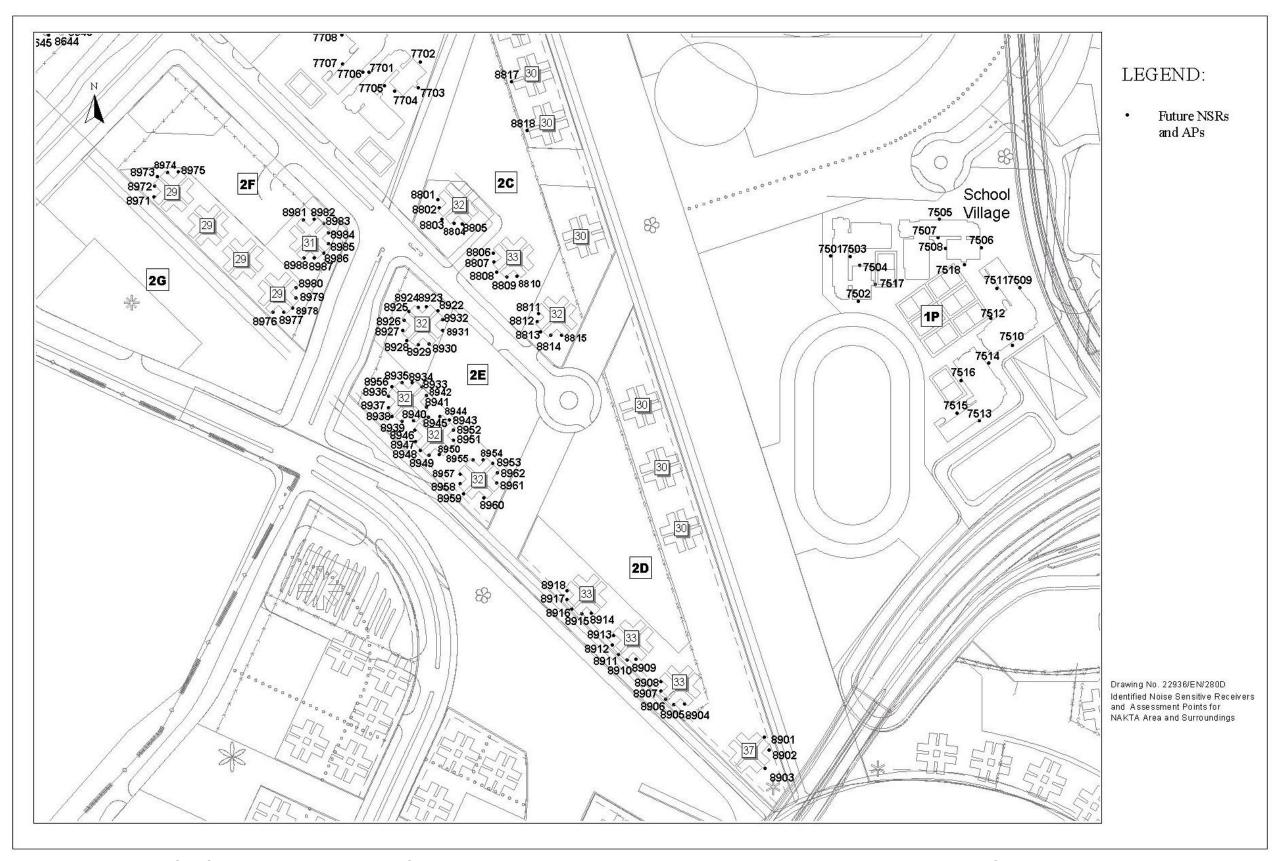


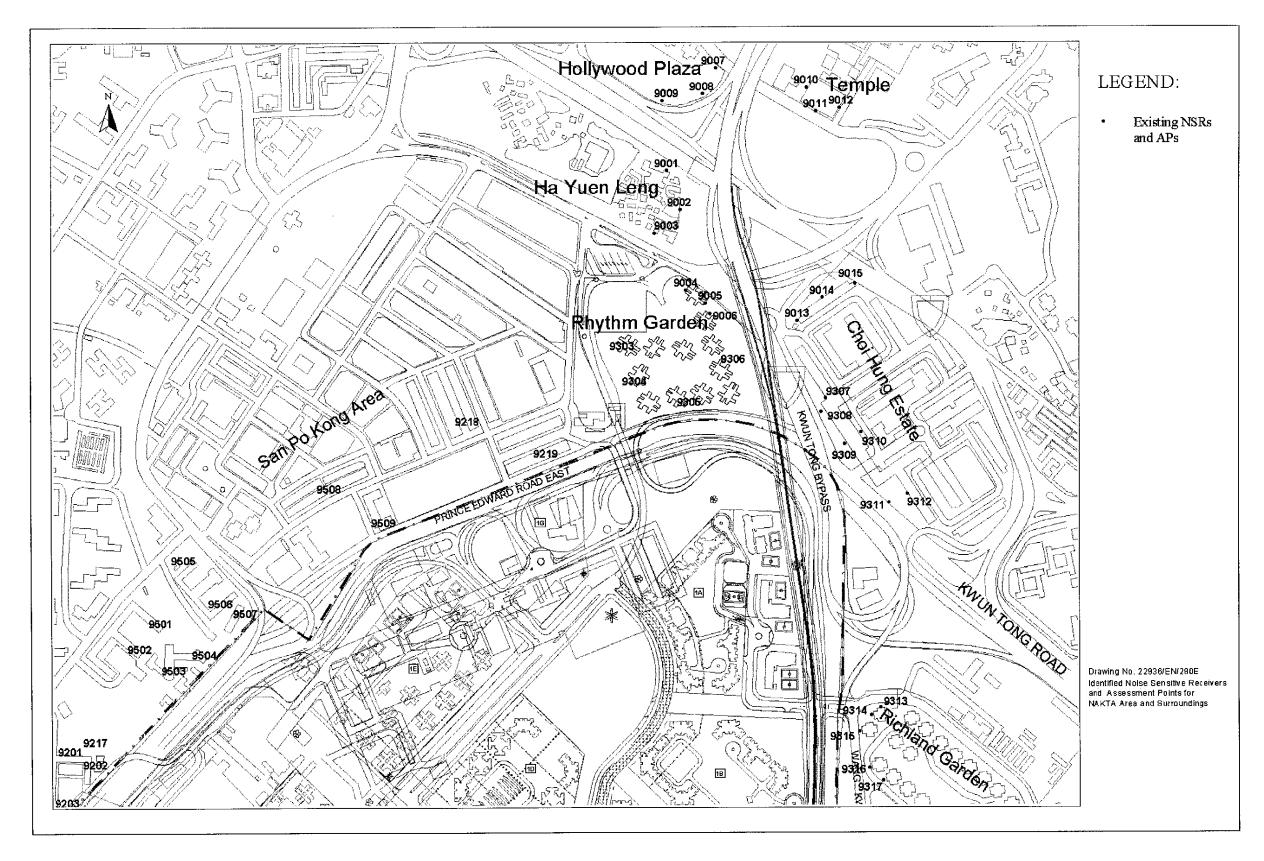
Drawing No. 22936/EN/280B Identified Noise Sensitive Receivers and Assessment Points for NAKTA Area and Surroundings



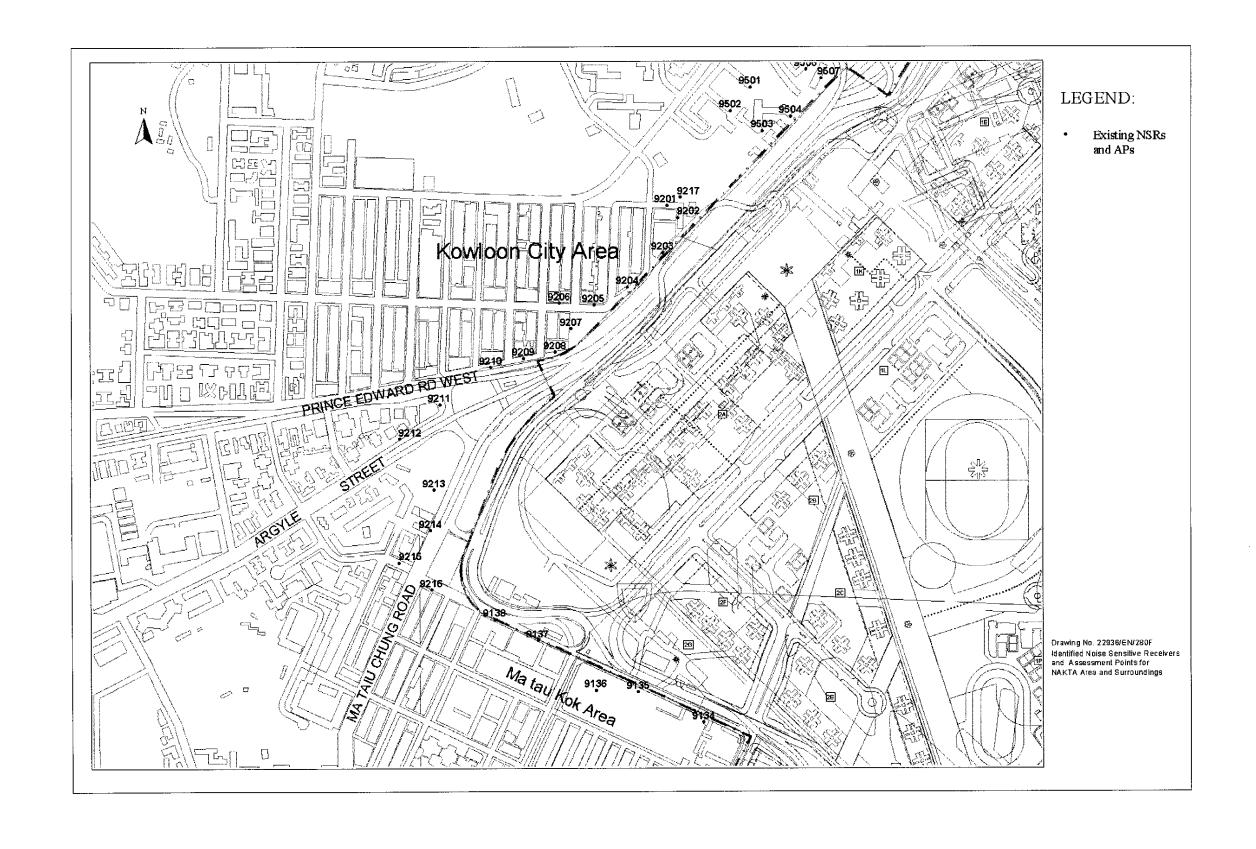
Drawing No. 22936/EN/280C Identified Noise Sensitive Receivers and Assessment Points for NAKTA Area and Surroundings

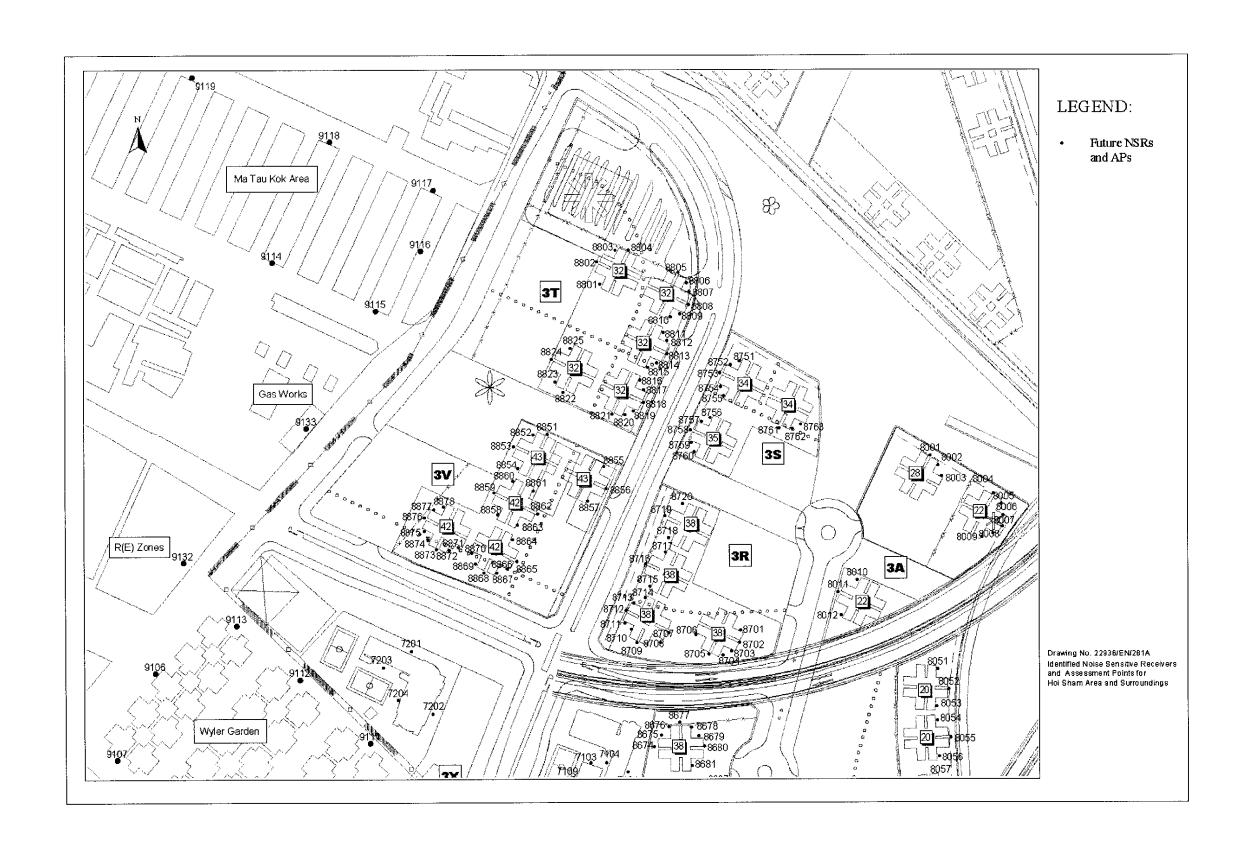


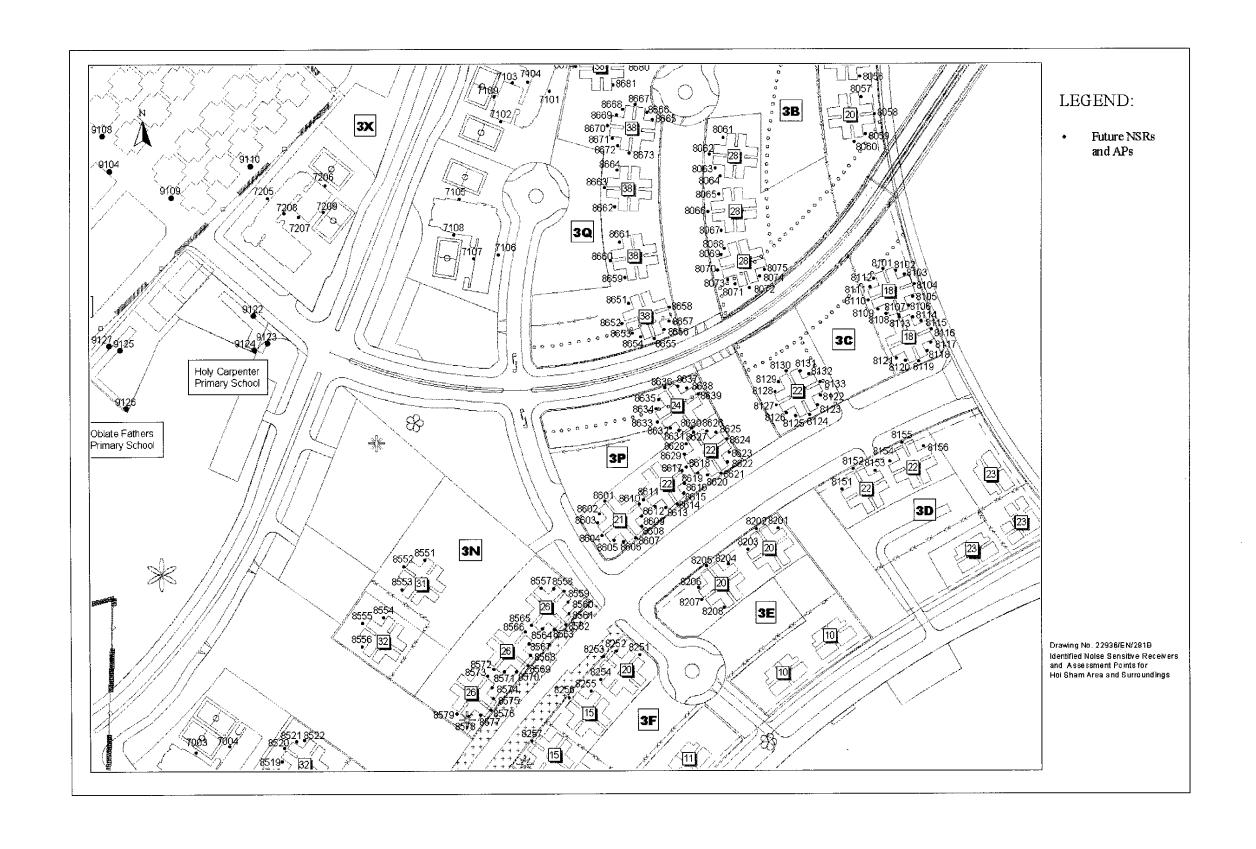
Drawing No. 22936/EN/280D Identified Noise Sensitive Receivers and Assessment Points for NAKTA Area and Surroundings



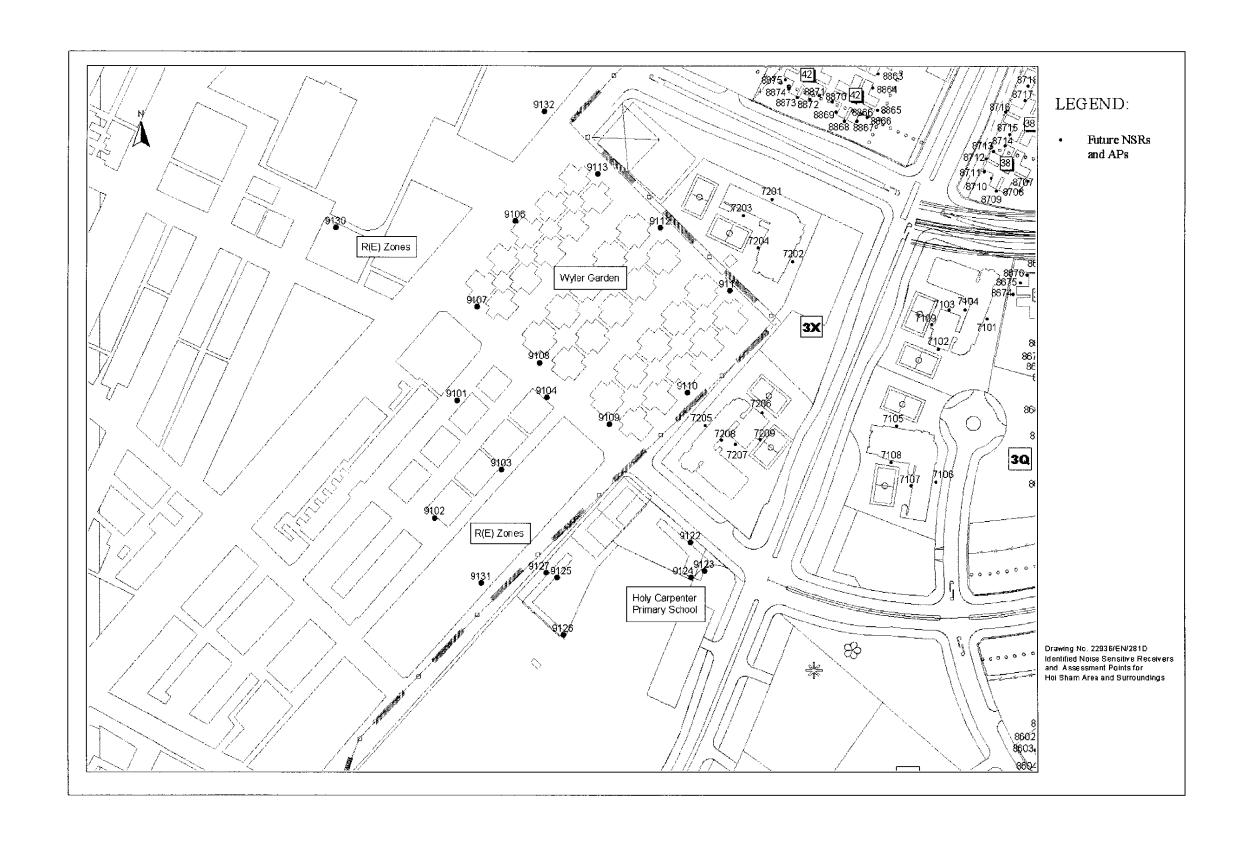
Drawing No. 22936/EN/280E Identified Noise Sensitive Receivers and Assessment Points for NAKTA Area and Surroundings

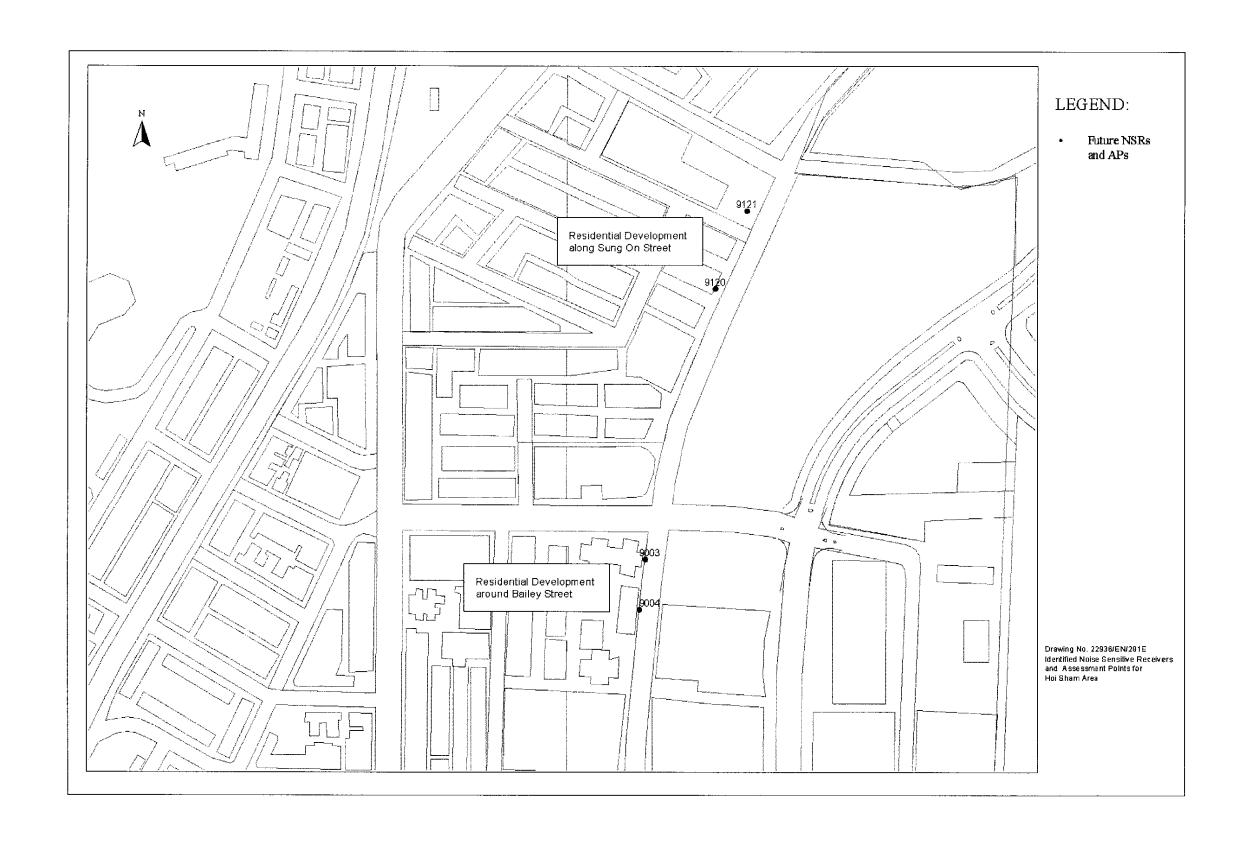


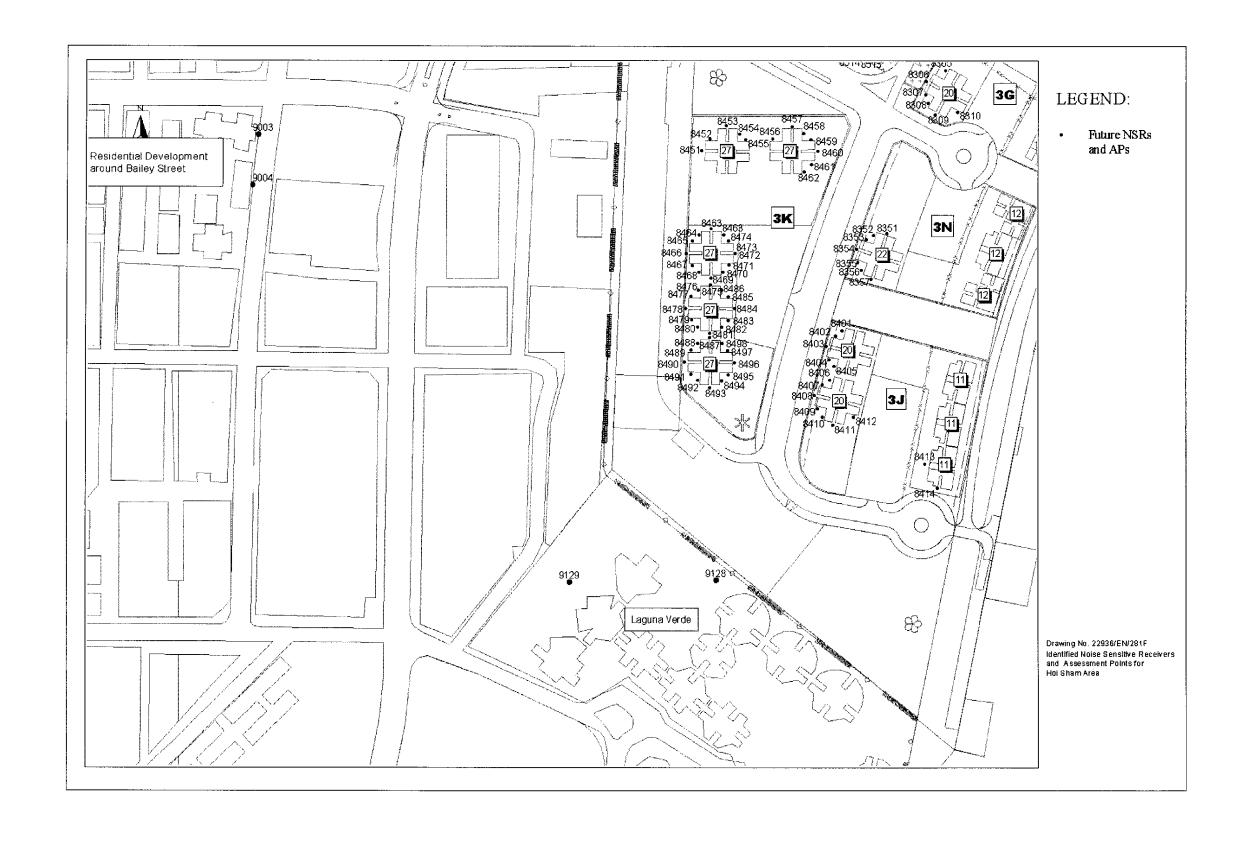


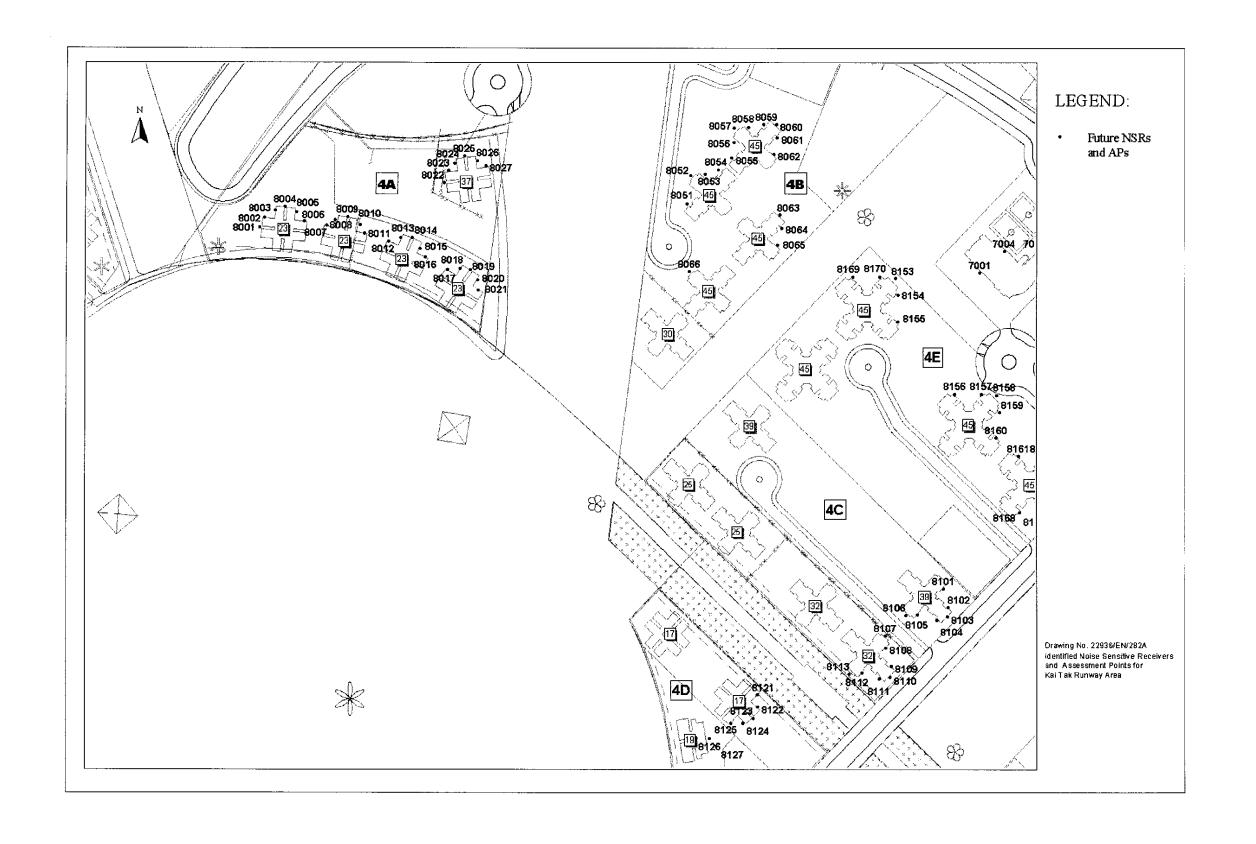


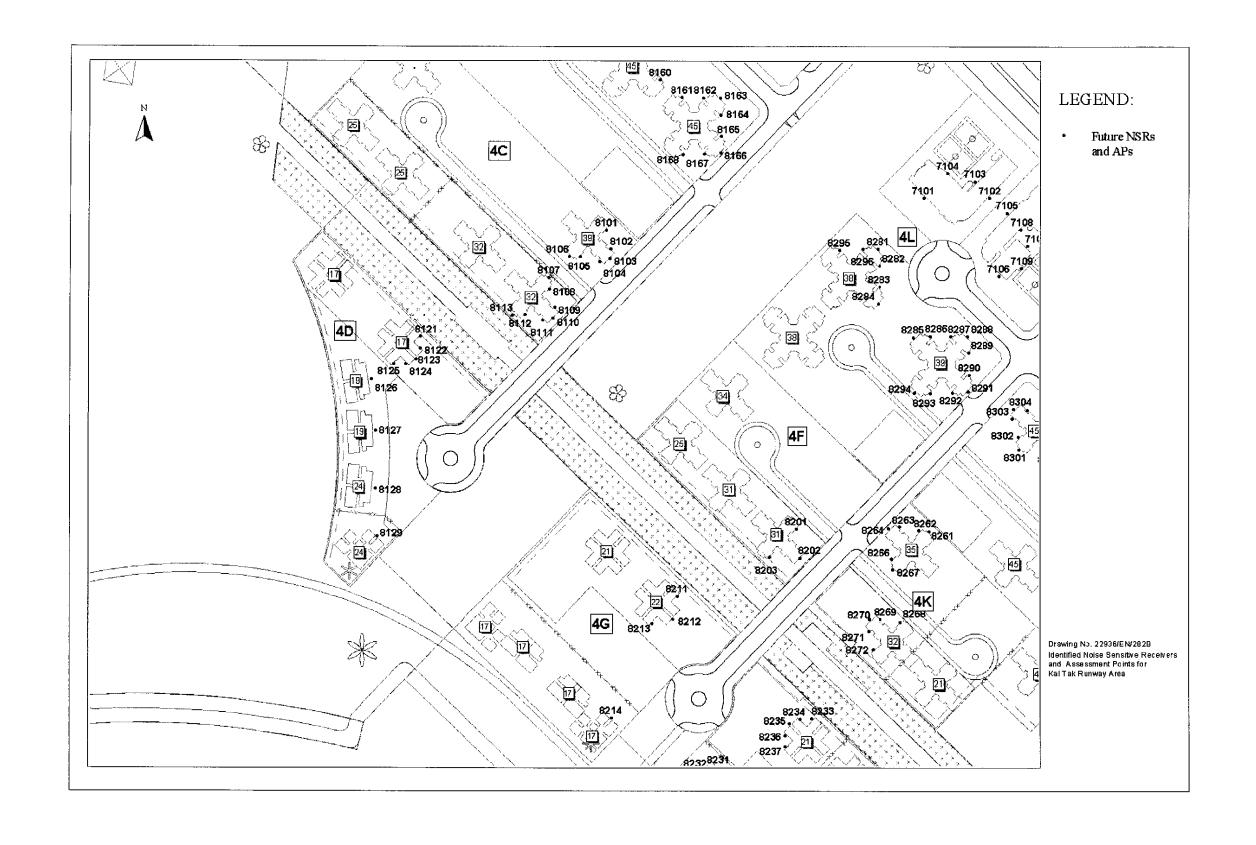


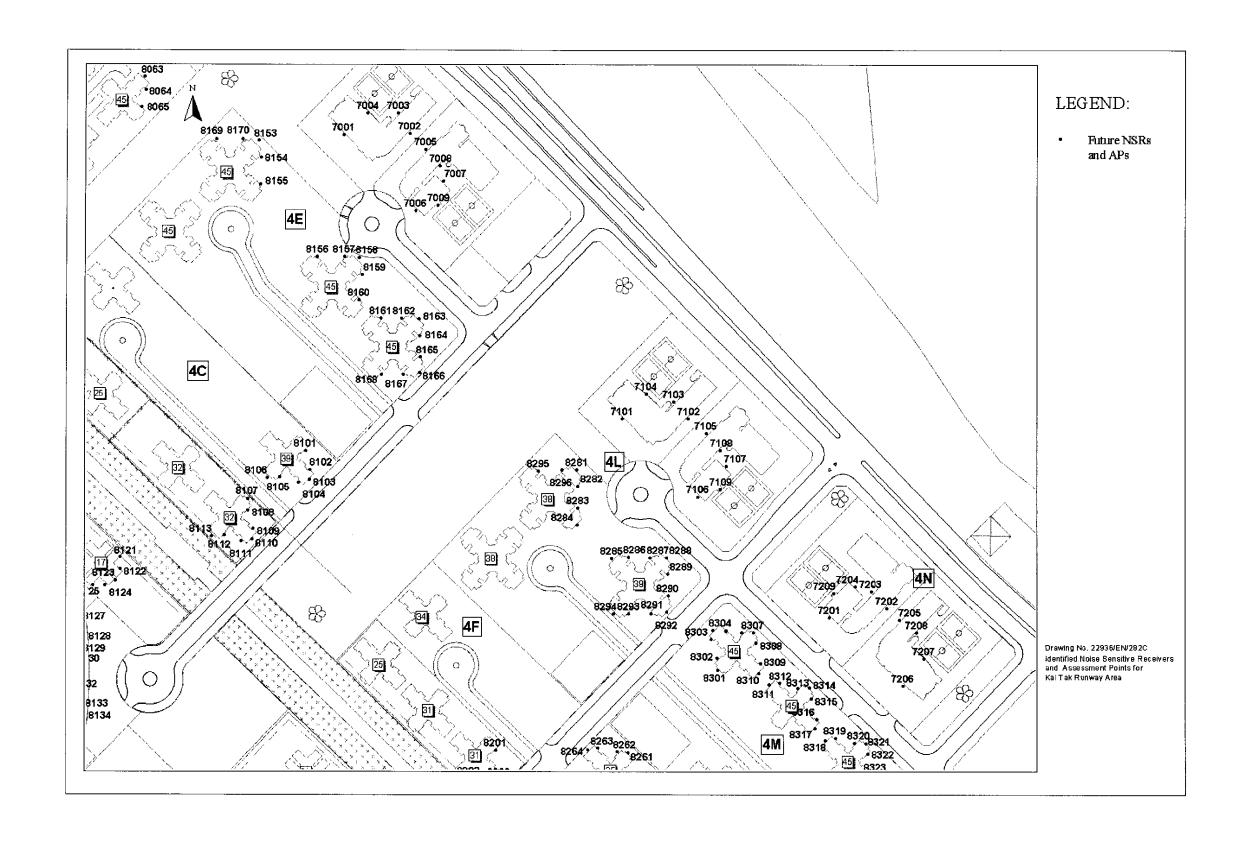


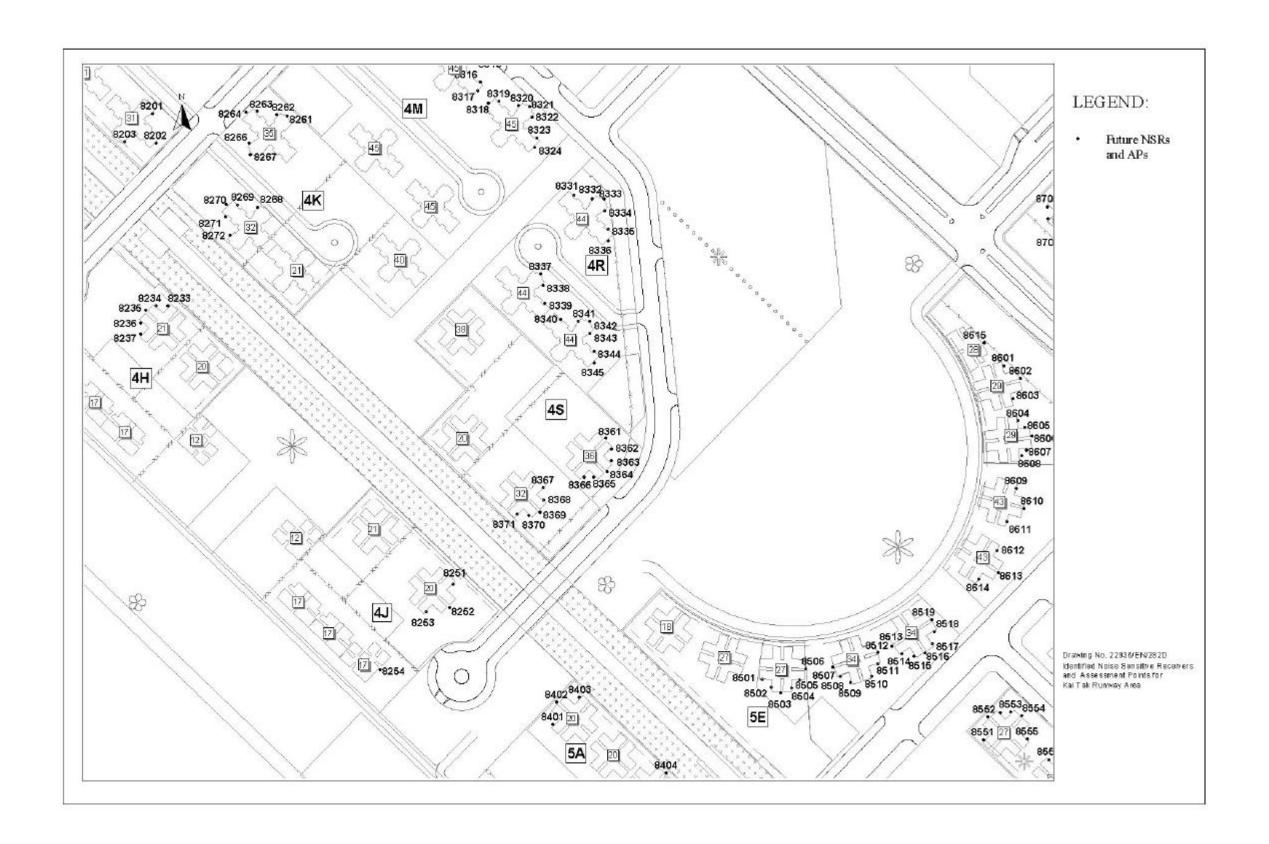


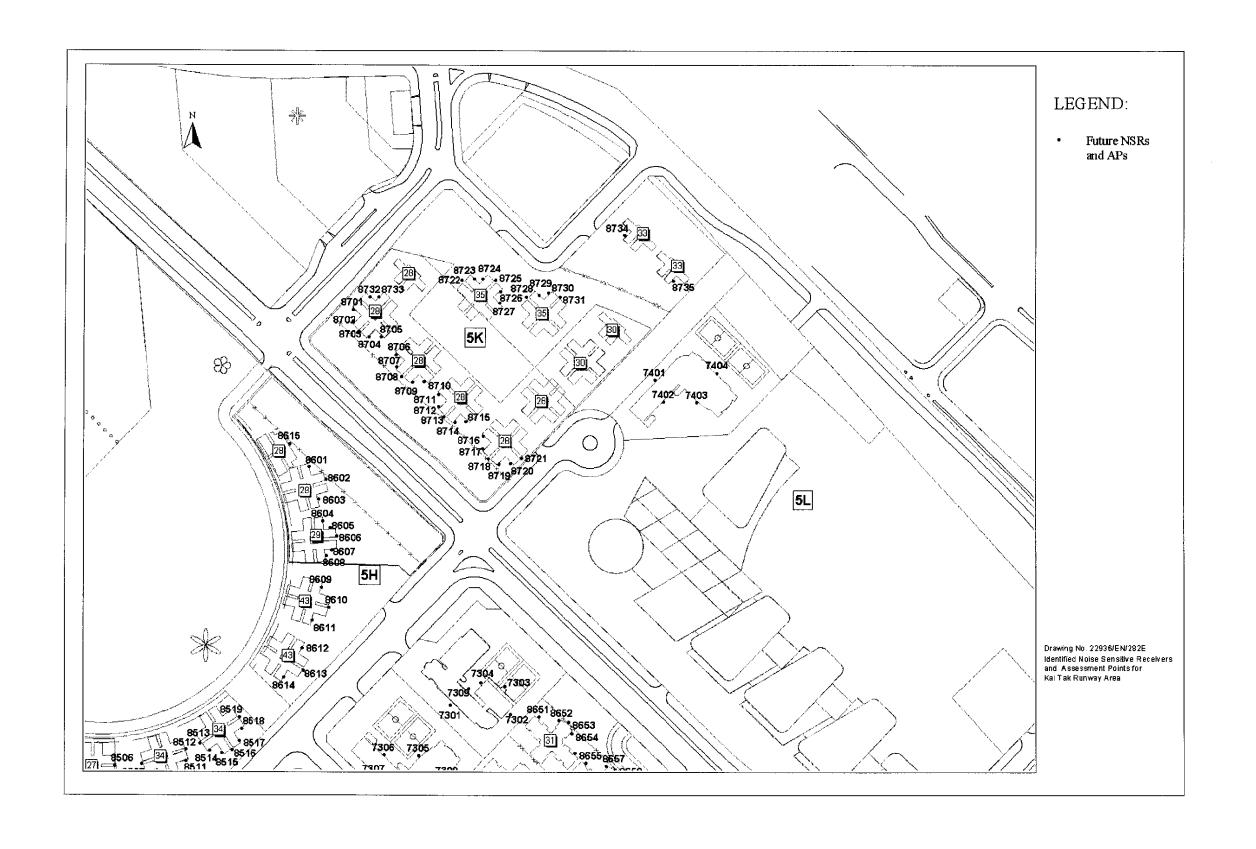


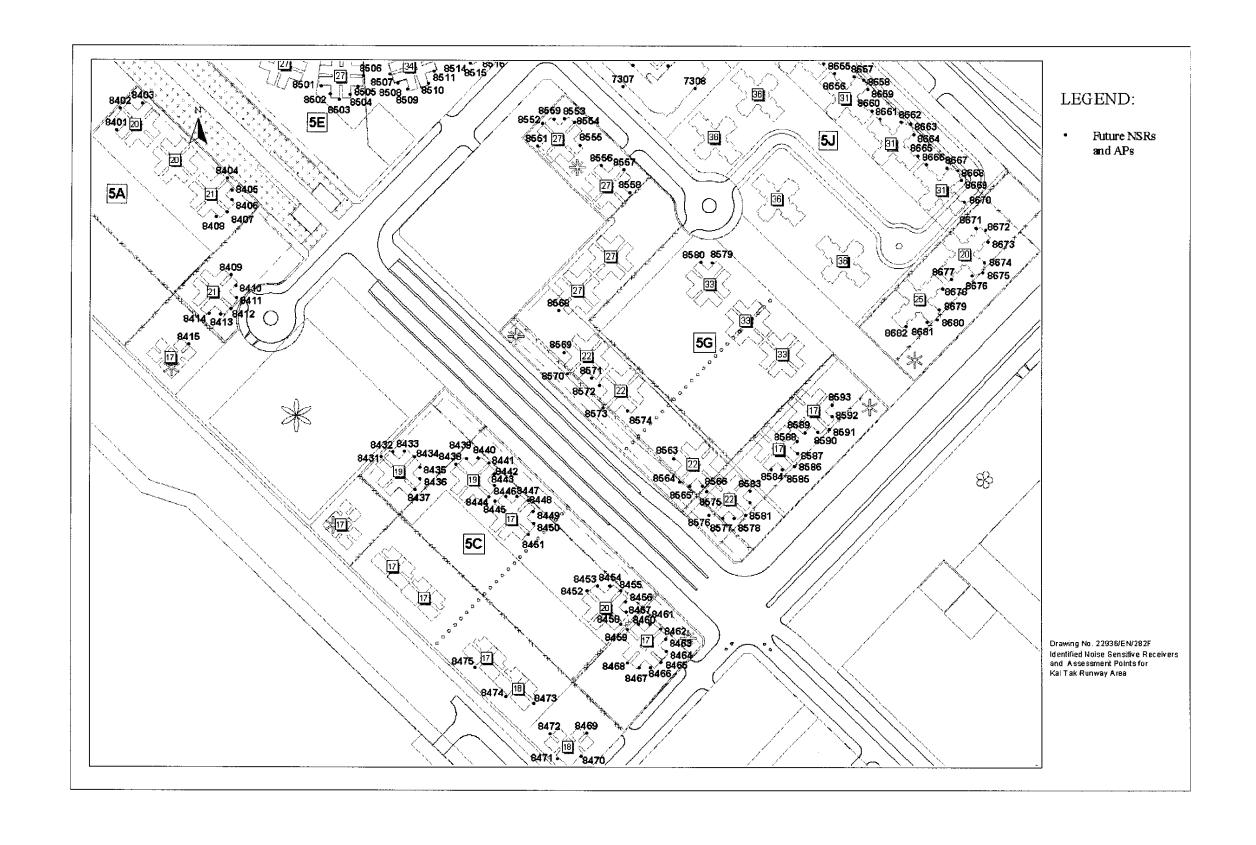


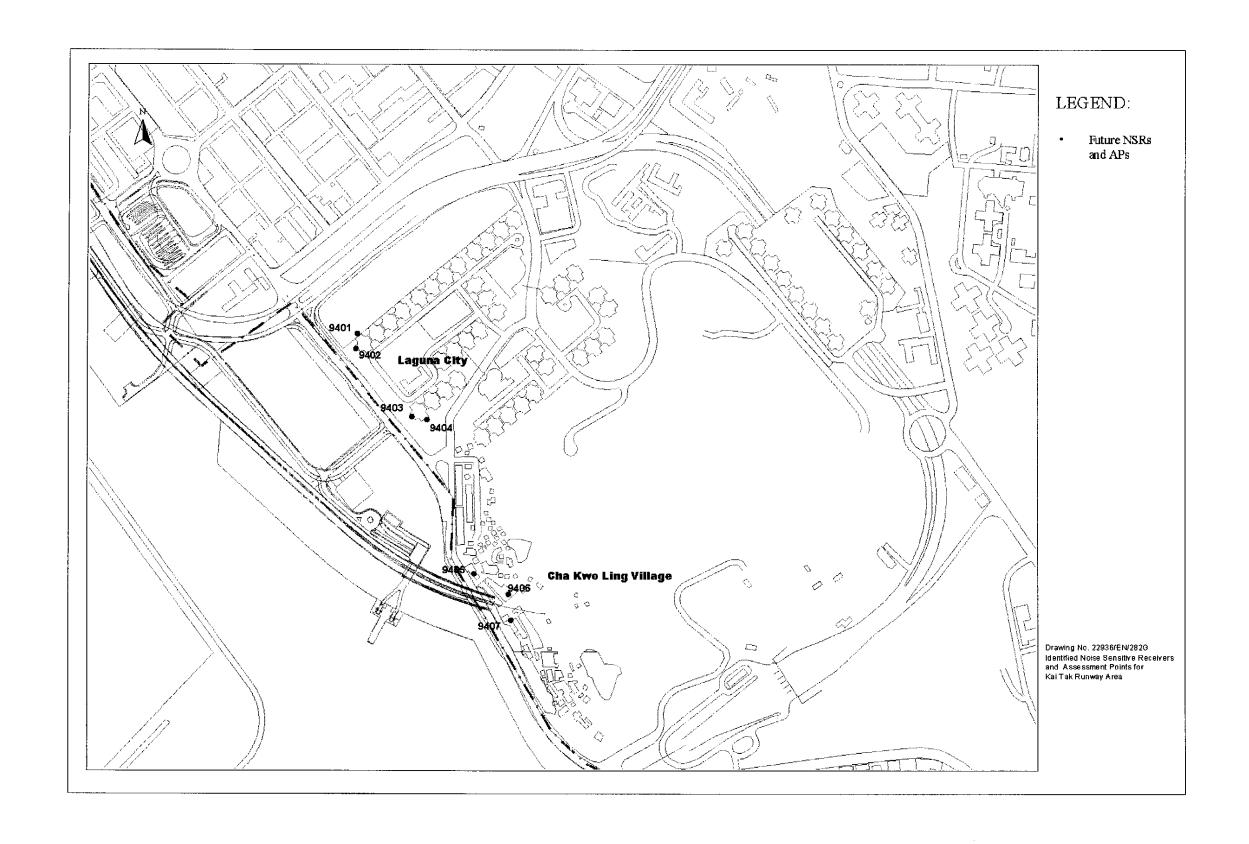


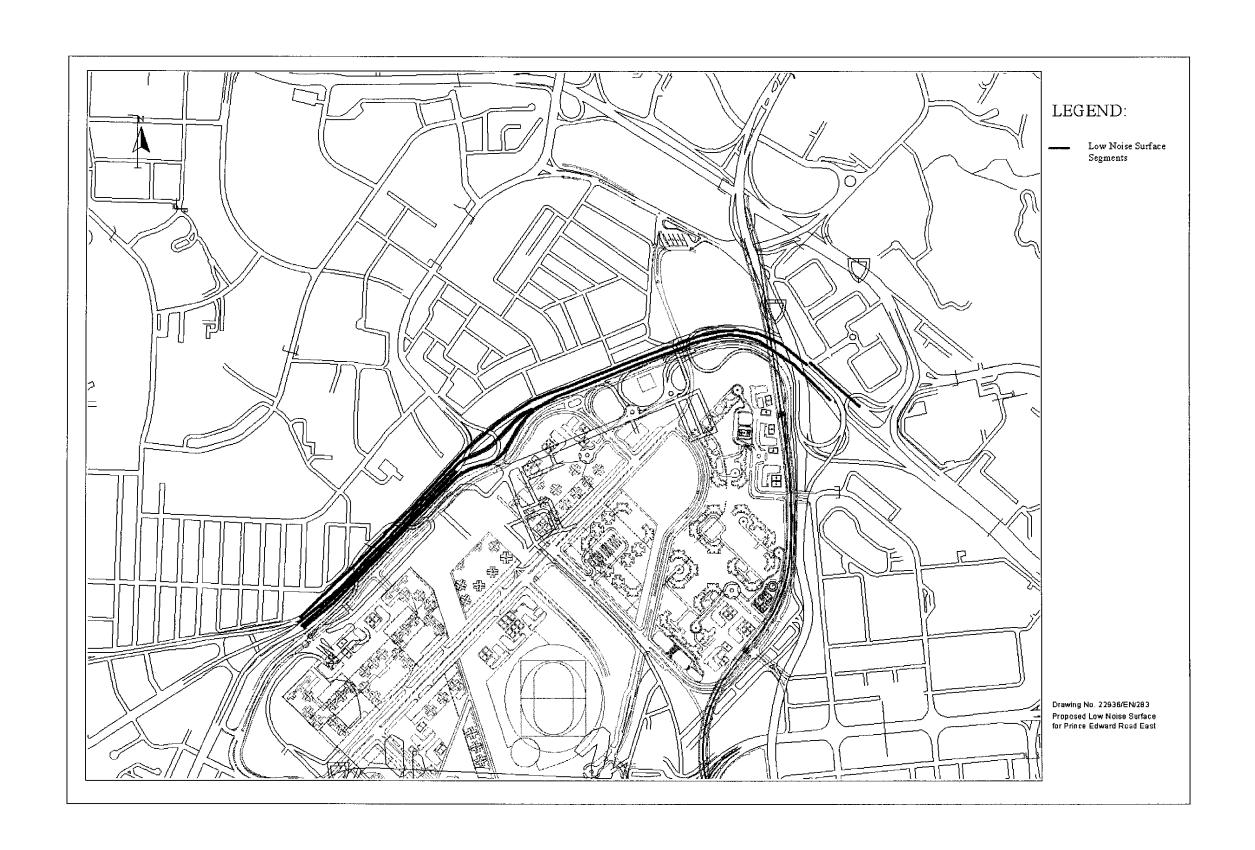


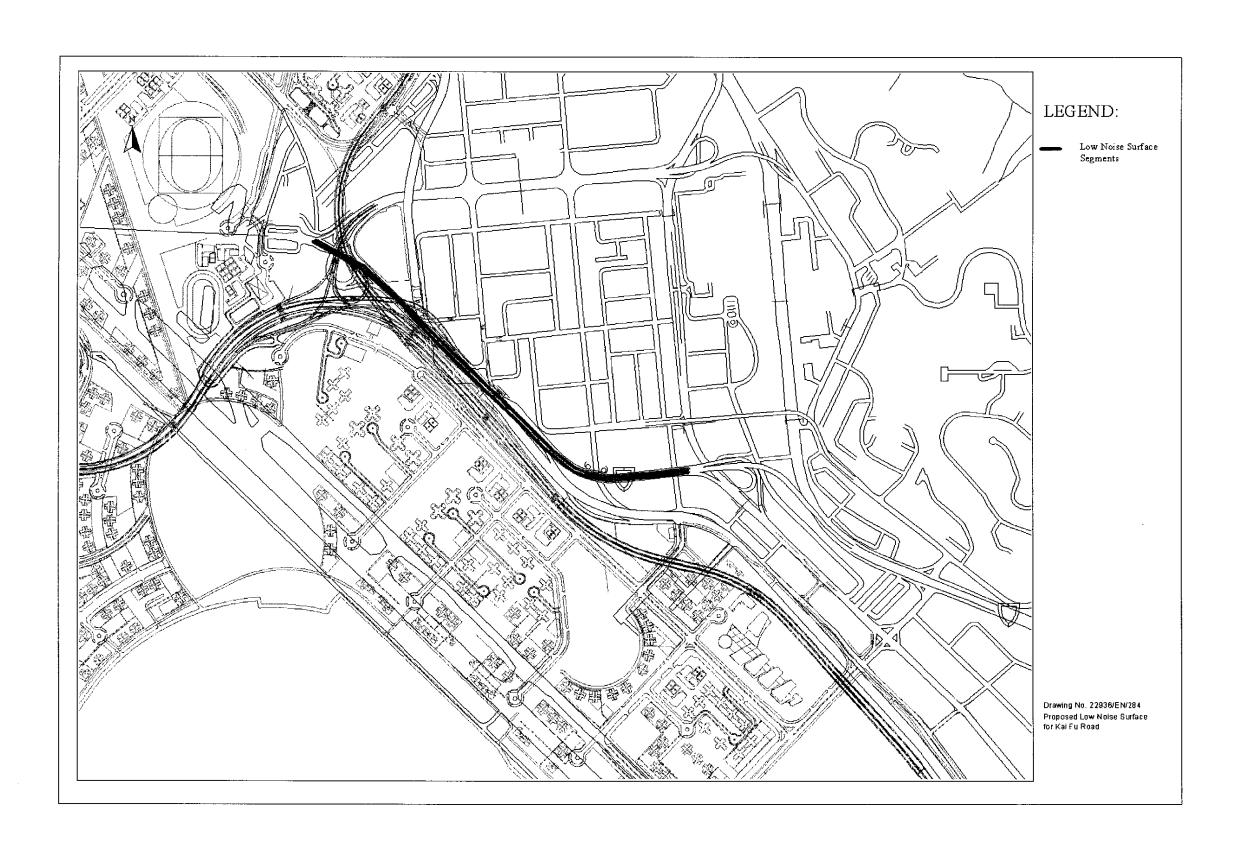


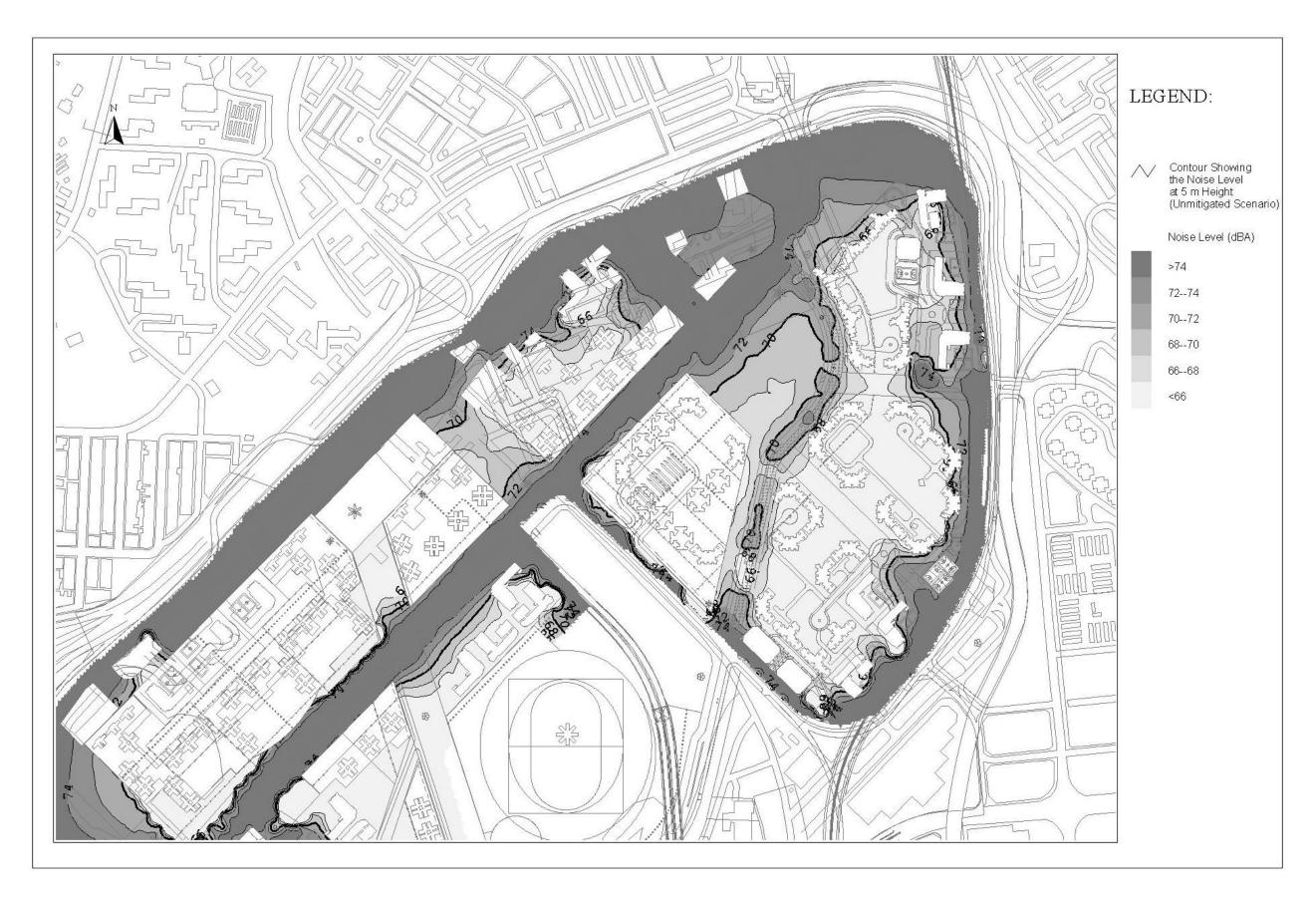




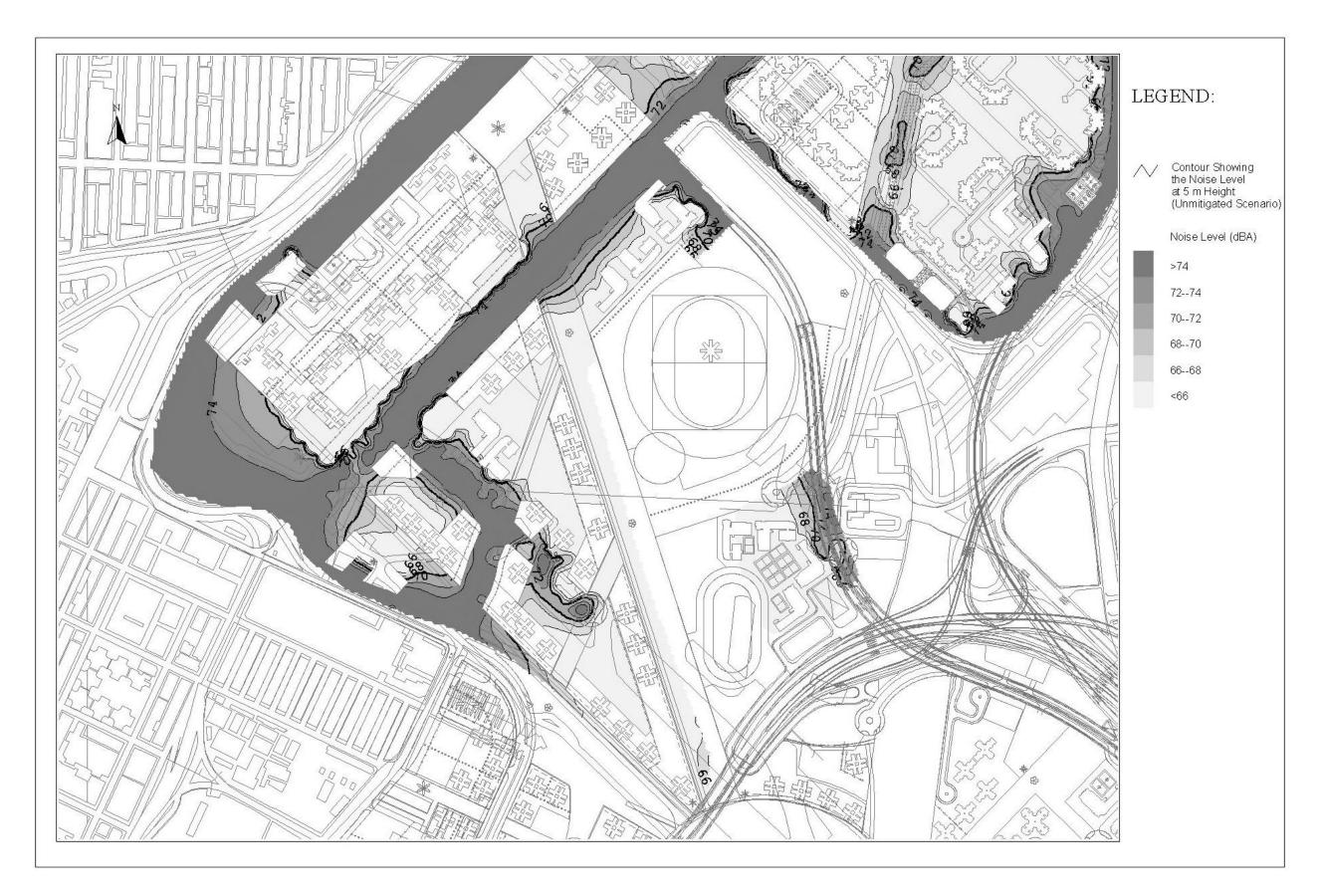




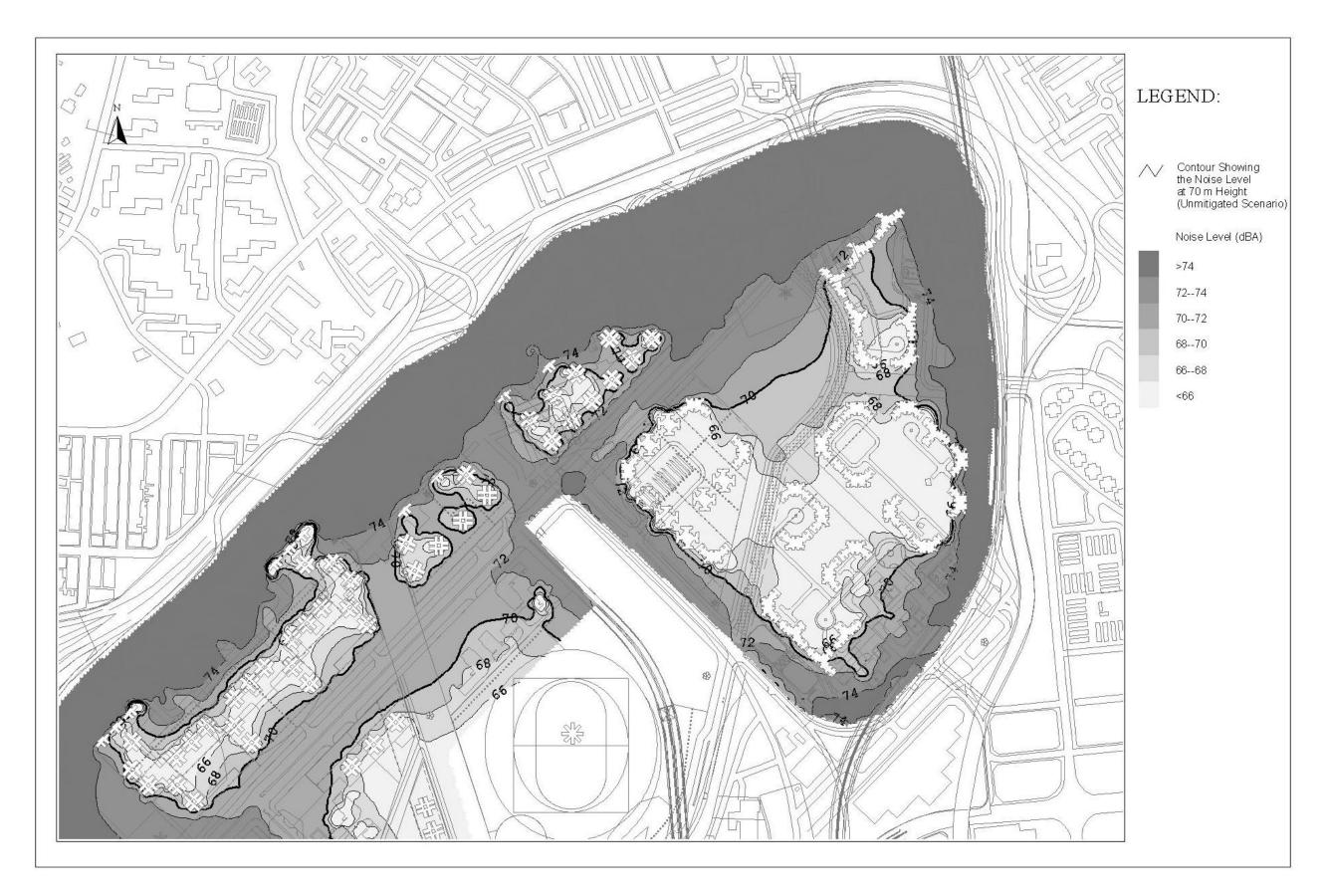




Drawing No. 22936/EN/285A Traffic Noise Contour for NAKTA Area



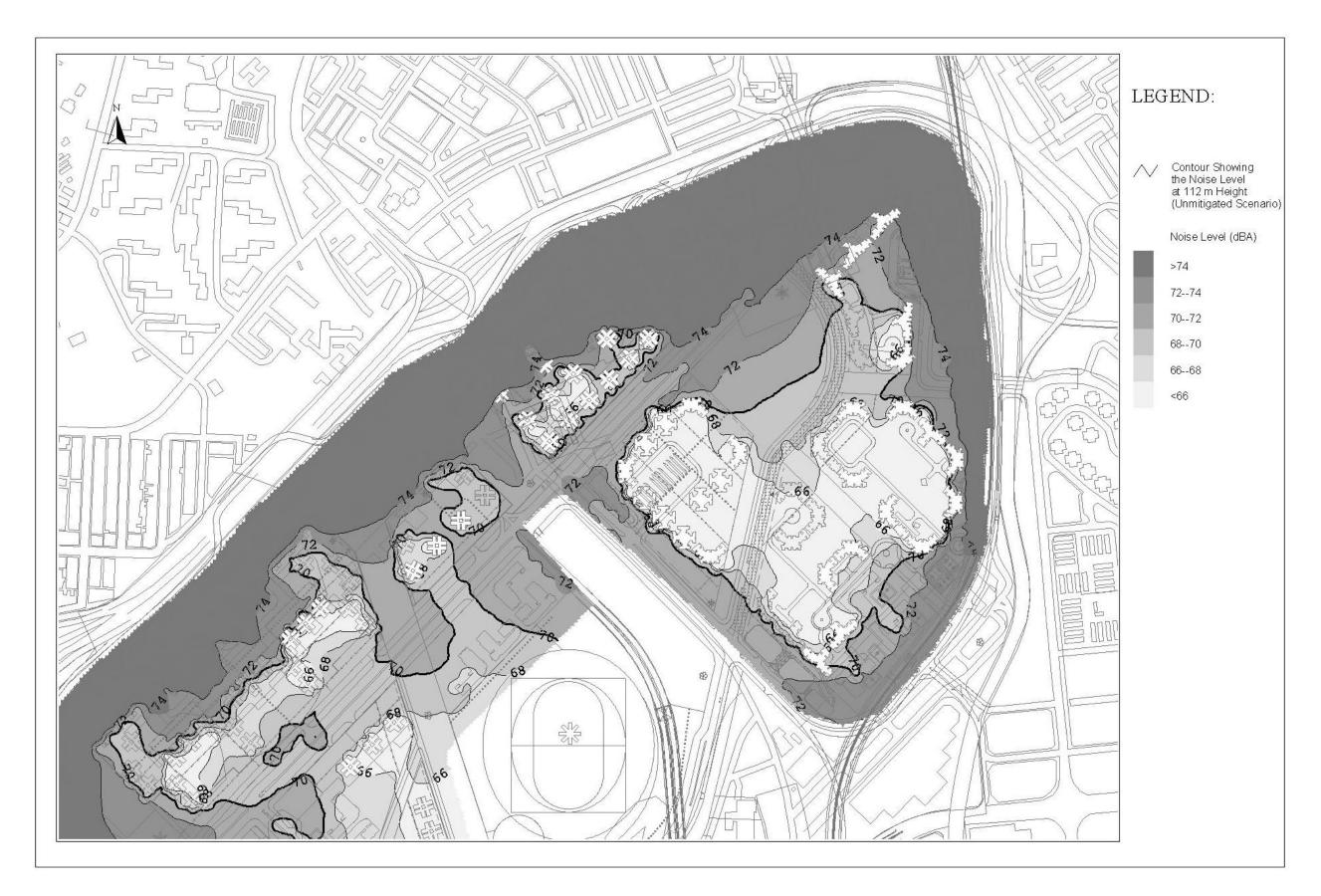
Drawing No. 22936/EN/285B Traffic Noise Contour for NAKTA Area



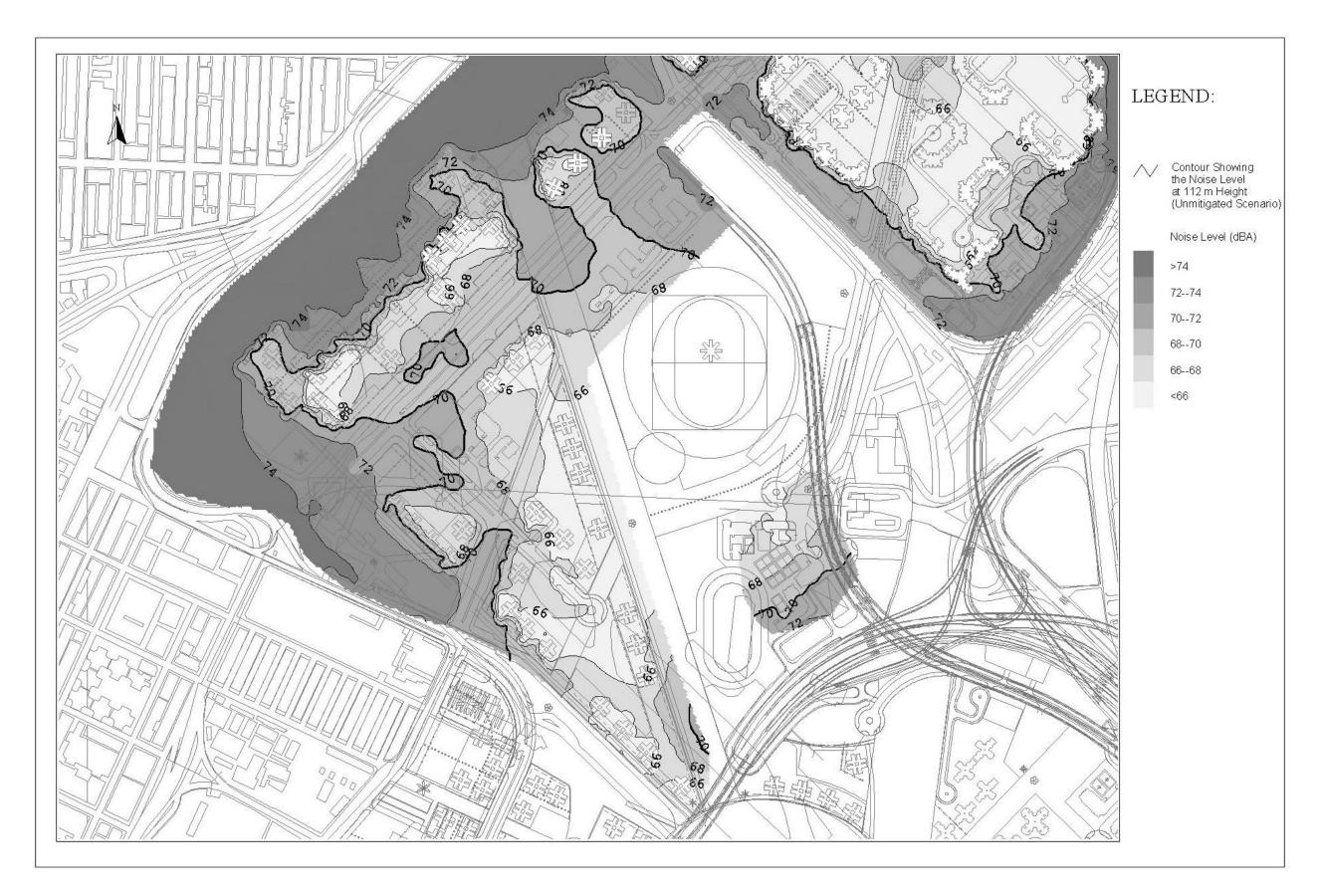
Drawing No. 22936/EN/285C Traffic Noise Contour for NAKTA Area



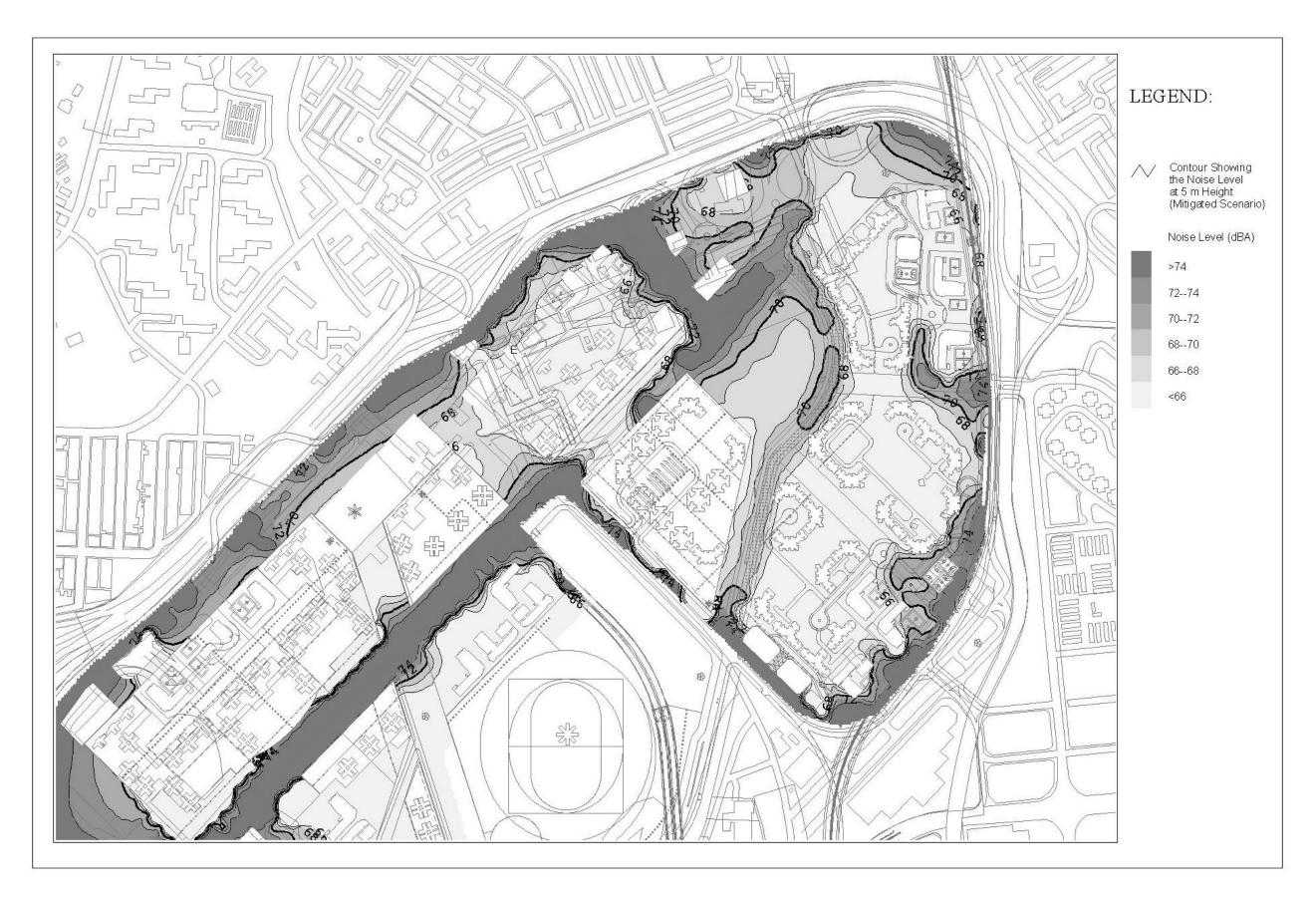
Drawing No. 22936/EN/285D Traffic Noise Contour for NAKTA Area



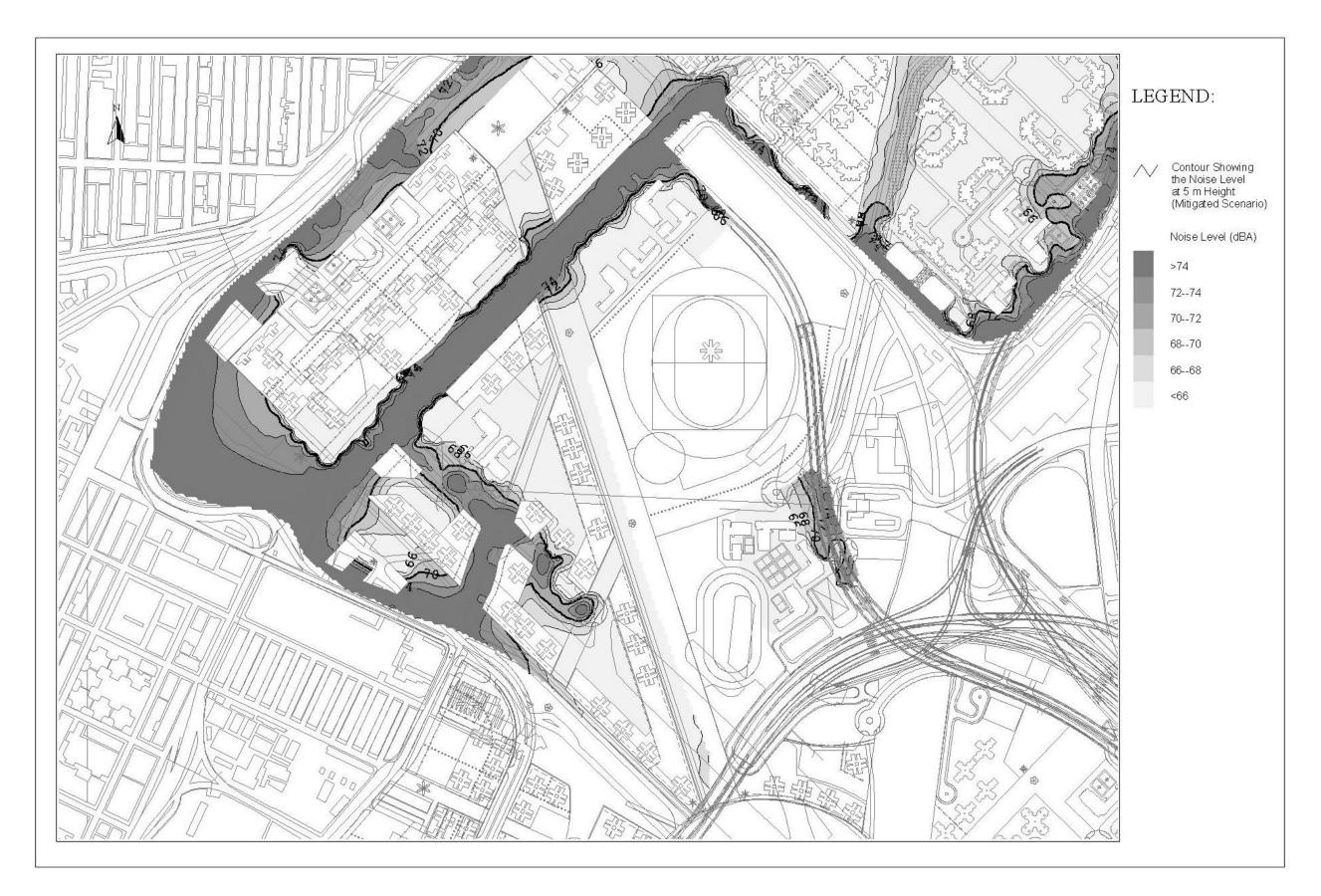
Drawing No. 22936/EN/285E Traffic Noise Contour for NAKTA Area



Drawing No. 22936/EN/285F Traffic Noise Contour for NAKTA Area



Drawing No. 22936/EN/285G Traffic Noise Contour for NAKTA Area



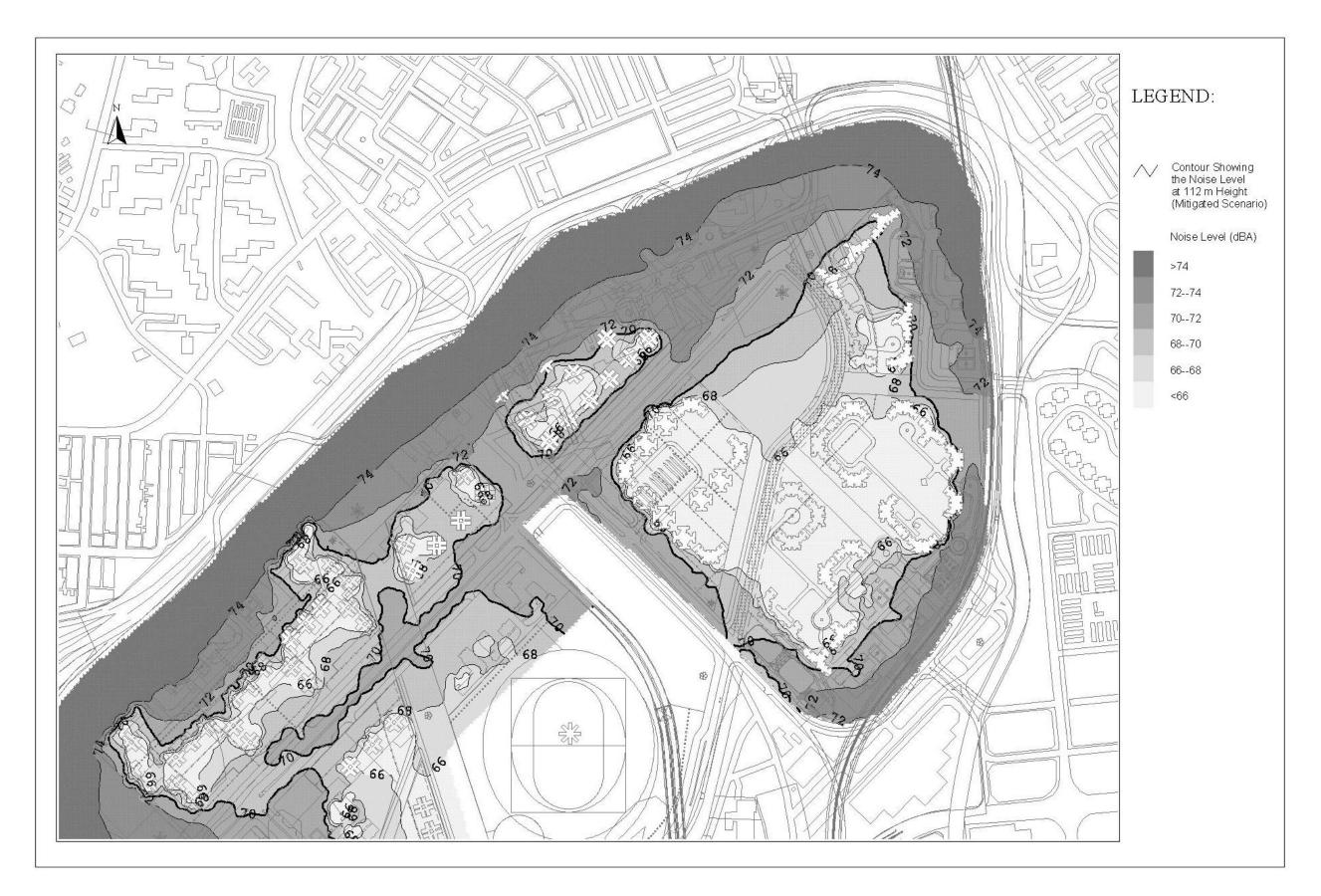
Drawing No. 22936/EN/285H Traffic Noise Contour for NAKTA Area



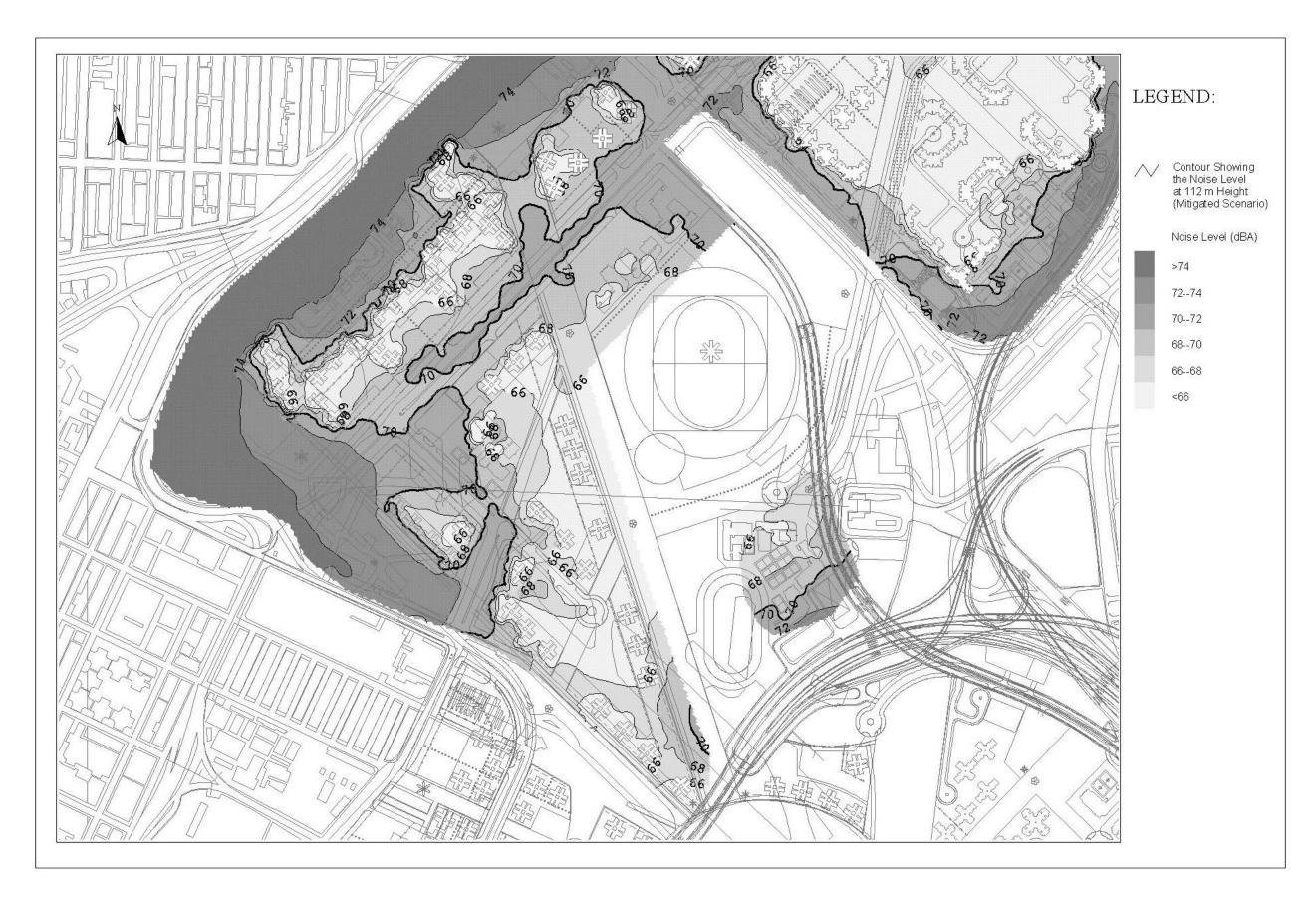
Drawing No. 22936/EN/285I Traffic Noise Contour for NAKTA Area



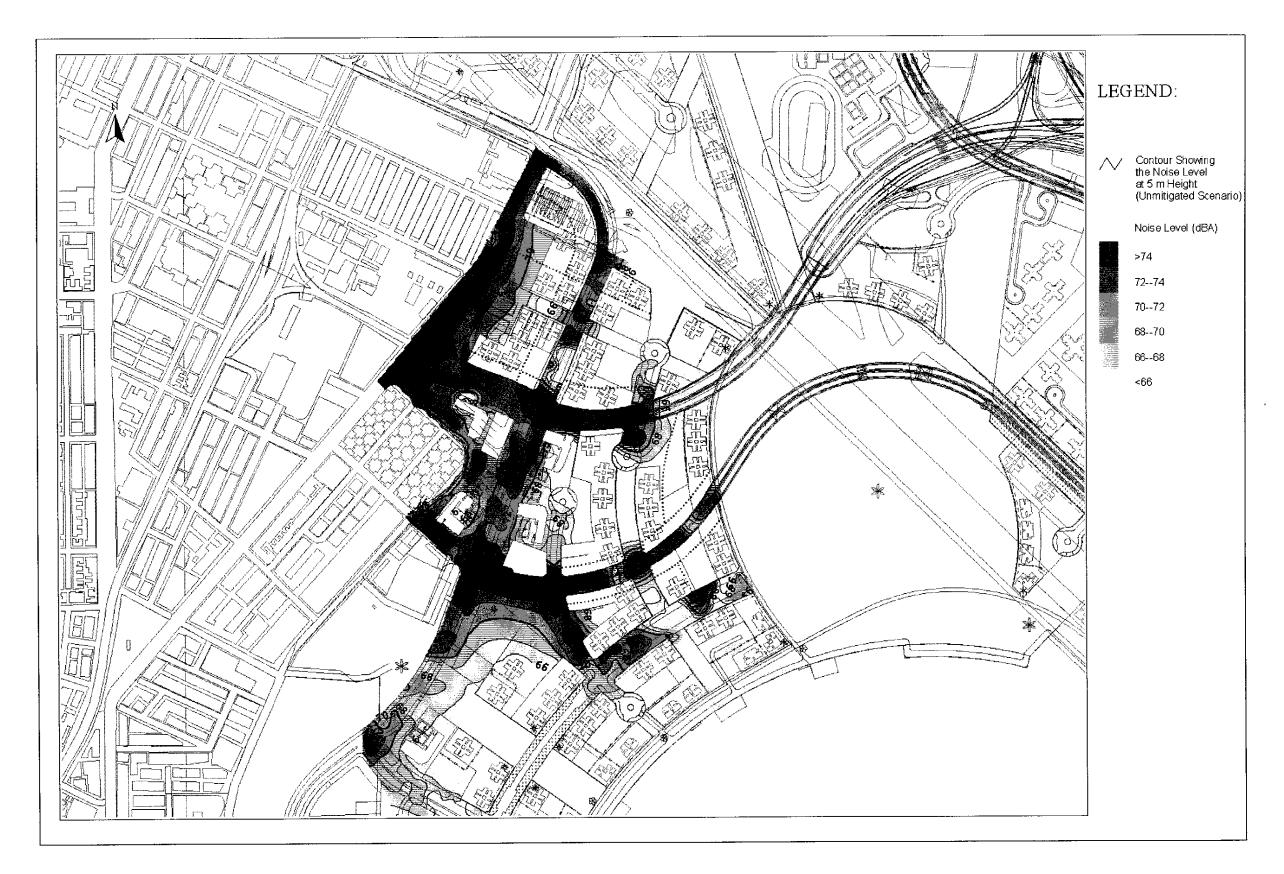
Drawing No. 22936/EN/285J Traffic Noise Contour for NAKTA Area



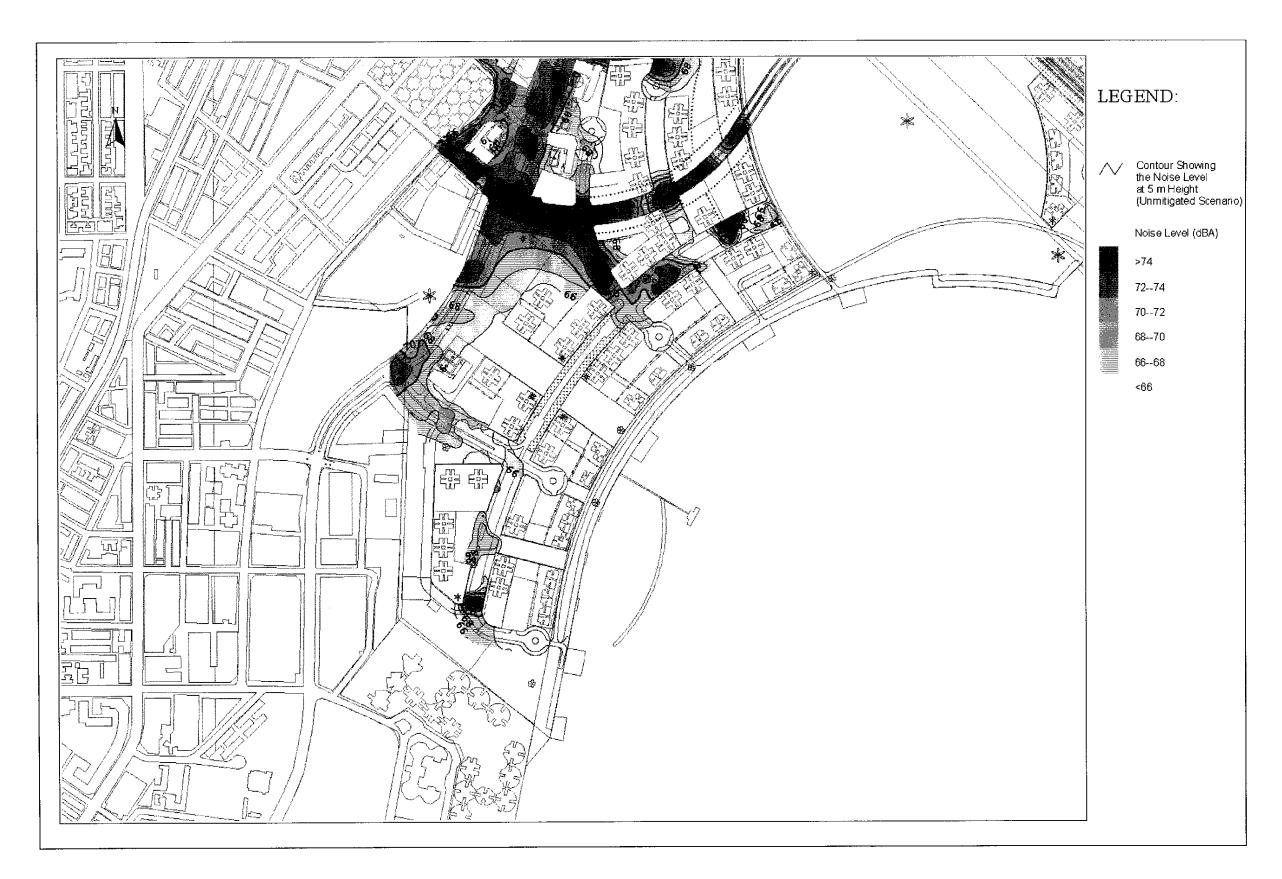
Drawing No. 22936/EN/285K Traffic Noise Contour for NAKTA Area



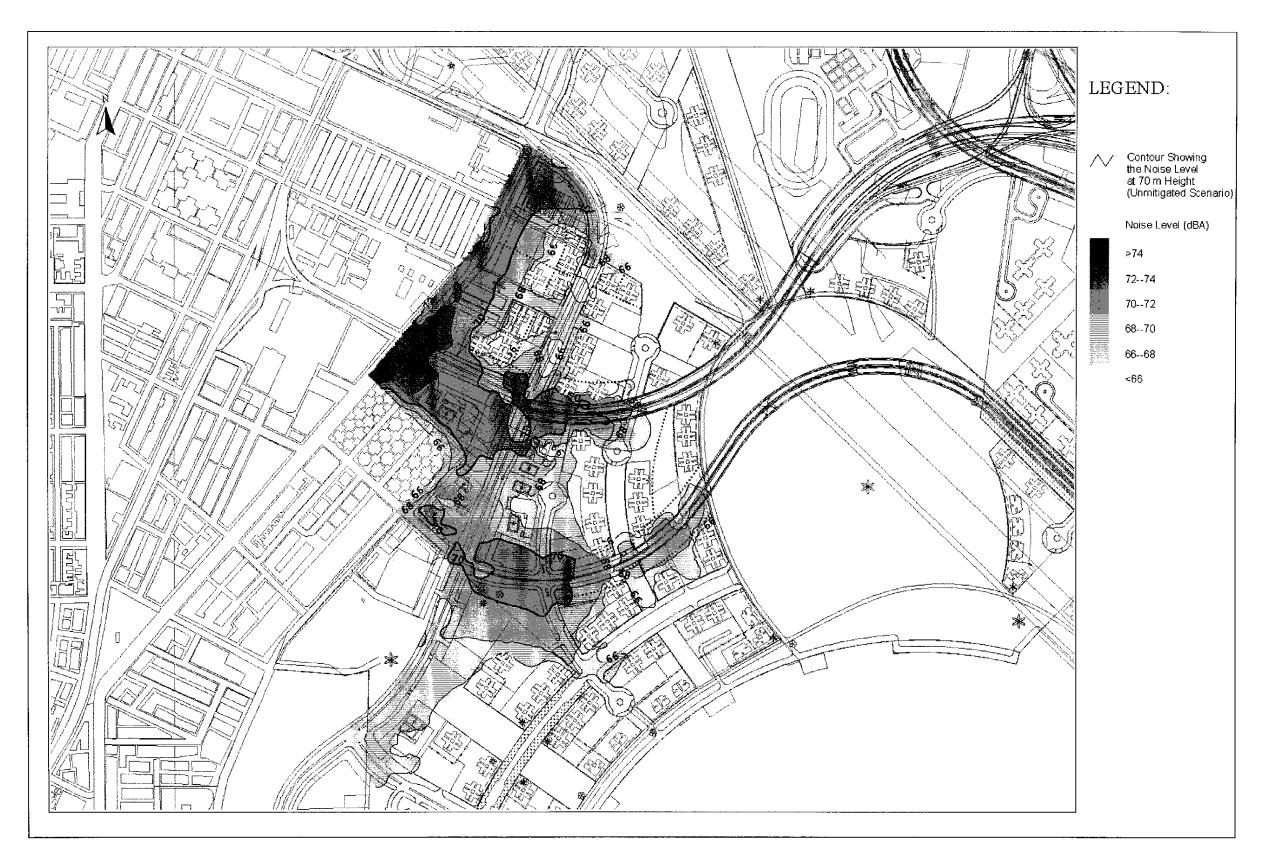
Drawing No. 22936/EN/285L Traffic Noise Contour for NAKTA Area



Drawing No. 22936/EN/286A Traffic Noise Contour for Hoi Sham Area



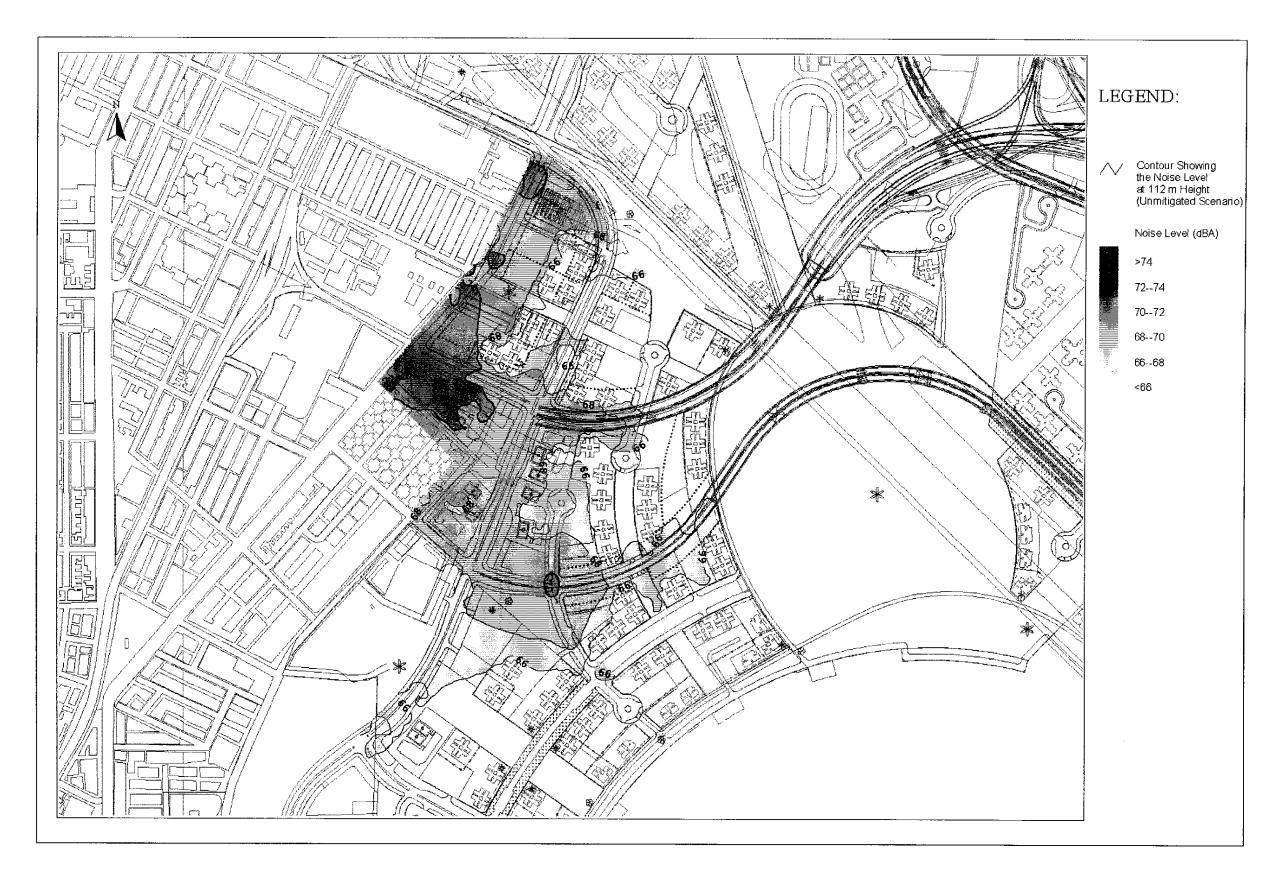
Drawing No. 22936/EN/286B Traffic Noise Contour for Hoi Sham Area



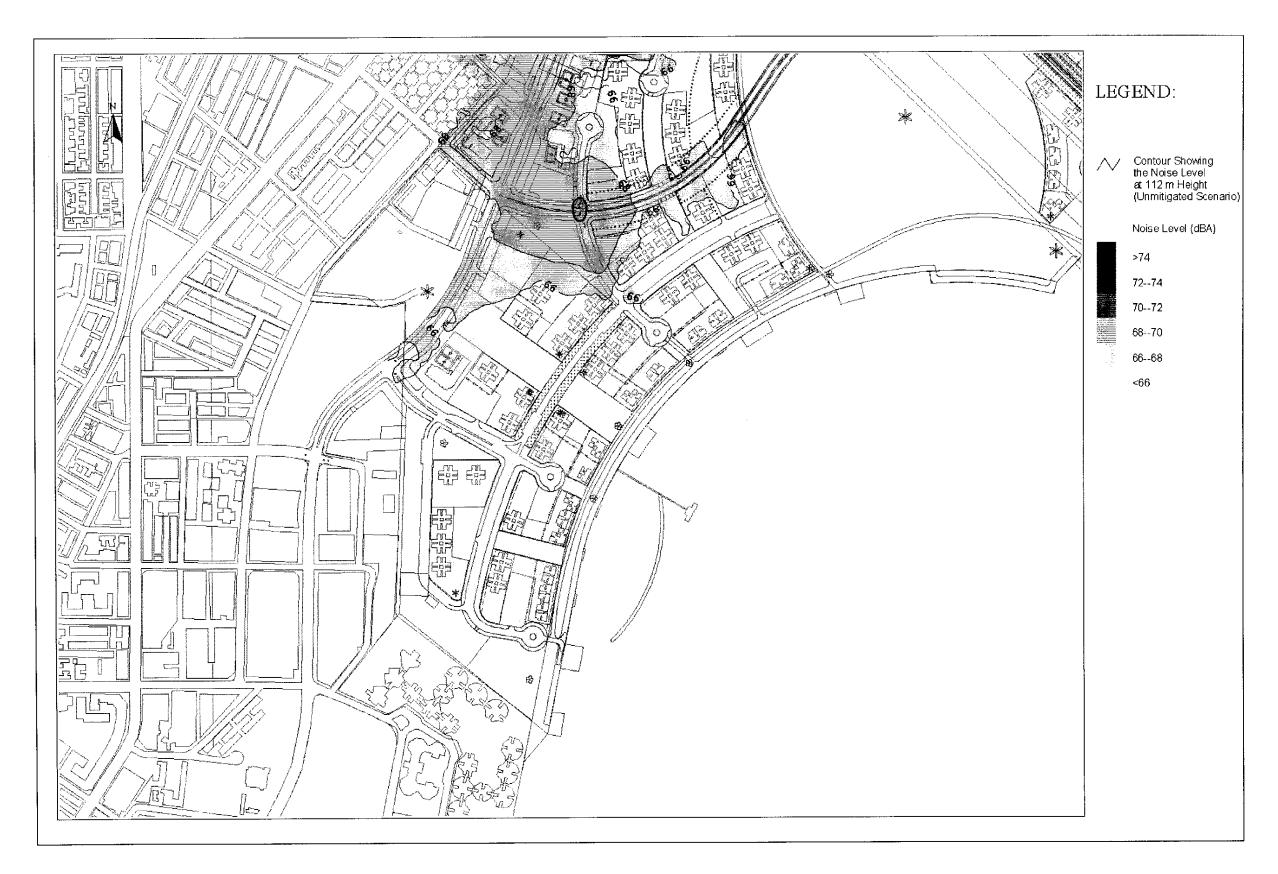
Drawing No. 22936/EN/286C Traffic Noise Contour for Hoi Sham Area



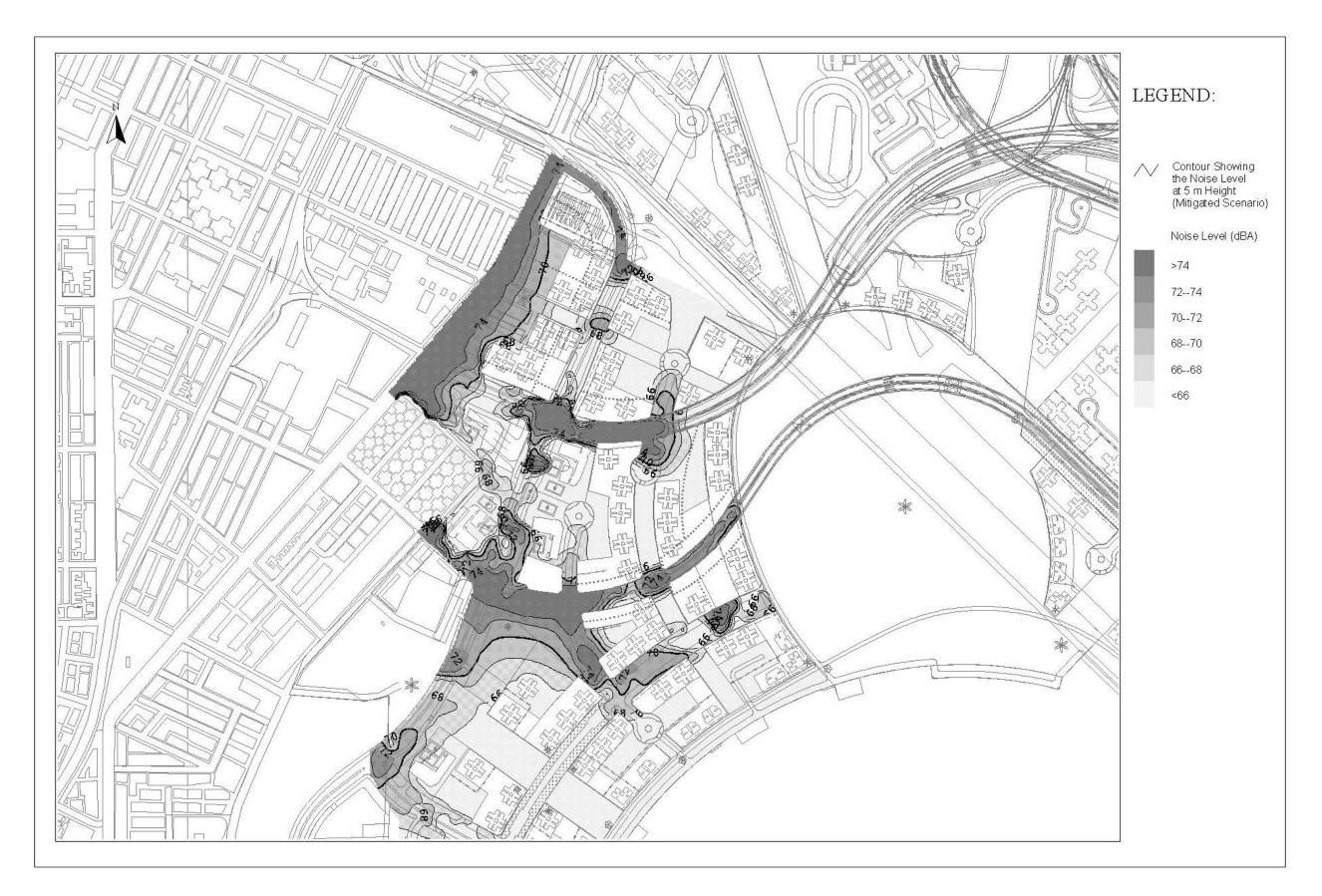
Drawing No. 22936/EN/286D Traffic Noise Contour for Hoi Sham Area



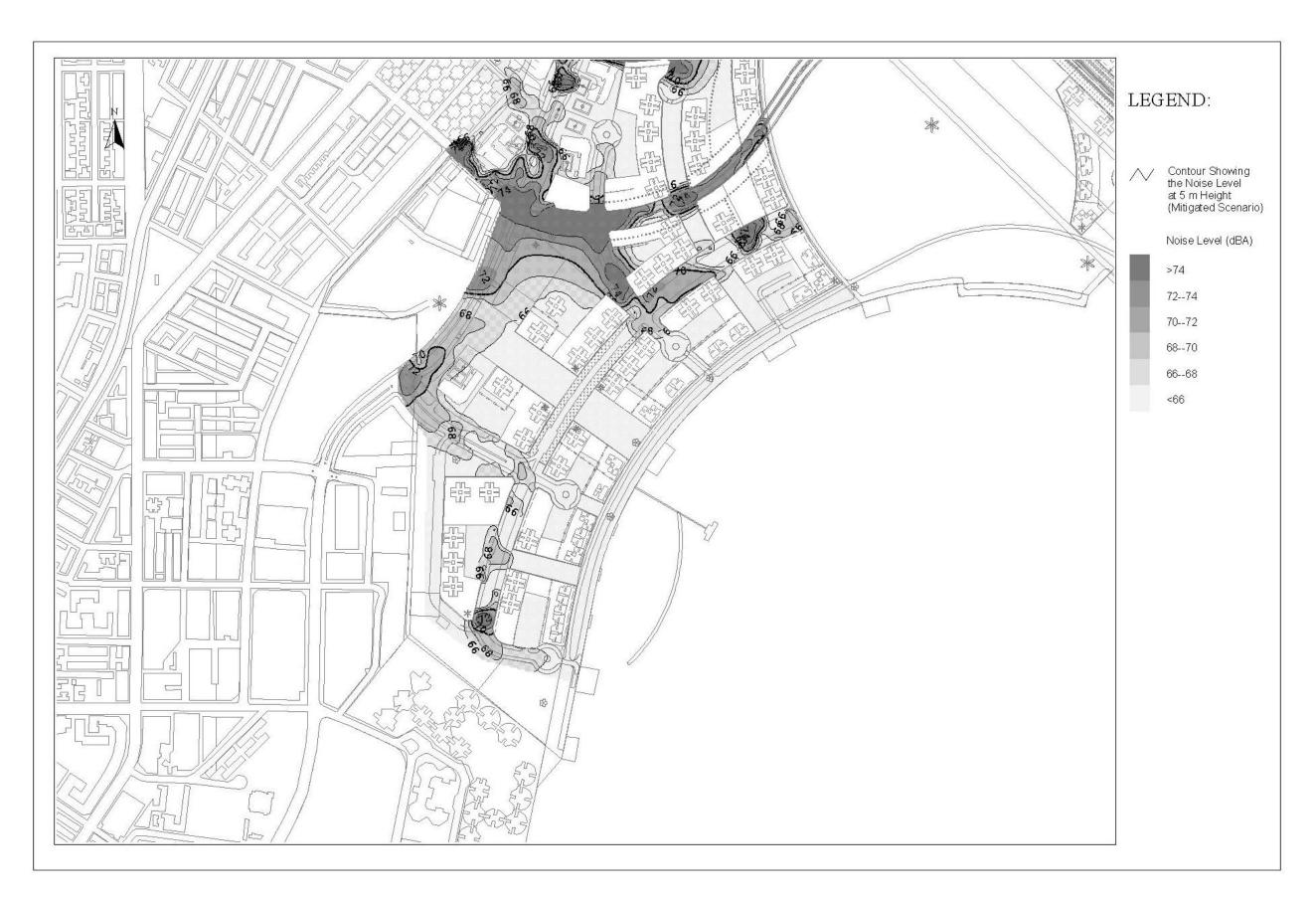
Drawing No. 22936/EN/286E Traffic Noise Contour for Hoi Sham Area



Drawing No. 22936/EN/286F Traffic Noise Contour for Hoi Sham Area



Drawing No. 22936/EN/286G Traffic Noise Contour for Hoi Sham Area



Drawing No. 22936/EN/286H Traffic Noise Contour for Hoi Sham Area



Drawing No. 22936/EN/286I Traffic Noise Contour for Hoi Sham Area



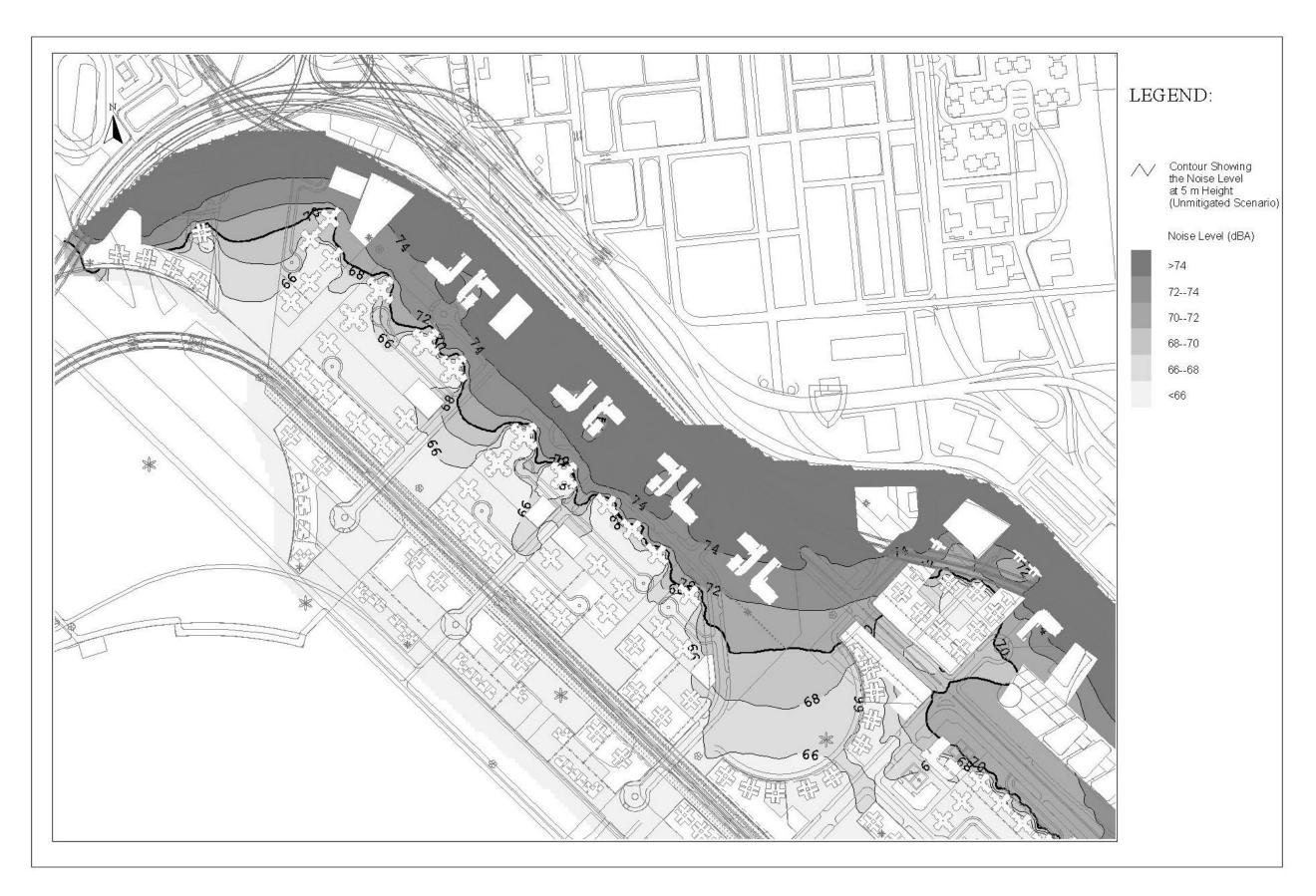
Drawing No. 22936/EN/286J Traffic Noise Contour for Hoi Sham Area



Drawing No. 22936/EN/286K Traffic Noise Contour for Hoi Sham Area



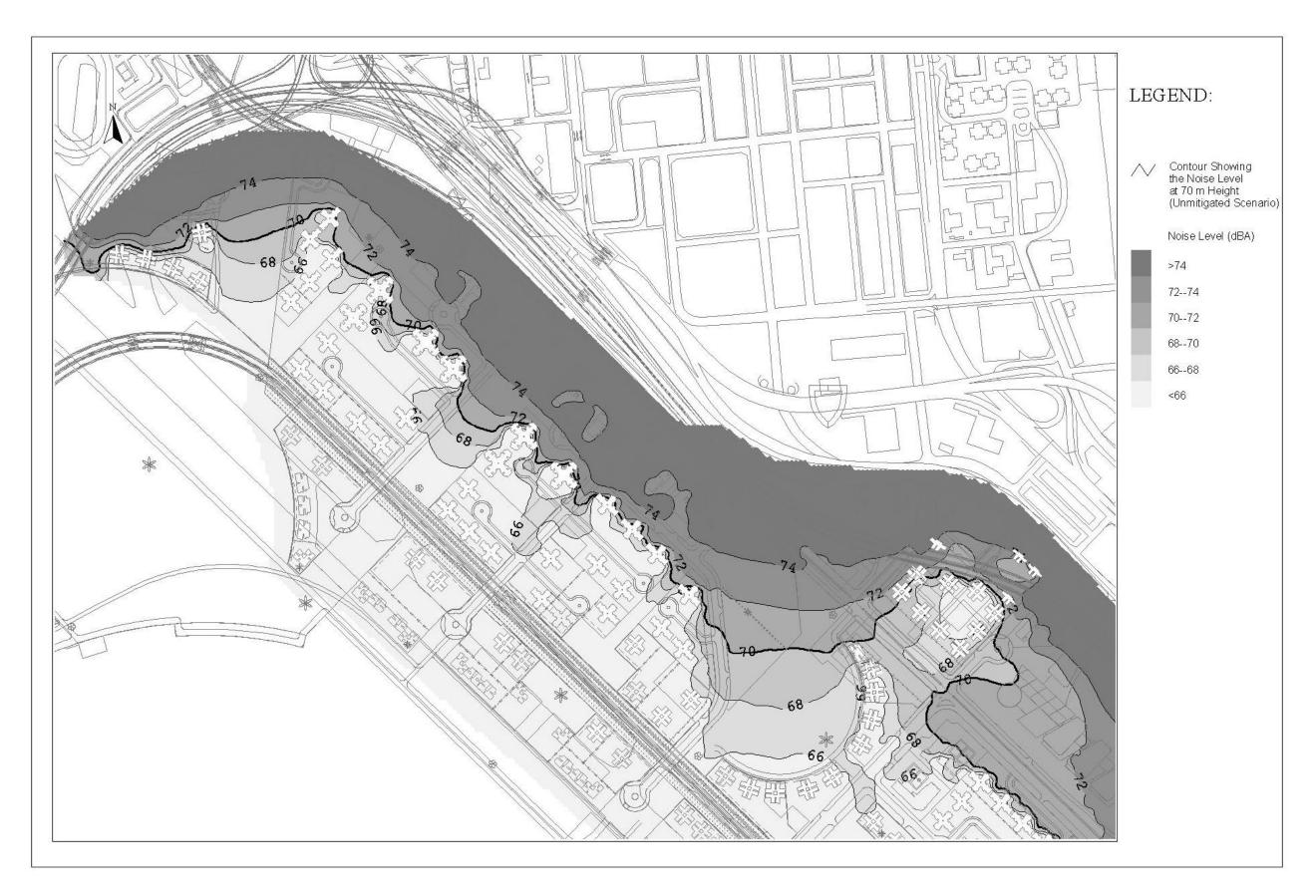
Drawing No. 22936/EN/286L Traffic Noise Contour for Hoi Sham Area



Drawing No. 22936/EN/287A Traffic Noise Contour for Kai Tak Runway Area



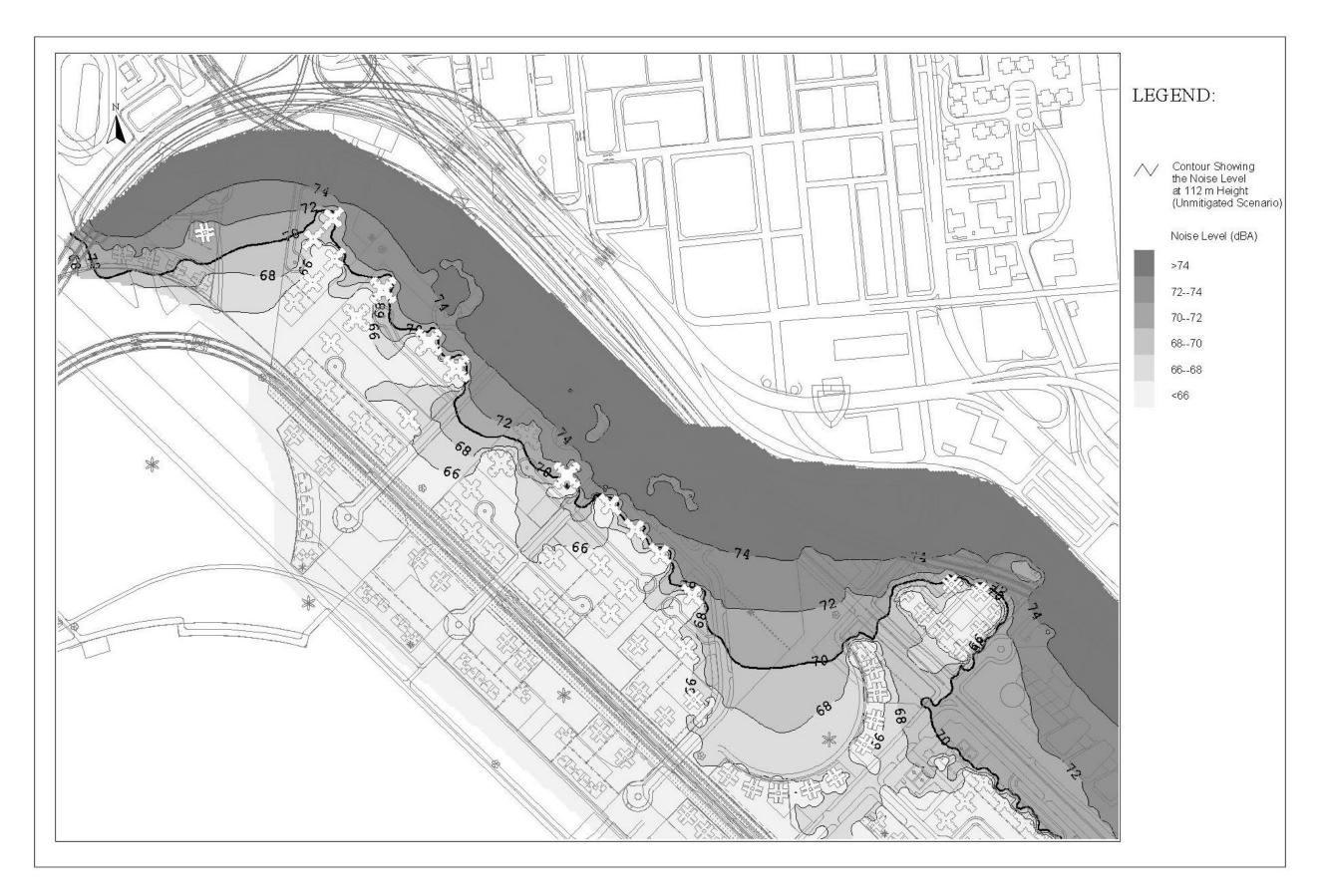
Drawing No. 22936/EN/287B Traffic Noise Contour for Kai Tak Runway Area



Drawing No. 22936/EN/287C Traffic Noise Contour for Kai Tak Runway Area



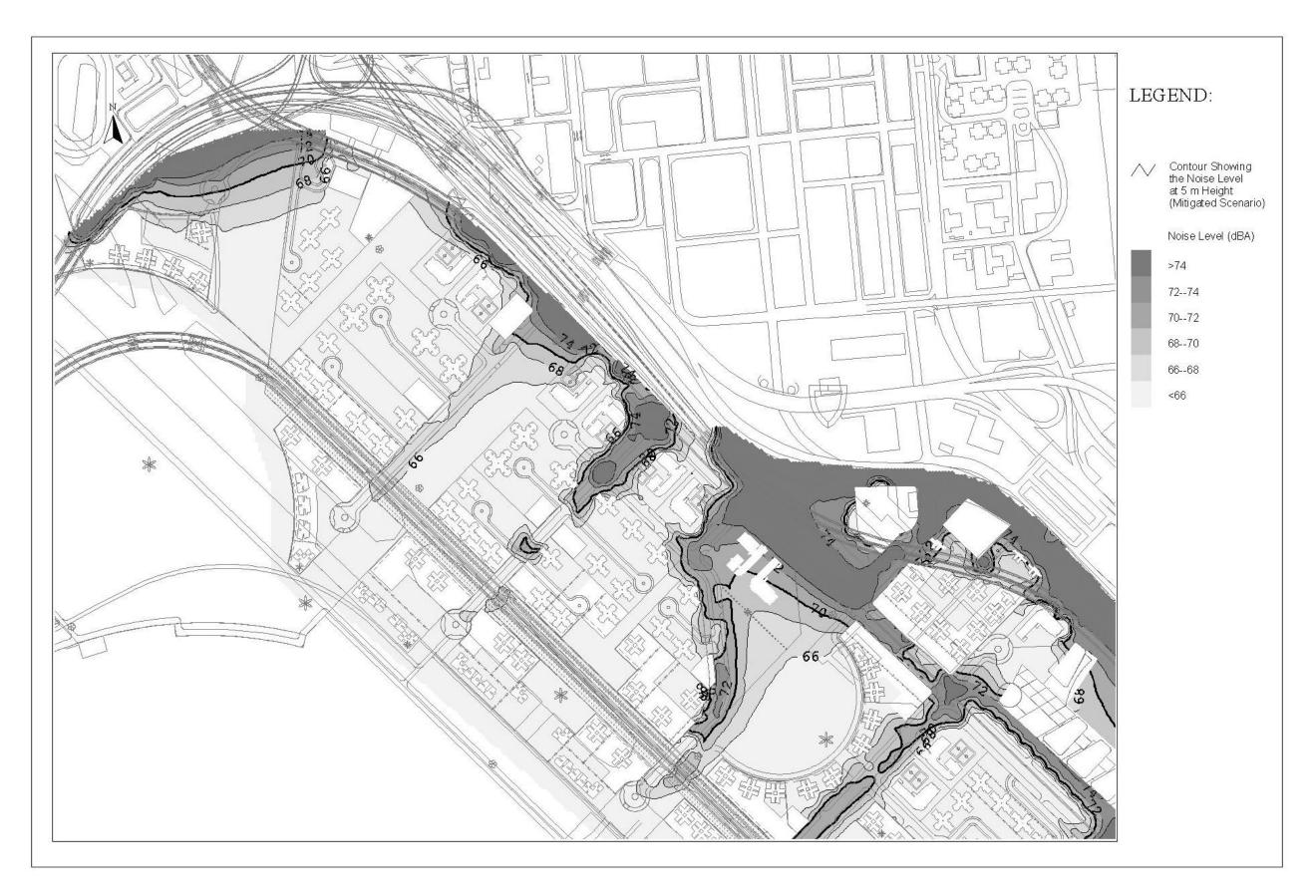
Drawing No. 22936/EN/287D Traffic Noise Contour for Kai Tak Runway Area



Drawing No. 22936/EN/287E Traffic Noise Contour for Kai Tak Runway Area



Drawing No. 22936/EN/287F Traffic Noise Contour for Kai Tak Runway Area



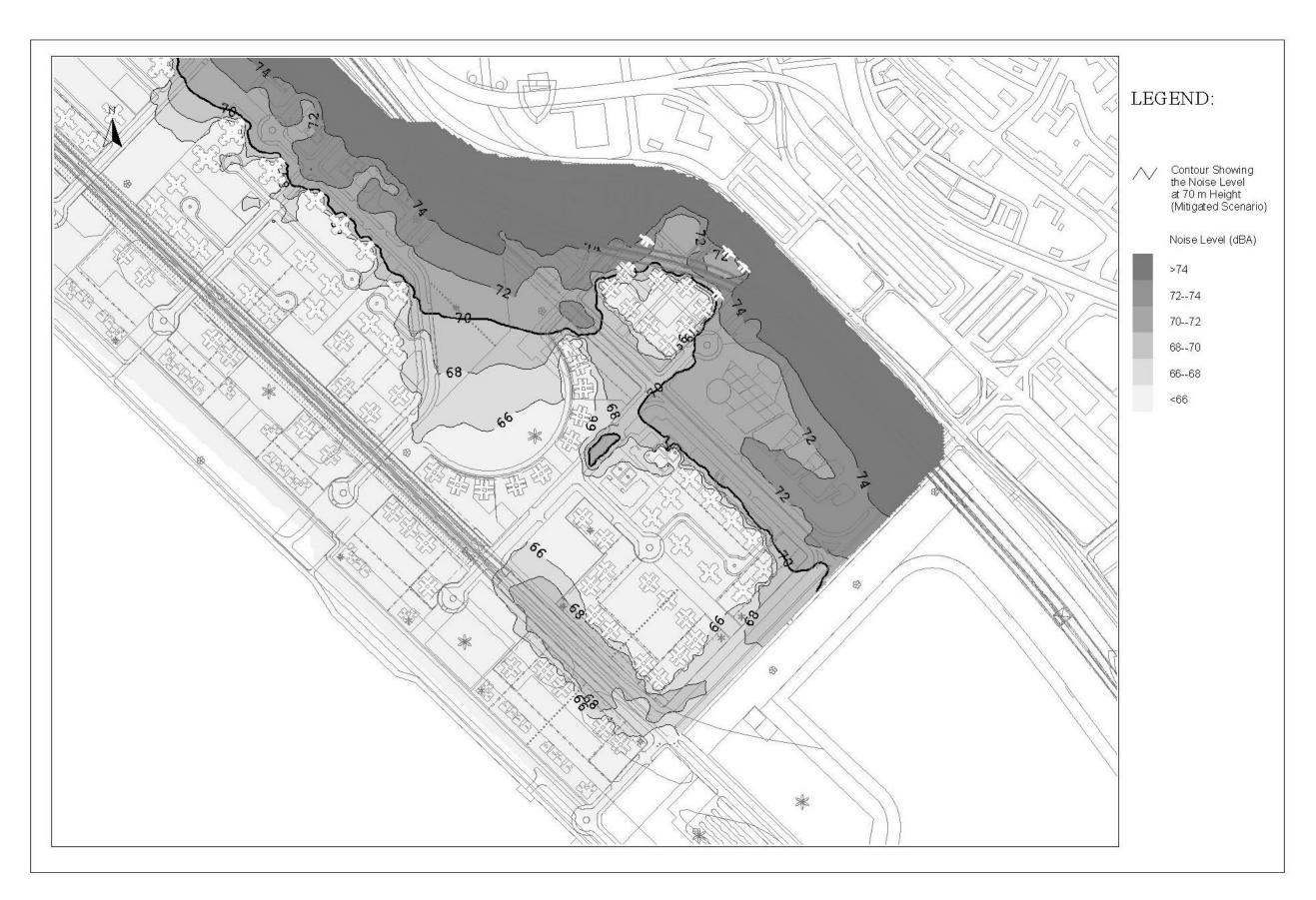
Drawing No. 22936/EN/287G Traffic Noise Contour for Kai Tak Runway Area



Drawing No. 22936/EN/287H Traffic Noise Contour for Kai Tak Runway Area



Drawing No. 22936/EN/287I Traffic Noise Contour for Kai Tak Runway Area



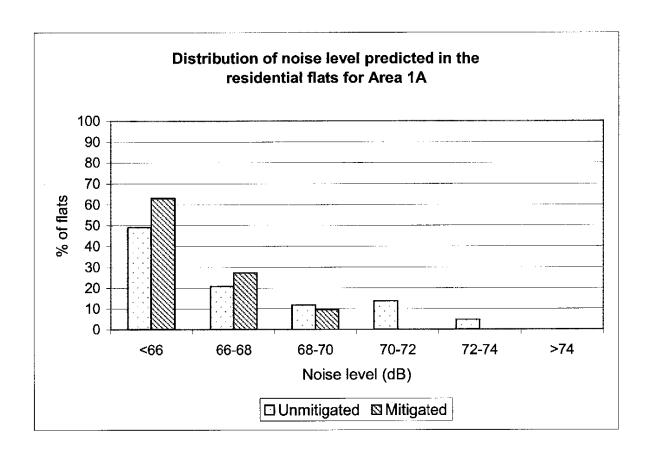
Drawing No. 22936/EN/287J Traffic Noise Contour for Kai Tak Runway Area

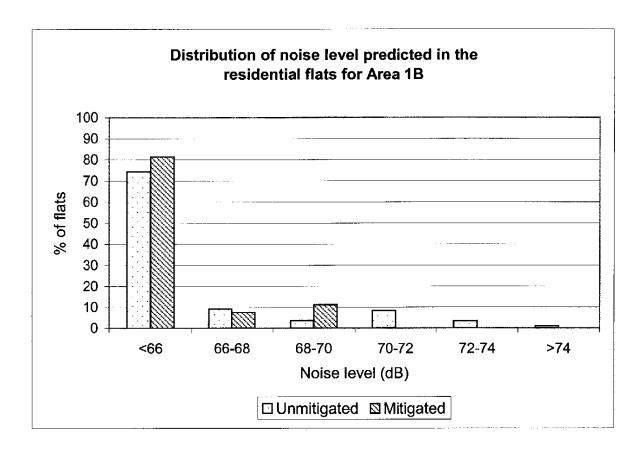


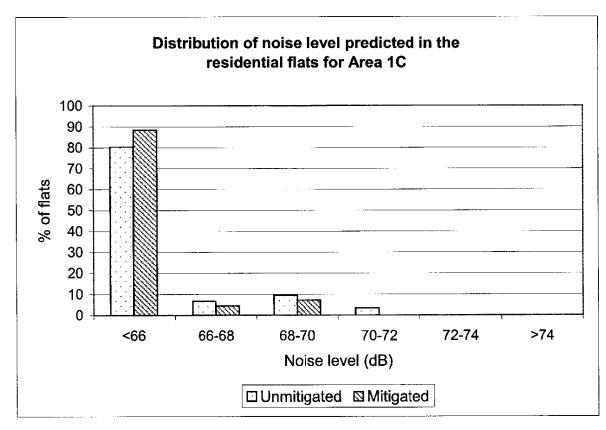
Drawing No. 22936/EN/287K Traffic Noise Contour for Kai Tak Runway Area

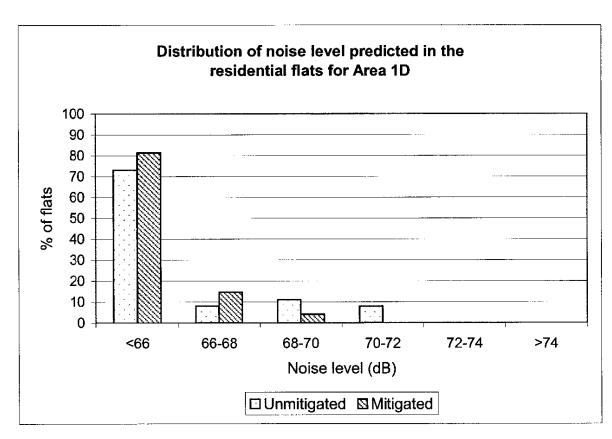


Drawing No. 22936/EN/287L Traffic Noise Contour for Kai Tak Runway Area

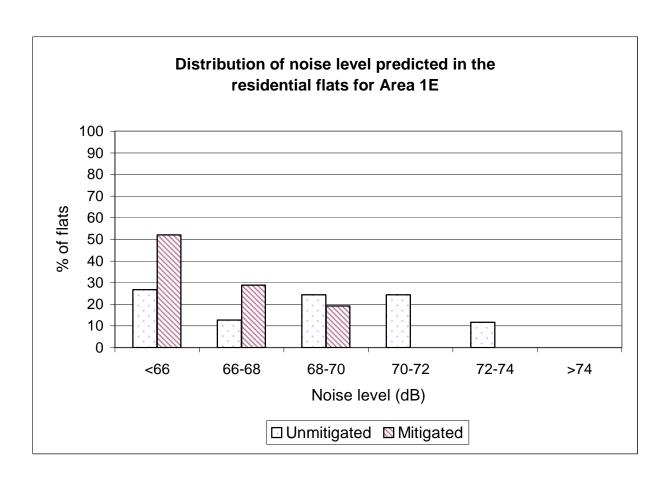


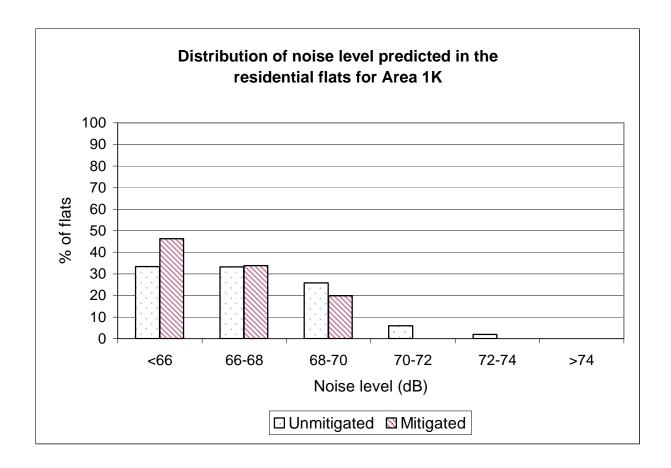


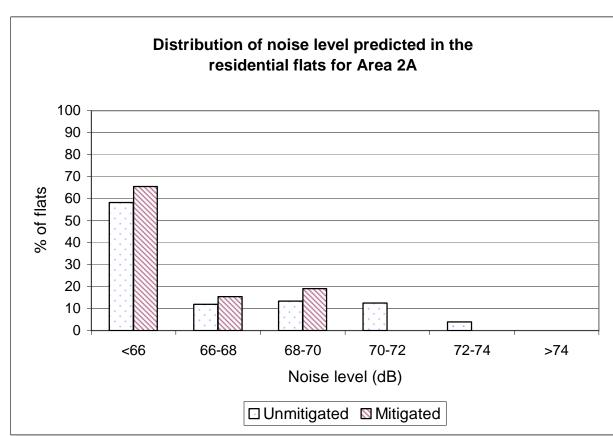


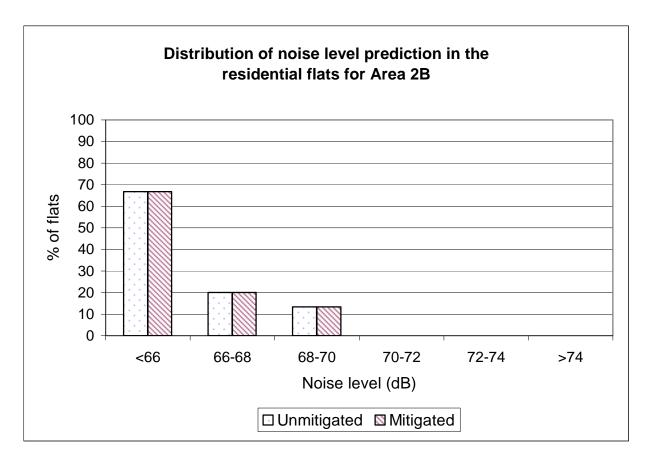


Drawing No. 22936/EN/351A Distribution of Noise Level Predicted in NAKTA Area

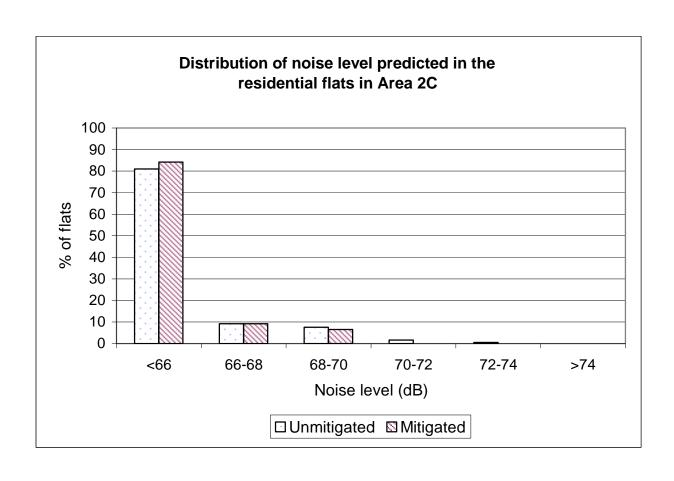


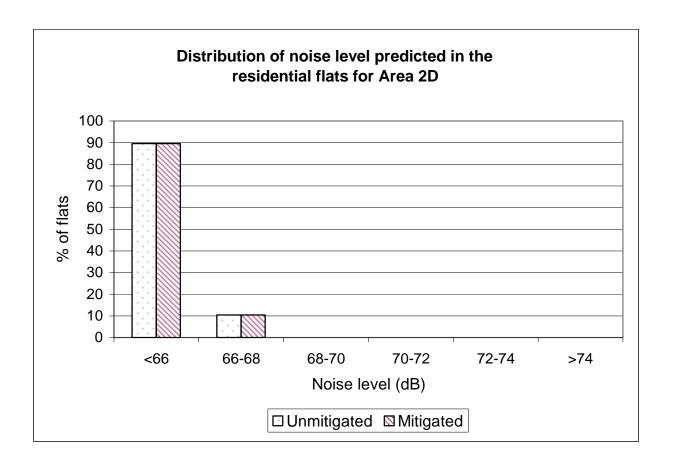


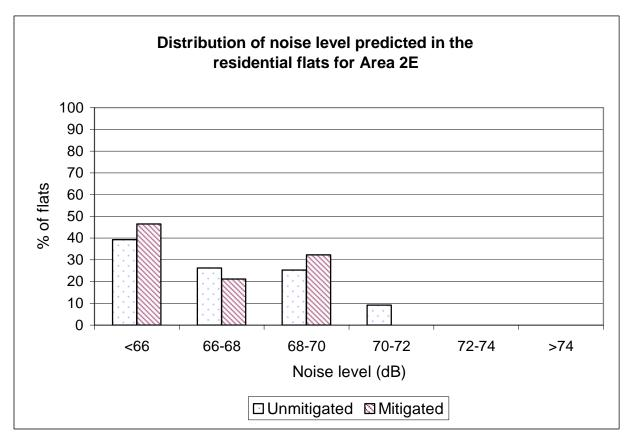


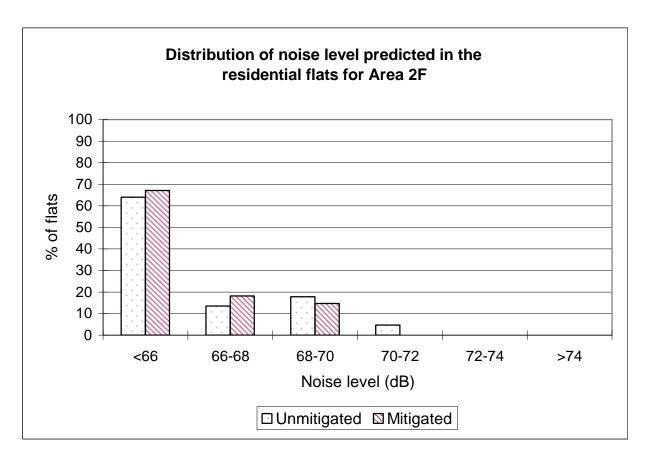


Drawing No. 22936/EN/351B Distribution of Noise Level Predicted in NAKTA Area

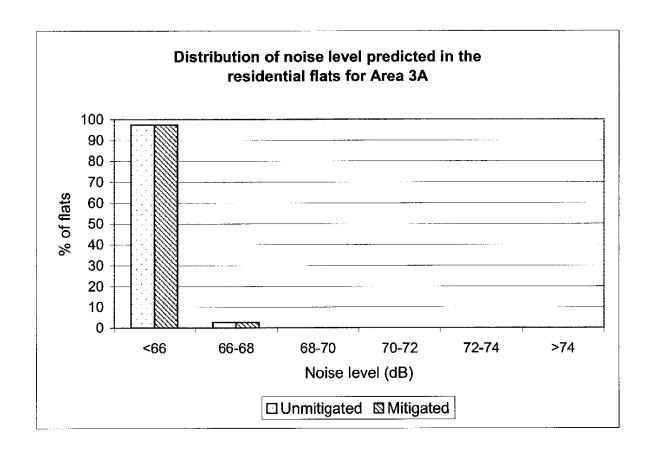


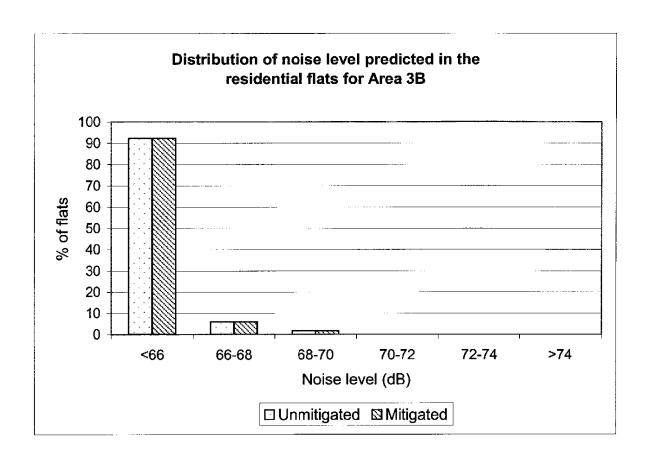


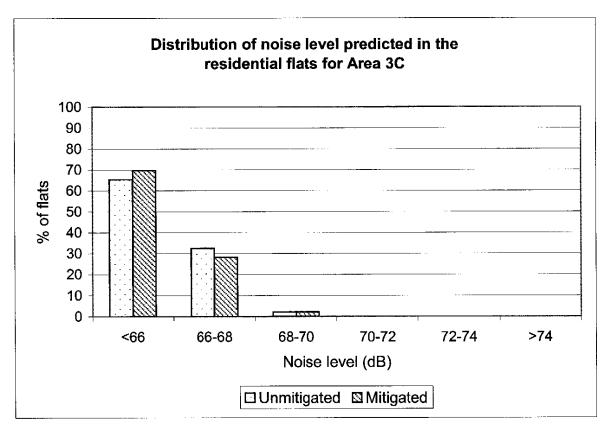


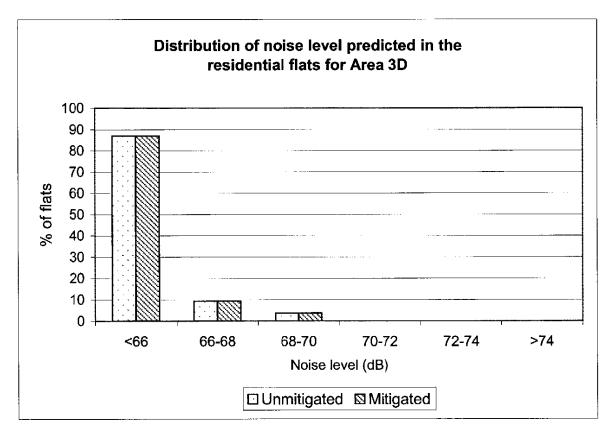


Drawing No. 22936/EN/351C Distribution of Noise Level Predicted in NAKTA Area

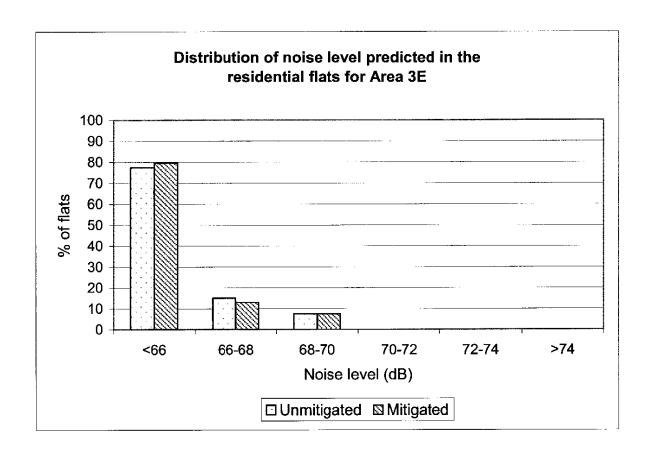


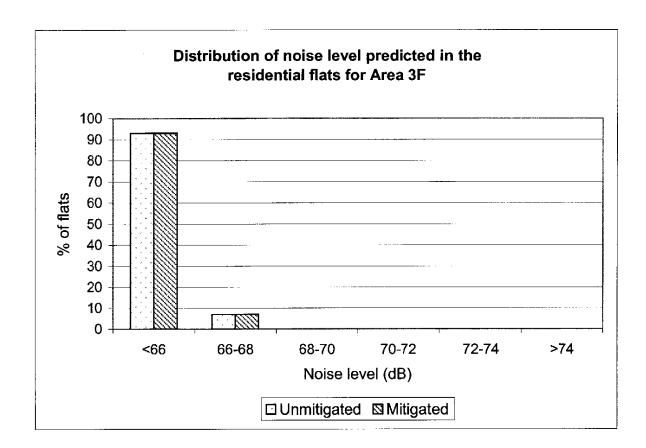


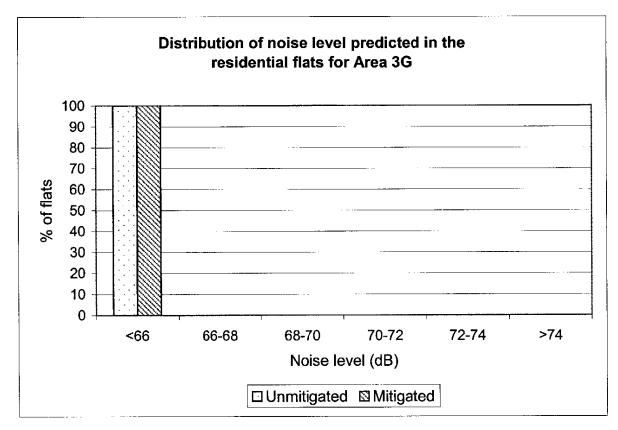


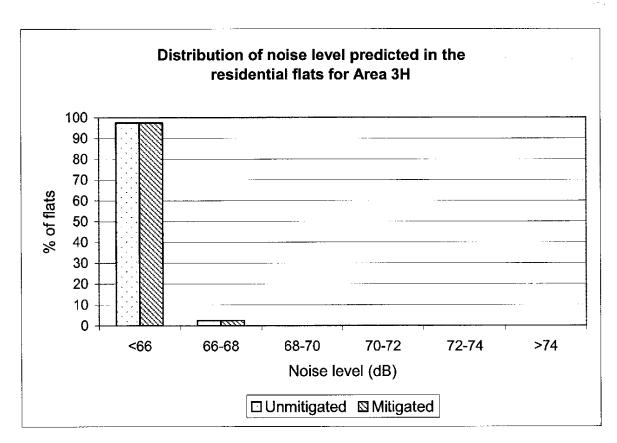


Drawing No. 22936/EN/352A Distribution of Noise Level Predicted in Hoi Sham Area

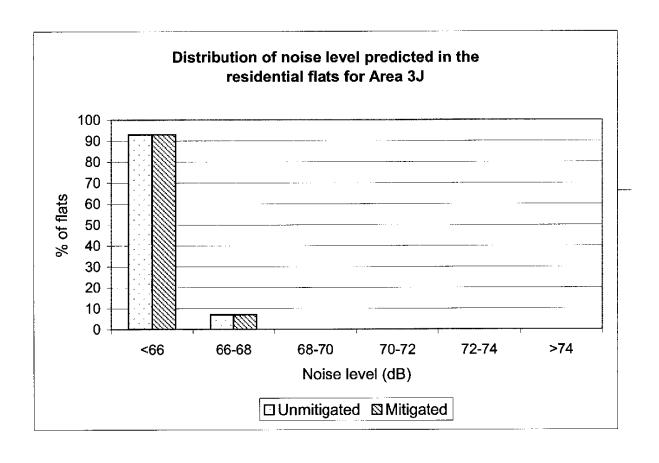


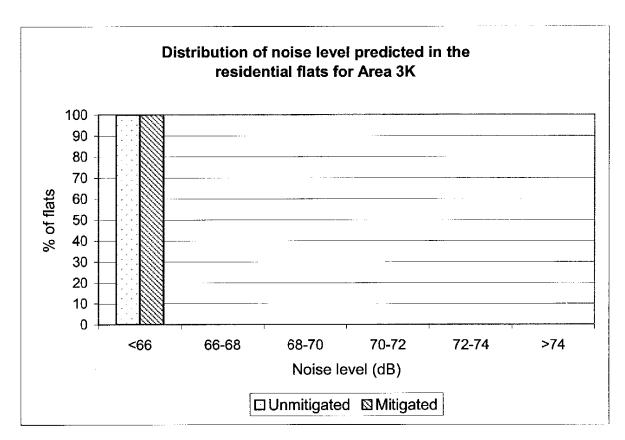


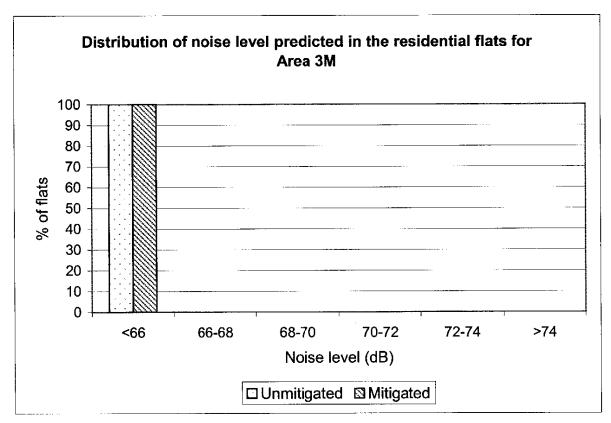


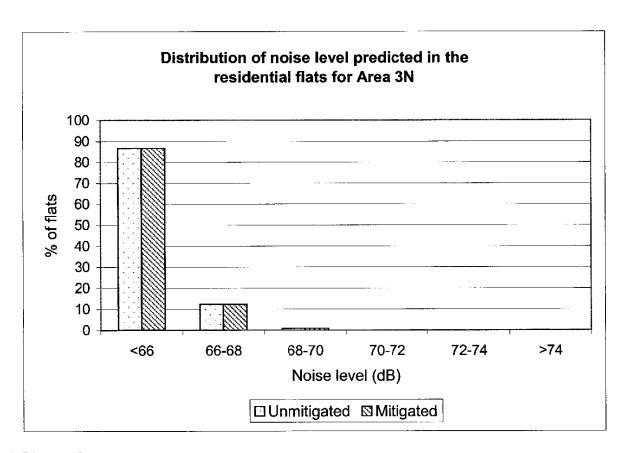


Drawing No. 22936/EN/352B Distribution of Noise Level Predicted in Hoi Sham Area

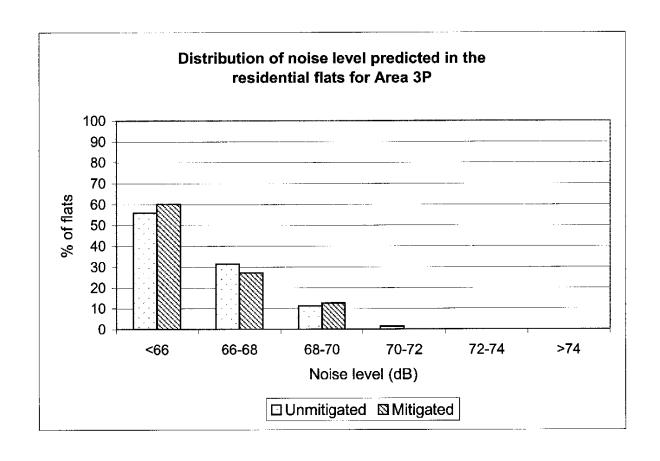


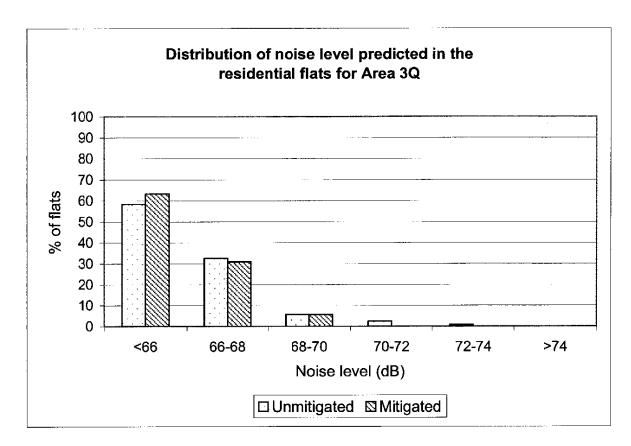


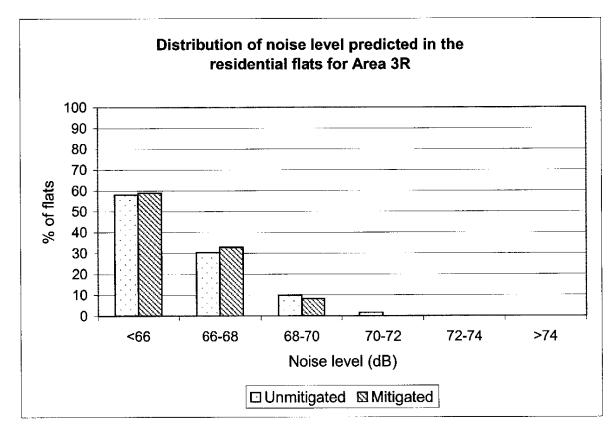


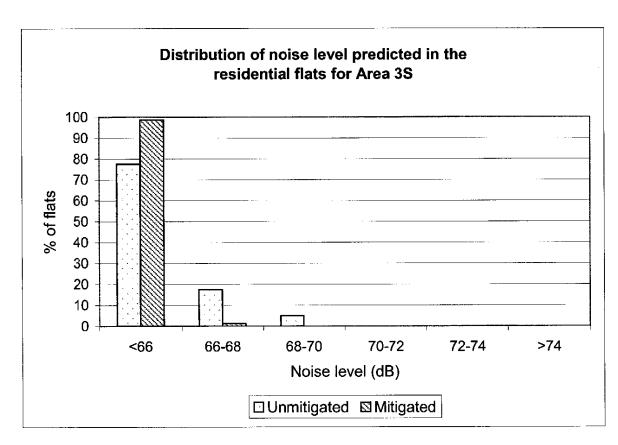


Drawing No. 22936/EN/352C Distribution of Noise Level Predicted in Hoi Sham Area

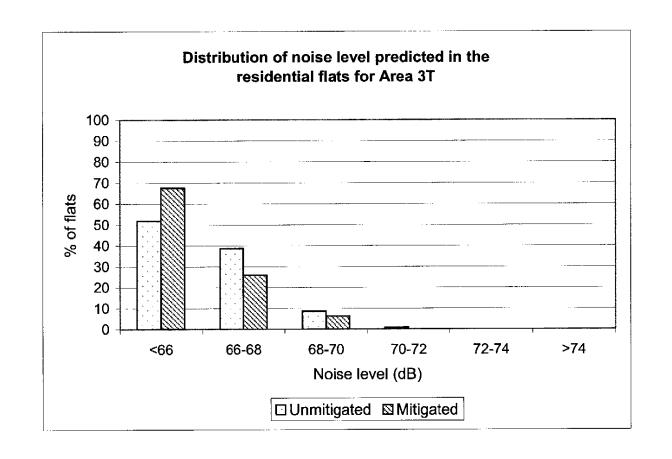


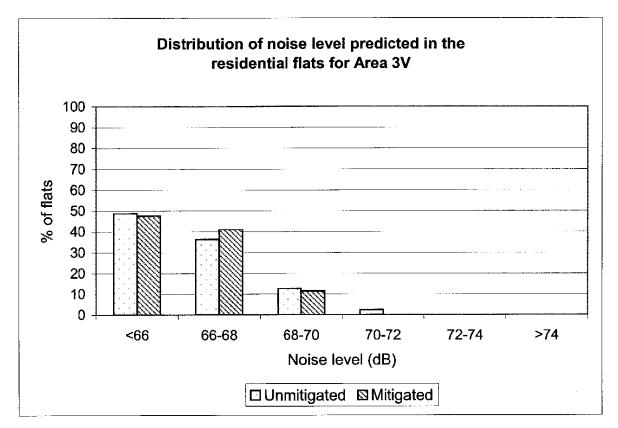


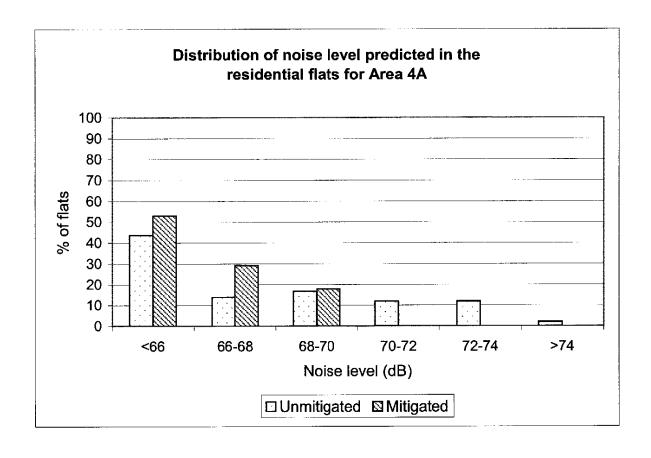


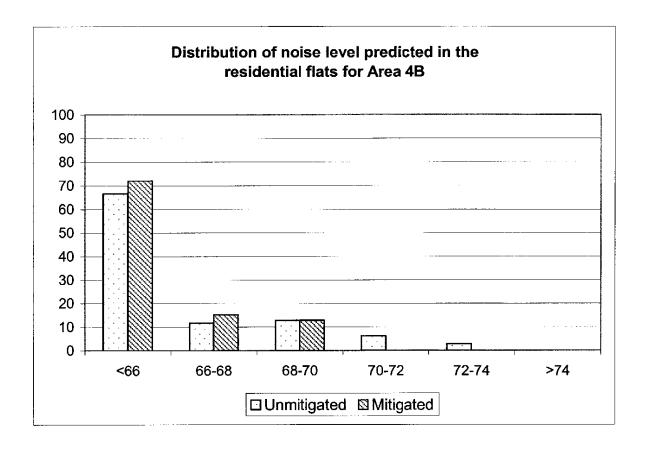


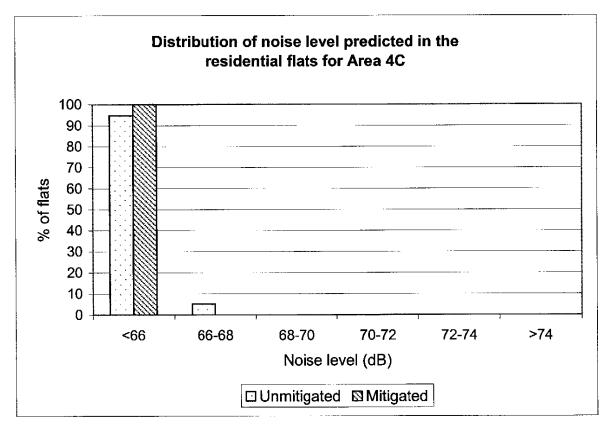
Drawing No. 22936/EN/352D Distribution of Noise Level Predicted in Hoi Sham Area

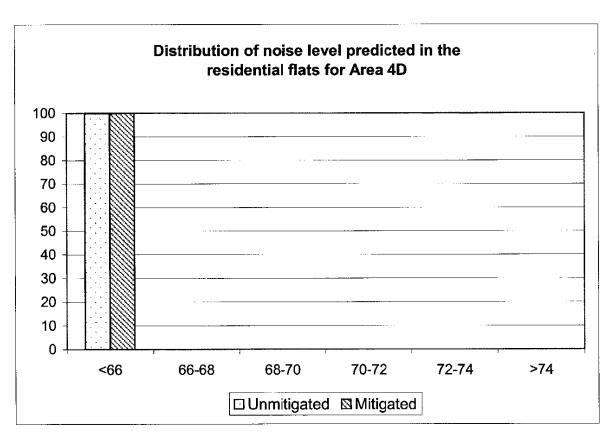




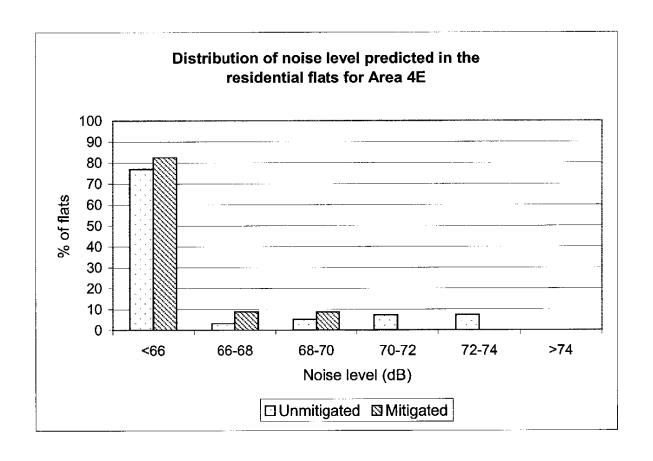


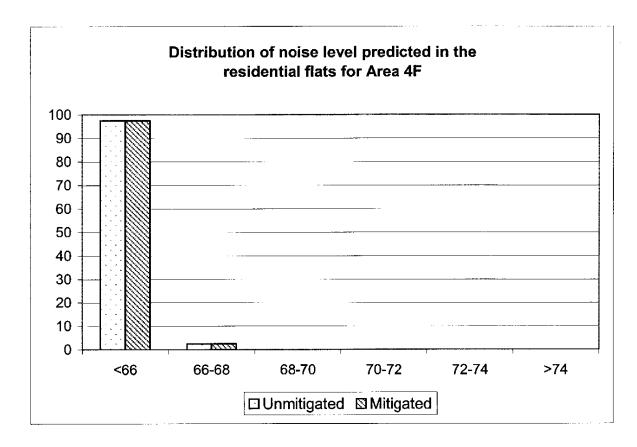


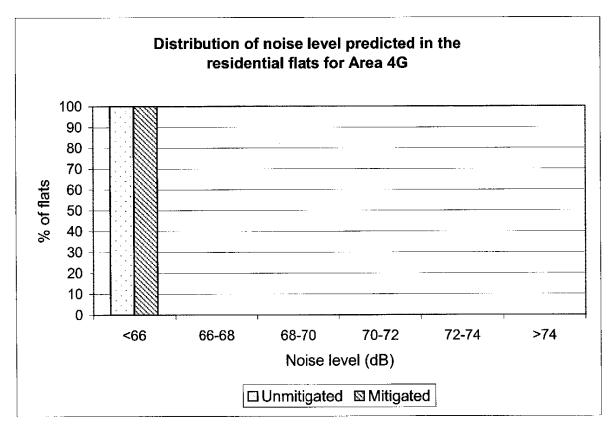


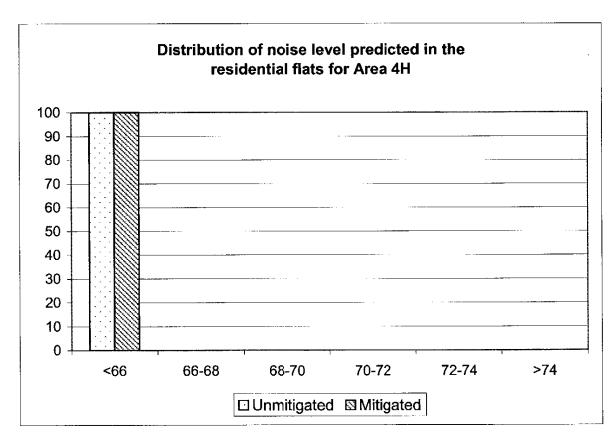


Drawing No. 22936/EN/353A Distribution of Noise Level Predicted in KTAC Area

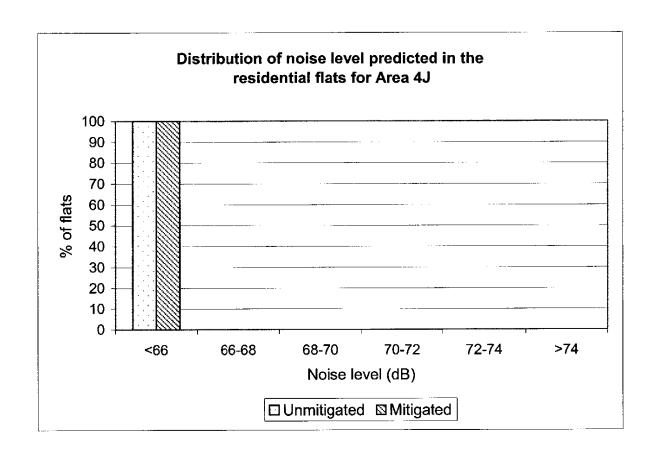


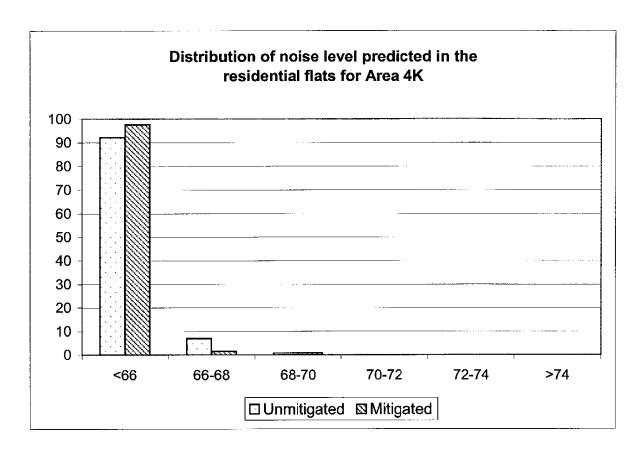


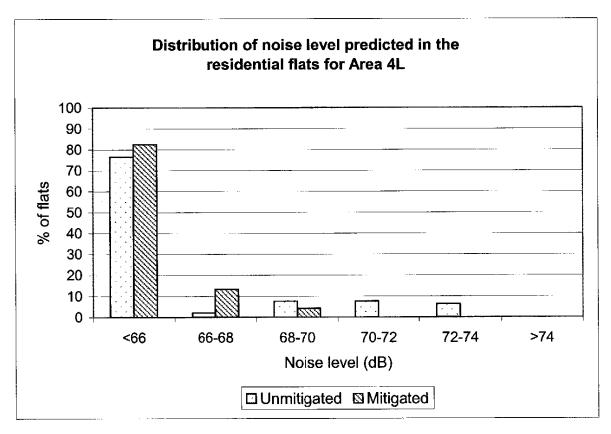


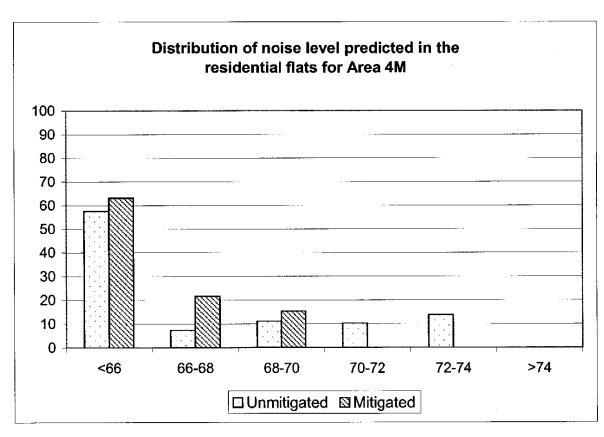


Drawing No. 22936/EN/353B Distribution of Noise Level Predicted in KTAC Area

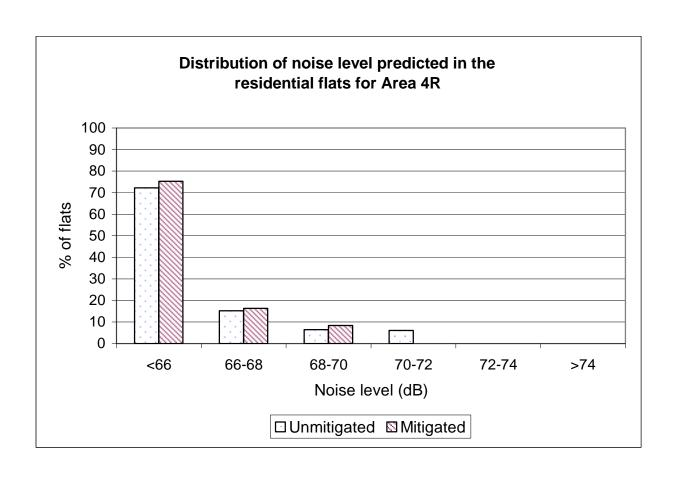


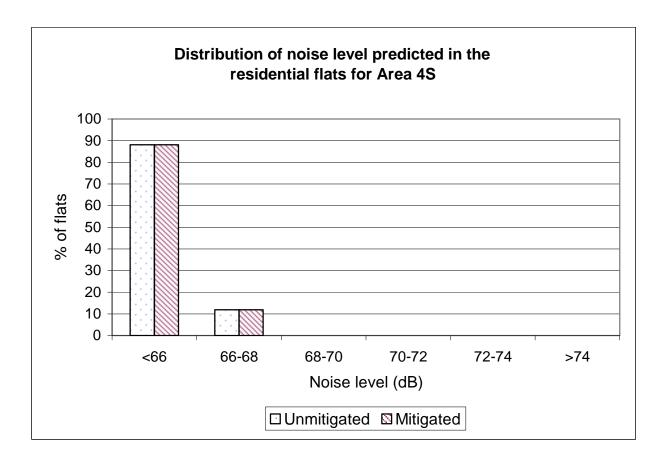


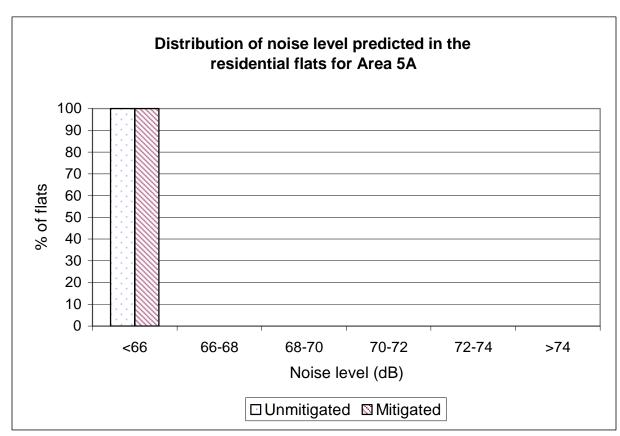


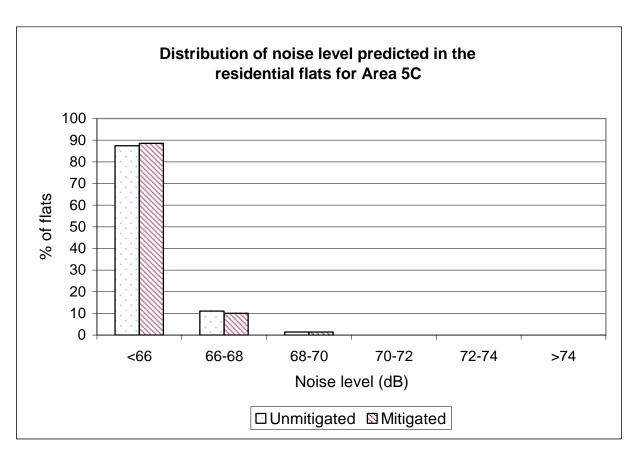


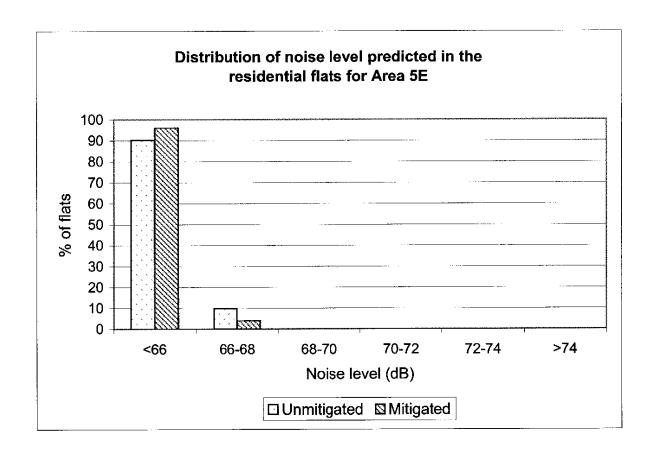
Drawing No. 22936/EN/353C Distribution of Noise Level Predicted in KTAC Area

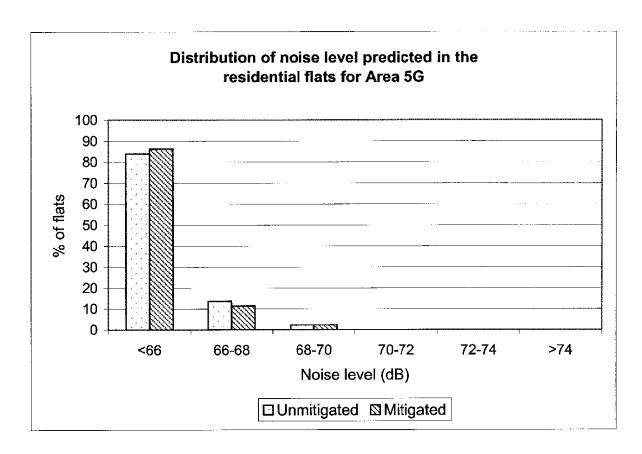


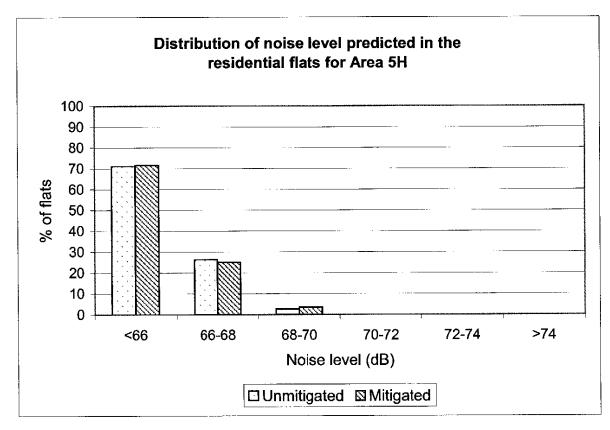


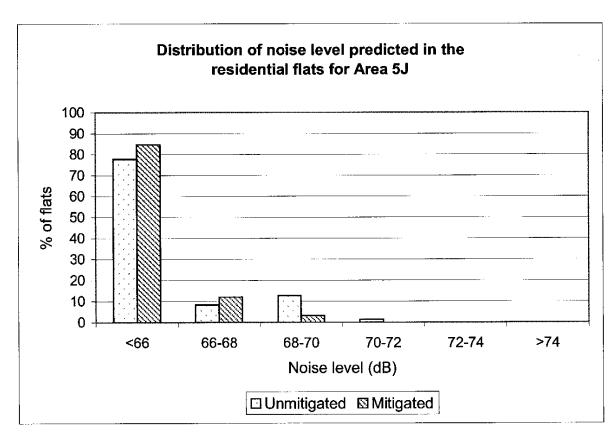




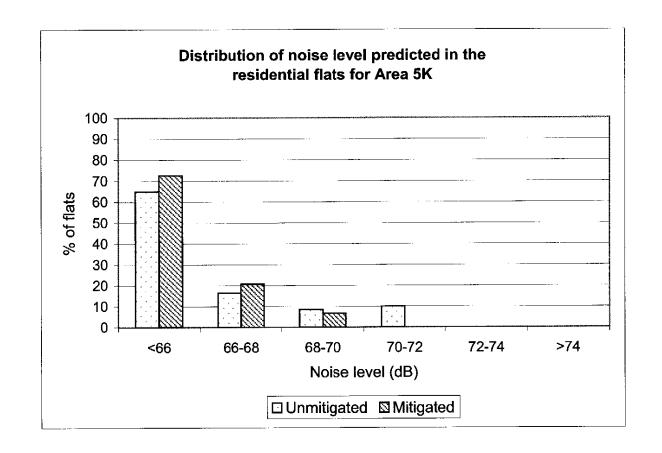


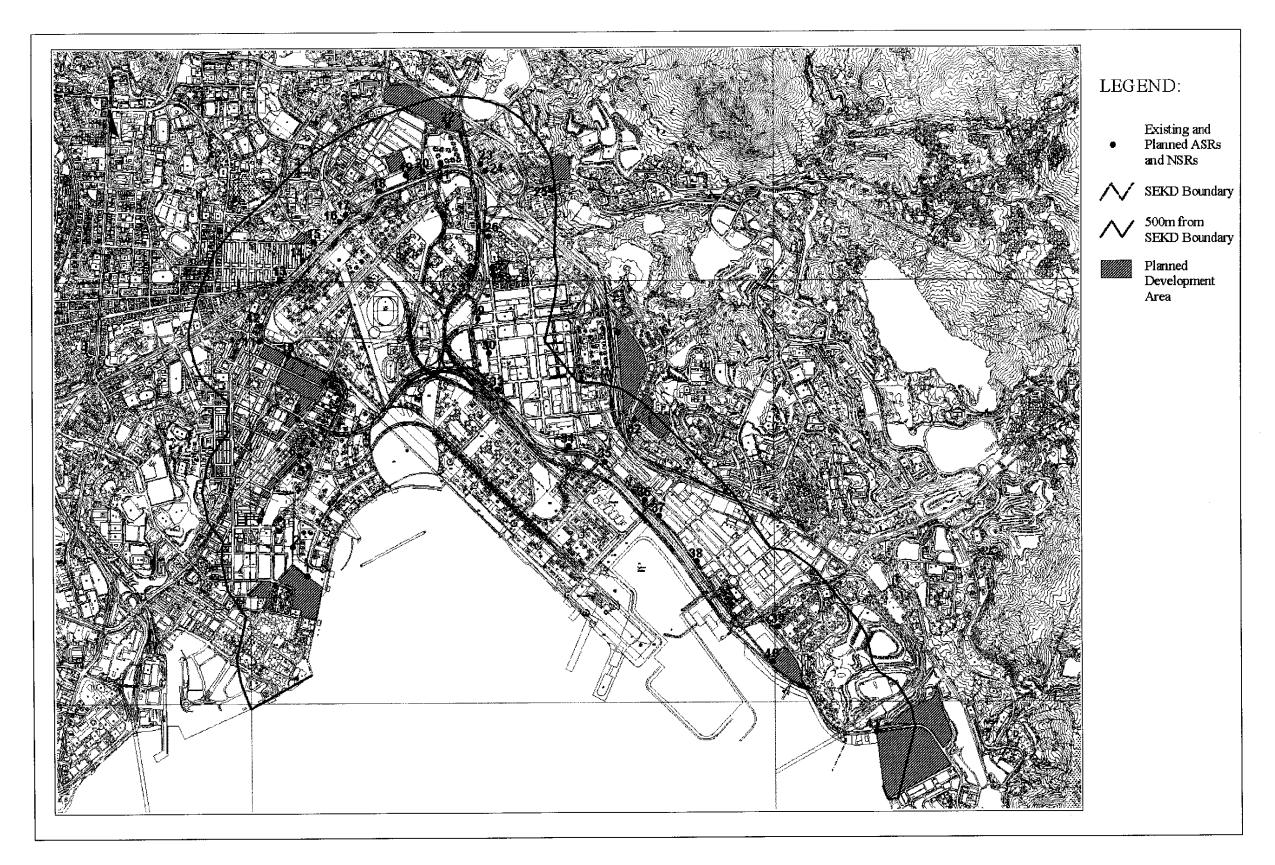




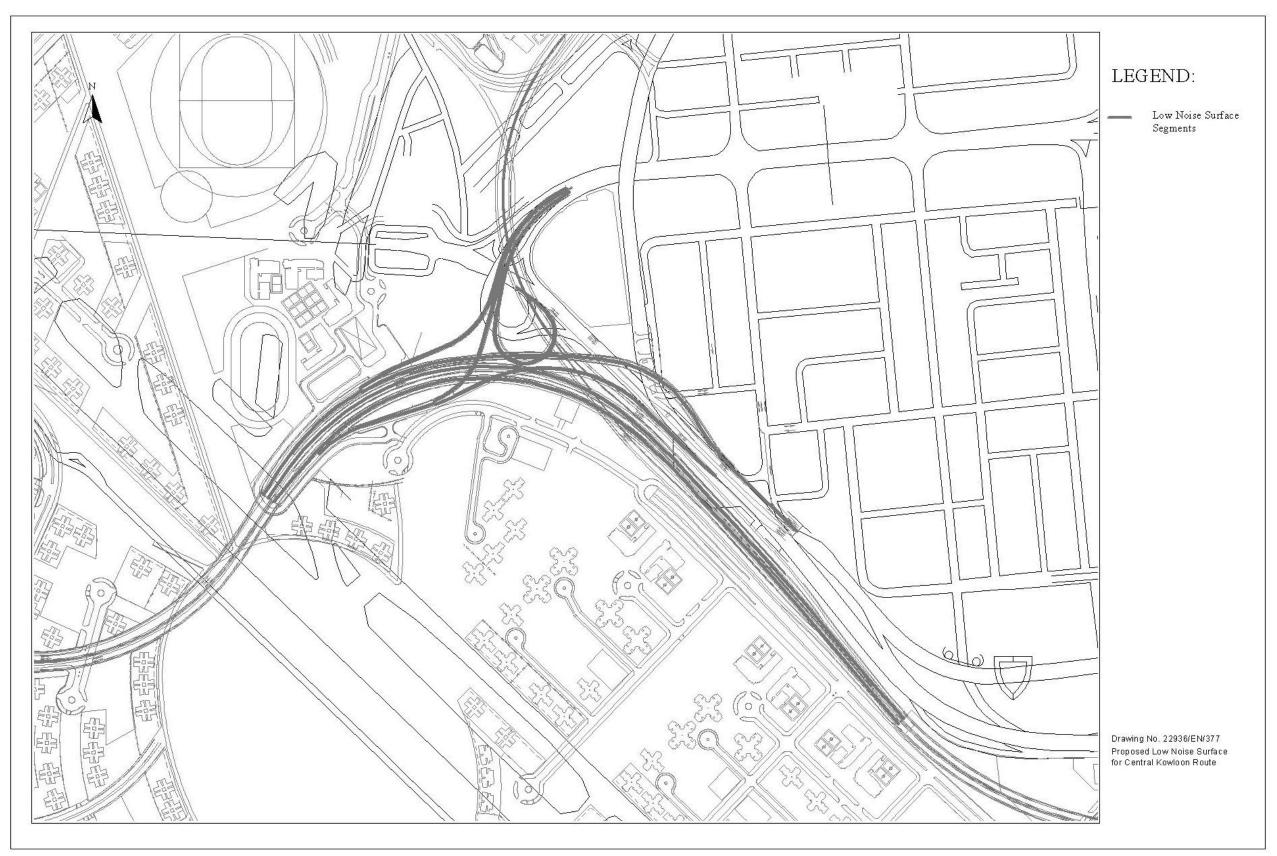


Drawing No. 22936/EN/353E Distribution of Noise Level Predicted in KTAC Area

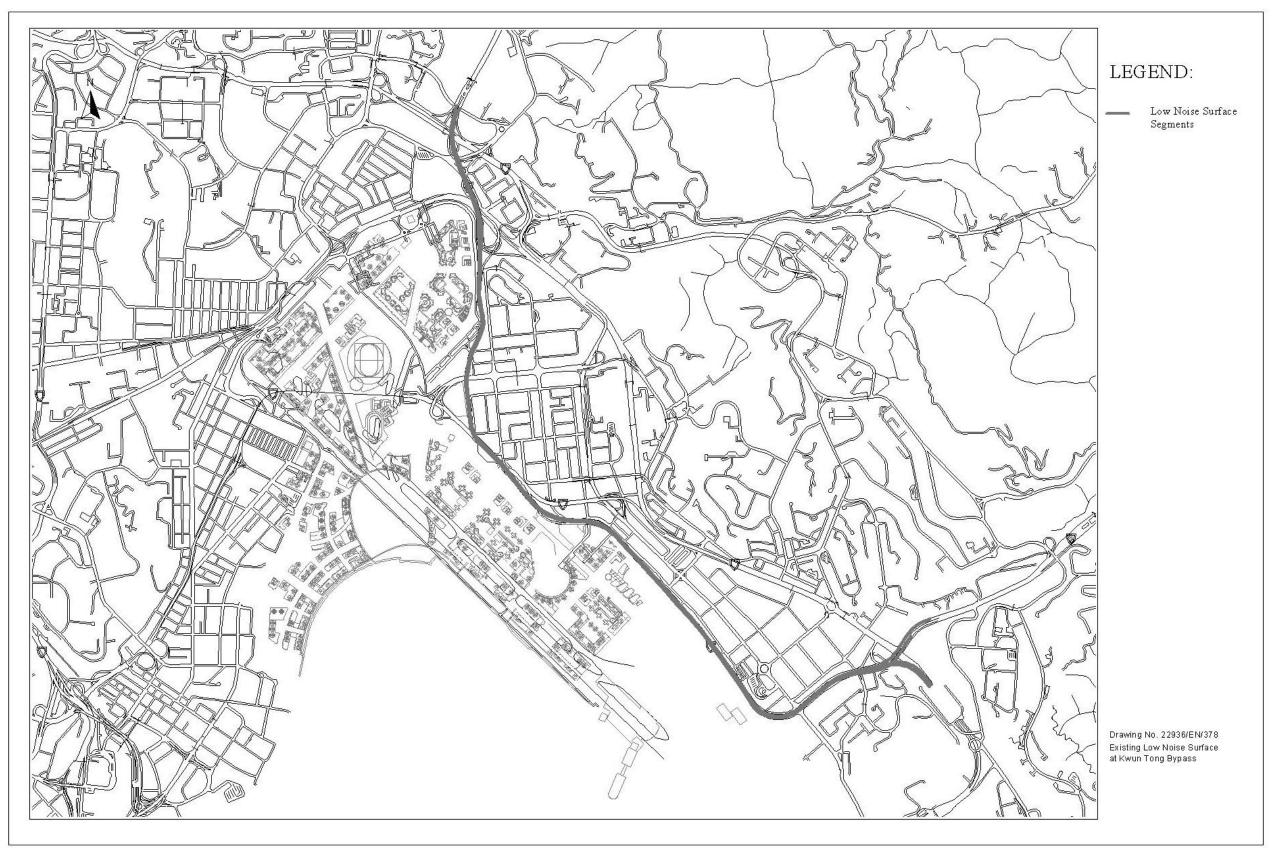




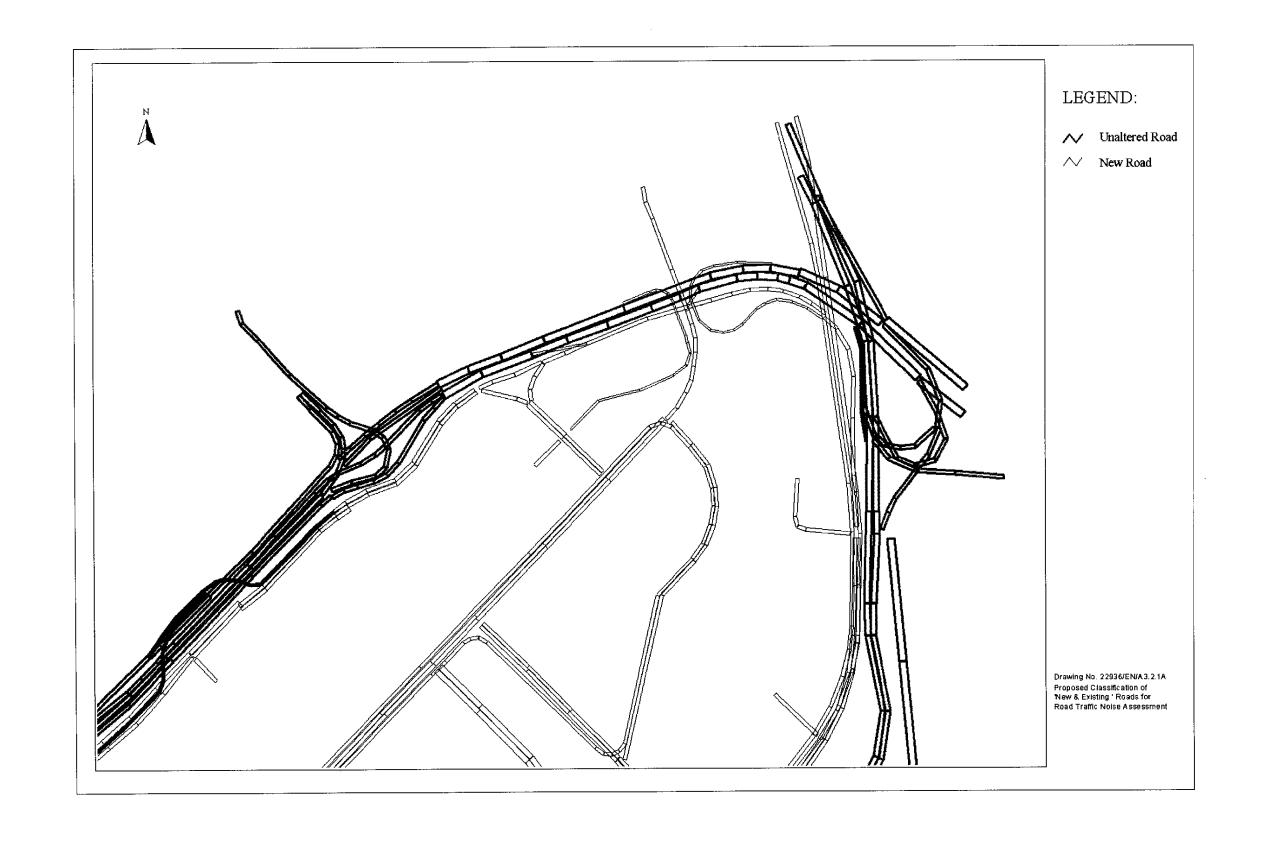
Drawing No. 22936/EN/354 Locations of Selected Existing and Planned Air and Noise Sensitive Receivers



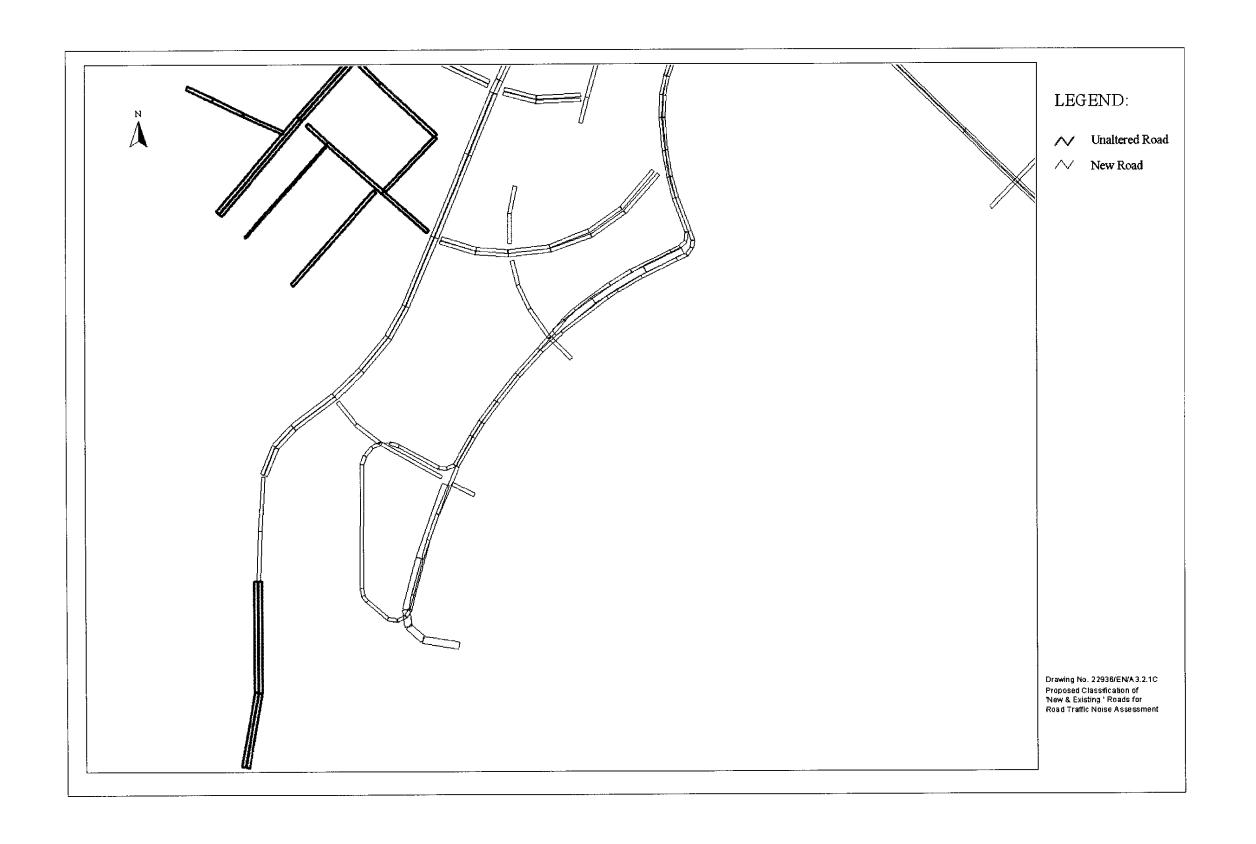
Drawing No. 22936/EN/377 Proposed Low Noise Surface for Central Kowloon Route



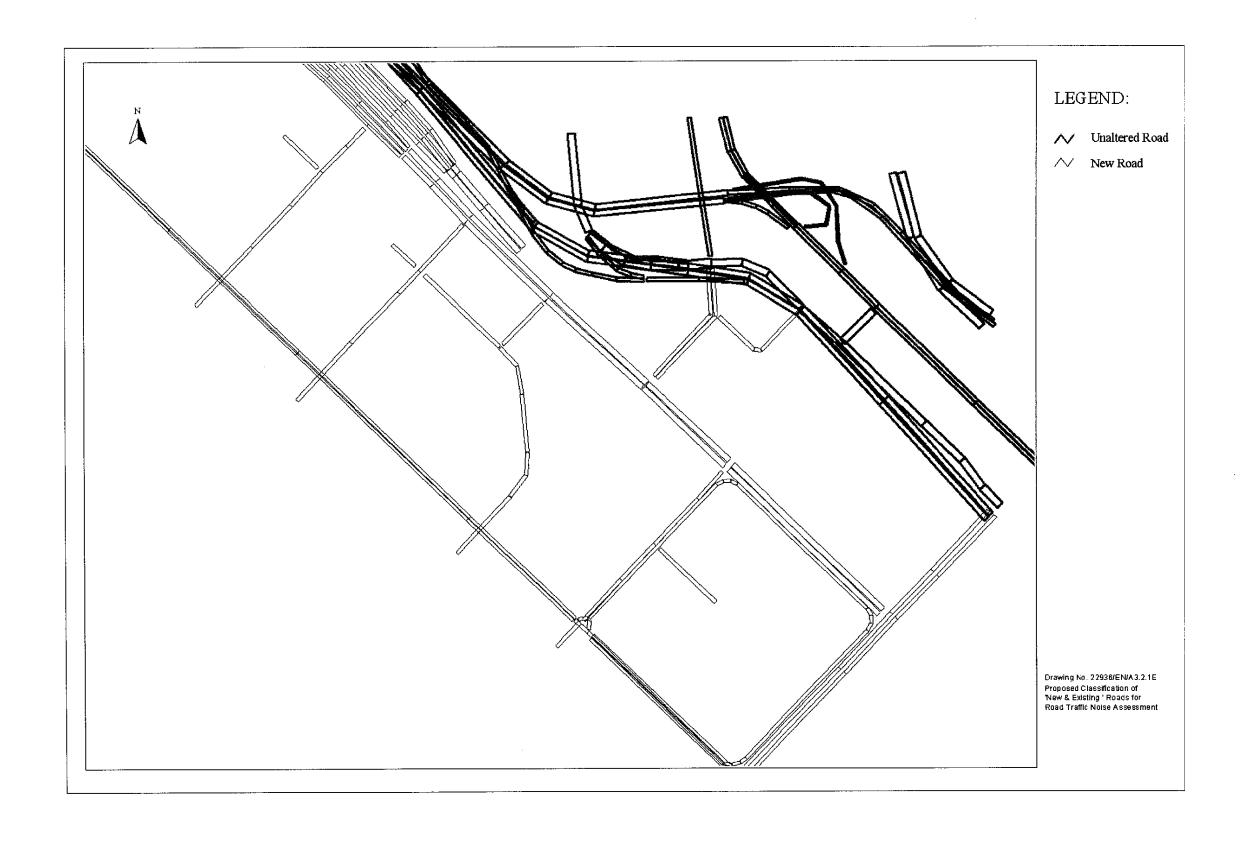
Drawing No. 22936/EN/378 Existing Low Noise Surface at Kwun Tong Bypass

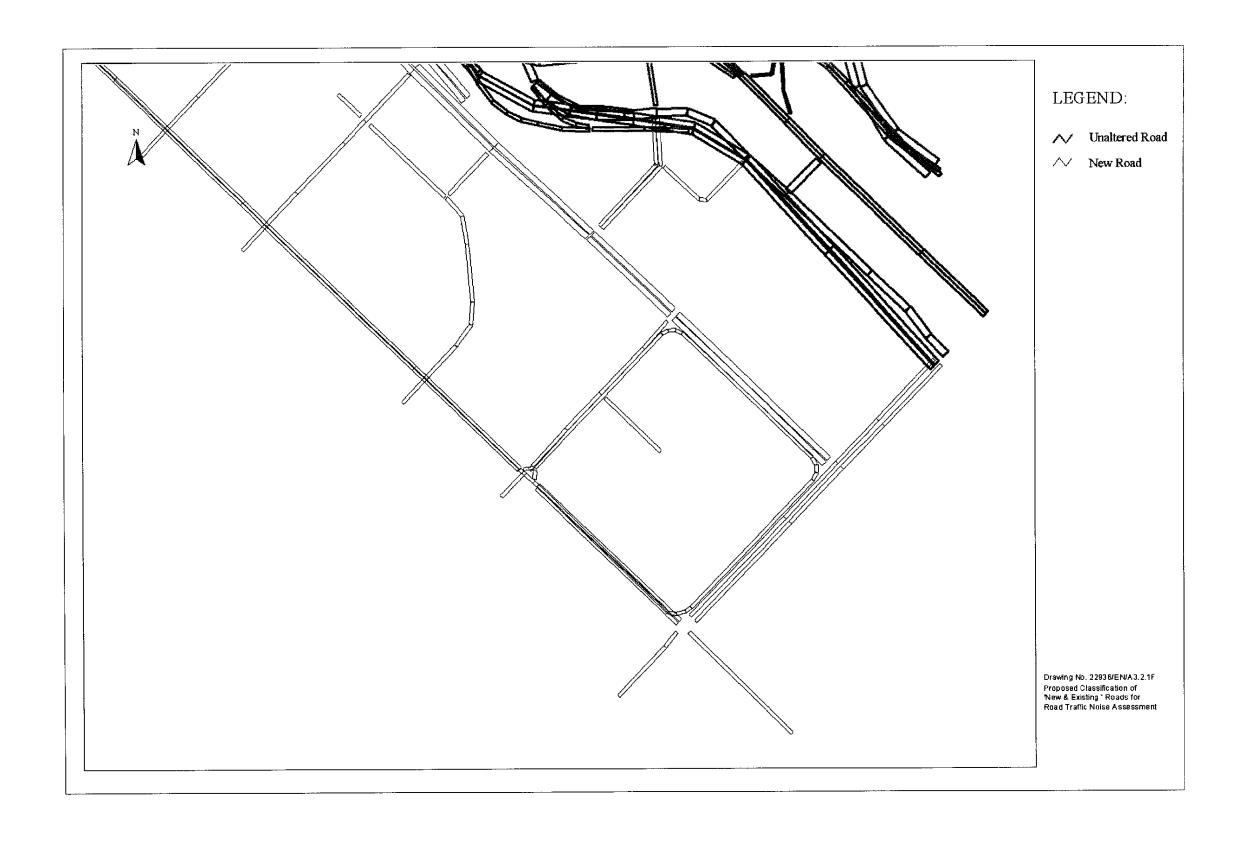






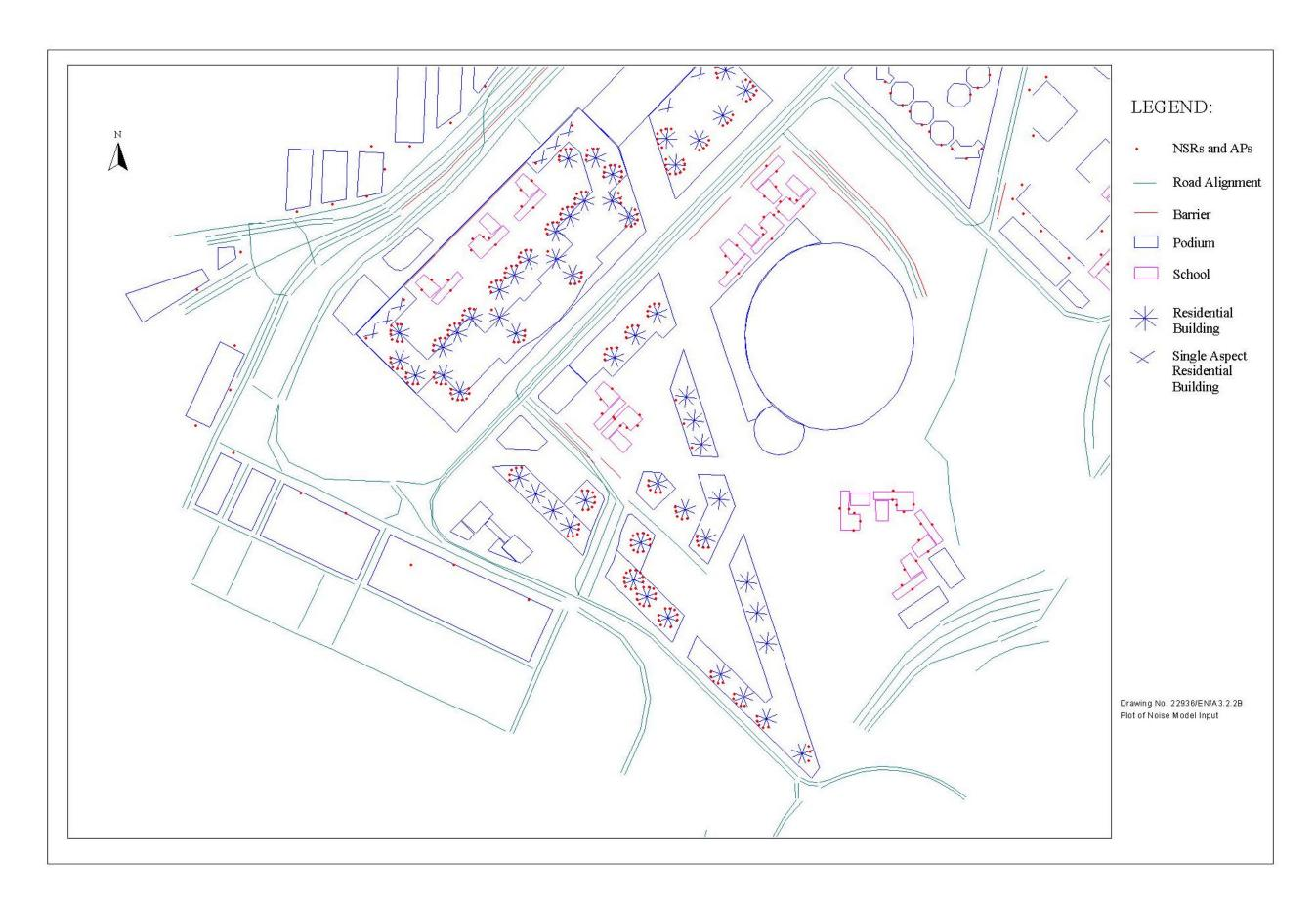








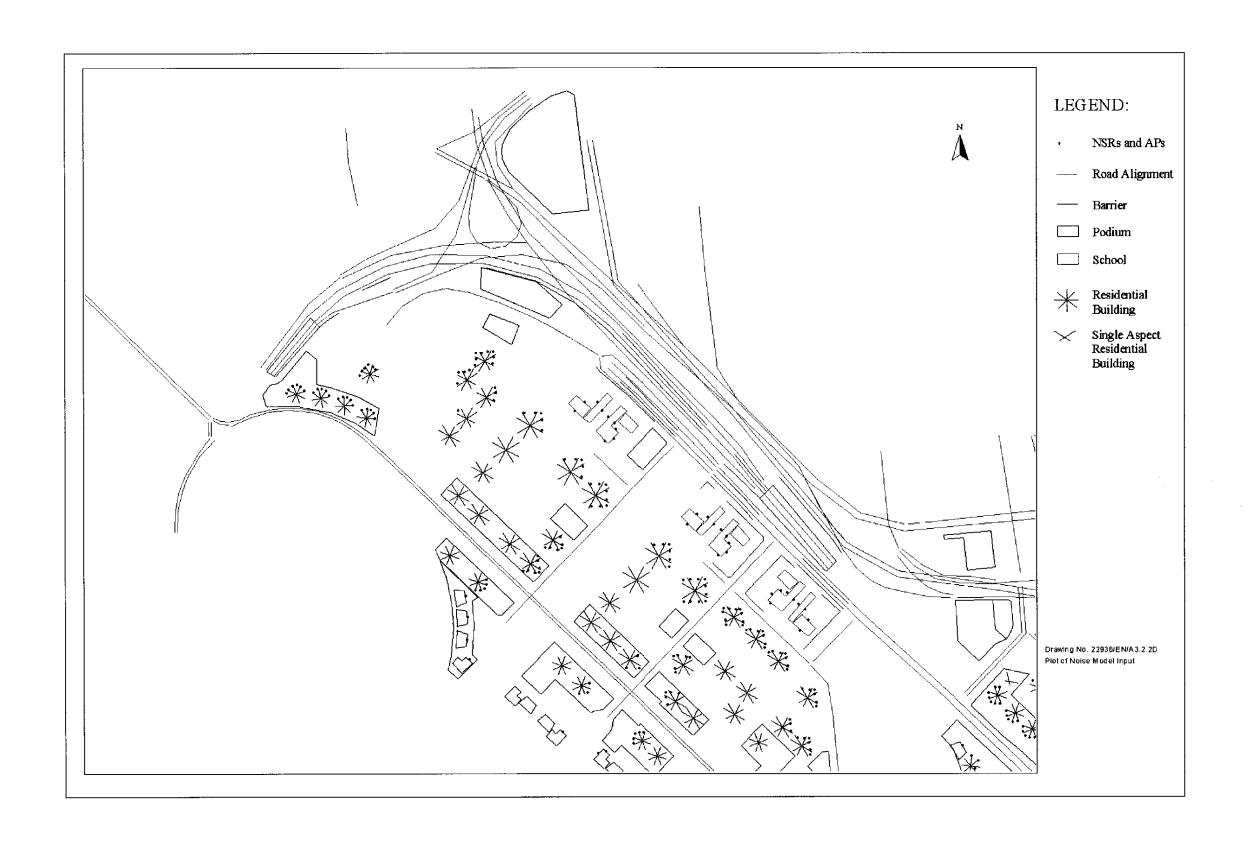
Drawing No. 22936/EN/A3.2.2A Plot of Noise Model Input

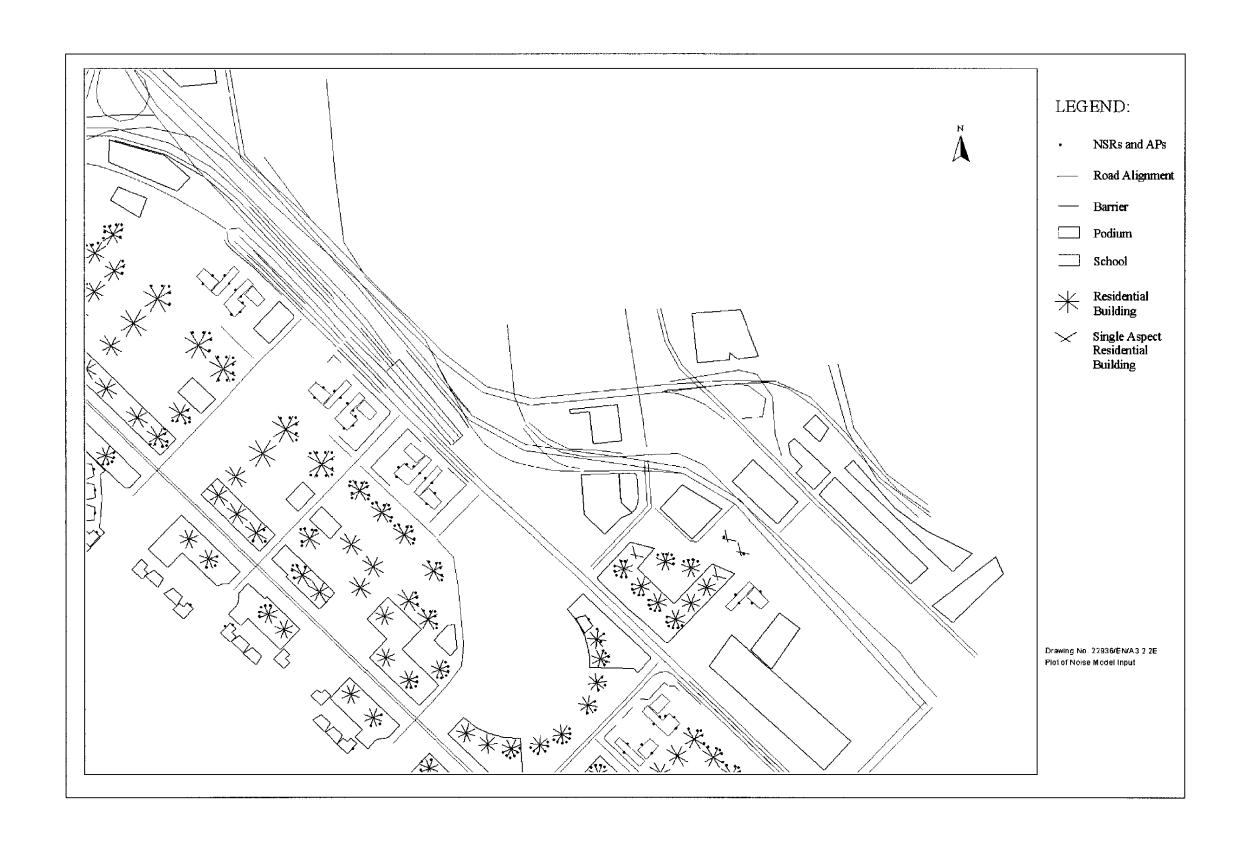


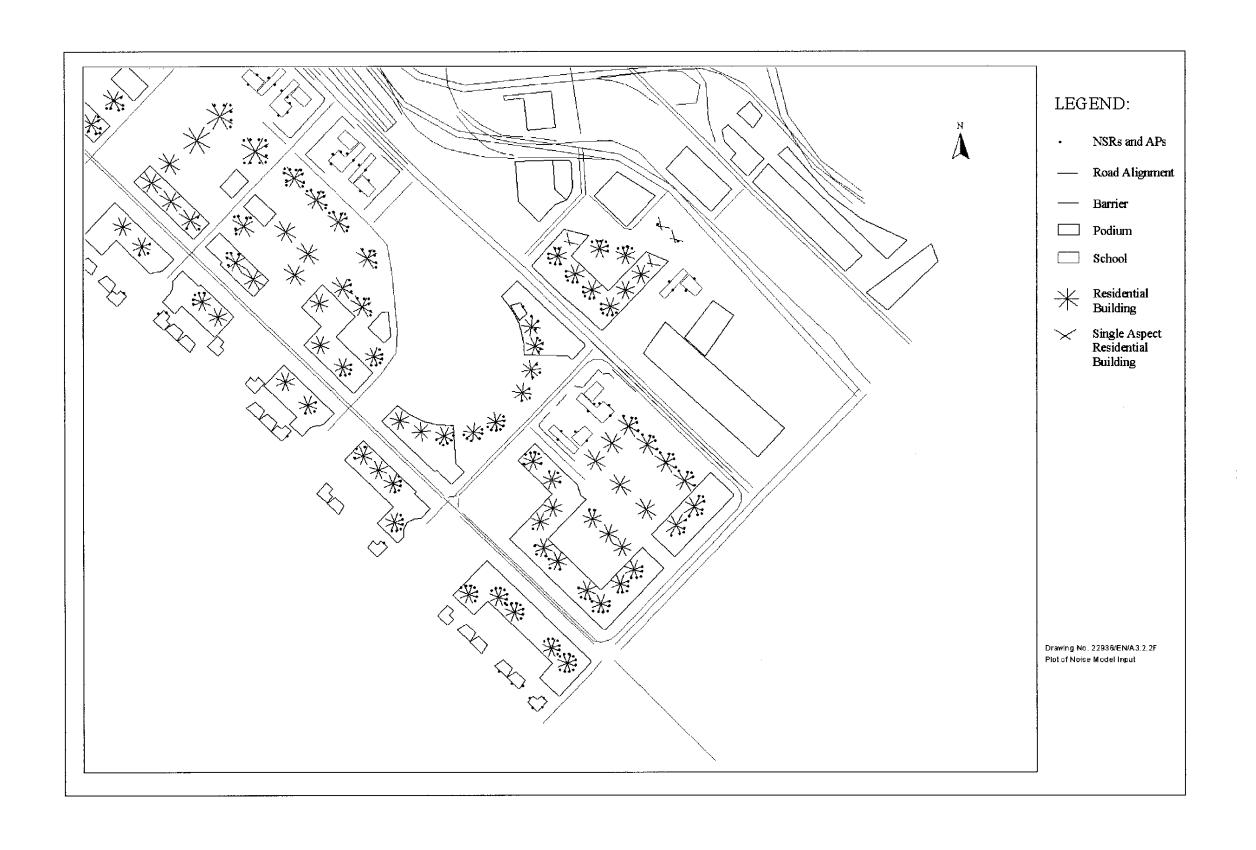
Drawing No. 22936/EN/A3.2.2B Plot of Noise Model Input



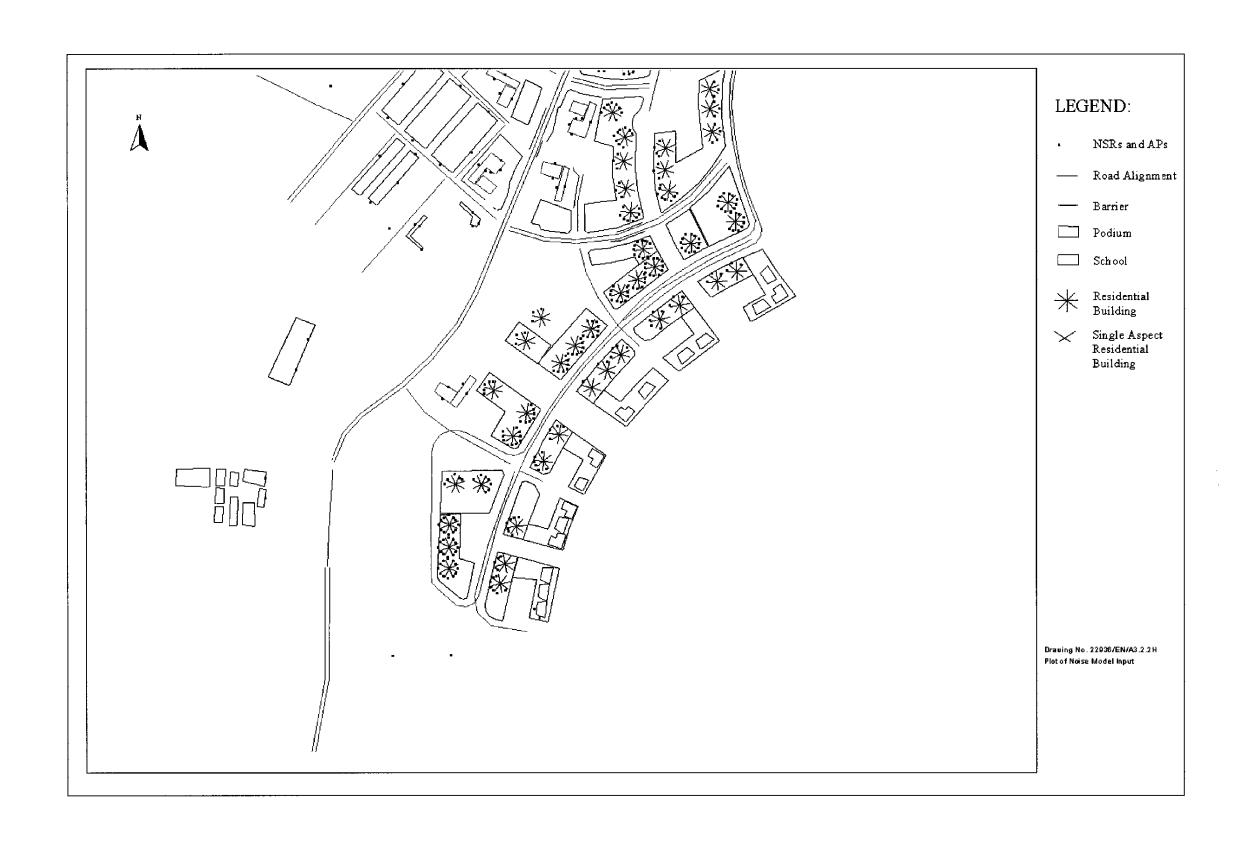
Drawing No. 22936/EN/A3.2.2C Plot of Noise Model Input

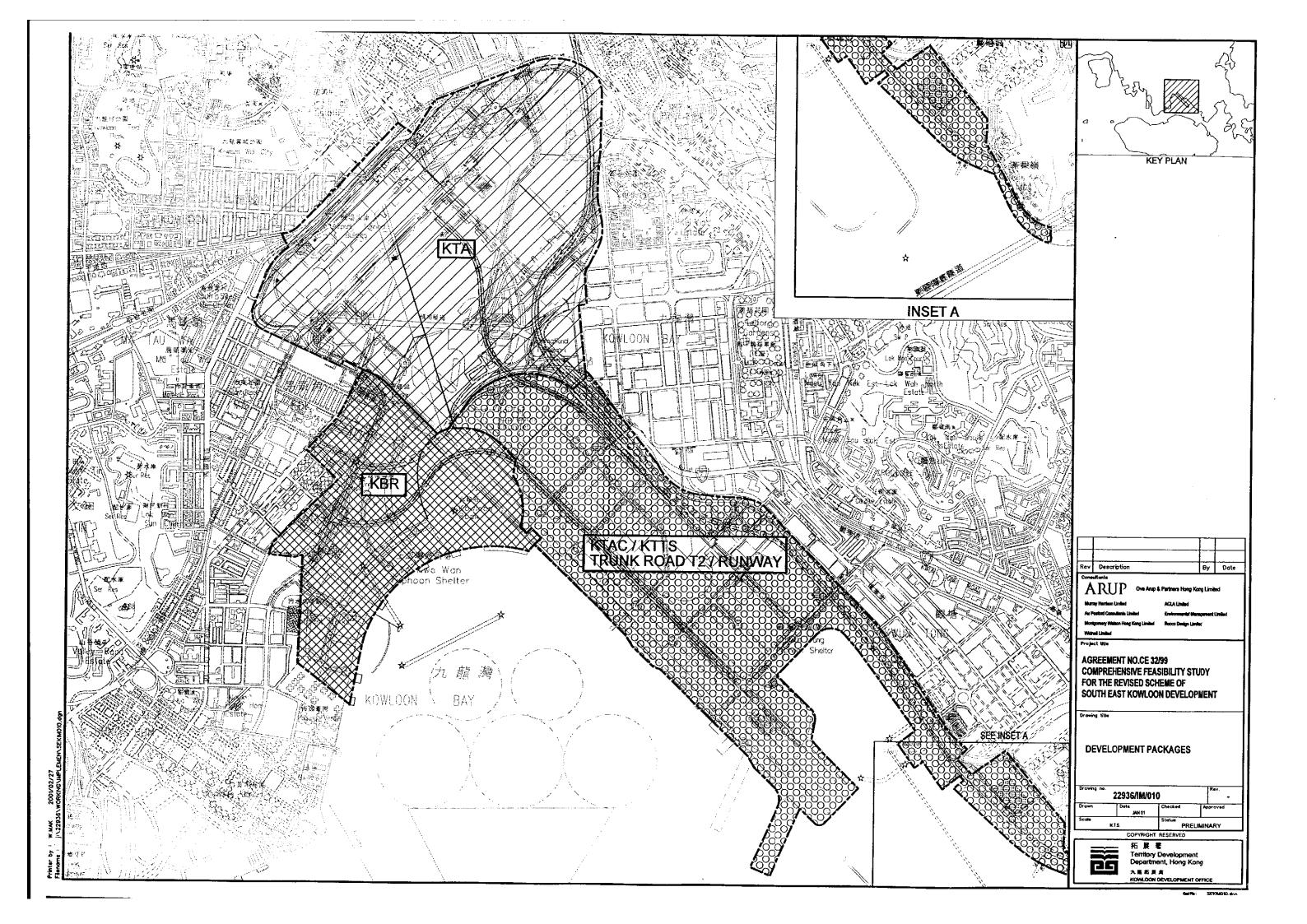


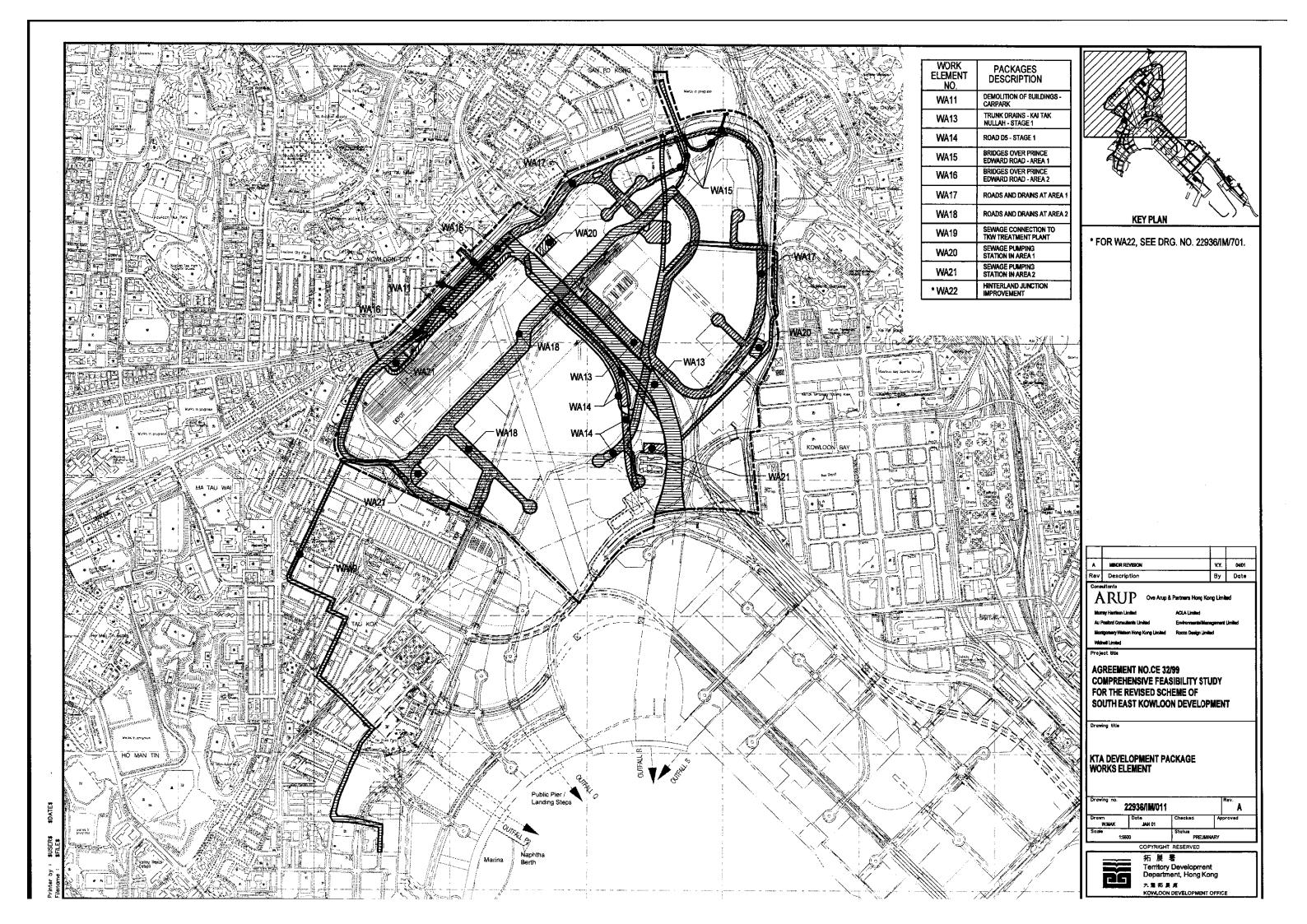


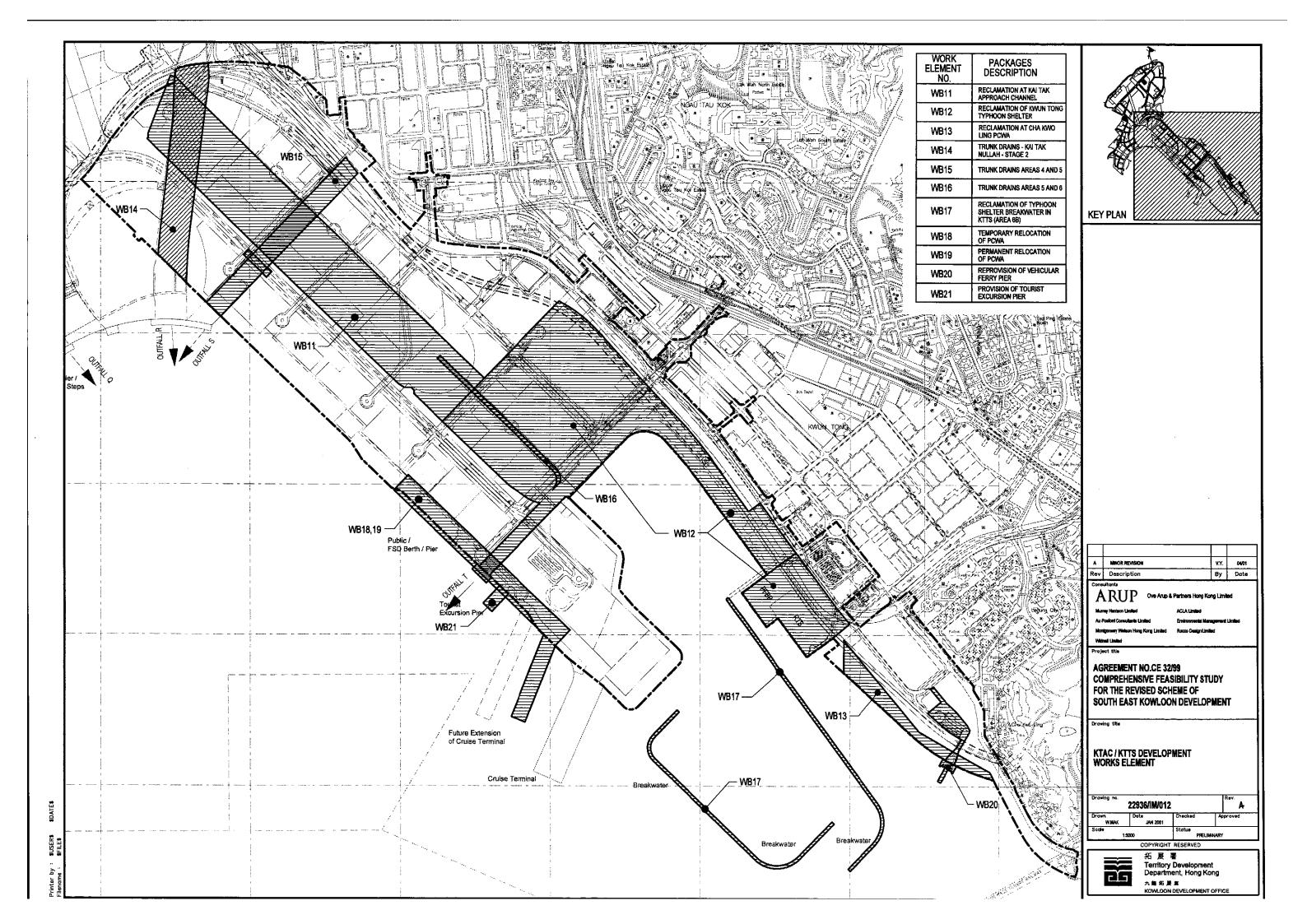


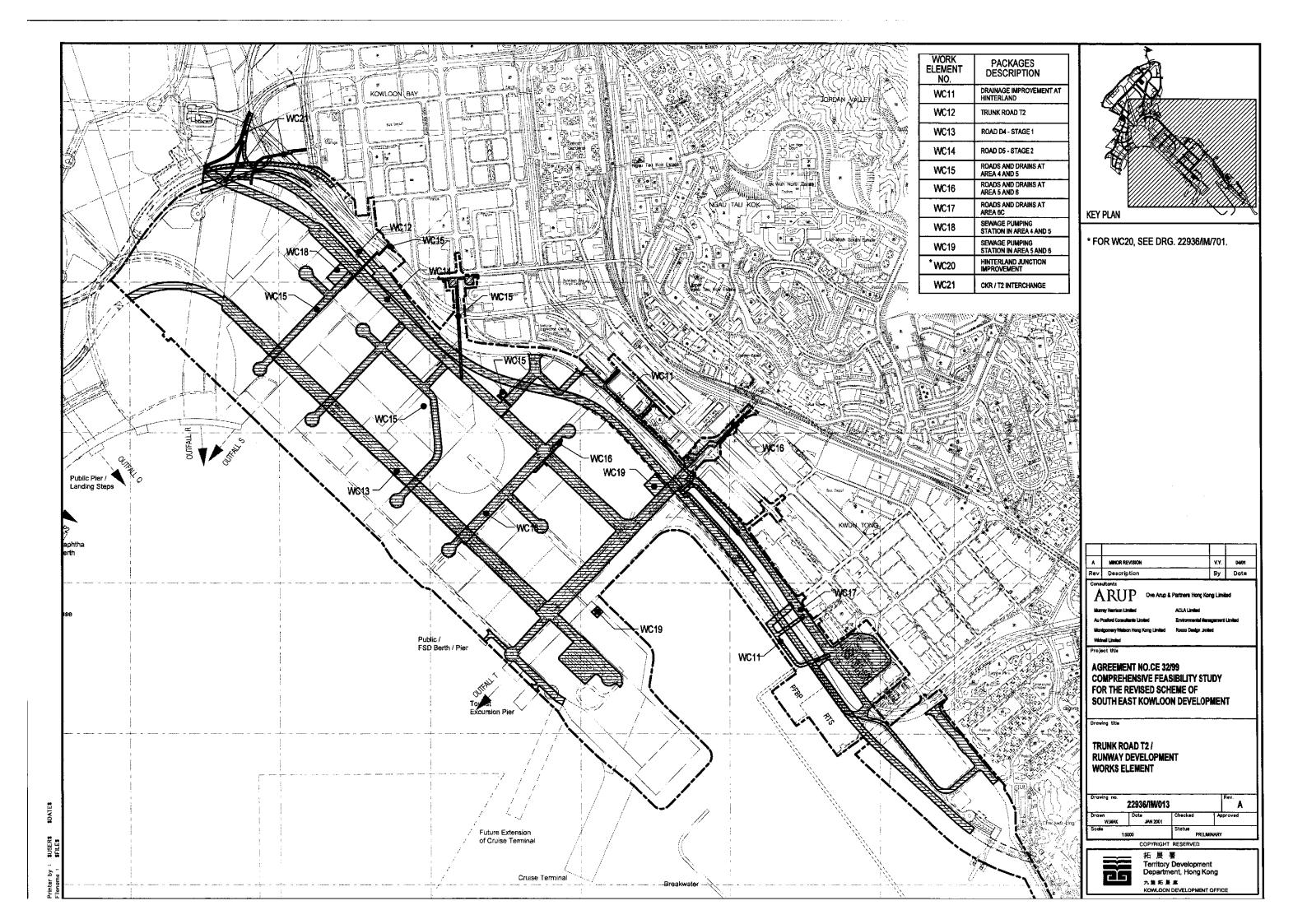


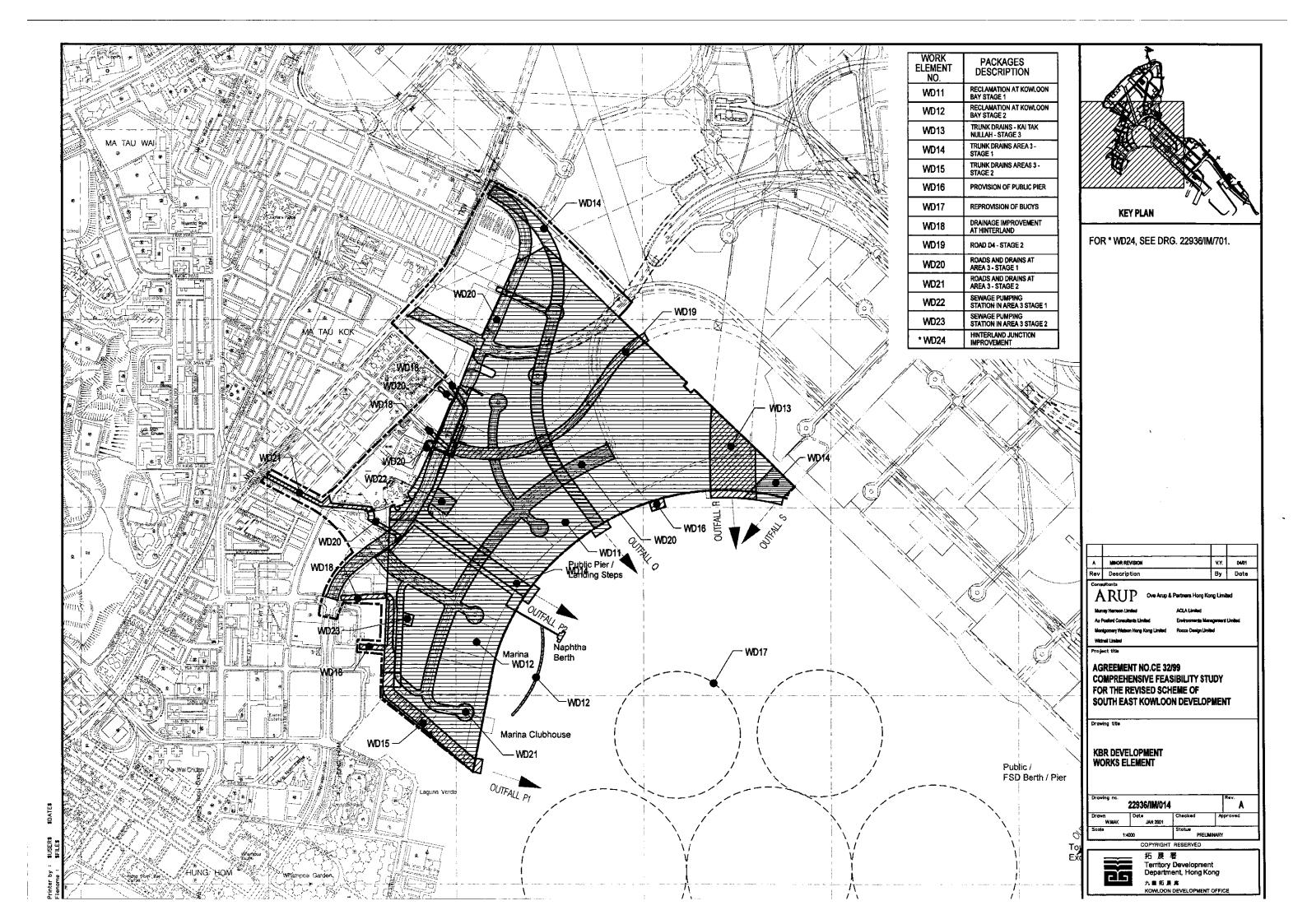


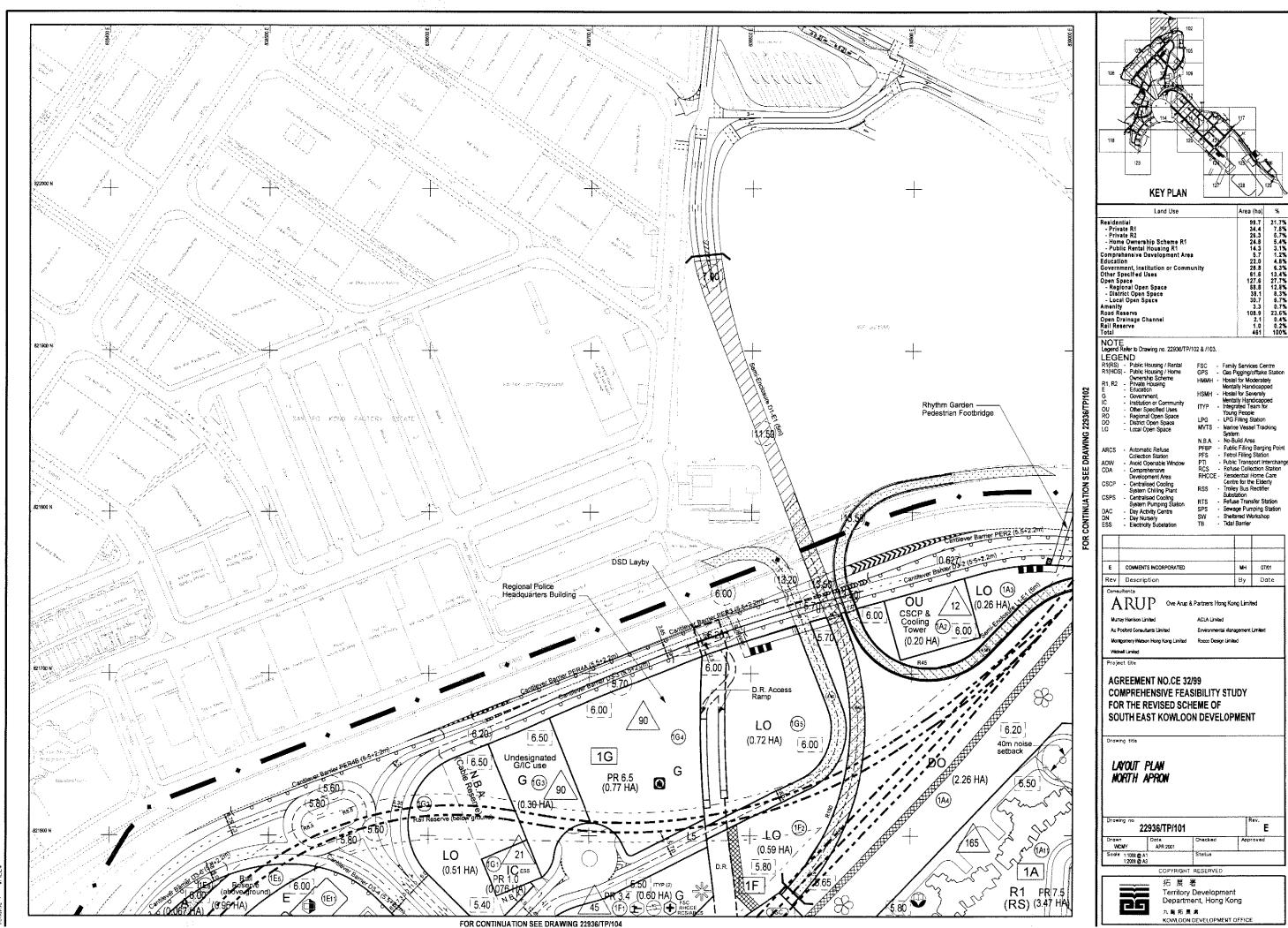




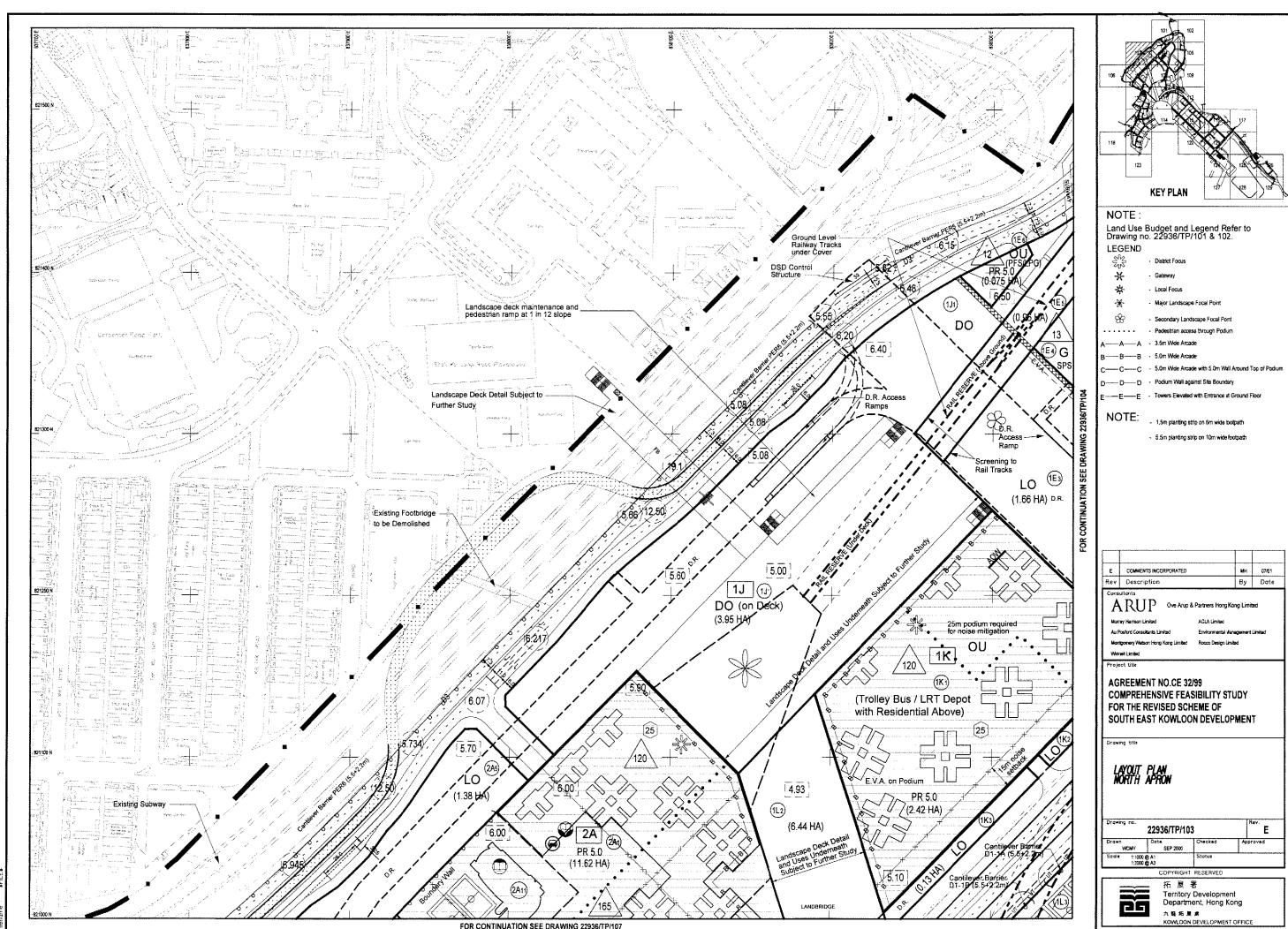


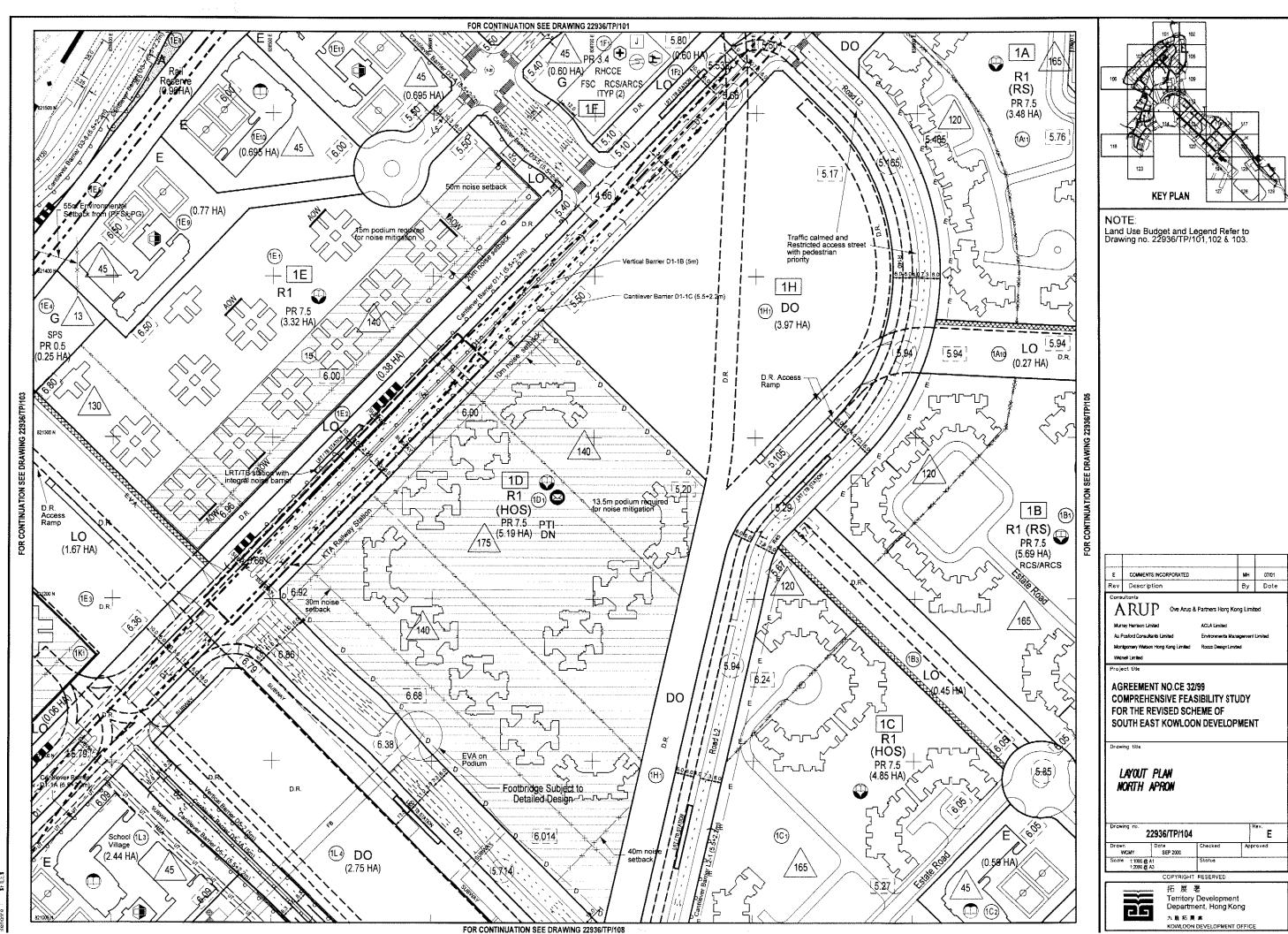


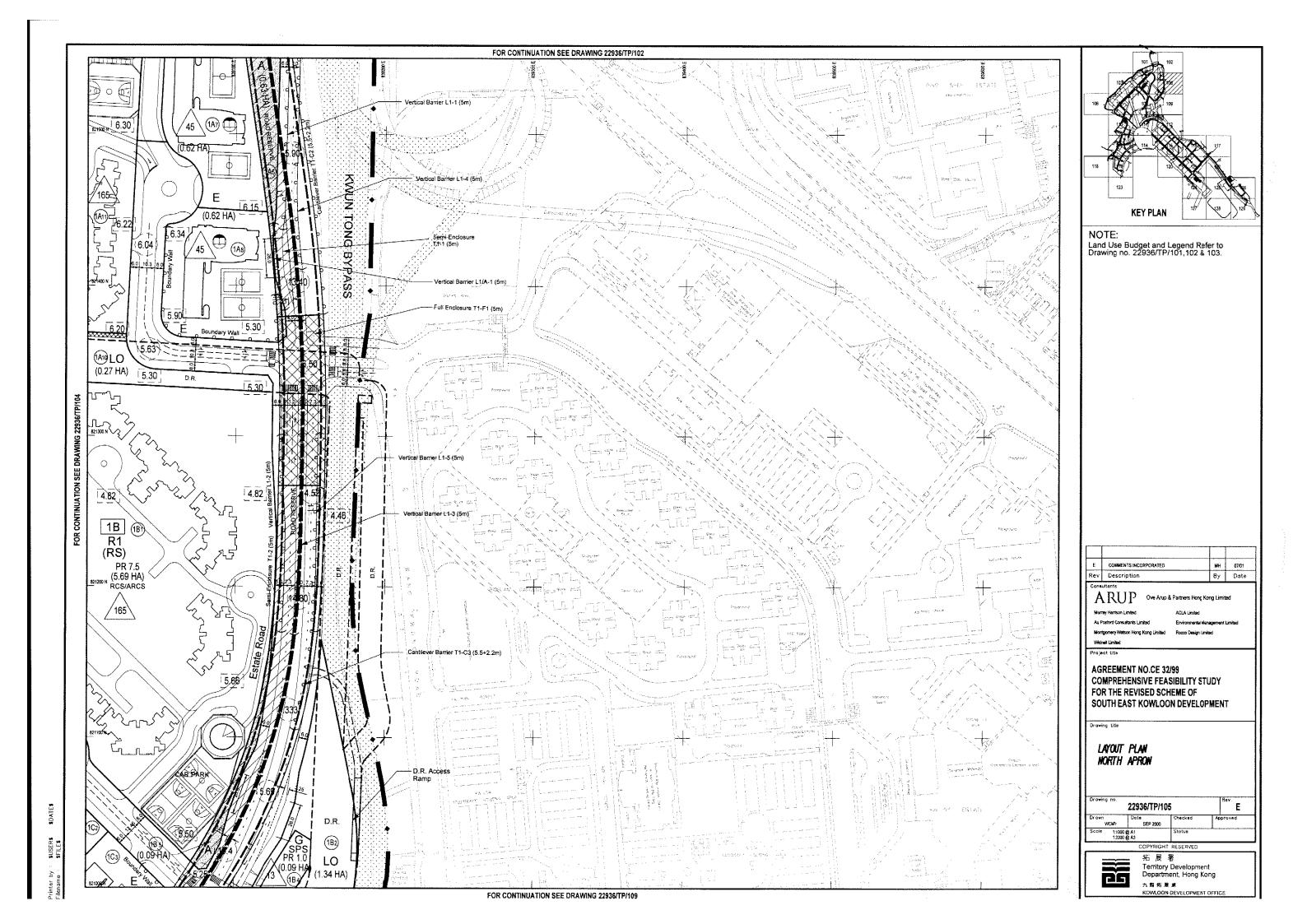


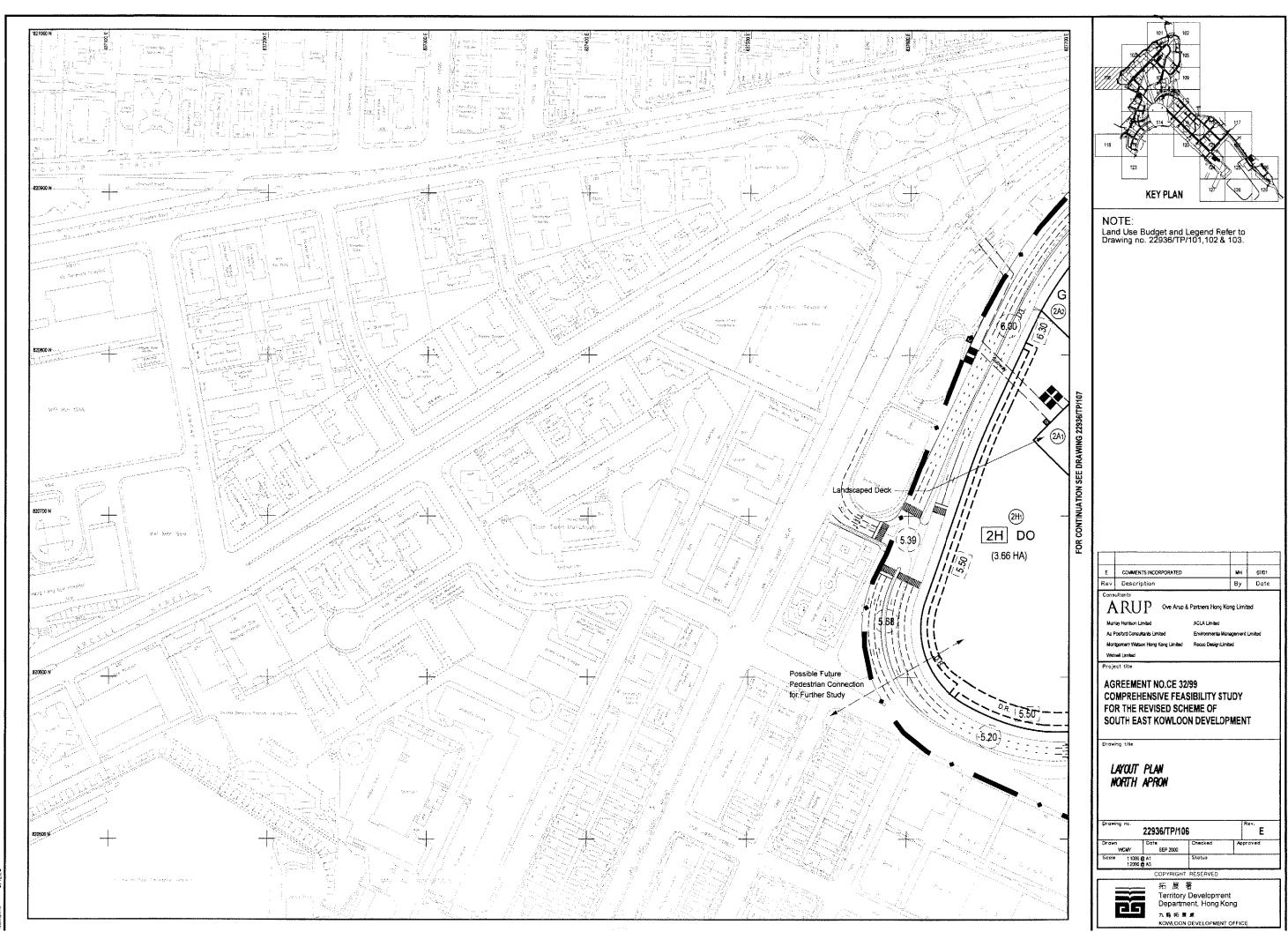






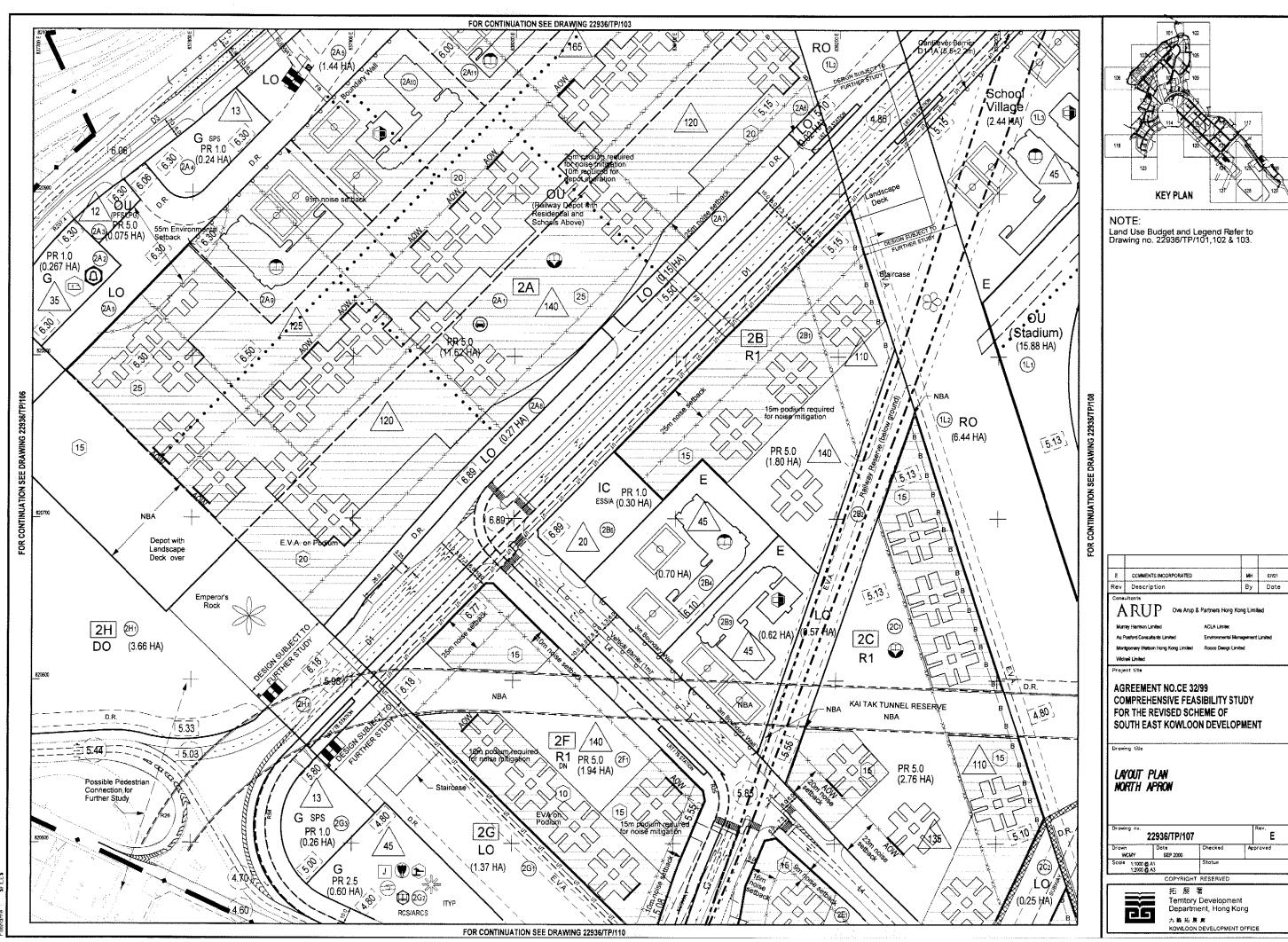


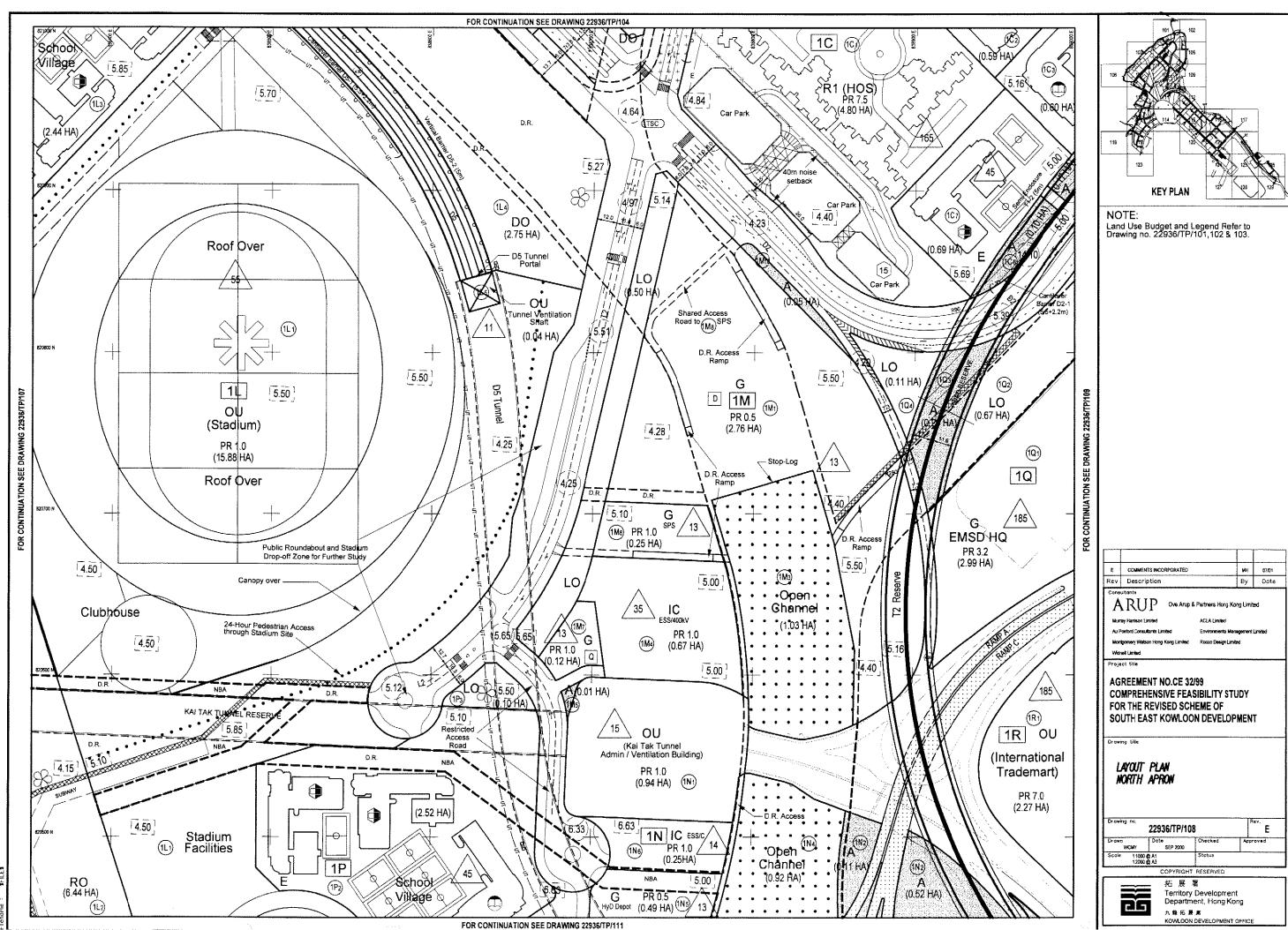


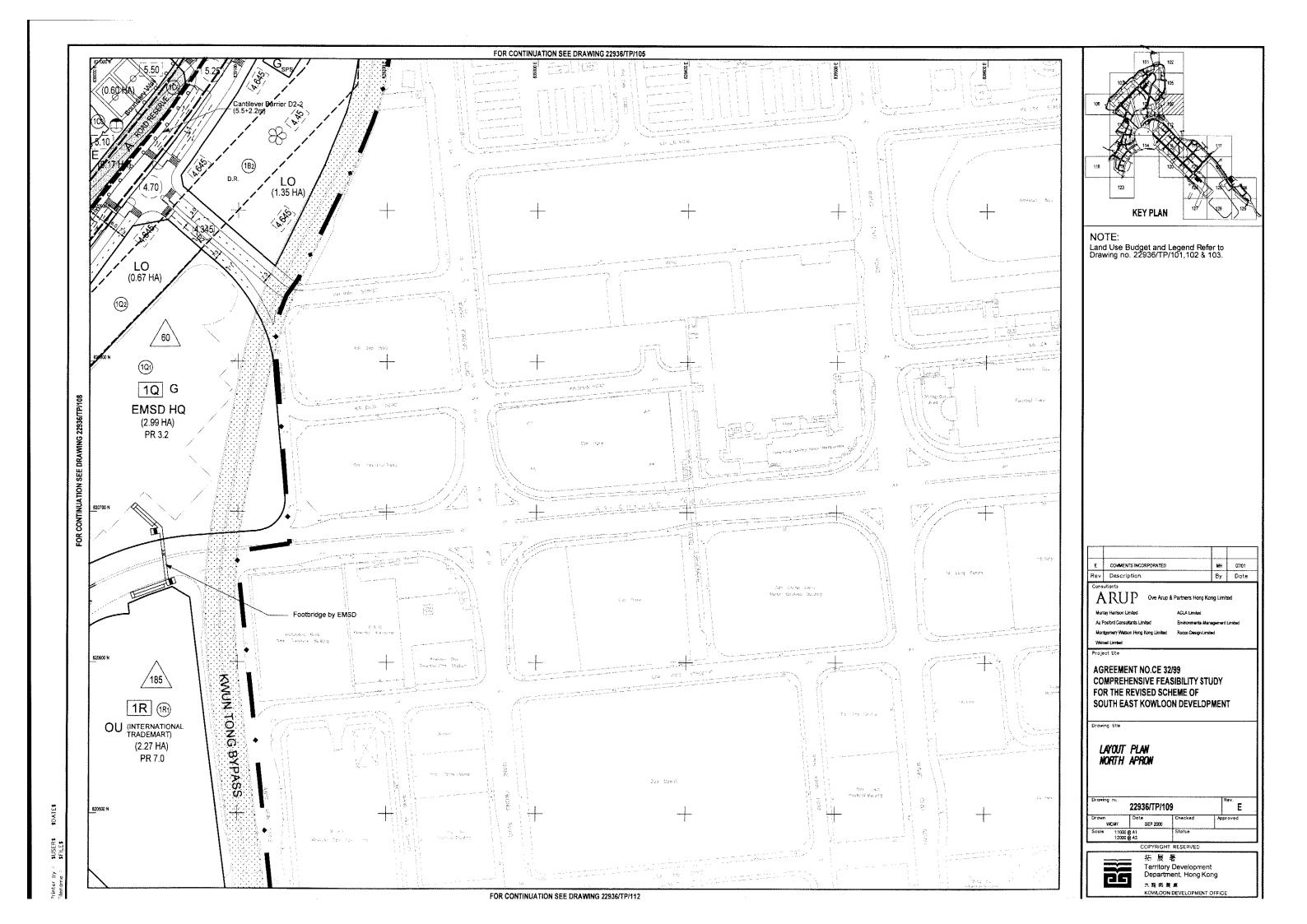


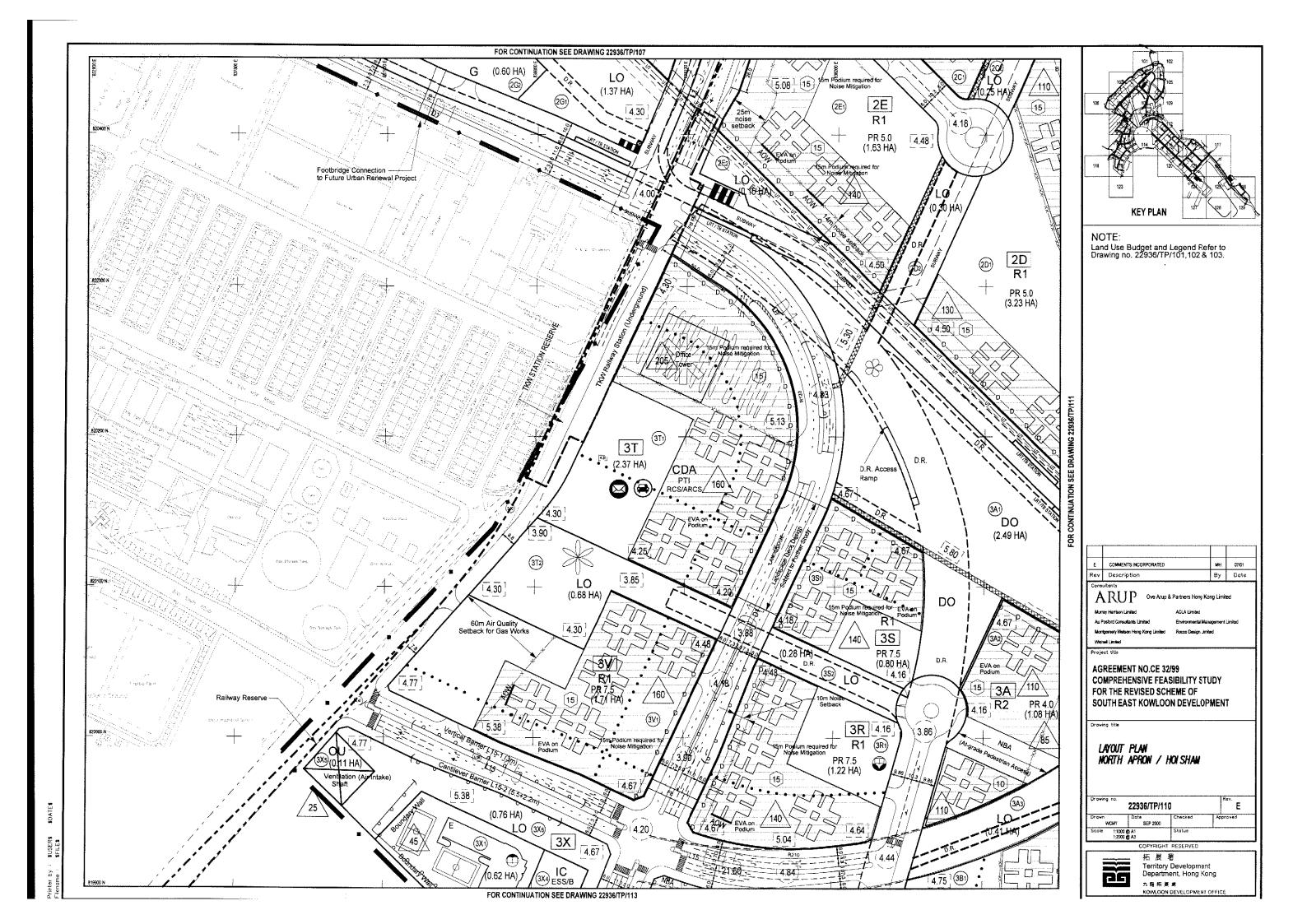
R\$ \$DATE

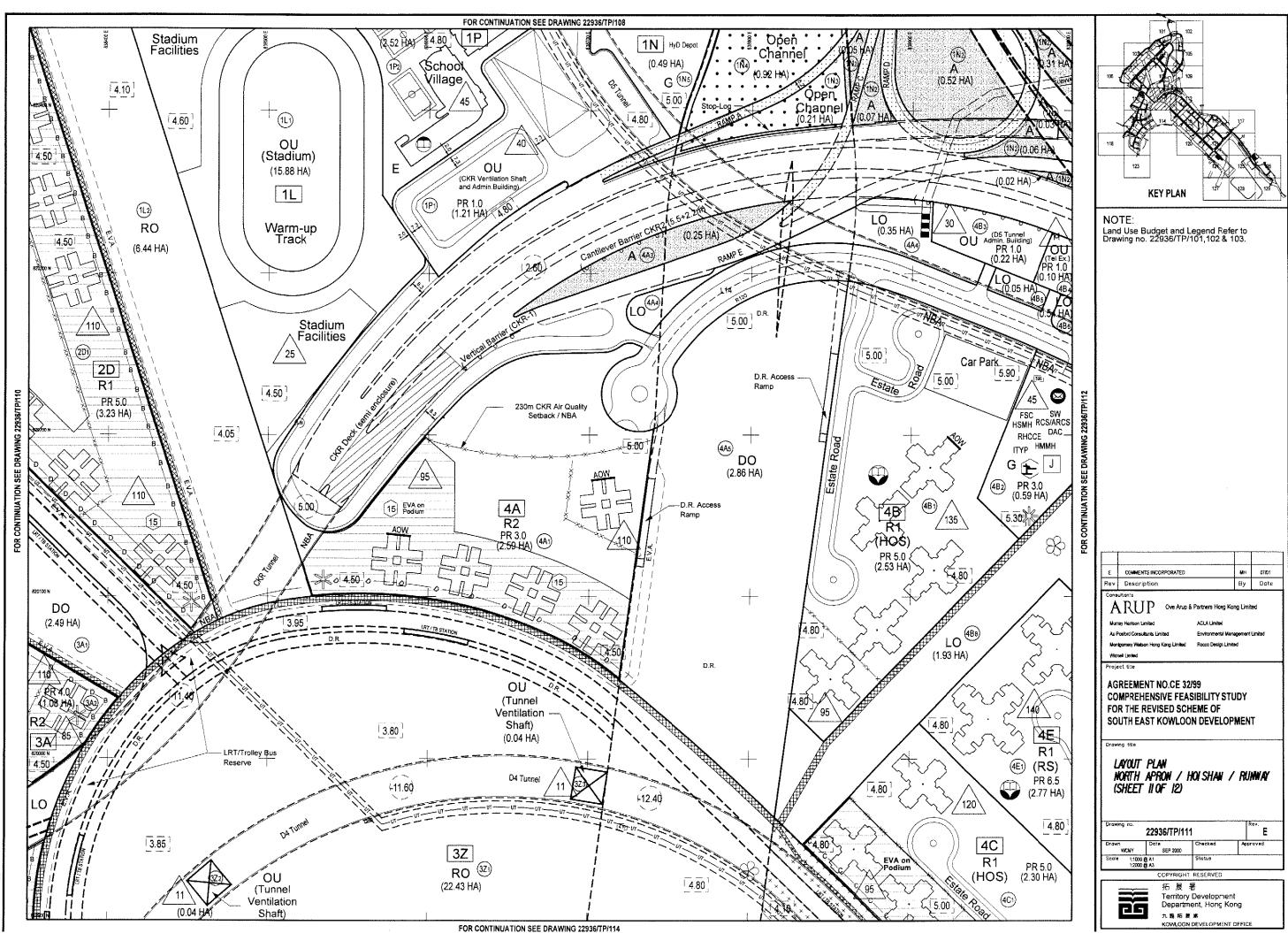
ter by : SUSER\$ \$



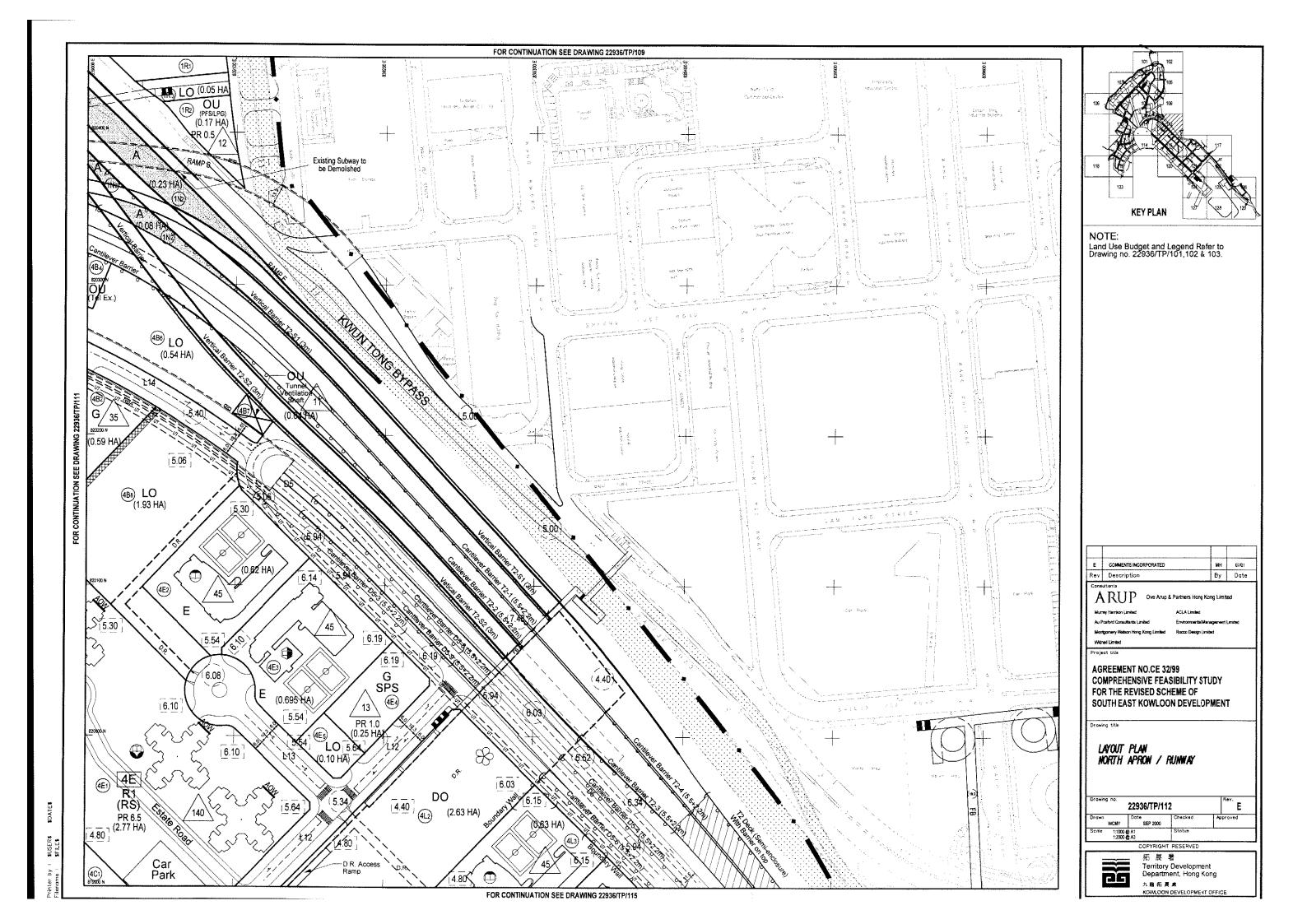


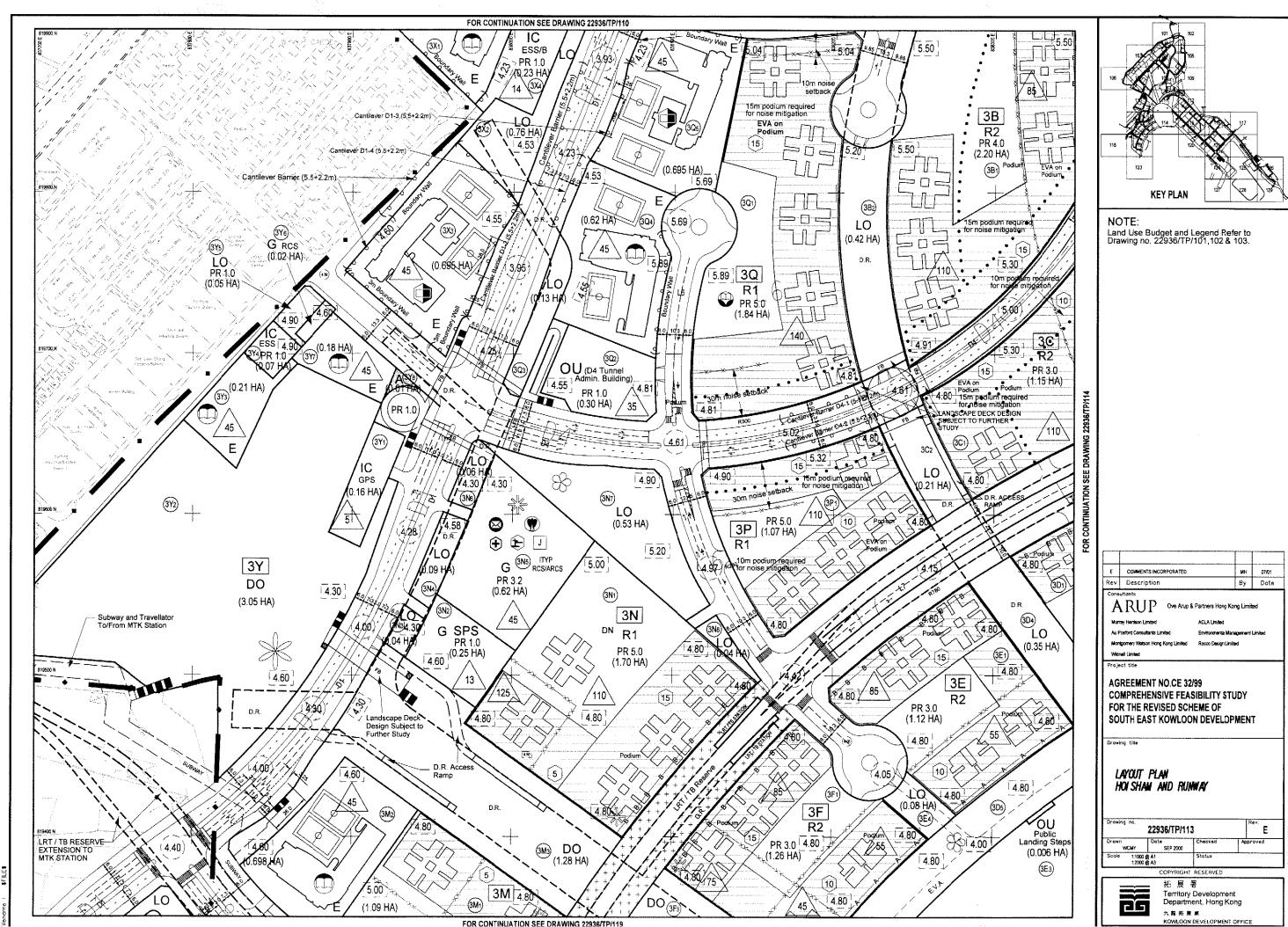


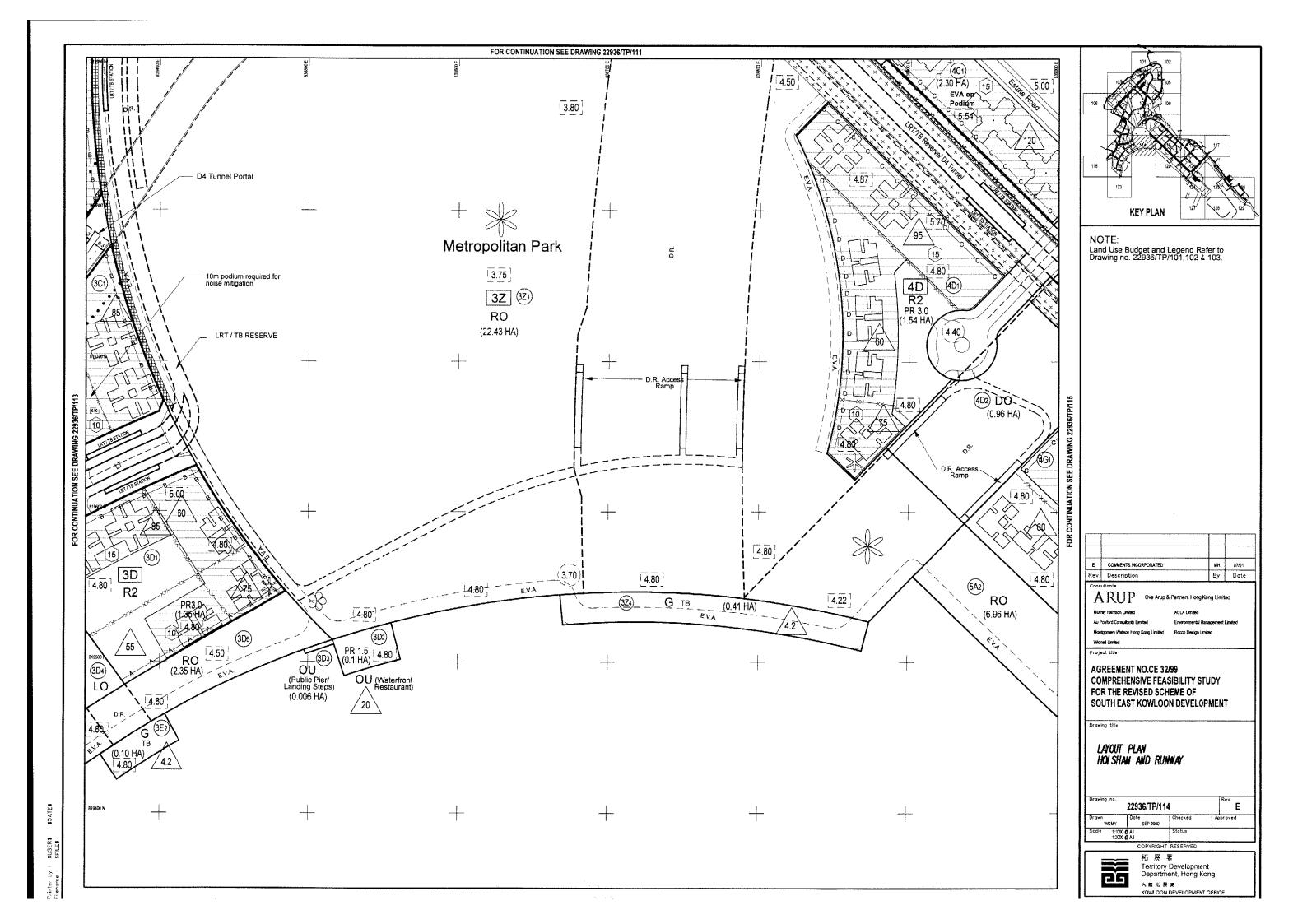


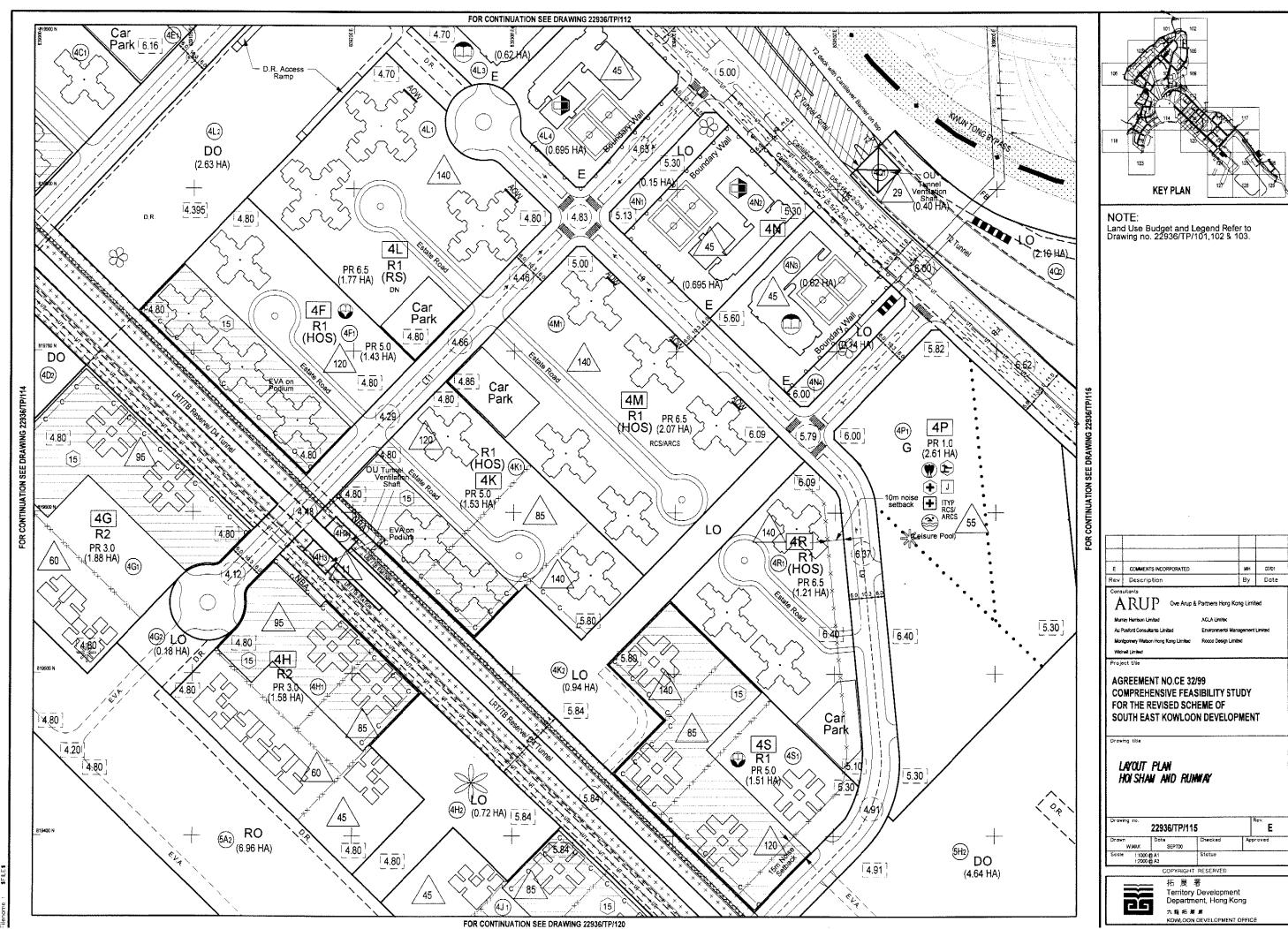


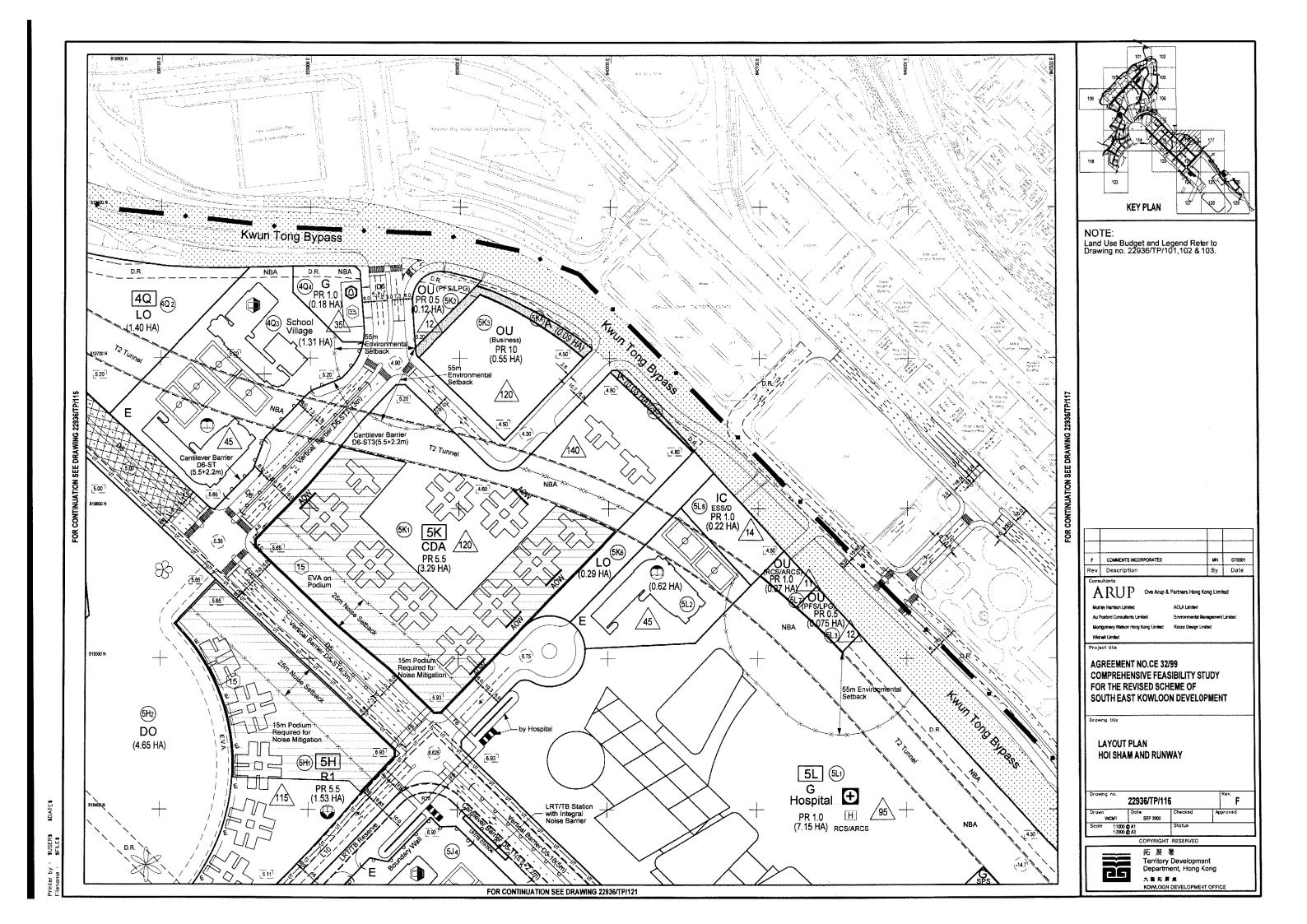
by: #USERs sDATES

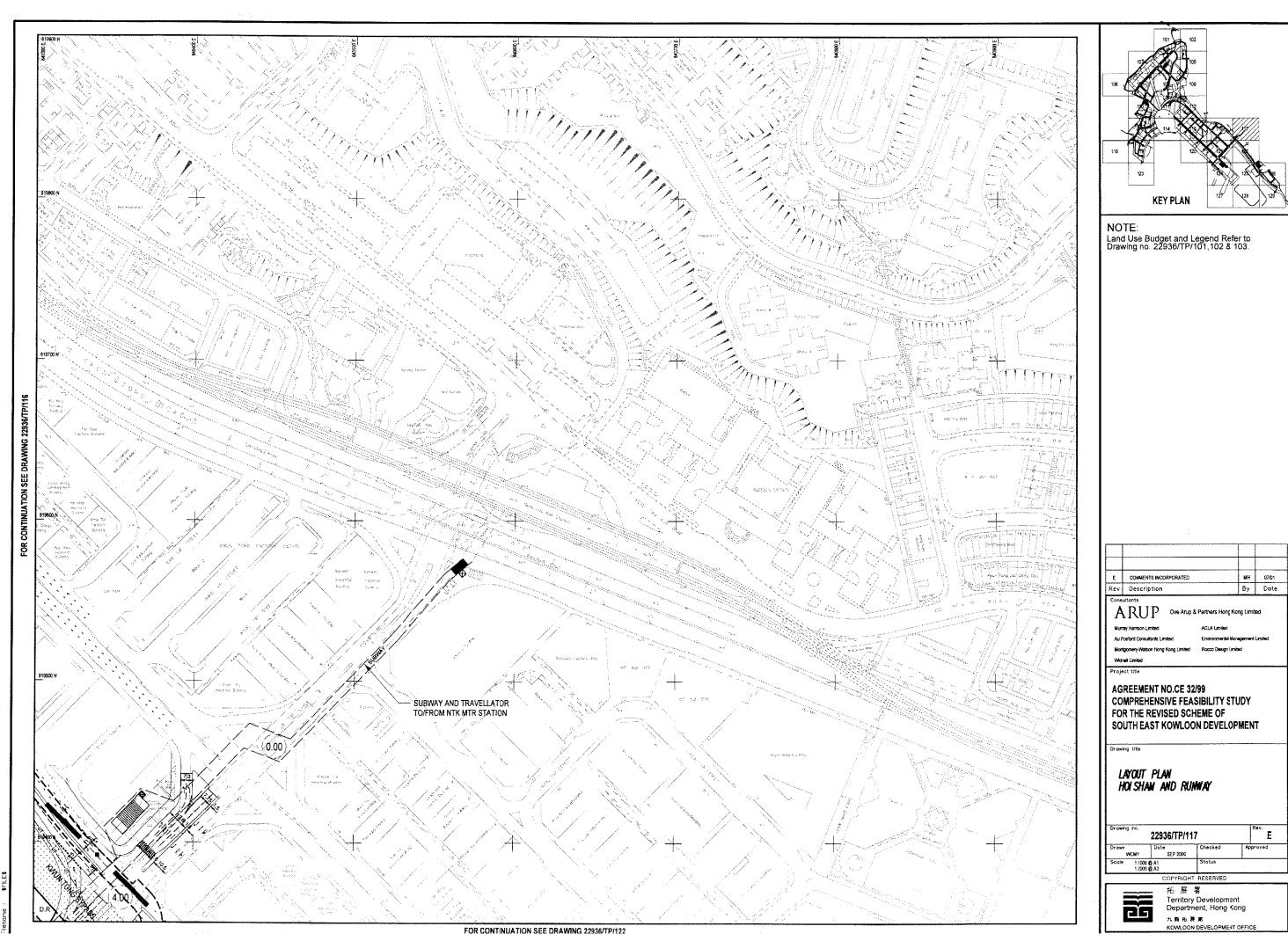


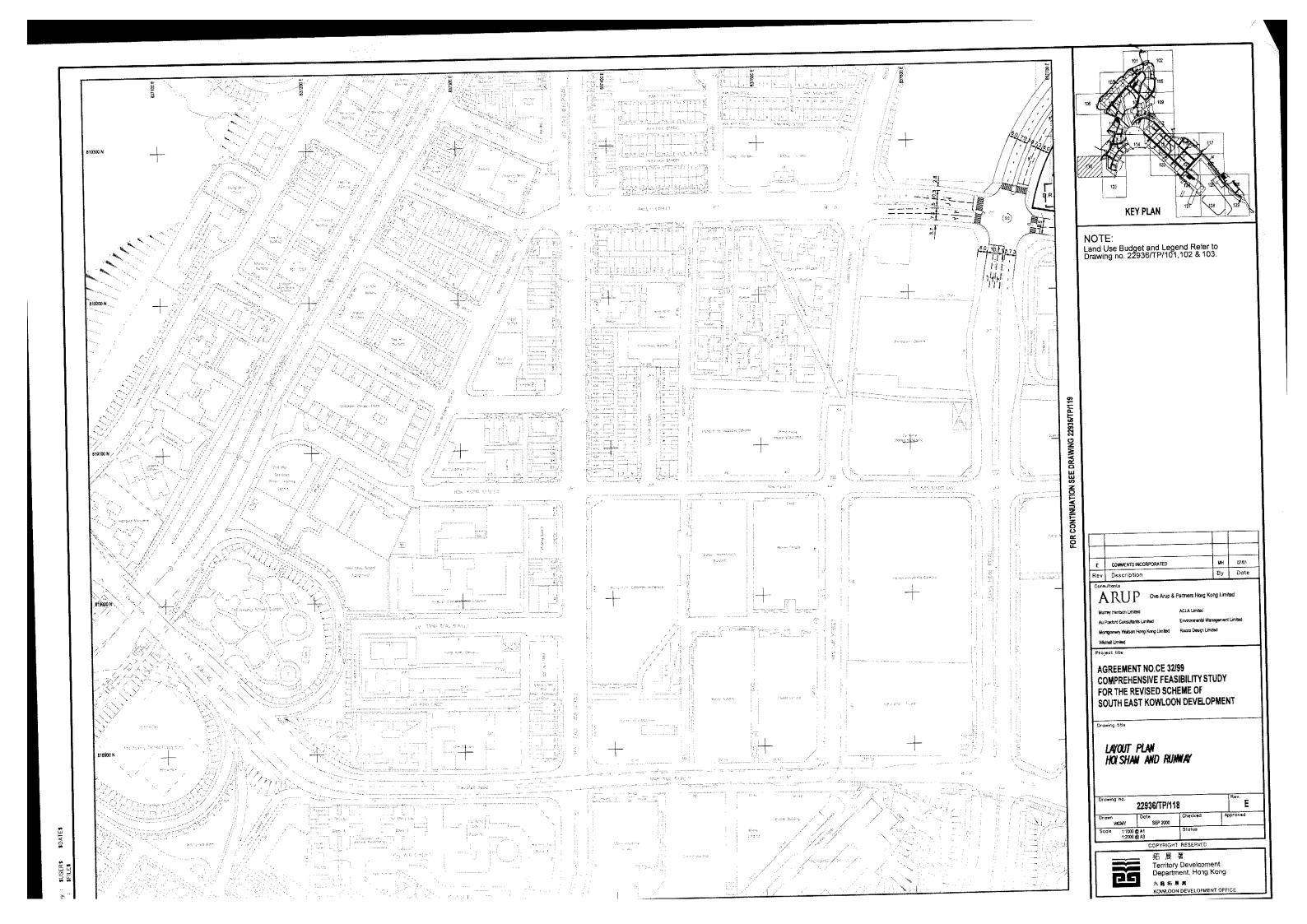


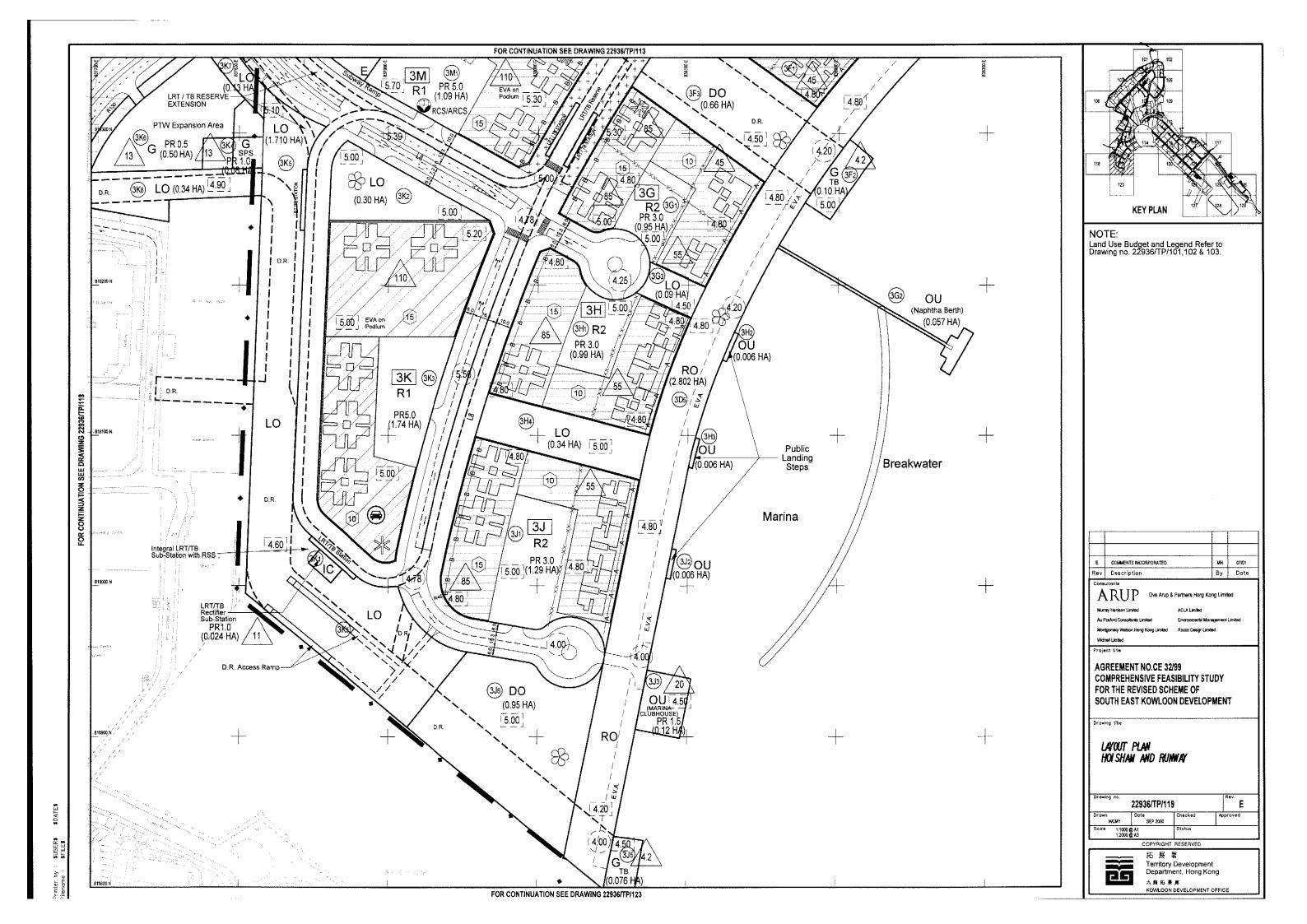


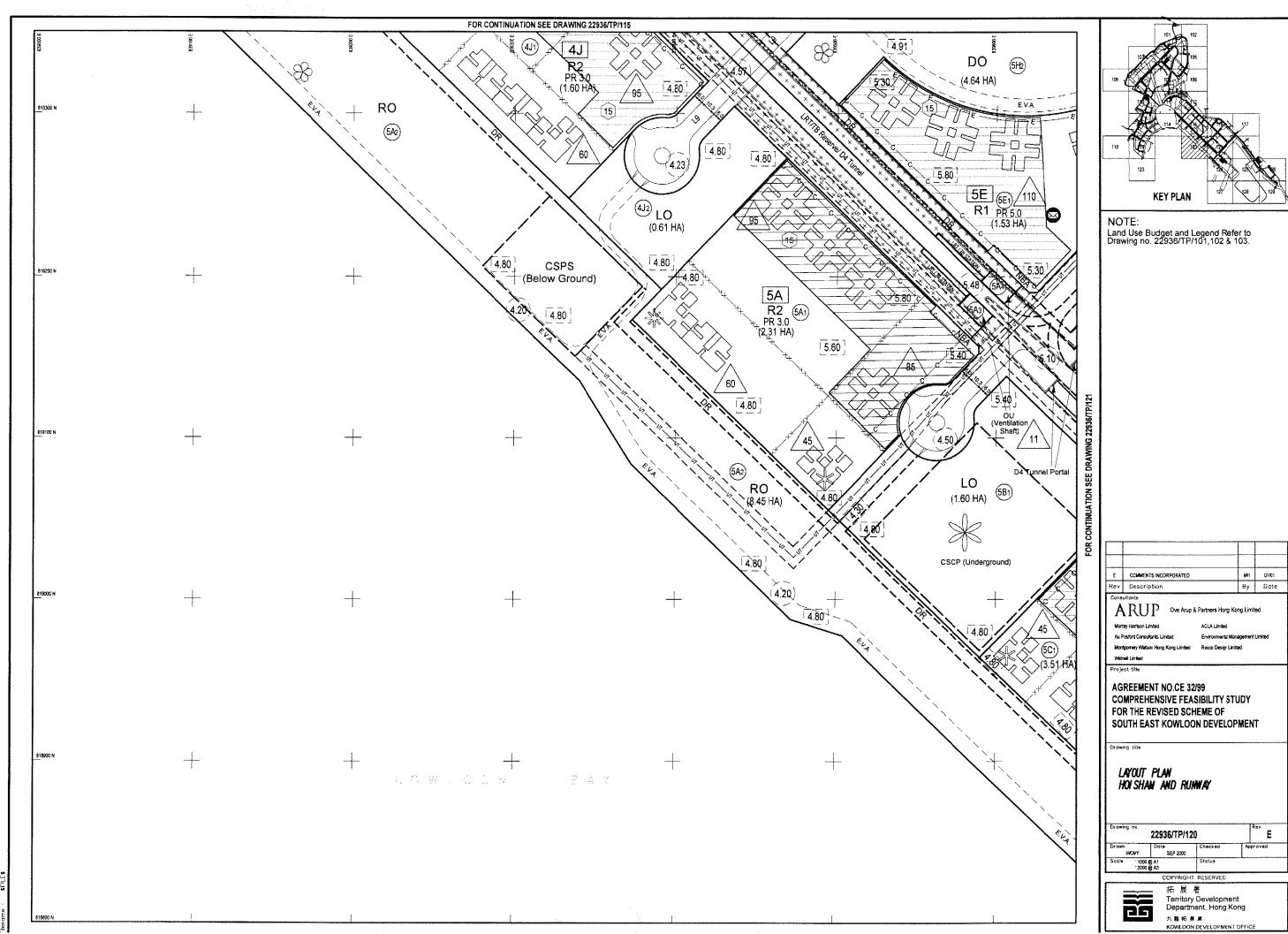




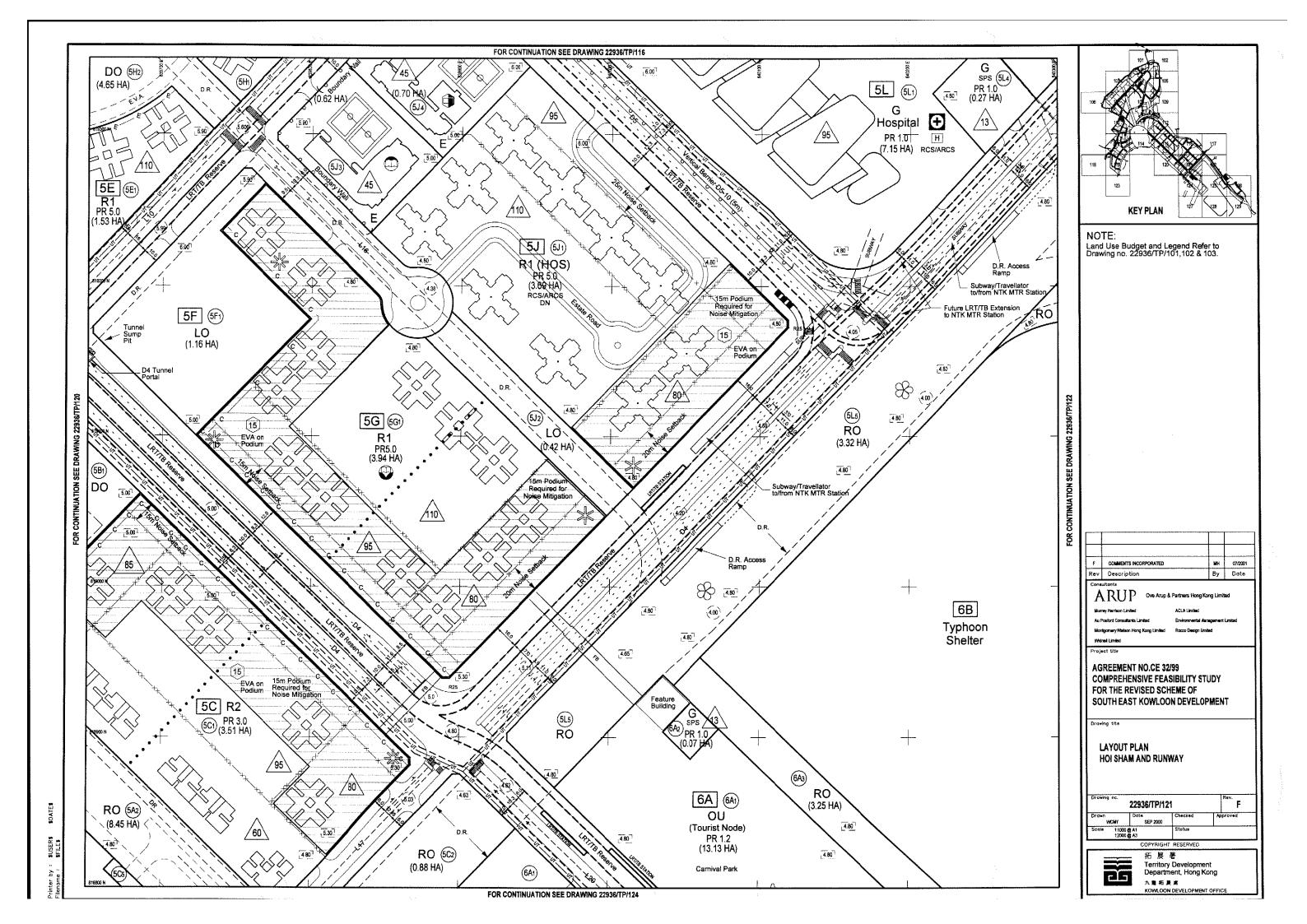


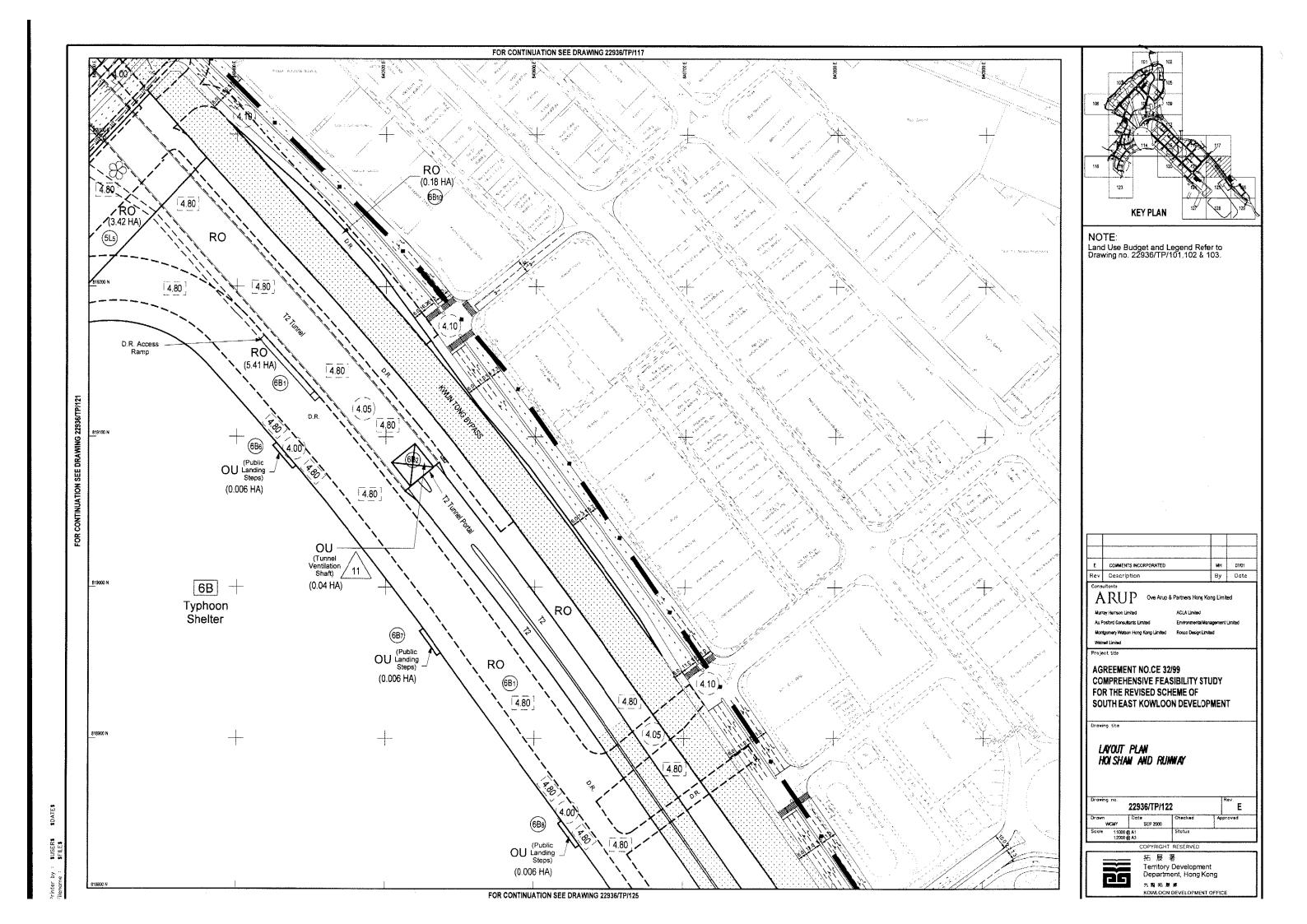




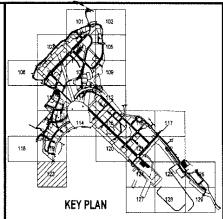


by : SUSER\$ SDATES







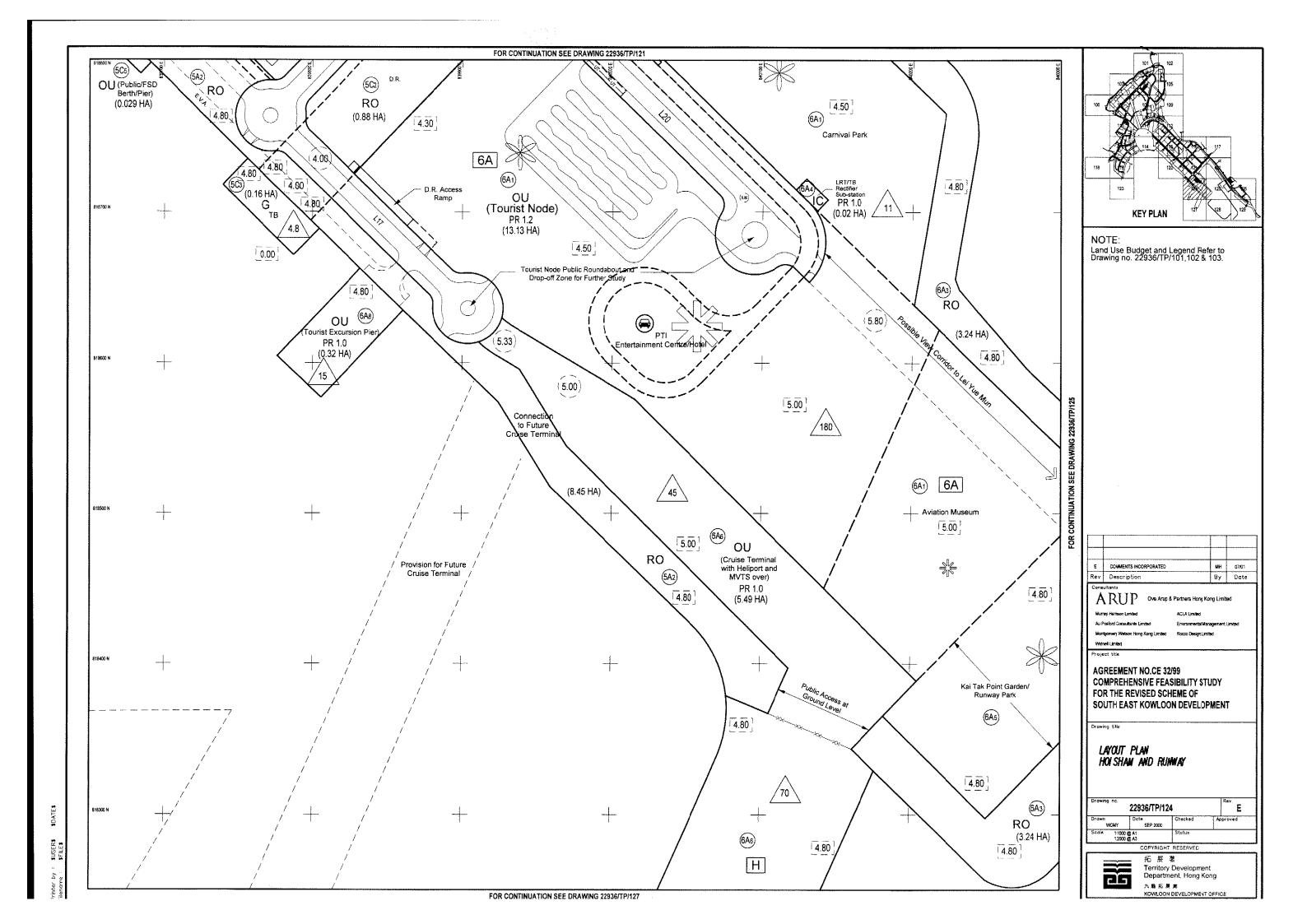


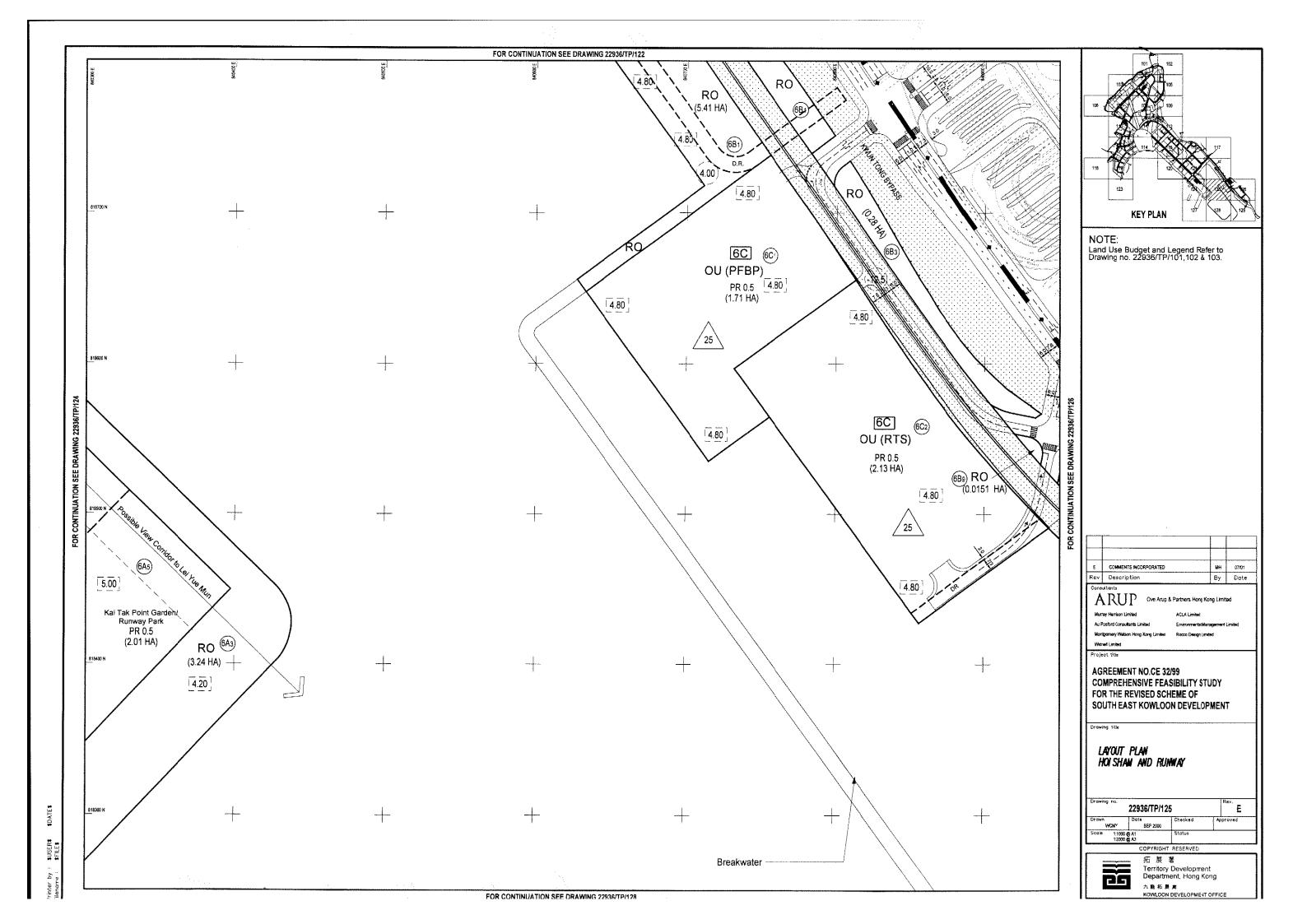
E	COMMENTS INCORPORATED	MH	07/01
Rev	Description	Ву	Date

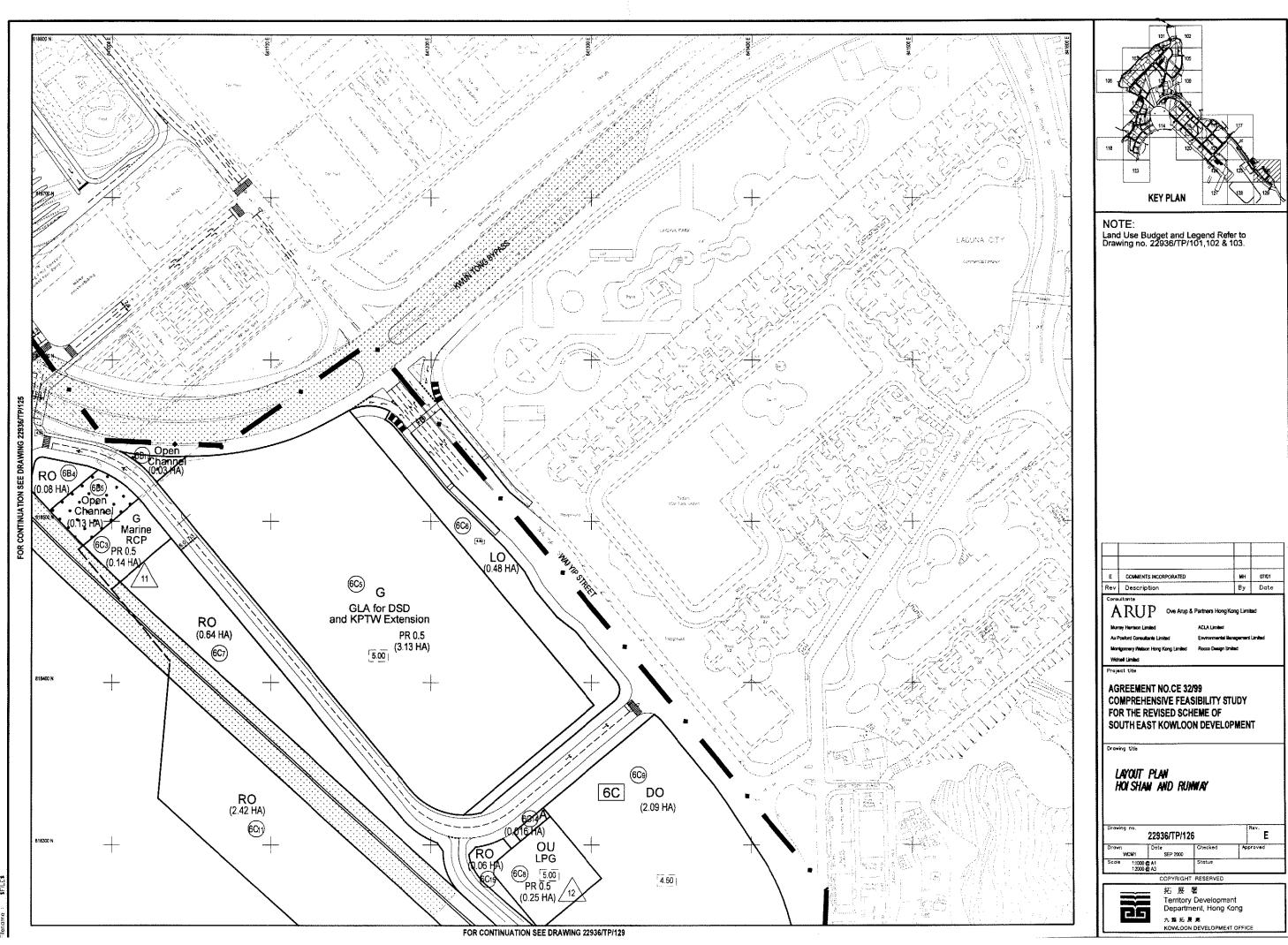
AGREEMENT NO.CE 32/99 COMPREHENSIVE FEASIBILITY STUDY FOR THE REVISED SCHEME OF

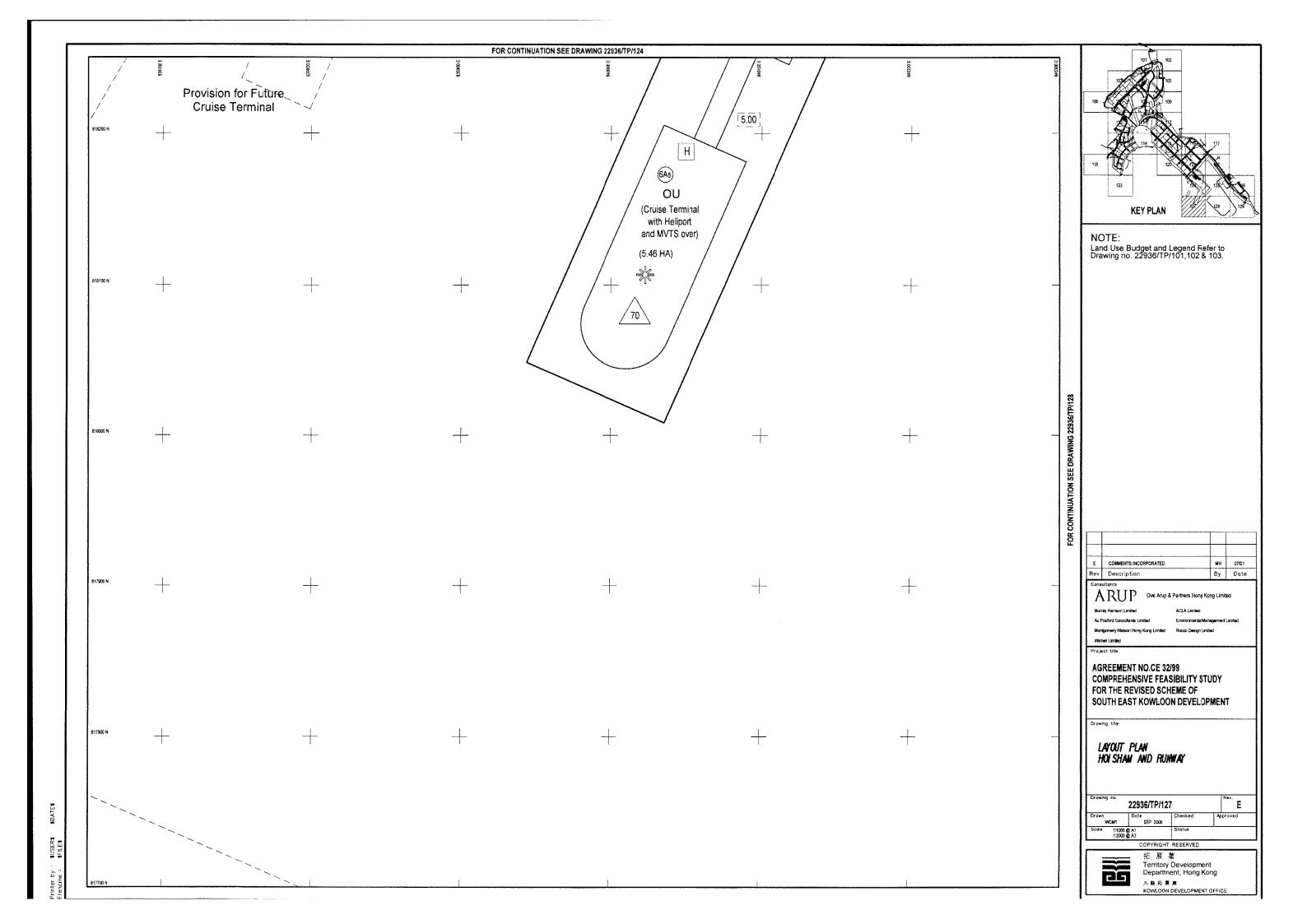
Orawing		22936/TP/123			Rev.	
Drawn W	CMY	Date SEP 2000	Checked	4	proved	
Scole 1 1000 @ A1 1 2000 @ A3		Stotus		.,		

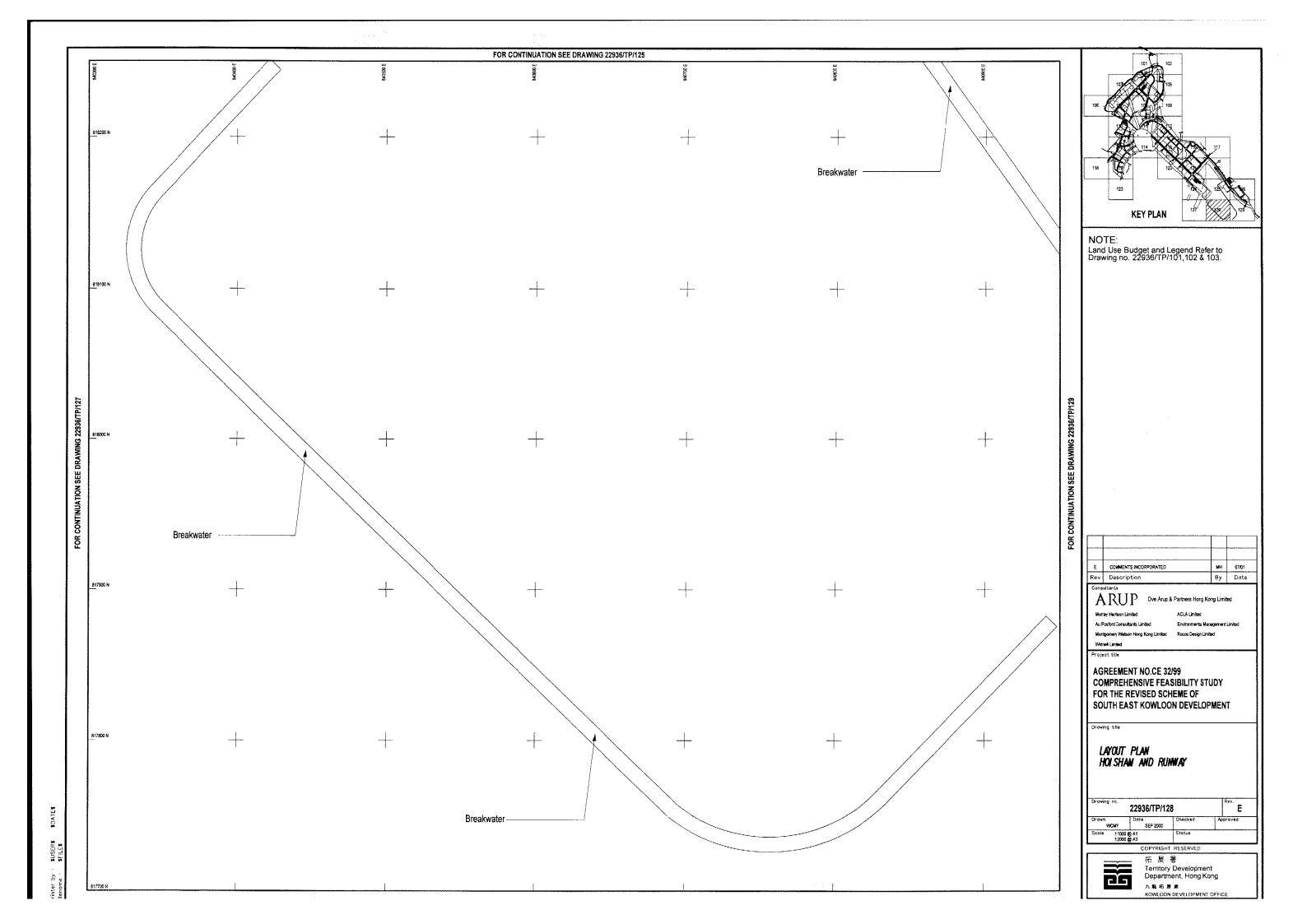
拓 展 署 Territory Development Department, Hong Kong

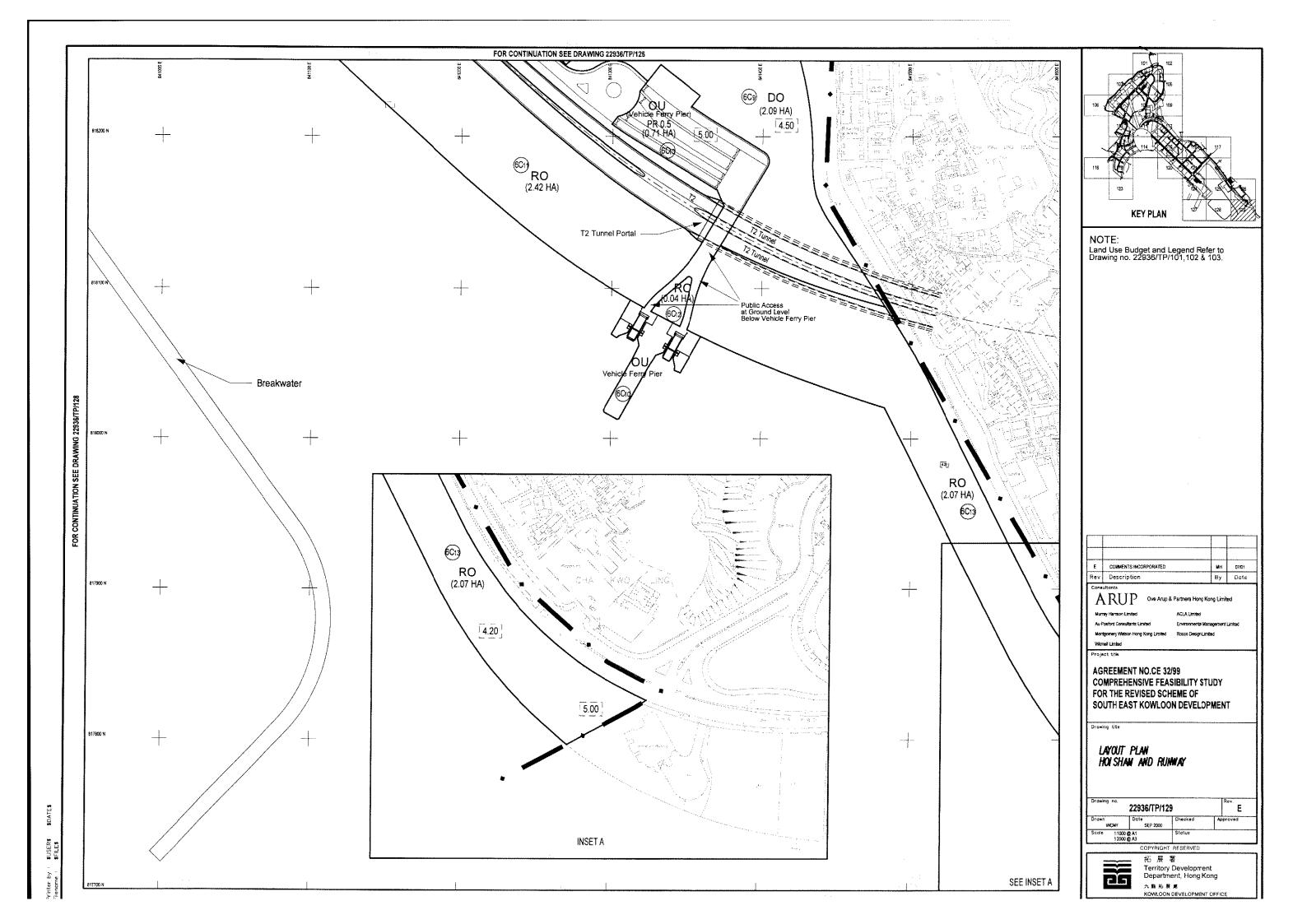


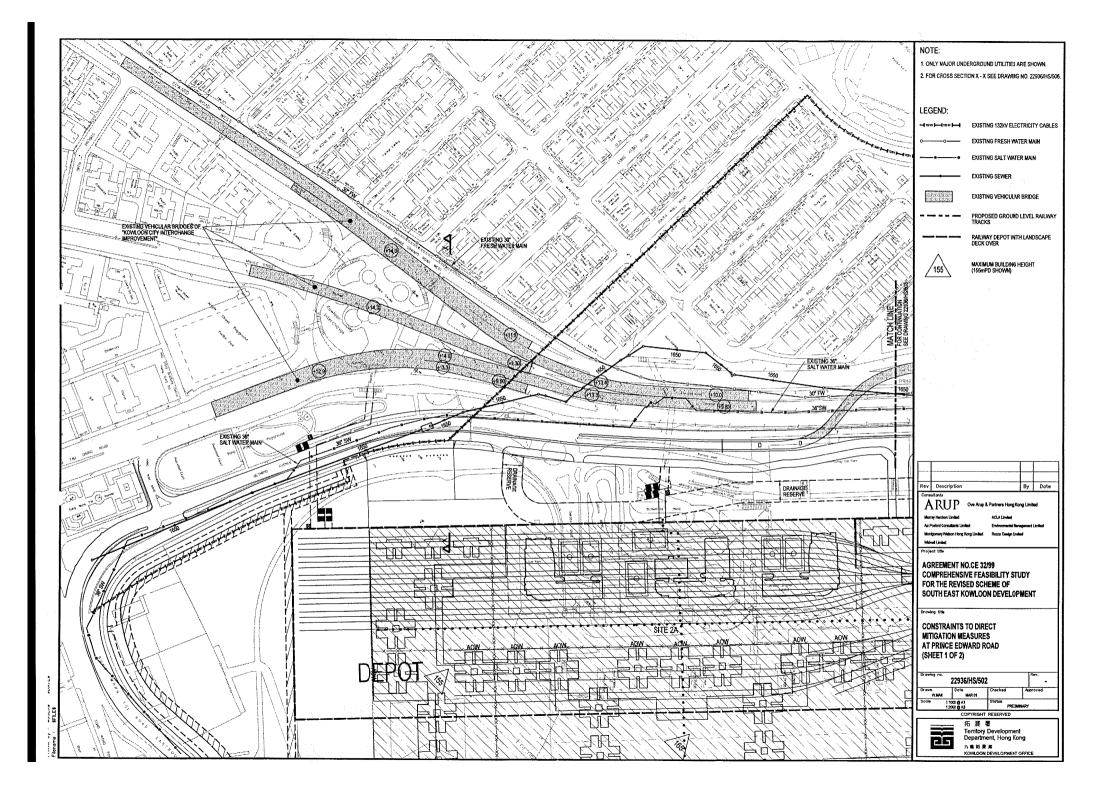


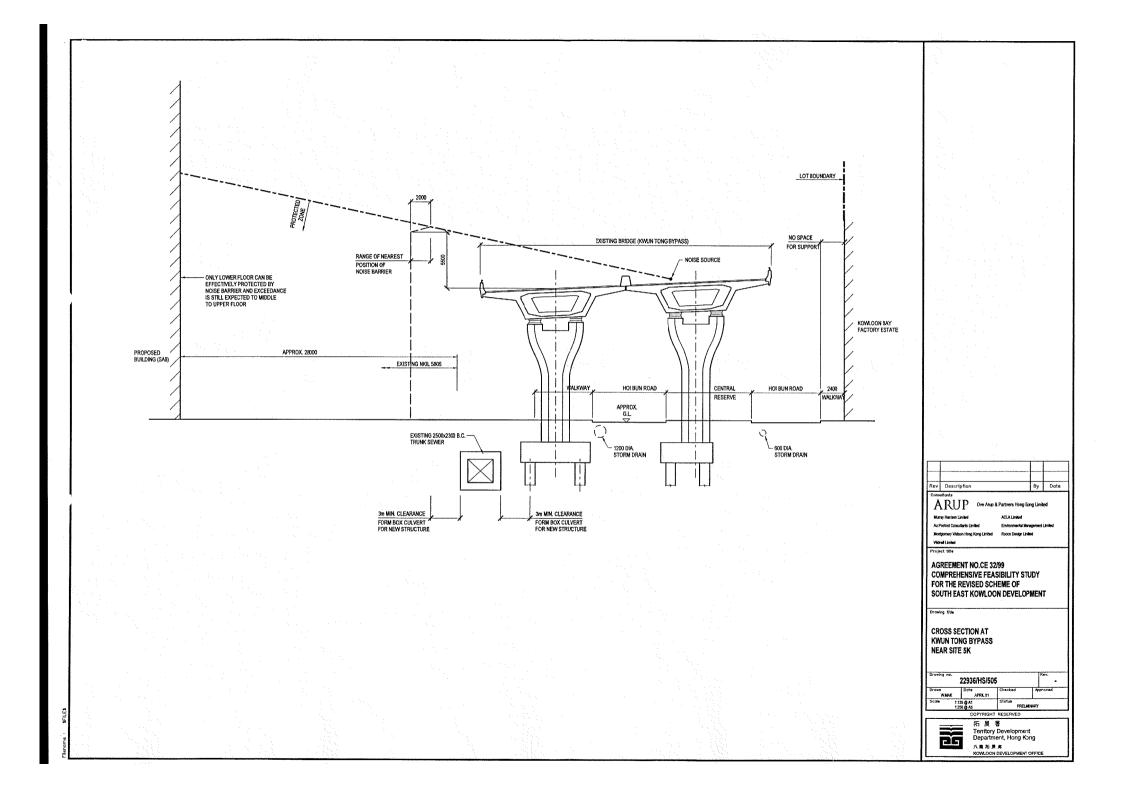


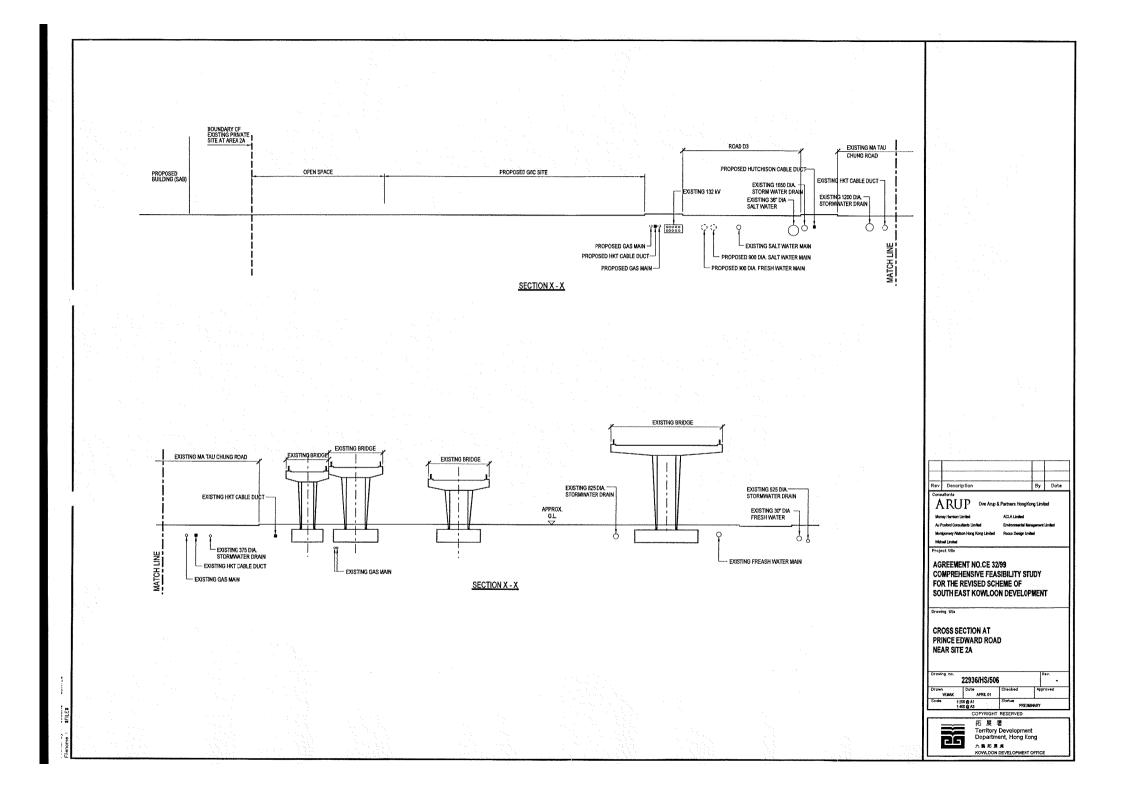


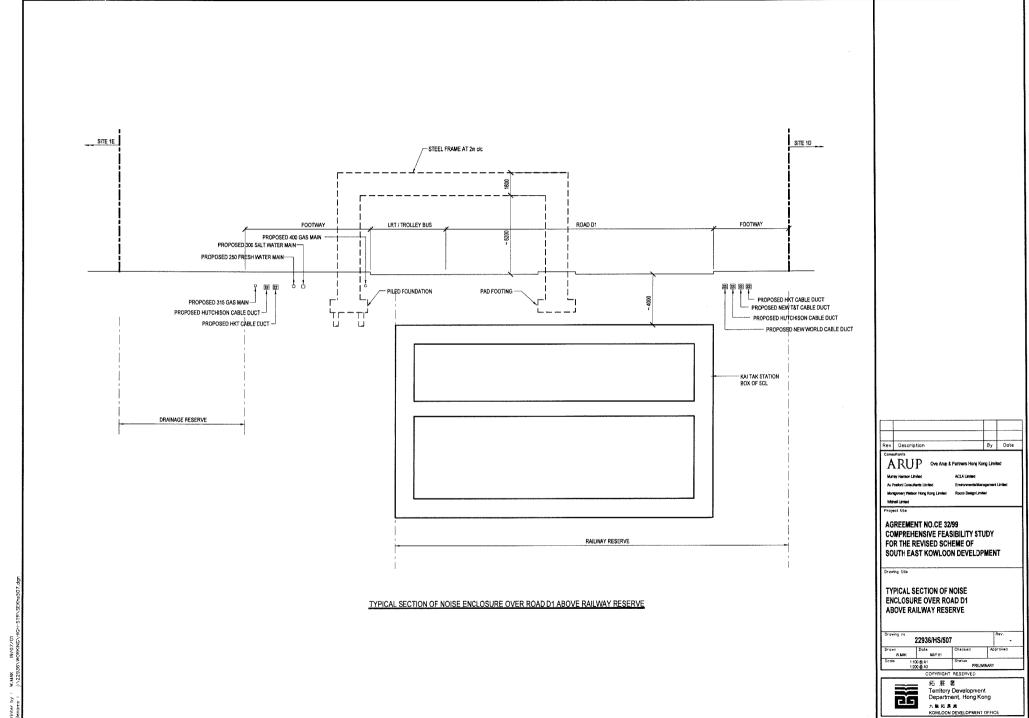




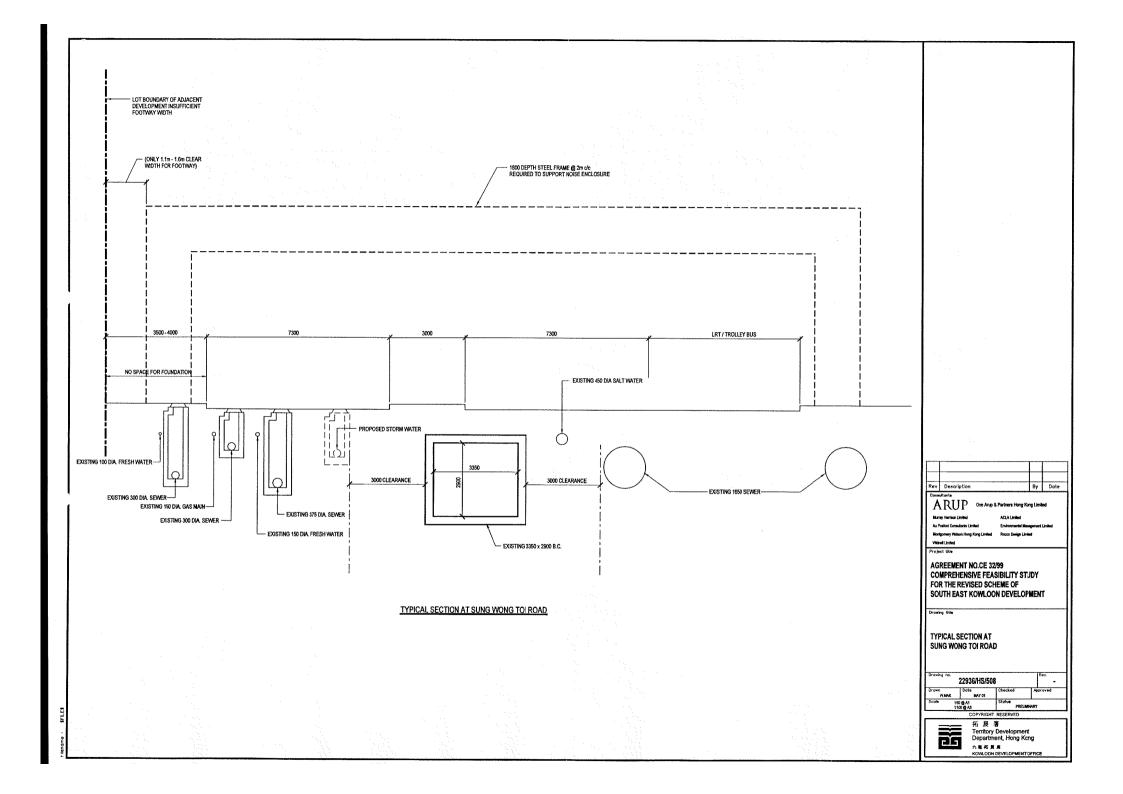


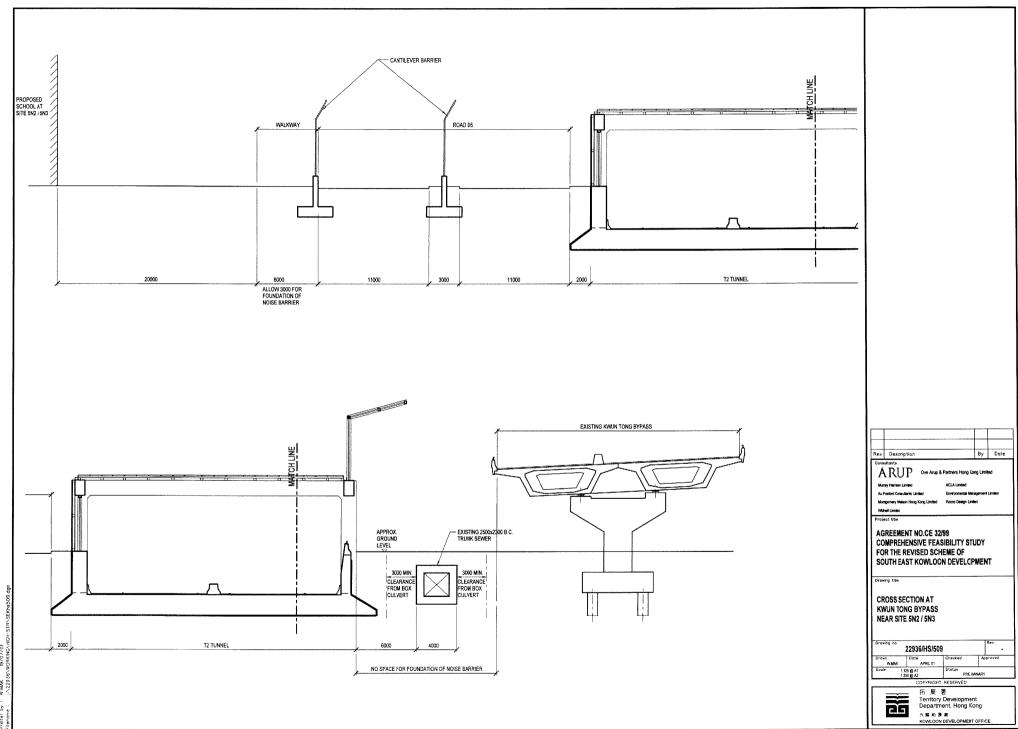




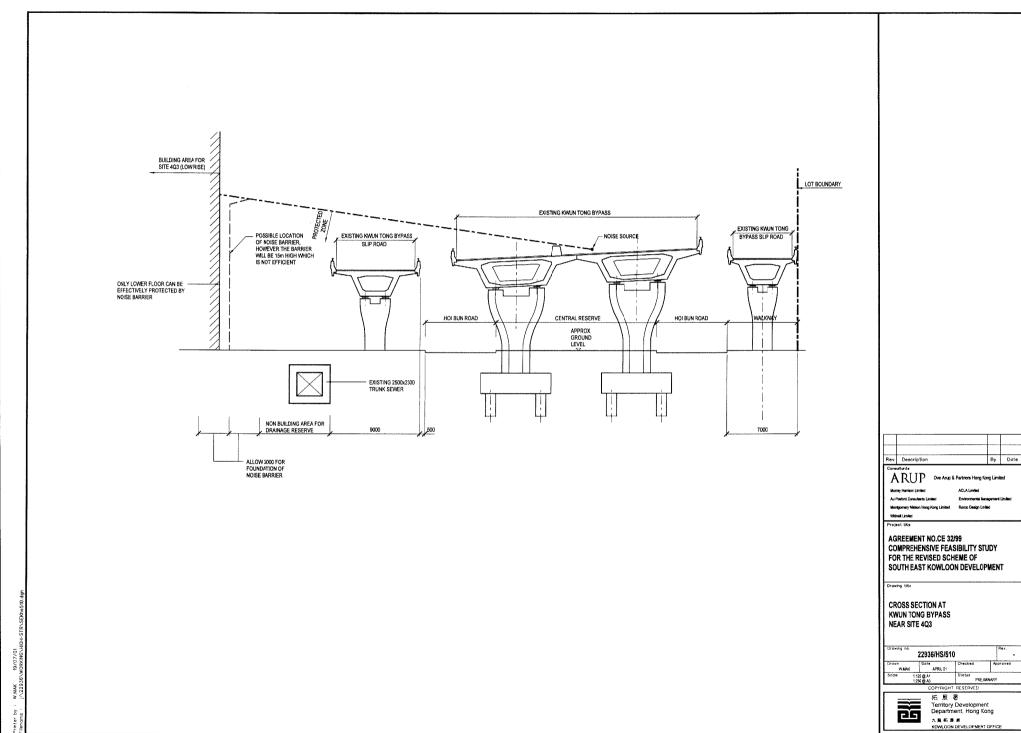


Cut Fe : SE05507.004

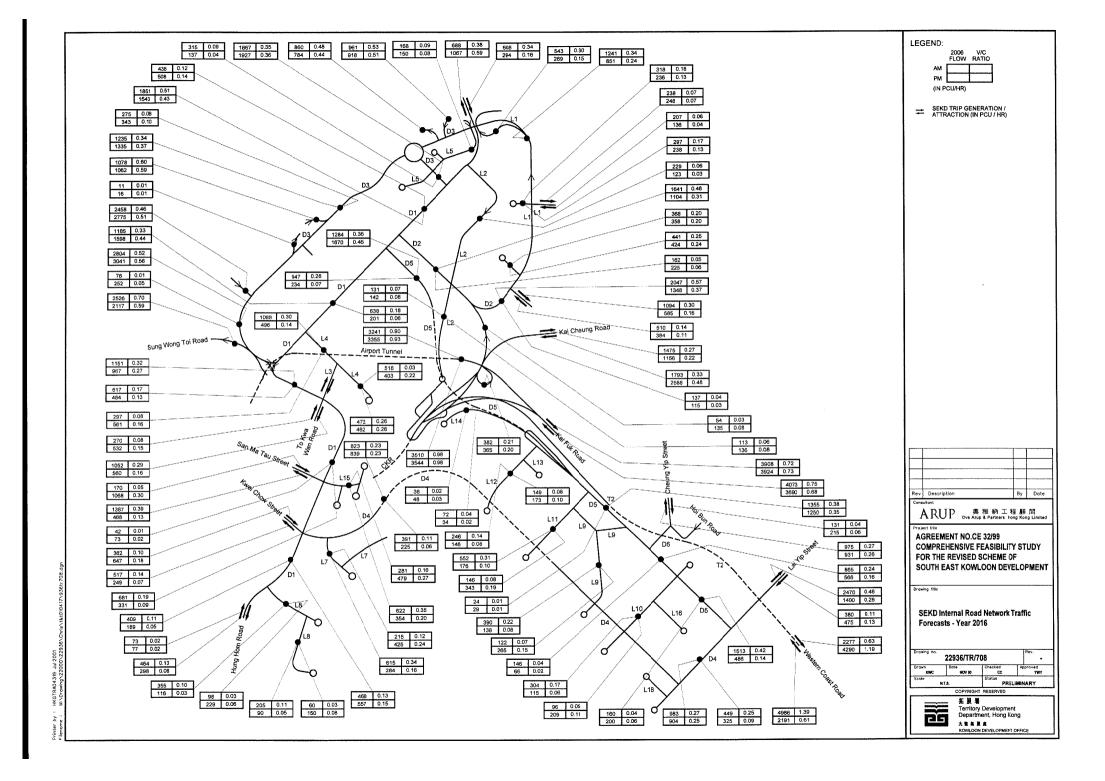


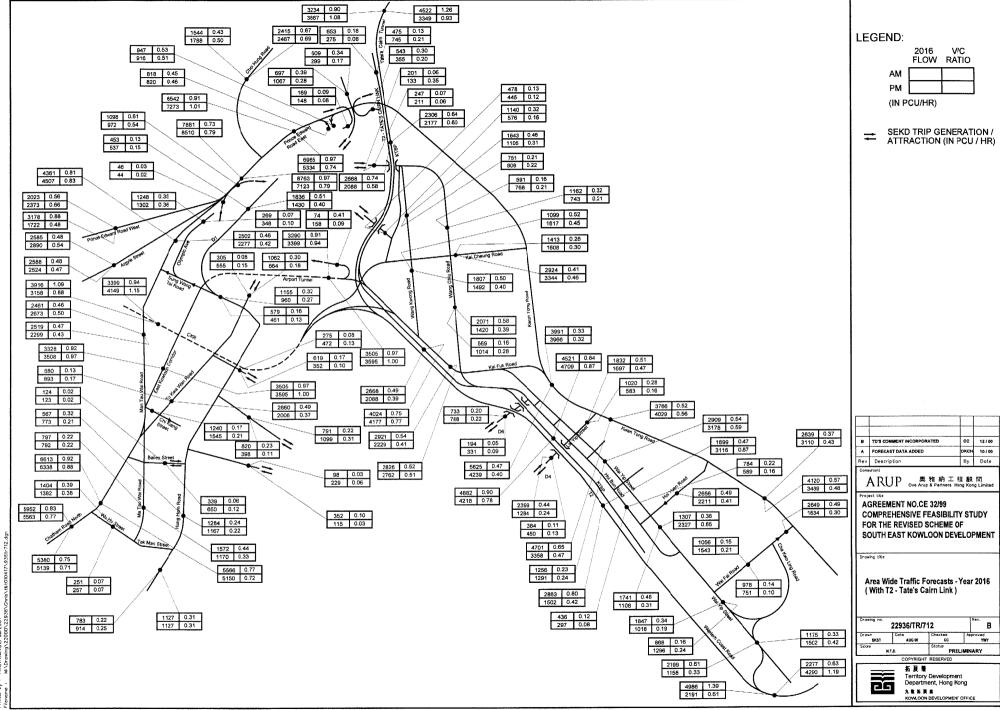


Certifie SERVISOR DGN



CarFile: SEXPS510:0GN





: HKGTRA04319 Jul 2001

Printer by: HKG