Project: Harbour Area Treatment Scheme (HATS) Stage 2A: Built Heritage Impact Assessment – Investigation	Location: Fortress Hill	Ref # HATS-01
Originally Recorded: 14/05/07	Updated On: N/A	
Original Usage: Former club house of the Royal Hong Kong Yacht Club	Current Usage: Governm	ent
Orientation: North	Map Reference: #12 Oil S	treet
Construction Date: Early part of the 20 th Century	Ownership: Government	
Setting: Urban commercial district	Historical Associations: N	one
Condition: Good	Degree of Modification: Low	
Architectural Significance: High	Cultural Significance: Moderate	

Description: Red brick building with covering over some upper sections. Two large rectangular two storey buildings with single storey middle section, side buildings also single storey. Tile roof with black covered chunam rolls. Roofs of the two strory sections of the building are supported by wooden brackets. The area in front of the building has mature trees.

Inscriptions: None

Additional Notes: The site was vacated by the HKRYC around 1940 when it was moved to Kellett Island. Grade II Historical Building.



View of the Former Yacht Club House(前香港皇家遊艇會會所) at Electric Road (HATS-01)



Close up of central rear section of the former Yacht Club House (前香港皇家遊艇會會所) at Electric Road (HATS-01)

Project: Harbour Area Treatment Scheme (HATS) Stage 2A: Built Heritage Impact Assessment – Investigation	Location: Fortress Hill Ref # HATS-02	
Originally Recorded: 15/05/07	Updated On: N/A	
Original Usage: Temple	Current Usage: Temple	
Orientation: Northwest	Map Reference: 158-160 Electric Road	
Construction Date: Unknown	Ownership: Private	
Setting: Urban commercial district	Historical Associations: None	
Condition: Good	Degree of Modification: High	
Architectural Significance: Low	Cultural Significance: High	

Description: Metal and glasss building with granite wall along roadside. Area in the compound has trees. Modern gate with inscription leading into the compound.

Inscriptions: 岳王古廟

Additional Notes: None



Ngo Wong Temple (岳王古廟) on Electric Road near North Point (HATS -02)

Project: Harbour Area Treatment Scheme (HATS) Stage 2A: Built Heritage Impact Assessment – Investigation	Location: Sai Ying Ref # HATS-03 Pun
Originally Recorded: 24.08.06	Updated On: N/A
Original Usage: Shophouse (shop on ground floor, residences above)	Current Usage: Shop on ground floor, upper stories vacant/ storage
Orientation: South	Map Reference: #207 Des Veoux Rd West
Construction Date: Unknown	Ownership: Private
Setting: On the corner of two streets in a mixed commercial and residential area of Hong Kong Island	Historical Associations: None
Condition: Fair (structure is in need of repair)	Degree of Modification: Low
Architectural Significance: Moderate	Cultural Significance: Moderate

Description: Four storey rectangular concrete structure with flat roof. The ground floor has retained the original architectural style of shop in central and back section of the building with a covered area over pavement supported by two pillars. The three upper stories each have rooms above the front section. The front section of the building has windows over urn style balusters. The eastern side of the building (upper 3 floors) have three decorative balconies each with four paned window above. The building is painted cream in colour.

Inscriptions: None

Additional Notes: This is a rare example of a historical (i.e. non-renovated) shop house style building retaining its original function in Hong Kong. Thus both architecturally and culturally significant.



View of the old shophouse at 207 Des Veoux Rd West (HATS-03) 中環德輔道西 207 號

Project: Harbour Area Treatment Scheme (HATS) Stage 2A: Built Heritage Impact Assessment – Investigation	Location: Western District	Ref # HATS - 04
Originally Recorded: 24.08.06	Updated On: N/A	1
Original Usage: Shophouse (shop on ground floor, residential above)	Current Usage: Shop on ground floor, upper stories vacant/ storage	
Orientation: South	Map Reference: #67 West	and 69 Des Veoux Rd
Construction Date: Unknown	Ownership: Private	
Setting: On busy commercial street, there are modern structures on either side of the buildings.	Historical Associations: None	
Condition: Fair (building is in need of repairs)	Degree of Modification: #69 Moderate (Upper façade has been modernised) #67 Low (Original features still present on façade)	
Architectural Significance: #69 Moderate; #67 High	Cultural Significance historically intact un	
Description: Two traditional shop house structures with ground floor shops and projecting roof over pavement supported by pillars. #69 has modern covering on ground level façade; #67 has traditional style façade covering. #69 has modern windows on façade and #67 has traditional shutter style windows on 1 st and 2 nd floor.		
Inscriptions: 大森海味		
Additional Notes: None		



View of the two shophouses at 67 and 69 Des Veoux Road (HATS – 04) 中環德輔道西 67, 69 號

Project: Harbour Area Treatment Scheme (HATS) Stage 2A: Built Heritage Impact Assessment – Investigation	Location: Western Market in Central	Ref # HATS-05
Originally Recorded: 01.03.07	Updated On: N/A	
Original Usage: Public Market	Current Usage: Commerce restaurants	cial shops and
Orientation: North	Map Reference: N/A	
Construction Date: 1906	Ownership: Government	
Setting: The market building is located in an urban commercial district on Hong Kong Island. The market faces onto a busy road. Reclamation has separated the building from its original waterfront location.	g	
Condition: Excellent	Degree of Modification: I	LOW
Architectural Significance: High	Cultural Significance: Hi	gh

Description: Edwardian style brick structure. The exterior of the building has been painted. The building has three floors with four corner towers. Decorative features include rounded arches and bandaged brickwork

Inscriptions: "Western Market" over the entrance

Additional Notes: This is one of the few remaining historical market buildings in Hong Kong. The market originally consisted of two blocks, the larger block which was formerly located at Queen's Road in Central was built in 1868 and demolished in 1980.



View of Western Market (HATS-05) 前上環街市 (西港城)

Project: Harbour Area Treatment Scheme (HATS) Stage 2A: Built Heritage Impact Assessment – Investigation	Location: Central District	Ref # HATS-06
Originally Recorded:	Updated On: N/A	
Original Usage: Public Pier	Current Usage: Public P	ier
Orientation: N/A	Map Reference: N/A	
Construction Date: 1957	Ownership: Government	t
Setting: On Victoria Harbour, Hong Kong Island	Historical Associations: landing area during the Period for Governors an family.	British Colonial
Condition: Good	Degree of Modification:	Low
Architectural Significance: Moderate	Cultural Significance: H	igh
Description: Concrete base and pillars with small rectangular concrete building with kiosk. Roof over larger area.		
Inscriptions: "Queen's Pier" 皇后碼頭		
Additional Notes:		
Grade I Structure. The Structure has been dismantled pending reconstruction.		



English sign at Queen's Pier (HATS-06) 皇后碼頭



Chinese sign at Queen's Pier (HATS-06) 皇后碼頭

Project: Harbour Area Treatment Scheme (HATS) Stage 2A: Built Heritage Impact Assessment – Investigation	Location: Southern District	Ref # HATS-07
Originally Recorded:	Updated On: N/A	
Original Usage: Mount Davis Battery and Western Fire Command Headquarters	Current Usage: Abandon	ned
Orientation: N/A	Map Reference: N/A	
Construction Date: Completed in 1912	Ownership: Government	
Setting: Summit of Mount Davis	Historical Associations: None	
Condition: Good	Degree of Modification: Low	
Architectural Significance: Moderate	Cultural Significance: Hi	gh

Description: Series of battery buildings and a series of 9.2 inch gun emplacements. The site was attacked by the Japanese during the Second World War and part sustained heavy damage. A site near the summit of Mount Davis is also the site as the Western Fire Command Headquarters

Inscriptions: N/A

Additional Notes:



Gun emplacement at Mt. Davis (HATS-07) 摩星嶺炮台炮床



bunker at Mt. Davis (HATS-07) 摩星嶺炮台掩蔽體



Gun emplacement at Mt. Davis (HATS-07) 摩星嶺炮台炮床

Project: Harbour Area Treatment Scheme (HATS) Stage 2A: Built Heritage Impact Assessment – Investigation	Location: Kennedy Town	Ref # HATS-08
Originally Recorded: 15/05/07	Updated On: N/A	
Original Usage: Lo Pan Temple	Current Usage: Lo Pan T	emple
Orientation: North	Map Reference: #15 Chin	g Lin Terrace
Construction Date: 1884	Ownership: Private	
Setting: Residential area on hillside terrace, footpath only, no cars.	Historical Associations: N	None
Condition: Good	Degree of Modification: Low	
Architectural Significance: High	Cultural Significance: Hi	gh

Description: Green brick structure with elaborate decorative features. Façade with piers at either end and three cut granite steps across the entire length of the façade. Decorative frieze panels across the top of the façade and also two panels with ceramic figures on either side of the entrance. Entranceway has cut granite frame with carved stone. Golden inscription above the door and red painted inscriptions on either side of the door. Stylised wok yee gables and decorative frieze panels.

Inscriptions: 魯班先師廟

Additional Notes: This is the only temple dedicated to Lo Pan (the protector of builders and contractors) it was constructed by the contractors Guild. Grade I Historical Building.



Lo Pan Temple (HATS-08) 魯班先師廟

Project: Harbour Area Treatment Scheme (HATS) Stage 2A: Built Heritage Impact Assessment – Investigation	Location: Kong Sin Wan	Ref # HATS-09
Originally Recorded: 15/05/07	Updated On: N/A	
Original Usage: Cable House	Current Usage: Within w school building	ork site of new
Orientation: West	Map Reference: Kong Si	n Wan Road
Construction Date: Early part of the 20 th Century	Ownership: Government	
Setting: In school grounds	Historical Associations: N	None
Condition: Good	Degree of Modification: l	Low
Architectural Significance: Moderate	Cultural Significance: Lo)W
Description: Plain concrete structure square section with extension. Ventilation openings on the roof with concrete coverings that have been painted with camouflage pattern. No decorative features.		
Inscriptions: None		
Additional Notes: None		



View of the northeastern corner of the old cable house at Kong Sin Wan (HATS-09) 鋼線灣前大東電報局電報站



View of the southeastern corner of the old cable house at Kong Sin Wan (HATS-09) 鋼線灣前大東電報局電報站

Project: Harbour Area Treatment Scheme	
(HATS) Stage 2A: Built Heritage Impact	
Assessment – Investigation	Area, Block 318)
Originally Recorded: 01.03.07	Updated On: N/A
Original Usage: Prison Watch Tower	Current Usage: Military
Orientation: Door facing SSW	Map Reference: N/A
Construction Date: Between 1863 and 1866	Ownership: PLA
Setting: The tower is located on the eastern	Historical Associations: The structure was
side of the island. The tower is currently set	originally built for a prison that was never
at the roads edge with pavement up to its foundation.	used.
Condition: Very Good (some vegetation growth on side walls)	Degree of Modification: Low
Architectural Significance: High	Cultural Significance: High
	·

Description:

Block 318: Octagonal two storey structure. The ground floor is constructed of granite masonry blocks with quoins at the corners. There are small slit like openings in the stone work. The upper floor of the building has an exterior covered in render with quoins on all of the corners and a cornice (with dentil style decoration). The roof is Chinese style with round chunam covered end tiles. There is a modern wooden door on the ground floor at ground level and directly onto the pavement. There are modern glass windows in the upper storey.

Inscriptions: None



Old Prison Area, Block 318 第三百一十八座(舊監獄範圍)



Old Prison Area, wall attached to Block 318 第三百一十八座(舊監獄範圍)

Project: Harbour Area Treatment Scheme (HATS) Stage 2A: Built Heritage Impact Assessment – Investigation	Location: Stonecutters Island (Old Prison Area, Block 319)
Originally Recorded: 01.03.07	Updated On: N/A
Original Usage: Prison Watch Tower	Current Usage: Military
Orientation: Northeast	Map Reference: N/A
Construction Date: Between 1863 and 1866	Ownership: PLA
Setting: The building is located on the eastern side of the island It is situated at the current roadside and at the end of a stone wall.	Historical Associations: The structure was originally built for a prison that was never used.
Condition: Excellent	Degree of Modification: Exterior low (air- conditioning and electricity added, modern windows)
Architectural Significance: High	Cultural Significance: High

Description:

Block 319: Octagonal tower with two stories. Ground floor has a concrete foundation with cut granite block walls. There are two doors the first faces in a northerly direction and is situated above the current ground level and is reached by a set of concrete steps. The door is made of vertical wooden boards and painted white. The other door faces in a southerly and is set at ground level. There are four projecting granite brackets over the doorway. The exterior of the first floor of the building is covered in render and painted white with black trim, painted quoins and cornice with dentil pattern decoration. There are small slit windows on the ground floor. The roof of the building is similar to that of Block 318 with chunam covered round end tiles.

Inscriptions: None



Old Prison Area, Block 319 (front view)第三百一十九座(舊監獄範圍)



Old Prison Area, Block 319 (side view)第三百一十九座(舊監獄範圍)

Project: Harbour Area Treatment Scheme (HATS) Stage 2A: Built Heritage Impact	Location: Stonecutters Ref # HATS-12 Island (Old Prison
Assessment – Investigation	Area, Block A)
Originally Recorded: 01.03.07	Updated On: N/A
Original Usage: Part of the old prison	Current Usage: Military
Orientation: The south-east side of the building is currently being used as the entrance. It was not possible to tell if this was the original entrance.	Map Reference: N/A
Construction Date: Between 1863 and 1866	Ownership: PLA
Setting: The building is situated in an area containing a number of newly built buildings. The northern facing side of the building faces directly onto the road.	Historical Associations: The structures were originally built for a prison that was never used.
Condition: Excellent	Degree of Modification: Exterior low
Architectural Significance: High	Cultural Significance: High

Description:

Rectangular two storey building with cut granite masonry ground floor exterior and render covered first floor exterior walls. The northwest facing wall has two projecting bays (5 sided) on either side of the doorway (modern wooden door set in niche; rounded roman style arch with keystone). The window above the doorway on the first floor has similar flat arch around it. The windows in the bays are on the first floor only and consist of narrow slits. The other parts of the building have modern windows and doors.

The bay sections have quoins, the other corners of the building are undecorated. The first floor is painted white and has cornice with black painted trim. Details of the roof were not possible to discern from the ground, apart from the fact that it was flat.

Inscriptions: None



Old Prison Area, Block A (Rear elevation) A 座(舊監獄範圍)



Old Prison Area, Block A (Side elevation) A 座(舊監獄範圍)

Project: Harbour Area Treatment Scheme (HATS) Stage 2A: Built Heritage Impact Assessment – Investigation	Location: Stonecutters Island (Old Prison Area, Block 322) Ref # HATS-13	
Originally Recorded: 01.03.07	Updated On: N/A	
Original Usage: Unknown (Associated with the military history of Stonecutters Island)	Current Usage: Military	
Orientation: North-west	Map Reference: N/A	
Construction Date: Unknown	Ownership: PLA	
Setting: The block is located at the north- western end of the old prison area. There is a garden area between the building and the current road.	Historical Associations: Stonecutters Island as a military base	
Condition: Good	Degree of Modification: Exterior low (modern gates and doors, aircon added)	
Architectural Significance: Moderate	Cultural Significance: Moderate	
Description:		
Single storey concrete structure (rectangular) with doors into individual units on the north-western facing side of the building. The original doors have been replaced by modern ones and modern metal gates have added. The building has a colonnade with slightly rounded arches between the support pillars. The roof of the building is Chinese style with chunam covered tiles		

Inscriptions: None



View of the setting of Block 322 (Old Prison Area)第三百二十二座(舊監獄範圍)



Block 322 (Old Prison Area) View of the façade 第三百二十二座(舊監獄範圍)

Project: Harbour Area Treatment Scheme	Location: Stonecutters Ref # HATS-14
(HATS) Stage 2A: Built Heritage Impact Assessment – Investigation	Island (Old West Battery, Block 29)
Originally Recorded: 01.03.07	Updated On: N/A
Original Usage: Military	Current Usage: Military
Orientation: Southeast	Map Reference: N/A
Construction Date: Unknown	Ownership: PLA
Setting: Near to the former West Battery and near the current battery. Building faces onto a road and has wooded area behind.	Historical Associations: Stonecutters' Island as a military base
Condition: Excellent; building has been maintained and undergone regular maintenance	Degree of Modification: Low
Architectural Significance: Moderate	Cultural Significance: Moderate
Description: A single storey rectangular concrete structure with small annex on southern	

Description: A single storey rectangular concrete structure with small annex on southern end. The main building has a pitched roof with chimney at southern end and the annex a flat roof. There is a raised porch at the front of the main section of the building, flat roof supported by square columns. The building has been painted a cream colour with black trim around the roof edges.

Inscriptions: None



Side view of Block 29 (Old West Battery) 第二十九座(舊西炮台)



Front view of Block 29 (Old West Battery)第二十九座(舊西炮台)

Project: Harbour Area Treatment Scheme (HATS) Stage 2A: Built Heritage Impact Assessment – Investigation	Location: Stonecutters Island (Old West Battery, Block 35)	
Originally Recorded: 01.03.07	Updated On: N/A	
Original Usage: Military	Current Usage: Military	
Orientation: South-west	Map Reference: N/A	
Construction Date: Unknown	Ownership: PLA	
Setting: Located at the roadside with other structures around it.	Historical Associations: Stonecutters' Island as a military base	
Condition: Excellent	Degree of Modification: Moderate (the building has been renovated, modern windows and doors added)	
Architectural Significance: Low	Cultural Significance: Moderate	
Description: Small rectangular shaped building; single storey, flat roof.		
Inscriptions: None		
Additional Notes: Grade III historical building		



View of Block 35 (Old West Battery)第三十五座(舊西炮台)

Project: Harbour Area Treatment Scheme (HATS) Stage 2A: Built Heritage Impact Assessment – Investigation	Location: Stonecutters Island (Old West Battery, Block 36) Ref # HATS-16
Originally Recorded: 01.03.07	Updated On: N/A
Original Usage: Military	Current Usage: Military
Orientation: Southwest	Map Reference: N/A
Construction Date: Unknown	Ownership: PLA
Setting: In a slightly lower section of the West Battery.	Historical Associations: Stonecutters' Island as a military base
Condition: Excellent	Degree of Modification: Low to Moderate
Architectural Significance: Moderate	Cultural Significance: Moderate

Description: A long rectangular structure with a flat roof. Walls are constructed of brick with heavy coat of ochre red paint. The main building has a colonnade all around it, supported by square brick pillars, also painted red. The building has been modified through the addition of modern windows and doors.

Inscriptions: None



View of Block 36 (Old West Battery) 第三十六座(舊西炮台)



View of the façade of Block 36 (Old West Battery)第三十六座(舊西炮台)

Project: Harbour Area Treatment Scheme (HATS) Stage 2A: Built Heritage Impact Assessment – Investigation	Location: Stonecutters Island (Old West Battery, Block 37) Ref # HATS-17
Originally Recorded: 01.03.07	Updated On: N/A
Original Usage: Barracks	Current Usage: Military
Orientation: Southwest	Map Reference: N/A
Construction Date: Unknown	Ownership: PLA
Setting: On a flat section of paved area.	Historical Associations: Stonecutters' Island as a military base
Condition: Good	Degree of Modification: Moderate
Architectural Significance: Moderate	Cultural Significance: High

Description: Large rectangular two storey concrete building with flat roof and two storey colonnades on both lengths of the structure. The supporting columns on the ground floor have rounded arches for openings. The upper floor has square columns and openings. A modern metal balustrade has been installed on both floors, roughly similar to the traditional wrought iron style seen on colonial government structures in Hong Kong. The roof of the main structure and the colonnade are both flat.

Inscriptions: None



View of the façade and south-eastern side of Block 37 (Old West Battery) 第三十七座(舊西炮台)



View of the rear of Block 37 (Old West Battery)

第三十七座(舊西炮台)

Location: Stonecutters Ref # HATS-18
Island (Old West
Battery, Block 41)
Updated On: N/A
_
Current Usage: Military
Map Reference: N/A
Ownership: PLA
Historical Associations: Stonecutters"
Island as a military base
Degree of Modification: Moderate
Cultural Significance: High

Description: Large rectangular two storey concrete building with flat roof and two storey colonnades on both lengths of the structure. The supporting columns on the ground floor have rounded arches for openings. The upper floor has square columns and openings. Some of the arches on the ground floor have been filled in. The roof of the main structure and the colonnade are both flat. Modern windows and air-conditioning have been added to the building.

Inscriptions: None



View of the façade and south-eastern side of Block 41 (Old West Battery) 第四十一座(舊西炮台)



View of the rear of Block 41 (Old West Battery)

第四十一座(舊西炮台)

Project: Harbour Area Treatment Scheme (HATS) Stage 2A: Built Heritage Impact Assessment – Investigation	Location: Stonecutters Island (Old West Battery, Block 43) Ref # HATS-19
Originally Recorded: 01.03.07	Updated On: N/A
Original Usage: Military	Current Usage: Military
Orientation: Northwest	Map Reference: N/A
Construction Date: Unknown	Ownership: PLA
Setting: At the side of a road at the base of a wooded hill.	Historical Associations: Stonecutters" Island as a military base
Condition: Good	Degree of Modification: Low
Architectural Significance: Moderate	Cultural Significance: Moderate

Description: Rectangular shaped single story brick structure with small annex to the side. The building has been painted a cream colour on the exterior. The roof is covered in chunam, cylinders with plain ends and plain roof ridge. There is a chimney at the southwestern corner of the building next to the annex. The roof projects over the façade of the building creating a covered area in front of the building. The roof is supported at the front by four pillars and cross-beams at the ends.

Inscriptions: None



Front elevation of Block 43 (Old West Battery)第四十三座(舊西炮台)



Side elevation of Block 43 (Old West Battery)第四十三座(舊西炮台)

Project: Harbour Area Treatment Scheme	Location: Stonecutters Ref # HATS-20	
(HATS) Stage 2A: Built Heritage Impact	Island (Old West	
Assessment – Investigation	Battery, Ruins of	
	Generator House)	
Originally Recorded: 01.03.07	Updated On: N/A	
Original Usage: Generator house	Current Usage: Abandoned	
Orientation: N/A	Map Reference: N/A	
Construction Date: Unknown	Ownership: PLA	
Setting: Near the South Shore Battery gun	Historical Associations: Stonecutters Island	
emplacement	as a military base	
Condition: Ruin	Degree of Modification: Low	
Architectural Significance: Low	Cultural Significance: Moderate	
	1141 4 641 1 111	

Description: The structure is in extremely ruinous condition with most of the building collapsed and just consisting of piles of bricks. There are some red brick walls still remaining, heavily overgrown.

Inscriptions: None

Additional Notes: Grade III historical building



Project: Harbour Area Treatment Scheme (HATS) Stage 2A: Built Heritage Impact Assessment – Investigation	Location: Stonecutters Island (Old West Battery, Ruins of West Battery) Ref # HATS-21
Originally Recorded: 01.03.07	Updated On: N/A
Original Usage: Military	Current Usage: Abandoned
Orientation: The gun emplacement covered the western shore of the island.	Map Reference: N/A
Construction Date: 1884 to 1890	Ownership: PLA
Setting: The site is located on a hill top on the Western side of the island and reached from the current west battery structures via an old gun road.	Historical Associations: Stonecutters' Island as a military base
Condition: Poor	Degree of Modification: Low
Architectural Significance: Moderate	Cultural Significance: High
D	I .

Description:

The gun emplacement is overgrown by grassy vegetation, but not as heavily overgrown as at the Central Battery. The gun emplacement is reached by a set of cut granite steps. There is a brick building in very poor condition at the level directly below the gun emplacement. Below this level there are numerous magazine structures cut into the hillside with cut stone exteriors.

The gun road leading up to the gun emplacement still retains features such as tunnels and transport rings for hauling the guns and heavy equipment up to the battery and gun position.,


Inscriptions: None

Additional Notes: Grade II historical site




The former gun emplacement at the ruins of the West Battery 前西炮台炮床遺址







Photograph of the steps leading up to the gun Emplacement at the former West Battery 通往前西炮台炮床遺址的石階



View tunnel with brick arch on the gun road leading to the old West Battery 設置在運送槍炮往前西炮台的通道之磚砌拱門隧道



View of metal ring used for transporting of guns and equipment to the old West Battery 用作運送槍炮及裝備往前西炮台的鐵環


Project: Harbour Area Treatment Scheme (HATS) Stage 2A: Built Heritage Impact Assessment – Investigation	Location: Stonecutters Island (Old Central Battery, Gun Emplacement Associated with Underground Magazines)	Ref # HATS-22
Originally Recorded: 01.03.07	Updated On: N/A	
Original Usage: Military	Current Usage: Abandon	ed
Orientation: The ruins do not show the original orientation of the structure	Map Reference: N/A	
Construction Date: 1891 to 1893	Ownership: PLA	
Setting: On a hill top at the centre of the former island. Very overgrown site with no sign of the original circular concrete gun emplacement.	was listed as in reserve in the armaments	
Condition: Poor	Degree of Modification: L	.ow
Architectural Significance: Low	Cultural Significance: Hig	gh
Description		

Description:

The hilltop is very overgrown and it was difficult to make out details of the former structures associated with the site. The flat circular gun emplacement is covered by vegetation and the concrete platform could not be discerned. There were concrete structures around the hill top in very poor condition. The structures were concrete shells with rectangular openings and no roof coverings.

Inscriptions: None

Additional Notes: Grade II Historical Structure



View of the magazines associated with the old Central Battery 中炮台舊軍火庫遺址



View of magazines associated with the old Central Battery 中炮台舊軍火庫遺址

Project: Harbour Area Treatment Scheme (HATS) Stage 2A: Built Heritage Impact Assessment – Investigation	Location: Southern District (Mount Davis)	Ref # HATS-23
Originally Recorded: 28.11.07	Updated On: N/A	
Original Usage: Residential	Current Usage: (Felix Villas) Residential	
Orientation: South	Map Reference: #61 Mount Davis Road	
Construction Date: Pre-1945 (Victoria Road was constructed between 1901-1910)	Ownership: Private (The University of Hong Kong)	
Setting: On the hillside above Victoria Road overlooking Sulpher Channel	Historical Associations: None	
Condition: Good	Degree of Modification: Moderate (used as modern flats)	
Architectural Significance: Low	Cultural Significance: Low	

Description: Rectangular block of residential units in colonial style. The units have historical features such as chimneys and moulded exterior trim. Small garage on Mt. Davis Road.

Inscriptions: None

Additional Notes: A block was temporarily provisioned by the government in 1946 as a 100 bed hospital for curable tuberculosis cases.





Project: Harbour Area Treatment Scheme (HATS) Stage 2A: Built Heritage Impact Assessment – Investigation	Location: Mount Davis	Ref # HATS-24
Originally Recorded: 28.11.07	Updated On: N/A	
Original Usage: Jubilee Battery	Current Usage: Abandoned	
Orientation: Generally facing west	Map Reference: N/A	
Construction Date: 1938 and 1939	Ownership: HKSAR Government	
Setting: along the coast below Victoria Road	Historical Associations: WWII	
Condition: Ruinous	Degree of Modification: Low	
Architectural Significance: Low	Cultural Significance: Moderate	

Description: A series of military installations including tunnels, search light positions, battery buildings, gun emplacements. Very overgrown.

Inscriptions: N/A

Additional Notes: Part of the Western Fire Command (manned by the 26th Coastal Battery, 12th Coast regiment Royal Artillery. The only recorded action of the battery



Project: Harbour Area Treatment Scheme (HATS) Stage 2A: Built Heritage Impact Assessment – Investigation	Location: Western District	Ref # HATS-25
Originally Recorded: 28.11.07	Updated On: N/A	
Original Usage: Kennedy Town Fire Station	Current Usage: Home for the Elderly (Chan Au Big Yan)	
Orientation: Northwest	Map Reference: #12 Belcher Street	
Construction Date: 1923	Ownership: HKSAR Government (rented to Po Leung Kuk)	
Setting: Urban district	Historical Associations: None	
Condition: Good	Degree of Modification: Moderate	
Architectural Significance: Moderate	Cultural Significance: Mo	derate

Description: Rectangular structure with cut granite foundation and three stories above with rows of windows with shutters.

Inscriptions: None

Additional Notes: Grade III Historical Building: Ex-Western Fire Station

Originally called the Kennedy Town Fire Station and renamed the Western Fire Station in 1937. 1950's was used as a dormitory and then as primary school from 1951 to 1976. Home for the elderly since 1991.



Project: Harbour Area Treatment Scheme (HATS) Stage 2A: Built Heritage Impact Assessment – Investigation	Location: Southern District	Ref # HATS-26
Originally Recorded: 28.11.07	Updated On: N/A	
Original Usage: Church property	Current Usage: St. Luke's Settlement Elderly Home (Since 1979)	
Orientation: North-east	Map Reference: 47 Victoria Road	
Construction Date: Pre 1945	Ownership: Private (Church)	
Setting: On the hillside overlooking Sulpher Channel	Historical Associations: None	
Condition: Good	Degree of Modification: Moderate	
Architectural Significance: Low	Cultural Significance: Low	

Description: Stone building single storey with central higher section, peaked roof with bell tower and cross on top. Pitched roof on the central section and flat roof on the side sections. Building is currently painted pink.

Inscriptions: None

Additional Notes: None



Project: Harbour Area Treatment Scheme (HATS) Stage 2A: Built Heritage Impact Assessment – Investigation	Location: Western District	Ref # HATS-27
Originally Recorded: 28.11.07	Updated On: N/A	l
Original Usage: Arch and Foundation Stone of the Tung Wah Small Pox Hospital	Current Usage: Memorial	
Orientation: N/A	Map Reference: N/A	
Construction Date: 1902	Ownership: HKSAR Government	
Setting: Sai Ling Street Bus Terminus	Historical Associations: None	
Condition: Good	Degree of Modification: Low	
Architectural Significance: Low	Cultural Significance: Low	

Description: Cut granite blocks arch with side pillars and rounded top. Inscription on front.

Inscriptions: Tung Wah Small Pox Hospital A.D. 1910

Additional Notes: The now demolished structure was originally constructed as a contagious diseases hospital in 1902 and converted to a small pox hospital in 1910. The building is stated as having been in very poor condition in 1937.



Project: Harbour Area Treatment Scheme (HATS) Stage 2A: Built Heritage Impact Assessment – Investigation	Location: Near Kennedy Town	Ref # HATS-28
Originally Recorded: 28.22.07	Updated On: N/A	
Original Usage: To Chi Fat She Temple	Current Usage: Temple	
Orientation: Northwest	Map Reference: Near Kai Wai Man Street	
Construction Date: 1954	Ownership: Private	
Setting: On steep hill side	Historical Associations: None	
Condition: Good	Degree of Modification: Low	
Architectural Significance: Low	Cultural Significance: Low	

Description: Modern structure behind gated compound.

Inscriptions: 淨土道場

Additional Notes: Established by Yeung Yat Lam in 1954 (school)



Project: Harbour Area Treatment Scheme (HATS) Stage 2A: Built Heritage Impact Assessment – Investigation	Location: Causeway Bay	Ref # HATS-29
Originally Recorded: 28.11.07	Updated On: N/A	
Original Usage: Noon Day Gun	Current Usage: Noon Day Gun	
Orientation: North	Map Reference: N/A	
Construction Date: N/A Tradition dates back to the 1860's.	Ownership: Private (Jardine Matheson Group)	
Setting: Overlooking Marina of the Hong Kong Yacht Club	Historical Associations: None	
Condition: Good	Degree of Modification: Low	
Architectural Significance: None	Cultural Significance: As a tradition (intangible resource) High	


Description: Hotchkiss 3 pound Recoilless Cannon Mounted on modern stone platform. There are cannons mounted along side the gun.

Inscriptions: N/A

Additional Notes: The original gun was dismantled by the Japanese during WWII. The current gun was given to Jardines by the British Navy after WWII.



Project: Harbour Area Treatment Scheme (HATS) Stage 2A: Built Heritage Impact Assessment – Investigation	Location: Sai Ning Street, Kennedy Town	Ref # HATS-30
Originally Recorded: 28.11.07	Updated On: N/A	
Original Usage: Boundary Marker	Current Usage: N/A	
Orientation: N/A	Map Reference: Near Sai Ning Street	
Construction Date: 1903	Ownership: HKSAR Government	
Setting: In a sports ground	Historical Associations: None	
Condition: Good	Degree of Modification: I	∠ow
Architectural Significance: Low	Cultural Significance: Low	
Description: Granite obelisk shaped stone with engraved marking.		
Inscriptions: CITY BOUNDARY 1903		
Additional Notes:		



Project: Harbour Area Treatment Scheme (HATS) Stage 2A: Built Heritage Impact Assessment – Investigation	Location: Western District	Ref # HATS-31
Originally Recorded: 28.11.07	Updated On: N/A	
Original Usage: Fok Hing Tong	Current Usage: Fok Hing Tong	
Orientation: Northwest	Map Reference: #8-9 Tai Pak Terrace	
Construction Date: 1923	Ownership: Fok Hing Tong Hong Kong Society for the Promotion of Virute	
Setting: Urban district	Historical Associations: None	
Condition: Good	Degree of Modification: Low	
Architectural Significance: Low	Cultural Significance: Moderate	

Description: Five storey Chinese tenement buildings, with balconies on each floor enclosed with iron balconies or glassed fronts. The ground floor entrances have barred gates.

Inscriptions: None

Additional Notes: Full name: Fok Hing Tong Hong Kong Society for the Promotion of Virtue. Typical Chinese tenement structures from the early 20th Century. Was first established in 1924 on the 4th floor of #6-7 Tai Pak Terrace. In 1927 the Society bought #8-9 Tai Pak Terrace as permanent location.

