Appendix 7-2 Historic Aerial Photos

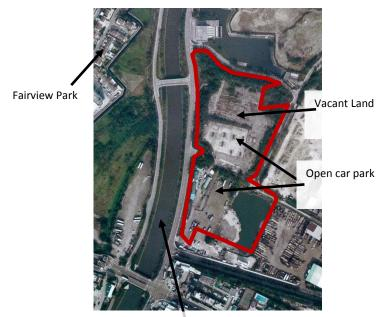


## Appendix 7-2-1 - Past Aerial Photos Records



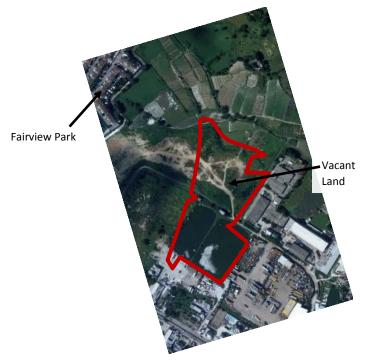
Ngau Tam Mei Drainage Channel

## Past Aerial Photo of Project Site in Year 2014



Ngau Tam Mei Drainage Channel

Past Aerial Photo of Project Site in Year 2009



Past Aerial Photo of Project Site in Year 1999

Appendix 7-2-2 Site Photos Taken On-site



Location Map of Photos



Photo A1 – View of existing open air car park at the southern portion of Project Site (there was no car repairing facility)



Photo A2 – Existing open air car park is fenced off.



Photo B – View of vacant land and open car park from northern portion of Project Site (no hot spot was identified)



Photo C – View of vacant land at northern portion of Project Site (no hot spot was identified)




Photo D - View of Existing Abandoned Water Pond