


Developed Area/Wasteland



Village/Orchard

AECOM	Agreement No. CE 2/2011 (CE) Hung Shui Kiu New Development Area Planning and Engineering Study - Investigation	SCALE	N.T.S.	DATE	May 2016	
		CHECK	LAMCCG	DRAWN	TSOIWYC	
	Representative Photographs of Habitats Recorded within the Assessment Area	JOB NO. 602225	60222570	Appendix	(No. 9.1	Rev






Storm Water Drain/Recreational Pond



Lower Section of Natural Watercourse at West of Kau Lee Uk Tsuen (Watercourse 5)

AECOM	Agreement No. CE 2/2011 (CE) Hung Shui Kiu New Development Area Planning and Engineering Study - Investigation	SCALE	N.T.S.	DATE	May 2016	
		CHECK	LAMCCG	DRAWN	TSOIWYC	
	Representative Photographs of Habitats Recorded within the Assessment Area	JOB NO.	60222570			Rev 2







Modified Watercourse (Drainage) at Tsing Chuen Wai




Modified Watercourse (Ditch) at San Sang San Tsuen

AECOM	Agreement No. CE 2/2011 (CE) Hung Shui Kiu New Development Area Planning and Engineering Study - Investigation	SCALE	N.T.S.	DATE	May 2016	
		CHECK	LAMCCG	DRAWN	TSOIWY	′C
	Representative Photographs of Habitats Recorded within the Assessment Area	JOB NO.	60222570			Rev 2










Mitigation Ponds (Showing the Eastern, Smaller Pond)



Mitigation Ponds (Showing the Eastern, Larger Pond and Its Existing Tree Belt)

AECOM	Agreement No. CE 2/2011 (CE) Hung Shui Kiu New Development Area Planning and Engineering Study - Investigation	SCALE	N.T.S.	DATE	May 2016	
		CHECK	LAMCCG	DRAWN	TSOIWY	′C
	Representative Photographs of Habitats Recorded within the Assessment Area	JOB NO. 60222570		(No. 9.1	Rev 2	

