# Maeda Corporation

Castle Peak Road Improvement Between Sham Tseng and Ka Loon Tsuen, Tsuen Wan West Contract No. HY/99/18

Monthly Environmental Monitoring and Audit Report April 2004

**Second Issue** 

# Maeda Corporation

# West Contract No. HY/99/18 Castle Peak Road Improvement Between Sham Tseng and Ka Loon Tsuen, Tsuen Wan

**Environmental Monitoring and Audit** 

Monthly Environmental Monitoring and Audit Report - April 2004

May 2004

## Ove Arup & Partners Hong Kong Ltd

Level 5, Festival Walk, 80 Tat Chee Avenue, Kowloon Tong, Kowloon, Hong Kong Tel +852 2528 3031 Fax +852 2268 3950 www.arup.com

Job number 23437

Consulting

TO 22683950

安號工程顧問有限公司

香港灣仔

皇后大道東 183號

合和中心 47 楼

話: (852) 2911 2233 屋文傳真: (852) 2805 5028

電子郵箱: hyder@hyder.com.hk

对: www.hyderconsulting.com

. Tel : (852) 2911 2233

47/F Hopewell Centre,

183 Queen's Road East,

Wan Chai, Hong Kong

Fax: (852) 2805 5028 Email: hyder@hyder.com.hk Website: www.hyderconsulting.con

**Hyder Consulting Limited** 

P.02/02

Hyder Consulting Limited is incorporated in Hong Kong with limited liability. COI Number 126012

13 May 2004

BY POST & FAX (2268-3950)

Ove Arup & Partners Hong Kong Ltd.

Level 5 Festival Walk

80 Tat Chee Avenue

Kowloon Tong

Kowloon

Your.

Ref:

nuO Ref:

910-06/E04-36774

For attention of: Mr. Sam Tsoi

Dear Mr. Tsoi

Contract HY/99/18 West Contract Castle Peak Road Improvement between Sham Tseng and Ka Loon Tsuen, Tsuen Wan Monthly EM&A Report (April 2004)

We refer to the electronic version of the captioned report submitted by your Ms. Sherry Tsang via e-mail on 7 May 2004 and subsequent submission. We have no further comment and endorse the report.

Please do not hesitate to contact the undersigned on 2911-2719 if you wish to discuss any further issues.

Yours sincerely

Coleman Ng **Project Manager** 

HYDER CONSULTING LIMITED

CC

MHJV

Attention: Mr. Jeff Yu

(Fax: 2417-0134)

Maeda

Attention: Mr. Derek Elliott

(Fax: 2491-9678)

CN/TKF





Job title		West Contract No. HY/99/18			Job number	
		Castle Peak Road Improvement Between Sham Tseng and Ka Loon Tsuen, Tsuen Wan			23437	
Document title		Environmental Monitoring and Audit			File reference	
Document	ref	23437-39				
Revision	Date	Filename	G:\env\project\23437\re	ports\Monthly\39-Apr-04.d	loc	
First Issue	07/05/04	Description	Issue to IEC for con	nments		
			Prepared by	Checked by	Approved by	
		Name	Fredrick Leong	Sam Tsoi	Sam Tsoi	
		Signature				
Second	14/05/04	Filename	G:\env\project\23437\rep	ports\Monthly\2004-04\39-	Apr-04-RevA.doc	
Issue		Description Issue to EPD with IEC verification				
			Prepared by	Checked by	Approved by	
		Name	Fredrick Leong	Sam Tsoi	Sam Tsoi	
		Signature	The state of the s	Sam	Q	
		Filename				
		Description				
			Prepared by	Checked by	Approved by	
		Name				
		Signature				
		Filename				
		Description				
			Prepared by	Checked by	Approved by	
		Name				
		Signature				
				Issue Document	Verification with Document	

©Ove Arup Partnership Ltd F8.5 QA Rev 1/00 1 December 2000

# **CONTENTS**

		Page
EXECUTIV	E SUMMARY	1
1. 1.1 1.2 1.3 1.4	INTRODUCTION Project Background Designated Project Impact EM&A Requirements Purpose of the Report	3 3 4 4 4
<b>2.</b> 2.1 2.2	ENVIRONMENTAL STATUS Construction Programme Construction Activities of the Month	<b>6</b> 6 6
3. 3.1 3.2 3.3 3.4 3.5 3.6	SUMMARY OF EM&A REQUIREMENTS Air Quality Monitoring Construction Noise Monitoring Water Quality (Designated Project) Landscape and Visual Monitoring and Audit Performance Limits and Event-Action Plans Site Inspection and Environmental Complaint Handling	7 7 8 10 15 15 25
<b>4.</b> 4.1 4.2 4.3	AIR QUALITY Monitoring Parameters and Equipment Methodology Results and Observations	28 28 28 31
<b>5.</b> 5.1 5.2 5.3	NOISE Monitoring Equipment Methodology Results and Observations	34 34 34 35
<b>6.</b> 6.1 6.2 6.3	WATER QUALITY (DESGINATED PROJECT) Water Quality Equipment Methodology Suspension of Marine Monitoring	37 37 37 39
<b>7.</b> 7.1 7.2 7.3 7.4 7.5	LANDSCAPE AND VISUAL MONITORING AND AUDIT Summary of Inspection – 1 April 2004 Summary of Inspection – 15 April 2004 Summary of Inspection – 29 April 2004 Tree Transplanting Survival Rate Audit Schedule	40 40 41 42 43 43
8.1 8.2 8.3 8.4 8.5 8.6	SITE INSPECTION, WASTE DISOSPAL, ENVIRONMENTAL COMPLAINTS, ENVIRONMENTAL LICENSES AND NON-COMPLIANCE RECORDS Site Audit Results Waste Disposal Complaint Record Non-compliances Notification of Summons and Successful Prosecution Environmental Licenses	44 44 45 46 46 46
9.	REFERENCES	48

## **TABLES**

TSP monitoring parameters and frequency
Air quality monitoring locations
Construction noise monitoring parameters and frequency
Construction noise monitoring locations
Water quality monitoring locations (Original)
Water quality monitoring locations (New)
Action and Limit Level for air quality
Event/Action plan for air quality
Action and Limit Levels for construction noise
Event/Action plan for construction noise
Action and Limit Levels of water quality
Event/Action plan for water quality
Event/Action plan for landscape and visual impact
Equipment list for air quality monitoring
Calibration dates of 1-hour TSP monitoring equipment
Equipment list for construction noise monitoring
Water quality monitoring equipment
Summary of environmental concerns identified in the site audits in April 200-
Waste disposal quantity in April 2004
Cumulative statistics on environmental complaints

## **FIGURES**

Figure 1-1	Site location plan
Figure 3-1	a Monitoring locations
Figure 3-1	b Monitoring locations
Figure 3-1	c Monitoring locations
Figure 3-1	d Monitoring locations
Figure 3-1	d Monitoring locations
Figure 3-1	e Monitoring locations
Figure 3-2	Provided the Procedure Procedure
Figure 4-1	Graphical presentation of 1-hour TSP levels for April 2004
Figure 4-2	Graphical presentation of 24-hour TSP levels for April 2004
Figure 5-1	Graphical presentation of daytime noise levels for April 2004

Table 8-4 Summary of valid environmental licenses in April 2004

#### **APPENDICES**

#### APPENDIX A

Detailed site layout plans

#### **APPENDIX B**

Construction programme

#### **APPENDIX C**

Monitoring schedule for April 2004 and May 2004

#### **APPENDIX D**

Calibration certificates of 24-hour TSP monitoring equipment

#### **APPENDIX E**

Calibration certificates of 1-hour TSP monitoring equipment

#### APPENDIX F

Detailed air quality (1-hour TSP) monitoring results

#### **APPENDIX G**

Detailed air quality (24-hour TSP) monitoring results

#### **APPENDIX H**

Detailed wind monitoring data for the air quality monitoring period

#### **APPENDIX I**

Calibration certificates of noise monitoring equipment

#### **APPENDIX J**

Detailed noise monitoring results

#### **APPENDIX K**

Details of Suspension of Marine Water Monitoring

#### APPENDIX L

Landscape and visual monitoring and audit report

## APPENDIX M

Log record on environmental complaints

#### **APPENDIX N**

Effluent Discharge Report from 9 November 2003 to 8 February 2004

#### ABBREVIATIONS AND ACTONYMS

A/L Action or Limit Levels AQO Air Quality Objectives

Arup Ove Arup & Partners Hong Kong Limited

ASR Area Sensitive Rating

BOD Biochemical Oxygen Demand

B&K Brüel & Kjær

CFM Cubic Feet per Minute
CNP Construction Noise Permit

CT Contractor

C&D Construction & Demolition

DO Dissolved Oxygen

DGPS Differential Global Positioning System

EA Environmental Auditor

EIA Environmental Impact Assessment
EM&A Environmental Monitoring and Audit

EP Environmental Permit

EPD Environmental Protection Department ER Engineer / Engineer's Representative

ET Environmental Team

HKPSG Hong Kong Planning Standards and Guidelines HKSAR Hong Kong Special Administrative Region

HOKLAS The Hong Kong Laboratory accreditation Scheme

HVS High Volume Sampler

IC(E) Independent Checker (Environment)

IEC International Electrotechnical Commission Publications

K Degrees KelvinMC Maeda Corporation

MHJV Mouchel Halcrow Joint Venture

NAMAS National Measurement accreditation Service

NTU Nephelometric Turbidity Unit NSR Noise Sensitive Receiver

SCFM Standard Cubic Feet per Minute

SS Suspended Solids

TSP Total Suspended Particulates

Tby Turbidity

#### **EXECUTIVE SUMMARY**

This is the twenty-seventh monthly environmental monitoring and audit (EM&A) report presenting the progress of environmental monitoring and audit works for the period between 1 April 2004 and 30 April 2004. Monitoring works included air quality monitoring and noise monitoring. Air quality was recorded in terms of 1-hour Total Suspended Particulates (TSP) and 24-hour TSP. Noise was measured in terms of  $L_{eq(30min)}$  with  $L_{10}$  and  $L_{90}$  measurements as references. Audit works included the weekly environmental audit and the bi-weekly landscape and visual monitoring and audit.

## **Air Quality**

A total of 5 sets of 3 consecutive 1-hour TSP measurements had been taken during the reporting month. The highest 1-hour TSP level was 272.1µg/m³ recorded at Car Park of Sea Crest Villa Phase 2 Block 6 (WA9) on 16 April 2004 while the lowest 1-hour TSP level was 92.3µg/m³ recorded at Podium of Sea Crest Villa Phase 4 Block 12 (WA7) on 22 April 2004. There was no exceedance of the Action and Limit (A/L) Levels during the monitoring period.

A total of 5 sets of 24-hours TSP measurement had been taken during the reporting month. The highest 24-hour TSP level was 125.9µg/m³ recorded at Hong Kong Garden between Blocks 1 and 2 (WA4) on 20 April 2004 while the lowest 24-hour TSP level was 25.9µg/m³ recorded at Podium of Sea Crest Villa Phase 1 Block 1 (WA10) on 14 April 2004. There was no exceedance of the Action and Limit (A/L) Levels during the monitoring period.

## <u>Noise</u>

A total of 4 sets of daytime (0700 – 1900 hours) noise monitoring had been taken during the reporting month. The highest noise level was 74.9dB(A) recorded at House 1 Tsing Lung Tau Village (WN9) on 28 April 2004 while the lowest noise level was 61.6dB(A) recorded at Podium of Sea Crest Villa Phase 3 Block 8 (WN13) on 16 April 2004. There was no exceedance of the A/L Levels during the monitoring period.

#### **Marine Water Quality**

As reported by the Contractor, major sea works at level below +2.5mPD had been completed in July 2003. The proposal on suspension of marine monitoring was submitted to IC(E), HyD, EPD and AFCD for comments on 25 September 2003. It was confirmed with IC(E) and AFCD that suspension of marine monitoring was acceptable if there is no "active" marine work being carried out. In future, if there is any marine work on or below +2.5mPD, the Contractor shall notify the relevant parties one month in advance and resume the marine monitoring. Subsequently, as instructed by the Contractor/ HyD, the marine monitoring was suspended since 10 October 2003. Since then, there was neither instruction from RE/Contractor on further marine monitoring nor additional information on marine reclamation works.

## **Environmental Auditing**

A total of 4 environmental site audits had been carried out on a weekly basis in April 2004. The major environmental concerns included the following issues:

- Water quality: cleaning of the drainage systems and maintenance of desilting facilities; provision of wheel washing facilities; cleaning of muddy water and removal of stagnant water.
- Air quality: watering of unpaved/public roads and dusty activities; covering of exposed slopes and stockpile; and cleaning up of mud trails.
- **Construction Noise:** provision of noise labels on backhoe.
- **Handling of waste and chemicals:** clearing and proper disposal of waste and cleaning up of oil stains.

## Landscape and Visual

A total of 3 landscape and visual monitoring and audits had been carried out on a biweekly basis in April 2004. The Registered Landscape Architect had recommended as follows:

- To clear away all scattered litter and garbage as found on site, and keep the site in a tidy condition at all times.
- To re-hydroseed all the patchy surface areas at Slope No.8. However, it was advised by the Contractor that the hydroseeding bald patches were conforming design issues and beyond the scope of the Contractor's control. Nonetheless, the Contractor had presented alternative method proposals to the Engineer previously for comments.
- To carry out watering of the site more frequent to prevent dust nuisance during the dry season.

## **Waste Disposal**

A total of 24 loads of Construction & Demolition (C&D) waste materials and a total of 2,168 loads of C&D fill materials (Public Fill) had been disposed of at WENT Landfills and at Public Filling Area in Tuen Mun respectively in April 2004. No chemical waste was disposed of in April 2004.

## **Complaint Records**

There was no complaint received in April 2004.

## Non-compliances

There was no non-compliance for air quality and noise monitoring during the monitoring period in April 2004.

## **Notification of Summons and Successful Prosecution**

There was neither notification of summons nor prosecution received during the reporting month.

## **Environmental Licenses**

There was no new environmental license granted in the reporting month.

### 1. INTRODUCTION

Ove Arup & Partners Hong Kong Limited (Arup) was appointed by the Contractor - Maeda Corporation (MC) as the Environmental Team (ET) for *Contract No. HY/99/18 Castle Peak Road Improvements between Sham Tseng and Ka Loon Tsuen, Tsuen Wan* (hereafter called the "Project"). Environmental parameters including air quality, construction noise, water quality and landscape & visual issues were selected for impact monitoring for the Project. The major construction period of the Project are anticipated as 36 months from December 2001 to November 2004.

## 1.1 Project Background

The Castle Peak Road improvements works consists of upgrading the existing Castle Peak Road to provide a dual two-lane carriageway of "Rural Road A" classification between Area 2, Tsuen Wan and Ka Loon Tsuen, and all associated utility, junction and pedestrian facilities. The Castle Peak Improvement project is divided into three contracts. This Environmental Monitoring and Audit (EM&A) exercise only concerns the West Contract No. HY/99/18 between Sham Tseng and Ka Loon Tsuen, Tsuen Wan. Figure 1-1 shows the site location plan and the detailed site layout plans are provided in Appendix A.

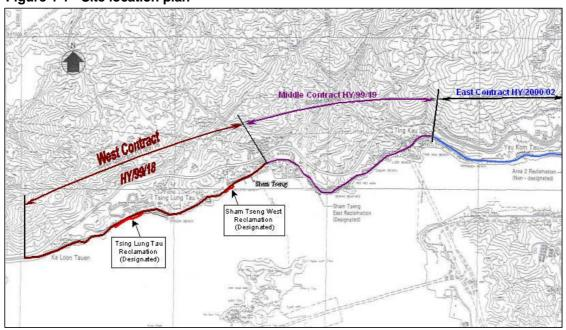


Figure 1-1 Site location plan

The scope of the construction work includes:

- Improvement to Castle Peak Road between Area 2 and Ka Loon Tsuen, Tsuen Wan to a dual two-lane carriageway;
- Provision of pedestrian facilities in the form of footpaths, subways, footbridges and Crossings;
- Road junction and signal design and the re-provision of access roads and connections to existing road networks;
- Construction of associated drainage and landscaping works;
- Environmental mitigation measures;
- Design and construction of watermains;
- Construction of entrusted sewerage works; and
- Dredging and reclamation (designated project see also Section 1.2)

# 1.2 Designated Project

The marine reclamation and the construction of the associated seawall at Tsing Lung Tau and Sham Tseng West within Contract No. HY/99/18 had been classified as designated projects under the Environmental Permits No. EP-093/2001 and EP-094/2001 respectively.

## 1.3 Impact EM&A Requirements

The impact environmental monitoring and audit included air quality monitoring (both 1-hour and 24-hour TSP), noise, water quality, landscape and visual monitoring, and environmental audit.

## 1.4 Purpose of the Report

The purpose of the monthly EM&A report is to provide the information on monitoring methodology, monitoring results, environmental permit status, site audit findings, recommendations and conclusions.

This is the twenty-seventh monthly EM&A report prepared by Arup for the submission to Maeda Corporation summarising the monitoring methodology, locations, periods, frequencies, results and any observation from the air quality, noise, marine water quality, and landscape and visual monitoring and audit from 1 April to 30 April 2004.

## 2. ENVIRONMENTAL STATUS

## 2.1 Construction Programme

The construction work was commenced in February 2002. An up-to-date construction programme is given in Appendix B.

#### 2.2 Construction Activities of the Month

The major construction activities carried out by the Contractor (CT) in April 2004 included:

- Slope formation by rock breaking, rock drilling and chemical blasting at Slope No.
   1;
- Installation of retaining walls and filling of sub-base at RW-B and RW-13;
- Shotcrete the exposed slope surface and construction of drainage system at BPRW60;
- Construction of bored pile wall for BPRW03;
- Reprovisioning of LCSD & FEHD facilities;
- Dragon Darden Accommodation Work;
- Construction of footbridges FB01 & FB02;
- Construction of noise barriers NM02, NM03 & NM04;
- Construction of outfalls; and
- Construction of retaining wall RW74 and RW01.

The major sea works at level below +2.5mPD had been completed in July 2003.

### 3. SUMMARY OF EM&A REQUIREMENTS

Air quality, construction noise, marine water quality and landscape issues are significant environmental impacts identified for the construction period of the project. In accordance with the Project specific EM&A Manual<sup>[1]</sup>, air quality, noise, water quality, landscape and visual monitoring and audit shall be performed by an ET at all specified monitoring locations during the construction and operational stages. As instructed by the Contractor, the marine monitoring was suspended since 10 October 2003 as the major sea works at level below +2.5mPD had been completed in July 2003. Since then, there was neither instruction from RE/Contractor on further marine monitoring nor additional information on marine reclamation works.

The monitoring schedule for April 2004 and the tentative schedule for May 2004 are attached in Appendix C.

## 3.1 Air Quality Monitoring

### 3.1.1 Monitoring Parameters

Air monitoring was measured in terms of the TSP levels for both 24-hour and 1-hour periods.

#### 3.1.2 Monitoring Frequency

24-hour TSP and 1-hour TSP levels were monitored during the course of construction in accordance with the EM&A Manual. The monitoring parameters and frequency are specified in Table 3-1.

Table 3-1 TSP monitoring parameters and frequency

Parameters	Monitoring Frequency	Time Period	No. of measurement for each monitoring
24-hour TSP	Once every six days	0000 - 2400	1
1-hour TSP	Three times per every six days	0700 - 1900	1

Monthly EM&A Report - April 2004

### 3.1.3 Monitoring Locations

A total of eleven locations had been specified for the air quality monitoring and they are given in Table 3-2 and presented in Figures 3-1a to 3-1d.

Table 3-2 Air quality monitoring locations

Air Monitoring Station No.	Location	Location description	
WA1	Bayside Villas	G/F, Bayside Villas (Temporary Suspended)	
WA2	Grand Bay Villas	G/F, Grand Bay Villas (Temporary Suspended)	
WA3	Hong Kong Garden	G/F, Hong Kong Garden (Regent Heights)	
WA4	Hong Kong Garden	G/F, Hong Kong Garden (Between Blk 1 & 2)	
WA5	Hong Kong Garden	G/F, Hong Kong Garden (Block 4)	
WA6	Tsing Lung Tau Tin Hau Temple	G/F, Tsing Lung Tau Tin Hau Temple	
WA7	Sea Crest Villa	Podium, Sea Crest Villa (Phase 4 Block 12)	
WA8	Sea Crest Villa	Podium, Sea Crest Villa (Phase 3 Block 8)	
WA9	Sea Crest Villa	Car Park (L3), Sea Crest Villa (Phase 2 Block 6)	
WA10	Sea Crest Villa	Podium, Sea Crest Villa (Phase 1 Block 1)	
WA11	Lido Garden	G/F, Carpark, Lido Garden Tower 1	

**Note:** Bayside Villas (WA1) and Grand Bay Villas (WA2) are no longer the air sensitive receivers as all residents of Bayside Villas and Grand Bay Villas had been evacuated since September 2002. Therefore, the air quality monitoring at Bayside Villas and Grand Bay Villas were temporary suspended since October 2002 after approval from IC(E) and EPD.

#### 3.1.4 Wind Monitoring

Wind monitoring data, which included the wind speed and wind directions are extracted from Hong Kong Observatory – Tsing Yi Wind Monitoring Station.

## 3.2 Construction Noise Monitoring

## 3.2.1 Monitoring Parameters

Construction noise monitoring was measured in terms of the A-weighted equivalent continuous sound pressure level ( $L_{eq}$ ).  $L_{10}$  and  $L_{90}$  will also be recorded as supplementary reference information for data auditing.

#### 3.2.2 Monitoring Frequency

Construction noise measurements were required to be taken on a weekly basis in accordance with the EM&A Manual. The monitoring time periods, monitoring parameters and frequency are specified in Table 3-3.

Table 3-3 Construction noise monitoring parameters and frequency

Time Period (when construction activity is found)	Parameters	Monitoring Frequency	No. of Measurements for Each Monitoring
Between 0700-1900 hours on normal weekdays	L <sub>eq</sub> (30 min)		1
Between 1900-2300 hours on normal weekdays		Once per week	
Between 2300-0700 hours of next day	L <sub>eq(5 min)</sub> *		3 (consecutive)
Between 0700-1900 hours on holidays			

**Remarks:** \* The L<sub>eq(5 min)</sub> will only be measured if construction activities are conducted in holidays and between the period of 1900 and 0700 hours during normal weekdays.

## 3.2.3 Monitoring Locations

A total of sixteen noise monitoring locations had been specified. They are given in Table 3-4 and presented in Figures 3-1a to 3-1d. The measurements were taken at a position 1m from the exterior of building façade and at a position of 1.2m above ground.

Table 3-4 Construction noise monitoring locations

Noise Monitoring Station No.	Location	Monitoring Point	
WN1	Ka Loon Tsuen	House No.3, Ka Loon Tsuen	
WN2	Ka Loon Tsuen	House No.15, Ka Loon Tsuen	
WN3	Bayside Villas	Upper G/F, Bayside Villas (Temporary Suspended)	
WN4	Bayside Villas	Lower G/F, Bayside Villas (Temporary Suspended)	
WN5	Grand Bay Villas	G/F, Grand Bay Villas (Temporary Suspended)	
WN6	Hong Kong Garden	G/F, Hong Kong Garden (Regent Heights)	
WN7	Hong Kong Garden	G/F, Hong Kong Garden (Between Blk 1 & 2)	
WN8	Hong Kong Garden	G/F, Hong Kong Garden (Block 4)	
WN9	Tsing Lung Tau Village	House 1,Tsing Lung Tau Village	
WN10	Tsing Lung Tau Village	House 60-64, Tsing Lung Tau Village	
WN11	Villa Alfavista	G/F, Villa Alfavista	

Noise Monitoring Station No.	Location	Monitoring Point	
WN12	Sea Crest Villa	Podium, Sea Crest Villa (Phase 4 Block 12)	
WN13	/N13 Sea Crest Villa Podium, Sea Crest Villa (Phase 3 Block 8)		
WN14	Sea Crest Villa Car Park (L3), Sea Crest Villa (Phase 2 Block 6)		
WN15	WN15 Sea Crest Villa Podium, Sea Crest Villa (Phase 1 Block 1)		
WN16	Lido Garden	G/F, Carpark, Lido Garden Tower 1	

**Note:** Bayside Villas (WN3 and WN4) and Grand Bay Villas (WN5) are no longer the noise sensitive receivers as all residents of Bayside Villas and Grand Bay Villas had been evacuated since September 2002. Therefore, the noise monitoring at Bayside Villas and Grand Bay Villas were temporary suspended since October 2002 after approval from IC(E) and EPD.

## 3.3 Water Quality (Designated Project)

## 3.3.1 Monitoring Parameters

Water quality monitoring includes Turbidity (Tby) in the unit of NTU, Dissolved Oxygen (DO) in the unit of mg/L and Suspended Solids (SS) in the unit of mg/L. In addition to the water quality parameters, other relevant data, such as monitoring location/position, time, water depth, water temperature, salinity, DO saturation, weather conditions, sea conditions, tidal stage will be recorded including any special phenomena, work underway at the construction site, etc.

#### 3.3.2 Monitoring Frequency

Water quality monitoring during the impact stage was conducted three times per week, during mid-flood and mid-ebb tides and at sixteen designated sampling. The interval between two sets of monitoring will not be less than 36 hours except where exceedances above the Action Level or Limit Level were detected (see also Section 3.5). In these cases, the monitoring frequency will be increased.

#### 3.3.3 Monitoring Locations

A total of sixteen locations, 9 for impact and 7 for control were originally selected for marine water quality monitoring and the locations are given in Table 3-5a and presented in Figure 3-1b to 3-1e.

Monthly EM&A Report - April 2004

The new marine water quality monitoring programme, was commenced on 12 February 2003 and suspended on 10 October 2003, as agreed by the IC(E) and EPD. A total of twelve locations, 8 for impact and 4 for control were selected for the new marine water quality monitoring programme and the locations are given in Table 3-5b and presented in Figure 3-1b to Figure 3-1e.

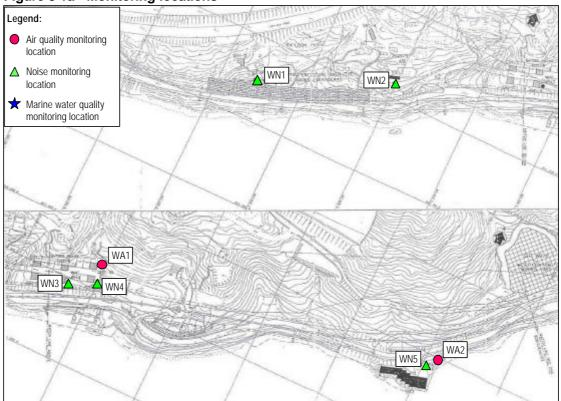
Table 3-5a Water quality monitoring locations (Original)

Water Manitoring Station	No	Location		
Water Monitoring Station	NO.	Eastings	Northings	
Tsing Lung Tau	WW1 (Impact Station)	822260	824491	
	WR1 (Control Station)	822278	824459	
Tsing Lung Tau	WW2 (Impact Station)	822352	824538	
	WR2 (Control Station)	822363	824505	
Tsing Lung Tau	WW3 (Impact Station)	822506	824609	
	WR3 (Control Station)	822518	824578	
Tsing Lung Tau	WW4 (Impact Station)	822820	824640	
	WR4 (Control Station)	822800	824603	
Angler's Beach: Sham	WW5 (Impact Station)	823697	824937	
Tseung	WR5 (Control Station)	823700	824905	
Angler's Beach: Sham	WW6 (Impact Station)	823775	824991	
Tseung	WW7 (Impact Station)	823797	825042	
	WR6/WR7 (Control Station)	823797	824964	
Angler's Beach	WW8 (Impact station)	823994	825141	
	WR8 (Control Station)	824006	825107	
Ma Wan Fish Culture Zone	FCZ1 (Impact Station)	823500	823870	

Table 3-5b Water quality monitoring locations (New)

Water Monitoring S	tation No	Location		
Water Monitoring 3	ration No.	Eastings	Northings	
Tsing Lung Tau	WW1 (Impact Station)	822306	824405	
	WW2 (Impact Station)	822377	824462	
	WW3 (Impact Station)	822529	824500	
	WW4 (Impact Station)	822775	824560	
	WR-E-1234 (Control Station for Mid-Ebb Tide)	822204	824312	
	WR-F-1234 (Control Station for Mid-Flood Tide)	822850	824519	
Angler's Beach:	WW5 (Impact Station)	823700	824905	
Sham Tseung West	WW6/7 (Impact Station)	823797	824964	
	WW8 (Impact Station)	823900	825023	
	WR-E-5678 (Control Station for Mid-Ebb Tide)	823590	824830	
	WR-F-5678 (Control Station for Mid-Flood Tide)	823994	825034	
Ma Wan Fish Culture Zone	FCZ1 (Impact Station)	823500	823870	





Legend: Air quality monitoring location ▲ Noise monitoring location ★ Marine water quality monitoring location New marine water quality monitoring location WA5 ★WW2 ₩W3 🖈 WW1 **★** WR3 ★ WR2

New WW3

Figure 3-1b Monitoring locations



₩ New WR-E-1234

★ WR1

New WW1

New WW2

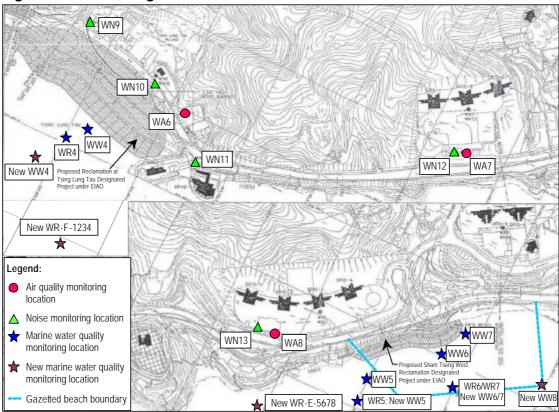


Figure 3-1d Monitoring locations

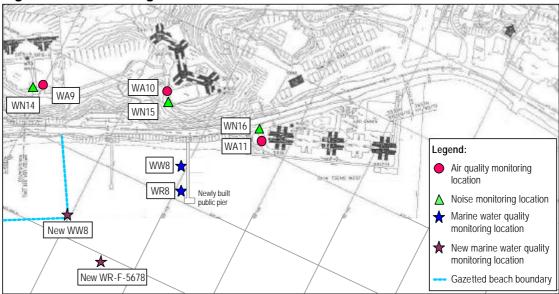
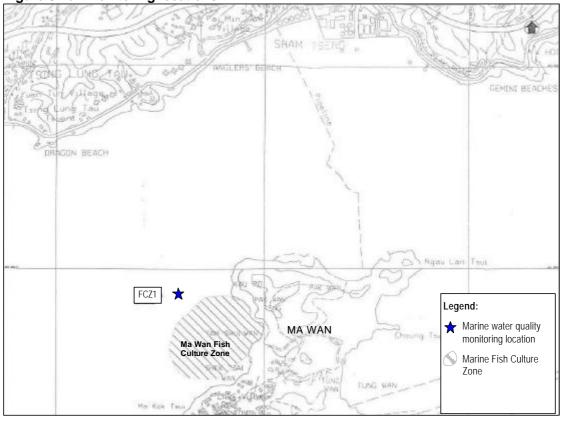


Figure 3-1e Monitoring locations



## 3.4 Landscape and Visual Monitoring and Audit

#### 3.4.1 Audit Parameters

All landscape and visual mitigation measures undertaken by both the CT and the Landscape Contractor during the construction phase and during the first year of the operational phase shall be audited by a Registered Landscape Architect, to ensure compliance with the intended aims of the mitigation measures.

#### 3.4.2 Audit Frequency

The landscape and visual monitoring and audit shall be undertaken at least once every two weeks throughout the construction period and once every two months during the operational phase.

#### 3.4.3 Audit Location

The landscape and visual monitoring and audit shall be conducted throughout the entire site area.

## 3.5 Performance Limits and Event-Action Plans

The monitoring results shall be checked against appropriate standards and requirements. A two-tier system performance limits have been established in the Project specific EM&A Manual. The "Action Level" and the "Limit Level" (A/L) are established according to the EPD requirements. ET, ER, IC(E), and CT will take corresponding actions in accordance with the Event-Action Plans if the monitoring results exceed the performance limits.

Monthly EM&A Report - April 2004

## 3.5.1 Air Quality

The action and limit levels for air quality have been established during the baseline monitoring and are provided in Table 3-6.

Table 3-6 Action and Limit Level for air quality

Air Monitoring	1-hour TSP Level in μg/m³		24-hour TSP Level in μg/m³	
Station No.	Action Level	Limit Level	Action Level	Limit Level
WA1	350		187	
WA2	362		192	
WA3	353		190	
WA4	362		187	
WA5	346		185	
WA6	362	500	204	260
WA7	351		187	
WA8	347		188	
WA9	345		182	
WA10	352	]	183	
WA11	357	1	195	

Table 3-7 details the actions required to be carried out by different parties in case of an exceedance of performance limits being detected.

Table 3-7 Event/Action plan for air quality

Event	Action					
LVCIII	ET Leader	IC(E)	ER	Contractor		
Action Level						
Exceedance for one sample	<ol> <li>Identify the source.</li> <li>Inform the IC(E) and the ER.</li> <li>Repeat measurement to confirm finding.</li> <li>Increase monitoring frequency to daily.</li> </ol>	Check monitoring data submitted by the ET Leader.     Check Contractor's working method.	Notify the Contractor.	Rectify any unacceptable practice.     Amend working methods if appropriate.		
Exceedance for two or more consecutive samples	<ol> <li>Identify the source.</li> <li>Inform the IC(E) and the ER.</li> <li>Repeat measurements to confirm findings.</li> <li>Increase monitoring frequency to daily.</li> <li>Discuss with the IC(E) and the Contractor on remedial actions required.</li> <li>If exceedance continues, arrange meeting with the IC(E) and the ER.</li> <li>If exceedance stops, cease additional monitoring.</li> </ol>	<ol> <li>Check monitoring data submitted by the ET Leader.</li> <li>Check the Contractor's working method.</li> <li>Discuss with the ET Leader and the Contractor on possible remedial measures.</li> <li>Advise the ER on the effectiveness of the proposed remedial measures.</li> <li>Supervisor implementation of remedial measures.</li> </ol>	<ol> <li>Confirm receipt of notification of failure in writing.</li> <li>Notify the Contractor.</li> <li>Ensure remedial measures properly implemented.</li> </ol>	<ol> <li>Submit proposals for remedial actions to IC(E) within 3 working days of notification.</li> <li>Implement the agreed proposals.</li> <li>Amend proposal if appropriate.</li> </ol>		
Limit Level						
Exceedance for one sample	<ol> <li>Identify the source.</li> <li>Inform the ER and the EPD.</li> <li>Repeat measurement to confirm finding.</li> <li>Increase monitoring frequency to daily.</li> <li>Assess effectiveness of Contractor's remedial actions and keep the IC(E), the EPD and the ER informed of the results.</li> </ol>	<ol> <li>Check monitoring data submitted by the ET Leader.</li> <li>Check the Contractor's working method.</li> <li>Discuss with the ET Leader and the Contractor on possible remedial measures.</li> <li>Advise the ER on the effectiveness of the proposed remedial measures.</li> <li>Supervisor implementation of remedial measures.</li> </ol>	Confirm receipt of notification of failure in writing.     Notify the Contractor.     Ensure remedial measures properly implemented.	<ol> <li>Take immediate action to avoid further exceedance.</li> <li>Submit proposals for remedial actions to IC(E) within 3 working days of notification.</li> <li>Implement the agreed proposals.</li> <li>Amend proposal if appropriate.</li> </ol>		
Exceedance for two or more consecutive samples	<ol> <li>Notify the IC(E), the ER, the EPD and the Contractor.</li> <li>Identify the source.</li> <li>Repeat measurements to confirm findings.</li> <li>Increase monitoring frequency to daily.</li> <li>Carry out analysis of the Contractor's working procedures to determine possible mitigation to be implemented.</li> <li>Arrange meeting the IC(E) and the ER to discuss the remedial actions to be taken.</li> <li>Assess effectiveness of the Contractor's remedial actions and keep the IC(E), the EPD and the ER informed of the results.</li> <li>If exceedance stops, cease additional monitoring.</li> </ol>	Discuss amongst the ER, the ET Leader and the Contractor on the potential remedial actions.     Review the Contractor's remedial actions whenever necessary and advise the ER accordingly.     Supervise the implementation of remedial measures.	Confirm receipt of notification of failure in writing.     Notify the Contractor.     In consultation with the IC(E), agree with the remedial measures to be implemented.     Ensure remedial measures are properly implemented.     If exceedance continues, consider what activity of the work is responsible and instruct the Contractor to stop that activity of work until the exceedance is abated.	<ol> <li>Take immediate action to avoid further exceedance.</li> <li>Submit proposals for remedial actions to IC(E) within 3 working days of notification.</li> <li>Implement the agreed proposals.</li> <li>Resubmit proposals if problem still not under control.</li> <li>Stop the relevant activity of works as determined by the ER until the exceedance is abated.</li> </ol>		

### 3.5.2 Construction Noise Impact

The action and limit levels for the construction noise extracted from the Baseline Monitoring Report<sup>[2]</sup> are tabulated in Table 3-8.

Table 3-8 Action and Limit Levels for construction noise

Time Period	Action	Limit
0700 - 1900 hours on any day not being a Sunday or public holiday		75dB(A) <sup>(1)</sup>
19:00 - 23:00 hours on all days and 07:00 - 23:00 on general holidays (including Sundays)	When one documented complaint is received	55(2) / 70(3)
23:00 - 07:00 hours on all days		40(2) / 55(3)

Remarks:

- (1) For educational establishments the limit level shall be 70dB(A) and reduced to 65dB(A) during examination periods.
- (2) Refers to the types of Plant regulated under the Technical Memorandum on Noise from Construction Work in Designated Areas (DA-TM).
- (3) Refers to the types of Plant regulated under the Technical Memorandum on Noise Other than Percussive Piling (GW-TM).
- (4) Owing to the high background noise level recorded at WN5, WN9, and WN10, the noise impact monitoring results at these 3 locations will be corrected by its background using the following background correction equation:  $L_{eq(30min)}=10 \log (10^{m/10} 10^{b/10})$  as m= Measured  $L_{eq(30min)}$ , b=Average Baseline  $L_{eq(30min)}$ .
  - Only up to the maximum of 3dB(A) is allowed to be deducted after the background correction.

Table 3-9 details the actions required to be carried out by different parties in the case of an exceedance of performance limits being detected.

Table 3-9 Event/Action plan for construction noise

Event	Action						
Lvent	ET Leader	IC(E)	ER	Contractor			
Action Level	Notify the IC(E) and the Contractor.	Review with analysed results submitted by the ET.	Confirm receipt of notification of failure in writing.	Submit noise mitigation proposals to IC(E).			
	<ol> <li>Carry out investigation.</li> <li>Report the results of investigation to the IC(E) and the Contractor.</li> <li>Discuss with the Contractor and formulate</li> </ol>	Review the proposed remedial measures by the Contractor and advise the ER accordingly.     Supervise the implement of remedial	Notify the Contractor.     Require the Contractor to propose remedial measures for the analysed noise problem.	Implement noise mitigation proposals.			
	remedial measures.  5. Increase monitoring frequency to check mitigation measures.	measures.	Ensure remedial measures are properly implemented.				
Limit Level	1. Notify the IC(E), the ER, the EPD and the Contractor.	Discuss amongst the ER, the ET Leader and the Contractor on the	Confirm receipt of notification of failure in writing.	Take immediate action to avoid further exceedance.			
	2. Identify the source.	potential remedial actions. 2.	2. Notify the Contractor.	2. Submit proposals for			
	<ul><li>3. Repeat measurement to confirm findings.</li><li>4. Increase monitoring frequency.</li></ul>	2. Review the Contractor's remedial actions whenever necessary to assure their effectiveness and	Require the Contractor to propose remedial measures for the analysed noise problem.	remedial actions to IC(E) within 3 working days of notification.			
	5. Carry out analysis of Contractor's working procedures to determine possible mitigation to be implemented.	<ul><li>advise the ER accordingly.</li><li>3. Supervise the implementation of remedial measures.</li></ul>	Ensure remedial measures are properly implemented.	3. Implement the agreed proposals.			
	6. Inform the IC(E), the ER, and the EPD the causes & actions taken for the exceedances.		If exceedance continues, consider what activity of the work is responsible and instruct the Contractor to get a start that the contractor that the contractor to get a start that the contractor that the cont	Resubmit proposals if problem still not under control.  Step the relevant activity of			
	7. Assess effectiveness of the contractor's remedial actions and keep the IC(E), the EPD and the ER informed of the results.		the Contractor to stop that activity of work until the exceedance is abated.	<ol><li>Stop the relevant activity of works as determined by the ER until the exceedance is abated.</li></ol>			
	8. If exceedance stops, cease additional monitoring						

Monthly EM&A Report - April 2004

### 3.5.3 Water Quality (Designated Project)

The action and limit levels for the water quality have been established in accordance with the EM&A Manual and approved by EPD on 15 October 2002. EPD and IC(E) had agreed on 10 April 2003 to apply the "Direct Comparison" method for evaluation of the marine water quality exceedance. The A/L levels had been revised in April 2003 and are presented in Table 3-10.

Table 3-10 Action and Limit Levels of water quality

Table 3-10 Action and Limit Levels of water quality						
Parameters		Monitoring Location				
		WW1 to WW8		FC	Z1	
		Action Level	Limit Level	Action Level	Limit Level	
Mid-Ebi	b					
DO (mg/L)	Surface & Middle	4.9	4.8	4.7	4.6	
(IIIg/L)	Bottom	4.8	4.8	4.0	4.0	
		17.0	23.4	<u>For EPD</u> : <b>12.9</b>	<u>For EPD</u> : <b>14.0</b>	
SS (mg/L) (Depth-averaged)				For AFCD: 12.9 and 120% of upstream control station's SS at the same tide of the same day	For AFCD: 14.0 and 130% of upstream control station's SS at the same tide of the same day	
		12.0	13.6	<u>For EPD</u> : <b>9.1</b>	<u>For EPD</u> : <b>10.3</b>	
Tby (NTU) (Depth-averaged)				For AFCD: <b>9.1 and 120%</b> of upstream control station's Tby at the same tide of the same day	For AFCD: 10.3 and 130% of upstream control station's Tby at the same tide of the same day.	
Mid-Flo	od					
DO (mg/L)	Surface & Middle	4.3	4.2	4.5	4.4	
(ITIG/L)	Bottom	4.3	4.1	4.1	4.1	
		25.3	28.7	For EPD: 23.3	For EPD: <b>25.9</b>	
SS (mg/L) (Depth-averaged)				For AFCD: 23.3 and 120% of upstream control station's SS at the same tide of the same day	For AFCD: 25.9 and 130% of upstream control station's SS at the same tide of the same	
		25.2	31.5	For EPD: <b>18.7</b>	For EPD: <b>22.3</b>	
Tby (NTU) (Depth-averaged)				For AFCD: <b>18.7 and 120%</b> of upstream control station's Tby at the same tide of the same day	For AFCD: 22.3 and 130% of upstream control station's Tby at the same tide of the same day.	

**Notes:** "Depth-averaged" is calculated by taking the arithmetic means of reading of all three depths. For DO, non-compliance of the water quality limits occurs when monitoring result is lower than the limits.

In order to better differentiate between exceedance caused by the contract works and elevated readings arising from causes unrelated to contract works, all parties had agreed to introduce a term "Reaching of Trigger Value" to represent the scenario

where the A/L levels were exceeded by the "Direct Comparison" evaluation method. Upon the detection of "Reaching of Trigger Value", an initial analysis would be carried out to determine whether it was caused by contract works. Exceedance and non-compliance should only be recorded in case where the "Reaching of Trigger Value" was caused by the contract works.

Table 3-11 details the actions required to be carried out by different parties in the case of water quality exceedance of performance limits being detected. The revised Event/Action Plan for water quality has been endorsed by IC(E) in May 2003, and will be finalised subject to agreement with EPD.

Table 3-11 Event/Action plan for water quality

Event	Action				
Event	ET Leader	IC(E)	ER	Contractor	
Trigger Value					
Trigger Value     being surpassed     for one sampling     day	1. Repeat in-situ measurement to confirm findings. 2. Conduct investigation to identify the source(s) of impact. 3. Check monitoring data, all plant, equipment, mitigation measures and the Contractor's working methods. 4. Inform the IC(E), ER, EPD, HyD, Contractor and AFCD (if required) the investigation results. 5. If exceedance is confirmed as caused by the construction works, take relevant actions as detailed in "Action Level" and "Limit Level"	If exceedance is confirmed as caused by the construction works, take relevant actions as detailed in "Action Level" and "Limit Level"	If exceedance is confirmed as caused by the construction works, take relevant actions as detailed in "Action Level" and "Limit Level"	If exceedance is confirmed as caused by the construction works, take relevant actions as detailed in "Action Level" and "Limit Level"	
Action Level					
Action level being exceeded by one sampling day and is caused by the construction works      Action level being exceeded by more than one consecutive days and is cause by the construction works	<ol> <li>Discuss the current mitigation measures with the IC(E) and the Contractor.</li> <li>Pay attention on the monitoring results collected on the subsequent scheduled monitoring date to see if an exceedance, caused by the same or related construction works, is recurring.</li> <li>Discuss mitigation measures with the IC(E) and the Contractor.</li> <li>Ensure the proposed mitigation measures are implemented.</li> <li>Further evaluation of the monitoring results on the next scheduled monitoring day and report to all concerned parties, if the affected monitoring stations are still being affected (or are no longer affected) by the construction works.</li> <li>Prepare to increase the monitoring frequency to daily, if the Limit Level is exceeded as below.</li> </ol>	Discuss with the ET Leader and the Contractor on the current mitigation measures.     Assess the effectiveness of the current mitigation measures and advised the ER accordingly.      Discuss with the ET Leader and the Contractor on the proposed mitigation measures.     Review proposals on mitigation measures submitted by the Contractor and advised the ER accordingly.     Assess the effectiveness of the implemented mitigation measures.	Discuss with IC(E) on the current mitigation measures.      Discuss with IC(E), the ET Leader and the Contractor on the proposed mitigation measures.      Make agreement on the proposed mitigation measures to be implemented.      Assess the effectiveness of the implemented mitigation measures.	Inform the ER and confirm notification of the exceedance in writing.     Rectify unacceptable practice.     Check all plants and equipment.     Consider changes of working methods.     Discuss with the ET Leader and the IC(E) on the current mitigation measures.     Inform the ER and confirm notification of the consecutive exceedance in writing.     Rectify unacceptable practice.     Check all plants and equipment.     Consider changes of working methods.     Discuss with the ET Leader and the IC(E) and propose mitigation measures to the IC(E) and the ER within 3 working day.     Implement the agreed mitigation measures.	
Limit Level	the Limit Level is exceeded as below.				
Limit level being exceeded by one sampling day and is cause by the construction works	Discuss mitigation measures with the IC(E), the ER and the Contractor.     Ensure the proposed mitigation measures are implemented.     Prepare to increase the monitoring frequency to daily if further exceedances of the Limit Level are detected on the next sampling day.	Discuss with the ET Leader and the Contractor on the proposed mitigation measures.     Review proposals on mitigation measures submitted by the Contractor and advised the ER accordingly.     Assess the effectiveness of the implemented mitigation measures.	Discuss with IC(E), the ET Leader and the Contractor on the proposed mitigation measures.     Request the Contractor to Critically review the working methods.     Make agreement on the proposed mitigation measures to be implemented.     Assess the effectiveness of the implemented mitigation measures.	Inform the ER and confirm notification of the exceedance in writing.     Rectify unacceptable practice.     Check all plants and equipment.     Consider changes of working methods.     Discuss with the ET Leader, the IC(E) and the ER, and propose mitigation measures to the IC(E) and the ER within 3 working days.     Implement the agreed mitigation measures.	

Event		Action	n	
LVCIII	ET Leader	IC(E)	ER	Contractor
Limit level being exceeded by more than one consecutive days and is cause by the construction works	<ol> <li>Discuss further mitigation measures with the IC(E), the ER and the Contractor.</li> <li>Ensure the proposed further mitigation measures are implemented.</li> <li>Increase the monitoring frequency to daily until no exceedance of the Limit Level.</li> </ol>	Discuss with the ET Leader and the Contractor on the proposed further mitigation measures.     Review proposals on further mitigation measures submitted by the Contractor and advised the ER accordingly.     Assess the effectiveness of the implemented further mitigation measures.	Discuss with IC(E), the ET Leader and the Contractor on the proposed further mitigation measures.     Request the Contractor to Critically review the working methods.     Make agreement on the further mitigation measures to be implemented.     Assess the effectiveness of the implemented further mitigation measures.     Consider and instruct, if necessary, the Contractor to slow down or to stop all or part of the marine work until no exceedance of Limit Level.	Inform the ER and confirm notification of the consecutive exceedance in writing.     Rectify unacceptable practice.     Check all plants and equipment.     Consider changes of working methods.     Discuss with the ET Leader, the IC(E) and the ER, and propose further mitigation measures to the IC(E) and the ER within 3 working days.     Implement the agreed further mitigation measures.     As directed by the ER, slow down or stop all or part of the construction activities.

## 3.5.4 Landscape and Visual

The Final Tree Survey Report<sup>[3]</sup> approved in April 2001 was adopted as the framework of the baseline landscape condition of this road section. In addition, a supplementary tree survey has been carried out in December 2001. The Supplementary Tree Survey Report (Revision A)<sup>[4]</sup> completed in March 2002 is also adopted to provide supplementary information of the baseline landscape condition of this road section.

If any non-conformity on landscape and visual issue is observed, the actions in accordance with Event/Action Plan shown in Table 3-12 shall be carried out.

Table 3-12 Event/Action plan for landscape and visual impact

Event	Action					
Event	ET Leader	IC(E)	ER	Contractor		
Non-conformity on one occasion	<ol> <li>Identify Source(s).</li> <li>Inform the IC(E) and the ER.</li> <li>Discuss mitigation actions with the IC(E), the ER and the Contractor.</li> <li>Monitor remedial actions until rectification has been completed.</li> </ol>	<ol> <li>Check report.</li> <li>Check the Contractor's working method.</li> <li>Discuss with the ET Leader and the Contractor on possible remedial measures.</li> <li>Advise the ER on effectiveness of proposed remedial measures.</li> <li>Check implementation of remedial measures.</li> </ol>	Notify the Contractor.     Ensure remedial measures are properly implemented.	<ol> <li>Amend working method.</li> <li>Rectify damage and undertaken any necessary replacement.</li> </ol>		
Repeated Non-conformity	<ol> <li>Identify Source(s).</li> <li>Inform the IC(E) and the ER.</li> <li>Increase monitoring frequency</li> <li>Discuss mitigation actions with the IC(E), the ER and the Contractor.</li> <li>Monitor remedial actions until rectification has been completed.</li> <li>If exceedance stops, cease additional monitoring</li> </ol>	<ol> <li>Check monitoring report</li> <li>Check the Contractor's working method</li> <li>Discuss with the ET Leader and the Contractor on possible remedial measures.</li> <li>Advise the ER on effectiveness of proposed remedial measures.</li> <li>Supervise implementation of remedial measures.</li> </ol>	Notify the Contractor.     Ensure remedial measures are properly implemented.	<ol> <li>Amend working method.</li> <li>Rectify damage and undertaken any necessary replacement.</li> </ol>		

## 3.6 Site Inspection and Environmental Complaint Handling

## 3.6.1 Site Inspection Frequency and Areas Covered

Regular site inspections shall be carried out on a weekly basis. The areas of inspection cover the different environmental impacts, such as air, noise, water and waste, and their pollution controls and mitigation measures for both within and outside the site area. Site inspection for landscape and visual impact shall be carried out on a bi-weekly basis.

Ad hoc site inspection will be carried out if significant environmental non-compliance is identified. Inspections may also be carried out subsequent to receipt of any environmental complaints, or as part of the investigation work, as specified in the Event-Action Plans.

#### 3.6.2 Site Inspection Procedures

- a) The CT and/or ER will advise the Environmental Auditor (EA) for all information on any environmental related aspects.
- b) The EA will conduct discussion with the CT and/or ER to sort out and forecast any potential environmental impact.
- c) The EA will conduct a site walk with the CT and/or ER, particularly the areas with extensive construction works.
- d) The EA will conduct inspection for the main environmental facilities and measures such as the wheel washing facilities located at the site exits, water spraying truck, temporary noise barrier, and the internal noise-reducing measures of the heavy equipment etc, to ensure that these environmental facilities operate normally and effectively.
- e) The EA will fill up a site inspection checklist during the site inspection for recording of any special observations.
- f) The EA will conduct post-discussion with the CT and/or ER for the establishment of additional/special measures if any non-conformance is found. The completion date for such additional measures will be confirmed during the post-discussion.
- g) The EA will propose a reasonable timeframe together with the CT and/or ER, for the preparation of the proposal for the remediation of environmental noncompliance.

h) The completed site inspection checklist will be signed by the EA, the CT and/or ER, for reference and for taking actions in accordance with the agreed procedures, reporting systems and time frame.

## 3.6.3 Environmental Complaints

In accordance with the EM&A Manual, environmental complaints will be referred to the ET for initiation of the complaint investigation procedures. The ET will undertake the following procedures upon receipt of the complaints:

- a) The ET will record the details of the complaint and the date of receipt onto the complaint database, and inform ER immediately.
- b) The ET will perform compliant investigation to determine its validity, and to assess whether the source of the problem is due to work activities.
- c) The ER will instruct the CT to identify mitigation measures in consultation with the ET, if the compliant is valid and due to works.
- d) The ET will liaise with the CT on their mitigation measure proposals and implementation, if required.
- e) The ET will conduct review of the CT's response on the identified mitigation measures, and of the updated situation.
- f) The ET will submit interim report to EPD if the complaint is received via EPD. The interim report will clearly state the status of the complaint investigation and the follow-up action within the time frame assigned by EPD.
- g) The ET will undertake additional monitoring and audit to verify the situation if necessary, and ensure that any valid reason for complaint does not recur.
- h) The ET will report on the investigation results and the subsequent actions to the source of complaint for responding to the complainant (If the source of complaint is via EPD, the results will be reported within the time frame assigned by EPD).
- i) The ET will record the details of the complaint, investigation, subsequent actions and results in the monthly EM&A reports.

During the complaint investigation work undertaken by the ET, the CT and ER shall cooperate with the ET on providing all the necessary information and assistance for completion of the investigation. If mitigation measures are identified as necessary after the investigation, the CT shall promptly carry out the required mitigation to the satisfaction of ET. The ER shall ensure that the CT has carried out such identified measures.

A flow chart of the complaint response procedures is shown in Figure 3-2 for reference.

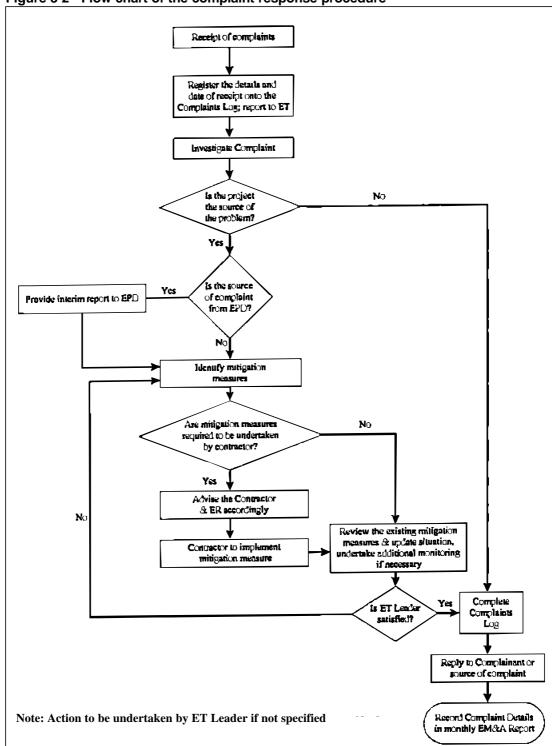


Figure 3-2 Flow chart of the complaint response procedure

## 4. AIR QUALITY

## 4.1 Monitoring Parameters and Equipment

Impact air quality monitoring was conducted in terms of both 1-hour and 24-hour TSP using a direct reading meter, MIE Data-RAM Portable Real Time Aerosol Monitor (MIE) and High Volume Sampler (HVS) respectively. Table 4-1 shows the equipment list for air quality monitoring.

Table 4-1 Equipment list for air quality monitoring

Equipment	Manufacturer & Model No.	Measurement Parameter	Qty.
High Volume Sampler	GS-2310105 & TE-5170		11
Fibreglass Filter	G810	24-hour TSP	
HVS Calibration Kit	GMW-2535		1
Photometric Aerosol Monitor	MIE personalDataRAM	1-hour TSP	10
Hand Held Barometer	Cole-Parmer EB833	Pa, Temperature	2

## 4.2 Methodology

## 4.2.1 1-hour TSP Monitoring

The procedure for 1-hour TSP monitoring is described as follows:

The MIE monitor was switched on by pressing the ON/OFF button. The NEXT button was pressed to select Run or Ready mode.

The NEXT button was pressed subsequently to check the following settings:

i. data logging function: on

ii. log period: 5 minutes

iii. tag number: storage

iv. analogue output: 0-4.000mg/m<sup>3</sup>

v. calibration factor:1.0

vi. averaging time: 10s

vii. battery charge: ≥50%

viii. remaining memory: ≥10%

The monitoring was started by pressing ENTER. The real-time concentration would display "CONC" and the time-averaged concentration would display "TWA".

The monitoring was stopped by pressing EXIT and ENTER buttons.

The date and start time, weather, site condition and the downloaded monitoring results were recorded on specified field record sheet.

## 4.2.2 24-hour TSP Monitoring

24-hour TSP by using a High Volume Sampler (HVS). The HVS should be in compliance with the following specifications:

- $0.6 1.7 \text{ m}^3/\text{min} (20 60\text{SCFM});$
- equipped with a timing/control device with +/- 5 minutes accuracy for 24 hours operation;
- installed with elapsed time meter with +/- 2 minutes accuracy for 24 hours operation;
- capable of providing a minimum exposed area of 406 cm<sup>2</sup>(63in<sup>2</sup>);
- flow control accuracy: +/-2.5% deviation over 24-hr sampling period;
- equipped with a shelter to protect the filter and sampler;
- incorporated with an electronic mass flow rate controller or other equivalent devices;
- equipped with a flow recorder for continuous monitoring;
- provided with a peaked roof inlet;
- incorporated with a manometer;
- able to hold and seal the filter paper to the sampler housing at horizontal position;
- easy to change the filter; and
- capable of operating continuously for a 24-hour period.

#### 4.2.3 Maintenance and Calibration

The HVS and their accessories were frequently checked and maintained in accordance with the manufacturer's operation & maintenance manual. Maintenance includes the checking of the supporting screen and the gasket, and routine replacement of motor carbon brushes for the blower motor. The power cords and power supply were checked each time before sampling to ensure proper operation.

The HVS are calibrated at 2-month intervals using GMW-2535 Calibration Kit. The calibration kit will be re-calibrated by the manufacturer after one year of use. The calibration certificates of the HVS and the calibration kit are provided in Appendix D. The next calibration will be conducted on or before 22 May 2004 for the HVS and 1 March 2005 for the GMW-2535.

The MIE monitor and its accessories were frequently checked and maintained in accordance with the manufacturer's operation & maintenance manual to ensure proper operation. Maintenance includes the checking of batteries, zero and sensitive adjustment and filter replacement.

The MIE monitor is returned to the manufacturer for calibration bi-annually. The calibration certificates are provided in Appendix E. The next calibration dates for the MIE monitors are given in Table 4-2.

Table 4-2 Calibration dates of 1-hour TSP monitoring equipment

1-hour TPS monitoring equipment	Serial number	Last calibration date	Next calibration date (on or before)
	3809	31-Oct-02	31-Oct-04
	3893	12-Jul-02	12-Jul-04
	4239	17-Dec-02	17-Dec-04
	4243	31-Oct-02	31-Oct-04
MIE Data-RAM Portable Real Time	4492	12-Jun-03	12-Jun-05
Aerosol Monitor	4736	21-Nov-03	21-Nov-05
	4715	21-Nov-03	21-Nov-05
	4496	25-Sep-03	25-Sep-05
	4615 15-Jan-04 15-Jan-0	15-Jan-05	
	4705	15-Jan-04	15-Jan-05

## 4.3 Results and Observations

## 4.3.1 Weather conditions and other factors

The weather condition varied from sunny to cloudy during the air quality monitoring period in April 2004. Amber rainstorm warning signal was occasionally hoisted during the 24-hour TSP monitoring on 14 April 2004.

The construction site had been under normal operation during the air quality monitoring period and no unusual operation, equipment failure or dust from other source was observed.

## 4.3.2 Summary Results

#### 1-hour TSP

A total of 5 sets of 3 consecutive 1-hour TSP measurements had been taken on 2, 7, 16, 22 and 28 April 2004.

The highest 1-hour TSP level was  $272.1\mu g/m^3$  recorded at Car Park of Sea Crest Villa Phase 2 Block 6 (WA9) on 16 April 2004 while the lowest 1-hour TSP level was  $92.3\mu g/m^3$  recorded at Podium of Sea Crest Villa Phase 4 Block 12 (WA7) on 22 April 2004.

There was no exceedance of the A/L Levels during the monitoring period.

The detailed monitoring results of 1-hour TSP are given in Appendix F and the 1-hour TSP level at each monitoring location are plotted and presented in Figure 4-1.

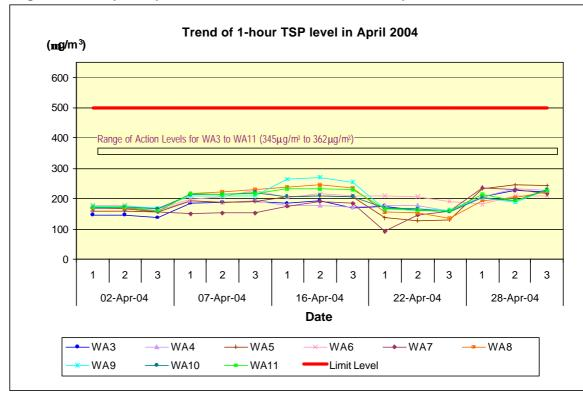


Figure 4-1 Graphical presentation of 1-hour TSP levels for April 2004

#### 24-hourTSP

A total of 5 sets of 24-hour TSP measurement had been taken on 2, 8, 14, 20 and 26 April 2004.

The highest 24-hour TSP level was  $125.9\mu g/m^3$  recorded at Hong Kong Garden between Blocks 1 and 2 (WA4) on 20 April 2004 while the lowest 24-hour TSP level was  $25.9\mu g/m^3$  recorded at Podium of Sea Crest Villa Phase 1 Block 1 (WA10) on 14 April 2004.

There was no exceedance of the A/L Levels during the monitoring period.

The detailed monitoring results of 24-hour TSP are given in Appendix G and the 24-hour TSP level at each monitoring location are plotted and presented in Figure 4-2.

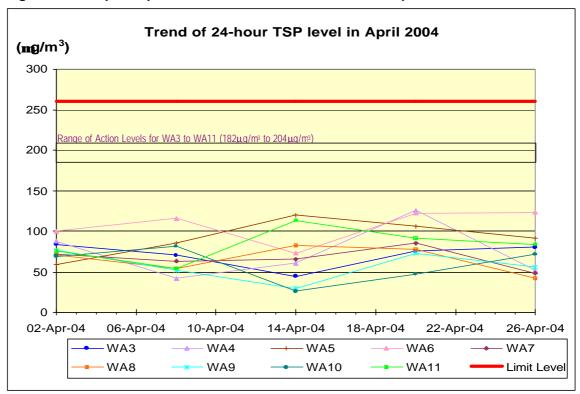


Figure 4-2 Graphical presentation of 24-hour TSP levels for April 2004

## 4.3.3 Wind Monitoring Data

The detailed wind monitoring data for the air quality monitoring period in April 2004 extracted from Hong Kong Observatory – Tsing Yi Wind Monitoring Station is attached in Appendix H.

# 5. NOISE

# 5.1 Monitoring Equipment

An integrating sound level meter was used for the noise monitoring. The sound level meter equipment are listed in Table 5-1.

Table 5-1 Equipment list for construction noise monitoring

Equipment	Manufacturer & Model No.	Precision Grade	Qty.
Integrating sound level meter	Brüel & Kjær 2231		2
Integrating sound level meter	Brüel & Kjær 2238	IEC 651 Type 1	3
Integrating sound level meter	Rion NA27	IEC 804 Type 1	2
Windshield	Brüel & Kjær UA0237		6
Acoustical calibrator	Brüel & Kjær 4230	IEC 942 Type 1	2
Acoustical calibrator	Brüel & Kjær 4226	120 742 Type 1	1
LCD wind speed indicator	Kestrel Vane Anemometer		2

# 5.2 Methodology

## 5.2.1 Field Measurement

- The sound level meter and the battery were checked to ensure that they were in proper condition.
- The sound level meter was set on a tripod at 1.2m above ground and at 1m from the exterior of the building façade.
- Before conducting the measurement, the sound level meter was calibrated by an acoustical calibrator.

- The measurement parameter was set to Aweighted sound pressure level. The time weighting was set in fast response and the time period of measurement at 30 minutes.
- The wind speed was checked during noise monitoring to ensure the steady wind speed did not exceed 5m/s, or wind with gusts did not exceed 10m/s.
- Any abnormal conditions that generated intrusive noise during the measurement were recorded on the field record sheet.
- After each measurement, the equivalent continuous sound pressure level ( $L_{eq}$ ),  $L_{10}$  and  $L_{90}$  were recorded on the field record sheet.
- The sound level meter was re-calibrated by the acoustical calibrator to confirm that there was no significant drift of reading.

## 5.2.2 Equipment Maintenance and Calibration

The sound level meter complies with the standards of IEC 651 (Fast, Slow, Impulse rms detector tests) and IEC 804 ( $L_{eq}$  functions). The acoustical calibrator model no. 4230 is in compliance with IEC 942. Both equipment are calibrated annually in-house using Brüel & Kjær (B&K) calibrator model no. 4226.

The National Physical Laboratory in Teddington, London, which is accredited by National Measurement accreditation Service (NAMAS), annually calibrates the B&K calibrator model no. 4226. All in-house calibrations that are undertaken can be traced back to the National Physical Laboratory. The calibration certificates of the noise monitoring equipment are given Appendix I. The next calibration will be conducted on or before 18 August 2004 for the sound level meters and the acoustical calibrators.

## 5.3 Results and Observations

#### 5.3.1 Weather Conditions and Other Factors

The weather condition varied from sunny to cloudy during the noise monitoring period in April 2004.

The construction site had been under normal operation during the noise monitoring period and no unusual operation was observed. Traffic noise had been noticed at some noise monitoring locations during the noise monitoring period.

#### 5.3.2 Summary Results

A total of 4 set of noise measurement had been conducted between 0700-1900 hours on 7, 16, 22 and 28 April 2004. The detailed construction noise monitoring results are given in Appendix J.

The highest noise level was 74.9dB(A) recorded at House 1 Tsing Lung Tau Village (WN9) on 28 April 2004 while the lowest noise level was 61.6dB(A) recorded at Podium of Sea Crest Villa Phase 3 Block 8 (WN13) on 16 April 2004.

There was no exceedance of the A/L Levels during the monitoring period.

The noise levels at each monitoring location are plotted and presented in Figure 5-1.

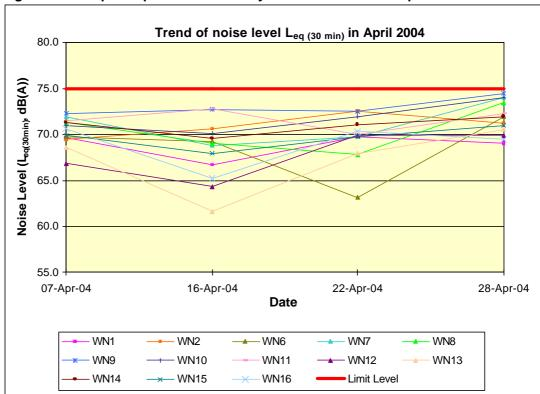


Figure 5-1 Graphical presentation of daytime noise levels for April 2004

# 6. WATER QUALITY (DESGINATED PROJECT)

# 6.1 Water Quality Equipment

Monitoring of Turbidity (Tby) in NTU, Dissolved Oxygen (DO) in mg/L and Suspended Solids (SS) in mg/L were carried out by the ET to ensure that any deteriorating water quality could be readily detected and timely action be taken to rectify the situation. The Tby and DO were measured in-situ while the SS was determined in the laboratory. A summary of the water quality monitoring equipment is provided in Table 6-1.

Table 6-1 Water quality monitoring equipment

Equipment	Manufacturer & Model No.	Qty
Handheld Salinity, Conductivity & Temperature System	YSI Model 30	1
Dissolved Oxygen Meter	YSI Model 52	1
pH meter	Hanna	1
Turbidimeter	HACH 2100P	1
Nephelometer	Analite Model 156	1

# 6.2 Methodology

## Dissolved Oxygen and Temperature Measuring Equipment

The equipment to measure DO and temperature complies with the following:

- i. The instrument shall be a portable, weatherproof dissolved oxygen measuring instrument complete with cable and use a DC power source. It shall be capable of measuring:
  - A dissolved oxygen level in the range of 0-20 mg/L and 0-200% saturation;
     and
  - A temperature of 0-45°C.
- ii. It shall have a membrane electrode with automatic temperature compensation complete with a cable. Sufficient stocks of spare electrodes and cables shall be available for replacement where necessary (e.g. YSI model 59 meter, YSI 5739 probe, YSI 5795A submersible stirrer with reel and cable or an approved similar instrument).

iii. Should salinity compensation not be integrated in the DO equipment, in-situ salinity shall be measured to calibrate the DO equipment prior to each DO measurement.

## **Turbidity Measurement Instrument**

The instrument is a portable, weatherproof turbidity-measuring instrument complete with comprehensive operations manual. The equipment shall use a DC power source. It shall have a photoelectric sensor capable of measuring turbidity between 0-1000 NTU and be completed with a cable (e.g. Hach model 2100P or an approved similar instrument).

## Suspended Solids

The following equipment is required to monitor the SS:

- i. A water sampler comprising a transparent PVC cylinder, with a capacity of not less than 2 litres and which can be effectively sealed with latex cups at both ends. The sampler shall have a positive latching system to keep it open and prevent premature closure until released by a messenger when the sampler is at the selected water depth (e.g. Kahlsico Water Sampler or an approved similar instrument).
- ii. Water samples for SS measurement of both the marine and freshwater environment shall be collected in high density polythene bottles, packed in ice (cooled at 4°C without being frozen) and delivered to the laboratory as soon as possible after collection.

## Water Depth Detector

A portable, battery-operated echo sounder was used for the determination of water depth at each designated monitoring. This unit can either be handheld or affixed to the bottom of the monitoring boat, if the same vessel is to be used throughout the monitoring programme.

## Salinity

A portable salinometer capable of measuring salinity in the range of 0-40 ppt shall be provided for measuring salinity of the water at each monitoring location and setting salinity compensation on the DO Meter.

## Location of the Monitoring Site

A hand-held or boat-fixed type Differential Global Positioning System (DGPS) or other equivalent instrument of similar accuracy shall be provided and used during monitoring to ensure the monitoring vessel is at the correct location before taking measurements. For the monitoring locations in the water courses a hand-held DGPS, together with a suitably scaled map shall be used.

## 6.2.1 Calibration and Accuracy of Instrumentation

All in-situ monitoring instruments were checked, calibrated and certified by a laboratory accredited under HOKLAS or any other international accreditation scheme before use, and subsequently re-calibrated at 3 monthly intervals throughout all stages of the water quality monitoring. Responses of sensors and electrodes were checked with certified standard solutions before each use. Wet bulb calibration for a DO meter shall be carried out before measurement at each monitoring location.

For the on site calibration of field equipment, the BS 1427:1993, "Guide to Field and on-site test methods for the analysis of waters" shall be followed.

# 6.3 Suspension of Marine Monitoring

As reported by the Contractor, major sea works at level below +2.5mPD had been completed in July 2003. The proposal on suspension of marine monitoring was submitted to IC(E), HyD, EPD and AFCD for comments on 25 September 2003. It was confirmed with IC(E) and AFCD that suspension of marine monitoring was acceptable if there is no "active" marine work being carried out. In future, if there is any marine work on or below +2.5mPD, the Contractor shall notify the relevant parties one month in advance and resume the marine monitoring. Subsequently, as instructed by the Contractor/ HyD, the marine monitoring was suspended since 10 October 2003. Since then, there was neither instruction from RE/Contractor on further marine monitoring nor additional information on marine reclamation works. Details are given in Appendix K.

## 7. LANDSCAPE AND VISUAL MONITORING AND AUDIT

The landscape and visual monitoring and audits were carried out on 1, 15 and 29 April 2004 by a Registered Landscape Architect.

The audit findings and recommendations are summarised in the following paragraphs.

# 7.1 Summary of Inspection – 1 April 2004

## 7.1.1 Matters Arising from Previous Inspections

- The Contractor had cleared away the garbage pile at Ma Wan Pier. However, new scrap wood pile was found. The Contractor was requested to clear it away as soon as possible.
- The Contractor had cleared away the scattered construction waste and tidied up the site area at Seawall 'C'. Also, exposed slope surface was covered with temporary plastic sheet.
- The Contractor had cleared away the scattered construction waste at Slopes 9 & 11 areas. However, new garbage was found at Slope 11 area. The Contractor was requested to clear it away as soon as possible.
- The Contractor had cleared away the construction waste piles found at the BPRW13 area. However, new garbage and construction waste piles were found, and the Contractor was requested to clear it away as soon as possible.
- The Contractor had cleared away the scattered litter found at the Seawall 'B' area. However, new construction waste piles were found. The Contractor was again requested to clear it away as soon as possible.
- The Contractor had cleared away the garbage piles found at the retaining walls RW74 and RE-01 areas. However, new pile was found at RE-01 area. The Contractor was requested to clear it away as soon as possible.
- Parts of the soil-filled slope at RW74 were still found not covered. The Contractor
  was requested to properly cover up the slope surface to prevent dust nuisance and
  runoff.
- Re-hydroseeding of the Slope No. 8 was still outstanding. The Contractor was requested to re-hydroseed the patches of barren slope surface area.
- No dry surface condition observed on site due to rain previously.

#### 7.1.2 Site Clearance and Formation Works

- The temporary slope surface at Ma Wan Pier area was found exposed. The Contractor was requested to provide temporary cover as soon as possible.
- Garbage pile was found behind retaining wall at the Dragon View area. The Contractor was requested to clear it away as soon as possible.
- The waste container bin at Seawall 'B' area was found to be full. The Contractor was requested to empty the container bin as soon as possible.

## 7.1.3 Tree Felling and Transplanting Works

• No tree transplanting work was carried out during the inspection period.

#### 7.1.4 Recommendations

- The Contractor was requested to clear away all scattered litter, construction waste, and garbage as found on site, and keep the site in a tidy condition at all times.
- The Contractor was recommended to re-hydroseed all patchy slope surface area at Slope No. 8. However, it was advised by the Contractor that the hydroseeding bald patches were conforming design issues and beyond the scope of the Contractor's control. Nonetheless, the Contractor had presented alternative method proposals to the Engineer previously for comments.

# 7.2 Summary of Inspection – 15 April 2004

## 7.2.1 Matters Arising from Previous Inspections

- The Contractor had cleared away the scrap woods pile at Ma Wan Pier.
- The Contractor had cleared away the garbage bags at Slope 11 and also garbage pile at Dragon View.
- The Contractor had cleared away the garbage and construction waste piles at BPRW13 area. New garbage pile was found near existing Bus Stop area, the Contractor was requested to clear it away as soon as possible.
- The Contractor had cleared away the construction waste piles at Seawall 'B' area.
- Re-hydroseeding of the Slope No. 8 was still outstanding. The Contractor was requested to re-hydroseed the patches of barren slope surface area.
- Dry surface condition was observed at Seawall 'B' area. The Contractor was requested to carry out more frequent watering of the site to prevent dust nuisance.

## 7.2.2 Site Clearance and Formation Works

• Scattered construction waste was found at retaining wall BPRW70 and footbridge FB-03 areas. The Contractor was requested to clear it away as soon as possible.

- A large construction waste pile was found at Junction A15 area. The Contractor was requested to clear it away as soon as possible.
- A garbage pile was found at Seawall 'C' area. The Contractor was requested to clear it away as soon as possible.
- Construction waste pile was found at Slope 9 area. The Contractor was requested to clear it away as soon as possible.
- The waste container bin at Seawall 'B' was found to be full. The Contractor was requested to empty the container bin as soon as possible.

## 7.2.3 Tree Felling and Transplanting Works

• No tree transplanting works was carried out during the inspection period.

#### 7.2.4 Recommendations

- The Contractor was requested to clear away all scattered litter, garbage, etc. as found on site, and keep the site in a tidy condition at all times.
- The Contractor was recommended to re-hydroseed all the patchy surface areas at Slope No. 8 for planting works. However, it was advised by the Contractor that the hydroseeding bald patches were conforming design issues and beyond the scope of the Contractor's control. Nonetheless, the Contractor had presented alternative method proposals to the Engineer previously for comments.
- The Contractor was recommended to carry out more frequent watering of the site to prevent dust nuisance during the dry season.

# 7.3 Summary of Inspection – 29 April 2004

#### 7.3.1 Matters Arising from Previous Inspections

- The Contractor had cleared away the large construction waste pile at Junction A15 area. However, new scrap woods pile was found and the Contractor was requested to clear it away as soon as possible.
- The Contractor had cleared away the scattered construction waste at retaining wall BPRW70 and footbridge FB-03 areas. However, the garbage drum at FB-03 was found to be full, and the Contractor was requested to clear it away as soon as possible.
- The Contractor had cleared away the garbage pile at Seawall 'C' area. However, new scrap woods piles were found and the Contractor was requested to clear it away as soon as possible.
- The Contractor had cleared away the garbage pile at BPRW13 area. However, new scattered construction waste piles were found and the Contractor was requested to clear it away as soon as possible.
- The Contractor had emptied the waste container bin at Seawall 'B' area.

- The Contractor had hydroseeded the exposed soil slope at retaining wall RW74 area.
- The Contractor had clear away the garbage at RE-01 area.

#### 7.3.2 Site Clearance and Formation Works

- Scattered construction waste was found at construction area in front of Lido Bach Garden. The Contractor was requested to clear it away as soon as possible.
- Litter pile was found at Ma Wan Pier area. The Contractor was requested to clear it away as soon as possible.
- Scrap woods piles were found at Seawall 'B' and RW74 areas. The Contractor was requested to clear it away as soon as possible.

## 7.3.3 Tree Felling and Transplanting Works

• No tree transplanting works was carried out during the inspection period.

#### 7.3.4 Recommendations

- The Contractor was requested to clear away all scattered litter, garbage, etc. as found on site, and keep the site in a tidy condition at all times.
- The Contractor was recommended to re-hydroseed all the patchy surface areas at Slope No. 8 for planting works. However, it was advised by the Contractor that the hydroseeding bald patches were conforming design issues and beyond the scope of the Contractor's control. Nonetheless, the Contractor had presented alternative method proposals to the Engineer previously for comments.

## 7.4 Tree Transplanting Survival Rate

## 7.4.1 Tree Transplanting Survival Rate

• The tree transplanting survival rate as reported by the Contractor for the period up to the end of April is 100%.

## 7.5 Audit Schedule

## 7.5.1 Audit Schedule for May 2004

• The next audits are schedule to be conducted on 13 and 27 May 2004.

The Landscape and Visual Monitoring & Audit Report for April 2004 prepared by the Registered Landscape Architect is attached in Appendix L.

# 8. SITE INSPECTION, WASTE DISOSPAL, ENVIRONMENTAL COMPLAINTS, ENVIRONMENTAL LICENSES AND NON-COMPLIANCE RECORDS

## 8.1 Site Audit Results

Weekly environmental site audits were carried out on 1, 8, 15, 22 and 29 April 2004. The environmental concerns identified in the site audits are summarised in Table 8-1.

Table 8-1 Summary of environmental concerns identified in the site audits in April 2004

Date of Issue Raised	Observation	Advice from EA	CT's Response / Environmental Outcomes	Closing Date
Water Quality				
18-Mar-04	Wheel washing basin and facilities were insufficient at the entrances of RERW70 (W30), Seawall C (W29), Dragon Garden Accommodation Work East (W19), Dragon Garden Accommodation Work West (W10), Seawall B East (W25), RW74 (W27) and Outfall E (Old entrance). Mud trails were found near these entrance.	wheel washing facilities and clean	provided with wheel washing	08-Apr-04
25-Mar-04	The result of pH test conducted at Outfall D was 10.	To stop the effluent discharge until proper neutralisation was in place.	pH test was conducted again, the result was 7.	01-Apr-04
01-Apr-04	U-channel at Slope No. 11 was full of sand.	To clean the U-channel.	U-channel was cleaned.	08-Apr-04
08-Apr-04	Muddy water was discharged into the sea directly at Outfall C.	To provide with desilting facilities before discharged.	De-silting facilities were provided. No muddy water was observed.	22-Apr-04
15-Apr-04	Stagnant water was found under FB03 north end.	To remove stagnant water throughout the site.		22-Apr-04
29-Apr-04	Sedimentation tank at Outfall D was silty. Wastewater treatment plant was not functioning effectively.	and repair the	Wastewater treatment plant at Outfall D was fixed. Sedimentation tank was cleaned.	06-May-04
29-Apr-04	Sediment on the slope at Outfall IE washed down by water hose. Sediment plumes was found at Ma Wan Pier.	To provide with silt trap.	Sediment plumes settled.	06-May-04
Air Quality				
01-Apr-04	Slope at RW74 was exposed.	To cover the slope with tarpaulin.	The slope was covered.	08-Apr-04

Date of Issue Raised	Observation	Advice from EA	CT's Response / Environmental Outcomes	Closing Date
01-Apr-04	Stockpile at Seawall B west was exposed.	To cover the stockpile with tarpaulin.	The stockpile was covered.	08-Apr-04
01-Apr-04	Mud trails were found on public road surface site entrance W7.	To clean the mud trails.	No mud trail was found.	08-Apr-04
01-Apr-04	No water spraying was provided for rock breaking at FB09 south ramp.	To spray dusty activities with water.	Rock breaking was sprayed with water.	08-Apr-04
08-Apr-04	No water spraying was provided for earth moving operation at BPRW60.	To spray dusty activities with water.	Earth moving operation was sprayed with water.	15-Apr-04
22-Apr-04	Public road surface outside site entrance W19 and W3 were dusty and mud trails were found.	To spray dusty road with water and clean the mud trails.		06-May-04
Construction	n Noise			
15-Apr-04	No noise label was provided for backhoe at RW13.	To provide noise labels for backhoe.	Noise label was provided.	22-Apr-04
Handling of v	wastes and chemicals			
01-Apr-04	Large amount of concrete waste was found accumulated at Seawall B.	To reduce waste generation.	Concrete waste was removed.	08-Apr-04
08-Apr-04	Waste was found accumulated at RERW13.	To remove the waste before holiday.	The waste was removed.	15-Apr-04
15-Apr-04	Waste was found accumulated under RERW70.	To remove the waste.	The waste was removed.	22-Apr-04
15-Apr-04	Oil stains were found near backhoe at Seawall C.	To remove the oil stains.	Oil stains were removed.	22-Apr-04
22-Apr-04	General refuse was mixed with re-usable C&D waste at area opposite Ma Wan Pier.	To segregate the general refuse.	The general refuse was segregated and disposed of.	29-Apr-04
29-Apr-04	The number of rubbish bins was insufficient at RERW13.	To provide sufficient rubbish bins.	Sufficient rubbish bins were provided.	06-May-04

# 8.2 Waste Disposal

The Contractor had properly disposed of the waste material in the reporting month, and the disposal quantity in the reporting month is summarised in Table 8-2.

Table 8-2 Waste disposal quantity in April 2004

Type of waste or material		Disposal at	No. of loads or quantities	Remarks
C&D waste		WENT Landfill	24 loads	
C&D material		Public Filling Area in Tuen Mun 2,168 loads		
Grease trap waste		Interim Grease Trap Waste Treatment Facility at WENT Landfill	0	
Chemical waste Spent lube oil		Collected by licenced collector	0	-1

# 8.3 Complaint Record

There was no environmental complaint received in April 2004.

A log record on the environmental complaints is given in Appendix M and a cumulative statistics on environmental complaints is given in Table 8-3.

Table 8-3 Cumulative statistics on environmental complaints

No. of complaints received in the reporting month	No. of outstanding complaints	Cumulative no. of complaints received since the commencement of project
0	0	26

## 8.4 Non-compliances

There was no non-compliance for air quality and noise monitoring during the monitoring period in April 2004.

## 8.5 Notification of Summons and Successful Prosecution

There was neither notification of summons nor prosecution received during the reporting month.

## 8.6 Environmental Licenses

No new environmental license was granted in the reporting month. A summary of the valid environmental licenses in April 2004 is given in Table 8-4.

Table 8-4 Summary of valid environmental licenses in April 2004

able of Femiliary of Femiliar of Femiliar modified in 7 fpm 2007.				
Type of Licence	Reference No.	Valid from	Valid to	
Environmental Permits	EP-093/2001	Not applicable	Not applicable	
	EP-094/2001	Not applicable	Not applicable	
Water Discharge Licence	EP742/336/0029 I	09-May-2002	31-May-2007	
Registration of Chemical Waste Producer	5213-336-M2446-04	09-Mar-2002	Not applicable	
	5213-336-G2040-68	10-Sep-2002	Not applicable	

## 9. REFERENCES

- [1] Mouchel Halcrow Joint Venture. 2001. Castle Peak Road Improvement between Area 2 and Ka Loon Tsuen, Tsuen Wan West Contract No. HY/99/18, Environmental Monitoring & Audit Manual.
- [2] Ove Arup & Partners Hong Kong Limited. July 2002. Contract No. HY/99/18 Castle Peak Road Improvement between Shem Tseng and Ka Lung Tsuen, Tsuen Wan, Environmental Baseline Monitoring Report (Second Issue).
- [3] Mouchel Halcrow Joint Venture. 2001. D&C Consultancy Agreement No. CE 1/96 Castle Peak Road Improvement between Area 2 and Ka Loon Tsuen, Tsuen Wan, Tree Survey Report & Tree Felling Application Revision D.
- [4] Mouchel Halcrow Joint Venture. Contract No. HY/99/18 March 2002. D&C Consultancy Agreement No. CE 1/96 Castle Peak Road Improvement between Area 2 and Ka Loon Tsuen, Tsuen Wan, Supplementary Tree Survey Report & Tree Felling Application Revision A.