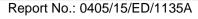
FUGRO TECHNICAL SERVICES LIMITED

Fugro Development Centre, 5 Lok Yi Street, Tai Lam, Tuen Mun, N.T., Hong Kong.

Tel : +852 2450 8233 Fax : +852 2450 6138 E-mail : matlab@fugro.com Website : www.fugro.com





MONTHLY EM&A REPORT

November 2018

Client	:	Civil Engineering and Development Department, HKSAR		
Contract No.	:	KLN/2015/07		
Contract Name	:	Environmental Monitoring Works for Contract KL/2014/03 – Kai Tak Development – Stage 3 Infrastructure Works for Developments at the Southern Part of the Former Runway		
Report No.	:	0405/15/ED/1135A		
EP-337/2009		Distributor Roads Serving the Planned Kai Tak elopment Area		
EP-339/2009/A	Build	commissioning of the Remaining Parts (Ex-GFS ilding, Radar Station and Hong Kong Aviation Club) the former Kai Tak Airport		
	- .			

EP-451/2013 Trunk Road T2

Prepared by Toby K. H. Wan :

1

Reviewed by 2

Certified by

Alfred Y. S. Lam

Colin K. L. Yung Environmental Team Leader **Fugro Technical Services Limited**

A Fugro Group Company



Ref.: CEDKTDS3EM00 0 0350L.18

12 December 2018

By Post and Email

Hyder-Meinhardt Joint Venture 17/F, Two Harbour Square, 180 Wai Yip Street, Kwun Tong Kowloon, Hong Kong

Attention: Mr. Wong W. K., Chris

Dear Mr. Wong,

Re: Contract No. KL/2014/03 – Kai Tak Development – Stage 3 Infrastructure Works for Developments at the Southern Part of the Former Runway Monthly EM&A Report for November 2018

Reference is made to the Environmental Team's submission of the Monthly EM&A Report for November 2018 (Report No. 0405/15/ED/1135A) we received by e-mail on 11 December 2018.

Please be informed that we have no adverse comment on the captioned report. We hereby verify the captioned submission according to Condition 3.3 of EP-337/2009, Condition 3.3 of EP-339/2009/A and Condition 3.4 of EP-451/2013.

Thank you for your attention. Please do not hesitate to contact us should you have any queries.

Yours sincerely, For and on behalf of Ramboll Hong Kong Limited

Trafte Reary

F. C. Tsang Independent Environmental Checker

c.c.

CEDD Attn.: Ms. Amy Chu CRBC

MateriaLab Attn.: Mr. Colin K. L. Yung Attn.: Mr. Dickey Yau

Fax: 2369 4980 By email Fax: 2283 1689

Q:\Projects\CEDKTDS3EM00\02_Proj_Mgt\02_Corr\CEDKTDS3EM00_0_0350L.18.docx

Ramboll Hong Kong Limited 英環香港有限公司

21/F, BEA Harbour View Centre, 56 Gloucester Road, Wan Chai, Hong Kong Tel: 852.3465 2888 Fax: 852.3465 2899 www.ramboll.com



TABLE OF CONTENTS

EXE(CUTIVE SUMMARY	
1.	INTRODUCTION	1
2.	AIR QUALITY	4
3.	NOISE	9
4.	LANDSCAPE AND VISUAL	13
5.	WASTE MANAGEMENT	14
6.	SITE INSPECTION	15
7.	ENVIRONMENTAL COMPLAINT AND NON-COMPLIANCE	16
8.	IMPLEMENTATION STATUS OF ENVIRONMENTAL MITIGATION MEASURES	17
9.	FUTURE KEY ISSUES	18
10.	CONCLUSIONS	19

FIGURES

Figure 1	Project General Layout
Figure 2	Air and Noise Monitoring Locations

LIST OF APPENDICES

Appendix A	Construction Programme
------------	------------------------

- Appendix B Project Organization Chart
- Appendix C Action and Limit Levels for Air Quality and Noise
- Appendix D Calibration Certificates of Monitoring Equipment
- Appendix E Environmental Monitoring Schedules
- Appendix F Air Quality Monitoring Data
- Appendix G Noise Monitoring Data
- Appendix H Event Action Plans
- Appendix I Waste Flow Table
- Appendix J Environmental Mitigation Implementation Schedule (EMIS)
- Appendix K Weather and Meteorological Conditions during Reporting Month
- Appendix L Cumulative statistics on Environmental Complaints, Notifications of Summons and Successful Prosecutions
- Appendix M Summary of Site Audit in the Reporting Month
- Appendix N Outstanding Issues and Deficiencies



EXECUTIVE SUMMARY

- i. The Civil Engineering and Development Department HKSAR has appointed Fugro Technical Services Limited (FTS) to undertake the Environmental Team services for the Project and implement the EM&A works.
- ii. This Monthly EM&A report presents the environmental monitoring and audit works for the period between 1 November and 30 November 2018. As informed by the Contractor, major activities in the reporting month were:
 - Excavation and laying of drainage pipe and manhole;
 - Excavation and ELS construction.
 - · Construction of SUS structure; and
 - · Construction of District Cooling System.

Breaches of the Action and Limit Levels

iii. No Action / Limit Level exceedance was recorded for 24-hr TSP and construction noise at KTD1a, KTD2b and KER1b in the reporting month.

Complaint, Notification of Summons and Successful Prosecution

iv. No environmental complaint, notification of summons and successful prosecution were received in the reporting month.

Reporting Changes

v. There was no reporting change in the reporting month.

Future Key Issues

vi. The key issues to be considered in the coming reporting month include:

Potential environmental impacts arising from the above construction activities are mainly associated with construction dust, construction noise, water quality, waste management and landscape and visual impact.



1. INTRODUCTION

1.1 Background

- 1.1.1 The Kai Tak Development is located in the south-eastern part of Kowloon Peninsula of the HKSAR, comprising the apron and runway areas of the former Kai Tak Airport and existing waterfront areas at To Kwa Wan, Ma Tau Kok, Kowloon Bay, Kwun Tong and Cha Kwo Ling.
- 1.1.2 Contract No. KL/2014/03 is the works package to construct an approximately 420m long supporting underground structure (SUS) underneath Shing Cheong Road and Cheung Yip Street. The EM&A programme under this Contract is governed by three EPs (EP-337/2009, EP-339/2009/A and EP-451/2013) and two EM&A Manuals (AEIAR-130/2009 and AEIAR-174/2013). The Works to be executed under this Contract and corresponding EPs include but not be limited to the following main items:

EP-451/2013 – Trunk Road T2

(i) Construction of approximately 420m long supporting underground structure (SUS) including diaphragm walls, barrettes, piled foundation, top and bottom slabs, end wall and adits underneath Shing Cheong Road and Cheung Yip Street;

EP-337/2009 – New Distributor Roads Serving the Planned Kai Tak Development

- (ii) Widening and re-alignment of Cheung Yip Street of approximately 330m long and associated footpaths;
- (iii) Demolition, reconstruction and widening of Shing Cheong Road of approximately 410m long and associated footpaths;
- (iv) Construction of drainage outfall and modification of existing seawall;
- (v) Construction of ancillary works including surface drainage, sewerage, water, fire fighting, street lighting, street furniture, road marking, road signage, utilities and services, irrigation and landscape works.

EP-339/2009/A – Decommissioning of the Remaining Parts (Ex-GFS Building, Radar Station and Hong Kong Aviation Club) of the former Kai Tak Airport

(vi) Demolition of RADAR Tower and guard house;

Other works not covered by any EP

- (vii) Construction of two subways between Phase II of New Acute Hospital (Site A) and Hong Kong Children's Hospital (Site C), and between Phase I of New Acute Hospital (Site B) and Site C;
- (viii) Construction of District Cooling System (DCS) along Cheung Yip Street and Shing Cheong Road
- 1.1.3 The location and boundary of the site is shown in **Figure 1**.
- 1.1.4 This Monthly EM&A report is required under EP-337/2009 Condition 3.3, EP-339/2009/A Condition 3.3 and EP-451/2013 Condition 3.4. It is to report the results and findings of the EM&A programme required in the EM&A Manuals.
- 1.1.5 This is the thirty third monthly EM&A Report which summarize the impact monitoring results and audit findings for the Project within the period between 1 November 2018 and 30 November 2018.



1.2 **Project Organization**

- 1.2.1 The project proponent was the Civil Engineering and Development Department, HKSAR (CEDD). Hyder Meinhardt Joint Venture (HMJV) was commissioned by CEDD as the Engineer for the Project. Ramboll Hong Kong Limited was commissioned as the Independent Environmental Checker (IEC). China Road and Bridge Corporation (Hong Kong) (CRBC) was appointed as the main contractor for the construction works under the contract KL/2014/03. Fugro Technical Services Limited (FTS) was appointed as the Environmental Team (ET) by CEDD to implement the EM&A programme for the Project.
- 1.2.2 The organization structure is shown in **Appendix B**. The key personnel contact names and numbers for the Project are summarized in **Table 1.1**.

Party	Position	Name	Telephone	Fax
Project Proponent (CEDD)	Co-ordinator	Ms. Amy Chu	3106 3172	2369 4980
Engineer's Representative (HMJV)	Chief Resident Engineer	Mr. W. K., Chris Wong	3742 3803	3742 3899
IEC (Ramboll Hong Kong Limited)	Independent Environmental Checker	Mr. F. C. Tsang	3465 2851	3465 2899
Main Contractor (CRBC)	Site Agent	Mr. Yau Kwok Kiu, Dickey	5699 4503	2283 1689
	Environmental Officer	Mr. Calvin So	9724 6254	2283 1689
ET (FTS)	Environmental Team Leader	Mr. Colin Yung	3565 4114	3565 4160

 Table 1.1
 Contact Information of Key Personnel

1.3 Construction Programme and Activities

- 1.3.1 The construction of the Project commenced in February 2016 and is expected to complete in 2020. The construction programme is shown in **Appendix A**.
- 1.3.2 A summary of the major construction activities undertaken in the reporting month were:
 - Excavation and laying of drainage pipe and manhole;
 - Excavation and ELS construction.
 - · Construction of SUS structure; and
 - Construction of District Cooling System.

1.4 Inter-relationship with the environmental protection/ mitigation measures with the construction programme

1.4.1 According to the construction activities in the construction programme mentioned in Section 1.3.2, the following environmental protection/ mitigation measures including Air Quality Impact, Construction Noise Impact, Water Quality Impact, Chemical and Waste Management, Landscape and Visual Impact shall be implemented: 5 Lok Yi Street, Tai Lam, Tuen Mun, N.T., Hong Kong. Tel : +852 2450 8233 Fax : +852 2450 6138 E-mail : matlab@fugro.com Website : www.fugro.com



Construction Noise Impact, Water Quality Impact, Chemical and Waste Management, Landscape and Visual Impact shall be implemented:

· Sufficient watering of the works site with the active dust emitting activities;

- · Limitation of the speed for vehicles on unpaved site roads;
- Properly cover or enclosure of the stockpiles and dusty materials;
- · Good site practices on loading dusty materials;
- · Providing sufficient vehicles washing facilities at every vehicle exit point;
- · Good maintenance to the plant and equipment;
- Use of quieter plant and Quality Powered Mechanical Equipment (QPME);
- Use of acoustic fabric and noise barrier;
- Using the approved Non-road Mobile Machineries (NRMMs);
- Proper storage and handling of chemical;
- Appropriate desilting, oil interceptors or sedimentation devices provided on site for treatment before discharge;
- · Onsite waste sorting and implementation of trip ticket system;
- Training of the site personnel in proper waste management and chemical waste handling procedures;
- Proper storage of the construction materials;
- · Erection of decorative screen hoarding;
- Strictly following the Environmental Permits and Licenses;
- Provide sufficient mitigation measures as recommended in Approved EIA Reports

1.5 Status of Environmental Licences, Notifications and Permits

1.5.1 A summary of the relevant environmental licenses, permits and/or notifications on environmental protection for this Contract is presented in **Table 1.2**.

Environmental License / Permit /	Reference Number	Valid From	Valid Till
Notification			
Environmental Permit	EP-337/2009	23 April 2009	Not Applicable
	EP-339/2009/A	18 June 2009	Not Applicable
	EP-451/2013	19 September 2013	Not Applicable
Notification pursuant to Air Pollution (Construction Dust) Regulation	395601	4 December 2015	Not Applicable
Billing Account for Waste Disposal	A/C No.: 7023814	22 December 2015	Not Applicable
Billing Account for Waste Disposal (Vessel)	A/C No.: 7027469	16 November 2018	16 February 2019
Construction Noise Permit	GW-RE0395-18	5 June 2018	4 December 2018
Construction Noise Permit	GW-RE0489-18	14 July 2018	11 January 2019
Wastewater Discharge License	WT00023125-2015	6 January 2016	31 January 2021
Chemical Waste Producer License	5213-247-C1232-12	23 November 2015	Not Applicable

 Table 1.2
 Relevant Environmental Licenses, Permits and/or Notifications

The copyright of this document is owned by Fugro Technical Services Limited. It may not be reproduced except with prior written approval from the Company.



2. AIR QUALITY

2.1 Monitoring Requirement

In accordance with the approved EM&A Manuals, 24-hour Total Suspended Particulates (TSP) level at the designated air quality monitoring station is required. Impact 24-hour TSP monitoring should be carried out at least once every 6 days. In case of complaints, 1-hour TSP monitoring should be carried out at least 3 times per 6 days when the highest dust impacts are likely to occur. The Action and Limit Levels of the air quality monitoring are given in **Appendix C**.

2.2 Monitoring Equipment

The 24-hour TSP air quality monitoring was performed using High Volume Air Samplers (HVS) located at each of the designated monitoring station. Portable TSP Monitors would be used in case of complaints for 1-hour TSP monitoring.

Table 2.1 summarizes the equipment used in air quality monitoring.

ltem	Location	Brand	Model Equipment		Serial Number
			TE-5170 (TSP)	High Volume Sampler	
			TE-300-310X	- Mass Flow Controller	2037
1	KER1b	Tisch	TE-5005X	- Blower Motor Assembly	3482
			TE-5007X	- Mechanical Timer	4488
			TE-5009X	- Continuous Flow Recorder	4371
			TE-5170 (TSP)	High Volume Sampler	
		Tisch	TE-300-310X	- Mass Flow Controller	2524
2	KTD1a		TE-5005X	- Blower Motor Assembly	4037
			TE-5007X	- Mechanical Timer	5160
			TE-5009X	- Continuous Flow Recorder	4377
			TE-5170 (TSP)	High Volume Sampler	
	Т	TE-300-310X	- Mass Flow Controller	2618	
3	KTD2b	KTD2b Tisch TE-5	TE-5005X	- Blower Motor Assembly	3838
			G3031	- Mechanical Timer	2251
		G1051	- Continuous Flow Recorder	2307	
4	4	Tiesek	TE-5025A	LIV/C Complex Colibrator	438320/2154
4		Tisch	1E-3023A	HVS Sampler Calibrator	438320/2456
5		*Sibata	Model LD-3B	Sibata Portable TSP Monitors	NA

 Table 2.1
 Air Quality Monitoring Equipment

Note:

No complaint of air quality was received. Therefore, no impact 1-hour TSP monitoring was conducted.

2.3 Monitoring Methodology

2.3.1 24-hour TSP air quality monitoring

HVS Installation

The following guidelines were adopted during the installation of HVS:

- Sufficient support is provided to secure the samplers against gusty wind.
- No two samplers are placed less than 2 meters apart.



- The distance between the sampler and an obstacle, such as buildings, is at least twice the height that the obstacle protrudes above the sampler.
- A minimum of 2 meters of separation from walls, parapets and penthouses is required for rooftop samples.
- A minimum of 2 meters separation from any supporting structure, measured horizontally is required.
- No furnaces or incineration flues are nearby.
- Airflow around the samplers is unrestricted.
- The samplers are more than 20 meters from the drip line.
- Any wire fence and gate, to protect the sampler, should not cause any obstruction during monitoring.

Filters Preparation

Fiberglass filters (provided by the HOKLAS accredited laboratory) shall be used (Note: these filters have a collection efficiency of larger than 99% for particles of 0.3 μ m diameter). A HOKLAS accredited laboratory (ALS Technichem (HK) Pty Ltd.) is responsible for the preparation of 24-hr conditioned and pre-weighed filter papers for monitoring team.

All filters are equilibrated in the conditioning environment for 24 hours before weighing. The conditioning environment temperature is around 25°C and not variable by more than \pm 3°C; the relative humidity (RH) is < 50% and not variable by more than \pm 5%. A convenient working RH is 40%.

Operating / Analytical Procedures

Operating / analytical procedures for the air quality monitoring are highlighted as follows:

- Prior to the commencement of the dust sampling, the flow rate of the HVS are properly set (between 0.6 m³/min and 1.7 m³/min) in accordance with the EM&A manual. The flow rate shall be indicated on the flow rate chart.
- The power supply shall be checked to ensure the samplers worked properly.
- On sampling, the samplers shall be operated for 5 minutes to establish thermal equilibrium before placing any filter media at the designated air quality monitoring station.
- The filter holding frame is then removed by loosening the four nuts and carefully a weighted and conditioned filter is centered with the stamped number upwards, on a supporting screen.
- The filter shall be aligned on the screen so that the gasket formed an airtight seal on the outer edges of the filter. Then the filter holding frame is tightened to the filter holder with swing bolts. The applied pressure should be sufficient to avoid air leakage at the edges.
- The shelter lid shall be closed and secured with the aluminum strip.
- The timer is then programmed. Information shall be recorded on the record sheet, which included the starting time, the weather condition and the filter number (the initial weight of the filter paper can be found out by using the filter number).
- After sampling, the filter shall be removed and sent to laboratory for weighing. The elapsed time is also recorded.
- Before weighing, all filters are equilibrated in a conditioning environment for 24 hours. The conditioning environment temperature should be between 25°C and 30°C and not vary by more than ±3°C; the relative humidity (RH) should be < 50% and not vary by more than ±5%. A convenient working RH is 40%. Weighing results are returned to MCL for further analysis of TSP concentrations collected by each filter.

The copyright of this document is owned by Fugro Technical Services Limited. It may not be reproduced except with prior written approval from the Company.



2.3.2 1-hour TSP air quality monitoring

Operating / Analytical Procedures

The measuring procedures of the 1-hr dust meter are in accordance with the Manufacturer's instruction Manual as follows:

- Pull up the air sampling inlet cover
- Change the Mode 0 to BG once
- Push Start/Stop switch once
- Turn the knob to SENSI.ADJ and press it
- Push Start/Stop switch once
- Return the knob to the position MEASURE slowly
- Push the timer set switch to set measuring time
- Remove the cap and make a measurement

2.4 Maintenance / Calibration

2.4.1 24-hour TSP air quality monitoring

The following maintenance / calibration are required for the HVS:

- The high volume motors and their accessories are properly maintained. Appropriate maintenance such as routine motor brushes replacement and electrical wiring checking are made to ensure that the equipments and necessary power supply are in good working condition.
- All HVS shall be calibrated (five point calibration) using Calibration Kit upon installation and thereafter in every 3 months.
- A copy of the calibration certificates for the HVS and calibrator are provided in Appendix D.
- 2.4.2 1-hour TSP air quality monitoring

The portable TSP monitor should be calibrated at 1 year intervals

2.5 Monitoring Locations

- 2.5.1 According to the EM&A Manual, three air quality monitoring locations, namely KTD1, KTD2 and KER1, are covered by this Contract within the South Apron Area of Former Kai Tak Airport. The other two air quality monitoring locations, which are identified in Cha Kwo Ling area, are farther than 500m away from the site boundary and thus not covered by this Contract. The monitoring works in Cha Kwo Ling area are covered by other Contract(s) respectively.
- 2.5.2 According to the approved alternative baseline air quality and noise monitoring locations (EPD reference: () in EP2/K19/A/21 pt.5), the original monitoring locations (KTD1, KTD2 and KER1) are proposed to be replaced by alternative monitoring locations (KTD1a, KTD2a and KER1a) for air quality monitoring.
- 2.5.3 According to the approved relocation of monitoring location KER1a (EPD reference: () in EP2/K19/A/21 pt.5), the monitoring location KER1a are proposed to be relocated by alternative monitoring locations KER1b for air quality monitoring.



- 2.5.4 According to the approved relocation of monitoring location KTD2a (EPD reference: () in EP2/K19/A/21 pt.6), the monitoring location KTD2a are proposed to be relocated by alternative monitoring locations KTD2b for air quality monitoring.
- 2.5.5 The most updated locations are summarized in **Table 2.2** and shown in **Figure 2**.

Monitoring Station	Location		
KTD1a	Centre of Excellence in Paediatrics (Children's Hospital)		
KTD2b	G/IC Zone next to Kwun Tong Bypass (Next to the site of the New Acute Hospital)		
KER1b	Site Boundary at Cheung Yip Street		

 Table 2.2
 Location of Air Quality Monitoring Station

2.6 Results and Observations

- 2.6.1 The schedule of air quality monitoring in reporting month is provided in **Appendix E**.
- 2.6.2 No Action / Limit Level exceedance was recorded for 24-hr TSP at KTD1a, KTD2b and KER1b in the reporting month.
- 2.6.3 No complaint of air quality was received. Therefore, no impact 1-hour TSP monitoring was conducted in the reporting month.
- 2.6.4 During the reporting month, major dust sources including loading and unloading of C&D wastes, vehicles movement were observed in the site. Non-project related construction activities at the nearby construction site and road traffic along Shing Cheong Road, Cheung Yip Street and the Kwun Tong By-pass were observed. The above factors may affect the monitoring results.
- 2.6.5 The weather conditions during the monitoring are provided in **Appendix K**.
- 2.6.6 The monitoring data of 24-hr TSP are summarized in **Table 2.3**. Detailed monitoring data are presented in **Appendix F**.

Parameter	Monitoring Station	Average (µg/m³)	Range (µg/ m ³)	Action Level (µg/ m ³)	Limit Level (µg/ m ³)
24-hr TSP	KTD1a	77	34 - 132	177	
$\frac{24-11}{15P}$ in µg/m ³	KTD2b	86	50 - 121	157	260
11 µg/11*	KER1b	68	37 - 127	172	

Table 2.3Summary of 24-hr TSP Monitoring Results

2.6.7 The Event and Action Plan for air quality is given in Appendix H.

2.7 Comparison of 24-hr TSP Monitoring Results with EIA Predictions

2.7.1 The monitoring data of 24-hr TSP was compared with the EIA predictions as summarized in **Table 2.4**.

The copyright of this document is owned by Fugro Technical Services Limited. It may not be reproduced except with prior written approval from the Company.

Table 2.4	Table 2.4 Comparison of 24-nr TSP data with EIA predictions				
Monitoring Station	Receiver Reference	Predicted Maximum 24-hour TSP Concentration (μg/m ³)	24-hour TSP concentration in November 2018 (µg/m³)	Average 24-hour TSP concentration in November 2018 (µg/m³)	
KTD1a	KTD3	126	34 - 132	77	
KTD2b	-	-	50 - 121	86	
KER1b	KTD6	169	37 - 127	68	

Table 2.4 Comparison of 24-hr TSP data with EIA predictions

E-mail : matlab@fugro.com

Website : www.fugro.com

Note:

Tuen Mun, N.T.,

Hong Kong.

For KTD2b, there was no receiver reference in the EIA report, EIAR-174/2013.

Predicted Maximum TSP Concentration extracted from Table 4.14 of EIA Report, EIAR-174/2013.

- 2.7.2 The 24-hour TSP monitoring results at KER1b were below the Predicted Maximum 24-hr TSP concentration in the approved Environmental Impact Assessment (EIA) Report and no Action / Limit Level exceedance was recorded in the reporting period.
- 2.7.3 The 24-hour TSP monitoring result of KTD1a on 10 November 2018 exceeded the prediction in the approved EIA report. No project related dust source was observed during the site monitoring. The discrepancy between the 24-hour TSP concentration and EIA Prediction in KTD1a is considered due to dust source from the non-project related construction activities near the monitoring station and the road travel along Shing Fung Road.



3. NOISE

3.1 Monitoring Requirement

3.1.1 In accordance with the approved EM&A Manuals, Leq (30min) monitoring is conducted for at least once a week during the construction phase between 0700 and 1900 on normal weekdays at the designated monitoring locations.

3.2 Monitoring Equipment

- 3.2.1 The sound level meter used in noise monitoring will comply with the International Electrotechnical Commission Publication (IEC) 651:1979 (Type 1) and 804:1985 (Type 1) specifications as referred to in the Technical Memorandum issued under the Noise Control Ordinance (NCO).
- 3.2.2 Sound level calibrator will be used for the on-site calibration of the meter. This calibrator complies with the IEC Publication 942 (1988) Class 1 and ANSI S1.40 1984. Noise measurements were only accepted to be valid if the calibration levels from before and after the measurement agree to within 1.0dB.
- 3.2.3 Measurements shall be recorded to the nearest 0.1dB. Sound level meters are programmed to measure A-weighted equivalent continuous sound pressure level at 30-minute intervals between 0700 and 1900 on normal weekdays at least once a week when construction activities are underway.

Table 3.1 summarizes the noise monitoring equipment model being used for this project.

Item	Brand	Model	Equipment	Serial Number
1	Casella	CEL-63X Series	Integrating Sound Level Meter	1057055
2	Casella	CEL-63X Series	Integrating Sound Level Meter	3756072
4	Honglim	HLES-01	Integrating Sound Level Meter	201591123
5	Casella	CEL-120/1	Calibrator	5230742
6	Benetech	GM816	Wind Speed Anemometer	13372555
7	Testo	05600480	Wind Speed Anemometer	61003846

Table 3.1 Noise Monitoring Equipment

3.3 Monitoring Parameters and Frequency

Table 3.2 presents the noise monitoring parameters and frequencies.

Table 3.2 Monitoring Parameters and Frequencies of Noise Monitoring

Parameter	Frequency and Period
LAeq (30min)	At each station at 0700-1900 hours on normal weekdays at a frequency
L10 and L90 will be recorded for reference	of once a week



3.4 Monitoring Methodology

- 3.4.1 The monitoring procedures are as follows:
 - The monitoring station is set at a point 1m from the exterior of the sensitive receivers building façade and set at a position 1.2m above the ground.
 - The battery condition is checked to ensure good functioning of the meter.
 - Parameters such as frequency weighting, the time weighting and the measurement time are set as follows:
 - frequency weighting : A
 - time weighting : Fast
 - measurement time : Weekly 30 minutes between 0700-1900 on normal weekdays
 - Prior to and after noise measurement, the meter shall be calibrated using the calibrator for 94.0 dB at 1000 Hz. If the difference in the calibration level before and after measurement is more than 1.0 dB, the measurement will be considered invalid and repeat of noise measurement is required after re-calibration or repair of the equipment.
 - Noise monitoring should be cancelled in the presence of fog, rain, and wind with a steady speed exceeding 5 m/s, or wind with gusts exceeding 10 m/s.
 - Noise measurement should be paused during periods of high intrusive noise if possible and observation shall be recorded when intrusive noise is not avoided.
 - At the end of the monitoring period, the Leq, L10 and L90 are recorded. In addition, site conditions and noise sources are recorded on a standard record sheet.

3.5 Maintenance / Calibration

- 3.5.1 Maintenance and Calibration procedures are as follows:
 - The microphone head of the sound level meter and calibrator should be cleaned with a soft cloth at quarterly intervals.
 - The sound level meter and calibrator should be calibrated annually by a HOKLAS laboratory.
 - Relevant calibration certificates are provided in Appendix D.

3.6 Monitoring Locations

- 3.6.1 According to the EM&A Manual, three noise monitoring locations, namely KTD1, KTD2 and KER1, are covered by this Contract within the South Apron Area of Former Kai Tak Airport. The other two noise monitoring locations, which are identified in Cha Kwo Ling area, are farther than 300m away from the site boundary and thus not covered by this Contract. The monitoring works in Cha Kwo Ling area are covered by other Contract(s) respectively.
- 3.6.2 According to the approved alternative baseline air quality and noise monitoring locations (EPD reference: () in EP2/K19/A/21 pt.5), the original monitoring locations (KTD1, KTD2 and KER1) are proposed to be replaced by alternative monitoring locations (KTD1a, KTD2a and KER1a) for noise monitoring.
- 3.6.3 According to the approved relocation of monitoring location KER1a (EPD reference: () in EP2/K19/A/21 pt.5), the monitoring location KER1a are proposed to be relocated by alternative monitoring locations KER1b for noise monitoring.



- 3.6.4 According to the approved relocation of monitoring location KTD2a (EPD reference: () in EP2/K19/A/21 pt.6), the monitoring location KTD2a are proposed to be relocated by alternative monitoring locations KTD2b for noise monitoring.
- 3.6.5 The most updated locations are summarized in **Table 3.3** and shown in **Figure 2**.

Monitoring Station	Location
KTD1a	Centre of Excellence in Paediatrics (Children's Hospital)
KTD2b	G/IC Zone next to Kwun Tong Bypass (Next to the site of the New Acute Hospital)
KER1b	Site Boundary at Cheung Yip Street

 Table 3.3
 Location of Noise Monitoring Station

3.7 Results and Observations

- 3.7.1 The schedule of noise monitoring in reporting month is provided in **Appendix E**.
- 3.7.2 During the monitoring month, at KTD1a, project related construction activities and road traffic along Shing Cheong Road were observed in the surroundings. At KTD2b, road traffic along the Kwun Tong By-pass and non-project related construction activities at the nearby construction site was observed. At KER1b, road traffic along Cheung Yip Street was observed. Major noise sources including noise emission from plant & PME and some other construction activities, travel of vehicles, loading and unloading of C&D waste were observed in the site. The above factors may affect the monitoring results.
- 3.7.3 No raining and wind with speed over 5 m/s was observed during noise monitoring according to the onsite observation. The weather conditions during the monitoring month are provided in **Appendix K**.
- 3.7.4 The noise monitoring data are summarized in **Table 3.4**. Detailed monitoring data are presented in **Appendix G**.

Time Period		eq _(30min) dB(/ (Range) Monitoring S		Action Level	Limit Level
	KTD1a	KTD2b	KER1b		
0700-1900 hrs on normal weekdays	65 - 74	65 - 71	64 - 72	When one documented complaint is received	75 dB(A)

 Table 3.4
 Summary of Noise Impact Monitoring Results

Note:

KTD1a: Façade Measurement

KTD2b & KER1b: Free-field measurement (+3dB(A) correction has been applied)

- 3.7.5 No Action / Limit Level exceedance of location KTD1a, KTD2b and KER1b was recorded for construction noise in the reporting month.
- 3.7.6 The Action and Limit Levels for noise impact monitoring have been set and are presented in **Appendix C**.



3.7.7 The Event and Action Plan for noise is given in **Appendix H**.

3.8 Comparison of Noise Monitoring Results with EIA Predictions

3.8.1 The noise monitoring data was compared with the EIA predictions as summarized in **Table 3.5**.

Table 3.5	Comparison of Noise Monitoring data with EIA predictions
-----------	--

		olse monitoring data with LIA	predictions
Monitoring Station	Receiver Reference	Maximum Predicted Mitigated Construction Noise Level, dB(A)	Maximum Leq _(30min) dB(A) In November 2018
KTD1a	KTD1	74	74
KTD2b	KTD2	75	71
KER1b	KER1	75	72

Note:

Maximum Predicted Mitigated Construction Noise Level extracted from Table 5.13 of EIA Report, EIAR-174/2013.

3.8.2 The impact noise monitoring results of location KTD1a, KTD2b and KER1b in the reporting month did not exceed the Maximum Predicted Mitigated Construction Noise Level in the approved Environmental Impact Assessment (EIA) Report and no Action / Limit Level exceedance was recorded in the reporting period.



4. LANDSCAPE AND VISUAL

4.1 Audit Requirements

- 4.1.1 As per the Trunk Road T2 EM&A Manual, the landscape and visual mitigation measures during the construction phase shall be audited by a Registered Landscape Architect, as a member of the Environmental Team, at least once every two weeks to ensure compliance with the intended aims of the measures.
- 4.1.2 According to the Kai Tak Development EM&A Manual, measures to mitigate landscape and visual impacts during construction should be checked to ensure compliance with the intended aims of the measures. The progress of the engineering works shall be regularly reviewed onsite to identify the earliest practical opportunities for the landscape works to be undertaken. The ET shall report on the Contractor's compliance on a weekly basis.

4.2 Results and Observations

- 4.2.1 To monitor and audit the implementation of landscape and visual mitigation measures, four weekly Landscape and Visual Site audits were carried out on 7, 14, 21 and 28 November 2018 and two of them 7 and 21 November 2018 were carried out by a Registered Landscape Architect. The weekly Landscape and Visual Impact reports were counter-signed by IEC as according to the requirement of EM&A Manual (AEIAR-130/2009).
- 4.2.2 Should non-compliance of the landscape and visual impact occur, action in accordance to the event action plan presented in **Appendix H** shall be carried out.



5. WASTE MANAGEMENT

5.1 Audit Requirements

- 5.1.1 The effective management of waste arising during the construction phase will be monitored through the site audit programme. Regular audits and site inspections should be carried out to ensure that the recommended good site practices and other mitigation measures are implemented by the Contractor.
- 5.1.2 The audit should look at all aspects of on-site waste management practices including the waste generation, storage, recycling, transport and disposal. The aims of waste audit are:
 - to ensure the waste arising from the works are handled, stored, collected, transferred and disposed of in an environmentally acceptable manner;
 - verify the implementation status and evaluate the effectiveness of the mitigation measures; and
 - to encourage the reuse and recycling of material.

5.2 Results and Observations

- 5.2.1 C&D materials and wastes sorting were carried out on site. Receptacles were available for C&D wastes and general refuse collection.
- 5.2.2 The amount of wastes generated by the site activities in the reporting month is shown in **Appendix I**.



6. SITE INSPECTION

6.1 Site Inspection

- 6.1.1 Site inspections were carried out weekly to monitor the implementation of proper environmental pollution control and mitigation measures for the Project. A summary of the mitigation measures implementation schedule is provided in **Appendix J**.
- 6.1.2 In the reporting month, four site inspections were carried out on 7, 14, 21 and 28 November 2018. Two of them, held on 7 and 21 November 2018 was the joint inspections with the IEC, ER, the Contractor and the ET.
- 6.1.3 No outstanding issues were reported during the reporting month. Details of observations recorded during the site inspections are summarized in **Appendix M**.
- 6.1.4 All the follow-up actions requested by Contractor's ET and IEC during the site inspections were undertaken as reported by the Contractor and confirmed in the following weekly site inspection conducted during the reporting month.



7. ENVIRONMENTAL COMPLAINT AND NON-COMPLIANCE

7.1 Environmental Exceedance

7.1.1 No Action / Limit Level exceedance was recorded for 24-hr TSP and construction noise at KTD1a, KTD2b and KER1b in the reporting month.

7.2 Complaints, Notification of Summons and Prosecution

- 7.2.1 No environmental complaint, notification of summons and successful prosecution were received in the reporting month.
- 7.2.2 Cumulative complaint log, summaries of complaints, notification of summons and successful prosecutions are presented in **Appendix L.**



8. IMPLEMENTATION STATUS OF ENVIRONMENTAL MITIGATION MEASURES

8.1 Implementation Status

8.1.1 The Contractor has implemented environmental mitigation measures and requirements as stated in the EIA Reports, the EP and the EM&A Manuals. The implementation status of the mitigation measures during the reporting month is summarized in **Appendix J**. Status of required submission under the EP during the reporting period is summarized in **Table 8.1**.

EP Condition	Submission	Submission Date
EP-337/2009		
Condition 2.3	Management Organization of Main Construction Companies	18/12/2015
Condition 2.4	Design Drawing of the Project	18/12/2015
Condition 2.11	Landscape Mitigation Plan(s)	18/12/2015
Condition 3.3	Monthly EM&A Report (October 2018)	14/11/2018
EP-339/2009/A		
Condition 2.4	Management Organization of Main Construction Companies	18/12/2015
Condition 2.5	Design Drawing of the Project	18/12/2015
Condition 3.3	Monthly EM&A Report (October 2018)	14/11/2018
EP-451/2013		
Condition 2.3	Management Organization of Main Construction Companies	18/12/2015
Condition 2.4	Design Drawing of the Project	18/12/2015
Condition 2.5	Landscape Mitigation Plan(s)	18/12/2015
Condition 2.10	Supplementary Contamination Assessment Report	18/12/2015
Condition 3.3	Baseline Monitoring Report	12/02/2016
Condition 3.4	Monthly EM&A Report (October 2018)	14/11/2018

 Table 8.1
 Status of Required Submission under Environmental Permit

FUGRO TECHNICAL SERVICES LIMITEDFugro Development Centre,
5 Lok Yi Street, Tai Lam,Tel
Fax: +852 2450 8233
: +852 2450 6138

Fax : +852 2450 6138 E-mail : matlab@fugro.com Website : www.fugro.com



9. FUTURE KEY ISSUES

Tuen Mun, N.T.,

Hong Kong.

9.1 Construction Programme for the Next Two Months

- · Installation of sheet pile for drainage works;
- Excavation and laying of drainage pipe and manhole;
- · Construction of road base and road pavement;
- Construction of SUS structure;
- · Construction of socketed H-Pile;
- · Excavation and ELS construction; and
- · Construction of District Cooling System.

9.2 Key Issues for the Coming Month

9.2.1 Potential environmental impacts arising from the above construction activities are mainly associated with construction dust, construction noise, water quality, waste management and landscape and visual impact.

9.3 Monitoring Schedules for the Next Three Months

9.3.1 The tentative schedules for environmental monitoring in the coming three months are provided in **Appendix E**.



10. CONCLUSIONS

- 10.1.1 24-hour TSP impact monitoring and construction noise monitoring were carried out in the reporting month, no Action / Limit Level exceedance was recorded during the period.
- 10.1.2 No complaint of air quality was received. Therefore, no impact 1-hour TSP monitoring was conducted in the reporting month.
- 10.1.3 Four environmental site inspections were carried out in the reporting month. Recommendations on mitigation measures on air quality, chemical and waste management and landscape and visual impact were given to the Contractor for remediating the deficiencies identified during the site inspections.
- 10.1.4 Four weekly Landscape and Visual Site audits were carried out on 7, 14, 21 and 28 November 2018 and two of them, 7 and 21 November 2018 were carried out by a Registered Landscape Architect in the reporting month. The weekly Landscape and Visual Impact reports were counter-signed by IEC as according to the requirement of EM&A Manual (AEIAR-130/2009).
- 10.1.5 Referring to the Contractor's information, no environmental complaint, notification of summons and successful prosecution was received in the reporting month.

10.2 Comment and Recommendations

- 10.2.1 The recommended environmental mitigation measures, as proposed in the EIA reports and EM&A Manuals shall be effectively implemented to minimize the potential environmental impacts from the Project. The EM&A programme would effectively monitor the environmental impacts generated from the construction activities and ensure the proper implementation of mitigation measures.
- 10.2.2 According to the environmental audit performed in the reporting month, the following recommendations were made:

Air Quality Impact

• Dust was observed on the ground.

Construction Noise Impact

• Contractor was reminded to use acoustic fabric during breaking.

Water Quality Impact

- Contractor was reminded to clear the sediments in the sedimentation tank regularly.
- Broken water pipe shall be repaired as soon as possible.

Chemical and Waste Management

• No specific observation was identified in the reporting month.

Land Contamination

• No specific observation was identified in the reporting month.

Landscape and Visual Impact

• No specific observation was identified in the reporting month.

Fugro Development Centre, 5 Lok Yi Street, Tai Lam, Tuen Mun, N.T., Hong Kong. Tel : +852 2450 8233 Fax : +852 2450 6138 E-mail : matlab@fugro.com Website : www.fugro.com



General Condition

• No specific observation was identified in the reporting month.

Permit / Licenses

• No specific observation was identified in the reporting month.

The copyright of this document is owned by Fugro Technical Services Limited. It may not be reproduced except with prior written approval from the Company.

FUGRO TECHNICAL SERVICES LIMITED

Fugro Development Centre, 5 Lok Yi Street, Tai Lam, Tuen Mun, N.T., Hong Kong.

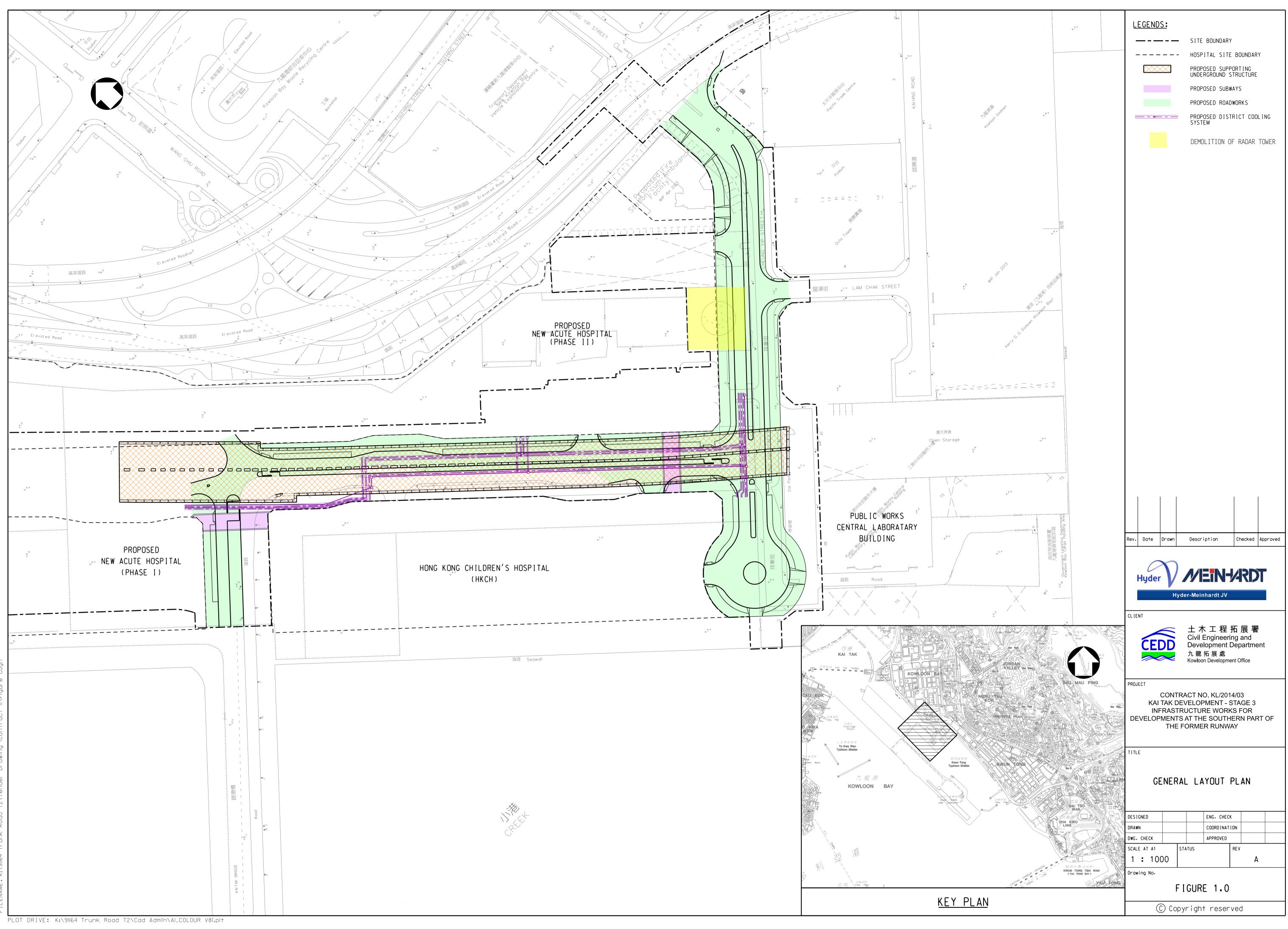
Tel : +852 2450 8233 Fax : +852 2450 6138 E-mail : matlab@fugro.com Website : www.fugro.com



Figure 1

Project General Layout

The copyright of this document is owned by Fugro Technical Services Limited. It may not be reproduced except with prior written approval from the Company.



NTED BY: kitchan 18/2/2015 13:00:43 .ENAME: K:\91164 Trunk Road T2\Tender Drawing (Contract 1)\

FUGRO TECHNICAL SERVICES LIMITED

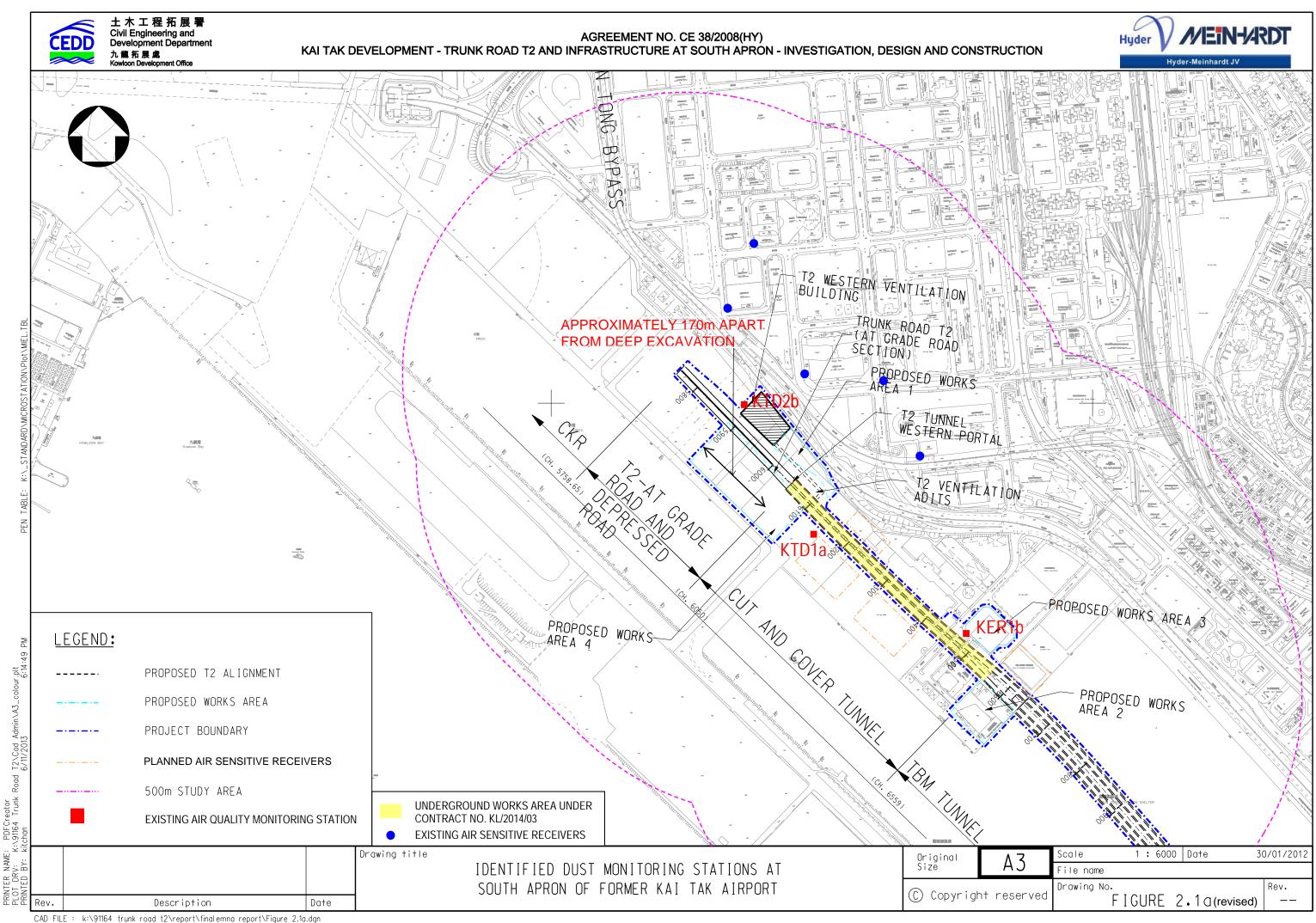
Fugro Development Centre, 5 Lok Yi Street, Tai Lam, Tuen Mun, N.T., Hong Kong. Tel : +852 2450 8233 Fax : +852 2450 6138 E-mail : matlab@fugro.com Website : www.fugro.com

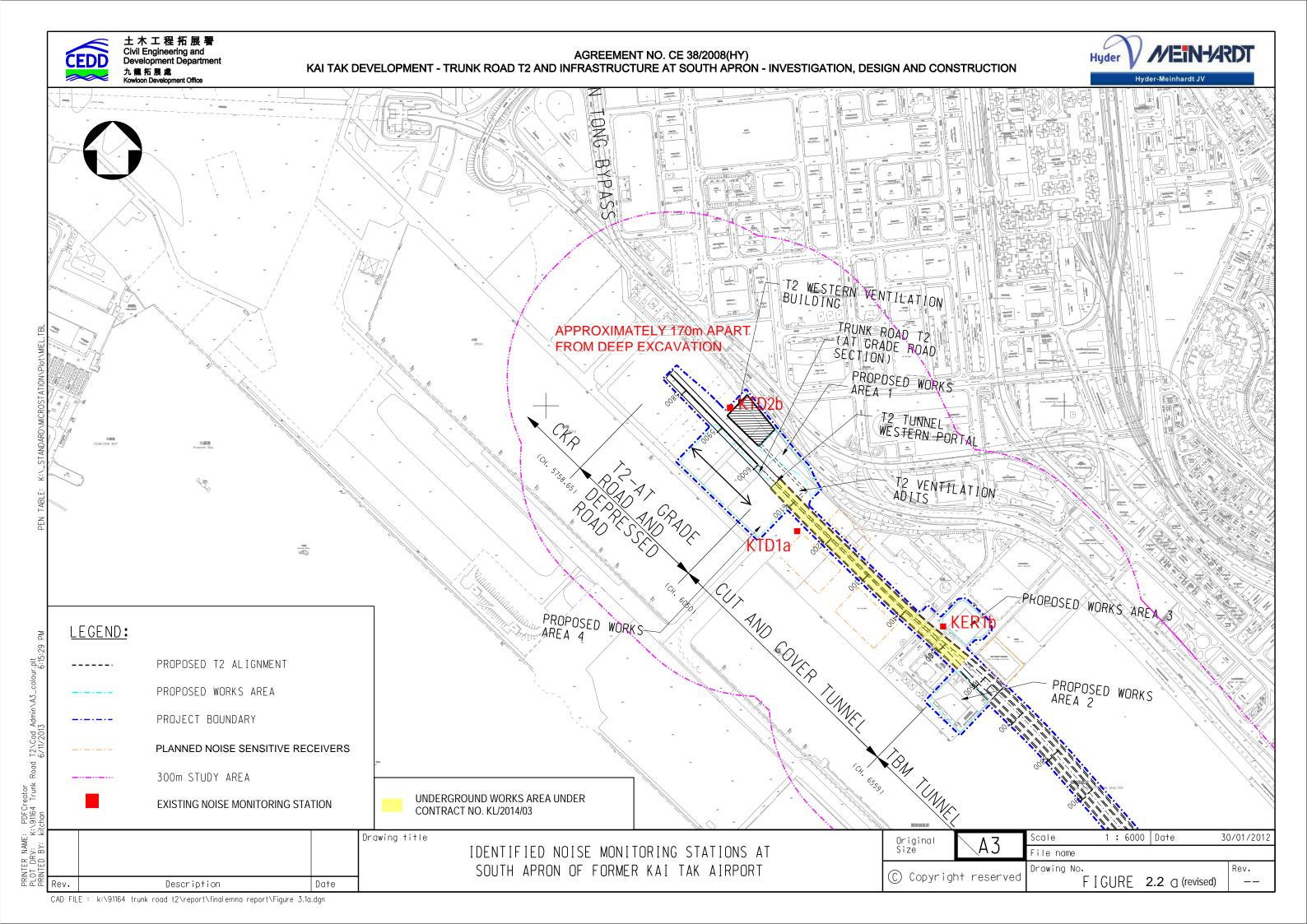


Figure 2

Air and Noise Monitoring Locations

The copyright of this document is owned by Fugro Technical Services Limited. It may not be reproduced except with prior written approval from the Company.





FUGRO TECHNICAL SERVICES LIMITED

Fugro Development Centre, 5 Lok Yi Street, Tai Lam, Tuen Mun, N.T., Hong Kong.

Tel : +852 2450 8233 Fax : +852 2450 6138 E-mail : matlab@fugro.com Website : www.fugro.com



Appendix A

Construction Programme

The copyright of this document is owned by Fugro Technical Services Limited. It may not be reproduced except with prior written approval from the Company.

Hyder

ity ID	Activity Name	Rem	Start	Finish		Octob 40	er		November 41	r	
		Dur			30	07 1	4 21	28 04	11	18 25	
KL/2014/03-Sta	age 3 Infrastructure Works for Developments at the Southern Part of the	Former	Runway								
Project Key Dat	es										
Project Comple	tion Date										
K-PK-PCD-1500	Section 4B - Construction of Subway B	0		03-Jan-19*							
Site Handover	Date										
K-PK-SHD-1100	Portion B	0		31-Oct-18*				 Portion 			
K-PK-SHD-1200	Portion B1	0		31-Oct-18*				 Portion 	B1		
K-PK-SHD-1300	Portion C	0		31-Oct-18*				 Portion 	Ċ		
K-PK-SHD-1400	Portion D	0		30-Nov-18*							 Port
K-PK-SHD-1500	Portion E	0		31-Oct-18*				 Portion 	Ë		
K-PK-SHD-1600	Portion F	0		06-Nov-18*				•	Portion F		
K-PK-SHD-1700	Portion H	0		31-Oct-18*				 Portion 	Н		
K-PK-SHD-1900	Portion K	0		31-Dec-18*							
K-PK-SHD-2200	Portion O	0		31-Dec-18*							
K-PK-SHD-2300	Portion P	0		31-Oct-18*				 Portion 	Р		
K-PK-SHD-2500	Portion R	0		31-Oct-18*				 Portion 	R		
General Submi	ssion										
Major Constru	ction Works Method Statement										
K-PA-GSP-7455	Engineer's comments and approval	7	23-Oct-17 A	06-Nov-18					Engineer's cor	mments and a	approv
K-PA-GSP-7460	Method statement for Construction of subway A (Bay 1&5)	3	16-Aug-18 A	02-Nov-18				💻 Metl	nod statement f	for Construct	tion of
K-PA-GSP-7465	Engineer's comments and approval	28	03-Nov-18	30-Nov-18							Eng
Temporary Util	ity Diversion Works										
 Temporary Diver	sion for CLP Cable at CH6+560										
K-PA-TUD-4100	Removal of Temporary Support to Utilities at Zone 4	15	30-Jan-19	13-Feb-19							
Temporary Tra	ffic Management										
Temp Traffic Arro	angement Schemes										
K-PA-TTA-8950	Submission and approval of TTA schemes-TTA stage 4 for re-construction of Shing Cheong Road	90	31-Oct-18	28-Jan-19							
Materials Procu	rement (Major Materials)										
Water Works											
K-PA-MP-1050	Manufacturing & delivery to site	50	20-Aug-18 A	19-Dec-18							



中國路橋工程有限責任公司 CHINA ROAD AND BRIDGE CORPORATION Milestone
 Critical Activity
 Non-Critical Activity
 Remaining Level of Effort
 Actual Work

3 MRP Nov 2018 - Jan 2019 Page 1 of 9 Project ID :35 3MRP Nov -Jan 19-1 Layout : KL201403 3MRP Page 1 of 9

r Rur						CE			土木 Civil E Develo 九龍 Kowloon Ja	工利 ingine opme 石展劇 Develo	呈拓 eering nt De ment	展 and partn Office	署 nent		
	Dece 4								Ja	inuai 43	ry				ary 44
02	09	2 16		23		30		06	<u> </u>	13		20	-	27	
						•	Sec	tion	4B -	Co	nstru	ictio	on o	f Su	bwa
rtion D															
					•	Por	tion	ĸ							
						Por	tion	<u></u>							
						101	1011	0							
															•••••
val															
f subway	y A (Ba	y 1&5)												
igineer's	comme	ents an	d an	nroy	val										• • • • •
ignicer 3	COILIIN	ins an	u ap	pio	vai										
															•••••
						•••••									•••••
							_					_			
				<u></u> .	<u></u>			<u></u> .			<u></u> .			~	
														S	ubn
															•••••
															•••••
		Ň	/lani	ıfac	turin	g & (deli	very	to s	ite					
				3 N	lonti	ns Ro	olling	g Pr	ogra	mme	e				
		Date			R	evisio	on			hec			App	prove	ed
	31-Oc	t-18		Nov	18 ·	- Jan	19								

Hyder	MEINHARDT	KL/2014/03 Kai Tak Development - S	Developments at t	he Southern Part of the Former			
Hyder - tivity ID	Meinhardt JV Activity Name		Rem Dur	Start	Finish	October 40	November 41
K-PA-MP-115	0 Manufacturing & de	livery to site		10-Jun-16 A	22-Dec-18	30 07 14 2	21 28 04 11 18 25 0
Chilled Wate	er Pipes - DCS						
K-PA-MP-135		livery to site	0	06-Feb-17 A	27-Oct-18 A		Manufacturing & delivery to site
Prelimiaries							
K-DR-PRE-18	00 Submission of time-	lapsed photographs and video	361	20-Feb-16 A	26-Oct-19		
Barge Loadi	ng Facilities						
K-DR-PRE-14	185 Demolition of the ba	arging point	30	24-Nov-18	31-Dec-18		
Instrumenta	tion and Monitoring						
Tilt Monitor	ing Tile Plates						
K-IM-TMT-10	000 Tilt Monitoring near	PWCL	90	25-Apr-16 A	28-Jan-19		
Section 1 of t	he Works-Remainde	r of the Works					
Roadwork a	nd Drainage Works						
Road D4-3 (Ching Shung Road)						
Zone 2 R & D	Works (Stage 1) CH410	-CH340			_		
SCR1030	DCS at Zone 2 Bay	2 to Bay 4 (CH35 - CH110)	25	01-Dec-18	02-Jan-19		
SCR1040	DN250 sewerage (I	HKCH - FMH24-1E - FMH24-1G)	21	22-Dec-18	18-Jan-19		
SCR1043	DN375 sewerage (I	FMH-E to FMH-D)	21	22-Dec-18	18-Jan-19		
SCR1045	Lay 300mm dia. sal	t watermain (westbound)	21	22-Dec-18	18-Jan-19		
SCR1050	Proposed drainage (westbound) SMH14-13 to M111c	18	03-Jan-19	23-Jan-19		
SCR1060	Gully Construction		6	24-Jan-19	30-Jan-19		
SCR1085	Laying of New Util	ties at Roundabout	13	24-Jan-19	11-Feb-19		
SCR1120	DN250 sewerage (I	FMH24-1G - FMH24-1F)	12	07-Dec-18	20-Dec-18		
SCR1130	DN350x3 Rising m	ain (from Subway B - FMH24-1B) phase 1 near EB Dwall	12	07-Dec-18	20-Dec-18		
SCR1132	DN375 Sewerage (FMH-E to FMH24-B)	11	21-Dec-18	05-Jan-19		
SCR1133	Construct and divert	temporary footpath	6	07-Jan-19	12-Jan-19		
SCR1135	Sewerage (from FM	H24-1F - FMH24-1B - FMH24-1C)	44	14-Jan-19	08-Mar-19		
SCR1139	Lay fresh watermain	n (eastbound)	27	01-Dec-18	04-Jan-19		
SCR1140	Proposed drainage N	A112 to M110 (eastbound)	23	15-Dec-18	14-Jan-19		
SCR1160	Proposed drainage N	A110c to M110 (eastbound)	8	15-Jan-19	23-Jan-19		
SCR1170	Gully Construction		8	24-Jan-19	01-Feb-19		
SCR1180	Laying of New Util	ties at Roundabout	13	24-Jan-19	11-Feb-19		



Critical Activity Non-Critical Activity Remaining Level of Effort Actual Work

Milestone

•

3 MRP Nov 2018 - Jan 2019

Project ID :35 3MRP Nov -Jan 19-1 Layout : KL201403 3MRP Page 2 of 9

Page 2 of 9

r Runway		CEDD	土木工程拓展署 Civil Engineering and Development Department 九龍拓展處 Kowtoon Development Office							
December			January	ary						
42 02 09 16	23	30 06	43	44 27						
02 09 10 N	lanufact	uring & del	ivery to site	21						
		Ű								
				•••••						
		Demolition	n of the barging p	oint						
				••••••						
				Tilt N						
				IIIU P						
		DCS at	Zone 2 Bay 2 to	Bay 4 (CH3						
		Debut	20110 2 Duy 2 10	Buy 4 (CIII)						
			DN2	50 sewerage						
			DN2	75 sewerage						
_			DNS	5 Sewelage						
			Lay 3	00mm dia.						
		<u></u>	<u></u> .	·						
				Proposed d						
				Gi						
			Ĩ							
DN	250 sew	erage (FMI	H24-1G - FMH24	4-1F)						
DN:	350x3 R	ising main	(from Subway B	- FMH24-1						
		DN	375 Sewerage (F	MH-E to FN						
		D10.								
		_	Construct and	l divert tem						
		Lay f	resh watermain (eastbound)						
			Duerrest	drains of Mi						
			Proposed of	lrainage M1						
				Proposed d						
			I							
1	0.14									

Hyder MEINHARDT

KL/2014/03 Kai Tak Development - Stage 3 Infrastructure Works for Developments at the Southern Part of the Former

ty ID	Activity Name	Rem	Start	Finish		October 40	r		November 41				
		Dur			30 0	07 14	21	28	04	11	18	25	
Shing Fung Ro	pad R & D Works (Stage 1)												
SCR1250	Subway B construction (Bay 4)	0		07-Jan-19									
SCR1260	DCS at Zone 2 Bay 1 (CH20 - CH35)	44	14-Nov-18	07-Jan-19						_			
SCR1262	Backfill to level approx. +3.0 mPD	5	08-Jan-19	12-Jan-19									
SCR1265	Sewerage (FMH-B to FMH-D)	23	14-Jan-19	12-Feb-19									
SCR1270	Lay fresh and salt watermains	28	14-Jan-19	18-Feb-19									
SCR1280	DN350x3 Rising main (from Subway B - FMH24-1B & FMH24-1B to FMH2.0)	23	14-Jan-19	12-Feb-19									
Zone 3 R & D	Works (Stage 1) CH340 to CH270 - For shifting of gate no. 1												
SCR1485	Removal of temporary crane platform	0	20-Oct-18 A	27-Oct-18 A							rane platfo		
SCR1500	Zone 3 DCS (3 x 900) south of Gate 1 bridge (CH140 - CH190)	15	31-Oct-18 A	16-Nov-18									
SCR1502	Trim W/B D-Wall	5	17-Nov-18	22-Nov-18							Tri	im W/B I	
SCR1505	Backfill to Formation	3	23-Nov-18	26-Nov-18								Backfi	
SCR1507	Lay 300mm dia. salt watermain (westbound)	5	27-Nov-18	01-Dec-18]	
SCR1510	Drainage (westbound) SMH14-9A to SMH14-8	5	03-Dec-18	07-Dec-18									
SCR1520	Gully Construction	2	08-Dec-18	10-Dec-18									
SCR1546	Lay 600mm dia. fresh watermain (eastbound)	7	08-Nov-18	15-Nov-18							ay 600mm		
SCR1550	Proposed drainage M108 to M110 (eastbound)	8	16-Nov-18	24-Nov-18								Proposed	
SCR1555	Backfilling to Formation	3	26-Nov-18	28-Nov-18								Bac	
SCR1560	Proposed drainage M109c to M109 (eastbound) and 750.dia	5	29-Nov-18	04-Dec-18									
SCR1570	Gully Construction	4	05-Dec-18	08-Dec-18									
SCR1575	Proposed drainage M108a to M108b (eastbound)	5	29-Nov-18	04-Dec-18									
SCR1576	Gully Construction	4	05-Dec-18	08-Dec-18									
SCR1577	Trim formation, lay subbase and kerb	7	11-Dec-18	18-Dec-18									
SCR1579	Road Pavement Works	5	19-Dec-18	24-Dec-18									
SCR1610	TTA Setup and Diversion of Gate No.1 Access Road (Permanent Road) to HKCH	6	27-Dec-18	03-Jan-19									
SCR1620	Remove temporary bridge no. 1 to HKCH	11	04-Jan-19	16-Jan-19									
SCR1630	Backfill to level approx. +3.0 mPD (CH110 - CH140)	9	17-Jan-19	26-Jan-19									
SCR1640	Zone 3 DCS (3 x 900) westbound (CH110 - CH140)	11	28-Jan-19	12-Feb-19									
SCR1670	Lay new UU across Gate 1	20	28-Jan-19	22-Feb-19									
SCR1680	Proposed drainage M110 to M109 (eastbound)	11	28-Jan-19	12-Feb-19									



中國路檔工程有限責任公司 CHINA ROAD AND BRIDGE CORPORATION

Milestone
 Critical Activity
 Non-Critical Activity
 Remaining Level of Effort
 Actual Work

3 MRP Nov 2018 - Jan 2019

Page 3 of 9

Project ID :35 3MRP Nov -Jan 19-1 Layout : KL201403 3MRP Page 3 of 9

r Rur			CE			土木工程拓展署 Civil Engineering and Development Department 九龍拓展處 Kowloon Development Office								
	Decer 42									Januar 43	y			ary 44
02	09	2 16		23	г	30	Т	06		43	—	20	Т	27
								♦ Sι	ıbw	ay B c	onst	ruct	ion	(Bay 4
										-				CH20 -
												-		pprox.
					••••									
00) sout	h of Ga	te 1 bri	dge	(CH	14	0 - C	ΗÌ	90)						
-Wall														
l to Forn														
ay 300n														
	rainage				ИН	14-9	A	to Sl	МН	14-8				
	Gully			on										
h wateri														
drainage			.0 (eastb	ou	nd)								
filling to				0.4		100					750			
Propo		-				109	(ea			i) and	/50.	dia		
Propo	-				M	1081) (e	asth	our	d)				
	Gully Co													
					ior	ı, lay	su	bbas	se a	nd ker	b			
				Road	d P	avem	nen	t Wo	orks					
							ŤŤ	A Se	etup	and I	Dive	rsior	n of	Gate N
					••••					H	Rem	ove	tem	porary
														Backfil
													1	
													1	
													1	
				3 Mo				ng P		amme				
	D 31-Oct	Date :-18	-	Nov 1		evisio - Jan			+	Check	ed	A	ppr	oved

KL/2014/03 Kai Tak Development - Stage 3 Infrastructure Works for Developments at the Southern Part of the Former

ty ID	Activity Name	Rem	Start	art Finish	October	No	November 41				
		Dur			40 30 07 14 21	28 04 1	41 1 18 25	5			
SCR1730	Bckfilling to Level approx. +3.0 mPD (Phase 2)	0		20-Dec-18							
SCR1740	Zone 3 DCS (3 x 900) westbound (CH190 - CH270)	23	20-Dec-18	18-Jan-19							
SCR1750	Drainage (westbound) SMH14-8 to SMH14-5	10	14-Jan-19	24-Jan-19							
SCR1760	Gully Construction	9	25-Jan-19	04-Feb-19							
SCR1770	Lay 300mm dia. salt watermain (westbound)	9	25-Jan-19	04-Feb-19							
SCR1780	Proposed drainage M107 to M108 (eastbound)	16	20-Dec-18	10-Jan-19							
SCR1790	Lay 600mm dia. fresh watermain (eastbound)	11	11-Jan-19	23-Jan-19							
SCR1800	Proposed drainage M107e to M107b (eastbound)	11	11-Jan-19	23-Jan-19							
SCR1810	Gully Construction	9	24-Jan-19	02-Feb-19							
Zone 4 SUS]									
SCR1880	Dismantling of Struts_S3 - 1 to 10 for Subway A	0		14-Dec-18							
SCR1890	Backfill to level approx2.3 mPD for DCS	33	14-Dec-18	24-Jan-19							
SCR1900	Backfill to level approx. +1.0 mPD for drainage and sewerage	23	25-Jan-19	23-Feb-19							
Zone 4 R & D	Works]									
SCR1980	Construction of DCS Valve Pit	70	10-Aug-18 A	23-Jan-19							
SCR1990	ELS for DCS (Outside of SUS)	48	14-Dec-18	14-Feb-19							
SCR2000	Form wall opening for DCS CYS Section	16	25-Jan-19	15-Feb-19							
SCR2010	Zone 4 DCS Works (CH270 - CH330 & CYS Section)	61	24-Jan-19	09-Apr-19							
Road D4-4 (C	Cheung Yip Street)										
CH100 to CH1	150 Cheung Yip Street Cul de Sac			_							
Cheung Yip St	treet Cul de Sac										
SCR2560	Pipe laying of M102h to M102j	0	09-Oct-18 A	19-Oct-18 A	Pipe lay	ing of M102h to M102	2j				
SCR2570	SRT for half of cul de sac near HKCH	10	12-Oct-18 A	10-Nov-18		SR	T for half of cul d	e sac			
SCR2580	Excavation Works and PVC Pipe Laying for Utilities	5	12-Nov-18	16-Nov-18			Excavation W	orks			
SCR2590	Trim formation, lay subbase and kerb (half of cul de sac)	18	17-Nov-18	07-Dec-18							
SCR2600	Laying of Bituminous Pavement(half of cul de sac)	4	08-Dec-18	12-Dec-18							
SCR2610	TTA Setup and Diversion of Permanent Road to HKCH	5	13-Dec-18	18-Dec-18*							
SCR2620	Storm drainage M103 to M105/M104 to M201/M104a to M104	48	20-Dec-18	20-Feb-19							
CH220 - CH42	20 Southbound]]		1							
Part 1											
	inage Pipe and Construction of Manhole (M301 to M306)										



中國路橋工程有限責任公司 CHINA ROAD AND BRIDGE CORPORATION

Milestone Critical Activity Non-Critical Activity Remaining Level of Effort Actual Work

3 MRP Nov 2018 - Jan 2019

Project ID :35 3MRP Nov -Jan 19-1 Layout : KL201403 3MRP Page 4 of 9

Page 4 of 9

r Rur	nway			CEDD	土木工程拓 Civil Engineering a Development Depa 九龍拓展處	ind
	Deeee				Kowloon Development Of	
	Decem 42	ber			January 43	זרא 44
02	09	16	23	30 06	13	20 27
		♦ Bck	filling to	Level appr	ox. +3.0 mPD	(Phase 2)
					Zot	ne 3 DCS (3 x
						Drainage
					Drop good dro	inage M107 to
						Lay 600mr
						Proposed d
	♦ Di	smantlin	g of Stru	ts_S3 - 1 to	10 for Subway	
						Backfill to
						Constructio
near HK	СН					
and PVC	Pipe La	ying for	Utilities			
					half of cul de s	
					half of cul de s	
		TTA S	Setup and	Diversion	of Permanent F	Road to HKCH
			2 Mant	he Dolline D	rogramma	
	Da	ate		hs Rolling P evision	Checked	Approved

3 Months Rolling Programme										
Date	Revision	Checked	Approved							
31-Oct-18	Nov 18 - Jan 19									

KL/2014/03 Kai Tak Development - Stage 3 Infrastructure Works for Developments at the Southern Part of the Former

	Hyder - Meint						
Activ	ity ID	Activity Name	Rem Dur	Start	Finish	October 40	November 41
	K-01-RWS-950	Backfilling Drainage Pipe and Manhole (M301 to M306)	0	18-Sep-18 A	26-Oct-18 A	30 07 14 21 B	28 04 11 18 25 0 ackfilling Drainage Pipe and Manhole (M301)
	Water Works						
	K-01-RWS-9604	Laying of Salt Watermain Pipe	0	13-Oct-18 A	14-Oct-18 A	■ Laying of Salt W	atermain Pipe
	Road Works						
	K-01-RWS-107:	Construction Works for Translation Slab	8	29-Sep-18 A	08-Nov-18		Construction Works for Transla
	K-01-RWS-107:	Construction of Subgrade Works and Subbase Works	7	23-Oct-18 A	07-Nov-18		Construction of Subgrade Works
	K-01-RWS-107	6 Road Base and Pavement Works	5	08-Nov-18	13-Nov-18		Road Base and Pavemen
	K-01-RWS-107	7 Temporary Road Construction for TTA stage 3 - phase 2	3	14-Nov-18	16-Nov-18		Temporary Road Cor
	Part 2						
	Sewerage Works						
	K-01-RWS-105	Excavation of Sewerage Pipe and FMH23-16A to FMH23-17 (Part 3)	10	17-Nov-18	28-Nov-18		Excav
	K-01-RWS-105	Laying Sewerage Pipe and Construction of FMH23-17 (Part 3)	18	29-Nov-18	19-Dec-18		
	K-01-RWS-105	Backfilling Sewerage Pipe and FMH23-17 (Part 3)	9	20-Dec-18	02-Jan-19		
	Water Works						
	K-01-RWS-106	Laying of Fresh Watermain Pipe	5	03-Jan-19	08-Jan-19		
	K-01-RWS-1098	Laying of Salt Watermain Pipe	5	09-Jan-19	14-Jan-19		
	Road Works						
	K-01-RWS-107	Construction of Subgrade Works and Subbase Works	7	15-Jan-19	22-Jan-19		
	K-01-RWS-1079	Road Base and Pavement Works	5	23-Jan-19	28-Jan-19		
	K-01-RWS-108	Temporary Road Construction for TTA stage 3 - phase 3	10	26-Jan-19	09-Feb-19		
	Section 1A of the	Works -Construction of Supporting Underground Structure					
	SUS and Ventila	tion Adits from CH6+150 to CH6+220 in Zone 1					
	Construction of	Tunnel Box Structure					
	Backfilling Works						
	K-1A-SV1-6900	Backfilling (bay 1 to bay 2) (to +3.7m)	6	23-Apr-18 A	06-Nov-18		Backfilling (bay 1 to bay 2) (to
	SUS and Ventila	tion Adits from CH6+220 to CH6+291 in Zone 2					
	Construction of	SUS Structure at Zone 2					
	VA2						
	A1630	Soffit formworks_Base Slab 1A & B	0	02-Oct-18 A	02-Oct-18 A	Soffit formworks_Base Slab 1	A& B
	Scaffolding / Fals	eworks					
	Bay 1						



Project ID :35 3MRP Nov -Jan 19-1 Layout : KL201403 3MRP Page 5 of 9

r Rur	nway	/			CED		土木工程拓展署 Civil Engineering and Development Department 九龍拓展處 Kowloon Development Office January 177						
	Dece			1			Janua	iry	100	ary			
00	4			00			43			44			
02 01 to M3	09 06)	16		23	30	06	13	4	20	27			
1 10 1015	00)												
lation Sl	ab												
ks and Si	ubbaga	Wor											
ks and Si	uooase	wor	KS										
ent Work	s												
in work	.0												
onstructi	on for	TTA :	stage	3 - phas	e 2								
			•	-									
vation of	f Sewe	rage	Pipe a	and FMF	123-16/	A to F	MH23-	17 (Pa	art 3)				
<u></u> .	<u></u> .	<u></u> .					10						
			Layıı	ng Sewe	rage Pip	e and	d Constr	uction	of FN	IH23-1			
					Bac	kfilli	ng Sewe	rage l	Dine a	d FMH			
					Dae	KIIIII	ing be we	luge i	ipe a				
						L	aying of	Fresh	Wate	rmain Pi			
							La	iying c	of Salt	Watern			
									Cons	truction			
										Road			
								•••••					
o +3.7m))												
							•••••						
	1												
						ng Pr	ogramm						
		Date			evision		Chec	ked	Арр	roved			
	31-Oc	t-18		Nov 18	- Jan 19)	<u> </u>						
							1						
	1												

	Activity Name	Rem	Start	Finish	October 40	November 41
A1642	Base Slab Bay 1B	0	03-Oct-18 A	08-Oct-18 A		28 04 11 18 25
A1710			19-Oct-18 A	09-Nov-18	,	Top Slab 1B
	Top Slab _1B					Dismantling of Struts
A2500	Dismantling of Struts_S1B - 1 to 5	3	13-Nov-18	15-Nov-18		Waterproofing
A2510	Waterproofing Works (1440 m2) and Screeding Works (108 m3)	5	16-Nov-18	20-Nov-18		waterproofing
A2515	Backfilling Works for Bay 1 to +2mPD (950m3)	10	21-Nov-18	30-Nov-18		Ba
A2520	Demolition of Dwall (96mL)	10	01-Dec-18	10-Dec-18		-
Bay 2				-		
A2550	Waterproofing Works (1440 m2) and Screeding Works (108 m3)	0	06-Oct-18 A	12-Oct-18 A		(1440 m2) and Screeding Works (108 m
A2551	Dismantling of Struts_S1B - 6 to 9, S1A - 1 to 6	0	13-Oct-18 A	18-Oct-18 A	Dismantling o	Struts_S1B - 6 to 9, S1A - 1 to 6
A2552	Backfilling Works to S1B (950m3)	15	20-Oct-18 A	14-Nov-18		Backfilling Works to
A2560	Demolition of Dwall (142mL)	15	01-Dec-18	15-Dec-18		
	Backfilling Works to S1A (6850m3)	5	23-Sep-18 A	04-Nov-18		Backfilling Works to S1A (6850r
Bay 5 to 7						
A2590	Backfilling Works to S1A (6850m3)	5	23-Sep-18 A	04-Nov-18		
A2600	Dismantling of Struts_S1A - 7 to 12	0	09-Oct-18 A	13-Oct-18 A	Dismantling of Strut	s_S1A - 7 to 12
A2610	Demolition of Dwall (105mL)	11	17-Nov-18	27-Nov-18		Demo
	Demolition of Dwall (105mL)	11	17-Nov-18	27-Nov-18		
3ay 8 to 10	Demolition of Dwall (105mL) Top slab_SF_Bay 10		17-Nov-18 29-Sep-18 A		ı	op slab_SF_Bay 10
Bay 8 to 10 A2290		0			Dismantl	op slab_SF_Bay 10 ng of Struts_S4 - 8 to 12 for Bay 8 and E
Bay 8 to 10 A2290 A2620	Top slab_SF_Bay 10	0	29-Sep-18 A 05-Oct-18 A	28-Oct-18 A	Dismantl	op slab_SF_Bay 10 ng of Struts_S4 - 8 to 12 for Bay 8 and E
Bay 8 to 10 A2290 A2620 A2625	Top slab_SF_Bay 10 Dismantling of Struts_S4 - 8 to 12 for Bay 8 and Bay9	0 0 3	29-Sep-18 A 05-Oct-18 A	28-Oct-18 A 22-Oct-18 A	Dismantl	op slab_SF_Bay 10 ng of Struts_S4 - 8 to 12 for Bay 8 and E Dismantling of Struts_S4 - 13 to 15
Bay 8 to 10 A2290 A2620 A2625 A2630	Top slab_SF_Bay 10 Dismantling of Struts_S4 - 8 to 12 for Bay 8 and Bay9 Dismantling of Struts_S4 - 13 to 15 for Bay 10	0 0 3	29-Sep-18 A 05-Oct-18 A 19-Oct-18 A	28-Oct-18 A 22-Oct-18 A 03-Nov-18	Dismantl	op slab_SF_Bay 10 ng of Struts_S4 - 8 to 12 for Bay 8 and E Dismantling of Struts_S4 - 13 to 15 Waterproofing Works (1 Screeding Works (115
Bay 8 to 10 A2290 A2620 A2625 A2630 A2635	Top slab_SF_Bay 10 Dismantling of Struts_S4 - 8 to 12 for Bay 8 and Bay9 Dismantling of Struts_S4 - 13 to 15 for Bay 10 Waterproofing Works (1540 m2)	0 0 3 13	29-Sep-18 A 05-Oct-18 A 19-Oct-18 A 31-Oct-18 A	28-Oct-18 A 22-Oct-18 A 03-Nov-18 12-Nov-18	Dismantl	op slab_SF_Bay 10 ng of Struts_S4 - 8 to 12 for Bay 8 and F Dismantling of Struts_S4 - 13 to 1 Waterproofing Works (11 Screeding Works (11)
Bay 8 to 10 A2290 A2620 A2625 A2630 A2635 A2640	Top slab_SF_Bay 10 Dismantling of Struts_S4 - 8 to 12 for Bay 8 and Bay9 Dismantling of Struts_S4 - 13 to 15 for Bay 10 Waterproofing Works (1540 m2) Screeding Works (115 m3)	0 0 3 13 2	29-Sep-18 A 05-Oct-18 A 19-Oct-18 A 31-Oct-18 A 13-Nov-18	28-Oct-18 A 22-Oct-18 A 03-Nov-18 12-Nov-18 14-Nov-18	Dismantl	op slab_SF_Bay 10 ng of Struts_S4 - 8 to 12 for Bay 8 and F Dismantling of Struts_S4 - 13 to 1 Waterproofing Works (11 Screeding Works (11)
Bay 8 to 10 A2290 A2620 A2625 A2630 A2635 A2640 A2645	Top slab_SF_Bay 10 Dismantling of Struts_S4 - 8 to 12 for Bay 8 and Bay9 Dismantling of Struts_S4 - 13 to 15 for Bay 10 Waterproofing Works (1540 m2) Screeding Works (115 m3) Backfilling Works to S2A (6850m3) @400m3 (A)	0 0 3 13 2	29-Sep-18 A 05-Oct-18 A 19-Oct-18 A 31-Oct-18 A 13-Nov-18 09-Nov-18	28-Oct-18 A 22-Oct-18 A 03-Nov-18 12-Nov-18 14-Nov-18 26-Nov-18	Dismantl	op slab_SF_Bay 10 ng of Struts_S4 - 8 to 12 for Bay 8 and F Dismantling of Struts_S4 - 13 to 1 Waterproofing Works (11 Screeding Works (11)
A2610 Bay 8 to 10 A2290 A2620 A2625 A2630 A2635 A2640 A2645 A2649 A2650	Top slab_SF_Bay 10 Dismantling of Struts_S4 - 8 to 12 for Bay 8 and Bay9 Dismantling of Struts_S4 - 13 to 15 for Bay 10 Waterproofing Works (1540 m2) Screeding Works (115 m3) Backfilling Works to S2A (6850m3) @400m3 (A) Dismantling of Struts_S2A - 1 to 8	0 0 3 13 2 18 7	29-Sep-18 A 05-Oct-18 A 19-Oct-18 A 31-Oct-18 A 13-Nov-18 09-Nov-18 27-Nov-18	28-Oct-18 A 22-Oct-18 A 03-Nov-18 12-Nov-18 14-Nov-18 26-Nov-18 03-Dec-18	Dismantl	op slab_SF_Bay 10 ng of Struts_S4 - 8 to 12 for Bay 8 and F Dismantling of Struts_S4 - 13 to 1 Waterproofing Works (11 Screeding Works (11)
Bay 8 to 10 A2290 A2620 A2625 A2630 A2635 A2640 A2645 A2649	Top slab_SF_Bay 10Dismantling of Struts_S4 - 8 to 12 for Bay 8 and Bay9Dismantling of Struts_S4 - 13 to 15 for Bay 10Waterproofing Works (1540 m2)Screeding Works (115 m3)Backfilling Works to S2A (6850m3) @400m3 (A)Dismantling of Struts_S2A - 1 to 8Backfilling Works to S1 (6350m3) @400m3 (B)	0 0 3 13 2 18 7	29-Sep-18 A 05-Oct-18 A 19-Oct-18 A 31-Oct-18 A 13-Nov-18 09-Nov-18 27-Nov-18 04-Dec-18	28-Oct-18 A 22-Oct-18 A 03-Nov-18 12-Nov-18 14-Nov-18 26-Nov-18 03-Dec-18 19-Dec-18	Dismantl	op slab_SF_Bay 10 ng of Struts_S4 - 8 to 12 for Bay 8 and B Dismantling of Struts_S4 - 13 to 15 Waterproofing Works (1 Screeding Works (115 Backfil



中國路檔工程有限責任公司 CHINA ROAD AND BRIDGE CORPORATION

Milestone • Critical Activity Non-Critical Activity Remaining Level of Effort Actual Work

3 MRP Nov 2018 - Jan 2019

Project ID :35 3MRP Nov -Jan 19-1 Layout : KL201403 3MRP

Page 6 of 9

Page 6 of 9

r Rur				CE			Civil E Devel 九龍: Kowloo	、工 稻 Engine lopmer 拓展處 n Develop	ering nt Dep t pment (and partme					
		ember 12			+				Ja	anuar 43	у				ary 44
02	09	16		23	-	30		06		13		20		27	Ë
					-										••••
S1B -	1 to 5				-										
-		m2) and	Sci	reeding	, W	Vork	s (1	08	m3)						
		,													
ickfilling	-	s for Ba	-				950)m3)						
	Dem	olition of	D	wall (9	961	mL)									••••
					÷										
3)															
, 															
S1B (95	0m3)				1										•••••
		Demoli	tio	n of D	wa	11 (1	42r	nL)							••••
					T										
					-										
1 <u>3</u>)					-										
, 															
lition of	Dwall	(105mL)		T										••••
					-										
					-										
ave															
ay9															
for Bay	10				T										
540 m2))														
m3)															
	rke to 9	S2A (68	50-	m3) @	10	0	74	····							
							(A								
Dismar	ntling o	of Struts_	S2	2A - 11	to 8	8									
		B a	ick	filling	W	orks	to	S1 ((635	0m3))@4	400n	n3 (1	B)	
				Disn	nar	ntling	g of	Str	uts	S1 -	1 to	7			
													mI		
						• U			0	1 D W	all (
															-
					-+-										
					1										
				2 1/0-	the		llin	- D	r00						
		Date	Τ	3 Mon		s Ro visic		y Pi	-	imme Check		A	ppro	ove	d
	31-Oc			Nov 18											

Hyder MEIN-ARDT

KL/2014/03 Kai Tak Development - Stage 3 Infrastructure Works for Developments at the Southern Part of the Former

ty ID	Activity Name	Rem	Start	Finish		October	ſ		November	
		Dur			30	40 07 14	21	28 04	41 11 18	25
Bay 11 to 13	(Top Slab)									
A2670	Top slab_SF_Bay 13	0	30-Sep-18 A	13-Oct-18 A		Top s	lab_SF_Bay 1	3		
A2680	Dismantling of Struts_S4 - 16 to 25	0	10-Oct-18 A	31-Oct-18 A				Dismantling	of Struts_S4 -	16 to 25
A2700	Waterproofing Works (1900 m2)	4	05-Nov-18	08-Nov-18				— W	aterproofing V	Vorks (1900
A2710	Screeding Works (145 m3)	3	09-Nov-18	11-Nov-18					Screeding W	/orks (145 m
A2720	Backfilling Works to S3 (8760m3) @400m3 (C)	22	12-Nov-18	03-Dec-18						
A2730	Dismantling of Struts_S3 - 1 to 10	10	04-Dec-18	13-Dec-18						
A2740	Backfilling Works to S2 (3230m3) @400m3 (D)	8	14-Dec-18	21-Dec-18	+					
A2750	Dismantling of Struts_S2 - 1 to 5	5	21-Dec-18	25-Dec-18						
A2752	Backfilling Works to S1 (7730m3)@400m3 (E)	20	26-Dec-18	14-Jan-19						
A2755	Dismantling of Struts_S1 - 8 to 18	11	14-Jan-19	24-Jan-19						
A2760	Demolition of Dwall (120mL)	12	25-Jan-19	05-Feb-19	+					
Bay 14 (Top S	Slab)			1						
A2450	Dismantling of Struts _Bay 14	0	10-Oct-18 A	22-Oct-18 A	+		Dismantl	ng of Struts _1	Bay 14	
A2460	Wall_Bay 14	4	23-Oct-18 A	03-Nov-18				📕 Wall_Ba	ay 14	
A2490	Top slab_Bay 14	5	26-Oct-18 A	15-Nov-18					Top sla	
A2770	Dismantling of Struts_S4 - 26 to 28 & DS1-4	7	18-Nov-18	24-Nov-18						Dismantl
A2780	Waterproofing Works (1350 m2)	3	25-Nov-18	27-Nov-18						Wate
A2790	Screeding Works (100 m3)	2	28-Nov-18	29-Nov-18						Sc Sc
A2800	Backfilling Works to S3 (5670m3)@400m3 (F)	15	30-Nov-18	14-Dec-18						
A2810	Dismantling of Struts_S3 - 11 to 14	8	15-Dec-18	22-Dec-18						
A2830	Backfilling Works to S2 (6040m3) @400m3 (G)	16	23-Dec-18	07-Jan-19						
A2840	Dismantling of Struts_S2 - 10 to 14	8	07-Jan-19	14-Jan-19						
A2850	Backfilling Works to S1 (3370m3)@400m3 (H)	9	15-Jan-19	23-Jan-19						
A2860	Dismantling of Struts_S1 - 21 to 22 & DS1 to 4	6	23-Jan-19	28-Jan-19						
A2870	Demolition of Dwall (100mL)	10	29-Jan-19	07-Feb-19						
ection 3 of t	the Works- Construction of District Cooling System (Subject to	Excision)								
Construction	n of District Cooling System									
Constructio	n of DCS Works at Zone 2									
SCR2760	DCS at Zone 2 Bay 2 to Bay 4 (CH35 - CH110)	25	01-Dec-18	02-Jan-19						
SCR2770	DCS at Zone 2 Bay 1 (CH20 - CH35)	44	14-Nov-18	07-Jan-19						



Milestone
 Critical Activity
 Non-Critical Activity
 Remaining Level of Effort
 Actual Work

3 MRP Nov 2018 - Jan 2019

Project ID :35 3MRP Nov -Jan 19-1 Layout : KL201403 3MRP Page 7 of 9

Page 7 of 9

er Runway		CEDD	土木工程 Civil Engineer Development 九龍拓展處	ing and Department	
December		~ ~ ~	Kowloon Developm January	ent Office	ary
42 02 09 16	23	30 06	43	20	44 27
m2)					
3)					
,					
Backfilling Works to S3	(8760m	3)@400m	3 (C)		
Dismantling	of Strut	s_S3 - 1 to	10		
Ba	ckfilling	Works to S	32 (3230m3)@400r	n3 (D)
	-				
	Disma	intling of St	ruts_S2 - 1	10 5	
			Bacl	cfilling W	orks to S
				E	Dismantli
				<u></u>	
				_	
ing of Struts_S4 - 26 to 28	& DS1	4			
proofing Works (1350 m2					
	.) 				
reeding Works (100 m3)					
Backfilling	Works	o S3 (5670	m3)@400	m3 (F)	
	Dismantli	ng of Struts	_S3 - 11 to	14	
		— B	ackfilling V	Vorks to S	82 (6040
			Disn	nantling c	of Struts_
				Ba	ckfilling
				·····	
					Dism
		DCS at	Zone 2 Bay	2 to Bay	y 4 (CH3
		D	CS at Zone	2 Bay 1	(CH20 -
		•			

	3 Months Rolling Pro	gramme	
Date	Revision	Checked	Approved
31-Oct-18	Nov 18 - Jan 19		

Hyder

KL/2014/03 Kai Tak Development - Stage 3 Infrastructure Works for Developments at the Southern Part of the Former

vity ID	Activity Name	Rem	Start	Finish	00	ctober	November
		Dur			30 07	40 14 21	41 28 04 11 18 25
Construction o	f DCS Works at Zone 3						
SCR2730	Zone 3 DCS (3 x 900) south of Gate 1 bridge (CH140 - CH190)	15	31-Oct-18 A	16-Nov-18			Zone 3 DCS (3 x 90
SCR2740	Zone 3 DCS (3 x 900) westbound (CH110 - CH140)	11	28-Jan-19	12-Feb-19			
SCR2750	Zone 3 DCS (3 x 900) westbound (CH190 - CH270)	23	20-Dec-18	18-Jan-19			
Construction o	f DCS Works at Zone 4						
SCR2321	Construction of DCS Valve Pit	70	10-Aug-18 A	23-Jan-19			
SCR2323	ELS for DCS (Outside of SUS)	48	14-Dec-18	14-Feb-19			
SCR2325	Form wall opening for DCS CYS Section	16	25-Jan-19	15-Feb-19			
SCR2327	Zone 4 DCS Works (CH270 - CH330 & CYS Section)	61	24-Jan-19	09-Apr-19			
Section 4A of th	ne Works-Construction of Subway A (Subject to Excision)						
Bay 1 to Bay 3							
SCR1910	ELS for Subway A Bay 1 (west of D-wall)	49	12-Nov-18	10-Jan-19			
SCR1920	Form wall opening for Subway A	27	11-Jan-19	14-Feb-19			
SCR1940	ELS for Subway A Bay 3 (east of D-wall)	25	15-Nov-18	13-Dec-18			
SCR1950	Form wall opening for Subway A	32	14-Dec-18	23-Jan-19			
SCR1960	Construction of Subway A Bay 3 (east of D-wall)	67	24-Jan-19	16-Apr-19			
SCR1970	Construction of Subway A Bay 2 (within SUS)	66	14-Dec-18	07-Mar-19			
Section 4B of th	ne Works- Construction of Subway B (Subject to Excision)						
Bay 1 & 2							
K-4B-BAY-3100	Handover of Portion B	0		31-Oct-18*			 Handover of Portion B
Bay 3 & 4							
K-4B-BAY-3331	Utilities Diversion by Other Parties	0	04-Sep-18 A	31-Oct-18 A	1 		Utilities Diversion by Other Parties
K-4B-BAY-3335	Excavation and Lateral Support works for Bay 4 (Stage 2)	17	31-Oct-18	19-Nov-18			Excavation and
K-4B-BAY-3340	Casting Blinding Layer for Bay 4	5	20-Nov-18	24-Nov-18			Casting B
K-4B-BAY-3350	Construction of Base Slab at Bay 4	12	26-Nov-18	08-Dec-18			
K-4B-BAY-3360	Construction of Wall and Top Slab at Bay 4	17	10-Dec-18	31-Dec-18			
K-4B-BAY-3370	Backfilling Works (Bay 4)	5	02-Jan-19	07-Jan-19			
K-4B-BAY-3380	Miscellaneous works of Subway B (internal remedial works)	70	08-Jan-19	02-Apr-19			
Section 5 of the	Works-Completion of All Landscape Softworks						
K-05-LCS-1000	Procurement of plant species	90	31-Oct-18	28-Jan-19	 		

Milestone
Critical Activity
Non-Critical Activity
Remaining Level of Effort
Actual Work

3 MRP Nov 2018 - Jan 2019

Project ID :35 3MRP Nov -Jan 19-1 Layout : KL201403 3MRP Page 8 of 9

Page 8 of 9

r Rur	nway				CE			土木工稻 Civil Enginee Developmen 九龍拓展處 Kowloon Develop	ering ar t Depa	nd rtment	
	Decem	ber						Januar	y y	06	ary
02	42	16	23		30	0	6	43	2	20	44 27
I	h of Gate	L		114							
									Zon	e 3 D	CS (3 x
										Con	structic
								ELS for	Subw	vay A 🛛	Bay 1 (
	EL	S for Su	ibway	ΑE	ay 3	(east	of	f D-wall)			
										For	n wall
	Support		or Bay	74 (Stage	2)					
	ayer for		Base S	lab	at Ba	y 4					
•								n of Wall			
						••••••••••••••••••••••••••••••••••••••	Ba	ckfilling	Work	s (Bay	74)
											Proci
			2 14	0041		lling	D-	ogramme			
	D	ate	3 M		ns Ro evisio		г 1)	ogramme Check		Ann	roved
	31-Oct-		Nov		- Jan					, ,ppi	5.00

Hyder V Hyder - Meir	Hardt JV	KL/2014/03 Kai Tak Development - Stage 3	Infras	structure W	orks for C	evelopments at the So	outhern Part of the For	mer Runway	CED	土 7 Civil Deve 九離 Kowlo	木工程拓展 Engineering and alopment Depart 拓展處 on Development Office	署 J ment
Activity ID	Activity Name		Rem	Start	Finish	October	November	December		,	lanuary	ary
			Dur			40	41	42			43	44
						30 07 14 21 2	28 04 11 18 25	02 09 16 23	30	06	13 20) 27
K-07-001-1000	Section 7 of the Wor	ks-Preservation and Protection of Existing Trees	360	04-Jan-16 A	25-Oct-19							
1. 0, 001 1000	Section , of the wor	as most when and motion of Easting most	500	010011011	25 000 17	;			:			
						B			1			





Page 9 of 9

Project ID :35 3MRP Nov -Jan 19-1 Layout : KL201403 3MRP Page 9 of 9

	3 Months Rolling Pr	ogramme	
Date	Revision	Checked	Approved
31-Oct-18	Nov 18 - Jan 19		

Fugro Development Centre, 5 Lok Yi Street, Tai Lam, Tuen Mun, N.T., Hong Kong.

Tel : +852 2450 8233 Fax : +852 2450 6138 E-mail : matlab@fugro.com Website : www.fugro.com

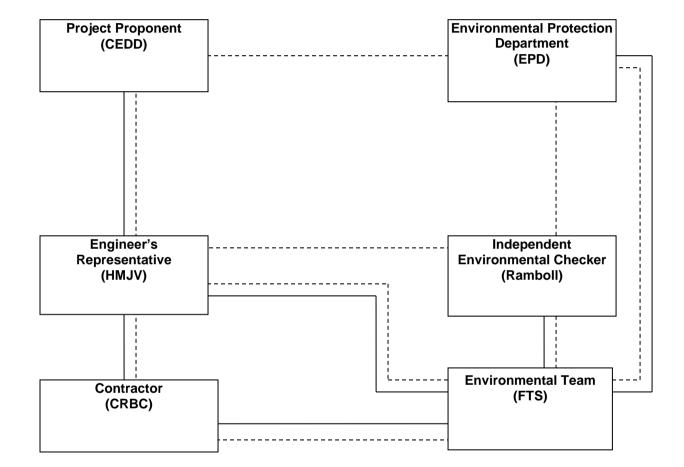


Appendix B

Project Organization Chart

Fugro Development Centre, 5 Lok Yi Street, Tai Lam, Tuen Mun, N.T., Hong Kong. Tel : +852 2450 8233 Fax : +852 2450 6138 E-mail : matlab@fugro.com Website : www.fugro.com





Legend	1:
	Line of Reporting
	Line of Communication

Fugro Development Centre, 5 Lok Yi Street, Tai Lam, Tuen Mun, N.T., Hong Kong. Tel : +852 2450 8233 Fax : +852 2450 6138 E-mail : matlab@fugro.com Website : www.fugro.com



Appendix C

Action and Limit Levels for Air Quality and Noise

Fugro Development Centre, 5 Lok Yi Street, Tai Lam, Tuen Mun, N.T., Hong Kong. Tel : +852 2450 8233 Fax : +852 2450 6138 E-mail : matlab@fugro.com Website : www.fugro.com



Action and Limit Levels for 24-hr TSP and 1-hr TSP

Parameter	Monitoring Station	Action Level (µg/m³)	Limit Level (µg/ m³)		
	KTD1a	177			
24-hr TSP	KTD2b	157	260		
(µg/m³)	KER1b	172			
*1 br TOD	KTD1a	285			
*1-hr TSP (µg/m³)	KTD2b	279	500		
(µg/m°)	KER1b	295			

Note:

1-hr TSP monitoring should be required in case of complaints.

Action and Limit Levels for Construction Noise, Leq (30min), dB(A)

Time Period	Location	Action	Limit
0700-1900 hrs on normal weekdays	KTD1a KTD2b KER1b	When one documented complaint is received	75 dB(A)

Fugro Development Centre, 5 Lok Yi Street, Tai Lam, Tuen Mun, N.T., Hong Kong. Tel : +852 2450 8233 Fax : +852 2450 6138 E-mail : matlab@fugro.com Website : www.fugro.com



Appendix D

Calibration Certificates of Monitoring Equipment

And a second second		C h e n t		7			D	ALIBRATION UE DATE: ber 17, 2019
	Ce	rtifu	Calibration				tion	
				and the second se				
Cal. Date:	October 17	, 2018	Roots	meter S/N:	438320	Ta:	294	°К
Operator:	Jim Tisch					Pa:	755.7	mm Hg
Calibration	Model #:	TE-5025A	Calil	brator S/N:	2154			
		Mal I. M	Mal Pt. 1	A14-1		4.0]
		Vol. Init	Vol. Final	ΔVol.	ΔTime	ΔΡ	ΔH	
	Run 1	(m3)	(m3)	(m3)	(min) 1.4590	(mm Hg) 3.2	(in H2O)	
	2	3	2	1	1.4590	3.2 6.4	2.00	1
	3	5		1	0.9310	7.9	5.00	4
	4	7	8	1	0.8840	8.8	5.50	1
	5	9	10	1	0.7320	12.7	8.00	
		6		Note Tabula				1
			L	Data Tabula	ation			
	Vstd	Qstd	$\sqrt{\Delta H \left(\frac{Pa}{Pstd}\right)}$	<u>)(Tstd</u>)		Qa	$\sqrt{\Delta H(Ta/Pa)}$	
	(m3)	(x-axis)	(y-ax	the second s	Va	(x-axis)	(y-axis)	
	1.0035	0.6878	1.419		0.9958	0.6825	0.8821	
	0.9993	0.9599	2.007		0.9915	0.9525	1.2475	
	0.9973	1.0712	2.244		0.9895	1.0629	1.3948	
	0.9961	1.1268	2.354		0.9884	1.1180	1.4628	
	0.9909	1.5556 m=	2.05		0.9652	1.3432 m=	1.7642 1.33386	
	QSTD	b=	-0.041		QA	b=	-0.02601	
	QUID	r=	0.999		Qn .	r=	0.99996	
				Calculation	l			
	Vstd=	ΔVol((Pa-ΔP)	/Pstd)(Tstd/Ta		and the second se	∆Vol((Pa-∆F	P)/Pa)	
	and the second se	Vstd/ATime	, , (,)	.,		Va/ATime	,,,	
			For subsequ	ent flow rat				
	Qstd=	1/m ((\\ \[\[\[\] \[\] \[\ \ \ \ \ \ \ \ \ \ \ \ \	Pa <u>(Tstd</u>) Pstd Ta))-b)	Qa=	11	(Ta/Pa))-b)	
	Standard	Conditions						
Tstd:						RECAI	IBRATION	
Pstd:	Contraction of the local data and the local data an	mm Hg		ľ				1000
I h and the set		ey	1120)				nual recalibratio	
		er reading (ir eter reading (egulations Part !	
		perature (°K)					Reference Meth	
							ended Particulat	
a: actual ba	rometric pr	essure (mm l	Hg) I	1	+ -	Atmochha	re, 9.2.17, page	20 1

sch Environmental, Inc.

45 South Miami Avenue

illage of Cleves, OH 45002

<u>www.tisch-env.com</u> TOLL FREE: (877)263-7610 FAX: (513)467-9009



RECALIBRATION DUE DATE:

November 20, 2018

Certificate of Calibration

			Calibration	Certificati	on Informat	ion		
Cal. Date:	November	20, 2017	Roots	meter S/N:	438320	Ta:	294	°К
Operator:	Jim Tisch					Pa:	756.9	mm Hg
Calibration	Model #:	TE-5025A	Cali	brator S/N:	2456			
		Vol. Init	Vol. Final	ΔVol.	ΔTime	ΔΡ	ΔН	
	Run	(m3)	(m3)	(m3)	(min)	(mm Hg)	(in H2O)	
	1	1	2	1	1.4440	3.2	2.00	
	2	3	4	1	1.0260	6.4	4.00	
	3	5	6	1		7.8	5.00	
	4	7	8	1		8.8	5.50	
	5	9	10	1	0.7190	12.7	8.00	
			(Data Tabula	ition			
	Vstd	Qstd	$\sqrt{\Delta H \left(\frac{Pa}{Pstd}\right)}$)(<u>Tstd</u>)		Qa	$\sqrt{\Delta H(Ta/Pa)}$	
	(m3)	(x-axis)	(y-ax	is)	Va	(x-axis)	(y-axis)	
	1.0052	0.6961	1.42	09	0.9958	0.6896	0.8814	
	1.0010	0.9756	2.00	95	0.9915	0.9664	1.2465	
	0.9991	1.0943	2.24	67	0.9897	1.0840	1.3936	
	0.9978	1.1495	2.35	63	0.9884	1.1387	1.4616	
	0.9926	1.3805	2.84	and the second se	0.9832	1.3675	1.7628	
		m=	2.071			m=	1.29703	
	QSTD	b=	-0.018		QA	b=	-0.01173	
		r=	0.999	995		r=	0.99995	
				Calculatio				
	and the second design of the s	The second s	/Pstd)(Tstd/Ta	a)	The second se	ΔVol((Pa-ΔI	P)/Pa)	
	Qstd=	Vstd/∆Time			Qa=	Va/∆Time		
			For subsequ	ent flow ra	te calculation	ns:		
	Qstd=	$1/m\left(\sqrt{\Delta H}\right)$	Pa Pstd / Tstd Ta	-b)	Qa=	$1/m\left(\sqrt{\Delta F}\right)$	I(Ta/Pa))-b)	
	Standard	Conditions]					
Tstd:	298.15					RECA	LIBRATION	
Pstd:	And the second s	mm Hg						4000
A11 - 11		(ey					nnual recalibratio	
		er reading (i					Regulations Part 5	
		eter reading					Reference Meth	
		perature (°K) ressure (mm					ended Particulate	
b: intercept	The second se	essure (mm	uR)		the	e Atmosphe	re, 9.2.17, page 3	30
n: slope	an Angelan ang ang ang ang ang			I				
n. stope								

Tisch Environmental, Inc. 145 South Miami Avenue Village of Cleves, OH 45002

<u>www.tisch-env.com</u> TOLL FREE: (877)263-7610 FAX: (513)467-9009

Room 723 & 725, 7/F, Block B, Profit Industrial Building, 1-15 Kwai Fung Crescent, Kwai Fong, Hong Kong.

Tel : (852)-24508238 Fax : (852)-24508032 Email : mcl@fugro.com.hk



Project : Env	rironmantal N	Ionitoring Wor	ks For Con	tract No. Kl	_N/2	015/07		Date of (Calibration: 2-0	Oct-18
_ocation : KE		10-04						Next Calibr	ation Date: 1-J	lan-19
Brand:		Tisch						Į.	Fechnician: To	by War
Model:		TE-5170		S/N:	348	32				
				0.01/5						
	0	I		CONE			atad Draaau	o (mm Ha).	761	
	Se	a Level Press		1014.9 27	,	Corre	ected Pressu	e (mm ng). erature (K):	300	
		remper	ature (°C):	21			remp		500	
				CALIBRAT	ION	ORIFICE				
		Make:		Tisch			Qstd Slope:		2.07013	
		Model:		TE-5025A		Q	std Intercept:		-0.01892	
	Calib	ration Date:		20-Nov-17			Expiry Date:		20-Nov-18	
		S/N:		2456						
				CALIB	RAT	IONS				
Plate No.	H2O (L)	H2O (R)	H2O	Qstd		I	IC	_	LINEAR	
	(in)	(in)	(in)	(m ³ /min)		(chart)	(corrected)		REGRESSION	
18	12.00	0.00	12.000	1.678		56.00	55.85	Slope =	32.9848	
13	10.60	1.30	9.300	1.478		49.00	48.87	Intercept =	0.1261	
10	9.40	2.10	7.300	1.311		44.00	43.88	Corr. coeff.:	0.9961	
7	8.70	3.50	5.200	1.108		35.00	34.91			
5	7.60	5.20	2.400	0.755		26.00	25.93		-2156 - 2232	
Calculation		/Pstd)(Tstd/Ta	a))-b]				FLO	V RATE CHA	RT	
55 ST 1	a/Pstd)(Tstd		,,, 0]			60.00 -				
	ard flow rate					00.00			1	
0	ed chart resp					50.00 -				
	art response									
	or Qstd slop				(IC)	40.00 -		/		
b = calibrato	or Qstd interd	cept			JSe					
Ta = actual t	emperature	during calibrat	ion (deg K)		lart Response (IC)	30.00 -		-A		
Pa = actual	pressure dur	ing calibration	(mm Hg)		Re			*		
Tstd = 298 d	leg K				hart	20.00 -				
Pstd = 760 r	nm Hg				al C					
For subseq	uent calcula	tion of samp	ler flow:		Actual Ch	10.00 -				
1/m((I)[Sqrt(298/Tav)(Pa	v/760)]-b)			4					
m = sample	er slope					0.00 ·				4
b = sample	r intercept					0.0	000 0.500	1.000	1.500 2.0	000
I = chart re	sponse						Standa	rd Flow Rate (n	ו ³ /min)	
Tav = daily a	average temp	perature					otanda			
Pay = daily a	average pres	sure								

CHOI KAM HO **Project Consultant** Report Date: 2nd October, 2018

The copyright of this document is owned by MateriaLab Consultants Ltd. It may not be reproduced except with prior written approval from the Company.

A Fugro Group Company

Room 723 & 725, 7/F, Block B, Profit Industrial Building, 1-15 Kwai Fung Crescent, Kwai Fong, Hong Kong.

Tel : (852)-24508238 Fax : (852)-24508032 Email : mcl@fugro.com.hk



Project : Environmantal Monitoring Works For Contract No. KLN/2015/07 Date of Calibration: 2-Oct-18							ION SPREA		f Calibration:	2-Oct-18
Location : K		Normoning VV		111001110.1		2010/01		1.000	pration Date:	
Brand:		Tisch							Technician:	
Model:		TE-5170		S/N:	4(037				,
				CON	IDIT	IONS				
Sea Level Pressure (hPa): 1014.					.9	Corre	ected Pressu	ure (mm Hg):	761	
		Tempe	erature (°C):	2	7		Tem	perature (K):	300	
				CALIBRA	TIOI					
		Make:		Tisch			Qstd Slope		2.07013	
		Model:		TE-5025A		Q	std Intercept		-0.01892	
		oration Date:		20-Nov-17	7		Expiry Date	:	20-Nov-18	
		S/N:		2456						
r		1100			BRA	TIONS		T		
Plate No.	H2O (L)	H2O (R)	H2O	Qstd		I	IC		LINEAR	
	(in)	(in)	(in)	(m ³ /min	_	(chart)	(corrected)		REGRESSIO	N
18	11.50	0.40	11.100	1.61		59.00	58.84		31.9470	
13	10.30	1.60	8.700	1.43	S.5	55.00	54.85	Intercept =	7.5845	
10	9.40	2.30	7.100	1.29		48.00	47.87	Corr. coeff.:	0.9939	
7 5	8.30	3.70	4.600	1.04		40.00	39.89			
⊃ Calculation	7.30	4.60	2.700	0.80		34.00	33.91			
	- 1917-	/Pstd)(Tstd/T	a))-b]		FLOW RATE CHART				RT	
IC = I[Sqrt(P	- San San and San a		a))-b]			70.00 т				
Qstd = stand						/ 0.00				
IC = correcte						60.00 -				
I = actual cha					_	50.00 -				
m = calibrate	•				0)	50.00				
b = calibrato	2. T				Suce	40.00				
		during calibra	tion (deg K)		odse	22.00		×		
	÷	ing calibratior			Chart Response (IC)	30.00 -				
Tstd = 298 d					Cha	20.00				
Pstd = 760 m	nm Hg				12000					
	accession and and	tion of samp	oler flow:		Actual	10.00				
1/m((I)[Sqrt(2	298/Tav)(Pa	v/760)]-b)				0.00				
m = sample	er slope					0.00	0 0.500	1.000 1	.500 2.000	
b = samplei	r intercept					0.00				
I = chart res	sponse						Standard	l Flow Rate (m ³	/min)	
Tav = daily a	verage temp	oerature]
Pav = dailv a	verage pres	sure								

CHOI KAM HO

Project Consultant

Report Date: 2nd October, 2018

The copyright of this document is owned by MateriaLab Consultants Ltd. It may not be reproduced except with prior written approval from the Company.

A Fugro Group Company

Room 723 & 725, 7/F, Block B, Profit Industrial Building, 1-15 Kwai Fung Crescent, Kwai Fong, Hong Kong.

Tel : (852)-24508238 Fax : (852)-24508032 Email : mcl@fugro.com.hk MateriaLab

Project : Env	ironmantal N	Ionitoring Wo	rks For Con	tract No. KL	N/2(015/07			Calibration: 9	
ocation : KT								Next Calib	oration Date: 8	
Brand:		Tisch							Technician: T	oby War
Model:		TE-5170		S/N:	383	38				
				COND		ONS				
	Sea Level Pressure (hPa): 1003						ected Pressu	re (mm Hg):	753	
			rature (°C):	30				erature (K):	303	
				CALIBRAT	ION	ORIFICE			0.07040	
		Make:		Tisch		<u> 20</u> 12	Qstd Slope:		2.07013	
		Model:		TE-5025A		Q	std Intercept:		-0.01892	
		ration Date:		20-Nov-17			Expiry Date:		20-Nov-18	
		S/N:		2456						
				CALIBI	RAT	IONS	10			
Plate No.	H2O (L)	H2O (R)	H2O	Qstd			IC			
	(in)	(in)	(in)	(m ³ /min)	-	(chart)	(corrected)		REGRESSIO	N
18	3.80	-8.50	12.300	1.682		55.00	54.29	Slope =	31.2460	
13	2.90	-6.50	9.400	1.471		46.00	45.41	Intercept =	0.7345	
10	1.00	-5.70	6.700	1.243		41.00	40.47	Corr. coeff.:	0.9933	
7	0.20	-4.20	4.400	1.009		31.00	30.60			
5	-0.80	-3.10	2.300	0.732		25.00	24.68			
			a)) b1	Γ			EL ON		ADT	
		/Pstd)(Tstd/T	a))-b]		FLOW RATE CHART					
	a/Pstd)(Tstd lard flow rate	. –				60.00 -				
	ed chart resp					50.00			1	
	art response					50.00 -				
	or Qstd slop				ΰ	10.00				
	or Qstd interc				se (I	40.00 -				
		during calibra	tion (dea K)		Response (IC)	30.00 -				
	50 AU 10	ing calibration			Ses	50.00				
Tstd = 298 d	Construction of the second s	ing calibration	· (····· ··9/		+	20.00 -		•		
Pstd = 760 r	-				ъ	20.00				
	-	ation of samp	oler flow:		Actual Char	10.00 -				
a sola sadatabatas.	298/Tav)(Pa				Ac	10.00				
m = sample						0.00 -				
b = sample							000 0.500	1.000	1.500 2	.000
I = chart re						0.0				
	average temp	perature					Standa	rd Flow Rate (i	m³/min)	
		sure		L						

CHOI KAM HO Project Consultant Report Date: 9th August, 2018

The copyright of this document is owned by MateriaLab Consultants Ltd. It may not be reproduced except with prior written approval from the Company.

A Fugro Group Company

Room 723 & 725, 7/F, Block B, Profit Industrial Building, 1-15 Kwai Fung Crescent, Kwai Fong, Hong Kong.

Tel : (852)-24508238 Fax : (852)-24508032 Email : mcl@fugro.com.hk



Project : Env	vironmantal N	Aonitoring Wo	orks For Cor	tract No. KLI	N/20	15/07		Date of	Calibration:	6-Nov-18
Location : K		U						Next Calib	ration Date:	5-Feb-19
Brand:		Tisch							Technician:	Ting Cha
Model:		TE-5170		S/N:	383	8				
				COND	ΙΤΙΟ	NS				
Sea Level Pressure (hPa): 1017.5				Corre	ected Pressu	re (mm Hg):	763			
		Tempe	erature (°C):	27			Temp	perature (K):	300	
				CALIBRATI	ON	ORIFICE				
		Make:		Tisch			Qstd Slope:		2.13015	
		Model:		TE-5025A			std Intercept:		-0.04186	
		oration Date:		17-Oct-18			Expiry Date:		17-Oct-19	
		S/N:		2154						
		1100 (7)		CALIBR	ATI		10			
Plate No.	H2O (L)	H2O (R)	H2O	Qstd (m ³ /min)	,		IC			
10	(in)	(in)	(in)		(chart)	(corrected)		REGRESSIC	PIN
18	5.40	-6.10	11.500	1.609		49.00	48.93	Slope =	24.9721	
13	4.00	-4.80	8.800	1.410		43.00	42.94 36.95	Intercept = Corr. coeff.:	8.1265 0.9962	
10	2.70 1.80	-3.20 -2.50	5.900 4.300	1.158 0.992		37.00 32.00	30.95	Con. coen	0.9902	
7 5	0.90	-2.50	2.500	0.992		28.00	27.96			
Calculation		-1.00	2.000	0.701		20.00	21.50			
		/Pstd)(Tstd/T	a))-b]							
	a/Pstd)(Tstd	12020	-// -1		FLOW RATE CHART					
and the second s	lard flow rate					60.00	T			
IC = correcte	ed chart resp	onse								
I = actual cha	art response					50.00			1	
m = calibrat	or Qstd slope	е			ô					
b = calibrato	or Qstd interc	cept			e (I(40.00	-		/	
Ta = actual t	emperature	during calibra	tion (deg K)		suo					
		ing calibratior	n (mm Hg)		Response (IC)	30.00	1			
Tstd = 298 d										
Pstd = 760 n	nm Hg				Cha	20.00				
For subsequ	uent calcula	tion of samp	oler flow:		Actual Chart					
	298/Tav)(Pav	v/760)]-b)			Act	10.00				
m = sample	-									
b = sample						0.00	000 0.50	00 1.000	1.500	2.000
= chart res						0.	000 0.50	1.000	1.000	2.000
ACTORNAL CONSIDERATION	werage temp						Stand	dard Flow Rate	(m³/min)	
Pav = daily a	verage pres	sure								

AX

CHOI KAM HO Project Consultant Report Date: 8th November, 2018

Fugro Development Centre, 5 Lok Yi Street, Tai Lam, Tuen Mun, N.T., Hong Kong. Tel : +852 2450 8233 Fax : +852 2450 6138 E-mail : matlab@fugro.com Website : www.fugro.com



Report no.: 172379CA180329A

Page 1 of 1

CALIBRATION CERTIFICATE OF SOUND LEVEL METER

Client Supplied Information

Client : MateriaLab Consultants Ltd.

Address : Room 723 & 725, 7/F., Block B Profit Industrial Building, 1-15 Kwai Fung Crescent, Kwai Chung, N.T.

Project : Calibration Services

Details of Unit Under Test, UUT

Description	:	Sound Level Meter				
Manufacturer	:	Casella				
		Meter	Microphone	Preamplifier		
Model No.		CEL-63X	CE-251	CEL-495		
Serial No.	:	1057055	00995	002317		
Next Calibration Date	:	12-Feb-2019				
Specification Limit	:	EN 61672: 2003 Type 1				
Laboratory Information						
Description : B & K Acoustic Multifunction Calibrator 4226 (Traditional free field setting)						

Description	:	B & K Acoustic Multifu	Inction Calibrator 4226 (Tra	ditior	al free field setting
Equipment ID.	:	R-108-1			
Date of Calibrat	tion :	13-Feb-2018	Ambient Temperature :	22	°C
Calibration Loca	ation	: Calibration Labora	tory of FTS		
Method Used	:	By direct comparison			

Calibration Results :

Parame	ters	Mean Value (dB)	Specific	Specification Limit(dB)			
	4000Hz	0.4	2.6	to	-0.6		
	2000Hz	1.0	2.8	to	-0.4		
	1000Hz	0.2	1.1	to	-1.1		
A-weighing frequency	500Hz	-3.0	-1.8	to	-4.6		
response	250Hz	-8.3	-7.2	to	-10.0		
	125Hz	-15.7	-14.6	to	-17.6		
	63Hz	-25.7	-24.7	to	-27.7		
	31.5Hz	-38.7	-37.4	to	-41.4		
Differential level	94dB-104dB	0.1	± 0.6				
linearity	104dB-114dB	0.0		± 0.6	;		

Remarks :

1. The equipment used in this calibration is traceable to recognized National Standards.

2. The mean value is the average of four measurements.

3. For calibration: Reference SPL are 94, 104 & 114dB, range setting is 20-140dB & time weighing is fast

4. The equipment does comply with EN 61672: 2003 Type 1 sound level meter for the above measurement.

5. This is to supersede the previous report no. 172379CA180329.

Checked by :	Date : 5-7-2018	_ Certified by : KIVering	_ Date :	7-7-2018
CA-R-297 (22/07/2009)		Leung Kwok Tai (Assista	nt Manager)	
	** F	End of Report **		

This report shall not be reproduced except in full with prior written approval from the Company.

Fugro Development Centre, 5 Lok Yi Street, Tai Lam, Tuen Mun, N.T., Hong Kong. Tel : +852 2450 8233 Fax : +852 2450 6138 E-mail : matlab@fugro.com Website : www.fugro.com



Page 1 of 1

Report no.: 172379CA185194

CALIBRATION CERTIFICATE OF SOUND LEVEL METER

Client Supplied Information

Client : MateriaLab Consultants Ltd.

Address : Room 723 & 725, 7/F., Block B Profit Industrial Building, 1-15 Kwai Fung Crescent, Kwai Chung, N.T. Project : Calibration Services

Details of Unit Under Test, UUT

Description	:	Sound Level Meter				
Manufacturer	:	Casella				
		Meter	Microphone	Preamplifier		
Model No.	:	CL63X	CE-251	CEL-495		
Serial No.	:	3756072	2403	002109		
Equipment ID	:	N/A				
Next Calibration Date	:	11-Jun-2019				
Specification Limit	:	EN 61672: 2003 Type 1				
aboratory Information						

Laboratory Information

Description : B & K Acoustic Multifunction Calibrator 4226 (Traditional free field setting) Equipment ID. : R-108-1 Date of Calibration : 12-Jun-2018 Ambient Temperature : 22 °C Calibration Location : Calibration Laboratory of FTS Method Used : By direct comparison

Calibration Results :

Parame	ters	Mean Value (dB)	Specific	Specification Limit(dB)			
	4000Hz	0.4	2.6	to	-0.6		
	2000Hz	1.0	2.8	to	-0.4		
A-weighing	1000Hz	-0.1	1.1	to	-1.1		
frequency	500Hz	-3.4	-1.8	to	-4.6		
1	250Hz	-9.6	-7.2	to	-10.0		
response	125Hz	-16.2	-14.6	to	-17.6		
	63Hz	-26.3	-24.7	to	-27.7		
	31.5Hz	-39.2	-37.4	to	-41.4		
Differential level	94dB-104dB	0.0	± 0.6				
linearity 104dB-114dB		0.0	± 0.6				

Remarks:

1. The equipment used in this calibration is traceable to recognized National Standards.

2. The mean value is the average of four measurements.

3. For calibration: Reference range is 30-130dB, reference SPL is 94,104 & 114dB, frequency weighing is A,

4. The equipment does comply with EN 61672: 2003 Type 1 sound level meter for the above measurement.

Checked by :	Date: 22-6-2016 Certified by: KTh Key Date: 23-6-2016
CA-R-297 (22/07/2009)	Leung Kwok Tai (Assistant Manager)
	** End of Report **

Fugro Development Centre, 5 Lok Yi Street, Tai Lam, Tuen Mun, N.T., Hong Kong.
 Tel
 : +852 2450 8233

 Fax
 : +852 2450 6138

 E-mail
 : matlab@fugro.com

 Website
 : www.fugro.com



Report no.: 172379CA185194(2)

Page 1 of 1

CALIBRATION CERTIFICATE OF SOUND LEVEL METER

Client Supplied Information

Client : MateriaLab Consultants Ltd.

Address : Room 723 & 725, 7F., Block B Profit Industrial Building, 1-15 Kwai Fung Crescent, Kwai Chung, N.T. Project : Calibration Services

Details of Unit Under Test, UUT

Description	:	Sound Level Meter
Manufacturer	:	Honglim Co.,Ltd
Model No.		HLES-01
Serial No.	:	201591123
Next Calibration Date	:	11-Jun-2019
Specification Limit	:	EN 61672: 2003 Type 1

Laboratory Information

Description	:	B & K Acoustic Multifun	ction Calibrator 4226		
Equipment ID.	:	R-108-1			
Date of Calibra	tion	: 12-Jun-2018	Ambient Temperature :	22	°C
Calibration Location : Calibration Laboratory of FTS					
Method Used	:	By direct comparison			

Calibration Results :

Parame	ters	Mean Value (dB)	Specific	ation	Limit (dB)
	4000Hz	2.4	2.6	to	-0.6
	2000Hz	1.0	$\begin{array}{c c c c c c c c c c c c c c c c c c c $		
A-weighing	1000Hz	-0.5	1.1	to	-1.1
frequency	500Hz	-3.8	-1.8	to	-4.6
	250Hz	-9.4	-7.2	to	-10.0
response	125Hz	-17.3	-14.6	to	-17.6
	63Hz	-27.6	-24.7	to	-27.7
	31.5Hz	-40.5	-37.4	to	-41.4
	4000Hz	0.5	0.8	to	-2.4
C-weighing	2000Hz	-0.4	1.4	to	-1.8
C-weighing	1000Hz	-0.5	1.1	to	-1.1
frequency	500Hz	-0.5	1.4	to	-1.4
	250Hz	-0.5	1.4	to	-1.4
response	125Hz	-0.7	1.3	to	-1.7
	63Hz	-1.4	$\begin{array}{c ccccccccccccccccccccccccccccccccccc$		
	31.5Hz	-3.7	-1.0	to	-5.0
Level range control	45-115 (Ref.)	93.5		NA	
	65dB-135dB	-0.1		± 0.5	
Differential level	94dB-104dB	0.0		± 0.6	1
linearity	104dB-114dB	0.1		± 0.6	

Remarks:

1. The equipment used in this calibration is traceable to recognized National Standards.

2. The mean value is the average of four measurements.

3. For calibration setting: Ref. SPL is 94,104 & 114dB, range setting is 45-115dB & time weighing is fast

4. The equipment does comply with EN 61672: 2003 Type 1 sound level meter for the above measurement.

	Checked by :	_ Date : <u>22-6-2118</u>	_Certified by : Date : <u>>3-6-201</u>
() · · · · · · · · · · · · · · · · · · ·			Leung Kwok Tai (Assistant Manager)

** End of Report **

Fugro Development Centre, 5 Lok Yi Street, Tai Lam, Tuen Mun, N.T., Hong Kong.

: +852 2450 8233 Tel Fax : +852 2450 6138 E-mail : matlab@fugro.com Website : www.fugro.com



Page 1 of 1

Report no.: 172379CA180671(1) CALIBRATION CERTIFICATE OF SOUND CALIBRATOR

Client Supplied Information

Client : MateriaLab Consultants Ltd.

Address : Room 723 & 725, 7/F., Block B Profit Industrial Building, 1-15 Kwai Fung Crescent, Kwai Chung, N.T.

Project : Calibration Services

Details of Unit Under Test, UUT

Description	:	Sound Calibrator
Manufacturer	:	Casella (Model no. CEL-120/1)
Serial No.	:	5230742
Next Calibration Date	:	10-Apr-2019
Specification Limit	1	EN 60942: 2003 Type 1

Laboratory Information

Description	;	Reference Sound Level	Meter		
Equipment ID.	:	R-119-1			
Date of Calibrat	tion	: 11-Apr-2018	Ambient Temperature :	21	°C
Calibration Loca	atio	n: Calibration Laborato	ry of FTS		
Method Used		By direct comparison			

Calibration Results :

Parameters (Setting of UUT)	Mean Value (error of measurement)	Specification Limit (dB)			
94dB	-0.4 dB	+0.4dP			
114dB	0.0 dB	- ±0.4dB			

Remarks:

- 1. The equipment used in this calibration is traceable to recognized National Standards.
- 2. The mean value is the average of four measurements.
- 3. The equipment does comply with the specification limit.

Checked by :	J	Date : <u>16 (6 2018</u>	_ Certified by :	hom	_Date : 164.300
CA-R-297 (22/07/2009)	1		Chan	Chun Wai (Man	lager)
		**	End of Report **	*	

** End of Report **

This report shall not be reproduced except in full with prior written approval from the Company,

Fugro Development Centre, 5 Lok Yi Street, Tai Lam, Tuen Mun, N.T., Hong Kong. Tel : +852 2450 8233 Fax : +852 2450 6138 E-mail : matlab@fugro.com Website : www.fugro.com



Report No. : 183057CA185180(1)

CALIBRATION CERTIFICATE OF ANEMOMETER

Client Supplied Information

Client : MateriaLab Consultants Ltd.

Project : Calibration Services

Details of Unit Under Test, UUT

Description	:	Anemometer
Manufacturer	:	Benetech
Model No.	:	GM816
Serial No.	:	13372555
Equipment ID.	:	N/A
Next Calibration Date	:	08-Jun-2019

Laboratory Information

Details of Reference Equipment -

Description :	Reference Anemometer			
Equipment ID.:	R-101-4			
Date of Calibration :	09-Jun-2018	Ambient Temperature	:	22 °C
Calibration Location :	Calibration Laboratory of	FTS		
Method Used : By dire	ect Comparison			

Calibration Results :

Reference Reading	UUT Reading	Error
(m/s)	(m/s)	(m/s)
1.96	2.2	0.2
4.04	4.1	0.1
6.05	6.2	0.2
8.02	7.9	-0.1
10.06	9.7	-0.4

Remark :

1. The equipment being used in this calibration is traceable to recognized National Standards.

Checked by : / Milliam	Date :	12-6-2018	Certified by :	his	Date :	13.6.20/8-
CA-R-297 (22/07/2009)			Chan	Chun Wai (Mar	nager)	

** End of Report **

This report shall not be reproduced except in full with prior written approval from the Company.

Page 1 of 1

Fugro Development Centre, 5 Lok Yi Street, Tai Lam, Tuen Mun, N.T., Hong Kong.
 Tel
 : +852 2450 8233

 Fax
 : +852 2450 6138

 E-mail
 : matlab@fugro.com

 Website
 : www.fugro.com



Page 1 of 1

Report No. : 182933CA185214(2)

CALIBRATION CERTIFICATE OF ANEMOMETER

Client Supplied Information

Client : Materialab Consultants Ltd.

Address: Room 723 & 725, 7F., Block B Profit Industrial Building, 1-15 Kwai Fung Crescent, Kwai Chung, N.T.

Project : Calibration Services

Details of Unit Under Test, UUT

Description	•	Comfort Level F	Probe				
Manufacturer	•	Testo		_			
		Meter	Probe				
Model No.	•	480	409				
Serial No.	0 0	61003846	03216409				
Equipment ID	e 0	N/A		-			
Next Calibration Due Date	•	22-Aug-2019					
Laboratory Information							
Details of Reference Equipment							
Description : Referen	ence	e Anemometer					
Equipment ID. : R-101	-4						
Date of Calibration : 23-Au	Ig-2	018 A	Ambient Temperature	3	0 0	20± 2	°C
Calibration Location : Calibr	atio	n Laboratory of F	-TS				
Method Used : By direct Con	npar	ison					

Calibration Results :

Reference Reading	UUT Reading	Error
(m/s)	(m/s)	(m/s)
1.05	1.06	0.01
3.02	3.06	0.04
5.04	5.07	0.03

Remarks :

- 1. The equipment being used in this calibration is traceable to recognized National Standards.
- 2. The reported readings in this calibration are an average from 10 trials.

Checked by :	Date: 31-8-2018	Certified by :	+ J. Loung	Date : <u>3</u>	1-8-2018
CA-R-297 (22/07/2009)		Leung Kwo	ok Tai (Assistant I	Manager)	

** End of Report **

This report shall not be reproduced except in full with prior written approval from the Company.

Fugro Development Centre, 5 Lok Yi Street, Tai Lam, Tuen Mun, N.T., Hong Kong. Tel : +852 2450 8233 Fax : +852 2450 6138 E-mail : matlab@fugro.com Website : www.fugro.com



Appendix E

Environmental Monitoring Schedule

Fugro Development Centre,
5 Lok Yi Street, Tai Lam,
Tuen Mun, N.T.,
Hong Kong.

: +852 2450 8233 Fax : +852 2450 6138 E-mail : matlab@fugro.com Website : www.fugro.com



KL/2014/03 - Kai Tak Development – Stage 3 Infrastructure Works for Developments at the **Project:** Southern Part of the Former Runway

Impact Monitoring Schedule (November 2018)

Sun	Mon	Tue	Wed	Thur	Fri	Sat
				1	2	3
4	5 TSP Monitoring Noise Monitoring	6	7	8	9	10 TSP Monitoring Noise Monitoring
11	12	13	14	15	16 TSP Monitoring Noise Monitoring	17
18	19	20	21	22 TSP Monitoring Noise Monitoring	23	24
25	26	27	28 TSP Monitoring Noise Monitoring	29	30	

Remarks

1. Monitoring Locations - KTD1a: Centre of Excellence in Paediatric (Children's Hospital), KTD2b: G/IC Zone next to Kwun Tong Bypass (Next to the site of the New Acute Hospital), KER1b: Site Boundary at Cheung Yip Street

2. TSP Monitoring: 24-hours TSP Monitoring per 6 days, and 3 x 1-hour TSP Monitoring per 6 days (as required in case of complaints)

3. Noise Monitoring: Leg (30 min) between 0700 and 1900 hours.

Fugro Development Centre, 5 Lok Yi Street, Tai Lam, Tuen Mun, N.T., Hong Kong.

: +852 2450 8233 Fax : +852 2450 6138 E-mail : matlab@fugro.com Website : www.fugro.com



Project: KL/2014/03 - Kai Tak Development – Stage 3 Infrastructure Works for Developments at the Southern Part of the Former Runway

Impact Monitoring Schedule (December 2018)

Sun	Mon	Tue	Wed	Thur	Fri	Sat
						1
2	3	4 TSP Monitoring Noise Monitoring	5	6	7	8
9	10 TSP Monitoring Noise Monitoring	11	12	13	14	15 TSP Monitoring Noise Monitoring
16	17	18	19	20	21 TSP Monitoring Noise Monitoring	22
23	24	25	26	27 TSP Monitoring Noise Monitoring	28	29
30	31					

Remarks

1. Monitoring Locations - KTD1a: Centre of Excellence in Paediatric (Children's Hospital), KTD2b: G/IC Zone next to Kwun Tong Bypass (Next to the site of the New Acute Hospital), KER1b: Site Boundary at Cheung Yip Street

2. TSP Monitoring: 24-hours TSP Monitoring per 6 days, and 3 x 1-hour TSP Monitoring per 6 days (as required in case of complaints)

3. Noise Monitoring: Leq (30 min) between 0700 and 1900 hours.

The copyright of this document is owned by MateriaLab Consultants Ltd. It may not be reproduced except with prior written approval from the Company

Fugro Development Centre, 5 Lok Yi Street, Tai Lam, Tuen Mun, N.T., Hong Kong.

: +852 2450 8233 Fax : +852 2450 6138 E-mail : matlab@fugro.com Website : www.fugro.com



Project: KL/2014/03 - Kai Tak Development – Stage 3 Infrastructure Works for Developments at the Southern Part of the Former Runway

Impact Monitoring Schedule (January 2019)

Sun	Mon	Tue	Wed	Thur	Fri	Sat
		1	2 TSP Monitoring Noise Monitoring	3	4	5
6	7	8 TSP Monitoring Noise Monitoring	9	10	11	12
13	14 TSP Monitoring Noise Monitoring	15	16	17	18	19 TSP Monitoring Noise Monitoring
20	21	22	23	24	25 TSP Monitoring Noise Monitoring	26
27	28	29	30	31 TSP Monitoring Noise Monitoring		

Remarks

1. Monitoring Locations - KTD1a: Centre of Excellence in Paediatric (Children's Hospital), KTD2b: G/IC Zone next to Kwun Tong Bypass (Next to the site of the New Acute Hospital), KER1b: Site Boundary at Cheung Yip Street

2. TSP Monitoring: 24-hours TSP Monitoring per 6 days, and 3 x 1-hour TSP Monitoring per 6 days (as required in case of complaints)

3. Noise Monitoring: Leg (30 min) between 0700 and 1900 hours.

Fugro Development Centre, 5 Lok Yi Street, Tai Lam, Tuen Mun, N.T., Hong Kong.

: +852 2450 8233 Fax : +852 2450 6138 E-mail : matlab@fugro.com Website : www.fugro.com



Project: KL/2014/03 - Kai Tak Development – Stage 3 Infrastructure Works for Developments at the Southern Part of the Former Runway

Impact Monitoring Schedule (February 2019)

Sun	Mon	Tue	Wed	Thur	Fri	Sat
					1	2 TSP Monitoring Noise Monitoring
3	4	5	6	7	8 TSP Monitoring Noise Monitoring	9
10	11	12	13	14 TSP Monitoring Noise Monitoring	15	16
17	18	19	20 TSP Monitoring Noise Monitoring	21	22	23
24	25	26 TSP Monitoring Noise Monitoring	27	28		

Remarks

1. Monitoring Locations - KTD1a: Centre of Excellence in Paediatric (Children's Hospital), KTD2b: G/IC Zone next to Kwun Tong Bypass (Next to the site of the New Acute Hospital), KER1b: Site Boundary at Cheung Yip Street

2. TSP Monitoring: 24-hours TSP Monitoring per 6 days, and 3 x 1-hour TSP Monitoring per 6 days (as required in case of complaints)

3. Noise Monitoring: Leg (30 min) between 0700 and 1900 hours.

Fugro Development Centre, 5 Lok Yi Street, Tai Lam, Tuen Mun, N.T., Hong Kong. Tel : +852 2450 8233 Fax : +852 2450 6138 E-mail : matlab@fugro.com Website : www.fugro.com



Appendix F

Air Quality Monitoring Data

24-hour TSP Monitoring Result for Kai Tak Development - Stage 3 Infrastructure Works for Developments at the Southern Part of the Former Runway

KTD1a - Centre of Excellence in Paediatrics (Children's Hospital)

Start Date	Weather Condition	Air Temperature (K)	Atmospheric Pressure, Pa	Filter W	eight (g)	Particulate weight (g)	Sampling Time(hrs)	(m^{3})	Rate min.)	Average flow (m ³ /min.)	Total volume (m ³⁾	Conc. (ug/m ³)	Action Level	Limit Level
	Condition	(14)	(mmHg)	Initial	Final	weight (g)	Time(III3)	Initial	Final	(111 /11111.)	(11)	(ug/m)	(ug/m^3)	(ug/m^3)
5-Nov-18	Fine	297.5	762.7	2.6566	2.7569	0.1003	24	1.45	1.44	1.44	2078.8	48		
10-Nov-18	Fine	269.9	763.5	2.6666	2.9349	0.2683	24	1.46	1.38	1.42	2039.8	132		
16-Nov-18	Fine	269.9	761.5	2.6217	2.7556	0.1339	24	1.45	1.38	1.42	2038.3	66	177	260
22-Nov-18	Fine	293.4	765.0	2.6773	2.8871	0.2098	24	1.39	1.38	1.39	1994.8	105		
28-Nov-18	Cloudy	293.3	764.5	2.6206	2.6853	0.0647	24	1.33	1.31	1.32	1901.1	34		
											Min	34		
											Max	132]	
											Average	77		

KTD 2b: G/IC Zone next to Kwun Tong Bypass (Next to the site of the New Acute Hospital)

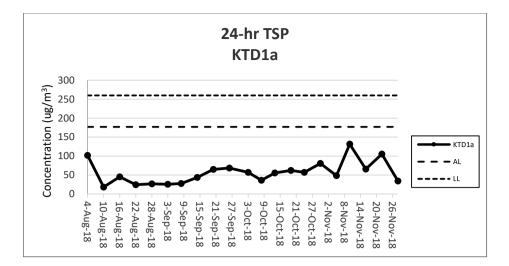
Start Date	Weather Condition	Air Temperature (K)	Atmospheric Pressure, Pa	Filter W	eight (g)	Particulate weight (g)	Sampling Time(hrs)	(m^{3}/m^{3})	Rate min.)	Average flow (m ³ /min.)	Total volume (m ³⁾	Conc.	Action Level	Limit Level
	Condition	(rx)	(mmHg)	Initial	Final	weight (g)	11116(1115)	Initial	Final	(m /mn.)	(m)	(ug/m³)	(ug/m^3)	(ug/m ³)
5-Nov-18	Fine	297.5	762.7	2.6485	2.8088	0.1603	24	1.28	1.27	1.28	1838.1	87		
10-Nov-18	Fine	269.9	763.5	2.6684	2.8989	0.2305	24	1.67	1.57	1.62	2328.4	99		
16-Nov-18	Fine	269.9	761.5	2.6896	2.8608	0.1712	24	1.66	1.57	1.62	2326.6	74	157	260
22-Nov-18	Fine	293.4	765.0	2.6722	2.9471	0.2749	24	1.59	1.57	1.58	2272.8	121		
28-Nov-18	Cloudy	293.3	764.5	2.6166	2.7311	0.1145	24	1.59	1.57	1.58	2272.6	50		
											Min	50		
											Max	121]	
											Average	86		

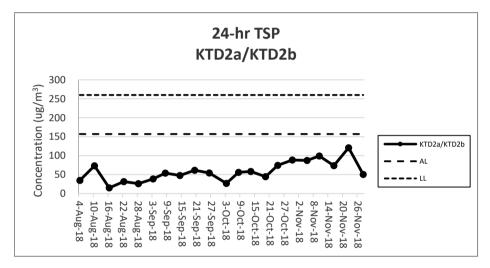
KER1b - Site Boundary at Cheung Yip Street

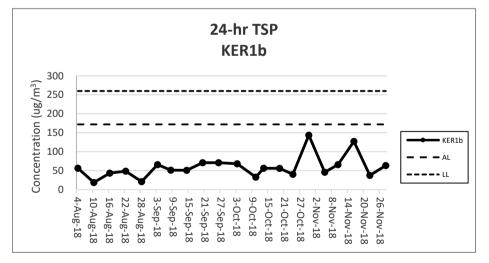
Start Date	Weather Condition	Air Temperature (K)	Atmospheric Pressure, Pa	Filter W	eight (g)	Particulate weight (g)	Sampling Time(hrs)	Flow (m ³ /i	Rate min.)	Average flow (m ³ /min.)	Total volume (m ³⁾	Conc.	Action Level	Limit Level
	Condition	(14)	(mmHg)	Initial	Final	weight (g)	11110(1113)	Initial	Final	(111 /11111.)	(III	(ug/m³)	(ug/m^3)	(ug/m ³)
5-Nov-18	Fine	297.5	762.7	2.6583	2.7350	0.0767	24	1.17	1.16	1.17	1678.3	46		
10-Nov-18	Fine	269.9	763.5	2.6382	2.7519	0.1137	24	1.24	1.16	1.20	1730.1	66		
16-Nov-18	Fine	269.9	761.5	2.6833	2.9144	0.2311	24	1.30	1.23	1.26	1820.0	127	172	260
22-Nov-18	Fine	293.4	765.0	2.6874	2.7573	0.0699	24	1.30	1.29	1.30	1866.0	37		
28-Nov-18	Cloudy	293.3	764.5	2.6677	2.7689	0.1012	24	1.12	1.10	1.11	1597.4	63		
											Min	37		
											Max	127		

Average 68

Note: <u>Underline</u>: Exceedance of Action Level <u>Underline and Bold</u>: Exceedance of Limit Level







Note:

- 1) The major activities being carried out on site during the reporting period can be referred to Section 1.3.2.
- 2) The weather conditions during the reporting period can be referred to Appendix K.
- 3) Any other factors which might affect the monitoing results can be referred to Section 2.6.4.
- 4) QA/QC results, calibration results and detection limits can be referred to Appendix D.
- 5) KTD 2a was relocated to KTD2b on 9 August 2018
- 6) Power supply of high volume sampler at KER1b was suspended on 8 October 2018 due to the damage of the cable, TSP monitoring was resumed at 10 October 2018.

Fugro Development Centre, 5 Lok Yi Street, Tai Lam, Tuen Mun, N.T., Hong Kong.

Tel : +852 2450 8233 Fax : +852 2450 6138 E-mail : matlab@fugro.com Website : www.fugro.com



Appendix G

Noise Monitoring Data

Noise Impact Monitoring Result for Kai Tak Development - Stage 3 Infrastructure Works for Developments at the Southern Part of the Former Runway

Date	Start Time	Leq 30min dB(A)	L10 dB(A)	L90 dB(A)	Wind Speed (m/s)	Weather
5-Nov-18	14:18	74	77	69	0.0	Fine
10-Nov-18	10:47	65	67	62	0.2	Fine
16-Nov-18	9:28	72	75	66	0.4	Fine
22-Nov-18	9:17	70	72	68	0.2	Fine
28-Nov-18	9:15	68	70	66	0.4	Cloudy
	Max	74				
	Min	65				
	Limit Level	75				

KTD 1a: Centre of Excellence in Paediatrics (Children's Hospital)

KTD 2b: G/IC Zone next to Kwun Tong Bypass (Next to the site of the New Acute Hospital)

Date	Start Time	Leq 30min dB(A)	L10 dB(A)	L90 dB(A)	Wind Speed (m/s)	Weather
5-Nov-18	13:39	66	69	62	1.3	Fine
10-Nov-18	9:22	68	70	65	1.4	Fine
16-Nov-18	10:13	65	66	63	0.4	Fine
22-Nov-18	10:05	71	72	69	0.3	Fine
28-Nov-18	10:30	67	68	66	0.3	Cloudy
	Max	71				
	Min	65				
	Limit Level	75				

KER 1b: Site Boundary at Cheung Yip Street

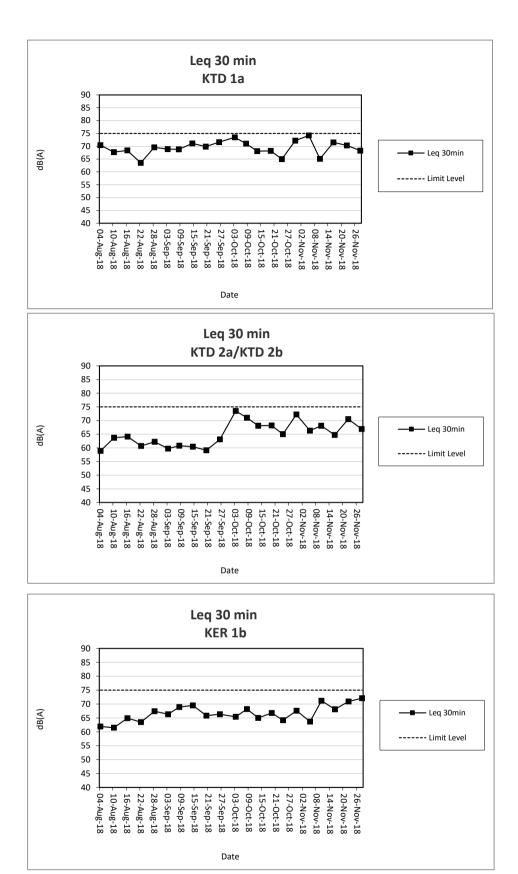
Date	Start Time	Leq 30min dB(A)	L10 dB(A)	L90 dB(A)	Wind Speed (m/s)	Weather
5-Nov-18	14:58	64	65	60	0.0	Fine
10-Nov-18	10:06	71	72	70	1.6	Fine
16-Nov-18	8:50	68	69	66	0.8	Fine
22-Nov-18	8:30	71	74	68	0.1	Fine
28-Nov-18	8:30	72	74	67	0.2	Cloudy
	Max	72				
	Min	64				
	Limit Level	75				

Note:

KTD1a: Façade Measurement

KTD2b & KER1b: Free-field measurement (+3dB(A) correction has been applied)

No raining or wind with speed over 5 m/s was observed during noise monitoring according to the onsite observation.



Note:

1) The major activities being carried out on site during the reporting period can be referred to Section 1.3.2.

2) The weather conditions during the reporting period can be referred to Appendix K.

3) Any other factors which might affect the monitoing results can be referred to Section 3.7.2.

4) QA/QC results, calibration results and detection limits can be referred to Appendix D.

5) KTD 2a was relocated to KTD2b on 9 August 2018.

Fugro Development Centre, 5 Lok Yi Street, Tai Lam, Tuen Mun, N.T., Hong Kong. Tel : +852 2450 8233 Fax : +852 2450 6138 E-mail : matlab@fugro.com Website : www.fugro.com



Appendix H

Events and Action Plan

Fugro Development Centre, 5 Lok Yi Street, Tai Lam, Tuen Mun, N.T., Hong Kong. Tel : +852 2450 8233 Fax : +852 2450 6138 E-mail : matlab@fugro.com Website : www.fugro.com



Event and Action Plan for Construction Dust Monitoring

EVENT	EVENT ACTION			
Action Level	ET	IEC	ER	Contractor
Exceedance for one	1. Identify sources,	1. Check monitoring	1. Notify the Contractor.	1. Rectify any
sample.	 investigate the causes of complaint and propose remedial measures. Inform IEC and ER. Repeat measurement to confirm finding;. Increase monitoring frequency 	 Check the Inductor's working methods. 		 Amend working methods agreed with the ER as appropriate.
Exceedance for two or more consecutive samples.	 I.Identify sources. Inform the IEC and ER. Advise the ER on the effectiveness of the proposed remedial measures; Repeat measurements to confirm findings. Increase monitoring frequency to daily. Discuss with the IEC, ER and Contractor on remedial action required. If exceedance continues, arrange meeting with the IEC, Contractor and ER. If exceedance stops, cease additional monitoring. 	 Check monitoring data submitted by the ET. Check the Contractor's working methods. Discuss with the ET, ER and Contractor on possible remedial measures if required. Advise the ER on the effectiveness of proposed remedial measures if required. 	 Notify the Contractor. Ensure remedial measures properly implemented. 	 Submit proposals for remedial action to the ER within 3 working days of notification. Implement the agreed proposals. Amend proposal as appropriate
Limit Level				
Exceedance for one sample.	 Identify sources, investigate causes of exceedance and proposed remedial measures. Inform the IEC, ER, and Contractor. Repeat measurement to confirm finding. Increase monitoring frequency to daily. Assess effectiveness of the Contractor's remedial action and keep the IEC and ER informed of the results 	 Check monitoring data submitted by the ET. Check the Contractor's working methods. Discuss with the ET, ER and Contractor on possible remedial measures. Advise the ER and ET on the effectiveness of the proposed remedial measures. Supervise the implementation of remedial measures. 	 Confirm receipt of the notification of exceedance in writing. Notify the Contractor. Ensure remedial measures are properly implemented. 	 Take immediate action to avoid further exceedance. Submit proposals for remedial action to the ER and copy to the ET and IEC within 3 working days of notification. Implement the agreed proposals. Amend proposal as appropriate.
Exceedance for two or more consecutive samples	 Notify the IEC, ER and Contractor. Identify sources. Repeat measurements to confirm findings. Increase monitoring frequency to daily. Carry out analysis of the Contractor's working procedures with the ER to determine the possible mitigation to be implemented. Arrange meeting with the IEC and ER to discuss the remedial 	 Discuss amongst the ER, ET and Contractor on the potential remedial action. Review the Contractor's remedial action whenever necessary to assure their effectiveness and advise the ER and ET accordingly. Supervise the implementation of remedial measures. 	 Confirm receipt of the notification of exceedance in writing. Notify the Contractor. In consultation with the IEC and ET, agree with the Contractor on the remedial measures to be implemented. Ensure remedial measures are properly implemented. If exceedance continues, consider 	 Take immediate action to avoid further exceedance. Submit proposals for remedial action to the ER and copy to the IEC and ET within 3 working days of notification. Implement the agreed proposals. Resubmit proposals if problems still not under control. Stop the relevant portion of works as determined by the ER

Fugro Development Centre, 5 Lok Yi Street, Tai Lam, Tuen Mun, N.T., Hong Kong. Tel : +852 2450 8233 Fax : +852 2450 6138 E-mail : matlab@fugro.com Website : www.fugro.com



EVENT	ACTION				
EVENI	ET	IEC	ER	Contractor	
	action to be taken. 7. Assess the effectiveness of the Contractor's remedial action and keep the IEC, EPD and ER informed of the results. 8. If exceedance stops, cease additional monitoring		what portion of works is responsible and instruct the Contractor to stop that portion of works until the exceedance is abated.	until the exceedance is abated.	

Fugro Development Centre, 5 Lok Yi Street, Tai Lam, Tuen Mun, N.T., Hong Kong. Tel : +852 2450 8233 Fax : +852 2450 6138 E-mail : matlab@fugro.com Website : www.fugro.com



Event and Action Plan for Noise Impact

EVENT	ACTION				
EVENT	ET	IEC	ER	Contractor	
Action Level	 Notify the IEC, ER and Contractor. Carry out investigation. Report the results of investigation to the IEC and Contractor. Discuss jointly with the ER and Contractor and formulate remedial measures. Increase the monitoring frequency to check the mitigation effectiveness 	 Review the monitoring data submitted by the ET. Review the construction methods and proposed redial measures by the Contractor, and advise the ET and ER if the proposed remedial measures would be sufficient 	 Notify the Contractor. Require the Contractor to propose remedial measures for implementation if required. 	 Submit noise mitigation proposals to the ER and copy to the IEC and ET. Implement noise mitigation proposals. 	
Limit Level	 Notify the IEC, ER and Contractor. Identify sources. Repeat measurements to confirm findings. Carry out analysis of the Contractor's working procedures with the ER and Contractor to determine possible mitigations to be implemented. Record the causes and action taken for the exceedances. Increase the monitoring frequency. Assess the effectiveness of the Contractor's remedial action with the ER and keep the IEC informed of the results. If exceedance stops, cease additional monitoring 	 Discuss amongst the ER, ET and Contractor on the potential remedial action. Review the Contractor's remedial action whenever necessary to assure their effectiveness and advise the ER accordingly. Supervise the implementation of remedial measures. 	 Confirm receipt of notification of exceedance in writing. Notify the Contractor. Require the Contractor to propose remedial measures for the analysed noise problems. Ensure remedial measures are properly implemented. If exceedance continues, consider what portion of work is responsible and instruct the Contractor to stop that portion of works until the exceedance is abated. 	 Take immediate action to avoid further exceedance. Submit proposals for remedial action to the ER and copy to the ET and IEC within 3 working days of notification. Implement the agreed proposals. Resubmit proposals if problems still not under control. Stop the relevant portion of works as determined by the ER until the exceedance is abated. 	

Fugro Development Centre, 5 Lok Yi Street, Tai Lam, Tuen Mun, N.T., Hong Kong. Tel : +852 2450 8233 Fax : +852 2450 6138 E-mail : matlab@fugro.com Website : www.fugro.com



Event and Action Plan for Landscape and Visual Impact

EVENT	ACTION				
EVENT	ET	IEC	ER	Contractor	
Non-conformity on one occasion	 Identify Source Inform the IEC and the ER Discuss remedial actions with the IEC, the ER and the Contractor Monitor remedial actions until rectification has been completed 	 Check report Check the Contractor's working method Discuss with the ET and the Contractor on possible remedial measures Advise the ER on effectiveness of proposed remedial measures. Check implementation of remedial measures. 	 Notify Contractor Ensure remedial measures are properly implemented 	 Amend working methods Rectify damage and undertake any necessary replacement 	
Repeated Non- conformity	 Identify Source Inform the IEC and the ER Increase monitoring frequency Discuss remedial actions with the IEC, the ER and the Contractor Monitor remedial actions until rectification has been completed If exceedance stops, cease additional monitoring 	 Check monitoring report Check the Contractor's working method Discuss with the ET and the Contractor on possible remedial measures Advise the ER on effectiveness of proposed remedial measures Supervise implementation of remedial measures. 	 Notify the Contractor Ensure remedial measures are properly implemented 	 Amend working methods Rectify damage and undertake any necessary replacement 	

Fugro Development Centre, 5 Lok Yi Street, Tai Lam, Tuen Mun, N.T., Hong Kong.

Tel : +852 2450 8233 Fax : +852 2450 6138 E-mail : matlab@fugro.com Website : www.fugro.com



Appendix I

Waste Flow Table

Fugro Development Centre, 5 Lok Yi Street, Tai Lam, Tuen Mun, N.T., Hong Kong.
 Tel
 : +852 2450 8233

 Fax
 : +852 2450 6138

 E-mail
 : matlab@fugro.com

 Website
 : www.fugro.com



Waste Flow	Table for Ye	ar 2016									
		Actual Quant	ities of Inert C&I	D Materials Gene	erated Monthly		Actual Quantities of Non-inert C&D Wastes Generated Monthly				
Monthly Ending	Total Quantity Generated (Inert C&D)	Hard Rock and Large Broken Concrete	Reused in the Contract	Reused in other Projects	Disposed as Public Fill	Imported Fill	Metals	Paper/ cardboard packaging	Plastics (see Note 2)	Chemical Waste	Others, e.g. general refuse
	(in '000m ³)	(in '000m ³)	(in '000m ³)	(in '000m ³)	(in '000m ³)	(in '000m ³)	(in '000 kg)	(in '000kg)	(in '000kg)	(in '000kg)	(in '000m ³)
2016 Jan	0.159	0.101	0.058	Nil	Nil	Nil	Nil	0.023	0.00002	0.0158	0.0335
2016 Feb	0.291	0.050	0.241	Nil	Nil	Nil	1.34	0.023	0.00002	0.0158	0.0335
2016 Mar	2.7389	0.0407	0.0662	Nil	2.632	Nil	5.92	0.023	0.00002	0.0158	0.0571
2016 Apr	4.1718	0.0578	0.462	Nil	3.652	Nil	12.5	0.023	0.00002	0.0158	0.0426
2016 May	3.592	Nil	0.299	Nil	3.293	Nil	5.23	0.023	0.00002	0.0158	0.0621
2016 June	4.6035	Nil	0.8555	Nil	3.748	Nil	Nil	0.023	0.00002	0.0158	0.0619
2016 July	6.155	0.153	0.015	Nil	5.987	Nil	7.84	0.023	0.00002	0.0158	0.0433
2016 Aug	5.1155	Nil	Nil	Nil	5.1155	Nil	19.93	0.023	Nil	Nil	0.0147
2016 Sept	7.2267	Nil	Nil	Nil	7.2267	Nil	33.65	0.023	Nil	Nil	0.0103
2016 Oct	4.6448	Nil	Nil	Nil	4.6448	Nil	13.30	0.023	Nil	Nil	0.0385
2016 Nov	6.1626	Nil	Nil	Nil	6.1626	Nil	27.06	0.023	Nil	Nil	0.0192
2016 Dec	6.3522	Nil	Nil	Nil	6.3522	Nil	13.30	0.023	Nil	Nil	0.0121
Total	51.213	0.4025	1.9967	Nil	48.8138	Nil	140.07	0.276	0.00014	0.1106	0.4288

Note:

1) The waste flow table shall also include C&D materials that are specified in the Contract to be imported for use at the Site.

2) Plastics refer to plastic bottles/containers, plastic sheets/foam from packaging materials.

3) Total Quantity Generated (Inert) = Hard Rock and Large Broken Concrete + Reused in the Contract + Disposed as Public Fill - Imported Fill

Fugro Development Centre, 5 Lok Yi Street, Tai Lam, Tuen Mun, N.T., Hong Kong.
 Tel
 : +852 2450 8233

 Fax
 : +852 2450 6138

 E-mail
 : matlab@fugro.com

 Website
 : www.fugro.com



Waste Flow	Table for Ye	ear 2017									
		Actual Quant	ities of Inert C&I	D Materials Gene	erated Monthly		Actual Quantities of Non-inert C&D Wastes Generated Monthly				
Monthly Ending	Total Quantity Generated (Inert C&D)	Hard Rock and Large Broken Concrete	Reused in the Contract	Reused in other Projects	Disposed as Public Fill	Imported Fill	Metals	Paper/ cardboard packaging	Plastics (see Note 2)	Chemical Waste	Others, e.g. general refuse
	(in '000m ³)	(in '000m ³)	(in '000m ³)	(in '000m ³)	(in '000m ³)	(in '000m ³)	(in '000 kg)	(in '000kg)	(in '000kg)	(in '000kg)	(in '000m ³)
2017 Jan	4.2300	Nil	Nil	Nil	4.2300	Nil	0.015	0.023	Nil	Nil	0.0109
2017 Feb	3.2128	Nil	Nil	Nil	3.2128	Nil	0.015	0.023	Nil	Nil	0.0096
2017 Mar	9.4759	Nil	Nil	Nil	9.4759	Nil	0.034	0.023	Nil	Nil	0.0162
2017 Apr	4.8827	Nil	Nil	Nil	4.8827	Nil	0.016	0.023	Nil	Nil	0.0062
2017 May	3.0366	Nil	Nil	Nil	3.0366	Nil	0.022	0.023	Nil	Nil	0.0282
2017 Jun	2.5656	Nil	Nil	Nil	2.5656	Nil	41.25	Nil	Nil	Nil	0.0357
2017 Jul	5.5267	Nil	0.7851	Nil	4.7416	Nil	4.01	0.4515	Nil	0.25	0.0364
2017 Aug	11.4734	Nil	0.0276	Nil	11.4458	Nil	7.4	Nil	Nil	Nil	0.0196
2017 Sep	23.9373	Nil	2.6167	Nil	21.3206	Nil	3.52	Nil	Nil	Nil	0.0333
2017 Oct	17.8261	Nil	0.4069	Nil	17.4192	Nil	Nil	Nil	Nil	Nil	0.0156
2017 Nov	5.8834	Nil	0.6664	Nil	5.217	Nil	Nil	Nil	Nil	Nil	0.023
2017 Dec	21.3554	Nil	0.4763	Nil	20.8791	Nil	29.13	Nil	Nil	Nil	0.022
Total	113.4059	Nil	4.9790	Nil	108.4269	Nil	85.412	0.5665	Nil	0.25	0.2567

Note:

1) The waste flow table shall also include C&D materials that are specified in the Contract to be imported for use at the Site.

2) Plastics refer to plastic bottles/containers, plastic sheets/foam from packaging materials.

3) Total Quantity Generated (Inert) = Hard Rock and Large Broken Concrete + Reused in the Contract + Disposed as Public Fill – Imported Fill

Fugro Development Centre, 5 Lok Yi Street, Tai Lam, Tuen Mun, N.T., Hong Kong.
 Tel
 : +852 2450 8233

 Fax
 : +852 2450 6138

 E-mail
 : matlab@fugro.com

 Website
 : www.fugro.com



Waste Flow	Table for Ye	ar 2018									
		Actual Quant	tities of Inert C&I	D Materials Gene	erated Monthly		Actual Quantities of Non-inert C&D Wastes Generated Monthly				
Monthly Ending	Total Quantity Generated (Inert C&D)	Hard Rock and Large Broken Concrete	Reused in the Contract	Reused in other Projects	Disposed as Public Fill	Imported Fill	Metals	Paper/ cardboard packaging	Plastics (see Note 2)	Chemical Waste	Others, e.g. general refuse
	(in '000m ³)	(in '000m ³)	(in '000m ³)	(in '000m ³)	(in '000m ³)	(in '000m ³)	(in '000 kg)	(in '000kg)	(in '000kg)	(in '000kg)	(in '000m ³)
2018 Jan	10.2340	Nil	Nil	Nil	10.2340	Nil	32.39	Nil	Nil	Nil	0.0161
2018 Feb	6.5256	Nil	Nil	Nil	6.5256	Nil	Nil	Nil	Nil	Nil	0.0235
2018 Mar	28.1995	Nil	Nil	Nil	28.1995	Nil	54.54	Nil	Nil	Nil	0.0190
2018 Apr	11.2165	Nil	Nil	Nil	11.2165	Nil	Nil	Nil	Nil	Nil	0.0270
2018 May	5.6011	Nil	Nil	Nil	5.6011	Nil	Nil	Nil	Nil	Nil	0.0140
2018 Jun	5.8072	Nil	Nil	Nil	5.8072	Nil	93.3	Nil	Nil	Nil	0.0235
2018 Jul	7.4206	Nil	Nil	Nil	7.4206	Nil	Nil	Nil	Nil	Nil	0.0383
2018 Aug	2.0815	Nil	Nil	Nil	2.0815	Nil	Nil	Nil	Nil	Nil	0.0665
2018 Sep	0.3710	Nil	Nil	Nil	0.3710	Nil	Nil	Nil	Nil	Nil	0.0436
2018 Oct	0.9087	Nil	Nil	Nil	0.9620	0.0533	Nil	Nil	Nil	Nil	0.0444
2018 Nov	0.7291	Nil	Nil	Nil	0.7880	0.0589	Nil	Nil	Nil	Nil	0.0180
2018 Dec											
Total	79.0948	Nil	Nil	Nil	79.2070	0.112116	180.23	Nil	Nil	Nil	0.3339

Note:

1) The waste flow table shall also include C&D materials that are specified in the Contract to be imported for use at the Site.

2) Plastics refer to plastic bottles/containers, plastic sheets/foam from packaging materials.

3) Total Quantity Generated (Inert) = Hard Rock and Large Broken Concrete + Reused in the Contract + Disposed as Public Fill - Imported Fill

Fugro Development Centre, 5 Lok Yi Street, Tai Lam, Tuen Mun, N.T., Hong Kong. Tel : +852 2450 8233 Fax : +852 2450 6138 E-mail : matlab@fugro.com Website : www.fugro.com



Appendix J

Environmental Mitigation Implementation Schedule (EMIS)

Fugro Development Centre, 5 Lok Yi Street, Tai Lam, Tuen Mun, N.T., Hong Kong.
 Tel
 : +852 2450 8233

 Fax
 : +852 2450 6138

 E-mail
 : matlab@fugro.com

 Website
 : www.fugro.com



EIA Ref	EM&A Ref	Environmental Protection Measures / Mitigation Measures	Who to implement the measure	Location / Timing	Construction Phase Implementation Status
Air Quality Measur	res				
New Distributor Ro	oads Serving the Pla	anned KTD			
AEIAR-130/2009 S3.2	AEIAR 130/2009 EM&A Manual S2.2	8 times daily watering of the work site with active dust emitting activities.	Contractor	All relevant worksites	Implemented
Decommissioning	of the Radar Statior	n of the former Kai Tak Airport			
AEIAR-130/2009 S5.2.19	AEIAR 130/2009 EM&A Manual S4.2.4	The excavation area should be limited to as small in size as possible and backfilled with clean and/or treated soil shortly after excavation work. The exposed excavated area should be covered by the tarpaulin during night time. The top layer soils should be sprayed with fine misting of water immediately before the excavation.	Contractor	All relevant worksites	Not Applicable
Trunk Road T2					
AEIAR-174/2013 S4.9.2.1	AEIAR-174/2013 EM&A Manual S2.3.1.1	Watering of the construction areas 12 times per day to reduce dust emissions by 91.7%, with reference to the "Control of Open Fugitive Dust Sources" (USEPA AP-42). The amount of water to be applied would be 0.91L/m2 for the respective watering frequency.	Contractor	All relevant worksites	Implemented
		Dust enclosures with watering would be provided along the loading ramps and conveyor belts for unloading the C&D materials to the barge for dust suppression.	Contractor	All relevant worksites	Not Applicable
		8 km per hour is the recommended limit of the speed for vehicles on unpaved site roads.	Contractor	All relevant worksites	Implemented
		Good Site Practices			
AEIAR-130/2009	AEIAR 130/2009	Stockpiling site(s) should be lined with impermeable sheeting and bunded. Stockpiles should	Contractor	All relevant	Implemented

Fugro Development Centre, 5 Lok Yi Street, Tai Lam, Tuen Mun, N.T., Hong Kong.
 Tel
 : +852 2450 8233

 Fax
 : +852 2450 6138

 E-mail
 : matlab@fugro.com

 Website
 : www.fugro.com



EIA Ref	EM&A Ref	Environmental Protection Measures / Mitigation Measures	Who to implement the measure	Location / Timing	Construction Phase Implementation Status																
S3.2, S5.2.19, AEIAR-174/2013	EM&A Manual S2.2, S4.2, AEIAR	be fully covered by impermeable sheeting to reduce dust emission.		worksites																	
S4.9.2.2	174/2013 EM&A Manual S2.3.1.2	Use of regular watering to reduce dust emissions from exposed site surfaces and unpaved roads, particularly during dry weather. Use of frequent watering for particularly dusty construction areas and areas close to ASRs.	Contractor	All relevant worksites	Partially Implemented																
											Misting for the dusty material should be carried out before being loaded into the vehicle. Any vehicle with an open load carrying area should have properly fitted side and tail boards.	Contractor	All relevant worksites	Implemented							
																			Material having the potential to create dust should not be loaded from a level higher than the side and tail boards and should be dampened and covered by a clean tarpaulin.	Contractor	All relevant worksites
							Tarpaulin covering of all dusty vehicle loads transported to, from and between site locations; The tarpaulin should be properly secured and should extent at least 300 mm over the edges of the sides and tailboards. The material should also be dampened if necessary before transportation.	Contractor	All relevant worksites	Implemented											
		The vehicles should be restricted to maximum speed of 10 km per hour. Confined haulage and delivery vehicle to designated roadways insider the site. Onsite unpaved roads should be compacted and kept free of lose materials.	Contractor	All relevant worksites	Implemented																
				-														Vehicle washing facilities should be provided at every vehicle exit point. Every vehicle should be washed to remove any dusty materials from its body and wheels before leaving the construction sites.	Contractor	All relevant worksites	Implemented
									The area where vehicle washing takes place and the section of the road between the washing facilities and the exit point should be paved with concrete, bituminous materials or hardcores.												
					Every main haul road should be scaled with concrete and kept clear of dusty materials or sprayed with water so as to maintain the entire road surface wet.	Contractor	All relevant worksites	Implemented													
		Every stock of more than 20 bags of cement or dry pulverised fuel ash (PFA) should be covered entirely by impervious sheeting or placed in an area sheltered on the top and the 3 sides.	Contractor	All relevant worksites	Implemented																

Fugro Development Centre, 5 Lok Yi Street, Tai Lam, Tuen Mun, N.T., Hong Kong.
 Tel
 : +852 2450 8233

 Fax
 : +852 2450 6138

 E-mail
 : matlab@fugro.com

 Website
 : www.fugro.com



EIA Ref	EM&A Ref	Environmental Protection Measures / Mitigation Measures	Who to implement the measure	Location / Timing	Construction Phase Implementation Status
		Cement or dry PFA delivered in bulk should be stored in a closed silo fitted with an audible high level alarm which is interlocked with the material filling line and no overfilling is allowed.	Contractor	All relevant worksites	Implemented
		Loading, unloading, transfer, handling or storage of bulk cement or dry PFA should be carried out in a totally enclosed system or facility, and any vent or exhaust should be fitted with an effective fabric filter or equivalent air pollution control system.	Contractor	All relevant worksites	Implemented
		Side enclosure and covering of any aggregate or dusty material storage piles to reduce emissions. Where this is not practicable owing to frequent usage, watering shall be applied to aggregate fines.	Contractor	All relevant worksites	Implemented
		Open stockpiles shall be avoided or covered. Prevent placing dusty material storage piles near ASRs.	Contractor	All relevant worksites	Implemented
		Routing of vehicles and position of construction plant should be at the maximum possible distance from ASRs.	Contractor	All relevant worksites	Implemented
		Dark smoke			
		Dark smoke emission shall be control in accordance with the Air Pollution Control (Smoke) Regulation and ETWB TCW 19/2005.	Contractor	All relevant worksites	Implemented
		Plant and equipment should be well maintained to prevent dark smoke emission.	Contractor	All relevant worksites	Implemented
Noise Measures					
Trunk Road T2					
AEIAR-174/2013 \$5.9.2.1	AEIAR-174/2013 EM&A Manual S3.4.1.1	The use of quieter plant, including Quality Powered Mechanical Equipment (QPME) is specified for the list of equipment: • Concrete lorry mixer • Dump Truck, 5.5 tonne < gross vehicle weight <= 38 tonne • Generator, Super Silenced, 70 dB(A) at 7m	Contractor	All relevant worksites	Implemented

Fugro Development Centre, 5 Lok Yi Street, Tai Lam, Tuen Mun, N.T., Hong Kong.
 Tel
 : +852 2450 8233

 Fax
 : +852 2450 6138

 E-mail
 : matlab@fugro.com

 Website
 : www.fugro.com



EIA Ref	EM&A Ref	Environmental Protection Measures / Mitigation Measures	Who to implement the measure	Location / Timing	Construction Phase Implementation Status
		 Poker, vibratory, Hand-held (electric) Water Pump, Submersible (Electric) Mobile Crane - KOBELCO CKS900 Excavator, wheeled/tracked - HYUNDAI R80CR-9 			
		Use of temporary or fixed noise barriers with a surface density of at least 10kg/m ² to screen noise from movable and stationary plant.	Contractor	All relevant worksites	Implemented
		Use of enclosures with covers at top and three sides and a surface density of at least 10kg/m ² to screen noise from generally static noisy plant such as air compressors.	Contractor	All relevant worksites	Implemented
		Use of acoustic fabric for the silent piling system, drill rigs, rock drills etc.	Contractor	All relevant worksites	Partially Implemented
		Good Site Practices			
AEIAR-130/2009 S3.3, S5.3.10, AEIAR-174/2013	AEIAR 130/2009 EM&A Manual	Only well-maintained plant should be operated on-site and plant shall be serviced regularly during the construction/ decommissioning program.	Contractor	All relevant worksites	Implemented
S5.9.2.1	S2.3, S4.3.2, AEIAR-174/2013 EM&A Manual S3.4.1.1	Silencers or mufflers on construction equipment should be utilized and shall be properly maintained during the construction/ decommissioning program.	Contractor	All relevant worksites	Implemented
	33.4.1.1	Mobile plant, if any, should be sited as far away from NSRs as possible.	Contractor	All relevant worksites	Implemented
		Machines and plant (such as trucks) that may be in intermittent use shall be shut down between works periods or should be throttled down to a minimum.	Contractor	All relevant worksites	Implemented
		Plant known to emit noise strongly in one direction shall, wherever possible, be orientated so that the noise is directed away from the nearby NSRs.	Contractor	All relevant worksites	Implemented
		Material stockpiles and other structures should be effectively utilized, wherever practicable, in screening noise from on-site construction/ decommissioning activities.	Contractor	All relevant worksites	Implemented

Fugro Development Centre, 5 Lok Yi Street, Tai Lam, Tuen Mun, N.T., Hong Kong.
 Tel
 : +852 2450 8233

 Fax
 : +852 2450 6138

 E-mail
 : matlab@fugro.com

 Website
 : www.fugro.com



EIA Ref	EM&A Ref	Environmental Protection Measures / Mitigation Measures	Who to implement the measure	Location / Timing	Construction Phase Implementation Status
		Use of site hoarding as a noise barrier to screen noise at low level NSRs.	Contractor	All relevant worksites	Implemented
		For the use of hand held percussive breakers (with mass of above 10kg) and portable air compressors (supply air at 500 kPa or above), the noise level of such PME shall comply with a stringent noise emission standard and a noise emission label shall be obtained from the DEP before use at any time in construction site.	Contractor	All relevant worksites	Implemented
		Quiet powered mechanical equipment (PME) shall be used for the construction of the Project.	Contractor	All relevant worksites	Implemented
		Full enclosures shall be used to screen noise from relatively static PMEs (including air compressor, bar bender, concrete pump, generator and water pump) from sensitive receiver(s).	Contractor	All relevant worksites	Implemented
		Movable cantilevered noise barriers shall be used to screen noise from mobile PMEs (including asphalt paver, breaker, excavator and hand-held breaker) from sensitive receiver(s). These movable cantilevered noise barriers shall be located close to the mobile PMEs and shall be moved/adjusted iteratively in step with each movement of the corresponding mobile PMEs in order to maximize their noise reduction effects.	Contractor	All relevant worksites	Implemented
		Only approved or exempted Non-road Mobile Machineries (NRMMs) including regulated machines and non-road vechicles with proper labels are allowed to be used in specified activities on-site.	Contractor	All relevant worksites	Implemented
Water Quality Mea	asures				
Trunk Road T2					
		Accidental Spillage			
AEIAR-174/2013 S6.4.8.5	AEIAR-174/2013 EM&A Manual S4.2.1.1	All bentonite slurry should be stored in a container that resistant to corrosion, maintained in good conditions and securely closed; The container should be labelled in English and Chinese and note that the container is for storage of bentonite slurry only.	Contractor	All relevant worksites	Implemented

Fugro Development Centre, 5 Lok Yi Street, Tai Lam, Tuen Mun, N.T., Hong Kong.
 Tel
 : +852 2450 8233

 Fax
 : +852 2450 6138

 E-mail
 : matlab@fugro.com

 Website
 : www.fugro.com



EIA Ref	EM&A Ref	Environmental Protection Measures / Mitigation Measures	Who to implement the measure	Location / Timing	Construction Phase Implementation Status
		The storage container should be placed on an area of impermeable flooring and bunded with capacity to accommodate 110% of the volume of the container size or 20% by volume stored in the area and enclosed with at least 3 sides.	Contractor	All relevant worksites	Implemented
		The storage container should be sufficiently covered to prevent rainfall entering the container or bunded area (water collected within the bund must be tested and disposed of as chemical waste, if necessary). An emergency clean up kit shall be readily available where bentonite fluid will be stored or used.	Contractor	All relevant worksites	Implemented
		The handling and disposal of bentonite slurries should be undertaken in accordance within ProPECC PN 1/94. Surplus bentonite slurries used in construction works shall be reconditioned and reused wherever practicable. Residual bentonite slurry shall be disposed of from the site as soon as possible as stipulated in Clause 8.56 of the General Specification for Civil Engineering Works. The Contractor should explore alternative disposal outlets for the residual bentonite slurry to be disposed to a public filling area and liquid bentonite slurry, if mixed with inert fill material, to be disposed to a public filling area) and disposal at landfill should be the last resort.	Contractor	All relevant worksites	Implemented
AEIAR-174/2013 S6.4.8.8	AEIAR-174/2013 EM&A Manual S4.2.1.1	In order to protect against impacts to the surrounding marine waters of the KTTS and Victoria Harbour in the event of an accidental spillage of fuel or oil, the Contractor will be required to prepare a spill response plan to the satisfaction of AFCD, EPD, FSD, Police, TD and WSD to define procedures for the control, containment and clean-up of any spillage that could occur on the construction site.	Contractor	All relevant worksites	Implemented
		Dredging, Reclamation and Filling			
		No dredging, reclamation or filling in the marine environment shall be carried out.	Contractor	All relevant worksites	Implemented
Decommissioning	of the Radar Statior	n of the former Kai Tak Airport			
		Building Demolition			

Fugro Development Centre, 5 Lok Yi Street, Tai Lam, Tuen Mun, N.T., Hong Kong.
 Tel
 : +852 2450 8233

 Fax
 : +852 2450 6138

 E-mail
 : matlab@fugro.com

 Website
 : www.fugro.com



EIA Ref	EM&A Ref	Environmental Protection Measures / Mitigation Measures	Who to implement the measure	Location / Timing	Construction Phase Implementation Status
AEIAR-130/2009 S5.4	AEIAR 130/2009 EM&A Manual	The site practices outlined in ProPECC PN 1/94 "Construction Site Drainage" should be followed as far as practicable in order to minimise surface runoff and the chance of erosion.	Contractor	All relevant worksites	Not Applicable
S4.4	There is a need to apply to EPD for a discharge licence under the WPCO for discharging effluent from the construction site. The discharge quality is required to meet the requirements specified in the discharge licence. All the runoff, wastewater or extracted groundwater generated from the works areas should be treated so that it satisfies all the standards listed in the TM-DSS. It is anticipated that the wastewater generated from the works areas would be of small quantity. Monitoring of the treated effluent quality from the works areas should be carried out in accordance with the WPCO license which is under the ambit of regional office (RO) of EPD.	Contractor	All relevant worksites	Not Applicable	
		General Construction Works			
		Construction Runoff			
AEIAR- 130/2009 S3.4, S5.4/ AEIAR- 174/2013 S6.4.8.1	AEIAR 130/2009 EM&A Manual S2.4, S4.4/ AEIAR 174/2013 EM&A Manual S4.2.1.1	Exposed soil areas should be minimised to reduce the potential for increased siltation, contamination of runoff, and erosion. Construction runoff related impacts associated with the above ground construction activities can be readily controlled through the use of appropriate mitigation measures which include the use of sediment traps and adequate maintenance of drainage systems to prevent flooding and overflow.	Contractor	All relevant worksites	Implemented
		Construction site should be provided with adequately designed perimeter channel and pre- treatment facilities and proper maintenance. The boundaries of critical areas of earthworks should be marked and surrounded by dykes or embankments for flood protection. Temporary ditches should be provided to facilitate runoff discharge into the appropriate watercourses, via a silt retention pond. Permanent drainage channels should incorporate sediment basins or traps and baffles to enhance deposition rates. The design of efficient silt removal facilities should be based on the guidelines in Appendix A1 of ProPECC PN 1/94.	Contractor	All relevant worksites	Implemented
		Ideally, construction works should be programmed to minimise surface excavation works during the rainy season (April to September). All exposed earth areas should be completed as soon as possible after earthworks have been completed, or alternatively, within 14 days of the cessation of earthworks where practicable. If excavation of soil cannot be avoided during the	Contractor	All relevant worksites	Implemented

Fugro Development Centre, 5 Lok Yi Street, Tai Lam, Tuen Mun, N.T., Hong Kong.
 Tel
 : +852 2450 8233

 Fax
 : +852 2450 6138

 E-mail
 : matlab@fugro.com

 Website
 : www.fugro.com



EIA Ref	EM&A Ref	Environmental Protection Measures / Mitigation Measures	Who to implement the measure	Location / Timing	Construction Phase Implementation Status
		rainy season, or at any time of year when rainstorms are likely, exposed slope surfaces should be covered by tarpaulin or other means.			
		Sediment tanks of sufficient capacity, constructed from pre-formed individual cells of approximately 6 to 8 m3 capacity, are recommended as a general mitigation measure which can be used for settling surface runoff prior to disposal. The system capacity is flexible and able to handle multiple inputs from a variety of sources and particularly suited to applications where the influent is pumped.	Contractor	All relevant worksites	Implemented
		Open stockpiles of construction materials (for examples, aggregates, sand and fill material) of more than 50 m ³ should be covered with tarpaulin or similar fabric during rainstorms. Measures should be taken to prevent the washing away of construction materials, soil, silt or debris into any drainage system.	Contractor	All relevant worksites	Implemented
		Manholes (including newly constructed ones) should always be adequately covered and temporarily sealed so as to prevent silt, construction materials or debris being washed into the drainage system and storm runoff being directed into foul sewers.	Contractor	All relevant worksites	Implemented
		Precautions to be taken at any time of year when rainstorms are likely, actions to be taken when a rainstorm is imminent or forecast, and actions to be taken during or after rainstorms are summarised in Appendix A2 of ProPECC PN 1/94. Particular attention should be paid to the control of silty surface runoff during storm events.	Contractor	All relevant worksites	Implemented
		Oil interceptors should be provided in the drainage system and regularly cleaned to prevent the release of oils and grease into the storm water drainage system after accidental spillages. The interceptor should have a bypass to prevent flushing during periods of heavy rain.	Contractor	All relevant worksites	Implemented
		An adequately designed and located wheel washing bay should be provided at every site exit, and wash-water should have sand and silt settled out and removed at least on a weekly basis to ensure the continued efficiency of the process. The section of access road leading to, and exiting from, the wheel-wash bay to the public road should be paved with sufficient backfall toward the wheel-wash bay to prevent vehicle tracking of soil and silty water to public roads and drains.	Contractor	All relevant worksites	Implemented

Fugro Development Centre, 5 Lok Yi Street, Tai Lam, Tuen Mun, N.T., Hong Kong.
 Tel
 : +852 2450 8233

 Fax
 : +852 2450 6138

 E-mail
 : matlab@fugro.com

 Website
 : www.fugro.com



EIA Ref	EM&A Ref	Environmental Protection Measures / Mitigation Measures	Who to implement the measure	Location / Timing	Construction Phase Implementation Status
		Drainage			
		It is recommended that on-site drainage system should be installed prior to the commencement of other construction activities. Sediment traps should be installed in order to minimise the sediment loading of the effluent prior to discharge into foul sewers. There should be no direct discharge of effluent from the site into the sea.	Contractor	All relevant worksites	Implemented
		All temporary and permanent drainage pipes and culverts provided to facilitate runoff discharge should be adequately designed for the controlled release of storm flows. All sediment control measures should be regularly inspected and maintained to ensure proper and efficient operation at all times and particularly following rain storms. The temporarily diverted drainage should be reinstated to its original condition when the construction work has finished or the temporary diversion is no longer required.	Contractor	All relevant worksites	Implemented
		Stormwater Discharges			
		Minimum distances of 100 m should be maintained between the existing or planned stormwater discharges and the existing or planned seawater intakes.	Contractor	All relevant worksites	Implemented
		Sewage Effluent			
		Construction work force sewage discharges on site are expected to be connected to the existing trunk sewer or sewage treatment facilities. The construction sewage may need to be handled by portable chemical toilets prior to the commission of the on-site sewer system. Appropriate numbers of portable toilets should be provided by a licensed contractor to serve the large number of construction workers over the construction site. The Contractor should also be responsible for waste disposal and maintenance practices.	Contractor	All relevant worksites	Implemented
		Debris and Litter			
		In order to maintain water quality in acceptable conditions with regard to aesthetic quality, contractors should be required, under conditions of contract, to ensure that site management is optimised and that disposal of any solid materials, litter or wastes to marine waters does not occur. Debris and refuse generated on-site should be collected, handled and disposed of	Contractor	All relevant worksites	Implemented

Fugro Development Centre, 5 Lok Yi Street, Tai Lam, Tuen Mun, N.T., Hong Kong.
 Tel
 : +852 2450 8233

 Fax
 : +852 2450 6138

 E-mail
 : matlab@fugro.com

 Website
 : www.fugro.com



EIA Ref	EM&A Ref	Environmental Protection Measures / Mitigation Measures		Location / Timing	Construction Phase Implementation Status
		properly to avoid entering into the adjacent harbour waters. Stockpiles of cement and other construction materials should be kept covered when not being used.			
		Accidental Spillage			
		Oils and fuels should only be used and stored in designated areas which have pollution prevention facilities. To prevent spillage of fuels and solvents to the nearby harbour waters, all fuel tanks and storage areas should be provided with locks and be sited on sealed areas, within bunds of a capacity equal to 110% of the storage capacity of the largest tank, to prevent spilled fuel oils from reaching the coastal waters of the Victoria Harbour WCZ. The bund should be drained of rainwater after a rain event.	Contractor	All relevant worksites	Implemented
		Waste Management Measures			
		Waste Management Plan			
AEIAR-174/2013 S11.4.8.1	AEIAR-174/2013 EM&A Manual S9.2.1.2	Contractor should be requested to submit an outline Waste Management Plan (WMP) prior to the commencement of construction work, in accordance with the ETWB TC(W) No.19/2005 so as to provide an overall framework of waste management and reduction.	Contractor	All relevant worksites	Implemented
		Good Site Practices			
AEIAR-130/2009 S3.5, S5.5	AEIAR 130/2009 EM&A Manual S2.5, S4.5	Nomination of an approved person, such as a site manager, to be responsible for good site practices, arrangements for collection and effective disposal to an appropriate facility, of all wastes generated at the site.	Contractor	All relevant worksites	Implemented
		Training of site personnel in proper waste management and chemical waste handling procedures.	Contractor	All relevant worksites	Implemented
		Provision of sufficient waste disposal points and regular collection for disposal.	Contractor	All relevant worksites	Implemented
		Appropriate measures to minimize windblown litter and dust during transportation of waste by either covering trucks or by transporting wastes in enclosed containers.	Contractor	All relevant worksites	Implemented

Fugro Development Centre, 5 Lok Yi Street, Tai Lam, Tuen Mun, N.T., Hong Kong.
 Tel
 : +852 2450 8233

 Fax
 : +852 2450 6138

 E-mail
 : matlab@fugro.com

 Website
 : www.fugro.com



EIA Ref	EM&A Ref	Environmental Protection Measures / Mitigation Measures		Location / Timing	Construction Phase Implementation Status
		A recording system for the amount of wastes generated, recycled and disposed of (including the disposal sites).	Contractor	All relevant worksites	Implemented
		Waste Reduction Measures			
		Sort C&D waste from demolition of the remaining structures to recover recyclable portions such as metals.	Contractor	All relevant worksites	Implemented
		Segregation and storage of different types of waste in different containers, skips or stockpiles to enhance reuse or recycling of materials and their proper disposal.	Contractor	All relevant worksites	Implemented
		Encourage collection of aluminum cans, PET bottles and paper by providing separate labelled bins to enable these wastes to be segregated from other general refuse generated by the work force.	Contractor	All relevant worksites	Implemented
		Any unused chemicals or those with remaining functional capacity should be recycled.	Contractor	All relevant worksites	Implemented
		Proper storage and site practices to minimize the potential for damage or contamination of construction materials.	Contractor	All relevant worksites	Implemented
		Construction and Demolition Materials			
		Where it is unavoidable to have transient stockpiles of C&D material within the work site pending collection for disposal, the transient stockpiles shall be located away from waterfront or storm drains as far as possible.	Contractor	All relevant worksites	Implemented
		Open stockpiles of construction materials or construction wastes on-site should be covered with tarpaulin or similar fabric.	Contractor	All relevant worksites	Implemented
		Skip hoist for material transport should be totally enclosed by impervious sheeting.	Contractor	All relevant worksites	Implemented

Fugro Development Centre, 5 Lok Yi Street, Tai Lam, Tuen Mun, N.T., Hong Kong.
 Tel
 : +852 2450 8233

 Fax
 : +852 2450 6138

 E-mail
 : matlab@fugro.com

 Website
 : www.fugro.com



EIA Ref	EM&A Ref	Environmental Protection Measures / Mitigation Measures		Location / Timing	Construction Phase Implementation Status
		Every vehicle should be washed to remove any dusty materials from its body and wheels before leaving a construction site.	Contractor	All relevant worksites	Implemented
		The area where vehicle washing takes place and the section of the road between the washing facilities and the exit point should be paved with concrete, bituminous materials or hardcores.	Contractor	All relevant worksites	Implemented
		The load of dusty materials carried by vehicle leaving a construction site should be covered entirely by clean impervious sheeting to ensure dust materials do not leak from the vehicle.	Contractor	All relevant worksites	Implemented
		All dusty materials should be sprayed with water prior to any loading, unloading or transfer operation so as to maintain the dusty materials wet.	Contractor	All relevant worksites	Implemented
		The height from which excavated materials are dropped should be controlled to a minimum practical height to limit fugitive dust generation from unloading.	Contractor	All relevant worksites	Implemented
		When delivering inert C&D material to public fill reception facilities, the material should consist entirely of inert construction waste and of size less than 250mm or other sizes as agreed with the Secretary of the Public Fill Committee. In order to monitor the disposal of the surplus C&D material at the designed public fill reception facility and to control fly tipping, a trip-ticket system as stipulated in the ETWB TCW No. 31/2004 "Trip Ticket System for Disposal of Construction and Demolition Materials" should be included as one of the contractual requirements and implemented by an Environmental Team undertaking the Environmental Monitoring and Audit work. An Independent Environmental Checker should be responsible for auditing the results of the system.	Contractor	All relevant worksites	Implemented
		Chemical Waste			
		After use, chemical wastes (for example, cleaning fluids, solvents, lubrication oil and fuel) should be handled according to the Code of Practice on the Packaging, Labelling and Storage of Chemical Wastes. Spent chemicals should be collected by a licensed collector for disposal at the CWTF or other licensed facility, in accordance with the Waste Disposal (Chemical Waste) (General) Regulation.	Contractor	All relevant worksites	Implemented

Fugro Development Centre, 5 Lok Yi Street, Tai Lam, Tuen Mun, N.T., Hong Kong.
 Tel
 : +852 2450 8233

 Fax
 : +852 2450 6138

 E-mail
 : matlab@fugro.com

 Website
 : www.fugro.com



EIA Ref	EM&A Ref	Environmental Protection Measures / Mitigation Measures		Location / Timing	Construction Phase Implementation Status
		General Refuse			
		General refuse should be stored in enclosed bins or compaction units separate from C&D material. A licensed waste collector should be employed by the contractor to remove general refuse from the site, separately from C&D material. Effective collection and storage methods (including enclosed and covered area) of site wastes would be required to prevent waste materials from being blown around by wind, wastewater discharge by flushing or leaching into the marine environment, or creating odour nuisance or pest and vermin problem.	Contractor	All relevant worksites	Implemented
Land Contamination	on Measures				
		For any excavation works conducted at Radar Station			
		As the risk due to dermal contact with groundwater by site workers is uncertain, it is recommended that personnel protective equipment (PPE) be used by site workers as a mitigation measure.	Contractor	All relevant worksites	Not Applicable
Landscape and Vi	sual Impact				
		New Distributor Roads Serving the Planned KTD			
		Construction Phase			
		All existing trees should be carefully protected during construction.	Contractor	All relevant worksites	Not Applicable
		Trees unavoidably affected by the works should be transplanted where practical. Detailed transplanting proposal will be submitted to relevant government departments for approval in accordance with ETWBC 2/2004 and 3/2006. Final locations of transplanted trees should be agreed prior to commencement of the work.	Contractor	All relevant worksites	Not Applicable
		Control of night-time lighting.	Contractor	All relevant worksites	Not Applicable

Fugro Development Centre, 5 Lok Yi Street, Tai Lam, Tuen Mun, N.T., Hong Kong.
 Tel
 : +852 2450 8233

 Fax
 : +852 2450 6138

 E-mail
 : matlab@fugro.com

 Website
 : www.fugro.com



EIA Ref	EM&A Ref	Environmental Protection Measures / Mitigation Measures		Location / Timing	Construction Phase Implementation Status
		Erection of decorative screen hoarding.	Contractor	All relevant worksites	Implemented
		Trunk Road T2			
		Construction Phase			
AEIAR-174/2013 S9.9.1.1	AEIAR-174/2013 EM&A Manual S7.2.1.2	All works shall be carefully designed to minimize impacts on existing landscape resources and visually sensitive receivers. Existing trees within works area shall be retained and protected.	Contractor	All relevant worksites	Not Applicable
	57.2.1.2	Existing trees of good quality and condition that are unavoidably affected by the works should be transplanted.	Contractor	All relevant worksites	Not Applicable
		Large temporary stockpiles of excavated material shall be covered with unobtrusive sheeting to prevent dust and dirt spreading to adjacent landscape areas and vegetation, and to create a neat and tidy visual appearance.	Contractor	All relevant worksites	Implemented
		Construction plant and building material shall be orderly and carefully stored in order to create a neat and tidy visual appearance.	Contractor	All relevant worksites	Implemented
		Erection of decorative screen hoarding should be designed to be compatible with the existing urban context.	Contractor	All relevant worksites	Implemented
		All lighting in construction site shall be carefully controlled to minimize light pollution and night- time glare to nearby residences and GIC user. The contractor shall consider other security measures, which shall minimize the visual impacts.	Contractor	All relevant worksites	Not Applicable
General Condition					
		The Permit Holder shall display conspicuously a copy of this Permit on the Project site(s) at all vehicular site entrances/exits or at a convenient location for public's information at all times. The Permit Holder shall ensure that the most updated information about the Permit, including any amended Permit, is displayed at such locations. If the Permit Holder surrenders a part or the whole of the Permit, the notice he sends to the Director shall also be displayed at the same	Contractor	All relevant worksites	Implemented

Fugro Development Centre, 5 Lok Yi Street, Tai Lam, Tuen Mun, N.T., Hong Kong.
 Tel
 : +852 2450 8233

 Fax
 : +852 2450 6138

 E-mail
 : matlab@fugro.com

 Website
 : www.fugro.com



EIA Ref	EM&A Ref	Environmental Protection Measures / Mitigation Measures		Location / Timing	Construction Phase Implementation Status
		locations as the original Permit. The suspended, varied or cancelled Permit shall be removed from display at the Project site(s).			

Implementation status: Implemented / Partially Implemented / Not Implemented / Not Applicable

Fugro Development Centre, 5 Lok Yi Street, Tai Lam, Tuen Mun, N.T., Hong Kong. Tel : +852 2450 8233 Fax : +852 2450 6138 E-mail : matlab@fugro.com Website : www.fugro.com



Appendix K

Weather and Meteorological Conditions during Reporting Month

Fugro Development Centre, 5 Lok Yi Street, Tai Lam, Tuen Mun, N.T., Hong Kong. Tel : +852 2450 8233 Fax : +852 2450 6138 E-mail : matlab@fugro.com Website : www.fugro.com



	Mean		Air Temperature	9	Mean Relative	Total
Date	Pressure (hPa)	Maximum (deg. C)	Mean (deg. C)	Minimum (deg. C)	Humidity (%)	Rainfall (mm)
			November 2018	5		
01	1012.5	27.4	24.6	22.6	45	0.0
02	1015.5	24.8	22.4	20.1	70	0.1
03	1016.7	23.4	21.5	19.4	86	8.3
04	1016.6	25.7	23.7	22.3	83	Trace
05	1016.8	26.7	24.5	23.5	79	Trace
06	1017.5	27.1	24.7	23.3	78	0.0
07	1017.6	27.1	25.0	23.6	77	0.0
08	1016.6	27.3	25.2	23.9	75	Trace
09	1016.8	27.1	24.5	22.9	74	0.0
10	1017.9	25.4	23.9	23.4	78	Trace
11	1017.0	25.7	23.8	22.5	79	0.0
12	1014.2	28.0	24.9	23.2	77	Trace
13	1014.1	26.3	24.3	23.2	76	Trace
14	1015.6	25.5	23.5	22.7	76	Trace
15	1015.8	23.6	23.2	22.7	82	Trace
16	1015.2	24.9	23.9	22.9	85	1.1
17	1015.8	23.8	23.5	23.1	87	0.5
18	1016.2	25.8	23.8	22.7	84	0.0
19	1017.5	25.8	23.9	22.0	75	0.0
20	1017.4	24.0	23.1	22.0	80	0.1
21	1016.4	27.2	23.9	21.2	81	2.4
22	1019.9	21.9	20.4	18.8	65	0.2
23	1020.1	23.4	20.9	18.1	66	Trace
24	1019.7	23.1	21.7	20.5	73	Trace
25	1018.8	21.6	19.5	17.4	84	21.0
26	1018.9	20.9	19.0	17.0	89	15.7
27	1019.0	22.5	20.5	19.0	83	16.3
28	1019.3	21.4	20.3	19.2	89	7.7
29	1021.0	23.3	21.3	19.8	75	Trace
30	1012.5	27.4	24.6	22.6	45	0.0

Source: Hong Kong Observatory

Fugro Development Centre, 5 Lok Yi Street, Tai Lam, Tuen Mun, N.T., Hong Kong. Tel : +852 2450 8233 Fax : +852 2450 6138 E-mail : matlab@fugro.com Website : www.fugro.com



Appendix L

Cumulative statistics on Environmental Complaints, Notifications of Summons and Successful Prosecution

Tuen Mun, N.T., Hong Kong.

: +852 2450 6138 E-mail : matlab@fugro.com Website : www.fugro.com



Environmental Complaints Log

Reference No.	Date of Complaint Received	Received From	Received By	Nature of Complaint	Date of Investigation	Outcome	Date of Reply
20161207_complaint_c	7 Dec 2016	EPD	Andy Choy (CRBC)	Air	13 Feb 2017	Project- related	13 Feb 2017
20170209_complaint_c	9 Feb 2017	EPD	Andy Choy (CRBC)	Air	22 Feb2017	Not Project- related	7 Mar 2017
20170502_complaint_c	2 May 2017	CEDD	Andy Choy (CRBC)	Noise	4 May 2017	Not Valid	22 May 2017
20170716_complaint_a	16 July 2017	CEDD	HMJV	Water Quality	4 Aug 2017	Not Project- related	4 Aug 2017
20180530_complaint	30 May 2018	EPD	CRBC	Air	9 June 2018	Not Valid	20 June 2018

Cumulative Statistics on Complaints

Environmental Parameters	Cumulative No. Brought Forward	No. of Complaints This Month	Cumulative Project- to-Date
Air	3	0	3
Noise	1	0	1
Water	1	0	1
Waste	0	0	0
Total	0	0	0

Cumulative Statistics on Notification of Summons and Successful Prosecutions

Environmental Parameters	Cumulative No. Brought Forward	No. of Notification of Summons and Prosecutions This Month	Cumulative Project- to-Date
Air	0	0	0
Noise	0	0	0
Water	0	0	0
Waste	0	0	0
Total	0	0	0

Fugro Development Centre, 5 Lok Yi Street, Tai Lam, Tuen Mun, N.T., Hong Kong. Tel : +852 2450 8233 Fax : +852 2450 6138 E-mail : matlab@fugro.com Website : www.fugro.com



Appendix M

Summary of Site Audit in the Reporting Month

FUGRO TECHNICAL SERVICES LIMITEDFugro Development Centre,
5 Lok Yi Street, Tai Lam,
Tuen Mun, N.T.,
Hong Kong.Tel
Fax: +852 2450 8233
FaxFax: +852 2450 6138
E-mail
: matlab@fugro.com
Website : www.fugro.com



Summary of Site Audit in the Reporting Month

Parameters	Date	Observations and Recommendations	Follow-up		
Air Quality	14 November 2018	Dust was observed on the ground. Contractor should clean up the dust. (Portion I)	The item was rectified by the Contractor and inspected on 21 November 2018.		
Noise	7 November 2018	Contractor was reminded to use acoustic fabric during breaking. (zone 3)	NA		
TNUISE	21 November 2018	Acoustic fabric should be used during breaking to reduce noise. (zone 3)	The item was rectified by the Contractor and inspected on 28 November 2018.		
Water Quelity	21 November 2018 Contractor was reminded to sediments in the sedimentat regularly. (zone 1)		NA		
Water Quality	28 November 2018	Broken water pipe shall be repaired as soon as possible. (zone 1)	NA		
Chemical and Waste Management	NA				
Land Contamination	NA				
Landscape and Visual Impact	NA				
General Condition		NA			

Fugro Development Centre, 5 Lok Yi Street, Tai Lam, Tuen Mun, N.T., Hong Kong. Tel : +852 2450 8233 Fax : +852 2450 6138 E-mail : matlab@fugro.com Website : www.fugro.com



Appendix N

Outstanding Issues and Deficiencies



Summary of Outstanding Issues and Deficiencies in the Reporting Month

Parameters	Outstanding Issues	Deficiencies
Air Quality	NA	
Noise	NA	
Water Quality	NA	
Chemical and Waste Management	NA	Any items of deficiencies can be referred to Appendix M .
Land Contamination	NA	
Landscape and Visual Impact	NA	
General Condition	NA	
Others	NA	