#### CONTRACT NO: HK/2011/07

# WANCHAI DEVELOPMENT PHASE II AND CENTRAL WANCHAI BYPASS SAMPLING, FIELD MEASUREMENT AND TESTING WORKS (STAGE 2)

ENVIRONMENTAL PERMIT NO. EP-356/2009, FURTHER EVIRONMENTAL PERMIT NOS. FEP-01/356/2009, FEP-02/356/2009, FEP-03/356/2009, FEP-04/356/2009 AND FEP-05/356/2009

#### MONTHLY ENVIRONMENTAL MONITORING & AUDIT REPORT

- SEPTEMBER 2012 -

**CLIENTS:** 

**Civil Engineering and Development Department** 

and

**Highways Department** 

PREPARED BY:

Lam Geotechnics Limited

11/F Centre Point 181-185 Gloucester Road, Wanchai, H.K.

Telephone: (852) 2882-3939
Facsimile: (852) 2882-3331
E-mail: info@lamenviro.com
Website: http://www.lamenviro.com

**CERTIFIED BY:** 

Raymond Dai

Environmental Team Leader

DATE:

/ October 2012



Ref.: AACWBIECEM00 0 3253L.12

11 October 2012

AECOM Asia Company Limited 8/F, Tower 2 Grand Central Plaza 138 Shatin Rural Committee Road, Shatin, New Territories, Hong Kong

By Post and Fax (2691 2649)

Attention: Mr. Kelvin CHENG

Dear Sir,

Re: Wan Chai Development Phase II and Central-Wan Chai Bypass Monthly Environmental Monitoring and Audit Report (September 2012) for EP-356/2009, FEP-01/356/2009, FEP-02/356/2009, FEP-03/356/2009, FEP-04/356/2009 and FEP-05/356/2009

Reference is made to the Environmental Team's submission of the captioned Monthly Environmental Monitoring and Audit (EM&A) Report for September 2012 dated 11 October 2012.

Please be informed that we have no adverse comment on the captioned submission. We write to verify the captioned submission in accordance with Condition 3.4 in the captioned Environmental Permits.

Thank you very much for your kind attention and please do not hesitate to contact the undersigned should you have any queries.

Yours sincerely,

David Yeung

Independent Environmental Checker

c.c. HyD Mr. Jones Lai

by fax: 2714 5289

CEDD

Mr. Patrick Keung

by fax: 2577 5040

AECOM

Mr. Francis Leong / Mr. Stephen Lai

by fax: 2691 2649

Lam

Mr. Raymond Dai

by fax: 2882 3331

Q:\Projects\AACWBIECEM00\Corr\AACWBIECEM00\_0\_3253L.12.doc



# **TABLE OF CONTENTS**

EXE	XECUTIVE SUMMARY	4
1.	INTRODUCTION	12
	Scope of the Report      Structure of the Report	
2.	PROJECT BACKGROUND	15
	Background      Scope of the Project and Site Description      Division of the Project Responsibility	15 16
3.	STATUS OF REGULATORY COMPLIANCE	25
	3.1 Status of Environmental Licensing and Permitting under the Project	25
4.	MONITORING REQUIREMENTS	37
	4.1 Noise Monitoring	38
5.	MONITORING RESULTS	46
	5.1 Noise Monitoring Results	48 50
6.	COMPLIANCE AUDIT	59
	<ul> <li>6.1 Noise Monitoring</li> <li>6.2 Real-time noise Monitoring</li> <li>6.3 Air Monitoring</li> <li>6.4 Water Quality Monitoring</li> <li>6.5 Review of the Reasons for and the Implications of Non-compliance</li> <li>6.6 Summary of action taken in the event of and follow-up on non-compl</li> </ul>	60 60 60
7.	CUMULATIVE CONSTRUCTION IMPACT DUE TO THE CONCURRENT P	ROJECTS63
8.	ENVIRONMENTAL SITE AUDIT	64
9.	COMPLAINTS, NOTIFICATION OF SUMMONS AND PROSECUTION	65
10.	). CONCLUSION	68



# **LIST OF TABLES**

Table I	Summary of Water Quality Monitoring Exceedances in Reporting Month
Table II	Summary of Enhanced Dissolved Oxygen Monitoring Exceedances in Reporting Month
Table 2.1	Schedule 2 Designated Projects under this Project
Table 2.2	Details of Individual Contracts under the Project
Table 2.3	Contact Details of Key Personnel
Table 3.1	Summary of the current status on licences and/or permits on environmental protection pertinent to the Project
Table 3.2	Cumulative Summary of Valid Licences and Permits under Contract no.  HY/2009/11
Table 3.3	Summary of submission status under FEP-01/356/2009 Condition
Table 3.4	Cumulative Summary of Valid Licences and Permits under Contract no. HK/2009/01
Table 3.5	Summary of submission status under FEP-02/356/2009 Condition
Table 3.6	Cumulative Summary of Valid Licences and Permits under Contract no. HK/2009/02
Table 3.7	Summary of submission status under FEP-03/356/2009 Condition
Table 3.8	Cumulative Summary of Valid Licences and Permits under Contract no. HY/2009/15
Table 3.9	Summary of submission status under FEP-04/356/2009 Condition
Table 3.10	Cumulative Summary of Valid Licences and Permits under Contract no. HK/2010/06
Table 3.11	Summary of submission status under EP-356/2009 and FEP-05/356/2009 Condition
Table 3.12	Cumulative Summary of Valid Licences and Permits under Contract no. HY/2009/19
Table 4.1	Noise Monitoring Station
Table 4.2	Real Time Noise Monitoring Station
Table 4.3	Air Monitoring Station
Table 4.4	Marine Water Quality Stations for Water Quality Monitoring
Table 4.5	Marine Water Quality Monitoring Frequency and Parameters
Table 4.6	Marine Water Quality Stations for Enhanced Water Quality Monitoring
Table 4.7	Marine Water Quality Stations for Additional DO Monitoring
Table 5.1	Noise Monitoring Stations for Contract no. HY/2009/11
Table 5.2	Noise Monitoring Station for Contract nos. HK/2009/01, HK/2009/02 and HK/2010/06
Table 5.3	Noise Monitoring Station for Contract no. HY/2009/15
Table 5.4	Noise Monitoring Station for Contract no. HY/2009/19
Table 5.5	Real Time Noise Monitoring Station for Contract no. HY/2009/11 and HY/2009/19
Table 5.6	Air Monitoring Stations for Contract no. HY/2009/11
Table 5.7	Air Monitoring Stations for Contract no. HK/2009/01
Table 5.8	Air Monitoring Station for Contract no. HK/2009/02
Table 5.9	Air Monitoring Station for Contract no. HY/2009/15
Table 5.10	Air Monitoring Stations for Contract no. HY/2009/19
Table 5.11	Water Monitoring Stations for Contract no. HY/2009/11
Table 5.12	Water Monitoring Stations for Contract no. HK/2009/01
Table 5.13	Water Monitoring Stations for Contract no. HK/2009/02
Table 5.14	Water Monitoring Stations for Contract no. HK/2010/06
Table 5.15	Water Monitoring Stations for Contract no. HY/2009/15
Table 5.16	Water Monitoring Stations for Contract no. HY/2009/19
Table 5.17	Summary of Water Quality Monitoring Exceedances in Reporting Month
Table 5.18	Summary of Enhanced Dissolved Oxygen Monitoring Exceedances in Reporting Month
Table 5.19	Details of Waste Disposal for Contract no. HK/2009/01
Table 5.20	Details of Waste Disposal for Contract no. HK/2009/02
Table 5.21	Details of Waste Disposal for Contract no. HY/2009/15
Table 5.22	Details of Waste Disposal for Contract no. HK/2010/06
Table 5.23	Details of Waste Disposal for Contract no. HY/2009/19

Table 8.1	Summary of Environmental Inspections for Contract no. HK/2009/01
Table 8.2	Summary of Environmental Inspections for Contract no. HK/2009/02
Table 8.3	Summary of Environmental Inspections for Contract no. HY/2009/15
Table 8.4	Summary of Environmental Inspections for Contract no. HK/2010/06
Table 8.5	Summary of Environmental Inspections for Contract no. HY/2009/19
Table 9.1	Cumulative Statistics on Complaints
Table 9.2	Cumulative Statistics on Successful Prosecutions
Table 10.1	Construction Activities and Recommended Mitigation Measures in Coming
	Reporting Month

#### **LIST OF FIGURES**

Figure 2.1	Project Layout
------------	----------------

Figure 2.2 Project Organization Chart

Figure 2.3 Locations of Environmental Monitoring Stations

#### **LIST OF APPENDICES**

Appendix 3.1 Environmental Mitigation Implementation Schedule
---

Appendix 4.1 Action and Limit Level

Appendix 4.2 Copies of Calibration Certificates

Appendix 5.1 Monitoring Schedule for Reporting Month and Coming month

Appendix 5.2 Noise Monitoring Results and Graphical Presentations

Appendix 5.3 Air Quality Monitoring Results and Graphical Presentations, and Odour Patrol Results

Appendix 5.4 Water Quality Monitoring Results and Graphical Presentations

Appendix 5.4a Additional Dissolved Oxygen Monitoring Results

Appendix 5.5 Real-time Noise Monitoring Results and Graphical Presentations

Appendix 6.1 Event Action Plans

Appendix 6.2 Summary for Notification of Exceedance

Appendix 7.1 Complaint Log

Appendix 8.1 Construction Programme of Individual Contracts

#### **EXECUTIVE SUMMARY**

i. This is the Environmental Monitoring and Audit (EM&A) Monthly Report –September 2012 for the Project of Wan Chai Development Phase II and Central-Wanchai Bypass under Environmental Permit no. EP-356/2009 and Further Environmental permit nos. FEP-01/356/2009, FEP-02/356/2009, FEP-03/356/2009, FEP-04/356/2009 and FEP-05/356/2009. This report presents the environmental monitoring findings and information recorded during the period August 2012 to September 2012. The cut-off date of reporting is at 27<sup>th</sup> of each reporting month.

## Construction Activities for the Reported Period

- ii. Contract no. HY/2009/11- North Point Reclamation
  - The major work activities for Contract no. HY/2009/11 was confirmed substantial complete by RSS on 4 January 2012. The construction site was handed over to contractor HY/2009/19.
- iii. During this reporting period, the major work activities for Contract no. HK/2009/01 included: Marine Works (at Wan Chai)
  - Rockfilling for rock bund across HKCEC Water Channel from Ch220 to Ch230
     Reclamation of HKCEC3W within HKCEC Water Channel
  - Installation of pipe pile wall for demolition of existing seawall at Expo Drive East
  - Demolition of Wan Chai West Ferry Pier
  - Fabrication of 3 nos. of precast concrete caisson seawall

### Cross-Harbour Watermains Installation (CHA & CHB) and Marine Works (at TST)

- Rockfilling and rock protection to cross-harbour watermains
- Thrust block construction for A16 & B16 and A17 & B17
- Site area at Salisbury Garden was handed over to LCSD

# Fresh Watermains, Cooling Watermains and Salt Watermains (On Land)

- Mainlaying works at Zone B1-5A, B2-1, B3-1, B4-3, B4-1A, B5-1(Switch Room), B5-3(Switch Room), A1-1, A1-2, A1-3B, A2-2, A3-2A, A3-4B and Run-out of Renaissance Hotel
- Mainlaying works and subsequent reinstatement in Zone A4-2A and Zone A3-5B
- Mainlaying works and part of the carriageway reinstatement in Zone A3-2A. Heading
   No. H1 would be carried out in the excavated trench as a jacking pit
- Mainlaying works at Zone A3-4B
- Mainlaying works at Run-out of Renaissance Hotel
- Excavation works for Heading No. H6c (Mainlaying works by trenchless method) and pipe laying works
- Heading No. H1

- Pipe laying works for heading No. H6a
- Mainlaying and chamber construction works at the traffic island near junction of Convention Avenue and Fenwick Pier Street
- Mainlaying works at Expo Drive East in Zone C1-10
- Trial pit at Zone X1-6 of Fleming Road
- Pipe Laying works including 9 nos. cooling mains and 2 nos. cross harbour watermains at North Bank of HKCEC Water Channel
- Pipe Laying works including 9 nos. cooling mains and 2 nos. cross harbour watermains across E/D section within HKCEC Water Channel
- Pipe Laying works including 9 nos. cooling mains and 2 nos. cross harbour watermains across SCL section within HKCEC Water Channel
- Final cleaning, CCTV inspection and pressure test for the 9 nos. cooling watermains
- iv. During this reporting period, the major work activities for Contract no. HK/2009/02 included:
  - Modification work of PTI at Expo Drive East
  - Modification work of bus station at Expo Drive East near EVA
  - Initial testing of the pumping stations of P7 (GE/HC), P8 (SHK) and P9 (CRB)
  - Reinstatement at Tonnochy Road Harbour Road junction
  - Cooling mains installation at west of Gate 1 inside ex-pet garden and the steel fixing
    of the damaged thrust box was casted
  - Waterproofing membrane at roof level of WSD Salt Water Pumping Station
  - E&M works at WSD Salt Water Pumping Station
  - Cutting opening and removing sheet pile of WSD receiving pit connecting to Wan Shing Street Intake Culverts
  - Concreting of the inspection chamber (1st lift) at salt water intake culvert Bay 20
  - Stripping of formwork and cement mortar of tie holes for wall shaft inside salt intake culvert Bay 19b ~ Bay 24
  - Welding for the 1st layer waling at salt water intake culvert Bay 9 to Bay 11 at WCR1
  - Concreting of pile caps of Bay 2 in salt water intake seaside cofferdam
  - Concreting of pile caps of Bay 6 in salt water intake landside cofferdam
  - Cutting the opening of sheet piles and saw cutting of D-wall & thrust wall between Launching Pit and Jacking Pit
  - Placing concrete for surround the HDPE pipe at Submarine Sewage Outfall Seaside Cofferdam
  - Placing of 25.5°Bend to pipeline B at TBM Jacking Pit
  - Placing of Mild Steel Horizontal Bend at DSD Receiving Pit of pipeline A
  - Fixing brackets to the bend section at temporary steel bridge
  - Laying HDPE pipes and placing concrete surround for the pipes at Launching Pit & TBM Jacking Pit



Concreting the base slab of Box Culvert N1 Bay 1

Lam Geotechnics Limited

- The wall & top slab of Bay 2 and Bay 3 on UU bridge
- Welding steel capping plate for pile cap of Box N1 Bay 4, steel re-bars for pile cap
- Welding steel capping plate for pile cap of Box N1 Bay 5
- TTA for trial excavation and preparation works for Hung Hing Road Diversion
- Dewatering for the construction new Ø1800mm drainage pipe
- Concreting the columns at New Ferry Pier C8B to C9F total 10nos and C10B & G.L.
   C11-14/B-D total 13nos
- Concreting the column at New Ferry Pier C10D and hanger wall between Level 2 G.L. 10-11/C- E
- Concreting the slab at New Ferry Pier Level 2 G.L.2-5/C-E
- Deep excavation works were ongoing. The excavation levels have reached -20mPD to -23mPD on the eastern and western portion of the site
- Rockfilling and placing bagged concrete for the temporary seawall at WCR2 Reclamation of WCR2
- v. During this reporting period, the major work activities for Contract no. HY/2009/15 included:
  - TZ1 reclamation works
  - Removal of temporary reclamation at TS1
  - Dredging for seawall foundation at TS2
  - Formation of temporary seawall at TS2
  - Seawall trench works at TS2
- vi. During this reporting period, the major work activities for Contract no. HK/2010/06 included:
  - Pile head breaking
  - Sonic tube trimming
- vii. During this reporting period, the major work activities for Contract no. HY/2009/19 included:
  - Marine bored piling
  - Construction works for Box Culvert T

#### **Noise Monitoring**

- viii. Noise monitoring during daytime and restricted hour were conducted at the stations M1a, M2b, M3a, M4b, M5b and M6 on a weekly basis in the reporting month.
- ix. Three limit level exceedance was recorded at M6 on 4, 20 and 27 September 2012. The limit level exceedance was considered as non-project related.
  - Real-time Noise Monitoring
- x. Real-time noise monitoring at FEHD Hong Kong Transport Section Whitefield Depot and Oil Street Community Centre have been commenced on 5 October 2010 for the filling works of Contract no. HY/2009/11.

- xi. Real-time noise monitoring at FEHD Hong Kong Transport Section Whitefield Depot commenced external wall renovation since 1 June 2012
- xii. Oil Street Community Liaison Centre was confirmed to be demolished in mid-October by CWB RSS. This presented a need for relocation of RTN2 Oil Street Community Liaison Centre. After liaison with Hong Kong Electric, permission was granted on 21 Sep 2012 for real time noise monitoring set up at City Garden Electric Centre (RTN2a Electric Centre), which is a representative of the noise sensitive receiver City Garden. The tentative schedule for relocation of RTN2 is on 5 Oct 2012.
- xiii. No exceedance was recorded in this reporting month.

#### Air Quality Monitoring

- xiv. Due to extension of site boundary by contractor of HY/2009/19, location of air monitoring station CMA1b Oil Street Community Liaison Centre has been finely adjusted on 21 April 2012.
- xv. Due to lack of electricity supply, the 24-hr TSP monitoring at the following stations were rescheduled:

CMA1b: from 6 and 24 September 2012 to 7 and 25 September 2012

CMA3a: from 18 September 2012 to 19 September 2012

CMA4a: from 24 September 2012 to 25 September 2012

CMA5a: from 31 August and 24 September 2012 to 1 and 26 September 2012

CMA6a: from 31 August 2012 to 1 September 2012

- xvi. Air quality monitoring has been conducted at stations CMA1b, CMA2a, CMA3a, CMA4a, CMA5a and CMA6a. No exceedance was recorded in the reporting month.
- xvii. The odour patrol along the odour route with 7 sniffing locations was conducted by a qualified odour patrol member on 3 and 17 September 2012 at the concerned hours (afternoon for higher daily temperature). No exceedance was recorded in this reporting period.

  Water Quality Monitoring
- xviii. Due to the enforcement of Amber Rainstorm on 24 September 2012, water quality monitoring at flood tide was cancelled.
- xix. Based on the safety concern of the mal-functioned lightning system for the access to C5e and C5w water quality monitoring stations on 22 September 2012, the water quality monitoring stations at C5e and C5w were temporary suspended on 22 September 2012 at ebb tide.
- xx. WDII/RSS advised that the dredging works for submarine pipeline at Victoria Harbour had been completed in January 2012. Therefore, the concurrent dredging activities at Sewage Pipeline Zone and reclamation shoreline zone TCBR under the EP-356/2009 scenario 2B no longer exist. As such, with reference to Table 5.39 of the EIA Report for Wan Chai Development Phase II and Central-Wan Chai Bypass, the application of silt screen for cooling water intakes for Queensway Government Offices was suspended and the others were remains unchanged.
- xxi. Based on the joint inspection on 4 Jan 2012 for the NPR area, the 4-week water quality monitoring at WSD9, WSD10, WSD15, WSD17, C8, C9 to confirm no water deterioration with respect to NPR was commenced since 7 Jan 2012 and was completed on 6 Feb 2012 water quality monitoring.

#### Lam Geotechnics Limited

Contract No. HK/2011/07 Wanchai Development Phase II and Central-Wanchai Bypass Sampling, Field Measurement and testing Works (Stage 2) Monthly EM&A Report (September 2012)

- xxii. Water quality monitoring at WSD10 and WSD15 will be temporary suspended while water quality monitoring at WSD9 and WSD17 was implemented with respect to HK/2009/02 from 8 Feb 12 onwards:
- xxiii. Water quality monitoring at C8 and C9 have been implemented with respect to HY/2009/19 since the marine bore piling work started on 28 Jan 12.
- xxiv. Based on the safety concern when external façade refurbishment was conducted by contractor employed by Provident Centre (C9) between 9 January 2012 to 30 July 2012 which caused to the inaccessibility of sampling either land and marine since 3 Feb 2012, there is a fine adjustment of the sampling location of water quality monitoring at C9 since 10 March 2012 to the closest accessible point prior to the completion of the external façade refurbishment work.
  - xxv. Due to the access of water monitoring station at WSD19 was blocked by LCSD construction works from 3 April 2012 to 2 May 2012 and lead to the inaccessibility of sampling either land and marine, there is a fine adjustment of the sampling point of WSD 19 since 5 April 2012 to the closest accessible point prior to the completion of the construction activities.
- xxvi. Due to the dredging works for Cross Harbour Water Mains from Wan Chai to Tsim Sha Tsui-DP6 was completed on 26 March 2012, the temporary suspension of impact water quality monitoring at WSD7 and WSD20 after 27 April 2012 for the water quality monitoring at WSD7 and WSD20 have been monitored for 4-week period after the completion of DP6 to confirm no water deterioration.
- xxvii. As the removal of reclamation work of TS1 at CBTS has been completed, all procedures have been rectified and complied with the conditions set in EP-356/2009 and FEP-04/356/2009.
- xxviii. Water quality monitoring at 14 monitoring stations was conducted three days per week during the reporting period. The action and limit level exceedances of water quality monitoring are summarized in *Table I*.

Table I Summary of Water Quality Monitoring Exceedances in Reporting Month

		Mid-flood					Mid-ebb						
Contract no.	Water Monitoring	DO		Turbidit y		SS		DO		Turbidity		SS	
	Station	AL	LL	AL	L L	AL	LL	AL	LL	AL	LL	AL	LL
HY/2009/11	WSD9	0	0	0	0	0	0	0	0	0	0	0	0
Monitoring finished on 6 Feb 2012	WSD10	0	0	0	0	0	0	0	0	0	0	0	0
	WSD15	0	0	0	0	0	0	0	0	0	0	0	0
	WSD17	0	0	0	0	0	0	0	0	0	0	0	0
	C8	0	0	0	0	0	0	0	0	0	0	0	0
	C9	0	0	0	0	0	0	0	0	0	0	0	0
HK/2009/01	WSD19	0	0	0	0	0	0	0	0	0	0	0	0
	C1	0	0	0	0	0	0	0	0	0	0	0	0
	С3	1	0	0	0	0	0	1	1	0	0	0	0
	C4e	0	0	0	0	0	0	3	0	0	0	0	0
	C4w	1	0	0	0	0	0	3	0	0	0	0	0
Monitoring finished on	WSD20	0	0	0	0	0	0	0	0	0	0	0	0
27 April 2012	WSD7	0	0	0	0	0	0	0	0	0	0	0	0

		Mid-flood					Mid-ebb						
Contract no.	Water Monitoring	D	0	Turk y	oidit '	S	S	D	0	Turb	idity	S	S
	Station	AL	LL	AL	L	AL	LL	AL	LL	AL	LL	AL	LL
HK/2009/01 & HK/2010/06	C2	0	0	0	0	0	0	0	0	0	0	0	0
HK/2009/02	C5e	1	0	0	0	0	0	0	0	0	0	0	1
	C5w	0	0	0	0	0	0	0	0	0	0	0	0
Monitoring started on	WSD21	1	0	0	0	0	0	2	2	0	0	0	0
8 Feb 2012	WSD9	0	0	0	0	0	0	1	0	0	0	0	0
	WSD17	0	0	0	0	0	0	0	0	0	0	0	0
HY/2009/15	C7	1	1	0	0	0	0	3	0	0	0	0	0
HY/2009/19	C8	0	0	1	0	1	0	1	0	0	1	0	0
Monitoring started on 28 Jan 2012	C9	1	0	0	2	0	0	0	0	0	0	0	0
Total	Total		1	1	2	1	0	14	3	0	1	0	1

- Remarks: The cessation of seawater intake operation for C6 was confirmed on 17 May 2011, the water monitoring at C6 was then terminated since 17 May 2011.
  - WSD9 and WSD17 were implemented with respect to HK/2009/02 from 8 Feb 2012.
  - 4-week water quality monitoring at WSD9, WSD10, WSD15, WSD17, C8 and C9 were completed on 6 Feb 2012.
  - C8 and C9 were implemented with respect to HY/2009/19 from 28 Jan 2012.
  - WSD7 and WSD20 water quality monitoring were temporarily suspended from 27 Apr 2012.
- xxix. Investigations were found that the exceedances were not related to the Project works. The details of the recorded exceedances can be referred to the Section 6.4.
- xxx. Enhanced DO monitoring at 4 monitoring stations in Causeway Bay Typhoon Shelter and Ex-Public Cargo Works Area was conducted three days per week during the reporting period. The action and limit level exceedances of water quality monitoring are summarized in *Table II*.

Table II Summary of Enhanced Dissolved Oxygen Monitoring Exceedances in Reporting Month

		Mid-f	lood	Mid-ebb DO		
Contract no.	Water Monitoring Station	D	0			
		AL	LL	AL	LL	
	C6	0	0	1	0	
HY/2009/15	C7	1	1	2	1	
H1/2009/15	Ex-WPCWA SW	2	4	0	7	
	Ex-WPCWA SE	4	4	2	8	
	Total			5	16	

xxxi. There were 12 action level exceedances and 25 limit level exceedances of enhanced dissolved oxygen recorded in this reporting month. Investigation found that the exceedances

are not related to the Project works. The details of the recorded exceedances can be referred to the Section 6.4.

xxxii. In response to the Condition 2.18 of the Environmental Permit no. EP-356/2009 requiring that a silt curtain / impermeable barrier system be installed to channel water discharge flow from Culvert L to locations outside the embayment area, a proposed replacement of the requirement with additional dissolved oxygen monitoring has been conducted at three monitoring stations, namely A, B and C between the eastern seawall of Central Reclamation Phase III and the HKCEC Extension since November 2011 under EP-356/2009 so that DO level between the eastern seawall of Central Reclamation Phase II and the HKCEC extension could be continuously monitored.

# Complaints, Notifications of Summons and Successful Prosecutions

xxxiii. There was no complaint received in this reporting month.

### Site Inspections and Audit

xxxiv. The Environmental Team (ET) conducted weekly site inspections for Contract nos. HK/2009/01, HK/2009/02, HY/2009/15 HK/2010/06 and HY/2009/19 under EP no. EP-356/2009 in the reporting month. Major observations and recommendations made during the audit sessions were rectified by the Contractors. No non-conformance was identified during the site inspections.

#### Future Key Issues

xxxv. In coming reporting month, the principal work activities of individual contracts are anticipated as follows:

### Contract no. HY/2009/11- North Point Reclamation

 The major work activities for Contract no. HY/2009/11 was confirmed substantial complete by RSS on 4 January 2012. The construction site was handed over to contractor HY/2009/19 on 31 December 2011.

<u>Contract no. HK/2009/01 - Wan Chai Development Phase II - Central -Wanchai Bypass at HKCEC</u>

#### Marine Works

- Fabrication of 3 nos. precast concrete caisson seawall was in progress and anticipated to be delivered to Site
- Dredging works for Type 3 sediment underneath Expo Drive East Bridge
- Installation pipe pile wall for modification of vertical seawall near Expo Drive East
- Rockfilling at east of HKCEC near Expo Drive East
- Trust block construction and rockfilling protection works for cross-harbour watermains in Victoria Harbour
- Reinstatement works at TST seashore including removal of silt screen and



### demobilization of jack-up barge

# Fresh Watermains, Cooling Watermains and Salt Watermains (On Land)

- Zone B1-5A, B2-1, B5-1(Switch Room), B5-3(Switch Room), A1-1, A1-2, A2-2, A3-2A, A3-4B, run-out of Renaissance Hotel and C1-10
- Mainlaying works at Zone C1-10 and run-out of Renaissance Hotel
- Reinstatement works at Zone B4-3 and B4-1A
- Mainlaying works at Convention Avenue in Zone A1-1 and A1-2
- Mainlaying works at Convention Avenue in Zone A2-2, Zone A2-3D
- Workfront at Zone A1-4 (CHWM)
- Mainlaying works at traffic island near junction between Convention Avenue and Fenwick Pier Street Heading no. H1
- Mainlaying works at Zone A3-4B, A3-4A & A3-5A, Zone A3-4B
- Pipe laying works for cross harbour watermains across HKCEC water channel
- Final cleaning, CCTV inspection and pressure test for the 9 nos. cooling watermains

# Contract no. HK/2009/02 - Wan Chai Development Phase II - Central - Wan Chai Bypass at WanChai East

- Commence drainage diversion works to suit TWCR4 construction.
- Complete diversion of uncharted drainage works at Box culvert "O".
- Commence trial excavation and preparation works for Hung Hing Road Diversion
- Commence caisson seawall precast unit 2X in-situ work on flat-top barge.
- Commence seawall strengthening works at WCR2 area.
- Complete PTI modification works after completion of New Public Toilet in East Island at Expo Drive East.
- Complete all cooling mains and cabling works for P7, P8 & P9 Pumping Stations permanent power-on and signal control.
- Continue 800MS pipe installation inside Ex-pet Garden.
- Conduct Fire Service Inspection of WSD Salt Water Pumping Station on 27 Sept 2012
- Complete the finishing works of WSD Salt Water Pumping Station.
- Continue construction of Bay 1b 2, Bay 6 8 salt water intake culverts at WCR1 area.
- Complete ELS of the salt water intake culverts Bay 9 11 to formation level at WCR1 area and commence culvert works.
- Continue salt water intake culvert at transition bays inside jacking pit and receiving pit.
- Continue remaining drainage works and reinstatement works along Wan Shing Street.
- Continue HDPE piping on UU Bridge and inside outfall seaside cofferdam.

- Continue construction for Box Culvert N1 at WCR1 area.
- Complete concreting works for the Level 2 at the New Ferry Pier.

# <u>Contract no. HY/2009/15 - Central-Wanchai Bypass - Tunnel (Causeway Bay Typhoon Shelter Section)</u>

- TZ1 reclamation works
- Seawall trench works at TS2
- Formation of temporary seawall at TS2

# Contract no. HK/2010/06 - Wan Chai Development Phase II - Central - Wan Chai Bypass over MTR Tsuen Wan Line

- Pile head breaking
- · Platform Disassembly
- Sonic tube trimming

# Contract no. HY/2009/19- Wan Chai Bypass Tunnel (North Point Section) and Island Eastern Corridor Link

- · Construction works for Box Culvert T
- Marine Piling



#### 1. Introduction

# 1.1 Scope of the Report

- 1.1.1. Lam Geotechnics Limited (LGL) has been appointed to work as the Environmental Team (ET) under Environmental Permit no. EP-356/2009 and Further Environmental permit nos. FEP-01/356/2009, FEP-02/356/2009, FEP-03/356/2009, FEP-04/356/2009 and FEP-05/356/2009 to implement the Environmental Monitoring and Audit (EM&A) programme as stipulated in the EM&A Manual of the approved Environmental Impact Assessment (EIA) Report for Wan Chai Development phase II and Central-Wan Chai Bypass (Register No.: AEIAR-125/2008) and in the EM&A Manual of the approved EIA Report for Central-Wan Chai Bypass and Island Eastern Corridor Link (Register No. AEIAR-014/2001).
- 1.1.2. This report presents the environmental monitoring and auditing work carried out in accordance to the Section 10.3 of EM&A Manual and "Environmental Monitoring and Audit Requirements" under Particular Specification Section 27.
- 1.1.3. This report documents the finding of EM&A works for Environmental Permit no. EP-356/2009, Further Environmental Permit no. FEP-01/356/2009, FEP-02/356/2009, FEP-03/356/2009, FEP-04/356/2009 and FEP-05/356/2009 and during the period of August to September. The cut-off date of reporting is at 27<sup>th</sup> of each reporting month.

# 1.2 Structure of the Report

- **Section 1** *Introduction* details the scope and structure of the report.
- **Section 2 Project Background** summarizes background and scope of the project, site description, project organization and contact details of key personnel during the reporting period.
- **Section 3 Status of Regulatory Compliance** summarizes the status of valid Environmental Permits / Licenses during the reporting period.
- **Section 4** *Monitoring Requirements* summarizes all monitoring parameters, monitoring methodology and equipment, monitoring locations, monitoring frequency, criteria and respective event and action plan and monitoring programmes.
- **Section 5** *Monitoring Results* summarizes the monitoring results obtained in the reporting period.
- **Section 6 Compliance Audit** summarizes the auditing of monitoring results, all exceedances environmental parameters.
- Section 7 Cumulative Construction Impact due to the Concurrent Projects summarizes the relevant cumulative construction impact due to the concurrent activities of the concurrent Projects.

**Section 8 Site Inspection** – summarizes the findings of weekly site inspections undertaken within the reporting period, with a review of any relevant follow-up actions within the reporting period.

**Section 9** *Complaints, Notification of summons and Prosecution* – summarizes the cumulative statistics on complaints, notification of summons and prosecution

Section 10 Conclusion



# 2. Project Background

### 2.1 Background

- 2.1.1. "Wan Chai Development phase II and Central-Wan Chai Bypass" and "Central-Wan Chai Bypass and Island Eastern Corridor Link" (hereafter called "the Project") are Designed Project (DP) under the Environmental Impact Assessment Ordinance (Cap. 499) (EIAO). The Environmental Impact Assessment (EIA) Reports for Central-Wan Chai Bypass and Island Eastern Corridor Link (Register No. AEIAR-041/2001) and Wan Chai Development phase II and Central-Wan Chai Bypass (Register No.: AEIAR-125/2008) have been approved on 31 August 2001 and 11 December 2008 respectively.
- 2.1.2. The key purpose of Wan Chai Development Phase II (WDII) is to provide land at Wan Chai North and North Point for construction of the Central-Wan Chai Bypass and Island Eastern Corridor Link (CWB). Land formed under the project will be developed as a world-class waterfront promenade joining that at the new Central waterfront for public enjoyment.
- 2.1.3. There is a compelling and present need for the CWB to provide relief to the very congested east-west Connaught Road Central/Harcourt Road / Gloucester Road Corridor (the Corridor) which is currently operating beyond its capacity. The CWB will provide relief to the existing congestion along the Corridor and cater for the anticipated growth of traffic on Hong Kong Island. Without the CWB and its access roads, there will not be sufficient capacity to serve the heavy traffic demands at both strategic and local levels.

# 2.2 Scope of the Project and Site Description

- 2.2.1. The Project is located mainly in Wan Chai North, Causeway Bay and North Point, and is demarcated by Gloucester Road and Victoria Park Road to the south, Fenwick Pier Street to the west and Tong Shui Road Interchange to the east, as shown in *Figure 2.1*.
- 2.2.2. The study area encompasses existing developments along the Wan Chai, Causeway Bay and North Point shorelines. Major land uses include the Hong Kong Convention & Exhibition Centre (HKCEC) Extension, the Wan Chai Ferry Pier, the ex-Wan Chai Public Cargo Working Area (ex-PCWA), the Royal Hong Kong Yacht Club (RHKYC), the Police Officers' Club, the Causeway Bay Typhoon Shelter (CBTS) and commercial and residential developments.

### 2.2.3. The scope of the Project comprises:

- Land formation for key transport infrastructure and facilities, including the Trunk Road
   (i.e. CWB) and the associated slip roads for connection to the Trunk Road and for
   through traffic from Central to Wan Chai and Causeway Bay. The land formed for the
   above transport infrastructure will provide opportunities for the development of an
   attractive waterfront promenade for the enjoyment of the public
- Reprovisioning / protection of the existing facilities and structures affected by the land formation works mentioned above
- Extension, modification, reprovisioning or protection of existing storm water drainage outfalls, sewerage outfalls and watermains affected by the revised land use and land formation works mentioned above

- Upgrading of hinterland storm water drainage system and sewerage system, which would be rendered insufficient by the land formation works mentioned above
- Provision of the ground level roads, flyovers, footbridges, necessary transport facilities and the associated utility services
- Construction of the new waterfront promenade, landscape works and the associated utility services
- The Trunk Road (i.e. CWB) within the study area and the associated slip roads for connection to the Trunk Road.
- 2.2.4. The project also contains various Schedule 2 DPs that, under the EIAO, require Environmental Permits (EPs) to be granted by the DEP before they may be either constructed or operated. *Table 2.1* summarises the five individual DPs under this Project. *Figure 2.1* shows the locations of these Schedule 2 DPs.

Table 2.1 Schedule 2 Designated Projects under this Project

Item	Designated Project	EIAO Reference	Reason for inclusion
DP1	Central-Wanchai Bypass (CWB) including its road tunnel and slip roads	Schedule 2, Part I, A.1 and A.7	Trunk road and road tunnel more than 800 m in length
DP2	Road P2 and other roads which are classified as primary/district distributor roads	Schedule 2, Part I, A.1	Primary / district distributor roads
DP3	Reclamation works including associated dredging works	Schedule 2, Part I, C.1 and C.12	Reclamation more than 5 ha in size and a dredging operation less than 100 m from a seawater intake point
DP5	Wan Chai East Sewage Outfall	Schedule 2, Part I, F.5 and F.6	Submarine sewage pipelines with a total diameter more than 1,200 mm and include a submarine sewage outfall
DP6	Dredging for the Cross-harbour Water Mains from Wan Chai to Tsim Sha Tsui	Schedule 2, Part I, C.12	A dredging operation less than 100 m from a seawater intake point

### 2.3 Division of the Project Responsibility

- 2.3.1. Due to the multi-contract nature of the Project, there are a number of contracts sub-dividing the whole works area into different work areas to be commenced. Contractors of individual contracts will be required by the EP holder to apply Further Environmental Permits (FEP) such that the impact monitoring stations are sub-divided accordingly to facilitate the implementation of EM&A programme and to streamline the EM&A reporting for individual FEP holders correspondingly.
- 2.3.2. The details of individual contracts are summarized in *Table 2.2*.



Table 2.2 Details of Individual Contracts under the Project

Contract No.	Contract Title	Associated DP(s)	Construction Commencement Date	
HK/2009/01	Wan Chai Development Phase II – Central –Wanchai Bypass at Hong	DP3, DP6	23 July 2010	
	Kong Convention and Exhibition Centre	DP1, DP2	25 August 2011	
HK/2009/02	Wan Chai Development Phase II –	DP3, DP5	5 July 2010	
	Central – Wan Chai Bypass at WanChai East	DP1	26 April 2011	
HY/2009/11	Wan Chai Development Phase II and Central – Wan Chai Bypass – North Point Reclamation	DP3	17 March 2010 (Under application of surrender)	
HY/2009/15	Central-Wanchai Bypass – Tunnel	DP3	10 November 2010	
	(Causeway Bay Typhoon Shelter Section)	DP1	13 July 2011	
HK/2010/06	Wan Chai Development Phase II-Central-Wan Chai Bypass over MTR Tsuen Wan Line	DP3	22 March 2011	
04/HY/2006	Reconstruction of Bus Terminus near Man Yiu Street and Man Kwong Street	DP1	September 2010	
HY/2009/17	Central - Wan Chai Bypass (CWB) at FEHD Whitfield Depot - Advanced piling works.	DP1	5 October 2010	
HY/2009/18	Central - Wan Chai Bypass (CWB) – Central Interchange	DP1	21 April 2011	
HY/2009/19	Central - Wanchai Bypass Tunnel (North Point Section) and Island Eastern Corridor Link	DP1	24 March 2011	

# 2.4 Project Organization and Contact Personnel

- 2.4.1. Civil Engineering and Development Department and Highways Department are the overall project controllers for the Wan Chai Development Phase II and Central-Wan Chai Bypass respectively. For the construction phase of the Project, Project Engineer, Contractor(s), Environmental Team and Independent Environmental Checker are appointed to manage and control environmental issues.
- 2.4.2. The proposed project organization and lines of communication with respect to environmental protection works are shown in <u>Figure 2.2.</u> Key personnel and contact particulars are summarized in **Table 2.3**:

Table 2.3 Contact Details of Key Personnel

Party	Role	Post	Name	Contact No.	Contact Fax
AECOM	Engineer's Representative for WDII	Principal Resident Engineer	Mr. Frankie Fan	2587 1778	2587 1877
	Engineer's Representative for CWB	Principal Resident Engineer	Mr. Peter Poon	3912 3388	3912 3010
China Harbour-	Contractor under Contract no.	Project Director	Mr. Cho Yu Fun	3157 1086	3157 1085



Party	Role	Post	Name	Contact No.	Contact Fax
CRBC Joint Venture	HY/2009/11	Project Manager	Mr. Gregory Wong	3157 1086	
venture		Site Agent	Mr. Daniel Cheung	3157 1086	
		Environmental Officer	Mr. C. M. Wong	3157 1086	
Chun Wo – Leader	Contractor under Contract no.	Project Director	Mr. PL Yue	2162 9909	2587 1878
Joint Venture	HK/2009/01	Site Agent	Mr. Paul Yu	9456 9819	
		Sub-Agent	Mr Terry Wong	9757 9846	
		Construction Manager	Mr. Wyman Wong	9627 2467	
		Construction Manager	Mr. Jack Chu	9775 3008	
		Construction Manager	Mr. KK Yuen	9498 1213	
		Environmental Officer (Compliance Manager)	Mr. Andy Mak	9103 2370	
Chun Wo – CRGL	Contractor under Contract no.	Site Agent	Mr. Chan Sing Cho	3658 3002	2827 9996
Joint Venture	HK/2009/02	Quality & Environmental Manager	Mr. C.P. Ho	3658 3000	
China State	Contract no. HY/2009/15 eerin	Project Director	Chan Wai Hung	2823 7813	2865 5229
Constructi on Engineerin g (HK) Ltd.		Site Manager	P J Fan	3557 6368	2566 2192
		Contractor's Representativ e	Mr. David Lau	3557 6358	
		Head of Construction Manager	Roger Cheung	3557 6371	
		Senior Construction Manager	Gene Cheung	3557 6395	
		Environmental Officer	Mr. Daniel Sin	3557 6347	
Gammon -Leader JV	Contractor under Contract no.	Project Manager	Mr. Paul Lui	9095 7922	2529 2880
	HK/2010/06	Site Agent	Mr. Keith Tse	2529 2068	1
		Environmental Officer	Mr. Lee Wai Man	9481 6024	



Party	Role	Post	Name	Contact No.	Contact Fax
Chun Wo - CRGL -	Contractor under Contract no.	Project Manager	Mr. Rayland Lee	3758 8879	2570 8013
MBEC_ Joint Venture	HY/2009/19	Site Agent	Mr. Cheung Kit Cheung	6909 1555	
		Environmental Engineer	Mr. Calvin Leung	9286 9208	
		Environmental Manager / Environmental Officer	Mr. M.H. Isa	9884 0810	
		Construction Manager (Marine)	William Luk	9610 1101	
		Construction Manager (Land)	Patrick Cheung	9643 3012	
		Construction Manager (Land)	Eric Fong	6191 9337	
ENVIRON Hong Kong Limited	Independent Environmental Checker (IEC)	Independent Environmental Checker (IEC)	Mr. David Yeung	3743 0788	3548 6988
Lam Geotechni cs Limited	Environmental Team (ET)	Environmental Team Leader (ETL)	Mr. Raymond Dai	2882 3939	2882 3331

- 2.4.3. For Contract no. HY/2009/11, the principal work activities in this reporting month included:
  - The major work activities for Contract no. HY/2009/11 was confirmed substantial complete by RSS on 4 January 2012. The construction site was handed over to contractor HY/2009/19 on 31 December 2011.
- 2.4.4. For Contract no. HK/2009/01, the principal work activities in this reporting month included:Marine Works (at Wan Chai)
  - Rockfilling for rock bund across HKCEC Water Channel from Ch220 to Ch230
     Reclamation of HKCEC3W within HKCEC Water Channel
  - Installation of pipe pile wall for demolition of existing seawall at Expo Drive East
  - Demolition of Wan Chai West Ferry Pier
  - Fabrication of 3 nos. of precast concrete caisson seawall

Cross-Harbour Watermains Installation (CHA & CHB) and Marine Works (at TST)

- Rockfilling and rock protection to cross-harbour watermains
- Thrust block construction for A16 & B16 and A17 & B17



Site area at Salisbury Garden was handed over to LCSD

#### Fresh Watermains, Cooling Watermains and Salt Watermains (On Land)

- Mainlaying works at Zone B1-5A, B2-1, B3-1, B4-3, B4-1A, B5-1(Switch Room), B5-3(Switch Room), A1-1, A1-2, A1-3B, A2-2, A3-2A, A3-4B and Run-out of Renaissance Hotel
- Mainlaying works and subsequent reinstatement in Zone A4-2A and Zone A3-5B
- Mainlaying works and part of the carriageway reinstatement in Zone A3-2A. Heading
   No. H1 would be carried out in the excavated trench as a jacking pit
- Mainlaying works at Zone A3-4B
- Mainlaying works at Run-out of Renaissance Hotel
- Excavation works for Heading No. H6c (Mainlaying works by trenchless method) and pipe laying works
- · Heading No. H1
- Pipe laying works for heading No. H6a
- Mainlaying and chamber construction works at the traffic island near junction of Convention Avenue and Fenwick Pier Street
- Mainlaying works at Expo Drive East in Zone C1-10
- Trial pit at Zone X1-6 of Fleming Road
- Pipe Laying works including 9 nos. cooling mains and 2 nos. cross harbour watermains at North Bank of HKCEC Water Channel
- Pipe Laying works including 9 nos. cooling mains and 2 nos. cross harbour watermains across E/D section within HKCEC Water Channel
- Pipe Laying works including 9 nos. cooling mains and 2 nos. cross harbour watermains across SCL section within HKCEC Water Channel
- Final cleaning, CCTV inspection and pressure test for the 9 nos. cooling watermains

### 2.4.5. For Contract no. HK/2009/02, the principal work activities in this reporting month included:

- Modification work of PTI at Expo Drive East
- Modification work of bus station at Expo Drive East near EVA
- Initial testing of the pumping stations of P7 (GE/HC), P8 (SHK) and P9 (CRB)
- Reinstatement at Tonnochy Road Harbour Road junction
- Cooling mains installation at west of Gate 1 inside ex-pet garden and the steel fixing
  of the damaged thrust box was casted
- Waterproofing membrane at roof level of WSD Salt Water Pumping Station
- E&M works at WSD Salt Water Pumping Station
- Cutting opening and removing sheet pile of WSD receiving pit connecting to Wan Shing Street Intake Culverts
- Concreting of the inspection chamber (1st lift) at salt water intake culvert Bay 20
- Stripping of formwork and cement mortar of tie holes for wall shaft inside salt intake



### culvert Bay 19b ~ Bay 24

- Welding for the 1st layer waling at salt water intake culvert Bay 9 to Bay 11 at WCR1
- Concreting of pile caps of Bay 2 in salt water intake seaside cofferdam
- Concreting of pile caps of Bay 6 in salt water intake landside cofferdam
- Cutting the opening of sheet piles and saw cutting of D-wall & thrust wall between Launching Pit and Jacking Pit
- Placing concrete for surround the HDPE pipe at Submarine Sewage Outfall Seaside Cofferdam
- Placing of 25.5°Bend to pipeline B at TBM Jacking Pit
- Placing of Mild Steel Horizontal Bend at DSD Receiving Pit of pipeline A
- Fixing brackets to the bend section at temporary steel bridge
- Laying HDPE pipes and placing concrete surround for the pipes at Launching Pit & TBM Jacking Pit
- Concreting the base slab of Box Culvert N1 Bay 1
- The wall & top slab of Bay 2 and Bay 3 on UU bridge
- Welding steel capping plate for pile cap of Box N1 Bay 4, steel re-bars for pile cap
- Welding steel capping plate for pile cap of Box N1 Bay 5
- TTA for trial excavation and preparation works for Hung Hing Road Diversion
- Dewatering for the construction new Ø1800mm drainage pipe
- Concreting the columns at New Ferry Pier C8B to C9F total 10nos and C10B & G.L.
   C11-14/B-D total 13nos
- Concreting the column at New Ferry Pier C10D and hanger wall between Level 2 G.L.
   10-11/C- E
- Concreting the slab at New Ferry Pier Level 2 G.L.2-5/C-E
- Deep excavation works were ongoing. The excavation levels have reached -20mPD to -23mPD on the eastern and western portion of the site
- Rockfilling and placing bagged concrete for the temporary seawall at WCR2
   Reclamation of WCR2
- 2.4.6. For Contract no. HY/2009/15, the principal work activities in this reporting month included:
  - TZ1 reclamation works
  - Removal of temporary reclamation at TS1
  - Dredging for seawall foundation at TS2
  - Formation of temporary seawall at TS2
  - Seawall trench works at TS2
- 2.4.7. For Contract no. HK/2010/06, the principal work activities in this reporting month included:
  - Pile head breaking
  - Sonic tube trimming
- 2.4.8. For Contract no. HY/2009/19, the principal work activity in this reporting month included:



- Marine bored piling
- Construction works for Box Culvert T
- 2.4.9. In coming reporting month, the principal work activities of individual contracts are anticipated as follows:

#### Contract no. HY/2009/11- North Point Reclamation

 The major work activities for Contract no. HY/2009/11 was confirmed substantial complete by RSS on 4 January 2012. The construction site was handed over to contractor HY/2009/19 on 31 December 2011.

# <u>Contract no. HK/2009/01 - Wan Chai Development Phase II - Central -Wanchai Bypass at HKCEC</u>

#### Marine Works

- Fabrication of 3 nos. precast concrete caisson seawall was in progress and anticipated to be delivered to Site
- Dredging works for Type 3 sediment underneath Expo Drive East Bridge
- Installation pipe pile wall for modification of vertical seawall near Expo Drive East
- Rockfilling at east of HKCEC near Expo Drive East
- Trust block construction and rockfilling protection works for cross-harbour watermains in Victoria Harbour
- Reinstatement works at TST seashore including removal of silt screen and demobilization of jack-up barge

# Fresh Watermains, Cooling Watermains and Salt Watermains (On Land)

- Zone B1-5A, B2-1, B5-1(Switch Room), B5-3(Switch Room), A1-1, A1-2, A2-2,
   A3-2A, A3-4B, run-out of Renaissance Hotel and C1-10
- Mainlaying works at Zone C1-10 and run-out of Renaissance Hotel
- Reinstatement works at Zone B4-3 and B4-1A
- Mainlaying works at Convention Avenue in Zone A1-1 and A1-2
- Mainlaying works at Convention Avenue in Zone A2-2, Zone A2-3D
- Workfront at Zone A1-4 (CHWM)
- Mainlaying works at traffic island near junction between Convention Avenue and Fenwick Pier Street Heading no. H1
- Mainlaying works at Zone A3-4B, A3-4A & A3-5A, Zone A3-4B
- Pipe laying works for cross harbour watermains across HKCEC water channel
- Final cleaning, CCTV inspection and pressure test for the 9 nos. cooling watermains

<u>Contract no. HK/2009/02 - Wan Chai Development Phase II - Central - Wan Chai Bypass at</u> WanChai East

### Lam Geotechnics Limited

- Commence drainage diversion works to suit TWCR4 construction.
- Complete diversion of uncharted drainage works at Box culvert "O".
- Commence trial excavation and preparation works for Hung Hing Road Diversion
- Commence caisson seawall precast unit 2X in-situ work on flat-top barge.
- · Commence seawall strengthening works at WCR2 area.
- Complete PTI modification works after completion of New Public Toilet in East Island at Expo Drive East.
- Complete all cooling mains and cabling works for P7, P8 & P9 Pumping Stations permanent power-on and signal control.
- Continue 800MS pipe installation inside Ex-pet Garden.
- Conduct Fire Service Inspection of WSD Salt Water Pumping Station on 27 Sept 2012
- Complete the finishing works of WSD Salt Water Pumping Station.
- Continue construction of Bay 1b 2, Bay 6 8 salt water intake culverts at WCR1 area.
- Complete ELS of the salt water intake culverts Bay 9 11 to formation level at WCR1 area and commence culvert works.
- Continue salt water intake culvert at transition bays inside jacking pit and receiving pit.
- Continue remaining drainage works and reinstatement works along Wan Shing Street.
- Continue HDPE piping on UU Bridge and inside outfall seaside cofferdam.
- Continue construction for Box Culvert N1 at WCR1 area.
- Complete concreting works for the Level 2 at the New Ferry Pier.

# <u>Contract no. HY/2009/15 - Central-Wanchai Bypass - Tunnel (Causeway Bay Typhoon Shelter Section)</u>

- TZ1 reclamation works
- Seawall trench works at TS2
- Formation of temporary seawall at TS2

# Contract no. HK/2010/06 - Wan Chai Development Phase II - Central - Wan Chai Bypass over MTR Tsuen Wan Line

- Pile head breaking
- · Platform Disassembly
- Sonic tube trimming

# Contract no. HY/2009/19 – Central- Wan Chai Bypass Tunnel (North Point Section) and Island Eastern Corridor Link

- Construction works for Box Culvert T
- Marine Piling
- Construction of 1500∮ drainage pipe



- 3. Status of Regulatory Compliance
- 3.1 Status of Environmental Licensing and Permitting under the Project
- 3.1.1. A summary of the current status on licences and/or permits on environmental protection pertinent to the Project is shown in *Table 3.1*.

Table 3.1 Summary of the current status on licences and/or permits on environmental protection pertinent to the Project

Permits and/or Licences	Reference No.	Issued Date	Status
Environmental Permit	EP-356/2009	30 Jul 2009	Valid
Environmental Permit	EP-364/2009/A	4 Aug 2010	Valid
Environmental Permit	EP-364/2009	17 Aug 2009	Superseded
Environmental Permit	EP-376/2009	13 Nov 2010	Valid
Further Environmental Permit	FEP-01/356/2009	18 Feb 2010	Under application of surrender
Further Environmental Permit	FEP-02/356/2009	24 Mar 2010	Valid
Further Environmental Permit	FEP-03/356/2009	24 Mar 2010	Valid
Further Environmental Permit	FEP-04/356/2009	22 Nov 2010	Valid
Further Environmental Permit	FEP-05/356/2009	24 Mar 2011	Valid
Further Environmental Permit	FEP-01/364/2009	24 Mar 2010	Valid
Further Environmental Permit	FEP-02/364/2009	21 Apr 2010	Valid
Further Environmental Permit	FEP-03/364/2009	12 Jul 2010	Valid
Further Environmental Permit	FEP-04/364/2009/A	14 Oct 2010	Surrendered
Further Environmental Permit	FEP-05/364/2009/A	15 Nov 2010	Valid
Further Environmental Permit	FEP-06/364/2009/A	22 Nov 2010	Valid
Further Environmental Permit	FEP-07/364/2009/A	25 Feb 2011	Valid
Further Environmental Permit	FEP-08/364/2009/A	15 Jun 2012	Valid

3.1.2. Due to the multi-contract nature of the Project, the status of permits and/or licences under the individual contract(s) are presented as below:

# Contract no. HY/2009/11 - Central - Wanchai Bypass, North Point Reclamation

3.1.3. The major work activities for Contract no. HY/2009/11 was confirmed substantial complete by RSS on 4 January 2012. The construction site was handed over to contractor HY/2009/19 on 31 December 2011.



- 3.1.4. Summary of the current status on licences and/or permits on environmental protection pertinent and submission under FEP-01/356/2009 for contract no. HY/2009/11 are shown in *Table 3.2* and *Table 3.3*.
- 3.1.5. Contractor submitted a letter dated 20 July 2011 to confirm that the dredging works and dumping operation were completed.

Table 3.2 Cumulative Summary of Valid Licences and Permits under Contract no. HY/2009/11

Permits and/or Licences	Reference No.	Issued Date	Valid Period/ Expiry Date	Status
Further Environmental Permit	FEP-01/356/2009	18 Feb 2010	N/A	Valid
Notification of Works Under APCO	331892	4 Jul. 2011	N/A	Valid
Registration as a Chemical Waste Producer	WPN5213-151-C36 31-02	12 Oct 2010	N/A	Valid
Billing Account under Waste Disposal Ordinance	7010037	13 Jan 2010	N/A	Valid
Discharge Licence	WT00007942-2010	29 Nov 2010	30 Nov 2015	Valid

Table 3.3 Summary of submission status under FEP-01/356/2009 Condition

EP Condition	Submission	Date of Submission
Condition 2.6	Management Organization of Main Construction Companies	18 Dec 2009
Condition 2.7	Submission of works schedule and location plan	8 Feb 2010
Condition 2.8	Revised Silt Curtain Deployment Plan (Rev. 3)	4 Dec 2010
Condition 2.9	Silt Screen Deployment Plan (Rev. 6)	18 May 2011
Condition 2.10	Coral Translocation Plan	20 Nov 2009
Condition 2.16	Revised Noise Management Plan (Rev 5)	19 Feb 2011
Condition 2.17	Landscape Plan	12 May 2010
	Revised landscape Plan	30 Jun 2010
	Submission of Supplementary Information - Revised Management & Maintenance Schedule for Submitted Revised Landscape Plan	25 Aug 2010

# <u>Contract no. HK/2009/01 - Wan Chai Development Phase II - Central -Wanchai Bypass at HKCEC</u>

3.1.6. Summary of the current status on licences and/or permits on environmental protection pertinent and submission for contract no. HK/2009/01 under FEP-02/356/2009 are shown in *Table 3.4* and *Table 3.5*.

Table 3.4 Cumulative Summary of Valid Licences and Permits under Contract no. HK/2009/01

Permits and/or Licences	Reference No.	Issued Date	Valid Period/ Expiry Date	Status
Further Environmental Permit	FEP-02/356/2009	24 Mar 2010	N/A	Valid
	FEP-02/364/2009	21 Apr 2010	N/A	Valid
Notification of Works Under APCO	313088	6 Jan 2010	N/A	Valid
Construction Noise Permit (CNP) for non-piling equipment	GW-RS0225-12	2 Mar 2012	14 Mar 2011 to 13 Sep 2012	Expired
	GW-RS0227-12	2 Mar 2012	16 Mar 2011 to 15 Sep 2012	Expired
	GW-RE0174-12	5 Mar 2012	30 Mar 2012 to 29 Sep 2012	Valid
	GW-RS0356-12	03 Apr 2012	11 Apr 2012 to 29 Sep 2012	Valid
	GW-RS0394-12	16 Apr 2012	19 Apr 2012 to 12 Oct 2012	Valid
	GW-RS0806-12	3 Aug 2012	4 Aug 2012 to 03 Feb 2013	Valid
	GW-RS0823-12	3 Aug 2012	3 Aug 2012 to 02 Feb 2013	Valid
	GW-RS0852-12	16 Aug 2012	16 Aug 2012 to 01 Feb 2013	Valid
	GW-RS0312-12	28 Mar 2012	30 Mar 2012 to 29 Sep 2012	Cancelled
	GW-RS0855-12	16 Aug 2012	17 Aug 2012 to 9 Feb 2013	Valid

Permits and/or Licences	Reference No.	Issued Date	Valid Period/ Expiry Date	Status
	GW-RS0862-12	20 Aug 2012	28 Aug 2012 to 27 Feb 2013	Valid
	GW-RS0949-12	12 Sep 2012	16 Sep 2012 to 15 Mar 2013	Valid
	GW-RS0545-12	24 May 2012	26 May 2012 to 25 Nov 2012	Valid
	GW-RS0546-12	25 May 2012	26 May 2012 to 25 Nov 2012	Valid
	GW-RS0460-12	10 May 2012	13 May 2012 to 6 Nov 2012	Valid
	GW-RS0514-12	14 May 2012	27 May 2012 to 26 Nov 2012	Valid
	GW-RS0760-12	18 Jul 2012	20 Jul 2012 to 19 Jan 2013	Valid
	GW-RS0771-12	23 Jul 2012	23 Jul 2012 to 31 Aug 2012	Expired
	GW-RS0994-12	25 Sep 2012	25 Sep 2012 to 19 Nov 2012	Valid
	GW-RS1011-12	26 Sep 2012	30 Sep 2012 to 29 Mar 2013	Valid
	GW-RS1017-12	27 Sep 2012	30 Sep 2012 to 24 Mar 2013	Valid
	GW-RE0793-12	21 Sep 2012	30 Sep 2012 to 29 Mar 2013	Valid
Discharge Licence	WT00006220-2010	18 Mar 2010	31 Mar 2015	Valid

Permits and/or Licences	Reference No.	Issued Date	Valid Period/ Expiry Date	Status
	WT00009641-2011	24 Jul 2011	31 Jul 2016	Valid
Billing account under Waste Disposal Ordinance	7010069	21 Jan 2010	N/A	Valid
Registration as a Chemical Waste Producer	WPN5213-134-C3585-01	21 Jan 2010	N/A	Valid
Dumping Permit (Type 1 – Open Sea Disposal)	EP/MD/13-004	23 May 2012	24 May 2012 to 23 Nov 2012	Valid
Permit for Dumping at Sea - Dredged Sediment Requiring Type 3 – Special Treatment / Disposal contained in Geosynthetic Containers	EP/MD/13-061	4 Sep 2012	17 Sep 2012 to 16 Oct 2012	Valid

Table 3.5 Summary of submission status under FEP-02/356/2009 Condition

EP Condition	Submission	Date of Submission
Condition 2.6	Management Organization of Main Construction Companies	13 Apr 2010
Condition 2.7	Works Schedule and Location Plan	8 Apr 2010
Condition 2.8	Silt Curtain Deployment Plan (Rev. 5)	24 Aug 2012
Condition 2.8	Silt Curtain Deployment Plan (Rev. 4)	12 July 2012
Condition 2.9	Silt Screen Deployment Plan	19 Apr 2010
Canditions 2.0	Supplementary Document on Silt Curtain and Silt Screen Deployment Plan	19 Jul 2010
Conditions 2.8 and 2.9	Report on Field Testing for Silt Curtain	26 Aug 2010
	Report on Field Testing for Silt Curtain (Rev. A)	15 Nov 2010
Condition 2.12(d)	Alternative Proposal on Concurrent Dredging for Sewage Pipeline and Cross Harbour Water Mains	15 Apr 2011

<b>EP Condition</b>	Submission	Date of Submission
Condition 2.17	Noise Management Plan	23 Apr 2010
Condition 2.18	Landscape Plan (Erection of Decorative Screen Hoarding along Construction Site around Hong Kong Exhibition and Convention Centre)	15 May 2010
	Landscape Plan (Night-time Lighting)	22 Oct 2010
	Landscape Plan (Rev. B)	15 Nov 2010

Contract no. HK/2009/02 - Wan Chai Development Phase II - Central - Wan Chai Bypass at WanChai East

3.1.7. Summary of the current status on licences and/or permits on environmental protection pertinent and submission for contract no. HK/2009/02 under FEP-03/356/2009 are shown in *Table 3.6* and *Table 3.7*.

Table 3.6 Cumulative Summary of Valid Licences and Permits under Contract no. HK/2009/02

Permits and/or Licences	Reference No.	Issued Date	Valid Period/ Expiry Date	Status
Further Environmental Permit	FEP-03/356/2009	24 Mar 2010	N/A	Valid
	FEP-01/364/2009	24 Mar 2010	N/A	Valid
Notification of Works Under APCO	313962	2 Feb 2010	N/A	Valid
Construction Noise Permit (CNP) for piling equipment	PP-RS0007-12	27 Mar 2012	28 Mar 2012 to 27 Sept 2012	Cancelled
Construction Noise Permit (CNP) for non-piling equipment	GW-RS0671-12	25 June 2012	17 Jul 2012 to 16 Jan 2013	Valid
	GW-RS0730-12	9 July 2012	10 Jul 2012 to 8 Jan 2013	Valid
	GW-RS0736-12	9 July 2012	9 Jul 2012 to 8 Jan 2013	Valid
	GW-RS0255-12	14 Mar 2012	17 Mar 2012 to 15 Sept 2012	Valid
	GW-RE0283-12	5 Apr 2012	1 May 2012 to 30 Nov 2012	Valid
	GW-RS0739-12	9 July 2012	1 Aug 2012 to 31 Jan 2013	Valid
	GW-RS0301-12	20 Mar 2012	21 Mar 2012 to 20 Sept 2012	Cancelled
	GW-RS0303-12	26 Mar 2012	27 Mar 2012 to 27 Sept 2012	Valid
	GW-RS0341-12	3 Apr 2012	28 Apr 2012 to 27 Oct 2012	Valid



			1	
Permits and/or Licences	Reference No.	Issued Date	Valid Period/ Expiry Date	Status
	GW-RS0348-12	3 Apr 2012	10 Apr 2012 to 9 Oct 2012	Valid
	GW-RS0380-12	12 Apr 2012	1 May 2012 to 31 Oct 2012	Valid
	GW-RS0388-12	13 Apr 2012	1 May 2012 to 31 Oct 2012	Valid
	GW-RS0418-12	30 Apr 2012	23 May 2012 to 22 Nov 2012	Valid
	GW-RS0420-12	30 Apr 2012	18 May 2012 to 17 Nov 2012	Cancelled
	GW-RS0423-12	30 Apr 2012	19 May 2012 to 18 Nov 2012	Cancelled
	GW-RS0427-12	30 Apr 2012	23 May 2012 to 22 Nov 2012	Valid
	GW-RS0445-12	30 Apr 2012	1 May 2012 to 25 Sept 2012	Expired
	GW-RS0533-12	21 May 2012	21 May 2012 to 10 Nov 2012	Valid
	GW-RS0550-12	25 May 2012	7 June 2012 to 6 Dec 2012	Valid
	GW-RS0611-12	14 June 2012	15 Jun 2012 to 28 Nov 2012	Valid
	GW-RS0611-12	14 June 2012	15 Jun 2012 to 28 Nov 2012	Valid
	GW-RS0633-12	13 June 2012	16 Jun 2012 to 14 Dec 2012	Valid
	GW-RS0814-12	3 Aug 2012	6 Aug 2012 to 5 Dec 2012	Valid
	GW-RS0850-12	10 Aug 2012	14 Aug 2012 to 13 Feb 2013	Valid
	GW-RS0870-12	21 Aug 2012	16 Sept 2012 to 31 Dec 2012	Valid
	GW-RS0996-12	25 Sept 2012	26 Sept 2012 to 25 Mar 2013	Valid
Discharge Licence	WT00006249-2010	22 Mar 2010	31 Mar 2015	Valid
	WT00006436-2010	15 Apr 2010	30 Apr 2015	Valid
	WT00006673-2010	14 May 2010	31 Mar 2015	Cancelled
	WT00006757-2010	28 May 2010	31 May 2015	Valid
	WT00007129-2010	28 July 2010	31 Jul 2015	Valid
	WT00008982-2011	26 April 2011	30 April 2016	Valid
	WT00009691-2011	1 Aug 2011	31 July 2016	Valid
Billing Account under Waste Disposal Ordinance (Land)	7010255	10 Feb 2010	N/A	Valid
Billing Account under Waste Disposal Ordinance (Marine)	7011496	6 Oct 2010	N/A	Valid
Registration as Chemical Waste Producer (Wan Chai)	WPN5213-135-C3 593-01	10 Mar 2010	N/A	Valid
Registration as Chemical Waste Producer (TKO 137)	WPN5213-839-C3 593-02	22 Sep 2010	N/A	Valid
Dumping Permit (Type 1 – Open Sea Disposal)	EP/MD/13015	25 May 2012	29 May 2012 to 28 Nov 2012	Valid

Permits and/or Licences	Reference No.	Issued Date	Valid Period/ Expiry Date	Status
Dumping Permit (Type 1 – Open Sea Disposal (Dedicate Sites) & Type 2 – Confined Marine disposal)	EP/MD/13-046	27 July 2012	6 Aug 2012 to 5 Sept 2012	Expired
	EP/MD/13-058	29 Aug 2012	6 Sep 2012 to 5 Oct 2012	Valid

Table 3.7 Summary of submission status under FEP-03/356/2009 Condition

EP Condition	Submission	Date of Submission	
Condition 1.12	Commencement Date of Construction of Marine Works	8 April 2010	
Condition 2.6	Management Organization of Main Construction Companies	10 April 2010	
Condition 2.7	Works Schedule and Location Plans	8 April 2010	
	Silt Curtain Deployment Plan (Revision A)	20 April 2010	
	Silt Curtain Deployment Plan (Revision B)	25 May 2010	
Condition 2.8	Silt Curtain Deployment Plan (Revision C)	14 Jun 2010	
	Silt Curtain Deployment Plan (Revision H)	15 Feb 2011	
	Silt Curtain Deployment Plan (Revision I)	17 Nov 2011	
	Silt Curtain Deployment Plan (Revision J)	15 Feb 2012	
	Silt Curtain Deployment Plan (Revision K)	3 May 2012	
Condition 2.9	Silt Screen Deployment Plan	21 April 2010	
	Supplementary Information for Existing WSD Salt Water Intakes at Quarry Bay and Sai Wan Ho	5 Oct 2010	
	Silt Screen Deployment Plan (Revision B)	15 Feb 2012	
	Silt Screen Deployment Plan (Revision C)	3 May 2012	
Condition 2.17	Noise Management Plan	6 May 2010	
Condition 2.18	Landscape Plan (Decorative Screen Hoarding)	11 May 2010	
	Landscape Plan (Control of Night Time Lighting)	2 June 2010	
	Landscape Plan (Combined Version)	20 July 2011	
	Landscape Plan (Combined Version)	5 Aug 2011	
	Acknowledge of Submission	22 Aug 2011	

# <u>Contract no. HY/2009/15 - Central-Wanchai Bypass – Tunnel (Causeway Bay Typhoon Shelter Section)</u>

3.1.8. Summary of the current status on licences and/or permits on environmental protection pertinent and submission for contract no. HY/2009/15 under EP-356/2009 are shown in *Table* 3.8 and *Table* 3.9.

Table 3.8 Cumulative Summary of Valid Licences and Permits under Contract no. HY/2009/15

Permits and/or Licences	Reference No.	Issued Date	Valid Period/ Expiry Date	Status
Further Environmental Permit	FEP-04/356/2009	22 Nov 2010	N/A	Valid
	FEP-06/364/2009/A	22 Nov 2010	N/A	Valid
	FEP-01/416/2011	11 Nov 2011	N/A	Valid
Notification of Works Under APCO	321822	24 Sep 2010	N/A	Valid
Construction Noise Permit (CNP) for Filling and Diaphragm Wall	GW-RS0249-12	10 Feb 2012	9 Mar 2012 to 31 Aug 2012	Expired
Works at TS4/ME4	GW-RS0924-12	31 Aug 2012	01 Sep 2012 to 28 Feb 2013	Valid
Construction Noise Permit (CNP) for non-piling equipment	GW-RS0343-12	12 Apr 2012	13 Apr 2012 to 8 Oct 2012	Valid
Construction Noise Permit (CNP) for Removal Works at TS1	GW-RS0607-12	12 Jun 2012	13 Jun 2012 to 7 Dec 2012	Valid
Registration as a Chemical Waste Producer	WPN5213-147-C116 9-35	15 Nov 2010	N/A	Valid
Billing Account under Waste Disposal Ordinance	7011553	30 Sep 2010	27 Sep 2010 to 27 Jan 2016	Valid
Billing Account under Waste Disposal Ordinance (Dumping by Vessel)	7011761	10 Jul 2012	17 Jul 2012 to 16 Oct 2012	Valid
Dumping Permit (Type 1 - Open Sea Disposal)	EP/MD/13-018	6 Jun 2012	6 Jun 2012 to 5 Dec 2012	Valid
Dumping Permit (Type 1 – Open Sea Disposal (Dedicate Sites) &	EP/MD/13-048	30 Jul 2012	8 Aug 2012 to 7 Sep 2012	Expired
Type 2 – Confined Marine disposal)	EP/MD/13-059	31 Aug 2012	8 Sep 2012 to 7 Oct 2012	Valid

Table 3.9 Summary of submission status under FEP-04/356/2009 Condition

FEP Condition	Submission	Date of Submission
Condition 2.7	Works Schedule and Location Plans	27 Oct 2010
	Amendment for Works Schedule and Location Plans	12 Nov 2010
Condition 2.8	Silt Curtain Deployment Plan	30 Nov 2010

FEP Condition	Submission	Date of Submission
	Amendment for Silt Curtain Deployment Plan	24 Feb 2011
	Amendment for Silt Curtain Deployment Plan	11 May 2011
Condition 2.9	Silt Screen Deployment Plan	19 Oct 2010
	Amendment for Silt Screen Deployment Plan	18 Feb 2011
	Amendment for Silt Screen Deployment Plan	15 Jun 2011
Condition 2.18	Proposal for the Removal of Odorous Sediment and Slime	13 Jan 2011
	Amendment for Proposal for the Removal of Odorous Sediment and Slime	8 Mar 2011
	Amendment for Proposal for the Removal of Odorous Sediment and Slime	2 Aug 2011
Condition 2.21	Landscape Plan	18 Feb 2011
Condition 2.23	Noise Management Plan	20 Oct 2010
	Amendment for Noise Management Plan	27 Jan 2011

3.1.9. Implementation status of the recommended mitigation measures during this reporting period is presented in *Appendix 3.1*.

<u>Contract no. HK/2010/06 - Wan Chai Development Phase II - Central -Wanchai Bypass over</u> MTR Tsuen Wan Line

3.1.10. Summary of the current status on licences and/or permits on environmental protection pertinent and submission for contract no. HK/2010/06 under EP-356/2009 are shown in *Table 3.10* and *Table 3.11*.

Table 3.10 Cumulative Summary of Valid Licences and Permits under Contract no. HK/2010/06

Permits and/or Licences	Reference No.	Issued Date	Valid Period/ Expiry Date	Status
Further Environmental Permit	FEP-05/356/2009	24 Mar 2011	N/A	Valid
Tuttler Environmental Fernit	FEP-08/364//2009/A	15 June 2012	N/A	Valid
Notification of Works Under APCO	326344	18 Jan 2011	N/A	Valid
Construction Noise Permit (CNP) for piling equipment	PP-RS0012-12	18 June 2012	6 Jul 2012 to 5 Jan 2013	Valid
Construction Noise Permit (CNP) for non-piling equipment	GW-RS0989-12	21 Sept 2012	6 Oct 2012 to 5 Apr 2013	Granted
	GW-RS0313-12	27 Mar 2012	6 Apr to 5 Oct 2012	Valid
	GW-RS0658-12	21 June 2012	13 Jul 2012 to 12 Jan 2013	Valid
Billing Account under Waste Disposal Ordinance	7012338	16 Feb 2011	N/A	Valid
Registration as Chemical Waste Producer	WPN5213-134-G25 33-01	11 Feb 2011	N/A	Valid

Permits and/or Licences	Reference No.	Issued Date	Valid Period/ Expiry Date	Status
Water Discharge Licence	WT00010905-2011	4 November 2011	31 July 2016	Valid

Table 3.11 Summary of submission status under EP-356/2009 and FEP-05/356/2009 Condition

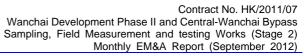
EP Condition	Submission	Date of Submission
Condition 2.6	Management Organization of Main Construction Companies	24 October 2011
Condition 2.7	Works Schedule and Location Plans	11 March 2011
Condition 2.8	Revised Silt Curtain Deployment Plan	31 Aug 2011
Condition 2.9	Silt Screen Deployment Plan	11 April 2011
Condition 2.23	Noise Management Plan	11 March 2011

Contract no. HY/2009/19 - Central- Wan Chai Bypass Tunnel (North Point Section) and Island Eastern Corridor Link

3.1.11. Summary of the current status on licences and/or permits on environmental protection pertinent for contract no. HY/2009/19 is shown in *Table 3.12*.

<u>Table 3.12</u> Cumulative Summary of Valid Licences and Permits under Contract no. HY/2009/19

Permit / Licence / Notification / Approval	Reference No.	Issued Date	Valid Period / Expiry date	Status
Further Environmental Permit	FEP-07/364/2009/A	25 Feb 2011	Granted	Valid
Notification of Works Under APCO	326160	24 Jan 2011	Notified	Valid
Construction Noise Permit (CNP) (For D-wall construction) (Portion I, VII, VIII & IX)	GW-RS0871-12	27-Aug-12	26-Feb-13	Valid
Construction Noise Permit (CNP) (For Bored pile construction at Portion III)	GW-RS0507-12	22-May-12	23-Nov-12	Cancelled
Construction Noise Permit (CNP) (For Bored pile construction at Portion III, V)	GW-RS0885-12	27-Aug-12	26-Feb-13	Valid
Construction Noise Permit (CNP) (For Watson Road)	GW-RS0589-12	18-Jun-12	17-Dec-12	Valid
Construction Noise Permit (CNP) (For IEC)	GW-RS0953-12	17-Sep-12	20-Mar-13	Valid



			1	
Permit / Licence / Notification / Approval	Reference No.	Issued Date	Valid Period / Expiry date	Status
Discharge Licence (Land)	WT00010093-2011	17 Aug 2012	30-Sept-16	Cancelled
Discharge Licence (Sea)	WT00010865-2011	03 Nov 2011	30-Nov-16	Valid
Registration as a Waste Producer	7012306	21 Jan 2011	Registered	-
C&D Waste Disposal	7012306	10 Feb 2011	Registered	-
Vessel Disposal	7013285	21 July 2011	Registered	-
Registration as Chemical Waste Producer	5213-151-C3654-01	24 Mar 2011	Registered	-
Dumping Permit (Type 1 – Open Sea Disposal)	EP/MD/12-150	14-May-12	14-Nov-12	Valid

## 4. Monitoring Requirements

### 4.1 Noise Monitoring

## **NOISE MONITORING STATIONS**

4.1.1. The noise monitoring stations for the Project are listed and shown in *Table 4.1* and *Figure 4.1*.
Appendix 4.1 shows the established Action/Limit Levels for the monitoring works.

Table 4.1 Noise Monitoring Station

Station	Description
M1a	Harbour Road Sports Centre
M2b	Noon Gun Area
МЗа	Tung Lo Wan Fire Station
M4b	Victoria Centre
M5b	City Garden
M6	HK Baptist Church Henrietta Secondary School

### **REAL-TIME NOISE MONITORING STATIONS**

4.1.2. The real-time noise monitoring stations for the Project are listed and shown in *Table 4.2* and *Figure 4.1*. Appendix 4.1 shows the established Action/Limit Levels for the monitoring works.

Table 4.2 Real Time Noise Monitoring Station

District	Station	Description
Tin Hau	RTN1	FEHD Hong Kong Transport Section Whitefield Depot
North Point	RTN2	Oil Street Community Liaison Centre

## NOISE MONITORING PARAMETERS, FREQUENCY AND DURATION

- 4.1.3. The construction noise level shall be measured in terms of the A-weighted equivalent continuous sound pressure level (L<sub>eq</sub>). L<sub>eq (30 minutes)</sub> shall be used as the monitoring parameter for the time period between 0700 and 1900 hours on normal weekdays. For all other time periods, L<sub>eq (5 minutes)</sub> shall be employed for comparison with the Noise Control Ordinance (NCO) criteria. Supplementary information for data auditing, statistical results such as L10 and L90 shall also be obtained for reference.
- 4.1.4. Noise monitoring shall be carried out at all the designated monitoring stations. The monitoring frequency shall depend on the scale of the construction activities. The following is an initial guide on the regular monitoring frequency for each station on a weekly basis when noise generating activities are underway:
  - one set of measurements between 0700 and 1900 hours on normal weekdays.
- 4.1.5. If construction works are extended to include works during the hours of 1900 0700 as well as public holidays and Sundays, additional weekly impact monitoring shall be carried out during

respective restricted hours periods. Applicable permits under NCO shall be obtained by the Contractor.

## **MONITORING EQUIPMENT**

- 4.1.6. As referred to in the Technical Memorandum ™ issued under the NCO, sound level meters in compliance with the International Electrotechnical Commission Publications 651: 1979 (Type 1) and 804: 1985 (Type 1) specifications shall be used for carrying out the noise monitoring. Immediately prior to and following each noise measurement the accuracy of the sound level meter shall be checked using an acoustic calibrator generating a known sound pressure level at a known frequency. Measurements may be accepted as valid only if the calibration level from before and after the noise measurement agree to within 1.0 dB.
- 4.1.7. Noise measurements shall not be made in fog, rain, wind with a steady speed exceeding 5 m/s or wind with gusts exceeding 10 m/s. The wind speed shall be checked with a portable wind speed meter capable of measuring the wind speed in m/s.

## 4.2 Air Monitoring

### AIR QUALITY MONITORING STATIONS

4.2.1. The air monitoring stations for the Project are listed and shown in *Table 4.3* and *Figure 4.1*. *Appendix 4.1* shows the established Action/Limit Levels for the monitoring works.

Table 4.3 Air Monitoring Station

Station ID	Monitoring Location	Description
CMA1b	Oil Street Community Liaison Centre	North Point
CMA2a	Causeway Bay Community Centre	Causeway Bay
CMA3a	CWB PRE Site Office *	Causeway Bay
CMA4a	Society for the Prevention of Cruelty to Animals	Wan Chai
CMA5a	Children Playgrounds opposite to Pedestrian Plaza	Wan Chai
CMA6a	WDII PRE Site Office *	Wan Chai

<sup>\*</sup> Remarks: As per the ENPC meeting in January 2011, the monitoring stations CMA3a - Future CWB site office at Wanchai Waterfront Promenade and CMA6a - Future AECOM site office at Work Area were renamed as remark.



## AIR MONITORING PARAMETERS, FREQUENCY AND DURATION

- 4.2.2. One-hour and 24-hour TSP levels should be measured to indicate the impacts of construction dust on air quality. The 24-hour TSP levels shall be measured by following the standard high volume sampling method as set out in the Title 40 of the Code of Federal Regulations, Chapter 1 (Part 50), Appendix B.
- 4.2.3. All relevant data including temperature, pressure, weather conditions, elapsed-time meter reading for the start and stop of the sampler, identification and weight of the filter paper, and any other local atmospheric factors affecting or affected by site conditions, etc., shall be recorded down in detail.
- 4.2.4. For regular impact monitoring, the sampling frequency of at least once in every six-days, shall be strictly observed at all the monitoring stations for 24-hour TSP monitoring. For 1-hour TSP monitoring, the sampling frequency of at least three times in every six-days should be undertaken when the highest dust impact occurs.

## SAMPLING PROCEDURE AND MONITORING EQUIPMENT

- 4.2.5. High volume samplers (HVSs) in compliance with the following specifications shall be used for carrying out the 1-hour and 24-hour TSP monitoring:
  - 0.6 1.7 m3 per minute adjustable flow range;
  - equipped with a timing / control device with +/- 5 minutes accuracy for 24 hours operation;
  - installed with elapsed-time meter with +/- 2 minutes accuracy for 24 hours operation;
  - capable of providing a minimum exposed area of 406 cm2;
  - flow control accuracy: +/- 2.5% deviation over 24-hour sampling period;
  - equipped with a shelter to protect the filter and sampler;
  - incorporated with an electronic mass flow rate controller or other equivalent devices;
  - equipped with a flow recorder for continuous monitoring;
  - provided with a peaked roof inlet;
  - incorporated with a manometer;
  - able to hold and seal the filter paper to the sampler housing at horizontal position;
  - · easily changeable filter; and
  - capable of operating continuously for a 24-hour period.
- 4.2.6. Initial calibration of dust monitoring equipment shall be conducted upon installation and thereafter at bi-monthly intervals. The transfer standard shall be traceable to the internationally recognized primary standard and be calibrated annually. The concern parties such as IEC shall properly document the calibration data for future reference. All the data should be converted into standard temperature and pressure condition.

## **LABORATORY MEASUREMENT / ANALYSIS**

4.2.7. A clean laboratory with constant temperature and humidity control, and equipped with necessary measuring and conditioning instruments to handle the dust samples collected, shall be available for sample analysis, and equipment calibration and maintenance. The laboratory should be HOKLAS accredited.



- 4.2.8. An alternative non-HOKLAS accredited laboratory was set-up for carrying out the laboratory analysis, the laboratory equipment was approved by the ER on 8 February 2011 and the measurement procedures were witnessed by the IEC. Any measurement performed by the laboratory was be demonstrated to the satisfaction of the ER and IEC. IEC shall regularly audit to the measurement performed by the laboratory to ensure the accuracy of measurement results.
- 4.2.9. Filter paper of size 8" x 10" shall be labelled before sampling. It shall be a clean filter paper with no pinholes, and shall be conditioned in a humidity-controlled chamber for over 24-hours and be pre-weighed before use for the sampling.
- 4.2.10. After sampling, the filter paper loaded with dust shall be kept in a clean and tightly sealed plastic bag. The filter paper shall then be returned to the laboratory for reconditioning in the humidity controlled chamber followed by accurate weighing by an electronic balance with readout down to 0.1 mg. The balance shall be regularly calibrated against a traceable standard.
- 4.2.11. All the collected samples shall be kept in a good condition for 6 months before disposal.

### IMPACT MONITORING FOR ODOUR PATROL

- 4.2.12. Odour patrols along the shorelines of Causeway Bay Typhoon Shelter and ex-Wan Chai Public Cargo Working Area when there is temporary reclamation in Causeway Bay Typhoon Shelter and/or in the ex-Wan Chai Public Cargo Working Area, or when there is dredging of the odorous sediment and slime at the south-western corner of the Causeway Bay Typhoon Shelter. Odour patrols will be carried out at bi-weekly intervals during July, August and September by a qualified person of the ET who shall:
  - be at least 16 years of age;
  - be free from any respiratory illnesses; and
  - not be allowed to smoke, eat, drink (except water) or use chewing gum or sweets 30 min
  - before and during odour patrol
- 4.2.13. Odour patrol shall be conducted by independent trained personnel / competent persons patrolling and sniffing around the shore as shown in <u>Figure 4.1</u> to detect any odour at the concerned hours (afternoon is preferred for higher daily temperature).
- 4.2.14. The qualified person will use the nose (olfactory sensor) to sniff odours at different locations. The main odour emission sources and the areas to be affected by the odour nuisance will be identified.
- 4.2.15. The perceived odour intensity is to be divided into 5 levels which are ranked in the descending order as follows:
  - 0 Not detected. No odour perceived or an odour so weak that it cannot be easily characterized or described;
  - 1 Slight Identifiable odour, and slight chance to have odour nuisance;
  - 2 Moderate Identifiable odour, and moderate chance to have odour nuisance;
  - 3 Strong Identifiable, likely to have odour nuisance;
  - 4 Extreme Severe odour, and unacceptable odour level.

## Lam Geotechnics Limited



- 4.2.16. The findings including odour intensity, odour nature and possible odour sources, and also the local wind speed and direction at each location will be recorded. In addition, some relevant meteorological and tidal data such as daily average temperature, and daily average humidity, on that surveyed day will be obtained from the Hong Kong Observatory Station for reference. The Action and Limit levels for odour patrol are shown in *Appendix 6.1*.
- 4.2.17. The qualified odour patrol member has individual n-butanol thresholds complied with the requirement of European Standard Method of Air Quality Determination of Odour Concentration by Dynamic Olfactometry (EN13725) in the range of 20 to 80 ppb. The certificate for the qualified odour panel member is shown in *Appendix 4.2*.

## 4.3 Water Quality Monitoring

- 4.3.1. The EIA Report has identified that the key water quality impact would be associated with the dredging works during the construction phase. Marine water quality monitoring for dissolved oxygen (DO), suspended solid (SS) and turbidity is therefore recommended to be carried out at selected WSD flushing water intakes. The impact monitoring should be carried out during the proposed dredging works to ensure the compliance with the water quality standards.
- 4.3.2. The updated EM&A Manual for EP-356/2009 (Version in March 2011) is approval by EPD on 29 April 2011. As such, the Action Level and Limit Level for the wet season (April September) will be effected and applied to the water quality monitoring data from 30 April 2011.

### Water Quality Monitoring Stations

4.3.3. It is proposed to monitor the water quality at 9 WSD salt water intakes and 14 cooling water intakes along the seafront of the Victoria Harbour. The proposed water quality monitoring stations of the Project are shown in *Table 4.4* and *Figure 4.1*. *Appendix 4.1* shows the established Action/Limit Levels for the monitoring works.

Table 4.4 Marine Water Quality Stations for Water Quality Monitoring

Station Ref.	Location	Easting	Northing	
WSD Salt Water Int	WSD Salt Water Intake			
WSD7	Kowloon South	834150.0	818300.3	
WSD9	Tai Wan	837921.0	818330.0	
WSD10	Cha Kwo Ling	841900.9	817700.1	
WSD15	Sai Wan Ho	841110.4	816450.1	
WSD17	Quarry Bay	839790.3	817032.2	
WSD19	Sheung Wan	833415.0	816771.0	
WSD20	Kennedy Town	830750.6	816030.3	
WSD21	Wan Chai	836220.8	815940.1	
RW1	Wan Chai (Reprovision)	836188.8	815911.1	
Cooling Water Intake				
C1	HKCEC Extension	835885.6	816223.0	
C2	Telecom House	835647.9	815864.4	
C3	HKCEC Phase I	835836.2	815910.0	



#### Lam Geotechnics Limited

Station Ref.	Location	Easting	Northing
C4e	Great Eagle Centre	835932.8	815888.2
C4w	Wan Chai Tower	835629.8	815889.2
C5e	Sun Hung Kai Centre (Eastern)	836250.1	815932.2
C5w	Sun Hung Kai Centre (Western)	836248.1	815933.2
C6	Excelsior Hotel	837009.6	815999.3
C7	Windsor House	837193.7	816150.0
C8	City Garden	837970.6	816957.3
C9	Provident Garden	838355.0	817116.6
RC1	Proposed HKAPA Extension	835487.7	815987.7
RC5	Sun Hung Kai Centre (Reprovision)	836291.4	816029.7
RC7	Windsor House (Temporary Dilution)	837245.2	816156.6

## WATER QUALITY PARAMETERS

- 4.3.4. Monitoring of dissolved oxygen (DO), turbidity and suspended solids (SS) shall be carried out at WSD flushing water intakes and cooling water intakes. DO and Turbidity are measured in-situ while SS is determined in laboratory.
- 4.3.5. In association with the water quality parameters, other relevant data shall also be measured, such as monitoring location/position, time, sampling depth, water temperature, pH, salinity, dissolved oxygen (DO) saturation, weather conditions, sea conditions, tidal stage, and any special phenomena and work underway at the construction site etc.

## SAMPLING PROCEDURES AND MONITORING EQUIPMENT

4.3.6. The interval between two sets of monitoring should not be less than 36 hours except where there are exceedances of Action and/or Limit Levels, in which case the monitoring frequency will be increased. *Table 4.5* shows the proposed monitoring frequency and water quality parameters. Duplicate in-situ measurements and water sampling should be carried out in each sampling event. For selection of tides for in-situ measurement and water sampling, tidal range of individual flood and ebb tides should be not less than 0.5m.

Table 4.5 Marine Water Quality Monitoring Frequency and Parameters

Activities	Monitoring Frequency <sup>1</sup>	Parameters <sup>2</sup>
During the 4-week baseline monitoring period	Three days per week, at mid-flood and mid-ebb tides	Turbidity, Suspended Solids (SS), Dissolved Oxygen (DO), pH, Temperature, Salinity
During marine construction works	Three days per week, at mid-flood and mid-ebb tides	Turbidity, Suspended Solids (SS), Dissolved Oxygen (DO), pH, Temperature, Salinity
After completion of marine construction works	Three days per week, at mid-flood and mid-ebb tides	Turbidity, Suspended Solids (SS), Dissolved Oxygen (DO), pH, Temperature, Salinity

#### Notes:

- For selection of tides for in-situ measurement and water sampling, tidal range of individual flood and ebb tides should be not less than 0.5m.
- 2. Turbidity should be measured in situ whereas SS should be determined by laboratory.

## DISSOLVED OXYGEN AND TEMPERATURE MEASURING EQUIPMENT

- 4.3.7. The instrument should be a portable, weatherproof dissolved oxygen measuring instrument complete with cable, sensor, comprehensive operation manuals, and use a DC power source. It should be capable of measuring:
  - a dissolved oxygen level in the range of 0-20 mg/l and 0-200% saturation
  - a temperature of 0-45 degree Celsius
- 4.3.8. It should have a membrane electrode with automatic temperature compensation complete with a cable. Sufficient stocks of spare electrodes and cables should be available for replacement where necessary. (e.g. YSI model 59 meter, YSI 5739 probe, YSI 5795A submersible stirrer with reel and cable or an approved similar instrument).
- 4.3.9. Should salinity compensation not be build-in in the DO equipment, in-situ salinity shall be measured to calibrate the DO equipment prior to each DO measurement.

## **TURBIDITY MEASUREMENT INSTRUMENT**

4.3.10. The instrument should be a portable, weatherproof turbidity-measuring instrument complete with comprehensive operation manual. The equipment should use a DC power source. It should have a photoelectric sensor capable of measuring turbidity between 0-1000 NTU and be complete with a cable (e.g. Hach model 2100P or an approved similar instrument).

### **SAMPLER**

4.3.11. A water sampler comprises a transparent PVC cylinder, with a capacity of not less than 2 litres, and can be effectively sealed with latex cups at both ends. The sampler should have a positive latching system to keep it open and prevent premature closure until released by a messenger when the sampler is at the selected water depth (e.g. Kahlsico Water Sampler or an approved similar instrument).

### SAMPLE CONTAINER AND STORAGE

4.3.12. Water samples for suspended solids measurement should be collected in high-density polythene bottles, packed in ice (cooled to 4°C without being frozen), and delivered to ALS Technichem (HK) Pty Ltd. as soon as possible after collection for analysis.

### WATER DEPTH DETECTOR

4.3.13. A portable, battery-operated echo sounder shall be used for the determination of water depth at each designated monitoring station. This unit can either be handheld or affixed to the bottom of the workboat, if the same vessel is to be used throughout the monitoring programme.

### **SALINITY**

4.3.14. A portable salinometer capable of measuring salinity in the range of 0-40 ppt shall be provided for measuring salinity of the water at each of monitoring location.

### MONITORING POSITION EQUIPMENT

4.3.15. A hand-held or boat-fixed type digital Global Positioning System (GPS) with waypoint bearing indication or other equivalent instrument of similar accuracy shall be provided and used during monitoring to ensure the monitoring vessel is at the correct location before taking measurements.



## **CALIBRATION OF IN-SITU INSTRUMENTS**

- 4.3.16. All in-situ monitoring instrument shall be checked, calibrated and certified by a laboratory accredited under HOKLAS or equivalent before use, and subsequently re-calibrated at 3 monthly intervals throughout all stages of the water quality monitoring. Responses of sensors and electrodes should be checked with certified standard solutions before each use. Wet bulb calibration for a DO meter shall be carried out before measurement at each monitoring location.
- 4.3.17. For the on site calibration of field equipment by the ET, the BS 127:1993, "Guide to Field and on-site test methods for the analysis of waters" should be observed.
- 4.3.18. Sufficient stocks of spare parts should be maintained for replacements when necessary. Backup monitoring equipment shall also be made available so that monitoring can proceed uninterrupted even when some equipment is under maintenance, calibration, etc.
- 4.3.19. Current calibration certificates of equipments are presented in <u>Appendix 4.2</u>.

## **LABORATORY MEASUREMENT / ANALYSIS**

4.3.20. Analysis of suspended solids has been carried out in a HOKLAS accredited laboratory, ALS Technichem (HK) Pty Ltd. Water samples of about 1L shall be collected at the monitoring stations for carrying out the laboratory SS determination. The SS determination work shall start within 24 hours after collection of the water samples. The SS determination shall follow APHA 19ed or equivalent methods subject to the approval of IEC and EPD.

## ENHANCED WATER QUALITY MONITORING IN THE EX-WAN CHAI PUBLIC CARGO WORKING AREA AND THE CAUSEWAY BAY TYPHOON SHELTER

- 4.3.21. The enhanced water quality monitoring and audit programme is to avoid aggravation of odour nuisance from seawater arising from temporary reclamation in the ex-Wan Chai Public Cargo Working Area and the Causeway Bay Typhoon Shelter.
- 4.3.22. Dissolved oxygen monitoring at the intakes C6 and C7 in Causeway Bay Typhoon Shelter when there is temporary reclamation in Causeway Bay Typhoon Shelter and at the south-western and south-eastern corners of the ex-Wan Chai Public Cargo Working Area. The proposed water quality monitoring stations of the Project are shown in *Table 4.6* and *Figure 4.1*.

Table 4.6 Marine Water Quality Stations for Enhanced Water Quality Monitoring

Station	Location
C6	Excelsior Hotel
C7	Windsor House
Ex-WPCWA-SW	South-western of the ex-Wan Chai Public Cargo Working Area
Ex-WPCWA-SE	South-eastern of the ex-Wan Chai Public Cargo Working Area

4.3.23. The monitoring of dissolved oxygen are to be carried out 3 days per week, at mid-flood and mid-ebb tides for 3 water depths (1m below water surface, mid-depth and 1m above sea bed, except where the water depth less than 6m, the mid-depth may be omitted. If the water depth be equal to or less than 3m, only the mid-depth will be monitored).



- 4.3.24. During dredging of the sediment at the south-western corner of the Causeway Bay Typhoon Shelter, daily monitoring of suspended solids and 24 hour monitoring of turbidity at the cooling water intakes (C6 and C7) shall be conducted.
- 4.3.25. The 24 hours monitoring of turbidty at the cooling water intakes (C6 and C7) shall be established by setting up a continuous water quality monitoring station in front of the intakes during the dredging activities. The monitoring system include the turbidity sensor and data logger which is capable of data capturing at every 5 minutes. The data sahll be downloaded daily and compared with the Action and Limit level determined during the baseline water quality monitoring at the cooling water intake locations.

# $\frac{\text{ADDITIONAL DISSOVLED OXYGEN MONITORING FOR CULVERT L WATER DISCHARGE}}{\text{FLOW}}$

- 4.3.26. In response to the Condition 2.18 of the Environmental Permit no. EP-356/2009 requiring that a silt curtain / impermeable barrier system be installed to channel water discharge flow from Culvert L to locations outside the embayment area, a proposed replacement of the requirement with additional dissolved oxygen monitoring has been conducted at three monitoring stations, namely A, B and C between the eastern seawall of Central Reclamation Phase III and the HKCEC Extension since November 2011 under EP-356/2009 so that DO level between the eastern seawall of Central Reclamation Phase II and the HKCEC extension could be continuously monitored.
- 4.3.27. The proposed DO monitoring stations of the Project are shown in *Table 4.7* and *Figure 4.1*.

Table 4.7 Marine Water Quality Stations for Additional DO Monitoring

Station	Easting	Northing
Α	835468	815857
В	835572	815961
С	835659	816271

4.3.28. The monitoring of dissolved oxygen are to be carried out once per week, at mid-flood and mid-ebb tides for 3 water depths (1m below water surface, mid-depth and 1m above sea bed, except where the water depth less than 6m, the mid-depth may be omitted. If the water depth be equal to or less than 3m, only the mid-depth will be monitored).



## 5. Monitoring Results

- 5.0.1. The environmental monitoring will be implemented based on the division of works areas of each designed project managed under different contracts with separate FEP applied by individual contractors. Overall layout showing work areas of various contracts, latest status of work commencement and monitoring stations is shown in <u>Figure 2.1</u> and <u>Figure 4.1</u>. The monitoring results are presented in according to the Individual Contract(s).
- 5.0.2. The major work activities for Contract no. HY/2009/11 was confirmed substantial complete by RSS on 4 January 2012. The construction site was handed over to contractor HY/2009/19 on 31 December 2011.
- 5.0.3. The surrender of the Further Environmental Permit for HY/2009/11 withdrew by contractor on 14 February 2012. However, there is no work was conducted by the contractor.
- 5.0.4. In the reporting month, the concurrent contracts are as follows:
  - Contract no. HY/2009/11 Central Wan Chai Bypass North Point Reclamation;
  - Contract no. HK/2009/01 Wan Chai Development Phase II Central-Wan Chai Bypass at Hong Kong Convention and Exhibition Centre; and
  - Contract no. HK/2009/02 Wan Chai Development Phase II Central-Wan Chai Bypass at Wan Chai East
  - Contract no. HY/2009/15 Central-Wanchai Bypass Tunnel (Causeway Bay Typhoon Shelter Section)
  - Contract no. HK/2010/06 Wan Chai Development Phase II Central-Wan Chai Bypass over MTR Tsuen Wan Line
  - Contract no. HY/2009/19- Cental- Wan Chai Bypass Tunnel (North Point Section) and Island Eastern Corridor Link
- 5.0.5. The environment monitoring schedules for reporting month and coming month are presented in *Appendix 5.1*.

### 5.1 Noise Monitoring Results

Contract no. HY/2009/11 - Central - Wanchai Bypass, North Point Reclamation

- 5.1.1. The major work activities for Contract no. HY/2009/11 was confirmed substantial complete by RSS on 4 January 2012. The construction site was handed over to contractor HY/2009/19 on 31 December 2011 and the FEP-01/356/2009 was under application of surrender in this reporting period. The monitoring was temporary suspended since 5 January 2012.
- 5.1.2. The proposed division of noise monitoring stations for Contract no. HY/2009/11 are summarized in *Table 5.1* below:

Table 5.1 Noise Monitoring Stations for Contract no. HY/2009/11

Station	Description
M4b	Victoria Centre
M5b	City Garden

5.1.3. Day time and evening period noise monitoring was conducted at the City Garden and Victoria Centre in the reporting month.



5.1.4. Noise monitoring results measured in this reporting period are reviewed and summarized. No exceedance was recorded in reporting month. Details of noise monitoring results and graphical presentation can be referred in *Appendix 5.2*.

Contract no. HK/2009/01 - Wan Chai Development Phase II - Central - Wanchai Bypass at HKCEC, Contract no. HK/2009/02 - Wan Chai Development Phase II - Central - Wan Chai Bypass at WanChai East and Contract no. HK/2010/06 Wan Chai Development Phase II - Central-Wan Chai Bypass over MTR Tsuen Wan Line

5.1.5. The proposed division of noise monitoring stations are summarized in *Table 5.2* below.

Table 5.2 Noise Monitoring Station for Contract nos. HK/2009/01, HK/2009/02 and HK/2010/06

Station	Description
M1a	Harbour Road Sports Centre

- **5.1.6.** Daytime and evening period noise monitoring was conducted at the Harbour Road Sport Centre in the reporting month.
- 5.1.7. No exceedance was recorded in this reporting period. Details of noise monitoring results and graphical presentation can be referred in *Appendix 5.2* 
  - <u>Contract no. HY/2009/15 Central-Wanchai Bypass Tunnel (Causeway Bay Typhoon Shelter Section)</u>
- 5.1.8. The noise monitoring for HY/2009/15 was commenced on 10 November 2010. The proposed division of noise monitoring stations are summarized in *Table 5.3* below.

Table 5.3 Noise Monitoring Station for Contract no. HY/2009/15

Station	Description	
M2b	Noon Gun Area	
МЗа	Tung Lo Wan Fire Station	

- 5.1.9. Noise monitoring results measured in the period of daytime and restricted hour are reviewed and summarized. No exceedance was recorded in this reporting period. Details of noise monitoring results and graphical presentation can be referred in <u>Appendix 5.2</u>
  - Contract no. HY/2009/19- Wan Chai Bypass Tunnal (North Point Section) and Island Eastern Corridor Link
- 5.1.10. The proposed division of noise monitoring stations are summarized in *Table 5.4* below.

Table 5.4 Noise Monitoring Station for Contract no. HY/2009/19



Station	Description
МЗа	Tung Lo Wan Fire Station
M4b	Victoria Centre
M5b	City Garden
M6	HK Baptist Church Henrietta Secondary School

5.1.11. Three limit level exceedances were recorded at M6 on 4,20 and 27 September 2012 in this reporting month. Details of noise monitoring results and graphical presentation can be referred in *Appendix* 5.2

## 5.2 Real-time Noise Monitoring

Contract no. HY/2009/11 – Central – Wanchai Bypass, North Point Reclamation and Contract no. HY/2009/19 – Central- Wan Chai Bypass Tunnel (North Point Section) and Island Eastern Corridor Link

- 5.2.1. Oil Street Community Liaison Centre was confirmed to be demolished in mid-October by CWB RSS. This presented a need for relocation of RTN2 Oil Street Community Liaison Centre. After liaison with Hong Kong Electric, permission was granted on 21 Sep 2012 for real time noise monitoring set up at City Garden Electric Centre (RTN2a Electric Centre), which is a representative of the noise sensitive receiver City Garden. The tentative schedule for relocation of RTN2 is on 5 Oct 2012.
- 5.2.2. The major work activities for Contract no. HY/2009/11 was confirmed substantial complete by RSS on 4 January 2012. The construction site was handed over to contractor HY/2009/19 on 31 December 2011 and the FEP-01/356/2009 was under application of surrender in this reporting period.
- 5.2.3. Real-time noise monitoring at FEHD Hong Kong Transport Section Whitefield Depot commenced external wall renovation since 1 June 2012

Table 5.5 Real Time Noise Monitoring Station for Contract no. HY/2009/11 and HY/2009/19

District	Station	Description	
Tin Hau	RTN1	FEHD Hong Kong Transport Section Whitefield Depot	
North Point	RTN2	Oil Street Community Liaison Centre	

<sup>\*</sup> Real time noise monitoring results and graphical presentation during night time period are for information only.

5.2.4. Details of real time noise monitoring results and graphical presentation can be referred to **Appendix 5.5.** 

## 5.3 Air Monitoring Results

5.3.1. Due to extension of site boundary by contractor of HY/2009/19, location of air monitoring station CMA1b – Oil Street Community Liaison Centre has been finely adjusted on 21 April 2012.



5.3.2. Due to lack of electricity supply, the 24-hr TSP monitoring at the following stations were rescheduled:

CMA1b: from 6 and 24 September 2012 to 7 and 25 September 2012

CMA3a: from 18 September 2012 to 19 September 2012 CMA4a: from 24 September 2012 to 25 September 2012

CMA5a: from 31 August and 24 September 2012 to 1 and 26 September 2012

CMA6a: from 31 August 2012 to 1 September 2012

## Contract no. HY/2009/11 - Central - Wanchai Bypass, North Point Reclamation

- 5.3.3. The major work activities for Contract no. HY/2009/11 was confirmed substantial complete by RSS on 4 January 2012. The construction site was handed over to contractor HY/2009/19 on 31 December 2011and the FEP-01/356/2009 was valid in this reporting period. The monitoring for the contract was temporary suspended on 6 January 2012.
- 5.3.4. The proposed division air monitoring stations is summarized in *Table 5.6* below.

Table 5.6 Air Monitoring Stations for Contract no. HY/2009/11

Station	Description
CMA1b	Oil Street Community Liaison Centre
CMA2a	Causeway Bay Community Centre

5.3.5. No exceedance was recorded in the reporting month. Details of air monitoring results and graphical presentation can be referred in *Appendix 5.3*.

<u>Contract no. HK/2009/01 - Wan Chai Development Phase II - Central -Wanchai Bypass at</u> HKCEC

5.3.6. Air monitoring was commenced on 1 April 2011 in response to the commencement of the land-filling work for Contract no. HK/2009/01. The proposed divisions of air monitoring stations are summarized in *Table 5.7* below. No exceedance was recorded in the reporting month.

Table 5.7 Air Monitoring Stations for Contract no. HK/2009/01

Station	Description	
CMA5a	Children Playgrounds opposite to Pedestrian Plaza	
CMA6a	WDII PRE Site Office	

<u>Contract no. HK/2009/02 - Wan Chai Development Phase II - Central - Wan Chai Bypass at WanChai East</u>

5.3.7. Air monitoring was commenced in mid-January 2011 for the land-filling work for Contract no. HK/2009/02. The proposed division of air monitoring stations are summarized in *Table 5.8* below. No exceedance was recorded in the reporting month.

Table 5.8 Air Monitoring Station for Contract no. HK/2009/02

Station	Description
CMA4a	Society for the Prevention of Cruelty to Animals

# <u>Contract no. HY/2009/15 - Central-Wanchai Bypass - Tunnel (Causeway Bay Typhoon Shelter Section)</u>

5.3.8. Air monitoring was commenced on 15 March 2011 for the land filling work for Contract no. HY/2009/15. The proposed division of air monitoring stations are summarized in *Table 5.9* below. No exceedance was recorded in the reporting month.

Table 5.9 Air Monitoring Station for Contract no. HY/2009/15

Station	Description
CMA3a	CWB PRE Site Office

5.3.9. The odour patrol along the odour route with 7 sniffing locations was conducted by a qualified odour patrol member on 3 and 17 September 2012 at the concerned hours (afternoon for higher daily temperature). No exceedance was recorded in this reporting month. The details of the odour patrol results and meteorological conditions and on the date of odour patrol are shown in *Appendix 5.3*.

Contract no. HY/2009/19- Wan Chai Bypass Tunnal (North Point Section) and Island Eastern Corridor Link

5.3.10. The proposed division of air monitoring stations are summarized in Table 5.10 below. No exceedance was recorded in the reporting month.

Table 5.10 Air Monitoring Stations for Contract no. HY/2009/19

Station	Description	
CMA1b	Oil St Community Liaison Centre	
CMA2a	Causeway Bay Community Centre	

## 5.4 Water Monitoring Results.

- 5.4.1. Due to the enforcement of Amber Rainstorm on 24 September 2012, water quality monitoring at flood tide was cancelled.
- 5.4.2. Based on the safety concern of the malfunctioned lightning system for the access to C5e and C5w water quality monitoring stations on 22 September 2012, the water quality monitoring stations at C5e and C5w were temporary suspended on 22 September 2012 at ebb tide.
- 5.4.3. WDII/RSS advised that the dredging works for submarine pipeline at Victoria Harbour had been completed in January 2012. Therefore, the concurrent dredging activities at Sewage Pipeline Zone and reclamation shoreline zone TCBR under the EP-356/2009 scenario 2B no longer exist. As such, with reference to Table 5.39 of the EIA Report for Wan Chai Development Phase II and Central-Wan Chai Bypass, the application of silt screen for cooling water intakes for Queensway Government Offices was suspended and the others remain unchanged.

# Lam Geotechnics Limited

- 5.4.4. Based on the joint inspection on 4 Jan 2012 for the NPR area, the 4-week water quality monitoring at WSD9, WSD10, WSD15, WSD17, C8, C9 to confirm no water deterioration with respect to NPR was commenced since 7 Jan 2012 and it was completed on 6 February 2012.
- 5.4.5. Water quality monitoring at WSD10 and WSD15 was temporary suspended while water quality monitoring at WSD9 and WSD17 was implemented with respect to HK/2009/02 from 8 Feb 12 onwards;
- 5.4.6. Water quality monitoring at C8 and C9 have been implemented with respect to HY/2009/19 since the marine bore piling work started on 28 Jan 12.
- 5.4.7. Based on the safety concern when external façade refurbishment was conducted by contractor employed by Provident Centre (C9) since 3 Feb 2012, there is a fine adjustment of the sampling location of water quality monitoring at C9 to the closest accessible point prior to the completion of the external façade refurbishment work.
- 5.4.8. With respect to the trial dredging at WCR2 was scheduled on 20, 22, 24, 25 March and 1, 3, 11, 13, 15, 17, 19, 20 Apr and 3 May 2012, on-going water quality monitoring results at WSD21 during this period was checked and indicated that there was no contribution due to the trial dredging operation. Enhanced review of water quality around WCR2 was also implemented and no deterioration in the water quality was observed.
- 5.4.9. Due to the access of water monitoring station at WSD19 was blocked by LCSD construction works from 3 April 2012 to 2 May 2012 and lead to the inaccessibility of sampling either land and marine, there is a fine adjustment of the sampling point of WSD 19 since 5 April 2012 to the closest accessible point prior to the completion of the construction activities.
- 5.4.10. Due to the dredging works for Cross Harbour Water Mains from Wan Chai to Tsim Sha Tsui-DP6 was completed on 26 March 2012, the temporary suspension of impact water quality monitoring at WSD7 and WSD20 after 27 April 2012 for the water quality monitoring at WSD7 and WSD20 have been monitored for 4-week period after the completion of DP6 to confirm no water deterioration.

## Contract no. HY/2009/11 - Central - Wanchai Bypass, North Point Reclamation

- 5.4.11. The major work activities for Contract no. HY/2009/11 was confirmed substantial complete by RSS on 4 January 2012. The construction site was handed over to contractor HY/2009/19 on 31 December 2011 and the FEP-01/356/2009 was valid in this reporting period.
- 5.4.12. The proposed division of water monitoring stations for Contract no. HY/2009/11 are summarized in *Table 5.11* below:

Table 5.11 Water Monitoring Stations for Contract no. HY/2009/11

Station Ref.	Location	Easting	Northing
WSD Salt Water Intake			
WSD9	Tai Wan	837921.0	818330.0
WSD10	Cha Kwo Ling	841900.9	817700.1
WSD15	Sai Wan Ho	841110.4	816450.1
WSD17	Quarry Bay	839790.3	817032.2



Station Ref.	Location	Easting	Northing	
Cooling Water Intake				
C8	City Garden	837970.6	816957.3	
C9	Provident Garden	838355.0	817116.6	

Remarks: WSD9, WSD10, WSD15, WSD17, C8 and C9 water monitoring finished on 6 Feb 2012.

Contract no. HK/2009/01 - Wan Chai Development Phase II - Central -Wanchai Bypass at HKCEC

5.4.13. Water monitoring for Contract no. HK/2009/01 was commenced on 23 July 2010. The proposed division of water monitoring stations are summarized in *Table 5.12* below.

Table 5.12 Water Monitoring Stations for Contract no. HK/2009/01

Station Ref.	Location	Easting	Northing					
WSD Salt Water Intake								
WSD7	Kowloon South	834150.0	818300.3					
WSD19	Sheung Wan	833415.0	816771.0					
WSD20	Kennedy Town	830750.6	816030.3					
Cooling Water Inta	ke							
C1	HKCEC Extension	835885.6	816223.0					
C2	Telecom House	835647.9	815864.4					
C3	HKCEC Phase I	835836.2	815910.0					
C4e	Great Eagle Centre	835932.8	815888.2					
C4w	Wan Chai Tower	835629.8	815889.2					

#### Remarks:

- The water monitoring stations for the dredging works under Contract No. HK/2009/01 should also include WSD9, WSD17, WSD 21 and C5 if water quality monitoring at these locations have not been carried out by others. Similarly, the water monitoring stations for the dredging works under Contract No. HK/2009/02 should also include WSD7, WSD9, WSD17, WSD 19, C1, C2, C3 and C4 if water quality monitoring at these locations have not been carried out by others.
- WSD7 and WSD20 water quality monitoring were temporarily suspended since 27 Apr 2012.

<u>Contract no. HK/2009/02 - Wan Chai Development Wan Chai Development Phase II – Central – Wan Chai Bypass at WanChai East</u>

5.4.14. Water monitoring for Contract no. HK/2009/02 was commenced on 8 July 2010. The proposed division of water monitoring stations are summarized in *Table 5.13* below.

Table 5.13 Water Monitoring Stations for Contract no. HK/2009/02

Station Ref.	Location	Easting Northing						
WSD Salt Water Intake								
WSD21	Wan Chai	836220.8	815940.1					
WSD9	Tai Wan	837921.0	818330.0					
WSD17	Quarry Bay	839790.3	817032.2					
Cooling Water Intake								

Station Ref.	Location	Easting	Northing
C5e	Sun Hung Kai Centre (Eastern)	836250.1	815932.2
C5w	Sun Hung Kai Centre (Western)	836248.1	815933.2

#### Remarks:

- The water monitoring stations for the dredging works under Contract No. HK/2009/01 should also include WSD9, WSD17, WSD 21 and C5 if water quality monitoring at these locations have not been carried out by others. Similarly, the water monitoring stations for the dredging works under Contract No. HK/2009/02 should also include WSD7, WSD9, WSD17, WSD 19, C1, C2, C3 and C4 if water quality monitoring at these locations has not been carried out by others.
- Water quality monitoring at WSD9 and WSD 17 was implemented with respect to HK/2009/02 from 8
   Feb 2012.

Contract no. HK/2010/06 - Wan Chai Development Phase II - Central -Wanchai Bypass over MTR Tsuen Wan Line

5.4.15. Water monitoring for Contract no. HK/2010/06 was commenced on 8 March 2011. The proposed division of water monitoring stations are summarized in *Table 5.14* below.

Table 5.14 Water Monitoring Stations for Contract no. HK/2010/06

Station Ref.	Location	Easting	Northing					
Cooling Water Inta	Cooling Water Intake							
C2	Telecom House	835647.9	815864.4					

Contract no. HY/2009/15 - Central-Wanchai Bypass - Tunnel (Causeway Bay Typhoon Shelter Section)

- 5.4.16. As the removal of reclamation work of TS1 at CBTS has been completed, all procedures have been rectified and complied with the conditions set in EP-356/2009 and FEP-04/356/2009.
- 5.4.17. Due to the commencement of the maintenance dredging on 10 November 2010, water quality monitoring for Contract no. HY/2009/15 was commenced on 9 November 2010. The proposed division of water monitoring stations are summarized in *Table 5.15* below.

Table 5.15 Water Monitoring Stations for Contract no. HY/2009/15

Station Ref.	Location	Easting	Northing					
Cooling Water Intake								
C6	Excelsior Hotel	837009.6	815999.3					
C7	Windsor House	837193.7	816150.0					

Remarks: - The cessation of seawater intake operation for C6 was confirmed on 17 May 2011, the water monitoring at C6 was then terminated since 17 May 2011.

Contract no. HY/2009/19 – Central- Wan Chai Bypass Tunnel (North Point Section) and Island Eastern Corridor Link

5.4.18. Due to the commencement of the marine bored piling on 28 Jan 2012, water quality monitoring for Contract no. HY/2009/19 was commenced on 28 Jan 2012. The proposed division of water monitoring stations are summarized in *Table 5.16* below.

Table 5.16 Water Monitoring Stations for Contract no. HY/2009/19

Station Ref.	Location	Easting	Northing			
Cooling Water Intake						
C8	City Garden	837970.6	816957.3			
C9	Provident Garden	838355.0	817116.6			

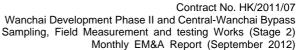
Remarks: C8 and C9 monitoring commenced on 28 Jan 2012.

- 5.4.19. Based on the safety concern when external façade refurbishment was conducted by contractor employed by Provident Center (C9) between 9 January 2012 to 30 July 2012 which caused to the inaccessibility of sampling either land and marine since 3 Feb 2012, there is a fine adjustment of the sampling location of water quality monitoring at C9 since 10 March 2012 to the closest accessible point prior to the completion of the external façade refurbishment work.
- 5.4.20. Due to the access of water monitoring station at WSD19 was blocked by LCSD construction works from 3 April 2012 to 2 May 2012 and lead to the inaccessibility of sampling either land and marine, there is a fine adjustment of the sampling point of WSD 19 since 5 April 2012 to the closest accessible point prior to the completion of the construction activities.
- 5.4.21. As per the meeting with the representative of Excelsior Hotel and World Trade Centre on 17 May 2011, they confirmed that the seawater intake for The Excelsior was no longer in use and replaced by the connected permanent water supply from WSD pipelines since 11 January 2011. Thus, the impact water quality monitoring for the cooling intake C6 was terminated effective from 26 May 2011.
- 5.4.22. 24 hours monitoring of turbidity at the cooling water intakes at C7 was conducted. With respect to the seawall collapsing at TS4 on 17 November 2011, the 24 hours turbidity monitoring and was kept in November 2011. Since the reinstating the seawall was completed on 13 January 2012 and no any water deterioration was performed, 24 hour turbidity monitoring was then suspended on 27 January 2012.
- 5.4.23. Water monitoring results measured in this reporting period are reviewed and summarized.

  Details of water quality monitoring results and graphical presentation can be referred in 
  Appendix 5.4.

Table 5.17 Summary of Water Quality Monitoring Exceedances in Reporting Month

			Mid-flood						Mid-ebb				
Contract no.	Water Monitoring	D	0	Turk	idit	SS	S	D	0	Turb	idity	S	S
	Station	AL	LL	AL	LL	AL	LL	AL	LL	AL	LL	AL	LL
HY/2009/11	WSD9	0	0	0	0	0	0	0	0	0	0	0	0
Monitoring finished on 6 Feb 2012	WSD10	0	0	0	0	0	0	0	0	0	0	0	0
	WSD15	0	0	0	0	0	0	0	0	0	0	0	0
	WSD17	0	0	0	0	0	0	0	0	0	0	0	0
	C8	0	0	0	0	0	0	0	0	0	0	0	0
	C9	0	0	0	0	0	0	0	0	0	0	0	0
HK/2009/01	WSD19	0	0	0	0	0	0	0	0	0	0	0	0



	<u> </u>	1											
	Water		Mid-flood						Mid-ebb				
Contract no.	Monitoring	D	0	Turk y		S	S	D	0	Turb	idity	S	S
	Station	AL	LL	AL	LL	AL	LL	AL	LL	AL	LL	AL	LL
	C1	0	0	0	0	0	0	0	0	0	0	0	0
	C3	1	0	0	0	0	0	1	1	0	0	0	0
	C4e	0	0	0	0	0	0	3	0	0	0	0	0
	C4w	1	0	0	0	0	0	3	0	0	0	0	0
Monitoring finished on 27 April 2012	WSD20	0	0	0	0	0	0	0	0	0	0	0	0
	WSD7	0	0	0	0	0	0	0	0	0	0	0	0
HK/2009/01 & HK/2010/06	C2	0	0	0	0	0	0	0	0	0	0	0	0
HK/2009/02	C5e	1	0	0	0	0	0	0	0	0	0	0	1
	C5w	0	0	0	0	0	0	0	0	0	0	0	0
Monitoring started on	WSD21	1	0	0	0	0	0	2	2	0	0	0	0
8 Feb 2012	WSD9	0	0	0	0	0	0	1	0	0	0	0	0
	WSD17	0	0	0	0	0	0	0	0	0	0	0	0
HY/2009/15	C7	1	1	0	0	0	0	3	0	0	0	0	0
HY/2009/19	C8	0	0	1	0	1	0	1	0	0	1	0	0
Monitoring started on 28 Jan 2012	C9	1	0	0	2	0	0	0	0	0	0	0	0
Total		6	1	1	2	1	0	14	3	0	1	0	1

- The cessation of seawater intake operation for C6 was confirmed on 17 May 2011, the water monitoring at C6 was then terminated since 17 May 2011.
  - WSD9 and WSD17 were implemented with respect to HK/2009/02 from 8 Feb 2012.
  - 4-week water quality monitoring at WSD9, WSD10, WSD15, WSD17, C8, C9 were completed on 6 Feb 2012.
  - C8 and C9 were implemented with respect to HY/2009/19 from 28 Jan 2012.
  - WSD7 and WSD20 were temporarily suspended from 27 Apr 2012

5.4.24. Enhanced DO monitoring at 4 monitoring stations in Causeway Bay Typhoon Shelter and Ex-Public Cargo Works Area was conducted three days per week during the reporting period. The action and limit level exceedances of water quality monitoring are summarized in Table **5.18**.

**Table 5.18** Summary of Enhanced Dissolved Oxygen Monitoring Exceedances in Reporting Month

			lood	Mid-ebb		
Contract no.	Water Monitoring Station	D	0	DO		
	ou.ioii	AL	LL	AL	LL	
	C6	0	0	1	0	
HY/2009/15	C7	1	1	2	1	
H1/2009/13	Ex-WPCWA SW	2	4	0	7	
	Ex-WPCWA SE	4	4	2	8	
Total		7	9	5	16	

- 5.4.25. There were 12 action level exceedances and 25 limit level exceedances recorded in enhanced dissolved oxygen monitoring in this reporting period.
- 5.4.26. In response to the Condition 2.18 of the Environmental Permit no. EP-356/2009 requiring that a silt curtain / impermeable barrier system be installed to channel water discharge flow from Culvert L to locations outside the embayment area, a proposed replacement of the requirement with additional dissolved oxygen monitoring has been conducted at three monitoring stations, namely A, B and C between the eastern seawall of Central Reclamation Phase III and the HKCEC Extension since November 2011 under EP-356/2009 so that DO level between the eastern seawall of Central Reclamation Phase II and the HKCEC extension could be continuously monitored. Details of additional DO monitoring results can be referred in Appendix 5.4a.

## 5.5 Waste Monitoring Results

Contract no. HY/2009/11 - Central - Wanchai Bypass, North Point Reclamation

5.5.1. The major work activities for Contract no. HY/2009/11 was confirmed substantial complete by RSS on 4 January 2012. Therefore, no C&D waste was generated.

<u>Contract no. HK/2009/01 - Wan Chai Development Phase II - Central -Wanchai Bypass at HKCEC</u>

5.5.2. Inert C&D waste was recycled and non- inert C&D waste was disposed of in this reporting month. Details of the waste flow table are summarized in *Table 5.19*.

Table 5.19 Details of Waste Disposal for Contract no. HK/2009/01

Waste Type	Quantity this month	Cumulative Quantity-to-Date	Disposal / Dumping Grounds
Inert C&D materials disposed, m <sup>3</sup>	0	22245.415	TKO137, TM38
Inert C&D materials recycled, m <sup>3</sup>	20	4999.5	N/A
Non-inert C&D materials disposed, m <sup>3</sup>	74.06	1016.94	SENT Landfill
Non-inert C&D materials recycled, kg	0	151143	N/A
Chemical waste disposed, kg	600	7800	N/A
*Marine Sediment (Type 1 – Open Sea Disposal), m <sup>3</sup>	0 (Bulk Volume)	91164.2 (Bulk Volume)	South of Cheung Chau
* Marine Sediment (Type 1 – Open Sea Disposal (Dedicate Sites) & Type 2 – Confined Marine Disposal) , m <sup>3</sup>	0 (Bulk Volume)	43018 (Bulk Volume)	East of Cha Chau
Dredged Sediment Requiring Type 3 –	0	5613	East of Cha Chau



Waste Type	Quantity this month	Cumulative Quantity-to-Date	Disposal / Dumping Grounds
Special Treatment / Disposal contained in Geosynthetic Containers	(Bulk Volume)	(Bulk Volume)	

5.5.3. There were no marine sediments Type 1 – Open Sea Disposal (Dedicate Sites) & Type 2 – Confined Marine Disposal disposed in the reporting month.

<u>Contract no. HK/2009/02 - Wan Chai Development Phase II - Central - Wan Chai Bypass at</u> WanChai East

5.5.4. Inert and non- inert C&D waste were disposed of in this reporting month. Details of the waste flow table are summarized in *Table 5.20*.

Table 5.20 Details of Waste Disposal for Contract no. HK/2009/02

Waste Type	Quantity this month	Cumulative Quantity-to-Date	Disposal / Dumping Grounds	
Inert C&D materials disposed, m <sup>3</sup>	26,509	200,807	TKO137 / TM 38	
Inert C&D materials recycled, m <sup>3</sup>	NIL	18161	N/A	
Non-inert C&D materials disposed, m <sup>3</sup>	23	609	SENT Landfill	
Non-inert C&D materials recycled, m <sup>3</sup>	NIL	NIL	N/A	
Chemical waste disposed, kg	800	5521	N/A	
Marine Sediment (Type 1 – Open Sea Disposal), m <sup>3</sup>	NIL	154,827 (Bulk volume)	South of Cheung Chau	
Marine Sediment (Type 1 – Open Sea Disposal (Dedicate Sites) & Type 2 – Confined Marine Disposal), m <sup>3</sup>	Nil	114464 (Bulk volume)	East of Sha Chau	

<u>Contract no. HY/2009/15 - Central-Wanchai Bypass - Tunnel (Causeway Bay Typhoon Shelter Section)</u>

5.5.5. Marine sediment (Type 1 – Open Sea Disposal) was disposed of in this reporting month.

Details of the waste flow table are summarized in *Table 5.21* 

Table 5.21 Details of Waste Disposal for Contract no. HY/2009/15

Waste Type	Quantity this month	Cumulative Quantity-to-Date	Disposal / Dumping Grounds
Inert C&D materials disposed,	NIL	141579.2	Tuen Mun Area 38
$m^3$	NIL	65216	TKO137 FB



Waste Type	Quantity this month	Cumulative Quantity-to-Date	Disposal / Dumping Grounds
Inert C&D materials recycled, m <sup>3</sup>	NIL	184.0	To Contract HY/2009/11
	NIL	304	ex-PCWA
	NIL	111.9	TS4
Non-inert C&D materials disposed, m <sup>3</sup>	NIL	252.2	SENT Landfill
Non-inert C&D materials recycled, kg	NIL	299361.5	N/A
Chemical waste disposed, kg	NIL	8,200	N/A
Marine Sediment (Type 1 – Open Sea Disposal), m <sup>3</sup>	980	97,857 (Bulk Volume)	South of Cheung Chau
Marine Sediment (Type 1 – Open Sea Disposal (Dedicate Sites) & Type 2 – Confined Marine Disposal) , m <sup>3</sup>	NIL	207,285 (Bulk Volume)	East of Sha Chau
Marine Sediment (Type 3 – Special Treatment / Disposal contained in Geosynthetic Containers)	NIL	7,050 (Bulk Volume)	East of Sha Chau

There was marine sediment Type 1- Open Sea Disposal disposed of in the reporting month.

Contract no. HK/2010/06 - Wan Chai Development Phase II - Central - Wan Chai Bypass over MTR Tsuen Wan Line

5.5.6. Non-inert C&D waste was recycled of in this reporting month. Details of the waste flow table are summarized in *Table 5.22*.

Table 5.22 Details of Waste Disposal for Contract no. HK/2010/06

Waste Type	Quantity this month	Cumulative Quantity-to-Date	Disposal / Dumping Grounds
Inert C&D materials disposed, m <sup>3</sup>	338.4	11366.23	TM38
Inert C&D materials recycled, m <sup>3</sup>	NIL	266.8	N/A
Non-inert C&D materials disposed, m <sup>3</sup>	NIL	NIL	N/A
Non-inert C&D materials recycled, kg	0	1374.5	N/A
Chemical waste disposed, L	0	600	N/A
Marine Sediment (Type 1 – Open Sea Disposal), m <sup>3</sup>	0 (Bulk Volume)	3,694 (Bulk Volume)	South Cheung Chau
Marine Sediment (Type 1 – Open Sea Disposal (Dedicate Sites) & Type 2 – Confined Marine Disposal) , m <sup>3</sup>	0 (Bulk Volume)	12,297 (Bulk Volume)	East Sha Chau

There were no marine sediments Type 1 – Open Sea Disposal (Dedicate Sites) & Type 2 – Confined Marine Disposal dredging from bore-piling casing in the reporting month.

## Contract no. HY/2009/19 - Central- WanChai Bypass Tunnel (North Point Section) and Island Eastern Corridor Link

5.5.7. Inert and non-inert C&D waste were disposed of in this reporting month. Details of the waste flow table are summarized in *Table 5.23*.

Table 5.23 Details of Waste Disposal for Contract no. HY/2009/19

Waste Type	Quantity this month	Cumulative Quantity-to-Date	Disposal / Dumping Grounds
Inert C&D materials disposed, m <sup>3</sup>	18999.07	55584.77	TM38
Inert C&D materials recycled, m <sup>3</sup>	NIL	NIL	N/A
Non-inert C&D materials disposed, m <sup>3</sup>	28.85	84.82	N/A
Non-inert C&D materials recycled, kg	NIL	NIL	N/A
Chemical waste disposed, L	NIL	0.29	N/A
Marine Sediment (Type 1 – Open Sea Disposal), m <sup>3</sup>	83	83	South Cheung Chau
Marine Sediment (Type 1 – Open Sea Disposal (Dedicate Sites) & Type 2 – Confined Marine Disposal) , m <sup>3</sup>	377	482	East Sha Chau

There were marine sediments Type1- Open Sea Disposal and Type 1 – Open Sea Disposal (Dedicate Sites) & Type 2 – Confined Marine Disposal dredging from bore-piling casing in the reporting month.



## 6. Compliance Audit

6.0.1. The Event Action Plan for construction noise, air quality and water quality are presented in *Appendix 6.1*.

## 6.1 Noise Monitoring

Contract no. HY/2009/11 - Central - Wanchai Bypass, North Point Reclamation

6.1.1 No exceedance was recorded in the reporting month.

Contract no. HK/2009/01 - Wan Chai Development Phase II - Central - Wanchai Bypass at HKCEC

6.1.2 No exceedance was recorded in the reporting month.

Contract no. HK/2009/02 - Wan Chai Development Phase II - Central - Wan Chai Bypass at WanChai East

6.1.3 No exceedance was recorded in the reporting month.

<u>Contract no. HY/2009/15 - Central-Wanchai Bypass – Tunnel (Causeway Bay Typhoon Shelter Section)</u>

6.1.4 No exceedance was recorded in the reporting month.

Contract no. HK/2010/06 - Wan Chai Development Phase II - Central - Wanchai Bypass over MTR Tsuen Wan Line

6.1.5 No exceedance was recorded in the reporting month.

Contract no. HY/2009/19 – Central – Wanchai Bypass Tunnel (North Point Section) and Island Eastern Corridor Link under FEP-07/364/2009/A

6.1.6 Three limit level exceedances were recorded at M6 – HK Baptist Church Henrietta Secondary School on 4, 20 and 27 September 2012 in the reporting month. Investigations found that major traffic noise was contributed in the noise monitoring and not related to the Project.

## 6.2 Real-time noise Monitoring

6.2.1 No exceedance was recorded in the reporting month.

## 6.3 Air Monitoring

- 6.3.1. No exceedance was recorded in 1-hr TSP and 24-hrs TSP monitoring in the reporting month.
- 6.3.2. No exceedance for odour patrol monitoring was recorded in the reporting month.

## 6.4 Water Quality Monitoring

Contract no. HY/2009/11 - Central - Wanchai Bypass, North Point Reclamation

6.4.1 No exceedance was recorded in the reporting month.

Contract no. HK/2009/01 - Wan Chai Development Phase II - Central - Wanchai Bypass at HKCEC

6.4.2 There were occasionally DO exceedances recorded at C3, C4e and C4w in this reporting month. No odour nuisance was noted during DO monitoring. Confirmed with Contractor, there was no work conducted during the water quality monitoring. The exceedances were possible in relation to the natural variation or changes of water quality in the vicinity of the water quality monitoring station.



- 6.4.3 DO exceedances at C3 were recorded on 12 September 2012. Confirmed with Contractor, there was no work conducted on that day. After checking with Contractor, floating debris was observed within silt screen and the debris was removed after inspection. The exceedances were possible in relation to the accumulation of floating debris in the vicinity of the monitoring station.
- 6.4.4 DO exceedances at C3 were recorded on 3 September 2012. Confirmed with Contractor, there was no work conducted on that day. The exceedance was possible in relation to the accumulation of floating debris near to the intake. Contractor was reminded the water quality near to the intake should be provided with sufficient inspection and prevents the accumulation of floating rubbish. The exceedance was considered not project related.

<u>Contract no. HK/2009/02 - Wan Chai Development Phase II – Central – Wan Chai Bypass at WanChai East</u>

- 6.4.5 There was one DO exceedance at mid-flood recorded at WSD21 on 3 September 2012. No odour nuisance was noted during DO monitoring. Checking with Contractor's work, rockfilling in WCR2 was conducted on that day. Checking with contractor's inspection record, the silt screen and silt curtain for rockfilling were in proper condition on that day. The exceedance was considered as natural variation or changes of water quality in the vicinity of the water quality monitoring station and not project related.
- 6.4.6 There was SS exceedance at mid-ebb recorded at C5e on 19 September 2012. Confirmed with Contractor, there was no work conducted on that day. The exceedance was possibly due to cleaning of screen panels at the pumping station. Materials from the cleaning of screen panels were unavoidably collected during monitoring. The exceedance was considered as not project related.
- 6.4.7 There was DO exceedance at mid-flood recorded at C5e on 12 September 2012 in this reporting month. No odour nuisance was noted during DO monitoring. Confirmed with Contractor, there was no work conducted during the water quality monitoring. The exceedance was considered as natural variation or changes of water quality in the vicinity of the water quality monitoring station and not project related.
- 6.4.8 There were occasionally DO exceedances recorded at WSD21 and WSD9 in this reporting month. No odour nuisance was noted during DO monitoring. Confirmed with Contractor, there was no work conducted during the water quality monitoring. The exceedances were possible in relation to the low flow and low water depth during ebb tide and considered as not project related.

<u>Contract no. HY/2009/15 - Central-Wanchai Bypass – Tunnel (Causeway Bay Typhoon Shelter Section)</u>

6.4.9 There were occasionally DO exceedances recorded at C7 in this reporting month. After checking with the Contractor's works, the deployed silt curtain was in proper condition for TS2 seawall construction. The exceedances were possible in relation to the accumulation of particles discharged from outfalls near monitoring station. The exceedances were considered not related to Project works.

- 6.4.10 There was one DO action level exceedance at C6 on 14 September 2012. No odour nuisance was noted during the DO monitoring. Checked with Contractor's works, TS2 seawall construction was conducted on that day. Reviewing the results at the monitoring stations nearer than C6, no exceedance was recorded. The exceedance was possible in relation to the low flow and low water depth during ebb tide and considered not related to Project works.
- 6.4.11 There were occasionally DO exceedances at Ex-WPCWA SE and Ex-WPCWA SW recorded in this reporting month. No odour nuisance was noted during DO monitoring. After checking with Contractor, there was no marine work undertaken at ex-WPCWA. The exceedances were possible in relation to the accumulation of organic particles discharge from culvert near monitoring station and considered not related to the Projects works.

Contract no. HK/2010/06 - Wan Chai Development Phase II - Central - Wanchai Bypass over MTR Tsuen Wan Line

6.4.12 No exceedance was recorded in this reporting month.

Contract no. HY/2009/19- Central- Wan Chai Bypass Tunnel (North Point Section) and Island Eastern Corridor Link

- 6.4.13 There were occasionally DO and turbidity exceedances at C8 and C9 recorded in this reporting month. Confirmed with Contractor, there was no marine work conducted near C8 and C9. The exceedances were possible in relation to the accumulation of particles discharged from outfalls near monitoring stations and not related to project.
- 6.4.14 Summary for notification of exceedances can be referred to *Appendix* 6.2.

## 6.5 Review of the Reasons for and the Implications of Non-compliance

- 6.5.1 There was no non-compliance from the site audits in the reporting month. The observations and recommendations made in each individual site audit session were presented in Section 8.
- 6.6 Summary of action taken in the event of and follow-up on non-compliance
- 6.6.1 There was no particular action taken since no project-related non-compliance was recorded from the site audits and environmental monitoring in the reporting month.

Contract No. HK/2011/07 Wanchai Development Phase II and Central-Wanchai Bypass Sampling, Field Measurement and testing Works (Stage 2) Monthly EM&A Report (September 2012)

## 7. Cumulative Construction Impact due to the Concurrent Projects

- 7.0.1. According to Condition 3.4 of the EP-356/2009, this section addresses the relevant cumulative construction impact due to the concurrent activities of the current projects including the Central Reclamation Phase III, Central-Wanchai Bypass and Island Eastern Corridor Link projects.
- 7.0.2. According to the Monthly EM&A report (August 2012) of Central Reclamation Phase III (CRIII), filling works, building construction works and pipe works were performed in the September 2012 reporting month. The water quality monitoring was completed in October 2011 and no exceedance was recorded for air and noise monitoring. It can be concluded that cumulative construction impact due to the concurrent activities of the current projects with the Central Reclamation Phase III (CRIII) was insignificant.
- 7.0.3. According to the construction programme of Wan Chai Development Phase II, Central-Wan Chai Bypass and Island Eastern Corridor Link projects, the major construction activities at Reclamation Shoreline Sub-zones under Wan Chai Development Phase II were the dredging and filling at HKCEC3w, dredging at submarine sewage pipelines, reinstatement of seawall block construction at TCBR1W and marine bored piling at MTR Tunnel Crossing in the reporting month. The major environmental impact was water quality impact at, Causeway Bay and Wan Chai.
- 7.0.4. The major environmental impacts generated from the reclamation work at Central Reclamation Phase III were only located along the coastline of Central and Admiralty. As no project related exceedance was recorded in the Project, it was considered no adverse environmental impact caused by the Project works. Thus, it is evaluated the cumulative construction impact was insignificant.

## 8. Environmental Site Audit

- 8.0.1. During this reporting month, weekly environmental site audits were conducted for Contracts no. HK/2009/01, HK/2009/02, HY/2009/15, HK/2010/06 and HY/2009/19. No non-conformance was identified during the site audits.
- 8.0.2. Five site inspections for Contract no. HK/2009/01 were carried out on 29 August 2012, 5, 12, 20 and 26 September 2012 in reporting month. Results of these inspections and outcomes are summarized in Table 8.1.

Table 8.1 Summary of Environmental Inspections for Contract no. HK/2009/01

Item	Date	Observations	Action taken by Contractor	Outcome
120829_01	29-Aug-12	The oil stain should be removed and disposed as chemical waste. (VIP area)	The oil stain was removed	Completion as observed on 5-Sep-12
120905_01	5-Sep-12	Drip trays should be provided for oil drums (TST)	The oil drums were removed.	Completion as observed on 12-Sep-12
120912_01	12-Sep-12	The soil from the site area was observed on the public area which should be removed immediately (A4-3)	The exposed soil was removed	Completion as observed on 20-Sep-12
120912_02	12-Sep-12	The construction materials should be moved away from the plants (A1-1)	The construction material was removed.	Completion as observed on 20-Sep-12
120920_02	20-Sep-12	Existing trees to be retained shall be kept free from construction materials (C1 Site office)	The construction material was removed.	Completion as observed on 26-Sep-12
120926_01	26-Sep-12	Drip tray should be provided for oil drums (Water Channel)	The oil drums were removed.	Completion as observed on 3-Oct-12

8.0.3. Five site inspections for Contract no. HK/2009/02 were carried out on 30 August 2012, 6, 13, 19 and 27 September 2012 during this reporting period. The results of these inspections and outcomes are summarized in *Table 8.2*.

Table 8.2 Summary of Environmental Inspections for Contract no. HK/2009/02

Item	Date	Observations	Action taken by Contractor	Outcome
120830_01	30-Aug-12	The valid noise emission label should be displayed on hand-held breaker (SPCA)	The hand-held breaker was removed from the site.	Completion as observed or 6-Sep-12
120830_02	_	The measures should be taken to improve the efficiency of wheel washing facilities (Small Ex-pet garden, Gate 2 in WCR1)	The efficiency of wheel washing facilities has been improved.	Completion as observed or 6-Sep-12
120906_01	6-Sep-12	The stockpile should be covered by tarpaulin sheet (Small Ex-pet garden)	The stockpile was removed,	Completion as observed or 13-Sep-12
120919_01	19-Sep-12	The lubricating oil was observed on ground which should be cleaned and	The oil was removed.	Completion as observed or 26-Sep-12



Item	Date		Action Contrac	by	Outcome
		removed as chemical waste (WCR1)			

8.0.4. Five site inspections for Contract no. HY/2009/15 were carried out on 28 August 2012, 4, 11, 18 and 25 September 2012 in reporting month. The results of these inspections and outcomes are summarized in *Table 8.3*.

Table 8.3 Summary of Environmental Inspections for Contract no. HY/2009/15

Item	Date	Observations	Action taken by Contractor	Outcome
28-Aug-12	120828_01		Stock of impermeable	Completion as observed on 4-Sep-12
28-Aug-12	120828_02	Silt curtains and impermeable barriers were observed to be inadequate at TS1. Better maintenance should be performed to avoid gaps & holes. (Diaphragm wall, TS1)	were completed.	Completion as observed on 4-Sep-12
28-Aug-12	120828_03	Mud was observed on the seawall blocks, contractor should clear it to avoid runoff into sea. Protection should also be provided (Eastern Breakwater, TS1).	from the seawall blocks.	
28-Aug-12	120828_04	Haul roads should be kept wet (TS4)		Completion as observed on 4-Sep-12
18-Sep-12	120918_01	Silty water was observed to be discharging at discharge point. Contractor immediately stopped discharging, but the contractor is recommended to review the frequency of sludge removal at water treatment plants (TS4)	removed.	Completion as observed on 25-Sep-12
25-Sep-12	120925_01	Oil leakage should be cleared	cleared.	Completion as observed on 3-Oct-12

8.0.5. Four site inspections for Contract no. HK/2010/06 was carried out on 3, 10, 20 and 24 September 2012 in reporting month. The results of these inspections and outcomes are summarized in Table 8.4.

Table 8.4 Summary of Environmental Inspections for Contract no. HK/2010/06

Item Date Observations	Action taken by Outcome Contractor
------------------------	------------------------------------



Item	Date	Observations	Action taken by Contractor	Outcome
120903_01	3-Sep-12	The U-channel should be connected with oil interceptor (2w)		Completion as observed on 10-Sep-12
121003_01	3-Oct-12	The oil stain was observed on the ground which should be removed and disposed as chemical waste.(2w)	removed as	Completion as observed on 8-Oct-12

8.0.6. Five site inspections for Contract no. HY/2009/19 were carried out on 30 August 2012, 5, 12, 19 and 26 September 2012 in reporting month. The results of these inspections and outcomes are summarized in *Table 8.5*.

Table 8.5 Summary of Environmental Inspections for Contract no. HY/2009/19

Item	Date	Observations	Action taken by Contractor	Outcome
120830_01	30-Aug-12	The oil stain was observed on the ground which should be removed and disposed as chemical waste (Portion3, D7 and Portion 6, F5)	Oil stain was removed as chemical waste.	Completion as observed on 12-Sep-12
120912_01	12-Sep-12	Oil leakage was observed on the water surface and on platform 9. The contractor should provide measures to prevent further leakage.	Oil leakage was removed and tarpaulin sheet was provided below the leaking plant.	Completion as observed on 19-Sep-12
120926_01	26-Sep-12	Oil leakage was observed at some plants & vehicles, the contractor is recommended to provide adequate measures to prevent leakage and treat leakage as chemical waste. Also, the contractor is recommended to provide training to all staff on how to handle chemical waste (Portion VII & Platform FVII)	Oil leakage was removed.	Completion as observed on 3-Oct-12

## 9. Complaints, Notification of Summons and Prosecution

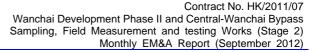
- 9.0.1. There was no complaint received in this reporting month.
- 9.0.2. The details of cumulative complaint log and updated summary of complaints are presented in *Appendix 9.1*.
- 9.0.3. Cumulative statistic on complaints and successful prosecutions are summarized in *Table 9.1* and *Table 9.2* respectively.

**Table 9.1 Cumulative Statistics on Complaints** 

Reporting Period	No. of Complaints
Commencement works (Mar 2010) to last reporting month	27
September 2012	0
Project-to-Date	27

Table 9.2 Cumulative Statistics on Successful Prosecutions

Environmental Parameters	Cumulative No. Brought Forward	No. of Successful Prosecutions this month (Offence Date)	Cumulative No. Project-to-Date
Air	-	0	0
Noise	-	0	0
Water	-	0	0
Waste	-	0	0
Total	-	0	0



## 10. Conclusion

- 10.0.1. The EM&A programme was carried out in accordance with the EM&A Manual requirements, minor alterations to the programme proposed were made in response to changing circumstances.
- 10.0.2. WDII/RSS advised that the dredging works for submarine pipeline at Victoria Harbour had been completed in January 2012. Therefore, the concurrent dredging activities at Sewage Pipeline Zone and reclamation shoreline zone TCBR under the EP-356/2009 scenario 2B no longer exist. As such, with reference to Table 5.39 of the EIA Report for Wan Chai Development Phase II and Central-Wan Chai Bypass, the application of silt screen for cooling water intakes for Queensway Government Offices was suspended and the others were remains unchanged.
- 10.0.3. Oil Street Community Liaison Centre was confirmed to be demolished in mid-October by CWB RSS. This presented a need for relocation of RTN2 Oil Street Community Liaison Centre. After liaison with Hong Kong Electric, permission was granted on 21 Sep 2012 for real time noise monitoring set up at City Garden Electric Centre (RTN2a-Electric Centre), which is a representative of the noise sensitive receiver City Garden. The tentative schedule for relocation of RTN2 is on 5 Oct 2012.
- 10.0.4. Water quality monitoring at WSD10 and WSD15 will be temporary suspended while water quality monitoring at WSD9 and WSD17 were implemented with respect to HK/2009/02 for the water quality monitoring scheduled on 8 Feb 12 onwards;
- 10.0.5. Water quality monitoring at C8 and C9 have been implemented with respect to HY/2009/19 since the marine bore piling work started on 28 January 2012.
- 10.0.6. Based on the safety concern when external façade refurbishment was conducted by contractor employed by Provident Centre (C9) between 9 January 2012 to 30 July 2012 which caused to the inaccessibility of sampling either land and marine since 3 Feb 2012, there is a fine adjustment of the sampling location of water quality monitoring at C9 since 10 March 2012 to the closest accessible point prior to the completion of the external façade refurbishment work.
- 10.0.7. Due to the access of water monitoring station at WSD19 was blocked by LCSD construction works from 3 April 2012 to 2 May 2012 and lead to the inaccessibility of sampling either land and marine, there is a fine adjustment of the sampling point of WSD 19 since 5 April 2012 to the closest accessible point prior to the completion of the construction activities.
- 10.0.8. With respect to the trial dredging at WCR2 was scheduled on 20, 22, 24, 25 March and 1, 3, 11, 13, 15, 17, 19, 20 Apr and 3 May 2012, on-going water quality monitoring results at WSD21 during this period was checked and indicated that there was no contribution due to the trial dredging operation. Enhanced review of water quality around WCR2 was also implemented and no deterioration in the water quality was observed.
- 10.0.9. Due to the dredging works for Cross Harbour Water Mains from Wan Chai to Tsim Sha Tsui-DP6 was completed on 26 March 2012, the temporary suspension of impact water quality monitoring at WSD7 and WSD20 after 27 April 2012 for the water quality monitoring at WSD7 and WSD20 have been monitored for 4-week period after the completion of DP6 to confirm no water deterioration.



10.0.10. The scheduled construction activities and the recommended mitigation measures for the coming month are listed in *Table 10.1*.

Table 10.1 Construction Activities and Recommended Mitigation Measures in Coming Reporting Month

Contract No.	Key Construction Works	Recommended Mitigation Measures
HK/2009/01	<ul> <li>Marine Works</li> <li>Fabrication of 3 nos. precast concrete caisson seawall was in progress and anticipated to be delivered to Site</li> <li>Dredging works for Type 3 sediment underneath Expo Drive East Bridge</li> <li>Installation pipe pile wall for modification of vertical seawall near Expo Drive East</li> <li>Rockfilling at east of HKCEC near Expo Drive East</li> <li>Trust block construction and rockfilling protection works for cross-harbour watermains in Victoria Harbour</li> <li>Reinstatement works at TST seashore including removal of silt screen and demobilization of jack-up barge</li> <li>Fresh Watermains, Cooling Watermains and Salt Watermains (On Land)</li> <li>Zone B1-5A, B2-1, B5-1(Switch Room), A1-1, A1-2, A2-2, A3-2A, A3-4B, run-out of Renaissance Hotel and C1-10</li> <li>Mainlaying works at Zone C1-10 and run-out of Renaissance Hotel</li> <li>Reinstatement works at Zone B4-3 and B4-1A</li> <li>Mainlaying works at Convention Avenue in Zone A1-1 and A1-2</li> <li>Mainlaying works at Convention Avenue in Zone A2-2, Zone A2-3D</li> </ul>	<ul> <li>To conform the installation and setting as in the silt screen deployment plan</li> <li>Frequency spray water on the dry dusty road and on the surface of concrete breaking</li> <li>To cover the dusty material or stockpile by impervious sheet</li> <li>To space out noisy equipment and position as far as possible from sensitive receiver.</li> <li>To well maintain the mechanical equipments / machineries to avoid abnormal noise nuisance.</li> <li>Machines and plant that may be in intermittent use should be shut down between work periods or should be throttled down to a minimum</li> <li>Daily visual inspection of silt screen and silt curtain to ensure its operation properly</li> </ul>



Contract No.	Key Construction Works	Recommended Mitigation Measures	
	Workfront at Zone A1-4 (CHWM)		
	Mainlaying works at traffic island		
	near junction between		
	Convention Avenue and Fenwick		
	Pier Street Heading no. H1		
	• Mainlaying works at Zone A3-4B,		
	A3-4A & A3-5A, Zone A3-4B		
	Pipe laying works for cross		
	harbour watermains across		
	HKCEC water channel		
	Final cleaning, CCTV inspection		
	and pressure test for the 9 nos.		
	cooling watermains		
HK/2009/02	Commence drainage diversion	To cover the dusty material or	
	works to suit TWCR4	stockpile by impervious sheet;	
	construction.	<ul> <li>Frequency spray water on the dry dusty road and on the surface of</li> </ul>	
	Complete diversion of uncharted	concrete breaking	
	drainage works at Box culvert	To well maintain the mechanical	
	"O".	equipments / machineries to avoid abnormal noise nuisance and dark	
	Commence trial excavation and	smoke emission	
	preparation works for Hung Hing	To conform the installation and     actting as in the silt agree and silt.	
	Road Diversion	setting as in the silt screen and silt curtain deployment plan	
	Commence caisson seawall	Movable noise barrier shall be	
	precast unit 2X in-situ work on	deployed for demolition works	
	flat-top barge.	Daily visual inspection of silt screen and silt curtain to ensure its	
	Commence seawall	operation properly	
	strengthening works at WCR2	Review silt screen deployment and silt curtain deployment and	
	area.	resubmit associate plans to EPD	
	Complete PTI modification works	Implement silt screen and silt     curtain in accordance with the	
	after completion of New Public	curtain in accordance with the associated plans submitted to	
	Toilet in East Island at Expo	EPD.	
	Drive East.		
	Complete all cooling mains and		
	cabling works for P7, P8 & P9		
	Pumping Stations permanent		
	power-on and signal control.		
	Continue 800MS pipe installation		



Contract No.	Key Construction Works	Recommended Mitigation Measures
Contract No.	<ul> <li>Key Construction Works         <ul> <li>inside Ex-pet Garden.</li> </ul> </li> <li>Conduct Fire Service Inspection of WSD Salt Water Pumping Station on 27 Sept 2012</li> <li>Complete the finishing works of WSD Salt Water Pumping Station.</li> <li>Continue construction of Bay 1b – 2, Bay 6 – 8 salt water intake culverts at WCR1 area.</li> <li>Complete ELS of the salt water intake culverts Bay 9 – 11 to formation level at WCR1 area and commence culvert works.</li> <li>Continue salt water intake culvert at transition bays inside jacking pit and receiving pit.</li> <li>Continue remaining drainage works and reinstatement works along Wan Shing Street.</li> <li>Continue HDPE piping on UU Bridge and inside outfall seaside cofferdam.</li> <li>Continue construction for Box Culvert N1 at WCR1 area.</li> <li>Complete concreting works for</li> </ul>	Recommended Mitigation Measures
HY/2009/15	<ul> <li>the Level 2 at the New Ferry Pier.</li> <li>TZ1 reclamation works</li> <li>Seawall trench works at TS2</li> <li>Formation of temporary seawall at TS2</li> </ul>	<ul> <li>Watering any dust generating activities</li> <li>Checking all drip trays frequently and clear any stagnant water and mud inside it.</li> <li>Noise control measures shall be provided during restricted hours.</li> </ul>
HK/2010/06	<ul><li>Pile head breaking</li><li>Platform Disassembly</li><li>Sonic tube trimming</li></ul>	<ul> <li>To conform the installation and setting as in the silt screen and silt curtain deployment plan</li> <li>To space out noisy equipment and</li> </ul>

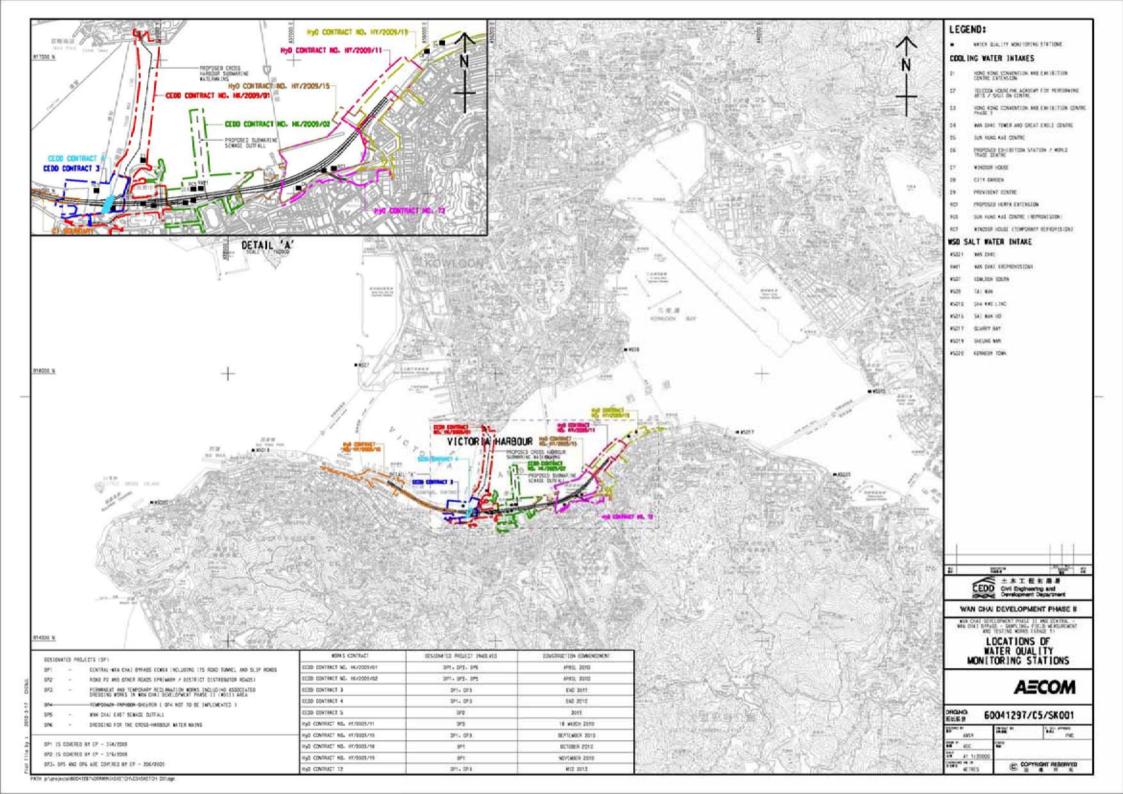
### **Lam Geotechnics Limited**

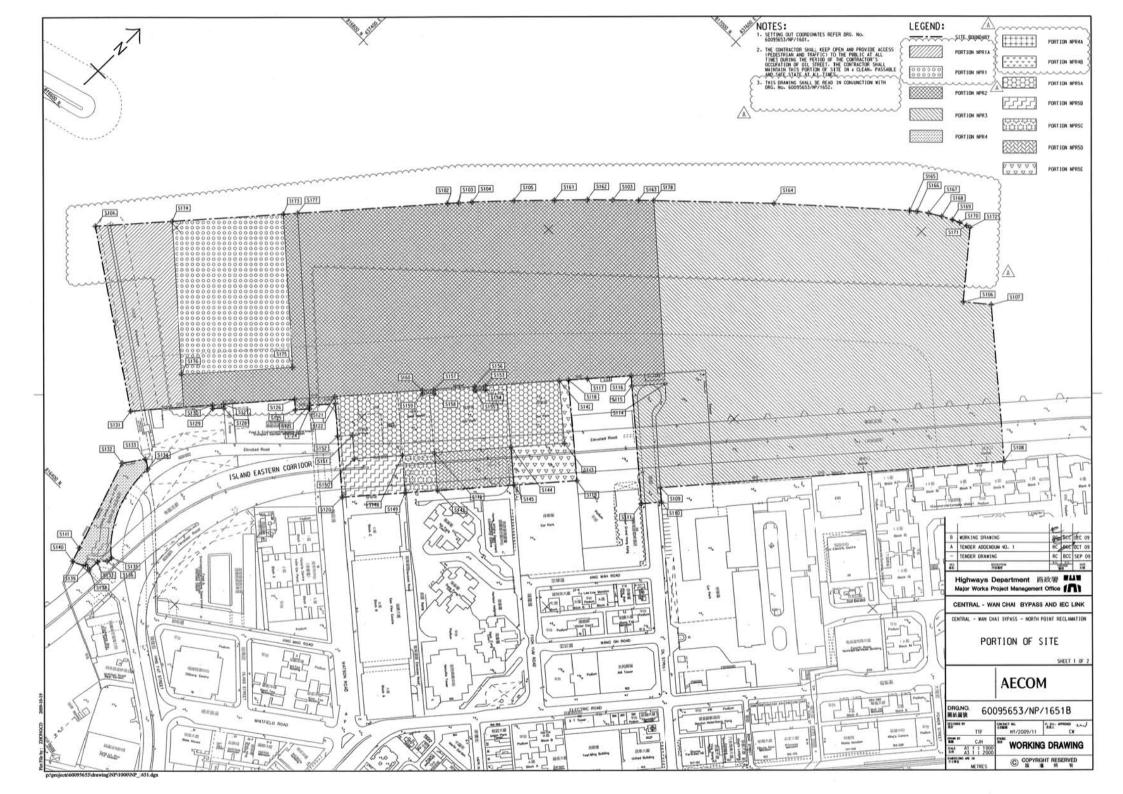
Contract No. HK/2011/07 Wanchai Development Phase II and Central-Wanchai Bypass Sampling, Field Measurement and testing Works (Stage 2) Monthly EM&A Report (September 2012)

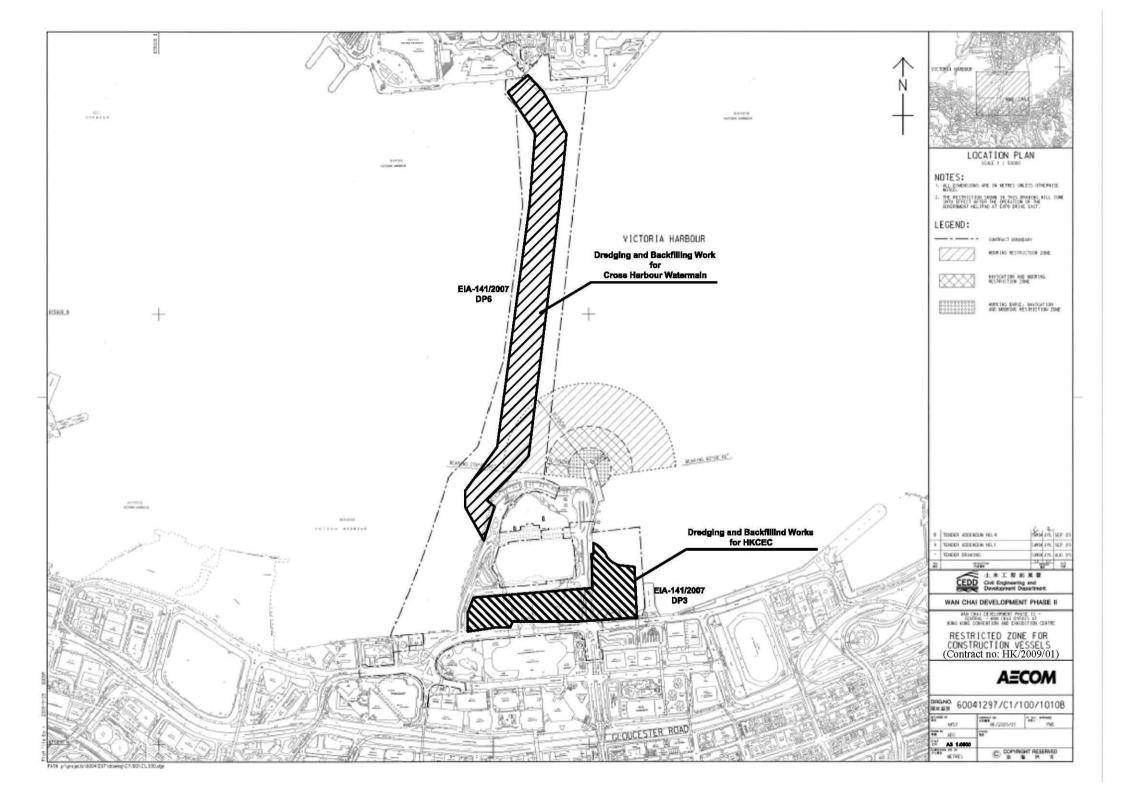
		commended Mitigation Measures
		position as far as possible from sensitive receiver.
	•	Daily visual inspection of silt screen and silt curtain to ensure its operation properly
Construction works for Box Culvert T Marine Piling Construction of 1500¢ drainage	•	To conform the installation and setting as in the silt screen and silt curtain deployment plan
	Culvert T Marine Piling	Construction works for Box Culvert T Marine Piling Construction of 1500\( \phi\) drainage

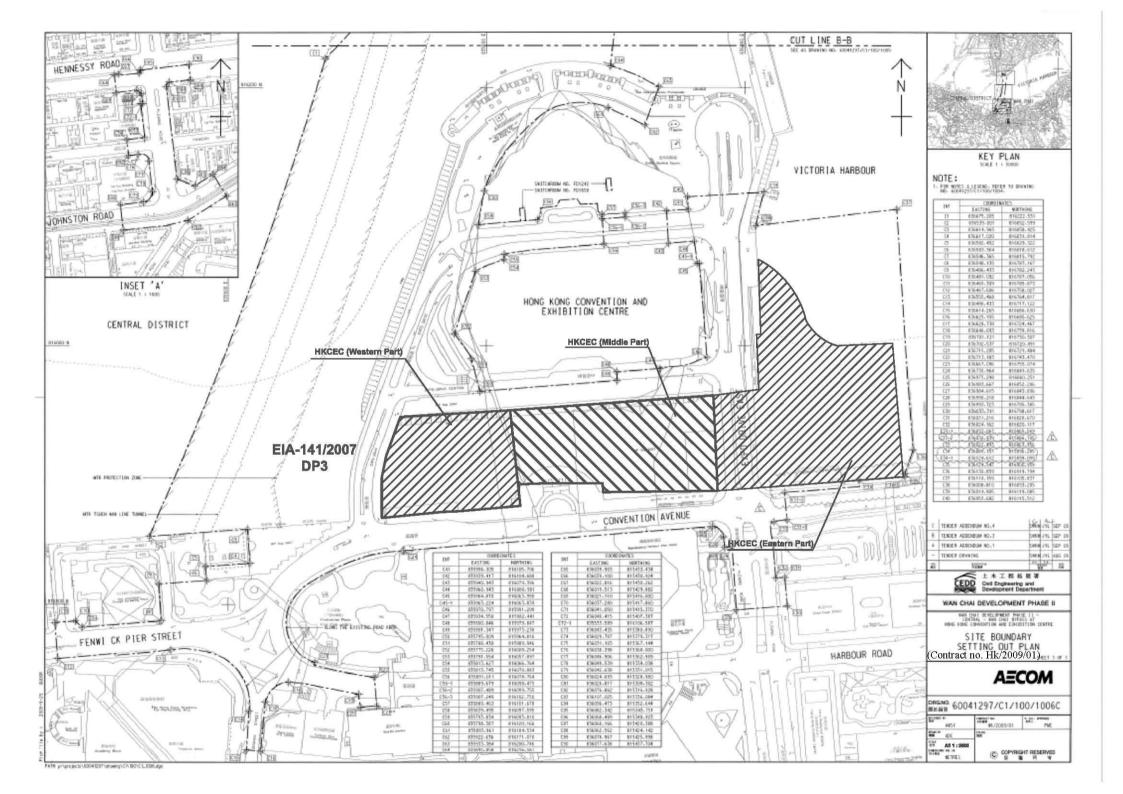
Figure 2.1

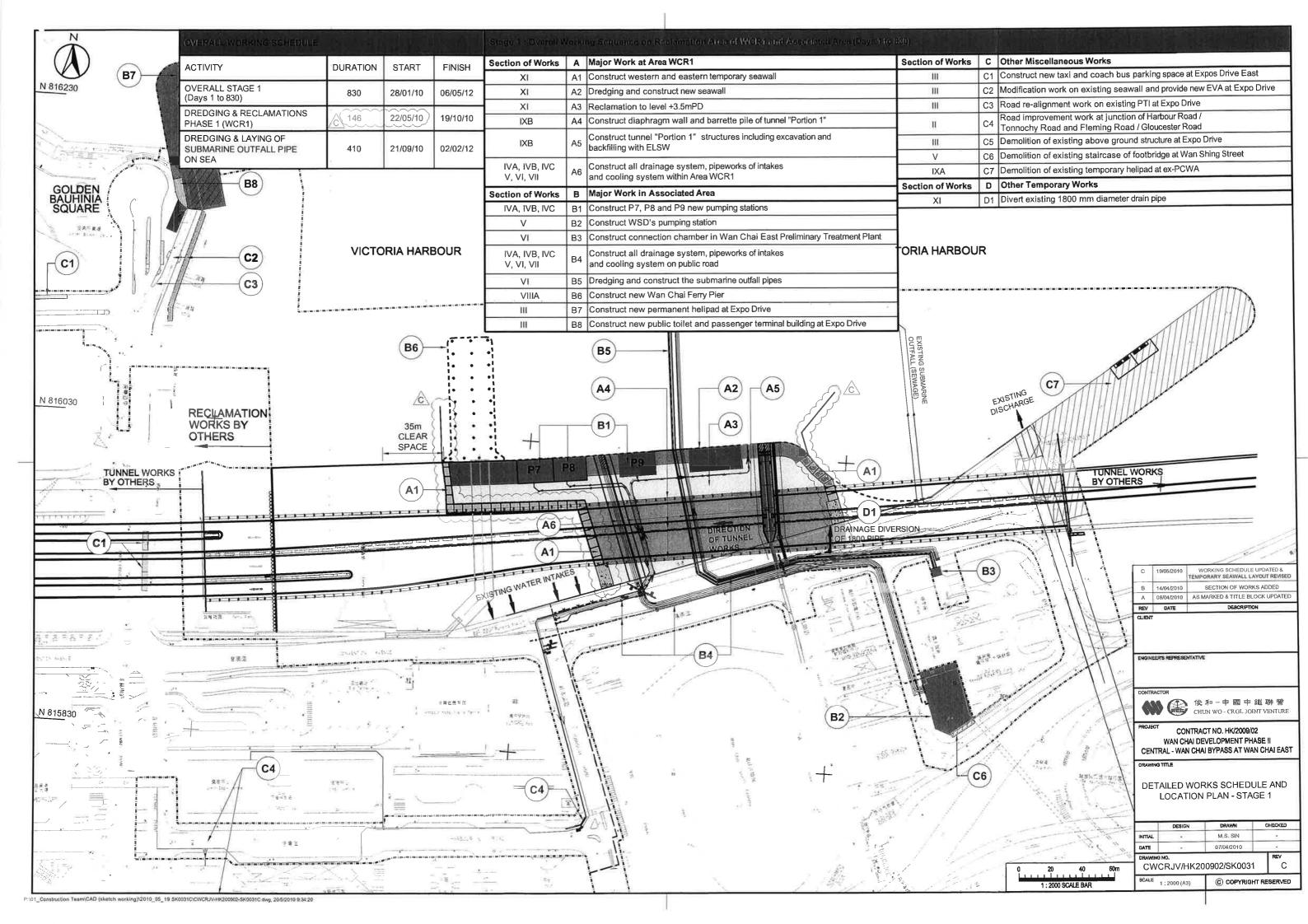
Project Layout

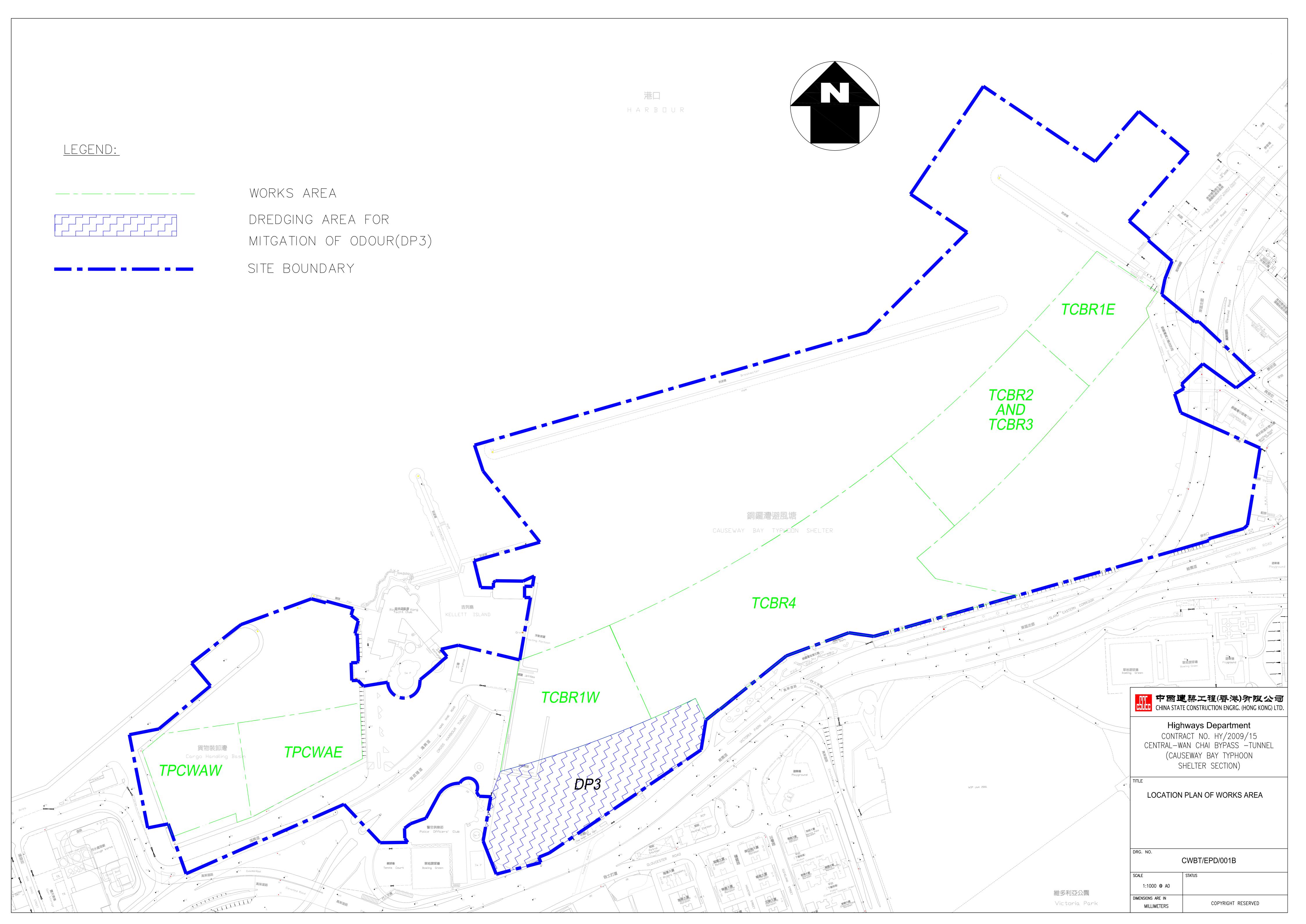


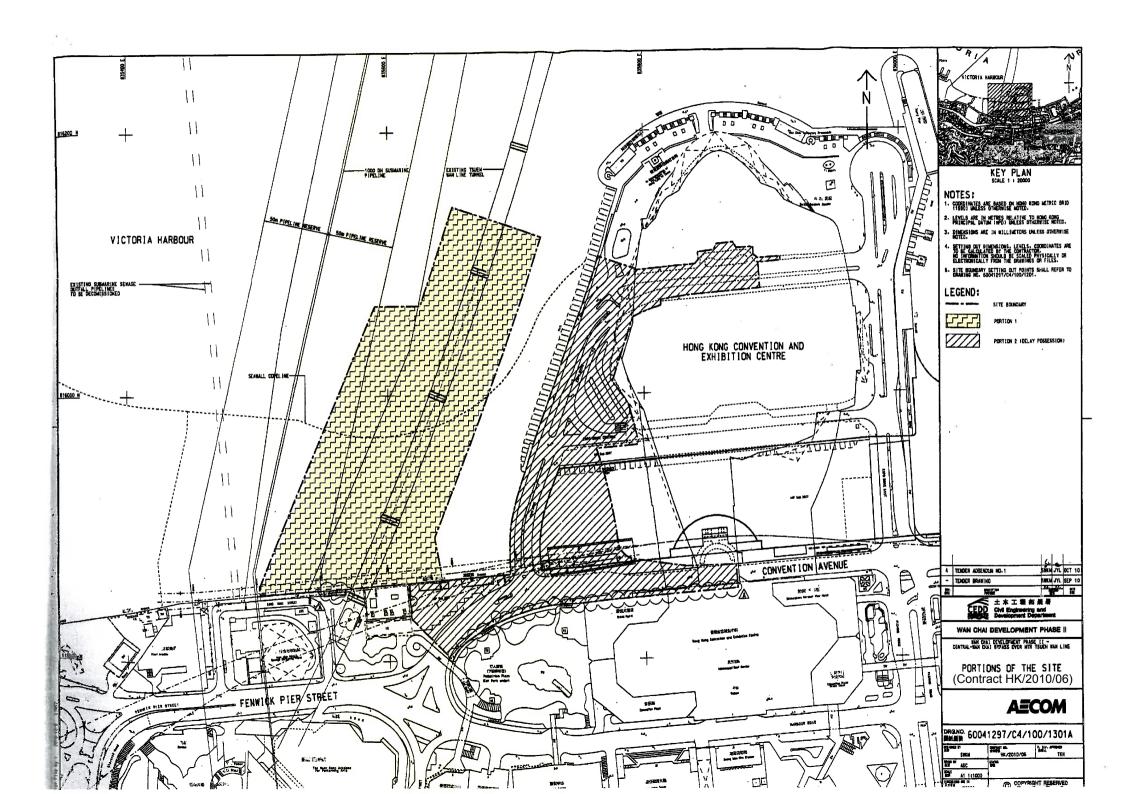






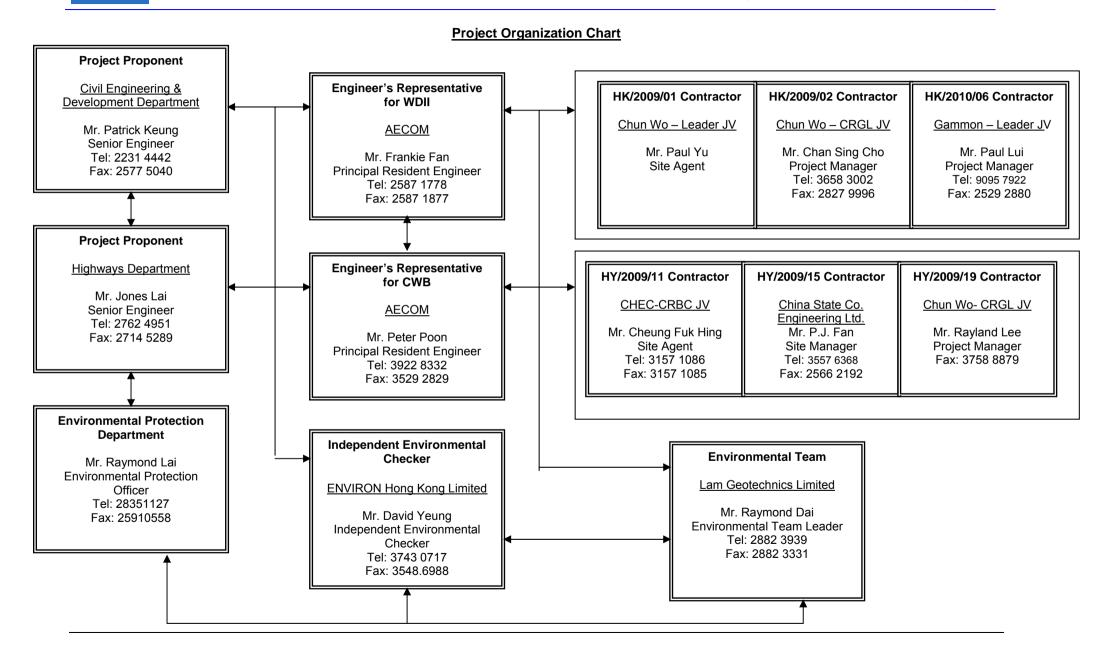






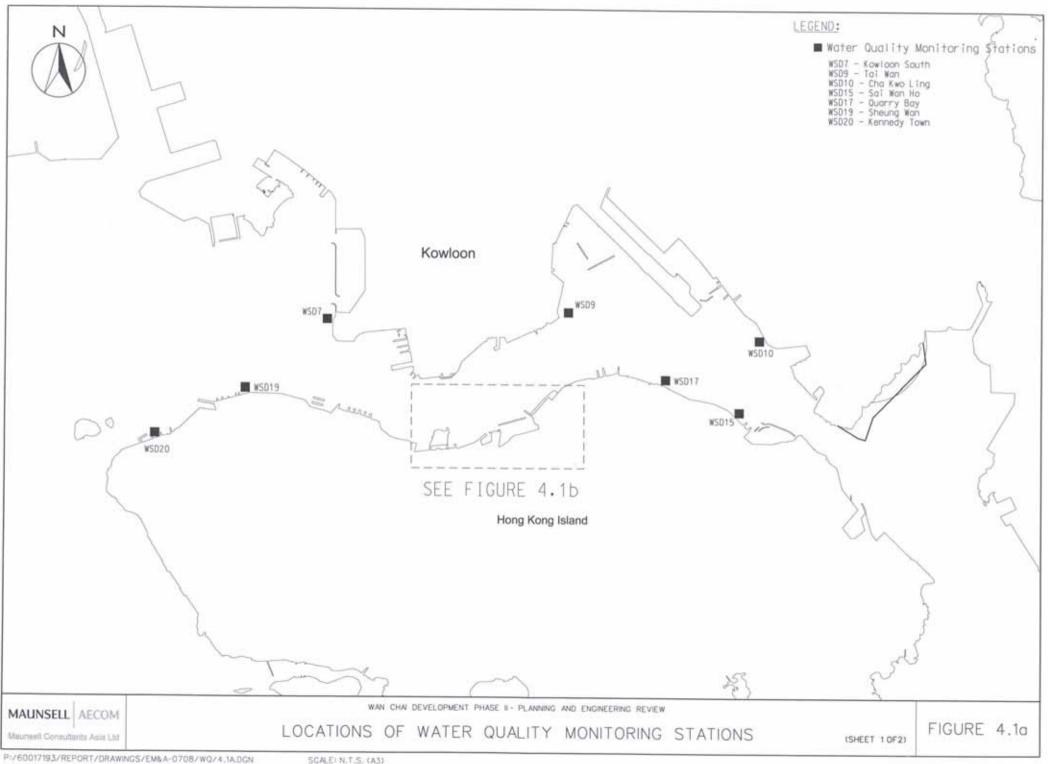
# Figure 2.2

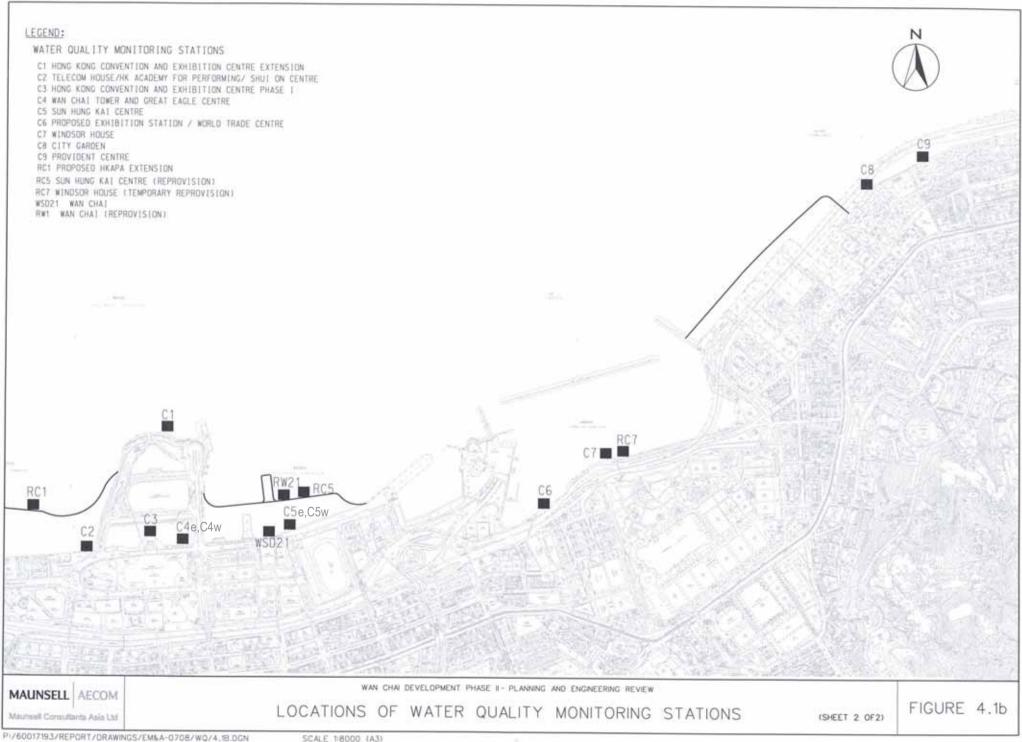
**Project Organization Chart** 

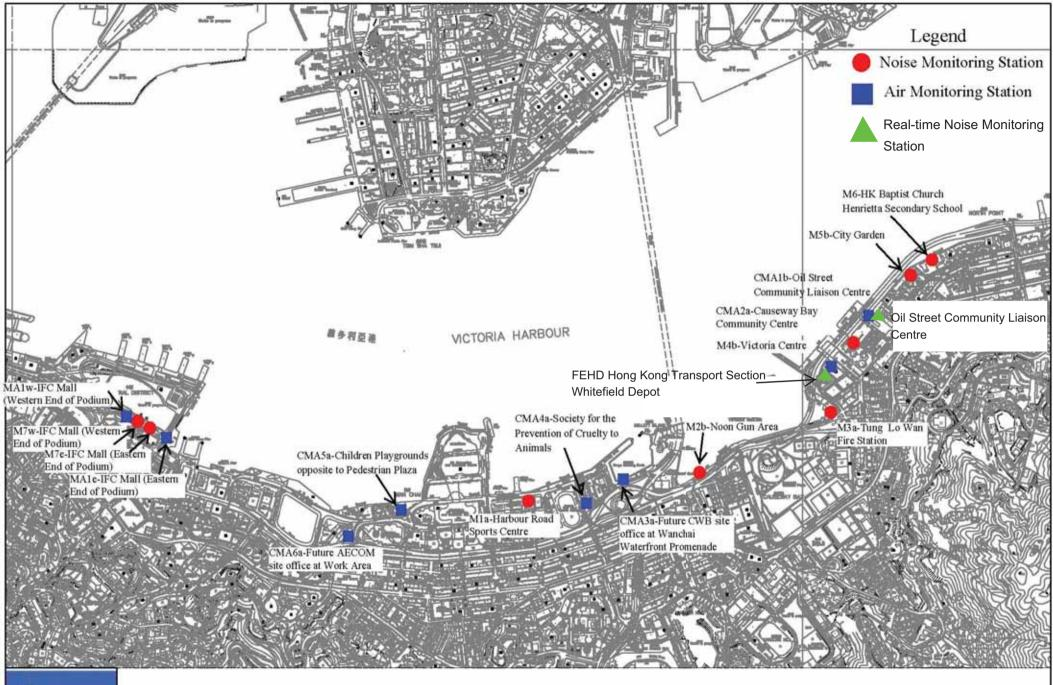


# Figure 2.3

**Locations of Monitoring Stations** 

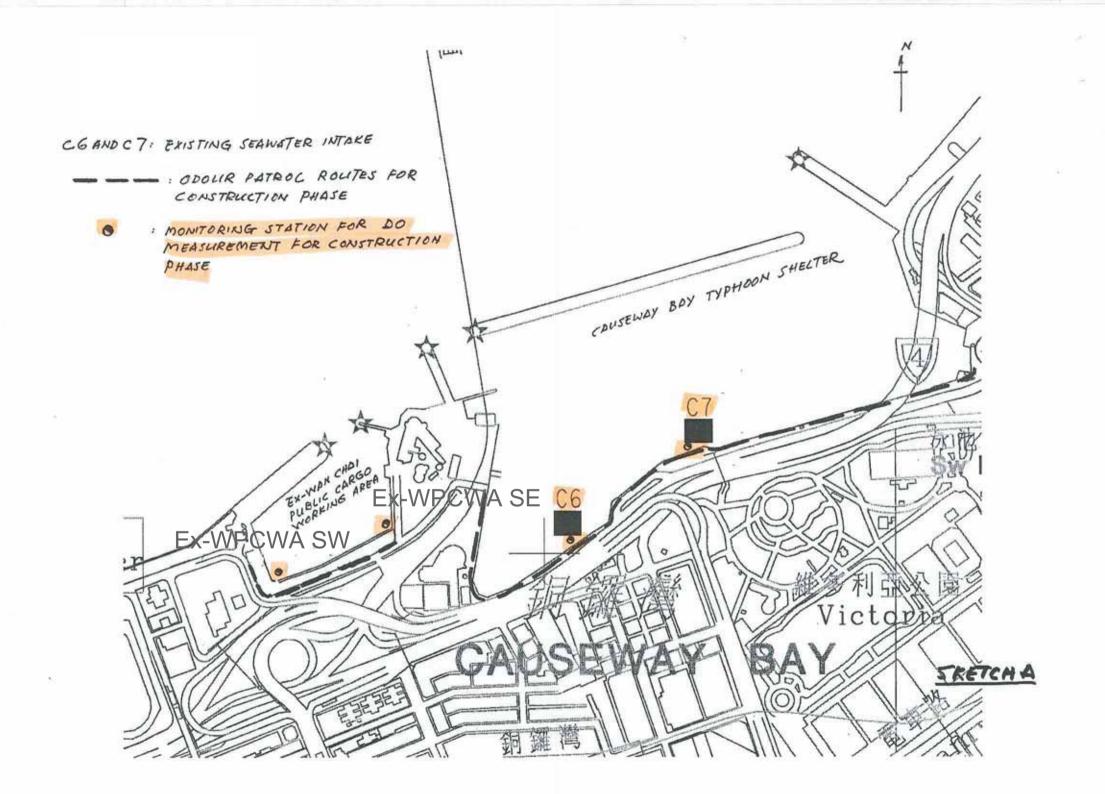


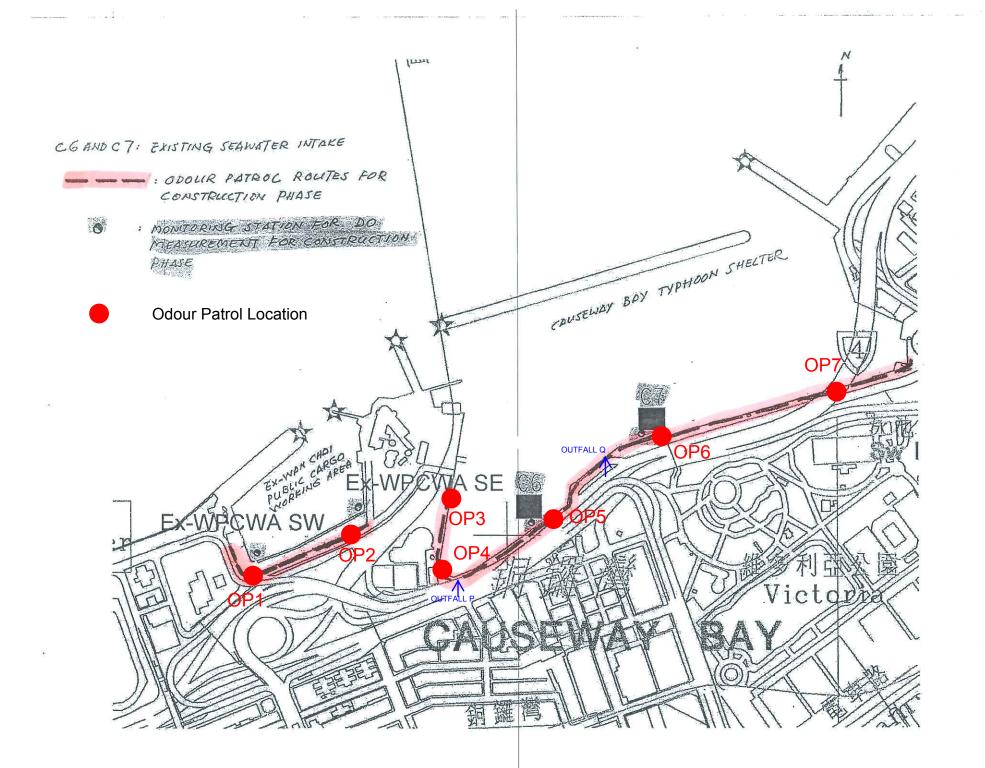


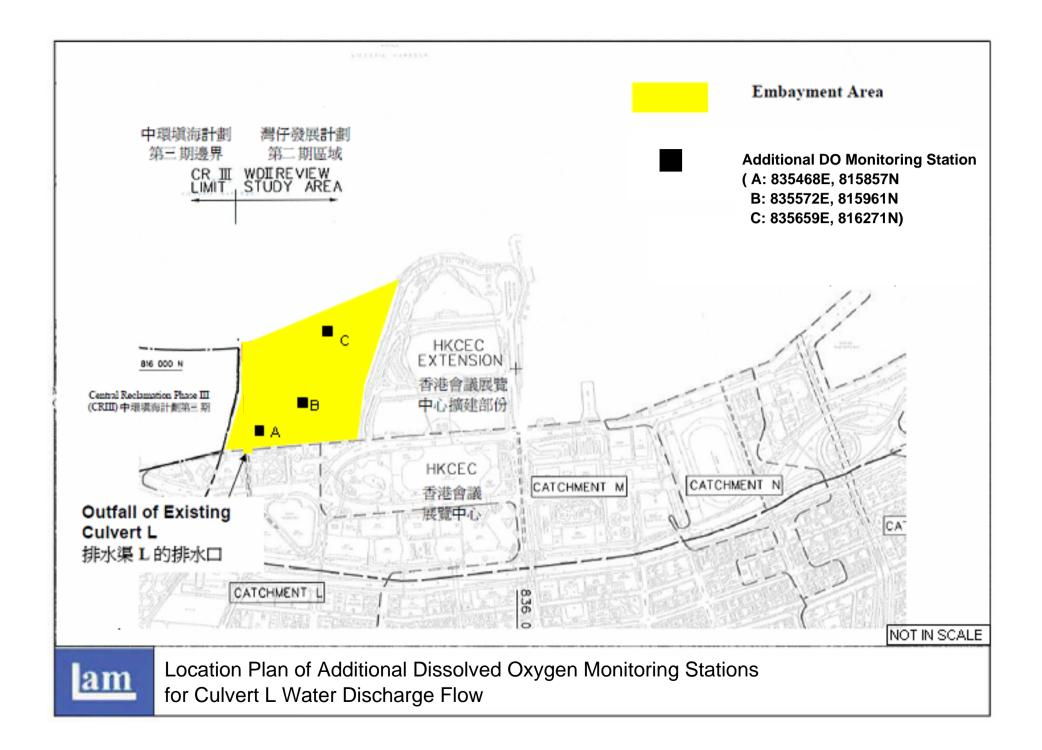


am

Location plan of Environmental Monitoring Stations







## Appendix 3.1

**Environmental Mitigation Implementation Schedule** 

Wan Chai Development Phase II and Central-Wanchai Bypass

- Sampling, Field Measurement and Testing Works (Stage 2)

Environmental Mitigation Implementation Schedule

#### Implementation Schedule for Air Quality Control

EIA Ref	Environmental Protection Measures / Mitigation Measures	Location / Timing	Implementation	Implementation Stages*				Relevant Legislation
		8	Agent	Des	C	o	Dec	and Guidelines
Constructio								
For the Who	ole Project							
S3.6.5	Four times a day watering of the work site with active operations.	Work site / during construction	Contractor		√			EIAO-TM
S3.8.1	Implementation of dust suppression measures stipulated in Air Pollution Control (Construction Dust) Regulation. The following mitigation measures, good site practices and a comprehensive dust monitoring and audit programme are recommended to minimise cumulative dust impacts.  Strictly limit the truck speed on site to below 10 km per hour and water spraying to keep the haul roads in wet condition;  Watering during excavation and material handling;  Provision of vehicle wheel and body washing facilities at the exit points of the site, combined with cleaning of public roads where necessary; and  Tarpaulin covering of all dusty vehicle loads transported to, from and between site locations.	Work site / during construction	Contractor		٨			

Appendix 3.1

Contract no. HK/2011/07

Wan Chai Development Phase II and Central-Wanchai Bypass

- Sampling, Field Measurement and Testing Works (Stage 2)

EIA Ref	Environmental Protection Measures / Mitigation Measures	Location / Timing	Implementation	Implementation Stages*				Relevant Legislation
2111111	22/10 omited in 1 occord in 1	Doewion, Timing	Agent	Des	C	0	Dec	and Guidelines
\$3.5.6	For the dredging activities carried out in the vicinity of Police Officers' Club, the dredging operation will be restricted to only 1 small close grab dredger to minimise the odour impact during the dredging activity. The dredging rate should be reduced as much as practicable for the area in close proximity to the Police Officers' Club. The sediments contain highly contaminated mud which may be disposed with the use of geosynthetic containers (details shall refer to Section 6), grab dredger has to be used for filling up the geosynthetic containers on barges. the dredging rate for the removal of the sediments at the south-west corner of the typhoon shelter shall be slowed down or restricted to specific non-popular hours in weekdays when it is necessary during construction.	Corner of CBTS/implementation of harbour-front enhancement	CEDD <u>1</u>		√			EIAO-TM
S3.8.8	Carry out dredging at the corner of CBTS to remove the sediment and clean the slime attached on the CBTS shoreline seawall	Corner of CBTS & CBTS shoreline seawall/implementation of harbour-front enhancement	CEDD <sup>2</sup>		√			EIAO-TM
Operation I	Phase	I	I	l	1	1	1	
For the Who	ole Project		·					·

<sup>&</sup>lt;sup>1</sup> CEDD will identify an implementation agent.

 $<sup>^{\</sup>rm 2}$  CEDD will identify an implementation agent.

Wan Chai Development Phase II and Central-Wanchai Bypass

- Sampling, Field Measurement and Testing Works (Stage 2)

EIA Ref	Environmental Protection Measures / Mitigation Measures	Location / Timing	Implementation	In	nplem Sta	entati ges*	on	Relevant Legislation
	Zarra ominina i i oceonom vicuom con vicuom co	Location, Timing	Agent	Des	C	0	Dec	and Guidelines
S3.10.2	Monthly (from July to September) monitoring of odour impacts, for a period of 5 years, is proposed during the operational phase of the Project to ascertain the effectiveness of the Enhancement Package over time, and to monitor any ongoing odour impacts at the ASRs.	Planned ASRs (CBTS Breakwater)/First 5-year period of operation phase	CEDD <sup>1</sup>			√		EIAO-TM
For DP1 - 0	CWB (Within the Project Boundary)							
S3.6.53 -	The design parameters of the East and Central Ventilation	East and Central	HyD			1		
S3.6.54	Buildings as set in Tables 3.10 and 3.11	Ventilation Buildings / During operation of the Trunk Road						
S3.10.2	Air quality monitoring for the operation performance of the East Ventilation Building and associated East Vent Shaft will be conducted.	East Vent Shaft / During operation of the East Ventilation Building and associated East Vent Shaft	HyD			1		EIAO-TM

• Des - Design, C - Construction, O - Operation, and Dec - Decommissioning

Appendix 3.1

Contract no. HK/2011/07

 $\label{thm:chain} \mbox{Wan Chai Development Phase II and Central-Wanchai Bypass}$ 

- Sampling, Field Measurement and Testing Works (Stage 2)

Monthly EM&A Report

#### Table A13.2 Implementation Schedule for Noise Control

Construction Phase	EIA Ref	<b>Environmental Protection Measures / Mitigation Measures</b>	Location / Timing	Implementation Agent	Des	1	entati ges* O	on Dec	Relevant Legislation and Guidelines
Constituction I mast	Constructio	n Phase							

Monthly EM&A Report

EIA Ref	Environmental Protection Measures / Mitigation Measures	Location / Timing	Implementation	In		entati ges*	on	Relevant Legislation
22.2.10.		Location / Tilling	Agent	Des	C	0	Dec	and Guidelines
S4.9.4	<ul> <li>Good Site Practice:</li> <li>Only well-maintained plant shall be operated on-site and plant shall be serviced regularly during the construction program.</li> <li>Silencers or mufflers on construction equipment shall be utilized and shall be properly maintained during the construction program.</li> <li>Mobile plant, if any, shall be sited as far away from NSRs as possible.</li> <li>Machines and plant (such as trucks) that may be in intermittent use shall be shut down between works periods or shall be throttled down to a minimum.</li> <li>Plant known to emit noise strongly in one direction shall, wherever possible, be orientated so that the noise is directed away from the nearby NSRs.</li> <li>Material stockpiles and other structures shall be effectively utilized, wherever practicable, in screening noise from onsite construction activities.</li> </ul>	Work Sites / During Construction	Contractor		\ \ \ \ \ \ \ \ \ \ \ \ \ \ \ \ \ \ \			EIAO-TM, NCO
For DP1 –	CWB (Within the Project Boundary)							

Appendix 3.1

Contract no. HK/2011/07

Wan Chai Development Phase II and Central-Wanchai Bypass

- Sampling, Field Measurement and Testing Works (Stage 2)

EIA Ref	Environmental Protection Measures / Mitigation Measures	Location / Timing	Implementation	In	nplem Sta	entati ges*	on	Relevant Legislation
		g	Agent	Des	C	О	Dec	and Guidelines
S4.8.5 S4.8.5	Use of quiet powered mechanical equipment, movable noise barrier and temporary noise barrier for the following tasks:  Slip road 8 tunnel  Construction of diaphragm wall and substructures of the tunnel approach ramp  Excavation  Construction of slabs  Backfill  Demolition and construction of substructures for the IEC  Demolition works of existing piers and crossheads of the marine section of the existing IEC  Use of PME grouping for the following tasks:  At-grade road construction  Substructure for IECL connection	Work Sites / During Construction	Contractor		V			EIAO-TM, NCO
	WDII Major Roads (Road P2)							
S4.8.3 – S4.8.4	Use of quiet powered mechanical equipment, movable noise barrier and temporary noise barrier for the following tasks:  Temporary road diversion Resurfacing At-grade roadwork	Work Sites / During Construction	Contractor		V			EIAO-TM, NCO
For DP3 -	Reclamation Works							
S4.8.3 – S4.8.4	Use of quiet powered mechanical equipment for the following task:  Filling behind seawall Seawall construction	Work Sites / During Construction	Contractor		V			EIAO-TM, NCO

Monthly EM&A Report

EIA Ref	Environmental Protection Measures / Mitigation Measures	Location / Timing	Implementation	Ir	nplem Sta	entati ges*	on	Relevant Legislation
	8		Agent	Des	C	0	Dec	and Guidelines
For DP5 –	Wan Chai East Sewage Outfall							
S4.8.3 – S4.8.4	Use of quiet powered mechanical equipment for the following tasks:  • Submarine pipelines (marine section)  Use of quiet powered mechanical equipment and movable noise barrier for the following tasks:  • Installation of a new pipeline (land section)	Work Sites / During Construction	Contractor		V			EIAO-TM, NCO
For DP6 -	Cross-Harbour Water Mains from Wan Chai to Tsim Sha Tsui							
S4.8.3 – S4.8.4	Use of quiet powered mechanical equipment for the following tasks:  • Submarine pipelines (marine section) •	Work Sites / During Construction	Contractor		1			EIAO-TM, NCO

Appendix 3.1

Contract no. HK/2011/07

Wan Chai Development Phase II and Central-Wanchai Bypass

- Sampling, Field Measurement and Testing Works (Stage 2)

EIA Ref	Environmental Protection Measures / Mitigation Measures	Location / Timing	Implementation	In		entati ges*	on	Relevant Legislation and Guidelines
			Agent	Des	C	0	Dec	
Operation 1	Phase							
For DP1 -	CWB (Within the Project Boundary)							

Monthly EM&A Report

EIA Ref	Environmental Protection Measures / Mitigation Measures	Location / Timing	Implementation	Ir	nplem Sta	entati ges*	on	Relevant Legislation
			Agent	Des	C	О	Dec	and Guidelines
S4.8.14 – S4.8.18	For Existing NSRs     about 235m length of noise semi-enclosure with transparent panel covering the westbound slip road from the IEC     about 230m length of noise semi-enclosure with transparent panel covering the main carriageways (eastbound and westbound) of the CWB and IEC     about 135m length of 5.5m high cantilevered noise barrier with 3m cantilever inclined at 45° with transparent panel on the eastbound slip road to the IEC     about 95m length of 5.5m high cantilevered noise barrier with 1m cantilever inclined at 45° with transparent panel	Near North Point / Before commencement of operation of road project	HyD	√ √	√	√		EIAO-TM
	on the eastbound slip road to the IEC  about 350m length of 3.5m high vertical noise barrier with transparent panel on the eastbound slip road to the IEC  low noise road surfacing for the trunk road (except tunnel section and beneath the landscaped deck at the eastern portal area) with speed limit of 70 km/hour  For Future/Planned NSRs  about 265m length of noise semi-enclosure with transparent panel covering the westbound slip road from the IEC	In between the Electric Centre (next to City Garden) and CDA(1) site / Before occupation of Planned NSRs in CDA and CDA(1) sites.	HyD	√	√#			

Appendix 3.1

Contract no. HK/2011/07

Wan Chai Development Phase II and Central-Wanchai Bypass

- Sampling, Field Measurement and Testing Works (Stage 2)

EIA Ref	Environmental Protection Measures / Mitigation Measures	Location / Timing	Implementation	In	nplem Sta		on	Relevant Legislation
		g	Agent	Des	C	О	Dec	and Guidelines
	• The openable windows of the temple, if any, should be	Near Causeway Bay Fire	Project	1				
	orientated so as to avoid direct line of sight to the existing	Station / During detailed	Proponent for					
	Victoria Park Road as far as practicable.	design of the re-	the					
		provisioned Tin Hau	re-provisioned					
		Temple	Tin Hau Temple					

<sup>\*</sup> Des - Design, C - Construction, O - Operation, and Dec - Decommissioning

<sup>#</sup> Only the steel frame for this section of noise semi-enclosure would be erected in advance during the construction of the westbound slip road.

Table A13.3 Implementation Schedule for Water Quality Control

EIA Ref	Environmental Protection Measures / Mitigation Measures	Location /	Implementation	Implementation Stages*				Relevant Legislation
LIII KCI	Environmental Protection Measures / Mitigation Measures	Timing	Agent	Des	C	0	Dec	and Guidelines
Construction	on Phase							
For DP3 - Boundary)	Reclamation Works, DP5 (Wan Chai East Sewage Outfall), DP6 (Cross-Harbo	our Water Mains	from Wan Chai to T	sim Sh	a Tsu	i), DP	1 – CW	B (within the Project
S5.8	A phased reclamation approach is planned for the WDII. Containment of fill within each of the reclamation phases by seawalls is proposed, with the seawall constructed first (above high water mark) with filling carried out behind the completed seawalls. Any gaps that may need to be provided for marine access will be shielded by silt curtains to control sediment plume dispersion away from the site. Filling for seawall construction should be carried out behind the silt curtain	Work site / During the construction period	Contractor		√			EIAO-TM, WPCO
S5.8	Dredging shall be carried out by closed grab dredger for the following works:  Seawall construction in all the reclamation areas;  Construction of the CWB Tunnel  Construction of the proposed WSD water mains; and  Construction of the proposed Wan Chai East sewage outfall pipelines.	Work site / During the construction period	Contractor		1			EIAO-TM, WPCO
S5.8, Figure 5.3	Dredging for the Wan Chai East sewage outfall pipelines shall not be carried out concurrently with the following activities:  Dredging along the proposed cross-harbour water mains;  Dredging along the seawall in the Wan Chai Reclamation (WCR) zone (area between HKCEC Extension and PCWA).	Work site / During the construction period	Contractor		V			EIAO-TM, WPCO

Appendix 3.1

Contract no. HK/2011/07

Wan Chai Development Phase II and Central-Wanchai Bypass

- Sampling, Field Measurement and Testing Works (Stage 2)

EIA Ref	Environmental Prot	tection Measures / N	Aitigation	ı Measures		Location /	Implementation	Ir	nplem Sta	entati ges*	ion	Relevant Legislation
						Timing	Agent	Des	C	О	Dec	and Guidelines
S5.8	The water body behind the temporary reclamations within the Causeway Bay typhoon shelter shall not be fully enclosed.		Work site / During the construction period	Contractor		√			EIAO-TM, WPCO			
S5.8	As a mitigation meas within the tempor impermeable barrier	ary embayment be	tween C	RIII and	HKCEC1, an	Work site / During the construction	Contractor		<b>√</b>			EIAO-TM, WPCO
	the HKCEC1 commodischarge flows from contractor will ma	and extending down to the seabed, will be erected by the contractor before the HKCEC1 commences. The barrier will channel the stormwater discharge flows from Culvert L to the outside of the embayment. The contractor will maintain this barrier until the reclamation works in HKCEC2W are carried out and the new Culvert L extension is constructed.			period							
S5.8, Figure 5.3	The total dredging rates in each of the marine works zones shall not be more than the maximum production rates stated in the table below. These are the production rates without considering the effect of silt curtain.			Work site / During the construction period	Contractor		<b>V</b>			EIAO-TM, WPCO		
	Reclama	tion Area										
	Duadaina along saguall	per day)										
		Dredging along seawall or breakwater   North Point Shoreline Zone (NPR)   6,000   375   42,000										
	Causeway Bay	TBW	1,500	94	10,500							
	Shoreline Zone	TCBR	6,000	375	42,000							
	PCWA Zone		5,000	313	35,000							

Monthly EM&A Report

EIA Ref	Environmental Protection Measures / Mitigation Measures	Location /	Implementation	In		entati ges*	Relevant Legislation	
		Timing	Agent	Des	C	О	Dec	and Guidelines
	Wan Chai Shoreline Zone (WCR)         6,000         375         42,000           HKCEC Shoreline Zone (HKCEC)         HKCEC Stage 1 & 3         1,500         94         10,500           (HKCEC)         HKCEC Stage 2         6,000         375         42,000           Cross Harbour Water Mains         1,500         94         10,500           Wan Chai East Submarine Sewage Pipeline         1,500         94         10,500							
	Note: 1,500 m <sup>3</sup> per day shall be applied for construction of the western seawall of WCR1.							
S5.8, Figure 5.3	Dredging along the seawall at WCR1 shall be undertaken initially at 1,500m³ per day for construction of the western seawall (which is in close proximity of the WSD intake), followed by partial seawall construction at the western seawall (above high water mark) to protect the adjacent intakes as much as possible from further dredging activities.	Work site / During the construction period	Contractor		1			EIAO-TM, WPCO
S5.8, Figure 5.3	For dredging within the Causeway Bay typhoon shelter, seawall shall be partially constructed to protect the nearby seawater intakes from further dredging activities. For example, at TCBRIW, the southern and eastern seawalls shall be constructed first (above high water mark) so that the seawater intakes at the inner water would be protected from the impacts from the remaining dredging activities along the northern boundary.	Work site / During the construction period	Contractor		√			EIAO-TM, WPCO
S5.8, Figure 5.3	Silt curtains shall be deployed around the closed grab dredgers during seawall dredging and seawall trench filling in the areas of HKCEC, WCR, TCBR and NP.	Work site / During the construction period	Contractor		1			EIAO-TM, WPCO
S5.8, Figure 5.3	Silt screens shall be applied to seawater intakes at interim construction stages as stated below:    Interim Construction   Location of Applications	Work site / During the construction period	Contractor		1			EIAO-TM, WPCO

Appendix 3.1

Contract no. HK/2011/07

Wan Chai Development Phase II and Central-Wanchai Bypass

- Sampling, Field Measurement and Testing Works (Stage 2)

EIA Ref	Environmental Protection Measures / Mitigation Measures	Location /	Implementation	In	nplem Sta	entati ges*	Relevant Legislation	
	<b>S</b>	Timing	Agent	Des	C	О	Dec	and Guidelines
	TBW, NP and Water Mains Zone    Convention and Exhibition Centre Phase I, Telecon House / HK Academy for Performing Arts / Shun Or Centre, Wan Chai Tower / Revenue Tower Immigration Tower and Sun Hung Kai Centre   Scenario 2B in late 2009/2010 with concurrent dredging activities at Sewage Pipelines Zone and TCBR.   Convention and Exhibition Centre Phase I, Telecon House / HK Academy for Performing Arts / Shun Or Centre, Wan Chai Tower / Revenue Tower Immigration Tower and Sun Hung Kai Centre (Cooling water intakes at Sheung Wan, Wan Chai Cooling water intakes for Queensway Governmen Offices, Excelsior Hotel, World Trade Centre and Windsor House.							
	Scenario 2C in 2011 with concurrent dredging activities at HKCEC and TCBR.  WSD saltwater intakes at Sheung Wan and Reprovisioned WSD Wan Chai saltwater intake.  Cooling water intakes for MTR South, Excelsio Hotel & World Trade Centre and reprovisioned Windsor House.							
S5.8	Other mitigation measures include:  • mechanical grabs, if used, shall be designed and maintained to avoid spillage and sealed tightly while being lifted. For dredging of any contaminated mud, closed watertight grabs must be used;  • all vessels shall be sized so that adequate clearance is maintained between	construction period	Contractor		1			ProPECC PN 1/94; WPCO (TM-DSS)
	vessels and the seabed in all tide conditions, to ensure that und turbidity is not generated by turbulence from vessel movement propeller wash;  • all hopper barges and dredgers shall be fitted with tight fitting seals	or						
	their bottom openings to prevent leakage of material;  construction activities shall not cause foam, oil, grease, scum, litter other objectionable matter to be present on the water within the site dumping grounds;	or						
	loading of barges and hoppers shall be controlled to prevent splashing dredged material into the surrounding water. Barges or hoppers shall n be filled to a level that will cause the overflow of materials or pollut- water during loading or transportation; and	ot						

EIA Ref	Environmental Protection Measures / Mitigation Measures	Location /	Implementation Agent	In		entati ges*	Relevant Legislation	
		Timing		Des	C	О	Dec	and Guidelines
	before commencement of the reclamation works, the holder of Environmental Permit has to submit plans showing the phased construction of the reclamation, design and operation of the silt curtain.							
S5.8	Silt screens are recommended to be deployed at the seawater intakes during the reclamation works period. Installation of silt screens at the seawater intake points may cause a potential for accumulation and trapping of pollutants, floating debris and refuse behind the silt screens and may lead to potential water quality deterioration at the seawater intake points. Major sources of pollutants and floating refuse include the runoff and storm water discharges from the nearby coastal areas. As a mitigation measure to avoid the pollutant and refuse entrapment problems and to ensure that the impact monitoring results are representative, regular maintenance of the silt screens and refuse collection shall be performed at the monitoring stations at regular intervals on a daily basis. The Contractor shall be responsible for keeping the water behind the silt screen free from floating rubbish and debris during the impact monitoring period.	Work site / During the construction period	Contractor		√			EIAO-TM, WPCO

Appendix 3.1

Contract no. HK/2011/07 Wan Chai Development Phase II and Central-Wanchai Bypass

- Sampling, Field Measurement and Testing Works (Stage 2)

EIA Ref	Environmental Protection Measures / Mitigation Measures	Location /	Implementation	In		entati ges*	Relevant Legislation	
22.7.10.7	Zinyi olimetikii 1 tottettoi intensii es / intensii es	Timing	Agent	Des	C	0	Dec	and Guidelines
\$5.8	Dredging of contaminated mud is recommended as a mitigation measures for control of operational odour impact from the Causeway Bay typhoon shelter. In recognition of the potential impacts caused by dredging activities close to the seawater intakes, only I small close grab dredger shall be operated within the typhoon shelter (for the dredging to mitigate odour impact) at any time to minimize the potential impact. Double silt curtains shall be deployed to fully enclose the closed grab dredger during the dredging operation. In addition, an impermeable barrier, suspended from a floating boom on the water surface and extended down to the seabed, shall be erected to isolate the adjacent intakes as much as possible from dredging activities. For example, if dredging is to be carried out at the southwest corner of the typhoon shelter, physical barriers shall be erected to west of the cooling water intake for Excelsior Hotel so that the intake would be shielded from most of the Sgenerated from the dredging operation to the west of the intake. For area in close proximity of the cooling water intake point, the dredging rate shall be reduced as much as practicable. Site audit and water quality monitoring shall be carried out at the seawater intakes during the dredging operations. Daily monitoring of SS at the cooling water intake shall be carried out, and 24 hour monitoring of turbidity at the intakes shall be implemented during the dredging activities. If the monitoring results indicate that the dredging operation has caused significant changes in water quality conditions at the seawater intakes, appropriate actions shall be taken to stop the dredging and mitigation measures such as slowing down the dredging rate shall be implemented.	Causeway Bay typhoon shelter/Imple mentation of harbour-front enhancement.	CEDD <u>3</u>		1			WPCO

Monthly EM&A Report

EIA Ref	Fr	nvironmental Protection Measures / Mitigation Measures	Location /	Implementation	In		entati ges*	on	Relevant Legislation
LIA KU	Li	ivitolimental Protection (vicasures / ivitigation (vicasures	Timing	Agent	Des	C	0	Dec	and Guidelines
For the Wh	ole .	Project					•		
S5.8	•	Construction Runoff and Drainage	Work site	Contractor		<b>V</b>			ProPECC PN 1/94; WPCO (TM-DSS)
	•	use of sediment traps, wheel washing facilities for vehicles leaving the site, and adequate maintenance of drainage systems to prevent flooding and overflow;	/ During the constructi on period						wico (im-bss)
	•	Permanent drainage channels shall incorporate sediment basins or traps and baffles to enhance deposition rates. The design of efficient silt removal facilities shall be based on the guidelines in Appendix A1 of ProPECC PN 1/94;							
	•	a sediment tank constructed from pre-formed individual cells of approximately 6 - 8 m3 capacity can be used for settling ground water prior to disposal;							
	•	oil interceptors shall be provided in the drainage system for the tunnels and regularly cleaned to prevent the release of oils and grease into the storm water drainage system after accidental spillages. The interceptor shall have a bypass to prevent flushing during periods of heavy rain;							
	•	precautions and actions to be taken when a rainstorm is imminent or forecast, and during or after rainstorms. Particular attention shall be paid to the control of any silty surface runoff during storm events;							
	•	on-site drainage system shall be installed prior to the commencement of other construction activities. Sediment traps shall be installed in order to minimise the sediment loading of the effluent prior to discharge;							
	•	All temporary and permanent drainage pipes and culverts provided to facilitate runoff discharge shall be adequately designed for the controlled release of storm flows. All sediment control measures shall be regularly inspected and maintained to ensure proper and efficient operation at all times and particularly following rain storms. The temporarily diverted drainage shall be reinstated to its original condition when the construction work is finished or the temporary diversion is no longer							

 $<sup>^{\</sup>rm 3}$  CEDD will identify an implementation agent.

Appendix 3.1

Contract no. HK/2011/07

Wan Chai Development Phase II and Central-Wanchai Bypass

- Sampling, Field Measurement and Testing Works (Stage 2)

EIA Ref	Environmental Protection Measures / Mitigation Measures	Location /	Implementation	In		entati ges*	Relevant Legislation	
	8	Timing	Agent	Des	C	О	Dec	and Guidelines
	required.							
	All fuel tanks and store areas shall be provided with locks and be sited on sealed areas, within bunds of a capacity equal to 110% of the storage capacity.							
	Minimum distances of 100 m shall be maintained between the storm water discharges and the existing or planned WSD flushing water intakes during construction phase.							
S5.8	Sewage from Construction Work Force  Construction work force sewage discharges on site shall be connected to the existing trunk sewer or sewage treatment facilities. The construction sewage shall be handled by portable chemical toilets prior to the commission of the on-site sewer system. Appropriate numbers of portable toilets shall be provided by a licensed contractor to serve the large number of construction workers over the construction site. The Contractor shall also be responsible for waste disposal and maintenance practices.	Work site / During the construction period	Contractor		1			ProPECC PN 1/94; WPCO (TM-DSS)
S5.8	Floating Debris and Refuse  Collection and removal of floating refuse shall be performed at regular intervals on a daily basis. The contractor shall be responsible for keeping the water within the site boundary and the neighbouring water free from rubbish.	Work site and adjacent water / During the construction period.	Contractor		1			WPCO

Monthly EM&A Report

EIA Ref	Environmental Protection Measures / Mitigation Measures	Location /	Implementation	In	nplem Sta	entati ges*	on	Relevant Legislation
2111101	23. To the total of the total o	Timing	Agent	Des	C	o	Dec	and Guidelines
\$5.8	Storm Water Discharges  Minimum distances of 100 m shall be maintained between the existing or planned stormwater discharges and the existing or planned WSD flushing water intakes.	Work site and adjacent water / During the design and construction period.	Contractor	<b>V</b>	V			WPCO
Operation	Phase	I.	l.		1		1	<u>I</u>
	B (within the Project Boundary)							
\$5.8	For the operation of CWB, a surface water drainage system would be provided to collect road runoff. The following operation stage mitigation measures are recommended to ensure road runoff would comply with the TM under the WPCO:  • The drainage from tunnel sections shall be directed through petrol interceptors to remove oil and grease before being discharged to the nearby foul water manholes.	CWB/During design and operational period	HyD/TD <sup>3</sup>	√ 		√		WPCO
	Petrol interceptors shall be regularly cleaned and maintained in good working condition.							
	Oily contents of the petrol interceptors shall be properly handled and disposed of, in compliance with the requirements of the Waste Disposal Ordinance.							
	Sewage arising from ancillary facilities of CWB (for examples, car park,							

Appendix 3.1

Contract no. HK/2011/07

Wan Chai Development Phase II and Central-Wanchai Bypass

- Sampling, Field Measurement and Testing Works (Stage 2)

EIA Ref	Environmental Protection Measures / Mitigation Measures	Location /	Implementation Agent	In		entatio	on	Relevant Legislation
	Zana omitoria a control a	Timing		Des	C	О	Dec	and Guidelines
	control room, ventilation and administration buildings and tunnel portals) shall be connected to public sewerage system. Sufficient capacity in public sewerage shall be made available to the proposed facilities.  • Road drainage shall also be provided with adequately designed silt trap to minimize discharge of silty runoff.  • The design of the operational stage mitigation measures for CWB shall take into account the guidelines published in ProPECC PN 5/93 "Drainage Plans subject to Comment by the EPD." All operational discharges from the CWB into drainage or sewerage systems are required to be licensed by EPD under the WPCO.							

<sup>\*</sup> Des - Design, C - Construction, O - Operation, and Dec - Decommissioning

 $<sup>^{3}\,\</sup>mathrm{if}$  employ Management, Operation and Maintenance (MOM) Contract

Table A13.4 Implementation Schedule for Waste Management

EIA Ref	Environmental Protection Measures / Mitigation Measures	Location / Timing	Implementation	Implementation Stages*			on	Relevant Legislation
		b	Agent	Des	C	О	Dec	and Guidelines
Construction	on Phase							
For DP3 -	Reclamation Works							
S6.7.2	Marine Sediments  The dredged marine sediments would be loaded onto barges, transported to and disposed of at the designated disposal sites at South of Cheung Chau, East of Ninepin, East of Tung Lung Chau, South of Tsing Yi or East of Sha Chau to be allocated by the MFC depending on their level of contamination or at other disposal sites after consultation with the MFC and EPD. In accordance with the ETWB TCW No. 34/2002, the contaminated material must be dredged and transported with great care. The mitigation measures recommended in Section 5 of the EIA Report shall be incorporated. The dredged contaminated sediment must be effectively isolated from the environment upon final disposal and shall be disposed of at the Type 2 confined marine disposal contaminated mud pit.	Work site / During the construction period	Contractor		√ 			ETWB TCW No. 34/2002
S6.7.3	Based on the biological screening results, the Category H (>10xLCEL) sediment which failed the biological testing would require Type 3 special disposal. The volume of Category H sediment from the Causeway Bay typhoon shelter which would require special disposal arrangements is estimated to be approximately 0.05 Mm³. A feasible containment method is proposed whereby the dredged sediments are sealed in geosynthetic containers and, at the disposal site, the containers would be dropped into the designated contaminated mud pit where they would be covered by further mud disposal and later by the mud pit capping, thereby meeting the requirements for fully confined mud disposal.							

Appendix 3.1

Contract no. HK/2011/07

Wan Chai Development Phase II and Central-Wanchai Bypass

- Sampling, Field Measurement and Testing Works (Stage 2)

Environmental Protection Measures / Mitigation Measures	Location / Timing	Implementation	In			Relevant Legislation	
		Agent	Des	C	О	Dec	and Guidelines
It will be the responsibility of the Contractor to satisfy the appropriate authorities that the contamination levels of the marine sediment to be dredged have been analysed and recorded. According to the ETWB TCW No. 34/2002, this will involve the submission of a formal Sediment Quality Report to the DEP, at least 3 months prior to the dredging contract being tendered							
During transportation and disposal of the dredged marine sediments requiring Type 1 and Type 2 disposal, the following measures shall be taken to minimise potential impacts on water quality:  Bottom opening of barges shall be fitted with tight fitting seals to prevent leakage of material. Excess material shall							
	appropriate authorities that the contamination levels of the marine sediment to be dredged have been analysed and recorded. According to the ETWB TCW No. 34/2002, this will involve the submission of a formal Sediment Quality Report to the DEP, at least 3 months prior to the dredging contract being tendered  During transportation and disposal of the dredged marine sediments requiring Type 1 and Type 2 disposal, the following measures shall be taken to minimise potential impacts on water quality:  Bottom opening of barges shall be fitted with tight fitting seals to prevent leakage of material. Excess material shall	It will be the responsibility of the Contractor to satisfy the appropriate authorities that the contamination levels of the marine sediment to be dredged have been analysed and recorded. According to the ETWB TCW No. 34/2002, this will involve the submission of a formal Sediment Quality Report to the DEP, at least 3 months prior to the dredging contract being tendered  During transportation and disposal of the dredged marine sediments requiring Type 1 and Type 2 disposal, the following measures shall be taken to minimise potential impacts on water quality:  Bottom opening of barges shall be fitted with tight fitting seals to prevent leakage of material. Excess material shall	It will be the responsibility of the Contractor to satisfy the appropriate authorities that the contamination levels of the marine sediment to be dredged have been analysed and recorded. According to the ETWB TCW No. 34/2002, this will involve the submission of a formal Sediment Quality Report to the DEP, at least 3 months prior to the dredging contract being tendered  During transportation and disposal of the dredged marine sediments requiring Type 1 and Type 2 disposal, the following measures shall be taken to minimise potential impacts on water quality:  Bottom opening of barges shall be fitted with tight fitting seals to prevent leakage of material. Excess material shall	Environmental Protection Measures / Mitigation Measures  It will be the responsibility of the Contractor to satisfy the appropriate authorities that the contamination levels of the marine sediment to be dredged have been analysed and recorded. According to the ETWB TCW No. 34/2002, this will involve the submission of a formal Sediment Quality Report to the DEP, at least 3 months prior to the dredging contract being tendered  During transportation and disposal of the dredged marine sediments requiring Type 1 and Type 2 disposal, the following measures shall be taken to minimise potential impacts on water quality:  Bottom opening of barges shall be fitted with tight fitting seals to prevent leakage of material. Excess material shall	Environmental Protection Measures / Mitigation Measures  Location / Timing Implementation Agent Des C  It will be the responsibility of the Contractor to satisfy the appropriate authorities that the contamination levels of the marine sediment to be dredged have been analysed and recorded. According to the ETWB TCW No. 34/2002, this will involve the submission of a formal Sediment Quality Report to the DEP, at least 3 months prior to the dredged marine sediments requiring Type 1 and Type 2 disposal, the following measures shall be taken to minimise potential impacts on water quality:  Bottom opening of barges shall be fitted with tight fitting seals to prevent leakage of material. Excess material shall	Environmental Protection Measures / Mitigation Measures  Location / Timing   Implementation Agent   Des   C   O    It will be the responsibility of the Contractor to satisfy the appropriate authorities that the contamination levels of the marine sediment to be dredged have been analysed and recorded. According to the ETWB TCW No. 34/2002, this will involve the submission of a formal Sediment Quality Report to the DEP, at least 3 months prior to the dredging contract being tendered  During transportation and disposal of the dredged marine sediments requiring Type 1 and Type 2 disposal, the following measures shall be taken to minimise potential impacts on water quality:  Bottom opening of barges shall be fitted with tight fitting	It will be the responsibility of the Contractor to satisfy the appropriate authorities that the contamination levels of the marine sediment to be dredged have been analysed and recorded. According to the ETWB TCW No. 34/2002, this will involve the submission of a formal Sediment Quality Report to the DEP, at least 3 months prior to the dredging contract being tendered  During transportation and disposal of the dredged marine sediments requiring Type 1 and Type 2 disposal, the following measures shall be taken to minimise potential impacts on water quality:  Bottom opening of barges shall be fitted with tight fitting seals to prevent leakage of material. Excess material shall

Monthly EM&A Report

EIA Ref	Environmental Protection Measures / Mitigation Measures	Location / Timing	Implementation	In		entati ges*	on	Relevant Legislation
		g	Agent	Des	C	o	Dec	and Guidelines
	Monitoring of the barge loading shall be conducted to ensure that loss of material does not take place during transportation. Transport barges or vessels shall be equipped with automatic self-monitoring devices as specified by the DEP.      Barges or hopper barges shall not be filled to a level that would cause the overflow of materials or sediment laden water during loading or transportation.							
S6.6.12	Floating Refuse During the construction phase, the project proponent's contractor will be responsible for the collection of any refuse within their works area. Floating booms will be provided on the water surface to confine the refuse from the working barges as well as to avoid the accumulation of pollutants within temporary embayment as mentioned in Table 13.3.	Work site / During the construction period	Contractor		√			
For the Wh	ole Project		•					

Appendix 3.1

Contract no. HK/2011/07

Wan Chai Development Phase II and Central-Wanchai Bypass

- Sampling, Field Measurement and Testing Works (Stage 2)

EIA Ref	Environmental Protection Measures / Mitigation Measures	Location / Timing	Implementation	In		entati ges*	on	Relevant Legislation
Ent itel	Environmental Protection Measures / Mitigation Measures	Document Timing	Agent	Des	C	О	Dec	and Guidelines
86.7.7	Recommendations for good site practices during the construction activities include:  nomination of an approved person, such as a site manager, to be responsible for good site practices, arrangements for collection and effective disposal to an appropriate facility, of all wastes generated at the site; training of site personnel in proper waste management and chemical waste handling procedures; provision of sufficient waste disposal points and regular collection for disposal; appropriate measures to minimise windblown litter and dust during transportation of waste by either covering trucks or by transporting wastes in enclosed containers; regular cleaning and maintenance programme for drainage systems, sumps and oil interceptors; and a recording system for the amount of wastes generated, recycled and disposed of (including the disposal sites).	Work site / During the construction period	Contractor		7			Waste Disposal Ordinance (Cap.354)

Monthly EM&A Report

EIA Ref	Environmental Protection Measures / Mitigation Measures	Location / Timing	Implementation	In		entati ges*	Relevant Legislation	
22.7.10.	Salar of the salar	Economy 1 mmng	Agent	Des	C	О	Dec	and Guidelines
S6.7.8	Waste Reduction Measures  Waste reduction is best achieved at the planning and design stage, as well as by ensuring the implementation of good site practices. Recommendations to achieve waste reduction include:  • segregation and storage of different types of waste in different containers, skips or stockpiles to enhance reuse or recycling of materials and their proper disposal;  • to encourage collection of aluminium cans, PET bottles and paper, separate labelled bins shall be provided to segregate these wastes from other general refuse generated by the work force;  • any unused chemicals or those with remaining functional capacity shall be recycled;  • use of reusable non-timber formwork, such as in casting the tunnel box sections, to reduce the amount of C&D material.  • prior to disposal of C&D waste, it is recommended that wood, steel and other metals shall be separated for re-use and / or recycling to minimise the quantity of waste to be disposed of to landfill;  • proper storage and site practices to minimise the potential for damage or contamination of construction materials; and  • plan and stock construction materials carefully to minimise amount of waste generated and avoid unnecessary generation of waste.	Work site / During planning and design stage, and construction stage	Contractor	٧	1			

Appendix 3.1

Contract no. HK/2011/07

Wan Chai Development Phase II and Central-Wanchai Bypass

- Sampling, Field Measurement and Testing Works (Stage 2)

EIA Ref	Environmental Protection Measures / Mitigation Measures	Location / Timing	Implementation	Ir		entati ges*	on	Relevant Legislation and Guidelines
		_	Agent	Des	C	0	Dec	and Guidennes
S6.7.10	General Refuse  General refuse shall be stored in enclosed bins or compaction units separate from C&D material. A licensed waste collector shall be employed by the contractor to remove general refuse from the site, separately from C&D material.  A collection area shall be provided where wastes can be stored and loaded prior to removal from site. An enclosed and covered area is recommended to reduce the occurrence of 'wind blow' light material.	Work site / During the construction period	Contractor		V			Public Health and Municipal Services Ordinance (Cap. 132)
S6.7.11	Chemical Wastes  After use, chemical wastes (for example, cleaning fluids, solvents, lubrication oil and fuel) shall be handled according to the Code of Practice on the Packaging, Labelling and Storage of Chemical Wastes. Spent chemicals shall be collected by a licensed collector for disposal at the CWTF or other licensed facility in accordance with the Waste Disposal (Chemical Waste) (General) Regulation.	Work site / During the construction period	Contractor		V			Waste Disposal (Chemical Waste) (General) Regulation Code of Practice on the Packaging, Labelling and Storage of Chemical Wastes
\$6.7.12	Construction and Demolition Material  C&D material shall be sorted on-site into inert C&D material (that is, public fill) and C&D waste. All the suitable inert C&D material shall be broken down to 250 mm in size for reuse as public fill in the WDII reclamation. C&D waste, such as wood, glass, plastic, steel and other metals shall be reused or recycled and, as a last resort, disposed of to landfill. A suitable area shall be designated to facilitate the sorting process and a temporary stockpiling area will be required for the separated materials.	Work site / During the construction period	Contractor		1			ETWB TCW No. 33/2002, 31/2004, 19/2005

EIA Ref	Environmental Protection Measures / Mitigation Measures	Location / Timing	Implementation	In		entati ges*	on	Relevant Legislation	
22.7.1.0.	Zam omnem r receitor raciones, rranguism racionies	200mion, 1mmig	Agent	Des	C	О	Dec	and Guidelines	
S6.7.13	In order to monitor the disposal of public fill and C&D waste at public filling facilities and landfills, respectively, and to control fly tipping, a trip-ticket system shall be included as one of the contractual requirements and implemented by the Environmental Team undertaking the environmental monitoring and audit work. An Independent Environment Checker shall be responsible for auditing the results of the system.	Work site / During the construction period	Contractor and Independent Environmental Checker		V			ETWB TCW No. 31/2004	
\$6.7.14	Bentonite Slurry  The disposal of residual used bentonite slurry shall follow the good practice guidelines stated in ProPECC PN 1/94  "Construction Site Drainage" and listed as follows:  If the disposal of a certain residual quantity cannot be avoided, the used slurry may be disposed of at the marine spoil grounds subject to obtaining a marine dumping licence from EPD on a case-by-case basis.	Work site / During the construction period	Contractor		1			ProPECC PN 1/94	
	If the used bentonite slurry is intended to be disposed of through the public drainage system, it shall be treated to the respective effluent standards applicable to foul sewers, storm drains or the receiving waters as set out in the Technical Memorandum of Standards for Effluents Discharged into Drainage and Sewerage Systems, Inland and Coastal Waters.								
	If the used bentonite slurry is intended to be disposed to public fill reception facilities, it will be mixed with dry soil on site before disposal.								

<sup>\*</sup> Des - Design, C - Construction, O - Operation, and Dec - Decommissioning

Appendix 3.1

Contract no. HK/2011/07

Wan Chai Development Phase II and Central-Wanchai Bypass

- Sampling, Field Measurement and Testing Works (Stage 2)

Table A13.5 Implementation Schedule for Land Contamination

EIA Ref	Environmental Protection Measures / Mitigation Measures	Location / Timing	Implementation	In		entati ges*	on	Relevant Legislation
Linite	Environmental Protection Measures / Mitagation Measures	Location / Timing	Agent	Des	C	0	Dec	and Guidelines
Constructi								
For the Wh	hole Project							
S.12.6	The contaminated site shall be cleaned up before commencement of site clearance and construction work at the concerned area which may disturb the ground.	A King Marine / Before commencement of construction activities at A King Marine.	Project proponent for the re- provisioned Tin Hau Temple	√				"Guidance Notes for Investigation and Remediation of Contaminated Sites of Petrol Filling Stations, Boatyards, and Car Repair/Dismantling Workshops" published by EPD, HKSAR  EPD ProPECC Note No. 3/94
S7.10	During soil remediation works, the Contractor for the excavation works shall take note of the following points for excavation:  • Excavation profiles must be properly designed and executed;  • In case the soil to be excavated is situated beneath the groundwater table, it may be necessary to lower the groundwater table by installing well points or similar means;  • Quantities of soil to be excavated must be estimated;  • It maybe necessary to split quantities of soil according to soil type, degree and nature of contamination.  • Temporary storage of soil at intermediate depot or on-site	A King Marine / During soil remediation works	Contractor	√ ·				Air Pollution Control Ordinance Noise Control Ordinance Waste Disposal Ordinance Waste Disposal (Chemical Waste) (General) Regulation

Monthly EM&A Report

EIA Ref	Environmental Protection Measures / Mitigation Measures	Location / Timing	Implementation	In	nplem Sta	entati ges*	on	Relevant Legislation
		g	Agent	Des	C	o	Dec	and Guidelines
	maybe required. The storage site shall include protection facilities for leaching into the ground. eg. Liner maybe required.							
	Supply of suitable clean backfill materials is needed after excavation.     Care must be taken of existing buildings and utilities.     Precautions must be taken to control of ground settlement     Speed controls for vehicles shall be imposed on dusty site areas.     Vehicle wheel and body washing facilities at the site's exit points shall be established and used.  The following environmental mitigation measures shall be strictly followed during the operation and/or maintenance of the CS/S facilities:							Water Pollution Control Ordinance

Appendix 5.	٩p	pendix	3.	•
-------------	----	--------	----	---

Contract no. HK/2011/07

Wan Chai Development Phase II and Central-Wanchai Bypass

- Sampling, Field Measurement and Testing Works (Stage 2)

EIA Ref	Environmental Protection Measures / Mitigation Measures	Location / Timing	Implementation	In		entati ges*	ion	Relevant Legislation
EIA KCI	Environmental Proceedon Measures / Mitigation Measures	Location / Timing	Agent	Des	C	0	Dec	and Guidelines
	Air Quality Mitigation Measures     The loading, unloading, handling, transfer or storage of cement shall be carried out in an enclosed system.     The loading, unloading, handling, transfer or storage of other materials which may generate airborne dust emissions such as untreated soil and oversize materials sorted out from the screening plant and stabilized soil stockpiled in the designated handling area, shall be carried out in such a manner to prevent or minimise dust emissions. These materials shall be adequately wetted prior to and during the loading, unloading and handling operations.     All practicable measures, including speed controls for vehicles, shall be taken to prevent or minimize the dust emission caused by vehicle movement.     Tarpaulin or low permeable sheet shall be put on dusty vehicle loads transported between site locations.							
	Noise Mitigation Measures     The mixing facilities shall be sited as far as practicable to the nearby noise sensitive receivers.     Simultaneous operation of mixing facilities and other equipment shall be avoided.     Mixing process and other associated material handling activities shall be properly scheduled to minimise potential cumulative noise impact on the nearby noise sensitive receivers.     Construction Noise Permit shall be applied for the operation of powered mechanical equipment during restricted hours (if any).							

EIA Ref	Environmental Protection Measures / Mitigation Measures	Location / Timing	Implementation	In	Implementation Stages*		on	Relevant Legislation	
	8		Agent	Des	C	0	Dec	and Guidelines	
	Water Quality Mitigation Measures     Stockpile of untreated soil shall be covered as far as practicable to prevent the contaminated material from leaching out. The leachate shall be discharged following the requirements of WPCO.								
	Waste Mitigation Measures  Treated oversize materials will be used as filling material for backfilling within the site. Sorted materials of size smaller than 5 cm will be collected and transferred to the mixing plant for further decontamination treatment.  Stabilized soils shall be broken into suitable size for backfilling or reuse on site.  A high standard of housekeeping shall be maintained within the mixing plant area.  If necessary, there shall be clear and separated areas for stockpiling of untreated and treated materials.								

<sup>\*</sup> Des - Design, C - Construction, O - Operation, and Dec - Decommissioning

Appendix 3.1

Contract no. HK/2011/07

Wan Chai Development Phase II and Central-Wanchai Bypass

- Sampling, Field Measurement and Testing Works (Stage 2)

Monthly EM&A Report

#### Table A13.6 Implementation Schedule for Marine Ecology

EIA Ref	Environmental Protection Measures / Mitigation Measures	Location / Timing	Implementation	In	nplem Sta	entati ges*	on	Relevant Legislation
		g	Agent	Des	C	O	Dec	and Guidelines
Construction	on Phase							
For the Wh	ole Project - Schedule 3 DP							
S.9.7.2	Alternative design of the Trunk Road constructed in tunnel shall be adopted to avoid permanent reclamation in CBTS and ex-PWCA Basin.	-	CEDD/HyD	<b>√</b>				EIAO TM Annex 16 (Section 8.4) & EIAO Guidance Note No. 3/2002.
For DP3 -	Reclamation Works							
S.9.7.3	Translocation of those potentially affected coral colonies to the nearby suitable habitats such as Junk Bay is recommended. A detailed translocation plan (including translocation methodology, monitoring of transplanted corals, etc.) should be drafted and approval by AFCD during the detailed design stage of the Project.	Ex-PCWA Basin and along seawall next to a public pier which is about 250 m away from the CBTS	CEDD/HyD	1				EIAO TM Annex 16 (Section 8.4) & EIAO Guidance Note No. 3/2002.

- Sampling, Field Measurement and Testing Works (Stage 2)

Monthly EM&A Report

EIA Ref	Environmental Protection Measures / Mitigation Measures	Location / Timing	Implementation	In		entati ges*	on	Relevant Legislation	
	Zivi oimona 1 Tottottoi Natala (Carata)	Bookin, 1mmg	Agent	Des	C	0	Dec	and Guidelines	
S.9.7.4	During dredging and filling operations, a number of mitigation measures to control water quality shall be adopted to confine sediment plume within reclamation area and protect marine fauna in proximity to the reclamation. The mitigation measures include the following:  • Installation of silt curtains during dredging activities  • Use of tightly-closed grab dredger  • Reduction of dredging rate  • Control of grab descending speed  • Construction of leading edges of seawall in the early stages of the reclamation works	Work site / during construction phase	Contractor		√ 			EIAO TM Annex 16 (Section 8.4) & EIAO Guidance Note No. 3/2002.	
_	Adoption of multiple-phase construction schedule								

Appendix 3.1

Contract no. HK/2011/07

Wan Chai Development Phase II and Central-Wanchai Bypass

- Sampling, Field Measurement and Testing Works (Stage 2)

Monthly EM&A Report

EIA Ref	Environmental Protection Measures / Mitigation Measures	Location / Timing	Implementation	Iı	nplem Sta	entati ges*	ion	Relevant Legislation
2111101	Zaria ominera i rottotton i zenom co / riangunon i zenom co	Location / Timing	Agent	Des	C	О	Dec	and Guidelines
8.9.7.6	To minimize potential disturbance impacts on the foraging ardeid population in the CBTS, particularly in the area near the A King Shipyard, appropriate mitigation measures shall be adopted particularly during the construction phase. The following measures are recommended:  • Use of Quiet Mechanical Plant during the construction phase shall be adopted wherever possible.  • Adoption of multiple-phase construction schedule.  • General measures to reduce noise generated during the construction phase (see noise impact assessment) shall be	Work site / during construction phase	Contractor		√ 			EIAO TM Annex 16 (Section 8.4) & EIAO Guidance Note No. 3/2002.
S.9.7.7	effectively implemented.  Seawalls shall be constructed in advance around the reclamation areas within the area of the CBTS to screen adjacent feeding ground from construction phase activities, reduce noise disturbance to the associated seabirds and also to restrict access to this habitat adjacent to works areas by ship traffic.	Work site / during construction phase	Contractor		<b>√</b>			EIAO TM Annex 16 (Section 8.4) & EIAO Guidance Note No. 3/2002.
S.9.7.8	Loss of artificial seawall habitats shall be reinstated by the construction of about 1 km vertical wave absorbing seawall along the coastlines of the new reclamation around the HKCEC and at North Point. The new seawalls are expected to provide large area of hard substrata for settlement and recruitment of intertidal fauna similar to those previously recorded from existing intertidal habitats.	Work site / during construction phase	Contractor		√			EIAO TM Annex 16 (Section 8.4) & EIAO Guidance Note No. 3/2002.

<sup>\*</sup>Des - Design, C - Construction, O - Operation, and Dec - Decommissioning

Table A13.7 Implementation Schedule for Landscape and Visual

EIA Ref	Environmental Protection Measures / Mitigation Measures		Location / Timing	Implementation Agent	Ir		entati ges*	on	Relevant Legislation and Guidelines
					Des	C	О	Dec	
Construction	Phase			•					•
For the Whole	Project								
Table 10.5	CM1	Topsoil, where identified, shall be stripped and stored for re-use in the construction of the soft landscape works, where practical.	Work site / During Construction Phase	Contractor	√	1			EIAO TM
Table 10.5	CM2	Existing trees to be retained on site shall be carefully protected during construction.	Work site / During Construction Phase	Contractor	√	<b>√</b>			EIAO TM
Table 10.5	CM3	Trees unavoidably affected by the works shall be transplanted where practical.	Work site / During Construction Phase	Contractor	√	<b>√</b>			EIAO TM
Table 10.5	CM4	Compensatory tree planting shall be provided to compensate for felled trees.	Work site / During Construction Phase	Contractor	<b>√</b>	<b>√</b>			EIAO TM
Table 10.5	CM5	Control of night-time lighting.	Work site / During Construction Phase	Contractor		√			EIAO TM
Table 10.5	CM6	Erection of decorative screen hoarding compatible with the surrounding setting.	Work site / During Construction Phase	Contractor		√			EIAO TM
For DP1 - CV	VB (With	in the Project Boundary)	1						
Table 10.5	CM1	Topsoil, where identified, shall be stripped and stored for re-use in the construction of the soft landscape works, where practical.	Work site / During Construction Phase	Contractor		V			EIAO TM
Table 10.5	CM2	Existing trees to be retained on site shall be carefully protected during construction.	Work site / During Construction Phase	Contractor	<b>V</b>	<b>√</b>			EIAO TM
Table 10.5	CM3	Trees unavoidably affected by the works shall be transplanted where practical.	Work site / During Construction Phase	Contractor	<b>V</b>	1			EIAO TM
Table 10.5	CM4	Compensatory tree planting shall be provided to compensate for felled trees.	Work site / During Construction Phase	Contractor	1	1			EIAO TM
Table 10.5	CM5	Control of night-time lighting.	Work site / During Construction Phase	Contractor		1			EIAO TM

Appendix 3.1

Contract no. HK/2011/07

Wan Chai Development Phase II and Central-Wanchai Bypass

- Sampling, Field Measurement and Testing Works (Stage 2)

Monthly EM&A Report

EIA Ref	Environmental Protection Measures / Mitigation Measures		Location / Timing	Implementation Agent	In	nplem Sta	entati ges*	ion	Relevant Legislation and Guidelines
					Des	C	О	Dec	
Table 10.5	CM6	Erection of decorative screen hoarding compatible with the surrounding setting.	Work site / During Construction Phase	Contractor		V			EIAO TM
For DP2 – WD	II Maio	or Roads (Road P2)							
Table 10.5	10.5 CM1 Topsoil, where identified, shall be stripped and stored for re-use in the construction of the soft landscape works, where practical.		Work site / During Construction Phase	Contractor	1	V			EIAO TM
Table 10.5	CM2			Contractor	V	V			EIAO TM
Table 10.5	CM3	Trees unavoidably affected by the works shall be transplanted where practical.	Work site / During Construction Phase	Contractor	1	V			EIAO TM
Table 10.5	CM4	Compensatory tree planting shall be provided to compensate for felled trees.	Work site / During Construction Phase	Contractor	1	V			EIAO TM
Table 10.5	CM5	Control of night-time lighting.	Work site / During Construction Phase	Contractor		V			EIAO TM
Table 10.5	CM6	Erection of decorative screen hoarding compatible with the surrounding setting.	Work site / During Construction Phase	Contractor		V			EIAO TM
For DP3 - Rec	lamatio	n Works							
Table 10.5	CM5	Control of night-time lighting.	Work site / During Construction Phase	Contractor		V			EIAO TM
Table 10.5	CM6	Erection of decorative screen hoarding compatible with the surrounding setting.	Work site / During Construction Phase	Contractor		V			EIAO TM
For DP5 - War	n Chai I	East Sewage Outfall							
Refer to EIA- 058/2001 Table 10.13	CM2	Minimisation of works areas.	Work site / During Construction Phase	Contractor		1			EIAO TM
Refer to EIA- 058/2001 Table 10.13	СМЗ	Erection of decorative hoardings.	Work site / During Construction Phase	Contractor		V			EIAO TM

Monthly EM&A Report

- Sampling, Field Measurement and Testing Works (Stage 2)

EIA Ref	Envir	onmental Protection Measures / Mitigation Measures	Location / Timing	Implementation Agent	In		entati ges*	on	Relevant Legislation and Guidelines
					Des	C	О	Dec	
Refer to EIA- 058/2001 Table 10.13	CM4	Control night-time lighting.	Work site / During Construction Phase	Contractor		V			EIAO TM
Refer to EIA- 058/2001 Table 10.13	CM5	Minimisation of disruption to public by effective programming of the works.	Work site / During Construction Phase	Contractor		√			EIAO TM
	ss-Harb	our Water Mains from Wan Chai to Tsim Sha Tsui							
Refer to EIA- 058/2001 Table 10.13		Minimisation of works areas.	Work site / During Construction Phase	Contractor		V			EIAO TM
Refer to EIA- 058/2001 Table 10.13	CM3	Erection of decorative hoardings.	Work site / During Construction Phase	Contractor		V			EIAO TM
Refer to EIA- 058/2001 Table 10.13	CM4	Control night-time lighting.	Work site / During Construction Phase	Contractor		V			EIAO TM
Refer to EIA- 058/2001 Table 10.13	CM5	Minimisation of disruption to public by effective programming of the works.	Work site / During Construction Phase	Contractor		V			EIAO TM
Operation Pha	se					-			
For the Whole	Project	- Schedule 3 DP							
Table 10.6, Figure 10.5.1- 10.5.5	OM1	Aesthetic design of buildings and road-related structures, including viaducts, vent buildings, subways, footbridges and noise barriers and enclosure.	Work site / During Design Stage and Operation Phases	CEDD/HyD	1	1	1		ETWB TCW 2/2004
Table 10.6, Figure 10.5.1- 10.5.5	OM2	Shrub and Climbing Plants to soften proposed structures.	Work site / During Design Stage and Operation Phases	CEDD/HyD	<b>V</b>	1	1		ETWB TCW 2/2004

Appendix 3.1

Contract no. HK/2011/07

Wan Chai Development Phase II and Central-Wanchai Bypass

- Sampling, Field Measurement and Testing Works (Stage 2)

Monthly EM&A Report

EIA Ref	Enviro	onmental Protection Measures / Mitigation Measures	Location / Timing	Implementation Agent	In	nplem Sta	entat ges*	ion	Relevant Legislation and Guidelines
					Des	C	0	Dec	
Table 10.6,	OM3	Buffer Tree and Shrub Planting to screen proposed roads	Work site / During	CEDD/HyD/	<b>√</b>	√	√		ETWB TCW 2/2004
Figure 10.5.1- 10.5.5		and associated structures.	Design Stage and Operation Phases						
Table 10.6, Figure 10.5.1- 10.5.5	OM4	Aesthetic design of proposed waterfront promenade.	Work site / During Design Stage and Operation Phases	CEDD <u></u>	V	1	1		ETWB TCW 2/2004
Table 10.6, Figure 10.5.1- 10.5.5	OM5	Aesthetic streetscape design.	Work site / During Design Stage and Operation Phases	CEDD/HyD	√	√	1		ETWB TCW 2/2004
Table 10.6, Figure 10.5.1- 10.5.5	OM6	Aesthetic design of roadside amenity areas.	Work site / During Design Stage and Operation Phases	CEDD/HyD	1	1	1		ETWB TCW 2/2004
For DP1 - CW	B (Withi	in the Project Boundary)							
Table 10.6,	OM1	Aesthetic design of buildings and road-related structures,	Work site / During	HyD	√		√		ETWB TCW 2/2004
Figure 10.5.1- 10.5.5		including viaducts, vent buildings, subways, footbridges and noise barriers and enclosure.	Design Stage and Operation Phases						
Table 10.6, Figure 10.5.1- 10.5.5	OM2	Shrub and Climbing Plants to soften proposed structures	Work site / During Design Stage and Operation Phases	HyD	<b>V</b>	1	1		ETWB TCW 2/2004
Table 10.6, Figure 10.5.1- 10.5.5	OM3	Buffer Tree and Shrub Planting to screen proposed roads and associated structures.	Work site / During Design Stage and Operation Phases	HyD	1	1	1		ETWB TCW 2/2004
Table 10.6, Figure 10.5.1- 10.5.5	OM5	Aesthetic streetscape design.	Work site / During Design Stage and Operation Phases	HyD	1	1	1		ETWB TCW 2/2004
Table 10.6, Figure 10.5.1- 10.5.5	OM6	Aesthetic design of roadside amenity areas.  *Roads (Road P2)	Work site / During Design Stage and Operation Phases	HyD	√	V	1		ETWB TCW 2/2004

<sup>&</sup>lt;sup>4</sup> CEDD will identify an implementation agent

- Sampling, Field Measurement and Testing Works (Stage 2)

Monthly EM&A Report

EIA Ref	Envir	onmental Protection Measures / Mitigation Measures	Location / Timing	Implementation Agent	In	nplem Sta	entati ges*	on	Relevant Legislation and Guidelines
					Des	C	0	Dec	
Table 10.6, Figure 10.5.1- 10.5.5	OM1	Aesthetic design of buildings and road-related structures, including viaducts, vent buildings, subways, footbridges and noise barriers and enclosure.	Work site / During Design Stage and Operation Phases	CEDD/HyD		V	V		ETWB TCW 2/2004
Table 10.6, Figure 10.5.1- 10.5.5	OM3	Buffer Tree and Shrub Planting to screen proposed roads and associated structures.	Work site / During Design Stage and Operation Phases	CEDD/HyD		1	1		ETWB TCW 2/2004
Table 10.6, Figure 10.5.1- 10.5.5	OM5	Aesthetic streetscape design.	Work site / During Design Stage and Operation Phases	CEDD/HyD		√	√		ETWB TCW 2/2004
Table 10.6, Figure 10.5.1- 10.5.5	OM6	Aesthetic design of roadside amenity areas	Work site / During Design Stage and Operation Phases	CEDD/HyD		V	1		ETWB TCW 2/2004
For DP3 - Rec	lamatio	n Works							
Table 10.6, Figure 10.5.1- 10.5.5	OM4	Aesthetic design of proposed waterfront promenade.	Work site / During Design Stage and Operation Phases	CEDD⁵_	√	V	<b>√</b>		ETWB TCW 2/2004

<sup>\*</sup>Des - Design, C - Construction, O - Operation, and Dec - Decommissioning

Appendix 3.1

 $<sup>^{\</sup>rm 5}$  CEDD will identify an implementation agent

#### Appendix 4.1

Action and Limit Level



#### **Lam Geotechnics Limited**

#### **Action and Limit Level**

#### Action and Limit Level for Noise Monitoring

Time Period	Action Level	Limit Level
07:00 – 19:00 hours on normal weekdays	When one documented complaint is received.	75 dB(A) <sup>Note 1</sup>

#### Note 1:

- 70dB(A) and 65 dB(A) for schools during normal teaching periods and school examination periods, respectively.
- If works are to be carried out during the restricted hours, the conditions stipulated in the Construction Noise Permit (CNP) issued by the Noise Control Authority have to be followed.

#### Action and Limit Level for Air Monitoring

Monitoring Location	1-hour TSP Leve	el in $\mu$ g/m <sup>3</sup>	24-hour TSP Le	vel in $\mu$ g/m $^3$
	Action Level	Limit Level	Action Level	Limit Level
CMA1b Note 2	320.1	500	176.7	260
CMA2a	323.4	500	169.5	260
CMA3a Note 2	311.3	500	171.0	260
CMA4a	312.5	500	171.2	260
CMA5a Note 2	332.0	500	181.0	260
CMA6a Note 2	300.1	500	187.3	260

#### Note 2:

- As per facing owner's rejection in allowing the implementation of long-term air quality impact monitoring at their premises, alternative monitoring stations and justification were proposed for IEC verification and EPD approval.
- The established Action and Limit Levels from the baseline air monitoring will be adopted to the alternative monitoring stations

#### Action and Limit Level for Water Monitoring

Parameters	Dry S	eason	Wet S	eason
r ai ailletei 3	Action	Limit	Action	Limit
WSD Salt Water Int	ake			
SS in mg L <sup>-1</sup>	13.00	14.43	16.26	19.74
Turbidity in NTU	8.04	9.49	10.01	11.54
DO in mg/L	3.66	3.28	3.17	2.63
Cooling Water Inta	ke			
SS in mg L <sup>-1</sup>	15.00	22.13	18.42	27.54
Turbidity in NTU	9.10	10.25	11.35	12.71
DO in mg/L	3.36	2.73	3.02	2.44

#### Remarks:

 Action and Limit Level for the wet season are applied after the EPD approval of Updated EM&A Manual on 29 April 2011.

#### Action and Limit Levels for Odour Patrol

Parameters	Action	Limit
Odour Nuisance (from odour intensity analysis or odour patrol)	<ul> <li>When two documented complaint are received; or</li> <li>Odour Intensity of 2 is measured from odour intensity analysis.</li> </ul>	<ul> <li>Five or more consecutive genuine documented complaints within a week; or</li> <li>Odour Intensity of 3 or above is measured from odour intensity analysis.</li> </ul>

#### Appendix 4.2

Copies of Calibration Certificates



Certificate No.

23166

Page

1

4 Pages

Customer: Lam Geotechnics Limited

Address: 11/F, Centre Point, 181-185 Gloucester Road, Wanchai, Hong Kong.

Order No.: Q21208

Date of receipt

24-May-12

Item Tested

**Description**: Precision Integrating Sound Level Meter

Manufacturer: Rion

Model

: NL-14

Serial No.

: 10303242

**Test Conditions** 

Date of Test:

5-Jun-12

Supply Voltage

**Ambient Temperature:** 

 $(23 \pm 3)^{\circ}C$ 

Relative Humidity: (50 ± 25) %

**Test Specifications** 

Calibration check.

Ref. Document/Procedure: Z01.

**Test Results** 

All results were within the IEC 651 Type 1 or IEC 804 Type 1 specification after adjustment.

The results are shown in the attached page(s).

Main Test equipment used:

Equipment No. Description

Cert. No.

Traceable to

S017

Multi-Function Generator

C101623

SCL-HKSAR

S024

Sound Level Calibrator

15136

NIM-PRC & SCL-HKSAR

The values given in this Calibration Certificate only relate to the values measured at the time of the test and any uncertainties quoted will not include allowance for the equipment long term drift, variations with environmental changes, vibration and shock during transportation, overloading, mis-handling, or the capability of any other laboratory to repeat the measurement. Hong Kong Calibration Ltd. shall not be liable for any loss or damage resulting from the use of the equipment.

The test equipment used for calibration are traceable to International System of Units (SI).

The test results apply to the above Unit-Under-Test only

Calibrated by

6-Jun-12

Date:

This Certificate is issued by

Hong Kong Calibration Ltd.

Unit 8B, 24/F., Well Fung Industrial Centre, No. 58-76, Ta Chuen Ping Street, Kwai Chung, NT, Hong Kong

Tel: 2425 8801 Fax: 2425 8646

The copyright of this certificate is owned by Hong Kong Calibration Ltd.. It may not be reproduced except in full.



Certificate No. 23166

Page 2 of 4 Pages

Results:

#### 1. SPL Accuracy

	UUT Set	ting			UUT Rea	ding (dB)		
Level Range (dB)	Filter	Weight	Time Const.	Applied Value (dB)	Before adjust.	After adjust.		
40 – 100	OFF	L <sub>P</sub>	Fast	94.0		94.1		
40 - 100	OII	L <sub>PA</sub>	Fast		*92.2	94.1		
		DIA.	Slow			94.1		
		L <sub>PC</sub>	Fast	1		94.1		
60 – 120	OFF		Fast	94.0		94.0		
00 – 120	011	Oll		$L_{P}$	Fast			94.0
		DPA	Slow			94.0		
		L <sub>PC</sub> Fas		45		94.0		
60 – 120	OFF	L <sub>P</sub>	Fast	114.0		114.1		
00 - 120	OH	$L_{PA}$	Fast			114.1		
		DPA	Slow			114.1		
		L <sub>PC</sub>	Fast			114.1		

IEC 651 Type 1 Spec. : ± 0.7 dB

Uncertainty :  $\pm 0.2 \text{ dB}$ 

2. Level Stability: 0.1 dB

IEC 651 Type 1 Spec. : ± 0.3 dB

Uncertainty: ± 0.01 dB



Certificate No. 23166

Page 3 of 4 Pages

#### 3. Linearity

3.1 Level Linearity

UUT Range	Applied	UUT Reading	Variation	IEC 651 Type 1 Spec.
(dB)	Value (dB)	(dB)	(dB)	(Primary Indicator Range)
140	114.0	113.9	-0.1	± 0.7 dB
130	104.0	103.9	-0.1	
120	94.0	94.0 (Ref.)		
110	84.0	84.0	0.0	
100	74.0	74.1	+0.1	
90	64.0	64.1	+0.1	
80	54.0	54.2	+0.2	=

Uncertainty: ± 0.1 dB

3.2 Differential level linearity

UUT Range (dB)	Applied Value (dB)	UUT Reading (dB)	Variation (dB)	IEC 651 Type 1 Spec.
120	84.0	84.1	+0.1	± 0.4 dB
	94.0	94.0 (Ref.)		
	95.0	95.0	0.0	± 0.2 dB

Uncertainty: ± 0. 1 dB

#### 4. Frequency Weighting

A weighting

Frequency	Attenuation (dB)	IEC 651 Type 1 Spec.
31.5 Hz	-39.0	$-39.4 \text{ dB}, \pm 1.5 \text{ dB}$
63 Hz	-25.9	- 26.2 dB, ± 1.5 dB
125 Hz	-15.9	- 16.1 dB, ± 1 dB
250 Hz	-8.5	- 8.6 dB, ± 1 dB
500 Hz	-3.2	- 3.2 dB, ± 1 dB
1 kHz	0.0 (Ref)	$0 \text{ dB}, \pm 1 \text{ dB}$
2 kHz	+1.1	+ 1.2 dB, ± 1 dB
4 kHz	+0.8	+ 1.0 dB, ± 1 dB
8 kHz	-1.5	- 1.1 dB, + 1.5 dB ~ -3 dB
16 kHz	-7.2	- 6.6 dB, + 3 dB $\sim$ - $\infty$

Uncertainty: ± 0.1 dB



Certificate No. 23166

Page 4 of 4 Pages

#### 5. Time Averaging

Applied Burst duty Factor	Applied Leq Value (dB)	UUT Reading (dB)	IEC 804 Type 1 Spec.
continuous	40.0	40.0	
1/10	40.0	39.9	± 0.5 dB
$1/10^2$	40.0	39.7	
$1/10^{3}$	40.0	39.4	± 1.0 dB
1/10 <sup>4</sup>	40.0	39.3	

Uncertainty: ± 0.1 dB

Remark: 1. UUT: Unit-Under-Test

2. The uncertainty claimed is for a confidence probability of not less than 95%.

3. Atmospheric Pressure: 1 000 hPa.

4. \*Out of Specification

----- END -----



Certificate No. 23167

Page 1 of 2 Pages

Customer: Lam Geotechnics Limited

Address: 11/F, Centre Point, 181-185 Gloucester Road, Wanchai, Hong Kong.

Order No.: Q21208

Date of receipt

24-May-12

Item Tested

**Description**: Sound Level Calibrator

Manufacturer: Rion

Model : NC-73

Serial No.

: 10465798

**Test Conditions** 

Date of Test:

6-Jun-12

Supply Voltage

.

Ambient Temperature :

 $(23 \pm 3)^{\circ}C$ 

Relative Humidity: (50 ± 25) %

**Test Specifications** 

Calibration check.

Ref. Document/Procedure: F21, Z02.

**Test Results** 

All results were within the manufacturer's specification.

The results are shown in the attached page(s).

Main Test equipment used:

Equipment No. Desc	ription	Cert. No.	<u>Traceable to</u>
S014 Spec	trum Analyzer	13535	NIM-PRC & SCL-HKSAR
S024 Sour	nd Level Calibrator	15136	NIM-PRC & SCL-HKSAR
S041 Univ	ersal Counter	15610	SCL-HKSAR
S206 Sour	nd Level Meter	16338	SCL-HKSAR

The values given in this Calibration Certificate only relate to the values measured at the time of the test and any uncertainties quoted will not include allowance for the equipment long term drift, variations with environmental changes, vibration and shock during transportation, overloading, mis-handling, or the capability of any other laboratory to repeat the measurement. Hong Kong Calibration Ltd. shall not be liable for any loss or damage resulting from the use of the equipment.

The test equipment used for calibration are traceable to International System of Units (SI).

The test results apply to the above Unit-Under-Test only

Calibrated by :

P. F. Wong

Approved by :

6-Jun-12

Date:

Dorothy Cheuk

This Certificate is issued by:

Hong Kong Calibration Ltd.

Unit 8B, 24/F., Well Fung Industrial Centre, No. 58-76, Ta Chuen Ping Street, Kwai Chung, NT, Hong Kong.

Tel: 2425 8801 Fax: 2425 8646

The copyright of this certificate is owned by Hong Kong Calibration Ltd.. It may not be reproduced except in full.



Certificate No. 23167

Page 2 of 2 Pages

Results:

#### 1. Level Accuracy (at 1 kHz)

UUT Nominal Value	Measured Value	Mfr's Spec.
94 dB	94.43	± 1 dB

Uncertainty: ± 0.2 dB

#### 2. Frequency Accuracy

UUT Nominal Value	Measured Value	Mfr's Spec.
1 kHz	0.982 kHz	± 2 %

Uncertainty: ± 0.1 %

**3. Level Stability**: 0.0 dB Uncertainty: ± 0.01 dB

4. Total Harmonic Distortion : < 0.5 %

Mfr's Spec. : < 3 %

Uncertainty:  $\pm 2.3$  % of reading

Remark: 1. UUT: Unit-Under-Test

- 2. The uncertainty claimed is for a confidence probability of not less than 95%.
- 3. The above measured values are the mean of 3 measurement.
- 4. Atmospheric Pressure: 1 000 hPa

----- END -----



Certificate No. 24235

Page 1 of 4 Pages

Customer: Lam Geotechnics Limited

Address: 11/F, Centre Point, 181-185 Gloucester Road, Wanchai, Hong Kong.

Order No.: Q21745 Date of receipt : 4-Jul-12

**Item Tested** 

**Description**: Sound Level Meter

Manufacturer: B&K

**Test Conditions** 

Date of Test: 6-Jul-12 Supply Voltage : --

Ambient Temperature :  $(23 \pm 3)^{\circ}$ C Relative Humidity :  $(50 \pm 25)$  %

**Test Specifications** 

Calibration check.

Ref. Document/Procedure: Z01.

**Test Results** 

All results were within the IEC 651 Type 1, IEC 804 Type 1 & IEC 1260 Class 1 specification.

The results are shown in the attached page(s).

Main Test equipment used:

Equipment No. Description Cert. No. Traceable to

S017 Multi-Function Generator C101623 SCL-HKSAR

S024 Sound Level Calibrator 15136 NIM-PRC & SCL-HKSAR

The values given in this Calibration Certificate only relate to the values measured at the time of the test and any uncertainties quoted will not include allowance for the equipment long term drift, variations with environmental changes, vibration and shock during transportation, overloading, mis-handling, or the capability of any other laboratory to repeat the measurement. Hong Kong Calibration Ltd. shall not be liable for any loss or damage resulting from the use of the equipment.

The test equipment used for calibration are traceable to International System of Units (SI). The test results apply to the above Unit-Under-Test only

Calibrated by :

Approved by :

6-Jul-12

orothy Cheuk

This Certificate is issued by:

Hong Kong Calibration Ltd.

Unit 8B, 24/F., Well Fung Industrial Centre, No. 58-76, Ta Chuen Ping Street, Kwai Chung, NT, Hong Kong.

Tel: 2425 8801 Fax: 2425 8646

The copyright of this certificate is owned by Hong Kong Calibration Ltd., It may not be reproduced except in full,



Certificate No. 24235

Page 2 of 4 Pages

Results:

#### 1. SPL

	UUT Setting					
				Applied	UUT Read	ding (dB)
Range	Freq. Wgt.	Time Const.	Center Freq.	Value (dB)	Before adjust	After adjust
20 - 140	A (SPL)	Fast		94.0	93.5	93.7
		Slow	11			93.7
	C (SPL)	Fast		94.0		93.7
	A (SPL)	Fast		114.0		113.8
		Slow				113.8
	C (SPL)	Fast		114.0		113.8
		1/1 - Oct/Fast	1 kHz	94.0		93.7
				114.0		113.8
		1/3 – Oct/Fast	1 kHz	94.0		93.6
				114.0		113.7

IEC 651 Type 1 Spec. :  $\pm$  0.7 dB

Uncertainty:  $\pm 0.1 \text{ dB}$ 

2. Level Stability: 0.0 dB

IEC 651 Type 1 Spec. :  $\pm$  0.3 dB

Uncertainty: ± 0.01 dB

#### 3. Linearity

Differential level linearity

UUT Range (dB)	Applied Value (dB)	UUT Rdg (dB)	Variation (dB)	IEC 651 Type 1 Spec.
20~140	84.0	83.7	0.0	± 0.4 dB
	94.0	93.7 (Ref.)		
	95.0	94.7	0.0	± 0.2 dB

Uncertainty: ± 0.1 dB

Certificate No. 24235

Page 3 of 4 Pages

#### 4. Frequency Weighting

A weighting

Frequency	Attenuation (dB)	IEC 651 Type 1 Spec.
31.5 Hz	-39.4	- 39.4 dB, ± 1.5 dB
63 Hz	-26.2	- 26.2 dB, ± 1.5 dB
125 Hz	-16.2	- 16.1 dB, ± 1 dB
250 Hz	-8.7	- 8.6 dB, ± 1 dB
500 Hz	-3.2	- 3.2 dB, ± 1 dB
1 kHz	0.0 (Ref)	0 dB, ± 1 dB
2 kHz	+1.2	+ 1.2 dB, ± 1 dB
4 kHz	+0.9	+ 1.0 dB, ± 1 dB
8 kHz	-1.5	- $1.1 \text{ dB}$ , $+ 1.5 \text{ dB} \sim -3 \text{ dB}$
16 kHz	-6.1	- 6.6 dB, + 3 dB $\sim$ - $\infty$

Uncertainty: ± 0.1 dB

#### 5. Time Averaging

Applied Burst duty Factor	Applied Leq Value (dB)	UUT Reading (dB)	IEC 804 Type 1 Spec.
continuous	40.0	<b></b>	
1/10	40.0	40.1	± 0.5 dB
$1/10^2$	40.0	40.1	
$1/10^3$	40.0	40.1	± 1.0 dB
$1/10^4$	40.0	40.0	

Uncertainty:  $\pm 0.1 dB$ 



Certificate No. 24235

Page 4 of 4 Pages

#### 6. Filter Characteristics

#### $6.1 \quad 1/1 - Octave Filter$

Frequency	Attenuation (dB)	IEC 1260 Class 1 Spec. (dB)
125 Hz	-74.5	<- 61
250 Hz	-53.2	<- 42
500 Hz	-24.0	<- 17.5
707 Hz	-4.8	- 2 ~ - 5
1 kHz (Ref)		
1.414 kHz	-2.8	- 2 ~ - 5
2 kHz	-19.7	< - 17.5
4 kHz	-55.4	<- 42
8 kHz	-85.8	<- 61

Uncertainty: ± 0.25 dB

#### 6.2 1/3 – Octave Filter

Frequency	Attenuation (dB)	IEC 1260 Class 1 Spec.(dB)
326 Hz	-67.7	<- 61
530 Hz	-50.7	<- 42
772 Hz	-24.3	<- 17.5
891 Hz	-4.1	+ 0.3 ~ - 5.0
1 kHz (Ref)		
1.122 kHz	-3.4	+ 0.3 ~ - 5.0
1.296 kHz	-23.0	< - 17.5
1.887 kHz	-47.7	<- 42
3.070 kHz	-69.2	<- 61

Uncertainty: ± 0.25 dB

Remarks: 1. UUT: Unit-Under-Test

- 2. The uncertainty claimed is for a confidence probability of not less than 95%.
- 3. Atmospheric pressure: 1000 hPa.
- 4. The UUT was adjusted with the laboratory's sound calibrator at the reference sound pressure level before the calibration.



### ALS Technichem (HK) Ptv Ltd

### REPORT OF EQUIPMENT PERFORMANCE CHECK/CALIBRATION

CONTACT:

MS EMILY KONG

CLIENT:

LAM GEOTECHNICS LIMITED

ADDRESS:

11/F., CENTRE POINT,

181-185 GLOUCESTER ROAD,

WAN CHAI, HONG KONG

PROJECT:

WORK ORDER:

HK1221110

LABORATORY:

HONG KONG

DATE RECEIVED:

10/08/2012

DATE OF ISSUE:

14/08/2012

#### COMMENTS

It is certified that the item under calibration/checking has been calibrated/checked by corresponding calibrated equipment in the laboratory.

Maximum Tolerance and calibration frequency stated in the report, unless otherwise stated, the internal aceptance criteria of ALS will be followed.

Scope of Test:

Dissolved Oxygen, pH, Salinity and Temperature

Description:

YSI SONDE

Brand Name:

YSI

Model No.:

YSI Professional plus 11H100476

Serial No.: Equipment No.:

Date of Calibration: 13 August, 2012

#### **NOTES**

This is the Final Report and supersedes any preliminary report with this batch number. Results apply to sample(s) as submitted. All pages of this report have been checked and approved for release.

#### ISSUING LABORATORY: HONG KONG

#### Address

ALS Technichem (HK) Pty Ltd

11/F Chung Shun Knitting Centre

1-3 Wing Yip Street

Kwai Chung HONG KONG Phone:

852-2610 1044

Fax: Email: 852-2610 2021

hongkong@alsglobal.com

Mr Chan Kwok Fai, Godfrey Laboratory Manager - Hong Kong

This report may not be reproduced except with prior written approval from ALS Technichem (HK) Pty Ltd.

Page 1 of 2

ADDRESS 11/F, Chung Shun Knitting Centre, 1-3 Wing Yip Street, Kwai Chung, N.T., Hong Kong PHONE +852 2610 1044 FAX +852 2610 2021

### REPORT OF EQUIPMENT PERFORMANCE CHECK/CALIBRATION

Work Order: Date of Issue: HK1221110 14/08/2012

Client:

LAM GEOTECHNICS LIMITED



Description:

YSI SONDE

Brand Name:

YSI

Model No.:

YSI Professional plus

Serial No.:

11H100476

Equipment No.:

\_\_

Date of Calibration:

13 August, 2012

Date of next Calibration:

13 November, 2012

Parameters:

Dissolved Oxygen

Method Ref: APHA (21st edition), 45000: G

Expected Reading (mg/L)	Displayed Reading (mg/L)	Tolerance (mg/L)
3.10	3.06	-0.04
5.65	5.64	-0.01
8.19	8.18	-0.01
	Tolerance Limit (±mg/L)	0.20

pH Value

Method Ref: APHA (21st edition), 4500H:B

Expected Reading (pH Unit)	Displayed Reading (pH Unit)	Tolerance (pH unit)
4.0	4.02	0.02
7.0	7.02	0.02
10.0	9.86	-0.14
	Tolerance Limit (±unit)	0.20

Salinity

Method Ref: APHA (21st edition), 2520B

Method Rel. Al IIA (213) culti	)II), 2320D	
Expected Reading (ppt)	Displayed Reading (ppt)	Tolerance (%)
0	0.00	
10	9.74	-2.6
20	18.89	-5.6
30	28.96	-3.5
	Tolerance Limit (±%)	10.0

**Temperature** 

Method Ref: Section 6 of International Accreditation New Zealand Technical

Guide No. 3 Second edition March 2008: Working Thermometer Calibration Procedure.

Expected Reading (°C )	Displayed Reading (°C )	Tolerance (°C )
9.5	9.8	0.3
20.5	21.2	0.7
39.5	38.3	-1.2
	Tolerance Limit (°C)	2.0

Mr Chan Kwok Fai, Godfrey Laboratory Manager – Hong Kong

ALS Technichem (HK) Pty Ltd

ALS Environmental



### 佳力高試驗中心有限公司 CASTCO TESTING CENTRE LTD.

# TEST REPORT Performance Check / Calibration of Turbidity Meter

Date of issue: 31-07-2012

Page 1 of 1 page(s)

Castco LRN: EN0120726-13

#### Sample details as supplied by customer:-

Customer: Lam Geotechnics Ltd.

Customer Ref. No.: --

Address: 11/F., Centre Point, 181-185 Gloucester Rosd, Wanchai, Hong Kong

Contract No.: --

Job Title: --

Sample Identification No.: --

Date Sampled: --

#### Laboratory Test Results:-

Date of sample received: 26-07-2012

Test period: 27-07-2012

Expected Reading (NTU)	Displayed Reading (NTU)	Tolerance (%)	Method
0	0.06		
5	4.53	-9.4	
10	9.08	-9.2	ENV-WAT-TUR
50	46.0	-8.0	ENV-WAI-TOR
100	101	+1.0	
200	190	-5.0	

#### Remark(s):

- 1. Test results only relate to the specimen tested.
- 2. Compliance requirement : Tolerance Limit  $\pm$  10.0%.
- 3. Turbidity meter model No.: HACH 2100P.
- 4. Turbidity meter serial No.: 931000003861.
- 5. Next Calibration due date: 27-10-2012.
- 6. Reference method: APHA 21st Ed. 2130B (Nephelometric method).

Checked by

H T MA

Certified by:

**End of Report** 

LEE STEPHEN SHU HANG

Form No. ENV CAL Tur T1 dd 26/06/2012

Chief Chemist



TISCH ENVIROMENTAL, INC. 145 SOUTH MIAMI AVE. VILLAGE OF CLEVES, OH 45002 513.467.9000 877.263.7610 TOLL FREE 513.467.9009 FAX WWW.TISCH-ENV.COM

#### AIR POLLUTION MONITORING EQUIPMENT

## ORIFICE TRANSFER STANDARD CERTIFICATION WORKSHEET TE-5025A

	l 19, 2012 Tisch	Rootsmeter Orifice I.I	D / = .	138320 0005	Ta (K) - Pa (mm) -	298 751.84
PLATE OR Run #	VOLUME START (m3)	VOLUME STOP (m3)	DIFF VOLUME (m3)	DIFF TIME (min)	METER DIFF Hg (mm)	ORFICE DIFF H2O (in.)
1 2 3 4 5	NA NA NA NA NA	NA NA NA NA NA	1.00 1.00 1.00 1.00 1.00	1.3840 0.9760 0.8730 0.8340 0.6890	3.2 6.4 7.9 8.8 12.7	2.00 4.00 5.00 5.50 8.00

#### DATA TABULATION

Vstd	(x axis) Qstd	(y axis)		Va	(x axis) Qa	(y axis)
0.9850 0.9809 0.9788 0.9777 0.9725	0.7117 1.0050 1.1212 1.1723 1.4115	1.4066 1.9892 2.2240 2.3326 2.8132		0.9957 0.9915 0.9894 0.9883 0.9831	0.7194 1.0159 1.1333 1.1850 1.4268	0.8903 1.2591 1.4078 1.4765 1.7807
Qstd slo intercep coeffici	t (b) =	2.01145 -0.02803 0.99995		Qa slop intercep coeffici	t (b) = ent (r) =	1.25953 -0.01774 0.99995
v axis =	SORT[H2O(	- Pa/760)(298/	Ta)]	'y axis =	SQRT [H20 (	[a/Pa)]

#### CALCULATIONS

Vstd = Diff. Vol[(Pa-Diff. Hg)/760](298/Ta)
Qstd = Vstd/Time

Va = Diff Vol [(Pa-Diff Hg)/Pa]

Qa = Va/Time

For subsequent flow rate calculations:

Qstd =  $1/m\{[SQRT(H2O(Pa/760)(298/Ta))] - b\}$ Qa =  $1/m\{[SQRT H2O(Ta/Pa)] - b\}$ 



Location :		CMA1b				Calbra	tion Date	:	13-Aug-12
Equipment no.		EL452			Calbra	tion Due Dat	:	13-Oct-12	
CALIBRATION OF CON	ITINUOUS	S FLOW R	ECORDER						
				mbient Co	ndition				
Temperature, T <sub>a</sub>		305		1	Pressure, P	, a	T	1015	mmHg
. , ,									
	ı		Orifice Tra	I I	dard Informa	<u> </u>			
Equipment No.		EL086		Slope, m <sub>c</sub>	2.0114		Intercept, b		-0.02803
Last Calibration Date		19-Jul-12	2				3.3 x 298		1/2
Next Calibration Date		19-Jul-1	3		=	$m_c x$	$Q_{std} + b_c$		
			C	alibration	of RSP				
Calibration	Manometer Reading			C	std	Continu	ious Flow		IC
Point	Н (	inches of	water)	(m <sup>3</sup>	/ min.)	Reco	rder, W	(W(P <sub>a</sub> /1	013.3x298/T <sub>a</sub> ) <sup>1/2</sup> /35.31)
	(up)	(down)	(difference)	X-	axis	(C	FM)		Y-axis
1	6.0	6.0	12.0	1.7	7177		60		59.3572
2	5.0	5.0	10.0	1.5	5692		54		53.4215
3	4.0	4.0	8.0	1.4	1050		47		46.4965
4	2.5	2.5	5.0	1.1	1137	:	36		35.6143
5	1.5	1.5	3.0	0.8	3658	:	24		23.7429
By Linear Regression of	Y on X		•	•		•			
	Slope, m	=	41.2	723	Inte	ercept, b =	= -1	1.3427	
Correlation C	oefficient*	=	0.99	991					
Calibration	Accepted	=	Yes/l	No**					
* if Correlation Coefficier	nt < 0.990,	check and	I recalibratio	n again.					
** Delete as appropriate.									
Remarks :									
<u> </u>									
		Fung				Checke	ed by		Derek Lo
Calibrated by .	1	3-Aug-12				Date	<del> ,</del>	· —	13-Aug-12
Date		- / wy 12		Date .				·	



Location :		CMA5a				Calbr	ation Date	:	13-Aug-12												
Equipment no.		EL380				Calbr	ation Due Dat	۱:	13-Oct-12												
								-													
CALIBRATION OF COM	ITINUOU:	S FLOW R	ECORDER																		
			Δ.	Ambient Co	ndition																
Temperature, T <sub>a</sub>		305	5	Kelvin	Pressure, P	a		101	15 mmHg												
			Orifice Tra	nsfer Stan	dard Inform	ation															
Equipment No.		EL086		Slope, m <sub>c</sub>	2.011	45	Intercept, b	С	-0.02803												
Last Calibration Date		19-Jul-1	2		(Hxl	P <sub>a</sub> / 10	13.3 x 298	/ 7	a) 1/2												
Next Calibration Date		19-Jul-1	3				$x Q_{std} + b_c$														
			C	Calibration	of RSP																
Calibration	Mar	nometer R	eading	C	std	Contir	nuous Flow		IC												
Point	Н (	inches of	water)	(m <sup>3</sup>	/ min.)	Recorder, W			Recorder, W		Recorder, W		Recorder, W		Recorder, W		Recorder, W		<b>Recorder, W</b> (W(P <sub>a</sub> /1		P <sub>a</sub> /1013.3x298/T <sub>a</sub> ) <sup>1/2</sup> /35.31)
	(up)	(down)	(difference)	) X-	axis	(	(CFM)	Y-axis													
1	6.1	6.1	12.2	1.	7318		58	57.3786													
2	5.0	5.0	10.0	1.5	5692		52	51.4429													
3	3.7	3.7	7.4	1.3	3519		44	43.5286													
4	2.4	2.4	4.8	1.0	0915	35 34		34.6250													
5	1.4	1.4	2.8	0.8	3369		26		25.7215												
By Linear Regression of	Y on X																				
	Slope, m	=	35.3	3013	Int	ercept, b	= -	-3.92	263												
Correlation Co	oefficient*	=	0.99	999																	
Calibration	Accepted	=	Yes/	No**																	
* if Correlation Coefficier	nt < 0.990	check and	d recalibratio	n again																	
ii Gerreialieri Geerreia		, orroon arn	a roodiibratio	ir again.																	
** Delete as appropriate.																					
Remarks :																					
Calibrated by		Fung				Chec	ked by	:	Derek Lo												
Date	1	3-Aug-12				Date		:	13-Aug-12												



Location :		CMA4a				Calbr	ation Date	:	13-Aug-12
Equipment no.		EL390		Calbratio			ation Due Dat	: -	13-Oct-12
								_	
CALIBRATION OF CON	ITINUOUS	S FLOW RI	ECORDER					_	
			A	mbient Co	ndition				
Temperature, T <sub>a</sub>	305 Kelvin <b>Pressure</b> , <b>P</b> <sub>a</sub> 1015								5 mmHg
			Orifice Tra	nsfer Stan	dard Informa	ation			
Equipment No.		EL086		Slope, m <sub>c</sub>	2.0114	45	Intercept, b	С	-0.02803
Last Calibration Date		19-Jul-12	2		(HxI	P <sub>a</sub> / 10	13.3 x 298	/ T	a) <sup>1/2</sup>
Next Calibration Date		19-Jul-13	3		=	$m_c$	$Q_{std} + b_c$	;	
			C	alibration	of RSP				
Calibration	Calibration Manometer Reading Q std Contin					uous Flow		IC	
Point	Н (	inches of v	water)	(m <sup>3</sup> /	min.)	Rec	order, W	(W(F	P <sub>a</sub> /1013.3x298/T <sub>a</sub> ) <sup>1/2</sup> /35.31)
	(up)	(down)	(difference)	X-	axis	(	CFM)		Y-axis
1	6.1	6.1	12.2	1.7	'318		60		59.3572
2	5.0	5.0	10.0	1.5	1.5692 53		53		52.4322
3	3.7	3.7	7.4	1.3	3519		45		44.5179
4	2.5	2.5	5.0	1.1	137		36		35.6143
5	1.4	1.4	2.8	0.8	369		26		25.7215
By Linear Regression of	Y on X								
	Slope, m	=	37.3	619	Int	ercept, b	= -	5.81	54
Correlation Co	oefficient*	=	0.99	996					
Calibration	Accepted	=	Yes/	No**					
* if Correlation Coefficier	nt < 0.990,	check and	l recalibratio	n again.					
** Delete as appropriate.									
Remarks :									
Calibrated by		Fung				Checl	ked by	:	Derek Lo
Date	1	3-Aug-12				Date		: -	13-Aug-12
Date								_	



Calibration   Due Dat	Location :		CMA3a		Calbration Date : 13-					13-Aug-12
Temperature, T_s   305   Kelvin   Pressure, P_s   1015   mmHg	Equipment no.		EL888		Calbration Due Dat : 1:					13-Oct-12
Temperature, T_s   305   Kelvin   Pressure, P_s   1015   mmHg									-	
Temperature, T_s   305   Kelvin   Pressure, P_s   1015   mmHg										
Temperature, T <sub>a</sub>   305   Kelvin   Pressure, P <sub>a</sub>   1015   mmHg	CALIBRATION OF CON	ITINUOUS	S FLOW R	ECORDER						
Stope, m				Α	mbient Co	ndition				
Equipment No.   EL086   Slope, m;   2.01145   Intercept, bc   -0.02803	Temperature, T <sub>a</sub>		305	,	Kelvin	Pressure, P	a		101	15 mmHg
Last Calibration Date   19-Jul-12				Orifice Tra	nsfer Stan	dard Inform	ation			
Next Calibration Date   19-Jul-13	Equipment No.		EL086		Slope, m <sub>c</sub>	2.011	45	Intercept, b	С	-0.02803
Calibration   Manometer Reading   Q std   Continuous Flow   IC	Last Calibration Date		19-Jul-1	2		(HxI	P <sub>a</sub> / 10	)13.3 x 298	/7	a) <sup>1/2</sup>
Calibration         Manometer Reading Point         Q and (m³ / min.)         Continuous Flow Recorder, W (W(P₂/1013.3x298/T₂)¹²²/35.31)           1         6.0         6.0         12.0         1.7177         48         47.4858           2         4.7         4.7         9.4         1.5219         41         40.5608           3         3.9         3.9         7.8         1.3875         36         35.6143           4         2.4         2.4         4.8         1.0915         24         23.7429           5         1.5         1.5         3.0         0.8658         15         14.8393           By Linear Regression of Y on X           Correlation Coefficient* = 0.9997           Calibration Accepted = Yes/Ne**         1.8.3502    **If Correlation Coefficient < 0.990, check and recalibration again.  **Delete as appropriate.  **Pulper Support Suppor	Next Calibration Date		19-Jul-1	3		=	$m_c$	$x Q_{std} + b_{o}$	;	
Point         H (inches of water) (up) (down) (difference)         (m³ / min.)         Recorder, W (W(P₂/1013.3x2990T₂) <sup>1/2</sup> /35.31)           1         6.0         6.0         12.0         1.7177         48         47.4858           2         4.7         4.7         9.4         1.5219         41         40.5608           3         3.9         3.9         7.8         1.3875         36         35.6143           4         2.4         2.4         4.8         1.0915         24         23.7429           5         1.5         1.5         3.0         0.8658         15         14.8393           By Linear Regression of Y on X           Slope, m = 38.5754				C	alibration	of RSP				
(up)   (down)   (difference)   X-axis   (CFM)   Y-axis     1	Calibration	Mar	nometer R	eading	C	std	Conti	nuous Flow		IC
1       6.0       6.0       12.0       1.7177       48       47.4858         2       4.7       4.7       9.4       1.5219       41       40.5608         3       3.9       3.9       7.8       1.3875       36       35.6143         4       2.4       2.4       4.8       1.0915       24       23.7429         5       1.5       1.5       3.0       0.8658       15       14.8393         By Linear Regression of Y on X         Slope, m = 38.5754 Intercept, b = -18.3502         Correlation Coefficient* = 0.9997         Calibration Accepted = Yes/No**     ** Delete as appropriate.  Remarks:  Calibrated by : Fung Checked by : Derek Lo  Date : 13-Aug-12	Point	Н (	inches of	water)	(m <sup>3</sup>	/ min.)	nin.) Recorder, W			(P <sub>a</sub> /1013.3x298/T <sub>a</sub> ) <sup>1/2</sup> /35.31)
2 4.7 4.7 9.4 1.5219 41 40.5608  3 3.9 3.9 7.8 1.3875 36 35.6143  4 2.4 2.4 4.8 1.0915 24 23.7429  5 1.5 1.5 3.0 0.8658 15 14.8393  By Linear Regression of Y on X  Slope, m = 38.5754 Intercept, b = -18.3502  Correlation Coefficient* = 0.9997  Calibration Accepted = Yes/No**  * if Correlation Coefficient < 0.990, check and recalibration again.  ** Delete as appropriate.  Remarks:  Calibrated by : Fung Checked by : Derek Lo		(up)	(down)	(difference)	X-	axis		(CFM)	Y-axis	
3 3.9 3.9 7.8 1.3875 36 35.6143  4 2.4 2.4 4.8 1.0915 24 23.7429  5 1.5 1.5 3.0 0.8658 15 14.8393  By Linear Regression of Y on X  Slope, m = 38.5754 Intercept, b = -18.3502  Correlation Coefficient* = 0.9997  Calibration Accepted = Yes/Ne**  * if Correlation Coefficient < 0.990, check and recalibration again.  ** Delete as appropriate.  Remarks:  Calibrated by : Fung Checked by : Derek Lo	1	6.0	6.0	12.0	1.	7177		48	47.4858	
4       2.4       2.4       4.8       1.0915       24       23.7429         5       1.5       1.5       3.0       0.8658       15       14.8393         By Linear Regression of Y on X         Slope, m = 38.5754 Intercept, b = -18.3502         Correlation Coefficient* = 0.9997         Calibration Accepted = Yes/Ne**         * if Correlation Coefficient < 0.990, check and recalibration again.         ** Delete as appropriate.         Remarks :         Checked by : Derek Lo         Lagrange (13-August 2)	2	4.7	4.7	9.4	1.5	5219		41		40.5608
5         1.5         1.5         3.0         0.8658         15         14.8393           By Linear Regression of Y on X           Slope, m = 38.5754 Intercept, b = -18.3502           Correlation Coefficient* = 0.9997           Calibration Accepted = Yes/Ne**           * if Correlation Coefficient < 0.990, check and recalibration again.           ** Delete as appropriate.           Remarks :           Checked by : Derek Lo           Logical School (13-Aug-12)	3	3.9	3.9	7.8	1.3	3875		36		35.6143
By Linear Regression of Y on X  Slope, m = 38.5754	4	2.4	2.4	4.8	1.0	0915		24		23.7429
Slope, m = 38.5754 Intercept, b = -18.3502  Correlation Coefficient* = 0.9997  Calibration Accepted = Yes/Ne**  * if Correlation Coefficient < 0.990, check and recalibration again.  ** Delete as appropriate.  Remarks:  Calibrated by : Fung Checked by : Derek Lo	5	1.5	1.5	3.0	0.8	3658		15		14.8393
Correlation Coefficient* = 0.9997  Calibration Accepted = Yes/Ne**  * if Correlation Coefficient < 0.990, check and recalibration again.  ** Delete as appropriate.  Remarks:  Calibrated by : Fung Checked by : Derek Lo	By Linear Regression of	Y on X								
* if Correlation Coefficient < 0.990, check and recalibration again.  ** Delete as appropriate.  **Calibrated by : Fung Checked by : Derek Lo  13-Aug-12  **Date : 13-Aug-12		Slope, m	=	38.5	754	Int	ercept, b	= -	18.3	502
* if Correlation Coefficient < 0.990, check and recalibration again.  ** Delete as appropriate.  Remarks:  Calibrated by : Fung Checked by : Derek Lo	Correlation Co	pefficient*	=	0.99	997					
** Delete as appropriate.  Remarks:  Calibrated by : Fung Checked by : Derek Lo : 13-Aug-12	Calibration	Accepted	=	Yes/l	Ne**					
** Delete as appropriate.  Remarks:  Calibrated by : Fung Checked by : Derek Lo : 13-Aug-12										
** Delete as appropriate.  Remarks:  Calibrated by : Fung Checked by : Derek Lo : 13-Aug-12	****			1 19 6						
Calibrated by : Fung Checked by : Derek Lo	a if Correlation Coefficier	it < 0.990,	cneck and	recalibratio	n agaın.					
Calibrated by : Fung Checked by : Derek Lo  13-Aug-12 Date : 13-Aug-12	** Delete as appropriate.									
13-Aug-12	Remarks :									
13-Aug-12										
. 13-Aug-12 Date : 13-Aug-12	Calibrated by		Fung				Chec	ked by	:	Derek Lo
		1:	3-Aug-12				Date		:	13-Aug-12



Location		CIVIAZA				Calbrat	ion Date	•	13-Aug-12		
Equipment no.		EL449				Calbrat	ion Due Dat	:	13-Oct-12		
CALIBRATION OF CON	ITINUOUS	S FLOW R	ECORDER								
				mbient Co	ndition						
Temperature, T <sub>a</sub>		305	;	Kelvin	Pressure, P	a		101	5 mmHg		
			Orifice Tra	nsfer Stan	dard Informa	ation					
Equipment No.		EL086		Slope, m <sub>c</sub>	2.011	45	Intercept, be	С	-0.02803		
Last Calibration Date		19-Jul-12	2	(HxP <sub>a</sub> / 1013.3 x 298 / T <sub>a</sub> ) <sup>1/2</sup>							
Next Calibration Date		19-Jul-1	3	$= m_c \times Q_{std} + b_c$							
			C	alibration	of RSP						
Calibration	Mar	nometer R	eading	G	l <sub>std</sub>	Continu	ous Flow		IC		
Point	Н(	inches of	water)	(m <sup>3</sup>	/ min.)	Reco	der, W	(W(	P <sub>a</sub> /1013.3x298/T <sub>a</sub> ) <sup>1/2</sup> /35.31)		
	(up)	(down)	(difference)	X-	axis	(C	FM)		Y-axis		
1	6.0	6.0	12.0	1.5	7177	Ę	51		50.4536		
2	5.0	5.0	10.0	1.5	5692	4	14		43.5286		
3	3.9	3.9	7.8	1.0	3875	3	36		35.6143		
4	2.5	2.5	5.0	1.1	1137	2	26		25.7215		
5	1.4	1.4	2.8	0.8	3369	1	14		13.8500		
By Linear Regression of	Y on X										
	Slope, m	=	40.8	952	Int	ercept, b =	= -2	20.3	530		
Correlation Co	oefficient*	=	0.99	992							
Calibration	Accepted	=	Yes/	No**							
* if Correlation Coefficier	nt < 0.990,	, check and	l recalibratio	n again.							
** 5											
** Delete as appropriate.											
Remarks :											
Calibrated by		Fung	<u></u>			Checke	d by	: -	Derek Lo		
Date :	1	3-Aug-12				Date		:_	13-Aug-12		



Location		CIVIAGA				Calbrat	ion Date	•	13-Aug-12
Equipment no. :		EL448				Calbrat	ion Due Dat	:	13-Oct-12
CALIBRATION OF CON	HINUOUS	S FLOW R	ECORDER						
	ī		Α	mbient Co	ndition				
Temperature, T <sub>a</sub>		305		Kelvin	Pressure, P	a		1015	mmHg
			Orifice Tra	nsfer Stan	dard Informa	ation			
Equipment No.		EL086		Slope, m <sub>c</sub>	2.0114	45	Intercept, b	С	-0.02803
Last Calibration Date		19-Jul-12	2		(HxI	P <sub>a</sub> / 101	3.3 x 298	/ T <sub>a</sub>	) 1/2
Next Calibration Date		19-Jul-1	3		=	$m_c x$	$Q_{std} + b_c$	:	
			C	alibration	of RSP				
Calibration	Mar	nometer R		ı	) <sub>std</sub>	Continu	ous Flow		IC
Point		inches of		(m <sup>3</sup>	/ min.)	Reco	rder, W	(W(P <sub>a</sub> /	1013.3x298/T <sub>a</sub> ) <sup>1/2</sup> /35.31)
	(up)	(down)	(difference)		axis		FM)		Y-axis
1	6.2	6.2	12.4		7458	,	61		60.3465
2	5.0	5.0	10.0		5692		53		52.4322
3	4.1	4.1	8.2		4223		46		45.5072
4	2.5	2.5	5.0		1137		34		33.6358
5	1.5	1.5	3.0		8658		24		23.7429
		1.0	3.0	0.0	J030		24		23.1429
By Linear Regression of			44.0	400	l-a			10.000	2
	Slope, m		41.3		int	ercept, b =	= -·	12.362	<u></u>
Correlation Co			0.99						
Calibration	Accepted	=	Yes/l	Ne**					
* if Correlation Coefficier	nt < 0.990.	. check and	I recalibratio	n again.					
		,							
** Delete as appropriate.									
Remarks :									
_									
Calibrate d les		Fung				Checke	ed by	:	Derek Lo
Calibrated by	1	3-Aug-12				Date	-	<u> </u>	13-Aug-12
Date		· · · · · · · · · · · · · · · ·				- 4.0	. 10 / tug 12		

#### Certificate for a Qualified Odour Panel Member



Odour Research Laboratory
The Hong Kong Polytechnic University,
Hung Hom, Kowloon, Hong Kong
Tel: (852) 2766 6011 Fax: (852) 2334 6389

25 June 2012

#### Re: A Certificate for a Qualified Odour Panel Member

This is to certify that Mr. Ng Kin-hung participated in a set of n-butanol screening tests in our laboratory between Nov 2011 – May 2012 and his odour threshold of n-butanol in nitrogen gas was found to be in the range of 20 – 80 ppb/v. According to the requirement of the European Standard Method of Air Quality – Determination of Odour Concentration by Dynamic Olfactometry (EN13725), he is qualified to participate olfactometry analysis to determine odour concentration.

Yours sincerely

Professor S. C. Lee

Odour Research Laboratory at PolyU

#### Appendix 5.1

Monitoring Schedules for Reporting Month and Coming Reporting Month

# Contract No. HK/2011/07 Wan Chai Development Phase II and Central-Wan Chai Bypass Sampling, Field Measurement and Testing Works (Stage2)

#### Tentative Environmental Monitoring Schedule September 2012

			September	1		
Sunday	Monday	Tuesday	Wednesday	Thursday	Friday	Saturday
26-Aug	27-Aug	28-Aug	29-Aug	30-Aug	31-Aug	1-Sep
		Noise Monitoring				
					24hr TSP	24hr TSP (CMA5a, CMA6a)
						1hr TSP
			Impact WQM		Impact WQM	
			Mid-ebb: 10:43		Mid-ebb: 12:07	
			Mid-flood: 17:49		Mid-flood: 18:50	
2-Sep	3-Sep	4-Sep			7-Sep	8-Sep
		1				
		Noise Monitoring				
		Noise Monitoring				
				24hr TSP	OAL-TOD (CMAAL)	
					24hr TSP (CMA1b)	
					1hr TSP	
	Impact WQM		Impact WQM		Impact WQM	Impact WQM
	Mid-ebb: 13:53	<b>.</b>	Mid-ebb: 14:57	1  .		Mid-ebb: 5:18
	Mid-flood: 20:08	3	Mid-flood: 21:02		Mid-flood: 21:50	
9-Sep	10-Sep	11-Sep	12-Sep	13-Sep	14-Sep	15-Sep
		Noise Monitoring				
			24hr TSP			
				1hr TSP		
	Impact WQM		Impact WQM		Impact WQM	
	Mid-ebb: 8:01		Mid-ebb: 9:39		Mid-ebb: 11:02	
	Mid-flood: 20:32	<del>T</del>	Mid-flood: 17:05		Mid-flood: 17:41	
16-Sep		18-Sep			21-Sep	22-Sep
16-5ер	17-5ep	18-Sер	19-Sep	20-Ѕер	21-Sep	22-Sep
				L		
				Noise Monitoring		
		24hr TSP	24hr TSP (CMA3a)			
			1hr TSP			
	Impact WQM		Impact WQM			Impact WQM
	Mid-ebb: 13:06	5	Mid-ebb: 14:29	<u>ll</u>		Mid-ebb: 4:35
	Mid-flood: 19:09		Mid-flood: 20:20			Mid-flood: 11:48
23-Sep	24-Sep	25-Sep	26-Sep	27-Sep	28-Sep	29-Sep
				Noise Monitoring		
				Ŭ		
	24hr TSP	24hr TSP(CMA1b,CMA4a)	24hr TSP (CMA5a)			
	···	1hr TSP	J. (2			24hr TSP
	Impact WQM	1	Impact WQM		Impact WQM	
	Mid-ebb: 7:25	<del>i</del>	Mid-ebb: 9:34		Mid-ebb: 11:04	
	IVIIU-600. 7:23	<u>'I</u>				
			Mid-flood: 16:39	1	Mid-flood: 17:38	

# Contract No. HK/2011/07 Wan Chai Development Phase II and Central-Wan Chai Bypass Sampling, Field Measurement and Testing Works (Stage2)

#### Tentative Environmental Monitoring Schedule October 2012

Sunday	Monday	Tuesday	Wednesday	Thursday	Friday	Saturday
30-Sep	1-Oc	2-Oct	3-00	t 4-Oct	5-Oct	6-Oct
					Noise monitoring	
					24hr TSP	
			1hr TSP			1hr TSP
		Impact WQM		Impact WQM		Impact WQM
		Mid-flood: 7:31		Mid-ebb: 2:19		Mid-ebb: 2:57
		Mid-ebb: 13:26		Mid-flood: 8:50		Mid-flood: 10:26
7-Oc	t 8-Oc	9-Oct	10-Oc	t 11-Oct	12-Oct	13-Oct
		Noise monitoring				
		Noise monitoring				
				24hr TSP		
					1hr TSP	
	Impact WQM		Impact WQM			Impact WQM
	Mid-ebb: 5:02	4	Mid-ebb: 7:54	<b>-</b>		Mid-ebb: 10:30
	Mid-flood: 17:49		Mid-flood: 15:39			Mid-flood: 16:50
14-Oc	t 15-Oc	16-Oct	17-Oc	t 18-Oct	19-Oct	20-Oct
		Noise monitoring				
			24hr TSP			
				1hr TSP		
	Impact WQM		Impact WQM			Impact WQM
	Mid-ebb: 12:01	•	Mid-ebb: 13:28	<b>=</b>		Mid-ebb: 3:17
24.0-	Mid-flood: 17:55		Mid-flood: 19:08		00.0	Mid-flood: 10:30
21-Oc	t 22-Oc	23-Oct	24-Oc	t 25-Oct	26-Oct	27-Oct
					Noise monitoring	
	24hr TSP					24hr TSP
			1hr TSP			
	Impact WQM			Impact WQM		Impact WQM
	Mid-ebb: 5:32			Mid-flood: 15:52		Mid-ebb: 10:39
	Mid-flood: 13:11			Mid-ebb: 21:57		Mid-flood: 16:54

#### Appendix 5.2

Noise Monitoring Results and Graphical Presentations



#### **Noise Monitoring Result**

#### Day Time (0700 - 1900hrs on normal weekdays)

Location: M1a - Harbour Road Sports Centre

			Measurement Noise Level			Baseline Level	Construction Noise Level	Limit Level
Date	Time	Weather	Leq	L10	L90	Leq	Leq	Leq
						30-min)		
28/08/12	10:55	Fine	76.6	80.4	70.1	72	75	75
04/09/12	10:15	Fine	73.3	76.0	68.5	72	67	75
11/09/12	10:30	Fine	74.0	76.5	68.0	72	69	75
20/09/12	10:27	Cloudy	73.8	76.5	69.0	72	69	75
27/09/12	09:48	Fine	73.4	76.0	69.5	72	67	75

Location: M2b - Noon-day gun area

			Measurement Noise Level			Baseline Level	Construction Noise Level	Limit Level		
Date	Time	Weather	Leq	L10	L90	Leq	Leq	Leq		
						Unit: dB(A), (3	nit: dB(A), (30-min)			
28/08/12	11:25	Fine	69.8	70.9	67.7	68	66	75		
04/09/12	11:00	Fine	70.3	72.0	70.0	68	67	75		
11/09/12	11:14	Fine	70.8	73.5	67.5	68	68	75		
20/09/12	11:13	Cloudy	70.6	72.0	68.5	68	68	75		
27/09/12	13:50	Sunny	68.1	69.0	66.0	68	58	75		

Location: M3a - Tung Lo Wan Fire Station

			Measurement Noise Level			Baseline Level	Construction Noise Level	Limit Level
Date	Time	Weather	Leq	L10	L90	Leq	Leq	Leq
						Unit: dB(A), (3	30-min)	•
28/08/12	13:00	Fine	68.0	69.6	65.8	69	68	75
04/09/12	13:10	Fine	67.0	68.5	65.0	69	67	75
11/09/12	13:00	Sunny	66.6	68.5	64.0	69	67	75
20/09/12	13:00	Cloudy	66.9	68.5	64.5	69	67	75
27/09/12	10:34	Fine	67.3	69.0	65.0	69	67	75

Location: M4b - Victoria Centre

			Measure	ement Noi	se Level	Baseline Noise Level	Construction Noise Level	Limit Level
Date	Time	Weather	Leq	L10	L90	Leq	Leq	Leq
						Unit: dB(A), (	30min)	
28/08/12	13:45	Fine	72.9	74.0	70.4	67	72	75
04/09/12	13:58	Fine	72.2	73.5	70.5	67	71	75
11/09/12	13:45	Sunny	71.2	72.5	69.0	67	69	75
20/09/12	13:49	Cloudy	71.7	73.5	69.0	67	70	75
27/09/12	11:10	Fine	72.0	74.0	68.5	67	70	75

Location: M5b - City Garden

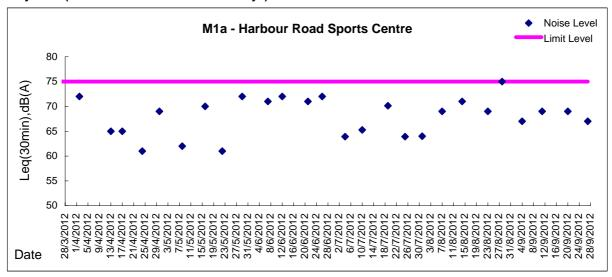
			Measure	ement Noi	se Level	Baseline Level	Construction Noise Level	Limit Level			
Date	Time	Weather	Leq	L10	L90	Leq	Leq	Leq			
				Unit: dB(A), (30min)							
30/08/12	10:11	Fine	75.8	77.9	70.5	68	75	75			
04/09/12	14:44	Fine	71.2	72.5	69.5	68	68	75			
11/09/12	14:30	Sunny	70.6	72.5	68.5	68	67	75			
20/09/12	14:30	Cloudy	70.3	71.5	68.5	68	66	75			
27/09/12	13:00	Sunny	68.9	70.0	67.0	68	62	75			

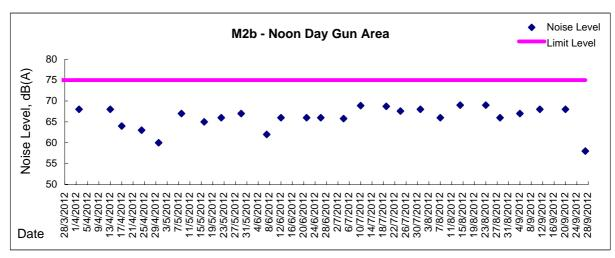
Location: M6 - HK Baptist Church Henrietta Secondary School

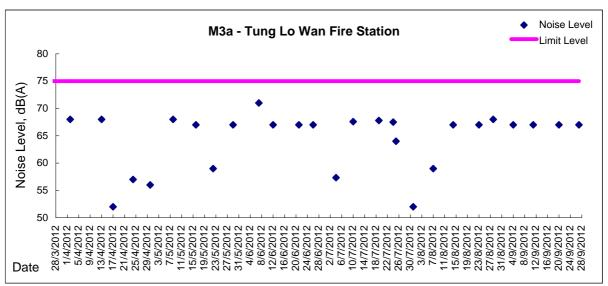
			Measurement Noise Level			Baseline Level	Construction Noise Level	Limit Level	
Date	Time	Weather	Leq	L10	L90	Leq	Leq	Leq	
						Unit: dB(A), (30-min)			
28/08/12	15:25	Fine	73.5	75.3	71.6	71	70	70	
04/09/12	15:39	Fine	74.4	75.5	73.0	71	72	70	
11/09/12	15:10	Sunny	73.1	74.5	71.0	71	69	70	
20/09/12	15:10	Cloudy	74.5	75.5	73.0	71	72	70	
27/09/12	13:20	Fine	73.8	75.0	72.0	71	71	70	



Graphic Presentation of Noise Monitoring Result Day Time (0700 - 1900hrs on normal weekdays)

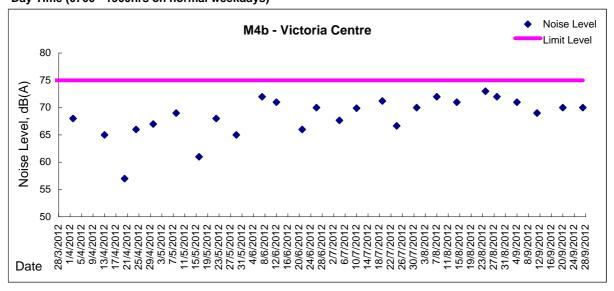


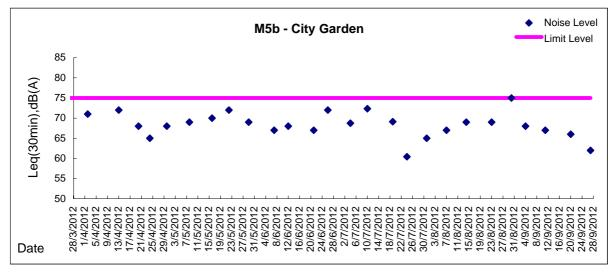


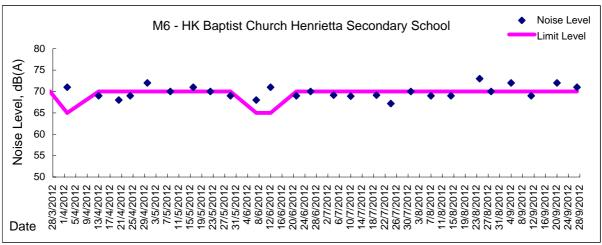




Graphic Presentation of Noise Monitoring Result Day Time (0700 - 1900hrs on normal weekdays)







#### Appendix 5.3

Air Quality Monitoring Results and Graphical Presentations, and odour Patrol Results



Location: CMA1b - Oil St Community Liaison Centre

Report on 24-hour TSP monitoring Action Level (  $\mu$  g/m3) - 176.7 Limit Level (  $\mu$  g/m3) - 260

Date	Sampling	Weather	Filter	Filter Weight,	g	Elapse Tim	ie, hr	Sampling	Flo	w Rate, m <sup>3</sup> /	min	Total	TSP Level,
	Time	Condition	paper no.	Initial	Final	Initial	Final	Time, hr	Initial, Q <sub>si</sub>	Final, Q <sub>sf</sub>	Average	Volume, m <sup>3</sup>	μg/m³
31-Aug-12	8:00	Cloudy	003650	2.7291	2.7977	1559.65	1583.66	24.01	1.06	1.06	1.06	1714	40
7-Sep-12	11:30	Cloudy	004813	2.8298	2.9075	1589.54	1613.54	24.00	1.25	1.25	1.25	1800	43
12-Sep-12	8:00	Sunny	003610	2.8797	2.9445	1613.54	1637.54	24.00	1.20	1.20	1.20	1728	38
18-Sep-12	8:00	Cloudy	003602	2.8888	3.0540	1640.54	1664.53	23.99	1.20	1.20	1.20	1727	96
25-Sep-12	8:00	Cloudy	003378	2.7590	2.8534	1684.15	1708.15	24.00	0.92	0.92	0.92	1324	71

<sup>\*</sup> Due to lack of electricity supply, the 24 hr-TSP was rescheduled from 6 and 24 Sep 12 to 7 and 25 Sep 12

Report on 1-hour TSP monitoring Action Level ( $\mu$  g/m3) - 320.1 Limit Level ( $\mu$  g/m3) - 500

Date	Sampling	Weather	Filter	Filter Weight,	g	Elapse Tim	e, hr	Sampling	Flo	w Rate, m <sup>3</sup> /	min	Total	TSP Level,
	Time	Condition	paper no.	Initial	Final	Initial	Final	Time, hr	Initial, Q <sub>si</sub>	Final, Q <sub>sf</sub>	Average	Volume, m <sup>3</sup>	μg/m³
1-Sep-12	8:00	Cloudy	003498	2.8110	2.8178	1583.66	1584.66	1.00	1.01	0.92	0.97	58	117
1-Sep-12	9:13	Cloudy	003357	2.7516	2.7611	1584.66	1585.66	1.00	1.20	1.11	1.15	69	137
1-Sep-12	10:29	Cloudy	003296	2.7984	2.8031	1585.66	1586.66	1.00	1.01	0.92	0.97	58	81
7-Sep-12	8:00	Cloudy	003234	2.7677	2.7783	1586.54	1587.54	1.00	1.25	1.25	1.25	75	142
7-Sep-12	9:06	Cloudy	004817	2.7489	2.7512	1587.54	1588.54	1.00	1.25	1.25	1.25	75	31
7-Sep-12	10:29	Cloudy	004815	2.7660	2.7689	1588.54	1589.54	1.00	1.25	1.25	1.25	75	39
13-Sep-12	8:04	Sunny	003608	2.8869	2.8902	1637.54	1638.54	1.00	1.20	1.20	1.20	72	46
13-Sep-12	9:11	Sunny	003606	2.8860	2.8892	1638.54	1639.54	1.00	1.20	1.20	1.20	72	45
13-Sep-12	10:15	Sunny	003604	2.8831	2.8867	1639.54	1640.54	1.00	1.20	1.20	1.20	72	50
19-Sep-12	8:07	Cloudy	003620	2.7483	2.7546	1664.53	1665.53	1.00	1.06	1.02	1.04	62	101
19-Sep-12	9:11	Cloudy	004866	2.7687	2.7780	1665.53	1666.53	1.00	1.20	1.20	1.20	72	129
19-Sep-12	10:16	Cloudy	004868	2.7512	2.7674	1666.53	1667.53	1.00	1.25	1.25	1.25	75	216
25-Sep-12	8:31	Cloudy	004872	2.7536	2.7642	1681.15	1682.15	1.00	1.16	1.16	1.16	69	153
25-Sep-12	9:38	Cloudy	003386	2.7723	2.7805	1682.15	1683.15	1.00	1.25	1.16	1.20	72	114
25-Sep-12	10:42	Cloudy	003383	2.7615	2.7715	1683.15	1684.15	1.00	1.20	1.20	1.20	72	139



Location: CMA2a - Causeway Bay Community Centre

Report on 24-hour TSP monitoring Action Level (µg/m3) - 169.5 Limit Level (µg/m3) - 260

Date	Sampling	Weather	Filter paper	Filter Weigh	ıt, g	Elapse Time	e, hr	Sampling	Flo	w Rate, m³/ı	min	Total	TSP Level,
	Time	Condition	no.	Initial	Final	Initial	Final	Time, hr	Initial, Q <sub>si</sub>	Final, Q <sub>sf</sub>	Average	Volume, m <sup>3</sup>	μg/m³
31-Aug-12	8:00	Cloudy	003647	2.6951	2.7804	11266.64	11290.64	24.00	1.43	1.43	1.43	2059	41
6-Sep-12	8:00	Cloudy	003353	2.7609	2.8602	11293.65	11317.64	23.99	1.38	1.39	1.39	2059	48
12-Sep-12	8:00	Sunny	004812	2.8373	2.9071	11320.64	11344.64	24.00	1.50	1.50	1.50	2160	32
18-Sep-12	8:00	Cloudy	003601	2.8901	3.0919	11347.64	11371.63	23.99	1.53	1.53	1.53	2203	92
24-Sep-12	8:00	Rainy	004871	2.7705	2.8832	11374.62	11398.62	24.00	1.52	1.53	1.53	2203	51

Report on 1-hour TSP monitoring Action Level (µg/m3) - 323.4 Limit Level (µg/m3) - 500

Date	Sampling	Weather	Filter paper	Filter Weigh	nt, g	Elapse Time	e, hr	Sampling	Flo	w Rate, m³/r	min	Total	TSP Level,
	Time	Condition	no.	Initial	Final	Initial	Final	Time, hr	Initial, Q <sub>si</sub>	Final, Q <sub>sf</sub>	Average	Volume, m <sup>3</sup>	μ <b>g</b> /m³
1-Sep-12	8:10	Cloudy	003499	2.7787	2.7840	11290.65	11291.65	1.00	1.48	1.48	1.48	89	60
1-Sep-12	9:12	Cloudy	003244	2.7827	2.7893	11291.65	11292.65	1.00	1.48	1.48	1.48	89	74
1-Sep-12	10:16	Cloudy	003167	2.7383	2.7458	11292.65	11293.65	1.00	1.48	1.48	1.48	89	85
7-Sep-12	8:22	Cloudy	004818	2.7379	2.7402	11317.64	11318.64	1.00	1.43	1.43	1.43	86	27
7-Sep-12	9:25	Cloudy	004816	2.7499	2.7536	11318.64	11319.64	1.00	1.43	1.43	1.43	86	43
7-Sep-12	10:27	Cloudy	004814	2.8349	2.8385	11319.64	11320.64	1.00	1.43	1.43	1.43	86	42
13-Sep-12	8:15	Sunny	003607	2.8960	2.9019	11344.64	11345.64	1.00	1.50	1.50	1.50	90	66
13-Sep-12	9:20	Sunny	003605	2.8759	2.8827	11345.64	11346.64	1.00	1.50	1.50	1.50	90	76
13-Sep-12	10:35	Sunny	003603	2.8780	2.8861	11346.64	11347.64	1.00	1.50	1.50	1.50	90	90
19-Sep-12	8:17	Cloudy	004865	2.7628	2.7738	11371.63	11372.63	1.00	1.53	1.53	1.53	92	120
19-Sep-12	9:20	Cloudy	004867	2.7492	2.7580	11372.63	11373.63	1.00	1.53	1.53	1.53	92	96
19-Sep-12	10:24	Cloudy	004869	2.7413	2.7512	11373.63	11374.63	1.00	1.53	1.53	1.53	92	108
25-Sep-12	8:43	Cloudy	003355	2.7499	2.7562	11398.62	11399.62	1.00	1.48	1.48	1.48	89	71
25-Sep-12	9:48	Cloudy	003385	2.7668	2.7750	11399.62	11400.62	1.00	1.48	1.48	1.48	89	92
25-Sep-12	10:50	Cloudy	003382	2.7602	2.7698	11400.62	11401.62	1.00	1.48	1.48	1.48	89	108



Location: CMA3a - CWB PRE Site Office Area

Report on 24-hour TSP monitoring Action Level (µg/m3) - 171 Limit Level (µg/m3) - 260

Date	Sampling	Weather	Filter paper	Filter Weigh	ıt, g	Elapse Time	e, hr	Sampling	Flo	w Rate, m³/r	min	Total	TSP Level,
	Time	Condition	no.	Initial	Final	Initial	Final	Time, hr	Initial, Q <sub>si</sub>	Final, Q <sub>sf</sub>	Average	Volume, m <sup>3</sup>	μg/m³
31-Aug-12	8:00	Cloudy	002966	2.7605	2.9371	11991.97	12015.97	24.00	1.56	1.56	1.56	2390	74
6-Sep-12	8:00	Cloudy	003233	2.7835	2.9550	12018.97	12042.97	24.00	1.56	1.57	1.57	2390	72
12-Sep-12	8:00	Sunny	004877	2.7589	2.9078	12045.97	12069.98	24.01	1.46	1.46	1.46	2102	71
19-Sep-12	11:30	Cloudy	003699	2.7438	3.0741	12133.90	12157.90	24.00	1.57	1.57	1.57	2261	146
24-Sep-12	8:00	Rainy	003893	2.7249	2.9310	12157.90	12181.90	24.00	1.52	1.52	1.52	2189	94

Due to lack of electricity supply, the 24 hr-TSP was rescheduled form 18 Sep 2012 to 19 Sep 2012

Report on 1-hour TSP monitoring Action Level (µg/m3) - 311.3 Limit Level (µg/m3) - 500

Date	Sampling	Weather	Filter paper	Filter Weigh	nt, g	Elapse Time	e, hr	Sampling	Flo	w Rate, m³/ı	min	Total	TSP Level,
	Time	Condition	no.	Initial	Final	Initial	Final	Time, hr	Initial, Q <sub>si</sub>	Final, Q <sub>sf</sub>	Average	Volume, m <sup>3</sup>	μg/m³
1-Sep-12	8:00	Cloudy	003661	2.7157	2.7309	12015.97	12016.97	1.00	1.52	1.52	1.52	91	167
1-Sep-12	9:27	Cloudy	003500	2.7887	2.8026	12016.97	12017.97	1.00	1.52	1.52	1.52	91	153
1-Sep-12	10:58	Cloudy	003390	2.7747	2.7902	12017.97	12018.97	1.00	1.52	1.52	1.52	91	171
7-Sep-12	9:20	Cloudy	004884	2.7424	2.7523	12042.98	12043.98	1.00	1.52	1.52	1.52	91	109
7-Sep-12	10:35	Cloudy	004882	2.7307	2.7422	12043.98	12044.98	1.00	1.57	1.57	1.57	94	122
7-Sep-12	13:00	Cloudy	004880	2.7707	2.7760	12044.98	12045.98	1.00	1.57	1.57	1.57	94	56
13-Sep-12	8:00	Sunny	003611	2.8855	2.8971	12069.98	12070.98	1.00	1.56	1.56	1.56	94	124
13-Sep-12	9:10	Sunny	003613	2.9051	2.9190	12070.98	12071.98	1.00	1.56	1.56	1.56	94	148
13-Sep-12	10:10	Sunny	003615	2.8860	2.8986	12071.98	12072.98	1.00	1.56	1.56	1.56	94	134
19-Sep-12	8:00	Cloudy	003550	2.7965	2.8191	12130.90	12131.92	1.02	1.57	1.57	1.57	96	235
19-Sep-12	9:05	Cloudy	003548	2.7819	2.8002	12131.92	12132.92	1.00	1.67	1.67	1.67	100	183
19-Sep-12	10:10	Cloudy	003528	2.7581	2.7766	12132.92	12133.92	1.00	1.72	1.72	1.72	103	180
25-Sep-12	8:00	Cloudy	003546	2.7777	2.7910	12181.90	12182.90	1.00	1.62	1.62	1.62	97	137
25-Sep-12	9:03	Cloudy	003544	2.8006	2.8150	12182.90	12183.90	1.00	1.62	1.62	1.62	97	148
25-Sep-12	10:05	Cloudy	003542	2.7836	2.7965	12183.90	12184.90	1.00	1.62	1.62	1.62	97	133



Location: CMA4a - SPCA

 $\begin{array}{lll} \mbox{Report on 24-hour TSP monitoring} \\ \mbox{Action Level } (\mu g/m3) - & 171.2 \\ \mbox{Limit Level } (\mu g/m3) - & 260 \end{array}$ 

Date	Sampling	Weather	Filter paper	Filter Weigh	nt, g	Elapse Time	e, hr	Sampling	Flo	w Rate, m³/r	min	Total	TSP Level,
	Time	Condition	no.	Initial	Final	Initial	Final	Time, hr	Initial, Q <sub>si</sub>	Final, Q <sub>sf</sub>	Average	Volume, m <sup>3</sup>	μg/m³
31-Aug-12	8:00	Cloudy	003497	2.7891	2.8683	15472.13	15496.13	24.00	1.38	1.38	1.38	1987	40
6-Sep-12	8:00	Cloudy	003354	2.7496	2.8563	15499.13	15523.13	24.00	1.28	1.28	1.28	1843	58
12-Sep-12	8:00	Sunny	004878	2.7444	2.8230	15526.13	15550.13	24.00	1.33	1.33	1.33	1915	41
18-Sep-12	8:00	Cloudy	004888	2.7277	2.9309	15553.12	15577.12	24.00	1.28	1.28	1.28	1843	110
25-Sep-12	17:00	Rainy	003538	2.7732	2.9105	15593.50	15617.50	24.00	1.28	1.28	1.28	1843	74

<sup>\*</sup> Due to lack of electricity supply, the 24 hr-TSP was rescheduled from 24 Sep 12 to 25 Sep 12

Report on 1-hour TSP monitoring Action Level ( $\mu$ g/m3) - 312.5 Limit Level ( $\mu$ g/m3) - 500

Date	Sampling	Weather	Filter paper	Filter Weigh	nt, g	Elapse Time	e, hr	Sampling	Flo	w Rate, m³/ı	min	Total	TSP Level,
	Time	Condition	no.	Initial	Final	Initial	Final	Time, hr	Initial, Q <sub>si</sub>	Final, Q <sub>sf</sub>	Average	Volume, m <sup>3</sup>	μ <b>g</b> /m³
1-Sep-12	8:30	Cloudy	003374	2.7573	2.7673	15496.13	15497.13	1.00	1.23	1.23	1.23	74	136
1-Sep-12	9:32	Cloudy	003245	2.7874	2.7922	15497.13	15498.13	1.00	1.23	1.23	1.23	74	65
1-Sep-12	10:45	Cloudy	003184	2.7642	2.7716	15498.13	15499.13	1.00	1.23	1.23	1.23	74	100
7-Sep-12	8:50	Cloudy	004891	2.7750	2.7788	15523.13	15524.13	1.00	1.28	1.28	1.28	77	49
7-Sep-12	9:53	Cloudy	004883	2.7379	2.7442	15524.13	15525.13	1.00	1.18	1.23	1.20	72	87
7-Sep-12	10:56	Cloudy	004881	2.7608	2.7645	15525.13	15526.13	1.00	1.23	1.23	1.23	74	50
13-Sep-12	8:10	Sunny	004886	2.7556	2.7604	15550.12	15551.12	1.00	1.33	1.33	1.33	80	60
13-Sep-12	9:10	Sunny	004887	2.7344	2.7392	15551.12	15552.12	1.00	1.33	1.33	1.33	80	60
13-Sep-12	10:10	Sunny	003614	2.9024	2.9086	15552.12	15553.12	1.00	1.23	1.23	1.23	74	84
19-Sep-12	8:10	Cloudy	003549	2.7894	2.8030	15577.12	15578.12	1.00	1.28	1.28	1.28	77	177
19-Sep-12	9:15	Cloudy	003527	2.7597	2.7727	15578.12	15579.12	1.00	1.28	1.28	1.28	77	169
19-Sep-12	10:20	Cloudy	003547	2.8076	2.8217	15579.12	15580.12	1.00	1.28	1.28	1.28	77	183
25-Sep-12	13:00	Cloudy	003545	2.7950	2.8107	15590.50	15591.50	1.00	1.23	1.23	1.23	74	212
25-Sep-12	14:00	Cloudy	003543	2.7817	2.7895	15591.50	15592.50	1.00	1.23	1.23	1.23	74	106
25-Sep-12	15:00	Cloudy	003539	2.7825	2.7930	15592.50	15593.50	1.00	1.23	1.23	1.23	74	142



Location: CMA5a - Children Garden opposite to Pedestrian Plaza

Report on 24-hour TSP monitoring Action Level ( $\mu$ g/m3) - 181 Limit Level ( $\mu$ g/m3) - 260

Date	Sampling	Weather	Filter paper	Filter Weigh	ıt, g	Elapse Time	e, hr	Sampling	Flo	w Rate, m <sup>3</sup> /	min	Total	TSP Level,
	Time	Condition	no.	Initial	Final	Initial	Final	Time, hr	Initial, Q <sub>si</sub>	Final, Q <sub>sf</sub>	Average	Volume, m <sup>3</sup>	μg/m³
1-Sep-12	14:40	Cloudy	003566	2.7647	2.8604	16495.92	16519.92	24.00	1.46	1.46	1.46	2102	46
6-Sep-12	8:00	Cloudy	004890	2.7659	2.8844	16500.67	16524.67	24.00	1.46	1.47	1.46	2102	56
12-Sep-12	8:00	Sunny	004864	2.7521	2.8274	16527.66	16551.66	24.00	1.46	1.46	1.46	2102	36
18-Sep-12	8:00	Cloudy	003532	2.7728	2.9872	16554.69	16578.69	24.00	1.47	1.47	1.47	2117	101
26-Sep-12		Cloudy	003469	2.7874	2.9594	16585.49	16609.49	24.00	1.47	1.46	1.46	2102	82

<sup>\*</sup> Due to lack of electricity supply, the 24 hr-TSP was rescheduled from 31 Aug and 24 Sep 12 to 1 and 26 Sep 12

Report on 1-hour TSP monitoring Action Level (µg/m3) - 332 Limit Level (µg/m3) - 500

Date	Sampling	Weather	Filter paper	Filter Weigh	ıt, g	Elapse Time	e, hr	Sampling	Flo	w Rate, m³/r	min	Total	TSP Level,
	Time	Condition	no.	Initial	Final	Initial	Final	Time, hr	Initial, Q <sub>si</sub>	Final, $Q_{sf}$	Average	Volume, m <sup>3</sup>	μg/m³
1-Sep-12	8:20	Cloudy	002967	2.7930	2.8020	16492.91	16493.91	1.00	1.46	1.46	1.46	88	103
1-Sep-12	9:30	Cloudy	003243	2.7929	2.8026	16494.91	16495.91	1.00	1.46	1.46	1.46	88	110
1-Sep-12	10:40	Cloudy	003297	2.8022	2.8255	16493.91	16494.91	1.00	1.46	1.46	1.46	88	265
7-Sep-12	8:55	Cloudy	003224	2.7587	2.7684	16524.67	16525.67	1.00	1.47	1.47	1.47	88	110
7-Sep-12	9:58	Cloudy	004879	2.7371	2.7411	16526.67	16527.67	1.00	1.47	1.47	1.47	88	45
7-Sep-12	11:07	Cloudy	004862	2.7507	2.7563	16525.67	16526.67	1.00	1.47	1.47	1.47	88	64
13-Sep-12	13:00	Sunny	003901	2.7192	2.7343	16551.69	16552.69	1.00	1.46	1.46	1.46	88	172
13-Sep-12	14:00	Sunny	003535	2.7792	2.7884	16553.69	16554.69	1.00	1.46	1.46	1.46	88	105
13-Sep-12	15:00	Sunny	003534	2.7845	2.7938	16552.69	16553.69	1.00	1.46	1.46	1.46	88	106
19-Sep-12	8:28	Cloudy	003479	2.7975	2.8116	16578.69	16579.69	1.00	1.47	1.47	1.47	88	160
19-Sep-12	9:33	Cloudy	003476	2.8107	2.8202	16580.69	16581.69	1.00	1.20	1.20	1.20	72	132
19-Sep-12	10:40	Cloudy	003473	2.8185	2.8329	16579.69	16580.69	1.00	1.47	1.47	1.47	88	163
25-Sep-12	8:00	Cloudy	003477	2.8263	2.8435	16581.69	16582.69	1.00	1.47	1.47	1.47	88	195
25-Sep-12	10:00	Cloudy	003464	2.7960	2.8057	16583.69	16584.69	1.00	1.47	1.47	1.47	88	110
25-Sep-12	11:00	Cloudy	003468	2.8038	2.8135	16582.69	16583.69	1.00	1.47	1.47	1.47	88	110



Location: CMA6a - WD2 PRE Office

 $\begin{array}{ccc} \text{Report on 24-hour TSP monitoring} \\ \text{Action Level -} & 187.3 & \mu\text{g/m3} \\ \text{Limit Level -} & 260 & \mu\text{g/m3} \end{array}$ 

Date	Sampling	Weather	Filter paper	Filter Weigh	ıt, g	Elapse Time	e, hr	Sampling	Flo	w Rate, m³/r	min	Total	TSP Level,
	Time	Condition	no.	Initial	Final	Initial	Final	Time, hr	Initial, Q <sub>si</sub>	Final, Q <sub>sf</sub>	Average	Volume, m <sup>3</sup>	μg/m³
1-Sep-12	14:50	Cloudy	003856	2.7144	2.7659	14800.02	14824.02	24.00	1.22	1.22	1.22	1757	29
6-Sep-12	8:00	Cloudy	003232	2.7793	2.9048	14824.02	14848.02	24.00	1.18	1.18	1.18	1699	74
12-Sep-12	8:00	Sunny	004863	2.7453	2.8084	14851.02	14875.02	24.00	1.22	1.22	1.22	1699	37
18-Sep-12	8:00	Cloudy	003531	2.7613	2.9343	14878.02	14902.02	24.00	1.36	1.32	1.34	1930	90
24-Sep-12	8:00	Rainy	003478	2.8058	2.9200	14905.02	14929.02	24.00	1.32	1.32	1.32	1901	60

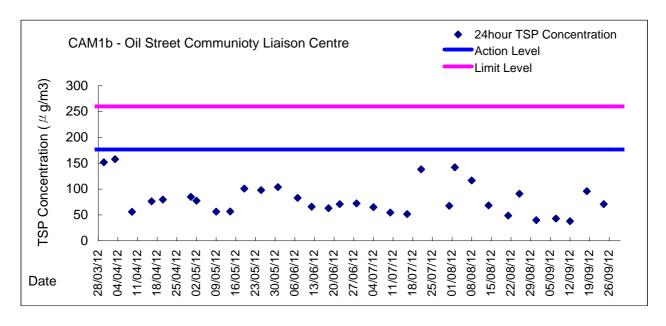
<sup>\*</sup> Due to lack of electricity supply, the 24 hr-TSP was rescheduled from 31 Aug 12 to 1 Sep 12

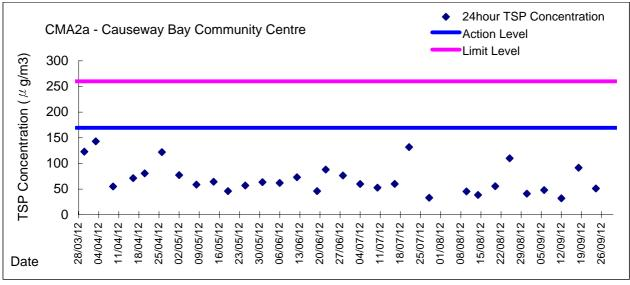
Report on 1-hour TSP monitoring Action Level - 300.1  $\mu$  g/m³ Limit Level - 500  $\mu$  g/m3

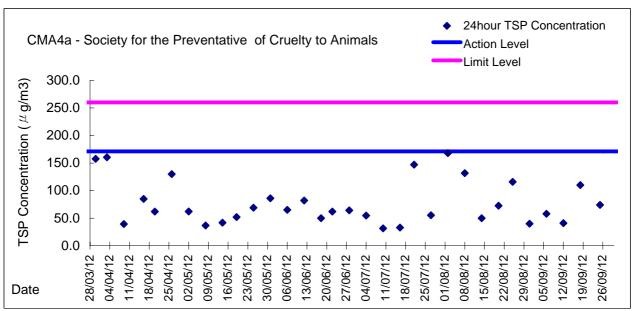
Date	Sampling	Weather	Filter paper	Filter Weigh	nt, g	Elapse Time	e, hr	Sampling	Flo	w Rate, m <sup>3</sup> /ı	min	Total	TSP Level,
	Time	Condition	no.	Initial	Final	Initial	Final	Time, hr	Initial, Q <sub>si</sub>	Final, Q <sub>sf</sub>	Average	Volume, m <sup>3</sup>	μg/m³
1-Sep-12	8:45	Cloudy	003242	2.7940	2.8014	14797.01	14798.01	1.00	1.22	1.22	1.22	73	101
1-Sep-12	9:55	Cloudy	003298	2.7843	2.7912	14798.01	14799.01	1.00	1.22	1.22	1.22	73	94
1-Sep-12	10:10	Cloudy	004889	2.7485	2.7583	14799.01	14800.01	1.00	1.22	1.22	1.22	73	133
7-Sep-12	9:45	Cloudy	003226	2.7525	2.7646	14848.02	14849.02	1.00	1.18	1.18	1.18	71	171
7-Sep-12	10:47	Cloudy	004811	2.8419	2.8447	14849.02	14850.02	1.00	1.18	1.18	1.18	71	40
7-Sep-12	13:00	Cloudy	004861	2.7365	2.7404	14850.02	14851.02	1.00	1.18	1.18	1.18	71	55
13-Sep-12	13:00	Sunny	003900	2.7056	2.7138	14875.02	14876.02	1.00	1.22	1.22	1.22	73	112
13-Sep-12	14:10	Sunny	003536	2.7616	2.7678	14876.02	14877.02	1.00	1.22	1.22	1.22	73	85
13-Sep-12	15:20	Sunny	003533	2.7834	2.7920	14877.02	14878.02	1.00	1.22	1.22	1.22	73	117
19-Sep-12	8:10	Cloudy	003480	2.8025	2.8131	14902.02	14903.02	1.00	1.46	1.41	1.44	86	123
19-Sep-12	9:22	Cloudy	003466	2.7758	2.7867	14903.02	14904.02	1.00	1.23	1.27	1.25	75	145
19-Sep-12	10:30	Cloudy	003474	2.8240	2.8339	14904.02	14905.02	1.00	1.60	1.55	1.57	94	105
25-Sep-12	8:05	Cloudy	003465	2.7764	2.7840	14929.02	14930.02	1.00	1.23	1.23	1.23	74	103
25-Sep-12	10:00	Cloudy	003462	2.7980	2.8065	14930.02	14931.02	1.00	1.55	1.55	1.55	93	91
25-Sep-12	11:00	Cloudy	003472	2.8208	2.8282	14931.02	14932.02	1.00	1.23	1.23	1.23	74	101



### **Graphic Presentation of 24 hour TSP Result**

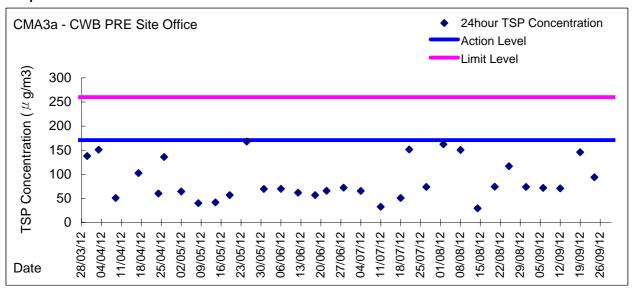


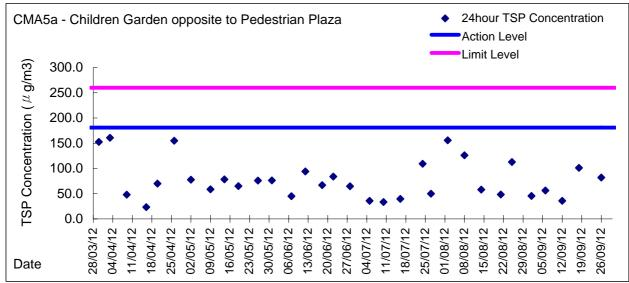


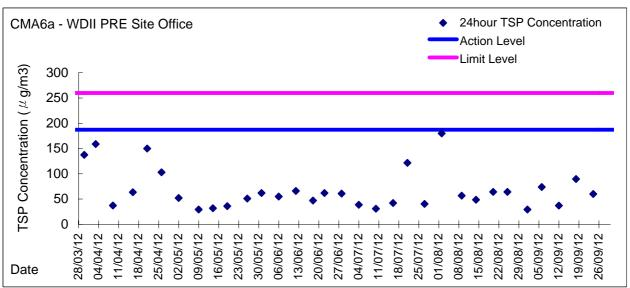




## **Graphic Presentation of 24 hour TSP Result**

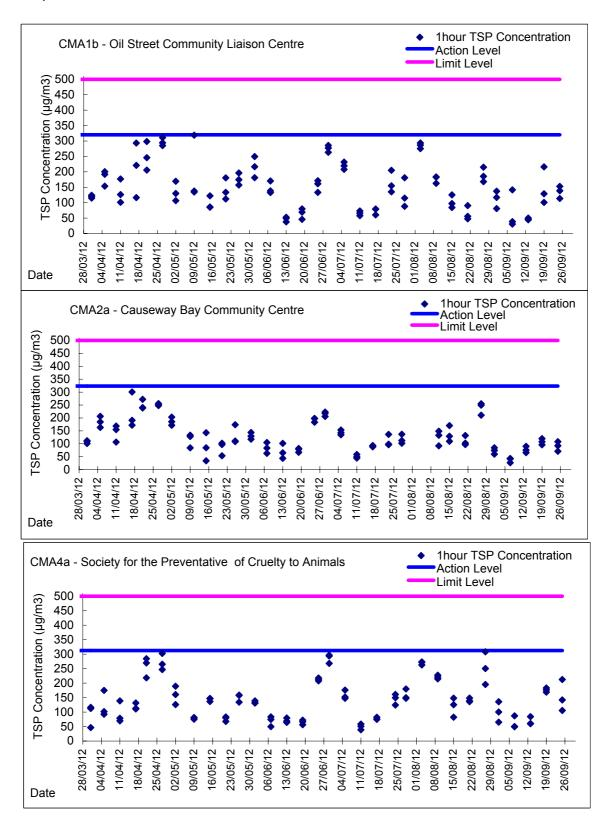






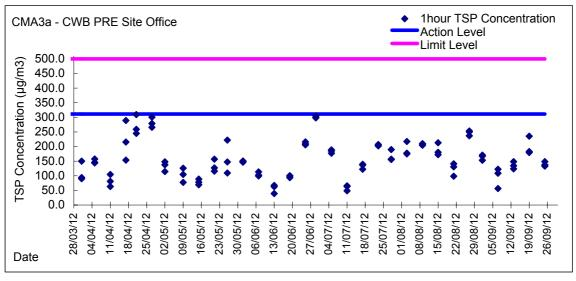


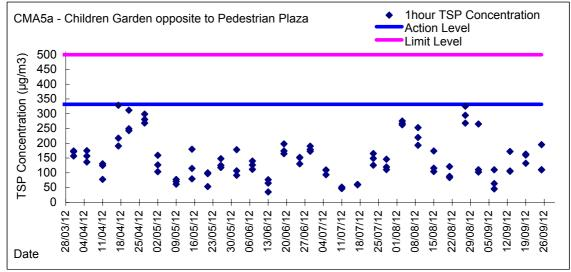
**Graphic Presentation of 1 hour TSP Result** 

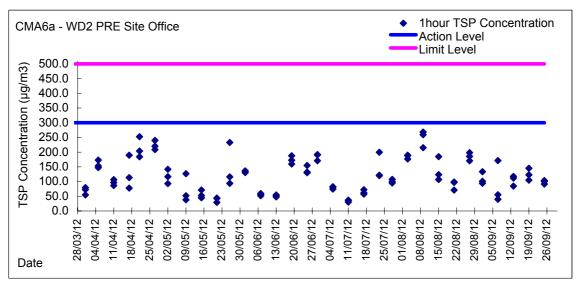




**Graphic Presentation of 1 hour TSP Result** 







Contract No. HK/2011/07 Wanchai Development Phase II and Central-Wanchai Bypass Sampling, Field Measurement and testing Works (Stage 2) Proposal on Impact Monitoring for Odour Patrol along the shorelines of CBTS and ex-PCWA

|--|

Monitoring Date:	3-9-2012	Weather Condition:	Fine	Tidal	Ebb	
				Condition:		
Temperature:	<b>32.5- 32.8</b> ℃	Relative Humidity:	28.8- 29.2%			

Location	Time	Temperature (°C)	Relative Humidity (%)	Odour Intensity	Odour Nature	Possible Odour Sources	Duration	Wind Speed(m/s)	Wind Direction	Remarks
OP7	14:00	25.2	87.4	0				0.1	E	
OP6	14:08	29.3	70.2	0				4.7	E	
OP5	14:14	32.9	57.7	0				1.1	E	
OP4	14:21	32.5	60.6	1-2	Rotten Egg	Sea	Continuous	5.3	E	
OP3	14:26	33.1	61.5	0				0.2	E	
OP2	14:34	34.6	57.0	0				0.6	E	
OP1	14:41	31.4	63.6	1-2	Rotten Egg	Sea	Continuous	3.5	E	

Remarks for Odour Intensity:

The perceived odour intensity is to be divided into 5 levels which are ranked in the descending order as follows:

- 0 Not detected. No odour perceived or an odour so weak that it cannot be easily characterised or described;
- 1 Slight Identifiable odour, and slight chance to have odour nuisance;
- 2 Moderate Identifiable odour, and moderate chance to have odour nuisance
- 3 Strong Identifiable, likely to have odour nuisance;
- 4 Extreme Severe odour, and unacceptable level



## **Meteorological Conditions on 3 September 2012**

Hong Kong Observatory Weather Station at Hong Kong Observatory

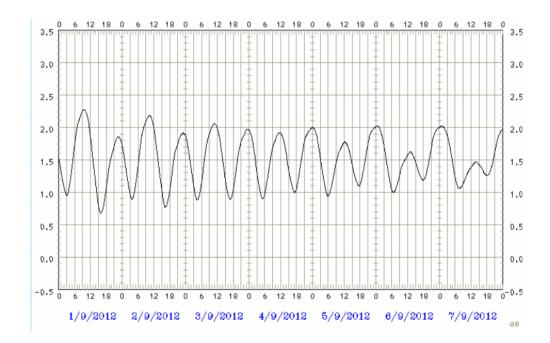
Air Temperature: 27.4 - 32.7 Relative humidity: 64%

Hong Kong Observatory Weather Station at Hong Kong Park

Air Temperature: 26.4-32.0

· The tidal data at Quarry Bay Station

Tide Time	Tide Height (m)
04:27	0.9
10:57	2.1
16:50	0.9
23:27	2.0



Contract No. HK/2011/07 Wanchai Development Phase II and Central-Wanchai Bypass Sampling, Field Measurement and testing Works (Stage 2) Proposal on Impact Monitoring for Odour Patrol along the shorelines of CBTS and ex-PCWA

		Field Data Record	<u>Sheet</u>		
Monitoring Date:	17-9-2012	Weather Condition:	Fine	Tidal _	Ebb
				Condition:	
Temperature:	<b>29.8-30.8</b> ℃	Relative Humidity:	35-44%		

Location	Time	Temperature (°C)	Relative Humidity (%)	Odour Intensity	Odour Nature	Possible Odour Sources	Duration	Wind Speed(m/s)	Wind Direction	Remarks
OP7	14:06	29.0	47.2	0				1.3	N-NE	
OP6	14:20	31.4	43.6	0-1	Rotten Egg	Sea	Intermittent	1.9	N-NE	
OP5	14:30	32.9	42.4	0				0.4	N-NE	
OP4	14:40	34.2	39.5	1-2	Rotten Egg	Sea	Continuous	1.1	N-NE	
OP3	14:48	32.7	41.5	0				0.7	N-NE	
OP2	14:56	33.4	39.8	0				0.8	N-NE	
OP1	15:05	31.7	43.2	1	Rotten Egg	Sea	Continuous	0.2	N-NE	

Remarks for Odour Intensity:

The perceived odour intensity is to be divided into 5 levels which are ranked in the descending order as follows:

- 0 Not detected. No odour perceived or an odour so weak that it cannot be easily characterised or described;
- 1 Slight Identifiable odour, and slight chance to have odour nuisance;
- 2 Moderate Identifiable odour, and moderate chance to have odour nuisance
- 3 Strong Identifiable, likely to have odour nuisance;
- 4 Extreme Severe odour, and unacceptable level



## **Meteorological Conditions on 17 September 2012**

Hong Kong Observatory Weather Station at Hong Kong Observatory

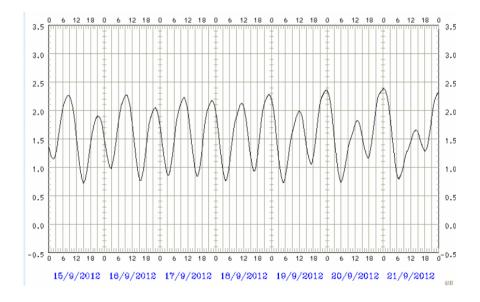
Air Temperature: 23.8-30.8 °C Relative humidity: 39-62%

Hong Kong Observatory Weather Station at Hong Kong Park

Air Temperature: 23.2-31.2 °C

· The tidal data at Quarry Bay Station

Tide Time	Tide Height (m)
3:31	0.9
10:12	2.2
16:00	0.8
22:19	2.2



## Appendix 5.4

Water Quality Monitoring Results and Graphical Presentations



# Water Monitoring Result at WSD9 - Tai Wan Mid-Flood Tide

Date	Time	Weater Condition	Samplin	•	Wat	er Temp °C	erature		pH -			Salinit	у	D	O Satur %	ation		DO mg/L			Turbid NTU		Suspende	
			- 11	1	Va	llue	Average	Va	lue	Average	Va	lue	Average	Va	lue	Average	Va	lue	Average	Va	lue	Average	Value	Average
29/8/2012	17:59	Fine	Middle	2.5	27.86	27.86	27.88	7.37	7.37	7.37	31.69	31.69	31.69	91.9	91.7	91.7	6.05	6.03	6.03	2.13	2.18	2.19	3	3.00
	18:01		Middle	2.5	27.90	27.90		7.37	7.37		31.69	31.69		91.6	91.4		6.02	6.01		2.28	2.16		3	
31/8/2012	17:20	Cloudy	Middle	2.5	28.17	28.17	28.17	7.19	7.20	7.20	31.18	31.18	31.18	92.8	92.7	92.6	6.08	6.08	6.08	2.53	2.25	2.26	5	5.00
	17:21		Middle	2.5	28.17	28.17		7.20	7.20		31.18	31.18		92.5	92.5		6.07	6.07		2.17	2.07		5	
3/9/2012	19:00	Fine	Middle	2.5	27.98	27.98	27.98	7.53	7.53	7.53	30.25	30.25	30.26	95.0	95.0	94.9	6.29	6.28	6.28	3.90	3.92	3.82	7	6.50
	19:01		Middle	2.5	27.98	27.98		7.53	7.53		30.26	30.26		94.8	94.8		6.28	6.27		4.01	3.45		6	
5/9/2012	19:00	Cloudy	Middle	2.5	27.96	27.96	27.96	7.61	7.61	7.61	29.16	29.16	29.16	65.7	65.8	65.8	4.38	4.38	4.38	1.86	1.84	1.82	3	4.00
	19:01		Middle	2.5	27.96	27.96		7.61	7.61		29.16	29.16		65.8	65.9		4.38	4.39		1.76	1.80		5	<u> </u>
7/9/2012	20:51	Cloudy	Middle	2.5	28.30	28.30	28.30	7.87	7.87	7.87	30.24	30.24	30.24	74.9	76.8	76.2	5.12	5.18	5.17	2.72	2.60	2.59	6	6.50
	20:52		Middle	2.5	28.30	28.30		7.87	7.87		30.23	30.23		76.9	76.1		5.16	5.20		2.50	2.52		7	
10/9/2012	22:47	Fine	Middle	2.5	28.80	28.80	28.80	7.86	7.86	7.86	29.46	29.46	29.46	72.5	72.4	72.8	4.75	4.75	4.78	1.91	1.89	1.83	3	2.50
	22:48		Middle	2.5	28.80	28.80		7.86	7.86		29.46	29.46		73.1	73.3		4.80	4.81		1.77	1.74		2	
12/9/2012	16:45	Fine	Middle	2.0	29.16	29.16	29.15	7.36	7.36	7.37	29.70	29.70	29.70	96.1	96.0	96.0	6.26	6.25	6.25	3.38	3.19	3.27	7	7.50
	16:47		Middle	2.0	29.14	29.14		7.37	7.37		29.70	29.70		96.1	95.9		6.26	6.24		3.24	3.25		8	
14/9/2012	18:11	Fine	Middle	2.5	27.70	27.70	27.69	7.49	7.49	7.48	30.43	30.43	30.44	62.0	63.3	63.8	4.12	4.21	4.24	4.45	4.46	4.43	7	6.50
	18:13		Middle	2.5	27.68	27.68		7.46	7.46		30.44	30.44		64.4	65.5		4.28	4.35		4.20	4.61		6	<u> </u>
17/9/2012	17:50	Fine	Middle	2.5	27.50	27.50	27.50	7.92	7.92	7.92	31.44	31.44	31.44	66.6	66.6	66.6	4.42	4.42	4.42	4.43	4.08	4.32	9	9.50
	17:51		Middle	2.5	27.50	27.50		7.92	7.92		31.44	31.44		66.6	66.6		4.42	4.42		4.51	4.25		10	<u> </u>
19/9/2012	17:34	Cloudy	Middle	2.0	27.40	27.40	27.40	7.84	7.84	7.84	31.59	31.59	31.59	66.2	66.2	66.7	4.48	4.48	4.47	2.62	2.58	2.54	6	6.00
	17:35		Middle	2.0	27.40	27.40		7.84	7.84		31.59	31.59		67.4	66.8		4.47	4.44		2.51	2.44		6	<u> </u>
22/9/2012	9:42	Cloudy	Middle	2.0	27.81	27.81	27.82	7.12	7.12	7.14	31.67	31.67	31.68	89.0	87.5	87.9	5.79	5.69	5.71	3.75	3.85	3.83	10	9.00
	9:44		Middle	2.0	27.83	27.83		7.15	7.15		31.67	31.69		87.9	87.3		5.66	5.68		3.81	3.90		8	<u> </u>
24/9/2012	-	Amber Rainstorm	Middle	-	-	-	-	-	-	-	-	-	-	-	-	-	-	-	-	-	-	-	-	-
	47.00		Middle	-	- 07.00	- 07.00		- 0.05	- 0.05		-	- 04.00		-	70.0		-	-			-		-	
26/9/2012	17:06	Cloudy	Middle	2.5	27.90	27.90	27.90	8.05	8.05	8.06	31.80	31.80	31.80	80.0	79.3	79.7	5.26	5.21	5.24	3.75	3.80	3.79	7	6.00
	17:08		Middle	2.5	27.90	27.90		8.06	8.06		31.80	31.80		79.9	79.5		5.26	5.23		3.77	3.85		5	<u> </u>

Remarks: Single underline denotes exceedance over Action Level Double underline denotes exceedance over Limit Level



### Water Monitoring Result at WSD17 - Quarry Bay Mid-Flood Tide

Date	Time	Weater Condition		g Depth	Wat	er Temp	erature		pH			Salinit	у	D	O Satur	ation		DO mg/L			Turbid NTU		Suspende	
		Corrainon	r	n	Va	lue	Average	Va	lue	Average	Va	lue	Average	Va	lue	Average	Va		Average	Va	lue	Average	Value	Average
29/8/2012	16:38	Fine	Middle	2.0	27.63	27.63	27.64	6.72	6.72	6.73	32.37	32.37	32.37	78.6	78.4	78.3	5.17	5.16	5.15	6.67	6.74	6.67	9	8.50
20/0/2012	16:40		Middle	2.0	27.64	27.64	27.10	6.73	6.73	00	32.37	32.37	02.07	78.2	78.1	70.0	5.14	5.13	0.10	6.76	6.51	0.01	8	0.00
31/8/2012	19:15	Cloudy	Middle	3.0	27.47	27.47	27.51	7.53	7.53	7.53	32.22	32.22	32.22	93.2	93.2	93.2	6.15	6.15	6.15	5.10	5.11	4.84	5	5.50
	19:16	,	Middle	3.0	27.54	27.54		7.53	7.53		32.22	32.22		93.2	93.2		6.14	6.14		4.67	4.49		6	
3/9/2012	21:25	Fine	Middle	3.0	27.58	27.58	27.53	7.69	7.69	7.69	31.62	31.61	31.62	88.2	88.3	88.3	5.84	5.85	5.85	5.50	5.55	5.41	6	6.00
0,0,2012	21:26		Middle	3.0	27.48	27.48	27.00	7.69	7.69	1.00	31.63	31.63	01.02	88.3	88.4	00.0	5.85	5.85	0.00	5.09	5.48	0	6	0.00
5/9/2012	22:15	Cloudy	Middle	3.0	27.62	27.62	27.63	7.74	7.74	7.74	30.79	30.79	30.79	73.1	73.2	73.1	4.85	4.85	4.85	1.96	2.11	1.98	4	5.00
0/0/2012	22:16	Cloudy	Middle	3.0	27.64	27.64	27.00	7.73	7.73	7.7	30.79	30.79	00.70	73.1	73.1	70.1	4.85	4.85	4.00	1.90	1.95	1.00	6	0.00
7/9/2012	22:55	Cloudy	Middle	3.0	28.30	28.30	28.30	7.98	7.98	7.97	27.53	27.53	27.56	75.3	77.7	76.8	5.47	5.59	5.51	2.12	1.96	2.03	3	3.00
170/2012	22:56	Cicacy	Middle	3.0	28.30	28.30	20.00	7.95	7.95		27.58	27.58	27.00	76.6	77.5	7 0.0	5.46	5.53	0.01	2.05	1.98	2.00	3	0.00
10/9/2012	0:53	Fine	Middle	3.0	28.50	28.50	28.50	7.83	7.83	7.83	29.35	29.35	29.35	71.7	71.4	71.5	4.73	4.71	4.59	1.55	1.79	1.66	2	2.00
10/0/2012	0:54		Middle	3.0	28.50	28.50	20.00	7.83	7.83	7.00	29.35	29.35	20.00	71.2	71.6	7 1.0	4.20	4.72		1.64	1.65		2	2.00
12/9/2012	15:10	Fine	Middle	2.0	29.85	29.85	29.89	6.75	6.75	6.75	29.60	29.60	29.62	89.1	88.7	88.7	5.73	5.71	5.71	3.17	2.98	3.08	6	6.00
, 0,	15:12		Middle	2.0	29.93	29.93		6.75	6.75		29.64	29.64		88.6	88.3		5.70	5.68		3.06	3.10		6	
14/9/2012	16:44	Fine	Middle	3.5	27.85	27.85	27.84	7.40	7.40	7.40	30.20	30.20	30.21	64.1	62.3	63.3	4.25	4.13	4.19	1.78	1.66	1.70	3	3.00
	16:46	-	Middle	3.5	27.83	27.83	-	7.39	7.39	-	30.21	30.21		62.9	63.7		4.17	4.22		1.59	1.78		3	
17/9/2012	19:53	Fine	Middle	3.0	26.70	26.70	26.70	8.01	8.01	8.01	31.98	31.98	31.98	73.4	73.8	73.7	5.16	4.96	5.01	5.12	5.06	4.78	9	9.50
	19:54		Middle	3.0	26.70	26.70		8.01	8.01		31.98	31.98		74.2	73.4		4.98	4.92		4.54	4.41		10	
19/9/2012	19:31	Cloudy	Middle	2.5	27.30	27.30	27.30	7.84	7.84	7.84	31.60	31.60	31.60	70.6	71.0	70.8	4.83	4.74	4.93	4.29	4.35	4.28	8	8.00
	19:32	,	Middle	2.5	27.30	27.30		7.84	7.84		31.60	31.60		71.0	70.6		5.04	5.10		4.14	4.34		8	
22/9/2012	11:13	Cloudy	Middle	2.0	28.50	28.50	28.55	7.95	7.95	7.95	31.85	31.85	31.85	71.0	70.8	70.9	4.61	4.60	4.60	4.09	4.13	4.17	10	11.00
	11:15		Middle	2.0	28.60	28.60		7.95	7.95		31.85	31.85		71.3	70.5		4.62	4.57		4.19	4.25		12	<u> </u>
24/9/2012	-	Amber Rainstorm	Middle	-	-	-	-	-	-	-	-	-	-	-	-	-	-	-	. <u>-</u>	-	-	-	-	_
	-		Middle	-	-	-		-	-		-	-		-	-		-	-		-	-		-	<u> </u>
26/9/2012	15:37	Cloudy	Middle	2.5	28.10	28.10	28.10	8.08	8.08	8.08	32.12	32.12	32.12	82.2	81.7	82.1	5.37	5.34	5.36	2.79	2.85	2.75	3	3.50
	15:39	,	Middle	2.5	28.10	28.10		8.08	8.08		32.12	32.12		82.6	81.7		5.40	5.34		2.68	2.68		4	

Remarks:

Single underline denotes exceedance over Action Level Double underline denotes exceedance over Limit Level



## Water Monitoring Result at C9 - Provident Centre Mid-Flood Tide

Date	Time	Weater Condition	Samplin	g Depth	Wat	er Temp	erature		рН			Salini	ty	D	O Satur %	ation		DO mg/L			Turbid NTU		Suspend	led Solids
		Condition	r	n	Va	lue	Average	Va	lue	Average	Va	lue	Average	Va	lue	Average	Va	lue	Average	Va	lue	Average	Value	Average
29/8/2012	16:22	Fine	Middle	2.0	28.26	28.26	28.33	6.72	6.72	6.71	31.83	31.83	31.81	78.7	78.2	77.9	5.13	5.09	5.07	18.00	17.50	<u>17.35</u>	16	16.50
29/0/2012	16:23	Tille	Middle	2.0	28.39	28.39	20.55	6.70	6.70	0.71	31.78	31.78	31.01	77.5	77.1	77.5	5.05	5.02	3.07	17.30	16.60	17.00	17	10.50
31/8/2012	19:00	Cloudy	Middle	2.0	27.91	27.91	27.91	7.54	7.54	7.54	31.21	31.22	31.22	98.9	98.9	98.9	6.52	6.52	6.52	10.80	10.50	10.85	14	13.50
01/0/2012	19:01	Oloudy	Middle	2.0	27.91	27.91	27.01	7.54	7.54	7.04	31.22	31.22	O1.EE	98.9	99.0	50.5	6.52	6.52	0.02	11.10	11.00	10.00	13	10.00
3/9/2012	21:03	Fine	Middle	2.0	28.09	28.09	28.10	7.67	7.67	7.67	30.31	30.31	30.31	89.8	89.9	89.9	5.93	5.93	5.95	5.61	5.67	5.31	6	7.00
0/3/2012	21:04	7 1110	Middle	2.0	28.10	28.10	20.10	7.66	7.66	7.07	30.31	30.31	00.01	89.9	90.1	00.0	5.93	6.00	0.00	5.04	4.91	0.01	8	7.00
5/9/2012	22:00	Cloudy	Middle	2.0	28.00	28.00	28.00	7.70	7.70	7.70	30.38	30.38	30.38	69.3	69.3	69.3	4.58	4.58	4.58	4.87	5.17	5.13	8	8.00
0/0/2012	22:01	Cicacy	Middle	2.0	28.00	28.00	20.00	7.70	7.69	0	30.38	30.38	00.00	69.3	69.3	00.0	4.58	4.58		5.15	5.32	0.10	8	0.00
7/9/2012	22:35	Cloudy	Middle	2.0	28.30	28.30	28.30	7.80	7.80	7.80	30.00	30.00	30.00	82.8	83.2	82.3	5.78	5.48	5.56	3.44	3.12	3.31	7	7.50
	22:36	,	Middle	2.0	28.30	28.30		7.80	7.80		30.00	30.00		81.4	81.8		5.49	5.50		3.49	3.20		8	
10/9/2012	0:30	Fine	Middle	2.0	28.50	28.50	28.50	7.73	7.73	7.73	29.16	29.16	29.16	77.8	77.7	77.9	5.13	5.12	5.14	2.04	2.10	2.09	4	3.50
	0:31	-	Middle	2.0	28.50	28.50		7.73	7.73		29.16	29.16		77.9	78.2		5.14	5.16		2.02	2.19		3	
12/9/2012	15:14	Fine	Middle	2.0	30.00	30.00	30.00	7.83	7.83	7.82	28.08	28.08	28.08	45.2	44.7	46.6	2.92	2.89	<u>3.01</u>	9.34	9.73	9.45	12	11.50
	15:16		Middle	2.0	30.00	30.00		7.81	7.81		28.07	28.07		48.2	48.1		3.12	3.12		9.34	9.38		11	
14/9/2012	16:25	Fine	Middle	2.0	27.74	27.74	27.75	7.32	7.32	7.32	29.78	29.78	29.77	85.0	85.8	86.5	5.66	5.71	5.76	8.16	8.23	8.16	14	15.00
	16:27		Middle	2.0	27.75	27.75		7.32	7.32		29.76	29.76		87.2	87.9		5.81	5.86		8.37	7.88		16	<u> </u>
17/9/2012	19:25	Fine	Middle	2.0	27.30	27.30	27.30	7.84	7.84	7.84	31.25	31.25	31.25	76.3	77.8	77.7	5.27	5.19	5.23	4.55	4.31	4.58	7	7.00
	19:26		Middle	2.0	27.30	27.30		7.84	7.84		31.25	31.25		78.2	78.4		5.22	5.22		4.67	4.78		7	
19/9/2012	19:15	Cloudy	Middle	1.5	27.30	27.30	27.30	7.80	7.80	7.80	31.27	31.27	31.27	72.0	72.8	72.5	4.82	4.87	4.88	7.16	7.68	7.32	14	13.00
	19:16		Middle	1.5	27.30	27.30		7.80	7.80		31.27	31.27		72.5	72.7		4.93	4.91		7.02	7.42		12	<u> </u>
22/9/2012	13:45	Cloudy	Middle	2.0	28.50	28.50	28.60	7.89	7.89	7.89	31.63	31.63	31.64	69.7	69.2	69.5	4.52	4.49	4.51	7.72	7.79	7.74	14	14.00
	13:46		Middle	2.0	28.70	28.70		7.89	7.89		31.64	31.64		70.1	69.1		4.55	4.48		7.85	7.60		14	<u> </u>
24/9/2012	-	Amber Rainstorm	Middle	-	-	-	-	-	-	-	-	-	-	-	-	-	-	-	-	-	-	-	-	_
	-		Middle	-	-	-		-	-		-	-		-	-		-	-		-	-		-	<u> </u>
26/9/2012	15:25	Cloudy	Middle	2.0	27.60	27.60	27.60	8.18	8.18	8.19	31.73	31.73	31.73	54.2	50.6	53.6	3.56	3.33	3.51	12.80	13.50	<u>13.30</u>	16	16.00
	15:26		Middle	2.0	27.60	27.60		8.19	8.19		31.73	31.73		56.3	53.1		3.72	3.43		12.90	14.00		16	



# Water Monitoring Result at C8 - City Garden Mid-Flood Tide

Date	Time	Weater Condition	Samplin		Wat	er Temp °C	erature		pН			Salini	у	D	O Satur	ation		DO mg/L			Turbid NTU		Suspende	
		Condition	r	n	Va	lue	Average	Va	lue	Average	Va	lue	Average	Va	lue	Average	Va	lue	Average	Va	lue	Average	Value	Average
29/8/2012	16:06	Fine	Middle	1.5	28.17	28.17	28.25	6.75	6.75	6.75	31.65	31.65	31.60	78.0	76.7	77.3	5.10	5.02	5.05	8.87	9.33	9.17	22	22.00
23/0/2012	16:07	Tille	Middle	1.5	28.32	28.32	20.23	6.74	6.74	0.75	31.55	31.55	31.00	78.1	76.4	77.5	5.10	4.99	5.05	9.24	9.24	5.17	22	22.00
31/8/2012	18:45	Cloudy	Middle	2.0	28.01	28.01	28.01	7.57	7.57	7.57	30.99	30.98	30.99	92.0	91.9	91.6	6.02	6.02	6.02	7.99	8.15	7.99	13	12.00
31/0/2012	18:46	Cloudy	Middle	2.0	28.01	28.01	20.01	7.57	7.57	7.57	30.99	30.98	30.33	91.2	91.1	31.0	6.01	6.01	0.02	8.07	7.74	7.55	11	12.00
3/9/2012	20:40	Fine	Middle	2.0	28.20	28.20	28.21	7.75	7.75	7.75	30.14	30.14	30.14	81.4	81.3	81.3	5.35	5.34	5.34	6.46	5.79	5.95	10	9.50
3/3/2012	20:41	Tille	Middle	2.0	28.22	28.22	20.21	7.75	7.75	7.75	30.14	30.14	30.14	81.2	81.1	01.5	5.33	5.33	0.04	5.80	5.75	0.90	9	3.50
5/9/2012	21:40	Cloudy	Middle	2.0	28.06	28.06	28.08	7.73	7.73	7.73	30.31	30.31	30.31	53.6	53.6	53.6	3.54	3.54	3.54	4.03	4.07	4.08	9	9.50
0/0/2012	21:41	Cloudy	Middle	2.0	28.09	28.09	20.00	7.73	7.73	7.70	30.31	30.30	00.01	53.5	53.5	00.0	3.53	3.53	0.04	4.13	4.10	4.00	10	0.00
7/9/2012	22:20	Cloudy	Middle	2.0	28.60	28.60	28.60	7.76	7.76	7.76	29.72	29.72	29.72	58.3	58.5	58.3	3.97	3.91	3.88	2.72	2.65	2.58	4	5.00
17672012	22:21	o.sua,	Middle	2.0	28.60	28.60	20.00	7.76	7.76		29.72	29.72	202	58.4	57.8	00.0	3.85	3.78	0.00	2.50	2.43	2.00	6	0.00
10/9/2012	0:19	Fine	Middle	2.0	28.80	28.80	28.80	7.70	7.70	7.70	29.23	29.23	29.23	59.7	59.7	59.9	3.92	3.92	3.93	1.79	1.73	1.76	4	3.50
10/0/2012	0:20		Middle	2.0	28.80	28.80	20.00	7.70	7.70	0	29.23	29.23	20.20	60.0	60.0	00.0	3.94	3.94	0.00	1.78	1.72	0	3	0.00
12/9/2012	15:20	Fine	Middle	1.0	29.60	29.60	29.65	7.80	7.80	7.80	27.91	27.91	27.91	70.3	70.2	70.6	4.58	4.57	4.60	12.10	12.50	12.38	18	17.00
	15:22		Middle	1.0	29.70	29.70		7.80	7.80		27.91	27.91		69.9	72.0		4.56	4.70		12.20	12.70		16	
14/9/2012	16:07	Fine	Middle	2.0	28.15	28.15	28.15	7.40	7.40	7.39	29.32	29.32	29.33	49.3	49.3	49.4	3.27	3.27	3.28	10.80	10.40	10.63	16	15.00
	16:09		Middle	2.0	28.14	28.14		7.38	7.38		29.33	29.33		49.4	49.4		3.28	3.29		10.30	11.00		14	
17/9/2012	19:15	Fine	Middle	2.0	27.50	27.50	27.50	7.84	7.84	7.84	31.31	31.31	31.31	60.2	60.0	60.0	4.34	4.23	4.23	5.94	6.08	6.06	8	7.50
	19:16		Middle	2.0	27.50	27.50		7.84	7.84		31.31	31.31		60.0	59.7		4.27	4.08		6.07	6.14		7	
19/9/2012	19:00	Cloudy	Middle	1.5	27.10	27.10	27.10	7.81	7.81	7.81	31.36	31.36	31.36	66.4	66.8	66.5	4.84	4.73	4.71	7.73	7.24	7.39	14	14.50
	19:01	-	Middle	1.5	27.10	27.10		7.81	7.81		31.36	31.36		66.4	66.4		4.71	4.54		6.96	7.62		15	
22/9/2012	13:33	Cloudy	Middle	2.0	28.90	28.90	29.05	7.86	7.86	7.86	30.99	30.99	30.99	63.2	62.3	63.0	4.09	4.02	4.07	7.44	7.66	7.58	10	10.50
	13:34	,	Middle	2.0	29.20	29.20		7.86	7.86		30.98	30.98		63.5	63.1		4.10	4.07		7.68	7.54		11	
24/9/2012	-	Amber Rainstorm	Middle	-	-	-	-	-	-	-	-	-	-	-	-	-	-	-	-	-	-	-	-	_
	-		Middle	-	-	-		-	-		-	-		-	-		-	-		-	-		-	
26/9/2012	15:32	Cloudy	Middle	2.0	28.10	28.10	28.10	7.78	7.78	7.78	31.50	31.50	31.50	54.1	54.7	54.8	3.55	3.59	3.59	11.60	11.00	10.95	11	11.50
	15:33	•••	Middle	2.0	28.10	28.10		7.78	7.78	-	31.50	31.50		55.2	55.0		3.61	3.60		10.50	10.70		12	



## Water Monitoring Result at C7 - Windsor House Mid-Flood Tide

Date	Time	Weater Condition	Samplin		Wat	er Temp °C	erature		pH -			Salini	у	D	O Satur	ation		DO mg/L			Turbid NTU		Suspend	ed Solids g/L
			n	n	Va	alue	Average	Va	llue	Average	Va	lue	Average	Va	lue	Average	Va	lue	Average	Va	lue	Average	Value	Average
29/8/2012	15:50	Fine	Middle	1.5	28.84	28.84	28.84	6.56	6.56	6.56	30.13	30.13	30.13	54.1	53.8	53.6	3.55	3.51	3.51	1.98	2.00	1.91	3	3.50
	15:52		Middle	1.5	28.83	28.83		6.55	6.55		30.13	30.13		53.6	52.9		3.51	3.47		1.87	1.79		4	
31/8/2012	18:20	Cloudy	Middle	1.5	28.29	28.29	28.29	7.20	7.20	7.20	29.44	29.43	29.43	83.8	83.7	83.7	5.54	5.53	5.53	0.94	0.97	0.91	<2	<2
	18:21	•	Middle	1.5	28.29	28.29		7.20	7.20		29.43	29.43		83.6	83.6		5.53	5.53		0.88	0.86		<2	
3/9/2012	20:15	Fine	Middle	1.5	28.29	28.29	28.30	7.63	7.63	7.63	29.45	29.44	29.45	92.6	92.6	92.6	6.12	6.12	6.12	3.44	3.24	3.24	5	5.50
	20:16		Middle	1.5	28.31	28.31		7.62	7.62		29.45	29.45		92.6	92.6		6.12	6.12		3.21	3.07		6	
5/9/2012	21:00	Cloudy	Middle	1.5	27.82	27.82	27.82	7.43	7.43	7.42	29.42	29.42	29.42	53.4	53.7	53.8	3.56	3.58	3.59	0.32	0.93	0.79	3	3.50
	21:01		Middle	1.5	27.82	27.82		7.41	7.41		29.42	29.42		53.9	54.3		3.60	3.62		1.03	0.87		4	<u> </u>
7/9/2012	21:45	Cloudy	Middle	1.5	28.70	28.70	28.60	7.83	7.83	7.83	29.12	29.12	29.12	60.5	61.0	60.7	4.20	4.34	4.24	1.78	1.44	1.55	4	4.50
	21:46		Middle	1.5	28.50	28.50		7.83	7.83		29.12	29.12		60.6	60.5		4.23	4.18		1.31	1.67		5	
10/9/2012	23:55	Fine	Middle	1.5	28.60	28.60	28.60	7.63	7.63	7.63	28.45	28.45	28.45	58.3	58.7	58.1	3.90	3.89	3.86	1.42	1.51	1.39	2	2.00
	23:56		Middle	1.5	28.60	28.60		7.63	7.63		28.45	28.45		57.6	57.8		3.83	3.83		1.30	1.33		2	
12/9/2012	15:55	Fine	Middle	1.5	29.80	29.80	29.80	7.86	7.86	7.86	27.46	27.46	27.46	59.5	54.8	57.5	3.81	3.57	3.72	4.27	4.46	4.50	3	2.50
	15:56		Middle	1.5	29.80	29.80		7.85	7.85		27.46	27.46		58.4	57.3		3.77	3.73		4.39	4.86		2	
14/9/2012	15:50	Fine	Middle	1.5	28.40	28.40	28.41	7.45	7.45	7.44	28.71	28.71	28.71	57.3	55.2	54.6	3.80	3.66	3.62	1.04	0.98	1.04	<2	<2
	15:52		Middle	1.5	28.41	28.41		7.43	7.43		28.71	28.71		53.5	52.3		3.55	3.46		1.09	1.03		<2	
17/9/2012	18:50	Fine	Middle	1.5	27.60	27.60	27.60	7.75	7.75	7.75	30.49	30.49	30.49	62.8	63.2	62.5	4.39	4.22	4.21	1.68	1.69	1.59	5	4.50
	18:51		Middle	1.5	27.60	27.60		7.75	7.75		30.49	30.49		62.5	61.3		4.16	4.06		1.53	1.47		4	
19/9/2012	18:32	Cloudy	Middle	1.0	27.20	27.20	27.20	7.68	7.68	7.68	30.78	30.78	30.78	53.8	54.3	54.1	3.83	3.78	3.81	2.03	1.85	1.87	5	4.50
	18:33		Middle	1.0	27.20	27.20		7.68	7.68		30.78	30.78		54.4	53.9		3.91	3.73		1.87	1.71		4	<u> </u>
22/9/2012	13:16	Cloudy	Middle	1.5	29.30	29.30	29.30	7.73	7.73	7.73	29.98	29.98	29.98	45.5	44.7	45.8	2.95	2.90	<u>2.97</u>	0.49	0.60	0.59	6	5.50
	13:17		Middle	1.5	29.30	29.30		7.73	7.73		29.98	29.98		46.5	46.6		3.02	3.00		0.61	0.64		5	
24/9/2012	-	Amber Rainstorm	Middle	-	-	-	-	-	-	-	-	-	-	-	-	-	-	-	-	-	-	-	-	_
	-		Middle	-	-	-		-	-		-	-		-	-		-	-		-	-		-	
26/9/2012	15:44	Cloudy	Middle	1.5	28.10	28.10	28.10	7.58	7.58	7.58	30.44	30.44	30.44	34.2	34.3	34.4	2.25	2.26	2.27	5.07	5.23	5.21	8	8.00
	15:45		Middle	1.5	28.10	28.10		7.58	7.58		30.45	3045		34.3	34.7		2.26	2.30		5.29	5.26		8	



# Water Monitoring Result at C1 - HKCEC Extension Mid-Flood Tide

Date	Time	Weater Condition		g Depth	Wat	er Temp °C	erature		pH -			Salini	ty	D	O Satur	ation		DO ma/L			Turbid NTU		Suspend	
		Condition	r	n	Va	lue	Average	Va	llue	Average	Va	lue	Average	Va	lue	Average	Va	lue	Average	Va	lue	Average		Average
29/8/2012	16:59	Fine	Middle	2.0	28.30	28.30	28.35	7.79	7.79	7.80	30.20	30.20	30.21	63.4	65.4	64.2	4.18	4.31	4.23	5.56	5.70	5.59	6	6.00
23/0/2012	17:01	Tille	Middle	2.0	28.40	28.40	20.55	7.80	7.80	7.00	30.21	30.21	30.21	64.0	64.1	04.2	4.21	4.22	4.25	5.50	5.60	3.33	6	0.00
31/8/2012	18:02	Cloudy	Middle	2.0	28.10	28.10	28.10	7.79	7.79	7.78	29.34	29.34	29.35	62.9	62.7	62.8	4.18	4.16	4.17	4.73	4.63	4.74	7	6.50
01/0/2012	18:04	Cloudy	Middle	2.0	28.10	28.10	20.10	7.76	7.76	7.70	29.36	29.36	20.00	62.7	62.7	02.0	4.16	4.16	7.17	4.78	4.81	7.77	6	0.00
3/9/2012	19:27	Fine	Middle	2.5	28.20	28.20	28.20	7.78	7.78	7.78	28.20	28.20	28.24	59.5	56.2	55.2	3.97	3.68	3.67	3.62	3.89	3.69	4	4.00
0/0/2012	19:29	Tille	Middle	2.5	28.20	28.20	20.20	7.77	7.77	7.70	28.28	28.28	20.24	50.3	54.8	00.2	3.36	3.66	0.07	3.36	3.88	0.00	4	4.00
5/9/2012	18:15	Cloudy	Middle	2.0	27.60	27.60	27.55	7.75	7.75	7.74	28.34	28.34	28.33	62.5	60.2	60.3	4.21	4.04	4.05	3.32	3.12	3.10	4	4.50
0/0/2012	18:18	Cloudy	Middle	2.0	27.50	27.50	27.00	7.72	7.72	7.74	28.31	28.31	20.00	59.3	59.1	00.0	3.99	3.97	4.00	3.02	2.95	0.10	5	4.00
7/9/2012	21:35	Cloudy	Middle	2.0	28.30	28.30	28.25	7.65	7.65	7.65	28.51	28.51	28.54	50.3	52.3	51.8	3.35	3.48	3.45	2.06	2.50	2.33	4	3.00
17072012	21:37		Middle	2.0	28.20	28.20	20.20	7.65	7.65	7.00	28.57	28.57	20.01	51.9	52.8	01.0	3.46	3.52	0.10	2.43	2.32	2.00	2	0.00
10/9/2012	19:12	Fine	Middle	1.0	28.70	28.70	28.70	7.79	7.79	7.80	27.89	27.89	27.89	55.2	55.0	54.9	3.67	3.65	3.64	4.39	3.94	4.17	2	2.00
10/0/2012	19:15		Middle	1.0	28.70	28.70	20.70	7.80	7.80	7.00	27.89	27.89	27.00	54.8	54.7	00	3.62	3.61	0.01	4.21	4.14		2	2.00
12/9/2012	16:35	Fine	Middle	2.5	29.10	29.10	29.20	8.04	8.04	8.04	28.09	28.09	28.09	72.7	73.6	73.6	4.77	4.82	4.83	6.54	6.84	6.49	12	11.50
	16:38		Middle	2.5	29.30	29.30		8.03	8.03		28.09	28.09		73.3	74.7		4.81	4.90		6.46	6.11		11	
14/9/2012	17:05	Fine	Middle	1.5	27.90	27.90	27.80	7.83	7.83	7.83	28.58	28.58	28.59	60.1	60.9	60.6	4.03	4.08	4.07	4.04	4.54	4.26	5	4.50
	17:07		Middle	1.5	27.70	27.70		7.83	7.83		28.59	28.59		61.2	60.1		4.11	4.04		4.26	4.20		4	
17/9/2012	18:20	Fine	Middle	2.0	27.30	27.30	27.25	7.74	7.74	7.74	29.96	29.96	29.87	60.3	60.1	60.0	4.05	4.04	4.03	6.73	6.63	6.62	8	7.50
	18:22		Middle	2.0	27.20	27.20		7.73	7.73		29.93	29.63		59.9	59.7		4.02	4.00		6.56	6.55		7	
19/9/2012	20:05	Cloudy	Middle	2.0	27.00	27.00	27.00	7.74	7.74	7.74	30.16	30.16	30.17	53.7	52.5	53.3	3.63	3.54	3.60	5.96	5.86	5.52	9	10.00
	20:07	-	Middle	2.0	27.00	27.00		7.73	7.73		30.17	30.17		56.0	51.0		3.79	3.44		5.15	5.10		11	<u> </u>
22/9/2012	12:02	Cloudy	Middle	1.5	28.50	28.50	28.50	7.28	7.28	7.28	31.50	31.50	31.51	55.1	55.7	55.5	3.60	3.62	3.64	9.65	9.95	9.82	17	17.50
	12:04		Middle	1.5	28.50	28.50		7.28	7.28		31.51	31.51		55.3	55.8		3.69	3.63		10.00	9.66		18	<u> </u>
24/9/2012	-	Amber Rainstorm	Middle	-	-	-	-	-	-	-	-	-	-	-	-	-	-	-	-	-	-		-	_
	-		Middle	-	-	-		-	-		-	-		-	-		-	-		-	-		-	<u> </u>
26/9/2012	16:35	Cloudy	Middle	2.0	27.90	27.90	27.90	7.76	7.76	7.76	31.57	31.57	31.57	56.8	57.2	56.6	3.74	3.76	3.73	6.31	6.47	6.31	8	7.00
	16:37		Middle	2.0	27.90	27.90		7.76	7.76		31.56	31.56		56.1	56.4		3.69	3.71		6.25	6.22		6	



# Water Monitoring Result at C2 - TH / APA / SOC Mid-Flood Tide

Date	Time	Weater Condition	Samplin	•	Wat	er Temp °C	erature		pH -			Salini ppt	ty	D	O Satur %	ation		DO mg/L			Turbid NTU	ity	Suspend	led Solids g/L
			11	11	Va	lue	Average	Va	lue	Average	Va	alue	Average	Va	lue	Average	Va	lue	Average	Va	lue	Average	Value	Average
29/8/2012	15:20	Fine	Middle	1.0	29.00	29.00	29.05	7.80	7.80	7.80	30.07	30.07	30.07	73.6	74.7	73.8	4.77	4.80	4.75	5.67	4.93	5.18	7	6.50
	15:22	-	Middle	1.0	29.10	29.10		7.79	7.79		30.06	30.06		71.5	75.4		4.60	4.84		5.01	5.11		6	
31/8/2012	17:54	Cloudy	Middle	1.5	28.40	28.40	28.30	7.77	7.77	7.76	29.38	29.38	29.38	65.5	65.6	65.8	4.34	4.34	4.36	4.39	4.49	4.54	4	3.50
	17:56	•	Middle	1.5	28.20	28.20		7.76	7.75		29.38	29.38		66.0	65.9		4.37	4.37		4.68	4.58		3	
3/9/2012	19:15	Fine	Middle	1.0	28.40	28.40	28.30	7.80	7.80	7.80	28.16	28.16	28.16	69.8	69.7	68.4	4.65	4.63	4.56	4.02	4.45	4.31	3	3.50
	19:17		Middle	1.0	28.20	28.20		7.80	7.80		28.16	28.16		68.0	66.2		4.53	4.42		4.61	4.17		4	
5/9/2012	17:58	Cloudy	Middle	1.0	28.20	28.20	28.25	7.72	7.72	7.70	28.60	28.60	28.62	67.7	67.0	67.1	4.73	4.69	4.69	2.86	2.96	2.93	5	5.50
0,0,-0,-	18:00		Middle	1.0	28.30	28.30		7.67	7.67		28.63	28.63		66.9	66.8	• • • • • • • • • • • • • • • • • • • •	4.68	4.66		2.91	3.00		6	
7/9/2012	21:25	Cloudy	Middle	2.0	28.00	28.00	28.00	7.52	7.52	7.53	28.37	28.37	28.39	59.9	60.5	60.7	4.00	4.04	4.06	2.67	2.86	2.52	4	4.00
170/2012	21:27	Cicacy	Middle	2.0	28.00	28.00	20.00	7.53	7.53	7.00	28.41	28.41	20.00	60.0	62.3	00.7	4.01	4.17		2.32	2.24	2.02	4	
10/9/2012	19:01	Fine	Middle	1.0	28.20	28.20	28.20	7.65	7.65	7.65	27.59	27.59	27.59	68.6	68.8	67.8	4.57	4.58	4.51	2.58	2.82	2.61	2	2.00
10,0,2012	19:03	0	Middle	1.0	28.20	28.20	20.20	7.64	7.64	7.00	27.58	27.58	27.00	66.0	67.6	01.0	4.39	4.50		2.40	2.65	2.01	2	2.00
12/9/2012	17:36	Fine	Middle	2.0	29.50	29.50	29.50	7.81	7.81	7.81	28.04	28.04	28.05	67.8	68.3	68.1	4.42	4.44	4.44	5.64	5.27	5.43	7	5.50
12,0,2012	17:38	0	Middle	2.0	29.50	29.50	20.00	7.80	7.80	7.01	28.05	28.05	20.00	67.6	68.7	00.1	4.40	4.48		5.21	5.59	0.10	4	0.00
14/9/2012	16:53	Fine	Middle	1.0	28.10	28.10	27.95	7.85	7.85	7.85	28.58	28.58	28.58	65.5	63.5	64.9	4.35	4.25	4.34	3.86	3.80	3.86	3	3.00
, .,	16:54		Middle	1.0	27.80	27.80		7.85	7.85		28.58	28.58		66.1	64.5		4.43	4.33		3.91	3.88		3	
17/9/2012	18:10	Fine	Middle	2.0	26.60	26.60	26.60	7.76	7.76	7.75	30.16	30.16	30.17	63.4	62.6	62.6	4.30	4.24	4.25	3.66	3.68	3.65	6	5.50
,,,	18:12		Middle	2.0	26.60	26.60		7.74	7.74		30.17	30.17		62.4	62.1		4.23	4.21		3.60	3.66		5	
19/9/2012	19:23	Cloudy	Middle	2.0	26.70	26.70	26.70	7.72	7.72	7.73	30.03	30.03	30.06	52.7	52.9	53.0	3.58	3.59	3.60	5.60	5.05	5.25	7	6.50
	19:25	,	Middle	2.0	26.70	26.70		7.73	7.73		30.08	30.08		52.6	53.9		3.57	3.66		5.30	5.05		6	
22/9/2012	10:45	Cloudy	Middle	1.5	28.10	28.10	28.10	9.36	9.36	9.36	31.22	31.22	31.22	59.0	54.0	56.6	3.85	3.51	3.68	5.61	5.58	5.53	7	7.50
22,0,20.2	10:47	0.000,	Middle	1.5	28.10	28.10	200	9.35	9.35	0.00	31.22	31.22	·	55.9	57.4	00.0	3.63	3.73		5.26	5.65	0.00	8	
24/9/2012	-	Amber Rainstorm	Middle	-	-	-	_	-	-	_	-	-		-	-		-	-	_	-	-	_	-	_
3, 23 . 2	-		Middle	-	-	-		-	-		-	-		-	-		-	-		-	-		-	
26/9/2012	17:54	Cloudy	Middle	1.5	28.20	28.20	28.20	7.93	7.93	7.92	31.55	31.55	31.55	62.5	62.3	62.4	4.09	4.08	4.08	6.55	6.54	6.65	3	3.50
20/3/2012	17:56	Oloudy	Middle	1.5	28.20	28.20	20.20	7.90	7.90	1.52	31.55	31.55	31.33	62.3	62.3	02.7	4.08	4.07	7.00	6.94	6.58	0.00	4	3.30



# Water Monitoring Result at C3 - HKCEC Phase I Mid-Flood Tide

Date	Time	Weater Condition		g Depth	Wat	er Temp	erature		pН			Salinit	у	D	O Satura	ation		DO mg/L			Turbid NTU	ity	Suspende	
		Condition	r	n	Va	llue	Average	Va	lue	Average	Va	llue	Average	Va	lue	Average	Va		Average	Va	lue	Average	Value	Average
29/8/2012	15:50	Fine	Middle	2.0	28.80	28.80	28.85	7.72	7.72	7.73	30.11	30.11	30.12	58.7	58.8	58.5	3.91	3.92	3.89	3.45	3.41	3.36	14	14.00
	15:53		Middle	2.0	28.90	28.90		7.73	7.73		30.12	30.12		58.3	58.0		3.88	3.85		3.22	3.36	0.00	14	
31/8/2012	19:31	Cloudy	Middle	3.0	28.90	28.90	28.80	7.64	7.64	7.64	29.35	29.35	29.36	46.2	45.9	46.0	3.02	3.01	3.02	3.42	3.41	3.51	6	5.50
	19:33	,	Middle	3.0	28.70	28.70		7.64	7.64		29.37	29.37		46.0	45.9		3.02	3.02		3.51	3.69		5	
3/9/2012	20:35	Fine	Middle	3.0	29.00	29.00	29.00	7.67	7.67	7.67	28.43	28.43	28.43	33.8	34.7	34.6	2.23	2.52	2.45	2.20	2.27	2.20	<2	<2
	20:39	-	Middle	3.0	29.00	29.00		7.66	7.66		28.42	28.42		33.7	36.2		2.23	2.81		2.15	2.18		<2	
5/9/2012	20:00	Cloudy	Middle	2.5	28.30	28.30	28.25	7.70	7.70	7.70	28.61	28.61	28.62	50.2	50.0	49.9	3.39	3.36	3.35	3.95	3.56	3.65	6	6.50
	20:03	,	Middle	2.5	28.20	28.20		7.70	7.70		28.62	28.62		49.8	49.7		3.33	3.32		3.53	3.54		7	
7/9/2012	22:40	Cloudy	Middle	3.0	28.50	28.50	28.50	7.63	7.63	7.64	28.25	28.25	28.25	49.9	50.7	50.8	3.32	3.37	3.38	3.78	3.68	3.72	3	4.00
	22:42	·	Middle	3.0	28.50	28.50		7.64	7.64		28.24	28.24		51.1	51.6		3.40	3.43		3.78	3.63		5	
10/9/2012	21:00	Fine	Middle	3.0	28.90	28.90	28.88	7.69	7.69	7.69	27.89	27.89	27.89	50.1	50.0	51.0	3.32	3.31	3.38	4.17	3.89	4.06	3	3.50
	21:02		Middle	3.0	28.80	28.90		7.69	7.69		27.89	27.89		51.9	52.0		3.44	3.45		3.96	4.21		4	<u> </u>
12/9/2012	17:25	Fine	Middle	2.5	29.60	29.60	29.55	7.83	7.83	7.83	27.70	27.70	27.71	59.1	58.7	58.8	3.87	3.84	3.85	6.71	6.75	6.73	10	10.50
	17:27		Middle	2.5	29.50	29.50		7.82	7.82		27.71	27.71		58.8	58.7		3.85	3.84		6.58	6.88		11	
14/9/2012	18:08	Fine	Middle	2.5	28.20	28.20	28.10	7.76	7.76	7.76	28.32	28.32	28.32	50.7	50.8	51.1	3.39	3.40	3.42	4.48	4.49	4.52	3	3.50
	18:10		Middle	2.5	28.00	28.00		7.76	7.76		28.32	28.32		51.5	51.2		3.45	3.43		4.59	4.53		4	1
17/9/2012	19:55	Fine	Middle	3.0	28.00	28.00	27.95	7.69	7.69	7.70	29.86	29.86	29.88	53.0	52.8	52.7	3.50	3.48	3.48	2.69	2.40	2.49	5	4.50
	19:57		Middle	3.0	27.90	27.90		7.70	7.70		29.89	29.89		52.6	52.4		3.47	3.45		2.39	2.49		4	
19/9/2012	20:46	Cloudy	Middle	3.0	27.30	27.30	27.25	7.66	7.66	7.66	30.07	30.07	30.11	52.4	51.1	52.5	3.56	3.48	3.57	2.78	2.75	2.72	5	4.50
	20:50		Middle	3.0	27.20	27.20		7.65	7.65		30.15	30.15		52.9	53.6		3.58	3.64		2.67	2.66		4	<u> </u>
22/9/2012	11:25	Cloudy	Middle	2.5	27.90	27.90	27.85	8.32	8.32	8.32	30.81	30.81	30.81	45.5	45.6	46.1	3.01	3.03	3.06	4.46	4.83	4.74	7	8.00
	11:27		Middle	2.5	27.80	27.80		8.31	8.31		30.80	30.81		46.5	46.8		3.08	3.10		4.68	4.98		9	<u> </u>
24/9/2012	-	Amber Rainstorm	Middle	-	-	-	-	-	-	-	-	-	-	-	-	-	-	-	-	-	-	-	-	-
	-		Middle	-	-	-		-	-		-	-		-	-		-	-		-	-		-	<u> </u>
26/9/2012	17:34	Cloudy	Middle	2.5	28.60	28.60	28.55	7.76	7.76	7.77	31.28	31.28	31.28	54.6	55.3	55.2	3.57	3.62	3.61	6.59	6.40	6.42	5	5.50
	17:36		Middle	2.5	28.50	28.50		7.77	7.77		31.27	31.27		55.0	55.7		3.60	3.64		6.30	6.38		6	



# Water Monitoring Result at C4e - WCT / GEC Mid-Flood Tide

Date	Time	Weater Condition	Samplin	g Depth	Wat	er Temp	erature		рН			Salinit	ty	D	O Satur	ation		DO mg/L			Turbid NTU		Suspend	led Solids
		Condition	r	n	Va	alue	Average	Va	ılue	Average	Va	lue	Average	Va	lue	Average	Va	lue	Average	Va	alue	Average	Value	Average
29/8/2012	15:33	Fine	Middle	1.0	29.00	29.00	29.05	7.74	7.74	7.74	29.60	29.37	29.43	57.4	57.5	57.4	3.74	3.75	3.75	4.11	4.30	4.16	5	4.50
29/0/2012	15:36	Tille	Middle	1.0	29.10	29.10	29.03	7.73	7.73	7.74	29.38	29.38	29.43	57.0	57.6	57.4	3.72	3.78	3.73	3.98	4.25	4.10	4	4.30
31/8/2012	18:58	Cloudy	Middle	1.5	28.70	28.70	28.70	7.76	7.76	7.76	29.30	29.30	29.31	54.3	55.5	55.3	3.58	3.66	3.65	3.06	3.18	3.04	<2	- <2
31/0/2012	19:00	Cloudy	Middle	1.5	28.70	28.70	20.70	7.75	7.75	7.70	29.31	29.31	23.31	56.1	55.4	55.5	3.70	3.65	5.05	3.02	2.91	3.04	<2	\Z
3/9/2012	20:17	Fine	Middle	1.5	28.70	28.70	28.60	7.71	7.71	7.71	28.50	28.50	28.52	51.2	51.4	51.3	3.39	3.40	3.40	3.33	3.37	3.29	3	3.00
3/3/2012	20:19	11116	Middle	1.5	28.50	28.50	20.00	7.70	7.70	7.71	28.53	28.53	20.32	51.1	51.6	31.3	3.39	3.42	5.40	3.25	3.21	5.29	3	3.00
5/9/2012	19:47	Cloudy	Middle	2.0	28.40	28.40	28.35	7.69	7.69	7.69	28.59	28.59	28.61	51.3	50.9	50.9	3.47	3.41	3.42	2.07	2.03	2.03	<2	<2
0/0/2012	19:49	Cloudy	Middle	2.0	28.30	28.30	20.00	7.68	7.68	7.00	28.62	28.62	20.01	50.8	50.6	00.0	3.41	3.39	0.42	2.02	2.00	2.00	<2	
7/9/2012	22:20	Cloudy	Middle	2.0	28.40	28.40	28.40	7.64	7.64	7.64	28.50	28.50	28.51	50.2	50.9	51.2	3.35	3.42	3.42	2.33	2.09	2.24	5	4.50
170/2012	22:22	Cicacy	Middle	2.0	28.40	28.40	20.10	7.63	7.63	7101	28.51	28.51	20.01	51.7	52.1	01.12	3.44	3.47	0.12	2.52	2.00	2.2 .	4	1.00
10/9/2012	20:45	Fine	Middle	2.0	28.80	28.80	28.80	7.69	7.69	7.69	28.00	28.00	28.00	50.1	50.7	51.1	3.32	3.35	3.38	3.62	3.82	3.56	4	4.00
10/0/2012	20:47	0	Middle	2.0	28.80	28.80	20.00	7.69	7.69	7.00	28.00	28.00	20.00	51.3	52.1	0111	3.40	3.45	0.00	3.31	3.49	0.00	4	
12/9/2012	17:08	Fine	Middle	2.0	29.70	29.50	29.60	7.78	7.78	7.79	27.95	27.95	27.96	61.1	61.0	61.1	3.99	3.98	4.00	4.34	4.53	4.36	6	6.00
	17:10	-	Middle	2.0	29.60	29.60		7.80	7.80		27.96	27.96		61.2	61.2		4.00	4.01		4.19	4.36		6	
14/9/2012	17:49	Fine	Middle	1.5	28.90	28.90	28.80	7.80	7.80	7.80	28.31	28.31	28.33	54.9	54.7	55.6	3.62	3.61	3.67	4.26	4.37	4.38	5	4.50
	17:51		Middle	1.5	28.70	28.70		7.80	7.80		28.34	28.34		56.8	55.8		3.75	3.69		4.35	4.53		4	<u> </u>
17/9/2012	19:35	Fine	Middle	2.5	27.60	27.60	27.55	7.72	7.72	7.72	29.91	29.91	29.88	50.7	50.4	50.3	3.42	3.39	3.38	3.94	3.55	3.44	6	7.00
	19:37		Middle	2.5	27.50	27.50		7.72	7.72		29.84	29.84		50.1	49.9		3.37	3.35		3.29	2.97		8	
19/9/2012	20:25	Cloudy	Middle	2.0	27.20	27.20	27.15	7.71	7.71	7.71	30.14	30.14	30.14	56.7	56.4	57.3	3.83	3.79	3.79	2.39	2.29	2.31	5	6.00
	20:28	•	Middle	2.0	27.10	27.10		7.70	7.70		30.13	30.13		56.3	59.8		3.78	3.75		2.29	2.25		7	
22/9/2012	11:00	Cloudy	Middle	1.0	28.40	28.40	28.40	7.28	7.28	7.29	30.78	30.78	30.78	47.0	47.0	48.9	3.08	3.08	3.21	4.20	4.32	4.38	6	6.00
	11:02		Middle	1.0	28.40	28.40		7.29	7.29		30.78	30.78		50.6	50.9		3.32	3.34		4.45	4.54		6	<u> </u>
24/9/2012	-	Amber Rainstorm	Middle	-	-	-	-	-	-	-	-	-	-	-	-	-	-	-	-	-	-		-	_
	-		Middle	-	-	-		-	-		-	-		-	-		-	-		-	-		-	<u> </u>
26/9/2012	17:21	Cloudy	Middle	1.5	28.50	28.50	28.50	7.82	7.82	7.82	31.38	31.38	31.38	56.2	57.0	56.4	3.67	3.72	3.69	4.80	4.63	4.76	6	5.50
	17:23	,	Middle	1.5	28.50	28.50		7.82	7.82		31.38	31.38		56.2	56.3		3.67	3.68		4.84	4.78		5	



# Water Monitoring Result at C4w - WCT / GEC Mid-Flood Tide

Date	Time	Weater Condition		g Depth	Wat	er Temp °C	erature		pH -			Salini	у	D	O Satur	ation		DO mg/L			Turbid NTU		Suspende	
			r	n	Va	lue	Average	Va	alue	Average	Va	lue	Average	Va	lue	Average	Va		Average	Va	lue	Average	Value	Average
29/8/2012	15:42	Fine	Middle	1.5	28.90	28.90	28.95	7.72	7.72	7.73	29.30	29.30	29.31	60.1	60.0	59.1	3.92	3.91	3.88	3.59	3.57	3.41	6	6.50
	15:44		Middle	1.5	29.00	29.00		7.73	7.73		29.31	29.31		58.1	58.3		3.83	3.85		3.23	3.24		7	
31/8/2012	19:12	Cloudy	Middle	1.5	29.00	29.00	28.90	7.67	7.67	7.66	29.12	29.12	29.13	46.4	46.8	46.8	3.05	3.07	3.08	3.04	3.09	3.11	<2	<2
	19:14	,	Middle	1.5	28.80	28.80		7.65	7.65		29.14	29.14		46.9	47.2		3.08	3.11		3.12	3.20		<2	
3/9/2012	20:27	Fine	Middle	1.5	29.20	29.20	29.15	7.61	7.61	7.61	28.47	28.47	28.50	40.7	37.0	38.8	2.68	2.52	2.61	1.85	1.78	1.86	<2	<2
	20:30		Middle	1.5	29.10	29.10		7.61	7.61		28.52	28.52		37.2	40.4		2.56	2.67		1.91	1.88		<2	
5/9/2012	19:53	Cloudy	Middle	1.5	28.40	28.40	28.35	7.68	7.68	7.68	28.53	28.53	28.52	50.6	50.4	50.4	3.42	3.41	3.40	2.10	2.03	2.02	5	5.50
	19:55	,	Middle	1.5	28.30	28.30		7.67	7.67		28.50	28.50		50.3	50.2		3.40	3.38		2.01	1.95		6	
7/9/2012	22:31	Cloudy	Middle	2.0	28.70	28.70	28.70	7.57	7.57	7.58	28.44	28.44	28.45	50.3	51.2	51.5	3.33	3.40	3.42	1.35	1.68	1.49	3	3.00
	22:33	,	Middle	2.0	28.70	28.70		7.58	7.58		28.45	28.45		52.0	52.5		3.45	3.48		1.37	1.56		3	<u> </u>
10/9/2012	20:50	Fine	Middle	2.0	28.90	28.90	28.95	7.59	7.59	7.60	27.89	27.89	27.89	49.9	50.4	50.4	3.31	3.35	3.34	2.47	2.05	2.20	2	2.50
	20:52		Middle	2.0	29.00	29.00		7.60	7.60		27.89	27.89		50.3	51.0		3.33	3.37		2.10	2.17		3	
12/9/2012	17:15	Fine	Middle	1.5	29.70	29.70	29.65	7.76	7.76	7.76	27.89	27.89	27.90	56.3	56.2	55.8	3.68	3.67	3.65	4.39	4.25	4.25	4	4.00
	17:17		Middle	1.5	29.60	29.60		7.76	7.76		27.90	27.90		55.2	55.6		3.61	3.64		4.17	4.19		4	<u> </u>
14/9/2012	17:39	Fine	Middle	1.5	29.00	29.00	28.80	7.75	7.75	7.75	28.32	28.32	28.33	48.6	48.8	49.5	3.21	3.24	3.28	3.83	3.76	3.86	4	5.00
	18:01		Middle	1.5	28.60	28.60		7.75	7.75		28.33	28.33		50.0	50.4		3.32	3.35		3.81	4.03		6	1
17/9/2012	19:40	Fine	Middle	2.5	27.80	27.80	27.70	7.68	7.68	7.69	29.88	29.88	29.89	55.6	55.4	55.3	3.78	3.76	3.75	2.26	2.37	2.38	7	6.50
	19:42		Middle	2.5	27.60	27.60		7.70	7.70		29.89	29.89		55.2	55.0		3.74	3.73		2.18	2.70		6	
19/9/2012	20:32	Cloudy	Middle	2.0	27.30	27.30	27.25	7.63	7.63	7.64	30.09	30.09	30.09	58.4	58.2	58.1	3.69	3.68	3.68	2.06	1.99	1.99	4	3.50
	20:25		Middle	2.0	27.20	27.20		7.64	7.64		30.08	30.08		58.1	57.7		3.68	3.66		1.97	1.95		3	<u> </u>
22/9/2012	11:05	Cloudy	Middle	1.5	27.80	27.80	27.75	7.32	7.32	7.33	30.71	30.71	30.71	49.2	50.3	50.7	3.26	3.34	3.36	1.88	2.12	1.96	5	5.50
	11:07		Middle	1.5	27.70	27.70		7.33	7.33		30.70	30.70		51.2	52.1		3.41	3.43		1.90	1.95		6	<u> </u>
24/9/2012	-	Amber Rainstorm	Middle	-	-	-	-	-	-	-	-	-	-	-	-	-	-	-	-	-	-	-	-	-
	-		Middle	-	-	-		-	-		-	-		-	-		-	-		-	-		-	<u> </u>
26/9/2012	17:25	Cloudy	Middle	1.5	28.60	28.60	28.55	7.80	7.80	7.80	31.35	31.35	31.36	50.6	50.9	50.7	3.30	3.31	3.30	6.65	6.72	6.57	5	6.00
	17:27		Middle	1.5	28.50	28.50		7.80	7.80		31.36	31.36		50.6	50.5		3.30	3.30		6.39	6.52		7	



### Water Monitoring Result at C5e - Sun Hung Kai Centre Mid-Flood Tide

Date	Time	Weater Condition	Samplin	•	Wat	er Temp °C	erature		pH -			Salinit	у	П	OO Satur	ation		DO mg/L			Turbidi NTU		Suspend	led Solids g/L
			n	n	Va	lue	Average	Va	lue	Average	Va	lue	Average	Va	alue	Average	Va	ue	Average	Va	ılue	Average	Value	Average
29/8/2012	16:36	Fine	Middle	1.0	30.20	30.20	30.25	7.74	7.74	7.75	27.11	27.11	27.12	70.2	70.3	69.9	4.48	4.49	4.47	7.12	7.13	7.08	17	17.50
	16:38		Middle	1.0	30.30	30.30		7.75	7.75		27.13	27.13		69.6	69.5		4.46	4.45		7.01	7.06		18	
31/8/2012	18:30	Cloudy	Middle	1.5	28.90	28.90	28.80	7.71	7.71	7.71	29.44	29.44	29.44	54.9	55.5	55.4	3.60	3.65	3.64	3.77	3.77	3.66	5	4.00
	18:32		Middle	1.5	28.70	28.70		7.70	7.70		29.43	29.43		55.7	55.5		3.66	3.65		3.40	3.70		3	
3/9/2012	19:59	Fine	Middle	2.0	29.00	29.00	28.90	7.77	7.77	7.77	28.52	28.52	28.52	51.3	51.7	51.8	3.38	3.42	3.42	7.51	7.59	7.43	8	7.00
5/5/2512	20:01		Middle	2.0	28.80	28.80	20.00	7.77	7.77		28.51	28.51	20.02	52.2	52.1	01.0	3.44	3.43	02	7.57	7.05	0	6	1.00
5/9/2012	19:23	Cloudy	Middle	1.5	28.50	28.50	28.45	7.67	7.67	7.67	28.56	28.56	28.58	50.7	50.3	50.0	3.47	3.44	3.41	2.30	2.27	2.26	4	5.00
3/3/2012	19:25	Oloudy	Middle	1.5	28.40	28.40	20.10	7.66	7.66		28.60	28.60	20.00	49.6	49.5	00.0	3.36	3.35		2.26	2.21	2.20	6	0.00
7/9/2012	22:00	Cloudy	Middle	2.0	28.40	28.40	28.40	7.65	7.65	7.65	28.30	28.30	28.30	51.0	52.1	51.9	3.40	3.47	3.46	4.75	4.73	4.89	8	7.00
17072012	22:02	Oldudy	Middle	2.0	28.40	28.40	20.10	7.65	7.65	7.00	28.30	28.30	20.00	51.8	52.8	01.0	3.44	3.51	00	4.61	5.47		6	1.00
10/9/2012	20:30	Fine	Middle	1.5	29.00	29.00	29.00	7.62	7.62	7.62	27.73	27.73	27.74	54.7	52.8	54.0	3.62	3.48	3.58	2.73	2.85	2.88	3	3.50
10/3/2012	20:32	Tillo	Middle	1.5	29.00	29.00	20.00	7.62	7.62	7.02	27.74	27.74	27.77	52.1	56.3	04.0	3.46	3.74	0.00	2.94	3.01	2.00	4	0.00
12/9/2012	14:24	Fine	Middle	1.5	31.41	31.41	31.50	7.02	7.02	7.01	29.61	29.61	29.62	46.6	46.4	47.7	2.94	2.93	3.00	4.02	3.74	3.89	5	6.00
12/0/2012	14:26		Middle	1.5	31.59	31.59	01.00	7.00	7.00		29.62	29.62	20.02	48.7	49.0		3.05	3.07	<u> </u>	3.89	3.92	0.00	7	0.00
14/9/2012	15:00	Fine	Middle	1.5	30.20	30.20	30.21	7.38	7.38	7.37	29.44	29.44	29.45	56.5	59.4	58.5	3.63	3.81	3.76	1.72	1.81	1.74	5	4.00
11/0/2012	15:02		Middle	1.5	30.22	30.22	00.21	7.35	7.35		29.45	29.45	200	58.5	59.4	00.0	3.76	3.82	0.70	1.72	1.72		3	
17/9/2012	21:06	Fine	Middle	1.5	27.00	27.00	27.00	7.85	7.85	7.85	31.22	31.22	31.22	61.4	61.4	61.9	4.11	4.11	4.14	2.23	1.94	2.02	6	5.50
1170/2012	21:07		Middle	1.5	27.00	27.00	27.00	7.85	7.85		31.22	31.22	01.22	62.4	62.3	01.0	4.17	4.17		1.92	1.97	2.02	5	0.00
19/9/2012	21:24	Cloudy	Middle	1.5	27.10	27.10	27.10	7.77	7.77	7.77	31.17	31.17	31.17	78.7	78.2	78.7	5.26	5.26	5.30	2.69	2.56	2.68	4	4.50
	21:25		Middle	1.5	27.10	27.10		7.77	7.77		31.17	31.17		78.7	79.2		5.37	5.30		2.78	2.70		5	
22/9/2012	12:33	Cloudy	Middle	1.5	28.60	28.60	28.70	7.82	7.82	7.82	31.24	31.24	31.24	53.1	52.8	53.5	3.44	3.42	3.47	2.46	2.64	2.58	9	8.00
	12:34	,	Middle	1.5	28.80	28.80		7.82	7.82		31.23	31.23		54.5	53.5	****	3.54	3.46	****	2.66	2.57		7	
24/9/2012	-	Amber Rainstorm	Middle	-	-	-	_	-	-		-	-	_	-	-	-	-	-	-	-	-	_	-	_
	-		Middle	-	-	-		-	-		-	-		-	-		-	-		-	-		-	<u> </u>
26/9/2012	15:05	Cloudy	Middle	1.5	28.90	28.90	28.90	7.98	7.98	7.98	31.61	31.61	31.62	59.0	58.7	58.9	3.83	3.80	3.82	2.22	2.11	2.18	4	4.50
-5,5,-2 . 2	15:06	,	Middle	1.5	28.90	28.90		7.98	7.98		31.62	31.62		59.8	58.2		3.87	3.76		2.21	2.17		5	



# Water Monitoring Result at C5w - Sun Hung Kai Centre Mid-Flood Tide

Date	Time	Weater Condition	Samplin	•	Wat	er Temp °C	erature		pH -			Salinit	у	С	O Satur	ation		DO mg/L			Turbidi NTU		Suspend	led Solids g/L
			n	n	Va	lue	Average	Va	lue	Average	Va	lue	Average	Va	lue	Average	Va	ue	Average	Va	ılue	Average	Value	Average
29/8/2012	16:40	Fine	Middle	1.5	29.90	29.90	29.85	7.72	7.72	7.71	27.41	27.41	27.41	65.4	65.5	63.6	4.54	4.55	4.26	7.57	7.76	7.43	8	7.50
	16:43		Middle	1.5	29.80	29.80		7.70	7.70		27.40	27.40		61.6	61.8		3.96	3.98		7.04	7.33		7	
31/8/2012	18:45	Cloudy	Middle	1.5	28.90	28.90	28.75	7.71	7.71	7.71	28.47	28.47	28.49	64.8	64.0	64.9	4.28	4.23	4.29	3.50	3.57	3.64	2	2.50
	18:47		Middle	1.5	28.60	28.60		7.70	7.70		28.50	28.50		65.8	64.8		4.35	4.29		3.81	3.69		3	
3/9/2012	20:04	Fine	Middle	2.0	29.00	29.00	28.95	7.75	7.75	7.76	28.15	28.15	28.16	58.1	58.2	58.1	3.82	3.83	3.82	4.04	3.72	3.95	5	5.00
	20:06		Middle	2.0	28.90	28.90		7.76	7.76		28.17	28.17		57.7	58.3		3.80	3.84		4.00	4.04		5	
5/9/2012	19:28	Cloudy	Middle	1.5	28.70	28.70	28.60	7.65	7.65	7.65	28.44	28.44	28.44	47.7	47.6	47.3	3.38	3.37	3.35	3.31	3.27	3.21	5	5.50
	19:30	,	Middle	1.5	28.50	28.50		7.64	7.64		28.43	28.43		47.0	46.9		3.32	3.31		3.20	3.07		6	
7/9/2012	22:10	Cloudy	Middle	2.0	28.50	28.50	28.50	7.65	7.65	7.65	28.52	28.52	28.52	51.4	51.8	51.9	3.42	3.45	3.45	5.19	5.43	5.37	7	6.00
	22:12		Middle	2.0	28.50	28.50		7.65	7.65		28.52	28.52		51.9	52.4		3.45	3.49		5.25	5.61		5	<u> </u>
10/9/2012	20:33	Fine	Middle	1.5	29.10	29.10	29.10	7.63	7.63	7.63	27.77	27.77	27.77	53.7	54.3	53.4	3.54	3.59	3.53	3.12	2.71	2.90	5	5.00
	20:35		Middle	1.5	29.10	29.10		7.63	7.63		27.77	27.77		52.1	53.4		3.45	3.52		2.94	2.83		5	<u> </u>
12/9/2012	14:32	Fine	Middle	1.0	30.41	30.41	30.49	6.57	6.57	6.55	29.46	29.46	29.46	65.9	64.6	65.0	4.20	4.12	4.15	2.47	2.44	2.44	4	4.50
	14:34		Middle	1.0	30.57	30.57		6.53	6.53		29.46	29.46		65.0	64.4		4.15	4.11		2.37	2.48		5	
14/9/2012	15:05	Fine	Middle	1.5	29.91	29.91	29.91	7.30	7.30	7.30	29.12	29.12	29.13	75.1	74.5	74.3	4.84	4.80	4.79	3.45	3.20	3.23	5	6.00
	15:07		Middle	1.5	29.90	29.90		7.30	7.30		29.13	29.13		74.0	73.6		4.77	4.75		3.13	3.12		7	
17/9/2012	21:18	Fine	Middle	1.5	27.30	27.30	27.30	7.81	7.81	7.81	30.88	30.88	30.88	61.6	62.8	62.9	4.11	4.19	4.19	2.19	1.92	2.09	7	6.00
	21:19		Middle	1.5	27.30	27.30		7.81	7.81		30.88	30.88		63.3	63.7		4.22	4.25		2.07	2.17		5	
19/9/2012	21:35	Cloudy	Middle	1.5	27.30	27.30	27.30	7.77	7.77	7.77	31.25	31.25	31.25	58.4	58.7	58.4	4.12	4.01	4.05	2.15	2.27	2.13	8	7.00
	21:36		Middle	1.5	27.30	27.30		7.77	7.77		31.25	31.25		58.2	58.2		3.89	4.17		2.07	2.01		6	
22/9/2012	12:39	Cloudy	Middle	1.5	28.60	28.60	28.65	7.81	7.81	7.81	31.08	31.08	31.15	57.3	56.9	57.4	3.73	3.70	3.73	1.93	2.13	2.09	7	6.50
	12:40		Middle	1.5	28.70	28.70		7.81	7.81		31.21	31.21		58.2	57.0		3.78	3.70		2.19	2.10		6	<u> </u>
24/9/2012	-	Amber Rainstorm	Middle	-	-	-	-	-	-	-	-	-	-	-	-	-	-	-	-	-	-	-	-	_
	-		Middle	-	-	-		-	-		-	-		-	-		-	-		-	-		-	<u> </u>
26/9/2012	15:10	Cloudy	Middle	1.5	28.90	28.90	28.90	7.98	7.98	7.98	30.88	30.88	30.89	66.0	64.4	65.3	4.29	4.18	4.24	1.72	1.99	1.81	3	3.50
	15:11		Middle	1.5	28.90	28.90		7.98	7.98		30.89	30.89		66.2	64.5		4.30	4.19		1.75	1.78		4	



#### Water Monitoring Result at WSD21 - Wan Chai Mid-Flood Tide

Date	Time	Weater Condition	Samplin		Wat	er Temp °C	erature		pH -			Salinit	у	D	O Satur	ation		DO mg/L			Turbid NTU		Suspende	
			n	n	Va	lue	Average	Va	lue	Average	Va	lue	Average	Va	lue	Average	Va		Average	Va	lue	Average	Value	Average
29/8/2012	16:21	Fine	Middle	1.5	29.10	29.10	29.05	7.77	7.77	7.78	28.43	28.43	28.44	60.4	60.5	58.0	4.00	4.00	3.78	3.83	4.01	3.76	4	4.00
	16:23		Middle	1.5	29.00	29.00		7.78	7.78		28.44	28.44		55.6	55.5		3.55	3.57		3.77	3.42		4	
31/8/2012	18:20	Cloudy	Middle	2.0	29.20	29.20	29.10	7.69	7.69	7.69	29.32	29.32	29.34	50.0	49.9	49.7	3.27	3.26	3.25	2.89	3.04	2.89	3	3.50
	18:22	,	Middle	2.0	29.00	29.00		7.68	7.68		29.35	29.35		49.2	49.8	_	3.21	3.25		2.81	2.81		4	
3/9/2012	19:46	Fine	Middle	1.5	29.10	29.10	29.05	7.80	7.80	7.79	28.56	28.56	28.54	48.0	45.0	46.3	3.15	2.95	3.01	6.86	6.78	6.64	5	6.00
	19:48	-	Middle	1.5	29.00	29.00		7.78	7.78		28.52	28.52		45.6	46.4		2.90	3.05		6.39	6.51		7	
5/9/2012	19:07	Cloudy	Middle	1.5	28.60	28.60	28.55	7.69	7.69	7.69	28.73	28.73	28.75	54.8	54.5	54.4	3.63	3.60	3.59	3.19	3.20	3.17	4	4.00
	19:09	,	Middle	1.5	28.50	28.50		7.68	7.68		28.77	28.77		54.3	54.1		3.58	3.56		3.14	3.13		4	
7/9/2012	21:50	Cloudy	Middle	1.5	28.40	28.40	28.40	7.66	7.66	7.67	28.61	28.61	28.61	50.0	49.9	50.5	3.34	3.31	3.36	3.79	3.36	3.48	5	4.50
	21:52	-	Middle	1.5	28.40	28.40		7.67	7.67		28.60	28.60		51.1	50.9		3.39	3.38		3.33	3.42		4	
10/9/2012	20:15	Fine	Middle	1.5	28.90	28.90	28.90	7.65	7.65	7.65	27.88	27.88	27.88	52.5	52.1	52.0	3.47	3.45	3.44	5.96	5.26	5.52	4	3.50
	20:17		Middle	1.5	28.90	28.90		7.64	7.64		27.88	27.88		51.8	51.6		3.42	3.40		5.34	5.53		3	
12/9/2012	16:55	Fine	Middle	1.5	29.80	29.80	29.90	7.83	7.83	7.83	28.00	28.00	28.01	59.8	58.9	60.1	3.88	3.82	3.89	4.91	5.06	4.79	7	7.50
	16:57		Middle	1.5	30.00	30.00		7.82	7.82		28.01	28.01		60.1	61.4		3.89	3.98		4.80	4.38		8	
14/9/2012	17:24	Fine	Middle	1.0	28.60	28.60	28.50	7.77	7.77	7.77	28.40	28.40	28.41	56.7	57.7	57.5	3.76	3.83	3.82	4.96	5.12	5.05	6	5.00
	17:26		Middle	1.0	28.40	28.40		7.77	7.77		28.42	28.42		58.1	57.3		3.86	3.81		5.06	5.04		4	
17/9/2012	18:33	Fine	Middle	1.5	27.30	27.30	27.25	7.73	7.73	7.73	29.88	29.88	29.93	50.6	50.3	50.2	3.40	3.38	3.37	2.94	2.89	2.83	6	6.00
	18:35		Middle	1.5	27.20	27.20		7.73	7.73		29.98	29.98		50.2	49.8		3.37	3.34		2.76	2.72		6	
19/9/2012	20:15	Cloudy	Middle	1.5	27.10	27.10	27.10	7.70	7.70	7.70	30.16	30.16	30.16	53.7	53.4	53.1	3.57	3.55	3.52	3.59	3.53	3.51	9	8.50
	20:17		Middle	1.5	27.10	27.10		7.70	7.70		30.15	30.15		52.7	52.5		3.49	3.46		3.47	3.45		8	
22/9/2012	11:50	Cloudy	Middle	1.5	28.20	28.20	28.20	8.42	8.42	8.43	31.11	31.11	31.11	48.3	48.5	48.8	3.17	3.18	3.20	3.12	2.79	2.78	5	5.50
	11:52		Middle	1.5	28.20	28.20		8.43	8.43		31.11	31.11		49.0	49.3		3.22	3.24		2.66	2.53	<u> </u>	6	
24/9/2012	-	Amber Rainstorm	Middle	-	-	-	-	-	-	-	-	-	-	-	-	-	-	-	-	-	-	_	-	
	-		Middle	-	-	-		-	-		-	-		-	-		-	-		-	-		-	
26/9/2012	16:55	Cloudy	Middle	1.0	28.50	28.50	28.45	7.84	7.84	7.84	31.41	31.41	31.43	50.1	50.6	50.2	3.27	3.30	3.28	3.73	3.76	3.67	3	4.00
	16:57		Middle	1.0	28.40	28.40		7.84	7.84		31.44	31.44		50.0	50.1		3.26	3.27		3.73	3.47		5	



#### Water Monitoring Result at WSD19 - Sheung Wan Mid-Flood Tide

Date	Time	Weater Condition	Samplin	g Depth	Wat	er Temp °C	erature		рН			Salini	ty	D	O Satur	ation		DO mg/L			Turbid NTU		Suspend	ded Solids
		Condition	r	n	Va	lue	Average	Va	lue	Average	Va	llue	Average	Va	lue	Average	Va	lue	Average	Va	lue	Average	Value	Average
29/8/2012	14:53	Fine	Middle	1.5	28.43	28.43	28.44	7.48	7.48	7.46	31.34	31.34	31.34	91.6	91.4	91.0	5.98	5.96	5.94	4.09	4.03	4.01	7	7.00
29/0/2012	14:55	Tille	Middle	1.5	28.44	28.44	20.44	7.44	7.44	7.40	31.34	31.34	31.34	90.5	90.4	91.0	5.91	5.90	3.94	4.04	3.88	4.01	7	7.00
31/8/2012	20:25	Cloudy	Middle	2.0	27.65	27.65	27.65	7.31	7.31	7.31	30.86	30.86	30.86	85.8	85.8	86.0	5.69	5.69	5.70	5.99	6.09	5.89	10	9.50
31/0/2012	20:26	Cloudy	Middle	2.0	27.65	27.65	27.03	7.31	7.31	7.51	30.86	30.86	30.00	86.1	86.1	80.0	5.71	5.71	3.70	5.86	5.61	5.09	9	9.30
3/9/2012	22:20	Fine	Middle	2.0	27.88	27.88	27.87	7.62	7.62	7.62	29.76	29.76	29.76	86.7	86.7	86.7	5.77	5.76	5.76	4.69	4.64	4.77	5	5.50
3/9/2012	22:21	Tille	Middle	2.0	27.86	27.86	21.01	7.62	7.62	7.02	29.76	29.76	29.70	86.7	86.7	80.7	5.76	5.76	3.70	4.63	5.10	4.77	6	3.30
5/9/2012	20:00	Cloudy	Middle	2.0	27.98	27.98	27.99	7.69	7.69	7.69	29.59	29.59	29.59	65.1	65.2	65.3	4.44	4.43	4.44	4.52	4.44	4.39	10	9.50
3/3/2012	20:01	Cloudy	Middle	2.0	27.99	27.99	27.55	7.69	7.69	7.03	29.59	29.59	25.55	65.4	65.6	03.3	4.44	4.45	7.77	4.27	4.31	4.55	9	3.30
7/9/2012	0:10	Cloudy	Middle	2.0	28.10	28.10	28.10	7.79	7.79	7.79	29.56	29.56	29.56	74.1	74.6	74.1	5.30	5.37	5.21	1.99	2.07	2.01	4	4.50
170/2012	0:11	Cloudy	Middle	2.0	28.10	28.10	20.10	7.78	7.78	7.70	29.56	29.56	20.00	74.3	73.5	, -, ,	5.31	4.87	0.21	1.91	2.06	2.01	5	4.00
10/9/2012	2:10	Fine	Middle	2.0	28.50	28.50	28.50	7.70	7.70	7.70	29.04	29.04	29.04	72.0	73.9	73.1	4.76	4.88	4.83	2.43	2.49	2.30	5	4.00
10/0/2012	2:11	11110	Middle	2.0	28.50	28.50	20.00	7.70	7.70	7.70	29.04	29.04	20.04	73.2	73.1	70.1	4.83	4.83	4.00	2.08	2.18	2.00	3	4.00
12/9/2012	17:42	Fine	Middle	2.0	29.21	29.21	29.22	7.28	7.28	7.26	29.59	29.59	29.59	62.2	62.0	62.1	4.05	4.04	4.04	4.47	4.04	4.25	8	8.50
12,0,2012	17:44	0	Middle	2.0	29.22	29.22	20.22	7.24	7.24	7.20	29.58	29.58	20.00	62.0	62.2	02	4.03	4.04		4.28	4.22	20	9	0.00
14/9/2012	19:13	Fine	Middle	2.5	27.68	27.68	27.69	7.63	7.63	7.63	29.86	29.86	29.87	74.2	75.7	76.4	4.95	5.05	5.10	5.40	5.24	5.28	4	4.00
	19:15		Middle	2.5	27.69	27.69		7.63	7.63		29.87	29.87		77.2	78.6		5.14	5.24		5.26	5.21	0.20	4	
17/9/2012	20:35	Fine	Middle	2.0	27.20	27.20	27.20	7.94	7.94	7.94	31.14	31.14	31.14	69.6	69.6	69.4	4.66	4.66	4.66	4.42	4.62	4.36	11	11.00
	20:36		Middle	2.0	27.20	27.20		7.94	7.94		31.14	31.14	• • • • • • • • • • • • • • • • • • • •	69.5	68.7		4.64	4.66		4.06	4.33		11	
19/9/2012	20:53	Cloudy	Middle	2.0	27.10	27.10	27.10	7.85	7.85	7.85	31.34	31.34	31.34	67.3	67.6	67.5	4.81	4.54	4.69	3.60	3.98	3.84	9	9.00
	20:54	,	Middle	2.0	27.10	27.10		7.85	7.85		31.34	31.34		67.6	67.3		4.77	4.64		3.69	4.07		9	
22/9/2012	11:47	Cloudy	Middle	1.5	28.70	28.70	28.70	7.90	7.90	7.90	31.43	31.43	31.44	89.9	87.2	88.7	5.84	5.66	5.75	4.66	4.55	4.50	11	10.50
	11:49	,	Middle	1.5	28.70	28.70		7.90	7.90		31.44	31.44	*****	89.6	88.2		5.75	5.73		4.36	4.42		10	
24/9/2012	-	Amber Rainstorm	Middle	-	-	-	_	-	-		-	-		-	-		-	-		-	-		-	_
	-		Middle	-	-	-		-	-		-	-		-	-		-	-		-	-		-	
26/9/2012	14:25	Cloudy	Middle	2.5	28.30	28.30	28.35	7.93	7.93	7.93	31.58	31.58	31.58	70.6	69.8	70.3	4.61	4.56	4.59	3.06	3.11	3.05	6	5.00
25,5/2012	14:27	Siduly	Middle	2.5	28.40	28.40	20.00	7.93	7.93		31.58	31.58	000	70.5	70.1	. 5.0	4.60	4.57		2.90	3.13	0.50	4	0.00



#### Water Monitoring Result at WSD9 - Tai Wan Mid-Ebb Tide

Date	Time	Weater Condition	Samplin	g Depth	Wat	er Temp	erature		pН			Salini	ty	D	O Satur	ation		DO ma/L			Turbid		Suspend	
		Condition	n	n	Va	llue	Average	Va	lue	Average	Va	llue	Average	Va	lue	Average	Va	lue	Average	Va	lue	Average	Value	Average
29/8/2012	8:13	Fine	Middle	3.0	27.90	27.90	27.93	7.25	7.25	7.25	32.54	32.54	32.56	78.0	77.3	77.4	5.10	5.06	5.06	2.67	2.89	2.91	6	6.50
29/6/2012	8:15	rille	Middle	3.0	27.95	27.95	27.93	7.25	7.25	7.25	32.58	32.58	32.30	77.5	76.8	77.4	5.07	5.01	5.06	3.06	3.03	2.91	7	0.50
31/8/2012	10:10	Fine	Middle	2.5	28.24	28.24	28,25	7.24	7.24	7.24	31.57	31.57	31.57	74.5	74.2	73.9	4.87	4.85	4.83	2.87	2.91	2.82	7	7.00
31/6/2012	10:12	Fille	Middle	2.5	28.25	28.25	20.23	7.23	7.23	7.24	31.57	31.57	31.37	73.5	73.4	73.9	4.81	4.80	4.03	2.63	2.85	2.02	7	7.00
3/9/2012	11:51	Fine	Middle	2.5	29.29	29.29	29.30	7.30	7.30	7.31	30.85	30.85	30.85	84.1	84.1	84.1	5.42	5.43	5.43	3.23	3.19	3.17	10	9.50
3/3/2012	11:53	Tille	Middle	2.5	29.30	29.30	20.00	7.31	7.31	7.51	30.84	30.84	30.03	84.1	84.2	04.1	5.42	5.43	0.40	3.09	3.18	5.17	9	3.30
5/9/2012	13:35	Fine	Middle	2.5	28.21	28.21	28.22	7.51	7.51	7.51	30.56	3.56	23.82	58.0	58.0	58.3	3.81	3.81	3.83	4.86	4.65	4.62	7	6.00
3/3/2012	13:37	Tille	Middle	2.5	28.22	28.22	20.22	7.50	7.50	7.51	30.58	30.58	20.02	58.4	58.6	30.5	3.84	3.85	5.05	4.68	4.28	4.02	5	0.00
8/9/2012	6:50	Cloudy	Middle	2.0	28.40	28.40	28.40	7.82	7.82	7.82	30.30	30.03	30.10	74.4	74.5	74.8	4.91	4.89	4.93	2.21	1.67	1.65	3	3.50
0,0,2012	6:51	Cidady	Middle	2.0	28.40	28.40	20.10	7.82	7.82	7.02	30.03	30.03	00.10	74.6	75.6	7 110	4.93	4.97		1.34	1.36	1.00	4	0.00
10/9/2012	7:05	Fine	Middle	3.0	28.43	28.43	28.42	7.59	7.59	7.55	29.50	29.50	29.51	70.4	70.4	70.4	4.64	4.64	4.64	1.74	1.69	1.71	<2	<2
10/0/2012	7:07	7 1110	Middle	3.0	28.40	28.40	20.42	7.51	7.51	7.00	29.51	29.51	20.01	70.4	70.4	70.4	4.64	4.64	4.04	1.77	1.65	1.71	<2	
12/9/2012	8:05	Fine	Middle	2.5	29.15	29.15	29.14	6.73	6.73	6.74	29.49	29.49	29.50	85.6	85.3	85.3	5.58	5.56	5.56	2.28	2.31	2.28	3	3.00
, 0,	8:07		Middle	2.5	29.13	29.13		6.74	6.74		29.50	29.50		85.4	84.9		5.57	5.54		2.30	2.24		3	
14/9/2012	9:36	Fine	Middle	2.5	27.40	27.40	27.41	7.66	7.66	7.66	30.69	30.69	30.69	43.8	43.9	44.0	2.92	2.92	2.93	2.10	2.05	2.04	6	5.00
. , , ,	9:38		Middle	2.5	27.42	27.42		7.66	7.66		30.69	30.69		44.0	44.1		2.93	2.93		2.03	1.98		4	
17/9/2012	10:55	Fine	Middle	2.5	27.51	27.51	27.51	7.38	7.38	7.37	31.77	31.77	31.76	51.1	51.7	52.0	3.37	3.41	3.43	3.24	3.26	3.23	5	4.50
	10:57		Middle	2.5	27.50	27.50		7.36	7.36		31.75	31.75		52.3	53.0		3.45	3.49		3.33	3.09		4	
19/9/2012	15:18	Fine	Middle	2.5	26.86	26.86	26.87	7.33	7.33	7.34	32.97	32.97	32.98	56.1	55.3	55.2	3.72	3.67	3.67	3.69	3.94	3.83	6	6.50
	15:20		Middle	2.5	26.88	26.88		7.34	7.34		32.99	32.99	0	54.8	54.6		3.65	3.63		3.72	3.97		7	
22/9/2012	1:56	Cloudy	Middle	2.5	27.40	27.40	27.40	7.99	7.99	7.99	31.76	31.76	31.76	84.8	83.4	84.5	5.60	5.52	5.60	3.11	3.16	3.11	5	5.00
	1:57		Middle	2.5	27.40	27.40	-	7.99	7.99		31.76	31.76		84.9	84.9		5.64	5.62		2.99	3.17		5	
24/9/2012	5:30	Cloudy	Middle	2.5	28.00	28.00	28.00	7.91	7.91	7.91	31.62	31.62	31.62	75.9	75.9	74.7	4.97	4.97	4.89	1.82	1.99	1.89	2	2.50
	5:31		Middle	2.5	28.00	28.00		7.91	7.91		31.62	31.62		73.8	73.2		4.82	4.80		1.89	1.86		3	
26/9/2012	9:23	Fine	Middle	2.5	27.70	27.70	27.75	8.10	8.11	8.10	32.00	32.00	32.01	77.8	77.6	78.1	5.11	5.10	5.13	2.86	2.67	2.68	6	5.50
	9:25		Middle	2.5	27.80	27.80		8.10	8.10		32.01	32.01		78.8	78.1		5.18	5.13		2.66	2.53	,-	5	



### Water Monitoring Result at WSD17 - Quarry Bay Mid-Ebb Tide

Date	Time	Weater Condition	Samplin	g Depth	Wat	er Temp	erature		pН			Salini	ty	D	O Satur	ation		DO ma/L			Turbid		Suspend	led Solids
		Condition	n	n	Va	lue	Average	Va	alue	Average	Va	lue	Average	Va	,,	Average	Va		Average	Va	alue	Average		Average
00/0/0040	9:55	Ein -	Middle	3	27.84	27.84	07.05	7.19	7.19	7.19	32.39	32.39	32.36	79.2	78.4	78.1	5.19	5.14	F 40	3.54	3.60	0.40	6	0.00
29/8/2012	9:57	Fine	Middle	3	27.86	27.86	27.85	7.19	7.19	7.19	32.33	32.33	32.30	77.6	77.3	76.1	5.09	5.06	5.12	3.23	3.29	3.42	6	6.00
31/8/2012	12:45	Fine	Middle	2	27.71	27.71	27.72	7.28	7.28	7.27	30.66	30.66	30.66	85.7	85.0	84.9	5.68	5.63	5.63	4.67	4.44	4.58	7	6.50
31/6/2012	12:47	rine	Middle	2	27.72	27.72	21.12	7.26	7.26	1.21	30.65	30.65	30.00	84.6	84.4	84.9	5.61	5.59	5.03	4.63	4.58	4.58	6	6.50
3/9/2012	13:11	Fine	Middle	2	28.41	28.41	28.42	6.91	6.91	6.90	30.97	30.97	30.97	75.7	75.6	75.6	4.95	4.94	4.94	3.56	3.45	3.51	9	8.00
3/9/2012	13:13	rille	Middle	2	28.43	28.43	20.42	6.88	6.88	0.90	30.97	30.97	30.97	75.5	75.4	75.0	4.94	4.93	4.94	3.50	3.52	3.51	7	6.00
5/9/2012	15:13	Fine	Middle	3	28.13	28.13	28.14	7.08	7.08	7.07	30.23	30.23	30.23	56.4	56.2	56.1	3.72	3.70	3.70	4.05	4.09	4.10	6	7.00
3/9/2012	15:15	Tille	Middle	3	28.15	28.15	20.14	7.06	7.06	7.07	30.22	30.22	30.23	55.9	55.8	30.1	3.69	3.68	3.70	4.12	4.12	4.10	8	7.00
8/9/2012	4:00	Cloudy	Middle	3	28.10	28.10	28.10	7.86	7.86	7.86	28.42	28.42	28.42	66.9	67.6	67.6	4.59	4.71	4.65	1.58	1.69	1.65	3	3.50
0/3/2012	4:01	Cloudy	Middle	3	28.10	28.10	20.10	7.86	7.86	7.00	28.42	28.42	20.42	67.9	67.9	07.0	4.54	4.74	4.00	1.72	1.61	1.00	4	3.30
10/9/2012	8:43	Fine	Middle	3	28.95	28.95	28.95	7.46	7.46	7.45	29.64	29.64	29.66	60.5	60.2	60.2	3.95	3.93	3.93	1.68	1.71	1.58	<2	<b>-</b> <2
10/3/2012	8:45	Tine	Middle	3	28.95	28.95	20.55	7.43	7.43	7.40	29.67	29.67	25.00	60.1	60.0	00.2	3.93	3.92	3.33	1.52	1.42	1.50	<2	\Z
12/9/2012	9:56	Fine	Middle	3	29.70	29.70	29.74	6.88	6.88	6.88	29.57	29.57	29.56	67.5	66.5	66.7	4.36	4.29	4.31	2.04	2.06	2.01	5	4.50
12/0/2012	9:58	Tillo	Middle	3	29.77	29.77	20.14	6.88	6.88	0.00	29.54	29.54	20.00	66.6	66.1	00.7	4.30	4.27	4.01	1.91	2.02	2.01	4	4.00
14/9/2012	11:40	Fine	Middle	4	28.11	28.11	28.12	7.05	7.05	7.04	30.24	30.24	30.23	80.9	82.4	83.4	5.33	5.43	5.49	2.25	2.24	2.11	5	4.00
14/0/2012	11:41	Tillo	Middle	4	28.13	28.13	20.12	7.02	7.02	7.04	30.21	30.21	00.20	83.8	86.4	00.4	5.52	5.69	0.40	1.97	1.99	2.11	3	4.00
17/9/2012	12:27	Fine	Middle	3	27.58	27.58	27.60	7.13	7.13	7.12	32.04	32.04	32.04	79.6	79.3	79.1	5.25	5.23	5.21	4.34	4.67	4.37	4	5.00
1170/2012	12:29	Tille	Middle	3	27.61	27.61	27.00	7.10	7.10	7.12	32.03	32.03	02.04	78.8	78.6	70.1	5.19	5.18	0.21	4.21	4.27	4.07	6	0.00
19/9/2012	12:05	Fine	Middle	3	27.03	27.03	27.04	7.86	7.86	7.87	33.18	33.18	33.19	77.2	76.8	76.5	5.10	5.07	5.05	7.11	7.14	7.08	9	8.50
10/0/2012	12:07		Middle	3	27.04	27.04	27.01	7.87	7.87	1.01	33.20	33.20	55.15	76.2	75.7	7 0.0	5.04	5.00	0.00	7.01	7.06	7.00	8	0.00
22/9/2012	4:10	Cloudy	Middle	3	27.20	27.20	27.20	7.96	7.96	7.96	30.13	30.13	30.13	84.2	85.5	84.9	5.65	5.73	5.69	3.34	3.55	3.39	6	6.00
22,0,20.2	4:11	0.000,	Middle	3	27.20	27.20		7.96	7.96		30.13	30.13	555	85.0	85.0	0	5.69	5.69		3.35	3.32	5.55	6	0.00
24/9/2012	7:35	Cloudy	Middle	3	28.30	28.30	28.30	7.89	7.89	7.89	31.70	31.70	31.70	72.3	71.8	71.9	4.70	4.67	4.68	2.56	2.54	2.54	4	4.00
	7:36	,	Middle	3	28.30	28.30		7.89	7.89		31.70	31.70		71.4	72.1		4.65	4.70		2.51	2.56		4	
26/9/2012	10:48	Fine	Middle	4	28.00	28.00	28.00	8.08	8.08	8.08	31.85	31.85	31.84	74.2	74.0	74.6	4.86	4.85	4.89	3.00	2.74	2.87	6	5.50
	10:50		Middle	4	28.00	28.00		8.08	8.08	5.30	31.83	31.83	2	75.2	74.9		4.93	4.91		2.83	2.89		5	2.30



# Water Monitoring Result at C9 - Provident Centre Mid-Ebb Tide

Date	Time	Weater Condition	Samplin	•	Wat	er Temp °C	erature		pH -			Salini	,	С	OO Satur	ation		DO mg/L			Turbidi NTU		Suspende	
			n	n	Va	lue	Average	Va	llue	Average	Va	alue	Average	Va	lue	Average	Va	lue	Average	Va	llue	Average		Average
29/8/2012	9:42	Fine	Middle	3	27.60	27.60	27.60	7.87	7.87	7.86	26.70	26.70	26.71	63.9	63.8	64.0	4.26	4.27	4.29	6.18	5.94	5.99	9	9.50
	9:44		Middle	3	27.60	27.60		7.85	7.85		26.71	26.71		64.2	64.1		4.31	4.30		6.08	5.77		10	
31/8/2012	12:29	Fine	Middle	2	27.96	27.96	27.97	6.90	6.90	6.90	30.30	30.73	30.61	85.7	85.4	85.3	5.64	5.62	5.61	7.56	7.74	7.76	6	7.00
01/0/2012	12:31	0	Middle	2	27.98	27.98	21.01	6.90	6.90	0.00	30.70	30.70	00.01	85.2	84.8	00.0	5.60	5.58	0.01	7.91	7.83	7.110	8	7.00
3/9/2012	14:40	Fine	Middle	2	29.04	29.04	29.05	6.35	6.34	6.36	30.01	30.01	30.01	84.8	84.0	84.0	5.52	5.47	5.47	8.19	8.25	8.13	12	12.00
0,0,2012	14:42	0	Middle	2	29.05	29.05	20.00	6.37	6.37	0.00	30.00	30.00	00.01	83.6	83.5	00	5.44	5.43	0	8.08	7.99	0.10	12	12.00
5/9/2012	16:04	Fine	Middle	3	28.30	28.30	28.31	7.77	7.77	7.78	28.83	28.83	28.84	62.2	65.3	64.3	4.13	4.73	4.40	6.62	6.27	6.49	10	10.50
3/3/2012	16:06	0	Middle	3	28.32	28.32	20.01	7.78	7.78		28.85	28.85	20.0 .	63.8	65.7	0 1.0	4.27	4.47		6.32	6.74	0.10	11	10.00
8/9/2012	3:45	Cloudy	Middle	2	28.10	28.10	28.15	7.82	7.82	7.82	30.02	30.02	30.02	70.8	71.1	70.9	4.81	4.71	4.79	1.67	1.50	1.64	4	5.00
0,0,2012	3:46	Cicacy	Middle	2	28.20	28.20	20.10	7.82	7.82	7.102	30.02	30.02	00.02	70.9	70.6	. 0.0	4.68	4.94	0	1.75	1.64		6	0.00
10/9/2012	11:25	Fine	Middle	2	28.91	28.91	28.91	7.30	7.30	7.30	29.21	29.21	29.20	51.4	51.2	51.1	3.36	3.35	3.34	4.53	4.53	4.48	4	4.50
10/0/2012	11:27	7 1110	Middle	2	28.91	28.91	20.01	7.29	7.29	7.00	29.19	29.19	20.20	51.0	50.9	01.1	3.33	3.33	0.04	4.60	4.26	4.40	5	4.00
12/9/2012	11:30	Fine	Middle	2	28.40	28.40	28.45	7.82	7.82	7.83	28.14	28.14	28.15	52.5	52.4	53.1	3.45	3.45	3.51	7.81	8.05	7.90	15	15.00
12,0,2012	11:32	0	Middle	2	28.50	28.50	20.10	7.83	7.83	7.00	28.15	28.15	20.10	53.9	53.5		3.58	3.57	0.01	7.79	7.95	7.00	15	10.00
14/9/2012	13:15	Fine	Middle	2	29.19	29.19	29.20	6.62	6.62	6.63	29.82	29.82	29.84	49.4	51.4	51.7	3.21	3.34	3.37	4.54	4.86	4.70	8	8.00
1 1,0,2012	13:17	0	Middle	2	29.20	29.20	20:20	6.63	6.63	0.00	29.85	29.85	20.0.	52.8	53.2	• • • • • • • • • • • • • • • • • • • •	3.44	3.47	0.0.	4.69	4.72	0	8	0.00
17/9/2012	14:59	Fine	Middle	2	27.74	27.74	27.75	6.63	6.63	6.62	31.30	31.30	31.31	51.6	50.6	50.2	3.41	3.34	3.32	5.57	5.34	5.35	9	10.00
1170,2012	15:01	0	Middle	2	27.76	27.76	21.110	6.60	6.60	0.02	31.32	31.32	01.01	49.7	49.0	00.2	3.28	3.24	0.02	5.36	5.14	0.00	11	10.00
19/9/2012	14:01	Fine	Middle	2	26.60	26.60	26.60	7.67	7.67	7.67	30.11	30.11	30.11	52.8	52.2	52.5	3.59	3.56	3.58	5.60	5.82	5.59	6	5.50
	14:02		Middle	2	26.60	26.60		7.67	7.67		30.11	30.11		52.5	52.3		3.58	3.57		5.37	5.55		5	
22/9/2012	3:50	Cloudy	Middle	2	27.50	27.50	27.50	7.92	7.92	7.92	30.65	30.65	30.65	81.7	78.7	79.6	5.44	5.23	5.29	3.87	3.79	3.89	8	7.00
	3:51	,	Middle	2	27.50	27.50		7.92	7.92		30.65	30.65		78.7	79.1		5.23	5.26		4.05	3.84		6	
24/9/2012	7:05	Cloudy	Middle	2	27.90	27.90	27.90	7.82	7.82	7.82	31.67	31.67	31.67	72.8	73.9	73.3	4.78	4.81	4.80	3.92	3.82	3.64	8	7.00
	7:06	,	Middle	2	27.90	27.90		7.82	7.82		31.67	31.67		73.4	73.1		4.82	4.80		3.16	3.66		6	
26/9/2012	11:30	Fine	Middle	2	28.00	28.00	28.00	6.28	6.28	6.28	30.70	30.70	30.70	59.6	58.8	59.3	3.94	3.87	3.92	10.30	10.20	10.14	8	8.50
20,0,20.2	11:32		Middle	2	28.00	28.00	20.00	6.28	6.28	0.20	30.70	30.70	000	59.6	59.3		3.94	3.92	0.02	9.74	10.30		9	0.00



### Water Monitoring Result at C8 - City Garden Mid-Ebb Tide

Date	Time	Weater	Samplin	g Depth	Wat	er Temp	erature		рН			Salini	ty	D	O Satur	ation		DO ma/l			Turbidi NTU		Suspended Solids mg/L	
		Condition	n	า	Va	°C ilue	Average	Va	lue -	Average	Va	ppt llue	Average	Va	% alue	Average	Va	mg/L lue	Average	Va	lue	Average	Value	g/L Average
	9:19	_	Middle	ddle 2 27.70 2		27.70		7.81	7.81		30.50	30.50		66.5	64.4	<u> </u>	4.43	4.42	J	5.05	4.83		7	
29/8/2012	9:21	Fine	Middle	2	27.60	27.60	27.65	7.81	7.81	7.81	30.52	30.52	30.51	66.0	66.0	65.7	4.40	4.39	4.41	4.94	4.96	4.95	8	7.50
31/8/2012	12:11	Fine	Middle	2	28.50	28.50	28.52	6.86	6.86	0.00	21.43	21.43	21.45	71.1	70.7	70.4	4.89	4.87	4.85	16.10	16.50	16.15	6	7.00
31/6/2012	12:13	rine	Middle	2	28.53	28.53	28.52	6.85	6.85	6.86	21.46	21.46	21.45	70.4	69.4	70.4	4.85	4.78		15.80	16.20	<u>16.15</u>	8	7.00
3/9/2012	14:20	Fine	Middle	2	29.61	29.61	29.62	6.92	6.92	6.91	29.89	29.89	29.90	72.4	72.4	72.3	4.65	4.65	4.65	6.82	7.12	6.89	11	10.50
3/3/2012	14:22	Tille	Middle	2	29.62	29.62	25.02	6.90	6.90	0.51	29.90	29.90	23.30	72.2	72.1	72.5	4.65	4.64	4.00	7.17	6.43	0.03	10	10.50
5/9/2012	16:09	Fine	Middle	3	28.30	28.30	28.30	7.75	7.75	7.74	28.69	28.69	28.70	62.1	61.7	62.7	4.20	4.16	4.23	4.62	4.51	4.65	11	10.00
0/0/2012	16:11	7 1110	Middle	3	28.30	28.30	20.00	7.73	7.73	7.74	28.71	28.71	20.70	63.1	63.9	02.7	4.30	4.26	4.20	4.48	4.98	4.00	9	10.00
8/9/2012	3:20	Cloudy	Middle	2	28.20	28.20	28.20	7.78	7.78	7.78	29.90	29.90	29.90	61.4	61.7	61.1	4.34	4.34	4.20	1.90	1.67	1.75	4	4.50
	3:21		Middle	2	28.20	28.20		7.78	7.78		29.90	29.90		60.5	60.6		4.07	4.04	-	1.65	1.77	-	5	
10/9/2012	11:05	Fine	Middle	2	29.29	29.29	29.30	7.46	7.46	7.46	28.96	28.96	28.97	42.4	43.6	44.4	2.77	2.84	2.90	5.63	5.65	5.66	3	3.50
	11:07		Middle	2	29.31	29.31		7.45	7.45		28.97	28.97		45.4	46.3		2.96	3.02		6.04	5.30		4	<u> </u>
12/9/2012	11:40	Fine	Middle	2	28.90	28.90	28.90	7.84	7.84	7.83	28.34	28.34	28.34	56.8	56.7	56.6	3.70	3.69	3.69	8.76	8.73	8.81	13	12.50
	11:42		Middle	2	28.90	28.90		7.82	7.82		28.34	28.34		56.5	56.5		3.68	3.68		8.87	8.86		12	
14/9/2012	13:00	Fine	Middle	2	29.35	29.35	29.34	6.84	6.84	6.84	29.55	29.55	29.55	50.5	48.5	49.6	3.27	3.14	3.21	4.89	5.08	5.06	10	9.50
	13:02		Middle	2	29.33	29.33		6.84	6.84		29.54	29.54		49.3	49.9		3.19	3.23		5.19	5.09		9	
17/9/2012	14:42	Fine	Middle	2	28.13	28.13	28.15	6.91	6.91	6.90	31.29	31.29	31.29	53.4	52.5	52.2	3.50	3.44	3.42	4.45	4.52	4.58	7	8.00
	14:44		Middle	2	28.16	28.16		6.89	6.89		31.28	31.28		51.7	51.0		3.39	3.35		4.75	4.59		9	
19/9/2012	14:09	Fine	Middle	2	27.20	27.20	27.15	7.69	7.69	7.70	30.01	30.01	30.02	51.3	51.6	51.4	3.46	3.46	3.46	5.59	5.72	5.59	7	6.00
	14:10		Middle	2	27.10	27.10		7.70	7.70		30.03	30.03		51.4	51.1		3.47	3.45		5.48	5.55		5	
22/9/2012	3:40	Cloudy	Middle	2	28.30	28.30	28.30	7.93	7.93	7.93	30.38	30.38	30.38	95.2	93.8	93.6	6.26	6.16	6.16	4.67	4.38	4.25	7	6.50
	3:41		Middle	2	28.30	28.30		7.93	7.93		30.38	30.38		93.1	92.2		6.15	6.06		3.99	3.97		6	<u> </u>
24/9/2012	6:55	Cloudy	Middle	2	28.00	28.00	28.00	7.64	7.64	7.64	30.45	30.45	30.45	55.8	56.4	55.9	3.69	3.72	3.71	4.22	4.24	4.32	5	4.50
	6:56		Middle	2	28.00	28.00		7.64	7.64		30.45	30.45		56.2	55.2		3.72	3.71		4.20	4.61		4	
26/9/2012	11:21	Fine	Middle	2	27.90	27.90	27.90	6.28	6.28	6.28	31.64	31.64	31.64	63.4	63.7	63.5	4.18	4.20	4.19	8.50	8.08	8.23	12	11.50
26/9/2012	rine	Middle	2	27.90	27.90		6.28	6.28		31.64	31.64		63.5	63.4		4.18	4.18		8.33	8.02	0.23	11		



## Water Monitoring Result at C7 - Windsor House Mid-Ebb Tide

Date	Time	Weater Condition	Samplin	•	Wat	er Temp	erature		pН			Salini	ty	D	O Satur	ation		DO mg/L			Turbidi NTU		Suspende	
		Odridition	n	n	Va	llue	Average	Va	lue	Average	Va	llue	Average	Va	lue	Average	Va		Average	Va	llue	Average	Value	Average
29/8/2012	8:43	Fine	Middle	2	27.70 27.70		27.70	7.63	7.63	7.63	28.32	28.32	28.32	48.0	48.2	48.1	3.22	3.23	3,23	5.27	4.83	5.02	3	3.00
29/0/2012	8:44	Tille	Middle	2	27.70	27.70	21.10	7.63		7.03	28.32	28.32	20.32	48.2	47.8	40.1	3.23	322	5.25	4.85	5.11	J.UZ	3	3.00
31/8/2012	11:55	Fine	Middle	2	28.38	28.38	28.39	7.13	7.13	7.12	28.73	28.73	28.74	64.1	64.1	63.8	4.25	4.25	4.23	2.51	2.42	2.49	4	4.50
31/0/2012	11:57	Tille	Middle	2	28.40	28.40		7.10	7.10	7.12	28.74	28.74	20.74	63.6	63.3	l I	4.21	4.19	4.23	2.46	2.55	2.43	5	4.30
3/9/2012	14:00	Fine	Middle	2	29.87	29.87	29.86	6.54	6.54	6.52	29.37	29.37	29.38	88.9	88.9	88.9	5.73	5.74	5.74	2.12	2.14	2.21	3	3.00
3/9/2012	14:02	Tille	Middle	2	29.85	29.85	29.00	6.50	6.50	0.52	29.39	29.38	29.30	89.0	88.9	00.9	5.74	5.74	3.74	2.36	2.22	2.21	3	3.00
5/9/2012	15:46	Fine	Middle	2	28.60	28.60	28.60	7.74	7.74	7.75	27.76	27.76	27.77	49.8	50.9	50.3	3.28	3.37	3.32	2.10	1.98	2.05	<2	<2
3/3/2012	15:48	Tine	Middle	2	28.60	28.60	20.00	7.75	7.75	1.13	27.78	27.78	21.11	50.1	50.5	50.5	3.30	3.33	5.52	2.07	2.04	2.00	<2	~2
8/9/2012	2:42	Cloudy	Middle	2	28.20		28.20	7.70	7.70	7.70	28.21	28.21	28.21	69.0	69.0	69.6	4.60	4.60	4.64	0.89	0.98	0.99	3	3.00
0/3/2012	2:43	Oloudy	Middle	2	28.20	28.20	20.20	7.70	7.70	7.70	28.21	28.21	20.21	70.3	70.0	03.0	4.68	4.67	4.04	1.03	1.04	0.55	3	3.00
10/9/2012	10:28	Fine	Middle	2	29.12	29.12	29.13	7.21	7.21	7.21	28.52	28.52	28.52	87.9	88.4	89.1	5.76	5.79	5.84	4.24	3.97	4.03	2	2.00
10/3/2012	10:30	Tille	Middle	2	29.13	29.13		7.20	7.20		28.51	28.51	20.52	89.5	90.5	03.1	5.87	5.94	5.04	3.94	3.96	4.00	2	2.00
12/9/2012	11:20	Fine	Middle	2	29.20	29.20	29.25	7.60	7.60	7.60	26.68	26.68	26.44	43.8	43.6	43.5	2.89	2.87	2.87	3.73	4.08	3.93	16	15.00
12/0/2012	11:22	Tine	Middle	2	29.30		7.60	7.60	7.00	26.20	26.20		43.7	43.0	40.0	2.88	2.83	2.01	3.87	4.04	0.00	14	10.00	
14/9/2012	12:45	Fine	Middle	2	29.53	29.53	29.54	6.47	6.47	6.46	28.25	28.25	28.25	47.5	49.1	49.6	3.10	3.20	3.23	1.26	1.28	1.30	<2	<2
1 1/0/2012	12:47	0	Middle	2	29.54	29.54	20.0	6.45	6.45	0.10	28.24	28.24	20.20	50.4	51.2		3.29	3.34	0.20	1.38	1.28	1.00	<2	
17/9/2012	14:24	Fine	Middle	2	28.20	28.20	28.20	6.41	6.41	6.41	30.38	30.38	30.39	38.0	36.6	36.1	2.80	2.40	<u>2.45</u>	1.11	1.15	1.13	4	4.00
1170/2012	14:26	7 1110	Middle	2	28.20	28.20	20.20	6.40	6.40	0.41	30.39	30.39	00.00	35.4	34.4	00.1	2.32	2.26	2.40	1.16	1.10	1.10	4	4.00
19/9/2012	14:29	Fine	Middle	2	27.10	27.10	27.10	7.63	7.63	7.63	29.43	29.43	29.43	40.3	40.7	41.0	2.73	2.75	2.78	2.10	2.16	2.28	4	4.00
10,0,2012	14:31	0	Middle	2	27.10	27.10	21110	7.63	7.63	7.00	29.43	29.43	20.10	41.7	41.4		2.82	2.80	<u> </u>	2.41	2.43	2.20	4	
22/9/2012	2:56	Cloudy	Middle	2	27.20	27.20	27.20	7.81	7.81	7.81	28.23	28.23	28.23	79.0	79.0	79.0	5.35	5.35	5.35	3.81	3.93	3.95	5	4.50
	2:57		Middle	2	27.20	27.20	0	7.81	7.81		28.23	28.23		78.3	79.5		5.30	5.39	2.30	4.03	4.02	2.30	4	
24/9/2012	6:30	Cloudy	Middle	2	27.90	27.90	27.90	7.77	7.77	7.77	29.85	29.85	29.84	91.1	90.9	89.9	6.04	6.03	5.97	1.19	1.23	1.20	7	6.50
- " " - " -	6:31	,	Middle	2	27.90	27.90		7.77	7.77		29.83	29.83		89.0	88.7		5.91	5.89	****	1.17	1.21		6	
26/9/2012	11:04	Fine	Middle	2	27.80	27.80	27.80	6.36	6.36	6.36	29.94	29.94	29.94	50.7	50.9	50.8	3.38	3.39	3.39	3.58	3.74	3.61	6	6.00
25,5/2012	11:06	0	Middle	2	27.80	27.80	200	6.36	6.36	5.50	29.94	29.94	20.04	50.4	51.2	55.0	3.36	3.41	5.50	3.58	3.53	5.51	6	5.50



### Water Monitoring Result at C1 - HKCEC Mid-Ebb Tide

Date	Time	Weater Condition	Samplin	•	Wat	er Temp °C	erature		pН			Salini	ty	D	O Satur	ation		DO mg/L			Turbidi NTU		Suspende	
		Condition	n	n	Va	llue	Average	Va	lue	Average	Va	llue	Average	Va	lue	Average	Va		Average	Va	llue	Average	Value	Average
29/8/2012	9:51	Fine	Middle	2.5	27.50 27.50		27.55	7.81	7.81	7.81	30.18	30.18	30.18	68.5	68.4	68.1	4.57	4.55	4.54	3.85	3.60	3.60	4	4.00
29/6/2012	9:53	rille	Middle	2.5	27.60	27.60	27.55	7.81	7.81	7.01	30.18	30.18	30.10	67.2	68.2	00.1	4.48	4.55	4.54	3.52	3.78	3.69	4	4.00
31/8/2012	12:00	Fine	Middle	2.5	27.90	27.90	28.00	7.78	7.78	7.78	29.71	29.71	29.77	63.9	63.3	63.3	4.30	4.23	4.22	5.67	5.13	5.31	6	6.50
31/0/2012	12:02	i ille	Middle	2.5	28.10	28.10	20.00	7.78	7.78		29.82	29.82	29.11	63.1	62.8	03.3	4.19	4.17	4.22	5.18	5.25	5.51	7	0.30
3/9/2012	13:36	Fine	Middle	2.5	29.00	29.00	29.10	7.95	7.95	7.65	28.33	28.37	27.41	73.1	72.3	72.2	4.79	4.74	4.73	5.49	5.33	5.43	5	5.50
3/3/2012	13:38	Tille	Middle	2.5	29.20	29.20	23.10	7.34	7.34	7.00	26.46	26.46	27.41	71.9	71.5	72.2	4.70	4.69	4.75	5.40	5.48	0.40	6	3.30
5/9/2012	14:55	Fine	Middle	Middle 2.0 28.60	28.60	28.55	7.76	7.76	7.76	28.79	28.79	28.81	71.9	70.9	71.4	4.76	4.69	4.73	3.32	3.34	3.35	4	5.00	
0/0/2012	14:56	7 1110	Middle	2.0	28.50	28.50	20.00	7.75	7.75	7.70	28.82	28.82	20.01	71.5	71.2	, , , -,	4.75	4.72	4.70	3.47	3.28	0.00	6	0.00
8/9/2012	2:00	Cloudy	Middle	1.5	27.90		27.90	7.63	7.63	7.63	28.62	28.62	28.62	50.0	50.6	50.8	3.45	3.49	3.53	2.05	2.15	2.13	<2	<2
0,0,2012	2:02	Cidady	Middle	1.5	27.90	27.90	27.00	7.63	7.63	7.00	28.62	28.62	20.02	50.9	51.7		3.50	3.67	0.00	2.16	2.15	2.10	<2	
10/9/2012	8:00	Fine	Middle	1.5	28.40	28.40	28.40	7.72	7.72	7.71	27.94	27.94	27.94	62.0	62.3	62.3	4.13	4.15	4.15	4.05	4.00	4.06	3	4.00
10,0,2012	8:02		Middle	1.5	28.40	28.40	20.10	-	7.69		27.94	27.94		62.7	62.2	02.0	4.17	4.14	0	4.07	4.11		5	
12/9/2012	9:36	Fine	Middle	2.0	29.00	29.00	29.10	7.85	7.85	7.85	27.08	27.08	27.09	73.1	72.3	72.6	4.80	4.75	4.77	5.63	5.66	5.51	6	5.00
	9:38		Middle	2.0	29.20	29.20		7.84	7.84	1.00	27.10	27.10		71.9	73.2		4.72	4.81		5.40	5.35		4	
14/9/2012	10:51	Fine	Middle	1.0	28.50	28.50	28.45	7.85	7.85	7.85	28.54	28.54	28.55	68.4	68.3	68.4	4.53	4.53	4.54	5.13	4.97	5.06	7	6.50
	10:52		Middle	1.0	28.40	28.40		7.84	7.84		28.55	28.55		68.6	68.3		4.55	4.53		5.06	5.07		6	
17/9/2012	12:57	Fine	Middle	1.5	28.40	28.40	28.40	7.75	7.75	7.75	30.02	30.02	30.05	56.8	55.7	56.8	3.75	3.67	3.74	3.92	3.86	3.89	5	5.00
	12:58		Middle	1.5	28.40	28.40		7.75	7.75		30.07	30.07		57.8	57.0		3.80	3.75		3.85	3.94		5	
19/9/2012	15:23	Fine	Middle	2.0	27.20	27.20	27.10	7.71	7.71	7.71	30.19	30.19	30.19	58.4	57.9	58.2	3.93	3.90	3.93	4.47	4.54	4.58	8	8.50
	15:25		Middle	2.0	27.00	27.00		7.71	7.71		30.19	30.19		58.0	58.6		3.91	3.99		4.67	4.63		9	
22/9/2012	3:28	Cloudy	Middle	2.0	26.40	26.40	26.35	7.79	7.79	7.79	28.30	28.30	28.29	56.3	56.2	56.0	3.92	3.91	3.89	3.15	3.09	3.06	7	6.50
	3:33	-	Middle	2.0	26.30	26.30		7.78	7.78		28.28	28.28		55.9	55.7		3.88	3.86		3.03	2.95		6	
24/9/2012	6:33	Cloudy	Middle	2.0	27.40	27.40	27.40	7.89	7.89	7.91	31.49	31.49	31.49	54.5	54.1	54.0	3.62	3.59	3.58	3.74	3.68	3.66	7	6.00
	6:36		Middle	2.0	27.40	27.40		7.95	7.90		31.49	31.49		53.8	53.4		3.57	3.54		3.63	3.60		5	
26/9/2012	10:00	Fine	Middle	1.5	27.80	27.80	27.75	5.86	5.86	5.86	31.76	31.76	31.76	62.8	63.0	62.9	4.14	4.15	4.15	5.40	5.28	5.40	5	6.00
	10:02		Middle	1.5	27.70	27.70		75 5.85			31.76	31.76		62.6	63.2		4.13	4.17		5.48	5.42	5.40	7	



# Water Monitoring Result at C2 - TH / APA / SOC Mid-Ebb Tide

Date	Time	Weater Condition	Samplin	•	Wat	er Temp °C	erature		pН			Salini	ty	D	O Satur	ation		DO mg/L			Turbidi NTU	ty	Suspende	
		Official	n	n	Va	llue	Average	Va	lue	Average	Va	lue	Average	Va	lue	Average	Va		Average	Va	lue	Average	Value	Average
29/8/2012	8:32	Fine	Middle	1.5	26.70	70 26.70 26.75	7.74	7.74	- 7.74	30.70	30.70	30.70	59.3	59.4	59.5	4.00	4.00	4.01	3.47	3.14	2.20	3	3.50	
29/8/2012	8:34	rine	Middle	1.5	26.80	26.80	20.75	7.74 7.74		30.70	30.70	30.70	59.4	59.7	59.5	4.00	4.02	4.01	3.00	3.42	3.26	4	3.50	
31/8/2012	11:45	Fine	Middle	1.0	28.20	28.20	28.25	7.55	7.55	7.64	29.61	29.61	29.68	67.0	66.4	66.3	4.57	4.40	4.42	3.33	2.97	3.18	3	4.00
31/6/2012	11:47	rine	Middle	1.0	28.30	28.30	20.25	7.72	7.72		29.74	29.74	29.00	66.1	65.8	00.3	4.37	4.35	4.42	3.24	3.18	3.10	5	4.00
3/9/2012	13:20	Fine	Middle	1.0	29.30	29.30	29.35	7.72	7.72	7.73	27.95	28.73	28.52	64.1	62.3	62.5	4.58	4.40	4.40	4.63	4.58	4.70	5	4.50
3/9/2012	13:22	Tille	Middle	1.0	29.40	29.40	29.33	7.74	7.74	7.73	28.68	28.72	20.32	60.2	63.5	02.3	4.28	4.32	4.40	4.86	4.72	4.70	4	4.30
5/9/2012	13:30	Fine	Middle	Middle 1.0 28.00 28	28.00	28.00	7.45	7.45	7.55	28.41	28.41	28.30	63.3	62.4	62.7	4.25	4.17	4.20	3.24	3.14	3.20	5	4.50	
3/3/2012	13:32	Tille	Middle	1.0	28.00	28.00	20.00	7.65	7.65	7.55	28.18	28.18	20.30	63.9	61.1	02.7	4.27	4.09	4.20	3.39	3.03	3.20	4	4.50
8/9/2012	1:42	Cloudy	Middle	2.0	27.80		27.75	7.60	7.60	7.60	28.29	28.29	28.29	52.5	52.6	53.1	3.73	3.55	3.64	2.52	3.14	3.19	<2	<2
0/3/2012	1:44	Cloudy	Middle	2.0	27.70	27.70	21.13	7.60	7.60	7.00	28.29	28.29	20.23	51.3	56.1	33.1	3.47	3.79	3.04	3.59	3.50	3.13	<2	
10/9/2012	7:40	Fine	Middle	1.0	28.20	28.20	28.20	7.55	7.55	- 7.56	30.02	30.02	30.01	57.7	57.2	57.5	4.06	4.03	4.05	2.77	2.71	2.79	3	3.00
10/3/2012	7:41	Tille	Middle	1.0	28.20	28.20		7.57	7.57		30.00	30.00	30.01	57.9	57.0	37.3	4.07	4.02	4.00	2.87	2.79	2.75	3	3.00
12/9/2012	8:30	Fine	Middle	1.5	28.10	28.10	28.10	7.62	7.62	7.64	27.03	27.03	- 27.04	54.8	55.5	55.2	3.68	3.72	3.70	3.75	3.54	3.58	4	5.00
12/0/2012	8:32	7 1110	Middle	1.5	28.10		20.10	7.65	7.65	7.04	27.04	27.04		55.5	55.0	00.2	3.72	3.69	0.70	3.42	3.61	0.00	6	0.00
14/9/2012	10:26	Fine	Middle	1.0	28.10	28.10	27.90	7.62	7.62	7.69	28.07	28.07	28.37	63.5	63.9	65.0	4.26	4.29	4.37	2.99	3.11	3.07	6	5.00
1 1/0/2012	10:27	0	Middle	1.0	27.70	27.70	21.00	7.76	7.76	1.00	28.66	28.66	20.07	66.7	66.0	00.0	4.48	4.43		3.15	3.01	0.07	4	0.00
17/9/2012	12:42	Fine	Middle	1.0	27.90	27.90	27.90	7.63	7.63	7.64	29.98	29.98	29.98	55.0	54.5	55.0	3.65	3.62	3.64	5.22	5.52	5.28	6	7.00
1170/2012	12:43	7 1110	Middle	1.0	27.90	27.90	27.00	7.65	7.65	7.04	29.98	29.98	20.00	55.4	55.1	00.0	3.69	3.60	0.04	5.08	5.29	0.20	8	7.00
19/9/2012	16:33	Fine	Middle	1.5	27.40	27.40	27.35	7.70	7.70	7.70	30.47	30.47	30.47	55.6	56.0	55.9	3.72	3.75	3.74	2.86	2.80	2.90	4	4.50
10/0/2012	16:35	0	Middle	1.5	27.30	27.30	27.00	7.70	7.70	0	30.47	30.47	00.17	55.9	56.1		3.72	3.76	0	3.00	2.92	2.00	5	
22/9/2012	3:19	Cloudy	Middle	2.0	26.00	26.00	26.00	7.75	7.75	7.75	28.83	28.83	28.83	55.8	55.4	55.3	3.88	3.85	3.84	7.08	7.05	7.03	10	10.50
	3:23		Cloudy Middle 2.0 26.00 26.00 26.00		7.74	7.74		28.82	28.82		55.1	54.9	55.3	3.83	3.81	3.84	7.01	6.98		11	1.00			
24/9/2012	6:15	Cloudy	Middle	2.0	27.10	27.10	27.05	7.40	7.40	7.41	31.48	31.48	31.49	53.5	53.3	53.1	3.58	3.57	3.56	1.84	1.83	1.82	5	5.00
- " " - " -	6:18	,	Middle	2.0	27.00	27.00		7.41	7.41		31.50	31.50		52.9	52.6	53.1	3.54	3.53	3.56	1.81	1.79	1.02	5	
26/9/2012	8:43	Fine	Middle	1.5	26.80	26.80	26.80	7.86	7.86	7.86	31.61	31.64	31.62	64.9	65.1	65.0	4.34	4.35	4.35	3.79	3.81	3.78	5	5.50
25,5/2512	/9/2012 8:45	0	Middle	1.5	26.80	26.80	25.00	7.86	7.86		31.61	31.61	51.02	64.9	65.2	55.0	4.34	4.36	50	3.68	3.83	50	6	

Remarks

Single underline denotes exceedance over Action Level Double underline denotes exceedance over Limit Level



#### Water Monitoring Result at C3 - HKCEC Phase I Mid-Ebb Tide

Date	Time	Weater Condition	Samplin	g Depth	Wat	er Temp	erature		рН			Salini	ty	D	O Satur	ation		DO mg/L			Turbidi		Suspende	
		Condition	n	n	Va	lue	Average	Va	lue	Average	Va	llue	Average	Va	lue	Average	Va	lue	Average	Va		Average		Average
00/0/0040	9:00	Ein -	Middle	3.0	27.40	27.40	07.05	7.78	7.78	7.70	30.55	30.55	00.57	52.2	52.4	50.0	3.51	3.52	0.50	4.05	3.87	0.04	3	0.50
29/8/2012	9:02	Fine	Middle	3.0	27.30	27.30	27.35	7.78	7.78	7.78	30.58	30.58	30.57	52.7	52.9	52.6	3.54	3.55	3.53	3.65	4.19	3.94	4	3.50
31/8/2012	13:49	Fine	Middle	2.5	28.40	28.40	28.30	7.72	7.72	7.72	29.43	29.43	29.44	54.1	53.9	53.6	3.58	3.56	3.54	2.78	2.88	2.72	3	3.50
31/0/2012	13:51	Tille	Middle	2.5	28.20	28.20	20.30	7.71	7.71	7.72	29.44	29.44	20.44	53.3	53.0	55.0	3.52	3.51	0.04	2.62	2.58	2.72	4	3.30
3/9/2012	14:50	Fine	Middle	2.5	28.60	28.60	28.45	7.69	7.69	7.69	28.06	28.06	28.05	53.8	53.6	53.3	3.63	3.60	3.58	3.55	3.70	3.47	4	3.50
0/0/2012	14:52	7 1110	Middle	2.5	28.30	28.30	20.40	7.69	7.69	7.00	28.03	28.03	20.00	53.1	52.7	00.0	3.57	3.50	0.00	3.41	3.23	0.47	3	0.00
5/9/2012	14:06	Fine	Middle	2.5	28.40	28.40	28.30	7.72	7.72	7.73	28.59	28.59	28.61	55.8	57.1	56.7	3.71	3.80	3.77	3.83	3.60	3.81	5	6.00
	14:08		Middle	2.5	28.20	28.20		7.73	7.73		28.62	28.62		56.4	57.3		3.76	3.81		3.97	3.85		7	
8/9/2012	2:59	Cloudy	Middle	2.5	28.40	28.40	28.40	7.64	7.64	7.64	28.58	28.58	28.58	49.8	50.5	50.6	3.36	3.41	3.46	2.77	2.41	2.57	4	3.00
	3:01		Middle	2.5	28.40	28.40		7.64	7.64		28.58	28.58		51.5	50.7		3.56	3.49		2.54	2.57		2	
10/9/2012	9:30	Fine	Middle	2.5	28.80	28.80	28.75	7.56	7.56	7.56	27.77	27.77	27.82	41.1	40.4	41.2	2.74	2.69	2.74	2.86	2.92	2.91	3	3.50
	9:32		Middle	2.5	28.70	28.70		7.55	7.55		27.86	27.86		42.2	41.1		2.80	2.73		2.95	2.89		4	
12/9/2012	9:00	Fine	Middle	2.0	28.20	28.20	28.25	7.68	7.68	7.68	27.78	27.78	27.77	36.9	36.8	36.7	2.44	2.44	2.43	6.23	6.55	6.36	7	17.00
	9:02		Middle	2.0	28.30	28.30		7.68	7.68		27.75	27.75		36.7	36.5		2.43	2.42		6.42	6.24		27	
14/9/2012	11:49	Fine	Middle	3.0	28.70	28.70	28.50	7.76	7.76	7.76	28.52	28.52	28.53	47.7	47.3	48.6	3.17	3.14	3.25	3.85	3.75	3.77	4	3.50
	11:51		Middle	3.0	28.30	28.30		7.76	7.76		28.54	28.54		49.9	49.6		3.30	3.37		3.73	3.76		3	
17/9/2012	14:09	Fine	Middle	2.5	27.10	27.10	27.05	7.75	7.75	7.76	30.05	30.05	30.07	51.5	49.9	51.6	3.47	3.36	3.47	3.11	3.18	3.17	3	3.00
	14:11		Middle	2.5	27.00	27.00		7.76	7.76		30.08	30.08		52.1	52.8		3.51	3.55		3.24	3.16		3	
19/9/2012	16:13	Fine	Middle	2.5	27.70	27.70	27.65	7.68	7.68	7.68	30.09	30.09	30.09	46.6	46.4	45.5	3.11	3.10	3.03	3.36	3.55	3.43	6	6.00
	16:15		Middle	2.5	27.60	27.60		7.68	7.68		30.09	30.09		44.3	44.6		2.95	2.97		3.43	3.39		6	
22/9/2012	4:53	Cloudy	Middle	2.5	27.10	27.10	27.10	7.52	7.52	7.52	28.44	28.44	28.44	52.7	52.4	52.3	3.52	3.49	3.48	4.74	4.69	4.67	4	4.00
	4:55		Middle	2.5	27.10	27.10		7.51	7.51		28.43	28.43		52.1	51.9		3.48	3.44		4.66	4.59		4	
24/9/2012	8:01	Cloudy	Middle	2.5	27.50	27.50	27.45	7.33	7.33	7.34	31.52	31.52	31.53	52.1	51.9	51.8	3.41	3.39	3.38	6.40	6.27	6.23	10	11.00
	8:03		Middle	2.5	27.40	27.40		7.35	7.35		31.53	31.53		51.6	51.4		3.37	3.35		6.13	6.12		12	
26/9/2012	9:15	Fine	Middle	3.0	27.70	27.70	27.70	6.92	6.92	6.93	31.21	31.21	31.21	59.0	58.5	59.0	3.91	3.88	3.91	3.71	3.88	3.73	7	6.00
	9:17		Middle	3.0	27.70	27.70		6.93	6.93		31.20	31.20		59.1	59.3		3.92	3.93		3.66	3.68		5	



#### Water Monitoring Result at C4e - WCT / GEC Mid-Ebb Tide

Date	Time	Weater Condition	Samplin	•	Wat	er Temp °C	erature		pН			Salini	ty	D	O Satur	ation		DO mg/L			Turbid NTU		Suspend	led Solids
		Condition	n	n	Va	llue	Average	Va	lue	Average	Va	llue	Average	Va	lue	Average	Va		Average	Va	lue	Average	Value	Average
29/8/2012	8:49	Fine	Middle	2.0	27.20	27.20	27.20	7.65	7.65	7.66	29.69	29.69	29.70	45.4	45.5	45.6	3.05	3.06	3.06	2.48	2.89	2.84	<2	<2
29/6/2012	8:51	rille	Middle	2.0	27.20	27.20	27.20	7.66	7.66	7.00	29.70	29.70	29.70	45.6	45.7	45.0	3.07	3.07	3.00	2.99	2.98	2.04	<2	<2
31/8/2012	13:30	Fine	Middle	2.0	28.30	28.30	28.35	7.73	7.73	7.72	29.49	29.49	29.49	52.3	52.0	51.9	3.53	3.51	3.47	3.18	3.72	3.46	4	3.50
31/0/2012	13:32	Tille	Middle	2.0	28.40	28.40	20.33	7.71	7.71	1.12	29.48	29.48	29.49	51.8	51.4	51.9	3.45	3.40	5.47	3.39	3.56	3.40	3	3.30
3/9/2012	14:30	Fine	Middle	2.0	29.10	29.10	28.95	7.71	7.71	7.71	26.42	24.42	25.93	58.5	59.9	59.7	4.00	4.05	4.05	5.41	5.45	5.51	4	4.00
3/9/2012	14:32	i iiie	Middle	2.0	28.80	28.80	20.93	7.71	7.71	7.71	26.43	26.43	25.95	60.1	60.2	39.7	4.06	4.08	4.03	5.75	5.44	3.51	4	4.00
5/9/2012	13:47	Fine	Middle	2.0	28.20	28.20	28.15	7.78	7.78	7.79	28.95	28.95	28.95	51.7	50.8	51.2	3.45	3.38	3.42	3.29	3.35	3.35	5	5.00
3/3/2012	13:48	Tille	Middle	2.0	28.10	28.10	20.13	7.79	7.79	1.13	28.94	28.94	20.55	51.5	50.9	31.2	3.44	3.39	5.42	3.41	3.35	0.00	5	3.00
8/9/2012	2:50	Cloudy	Middle	1.5	28.20	28.20	28.20	7.61	7.61	7.61	28.49	28.49	28.49	49.1	49.9	50.6	3.32	3.34	3.39	3.05	2.74	2.89	5	4.00
0/3/2012	2:52	Cloudy	Middle	1.5	28.20	28.20	20.20	7.61	7.61	7.01	28.49	28.49	20.43	51.2	52.1	30.0	3.42	3.49	0.00	2.84	2.93	2.03	3	4.00
10/9/2012	9:10	Fine	Middle	1.5	29.20	29.20	29.20	7.57	7.57	7.57	27.87	27.87	27.90	43.8	44.8	44.7	2.88	2.95	2.93	3.37	3.46	3.35	4	3.50
10/3/2012	9:11	Tille	Middle	1.5	29.20	29.20	25.20	7.57	7.57	7.07	27.92	27.92	21.50	45.1	44.9	44.7	2.96	2.92	2.55	3.30	3.25	0.00	3	3.30
12/9/2012	8:46	Fine	Middle	1.5	28.10	28.10	28.10	7.64	7.64	7.65	27.66	27.66	27.66	43.4	43.5	43.6	2.90	2.90	2.91	3.58	3.40	3.45	3	3.50
12/0/2012	8:48	Tine	Middle	1.5	28.10	28.10	20.10	7.65	7.65	7.00	27.66	27.66	27.00	43.1	44.5	40.0	2.88	2.97	2.01	3.42	3.38	0.40	4	0.00
14/9/2012	11:32	Fine	Middle	2.5	29.20	29.20	29.20	7.78	7.78	7.78	28.51	28.51	28.52	52.2	52.9	52.4	3.42	3.47	3.44	4.37	4.25	4.34	7	7.00
1 1/0/2012	11:34	0	Middle	2.5	29.20	29.20	20.20	7.77	7.77		28.53	28.53	20.02	52.5	52.1	02	3.44	3.42	0	4.30	4.42		7	1.00
17/9/2012	13:45	Fine	Middle	2.0	27.60	27.60	27.50	7.77	7.77	7.77	29.94	29.94	29.96	52.3	53.4	53.2	3.50	3.57	3.56	3.42	3.57	3.49	5	4.00
1770/2012	13:46	Tine	Middle	2.0	27.40	27.40	27.00	7.77	7.77	****	29.98	29.98	20.00	54.0	53.1	00.2	3.62	3.55	0.00	3.46	3.49	0.40	3	4.00
19/9/2012	16:01	Fine	Middle	2.0	27.70	27.70	27.65	7.69	7.69	7.69	30.02	30.02	30.03	48.1	47.4	47.9	3.20	3.16	3.19	3.14	3.58	3.35	3	3.50
10,0,2012	16:23		Middle	2.0	27.60	27.60	27.00	7.69	7.69	7.00	30.03	30.03	00.00	48.1	47.8		3.21	3.18	0.10	3.24	3.43	0.00	4	0.00
22/9/2012	4:31	Cloudy	Middle	2.0	27.10	27.10	27.05	7.67	7.67	7.67	28.83	28.83	28.82	51.1	50.9	50.8	3.42	3.41	3.40	3.69	3.65	3.62	3	3.00
	4:33		Middle	2.0	27.00	27.00	00	7.66	7.66		28.81	28.81		50.7	50.6	22.0	3.39	3.38	20	3.59	3.53		3	
24/9/2012	7:40	Cloudy	Middle	2.0	27.70	27.70	27.65	7.39	7.39	7.39	31.08	31.08	31.09	52.9	52.7	52.6	3.51	3.50	3.49	2.93	2.87	2.87	2	3.00
	7:42		Middle	2.0	27.60	27.60		7.38	7.38		31.10	31.10		52.5	52.3		3.48	3.47		2.84	2.83		4	
26/9/2012	9:00	Fine	Middle	2.0	27.30	27.30	27.30	6.86	6.86	6.86	28.24	28.24	28.24	38.9	39.1	39.7	2.64	2.60	2.69	3.53	3.54	3.55	3	3.00
20,0,2012	9:02	1 1110	Middle	2.0	27.30	27.30	27.00	6.84	6.86	0.00	28.24	28.24	20.24	40.6	40.3	00.7	2.76	2.74	2.00	3.57	3.56	0.00	3	0.00



#### Water Monitoring Result at C4w - WCT / GEC Mid-Ebb Tide

Date	Time	Weater Condition	Samplin	•	Wat	er Temp °C	erature		pН			Salini	ty	D	O Satur	ation		DO mg/L			Turbidi NTU		Suspend	led Solids
		Condition	n	n	Va	lue	Average	Va	lue	Average	Va	llue	Average	Va	lue	Average	Va		Average	Va	llue	Average	Value	Average
29/8/2012	8:55	Fine	Middle	2.0	27.40	27.40	27.40	7.75	7.75	7.76	30.31	30.31	30.31	52.5	53.4	53.4	3.51	3.57	3.57	3.42	3.52	3.62	6	6.50
29/6/2012	8:57	rille	Middle	2.0	27.40	27.40	27.40	7.76	7.76	7.76	30.30	30.30	30.31	53.9	53.6	55.4	3.60	3.58	5.57	3.63	3.90	3.02	7	0.50
31/8/2012	13:40	Fine	Middle	1.5	28.50	28.50	28.55	7.70	7.70	7.70	29.35	29.35	29.38	51.5	51.0	50.9	3.42	3.39	3.38	2.19	2.47	2.64	3	3.00
31/0/2012	13:42	i iiie	Middle	1.5	28.60	28.60	20.55	7.69	7.69	7.70	29.40	29.40	29.30	50.7	50.4	30.9	3.36	3.34	3.30	3.00	2.89	2.04	3	3.00
3/9/2012	14:40	Fine	Middle	2.0	28.60	28.60	28.55	7.69	7.69	7.69	28.70	28.70	28.55	43.1	41.6	41.4	2.85	2.75	2.63	3.97	3.80	3.91	4	4.50
3/3/2012	14:42	Tille	Middle	2.0	28.50	28.50	20.55	7.68	7.68	7.03	28.40	28.40	20.00	40.6	40.2	41.4	2.52	2.40	2.00	3.89	3.98	5.51	5	4.50
5/9/2012	13:56	Fine	Middle	2.0	28.40	28.40	28.35	7.72	7.72	7.73	28.87	28.87	28.86	53.2	51.9	52.7	3.60	3.45	3.54	3.81	3.78	3.75	10	11.00
0/0/2012	13:57	Tine	Middle	2.0	28.30	28.30	20.00	7.74	7.74	7.70	28.84	28.84	20.00	53.5	52.2	02.7	3.62	3.47	0.04	3.67	3.74	0.70	12	11.00
8/9/2012	2:55	Cloudy	Middle	1.5	28.50	28.50	28.50	7.58	7.58	7.58	28.59	28.59	28.59	49.1	50.0	50.5	3.30	3.37	3.38	1.29	1.49	1.42	<2	<2
0/0/2012	2:57		Middle	1.5	28.50	28.50	20.00	7.58	7.58	7.00	28.59	28.59	20.00	50.7	52.1		3.39	3.46	0.00	1.38	1.52	2	<2	
10/9/2012	9:20	Fine	Middle	1.5	28.80	28.80	28.85	7.67	7.67	7.64	27.47	27.47	27.46	45.8	45.6	45.9	3.02	3.01	3.03	4.50	4.66	4.55	6	5.00
10,0,2012	9:22		Middle	1.5	28.90	28.90	20.00	7.60	7.60		27.45	27.45	27110	45.9	46.2	.0.0	3.02	3.05	0.00	4.42	4.60		4	0.00
12/9/2012	8:50	Fine	Middle	1.5	28.60	28.60	28.55	7.66	7.66	7.66	27.92	27.92	27.94	41.1	41.0	41.2	2.72	2.72	2.74	3.81	3.55	3.69	5	5.50
	8:52		Middle	1.5	28.50	28.50		7.66	7.66		27.96	27.96		41.2	41.6		2.74	2.76		3.68	3.72		6	
14/9/2012	11:39	Fine	Middle	2.0	28.80	28.80	28.70	7.78	7.78	7.77	28.49	28.49	28.50	51.4	52.3	52.2	3.41	3.40	3.44	3.86	3.99	3.99	6	7.00
	11:40		Middle	2.0	28.60	28.60		7.76	7.76		28.50	28.52		53.6	51.5		3.55	3.40		4.00	4.10		8	
17/9/2012	13:57	Fine	Middle	2.0	27.60	27.60	27.50	7.72	7.72	7.72	29.89	29.89	29.89	41.7	40.8	41.8	2.79	2.73	2.78	2.28	2.32	2.31	<2	<2
	13:58		Middle	2.0	27.40	27.40		7.72	7.72		29.88	29.88		43.1	41.4		2.83	2.77		2.29	2.34		<2	
19/9/2012	16:07	Fine	Middle	2.0	27.80	27.80	27.80	7.68	7.68	7.68	30.02	30.02	30.02	47.5	47.4	47.5	3.16	3.14	3.16	3.29	3.20	3.23	6	5.50
	16:09		Middle	2.0	27.80	27.80		7.68	7.68		30.02	30.02		47.1	47.8		3.14	3.19		3.20	3.24		5	
22/9/2012	4:37	Cloudy	Middle	2.0	27.30	27.30	27.25	7.54	7.54	7.54	28.38	28.38	28.39	51.9	51.6	51.5	3.49	3.46	3.45	4.99	4.87	4.88	3	4.00
	4:43	-	Middle	2.0	27.20	27.20		7.53	7.53		28.40	28.40		51.3	51.2		3.44	3.42		4.85	4.82		5	
24/9/2012	7:51	Cloudy	Middle	2.0	27.80	27.80	27.78	7.40	7.40	7.41	31.48	31.48	31.47	53.8	53.4	53.2	3.56	3.53	3.52	1.80	1.78	1.76	3	3.50
	7:53		Middle	2.0	27.70	27.80		7.41	7.41		31.46	31.46	1	52.8	52.7		3.50	3.49		1.74	1.71		4	
26/9/2012	9:08	Fine	Middle	2.0	27.60	27.60	27.60	6.96	6.96	6.96	31.06	31.06	31.06	57.9	57.3	57.6	3.85	3.82	3.83	3.50	3.48	3.50	4	4.00
	9:10		Middle	2.0	27.60	27.60		6.96	6.96		31.06	31.06		58.0	57.1		3.86	3.80		3.50	3.52		4	



# Water Monitoring Result at C5e - Sun Hung Kai Centre Mid-Ebb Tide

Date	Time	Weater Condition	Samplin	g Depth	Wat	er Temp	erature		рН			Salini	ty	D	O Satur	ation		DO ma/L			Turbidi		Suspend	
		Condition	n	า	Va	llue	Average	Va	lue	Average	Va	llue	Average	Va	lue	Average	Va	lue	Average	Va		Average	Value	Average
29/8/2012	9:25	Fine	Middle	2.0	27.50	27.50	27.50	7.72	7.72	7.71	30.26	30.26	30.27	57.3	57.8	57.7	3.82	3.85	3.85	2.27	2.82	2.42	3	3.50
29/0/2012	9:27	Tille	Middle	2.0	27.50	27.50	27.50	7.70	7.70	7.71	30.28	30.28	30.27	58.0	57.8	51.1	3.87	3.85	5.65	2.48	2.10	2.42	4	3.30
31/8/2012	12:59	Fine	Middle	1.5	28.40	28.40	28.45	7.76	7.76	7.77	28.27	28.27	28.31	73.3	73.0	72.8	4.86	4.84	4.83	5.92	6.72	6.78	6	6.50
31/0/2012	13:01	Tille	Middle	1.5	28.50	28.50	20.40	7.78	7.78	7.77	28.35	28.35	20.51	72.8	72.1	72.0	4.81	4.79	4.03	7.60	6.88	0.70	7	0.50
3/9/2012	14:05	Fine	Middle	1.5	28.90	28.90	28.63	7.70	7.70	7.70	28.53	28.53	28.57	65.4	63.5	64.7	4.33	4.27	4.31	3.63	3.40	3.56	4	4.00
0/0/2012	14:07	7 1110	Middle	1.5	28.30	28.40	20.00	7.70	7.70	7.70	28.61	28.61	20.07	65.3	64.6	04.7	4.37	4.27	4.01	3.68	3.51	0.00	4	4.00
5/9/2012	14:30	Fine	Middle	1.0	28.70	28.70	28.75	7.68	7.68	7.67	28.57	28.57	28.46	63.9	64.5	64.2	4.22	4.25	4.23	3.51	3.62	3.53	4	4.50
0,0,2012	14:32	0	Middle	1.0	28.80	28.80	20.10	7.66	7.66	7.01	28.34	28.34	20.10	64.8	63.6	02	4.27	4.19	20	3.44	3.56	0.00	5	1.00
8/9/2012	2:30	Cloudy	Middle	1.5	28.10	28.10	28.10	7.64	7.64	7.64	28.54	28.54	28.55	50.7	51.3	51.4	3.42	3.44	3.45	4.71	4.26	4.24	3	2.50
	2:32	,	Middle	1.5	28.10	28.10		7.64	7.64		28.55	28.55		51.3	52.2	• • • • • • • • • • • • • • • • • • • •	3.43	3.49		3.98	3.99		2	
10/9/2012	8:41	Fine	Middle	2.0	28.80	28.80	28.75	7.63	7.63	7.63	28.19	28.19	28.20	61.6	61.0	61.2	4.14	4.10	4.12	3.34	3.60	3.48	4	3.50
	8:42		Middle	2.0	28.70	28.70		7.63	7.63		28.21	28.21		61.5	60.8		4.14	4.09		3.57	3.39		3	
12/9/2012	11:23	Fine	Middle	1.0	30.58	30.58	30.56	6.75	6.75	6.74	29.32	29.32	29.33	80.7	80.5	80.3	5.14	5.13	5.12	3.99	3.83	3.92	6	5.00
	11:24	-	Middle	1.0	30.54	30.54		6.73	6.73		29.33	29.33		80.1	80.0		5.11	5.11		3.99	3.88		4	
14/9/2012	12:10	Fine	Middle	1.5	29.40	29.40	29.39	7.04	7.04	7.05	29.38	29.38	29.39	50.1	51.0	51.5	3.26	3.31	3.35	3.65	3.23	3.44	5	6.00
	12:12	-	Middle	1.5	29.38	29.38		7.05	7.05		29.40	29.40		52.7	52.0		3.43	3.38		3.46	3.40		7	
17/9/2012	13:35	Fine	Middle	1.5	29.05	29.05	29.06	6.53	6.53	6.53	30.80	30.80	30.80	97.6	97.4	97.3	6.32	6.31	6.31	4.24	4.04	4.21	5	5.50
	13:37		Middle	1.5	29.06	29.06		6.53	6.53		30.80	30.80		97.2	97.1		6.30	6.29		4.16	4.39		6	
19/9/2012	16:59	Fine	Middle	1.5	27.07	27.07	27.06	7.39	7.39	7.40	32.23	32.23	32.23	66.9	65.8	65.4	4.45	4.35	4.35	6.75	6.16	6.56	41	40.00
	17:00		Middle	1.5	27.05	27.05		7.40	7.40		32.23	32.23		64.9	64.1		4.32	4.26		6.57	6.77		39	
22/9/2012	-	Lighting	Middle	-	-	-	-	-	-	-	-	-	-	-	-	-	-	-	-	-	-	-	-	_
	-	system was off	Middle	-	-	-		-	-		-	-		-	-		-	-		-	-		-	
24/9/2012	8:30	Cloudy	Middle	1.0	28.80	28.80	28.80	7.81	7.81	7.81	31.37	31.37	31.37	84.1	84.6	83.7	5.45	5.48	5.42	1.34	1.55	1.39	4	4.00
	8:31		Middle	1.0	28.80	28.80		7.81	7.81		31.37	31.37		82.9	83.1		5.37	5.38		1.49	1.18		4	
26/9/2012	11:23	Fine	Middle	1.0	28.40	28.40	28.40	7.93	7.93	7.93	30.00	30.00	30.01	61.1	60.7	61.5	4.03	4.00	4.05	1.91	2.37	2.20	13	13.50
	11:25		Middle	1.0	28.40	28.40		7.93	7.93		30.01	30.01		62.2	61.9		4.09	4.07		2.37	2.16		14	



#### Water Monitoring Result at C5w - Sun Hung Kai Centre Mid-Ebb Tide

Date	Time	Weater Condition	Samplin		Wat	er Temp	erature		pН			Salini	ty	D	O Satur	ation		DO mg/L			Turbidi NTU	ty	Suspende	
		Condition	n	า	Va	llue	Average	Va	lue	Average	Va	lue	Average	Va	lue	Average	Va		Average	Va	lue	Average	Value	Average
29/8/2012	9:34	Fine	Middle	2.0	27.60	27.60	27.60	7.71	7.71	7.71	29.92	29.92	29.93	57.4	58.0	58.1	3.83	3.88	3.88	2.16	2.16	2.09	3	3.00
29/6/2012	9:36	rille	Middle	2.0	27.60	27.60	27.00	7.70	7.70	7.71	29.93	29.93	29.93	58.7	58.3	30.1	3.92	3.89	5.00	1.99	2.04	2.09	3	3.00
31/8/2012	13:05	Fine	Middle	1.5	28.50	28.50	28.55	7.69	7.69	7.69	29.44	29.44	29.46	64.3	63.9	63.9	4.28	4.23	4.22	7.75	7.62	7.60	5	5.00
31/0/2012	13:07	Tille	Middle	1.5	28.60	28.60	20.55	7.68	7.68	7.09	29.47	29.47	29.40	63.7	63.5	03.9	4.20	4.18	4.22	7.63	7.41	7.00	5	3.00
3/9/2012	14:12	Fine	Middle	1.5	29.00	29.00	29.10	7.59	7.59	7.59	28.59	28.59	28.61	65.1	65.5	65.0	4.35	4.33	4.30	4.14	3.43	3.68	4	4.00
3/3/2012	14:14	Tille	Middle	1.5	29.20	29.20	29.10	7.59	7.59	7.59	28.62	28.62	20.01	64.2	65.0	03.0	4.21	4.31	4.30	3.63	3.51	3.00	4	4.00
5/9/2012	14:38	Fine	Middle	1.0	28.50	28.50	28.60	7.65	7.65	7.65	28.16	28.16	28.12	61.3	60.8	61.6	4.09	4.02	4.10	3.08	3.06	3.07	4	4.00
3/3/2012	14:39	Tille	Middle	1.0	28.70	28.70	20.00	7.64	7.64	7.00	28.07	28.07	20.12	61.9	62.3	01.0	4.13	4.17	4.10	3.06	3.07	3.07	4	4.00
8/9/2012	2:35	Cloudy	Middle	1.5	28.40	28.40	28.40	7.62	7.62	7.62	28.53	28.53	28.54	50.0	50.6	50.6	3.36	3.38	3.39	1.90	1.69	1.87	5	5.00
0/0/2012	2:37	Oloudy	Middle	1.5	28.40	28.40	20.40	7.62	7.62	7.02	28.54	28.54	20.04	50.7	51.1	00.0	3.38	3.44	0.00	1.88	2.00	1.07	5	0.00
10/9/2012	8:54	Fine	Middle	2.0	29.10	29.10	28.65	7.69	7.69	7.69	28.19	28.19	28.17	65.9	65.3	65.3	4.31	4.28	4.28	3.32	3.30	3.29	4	3.50
10/0/2012	8:56	Tille	Middle	2.0	29.20	27.20	20.00	7.68	7.68	7.00	28.15	28.15	20.11	65.3	64.7	00.0	4.28	4.24	4.20	3.29	3.24	0.20	3	0.00
12/9/2012	11:29	Fine	Middle	1.0	29.97	29.97	29.98	6.63	6.63	6.62	29.44	29.44	29.43	78.2	76.6	76.8	5.03	4.93	4.94	4.01	3.97	3.99	6	6.50
12,0,2012	11:30	0	Middle	1.0	29.99	29.99	20.00	6.60	6.60	0.02	29.42	29.42	20110	76.4	76.0	. 0.0	4.92	4.89		4.04	3.94	0.00	7	0.00
14/9/2012	12:15	Fine	Middle	1.5	28.89	28.89	28.90	6.85	6.85	6.85	29.48	29.48	29.49	69.3	68.4	68.2	4.54	4.48	4.46	2.65	2.57	2.56	10	9.50
. , , ,	12:17		Middle	1.5	28.90	28.90		6.84	6.84		29.50	29.50		67.7	67.2		4.43	4.40		2.58	2.44		9	
17/9/2012	13:40	Fine	Middle	1.5	28.40	28.40	28.42	6.44	6.44	6.44	30.50	30.50	30.50	97.0	96.4	96.7	6.29	6.26	6.27	3.59	3.85	3.66	4	4.50
	13:42		Middle	1.5	28.43	28.43		6.44	6.44		30.49	30.49		96.8	96.5		6.28	6.26	<u> </u>	3.59	3.62		5	
19/9/2012	17:01	Fine	Middle	1.5	27.30	27.30	27.30	7.44	7.44	7.45	32.13	32.13	32.13	54.0	53.7	53.7	3.58	3.56	3.43	2.37	2.23	2.28	6	6.50
	17:03		Middle	1.5	27.30	27.30		7.45	7.45		32.13	32.13		53.6	53.3		3.55	3.03		2.20	2.30		7	
22/9/2012	-	Lighting	Middle	-	-	-	_	-	-	_	-	-	_	-	-		-	-	_	-	-	<u> </u>	-	
	-	system was off	Middle	-	-	-		-	-		-	-		-	-		-	-		-	-	=	-	
24/9/2012	8:40	Cloudy	Middle	1.0	28.60	28.60	28.65	7.77	7.77	7.77	31.39	31.39	31.39	72.8	73.2	72.1	4.73	4.75	4.71	4.43	4.24	4.22	9	8.00
	8:41		Middle	1.0	28.70	28.70		7.77	7.77		31.39	31.39		70.5	71.7		4.58	4.77		3.90	4.29		7	
26/9/2012	11:27	Fine	Middle	1.0	28.50	28.50	28.50	7.91	7.91	7.91	29.97	29.97	29.97	65.6	65.0	65.1	4.31	4.26	4.27	3.09	2.92	3.00	5	5.00
	11:29		Middle	1.0	28.50	28.50		7.91	7.91		29.97	29.97		64.9	64.9		4.26	4.26		3.00	2.98		5	



# Water Monitoring Result at WSD 21 - Wan Chai Mid-Ebb Tide

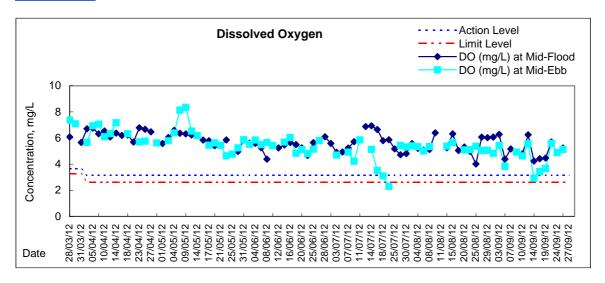
Date	Time	Weater Condition	·	g Depth	Wat	er Temp °C	erature		pH -			Salini	,	D	OO Satur	ation		DO mg/L			Turbidi NTU		Suspende	
			n	n	Va	lue	Average	Va	lue	Average	Va	alue	Average	Va	lue	Average	Va	lue	Average	Va	lue	Average	Value	Average
29/8/2012	9:17	Fine	Middle	1.5	27.40	27.40	27.40	7.76	7.76	7.76	30.54	30.54	30.53	52.8	53.2	52.9	3.52	3.54	3.52	6.56	6.40	6.44	3	3.50
	9:19		Middle	1.5	27.40	27.40		7.76	7.76		30.52	30.52		52.7	52.8		3.52	3.50		6.38	6.41	••••	4	
31/8/2012	12:40	Fine	Middle	2.0	28.30	28.30	28.35	7.64	7.64	7.64	29.28	29.28	29.28	51.3	50.9	50.8	3.44	3.41	3.39	3.15	3.08	3.29	2	2.00
01/0/2012	12:42		Middle	2.0	28.40	28.40	20.00	7.64	7.64	7.01	29.28	29.28	20.20	50.6	50.2	00.0	3.39	3.32	0.00	3.26	3.68	0.20	2	2.00
3/9/2012	13:52	Fine	Middle	2.0	29.30	29.30	29.30	7.64	7.64	7.64	28.45	28.45	28.47	52.7	53.7	53.5	3.47	3.52	3.50	3.21	3.67	3.29	4	4.50
3,3,2012	13:54	0	Middle	2.0	29.30	29.30	20.00	7.63	7.63	7.01	28.49	28.49	20.11	54.4	53.1		3.54	3.48	0.00	3.30	2.98	0.20	5	1.00
5/9/2012	14:20	Fine	Middle	1.0	28.70	28.70	28.70	7.68	7.68	7.68	28.74	28.74	28.78	55.1	54.7	55.5	3.63	3.61	3.66	3.27	3.28	3.22	3	4.00
3/3/2012	14:21		Middle	1.0	28.70	28.70	20.10	7.67	7.67	7.00	28.81	28.81	20.70	56.3	55.8	00.0	3.71	3.68	0.00	3.19	3.14	0.22	5	
8/9/2012	2:15	Cloudy	Middle	1.5	28.30	28.30	28.30	7.57	7.57	7.57	28.51	28.51	28.51	44.4	45.0	45.1	2.95	3.00	3.00	2.82	3.32	2.95	2	2.50
3,3,2012	2:17	Cicaay	Middle	1.5	28.30	28.30	20.00	7.57	7.57	7.07	28.51	28.51	20.0	45.1	45.7		3.00	3.06	0.00	2.79	2.85	2.00	3	2.00
10/9/2012	8:19	Fine	Middle	1.5	28.90	28.90	28.80	7.47	7.47	7.47	27.74	27.74	27.74	36.6	34.4	35.9	2.43	2.28	2.39	2.99	2.93	2.99	3	3.00
10/3/2012	8:20	Tille	Middle	1.5	28.70	28.70	20.00	7.47	7.47	7.47	27.74	27.74	21.14	37.5	35.2	00.0	2.50	2.34	2.00	3.07	2.95	2.00	3	0.00
12/9/2012	9:14	Fine	Middle	2.0	28.90	28.90	28.90	7.70	7.70	7.71	28.11	28.11	28.13	43.2	43.3	43.7	2.95	2.96	2.98	3.32	3.81	3.52	4	3.50
12/0/2012	9:16	0	Middle	2.0	28.90	28.90	20.00	7.71	7.71		28.14	28.14	20.10	44.1	44.2		3.00	3.01		3.65	3.30	0.02	3	0.00
14/9/2012	11:07	Fine	Middle	2.0	28.70	28.70	28.50	7.66	7.66	7.67	28.10	28.10	28.12	48.4	49.6	48.9	3.22	3.31	3.26	2.11	2.25	2.19	4	4.00
1 1/0/2012	11:09	0	Middle	2.0	28.30	28.30	20.00	7.68	7.68	7.07	28.13	28.13	20112	48.8	48.9	.0.0	3.25	3.26	0.20	2.24	2.17	20	4	
17/9/2012	13:18	Fine	Middle	1.5	27.70	27.70	27.60	7.63	7.63	7.63	29.47	29.47	29.49	37.0	35.7	36.6	2.47	2.39	2.45	1.68	1.87	1.75	5	4.50
1170/2012	13:20	0	Middle	1.5	27.50	27.50	27.00	7.63	7.63	7.00	29.51	29.51	20110	37.1	36.6		2.49	2.46		1.72	1.74	0	4	1.00
19/9/2012	15:41	Fine	Middle	1.5	27.80	27.80	27.80	7.71	7.71	7.71	29.88	29.88	29.88	55.2	54.7	55.2	3.67	3.64	3.67	4.09	4.10	4.08	4	4.00
10/0/2012	15:43		Middle	1.5	27.80	27.80	27.100	7.71	7.71		29.88	29.88	20.00	55.4	55.3	00.2	3.69	3.68	0.01	4.05	4.07		4	
22/9/2012	3:48	Cloudy	Middle	1.5	27.30	27.30	27.20	7.70	7.70	7.72	30.47	30.47	30.46	51.3	51.2	51.0	3.43	3.42	3.41	5.68	5.64	5.62	7	6.00
22,0,2012	3:53	0.000,	Middle	1.5	27.10	27.10	220	7.73	7.73	2	30.45	30.45	00.10	50.9	50.7		3.39	3.38		5.58	5.56	0.02	5	0.00
24/9/2012	7:08	Cloudy	Middle	1.5	28.00	28.00	27.95	7.82	7.82	7.82	30.99	30.99	30.97	52.4	52.1	52.0	3.42	3.40	3.40	2.51	2.48	2.47	4	4.00
	7:10	,	Middle	1.5	27.90	27.90		7.81	7.81		30.95	30.95		51.9	51.7		3.39	3.37		2.45	2.44		4	
26/9/2012	9:30	Fine	Middle	1.0	27.70	27.70	27.70	6.80	6.80	6.80	29.86	29.86	29.86	62.4	62.2	62.4	4.13	4.13	4.13	4.38	4.45	4.44	3	3.50
20/0/2012	9:32	1 1110	Middle	1.0	27.70	27.70	27.70	6.80	6.80	0.00	29.86	29.86	20.00	62.6	62.2	02. <del>-</del>	4.13	4.12	7.10	4.48	4.44	7.77	4	0.00

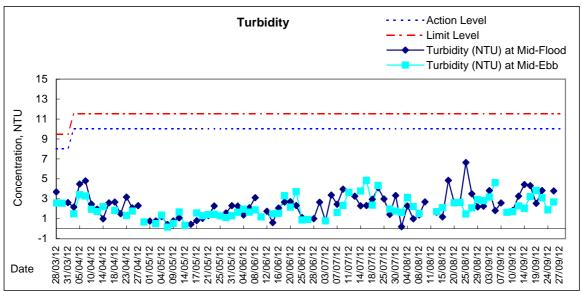


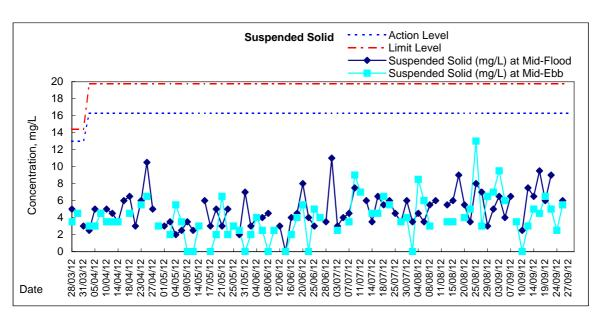
#### Water Monitoring Result at WSD19 - Sheung Wan Mid-Ebb Tide

Date	Time	Weater Condition	Samplin	g Depth	Wat	er Temp	erature		рН			Salini	ty	D	O Satur	ation		DO ma/L			Turbidi		Suspend	
		Condition	n	n	Va	llue	Average	Va	lue	Average	Va	llue	Average	Va	lue	Average	Va	lue	Average	Va	llue	Average	Value	Average
29/8/2012	10:47	Fine	Middle	2.0	27.84	27.84	27.83	7.14	7.14	7.15	31.59	31.59	31.62	79.4	78.4	79.0	5.23	5.16	5.20	3.42	3.52	3.44	5	5.50
29/0/2012	10:49	Tille	Middle	2.0	27.81	27.81	27.03	7.15	7.15	7.13	31.64	31.64	31.02	79.7	78.3	79.0	5.25	5.16	5.20	3.37	3.46	3.44	6	3.30
31/8/2012	10:38	Fine	Middle	2.0	27.92	27.92	27.96	6.89	6.89	6.89	30.85	30.85	30.85	69.8	69.4	69.1	4.80	4.58	4.61	3.50	3.42	3.47	8	7.50
31/0/2012	10:40	i ille	Middle	2.0	27.99	27.99	27.90	6.89	6.89	0.09	30.84	30.84	30.63	68.6	68.4	09.1	4.53	4.51	4.01	3.50	3.46	3.47	7	7.50
3/9/2012	15:10	Fine	Middle	2.5	28.73	28.73	28.74	6.84	6.84	6.84	29.51	29.51	29.51	79.7	79.6	79.6	5.23	5.22	5.22	5.29	5.31	5.27	8	9.00
0/0/2012	15:12	- 1110	Middle	2.5	28.75	28.75	20.74	6.83	6.83	0.04	29.50	29.50	20.01	79.5	79.5	7 0.0	5.21	5.21	0.22	5.25	5.21	0.27	10	0.00
5/9/2012	15:53	Fine	Middle	3.0	28.36	28.36	28.37	7.27	7.27	7.27	29.57	29.57	29.56	57.3	57.4	57.5	3.78	3.78	3.79	6.07	6.29	6.19	8	9.00
0,0,2012	15:55		Middle	3.0	28.38	28.38	20.07	7.26	7.26	7.12.1	29.55	29.55	20.00	57.6	57.8	01.0	3.80	3.80	00	6.11	6.27	0.10	10	0.00
8/9/2012	2:00	Cloudy	Middle	2.0	28.20	28.20	28.25	7.75	7.75	7.75	29.44	29.44	29.44	69.7	69.9	69.4	4.72	4.63	4.64	2.18	2.25	2.17	4	4.00
	2:01		Middle	2.0	28.30	28.30		7.75	7.75		29.44	29.44		69.4	68.6		4.58	4.61		2.12	2.11		4	
10/9/2012	9:33	Fine	Middle	2.5	28.89	28.89	28.88	7.52	7.51	7.51	29.19	29.19	29.19	61.6	61.5	61.4	4.04	4.03	4.02	4.27	4.15	4.14	5	5.00
	9:35		Middle	2.5	28.86	28.86		7.50	7.50		29.19	29.19		61.2	61.2		4.01	4.01		4.01	4.12		5	
12/9/2012	10:46	Fine	Middle	1.5	29.60	29.60	29.61	6.96	6.96	6.96	29.22	29.22	29.21	81.7	81.8	81.7	5.30	5.30	5.30	7.11	6.84	6.97	11	11.50
	10:49		Middle	1.5	29.61	29.61		6.95	6.95		29.20	29.20		81.8	81.6		5.30	5.29		6.87	7.04		12	
14/9/2012	11:55	Fine	Middle	2.5	28.91	28.91	28.92	6.91	6.91	6.90	29.81	29.81	29.82	65.5	65.5	66.1	4.28	4.28	4.32	4.15	4.26	4.16	9	9.50
	11:57		Middle	2.5	28.93	28.93		6.88	6.88		29.83	29.83		66.1	67.2		4.32	4.39		4.15	4.09		10	<u> </u>
17/9/2012	13:09	Fine	Middle	2.5	28.27	28.27	28.28	7.57	7.57	7.56	31.73	31.73	31.74	54.5	54.0	54.1	3.55	3.52	3.53	6.58	6.67	6.48	8	8.00
	13:11		Middle	2.5	28.29	28.29		7.54	7.54		31.74	31.74		54.0	54.0		3.52	3.51		6.28	6.40		8	
19/9/2012	16:33	Fine	Middle	2.5	26.97	26.97	26.98	7.59	7.59	7.59	32.51	32.51	32.51	55.1	53.4	52.8	3.70	3.58	3.54	4.95	4.78	4.90	8	8.00
	16:35		Middle	2.5	26.98	26.98		7.59	7.59		32.50	32.50		51.9	50.8		3.48	3.41		4.90	4.96		8	
22/9/2012	5:55	Cloudy	Middle	1.5	27.20	27.20	27.20	7.76	7.76	7.76	30.77	30.77	30.77	83.2	81.5	81.9	5.56	5.44	5.47	4.51	4.46	4.30	7	6.50
	5:56		Middle	1.5	27.20	27.20		7.76	7.76		30.77	30.77		81.4	81.4		5.43	5.43		4.24	3.97		6	
24/9/2012	6:08	Cloudy	Middle	2.0	27.90	27.90	27.90	7.82	7.82	7.82	31.53	31.53	31.53	75.3	75.4	75.7	4.94	4.96	4.97	2.96	2.71	2.79	4	4.00
	6:09		Middle	2.0	27.90	27.90		7.82	7.82		31.53	31.53		75.6	76.3		4.96	5.00		2.73	2.77		4	
26/9/2012	12:02	Fine	Middle	2.5	28.20	28.20	28.25	7.98	7.98	7.98	31.45	31.45	31.45	73.1	72.5	72.7	4.78	4.71	4.75	3.30	3.33	3.26	8	7.50
	12:04		Middle	2.5	28.30	28.30		7.98	7.98		31.45	31.45		72.3	72.8		4.73	4.76		3.11	3.28		7	

# Graphic Presentation of Water Quality Result of WSD9 - Tai Wan

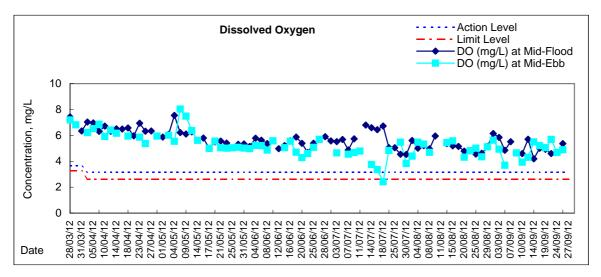


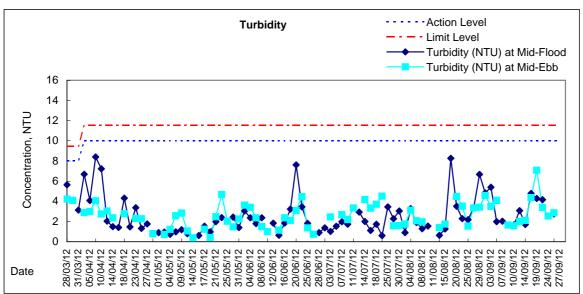


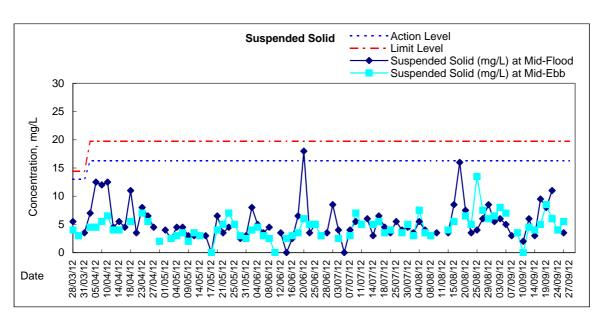


#### Remarks:

## Graphic Presentation of Water Quality Result of WSD17 - Quarry Bay

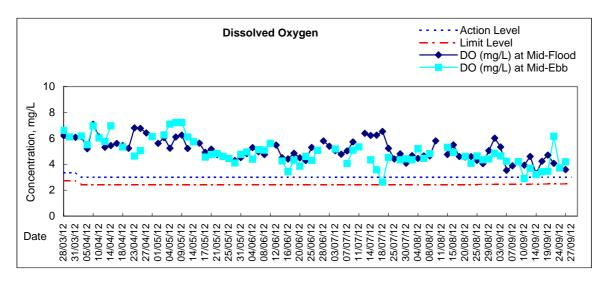


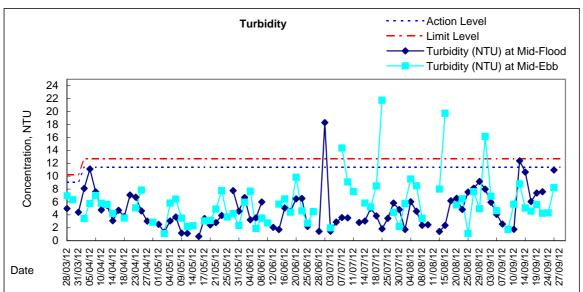


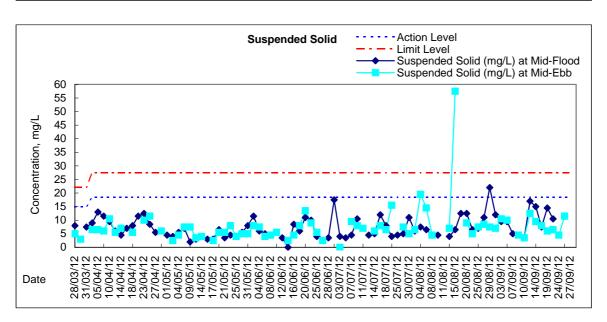


#### Remarks:

# Graphic Presentation of Water Quality Result of C8 - City Garden

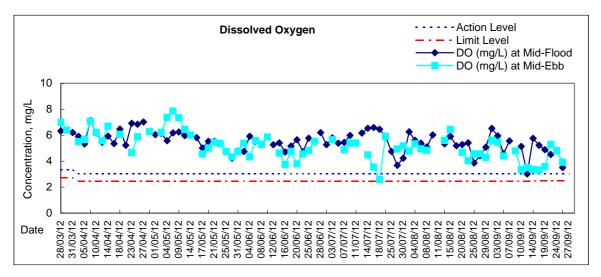


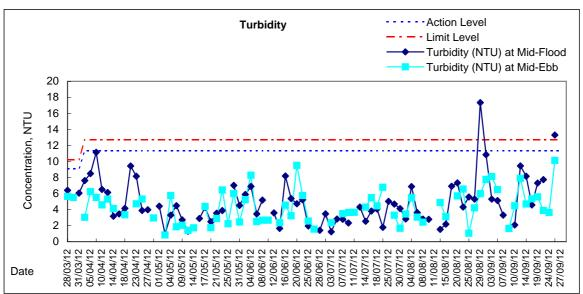


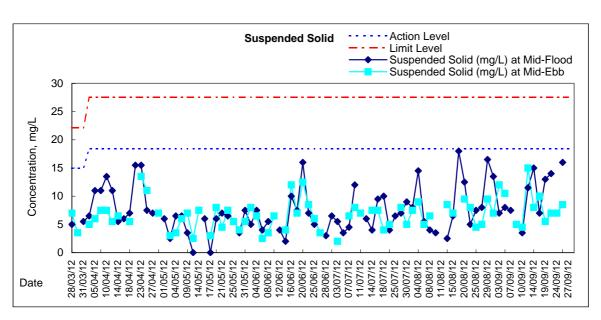


#### Remarks:

## **Graphic Presentation of Water Quality Result of C9 - Provident Centre**

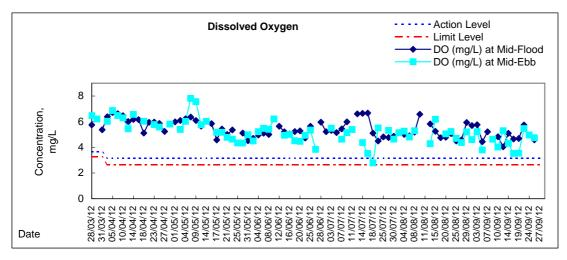


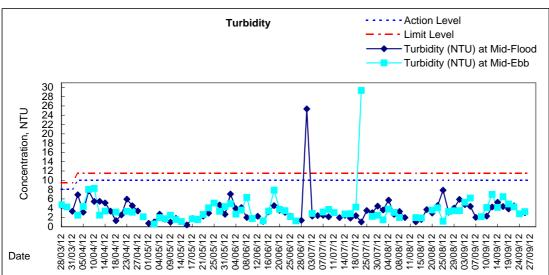


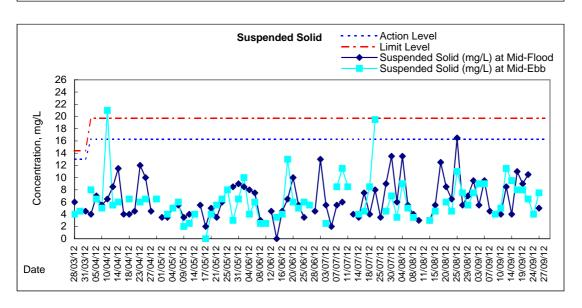


#### Remarks:

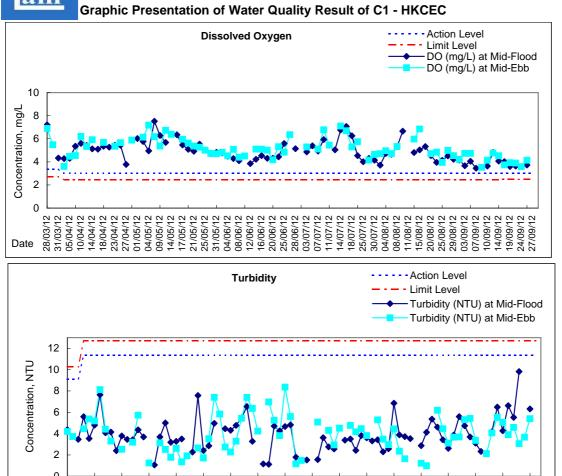
### Graphic Presentation of Water Quality Result of WSD19 - Sheung Wan

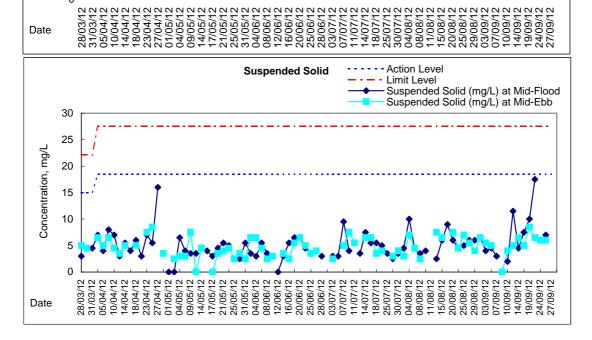






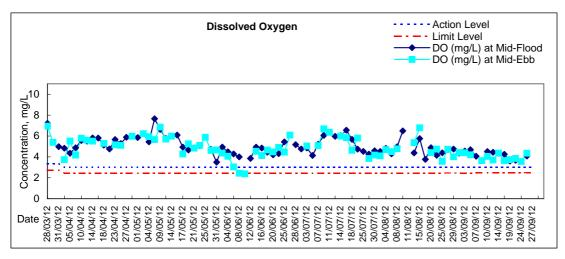
### Remarks:

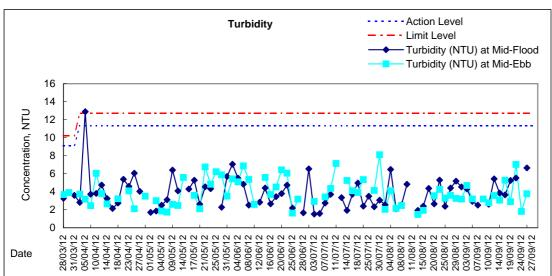


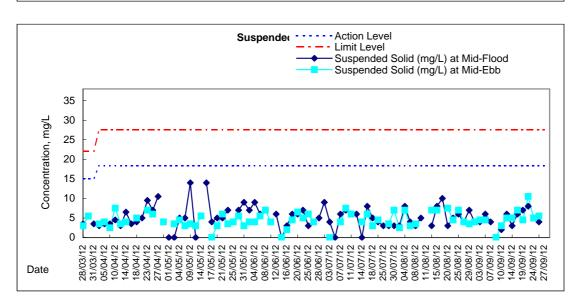


#### Remarks:

#### Graphic Presentation of Water Quality Result of C2 - TH / APA / SOC

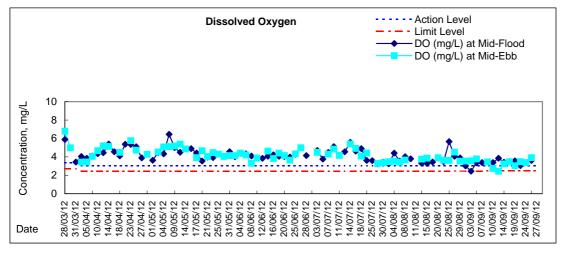


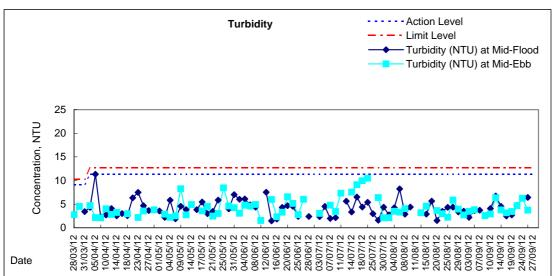


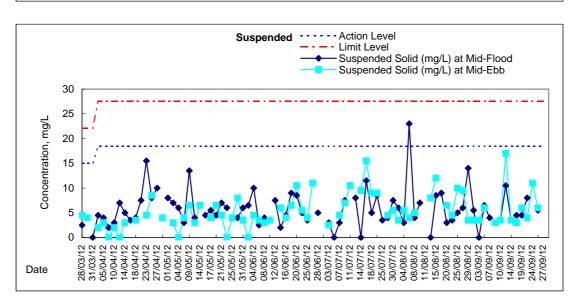


### Remarks:

### Graphic Presentation of Water Quality Result of C3 - WCT and GEC

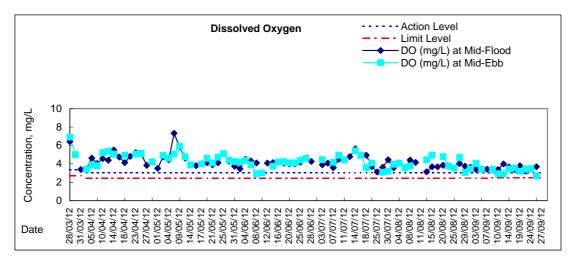


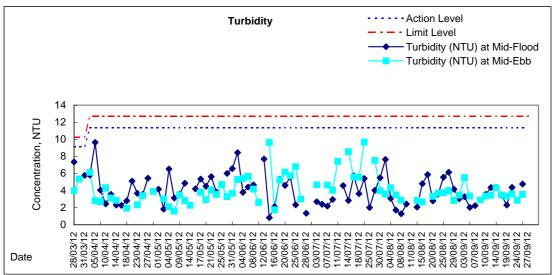


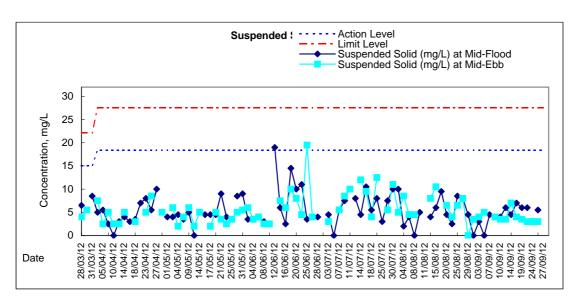


### Remarks:

## Graphic Presentation of Water Quality Result of C4e - WCT and GEC (Eastern)

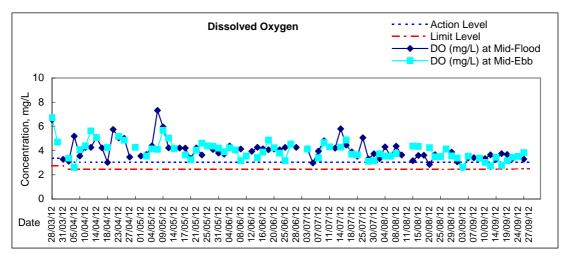


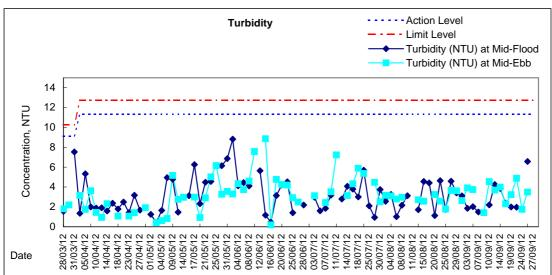


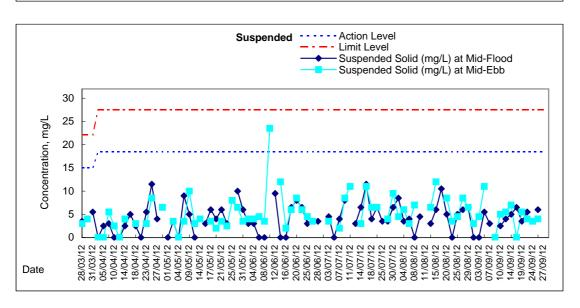


### Remarks:

## Graphic Presentation of Water Quality Result of C4w - WCT and GEC (Western)

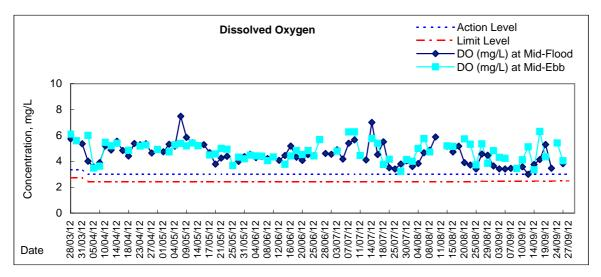


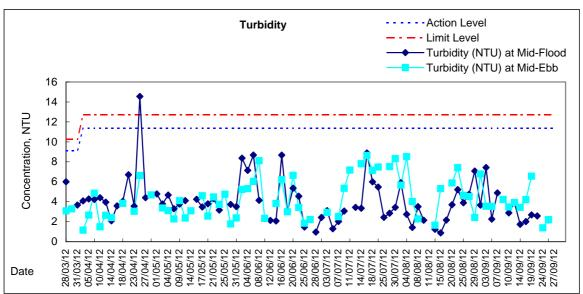


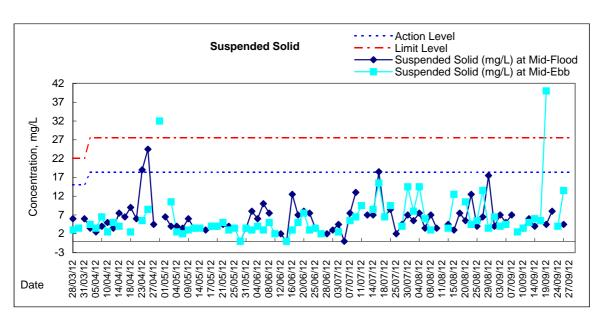


#### Remarks

## Graphic Presentation of Water Quality Result of C5e - SHKC (Eastern)

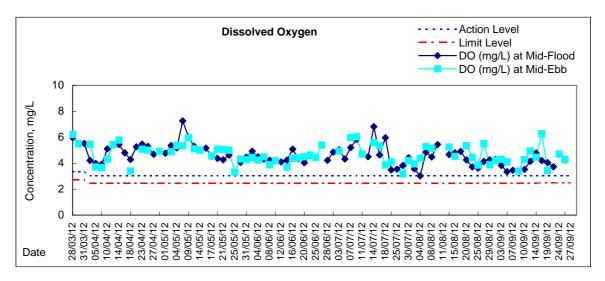


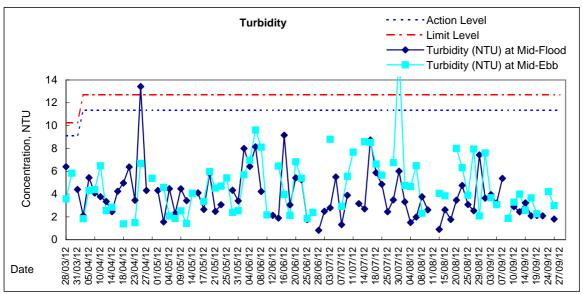


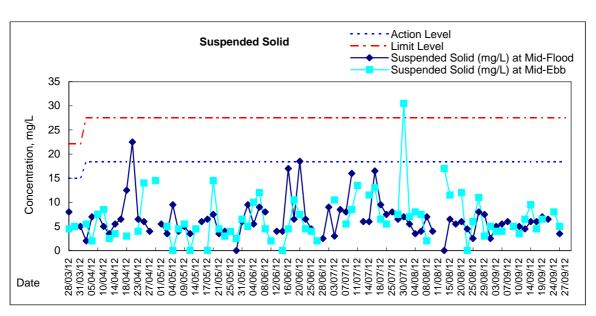


#### Remarks:

# Graphic Presentation of Water Quality Result of C5w - SHKC (Western)

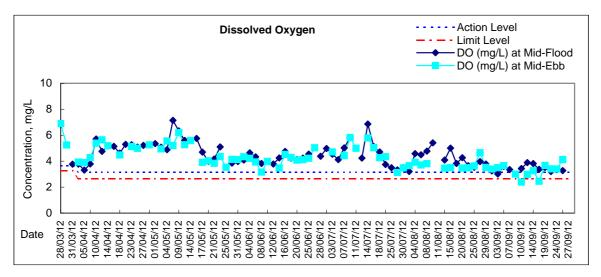


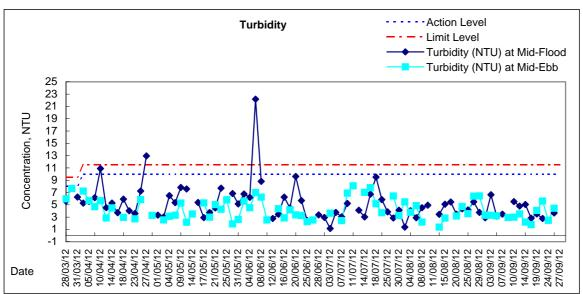


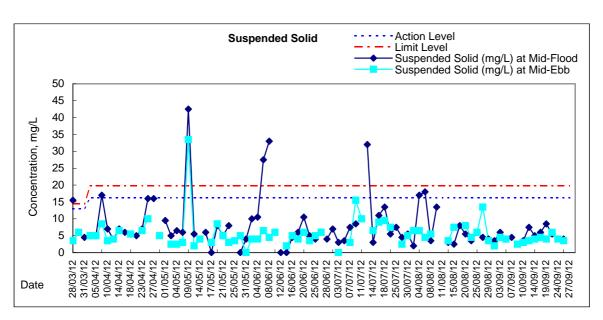


#### Remarks:

## Graphic Presentation of Water Quality Result of WSD21 - Wan Chai

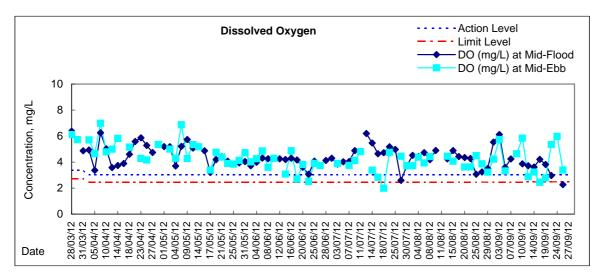


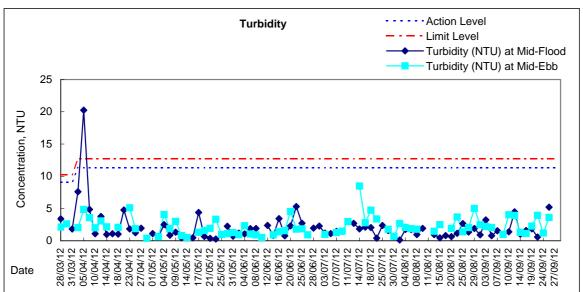


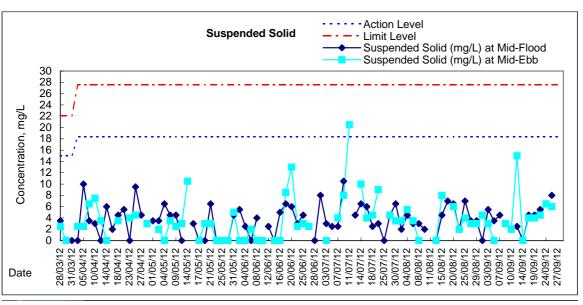


#### Remarks:

## **Graphic Presentation of Water Quality Result of C7 - Windsor House**







#### Remarks:

\*Due to adverse weather condition (e.g. Amber rainstorm signal or Strong wind signal no.3 or above) was hoisted on 24 Sep 12 at flood tide, WQM were cancelled



# Water Monitoring Result at C6 - Excelsior Hotel Mid-Flood Tide

			1		1						1								
Date	Time	Weater	Samplin	g Depth	Wat	er Temp	erature		рН			Salini	ty	D	O Satur	ration		DO mg/l	
		Condition	n	n	Va	°C llue	Average	Va	lue	Average	Va	ppt lue	Average	Va	% alue	Average	Va	mg/L lue	Average
	-		Surface	-	-	-	-	-	-	-	-	-	-	-	-	-	-	-	-
29/8/2012	15:45	Fine	Middle	1.0	28.17	28.17	28.2	6.63	6.63	6.6	31.41	31.41	31.4	62.5	61.5	62.0	4.08	4.00	4.04
	-		Bottom	-	-	-	-	-	-	-	-	-	-	-	-	-	-	-	-
	-		Surface	-	-	-	-	-	-	-	-	-	-	-	-	-	-	-	-
31/8/2012	18:31	Cloudy	Middle	1.5	28.05	28.05	28.1	7.56	7.56	7.6	29.54	29.54	29.5	104.4	104.4	104.4	6.92	6.92	6.92
	-		Bottom	-	-	-	-	-	-	-	-	-	-	-	-	-	-	-	-
	-		Surface	-	-	-	-	-	-	-	-	-	-	-	-	-	-	-	-
3/9/2012	20:30	Fine	Middle	1.5	28.31	28.31	28.3	7.77	7.77	7.8	29.67	29.67	29.7	93.7	93.9	93.8	6.18	6.20	6.19
	-		Bottom	-	-	-	-	-	-	-	-	-	-	-	-	-	-	-	-
	-		Surface	-	-	-	-	-	-	-	-	-	-	-	-	-	-	-	-
5/9/2012	21:20	Cloudy	Middle	1.5	27.89	27.89	27.9	7.76	7.76	7.8	29.45	29.46	29.5	64.2	64.2	64.2	4.27	4.28	4.28
	-		Bottom	-	-	-	-	-	-	-	-	-	-	-	-	-	-	-	-
	-		Surface	-	-	-	-	-	-	-	-	-	-	-	-	-	-	-	-
7/9/2012	21:55	Cloudy	Middle	1.5	28.50	28.50	28.5	7.79	7.79	7.8	26.08	26.08	26.1	80.7	79.1	79.9	5.71	5.04	5.38
	-		Bottom	-	-	-	-	-	-	-	-	-	-	-	-	-	-	-	-
	-		Surface	-	-	-	-	-	-	-	-	-	-	-	-	-	-	-	-
10/9/2012	23:45	Fine	Middle	1.5	28.70	28.70	28.7	7.73	7.73	7.7	28.56	28.56	28.6	69.0	68.8	68.9	4.90	4.91	4.91
	-		Bottom	-	-	-	-	-	-	-	-	-	-	-	-	-	-	-	-
	-		Surface	-	-	-	-	-	-	-	-	-	-	-	-	-	-	-	-
12/9/2012	15:58	Sunny	Middle	1.5	29.40	29.40	29.4	7.78	7.78	7.8	27.65	27.65	27.7	50.9	50.8	50.9	3.34	3.32	3.33
	-		Bottom	-	-	-	-	-	-	-	-	-	-	-	-	-	-	-	-
	-		Surface	-	-	-	-	-	-	-	-	-	-	-	-	-	-	-	-
14/9/2012	15:40	Fine	Middle	1.5	28.42	28.42	28.4	7.54	7.54	7.5	28.60	28.62	28.6	56.2	56.4	56.3	3.73	3.75	3.74
	-		Bottom	-	-	-	-	-	-	-	-	-	-	-	-	-	-	-	-
	-		Surface	-	-	-	-	-	-	-	-	-	-	-	-	-	-	-	-
17/9/2012	19:00	Fine	Middle	1.5	27.50	27.50	27.5	8.00	8.00	8.0	27.71	27.71	27.7	69.9	70.5	70.2	4.83	4.80	4.82
	-		Bottom	-	-	-	-	-	-	-	-	-	-	-	-	-	-	-	-
	-		Surface	-	-	-	-	-	-	-	-	-	-	-	-	-	-	-	-
19/9/2012	18:42	Cloudy	Middle	1.0	27.40	27.40	27.4	7.90	7.90	7.9	31.05	31.05	31.1	65.3	65.7	65.5	4.75	4.78	4.77
	-		Bottom	-	-	-	-	-	-	-	-	-	-	-	-	-	-	-	-
	-		Surface	-	-	-	-	-	-	-	-	-	-	-	-	-	-	-	-
22/9/2012	13:05	Cloudy	Middle	1.5	28.30	28.30	28.3	7.98	7.98	8.0	30.47	30.47	30.5	53.9	53.6	53.8	3.48	3.51	3.50
	-		Bottom	-	-	-	-	-	-	-	-	-	-	-	-	-	-	-	-
	-		Surface	-	-	-	-	-	-	-	-	-	-	-	-	-	-	-	-
24/9/2012	-	Amber Rainstorm	Middle	-	-	-	-	-	-	-	-	-	-	-	-	-	-	-	-
	-		Bottom	-	-	-	-	-	-	-	-	-	-	-	-	-	-	-	-
	-		Surface	-	-	-	-	-	-	-	-	-	-	-	-	-	-	-	-
26/9/2012	15:51	Cloudy	Middle	1.5	28.20	28.20	28.2	7.64	7.64	7.6	30.80	30.80	30.8	40.3	40.7	40.5	2.65	2.67	2.66
	-		Bottom	-	-	-	-	-	-	-	-	-	-	-	-	-	-	-	-



# Water Monitoring Result at C7 - Windsor House Mid-Flood Tide

																	1		
Date	Time	Weater Condition	Samplin		Wat	er Temp °C	erature		pH -			Salini ppt	ty	С	OO Satu	ration		DO mg/l	_
			n	n	Va	lue	Average	Va	lue	Average	Va	lue	Average	Va	alue	Average	Va	lue	Average
	-		Surface	-	-	-	-	-	-	-	-	-	-	-	-	-	-	-	-
29/8/2012	15:30	Fine	Middle	1.5	28.32	28.32	28.3	6.57	6.57	6.6	30.13	30.13	30.1	54.1	52.9	53.5	3.55	3.47	3.51
	-		Bottom	-	-	-	-	-	-	-	-	-	-	-	-	-	-	-	-
	-		Surface	-	-	-	-	-	-	-	-	-	-	-	-	-	-	-	-
31/8/2012	18:20	Cloudy	Middle	1.5	28.29	28.29	28.3	7.20	7.20	7.2	29.44	29.43	29.4	83.8	83.7	83.8	5.54	5.53	5.54
	-		Bottom	-	-	-	-	-	-	-	-	-	-	-	-	-	-	-	-
	-		Surface	-	-	-	-	-	-	-	-	-	-	-	-	-	-	-	-
3/9/2012	20:15	Fine	Middle	1.5	28.29	28.29	28.3	7.63	7.63	7.6	29.45	29.44	29.4	92.6	92.6	92.6	6.12	6.12	6.12
	-		Bottom	-	-	-	-	-	-	-	-	-	-	-	-	-	-	-	-
	-		Surface	-	-	-	-	-	-	-	-	-	-	-	-	-	-	-	-
5/9/2012	21:00	Cloudy	Middle	1.5	27.82	27.82	27.8	7.43	7.43	7.4	29.42	29.42	29.4	53.4	53.7	53.6	3.56	3.58	3.57
	-		Bottom	-	-	-	-	-	-	-	-	-	-	-	-	-	-	-	-
	-		Surface	-	-	-	-	-	-	-	-	-	-	-	-	-	-	-	-
7/9/2012	21:45	Cloudy	Middle	1.5	28.70	28.70	28.7	7.83	7.83	7.8	29.12	29.12	29.1	60.5	61.0	60.8	4.20	4.34	4.27
	-		Bottom	-	-	-	-	-	-	-	-	-	-	-	-	-	-	-	-
	-		Surface	1	-	-	-	-	-	-	-	-	-	-	-	-	-	-	-
10/9/2012	23:55	Fine	Middle	1.5	28.60	28.60	28.6	7.63	7.63	7.6	28.45	28.45	28.5	58.3	58.7	58.5	3.90	3.89	3.90
	-		Bottom	-	-	-	-	-	-	-	-	-	-	-	-	-	-	-	-
	-		Surface	-	-	-	-	-	-	-	-	-	-	-	-	-	-	-	-
12/9/2012	15:55	Sunny	Middle	1.5	29.80	29.80	29.8	7.86	7.86	7.9	27.46	27.46	27.5	59.5	54.8	57.2	3.81	3.57	3.69
	-		Bottom	-	-	-	-	-	-	-	-	-	-	-	-	-	-	-	-
	-		Surface	-	-	-	-	-	-	-	-	-	-	-	-	-	-	-	-
14/9/2012	15:50	Fine	Middle	1.5	28.40	28.40	28.4	7.45	7.45	7.5	28.71	28.71	28.7	57.3	55.2	56.3	3.80	3.66	3.73
	-		Bottom	-	-	-	-	-	-	-	-	-	-	-	-	-	-	-	-
	-		Surface	1	-	-	-	-	-	-	-	-	-	-	-	-	-	-	-
17/9/2012	18:50	Fine	Middle	1.5	27.60	27.60	27.6	7.75	7.75	7.8	30.49	30.49	30.5	62.8	63.2	63.0	4.39	4.22	4.31
	-		Bottom	-	-	-	-	-	-	-	-	-	-	-	-	-	-	-	-
	-		Surface	-	-	-	-	-	-	-	-	-	-	-	-	-	-	-	-
19/9/2012	18:32	Cloudy	Middle	1.0	27.20	27.20	27.2	7.68	7.68	7.7	30.78	30.78	30.8	53.8	54.3	54.1	3.83	3.78	3.81
	-		Bottom	-	-	-	-	-	-	-	-	-	-	-	-	-	-	-	-
	-		Surface	-	-	-	-	-	-	-	-	-	-	-	-	-	-	-	-
22/9/2012	13:15	Cloudy	Middle	1.5	28.70	28.70	28.7	7.73	7.73	7.7	30.00	30.00	30.0	43.0	41.9	42.5	2.80	2.73	<u>2.77</u>
	-		Bottom	-	-	-	-	-	-	-	-	-	-	-	-	-	-	-	-
	-		Surface	-	-	-	-	-	-	-	-	-	-	-	-	-	-	-	-
24/9/2012	-	Amber Rainstorm	Middle	i	-	-	-	-	-	-	-	-	-	-	-	-	-	-	-
	-		Bottom	-	-	-	-	-	-	-	-	-	-	-	-	-		-	-
	-		Surface	-	-	-	-	-	-	-	-	-	-	-	-	-	-	-	-
26/9/2012	15:44	Cloudy	Middle	1.5	28.10	28.10	28.1	7.58	7.58	7.6	30.45	30.45	30.5	35.4	34.7	35.1	2.34	2.30	<u>2.32</u>
	-		Bottom	-	-	-	-	-	-	-	-	-	-	-	-	-	-	-	-



#### Water Monitoring Result at Ex-WPCWA SW - South-western corners of ex-Public Cargo Works Area Mid-Flood Tide

	IVIIG-1 I																		
Date	Time	Weater	Samplin	g Depth	Wat	er Temp	erature		рН			Salini	ty	D	O Satur	ation		DO	
Date		Condition	n	n	Va	°C lue	Average	Va	- lue	Average	Va	ppt lue	Average	Va	% lue	Average	Va	mg/L llue	Average
	-		Surface	-	-	-	-	-	-	-	-	-	-	-	-	-	-	-	-
29/8/2012	15:35	Fine	Middle	1.0	28.01	28.01	28.0	6.51	6.51	6.5	27.64	27.63	27.6	65.1	63.5	64.3	4.37	4.26	4.32
	-		Bottom	-	-	-	-			-	-	-	-		-	-	-	-	-
	-		Surface	-	-	-	-	-	-	-	-	-	-	-	-	-	-	-	-
31/8/2012	19:55	Cloudy	Middle	1.5	27.76	27.76	27.8	7.53	7.53	7.5	24.90	24.91	24.9	78.8	77.4	78.1	5.39	5.30	5.35
	-		Bottom	-	-	-	-	-	-	-	-	-	-	-	-	-	-	-	-
	-		Surface	-	-	-	-	-	-	-	-	-	-	-	-	-	-	-	-
3/9/2012	19:49	Fine	Middle	28.1	28.08	28.08	28.1	7.49	7.49	7.5	26.53	26.53	26.5	73.6	73.3	73.5	4.96	4.94	4.95
	-		Bottom	-	-	-	-	-	-	-	-	-	-	-	-	-	-	-	-
	-		Surface		-	-	-	-	-	-	-	-	-	1	-	-	-	-	-
5/9/2012	20:35	Cloudy	Middle	1.5	28.10	28.10	28.1	7.66	7.66	7.7	28.45	28.45	28.5	60.3	60.0	60.2	4.10	3.99	4.05
	-		Bottom	-	-	-	-	-	-	-	-	-	-	-	-	-	-	-	-
	-		Surface	-	-	-	-	-	-	-	-	-	-	-	-	-	-	-	-
7/9/2012	23:45	Cloudy	Middle	1.5	28.20	28.20	28.2	7.75	7.74	7.7	26.84	26.84	26.8	56.5	57.4	57.0	3.87	4.12	4.00
	-		Bottom	-	-	-	-	-	-	-	-	-	-	-	-	-	-	-	-
	-		Surface	-	-	-	-	-	-	-	-	-	-		-	-	-	-	-
10/9/2012	1:40	Fine	Middle	1.5	28.40	28.40	28.4	7.65	7.65	7.7	23.78	23.78	23.8	46.3	46.5	46.4	3.15	3.16	<u>3.16</u>
	-		Bottom	-	-	-	-	-	-	-	-	-	-	-	-	-	-	-	-
	-		Surface	-	-	-	-	-	-	-	-	-	-		-	-	-	-	-
12/9/2012	16:05	Sunny	Middle	1.5	29.20	29.20	29.2	7.86	7.86	7.9	27.59	27.59	27.6	70.2	67.9	69.1	4.62	4.47	4.55
	-		Bottom	-	-	-	-	-	-	-	-	-	-	-	-	-	-	-	-
	-		Surface	-	-	-	-	-	-	-	-	-	-	-	-	-	-	-	-
14/9/2012	15:23	Fine	Middle	1.5	28.24	28.24	28.2	7.17	7.17	7.2	26.92	26.92	26.9	32.7	27.7	30.2	2.19	1.89	<u>2.04</u>
	-		Bottom	-	-	-	-	-	-	-	-	-	-	-	-	-	-	-	-
	-		Surface	-	-	-	-	-	-	-	-	-	-	-	-	-	-	-	-
17/9/2012	21:27	Fine	Middle	1.5	27.20	27.20	27.2	7.76	7.76	7.8	28.95	28.95	29.0	45.7	46.2	46.0	3.09	3.12	<u>3.11</u>
	-		Bottom	-	-	-	-	-	-	-	-	-	-	-	-	-	-	-	-
	-		Surface	-	-	-	-	-	-	-	-	-	-	-	-	-	-	-	-
19/9/2012	21:44	Cloudy	Middle	1.5	26.70	26.70	26.7	7.81	7.81	7.8	25.17	25.17	25.2	35.3	35.8	35.6	2.48	2.49	2.49
	-		Bottom	-	-	-	-	-	-	-	-	-	-	-	-	-	-	-	-
	-		Surface	-	-	-	-	-	-	-	-	-	-	1	-	-	-	-	-
22/9/2012	12:50	Cloudy	Middle	1.5	27.80	27.80	27.8	7.61	7.61	7.6	27.99	27.99	28.0	41.0	41.9	41.5	2.76	2.82	2.79
	-		Bottom	-	-	-	-	-	-	-	-	-	-	-	-	-	-	-	-
	-		Surface	-	-	-	-	-	-	-	-	-	-	-	-	-	-	-	-
24/9/2012	-	Amber Rainstorm	Middle	-	-	-	-	-	-	-	-	-	-	-	-	-	-	-	-
	-		Bottom	-	-	-	-	-	-	-	-	-	-	-	-	-	-	-	-
	-		Surface	-	-	-	-	-	-	-	-	-	-	-	-	-	-	-	-
26/9/2012	16:06	Cloudy	Middle	1.5	28.10	28.10	28.1	7.67	7.67	7.7	28.00	28.00	28.0	45.9	46.2	46.1	3.08	3.10	<u>3.09</u>
	-		Bottom	-	-	-	-	-	-	-	-	-	-	-	-	-	-	-	-
				<u> </u>	·	·	<u> </u>						<u> </u>	·			·		<u> </u>



# Water Monitoring Result at Ex-WPCWA SE - South-eastern corners of ex-Public Cargo Works Area Mid-Flood Tide

	Time	Weater	Samplin	ng Depth	Wat	er Temp	erature		pН			Salini	tv	Г	O Satur	ation		DO	
Date		Condition	n	•		°C	Average	\/a	- lue	Average	\/a	ppt			%	Average	Va	mg/L llue	
	_		Surface	-	- va	-		- va	-	Average -		-	Average -	-	-		- va	ilue -	Average -
29/8/2012	15:30	Fine	Middle	1.0	28.19	28.19	28.2	6.75	6.75	6.8	30.08	30.08	30.1	67.0	65.1	66.1	4.42	4.30	4.36
	-		Bottom	-	-	-	-	-	-	-	-	-	-	-	-	-	-	-	-
	-		Surface	-	-	-	-	-	-	-	-	-	-	-	-	-	-	-	-
31/8/2012	20:03	Cloudy	Middle	1.5	27.78	27.78	27.8	7.40	7.40	7.4	24.61	24.61	24.6	70.2	70.0	70.1	4.81	4.79	4.80
	-		Bottom	-	-	-	-	-	-	-	-	-	-	-	-	-	-	-	-
	-		Surface	-	-	-	-	-	-	-	-	-	-	-	-	-	-	-	-
3/9/2012	19:55	Fine	Middle	1.5	28.13	28.13	28.1	7.47	7.47	7.5	26.62	26.62	26.6	71.4	71.2	71.3	4.81	4.92	4.87
	-		Bottom	-	-	-	-	-	-	-	-	-	-	-	-	-	-	-	-
5/9/2012	20:41	Cloudy	Surface Middle	1.5	27.86	27.87	27.9	7.54	7.54	7.5	26.94	26.94	26.9	51.7	51.7	51.7	3.49	3.49	- 2.40
5/9/2012	-	Cloudy	Bottom	-	-	-	-	7.54	7.54	7.5	-	20.94	20.9	- 51.7	-	-	3.49	3.49	3.49
			Surface	_	_	_	-	-	_	-	_	-	-	-	-	-	-	-	-
7/9/2012	23:50	Cloudy	Middle	1.5	28.00	28.00	28.0	7.64	7.64	7.6	26.99	27.00	27.0	49.2	48.3	48.8	3.34	3.42	3.38
	-		Bottom	-	-	-	-	-	-	-	-	-	-		-	-	-	-	-
	-		Surface	-	-	-	-	-	-	-	-	-	-	-	-	-	-	-	-
10/9/2012	1:47	Fine	Middle	1.5	28.40	28.40	28.4	7.56	7.56	7.6	26.51	26.51	26.5	46.1	47.9	47.0	3.09	3.21	3.15
	-		Bottom	-	-	-	-	ı	-	-	-	-	-	1	-	-	-	-	-
	-		Surface	-	-	-	-	-	-	-	-	-	-	1	-	-	-	-	-
12/9/2012	16:08	Sunny	Middle	1.5	29.20	29.20	29.2	7.81	7.81	7.8	26.54	26.54	26.5	61.0	58.3	59.7	4.03	3.80	3.92
	-		Bottom	-	-	-	-	-	-	-	-	-	-	-	-	-	-	-	-
	-		Surface	-	-	-	-	-	-	-	-	-	-	-	-	-	-	-	-
14/9/2012	15:20	Fine	Middle	1.5	28.41	28.41	28.4	7.48	7.48	7.5	27.63	27.63	27.6	41.3	43.9	42.6	2.76	2.30	2.53
	-		Bottom	-	-	-	-	-	-	-	-	-	-	-	-	-	-	-	-
17/9/2012	21:32	Fine	Surface Middle	1.5	27.10	27.10	27.1	7.70	7.70	7.7	28.83	28.83	28.8	43.7	44.3	44.0	2.96	3.00	- 2.98
1779/2012	-	Tille	Bottom	-	-	-	-	-	-	-	-	-	-	-	-	-	2.90	3.00	<u>2.90</u>
	_		Surface	_	-	-	_	-	-	_	-	-	_	-	-	_	-	-	-
19/9/2012	21:50	Cloudy	Middle	1.5	26.70	26.70	26.7	7.68	7.68	7.7	25.04	25.04	25.0	39.0	39.9	39.5	2.77	2.84	<u>2.81</u>
	-		Bottom	-	-	-	-	-	-	-	-	-	-	-	-	-	-	-	-
	-		Surface	-	-	-	-	-	-	-	-	-	-	-	-	-	-	-	-
22/9/2012	12:45	Cloudy	Middle	1.5	28.40	28.40	28.4	7.14	7.14	7.1	21.37	21.37	21.4	42.3	42.8	42.6	2.93	2.95	<u>2.94</u>
	-		Bottom	-	-	-	-	-	-	-	-	-	-	-	-	-	-	-	-
	-		Surface	-	-	-	-	-	-	-	-	-	-	-	-	-	-	-	-
24/9/2012	-	Amber Rainstorm	Middle	-	-	-	-	-	-	-	-	-	-	-	-	-	-	-	-
	-		Bottom	-	-	-	-	-	-	-	-	-	-	-	-	-	-	-	-
	-		Surface	-	-	-	-	-	-	-	-	-	-	-	-	-	-	-	-
26/9/2012	16:02	Cloudy	Middle	1.5	28.10	28.10	28.1	7.71	7.71	7.7	28.95	28.95	29.0	45.2	45.3	45.3	3.01	3.01	3.01
	-		Bottom	-	-	-	-	-	-	-	-	-	-	-	-	-	-	-	-



# Water Monitoring Result at C6 - Excelsior Hotel Mid-Ebb Tide

Date	Time	Weater	Samplin	ng Depth	Wat	er Temp	perature		pH -			Salini	ty	D	O Satur	ation		DO mg/l	
		Condition	r	m	Va	lue	Average	Va	lue	Average	Va	ppt llue	Average	Va	ilue	Average	Va	mg/L ilue	Average
	10:38		Surface	1	27.50	27.50	27.5	7.78	7.78	7.8	28.88	28.88	28.9	55.6	55.4	55.5	3.72	3.70	3.71
29/8/2012	-	Fine	Middle	-	-	-	-	-	-	-	-	-	-	-	-	-	-	-	-
	10:40		Bottom	3	27.30	27.30	27.3	7.76	7.76	7.8	29.28	29.28	29.3	57.0	56.5	56.8	3.82	3.77	3.80
	-		Surface	-	-	-	-	-	-	-	-	-	-	-	-	-	-	-	-
31/8/2012	11:35	Fine	Middle	2	27.96	27.96	28.0	7.08	7.08	7.1	29.53	29.53	29.5	58.9	58.4	58.7	3.91	3.88	3.90
	-		Bottom	-	-	-	-	-	-	-	-	-	-	-	-	-	-	-	-
	-		Surface	-	-	-	-	-	-	-	-	-	-	-	-	-	-	-	-
3/9/2012	13:45	Fine	Middle	2	28.64	28.64	28.6	7.02	7.02	7.0	29.16	29.16	29.2	61.5	62.7	62.1	4.04	4.12	4.08
	-		Bottom	-	-	-	-	-	-	-	-	-	-	-	-	-	-	-	-
	-		Surface	-	-	-	-	-	-	-	-	-	-	-	-	-	-	-	-
5/9/2012	15:40	Fine	Middle	2	28.30	28.30	28.3	7.88	7.88	7.9	28.17	28.17	28.2	46.3	46.1	46.2	3.08	3.07	3.08
	-		Bottom	-	-	-	-	-	-	-	-	-	-	-	-	-	-	-	-
	-		Surface	-	-	-	-	-	-	-	-	-	-	-	-	-	-	-	-
8/9/2012	3:02	Cloudy	Middle	2	28.20	28.20	28.2	7.90	7.90	7.9	29.31	29.31	29.3	65.9	66.1	66.0	4.57	4.65	4.61
	-		Bottom	-	-	-	-	-	-	-	-	-	-	-	-	-	-	-	-
	-		Surface	-	-	-	-	-	-	-	-	-	-	-	-	-	-	-	-
10/9/2012	11:10	Fine	Middle	2	28.67	28.67	28.7	7.29	7.29	7.3	28.51	28.51	28.5	56.0	52.1	54.1	3.70	3.44	3.57
	-		Bottom	-	-	-	-	-	-	-	-	-	-	-	-	-	-	-	-
	-		Surface	-	-	-	-	-	-	-	-	-	-	-	-	-	-	-	-
12/9/2012	11:05	Fine	Middle	2	29.10	29.10	29.1	7.73	7.73	7.7	27.89	27.89	27.9	48.0	47.7	47.9	3.11	3.09	3.10
	-		Bottom	-	-	1	-	-	-	-	-	-	-	-	-	-	1	-	-
	-		Surface	-	-	-	-	-	-	-	-	-	-	-	-	-	-	-	-
14/9/2012	12:30	Fine	Middle	2	29.10	29.10	29.1	6.84	6.84	6.8	28.97	28.97	29.0	34.4	31.6	33.0	2.25	2.07	<u>2.16</u>
	-		Bottom	-	-	-	-	-	-	-	-	-	-	-	-	-	-	-	-
	-		Surface	-	-	-	-	-	-	-	-	-	-	-	-	-	-	-	-
17/9/2012	14:09	Fine	Middle	2	27.90	27.90	27.9	6.75	6.75	6.8	30.91	30.91	30.9	96.2	96.4	96.3	6.35	6.36	6.36
	-		Bottom	-	-	-	-	-	-	-	-	-	-	-	-	-	-	-	-
	-		Surface	-	-	-	-	-	-	-	-	-	-	-	-	-	-	-	-
19/9/2012	14:37	Fine	Middle	2	27.30	27.30	27.3	7.72	7.72	7.7	29.93	29.93	29.9	44.8	45.2	45.0	3.01	3.02	3.02
	-		Bottom	-	-	-	-	-	-	-	-	-	-	-	-	-	-	-	-
	-		Surface	-	-	-	-	-	-	-	-	-	-	-	-	-	-	-	-
22/9/2012	3:19	Cloudy	Middle	2	27.60	27.60	27.6	7.83	7.83	7.8	27.49	27.49	27.5	68.7	68.9	68.8	4.65	4.66	4.66
	-		Bottom	-	-	•	-	-	-	-	-	-	-	_	-	-	-	-	-
	-		Surface	-	-	-	-	-	-	-	-	-	-	-	-	-	-	-	-
24/9/2012	6:40	Cloudy	Middle	2	27.80	27.80	27.8	7.64	7.64	7.6	28.82	28.82	28.8	61.7	62.3	62.0	4.12	4.16	4.14
	-		Bottom	-	-	-	-	-	-	-	-	-	-	-	-	-	-	-	-
	-		Surface	-	-	-	-	-	-	-	-	-	-	-	-	-	-	-	-
26/9/2012	10:59	Cloudy	Middle	2	28.00	28.00	28.0	5.78	5.78	5.8	30.65	30.65	30.7	40.1	40.0	40.1	2.64	2.63	2.64
	-		Bottom	-	-	-	-	-	-	-	-	-	-	-	-	-	-	-	-



# Water Monitoring Result at C7 - Windsor House Mid-Ebb Tide

		10/		- D	121							C-" ·			0.0-:	atio.	DO			
Date	Time	Weater Condition	Samplin		°C	erature		рН -			Salini ppt			O Satur			DO mg/L			
	_		Surface		va -	lue -	Average	va -	lue -	Average	va	lue -	Average	va	lue -	Average	va	lue -	Average	
29/8/2012	10:49	Fine	Middle	2	27.60	27.60	27.6	7.65	7.65	7.7	27.53	27.53	27.5	44.8	44.9	44.9	3.01	3.02	3.02	
	-		Bottom	-	-	-	-	-	-	-	-	-	-	-	-	-	-	-	-	
	-		Surface	-	-	-	-	-	-	-	-	-	-	-	-	-	-	-	-	
31/8/2012	11:55	Fine	Middle	2	28.39	28.39	28.4	7.16	7.16	7.2	28.85	28.85	28.9	65.2	65.4	65.3	4.30	4.31	4.31	
	-		Bottom	-	-	-	-	-	-	-	-	-	-	-	-	-	-	-	-	
	-	,	Surface	-	-	-	-	-	-	-	-	-	-	-	-	-	-	-	-	
3/9/2012	14:02	Fine	Middle	2	29.88	29.88	29.9	6.50	6.50	6.5	29.39	29.39	29.4	89.0	88.9	89.0	5.74	5.74	5.74	
	-		Bottom	-	-	-	-	-	-	-	-	-	-	-	-	-	-	-	-	
	-		Surface	-	-	-	-	-	-	-	-	-	-	-	-	-	-	-	-	
5/9/2012	15:46	Fine	Middle	2	28.60	28.60	28.6	7.74	7.74	7.7	27.76	27.76	27.8	49.8	50.9	50.4	3.28	3.37	3.33	
	-		Bottom	-	-	-	-	-	-	-	-	-	-	-	-	-	-	-	-	
	-	,	Surface	-	-	-	-	-	-	-	-	-	-	-	-	-	-	-	-	
8/9/2012	2:42	Cloudy	Middle	2	28.20	28.20	28.2	7.70	7.70	7.7	28.21	28.21	28.2	69.0	69.0	69.0	4.60	4.60	4.60	
	-		Bottom	-	-	-	-	-	-	-	-	-	-	-	-	-	-	-	-	
10/0/0010	-		Surface	-	-	-	-	-	-	-	-	-	-	-	-	-	-	-	-	
10/9/2012	10:28	Fine	Middle	2	29.12	29.12	29.1	7.21	7.21	7.2	28.52	28.52	28.5	87.9	88.4	88.2	5.76	5.79	5.78	
	-		Bottom	-	-	-	-	-	-	-	-	-	-	-	-	-	-	-	-	
12/9/2012	11:20	Fine	Surface Middle	2	29.20	29.20	29.2	7.61	7.61	7.6	26.65	26.65	26.7	56.7	56.5	56.6	3.69	3.68	3.69	
12/9/2012	- 11.20	1 1116	Bottom		-	-	29.2	7.01	7.01	-	-	-	20.7	-	-	-	3.09	3.00	3.09	
	_		Surface		_	_	_	_	_	_	-	_	_		_	_	_	_	_	
14/9/2012	12:45	Fine	Middle	2	29.64	29.64	29.6	6.31	6.31	6.3	28.26	28.26	28.3	57.4	57.9	57.7	3.73	3.76	3.75	
	-	·	Bottom	-	-	-	-	-	-	-	-	-	-	-	-	-	-	-	-	
	-		Surface	-	-	-	-	-	-	-	-	-	-	-	-	-	-	-	-	
17/9/2012	14:22	Fine	Middle	2	28.18	28.18	28.2	6.46	6.46	6.5	30.34	30.34	30.3	30.0	29.2	29.6	1.98	1.92	<u>1.95</u>	
	-		Bottom	-	-	-	-	-	-	-	-	-	-	-	-	-	-	-	-	
	-		Surface	-	-	-	-	-	-	-	1	-	-	-	-	-	1	1	-	
19/9/2012	14:29	Fine	Middle	2	27.10	27.10	27.1	7.63	7.63	7.6	29.43	29.43	29.4	41.7	46.2	44.0	2.82	3.16	2.99	
	-		Bottom	-	-	-	-	-	-	-	1	-	-	-	-	-	1	-	-	
	-		Surface	-	-	-	-	-	-	-	-	-	-	-	-	-	-	-	-	
22/9/2012	2:56	Cloudy	Middle	2	27.20	27.20	27.2	7.81	7.81	7.8	28.23	28.23	28.2	79.0	79.0	79.0	5.35	5.35	5.35	
	-		Bottom	-	-	-	-	-	-	-	-	-	-	-	-	-	-	-	-	
	-	,	Surface	-	-	-	-	-	-	-	-	-	-	-	-	-	-	-	-	
24/9/2012	6:30	Cloudy	Middle	2	27.90	27.90	27.9	7.77	7.77	7.8	29.85	29.85	29.9	91.1	90.9	91.0	6.04	6.03	6.04	
	-		Bottom	-	-	-	-	-	-	-	-	-	-	-	-	-	-	-	-	
	-		Surface	-	-	-	-	-	-	-	-	-	-	-	-	-	-	-	-	
26/9/2012	11:04	Cloudy	Middle	2	27.80	27.80	27.8	6.36	6.36	6.4	29.90	29.90	29.9	50.7	50.9	50.8	3.38	3.39	3.39	
	-		Bottom	-	-	-	-	-	-	-	-	-	-	-	-	-	-	-	-	



# Water Monitoring Result at Ex-WPCWA SW - South-western corners of ex-Public Cargo Works Area Mid-Ebb Tide

								nu nu			l						50			
Date	Time	Weater Condition	Samplin	ng Depth	Wat	er Temp °C	erature		рН -			Salinit ppt	У	D	O Satur %	ation		DO mg/L		
	40.00					lue	Average		lue	Average		lue	Average		lue	Average		lue	Average	
29/8/2012	10:30	Fine	Surface	1.0	27.70	27.70	27.7	8.00	8.00	8.0	28.07	28.07	28.1	55.1	55.4	55.3	3.72	3.74	3.73	
20/0/2012	10:32	rine	Middle	-	- 27.40	- 07.40	- 07.4	7.75	7.75	- 7.0	- 07.05	- 27.05	- 07.0	- 54.5	-	- 54.0	- 2.00	- 2.00	- 2.04	
			Bottom	4.0	27.40	27.40	27.4	7.75	7.75	7.8	27.25	27.25	27.3	54.5	54.1	54.3	3.66	3.62	3.64	
24/0/2042	11:23	Fina	Surface	1.0	27.38	27.38	27.4	7.07	7.07	7.1	13.85	13.85	13.9	75.2	73.2	74.2	5.51	5.36	5.44	
31/8/2012	- 44.05	Fine	Middle	-	07.40	- 07.40	- 07.5	. 70		-	20.40	20.40	- 20.0				2.54	2.44	- 2.40	
	11:25		Bottom	3.0	27.49	27.49	27.5	6.76	6.77	6.8	30.19	30.19	30.2	52.7	51.1	51.9	3.51	3.41	3.46	
2/0/2042		Fina	Surface																	
3/9/2012	13:35	Fine	Middle	1.5	28.20	28.20	28.2	6.82	6.82	6.8	25.60	25.60	25.6	69.7	66.8	68.3	4.71	4.51	4.61	
	- 45.00		Bottom	-	-	-	-	7.05	7.05	-		- 07.74	-	-	-	-	-	-	-	
F/0/0040	15:32	_	Surface	1.0	28.20	28.20	28.2	7.65	7.65	7.7	27.71	27.71	27.7	39.8	37.3	38.6	2.53	2.50	<u>2.52</u>	
5/9/2012	-	Fine	Middle	-	-	-	-	-	-	-	-	-	-	-	-	-	-	-	-	
	15:34		Bottom	4.0	28.00	28.00	28.0	7.60	7.60	7.6	28.94	28.94	28.9	24.9	23.8	24.4	1.66	1.58	<u>1.62</u>	
	-		Surface	-	-	-	-			-	-	-	-		-	-	-	-	-	
8/9/2012	2:20	Cloudy	Middle	1.5	28.20	28.20	28.2	7.75	7.74	7.7	27.45	27.45	27.5	55.3	55.7	55.5	3.85	3.79	3.82	
	-		Bottom	-	-	-	-	-	-	-	-	-	-	-	-	-	-	-	-	
	-		Surface	-	-	-	-	-	-	-	-	-	-	-	-	-	-	-	-	
10/9/2012	10:52	Fine	Middle	1.5	28.05	28.05	28.1	7.15	7.15	7.2	27.80	27.80	27.8	27.3	20.8	24.1	1.90	1.45	1.68	
	-		Bottom	-	-	-	-	-	-	-	-	-	-	-	-	-	-	-	-	
	-		Surface	-	-	-	-	-	-	-	-	-	-	-	-	-	-	-	-	
12/9/2012	10:45	Fine	Middle	1.5	28.80	28.80	28.8	7.67	7.67	7.7	27.88	27.88	27.9	25.8	25.7	25.8	1.45	1.47	1.46	
	-		Bottom	-	-	-	-	-	-	-	-	-	-	-	-	-	-	-	-	
	-		Surface	-	-	-	-	-	-	-	-	-	-	-	-	-	-	-	-	
14/9/2012	12:30	Fine	Middle	1.5	29.03	29.03	29.0	6.86	6.86	6.9	28.43	28.43	28.4	46.8	45.6	46.2	3.31	3.23	3.27	
	-		Bottom	-	-	-	-	-	-	-	-	-	-	-	-	-	-	-	-	
	-		Surface	-	-	-	-	-	-	-	-	-	-	-	-	-	-	-	-	
17/9/2012	13:50	Fine	Middle	1.5	27.63	27.63	27.6	6.37	6.37	6.4	28.79	28.79	28.8	54.6	51.8	53.2	3.67	3.48	3.58	
	-		Bottom	-	-	-	-	-	-	-	-	-	-	-	-	-	-	-	-	
	-		Surface	-	-	-	-	-	-	-	-	-	-	-	-	-	-	-	-	
19/9/2012	14:50	Fine	Middle	1.5	27.20	27.20	27.2	7.64	7.64	7.6	26.80	26.80	26.8	32.2	32.0	32.1	2.20	2.19	2.20	
	-		Bottom	-	-	-	-	-	-	-	-	-	-	-	-	-	-	-	-	
	-		Surface	-	-	-	-	-	-	-	-	-	-	-	-	-	-	-	-	
22/9/2012	5:15	Cloudy	Middle	1.0	27.10	27.10	27.1	8.02	8.02	8.0	19.92	19.92	19.9	72.2	71.9	72.1	5.13	5.11	5.12	
	-		Bottom	-	-	-	-	-	-	-	-	-	-	-	-	-	-	-	-	
	-		Surface	-	-	-	-	-	-	-	-	-	-	-	-	-	-	-	-	
24/9/2012	9:00	Cloudy	Middle	1.0	28.30	28.30	28.3	7.72	7.72	7.7	29.40	29.40	29.4	63.2	63.0	63.1	4.18	4.17	4.18	
	-		Bottom	-	-	-	-	-	-	-	-	-	-	-	-	-	-	-	-	
	10:48		Surface	1.0	27.80	27.80	27.8	5.63	5.63	5.6	31.20	31.20	31.2	41.8	37.8	39.8	2.69	2.49	<u>2.59</u>	
26/9/2012	-	Cloudy	Middle	-	-	-	-	-	-	-	-	-	-	-	-	-	-	-	-	
	10:50		Bottom	4.0	28.00	28.00	28.0	6.75	6.75	6.8	31.79	31.79	31.8	28.8	28.5	28.7	1.89	1.87	<u>1.88</u>	

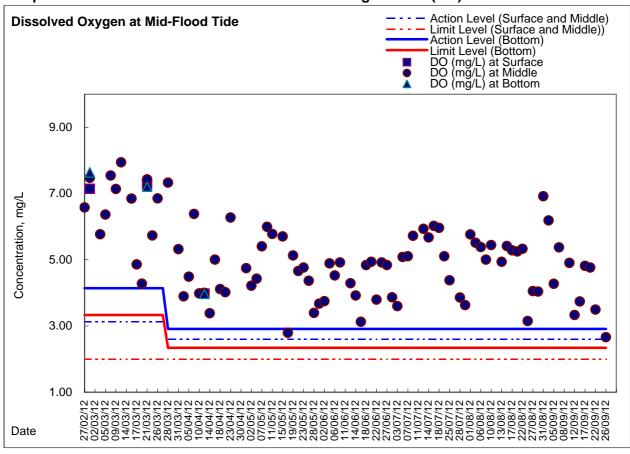


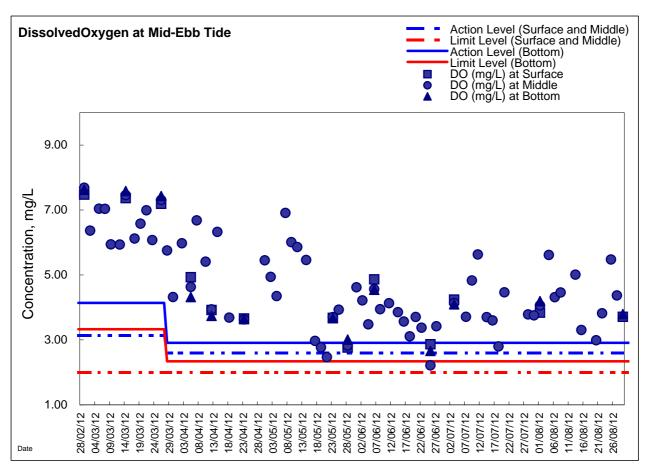
# Water Monitoring Result at Ex-WPCWA SE - South-eastern corners of ex-Public Cargo Works Area Mid-Ebb Tide

5 .	Time	Weater	Samplin	ng Depth	Wat	er Temp	erature		рН			Salini	ty	D	O Satur	ation	DO		
Date		Condition		n		°C	Average	\/2	lue .	Average	\/2	ppt ilue	Average	\/2	%         Nerge         Value           56.0         56.3         3.84         3.80           55.7         55.7         3.77         3.78           66.6         67.3         4.60         4.50           55.3         55.4         3.70         3.69           -         -         -         -           48.9         49.9         3.43         3.30           -         -         -         -           38.5         39.4         2.69         2.58           -         -         -         -           33.2         33.9         2.30         2.21           -         -         -         -           45.8         45.5         3.06         3.09           -         -         -         -           29.8         30.2         2.03         1.98           -         -         -         -           30.1         29.9         1.95         2.02           -         -         -         -           51.4         52.2         3.60         3.55           -         -         -         -           59	mg/L lue	Average		
	10:25		Surface	1.0	27.40	27.40	27.4	7.80	7.80	7.8	26.77	26.77	26.8	56.5					3.82
29/8/2012	-	Fine	Middle	-	-	-	-	-	-	-	-	-	-	-					-
	10:27		Bottom	4.0	27.30	27.30	27.3	7.77	7.77	7.8	26.74	26.74	26.7	55.6	55.7	55.7	3.77	3.78	3.78
	11:15		Surface	1.0	27.80	27.80	27.8	7.11	7.11	7.1	26.98	2698	27.0	68.0	66.6	67.3	4.60	4.50	4.55
31/8/2012	-	Fine	Middle	-	-	-	-	-	-	-	-	-	-	-	-	-	-	-	-
	11:17		Bottom	3.0	27.55	27.55	27.6	6.94	6.94	6.9	29.72	29.72	29.7	55.4	55.3	55.4	3.70	3.69	<u>3.70</u>
	-		Surface	-	-	-	-	-	-	-	-	-	-	-	-	-	-	-	-
3/9/2012	13:30	Fine	Middle	1.5	28.49	28.49	28.5	7.02	7.02	7.0	24.83	24.83	24.8	50.8	48.9	49.9	3.43	3.30	3.37
	-		Bottom	-	-	-	-	-	-	-	-	-	-	-	-	-	-	-	-
	15:28		Surface	1.0	28.10	28.10	28.1	7.84	7.84	7.8	27.95	27.95	28.0	40.2	38.5	39.4	2.69	2.58	<u>2.64</u>
5/9/2012	-	Fine	Middle	-	-	-	-	-	-	-	-	-	-	-	-	-	-	-	-
	15:30		Bottom	4.0	28.00	28.00	28.0	7.67	7.67	7.7	28.97	28.97	29.0	34.5	33.2	33.9	2.30	2.21	<u>2.26</u>
	-		Surface	-	-	-	-	-	-	-	-	-	-	-	-	-	-	-	-
8/9/2012	2:26	Cloudy	Middle	1.5	28.00	28.00	28.0	7.62	7.62	7.6	27.08	27.08	27.1	45.2	45.8	45.5	3.06	3.09	3.08
	-		Bottom	-	-	-	-	-	-	-	-	-	-	-	-	-	-	-	-
	-		Surface	-	-	-	-	-	-	-	-	-	-	-	-	-	-	-	-
10/9/2012	10:50	Fine	Middle	1.5	28.55	28.55	28.6	7.45	7.45	7.5	27.95	27.95	28.0	30.6	29.8	30.2	2.03	1.98	2.01
	-		Bottom	-	-	-	-	-	-	-	-	-	-	-	-	-	-	-	-
	-	Fine	Surface	-	-	-	-	-	-	-	-	-	-	-	-	-	-	-	-
12/9/2012	11:00		Middle	1.5	28.80	28.80	28.8	7.63	7.62	7.6	26.72	26.72	26.7	29.7	30.1	29.9	1.95	2.02	<u>1.99</u>
	-		Bottom	-	-	-	-	-	-	-	-	-	-	-	-	-	-	-	-
	-		Surface	-	-	-	-	-	-	-	-	-	-	-	-	-	-	-	-
14/9/2012	12:32	Fine	Middle	1.5	28.51	28.51	28.5	6.41	6.41	6.4	28.47	28.47	28.5	52.9	51.4	52.2	3.60	3.55	3.58
	-		Bottom	-	-	-	-	-	-	-	-	-	-	-	-	-	-	-	-
	-		Surface	-	-	-	-	-	-	-	-	-	-	-	-	-	-	-	-
17/9/2012	13:53	Fine	Middle	1.5	27.48	27.48	27.5	6.57	6.57	6.6	29.88	29.88	29.9	61.4	59.6	60.5	4.10	3.99	4.05
	-		Bottom	-	-	-	-	-	-	-	-	-	-	-	-	-	-	-	-
	-		Surface	-	-	-	-	-	-	-	-	-	-	-	-		-	-	-
19/9/2012	14:45	Fine	Middle	1.5	27.30	27.30	27.3	7.68	7.68	7.7	29.05	29.05	29.1	39.8			2.69		2.70
	-		Bottom	-	-	-	-	-	-	-	-	-	-	-					-
	-	_	Surface	-	-	-	-	-	-	-	-	-	-	-					-
22/9/2012	5:22	Cloudy	Middle	1.0	27.10	27.10	27.1	8.01	8.01	8.0	19.55	19.55	19.6	69.8				4.92	4.95
	-		Bottom	-	-	-	-	-	-	-	-	-	-	-					-
	-		Surface	-	-	-	-	-	-	-	-	-	-	-					-
24/9/2012	9:07	Cloudy	Middle	1.0	27.90	27.90	27.9	7.67	7.67	7.7	25.94	25.94	25.9	54.7	56.2		3.71	3.81	3.76
	-		Bottom	-	-	-	-	-	-	-	-	-	-	-	-	-	-	-	-
	10:42		Surface	1.0	27.90	27.70	27.8	5.54	5.54	5.5	28.15	28.15	28.2	37.4	38.4	37.9	2.51	2.57	2.54
26/9/2012	-	Cloudy	Middle	-	-	-	-	-	-	-	-	-	-	-	-	-	-	-	-
	10:44		Bottom	3.0	28.00	28.00	28.0	5.62	5.62	5.6	31.73	31.73	31.7	26.5	27.1	26.8	1.74	1.77	<u>1.76</u>

# am

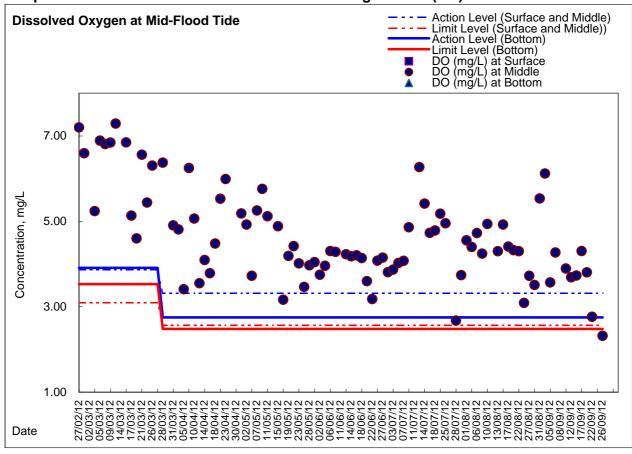
## Graphic Presentation of Enhanced Water Monitoring Results (DO) at C6 - Excelsior Hotel

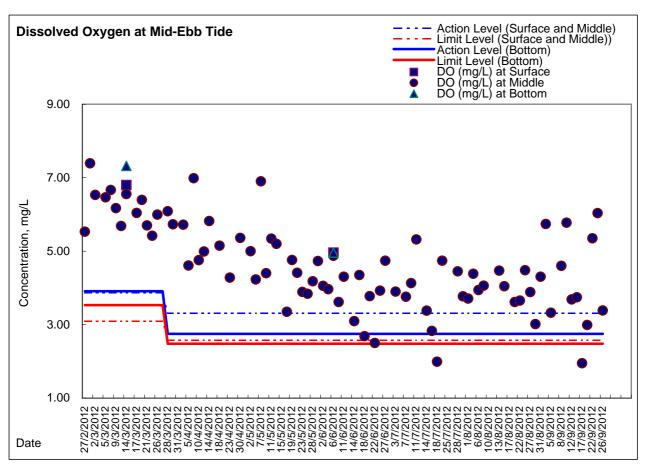




# am

## Graphic Presentation of Enhanced Water Monitoring Results (DO) at C7 - Windsor House

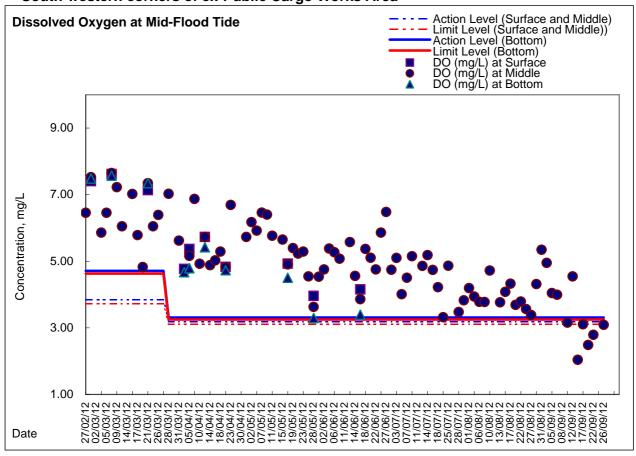


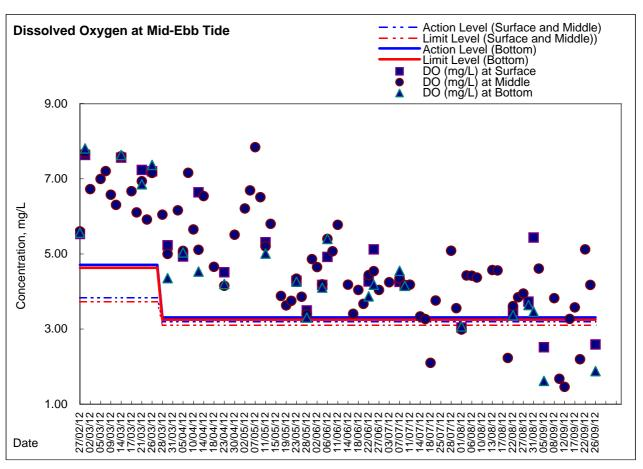




# Graphic Presentation of Enhanced Water Monitoring Results (DO) at Ex-WPCWA SW

- South-western corners of ex-Public Cargo Works Area

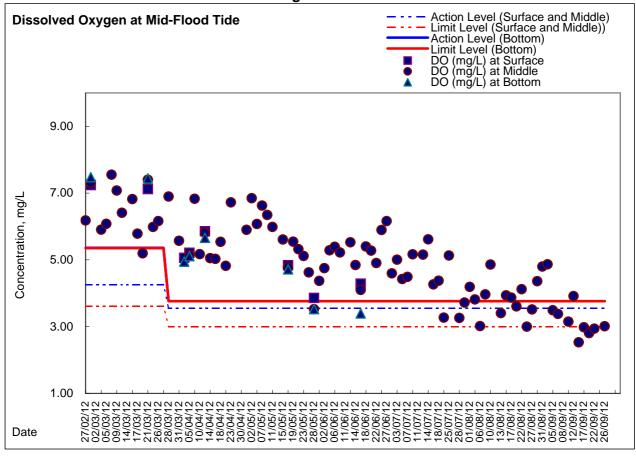


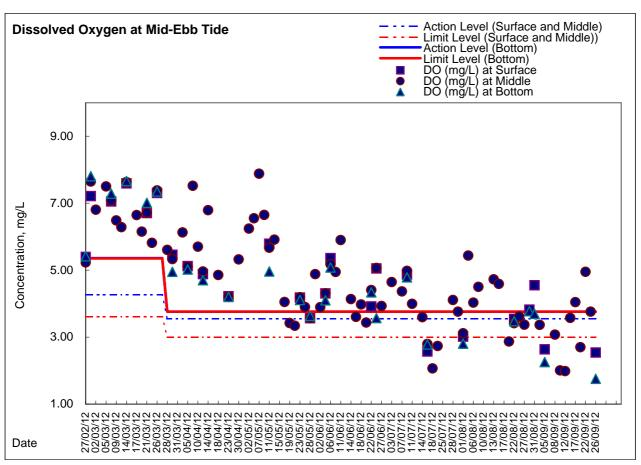




# Graphic Presentation of Enhanced Water Monitoring Results (DO) at Ex-WPCWA SE

- South-eastern corners of ex-Public Cargo Works Area





# Appendix 5.4a

Additional Dissolved Oxygen Monitoring Results

Location: Station A
Coordinate: 835468E, 815857N

Date	Time	Weater Condition		Sampling Depth m		Water Temperature  °C  Value   Average			pH -			Salinity ppt			DO Saturation %			DO mg/L		
			- 11			Value		Va	lue	Average	Va	lue	Average	Va	lue	Average	Va	lue	Average	
29-Aug-12	-		Surface	ı	-	-	-	-	-	-	-	-	1	i	1	ı	1	-	-	
	17:25	Fine	Middle	1.5	28.10	28.10	28.10	7.80	7.80	7.80	30.19	30.19	30.19	65.5	64.9	65.20	4.31	4.20	4.26	
	-		Bottom	1	-	-	-	-	-	-	-	-	1	1	-	-	-	-	-	
	18:52		Surface	1.0	28.60	28.60	28.60	7.66	7.66	7.66	27.70	27.70	27.70	54.5	54.3	54.40	3.42	3.40	3.41	
05-Sep-12	-	Fine	Middle	-	-	-	-	-	-	-	-	-	-	-	-	-	-	-	-	
	18:55		Bottom	4.0	28.70	28.70	28.70	7.71	7.71	7.71	28.68	28.68	28.68	55.4	55.1	55.25	3.65	3.61	3.63	
	16:30		Surface	1.0	29.70	29.70	29.70	8.00	7.99	8.00	27.63	27.63	27.63	75.1	75.3	75.20	4.92	4.93	4.93	
12-Sep-12	-	Sunny	Middle	-	-	-	-	-	-	-	-	-	-	-	-	-	-	-	-	
	16:34		Bottom	3.0	29.30	29.30	29.30	7.87	7.87	7.87	28.04	28.04	28.04	71.2	72.5	71.85	4.73	4.77	4.75	
	20:00		Surface	1.0	27.70	27.70	27.70	7.69	7.69	7.69	29.43	29.47	29.45	39.9	40.7	40.30	2.66	2.71	2.69	
19-Sep-12	-	Fine	Middle	-	-	-	-	-	-	-	-	-	-	-	-	-	-	-	-	
	20:07		Bottom	3.0	27.70	27.70	27.70	7.71	7.71	7.71	30.12	30.10	30.11	40.4	40.6	40.50	2.69	2.70	2.70	
	16:25		Surface	1.0	28.40	28.40	28.40	7.78	7.78	7.78	31.09	31.09	31.09	64.7	64.0	64.35	4.24	4.20	4.22	
26-Sep-12	-	Cloudy	Middle	-	-	-	-	-	_	-	-	-	-	-	-	-	-	-	-	
	16:27		Bottom	3.0	28.20	28.20	28.20	7.77	7.77	7.77	31.25	31.25	31.25	63.2	63.2	63.20	4.14	4.14	4.14	

Location: Station B
Coordinate: 835572E, 815961N

Date	Time	Weater Condition	Samplin		Wat	er Temp °C	erature		pH -			Salinit	у	DO Saturation				DO mg/L		
			11	m		Value		Value		Average	Value Average		Value		Average	Value		Average		
29-Aug-12	17:15		Surface	1.0	28.00	28.00	28.00	7.83	7.83	7.83	30.15	30.15	30.15	68.4	67.1	67.75	4.51	4.44	4.48	
	17:17	Fine	Middle	5.0	27.90	27.90	27.90	7.80	7.80	7.80	30.37	30.37	30.37	60.8	60.9	60.85	4.05	4.05	4.05	
	17:19		Bottom	9.0	27.60	27.60	27.60	7.80	7.80	7.80	30.39	30.39	30.39	59.5	59.8	59.65	3.96	3.98	3.97	
05-Sep-12	18:44		Surface	1.0	28.20	28.20	28.20	7.75	7.75	7.75	28.40	28.42	28.41	63.0	63.5	63.25	4.19	4.23	4.21	
	18:47	Fine	Middle	5.5	28.20	28.20	28.20	7.75	7.75	7.75	28.37	28.37	28.37	61.7	62.0	61.85	4.11	4.13	4.12	
	18:50		Bottom	10.0	28.20	28.20	28.20	7.75	7.75	7.75	28.41	28.41	28.41	62.5	62.2	62.35	4.16	4.14	4.15	
	16:21		Surface	1.0	29.20	29.20	29.20	7.97	7.97	7.97	28.02	28.02	28.02	91.2	91.5	91.35	5.98	6.00	5.99	
12-Sep-12	16:23	Sunny	Middle	5.0	29.10	29.10	29.10	7.89	7.88	7.89	28.22	28.22	28.22	65.8	66.0	65.90	4.34	4.35	4.35	
	16:25		Bottom	9.0	28.90	28.90	28.90	7.87	7.87	7.87	28.29	28.29	28.29	58.3	55.1	56.70	3.81	5.64	4.73	
	19:50		Surface	1.0	27.30	27.30	27.30	7.74	7.74	7.74	30.08	30.08	30.08	45.2	44.4	44.80	3.04	2.96	3.00	
19-Sep-12	19:53	Fine	Middle	5.0	27.60	27.60	27.60	7.74	7.74	7.74	30.09	30.09	30.09	43.7	44.0	43.85	2.91	2.94	2.93	
	19:57		Bottom	9.0	27.70	27.70	27.70	7.74	7.74	7.74	30.11	30.11	30.11	43.9	44.0	43.95	2.92	2.93	2.93	
	16:17		Surface	1.0	28.30	28.30	28.30	7.79	7.79	7.79	31.29	31.29	31.29	63.3	63.5	63.40	4.14	4.15	4.15	
26-Sep-12	16:18	Cloudy	Middle	5.0	28.20	28.20	28.20	7.78	7.78	7.78	31.43	31.43	31.43	68.7	68.8	68.75	4.49	4.50	4.50	
	16:19		Bottom	9.0	28.20	28.20	28.20	7.79	7.79	7.79	31.48	31.48	31.48	65.1	65.0	65.05	4.27	4.26	4.27	

Location: Station C
Coordinate: 835659E, 816271N

Date	Time	Weater Condition	Samplin	3 -1	Wat	er Temp °C			pH -			Salinit ppt	у		O Satur %	ation		DO mg/L	
					Va	lue	Average	Va	lue	Average	Va	lue	Average	Va	lue	Average	Va	lue	Average
	17:06		Surface	1.0	28.00	28.00	28.00	8.07	8.07	8.07	30.15	30.15	30.15	72.8	71.9	72.35	4.82	4.50	4.66
29-Aug-12	17:08	Fine	Middle	6.5	27.80	27.80	27.80	7.85	7.85	7.85	30.20	30.20	30.20	65.3	64.5	64.90	3.54	3.43	3.49
	17:10		Bottom	12.0	27.60	27.60	27.60	7.82	7.82	7.82	30.25	30.25	30.25	60.8	61.9	61.35	4.06	4.12	4.09
	18:34		Surface	1.0	28.30	28.30	28.30	7.75	7.75	7.75	28.36	28.36	28.36	60.1	59.6	59.85	4.03	3.98	4.01
05-Sep-12	18:36	Fine	Middle	7.0	28.20	28.20	28.20	7.80	7.80	7.80	28.46	28.46	28.46	55.2	54.9	55.05	3.68	3.65	3.67
	18:40		Bottom	13.0	28.10	28.10	28.10	7.72	7.72	7.72	28.63	28.63	28.63	52.5	52.2	52.35	3.55	3.48	3.52
	16:15		Surface	1.0	29.30	29.30	29.30	7.90	7.90	7.90	28.05	28.05	28.05	77.5	76.8	77.15	5.03	5.00	5.02
12-Sep-12	16:17	Sunny	Middle	6.0	29.10	29.10	29.10	7.91	7.91	7.91	28.10	28.10	28.10	75.2	74.3	74.75	4.96	4.90	4.93
	16:19		Bottom	11.0	28.70	28.70	28.70	7.86	7.86	7.86	28.28	28.28	28.28	66.2	66.5	66.35	4.38	4.40	4.39
	19:35		Surface	1.0	27.60	27.60	27.60	7.80	7.80	7.80	30.09	30.08	30.09	45.6	45.5	45.55	3.04	3.03	3.04
19-Sep-12	19:38	Fine	Middle	6.5	27.60	27.60	27.60	7.77	7.77	7.77	30.08	30.08	30.08	43.6	43.4	43.50	2.92	2.91	2.92
	19:41		Bottom	12.0	27.60	27.60	27.60	7.78	7.78	7.78	30.09	30.09	30.09	43.6	44.1	43.85	2.92	2.97	2.95
	16:14		Surface	1.0	27.20	27.20	27.20	7.76	7.76	7.76	31.45	31.45	31.45	62.4	62.5	62.45	4.10	4.11	4.11
26-Sep-12	16:15	Cloudy	Middle	6.5	27.80	27.80	27.80	7.78	7.78	7.78	31.54	31.54	31.54	61.1	60.9	61.00	4.01	4.00	4.01
	16:16		Bottom	12.0	28.00	28.00	28.00	7.78	7.78	7.78	31.55	31.55	31.55	61.2	61.1	61.15	4.02	4.01	4.02

Location: Station A
Coordinate: 835468E, 815857N

Date	Time	Weater Condition	'	g Depth	Wat	Water Temperature °C		pH -		Salinity ppt		DO Saturation		DO mg/L					
			n	n	Va	llue	Average	Va	llue	Average	Va	ılue	Average	Va	lue	Average	Va	alue	Average
	10:12		Surface	1.0	27.60	27.60	27.60	7.81	7.81	7.81	29.20	29.20	29.20	61.8	62.6	62.20	4.13	4.18	4.16
29-Aug-12	-	Fine	Middle	ı	-	-	-	-	-	-	-	-	-	-	-	-	1	-	-
	10:14		Bottom	3.0	27.60	27.60	27.60	7.79	7.79	7.79	29.44	29.44	29.44	61.3	62.0	61.65	4.14	4.16	4.15
	-		Surface	1	-	-	-	1	-	-	-	-	-	1	1	-	-	-	-
05-Sep-12	15:16	Fine	Middle	1.5	28.40	28.40	28.40	7.72	7.72	7.72	28.38	28.38	28.38	51.4	50.1	50.75	3.41	3.33	3.37
	-		Bottom	-	-	-	-	-	-	-	-	-	-	-	-	-	-	-	-
	10:10		Surface	1.0	28.80	28.80	28.80	7.97	7.97	7.97	27.92	27.92	27.92	57.1	55.2	56.15	3.71	3.63	3.67
12-Sep-12	10:12	Fine	Middle	6.5	28.70	28.70	28.70	7.88	7.88	7.88	27.49	27.49	27.49	55.3	50.6	52.95	3.66	3.35	3.51
	10:14		Bottom	12.0	28.70	28.70	28.70	7.84	7.84	7.84	28.02	28.02	28.02	63.0	63.7	63.35	4.17	4.21	4.19
	-		Surface	-	-	-	-	-	-	-	-	-	-	-	-	-	-	-	-
19-Sep-12	15:14	Fine	Middle	1.5	27.40	27.40	27.40	7.63	7.63	7.63	27.78	27.78	27.78	40.9	41.0	40.95	2.78	2.79	2.79
	-		Bottom	-	-	-	-	-	-	-	-	-	-	-	-	-	-	-	-
	10:32		Surface	1.0	28.30	28.30	28.30	5.28	5.28	5.28	30.23	30.23	30.23	51.6	52.3	51.95	3.40	3.45	3.43
26-Sep-12	-	Cloudy	Middle	-	-	-	-	-	-	-	-	-	-	-	-	-	-	-	-
	10:34		Bottom	3.0	28.20	28.20	28.20	5.30	5.30	5.30	31.67	31.67	31.67	42.3	43.6	42.95	2.77	2.86	2.82

Location: Station B
Coordinate: 835572E, 815961N

Date	Time	Weater Condition		ng Depth	Wat	er Temp °C	perature		pH -			Salini	ty	D	O Satur %	ration		DO mg/L	
			n	n	Va	llue	Average	Va	llue	Average	Va	alue	Average	Va	lue	Average	Va	alue	Average
	10:06		Surface	1.0	27.40	27.40	27.40	7.83	7.83	7.83	30.33	30.33	30.33	72.4	72.6	72.50	4.84	4.85	4.85
29-Aug-12	10:07	Fine	Middle	5.5	27.30	27.30	27.30	7.83	7.83	7.83	30.22	30.22	30.22	71.1	70.7	70.90	4.75	4.70	4.73
	10:08		Bottom	10.0	27.40	27.40	27.40	7.83	7.83	7.83	30.22	30.22	30.22	70.1	70.1	70.10	4.69	4.67	4.68
	15:12		Surface	1.0	28.50	28.50	28.50	7.77	7.77	7.77	28.56	28.56	28.56	59.8	59.5	59.68	3.96	3.94	3.95
05-Sep-12	15:13	Fine	Middle	5.0	28.30	28.30	28.30	7.75	7.75	7.75	28.72	28.72	28.72	60.6	60.7	60.65	4.02	4.03	4.03
	15:14		Bottom	9.0	28.20	28.20	28.20	7.75	7.75	7.75	28.76	28.76	28.76	59.8	60.0	59.90	3.97	3.98	3.98
	10:20		Surface	1.0	29.00	29.00	29.00	7.82	7.82	7.82	28.22	28.22	28.22	62.5	63.2	62.85	4.10	4.15	4.13
12-Sep-12	10:22	Fine	Middle	5.0	28.80	28.80	28.80	7.83	7.83	7.83	28.20	28.20	28.20	62.7	62.0	62.35	4.13	4.09	4.11
	10:25		Bottom	9.0	28.80	28.80	28.80	7.83	7.83	7.83	28.20	28.20	28.20	62.9	62.8	62.85	4.15	4.14	4.15
	15:09		Surface	1.0	27.60	27.60	27.60	7.74	7.74	7.74	30.17	30.17	30.17	54.8	54.4	54.60	3.68	3.63	3.66
19-Sep-12	15:11	Fine	Middle	6.0	27.70	27.70	27.70	7.73	7.73	7.73	30.18	30.18	30.18	54.2	54.6	54.40	3.91	3.61	3.76
	15:14		Bottom	10.0	27.70	27.70	27.70	7.72	7.73	7.73	30.18	30.18	30.18	54.4	54.2	54.30	3.62	3.61	3.62
	10:25		Surface	1.0	28.00	28.00	28.00	5.87	5.87	5.87	31.65	31.65	31.65	59.2	59.0	59.10	3.89	3.87	3.88
26-Sep-12	10:26	Cloudy	Middle	5.0	28.00	28.00	28.00	5.53	5.53	5.53	31.66	31.66	31.66	58.9	59.1	59.00	3.86	3.85	3.86
	10:27		Bottom	9.0	28.00	28.00	28.00	5.10	5.10	5.10	31.66	31.66	31.66	57.7	57.5	57.60	3.78	3.77	3.78

Location: Station C
Coordinate: 835659E, 816271N

Date	Time	Weater Condition		g Depth	Water Temperature °C		pH -		Salinity ppt		DO Saturation		DO mg/L						
			n	n	Va	llue	Average	Va	llue	Average	Va	ılue	Average	Va	llue	Average	Va	lue	Average
	9:58		Surface	1.0	27.40	27.40	27.40	7.84	7.84	7.84	30.44	30.44	30.44	73.1	72.8	72.95	4.88	4.85	4.87
29-Aug-12	9:59	Fine	Middle	7.0	27.40	27.40	27.40	7.83	7.83	7.83	30.46	30.46	30.46	70.3	69.9	70.10	4.69	4.66	4.68
	10:00		Bottom	13.0	27.20	27.20	27.20	7.83	7.83	7.83	30.06	30.06	30.06	71.5	72.2	71.85	4.77	4.83	4.80
	15:05		Surface	1.0	28.20	28.20	28.20	7.76	7.76	7.76	28.48	28.48	28.48	65.9	61.8	63.85	4.39	4.11	4.25
05-Sep-12	15:07	Fine	Middle	7.0	28.10	28.10	28.10	7.75	7.75	7.75	28.60	28.60	28.60	59.3	60.0	59.65	3.95	4.00	3.98
	15:08		Bottom	13.0	28.20	28.20	28.20	7.77	7.77	7.77	28.67	28.67	28.67	59.0	59.4	59.20	3.92	3.96	3.94
	10:30		Surface	1.0	29.20	29.20	29.20	7.79	7.79	7.79	28.09	28.09	28.09	58.1	57.1	57.60	3.81	3.75	3.78
12-Sep-12	-	Fine	Middle	-	-	-	-	-	-	-	-	-	-	-	-	-	-	-	-
	10:32		Bottom	3.0	29.10	29.10	29.10	7.78	7.78	7.78	28.20	28.20	28.20	59.9	59.2	59.55	3.93	3.90	3.92
	15:01		Surface	1.0	27.40	27.40	27.40	7.82	7.82	7.82	30.14	30.14	30.14	56.8	56.5	56.65	3.82	3.79	3.81
19-Sep-12	15:04	Fine	Middle	7.0	27.40	27.40	27.40	7.75	7.75	7.75	30.14	30.14	30.14	57.7	57.3	57.50	3.87	3.84	3.86
	15:07		Bottom	13.0	27.40	27.40	27.40	7.75	7.75	7.75	30.15	30.15	30.15	57.3	57.2	57.25	3.84	3.83	3.84
	10:18		Surface	1.0	28.00	28.00	28.00	5.87	5.87	5.87	31.55	31.55	31.55	61.3	60.6	60.95	4.03	3.98	4.01
26-Sep-12	10:19	Cloudy	Middle	6.5	28.00	28.00	28.00	7.86	7.86	7.86	31.55	31.55	31.55	60.7	60.5	60.60	3.99	3.97	3.98
	10:20		Bottom	12.0	28.00	28.00	28.00	6.11	6.11	6.11	31.61	31.61	31.61	58.8	58.7	58.75	3.86	3.85	3.86

## Appendix 5.5

Real-time Noise Monitoring Results and Graphical Presentations

## Appendix 6.1

**Event Action Plans** 

### **Event/Action Plan for Construction Noise**

EVENT		AG	CTION	
	ET	IEC	ER	CONTRACTOR
Action Level being exceeded	<ol> <li>Notify ER, IEC and Contractor;</li> <li>Carry out investigation;</li> <li>Report the results of investigation to the IEC, ER and Contractor;</li> <li>Discuss with the IEC and Contractor on remedial measures required;</li> <li>Increase monitoring frequency to check mitigation effectiveness.</li> <li>(The above actions should be taken within 2 working days after the exceedance is identified)</li> </ol>	1. Review the investigation results submitted by the ET; 2. Review the proposed remedial measures by the Contractor and advise the ER accordingly; 3. Advise the ER on the effectiveness of the proposed remedial measures.  (The above actions should be taken within 2 working days after the exceedance is identified)	<ol> <li>Confirm receipt of notification of failure in writing;</li> <li>Notify Contractor;</li> <li>In consolidation with the IEC, agree with the Contractor on the remedial measures to be implemented;</li> <li>Supervise the implementation of remedial measures.</li> <li>(The above actions should be taken within 2 working days after the exceedance is identified)</li> </ol>	Submit noise mitigation proposals to IEC and ER;     Implement noise mitigation proposals.     (The above actions should be taken within 2 working days after the exceedance is identified)

am	Lam Geotechnics Limit

EVENT		AC	CTION	
	ET	IEC	ER	CONTRACTOR
Limit Level being exceeded	<ol> <li>Inform IEC, ER, Contractor and EPD;</li> <li>Repeat measurements to confirm findings;</li> <li>Increase monitoring frequency;</li> <li>4. Identify source and investigate the cause of exceedance;</li> <li>5. Carry out analysis of Contractor's working procedures;</li> <li>6. Discuss with the IEC, Contractor and ER on remedial measures required;</li> <li>Assess effectiveness of Contractor's remedial actions and keep IEC, EPD and ER informed of the results;</li> <li>If exceedance stops, cease additional monitoring.</li> <li>(The above actions should be taken within 2 working days after the exceedance is identified)</li> </ol>	Discuss amongst ER, ET, and Contractor on the potential remedial actions;     Review Contractor's remedial actions whenever necessary to assure their effectiveness and advise the ER accordingly.  (The above actions should be taken within 2 working days after the exceedance is identified)	<ol> <li>Confirm receipt of notification of failure in writing;</li> <li>Notify Contractor;</li> <li>In consolidation with the IEC, agree with the Contractor on the remedial measures to be implemented;</li> <li>Supervise the implementation of remedial measures;</li> <li>If exceedance continues, consider stopping the Contractor to continue working on that portion of work which causes the exceedance until the exceedance is abated.</li> <li>The above actions should be taken within 2 working days after the exceedance is identified)</li> </ol>	<ol> <li>Take immediate action to avoid further exceedance;</li> <li>Submit proposals for remedial actions to IEC and ER within 3 working days of notification;</li> <li>Implement the agreed proposals;</li> <li>Submit further proposal if problem still not under control;</li> <li>Stop the relevant portion of works as instructed by the ER until the exceedance is abated.</li> <li>(The above actions should be taken within 2 working days after the exceedance is identified)</li> </ol>



**Event / Action Plan for Construction Air Quality** 

EVENT		ACTION		
EVENI	ET	IEC	ER	CONTRACTOR
ACTION LEVEL				
Exceedance for one sample	Identify source, investigate the causes of exceedance and propose remedial measures;     Inform IEC and ER;     Repeat measurement to confirm finding;     Increase monitoring frequency to daily.  (The above actions should be taken within 2 working days after the exceedance is identified)	Check monitoring data submitted by ET;     Check Contractor's working method.  (The above actions should be taken within 2 working days after the exceedance is identified)	Notify Contractor. (The above actions should be taken within 2 working days after the exceedance is identified)	Rectify any unacceptable practice;     Amend working methods if appropriate. (The above actions should be taken within 2 working days after the exceedance is identified)
2. Exceedance for two or more consecutive samples	Identify source;     Inform IEC and ER;     Advise the ER on the effectiveness of the proposed remedial measures;     Repeat measurements to confirm findings;     Increase monitoring frequency to daily;     Discuss with IEC and Contractor on remedial actions required;     If exceedance continues, arrange meeting with IEC and ER;     If exceedance stops, cease additional monitoring. (The above actions should be taken within 2 working days after the exceedance is identified)	Check monitoring data submitted by ET;     Check Contractor's working method;     Discuss with ET and Contractor on possible remedial measures;     Advise the ET on the effectiveness of the proposed remedial measures;     Supervise Implementation of remedial measures.  (The above actions should be taken within 2 working days after the exceedance is identified)	Confirm receipt of notification of failure in writing;     Notify Contractor;     Ensure remedial measures properly implemented.  (The above actions should be taken within 2 working days after the exceedance is identified)	Submit proposals for remedial to ER within 3 working days of notification;     Implement the agreed proposals;     Amend proposal if appropriate.  (The above actions should be taken within 2 working days after the exceedance is identified)
LIMIT LEVEL			1	I
Exceedance for one sample	Identify source, investigate the causes of exceedance and propose remedial measures;     Inform ER, Contractor and EPD;     Repeat measurement to confirm finding;     Increase monitoring frequency to daily;     Assess effectiveness of Contractor's remedial actions and keep IEC, EPD and ER informed of the results.  (The above actions should be taken within 2 working days after the exceedance is identified)	Check monitoring data submitted by ET;     Check Contractor's working method;     Discuss with ET and Contractor on possible remedial measures;     Advise the ER on the effectiveness of the proposed remedial measures;     Supervise implementation of remedial measures.  (The above actions should be taken within 2 working days after the exceedance is identified)	Confirm receipt of notification of failure in writing;     Notify Contractor;     Ensure remedial measures properly implemented.  (The above actions should be taken within 2 working days after the exceedance is identified)	Take immediate action to avoid further exceedance;     Submit proposals for remedial actions to IEC within 3 working days of notification 3. Implement the agreed proposals;     Amend proposal if appropriate. (The above actions should be taken within 2 working days after the exceedance is identified)
Exceedance for two or more consecutive samples	Notify IEC, ER, Contractor and EPD;     Identify source;     Repeat measurement to confirm findings;     Increase monitoring frequency to daily;     Carry out analysis of Contractor's working procedures to determine possible mitigation to be implemented;     Arrange meeting with IEC and ER to discuss the remedial actions to be taken;     Assess effectiveness of Contractor's remedial actions and keep IEC, EPD and ER informed of the results;     If exceedance stops, cease additional monitoring. (The above actions should be taken within 2 working days after the exceedance is identified)	Discuss amongst ER, ET, and Contractor on the potential remedial actions;     Review Contractor's remedial actions whenever necessary to assure their effectiveness and advise the ER accordingly;     Supervise the implementation of remedial measures.	Confirm receipt of notification of failure in writing;     Notify Contractor;     In consolidation with the IEC, agree with the Contractor on the remedial measures to be implemented;     Ensure remedial measures properly implemented;     If exceedance continues, consider what portion of the work is responsible and instruct the Contractor to stop that portion of work until the exceedance is abated. (The above actions should be taken within 2 working days after the exceedance is identified)	Take immediate action to avoid further exceedance;     Submit proposals for remedial actions to IEC within 3 working days of notification and IEC within 3 morking days of notification structure.  Resubmit proposals if problem still not under control;  Stop the relevant portion of works as determined by the ER until the exceedance is abated. (The above actions should be taken within 2 working days after the exceedance is identified)



**Event and Action Plan for Marine Water Quality** 

EVENT		ACTION										
	ET	IEC	ER	CONTRACTOR								
Action level being exceeded by one sampling day	Repeat in-situ measurement to confirm findings; Identify source(s) of impact; Inform IEC and Contractor; Check monitoring data, all plant, equipment and Contractor's working methods; Discuss mitigation measures with IEC and Contractor; (The above actions should be taken within 1 working day after the exceedance is identified) Repeat measurement on next day of exceedance.	Discuss with ET and Contractor on the mitigation measures; Review proposals on mitigation measures submitted by Contractor and advise the ER accordingly; Assess the effectiveness of the implemented mitigation measures. (The above actions should be taken within 1 working day after the exceedance is identified)	Discuss with IEC on the proposed mitigation measures; Make agreement on the mitigation measures to be implemented. (The above actions should be taken within 1 working day after the exceedance is identified)	Inform the ER and confirm notification of the non-compliance in writing; Rectify unacceptable practice; Check all plant and equipment; Consider changes of working methods; Discuss with ET and IEC and propose mitigation measures to IEC and ER; Implement the agreed mitigation measures. (The above actions should be taken within 1 working day after the exceedance is identified)								
Action level being exceeded by more than one consecutive sampling days	Identify source(s) of impact; Inform IEC and Contractor; Check monitoring data, all plant, equipment and Contractor's working methods; Discuss mitigation measures with IEC and Contractor; Ensure mitigation measures are implemented; Prepare to increase the monitoring frequency to daily; (The above actions should be taken within 1 working day after the exceedance is identified) Repeat measurement on next working day of exceedance.	Discuss with ET and Contractor on the mitigation measures; Review proposals on mitigation measures submitted by Contractor and advise the ER accordingly; Assess the effectiveness of the implemented mitigation measures. (The above actions should be taken within 1 working day after the exceedance is identified)	Discuss with IEC on the proposed mitigation measures; Make agreement on the mitigation measures to be implemented; Assess the effectiveness of the implemented mitigation measures. (The above actions should be taken within 1 working day after the exceedance is identified)	Inform the Engineer and confirm notification of the non-compliance in writing; Rectify unacceptable practice; Check all plant and equipment; Consider changes of working methods; Discuss with ET and IEC and propose mitigation measures to IEC and ER within 3 working days; Implement the agreed mitigation measures. (The above actions should be taken within 1 working day after the exceedance is identified)								

EVENT		ACTION								
	ET	IEC	ER	CONTRACTOR						
Limit level being exceeded by one sampling day	Repeat in-situ measurement to confirm findings; Identify source(s) of impact; Inform IEC, contractor and EPD; Check monitoring data, all plant, equipment and Contractor's working methods; Discuss mitigation measures with IEC, ER and Contractor; Ensure mitigation measures are implemented; Increase the monitoring frequency to daily until no exceedance of Limit level. (The above actions should be taken within 1 working day after the exceedance is identified)	Discuss with ET and Contractor on the mitigation measures; Review proposals on mitigation measures submitted by Contractor and advise the ER accordingly; Assess the effectiveness of the implemented mitigation measures. (The above actions should be taken within 1 working day after the exceedance is identified)	Discuss with IEC, ET and Contractor on the proposed mitigation measures; Request Contractor to critically review the working methods; Make agreement on the mitigation measures to be implemented; Assess the effectiveness of the implemented mitigation measures. (The above actions should be taken within 1 working day after the exceedance is identified)	Inform the Engineer and confirm notification of the non-compliance in writing; Rectify unacceptable practice; Check all plant and equipment; Consider changes of working methods; Discuss with ET, IEC and ER and propose mitigation measures to IEC and ER within 3 working days; Implement the agreed mitigation measures. (The above actions should be taken within 1 working day after the exceedance is identified)						
Limit level being exceeded by more than one consecutive sampling days	Identify source(s) of impact; Inform IEC, contractor and EPD; Check monitoring data, all plant, equipment and Contractor's working methods; Discuss mitigation measures with IEC, ER and Contractor; Ensure mitigation measures are implemented; Increase the monitoring frequency to daily until no exceedance of Limit level for two consecutive days. (The above actions should be taken within 1 working day after the exceedance is identified)	Discuss with ET and Contractor on the mitigation measures; Review proposals on mitigation measures submitted by Contractor and advise the ER accordingly; Assess the effectiveness of the implemented mitigation measures. (The above actions should be taken within 1 working day after the exceedance is identified)	Discuss with IEC, ET and Contractor on the proposed mitigation measures; Request Contractor to critically review the working methods; Make agreement on the mitigation measures to be implemented; Assess the effectiveness of the implemented mitigation measures; Consider and instruct, if necessary, the Contractor to slow down or to stop all or part of the marine work until no exceedance of Limit level. (The above actions should be taken within 1 working day after the exceedance is identified)	Inform the ER and confirm notification of the non-compliance in writing; Rectify unacceptable practice; Check all plant and equipment; Consider changes of working methods; Discuss with ET, IEC and ER and propose mitigation measures to IEC and ER within 3working days; Implement the agreed mitigation measures; As directed by the Engineer, to slow down or to stop all or part of the marine work or construction activities. (The above actions should be taken within 1 working day after the exceedance is identified)						

### **Event and Action Plan for Odour Patrol**

Event		ACTION
	Person-in-charge of Odour Monitoring	Implementation Agent Identified by CEDD
Action Level		
Exceedance of Action Level	Identify source/reason of exceedance;     Repeat odour patrol to confirm finding.	<ol> <li>Carry out investigation to identify the source/reason of exceedance;</li> <li>Rectify any unacceptable practice</li> <li>Implement more mitigation measures if necessary;</li> <li>Inform EPD or MD if exceedance is considered to be caused by expedient connections or floating debris.</li> </ol>
Limit Level		· · ·
Exceedance of Limit Level	1. Identify source / reason of exceedance; 2. Repeat odour patrol to confirm findings; 3. Increase odour patrol frequency; 4. If exceedance stops, cease additional odour patrol.	<ol> <li>Carry out investigation to identify the source/reason of exceedance. Investigation shall be completed within 2 weeks;</li> <li>Rectify any unacceptable practice;</li> <li>Formulate remedial actions;</li> <li>Ensure remedial actions properly implemented;</li> <li>If exceedance continues, consider what more/enhanced mitigation measures shall be implemented;</li> <li>Inform EPD or MD if exceedance is considered to be caused by expedient connections or floating debris.</li> </ol>

## Appendix 6.2

Summary for Notification of Exceedance



Ref. No.	Date	Time	Location	Construction Noise Level	Unit	Action Level	Limit Level	Follow-up action	
X_10N098	4-Sep-12	15:39	M6 - HK baptist Church henrietta Secondary School	72	Leq(30-min)	when one documented complaint was received.	70	Possible reason:	No construction activity and traffic nearby was observed during monitoring.  Traffic noise contributed as a major noise source during monitoring.
						Toolived.		Action taken / to be taken:	Reviewed the trend of noise measurement results and analysis of contractor's working procedure. Review the basline noise level at this monitoring station.
								Remarks / Other Obs:	No construction work for Contract no. HY/2009/19 was conducted during the measurement; it is concluded that the exceedance was not due to the Project but to traffic noise nearby.
X_10N099	20-Sep-12	15:10	M6 - HK baptist Church henrietta Secondary School	72	Leq(30-min)	when one documented complaint was		Possible reason:	Bored piling and drilling activities and traffic nearby were observed during monitoring. Traffic noise contributed as a major noise source during monitoring.
								Action taken / to be taken:	Reviewed the trend of noise measurement results and analysis of contractor's working procedure. Review the basline noise level at this monitoring station.
								Remarks / Other Obs:	Although bored piling and drilling activities for Contract no. HY/2009/19 were conducted during the measurement, it was observed that traffic noise was a major noise source during monitoring; it is concluded that the exceedance was not due to the Project but to traffic noise nearby.
X_10N100	27-Sep-12	14:10	M6 - HK baptist Church henrietta Secondary School	71	Leq(30-min)	when one documented complaint was received.		Possible reason:	No construction activity and traffic nearby was observed during monitoring.  Traffic noise contributed as a major noise source during monitoring.
								Action taken / to be taken:	Reviewed the trend of noise measurement results and analysis of contractor's working procedure. Review the basline noise level at this monitoring station.
								Remarks / Other Obs:	No construction work for Contract no. HY/2009/19 was conducted during the measurement; it is concluded that the exceedance was not due to the Project but to traffic noise nearby.

Ref no.	Date	Tidal	Location	Parameters (Unit	Measure A	ction Leve Lin	nit Level Follow-up action	
X 10C412 2	29-Aug-12	Mid-Flood	C9	DO(mg/L) Turbidity	5.07 17.35	3.02 11.35	2.44 Possible reason: 12.71 Action taken / to be taken:	Accumulation of particles discharged from outfalls near monitoring station Immediate repeated measurements had conducted to confirm the exceedance. Checking with the contractor marine work activities on 29 Aug 12, there was no marine work conducted on that day.
				SS	16.50	18.42	27.54 Remarks / Other Obs:	No further exceedance was recorded in the next consecutive monitoring. In view that no marine work was conducted on that day, the exceedance was considered to be caused from the accumulation of particles discharged from outfalls near monitoring station and not related to Project works.
X 10C413 2	29-Aug-12	Mid-Flood	C8	DO(mg/L)	5.05	3.02	2.44 Possible reason:	Accumulation of particles discharged from outfalls near monitoring station
				Turbidity	9.17	11.35	12.71 Action taken / to be taken:	Checking with the contractor marine work activities on 29 Aug 12, there was no marine work conducted on that day.
				SS	22.00	18.42	27.54 Remarks / Other Obs:	In view that no marine work was conducted on that day, the exceedance was considered to be caused from the accumulation of particles discharged from outfalls near monitoring station and not related to Project works.
X 10C414 3	31-Aug-12	Mid-Ebb	C8	DO(mg/L) Turbidity	4.85 16.15	3.02 11.35	2.44 Possible reason: 12.71 Action taken / to be taken:	Accumulation of particles discharged from outfalls near monitoring station Immediate repeated measurements had conducted to confirm the exceedance. Checking with the contractor marine work activities on 31 Aug 12, installation of permanent casing was conducted on that day.
				SS	7.00	18.42	27.54 Remarks / Other Obs:	No further exceedance was recorded in the next consecutive monitoring. In view that no major marine work affected water quality was conducted on that day, the exceedance was considered to be caused from the accumulation of particles discharged from outfalls near monitoring station and not related to Project works
X_10C415 3	3-Sep-12	Mid-Flood	C4w	DO(mg/L)	2.61	3.02	2.44 Possible reason:	Natural variation or changes of water quality in the vicinity of the water quality monitoring station
				Turbidity	1.86	11.35	12.71 Action taken / to be taken:	Immediate repeated measurements had conducted to confirm the exceedance. No odour nuisance was detected during monitoring. Confirmed with the contractor marine work activities on 3 Sep 12, no work was conducted on that day. Checking with the Contractor and RSS daily records, the silt screen and silt curtain were in proper condition.
				SS	<2	18.42	27.54 Remarks / Other Obs:	No further DO exceedance was recorded in the next consecutive monitoring. In view that no marine work and no odour was detected during monitoring, it was considered not related to Project works.
X 10C416 3	3-Sep-12	Mid-Ebb	C4w	DO(mg/L) Turbidity	2.63 3.91	3.02 11.35	2.44 Possible reason: 12.71 Action taken / to be taken:	Possible in relation to the low flow and low water depth during ebb tid- Immediate repeated measurements had conducted to confirm the exceedance. No odour nuisance was detected during monitoring. Confirmed with the contractor marine work activities on 3 Sep 12, no work was conducted on that day. Checking with the Contractor and RSS daily records, the silt screen and silt curtain were in proper condition.
				SS	4.50	18.42	27.54 Remarks / Other Obs:	No further DO exceedance was recorded in the next consecutive monitoring. In view that no marine work and no odour was detected during monitoring, it was considered not related to Project works.
X_10C417 3	3-Sep-12	Mid-Flood	C3	DO(mg/L)	2.45	3.02	2.44 Possible reason:	Accumulation of floating debris near to the intake was observed during water monitoring.
				Turbidity	2.20	11.35	12.71 Action taken / to be taken:	Immediate repeated measurements had conducted to confirm the exceedance. No Odour nuisance was detected during monitoring. Checking with the contractor marine work activities on 3 Sep 12, no work was conducted on that day. Floating debris near to intake was observed during monitoring. Checking with the Contractor and RSS daily records, the silt screen and silt curtain were in proper condition.
				SS	<2	18.42	27.54 Remarks / Other Obs:	No further exceedance was recorded in the next consecutive monitoring. The exceedance was possible in relation to the accumulation of floating debris near to intake. Contractor was reminded the water quality near to the intake should be provided with sufficient inspection and prevent the accumulation of floating rubbish. The exceedance was considered not project related.

1								
Ref no.	Date	Tidal	Location				nit Level Follow-up action	-
X 10C418	10-Sep-12	Mid-Ebb	C4e	DO(mg/L) Turbidity	2.93 3.35	3.02 11.35	2.44 Possible reason: 12.71 Action taken / to be taken:	Possible in relation to the low flow and low water depth during ebb tid- Immediate repeated measurements had conducted to confirm the exceedance. No odour nuisance was detected during monitoring. Confirmed with the contractor marine work activities on 10 Sep 12, no work was conducted on that day. Checking with the Contractor and RSS daily records, the silt screen and silt curtain were in proper condition.
				SS	3.50	18.42	27.54 Remarks / Other Obs:	No further DO exceedance was recorded in the next consecutive monitoring. In view that no marine work and no odour was detected during monitoring, it was considered not related to Project works.
X 10C419	10-Sep-12	Mid-Ebb	С3	DO(mg/L) Turbidity	2.74 2.91	3.02 11.35	2.44 Possible reason: 12.71 Action taken / to be taken:	Possible in relation to the low flow and low water depth during ebb tid- Immediate repeated measurements had conducted to confirm the exceedance. No odour nuisance was detected during monitoring. Confirmed with the contractor marine work activities on 10 Sep 12, no work was conducted on that day. Checking with the Contractor and RSS daily records, the silt screen and silt curtain were in proper condition.
				SS	3.50	18.42	27.54 Remarks / Other Obs:	No further DO exceedance was recorded in the next consecutive monitoring. In view that no marine work and no odour was detected during monitoring, it was considered not related to Project works.
X 10C420	10-Sep-12	Mid-Ebb	C8	DO(mg/L) Turbidity	2.90 5.66	3.02 11.35	2.44 Possible reason: 12.71 Action taken / to be taken:	Accumulation of particles discharged from outfalls near monitoring station Immediate repeated measurements had conducted to confirm the exceedance. Checking with the contractor marine work activities on 10 Sep 12, there was no marine work conducted on that day.
				ss	3.50	18.42	27.54 Remarks / Other Obs:	In view that no marine work was conducted on that day, the exceedance was considered to be caused from the accumulation of particles discharged from outfalls near monitoring station and not related to Project works.
X 10C421	12-Sep-12	Mid-Flood	C8	DO(mg/L) Turbidity	4.60 12.38	3.02 11.35	2.44 Possible reason: 12.71 Action taken / to be taken:	Accumulation of particles discharged from outfalls near monitoring station Immediate repeated measurements had conducted to confirm the exceedance. Checking with the contractor marine work activities on 12 Sep 12, there was no marine work conducted on that day.
				ss	17.00	18.42	27.54 Remarks / Other Obs:	In view that no marine work was conducted on that day, the exceedance was considered to be caused from the accumulation of particles discharged from outfalls near monitoring station and not related to Project works.
V 10C122	10 Con 10	Mid-Flood	CO	DO(ma/L)	3.01	3.02	2.44 Possible reason:	Assumulation of nexticles discharged from outfalls near monitoring station
100422	12-Sep-12	IVIIU-FIOOD	Ca	DO(mg/L) Turbidity	9.45	11.35	12.71 Action taken / to be taken:	Accumulation of particles discharged from outfalls near monitoring station Immediate repeated measurements had conducted to confirm the exceedance. Checking with the contractor marine work activities on 12 Sep 12, there was no marine work conducted on that day.
				SS	11.50	18.42	27.54 Remarks / Other Obs:	In view that no marine work was conducted on that day, the exceedance was considered to be caused from the accumulation of particles discharged from outfalls near monitoring station and not related to Project works.
X 10C423	12-Sep-12	Mid-Ebb	C3	DO(mg/L)	2.43	3.02	2.44 Possible reason:	
								Accumulation of particles and debris in the vicinity of the monitoring statio
				Turbidity	6.36	11.35	12.71 Action taken / to be taken:	Immediate repeated measurements had conducted to confirm the exceedance. No odour nuisance was detected during monitoring. Confirmed with the contractor marine work activities on 12 Sep 12, no work was conducted on that day. Checking with the Contractor and RSS daily records, floating debris was observed within silt screen and the debris was removed after inspection.
				SS	17.00	18.42	27.54 Remarks / Other Obs:	No further DO exceedance was recorded in the next consecutive monitoring. In view that no marine work and no odour was detected during monitoring, the exceedance was possible related to the accumulation of particles and not related to Project works.

Ref no.	Date	Tidal	Location	Parameters (Unit)	Measure	Action Leve Lin	nit Level Follow-up action	
X 10C424	12-Sep-12	Mid-Ebb	C4e	DO(mg/L)	2.91	3.02	2.44 Possible reason:	Possible in relation to the low flow and low water depth during ebb tide
				Turbidity	3.45	11.35	12.71 Action taken / to be	Immediate repeated measurements had conducted to confirm the exceedance.
							taken:	No odour nuisance was detected during monitoring. Confirmed with the contractor marine work activities on 12 Sep 12, no work was conducted on that day. Checking with the Contractor and RSS daily records, the silt screen and silt curtain were in proper condition.
				SS	3.50	18.42	27.54 Remarks / Other Obs:	No further DO exceedance was recorded in the next consecutive monitoring. In view that no marine work and no odour was detected during monitoring, it was considered not related to Project works.
X 10C425	12-Sep-12	Mid-Ebb	C4w	DO(mg/L)	2.74		2.44 Possible reason:	Possible in relation to the low flow and low water depth during ebb tide
				Turbidity	3.69	11.35	12.71 Action taken / to be taken:	Immediate repeated measurements had conducted to confirm the exceedance. No Odour nuisance was detected during monitoring. Confirmed with the contractor marine work activities on 12 Sep 12, no work was conducted on that day. Checking with the Contractor and RSS daily records, the silt screen and silt curtain were in proper condition.
				SS	5.50	18.42	27.54 Remarks / Other Obs:	No further DO exceedance was recorded in the next consecutive monitoring. In view that no marine work and no odour was detected during monitoring, it was considered not related to Project works.

Ref no.	Date	Tidal	Location	Parameters (Un	it) Measure Ad	ction Leve Li	mit Level Follow-up action	
X_10C426	12-Sep-12	Mid-Flood	C5e	DO(mg/L)	3.00	3.02	2.44 Possible reason:	Natural variation or changes of water quality in the vicinity of the water quality monitoring station
				Turbidity	3.89	11.35	12.71 Action taken / to be taken:	Immediate repeated measurements had conducted to confirm the exceedance. No odour nuisance was detected during monitoring. Confirmed with the contractor marine work activities on 12 Sep 12, no work was conducted on that day. Checking with the Contractor and RSS daily records, the silt screen and silt curtain were in proper condition.
				SS	6.00	18.42	27.54 Remarks / Other Obs:	No further DO exceedance was recorded in the next consecutive monitoring. In view that no marine work and no odour was detected during monitoring, it was considered not related to Project works.
X 10C427	12-Sep-12	Mid-Ebb	C7	DO(mg/L) Turbidity	2.87 3.93	3.02 11.35	2.44 Possible reason: 12.71 Action taken / to be taken:	Possible in relation to the low flow and low water depth during ebb tiding Repeated the measurement to confirm the result. Checked with Contractor's works, TS2 seawall construction was conducted on that day. Checked with Contractor inspection's record, the silt screen and silt curtain were in proper condition.
				SS	15.00	18.42	27.54 Remarks / Other Obs:	No further DO exceedance was recorded in the next consecutive monitoring. In view that the silt curtain and silt screen were in proper condition and no dredging work was conducted on that day, the exceedance was considered not related to Project works.
X 10C428	17-Sep-12	Mid-Ebb	C4w	DO(mg/L) Turbidity	2.78 2.31	3.02 11.35	2.44 Possible reason: 12.71 Action taken / to be taken:	Possible in relation to the low flow and low water depth during ebb tid- Immediate repeated measurements had conducted to confirm the exceedance. No Odour nuisance was detected during monitoring. Confirmed with the contractor marine work activities on 17 Sep 12, no work was conducted on that day. Checking with the Contractor and RSS daily records, the silt screen and silt curtain were in proper condition
				ss	<2	18.42	27.54 Remarks / Other Obs:	No further DO exceedance was recorded in the next consecutive monitoring. In view that no marine work and no odour was detected during monitoring, it was considered not related to Project works.
X 10C429	17-Sep-12	Mid-Ebb	C7	DO(mg/L) Turbidity	2.45 1.13	3.02 11.35	2.44 Possible reason: 12.71 Action taken / to be taken:	Accumulation of particles discharged from outfalls near monitoring station Repeated the measurement to confirm the result. Checked with Contractor's works, TS2 seawall construction was conducted on that day. Checked with Contractor inspection's record, the silt screen and silt curtain were in proper condition.
				SS	4.00	18.42	27.54 Remarks / Other Obs:	In view that the silt curtain and silt screen were in proper condition and no dredging work was conducted on that day. The exceedance was possibly to be caused from the accumulation of particles discharged from outfalls near monitoring station and not related to Project works.
X_10C430	19-Sep-12	Mid-Ebb	C7	DO(mg/L)	2.78	3.02	2.44 Possible reason:	Accumulation of particles discharged from outfalls near monitoring station
				Turbidity	2.28	11.35	12.71 Action taken / to be taken:	Repeated the measurement to confirm the result. Checked with Contractor's works, TS2 seawall construction was conducted on that day. Checked with Contractor inspection's record, the silt screen and silt curtain were in proper condition.
				SS	4.00	18.42	27.54 Remarks / Other Obs:	In view that the silt curtain and silt screen were in proper condition and no dredging work was conducted on that day. The exceedance was possibly to be caused from the accumulation of particles discharged from outfalls near monitoring station and not related to Project works.
X_10C431	19-Sep-12	Mid-Ebb	C5e	DO(mg/L)	4.35	3.02	2.44 Possible reason:	Possible in relation to cleaning of screen panels at SHK and Wan Chai WSD Pumping Station was recorded on 19 Sep.
				Turbidity	6.56	11.35	12.71 Action taken / to be taken:	Checking with Contractor's records,no marine work was conducted on that day. Reviewing the results at the monitoing stations nearer than C5e, no exceedance was recorded.  Checking with the Contractor and RSS daily records, the silt screen and silt curtain were in proper condition.
				SS	40.00	18.42	27.54 Remarks / Other Obs:	The exceedances was possibly due to cleaning of screen panels at the pumping station. Materials from the cleaning of screen panels was unavoidably collected during monitoring. The exceedance was considered as not project related.

Ref no.	Date	Tidal	Location	Parameters (Unit)	Measure Act	tion Leve Lin	nit Level Follow-up action	
X_10C432	22-Sep-12	Mid-Flood	C7	DO(mg/L)	2.97	3.02	2.44 Possible reason:	Natural variation or changes of water quality in the vicinity of the water quality monitoring station
				Turbidity	0.59	11.35	12.71 Action taken / to be taken:	Repeated the measurement to confirm the result. Checked with Contractor's works, TS4 seawall foundation work was conducted on that day. Checked with Contractor inspection's record, the silt screen and silt curtain were in proper condition.
				SS	5.50	18.42	27.54 Remarks / Other Obs:	In view that the silt curtain and silt screen were in proper condition and no dredging work was conducted on that day. The exceedance was possibly to be caused from the accumulation of particles discharged from outfalls near monitoring station and not related to Project works.
X_10C434	26-Sep-12	Mid-Flood	C7	DO(mg/L)	2.27	3.02	2.44 Possible reason:	Accumulation of particles discharged from outfalls near monitoring station
				Turbidity	5.21	11.35	12.71 Action taken / to be taken:	Repeated the measurement to confirm the result. Checked with Contractor's works, TS2 seawall construction was conducted on that day. Checked with Contractor inspection's record, the silt screen and silt curtain were in proper condition.
				SS	8.00	18.42	27.54 Remarks / Other Obs:	In view that the silt curtain and silt screen were in proper condition and no dredging work was conducted on that day. The exceedance was possibly to be caused from the accumulation of particles discharged from outfalls near monitoring station and not related to Project works.
X 10C435	26-Sep-12	Mid-Ebb	C4e	DO(mg/L) Turbidity	2.69 3.55	3.02 11.35	2.44 Possible reason: 12.71 Action taken / to be taken:	Possible in relation to the low flow and low water depth during ebb tid- Immediate repeated measurements had conducted to confirm the exceedance. No Odour nuisance was detected during monitoring. Confirmed with the contractor marine work activities on 26 Sep 12, no work was conducted on that day. Checking with the Contractor and RSS daily records, the silt screen and silt curtain ware in proper condition.
				SS	3.00	18.42	27.54 Remarks / Other Obs:	No further DO exceedance was recorded in the next consecutive monitoring. In view that no marine work and no odour was detected during monitoring, it was considered not related to Project works.
X 10C436	26-Sep-12	Mid-Flood	C9	DO(mg/L)	3.51	3.02	2.44 Possible reason:	Accumulation of particles discharged from outfalls near monitoring station
				Turbidity	13.30	11.35	12.71 Action taken / to be	Immediate repeated measurements had conducted to confirm the exceedance.
							taken:	Checking with the contractor marine work activities on 26 Sep 12, there was no
				ss	16.00	18.42	27.54 Remarks / Other Obs:	marine work conducted on that day In view that no marine work was conducted on that day, the exceedance was
								considered to be caused from the accumulation of particles discharged from outfalls near monitoring station and not related to Project works

Action Level - Value highlight in blue colour Limit Level - Value highlight in red colour



Ref no.	Date	Tidal	Location	Parameters (Unit)	Measured	Action Leve	Limit Level	Follow-up action	
X_W336	3-Sep-12	Mid-Flood		DO (mg/L)	3.01	3.17		Possible reason:	Natural variation or changes of water quality in the vicinity of the water quality
									monitoring station
				Turbidity	6.64	10.01	11.54	Action taken / to be taken:	exceedances. No odour nuisance was noted during monitoring. Checking with
									contractor's works on 3 Sep, general rock fill in WCR2 was conducted on that day.
									Checking with contractor's inspection record, the silt screen and silt curtain
									were in proper condition on 3 Sep 12. Reviewing the results at the monitoring
									stations nearer than WSD21, no exceedance was recorded.
				Suspended Solid	6.00	16.26	19.74	Remarks / Other Obs:	No further exceedance was observed in the next consecutive monitoring.
									In view that the water quality at monitoring stations located nearest the marine
									work site were well below the Action level and the silt screen and silt curtain
									were in proper condition, the exceedances was considered not project related.
X_W337	8-Sep-12	Mid-Ebb	WSD21	DO (mg/L)	3.00	3.17		Possible reason:	Possible in relation to the low flow and low water depth during ebb tide
				Turbidity	2.95	10.01	11.54	Action taken / to be taken	: Immediate repeated in-situ measurements had conducted to confirm the exceedances. No odour nuisance was noted during monitoring. Checked with
									Contractor's work on 8 Sep, no marine work was conducted on that day.
									Checking with contractor's inspection record, the silt screen and silt curtain
									were in proper condition on that dav.
				Suspended Solid	2.50	16.26	19.74	Remarks / Other Obs:	No marine work was conducted on that day. In view that the silt screen and silt
									curtain were in proper condition and no odour was detected during monitoring, it was considered not related to Project works.
X_W338	10-Sep-12	Mid-Ebb	WSD21	DO (mg/L)	2.39	3.17	2.63	Possible reason:	Possible in relation to the low flow and low water depth during ebb tide
				,	2.99	10.01	11 54	Action taken / to be taken	, , , ,
				Turbidity	2.99	10.01	11.54	Action taken / to be taken	: Immediate repeated in-situ measurements had conducted to confirm the exceedances. No odour nuisance was noted during monitoring. Checked with
									Contractor's work on 10 Sep, no marine work was conducted on that day.
									Checking with contractor's inspection record, the silt screen and silt curtain
									were in proper condition on that day.
				Suspended Solid	3.00	16.26	19.74	Remarks / Other Obs:	No marine work was conducted on that day. In view that the silt screen and silt
									curtain were in proper condition and no odour was detected during monitoring,
X W339	12-Sep-12	Mid-Ebb	WSD21	DO (mg/L)	2.98	3.17	2.62	Possible reason:	it was considered not related to Project works.
X_VV339	12-Sep-12	IVIIQ-EDD	WSD21	Turbidity	3.52	10.01			Possible in relation to the low flow and low water depth during ebb tide : Immediate repeated in-situ measurements had conducted to confirm the
				Tanbianty	0.02			riolon takon rio bo takon	exceedances. No odour nuisance was noted during monitoring. Checked with
									Contractor's work on 12 Sep, no marine work was conducted on that day.
									Checking with contractor's inspection record, the silt screen and silt curtain
									were in proper condition on that day.
				Suspended Solid	3.50	16.26	19.74	Remarks / Other Obs:	No marine work was conducted on that day. In view that the silt screen and silt
									curtain were in proper condition and no odour was detected during monitoring, it was considered not related to Project works.
X W340	14-Sep-12	Mid-Ebb	WSD9	DO (mg/L)	2.93	3.17	2.63	Possible reason:	Possible in relation to the low flow and low water depth during ebb tide
				Turbidity	2.04	10.01	11.54	Action taken / to be taken:	: Immediate repeated in-situ measurements had conducted to confirm the
									exceedances. No odour nuisance was noted during monitoring. Checking with
									contractor's works on 14 Sep, no marine work was conducted on that day.
				Cusasandad Calid	F 00	40.00	40.74	Damania / Othan Ohai	Reviewing the results at the monitoring stations nearer than WSD9, no  No further exceedance was observed in the next consecutive monitoring. In
				Suspended Solid	5.00	16.26	19.74	Remarks / Other Obs:	view that the water quality at monitoring stations located nearest the marine
									work site were well below the Action level, the exceedances was considered
X_W341	17-Sep-12	Mid-Ebb	WSD21	DO (mg/L)	2.45	3.17		Possible reason:	Possible in relation to the low flow and low water depth during ebb tide
				Turbidity	1.75	10.01	11.54	Action taken / to be taken	: Immediate repeated in-situ measurements had conducted to confirm the
									exceedances. No odour nuisance was noted during monitoring. Checking with contractor's works on 17 Sep, no marine work was conducted on that day.
									Checking with contractor's inspection record, the silt screen and silt curtain
									were in proper condition on that day.
				Suspended Solid	4.50	16.26	19 74	Remarks / Other Obs:	No marine work was conducted on that day. In view that the silt screen and silt
				Sasps.idea colla	1.00	10.20	10.74		curtain were in proper condition and no odour was detected during monitoring,
									it was considered not related to Project works.

Ref no.	Date	Tidal	Location	Depth	Parameters (Unit)	Measured Ad	ction Level Lim	nit Level	Follow-up action	
X_10D81	29-Aug-12	Mid-Ebb	C7	Middle	DO (mg/L)	3.02	3.31	2.57	Possible reason: Action taken / to be taken:	Possible in relation to the low flow and low water depth during ebb tide Repeated the measurement to confirm the result. No odour nuisance was noted during the DO monitoring. Checked with Contractor's works, TS2 dredging was conducted on that day. Checked with Contractor inspection's record, silt screen and silt curtain were in proper condition.
									Remarks / Other Obs:	No further DO exceedance was recorded in the next consecutive monitoring. In view that silt curtains for dredging works were in proper condition and no odour was detected during monitoring. The exceedance was considered not related to Project works.
X_10D82	31-Aug-12	Mid-Ebb	Ex-WPCWA SE	Bottom	DO (mg/L)	3.70	3.76	3.76	Possible reason:	Possible in relation to the accumulation of organic particles discharged from culvert
									Action taken / to be taken:	near monitoring station Repeated the measurement to confirm the result. No odour nuisance was noted during the DO monitoring. Checked with Contract works, there was no marine works undertaken at ex-WPCWA on 31 Aug 2012.
									Remarks / Other Obs:	In view that there was no marine activities at ex-WPCWA, it was considered not related to Project works.
X_10D83	3-Sep-12	Mid-Ebb	Ex-WPCWA SE	Middle	DO (mg/L)	3.37	3.55	3	Possible reason:	Possible in relation to the accumulation of organic particles discharged from culvert near monitoring station
									Action taken / to be taken:	Repeated the measurement to confirm the result. No odour nuisance was noted during the DO monitoring. Checked with Contract works, there was no marine works
									Remarks / Other Obs:	undertaken at ex-WPCWA on 3 Sep 2012. In view that there was no marine activities at ex-WPCWA, it was considered not related to Project works.
X_10D84	5-Sep-12	Mid-Ebb	Ex-WPCWA SW	Surface	DO (mg/L)	2.52	3.19	3.1	Possible reason:	Possible in relation to the accumulation of organic particles discharged from culvert
									Action taken / to be taken:	near monitoring station Repeated the measurement to confirm the result. No odour nuisance was noted during the DO monitoring. Checked with Contract works, there was no marine works undertaken at ex-WPCWA on 5 Sep 2012.
									Remarks / Other Obs:	In view that there was no marine activities at ex-WPCWA, it was considered not related to Project works.
X_10D85	5-Sep-12	Mid-Ebb	Ex-WPCWA SE	Surface	DO (mg/L)	2.64	3.55	3	Possible reason:	Possible in relation to the accumulation of organic particles discharged from culvert near monitoring station
									Action taken / to be taken:	Repeated the measurement to confirm the result. No odour nuisance was noted during the DO monitoring. Checked with Contract works, there was no marine works undertaken at ex-WPCWA on 5 Sep 2012.
									Remarks / Other Obs:	In view that there was no marine activities at ex-WPCWA, it was considered not related to Project works.
X_10D86	5-Sep-12	Mid-Ebb	Ex-WPCWA SE	Bottom	DO (mg/L)	2.26	3.76	3.76	Possible reason:	Possible in relation to the accumulation of organic particles discharged from culvert near monitoring station
									Action taken / to be taken:	Repeated the measurement to confirm the result. No odour nuisance was noted during the DO monitoring. Checked with Contract works, there was no marine works undertaken at ex-WPCWA on 5 Sep 2012.
									Remarks / Other Obs:	In view that there was no marine activities at ex-WPCWA, it was considered not related to Project works.
X_10D87	5-Sep-12	Mid-Ebb	Ex-WPCWA SW	Bottom	DO (mg/L)	1.62	3.31	3.25	Possible reason:	Possible in relation to the accumulation of organic particles discharged from culvert near monitoring station
									Action taken / to be taken:	Repeated the measurement to confirm the result. No odour nuisance was noted during the DO monitoring. Checked with Contract works, there was no marine works undertaken at ex-WPCWA on 5 Sep 2012.
									Remarks / Other Obs:	In view that there was no marine activities at ex-WPCWA, it was considered not related to Project works.
X_10D88	5-Sep-12	Mid-Ebb	Ex-WPCWA SE	Bottom	DO (mg/L)	2.64	3.76	3.76	Possible reason:	Possible in relation to the accumulation of organic particles discharged from culvert near monitoring station
									Action taken / to be taken:	Repeated the measurement to confirm the result. No odour nuisance was noted during the DO monitoring. Checked with Contract works, there was no marine works undertaken at ex-WPCWA on 5 Sep 2012.
									Remarks / Other Obs:	In view that there was no marine activities at ex-WPCWA, it was considered not related to Project works.

Ref no.	Date	Tidal	Location	Depth	Parameters (Unit)	Measured /	Action Level I	imit Level	Follow-up action	
X_10D89	5-Sep-12	Mid-Flood	Ex-WPCWA SE	Middle	DO (mg/l)	3.49	3.55	3	Possible reason:	Possible in relation to the accumulation of organic particles discharged from culvert
										near monitoring station
									Action taken / to be taken:	Repeated the measurement to confirm the result. No odour nuisance was noted
										during the DO monitoring. Checked with Contract works, there was no marine works undertaken at ex-WPCWA on 5 Sep 2012.
									Remarks / Other Obs:	In view that there was no marine activities at ex-WPCWA, it was considered not
									remarko / Otrici Obo.	related to Project works.
X 10D90	7-Sep-12	Mid-Flood	Ex-WPCWA SE	Middle	DO (mg/L)	3.38	3.55	3	Possible reason:	Possible in relation to the accumulation of organic particles discharged from culvert
					1					near monitoring station
									Action taken / to be taken:	Repeated the measurement to confirm the result. No odour nuisance was noted
										during the DO monitoring. Checked with Contract works, there was no marine works
									Remarks / Other Obs:	undertaken at ex-WPCWA on 7 Sep 2012.  In view that there was no marine activities at ex-WPCWA, it was considered not
									Remarks / Other Obs.	related to Project works.
X_10D91	8-Sep-12	Mid-Ebb	Ex-WPCWA SE	Middle	DO (mg/L)	3.08	3.55	3	Possible reason:	Possible in relation to the accumulation of organic particles discharged from culvert
										near monitoring station
									Action taken / to be taken:	Repeated the measurement to confirm the result. No odour nuisance was noted
										during the DO monitoring. Checked with Contract works, there was no marine works undertaken at ex-WPCWA on 8 Sep 2012.
									Remarks / Other Obs:	In view that there was no marine activities at ex-WPCWA, it was considered not
									rtemarko / Otrici Obo.	related to Project works.
X_10D92	10-Sep-12	Mid-Flood	Ex-WPCWA SW	Middle	DO (mg/L)	3.16	3.19	3.1	Possible reason:	Possible in relation to the accumulation of organic particles discharged from culvert
										near monitoring station
									Action taken / to be taken:	Repeated the measurement to confirm the result. No odour nuisance was noted
										during the DO monitoring. Checked with Contract works, there was no marine works undertaken at ex-WPCWA on 10 Sep 2012.
									Remarks / Other Obs:	In view that there was no marine activities at ex-WPCWA, it was considered not
									rtomanto / Otrior Ope.	related to Project works.
X_10D93	10-Sep-12	Mid-Flood	Ex-WPCWA SE	Middle	DO (mg/L)	3.15	3.55	3	Possible reason:	Possible in relation to the accumulation of organic particles discharged from culvert
										near monitoring station
									Action taken / to be taken:	Repeated the measurement to confirm the result. No odour nuisance was noted
										during the DO monitoring. Checked with Contract works, there was no marine works undertaken at ex-WPCWA on 10 Sep 2012.
									Remarks / Other Obs:	In view that there was no marine activities at ex-WPCWA, it was considered not
										related to Project works.
X_10D94	10-Sep-12	Mid-Ebb	Ex-WPCWA SW	Middle	DO (mg/L)	1.68	3.19	3.1	Possible reason:	Possible in relation to the accumulation of organic particles discharged from culvert
										near monitoring station
									Action taken / to be taken:	Repeated the measurement to confirm the result. No odour nuisance was noted
										during the DO monitoring. Checked with Contract works, there was no marine works undertaken at ex-WPCWA on 10 Sep 2012.
									Remarks / Other Obs:	In view that there was no marine activities at ex-WPCWA, it was considered not
										related to Project works.
X_10D95	10-Sep-12	Mid-Ebb	Ex-WPCWA SE	Middle	DO (mg/L)	2.01	3.55	3	Possible reason:	Possible in relation to the accumulation of organic particles discharged from culvert
										near monitoring station
									Action taken / to be taken:	Repeated the measurement to confirm the result. No odour nuisance was noted
										during the DO monitoring. Checked with Contract works, there was no marine works undertaken at ex-WPCWA on 10 Sep 2012.
									Remarks / Other Obs:	In view that there was no marine activities at ex-WPCWA, it was considered not
									rtomanto / Otrior Ope.	related to Project works.
X_10D96	12-Sep-12	Mid-Ebb	Ex-WPCWA SW	Middle	DO (mg/L)	1.46	3.19	3.1	Possible reason:	Unknow source of milky water was discharged from culvert near monitoring station
										during monitoring
									Action taken / to be taken:	Repeated the measurement to confirm the result. Checked with Contract works,
										there was no marine works undertaken at ex-WPCWA on 12 Sep 2012.  Milky water discharge from culvert near monitoring station was observed during
										monitoring. Investigation found that the outfall was come from the upstream with
										unknown sources.
			1						Remarks / Other Obs:	In view that there was no marine activities at ex-WPCWA, the exceedance was
										possible related to the milky water discharge from culvert. The exceedancewas
			<u> </u>							considered not related to Project works.

Ref no.	Date	Tidal	Location	Depth	Parameters (Unit)	Measured A	Action Level L	imit Level	Follow-up action	
X_10D97	12-Sep-12	Mid-Ebb	Ex-WPCWA SE	Middle	DO (mg/L)	1.99	3.55	3	Possible reason:	Unknown source of milky water was discharged from culvert near monitoring station
-	·									during monitoring
									Action taken / to be taken:	Repeated the measurement to confirm the result. Checked with Contract works,
										there was no marine works undertaken at ex-WPCWA on 12 Sep 2012.
										Milky water discharge from culvert near monitoring station was observed during
										monitoring. Investigation found that the outfall was come from the upstream with
										unknown sources.
									Remarks / Other Obs:	In view that there was no marine activities at ex-WPCWA, the exceedance was
										possible related to the milky water discharge from culvert. The exceedancewas
										considered not related to Project works.
X_10D98	14-Sep-12	Mid-Flood	Ex-WPCWA SW	Middle	DO (mg/L)	2.04	3.19	3.1	Possible reason:	Possible in relation to the accumulation of organic particles discharged from culvert
										near monitoring station
									Action taken / to be taken:	Repeated the measurement to confirm the result. No odour nuisance was noted
										during the DO monitoring. Checked with Contract works, there was no marine works
									D 1 1011 01	undertaken at ex-WPCWA on 14 Sep 2012.
									Remarks / Other Obs:	In view that there was no marine activities at ex-WPCWA, it was considered not
X 10D99	14-Sep-12	Mid-Flood	Ex-WPCWA SE	Middle	DO (mg/L)	2.53	3.55	3	Possible reason:	related to Project works.  Possible in relation to the accumulation of organic particles discharged from culvert
V_10D99	14-3ep-12	IVIIU-FIOOU	EX-VVPCVVA SE	Middle	DO (IIIg/L)	2.55	3.55	3	Possible reason.	near monitoring station
									Action taken / to be taken:	Repeated the measurement to confirm the result. No odour nuisance was noted
									Action taken 7 to be taken.	during the DO monitoring. Checked with Contract works, there was no marine works
										undertaken at ex-WPCWA on 14 Sep 2012.
									Remarks / Other Obs:	In view that there was no marine activities at ex-WPCWA, it was considered not
									rtemanto / Other Obs.	related to Project works.
X 10D100	14-Sep-12	Mid-Ebb	C6	Middle	DO (mg/L)	2.16	2.6	2	Possible reason:	Possible in relation to the low flow and low water depth during ebb tide
					(···g·-/				Action taken / to be taken:	Repeated the measurement to confirm the result. No odour nuisance was noted
										during the DO monitoring. Checked with Contractor's works, TS2 seawall
										construction was conducted on that day. Reviewing the results at the monitoring
										stations nearer than C6, no exceedance was recorded.
									Remarks / Other Obs:	No further DO exceedance was recorded in the next consecutive monitoring. In view
										that no odour was detected during monitoring and the water quality at monitoring
										stations located nearest the marine work site were well below Action level, the
										exceedance was considered not related to Project works.
X_10D101	17-Sep-12	Mid-Flood	Ex-WPCWA SW	Middle	DO (mg/L)	3.11	3.19	3.1	Possible reason:	Possible in relation to the accumulation of organic particles discharged from culvert
										near monitoring station
									Action taken / to be taken:	Repeated the measurement to confirm the result. No odour nuisance was noted
										during the DO monitoring. Checked with Contract works, there was no marine works
									Remarks / Other Obs:	undertaken at ex-WPCWA on 17 Sep 2012.  In view that there was no marine activities at ex-WPCWA, it was considered not
									Remarks / Other Obs.	related to Project works.
X 10D102	17-Sep-12	Mid-Ebb	C7	Middle	DO (mg/L)	1.95	3.31	2 57	Possible reason:	Accumulation of particles discharged from outfalls near monitoring station
X_10D102	17-0CP-12	IVIIG-LDD	O1	Wildale	DO (IIIg/L)	1.55	3.51	2.57	Action taken / to be taken:	Repeated the measurement to confirm the result. Checked with Contractor's works,
									riction taken ric be taken.	TS2 seawall construction was conducted on that day. Checked with Contractor
										inspection's record, the silt screen and silt curtain were in proper condition.
							1			,
							1		Remarks / Other Obs:	In view that the silt curtain and silt screen were in proper condition and no dredging
						1 1	1			work was conducted on that day. The exceedance was possibly to be caused from
										the accumulation of particles discharged from outfalls near monitoring station and not
										related to Project works.
X_10D103	17-Sep-12	Mid-Flood	Ex-WPCWA SE	Middle	DO (mg/L)	2.98	3.55	3	Possible reason:	Possible in relation to the accumulation of organic particles discharged from culvert
						1 1	1			near monitoring station
							1		Action taken / to be taken:	Repeated the measurement to confirm the result. No odour nuisance was noted
			1				1			during the DO monitoring. Checked with Contract works, there was no marine works
										undertaken at ex-WPCWA on 17 Sep 2012.
							1		Remarks / Other Obs:	In view that there was no marine activities at ex-WPCWA, it was considered not
	l	1	i	1	1		1			related to Project works.

Campaigness   Seep   2   Mad Place   PackWPCWA SW   Madde   DQ (mgst)   2.49   3.19   3.19   Approache reason   Pessable in reason	Ref no.	Date	Tidal	Location	Depth	Parameters (Unit)	Measured	Action Level	Limit Level	Follow-up action	
Action blazer i to be blazer.  In view that the was no marine advisities at ex-WPCWA in 15 Sep 2012.  Remarks / Other Obe: In view that the was no marine advisities at ex-WPCWA, in 15 Sep 2012.  Remarks / Other Obe: In view that the was no marine advisities at ex-WPCWA, in 15 Sep 2012.  Remarks / Other Obe: In view that the was no marine advisities at ex-WPCWA, in 15 Sep 2012.  Remarks / Other Obe: In view that the was no marine advisities at ex-WPCWA, in 15 Sep 2012.  Remarks / Other Obe: In view that the was no marine advisities at ex-WPCWA, in 15 Sep 2012.  Remarks / Other Obe: In view that the was no marine advisities at ex-WPCWA, in 15 Sep 2012.  Remarks / Other Obe: In view that the was no marine advisities at ex-WPCWA, in 15 Sep 2012.  Remarks / Other Obe: In view that the was no marine advisities at ex-WPCWA, in 15 Sep 2012.  Remarks / Other Obe: In view that the was no marine advisities at ex-WPCWA, in 15 Sep 2012.  Remarks / Other Obe: In view that the was no marine advisities at ex-WPCWA, in 15 Sep 2012.  Remarks / Other Obe: In view that the was no marine advisities at ex-WPCWA, in 15 Sep 2012.  Remarks / Other Obe: In view that the was no marine advisities at ex-WPCWA, in 15 Sep 2012.  Remarks / Other Obe: In view that the examination may conduct to not make a common that the marine advisities at ex-WPCWA, in 15 Sep 2012.  Remarks / Other Obe: In view that the examination may conduct to not make a common that the marine advisities at ex-WPCWA, in 15 Sep 2012.  Remarks / Other Obe: In view that the examination may conduct the marine advisities at examination and confidence							2.49				Possible in relation to the accumulation of organic particles discharged from culvert
Action taken / for bot lack  Registed the measurement to confirm the result. No obsur nuisance was noted  with register of the lack  Remarks / Other Chs.  Wild Floor  Lack WPCWA SE  Wild Floor  Lack WPCWA SW  W			7 1000			(g/	2.43	0.10	0.1		
Remarks / Other Cos:    Semantics   Other Cos:   Proceed by reason.   Procedure of the content of the project works.										Action taken / to be taken:	Repeated the measurement to confirm the result. No odour nuisance was noted during the DO monitoring. Checked with Contract works, there was no marine works
X_100105 IP-Sep-12 Mid-Flood E-WPCWA SE Middle D0 (mg/L) 2.81 3.55 3-50 SPossible reason: Action taken / to be bissen. Action taken / to be bissen. Action taken / to be bissen. X_100106 IP-Sep-12 Mid-Flood C7 Middle D0 (mg/L) 2.88 3.31 2.27 Possible reason: Action taken / to be bissen. X_100107 IP-Sep-12 Mid-Flood C7 Middle D0 (mg/L) 2.89 3.31 2.77 Possible reason: Action taken / to be bissen. X_100107 IP-Sep-12 Mid-Flood C7 Middle D0 (mg/L) 2.80 3.19 3.19 Possible reason: Action taken / to be bissen. X_100107 IP-Sep-12 Mid-Flood C7 Middle D0 (mg/L) 2.70 3.56 3-50 Possible reason: Action taken / to be bissen. X_100107 IP-Sep-12 Mid-Flood C7 Middle D0 (mg/L) 2.70 3.58 3-50 Possible reason: Action taken / to be bissen. X_100107 IP-Sep-12 Mid-Flood C7 Middle D0 (mg/L) 2.70 3.58 3-50 Possible reason: Action taken / to be bissen. X_100107 IP-Sep-12 Mid-Flood C7 Middle D0 (mg/L) 2.70 3.59 3-50 Possible reason: Action taken / to be bissen. X_100107 IP-Sep-12 Mid-Flood C7 Middle D0 (mg/L) 2.70 3.59 3-50 Possible reason: Action taken / to be bissen. X_100107 IP-Sep-12 Mid-Flood C7 Middle D0 (mg/L) 2.70 3.59 3-50 Possible reason: Action taken / to be bissen. X_100107 IP-Sep-12 Mid-Flood C7 Middle D0 (mg/L) 2.70 3.59 3-50 Possible reason: Action taken / to be bissen. X_100107 IP-Sep-12 Mid-Flood C7 Middle D0 (mg/L) 2.70 3.59 3-50 Possible reason: Action taken / to be bissen. X_100107 IP-Sep-12 Mid-Flood C7 Middle D0 (mg/L) 2.70 3.59 3-50 Possible reason: Action taken / to be bissen. X_100107 IP-Sep-12 Mid-Flood C7 Middle D0 (mg/L) 2.70 3.59 3-50 Possible reason: Action taken / to be bissen. X_100107 IP-Sep-12 Mid-Flood C7 Middle D0 (mg/L) 2.70 3.59 3-50 Possible reason: Action taken / to be bissen. X_100107 IP-Sep-12 Mid-Flood C7 Middle D0 (mg/L) 2.70 3.31 2.57 Possible reason: Action taken / to be bissen. X_100107 IP-Sep-12 Mid-Flood C7 Middle D0 (mg/L) 2.70 3.31 2.57 Possible reason: Action taken / to be bissen. X_100107 IP-Sep-12 Mid-Flood C7 Middle D0 (mg/L) 2.70 3.31 2.57 Possible reason: Action taken / to be bissen.										Remarks / Other Obs:	In view that there was no marine activities at ex-WPCWA, it was considered not
Action talken / to be talken:	X 10D105	19-Sep-12	Mid-Flood	Ex-WPCWA SE	Middle	DO (mg/L)	2.81	3.55	3	Possible reason:	
Remarks / Other Obs.  X_100106 19-Sep-12  Mid-Eto	_	·				, , ,					- · · · · · · · · · · · · · · · · · · ·
Remarks / Other Obs.										Action taken / to be taken:	during the DO monitoring. Checked with Contract works, there was no marine works
Action taken / to be taken Repeated the measurement to confirm the result. Checked with Contractor's works. The season construction was conducted on that day. The exceedance was possibly to be caused from the accumulation of particles discharged from cultivary repeated to the result. Checked with Contractor's work is particled with Contractor's work is particled to the result. Checked with Contract was conducted on that day. The exceedance was possibly to be caused from the accumulation of particles discharged from cultivary near maniforming station was conducted on that day. The exceedance was possibly to be caused from the accumulation of particles discharged from cultivary near maniforming station was conducted on particles. Action taken / to be taken.  Act										Remarks / Other Obs:	In view that there was no marine activities at ex-WPCWA, it was considered not
Remarks / Other Obs:  Note that the sill custin and sill screen were in proper condition or inspections remove the proper condition and sill screen were in proper condition and screen screen in the screen were in proper condition and screen screen in the screen screen screen in the screen scr	X_10D106	19-Sep-12	Mid-Ebb	C7	Middle	DO (mg/L)	2.99	3.31	2.57	Possible reason:	Accumulation of particles discharged from outfalls near monitoring station
work was conducted on that day. The exceedance was possibly to be caused from the accumulation of particles ducharged from outlies hear monitoring station and in related to Project works.  X_100107 19-Sep-12										Action taken / to be taken:	
the accumulation of particles discharged from cultiful rear monitoring station and ner related to Project works water was discharged from culvert near monitoring station and ner related to Project works.  X_100107 19-Sep-12 Mid-Ebb Ex-WPCWA SW Middle DO (mg/L) 2.20 3.19 3.1 Possible reason: Unknown source of milky water was discharged from culvert near monitoring station water works understate in et av-WPCWA on 15 Sep 2012.  X_100108 19-Sep-12 Mid-Ebb Ex-WPCWA SE Middle DO (mg/L) 2.70 3.55 3 Possible reason: In view that there was no marrine activities at ex-WPCWA the exceedance was possible related to the milky water discharged from culvert The exceedance was possible related to the milky water discharged from culvert The exceedance was possible related to the milky water discharged from culvert The exceedance was possible related to the milky water discharged from culvert The exceedance was possible related to the milky water discharged from culvert The exceedance was possible related to the milky water discharged from culvert The exceedance was possible related to Project works.  X_100109 22-Sep-12 Mid-Flood Gr Middle DO (mg/L) 2.77 3.31 2.57 Possible reason: Repeated the measurement to confirm the result. No odour nuisance was norted water from the measurement to confirm the result in the vicinity of the water quality may not the second to the milky water discharged from culvert related to Project works.  X_100109 22-Sep-12 Mid-Flood Gr Middle DO (mg/L) 2.79 3.19 3.1 Possible reason: Possible in relation to ornation and its current were in proper condition and no dredging work was conducted on that day. Checked with Contractor's works. To desirable to Project works.  X_100110 22-Sep-12 Mid-Flood Ex-WPCWA SW Middle DO (mg/L) 2.79 3.19 3.19 Possible reason: Possible in relation to the accumulation of organic particles discharged from culvert near monitoring stat										Remarks / Other Obs:	In view that the silt curtain and silt screen were in proper condition and no dredging work was conducted on that day. The exceedance was possibly to be caused from
Telebed to Project works.											
Action taken / to be taken.  Remarks / Other Obs:    Action taken / to be taken.   To be taken.   Repeated the measurement to confirm the result. Checked with Contract vorks, there was no marine works undertaken at ex-WPCWA on 19 Sep 2012. Mild-Ebb											
Action taken / to be taken:  Action taken / t	X_10D107	19-Sep-12	Mid-Ebb	Ex-WPCWA SW	Middle	DO (mg/L)	2.20	3.19	3.1	Possible reason:	Unknown source of milky water was discharged from culvert near monitoring station
there was no marine works undertaken at ex-WPCWA on 19 Sep 2012.  Mild-Ebb Ex-WPCWA SE Middle DO (mg/L) 2.70 3.55 Possible reason:  X_10D108 19-Sep-12 Mid-Flood C7 Middle DO (mg/L) 2.77 3.31 2.57 Possible reason:  X_10D109 22-Sep-12 Mid-Flood Ex-WPCWA SW Middle DO (mg/L) 2.79 3.19 3.1 Possible reason:  X_10D110 22-Sep-12 Mid-Flood Ex-WPCWA SW Middle DO (mg/L) 2.79 3.19 3.1 Possible reason:  X_10D110 22-Sep-12 Mid-Flood Ex-WPCWA SW Middle DO (mg/L) 2.79 3.19 3.1 Possible reason:  X_10D110 22-Sep-12 Mid-Flood Ex-WPCWA SW Middle DO (mg/L) 2.79 3.19 3.1 Possible reason:  X_10D110 22-Sep-12 Mid-Flood Ex-WPCWA SW Middle DO (mg/L) 2.79 3.19 3.1 Possible reason:  X_10D110 22-Sep-12 Mid-Flood Ex-WPCWA SW Middle DO (mg/L) 2.79 3.19 3.1 Possible reason:  X_10D110 22-Sep-12 Mid-Flood Ex-WPCWA SW Middle DO (mg/L) 2.79 3.19 3.1 Possible reason:  X_10D110 22-Sep-12 Mid-Flood Ex-WPCWA SW Middle DO (mg/L) 2.79 3.19 3.1 Possible reason:  X_10D110 22-Sep-12 Mid-Flood Ex-WPCWA SW Middle DO (mg/L) 2.79 3.19 3.1 Possible reason:  X_10D110 22-Sep-12 Mid-Flood Ex-WPCWA SW Middle DO (mg/L) 2.79 3.19 3.1 Possible reason:  X_10D110 22-Sep-12 Mid-Flood Ex-WPCWA SW Middle DO (mg/L) 2.79 3.19 3.1 Possible reason:  X_10D110 22-Sep-12 Mid-Flood Ex-WPCWA SW Middle DO (mg/L) 2.79 3.19 3.1 Possible reason:  X_10D110 22-Sep-12 Mid-Flood Ex-WPCWA SW Middle DO (mg/L) 2.79 3.19 3.1 Possible reason:  X_10D110 22-Sep-12 Mid-Flood Ex-WPCWA SW Middle DO (mg/L) 2.79 3.19 3.1 Possible reason:  X_10D110 22-Sep-12 Mid-Flood Ex-WPCWA SW Middle DO (mg/L) 2.79 3.19 3.1 Possible reason:  X_10D110 22-Sep-12 Mid-Flood Ex-WPCWA SE Middle DO (mg/L) 2.94 3.55 3 Possible reason:  X_10D111 22-Sep-12 Mid-Flood Ex-WPCWA SE Middle DO (mg/L) 2.94 3.55 3 Possible reason:  X_10D111 22-Sep-12 Mid-Flood Ex-WPCWA SE Middle DO (mg/L) 2.94 3.55 3 Possible reason:  X_10D111 22-Sep-12 Mid-Flood Ex-WPCWA SE Middle DO (mg/L) 2.94 3.55 3 Possible reason:  X_10D111 22-Sep-12 Mid-Flood Ex-WPCWA SE Middle DO (mg/L) 2.94 3.55 3 Possible reason:  X_10D111 22-Sep-12 Mid-Flood Ex-WPCWA SE M										A -4: 4-1 / 4- ls - 4-1	
Milly water discharge from culvent near monitoring station was observed during monitoring, Investigation found that the outfall was come from the upsteam with unknown sources.  In view that there was no marine activities at ex-WPCWA, the exceedance was possible related to the milky water discharge from culvert. The exceedance was possible related to the milky water discharge from culvert. The exceedance was possible related to the milky water discharge from culvert. The exceedance was possible related to the milky water discharge from culvert. The exceedance was possible related to the milky water discharge from culvert. The exceedance was possible related to the milky water discharge from culvert. The exceedance was possible related to the milky water discharge from culvert. The exceedance was possible related to the milky water discharge from culvert. The exceedance was possible related to the milky water discharge from culvert. The exceedance was possible related to the milky water discharge from culvert near monitoring station. Action taken / to be taken:  X_10D109										Action taken / to be taken:	
monitoring, Investigation found that the outfall was come from the upstream with unknown sources.  Remarks / Other Obs:  Note that there was no marine activities at ex-WPCWA, the exceedance was possible related to the milky water discharge from culvert. The exceedance was possible related to the milky water discharge from culvert. The exceedance was possible related to the milky water discharge from culvert. The exceedance was possible related to the milky water discharge from culvert. The exceedance was considered not related to Project works.  Action taken / to be taken:  Remarks / Other Obs:  Nid-Flood  C7  Middle  D0 (mg/L)  Z.77  3.31  Z.57 Possible reason:  Natural variation or changes of water quality in the vicinity of the water quality monitoring station  Action taken / to be taken:  Remarks / Other Obs:  In view that there was no marine work undertaken at ex-WPCWA, it was considered not related to Project works.  Remarks / Other Obs:  Natural variation or changes of water quality in the vicinity of the water quality monitoring station  Action taken / to be taken:  Remarks / Other Obs:  In view that the sill curtain and sill curtain were in proper condition and not dredging work was conducted on that day. Checked with Contractor's works.  Remarks / Other Obs:  In view that the sill curtain and sill curtain were in proper condition and not dredging work was conducted on that day. The exceedance was possibly to be caused from the accumulation of particles discharged from culvert near monitoring station  Action taken / to be taken:  Repeated the measurement to confirm the result. No odour ruisance was noted during the D Omention, Checked with Contractor's works.  Repeated the measurement to confirm the result. No odour ruisance was noted during the D Omention, Checked with Contract works, there was no marine work undertaken at ex-WPCWA or 22 Sep 2012.  Note that there was no marine work undertaken at ex-WPCWA or 22 Sep 2012.  Note that there was no marine work undertaken at ex-WPCWA or 22 Sep 2012.  Note											
Remarks / Other Obs:    New Power   Computer   Computer											
Dossible related to the milky water discharge from culvert. The exceedance was considered not related to Project works.  X_10D108 19-Sep-12 Mid-Ebb											
X_10D108 19-Sep-12 Mid-Ebb										Remarks / Other Obs:	
X_10D108   19-Sep-12   Mid-Flood   Ex-WPCWA SE   Middle   DO (mg/L)   2.70   3.55   3   Possible reason:   Possible in relation to the accumulation of organic particles discharged from culvert near monitoring station   Repeated the measurement to confirm the result. No odour nuisance was noted during the DO (mg/L)   2.77   3.31   2.57   Possible reason:   Natural variation or changes of water quality in the vicinity of the water quality monitoring station   Repeated the measurement and extinct an extinct and extinct an extinct and extinct an extinct an extinct an extinct and extinct an extinct an extinct an extinct an extinct and extinct an extinct an extinct and extinct an extinct an extinct an extinct and extinct an extinct an extinct an extinct and extinct an extinct and extinct an e											
Action taken / to be taken:  Action taken / to be taken:  Repeated the measurement to confirm the result. No odour nuisance was noted during the DO monitoring. Checked with Contract works, there was no marine work undertaken at ex-WPCWA on 19 Sep 2012.  In view that there was no marine activities at ex-WPCWA it was considered not related to Project works.  X_10D109 22-Sep-12 Mid-Flood C7 Middle D0 (mg/L) 2.77 3.31 2.57 Possible reason:  Natural variation or changes of water quality in the vicinity of the water quality monitoring station.  Action taken / to be taken:  Repeated the measurement to confirm the result. Checked with Contractor inspection's record, the silt screen were in proper condition.  Action taken / to be taken:  Remarks / Other Obs:  In view that the silt curtain and silt curtain were in proper condition and no dredging work was conducted on that day. The exceedance was possibly to be caused from the accumulation of particles discharged from outlals near monitoring station and near related to Project works.  X_10D110 22-Sep-12 Mid-Flood Ex-WPCWA SW Middle D0 (mg/L) 2.79 3.19 3.1 Possible reason:  Action taken / to be taken:  Repeated the measurement to confirm the result. No odour nuisance was noted during the D0 monitoring. Checked with Contract works, there was no marine work undertaken at ex-WPCWA or 22 Sep 2012.  Remarks / Other Obs:  Mid-Flood Ex-WPCWA SE Middle D0 (mg/L) 2.94 3.55 3 Possible reason:  Possible in relation to the accumulation of organic particles discharged from culvert near monitoring station Action taken / to be taken:  Repeated the measurement to confirm the result. No odour nuisance was noted during the D0 monitoring. Checked with Contract works, there was no marine work undertaken at ex-WPCWA on 22 Sep 2012.  Remarks / Other Obs:  No were thank there was no marine activities at ex-WPCWA, it was considered not undertaken at ex-WPCWA on 22 Sep 2012.  Remarks / Other Obs:  No were thank there was no marine activities at ex-WPCWA, it was considered not undertaken at ex-WPC	V 40D400	10.0 10	Main Elli	E. MDOMA OF	NAC-1-II-	DO (/L)	0.70	0.55		Describle access	
Action taken / to be taken: Remarks / Other Obs:    Action taken / to be taken: Repeated the measurement to confirm the result. No odour nuisance was noted during the DO monitoring, checked with Contract works, there was no marine work undertaken at ex-WPCWA on 19 Sep 2012.   Remarks / Other Obs: In view that there was no marine activities at ex-WPCWA, it was considered not related to Project works.   X_10D109   22-Sep-12   Mid-Flood   C7   Middle   D0 (mg/L)   2.77   3.31   2.57   Possible reason: Natural variation or or changes of water quality in the vicinity of the water quality monitoring station   Action taken / to be taken: Repeated the measurement to confirm the result. Checked with Contractor's works, TS4 seavalf foundation work was conducted on that day. The exceedance was possibly to be caused from the accumulation of particles discharged from outfalls near monitoring station and related to Project works.   X_10D110   22-Sep-12   Mid-Flood   Ex-WPCWA SW   Middle   D0 (mg/L)   2.79   3.19   3.1   Possible reason:   Possible in relation to the accumulation of organic particles discharged from outleaf in relation to the accumulation of organic particles discharged from culvert near monitoring station   Action taken / to be taken: Repeated the measurement to confirm the result. No odour nuisance was noted during the D0 monitoring of Checked with Contract works, there was no marine work undertaken at ex-WPCWA or 22 Sep 2012. In view that there was no marine activities at ex-WPCWA, it was considered not related to D7 monitoring of D0 monit	X_10D108	19-Sep-12	IVIIG-EDD	EX-WPCWA SE	ivildale	DO (mg/L)	2.70	3.55	3	Possible reason:	
Remarks / Other Obs: In view that there was no marine activities at ex-WPCWA, it was considered not related to Project works.  X_10D109   22-Sep-12   Mid-Flood   C7   Middle   D0 (mg/L)   2.77   3.31   2.57   Possible reason: Natural variation or changes of water quality in the vicinity of the water quality monitoring station   Action taken / to be taken: Repeated the measurement to confirm the result. Checked with Contractor's works, TS4 seawall foundation work was conducted on that day. Checked with Contractor inspection's record, the silt screen and silt curtain were in proper condition.    X_10D110   22-Sep-12   Mid-Flood   Ex-WPCWA SW   Middle   D0 (mg/L)   2.79   3.19   3.1   Possible reason: Possible in relation to the accumulation of organic particles discharged from culvert near monitoring station. Action taken / to be taken: Repeated the measurement to confirm the result. No odour nuisance was noted understaken at ex-WPCWA or 22 Sep 2012. In view that there was no marine activities at ex-WPCWA, it was considered not related to Project works.    X_10D110   22-Sep-12   Mid-Flood   Ex-WPCWA SW   Middle   D0 (mg/L)   2.79   3.19   3.1   Possible reason: Possible in relation to the accumulation of organic particles discharged from culvert near monitoring station. Action taken / to be taken: Repeated the measurement to confirm the result. No odour nuisance was noted understaken at ex-WPCWA or 22 Sep 2012. In view that there was no marine work understaken at ex-WPCWA or 22 Sep 2012. In view that there was no marine work understaken at ex-WPCWA or 22 Sep 2012. Remarks / Other Obs: In view that there was no marine work understaken at ex-WPCWA or 22 Sep 2012. In view that there was no marine work understaken at ex-WPCWA or 22 Sep 2012. In view that there was no marine work understaken at ex-WPCWA or 22 Sep 2012. In view that there was no marine work understaken at ex-WPCWA or 22 Sep 2012. In view that there was no marine work understaken at ex-WPCWA or 22 Sep 2012. In view that there was no marine work understa										Action taken / to be taken:	
Telated to Project works.   Natural variation or changes of water quality in the vicinity of the water quality monitoring station											
Action taken / to be taken:  Repeated the measurement to confirm the result. Checked with Contractor's works, TS4 seawall foundation work was conducted on that day. Checked with Contractor inspection's record, the silt screen and silt curtain were in proper condition.  Remarks / Other Obs:  In view that the silt curtain and silt screen were in proper condition and no dredging work was conducted on that day. The exceedance was possibly to be caused from the accumulation of particles discharged from outfalls near monitoring station and nerlated to Project works of Project works.  X_10D110 22-Sep-12 Mid-Flood Ex-WPCWA SW Middle  DO (mg/L) 2.79 3.19 3.1 Possible reason:  Action taken / to be taken:  Repeated the measurement to confirm the result. No odour nuisance was noted during the DO monitoring. Checked with Contract works, there was no marine evorks undertaken at ex-WPCWA or 22 Sep 2012.  In view that there was no marine activities at ex-WPCWA, it was considered not related to Project works.  Possible in relation to the accumulation of organic particles discharged from culvert near monitoring station.  Action taken / to be taken:  Possible in relation to the accumulation of organic particles discharged from culvert near monitoring station.  Action taken / to be taken:  Repeated the measurement to confirm the result. No odour nuisance was noted during the DO monitoring. Checked with Contract works, there was no marine activities at ex-WPCWA or 22 Sep 2012.  Remarks / Other Obs:  In view that there was no marine activities at ex-WPCWA or 22 Sep 2012.  Remarks / Other Obs:  In view that there was no marine activities at ex-WPCWA or 22 Sep 2012.  Remarks / Other Obs:  In view that there was no marine activities at ex-WPCWA, it was considered not not near monitoring. Checked with Contract works, there was no marine activities at ex-WPCWA or 22 Sep 2012.  In view that there was no marine activities at ex-WPCWA, it was considered not not near monitoring that there was no marine activities at ex-WPCWA, it was consider	V 10D100	22 Can 42	Mid Flood	67	Middle	DO (mg/l)	2.77	2.24	0.57		related to Project works.
TS4 seawall foundation work was conducted on that day. Checked with Contractor inspection's record, the silt screen and silt curtain were in proper condition.  Remarks / Other Obs:  In view that the silt curtain and silt screen were in proper condition and no dredging work was conducted on that day. The exceedance was possibly to be caused from the accumulation of particles discharged from outfalls near monitoring station and n related to Project works.  X_10D110 22-Sep-12 Mild-Flood Ex-WPCWA SW Middle DO (mg/L) 2.79 3.19 3.1 Possible reason:  Action taken / to be taken:  Action taken / to be taken:  Remarks / Other Obs:  Mid-Flood Ex-WPCWA SE Middle DO (mg/L) 2.94 3.55 3 Possible reason:  Action taken / to be taken:  Action taken	X_10D109	22-5ep-12	IVIIQ-FIOOQ	C7	Middle	DO (mg/L)	2.11	3.31	2.57		monitoring station
work was conducted on that day. The exceedance was possibly to be caused from the accumulation of particles discharged from outfalls near monitoring station and n related to Project works.  X_10D110 22-Sep-12 Mid-Flood Ex-WPCWA SW Middle DO (mg/L) 2.79 3.19 3.1 Possible reason: Possible in relation to the accumulation of organic particles discharged from culvert near monitoring station Action taken / to be taken: Repeated the measurement to confirm the result. No odour nuisance was noted during the DO monitoring. Checked with Contract works, there was no marine work undertaken at ex-WPCWA on 22 Sep 2012. In view that there was no marine activities at ex-WPCWA, it was considered not related to Project works.  X_10D111 22-Sep-12 Mid-Flood Ex-WPCWA SE Middle DO (mg/L) 2.94 3.55 3 Possible reason: Possible in relation to the accumulation of organic particles discharged from culvert near monitoring station Action taken / to be taken: Repeated the measurement to confirm the result. No odour nuisance was noted during the DO monitoring. Checked with Contract works, there was no marine works undertaken at ex-WPCWA on 22 Sep 2012. Remarks / Other Obs: In view that there was no marine activities at ex-WPCWA, it was considered not										Action taken / to be taken:	TS4 seawall foundation work was conducted on that day. Checked with Contractor
near monitoring station  Action taken / to be taken:  Repeated the measurement to confirm the result. No odour nuisance was noted during the DO monitoring. Checked with Contract works, there was no marine work undertaken at ex-WPCWA on 22 Sep 2012.  Remarks / Other Obs: In view that there was no marine activities at ex-WPCWA, it was considered not related to Project works.  X_10D111 22-Sep-12 Mid-Flood Ex-WPCWA SE Middle DO (mg/L) 2.94 3.55 3 Possible reason: Possible in relation to the accumulation of organic particles discharged from culvert near monitoring station Action taken / to be taken: Repeated the measurement to confirm the result. No odour nuisance was noted during the DO monitoring. Checked with Contract works, there was no marine works undertaken at ex-WPCWA on 22 Sep 2012.  Remarks / Other Obs: In view that there was no marine activities at ex-WPCWA, it was considered not										Remarks / Other Obs:	In view that the silt curtain and silt screen were in proper condition and no dredging work was conducted on that day. The exceedance was possibly to be caused from the accumulation of particles discharged from outfalls near monitoring station and not related to Project works.
Action taken / to be taken:  Repeated the measurement to confirm the result. No odour nuisance was noted during the DO monitoring. Checked with Contract works, there was no marine work undertaken at ex-WPCWA on 22 Sep 2012.  Remarks / Other Obs:  Nation taken / to be taken:  Repeated the measurement to confirm the result. No odour nuisance was noted during the DO monitoring. Checked with Contract works, there was no marine activities at ex-WPCWA, it was considered not related to Project works.  Nation taken / to be taken:  Repeated the measurement to confirm the result. No odour nuisance was noted during the DO monitoring. Checked with Contract works, there was no marine works undertaken at ex-WPCWA on 22 Sep 2012.  Remarks / Other Obs:  Nation taken / to be taken:  Repeated the measurement to confirm the result. No odour nuisance was noted during the DO monitoring. Checked with Contract works, there was no marine works undertaken at ex-WPCWA on 22 Sep 2012.  Remarks / Other Obs:  Nation taken / to be taken:  Remarks / Other Obs:  Nation taken / to be taken:  Remarks / Other Obs:  Nation taken / to be taken:  Remarks / Other Obs:  Nation taken / to be taken:  Remarks / Other Obs:  Nation taken / to be taken:  Remarks / Other Obs:  Nation taken / to be taken:  Remarks / Other Obs:  Nation taken / to be taken:  Remarks / Other Obs:  Nation taken / to be taken:  Remarks / Other Obs:  Nation taken / to be taken:  Remarks / Other Obs:  Nation taken / to be taken:  Nation taken / to be taken:  Remarks / Other Obs:  Nation taken / to be taken:  Nation taken / to be taken:  Remarks / Other Obs:  Nation taken / to be taken:  Nation taken / to be take	X_10D110	22-Sep-12	Mid-Flood	Ex-WPCWA SW	Middle	DO (mg/L)	2.79	3.19	3.1	Possible reason:	Possible in relation to the accumulation of organic particles discharged from culvert
undertaken at ex-WPCWA on 22 Sep 2012.  Remarks / Other Obs: In view that there was no marine activities at ex-WPCWA, it was considered not related to Project works.  X_10D111										Action taken / to be taken:	Repeated the measurement to confirm the result. No odour nuisance was noted
Telated to Project works.										Romarka / Other Ohe	undertaken at ex-WPCWA on 22 Sep 2012.
near monitoring station  Action taken / to be taken: Repeated the measurement to confirm the result. No odour nuisance was noted during the DO monitoring. Checked with Contract works, there was no marine work: undertaken at ex-WPCWA on 22 Sep 2012.  Remarks / Other Obs: In view that there was no marine activities at ex-WPCWA, it was considered not											related to Project works.
Action taken / to be taken: Repeated the measurement to confirm the result. No odour nuisance was noted during the DO monitoring. Checked with Contract works, there was no marine work: undertaken at ex-WPCWA on 22 Sep 2012.  Remarks / Other Obs: In view that there was no marine activities at ex-WPCWA, it was considered not	X_10D111	22-Sep-12	Mid-Flood	Ex-WPCWA SE	Middle	DO (mg/L)	2.94	3.55	3	Possible reason:	0 1
Remarks / Other Obs: In view that there was no marine activities at ex-WPCWA, it was considered not										Action taken / to be taken:	Repeated the measurement to confirm the result. No odour nuisance was noted during the DO monitoring. Checked with Contract works, there was no marine works
										Remarks / Other Obs:	

Ref no.	Date	Tidal	Location	Depth	Parameters (Unit)	Measured	Action Level L	imit Level	Follow-up action	
X_10D112	26-Sep-12	Mid-Flood	C7	Middle	DO (mg/L)	2.32	3.31	2.57	Possible reason:	Accumulation of particles discharged from outfalls near monitoring station
									Action taken / to be taken:	Repeated the measurement to confirm the result. Checked with Contractor's works, TS2 seawall construction was conducted on that day. Checked with Contractor inspection's record, the silt screen and silt curtain were in proper condition.
									Remarks / Other Obs:	In view that the silt curtain and silt screen were in proper condition and no dredging work was conducted on that day. The exceedance was possibly to be caused from the accumulation of particles discharged from outfalls near monitoring station and not related to Project works.
X_10D113	26-Sep-12	Mid-Flood	Ex-WPCWA SE	Middle	DO (mg/L)	3.01	3.55	3	Possible reason:	Possible in relation to the accumulation of organic particles discharged from culvert near monitoring station
									Action taken / to be taken:	Repeated the measurement to confirm the result. No odour nuisance was noted during the DO monitoring. Checked with Contract works, there was no marine works undertaken at ex-WPCWA on 26 Sep 2012.
									Remarks / Other Obs:	In view that there was no marine activities at ex-WPCWA, it was considered not related to Project works.
X_10D114	26-Sep-12	Mid-Ebb	Ex-WPCWA SW	Surface	DO (mg/L)	2.59	3.19	3.1	Possible reason:	Possible in relation to the accumulation of organic particles discharged from culvert near monitoring station
									Action taken / to be taken:	Repeated the measurement to confirm the result. No odour nuisance was noted during the DO monitoring. Checked with Contract works, there was no marine works undertaken at ex-WPCWA on 26 Sep 2012.
									Remarks / Other Obs:	In view that there was no marine activities at ex-WPCWA, it was considered not related to Project works.
X_10D115	26-Sep-12	Mid-Ebb	Ex-WPCWA SE	Surface	DO (mg/L)	2.54	3.55	3	Possible reason:	Possible in relation to the accumulation of organic particles discharged from culvert near monitoring station
									Action taken / to be taken:	Repeated the measurement to confirm the result. No odour nuisance was noted during the DO monitoring. Checked with Contract works, there was no marine works undertaken at ex-WPCWA on 26 Sep 2012.
									Remarks / Other Obs:	In view that there was no marine activities at ex-WPCWA, it was considered not related to Project works.
X_10D116	26-Sep-12	Mid-Ebb	Ex-WPCWA SW	Bottom	DO (mg/L)	1.88	3.3	3.25	Possible reason:	Possible in relation to the accumulation of organic particles discharged from culvert near monitoring station
									Action taken / to be taken:	Repeated the measurement to confirm the result. No odour nuisance was noted during the DO monitoring. Checked with Contract works, there was no marine works undertaken at ex-WPCWA on 26 Sep 2012.
									Remarks / Other Obs:	In view that there was no marine activities at ex-WPCWA, it was considered not related to Project works.
X_10D117	26-Sep-12	Mid-Ebb	Ex-WPCWA SE	Bottom	DO (mg/L)	1.76	3.76	3.76	Possible reason:	Possible in relation to the accumulation of organic particles discharged from culvert near monitoring station
									Action taken / to be taken:	Repeated the measurement to confirm the result. No odour nuisance was noted during the DO monitoring. Checked with Contract works, there was no marine works
									Remarks / Other Obs:	undertaken at ex-WPCWA on 26 Sep 2012.  In view that there was no marine activities at ex-WPCWA, it was considered not related to Project works.
X_10D118	26-Sep-12	Mid-Flood	Ex-WPCWA SW	Middle	DO (mg/L)	3.01	3.19	3.1	Possible reason:	Possible in relation to the accumulation of organic particles discharged from culvert near monitoring station
									Action taken / to be taken:	Repeated the measurement to confirm the result. No odour nuisance was noted during the DO monitoring. Checked with Contract works, there was no marine works undertaken at ex-WPCWA on 26 Sep 2012.
									Remarks / Other Obs:	In view that there was no marine activities at ex-WPCWA, it was considered not related to Project works.

Appendix 7.1

Complaint Log

# Environmental Complaints Log

Complaint Log No.	Date of Complaint	Received From and Received By	Location of Complainant	Nature of Complaint	Outco	ome	Status
100321a	21/3/2010	ICC Case no. 1-224618029, Ms. Tsang	Location near Tin Hau	Complaint regarding the loud noise and dark smoke in the course of dredging works on 21 March 2010 (Sunday).	v d	A valid Construction Noise Permit no. GW-RS0119-10 was granted from EPD since 18 <sup>th</sup> Feb. 2010 for the dredging works which carry out at area for North Point Reclamation.	Closed
						Officer from Marine Department, Police and EPD's officer attended the scene for inspection and investigation.	
					o s C	The Contractor (CHEC-CRBC JV) strictly comply all the conditions in CNP and take all mitigation measures in order to minimize the potential impacts to surrounding sensitive receivers. A formal letter was issued out by CHEC-CRBC JV and to explain the status of the recent construction activities.	
					n n n	No limit level exceedance was recorded on the noise measurement during day time and evening time noise measurement on 23 March 2010. Additional restrict hours noise monitoring at Causeway Bay Community and City Garden was conducted on 5 April 2010 (Public Holiday). No limit level exceedance was recorded in the monitoring.	
						No further complaints were received from Mr. Tsang in the reporting month. The complaint is considered closed.	
100321b	21/3/2010	Unknown	breakwater of the	regarding loud noises emanated from dredging activities on 21/3/2010 (Sunday) until 2220 hours and between 1920-1946 hours in the evening of 22 March	y d g h	A valid Construction Noise Permit no. GW-RS0119-10 was granted from EPD since 18 <sup>th</sup> Feb. 2010 for the dredging works at area for North Point Reclamation during general holidays including Sunday between 0700-2300 nours and any day not being a general holiday between 1900-2300hours. It is complied with the condition of CNP.	Closed
				2010(Monday).		Officer from Marine Department, Police and EPD's officer attended the scene for inspection and investigation.	
					n n	No limit level exceedance was recorded on the noise measurement during day time and evening time noise measurement on 23 March 2010. Additional restrict hours noise monitoring at Causeway Bay Community and City Garden was conducted on 5 April 2010 (Public Holiday). No limit level exceedance was recorded in the monitoring.	
						No further complaints were received in the reporting month. The complaint is considered closed.	



Complaint Log No.	Date of Complaint	Received From and Received By	Location of Complainant	Nature of Complaint	Out	tcome	Status
100504 4/5/2010	4/5/2010	complainant due to the large scale of dredging machine (face to Island (ICC case: 1-	1)	Contractor for HY/2009/11 was granted valid Construction Noise Permit no. GW-RS0119-10 for their dredging works. Contractor has implemented mitigation measures to reduce the working hour not later than 2230.  According to RSS 's record, no more daytime and night time dredging since the departure of the split hopper barge from the workplace on 29 April 2010 at 1900 hrs to 5 May 2010.	Closed		
			3)	No further complaints were received in the reporting month. The complaint is considered closed.			
100731	31/7/2010	Mr. Lee received by ICC (CC Case: 1-250702681)		Complaint on the noise nuisance due to the dredging works. Three construction plants were operated concurrently.	1) 2) 3)	Contractor for HY/2009/11 was granted valid Construction Noise Permit no. GW-RS0371-10 for their dredging works. There was only 1 grab dredger operated by Contractor within NPR project site area for dredging works. No noise exceedance was recorded at noise monitoring station at Victoria Centre on 27 July and 3 August 2010 during daytime and evening time period.	Closed
					4)	It is considered as invalid from the EP and CNP point of view.	
100812	12/8/2010	Mr. Wong, Harbour Heights (Management) Ltd.	Harbour Heights	their resident complained on the noise nuisance from the dredging works at the marine	1)	Contractor for HY/2009/11 was granted valid Construction Noise Permit no. GW-RS0371-10 for their dredging works. Contractor has implemented mitigation measures to reduce the working hour not later than 2230.	Closed
					Harbour Height during the period	2)	No noise exceedance was recorded at noise monitoring station at Victoria Centre on 10 and 17 August 2010 during daytime and evening time period.
					3)	It is considered as invalid complaint. No further complaints were received in the reporting month. The complaint is considered closed.	



Complaint Log No.	Date of Complaint	Received From and Received By	Location of Complainant	Nature of Complaint	Out	come	Status			
101108 8/11/2		Mr. Nip received by ICC (CC Case)		Sai Wan Ho	Visual concern around the seaside silt screen outside the WSD freshwater intake pump at Sai Wan Ho (Monitoring station ref no WSD15)	1)	Contractor for HY/2009/11has been regular checked of condition and removal of trapped rubbish before the dismantling of the floating silt screen to be replaced by wall mount silt screen.	Closed		
					2)	Follow-up action had been immediately carried out to check and clear the floating refuse around the seaside silt screen after receipt of the complaint.				
					3)	Removal of seaside silt screen outside the WSD freshwater intake (WSD15) by contractor HY/2009/11 was checked and confirmed dated 9 November 2010. Silt screen has been deployed into the existing steel frame at WSD15 for the protection of WSD salt water intake.				
101110 10/11/2010	/11/2010 Mr. Wong, Harbour Heights (Management) Ltd.	Harbour Heights (Management)	_	Management office received their resident complained on the noise nuisance from the power mechanical equipment during the 0700 to 2200hrs	,	Contractor for HY/2009/11 was granted valid Construction Noise Permit no. GW-RS0870-10 for their dredging works during evening time. Contractor has implemented mitigation measures to reduce the working hour not later than 2230.	Closed			
				2)	No noise exceedance was recorded at noise monitoring station at Victoria Centre on 4 and 10 November 2010 during daytime and evening time period.					
									3)	It is considered as invalid complaint. No further complaints were received in the reporting month. The complaint is considered closed.
01:45a.m. Block Garden referral Marine	a.m. Block 11, City Garden by ICC referral from	the dredgir Point	the dredging plant off North Point	1)	The first investigation was carried out by Marine Department patrol in the morning on 3 Dec 2010 at around 10:00 and revealed that a few working barges were anchoring in the vicinity without carrying out dredging work.	Closed				
		Department		2)	A further specific investigation inspection on contractor's backhoe barge in the vicinity of City Garden was jointly conducted with Engineer Representatives (AECOM/RSS), and ET on 8 Dec 2010 at 11:30. No bad odour was noted during the investigation.					
					3)	Routine dredging operation of the backhoe barge was performed during the jointed investigation inspection and it was revealed that no bad odour was attributed by the dredged materials inspected.				
101206	6/12/2010	Ms Lui, the resident of 27/F, Block 10, City		Two barges were generating noise at 22:00 on 6 December 2010 in which the noise from	1)	ET confirmed the following information with resident site staff on the complaint:  • It was referred to the filling operation at North Point	Closed			



Complaint Log No.	Date of Complaint	Received From and Received By	Location of Complainant	Nature of Complaint	Outcome	Status
		Garden by ICC (ICC case: 1- 266039336)		filling operation was louder than the traffic noise & visual impact was generated due to the spotlight pointing directly to the complainant flat, suspected the filling operation was part of Wanchai Development Phase II;  Complainant also raised the same complaint to District Councillor, Mr. Hui on 7 Dec 2010 regarding the night-time noise and suspected earlier start of work at 06:30. Complaint also requested for limiting the plant operating hours from 09:00-21:00.	Reclamation of Central Wan Chai Bypass site area instead of part of Wanchai Development Phase II;  Two derrick barges were in operation at the time of complaint for placing 400 rockfill onto the excavation trench and for levelling the formation level to receive the pre-cast caisson seawall;  Flood light on the control mast of derrick barge have no lighting shields for the prevention of glare of flood lights;  No starting work on 7 Dec 2010 at 0630hours.  PME used in restricted hours were checked and confirmed compliant with valid CNP no. GW-RS0870-10. The noise level recorded on 6 Dec 2010 was complied with the noise criteria during restricted hour;  It was found that the occasional noise nuisance might be caused by the hitting or scratching onto the rock surface during loading down the grab onto the Grade 400 rockfill;  The absence of the lighting shields at flood light results in visual glare to the complainant at night-time.  Contractor was advised to minimize the finishing time of placing Grade 400 rockfill at 2100hrs and switch off all unnecessary flood lights apart from the light for the safety and security purpose;  No further complaint was received after implementation of proposed measures	
110415	15/04/2011	The resident, Mr Law at Victoria Centre by ICC (ICC#1- 281451236)	North Point	A dust generation and a concern of mosquitoes breeding complaint in which suspected the filling operation was part of North Point Reclamation.	<ol> <li>The concerned stockpile was a working stockpile under Contract HY/209/15 and was covered at night time after work.</li> <li>Water spraying on the haul road and potential dust generating material at least 4 times a day was conducted by contractor that complies with the requirement.</li> <li>It is considered invalid but preventive actions can be taken because the stockpile is relatively large and easily visible by complainant.</li> <li>It was recommended that increasing the frequency of water spraying shall be conducted to all potential dust generating materials and activities. Besides, Contractor should consider to cover the idle part of the stockpile</li> <li>The concern of mosquitoes breeding is out the scope of EM&amp;A, the follow-up action is not reported in this monthly EM&amp;A report.</li> </ol>	Closed



Complaint Log No.	Date of Complaint	Received From and Received By	Location of Complainant	Nature of Complaint	Out	come	Status
110419	19/04/2011	Ms Chiu at Victoria Centre at Victoria Centre by ICC (ICC# 1- 272874759)	North Point	The episode of night noise on 19/4/11 and 20/4/11 at 2:50 am and the noise lasted for 30 minutes per night.	1) 2) 3)	According to the RSS's record, there was no construction works undertaken under the EP-356/2009 during the concern time period.  There was no abnormal real-time noise monitoring data recorded in RTN1 - FEHD Hong Kong Transport Section Whitefield Depot which is next to the Victoria Centre.  It is considered as invalid complaint under this Project.	Closed
110617	Victoria Centre Management Office ger	An odour nuisance suspected generating from the discharge point – Channel T at Watson Road in part of the site area was related to CWB under Contract no. HY/2009/11	0)	The complaint was received by ET on 13 Jun 2011. During the weekly site inspection on 7 and 17 June 2011, there was no any odour impact detected in the site area.  According to the site record, there was muddy water discharged from the unknown source at upstream of Channel T during heavy rainstorm. No any site surface runoff to the Channel T and out of site boundary was observed in the inspection.	Closed		
				3)	In order to prevent muddy water washing out to the water body under heavy rainstorm, a silt curtain was installed at the outfall of the channel by Contractor. ET confirmed with the Resident Site Staff that a silt curtain was installed at the outfall of the channel to prevent muddy water washing out to the water body under heavy rainstorm. Besides, regular cleaning of refuse in the channel has been conducted by Contractor.		
			4)	A further site investigation on 28 June 2011 revealed that no odour nuisance was detected at the upstream of the Channel T and no source of odour nuisance was identified at site. As such, it was concluded that the source of odour nuisance was not related to the Project works.			
					5)	Although no source of odour nuisance was identified at site, the muddy water and dirt from the unknown source at upstream of Channel T may cause a potential smell during low tide and low water flow. Contractor was reminded to remove the silt curtain at the channel on non-rainy day so as to avoid the accumulation of the sediment and dirt in the water channel.	



Complaint Log No.	Date of Complaint	Received From and Received By	Location of Complainant	Nature of Complaint	Out	come	Status		
110709	09/07/2011	Mr. Au from City Garden Management Office	North Point	A complaint letter to Contractor HY/2009/11 was raised by Cayley Property Management Limit on 9 July 2011 regarding a series of pump breakdown events at seawater intake of City Garden on 4, 6, 7 and 8 July 2011. A lot of rubbish such as plastic bags, nylon bags, nylonwire mesh was observed sucking from the seawater intake at the seawater front of Block 7 of City Garden affecting the operation of seawater pump plant.	2)	Contractor conducted formation works for installation of caisson seawall at C27, C28, C29 and C30 on 4, 6, 7 and 8 July 2011 and no dredging work was conducted during this time period  Water mitigation measures of an 80m long silt curtain at the site boundary in front of City Garden Relocation of silt curtain and silt curtain at the outfall of the channel were provided and maintained to accommodate the site works. All vessels are equipped with rubbish collection facilities and disposed the rubbish regularly. Also, daily cleaning actions had been taken by contractor to minimize floating refuse within the site boundary.  Moreover, it has been reported several times that discharged from outfall pipeline outside the site boundary near the intake of the pump maybe considered as another source of rubbish generation.  Referring to the record provided by Cayley Property	Closed		
		,	Management Limit, the trapped rubbish was unlikely generated from the construction works. It was considered that complaint is invalid and not related to project.						
110710 09/07/2011	Complainant by ICC (ICC no. 1-301520309	ICC (ICC no. 1-	ICC (ICC no. 1-	ICC (ICC no. 1-	ICC (ICC no. 1- 301520309  July 2011. There complained a derrick unloading rockfill materia	complained a derrick barge unloading rockfill material off the shore facing the Harbour Grant HK Hotel causing noise	',	ET confirmed with the Resident Site Staff that the complaint was referred to Contract HY/2009/15 for the loading and unloading of fill material at two barges operation in the sea at around 300m adjacent to Island Eastern Corridor (Oil Street Chainage) where is outside the Site of HY/2009/15 in the period of around 19:45 on 9 July to 1:00 on 10 July 2011.	Closed
						2)	The material loading and unloading operation processed in restricted hours was checked without a valid CNP. It was found that the operation was due to an unexpected water leakage of the hopper barge and considered an incident.		
					3)	According to the incident report provided from RSS on 20 July 2011, around 7:30 pm the barge S22 was inclined slightly and slightly water leakage might occur. Due to marine safety concern, the hopper barge would open the hopper to release the contained materials in order to reduce the weight and stabilize the barge. In consider of slight water leakage, the operator decided to use the nearby Derrick Barge ST32 to help for unload the general fill materials first and the unloading operation was started at around 7:45pm, and end at around 1:00 am. Contractor was reminder to provide frequent check of vessel condition			



Complaint Log No.	Date of Complaint	Received From and Received By	Location of Complainant	Nature of Complaint	Out	tcome	Status
						so as to prevent recurrent by barge defect	
110723a	Victoria Centre by ICC no. 1-303887687  Department published a notice in their Management Office about construction works will be conducted from 0700 hours to 2300 hours during July to December 2011 including Saturday, Sunday and public holiday.	Victoria Centre by ICC no. 1-	North Point	Department published a notice in their Management Office about construction works will be conducted from 0700 hours to 2300 hours during July to December 2011 including Saturday, Sunday and public	1) 2) 3)	It was referred by AECOM to ET on 28 July 2011  RSS confirmed that the notice was prepared by Victoria Centre's Management office to their resident and the advice was only given on the extension construction works (for Contract HY/2009/15) to 7am-9pm from Monday to Saturday except Public Holidays and Sundays.  As a mitigation measure to minimize the noise nuisance in the vicinity of the residents, rock breaking activities will be	
		4)	started at 8am and is expected to be completed by mid-August 2011.  No noise exceedance was recorded at construction noise monitoring station at Victoria Centre on 19 and 25 July 2011 during daytime while breaking and excavation works were undertaken during monitoring.	Closed			
					5)	In conclusion, it was related to the construction works under Contract HY/2009/15 and mitigation measure was provided. The complainant was satisfied with the arrangement and no further complaint was received after proposed measures.	
110723b	23/07/2011	Ms. Yau at Block	North Point	Reclamation work was conducted at Causeway Bay Typhoon Shelter at 7am on 23 July 2011. She complained that the works shall be started later to minimize the noise pulsages.	1)	It was referred by AECOM to ET on 8 August 2011	
		2, Victoria Centre by ICC no. 1- 304013959	by ICC no. 1-304013959  Typhoon Shelter at 7am July 2011. She complaine the works shall be started to minimize the noise nu		2)	With reference to the construction noise monitoring at Vitoria Centre, no exceedance was recorded on 19 and 25 July 2011 during daytime while breaking and excavation works were undertaken during monitoring	
				to the vicinity of the residents in	3)	As a mitigation measure to minimize the noise nuisance in the vicinity of the residents, rock breaking activities will be started at 8am and is expected to be completed by mid- August 2011.	Closed
				4)	In conclusion, it was related to the construction works under Contract HY/2009/15 and mitigation measure was provided. The complainant was satisfied with the arrangement and no further complaint was received after proposed measures.		
110727a	27/07/2011	Mr. Law from Victoria Centre Management Office by ICC no. 1-304616162	North Point	It was complained by Mr. Law from Victoria Centre Management Office on 27 July 2011 regarding construction noise generated by the construction operations of	1) 2) 3)	It was referred by AECOM to ET on 28 July 2011  RSS confirmed to start the rock breaking activities for Contract HY/2009/15 at 8am as a mitigation measure to minimize the noise nuisance in the vicinity of the residents.  No noise exceedance was recorded at construction noise	Closed



Complaint Log No.	Date of Complaint	Received From and Received By	Location of Complainant	Nature of Complaint	Outcome	Status			
				Central-Wanchai Bypass at noon rather than in morning at 7am.	monitoring station at Victoria Centre on 25 July and 4 August 2011 during daytime while breaking and excavation works were undertaken during monitoring.				
					<ol> <li>In conclusion, it was related to the construction works under Contract HY/2009/15 and mitigation measure was provided. No further complaint from complainant was received after proposed the mitigation measure.</li> </ol>				
110727b	27/07/2011	Ms. Chiu by ICC	North Point	Noise nuisance from the excavation works for the	1) It was referred by AECOM to ET on 28 July 2011				
		no.1-304615409		Highways Department adjacent to the Victoria Centre was conducted from 7am	With reference to the construction noise monitoring at Vitoria Centre, no exceedance was recorded on 25 July and 4 and 10 August 2011 during daytime while breaking and excavation works were undertaken during monitoring.				
			3)	<ol> <li>As a mitigation measure to minimize the noise nuisance in the vicinity of the residents, rock breaking activities will be started at 8am.</li> </ol>					
	08/08/2011		4) However, complainant did not satisfy with the response on the noise nuisance from the rock-breaking during morning in front of Victoria Centre and then further complaint via 1823 on 7 August 2011.	Closed					
					5) Highways contacted the complainant on 15 August 2011 that the noisy rock breaking operation had been completed.				
					Remarks: There will be counted as two complaints in this complaint log.				
110810	10/08/2011		from work site to the seafront	It was referred by AECOM to ET on 17 August 2011.  (	Closed				
	no. 1 – 306740207	near Oil Street during heavy rain. The environmental protection measures were not good enough and are needed to rectify.	rain. protection good enou	rain. The environmental protection measures were not good enough and are needed to rectify.	near Oil Street during heavy rain. The environmental protection measures were not good enough and are needed to	near Oil Street during heavy rain. The environmental protection measures were not good enough and are needed to	rain. The environmental protection measures were not good enough and are needed to	2) Confirmed with RE, Muddy water was caused by a heap of earth being washed to the sea by heavy rain. The heap of earth was referred as a small stockpile placed close to the seafront in front of Oil Street within the site area under handover transition period from contract HY/2009/11 to contract HY/2009/19. The necessary mitigation measures to protect the small stockpile against rainfall were missing at the time of complaint.	
					<ol> <li>Due to the missing of mitigation measures to protect the small stockpile during handover transition period, loose material was washed into the harbour when heavy rain came. Muddy water was formed and dispersed in the sea that caused the water quality and visual concern to the public. The complaint was considered as valid.</li> <li>Contractors were advised to relocate the loose materials</li> </ol>				



Date of Complaint	Received From and Received By	Location of Complainant	Nature of Complaint	Outcome	Status
				material placed which needed to be placed r coastline shall be properly compacted or cov appropriate. To avoid any further environmental de Contractors shall ensure all necessary environmental	ear the ered as ficiency, nmental
26/08/2011	Grand Hyatt and a complainant by ICC	and a complainant by ICC nuisance gene works at Con and inside	Construction noise and vibration nuisance generated from the works at Convention Avenue and inside the HKCEC1 reclamation area.	construction works were referred to the Co HK/2009/01.  The Excavator mounted breaker at Convention and Drilling rig at HKCEC1 reclamation area v	ntractor  Avenue ere the
				mounted breaker at Convention Avenue we	
				cantilevered movable noise barrier for the drilling 1m movable noise barrier for the excavator	rig and nounted Closed
				construction plants at site. Further enhancement of	
		7 September 2011 revealed that the implemented	oise		
26/08/2011	A complaint letter from Mr. Au of Cayley Property of City Garden	North Point	Harbor front adjacent to their cooling water intake suction which caused 3 times of system breakdown of the sea water pump on 9, 22 and 25 August 2011.	Confirmed with the Resident Site Staff that the  construction works were referred to the Contra HY/2009/11 and HY/2009/19.  The pump is located on the site area of HY/200  A temporary garbage defender was installed o July 2011 by HY/2009/11 and the shape of the defender was adjusted on 8 August 2011 in ord excluse the outfall.	etors 9/19 1/23 ler to
	26/08/2011	26/08/2011 Grand Hyatt and a complainant by ICC  26/08/2011 A complaint letter from Mr. Au of Cayley Property of City	26/08/2011 A complaint letter from Mr. Au of Cayley Property of City  Complainant By Complainant  Wan Chai  Wan Chai  Wan Chai  North Point	26/08/2011  A complaint letter from Mr. Au of Cayley Property of City Garden  26/08/2011  A complaint letter from Mr. Au of Cayley Property of City Garden  Construction noise and vibration nuisance generated from the works at Convention Avenue and inside the HKCEC1 reclamation area.  Harbor front adjacent to their cooling water intake suction which caused 3 times of system breakdown of the sea water pump on 9, 22 and 25	26/08/2011   Grand Hyatt and a complainant by ICC   ICC

HK/2009/02 undertaking the water cooling main reprovision works along the Harbour Road. The plants including the excavator have been checked before using

Complaint Log No.	Date of Complaint	Received From and Received By	Location of Complainant	Nature of Complaint	Oute	come	Status
						team), contractor of HY/200911 and HY/2009/19 and IECon 29 August 2011. Inspection report of it was submitted to RSS on 19 September 2011.	
						<ul> <li>Daily cleaning near the water intake was conducted twice a day by contractor HY/2009/19.</li> </ul>	
						<ul> <li>In response to City Garden request, the contractors have set up the temporary garbage defender in function and collect the floating refuses, but cannot eliminate all refuses, in particular the refuse coming from the seabed</li> </ul>	
					2)	According to the complaint letter from Cayley Property, the outcomes of the preventive measures were not complying wih their expectation.	
					3)	During on-site inspection, floating refuses observed occasionally outside the garbage defender. No conclusion could be made for the source of these floating refuses. On the other hand, some of the refuses were observed floating behind the garbage defender during investigation.	
					4)	All daily cleaning actions had been taken by contractor to minimize floating refuse inside the construction site.	
					5)	It was noted that the cooling water intake was accessible to the public. As such, fish breeding and fishing activities were observed even though a notice has already hoisted. Also, tripping of rubbish by the passers-by could result in a lot of rubbish accumulated around the intake point.	
					6)	Referring to the record provided by CPML, there were a lot of nylon/ plastic bags and nylon wire mesh that matched those rubbishes generated from the public activities.	
					7)	Contractors have fulfilled the requirement of site cleanness and no exceedance was recorded during Water Quality Monitoring. It is consider the cause of this complaint is not related to project and environmental issue in this project as well. No more complaint received after ad-hoc inspection	
111014	14/10/2011	The complainant, Ms. Tam complained via hotline 1823	Wan Chai	The polluted fumes and exhaust from the excavation by sub-contractor of CEDD on pedestrian way outside no.25 Harbour Road (in front of the	1)	RSS notified ET to carry out investigation on 17 October 2011.  ET confirmed with the Resident Site Staff that the location of the excavator was within site area of Contract no.  HK/2009/02 undertaking the water cooling main	Closed

Harbour Centre)



Complaint Log No.	Date of Complaint	Received From and Received By	Location of Complainant	Nature of Complaint	Outcome	Status
					at the site. However, the polluted fumes and exhausted from the excavator was caused due to insufficient maintenance of the plant after using at site.  3) After receiving the complaint, the excavator was then removal off-site for checking and maintenance works on 17 October 2011.  4) Contractor was reminded to enhance regular checking and maintenance to all plants at site.  5) RSS has replied to the complainant on the arrangement of the measures taken on 17 October 2011. Complainant was satisfied with the response and follow-up action taken by the Contractor.	
111104	04/11/2011	Mr. Liu from LCSD complained via Contractor Complaint Hotline	Wan Chai	Complain about a tree near the site of pipe installation works outside Wan Chai Swimming Pool at Harbour Road, the status is not healthy and roof ball of two trees inside the site near Renaissance Hong Kong Harbour View Hotel at Convention Avenue were half cut.	<ol> <li>ET confirmed with the Resident Site Staff that         <ul> <li>A tree near the site of pipe installation works outside Wan Chai Swimming Pool at Harbour Road is the Tree no. TA1122 under Contract no. HK/2009/02. Leaves of a branch of this tree were shrivelled.</li> <li>Two trees inside the site near Renaissance Hong Kong Harbour View Hotel at Convention Avenue are the tree nos. A160 and A161 under Contract no. HK/2009/01. Part of roof ball of these two trees was covered by the metal plate.</li> </ul> </li> <li>Independent Tree Specialists for these two inspected the trees. Contractor HK/2009/01 has taken the measure as recommend downgrading the soil level around the trunk base. Reinstating of the ground works will be conducted in mid-December 2011. For the tree no. TA1122 under Contract no. HK/2009/02, the brown leaves were removed and fenced the tree with orange net is provided to prevent damage of tree trunk by construction works. The distance between the tree and the edge of the trench is kept approximate 2m. Two Contractors were reminded to carry out regular watering to the trees within their site area.</li> </ol>	Waiting RSS respond
111106	06/11/2011	Police officer	Wan Chai	Construction noise generated from the site at about 6:30 a.m on 6 November 2011 and require to stop the machine operation	According to the information reported by Contractor, one BC cutter and hoist were operated for Diaphragm Wall construction of Shatin-Central Link to inspect bentonite pipes and ensure no damages and all the joints are tightened in good position. Then, the subcontractor for Diaphragm wall, SAMBO Korean foreman stopped the engine of the BC cutter immediately. The police officer recorded the details and HKID number of the foreman and then left. Due to the different language communication between the police officer and the Korean foreman, no	Keep in view for three months from the date of complaint recevied



Complaint Log No.	Date of Complaint	Received From and Received By	Location of Complainant	Nature of Complaint	Out	come	Status
-					2)	CNP was checked by the police officer.  ET confirmed with the Resident Site Staff that same issue was also raised out by RSS at about 7:00a.m on the same day. Besides, it was confirmed that there is no valid Construction Noise Permit for the conducted construction works in the period between 2300 and 0700.	
					3)	Due to insufficient communication between Contractor HK/2009/01 and their Korean Sub-contractor, Korean Sub-contractor had not notified to Contractor before carrying out the inspection of the BC cutter, hoists and bentonite pipes at about 6:00a.m to ensure no damages and all the pipe joints should be tightened and in good position.	
					4)	Contractor was advised to enhance the communication between Contractor and sub-contractor and provide sufficient environmental training to all foreman and operators on restricted hour operation. Futhermore, Construction Noise Permit should be checked and in place for the construction works during restricted hour	
					5)	This complaint was considered in relation to the conducted construction works during restricted hours without valid Construction Noise Permit. No more construction works were conducted during night time period. The construction works will be conducted in accordance with the time period stated in valid CNP. This complaint will be kept in view of any follow-up action from the relevant government activities.	
120405	05/04/2012	N/A	North Point	A complaint regarding excessive noise from construction sites of CBTS was observed daily before 7:30am except on public holidays, and the noise source was mainly from piling works. The complainant requested that construction works should start after 8:30am to avoid nuisance to nearby residents and a speedy follow-up and reply.	2)	RSS notified ET on 5 April 2012. ET confirmed with the Resident Site Staff that no piling works were performed during the concerned period. After reviewing the results of noise monitoring (M2b and M3a), no exceedance was recorded during daytime period and the noise level was below 75dB(A). Site inspection for HY/2009/15 was conducted on 10 April 2012. The condition of noise mitigation measures around CBTS was found satisfactory. RSS confirmed that no pilings were performed during the concerned period. The major works included drilling, diaphragm wall construction and excavations.	Closed
					4)	HyD made a reply to the complainant on 16 April 2012 via 1823. HyD replied that the current works at CBTS were drilling, diaphragm wall construction and deep excavations. In order to minimize the noise generated	



Complaint Log No.	Date of Complaint	Received From and Received By	Location of Complainant	Nature of Complaint	Outcome	Status
120820	20/8/2012	Mr.Ho via hotline	The exit of Causeway	A complaint regarding turbid		
	33.5.33.2	1823	Bay typhoon Shelter and lighthouse	appearance in water quality generated from dredging operation at the exit of CBTS and lighthouse from two barges respectively in construction sites of CBTS on 18 and 19 August 2012 between 3:00 and 10:00pm. The complainant requested a follow-up and reply from relevant department.	blocks removal at north of TS1 and removal of amour rocks at tip of Eastern Breakwater for HY/2009/15 were conducted during the concerned period on 18 August 2012, and seawall blocks removal at north of TS1 during the concerned period on 19 August 2012.	



Complaint Log No.	Date of Complaint	Received From and Received By	Location of Complainant	Nature of Complaint	Outcome	Status
					requires further improvement. RSS has immediately urged the Contractor to implement mitigation measures and also stepped up supervision on Contractor's work. RSS would continue to work with the Contractor on the effectiveness of the environmental mitigation measures implemented on site, and the Contractor would take into account of ET and IEC's recommendations to enhance the environmental mitigation measures. No further complaint was received after the response.	

## Appendix 8.1

**Construction Programme of Individual Contracts** 

	NPR3 ver.9.5 2011_11_21	Executive	Summary		Data Date: 2	1-Nov-11				
rity ID	Activity Name	Original Duration	Remaining Duration	Start	Finish	Total Float			2011	
Reclam	nation in NPR3 ver.9.5 2011_11_21	115		21-Jul-11 A	19-Dec-11	-39	Sep	Oct	No	v De
Landsid		115	23	05-Aug-11 A	19-Dec-11	-39				
	ion Seawall Blocks to B6 and B7	55		13-Aug-11 A	18-Oct-11 A	_		<u> </u>		
	ect the Concrete Coping at B6 and B7	82		13-Aug-11 A	07-Nov-11 A	_		i i		
	Geotextile & Filter Material	86		05-Aug-11 A	14-Nov-11 A			1	<del></del>	
	act Open Channel U under IEC	33		23-Sep-11 A	30-Oct-11 A		·····			
	act Open Channel U outside IEC	32		30-Sep-11 A	15-Dec-11	-36	,	<del>`</del>		
	act the Drainage Pipeline at West of Open Channel U	34		30-Sep-11 A	31-Oct-11 A		,	<del>,</del>	<del>-</del>	
	ict the Drainage Pipeline at East of Open Channel U	28		01-Nov-11 A	15-Dec-11	-31		1	+	+ + -
	ng Sorted Public Fill behind new seawall	53	0	15-Aug-11 A	20-Nov-11 A	-		<u>i</u>	i	┥
Reclam		98		13-Aug-11 A	19-Dec-11	-39				
Seaside	9	100	23	21-Jul-11 A	19-Dec-11	-39		1		
	uction of Outlet Pipe from City Garden	54	20	12-Oct-11 A	19-Dec-11	-34		-	1	
	uction of B8	13	13	15-Nov-11 A	09-Dec-11	-31			_	
Act	tual Work	ry	Pa	age 1 of 1	TASK filter: All Act	ivities				

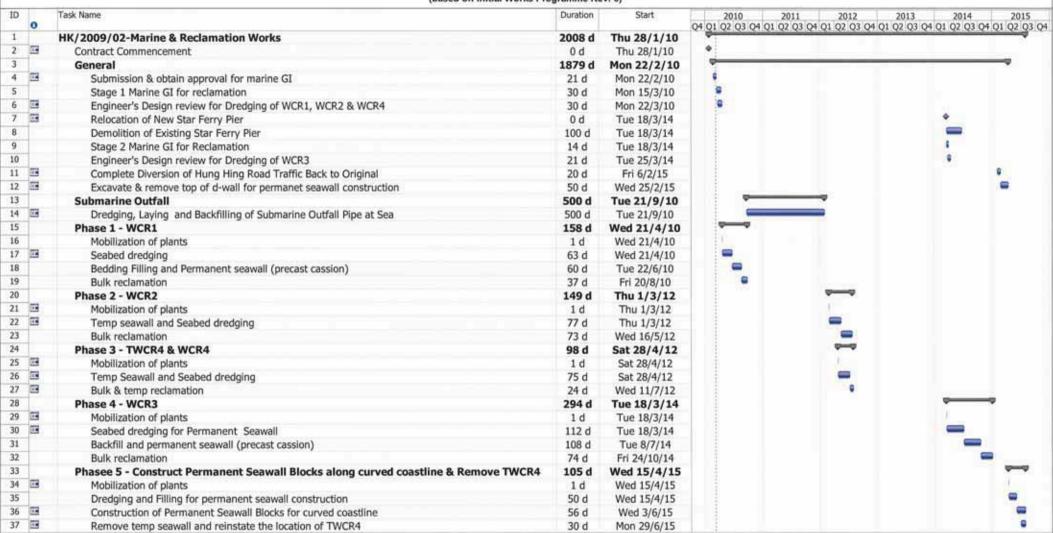
Contract No. HK/2009/01

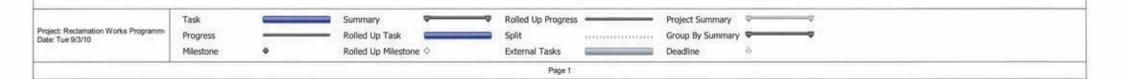
Contract Title: Wan Chai Development Phase II - Central - Wan Chai Bypass at HKCEC

Working Programme for Marine Works (Dredging and Backfilling)

ACTIVITY	START	FINISH	2010	2011	2012	2013
ACTIVITI	JIAKI	FIMSH	Feb Mar Apr Mar Jun Jul Aur Sep Oct No De	Jan Feb MarApaMa Jun Jul Au Sep Oct No De	Jan Feb Ma ApaMa Jun Jul Au Sep Oct No De	Jan Feb Mai AprMai Jun Jul Aus Sep Oct No Dec
Submissions before Works Commencement						
Submit silt curtain deployment plan	31/3/10	31/3/10	•			
Submit silt screen deployment plan	31/3/10	31/3/10	•			
Submit measures to mitigate noise impact	31/3/10	31/3/10	•			
Cross Harbour Watermains from WCN to TST (DP6)						
Trench dredging for marine watermains installation	29/4/10	28/10/10				
Backfilling for watermain	28/1/11	14/12/11				
Reclamation Works at HKCEC Water Channel (DP3)						
Dredging at HKCEC Water Channel (Western Part)	1/6/10	1/8/10				
Backfilling to +3.5mPD (Western Part)	17/8/10	6/2/11		200		
Dredging at HKCEC Water Channel (Middle Part)	2/8/10	6/1/11				
Backfilling to +3.5mPD (Middle Part)	21/2/11	1/6/11				
Dredging at HKCEC Water Channel (Eastern Part)	1/12/12	31/12/12				
Backfilling to +3.5mPD (Eastern Part)	16/1/13	30/4/13				

## Dredging & Reclamation Works Programme Summary (based on Initial Works Programme Rev. 0)





Activity ID	Cal	Activity Description	Orig	Early Start	Early Finish	2010 2011	2012	2013	2014	2015	2016	2017
CBR1E (T	S1 Area		501	Ottare	Timon							
105	1	TCBR1E(TS1)-dredging+rockfill(prep. for seawall)	86	03DEC10*	26FEB11	TCBR1E(TS	1)-dredging+rock	dill(prep. for se	awali)			
110	1	TCBR1E (TS1)-temporary reclamation	69	28JAN11*	06APR11		TS1)-temporary r	All the second s				
155	1	TCBR1E (TS1)- removal of temporary reclamation	27	30JAN12*	25FEB12				emporary reclama	ation		
CBR4					**		, ,	,	inportary resident			
100	1	Maintenance dredging for navigation safety for	7	20NOV10*	26NOV10	Maintenance dr	edging for naviga	tion safety for	relocation of RHK	YC mooring at	Area B	
CBR2 + TO	CBR3 (	TS2 Area)								y a mooning at		
115	1	TCBR2&TCBR3(TS2)- Maintenance dredging for	5	15NOV10*	19NOV10	TCBR2&TCBR3	TS2)- Maintenand	ce dredging for	navigation safety	at Area A for r	elocation of com	mercial ve
117	1	TCBR2&TCBR3(TS2)-dredge+rockfill seabed	64	16DEC11*	17FEB12				+rockfill seabed			
120	1	TCBR2&TCBR3(TS2)temporary reclamation	115	26FEB12*	19JUN12				temporary reclam			
160	1	TCBR2&TCBR3(TS2-removal temporary reclamation	57	18AUG13*	13OCT13				BR2&TCBR3(TS		orary reclamatio	n
CBR1W (T	S4 Are	a)									,,,,,,,,,,,,,,,,,,,,,,,,,,,,,,,,,,,,,,,	CO.
125	1	TCBR1W(TS4)-dredging+rockfill(prep. for seawall)	40	19DEC10*	27JAN11	■TCBR1W(TS4	l)-dredging+rock	fill(prep. for sea	wall)			
130	1	TCBR1W(TS4)temporary reclamation	68	28JAN11	05APR11	1 - 1 - 1 - 1 - 1 - 1 - 1 - 1 - 1 - 1 -	TS4)temporary					
165	1	TCBR1W(TS4)removal temporary reclamation	26	27OCT13*	21NOV13			101	CBR1W(TS4)re	moval tempora	ry reclamation	
PCWAE									1	*	•	
135	1	TPCWAE-dredging+rockfill(prep. for seawall)	55 (	03DEC10*	26JAN11	TPCWAE-dre	dging+rockfill(pre	ep. for seawall)				
140	1	TPCWAEtemporary reclamation	77	27JAN11	13APR11	TPCWAE	-temporary recla	mation				
170	1	TPCWAEremoval temporary reclamation	28	28SEP13*	25OCT13			ETT	PCWAEremoval	temporary recla	amation	
PCWAW					***							
145	1	TPCWAW-dredging+rockfill(prep. for seawall)	47	28OCT13*	13DEC13				TPCWAW-dredgin	ng+rockfill(prep	o. for seawall)	
150	1	TPCWAWtemporary reclamation	83	14DEC13	06MAR14				TPCWAWte			
175	1	TPCWAWremoval temporary reclamation	50 (	02JUL15*	20AUG15		TP		I temporary recla			

