## CONTRACT NO: HK/2011/07

WANCHAI DEVELOPMENT PHASE II AND CENTRAL WANCHAI BYPASS
SAMPLING, FIELD MEASUREMENT AND TESTING WORKS (STAGE 2)

ENVIRONMENTAL PERMIT NO. EP-356/2009, FURTHER EVIRONMENTAL PERMIT NOS. FEP-02/356/2009, FEP-03/356/2009, FEP-04/356/2009 ,FEP-05/356/2009, FEP-06/356/2009 AND FEP-07/356/2009

MONTHLY ENVIRONMENTAL MONITORING & AUDIT REPORT

- APRIL 2014 -

CLIENTS:

Civil Engineering and Development Department

and

**Highways Department** 

PREPARED BY:

Lam Geotechnics Limited

11/F Centre Point 181-185 Gloucester Road, Wanchai, H.K.

Telephone: (852) 2882-3939 Facsimile: (852) 2882-3331 E-mail: info@lamenviro.com

Website: http://www.lamenviro.com

**CERTIFIED BY:** 

Raymond Dai

Environmental Team Leader

DATE:

1 4 May 2014



By Post and Fax (2691 2649)

Ref.: AACWBIECEM00\_0\_5216L.14

14 May 2014

AECOM Asia Company Limited 11/F, Tower 2 Grand Central Plaza 138 Shatin Rural Committee Road Shatin, New Territories Hong Kong

Attention: Mr. Conrad Ng

Dear Sir,

Re: Wan Chai Development Phase II and Central-Wan Chai Bypass Monthly Environmental Monitoring and Audit Report (April 2014) for EP-356/2009, FEP-02/356/2009, FEP-03/356/2009, FEP-04/356/2009, FEP-05/356/2009, FEP-06/356/2009 and FEP-07/356/2009

Reference is made to the Environmental Team's submission of the captioned Monthly Environmental Monitoring and Audit (EM&A) Report for April 2014 received by email on 14 May 2014.

Please be informed that we have no adverse comment on the captioned submission. We write to verify the captioned submission in accordance with Condition 3.4 in the captioned Environmental Permits.

Thank you very much for your kind attention and please do not hesitate to contact the undersigned should you have any queries.

Yours sincerely,

David Yeung

Independent Environmental Checker

c.c. H

HyD

Mr. Jones Lai

by fax: 2714 5289

CEDD

Mr. Robert Tsoi

by fax: 2577 5040

**AECOM** 

Mr. Francis Leong / Mr. Stephen Lai

by fax: 2691 2649

Lam

Mr. Raymond Dai

by fax: 2882 3331

Q:\Projects\AACWBIECEM00\Corr\AACWBIECEM00\_0\_5216L.14.doc



## **TABLE OF CONTENTS**

EXE	CUTIVE	SUMMARY	4
1.	INTRO	DUCTION	12
	1.1 1.2	Scope of the Report	
2.	PROJ	ECT BACKGROUND	15
	2.1 2.2 2.3 2.4	Background	15 16
3.	STATI	JS OF REGULATORY COMPLIANCE	22
	3.1	Status of Environmental Licensing and Permitting under the Project	25
4.	MONIT	TORING REQUIREMENTS	35
	4.1 4.2 4.3	Noise Monitoring	39
5.	MONI	TORING RESULTS	47
	5.1 5.2 5.3 5.4 5.5	Noise Monitoring Results Real-time Noise Monitoring Air Monitoring Results Water Monitoring Results Waste Monitoring Results	48 49 50
6.	COMP	LIANCE AUDIT	61
	6.1 6.2 6.3 6.4 6.5 6.6	Noise Monitoring  Real-time noise Monitoring  Air Monitoring  Water Quality Monitoring  Review of the Reasons for and the Implications of Non-compliance  Summary of action taken in the event of and follow-up on non-compliance	63 63 64
7.	CUMU	LATIVE CONSTRUCTION IMPACT DUE TO THE CONCURRENT PROJECTS	65
8.	ENVIR	ONMENTAL SITE AUDIT	66
9.	COMP	LAINTS, NOTIFICATION OF SUMMONS AND PROSECUTION	68
10	CONC	LUSION	71



## **LIST OF TABLES**

Table I	Summary of Water Quality Monitoring Exceedances in Reporting Month
Table II	Summary of Enhanced Dissolved Oxygen Monitoring Exceedances in Reporting Month
Table 2.1	Schedule 2 Designated Projects under this Project
Table 2.2	Details of Individual Contracts under the Project
Table 2.3	Contact Details of Key Personnel
Table 3.1	Summary of the current status on licences and/or permits on environmental
	protection pertinent to the Project
Table 3.4	Cumulative Summary of Valid Licences and Permits under Contract no. HK/2009/01
Table 3.5	Summary of submission status under FEP-02/356/2009 Condition
Table 3.6	Cumulative Summary of Valid Licences and Permits under Contract no. HK/2009/02
Table 3.7	Summary of submission status under FEP-03/356/2009 Condition
Table 3.8	Cumulative Summary of Valid Licences and Permits under Contract no. HY/2009/15
Table 3.9	Summary of submission status under FEP-04/356/2009 Condition
Table 3.10	Cumulative Summary of Valid Licences and Permits under Contract no. HK/2010/06
Table 3.11	Summary of submission status under EP-356/2009 and FEP-05/356/2009 Condition
Table 3.12	Cumulative Summary of Valid Licences and Permits under Contract no. HY/2009/19
Table 4.1	Noise Monitoring Station
Table 4.2	Real Time Noise Monitoring Station
Table 4.3	Air Monitoring Station
Table 4.4	Marine Water Quality Stations for Water Quality Monitoring
Table 4.5	Marine Water Quality Monitoring Frequency and Parameters
Table 4.6	Marine Water Quality Stations for Enhanced Water Quality Monitoring
Table 4.7	Marine Water Quality Stations for Additional DO Monitoring
Table 5.2	Noise Monitoring Station for Contract nos. HK/2009/01, HK/2009/02 and HK/2010/06
Table 5.3	Noise Monitoring Station for Contract no. HY/2009/15
Table 5.4	Noise Monitoring Station for Contract no. HY/2009/19
Table 5.5	Real Time Noise Monitoring Station for Contract no. HY/2009/19
Table 5.8	Air Monitoring Station for Contract no. HK/2009/02
Table 5.9	Air Monitoring Station for Contract no. HY/2009/15
Table 5.10	Air Monitoring Stations for Contract no. HY/2009/19
Table 5.12	Water Monitoring Stations for Contract no. HK/2009/01
Table 5.13	Water Monitoring Stations for Contract no. HK/2009/02
Table 5.14	Water Monitoring Stations for Contract no. HK/2010/06
Table 5.15	Water Monitoring Stations for Contract no. HY/2009/15
Table 5.16	Water Monitoring Stations for Contract no. HY/2009/19
Table 5.17	Summary of Water Quality Monitoring Exceedances in Reporting Month
Table 5.18	Summary of Enhanced Dissolved Oxygen Monitoring Exceedances in Reporting Month
Table 5.19	Details of Waste Disposal for Contract no. HK/2009/01
Table 5.20	Details of Waste Disposal for Contract no. HK/2009/02
Table 5.21	Details of Waste Disposal for Contract no. HY/2009/15
Table 5.22	Details of Waste Disposal for Contract no. HK/2010/06
Table 5.23	Details of Waste Disposal for Contract no. HY/2009/19
Table 5.24	Details of Waste Disposal for Contract no. HK/2012/08
Table 5.25	Details of Waste Disposal for Contract no. HY/2010/08
Table 8.1	Summary of Environmental Inspections for Contract no. HK/2009/01
Table 8.2	Summary of Environmental Inspections for Contract no. HK/2009/02
Table 8.3	Summary of Environmental Inspections for Contract no. HY/2009/15
Table 8.4	Summary of Environmental Inspections for Contract no. HK/2010/06
Table 8 5	Summary of Environmental Inspections for Contract no. HV/2000/10

2



#### Lam Geotechnics Limited

Contract No. HK/2011/07 Wanchai Development Phase II and Central-Wanchai Bypass Sampling, Field Measurement and testing Works (Stage 2) Monthly EM&A Report (April 2014)

Table 9.1	Cumu	ılative	Statistics	on (	Complaints	•
	_		•			

Table 9.2 Cumulative Statistics on Successful Prosecutions

Table 10.1 Construction Activities and Recommended Mitigation Measures in Coming Reporting Month

#### **LIST OF FIGURES**

Figure	2.1	<b>Project</b>	Lavout
ı ıguı c	<b>4</b> . I	1 101000	Layout

Figure 2.2 Project Organization Chart

Figure 4.1 Locations of Environmental Monitoring Stations

#### **LIST OF APPENDICES**

Appendix 3.1	Environmental	Mitigation	Implementation	Schedule
--------------	---------------	------------	----------------	----------

Appendix 4.1 Action and Limit Level

Appendix 4.2 Copies of Calibration Certificates

Appendix 5.1 Monitoring Schedule for Reporting Month and Coming month

Appendix 5.2 Noise Monitoring Results and Graphical Presentations

Appendix 5.3 Air Quality Monitoring Results and Graphical Presentations

Appendix 5.4 Water Quality Monitoring Results and Graphical Presentations

Appendix 5.4a Additional Dissolved Oxygen Monitoring Results

Appendix 5.5 Real-time Noise Monitoring Results and Graphical Presentations

Appendix 6.1 Event Action Plans

Appendix 6.2 Summary for Notification of Exceedance

Appendix 9.1 Complaint Log

Appendix 10.1 Construction Programme of Individual Contracts



## **EXECUTIVE SUMMARY**

i. This is the Environmental Monitoring and Audit (EM&A) Monthly Report –March 2014 for the Project of Wan Chai Development Phase II and Central-Wanchai Bypass under Environmental Permit no. EP-356/2009 and Further Environmental permit nos. FEP-02/356/2009, FEP-03/356/2009, FEP-04/356/2009, FEP-05/356/2009, FEP-06/356/2009 and FEP-07/356/2009. This report presents the environmental monitoring findings and information recorded during the period March 2014 to April 2014. The cut-off date of reporting is at 27<sup>th</sup> of each reporting month.

### Construction Activities for the Reported Period

- ii. During this reporting period, the major work activities for Contract no. HK/2009/01 included:
  - New temporary road for diversion of Expo Drive East.
  - Stage 1 tunnel excavation work down to -10 mPD. Further trimming for C3 interface.
     Bay 6 base slab of 950 m3 concrete, and the side wall and mid wall construction. The concrete pouring for Bay 5.
  - Installation of pre-bored H-piles. In Stage 2, there were 2 nos. of piles at exhaust duct area (P10 & P24) and 3 nos. of piles at tunnel (P242, P244 & P246). In Stage 3, there were 5 nos. of pile casings (P252, P254, P348, P421 and P422).
  - Construction of D-wall for the remaining south D-wall panels at Stage 2. Panel WS05 and WS02. The target production rate of 1 panel per week.
  - Discharge cooling mainlaying works for BI, BG & BF. Junction areas with concerns
    that might in conflict to the route of new temporary road for Zone C1-7 and X1-4A
    before the temporary road opening.
  - Saltwater mainlaying works for S8B. Zone A5-4 and A5-6 at Harbour Road. Zone A1-5A3 and A1-5A2 at Convention Avenue near Grand Hyatt hotel.
  - Tree transplanting at the planter areas near Hong Kong Culture Centre at Tsim Sha Tsui.
  - Trimming works at Fairway.
- iii. During this reporting period, the major work activities for Contract no. HK/2009/02 included: Section III
  - Installation of steel post for the proposed covered walkway.
  - Modification of road junction between Expo Drive and Expo Drive East.

#### Sections IVA, IVB & IVC

- The shaft of 8x8 pit and the backfilling work.
- The cable relocation for cooling water pumping station. The backfilling works.
- Equipment removal of existing P8 Cooling Water Pumping Station.

#### Section V

- Temp DN600 discharge pipe at inspection chamber.
- The reprovisioned WSD Salt Water Pumping Station, the Salt Water Intake Culvert



- and DN800 salt water delivery main were started their permanent function after capping the existing pipe.
- WSD handed over the abandoned Wan Chai Salt Water Pumping Station at Hung Hing Road to CWCRGLJV.
- Defect rectification works and other outstanding ABWF Works in WSD Salt Water Pumping Station.

#### Section VII:

- Removal of the temporary bulkhead at FRP-N drain.
- Pre-inspection for the FRP-N drain and the reinstated existing manhole of SMH7007315 was done with DSD. DSD had no adverse comment.

#### Section VIIIA:

- At 1/F of Reprovisioned Wan Chai Ferry Pier, Gridline 10 -14 was handed over to Star Ferry.
- T&C of Movable Ramp.

Work related to HHR Flyover Diversion (Stage 2):

- Steel fixing for the pile cap.
- The backfilling works.
- Fabrication of temp bridges in fabrication yard in the Mainland China.
- iv. During this reporting period, the major work activities for Contract no. HY/2009/15 included:
  - · Construction of EVA
- v. During this reporting period, no major work activities for Contract no. HK/2010/06.
- vi. During this reporting period, the major work activities for Contract no. HY/2009/19 included:
  - Removal of strut at ELS
  - Removal of marine platform
  - Construction of Dolphin Cap
  - ELS, EVB and Cut & Cover Tunnel
  - Installation of dewatering well
  - Laying of 1500φ pipe
  - Launching of segments
  - Extraction of temporary pile from marine section
  - Construction of bridge TA1
  - Pre-bored H-pile for Admin. Building
  - U-beam installation
  - Parapet construction
  - Wing slab extension for segment
  - Construction of TD bridge

- vii. During this reporting period, the major work activities for Contract no. HK/2012/08 included:
  - . ELS for box culvert La at Lung King Street
  - Filling for seawall rock mound formation
  - Filling for reclamation
  - Works for abandoning submarine sewerage outfall
- viii. During this reporting period, the major work activities for Contract no. HY/2010/08.

## **Noise Monitoring**

- ix. No action and 3 limit level exceedances at M6 HK Baptist Church Henrietta Secondary School were recorded on 2, 8 and 15 April 2014 in this reporting month. The exceedances were concluded as non-project related.
- x. Noise monitoring during daytime and restricted hour were conducted at the stations M1a, M2b, M3a, M4b, M5b and M6 on a weekly basis in the reporting month.

## Real-time Noise Monitoring

- xi. As the land-based piling and filling works- DP3 at Tin Hau had been completed on 3 September 2012 and confirmed by RSS, the real-time noise monitoring results at FEHD Hong Kong Transport Section Whitfield Depot was excluded under EP-356/2009 since 28 November 2012.
- xii. The real-time noise monitoring at RTN2-Oil Street Community Liaison Centre has been relocated to City Garden Electric Centre (RTN2a- Electric Centre) on 5 Oct 2012, which is a representative of noise sensitive receiver- City Garden. The baseline noise level of RTN2a will adopt the results derived from the baseline noise monitoring conducted in Electric Centre from 4 December 2009 to 17 December 2009.
- xiii. 24-hour real time noise monitoring was conducted at RTN2a Hong Kong Electric Centre. No project related exceedance was recorded in the reporting month.
- xiv. 24-hour real time noise monitoring was conducted at RTN2a Hong Kong Electric Centre. Limit level exceedances were recorded at RTN2a-Electric Centre during restricted hours on 31 March 2014 and 6 April 2014 in the reporting month. After checking with Contractor, no construction activities were conducted at the concerned location during the recorded. The exceedances were considered to be contributed by the adverse weather condition during the hoisting period of black rainstorm signal on 31 March 2014 and mainly due to nearby traffic on 6 April 2014. As such the exceedances were considered as non-project related.

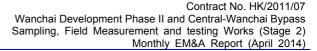
## Air Quality Monitoring

xv. Due to electricity interruption, the following 24hr TSP monitoring events were rescheduled in the reporting month,

24hr TSP monitoring at CMA1b was rescheduled from 3 April 2014 to 4 April 2014;

24hr TSP monitoring at CMA3a was rescheduled from 9 April 2014 to 10 April 2014;

24hr TSP monitoring at CMA4a was rescheduled from 21 April 2014 to 22 April 2014;



- xvi. Due to extension of site boundary by contractor of HY/2009/19, location of air monitoring station CMA1b Oil Street Community Liaison Centre has been finely adjusted on 21 April 2012.
- xvii. The location ID of air monitoring station CMA1b was updated as Oil Street Site Office in April 2013.
- xviii. 1-hour and 24-hour Total Suspended Particulates (TSP) monitoring were conducted at CMA1b Oil Street Site Office; CMA2a Causeway Bay Community Center; CMA3a CWB PRE Site Office Area; CMA4a Society for the Prevention of Cruelty to Animals; CMA5a Children Garden opposite to Pedestrian Plaza.

#### **Water Quality Monitoring**

- xix. Due to the Amber Rainstorm signal was hoisted on 31 March 2014, water quality monitoring at ebb tide were cancelled.
- xx. Action and Limit level of water quality monitoring was transited from dry season to wet season from 1 April 2014.
- i. As advised by WDII RSS, the pump station for WSD21 pump house relocation was implemented with respect to HK/2009/02 since 6 March 2014, according to the EM&A Manual the monitoring station WSD21 was relocated to RW21-P789 from 12 March 2014 accordingly.
- ii. According to CWB RSS, oil dispersion at the culvert outfall location at SW corner of CBTS was observed on 6, 22, 24 and 28 Feb 2014. An ICC case (ICC ref: 2-92821253) regarding the above issue was lodged by CWB RSS team to request for follow-up action by relevant departments.
- iii. Another oil dispersion at the culvert outfall location at Ex-Cargo handling area was observed on 28 Feb 2014 by CWB RSS. An ICC case (ICC ref: 2-125779508) regarding the above observation was lodged by CWB RSS team to request for follow-up action by relevant departments.
- iv. Since marine dredging works was commenced under contract HY/2010/08. The respective water quality monitoring station C7 have been started under HY/2009/15 and HY/201008
- v. Since marine dredging works was commenced under contract HK/2012/08. The respective water quality monitoring station WSD19, P1, P3, P4, and P5 have been started under contract HK/2012/08 September 2013.
- vi. Water quality monitoring station RW21-P789 has been implemented with respect to HK/2009/02 started on 29 July 2013.
- vii. As confirmed by CWB RSS, the marine pilling works under contract HY/2009/19 was confirmed completed by 4 March 2013. The water quality monitoring at the respective monitoring stations C8 and C9 were temporarily suspended since 30 March 2013.
- viii. WQM events on 22 April 2013 at monitoring stations C2, C3, C4e and C4w were temporarily suspended. Upon confirmation with WDII RSS and the IEC, water quality monitoring at relocated intakes monitoring location P1, P3, P4 and P5 were commenced since 24 April 2013.
- ix. WDII/RSS advised that the dredging works for submarine pipeline at Victoria Harbour had been completed in January 2012. Therefore, the concurrent dredging activities at Sewage Pipeline Zone and reclamation shoreline zone TCBR under the EP-356/2009 scenario 2B no longer exist. As such, with reference to Table 5.39 of the EIA Report for Wan Chai



- Development Phase II and Central-Wan Chai Bypass, the application of silt screen for cooling water intakes for Queensway Government Offices was suspended and the others were remains unchanged.
- x. Based on the joint inspection on 4 Jan 2012 for the NPR area, the 4-week water quality monitoring at WSD9, WSD10, WSD15, WSD17, C8, C9 to confirm no water deterioration with respect to NPR was commenced since 7 Jan 2012 and was completed on 6 Feb 2012 water quality monitoring.
- xi. Water quality monitoring at WSD10 and WSD15 will be temporary suspended while water quality monitoring at WSD9 and WSD17 was implemented with respect to HK/2009/02 from 8 Feb 12 onwards;
- xii. Water quality monitoring at C8 and C9 have been implemented with respect to HY/2009/19 since the marine bore piling work started on 28 Jan 12.
- xiii. Due to the marine piling under Contract no. HY/2009/19 was completed on 4 March 2013, the temporary suspension of impact water quality monitoring at C8 and C9 from 4 March 2013 have been monitored for 4-week period after the completion of marine works to confirm no water deterioration.
- xiv. Based on the safety concern when external façade refurbishment was conducted by contractor employed by Provident Centre (C9) between 9 January 2012 to 30 July 2012 which caused to the inaccessibility of sampling either land and marine since 3 Feb 2012, there is a fine adjustment of the sampling location of water quality monitoring at C9 since 10 March 2012 to the closest accessible point prior to the completion of the external façade refurbishment work.
- xv. Due to the access of water monitoring station at WSD19 was blocked by LCSD construction works from 3 April 2012 to 2 May 2012 and lead to the inaccessibility of sampling either land and marine, there is a fine adjustment of the sampling point of WSD 19 since 5 April 2012 to the closest accessible point prior to the completion of the construction activities.
- xvi. Due to the dredging works for Cross Harbour Water Mains from Wan Chai to Tsim Sha Tsui-DP6 was completed on 26 March 2012, the temporary suspension of impact water quality monitoring at WSD7 and WSD20 after 27 April 2012 for the water quality monitoring at WSD7 and WSD20 have been monitored for 4-week period after the completion of DP6 to confirm no water deterioration.
- xvii. Water quality monitoring at 11 monitoring stations was conducted three days per week during the reporting period. The action and limit level exceedances of water quality monitoring are summarized in *Table I*.

Table I Summary of Water Quality Monitoring Exceedances in Reporting Month

	Water			Mid-1	flood					Mid-	ebb			
Contract no.	Monitoring	D	0	Turb	idity	S	S	D	0	Turb	idity	S	S	
	Station	AL	LL	AL	LL	AL	LL	AL	LL	AL	LL	AL	LL	
HK/2009/01	C1	0	0	0	0	0	0	0	0	0	0	0	0	
	WSD19	0	0	1	0	0	0	0	0	0	2	0	0	
	P1	0	0	0	0	0	0	0	0	0	0	0	0	
HK/2012/08	P3	0	0	0	0	0	0	0	0	0	0	0	0	
	P4	0	0	0	0	0	0	0	0	0	0	0	0	
	P5	0	0	0	0	0	0	0	0	0	0	0	0	

#### Lam Geotechnics Limited

Contract No. HK/2011/07 Wanchai Development Phase II and Central-Wanchai Bypass Sampling, Field Measurement and testing Works (Stage 2) Monthly EM&A Report (April 2014)

	Water			Mid-	flood					Mid-	ebb	bb			
Contract no.	Monitoring	D	0	Turb	idity	S	S	D	0	Turb	idity	S	S		
	Station	AL	LL	AL	LL	AL	LL	AL	LL	AL	LL	AL	LL		
HK/2009/02	WSD21	0	0	0	0	0	0	0	0	0	0	0	0		
Monitoring started on 8 Feb 2012	WSD9	0	0	0	0	0	0	0	0	0	0	0	0		
	WSD17	0	0	0	0	0	0	0	0	0	0	0	0		
Monitoring started on 29 July 2013	RW21-P789	0	0	0	0	0	0	0	0	0	0	0	0		
HY/2009/15 & HY/2010/08	C7	0	0	0	0	0	0	0	0	0	0	0	0		
Total		0	0	1	0	0	0	0	0	0	2	0	0		

Remarks: - The cessation of seawater intake operation for C6 was confirmed on 17 May 2011, the water monitoring at C6 was then terminated since 17 May 2011.

- WSD9 and WSD17 were implemented with respect to HK/2009/02 from 8 Feb 2012.
- 4-week water quality monitoring at WSD9, WSD10, WSD15, WSD17, C8 and C9 were completed on 6 Feb 2012.
- C8 and C9 were implemented with respect to HY/2009/19 from 28 Jan 2012.
- C8 & C9 was temporary suspended on 30 March 2013 due to the marine works for Contract no. HY/2009/19 had been completed on 4 March 2013
- WSD7 and WSD20 water quality monitoring were temporarily suspended from 27 Apr 2012.
- C2, C3 C4e and C4w water quality monitoring station was temporarily suspended since 24 Apr 2013
- C5e and C5w water quality monitoring station was temporarily suspended since 29 July 2013
- xviii. Investigation found that the exceedances were not project-related. The details of the recorded exceedances can be referred to the **Section 6.4**.
- xix. Enhanced DO monitoring at 4 monitoring stations in Causeway Bay Typhoon Shelter and Ex-Public Cargo Works Area was conducted three days per week during the reporting period. The action and limit level exceedances of water quality monitoring are summarized in *Table II*.

Table II Summary of Enhanced Dissolved Oxygen Monitoring Exceedances in Reporting Month

		Mid-f	lood	Mid-ebb			
Contract no.	Water Monitoring Station	D(	0	D	DO		
110.	Clausii	AL LL		AL	LL		
	C6	0	0	0	0		
HY/2009/15	C7	0	0	0	0		
111/2009/13	Ex-WPCWA SW	0	3	0	4		
	Ex-WPCWA SE	0	3	0	4		
Total		0	6	0	8		

xx. There were no action level exceedances and 14 limit level exceedances of enhanced dissolved oxygen recorded in this reporting month. Investigation found that the exceedances are not related to the Project works. The details of the recorded exceedances can be referred to the **Section 6.4**.



#### Lam Geotechnics Limited

Contract No. HK/2011/07 Wanchai Development Phase II and Central-Wanchai Bypass Sampling, Field Measurement and testing Works (Stage 2) Monthly EM&A Report (April 2014)

- xxi. In response to the Condition 2.18 of the Environmental Permit no. EP-356/2009 requiring that a silt curtain / impermeable barrier system be installed to channel water discharge flow from Culvert L to locations outside the embayment area, a proposed replacement of the requirement with additional dissolved oxygen monitoring has been conducted at three monitoring stations, namely A, B and C between the eastern seawall of Central Reclamation Phase III and the HKCEC Extension since November 2011 under EP-356/2009 so that DO level between the eastern seawall of Central Reclamation Phase II and the HKCEC extension could be continuously monitored.
- xxii. With respect to the commencement of dredging works under HK/2012/08 and the installation of MTR precast protection unit, the enhanced water quality monitoring for Culvert L was temporarily suspended since 24 July 2013.

## Complaints, Notifications of Summons and Successful Prosecutions

xxiii. There was no environmental complaint received in this reporting month.

#### Site Inspections and Audit

xxiv. The Environmental Team (ET) conducted weekly site inspections for Contract nos. HK/2009/01, HK/2009/02, HY/2009/15 HK/2010/06, HY/2009/19, HK/2012/08 and HY/2010/08 under EP no. EP-356/2009 in the reporting month. Major observations and recommendations made during the audit sessions were rectified by the Contractors. No non-conformance was identified during the site inspections.

## Future Key Issues

xxv. In coming reporting month, the principal work activities of individual contracts are anticipated as follows:

## Contract no. HK/2009/01 - Wan Chai Development Phase II - Central -Wanchai Bypass at HKCEC

- A series of construction works would be carried out after the diversion of temporary road at Expo Drive East. i.e. Tree transplanting works, demolition of the existing Expo Drive East Bridge at southern bound, installation of pre-bored H-piles at the southern bound for box culvert Bay 1 and at the rockfilled area at west of temporary road for CWB. The overall project would be mainly focus on Stage 2 and Stage 3 tunnel foundation works.
- Stage 1 tunnel structure works.
- Remaining cooling mainlaying works (other than Zone C4 that lay on the East Bridge) after the confirmation of re-alignment.
- Sewer works at Fenwick Pier Street after confirmation of re-alignment.
- Remaining Saltwater mainlaying works would be night zones A4-2B and A4-2C near Renaissance Harbour View hotel.

## Contract no. HK/2009/02 – Wan Chai Development Phase II – Central – Wan Chai Bypass at Wan Chai East

#### Sections IVA, IVB & IVC:

 All outstanding works for P7, P8 and P9 Cooling Water Pumping Stations and trench backfilling adjacent to 8x8 pit.

#### Section V:

- Replace the installed DN600 mild steel coupling for connection to the existing salt watermains at Hung Hing Road and subsequently cast the bend block prior to permanent road reinstatement.
- All outstanding ABWF works at WSD Salt Water Pumping Station.

#### Section VII:

Backfilling to Tunnel Portion 1 for completing the Works at Area 7.

#### Section VIIIA & VIIIB:

- All plumbing system including the connection with the existing water supplies system in order to secure the Water Certificate (WWO46) from WSD.
- ABWF works at 1/F G.L.1-9 and 2/F of Ferry Pier and ready for handing over it to Star Ferry for commencing their fitting-out works.
- Installation of fender system.
- Testing & commissioning of both movable ramps and disabled lift for subsequent handing over to Star Ferry.
- Installation of seating base plates and steel frames and roof canopy cladding installation.
- Excavation and D-Wall trimming for capping beam construction along the bulkhead wall at Tunnel Portion 2

## Section XI:

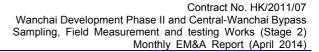
- Removal of existing E&M equipment at the abandoned SHK Cooling Water Pump House
- · Advanced dredging works of WCR3 by night work
- Remaining reclamation at WCR2 along the existing seawall.

# <u>Contract no. HY/2009/15 - Central-Wanchai Bypass - Tunnel (Causeway Bay Typhoon Shelter Section)</u>

- EVA construction at Eastern Breakwater
- · Reinstatement of Eastern Breakwater

## <u>Contract no. HK/2010/06 – Wan Chai Development Phase II – Central – Wan Chai Bypass</u> over MTR Tsuen Wan Line

Nil



## Contract no. HY/2009/19- Wan Chai Bypass Tunnel (North Point Section) and Island Eastern Corridor Link

- Removal of strut at ELS
- · Removal of marine platform
- · Construction of Dolphin Cap
- ELS, EVB and Cut & Cover Tunnel
- Laying of 1500 pipe
- · Launching of segments
- Extraction of temporary pile from marine section
- Construction of bridge TA1
- · Pre-bored H-pile for Admin. Building
- U-beam installation
- Parapet construction
- · Wing slab extension for segment
- Construction of TD bridge

# Contract no. HK/2012/08 – Wan Chai Development Phase II – Central- Wan Chai Bypass at Wan Chai West

- · ELS for box culvert La at Lung King Street
- · Filling for seawall rock mound formation
- · Filling for reclamation

## Contract no. HY/2010/08 - Central - Wan Chai Bypass (CWB) - Tunnel (Slip Road 8)

Dredging works (works commence subject to handover from other Contract)



#### 1 Introduction

## 1.1 Scope of the Report

- 1.1.1. Lam Geotechnics Limited (LGL) has been appointed to work as the Environmental Team (ET) under Environmental Permit no. EP-356/2009 and Further Environmental permit nos. FEP-02/356/2009, FEP-03/356/2009, FEP-04/356/2009, FEP-05/356/2009, FEP-06/356/2009 and FEP-07/356/2009 to implement the Environmental Monitoring and Audit (EM&A) programme as stipulated in the EM&A Manual of the approved Environmental Impact Assessment (EIA) Report for Wan Chai Development phase II and Central-Wan Chai Bypass (Register No.: AEIAR-125/2008) and in the EM&A Manual of the approved EIA Report for Central-Wan Chai Bypass and Island Eastern Corridor Link (Register No. AEIAR-014/2001).
- 1.1.2. This report presents the environmental monitoring and auditing work carried out in accordance to the Section 10.3 of EM&A Manual and "Environmental Monitoring and Audit Requirements" under Particular Specification Section 27.
- 1.1.3. This report documents the finding of EM&A works for Environmental Permit no. EP-356/2009, Further Environmental Permit no. FEP-02/356/2009, FEP-03/356/2009, FEP-04/356/2009, FEP-05/356/2009, FEP-06/356/2009 and FEP-07/356/2009 during the period of March 2014 to April 2014. The cut-off date of reporting is at 27<sup>th</sup> of each reporting month.

## 1.2 Structure of the Report

- **Section 1** *Introduction* details the scope and structure of the report.
- **Section 2 Project Background** summarizes background and scope of the project, site description, project organization and contact details of key personnel during the reporting period.
- **Section 3 Status of Regulatory Compliance** summarizes the status of valid Environmental Permits / Licenses during the reporting period.
- **Section 4** *Monitoring Requirements* summarizes all monitoring parameters, monitoring methodology and equipment, monitoring locations, monitoring frequency, criteria and respective event and action plan and monitoring programmes.
- **Section 5** *Monitoring Results* summarizes the monitoring results obtained in the reporting period.
- **Section 6 Compliance Audit** summarizes the auditing of monitoring results, all exceedances environmental parameters.
- Section 7 Cumulative Construction Impact due to the Concurrent Projects summarizes the relevant cumulative construction impact due to the concurrent activities of the concurrent Projects.

Contract No. HK/2011/07 Wanchai Development Phase II and Central-Wanchai Bypass Sampling, Field Measurement and testing Works (Stage 2) Monthly EM&A Report (April 2014)

**Section 8 Site Inspection** – summarizes the findings of weekly site inspections undertaken within the reporting period, with a review of any relevant follow-up actions within the reporting period.

Section 9 Complaints, Notification of summons and Prosecution – summarizes the cumulative statistics on complaints, notification of summons and prosecution

Section 10 Conclusion



## 2 Project Background

## 2.1 Background

- 2.1.1. "Wan Chai Development phase II and Central-Wan Chai Bypass" and "Central-Wan Chai Bypass and Island Eastern Corridor Link" (hereafter called "the Project") are Designed Project (DP) under the Environmental Impact Assessment Ordinance (Cap. 499) (EIAO). The Environmental Impact Assessment (EIA) Reports for Central-Wan Chai Bypass and Island Eastern Corridor Link (Register No. AEIAR-041/2001) and Wan Chai Development phase II and Central-Wan Chai Bypass (Register No.: AEIAR-125/2008) have been approved on 31 August 2001 and 11 December 2008 respectively.
- 2.1.2. The key purpose of Wan Chai Development Phase II (WDII) is to provide land at Wan Chai North and North Point for construction of the Central-Wan Chai Bypass and Island Eastern Corridor Link (CWB). Land formed under the project will be developed as a world-class waterfront promenade joining that at the new Central waterfront for public enjoyment.
- 2.1.3. There is a compelling and present need for the CWB to provide relief to the very congested east-west Connaught Road Central/Harcourt Road / Gloucester Road Corridor (the Corridor) which is currently operating beyond its capacity. The CWB will provide relief to the existing congestion along the Corridor and cater for the anticipated growth of traffic on Hong Kong Island. Without the CWB and its access roads, there will not be sufficient capacity to serve the heavy traffic demands at both strategic and local levels.

## 2.2 Scope of the Project and Site Description

- 2.2.1. The Project is located mainly in Wan Chai North, Causeway Bay and North Point, and is demarcated by Gloucester Road and Victoria Park Road to the south, Fenwick Pier Street to the west and Tong Shui Road Interchange to the east, as shown in *Figure 2.1*.
- 2.2.2. The study area encompasses existing developments along the Wan Chai, Causeway Bay and North Point shorelines. Major land uses include the Hong Kong Convention & Exhibition Centre (HKCEC) Extension, the Wan Chai Ferry Pier, the ex-Wan Chai Public Cargo Working Area (ex-PCWA), the Royal Hong Kong Yacht Club (RHKYC), the Police Officers' Club, the Causeway Bay Typhoon Shelter (CBTS) and commercial and residential developments.

## 2.2.3. The scope of the Project comprises:

- Land formation for key transport infrastructure and facilities, including the Trunk Road
  (i.e. CWB) and the associated slip roads for connection to the Trunk Road and for
  through traffic from Central to Wan Chai and Causeway Bay. The land formed for the
  above transport infrastructure will provide opportunities for the development of an
  attractive waterfront promenade for the enjoyment of the public
- Reprovisioning / protection of the existing facilities and structures affected by the land formation works mentioned above
- Extension, modification, reprovisioning or protection of existing storm water drainage outfalls, sewerage outfalls and watermains affected by the revised land use and land formation works mentioned above

#### Lam Geotechnics Limited

Contract No. HK/2011/07 Wanchai Development Phase II and Central-Wanchai Bypass Sampling, Field Measurement and testing Works (Stage 2) Monthly EM&A Report (April 2014)

- Upgrading of hinterland storm water drainage system and sewerage system, which would be rendered insufficient by the land formation works mentioned above
- Provision of the ground level roads, flyovers, footbridges, necessary transport facilities and the associated utility services
- Construction of the new waterfront promenade, landscape works and the associated utility services
- The Trunk Road (i.e. CWB) within the study area and the associated slip roads for connection to the Trunk Road.
- 2.2.4. The project also contains various Schedule 2 DPs that, under the EIAO, require Environmental Permits (Eps) to be granted by the DEP before they may be either constructed or operated. *Table 2.1* summarises the five individual DPs under this Project. *Figure 2.1* shows the locations of these Schedule 2 DPs.

Table 2.1 Schedule 2 Designated Projects under this Project

Item	Designated Project	EIAO Reference	Reason for inclusion
DP1	Central-Wanchai Bypass (CWB) including its road tunnel and slip roads	Schedule 2, Part I, A.1 and A.7	Trunk road and road tunnel more than 800 m in length
DP2	Road P2 and other roads which are classified as primary/district distributor roads	Schedule 2, Part I, A.1	Primary / district distributor roads
DP3	Reclamation works including associated dredging works	Schedule 2, Part I, C.1 and C.12	Reclamation more than 5 ha in size and a dredging operation less than 100 m from a seawater intake point
DP5	Wan Chai East Sewage Outfall	Schedule 2, Part I, F.5 and F.6	Submarine sewage pipelines with a total diameter more than 1,200 mm and include a submarine sewage outfall
DP6	Dredging for the Cross-harbour Water Mains from Wan Chai to Tsim Sha Tsui	Schedule 2, Part I, C.12	A dredging operation less than 100 m from a seawater intake point

## 2.3 Division of the Project Responsibility

- 2.3.1. Due to the multi-contract nature of the Project, there are a number of contracts sub-dividing the whole works area into different work areas to be commenced. Contractors of individual contracts will be required by the EP holder to apply Further Environmental Permits (FEP) such that the impact monitoring stations are sub-divided accordingly to facilitate the implementation of EM&A programme and to streamline the EM&A reporting for individual FEP holders correspondingly.
- 2.3.2. The details of individual contracts are summarized in *Table 2.2*.

Table 2.2 Details of Individual Contracts under the Project

Contract No.	Contract Title	Associated DP(s)	Construction Commencement Date
HK/2009/01	Wan Chai Development Phase II – Central –Wanchai Bypass at Hong	DP3, DP6	23 July 2010
	Kong Convention and Exhibition Centre	DP1, DP2	25 August 2011
HK/2009/02	Wan Chai Development Phase II –	DP3, DP5	5 July 2010
	Central – Wan Chai Bypass at WanChai East	DP1	26 April 2011
HY/2009/11	Wan Chai Development Phase II and Central – Wan Chai Bypass – North Point Reclamation	DP3	17 March 2010 (Completed)
HY/2009/15	Central-Wanchai Bypass – Tunnel	DP3	10 November 2010
	(Causeway Bay Typhoon Shelter Section)	DP1	13 July 2011
HK/2010/06	Wan Chai Development Phase II-Central-Wan Chai Bypass over MTR Tsuen Wan Line	DP3	22 March 2011
04/HY/2006	Reconstruction of Bus Terminus near Man Yiu Street and Man Kwong Street	DP1	September 2010 (Completed)
HY/2009/17	Central – Wan Chai Bypass (CWB) at FEHD Whitfield Depot – Advanced piling works.	DP1	5 October 2010 (Completed)
HY/2009/18	Central – Wan Chai Bypass (CWB) – Central Interchange	DP1	21 April 2011
HY/2009/19	Central – Wanchai Bypass Tunnel (North Point Section) and Island Eastern Corridor Link	DP1	24 March 2011
HK/2012/08	Wan Chai Development Phase II Central- Wan Chai Bypass at Wan Chai West	DP1,DP2, DP3	5 March 2013
HY/2010/08	Central- Wanchai Bypass Tunnel – Tunnel (Slip Road 8)	DP1, DP2, DP3	21 March 2013

## 2.4 Project Organization and Contact Personnel

- 2.4.1. Civil Engineering and Development Department and Highways Department are the overall project controllers for the Wan Chai Development Phase II and Central-Wan Chai Bypass respectively. For the construction phase of the Project, Project Engineer, Contractor(s), Environmental Team and Independent Environmental Checker are appointed to manage and control environmental issues.
- 2.4.2. The proposed project organization and lines of communication with respect to environmental protection works are shown in *Figure 2.2*. Key personnel and contact particulars are summarized in *Table 2.3*:

Table 2.3 Contact Details of Key Personnel

Party	Role	Post	Name	Contact	Contact
				No.	Fax



Party	Role	Post	Name	Contact No.	Contact Fax
AECOM	Engineer's Representative for WDII	Principal Resident Engineer	Mr. Frankie Fan	2587 1778	2587 1877
	Engineer's Representative for CWB	Principal Resident Engineer	Mr. Peter Poon	3912 3388	3912 3010
Chun Wo – Leader Joint	Contractor under Contract no. HK/2009/01	Joint Venture Board Representative	Mr. Simon Liu	9304 8355	2587 1878
Venture		Deputy Site Agent	Mr Andy Yu	9648 4896	
		Construction Manager	Mr Terry Wong	9757 9846	
		Construction Manager	Mr. Wyman Wong	9627 2467	
		Construction Manager	Mr Kenneth Chan	9160 3850	
		Environmental Officer (Compliance Manager)	Mr. Frank So	9863 6587	
		Assistant Environmental Engineer	Miss. Connie Chan	6157 7057	
		Environmental Supervisor	Stanley Chan	9047 6148	
Chun Wo – CRGL	Contractor under Contract no.	Project Manager	Mr. Alfred Leung	3658-3022	2827 9996
Joint Venture	HK/2009/02	Quality & Environmental Manager	Mr. C.P. Ho	9191 8856	
China	Contractor under	Project Director	K C Cheung	3557 6399	2566 2192
State Constructi on Engineerin g (HK) Ltd.	Contract no. HY/2009/15	Site Manager	J H Chen	3557 6368	
		Contractor's Representative	Andrew Wong	3557 6358	
		Head of Construction Manager	Roger Cheung	3557 6371	
		Senior Construction Manager	Gene Cheung	3557 6395	
		Environmental Officer	Andy Mak	3557 6347	
Gammon	Contractor under	Project Manager	Mr. Paul Lui	9095 7922	2529 2880
-Leader JV	Contract no.	Site Agent	Mr. Eric Yip	2529 2068	



Party	Role	Post	Name	Contact No.	Contact Fax
	HK/2010/06	Environmental Officer	Clement Pang	9735 9200	
		Environmental Supervisor	Jacky Cheung	9779 2292	
Chun Wo – CRGL –	Contractor under Contract no.	Project Manager	Mr. Rayland Lee	3758 8879	
MBEC_ Joint	HY/2009/19	Site Agent	Mr. Eric Yip	252902068	
Venture		Environmental Engineer	Mr. Calvin Leung	9286 9208	
		Environmental Manager / Environmental Officer	Mr. M.H. Isa	9884 0810	
		Construction Manager (Marine)	William Luk	9610 1101	
		Construction Manager (Land)	Patrick Cheung	9643 3012	
		Construction Manager (Land)	Eric Fong	6191 9337	
		Operation Manager (Land)	Yung Kwok Wah	9834 1010	
China	Contractor	Project Director	Andrew Tse	9137 1811	2877 1522
State- Leader JV	under Contract	Project Manager	Victor Wu	9193 8871	
Louder ov	no. HK/2012/08	Deputy Project Manager	George Cheung	9268 1918	
		Site Agent	Paul Lui	9095 7922	
		Environmental Officer	James Ma	9130 9549	
		Environmental Supervisor	Ching Man, Chan	6050 4919	
China State	Contractor under Contract no. HY/2010/08	Project Director	Cheung Kit Cheung	3557 6399	2566 8061
		Project Manager	Chan Ying Lun	9812 0592	
		Deputy Project Manager	Chris Leung	3467 4299	
		Site Agent	Dave Chan	3467 4277	
		Environmental Officer	C.M. Wong	3557 6464	
		Environmental Supervisor	Louis Lam Tsz Kwan	3557 6470	
ENVIRON Hong Kong Limited	Independent Environmental Checker (IEC)	Independent Environmental Checker (IEC)	Mr. David Yeung	3465 2888	3465 2899

Contract No. HK/2011/07 Wanchai Development Phase II and Central-Wanchai Bypass Sampling, Field Measurement and testing Works (Stage 2) Monthly EM&A Report (April 2014)

Party	Role	Post	Name	Contact No.	Contact Fax
Lam Geotechni cs Limited	Environmental Team (ET)	Environmental Team Leader (ETL)	Mr. Raymond Dai	2882 3939	2882 3331

- 2.4.3. For Contract no. HK/2009/01, the principal work activities in this reporting month included:
  - New temporary road for diversion of Expo Drive East.
  - Stage 1 tunnel excavation work down to -10 mPD. Further trimming for C3 interface.
     Bay 6 base slab of 950 m3 concrete, and the side wall and mid wall construction. The concrete pouring for Bay 5.
  - Installation of pre-bored H-piles. In Stage 2, there were 2 nos. of piles at exhaust duct area (P10 & P24) and 3 nos. of piles at tunnel (P242, P244 & P246). In Stage 3, there were 5 nos. of pile casings (P252, P254, P348, P421 and P422).
  - Construction of D-wall for the remaining south D-wall panels at Stage 2. Panel WS05 and WS02. The target production rate of 1 panel per week.
  - Discharge cooling mainlaying works for BI, BG & BF. Junction areas with concerns
    that might in conflict to the route of new temporary road for Zone C1-7 and X1-4A
    before the temporary road opening.
  - Saltwater mainlaying works for S8B. Zone A5-4 and A5-6 at Harbour Road. Zone A1-5A3 and A1-5A2 at Convention Avenue near Grand Hyatt hotel.
  - Tree transplanting at the planter areas near Hong Kong Culture Centre at Tsim Sha
     Tsui.
  - Trimming works at Fairway.
- 2.4.4. For Contract no. HK/2009/02, the principal work activities in this reporting month included:

### Section III

- Installation of steel post for the proposed covered walkway.
- Modification of road junction between Expo Drive and Expo Drive East.

#### Sections IVA, IVB & IVC

- The shaft of 8x8 pit and the backfilling work.
- The cable relocation for cooling water pumping station. The backfilling works.
- Equipment removal of existing P8 Cooling Water Pumping Station.

#### Section V

- Temp DN600 discharge pipe at inspection chamber.
- The reprovisioned WSD Salt Water Pumping Station, the Salt Water Intake Culvert and DN800 salt water delivery main were started their permanent function after capping the existing pipe.
- WSD handed over the abandoned Wan Chai Salt Water Pumping Station at Hung



 Defect rectification works and other outstanding ABWF Works in WSD Salt Water Pumping Station.

#### Section VII:

- Removal of the temporary bulkhead at FRP-N drain.
- Pre-inspection for the FRP-N drain and the reinstated existing manhole of SMH7007315 was done with DSD. DSD had no adverse comment.

#### Section VIIIA:

- At 1/F of Reprovisioned Wan Chai Ferry Pier, Gridline 10 -14 was handed over to Star Ferry.
- T&C of Movable Ramp.

Work related to HHR Flyover Diversion (Stage 2):

- Steel fixing for the pile cap.
- The backfilling works.
- Fabrication of temp bridges in fabrication yard in the Mainland China.
- 2.4.5. For Contract no. HY/2009/15, the principal work activities in this reporting month included:
  - Construction of EVA
- 2.4.6. For Contract no. HK/2010/06, no principal work activities in this reporting month.
- 2.4.7. For Contract no. HY/2009/19, the principal work activity in this reporting month included:
  - Removal of strut at ELS
  - Removal of marine platform
  - · Construction of Dolphin Cap
  - ELS, EVB and Cut & Cover Tunnel
  - Installation of dewatering well

  - · Launching of segments
  - Extraction of temporary pile from marine section
  - Construction of bridge TA1
  - Pre-bored H-pile for Admin. Building
  - U-beam installation
  - Parapet construction
  - · Wing slab extension for segment
  - Construction of TD bridge
- 2.4.8. For Contract no. HK/2012/08, the principal work activity in this reporting month included:
  - ELS for box culvert La at Lung King Street

Contract No. HK/2011/07 Wanchai Development Phase II and Central-Wanchai Bypass Sampling, Field Measurement and testing Works (Stage 2) Monthly EM&A Report (April 2014)

- Filling for seawall rock mound formation
- Filling for reclamation
- Works for abandoning submarine sewerage outfall
- 2.4.9. For Contract no. HY/2010/08, no principal work activities this reporting month.
- 2.4.10. In coming reporting month, the principal work activities of individual contracts are anticipated as follows:

## Contract no. HK/2009/01 – Wan Chai Development Phase II – Central –Wanchai Bypass at HKCEC

- A series of construction works would be carried out after the diversion of temporary road at Expo Drive East. i.e. Tree transplanting works, demolition of the existing Expo Drive East Bridge at southern bound, installation of pre-bored H-piles at the southern bound for box culvert Bay 1 and at the rockfilled area at west of temporary road for CWB. The overall project would be mainly focus on Stage 2 and Stage 3 tunnel foundation works.
- Stage 1 tunnel structure works.
- Remaining cooling mainlaying works (other than Zone C4 that lay on the East Bridge)
  after the confirmation of re-alignment.
- Sewer works at Fenwick Pier Street after confirmation of re-alignment.
- Remaining Saltwater mainlaying works would be night zones A4-2B and A4-2C near Renaissance Harbour View hotel.

## Contract no. HK/2009/02 – Wan Chai Development Phase II – Central – Wan Chai Bypass at Wan Chai East

## Sections IVA, IVB & IVC:

 All outstanding works for P7, P8 and P9 Cooling Water Pumping Stations and trench backfilling adjacent to 8x8 pit.

## Section V:

- Replace the installed DN600 mild steel coupling for connection to the existing salt
  watermains at Hung Hing Road and subsequently cast the bend block prior to
  permanent road reinstatement.
- All outstanding ABWF works at WSD Salt Water Pumping Station.

#### Section VII:

• Backfilling to Tunnel Portion 1 for completing the Works at Area 7.

#### Section VIIIA & VIIIB:

- All plumbing system including the connection with the existing water supplies system in order to secure the Water Certificate (WWO46) from WSD.
- ABWF works at 1/F G.L.1-9 and 2/F of Ferry Pier and ready for handing over it to Star Ferry for commencing their fitting-out works.
- Installation of fender system.
- Testing & commissioning of both movable ramps and disabled lift for subsequent handing over to Star Ferry.
- Installation of seating base plates and steel frames and roof canopy cladding installation.
- Excavation and D-Wall trimming for capping beam construction along the bulkhead wall at Tunnel Portion 2

#### Section XI:

- Removal of existing E&M equipment at the abandoned SHK Cooling Water Pump House.
- · Advanced dredging works of WCR3 by night work
- Remaining reclamation at WCR2 along the existing seawall.

## <u>Contract no. HY/2009/15 - Central-Wanchai Bypass - Tunnel (Causeway Bay Typhoon Shelter Section)</u>

- EVA construction at Eastern Breakwater
- Reinstatement of Eastern Breakwater

# <u>Contract no. HK/2010/06 – Wan Chai Development Phase II – Central – Wan Chai Bypass over MTR Tsuen Wan Line</u>

Nil

## Contract no. HY/2009/19- Wan Chai Bypass Tunnel (North Point Section) and Island Eastern Corridor Link

- Removal of strut at ELS
- · Removal of marine platform
- · Construction of Dolphin Cap
- ELS, EVB and Cut & Cover Tunnel
- · Launching of segments
- Extraction of temporary pile from marine section
- Construction of bridge TA1
- Pre-bored H-pile for Admin. Building
- U-beam installation

#### Lam Geotechnics Limited

Contract No. HK/2011/07 Wanchai Development Phase II and Central-Wanchai Bypass Sampling, Field Measurement and testing Works (Stage 2) Monthly EM&A Report (April 2014)

- Parapet construction
- · Wing slab extension for segment
- · Construction of TD bridge

# <u>Contract no. HK/2012/08 – Wan Chai Development Phase II – Central- Wan Chai Bypass at Wan Chai West</u>

- ELS for box culvert La at Lung King Street
- Filling for seawall rock mound formation
- Filling for reclamation
- Works for abandoning submarine sewerage outfall

## Contract no. HY/2010/08 - Central - Wan Chai Bypass (CWB) - Tunnel (Slip Road 8)

• Dredging works (works commence subject to handover from other Contract)



## 3 Status of Regulatory Compliance

## 3.1 Status of Environmental Licensing and Permitting under the Project

3.1.1. A summary of the current status on licences and/or permits on environmental protection pertinent to the Project is shown in *Table 3.1*.

Table 3.1 Summary of the current status on licences and/or permits on environmental protection pertinent to the Project

Permits and/or Licences	Reference No.	Issued Date	Status
Environmental Permit	EP-356/2009	30 Jul 2009	Valid
Environmental Permit	EP-364/2009/A	4 Aug 2010	Superseded
Environmental Permit	EP-364/2009/B	20 Sep 2012	Valid
Environmental Permit	EP-364/2009	17 Aug 2009	Superseded
Environmental Permit	EP-376/2009	13 Nov 2010	Valid
Further Environmental Permit	FEP-01/356/2009	18 Feb 2010	Surrendered
Further Environmental Permit	FEP-02/356/2009	24 Mar 2010	Valid
Further Environmental Permit	FEP-03/356/2009	24 Mar 2010	Valid
Further Environmental Permit	FEP-04/356/2009	22 Nov 2010	Valid
Further Environmental Permit	FEP-05/356/2009	24 Mar 2011	Valid
Further Environmental Permit	FEP-01/364/2009	24 Mar 2010	Valid
Further Environmental Permit	FEP-02/364/2009	21 Apr 2010	Valid
Further Environmental Permit	FEP-03/364/2009	12 Jul 2010	Surrendered
Further Environmental Permit	FEP-04/364/2009/A	14 Oct 2010	Surrendered
Further Environmental Permit	FEP-05/364/2009/A	15 Nov 2010	Valid
Further Environmental Permit	FEP-06/364/2009/A	22 Nov 2010	Valid
Further Environmental Permit	FEP-07/364/2009/B	20 Sep 2012	Valid
Further Environmental Permit	FEP-08/364/2009/A	15 Jun 2012	Valid
Further Environmental Permit	FEP-06/356/2009	5 Mar 2013	Valid
Further Environmental Permit	FEP-07/356/2009	26 July 2013	Valid
Further Environmental Permit	FEP-10/364/2009/B	26 July 2013	Valid

3.1.2. Due to the multi-contract nature of the Project, the status of permits and/or licences under the individual contract(s) are presented as below:



# <u>Contract no. HK/2009/01 – Wan Chai Development Phase II – Central –Wanchai Bypass at HKCEC</u>

3.1.3. Summary of the current status on licences and/or permits on environmental protection pertinent and submission for contract no. HK/2009/01 under FEP-02/356/2009 are shown in *Table 3.4* and *Table 3.5*.

Table 3.4 Cumulative Summary of Valid Licences and Permits under Contract no. HK/2009/01

Permits and/or Licences	Reference No.	Issued Date	Valid Period/ Expiry Date	Status
Further Environmental Permit	FEP-02/356/2009	24 Mar 2010	N/A	Valid
T GITIIL	FEP-02/364/2009	21 Apr 2010	N/A	Valid
Notification of Works Under APCO	313088	06 Jan 2010	N/A	Valid
Construction Noise Permit (CNP) for non-piling equipment	GW-RE1034-13	27 Sep 2013	30 Sep 2013 to 29 Mar 2014	Expired
	GW-RS1091-13	7/Oct/2013	8 Oct 2013 to 7 Apr 2014	Expired
	GW-RS1094-13	7 Oct 2013	08 Oct 2013 to 07 Apr 2014	Expired
	GW-RS1114-13	11 Oct 2013	13 Oct 2013 to 12 Apr 2014	Expired
	GW-RS1153-13	21Oct 2013	23 Oct 2013 to 20 Apr 2014	Cancelled
	GW-RS1083-13	27 Sep 2013	29 Sep 2013 to 26 Mar 2014	Cancelled
	GW-RS1211-13	4 Nov 2013	09 Nov 2013 to 08 May 2014	Valid
	GW-RS1246-13	8 Nov 2013	10 Nov 2013 to 07 May 2014	Valid
	GW-RS1265-13	14 Nov 2013	16 Nov 2013 to 12 May 2014	Valid
	GW-RS-1270-13	13 Nov 2013	14 Nov 2013 to 13 May 2014	Valid



Permits and/or Licences	Reference No.	Issued Date	Valid Period/ Expiry Date	Status
	GW-RS1324-13	19 Nov 2013	22 Nov 2013 to 18 May 2014	Valid
	GW-RS1374-13	2 Dec 2013	3 Dec 2013 to 2 Jun 2014	Valid
	GW-RS1433-13	20 Dec 2013	21 Dec 2013 to 20 Jun 2014	Valid
	GW-RS1450-13	20 Dec 2013	22 Dec 2013 to 19 June 2014	Valid
	GW-RS0111-14	11 Feb 2013	15 Feb 2014 to 14 August 2014	Valid
	GW-RS0200-14	18 Mar 2014	21 Mar 2014 to 15 Sept 2014	Valid
	GW-RS0317-14	7 Apr 2014	8 Apr 2014 to 7 Oct 2014	Valid
	GW-RS0362-14	17 Apr 2014	20 Apr 2014 to 8 Oct 2014	Valid
	GW-RS0381-14	8 Apr 2014	9 May 2014 to 11 Nov 2014	Valid
Discharge Licence	WT00006220-2010	18 Mar 2010	31 Mar 2015	Valid
	WT00009641-2011	24 Jul 2011	31 Jul 2016	Valid
	WT00018110-2014	6 Jan 2014	31 Mar 2015	Valid
Billing account under Waste Disposal Ordinance	7010069	21 Jan 2010	N/A	Valid



Permits and/or Licences	Reference No.	Issued Date	Valid Period/ Expiry Date	Status
Registration as a Chemical Waste Producer	WPN5213-134-C3585-01	21 Jan 2010	N/A	Valid
Dumping Permit (Type 1 – Open Sea Disposal (Dedicate Sites) & Type 2 – Confined Marine Disposal)	EP/MD/14-010	24 Apr 2014	01 Jun 2014 to 30 June 2014	Valid

Table 3.5 Summary of submission status under FEP-02/356/2009 Condition

EP Condition	Submission	Date of Submission
Condition 2.6	Management Organization of Main Construction Companies	13 Apr 2010
Condition 2.7	Works Schedule and Location Plan	8 Apr 2010
	Silt Curtain Deployment Plan (Rev. 5)	24 Aug 2012
Condition 2.8	Silt Curtain Deployment Plan (Rev. 4)	12 July 2012
Condition 2.6	Silt Curtain Deployment Plan (Rev. 3)	27 June 2012
	Silt Curtain Deployment Plan	19 Apr 2010
	Silt Screen Deployment Plan (Rev.5)	24 Jul 2013
Condition 2.9	Silt Screen Deployment Plan (Rev.4)	15 Nov 2012
	Silt Screen Deployment Plan	19 Apr 2010
0	Supplementary Document on Silt Curtain and Silt Screen Deployment Plan	19 Jul 2010
Conditions 2.8 and 2.9	Report on Field Testing for Silt Curtain	26 Aug 2010
	Report on Field Testing for Silt Curtain (Rev. A)	15 Nov 2010
Condition 2.12(d)	Alternative Proposal on Concurrent Dredging for Sewage Pipeline and Cross Harbour Water Mains	15 Apr 2011
Condition 2.17	Noise Management Plan	23 Apr 2010
Condition 2.18	Landscape Plan (Erection of Decorative Screen Hoarding along Construction Site around Hong Kong Exhibition and Convention Centre)	15 May 2010
	Landscape Plan (Night-time Lighting)	22 Oct 2010
	Landscape Plan (Rev. B)	15 Nov 2010



EP Condition	Submission	Date of Submission
Condition 1.12	Notification of Commencement Date	20 Jun 2011
Condition 2.6 to 2.8	Management Organization, Works Schedule and Location Plan	18 May 2011
Condition 2.9	Silt Screen Deployment Plan	10 Jun 2011
Condition 2.18	Landscape Plan	31 Oct 2013

# Contract no. HK/2009/02 - Wan Chai Development Phase II - Central - Wan Chai Bypass at WanChai East

3.1.4. Summary of the current status on licences and/or permits on environmental protection pertinent and submission for contract no. HK/2009/02 under FEP-03/356/2009 are shown in *Table 3.6* and *Table 3.7*.

Table 3.6 Cumulative Summary of Valid Licences and Permits under Contract no. HK/2009/02

Permits and/or Licences	Reference No.	Issued Date	Valid Period/ Expiry Date	Status
Further Environmental Permit	FEP-03/356/2009	24 Mar 2010	N/A	Valid
	FEP-01/364/2009	24 Mar 2010	N/A	Valid
Notification of Works Under APCO	313962	2 Feb 2010	N/A	Valid
Construction Noise Permit (CNP) for non-piling equipment	GW-RS1078-13	30 Sep 2013	18 Oct 2013 to 17 Apr 2014	Expired
	GW-RS1119-13	11 Oct 2013	16 Oct 2013 to 15 Apr 2014	Expired
	GW-RS1128-13	8 Oct 2013	11 Oct 2013 to 6 Apr 2014	Expired
	GW-RS1197-13	4 Nov 2013	10 Nov 2013 to 9 May 2014	Valid
	GW-RS1254-13	12 Nov 2013	17 Nov 2013 to 16 May 2014	Valid
	GW-RS1256-13	12 Nov 2013	22 Nov 2013 to 21 May 2014	Valid
	GW-RS1240-13	7 Nov 2013	28 Nov 2013 to 27 May 2014	Valid
	GW-RE1199-13	6 Nov 2013	30 Nov 2013 to 29 May 2014	Valid
	GW-RS1258-13	12 Nov 2013	17 Nov 2013 to 6 May 2014	Valid
	GW-RS1261-13	12 Nov 2013	13 Nov 2013 to 6 May 2014	Valid
	GW-RS1325-13	27 Nov 2013	30 Nov 2013 to 29 May 2014	Valid

Permits and/or Licences	Reference No.	Issued Date	Valid Period/ Expiry Date	Status
	GW-RS1337-13	27 Nov 2013	29 Nov 2013 to 26 May 2014	Valid
	GW-RS1466-13	24 Dec 2013	17 Jan 2014 to 16 July 2014	Valid
	GW-RS1458-13	24 Dec 2013	2 Jan 2014 to 1 July 2014	Valid
	GW-RS0067-14	29 Jan 2014	15 Feb 2014 to 14 Aug 2014	Valid
	GW-RS0112-14	13 Jan 2014	16 Feb 2014 to 13 Aug 2014	Valid
	GW-RS0161-14	7/3/2014	11 Mar 2014 to 10 Sep 2014	Valid
	GW-RS0162-14	7/3/2014	20 Mar 2014 to 19 Sep 2014	Valid
	GW-RS0233-14	21/3/2014	25 Mar 2014 to 24 Sep 2014	Valid
	GW-RS0269-14	28/3/2014	7 Apr 2014 to 6 Oct 2014	Valid
	GW-RS0319-14	7/4/2014	18 Apr 2014 to 17 Oct 2014	Valid
	GW-RS0407-14	25/4/2014	28 Apr 2014 to 16 Oct 2014	Valid
	WT00006249-2010	22 Mar 2010	31 Mar 2015	Valid
	WT00006436-2010	15 Apr 2010	30 Apr 2015	Valid
Discharge Licence	WT00006673-2010	14 May 2010	31 Mar 2015	Cancelled
Discharge Licence	WT00006757-2010	28 May 2010	31 May 2015	Valid
	WT00007129-2010	28 July 2010	31 Jul 2015	Valid
	WT00008982-2011	26 April 2011	30 April 2016	Valid
	WT00009691-2011	1 Aug 2011	31 July 2016	Valid
Billing Account under Waste Disposal Ordinance (Land)	7010255	10 Feb 2010	N/A	Valid
Billing Account under Waste Disposal Ordinance (Marine)	7011496	6 Oct 2010	N/A	Valid
Registration as Chemical Waste Producer (Wan Chai)	WPN5213-135-C3 593-01	10 Mar 2010	N/A	Valid
Registration as Chemical Waste Producer (TKO 137)	WPN5213-839-C3 593-02	22 Sep 2010	N/A	Valid
Dumping Permit (Type 1 – Open Sea Disposal)	EP/MD/14-098	26/11/2013	29 Nov 2013 to 28 May 2014	Valid
Dumping Permit (Type 2 – Confined Marine Disposal)	EP/MD/14-165	09/04/2014	13 Apr 2014 to 12 May 2014	Valid

Table 3.7 Summary of submission status under FEP-03/356/2009 Condition

EP Condition	Submission	Date of Submission
Condition 1.12	Commencement Date of Construction of Marine Works	8 April 2010
Condition 2.6	Management Organization of Main Construction Companies	10 April 2010



EP Condition	Submission	Date of Submission
Condition 2.7	Works Schedule and Location Plans	8 April 2010
	Silt Curtain Deployment Plan (Revision A)	20 April 2010
	Silt Curtain Deployment Plan (Revision B)	25 May 2010
	Silt Curtain Deployment Plan (Revision C)	14 Jun 2010
	Silt Curtain Deployment Plan (Revision H)	15 Feb 2011
Condition 2.8	Silt Curtain Deployment Plan (Revision I)	17 Nov 2011
	Silt Curtain Deployment Plan (Revision J)	15 Feb 2012
	Silt Curtain Deployment Plan (Revision K)	3 May 2012
	Silt Curtain Deployment Plan (Revision L)	25 Oct 2012
	Silt Curtain Deployment Plan (Revision M)	30 Nov 2012
	Silt Screen Deployment Plan	21 April 2010
	Supplementary Information for Existing WSD Salt Water Intakes at Quarry Bay and Sai Wan Ho	5 Oct 2010
Condition 2.9	Silt Screen Deployment Plan (Revision B)	15 Feb 2012
	Silt Screen Deployment Plan (Revision C)	3 May 2012
	Silt Screen Deployment Plan (Revision D)	10 Dec 2012
Condition 2.17	Noise Management Plan	6 May 2010
	Landscape Plan (Decorative Screen Hoarding)	11 May 2010
0 - 122 - 0 40	Landscape Plan (Control of Night Time Lighting)	2 June 2010
Condition 2.18	Landscape Plan (Combined Version)	20 July 2011
	Landscape Plan (Combined Version)	5 Aug 2011
	Acknowledge of Submission	22 Aug 2011

<u>Contract no. HY/2009/15 – Central-Wanchai Bypass – Tunnel (Causeway Bay Typhoon Shelter Section)</u>

3.1.5. Summary of the current status on licences and/or permits on environmental protection pertinent and submission for contract no. HY/2009/15 under EP-356/2009 are shown in *Table* 3.8 and *Table* 3.9.

Table 3.8 Cumulative Summary of Valid Licences and Permits under Contract no. HY/2009/15



Permits and/or Licences	Reference No.	Issued Date	Valid Period/ Expiry Date	Status
Further Environmental Permit	FEP-04/356/2009	22 Nov 2010	N/A	Valid
Notification of Works Under APCO	321822	24 Sep 2010	N/A	Valid
Construction Noise Permit (CNP) for concreting works at Eastern Breakwater of CBTS	GW-RS0095-14	10 Feb 2014	19 Feb 2014 to 18 Aug 2014	Valid
Construction Noise Permit (CNP) for Pre-treatment, ELS and rock breaking works at TS4/ME4	GW-RS1437-13	17 Dec 2013	31 Dec 2013 to 30 Jun 2014	Valid
Construction Noise Permit (CNP) for maintenance dredging	GW-RS1232-13	6 Nov 2013	6 Nov 2013 to 30 Apr 2014	Valid
Construction Noise Permit (CNP) for P3 Mooring	GW-RS0191-14	12 Mar 2014	12 Mar 2014 to 11 Sep 2014	Valid
Registration as a Chemical Waste Producer	WPN5213-147-C116 9-35	15 Nov 2010	N/A	Valid
Billing Account under Waste Disposal Ordinance	7011553	30 Sep 2010	27 Sep 2010 to 27 Jan 2016	Valid
Billing Account under Waste Disposal Ordinance (Dumping by Vessel)	7011761	27 Dec 2013	17 Jan 2014 to 16 Apr 2014	Valid
Dumping Permit (Type 1 – Open Sea Disposal)	EP/MD/14-122	23 Jan 2014	24 Jan 2014 to 23 Jul 2014	Valid
Dumping Permit (Type 1 – Open Sea Disposal) P3 Mooring	EP/MD/14-123	21 Jan 2014	23 Jan 2014 to 22 Jul 2014	Valid
Dumping Permit (Type 1 – Open Sea Disposal(Dedicated Site) and Type 2 – Confined Marine Disposal)	EP/MD/14-164	9 Apr 2014	11 Apr 2014 to 10 May 2014	Valid
Dumping Permit (Type 2 – Open Sea Disposal) P3 Mooring	EP/MD/14-154	17 Mar 2014	21 Mar 2014 to 20 Apr 2014	Expired
Dumping Permit (Type 3 – Open Sea Disposal) P3 Mooring	EP/MD/14-147	11 Mar 2014	15 Mar 2014 to 14 Apr 2014	Expired
_	EP/MD/14-106	10 Apr 2014	15 Apr 2014 to 14 May 2014	Valid

Table 3.9 Summary of submission status under FEP-04/356/2009 Condition

FEP Condition	Submission	Date of Submission
Condition 2.6	Management Organization of Main Construction Companies	30 Sep 2010



FEP Condition	Submission	Date of Submission
	Amendment for Management Organization of Main Construction Companies	16 May 2011
Condition 2.7	Works Schedule and Location Plans	27 Oct 2010
	Amendment for Works Schedule and Location Plans	12 Nov 2010
Condition 2.8	Silt Curtain Deployment Plan	30 Nov 2010
	Amendment for Silt Curtain Deployment Plan	24 Feb 2011
	Amendment for Silt Curtain Deployment Plan	11 May 2011
	Amendment for Silt Curtain Deployment Plan	11 Sep 2012
	Amendment for Silt Curtain Deployment Plan	30 Oct 2012
Condition 2.9	Silt Screen Deployment Plan	19 Oct 2010
	Amendment for Silt Screen Deployment Plan	18 Feb 2011
	Amendment for Silt Screen Deployment Plan	15 Jun 2011
Condition 2.18	Proposal for the Removal of Odorous Sediment and Slime	13 Jan 2011
	Amendment for Proposal for the Removal of Odorous Sediment and Slime	8 Mar 2011
	Amendment for Proposal for the Removal of Odorous Sediment and Slime	2 Aug 2011
Condition 2.21	Landscape Plan	18 Feb 2011
	Noise Management Plan	20 Oct 2010
Condition 2.20	Amendment for Noise Management Plan	27 Jan 2011

3.1.6. Implementation status of the recommended mitigation measures during this reporting period is presented in *Appendix 3.1*.

<u>Contract no. HK/2010/06 – Wan Chai Development Phase II – Central –Wanchai Bypass over MTR Tsuen Wan Line</u>

3.1.7. Summary of the current status on licences and/or permits on environmental protection pertinent and submission for contract no. HK/2010/06 under EP-356/2009 is shown in *Table 3.10* and *Table 3.11*.

Table 3.10 Cumulative Summary of Valid Licences and Permits under Contract no. HK/2010/06

Permits and/or Licences	Reference No.	Issued Date	Valid Period/ Expiry Date	Status
Further Environmental Permit	FEP-05/356/2009	24 Mar 2011	N/A	Valid
ruther Environmental Femilit	FEP-08/364//2009/A	15 June 2012	N/A	Valid
Notification of Works Under APCO	326344	18 Jan 2011	N/A	Valid
Construction Noise Permit (CNP) for piling equipment	PP-RS0030-13	19 Dec 2013	6 Jan 14 – 5 Jul 14	Valid
Billing Account under Waste Disposal Ordinance	7012338	16 Feb 2011	N/A	Valid

Table 3.11 Summary of submission status under EP-356/2009 and FEP-05/356/2009 Condition

EP Condition	Submission	Date of Submission
Condition 2.6	Management Organization of Main Construction Companies	29 April 2013
Condition 2.7	Works Schedule and Location Plans	11 March 2011
Condition 2.8	Revised Silt Curtain Deployment Plan	31 August 2011
	Revised Silt Curtain Deployment Plan	22 October 2012
	Revised Silt Curtain Deployment Plan	26 November 2012
	Revised Silt Curtain Deployment Plan	28 January 2013
Condition 2.9	Silt Screen Deployment Plan	11 April 2011

# Contract no. HY/2009/19 – Central- Wan Chai Bypass Tunnel (North Point Section) and Island Eastern Corridor Link

3.1.8. Summary of the current status on licences and/or permits on environmental protection pertinent for contract no. HY/2009/19 is shown in *Table 3.12*.

<u>Table 3.12</u> Cumulative Summary of Valid Licences and Permits under Contract no. HY/2009/19

Permit / Licence / Notification / Approval	Reference No.	Issued Date	Valid Period / Expiry date	Status
Further Environmental Permit	FEP-07/364/2009/B	20 Sep 2012	Granted	Valid
Notification of Works Under APCO	326160	24 Jan 2011	Notified	Valid
Construction Noise Permit (CNP) (For D-wall construction) (Portion I, VII, VIII & IX)	GW-RS1473-13	29-Dec-13	23-Jun-14	Cancelled
	GW-RS0152-14	06-Mar-14	27-Aug-14	Valid
Construction Noise Permit (CNP) (For Segment Launching at Portion III)	GW-RS1009-13	09-Sep-13	08-Mar-14	Cancelled
	GW-RS1176-13	25-Oct-13	22-Apr-14	Cancelled
	GW-RS1474-13	29-Dec-13	23-Jun-13	Cancelled
	GW-RS0072-14	06-Feb-14	02-Aug-14	Valid



Permit / Licence / Notification / Approval	Reference No.	Issued Date	Valid Period / Expiry date	Status
Construction Noise Permit (CNP) (For IEC Parapet Removal – Loading/Unloading)	GW-RS1099-13	21-Oct-13	20-Apr-14	Valid
Construction Noise Permit (CNP) (For Portion Vi Marine)	GW-RS1179-13	25-Oct-13	22-Apr-14	Cancelled
	GW-RS10073-14	06-Feb-14	02-Aug-14	Valid
Discharge Licence (Land)	WT00010093-2011	17 Aug 2012	30-Sept-16	Valid
Discharge Licence (Sea)	WT00010865-2011	03 Nov 2011	30-Nov-16	Valid
C&D Waste Disposal	7012306	10 Feb 2011	Registered	-
Vessel Disposal	7013285	21 July 2011	Registered	-
Registration as Chemical Waste Producer	5213-151-C3654-01	24 Mar 2011	Registered	-
Dumping Permit (Tunnel) (Type 1 – Open Sea Disposal)	EP/MD/14-104	10 Dec 2013	09 Jun 2013	Valid
	EP/MD/14-128	30 Jan 2014	30 Jun 2014	Valid
Dumping Permit (Tunnel) (Type 1 – Open Sea Disposal (Dedicate Sites) & Type 2 – Confined Marine Disposal)	EP/MD/14-150	19 Mar 2014	19 Apr 2014	Expired
	EP/MD/15-004	20 Apr 2014	19 May 2014	Valid

<u>Contract no. HK/2012/08 – Wan Chai Development Phase II – Central- Wan Chai Bypass at Wan Chai West</u>

3.1.9. Summary of the current status on licences and/or permits on environmental protection pertinent and submission for contract no. HK/2012/08 under EP-356/2009 are shown in *Table* 3.13 and *Table* 3.14.

<u>Table 3.1</u>3 Cumulative Summary of Valid Licences and Permits under Contract no. HK/2012/08

Permits and/or Licences	Reference No.	Issued Date	Valid Period/ Expiry Date	Status
Further Environmental Permit	FEP-06/356/2009	5 Mar 2013	N/A	Valid
Notification of Works Under APCO	355439	4 Feb 2013	N/A	Valid
Registration as a Chemical Waste Producer	5213-134-C3790-01	8 Mar 2013	N/A	Valid



Permits and/or Licences	Reference No.	Issued Date	Valid Period/ Expiry Date	Status
Billing Account under Waste Disposal Ordinance	7016883	18 Feb 2013	18 Jul 2017	Valid
Water Discharge Licence	WT00018223-2014	28 Jan 2014	31 Jan 2019	Valid
Construction Noise Permit	GW-RS1477-13	2 Jan 2014	3 Jan 2014 to 2 Jul 2014	Cancelled
	GW-RS0232-14	21 Mar 2014	23 Mar 2014 to 20 Sep 2014	Valid
	GW-RS1175-13	23 Oct 2013	25 Oct 2013 to 21 Apr 2014	Cancelled
	GW-RS1357-13	2 Dec 2013	4 Dec 2013 to 1 Jun 2014	Cancelled
	GW-RS0257-14	26 Mar 2014	28 Mar 2014 to 25 Sep 2014	Valid
	GW-RS0193-14	13 Mar 2014	27 Mar 2014 to 26 Sep 2014	Valid
	GW-RS0293-14	1 Apr 2014	1 Apr 2014 to 30 Sep 2014	Valid
Dumping Permit (Type 1 – Open Sea Disposal)	EP/MD/14-111	1 Jan 2014	30 Jun 2014	Valid
Dumping Permit (Type 1 – Open Sea Disposal (Dedicate Sites) &	EP/MD/14-152	19 Mar 2014	24 Apr 2014	Expired
Type 2 – Confined Marine disposal)	EP/MD/15-002	14 Apr 2014	24 May 2014	Valid

Table 3.14 Summary of submission status under EP-356/2009 and FEP-06/356/2009 Condition

FEP Condition	Submission	Date of Submission
Condition 2.8	Silt Curtain Deployment Plan (Rev. 3)	Submitted on 25 Nov 2013 was returned to CSLJV by EPD.
Condition 2.9	Silt Screen Deployment Plan (Rev. 2)	Generally in order as commented by EPD on 19 Sep 2013
Condition 2.23	Noise Management Plan (Rev. 2)	Generally in order as commented by EPD on 15 Aug 2013
Condition 2.24	Landscape Plan (Rev. 3)	Generally in order as commented by EPD on 31 Oct 2013



### Contract no. HY/2010/08 - Central - Wan Chai Bypass (CWB) - Tunnel (Slip Road 8)

3.1.10. Summary of the current status on licences and/or permits on environmental protection pertinent and submission for contract no. HY/2010/08 under EP-356/2009 are shown in Table 3.15 and Table 3.16.

Table 3.15 Cumulative Summary of Valid Licences and Permits under Contract no. HY/2010/08

		I	1	1
Permits and/or Licences	Reference No.	Issued Date	Valid Period/ Expiry Date	Status
Further Environmental Permit	FEP-07/356/2009	26 Jul 2013	NA	Valid
	FEP-10/364/2009/B	26 Jul 2013	NA	Valid
Notification of Works Under APCO	357176	2 Apr 2013	NIL	Valid
Registration as a Chemical Waste Producer	WPN5213-147-C11 69-44	27 Mar 2013	NIL	Valid
Billing Account under Waste Disposal Ordinance	7017170	27 Mar 2013	NIL	Valid
Water Discharge Licence	WT00016561-2013	9 Jul 2013	31 Jul 2018	Valid*
Dumping Permit (Type 1 – Open Sea Disposal)	EP/MD/14-095	29 Nov 2013	1 Jun 2014	Valid

Table 3.16 Summary of submission status under EP-356/2009 and FEP-07/356/2009 Condition

FEP Condition	Submission	Date of Submission
Condition 2.8	Silt Curtain Deployment Plan	28 Nov 2013
Condition 2.9	Silt Screen Deployment Plan	29 Nov 2013
Condition 2.23	Noise Management Plan (rev02)	25 Mar 2014
Condition 2.24	Landscape Plan (rev02)	25 Mar 2014

#### **Monitoring Requirements**

#### 4.1 Noise Monitoring

#### NOISE MONITORING STATIONS

4.1.1. The noise monitoring stations for the Project are listed and shown in *Table 4.1* and *Figure 4.1*. *Appendix 4.1* shows the established Action/Limit Levels for the monitoring works.

Table 4.1 Noise Monitoring Station

Station	Description
M1a	Harbour Road Sports Centre
M2b	Noon Gun Area
МЗа	Tung Lo Wan Fire Station
M4b	Victoria Centre
M5b	City Garden
M6	HK Baptist Church Henrietta Secondary School

#### REAL-TIME NOISE MONITORING STATIONS

- 4.1.2. The real-time noise monitoring stations for the Project are listed and shown in *Table 4.2* and *Figure 4.1*. Appendix 4.1 shows the established Action/Limit Levels for the monitoring works.
- 4.1.3. The real-time noise monitoring at RTN2-Oil Street Community Liaison Centre has been relocated to City Garden Electric Centre (RTN2a- Electric Centre) on 5 Oct 2012, which is a representative of noise sensitive receiver- City Garden. The baseline noise level of RTN2a will adopt the results derived from the baseline noise monitoring conducted in Electric Centre from 4 December 2009 to 17 December 2009.
- 4.1.4. As the land-based piling and filling works- DP3 at Tin Hau had been completed on 3 September 2012 and confirmed by RSS, the real-time noise monitoring results at FEHD Hong Kong Transport Section Whitfield Depot was excluded under EP-356/2009 since 28 November 2012.

Table 4.2 Real Time Noise Monitoring Station

District	Station	Description
Tin Hau	RTN1	FEHD Hong Kong Transport Section Whitfield Depot
North Point	RTN2	Oil Street Community Liaison Centre
North Point	RTN2a	Electric Centre

#### NOISE MONITORING PARAMETERS, FREQUENCY AND DURATION

4.1.5. The construction noise level shall be measured in terms of the A-weighted equivalent continuous sound pressure level (L<sub>eq</sub>). L<sub>eq (30 minutes)</sub> shall be used as the monitoring parameter for the time period between 0700 and 1900 hours on normal weekdays. For all other time

38

- periods,  $L_{eq (5 \text{ minutes})}$  shall be employed for comparison with the Noise Control Ordinance (NCO) criteria. Supplementary information for data auditing, statistical results such as L10 and L90 shall also be obtained for reference.
- 4.1.6. Noise monitoring shall be carried out at all the designated monitoring stations. The monitoring frequency shall depend on the scale of the construction activities. The following is an initial guide on the regular monitoring frequency for each station on a weekly basis when noise generating activities are underway:
  - One set of measurements between 0700 and 1900 hours on normal weekdays.
- 4.1.7. If construction works are extended to include works during the hours of 1900 0700 as well as public holidays and Sundays, additional weekly impact monitoring shall be carried out during respective restricted hours periods. Applicable permits under NCO shall be obtained by the Contractor.

#### MONITORING EQUIPMENT

- 4.1.8. As referred to in the Technical Memorandum ™ issued under the NCO, sound level meters in compliance with the International Electrotechnical Commission Publications 651: 1979 (Type 1) and 804: 1985 (Type 1) specifications shall be used for carrying out the noise monitoring. Immediately prior to and following each noise measurement the accuracy of the sound level meter shall be checked using an acoustic calibrator generating a known sound pressure level at a known frequency. Measurements may be accepted as valid only if the calibration level from before and after the noise measurement agree to within 1.0 dB.
- 4.1.9. Noise measurements shall not be made in fog, rain, wind with a steady speed exceeding 5 m/s or wind with gusts exceeding 10 m/s. The wind speed shall be checked with a portable wind speed meter capable of measuring the wind speed in m/s.

#### 4.2 Air Monitoring

#### AIR QUALITY MONITORING STATIONS

4.2.1. The air monitoring stations for the Project are listed and shown in *Table 4.3* and *Figure 4.1*. *Appendix 4.1* shows the established Action/Limit Levels for the monitoring works.

Table 4.3 Air Monitoring Station

Station ID	Monitoring Location	Description
CMA1b	Oil Street Community Liaison Centre	North Point
CMA2a	Causeway Bay Community Centre	Causeway Bay
CMA3a	CWB PRE Site Office *	Causeway Bay
CMA4a	Society for the Prevention of Cruelty to Animals	Wan Chai
CMA5a	Children Playgrounds opposite to Pedestrian Plaza	Wan Chai
CMA6a	WDII PRE Site Office *	Wan Chai

Remarks: As per the ENPC meeting in January 2011, the monitoring stations CMA3a – Future CWB site office at Wanchai Waterfront Promenade and CMA6a – Future AECOM site office at Work Area were renamed as remark.

#### AIR MONITORING PARAMETERS, FREQUENCY AND DURATION

- 4.2.2. One-hour and 24-hour TSP levels should be measured to indicate the impacts of construction dust on air quality. The 24-hour TSP levels shall be measured by following the standard high volume sampling method as set out in the Title 40 of the Code of Federal Regulations, Chapter 1 (Part 50), Appendix B.
- 4.2.3. All relevant data including temperature, pressure, weather conditions, elapsed-time meter reading for the start and stop of the sampler, identification and weight of the filter paper, and any other local atmospheric factors affecting or affected by site conditions, etc., shall be recorded down in detail.
- 4.2.4. For regular impact monitoring, the sampling frequency of at least once in every six-days, shall be strictly observed at all the monitoring stations for 24-hour TSP monitoring. For 1-hour TSP monitoring, the sampling frequency of at least three times in every six-days should be undertaken when the highest dust impact occurs.

#### SAMPLING PROCEDURE AND MONITORING EQUIPMENT

- 4.2.5. High volume samplers (HVSs) in compliance with the following specifications shall be used for carrying out the 1-hour and 24-hour TSP monitoring:
  - 0.6 1.7 m3 per minute adjustable flow range;
  - equipped with a timing / control device with +/- 5 minutes accuracy for 24 hours operation;
  - installed with elapsed-time meter with +/- 2 minutes accuracy for 24 hours operation;
  - capable of providing a minimum exposed area of 406 cm2;
  - flow control accuracy: +/- 2.5% deviation over 24-hour sampling period;
  - equipped with a shelter to protect the filter and sampler;
  - incorporated with an electronic mass flow rate controller or other equivalent devices;
  - equipped with a flow recorder for continuous monitoring;
  - provided with a peaked roof inlet;
  - incorporated with a manometer;
  - able to hold and seal the filter paper to the sampler housing at horizontal position;
  - easily changeable filter; and
  - capable of operating continuously for a 24-hour period.
- 4.2.6. Initial calibration of dust monitoring equipment shall be conducted upon installation and thereafter at bi-monthly intervals. The transfer standard shall be traceable to the internationally recognized primary standard and be calibrated annually. The concern parties such as IEC shall properly document the calibration data for future reference. All the data should be converted into standard temperature and pressure condition.

#### LABORATORY MEASUREMENT / ANALYSIS



- 4.2.7. A clean laboratory with constant temperature and humidity control, and equipped with necessary measuring and conditioning instruments to handle the dust samples collected, shall be available for sample analysis, and equipment calibration and maintenance. The laboratory should be HOKLAS accredited.
- 4.2.8. An alternative non-HOKLAS accredited laboratory was set-up for carrying out the laboratory analysis, the laboratory equipment was approved by the ER on 8 February 2011 and the measurement procedures were witnessed by the IEC. Any measurement performed by the laboratory was be demonstrated to the satisfaction of the ER and IEC. IEC shall regularly audit to the measurement performed by the laboratory to ensure the accuracy of measurement results.
- 4.2.9. Filter paper of size 8" x 10" shall be labelled before sampling. It shall be a clean filter paper with no pinholes, and shall be conditioned in a humidity-controlled chamber for over 24-hours and be pre-weighed before use for the sampling.
- 4.2.10. After sampling, the filter paper loaded with dust shall be kept in a clean and tightly sealed plastic bag. The filter paper shall then be returned to the laboratory for reconditioning in the humidity controlled chamber followed by accurate weighing by an electronic balance with readout down to 0.1 mg. The balance shall be regularly calibrated against a traceable standard.
- 4.2.11. All the collected samples shall be kept in a good condition for 6 months before disposal.

#### IMPACT MONITORING FOR ODOUR PATROL

- 4.2.12. Odour patrols along the shorelines of Causeway Bay Typhoon Shelter and ex-Wan Chai Public Cargo Working Area when there is temporary reclamation in Causeway Bay Typhoon Shelter and/or in the ex-Wan Chai Public Cargo Working Area, or when there is dredging of the odorous sediment and slime at the south-western corner of the Causeway Bay Typhoon Shelter. Odour patrols will be carried out at bi-weekly intervals during July, August and September by a qualified person of the ET who shall:
  - · be at least 16 years of age;
  - · be free from any respiratory illnesses; and
  - not be allowed to smoke, eat, drink (except water) or use chewing gum or sweets 30 min
  - before and during odour patrol
- 4.2.13. Odour patrol shall be conducted by independent trained personnel / competent persons patrolling and sniffing around the shore as shown in *Figure 4.1* to detect any odour at the concerned hours (afternoon is preferred for higher daily temperature).
- 4.2.14. The qualified person will use the nose (olfactory sensor) to sniff odours at different locations.

  The main odour emission sources and the areas to be affected by the odour nuisance will be identified.
- 4.2.15. The perceived odour intensity is to be divided into 5 levels which are ranked in the descending order as follows:
  - 0 Not detected. No odour perceived or an odour so weak that it cannot be easily characterized or described;
  - 1 Slight Identifiable odour, and slight chance to have odour nuisance;



- 2 Moderate Identifiable odour, and moderate chance to have odour nuisance;
- 3 Strong Identifiable, likely to have odour nuisance;
- 4 Extreme Severe odour, and unacceptable odour level.
- 4.2.16. The findings including odour intensity, odour nature and possible odour sources, and also the local wind speed and direction at each location will be recorded. In addition, some relevant meteorological and tidal data such as daily average temperature, and daily average humidity, on that surveyed day will be obtained from the Hong Kong Observatory Station for reference. The Action and Limit levels for odour patrol are shown in *Appendix 6.1*.
- 4.2.17. The qualified odour patrol member has individual n-butanol thresholds complied with the requirement of European Standard Method of Air Quality Determination of Odour Concentration by Dynamic Olfactometry (EN13725) in the range of 20 to 80 ppb.

#### 4.3 Water Quality Monitoring

- 4.3.1. The EIA Report has identified that the key water quality impact would be associated with the dredging works during the construction phase. Marine water quality monitoring for dissolved oxygen (DO), suspended solid (SS) and turbidity is therefore recommended to be carried out at selected WSD flushing water intakes. The impact monitoring should be carried out during the proposed dredging works to ensure the compliance with the water quality standards.
- 4.3.2. The updated EM&A Manual for EP-356/2009 (Version in March 2011) is approval by EPD on 29 April 2011. As such, the Action Level and Limit Level for the wet season (April September) will be effected and applied to the water quality monitoring data from 30 April 2011.

#### Water Quality Monitoring Stations

4.3.3. It is proposed to monitor the water quality at 4 WSD salt water intakes and 8 cooling water intakes along the seafront of the Victoria Harbour. The proposed water quality monitoring stations of the Project are shown in *Table 4.4* and *Figure 4.1*. *Appendix 4.1* shows the established Action/Limit Levels for the monitoring works.

Table 4.4 Marine Water Quality Stations for Water Quality Monitoring

Station Ref.	Location	Easting	Northing	
WSD Salt Water In	WSD Salt Water Intake			
WSD9	Tai Wan	837921.0	818330.0	
WSD17	Quarry Bay	839790.3	817032.2	
WSD19	Sheung Wan	833415.0	816771.0	
WSD21	Wan Chai	836220.8	815940.1	
Cooling Water Inta	ke			
C1	HKCEC Extension	835885.6	816223.0	
C7	Windsor House	837193.7	816150.0	
P1	HKCEC Phase I	835774.7	816179.4	
P3	The Academy of performing Arts	835824.6	816212.0	
P4	Shui on Centre	835865.6	816220.0	
P5	Government Buildings (Wanchai Tower / Revenue	835895.2	816215.2	

#### Lam Geotechnics Limited

Contract No. HK/2011/07 Wanchai Development Phase II and Central-Wanchai Bypass Sampling, Field Measurement and testing Works (Stage 2) Monthly EM&A Report (April 2014)

Station Ref.	Location	Easting	Northing
	Tower / Immigration Tower)		
RW21-P789	Great Eagle Centre/ Sun Hung Kai Centre/CWB	836268.0	816020.0

#### WATER QUALITY PARAMETERS

- 4.3.4. Monitoring of dissolved oxygen (DO), turbidity and suspended solids (SS) shall be carried out at WSD flushing water intakes and cooling water intakes. DO and Turbidity are measured in-situ while SS is determined in laboratory.
- 4.3.5. In association with the water quality parameters, other relevant data shall also be measured, such as monitoring location/position, time, sampling depth, water temperature, pH, salinity, dissolved oxygen (DO) saturation, weather conditions, sea conditions, tidal stage, and any special phenomena and work underway at the construction site etc.

#### SAMPLING PROCEDURES AND MONITORING EQUIPMENT

4.3.6. The interval between two sets of monitoring should not be less than 36 hours except where there are exceedances of Action and/or Limit Levels, in which case the monitoring frequency will be increased. *Table 4.5* shows the proposed monitoring frequency and water quality parameters. Duplicate in-situ measurements and water sampling should be carried out in each sampling event. For selection of tides for in-situ measurement and water sampling, tidal range of individual flood and ebb tides should be not less than 0.5m.

Table 4.5 Marine Water Quality Monitoring Frequency and Parameters

Activities	Monitoring Frequency <sup>1</sup>	Parameters <sup>2</sup>
During the 4-week baseline monitoring period	Three days per week, at mid-flood and mid-ebb tides	Turbidity, Suspended Solids (SS), Dissolved Oxygen (DO), pH, Temperature, Salinity
During marine construction works	Three days per week, at mid-flood and mid-ebb tides	Turbidity, Suspended Solids (SS), Dissolved Oxygen (DO), pH, Temperature, Salinity
After completion of marine construction works	Three days per week, at mid-flood and mid-ebb tides	Turbidity, Suspended Solids (SS), Dissolved Oxygen (DO), pH, Temperature, Salinity

# Notes:

- For selection of tides for in-situ measurement and water sampling, tidal range of individual flood and ebb tides should be not less than 0.5m.
- 2. Turbidity should be measured in situ whereas SS should be determined by laboratory. DISSOLVED OXYGEN AND TEMPERATURE MEASURING EQUIPMENT
- 4.3.7. The instrument should be a portable, weatherproof dissolved oxygen measuring instrument complete with cable, sensor, comprehensive operation manuals, and use a DC power source. It should be capable of measuring:
  - a dissolved oxygen level in the range of 0-20 mg/l and 0-200% saturation
  - a temperature of 0-45 degree Celsius
- 4.3.8. It should have a membrane electrode with automatic temperature compensation complete with a cable. Sufficient stocks of spare electrodes and cables should be available for replacement

- where necessary. (e.g. YSI model 59 meter, YSI 5739 probe, YSI 5795A submersible stirrer with reel and cable or an approved similar instrument).
- 4.3.9. Should salinity compensation not be build-in in the DO equipment, in-situ salinity shall be measured to calibrate the DO equipment prior to each DO measurement.

#### TURBIDITY MEASUREMENT INSTRUMENT

4.3.10. The instrument should be a portable, weatherproof turbidity-measuring instrument complete with comprehensive operation manual. The equipment should use a DC power source. It should have a photoelectric sensor capable of measuring turbidity between 0-1000 NTU and be complete with a cable (e.g. Hach model 2100P or an approved similar instrument).

#### **SAMPLER**

4.3.11. A water sampler comprises a transparent PVC cylinder, with a capacity of not less than 2 litres, and can be effectively sealed with latex cups at both ends. The sampler should have a positive latching system to keep it open and prevent premature closure until released by a messenger when the sampler is at the selected water depth (e.g. Kahlsico Water Sampler or an approved similar instrument).

#### SAMPLE CONTAINER AND STORAGE

4.3.12. Water samples for suspended solids measurement should be collected in high-density polythene bottles, packed in ice (cooled to 4°C without being frozen), and delivered to ALS Technichem (HK) Pty Ltd. as soon as possible after collection for analysis.

#### WATER DEPTH DETECTOR

4.3.13. A portable, battery-operated echo sounder shall be used for the determination of water depth at each designated monitoring station. This unit can either be handheld or affixed to the bottom of the workboat, if the same vessel is to be used throughout the monitoring programme.

#### SALINITY

4.3.14. A portable salinometer capable of measuring salinity in the range of 0-40 ppt shall be provided for measuring salinity of the water at each of monitoring location.

#### **MONITORING POSITION EQUIPMENT**

4.3.15. A hand-held or boat-fixed type digital Global Positioning System (GPS) with waypoint bearing indication or other equivalent instrument of similar accuracy shall be provided and used during monitoring to ensure the monitoring vessel is at the correct location before taking measurements.

#### **CALIBRATION OF IN-SITU INSTRUMENTS**

4.3.16. All in-situ monitoring instrument shall be checked, calibrated and certified by a laboratory accredited under HOKLAS or equivalent before use, and subsequently re-calibrated at 3 monthly intervals throughout all stages of the water quality monitoring. Responses of sensors and electrodes should be checked with certified standard solutions before each use. Wet bulb calibration for a DO meter shall be carried out before measurement at each monitoring location.



- 4.3.17. For the on site calibration of field equipment by the ET, the BS 127:1993, "Guide to Field and on-site test methods for the analysis of waters" should be observed.
- 4.3.18. Sufficient stocks of spare parts should be maintained for replacements when necessary. Backup monitoring equipment shall also be made available so that monitoring can proceed uninterrupted even when some equipment is under maintenance, calibration, etc.
- 4.3.19. Current calibration certificates of equipments are presented in *Appendix 4.2*.

#### LABORATORY MEASUREMENT / ANALYSIS

4.3.20. Analysis of suspended solids has been carried out in a HOKLAS accredited laboratory, ALS Technichem (HK) Pty Ltd. Water samples of about 1L shall be collected at the monitoring stations for carrying out the laboratory SS determination. The SS determination work shall start within 24 hours after collection of the water samples. The SS determination shall follow APHA 19ed or equivalent methods subject to the approval of IEC and EPD.

# ENHANCED WATER QUALITY MONITORING IN THE EX-WAN CHAI PUBLIC CARGO WORKING AREA AND THE CAUSEWAY BAY TYPHOON SHELTER

- 4.3.21. The enhanced water quality monitoring and audit programme is to avoid aggravation of odour nuisance from seawater arising from temporary reclamation in the ex-Wan Chai Public Cargo Working Area and the Causeway Bay Typhoon Shelter.
- 4.3.22. Dissolved oxygen monitoring at the intakes C6 and C7 in Causeway Bay Typhoon Shelter when there is temporary reclamation in Causeway Bay Typhoon Shelter and at the south-western and south-eastern corners of the ex-Wan Chai Public Cargo Working Area. The proposed water quality monitoring stations of the Project are shown in *Table 4.6* and *Figure 4.1*.

Table 4.6 Marine Water Quality Stations for Enhanced Water Quality Monitoring

Station	Location	
C6	Excelsior Hotel	
C7	Windsor House	
Ex-WPCWA-SW	South-western of the ex-Wan Chai Public Cargo Working Area	
Ex-WPCWA-SE	South-eastern of the ex-Wan Chai Public Cargo Working Area	

4.3.23. The monitoring of dissolved oxygen are to be carried out 3 days per week, at mid-flood and mid-ebb tides for 3 water depths (1m below water surface, mid-depth and 1m above sea bed, except where the water depth less than 6m, the mid-depth may be omitted. If the water depth be equal to or less than 3m, only the mid-depth will be monitored).

#### DAILY SS MONITORING AND 24 HOURS TURBIDITY MONITORING SYSTEM

- 4.3.24. During dredging of the sediment at the south-western corner of the Causeway Bay Typhoon Shelter, daily monitoring of suspended solids and 24 hour monitoring of turbidity at the cooling water intakes (C6 and C7) shall be conducted.
- 4.3.25. The 24 hours monitoring of turbidty at the cooling water intakes (C6 and C7) shall be established by setting up a continuous water quality monitoring station in front of the intakes



#### Lam Geotechnics Limited

Contract No. HK/2011/07 Wanchai Development Phase II and Central-Wanchai Bypass Sampling, Field Measurement and testing Works (Stage 2) Monthly EM&A Report (April 2014)

during the dredging activities. The monitoring system include the turbidity sensor and data logger which is capable of data capturing at every 5 minutes. The data sahll be downloaded daily and compared with the Action and Limit level determined during the baseline water quality monitoring at the cooling water intake locations.

# ADDITIONAL DISSOVLED OXYGEN MONITORING FOR CULVERT L WATER DISCHARGE FLOW

- 4.3.26. In response to the Condition 2.18 of the Environmental Permit no. EP-356/2009 requiring that a silt curtain / impermeable barrier system be installed to channel water discharge flow from Culvert L to locations outside the embayment area, a proposed replacement of the requirement with additional dissolved oxygen monitoring has been conducted at three monitoring stations, namely A, B and C between the eastern seawall of Central Reclamation Phase III and the HKCEC Extension since November 2011 under EP-356/2009 so that DO level between the eastern seawall of Central Reclamation Phase II and the HKCEC extension could be continuously monitored.
- 4.3.27. With respect to the commencement of dredging works under HK/2012/08 and the installation of MTR precast protection unit, the enhanced water quality monitoring for Culvert L was temporarily suspended since 24 July 2013
- 4.3.28. The monitoring of dissolved oxygen are to be carried out once per week, at mid-flood and mid-ebb tides for 3 water depths (1m below water surface, mid-depth and 1m above sea bed, except where the water depth less than 6m, the mid-depth may be omitted. If the water depth be equal to or less than 3m, only the mid-depth will be monitored).



#### 5. Monitoring Results

- 5.0.1. The environmental monitoring will be implemented based on the division of works areas of each designed project managed under different contracts with separate FEP applied by individual contractors. Overall layout showing work areas of various contracts, latest status of work commencement and monitoring stations is shown in <u>Figure 2.1</u> and <u>Figure 4.1</u>. The monitoring results are presented in according to the Individual Contract(s).
- 5.0.2. In the reporting month, the concurrent contracts are as follows:
  - Contract no. HK/2009/01 Wan Chai Development Phase II Central-Wan Chai Bypass at Hong Kong Convention and Exhibition Centre; and
  - Contract no. HK/2009/02 Wan Chai Development Phase II Central-Wan Chai Bypass at Wan Chai East
  - Contract no. HY/2009/15 Central-Wanchai Bypass Tunnel (Causeway Bay Typhoon Shelter Section)
  - Contract no. HK/2010/06 Wan Chai Development Phase II Central-Wan Chai Bypass over MTR Tsuen Wan Line
  - Contract no. HY/2009/19- Cental- Wan Chai Bypass Tunnel (North Point Section) and Island Eastern Corridor Link
  - Contract no. HK/2012/08 Wan Chai Development Phase II Central- Wan Chai Bypass at Wan Chai West
  - Contract no. HY/2010/08 Central- Wanchai Bypass Tunnel (Slip Road 8 Section)
- 5.0.3. The environment monitoring schedules for reporting month and coming month are presented in *Appendix 5.1*.

#### 5.1 Noise Monitoring Results

Contract no. HK/2009/01 - Wan Chai Development Phase II - Central - Wanchai Bypass at HKCEC, Contract no. HK/2009/02 - Wan Chai Development Phase II - Central - Wan Chai Bypass at WanChai East and Contract no. HK/2010/06 Wan Chai Development Phase II - Central-Wan Chai Bypass over MTR Tsuen Wan Line

5.1.1. The proposed division of noise monitoring stations are summarized in *Table 5.2* below.

Table 5.2 Noise Monitoring Station for Contract nos. HK/2009/01, HK/2009/02 and HK/2010/06

Station	Description	
M1a	Harbour Road Sports Centre	

- **5.1.2.** Daytime and evening period noise monitoring was conducted at the Harbour Road Sport Centre in the reporting month.
- 5.1.3. No exceedance was recorded in this reporting period. Details of noise monitoring results and graphical presentation can be referred in *Appendix 5.2*

Contract no. HY/2009/15 - Central-Wanchai Bypass - Tunnel (Causeway Bay Typhoon



#### Shelter Section)

5.1.4. The noise monitoring for HY/2009/15 was commenced on 10 November 2010. The proposed division of noise monitoring stations are summarized in *Table 5.3* below.

Table 5.3 Noise Monitoring Station for Contract no. HY/2009/15

Station	Description	
M2b	Noon Gun Area	
М3а	Tung Lo Wan Fire Station	

**5.1.5.** Noise monitoring results measured in the period of daytime and restricted hour are reviewed and summarized. No exceedance was recorded in this reporting period. Details of noise monitoring results and graphical presentation can be referred in *Appendix 5.2* 

Contract no. HY/2009/19- Wan Chai Bypass Tunnal (North Point Section) and Island Eastern Corridor Link

5.1.6. The proposed division of noise monitoring stations are summarized in *Table 5.4* below.

Table 5.4 Noise Monitoring Station for Contract no. HY/2009/19

Station	Description		
МЗа	Tung Lo Wan Fire Station		
M4b	Victoria Centre		
M5b	City Garden		
M6	HK Baptist Church Henrietta Secondary School		

- 5.1.7. Three limit level exceedances were recorded on 2, 8 and 15 April 2014 at M6 HK Baptist Church Henrietta Secondary School in the reporting month.
- 5.1.8. Major traffic noise observed during monitoring on 2, 8 and 15 April 2014 and it was considered as the major noise contribution. As such, the limit level exceedances were concluded as non-project related.
- 5.1.9. Noise monitoring results measured in this reporting period are reviewed and summarized. Details of noise monitoring results and graphical presentation can be referred in <u>Appendix</u> 5.2.

#### 5.2 Real-time Noise Monitoring

Contract no. HY/2009/19 – Central- Wan Chai Bypass Tunnel (North Point Section) and Island Eastern Corridor Link

5.2.1 As the land-based piling and filling works- DP3 at Tin Hau had been completed on 3 September 2012 and confirmed by RSS, the real-time noise monitoring results at FEHD Hong



- Kong Transport Section Whitfield Depot was excluded under EP-356/2009 since 28 November 2012.
- 5.2.2 The real-time noise monitoring at RTN2-Oil Street Community Liaison Centre has been relocated to City Garden Electric Centre (RTN2a- Electric Centre) on 5 Oct 2012, which is a representative of noise sensitive receiver- City Garden. The baseline noise level of RTN2a will adopt the results derived from the baseline noise monitoring conducted in Electric Centre from 4 December 2009 to 17 December 2009.
- 5.2.3 The major work activities for Contract no. HY/2009/11 was confirmed substantial complete by RSS on 4 January 2012. The construction site was handed over to contractor HY/2009/19 on 31 December 2011 and the FEP-01/356/2009 was surrendered on 22 Oct 2012.
- 5.2.4 Limit level exceedances were recorded at RTN2a-Electric Centre during restricted hours on 31 March 2014 and 6 April 2014 in the reporting month. After checking with Contractor, no construction activities were conducted at the concerned location during the recorded. The exceedances were considered to be contributed by the adverse weather condition during the hoisting period of black rainstorm signal on 31 March 2014 and mainly due to nearby traffic on 6 April 2014. As such the exceedances were considered as non-project related.
- 5.2.5 Real-time noise monitoring at FEHD Hong Kong Transport Section Whitfield Depot commenced external wall renovation since 1 June 2012

Table 5.5 Real Time Noise Monitoring Station for Contract no. HY/2009/19

District	Station	Description	
Tin Hau	RTN1	FEHD Hong Kong Transport Section Whitfield Depot	
North Point	RTN2	Oil Street Community Liaison Centre	
North Point	RTN2a	Electric Centre	

- Real time noise monitoring results and graphical presentation during night time period are for information only.
- RTN2 had been relocated to RTN2a since 5 Oct 2012
- RTN1 monitoring had been finished on 28 Nov 2012
- 5.2.6 Details of real time noise monitoring results and graphical presentation can be referred to *Appendix 5.5.*

#### 5.3 Air Monitoring Results

Contract no. HK/2009/01 - Wan Chai Development Phase II - Central -Wanchai Bypass at HKCEC

5.3.1. Air monitoring was commenced on 1 April 2011 in response to the commencement of the land-filling work for Contract no. HK/2009/01. The proposed divisions of air monitoring stations are summarized in *Table 5.7* below. No exceedance was recorded in the reporting month.

Table 5.7 Air Monitoring Stations for Contract no. HK/2009/01

Station	Description	
CMA5a	Children Playgrounds opposite to Pedestrian Plaza	
CMA6a	WDII PRE Site Office	

# Lam Geotechnics Limited

5.3.1 No exceedance was recorded in the reporting month. Air quality monitoring results measured in this reporting period are reviewed and summarized. Details of air monitoring results and graphical presentation can be referred in *Appendix 5.3*.

<u>Contract no. HK/2009/02 - Wan Chai Development Phase II – Central – Wan Chai Bypass at WanChai East</u>

5.3.2. Air monitoring was commenced in mid-January 2011 for the land-filling work for Contract no. HK/2009/02. The proposed division of air monitoring stations are summarized in *Table 5.8* below. No exceedance was recorded in the reporting month.

Table 5.8 Air Monitoring Station for Contract no. HK/2009/02

Station	Description	
CMA4a	Society for the Prevention of Cruelty to Animals	

<u>Contract no. HY/2009/15 - Central-Wanchai Bypass - Tunnel (Causeway Bay Typhoon Shelter Section)</u>

5.3.3. Air monitoring was commenced on 15 March 2011 for the land filling work for Contract no. HY/2009/15. The proposed division of air monitoring stations are summarized in *Table 5.9* below.

Table 5.9 Air Monitoring Station for Contract no. HY/2009/15

Station	Description	
СМАЗа	CWB PRE Site Office	

5.3.2 No exceedance was recorded in the reporting month. Air quality monitoring results measured in this reporting period are reviewed and summarized. Details of air monitoring results and graphical presentation can be referred in *Appendix 5.3*.

Contract no. HY/2009/19- Wan Chai Bypass Tunnal (North Point Section) and Island Eastern Corridor Link

5.3.4. The proposed division of air monitoring stations are summarized in Table 5.10 below. No exceedance was recorded in the reporting month.

Table 5.10 Air Monitoring Stations for Contract no. HY/2009/19

Station	Description	
CMA1b	Oil Street Site Office	
CMA2a	Causeway Bay Community Centre	

5.3.3 No exceedance was recorded in the reporting month. Air quality monitoring results measured in this reporting period are reviewed and summarized. Details of air monitoring results and graphical presentation can be referred in *Appendix 5.3*.

#### 5.4 Water Monitoring Results.

- 5.4.1. Due to the Amber Rainstorm signal was hoisted on 31 March 2014, water quality monitoring at ebb tide were cancelled.
- 5.4.2. Action and Limit level of water quality monitoring was transited from dry season to wet season from 1 April 2014.
- 5.4.3. According to CWB RSS, oil dispersion at the culvert outfall location at SW corner of CBTS was observed on 6, 22, 24 and 28 Feb 2014. An ICC case (ICC ref: 2-92821253) regarding the above issue was lodged by CWB RSS team to request for follow-up action by relevant departments.
- 5.4.4. Another oil dispersion at the culvert outfall location at Ex-Cargo handling area was observed on 28 Feb 2014 by CWB RSS. An ICC case (ICC ref: 2-125779508) regarding the above observation was lodged by CWB RSS team to request for follow-up action by relevant departments.
- 5.4.5. Water quality monitoring station RW21-P789 has been implemented with respect to HK/2009/02 started on 29 July 2013.
- 5.4.6. With respect to status of cooling intakes relocation, WQM events on 22 April 2013 at monitoring stations C2, C3, C4e and C4w were temporarily suspended to confirm the commissioning status of the relocated pump stations with the WDII RSS and the IEC for preparation of relocation of the WQM stations to the relocated cooling intake pump stations
- 5.4.7. WDII/RSS advised that the dredging works for submarine pipeline at Victoria Harbour had been completed in January 2012. Therefore, the concurrent dredging activities at Sewage Pipeline Zone and reclamation shoreline zone TCBR under the EP-356/2009 scenario 2B no longer exist. As such, with reference to Table 5.39 of the EIA Report for Wan Chai Development Phase II and Central-Wan Chai Bypass, the application of silt screen for cooling water intakes for Queensway Government Offices was suspended and the others remain unchanged.
- 5.4.8. Based on the joint inspection on 4 Jan 2012 for the NPR area, the 4-week water quality monitoring at WSD9, WSD10, WSD15, WSD17, C8, C9 to confirm no water deterioration with respect to NPR was commenced since 7 Jan 2012 and it was completed on 6 February 2012.
- 5.4.9. Water quality monitoring at WSD10 and WSD15 was temporary suspended while water quality monitoring at WSD9 and WSD17 was implemented with respect to HK/2009/02 from 8 Feb 12 onwards;
- 5.4.10. Due to the marine piling under Contract no. HY/2009/19 was completed on 4 March 2013, the temporary suspension of impact water quality monitoring at C8 and C9 from 4 March 2013 have been monitored for 4-week period after the completion of marine works to confirm no water deterioration.
- 5.4.11. Based on the safety concern when external façade refurbishment was conducted by contractor employed by Provident Centre (C9) since 3 Feb 2012, there is a fine adjustment of the sampling location of water quality monitoring at C9 to the closest accessible point prior to the completion of the external façade refurbishment work.



- 5.4.12. With respect to the trial dredging at WCR2 was scheduled on 20, 22, 24, 25 March and 1, 3, 11, 13, 15, 17, 19, 20 Apr and 3 May 2012, on-going water quality monitoring results at WSD21 during this period was checked and indicated that there was no contribution due to the trial dredging operation. Enhanced review of water quality around WCR2 was also implemented and no deterioration in the water quality was observed.
- 5.4.13. Due to the access of water monitoring station at WSD19 was blocked by LCSD construction works from 3 April 2012 to 2 May 2012 and lead to the inaccessibility of sampling either land and marine, there is a fine adjustment of the sampling point of WSD 19 since 5 April 2012 to the closest accessible point prior to the completion of the construction activities.
- 5.4.14. Due to the dredging works for Cross Harbour Water Mains from Wan Chai to Tsim Sha Tsui-DP6 was completed on 26 March 2012, the temporary suspension of impact water quality monitoring at WSD7 and WSD20 after 27 April 2012 for the water quality monitoring at WSD7 and WSD20 have been monitored for 4-week period after the completion of DP6 to confirm no water deterioration.
- 5.4.15. Due to the presence of obstacle within the inner silt curtain frame at sampling point, water quality point at C7 was finely adjusted to the outside of the inner silt curtain frame since 29 Dec 2012.
- 5.4.16. As confirmed by CWB RSS, the marine pilling works under contract HY/2009/19 was confirmed completed by 4 March 2013. The water quality monitoring at the respective monitoring stations C8 and C9 were temporarily suspended since 30 March 2013.
- 5.4.17. With respect to status of cooling intakes relocation, WQM events on 22 April 2013 at monitoring stations C2, C3, C4e and C4w were temporarily suspended to confirm the commissioning status of the relocated pump stations with the WDII RSS and the IEC for preparation of relocation of the WQM stations to the relocated cooling intake pump stations.
- 5.4.18. Upon confirmation with WDII RSS and the IEC, water quality monitoring at relocated intakes monitoring location P1, P3, P4 and P5 were commenced since 24 April 2013.

Table 5.11 Water Monitoring Stations for contracts with respect to remaining DP3 work areas after the completion of DP5 & DP6 in 2012 and intake diversion in 2013

Contract No.	Remaining DP3 and work area(s)	Relevant Water Monitoring Stations,	Division of WQM w.r.t tentative works commenced / to be commenced
HK/2009/01	WCR3	C1 <sup>1</sup>	Apr 2013
HK/2009/02	WCR3, WCR4, TWCR4	RW21-P789 <sup>1</sup>	Apr 2013
HK/2012/08	HKCEC2W, HKCEC2E	WSD19, P1 <sup>3</sup> , P3 <sup>3</sup> , P4 <sup>3</sup> , P5 <sup>3</sup>	Aug 2013
HY/2009/15	TCBR2, TCBR3, TCBR1W, TPCWAE, TPCWAW	C6 <sup>4</sup> , C7, Ex-WPCWA SW, Ex-WPCWA SE (plus enhanced DO monitoring described in 4.6.3)	Nov 2010

#### Lam Geotechnics Limited

Contract No. HK/2011/07 Wanchai Development Phase II and Central-Wanchai Bypass Sampling, Field Measurement and testing Works (Stage 2) Monthly EM&A Report (April 2014)

#### Remarks:

- -The water monitoring stations for WSD19, P1, P3, P4, P5 shall be associated with Contract No. HK/2009/01 prior to their transition to Contract HK/2012/08.
- -4 intakes (re-provisioned Wanchai WSD intake, Great Eagle Centre, China Resources Centre & Sun Hung Kai Centre constructed adjacent to each other) taken as a single group for silt screen protection and monitoring.
- -Re-provisioned intake reference: P1: HKCEC Phase 1; P3: APA, P4: Shui On; P5: Government Buildings (Wanchai Tower / Revenue Tower / Immigration Tower)
- -Enhanced DO Monitoring at C6 since the intake abandon in May 2011.
- <u>Contract no. HK/2009/01 Wan Chai Development Phase II Central -Wanchai Bypass at HKCEC</u>
- 5.4.19. Water monitoring for Contract no. HK/2009/01 was commenced on 23 July 2010. The proposed division of water monitoring stations are summarized in *Table 5.12* below.

Table 5.12 Water Monitoring Stations for Contract no. HK/2009/01

Station Ref.	Location	Easting	Northing
Cooling Water Intake			
C1	HKCEC Extension	835885.6	816223.0

#### Remarks:

- The water monitoring stations for the dredging works under Contract No. HK/2009/01 should also include WSD9, WSD17, WSD 21 and C5 if water quality monitoring at these locations have not been carried out by others. Similarly, the water monitoring stations for the dredging works under Contract No. HK/2009/02 should also include WSD7, WSD9, WSD17, WSD 19, C1, C2, C3 and C4 if water quality monitoring at these locations have not been carried out by others.
- WSD7 and WSD20 water quality monitoring were temporarily suspended since 27 Apr 2012.
- C2, C3 C4e and C4w water quality monitoring station was temporarily suspended since 24 Apr 2013

Contract no. HK/2009/02 - Wan Chai Development Wan Chai Development Phase II – Central – Wan Chai Bypass at WanChai East

5.4.20. Water monitoring for Contract no. HK/2009/02 was commenced on 8 July 2010. The proposed division of water monitoring stations are summarized in *Table 5.13* below.

Table 5.13 Water Monitoring Stations for Contract no. HK/2009/02

Station Ref.	Location	Easting	Northing		
WSD Salt Water Intake					
WSD21	Wan Chai	836220.8	815940.1		
WSD9	Tai Wan	837921.0	818330.0		
WSD17	Quarry Bay	839790.3	817032.2		
Cooling Water Intake					
RW21-P789	Great Eagle Centre/ Sun Hung Kai Centre/CWB	836268.0	816020.0		

#### Remarks:

 The water monitoring stations for the dredging works under Contract No. HK/2009/01 should also include WSD9, WSD17, WSD 21 and C5 if water quality monitoring at these locations have not been carried out by others. Similarly, the water monitoring stations for the dredging works under Contract



- No. HK/2009/02 should also include WSD7, WSD9, WSD17, WSD 19, C1, C2, C3 and C4 if water quality monitoring at these locations has not been carried out by others.
- Water quality monitoring at WSD9 and WSD 17 was implemented with respect to HK/2009/02 from 8
   Feb 2012.
- C5e and C5w water quality monitoring station was temporarily suspended since 29 July 2013

Contract no. HK/2012/08 - Wan Chai Development Phase II - Central- Wan Chai Bypass at Wan Chai West

5.4.21. Water monitoring for Contract no. HK/2012/08 was commenced on 5 March 2013. The proposed division of water monitoring stations are summarized in *Table 5.14* below.

Table 5.14 Water Monitoring Stations for Contract no. HK/2012/08

Station Ref.	Location	Easting	Northing			
WSD Salt Water Intake						
WSD19	Sheung Wan	833415.0	816771.0			
Cooling Water Intake						
P1	HKCEC Phase I	835774.7	816179.4			
P3	The Academy of performing Arts	835824.6	816212.0			
P4	Shui on Centre	835865.6	816220.0			
P5	Government Buildings (Wanchai Tower / Revenue Tower / Immigration Tower)	835895.2	816215.2			

<u>Contract no. HY/2009/15 - Central-Wanchai Bypass – Tunnel (Causeway Bay Typhoon Shelter Section)</u>

- 5.4.22. As the removal of reclamation work of TS1 at CBTS has been completed, all procedures have been rectified and complied with the conditions set in EP-356/2009 and FEP-04/356/2009.
- 5.4.23. Due to the commencement of the maintenance dredging on 10 November 2010, water quality monitoring for Contract no. HY/2009/15 was commenced on 9 November 2010. The proposed division of water monitoring stations are summarized in Table 5.15 below.
- 5.4.24. Due to the presence of obstacle within the inner silt curtain frame at sampling point, water quality point at C7 was finely adjusted to the outside of the inner silt curtain frame since 29 Dec 2012.

Table 5.15 Water Monitoring Stations for Contract no. HY/2009/15

Station Ref.	Location	Easting	Northing		
Cooling Water Intake					
C7	Windsor House	837193.7	816150.0		

Remarks: - The cessation of seawater intake operation for C6 was confirmed on 17 May 2011, the water monitoring at C6 was then terminated since 17 May 2011.

Contract no. HY/2009/19 - Central- Wan Chai Bypass Tunnel (North Point Section) and Island

Contract No. HK/2011/07 Wanchai Development Phase II and Central-Wanchai Bypass Sampling, Field Measurement and testing Works (Stage 2) Monthly EM&A Report (April 2014)

#### Eastern Corridor Link

- 5.4.25. Due to the commencement of the marine bored piling on 28 Jan 2012, water quality monitoring for Contract no. HY/2009/19 was commenced on 28 Jan 2012. The proposed division of water monitoring stations are summarized in *Table 5.16* below.
- 5.4.26. Due to the marine piling under Contract no. HY/2009/19 was completed on 4 March 2013, the temporary suspension of impact water quality monitoring at C8 and C9 from 4 March 2013 have been monitored for 4-week period after the completion of marine works to confirm no water deterioration.
- 5.4.27. Based on the safety concern when external façade refurbishment was conducted by contractor employed by Provident Center (C9) between 9 January 2012 to 30 July 2012 which caused to the inaccessibility of sampling either land and marine since 3 Feb 2012, there is a fine adjustment of the sampling location of water quality monitoring at C9 since 10 March 2012 to the closest accessible point prior to the completion of the external façade refurbishment work.
- 5.4.28. Due to the access of water monitoring station at WSD19 was blocked by LCSD construction works from 3 April 2012 to 2 May 2012 and lead to the inaccessibility of sampling either land and marine, there is a fine adjustment of the sampling point of WSD 19 since 5 April 2012 to the closest accessible point prior to the completion of the construction activities.
- 5.4.29. As per the meeting with the representative of Excelsior Hotel and World Trade Centre on 17 May 2011, they confirmed that the seawater intake for The Excelsior was no longer in use and replaced by the connected permanent water supply from WSD pipelines since 11 January 2011. Thus, the impact water quality monitoring for the cooling intake C6 was terminated effective from 26 May 2011.
- 5.4.30. 24 hours monitoring of turbidity at the cooling water intakes at C7 was conducted. With respect to the seawall collapsing at TS4 on 17 November 2011, the 24 hours turbidity monitoring and was kept in November 2011. Since the reinstating the seawall was completed on 13 January 2012 and no any water deterioration was performed, 24 hour turbidity monitoring was then suspended on 27 January 2012.
- 5.4.31. Water monitoring results measured in this reporting period are reviewed and summarized.

  Details of water quality monitoring results and graphical presentation can be referred in 
  Appendix 5.4.



#### Table 5.17 Summary of Water Quality Monitoring Exceedances in Reporting Month

	Water			Mid-	flood			Mid-ebb					
Contract no.	Monitoring	D	0	Turb	idity	S	S	D	0	Turb	idity	S	S
	Station	AL	LL	AL	LL	AL	LL	AL	LL	AL	LL	AL	LL
HK/2009/01	C1	0	0	0	0	0	0	0	0	0	0	0	0
	WSD19	0	0	1	0	0	0	0	0	0	2	0	0
	P1	0	0	0	0	0	0	0	0	0	0	0	0
HK/2012/08	P3	0	0	0	0	0	0	0	0	0	0	0	0
	P4	0	0	0	0	0	0	0	0	0	0	0	0
	P5	0	0	0	0	0	0	0	0	0	0	0	0
HK/2009/02	WSD21	0	0	0	0	0	0	0	0	0	0	0	0
Monitoring started on 8 Feb 2012	WSD9	0	0	0	0	0	0	0	0	0	0	0	0
	WSD17	0	0	0	0	0	0	0	0	0	0	0	0
Monitoring started on 29 July 2013	RW21-P789	0	0	0	0	0	0	0	0	0	0	0	0
HY/2009/15 & HY/2010/08	C7	0	0	0	0	0	0	0	0	0	0	0	0
Total		0	0	1	0	0	0	0	0	0	2	0	0

- Remarks: The cessation of seawater intake operation for C6 was confirmed on 17 May 2011, the water monitoring at C6 was then terminated since 17 May 2011.
  - WSD9 and WSD17 were implemented with respect to HK/2009/02 from 8 Feb 2012.
  - 4-week water quality monitoring at WSD9, WSD10, WSD15, WSD17, C8, C9 were completed on 6 Feb 2012.
  - C8 and C9 were implemented with respect to HY/2009/19 from 28 Jan 2012.
  - C8 & C9 was temporary suspended on 30 March 2013 due to the marine works for Contract no. HY/2009/19 had been completed on 4 March 2013
  - WSD7 and WSD20 were temporarily suspended from 27 Apr 2012
  - C2, C3 C4e and C4w water quality monitoring station was temporarily suspended since 24 Apr 2013
  - C5e and C5w water quality monitoring station was temporarily suspended since 29 July 2013
- 5.4.32. Investigation found that the exceedances were not project-related. The details of the recorded exceedances can be referred to the **Section 6.4**.
- 5.4.33. Enhanced DO monitoring at 4 monitoring stations in Causeway Bay Typhoon Shelter and Ex-Public Cargo Works Area was conducted three days per week during the reporting period. The action and limit level exceedances of water quality monitoring are summarized in *Table* 5.18.

Table 5.18 Summary of Enhanced Dissolved Oxygen Monitoring Exceedances in Reporting Month

	tract Water Menitoring		Mid-flood		-ebb
Contract Water Monitoring no. Station		DO		DO	
110.	Station	AL	LL	AL	LL
	C6		0	0	0
HY/2009/15	C7	0	0	0	0
111/2009/13	Ex-WPCWA SW	0	3	0	4
	Ex-WPCWA SE	0	3	0	4
Total		0	6	0	8

- 5.4.34. There were no action level exceedances and 14 limit level exceedances of enhanced dissolved oxygen recorded in this reporting month. Investigation found that the exceedances are not related to the Project works. The details of the recorded exceedances can be referred to the **Section 6.4**.
- 5.4.35. In response to the Condition 2.18 of the Environmental Permit no. EP-356/2009 requiring that a silt curtain / impermeable barrier system be installed to channel water discharge flow from Culvert L to locations outside the embayment area, a proposed replacement of the requirement with additional dissolved oxygen monitoring has been conducted at three monitoring stations, namely A, B and C between the eastern seawall of Central Reclamation Phase III and the HKCEC Extension since November 2011 under EP-356/2009 so that DO level between the eastern seawall of Central Reclamation Phase II and the HKCEC extension could be continuously monitored. Details of additional DO monitoring results can be referred in Appendix 5.4a.
- 5.4.36. With respect to the commencement of dredging works under HK/2012/08 and the installation of MTR precast protection unit, the enhanced water quality monitoring for Culvert L was temporarily suspended since 24 July 2013

# 5.5 Waste Monitoring Results

Contract no. HK/2009/01 - Wan Chai Development Phase II - Central -Wanchai Bypass at HKCEC

5.5.1. No Inert C&D waste was disposed and non- inert C&D waste was disposed of in this reporting month. Details of the waste flow table are summarized in *Table 5.19*.

Table 5.19 Details of Waste Disposal for Contract no. HK/2009/01

Waste Type	Quantity this month	Cumulative Quantity-to-Date	Disposal / Dumping Grounds
Inert C&D materials disposed, m <sup>3</sup>	0	53192.755	TKO137, TM38
Inert C&D materials recycled, m <sup>3</sup>		10104.5	N/A
Non-inert C&D materials disposed,	16.04	1625.25	SENT Landfill



Waste Type	Quantity this month	Cumulative Quantity-to-Date	Disposal / Dumping Grounds
m <sup>3</sup>			
Non-inert C&D materials recycled, kg	0	151143	N/A
Chemical waste disposed, kg	0	10250	N/A
*Marine Sediment (Type 1 – Open Sea Disposal), m <sup>3</sup>	0 (Bulk Volume)	97428.2 (Bulk Volume)	South of Cheung Chau
* Marine Sediment (Type 1 – Open Sea Disposal (Dedicate Sites) & Type 2 – Confined Marine Disposal), m <sup>3</sup>	0 (Bulk Volume)	52250 (Bulk Volume)	East of Cha Chau
Dredged Sediment Requiring Type 3 – Special Treatment / Disposal contained in Geosynthetic Containers	0 (Bulk Volume)	6773 (Bulk Volume)	East of Cha Chau

5.5.2. There were no marine sediment Type 1- Open Sea Disposal and no marine sediments Type 1 – Open Sea Disposal (Dedicate Sites) & Type 2 – Confined Marine Disposal disposed in this reporting month.

<u>Contract no. HK/2009/02 - Wan Chai Development Phase II - Central - Wan Chai Bypass at Wan Chai East</u>

5.5.3. Inert C&D waste and Non-inert C&D waste were disposed of in this reporting month. Details of the waste flow table are summarized in *Table 5.20*.

Table 5.20 Details of Waste Disposal for Contract no. HK/2009/02

Waste Type	Quantity this month	Cumulative Quantity-to-Date	Disposal / Dumping Grounds
Inert C&D materials disposed, m <sup>3</sup>	1816.08	258601.56	TKO137 / TM 38
Inert C&D materials recycled, m <sup>3</sup>	NIL	18161	N/A
Non-inert C&D materials disposed, m³	45.05	1418.873	SENT Landfill
Non-inert C&D materials recycled, m <sup>3</sup>	N/A	N/A	N/A
Chemical waste disposed, kg	0	11536	SENT Landfill
Marine Sediment (Type 1 – Open Sea Disposal), m³	0	184167 (Bulk volume)	South of Cheung Chau

Waste Type	Quantity this month	Cumulative Quantity-to-Date	Disposal / Dumping Grounds
Marine Sediment (Type 1 – Open Sea Disposal (Dedicate Sites) & Type 2 – Confined Marine Disposal) , m <sup>3</sup>	0	129320 (Bulk volume)	East of Sha Chau

5.5.4. There are no marine Sediment Type1- Open Sea Disposal and there are no Type 1 – Open Sea Disposal (Dedicate Sites) & Type 2 – Confined Marine Disposal was disposed of in this reporting month.

<u>Contract no. HY/2009/15 - Central-Wanchai Bypass - Tunnel (Causeway Bay Typhoon Shelter Section)</u>

5.5.5. No Inert C&D waste and no non- inert C&D waste were disposed of in this reporting month.

Details of the waste flow table are summarized in *Table 5.21* 

Table 5.21 Details of Waste Disposal for Contract no. HY/2009/15

Waste Type	Quantity this month	Cumulative Quantity-to-Date	Disposal / Dumping Grounds	Remarks
Inert C&D materials	NIL	141579.2	Tuen Mun Area 38	NIL
disposed, m <sup>3</sup>	NIL	65216	TKO137 FB	NIL
Inert C&D materials	NIL	304	ex-PCWA	NIL
recycled, m <sup>3</sup>	NIL	111.9	TS4	NIL
Non-inert C&D materials disposed, m <sup>3</sup>	NIL	252.2	SENT Landfill	NIL
Non-inert C&D materials recycled, kg	NIL	299361.5	N/A	NIL
Chemical waste disposed, kg	NIL	8,200	N/A	NIL
Marine Sediment (Type 1 – Open Sea Disposal), m <sup>3</sup>	0 (Bulk Volume)	100208 (Bulk Volume)	Cheung Chau South	Dredging from TCBR1E / TCBR1W / TCBR2/ TCBR3 / TCBR4 / Maintenance dredging
Marine Sediment (Type 1 – Open Sea Disposal (Dedicate Sites) & Type 2 – Confined Marine Disposal), m <sup>3</sup>	560 (Bulk Volume)	227055 (Bulk Volume)	East of Sha Chau / South of the Brothers	Dredging from TCBR1E / TCBR1W / TCBR2/ TCBR3 / TCBR4 / Maintenance dredging
Marine Sediment (Type 3 – Special Treatment / Disposal contained in Geosynthetic	0 (Bulk Volume)	8780 (Bulk Volume)	East of Sha Chau / South of the Brothers	Dredging from TCBR1W / Maintenance dredging

Waste Type	Quantity this month	Cumulative Quantity-to-Date	Disposal / Dumping Grounds	Remarks
Containers) m <sup>3</sup>				
Marine Sediment (Type 2 – Confined Marine Disposal), m <sup>3</sup>	0	9350 (Bulk Volume)	East of Sha Chau	Dredging from Eastern Breakwater of CBTS
Marine Sediment (Type 1 – Open Sea Disposal) , m <sup>3</sup>	600 (Bulk Volume)	600 (Bulk Volume)	East Sha Chau / South of The Brothers	Dredging from Phase 3 Mooring Re-arrangement
Marine Sediment (Type 2– Confined Marine Disposal) , m³	1,800 (Bulk Volume)	14,780 (Bulk Volume)	South of The Brothers	Dredging from Phase 3 Mooring Re-arrangement
Marine Sediment (Type 3 – Special Treatment / Disposal contained in Geosynehetic Containers), m <sup>3</sup>	2,760 (Bulk Volume)	2,760 (Bulk Volume)	South of The Brothers	Dredging from Phase 3 Mooring Re-arrangement

Remark: Cumulative quanitity was updated by contractor

5.5.6. There were marine sediment Type 2 – Confined Marine Disposal and marine sediment Type 3 – Special Treatment / Disposal contained in Geosynthetic Containers was disposed of in this reporting month.

Contract no. HK/2010/06 - Wan Chai Development Phase II - Central - Wan Chai Bypass over MTR Tsuen Wan Line

5.5.7. No inert C&D waste was disposed and no non-Inert C&D waste was recycled in this reporting month. Details of the waste flow table are summarized in *Table 5.22*.

Table 5.22 Details of Waste Disposal for Contract no. HK/2010/06

Waste Type	Quantity this month	Cumulative Quantity-to-Date	Disposal / Dumping Grounds
Inert C&D materials disposed, m³	0	12567.88	TM38
Inert C&D materials recycled, m³	NIL	267	HK/2009/01
Non-inert C&D materials disposed, m <sup>3</sup>	0	369.48	SENT/TKO137SF
Non-inert C&D materials recycled, T	0	60.58	Recyclers
Chemical waste disposed, L	0	2600	N/A
Marine Sediment (Type 1 – Open Sea Disposal), m³	0	3,891 (Bulk Volume)	South Cheung Chau
Marine Sediment (Type 1 – Open Sea Disposal (Dedicate Sites) & Type 2 – Confined Marine Disposal) , m <sup>3</sup>	0	12,586 (Bulk Volume)	East Sha Chau



5.5.8. There were no marine sediments Type1- Open Sea Disposal and no Type 1 – Open Sea Disposal (Dedicate Sites) & Type 2 – Confined Marine Disposal was deposed of in this reporting month.

Contract no. HY/2009/19 –Central- WanChai Bypass Tunnel (North Point Section) and Island Eastern Corridor Link

5.5.9. Inert C&D waste was disposed and non-inert C&D waste were disposed and recycled in this reporting month. Details of the waste flow table are summarized in *Table 5.23*.

Table 5.23 Details of Waste Disposal for Contract no. HY/2009/19

Waste Type	Quantity this month	Cumulative Quantity-to-Date	Disposal / Dumping Grounds
Inert C&D materials disposed, m <sup>3</sup>	8558.44	348537.10	TM38
Inert C&D materials recycled, m <sup>3</sup>	0	53707.97	N/A
Non-inert C&D materials disposed, m <sup>3</sup>	29.64	676.86	N/A
Non-inert C&D materials recycled, kg	0	320.82	N/A
Chemical waste disposed, L	0.38	2.01	N/A
Marine Sediment (Type 1 – Open Sea Disposal), m <sup>3</sup>	0	162	South Cheung Chau
Marine Sediment (Type 2 – Confined Marine Disposal) , m <sup>3</sup>	0	681	East Sha Chau
Marine Sediment (Type 1 – Open Sea Disposal (Dedicate Sites) & Type 2 – Confined Marine Disposal) , m3	0	4976.00	

5.5.10. There was no marine sediment Type1- Open Sea Disposal and there was no Type 1 – Open Sea Disposal (Dedicate Sites) & Type 2 – Confined Marine Disposal generated were disposed in this reporting month.

Contract no. HK/2012/08 -Wan Chai Development Phase II - Central- Wan Chai Bypass at Wan Chai West

5.5.11. Inert C&D waste was disposed and non-inert C&D waste were disposed in this reporting month. Details of the waste flow table are summarized in *Table 5.24*.

Table 5.24 Details of Waste Disposal for Contract no. HK/2012/08

Waste Type	Quantity this month	Cumulative Quantity-to-Date	Disposal / Dumping Grounds
Inert C&D materials disposed, m³	21	1247	TM38

Waste Type	Quantity this month	Cumulative Quantity-to-Date	Disposal / Dumping Grounds
Inert C&D materials recycled, m³	NIL	NIL	N/A
Non-inert C&D materials disposed, m <sup>3</sup>	130	150	N/A
Non-inert C&D materials recycled, kg	NIL	NIL	N/A
Chemical waste disposed, L	NIL	NIL	N/A
Marine Sediment (Type 1 – Open Sea Disposal), m³	0	31035	South of Cheung Chau
Marine Sediment (Type 1 – Open Sea Disposal (Dedicate Sites) & Type 2 – Confined Marine Disposal) , m3	0	108155	South of The Brothers (from 27 Aug 2013 onwards)

5.5.12. There was no marine sediment Type 1 – Open Sea Disposa was disposed in this reporting month.

#### Contract no. HY/2010/08 - Central - Wan Chai Bypass (CWB) - Tunnel (Slip Road 8)

5.5.13. No Inert C&D waste and non-inert C&D waste were disposed in this reporting month. Details of the waste flow table are summarized in *Table 5.25* 

Table 5.25 Details of Waste Disposal for Contract no. HY/2010/08

Waste Type	Quantity this month	Cumulative Quantity-to-Date	Disposal / Dumping Grounds
Inert C&D materials disposed, m <sup>3</sup>	Nil	Nil	N/A
Inert C&D materials recycled, m <sup>3</sup>	NII	NIL	N/A
Non-inert C&D materials disposed, m <sup>3</sup>	Nil	Nil	N/A
Non-inert C&D materials recycled, kg	NIL	NIL	N/A
Chemical waste disposed, L	NIL	NIL	N/A
Dumping Permit (Type 1 – Open Sea Disposal)	0	12860	South Cheung Chau
Dumping Permit (Type 1 – Open Sea Disposal (Dedicate Sites) & Type 2 – Confined Marine disposal)	0	17820	Brothers Island

5.5.14. There was no marine sediment Type 1 – Open Sea Disposa and no Type 1 – Open Sea Disposal (Dedicate Sites) & Type 2 – Confined Marine Disposal generated were disposed in this reporting month.



#### 6. Compliance Audit

6.0.1. The Event Action Plan for construction noise, air quality and water quality are presented in *Appendix 6.1*.

#### 6.1 Noise Monitoring

Contract no. HK/2009/01 - Wan Chai Development Phase II - Central - Wanchai Bypass at HKCEC

6.1.1 No exceedance was recorded in the reporting month.

Contract no. HK/2009/02 - Wan Chai Development Phase II – Central – Wan Chai Bypass at WanChai East

6.1.2 No exceedance was recorded in the reporting month.

<u>Contract no. HY/2009/15 - Central-Wanchai Bypass – Tunnel (Causeway Bay Typhoon Shelter Section)</u>

6.1.3 No exceedance was recorded in the reporting month.

<u>Contract no. HK/2010/06 - Wan Chai Development Phase II – Central – Wanchai Bypass over MTR Tsuen Wan Line</u>

6.1.4 No exceedance was recorded in the reporting month.

Contract no. HY/2009/19 – Central – Wanchai Bypass Tunnel (North Point Section) and Island Eastern Corridor Link

6.1.5 Three limit level exceedances were recorded on 2, 8 and 15 April 2014 at M6 – HK Baptist Church Henrietta Secondary School in the reporting month. Investigations found that on 2, 8 and 15 April 2014, traffic noise was major contribution in the noise monitoring and exceedances were not related to the Project.

#### 6.2 Real-time noise Monitoring

Contract no. HY/2009/19 – Central – Wanchai Bypass Tunnel (North Point Section) and Island Eastern Corridor Link

6.2.1 Limit level exceedances were recorded at RTN2a-Electric Centre during restricted hours on 31 March 2014 and 6 April 2014 in the reporting month. After checking with Contractor, no construction activities were conducted at the concerned location during the recorded. The exceedances were considered to be contributed by the adverse weather condition during the hoisting period of black rainstorm signal on 31 March 2014 and mainly due to nearby traffic on 6 April 2014. As such the exceedances were considered as non-project related.

#### 6.3 Air Monitoring

<u>Contract no. HK/2009/01 - Wan Chai Development Phase II – Central – Wanchai Bypass at HKCEC</u>

6.3.1 No exceedance was recorded in the reporting month.

Contract no. HY/2009/15 - Central-Wanchai Bypass - Tunnel (Causeway Bay Typhoon

Contract No. HK/2011/07 Wanchai Development Phase II and Central-Wanchai Bypass Sampling, Field Measurement and testing Works (Stage 2) Monthly EM&A Report (April 2014)

# Shelter Section)

6.3.2 No exceedance was recorded in the reporting month.

Contract no. HY/2009/19 – Central – Wanchai Bypass Tunnel (North Point Section) and Island Eastern Corridor Link

6.3.3 No exceedance was recorded in the reporting month.

#### 6.4 Water Quality Monitoring

Contract no. HK/2009/01 - Wan Chai Development Phase II - Central - Wanchai Bypass at HKCEC

6.4.1 There were turbidity exceedance recorded at WSD19 on 28 March 2014 and 2 April 2014 during flood and ebb tide. Despite marine filling at the sea area was conducted by Contractor HK/2012/08 during monitoring, contractor mitigation meaures including the deployment of silt curtain for filling works was in place. The exceedance was considered not project related.

Contract no. HK/2009/02 - Wan Chai Development Phase II – Central – Wan Chai Bypass at WanChai East

6.4.2 No exceedance was recorded in this reporting month

<u>Contract no. HY/2009/15 - Central-Wanchai Bypass – Tunnel (Causeway Bay Typhoon Shelter Section)</u>

6.4.3 There were occasionally DO exceedances at Ex-WPCWA SE and Ex-WPCWA SW recorded in this reporting month on 4, 7, 9, 11, 18 and 24 April 2014. No odour nuisance was noted during DO monitoring. After checking with Contractor, there was no marine work undertaken on 4, 7, 9, 11, 18 and 24 April 2014 at ex-WPCWA. The exceedances were possible in relation to the accumulation of organic particles discharge from culvert near monitoring station and considered not related to the Projects works.

<u>Contract no. HK/2010/06 - Wan Chai Development Phase II – Central –Wanchai Bypass over MTR Tsuen Wan Line</u>

6.4.4 No exceedance was recorded in this reporting month.

Contract no. HY/2009/19- Central- Wan Chai Bypass Tunnel (North Point Section) and Island Eastern Corridor Link

6.4.5 No exceedance was recorded in this reporting month.

<u>Contract no. HK/2012/08- Wan Chai Development Phase II – Central- Wan Chai Bypass at Wan Chai West</u>



6.4.6 There were turbidity exceedance recorded at WSD19 on 28 March 2014 and 2 April 2014 during flood and ebb tide. Despite marine filling at the sea area was conducted by Contractor HK/2012/08 during monitoring, contractor mitigation meaures including the deployment of silt curtain for filling works was in place. The exceedance was considered not project related.

Contract no. HY/2010/08 - Central - Wan Chai Bypass (CWB) - Tunnel (Slip Road 8)

6.4.7 No exceedance was recorded in this reporting month.

#### 6.5 Review of the Reasons for and the Implications of Non-compliance

- 6.5.1 There was no non-compliance from the site audits in the reporting period. The observations and recommendations made in each individual site audit session were presented in Section 8.
- 6.5.2 No project-related non-compliance from monitoring was recorded in the reporting month.
- 6.6 Summary of action taken in the event of and follow-up on non-compliance
- 6.6.1 There was no particular action taken since no non-compliance was recorded from the site audits in the reporting period.

Contract No. HK/2011/07 Wanchai Development Phase II and Central-Wanchai Bypass Sampling, Field Measurement and testing Works (Stage 2) Monthly EM&A Report (April 2014)

## 7. Cumulative Construction Impact due to the Concurrent Projects

- 7.0.1. According to Condition 3.4 of the EP-356/2009, this section addresses the relevant cumulative construction impact due to the concurrent activities of the current projects including the Central Reclamation Phase III, Central-Wanchai Bypass and Island Eastern Corridor Link projects.
- 7.0.2. According to the Final EM&A Report of Central Reclamation Phase III (CRIII) for Contract HK 12/02, the major construction activities were completed by end of January 2014 and no construction activities were undertaken thereafter and the water quality monitoring was completed in October 2011 and no Project-related exceedance was recorded for air and noise monitoring. It can be concluded that cumulative construction impact due to the concurrent activities of the current projects with the Central Reclamation Phase III (CRIII) was insignificant.
- 7.0.3. According to the construction programme of Central-Wanchai Bypass at Wanchai West at the Central Reclamation Phase III area, Diaphragm wall construction, Guide wall construction were performed in April 2014 reporting month. As no exceedances were recorded during the reporting period, cumulative construction impact due to the concurrent activities of the current projects with the Central Reclamation Phase III (CRIII) was considered as insignificant.
- 7.0.4. According to the construction programme of Wan Chai Development Phase II, Central-Wan Chai Bypass and Island Eastern Corridor Link projects, the major construction activity under Wan Chai Development Phase II were marine works at HKCEC areas, cross-harbour Watermains, Fresh Watermains and Cooling Watermains Installations, tunnel works at Wan Chai East and filling works at Wan Chai West. The major construction activities under Central-Wan Chai Bypass and Island Eastern Corridor Link Projects were tunnel construction at TS4 and tunnel construction and dismantling of struts at TPCWAE. Bridge construction and tunnel works at Central Interchange, ELS, segment launching works and tunnel works at North Point area. The major environmental impact was water quality impact at Causeway Bay and Wan Chai. Land-based construction activities were tunnel construction at TS2, TS4 and TPCWAE, tunnel works at Central and ELS and tunnel works at North Point and tunnel works at Wan Chai East in the reporting month.
- 7.0.5. The major environmental impacts generated from tunnel works at Central and tunnel works at Wan Chai East, IECL and Causeway Bay Typhoon Shelter were undertaken in the reporting month.. As no project related exceedance was recorded in the Project, it was considered no adverse environmental impact caused by the Project works. Thus, it is evaluated the cumulative construction impact was insignificant.



#### 8. Environmental Site Audit

- 8.0.1. During this reporting month, weekly environmental site audits were conducted for Contracts no. HK/2009/01, HK/2009/02, HY/2009/15, HK/2010/06, HY/2009/19, HK/2012/08 and HY/2010/08. No non-conformance was identified during the site audits.
- 8.0.2. Four site inspections for Contract no. HK/2009/01 was carried out on 2, 9, 17 and 23 April 2014 in reporting month. Results of these inspections and outcomes are summarized in *Table* 8.1.

# 9. Table 8.1 Summary of Environmental Inspections for Contract no. HK/2009/01

Item	Date	Observations	Action taken by Contractor	Outcome
140402_01	2-Apr-14	Mud and silt should be properly cleaned from the public drainage (Expo Drive Centre)		Completion as observed on 9 April 2014
140402_02	2-Apr-14	Floating refuse should be properly cleaned ( Water Channel)	Floating refuse was cleaned	Completion as observed on 9 April 2014
140417_01	17-Apr-14	Floating refuses should be properly cleaned and collected ( Bay 8 & 9)		Completion as observed on 23 April 2014
140417_02	17-Apr-14	Silt curtain should be properly deployed (Water Channel)	Silt curtain was deployed more properly	Completion as observed on 23 April 2014
140417_03	17-Apr-14	Drip tray should be provided to chemival container ( Water Channel )	container have	Completion as observed on 23 April 2014

9.0.1. Four site inspections for Contract no. HK/2009/02 was carried out on 3, 10, 16 and 24 April 2014 in reporting month. Results of these inspections and outcomes are summarized in *Table* 8.2.

Table 8.2 Summary of Environmental Inspections for Contract no. HK/2009/02

Item	Date	Observations	Action taken by Contractor	Outcome
140403_01	3-Apr-14	Drip tray should be provided	Chemical container was removed	Completion as observed on 10 April 2014
140410_01	10-Apr-14	Clear water at cretical area to prevent surface overflow to nearby water during rainstorm (WCR1)	Water from pit area was removed to avoid overflow	Completion as observed on 16 April 2014
140416_01	16-Apr-14	Drip tray should be provided to chemical container ( portain 3 & 4 )	Chemical container was removed	Completion as observed on 10 April 2014

9.0.2. Four site inspections for Contract no. HY/2009/15 was carried out on 1, 8, 15 and 22 April 2014 in reporting month. The results of these inspections and outcomes are summarized in *Table 8.3*.

Table 8.3 Summary of Environmental Inspections for Contract no. HY/2009/15

Item	Date	Observations	Action taken by Contractor	Outcome
140401_02	1/4/2014	Noise mitigation should be implemented during breaking works at TS2	Noise screen were provided	Completion as observed on 8 April 2014
140408_01	8/4/2014	Review the water handling procedure for dewatering during rainstorm to avoid direct discharge of muddy dispersion (Eastern Breakwater)	No further discharge of muddy dispersion was observed	Completion as observed on 15 April 2014
140408_02	8/4/2014	Tightened and provide necessary silt curtain around works area (TS2,TS4)	Silt curtain were provided around active worksarea	Completion as observed on 22 April 2014
140408_03	8/4/2014	Review wastewater treatment procedure to prevent turbid discharge	No further turbid discharge was observed	Completion as observed on 15 April 2014
140415_01	15/4/2014	Grouting related runoff shall be prevented from overflowing out of site area and into public drainage. Blocked public drainage shall be cleared as soon as possible (TS4)	No further discharge of grouting related runoff was observed and blocked drainage was cleared	Completion as observed on 29 Apr 2014

- 9.0.3. Four site inspections for Contract no. HK/2010/06 was carried out on 31 April 2014, 7, 17 and 22 April 2014 in reporting month. No particular finding was observed in this reporting month.
- 9.0.4. Four site inspections for Contract no. HY/2009/19 was carried out on 2, 9, 16 and 23 April 2014 in reporting month. No particular finding was observed in this reporting month.
- 9.0.5. Four site inspections for Contract no. HK/2012/08 was carried out on 1, 8, 15 and 22 April 2014 in this reporting period. The results of these inspections and outcomes are summarized in *Table 8.4*.

Table 8.4 Summary of Environmental Inspections for Contract no. HK/2012/08

Item	Date		Action taken by Contractor	Outcome
140401_01	1-Apr-14	Floating refuses should be cleared regularly.	Floating refuses were cleared.	Completion as observed on 8 April 2014
140401_01	1-Apr-14	Water with leaked oil should be cleaned as chemical waste.	Water with leaked oil was cleaned.	Completion as observed on 8 April 2014

9.0.6. Four site inspections for Contract no. HY/2010/08 was carried out on 3, 10, 17 and 24 April 2014 in this reporting period. The results of these inspections and outcomes are summarized in *Table 8.5*.

Table 8.5 Summary of Environmental Inspections for Contract no. HY/2010/08

# **Lam Geotechnics Limited**

Contract No. HK/2011/07 Wanchai Development Phase II and Central-Wanchai Bypass Sampling, Field Measurement and testing Works (Stage 2) Monthly EM&A Report (April 2014)

Item	Date	Observations	Action taken by Contractor	Outcome
140403_01	3-Apr-14	Enhance the embankment protection at works boundary to prevent surface runoff and clear the seeped sand and silt (Victoria Park/ Victroia Park Road)	The embankment protection have been improved.	Completion as observed on 10 April 2014
140410_01	10-Apr-14	Clear the silt deposit at public access within Victoria Park	Silt deposit were removed	Conpletion as observed on 17 April 2014
140410_02	10-Apr-14	Provide covering to public drainage opening to prevent falling of construction material	Covering of the public drainge operning were covered	Conpletion as observed on 17 April 2014
130424_01	24-Apr-14	Enhance the embankment protection near site boundary to prevent the deposition of muddy runoff outside site boundary (Victoria Park)	Additional embankment including snadbag have been provided	Completion as observed on 30 April 2014



# 9. Complaints, Notification of Summons and Prosecution

- 9.0.1. No environmental complaint was received in the reporting period.
- 9.0.2. The details of cumulative complaint log and updated summary of complaints are presented in *Appendix 9.1*
- 9.0.3. Cumulative statistic on complaints and successful prosecutions are summarized in *Table 9.1* and *Table 9.2* respectively.

**Table 9.1 Cumulative Statistics on Complaints** 

Reporting Period	No. of Complaints
Commencement works (Mar 2010) to last reporting month	28
April 2014	0

Table 9.2 Cumulative Statistics on Successful Prosecutions

Environmental Parameters	Cumulative No. Brought Forward	No. of Successful Prosecutions this month (Offence Date)	Cumulative No. Project-to-Date
Air	-	0	0
Noise	-	0	0
Water	-	0	0
Waste	-	0	0
Total	-	0	0

#### 10. Conclusion

- 10.0.1. The EM&A programme was carried out in accordance with the EM&A Manual requirements, minor alterations to the programme proposed were made in response to changing circumstances.
- 10.0.2. WDII/RSS advised that the dredging works for submarine pipeline at Victoria Harbour had been completed in January 2012. Therefore, the concurrent dredging activities at Sewage Pipeline Zone and reclamation shoreline zone TCBR under the EP-356/2009 scenario 2B no longer exist. As such, with reference to Table 5.39 of the EIA Report for Wan Chai Development Phase II and Central-Wan Chai Bypass, the application of silt screen for cooling water intakes for Queensway Government Offices was suspended and the others were remains unchanged.
- 10.0.3. As the land-based piling and filling works- DP3 at Tin Hau had been completed on 3 September 2012 and confirmed by RSS, the real-time noise monitoring results at FEHD Hong Kong Transport Section Whitfield Depot was excluded under EP-356/2009 since 28 November 2012.
- 10.0.4. The real-time noise monitoring at RTN2-Oil Street Community Liaison Centre has been relocated to City Garden Electric Centre (RTN2a- Electric Centre) on 5 Oct 2012, which is a representative of noise sensitive receiver- City Garden. The baseline noise level of RTN2a will adopt the results derived from the baseline noise monitoring conducted in Electric Centre from 4 December 2009 to 17 December 2009.
- 10.0.5. Water quality monitoring at WSD10 and WSD15 will be temporary suspended while water quality monitoring at WSD9 and WSD17 were implemented with respect to HK/2009/02 for the water quality monitoring scheduled on 8 Feb 12 onwards;
- 10.0.6. Due to the marine piling under Contract no. HY/2009/19 was completed on 4 March 2013, the temporary suspension of impact water quality monitoring at C8 and C9 from 4 March 2013 have been monitored for 4-week period after the completion of marine works to confirm no water deterioration.
- 10.0.7. Water quality monitoring at C8 & C9 was temporary suspended on 30 March 2013 due to the marine works for Contract no. HY/2009/19 had been completed on 4 March 2013, and conclude if any water deterioration had been identified during the 4-week water quality monitoring.
- 10.0.8. Based on the safety concern when external façade refurbishment was conducted by contractor employed by Provident Centre (C9) between 9 January 2012 to 30 July 2012 which caused to the inaccessibility of sampling either land and marine since 3 Feb 2012, there is a fine adjustment of the sampling location of water quality monitoring at C9 since 10 March 2012 to the closest accessible point prior to the completion of the external façade refurbishment work.
- 10.0.9. Due to the access of water monitoring station at WSD19 was blocked by LCSD construction works from 3 April 2012 to 2 May 2012 and lead to the inaccessibility of sampling either land and marine, there is a fine adjustment of the sampling point of WSD 19 since 5 April 2012 to the closest accessible point prior to the completion of the construction activities.

# Lam Geotechnics Limited

- 10.0.10. With respect to the trial dredging at WCR2 was scheduled on 20, 22, 24, 25 March and 1, 3, 11, 13, 15, 17, 19, 20 Apr and 3 May 2012, on-going water quality monitoring results at WSD21 during this period was checked and indicated that there was no contribution due to the trial dredging operation. Enhanced review of water quality around WCR2 was also implemented and no deterioration in the water quality was observed.
- 10.0.11. Due to the dredging works for Cross Harbour Water Mains from Wan Chai to Tsim Sha Tsui- DP6 was completed on 26 March 2012, the temporary suspension of impact water quality monitoring at WSD7 and WSD20 after 27 April 2012 for the water quality monitoring at WSD7 and WSD20 have been monitored for 4-week period after the completion of DP6 to confirm no water deterioration.
- 10.0.12. The scheduled construction activities and the recommended mitigation measures for the coming month are listed in *Table 10.1*.

Table 10.1 Construction Activities and Recommended Mitigation Measures in Coming Reporting Month

Contract No.	o. Key Construction Works	Recommended Mitigation Measures
HK/2009/01	<ul> <li>A series of construction works would be carried out after the diversion of temporary road at Expo Drive East. i.e. Tree transplanting works, demolition of the existing Expo Drive East Bridge at southern bound, installation of pre-bored H-piles at the southern bound for box culvert Bay 1 and at the rockfilled area at west of temporary road for CWB. The overall project would be mainly focus on Stage 2 and Stage 3 tunnel foundation works.</li> <li>Stage 1 tunnel structure works.</li> <li>Remaining cooling mainlaying works (other than Zone C4 that lay on the East Bridge) after the confirmation of re-alignment.</li> <li>Sewer works at Fenwick Pier Street after confirmation of re-alignment.</li> <li>Remaining Saltwater mainlaying works would be night zones</li> </ul>	<ul> <li>To conform the installation and setting as in the silt screen deployment plan</li> <li>Frequency spray water on the dry dusty road and on the surface of concrete breaking</li> <li>To cover the dusty material or stockpile by impervious sheet</li> <li>To space out noisy equipment and position as far as possible from sensitive receiver.</li> <li>To well maintain the mechanical equipments / machineries to avoid abnormal noise nuisance.</li> <li>Machines and plant that may be in intermittent use should be shut down between work periods or should be throttled down to a minimum</li> <li>Daily visual inspection of silt screen and silt curtain to ensure it operation properly</li> </ul>

Contract No.	Key Construction Works	Recommended Mitigation Measures
	Star Ferry.	
	Installation of seating base plates	
	and steel frames and roof canopy	
	cladding installation.	
	Excavation and D-Wall trimming	
	for capping beam construction	
	along the bulkhead wall at	
	Tunnel Portion 2	
	Section XI:	
	Removal of existing E&M	
	equipment at the abandoned	
	SHK Cooling Water Pump	
	House.	
	Advanced dredging works of	
	WCR3 by night work	
	Remaining reclamation at WCR2	
	along the existing seawall.	
HY/2009/15	EVA construction at Eastern	Daily visual inspection of silt
	Breakwater	screen and silt curtain to ensure its operation properly
	Reinstatement of Eastern	Implement silt screen and silt
	Breakwater	curtain in accordance with the
		associated plans submitted to EPD.
HK/2010/06	Dredging works (works	To conform the installation and
	commence subject to handover	setting as in the silt screen and silt
	from other Contract)	<ul><li>curtain deployment plan</li><li>To space out noisy equipment and</li></ul>
		position as far as possible from sensitive receiver.
		Daily visual inspection of silt screen and silt curtain to ensure its operation properly

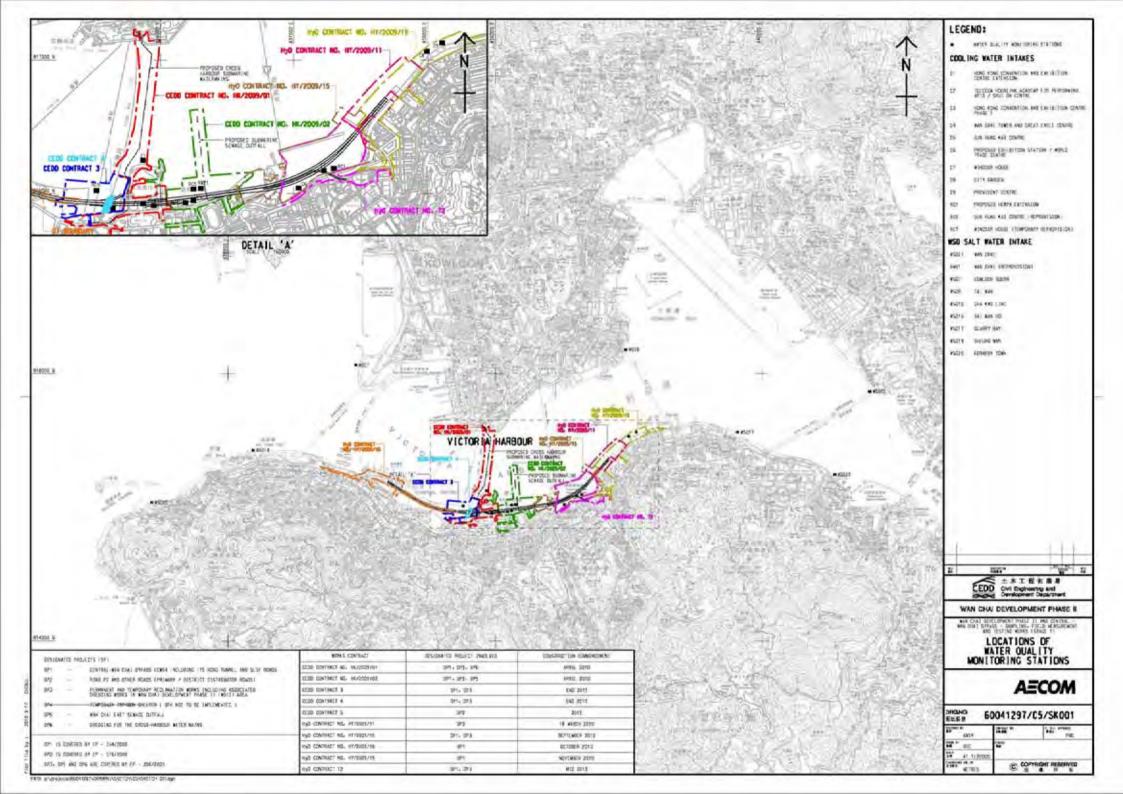
### **Lam Geotechnics Limited**

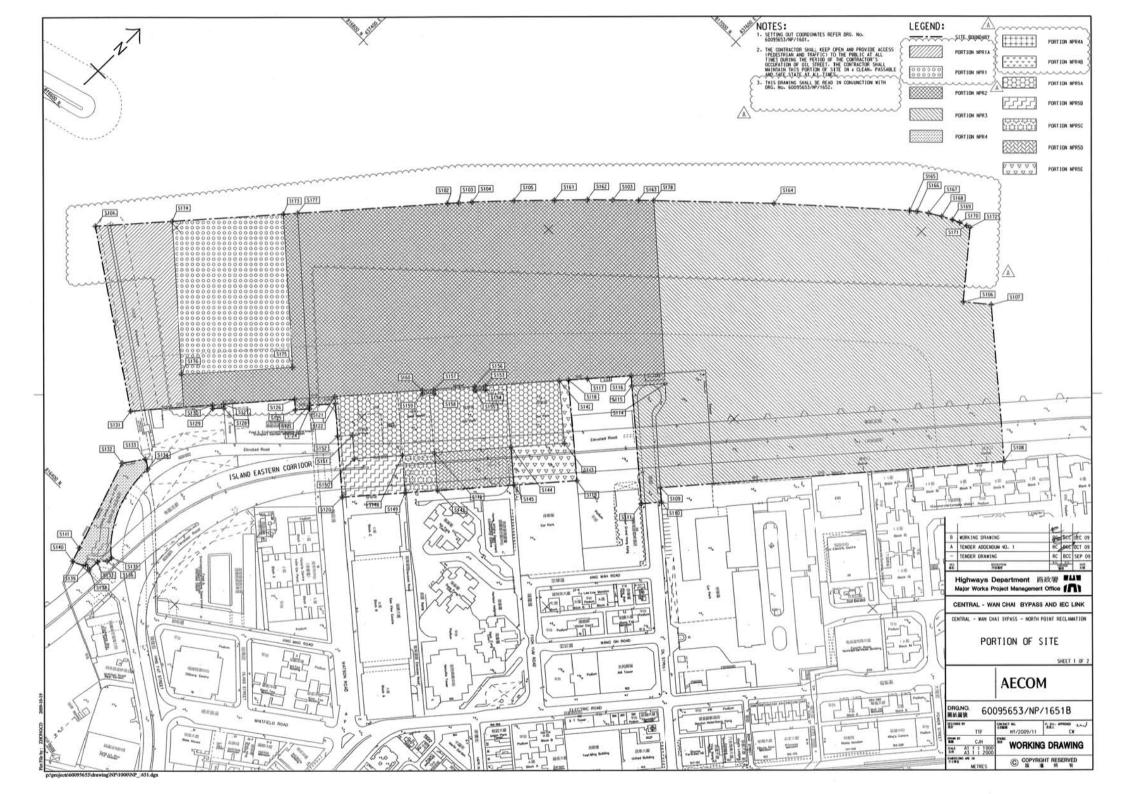
Contract No. HK/2011/07 Wanchai Development Phase II and Central-Wanchai Bypass Sampling, Field Measurement and testing Works (Stage 2) Monthly EM&A Report (April 2014)

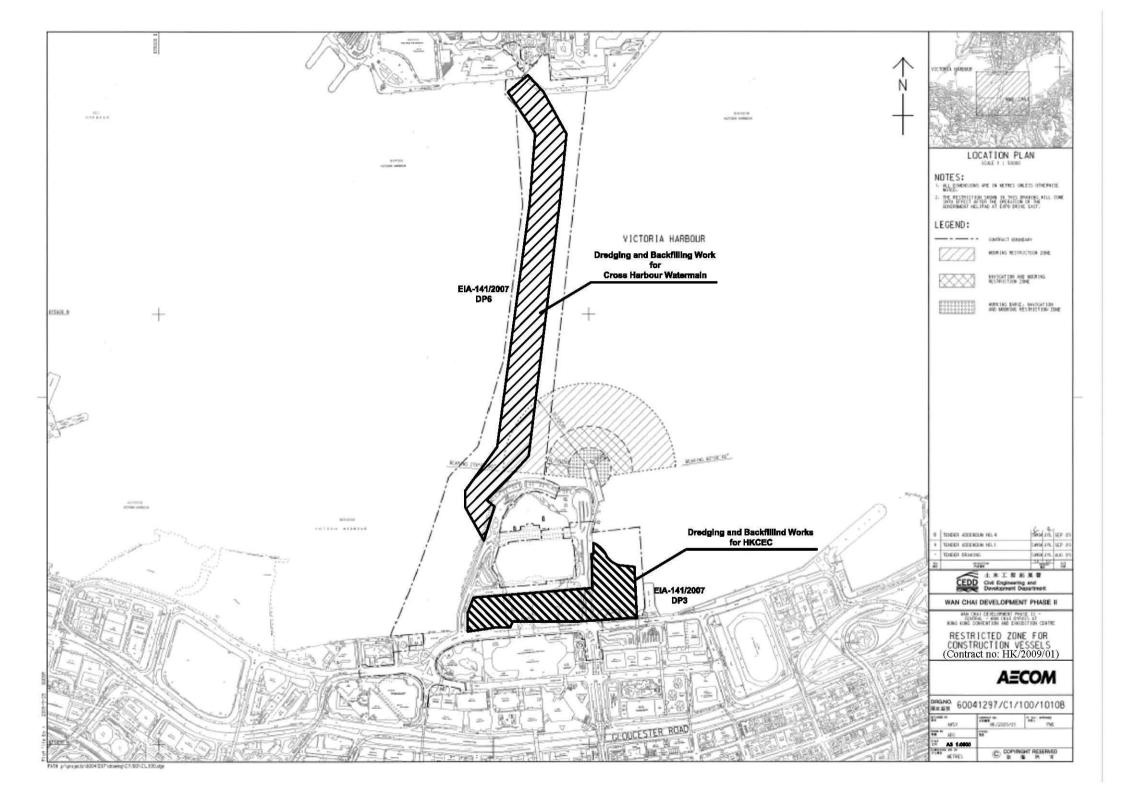
Contract No.	Key Construction Works	Recommended Mitigation Measures
HY/2009/19	<ul> <li>Removal of strut at ELS</li> <li>Removal of marine platform</li> <li>Construction of Dolphin Cap</li> <li>ELS, EVB and Cut &amp; Cover Tunnel</li> <li>Laying of 1500\( \phi\) pipe</li> <li>Launching of segments</li> <li>Extraction of temporary pile from marine section</li> <li>Construction of bridge TA1</li> <li>Pre-bored H-pile for Admin. Building</li> <li>U-beam installation</li> <li>Parapet construction</li> <li>Wing slab extension for segment</li> <li>Construction of TD bridge</li> </ul>	To conform the installation and setting as in the silt screen and silt curtain deployment plan
HK/2012/08	<ul> <li>ELS for box culvert La at Lung King Street</li> <li>Filling for seawall rock mound formation</li> <li>Filling for reclamation</li> <li>Works for abandoning submarine sewerage outfall</li> </ul>	<ul> <li>To conform the installation and setting as in the silt screen and silt curtain deployment plan</li> <li>To space out noisy equipment and position as far as possible from sensitive receiver.</li> <li>Daily visual inspection of silt screen and silt curtain to ensure its operation properly</li> </ul>
HY/2010/08	Dredging works (works commence subject to handover from other Contract)	<ul> <li>To conform the installation and setting as in the silt screen and silt curtain deployment plan</li> <li>Daily visual inspection of silt screen and silt curtain to ensure its operation properly</li> </ul>

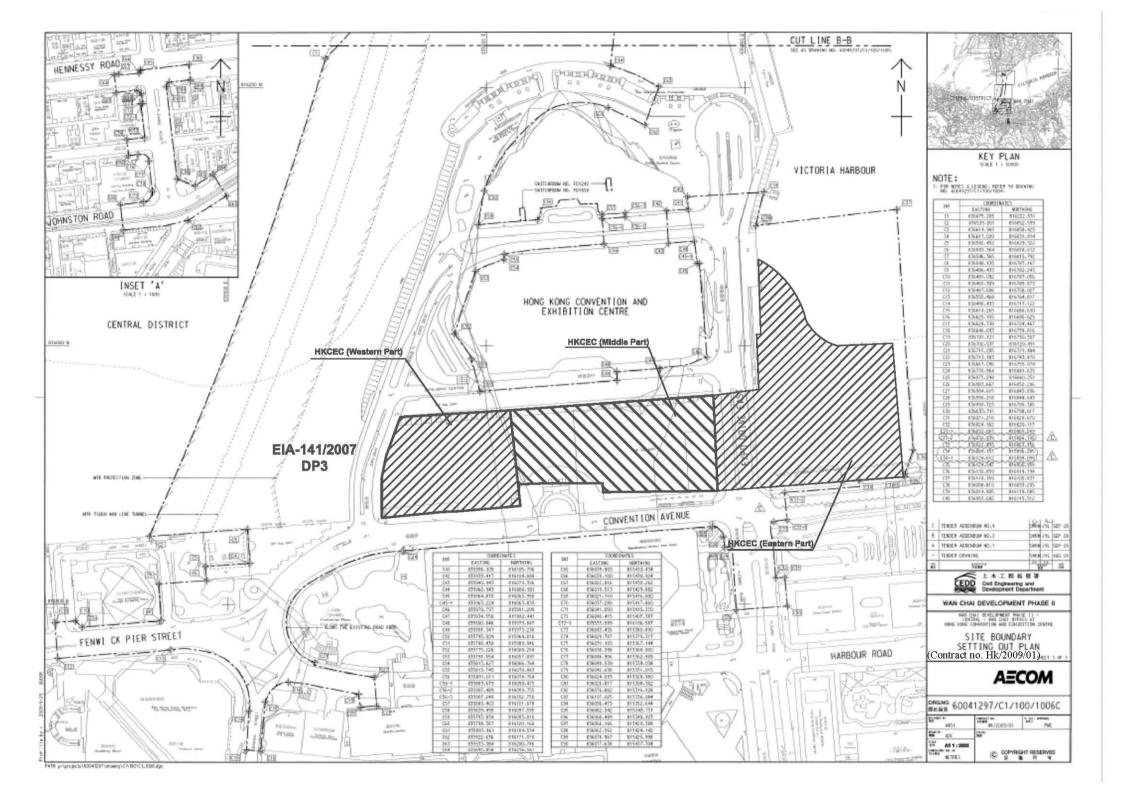
Figure 2.1

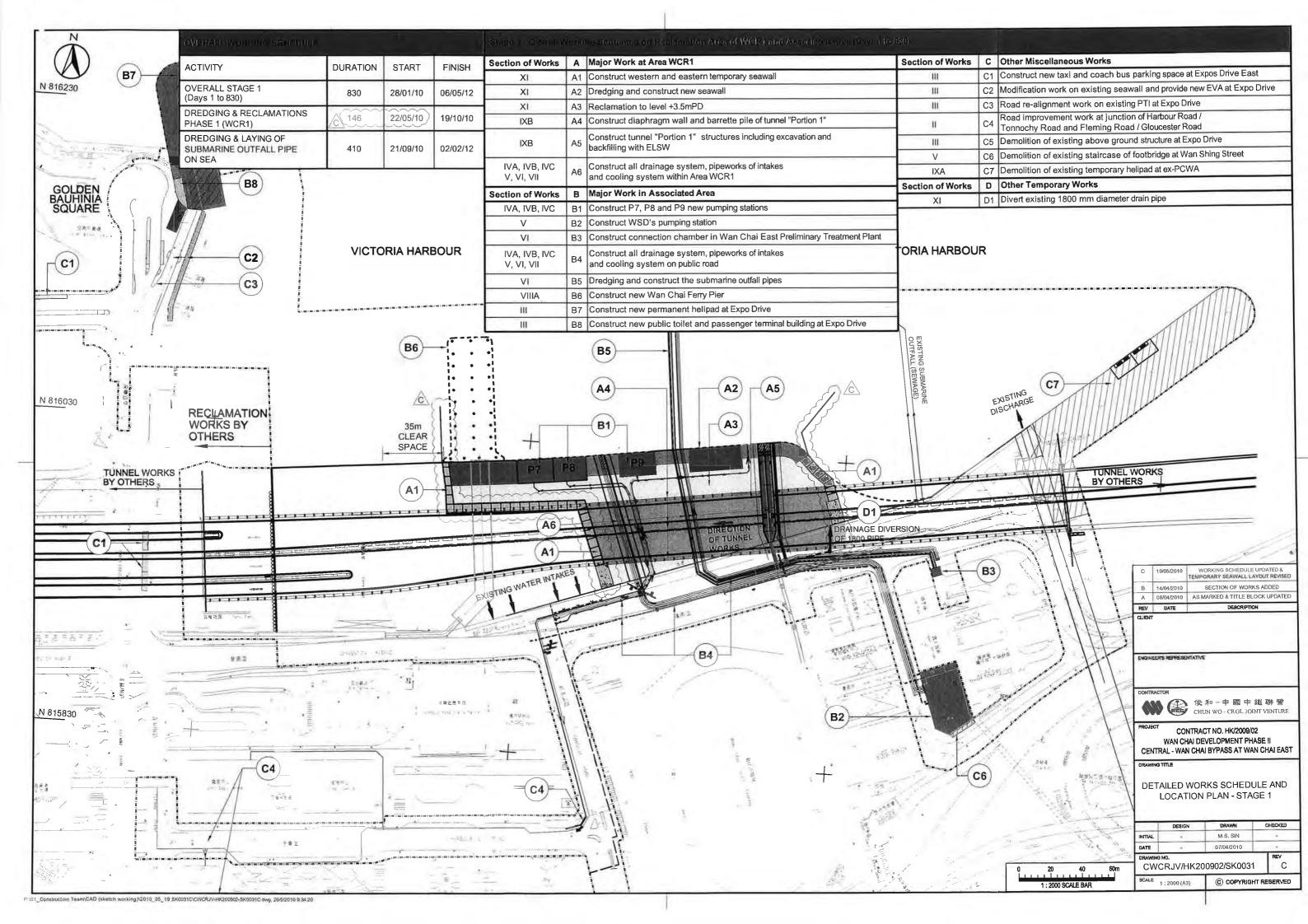
Project Layout

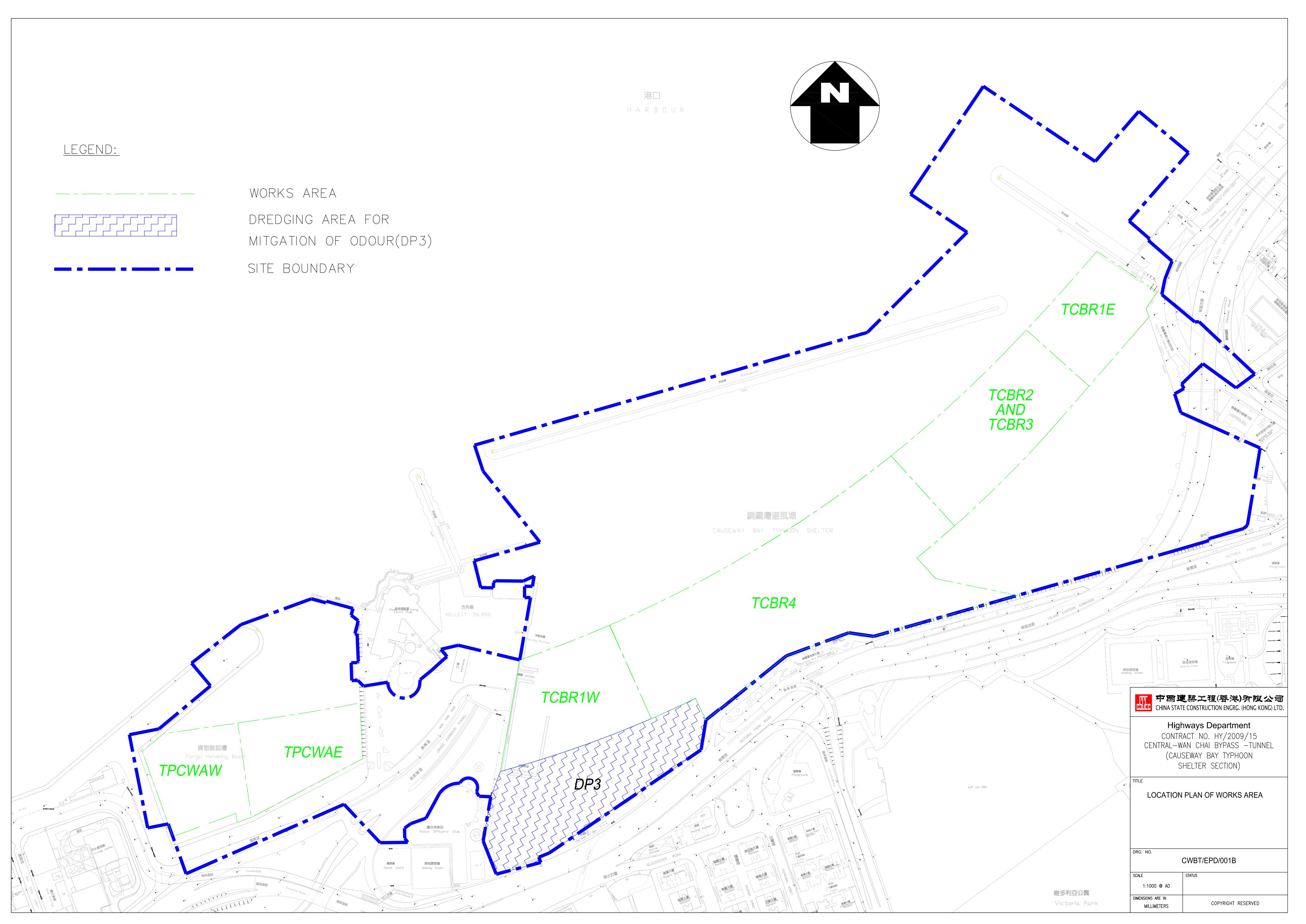


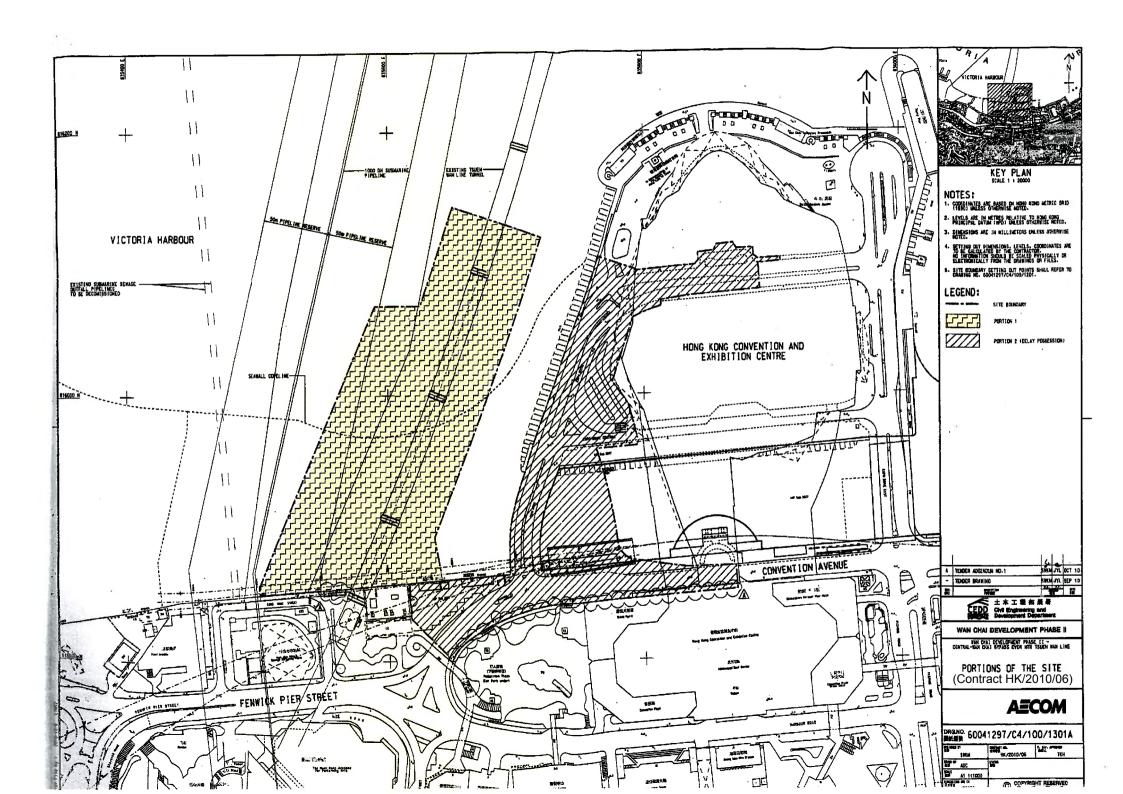








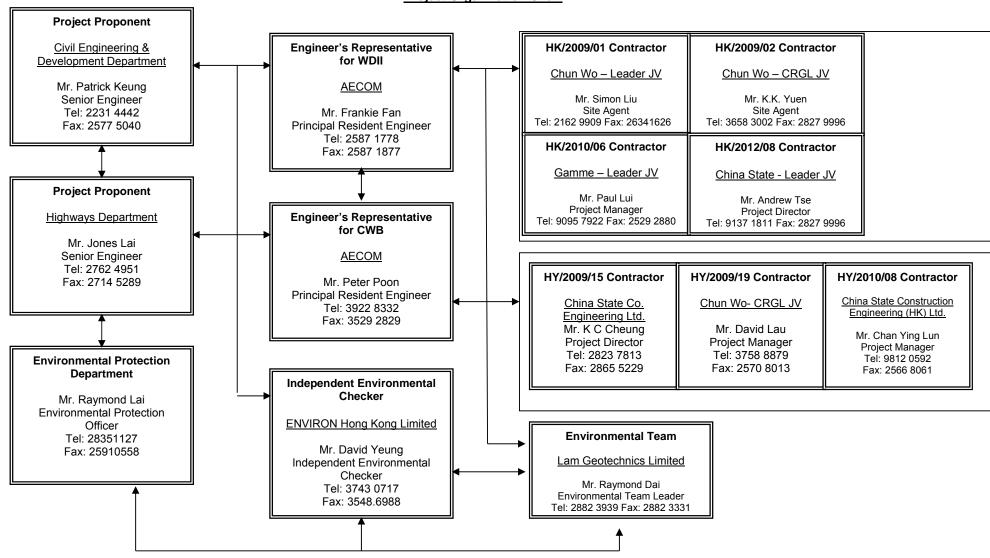




# Figure 2.2

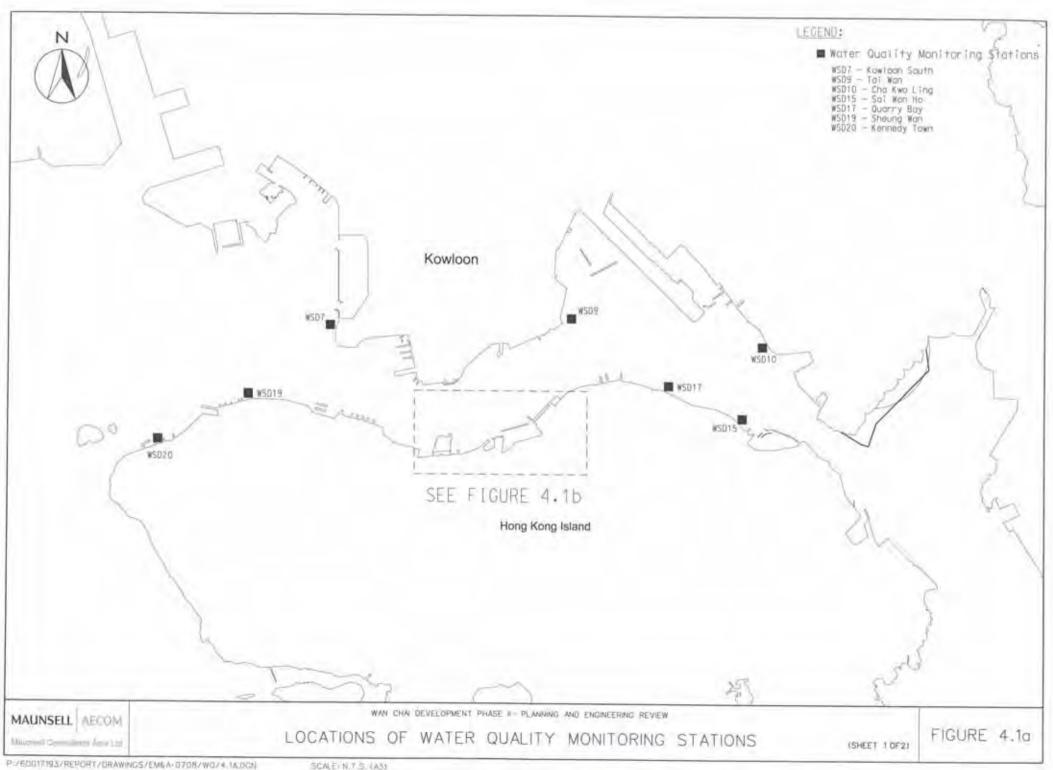
**Project Organization Chart** 

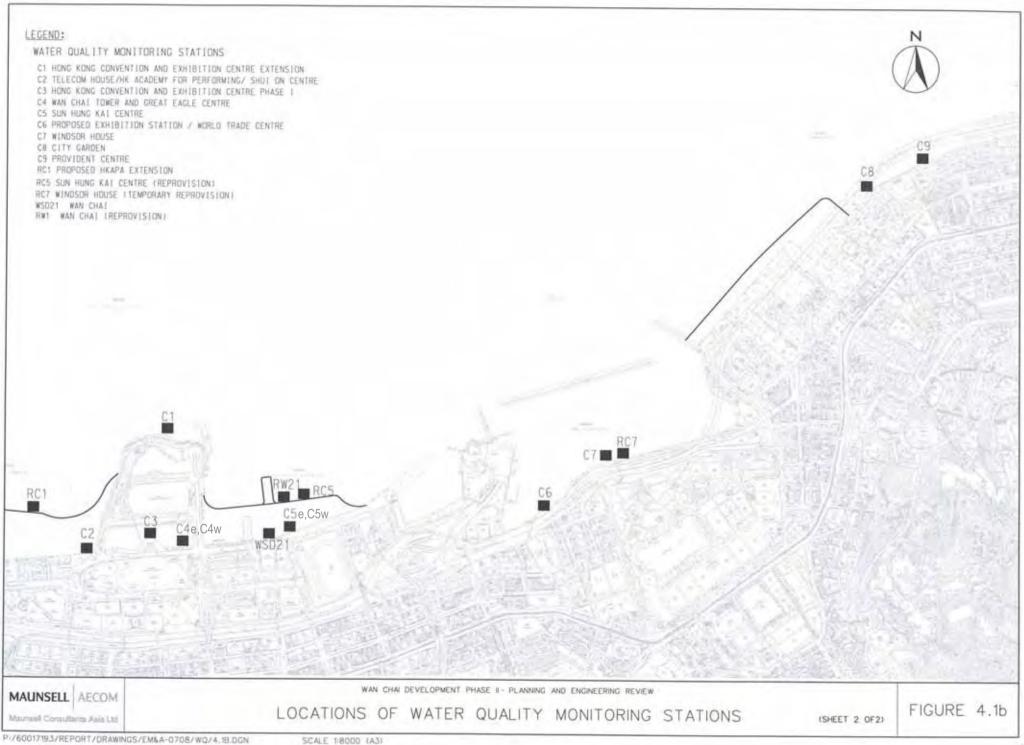
#### **Project Organization Chart**

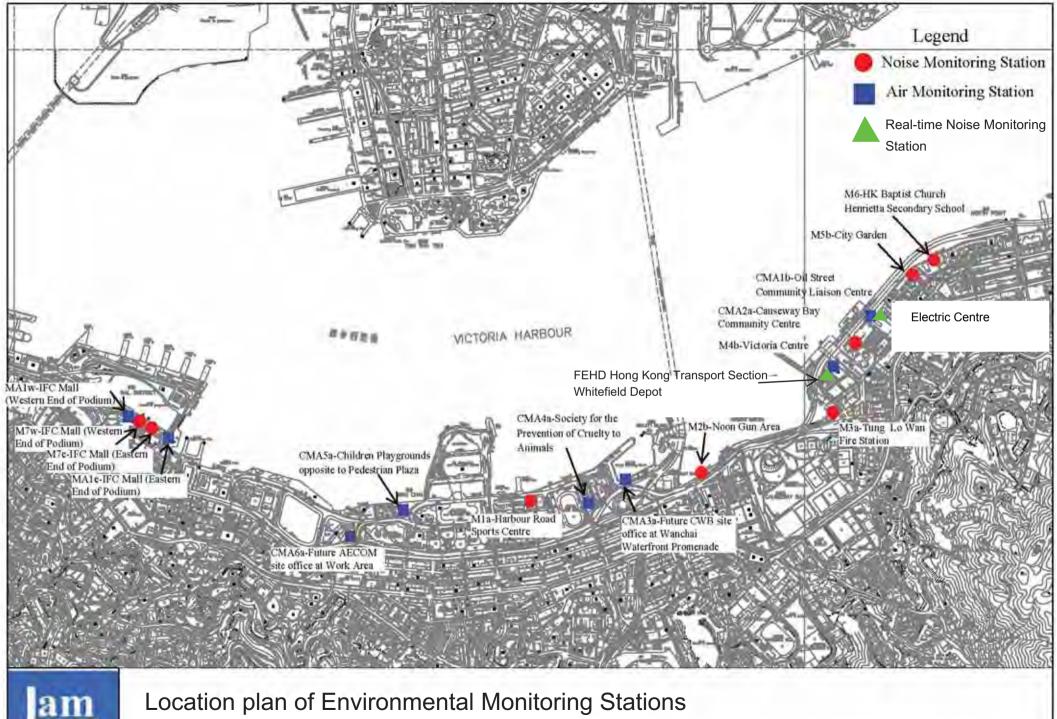


# Figure 4.1

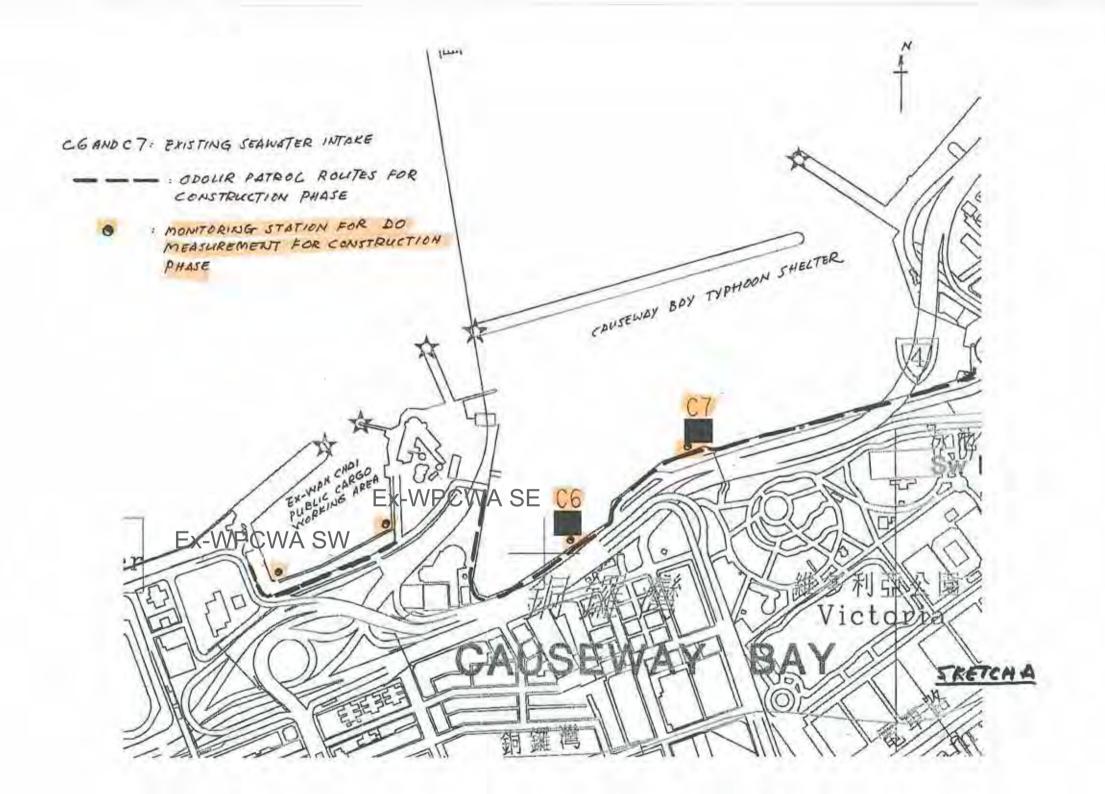
**Locations of Monitoring Stations** 

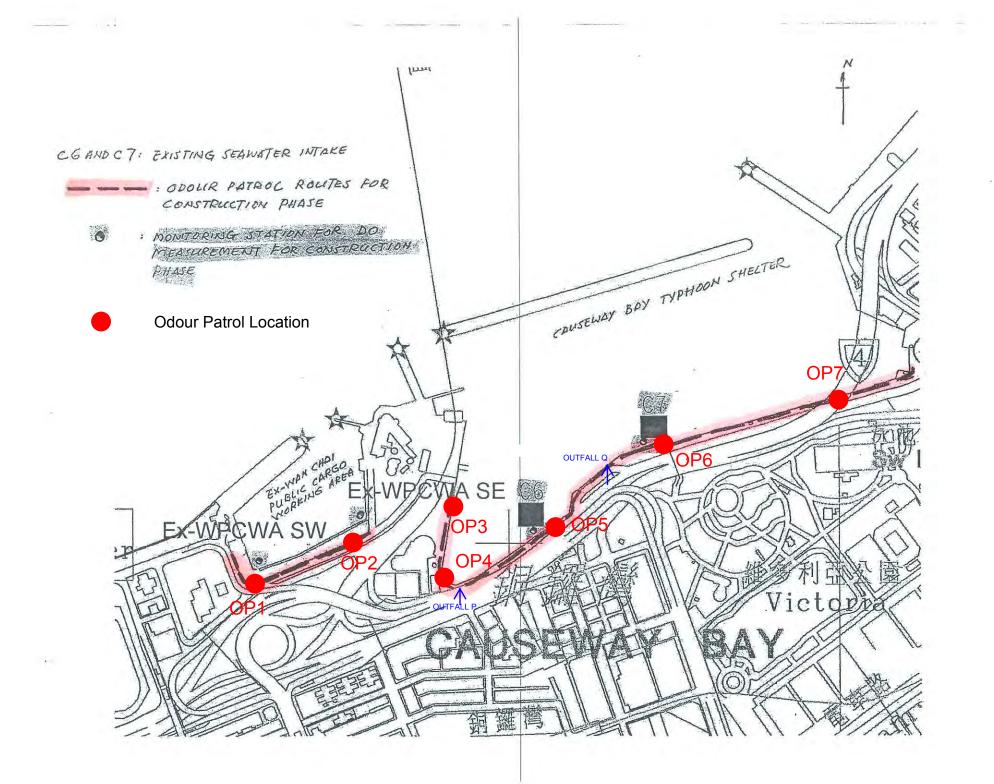


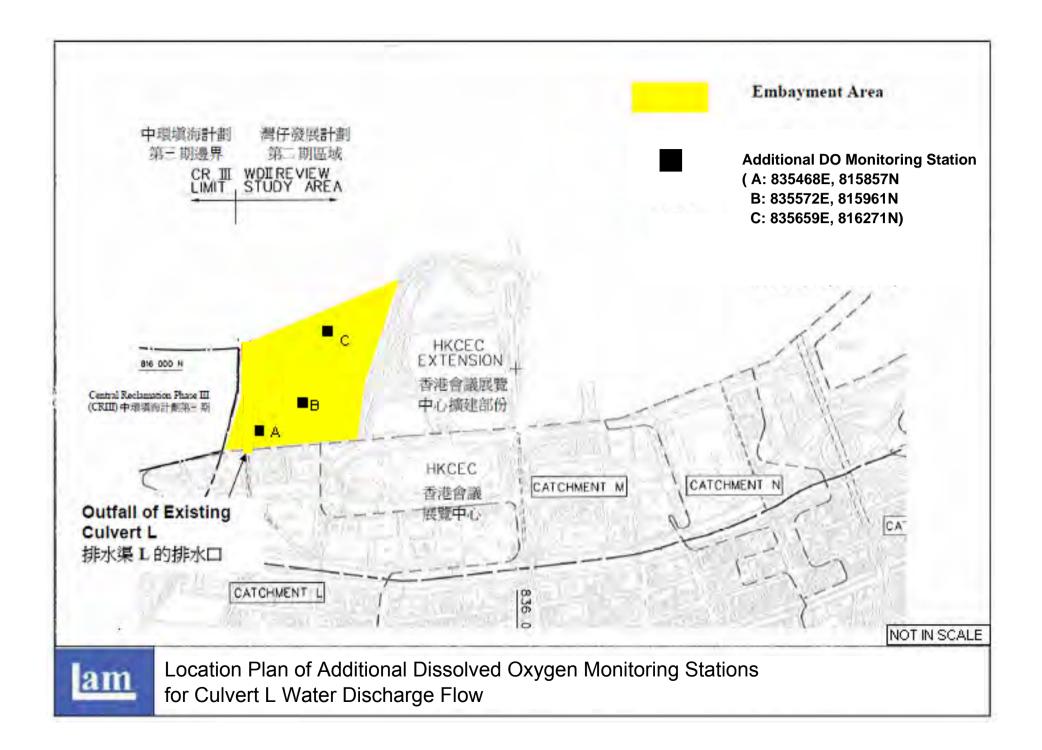


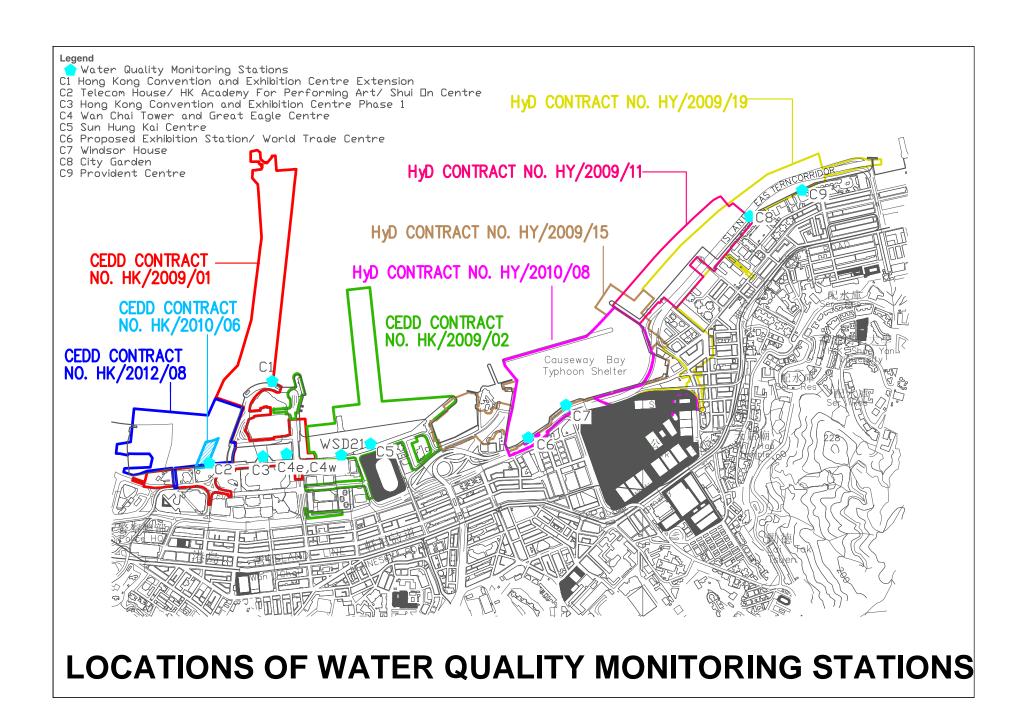


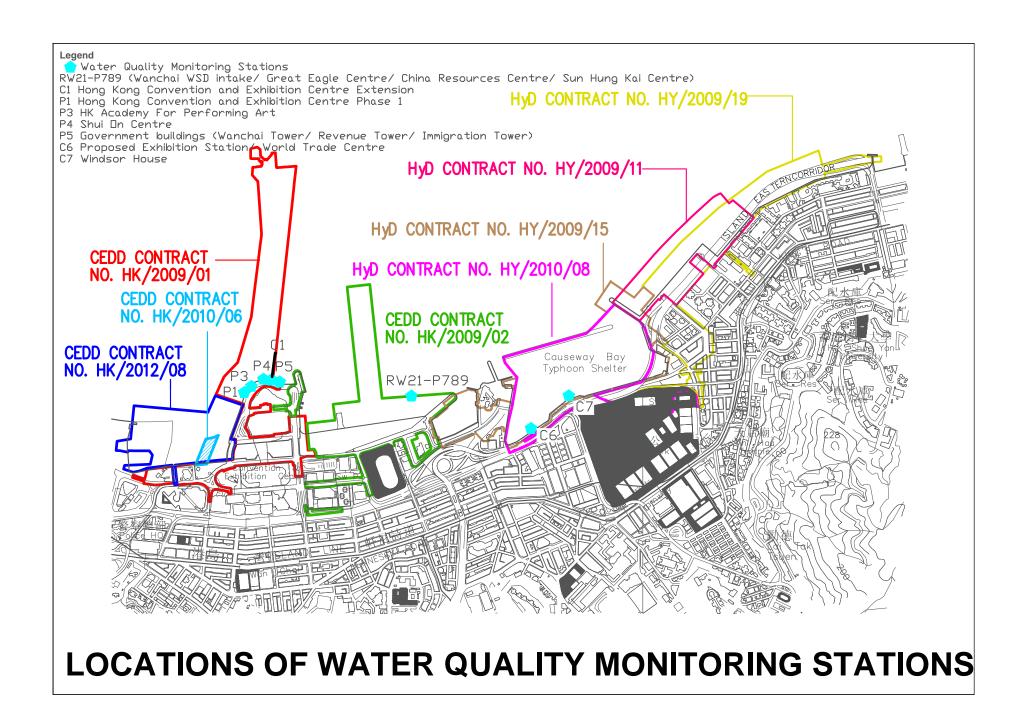
Location plan of Environmental Monitoring Stations

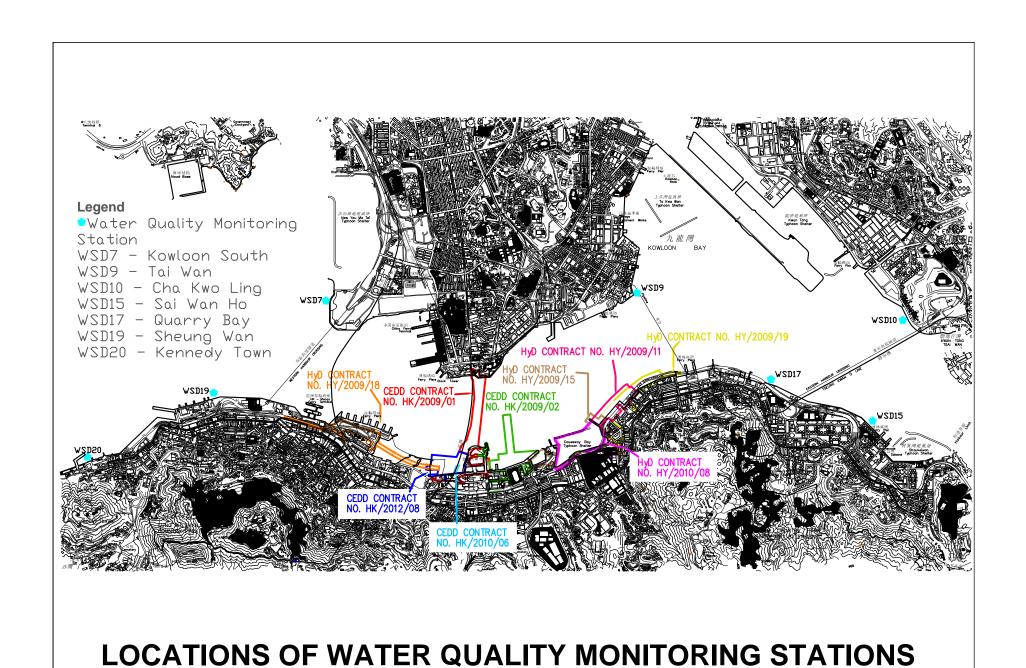


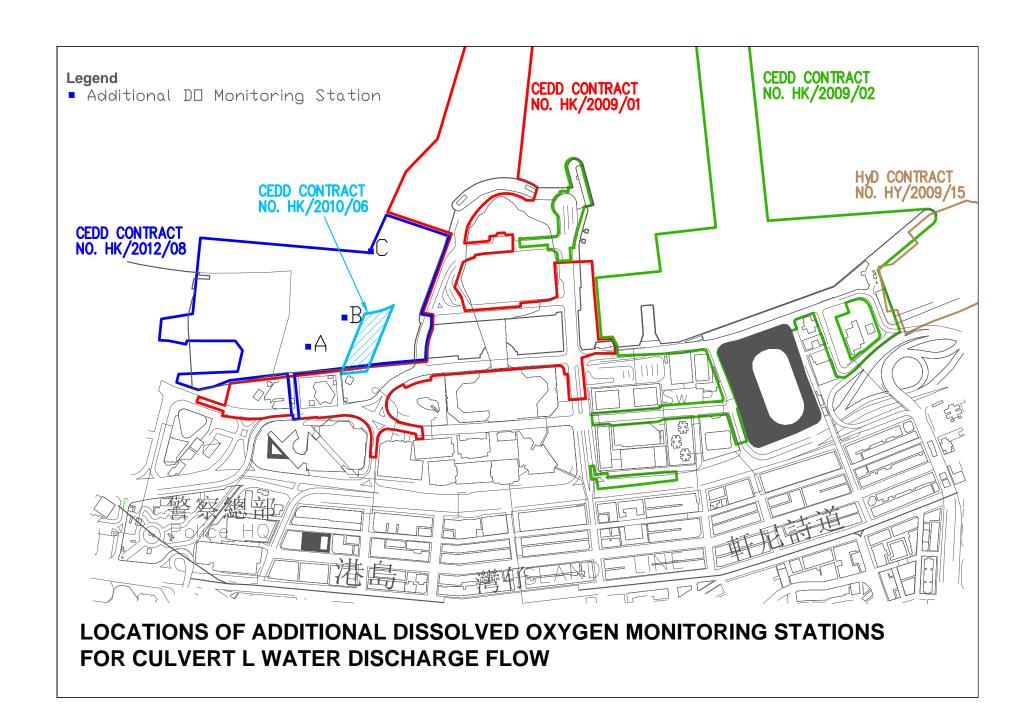












## Appendix 3.1

**Environmental Mitigation Implementation Schedule** 

Wan Chai Development Phase II and Central-Wanchai Bypass

- Sampling, Field Measurement and Testing Works (Stage 2)

Environmental Mitigation Implementation Schedule

### Implementation Schedule for Air Quality Control

EIA Ref	Environmental Protection Measures / Mitigation Measures	Location / Timing	Implementation	Implementation Stages*				Relevant Legislation
		8	Agent	Des	C	o	Dec	and Guidelines
Constructio								
For the Who	ole Project							
S3.6.5	Four times a day watering of the work site with active operations.	Work site / during construction	Contractor		√			EIAO-TM
S3.8.1	Implementation of dust suppression measures stipulated in Air Pollution Control (Construction Dust) Regulation. The following mitigation measures, good site practices and a comprehensive dust monitoring and audit programme are recommended to minimise cumulative dust impacts.  Strictly limit the truck speed on site to below 10 km per hour and water spraying to keep the haul roads in wet condition;  Watering during excavation and material handling;  Provision of vehicle wheel and body washing facilities at the exit points of the site, combined with cleaning of public roads where necessary; and  Tarpaulin covering of all dusty vehicle loads transported to, from and between site locations.	Work site / during construction	Contractor		٨			

Appendix 3.1

Contract no. HK/2011/07

Wan Chai Development Phase II and Central-Wanchai Bypass

- Sampling, Field Measurement and Testing Works (Stage 2)

EIA Ref	Environmental Protection Measures / Mitigation Measures	Location / Timing	Implementation	Implementation Stages*				Relevant Legislation
2111111	22/10 omited to 1 occord in the sound of 1 and 1 occord of	Doewion, Timing	Agent	Des	C	0	Dec	and Guidelines
\$3.5.6	For the dredging activities carried out in the vicinity of Police Officers' Club, the dredging operation will be restricted to only 1 small close grab dredger to minimise the odour impact during the dredging activity. The dredging rate should be reduced as much as practicable for the area in close proximity to the Police Officers' Club. The sediments contain highly contaminated mud which may be disposed with the use of geosynthetic containers (details shall refer to Section 6), grab dredger has to be used for filling up the geosynthetic containers on barges. the dredging rate for the removal of the sediments at the south-west corner of the typhoon shelter shall be slowed down or restricted to specific non-popular hours in weekdays when it is necessary during construction.	Corner of CBTS/implementation of harbour-front enhancement	CEDD <u>1</u>		√			EIAO-TM
S3.8.8	Carry out dredging at the corner of CBTS to remove the sediment and clean the slime attached on the CBTS shoreline seawall	Corner of CBTS & CBTS shoreline seawall/implementation of harbour-front enhancement	CEDD <sup>2</sup>		√			EIAO-TM
Operation I	Phase	I	I	l	1	1	1	
For the Who	ole Project		·					·

<sup>&</sup>lt;sup>1</sup> CEDD will identify an implementation agent.

 $<sup>^{\</sup>rm 2}$  CEDD will identify an implementation agent.

Wan Chai Development Phase II and Central-Wanchai Bypass

- Sampling, Field Measurement and Testing Works (Stage 2)

EIA Ref	Environmental Protection Measures / Mitigation Measures	Location / Timing	Implementation Agent	Implementation Stages*				Relevant Legislation
		Location, Timing		Des	C	0	Dec	and Guidelines
S3.10.2	Monthly (from July to September) monitoring of odour impacts, for a period of 5 years, is proposed during the operational phase of the Project to ascertain the effectiveness of the Enhancement Package over time, and to monitor any ongoing odour impacts at the ASRs.	Planned ASRs (CBTS Breakwater)/First 5-year period of operation phase	CEDD <sup>1</sup>			√		EIAO-TM
For DP1 - 0	CWB (Within the Project Boundary)							
S3.6.53 -	The design parameters of the East and Central Ventilation	East and Central	HyD			1		
S3.6.54	Buildings as set in Tables 3.10 and 3.11	Ventilation Buildings / During operation of the Trunk Road						
S3.10.2	Air quality monitoring for the operation performance of the East Ventilation Building and associated East Vent Shaft will be conducted.	East Vent Shaft / During operation of the East Ventilation Building and associated East Vent Shaft	HyD			1		EIAO-TM

• Des - Design, C - Construction, O - Operation, and Dec - Decommissioning

Appendix 3.1

Contract no. HK/2011/07

 $\label{thm:chain} \mbox{Wan Chai Development Phase II and Central-Wanchai Bypass}$ 

- Sampling, Field Measurement and Testing Works (Stage 2)

Monthly EM&A Report

### Table A13.2 Implementation Schedule for Noise Control

Construction Phase	EIA Ref	<b>Environmental Protection Measures / Mitigation Measures</b>	Location / Timing	Implementation Agent	Des	1	entati ges* O	on Dec	Relevant Legislation and Guidelines
Constituction I mast	Constructio	n Phase							

Monthly EM&A Report

EIA Ref	Environmental Protection Measures / Mitigation Measures	Location / Timing	Implementation Agent	In		entati ges*	Relevant Legislation	
22.2.10.				Des	C	0	Dec	and Guidelines
S4.9.4	<ul> <li>Good Site Practice:</li> <li>Only well-maintained plant shall be operated on-site and plant shall be serviced regularly during the construction program.</li> <li>Silencers or mufflers on construction equipment shall be utilized and shall be properly maintained during the construction program.</li> <li>Mobile plant, if any, shall be sited as far away from NSRs as possible.</li> <li>Machines and plant (such as trucks) that may be in intermittent use shall be shut down between works periods or shall be throttled down to a minimum.</li> <li>Plant known to emit noise strongly in one direction shall, wherever possible, be orientated so that the noise is directed away from the nearby NSRs.</li> <li>Material stockpiles and other structures shall be effectively utilized, wherever practicable, in screening noise from onsite construction activities.</li> </ul>	Work Sites / During Construction	Contractor		\ \ \ \ \ \ \ \ \ \ \ \ \ \ \ \ \ \ \			EIAO-TM, NCO
For DP1 –	CWB (Within the Project Boundary)							

Appendix 3.1

Contract no. HK/2011/07

Wan Chai Development Phase II and Central-Wanchai Bypass

- Sampling, Field Measurement and Testing Works (Stage 2)

EIA Ref	Environmental Protection Measures / Mitigation Measures	Location / Timing	Implementation	Implementation Stages*				Relevant Legislation
		g	Agent	Des	C	О	Dec	and Guidelines
S4.8.5 S4.8.5	Use of quiet powered mechanical equipment, movable noise barrier and temporary noise barrier for the following tasks:  Slip road 8 tunnel  Construction of diaphragm wall and substructures of the tunnel approach ramp  Excavation  Construction of slabs  Backfill  Demolition and construction of substructures for the IEC  Demolition works of existing piers and crossheads of the marine section of the existing IEC  Use of PME grouping for the following tasks:  At-grade road construction  Substructure for IECL connection	Work Sites / During Construction	Contractor		V			EIAO-TM, NCO
	WDII Major Roads (Road P2)							
S4.8.3 – S4.8.4	Use of quiet powered mechanical equipment, movable noise barrier and temporary noise barrier for the following tasks:  Temporary road diversion Resurfacing At-grade roadwork	Work Sites / During Construction	Contractor		V			EIAO-TM, NCO
For DP3 -	Reclamation Works							
S4.8.3 – S4.8.4	Use of quiet powered mechanical equipment for the following task:  Filling behind seawall Seawall construction	Work Sites / During Construction	Contractor		V			EIAO-TM, NCO

Monthly EM&A Report

EIA Ref	Environmental Protection Measures / Mitigation Measures	Location / Timing	Implementation	Ir	nplem Sta	entati ges*	Relevant Legislation	
	8		Agent	Des	C	0	Dec	and Guidelines
For DP5 –	Wan Chai East Sewage Outfall							
S4.8.3 – S4.8.4	Use of quiet powered mechanical equipment for the following tasks:  • Submarine pipelines (marine section)  Use of quiet powered mechanical equipment and movable noise barrier for the following tasks:  • Installation of a new pipeline (land section)	Work Sites / During Construction	Contractor		V			EIAO-TM, NCO
For DP6 -	Cross-Harbour Water Mains from Wan Chai to Tsim Sha Tsui							
S4.8.3 – S4.8.4	Use of quiet powered mechanical equipment for the following tasks:  • Submarine pipelines (marine section) •	Work Sites / During Construction	Contractor		1			EIAO-TM, NCO

Appendix 3.1

Contract no. HK/2011/07

Wan Chai Development Phase II and Central-Wanchai Bypass

- Sampling, Field Measurement and Testing Works (Stage 2)

EIA Ref	Environmental Protection Measures / Mitigation Measures	Location / Timing	Implementation Agent	Implementation Stages*				Relevant Legislation
				Des	C	0	Dec	and Guidelines
Operation 1	Phase							
For DP1 -	CWB (Within the Project Boundary)							

Monthly EM&A Report

EIA Ref	Environmental Protection Measures / Mitigation Measures	Location / Timing	Implementation	In	nplem Sta	entati ges*	on	Relevant Legislation
		Agent New North Print / Print		Des	C	О	Dec	and Guidelines
S4.8.14 – S4.8.18	<ul> <li>For Existing NSRs</li> <li>about 235m length of noise semi-enclosure with transparent panel covering the westbound slip road from the IEC</li> <li>about 230m length of noise semi-enclosure with transparent panel covering the main carriageways (eastbound and westbound) of the CWB and IEC</li> <li>about 135m length of 5.5m high cantilevered noise barrier with 3m cantilever inclined at 45° with transparent panel on the eastbound slip road to the IEC</li> <li>about 95m length of 5.5m high cantilevered noise barrier with 1m cantilever inclined at 45° with transparent panel</li> </ul>	Near North Point / Before commencement of operation of road project	HyD	V	√	√		EIAO-TM
	on the eastbound slip road to the IEC  about 350m length of 3.5m high vertical noise barrier with transparent panel on the eastbound slip road to the IEC  low noise road surfacing for the trunk road (except tunnel section and beneath the landscaped deck at the eastern portal area) with speed limit of 70 km/hour  For Future/Planned NSRs  about 265m length of noise semi-enclosure with transparent panel covering the westbound slip road from the IEC	In between the Electric Centre (next to City Garden) and CDA(1) site / Before occupation of Planned NSRs in CDA and CDA(1) sites.	HyD	√	√#			

Appendix 3.1

Contract no. HK/2011/07

Wan Chai Development Phase II and Central-Wanchai Bypass

- Sampling, Field Measurement and Testing Works (Stage 2)

EIA Ref	Environmental Protection Measures / Mitigation Measures	Location / Timing	Implementation Agent	In	nplem Sta		on	Relevant Legislation
		g		Des	C	О	Dec	and Guidelines
	• The openable windows of the temple, if any, should be	Near Causeway Bay Fire	Project					
	orientated so as to avoid direct line of sight to the existing	Station / During detailed	Proponent for					
	Victoria Park Road as far as practicable.	design of the re-	the					
		provisioned Tin Hau	re-provisioned					
		Temple	Tin Hau Temple					ļ

<sup>\*</sup> Des - Design, C - Construction, O - Operation, and Dec - Decommissioning

<sup>#</sup> Only the steel frame for this section of noise semi-enclosure would be erected in advance during the construction of the westbound slip road.

Table A13.3 Implementation Schedule for Water Quality Control

EIA Ref	Environmental Protection Measures / Mitigation Measures	Location /	Implementation Agent	In	•	entati ges*	on	Relevant Legislation
Listics	Environmental Protection Measures / Mitigation Measures	Timing		Des	C	0	Dec	and Guidelines
Construction	on Phase							
For DP3 - Boundary)	Reclamation Works, DP5 (Wan Chai East Sewage Outfall), DP6 (Cross-Harbo	our Water Mains	from Wan Chai to T	sim Sh	a Tsu	i), DP	1 – CW	B (within the Project
S5.8	A phased reclamation approach is planned for the WDII. Containment of fill within each of the reclamation phases by seawalls is proposed, with the seawall constructed first (above high water mark) with filling carried out behind the completed seawalls. Any gaps that may need to be provided for marine access will be shielded by silt curtains to control sediment plume dispersion away from the site. Filling for seawall construction should be carried out behind the silt curtain	Work site / During the construction period	Contractor		√			EIAO-TM, WPCO
S5.8	Dredging shall be carried out by closed grab dredger for the following works:  Seawall construction in all the reclamation areas;  Construction of the CWB Tunnel  Construction of the proposed WSD water mains; and  Construction of the proposed Wan Chai East sewage outfall pipelines.	Work site / During the construction period	Contractor		1			EIAO-TM, WPCO
S5.8, Figure 5.3	Dredging for the Wan Chai East sewage outfall pipelines shall not be carried out concurrently with the following activities:  Dredging along the proposed cross-harbour water mains;  Dredging along the seawall in the Wan Chai Reclamation (WCR) zone (area between HKCEC Extension and PCWA).	Work site / During the construction period	Contractor		1			EIAO-TM, WPCO

Appendix 3.1

Contract no. HK/2011/07

Wan Chai Development Phase II and Central-Wanchai Bypass

- Sampling, Field Measurement and Testing Works (Stage 2)

EIA Ref	Environmental Protection Measures / Mitigation Measures			Location /	Implementation	Ir	nplem Sta	entati ges*	Relevant Legislation			
				Timing	Agent	Des	C	О	Dec	and Guidelines		
S5.8	The water body behind the temporary reclamations within the Causeway Bay typhoon shelter shall not be fully enclosed.			Work site / During the construction period	Contractor		√			EIAO-TM, WPCO		
S5.8	As a mitigation meas within the tempor impermeable barrier	ary embayment be	tween C	RIII and	HKCEC1, an	Work site / During the construction	Contractor		<b>√</b>			EIAO-TM, WPCO
	and extending down the HKCEC1 communication discharge flows from contractor will ma HKCEC2W are carri	mences. The barr m Culvert L to the intain this barrier	ier will outside until the	channel the of the ember of the channel th	he stormwater payment. The tion works in	period						
S5.8, Figure 5.3	The total dredging rates in each of the marine works zones shall not be more than the maximum production rates stated in the table below. These are the production rates without considering the effect of silt curtain.					Work site / During the construction period	Contractor		<b>V</b>			EIAO-TM, WPCO
	Reclamation Area			m Dredging Rate m³ per hour (for 16 hrs	Maximum Dredging Rate (m³ per week)		eriod					
	Drodging along convoli											
		North Point Shoreline Zone (NPR) 6.			42,000							
	Causeway Bay	TBW	1,500	375 94	10,500							
	Shoreline Zone	TCBR	6,000	375	42,000							
	PCWA Zone		5,000	313	35,000							

Monthly EM&A Report

EIA Ref	Environmental Protection Measures / Mitigation Measures	Location /	Implementation	In		entati ges*	on	Relevant Legislation and Guidelines
		Timing	Agent	Des	C	O	Dec	
	Wan Chai Shoreline Zone (WCR)         6,000         375         42,000           HKCEC Shoreline Zone (HKCEC)         HKCEC Stage 1 & 3         1,500         94         10,500           (HKCEC)         HKCEC Stage 2         6,000         375         42,000           Cross Harbour Water Mains         1,500         94         10,500           Wan Chai East Submarine Sewage Pipeline         1,500         94         10,500							
	Note: 1,500 m <sup>3</sup> per day shall be applied for construction of the western seawall of WCR1.							
S5.8, Figure 5.3	Dredging along the seawall at WCR1 shall be undertaken initially at 1,500m³ per day for construction of the western seawall (which is in close proximity of the WSD intake), followed by partial seawall construction at the western seawall (above high water mark) to protect the adjacent intakes as much as possible from further dredging activities.	Work site / During the construction period	Contractor		1			EIAO-TM, WPCO
S5.8, Figure 5.3	For dredging within the Causeway Bay typhoon shelter, seawall shall be partially constructed to protect the nearby seawater intakes from further dredging activities. For example, at TCBRIW, the southern and eastern seawalls shall be constructed first (above high water mark) so that the seawater intakes at the inner water would be protected from the impacts from the remaining dredging activities along the northern boundary.	Work site / During the construction period	Contractor		√			EIAO-TM, WPCO
S5.8, Figure 5.3	Silt curtains shall be deployed around the closed grab dredgers during seawall dredging and seawall trench filling in the areas of HKCEC, WCR, TCBR and NP.	Work site / During the construction period	Contractor		1			EIAO-TM, WPCO
S5.8, Figure 5.3	Silt screens shall be applied to seawater intakes at interim construction stages as stated below:    Interim Construction   Location of Applications	Work site / During the construction period	Contractor		1			EIAO-TM, WPCO

Appendix 3.1

Contract no. HK/2011/07

Wan Chai Development Phase II and Central-Wanchai Bypass

- Sampling, Field Measurement and Testing Works (Stage 2)

EIA Ref	Environmental Protection Measures / Mitigation Measures	Location /	Implementation Agent	In	nplem Sta	entati ges*	Relevant Legislation	
		Timing		Des	C	О	Dec	and Guidelines
	TBW, NP and Water Mains Zone    Convention and Exhibition Centre Phase I, Telecom House / HK Academy for Performing Arts / Shun On Centre, Wan Chai Tower / Revenue Tower / Immigration Tower and Sun Hung Kai Centre   Scenario 2B in late 2009/2010 with concurrent dredging activities at Sewage Pipelines Zone and TCBR.   Convention and Exhibition Centre Phase I, Telecom House / HK Academy for Performing Arts / Shun On Centre, Wan Chai Tower / Revenue Tower / Immigration Tower and Sun Hung Kai Centre   WSD saltwater intakes at Sheung Wan, Wan Chai Cooling water intakes for Queensway Government Offices, Excelsior Hotel, World Trade Centre and Windsor House.							
	Scenario 2C in 2011 with concurrent dredging activities at HKCEC and TCBR.  WSD saltwater intakes at Sheung Wan and Reprovisioned WSD Wan Chai saltwater intake.  Cooling water intakes for MTR South, Excelsion Hotel & World Trade Centre and reprovisioned Windsor House.							
S5.8	Other mitigation measures include:  • mechanical grabs, if used, shall be designed and maintained to avoid spillage and sealed tightly while being lifted. For dredging of an contaminated mud, closed watertight grabs must be used;  • all vessels shall be sized so that adequate clearance is maintained between vessels and the seabed in all tide conditions, to ensure that undured the conditions of the seabed in all tide conditions.	y construction period	Contractor		V			ProPECC PN 1/94; WPCO (TM-DSS)
	turbidity is not generated by turbulence from vessel movement of propeller wash;  • all hopper barges and dredgers shall be fitted with tight fitting seals to	r						
	<ul> <li>their bottom openings to prevent leakage of material;</li> <li>construction activities shall not cause foam, oil, grease, scum, litter of other objectionable matter to be present on the water within the site of dumping grounds;</li> </ul>							
	loading of barges and hoppers shall be controlled to prevent splashing of dredged material into the surrounding water. Barges or hoppers shall not be filled to a level that will cause the overflow of materials or pollute water during loading or transportation; and	t						

EIA Ref	Environmental Protection Measures / Mitigation Measures	Location / Timing	Implementation	In		entati ges*	Relevant Legislation	
			Agent	Des	C	o	Dec	and Guidelines
	before commencement of the reclamation works, the holder of Environmental Permit has to submit plans showing the phased construction of the reclamation, design and operation of the silt curtain.							
S5.8	Silt screens are recommended to be deployed at the seawater intakes during the reclamation works period. Installation of silt screens at the seawater intake points may cause a potential for accumulation and trapping of pollutants, floating debris and refuse behind the silt screens and may lead to potential water quality deterioration at the seawater intake points. Major sources of pollutants and floating refuse include the runoff and storm water discharges from the nearby coastal areas. As a mitigation measure to avoid the pollutant and refuse entrapment problems and to ensure that the impact monitoring results are representative, regular maintenance of the silt screens and refuse collection shall be performed at the monitoring stations at regular intervals on a daily basis. The Contractor shall be responsible for keeping the water behind the silt screen free from floating rubbish and debris during the impact monitoring period.	Work site / During the construction period	Contractor		<b>V</b>			EIAO-TM, WPCO

Appendix 3.1

Contract no. HK/2011/07 Wan Chai Development Phase II and Central-Wanchai Bypass

- Sampling, Field Measurement and Testing Works (Stage 2)

EIA Ref	Environmental Protection Measures / Mitigation Measures	Location /	Implementation	In		entati ges*	Relevant Legislation		
22.7.10.7	Zinyi olimetikii 1 tottottoi intensii tot, intensii tot	Timing	Agent	Des	C	0	Dec	and Guidelines	
\$5.8	Dredging of contaminated mud is recommended as a mitigation measures for control of operational odour impact from the Causeway Bay typhoon shelter. In recognition of the potential impacts caused by dredging activities close to the seawater intakes, only I small close grab dredger shall be operated within the typhoon shelter (for the dredging to mitigate odour impact) at any time to minimize the potential impact. Double silt curtains shall be deployed to fully enclose the closed grab dredger during the dredging operation. In addition, an impermeable barrier, suspended from a floating boom on the water surface and extended down to the seabed, shall be erected to isolate the adjacent intakes as much as possible from dredging activities. For example, if dredging is to be carried out at the southwest corner of the typhoon shelter, physical barriers shall be erected to west of the cooling water intake for Excelsior Hotel so that the intake would be shielded from most of the Sgenerated from the dredging operation to the west of the intake. For area in close proximity of the cooling water intake point, the dredging rate shall be reduced as much as practicable. Site audit and water quality monitoring shall be carried out at the seawater intakes during the dredging operations. Daily monitoring of SS at the cooling water intake shall be carried out, and 24 hour monitoring of turbidity at the intakes shall be implemented during the dredging activities. If the monitoring results indicate that the dredging operation has caused significant changes in water quality conditions at the seawater intakes, appropriate actions shall be taken to stop the dredging and mitigation measures such as slowing down the dredging rate shall be implemented.	Causeway Bay typhoon shelter/Imple mentation of harbour-front enhancement.	CEDD <u>3</u>		1			WPCO	

Monthly EM&A Report

EIA Ref	Fr	Environmental Protection Measures / Mitigation Measures	Location / Timing	Implementation Agent	In		entati ges*	on	Relevant Legislation
LIA KU	121				Des	C	0	Dec	and Guidelines
For the Wh	ole 1	Project							
S5.8	•	Construction Runoff and Drainage	Work site	Contractor		<b>V</b>			ProPECC PN 1/94; WPCO (TM-DSS)
	•	use of sediment traps, wheel washing facilities for vehicles leaving the site, and adequate maintenance of drainage systems to prevent flooding and overflow;	/ During the constructi on period						wico (im-bss)
	•	Permanent drainage channels shall incorporate sediment basins or traps and baffles to enhance deposition rates. The design of efficient silt removal facilities shall be based on the guidelines in Appendix A1 of ProPECC PN 1/94;							
	•	a sediment tank constructed from pre-formed individual cells of approximately 6 - 8 m3 capacity can be used for settling ground water prior to disposal;							
	•	oil interceptors shall be provided in the drainage system for the tunnels and regularly cleaned to prevent the release of oils and grease into the storm water drainage system after accidental spillages. The interceptor shall have a bypass to prevent flushing during periods of heavy rain;							
	•	precautions and actions to be taken when a rainstorm is imminent or forecast, and during or after rainstorms. Particular attention shall be paid to the control of any silty surface runoff during storm events;							
	•	on-site drainage system shall be installed prior to the commencement of other construction activities. Sediment traps shall be installed in order to minimise the sediment loading of the effluent prior to discharge;							
	•	All temporary and permanent drainage pipes and culverts provided to facilitate runoff discharge shall be adequately designed for the controlled release of storm flows. All sediment control measures shall be regularly inspected and maintained to ensure proper and efficient operation at all times and particularly following rain storms. The temporarily diverted drainage shall be reinstated to its original condition when the construction work is finished or the temporary diversion is no longer							

 $<sup>^{\</sup>rm 3}$  CEDD will identify an implementation agent.

Appendix 3.1

Contract no. HK/2011/07

Wan Chai Development Phase II and Central-Wanchai Bypass

- Sampling, Field Measurement and Testing Works (Stage 2)

EIA Ref	Environmental Protection Measures / Mitigation Measures	Location / Timing	Implementation Agent	In		entati ges*	Relevant Legislation	
	8			Des	C	О	Dec	and Guidelines
	required.							
	All fuel tanks and store areas shall be provided with locks and be sited on sealed areas, within bunds of a capacity equal to 110% of the storage capacity.							
	Minimum distances of 100 m shall be maintained between the storm water discharges and the existing or planned WSD flushing water intakes during construction phase.							
S5.8	Sewage from Construction Work Force  Construction work force sewage discharges on site shall be connected to the existing trunk sewer or sewage treatment facilities. The construction sewage shall be handled by portable chemical toilets prior to the commission of the on-site sewer system. Appropriate numbers of portable toilets shall be provided by a licensed contractor to serve the large number of construction workers over the construction site. The Contractor shall also be responsible for waste disposal and maintenance practices.	Work site / During the construction period	Contractor		V			ProPECC PN 1/94; WPCO (TM-DSS)
S5.8	Floating Debris and Refuse  Collection and removal of floating refuse shall be performed at regular intervals on a daily basis. The contractor shall be responsible for keeping the water within the site boundary and the neighbouring water free from rubbish.	Work site and adjacent water / During the construction period.	Contractor		V			WPCO

- Sampling, Field Measurement and Testing Works (Stage 2)

Monthly EM&A Report

EIA Ref	Environmental Protection Measures / Mitigation Measures	Location /	Implementation	Implementation Stages*				Relevant Legislation
	8	Timing	Agent	Des	C	o	Dec	and Guidelines
\$5.8	Storm Water Discharges  Minimum distances of 100 m shall be maintained between the existing or planned stormwater discharges and the existing or planned WSD flushing water intakes.	Work site and adjacent water / During the design and construction period.	Contractor	√	√			WPCO
Operation	Phase							
DP1 – CW	B (within the Project Boundary)							
\$5.8	For the operation of CWB, a surface water drainage system would be provided to collect road runoff. The following operation stage mitigation measures are recommended to ensure road runoff would comply with the TM under the WPCO:  The drainage from tunnel sections shall be directed through petrol interceptors to remove oil and grease before being discharged to the nearby foul water manholes.	CWB/During design and operational period	HyD/TD <sup>3</sup>	√		√		WPCO
	Petrol interceptors shall be regularly cleaned and maintained in good working condition.							
	Oily contents of the petrol interceptors shall be properly handled and disposed of, in compliance with the requirements of the Waste Disposal Ordinance.							
	Sewage arising from ancillary facilities of CWB (for examples, car park,							

Appendix 3.1

Contract no. HK/2011/07

Wan Chai Development Phase II and Central-Wanchai Bypass

- Sampling, Field Measurement and Testing Works (Stage 2)

EIA Ref	Environmental Protection Measures / Mitigation Measures	Location / Timing	Implementation	Implementation Stages*				Relevant Legislation
	Zana omitoria a control a		Agent	Des	C	О	Dec	and Guidelines
	control room, ventilation and administration buildings and tunnel portals) shall be connected to public sewerage system. Sufficient capacity in public sewerage shall be made available to the proposed facilities.  • Road drainage shall also be provided with adequately designed silt trap to minimize discharge of silty runoff.  • The design of the operational stage mitigation measures for CWB shall take into account the guidelines published in ProPECC PN 5/93 "Drainage Plans subject to Comment by the EPD." All operational discharges from the CWB into drainage or sewerage systems are required to be licensed by EPD under the WPCO.							

<sup>\*</sup> Des - Design, C - Construction, O - Operation, and Dec - Decommissioning

 $<sup>^{3}\,\</sup>mathrm{if}$  employ Management, Operation and Maintenance (MOM) Contract

Table A13.4 Implementation Schedule for Waste Management

EIA Ref	Environmental Protection Measures / Mitigation Measures	Location / Timing	Implementation	Ir	nplem Sta	entati ges*	on	Relevant Legislation and Guidelines	
			Agent	Des	C	О	Dec	and Guidelines	
Construction	on Phase								
For DP3 -	Reclamation Works								
	Marine Sediments	Work site / During the construction period	Contractor		1			ETWB TCW No. 34/2002	
S6.7.2	The dredged marine sediments would be loaded onto barges, transported to and disposed of at the designated disposal sites at South of Cheung Chau, East of Ninepin, East of Tung Lung Chau, South of Tsing Yi or East of Sha Chau to be allocated by the MFC depending on their level of contamination or at other disposal sites after consultation with the MFC and EPD. In accordance with the ETWB TCW No. 34/2002, the contaminated material must be dredged and transported with great care. The mitigation measures recommended in Section 5 of the EIA Report shall be incorporated. The dredged contaminated sediment must be effectively isolated from the environment upon final disposal and shall be disposed of at the Type 2 confined marine disposal contaminated mud pit.								
S6.7.3	Based on the biological screening results, the Category H (>10xLCEL) sediment which failed the biological testing would require Type 3 special disposal. The volume of Category H sediment from the Causeway Bay typhoon shelter which would require special disposal arrangements is estimated to be approximately 0.05 Mm³. A feasible containment method is proposed whereby the dredged sediments are sealed in geosynthetic containers and, at the disposal site, the containers would be dropped into the designated contaminated mud pit where they would be covered by further mud disposal and later by the mud pit capping, thereby meeting the requirements for fully confined mud disposal.								

Appendix 3.1

Contract no. HK/2011/07

Wan Chai Development Phase II and Central-Wanchai Bypass

- Sampling, Field Measurement and Testing Works (Stage 2)

EIA Ref	Environmental Protection Measures / Mitigation Measures	Location / Timing	Implementation	In		entati ges*	Relevant Legislation	
	23. To same that I receive the same of the	Economy 1 mmng	Agent	Des	C	0	Dec	and Guidelines
S6.7.5	It will be the responsibility of the Contractor to satisfy the appropriate authorities that the contamination levels of the marine sediment to be dredged have been analysed and recorded. According to the ETWB TCW No. 34/2002, this will involve the submission of a formal Sediment Quality Report to the DEP, at least 3 months prior to the dredging contract being tendered							
S6.7.6	During transportation and disposal of the dredged marine sediments requiring Type 1 and Type 2 disposal, the following measures shall be taken to minimise potential impacts on water quality:  • Bottom opening of barges shall be fitted with tight fitting seals to prevent leakage of material. Excess material shall be cleaned from the decks and exposed fittings of barges and hopper dredgers before the vessel is moved.							

- Sampling, Field Measurement and Testing Works (Stage 2)

Monthly EM&A Report

EIA Ref	Environmental Protection Measures / Mitigation Measures	Location / Timing	Implementation	Implementation Stages*			Relevant Legislation	
		g	Agent	Des	C	o	Dec	and Guidelines
	Monitoring of the barge loading shall be conducted to ensure that loss of material does not take place during transportation. Transport barges or vessels shall be equipped with automatic self-monitoring devices as specified by the DEP.      Barges or hopper barges shall not be filled to a level that would cause the overflow of materials or sediment laden water during loading or transportation.							
S6.6.12	Floating Refuse During the construction phase, the project proponent's contractor will be responsible for the collection of any refuse within their works area. Floating booms will be provided on the water surface to confine the refuse from the working barges as well as to avoid the accumulation of pollutants within temporary embayment as mentioned in Table 13.3.	Work site / During the construction period	Contractor		√			

Appendix 3.1

Contract no. HK/2011/07

Wan Chai Development Phase II and Central-Wanchai Bypass

- Sampling, Field Measurement and Testing Works (Stage 2)

EIA Ref	Environmental Protection Measures / Mitigation Measures	Location / Timing	Implementation	Implementation Stages*				Relevant Legislation
Ent itel	Environmental Protection Measures / Mitigation Measures	Document Timing	Agent	Des	C	О	Dec	and Guidelines
S6.7.7	Recommendations for good site practices during the construction activities include:  nomination of an approved person, such as a site manager, to be responsible for good site practices, arrangements for collection and effective disposal to an appropriate facility, of all wastes generated at the site;  training of site personnel in proper waste management and chemical waste handling procedures;  provision of sufficient waste disposal points and regular collection for disposal;  appropriate measures to minimise windblown litter and dust during transportation of waste by either covering trucks or by transporting wastes in enclosed containers;  regular cleaning and maintenance programme for drainage systems, sumps and oil interceptors; and  a recording system for the amount of wastes generated, recycled and disposed of (including the disposal sites).	Work site / During the construction period	Contractor		1			Waste Disposal Ordinance (Cap.354)

- Sampling, Field Measurement and Testing Works (Stage 2)

Monthly EM&A Report

EIA Ref	Environmental Protection Measures / Mitigation Measures	Location / Timing	Implementation Agent	Implementation Stages*				Relevant Legislation
		g	Agent	Des	C	О	Dec	and Guidelines
S6.7.8	Waste Reduction Measures  Waste reduction is best achieved at the planning and design stage, as well as by ensuring the implementation of good site practices. Recommendations to achieve waste reduction include:  • segregation and storage of different types of waste in different containers, skips or stockpiles to enhance reuse or recycling of materials and their proper disposal;  • to encourage collection of aluminium cans, PET bottles and paper, separate labelled bins shall be provided to segregate these wastes from other general refuse generated by the work force;  • any unused chemicals or those with remaining functional capacity shall be recycled;  • use of reusable non-timber formwork, such as in casting the tunnel box sections, to reduce the amount of C&D material.  • prior to disposal of C&D waste, it is recommended that wood, steel and other metals shall be separated for re-use and / or recycling to minimise the quantity of waste to be disposed of to landfill;  • proper storage and site practices to minimise the potential for damage or contamination of construction materials; and  • plan and stock construction materials carefully to minimise amount of waste generated and avoid unnecessary generation of waste.	Work site / During planning and design stage, and construction stage	Contractor	7	7			

Appendix 3.1

Contract no. HK/2011/07

Wan Chai Development Phase II and Central-Wanchai Bypass

- Sampling, Field Measurement and Testing Works (Stage 2)

EIA Ref	Environmental Protection Measures / Mitigation Measures	Location / Timing	Implementation	Implementation Stages*				Relevant Legislation and Guidelines
		_	Agent	Des	C	0	Dec	and Guidennes
S6.7.10	General Refuse  General refuse shall be stored in enclosed bins or compaction units separate from C&D material. A licensed waste collector shall be employed by the contractor to remove general refuse from the site, separately from C&D material.  A collection area shall be provided where wastes can be stored and loaded prior to removal from site. An enclosed and covered area is recommended to reduce the occurrence of 'wind blow' light material.	Work site / During the construction period	Contractor		V			Public Health and Municipal Services Ordinance (Cap. 132)
S6.7.11	Chemical Wastes  After use, chemical wastes (for example, cleaning fluids, solvents, lubrication oil and fuel) shall be handled according to the Code of Practice on the Packaging, Labelling and Storage of Chemical Wastes. Spent chemicals shall be collected by a licensed collector for disposal at the CWTF or other licensed facility in accordance with the Waste Disposal (Chemical Waste) (General) Regulation.	Work site / During the construction period	Contractor		V			Waste Disposal (Chemical Waste) (General) Regulation Code of Practice on the Packaging, Labelling and Storage of Chemical Wastes
\$6.7.12	Construction and Demolition Material  C&D material shall be sorted on-site into inert C&D material (that is, public fill) and C&D waste. All the suitable inert C&D material shall be broken down to 250 mm in size for reuse as public fill in the WDII reclamation. C&D waste, such as wood, glass, plastic, steel and other metals shall be reused or recycled and, as a last resort, disposed of to landfill. A suitable area shall be designated to facilitate the sorting process and a temporary stockpiling area will be required for the separated materials.	Work site / During the construction period	Contractor		1			ETWB TCW No. 33/2002, 31/2004, 19/2005

EIA Ref	Environmental Protection Measures / Mitigation Measures	Location / Timing	Implementation	Stages			on	Relevant Legislation
		g	Agent	Des	C	О	Dec	and Guidelines
S6.7.13	In order to monitor the disposal of public fill and C&D waste at public filling facilities and landfills, respectively, and to control fly tipping, a trip-ticket system shall be included as one of the contractual requirements and implemented by the Environmental Team undertaking the environmental monitoring and audit work. An Independent Environment Checker shall be responsible for auditing the results of the system.	Work site / During the construction period	Contractor and Independent Environmental Checker		1			ETWB TCW No. 31/2004
S6.7.14	Bentonite Slurry  The disposal of residual used bentonite slurry shall follow the good practice guidelines stated in ProPECC PN 1/94 "Construction Site Drainage" and listed as follows:	Work site / During the construction period	Contractor		<b>V</b>			ProPECC PN 1/94
	If the disposal of a certain residual quantity cannot be avoided, the used slurry may be disposed of at the marine spoil grounds subject to obtaining a marine dumping licence from EPD on a case-by-case basis.							
	If the used bentonite slurry is intended to be disposed of through the public drainage system, it shall be treated to the respective effluent standards applicable to foul sewers, storm drains or the receiving waters as set out in the Technical Memorandum of Standards for Effluents Discharged into Drainage and Sewerage Systems, Inland and Coastal Waters.							
	If the used bentonite slurry is intended to be disposed to public fill reception facilities, it will be mixed with dry soil on site before disposal.							

<sup>\*</sup> Des - Design, C - Construction, O – Operation, and Dec - Decommissioning

Appendix 3.1

Contract no. HK/2011/07

Wan Chai Development Phase II and Central-Wanchai Bypass

- Sampling, Field Measurement and Testing Works (Stage 2)

Table A13.5 Implementation Schedule for Land Contamination

EIA Ref	Environmental Protection Measures / Mitigation Measures	Location / Timing	Implementation	In		entati ges*	on	Relevant Legislation
21.1101	23. To office the control of the con	Economy 11mmig	Agent	Des	C	0	Dec	and Guidelines
Construction	on Phase							
For the Wh	ole Project							
S.12.6	The contaminated site shall be cleaned up before commencement of site clearance and construction work at the concerned area which may disturb the ground.	A King Marine / Before commencement of construction activities at A King Marine.	Project proponent for the re- provisioned Tin Hau Temple	<b>V</b>				"Guidance Notes for Investigation and Remediation of Contaminated Sites of Petrol Filling Stations, Boatyards, and Car Repair/Dismantling Workshops" published by EPD, HKSAR  EPD ProPECC Note No. 3/94
S7.10	During soil remediation works, the Contractor for the excavation works shall take note of the following points for excavation:  • Excavation profiles must be properly designed and executed;  • In case the soil to be excavated is situated beneath the groundwater table, it may be necessary to lower the groundwater table by installing well points or similar means;  • Quantities of soil to be excavated must be estimated;  • It maybe necessary to split quantities of soil according to soil type, degree and nature of contamination.  • Temporary storage of soil at intermediate depot or on-site	A King Marine / During soil remediation works	Contractor	<b>V</b>				Air Pollution Control Ordinance Noise Control Ordinance Waste Disposal Ordinance Waste Disposal (Chemical Waste) (General) Regulation

- Sampling, Field Measurement and Testing Works (Stage 2)

Monthly EM&A Report

EIA Ref	Environmental Protection Measures / Mitigation Measures	Location / Timing	Implementation	Implementation Stages*				Relevant Legislation
			Agent	Des	C	o	Dec	and Guidelines
	maybe required. The storage site shall include protection facilities for leaching into the ground. eg. Liner maybe required.							
	Supply of suitable clean backfill materials is needed after excavation.     Care must be taken of existing buildings and utilities.     Precautions must be taken to control of ground settlement     Speed controls for vehicles shall be imposed on dusty site areas.     Vehicle wheel and body washing facilities at the site's exit points shall be established and used.  The following environmental mitigation measures shall be strictly followed during the operation and/or maintenance of the CS/S facilities:							Water Pollution Control Ordinance

Appendix 3.1	٩pper	ıdix	3.	1
--------------	-------	------	----	---

Contract no. HK/2011/07

Wan Chai Development Phase II and Central-Wanchai Bypass

- Sampling, Field Measurement and Testing Works (Stage 2)

EIA Ref	Environmental Protection Measures / Mitigation Measures	Location / Timing	Implementation	In	nplem Sta	entati ges*	on	Relevant Legislation
2111101	Zarra omnorma i i soccioni rizonsmico, rizongmico rizonsmico	Document Timing	Agent	Des	C	O	Dec	and Guidelines
	Air Quality Mitigation Measures     The loading, unloading, handling, transfer or storage of cement shall be carried out in an enclosed system.     The loading, unloading, handling, transfer or storage of other materials which may generate airborne dust emissions such as untreated soil and oversize materials sorted out from the screening plant and stabilized soil stockpiled in the designated handling area, shall be carried out in such a manner to prevent or minimise dust emissions. These materials shall be adequately wetted prior to and during the loading, unloading and handling operations.     All practicable measures, including speed controls for vehicles, shall be taken to prevent or minimize the dust emission caused by vehicle movement.     Tarpaulin or low permeable sheet shall be put on dusty vehicle loads transported between site locations.							
	Noise Mitigation Measures  The mixing facilities shall be sited as far as practicable to the nearby noise sensitive receivers.  Simultaneous operation of mixing facilities and other equipment shall be avoided.  Mixing process and other associated material handling activities shall be properly scheduled to minimise potential cumulative noise impact on the nearby noise sensitive receivers.  Construction Noise Permit shall be applied for the operation of powered mechanical equipment during restricted hours (if any).							

EIA Ref	Environmental Protection Measures / Mitigation Measures	Location / Timing	Implementation Agent	In	nplem Sta	entati ges*	Relevant Legislation	
	Environmental Protection Measures / Mitigation Measures Location / Timing		Agent	Des	C	0	Dec	and Guidelines
	Water Quality Mitigation Measures  Stockpile of untreated soil shall be covered as far as practicable to prevent the contaminated material from leaching out. The leachate shall be discharged following the requirements of WPCO.  Waste Mitigation Measures  Treated oversize materials will be used as filling material for backfilling within the site. Sorted materials of size smaller than 5 cm will be collected and transferred to the mixing plant for further decontamination treatment.							
	<ul> <li>Stabilized soils shall be broken into suitable size for backfilling or reuse on site.</li> <li>A high standard of housekeeping shall be maintained within the mixing plant area.</li> <li>If necessary, there shall be clear and separated areas for</li> </ul>							

<sup>\*</sup> Des - Design, C - Construction, O - Operation, and Dec - Decommissioning

Appendix 3.1

Contract no. HK/2011/07

Wan Chai Development Phase II and Central-Wanchai Bypass

- Sampling, Field Measurement and Testing Works (Stage 2)

Monthly EM&A Report

#### Table A13.6 Implementation Schedule for Marine Ecology

EIA Ref	Environmental Protection Measures / Mitigation Measures Location / Timing Imp	Implementation	Implementation Stages*			on	Relevant Legislation	
			Agent	Des	C	O	Dec	and Guidelines
Construction	on Phase							
For the Wh	ole Project - Schedule 3 DP							
S.9.7.2	Alternative design of the Trunk Road constructed in tunnel shall be adopted to avoid permanent reclamation in CBTS and ex-PWCA Basin.	-	CEDD/HyD	<b>√</b>				EIAO TM Annex 16 (Section 8.4) & EIAO Guidance Note No. 3/2002.
For DP3 -	Reclamation Works							
S.9.7.3	Translocation of those potentially affected coral colonies to the nearby suitable habitats such as Junk Bay is recommended. A detailed translocation plan (including translocation methodology, monitoring of transplanted corals, etc.) should be drafted and approval by AFCD during the detailed design stage of the Project.	Ex-PCWA Basin and along seawall next to a public pier which is about 250 m away from the CBTS	CEDD/HyD	1				EIAO TM Annex 16 (Section 8.4) & EIAO Guidance Note No. 3/2002.

- Sampling, Field Measurement and Testing Works (Stage 2)

Monthly EM&A Report

EIA Ref	Environmental Protection Measures / Mitigation Measures	Location / Timing	Implementation	In		entati ges*	on	Relevant Legislation
	Zivi oimona 1 Tottottoi Natala 1	Bookin, 1mmg	Agent	Des	C	0	Dec	and Guidelines
S.9.7.4	During dredging and filling operations, a number of mitigation measures to control water quality shall be adopted to confine sediment plume within reclamation area and protect marine fauna in proximity to the reclamation. The mitigation measures include the following:  Installation of silt curtains during dredging activities  Use of tightly-closed grab dredger  Reduction of dredging rate  Control of grab descending speed  Construction of leading edges of seawall in the early stages of the reclamation works	Work site / during construction phase	Contractor		√ 			EIAO TM Annex 16 (Section 8.4) & EIAO Guidance Note No. 3/2002.
_	Adoption of multiple-phase construction schedule							

Appendix 3.1

Contract no. HK/2011/07

Wan Chai Development Phase II and Central-Wanchai Bypass

- Sampling, Field Measurement and Testing Works (Stage 2)

EIA Ref	Environmental Protection Measures / Mitigation Measures	Location / Timing	Implementation	Iı	nplem Sta	entati ges*	ion	Relevant Legislation
2111101	Zaria ominera i rottotton i zenom co / riangunon i zenom co	Location / Timing	Agent	Des	C	О	Dec	and Guidelines
8.9.7.6	To minimize potential disturbance impacts on the foraging ardeid population in the CBTS, particularly in the area near the A King Shipyard, appropriate mitigation measures shall be adopted particularly during the construction phase. The following measures are recommended:  • Use of Quiet Mechanical Plant during the construction phase shall be adopted wherever possible.  • Adoption of multiple-phase construction schedule.  • General measures to reduce noise generated during the construction phase (see noise impact assessment) shall be	Work site / during construction phase	Contractor		√ 			EIAO TM Annex 16 (Section 8.4) & EIAO Guidance Note No. 3/2002.
S.9.7.7	effectively implemented.  Seawalls shall be constructed in advance around the reclamation areas within the area of the CBTS to screen adjacent feeding ground from construction phase activities, reduce noise disturbance to the associated seabirds and also to restrict access to this habitat adjacent to works areas by ship traffic.	Work site / during construction phase	Contractor		<b>√</b>			EIAO TM Annex 16 (Section 8.4) & EIAO Guidance Note No. 3/2002.
S.9.7.8	Loss of artificial seawall habitats shall be reinstated by the construction of about 1 km vertical wave absorbing seawall along the coastlines of the new reclamation around the HKCEC and at North Point. The new seawalls are expected to provide large area of hard substrata for settlement and recruitment of intertidal fauna similar to those previously recorded from existing intertidal habitats.	Work site / during construction phase	Contractor		√			EIAO TM Annex 16 (Section 8.4) & EIAO Guidance Note No. 3/2002.

<sup>\*</sup>Des - Design, C - Construction, O - Operation, and Dec - Decommissioning

Table A13.7 Implementation Schedule for Landscape and Visual

EIA Ref	Envir	onmental Protection Measures / Mitigation Measures	Location / Timing	Implementation Agent	Ir		entati ges*	on	Relevant Legislation and Guidelines
					Des	C	О	Dec	
Construction	Phase								•
For the Whole	Project								
Table 10.5	CM1	Topsoil, where identified, shall be stripped and stored for re-use in the construction of the soft landscape works, where practical.	Work site / During Construction Phase	Contractor	√	1			EIAO TM
Table 10.5	CM2	Existing trees to be retained on site shall be carefully protected during construction.	Work site / During Construction Phase	Contractor	√	<b>√</b>			EIAO TM
Table 10.5	CM3	Trees unavoidably affected by the works shall be transplanted where practical.	Work site / During Construction Phase	Contractor	√	<b>√</b>			EIAO TM
Table 10.5	CM4	Compensatory tree planting shall be provided to compensate for felled trees.	Work site / During Construction Phase	Contractor	√	<b>√</b>			EIAO TM
Table 10.5	CM5	Control of night-time lighting.	Work site / During Construction Phase	Contractor		√			EIAO TM
Table 10.5	CM6	Erection of decorative screen hoarding compatible with the surrounding setting.	Work site / During Construction Phase	Contractor		√			EIAO TM
For DP1 - CV	VB (With	in the Project Boundary)	1						
Table 10.5	CM1	Topsoil, where identified, shall be stripped and stored for re-use in the construction of the soft landscape works, where practical.	Work site / During Construction Phase	Contractor		V			EIAO TM
Table 10.5	CM2	Existing trees to be retained on site shall be carefully protected during construction.	Work site / During Construction Phase	Contractor	<b>V</b>	<b>V</b>			EIAO TM
Table 10.5	CM3	Trees unavoidably affected by the works shall be transplanted where practical.	Work site / During Construction Phase	Contractor	<b>V</b>	1			EIAO TM
Table 10.5	CM4	Compensatory tree planting shall be provided to compensate for felled trees.	Work site / During Construction Phase	Contractor	1	1			EIAO TM
Table 10.5	CM5	Control of night-time lighting.	Work site / During Construction Phase	Contractor		1			EIAO TM

Appendix 3.1

Contract no. HK/2011/07

Wan Chai Development Phase II and Central-Wanchai Bypass

- Sampling, Field Measurement and Testing Works (Stage 2)

EIA Ref	Envir	onmental Protection Measures / Mitigation Measures	Location / Timing	Implementation Agent	In	nplem Sta	entati ges*	ion	Relevant Legislation and Guidelines
					Des	C	О	Dec	
Table 10.5	CM6	Erection of decorative screen hoarding compatible with the surrounding setting.	Work site / During Construction Phase	Contractor		V			EIAO TM
For DP2 – WD	II Maio	or Roads (Road P2)							
Table 10.5		Topsoil, where identified, shall be stripped and stored for re-use in the construction of the soft landscape works, where practical.	Work site / During Construction Phase	Contractor	1	V			EIAO TM
Table 10.5	CM2	Existing trees to be retained on site shall be carefully protected during construction.	Work site / During Construction Phase	Contractor	V	V			EIAO TM
Table 10.5	CM3	Trees unavoidably affected by the works shall be transplanted where practical.	Work site / During Construction Phase	Contractor	1	V			EIAO TM
Table 10.5	CM4	Compensatory tree planting shall be provided to compensate for felled trees.	Work site / During Construction Phase	Contractor	1	V			EIAO TM
Table 10.5	CM5	Control of night-time lighting.	Work site / During Construction Phase	Contractor		V			EIAO TM
Table 10.5	CM6	Erection of decorative screen hoarding compatible with the surrounding setting.	Work site / During Construction Phase	Contractor		V			EIAO TM
For DP3 - Rec	lamatio	n Works							
Table 10.5	CM5	Control of night-time lighting.	Work site / During Construction Phase	Contractor		V			EIAO TM
Table 10.5	CM6	Erection of decorative screen hoarding compatible with the surrounding setting.	Work site / During Construction Phase	Contractor		V			EIAO TM
For DP5 - War	n Chai I	East Sewage Outfall							
Refer to EIA- 058/2001 Table 10.13	CM2	Minimisation of works areas.	Work site / During Construction Phase	Contractor		1			EIAO TM
Refer to EIA- 058/2001 Table 10.13	СМЗ	Erection of decorative hoardings.	Work site / During Construction Phase	Contractor		V			EIAO TM

Monthly EM&A Report

- Sampling, Field Measurement and Testing Works (Stage 2)

EIA Ref	Envir	onmental Protection Measures / Mitigation Measures	Location / Timing	Implementation Agent	In		entati ges*	on	Relevant Legislation and Guidelines
					Des	C	О	Dec	
Refer to EIA- 058/2001 Table 10.13	CM4	Control night-time lighting.	Work site / During Construction Phase	Contractor		V			EIAO TM
Refer to EIA- 058/2001 Table 10.13	CM5	Minimisation of disruption to public by effective programming of the works.	Work site / During Construction Phase	Contractor		√			EIAO TM
	ss-Harb	our Water Mains from Wan Chai to Tsim Sha Tsui							
Refer to EIA- 058/2001 Table 10.13		Minimisation of works areas.	Work site / During Construction Phase	Contractor		1			EIAO TM
Refer to EIA- 058/2001 Table 10.13	CM3	Erection of decorative hoardings.	Work site / During Construction Phase	Contractor		V			EIAO TM
Refer to EIA- 058/2001 Table 10.13	CM4	Control night-time lighting.	Work site / During Construction Phase	Contractor		V			EIAO TM
Refer to EIA- 058/2001 Table 10.13	CM5	Minimisation of disruption to public by effective programming of the works.	Work site / During Construction Phase	Contractor		V			EIAO TM
Operation Pha	se					-			
For the Whole	Project	- Schedule 3 DP							
Table 10.6, Figure 10.5.1- 10.5.5	OM1	Aesthetic design of buildings and road-related structures, including viaducts, vent buildings, subways, footbridges and noise barriers and enclosure.	Work site / During Design Stage and Operation Phases	CEDD/HyD	1	1	1		ETWB TCW 2/2004
Table 10.6, Figure 10.5.1- 10.5.5	OM2	Shrub and Climbing Plants to soften proposed structures.	Work site / During Design Stage and Operation Phases	CEDD/HyD	<b>V</b>	1	1		ETWB TCW 2/2004

Appendix 3.1

Contract no. HK/2011/07

Wan Chai Development Phase II and Central-Wanchai Bypass

- Sampling, Field Measurement and Testing Works (Stage 2)

EIA Ref	Enviro	onmental Protection Measures / Mitigation Measures	Location / Timing	Implementation Agent	In	nplem Sta	entat ges*	ion	Relevant Legislation and Guidelines
					Des	C	0	Dec	
Table 10.6,	OM3	Buffer Tree and Shrub Planting to screen proposed roads	Work site / During	CEDD/HyD/	<b>√</b>	√	√		ETWB TCW 2/2004
Figure 10.5.1- 10.5.5		and associated structures.	Design Stage and Operation Phases						
Table 10.6, Figure 10.5.1- 10.5.5	OM4	Aesthetic design of proposed waterfront promenade.	Work site / During Design Stage and Operation Phases	CEDD <u></u>	V	1	1		ETWB TCW 2/2004
Table 10.6, Figure 10.5.1- 10.5.5	OM5	Aesthetic streetscape design.	Work site / During Design Stage and Operation Phases	CEDD/HyD	√	√	V		ETWB TCW 2/2004
Table 10.6, Figure 10.5.1- 10.5.5	OM6	Aesthetic design of roadside amenity areas.	Work site / During Design Stage and Operation Phases	CEDD/HyD	1	1	1		ETWB TCW 2/2004
For DP1 - CW	B (Withi	in the Project Boundary)							
Table 10.6,	OM1	Aesthetic design of buildings and road-related structures,	Work site / During	HyD	√		√		ETWB TCW 2/2004
Figure 10.5.1- 10.5.5		including viaducts, vent buildings, subways, footbridges and noise barriers and enclosure.	Design Stage and Operation Phases						
Table 10.6, Figure 10.5.1- 10.5.5	OM2	Shrub and Climbing Plants to soften proposed structures	Work site / During Design Stage and Operation Phases	HyD	<b>V</b>	1	1		ETWB TCW 2/2004
Table 10.6, Figure 10.5.1- 10.5.5	OM3	Buffer Tree and Shrub Planting to screen proposed roads and associated structures.	Work site / During Design Stage and Operation Phases	HyD	1	1	1		ETWB TCW 2/2004
Table 10.6, Figure 10.5.1- 10.5.5	OM5	Aesthetic streetscape design.	Work site / During Design Stage and Operation Phases	HyD	1	1	1		ETWB TCW 2/2004
Table 10.6, Figure 10.5.1- 10.5.5	OM6	Aesthetic design of roadside amenity areas.  *Roads (Road P2)	Work site / During Design Stage and Operation Phases	HyD	√	V	1		ETWB TCW 2/2004

<sup>&</sup>lt;sup>4</sup> CEDD will identify an implementation agent

- Sampling, Field Measurement and Testing Works (Stage 2)

Monthly EM&A Report

EIA Ref	Envir	onmental Protection Measures / Mitigation Measures	Location / Timing	Implementation Agent	In	nplem Sta	entati ges*	on	Relevant Legislation and Guidelines
					Des	C	0	Dec	
Table 10.6, Figure 10.5.1- 10.5.5	OM1	Aesthetic design of buildings and road-related structures, including viaducts, vent buildings, subways, footbridges and noise barriers and enclosure.	Work site / During Design Stage and Operation Phases	CEDD/HyD		V	V		ETWB TCW 2/2004
Table 10.6, Figure 10.5.1- 10.5.5	OM3	Buffer Tree and Shrub Planting to screen proposed roads and associated structures.	Work site / During Design Stage and Operation Phases	CEDD/HyD		1	1		ETWB TCW 2/2004
Table 10.6, Figure 10.5.1- 10.5.5	OM5	Aesthetic streetscape design.	Work site / During Design Stage and Operation Phases	CEDD/HyD		√	√		ETWB TCW 2/2004
Table 10.6, Figure 10.5.1- 10.5.5	OM6	Aesthetic design of roadside amenity areas	Work site / During Design Stage and Operation Phases	CEDD/HyD		V	1		ETWB TCW 2/2004
For DP3 - Rec	lamatio	n Works							
Table 10.6, Figure 10.5.1- 10.5.5	OM4	Aesthetic design of proposed waterfront promenade.	Work site / During Design Stage and Operation Phases	CEDD⁵_	√	V	<b>√</b>		ETWB TCW 2/2004

<sup>\*</sup>Des - Design, C - Construction, O - Operation, and Dec - Decommissioning

Appendix 3.1

 $<sup>^{\</sup>rm 5}$  CEDD will identify an implementation agent

## Appendix 4.1

Action and Limit Level

#### **Lam Geotechnics Limited**

### **Action and Limit Level**

### Action and Limit Level for Noise Monitoring

Time Period	Action Level	Limit Level
07:00 – 19:00 hours on normal weekdays	When one documented complaint is received.	75 dB(A) <sup>Note 1</sup>

#### Note 1:

- 70dB(A) and 65 dB(A) for schools during normal teaching periods and school examination periods, respectively.
- If works are to be carried out during the restricted hours, the conditions stipulated in the Construction Noise Permit (CNP) issued by the Noise Control Authority have to be followed.

#### Action and Limit Level for Air Monitoring

Monitoring Location	1-hour TSP Leve	l in $\mu$ g/m $^3$	24-hour TSP Le	evel in $\mu$ g/m $^3$
	Action Level	Limit Level	Action Level	Limit Level
CMA1b Note 2	320.1	500	176.7	260
CMA2a	323.4	500	169.5	260
CMA3a Note 2	311.3	500	171.0	260
CMA4a	312.5	500	171.2	260
CMA5a Note 2	332.0	500	181.0	260
CMA6a Note 2	300.1	500	187.3	260

#### Note 2:

- As per facing owner's rejection in allowing the implementation of long-term air quality impact monitoring at their premises, alternative monitoring stations and justification were proposed for IEC verification and EPD approval.
- The established Action and Limit Levels from the baseline air monitoring will be adopted to the alternative monitoring stations

#### Action and Limit Level for Water Monitoring

Parameters	Dry Season		Wet Season	
r ai ailletei s	Action	Limit	Action	Limit
WSD Salt Water In	WSD Salt Water Intake			
SS in mg L <sup>-1</sup>	13.00	14.43	16.26	19.74
Turbidity in NTU	8.04	9.49	10.01	11.54
DO in mg/L	3.66	3.28	3.17	2.63
Cooling Water Intake				
SS in mg L <sup>-1</sup>	15.00	22.13	18.42	27.54
Turbidity in NTU	9.10	10.25	11.35	12.71
DO in mg/L	3.36	2.73	3.02	2.44

#### Remarks:

 Action and Limit Level for the wet season are applied after the EPD approval of Updated EM&A Manual on 29 April 2011.

#### Action and Limit Levels for Odour Patrol

Parameters	Action	Limit
Odour Nuisance (from odour intensity analysis or odour patrol)	<ul> <li>When two documented complaint are received; or</li> <li>Odour Intensity of 2 is measured from odour intensity analysis.</li> </ul>	<ul> <li>Five or more consecutive genuine documented complaints within a week; or</li> <li>Odour Intensity of 3 or above is measured from odour intensity analysis.</li> </ul>

### Appendix 4.2

Copies of Calibration Certificates



Information supplied by customer:

CONTACT: <u>DEREK LO</u> WORK ORDER: <u>HK1410014</u>

CLIENT: LAM GEOTECHNICS LIMITED

DATE RECEIVED: <u>03/03/2014</u>
DATE OF ISSUE: <u>08/03/2014</u>

ADDRESS: 11/F, CENTRE POINT, 181-185, GLOUCESTER ROAD,

WANCHAI, HONG KONG

PROJECT: ---

### METHOD OF PERFORMANCE CHECK/ CALIBRATION:

Ref: APHA22nd ed 2130B

#### **COMMENTS**

It is certified that the item under performance check/calibration has been calibrated/checked by corresponding calibrated equipment in the laboratory.

Maximum Tolerance and calibration frequency stated in the report, unless otherwise stated, the internal acceptance criteria of Pilot Testing Limited will be followed.

Scope of Test:	Turbidity	
<b>Equipment Type:</b>	Turbidimeter	
Brand Name:	Xin Rui	
Model No.:	WGZ-3B	
Serial No.:	1203008	
Equipment No.:		
Date of Calibration:	08 March, 2014	

#### Remarks:

This is the Final Report. Results apply to sample(s) as submitted. All pages of this report have been checked and approved for release.

Mr. Peter Lee

Director



WORK ORDER: HK1410014

DATE OF ISSUE: 08th March, 2014

**CLIENT: LAM GEOTECHNICS LIMITED** 

<b>Equipment Type:</b>	Turbidimeter	
Brand Name: Xin Rui		
Model No.:	WGZ-3B	
Serial No.:	1203008	
Equipment No.:		
Date of Calibration:	08 March, 2014	
Date of next Calibration: 08 June, 2014		

#### Parameters:

## **Turbidity**

Method Ref: APHA 22<sup>nd</sup> ed. 2130B

Expected Reading (NTU)	Displayed Reading (NTU)	Tolerance (%)
0	0.02	
4	3.94	-1.5
10	10.2	+2.0
40	41.4	+3.5
100	97.5	-2.5
400	416	+4.0
1000	980	-2.0
	Tolerance Limit (±%)	10.0

Remark: "Displayed Reading" presents the figures shown on item under calibration/checking regardless of equipment precision or significant figures.





Information supplied by customer:

CONTACT: DEREK LO

WORK ORDER: HK1310059

CLIENT: LAM GEOTECHNICS LIMITED

DATE RECEIVED: 3<u>0/01/2014</u> DATE OF ISSUE: <u>05/02/2014</u>

ADDRESS: 11/F, CENTRE POINT, 181-185, GLOUCESTER ROAD,

WANCHAI, HONG KONG

PROJECT: ---

#### METHOD OF PERFORMANCE CHECK/ CALIBRATION:

Ref: APHA22nd ed 2130B

### **COMMENTS**

It is certified that the item under performance check/calibration has been calibrated/checked by corresponding calibrated equipment in the laboratory.

Maximum Tolerance and calibration frequency stated in the report, unless otherwise stated, the internal acceptance criteria of Pilot Testing Limited will be followed.

Scope of Test:	Turbidity	
Equipment Type:	Turbidimeter	
Brand Name:	Xin Rui	- 80
Model No.:	WGZ-3B	
Serial No.:	1203016	
Equipment No.:		
Date of Calibration:	05 February, 2014	

#### Remarks:

This is the Final Report. Results apply to sample(s) as submitted. All pages of this report have been checked and approved for release.

Mr. Peter Lee

Director





WORK ORDER: HK1310059

DATE OF ISSUE: 05th February, 2014

CLIENT: LAM GEOTECHNICS LIMITED

Equipment Type:	Turbidimeter	
Brand Name:	Xin Rui	
Model No.:	WGZ-3B	
Serial No.:	1203016	
Equipment No.:		
Date of Calibration:	05 February, 2014	
Date of next Calibration:	05 May, 2014	

#### Parameters:

### **Turbidity**

Method Ref: APHA 22<sup>nd</sup> ed. 2130B

Expected Reading (NTU)	Displayed Reading (NTU)	Tolerance (%)
0	0.02	
4	3.72	-7.0
10	10.6	+6.0
40	42.6	+6.5
100	96.5	-3.5
400	430	+7.5
1000	972	-2.8
	Tolerance Limit (±%)	10.0

Remark: "Displayed Reading" presents the figures shown on item under calibration/checking regardless of equipment precision or significant figures.





**Information supplied by customer:** 

CONTACT: <u>DEREK LO</u> WORK ORDER: <u>HK1310060</u>

CLIENT: LAM GEOTECHNICS LIMITED

DATE RECEIVED: 3<u>0/01/2014</u>
DATE OF ISSUE: 05/02/2014

ADDRESS: 11/F, CENTRE POINT, 181-185, GLOUCESTER ROAD,

WANCHAI, HONG KONG

PROJECT: ---

#### METHOD OF PERFORMANCE CHECK/ CALIBRATION:

Ref: APHA22nd ed 2130B

#### **COMMENTS**

It is certified that the item under performance check/calibration has been calibrated/checked by corresponding calibrated equipment in the laboratory.

Maximum Tolerance and calibration frequency stated in the report, unless otherwise stated, the internal acceptance criteria of Pilot Testing Limited will be followed.

Scope of Test:	Turbidity	
<b>Equipment Type:</b>	Turbidimeter	
Brand Name:	Xin Rui	
Model No.:	WGZ-3B	
Serial No.:	1203025	
Equipment No.:		
Date of Calibration:	05 February, 2014	

#### Remarks:

This is the Final Report. Results apply to sample(s) as submitted. All pages of this report have been checked and approved for release.

Mr. Peter Lee

Director



WORK ORDER: HK1310060

DATE OF ISSUE: 05th February, 2014

**CLIENT: LAM GEOTECHNICS LIMITED** 

<b>Equipment Type:</b>	Turbidimeter	
Brand Name:	Xin Rui	
Model No.:	WGZ-3B	
Serial No.:	1203025	
Equipment No.:		
Date of Calibration:	05 February, 2014	
Date of next Calibration:	05 May, 2014	

#### Parameters:

## **Turbidity**

Method Ref: APHA 22<sup>nd</sup> ed. 2130B

Expected Reading (NTU)	Displayed Reading (NTU)	Tolerance (%)
0	0.02	
4	3.82	-4.5
10	10.4	+4.0
40	41.0	+2.5
100	95.0	-5.0
400	420	+5.0
1000	980	-2.0
	Tolerance Limit (±%)	10.0

Remark: "Displayed Reading" presents the figures shown on item under calibration/checking regardless of equipment precision or significant figures.



ALS Technichem (HK) Ptv Ltd 11/F, Chung Shun Knitting Centre

1-3 Wing Yip Street

Kwai Chung, N.T., Hong Kong

T: +852 2610 1044 F: +852 2610 2021 www.alsglobal.com

# REPORT OF EQUIPMENT PERFORMANCE CHECK/CALIBRATION

CONTACT:

MR DEREK LO

CLIENT:

LAM GEOTECHNICS LIMITED

ADDRESS:

11/F., CENTRE POINT, 181-185 GLOUCESTER ROAD,

WAN CHAI, HONG KONG

PROJECT:

WORK ORDER:

HK1401751

LABORATORY:

HONG KONG

DATE RECEIVED:

15/01/2014

DATE OF ISSUE:

24/01/2014

#### **COMMENTS**

It is certified that the item under calibration/checking has been calibrated/checked by corresponding calibrated equipment in the laboratory.

Maximum Tolerance and calibration frequency stated in the report, unless otherwise stated, the internal aceptance criteria of ALS will be followed.

Scope of Test:

Dissolved Oxygen, pH, Salinity and Temperature

Equipment Type:

Multimeter YSI

Brand Name: Model No.:

YSI Professional plus

Serial No.:

11F100597

Equipment No.:

Date of Calibration: 20 January, 2014

#### **NOTES**

This is the Final Report and supersedes any preliminary report with this batch number. Results apply to sample(s) as submitted. All pages of this report have been checked and approved for release.

> Mr. Fung Lim Chee. Richard General Manager -

Greater China & Hong Kong

This report may not be reproduced except with prior written approval from ALS Technichem (HK) Pty Ltd.

Work Order: Date of Issue: HK1401751 24/01/2014

Client:

LAM GEOTECHNICS LIMITED



Equipment Type:

Multimeter

Brand Name:

YSI

Model No.:

YSI Professional plus

Serial No.:

11F100597

Equipment No.:

--

Date of Calibration:

20 January, 2014

Date of next Calibration:

20 April, 2014

Parameters:

**Dissolved Oxygen** 

Method Ref: APHA (21st edition), 45000: G

Expected Reading (mg/L)	Displayed Reading (mg/L)	Tolerance (mg/L)
4.23	4.3.4	0.00
4.31	4.34	0.03
7.01	7.02	0.01
9.54	9.40	-0.14
	Tolerance Limit (±mg/L)	0.20

pH Value

Method Ref: APHA (21st edition), 4500H:B

Expected Reading (pH Unit)	Displayed Reading (pH Unit)	Tolerance (pH unit)
4.0	4.10	0.10
7.0	7.01	0.01
10.0	10.05	0.05
	Tolerance Limit (±pH unit)	0.20

Salinity

Method Ref: APHA (21st edition), 2520B

Expected Reading (ppt)	Displayed Reading (ppt)	Tolerance (%)
0	0	,
10	9.44	-5.6
20	19.37	-3.2
30	29.87	-0.4
	Tolerance Limit (±%)	10.0

**Temperature** 

Method Ref: Section 6 of International Accreditation New Zealand Technical

Guide No. 3 Second edition March 2008: Working Thermometer Calibration Procedure.

Expected Reading (°C)	Displayed Reading (°C )	Tolerance (°C )
9.0	9.7	0.7
18.5	18.6	0.1
38.5	38.6	0.1
5	Tolerance Limit (±°C)	2.0

Remark: "Displayed Reading" presents the figures shown on item under calibration / checking regardless of equipment precision or significant figures.

Mr. Fung Lim Chee, Richard

General Manager



ALS Technichem (HK) Pty Ltd 11/F, Chung Shun Knitting Centre

1-3 Wing Yip Street

Kwai Chung, N.T., Hong Kong

T: +852 2610 1044 F: +852 2610 2021 www.alsglobal.com

# REPORT OF EQUIPMENT PERFORMANCE CHECK/CALIBRATION

CONTACT:

MS EMILY KONG

CLIENT:

LAM GEOTECHNICS LIMITED

ADDRESS:

11/F., CENTRE POINT,

181-185 GLOUCESTER ROAD,

WAN CHAI, HONG KONG

PROJECT:

WORK ORDER: HK1400734 LABORATORY: HONG KONG DATE RECEIVED: 08/01/2014 DATE OF ISSUE: 14/01/2014

**COMMENTS** 

It is certified that the item under calibration/checking has been calibrated/checked by corresponding calibrated equipment in the laboratory.

Maximum Tolerance and calibration frequency stated in the report, unless otherwise stated, the internal aceptance criteria of ALS will be followed.

Scope of Test:

Dissolved Oxygen, pH, Salinity and Temperature

Equipment Type:

Multimeter

Brand Name:

YSI

Model No.:

YSI Professional plus

Serial No.:

11F100420

Equipment No.:

Date of Calibration: 13 January, 2014

#### **NOTES**

This is the Final Report and supersedes any preliminary report with this batch number. Results apply to sample(s) as submitted. All pages of this report have been checked and approved for release.

Mr. Fung Lim Chee, Richard

General Manager -

Work Order: Date of Issue: HK1400734 14/01/2014

Client:

LAM GEOTECHNICS LIMITED



Equipment Type:

Multimeter

Brand Name:

YSI

Model No.:

YSI Professional plus

Serial No.:

11F100420

Equipment No.:

--

Date of Calibration:

13 January, 2014

Date of next Calibration:

13 April, 2014

Parameters:

**Dissolved Oxygen** 

Method Ref: APHA (21st edition), 45000: G

Expected Reading (mg/L)	Displayed Reading (mg/L)	Tolerance (mg/L)
2.25	2.16	0.11
3.27	3.16	-0.11
6.58	6.73	0.15
9.37	9.34	-0.03
	Tolerance Limit (±mg/L)	0.20

pH Value

Method Ref: APHA (21st edition), 4500H:B

, ,, ,, ,, ,, ,, ,,		
Expected Reading (pH Unit)	Displayed Reading (pH Unit)	Tolerance (pH unit)
4.0	3.98	-0.02
7.0	6.96	-0.04
10.0	10.08	0.08
-	Tolerance Limit (±pH unit)	0.20

Salinity

Method Ref: APHA (21st edition), 2520B

Expected Reading (ppt)	Displayed Reading (ppt)	Tolerance (%)
0	0.00	
10	9.85	-1.5
20	18.35	-8.2
30	27.53	-8.2
		2.00
	Tolerance Limit (±%)	10.0

**Temperature** 

Method Ref: Section 6 of International Accreditation New Zealand Technical

Guide No. 3 Second edition March 2008: Working Thermometer Calibration Procedure.

Expected Reading (°C)	Displayed Reading (°C )	Tolerance (°C )
10.0 20.0	10.2 19.6	0.2 -0.4
39.0	39.7	0.7
	Tolerance Limit (±°C)	2.0

Remark: "Displayed Reading" presents the figures shown on item under calibration / checking regardless of equipment precision or significant figures.

Mr. Fung Lim Chee, Richard

General Manager -



ALS Technichem (HK) Pty Ltd 11/F, Chung Shun Knitting Centre 1-3 Wing Yip Street Kwai Chung, N.T., Hong Kong T: +852 2610 1044 F: +852 2610 2021 www.alsglobal.com

# REPORT OF EQUIPMENT PERFORMANCE CHECK/CALIBRATION

CONTACT:

MS PAULINE WONG

CLIENT:

LAM GEOTECHNICS LIMITED

ADDRESS:

11/F., CENTRE POINT,

181-185 GLOUCESTER ROAD,

WAN CHAI, HONG KONG

PROJECT:

WORK ORDER: HK1411576

LABORATORY:

HONG KONG

**DATE RECEIVED:** 

14/04/2014

DATE OF ISSUE:

17/04/2014

#### **COMMENTS**

It is certified that the item under calibration/checking has been calibrated/checked by corresponding calibrated equipment in the laboratory.

Maximum Tolerance and calibration frequency stated in the report, unless otherwise stated, the internal acceptance criteria of ALS will be followed.

Scope of Test:

pH, Temperature, Salinity and Dissolved Oxygen

Description:

Multimeter

Brand Name:

YSI

Model No.:

Professional Plus

Serial No.:

11F100420

Equipment No.:

Date of Calibration: 17 April, 2014

#### **NOTES**

This is the Final Report and supersedes any preliminary report with this batch number. Results apply to sample(s) as submitted. All pages of this report have been checked and approved for release.

> Mr. Fung Lim Chee Richard

General Manager

Work Order: Date of Issue: HK1411576 17/04/2014

Client:

LAM GEOTECHNICS LIMITED



Description:

Multimeter

Brand Name:

Model No.:

Professional Plus

Serial No.:

11F100420

Equipment No.:

Date of Calibration: 17 April, 2014

Date of next Calibration:

17 July, 2014

Parameters:

Dissolved Oxygen Method Ref: APHA (21st edition), 45000: G

Expected Reading (mg/L)	Displayed Reading (mg/L)	Tolerance (mg/L)
3.86	3.79	-0.07
5.65	5.76	+0.11
8.02	8.12	+0.10
	50.50 (1980)	
	Tolerance Limit (mg/L)	±0.20

pH Value

Method Ref: APHA (21st edition), 4500H:B

Expected Reading (pH Unit)	Displayed Reading (pH Unit)	Tolerance (pH unit)
4.0	3.97	-0.03
7.0	6.92	-0.08
10.0	9.97	-0.03
	Tolerance Limit (pH Unit)	±0.20

Salinity

Method Ref: APHA (21st edition), 2520R

Method Ref. APHA (21st edition), 25	ZUB	
Expected Reading (g/L)	Displayed Reading (g/L)	Tolerance (%)
0	0.00	<del>22</del>
10	9.57	-4.3
20	18.85	-5.7
30	30.14	+0.5
	Tolerance Limit (%)	+10.0

Temperature

Method Ref: Section 6 of International Accreditation New Zealand Technical

Guide No. 3 Second edition March 2008: Working Thermometer Calibration Procedure.

3		
Reading of Ref. thermometer (°C)	Displayed Reading (°C)	Tolerance (°C)
0.5	0.0	0.4
9.5	9.9	+0.4
22.0	22.1	+0.1
39.0	39.3	+0.3
	Tolerance Limit (°C)	±2.0

Remark: "Displayed Reading" presents the figures shown on item under calibration / checking regardless of equipment precision or significant figures.

Mr. Fung Lim Chee, Richard

General Manager -



ALS Technichem (HK) Pty Ltd 11/F, Chung Shun Knitting Centre 1-3 Wing Yip Street

Kwai Chung, N.T., Hong Kong

T: +852 2610 1044 F: +852 2610 2021 www.alsglobal.com

# REPORT OF EQUIPMENT PERFORMANCE CHECK/CALIBRATION

CONTACT:

MR ALAN LI

CLIENT:

LAM GEOTECHNICS LIMITED

ADDRESS:

11/F., CENTRE POINT, 181-185 GLOUCESTER ROAD,

WAN CHAI, HONG KONG

PROJECT:

WORK ORDER:

HK1406576

LABORATORY:

HONG KONG

DATE RECEIVED:

05/03/2014

DATE OF ISSUE:

12/03/2014

### **COMMENTS**

It is certified that the item under calibration/checking has been calibrated/checked by corresponding calibrated equipment in the laboratory.

Maximum Tolerance and calibration frequency stated in the report, unless otherwise stated, the internal aceptance criteria of ALS will be followed.

Scope of Test:

Dissolved Oxygen, pH, Salinity and Temperature

Equipment Type:

Multimeter

Brand Name:

YSI

Model No.:

Professional plus 13A100242

Serial No.: Equipment No.:

Date of Calibration: 12 March, 2014

#### **NOTES**

This is the Final Report and supersedes any preliminary report with this batch number. Results apply to sample(s) as submitted. All pages of this report have been checked and approved for release.

> Mr. Fung Lim Chee . Richard General Manager

Work Order: Date of Issue: HK1406576 12/03/2014

Client:

LAM GEOTECHNICS LIMITED



Equipment Type:

Multimeter

Brand Name:

YSI

Model No.:

Professional plus

Serial No.:

13A100242

Equipment No.:

--

Date of Calibration:

12 March, 2014

Date of next Calibration:

12 June, 2014

Parameters:

**Dissolved Oxygen** 

Method Ref: APHA (21st edition), 45000: G

Expected Reading (mg/L)	Displayed Reading (mg/L)	Tolerance (mg/L)
		0.00
2.63	2.55	-0.08
5.26	5.26	0.00
8.61	8.55	-0.06
	Tolerance Limit (±mg/L)	0.20

pH Value

Method Ref: APHA (21st edition), 4500H:B

Expected Reading (pH Unit)	Displayed Reading (pH Unit)	Tolerance (pH unit)						
4.0	3.92	-0.08						
7.0	6.80	-0.20						
10.0	9.85	-0.15						
	Tolerance Limit (±pH unit)	0.20						

Salinity

Method Ref: APHA (21st edition), 2520B

775	Method Reli Al IIA (213t culti	011/1, 23200	
	Expected Reading (ppt)	Displayed Reading (ppt)	Tolerance (%)
	0	0.00	
	10	10.12	1.2
	20	20.35	1.8
	30	30.92	3.1
		Tolerance Limit (±%)	10.0

**Temperature** 

Method Ref: Section 6 of International Accreditation New Zealand Technical

Guide No. 3 Second edition March 2008: Working Thermometer Calibration Procedure.

Expected Reading (°C)	Displayed Reading (°C )	Tolerance (°C )
10.0	9.6	-0.4
20.0	20.6	0.6
42.0	41.7	-0.3
	Tolerance Limit (±°C)	2.0

Remark: "Displayed Reading" presents the figures shown on item under calibration / checking regardless of equipment precision or significant figures.

Mr. Fung Lim Chee, Richard

General Manager



TISCH ENVIROMENTAL, INC. 145 SOUTH MIAMI AVE. VILLAGE OF CLEVES, OH 45002 513.467.9000 877.263.7610 TOLL FREE 513.467.9009 FAX WWW.TISCH-ENV.COM

#### AIR POLLUTION MONITORING EQUIPMENT

ORIFICE TRANSFER STANDARD CERTIFICATION WORKSHEET TE-5025A

					METER	ORFICE
PLATE	VOLUME	VOLUME	DIFF	DIFF	DIFF	DIFF
OR	START	STOP	VOLUME	TIME	Hg	H20
Run #	(m3)	(m3)	(m3)	(min)	(mm)	(in.)
1	NA	NA	1.00	1.3910	3.2	2.00
2	NA	NA	1.00	0.9830	6.4	4.0
3	NA	NA	1.00	0.8800	7.9	5.0
4	NA	NA	1.00	0.8380	8.8	5.5
5	NA	NA	1.00	0.6930	12.7	8.0

#### DATA TABULATION

Vstd	(x axis) Qstd	(y axis)	20202025	Va	(x axis) Qa	(y axis)
0.9884 0.9843 0.9822 0.9811 0.9760	0.7106 1.0013 1.1161 1.1708 1.4084	1.4090 1.9926 2.2278 2.3365 2.8180		0.9958 0.9916 0.9895 0.9884 0.9832	0.7159 1.0087 1.1244 1.1795 1.4188	0.8888 1.2570 1.4054 1.4740 1.7777
Qstd slo intercep coeffici  v axis =	t (b) = ent (r) =	2.01968 -0.02746 0.99999	  ) 1	Qa slop intercep coeffici v axis =	ot (b) =	1.26469 -0.01732 0.99999

#### CALCULATIONS

Vstd = Diff. Vol[(Pa-Diff. Hg)/760](298/Ta)
Qstd = Vstd/Time

Va = Diff Vol [(Pa-Diff Hg)/Pa] Qa = Va/Time

For subsequent flow rate calculations:

Qstd =  $1/m\{[SQRT(H2O(Pa/760)(298/Ta))] - b\}$ Qa =  $1/m\{[SQRT H2O(Ta/Pa)] - b\}$ 



Location :		CMA1b				Calbratio	on Date	:	15-Mar-14
Equipment no.		EL452				Calbratio	n Due Dat	:	15-May-14
CALIBRATION OF CON	TINUOUS	FLOW RE	CORDER						
			A	mbient Co	ndition				
Temperature, T <sub>a</sub>		298		Kelvin	Pressure, P	a		1015	mmHg
			Orifice Tra	nsfer Stand	dard Informa	ation			
Equipment No.		EL086		Slope, m <sub>c</sub>	2.0196	68 II	ntercept, bo	;	-0.02746
Last Calibration Date		15-Jul-1	3		(Hxl	P <sub>a</sub> / 1013	.3 x 298	/ T <sub>a</sub> )	1/2
Next Calibration Date		15-Jul-1	1		=	$m_c x G$	$a_{std} + b_c$		
			C	alibration	of RSP				
Calibration	Mar	nometer R	eading	Q	std	Continuo	us Flow		IC
Point	Н(	inches of v	water)	(m <sup>3</sup> /	min.)	Record	ler, W	(W(P <sub>a</sub> /1	013.3x298/T <sub>a</sub> ) <sup>1/2</sup> /35.31)
	(up)	(down)	(difference)	X-:	axis	(CF	M)		Y-axis
1	6.2	6.2	12.4	1.7	586	60	)		60.0503
2	5.1	5.1	10.2	1.5	962	51			51.0428
3	4.0	4.0	8.0	1.4	152	40	)		40.0335
4	2.5	2.5	5.0	1.1	217	24	l		24.0201
5	1.5	1.5	3.0	0.8	719	12	2		12.0101
By Linear Regression of	Y on X								
	Slope, m	=	54.5	933	Inte	ercept, b =	-3	6.4179	
Correlation C			0.99	93					
Calibration	Accepted	=	Yes/ <del>I</del>	<del>\0</del> **					
* if Correlation Coefficien	it < 0.990,	check and	recalibration	again.					
** Delete as appropriate.									
Remarks :									
Calibrated by		Felix Li				Checked	by	:	Derek Lo
Date .:	1	5-Mar-14				Date		:	15-Mar-14



Location

: CMA2a

## Calibration Data for High Volume Sampler (TSP Sampler)

**Calbration Date** 

15-Mar-14

Equipment no.		EL449		Calbration Due Dat : 15-May					15-May-14	
CALIBRATION OF CON	TINUOUS	FLOW RE	CORDER							
			A	mbient Co	ndition					
Temperature, T <sub>a</sub>		298		Kelvin	Pressure, P	a		1015	mmHg	
			Orifice Tra	nsfer Stand	lard Informa	ation				
Equipment No.		EL086		Slope, m <sub>c</sub>	2.019	68	Intercept, b	c	-0.02746	_
Last Calibration Date		15-Jul-1	3	L	(HxI	P <sub>a</sub> / 10	13.3 x 298	/ T <sub>a</sub> )	) 1/2	_
Next Calibration Date		15-Jul-1	1		=	$m_c$ x	$Q_{std} + b_c$			
			C	alibration	of RSP					
Calibration	Mar	nometer R	eading	Q	std	Contin	uous Flow		IC	_
Point	H (i	inches of	water)	(m <sup>3</sup> /	min.)	Recorder, W		(W(P <sub>a</sub> /	1013.3x298/T <sub>a</sub> ) <sup>1/2</sup> /35.31	I)
	(up)	(down)	(difference)	X-a	ıxis	((	CFM)		Y-axis	
1	6.1	6.1	12.2	1.7	445	59			59.0495	
2	5.0	5.0	10.0	1.5	806		50		50.0419	
3	4.0	4.0	8.0	1.4	152		41		41.0344	
4	2.5	2.5	5.0	1.1	217		28		28.0235	
5	1.4	1.4	2.8	0.8	0.8428 1		15		15.0126	
By Linear Regression of	Y on X									
	Slope, m	=	48.3	583	Int	ercept, b	= -2	26.2139	9	
Correlation C	oefficient*	=	0.99	90						
Calibration	Accepted	=	Yes/	<del>\0</del> **						
										_
* if Correlation Coefficien	t < 0.990,	check and	recalibration	again.						
** Delete as appropriate.										
Remarks :										_
Calibrated by		Felix Li					ed by	:		_
Date :	1	5-Mar-14				Date		:	15-Mar-14	



Location :		СМАЗа				Calbra	ation Date	:	20-Feb-14
Equipment no.		EL333				Calbra	ation Due Dat	: -	20-Apr-14
								_	
CALIBRATION OF CON	ITINUOUS	S FLOW RE	CORDER					_	
	Ī		Α	mbient Co	ndition				
Temperature, T <sub>a</sub>		288		Kelvin	Pressure, P	a		1020	) mmHg
			Orifice Tra	nsfer Stand	dard Inform	ation			
Equipment No.	uipment No. EL086				2.019	68	Intercept, b	С	-0.02746
Last Calibration Date		15-Jul-13	3	,	(HxI	P <sub>a</sub> / 10	13.3 x 298	/ T ,	a) <sup>1/2</sup>
Next Calibration Date		15-Jul-1	1		=	$m_c$ x	$\langle Q_{std} + b_c \rangle$	;	
			C	alibration	of RSP				
Calibration	Mar	nometer Re	eading	Q	std	Contin	uous Flow		IC
Point	Н(	inches of v	water)	(m <sup>3</sup> /	/ min.)	Recorder, W		(W(P <sub>a</sub> /1013.3x298/T <sub>a</sub> ) <sup>1/2</sup> /35.31)	
	(up)	(down)	(difference)	X-	axis	(CFM)		Y-axis	
1	6.1	6.1	12.2	1.7	786		62		63.2754
2	5.0	5.0	10.0	1.6	3115		52		53.0697
3	4.0	4.0	8.0	1.4	1428		41		41.8434
4	2.5	2.5	5.0	1.1	435		25		25.5143
5	1.6	1.6	3.2	0.9	9175		13		13.2674
By Linear Regression of	Y on X								
	Slope, m	=	58.0	066	Int	ercept, b	= -4	40.58	54
Correlation C	oefficient*	=	0.99	992					
Calibration	Accepted	=	Yes/	Ne**					
* if Correlation Coefficier	nt < 0.990,	check and	l recalibratio	n again.					
** Delete as appropriate.									
Remarks :									
Calibrated by		Henry				Check	ked by	:	Derek Lo
Date	2	0-Feb-14				Date		: -	20-Feb-14
Date								_	



Location	:	СМАЗа	Calbration Date :	19-Apr-14
Equipment no.	:	EL333	Calbration Due Dat :	19-Jun-14
CALIBRATION OF	CONTIN	IUOUS FLOW RECORD	<u>ER</u>	

	Ambient Condition						
Temperature, T <sub>a</sub>	298	Kelvin	Pressure, P <sub>a</sub>	1012	mmHg		

	Orifice Transfer Standard Information									
Equipment No.	EL086	Slope, m <sub>c</sub>	2.01968	Intercept, bc	-0.02746					
Last Calibration Date	15-Jul-13	$(HxP_a/1013.3x298/T_a)^{1/2}$								
Next Calibration Date 15-Jul-14 = $m_c \times Q_{std} + b_c$										

Calibration of TSP										
Calibration	Mar	ometer R	eading	Q <sub>std</sub>	Continuous Flow	IC				
Point	H (inches of water		water)	(m <sup>3</sup> / min.)	Recorder, W	(W(P <sub>a</sub> /1013.3x298/T <sub>a</sub> ) <sup>1/2</sup> /35.31)				
	(up) (down) (differe		(difference)	X-axis	(CFM)	Y-axis				
1	1 6.2 6.2		12.4	1.7560	61	60.9609				
2	5.0 5.0		10.0	1.5783	52	51.9666				
3	4.0	4.0 4.0		1.4131	43	42.9724				
4	2.5	2.5	5.0	1.1200	26	25.9833				
5	1.6	1.6	3.2	0.8987	14	13.9910				
By Linear Regression of	Y on X									
	Slope, m	=	55.30	043 Int	tercept, b = -	35.6654				
Correlation Coefficient* = 0.99			98							
Calibration Accepted = Yes/I				<del>\0</del> **						

<sup>\*</sup> if Correlation Coefficient < 0.990, check and recalibration again.

**	Delete	as	appropriate.
----	--------	----	--------------

Remarks :						
Calibrated by	:	Felix Li	Checked by	:	Derek Lo	

Calibrated by Felix Li Checked by Derek Lo

Date 19-Apr-14

Date 19-Apr-14



Location :	: CMA4a			Calbration Date : 15-Mar-14				15-Mar-14		
Equipment no.		EL390					ation Due Dat	: :	15-May-14	
								-		
CALIBRATION OF CON	ITINUOUS	S FLOW RE	CORDER							
			A	mbient Co	ondition					
Temperature, T <sub>a</sub>		298	}	Kelvin	Pressure, P	a		101	5 mmHg	
			Orifice Tra	nsfer Stan	dard Informa	ation				
Equipment No.		EL086		Slope, m <sub>c</sub>	2.01968 Intercept, b			-0.02746		
Last Calibration Date		15-Jul-1	3		(HxI	P <sub>a</sub> / 10	13.3 x 298	/ T	a) <sup>1/2</sup>	
Next Calibration Date		15-Jul-1	4		=	$m_c$	$x Q_{std} + b_{o}$	;		
			(	Calibration	of RSP					
Calibration	Manometer Reading			C	Q <sub>std</sub>	Continuous Flov		IC		
Point	Н (	inches of	water)	(m <sup>3</sup>	/ min.)	Recorder, W		(W(P <sub>a</sub> /1013.3x298/T <sub>a</sub> ) <sup>1/2</sup> /35.31		
	(up)	(down)	(difference)	X-	axis	(CFM)		Y-axis		
1	6.0	6.0	12.0	1.	1.7302 60		60	60.0503		
2	5.1	5.1	10.2	1.	.5962 52		52	52.0436		
3	4.0	4.0	8.0	1.	4152	42		42.0352		
4	2.5	2.5	5.0	1.	1217	28		28.0235		
5	1.5	1.5	3.0	0.	8719		15	15.0126		
By Linear Regression of	Y on X									
	Slope, m	=	51.8	132	Int	ercept, b	=	30.3	615	
Correlation C			0.99	994						
Calibration	Accepted	=	Yes/	No**						
* if Correlation Coefficier	nt < 0.990,	check and	recalibration	n again.						
** Delete as appropriate.										
Remarks :										
		Felix Li				Chac	ked by	:	Derek Lo	
Calibrated by	1	5-Mar-14				Date	neu by		15-Mar-14	
Date		O WIGHT 14				Date		٠.	10 Ivial-14	



Location

: CMA5a

## **Calibration Data for High Volume Sampler (TSP Sampler)**

**Calbration Date** 

15-Mar-14

Equipment no.	EL380			Calbration Due Dat : 15-May-					
CALIBRATION OF CON	TINUOUS	FLOW RE	CORDER						
			A	mbient Condition					
Temperature, T <sub>a</sub>		298	<u> </u>	Kelvin Pressure, P	) a		1015	mmHg	
			Orifice Tra	nsfer Standard Inform	ation				
Equipment No.		EL086	Offinee Tru	<b>Slope</b> , m <sub>c</sub> 2.019		ntercept, bo	-0.03	2746	
Last Calibration Date		15-Jul-1	3		P <sub>a</sub> / 1013				
Next Calibration Date		15-Jul-1		=		$Q_{std} + b_c$	'a/		
						- Sid C			
				alibration of RSP					
Calibration	Manometer Reading		Q <sub>std</sub>	Continuo		IC	o.c. \1/2/o.c. o.t.\		
Point	H (inches of water)		(m³ / min.)	Recorder, W		(W(P <sub>a</sub> /1013.3x29			
	(up)	(down)	1		(CFM)		Y-axis		
1	5.9	5.9	11.8		1.7158 60		60.05		
3	5.0	4.0	10.0		1.5806 52		52.04		
4	4.0 2.4	2.4	8.0 4.8	1.0993	1.4152 42 1.0993 25		42.03 25.02		
5	1.5	1.5	3.0	0.8719	1;		13.01		
By Linear Regression of			0.0	0.0710	1		10.01		
_,a	Slope, m	=	55.6	207 In	tercept, b =	-3	5.9089		
Correlation C	•			0.9996					
Calibration			Yes/						
	•								
* if Correlation Coefficien	t < 0.990,	check and	recalibration	again.					
** Delete as appropriate.									
Remarks :									
G-III					Checked	l by	: Dere	ek Lo	
Calibrated by		5-Mar-14			Date	,	-	ar-14	
Date									



Location :		CMA6a				Calbrati	on Date	:	15-Mar-14	
Equipment no.	quipment no. : EL448			Calbration Due Dat :			15-May-14			
CALIBRATION OF CON	ITINUOUS	FLOW RE	CORDER							
				mbient Co	ndition					
Temperature, T <sub>a</sub>		298		Kelvin	Pressure, P	a	T	1015	mmHg	
			Orifice Tra	nsfer Stan	dard Informa	ation				
Equipment No.		EL086		Slope, m <sub>c</sub>	2.019	68 Intercept, b		c	-0.02746	
Last Calibration Date		15-Jul-1	3		$(HxP_a/1013.3x298/T_a)^{1/2}$					
Next Calibration Date		15-Jul-1	4	$= m_c \times Q_{std} + b_c$						
			C	alibration	of RSP					
Calibration	Mar	nometer R	eading	d	Q <sub>std</sub> Continuo		ous Flow	IC		
Point	Н(	inches of	water)	(m <sup>3</sup>	(m <sup>3</sup> / min.) Record		der, W	(W(P <sub>a</sub> /1013.3x298/T <sub>a</sub> ) <sup>1/2</sup> /35.3		
	(up)	(down)	(difference)	X-	axis	(CF	(CFM)		Y-axis	
1	6.1	6.1	12.2	1.	7445 61		i1	61.0511		
2	5.1	5.1	10.2	1.	.5962 52		2	52.0436		
3	4.0	4.0	8.0	1.	4152	152 42		42.0352		
4	2.4	2.4	4.8	1.	0993	2	:5	25.0210		
5	1.4	1.4	2.8	0.	8428	1	3	13.0109		
By Linear Regression of	Y on X									
	Slope, m	=	53.2	826	Int	ercept, b =	-3	32.7446	i	
Correlation C	oefficient*	=	0.99	992						
Calibration Accepted = Y			Yes/	₩o**						
* if Correlation Coefficien	nt < 0.990,	check and	recalibration	again.						
** Delete as appropriate.										
Remarks :										
Calibrated by		Felix Li				Checke	d by	:	Derek Lo	
Date :	1	5-Mar-14				Date		:	15-Mar-14	

#### Appendix 5.1

Monitoring Schedules for Reporting Month and Coming Reporting Month

#### Contract No. HK/2011/07 Wan Chai Development Phase II and Central-Wan Chai Bypass Sampling, Field Measurement and Testing Works (Stage 2)

#### Environmental Monitoring Schedule

					Environment	April 201	14				
Sunday	Monday		Tuesday		Wednesda	av	Thursday	Frida	ıv	Saturda	av
			,			,			28-Mar	-	29-
								24hr TSP		1hr TSP	
								24111 101		1111 131	
								Impact WQM			
								Mid-ebb	10:47		
								Mid-flood	16:24		
30-M	ır	31-Mar		1-Apr		2-Apr	3-A <sub>1</sub>	or	4-Apr		5-
							24hr TSP	1hr TSP			
	Noise (Daytime)		Noise (Daytime)		Noise (Daytime)			24hr TSP			
	(M1a,M2b,M3a,M4b)		rioloc (Dayame)		(M5b.M6)			(CMA1b)			
	(W14,W20,W34,W40)				(IVISD.IVIO)			(CIVIA ID)			
								Impact WQM			
	Impact WQM				Impact WQM						
	Mid-ebb	12:47			Mid-ebb	14:04		Mid-ebb	15:25		
	Mid-flood	18:58			Mid-flood	20:28		Mid-flood	22:04		
6-A	or	7-Apr		8-Apr		9-Apr	10-A	or	11-Apr		12
					24hr TSP		1hr TSP				
	Noise (Daytime)		Noise (Daytime)				24hr TSP				
	(M1a,M2b,M3a,M4b)	١	(M5b,M6)				(CMA3a)				
	(11110,11120,11100,11110)		(11100,1110)				(OIII IOU)				
	Impact WQM				Impact WQM			Impact WQM			
	Mid-flood	5:41			Mid-flood	8:12		Mid-flood	15:54		
	Mid-ebb	18:24			Mid-ebb	20:37		Mid-ebb	22:21		
13-A	or	14-Apr		15-Apr		16-Apr	17-A	or	18-Apr		19
			24hr TSP		1hr TSP						
	Noise (Daytime)		Noise (Daytime)								
	(M1a,M2b,M3a,M4b,	M5b)	(M6)								
	(11110,11120,11100,111110,	,,,,,,	(MC)								
	Impact WQM				Impact WQM			Impact WQM			
	Mid-ebb	11:47			Mid-ebb	12:57		Mid-ebb	14:16		
	Mid-flood	18:09			Mid-flood	19:33		Mid-flood	21:05		
20-A	or	21-Apr		22-Apr		23-Apr	24-A <sub>1</sub>	or	25-Apr		26
	24hr TSP		1hr TSP								
			24hr TSP (CMA4a)		Noise (Daytime)		Noise (Daytime)				
					(M1a)		(M2b,M3a,M4b,M5b, M6)				
										1	
			Impact WQM				Impact WQM			Impact WQM	
			Mid-flood	10:52			Mid-flood 14:0	1		Mid-ebb	1
			Mid-ebb	18:08			Mid-ebb 20:3			Mid-flood	10
27-A			MIG-EDD	10.00			WIIU-600 20.3	0		IVIIU-IIOOU	
27-A	or										
										1	
										1	
										1	
										1	
										1	
										1	
										1	
										1	
										1	

#### Contract No. HK/2011/07 Wan Chai Development Phase II and Central-Wan Chai Bypass Sampling, Field Measurement and Testing Works (Stage 2)

#### Tentative Environmental Monitoring Schedule

Sunday	Monday		Tuesday		Wednesday	ay 201	Thursday	Friday		Saturday	
Sunday	Worlday		ruesuay		weunesuay		Thursday	Filday		Saturday	26-A
											2071
										24hr TSP	
27-Apr		28-Apr		29-Apr		30-Apr	1-M:		2-May		3-Ma
21 11/21		20 / 40		20740		00 / 40		,	2 1110)		0 1110
	VC 24hr TSP		VC 1hr TSP								
	1hr TSP							24hr TSP		1hr TSP	
	Impact WQM				Impact WQM			Impact WQM			
	Mid-ebb	11:47			Mid-ebb	13:04		Mid-ebb	14:20		
	Mid-flood	18:05			Mid-flood	19:38		Mid-flood	21:06		
4-May		5-May		6-May		7-May	8-Ma		9-May		10-Ma
4 1112)		o may		o may			0 111	,	o may		10 1110
	VC 24hr TSP				VC 1hr TSP						
							24hr TSP	1hr TSP			
					Noise (Daytime)		Noise (Daytime)				
	Impact WQM				Impact WQM					Impact WQM	
	Mid-flood	8:43			Mid-flood	5:41				Mid-ebb	9:4
	Mid-ebb	16:20			Mid-ebb	18:09				Mid-flood	21:2
11-May		12-May		13-May		14-May	15-Ma	v	16-May		17-Ma
	VC 24hr TSP		VC 1hr TSP								
					24hr TSP		1hr TSP				
	Noise (Daytime)		Noise (Daytime)								
	Impact WQM				Impact WQM			Impact WQM			
	Mid-flood	17:10			Mid-flood	18:41		Mid-ebb	13:18		
	Mid-ebb	10:43			Mid-ebb	11:55		Mid-flood	20:13		
18-May		19-May		20-May		21-May	22-Ma		23-May		24-Ma
	VC 24hr TSP		VC 1hr TSP								
			24hr TSP		1hr TSP						
			Noise (Daytime)				Noise (Daytime)				
	Impact WQM				Impact WQM			Impact WQM			
	Mid-flood	8:50			Mid-flood	10:52		Mid-ebb	8:14		
	Mid-ebb	15:44			Mid-ebb	17:48		Mid-flood	13:55		
25-May		26-May		27-May							
	VC 24hr TSP		VC 1hr TSP								
	24hr TSP		1hr TSP								
			l .		1		l .	1			
	Noise (Daytime)										
	Noise (Daytime)										
	Noise (Daytime)	10:49									
	Noise (Daytime)	10:49 17:11									

#### Appendix 5.2

Noise Monitoring Results and Graphical Presentations



#### Noise Monitoring Result

#### Day Time (0700 - 1900hrs on normal weekdays)

Location: M1a - Harbour Road Sports Centre

			Measure	ement Noi	se Level	Baseline Level	Construction Noise Level	Limit Level
Date	Time	Weather	Leq L10 L9		L90	Leq	Leq	Leq
						Unit: dl	B(A), (30-min)	
31/3/2014	14:40	Cloudy	72.0 74.5 67.5		72	72	75	
7/4/2014	13:40	Cloudy	71.2 74.0 65.5		72	71	75	
14/4/2014	13:40	Cloudy	71.2	73.5	66.0	72	71	75
23/4/2014	17:00	Cloudy	74.0	76.0	70.0	72	69	75

Location: M2b - Noon-day gun area

			Measure	ement Noi	se Level	Baseline Level	Construction Noise Level	Limit Level
Date	Time	Weather	Leq L10 L90		Leq	Leq	Leq	
						Unit: dE	3(A), (30-min)	
31/3/2014	15:28	Cloudy	69.0 70.5 67.0		68	63	75	
7/4/2014	16:05	Cloudy	67.9 69.5 66.0		68	56	75	
14/4/2014	14:25	Cloudy	67.8 69.0 65.5		68	54	75	
24/4/2014	8:58	Cloudy	71.2	74.0	66.5	68	69	75

Location: M3a - Tung Lo Wan Fire Station

			Measure	ement Noi	se Level	Baseline Level	Construction Noise Level	Limit Level
Date	Time	Weather	Leq L10 L90		L90	Leq	Leq	Leq
						Unit: de	B(A), (30-min)	
31/3/2014	16:13	Cloudy	68.3 70.5 65.5		69	68	75	
7/4/2014	16:50	Cloudy	67.4 69.0 65.0		65.0	69	67	75
14/4/2014	15:10	Cloudy	67.4 68.5 65.5		69	67	75	
24/4/2014	9:41	Cloudy	66.1	67.5	64.0	69	66	75

Location: M4b - Victoria Centre

			Measure	ement Noi	se Level	Baseline Noise Level	Construction Noise Level	Limit Level
Date	Time	Weather	Leq L10 L90		Leq	Leq	Leq	
						Unit: dl	B(A), (30min)	
31/3/2014	16:56	Cloudy	68.9 70.5 67.0		67	64	75	
7/4/2014	17:25	Cloudy	67.6 69.0 65.5		67	56	75	
14/4/2014	16:00	Cloudy	68.1 70.0 65.5		67	60	75	
24/4/2014	10:23	Cloudy	70.5 72.5 67.0		67	68	75	

Location: M5b - City Garden

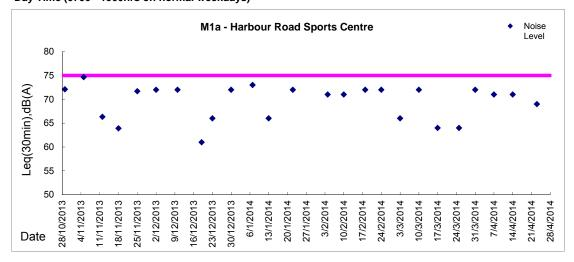
			Measure	ement Noi	se Level	Baseline Level	Construction Noise Level	Limit Level
Date	Time	Weather	Leq L10 L90			Leq	Leq	Leq
						Unit: d	B(A), (30min)	
2/4/2014	15:50	Cloudy	69.3 69.5 66.5		68	63	75	
8/4/2014	11:10	Cloudy	69.9 70.0 65.5		68	65	75	
14/4/2014	16:50	Cloudy	72.0 77.6 69.5		68	70	75	
24/4/2014	14:03	Cloudy	69.8 70.5 68.5		68	65	75	

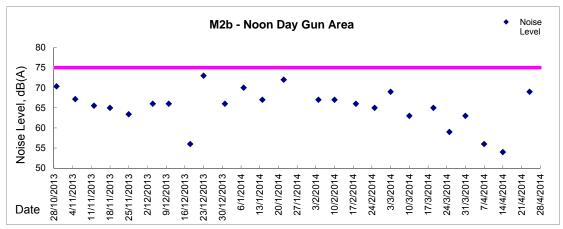
Location: M6 - HK Baptist Church Henrietta Secondary School

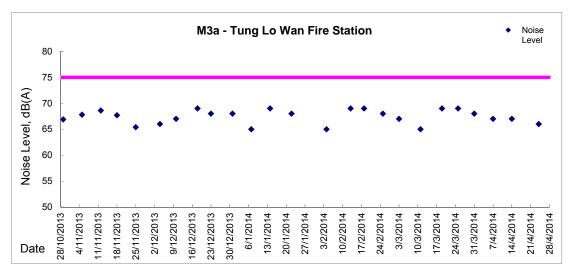
			Measurement Noise Level Leq L10 L90			Baseline Level	Construction Noise Level	Limit Level
Date	Time	Weather	Leq L10 L90		Leq	Leq	Leq	
						Unit: dE	B(A), (30-min)	
2/4/2014	10:30	Cloudy	74.8 75.1 72.0		71	73	70	
8/4/2014	9:50	Cloudy	75.4			71	74	65
15/4/2014	9:10	Fine	74.7	75.5	72.5	71	72	70
24/4/2014	14:52	Cloudy	73.5	74.5	71.5	71	70	70



Graphic Presentation of Noise Monitoring Result Day Time (0700 - 1900hrs on normal weekdays)

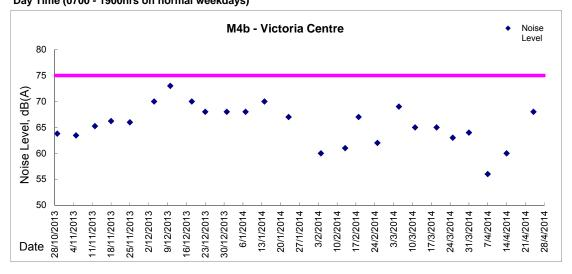


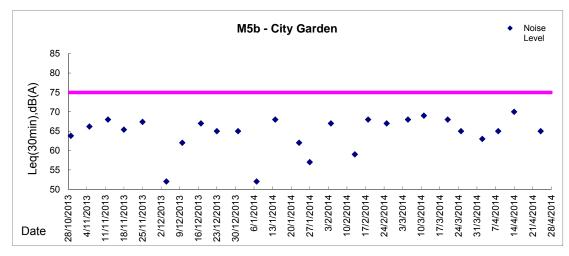


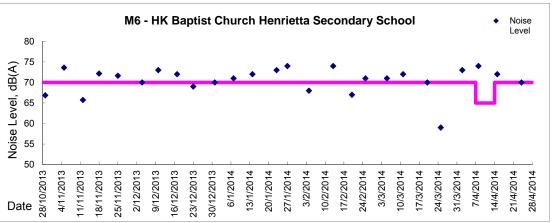




Graphic Presentation of Noise Monitoring Result Day Time (0700 - 1900hrs on normal weekdays)







#### Appendix 5.3

Air Quality Monitoring Results and Graphical Presentations, and odour Patrol Results



Location: CMA1b - Oil Street Site Office

Report on 24-hour TSP monitoring Action Level (  $\mu$  g/m3) - 176.7 Limit Level (  $\mu$  g/m3) - 260

Date	Sampling	Weather	Filter	Filter Weigh	nt, g	Elapse Time	e, hr	Sampling	Flo	w Rate, m³/r	min	Total	TSP Level,
	Time	Condition	paper no.	Initial	Final	Initial	Final	Time, hr	Initial, Q <sub>si</sub>	Final, $Q_{sf}$	Average	Volume, m <sup>3</sup>	μ <b>g</b> /m³
28-Mar-14	8:00	Rainy	008022	2.8269	2.9722	4326.77	4350.77	24.00	1.41	1.41	1.41	2029	72
4-Apr-14	11:25	Cloudy	008381	2.8528	3.0341	4383.77	4407.78	24.01	1.38	1.38	1.38	1983	91
9-Apr-14	8:00	Rainy	008384	2.8522	2.9396	4407.78	4431.78	24.00	1.30	1.30	1.30	1877	47
15-Apr-14	8:00	Fine	008391	2.8398	3.0245	4434.78	4458.78	24.00	1.34	1.34	1.34	1928	96
21-Apr-14	8:00	Rainy	008350	2.8492	2.9913	4461.78	4485.78	24.00	1.37	1.37	1.37	1975	72

Remarks: Due to electricity interruption, the 24hr TSP monitoring was rescheduled from 3 April 2014 to 4 April 2014

Report on 1-hour TSP monitoring Action Level (  $\mu$  g/m3) - 320.1 Limit Level (  $\mu$  g/m3) - 500

Date	Sampling	Weather	Filter	Filter Weigh	nt, g	Elapse Time	e, hr	Sampling	Flo	w Rate, m³/ı	min	Total	TSP Level,
	Time	Condition	paper no.	Initial	Final	Initial	Final	Time, hr	Initial, Q <sub>si</sub>	Final, $Q_{\text{sf}}$	Average	Volume, m <sup>3</sup>	μg/m³
29-Mar-14	9:46	Rainy	008301	2.8446	2.8637	4350.77	4351.77	1.00	1.37	1.37	1.37	82	232
29-Mar-14	13:05	Rainy	006413	2.6532	2.6754	4351.77	4352.77	1.00	1.37	1.37	1.37	82	269
29-Mar-14	14:10	Rainy	008361	2.8473	2.8493	4352.77	4353.77	1.00	1.37	1.37	1.37	82	24
4-Apr-14	8:05	Cloudy	008376	2.8702	2.8789	4380.77	4381.77	1.00	1.34	1.34	1.34	80	108
4-Apr-14	9:08	Cloudy	008377	2.8487	2.8561	4381.77	4382.77	1.00	1.38	1.38	1.38	83	90
4-Apr-14	10:20	Cloudy	008380	2.8602	2.8653	4382.77	4383.77	1.00	1.34	1.34	1.34	80	63
10-Apr-14	8:02	Rainy	008385	2.8443	2.8469	4431.78	4432.78	1.00	1.30	1.30	1.30	78	33
10-Apr-14	9:06	Rainy	008387	2.8519	2.8548	4432.78	4433.78	1.00	1.37	1.37	1.37	82	35
10-Apr-14	10:08	Rainy	008389	2.8420	2.8440	4433.78	4434.78	1.00	1.34	1.34	1.34	80	25
16-Apr-14	8:02	Fine	008344	2.8616	2.8732	4458.78	4459.78	1.00	1.34	1.34	1.34	80	144
16-Apr-14	9:10	Fine	008346	2.8675	2.8780	4459.78	4460.78	1.00	1.34	1.34	1.34	80	131
16-Apr-14	10:16	Fine	008348	2.8538	2.8620	4460.78	4461.78	1.00	1.34	1.34	1.34	80	102
22-Apr-14	11:00	Rainy	008623	2.8389	2.8470	4485.78	4486.78	1.00	1.37	1.37	1.37	82	98
22-Apr-14	13:05	Rainy	008329	2.8545	2.8610	4486.78	4487.78	1.00	1.37	1.37	1.37	82	79
22-Apr-14	14:34	Rainy	008331	2.8579	2.8645	4487.78	4488.78	1.00	1.37	1.37	1.37	82	80



Location: CMA2a - Causeway Bay Community Centre

Report on 24-hour TSP monitoring Action Level ( $\mu$ g/m3) - 169.5 Limit Level ( $\mu$ g/m3) - 260

Date	Sampling	Weather	Filter	Filter Weigh	nt, g	Elapse Time	e, hr	Sampling	Flo	w Rate, m <sup>3</sup> /i	min	Total	TSP Level,
	Time	Condition	paper no.	Initial	Final	Initial	Final	Time, hr	Initial, $Q_{\text{si}}$	Final, Q <sub>sf</sub>	Average	Volume, m <sup>3</sup>	μ <b>g</b> /m³
28-Mar-14	8:00	Rainy	008023	2.8382	2.9582	14037.22	14061.22	24.00	1.34	1.34	1.34	1929	62
3-Apr-14	8:00	Rainy	008363	2.8463	2.9097	14091.29	14115.29	24.00	1.30	1.30	1.30	1876	34
9-Apr-14	8:00	Rainy	008382	2.8579	2.9246	14118.29	14142.29	24.00	1.30	1.30	1.30	1873	36
15-Apr-14	8:00	Fine	008342	2.8551	3.0090	14145.29	14169.29	24.00	1.30	1.30	1.30	1873	82
21-Apr-14	8:00	Rainy	008349	2.8542	2.9960	14172.30	14196.30	24.00	1.38	1.38	1.38	1983	72

Report on 1-hour TSP monitoring Action Level (µg/m3) - 323.4 Limit Level (µg/m3) - 500

Date	Sampling	Weather	Filter	Filter Weigh	nt, g	Elapse Time	e, hr	Sampling	Flo	w Rate, m³/ı	min	Total	TSP Level,
	Time	Condition	paper no.	Initial	Final	Initial	Final	Time, hr	Initial, Q <sub>si</sub>	Final, Q <sub>sf</sub>	Average	Volume, m <sup>3</sup>	β μg/m³
29-Mar-14	10:50	Rainy	008300	2.8324	2.8424	14061.22	14062.22	1.00	1.38	1.38	1.38	83	121
29-Mar-14	13:03	Rainy	006414	2.7470	2.7535	14062.22	14063.22	1.00	1.38	1.38	1.38	83	79
29-Mar-14	14:08	Rainy	008360	2.8460	2.8530	14063.22	14064.22	1.00	1.38	1.38	1.38	83	85
4-Apr-14	8:02	Cloudy	008375	2.8633	2.8681	14115.29	14116.29	1.00	1.30	1.30	1.30	78	61
4-Apr-14	9:05	Cloudy	008378	2.8540	2.8585	14116.29	14117.29	1.00	1.30	1.30	1.30	78	58
4-Apr-14	10:10	Cloudy	008379	2.8584	2.8666	14117.29	14118.29	1.00	1.30	1.30	1.30	78	105
10-Apr-14	8:03	Rainy	008386	2.8576	2.8588	14142.29	14143.29	1.00	1.30	1.30	1.30	78	15
10-Apr-14	9:05	Rainy	008388	2.8457	2.8465	14143.29	14144.29	1.00	1.30	1.30	1.30	78	10
10-Apr-14	10:15	Rainy	008390	2.8320	2.8332	14144.29	14145.29	1.00	1.30	1.30	1.30	78	15
16-Apr-14	8:02	Fine	008343	2.8620	2.8670	14169.30	14170.30	1.00	1.30	1.30	1.30	78	64
16-Apr-14	9:05	Fine	008345	2.8569	2.8618	14170.30	14171.30	1.00	1.30	1.30	1.30	78	63
16-Apr-14	10:10	Fine	008347	2.8568	2.8631	14171.30	14172.30	1.00	1.30	1.30	1.30	78	81
22-Apr-14	11:03	Rainy	008327	2.8524	2.8595	14196.30	14197.30	1.00	1.30	1.30	1.30	78	91
22-Apr-14	13:10	Rainy	008328	2.8582	2.8648	14197.30	14198.30	1.00	1.30	1.30	1.30	78	85
22-Apr-14	14:50	Rainy	008330	2.8594	2.8663	14198.30	14199.30	1.00	1.30	1.30	1.30	78	89



Location: CMA3a - CWB PRE Site Office Area

Report on 24-hour TSP monitoring Action Level (µg/m3) - 171 Limit Level (µg/m3) - 260

Date	Sampling	Weather	Filter	Filter Weigh	nt, g	Elapse Time	e, hr	Sampling	Flo	w Rate, m³/ı	min	Total	TSP Level,
	Time	Condition	paper no.	Initial	Final	Initial	Final	Time, hr	Initial, Q <sub>si</sub>	Final, Q <sub>sf</sub>	Average	Volume, m <sup>3</sup>	μg/m³
28-Mar-14	8:00	Rainy	008158	2.8236	2.9319	1438.86	1462.86	24.00	1.36	1.36	1.36	1965	55
3-Apr-14	8:00	Rainy	008169	2.8299	2.9228	1492.86	1516.86	24.00	1.40	1.40	1.40	2017	46
10-Apr-14	14:30	Rainy	008358	2.8574	2.9504	1524.84	1548.84	24.00	1.26	1.26	1.26	1809	51
15-Apr-14	8:00	Fine	008264	2.8364	2.9402	1523.84	1547.84	24.00	1.33	1.33	1.33	1916	54
21-Apr-14	8:00	Rainy	008440	2.8591	3.0428	1550.84	1574.84	24.00	1.37	1.36	1.37	1966	93

Remarks: Due to electricity interruption, the 24hr TSP monitoring was rescheduled from 9 April 2014 to 10 April 2014 Report on 1-hour TSP monitoring Action Level (µg/m3) - 311.3

Limit Level (µg/m3) - 500

Date	Sampling	Weather	Filter	Filter Weigh	nt, g	Elapse Time	e, hr	Sampling	Flo	w Rate, m³/ı	min	Total	TSP Level,
	Time	Condition	paper no.	Initial	Final	Initial	Final	Time, hr	Initial, Q <sub>si</sub>	Final, Q <sub>sf</sub>	Average	Volume, m <sup>3</sup>	μ <b>g</b> /m³
29-Mar-14	13:27	Rainy	008308	2.8245	2.8286	1462.86	1463.86	1.00	1.36	1.36	1.36	82	50
29-Mar-14	14:46	Rainy	008170	2.8198	2.8281	1463.86	1464.86	1.00	1.36	1.36	1.36	82	101
29-Mar-14	15:53	Rainy	008161	2.8317	2.8458	1464.86	1465.86	1.00	1.36	1.36	1.36	82	172
4-Apr-14	8:05	Cloudy	008322	2.8618	2.8700	1516.86	1517.86	1.00	1.40	1.40	1.40	84	98
4-Apr-14	9:10	Cloudy	008324	2.8525	2.8619	1517.86	1518.86	1.00	1.40	1.40	1.40	84	112
4-Apr-14	10:30	Cloudy	008325	2.8521	2.8602	1518.86	1519.86	1.00	1.40	1.40	1.40	84	96
10-Apr-14	9:05	Rainy	008353	2.8562	2.8588	1520.84	1521.84	1.00	1.30	1.30	1.30	78	33
10-Apr-14	10:10	Rainy	008356	2.8403	2.8440	1521.84	1522.84	1.00	1.33	1.33	1.33	80	46
10-Apr-14	13:00	Rainy	008357	2.8438	2.8469	1522.84	1523.84	1.00	1.37	1.37	1.37	82	38
16-Apr-14	9:30	Fine	008619	2.8301	2.8415	1547.84	1548.84	1.00	1.37	1.37	1.37	82	139
16-Apr-14	10:33	Fine	008437	2.8560	2.8672	1548.84	1549.84	1.00	1.37	1.37	1.37	82	137
16-Apr-14	13:00	Fine	008439	2.8406	2.8530	1549.84	1550.84	1.00	1.37	1.37	1.37	82	151
22-Apr-14	9:20	Rainy	008239	2.8411	2.8590	1574.84	1575.84	1.00	1.37	1.37	1.37	82	217
22-Apr-14	11:00	Rainy	008474	2.8548	2.8657	1575.84	1576.84	1.00	1.37	1.37	1.37	82	132
22-Apr-14	14:00	Rainy	008241	2.8334	2.8483	1576.84	1577.84	1.00	1.37	1.37	1.37	82	181



Location: CMA4a - SPCA

Report on 24-hour TSP monitoring Action Level (µg/m3) - 171.2 Limit Level (µg/m3) - 260

Date	Sampling	Weather	Filter	Filter Weigh	nt, g	Elapse Time	e, hr	Sampling	Flo	w Rate, m³/ı	min	Total	TSP Level,
	Time	Condition	paper no.	Initial	Final	Initial	Final	Time, hr	Initial, Q <sub>si</sub>	Final, Q <sub>sf</sub>	Average	Volume, m <sup>3</sup>	μg/m³
28-Mar-14	8:00	Rainy	008157	2.8290	3.0378	18240.01	18264.01	24.00	1.33	1.33	1.33	1916	109
3-Apr-14	8:00	Rainy	008162	2.8301	2.9537	18294.00	18318.00	24.00	1.30	1.30	1.30	1867	66
9-Apr-14	8:00	Rainy	008359	2.8485	2.9631	18323.99	18347.99	24.00	1.26	1.26	1.26	1810	63
15-Apr-14	8:00	Fine	008423	2.8504	2.9509	18347.99	18371.99	24.00	1.29	1.29	1.29	1864	54
22-Apr-14	15:03	Rainy	008396	2.8577	3.0468	18402.00	18426.00	24.00	1.29	1.29	1.29	1860	102

Remarks: Due to electricity interruption, the 24hr TSP monitoring was rescheduled from 21 April 2014 to 22 April 2014

Report on 1-hour TSP monitoring Action Level ( $\mu$ g/m3) - 312.5 Limit Level ( $\mu$ g/m3) - 500

Date	Sampling	Weather	Filter	Filter Weigh	nt, g	Elapse Time	e, hr	Sampling	Flo	w Rate, m <sup>3</sup> /i	min	Total	TSP Level,
	Time	Condition	paper no.	Initial	Final	Initial	Final	Time, hr	Initial, Q <sub>si</sub>	Final, Q <sub>sf</sub>	Average	Volume, m <sup>3</sup>	μg/m³
29-Mar-14	8:43	Rainy	008307	2.8361	2.8464	18264.01	18265.01	1.00	1.29	1.29	1.29	78	133
29-Mar-14	9:51	Rainy	008167	2.8286	2.8369	18265.01	18266.01	1.00	1.29	1.29	1.29	78	107
29-Mar-14	10:56	Rainy	008168	2.8393	2.8469	18266.01	18267.01	1.00	1.29	1.29	1.29	78	98
4-Apr-14	8:30	Cloudy	008321	2.8580	2.8635	18318.00	18319.00	1.00	1.30	1.30	1.30	78	71
4-Apr-14	9:36	Cloudy	008323	2.8502	2.8589	18319.00	18320.00	1.00	1.30	1.30	1.30	78	112
4-Apr-14	10:40	Cloudy	008434	2.8470	2.8497	18320.00	18321.00	1.00	1.30	1.30	1.30	78	35
10-Apr-14	8:50	Rainy	008352	2.8478	2.8495	18320.99	18321.99	1.00	1.29	1.29	1.29	78	22
10-Apr-14	9:52	Rainy	008354	2.8549	2.8587	18321.99	18322.99	1.00	1.29	1.29	1.29	78	49
10-Apr-14	10:55	Rainy	008355	2.8299	2.8334	18322.99	18323.99	1.00	1.29	1.29	1.29	78	45
16-Apr-14	9:40	Fine	008618	2.8333	2.8412	18371.99	18372.99	1.00	1.29	1.29	1.29	78	102
16-Apr-14	10:50	Fine	008436	2.8535	2.8587	18372.99	18373.99	1.00	1.29	1.29	1.29	78	67
16-Apr-14	13:00	Fine	008438	2.8483	2.8542	18373.99	18374.99	1.00	1.29	1.29	1.29	78	76
22-Apr-14	9:00	Rainy	008238	2.8410	2.8474	18399.00	18400.00	1.00	1.29	1.29	1.29	77	83
22-Apr-14	10:45	Rainy	008240	2.8308	2.8371	18400.00	18401.00	1.00	1.29	1.29	1.29	77	81
22-Apr-14	13:50	Rainy	008243	2.8359	2.8431	18401.00	18402.00	1.00	1.29	1.29	1.29	77	93



Location: CMA5a - Children Garden opposite to Pedestrian Plaza

Report on 24-hour TSP monitoring Action Level (µg/m3) - 181 Limit Level (µg/m3) - 260

Date	Sampling	Weather	Filter	Filter Weigh	nt, g	Elapse Time	e, hr	Sampling	Flo	w Rate, m <sup>3</sup> /	min	Total	TSP Level,
	Time	Condition	paper no.	Initial	Final	Initial	Final	Time, hr	Initial, Q <sub>si</sub>	Final, Q <sub>sf</sub>	Average	Volume, m <sup>3</sup>	μg/m³
28-Mar-14	8:00	Rainy	008309	2.8404	2.9258	19244.18	19268.18	24.00	1.34	1.34	1.34	1928	44
3-Apr-14	8:00	Rainy	008139	2.8127	2.9205	19298.21	19322.21	24.00	1.38	1.38	1.38	1983	54
9-Apr-14	8:00	Rainy	008452	2.8508	2.9472	19325.20	19349.20	24.00	1.37	1.37	1.37	1980	49
15-Apr-14	8:00	Fine	008443	2.8532	3.1123	19352.19	19376.19	24.00	1.38	1.37	1.37	1980	131
21-Apr-14	8:00	Rainy	008794	2.8505	3.0426	19379.20	19403.20	24.00	1.34	1.34	1.34	1925	100

 $\begin{array}{ccc} \text{Report on 1-hour TSP monitoring} \\ \text{Action Level } (\mu\text{g/m3}) - & 332 \\ \text{Limit Level } (\mu\text{g/m3}) - & 500 \\ \end{array}$ 

Date	Sampling	Weather	Filter	Filter Weigh	nt, g	Elapse Tim	e, hr	Sampling	Flo	w Rate, m³/ı	min	Total	TSP Level,
	Time	Condition	paper no.	Initial	Final	Initial	Final	Time, hr	Initial, Q <sub>si</sub>	Final, Q <sub>sf</sub>	Average	Volume, m <sup>3</sup>	μg/m³
29-Mar-14	8:23	Rainy	008306	2.8381	2.8436	19268.18	19269.18	1.00	1.34	1.34	1.34	80	68
29-Mar-14	9:28	Rainy	008135	2.8178	2.8253	19269.18	19270.18	1.00	1.34	1.34	1.34	80	93
29-Mar-14	10:45	Rainy	008147	2.8087	2.8284	19270.18	19271.18	1.00	1.34	1.34	1.34	80	245
4-Apr-14	8:24	Cloudy	008558	2.8398	2.8475	19322.20	19323.20	1.00	1.38	1.38	1.38	83	93
4-Apr-14	9:30	Cloudy	008450	2.8528	2.8620	19323.20	19324.20	1.00	1.31	1.31	1.31	78	117
4-Apr-14	10:35	Cloudy	008451	2.8505	2.8607	19324.20	19325.20	1.00	1.31	1.31	1.31	78	130
10-Apr-14	8:40	Rainy	008815	2.8569	2.8580	19349.20	19350.20	1.00	1.37	1.37	1.37	82	13
10-Apr-14	9:45	Rainy	008441	2.8556	2.8564	19350.20	19351.20	1.00	1.37	1.37	1.37	82	10
10-Apr-14	10:55	Rainy	008442	2.8687	2.8696	19351.20	19352.20	1.00	1.37	1.37	1.37	82	11
16-Apr-14	9:55	Fine	008228	2.8372	2.8480	19376.20	19377.20	1.00	1.37	1.37	1.37	82	131
16-Apr-14	13:00	Fine	008227	2.8361	2.8471	19377.20	19378.20	1.00	1.37	1.37	1.37	82	133
16-Apr-14	14:25	Fine	008798	2.8558	2.8646	19378.20	19379.20	1.00	1.37	1.37	1.37	82	107
22-Apr-14	8:25	Rainy	008223	2.8282	2.8430	19403.20	19404.20	1.00	1.37	1.37	1.37	82	180
22-Apr-14	9:37	Rainy	008881	2.8604	2.8738	19404.20	19405.20	1.00	1.37	1.37	1.37	82	163
22-Apr-14	10:49	Rainy	008878	2.8634	2.8804	19405.20	19406.20	1.00	1.37	1.37	1.37	82	207



Location: CMA6a - WD2 PRE Office

 $\begin{array}{ccc} \text{Report on 24-hour TSP monitoring} \\ \text{Action Level -} & 187.3 & \mu\text{g/m3} \\ \text{Limit Level -} & 260 & \mu\text{g/m3} \end{array}$ 

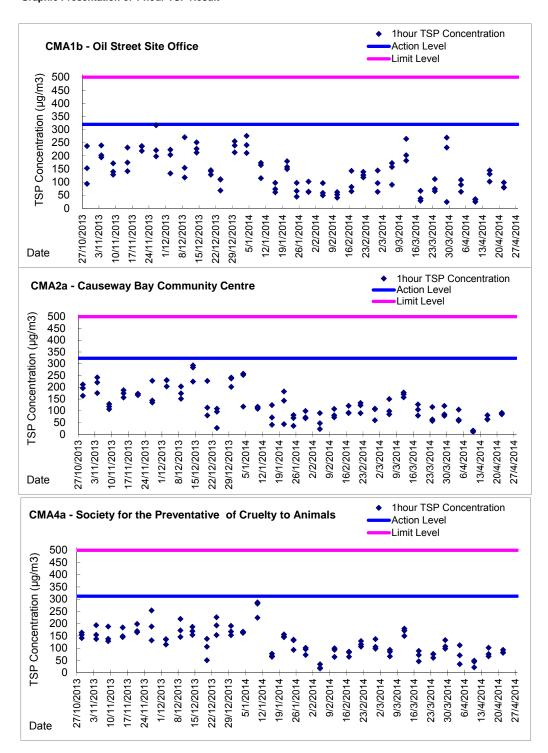
Date	Sampling	Weather	Filter	Filter Weigh	nt, g	Elapse Time	e, hr	Sampling	Flo	w Rate, m³/ı	min	Total	TSP Level,
	Time	Condition	paper no.	Initial	Final	Initial	Final	Time, hr	Initial, Q <sub>si</sub>	Final, Q <sub>sf</sub>	Average	Volume, m <sup>3</sup>	μg/m³
28-Mar-14	8:00	Rainy	008294	2.8457	2.9885	17599.57	17623.57	24.00	1.30	1.30	1.30	1878	76
3-Apr-14	8:00	Rainy	008141	2.8173	2.9153	17650.57	17674.57	24.00	1.31	1.31	1.31	1882	52
9-Apr-14	8:00	Rainy	008317	2.8666	2.9681	17677.56	17701.56	24.00	1.34	1.34	1.34	1930	53
15-Apr-14	8:00	Fine	008449	2.8625	3.0656	17704.56	17728.56	24.00	1.32	1.32	1.32	1905	107
21-Apr-14	8:00	Rainy	008394	2.8534	2.9761	17731.57	17755.57	24.00	1.30	1.30	1.30	1875	65

Report on 1-hour TSP monitoring Action Level - 300.1  $\mu$  g/m³ Limit Level - 500  $\mu$  g/m3

Date	Sampling	Weather	Filter	Filter Weigh	nt, g	Elapse Time	e, hr	Sampling	Flo	w Rate, m³/	min	Total	TSP Level,
	Time	Condition	paper no.	Initial	Final	Initial	Final	Time, hr	Initial, Q <sub>si</sub>	Final, Q <sub>sf</sub>	Average	Volume, m <sup>3</sup>	μg/m³
29-Mar-14	8:30	Rainy	008159	2.8200	2.8284	17596.57	17597.57	1.00	1.34	1.34	1.34	80	105
29-Mar-14	9:43	Rainy	008313	2.8375	2.8417	17597.57	17598.57	1.00	1.34	1.34	1.34	80	52
29-Mar-14	10:53	Rainy	008136	2.8129	2.8178	17598.57	17599.57	1.00	1.34	1.34	1.34	80	61
4-Apr-14	8:42	Cloudy	008556	2.8462	2.8574	17674.57	17675.57	1.00	1.34	1.34	1.34	80	139
4-Apr-14	9:46	Cloudy	008316	2.8679	2.8805	17675.57	17676.57	1.00	1.34	1.34	1.34	80	157
4-Apr-14	10:50	Cloudy	008315	2.8694	2.8803	17676.57	17677.57	1.00	1.34	1.34	1.34	80	135
10-Apr-14	8:58	Rainy	008817	2.8445	2.8458	17701.56	17702.56	1.00	1.30	1.30	1.30	78	17
10-Apr-14	10:16	Rainy	008447	2.8359	2.8368	17702.56	17703.56	1.00	1.30	1.30	1.30	78	12
10-Apr-14	13:00	Rainy	008448	2.8324	2.8339	17703.56	17704.56	1.00	1.30	1.30	1.30	78	19
16-Apr-14	9:46	Fine	008229	2.8312	2.8406	17728.57	17729.57	1.00	1.34	1.34	1.34	80	117
16-Apr-14	13:06	Fine	008403	2.8402	2.8520	17729.57	17730.57	1.00	1.34	1.34	1.34	80	147
16-Apr-14	14:50	Fine	008797	2.8735	2.8828	17730.57	17731.57	1.00	1.30	1.30	1.30	78	119
22-Apr-14	8:42	Rainy	008225	2.8383	2.8462	17755.57	17756.57	1.00	1.34	1.34	1.34	80	99
22-Apr-14	9:49	Rainy	008883	2.8588	2.8660	17756.57	17757.57	1.00	1.34	1.34	1.34	80	90
22-Apr-14	10:53	Rainy	008880	2.8659	2.8788	17757.57	17758.57	1.00	1.34	1.34	1.34	80	161

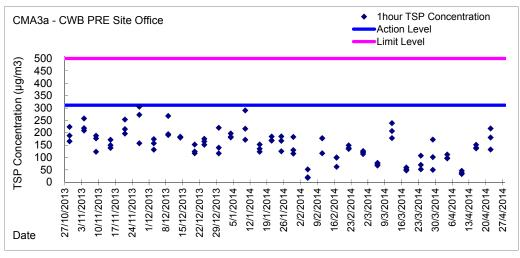


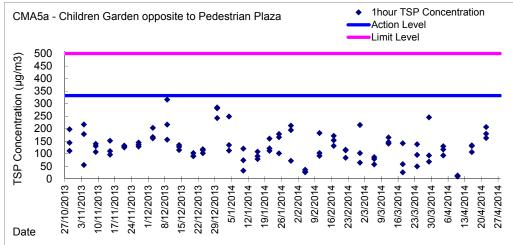
**Graphic Presentation of 1 hour TSP Result** 

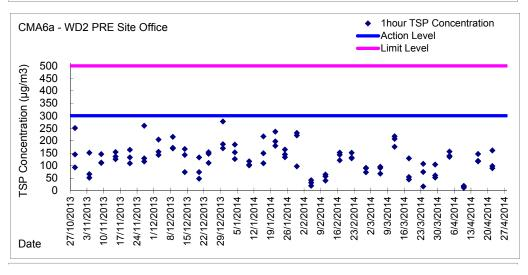




#### **Graphic Presentation of 1 hour TSP Result**

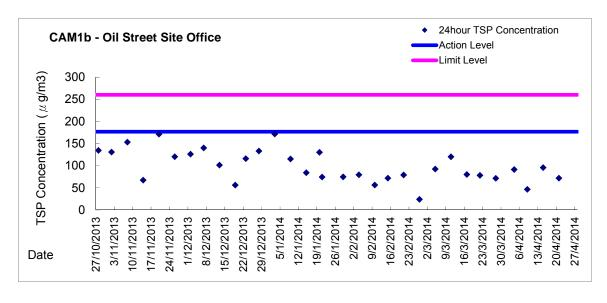


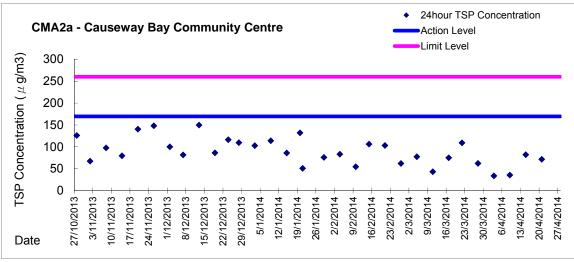


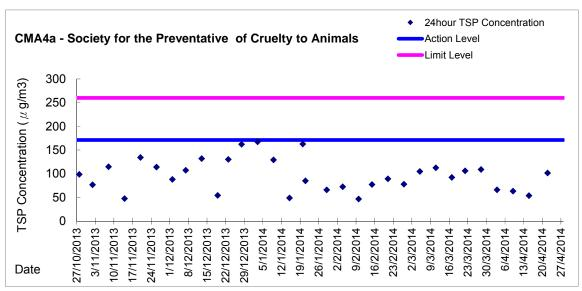




**Graphic Presentation of 24 hour TSP Result** 

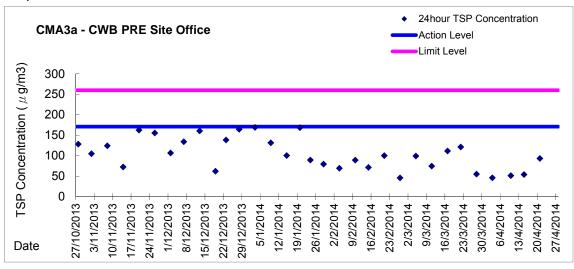


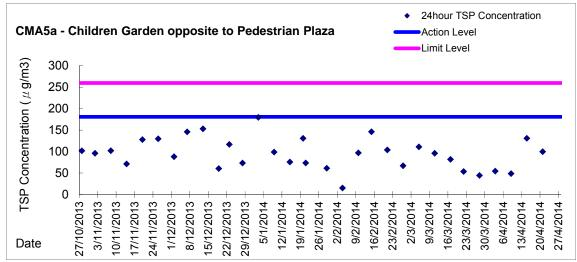


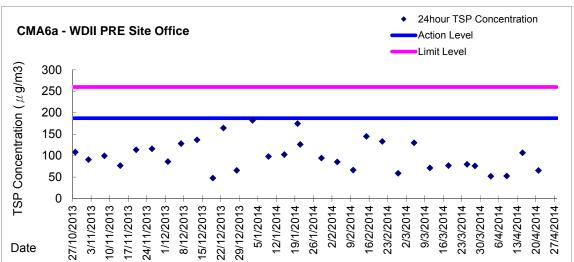




**Graphic Presentation of 24 hour TSP Result** 







#### Appendix 5.4

Water Quality Monitoring Results and Graphical Presentations



### Water Monitoring Result at WSD9 - Tai Wan Mid-Flood Tide

Date	Time	Weater	Samplin	g Depth	Wat	er Temp	erature		рН			Salinit	ty	D	O Satur	ation		DO			Turbid			led Solids
		Condition	r	n	Va	lue °C	Average	Va	lue -	Average	Va	ppt lue	Average	Va	lue %	Average	Va	mg/L lue	Average	Va	NTL lue	Average	Value mo	g/L Average
	17:35		Middle	3.5	20.60	20.60		8.09	8.09		32.51	32.51		87.0	87.4		6.46	6.49		4.24	4.30		2	
28/3/2014	17:37	Cloudy	Middle	3.5	20.70	20.70	20.65	8.10	8.10	8.10	32.52	32.52	32.52	87.9	87.7	87.5	6.52	6.50	6.49	4.30	4.30	4.29	4	3.00
24/2/2044	18:32	Claudy	Middle	2.5	20.10	20.10	20.40	8.10	8.10	0.40	33.40	33.39	22.20	70.0	69.9	70.0	5.22	5.21	5.00	3.29	3.31	2.25	7	6.00
31/3/2014	18:33	Cloudy	Middle	2.5	20.10	20.10	20.10	8.10	8.10	8.10	33.39	33.39	33.39	70.1	69.9	70.0	5.23	5.21	5.22	3.26	3.13	3.25	5	6.00
2/4/2014	19:25	Cloudy	Middle	2.0	20.80	20.80	20.80	7.84	7.84	7.85	32.85	32.91	32.87	67.0	67.7	67.8	5.15	5.10	5.10	4.09	4.10	4.07	4	4.00
2/4/2014	19:26	Cloudy	Middle	2.0	20.80	20.80	20.00	7.85	7.85	7.00	32.85	32.85	32.07	68.6	67.9	07.0	5.09	5.04	3.10	4.06	4.02	4.07	4	4.00
4/4/2014	19:35	Cloudy	Middle	2.0	20.40	20.40	20.40	7.78	7.78	7.79	34.33	34.32	34.29	64.8	67.4	66.5	5.00	5.08	5.10	3.28	3.30	3.26	2	3.00
4/4/2014	19:36	Oloudy	Middle	2.0	20.40	20.40	20.40	7.79	7.79	7.70	34.26	34.26	04.23	66.9	66.9	00.0	5.15	5.15	0.10	3.26	3.21	0.20	4	0.00
7/4/2014	4:55	Cloudy	Middle	2.5	21.00	21.00	21.00	7.95	7.95	7.95	34.38	34.38	34.39	77.4	77.9	76.4	6.02	6.00	5.89	1.04	1.03	1.06	5	4.50
	4:56	,	Middle	2.5	21.00	21.00		7.95	7.95		34.40	34.40		75.3	74.9		5.74	5.79		1.10	1.07		4	
9/4/2014	7:30	Fine	Middle	3.0	20.00	20.00	20.00	8.28	8.28	8.28	32.01	32.01	32.01	59.0	59.1	59.1	4.44	4.45	4.45	3.38	3.33	3.33	3	3.00
	7:32		Middle	3.0	20.00	20.00		8.28	8.28		32.01	32.01		59.1	59.0		4.45	4.44	-	3.31	3.31		3	
11/4/2014	17:25	Fine	Middle	2.5	21.60	21.60	21.75	8.24	8.24	8.25	32.57	32.57	32.58	85.9	86.5	86.0	6.21	6.29	6.24	2.87	2.90	2.88	2	2.00
	17:27		Middle	2.5	21.90	21.90		8.26	8.26		32.59	32.59		86.1	85.6		6.25	6.21		2.90	2.86		2	
14/4/2014	18:25	Cloudy	Middle	3.0	21.10	21.10	21.15	8.36	8.36	8.35	32.36	32.36	32.37	83.0	83.0	83.0	6.10	6.10	6.11	6.11	6.09	6.08	4	4.00
	18:27		Middle	3.0	21.20	21.20		8.33	8.33		32.37	32.37		82.9	83.2		6.10	6.12		6.06	6.05		4	
16/4/2014	18:22	Cloudy	Middle	2.5	23.00	23.20	23.13	7.99	7.99	7.99	32.40	32.40	32.40	79.8	79.9	79.9	5.67	5.68	5.68	3.90	3.24	3.43	7	7.00
	18:23		Middle	2.5	23.20	23.10		7.99	7.99		32.40	32.40		80.0	80.0		5.69	5.69		3.26	3.30		7	
18/4/2014	21:30	Fine	Middle	2.5	23.90	23.90	23.95	8.27	8.27	8.28	31.69	31.69	31.69	84.6	84.2	84.2	5.94	5.91	5.91	1.85	1.83	1.84	5	4.50
	21:31		Middle	2.5	24.00	24.00		8.28	8.28		31.69	31.69		84.0	84.1		5.90	5.90		1.86	1.80		4	
22/4/2014	9:30	Fine	Middle	2.5	23.30	23.30	23.40	7.83	7.83	7.83	35.57	35.57	35.60	80.8	80.6	80.4	5.59	5.59	5.57	3.18	3.20	3.24	4	4.50
	9:32		Middle	2.5	23.50	23.50		7.83	7.83		35.62	35.62		80.3	79.7		5.56	5.52		3.29	3.29		5	
24/4/2014	11:15	Fine	Middle	2.5	22.40	22.40	22.40	8.16	8.16	8.15	35.94	35.94	35.95	83.3	85.9	85.5	5.87	6.06	6.03	2.06	2.04	2.02	5	5.00
	11:17		Middle	2.5	22.40	22.40		8.13	8.13		35.95	35.95		86.5	86.4		6.10	6.09		2.00	1.99		5	<del>                                     </del>
26/4/2014	18:34	Cloudy	Middle	3.5	22.90	22.90	22.90	8.27	8.27	8.27	35.78	35.78	35.79	76.1	75.5	76.0	5.31	5.28	5.31	3.03	3.06	3.07	5	4.00
	18:36		Middle	3.5	22.90	22.90		8.27	8.27		35.80	35.80		76.4	76.1		5.33	5.31		3.08	3.11		3	

Remarks:

Single underline denotes exceedance over Action Level.

Double underline denotes exceedance over Limit Level.



#### Water Monitoring Result at WSD17 - Quarry Bay Mid-Flood Tide

Date	Time	Weater Condition	Samplin	g Depth	Wat	er Temp	erature		рН			Salinit	ty	D	O Satura	ation		DO ma/L			Turbid			ded Solids
		Condition	n	n	Va	lue	Average	Va	lue	Average	Va	llue	Average	Va		Average	Va	lue	Average	Va	ilue	Average		Average
00/0/00/	15:45		Middle	2.5	19.30	19.30		8.04	8.04		32.70	32.70		88.6	88.5	Ŭ	6.72	6.70		6.91	6.85		4	
28/3/2014	15:47	Cloudy	Middle	2.5	19.30	19.30	19.30	8.04	8.04	8.04	32.67	32.67	32.69	88.2	88.0	88.3	6.66	6.65	6.68	6.77	6.61	6.79	5	4.50
31/3/2014	20:10	Cloudy	Middle	3.5	20.80	20.80	20.85	8.05	8.05	8.05	32.21	32.78	32.84	68.6	69.0	69.5	4.95	5.06	5.07	4.21	4.11	4.14	9	8.50
31/3/2014	20:11	Cloudy	Middle	3.5	20.90	20.90	20.03	8.05	8.05	0.00	33.19	33.19	32.04	70.2	70.0	09.5	5.13	5.15	3.07	4.16	4.06	4.14	8	0.30
2/4/2014	20:30	Cloudy	Middle	3.5	20.60	20.60	20.65	7.97	7.97	7.98	34.13	34.13	34.59	68.2	68.0	67.7	5.00	4.97	4.95	5.56	5.59	5.53	4	4.50
	20:31	5.000,	Middle	3.5	20.70	20.70		7.99	7.99		35.04	35.04		67.4	67.2		4.92	4.92		5.50	5.48		5	
4/4/2014	20:30	Cloudy	Middle	3.0	20.10	20.10	20.10	7.93	7.93	7.93	34.57	34.57	34.72	68.9	68.9	69.1	5.18	5.18	5.19	6.32	6.23	6.26	6	5.50
	20:31	Í	Middle	3.0	20.10	20.10		7.93	7.93		34.86	34.86		69.4	69.0		5.19	5.19		6.29	6.20		5	
7/4/2014	7:00	Cloudy	Middle	3.5	21.00	21.00	21.00	8.18	8.18	8.18	34.56	34.56	34.43	70.4	72.6	72.4	5.13	5.29	5.28	2.44	2.77	2.38	3	4.00
	7:01		Middle	3.5	21.00	21.00		8.18	8.18		34.30	34.30		73.8	72.8		5.39	5.31		2.25	2.07		5	
9/4/2014	8:55	Fine	Middle	3.0	20.40	20.40	20.60	8.32	8.32	8.33	32.58	32.58	32.58	88.0	88.5	87.6	6.51	6.54	6.48	4.30	4.30	4.31	2	2.50
	8:57		Middle	3.0	20.80	20.80		8.34	8.34		32.58	32.58		87.5	86.3		6.47	6.38		4.31	4.31		3	
11/4/2014	15:00	Fine	Middle	2.5	22.00	22.00	22.05	8.19	8.19	8.21	32.51	32.51	32.50	87.7	86.8	86.7	6.34	6.28	6.27	2.61	2.60	2.60	4	4.00
	15:02		Middle	2.5	22.10	22.10		8.23	8.23		32.49	32.49		86.0	86.1		6.22	6.22		2.59	2.59		4	<del>                                     </del>
14/4/2014	15:05	Cloudy	Middle	3.0	21.40	21.40	21.45	8.22	8.22	8.24	32.50	32.50	32.50	83.9	84.2	83.8	6.13	6.16	6.12	3.31	3.40	3.31	6	6.00
	15:07		Middle Middle	3.0	21.50	21.50		8.26 8.25	8.26		32.49	32.49		83.6 83.2	83.4		6.11 5.90	6.09		3.23 4.89	3.29 4.96		8	$\vdash$
16/4/2014	19:42	Cloudy	Middle	3.5	23.00	23.00	23.00	8.27	8.27	8.26	33.00	33.00	33.00	85.1	84.9	84.5	6.03	6.02	5.99	4.41	4.44	4.68	6	7.00
	18:40		Middle	3.0	24.50	24.50		8.28	8.28		31.70	31.70		73.1	73.5		5.08	5.11		2.37	2.43		4	
18/4/2014	18:41	Fine	Middle	3.0	24.60	24.60	24.55	8.28	8.28	8.28	31.70	31.70	31.70	73.9	73.6	73.5	5.14	5.12	5.11	2.41	2.34	2.39	5	4.50
	10:35		Middle	2.5	23.20	23.20		8.16	8.16		35.34	35.34		89.5	88.3		6.22	6.14		1.79	1.79		5	
22/4/2014	10:37	Fine	Middle	2.5	23.30	23.30	23.25	8.16	8.16	8.16	35.50	35.50	35.42	88.0	87.3	88.3	6.11	6.01	6.12	1.78	1.79	1.79	5	5.00
	15:15		Middle	3.0	22.50	22.50		8.24	8.24		35.96	35.96		85.4	85.3		6.00	6.00		2.41	2.42		4	
24/4/2014	15:17	Fine	Middle	3.0	22.50	22.50	22.50	8.26	8.26	8.25	35.96	35.96	35.96	85.4	82.8	84.7	6.01	5.28	5.82	2.40	2.31	2.39	4	4.00
	16:41		Middle	3.0	22.80	22.80		8.18	8.18		36.01	36.01		81.1	82.4	a	5.66	5.76		5.94	5.81		8	
26/4/2014	16:43	Cloudy	Middle	3.0	22.90	22.90	22.85	8.18	8.18	8.18	36.00	36.00	36.01	81.8	80.0	81.3	5.71	5.57	5.68	5.60	5.59	5.74	8	8.00

Remarks:

Single underline denotes exceedance over Action Level.

Double underline denotes exceedance over Limit Level.



#### Water Monitoring Result at C7 - Windsor House Mid-Flood Tide

Date	Time	Weater Condition		ng Depth	Wa	ter Temp	erature		pH -			Salini	ty	С	OO Satur	ation		DO ma/L			Turbid NTU	ity	Suspend	led Solids
			r	m	Va	lue	Average	Va	llue	Average	Va	lue	Average	Va	lue	Average	Va	lue	Average	Va	alue	Average	Value	Average
28/3/2014	15:12	Cloudy	Middle	1.5	20.70	20.70	20.75	8.02	8.02	8.02	31.69	31.69	31.69	60.7	60.6	60.8	4.32	4.50	4.47	3.12	3.12	3.12	2	2.50
20/0/2014	15:14	Oloudy	Middle	1.5	20.80	20.80	20.70	8.01	8.01	0.02	31.69	31.69	01.00	60.8	61.0	00.0	4.52	4.53	7.77	3.12	3.12	0.12	3	2.00
31/3/2014	19:25	Cloudy	Middle	1.5	20.00	20.00	20.05	8.09	8.09	8.09	30.17	30.16	30.60	51.9	52.6	52.6	3.95	4.00	4.00	2.16	1.97	1.99	3	3.00
31/3/2014	19:26	Oloudy	Middle	1.5	20.10	20.10	20.03	8.08	8.08	0.09	31.03	31.03	30.00	53.0	53.0	32.0	4.03	4.03	4.00	1.93	1.90	1.55	3	3.00
2/4/2014	20:05	Cloudy	Middle	1.5	20.60	20.70	20.68	8.04	8.04	8.04	34.16	34.16	34.18	53.2	53.0	51.8	4.48	4.47	4.36	1.39	1.41	1.57	<2	<2
2/4/2014	20:06	Oloudy	Middle	1.5	20.70	20.70	20.00	8.04	8.04	0.04	34.20	34.20	34.10	50.4	50.6	31.0	4.24	4.25	4.50	1.82	1.66	1.07	<2	12
4/4/2014	20:00	Cloudy	Middle	1.0	20.30	20.30	20.30	7.71	7.71	7.71	32.56	32.49	32.58	53.2	54.2	54.0	4.38	4.42	4.49	1.73	1.81	1.77	<2	<2
41412014	20:01	Oloudy	Middle	1.0	20.30	20.30	20.00	7.71	7.72	7.71	32.63	32.63	02.00	54.5	54.1	04.0	4.63	4.53	4.40	1.79	1.76	1.77	<2	
7/4/2014	6:31	Cloudy	Middle	1.5	20.80	20.80	20.80	8.15	8.15	8.13	33.40	33.40	33.24	47.5	47.8	47.6	3.60	3.61	3.60	1.14	1.06	1.12	<2	<2
77.02011	6:32	oloudy	Middle	1.5	20.80	20.80	20.00	8.11	8.11	0.10	33.08	33.08	00.2	47.6	47.4		3.60	3.58	0.00	1.12	1.16	2	<2	
9/4/2014	10:42	Fine	Middle	1.5	20.90	20.90	20.95	8.18	8.18	8.18	31.30	31.30	31.30	57.4	57.4	57.6	4.27	4.26	4.28	1.97	1.96	1.95	2	2.50
0, 1,2011	10:44		Middle	1.5	21.00	21.00	20.00	8.18	8.18	5.10	31.30	31.30	01.00	57.7	57.8	01.0	4.29	4.29	1.20	1.95	1.91	1.00	3	2.00
11/4/2014	14:37	Fine	Middle	1.5	22.10	22.10	22.10	8.15	8.15	8.15	31.56	31.56	31.56	62.1	62.0	62.1	4.51	4.50	4.51	1.79	1.79	1.79	2	2.50
	14:39		Middle	1.5	22.10	22.10		8.14	8.14		31.55	31.55		62.0	62.4		4.50	4.53		1.79	1.78		3	
14/4/2014	16:47	Cloudy	Middle	1.5	21.90	21.90	21.95	8.22	8.22	8.21	30.81	30.81	30.81	62.8	62.9	63.2	4.59	4.61	4.63	2.22	2.20	2.19	4	3.50
	16:49	,	Middle	1.5	22.00	22.00		8.20	8.20		30.81	30.81		63.2	63.7		4.63	4.67		2.17	2.16		3	
16/4/2014	19:12	Cloudy	Middle	1.5	23.10	23.10	23.10	8.30	8.30	8.29	31.88	31.88	31.88	61.6	62.8	62.2	4.38	4.48	4.43	1.04	1.08	1.09	3	3.00
	19:13	,	Middle	1.5	23.10	23.10		8.28	8.28		31.88	31.88		62.6	61.8		4.46	4.38		1.14	1.11		3	
18/4/2014	19:32	Fine	Middle	1.0	24.10	24.10	24.15	7.79	7.80	7.81	30.38	30.38	30.38	56.4	56.6	56.8	3.98	3.99	4.00	1.02	1.05	1.05	3	3.00
	19:33		Middle	1.0	24.20	24.20		7.82	7.82		30.38	30.38		57.2	57.0		4.03	4.01		1.04	1.08		3	
22/4/2014	12:27	Fine	Middle	1.5	23.30	23.30	23.35	8.03	8.03	8.03	34.68	34.68	34.68	59.0	58.5	58.8	4.12	4.08	4.11	1.34	1.34	1.35	3	3.00
	12:29		Middle	1.5	23.40	23.40		8.02	8.02		34.69	34.68		58.7	59.0		4.10	4.12		1.35	1.37		3	
24/4/2014	14:52	Fine	Middle	1.5	22.70	22.70	22.75	8.15	8.15	8.15	34.95	34.95	34.95	61.9	62.3	61.3	4.36	4.40	4.33	2.62	2.62	2.62	5	4.50
	14:54		Middle	1.5	22.80	22.80		8.14	8.14		34.94	34.94		61.0	60.1		4.30	4.24		2.61	2.61		4	
26/4/2014	16:11	Cloudy	Middle	1.5	22.90	22.90	22.90	8.13	8.13	8.13	35.13	35.13	35.14	58.5	57.6	57.9	4.10	4.04	4.06	2.91	2.91	2.91	5	6.00
	16:13	,	Middle	1.5	22.90	22.90		8.13	8.13		35.14	35.14		58.3	57.2		4.09	4.01		2.92	2.91		7	

Remarks:

Single underline denotes exceedance over Action Level.

Double underline denotes exceedance over Limit Level.



### Water Monitoring Result at C1 - HKCEC Extension Mid-Flood Tide

Date	Time	Weater	Samplin	g Depth	Wat	er Temp	perature		рН			Salinit	ty	D	O Satur	ation		DO			Turbid			led Solids
		Condition	r	n	Va	lue °C	Average	Va	lue -	Average	Va	ppt ilue	Average	Va	lue	Average	Va	mg/L lue	Average	Va	NTL lue	Average	Value	g/L Average
	15:56		Middle	2.5	19.10	19.10		8.16	8.16		33.09	33.09		70.1	70.6		5.32	5.36		4.16	4.22		4	
28/3/2014	15:58	Cloudy	Middle	2.5	19.20	19.20	19.15	8.15	8.15	8.16	33.07	33.07	33.08	70.7	70.1	70.4	5.37	5.32	5.34	4.24	4.45	4.27	5	4.50
31/3/2014	18:50	Cloudy	Middle	2.5	19.10	19.10	19.15	8.22	8.22	8.21	31.79	31.79	31.80	79.7	79.6	79.4	6.09	6.08	6.07	4.10	4.06	4.05	4	4.00
31/3/2014	18:52	Cloudy	Middle	2.5	19.20	19.20	19.15	8.20	8.20	0.21	31.80	31.80	31.00	79.2	79.1	79.4	6.06	6.06	6.07	4.02	4.01	4.05	4	4.00
2/4/2014	21:15	Cloudy	Middle	2.5	19.20	19.20	19.20	8.16	8.16	8.16	32.12	32.12	32.13	74.7	74.5	74.4	5.70	5.69	5.69	5.38	5.41	5.36	7	6.50
24/2014	21:17	Oloudy	Middle	2.5	19.20	19.20	10.20	8.16	8.16	0.10	32.14	32.14	02.10	74.4	74.1	74.4	5.69	5.67	0.00	5.35	5.31	0.00	6	0.50
4/4/2014	22:01	Cloudy	Middle	2.5	19.40	19.40	19.40	8.16	8.16	8.17	31.87	31.87	31.85	73.8	73.6	73.4	5.63	5.62	5.61	3.01	2.99	2.95	3	4.00
	22:03	oloddy	Middle	2.5	19.40	19.40	10.10	8.17	8.17	0.11	31.83	31.83	01.00	73.2	73.0		5.60	5.59	0.01	2.94	2.87	2.00	5	1.00
7/4/2014	10:00	Cloudy	Middle	3.0	19.30	19.30	19.30	8.20	8.20	8.20	33.25	33.25	33.25	84.2	86.6	85.7	6.36	6.51	6.45	1.96	1.96	1.96	5	5.00
-	10:02	,	Middle	3.0	19.30	19.30		8.20	8.20		33.25	33.25		86.7	85.4		6.52	6.41		1.95	1.95		5	
9/4/2014	9:52	Fine	Middle	2.5	20.10	20.10	20.20	8.29	8.29	8.28	33.11	33.11	33.10	71.2	73.5	72.4	5.31	5.48	5.39	2.11	2.11	2.11	3	3.00
	9:54		Middle	2.5	20.30	20.30		8.27	8.27		33.08	33.08		72.2	72.8		5.37	5.41		2.11	2.11		3	
11/4/2014	15:44	Fine	Middle	2.5	21.00	21.00	21.00	8.16	8.16	8.17	32.92	32.92	32.92	68.0	66.7	67.2	5.00	4.90	4.94	1.08	1.08	1.08	3	3.50
	15:46		Middle	2.5	21.00	21.00		8.17	8.17		32.91	32.91		66.8	67.4		4.91	4.96		1.09	1.07		4	
14/4/2014	16:41	Cloudy	Middle	2.5	21.20	21.30	21.23	8.21	8.21	8.22	32.17	32.17	32.19	77.9	77.6	79.1	5.73	5.71	5.82	2.10	2.00	2.02	3	4.00
	16:43		Middle	2.5	21.20	21.20		8.22	8.22		32.20	32.20		80.2	80.6		5.90	5.92		2.00	1.97		5	
16/4/2014	16:56	Cloudy	Middle	2.0	21.50	21.50	21.50	8.29	8.29	8.30	32.86	32.86	32.86	83.7	83.5	83.3	6.10	6.09	6.08	1.69	1.64	1.62	5	5.50
	16:58		Middle	2.0	21.50	21.50		8.31	8.31		32.85	32.85		83.1	82.8		6.07	6.05		1.58	1.55		6	
18/4/2014	18:54	Fine	Middle	2.0	22.70	22.70	22.75	8.31	8.31	8.31	32.24	32.24	32.23	79.1	78.8	78.7	5.65	5.63	5.63	1.30	1.28	1.28	3	3.00
	18:56		Middle	2.0	22.80	22.80		8.31	8.31		32.22	32.22		78.6	78.4		5.62	5.61		1.27	1.25		3	
22/4/2014	10:23	Fine	Middle	3.0	22.70	22.70	22.70	8.24	8.24	8.24	32.96	32.97	32.97	75.5	76.7	75.2	5.37	5.46	5.34	1.52	1.48	1.49	3	3.00
	10:25		Middle	3.0	22.70	22.70		8.24	8.24		32.97	32.96		73.2	75.4		5.21	5.31		1.50	1.46		3	
24/4/2014	13:58	Fine	Middle	3.0	22.20	22.20	22.20	8.25	8.26	8.26	33.38	33.39	33.39	77.8	79.5	78.6	5.56	5.72	5.64	1.69	1.69	1.69	5	5.50
	14:00		Middle	3.0	22.20	22.20		8.25	8.26		33.39	33.38		77.7	79.4		5.58	5.71		1.69	1.69		6	<del>                                     </del>
26/4/2014	15:25	Cloudy	Middle	2.5	22.60	22.60	22.55	8.30	8.26	8.29	33.43	33.43	33.43	62.7	69.2	66.6	4.48	4.96	4.76	4.26	4.27	4.27	6	5.00
	15:27		Middle	2.5	22.50	22.50		8.30	8.29		33.43	33.43		67.2	67.1		4.80	4.80		4.27	4.27		4	

Remarks:

Single underline denotes exceedance over Action Level.

Double underline denotes exceedance over Limit Level.



### Water Monitoring Result at P1 - HKCEC Phase I Mid-Flood Tide

Date	Time	Weater Condition	Samplin	g Depth	Wat	er Temp	erature		pН			Salinit	ty	D	O Satur	ation		DO mg/L			Turbid	7	_	ded Solids
		Condition	r	n	Va		Average	Va	lue -	Average	Va	ppt lue	Average	Va		Average	Va	lue	Average	Va		Average		Average
00/0/0044	16:27	Oleventer	Middle	2.5	19.40	19.40	10.15	8.12	8.12	0.40	33.18	33.18	00.44	74.2	74.1	74.0	5.60	5.60	5.50	2.81	2.80	0.70	5	4.50
28/3/2014	16:29	Cloudy	Middle	2.5	19.50	19.50	19.45	8.12	8.12	8.12	33.10	33.10	33.14	73.1	74.5	74.0	5.52	5.62	5.59	2.80	2.74	2.79	4	4.50
31/3/2014	19:40	Cloudy	Middle	2.5	19.20	19.20	19.25	8.16	8.16	8.16	31.98	31.98	31.97	75.0	74.8	74.5	5.72	5.71	5.69	3.41	3.38	3.38	4	4.50
31/3/2014	19:42	Cloudy	Middle	2.5	19.30	19.30	19.25	8.15	8.15	0.10	31.96	31.96	31.97	74.3	73.9	74.5	5.68	5.66	5.09	3.39	3.33	3.36	5	4.50
2/4/2014	20:27	Cloudy	Middle	2.5	19.50	19.50	19.55	8.14	8.14	8.14	31.67	31.67	31.68	73.9	73.7	73.6	5.62	5.61	5.61	2.54	2.54	2.50	4	3.50
214/2014	20:29	Cloudy	Middle	2.5	19.60	19.60	19.55	8.14	8.14	0.14	31.69	31.69	31.00	73.5	73.4	73.0	5.60	5.60	5.01	2.48	2.43	2.50	3	3.50
4/4/2014	21:16	Cloudy	Middle	2.5	19.90	19.90	19.90	8.12	8.12	8.13	31.57	31.57	31.59	74.6	74.3	74.2	5.64	5.62	5.62	2.11	2.07	2.05	3	3.00
41412014	21:18	Oloudy	Middle	2.5	19.90	19.90	10.50	8.13	8.13	0.10	31.61	31.61	01.00	74.1	73.9	74.2	5.61	5.60	0.02	2.02	1.98	2.00	3	0.00
7/4/2014	10:31	Cloudy	Middle	3.0	19.40	19.40	19.40	8.29	8.29	8.30	33.26	33.26	33.26	79.0	82.2	81.7	5.97	6.21	6.18	1.81	1.81	1.81	3	3.50
77.02011	10:32	oloddy	Middle	3.0	19.40	19.40	10.10	8.30	8.30	0.00	33.26	33.26	00.20	82.9	82.6	· · · · · · · · · · · · · · · · · · ·	6.29	6.24	0.10	1.81	1.81	1.01	4	0.00
9/4/2014	10:30	Fine	Middle	3.0	20.90	20.90	20.90	8.26	8.26	8.26	33.13	33.12	33.11	74.9	75.2	75.6	5.51	5.53	5.56	1.10	1.10	1.10	4	4.00
	10:32		Middle	3.0	20.90	20.90		8.25	8.25		33.10	33.10		75.7	76.7		5.57	5.64		1.10	1.11		4	
11/4/2014	16:16	Fine	Middle	3.0	21.50	21.50	21.50	8.23	8.23	8.23	33.03	33.03	33.02	75.0	75.6	75.5	5.46	5.51	5.50	0.69	0.73	0.72	3	2.50
	16:18		Middle	3.0	21.50	21.50		8.23	8.23		33.00	33.00		74.6	76.7		5.43	5.58		0.73	0.74		2	
14/4/2014	17:16	Cloudy	Middle	2.5	21.70	21.70	21.70	8.27	8.27	8.28	32.25	32.25	32.26	75.1	75.8	74.6	5.47	5.52	5.44	0.96	0.86	0.89	2	2.00
	17:18		Middle	2.5	21.70	21.70		8.28	8.28		32.27	32.27		74.0	73.5		5.39	5.36		0.86	0.89		2	
16/4/2014	17:38	Cloudy	Middle	2.0	21.70	21.70	21.70	8.35	8.35	8.35	32.86	32.86	32.87	86.7	86.4	86.3	6.30	6.28	6.28	1.17	1.13	1.13	3	3.00
	17:40		Middle	2.0	21.70	21.70		8.35	8.35		32.88	32.88		86.2	85.7		6.27	6.25		1.12	1.08		3	
18/4/2014	18:19	Fine	Middle	2.0	22.30	22.30	22.35	8.34	8.34	8.36	32.28	32.28	32.28	79.7	79.5	78.9	5.74	5.73	5.72	1.43	1.45	1.42	6	5.00
	18:21		Middle	2.0	22.40	22.40		8.38	8.38		32.27	32.27		77.2	79.1		5.71	5.71		1.42	1.36		4	
22/4/2014	10:58	Fine	Middle	3.0	23.10	23.10	23.10	8.25	8.25	8.25	32.88	32.88	32.88	76.9	78.3	78.0	5.45	5.54	5.51	0.96	0.98	0.97	3	3.50
	11:00		Middle	3.0	23.10	23.10		8.25	8.25		32.88	32.88		77.7	78.9		5.50	5.56		0.96	0.98		4	
24/4/2014	14:38	Fine	Middle	3.0	22.60	22.60	22.60	8.31	8.31	8.31	33.43	33.43	33.43	77.6	79.0	78.2	5.53	5.63	5.82	1.17	1.17	1.18	7	7.00
	14:40		Middle	3.0	22.60	22.60		8.31	8.31		33.43	33.43		77.0	79.1		6.49	5.64		1.18	1.18		7	igwdown
26/4/2014	15:52	Cloudy	Middle	3.0	23.10	23.10	23.10	8.28	8.28	8.28	33.41	33.41	33.41	62.4	68.1	66.2	4.44	4.81	4.67	3.77	3.70	3.70	6	5.00
	15:54		Middle	3.0	23.10	23.10		8.28	8.28		33.41	33.41		66.7	67.7		4.71	4.71		3.68	3.63		4	

Remarks:

Single underline denotes exceedance over Action Level.

Double underline denotes exceedance over Limit Level.



# Water Monitoring Result at P3 - APA Mid-Flood Tide

Date	Time	Weater Condition	Samplin	g Depth	Wat	er Temp	erature		pН			Salini	y	D	O Satur	ation		DO mg/L			Turbid		_	ded Solids
		Condition	r	n	Va		Average	Va	lue	Average	Va	lue	Average	Va	, -	Average	Va	lue	Average	Va		Average		Average
28/3/2014	16:19	Cloudy	Middle	2.5	19.30	19.30	19.35	8.13	8.13	8.13	33.15	33.15	33.12	69.0	68.9	68.2	5.22	5.21	5.16	1.89	1.84	1.82	5	4.00
26/3/2014	16:21	Cloudy	Middle	2.5	19.40	19.40	19.55	8.12	8.12	0.13	33.09	33.09	33.12	67.9	67.1	00.2	5.14	5.07	5.16	1.77	1.76	1.02	3	4.00
31/3/2014	19:33	Cloudy	Middle	2.5	19.20	19.20	19.20	8.17	8.17	8.17	32.12	32.12	32.13	74.7	74.4	74.3	5.70	5.68	5.67	3.36	3.31	3.30	5	4.50
31/3/2014	19:35	Cloudy	Middle	2.5	19.20	19.20	19.20	8.16	8.16	0.17	32.13	32.13	32.13	74.1	73.9	74.5	5.66	5.65	3.07	3.29	3.24	3.50	4	4.30
2/4/2014	20:44	Cloudy	Middle	2.5	19.30	19.30	19.30	8.15	8.15	8.15	31.94	31.94	31.93	72.6	72.1	72.0	5.54	5.51	5.51	5.86	5.83	5.81	8	7.50
2 02011	20:46	oloddy	Middle	2.5	19.30	19.30	10.00	8.15	8.15	0.10	31.91	31.91	01.00	71.9	71.4	. 2.0	5.50	5.47	0.01	5.79	5.77	0.01	7	1.00
4/4/2014	21:31	Cloudy	Middle	2.5	19.70	19.70	19.70	8.16	8.16	8.16	31.62	31.62	31.62	72.9	72.7	72.6	6.52	6.51	6.51	2.02	1.96	1.95	4	3.50
	21:33	,	Middle	2.5	19.70	19.70		8.15	8.15		31.62	31.62		72.5	72.4		6.50	6.50		1.92	1.90		3	
7/4/2014	10:22	Cloudy	Middle	3.0	19.20	19.20	19.20	8.30	8.30	8.30	33.29	33.29	33.29	82.7	84.9	83.4	6.27	6.47	6.33	1.78	1.79	1.78	5	5.00
	10:24	,	Middle	3.0	19.20	19.20		8.30	8.30		33.29	33.29		81.9	83.9		6.21	6.36		1.77	1.78		5	
9/4/2014	10:20	Fine	Middle	2.5	20.00	20.00	20.05	8.26	8.26	8.26	33.11	33.11	33.10	70.5	70.0	70.9	5.27	5.22	5.29	2.13	2.12	2.12	5	5.00
	10:22		Middle	2.5	20.10	20.10		8.26	8.26		33.09	33.09		71.2	71.7		5.32	5.35		2.12	2.12		5	
11/4/2014	16:07	Fine	Middle	2.5	21.10	21.10	21.10	8.22	8.22	8.23	33.00	33.00	32.99	71.8	71.1	71.2	5.27	5.22	5.23	1.69	1.67	1.65	2	3.00
	16:09		Middle	2.5	21.10	21.10		8.23	8.23	l	32.98	32.98		71.4	70.6		5.24	5.18		1.63	1.60	l	4	
14/4/2014	17:06	Cloudy	Middle	2.5	21.40	21.40	21.40	8.28	8.28	8.29	32.21	32.21	32.23	75.1	75.6	75.4	5.50	5.55	5.53	1.26	1.25	1.23	4	3.00
	17:08		Middle	2.5	21.40	21.40		8.29	8.29		32.25	32.25		75.3	75.5		5.52	5.53		1.22	1.20		2	
16/4/2014	17:23	Cloudy	Middle	2.0	21.40	21.40	21.40	8.34	8.34	8.34	32.92	32.92	32.92	85.8	85.5	85.4	6.26	6.24	6.23	1.16	1.15	1.14	3	3.00
	17:25		Middle	2.0	21.40	21.40		8.34	8.34		32.92	32.92		85.2	85.0		6.22	6.21		1.15	1.09		3	
18/4/2014	18:27	Fine	Middle	2.0	22.50	22.50	22.55	8.33	8.33	8.33	32.24	32.24	32.25	80.9	80.7	80.6	5.80	5.79	5.78	1.79	1.73	1.73	3	3.00
	10:50		Middle Middle	3.0	22.80	22.80		8.24	8.24		32.23	32.25		76.7	76.0		5.76 5.46	5.40		0.53	0.53		3	<del></del>
22/4/2014	10:52	Fine	Middle	3.0	22.80	22.80	22.80	8.24	8.24	8.24	32.91	32.91	32.91	75.9	76.3	76.2	5.40	5.43	5.42	0.59	0.53	0.56	3	3.00
	14:28		Middle	3.0	22.50	22.50		8.31	8.31		33.42	33.42		74.4	75.1		5.32	5.37		1.11	1.11		6	
24/4/2014	14:30	Fine	Middle	3.0	22.50	22.50	22.50	8.31	8.31	8.31	33.42	33.42	33.42	74.9	75.8	75.1	5.36	5.42	5.37	1.12	1.12	1.12	6	6.00
	15:46		Middle	2.5	22.80	22.80		8.29	8.29		33.37	33.37		64.3	61.9		4.57	4.40		2.98	2.93		3	$\vdash \vdash$
26/4/2014	15:48	Cloudy	Middle	2.5	22.70	22.80	22.78	8.29	8.29	8.29	33.37	33.37	33.37	64.5	65.5	64.1	4.58	4.66	4.55	2.95	2.85	2.93	4	3.50

Remarks:

Single underline denotes exceedance over Action Level.

Double underline denotes exceedance over Limit Level.



### Water Monitoring Result at P4 - SOC Mid-Flood Tide

Date	Time	Weater	Samplin	g Depth	Wat	er Temp	erature		рН			Salinit	ty	D	O Satur	ation		DO			Turbid			ded Solids
		Condition	r	n	Va	lue	Average	Va	lue -	Average	Va	ppt ilue	Average	Va	lue	Average	Va	mg/L lue	Average	Va	NTL lue	Average	Value	g/L Average
	16:10		Middle	2.5	19.30	19.30		8.14	8.14		33.06	33.06		69.0	69.5		5.23	5.26		3.63	3.61		5	
28/3/2014	16:12	Cloudy	Middle	2.5	19.40	19.40	19.35	8.13	8.13	8.14	33.09	33.09	33.08	70.8	71.6	70.2	5.35	5.42	5.32	3.61	3.63	3.62	4	4.50
31/3/2014	19:24	Cloudy	Middle	2.5	19.10	19.10	19.15	8.18	8.18	8.18	32.20	32.20	32.20	79.1	78.7	78.6	6.05	6.03	6.03	4.72	4.68	4.67	9	8.50
31/3/2014	19:26	Cloudy	Middle	2.5	19.20	19.20	19.15	8.17	8.17	0.10	32.20	32.20	32.20	78.4	78.1	76.0	6.02	6.00	0.03	4.65	4.62	4.07	8	6.50
2/4/2014	20:55	Cloudy	Middle	2.5	19.40	19.40	19.40	8.15	0.15	6.15	31.79	31.79	31.79	73.1	72.8	72.7	5.57	5.55	5.54	3.36	3.31	3.30	5	4.50
2 //2011	20:57	oloddy	Middle	2.5	19.40	19.40	10.10	8.15	8.15	0.10	31.78	31.78	00	72.5	72.3		5.53	5.52	0.01	3.29	3.24	0.00	4	1.00
4/4/2014	21:47	Cloudy	Middle	2.5	20.00	20.00	20.00	8.14	8.14	8.14	31.62	31.62	31.63	76.5	76.3	76.2	5.77	5.76	5.76	1.70	1.64	1.65	2	2.50
	21:49	,	Middle	2.5	20.00	20.00		8.14	8.14		31.63	31.63		76.2	75.8		5.76	5.74		1.63	1.61		3	
7/4/2014	10:12	Cloudy	Middle	3.0	19.20	19.20	19.20	8.30	8.29	8.30	33.32	33.32	33.32	84.3	86.6	85.4	6.39	6.57	6.47	2.74	2.70	2.72	5	4.50
	10:14	,	Middle	3.0	19.20	19.20		8.29	8.30		33.32	33.32		86.0	84.5		6.52	6.41		2.73	2.71		4	
9/4/2014	10:10	Fine	Middle	2.5	20.40	20.40	20.45	8.27	8.27	8.27	33.04	33.00	33.01	75.2	73.2	74.2	5.55	5.47	5.51	1.17	1.18	1.19	3	3.00
	10:12		Middle	2.5	20.50	20.50		8.26	8.26		33.00	33.00		74.9	73.6		5.55	5.48		1.18	1.21		3	
11/4/2014	15:57	Fine	Middle	2.5	20.90	20.90	20.95	8.22	8.22	8.22	32.98	32.98	32.97	66.9	67.1	67.4	4.92	4.94	4.96	1.45	1.44	1.35	2	2.50
	15:59	1	Middle	2.5	21.00	21.00		8.22	8.22		32.95	32.95		67.7	67.7		4.98	4.98		1.25	1.26		3	<u> </u>
14/4/2014	16:56	Cloudy	Middle	2.5	21.30	21.30	21.25	8.29	8.29	8.29	32.34	32.34	32.36	81.2	80.7	80.9	5.96	5.93	5.94	2.24	2.25	2.23	4	3.50
	16:58		Middle	2.5	21.20	21.20		8.29	8.29		32.38	32.38		80.4	81.3		5.90	5.97		2.22	2.21		3	
16/4/2014	17:18	Cloudy	Middle	2.0	21.40	21.40	21.40	8.36	8.36	8.36	32.91	32.91	32.92	88.5	88.3	88.1	6.47	6.46	6.45	1.25	1.21	1.22	3	3.00
	17:20		Middle	2.0	21.40	21.40		8.36	8.36		32.92	32.92		87.9	87.7		6.44	6.43		1.22	1.18		3	
18/4/2014	18:39	Fine	Middle	2.0	22.60	22.60	22.60	8.32	8.32	8.32	32.23	32.23	32.24	81.2	80.9	80.8	5.83	5.81	5.81	1.57	1.54	1.52	3	3.50
	18:41		Middle	2.0	22.60	22.60		8.32	8.32		32.24	32.24		80.8	80.3		5.81	5.78		1.51	1.47		4	
22/4/2014	10:40	Fine	Middle Middle	3.0	22.70	22.70	22.70	8.25 8.25	8.25 8.25	8.25	32.99	32.99	32.99	71.0 74.9	74.9 75.7	74.1	5.06	5.34	5.28	1.11	1.10	1.09	4	4.00
	10:42		Middle	3.0	22.70	22.70		8.25	8.25		32.99	32.99		78.7	78.8		5.64	5.39		1.07	1.08		3	
24/4/2014	14:19	Fine	Middle	3.0	22.30	22.30	22.30	8.34	8.34	8.34	33.40	33.40	33.40	77.4	77.1	78.0	5.55	5.53	5.59	1.09	1.90	1.90	5	4.00
	15:40		Middle	2.5	22.70	22.70		8.30	8.29		33.38	33.38		68.8	67.3		4.82	4.79		3.66	3.66		7	
26/4/2014	15:42	Cloudy	Middle	2.5	22.70	22.70	22.70	8.29	8.29	8.29	33.38	33.38	33.38	65.8	68.4	67.6	4.68	4.79	4.79	3.66	3.66	3.66	7	7.00
	15.42		ivildale	2.5	22.70	22.70		0.29	0.29		33.38	33.36		00.0	00.4		4.00	4.00		3.00	3.00		,	

Remarks:

Single underline denotes exceedance over Action Level.

Double underline denotes exceedance over Limit Level.



### Water Monitoring Result at P5 - WCT / RT / IT Mid-Flood Tide

Date	Time	Weater Condition	Samplin	g Depth	Wat	er Temp	erature		рН			Salinit	ty	D	O Satur	ation		DO ma/L			Turbid			ded Solids
		Condition	r	n	Va		Average	Va	lue	Average	Va	lue	Average	Va		Average	Va	lue	Average	Va		Average		Average
28/3/2014	16:06	011	Middle	2.5	19.40	19.40	19.40	8.15	8.15	8.15	33.08	33.08	33.07	62.1	61.7	62.1	4.70	4.67	4.70	2.75	2.74	2.76	4	3.50
20/3/2014	16:08	Cloudy	Middle	2.5	19.40	19.40	19.40	8.14	8.14	0.15	33.06	33.06	33.07	62.1	62.4	02.1	4.70	4.72	4.70	2.77	2.78	2.70	3	3.50
31/3/2014	19:19	Cloudy	Middle	2.5	19.20	19.20	19.25	8.19	8.19	8.19	31.99	31.99	31.99	80.1	79.9	79.7	6.11	6.10	6.09	3.81	3.77	3.76	6	5.00
31/3/2014	19:21	Cloudy	Middle	2.5	19.30	19.30	19.25	8.19	8.19	0.19	31.99	31.99	31.99	79.5	79.3	19.1	6.08	6.07	0.09	3.74	3.70	3.70	4	5.00
2/4/2014	21:05	Cloudy	Middle	2.5	19.30	19.30	19.30	8.16	8.16	8.16	31.86	31.86	31.88	73.7	73.4	73.3	5.63	5.61	5.60	4.19	4.15	4.15	6	5.00
24/2014	21:07	Oloudy	Middle	2.5	19.30	19.30	10.00	8.16	8.16	0.10	31.90	31.90	01.00	73.1	72.8	70.0	5.59	5.57	0.00	4.13	4.11	4.10	4	0.00
4/4/2014	21:54	Cloudy	Middle	2.5	19.60	19.60	19.60	8.15	8.15	8.15	31.68	31.68	31.68	78.6	78.2	78.1	5.97	5.95	5.94	3.02	2.98	2.96	2	3.00
	21:56	5.02.5,	Middle	2.5	19.60	19.60		8.15	8.15		31.67	31.67		77.9	77.7		5.93	5.92		2.95	2.90		4	
7/4/2014	10:07	Cloudy	Middle	3.0	19.20	19.20	19.20	8.27	8.27	8.28	33.31	33.31	33.31	85.8	88.7	87.3	6.54	6.72	6.64	2.13	2.15	2.15	6	6.00
	10:09	,	Middle	3.0	19.20	19.20		8.28	8.28		33.31	33.31		86.1	88.6		6.58	6.72		2.15	2.17		6	
9/4/2014	10:02	Fine	Middle	2.5	20.60	20.60	20.70	8.26	8.26	8.27	33.02	33.02	33.01	77.7	78.8	78.5	5.74	5.82	5.80	1.55	1.55	1.53	3	3.00
	10:04		Middle	2.5	20.80	20.80		8.27	8.27		33.00	33.00		78.4	79.2		5.79	5.84		1.52	1.48		3	
11/4/2014	15:53	Fine	Middle	2.5	21.00	21.00	21.05	8.20	8.20	8.21	32.95	32.95	32.93	72.1	71.5	71.4	5.30	5.25	5.25	1.42	1.52	1.48	4	4.00
	15:55		Middle	2.5	21.10	21.10		8.21	8.21		32.91	32.91		71.3	70.7		5.24	5.19		1.52	1.47		4	
14/4/2014	16:52	Cloudy	Middle	2.5	21.30	21.30	21.30	8.27	8.27	8.28	32.35	32.35	32.36	80.9	79.5	79.9	5.93	5.83	5.86	2.14	2.12	2.13	4	3.50
	16:54		Middle	2.5	21.30	21.30		8.28	8.28	l	32.36	32.36		79.5	79.6		5.83	5.84		2.12	2.12		3	
16/4/2014	17:10	Cloudy	Middle	2.0	21.40	21.40	21.40	8.35	8.35	8.36	32.91	32.91	32.91	89.3	89.1	88.9	6.52	6.51	6.50	2.56	2.52	2.51	3	3.00
	17:12		Middle	2.0	21.40	21.40		8.36	8.36		32.91	32.91		88.7	88.4		6.49	6.47		2.49	2.47		3	
18/4/2014	18:47	Fine	Middle	2.0	22.70	22.70	22.75	8.32	8.32	8.32	32.23	32.23	32.23	83.6	83.4	83.2	5.99	5.98	5.97	5.49	5.45	5.43	8	7.50
	18:49		Middle	2.0	22.80	22.80		8.31	8.31		32.23	32.23		83.0	82.8		5.96	5.95		5.41	5.38		7	
22/4/2014	10:35	Fine	Middle	3.0	22.80	22.80	22.80	8.23	8.23	8.23	332.99	32.98	107.99	76.8	79.1	77.2	5.46	5.62	5.49	0.80	0.80	0.80	3	3.00
	10:37		Middle	3.0	22.80	22.80		8.23	8.23		32.98	32.99		75.5	77.4		5.37	5.51		0.80	0.80		3	
24/4/2014	14:13	Fine	Middle	3.0	22.20	22.20	22.20	8.32	8.33	8.33	33.39	33.39	33.39	79.3	79.4	79.9	5.69	5.70	5.74	1.64	1.63	1.63	4	4.00
	14:15		Middle	3.0	22.20	22.20		8.32	8.33		33.39	33.39		80.1	80.9		5.74	5.81		1.63	1.62		4	
26/4/2014	15:37	Cloudy	Middle	2.5	22.80	22.80	22.80	8.29	8.28	8.29	33.36	33.36	33.36	66.6	68.4	67.1	4.73	4.86	4.77	2.38	2.38	2.38	8	7.50
	15:39		Middle	2.5	22.80	22.80		8.29	8.29		33.36	33.36		66.6	66.8		4.73	4.74		2.38	2.37		7	

Remarks:

Single underline denotes exceedance over Action Level.

Double underline denotes exceedance over Limit Level.



# Water Monitoring Result at RW21-P789 - Sun Hung Kai Centre Mid-Flood Tide

Date	Time	Weater Condition	Samplin	g Depth	Wat	er Temp	erature		рН			Salini	ty	D	O Satur	ation		DO mg/L			Turbid			led Solids
		Condition	r	n	Va		Average	Va	lue	Average	Va	lue	Average	Va		Average	Va	lue	Average	Va		Average		Average
28/3/2014	14:30	Cloudy	Middle	3.0	19.90	19.90	20.05	8.07	8.07	8.08	32.29	32.29	32.30	82.1	81.8	81.3	6.15	6.13	6.09	2.40	2.39	2.40	4	3.50
20/3/2014	14:32	Cloudy	Middle	3.0	20.20	20.20	20.05	8.08	8.08	0.00	32.31	32.31	32.30	81.0	80.4	01.3	6.07	6.02	0.09	2.39	2.40	2.40	3	3.50
31/3/2014	20:50	Cloudy	Middle	3.5	21.30	21.30	21.30	7.95	7.95	7.95	31.64	31.64	31.64	68.9	71.2	69.8	5.02	5.13	5.06	2.90	2.88	2.91	4	4.00
31/3/2014	20:51	Cloudy	Middle	3.5	21.30	21.30	21.50	7.95	7.95	7.85	31.64	31.64	31.04	70.3	68.6	09.0	5.11	4.99	3.00	2.92	2.94	2.91	4	4.00
2/4/2014	21:15	Cloudy	Middle	3.5	20.40	20.40	20.40	7.92	7.92	7.92	34.20	34.69	34.38	61.1	65.2	64.5	4.78	5.10	5.04	6.44	6.06	6.41	4	4.00
24/2014	21:16	Oloudy	Middle	3.5	20.40	20.40	20.40	7.92	7.92	7.02	34.31	34.31	04.00	66.3	65.3	04.0	5.18	5.10	0.04	6.63	6.50	0.41	4	4.00
4/4/2014	21:13	Cloudy	Middle	3.0	20.40	20.40	20.45	7.97	7.97	7.97	33.24	33.24	33.25	70.5	70.6	70.5	5.23	5.25	5.23	4.33	4.36	4.35	4	3.50
0.02011	21:14	oloddy	Middle	3.0	20.50	20.50	20.10	7.97	7.97	7.01	33.22	33.29	00.20	70.7	70.2	70.0	5.23	5.21	0.20	4.38	4.31	1.00	3	0.00
7/4/2014	7:40	Cloudy	Middle	3.5	20.90	20.90	20.90	7.85	7.85	7.86	34.94	34.94	34.81	65.8	66.4	66.1	4.81	4.83	4.81	1.49	1.17	1.34	3	3.00
	7:41	5.02.5,	Middle	3.5	20.90	20.90		7.86	7.86		34.67	34.67		66.0	66.0		4.79	4.79		1.31	1.39		3	
9/4/2014	10:05	Fine	Middle	3.5	21.10	21.10	21.20	8.25	8.25	8.26	32.01	32.01	32.01	81.1	80.6	81.3	5.97	5.94	5.99	2.61	2.50	2.51	3	2.50
	10:07		Middle	3.5	21.30	21.30		8.26	8.26		32.00	32.00		81.5	82.1		6.00	6.04		2.44	2.49		2	
11/4/2014	14:00	Fine	Middle	3.5	22.20	22.20	22.30	8.25	8.25	8.25	32.09	32.09	32.09	83.0	82.3	82.3	5.98	5.94	5.93	2.41	2.31	2.33	4	3.00
	14:02		Middle	3.5	22.40	22.40		8.25	8.25		32.08	32.08		81.7	82.0		5.89	5.91		2.30	2.28		2	
14/4/2014	16:25	Cloudy	Middle	3.5	21.50	21.50	21.50	8.24	8.24	8.25	31.44	31.44	31.44	78.7	80.3	80.4	5.78	5.90	5.91	3.91	3.98	3.89	3	3.00
	16:27		Middle	3.5	21.50	21.50		8.25	8.25		31.44	31.44		81.1	81.6		5.96	5.99		3.92	3.73		3	
16/4/2014	20:30	Cloudy	Middle	3.5	23.00	23.00	23.05	8.27	8.27	8.27	32.41	32.41	32.41	74.5	76.3	75.4	5.29	5.42	5.36	2.85	2.59	2.62	3	4.00
	20:31		Middle	3.5	23.10	23.10		8.27	8.27		32.40	32.40		75.6	75.2		5.37	5.34		2.56	2.47		5	
18/4/2014	18:56	Fine	Middle	3.0	24.30	24.30	24.30	8.30	8.30	8.30	31.26	31.26	31.26	71.6	73.7	73.0	5.03	5.15	5.11	2.67	2.60	2.56	5	5.00
	18:57		Middle	3.0	24.30	24.30		8.30	8.30		31.25	31.25		73.7	73.1		5.16	5.11		2.51	2.45		5	
22/4/2014	11:55	Fine	Middle	4.0	23.40	23.40	23.45	8.14	8.14	6.14	35.28	35.28	35.29	83.1	82.9	82.7	5.77	5.75	5.74	1.60	1.61	1.63	4	3.50
	11:57		Middle	4.0	23.50	23.50		8.14	0.14		35.29	35.29		82.4	82.2		5.72	5.71		1.63	1.66		3	
24/4/2014	14:15	Fine	Middle	3.5	22.50	22.50	22.50	8.17	8.17	8.17	35.74	35.74	35.74	79.6	81.0	79.9	5.61	5.77	5.66	3.78	3.73	3.74	4	4.00
	14:17		Middle	3.5	22.50	22.50		8.17	8.17		35.74	35.74		78.6	80.5		5.57	5.67		3.73	3.73		4	
26/4/2014	15:17	Cloudy	Middle	3.0	22.80	22.80	22.80	8.18	8.18	8.18	35.60	35.60	35.60	80.1	79.0	77.9	5.82	5.77	5.68	3.43	3.43	3.36	10	10.00
	15:19		Middle	3.0	22.80	22.80		8.18	8.18		35.60	35.60		76.5	75.8		5.58	5.53		3.34	3.25		10	

Remarks:

Single underline denotes exceedance over Action Level.

Double underline denotes exceedance over Limit Level.



### Water Monitoring Result at WSD19 - Sheung Wan Mid-Flood Tide

Date	Time	Weater Condition	Samplin	g Depth	Wat	er Temp	erature		рН			Salinit	у	D	O Satur	ation		DO mg/L			Turbid			ded Solids
		Condition	r	n	Va		Average	Va	lue -	Average	Va	llue	Average	Va		Average	Va	lue	Average	Va		Average		Average
00/0/0044	14:05	a	Middle	3.0	20.70	20.70		8.08	8.08		32.24	32.24		77.9	78.2	=0.4	5.78	5.80		10.04	10.01		8	
28/3/2014	14:07	Cloudy	Middle	3.0	20.90	20.90	20.80	8.08	8.08	8.08	32.22	32.22	32.23	78.8	78.8	78.4	5.84	5.83	5.81	10.07	10.26	<u>10.10</u>	7	7.50
31/3/2014	21:35	Cloudy	Middle	2.5	20.90	20.90	20.90	7.90	7.90	7.91	31.99	31.99	31.89	63.7	67.7	65.4	4.89	5.32	5.04	5.67	5.64	5.63	6	6.50
31/3/2014	21:36	Cloudy	Middle	2.5	20.90	20.90	20.90	7.91	7.91	7.51	31.78	31.78	31.09	63.8	66.4	03.4	4.89	5.04	3.04	5.62	5.57	3.03	7	0.30
2/4/2014	21:55	Cloudy	Middle	2.5	20.70	20.70	20.70	8.06	8.06	8.06	33.97	33.97	33.65	62.8	62.5	62.3	4.64	4.63	4.63	6.61	6.46	6.54	5	5.50
	21:56	,	Middle	2.5	20.70	20.70		8.05	8.05		33.17	33.48		62.1	61.8		4.66	4.58		6.53	6.55		6	
4/4/2014	22:35	Cloudy	Middle	2.5	20.70	20.70	20.70	7.90	7.90	7.90	33.60	33.60	33.60	73.3	73.4	72.9	5.41	5.42	5.38	5.24	5.04	5.02	5	4.50
	22:36	,	Middle	2.5	20.70	20.70		7.90	7.90		33.60	33.60		73.1	71.6		5.44	5.26		4.86	4.92		4	
7/4/2014	5:56	Cloudy	Middle	2.5	20.90	20.90	20.90	8.03	8.03	8.04	34.39	34.39	34.39	65.2	65.0	64.8	4.73	4.74	4.71	1.38	1.42	1.44	5	5.00
	5:57		Middle	2.5	20.90	20.90		8.04	8.04		34.39	34.39		65.1	63.8		4.74	4.64		1.47	1.49		5	<u> </u>
9/4/2014	9:45	Fine	Middle	3.0	21.30	21.30	21.40	8.20	8.20	8.21	32.00	32.00	32.01	83.1	83.0	82.5	6.10	6.09	6.05	2.76	2.75	2.75	4	3.00
	9:47		Middle	3.0	21.50	21.50		8.21	8.21		32.01	32.01		82.2	81.7		6.03	5.99		2.75	2.75		2	
11/4/2014	13:35	Fine	Middle	3.0	22.60	22.60	22.85	8.32	8.32	8.31	32.33	32.33	32.32	87.8	86.7	86.3	6.27	6.18	6.15	3.47	3.60	3.58	3	3.00
	13:37		Middle	3.0	23.10	23.10		8.30	8.30		32.30	32.30		85.3	85.3		6.08	6.07		3.62	3.64		3	<u> </u>
14/4/2014	15:35	Cloudy	Middle	3.0	22.30	22.30	22.30	8.26	8.26	8.26	31.44	31.44	31.44	83.8	84.9	84.2	6.07	6.14	6.09	3.74	3.67	3.68	5	5.00
	15:37		Middle	3.0	22.30	22.30		8.26	8.26		31.44	31.44		83.7	84.4 78.9		6.06	6.10		3.66	3.66		5	<u> </u>
16/4/2014	21:20	Cloudy	Middle Middle	2.5	23.00	23.00	23.00	8.19	8.19	8.20	32.19	32.20	32.20	77.6 79.3	78.5	78.6	5.52	5.62 5.59	5.59	3.91 4.17	4.07	4.06	7	6.50
	20:00		Middle	2.0	24.30	24.30		8.28	8.28		31.50	31.50		79.3	73.1		5.07	5.10		4.17	4.09		5	$\vdash$
18/4/2014	20:01	Fine	Middle	2.0	24.30	24.30	24.30	8.28	8.28	8.28	31.50	31.50	31.50	72.9	72.5	72.8	5.09	5.04	5.08	3.91	3.79	4.06	7	6.00
	11:30		Middle	3.5	24.00	24.00		8.12	8.12		35.12	35.12		87.2	87.5		6.00	6.02		3.11	3.19		3	
22/4/2014	11:32	Fine	Middle	3.5	24.00	24.00	24.00	8.12	8.12	8.12	35.40	35.40	35.26	86.0	84.6	86.3	5.92	5.82	5.94	3.24	3.18	3.18	3	3.00
	13:45		Middle	3.0	22.50	22.50		8.21	8.21		35.40	35.40		76.2	76.5		5.37	5.39		4.35	4.38		5	+
24/4/2014	13:47	Fine	Middle	3.0	22.50	22.50	22.50	8.22	8.22	8.22	35.66	35.66	35.53	76.6	75.8	76.3	5.40	5.34	5.38	4.48	4.59	4.45	5	5.00
	14:28		Middle	3.5	23.10	23.10		8.24	8.24		35.80	35.80		70.2	70.0		4.89	4.88		3.28	3.26		9	
26/4/2014	14:30	Cloudy	Middle	3.5	23.20	23.20	23.15	8.22	8.22	8.23	35.75	35.74	35.77	70.3	69.8	70.1	4.89	4.86	4.88	3.21	3.21	3.24	9	9.00

Single underline denotes exceedance over Action Level.

Double underline denotes exceedance over Limit Level.



# Water Monitoring Result at WSD9 - Tai Wan Mid-Ebb Tide

Date	Time	Weater	Samplin	g Depth	Wat	er Temp	erature		рН			Salinit	у	D	O Satur	ation		DO			Turbid			ed Solids
		Condition	n	n	Va	lue °C	Average	Va	lue -	Average	Va	ppt ilue	Average	Va	% lue	Average	Va	mg/L	Average	Va	NTU alue	Average	Mg Value	g/L Average
	9:15		Middle	3.0	19.90	19.90		8.21	8.21		32.62	32.62		91.3	90.7		6.85	6.80		2.30	2.49		6	
28/3/2014	9:17	Cloudy	Middle	3.0	19.90	19.90	19.90	8.21	8.21	8.21	32.67	32.67	32.65	90.3	89.4	90.4	6.76	6.71	6.78	2.44	2.37	2.40	7	6.50
31/3/2014	-	Amber	Middle	-	-	-	-	-	-	_	-	-	-	-	-	-	-	-	_	-	-	<u> </u>	-	<u> </u>
	-	Rainstorm	Middle	=	=	-		-	-		-	-		=	-		-	-		-	-	=	-	-
2/4/2014	11:30	Cloudy	Middle	3.0	19.00	19.00	19.00	8.12	8.12	8.13	31.85	31.85	31.87	83.9	81.5	82.5	6.45	6.26	6.34	4.79	4.79	4.79	3	3.00
2/4/2014	11:32	Cioudy	Middle	3.0	19.00	19.00	10.00	8.13	8.13	0.10	31.88	31.88	01.07	82.1	82.5	02.0	6.30	6.34	0.04	4.78	4.79	4.70	3	0.00
4/4/2014	17:04	Fine	Middle	2.5	20.30	20.30	20.30	8.17	8.17	8.18	31.46	31.46	31.47	84.4	84.7	84.7	6.34	6.36	6.36	1.52	1.51	1.52	3	2.50
	17:06	1 1110	Middle	2.5	20.30	20.30	20.00	8.18	8.18	0.10	31.47	31.47	01.11	84.9	84.9	•	6.37	6.37	0.00	1.51	1.52	1.02	2	2.00
7/4/2014	18:59	Cloudy	Middle	3.0	20.10	20.10	20.10	8.04	8.04	8.04	31.65	31.65	31.65	60.8	60.9	61.3	4.57	4.57	4.60	2.59	2.60	2.60	3	4.00
77.02011	19:01	Cioudy	Middle	3.0	20.10	20.10	20.10	8.04	8.04	0.01	31.65	31.65	01.00	61.7	61.7	01.0	4.63	4.63	1.00	2.60	2.60	2.00	5	1.00
9/4/2014	19:15	Fine	Middle	2.5	22.60	22.60	22.60	8.12	8.12	8.12	35.19	35.19	35.23	76.5	77.7	76.8	5.39	5.47	5.41	1.05	1.10	1.09	3	3.50
07.112011	19:16	1 1110	Middle	2.5	22.60	22.60	22.00	8.12	8.12	0.12	35.27	35.27	00.20	75.7	77.1	7 0.0	5.33	5.43	0.11	1.07	1.15	1.00	4	0.00
11/4/2014	19:30	Cloudy	Middle	2.5	20.80	20.80	20.85	8.19	8.19	8.20	35.69	35.69	35.63	73.5	73.6	72.3	5.20	5.14	5.07	1.16	1.14	1.11	2	2.00
17772011	19:31	Cioudy	Middle	2.5	20.90	20.90	20.00	8.20	8.20	0.20	35.57	35.57	00.00	71.8	70.2	12.0	5.03	4.92	0.01	1.06	1.09		2	2.00
14/4/2014	9:20	Cloudy	Middle	3.0	21.70	21.70	21.80	8.30	8.30	8.31	33.11	33.11	33.12	87.5	88.1	87.0	6.33	6.37	6.29	4.01	4.16	4.20	4	3.50
	3:22	,	Middle	3.0	21.90	21.90		8.31	8.31		33.13	33.13		86.3	85.9		6.24	6.21		4.31	4.31		3	
16/4/2014	15:10	Fine	Middle	2.5	22.00	22.00	22.00	8.28	8.28	8.30	31.70	31.70	31.71	85.7	84.6	84.9	6.24	6.16	6.18	4.03	4.04	4.05	3	3.00
	15:12	_	Middle	2.5	22.00	22.00		8.31	8.31		31.71	31.71		84.7	84.6		6.17	6.15		4.06	4.07		3	
18/4/2014	13:52	Sunny	Middle	2.0	26.10	26.10	26.15	8.27	8.27	8.27	31.92	31.92	31.92	77.2	77.9	76.9	5.22	5.26	5.20	2.58	2.27	2.27	3	3.50
	13:53	,	Middle	2.0	26.20	26.20		8.27	8.27		31.92	31.92		76.5	76.0		5.17	5.13		2.07	2.17		4	
22/4/2014	18:30	Fine	Middle	3.0	23.30	23.30	23.35	8.06	8.06	8.07	35.61	35.61	35.61	81.3	82.3	81.8	5.64	5.71	5.66	2.01	2.03	2.03	5	4.50
	18:32	-	Middle	3.0	23.40	23.40		8.07	8.07		35.60	35.60		82.0	81.5		5.64	5.66		2.04	2.04		4	
24/4/2014	19:25	Cloudy	Middle	2.0	24.10	24.10	24.15	8.25	8.25	8.25	35.25	35.25	35.36	86.8	88.5	86.9	5.95	6.06	5.95	1.85	1.81	1.80	3	3.50
	19:26	Í	Middle	2.0	24.20	24.20		8.25	8.25		35.46	35.46		86.3	85.8		5.91	5.88		1.78	1.76		4	
26/4/2014	8:15	Cloudy	Middle	3.0	22.70	22.70	22.75	8.21	8.21	8.22	35.92	35.92	35.95	87.5	88.1	87.6	6.14	6.19	6.14	2.74	2.85	2.85	5	4.50
	8:17	,	Middle	3.0	22.80	22.80		8.23	8.23		35.98	35.98		88.1	86.7		6.17	6.06		2.89	2.90		4	

Remarks:

Single underline denotes exceedance over Action Level.

Double underline denotes exceedance over Limit Level.



# Water Monitoring Result at WSD17 - Quarry Bay Mid-Ebb Tide

Date	Time	Weater Condition	Samplin	g Depth	Wat	er Temp °C	erature		pH -			Salinit	ty	D	O Satur	ation		DO mg/L			Turbid		Suspend	ed Solids
		Condition	r	n	Va		Average	Va	lue	Average	Va	alue	Average	Va	ilue	Average	Va		Average	Va		Average	Value	Average
20/2/2014	10:40	Claudi	Middle	3	19.50	19.50	10.55	8.21	8.21	8.21	32.61	32.61	32.61	90.7	90.1	00.4	6.82	6.83	6.04	5.24	5.11	5.44	5	5.00
28/3/2014	10:42	Cloudy	Middle	3	19.60	19.60	19.55	8.21	8.21	0.21	32.61	32.61	32.01	90.2	89.3	90.1	6.82	6.75	6.81	5.11	5.11	5.14	5	5.00
31/3/2014	-	Amber	Middle	-	-	-		-	-		-	-		-	-		-	-		-	-	_	-	
31/3/2014	-	Rainstorm	Middle	-	-	-		-	-		-	-	_	-	-		-	i		-	-	=	-	Ē
2/4/2014	15:35	Cloudy	Middle	2	18.90	18.90	18.90	8.18	8.18	8.18	31.48	31.48	31.48	80.7	80.7	80.5	6.17	6.17	6.15	4.97	4.98	4.94	6	5.50
2 02011	15:37	Cicady	Middle	2	18.90	18.90	10.00	8.18	8.18	0.10	31.47	31.47	01.10	79.9	80.6	00.0	6.12	6.15	0.10	4.91	4.90	1.01	5	0.00
4/4/2014	15:00	Fine	Middle	2	20.30	20.30	20.40	8.08	8.08	8.10	31.85	31.85	31.85	88.9	88.2	88.3	6.65	6.59	6.60	2.79	2.76	2.76	2	2.50
	15:02		Middle	2	20.50	20.50	20.10	8.12	8.12	0.10	31.84	31.84	01.00	88.0	87.9	00.0	6.58	6.56	0.00	2.74	2.75	20	3	2.00
7/4/2014	16:30	Cloudy	Middle	3	19.60	19.60	19.65	8.24	8.24	8.27	32.66	32.66	32.66	90.2	90.0	90.0	6.81	6.79	6.79	5.41	5.54	5.51	3	4.00
	16:32	,	Middle	3	19.70	19.70		8.29	8.29		32.66	32.66		90.1	89.7		6.80	6.77		5.56	5.54		5	
9/4/2014	20:22	Fine	Middle	4	22.50	22.50	22.50	8.21	8.20	8.20	34.76	34.76	34.76	72.0	71.8	71.1	5.09	5.07	5.02	2.22	2.27	2.18	3	3.50
	20:23		Middle	4	22.50	22.50		8.19	8.19		34.76	34.76		70.2	70.2		4.96	4.96		2.09	2.15		4	
11/4/2014	20:32	Cloudy	Middle	4	21.30	21.30	21.30	8.24	8.24	8.24	34.72	34.72	34.87	71.1	72.1	72.1	4.93	4.99	5.01	2.45	2.43	2.55	4	4.00
	20:33		Middle	4	21.30	21.30		8.24	8.24		35.01	35.01		72.7	72.6		5.04	5.08		2.56	2.77		4	
14/4/2014	10:55	Cloudy	Middle	3	21.50	21.50	21.50	8.33	8.33	8.33	32.11	32.11	32.11	83.5	83.3	83.0	6.11	6.10	6.08	5.22	5.24	5.24	3	3.50
	10:57		Middle	3	21.50	21.50		8.33	8.33		32.11	32.11		82.7	82.5		6.06	6.04		5.26	5.25		4	
16/4/2014	10:40	Fine	Middle	3	22.10	22.10	22.10	8.33	8.33	8.33	33.21	33.21	33.22	87.5	88.2	87.8	6.30	6.34	6.31	4.98	4.90	4.87	6	5.50
	10:42		Middle	3	22.10	22.10		8.33	8.33		33.22	33.22		89.0	86.4		6.40	6.21		4.80	4.79		5	
18/4/2014	16:55	Sunny	Middle	3	24.60	24.60	24.60	8.05	8.05	8.05	30.88	30.88	30.88	69.0	70.7	70.3	4.81	4.93	4.91	2.96	2.77	2.77	3	3.50
	16:56		Middle	3	24.60	24.60		8.05	8.05		30.87	30.87		70.9	70.7		4.95	4.93		2.75	2.58		4	
22/4/2014	17:00	Fine	Middle	3	23.20	23.20	23.30	8.09	8.09	8.11	35.75	35.75	35.75	90.4	90.5	89.3	6.28	6.28	5.95	1.90	1.88	1.89	6	5.50
	17:02		Middle	3	23.40	23.40		8.12	8.12		35.75	35.75		86.0	90.1		5.97	5.25		1.89	1.90		5	
24/4/2014	20:25	Cloudy	Middle	3	23.90	23.90	23.90	8.20	8.20	8.20	34.63	35.63	35.13	81.6	82.1	81.0	5.61	5.64	5.56	3.00	3.29	3.04	6	5.00
	20:26		Middle	3	23.90	23.90		8.20	8.20		34.63	35.63		80.1	80.1		5.50	5.50		2.98	2.89		4	
26/4/2014	9:30	Cloudy	Middle	3	22.70	22.70	22.75	8.28	8.28	8.28	35.97	35.97	29.06	86.2	86.4	73.2	6.04	6.05	5.97	5.38	5.50	5.49	5	5.50
	9:32		Middle	3	22.80	22.80		8.28	8.28		8.28	36.03		36.0	84.1		5.89	5.89		5.55	5.53		6	

Remarks: Single underline denotes exceedance over Action Level.

Double underline denotes exceedance over Limit Level.



#### Water Monitoring Result at C7 - Windsor House Mid-Ebb Tide

Date	Time	Weater	Samplin	ng Depth	Wat	ter Temp	erature		pН			Salini	ty	С	OO Satur	ation		DO mg/L			Turbid		Suspend	led Solids
		Condition	r	m	Va	lue	Average	Va	lue -	Average	Va	ppt lue	Average	Va	alue	Average	Va	Ing/L	Average	Va	alue	Average	Value	Average
20/2/2014	12:15	Clt	Middle	2	20.20	20.20	20.05	7.94	7.94	7.04	31.87	31.87	24.07	52.6	53.2	50.0	3.96	3.99	2.00	1.09	1.09	4.00	3	2.00
28/3/2014	12:17	Cloudy	Middle	2	20.30	20.30	20.25	7.93	7.93	7.94	31.86	31.86	31.87	53.0	53.2	53.0	3.97	3.99	3.98	1.08	1.08	1.09	3	3.00
31/3/2014	-	Amber	Middle	-	-	-	N/A	-	-	N/A	-	-	N/A	-	-	N/A	-	-	N/A	1	-	N/A	-	N/A
31/3/2014	-	Rainstorm	Middle	-	-	-	IV/A	-	-	IVA	-	-	IN/A	-	-	IN/A	-	-	IN/A	-	-	IVA	-	IN/A
2/4/2014	15:02	Cloudy	Middle	2	19.60	19.60	19.60	8.05	8.05	8.05	29.19	29.19	29.19	61.0	61.4	61.3	4.71	4.74	4.74	2.67	2.67	2.73	<2	<2
2/4/2014	15:04	Cloudy	Middle	2	19.60	19.60	19.00	8.05	8.05	0.03	29.19	29.19	25.15	61.1	61.5	01.5	4.74	4.76	7.77	2.73	2.84	2.70	<2	-2
4/4/2014	14:40	Fine	Middle	2	21.00	21.00	21.05	8.07	8.07	8.07	30.15	30.15	30.15	60.0	60.8	61.0	4.49	4.54	4.56	1.33	1.31	1.32	6	6.50
4/4/2014	14:42	rine	Middle	2	21.10	21.10	21.05	8.07	8.07	6.07	30.15	30.15	30.13	61.2	61.9	01.0	4.57	4.62	4.50	1.31	1.31	1.52	7	0.50
7/4/2014	16:12	Cloudy	Middle	2	19.70	19.70	19.75	8.21	8.21	8.21	31.70	31.70	31.70	60.3	60.9	60.9	4.57	4.61	4.62	1.43	1.44	1.42	2	2.50
77472014	16:14	Cloudy	Middle	2	19.80	19.80	19.75	8.20	8.20	0.21	31.70	31.70	31.70	61.4	61.1	00.9	4.65	4.63	4.02	1.42	1.40	1.42	3	2.50
9/4/2014	19:48	Fine	Middle	2	22.50	22.50	22.50	7.88	7.88	7.89	34.23	34.23	34.23	49.4	50.5	49.8	3.51	3.59	3.55	1.09	1.18	1.13	3	3.00
5/4/2014	19:49	Tille	Middle	2	22.50	22.50	22.50	7.89	7.89	7.00	34.23	34.23	34.23	48.3	50.8	40.0	3.48	3.60	3.33	1.20	1.06	1.10	3	3.00
11/4/2014	20:02	Cloudy	Middle	2	20.60	20.80	20.75	7.87	7.87	7.88	34.22	34.22	34.19	51.8	51.5	51.0	3.66	3.64	3.62	1.14	1.03	1.09	4	3.50
111412014	20:03	Cicuay	Middle	2	20.80	20.80	20.70	7.88	7.88	7.00	34.15	34.15	04.10	50.6	50.0	01.0	3.59	3.57	0.02	1.08	1.10	1.00	3	0.00
14/4/2014	12:25	Cloudy	Middle	2	21.00	21.00	21.00	8.32	8.32	8.32	31.77	31.77	31.77	65.4	65.7	65.8	4.73	4.74	4.76	2.34	2.37	2.36	3	3.00
1 11 11 20 1 1	12:27	Cicaay	Middle	2	21.00	21.00	21.00	8.32	8.32	0.02	31.77	31.77	011	66.0	66.1	00.0	4.78	4.78	0	2.36	2.36	2.00	3	0.00
16/4/2014	14:12	Fine	Middle	2	22.10	22.10	22.15	8.25	8.25	8.25	31.11	31.11	31.11	65.7	66.7	66.2	4.79	4.86	4.82	2.65	2.72	2.69	3	3.00
10/4/2014	14:14	Tille	Middle	2	22.20	22.20	22.10	8.24	8.24	0.20	31.11	31.11	01.11	66.2	66.0	00.2	4.82	4.81	4.02	2.73	2.67	2.00	3	0.00
18/4/2014	16:27	Sunny	Middle	1	25.00	25.00	25.00	7.83	7.85	7.85	30.65	30.65	30.66	62.3	62.8	62.5	4.32	4.36	4.33	1.19	1.05	1.12	3	3.50
10/4/2014	16:28	Cunny	Middle	1	25.00	25.00	20.00	7.86	7.86	7.00	30.67	30.67	00.00	62.3	62.4	02.0	4.32	4.33	4.00	1.16	1.08	1.12	4	0.00
22/4/2014	16:27	Fine	Middle	2	23.50	23.50	23.50	8.07	8.07	8.07	34.76	34.76	34.76	65.0	65.4	65.0	4.52	4.55	4.52	1.16	1.16	1.16	6	6.50
22. 72014	16:29		Middle	2	23.50	23.50	20.00	8.06	8.06	5.51	34.76	34.76	00	64.6	64.9	55.0	4.49	4.52		1.17	1.15		7	3.50
24/4/2014	19:55	Cloudy	Middle	1	23.90	23.90	23.90	7.95	7.95	7.96	33.84	33.84	33.85	60.5	62.2	61.1	4.18	4.32	4.23	1.03	1.01	1.03	3	3.00
2 20	19:56	S.caa,	Middle	1	23.90	23.90	20.00	7.96	7.96		33.86	33.86	55.55	60.8	60.7	· · · ·	4.22	4.21	20	1.00	1.06		3	0.00
26/4/2014	10:49	Cloudy	Middle	2	23.30	23.30	23.30	8.15	8.15	8.15	35.15	35.15	35.15	64.1	65.2	64.0	4.46	4.51	4.45	0.96	0.98	0.98	7	8.00
20/4/2014	10:51	Cioday	Middle	2	23.30	23.30	20.00	8.14	8.14	0.10	35.15	35.15	00.10	63.5	63.2	04.0	4.42	4.40	7.70	0.99	0.99	0.00	9	0.00

Remarks:

Single underline denotes exceedance over Action Level.

Double underline denotes exceedance over Limit Level.



# Water Monitoring Result at C1 - HKCEC Mid-Ebb Tide

Date	Time	Weater	Samplin	g Depth	Wat	er Temp	erature		рН			Salinit	ту	С	O Satur	ation		DO			Turbid		Suspende	
		Condition	n	n	Va	lue	Average	Va	lue -	Average	Va	ppt lue	Average	Va	% ilue	Average	Va	mg/L lue	Average	Va	ilue	Average	Value	g/L Average
	9:44		Middle	2.5	19.30	19.30		8.25	8.25		33.34	33.35		76.1	76.8		5.74	5.77		1.27	1.28		5	
28/3/2014	9:46	Cloudy	Middle	2.5	19.30	19.30	19.30	8.25	8.25	8.25	33.34	33.35	33.35	76.3	76.2	76.4	5.76	5.75	5.76	1.27	1.28	1.28	5	5.00
31/3/2014	-	Amber	Middle	=	-	-		-	-		-	-		-	-		-	-		-	-		=	_
31/3/2014	-	Rainstorm	Middle	=	-	-	-	-	-	-	-	-	-	-	-	-	-	-	-	-	-	-	=	
2/4/2014	14:16	Cloudy	Middle	2.5	19.30	19.30	19.30	8.12	8.12	8.12	31.78	31.78	31.79	67.4	66.3	66.0	5.15	5.06	5.04	3.37	3.36	3.37	4	3.50
2/4/2014	14:18	Oloudy	Middle	2.5	19.30	19.30	10.00	8.12	8.12	0.12	31.79	31.79	01.70	65.2	65.1	00.0	4.98	4.97	0.04	3.36	3.39	0.01	3	0.00
4/4/2014	15:52	Fine	Middle	2.5	19.60	19.60	19.60	8.19	8.19	8.19	31.58	31.58	31.59	69.2	68.9	69.0	5.26	5.24	5.25	2.72	2.70	2.70	4	4.50
4/4/2014	15:54	Tille	Middle	2.5	19.60	19.60	19.00	8.18	8.18	0.19	31.60	31.60	31.33	69.2	68.8	09.0	5.27	5.23	3.23	2.69	2.68	2.70	5	4.50
7/4/2014	15:15	Cloudy	Middle	2.0	19.70	19.70	19.70	8.27	8.27	8.28	32.49	32.49	32.49	87.9	87.9	87.8	6.63	6.63	6.62	2.11	2.13	2.13	7	6.00
77472014	15:17	Cloudy	Middle	2.0	19.70	19.70	19.70	8.29	8.29	0.20	32.49	32.49	32.43	87.8	87.6	07.0	6.62	6.60	0.02	2.14	2.14	2.10	5	0.00
9/4/2014	21:26	Fine	Middle	2.5	20.60	20.60	20.60	8.25	8.25	8.25	32.88	32.88	32.88	79.3	79.1	79.0	5.87	5.86	5.85	1.05	1.02	1.00	4	3.50
0, 1,2011	21:28	0	Middle	2.5	20.60	20.60	20.00	8.25	8.25	0.20	32.88	32.88	02.00	78.8	78.6	70.0	5.84	5.83	0.00	0.99	0.95	1.00	3	0.00
11/4/2014	22:09	Cloudy	Middle	2.5	20.70	20.70	20.70	8.24	8.24	8.24	33.10	33.10	33.09	76.6	76.5	76.4	5.65	5.65	5.64	1.42	1.39	1.36	3	3.50
111112011	22:11	Oloudy	Middle	2.5	20.70	20.70	20.70	8.24	8.24	0.21	33.07	33.07	00.00	76.3	76.1	70.1	5.64	5.63	0.01	1.31	1.33	1.00	4	0.00
14/4/2014	10:50	Cloudy	Middle	2.5	21.50	21.50	21.50	8.15	8.15	8.16	32.74	32.74	32.75	82.8	83.0	82.4	6.04	6.05	6.01	1.72	1.73	1.73	3	3.50
111112011	10:52	Oloudy	Middle	2.5	21.50	21.50	21.00	8.17	8.17	0.10	32.75	32.75	02.70	82.1	81.7	02.1	5.99	5.96	0.01	1.74	1.73	10	4	0.00
16/4/2014	10:50	Fine	Middle	2.5	21.40	21.40	21.40	8.22	8.22	8.22	33.62	33.62	33.62	84.0	85.7	84.7	6.11	6.23	6.17	1.70	1.69	1.70	4	3.50
	10:52		Middle	2.5	21.40	21.40		8.22	8.22		33.62	33.62		84.5	84.4		6.18	6.14		1.69	1.70		3	
18/4/2014	14:39	Sunny	Middle	2.5	23.40	23.40	23.50	8.30	8.30	8.30	32.32	32.32	32.32	88.4	88.2	87.9	6.24	6.23	6.21	2.27	2.26	2.25	4	4.50
	14:41	,	Middle	2.5	23.60	23.60		8.30	8.30		32.32	32.32		87.7	87.3		6.20	6.18		2.24	2.21		5	
22/4/2014	15:30	Fine	Middle	2.5	24.00	24.00	24.05	8.11	8.11	8.11	35.55	35.55	35.54	85.0	84.8	84.2	5.83	5.82	5.78	1.88	1.87	1.87	4	3.50
227 1/2011	15:32		Middle	2.5	24.10	24.10	21.00	8.11	8.11	0.11	35.53	35.53	00.01	84.2	82.6	012	5.78	5.67	0.70	1.87	1.87	1.01	3	0.00
24/4/2014	20:55	Cloudy	Middle	2.5	22.40	22.40	22.40	8.34	8.34	8.34	33.53	33.53	33.52	72.3	72.1	71.9	5.16	5.15	5.14	0.99	0.99	0.96	5	5.50
	20:56	,	Middle	2.5	22.40	22.40		8.33	8.33		33.50	33.50		71.6	71.4		5.12	5.11	±	0.96	0.90		6	
26/4/2014	10:12	Cloudy	Middle	2.5	22.60	22.60	22.55	8.23	8.23	8.24	33.50	33.50	33.52	63.2	63.4	63.0	4.50	4.51	4.49	2.02	1.99	1.99	5	5.50
	10:14	,	Middle	2.5	22.50	22.50		8.24	8.24		33.53	33.53		63.0	62.3		4.49	4.44		1.97	1.96		6	

Remarks:

Single underline denotes exceedance over Action Level.

Double underline denotes exceedance over Limit Level.



# Water Monitoring Result at P1 - HKCEC Phase I Mid-Ebb Tide

Date	Time	Weater	Samplin	g Depth	Wat	er Temp	erature		рН			Salinit	ту	D	O Satur	ation		DO			Turbid		Suspende	
		Condition	n	n	Va	lue	Average	Va	lue -	Average	Va	ppt ilue	Average	Va	llue	Average	Va	mg/L lue	Average	Va	ilue	Average	Mg Value	g/L Average
00/0/0044	10:16	Q11	Middle	2.5	19.90	19.90	40.00	8.11	8.11	0.44	33.24	33.25	00.05	78.1	78.3	70.5	5.85	5.89		2.55	2.54	0.55	4	5.00
28/3/2014	10:18	Cloudy	Middle	2.5	19.90	19.90	19.90	8.11	8.11	8.11	33.24	33.25	33.25	78.8	78.7	78.5	5.93	5.92	5.90	2.55	2.54	2.55	6	5.00
31/3/2014	-	Amber	Middle	=	-	-		-	-		-	-		-	-		-	i		-	-		- E	_
31/3/2014	-	Rainstorm	Middle	=	-	-	-	-	-	-	-	-	-	-	-	-	-	-		-	-	-	=	
2/4/2014	14:35	Cloudy	Middle	2.5	19.20	19.20	19.20	8.16	8.16	8.16	31.87	31.87	31.88	72.5	76.9	73.8	5.53	5.80	5.62	4.67	4.59	4.56	4	4.50
2/4/2014	14:37	Cloudy	Middle	2.5	19.20	19.20	19.20	8.16	8.16	0.10	31.89	31.89	31.00	70.5	75.4	75.0	5.39	5.74	5.02	4.49	4.49	4.50	5	4.50
4/4/2014	16:25	Fine	Middle	2.5	19.80	19.80	19.80	8.19	8.19	8.19	31.62	31.62	31.62	71.3	71.5	70.9	5.40	5.42	5.37	2.26	2.26	2.26	4	3.50
4/4/2014	16:27	Tille	Middle	2.5	19.80	19.80	10.00	8.19	8.19	0.10	31.62	31.62	01.02	70.9	70.0	70.5	5.36	5.30	0.01	2.26	2.26	2.20	3	0.50
7/4/2014	15:20	Cloudy	Middle	2.5	19.80	19.80	19.80	8.29	8.29	8.30	32.48	32.48	32.48	88.6	88.9	88.9	6.68	6.70	6.70	2.41	2.40	2.41	4	4.50
77.02011	15:22	oloddy	Middle	2.5	19.80	19.80	10.00	8.30	8.30	0.00	32.47	32.47	02.10	88.9	89.0	00.0	6.70	6.71	0.70	2.40	2.42	2	5	1.00
9/4/2014	20:35	Fine	Middle	2.5	21.20	21.20	21.20	8.23	8.23	8.23	32.41	32.41	32.41	72.7	72.5	72.3	5.34	5.33	5.32	3.30	3.26	3.26	2	2.50
	20:37		Middle	2.5	21.20	21.20		8.23	8.23		32.40	32.40		72.2	71.8		5.31	5.29		3.24	3.24		3	
11/4/2014	21:17	Cloudy	Middle	2.5	20.90	20.90	20.95	8.19	8.19	8.21	30.89	30.89	30.93	73.4	73.1	73.0	5.50	5.48	5.47	3.87	3.83	3.82	3	3.00
-	21:19	,	Middle	2.5	21.00	21.00		8.22	8.22		30.96	30.96		72.8	72.5		5.46	5.44		3.80	3.78		3	
14/4/2014	11:27	Cloudy	Middle	3.0	21.30	21.30	21.35	8.25	8.25	8.26	32.54	32.54	32.55	78.4	78.1	78.4	5.74	5.72	5.74	1.84	1.78	1.78	3	3.50
-	11:29	,	Middle	3.0	21.40	21.40		8.27	8.27		32.56	32.56		78.7	78.4		5.76	5.74		1.75	1.75		4	
16/4/2014	11:22	Fine	Middle	3.0	21.20	21.20	21.20	8.34	8.34	8.34	33.62	33.62	33.62	86.2	88.3	87.3	6.29	6.44	6.37	1.56	1.56	1.56	4	4.00
	11:24		Middle	3.0	21.20	21.20		8.34	8.34		33.62	33.62		87.6	87.0		6.39	6.35		1.55	1.55		4	
18/4/2014	13:51	Sunny	Middle	2.5	23.20	23.20	23.25	8.23	8.23	8.27	32.54	32.54	32.55	83.4	83.1	83.0	5.84	5.82	5.82	2.80	2.77	2.75	3	3.00
	13:52		Middle	2.5	23.30	23.30		8.30	8.30		32.56	32.56		82.9	82.5		5.81	5.79		2.73	2.69		3	
22/4/2014	15:06	Fine	Middle	2.5	23.90	23.90	23.90	8.12	8.12	8.12	35.49	35.49	35.49	87.3	86.8	86.5	6.01	5.97	5.95	2.07	2.05	2.13	5	5.00
	15:08		Middle	2.5	23.90	23.90		8.12	8.12		35.49	35.49		86.2	85.7		5.93	5.90		2.14	2.24		5	<u> </u>
24/4/2014	20:04	Cloudy	Middle	2.5	22.20	22.20	22.15	8.33	8.33	8.34	33.51	33.51	33.54	77.7	77.4	77.3	5.57	5.55	5.54	3.47	3.44	3.42	7	7.50
	20:06		Middle	2.5	22.10	22.10		8.34	8.34		33.56	33.56		77.2	77.0		5.53	5.52		3.40	3.38		8	
26/4/2014	10:43	Cloudy	Middle	3.0	22.70	22.70	22.70	8.30	8.30	8.30	33.45	33.45	33.47	67.0	66.6	66.2	4.76	4.73	4.70	2.76	2.77	2.76	5	5.50
	10:45		Middle	3.0	22.70	22.70		8.30	8.30		33.49	33.49		66.9	64.3		4.75	4.57		2.76	2.75		6	

Remarks:

Single underline denotes exceedance over Action Level.

Double underline denotes exceedance over Limit Level.



# Water Monitoring Result at P3 - APA Mid-Ebb Tide

Date	Time	Weater	Samplin	g Depth	Wat	er Temp	erature		рН			Salinit	у	D	O Satur	ation		DO			Turbid			led Solids
		Condition	n	n	Va	lue	Average	Va	lue -	Average	Va	ppt ilue	Average	Va	% ilue	Average	Va	mg/L ue	Average	Va	ilue	Average	Mg Value	g/L Average
00/0/0044	10:08		Middle	2.5	19.30	19.30	40.00	8.14	8.14	0.44	33.26	33.26	00.00	76.3	76.5	70.4	5.76	5.78		2.67	2.68	0.00	4	4.00
28/3/2014	10:10	Cloudy	Middle	2.5	19.30	19.30	19.30	8.14	8.14	8.14	33.26	33.26	33.26	75.7	77.0	76.4	5.71	5.82	5.77	2.64	2.63	2.66	4	4.00
31/3/2014	-	Amber	Middle	=	-	-		-	-		-	-		-	-		-	-		-	-		- E	_
31/3/2014	-	Rainstorm	Middle	=	-	-	-	-	-	-	-	-		-	-	-	-	-		-	-	-	=	_
2/4/2014	14:32	Cloudy	Middle	2.5	19.40	19.40	19.40	8.16	8.16	8.16	31.85	31.85	31.85	73.9	72.9	72.6	5.64	5.54	5.54	4.58	4.58	4.56	4	4.00
2/4/2014	14:34	Cloudy	Middle	2.5	19.40	19.40	19.40	8.16	8.16	0.10	31.86	31.85	31.03	73.0	70.7	72.0	5.57	5.39	5.54	4.56	4.51	4.50	4	4.00
4/4/2014	16:15	Fine	Middle	2.5	19.80	19.80	19.80	8.18	8.18	8.19	31.61	31.61	31.63	74.3	74.7	73.7	5.63	5.66	5.58	2.11	2.14	2.14	3	3.00
	16:17	0	Middle	2.5	19.80	19.80	10.00	8.19	8.19	0.10	31.65	31.65	01.00	73.4	72.3	70.1	5.56	5.48	0.00	2.15	2.14	2	3	0.00
7/4/2014	15:27	Cloudy	Middle	2.5	19.50	19.50	19.50	8.31	8.31	8.31	32.49	32.49	32.49	86.2	86.2	86.2	6.53	6.53	6.53	2.98	2.94	2.94	4	4.50
77 1/2011	15:29	Oloudy	Middle	2.5	19.50	19.50	10.00	8.31	8.31	0.01	32.49	32.49	02.10	86.2	86.3	00.2	6.53	6.54	0.00	2.92	2.92	2.01	5	1.00
9/4/2014	20:53	Fine	Middle	2.5	20.50	20.50	20.55	8.25	8.25	8.25	32.86	32.86	32.86	79.1	78.9	78.8	5.86	5.84	5.83	2.27	2.25	2.23	2	2.50
	20:55		Middle	2.5	20.60	20.60		8.25	8.25		32.86	32.86		78.6	78.4		5.82	5.81		2.21	2.19		3	
11/4/2014	21:31	Cloudy	Middle	2.5	20.50	20.50	20.55	8.24	8.24	8.25	33.17	33.17	33.16	78.3	78.0	78.9	5.83	5.80	5.80	1.55	1.57	1.53	4	4.50
	21:33	-	Middle	2.5	20.60	20.60		8.25	8.25		33.14	33.14		79.9	79.4		5.80	5.77		1.54	1.46		5	
14/4/2014	11:17	Cloudy	Middle	2.5	21.50	21.50	21.55	8.25	8.25	8.26	32.58	32.58	32.59	78.2	78.9	78.7	5.71	5.76	5.75	1.80	1.81	1.86	3	3.00
	11:19	-	Middle	2.5	21.60	21.60		8.27	8.27		32.60	32.60		79.9	77.6		5.84	5.67		1.91	1.93		3	
16/4/2014	11:14	Fine	Middle	2.5	21.20	21.20	21.20	8.31	8.31	8.31	33.62	33.62	33.62	88.1	88.6	87.5	6.42	6.43	6.37	1.76	1.75	1.76	3	2.50
	11:16		Middle	2.5	21.20	21.20		8.31	8.31		33.62	33.62		85.4	87.8		6.23	6.41		1.76	1.75		2	
18/4/2014	14:08	Sunny	Middle	2.5	22.90	22.90	23.00	8.31	8.31	8.31	32.51	32.51	32.51	84.1	83.8	83.8	5.97	5.95	5.95	2.54	2.51	2.50	3	3.00
	14:10		Middle	2.5	23.10	23.10		8.31	8.31		32.50	32.50		83.7	83.5		5.95	5.94		2.48	2.46		3	
22/4/2014	15:11	Fine	Middle	2.5	24.00	24.00	24.00	8.13	8.13	8.13	35.47	35.47	35.47	84.3	84.3	84.5	5.79	5.80	5.81	2.90	2.91	2.91	4	3.50
	15:13		Middle	2.5	24.00	24.00		8.12	8.12		35.46	35.46		85.3	84.1		5.86	5.78		2.92	2.92		3	
24/4/2014	20:17	Cloudy	Middle	2.5	22.40	22.40	22.40	8.36	8.36	8.36	33.51	33.51	33.52	75.6	75.4	75.2	5.40	5.39	5.38	2.13	2.11	2.09	4	4.00
	20:19		Middle	2.5	22.40	22.40		8.36	8.36		33.52	33.52		75.1	74.8		5.37	5.35		2.09	2.02		4	
26/4/2014	10:34	Cloudy	Middle	2.5	22.70	22.70	22.70	8.29	8.29	8.30	33.49	33.49	33.50	66.1	66.4	66.6	4.70	4.72	4.73	2.80	2.80	2.80	7	6.00
	10:36		Middle	2.5	22.70	22.70		8.30	8.30		33.50	33.50		67.0	66.8		4.76	4.75		2.80	2.80		5	

Remarks:

Single underline denotes exceedance over Action Level.

Double underline denotes exceedance over Limit Level.



# Water Monitoring Result at P4 - SOC Mid-Ebb Tide

Date	Time	Weater Condition	Sampling Depth		Water Temperature			рН			Salinity		DO Saturation			DO			Turbidity NTU			Suspended Solids mg/L		
			m		Value Averag		Average	Value Avera		Average	ppt Value		Average	value		Average	mg/L Value		Average	Value		Average	Value	g/L Average
28/3/2014	9:56	Cloudy	Middle	2.5	18.90	18.90	18.90	8.17	8.17	6.17	33.37	33.37	33.37	73.1	75.9	75.5	5.56	5.81	5.75	2.26	2.22	2.22	3	4.00
	9:58		Middle	2.5	18.90	18.90	10.90	0.17	8.17	0.17	33.37	33.37	33.37	76.9	76.2		5.85	5.79		2.20	2.21		5	4.00
31/3/2014	-	Amber Rainstorm	Middle	-	-	-	-	-	-	-	-	-	_	-	-	_	-	-	-	i	-	-	-	_
	-		Middle	-	-	-		-	-		-	-		-	-		-	-		-	-		=	
2/4/2014	14:28	Cloudy	Middle	2.5	19.10	19.10	19.20	8.14	8.14	8.15	31.78	31.78	31.78	67.0	66.2	66.1	5.11	5.05	5.05	3.24	3.11	3.14	4	3.50
	14:30		Middle	2.5	19.30	19.30		8.15	8.15		31.78	31.78		66.0	65.2		5.04	4.98		3.10	3.09		3	
4/4/2014	16:05	Fine	Middle	2.5	19.70	19.70	19.70	8.18	8.18	8.19	31.59	31.59	31.62	69.5	72.7	71.0	5.27	5.52	5.39	2.26	2.26	2.26	6	5.50
	16:07		Middle	2.5	19.70	19.70		8.19	8.19		31.64	31.64		71.4	70.3		5.42	5.34		2.26	2.25		5	
7/4/2014	15:35	Cloudy	Middle	2.5	19.50	19.50	19.50	8.32	8.32	8.32	32.44	32.44	32.44	86.1	86.3	86.3	6.53	6.54	6.54	2.42	2.43	2.43	4	3.50
	15:37		Middle	2.5	19.50	19.50		8.32	8.32		32.44	32.44	l	86.3	86.3		6.55	6.54		2.42	2.43		3	
9/4/2014	21:07	Fine	Middle	2.5	21.30	21.30	21.30	8.24	8.24	8.24	32.84	32.84	32.85	81.2	80.8	80.8	5.94	5.92	5.92	2.09	2.04	2.03	5	4.00
	21:09		Middle	2.5	21.30	21.30		8.24	8.24		32.85	32.85		80.7	80.5		5.92	5.91		2.01	1.97		3	
11/4/2014	21:46	Cloudy	Middle	2.5	20.60	20.60	20.60	8.24	8.24	8.24	33.03	33.03	33.04	77.3	77.1	76.8	5.72	5.71	5.69	1.74	1.70	1.70	5	5.00
14/4/2014	21;48		Middle	2.5	20.60	20.60	21.40	8.24	8.24	8.26	33.04	33.04		76.6	76.3	7 74.9	5.68	5.66	5.48	1.69	1.65	1.39	5	
	11:07	Cloudy	Middle Middle	2.5	21.40	21.40		8.25	8.25 8.26		32.66	32.66 32.66	32.66		76.7 72.8		5.58	5.60		1.38	1.39		3	3.50
16/4/2014	11:06		Middle	2.5	21.20	21.40	21.20	8.32	8.32	8.32	33.60	33.60		81.2	82.9	82.2	5.40	6.05	5.99	1.60	1.40	1.59	3	3.00
	11:08	Fine	Middle	2.5	21.20	21.20		8.32	8.32		33.60	33.60	33.60	81.2	83.5		5.92	6.09		1.56	1.57		3	
18/4/2014	14:17		Middle	2.5	23.40	23.40		8.31	8.31	8.31	32.40	32.40		86.6	86.5		6.09	6.09	6.07	2.68	2.63	2.60	4	
	14:19	Sunny	Middle	2.5	23.70	23.70	23.55	8.31	8.31		32.36	32.36	32.38	86.1	85.7	86.2	6.06	6.04		2.57	2.53		4	4.00
22/4/2014	15:15	Fine	Middle	2.5	23.80	23.80	23.85	8.13	8.13	8.14	35.47	35.47		82.9	82.2	82.4	5.70	5.66		2.31	2.26	2.28	3	
	15:17		Middle	2.5	23.90	23.90		8.14	8.14		35.47	35.47	35.47	82.1	82.3		5.66	5.67	5.67	2.26	2.27		5	4.00
24/4/2014	20:34		Middle	2.5	22.40	22.40	22.40	8.35	8.35	8.36	33.57	33.57		76.2	75.9	75.9	5.45	5.43	5.43	2.37	2.34	2.33	4	
	20:36	Cloudy	Middle	2.5	22.40	22.40		8.36	8.36		33.53	33.53	33.55	75.8	75.6		5.43	5.42		2.31	2.29		4	4.00
26/4/2014	10:26	Claudi	Middle	2.5	22.70	22.70	22.70	8.27	8.27	8.28	33.48	33.51	33.51	65.5	65.0	64.4	4.65	4.62	4.57	1.90	1.87	1.89	6	5.50
	10:28	Cloudy	Middle	2.5	22.70	22.70	22.70	8.28	8.28		33.52	33.52		64.1	62.8		4.56	4.46		1.88	1.89		5	5.50

Remarks:

Single underline denotes exceedance over Action Level.

Double underline denotes exceedance over Limit Level.



# Water Monitoring Result at P5 - WCT / RT / IT Mid-Ebb Tide

Date	Time	Weater	Samplin	g Depth	Wat	er Temp	erature		рН			Salinit	у	D	O Satur	ation		DO			Turbid			led Solids
Date		Condition	r	n	Va	lue	Average	Va	lue -	Average	Va	ppt ilue	Average	Va	lue %	Average	Val	mg/L lue	Average	Va	NTU lue	Average	Value	g/L Average
28/3/2014	9:51	Cloudy	Middle	2.5	19.10	19.10	19.10	8.18	8.18	8.18	33.38	33.38	33.38	76.5	77.8	76.8	5.80	5.90	5.82	2.56	2.57	2.57	5	4.50
26/3/2014	9:53	Cloudy	Middle	2.5	19.10	19.10	19.10	8.18	8.18	0.10	33.38	33.38	33.36	76.3	76.6	70.6	5.78	5.80	5.62	2.58	2.55	2.57	4	4.50
31/3/2014	-	Amber	Middle	-	-	-	_	-	-	_	-	-		-	-	_	-	-	_	-	-	_	-	_
011012014	-	Rainstorm	Middle	=	-	-		-	-		-	-		-	-		-	-		=-	-		=	
2/4/2014	14:24	Cloudy	Middle	2.5	19.40	19.40	19.40	8.14	8.14	8.14	31.77	31.77	31.77	69.1	68.6	68.0	5.27	5.23	5.19	3.77	3.73	3.72	4	4.00
	14:26	,	Middle	2.5	19.40	19.40		8.14	8.14	• • • • • • • • • • • • • • • • • • • •	31.77	31.77	•	67.3	67.0		5.13	5.11		3.70	3.68		4	
4/4/2014	16:01	Fine	Middle	2.5	19.70	19.70	19.60	8.19	8.19	8.19	31.60	31.60	31.61	71.1	70.4	70.6	5.40	5.34	5.35	2.62	2.65	2.66	4	3.50
	16:03		Middle	2.5	19.50	19.50		8.19	8.19		31.62	31.62		71.0	69.8		5.39	5.28		2.67	2.71		3	
7/4/2014	15:43	Cloudy	Middle	2.5	19.50	19.50	19.50	8.33	8.33	8.33	32.45	32.45	32.45	86.9	86.8	86.7	6.58	6.58	6.57	2.61	2.60	2.60	3	3.00
	15:45		Middle	2.5	19.50	19.50		8.33	8.33		32.45	32.45		86.6	86.3		6.56	6.54		2.60	2.59		3	<u> </u>
9/4/2014	21:17	Fine	Middle	2.5	20.80	20.80	20.75	8.25	8.25	8.25	32.88	32.88	32.89	77.4	77.2	74.4	5.70	5.69	5.68	1.96	1.91	1.90	3	3.00
	21:19		Middle	2.5	20.70	20.70		8.25	8.25		32.89	32.89		71.8	71.3		5.67	5.64		1.87	1.84		3	<u> </u>
11/4/2014	21:56	Cloudy	Middle	2.5	20.30	20.30	20.35	8.25	8.25	8.25	33.08	33.08	33.07	76.8	76.5	76.4	5.66	5.64	5.63	1.41	1.39	1.35	2	3.00
	21:58		Middle	2.5	20.40	20.40		8.25	8.25		33.05	33.05		76.2	76.0		5.62	5.61		1.33	1.28		4	<u> </u>
14/4/2014	10:59	Cloudy	Middle	2.5	21.40	21.40	21.40	8.23	8.23	8.24	32.67	32.67	32.67	77.3	78.6	78.1	5.65	5.75	5.71	1.77	1.79	1.82	3	3.00
	11:01		Middle	2.5	21.40	21.40		8.24	8.24		32.67	32.67		78.3	78.1		5.73	5.71		1.84	1.89		3	
16/4/2014	10:59	Fine	Middle	2.5	21.30	21.30	21.30	8.29	8.29	8.29	33.63	33.62	33.63	85.3	86.8	86.0	6.21	6.32	6.26	1.61	1.62	1.62	3	3.00
	11:01 14:25		Middle Middle	2.5	21.30	21.30		8.29	8.29		33.62	33.63		85.1 84.9	86.6		6.20	6.31		1.60	1.63		3	
18/4/2014	14:25	Sunny	Middle	2.5	23.20	23.20	23.40	8.31	8.30	8.31	32.36	32.36	32.36	84.2	84.6 83.9	84.4	6.00 5.56	5.58	5.67	2.60	2.56	2.54	5	4.50
	15:25		Middle	2.5	23.80	23.80		8.14	8.14		35.48	35.48		82.0	81.9		5.65	5.64		2.24	2.24		3	
22/4/2014	15:27	Fine	Middle	2.5	23.80	23.80	23.80	8.14	8.14	8.14	35.47	35.47	35.48	81.9	81.8	81.9	5.65	5.63	5.64	2.24	2.23	2.24	3	3.00
	20:47		Middle	2.5	22.50	22.50		8.30	8.30		33.55	33.55		78.5	78.3		5.60	5.59		2.18	2.17		8	
24/4/2014	20:49	Cloudy	Middle	2.5	22.50	22.50	22.50	8.30	8.30	8.30	33.55	33.55	33.55	77.9	77.7	78.1	5.57	5.56	5.58	2.14	2.09	2.15	8	8.00
	10:21		Middle	2.5	22.70	22.70		8.26	8.26		33.51	33.51		65.5	65.1		4.65	4.63		2.45	2.43		9	
26/4/2014	10:23	Cloudy	Middle	2.5	22.70	22.70	22.70	8.27	8.27	8.27	33.52	33.52	33.52	64.0	63.0	64.4	4.55	4.47	4.58	2.40	2.39	2.42	9	9.00

Remarks:

Single underline denotes exceedance over Action Level.

Double underline denotes exceedance over Limit Level.



# Water Monitoring Result at RW21-P789 - Sun Hung Kai Centre Mid-Ebb Tide

Date	Time	Weater Condition	Samplin	•	Wat	er Temp	erature		pH -			Salinit	у	С	O Satur	ation		DO mg/L			Turbid NTU			led Solids
			n	n	Va	lue	Average	Va	lue	Average	Va	llue	Average	Va	lue	Average	Val		Average	Va	lue	Average	Value	Average
28/3/2014	11:45	Cloudy	Middle	3.0	19.90	19.90	19.90	8.06	8.06	8.06	32.28	32.28	32.28	79.2	78.2	78.8	5.95	5.88	5.92	3.67	3.57	3.70	3	3.00
	11:47	-	Middle	3.0	19.90	19.90		8.06	8.06		32.28	32.28		78.8	79.1		5.92	5.94		3.75	3.79		3	
31/3/2014	-	Amber	Middle	-	-	-	_	-	-	_	-	-	-	-	-	_	-	-	_	-	-	_	-	_
	-	Rainstorm	Middle	-	-	-		-	-		-	-		-	-		-	-		-	-		-	
2/4/2014	14:25	Cloudy	Middle	3.5	19.50	19.50	19.50	8.17	8.17	8.17	30.76	30.76	30.76	81.6	81.6	81.5	6.24	6.24	6.24	6.23	6.21	6.22	6	6.00
	14:27	,	Middle	3.5	19.50	19.50		8.17	8.17		30.76	30.76		81.5	81.3		6.24	6.22		6.21	6.21		6	
4/4/2014	14:05	Fine	Middle	3.5	21.00	21.00	21.05	8.18	8.18	8.18	31.20	31.20	31.20	84.6	84.6	84.2	6.29	6.29	6.26	4.05	4.07	4.07	3	3.50
	14:07		Middle	3.5	21.10	21.10		8.18	8.18		31.20	31.20		84.0	83.7		6.23	6.21		4.09	4.07		4	
7/4/2014	15:35	Cloudy	Middle	3.5	19.60	19.60	19.60	8.33	8.33	8.34	32.48	32.48	32.48	84.8	85.1	85.3	6.41	6.43	6.45	2.66	2.67	2.68	5	5.00
	15:37	,	Middle	3.5	19.60	19.60		8.34	8.34		32.48	32.48		85.5	85.9		6.46	6.49		2.69	2.71		5	
9/4/2014	21:20	Fine	Middle	3.0	22.50	22.50	22.50	7.95	7.95	7.96	34.97	34.97	34.97	66.5	62.0	61.9	5.86	4.38	4.67	1.07	1.03	1.12	5	4.00
	21:21		Middle	3.0	22.50	22.50		7.96	7.96		34.97	34.97		59.1	60.1		4.18	4.25		1.12	1.25		3	
11/4/2014	21:18	Cloudy	Middle	3.5	21.00	21.00	21.00	8.25	8.25	8.25	35.58	35.58	35.36	69.6	70.0	68.8	4.86	4.89	4.81	2.38	2.31	2.27	3	4.50
	21:19		Middle	3.5	21.00	21.00		8.24	8.24		35.13	35.13		68.1	67.4		4.76	4.71		2.25	2.12		6	
14/4/2014	11:50	Cloudy	Middle	3.5	21.50	21.50	21.50	8.28	8.28	8.28	31.83	31.83	31.83	76.9	78.0	78.1	5.64	5.72	5.72	3.12	3.12	3.13	4	3.50
	11:52		Middle	3.5	21.50	21.50		8.28	8.28		31.83	31.83		78.5	78.9		5.74	5.78		3.14	3.13		3	
16/4/2014	13:35	Fine	Middle	3.5	22.10	22.10	22.10	8.29	8.29	8.30	32.74	32.74	32.74	85.4	85.3	85.1	6.15	6.14	6.12	3.79	3.67	3.65	3	3.50
	13:37		Middle	3.5	22.10	22.10		8.30	8.30		32.74	32.74		84.6	84.9		6.09	6.11		3.56	3.56		4	
18/4/2014	15:30	Sunny	Middle	3.0	25.80	25.80	25.80	8.26	8.26	8.26	31.85	31.85	31.86	75.8	75.7	75.4	5.15	5.14	5.13	1.72	1.20	1.35	5	5.50
	15:31	,	Middle	3.0	25.80	25.80		8.26	8.26		31.87	31.87		75.4	74.7		5.13	5.08		1.22	1.26		6	
22/4/2014	15:50	Fine	Middle	4.0	23.70	23.70	23.75	8.13	8.13	8.14	35.44	35.44	35.44	84.6	83.4	83.0	5.84	5.76	5.73	2.79	2.62	2.65	2	2.50
	15:52	-	Middle	4.0	23.80	23.80		8.14	8.14		35.44	35.44		82.8	81.1		5.72	5.60		2.60	2.60		3	
24/4/2014	21:00	Cloudy	Middle	3.0	23.90	23.90	23.90	8.16	8.16	8.17	35.10	35.10	35.10	78.4	76.0	76.3	5.40	5.25	5.26	2.29	2.23	2.19	6	6.00
	21:01	Í	Middle	3.0	23.90	23.90		8.17	8.17		35.10	35.10		76.0	74.9		5.24	5.16		2.12	2.10		6	
26/4/2014	10:25	Cloudy	Middle	3.5	22.80	22.80	22.80	8.20	8.20	8.21	35.84	35.84	35.86	82.2	81.5	81.1	5.75	5.71	5.67	2.31	2.31	2.30	3	4.00
	10:27	•	Middle	3.5	22.80	22.80		8.21	8.21		35.88	35.88		80.6	80.0		5.63	5.60		2.30	2.29		5	

Remarks: Single underline denotes exceedance over Action Level.

Double underline denotes exceedance over Limit Level.



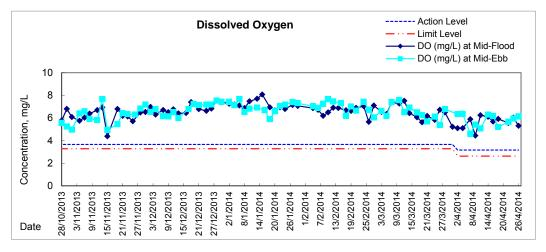
# Water Monitoring Result at WSD19 - Sheung Wan Mid-Ebb Tide

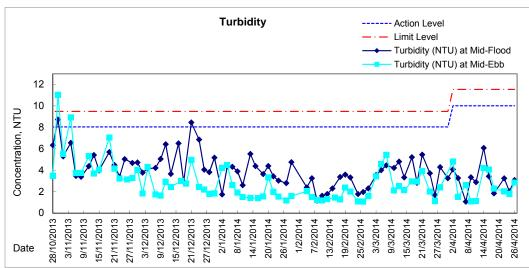
Date	Time	Weater Condition	Samplin	ng Depth	Wat	ter Temp	perature		рН			Salini	ty	С	O Satur	ation		DO mg/L			Turbid	ity	Suspend	led Solids
		Condition	r	m	Va	llue	Average	Va	lue -	Average	Va	lue Iue	Average	Va	lue	Average	Va		Average	Va	ilue	Average	Value	Average
00/0/0044	11:25	Olevertee	Middle	3.0	20.30	20.30	00.45	8.02	8.02	0.00	32.26	32.26	00.05	77.4	77.5	77.4	5.77	5.77	- 7-	13.73	13.74	40.74	7	7.00
28/3/2014	11:27	Cloudy	Middle	3.0	20.60	20.60	20.45	8.02	8.02	8.02	32.24	32.24	32.25	77.3	76.0	77.1	5.76	5.70	5.75	13.73	13.62	<u>13.71</u>	7	7.00
31/3/2014	-	Amber	Middle	-	-	-		-	-		-	-		-	-		-	-		-	-		-	
31/3/2014	-	Rainstorm	Middle	-	-	-	-	-	=	-	-	-	-	-	-	-	-	-	-	'n	-	-	-	-
2/4/2014	13:55	Cloudy	Middle	3.5	20.00	20.00	20.00	8.18	8.18	8.18	30.88	30.88	30.89	82.3	82.9	82.3	6.24	6.28	6.24	12.08	12.07	12.07	7	6.50
2/4/2014	13:57	Cloudy	Middle	3.5	20.00	20.00	20.00	8.18	8.18	0.10	30.89	30.89	00.00	82.3	81.5	02.0	6.24	6.18	0.24	12.07	12.07	12.01	6	0.50
4/4/2014	13:40	Fine	Middle	3.5	21.50	21.50	21.50	8.22	8.22	8.22	31.18	31.18	31.18	84.7	84.7	84.2	6.24	6.23	6.19	7.12	7.20	7.18	3	3.50
	13:42	1 1110	Middle	3.5	21.50	21.50	21.00	8.21	8.21	0.22	31.18	31.18	011.10	83.8	83.4	01.2	6.17	6.13	0.10	7.20	7.21	1.10	4	0.00
7/4/2014	14:35	Cloudy	Middle	3.5	20.10	20.10	20.15	8.26	8.26	8.26	32.44	32.44	32.45	83.1	84.0	83.9	6.22	6.28	6.28	4.62	4.76	4.76	4	4.50
	14:37	5.555,	Middle	3.5	20.20	20.20		8.26	8.26		32.45	32.45		84.4	84.1		6.31	6.29		4.83	4.81		5	
9/4/2014	21:48	Fine	Middle	2.0	23.20	23.20	23.20	7.95	7.95	7.95	34.68	34.68	34.49	71.8	75.7	73.3	5.02	5.29	5.14	2.56	2.59	2.45	3	3.00
	21:49		Middle	2.0	23.20	23.20		7.95	7.95		34.30	34.30		74.5	71.2		5.21	5.02		2.36	2.30		3	
11/4/2014	22:49	Cloudy	Middle	2.0	21.00	21.00	21.00	8.23	8.23	8.23	33.43	33.43	33.48	70.5	71.7	71.4	5.44	5.29	5.33	3.84	3.74	3.79	5	4.50
	22:50	-	Middle	2.0	21.00	21.00		8.23	8.23		33.53	33.53		71.7	71.7		5.29	5.29		3.81	3.77		4	
14/4/2014	11:25	Cloudy	Middle	3.0	21.70	21.70	21.75	8.31	8.31	8.34	31.32	31.32	31.31	84.4	83.1	82.9	6.18	6.09	6.07	3.21	3.21	3.22	3	3.50
	11:27		Middle	3.0	21.80	21.80		8.36	8.36		31.29	31.29		82.1	82.1		6.01	6.01		3.21	3.23		4	
16/4/2014	12:00	Fine	Middle	3.5	22.00	22.00	22.00	8.31	8.31	8.31	32.35	32.35	32.35	77.7	79.0	78.6	5.63	5.72	5.69	4.10	4.09	4.10	6	5.00
	12:02		Middle	3.5	22.00	22.00		8.31	8.31		32.35	32.35		79.1	78.5		5.73	5.69		4.10	4.11		4	
18/4/2014	16:06	Sunny	Middle	2.0	25.60	25.60	25.65	8.31	8.31	8.31	31.00	31.00	31.00	79.5	80.3	79.5	5.44	5.49	5.45	3.91	3.86	3.87	6	6.50
	16:07		Middle	2.0	25.70	25.70		8.31	8.31		31.00	30.99		78.6	79.4		5.44	5.43		3.88	3.84		7	
22/4/2014	14:45	Fine	Middle	3.5	24.50	24.50	24.50	8.09	8.09	8.09	35.15	35.15	35.16	79.2	80.2	79.7	5.38	5.46	5.42	2.30	2.31	2.35	5	5.50
	14:47		Middle	3.5	24.50	24.50	1	8.09	8.09		35.17	35.17	1	80.7	78.7	1	5.49	5.36		2.39	2.40		6	
24/4/2014	21:46	Cloudy	Middle	2.0	23.90	23.90	23.93	8.26	8.26	8.25	34.33	34.33	34.35	77.2	78.3	78.1	5.34	5.41	5.40	2.43	2.15	2.22	5	5.00
	21:47		Middle	2.0	24.00	23.90		8.24	8.24		34.36	34.36		79.2	77.5		5.48	5.36		2.12	2.18		5	
26/4/2014	10:02	Cloudy	Middle	3.0	23.00	23.00	23.00	8.23	8.23	8.24	35.51	35.51	35.55	79.1	77.5	78.1	5.53	5.41	5.45	3.91	3.87	3.87	6	7.00
	10:04		Middle	3.0	23.00	23.00		8.24	8.24		35.59	35.59		78.7	76.9		5.50	5.37		3.84	3.84		8	

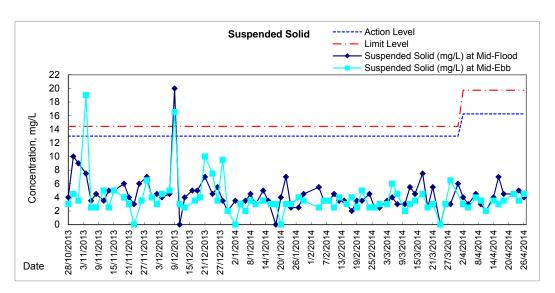
Remarks: Single underline denotes exceedance over Action Level.

Double underline denotes exceedance over Limit Level.

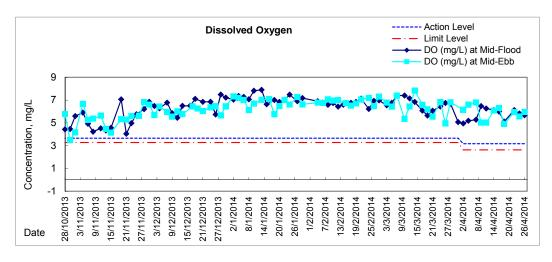
#### Graphic Presentation of Water Quality Result of WSD9 - Tai Wan

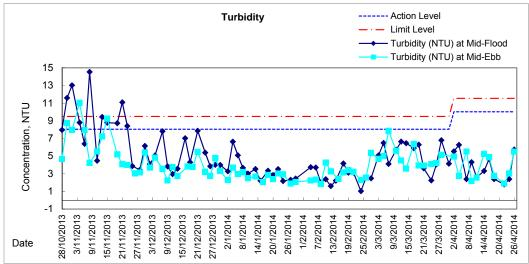


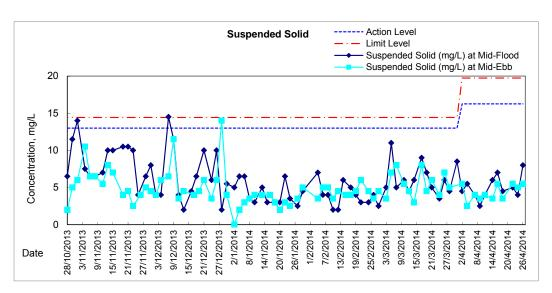




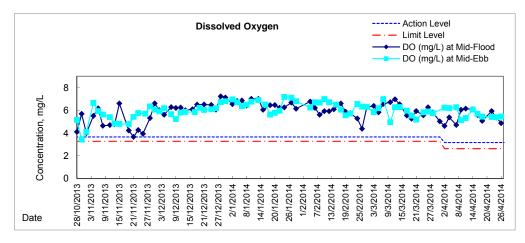
#### Graphic Presentation of Water Quality Result of WSD17 - Quarry Bay

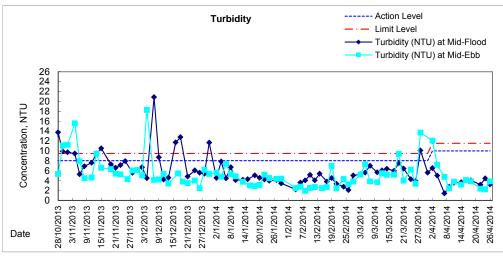


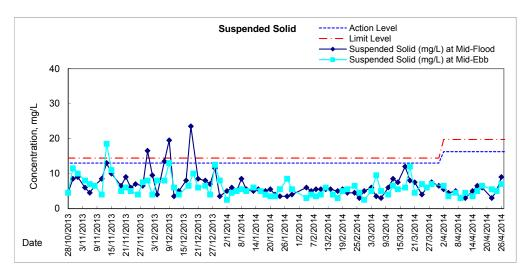




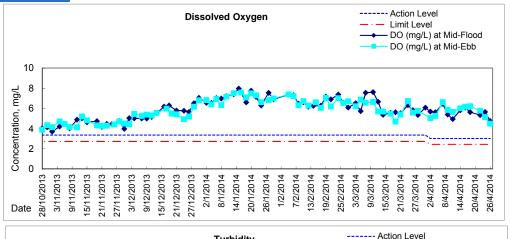
#### Graphic Presentation of Water Quality Result of WSD19 - Sheung Wan

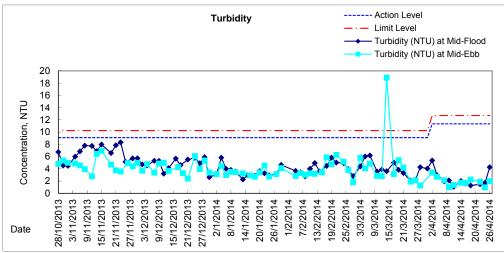


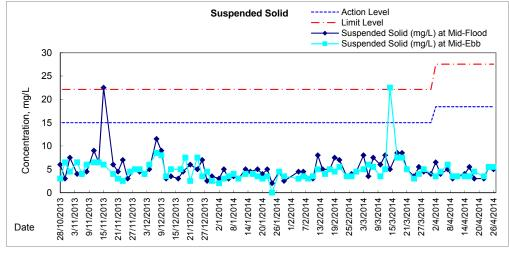




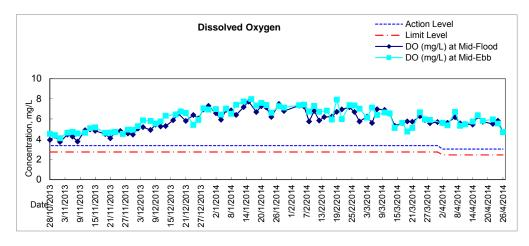
#### Graphic Presentation of Water Quality Result of C1 - HKCEC

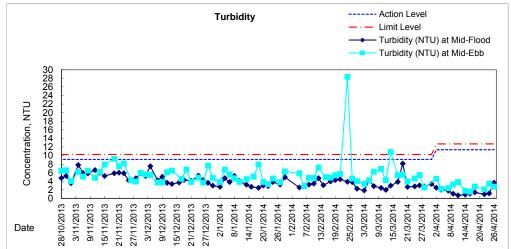


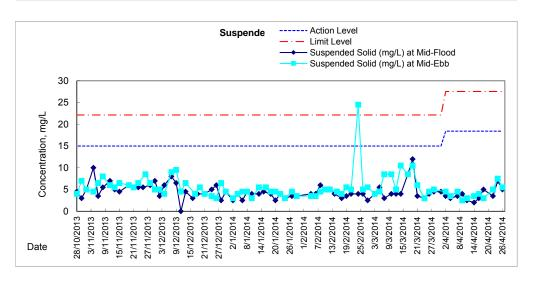




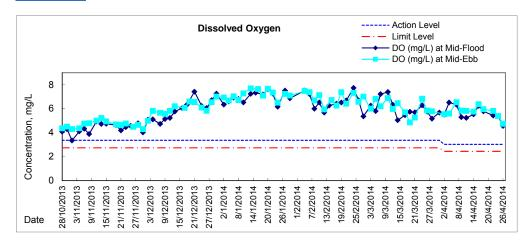
#### Graphic Presentation of Water Quality Result of P1 - HKCEC Phase I

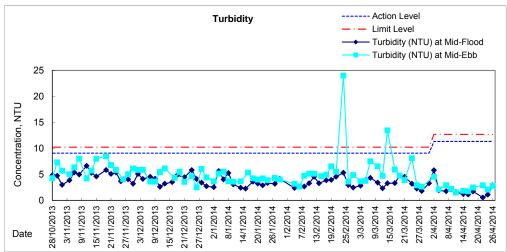


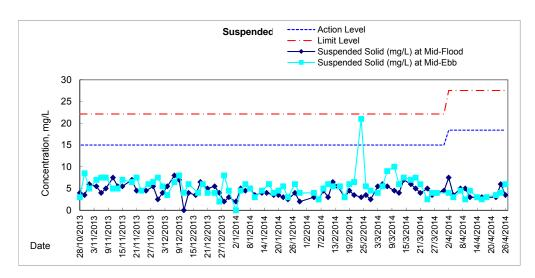




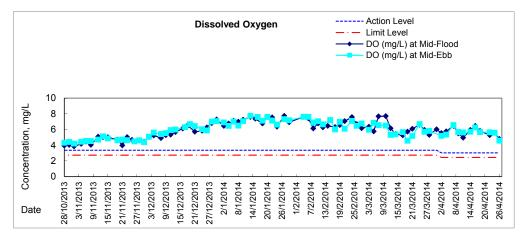


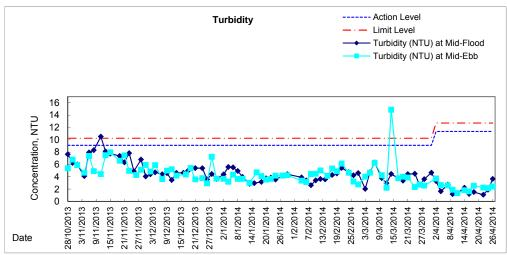


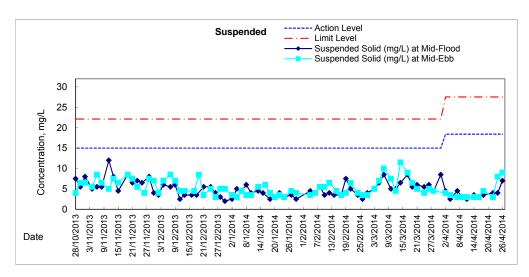




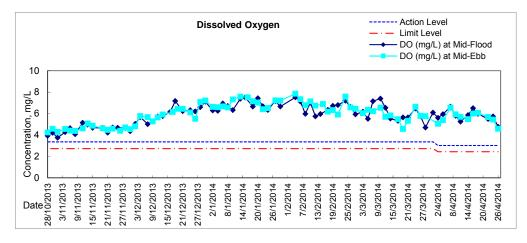
#### Graphic Presentation of Water Quality Result of P5 - WCT / RT / IT

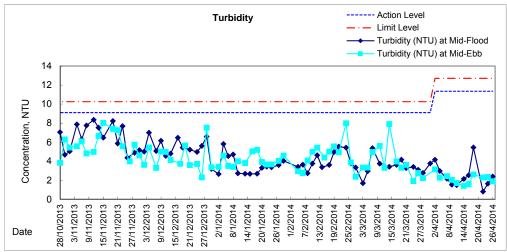


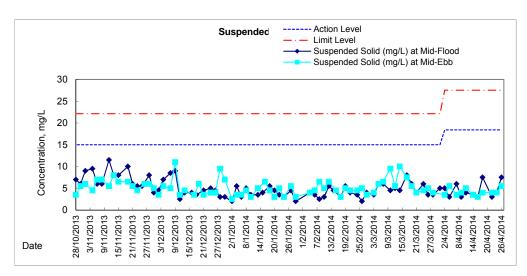




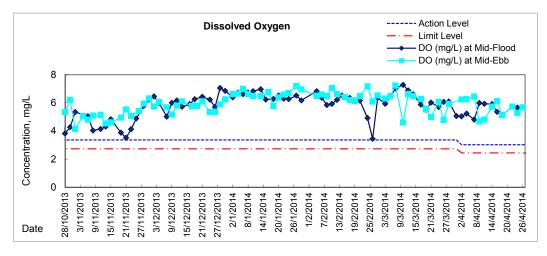
#### Graphic Presentation of Water Quality Result of P4 - SOC

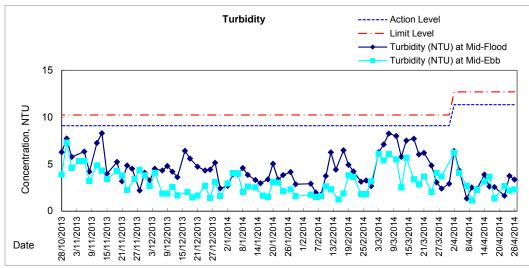


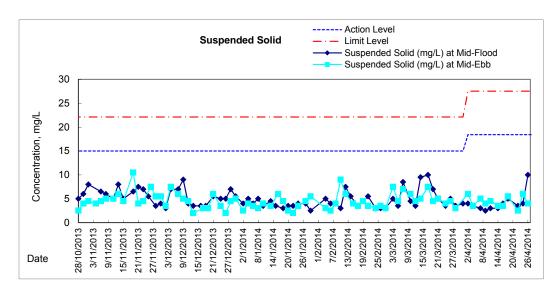




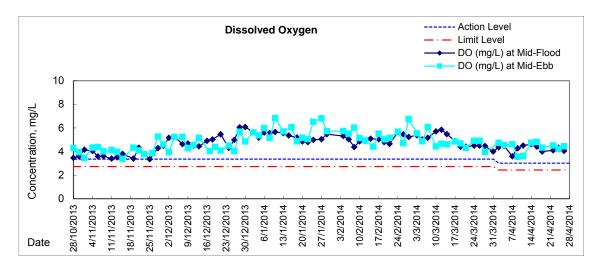
#### Graphic Presentation of Water Quality Result of RW21-P789 - GEC/CRC/SHK

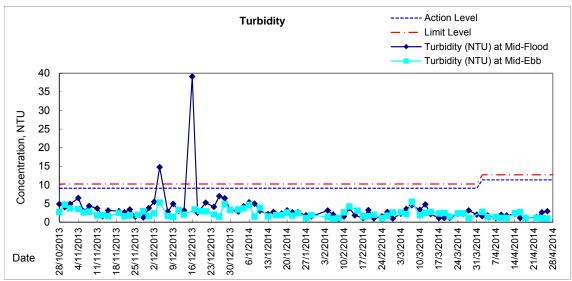


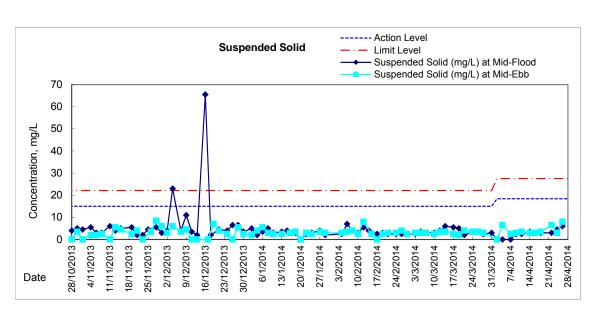




### Graphic Presentation of Water Quality Result of C7 - Windsor House









#### Water Monitoring Result at C6 - Excelsior Hotel Mid-Flood Tide

Date	Time	Weater	Samplin	g Depth	Wat	er Temp	erature		pН			Salinit	у	D	O Satur	ation		DO	
		Condition	r	n	Va	°C lue	Average	Va	lue -	Average	Va	ppt lue	Average	Va	% lue	Average	Va	mg/L lue	Average
	-		Surface	-	-	-	-	-	-	-	-	-		1	-	-	-	-	-
28/3/2014	15:05	Cloudy	Middle	1.5	20.40	20.40	20.4	8.04	8.04	8.0	31.63	31.63	31.6	65.0	64.1	64.6	4.85	4.79	4.82
	-		Bottom	-	-	-	-	-	-	-	-	-	-	-	-	-	-	-	-
	-		Surface	-	-	-	-	-	-	-	-	-	-	-	-	-	-	-	-
31/3/2014	19:48	Cloudy	Middle	1.5	21.10	21.10	21.1	8.07	8.07	8.1	30.12	30.15	30.1	59.1	59.0	59.1	4.40	4.38	4.39
	-		Bottom	-	-	-	-	-	-	-	-	-	-	-	-	-	-	-	-
	-		Surface	-	-	-	-	-	-	-	-	-	-	-	-	-	-	-	-
2/4/2014	20:15	Cloudy	Middle	1.5	20.70	20.70	20.7	8.09	8.09	8.1	34.45	34.46	34.5	59.4	59.8	59.6	4.45	4.51	4.48
	-		Bottom	-	-	-	-	-	-	-	-	-	-	-	-	-	-	-	-
	-		Surface		-	-	-	-		-	-	-	-		-	-	-	-	-
4/4/2014	20:10	Cloudy	Middle	1.0	20.40	20.40	20.4	7.59	7.59	7.6	33.42	33.66	33.5	61.0	62.3	61.7	4.83	4.77	4.80
	-		Bottom	-	-	-	-	-	-	-	-	-	-	-	-	-	-	-	-
	-		Surface	-	-	-	-	-	-	-	-	-	-	-	-	-	-	-	-
7/4/2014	6:40	Cloudy	Middle	1.5	21.30	21.30	21.3	7.95	7.94	7.9	32.04	32.04	32.0	55.4	55.3	55.4	4.06	4.04	4.05
	-		Bottom	-	-	-	-	-	-	-	-	-	-	-	-	-	-	-	-
	-		Surface	-	-	-	-	-	-	-	-	-	-	-	-	-	-		-
9/4/2014	10:40	Fine	Middle	1.5	20.70	20.70	20.7	8.20	8.20	8.2	31.32	31.32	31.3	58.6	59.1	58.9	4.37	4.40	4.39
	-		Bottom	-	-	-	-	-	-	-	-	-	-	-	-	-	-	-	-
	-		Surface	-	-	-	-	-	-	-	-	-	-	-	-	-	-	-	-
11/4/2014	14:30	Fine	Middle	1.5	22.30	22.30	22.3	8.18	8.18	8.2	31.40	31.40	31.4	82.1	80.8	81.5	6.00	5.89	5.95
	-		Bottom	-	-	-	-	-	-	-	-	-	-	-	-	-	-	-	-
	-		Surface	-	-	-	-	-	-	-	-	-	-	-	-	-	-	-	-
14/4/2014	16:40	Cloudy	Middle	1.5	21.60	21.60	21.6	8.26	8.26	8.3	31.22	31.22	31.2	70.5	70.4	70.5	5.17	5.16	5.17
	-		Bottom	-	-	-	-	-	-	-	-	-	-	-	-	-	-	-	-
	-		Surface	-	-	-	-	-	-	-	-	-	-	-	-	-	-	-	-
16/4/2014	19:21	Cloudy	Middle	1.5	22.80	22.80	22.8	8.40	8.40	8.4	31.90	31.90	31.9	73.3	72.6	73.0	5.24	5.19	5.22
	-		Bottom	-	-	-	-	-	-	-	-	-	-	-	-	-	-	-	-
	-		Surface	-	-	-	-	-	-	-	-	-	-	-	-	-	-	-	-
18/4/2014	19:40	Fine	Middle	1.0	24.10	24.10	24.1	7.95	7.95	8.0	30.89	30.89	30.9	67.0	67.3	67.2	4.72	4.74	4.73
	-		Bottom	-	-	-	-	-	-	-	-	-	-	-	-	-	-	-	-
	-		Surface	-	-	-	-	-	-	-	-	-	-	-	-	-	-	-	-
22/4/2014	12:15	Fine	Middle	1.5	23.10	23.10	23.1	8.11	8.11	8.1	34.41	34.41	34.4	69.7	69.8	69.8	4.99	4.99	4.99
	-		Bottom	-	-	-	-	-	-	-	-	-	-	-	-	-	-	-	-
	-		Surface	-	-	-	-	-	-	-	-	-	-	-	-	-	-	-	-
24/4/2014	14:40	Cloudy	Middle	1.5	22.50	22.50	22.5	8.18	8.18	8.2	35.13	35.13	35.1	83.1	79.0	81.1	5.87	5.58	5.73
	-		Bottom	-	-	-	-	-	-	-	-	-	-	-	-	-	-	-	-
	-		Surface	-	-	-	-	-	-	-	-	-	-	-	-	-	-	-	-
26/4/2014	16:04	Cloudy	Middle	1.5	22.90	22.90	22.9	8.11	8.11	8.1	35.06	35.06	35.1	62.8	61.5	62.2	4.41	4.32	4.37
	-		Bottom	-	-	-	-	-	-	-	-	-	-	-	-	-	-	-	-

#### Remarks:

Single underline denotes exceedance over  $\mbox{\it Action}$  Level.

Double underline denotes exceedance over Limit Level.



#### Water Monitoring Result at C7 - Windsor House Mid-Flood Tide

Date	Time	Weater Condition		g Depth	Wat	er Temp °C	erature		pH -			Salini ppt	ty	D	O Satur %	ation		DO mg/L	
			r	n	Va	lue	Average	Va	lue	Average	Va	lue	Average	Va	lue	Average	Va	lue	Average
	-		Surface	-	-	-	-	-	-	-	-	-	-	-	-	-	-	-	-
28/3/2014	15:10	Cloudy	Middle	1.5	20.60	20.60	20.6	8.04	8.04	8.0	31.69	31.69	31.7	58.6	58.6	58.6	4.37	4.37	4.37
	-		Bottom	-	-	-	-	-	-	-	-	-	-	-	-	-	-	-	-
	-		Surface	-	-	-	-	-	-	-	-	-	-	ı	-	-	-	-	-
31/3/2014	19:25	Cloudy	Middle	1.5	20.20	20.20	20.2	7.99	7.99	8.0	29.84	29.84	29.8	53.6	53.7	53.7	4.08	4.08	4.08
	-		Bottom	-	-	-	-	-	-	-	-	-	-	-	-	-	-	-	-
	-		Surface	-	-	-	-	-	-	-	-	-	-	-	-	-	-	-	-
2/4/2014	20:05	Cloudy	Middle	1.5	20.80	20.80	20.8	8.02	8.02	8.0	34.39	34.39	34.4	53.9	54.6	54.3	4.53	4.64	4.59
	-		Bottom	-	-	-	-	-	-	-	-	-	-	-	-	-	-	-	-
	-		Surface	-	-	-	-	-	-	-	-	-	-	-	-	-	-	-	-
4/4/2014	20:00	Cloudy	Middle	1.0	20.30	20.30	20.3	7.68	7.68	7.7	31.35	31.35	31.4	51.9	53.1	52.5	4.28	4.33	4.31
	-		Bottom	-	-	-	-	-	-	-	-	-	-	-	-	-	-	-	-
	-	<u> </u>	Surface	-	-	-	-	-	-	-	-	-	-	-	-	_	-	-	-
7/4/2014	6:31	Cloudy	Middle	1.5	20.90	20.90	20.9	7.97	7.97	8.0	33.49	33.49	33.5	48.2	47.9	48.1	3.53	3.51	3.52
	_		Bottom	_	_	_	_	_	_	_	_	_	_	_	_	_	_	_	-
	_		Surface	_	_	_	_	_	_	_	_	_	_	_	_	_	_	_	_
9/4/2014	10:30	Fine	Middle	1.5	20.70	20.70	20.7	8.20	8.20	8.2	31.68	31.68	31.7	73.4	72.3	72.9	5.45	5.37	5.41
07.112011	-		Bottom	-	-	-	-	-	-	-	-	-	-	-	-	-	0.40	-	-
	-		Surface	_	_	-	_	_	-	-	_	_	-		-	_	_	_	
44/4/0044		Ein -																	- 4.00
11/4/2014	14:35	Fine	Middle	1.5	21.60	21.60	21.6	8.19	8.19	8.2	31.54	31.54	31.5	59.9	60.3	60.1	4.36	4.39	4.38
	-		Bottom	-	-	-	-	-	-	-	-	-	-	-		-	-	-	-
	-		Surface	-	-	-	-	-	-	-	-	-	-	-	-	-	-	-	-
14/4/2014	16:45	Cloudy	Middle	1.5	21.80	21.80	21.8	8.25	8.25	8.3	30.81	30.81	30.8	58.9	60.2	59.6	4.32	4.42	4.37
	-		Bottom	-	-	-	-	-	-	-	-	-	-	-	-	-	-	-	-
	-		Surface	-	-	-	-	-	-	-	-	-	-	-	-	-	-	-	-
16/4/2014	19:12	Cloudy	Middle	1.5	23.10	23.10	23.1	8.24	8.24	8.2	31.89	31.89	31.9	60.0	60.2	60.1	4.28	4.29	4.29
	-		Bottom	-	-	-	-	-	-	-	-	-	-	-	-	-	-	-	-
	-		Surface	-	-	-	-	-	-	-	-	-	-	-	-	-	-	-	-
18/4/2014	19:32	Fine	Middle	1.0	24.20	24.20	24.2	7.91	7.91	7.9	30.38	30.38	30.4	56.3	57.5	56.9	3.96	4.05	4.01
	-		Bottom	-	-	-	-	-	-	-	-	-	-	-	-	-	-	-	-
	-		Surface	-	-	-	-	-	-	-	-	-	-	-	-	-	-	-	-
22/4/2014	12:25	Fine	Middle	1.5	23.20	23.20	23.2	8.06	8.06	8.1	34.65	34.65	34.7	55.9	55.9	55.9	3.91	3.91	3.91
	-		Bottom	-	-	-	-	-	-	-	-	-	-	1	-	-	-	-	-
	-		Surface	-	-	-	-	-	-	-	-	-	-	-	-	-	-	-	-
24/4/2014	14:50	Cloudy	Middle	1.5	22.70	22.70	22.7	8.17	8.17	8.2	34.95	34.95	35.0	60.6	61.7	61.2	4.28	4.35	4.32
	-		Bottom	-	-	-	-	-	-	-	-	-	-	-	-	-	-	-	-
	-		Surface	-	-	-	-	-	-	-	-	-	-	-	-	-	-	-	-
26/4/2014	16:14	Cloudy	Middle	1.5	23.00	23.00	23.0	8.10	8.10	8.1	35.12	35.12	35.1	54.5	55.4	55.0	3.82	3.88	3.85
	-		Bottom	-	-	-	-	-	-	-	-	-,	-	-	-	-	-	-,	-
					<u> </u>				<u> </u>			<u> </u>	<u> </u>		<u> </u>	<u> </u>		<u> </u>	<u> </u>

#### Remarks:

Single underline denotes exceedance over  $\mbox{\it Action}$  Level.

Double underline denotes exceedance over Limit Level.



#### Water Monitoring Result at Ex-WPCWA SW - South-western corners of ex-Public Cargo Works Area Mid-Flood Tide

			l			_													
Date	Time	Weater Condition	Samplin			°C	erature		pH -			Salini ppt			O Satur %			DO mg/L	
				n	Va	lue	Average	Va	lue	Average	Va	lue	Average	Va	lue	Average	Va	lue	Average
28/3/2014	44.57	Claudy	Surface	-	-	-	-	- 0.05	- 0.05	-	- 00.40	- 20.40	-	74.0	75.0	74.0			
28/3/2014	14:57	Cloudy	Middle	1.5	20.00	20.00	20.0	8.05	8.05	8.1	30.16	30.16	30.2	74.8	75.0	74.9	5.70	5.71	5.71
	-		Bottom	-	-	-	-	-	-	-	-	-	-	-	-	-	•	-	-
	-		Surface	-	-	-	-	-	-	-	-	-	-	-		-	-	-	-
31/3/2014	21:05	Cloudy	Middle	1.5	21.00	21.00	21.0	8.17	8.17	8.2	23.07	23.07	23.1	55.3	55.4	55.4	4.53	4.54	4.54
	-		Bottom	-	-	-	-	-	-	-	-	-	-	-	-	-	-	-	-
	-		Surface	-	-	-	-	-	-	-	-	-	-	-	-	-	-	-	-
2/4/2014	21:30	Cloudy	Middle	1.5	20.90	20.90	20.9	8.14	8.14	8.1	24.02	24.01	24.0	46.7	46.6	46.7	3.65	3.62	3.64
	-		Bottom	-	-	-	-	-	-	-	-	-	-	-	-	-	-	-	-
	-		Surface	-	-	-	-	-	-	-	-	-	-	-	-	-	-	-	-
4/4/2014	21:25	Cloudy	Middle	1.0	20.60	20.60	20.6	8.08	8.08	8.1	21.28	21.28	21.3	28.6	29.1	28.9	2.41	2.41	2.41
	-		Bottom	-	-	-	-	-	-	-	-	-	-	-	-	-	-	-	-
	-		Surface	-	-	-	-	-	-	-	-	-	-	-	-	-	-	-	-
7/4/2014	6:16	Cloudy	Middle	1.5	21.00	21.00	21.0	8.03	8.03	8.0	25.38	25.42	25.4	33.1	33.7	33.4	2.66	2.61	<u>2.64</u>
	-		Bottom	-	-	-	-	-	-	-	-	-	-	-	-	-	-	-	-
	-		Surface	-	-	-	-	-	-	-	-	-	-	-	-	-	-	-	-
9/4/2014	10:27	Fine	Middle	1.5	20.70	20.70	20.7	8.23	8.23	8.2	31.22	31.22	31.2	76.4	75.7	76.1	5.70	5.65	5.68
	-		Bottom	-	-	-	-	-	-	-	-	-	-	-	-	-	-	-	-
	-		Surface	-	-	-	-	-	-	-	-	-	-	-	-	-	-	-	-
11/4/2014	14:22	Fine	Middle	1.5	21.30	21.30	21.3	8.20	8.20	8.2	31.70	31.70	31.7	79.0	78.1	78.6	5.80	5.73	5.77
	-		Bottom	-	-	-	-	-	-	-	-	-	-	-	-	-	-	-	-
	-		Surface	-	-	-	-	-	-	-	-	-	-	-	-	-	-	-	-
14/4/2014	16:17	Cloudy	Middle	1.5	21.50	21.50	21.5	8.22	8.22	8.2	30.83	30.83	30.8	73.0	72.6	72.8	5.38	5.35	5.37
	-		Bottom	-	-	-	-	-	-	-	-	-	-	-	-	-	-	-	-
	-		Surface	-	-	-	-	-	-	-	-	-	-	-	-	-	-	-	-
16/4/2014	20:40	Cloudy	Middle	1.5	22.70	22.70	22.7	8.20	8.20	8.2	21.89	21.89	21.9	43.7	43.8	43.8	3.66	3.66	3.66
	-		Bottom	-	-	-	-	-	-	-	-	-	-	-	-	-	-	-	-
	-		Surface	-	-	-	-	-	-	-	-	-	-	-	-	-	-	-	-
18/4/2014	19:15	Fine	Middle	1.0	24.30	24.30	24.3	8.50	8.50	8.5	15.48	15.49	15.5	16.5	16.6	16.6	1.26	1.27	1.27
	-		Bottom	-	-	-	-	-	-	-	-	-	-	-	-	-		-	-
	12:07		Surface	1.0	23.00	23.00	23.0	8.10	8.10	8.1	33.90	33.90	33.9	75.8	75.3	75.6	5.34	5.31	5.33
22/4/2014	-	Fine	Middle	2.0	-	-	-	-	-	-	-	-	-	-	-	-	-	-	-
	12:09		Bottom	3.0	23.10	23.10	23.1	8.09	8.09	8.1	33.89	33.89	33.9	75.3	75.4	75.4	5.31	5.31	5.31
	-		Surface	-	-	-	-	-	-	-	-	-	-	-	-	-	-	-	-
24/4/2014	14:37	Cloudy	Middle	1.5	22.50	22.50	22.5	8.19	8.19	8.2	35.15	35.15	35.2	75.3	74.4	74.9	5.32	5.26	5.29
	-		Bottom	-	-	-	-	-	-	-	-	-	-	-	-	-	-	-	-
	-		Surface	-	-	-	-	-	-	-	-	-	-	-	-	-	-	-	-
26/4/2014	15:40	Cloudy	Middle	1.5	22.80	22.80	22.8	8.20	8.20	8.2	30.37	30.37	30.4	52.0	50.3	51.2	3.75	3.63	3.69
	-		Bottom	-	-	-	-	-	-	-	-	-	-	-	-	-	-	-	-

#### Remarks:

Single underline denotes exceedance over  $\mbox{\it Action}$  Level.

Double underline denotes exceedance over Limit Level.



#### Water Monitoring Result at Ex-WPCWA SE - South-eastern corners of ex-Public Cargo Works Area Mid-Flood Tide

					1														
Date	Time	Weater Condition		g Depth	Wat	er Temp °C	erature		pH -			Salinit ppt	ty	D	O Satur %	ation		DO mg/L	
				n	Va	lue	Average	Va	lue	Average	Va	lue	Average	Va	lue	Average	Va	lue	Average
	-		Surface	-	-	-	-	-	-	-	-	-	-	-	-	-	-	-	-
28/3/2014	14:55	Cloudy	Middle	1.5	19.90	19.90	19.9	8.06	8.06	8.1	31.35	31.35	31.4	75.5	75.1	75.3	5.69	5.66	5.68
	-		Bottom	-	-	-	-	-	-	-	-	-	-	-	-	-	-	-	-
	-		Surface	-	-	-	-	-	-	-	-	-	-	-	-	-	-	-	-
31/3/2014	21:12	Cloudy	Middle	1.5	21.10	21.10	21.1	8.11	8.11	8.1	23.12	23.12	23.1	56.7	56.3	56.5	4.74	4.71	4.73
	-		Bottom	-	-	-	-	-	-	-	-	-	-	-	-	-	-	-	-
	-		Surface	-	-	-	-	-	-	-	-	-	-	-	-	-	-	-	-
2/4/2014	21:37	Cloudy	Middle	1.5	21.00	21.00	21.0	7.98	7.98	8.0	23.64	23.64	23.6	46.9	47.3	47.1	3.67	3.79	3.73
	-		Bottom	-	-	-	-	-	-	-	-	-	-	-	-	-	-	-	-
	-		Surface	-	-	-	-	-	-	-	-	-	-	-	-	-	-	-	-
4/4/2014	21:32	Cloudy	Middle	1.0	20.70	20.70	20.7	7.86	7.86	7.9	21.06	21.06	21.1	27.3	27.8	27.6	2.33	2.37	2.35
	-		Bottom	-	-	-	-	-	-	-	-	-	-	-	-	-	-	-	-
	-		Surface	-	-	-	-	-	-	-	-	-	-	-	-	-	-	-	-
7/4/2014	6:22	Cloudy	Middle	1.5	21.00	21.00	21.0	7.88	7.88	7.9	25.61	25.61	25.6	25.7	26.2	26.0	1.98	2.03	2.01
	-		Bottom	-	-	-	-	-	-	-	-	-	-	-	-	-	-	-	-
	_		Surface	-	_	-	-	-	_	-	-	_	-	-	_	-	-	_	_
9/4/2014	10:25	Fine	Middle	1.5	20.90	20.90	20.9	8.27	8.27	8.3	30.77	30.77	30.8	69.7	69.1	69.4	5.18	5.14	5.16
	_		Bottom	_	_	_	_	_	_	_	_	_	_	_	_	-	_	_	-
	-		Surface	-	_	-	-	_	-	-	_	_	-	_	_	_	_	-	-
11/4/2014	14:20	Fine	Middle	1.5	21.60	21.60	21.6	8.23	8.23	8.2	31.27	31.27	31.3	74.0	73.3	73.7	5.40	5.34	5.37
111412014		Tille									31.27	31.27					3.40	3.54	
	-		Bottom	-	-	-	-	-	-	-	-	-	-		-	-	-	-	-
44/4/0044	- 10.15		Surface	-	-		-	-		-	-	-	-		-	-	-	-	-
14/4/2014	16:15	Cloudy	Middle	1.5	21.70	21.70	21.7	8.24	8.24	8.2	30.09	30.09	30.1	76.5	75.1	75.8	5.64	5.53	5.59
	-		Bottom	-	-	-	-	-	-	-	-	-	-	-	-	-	-	-	-
	-		Surface	-	-	-	-	-	-	-	-	-	-	-	-	-	-	-	-
16/4/2014	20:47	Cloudy	Middle	1.5	22.20	22.20	22.2	8.09	8.09	8.1	22.99	22.99	23.0	48.5	49.0	48.8	3.68	3.71	3.70
	-		Bottom	-	-	-	-	-	-	-	-	-	-	-	-	-	-	-	-
	-		Surface	-	-	-	-	-	-	-	-	-	-	-	-	-	-	-	-
18/4/2014	19:22	Fine	Middle	1.0	24.40	24.40	24.4	8.08	8.08	8.1	14.89	14.89	14.9	14.6	14.6	14.6	1.12	1.12	<u>1.12</u>
	-		Bottom	-	-	-	-	-	-	-	-	-	-	-	-	-	-	-	-
	12:00		Surface	1.0	23.00	23.00	23.0	8.11	8.11	8.1	34.77	34.77	34.8	82.6	82.5	82.6	5.79	5.78	5.79
22/4/2014	-	Fine	Middle	2.0	-	-	-	-	-	-	-	-	-	-	-	-	-	-	-
	12:02		Bottom	3.0	22.60	22.60	22.6	8.09	8.09	8.1	34.78	34.78	34.8	80.9	80.7	80.8	5.67	5.65	5.66
	-		Surface	-	-	-	-	-	-	-	-	-	-	-	-	-	-	-	-
24/4/2014	14:35	Cloudy	Middle	1.5	22.40	22.40	22.4	8.21	8.21	8.2	35.11	35.11	35.1	74.8	74.2	74.5	5.28	5.25	5.27
	-		Bottom	-	-	-	-	-	-	-	-	-	-	-	-	-	-	-	-
	-		Surface	-	-	-	-	-	-	-	-	-	-	-	-	-	-	-	-
26/4/2014	15:35	Cloudy	Middle	1.5	22.70	22.70	22.7	8.21	8.21	8.2	33.89	33.89	33.9	57.1	57.1	57.1	4.05	4.05	4.05
	-		Bottom	-	-	-	-	-	-	-	-	-	-	-	-	-	-	-	-
					<u> </u>				<u> </u>			<u> </u>			<u> </u>			<u> </u>	<u> </u>

#### Remarks:

Single underline denotes exceedance over  $\mbox{\it Action}$  Level.

Double underline denotes exceedance over Limit Level.



## Water Monitoring Result at C6 - Excelsior Hotel Mid-Ebb Tide

	_	ob ride																	
Date	Time	Weater	Samplin	ng Depth	Wat	er Temp	erature		рН			Salinit	y	D	O Satur	ation		DO	
		Condition	r	n	Va	°C lue	Average	Va	- lue	Average	Va	ppt lue	Average	Va	% lue	Average	Va	mg/L lue	Average
	-		Surface	-	-	-	-	-	-	-	-	-	-	-	-	-	-	-	-
28/3/2014	12:07	Cloudy	Middle	2	20.00	20.00	20.0	8.00	7.95	8.0	31.74	31.74	31.7	63.8	64.7	64.3	4.88	4.87	4.88
	-		Bottom	-	1	-	-	1	,	1	-	1	1	,	1	-	,	1	ı
	-		Surface	-	-	-	-	-	-	-	-	-	-	-	-	-	-	-	-
31/3/2014	-	nber Rainstoi	Middle	-	-	-	-	-	-	-	-	-	-		-	-		-	
	-		Bottom	-	-	-	-	-		-	-	-	-	,	-	-		-	-
	-		Surface	-	-	-	-	-	-	-	-	-	-	-	-	-	-	-	-
2/4/2014	14:50	Cloudy	Middle	2	19.60	19.60	19.6	8.14	8.14	8.1	28.45	28.45	28.5	70.4	70.5	70.5	5.46	5.46	5.46
	-		Bottom	-	-	-	-	-	-	-	-	-	-	-	-	-	-	-	-
	-		Surface	-	-	-	-	-	-	-	-	-	-	-	-	-	-	-	-
4/4/2014	14:30	Fine	Middle	2	20.70	20.70	20.7	8.10	8.10	8.1	30.10	30.10	30.1	70.1	70.1	70.1	5.25	5.25	5.25
	-		Bottom	-	-	-	-	-	-	-	-	-	-	-	-	-	-	-	-
	-		Surface	-	-	-	-	-	-	-	-	-	-	-	-	-	-	-	-
7/4/2014	16:00	Cloudy	Middle	2	19.70	19.70	19.7	8.28	8.28	8.3	31.48	31.48	31.5	78.1	75.7	76.9	5.90	5.74	5.82
	-		Bottom	-	-	-	-	-	-	-	-	-	-	-	-	-	-	-	-
	-		Surface	-	-	-	-	-	-	-	_	-	-	-	-	-	-	-	-
9/4/2014	19:58	Fine	Middle	2	22.80	22.80	22.8	7.77	7.77	7.8	33.84	33.84	33.8	58.2	57.9	58.1	4.12	4.10	4.11
	-		Bottom	-	-	-	-	-	-	-	-	-	-	-	-	-	-	-	-
	-		Surface	-	-	-	-	-	-	-	-	-	-	-	-	-	-	-	-
11/4/2014	20:15	Cloudy	Middle	2	21.10	21.10	21.1	8.18	8.18	8.2	34.29	34.29	34.3	64.2	63.6	63.9	5.22	5.17	5.20
	-		Bottom	-	-	-	-	-	-	-	-	-	-	-	-	-	-	-	-
	_		Surface	-	-	_	-	-	-	-	_	-	-	-	-	-	-	-	-
14/4/2014	12:15	Cloudy	Middle	2	21.60	21.60	21.6	8.16	8.16	8.2	30.84	30.84	30.8	62.4	62.1	62.3	4.59	4.57	4.58
	_	,	Bottom	_	-	_	_	-	-	_	_	-	_	_	-	_	_	-	_
	_		Surface	_	_	_	_	_	-	_	_	_	_	-	_	_	-	_	_
16/4/2014	14:00	Fine	Middle	2	21.80	21.80	21.8	8.23	8.23	8.2	31.12	31.12	31.1	75.3	75.7	75.5	5.50	5.53	5.52
	_		Bottom	_	-			-	-		-	-	-	-	-	_	-	-	-
	_		Surface	_	_	_	_	_	-	_	_	_	_	_	_	_	_	_	-
18/4/2014	16:34	Sunny	Middle	1	25.00	25.00	25.0	8.15	8.15	8.2	30.86	30.88	30.9	66.5	66.7	66.6	4.61	4.63	4.62
.5.02017	-	2019	Bottom	-	-	25.00	-	-	-	-	-	-	- 30.9	-	-	-	4.01	-	- 4.02
	_		Surface	_	_	_	_	_	-	_	_	_	-	-	_	_	-	_	-
22/4/2014	16:15	Fine	Middle	2	23.30	23.30	23.3	8.09	8.09	8.1	34.73	34.73	34.7	78.6	76.0	77.3	5.50	5.32	5.41
	-	7	Bottom	_	-	-	-	-	-	0.1	-	-	34.7	-	-	-	-	-	5.41
	-		Surface	-	-	-	-	-	-	-	-	-	-	-	-	-	-	-	-
24/4/2014		Cloudy																	4.89
24/4/2014	20:02	Cloudy	Middle	1	24.00	24.00	24.0	7.78	7.78	7.8	33.49	33.50	33.5	70.7	70.2	70.5	4.91	4.87	
	-		Bottom	-	-	-	-	-	-	-	-	-	-	-	-	-	-	-	-
00/4/22 : :			Surface	-	-	-	-	-	-	-	-	-	-	-	-	-	-	-	-
26/4/2014	10:45	Cloudy	Middle	2	22.90	22.90	22.9	8.17	8.17	8.2	35.36	35.36	35.4	75.1	74.3	74.7	5.26	5.21	5.24
	-		Bottom	-	-	-	-	-	-	-	-	-	-	-	-	-	-	-	-

Remarks:

Single underline denotes exceedance over Action Level.

Double underline denotes exceedance over Limit Level.



# Water Monitoring Result at Ex-WPCWA SW - South-western corners of ex-Public Cargo Works Area Mid-Ebb Tide

													,						
Date	Time	Weater Condition	Samplin	g Depth	Wate	er Temp °C	erature		pH -			Salinit	у	D	O Satur %	ation		DO mg/l	
		Jonation	r	n	Va	lue	Average	Va	lue	Average	Va	ppt lue	Average	Va	lue	Average	Va	mg/L lue	Average
	-		Surface	-	-	-	-	-	-	-	-	-	-	-	-	-	-	-	-
28/3/2014	12:02	Cloudy	Middle	1.5	19.90	19.90	19.9	8.01	8.01	8.0	30.42	30.42	30.4	78.7	78.6	78.7	5.96	5.95	5.96
	-		Bottom	-	-	-	-	-	-	-	-	-	-	-	-	-	-	-	-
	-		Surface	-	-	-	-	-	-	-	-	-	-	-	-	-	-	-	-
31/3/2014	-	nber Rainstor	Middle	-	-	-	-	-	-	-	-	-	-	-	-	-	-	-	-
	-		Bottom	-	-	-	-	-	-	-	-	-	-	-	-	-	-	-	-
	-		Surface	-	-	-	-	-	-	-	-	-	-	-	-	-	-	-	-
2/4/2014	14:47	Cloudy	Middle	1.5	19.20	19.20	19.2	8.12	8.12	8.1	29.62	29.62	29.6	77.7	78.0	77.9	6.01	6.03	6.02
	-		Bottom	-	-	-	-	-	-	-	-	-	-	-	-	-	-	-	-
	-		Surface	-	-	-	-	-	-	-	-	-	-	-	-	-	-	-	-
4/4/2014	14:27	Fine	Middle	1.5	20.40	20.40	20.4	8.15	8.15	8.2	28.42	28.42	28.4	80.5	80.3	80.4	6.14	6.12	6.13
	-		Bottom	-	-	-	-	-	-	-	-	-	-	-	-	-	-	-	-
	-		Surface	-	-	-	-	-	-	-	-	-	-	-	-	-	-	-	-
7/4/2014	15:52	Cloudy	Middle	1.5	19.60	19.60	19.6	8.31	8.31	8.3	31.18	31.18	31.2	80.0	80.0	80.0	6.10	6.11	6.11
	-		Bottom	-	-	-	-	-	-	-	-	-	-	-	-	-	-	-	-
	-		Surface	-	-	-	-	-	-	-	-	-	i	-	-	-	-	-	-
9/4/2014	21:32	Fine	Middle	1.0	22.80	22.80	22.8	8.24	8.24	8.2	22.06	22.06	22.1	23.3	23.8	23.6	1.77	1.80	<u>1.79</u>
	-		Bottom	-	-	-	-	-	-	-	-	-	-	-	-	-	-	-	-
	-		Surface	-	-	-	-	-	-	-	-	-	-	1	-	-	-	-	-
11/4/2014	21:30	Cloudy	Middle	1.5	20.90	20.90	20.9	8.19	8.19	8.2	23.05	23.05	23.1	13.7	14.1	13.9	1.03	1.06	1.05
	-		Bottom	-	-	-	-	-	-	-	-	-	-	-	-	-	-	-	-
	-		Surface	-	-	-	-	-	-	-	-	-	-	1	-	-	-	-	-
14/4/2014	12:02	Cloudy	Middle	1.5	21.70	21.70	21.7	8.24	8.24	8.2	28.58	28.58	28.6	62.1	62.0	62.1	4.62	4.61	4.62
	-		Bottom	-	-	-	-	-	-	i	-	-	-	ī	-	-	-	-	-
	-		Surface	-	-	-	-	-	-	-	-	-	-	-	-	-	-	-	-
16/4/2014	13:52	Fine	Middle	1.5	21.80	21.80	21.8	8.27	8.27	8.3	31.19	31.19	31.2	76.2	76.5	76.4	5.57	5.50	5.54
	-		Bottom	-	-	-	-	-	-	i	-	-	i	ī	-	-	-	-	-
	-		Surface	-	-	-	-	-	-	-	-	-	-	-	-	-	-	-	-
18/4/2014	15:45	Sunny	Middle	1.0	25.30	25.30	25.3	8.26	8.26	8.3	22.98	22.98	23.0	20.4	20.9	20.7	1.47	1.54	<u>1.51</u>
	-		Bottom	-	-	-	-	-	-	i	-	-	i	-	-	-	-	-	-
	-		Surface	-	-	-	-	-	-	-	-	-	-	-	-	-	-	-	-
22/4/2014	16:12	Fine	Middle	1.5	23.00	23.00	23.0	8.10	8.10	8.1	34.55	34.55	34.6	76.2	75.5	75.9	5.35	5.30	5.33
	-		Bottom	-	-	-	-	-	-	-	-	-	-	-	-	-	-	-	-
	1		Surface	-	ı	-	-	-	1	i	1	ı	i	1	1	-	-	-	-
24/4/2014	21:15	Cloudy	Middle	1.0	23.90	23.90	23.9	8.26	8.26	8.3	22.01	22.01	22.0	23.9	23.8	23.9	1.78	1.76	<u>1.77</u>
	-		Bottom	i	-	-	-	-	-	i	-	-	i	1	-	-	-	-	ı
	-		Surface	-	-	-	-	-	-	-	-	-	-	-	-	-	-	-	-
26/4/2014	10:37	Cloudy	Middle	1.5	22.60	22.60	22.6	8.18	8.18	8.2	35.01	35.01	35.0	86.3	86.6	86.5	6.07	6.09	6.08
	-		Bottom	-	-	-	-	-	-	-	-	-	-	-	-	-	-	-	-
							<u> </u>									<u> </u>		<u> </u>	

Remarks:

Single underline denotes exceedance over Action Level.

Double underline denotes exceedance over Limit Level.



#### Water Monitoring Result at C7 - Windsor House Mid-Ebb Tide

Date	Time	Weater	Samplin	g Depth	Wat	er Temp °C	perature		pН			Salini	ty	D	O Satur	ation		DO ma/l	
		Condition	n	n	Va	lue	Average	Va	lue -	Average	Va	ppt lue	Average	Va	lue	Average	Va	mg/l lue	Average
	-		Surface	-	-	-	-	-	-	-	-	-	-	-	-	-	-	-	-
28/3/2014	12:10	Cloudy	Middle	2	19.90	19.90	19.9	7.97	7.97	8.0	31.86	31.86	31.9	52.9	52.8	52.9	3.99	3.98	3.99
	-		Bottom	-	-	-	-	-	-	-	-	-	-	-	-	-	-	-	-
	-		Surface	-	-	-	-	-	-	-	-	-	-	-	-	-	-	-	-
31/3/2014	-	nber Rainsto	Middle	-	-	-	-	-	-	-	-	-	-	-	-	-	-	-	-
	-		Bottom	-	-	-	-	-	-	-	-	-	-	-	-	-	-	-	-
	-		Surface	-	-	-	-	-	-	-	-	-	-	-	-	-	-	-	-
2/4/2014	14:58	Cloudy	Middle	2	19.50	19.50	19.5	8.07	8.07	8.1	29.19	29.19	29.2	59.7	61.2	60.5	4.60	4.71	4.66
	-		Bottom	-	-	-	-	-	-	-	-	-	-	-	-	-	-	-	-
	-		Surface	-	-	-	-	-	-	-	-	-	-	-	-	-	-	-	-
4/4/2014	14:35	Fine	Middle	2	20.70	20.70	20.7	8.09	8.09	8.1	30.15	30.15	30.2	58.1	58.5	58.3	4.36	4.39	4.38
	-		Bottom	-	-	-	-	-	-	-	-	-	-	-	-	-	-	-	-
	-		Surface	-	-	-	-	-	-	-	-	-	-	-	-	-	-	-	-
7/4/2014	16:10	Cloudy	Middle	2	19.70	19.70	19.7	8.24	8.24	8.2	31.70	31.70	31.7	59.4	60.4	59.9	4.50	4.58	4.54
	-		Bottom	-	-	-	-	-	-	-	-	-	-	-		-		-	-
	-		Surface	-	-	-	-	-	-	-	-	-	-	-	-	-	-	-	-
9/4/2014	19:48	Fine	Middle	2	22.80	22.60	22.7	7.92	7.92	7.9	34.23	34.23	34.2	50.7	50.9	50.8	3.60	3.61	3.61
	-		Bottom	-	-	-	-	-	-	-	-	-	-	-	-	-	-	-	-
	-		Surface	-	-	-	-	-	-	-	-	-	-	-	-	-	-	-	-
11/4/2014	20:02	Cloudy	Middle	2	20.90	20.90	20.9	7.92	7.92	7.9	33.74	33.74	33.7	50.5	51.8	51.2	3.57	3.69	3.63
	-		Bottom	-	-	-	-	-	-	-	-	-	-	-	-	-	-	-	-
	-		Surface	-	-	-	-	-	-	-	-	-	-	-	-	-	-	-	-
14/4/2014	12:25	Cloudy	Middle	2	21.70	21.70	21.7	8.14	8.14	8.1	31.35	31.35	31.4	57.5	57.2	57.4	4.21	4.17	4.19
	-		Bottom	-	-	-	-	-	-	-	-	-	-	-	-	-	-	-	-
	-		Surface	-	-	-	-	-	-	-	-	-	-	-	-	-	-	-	-
16/4/2014	14:10	Fine	Middle	2	21.90	21.90	21.9	8.27	8.27	8.3	31.11	31.11	31.1	68.1	67.7	67.9	4.98	4.94	4.96
	-		Bottom	-	-	-	-	-	-	-	-	-	-	-	-	-	-	-	-
	-		Surface	-	-	-	-	-	-	-	-	-	-	-	-	-	-	-	-
18/4/2014	16:27	Sunny	Middle	1	25.10	25.10	25.1	7.95	7.95	8.0	30.67	30.67	30.7	62.3	61.8	62.1	4.32	4.28	4.30
	-		Bottom	-	-	-	-	-	-	-	-	-	-	-	-	-	-	-	-
	-		Surface	-	-	-	-	-	-	-	-	-	-	-	-	-	-	-	-
22/4/2014	16:25	Fine	Middle	2	23.30	23.30	23.3	8.07	8.07	8.1	34.77	34.77	34.8	63.6	64.1	63.9	4.45	4.47	4.46
	-		Bottom	-	-	-	-	-	-	-	-	-	-	-	-	-	-	-	-
	-		Surface	-	-	-	-	-	-	-	-	-	-	-	-	-	-	-	-
24/4/2014	19:55	Cloudy	Middle	1	23.80	23.80	23.8	7.93	7.93	7.9	33.66	33.66	33.7	61.8	60.7	61.3	4.30	4.22	4.26
	-		Bottom	-	-	-	-	-	-	-	-	-	-	-	-	-	-	-	-
	-		Surface	-	-	-	-	-	-	-	-	-	-	-	-	-	-	-	-
26/4/2014	10:55	Cloudy	Middle	2	23.30	23.30	23.3	8.18	8.18	8.2	35.09	35.09	35.1	70.3	68.5	69.4	4.90	4.77	4.84
	-		Bottom	-	-	-	-	-	-	-	-	-	-	-	-	-	-	-	-

Remarks:

Single underline denotes exceedance over Action Level.

Double underline denotes exceedance over Limit Level.



## Water Monitoring Result at Ex-WPCWA SE - South-eastern corners of ex-Public Cargo Works Area Mid-Ebb Tide

		ob ride															I		
Date	Time	Weater Condition		g Depth	Wat	er Temp °C	erature		pH -			Salinit ppt	:y	D	O Satur %	ation		DO mg/L	
				n		lue	Average		lue	Average		lue	Average		lue	Average		alue	Average
	-		Surface	-	-	-	-	-	-	-	-	-	-	-	-	-	-	-	-
28/3/2014	12:00	Cloudy	Middle	1.5	20.50	20.50	20.5	8.10	8.10	8.1	23.08	23.08	23.1	77.2	76.6	76.9	6.03	5.96	6.00
	-		Bottom	-	-	-	-	-	-	-	-	-	-	-	-	-	-	-	-
	-		Surface	-	-	-	-	-	-	-	-	-	-	-	-	-	-	-	-
31/3/2014	-	nber Rainstor	Middle	-	-	-	-	-	-	-	-	-	-	-	-	-	-	-	-
	-		Bottom	-	-	-	-	-	-	-	-	-	-	-	-	-	-	-	-
	-		Surface	-	-	-	-	-	-	-	-	-	-	-	-	-	-	-	-
2/4/2014	14:45	Cloudy	Middle	1.5	19.40	19.40	19.4	8.26	8.26	8.3	23.17	23.17	23.2	75.9	76.3	76.1	6.10	6.12	6.11
	-		Bottom	-	-	-	-	-	-	-	-	-	-	-	-	-	-	-	-
	-		Surface	-	-	-	-	-	-	-	-	-	-	-	-	-	-	-	-
4/4/2014	14:25	Fine	Middle	1.5	20.50	20.50	20.5	8.17	8.17	8.2	29.54	29.54	29.5	66.2	66.3	66.3	5.00	5.01	5.01
	-		Bottom	-	-	-	-	-	-	-	-	-	-	-	-	-	-	-	-
	-		Surface	-	-	-	-	-	-	-	-	-	-	-	-	-	-	-	-
7/4/2014	15:50	Cloudy	Middle	1.5	19.60	19.60	19.6	8.31	8.31	8.3	31.94	31.94	31.9	79.6	79.9	79.8	6.03	6.06	6.05
	-		Bottom	-	-	-	-	-	-	-	-	-	-	-	-	-	-	-	-
	-	-	Surface	-	-	-	-	-	-	-	-	-	-	-	-	-	-	-	-
9/4/2014	21:37	Fine	Middle	1.0	22.90	22.90	22.9	8.00	8.00	8.0	21.65	21.67	21.7	24.5	24.3	24.4	1.86	1.84	<u>1.85</u>
	-		Bottom	-	-	-	-	-	-		-	-	-	-	-	-	-	-	-
	-		Surface	-	-	-	-	-	-		-	-	-	-	-	-	-	-	-
11/4/2014	21:36	Cloudy	Middle	1.5	20.90	20.90	20.9	8.08	8.07	8.1	25.78	25.70	25.7	14.2	13.7	14.0	1.08	1.03	<u>1.06</u>
	-		Bottom	-	-	-	-	-	-	-	-	-	-	-	-	-	-	-	-
	-		Surface	-	1	-	-	-	-	-	-	-	-	-	-	-	-	-	-
14/4/2014	12:00	Cloudy	Middle	1.5	21.60	21.60	21.6	8.28	8.28	8.3	28.78	28.78	28.8	63.5	62.9	63.2	4.71	4.68	4.70
	-		Bottom	-	-	-	-	-	-	-	-	-	-	-	-	-	-	-	-
	-		Surface	-	-	-	-	-	-	-	-	-	-		-	-	-	-	-
16/4/2014	13:50	Fine	Middle	1.5	22.20	22.20	22.2	8.30	8.30	8.3	31.03	31.03	31.0	71.7	72.0	71.9	5.23	5.25	5.24
	-		Bottom	-	- 1	1	_	-	-	-	-	-	-	-	ı	-	-	-	-
	-		Surface	-	-	-	-	-	-	-	-	-	-	-	-	-	-	-	-
18/4/2014	15:51	Sunny	Middle	1.0	25.40	25.40	25.4	7.98	7.98	8.0	22.70	22.70	22.7	20.0	20.0	20.0	1.44	1.44	<u>1.44</u>
	-		Bottom	-	-	-	-	-	-	-	-	-	i	-	-	-	-	-	-
	-		Surface	-	-	-	-	-	-	-	-	-	-	-	-	-	-	-	-
22/4/2014	16:10	Fine	Middle	1.5	23.50	23.50	23.5	8.14	8.14	8.1	33.43	33.43	33.4	83.9	81.7	82.8	5.83	5.72	5.78
	-		Bottom	-	-	-	-	-	-	-	-	-		-	-	-	-	-	-
	-		Surface	-	-	-	-	-	-	-	-	-	-	-	-	-	-	-	-
24/4/2014	21:22	Cloudy	Middle	1.0	25.70	25.70	25.7	8.02	8.02	8.0	22.11	22.11	22.1	27.5	27.8	27.7	2.04	2.06	<u>2.05</u>
	-		Bottom	-	-	-	-	-	-	-	-	-	-	-	-	-	-	-	-
	-		Surface	-	-	-	-	-	-	-	-	-	-	-	-	-	-	-	-
26/4/2014	10:35	Cloudy	Middle	1.5	22.90	22.90	22.9	8.19	8.19	8.2	35.12	35.12	35.1	86.5	82.8	84.7	6.18	5.82	6.00
	-		Bottom	-	-	-	-	-	-	-	-	-	-	-	-	-	-	-	-
												<u> </u>				<u> </u>	<u> </u>	<u> </u>	<u> </u>

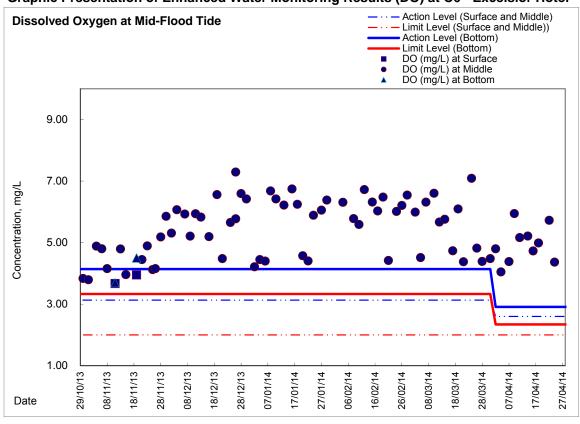
Remarks:

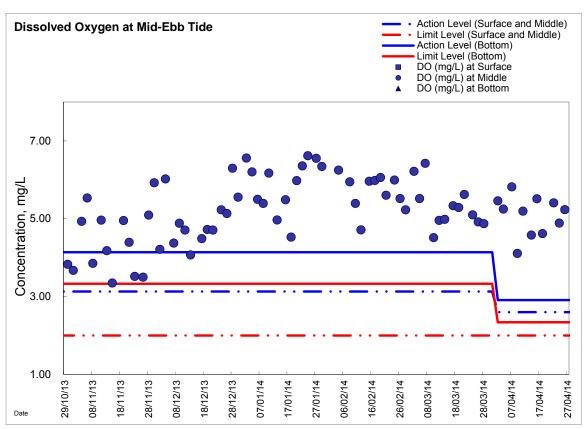
Single underline denotes exceedance over Action Level.

Double underline denotes exceedance over Limit Level.



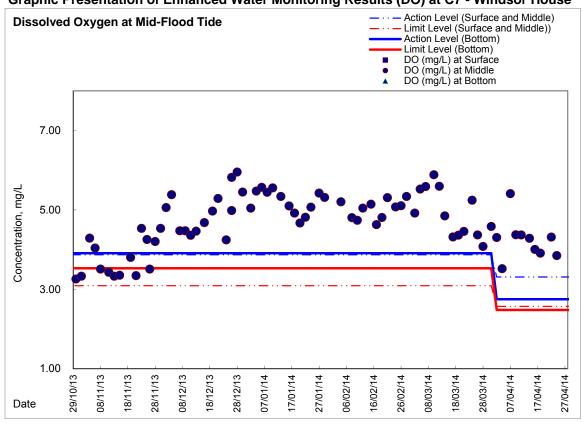
#### Graphic Presentation of Enhanced Water Monitoring Results (DO) at C6 - Excelsior Hotel

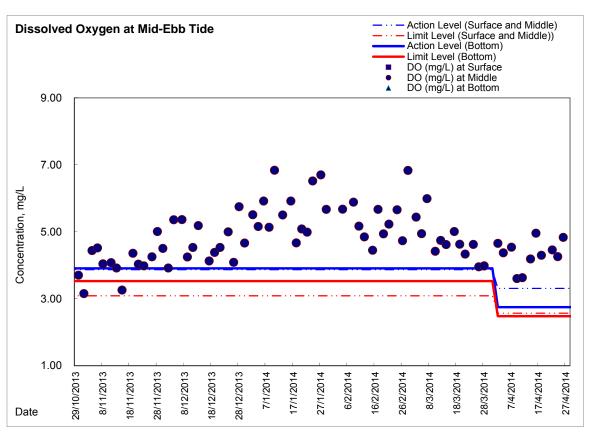






#### Graphic Presentation of Enhanced Water Monitoring Results (DO) at C7 - Windsor House

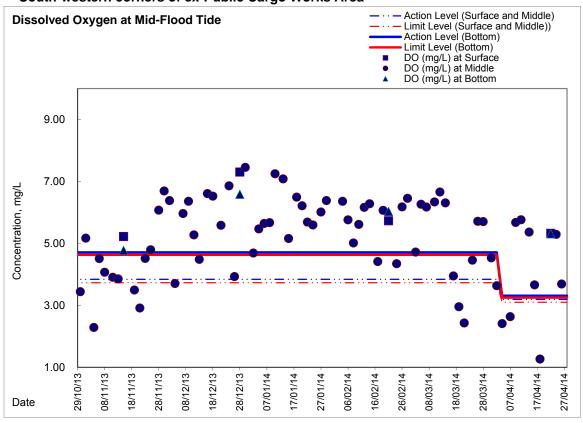


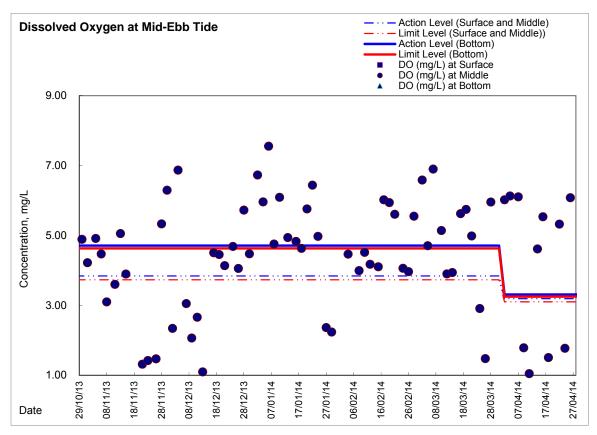




### Graphic Presentation of Enhanced Water Monitoring Results (DO) at Ex-WPCWA SW

- South-western corners of ex-Public Cargo Works Area

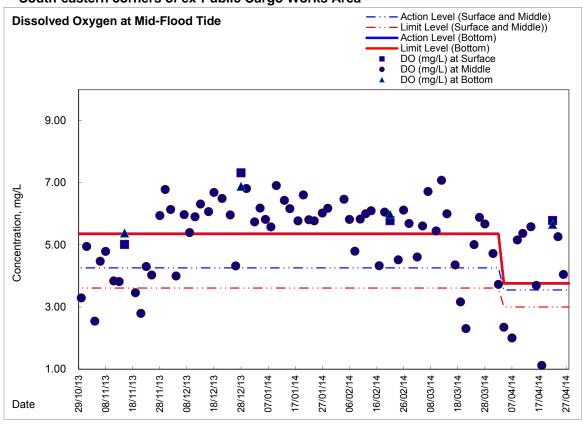


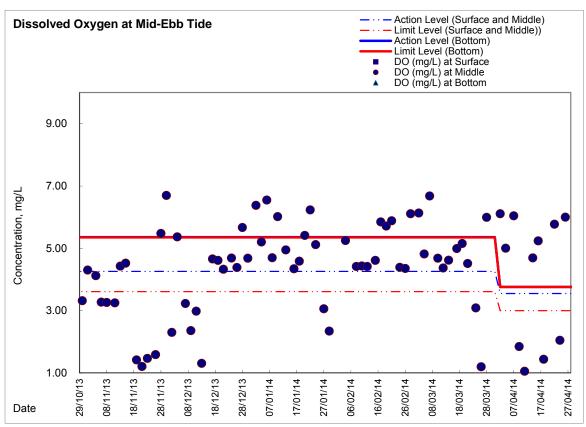




### Graphic Presentation of Enhanced Water Monitoring Results (DO) at Ex-WPCWA SE

- South-eastern corners of ex-Public Cargo Works Area





## Appendix 5.5

Real-time Noise Monitoring Results and Graphical Presentations

Real-time Noise Data	RTN2a (Hong Kong Electric Cent	re)			
Normal Day 07:00-19:00	1/4/2014 12:01 68.5	7/4/2014 18:31 63.8	12/4/2014 13:01 72.7	22/4/2014 7:31 67.5	26/4/2014 14:01 71.0
	1/4/2014 12:31 69.6	8/4/2014 7:01 49.2	12/4/2014 13:31 73.1	22/4/2014 8:01 71.3	26/4/2014 14:31 71.0
-	1/4/2014 13:01 71.3	8/4/2014 7:31 68.9	12/4/2014 14:01 73.0	22/4/2014 8:31 71.1	26/4/2014 15:01 71.0
28/3/2014 7:01 66.0	1/4/2014 13:31 71.4	8/4/2014 8:01 71.8	12/4/2014 14:31 71.0	22/4/2014 9:01 72.0	26/4/2014 15:31 69.4
28/3/2014 7:31 66.7	1/4/2014 14:01 71.5	8/4/2014 8:31 72.1	12/4/2014 15:01 71.7	22/4/2014 9:31 72.1	26/4/2014 16:01 69.0
28/3/2014 8:01 69.6	1/4/2014 14:31 71.6	8/4/2014 9:01 72.6	12/4/2014 15:31 71.2	22/4/2014 10:01 72.3	26/4/2014 16:31 69.4
28/3/2014 8:31 72.0	1/4/2014 15:01 71.1	8/4/2014 9:31 72.4	12/4/2014 16:01 70.9	22/4/2014 10:31 72.9	26/4/2014 17:01 69.4
28/3/2014 9:01 72.3	1/4/2014 15:31 70.2	8/4/2014 10:01 73.3	12/4/2014 16:31 69.6	22/4/2014 11:01 71.3	26/4/2014 17:31 69.4
28/3/2014 9:31 70.9	1/4/2014 16:01 71.6	8/4/2014 10:31 72.9	12/4/2014 17:01 67.8	22/4/2014 11:31 70.7	26/4/2014 18:01 67.0
28/3/2014 10:01 71.3	1/4/2014 16:31 71.0	8/4/2014 11:01 72.7	12/4/2014 17:31 68.6	22/4/2014 12:01 70.5	26/4/2014 18:31 66.6
28/3/2014 10:31 70.1	1/4/2014 17:01 71.8	8/4/2014 11:31 72.1	12/4/2014 18:01 67.5	22/4/2014 12:31 71.0	Normal Day 19:00-23:00,
28/3/2014 11:01 71.0	1/4/2014 17:31 71.6	8/4/2014 12:01 70.8	12/4/2014 18:31 65.4	22/4/2014 13:01 70.8	
28/3/2014 11:31 70.4	1/4/2014 18:01 70.1	8/4/2014 12:31 70.0	14/4/2014 7:01 66.1	22/4/2014 13:31 69.1	Sunday & Holiday
28/3/2014 12:01 69.3	1/4/2014 18:31 61.5	8/4/2014 13:01 72.7	14/4/2014 7:31 68.3	22/4/2014 14:01 70.1	07:00-23:00
28/3/2014 12:31 69.9	2/4/2014 7:01 63.0	8/4/2014 13:31 72.6	14/4/2014 8:01 70.9	22/4/2014 14:31 71.5	· · · · · · · · · · · · · · · · · · ·
28/3/2014 13:01 70.3	2/4/2014 7:31 69.5	8/4/2014 14:01 72.3	14/4/2014 8:31 71.0	22/4/2014 15:01 71.7	28/3/2014 19:01 62.3
28/3/2014 13:31 72.2	2/4/2014 8:01 71.0	8/4/2014 14:31 72.8	14/4/2014 9:01 70.5	22/4/2014 15:31 71.6	28/3/2014 19:06 62.7
28/3/2014 14:01 72.4	2/4/2014 8:31 71.5	8/4/2014 15:01 71.5	14/4/2014 9:31 72.0	22/4/2014 16:01 71.2	28/3/2014 19:11 62.1
28/3/2014 14:31 73.1	2/4/2014 9:01 74.6	8/4/2014 15:31 70.8	14/4/2014 10:01 71.9	22/4/2014 16:31 70.0	28/3/2014 19:16 62.4
28/3/2014 15:01 72.4 28/3/2014 15:31 71.1	2/4/2014 9:31 73.2	8/4/2014 16:01 70.2 8/4/2014 16:31 70.6	14/4/2014 10:31 71.3	22/4/2014 17:01 68.6 22/4/2014 17:31 70.5	28/3/2014 19:21 62.2 28/3/2014 19:26 67.8
28/3/2014 16:01 69.3	2/4/2014 10:31 72.3	8/4/2014 17:01 72.3	14/4/2014 11:01 71.3 14/4/2014 11:31 68.4	22/4/2014 18:01 70.4	28/3/2014 19:31 63.4
28/3/2014 16:31 72.2	2/4/2014 11:01 72.1	8/4/2014 17:31 72.0	14/4/2014 12:01 68.9	22/4/2014 18:31 63.7	28/3/2014 19:36 63.4
28/3/2014 17:01 73.1	2/4/2014 11:31 70.5	8/4/2014 18:01 71.7	14/4/2014 12:31 69.3	23/4/2014 7:01 66.5	28/3/2014 19:41 63.4
28/3/2014 17:31 71.6	2/4/2014 12:01 72.2	8/4/2014 18:31 64.5	14/4/2014 13:01 70.6	23/4/2014 7:31 67.2	28/3/2014 19:46 63.6
28/3/2014 18:01 71.2	2/4/2014 12:31 71.1	9/4/2014 7:01 66.3	14/4/2014 13:31 71.7	23/4/2014 8:01 70.1	28/3/2014 19:51 63.4
28/3/2014 18:31 65.8	2/4/2014 13:01 72.2	9/4/2014 7:31 69.4	14/4/2014 14:01 71.2	23/4/2014 8:31 71.7	28/3/2014 19:56 63.6
29/3/2014 7:01 66.6	2/4/2014 13:31 71.8	9/4/2014 8:01 70.3	14/4/2014 14:31 71.5	23/4/2014 9:01 72.0	28/3/2014 20:01 63.1
29/3/2014 7:31 69.2	2/4/2014 14:01 70.9	9/4/2014 8:31 71.5	14/4/2014 15:01 71.1	23/4/2014 9:31 71.4	28/3/2014 20:06 64.5
29/3/2014 8:01 71.9	2/4/2014 14:31 70.8	9/4/2014 9:01 71.2	14/4/2014 15:31 71.7	23/4/2014 10:01 71.8	28/3/2014 20:11 62.6
29/3/2014 8:31 73.5	2/4/2014 15:01 71.8	9/4/2014 9:31 68.7	14/4/2014 16:01 73.1	23/4/2014 10:31 71.6	28/3/2014 20:16 63.0
29/3/2014 9:01 72.4	2/4/2014 15:31 71.5	9/4/2014 10:01 68.9	14/4/2014 16:31 73.1	23/4/2014 11:01 71.4	28/3/2014 20:21 62.9
29/3/2014 9:31 73.0	2/4/2014 16:01 72.1	9/4/2014 10:31 70.3	14/4/2014 17:01 71.2	23/4/2014 11:31 70.8	28/3/2014 20:26 62.8
29/3/2014 10:01 72.1	2/4/2014 16:31 72.0	9/4/2014 11:01 70.0	14/4/2014 17:31 72.3	23/4/2014 12:01 68.7	28/3/2014 20:31 62.2
29/3/2014 10:31 72.0	2/4/2014 17:01 70.9	9/4/2014 11:31 67.0	14/4/2014 18:01 70.7	23/4/2014 12:31 68.7	28/3/2014 20:36 62.2
29/3/2014 11:01 70.8	2/4/2014 17:31 70.2	9/4/2014 12:01 65.5	14/4/2014 18:31 63.7	23/4/2014 13:01 71.3	28/3/2014 20:41 62.5
29/3/2014 11:31 72.5	2/4/2014 18:01 68.9	9/4/2014 12:31 68.3	15/4/2014 7:01 66.5	23/4/2014 13:31 71.2	28/3/2014 20:46 62.3
29/3/2014 12:01 69.0	2/4/2014 18:31 65.4	9/4/2014 13:01 68.9	15/4/2014 7:31 68.9	23/4/2014 14:01 70.7	28/3/2014 20:51 62.9
29/3/2014 12:31 69.6	3/4/2014 7:01 66.7	9/4/2014 13:31 70.4	15/4/2014 8:01 69.2	23/4/2014 14:31 68.2	28/3/2014 20:56 61.4
29/3/2014 13:01 72.8 29/3/2014 13:31 74.2	3/4/2014 8:01 71.7	9/4/2014 14:31 71.8	15/4/2014 8:31 71.0 15/4/2014 9:01 69.2	23/4/2014 15:01 68.6 23/4/2014 15:31 67.9	28/3/2014 21:01 61.9 28/3/2014 21:06 62.0
29/3/2014 14:01 73.8	3/4/2014 8:31 72.0	9/4/2014 15:01 72.3	15/4/2014 9:31 71.2	23/4/2014 16:01 68.9	28/3/2014 21:11 61.9
29/3/2014 14:31 72.7	3/4/2014 9:01 71.6	9/4/2014 15:31 72.4	15/4/2014 10:01 71.9	23/4/2014 16:31 69.3	28/3/2014 21:16 62.4
29/3/2014 15:01 70.3	3/4/2014 9:31 71.2	9/4/2014 16:01 72.3	15/4/2014 10:31 71.6	23/4/2014 17:01 69.4	28/3/2014 21:21 61.7
29/3/2014 15:31 71.3	3/4/2014 10:01 72.2	9/4/2014 16:31 71.5	15/4/2014 11:01 72.3	23/4/2014 17:31 68.5	28/3/2014 21:26 62.3
29/3/2014 16:01 71.2	3/4/2014 10:31 72.2	9/4/2014 17:01 71.6	15/4/2014 11:31 71.0	23/4/2014 18:01 65.6	28/3/2014 21:31 61.6
29/3/2014 16:31 70.6	3/4/2014 11:01 72.2	9/4/2014 17:31 71.6	15/4/2014 12:01 70.9	23/4/2014 18:31 54.7	28/3/2014 21:36 61.5
29/3/2014 17:01 71.7	3/4/2014 11:31 70.5	9/4/2014 18:01 70.9	15/4/2014 12:31 70.7	24/4/2014 7:01 67.1	28/3/2014 21:41 62.6
29/3/2014 17:31 71.3	3/4/2014 12:01 69.5	9/4/2014 18:31 60.5	15/4/2014 13:01 69.9	24/4/2014 7:31 69.5	28/3/2014 21:46 61.1
29/3/2014 18:01 70.6	3/4/2014 12:31 71.0	10/4/2014 7:01 66.9	15/4/2014 13:31 72.3	24/4/2014 8:01 71.2	28/3/2014 21:51 61.5
29/3/2014 18:31 65.1	3/4/2014 13:01 72.4	10/4/2014 7:31 68.4	15/4/2014 14:01 71.3	24/4/2014 8:31 70.1	28/3/2014 21:56 63.0
30/3/2014 7:01 64.0	3/4/2014 13:31 72.7	10/4/2014 8:01 69.6	15/4/2014 14:31 70.7	24/4/2014 9:01 71.0	28/3/2014 22:01 61.6
30/3/2014 7:31 64.0	3/4/2014 14:01 73.5	10/4/2014 8:31 70.7	15/4/2014 15:01 70.8	24/4/2014 9:31 69.2	28/3/2014 22:06 63.5
30/3/2014 8:01 64.7	3/4/2014 14:31 72.9	10/4/2014 9:01 70.9	15/4/2014 15:31 70.2	24/4/2014 10:01 70.8	28/3/2014 22:11 63.1
30/3/2014 8:31 65.6	3/4/2014 15:01 71.6	10/4/2014 9:31 71.6	15/4/2014 16:01 71.6	24/4/2014 10:31 71.8	28/3/2014 22:16 62.4
30/3/2014 9:01 65.5	3/4/2014 15:31 72.0	10/4/2014 10:01 71.6	15/4/2014 16:31 70.0	24/4/2014 11:01 70.4	28/3/2014 22:21 63.5
30/3/2014 9:31 66.0	3/4/2014 16:01 72.0	10/4/2014 10:31 71.6	15/4/2014 17:01 69.0	24/4/2014 11:31 69.1	28/3/2014 22:26 61.5
30/3/2014 10:01 66.8	3/4/2014 16:31 71.6	10/4/2014 11:01 70.4	15/4/2014 17:31 69.8	24/4/2014 12:01 69.5 24/4/2014 12:31 69.8	28/3/2014 22:31 61.9
30/3/2014 10:31 65.9 30/3/2014 11:01 66.1	3/4/2014 17:01 71.9 3/4/2014 17:31 70.5	10/4/2014 12:01 65.8	15/4/2014 18:01 70.8 15/4/2014 18:31 59.9	24/4/2014 13:01 70.7	28/3/2014 22:36 61.6 28/3/2014 22:41 64.0
30/3/2014 11:31 65.8	3/4/2014 18:01 69.6	10/4/2014 12:31 69.8	16/4/2014 7:01 66.1	24/4/2014 13:31 69.3	28/3/2014 22:46 61.9
30/3/2014 12:01 65.9	3/4/2014 18:31 55.8	10/4/2014 13:01 70.5	16/4/2014 7:31 68.3	24/4/2014 14:01 70.6	28/3/2014 22:51 65.2
30/3/2014 12:31 65.5	4/4/2014 7:01 66.6	10/4/2014 13:31 70.3	16/4/2014 8:01 69.4	24/4/2014 14:31 69.5	28/3/2014 22:56 62.5
30/3/2014 13:01 66.3	4/4/2014 7:31 71.0	10/4/2014 14:01 73.5	16/4/2014 8:31 71.3	24/4/2014 15:01 69.7	29/3/2014 19:01 66.7
30/3/2014 13:31 65.6	4/4/2014 8:01 72.2	10/4/2014 14:31 71.2	16/4/2014 9:01 71.1	24/4/2014 15:31 69.9	29/3/2014 19:06 65.5
30/3/2014 14:01 66.0	4/4/2014 9:01 73.9	10/4/2014 15:01 71.8	16/4/2014 9:31 72.8	24/4/2014 16:01 72.6	29/3/2014 19:11 65.5
30/3/2014 14:31 65.9		10/4/2014 15:31 70.3	16/4/2014 10:01 71.9	24/4/2014 16:31 72.5	29/3/2014 19:16 65.1
30/3/2014 15:01 66.1	4/4/2014 9:31 73.7	10/4/2014 16:01 72.0	16/4/2014 10:31 69.6	24/4/2014 17:01 71.6	29/3/2014 19:21 65.4
30/3/2014 15:31 65.9	4/4/2014 10:01 73.8	10/4/2014 16:31 72.3	16/4/2014 11:01 70.3	24/4/2014 17:31 72.9	29/3/2014 19:26 64.5
30/3/2014 16:01 65.7	4/4/2014 10:31 73.2	10/4/2014 17:01 72.2	16/4/2014 11:31 70.6	24/4/2014 18:01 70.3	29/3/2014 19:31 65.2
30/3/2014 16:31 66.0	4/4/2014 11:01 72.7	10/4/2014 17:31 71.7	16/4/2014 12:01 70.7	24/4/2014 18:31 65.1	29/3/2014 19:36 65.5
30/3/2014 17:01 65.9	4/4/2014 11:31 69.9	10/4/2014 18:01 70.6	16/4/2014 12:31 71.2	25/4/2014 7:01 66.8	29/3/2014 19:41 64.9
30/3/2014 17:31 65.4	4/4/2014 12:01 67.6	10/4/2014 18:31 60.1	16/4/2014 13:01 70.6	25/4/2014 7:31 66.7	29/3/2014 19:46 65.1
30/3/2014 18:01 65.0	4/4/2014 12:31 70.5	11/4/2014 7:01 67.0	16/4/2014 13:31 70.2	25/4/2014 8:01 69.1	29/3/2014 19:51 64.7
30/3/2014 18:31 65.1	4/4/2014 13:01 73.0	11/4/2014 7:31 68.8	16/4/2014 14:01 71.0	25/4/2014 8:31 71.6	29/3/2014 19:56 64.3
31/3/2014 7:01 66.7	4/4/2014 13:31 73.8	11/4/2014 8:01 71.3	16/4/2014 14:31 70.2	25/4/2014 9:01 72.5	29/3/2014 20:01 65.0
31/3/2014 7:31 66.7	4/4/2014 14:01 73.3	11/4/2014 8:31 71.6	16/4/2014 15:01 69.4	25/4/2014 9:31 71.7	29/3/2014 20:06 64.3
31/3/2014 8:01 70.2	4/4/2014 14:31 72.1	11/4/2014 9:01 71.2	16/4/2014 15:31 71.1	25/4/2014 10:01 70.5	29/3/2014 20:11 64.5
31/3/2014 8:31 71.3	4/4/2014 15:01 72.2	11/4/2014 9:31 71.4	16/4/2014 16:01 71.7	25/4/2014 10:31 70.3	29/3/2014 20:16 64.7
31/3/2014 9:01 72.4	4/4/2014 15:31 72.4	11/4/2014 10:01 71.3	16/4/2014 16:31 72.5	25/4/2014 11:01 71.3	29/3/2014 20:21 63.8
31/3/2014 9:31 72.6	4/4/2014 16:01 72.8	11/4/2014 10:31 72.1	16/4/2014 17:01 71.8	25/4/2014 11:31 69.9	29/3/2014 20:26 63.3
31/3/2014 10:01 70.1	4/4/2014 16:31 72.5	11/4/2014 11:01 71.9	16/4/2014 17:31 72.5	25/4/2014 12:01 69.6	29/3/2014 20:31 64.3
31/3/2014 10:31 69.4	4/4/2014 17:01 72.5	11/4/2014 11:31 70.5	16/4/2014 18:01 72.8	25/4/2014 12:31 68.6	29/3/2014 20:36 64.8
31/3/2014 11:01 69.3	4/4/2014 17:31 71.7	11/4/2014 12:01 70.2	16/4/2014 18:31 67.8	25/4/2014 13:01 68.5	29/3/2014 20:41 65.1
31/3/2014 11:31 67.2	4/4/2014 18:01 70.7	11/4/2014 12:31 70.3	17/4/2014 7:01 67.1	25/4/2014 13:31 69.8	29/3/2014 20:46 64.0
31/3/2014 12:01 66.4	4/4/2014 18:31 63.2	11/4/2014 13:01 69.3	17/4/2014 7:31 68.8	25/4/2014 14:01 70.7	29/3/2014 20:51 64.1
31/3/2014 12:31 68.3	7/4/2014 7:01 66.9	11/4/2014 13:31 69.8	17/4/2014 8:01 71.6	25/4/2014 14:31 70.5	29/3/2014 20:56 64.4
31/3/2014 13:01 69.4	7/4/2014 7:31 69.4	11/4/2014 14:01 69.8	17/4/2014 8:31 71.6	25/4/2014 15:01 69.7	29/3/2014 21:01 64.5
31/3/2014 13:31 68.9	7/4/2014 8:01 71.5	11/4/2014 14:31 70.6	17/4/2014 9:01 71.1	25/4/2014 15:31 68.6	29/3/2014 21:06 63.8
31/3/2014 14:01 70.2	7/4/2014 8:31 72.6	11/4/2014 15:01 72.1	17/4/2014 9:31 70.9	25/4/2014 16:01 71.1	29/3/2014 21:11 63.5
31/3/2014 14:31 70.5	7/4/2014 9:01 73.1	11/4/2014 15:31 69.9	17/4/2014 10:01 70.8	25/4/2014 16:31 71.5	29/3/2014 21:16 64.0
31/3/2014 15:01 69.5	7/4/2014 9:31 73.2	11/4/2014 16:01 71.8	17/4/2014 10:31 71.9	25/4/2014 17:01 69.4	29/3/2014 21:21 64.5
31/3/2014 15:31 69.9	7/4/2014 10:01 72.7	11/4/2014 16:31 71.0	17/4/2014 11:01 71.7	25/4/2014 17:31 74.0	29/3/2014 21:26 63.9
31/3/2014 16:01 70.1	7/4/2014 10:31 72.3	11/4/2014 17:01 70.5	17/4/2014 11:31 71.4	25/4/2014 18:01 66.7	29/3/2014 21:31 64.1
31/3/2014 16:31 69.9	7/4/2014 11:01 72.7	11/4/2014 17:31 70.0	17/4/2014 12:01 71.7	25/4/2014 18:31 64.1	29/3/2014 21:36 68.8
31/3/2014 17:01 69.8	7/4/2014 11:31 71.5	11/4/2014 18:01 68.6	17/4/2014 12:31 72.1	26/4/2014 7:01 66.1	29/3/2014 21:41 65.2
31/3/2014 17:31 69.3	7/4/2014 12:01 70.6	11/4/2014 18:31 66.3	17/4/2014 13:01 72.3	26/4/2014 7:31 66.3	29/3/2014 21:46 63.7
31/3/2014 18:01 68.2	7/4/2014 12:31 70.8	12/4/2014 7:01 66.5	17/4/2014 13:31 72.9	26/4/2014 8:01 70.5	29/3/2014 21:51 64.3
31/3/2014 18:31 67.0	7/4/2014 13:01 71.7	12/4/2014 7:31 67.5	17/4/2014 14:01 72.1	26/4/2014 8:31 70.6	29/3/2014 21:56 63.7
1/4/2014 7:01 66.5	7/4/2014 13:31 71.9	12/4/2014 8:01 71.0	17/4/2014 14:31 72.0	26/4/2014 9:01 71.5	29/3/2014 22:01 64.1
1/4/2014 7:31 67.2	7/4/2014 14:01 72.6	12/4/2014 8:31 72.2	17/4/2014 15:01 70.8	26/4/2014 9:31 71.1	29/3/2014 22:06 65.3
1/4/2014 8:01 69.5	7/4/2014 14:31 72.1	12/4/2014 9:01 71.9	17/4/2014 15:31 68.6	26/4/2014 10:01 70.2	29/3/2014 22:11 63.9
1/4/2014 8:31 70.4	7/4/2014 15:01 72.7	12/4/2014 9:31 71.4	17/4/2014 16:01 68.5	26/4/2014 10:31 71.3	29/3/2014 22:16 64.1
1/4/2014 9:01 70.9	7/4/2014 15:31 72.8	12/4/2014 10:01 71.5	17/4/2014 16:31 70.7	26/4/2014 11:01 71.6	29/3/2014 22:21 63.0
1/4/2014 9:31 70.0	7/4/2014 16:01 73.5	12/4/2014 10:31 71.7	17/4/2014 17:01 70.5	26/4/2014 11:31 71.5	29/3/2014 22:26 63.2
1/4/2014 10:01 70.1	7/4/2014 16:31 74.1	12/4/2014 11:01 71.1	17/4/2014 17:31 70.8	26/4/2014 12:01 69.9	29/3/2014 22:31 63.7
1/4/2014 10:31 71.1	7/4/2014 17:01 72.2	12/4/2014 11:31 71.0	17/4/2014 18:01 71.0	26/4/2014 12:31 68.7	29/3/2014 22:36 63.9
1/4/2014 11:01 71.1	7/4/2014 17:31 72.8	12/4/2014 12:01 68.7	17/4/2014 18:31 62.8	26/4/2014 13:01 71.1	29/3/2014 22:41 64.1
1/4/2014 11:31 69.2	7/4/2014 18:01 70.6	12/4/2014 12:31 69.1	22/4/2014 7:01 66.1	26/4/2014 13:31 71.4	29/3/2014 22:46 63.7

Deal time Naise Date	DTNO- (Hara Kara Flactic Occ				
Real-time Noise Data 29/3/2014 22:51 63.4	RTN2a (Hong Kong Electric Cent 30/3/2014 15:56 63.3	31/3/2014 21:01 64.7	2/4/2014 22:06 64.3	5/4/2014 7:11 61.8	5/4/2014 16:16 64.9
29/3/2014 22:56 63.0	30/3/2014 16:01 63.3	31/3/2014 21:06 63.6	2/4/2014 22:11 64.4	5/4/2014 7:16 61.3	5/4/2014 16:21 64.5
30/3/2014 7:01 56.6	30/3/2014 16:06 62.8	31/3/2014 21:11 64.3	2/4/2014 22:16 64.4	5/4/2014 7:21 61.2	5/4/2014 16:26 64.0
30/3/2014 7:06 58.5	30/3/2014 16:11 63.4	31/3/2014 21:16 64.4	2/4/2014 22:21 63.7	5/4/2014 7:26 62.6	5/4/2014 16:31 64.3
30/3/2014 7:11 59.2	30/3/2014 16:16 63.1	31/3/2014 21:21 64.9	2/4/2014 22:26 63.9	5/4/2014 7:31 62.8	5/4/2014 16:36 64.5
30/3/2014 7:16 58.3	30/3/2014 16:21 63.5	31/3/2014 21:26 64.0	2/4/2014 22:31 64.6	5/4/2014 7:36 60.6	5/4/2014 16:41 64.4
30/3/2014 7:21 59.4	30/3/2014 16:26 64.0	31/3/2014 21:31 64.4	2/4/2014 22:36 64.4	5/4/2014 7:41 61.6	5/4/2014 16:46 64.6
30/3/2014 7:26 63.5	30/3/2014 16:31 63.7	31/3/2014 21:36 65.0	2/4/2014 22:41 64.8	5/4/2014 7:46 61.2	5/4/2014 16:51 64.1
30/3/2014 7:31 60.0	30/3/2014 16:36 63.7	31/3/2014 21:41 64.5	2/4/2014 22:46 64.2	5/4/2014 7:51 61.3	5/4/2014 16:56 63.9
30/3/2014 7:36 57.2	30/3/2014 16:41 63.4	31/3/2014 21:46 64.6	2/4/2014 22:51 63.9	5/4/2014 7:56 61.9	5/4/2014 17:01 64.0
30/3/2014 7:41 60.8	30/3/2014 16:46 63.3	31/3/2014 21:51 64.3	2/4/2014 22:56 64.7	5/4/2014 8:01 60.8	5/4/2014 17:06 65.0
30/3/2014 7:46 60.4	30/3/2014 16:51 64.9	31/3/2014 21:56 64.5	3/4/2014 19:01 65.3	5/4/2014 8:06 62.1	5/4/2014 17:11 64.2
30/3/2014 7:51 61.2	30/3/2014 16:56 63.9	31/3/2014 22:01 64.4	3/4/2014 19:06 65.3	5/4/2014 8:11 61.3	5/4/2014 17:16 64.3
30/3/2014 7:56 58.9	30/3/2014 17:01 63.7	31/3/2014 22:06 64.6	3/4/2014 19:11 65.0	5/4/2014 8:16 62.8	5/4/2014 17:21 64.9
30/3/2014 8:01 60.5	30/3/2014 17:06 63.7	31/3/2014 22:11 64.8	3/4/2014 19:16 65.7	5/4/2014 8:21 62.6	5/4/2014 17:26 64.5
30/3/2014 8:06 59.7	30/3/2014 17:11 63.6	31/3/2014 22:16 63.8	3/4/2014 19:21 65.2	5/4/2014 8:26 62.5	5/4/2014 17:31 65.9
30/3/2014 8:11 61.6	30/3/2014 17:16 63.3	31/3/2014 22:21 63.9	3/4/2014 19:26 65.2	5/4/2014 8:31 62.1	5/4/2014 17:36 64.1
30/3/2014 8:16 63.3	30/3/2014 17:21 64.0	31/3/2014 22:26 64.4	3/4/2014 19:31 65.6	5/4/2014 8:36 63.4	5/4/2014 17:41 64.4
30/3/2014 8:21 62.0	30/3/2014 17:26 63.8	31/3/2014 22:31 63.3	3/4/2014 19:36 65.8	5/4/2014 8:41 62.7	5/4/2014 17:46 64.0
30/3/2014 8:26 61.2	30/3/2014 17:31 63.1	31/3/2014 22:36 63.8	3/4/2014 19:41 65.8	5/4/2014 8:46 65.0	5/4/2014 17:51 64.0
30/3/2014 8:31 62.5	30/3/2014 17:36 63.2	31/3/2014 22:41 63.2	3/4/2014 19:46 65.1	5/4/2014 8:51 64.2	5/4/2014 17:56 64.3
30/3/2014 8:36 62.6	30/3/2014 17:41 64.1	31/3/2014 22:46 63.6	3/4/2014 19:51 65.8	5/4/2014 8:56 63.7	5/4/2014 18:01 64.2
30/3/2014 8:41 63.3	30/3/2014 17:46 62.7	31/3/2014 22:51 63.8	3/4/2014 19:56 64.6	5/4/2014 9:01 63.3	5/4/2014 18:06 64.8
30/3/2014 8:46 63.1	30/3/2014 17:51 62.4	31/3/2014 22:56 63.5	3/4/2014 20:01 66.9	5/4/2014 9:06 64.0	5/4/2014 18:11 65.0
30/3/2014 8:51 63.7	30/3/2014 17:56 61.3	1/4/2014 19:01 66.8	3/4/2014 20:06 64.8	5/4/2014 9:11 64.7	5/4/2014 18:16 63.8
30/3/2014 8:56 63.8	30/3/2014 18:01 61.9	1/4/2014 19:06 66.2	3/4/2014 20:11 64.8	5/4/2014 9:16 65.4	5/4/2014 18:21 63.9
30/3/2014 9:01 62.5		1/4/2014 19:11 65.6	3/4/2014 20:16 64.1	5/4/2014 9:21 64.3	5/4/2014 18:26 64.1
30/3/2014 9:06 63.3	30/3/2014 18:06 62.5 30/3/2014 18:11 62.0	1/4/2014 19:16 65.9	3/4/2014 20:21 64.5	5/4/2014 9:21 64.3 5/4/2014 9:26 63.6	5/4/2014 18:31 64.2
30/3/2014 9:11 62.3	30/3/2014 18:16 61.8	1/4/2014 19:21 65.6	3/4/2014 20:26 64.4	5/4/2014 9:31 64.1	5/4/2014 18:36 63.9
30/3/2014 9:16 63.0	30/3/2014 18:21 62.0	1/4/2014 19:26 65.7	3/4/2014 20:31 64.9	5/4/2014 9:36 64.2	5/4/2014 18:41 64.2
30/3/2014 9:21 63.7	30/3/2014 18:26 61.9	1/4/2014 19:31 66.1	3/4/2014 20:36 64.4	5/4/2014 9:41 63.7	5/4/2014 18:46 63.7
30/3/2014 9:26 63.0	30/3/2014 18:31 61.5	1/4/2014 19:36 65.2	3/4/2014 20:41 64.3	5/4/2014 9:46 63.9	5/4/2014 18:51 64.2
30/3/2014 9:31 64.0	30/3/2014 18:36 61.7	1/4/2014 19:41 64.8	3/4/2014 20:46 63.6	5/4/2014 9:51 63.7	5/4/2014 18:56 63.6
30/3/2014 9:36 64.1 30/3/2014 9:41 63.0	30/3/2014 18:41 62.7	1/4/2014 19:46 64.9 1/4/2014 19:51 65.8	3/4/2014 20:51 64.6 3/4/2014 20:56 64.3	5/4/2014 9:56 63.5 5/4/2014 10:01 63.9	5/4/2014 19:01 63.8
30/3/2014 9:41 63.0	30/3/2014 18:46 62.1	1/4/2014 19:51 65.8	3/4/2014 20:56 64.3	5/4/2014 10:06 64.3	5/4/2014 19:06 64.2
30/3/2014 9:46 63.8	30/3/2014 18:51 62.5	1/4/2014 19:56 65.5	3/4/2014 21:01 63.7		5/4/2014 19:11 63.5
30/3/2014 9:51 63.9	30/3/2014 18:56 62.6	1/4/2014 20:01 65.1	3/4/2014 21:06 64.2	5/4/2014 10:11 64.4	5/4/2014 19:16 63.7
30/3/2014 9:56 64.2	30/3/2014 19:01 62.2	1/4/2014 20:06 64.9	3/4/2014 21:11 64.2	5/4/2014 10:16 63.6	5/4/2014 19:21 64.1
30/3/2014 10:01 64.6	30/3/2014 19:06 62.2	1/4/2014 20:11 64.7	3/4/2014 21:16 64.2	5/4/2014 10:21 64.2	5/4/2014 19:26 63.5
30/3/2014 10:06 64.3	30/3/2014 19:11 62.1	1/4/2014 20:16 65.2	3/4/2014 21:21 64.8	5/4/2014 10:26 65.4	5/4/2014 19:31 64.1
30/3/2014 10:11 66.7	30/3/2014 19:16 61.7	1/4/2014 20:21 64.8	3/4/2014 21:26 63.8	5/4/2014 10:31 64.0	5/4/2014 19:36 63.8
30/3/2014 10:16 64.7	30/3/2014 19:21 62.1	1/4/2014 20:26 64.9	3/4/2014 21:31 64.8	5/4/2014 10:36 62.8	5/4/2014 19:41 63.6
30/3/2014 10:21 64.5	30/3/2014 19:26 65.7	1/4/2014 20:31 64.5	3/4/2014 21:36 63.6	5/4/2014 10:41 63.6	5/4/2014 19:46 64.0
30/3/2014 10:26 65.2	30/3/2014 19:31 63.7	1/4/2014 20:36 64.9	3/4/2014 21:41 63.9	5/4/2014 10:46 64.2	5/4/2014 19:51 64.0
30/3/2014 10:31 64.6	30/3/2014 19:36 63.3	1/4/2014 20:41 64.5	3/4/2014 21:46 64.0	5/4/2014 10:51 63.9	5/4/2014 19:56 62.8
30/3/2014 10:36 64.5	30/3/2014 19:41 68.8	1/4/2014 20:46 64.1	3/4/2014 21:51 64.1	5/4/2014 10:56 64.3	5/4/2014 20:01 64.0
30/3/2014 10:41 64.0	30/3/2014 19:46 68.0	1/4/2014 20:51 64.4	3/4/2014 21:56 63.9	5/4/2014 11:01 64.0	5/4/2014 20:06 63.3
30/3/2014 10:46 63.4	30/3/2014 19:51 65.8	1/4/2014 20:56 64.2	3/4/2014 22:01 64.2	5/4/2014 11:06 64.7	5/4/2014 20:11 63.1
30/3/2014 10:51 62.6	30/3/2014 19:56 64.4	1/4/2014 21:01 64.2	3/4/2014 22:06 63.7	5/4/2014 11:11 64.2	5/4/2014 20:16 62.4
30/3/2014 10:56 62.6	30/3/2014 20:01 64.6	1/4/2014 21:06 64.9	3/4/2014 22:11 63.7	5/4/2014 11:16 64.8	5/4/2014 20:21 63.0
30/3/2014 11:01 64.0	30/3/2014 20:06 64.1	1/4/2014 21:11 64.9	3/4/2014 22:16 63.7	5/4/2014 11:21 65.2	5/4/2014 20:26 62.7
30/3/2014 11:06 64.0	30/3/2014 20:11 66.0	1/4/2014 21:16 65.1	3/4/2014 22:21 63.7	5/4/2014 11:26 64.1	5/4/2014 20:31 62.7
30/3/2014 11:11 64.1	30/3/2014 20:16 66.7	1/4/2014 21:21 64.4	3/4/2014 22:26 65.3	5/4/2014 11:31 63.8	5/4/2014 20:36 63.8
30/3/2014 11:16 64.1	30/3/2014 20:21 79.4	1/4/2014 21:26 64.2	3/4/2014 22:31 64.5	5/4/2014 11:36 64.0	5/4/2014 20:41 63.3
30/3/2014 11:21 63.9	30/3/2014 20:26 80.2	1/4/2014 21:31 64.6	3/4/2014 22:36 63.2	5/4/2014 11:41 63.5	5/4/2014 20:46 63.2
30/3/2014 11:26 63.9	30/3/2014 20:31 73.9	1/4/2014 21:36 64.6	3/4/2014 22:41 62.9	5/4/2014 11:46 63.3	5/4/2014 20:51 62.7
30/3/2014 11:31 63.4	30/3/2014 20:36 72.9	1/4/2014 21:41 64.7	3/4/2014 22:46 63.7	5/4/2014 11:51 63.4	5/4/2014 20:56 62.5
30/3/2014 11:36 62.7	30/3/2014 20:41 70.6	1/4/2014 21:46 64.6	3/4/2014 22:51 63.7	5/4/2014 11:56 63.7	5/4/2014 21:01 62.2
30/3/2014 11:41 63.8	30/3/2014 20:46 68.6	1/4/2014 21:51 64.1	3/4/2014 22:56 63.1	5/4/2014 12:01 63.4	5/4/2014 21:06 63.2
30/3/2014 11:46 63.6	30/3/2014 20:51 67.0	1/4/2014 21:56 64.5	4/4/2014 19:01 64.4	5/4/2014 12:06 64.2	5/4/2014 21:11 63.1
30/3/2014 11:51 63.9	30/3/2014 20:56 66.8	1/4/2014 22:01 64.5	4/4/2014 19:06 64.7	5/4/2014 12:11 65.1	5/4/2014 21:16 63.1
30/3/2014 11:56 63.6	30/3/2014 21:01 65.2	1/4/2014 22:06 64.6	4/4/2014 19:11 64.8	5/4/2014 12:16 63.4	5/4/2014 21:21 63.5
30/3/2014 12:01 63.0	30/3/2014 21:06 66.0	1/4/2014 22:11 63.9	4/4/2014 19:16 65.3	5/4/2014 12:21 63.7	5/4/2014 21:26 63.3
30/3/2014 12:06 63.7	30/3/2014 21:11 65.5	1/4/2014 22:16 64.4	4/4/2014 19:21 65.4	5/4/2014 12:26 63.5	5/4/2014 21:31 63.2
30/3/2014 12:11 64.6	30/3/2014 21:16 67.2	1/4/2014 22:21 64.8	4/4/2014 19:26 65.4	5/4/2014 12:31 64.5	5/4/2014 21:36 63.1
30/3/2014 12:16 64.1	30/3/2014 21:21 65.0	1/4/2014 22:26 63.9	4/4/2014 19:31 65.5	5/4/2014 12:36 63.6	5/4/2014 21:41 63.7
30/3/2014 12:21 63.3	30/3/2014 21:26 69.0	1/4/2014 22:31 64.6	4/4/2014 19:36 65.6	5/4/2014 12:41 63.7	5/4/2014 21:46 62.8
30/3/2014 12:26 62.7	30/3/2014 21:31 70.1	1/4/2014 22:36 64.2	4/4/2014 19:41 65.2	5/4/2014 12:46 63.5	5/4/2014 21:51 63.3
30/3/2014 12:31 62.7	30/3/2014 21:36 73.5	1/4/2014 22:41 64.3	4/4/2014 19:46 64.9	5/4/2014 12:51 64.0	5/4/2014 21:56 63.1
30/3/2014 12:36 61.7	30/3/2014 21:41 72.0	1/4/2014 22:46 63.8	4/4/2014 19:51 65.7	5/4/2014 12:56 63.7	5/4/2014 22:01 63.7
30/3/2014 12:41 63.9	30/3/2014 21:46 75.2	1/4/2014 22:51 64.0	4/4/2014 19:56 65.1	5/4/2014 13:01 64.5	5/4/2014 22:06 62.9
30/3/2014 12:46 63.8	30/3/2014 21:51 75.4	1/4/2014 22:56 64.4	4/4/2014 20:01 65.2	5/4/2014 13:06 64.4	5/4/2014 22:11 62.8
30/3/2014 12:51 62.7	30/3/2014 21:56 83.9	2/4/2014 19:01 66.3	4/4/2014 20:06 65.1	5/4/2014 13:11 64.0	5/4/2014 22:16 62.6
30/3/2014 12:56 63.2	30/3/2014 22:01 68.9	2/4/2014 19:06 65.5	4/4/2014 20:11 65.5	5/4/2014 13:16 64.1	5/4/2014 22:21 63.0
30/3/2014 13:01 64.6	30/3/2014 22:06 66.0	2/4/2014 19:11 65.9	4/4/2014 20:16 64.2	5/4/2014 13:21 64.0	5/4/2014 22:26 63.2
30/3/2014 13:06 64.2	30/3/2014 22:11 64.8	2/4/2014 19:16 65.8	4/4/2014 20:21 64.1	5/4/2014 13:26 63.7	5/4/2014 22:31 62.7
30/3/2014 13:11 64.4	30/3/2014 22:16 66.1	2/4/2014 19:21 65.3	4/4/2014 20:26 64.0	5/4/2014 13:31 63.9	5/4/2014 22:36 62.8
30/3/2014 13:16 64.1	30/3/2014 22:21 67.0	2/4/2014 19:26 65.3	4/4/2014 20:31 65.3	5/4/2014 13:36 63.7	5/4/2014 22:41 62.9
30/3/2014 13:21 63.8	30/3/2014 22:26 66.4	2/4/2014 19:31 65.0	4/4/2014 20:36 64.8	5/4/2014 13:41 63.8	5/4/2014 22:46 63.4
30/3/2014 13:26 64.6	30/3/2014 22:31 67.7	2/4/2014 19:36 65.4	4/4/2014 20:41 64.5	5/4/2014 13:46 63.8	5/4/2014 22:51 62.2
30/3/2014 13:31 64.2	30/3/2014 22:36 64.4	2/4/2014 19:41 66.0	4/4/2014 20:46 65.7	5/4/2014 13:51 64.3	5/4/2014 22:56 61.9
30/3/2014 13:36 63.8	30/3/2014 22:41 64.8	2/4/2014 19:46 65.5	4/4/2014 20:51 63.9	5/4/2014 13:56 64.0	6/4/2014 7:01 57.1
30/3/2014 13:41 62.7	30/3/2014 22:46 65.4	2/4/2014 19:51 65.4	4/4/2014 20:56 63.8	5/4/2014 14:01 64.1	6/4/2014 7:06 58.4
30/3/2014 13:46 62.4	30/3/2014 22:51 64.2	2/4/2014 19:56 65.0	4/4/2014 21:01 64.4	5/4/2014 14:06 64.5	6/4/2014 7:11 58.5
30/3/2014 13:51 62.4	30/3/2014 22:56 63.8	2/4/2014 20:01 65.0	4/4/2014 21:06 64.2	5/4/2014 14:11 64.0	6/4/2014 7:16 58.4
30/3/2014 13:56 62.8	31/3/2014 19:01 64.7	2/4/2014 20:06 64.9	4/4/2014 21:11 64.1	5/4/2014 14:16 64.6	6/4/2014 7:21 63.0
30/3/2014 14:01 63.3	31/3/2014 19:06 64.7	2/4/2014 20:11 65.6	4/4/2014 21:16 64.6	5/4/2014 14:21 64.2	6/4/2014 7:26 60.0
30/3/2014 14:06 63.0	31/3/2014 19:11 67.4	2/4/2014 20:16 65.0	4/4/2014 21:21 63.8	5/4/2014 14:26 64.2	6/4/2014 7:31 61.1
30/3/2014 14:11 64.9	31/3/2014 19:16 65.6	2/4/2014 20:21 65.1	4/4/2014 21:26 63.7	5/4/2014 14:31 64.2	6/4/2014 7:36 59.7
30/3/2014 14:16 63.3	31/3/2014 19:21 64.4	2/4/2014 20:26 64.7	4/4/2014 21:31 63.2	5/4/2014 14:36 63.8	6/4/2014 7:41 60.9
30/3/2014 14:21 63.9	31/3/2014 19:26 64.5	2/4/2014 20:31 64.6	4/4/2014 21:36 63.4	5/4/2014 14:41 63.8	6/4/2014 7:46 61.0
30/3/2014 14:26 64.1	31/3/2014 19:31 63.6	2/4/2014 20:36 67.5	4/4/2014 21:41 63.8	5/4/2014 14:46 64.2	6/4/2014 7:51 61.1
30/3/2014 14:31 63.5	31/3/2014 19:36 64.6	2/4/2014 20:41 65.0	4/4/2014 21:46 64.2	5/4/2014 14:56 64.4	6/4/2014 7:56 61.6
30/3/2014 14:36 63.1	31/3/2014 19:41 63.1	2/4/2014 20:46 64.2	4/4/2014 21:51 63.7		6/4/2014 8:01 61.6
30/3/2014 14:41 62.8	31/3/2014 19:46 65.1	2/4/2014 20:51 64.5	4/4/2014 21:56 63.9	5/4/2014 15:01 63.9	6/4/2014 8:06 61.2
30/3/2014 14:46 63.2	31/3/2014 19:51 68.9	2/4/2014 20:56 64.5	4/4/2014 22:01 63.9	5/4/2014 15:06 64.2	6/4/2014 8:11 62.1
30/3/2014 14:51 64.2	31/3/2014 19:56 67.0	2/4/2014 21:01 64.6	4/4/2014 22:06 65.6	5/4/2014 15:11 64.2	6/4/2014 8:16 61.9
30/3/2014 14:56 65.0	31/3/2014 20:01 65.3	2/4/2014 21:06 64.8	4/4/2014 22:11 64.1	5/4/2014 15:16 64.2	6/4/2014 8:21 62.6
30/3/2014 15:01 64.5	31/3/2014 20:06 65.5	2/4/2014 21:11 64.9	4/4/2014 22:16 63.9	5/4/2014 15:21 64.0	6/4/2014 8:26 63.1
30/3/2014 15:06 64.5	31/3/2014 20:11 66.2	2/4/2014 21:16 64.0	4/4/2014 22:21 63.5	5/4/2014 15:26 64.0	6/4/2014 8:31 61.9
30/3/2014 15:11 63.3	31/3/2014 20:16 66.0	2/4/2014 21:21 64.3	4/4/2014 22:26 63.4	5/4/2014 15:31 64.2	6/4/2014 8:36 61.5
30/3/2014 15:16 64.2	31/3/2014 20:21 65.2	2/4/2014 21:26 64.1	4/4/2014 22:31 63.9	5/4/2014 15:36 64.2	6/4/2014 8:41 63.6
30/3/2014 15:21 64.6	31/3/2014 20:26 65.6	2/4/2014 21:31 64.5	4/4/2014 22:36 63.4	5/4/2014 15:41 64.3	6/4/2014 8:46 62.2
30/3/2014 15:26 63.1	31/3/2014 20:31 65.1	2/4/2014 21:36 64.7	4/4/2014 22:41 64.4	5/4/2014 15:46 64.1	6/4/2014 8:51 62.6
30/3/2014 15:31 64.3	31/3/2014 20:36 65.5	2/4/2014 21:41 64.5	4/4/2014 22:46 63.8	5/4/2014 15:51 64.5	6/4/2014 8:56 62.7
30/3/2014 15:36 63.8	31/3/2014 20:41 64.8	2/4/2014 21:46 64.7	4/4/2014 22:51 63.8	5/4/2014 15:56 64.2	6/4/2014 9:01 63.2
30/3/2014 15:41 63.5	31/3/2014 20:46 65.0	2/4/2014 21:51 64.7	4/4/2014 22:56 66.5	5/4/2014 16:01 64.6	6/4/2014 9:06 62.4
30/3/2014 15:46 63.8	31/3/2014 20:51 64.6	2/4/2014 21:56 65.1	5/4/2014 7:01 61.9	5/4/2014 16:06 64.0	6/4/2014 9:11 63.1
30/3/2014 15:51 63.4	31/3/2014 20:56 64.7	2/4/2014 22:01 63.7	5/4/2014 7:06 60.2	5/4/2014 16:11 64.6	6/4/2014 9:16 64.1
30.0.23.4 10.01 00.4	0.0.2019 20.00 07.7		1 020.47.00 00.2	J. 3. 1.20. F 10.11 07.0	

Real-time Noise Data 6/4/2014 9:21 63.4	RTN2a (Hong Kong Electric Cent 6/4/2014 18:26 65.8	<u>re)</u>   8/4/2014 19:31 65.9	10/4/2014 20:36 64.4	12/4/2014 21:41 61.7	13/4/2014 14:46 63.2
6/4/2014 9:26 63.2	6/4/2014 18:31 65.5	8/4/2014 19:36 66.1	10/4/2014 20:41 64.4	12/4/2014 21:46 61.7	13/4/2014 14:51 63.4
6/4/2014 9:31 63.9	6/4/2014 18:36 65.6	8/4/2014 19:41 66.0	10/4/2014 20:46 64.0	12/4/2014 21:51 61.4	13/4/2014 14:56 64.0
6/4/2014 9:36 63.6	6/4/2014 18:41 65.9	8/4/2014 19:46 66.1	10/4/2014 20:51 64.8	12/4/2014 21:56 61.9	13/4/2014 15:01 63.5
6/4/2014 9:41 64.0	6/4/2014 18:46 66.0	8/4/2014 19:51 65.9	10/4/2014 20:56 63.8	12/4/2014 22:01 61.6	13/4/2014 15:06 62.7
6/4/2014 9:46 63.5	6/4/2014 18:51 65.8	8/4/2014 19:56 66.0	10/4/2014 21:01 63.8	12/4/2014 22:06 61.1	13/4/2014 15:11 63.1
6/4/2014 9:51 63.3	6/4/2014 18:56 65.8	8/4/2014 20:01 66.1	10/4/2014 21:06 62.4	12/4/2014 22:11 62.6	13/4/2014 15:16 63.3
6/4/2014 9:56 64.6	6/4/2014 19:01 65.7	8/4/2014 20:06 65.2	10/4/2014 21:11 63.5	12/4/2014 22:16 61.8	13/4/2014 15:21 62.6
6/4/2014 10:01 65.0	6/4/2014 19:06 65.7	8/4/2014 20:11 65.6	10/4/2014 21:16 63.2	12/4/2014 22:21 63.3	13/4/2014 15:26 63.0
6/4/2014 10:06 65.0	6/4/2014 19:11 65.8	8/4/2014 20:16 65.5	10/4/2014 21:21 63.0	12/4/2014 22:26 61.2	13/4/2014 15:31 63.6
6/4/2014 10:11 64.5	6/4/2014 19:16 64.9	8/4/2014 20:21 65.5	10/4/2014 21:26 64.5	12/4/2014 22:31 61.3	13/4/2014 15:36 63.0
6/4/2014 10:16 64.6	6/4/2014 19:21 65.7	8/4/2014 20:26 66.6	10/4/2014 21:31 62.9	12/4/2014 22:36 61.6	13/4/2014 15:41 65.0
6/4/2014 10:21 64.4	6/4/2014 19:26 65.4	8/4/2014 20:31 65.7	10/4/2014 21:36 63.0	12/4/2014 22:41 61.4	13/4/2014 15:46 64.4
6/4/2014 10:26 64.3	6/4/2014 19:31 65.2 6/4/2014 19:36 65.8	8/4/2014 20:36 65.6	10/4/2014 21:41 63.7	12/4/2014 22:46 62.3	13/4/2014 15:51 63.3
6/4/2014 10:31 64.0	6/4/2014 19:36 65.8	8/4/2014 20:41 65.4	10/4/2014 21:46 63.5	12/4/2014 22:51 60.9	13/4/2014 15:56 63.6
6/4/2014 10:36 64.1	6/4/2014 19:41 65.8	8/4/2014 20:46 65.7	10/4/2014 21:51 62.7	12/4/2014 22:56 61.4	13/4/2014 16:01 63.6
6/4/2014 10:41 63.6	6/4/2014 19:46 65.1	8/4/2014 20:51 65.2	10/4/2014 21:56 62.8	13/4/2014 7:01 56.7	13/4/2014 16:06 62.8
6/4/2014 10:46 63.7	6/4/2014 19:51 65.1	8/4/2014 20:56 64.8	10/4/2014 22:01 62.8	13/4/2014 7:06 52.8	13/4/2014 16:11 62.5
6/4/2014 10:51 64.4	6/4/2014 19:56 65.0	8/4/2014 21:01 65.4	10/4/2014 22:06 64.1	13/4/2014 7:11 57.1	13/4/2014 16:11 62:3
6/4/2014 10:56 64.6	6/4/2014 20:01 64.8	8/4/2014 21:06 65.6	10/4/2014 22:11 63.7	13/4/2014 7:16 58.1	13/4/2014 16:21 63.4
6/4/2014 11:01 64.0	6/4/2014 20:06 64.7	8/4/2014 21:11 65.1	10/4/2014 22:16 63.9	13/4/2014 7:21 59.4	13/4/2014 16:26 62.6
6/4/2014 11:06 64.0	6/4/2014 20:11 64.6	8/4/2014 21:16 64.9	10/4/2014 22:21 63.1	13/4/2014 7:26 56.0	13/4/2014 16:31 63.7
6/4/2014 11:11 63.5	6/4/2014 20:16 64.8	8/4/2014 21:21 65.4	10/4/2014 22:26 63.9	13/4/2014 7:31 55.9	13/4/2014 16:36 63.2
6/4/2014 11:16 64.0	6/4/2014 20:21 64.8	8/4/2014 21:26 65.9	10/4/2014 22:31 63.0	13/4/2014 7:36 61.7	13/4/2014 16:41 63.3
6/4/2014 11:21 64.2	6/4/2014 20:26 65.3	8/4/2014 21:31 64.7	10/4/2014 22:36 62.9	13/4/2014 7:41 57.5	13/4/2014 16:46 63.3
6/4/2014 11:26 64.2	6/4/2014 20:31 65.8	8/4/2014 21:36 64.5	10/4/2014 22:41 63.7	13/4/2014 7:46 59.5	13/4/2014 16:51 63.4
6/4/2014 11:31 63.4	6/4/2014 20:36 64.9	8/4/2014 21:41 66.0	10/4/2014 22:46 63.4	13/4/2014 7:51 58.9	13/4/2014 16:56 62.7
6/4/2014 11:36 63.4	6/4/2014 20:41 65.0	8/4/2014 21:46 65.6	10/4/2014 22:51 62.9	13/4/2014 7:56 60.9	13/4/2014 17:01 62.7
6/4/2014 11:41 63.7	6/4/2014 20:46 64.8	8/4/2014 21:51 64.9	10/4/2014 22:56 63.3	13/4/2014 8:01 58.4	13/4/2014 17:06 62.4
6/4/2014 11:46 63.9	6/4/2014 20:51 64.8	8/4/2014 21:56 65.0	11/4/2014 19:01 63.7	13/4/2014 8:06 61.2	13/4/2014 17:11 63.3
6/4/2014 11:51 64.6	6/4/2014 20:56 64.7	8/4/2014 22:01 64.8	11/4/2014 19:06 63.0	13/4/2014 8:11 61.4	13/4/2014 17:16 62.6
6/4/2014 11:56 63.5	6/4/2014 21:01 64.9	8/4/2014 22:06 64.6	11/4/2014 19:11 63.3	13/4/2014 8:16 60.5	13/4/2014 17:21 63.3
6/4/2014 12:01 63.6	6/4/2014 21:06 65.2	8/4/2014 22:11 64.8	11/4/2014 19:16 63.7	13/4/2014 8:21 61.8	13/4/2014 17:26 62.9
6/4/2014 12:06 62.8	6/4/2014 21:11 65.3	8/4/2014 22:16 64.9	11/4/2014 19:21 63.2	13/4/2014 8:26 63.0	13/4/2014 17:31 63.2
6/4/2014 12:11 62.3	6/4/2014 21:16 65.4	8/4/2014 22:21 64.3	11/4/2014 19:26 62.6	13/4/2014 8:31 63.3	13/4/2014 17:36 63.1
6/4/2014 12:16 63.3	6/4/2014 21:21 65.3	8/4/2014 22:26 64.3	11/4/2014 19:31 63.3	13/4/2014 8:36 62.5	13/4/2014 17:41 63.0
6/4/2014 12:21 63.5	6/4/2014 21:26 65.8	8/4/2014 22:31 64.6	11/4/2014 19:36 64.8	13/4/2014 8:41 61.8	13/4/2014 17:46 62.9
6/4/2014 12:26 63.5	6/4/2014 21:31 65.5	8/4/2014 22:36 63.9	11/4/2014 19:41 64.0	13/4/2014 8:46 62.8	13/4/2014 17:51 61.7
6/4/2014 12:31 63.5	6/4/2014 21:36 65.2	8/4/2014 22:41 64.7	11/4/2014 19:46 63.7	13/4/2014 8:51 62.6	13/4/2014 17:56 62.0
6/4/2014 12:36 63.5	6/4/2014 21:41 65.4	8/4/2014 22:46 64.1	11/4/2014 19:51 63.3	13/4/2014 8:56 63.0	13/4/2014 18:01 62.7
6/4/2014 12:41 63.9	6/4/2014 21:46 65.6	8/4/2014 22:51 64.2	11/4/2014 19:56 63.2	13/4/2014 9:01 62.8	13/4/2014 18:06 62.5
6/4/2014 12:46 63.6	6/4/2014 21:51 65.6	8/4/2014 22:56 64.8	11/4/2014 20:01 63.4	13/4/2014 9:06 62.6	13/4/2014 18:11 62.6
6/4/2014 12:51 62.9	6/4/2014 21:56 65.2	9/4/2014 19:01 65.2	11/4/2014 20:06 62.5	13/4/2014 9:11 62.7	13/4/2014 18:16 63.0
6/4/2014 12:56 63.3	6/4/2014 22:01 65.3	9/4/2014 19:06 64.7	11/4/2014 20:11 63.0	13/4/2014 9:16 62.5	13/4/2014 18:21 63.1
6/4/2014 13:01 66.3	6/4/2014 22:06 65.6	9/4/2014 19:11 64.1	11/4/2014 20:16 63.8	13/4/2014 9:21 62.6	13/4/2014 18:26 62.3
6/4/2014 13:06 64.5	6/4/2014 22:11 65.2	9/4/2014 19:16 64.5	11/4/2014 20:21 62.9	13/4/2014 9:26 62.4	13/4/2014 18:31 62.9
6/4/2014 13:11 64.4	6/4/2014 22:16 65.4	9/4/2014 19:21 64.5	11/4/2014 20:26 63.1	13/4/2014 9:31 62.5	13/4/2014 18:36 62.5
6/4/2014 13:16 65.0	6/4/2014 22:21 66.0	9/4/2014 19:26 63.8	11/4/2014 20:31 62.7	13/4/2014 9:36 62.4	13/4/2014 18:41 64.0
6/4/2014 13:21 65.5	6/4/2014 22:26 65.0	9/4/2014 19:31 64.5	11/4/2014 20:36 62.4	13/4/2014 9:41 62.9	13/4/2014 18:46 62.6
6/4/2014 13:26 65.4	6/4/2014 22:31 65.1	9/4/2014 19:36 64.2	11/4/2014 20:41 62.5	13/4/2014 9:46 62.6	13/4/2014 18:51 62.2
6/4/2014 13:31 65.7	6/4/2014 22:36 65.0	9/4/2014 19:41 64.3	11/4/2014 20:46 62.3	13/4/2014 9:51 62.1	13/4/2014 18:56 61.9
6/4/2014 13:36 64.8	6/4/2014 22:41 64.7	9/4/2014 19:46 64.1	11/4/2014 20:51 63.1	13/4/2014 9:56 62.0	13/4/2014 19:01 61.8
6/4/2014 13:41 67.0	6/4/2014 22:46 64.8	9/4/2014 19:51 64.6	11/4/2014 20:56 62.1	13/4/2014 10:01 62.5	13/4/2014 19:06 62.3
6/4/2014 13:46 65.4 6/4/2014 13:51 66.3	6/4/2014 22:51 64.2	9/4/2014 19:56 64.4	11/4/2014 21:01 61.9	13/4/2014 10:06 62.1	13/4/2014 19:11 62.2
6/4/2014 13:51 66.3	6/4/2014 22:56 63.8	9/4/2014 20:01 64.4	11/4/2014 21:06 62.2	13/4/2014 10:11 62.8	13/4/2014 19:16 61.3
6/4/2014 13:56 70.6	7/4/2014 19:01 64.9	9/4/2014 20:06 64.8	11/4/2014 21:11 62.2	13/4/2014 10:16 63.0	13/4/2014 19:21 61.7
6/4/2014 14:01 65.7	7/4/2014 19:06 64.5	9/4/2014 20:11 64.8	11/4/2014 21:16 61.6	13/4/2014 10:21 61.4	13/4/2014 19:26 61.7
6/4/2014 14:06 65.4	7/4/2014 19:11 65.0	9/4/2014 20:16 64.2	11/4/2014 21:21 62.5	13/4/2014 10:26 62.0	13/4/2014 19:31 62.5
6/4/2014 14:11 66.2	7/4/2014 19:16 64.8	9/4/2014 20:21 64.2	11/4/2014 21:26 63.0	13/4/2014 10:31 63.0	13/4/2014 19:36 61.2
6/4/2014 14:16 65.2	7/4/2014 19:21 64.8	9/4/2014 20:26 63.9	11/4/2014 21:31 62.7	13/4/2014 10:36 62.8	13/4/2014 19:41 62.9
6/4/2014 14:21 65.7	7/4/2014 19:26 65.2	9/4/2014 20:31 65.1	11/4/2014 21:36 62.0	13/4/2014 10:41 61.7	13/4/2014 19:46 61.2
6/4/2014 14:26 65.4	7/4/2014 19:31 64.6	9/4/2014 20:36 64.1	11/4/2014 21:41 61.7	13/4/2014 10:46 65.4	13/4/2014 19:51 62.7
6/4/2014 14:31 66.3	7/4/2014 19:36 64.8	9/4/2014 20:41 64.8	11/4/2014 21:46 61.7	13/4/2014 10:51 62.0	13/4/2014 19:56 61.1
6/4/2014 14:36 66.0	7/4/2014 19:41 65.4	9/4/2014 20:46 64.0	11/4/2014 21:51 62.0	13/4/2014 10:56 63.0	13/4/2014 20:01 61.6
6/4/2014 14:41 66.2	7/4/2014 19:46 64.8	9/4/2014 20:51 64.1	11/4/2014 21:56 62.3	13/4/2014 11:01 63.0	13/4/2014 20:06 60.7
6/4/2014 14:46 66.1	7/4/2014 19:51 64.6	9/4/2014 20:56 63.1	11/4/2014 22:01 63.2	13/4/2014 11:06 63.7	13/4/2014 20:11 61.1
6/4/2014 14:51 66.2	7/4/2014 19:56 64.4	9/4/2014 21:01 63.5	11/4/2014 22:06 62.3	13/4/2014 11:11 63.6	13/4/2014 20:16 61.8
6/4/2014 14:56 66.7	7/4/2014 20:01 65.2	9/4/2014 21:06 63.6	11/4/2014 22:11 62.4	13/4/2014 11:16 62.9	13/4/2014 20:21 61.5
6/4/2014 15:01 66.0	7/4/2014 20:06 65.9	9/4/2014 21:11 63.7	11/4/2014 22:16 62.5	13/4/2014 11:21 62.3	13/4/2014 20:26 61.7
6/4/2014 15:06 66.4	7/4/2014 20:11 64.7	9/4/2014 21:16 63.4	11/4/2014 22:21 62.2	13/4/2014 11:26 62.8	13/4/2014 20:31 61.6
6/4/2014 15:11 66.3	7/4/2014 20:16 66.0	9/4/2014 21:21 64.2	11/4/2014 22:26 62.9	13/4/2014 11:31 63.1	13/4/2014 20:36 60.8
6/4/2014 15:16 66.5	7/4/2014 20:21 64.1	9/4/2014 21:26 64.1	11/4/2014 22:31 62.7	13/4/2014 11:36 65.4	13/4/2014 20:41 62.0
6/4/2014 15:21 66.3	7/4/2014 20:26 64.0	9/4/2014 21:31 64.1	11/4/2014 22:36 61.6	13/4/2014 11:41 62.5	13/4/2014 20:46 61.0
6/4/2014 15:26 66.7	7/4/2014 20:31 63.7	9/4/2014 21:36 63.3	11/4/2014 22:41 62.8	13/4/2014 11:46 62.2	13/4/2014 20:51 60.6
6/4/2014 15:31 65.9	7/4/2014 20:36 64.1	9/4/2014 21:41 65.7	11/4/2014 22:46 62.8	13/4/2014 11:51 63.0	13/4/2014 20:56 61.3
6/4/2014 15:36 66.5	7/4/2014 20:41 63.6	9/4/2014 21:46 63.6	11/4/2014 22:51 62.2	13/4/2014 11:56 63.5	13/4/2014 21:01 61.5
6/4/2014 15:41 66.5	7/4/2014 20:46 63.6	9/4/2014 21:51 63.4	11/4/2014 22:56 62.5	13/4/2014 12:01 63.8	13/4/2014 21:06 62.0
6/4/2014 15:46 67.1	7/4/2014 20:51 63.6	9/4/2014 21:56 63.2	12/4/2014 19:01 61.3	13/4/2014 12:06 63.1	13/4/2014 21:11 61.9
6/4/2014 15:51 67.0	7/4/2014 20:56 63.8	9/4/2014 22:01 63.7	12/4/2014 19:06 60.9	13/4/2014 12:11 62.6	13/4/2014 21:16 61.4
6/4/2014 15:56 66.4	7/4/2014 21:01 64.0	9/4/2014 22:06 63.5	12/4/2014 19:11 60.9	13/4/2014 12:16 63.4	13/4/2014 21:21 62.3
6/4/2014 16:01 66.4	7/4/2014 21:06 63.8	9/4/2014 22:11 63.5	12/4/2014 19:16 62.3	13/4/2014 12:21 63.2	13/4/2014 21:26 61.1
6/4/2014 16:06 66.2	7/4/2014 21:11 63.6	9/4/2014 22:16 63.5	12/4/2014 19:21 58.9	13/4/2014 12:26 64.7	13/4/2014 21:31 61.3
6/4/2014 16:11 65.8	7/4/2014 21:16 63.3	9/4/2014 22:21 63.2	12/4/2014 19:26 60.3	13/4/2014 12:31 63.4	13/4/2014 21:36 62.4
6/4/2014 16:16 66.5	7/4/2014 21:21 63.9	9/4/2014 22:26 64.5	12/4/2014 19:31 62.3	13/4/2014 12:36 63.3	13/4/2014 21:41 62.3
6/4/2014 16:21 65.8	7/4/2014 21:26 63.6	9/4/2014 22:31 63.1	12/4/2014 19:36 62.2	13/4/2014 12:41 62.8	13/4/2014 21:46 62.9
6/4/2014 16:26 65.5	7/4/2014 21:31 64.1	9/4/2014 22:36 63.2	12/4/2014 19:41 62.5	13/4/2014 12:46 63.4	13/4/2014 21:51 61.0
6/4/2014 16:31 65.6	7/4/2014 21:36 62.7	9/4/2014 22:41 63.9	12/4/2014 19:41 62.5	13/4/2014 12:51 62.4	13/4/2014 21:56 60.6
6/4/2014 16:36 66.4	7/4/2014 21:41 63.9	9/4/2014 22:46 63.4	12/4/2014 19:51 62.7	13/4/2014 12:56 62.2	13/4/2014 22:01 61.3
6/4/2014 16:41 65.9	7/4/2014 21:46 63.4	9/4/2014 22:51 62.7	12/4/2014 19:56 62.3	13/4/2014 13:01 62.3	13/4/2014 22:06 60.6
6/4/2014 16:46 66.9	7/4/2014 21:51 63.0	9/4/2014 22:56 62.6	12/4/2014 20:01 62.7	13/4/2014 13:06 61.9	13/4/2014 22:11 60.7
6/4/2014 16:51 66.8	7/4/2014 21:56 63.2	10/4/2014 19:01 58.9	12/4/2014 20:06 62.6	13/4/2014 13:11 62.1	13/4/2014 22:16 60.9
6/4/2014 16:56 66.8	7/4/2014 22:01 63.7	10/4/2014 19:06 58.3	12/4/2014 20:11 62.1	13/4/2014 13:16 62.8	13/4/2014 22:21 60.9
6/4/2014 17:01 66.8	7/4/2014 22:06 63.6	10/4/2014 19:11 60.3	12/4/2014 20:16 62.1	13/4/2014 13:21 62.3	13/4/2014 22:26 61.1
6/4/2014 17:06 66.5	7/4/2014 22:11 63.3	10/4/2014 19:16 59.3	12/4/2014 20:21 61.0	13/4/2014 13:26 63.1	13/4/2014 22:31 60.0
6/4/2014 17:11 66.1	7/4/2014 22:16 63.3	10/4/2014 19:21 58.2	12/4/2014 20:26 60.9	13/4/2014 13:31 63.6	13/4/2014 22:36 60.0
6/4/2014 17:16 65.8	7/4/2014 22:21 62.6	10/4/2014 19:26 64.1	12/4/2014 20:31 61.9	13/4/2014 13:36 62.2	13/4/2014 22:41 61.5
6/4/2014 17:21 65.7	7/4/2014 22:26 63.0	10/4/2014 19:31 65.3	12/4/2014 20:36 60.1	13/4/2014 13:41 63.0	13/4/2014 22:46 61.4
6/4/2014 17:26 65.5	7/4/2014 22:31 62.5	10/4/2014 19:36 64.3	12/4/2014 20:41 61.8	13/4/2014 13:46 63.0	13/4/2014 22:51 61.4
6/4/2014 17:31 65.6	7/4/2014 22:36 63.5	10/4/2014 19:41 64.4	12/4/2014 20:46 61.8	13/4/2014 13:51 62.2	13/4/2014 22:56 61.6
6/4/2014 17:36 65.8	7/4/2014 22:41 63.7	10/4/2014 19:46 64.1	12/4/2014 20:51 61.8	13/4/2014 13:56 62.0	14/4/2014 19:01 64.2
6/4/2014 17:41 65.3	7/4/2014 22:46 62.8	10/4/2014 19:51 64.7	12/4/2014 20:56 62.0	13/4/2014 14:01 62.2	14/4/2014 19:06 63.8
6/4/2014 17:46 65.5	7/4/2014 22:51 62.6	10/4/2014 19:56 65.1	12/4/2014 21:01 60.8	13/4/2014 14:06 63.4	14/4/2014 19:11 64.5
6/4/2014 17:51 65.6	7/4/2014 22:56 63.1	10/4/2014 20:01 64.1	12/4/2014 21:06 62.6	13/4/2014 14:11 62.4	14/4/2014 19:16 64.3
6/4/2014 17:56 65.7	8/4/2014 19:01 66.1	10/4/2014 20:06 64.9	12/4/2014 21:11 61.7	13/4/2014 14:16 63.0	14/4/2014 19:21 64.1
6/4/2014 18:01 65.7	8/4/2014 19:06 67.0	10/4/2014 20:11 64.7	12/4/2014 21:16 62.0	13/4/2014 14:21 63.4	14/4/2014 19:26 63.7
6/4/2014 18:06 66.0	8/4/2014 19:11 66.1	10/4/2014 20:16 64.3	12/4/2014 21:21 61.3	13/4/2014 14:26 62.8	14/4/2014 19:31 64.1
6/4/2014 18:11 65.7	8/4/2014 19:16 65.6	10/4/2014 20:21 64.8	12/4/2014 21:26 61.1	13/4/2014 14:31 63.3	14/4/2014 19:36 63.8
6/4/2014 18:16 65.2	8/4/2014 19:21 65.9	10/4/2014 20:26 65.2	12/4/2014 21:31 62.2	13/4/2014 14:36 63.1	14/4/2014 19:41 64.6
6/4/2014 18:21 65.4	8/4/2014 19:26 66.3	10/4/2014 20:31 64.0	12/4/2014 21:36 62.4	13/4/2014 14:41 62.6	14/4/2014 19:46 64.1

Real-time Noise Data	RTN2a (Hong Kong Electric Centre	<u>e)</u>			
14/4/2014 19:51 64.4 14/4/2014 19:56 64.4	16/4/2014 20:56 63.1 16/4/2014 21:01 63.1	18/4/2014 10:01 63.0 18/4/2014 10:06 63.2	18/4/2014 19:06 62.5 18/4/2014 19:11 62.0	19/4/2014 12:11 61.4 19/4/2014 12:16 62.0	19/4/2014 21:16 60.4 19/4/2014 21:21 61.6
14/4/2014 19:50 64:4	16/4/2014 21:01 63:1	18/4/2014 10:11 62.3	18/4/2014 19:11 62:0	19/4/2014 12:10 62:0	19/4/2014 21:26 62.0
14/4/2014 20:06 64.6	16/4/2014 21:11 62.7	18/4/2014 10:16 64.0	18/4/2014 19:21 62.0	19/4/2014 12:26 61.3	19/4/2014 21:31 59.5
14/4/2014 20:11 63.7 14/4/2014 20:16 64.0	16/4/2014 21:16 62.7 16/4/2014 21:21 62.3	18/4/2014 10:21 62.3 18/4/2014 10:26 62.1	18/4/2014 19:26 62.6 18/4/2014 19:31 62.2	19/4/2014 12:31 61.9 19/4/2014 12:36 62.1	19/4/2014 21:36 60.1 19/4/2014 21:41 60.1
14/4/2014 20:21 63.7	16/4/2014 21:21 62:3	18/4/2014 10:20 62:1	18/4/2014 19:31 62:2	19/4/2014 12:30 62:1	19/4/2014 21:46 61.3
14/4/2014 20:26 64.2	16/4/2014 21:31 62.3	18/4/2014 10:36 62.7	18/4/2014 19:41 61.9	19/4/2014 12:46 61.3	19/4/2014 21:51 63.3
14/4/2014 20:31 62.7	16/4/2014 21:36 62.0	18/4/2014 10:41 63.6	18/4/2014 19:46 61.5	19/4/2014 12:51 61.6	19/4/2014 21:56 61.7
14/4/2014 20:36 63.2 14/4/2014 20:41 62.7	16/4/2014 21:41 61.8 16/4/2014 21:46 62.1	18/4/2014 10:46 63.8 18/4/2014 10:51 62.9	18/4/2014 19:51 62.2 18/4/2014 19:56 60.4	19/4/2014 12:56 61.4 19/4/2014 13:01 61.0	19/4/2014 22:01 60.1 19/4/2014 22:06 62.8
14/4/2014 20:46 62.9	16/4/2014 21:51 61.9	18/4/2014 10:56 63.9	18/4/2014 20:01 63.0	19/4/2014 13:06 62.2	19/4/2014 22:11 59.9
14/4/2014 20:51 62.5 14/4/2014 20:56 63.1	16/4/2014 21:56 62.3	18/4/2014 11:01 62.2	18/4/2014 20:06 60.8	19/4/2014 13:11 62.8	19/4/2014 22:16 61.3 19/4/2014 22:21 60.9
14/4/2014 20:56 63:1	16/4/2014 22:01 61.9 16/4/2014 22:06 62.3	18/4/2014 11:06 62.2 18/4/2014 11:11 62.6	18/4/2014 20:11 60.6 18/4/2014 20:16 62.6	19/4/2014 13:16 62.8 19/4/2014 13:21 61.9	19/4/2014 22:26 60.3
14/4/2014 21:06 62.8	16/4/2014 22:11 62.8	18/4/2014 11:16 61.8	18/4/2014 20:21 59.8	19/4/2014 13:26 61.6	19/4/2014 22:31 60.2
14/4/2014 21:11 62.8	16/4/2014 22:16 62.9 16/4/2014 22:21 61.7	18/4/2014 11:21 62.8 18/4/2014 11:26 62.9	18/4/2014 20:26 60.8	19/4/2014 13:31 62.2	19/4/2014 22:36 61.5
14/4/2014 21:16 63.0 14/4/2014 21:21 62.8	16/4/2014 22:21 61:7	18/4/2014 11:31 62.3	18/4/2014 20:31 61.8 18/4/2014 20:36 61.2	19/4/2014 13:36 62.3 19/4/2014 13:41 62.2	19/4/2014 22:41 60.3 19/4/2014 22:46 60.0
14/4/2014 21:26 62.4	16/4/2014 22:31 61.3	18/4/2014 11:36 63.5	18/4/2014 20:41 61.1	19/4/2014 13:46 62.0	19/4/2014 22:51 61.5
14/4/2014 21:31 62.2 14/4/2014 21:36 63.6	16/4/2014 22:36 61.1 16/4/2014 22:41 61.2	18/4/2014 11:41 63.2 18/4/2014 11:46 62.9	18/4/2014 20:46 60.3 18/4/2014 20:51 61.0	19/4/2014 13:51 62.1 19/4/2014 13:56 62.2	19/4/2014 22:56 62.7 20/4/2014 7:01 61.7
14/4/2014 21:41 62.4	16/4/2014 22:41 61:2	18/4/2014 11:51 62.1	18/4/2014 20:56 60.7	19/4/2014 13:30 62:2	20/4/2014 7:06 60.2
14/4/2014 21:46 61.7	16/4/2014 22:51 62.1	18/4/2014 11:56 62.0	18/4/2014 21:01 61.0	19/4/2014 14:06 63.0	20/4/2014 7:11 57.0
14/4/2014 21:51 62.0 14/4/2014 21:56 62.3	16/4/2014 22:56 61.4 17/4/2014 19:01 62.9	18/4/2014 12:01 62.6 18/4/2014 12:06 62.0	18/4/2014 21:06 60.8 18/4/2014 21:11 61.2	19/4/2014 14:11 62.2 19/4/2014 14:16 65.5	20/4/2014 7:16 66.5 20/4/2014 7:21 49.3
14/4/2014 22:01 62.9	17/4/2014 19:06 60.2	18/4/2014 12:11 62.1	18/4/2014 21:16 61.1	19/4/2014 14:10 63:5	20/4/2014 7:26 56.7
14/4/2014 22:06 62.6	17/4/2014 19:11 63.2	18/4/2014 12:16 61.7	18/4/2014 21:21 61.8	19/4/2014 14:26 62.2	20/4/2014 7:31 50.1
14/4/2014 22:11 62.9 14/4/2014 22:16 63.0	17/4/2014 19:16 63.2 17/4/2014 19:21 63.2	18/4/2014 12:21 61.8 18/4/2014 12:26 63.0	18/4/2014 21:26 60.5 18/4/2014 21:31 62.0	19/4/2014 14:31 62.3 19/4/2014 14:36 62.2	20/4/2014 7:36 47.6 20/4/2014 7:41 55.8
14/4/2014 22:21 64.7	17/4/2014 19:26 63.7	18/4/2014 12:31 61.5	18/4/2014 21:36 61.1	19/4/2014 14:41 63.5	20/4/2014 7:46 57.8
14/4/2014 22:26 61.9	17/4/2014 19:31 63.6	18/4/2014 12:36 61.8	18/4/2014 21:41 60.7	19/4/2014 14:46 63.0	20/4/2014 7:51 54.3
14/4/2014 22:31 62.2 14/4/2014 22:36 62.1	17/4/2014 19:36 63.5 17/4/2014 19:41 63.7	18/4/2014 12:41 61.7 18/4/2014 12:46 61.3	18/4/2014 21:46 61.2 18/4/2014 21:51 60.5	19/4/2014 14:51 61.7 19/4/2014 14:56 62.6	20/4/2014 7:56 56.3 20/4/2014 8:01 58.0
14/4/2014 22:41 61.6	17/4/2014 19:46 62.8	18/4/2014 12:51 60.7	18/4/2014 21:56 60.9	19/4/2014 15:01 62.1	20/4/2014 8:06 56.7
14/4/2014 22:46 63.1	17/4/2014 19:51 62.7	18/4/2014 12:56 61.4 18/4/2014 13:01 61.8	18/4/2014 22:01 61.0	19/4/2014 15:06 63.1	20/4/2014 8:11 61.9
14/4/2014 22:51 62.1 14/4/2014 22:56 64.8	17/4/2014 19:56 63.1 17/4/2014 20:01 63.6	18/4/2014 13:01 61.8 18/4/2014 13:06 61.8	18/4/2014 22:06 60.3 18/4/2014 22:11 60.7	19/4/2014 15:11 62.8 19/4/2014 15:16 62.6	20/4/2014 8:16 58.9 20/4/2014 8:21 58.1
15/4/2014 19:01 64.3	17/4/2014 20:06 63.4	18/4/2014 13:11 61.9	18/4/2014 22:16 60.6	19/4/2014 15:21 62.9	20/4/2014 8:26 62.1
15/4/2014 19:06 63.3 15/4/2014 19:11 63.8	17/4/2014 20:11 65.6 17/4/2014 20:16 65.5	18/4/2014 13:16 63.6 18/4/2014 13:21 63.0	18/4/2014 22:21 59.8 18/4/2014 22:26 61.9	19/4/2014 15:26 63.3 19/4/2014 15:31 62.8	20/4/2014 8:31 61.0 20/4/2014 8:36 59.2
15/4/2014 19:16 63.3	17/4/2014 20:16 63:3	18/4/2014 13:26 62.4	18/4/2014 22:20 61:9	19/4/2014 15:31 62:6	20/4/2014 8:41 59.7
15/4/2014 19:21 64.1	17/4/2014 20:26 62.2	18/4/2014 13:31 64.5	18/4/2014 22:36 61.7	19/4/2014 15:41 62.3	20/4/2014 8:46 61.4
15/4/2014 19:26 63.7 15/4/2014 19:31 64.5	17/4/2014 20:31 62.1 17/4/2014 20:36 62.3	18/4/2014 13:36 62.5 18/4/2014 13:41 62.6	18/4/2014 22:41 60.4 18/4/2014 22:46 59.4	19/4/2014 15:46 62.7 19/4/2014 15:51 62.1	20/4/2014 8:51 59.9 20/4/2014 8:56 60.7
15/4/2014 19:36 63.5	17/4/2014 20:30 02:3	18/4/2014 13:41 02:0	18/4/2014 22:51 59.6	19/4/2014 15:56 61.9	20/4/2014 9:01 60.8
15/4/2014 19:41 63.6	17/4/2014 20:46 62.2	18/4/2014 13:51 64.5	18/4/2014 22:56 60.5	19/4/2014 16:01 62.6	20/4/2014 9:06 60.3
15/4/2014 19:46 63.9 15/4/2014 19:51 63.5	17/4/2014 20:51 61.3 17/4/2014 20:56 61.0	18/4/2014 13:56 62.0 18/4/2014 14:01 62.0	19/4/2014 7:01 58.6 19/4/2014 7:06 54.6	19/4/2014 16:06 62.6 19/4/2014 16:11 62.7	20/4/2014 9:11 61.3 20/4/2014 9:16 61.0
15/4/2014 19:56 63.3	17/4/2014 21:01 61.1	18/4/2014 14:06 62.2	19/4/2014 7:11 58.3	19/4/2014 16:16 62.3	20/4/2014 9:21 61.1
15/4/2014 20:01 62.8	17/4/2014 21:06 62.8	18/4/2014 14:11 62.5	19/4/2014 7:16 53.1	19/4/2014 16:21 62.7	20/4/2014 9:26 61.8
15/4/2014 20:06 63.1 15/4/2014 20:11 62.9	17/4/2014 21:11 62.4 17/4/2014 21:16 61.8	18/4/2014 14:16 62.3 18/4/2014 14:21 63.3	19/4/2014 7:21 64.9 19/4/2014 7:26 54.5	19/4/2014 16:26 62.6 19/4/2014 16:31 62.7	20/4/2014 9:31 61.6 20/4/2014 9:36 61.4
15/4/2014 20:16 63.3	17/4/2014 21:21 62.3	18/4/2014 14:26 62.3	19/4/2014 7:31 56.7	19/4/2014 16:36 64.6	20/4/2014 9:41 61.8
15/4/2014 20:21 63.2 15/4/2014 20:26 62.8	17/4/2014 21:26 63.3 17/4/2014 21:31 62.4	18/4/2014 14:31 62.1 18/4/2014 14:36 62.5	19/4/2014 7:36 58.4 19/4/2014 7:41 57.6	19/4/2014 16:41 62.8 19/4/2014 16:46 63.2	20/4/2014 9:46 61.4 20/4/2014 9:51 61.7
15/4/2014 20:31 62.5	17/4/2014 21:31 02:4	18/4/2014 14:30 02:3	19/4/2014 7:41 57:0	19/4/2014 16:51 62.4	20/4/2014 9:56 64.1
15/4/2014 20:36 63.2	17/4/2014 21:41 62.4	18/4/2014 14:46 62.7	19/4/2014 7:51 56.4	19/4/2014 16:56 62.2	20/4/2014 10:01 62.5
15/4/2014 20:41 63.3 15/4/2014 20:46 62.4	17/4/2014 21:46 63.0 17/4/2014 21:51 62.0	18/4/2014 14:51 62.5 18/4/2014 14:56 62.4	19/4/2014 7:56 58.5 19/4/2014 8:01 58.9	19/4/2014 17:01 63.3 19/4/2014 17:06 62.7	20/4/2014 10:06 61.4 20/4/2014 10:11 61.1
15/4/2014 20:51 62.7	17/4/2014 21:56 61.5	18/4/2014 15:01 63.1	19/4/2014 8:06 59.2	19/4/2014 17:11 63.2	20/4/2014 10:16 61.9
15/4/2014 20:56 62.3	17/4/2014 22:01 62.6	18/4/2014 15:06 63.1	19/4/2014 8:11 58.7	19/4/2014 17:16 63.1	20/4/2014 10:21 60.9
15/4/2014 21:01 63.2 15/4/2014 21:06 65.7	17/4/2014 22:06 61.8 17/4/2014 22:11 62.5	18/4/2014 15:11 62.4 18/4/2014 15:16 62.5	19/4/2014 8:16 58.4 19/4/2014 8:21 60.4	19/4/2014 17:21 63.2 19/4/2014 17:26 62.6	20/4/2014 10:26 62.1 20/4/2014 10:31 61.8
15/4/2014 21:11 62.9	17/4/2014 22:16 61.3	18/4/2014 15:21 63.3	19/4/2014 8:26 58.8	19/4/2014 17:31 63.3	20/4/2014 10:36 61.2
15/4/2014 21:16 62.4 15/4/2014 21:21 63.5	17/4/2014 22:21 61.3 17/4/2014 22:26 61.3	18/4/2014 15:26 61.5 18/4/2014 15:31 61.6	19/4/2014 8:31 59.7 19/4/2014 8:36 59.4	19/4/2014 17:36 63.4 19/4/2014 17:41 63.9	20/4/2014 10:41 61.4 20/4/2014 10:46 60.9
15/4/2014 21:26 62.3	17/4/2014 22:20 01:3	18/4/2014 15:36 62.3	19/4/2014 8:41 60.5	19/4/2014 17:41 03:5	20/4/2014 10:51 61.6
15/4/2014 21:31 62.1	17/4/2014 22:36 60.5	18/4/2014 15:41 62.8	19/4/2014 8:46 62.8	19/4/2014 17:51 62.2	20/4/2014 10:56 62.7
15/4/2014 21:36 61.8 15/4/2014 21:41 63.3	17/4/2014 22:41 60.7 17/4/2014 22:46 61.3	18/4/2014 15:46 61.2 18/4/2014 15:51 61.4	19/4/2014 8:51 60.7 19/4/2014 8:56 62.1	19/4/2014 17:56 62.2 19/4/2014 18:01 62.3	20/4/2014 11:01 61.2 20/4/2014 11:06 61.8
15/4/2014 21:46 62.5	17/4/2014 22:51 61.3	18/4/2014 15:56 62.4	19/4/2014 9:01 61.5	19/4/2014 18:06 65.6	20/4/2014 11:11 61.6
15/4/2014 21:51 62.1	17/4/2014 22:56 61.0	18/4/2014 16:01 62.0	19/4/2014 9:06 60.6	19/4/2014 18:11 62.8	20/4/2014 11:16 61.2
15/4/2014 21:56 62.0 15/4/2014 22:01 61.7	18/4/2014 7:01 62.4 18/4/2014 7:06 62.9	18/4/2014 16:06 62.8 18/4/2014 16:11 61.8	19/4/2014 9:11 61.4 19/4/2014 9:16 61.1	19/4/2014 18:16 62.5 19/4/2014 18:21 61.9	20/4/2014 11:21 61.9 20/4/2014 11:26 61.3
15/4/2014 22:06 61.8	18/4/2014 7:11 57.6	18/4/2014 16:16 62.3	19/4/2014 9:21 61.0	19/4/2014 18:26 62.6	20/4/2014 11:31 61.8
15/4/2014 22:11 62.1 15/4/2014 22:16 62.6	18/4/2014 7:16 61.0 18/4/2014 7:21 59.8	18/4/2014 16:21 63.2 18/4/2014 16:26 63.7	19/4/2014 9:26 62.2 19/4/2014 9:31 60.9	19/4/2014 18:31 62.1 19/4/2014 18:36 61.7	20/4/2014 11:36 61.6 20/4/2014 11:41 60.9
15/4/2014 22:21 61.4	18/4/2014 7:21 59:8 18/4/2014 7:26 62:8	18/4/2014 16:31 63.4	19/4/2014 9:31 60:9	19/4/2014 18:30 61:7	20/4/2014 11:46 61.3
15/4/2014 22:26 62.5	18/4/2014 7:31 60.1	18/4/2014 16:36 62.0	19/4/2014 9:41 61.7	19/4/2014 18:46 61.8	20/4/2014 11:51 60.5
15/4/2014 22:31 62.3 15/4/2014 22:36 60.9	18/4/2014 7:36 58.5 18/4/2014 7:41 58.5	18/4/2014 16:41 63.0 18/4/2014 16:46 62.9	19/4/2014 9:46 62.2 19/4/2014 9:51 62.8	19/4/2014 18:51 62.4 19/4/2014 18:56 62.0	20/4/2014 11:56 61.4 20/4/2014 12:01 61.4
15/4/2014 22:41 61.8	18/4/2014 7:46 59.5	18/4/2014 16:51 62.5	19/4/2014 9:56 61.8	19/4/2014 19:01 61.0	20/4/2014 12:06 61.8
15/4/2014 22:46 61.2	18/4/2014 7:51 59.4	18/4/2014 16:56 62.8	19/4/2014 10:01 64.3	19/4/2014 19:06 66.6	20/4/2014 12:11 61.4
15/4/2014 22:51 61.2 15/4/2014 22:56 60.8	18/4/2014 7:56 60.5 18/4/2014 8:01 57.9	18/4/2014 17:01 63.2 18/4/2014 17:06 62.6	19/4/2014 10:06 62.8 19/4/2014 10:11 62.3	19/4/2014 19:11 64.5 19/4/2014 19:16 61.1	20/4/2014 12:16 60.1 20/4/2014 12:21 60.8
16/4/2014 19:01 62.8	18/4/2014 8:06 59.8	18/4/2014 17:11 63.4	19/4/2014 10:16 61.7	19/4/2014 19:21 62.0	20/4/2014 12:26 60.3
16/4/2014 19:06 63.6	18/4/2014 8:11 58.5	18/4/2014 17:16 62.2	19/4/2014 10:21 61.8	19/4/2014 19:26 61.3	20/4/2014 12:31 61.2
16/4/2014 19:11 63.4 16/4/2014 19:16 63.3	18/4/2014 8:16 62.0 18/4/2014 8:21 60.5	18/4/2014 17:21 62.2 18/4/2014 17:26 63.7	19/4/2014 10:26 62.3 19/4/2014 10:31 63.3	19/4/2014 19:31 61.2 19/4/2014 19:36 60.5	20/4/2014 12:36 61.2 20/4/2014 12:41 60.9
16/4/2014 19:21 63.2	18/4/2014 8:26 60.6	18/4/2014 17:31 62.4	19/4/2014 10:36 62.8	19/4/2014 19:41 62.1	20/4/2014 12:46 61.2
16/4/2014 19:26 63.9 16/4/2014 19:31 63.2	18/4/2014 8:31 59.9 18/4/2014 8:36 61.4	18/4/2014 17:36 63.2 18/4/2014 17:41 62.2	19/4/2014 10:41 61.9 19/4/2014 10:46 62.1	19/4/2014 19:46 62.6 19/4/2014 19:51 60.6	20/4/2014 12:51 61.6 20/4/2014 12:56 61.4
16/4/2014 19:31 63.2	18/4/2014 8:36 61.4 18/4/2014 8:41 62.3	18/4/2014 17:46 62.5	19/4/2014 10:51 62.7	19/4/2014 19:56 61.1	20/4/2014 12:56 61.4 20/4/2014 13:01 61.4
16/4/2014 19:41 63.7	18/4/2014 8:46 64.3	18/4/2014 17:51 61.9	19/4/2014 10:56 62.1	19/4/2014 20:01 60.7	20/4/2014 13:06 61.3
16/4/2014 19:46 63.8 16/4/2014 19:51 64.0	18/4/2014 8:51 62.0 18/4/2014 8:56 65.2	18/4/2014 17:56 62.6 18/4/2014 18:01 62.7	19/4/2014 11:01 62.0 19/4/2014 11:06 62.6	19/4/2014 20:06 60.7 19/4/2014 20:11 61.7	20/4/2014 13:11 61.7 20/4/2014 13:16 61.2
16/4/2014 19:56 63.6	18/4/2014 9:01 62.5	18/4/2014 18:06 62.8	19/4/2014 11:11 62.5	19/4/2014 20:16 60.8	20/4/2014 13:21 61.1
16/4/2014 20:01 63.4	18/4/2014 9:06 61.7	18/4/2014 18:11 63.2	19/4/2014 11:16 62.4	19/4/2014 20:21 60.0	20/4/2014 13:26 61.7
16/4/2014 20:06 63.4 16/4/2014 20:11 64.0	18/4/2014 9:11 62.9 18/4/2014 9:16 63.4	18/4/2014 18:16 63.0 18/4/2014 18:21 62.6	19/4/2014 11:21 62.6 19/4/2014 11:26 61.9	19/4/2014 20:26 60.3 19/4/2014 20:31 59.3	20/4/2014 13:31 61.4 20/4/2014 13:36 62.3
16/4/2014 20:16 63.5	18/4/2014 9:21 64.4	18/4/2014 18:26 64.0	19/4/2014 11:31 60.8	19/4/2014 20:36 59.7	20/4/2014 13:41 62.2
16/4/2014 20:21 63.7	18/4/2014 9:26 64.1	18/4/2014 18:31 62.5	19/4/2014 11:36 61.8	19/4/2014 20:41 61.2	20/4/2014 13:46 62.1
16/4/2014 20:26 63.0 16/4/2014 20:31 63.4	18/4/2014 9:31 62.6 18/4/2014 9:36 63.3	18/4/2014 18:36 61.8 18/4/2014 18:41 62.2	19/4/2014 11:41 61.3 19/4/2014 11:46 62.4	19/4/2014 20:46 59.9 19/4/2014 20:51 59.9	20/4/2014 13:51 62.9 20/4/2014 13:56 62.1
16/4/2014 20:36 62.9	18/4/2014 9:41 62.3	18/4/2014 18:46 61.7	19/4/2014 11:51 62.1	19/4/2014 20:56 60.0	20/4/2014 14:01 61.9
16/4/2014 20:41 64.8 16/4/2014 20:46 62.7	18/4/2014 9:46 62.3 18/4/2014 9:51 62.4	18/4/2014 18:51 62.3 18/4/2014 18:56 61.4	19/4/2014 11:56 61.5 19/4/2014 12:01 62.5	19/4/2014 21:01 61.8 19/4/2014 21:06 60.0	20/4/2014 14:06 62.8 20/4/2014 14:11 62.3
16/4/2014 20:46 62.7	18/4/2014 9:56 62.1	18/4/2014 19:01 62.3	19/4/2014 12:06 61.4	19/4/2014 21:11 59.8	20/4/2014 14:11 62:3
	·				

Real-time Noise Data	RTN2a (Hong Kong Electric Centr		1	1	
20/4/2014 14:21 62.2	21/4/2014 7:26 56.5	21/4/2014 16:31 63.1	22/4/2014 21:36 61.3	24/4/2014 22:41 63.5	27/4/2014 7:46 61.1
20/4/2014 14:26 62.4	21/4/2014 7:31 52.9	21/4/2014 16:36 63.0	22/4/2014 21:41 61.8	24/4/2014 22:46 63.7	27/4/2014 7:51 58.4
20/4/2014 14:31 61.7	21/4/2014 7:36 58.2	21/4/2014 16:41 63.9	22/4/2014 21:46 60.9	24/4/2014 22:51 63.6	27/4/2014 7:56 61.3
20/4/2014 14:36 62.2	21/4/2014 7:41 57.8	21/4/2014 16:46 63.9	22/4/2014 21:51 61.1	24/4/2014 22:56 64.2	27/4/2014 8:01 59.8
20/4/2014 14:41 62.2	21/4/2014 7:46 58.8	21/4/2014 16:51 63.9	22/4/2014 21:56 61.4	25/4/2014 19:01 64.8	27/4/2014 8:06 60.0
20/4/2014 14:46 61.4	21/4/2014 7:51 60.6	21/4/2014 16:56 63.4	22/4/2014 22:01 60.7	25/4/2014 19:06 63.3	27/4/2014 8:11 59.8
20/4/2014 14:51 61.3	21/4/2014 7:56 59.1	21/4/2014 17:01 62.7	22/4/2014 22:06 60.8	25/4/2014 19:11 63.0	27/4/2014 8:16 61.1
20/4/2014 14:56 60.8	21/4/2014 8:01 59.6	21/4/2014 17:06 63.4	22/4/2014 22:11 61.1	25/4/2014 19:16 63.1	27/4/2014 8:21 61.4
20/4/2014 15:01 61.5	21/4/2014 8:06 60.2	21/4/2014 17:11 63.0	22/4/2014 22:16 61.5	25/4/2014 19:21 62.8	27/4/2014 8:26 61.4
20/4/2014 15:06 61.9	21/4/2014 8:11 58.2	21/4/2014 17:16 63.1	22/4/2014 22:21 61.7	25/4/2014 19:26 62.9	27/4/2014 8:31 63.0
20/4/2014 15:11 60.4	21/4/2014 8:16 60.0	21/4/2014 17:21 62.6	22/4/2014 22:26 61.5	25/4/2014 19:31 63.9	27/4/2014 8:36 61.6
20/4/2014 15:16 60.7	21/4/2014 8:21 61.2	21/4/2014 17:26 63.1	22/4/2014 22:31 60.6	25/4/2014 19:36 64.5	27/4/2014 8:41 62.2
20/4/2014 15:21 61.6	21/4/2014 8:26 61.1	21/4/2014 17:31 63.6	22/4/2014 22:36 61.0	25/4/2014 19:41 64.6	27/4/2014 8:46 62.1
20/4/2014 15:26 61.1	21/4/2014 8:31 61.3	21/4/2014 17:36 62.5	22/4/2014 22:41 59.8	25/4/2014 19:46 64.0	27/4/2014 8:51 61.9
20/4/2014 15:31 60.8	21/4/2014 8:36 61.0	21/4/2014 17:41 63.2	22/4/2014 22:46 60.9	25/4/2014 19:51 64.5	27/4/2014 8:56 61.6
20/4/2014 15:36 61.2	21/4/2014 8:41 61.9	21/4/2014 17:46 63.3	22/4/2014 22:51 60.4	25/4/2014 19:56 63.8	27/4/2014 9:01 62.3
20/4/2014 15:41 62.1	21/4/2014 8:46 61.6	21/4/2014 17:51 63.0	22/4/2014 22:56 60.6	25/4/2014 20:01 64.4	27/4/2014 9:06 63.1
20/4/2014 15:46 62.6	21/4/2014 8:51 62.1	21/4/2014 17:56 63.6	23/4/2014 19:01 65.8	25/4/2014 20:06 63.8	27/4/2014 9:11 62.9
20/4/2014 15:51 62.3	21/4/2014 8:56 62.5	21/4/2014 18:01 63.7	23/4/2014 19:06 65.3	25/4/2014 20:11 64.2	27/4/2014 9:16 63.2
20/4/2014 15:56 62.8	21/4/2014 9:01 62.4	21/4/2014 18:06 63.3	23/4/2014 19:11 65.1	25/4/2014 20:16 63.7	27/4/2014 9:21 63.3
20/4/2014 16:01 62.7	21/4/2014 9:06 63.2	21/4/2014 18:11 63.8	23/4/2014 19:16 65.1	25/4/2014 20:21 63.6	27/4/2014 9:26 63.1
20/4/2014 16:06 62.6	21/4/2014 9:11 63.3	21/4/2014 18:16 63.3	23/4/2014 19:21 65.4	25/4/2014 20:26 63.9	27/4/2014 9:31 62.7
20/4/2014 16:11 61.7	21/4/2014 9:16 63.4	21/4/2014 18:21 63.3	23/4/2014 19:26 65.0	25/4/2014 20:31 63.6	27/4/2014 9:36 62.7
20/4/2014 16:16 62.8	21/4/2014 9:21 63.5	21/4/2014 18:26 63.2	23/4/2014 19:31 65.1	25/4/2014 20:36 64.1	27/4/2014 9:41 62.3
20/4/2014 16:21 62.3	21/4/2014 9:26 63.3	21/4/2014 18:31 62.6	23/4/2014 19:36 65.3	25/4/2014 20:41 65.3	27/4/2014 9:46 63.1
20/4/2014 16:26 63.6	21/4/2014 9:31 63.9	21/4/2014 18:36 63.3	23/4/2014 19:41 64.7	25/4/2014 20:46 63.7	27/4/2014 9:51 63.4
20/4/2014 16:31 63.8	21/4/2014 9:36 64.0	21/4/2014 18:41 63.3	23/4/2014 19:46 64.7	25/4/2014 20:51 62.9	27/4/2014 9:56 62.8
20/4/2014 16:36 62.2	21/4/2014 9:41 63.9	21/4/2014 18:46 62.9	23/4/2014 19:51 64.9	25/4/2014 20:56 63.5	27/4/2014 10:01 62.3
20/4/2014 16:41 62.7	21/4/2014 9:46 63.7	21/4/2014 18:51 63.0	23/4/2014 19:56 64.9	25/4/2014 21:01 63.2	27/4/2014 10:06 62.4
20/4/2014 16:46 62.2	21/4/2014 9:51 64.1	21/4/2014 18:56 62.5	23/4/2014 20:01 64.9	25/4/2014 21:06 62.6	27/4/2014 10:11 63.3
20/4/2014 16:51 64.0	21/4/2014 9:56 63.5	21/4/2014 19:01 63.8	23/4/2014 20:06 65.3	25/4/2014 21:11 62.5	27/4/2014 10:16 62.6
20/4/2014 16:56 62.8	21/4/2014 10:01 63.7	21/4/2014 19:06 62.6	23/4/2014 20:11 64.9	25/4/2014 21:16 63.3	27/4/2014 10:21 62.6
20/4/2014 17:01 61.8	21/4/2014 10:06 63.7	21/4/2014 19:11 61.7	23/4/2014 20:16 64.8	25/4/2014 21:21 62.9	27/4/2014 10:26 63.1
20/4/2014 17:06 62.5	21/4/2014 10:11 63.7	21/4/2014 19:16 62.4	23/4/2014 20:21 64.8	25/4/2014 21:26 63.4	27/4/2014 10:31 63.1
20/4/2014 17:11 63.1	21/4/2014 10:16 63.1	21/4/2014 19:21 61.9	23/4/2014 20:26 64.8	25/4/2014 21:31 63.6	27/4/2014 10:36 62.8
20/4/2014 17:16 62.1	21/4/2014 10:21 63.4	21/4/2014 19:26 62.0	23/4/2014 20:31 64.6	25/4/2014 21:36 63.5	27/4/2014 10:41 63.4
20/4/2014 17:21 63.0	21/4/2014 10:26 64.7	21/4/2014 19:31 60.8	23/4/2014 20:36 63.8	25/4/2014 21:41 63.7	27/4/2014 10:46 63.0
20/4/2014 17:26 62.9	21/4/2014 10:31 64.0	21/4/2014 19:36 62.6	23/4/2014 20:41 65.0	25/4/2014 21:46 63.2	27/4/2014 10:51 63.5
20/4/2014 17:31 62.6	21/4/2014 10:36 64.4	21/4/2014 19:41 62.9	23/4/2014 20:46 64.4	25/4/2014 21:51 62.7	27/4/2014 10:56 63.5
20/4/2014 17:36 62.3	21/4/2014 10:41 63.4	21/4/2014 19:46 61.9	23/4/2014 20:51 64.2	25/4/2014 21:56 62.7	27/4/2014 11:01 62.6
20/4/2014 17:41 61.2	21/4/2014 10:46 63.9	21/4/2014 19:51 62.6	23/4/2014 20:56 64.5	25/4/2014 22:01 64.5	27/4/2014 11:06 62.4
20/4/2014 17:46 61.3	21/4/2014 10:51 63.7	21/4/2014 19:56 64.2	23/4/2014 21:01 62.6	25/4/2014 22:06 63.3	27/4/2014 11:11 62.8
20/4/2014 17:51 61.4	21/4/2014 10:56 64.4	21/4/2014 20:01 62.5	23/4/2014 21:06 63.5	25/4/2014 22:11 63.4	27/4/2014 11:16 63.7
20/4/2014 17:56 61.3	21/4/2014 11:01 64.7	21/4/2014 20:06 62.2	23/4/2014 21:11 64.6	25/4/2014 22:16 63.1	27/4/2014 11:21 63.0
20/4/2014 18:01 61.4	21/4/2014 11:06 64.5	21/4/2014 20:11 61.2	23/4/2014 21:16 64.1	25/4/2014 22:21 63.1	27/4/2014 11:26 62.9
20/4/2014 18:06 62.3	21/4/2014 11:11 64.4	21/4/2014 20:16 61.8	23/4/2014 21:21 64.5	25/4/2014 22:26 62.8	27/4/2014 11:31 63.0
20/4/2014 18:11 62.6	21/4/2014 11:16 64.4	21/4/2014 20:21 61.6	23/4/2014 21:26 64.1	25/4/2014 22:31 63.4	27/4/2014 11:36 63.4
20/4/2014 18:16 62.8	21/4/2014 11:21 64.0	21/4/2014 20:26 61.4	23/4/2014 21:31 64.1	25/4/2014 22:36 62.8	27/4/2014 11:41 62.9
	21/4/2014 11:26 64.1	21/4/2014 20:31 61.2	23/4/2014 21:36 63.6	25/4/2014 22:41 63.0	27/4/2014 11:46 63.4
20/4/2014 18:26 61.9	21/4/2014 11:31 64.2	21/4/2014 20:36 62.2	23/4/2014 21:41 64.4	25/4/2014 22:46 62.2	27/4/2014 11:51 63.3
20/4/2014 18:31 61.6	21/4/2014 11:36 64.4	21/4/2014 20:41 62.1	23/4/2014 21:46 64.9	25/4/2014 22:51 62.7	27/4/2014 11:56 64.0
20/4/2014 18:36 62.2	21/4/2014 11:41 64.3	21/4/2014 20:46 61.9	23/4/2014 21:51 64.2	25/4/2014 22:56 63.1	27/4/2014 12:01 62.5
20/4/2014 18:41 62.7	21/4/2014 11:46 64.4	21/4/2014 20:51 62.4	23/4/2014 21:56 63.7	26/4/2014 19:01 63.7	27/4/2014 12:06 61.7
20/4/2014 18:46 62.2	21/4/2014 11:51 65.2	21/4/2014 20:56 64.0	23/4/2014 22:01 64.2	26/4/2014 19:06 63.5	27/4/2014 12:11 63.1
20/4/2014 18:51 61.8	21/4/2014 11:56 65.3	21/4/2014 21:01 61.4	23/4/2014 22:06 63.7	26/4/2014 19:11 64.7	27/4/2014 12:16 62.2
20/4/2014 18:56 60.8	21/4/2014 12:01 64.0	21/4/2014 21:06 62.1	23/4/2014 22:11 64.5	26/4/2014 19:16 63.7	27/4/2014 12:21 62.7
20/4/2014 19:01 61.1	21/4/2014 12:06 64.5	21/4/2014 21:11 62.0	23/4/2014 22:16 63.7	26/4/2014 19:21 64.3	27/4/2014 12:26 61.9
20/4/2014 19:06 61.1	21/4/2014 12:11 64.0	21/4/2014 21:16 61.9	23/4/2014 22:21 63.9	26/4/2014 19:26 64.3	27/4/2014 12:31 62.3
20/4/2014 19:11 60.9	21/4/2014 12:16 63.9	21/4/2014 21:21 61.9	23/4/2014 22:26 63.8	26/4/2014 19:31 64.0	27/4/2014 12:36 62.3
20/4/2014 19:16 59.7	21/4/2014 12:21 63.4	21/4/2014 21:26 61.5	23/4/2014 22:31 63.6	26/4/2014 19:36 63.4	27/4/2014 12:41 61.8
20/4/2014 19:21 61.7	21/4/2014 12:26 63.6	21/4/2014 21:31 61.9	23/4/2014 22:36 64.1	26/4/2014 19:41 63.5	27/4/2014 12:46 62.7
20/4/2014 19:26 61.1	21/4/2014 12:31 63.8	21/4/2014 21:36 61.3	23/4/2014 22:41 64.1	26/4/2014 19:46 63.9	27/4/2014 12:51 63.5
20/4/2014 19:31 60.8	21/4/2014 12:36 63.5	21/4/2014 21:41 62.7	23/4/2014 22:46 63.3	26/4/2014 19:51 63.5	27/4/2014 12:56 61.9
20/4/2014 19:36 60.3	21/4/2014 12:41 63.1	21/4/2014 21:46 61.7	23/4/2014 22:51 63.5	26/4/2014 19:56 63.3	27/4/2014 13:01 62.2
20/4/2014 19:41 60.5	21/4/2014 12:46 63.9	21/4/2014 21:51 61.8	23/4/2014 22:56 63.7	26/4/2014 20:01 63.5	27/4/2014 13:06 62.6
20/4/2014 19:46 61.7	21/4/2014 12:51 63.5	21/4/2014 21:56 61.6	24/4/2014 19:01 65.9	26/4/2014 20:06 63.3	27/4/2014 13:11 62.9
20/4/2014 19:51 59.4	21/4/2014 12:56 64.7	21/4/2014 22:01 61.2	24/4/2014 19:06 65.5	26/4/2014 20:11 63.0	27/4/2014 13:16 62.6
20/4/2014 19:56 60.0	21/4/2014 13:01 64.3	21/4/2014 22:06 61.5	24/4/2014 19:11 65.4	26/4/2014 20:16 63.5	27/4/2014 13:21 63.2
20/4/2014 20:01 60.2	21/4/2014 13:06 63.6	21/4/2014 22:11 61.9	24/4/2014 19:16 65.3	26/4/2014 20:21 63.2	27/4/2014 13:26 62.6
20/4/2014 20:06 60.7	21/4/2014 13:11 63.6	21/4/2014 22:16 61.0	24/4/2014 19:21 64.6	26/4/2014 20:26 63.7	27/4/2014 13:31 63.3
20/4/2014 20:11 60.0	21/4/2014 13:16 63.3	21/4/2014 22:21 61.0	24/4/2014 19:26 64.6	26/4/2014 20:31 63.4	27/4/2014 13:36 63.2
20/4/2014 20:16 59.5	21/4/2014 13:21 63.6	21/4/2014 22:26 61.5	24/4/2014 19:31 65.5	26/4/2014 20:36 62.6	27/4/2014 13:41 62.9
20/4/2014 20:21 60.5	21/4/2014 13:26 63.6	21/4/2014 22:31 61.1	24/4/2014 19:36 64.8	26/4/2014 20:41 62.9	27/4/2014 13:46 62.9
20/4/2014 20:26 60.1	21/4/2014 13:31 62.9	21/4/2014 22:36 60.5	24/4/2014 19:41 65.7	26/4/2014 20:46 63.0	27/4/2014 13:51 63.1
20/4/2014 20:31 60.8	21/4/2014 13:36 62.8	21/4/2014 22:41 61.9	24/4/2014 19:46 65.6	26/4/2014 20:51 62.5	27/4/2014 13:56 63.4
20/4/2014 20:36 60.3	21/4/2014 13:41 63.1	21/4/2014 22:46 60.5	24/4/2014 19:51 64.9	26/4/2014 20:56 62.6	27/4/2014 14:01 63.5
20/4/2014 20:41 60.4	21/4/2014 13:46 63.8	21/4/2014 22:51 60.5	24/4/2014 19:56 66.8	26/4/2014 21:01 62.2	27/4/2014 14:06 63.4
20/4/2014 20:46 60.3	21/4/2014 13:51 63.7	21/4/2014 22:56 60.2	24/4/2014 20:01 66.1	26/4/2014 21:06 62.7	27/4/2014 14:11 63.3
20/4/2014 20:51 62.4	21/4/2014 13:56 62.9	22/4/2014 19:01 63.2	24/4/2014 20:06 64.8	26/4/2014 21:11 62.9	27/4/2014 14:16 63.1
20/4/2014 20:56 61.3	21/4/2014 14:01 63.6	22/4/2014 19:06 62.9	24/4/2014 20:11 64.9	26/4/2014 21:16 62.8	27/4/2014 14:21 63.8
20/4/2014 21:01 59.8	21/4/2014 14:06 63.0	22/4/2014 19:11 63.5	24/4/2014 20:16 65.8	26/4/2014 21:21 63.1	27/4/2014 14:26 64.0
20/4/2014 21:06 61.0	21/4/2014 14:11 63.1	22/4/2014 19:16 62.8	24/4/2014 20:21 64.9	26/4/2014 21:26 63.5	27/4/2014 14:31 63.6
20/4/2014 21:11 61.8	21/4/2014 14:16 63.3	22/4/2014 19:21 62.9	24/4/2014 20:26 65.8	26/4/2014 21:31 62.3	27/4/2014 14:36 63.3
20/4/2014 21:16 60.8	21/4/2014 14:21 63.3	22/4/2014 19:26 63.4	24/4/2014 20:31 64.9	26/4/2014 21:36 63.1	27/4/2014 14:41 64.1
20/4/2014 21:21 60.9	21/4/2014 14:26 63.5	22/4/2014 19:31 63.6	24/4/2014 20:36 64.5	26/4/2014 21:41 62.4	27/4/2014 14:46 63.5
20/4/2014 21:26 61.0	21/4/2014 14:31 63.4	22/4/2014 19:36 63.9	24/4/2014 20:41 64.6	26/4/2014 21:46 61.8	27/4/2014 14:51 62.9
20/4/2014 21:31 60.2	21/4/2014 14:36 63.5	22/4/2014 19:41 63.8	24/4/2014 20:46 64.1	26/4/2014 21:51 63.1	27/4/2014 14:56 62.6
20/4/2014 21:36 62.7	21/4/2014 14:41 64.0	22/4/2014 19:46 63.4	24/4/2014 20:51 64.2	26/4/2014 21:56 62.8	27/4/2014 15:01 64.0
20/4/2014 21:41 61.4	21/4/2014 14:46 63.0	22/4/2014 19:51 62.4	24/4/2014 20:56 63.7	26/4/2014 22:01 61.9	27/4/2014 15:06 65.1
20/4/2014 21:46 61.0	21/4/2014 14:51 63.8	22/4/2014 19:56 62.8	24/4/2014 21:01 64.3	26/4/2014 22:06 62.2	27/4/2014 15:11 65.5
20/4/2014 21:51 59.4	21/4/2014 14:56 64.2	22/4/2014 20:01 62.6	24/4/2014 21:06 64.3	26/4/2014 22:11 62.5	27/4/2014 15:16 65.5
20/4/2014 21:56 60.2	21/4/2014 15:01 64.1	22/4/2014 20:06 62.6	24/4/2014 21:11 63.6	26/4/2014 22:16 62.3	27/4/2014 15:21 65.1
20/4/2014 22:01 60.4	21/4/2014 15:06 63.8	22/4/2014 20:11 63.1	24/4/2014 21:16 64.1	26/4/2014 22:21 62.3	27/4/2014 15:26 64.7
20/4/2014 22:06 60.5	21/4/2014 15:11 64.0	22/4/2014 20:16 63.1	24/4/2014 21:21 63.7	26/4/2014 22:26 61.9	27/4/2014 15:31 63.9
20/4/2014 22:11 60.3	21/4/2014 15:16 63.6	22/4/2014 20:21 62.6	24/4/2014 21:26 64.3	26/4/2014 22:31 63.0	27/4/2014 15:36 63.4
20/4/2014 22:16 62.6	21/4/2014 15:21 63.5	22/4/2014 20:26 62.4	24/4/2014 21:31 64.6	26/4/2014 22:36 63.0	27/4/2014 15:41 63.1
20/4/2014 22:21 61.0	21/4/2014 15:26 63.4	22/4/2014 20:31 61.9	24/4/2014 21:36 64.9	26/4/2014 22:41 62.9	27/4/2014 15:46 63.8
20/4/2014 22:26 59.9	21/4/2014 15:31 63.0	22/4/2014 20:36 61.5	24/4/2014 21:41 64.6	26/4/2014 22:46 61.8	27/4/2014 15:51 64.0
20/4/2014 22:31 59.7	21/4/2014 15:36 63.7	22/4/2014 20:41 62.2	24/4/2014 21:46 64.4	26/4/2014 22:51 63.2	27/4/2014 15:56 63.7
20/4/2014 22:36 61.3	21/4/2014 15:41 63.2	22/4/2014 20:46 62.0	24/4/2014 21:51 64.4	26/4/2014 22:56 61.9	27/4/2014 16:01 64.4
20/4/2014 22:41 59.9	21/4/2014 15:46 63.5	22/4/2014 20:51 61.8	24/4/2014 21:56 63.8	27/4/2014 7:01 57.8	27/4/2014 16:06 64.4
20/4/2014 22:46 58.9	21/4/2014 15:51 63.7	22/4/2014 20:56 62.3	24/4/2014 22:01 64.3	27/4/2014 7:06 55.9	27/4/2014 16:11 64.6
20/4/2014 22:51 60.4	21/4/2014 15:56 63.8	22/4/2014 21:01 62.2	24/4/2014 22:06 64.2	27/4/2014 7:11 55.8	27/4/2014 16:16 64.3
20/4/2014 22:56 60.4	21/4/2014 16:01 63.4	22/4/2014 21:06 61.1	24/4/2014 22:11 64.1	27/4/2014 7:16 57.1	27/4/2014 16:21 65.3
21/4/2014 7:01 49.3	21/4/2014 16:06 63.6	22/4/2014 21:11 62.1	24/4/2014 22:16 63.9	27/4/2014 7:21 58.9	27/4/2014 16:26 65.3
21/4/2014 7:06 55.1	21/4/2014 16:11 63.4	22/4/2014 21:16 62.0	24/4/2014 22:21 64.2	27/4/2014 7:26 58.4	27/4/2014 16:31 65.2
21/4/2014 7:11 61.8	21/4/2014 16:16 63.4	22/4/2014 21:21 62.0	24/4/2014 22:26 63.8	27/4/2014 7:31 60.4	27/4/2014 16:36 65.0
21/4/2014 7:16 51.1	21/4/2014 16:21 63.6	22/4/2014 21:26 62.3	24/4/2014 22:31 64.3	27/4/2014 7:36 57.8	27/4/2014 16:41 64.8
21/4/2014 7:21 49.3	21/4/2014 16:26 63.3	22/4/2014 21:31 62.4	24/4/2014 22:36 63.6	27/4/2014 7:41 57.4	27/4/2014 16:46 64.9

Real-time Noise Data	RTN2a (Hong Kong Electric Centre	0)			
27/4/2014 16:51 65.8	28/3/2014 2:41 55.9	29/3/2014 3:46 57.5	30/3/2014 4:51 57.0	31/3/2014 5:56 59.5	1/4/2014 23:01 64.6
27/4/2014 16:56 64.9	28/3/2014 2:46 56.5	29/3/2014 3:51 57.4	30/3/2014 4:56 55.5	31/3/2014 6:01 59.8	1/4/2014 23:06 64.7
27/4/2014 17:01 65.0 27/4/2014 17:06 65.0	28/3/2014 2:51 56.5 28/3/2014 2:56 55.0	29/3/2014 3:56 58.4 29/3/2014 4:01 57.5	30/3/2014 5:01 55.2 30/3/2014 5:06 59.9	31/3/2014 6:06 60.4 31/3/2014 6:11 61.0	1/4/2014 23:11 65.0 1/4/2014 23:16 65.1
27/4/2014 17:11 64.7	28/3/2014 3:01 55.7	29/3/2014 4:06 56.9	30/3/2014 5:11 58.8	31/3/2014 6:16 61.1	1/4/2014 23:21 65.0
27/4/2014 17:16 63.6	28/3/2014 3:06 54.9	29/3/2014 4:11 57.7	30/3/2014 5:16 59.2	31/3/2014 6:21 62.2	1/4/2014 23:26 64.6
27/4/2014 17:21 64.2 27/4/2014 17:26 64.2	28/3/2014 3:11 55.3 28/3/2014 3:16 53.8	29/3/2014 4:16 55.6 29/3/2014 4:21 55.1	30/3/2014 5:21 57.4 30/3/2014 5:26 58.8	31/3/2014 6:26 62.7 31/3/2014 6:31 63.3	1/4/2014 23:31 64.7 1/4/2014 23:36 64.2
27/4/2014 17:31 64.0	28/3/2014 3:21 58.6	29/3/2014 4:26 57.0	30/3/2014 5:31 57.5	31/3/2014 6:36 64.5	1/4/2014 23:41 64.5
27/4/2014 17:36 64.4	28/3/2014 3:26 51.4	29/3/2014 4:31 56.0	30/3/2014 5:36 57.6	31/3/2014 6:41 64.1	1/4/2014 23:46 63.9
27/4/2014 17:41 64.8 27/4/2014 17:46 64.0	28/3/2014 3:31 52.1 28/3/2014 3:36 54.2	29/3/2014 4:36 53.2 29/3/2014 4:41 57.5	30/3/2014 5:41 58.5 30/3/2014 5:46 59.0	31/3/2014 6:46 64.4 31/3/2014 6:51 67.2	1/4/2014 23:51 64.0 1/4/2014 23:56 63.9
27/4/2014 17:51 63.8	28/3/2014 3:41 52.1	29/3/2014 4:46 57.9	30/3/2014 5:51 59.3	31/3/2014 6:56 65.5	2/4/2014 0:01 63.7
27/4/2014 17:56 64.2	28/3/2014 3:46 52.8	29/3/2014 4:51 55.7	30/3/2014 5:56 60.4	31/3/2014 23:01 64.4	2/4/2014 0:06 64.1
27/4/2014 18:01 64.9 27/4/2014 18:06 65.2	28/3/2014 3:51 53.5 28/3/2014 3:56 51.3	29/3/2014 4:56 55.3 29/3/2014 5:01 56.9	30/3/2014 6:01 59.3 30/3/2014 6:06 59.9	31/3/2014 23:06 64.3 31/3/2014 23:11 64.6	2/4/2014 0:11 63.3 2/4/2014 0:16 63.4
27/4/2014 18:11 65.0	28/3/2014 4:01 54.1	29/3/2014 5:06 57.5	30/3/2014 6:11 59.5	31/3/2014 23:16 64.8	2/4/2014 0:21 63.7
27/4/2014 18:16 64.8	28/3/2014 4:06 58.3	29/3/2014 5:11 56.7	30/3/2014 6:16 59.7	31/3/2014 23:21 63.8	2/4/2014 0:26 63.5
27/4/2014 18:21 65.1 27/4/2014 18:26 65.2	28/3/2014 4:11 51.6 28/3/2014 4:16 52.3	29/3/2014 5:16 56.2 29/3/2014 5:21 57.1	30/3/2014 6:21 60.1 30/3/2014 6:26 61.1	31/3/2014 23:26 63.9 31/3/2014 23:31 64.5	2/4/2014 0:31 62.7 2/4/2014 0:36 63.1
27/4/2014 18:31 64.3	28/3/2014 4:21 54.7	29/3/2014 5:26 57.4	30/3/2014 6:31 60.3	31/3/2014 23:36 64.5	2/4/2014 0:41 63.1
27/4/2014 18:36 64.6	28/3/2014 4:26 51.7	29/3/2014 5:31 58.0	30/3/2014 6:36 60.0	31/3/2014 23:41 64.2	2/4/2014 0:46 63.0
27/4/2014 18:41 64.3 27/4/2014 18:46 64.0	28/3/2014 4:31 51.2 28/3/2014 4:36 51.2	29/3/2014 5:36 57.3 29/3/2014 5:41 58.2	30/3/2014 6:41 61.6 30/3/2014 6:46 62.1	31/3/2014 23:46 63.4 31/3/2014 23:51 63.8	2/4/2014 0:51 62.2 2/4/2014 0:56 61.7
27/4/2014 18:51 63.9	28/3/2014 4:41 51.4	29/3/2014 5:46 57.5	30/3/2014 6:51 61.6	31/3/2014 23:56 64.0	2/4/2014 1:01 61.4
27/4/2014 18:56 64.4	28/3/2014 4:46 53.7	29/3/2014 5:51 58.1	30/3/2014 6:56 61.1	1/4/2014 0:01 65.8	2/4/2014 1:06 61.3
27/4/2014 19:01 63.3 27/4/2014 19:06 61.8	28/3/2014 4:51 51.2 28/3/2014 4:56 52.8	29/3/2014 5:56 58.4 29/3/2014 6:01 58.0	30/3/2014 23:01 65.8 30/3/2014 23:06 65.5	1/4/2014 0:06 65.1 1/4/2014 0:11 64.4	2/4/2014 1:11 61.7 2/4/2014 1:16 62.2
27/4/2014 19:11 63.1	28/3/2014 5:01 53.3	29/3/2014 6:06 58.5	30/3/2014 23:11 64.6	1/4/2014 0:16 62.9	2/4/2014 1:21 61.9
27/4/2014 19:16 63.2 27/4/2014 19:21 62.2	28/3/2014 5:06 55.8 28/3/2014 5:11 49.7	29/3/2014 6:11 59.1 29/3/2014 6:16 60.1	30/3/2014 23:16 65.2 30/3/2014 23:21 65.3	1/4/2014 0:21 63.4 1/4/2014 0:26 62.7	2/4/2014 1:26 61.0 2/4/2014 1:31 59.7
27/4/2014 19:21 62:2	28/3/2014 5:11 49:7	29/3/2014 6:16 60:1	30/3/2014 23:21 63:3	1/4/2014 0:20 62.7	2/4/2014 1:36 59.7
27/4/2014 19:31 62.8	28/3/2014 5:21 54.3	29/3/2014 6:26 60.2	30/3/2014 23:31 64.1	1/4/2014 0:36 64.0	2/4/2014 1:41 59.8
27/4/2014 19:36 62.6 27/4/2014 19:41 61.9	28/3/2014 5:26 54.7 28/3/2014 5:31 58.9	29/3/2014 6:31 60.9 29/3/2014 6:36 61.2	30/3/2014 23:36 65.0 30/3/2014 23:41 64.6	1/4/2014 0:41 62.5 1/4/2014 0:46 61.8	2/4/2014 1:46 59.1 2/4/2014 1:51 60.3
27/4/2014 19:41 61.9	28/3/2014 5:36 56.7	29/3/2014 6:36 61.2	30/3/2014 23:41 64:6	1/4/2014 0:40 01:8	2/4/2014 1:56 59.5
27/4/2014 19:51 62.6	28/3/2014 5:41 55.0	29/3/2014 6:46 61.1	30/3/2014 23:51 64.4	1/4/2014 0:56 61.5	2/4/2014 2:01 59.3
27/4/2014 19:56 60.9 27/4/2014 20:01 61.4	28/3/2014 5:46 57.0 28/3/2014 5:51 57.5	29/3/2014 6:51 61.7 29/3/2014 6:56 62.6	30/3/2014 23:56 64.9 31/3/2014 0:01 65.7	1/4/2014 1:01 61.6 1/4/2014 1:06 64.2	2/4/2014 2:06 60.0 2/4/2014 2:11 58.6
27/4/2014 20:06 60.3	28/3/2014 5:56 54.2	29/3/2014 23:01 65.1	31/3/2014 0:06 63.7	1/4/2014 1:11 61.1	2/4/2014 2:16 60.7
27/4/2014 20:11 61.9	28/3/2014 6:01 59.2	29/3/2014 23:06 64.0	31/3/2014 0:11 63.5	1/4/2014 1:16 60.8	2/4/2014 2:21 59.6
27/4/2014 20:16 61.5 27/4/2014 20:21 62.5	28/3/2014 6:06 58.4 28/3/2014 6:11 59.3	29/3/2014 23:11 64.3 29/3/2014 23:16 64.3	31/3/2014 0:16 63.8 31/3/2014 0:21 69.7	1/4/2014 1:21 61.3 1/4/2014 1:26 61.7	2/4/2014 2:26 57.2 2/4/2014 2:31 58.5
27/4/2014 20:26 60.9	28/3/2014 6:16 58.8	29/3/2014 23:21 65.0	31/3/2014 0:26 69.9	1/4/2014 1:31 59.5	2/4/2014 2:36 58.9
27/4/2014 20:31 61.8	28/3/2014 6:21 60.2	29/3/2014 23:26 64.6	31/3/2014 0:31 65.8	1/4/2014 1:36 60.9	2/4/2014 2:41 57.8
27/4/2014 20:36 62.3 27/4/2014 20:41 62.1	28/3/2014 6:26 61.0 28/3/2014 6:31 61.2	29/3/2014 23:31 64.3 29/3/2014 23:36 64.1	31/3/2014 0:36 63.8 31/3/2014 0:41 63.4	1/4/2014 1:41 61.6 1/4/2014 1:46 62.3	2/4/2014 2:46 57.7 2/4/2014 2:51 58.6
27/4/2014 20:46 60.6	28/3/2014 6:36 61.6	29/3/2014 23:41 64.4	31/3/2014 0:46 62.5	1/4/2014 1:51 60.2	2/4/2014 2:56 57.2
27/4/2014 20:51 62.1	28/3/2014 6:41 62.3	29/3/2014 23:46 63.6	31/3/2014 0:51 62.3	1/4/2014 1:56 59.9	2/4/2014 3:01 58.4
27/4/2014 20:56 62.4 27/4/2014 21:01 61.3	28/3/2014 6:46 61.9 28/3/2014 6:51 63.3	29/3/2014 23:51 63.7 29/3/2014 23:56 64.0	31/3/2014 0:56 62.2 31/3/2014 1:01 61.6	1/4/2014 2:01 58.6 1/4/2014 2:06 58.5	2/4/2014 3:06 56.9 2/4/2014 3:11 55.1
27/4/2014 21:06 61.9	28/3/2014 6:56 63.9	30/3/2014 0:01 64.1	31/3/2014 1:06 61.5	1/4/2014 2:11 58.4	2/4/2014 3:16 55.4
27/4/2014 21:11 61.6	28/3/2014 23:01 64.2	30/3/2014 0:06 64.5	31/3/2014 1:11 62.6	1/4/2014 2:16 58.9	2/4/2014 3:21 56.1
27/4/2014 21:16 61.7 27/4/2014 21:21 62.1	28/3/2014 23:06 64.8 28/3/2014 23:11 63.4	30/3/2014 0:11 63.4 30/3/2014 0:16 64.4	31/3/2014 1:16 63.3 31/3/2014 1:21 61.5	1/4/2014 2:21 57.4 1/4/2014 2:26 57.8	2/4/2014 3:26 56.8 2/4/2014 3:31 54.9
27/4/2014 21:26 62.4	28/3/2014 23:16 63.6	30/3/2014 0:21 63.5	31/3/2014 1:26 60.7	1/4/2014 2:31 56.7	2/4/2014 3:36 57.6
27/4/2014 21:31 60.6	28/3/2014 23:21 64.0	30/3/2014 0:26 63.5	31/3/2014 1:31 60.3	1/4/2014 2:36 59.0	2/4/2014 3:41 58.9
27/4/2014 21:36 60.6 27/4/2014 21:41 62.3	28/3/2014 23:26 63.1 28/3/2014 23:31 63.5	30/3/2014 0:31 63.1 30/3/2014 0:36 63.6	31/3/2014 1:36 59.7 31/3/2014 1:41 64.0	1/4/2014 2:41 57.0 1/4/2014 2:46 58.1	2/4/2014 3:46 55.9 2/4/2014 3:51 55.6
27/4/2014 21:46 61.2	28/3/2014 23:36 63.6	30/3/2014 0:41 62.7	31/3/2014 1:46 60.5	1/4/2014 2:51 58.7	2/4/2014 3:56 54.9
27/4/2014 21:51 61.6	28/3/2014 23:41 62.7	30/3/2014 0:46 62.3	31/3/2014 1:51 61.9 31/3/2014 1:56 62.5	1/4/2014 2:56 57.7	2/4/2014 4:01 54.9
27/4/2014 21:56 60.9 27/4/2014 22:01 61.0	28/3/2014 23:46 63.1 28/3/2014 23:51 62.9	30/3/2014 0:51 63.2 30/3/2014 0:56 62.4	31/3/2014 1:56 62.5 31/3/2014 2:01 63.2	1/4/2014 3:01 57.7 1/4/2014 3:06 57.6	2/4/2014 4:06 54.9 2/4/2014 4:11 52.7
27/4/2014 22:06 60.1	28/3/2014 23:56 63.2	30/3/2014 1:01 62.7	31/3/2014 2:06 67.0	1/4/2014 3:11 56.9	2/4/2014 4:16 55.2
27/4/2014 22:11 60.1 27/4/2014 22:16 61.8	29/3/2014 0:01 62.9 29/3/2014 0:06 63.1	30/3/2014 1:06 62.1 30/3/2014 1:11 61.7	31/3/2014 2:11 65.3 31/3/2014 2:16 63.6	1/4/2014 3:16 56.5 1/4/2014 3:21 56.1	2/4/2014 4:21 54.8 2/4/2014 4:26 49.4
27/4/2014 22:21 61.3	29/3/2014 0:06 63:1	30/3/2014 1:11 61:7	31/3/2014 2:10 63.6	1/4/2014 3:21 56:1	2/4/2014 4:31 54.2
27/4/2014 22:26 59.3	29/3/2014 0:16 63.0	30/3/2014 1:21 62.5	31/3/2014 2:26 63.3	1/4/2014 3:31 55.9	2/4/2014 4:36 57.0
27/4/2014 22:31 59.0 27/4/2014 22:36 60.5	29/3/2014 0:21 63.7 29/3/2014 0:26 62.7	30/3/2014 1:26 62.5 30/3/2014 1:31 61.8	31/3/2014 2:31 57.3 31/3/2014 2:36 57.3	1/4/2014 3:36 57.3 1/4/2014 3:41 55.9	2/4/2014 4:41 51.3 2/4/2014 4:46 56.5
27/4/2014 22:41 62.2	29/3/2014 0:20 02:7	30/3/2014 1:36 62.1	31/3/2014 2:41 58.6	1/4/2014 3:41 53:9	2/4/2014 4:51 56.3
27/4/2014 22:46 60.2	29/3/2014 0:36 62.4	30/3/2014 1:41 62.3	31/3/2014 2:46 61.8	1/4/2014 3:51 55.6	2/4/2014 4:56 57.8
27/4/2014 22:51 60.8 27/4/2014 22:56 60.5	29/3/2014 0:41 61.8 29/3/2014 0:46 61.9	30/3/2014 1:46 61.5 30/3/2014 1:51 61.1	31/3/2014 2:51 65.1 31/3/2014 2:56 61.5	1/4/2014 3:56 55.6 1/4/2014 4:01 56.2	2/4/2014 5:01 56.8 2/4/2014 5:06 58.4
277472014 22.30 00.3	29/3/2014 0:51 61.8	30/3/2014 1:56 61.4	31/3/2014 3:01 55.9	1/4/2014 4:06 51.9	2/4/2014 5:11 57.0
Night time: 23:00-07:00	29/3/2014 0:56 61.8	30/3/2014 2:01 61.1	31/3/2014 3:06 57.0	1/4/2014 4:11 55.4	2/4/2014 5:16 57.3
28/3/2014 0:01 62.7	29/3/2014 1:01 62.9 29/3/2014 1:06 61.6	30/3/2014 2:06 61.0 30/3/2014 2:11 60.7	31/3/2014 3:11 58.7 31/3/2014 3:16 55.8	1/4/2014 4:16 56.5 1/4/2014 4:21 54.9	2/4/2014 5:21 57.5 2/4/2014 5:26 58.8
28/3/2014 0:06 62.2	29/3/2014 1:11 61.3	30/3/2014 2:16 60.3	31/3/2014 3:21 55.3	1/4/2014 4:26 54.7	2/4/2014 5:31 56.7
28/3/2014 0:11 62.4	29/3/2014 1:16 61.0	30/3/2014 2:21 61.2 30/3/2014 2:26 61.3	31/3/2014 3:26 56.2	1/4/2014 4:31 54.5	2/4/2014 5:36 59.4
28/3/2014 0:16 62.2 28/3/2014 0:21 62.6	29/3/2014 1:21 61.3 29/3/2014 1:26 61.3	30/3/2014 2:26 61.3 30/3/2014 2:31 61.2	31/3/2014 3:31 54.4 31/3/2014 3:36 55.1	1/4/2014 4:36 51.4 1/4/2014 4:41 57.1	2/4/2014 5:41 58.4 2/4/2014 5:46 59.0
28/3/2014 0:26 61.6	29/3/2014 1:31 60.7	30/3/2014 2:36 61.2	31/3/2014 3:41 51.8	1/4/2014 4:46 57.4	2/4/2014 5:51 58.1
28/3/2014 0:31 60.9 28/3/2014 0:36 61.1	29/3/2014 1:36 60.3 29/3/2014 1:41 61.1	30/3/2014 2:41 60.2 30/3/2014 2:46 59.8	31/3/2014 3:46 53.4 31/3/2014 3:51 55.4	1/4/2014 4:51 54.3 1/4/2014 4:56 56.8	2/4/2014 5:56 58.6 2/4/2014 6:01 59.5
28/3/2014 0:41 60.8	29/3/2014 1:46 60.5	30/3/2014 2:51 60.6	31/3/2014 3:56 56.0	1/4/2014 4:50 56:6	2/4/2014 6:06 59.8
28/3/2014 0:46 60.7	29/3/2014 1:51 60.7	30/3/2014 2:56 59.9	31/3/2014 4:01 55.4	1/4/2014 5:06 55.9	2/4/2014 6:11 60.8
28/3/2014 0:51 61.1 28/3/2014 0:56 60.9	29/3/2014 1:56 60.2 29/3/2014 2:01 60.7	30/3/2014 3:01 59.7 30/3/2014 3:06 60.2	31/3/2014 4:06 54.4 31/3/2014 4:11 52.5	1/4/2014 5:11 57.7 1/4/2014 5:16 58.5	2/4/2014 6:16 61.5 2/4/2014 6:21 62.3
28/3/2014 1:01 58.7	29/3/2014 2:06 60.3	30/3/2014 3:11 59.8	31/3/2014 4:16 56.6	1/4/2014 5:10 55.8	2/4/2014 6:26 62.7
28/3/2014 1:06 59.7	29/3/2014 2:11 59.8	30/3/2014 3:16 58.8	31/3/2014 4:21 55.9	1/4/2014 5:26 57.8	2/4/2014 6:31 62.8
28/3/2014 1:11 59.8 28/3/2014 1:16 60.1	29/3/2014 2:16 60.1 29/3/2014 2:21 60.1	30/3/2014 3:21 59.6 30/3/2014 3:26 58.5	31/3/2014 4:26 56.5 31/3/2014 4:31 55.6	1/4/2014 5:31 58.3 1/4/2014 5:36 58.5	2/4/2014 6:36 63.0 2/4/2014 6:41 64.2
28/3/2014 1:21 59.9	29/3/2014 2:26 59.8	30/3/2014 3:31 60.0	31/3/2014 4:36 56.4	1/4/2014 5:41 58.1	2/4/2014 6:46 63.7
28/3/2014 1:26 59.2	29/3/2014 2:31 59.0	30/3/2014 3:36 59.2	31/3/2014 4:41 57.0	1/4/2014 5:46 59.5	2/4/2014 6:51 64.6
28/3/2014 1:31 59.9 28/3/2014 1:36 60.0	29/3/2014 2:36 59.3 29/3/2014 2:41 58.8	30/3/2014 3:41 59.0 30/3/2014 3:46 59.3	31/3/2014 4:46 54.2 31/3/2014 4:51 58.5	1/4/2014 5:51 60.1 1/4/2014 5:56 59.7	2/4/2014 6:56 64.9 2/4/2014 23:01 65.3
28/3/2014 1:41 58.1	29/3/2014 2:46 60.2	30/3/2014 3:51 59.1	31/3/2014 4:56 56.2	1/4/2014 6:01 58.8	2/4/2014 23:06 65.2
28/3/2014 1:46 58.8	29/3/2014 2:51 60.0	30/3/2014 3:56 58.7	31/3/2014 5:01 58.8	1/4/2014 6:06 60.1	2/4/2014 23:11 65.6
28/3/2014 1:51 59.4 28/3/2014 1:56 57.6	29/3/2014 2:56 59.7 29/3/2014 3:01 57.4	30/3/2014 4:01 58.8 30/3/2014 4:06 58.7	31/3/2014 5:06 58.4 31/3/2014 5:11 57.7	1/4/2014 6:11 61.0 1/4/2014 6:16 61.6	2/4/2014 23:16 65.4 2/4/2014 23:21 66.0
28/3/2014 2:01 58.1	29/3/2014 3:06 59.4	30/3/2014 4:11 58.4	31/3/2014 5:16 55.5	1/4/2014 6:21 62.7	2/4/2014 23:26 65.2
28/3/2014 2:06 58.9	29/3/2014 3:11 59.7	30/3/2014 4:16 58.9 30/3/2014 4:21 58.4	31/3/2014 5:21 57.0 31/3/2014 5:26 58.5	1/4/2014 6:26 64.8	2/4/2014 23:31 65.0
28/3/2014 2:11 57.8 28/3/2014 2:16 58.1	29/3/2014 3:16 58.9 29/3/2014 3:21 58.3	30/3/2014 4:21 58.4 30/3/2014 4:26 58.1	31/3/2014 5:26 58.5 31/3/2014 5:31 58.1	1/4/2014 6:31 63.9 1/4/2014 6:36 64.1	2/4/2014 23:36 65.1 2/4/2014 23:41 64.4
28/3/2014 2:21 58.8	29/3/2014 3:26 58.4	30/3/2014 4:31 57.6	31/3/2014 5:36 59.6	1/4/2014 6:41 64.9	2/4/2014 23:46 64.6
28/3/2014 2:26 57.8 28/3/2014 2:31 56.6	29/3/2014 3:31 57.9 29/3/2014 3:36 58.1	30/3/2014 4:36 57.8 30/3/2014 4:41 58.7	31/3/2014 5:41 59.0 31/3/2014 5:46 59.1	1/4/2014 6:46 64.3 1/4/2014 6:51 64.7	2/4/2014 23:51 63.9 2/4/2014 23:56 63.7
28/3/2014 2:36 55.0	29/3/2014 3:41 57.2	30/3/2014 4:46 57.5	31/3/2014 5:51 59.4	1/4/2014 6:56 65.2	3/4/2014 0:01 64.5
	·		·	·	

Deal time Naise Date	DTNO- (Hann Kann Flantis Oant				
Real-time Noise Data 3/4/2014 0:06 64.4	RTN2a (Hong Kong Electric Cent 4/4/2014 1:11 61.9	5/4/2014 2:16 61.7	6/4/2014 3:21 59.2	7/4/2014 4:26 57.5	8/4/2014 5:31 60.9
3/4/2014 0:11 64.0 3/4/2014 0:16 63.4	4/4/2014 1:16 61.8 4/4/2014 1:21 60.9	5/4/2014 2:21 62.3 5/4/2014 2:26 62.3	6/4/2014 3:26 59.3 6/4/2014 3:31 59.2	7/4/2014 4:31 57.0 7/4/2014 4:36 58.1	8/4/2014 5:36 62.8 8/4/2014 5:41 61.8
3/4/2014 0:21 63.4	4/4/2014 1:26 60.6	5/4/2014 2:31 62.2	6/4/2014 3:36 59.9	7/4/2014 4:41 58.6	8/4/2014 5:46 61.6
3/4/2014 0:26 63.2 3/4/2014 0:31 63.4	4/4/2014 1:31 60.1 4/4/2014 1:36 60.2	5/4/2014 2:36 63.5 5/4/2014 2:41 62.4	6/4/2014 3:41 59.3 6/4/2014 3:46 59.1	7/4/2014 4:46 59.3 7/4/2014 4:51 59.2	8/4/2014 5:51 61.1 8/4/2014 5:56 60.9
3/4/2014 0:36 62.7	4/4/2014 1:41 60.3	5/4/2014 2:46 62.3	6/4/2014 3:51 60.7	7/4/2014 4:56 58.6	8/4/2014 6:01 62.2
3/4/2014 0:41 62.5 3/4/2014 0:46 62.8	4/4/2014 1:46 60.6 4/4/2014 1:51 60.2	5/4/2014 2:51 62.2 5/4/2014 2:56 61.7	6/4/2014 3:56 59.6 6/4/2014 4:01 59.2	7/4/2014 5:01 59.6 7/4/2014 5:06 59.9	8/4/2014 6:06 62.1 8/4/2014 6:11 62.2
3/4/2014 0:51 63.2	4/4/2014 1:56 59.8	5/4/2014 3:01 62.4	6/4/2014 4:06 59.3	7/4/2014 5:11 59.3	8/4/2014 6:16 63.0
3/4/2014 0:56 63.5 3/4/2014 1:01 61.9	4/4/2014 2:01 59.8 4/4/2014 2:06 59.1	5/4/2014 3:06 61.8 5/4/2014 3:11 61.9	6/4/2014 4:11 58.6 6/4/2014 4:16 59.5	7/4/2014 5:16 61.1 7/4/2014 5:21 59.2	8/4/2014 6:21 63.5 8/4/2014 6:26 64.5
3/4/2014 1:06 61.7	4/4/2014 2:11 59.6	5/4/2014 3:16 61.5	6/4/2014 4:21 60.0	7/4/2014 5:26 60.1	8/4/2014 6:31 63.8
3/4/2014 1:11 62.1 3/4/2014 1:16 61.2	4/4/2014 2:16 58.6 4/4/2014 2:21 59.1	5/4/2014 3:21 61.8 5/4/2014 3:26 60.7	6/4/2014 4:26 59.9 6/4/2014 4:31 60.1	7/4/2014 5:31 58.2 7/4/2014 5:36 57.4	8/4/2014 6:36 64.4 8/4/2014 6:41 64.6
3/4/2014 1:10 61.2	4/4/2014 2:26 59.0	5/4/2014 3:31 59.9	6/4/2014 4:36 60.1	7/4/2014 5:41 59.6	8/4/2014 6:46 65.8
3/4/2014 1:26 61.3 3/4/2014 1:31 59.8	4/4/2014 2:31 57.5 4/4/2014 2:36 58.5	5/4/2014 3:36 59.3 5/4/2014 3:41 60.3	6/4/2014 4:41 58.3	7/4/2014 5:46 60.8 7/4/2014 5:51 61.1	8/4/2014 6:51 65.4
3/4/2014 1:36 61.0	4/4/2014 2:41 59.6	5/4/2014 3:46 61.0	6/4/2014 4:46 58.5 6/4/2014 4:51 58.1	7/4/2014 5:51 61.1 7/4/2014 5:56 60.6	8/4/2014 6:56 65.8 8/4/2014 23:01 65.1
3/4/2014 1:41 60.1 3/4/2014 1:46 59.4	4/4/2014 2:46 58.1 4/4/2014 2:51 57.9	5/4/2014 3:51 61.3 5/4/2014 3:56 60.2	6/4/2014 4:56 61.4 6/4/2014 5:01 59.0	7/4/2014 6:01 60.4 7/4/2014 6:06 62.1	8/4/2014 23:06 64.9 8/4/2014 23:11 66.5
3/4/2014 1:51 60.1	4/4/2014 2:56 57.9	5/4/2014 4:01 60.3	6/4/2014 5:06 60.5	7/4/2014 6:11 62.0	8/4/2014 23:16 65.6
3/4/2014 1:56 60.0 3/4/2014 2:01 59.1	4/4/2014 3:01 56.6 4/4/2014 3:06 56.7	5/4/2014 4:06 61.1 5/4/2014 4:11 59.3	6/4/2014 5:11 59.0 6/4/2014 5:16 61.1	7/4/2014 6:16 62.3 7/4/2014 6:21 63.2	8/4/2014 23:21 65.1 8/4/2014 23:26 64.9
3/4/2014 2:06 58.4	4/4/2014 3:00 50:7	5/4/2014 4:16 60.9	6/4/2014 5:21 66.1	7/4/2014 6:26 63.4	8/4/2014 23:31 65.3
3/4/2014 2:11 59.2 3/4/2014 2:16 60.1	4/4/2014 3:16 55.1 4/4/2014 3:21 55.5	5/4/2014 4:21 61.4 5/4/2014 4:26 60.6	6/4/2014 5:26 59.9 6/4/2014 5:31 59.1	7/4/2014 6:31 63.4 7/4/2014 6:36 64.1	8/4/2014 23:36 64.9 8/4/2014 23:41 64.7
3/4/2014 2:21 59.4	4/4/2014 3:26 51.2	5/4/2014 4:31 60.6	6/4/2014 5:36 59.9	7/4/2014 6:41 64.6	8/4/2014 23:46 64.4
3/4/2014 2:26 58.5 3/4/2014 2:31 57.1	4/4/2014 3:31 56.2 4/4/2014 3:36 55.8	5/4/2014 4:36 60.9 5/4/2014 4:41 61.1	6/4/2014 5:41 59.4 6/4/2014 5:46 60.6	7/4/2014 6:46 65.1 7/4/2014 6:51 65.2	8/4/2014 23:51 64.9 8/4/2014 23:56 64.0
3/4/2014 2:36 59.4	4/4/2014 3:41 57.2	5/4/2014 4:46 59.3	6/4/2014 5:51 59.9	7/4/2014 6:56 65.5	9/4/2014 0:01 64.3
3/4/2014 2:41 58.7 3/4/2014 2:46 59.2	4/4/2014 3:46 58.2 4/4/2014 3:51 56.2	5/4/2014 4:51 60.0 5/4/2014 4:56 60.2	6/4/2014 5:56 60.1 6/4/2014 6:01 60.2	7/4/2014 23:01 64.7 7/4/2014 23:06 64.5	9/4/2014 0:06 64.3 9/4/2014 0:11 63.9
3/4/2014 2:51 60.1	4/4/2014 3:56 57.6	5/4/2014 5:01 60.4	6/4/2014 6:06 60.1	7/4/2014 23:11 64.8	9/4/2014 0:16 64.1
3/4/2014 2:56 58.8 3/4/2014 3:01 58.5	4/4/2014 4:01 52.6 4/4/2014 4:06 56.2	5/4/2014 5:06 60.5 5/4/2014 5:11 60.0	6/4/2014 6:11 61.0 6/4/2014 6:16 60.4	7/4/2014 23:16 64.1 7/4/2014 23:21 64.7	9/4/2014 0:21 64.7 9/4/2014 0:26 63.9
3/4/2014 3:06 60.5	4/4/2014 4:11 51.9	5/4/2014 5:16 60.6	6/4/2014 6:21 60.4	7/4/2014 23:26 64.2	9/4/2014 0:31 63.9
3/4/2014 3:11 60.9 3/4/2014 3:16 58.6	4/4/2014 4:16 57.1 4/4/2014 4:21 55.7	5/4/2014 5:21 60.6 5/4/2014 5:26 61.6	6/4/2014 6:26 61.6 6/4/2014 6:31 61.5	7/4/2014 23:31 63.5 7/4/2014 23:36 63.2	9/4/2014 0:36 63.1 9/4/2014 0:41 63.3
3/4/2014 3:21 57.0	4/4/2014 4:21 55.7 4/4/2014 4:26 54.4	5/4/2014 5:31 59.7	6/4/2014 6:36 61.4	7/4/2014 23:30 63.2	9/4/2014 0:41 63.3 9/4/2014 0:46 63.5
3/4/2014 3:26 58.4 3/4/2014 3:31 56.1	4/4/2014 4:31 51.9 4/4/2014 4:36 57.7	5/4/2014 5:36 60.2 5/4/2014 5:41 61.2	6/4/2014 6:41 61.5 6/4/2014 6:46 62.2	7/4/2014 23:46 63.8 7/4/2014 23:51 63.5	9/4/2014 0:51 62.9 9/4/2014 0:56 63.1
3/4/2014 3:36 57.5	4/4/2014 4:41 55.8	5/4/2014 5:46 63.1	6/4/2014 6:51 69.7	7/4/2014 23:56 64.2	9/4/2014 1:01 62.5
3/4/2014 3:41 66.1 3/4/2014 3:46 59.9	4/4/2014 4:46 54.8 4/4/2014 4:51 52.6	5/4/2014 5:51 61.6 5/4/2014 5:56 62.9	6/4/2014 6:56 62.2 6/4/2014 23:01 65.0	8/4/2014 0:01 63.4 8/4/2014 0:06 63.0	9/4/2014 1:06 63.0 9/4/2014 1:11 61.8
3/4/2014 3:51 58.5	4/4/2014 4:56 54.1	5/4/2014 6:01 62.1	6/4/2014 23:06 65.5	8/4/2014 0:11 63.5	9/4/2014 1:16 62.8
3/4/2014 3:56 58.9 3/4/2014 4:01 54.5	4/4/2014 5:01 57.0 4/4/2014 5:06 56.6	5/4/2014 6:06 61.9 5/4/2014 6:11 62.3	6/4/2014 23:11 64.9 6/4/2014 23:16 65.0	8/4/2014 0:16 63.8 8/4/2014 0:21 63.3	9/4/2014 1:21 62.2 9/4/2014 1:26 62.5
3/4/2014 4:06 56.1	4/4/2014 5:11 56.5	5/4/2014 6:16 61.4	6/4/2014 23:21 64.5	8/4/2014 0:26 62.4	9/4/2014 1:31 62.5
3/4/2014 4:11 55.3 3/4/2014 4:16 56.3	4/4/2014 5:16 57.8 4/4/2014 5:21 57.8	5/4/2014 6:21 61.4 5/4/2014 6:26 62.5	6/4/2014 23:26 64.5 6/4/2014 23:31 64.4	8/4/2014 0:31 62.7 8/4/2014 0:36 63.0	9/4/2014 1:36 61.7 9/4/2014 1:41 61.6
3/4/2014 4:21 56.9	4/4/2014 5:26 57.2	5/4/2014 6:31 62.7	6/4/2014 23:36 64.6	8/4/2014 0:41 62.6	9/4/2014 1:46 60.7
3/4/2014 4:26 56.1 3/4/2014 4:31 56.1	4/4/2014 5:31 55.9 4/4/2014 5:36 57.9	5/4/2014 6:36 62.7 5/4/2014 6:41 62.7	6/4/2014 23:41 64.7 6/4/2014 23:46 64.5	8/4/2014 0:46 62.5 8/4/2014 0:51 61.9	9/4/2014 1:51 61.7 9/4/2014 1:56 61.8
3/4/2014 4:36 67.4	4/4/2014 5:41 58.5	5/4/2014 6:46 63.2	6/4/2014 23:51 64.1	8/4/2014 0:56 61.8	9/4/2014 2:01 61.6
3/4/2014 4:41 69.4 3/4/2014 4:46 66.5	4/4/2014 5:46 57.8 4/4/2014 5:51 58.8	5/4/2014 6:51 62.9 5/4/2014 6:56 63.6	6/4/2014 23:56 63.9 7/4/2014 0:01 64.5	8/4/2014 1:01 65.4 8/4/2014 1:06 63.1	9/4/2014 2:06 61.0 9/4/2014 2:11 60.4
3/4/2014 4:51 69.2	4/4/2014 5:56 59.2	5/4/2014 23:01 63.8	7/4/2014 0:06 64.0	8/4/2014 1:11 61.5	9/4/2014 2:16 60.4
3/4/2014 4:56 63.7 3/4/2014 5:01 61.0	4/4/2014 6:01 60.7 4/4/2014 6:06 60.2	5/4/2014 23:06 64.3 5/4/2014 23:11 64.5	7/4/2014 0:11 63.3 7/4/2014 0:16 63.5	8/4/2014 1:16 63.0 8/4/2014 1:21 60.9	9/4/2014 2:21 61.2 9/4/2014 2:26 60.3
3/4/2014 5:06 65.6	4/4/2014 6:11 60.6	5/4/2014 23:16 64.3	7/4/2014 0:21 63.3	8/4/2014 1:26 60.9	9/4/2014 2:31 60.0
3/4/2014 5:11 64.6 3/4/2014 5:16 69.4	4/4/2014 6:16 61.4 4/4/2014 6:21 61.1	5/4/2014 23:21 64.0 5/4/2014 23:26 64.1	7/4/2014 0:26 63.1 7/4/2014 0:31 62.9	8/4/2014 1:31 60.4 8/4/2014 1:36 61.3	9/4/2014 2:36 59.4 9/4/2014 2:41 60.0
3/4/2014 5:21 68.9	4/4/2014 6:26 62.9	5/4/2014 23:31 64.4	7/4/2014 0:36 63.3	8/4/2014 1:41 63.4	9/4/2014 2:46 60.4
3/4/2014 5:26 64.1 3/4/2014 5:31 61.0	4/4/2014 6:31 62.6 4/4/2014 6:36 63.0	5/4/2014 23:36 64.0 5/4/2014 23:41 64.1	7/4/2014 0:41 63.6 7/4/2014 0:46 62.9	8/4/2014 1:46 60.5 8/4/2014 1:51 59.9	9/4/2014 2:51 60.2 9/4/2014 2:56 59.5
3/4/2014 5:36 62.9	4/4/2014 6:41 64.5	5/4/2014 23:46 65.5	7/4/2014 0:51 64.0	8/4/2014 1:56 59.8	9/4/2014 3:01 59.5
3/4/2014 5:41 62.4 3/4/2014 5:46 62.4	4/4/2014 6:46 64.1 4/4/2014 6:51 64.5	5/4/2014 23:51 62.9 5/4/2014 23:56 63.3	7/4/2014 0:56 63.1 7/4/2014 1:01 62.4	8/4/2014 2:01 60.0 8/4/2014 2:06 59.3	9/4/2014 3:06 59.0 9/4/2014 3:11 58.8
3/4/2014 5:51 61.8	4/4/2014 6:56 64.4	6/4/2014 0:01 63.1	7/4/2014 1:06 62.3	8/4/2014 2:11 59.0	9/4/2014 3:16 59.2
3/4/2014 5:56 60.9 3/4/2014 6:01 60.9	4/4/2014 23:01 65.0 4/4/2014 23:06 64.7	6/4/2014 0:06 63.2 6/4/2014 0:11 64.0	7/4/2014 1:11 61.4 7/4/2014 1:16 62.9	8/4/2014 2:16 59.5 8/4/2014 2:21 58.8	9/4/2014 3:21 58.4 9/4/2014 3:26 62.9
3/4/2014 6:06 61.9	4/4/2014 23:11 64.9	6/4/2014 0:16 63.7	7/4/2014 1:21 62.0	8/4/2014 2:26 59.2	9/4/2014 3:31 58.2
3/4/2014 6:11 63.1 3/4/2014 6:16 63.2	4/4/2014 23:16 64.7 4/4/2014 23:21 65.1	6/4/2014 0:21 62.9 6/4/2014 0:26 63.2	7/4/2014 1:26 61.6 7/4/2014 1:31 60.3	8/4/2014 2:31 61.0 8/4/2014 2:36 59.8	9/4/2014 3:36 60.8 9/4/2014 3:41 57.5
3/4/2014 6:21 63.9 3/4/2014 6:26 64.2	4/4/2014 23:26 64.5 4/4/2014 23:31 64.7	6/4/2014 0:31 65.2 6/4/2014 0:36 63.4	7/4/2014 1:36 61.1	8/4/2014 2:41 59.0 8/4/2014 2:46 59.9	9/4/2014 3:46 58.9 9/4/2014 3:51 59.8
3/4/2014 6:26 64.2 3/4/2014 6:31 64.1	4/4/2014 23:36 64.6	6/4/2014 0:36 63.4 6/4/2014 0:41 63.8	7/4/2014 1:41 59.6 7/4/2014 1:46 60.2	8/4/2014 2:51 59.2	9/4/2014 3:51 59.8 9/4/2014 3:56 58.5
3/4/2014 6:36 64.9 3/4/2014 6:41 65.4	4/4/2014 23:41 64.7 4/4/2014 23:46 64.7	6/4/2014 0:46 62.6 6/4/2014 0:51 62.7	7/4/2014 1:51 59.2 7/4/2014 1:56 59.3	8/4/2014 2:56 58.5 8/4/2014 3:01 58.8	9/4/2014 4:01 58.7 9/4/2014 4:06 58.7
3/4/2014 6:46 65.1	4/4/2014 23:51 64.3	6/4/2014 0:56 62.8	7/4/2014 1:30 59:3	8/4/2014 3:06 58.6	9/4/2014 4:11 59.2
3/4/2014 6:51 65.2 3/4/2014 6:56 65.4	4/4/2014 23:56 64.4 5/4/2014 0:01 65.1	6/4/2014 1:01 62.8 6/4/2014 1:06 62.7	7/4/2014 2:06 59.5 7/4/2014 2:11 59.5	8/4/2014 3:11 57.4 8/4/2014 3:16 57.4	9/4/2014 4:16 58.5 9/4/2014 4:21 59.1
3/4/2014 23:01 65.2	5/4/2014 0:06 67.2	6/4/2014 1:11 62.1	7/4/2014 2:16 58.8	8/4/2014 3:21 58.1	9/4/2014 4:26 58.3
3/4/2014 23:06 64.8 3/4/2014 23:11 65.0	5/4/2014 0:11 64.3 5/4/2014 0:16 64.4	6/4/2014 1:16 62.1 6/4/2014 1:21 62.3	7/4/2014 2:21 59.5 7/4/2014 2:26 58.4	8/4/2014 3:26 57.2 8/4/2014 3:31 57.6	9/4/2014 4:31 57.7 9/4/2014 4:36 57.9
3/4/2014 23:16 64.7	5/4/2014 0:10 64:4	6/4/2014 1:26 62.2	7/4/2014 2:31 59.5	8/4/2014 3:36 57.8	9/4/2014 4:41 58.2
3/4/2014 23:21 64.4 3/4/2014 23:26 64.4	5/4/2014 0:26 64.1 5/4/2014 0:31 64.7	6/4/2014 1:31 61.8 6/4/2014 1:36 62.4	7/4/2014 2:36 59.5 7/4/2014 2:41 60.2	8/4/2014 3:41 57.5 8/4/2014 3:46 57.8	9/4/2014 4:46 58.8 9/4/2014 4:51 58.4
3/4/2014 23:31 64.6	5/4/2014 0:36 64.3	6/4/2014 1:41 62.2	7/4/2014 2:46 59.3	8/4/2014 3:51 58.5	9/4/2014 4:56 58.9
3/4/2014 23:36 64.1 3/4/2014 23:41 64.6	5/4/2014 0:41 64.3 5/4/2014 0:46 64.2	6/4/2014 1:46 61.8 6/4/2014 1:51 61.4	7/4/2014 2:51 60.2 7/4/2014 2:56 59.2	8/4/2014 3:56 56.8 8/4/2014 4:01 56.0	9/4/2014 5:01 59.7 9/4/2014 5:06 59.3
3/4/2014 23:46 63.5	5/4/2014 0:51 64.1	6/4/2014 1:56 61.3	7/4/2014 3:01 59.4	8/4/2014 4:06 56.9	9/4/2014 5:11 59.5
3/4/2014 23:51 64.1 3/4/2014 23:56 62.9	5/4/2014 0:56 64.2 5/4/2014 1:01 63.9	6/4/2014 2:01 60.5 6/4/2014 2:06 61.7	7/4/2014 3:06 59.8 7/4/2014 3:11 59.1	8/4/2014 4:11 56.4 8/4/2014 4:16 55.6	9/4/2014 5:16 60.1 9/4/2014 5:21 60.7
4/4/2014 0:01 63.3	5/4/2014 1:06 63.4	6/4/2014 2:11 62.8	7/4/2014 3:16 58.7	8/4/2014 4:21 57.0	9/4/2014 5:26 60.7
4/4/2014 0:06 64.2 4/4/2014 0:11 63.2	5/4/2014 1:11 63.7 5/4/2014 1:16 64.0	6/4/2014 2:16 60.9 6/4/2014 2:21 61.5	7/4/2014 3:21 58.6 7/4/2014 3:26 57.7	8/4/2014 4:26 55.7 8/4/2014 4:31 56.6	9/4/2014 5:31 60.5 9/4/2014 5:36 60.2
4/4/2014 0:16 63.3	5/4/2014 1:21 63.6	6/4/2014 2:26 61.1	7/4/2014 3:31 57.2	8/4/2014 4:36 56.9	9/4/2014 5:41 60.8
4/4/2014 0:21 63.1 4/4/2014 0:26 63.5	5/4/2014 1:26 63.0 5/4/2014 1:31 63.2	6/4/2014 2:31 61.1 6/4/2014 2:36 61.5	7/4/2014 3:36 57.4 7/4/2014 3:41 57.1	8/4/2014 4:41 57.8 8/4/2014 4:46 57.0	9/4/2014 5:46 61.1 9/4/2014 5:51 61.7
4/4/2014 0:31 62.8	5/4/2014 1:36 62.6	6/4/2014 2:41 61.2	7/4/2014 3:46 56.5	8/4/2014 4:51 57.4	9/4/2014 5:56 60.6
4/4/2014 0:36 62.8 4/4/2014 0:41 62.9	5/4/2014 1:41 62.7 5/4/2014 1:46 62.8	6/4/2014 2:46 60.6 6/4/2014 2:51 60.4	7/4/2014 3:51 57.0 7/4/2014 3:56 57.8	8/4/2014 4:56 55.3 8/4/2014 5:01 56.8	9/4/2014 6:01 61.1 9/4/2014 6:06 62.3
4/4/2014 0:46 62.4	5/4/2014 1:51 63.0	6/4/2014 2:56 61.0	7/4/2014 4:01 56.1	8/4/2014 5:06 58.3	9/4/2014 6:11 62.8
4/4/2014 0:51 61.7 4/4/2014 0:56 61.7	5/4/2014 1:56 62.5 5/4/2014 2:01 62.2	6/4/2014 3:01 60.6 6/4/2014 3:06 60.6	7/4/2014 4:06 56.8 7/4/2014 4:11 56.7	8/4/2014 5:11 58.5 8/4/2014 5:16 60.0	9/4/2014 6:16 62.6 9/4/2014 6:21 63.2
4/4/2014 1:01 61.8	5/4/2014 2:06 62.5	6/4/2014 3:11 59.7	7/4/2014 4:16 57.3	8/4/2014 5:21 61.4	9/4/2014 6:26 63.9
4/4/2014 1:06 61.1	5/4/2014 2:11 62.0	6/4/2014 3:16 60.6	7/4/2014 4:21 58.5	8/4/2014 5:26 60.2	9/4/2014 6:31 64.0

Real-time Noise Data 9/4/2014 6:36 63.9	RTN2a (Hong Kong Electric Central 10/4/2014 23:41 60.5	<u>e)</u> 12/4/2014 0:46 62.4	13/4/2014 1:51 59.8	14/4/2014 2:56 46.4	15/4/2014 4:01 45.2
9/4/2014 6:41 64.9	10/4/2014 23:46 60.4	12/4/2014 0:51 61.4	13/4/2014 1:56 58.8	14/4/2014 3:01 58.2	15/4/2014 4:06 51.2
9/4/2014 6:46 64.5 9/4/2014 6:51 65.1	10/4/2014 23:51 59.6 10/4/2014 23:56 60.2	12/4/2014 0:56 62.4 12/4/2014 1:01 60.4	13/4/2014 2:01 59.2 13/4/2014 2:06 59.3	14/4/2014 3:06 55.5 14/4/2014 3:11 58.1	15/4/2014 4:11 53.5 15/4/2014 4:16 54.0
9/4/2014 6:56 65.5	11/4/2014 0:01 59.7	12/4/2014 1:06 60.9	13/4/2014 2:11 58.3	14/4/2014 3:16 57.9	15/4/2014 4:21 55.1
9/4/2014 23:01 64.6 9/4/2014 23:06 64.1	11/4/2014 0:06 60.4 11/4/2014 0:11 60.2	12/4/2014 1:11 61.3 12/4/2014 1:16 60.4	13/4/2014 2:16 59.7 13/4/2014 2:21 59.2	14/4/2014 3:21 44.8 14/4/2014 3:26 58.2	15/4/2014 4:26 44.6 15/4/2014 4:31 57.8
9/4/2014 23:11 64.6	11/4/2014 0:16 60.6	12/4/2014 1:21 61.8	13/4/2014 2:26 59.2	14/4/2014 3:31 57.6	15/4/2014 4:36 52.9
9/4/2014 23:16 64.3 9/4/2014 23:21 64.5	11/4/2014 0:21 60.6 11/4/2014 0:26 60.2	12/4/2014 1:26 60.0 12/4/2014 1:31 61.3	13/4/2014 2:31 59.1 13/4/2014 2:36 58.4	14/4/2014 3:36 57.8 14/4/2014 3:41 47.0	15/4/2014 4:41 49.1 15/4/2014 4:46 51.2
9/4/2014 23:26 64.8	11/4/2014 0:31 60.1	12/4/2014 1:36 60.0	13/4/2014 2:41 57.8	14/4/2014 3:46 57.8	15/4/2014 4:51 53.8
9/4/2014 23:31 64.4 9/4/2014 23:36 64.0	11/4/2014 0:36 60.6 11/4/2014 0:41 61.9	12/4/2014 1:41 61.5 12/4/2014 1:46 59.7	13/4/2014 2:46 60.5 13/4/2014 2:51 57.8	14/4/2014 3:51 53.7 14/4/2014 3:56 57.0	15/4/2014 4:56 52.6 15/4/2014 5:01 48.5
9/4/2014 23:41 63.7	11/4/2014 0:46 61.9	12/4/2014 1:51 60.4	13/4/2014 2:56 57.8	14/4/2014 4:01 47.7	15/4/2014 5:06 57.2
9/4/2014 23:46 64.2 9/4/2014 23:51 63.7	11/4/2014 0:51 62.5 11/4/2014 0:56 62.2	12/4/2014 1:56 60.6 12/4/2014 2:01 58.9	13/4/2014 3:01 57.8 13/4/2014 3:06 58.2	14/4/2014 4:06 58.2 14/4/2014 4:11 57.8	15/4/2014 5:11 54.8 15/4/2014 5:16 59.7
9/4/2014 23:56 64.5	11/4/2014 1:01 61.8	12/4/2014 2:06 60.3	13/4/2014 3:11 58.2	14/4/2014 4:16 45.7	15/4/2014 5:21 56.0
10/4/2014 0:01 63.3 10/4/2014 0:06 63.5	11/4/2014 1:06 62.3 11/4/2014 1:11 62.2	12/4/2014 2:11 59.5 12/4/2014 2:16 58.6	13/4/2014 3:16 57.7 13/4/2014 3:21 57.5	14/4/2014 4:21 58.3 14/4/2014 4:26 43.1	15/4/2014 5:26 55.7 15/4/2014 5:31 53.2
10/4/2014 0:11 63.0	11/4/2014 1:16 61.2	12/4/2014 2:21 58.9	13/4/2014 3:26 58.6	14/4/2014 4:31 48.0	15/4/2014 5:36 54.9
10/4/2014 0:16 63.0 10/4/2014 0:21 62.9	11/4/2014 1:21 61.4 11/4/2014 1:26 61.2	12/4/2014 2:26 60.6 12/4/2014 2:31 59.2	13/4/2014 3:31 58.1 13/4/2014 3:36 58.1	14/4/2014 4:36 50.5 14/4/2014 4:41 51.1	15/4/2014 5:41 59.3 15/4/2014 5:46 58.2
10/4/2014 0:26 63.3 10/4/2014 0:31 63.9	11/4/2014 1:31 60.8 11/4/2014 1:36 60.8	12/4/2014 2:36 59.2 12/4/2014 2:41 59.2	13/4/2014 3:41 58.9 13/4/2014 3:46 56.8	14/4/2014 4:46 58.2 14/4/2014 4:51 58.0	15/4/2014 5:51 58.6 15/4/2014 5:56 57.5
10/4/2014 0:36 63.7	11/4/2014 1:41 61.1	12/4/2014 2:41 59.2	13/4/2014 3:51 57.0	14/4/2014 4:56 49.8	15/4/2014 5:56 57.5 15/4/2014 6:01 59.7
10/4/2014 0:41 62.4 10/4/2014 0:46 62.7	11/4/2014 1:46 60.9 11/4/2014 1:51 60.9	12/4/2014 2:51 59.1 12/4/2014 2:56 59.2	13/4/2014 3:56 57.3 13/4/2014 4:01 57.7	14/4/2014 5:01 46.0 14/4/2014 5:06 53.8	15/4/2014 6:06 60.7 15/4/2014 6:11 59.8
10/4/2014 0:51 62.8	11/4/2014 1:56 60.2	12/4/2014 3:01 59.1	13/4/2014 4:06 56.8	14/4/2014 5:11 51.2	15/4/2014 6:16 60.4
10/4/2014 0:56 61.8 10/4/2014 1:01 61.9	11/4/2014 2:01 59.9 11/4/2014 2:06 60.8	12/4/2014 3:06 58.6 12/4/2014 3:11 58.4	13/4/2014 4:11 56.7 13/4/2014 4:16 57.0	14/4/2014 5:16 59.0 14/4/2014 5:21 55.1	15/4/2014 6:21 60.5 15/4/2014 6:26 61.3
10/4/2014 1:06 61.9	11/4/2014 2:11 60.3	12/4/2014 3:16 56.8	13/4/2014 4:21 56.9	14/4/2014 5:26 51.2	15/4/2014 6:31 62.2
10/4/2014 1:11 61.4 10/4/2014 1:16 61.6	11/4/2014 2:16 60.3 11/4/2014 2:21 59.4	12/4/2014 3:21 58.4 12/4/2014 3:26 56.5	13/4/2014 4:26 55.2 13/4/2014 4:31 56.6	14/4/2014 5:31 54.0 14/4/2014 5:36 56.2	15/4/2014 6:36 62.4 15/4/2014 6:41 63.5
10/4/2014 1:21 61.6	11/4/2014 2:26 60.0	12/4/2014 3:31 58.7	13/4/2014 4:36 55.6	14/4/2014 5:41 56.0	15/4/2014 6:46 65.6
10/4/2014 1:26 61.1 10/4/2014 1:31 60.4	11/4/2014 2:31 61.0 11/4/2014 2:36 60.2	12/4/2014 3:36 58.4 12/4/2014 3:41 57.9	13/4/2014 4:41 55.3 13/4/2014 4:46 57.0	14/4/2014 5:46 56.3 14/4/2014 5:51 56.6	15/4/2014 6:51 63.3 15/4/2014 6:56 63.5
10/4/2014 1:36 61.2	11/4/2014 2:41 60.2	12/4/2014 3:46 55.7	13/4/2014 4:51 55.0	14/4/2014 5:56 57.4	15/4/2014 23:01 63.5
10/4/2014 1:41 61.4 10/4/2014 1:46 60.3	11/4/2014 2:46 60.7 11/4/2014 2:51 59.5	12/4/2014 3:51 57.3 12/4/2014 3:56 56.2	13/4/2014 4:56 55.8 13/4/2014 5:01 55.6	14/4/2014 6:01 58.0 14/4/2014 6:06 59.2	15/4/2014 23:06 62.8 15/4/2014 23:11 63.6
10/4/2014 1:51 60.9	11/4/2014 2:56 59.9	12/4/2014 4:01 57.1	13/4/2014 5:06 57.5	14/4/2014 6:11 57.3	15/4/2014 23:16 63.6
10/4/2014 1:56 60.2 10/4/2014 2:01 60.1	11/4/2014 3:01 58.5 11/4/2014 3:06 58.4	12/4/2014 4:06 55.3 12/4/2014 4:11 56.8	13/4/2014 5:11 55.6 13/4/2014 5:16 59.8	14/4/2014 6:16 60.3 14/4/2014 6:21 60.5	15/4/2014 23:21 62.9 15/4/2014 23:26 62.1
10/4/2014 2:06 61.8	11/4/2014 3:11 58.0	12/4/2014 4:16 56.4	13/4/2014 5:21 56.9	14/4/2014 6:26 60.7	15/4/2014 23:31 62.9
10/4/2014 2:11 59.5 10/4/2014 2:16 59.7	11/4/2014 3:16 57.1 11/4/2014 3:21 57.2	12/4/2014 4:21 57.2 12/4/2014 4:26 56.3	13/4/2014 5:26 57.9 13/4/2014 5:31 54.6	14/4/2014 6:31 61.8 14/4/2014 6:36 61.9	15/4/2014 23:36 62.6 15/4/2014 23:41 62.6
10/4/2014 2:21 60.5	11/4/2014 3:26 58.6	12/4/2014 4:31 55.8	13/4/2014 5:36 57.7	14/4/2014 6:41 62.3	15/4/2014 23:46 62.8
10/4/2014 2:26 59.5 10/4/2014 2:31 58.2	11/4/2014 3:31 57.7 11/4/2014 3:36 58.6	12/4/2014 4:36 57.5 12/4/2014 4:41 56.6	13/4/2014 5:41 56.2 13/4/2014 5:46 57.2	14/4/2014 6:46 61.8 14/4/2014 6:51 62.9	15/4/2014 23:51 62.6 15/4/2014 23:56 62.5
10/4/2014 2:36 59.3	11/4/2014 3:41 57.6	12/4/2014 4:46 56.2	13/4/2014 5:51 59.1	14/4/2014 6:56 63.4	16/4/2014 0:01 62.0
10/4/2014 2:41 58.6 10/4/2014 2:46 58.9	11/4/2014 3:46 57.9 11/4/2014 3:51 58.3	12/4/2014 4:51 57.8 12/4/2014 4:56 56.0	13/4/2014 5:56 58.0 13/4/2014 6:01 56.9	14/4/2014 23:01 62.9 14/4/2014 23:06 63.2	16/4/2014 0:06 62.2 16/4/2014 0:11 62.1
10/4/2014 2:51 60.2	11/4/2014 3:56 58.5	12/4/2014 5:01 56.9	13/4/2014 6:06 59.5	14/4/2014 23:11 62.0	16/4/2014 0:16 61.7
10/4/2014 2:56 59.8 10/4/2014 3:01 58.3	11/4/2014 4:01 56.7 11/4/2014 4:06 56.3	12/4/2014 5:06 58.2 12/4/2014 5:11 60.9	13/4/2014 6:11 58.6 13/4/2014 6:16 59.6	14/4/2014 23:16 62.3 14/4/2014 23:21 61.5	16/4/2014 0:21 62.2 16/4/2014 0:26 61.7
10/4/2014 3:06 59.1 10/4/2014 3:11 57.6	11/4/2014 4:11 58.0 11/4/2014 4:16 59.1	12/4/2014 5:16 56.5 12/4/2014 5:21 57.7	13/4/2014 6:21 59.4 13/4/2014 6:26 59.8	14/4/2014 23:26 61.6 14/4/2014 23:31 61.2	16/4/2014 0:31 61.7 16/4/2014 0:36 61.3
10/4/2014 3:16 58.3	11/4/2014 4:10 59:1	12/4/2014 5:26 58.4	13/4/2014 6:31 59.8	14/4/2014 23:36 60.7	16/4/2014 0:41 61.6
10/4/2014 3:21 57.8 10/4/2014 3:26 57.4	11/4/2014 4:26 59.0 11/4/2014 4:31 58.4	12/4/2014 5:31 55.8 12/4/2014 5:36 57.3	13/4/2014 6:36 60.1 13/4/2014 6:41 60.3	14/4/2014 23:41 62.3 14/4/2014 23:46 61.1	16/4/2014 0:46 61.2 16/4/2014 0:51 61.1
10/4/2014 3:31 57.1	11/4/2014 4:36 58.8	12/4/2014 5:41 56.1	13/4/2014 6:46 64.8	14/4/2014 23:51 60.8	16/4/2014 0:56 60.4
10/4/2014 3:36 58.2 10/4/2014 3:41 57.8	11/4/2014 4:41 57.0 11/4/2014 4:46 58.5	12/4/2014 5:46 58.4 12/4/2014 5:51 58.5	13/4/2014 6:51 60.9 13/4/2014 6:56 61.1	14/4/2014 23:56 61.7 15/4/2014 0:01 59.0	16/4/2014 1:01 61.0 16/4/2014 1:06 60.0
10/4/2014 3:46 58.1	11/4/2014 4:51 57.5	12/4/2014 5:56 58.9	13/4/2014 23:01 62.8	15/4/2014 0:06 60.3	16/4/2014 1:11 59.9
10/4/2014 3:51 57.2 10/4/2014 3:56 56.7	11/4/2014 4:56 58.0 11/4/2014 5:01 59.0	12/4/2014 6:01 58.1 12/4/2014 6:06 59.2	13/4/2014 23:06 62.8 13/4/2014 23:11 62.4	15/4/2014 0:11 60.4 15/4/2014 0:16 60.9	16/4/2014 1:16 60.2 16/4/2014 1:21 59.8
10/4/2014 4:01 56.8	11/4/2014 5:06 61.1	12/4/2014 6:11 59.7	13/4/2014 23:16 62.6	15/4/2014 0:21 60.1	16/4/2014 1:26 60.3
10/4/2014 4:06 57.0 10/4/2014 4:11 57.5	11/4/2014 5:11 59.2 11/4/2014 5:16 58.0	12/4/2014 6:16 59.2 12/4/2014 6:21 60.5	13/4/2014 23:21 62.1 13/4/2014 23:26 62.0	15/4/2014 0:26 61.1 15/4/2014 0:31 59.3	16/4/2014 1:31 59.3 16/4/2014 1:36 60.2
10/4/2014 4:16 56.8	11/4/2014 5:21 59.1	12/4/2014 6:26 61.8	13/4/2014 23:31 61.0	15/4/2014 0:36 59.2	16/4/2014 1:41 58.3
10/4/2014 4:21 59.0 10/4/2014 4:26 56.8	11/4/2014 5:26 59.9 11/4/2014 5:31 59.1	12/4/2014 6:31 61.0 12/4/2014 6:36 63.2	13/4/2014 23:36 61.3 13/4/2014 23:41 62.6	15/4/2014 0:41 59.0 15/4/2014 0:46 58.5	16/4/2014 1:46 59.0 16/4/2014 1:51 59.0
10/4/2014 4:31 57.7 10/4/2014 4:36 58.0	11/4/2014 5:36 58.9 11/4/2014 5:41 58.7	12/4/2014 6:41 63.3	13/4/2014 23:46 61.7	15/4/2014 0:51 58.4 15/4/2014 0:56 58.7	16/4/2014 1:56 57.6
10/4/2014 4:41 57.5	11/4/2014 5:46 60.8	12/4/2014 6:46 61.7 12/4/2014 6:51 62.5	13/4/2014 23:51 62.7 13/4/2014 23:56 61.2	15/4/2014 1:01 58.6	16/4/2014 2:01 58.6 16/4/2014 2:06 58.7
10/4/2014 4:46 57.7 10/4/2014 4:51 58.8	11/4/2014 5:51 60.4 11/4/2014 5:56 60.1	12/4/2014 6:56 62.4 12/4/2014 23:01 63.1	14/4/2014 0:01 61.7 14/4/2014 0:06 61.2	15/4/2014 1:06 58.4 15/4/2014 1:11 57.7	16/4/2014 2:11 56.3 16/4/2014 2:16 56.4
10/4/2014 4:56 58.2	11/4/2014 6:01 60.8	12/4/2014 23:06 63.2	14/4/2014 0:11 61.5	15/4/2014 1:16 58.0	16/4/2014 2:21 56.4
10/4/2014 5:01 59.5 10/4/2014 5:06 58.9	11/4/2014 6:06 60.4 11/4/2014 6:11 61.4	12/4/2014 23:11 62.8 12/4/2014 23:16 63.0	14/4/2014 0:16 62.5 14/4/2014 0:21 61.8	15/4/2014 1:21 58.0 15/4/2014 1:26 57.2	16/4/2014 2:26 56.9 16/4/2014 2:31 56.5
10/4/2014 5:11 58.8	11/4/2014 6:16 61.7	12/4/2014 23:21 63.6	14/4/2014 0:26 60.4	15/4/2014 1:31 55.6	16/4/2014 2:36 56.6
10/4/2014 5:16 58.4 10/4/2014 5:21 58.8	11/4/2014 6:21 61.9 11/4/2014 6:26 62.3	12/4/2014 23:26 63.0 12/4/2014 23:31 63.5	14/4/2014 0:31 59.8 14/4/2014 0:36 59.1	15/4/2014 1:36 57.9 15/4/2014 1:41 57.0	16/4/2014 2:41 55.6 16/4/2014 2:46 55.8
10/4/2014 5:26 59.4	11/4/2014 6:31 63.0	12/4/2014 23:36 62.4	14/4/2014 0:41 59.5	15/4/2014 1:46 55.9	16/4/2014 2:51 58.3
10/4/2014 5:31 59.5 10/4/2014 5:36 60.0	11/4/2014 6:36 62.9 11/4/2014 6:41 64.1	12/4/2014 23:41 62.2 12/4/2014 23:46 62.6	14/4/2014 0:46 58.9 14/4/2014 0:51 57.9	15/4/2014 1:51 54.1 15/4/2014 1:56 55.1	16/4/2014 2:56 54.2 16/4/2014 3:01 53.7
10/4/2014 5:41 59.9	11/4/2014 6:46 64.2	12/4/2014 23:51 62.6	14/4/2014 0:56 58.9	15/4/2014 2:01 53.2	16/4/2014 3:06 58.8
10/4/2014 5:46 59.6 10/4/2014 5:51 60.1	11/4/2014 6:51 64.5 11/4/2014 6:56 64.4	12/4/2014 23:56 62.9 13/4/2014 0:01 62.5	14/4/2014 1:01 57.6 14/4/2014 1:06 57.7	15/4/2014 2:06 55.4 15/4/2014 2:11 54.3	16/4/2014 3:11 53.0 16/4/2014 3:16 54.6
10/4/2014 5:56 60.0	11/4/2014 23:01 64.4	13/4/2014 0:06 62.5	14/4/2014 1:11 58.9	15/4/2014 2:16 53.8	16/4/2014 3:21 54.8
10/4/2014 6:01 61.5 10/4/2014 6:06 61.9	11/4/2014 23:06 64.6 11/4/2014 23:11 64.4	13/4/2014 0:11 62.7 13/4/2014 0:16 62.3	14/4/2014 1:16 57.5 14/4/2014 1:21 56.9	15/4/2014 2:21 55.4 15/4/2014 2:26 54.2	16/4/2014 3:26 50.7 16/4/2014 3:31 50.9
10/4/2014 6:11 61.3	11/4/2014 23:16 64.2	13/4/2014 0:21 62.3	14/4/2014 1:26 58.7	15/4/2014 2:31 54.5	16/4/2014 3:36 54.9
10/4/2014 6:16 61.2 10/4/2014 6:21 62.7	11/4/2014 23:21 63.9 11/4/2014 23:26 64.0	13/4/2014 0:26 64.2 13/4/2014 0:31 62.3	14/4/2014 1:31 57.7 14/4/2014 1:36 58.0	15/4/2014 2:36 53.8 15/4/2014 2:41 54.5	16/4/2014 3:41 51.2 16/4/2014 3:46 52.5
10/4/2014 6:26 62.9	11/4/2014 23:31 63.5 11/4/2014 23:36 63.5	13/4/2014 0:36 62.4 13/4/2014 0:41 60.9	14/4/2014 1:41 54.7	15/4/2014 2:46 52.2 15/4/2014 2:51 54.1	16/4/2014 3:51 53.5 16/4/2014 3:56 52.5
10/4/2014 6:36 63.1	11/4/2014 23:41 63.0	13/4/2014 0:46 60.3	14/4/2014 1:46 56.2 14/4/2014 1:51 56.1	15/4/2014 2:56 51.2	16/4/2014 4:01 58.1
10/4/2014 6:41 63.9 10/4/2014 6:46 63.6	11/4/2014 23:46 63.3 11/4/2014 23:51 63.3	13/4/2014 0:51 61.1 13/4/2014 0:56 61.4	14/4/2014 1:56 55.0 14/4/2014 2:01 53.8	15/4/2014 3:01 51.2 15/4/2014 3:06 43.8	16/4/2014 4:06 51.8 16/4/2014 4:11 58.2
10/4/2014 6:51 64.2	11/4/2014 23:56 63.5	13/4/2014 1:01 61.0	14/4/2014 2:06 52.6	15/4/2014 3:11 47.1	16/4/2014 4:16 54.0
10/4/2014 6:56 64.8 10/4/2014 23:01 64.5	12/4/2014 0:01 62.9 12/4/2014 0:06 62.8	13/4/2014 1:06 60.9 13/4/2014 1:11 60.6	14/4/2014 2:11 52.6 14/4/2014 2:16 53.6	15/4/2014 3:16 54.3 15/4/2014 3:21 54.4	16/4/2014 4:21 52.8 16/4/2014 4:26 47.0
10/4/2014 23:06 64.3	12/4/2014 0:11 65.3	13/4/2014 1:16 59.9	14/4/2014 2:21 53.2	15/4/2014 3:26 50.2	16/4/2014 4:31 58.2
10/4/2014 23:11 64.8 10/4/2014 23:16 64.6	12/4/2014 0:16 63.1 12/4/2014 0:21 63.0	13/4/2014 1:21 60.8 13/4/2014 1:26 60.9	14/4/2014 2:26 56.8 14/4/2014 2:31 56.1	15/4/2014 3:31 53.6 15/4/2014 3:36 51.6	16/4/2014 4:36 51.3 16/4/2014 4:41 49.9
10/4/2014 23:21 63.7	12/4/2014 0:26 62.2	13/4/2014 1:31 59.8	14/4/2014 2:36 52.5	15/4/2014 3:41 49.2	16/4/2014 4:46 51.8
10/4/2014 23:26 61.9 10/4/2014 23:31 61.0	12/4/2014 0:31 61.5 12/4/2014 0:36 61.8	13/4/2014 1:36 59.8 13/4/2014 1:41 61.0	14/4/2014 2:41 51.8 14/4/2014 2:46 54.7	15/4/2014 3:46 57.8 15/4/2014 3:51 52.1	16/4/2014 4:51 52.6 16/4/2014 4:56 50.5
10/4/2014 23:36 68.8	12/4/2014 0:41 61.9	13/4/2014 1:46 58.8	14/4/2014 2:51 51.4	15/4/2014 3:56 36.7	16/4/2014 5:01 54.8

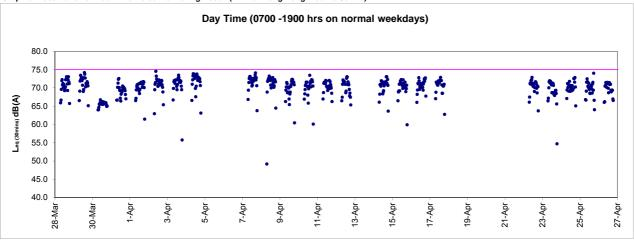
Security   Column	Real-time Noise Data	RTN2a (Hong Kong Electric Centr	e)			
	16/4/2014 5:06 53.5	17/4/2014 6:11 60.8	18/4/2014 23:16 62.5			
Security   Company   Com	16/4/2014 5:16 55.5	17/4/2014 6:21 59.8	18/4/2014 23:26 62.3	20/4/2014 0:31 61.2	21/4/2014 1:36 58.4	22/4/2014 2:41 58.5
Security   1.5						
SMACHANES    1	16/4/2014 5:31 55.4				21/4/2014 1:51 57.8	22/4/2014 2:56 48.4
SMACH   1967	16/4/2014 5:41 57.1	17/4/2014 6:46 61.4	18/4/2014 23:51 62.1	20/4/2014 0:56 59.8	21/4/2014 2:01 59.0	22/4/2014 3:06 40.4
SOURCHIEF   Co.						
Methods 6-18 S9	16/4/2014 6:06 59.5	17/4/2014 23:11 63.3	19/4/2014 0:16 61.6	20/4/2014 1:21 61.2	21/4/2014 2:26 56.0	22/4/2014 3:31 57.9
MACADIN 6-30   Files	16/4/2014 6:16 59.8	17/4/2014 23:21 63.2	19/4/2014 0:26 61.8	20/4/2014 1:31 59.5	21/4/2014 2:36 57.3	22/4/2014 3:41 47.1
MACADIN 6-31 61.2   174,0001-235 65.4   150,0001-101 61.2   204,0001-101 61.2   124,0001-235 65.4   174,0001-235 62.4   150,0001-235 65.4   174,0001-235 62.4   150,0001-235 65.4   150,						
	16/4/2014 6:31 61.2	17/4/2014 23:36 63.4	19/4/2014 0:41 61.2	20/4/2014 1:46 59.2	21/4/2014 2:51 55.0	22/4/2014 3:56 51.1
SMACHINE CHILD   S. P.   SMACHINE CHILD   S.	16/4/2014 6:41 62.5	17/4/2014 23:46 62.8	19/4/2014 0:51 60.2	20/4/2014 1:56 58.9	21/4/2014 3:01 51.2	22/4/2014 4:06 50.0
984/2016   201		17/4/2014 23:56 62.3	19/4/2014 1:01 59.7	20/4/2014 2:06 58.6	21/4/2014 3:11 54.6	22/4/2014 4:16 41.0
94.40014 2211 623 9 184.2014 616 627 9 194.2014 131 616 2 204.2014 238 512 214.2014 238 512 144.2014 238 512						
18440714 22-10   62.68   62.69   62.						
16440014 2236 620   16440014 021 022   16440014 025 610   16440014 021 021 021 021 021 021 021 021 021 021	16/4/2014 23:16 62.8	18/4/2014 0:21 61.6	19/4/2014 1:26 59.2	20/4/2014 2:31 58.5	21/4/2014 3:36 51.8	22/4/2014 4:41 31.9
1964/2016 2336 854 1 944/2016 011 820 1 944/2016 148 801 2 20/4/2016 231 801 2 146/2016 236 850 2 20/4/2016 231 801 801 801 801 801 801 801 801 801 80	16/4/2014 23:26 62.9				21/4/2014 3:46 54.1	22/4/2014 4:51 52.9
164/2014 237.1 627.1 154/2014 036 61.4 194/2014 135 853 204/2014 237.6 62.5 194/2014 131 86.0 194/2014 237.6 62.5 194/2014 101 81.0 194/2014 201 85.0 194/20						
9842014 235 63.1 18442014 056 62 1.5 19842014 201 83.2 20442014 516 82 22442014 516 82 516 82 22442014 516 82 516 82 22442014 516 82 516 82 22442014 516 82 516 82 22442014 516 82	16/4/2014 23:41 62.7	18/4/2014 0:46 61.4	19/4/2014 1:51 58.3	20/4/2014 2:56 58.3	21/4/2014 4:01 51.0	22/4/2014 5:06 56.7
17H/2014 0.01   C.B.   18H/2014 1.10   0.1   18H/2014 2.11   57.0   20H/2014 3.21   58.4   21H/2014 4.21   59.5   22H/2014 5.21   53.1   51.	16/4/2014 23:51 63.1	18/4/2014 0:56 61.5	19/4/2014 2:01 58.3	20/4/2014 3:06 56.5	21/4/2014 4:11 53.3	22/4/2014 5:16 53.8
174/2014   011   021   184/2014   219   90.5   194/2014   221   90.8   204/2014   331   60.9   214/2014   43.6   50.8   224/2014   43.6   77.7   74						
17H20014 016 67 1 8842014 229 615 1 19842014 229 678 678 2042014 336 572 2442014 435 518 2242014 436 514 71H20014 030 612 19842014 239 578 578 2442014 431 518 2242014 431 518 2242014 431 518 2242014 431 518 2242014 431 518 2242014 431 518 2242014 431 518 2242014 431 518 2242014 431 518 2242014 431 518 2242014 431 518 2242014 431 518 2242014 431 518 2242014 431 518 2242014 431 518 2242014 431 518 2242014 431 518 241 518 518 2442014 431 518 244						
174/2014   2-26   62.8   184/2014   36.9   184/2014   36.9   204	17/4/2014 0:16 62.7	18/4/2014 1:21 61.1	19/4/2014 2:26 57.8	20/4/2014 3:31 60.9	21/4/2014 4:36 54.5	22/4/2014 5:41 57.8
17M2004 0236 61.9 18M2014 236 60.9 18M2014 236 60.9 20M2014 236 63.0 21M2014 656 67.5 22M2014 620 69.5 17.7 17M2014 056 61.5 18M2014 236 60.9 20M2014 236 68.6 21M2014 236 68.6 21M2014 236 68.6 21M2014 236 69.5 21M2014 636 67.5 22M2014 620 69.5 17M2014 101 61.0 18M2014 236 61.5 18M2014 236 65.5 20M2014 236 65.5 21M2014 636 67.5 18M2014 236 65.5 21M2014 236 65.5 21M2014 236 63.0 18M2014 236 65.5 21M2014 236 65.5 21M2014 636 67.5 18M2014 236 65.5 21M2014 236 63.0 18M2014 236 65.5 21M2014 236 63.0 18M2014 236 65.5 21M2014 236 63.0 18M2014 236 63.0	17/4/2014 0:26 62.8	18/4/2014 1:31 59.7	19/4/2014 2:36 58.4	20/4/2014 3:41 55.9	21/4/2014 4:46 52.5	22/4/2014 5:51 58.7
1774/2014 0-49 61.4 194/2014 2-59 54.2 204/2014 4-01 54.6 214/2014 6-09 0.5 224/2014 6-11 60.0 1774/2014 1-01 61.0 11 6-09 1774/2014 1-01 61.0 11 6-09 1774/2014 1-01 61.0 11 6-09 1774/2014 1-01 61.0 11 6-09 1774/2014 1-01 61.0 11 6-09 1774/2014 1-01 61.0 11 6-09 1774/2014 1-01 61.0 11 6-09 1774/2014 1-01 61.0 11 6-09 1774/2014 1-01 60.1 11 6-09 1774/2014 1-01 60.0 11 6-09 1774/2014 1-01 60.0 1774/20						
174/2014 0.51 61.5	17/4/2014 0:41 62.0	18/4/2014 1:46 60.2	19/4/2014 2:51 60.9	20/4/2014 3:56 56.6	21/4/2014 5:01 49.9	22/4/2014 6:06 59.0
17H/2014 1-01   61.0   19H/2014 2-05   59.5   19H/2014 2-01   63.0   20H/2014 4-16   51.6   22H/2014 6-21   54.7   22H/2014 6-26   61.1   17H/2014 1-16   51.6   12   24H/2014 2-17   51.6   19H/2014 2-17	17/4/2014 0:51 61.9	18/4/2014 1:56 60.3	19/4/2014 3:01 57.0	20/4/2014 4:06 55.2	21/4/2014 5:11 53.6	22/4/2014 6:16 59.1
174/2014 1-11 60.5 188/2014 2-16 50.5 194/2014 3-21 54.5 204/2014 3-31 56.9 214/2014 5-36 5.9 22.24/2014 6-36 6-19 14/2014 1-21 56.6 19 14/2014 3-21 56.5 194/2014 3-26 54.5 204/2014 4-31 56.2 214/2014 5-36 5.9 22.24/2014 6-16 6.2 214/2014 1-21 56.6 194/2014 3-21 56.5 194/2014 3-	17/4/2014 1:01 61.0	18/4/2014 2:06 59.5	19/4/2014 3:11 56.9	20/4/2014 4:16 51.6	21/4/2014 5:21 54.7	22/4/2014 6:26 61.1
1774/2014 1:16 59.5						
1714/2014 126	17/4/2014 1:16 59.5	18/4/2014 2:21 59.2	19/4/2014 3:26 55.4	20/4/2014 4:31 54.2	21/4/2014 5:36 52.9	22/4/2014 6:41 62.2
1774/2014 1-36 60.1 194/2014 2-41 58.6 194/2014 3-35 6-42 204/2014 4-56 55.5 214/2014 5-56 5.9 224/2014 2-30 63.5 17/4/2014 1-46 50.2 194/2014 2-56 59.9 194/2014 3-35 6-42 204/2014 4-56 55.5 214/2014 6-01 56.5 3 224/2014 2-30 63.5 17/4/2014 1-46 50.3 194/2014 2-36 56.5 194/2014 3-35 6-42 204/2014 1-56 5.5 194/2014 1-46 50.3 194/2014 2-36 56.3 194/2014 2	17/4/2014 1:26 61.5	18/4/2014 2:31 59.5	19/4/2014 3:36 55.3	20/4/2014 4:41 55.5	21/4/2014 5:46 54.0	22/4/2014 6:51 62.8
1714/2014 1-36	17/4/2014 1:36 60.1	18/4/2014 2:41 58.6	19/4/2014 3:46 53.5	20/4/2014 4:51 58.5	21/4/2014 5:56 55.9	22/4/2014 23:01 63.5
1714/2014 1:51						
1714/2014 2:01 99.6	17/4/2014 1:51 59.4		19/4/2014 4:01 50.7	20/4/2014 5:06 56.4	21/4/2014 6:11 57.1	22/4/2014 23:16 62.8
1714/2014 2:11 59.1 1814/2014 3:16 57.0 1914/2014 4:21 55.6 2014/2014 6:36 59.3 22/4/2014 3:36 6:21 1714/2014 2:21 59.2 1814/2014 3:26 58.4 1914/2014 4:31 53.5 2014/2014 5:36 5.9 21/4/2014 6:36 59.9 22/4/2014 3:36 6:21 1714/2014 2:31 53.5 1814/2014 4:31 55.9 1914/2014 4:31 53.5 2014/2014 5:36 5.9 21/4/2014 6:46 6:5.8 22/4/2014 2:35 6:1.7 1714/2014 2:31 53.5 1814/2014 4:31 55.9 1914/2014 4:31 53.5 2014/2014 5:36 5.9 21/4/2014 6:46 6:5.8 22/4/2014 2:35 6:1.7 1714/2014 2:31 53.5 1814/2014 4:33 58.4 1914/2014 4:41 58.6 5.7 2014/2014 5:6 5.8 21/4/2014 6:4.5 6:0.7 22/4/2014 2:35 6:1.7 1714/2014 2:31 58.5 1814/2014 4:35 5.0 1914/2014 4:51 52.2 2004/2014 5:6 5.8 21/4/2014 6:5 6.7 22/4/2014 2:35 6:1.7 1714/2014 2:41 58.8 1814/2014 4:55 5.5 1914/2014 4:55 5.5 1914/2014 5:5 5.5 1914/2014 5:5 5.5 1914/2014 5:5 5.0 5.9 1814/2014 4:5 5.5 5.9 1814/2014 4:5 5.5 5.9 1814/2014 4:5 5.5 5.9 1814/2014 4:5 5.0 5.9 1814/2014 5:5 5.0 5.9 1814/2014 5:5 5.0 5.9 1814/2014 5:5 5.0 5.9 1814/2014 5:5 5.0 5.9 1814/2014 5:5 5.0 5.9 1814/2014 5:5 5.0 5.9 1814/2014 5:5 5.0 5.9 1814/2014 5:5 5.0 5.9 1814/2014 5:5 5.0 5.9 1814/2014 5:5 5.0 5.9 1814/2014 5:5 5.0 5.9 1814/2014 5:5 5.0 5.9 1814/2014 5:5 5.0 5.9 1814/2014 5:5 5.0 5.9 1814/2014 5:5 5.0 5.9 1814/2014 5:5 5.0 5.9 1814/2014 5:5 5.0 5.9 1814/2014 5:5 5.0 5.9 1814/2014 5:5 5.9 2004/2014 6:1 5.0 5.0 5.0 2004/2014 6:1 5.0	17/4/2014 2:01 59.6	18/4/2014 3:06 56.3	19/4/2014 4:11 54.2	20/4/2014 5:16 56.1	21/4/2014 6:21 59.2	22/4/2014 23:26 62.4
1714/2014 221 59.2 1814/2014 3.36 58.4 1914/2014 4.31 55.2 2014/2014 5.36 55.9 2114/2014 6.36 68.2 2214/2014 23.6 62.3 1714/2014 2.31 59.5 1814/2014 3.36 58.4 1914/2014 4.31 56.8 2014/2014 5.56 6.9 2114/2014 6.56 6.0 7 2214/2014 2.35 61.6 1714/2014 2.31 59.5 1814/2014 3.36 58.4 1914/2014 4.31 58.8 2014/2014 5.57 7.6 2114/2014 6.56 6.0 7 2214/2014 2.35 61.6 1714/2014 2.31 59.5 1814/2014 3.46 55.4 1914/2014 4.51 52.2 2014/2014 5.56 56.3 1214/2014 6.56 59.3 2314/2014 0.01 61.8 1714/2014 2.31 59.5 1814/2014 3.46 56.6 56.5 1914/2014 5.51 59.0 1814/2014 3.46 56.6 56.5 1914/2014 5.51 59.0 1814/2014 4.51 56.6 56.5 1914/2014 5.51 59.0 1814/2014 4.51 56.4 2014/2014 5.51 59.0 1814/2014 4.51 56.7 1914/2014 5.51 59.0 1814/2014 4.51 56.7 1914/2014 5.51 59.0 1814/2014 4.51 56.7 1914/2014 5.51 59.0 1814/2014 4.51 56.7 1914/2014 5.51 59.0 1814/2014 4.51 56.7 1914/2014 5.51 59.0 1814/2014 4.51 56.7 1914/2014 5.51 59.0 1814/2014 4.51 56.7 1914/2014 5.51 59.0 1814/2014 4.51 56.7 1914/2014 5.51 59.0 1814/2014 4.51 56.7 1914/2014 5.51 59.0 1814/2014 5.51 59.0 1814/2014 4.51 56.7 1914/2014 5.51 59.0 1814/2014 4.51 56.7 1914/2014 5.51 59.0 1814/2014 4.51 56.7 1914/2014 5.51 59.0 1814/2014 4.51 56.7 1914/2014 5.51 59.0 1814/2014 4.51 56.7 1914/2014 5.51 59.0 1814/2014 4.51 56.7 1914/2014 5.51 59.0 1814/2014 4.51 56.7 1914/2014 5.51 59.0 1814/2014 4.51 56.7 1914/2014 5.51 59.0 1814/2014 5.51 59.0 1814/2014 4.51 56.7 1914/2014 5.51 59.0 1814/2014 5.	17/4/2014 2:11 58.1	18/4/2014 3:16 57.0	19/4/2014 4:21 55.6	20/4/2014 5:26 55.8	21/4/2014 6:31 59.3	22/4/2014 23:36 62.1
1714/2014 2:26 58.6   1814/2014 3:31 55.9   1914/2014 4:36 55.7   2014/2014 6:46 56.9   2114/2014 6:66 65.8   2214/2014 2:35 61.6   1714/2014 2:36 59.3   1814/2014 3:31 55.9   1914/2014 4:31 52.2   2014/2014 6:56 59.8   2114/2014 6:56 59.8   2114/2014 6:56 59.8   2114/2014 6:56 59.8   2114/2014 6:56 59.8   2114/2014 2:36 59.9   1814/2014 3:31 56.4   1914/2014 4:31 52.2   2014/2014 6:56 59.8   2114/2014 2:30 62.9   2314/2014 0:01 61.8   2114/2014 2:31 62.9   2314/2014 0:01 61.8   2114/2014 2:31 62.9   2314/2014 0:01 61.8   2114/2014 2:01 59.9						
1714/2014 236 59.3   1814/2014 346 55.0   1914/2014 451 52.2   2014/2014 656 56.5   2114/2014 2306 62.9   2314/2014 0.01 61.8   2114/2014 2316 62.9   2314/2014 0.01 61.8   2114/2014 2316 62.9   2314/2014 0.01 61.8   2114/2014 2316 62.9   2314/2014 0.01 61.7   2114/2014 2316 62.9   2314/2014 0.01 61.7   2114/2014 2316 62.9   2314/2014 0.01 61.7   2114/2014 2316 62.9   2314/2014 0.01 61.7   2114/2014 2316 62.9   2314/2014 0.01 61.7   2114/2014 2316 62.9   2314/2014 0.01 61.7   2114/2014 2316 62.5   2114/2014 2316 62.7   2314/2014 0.01 61.7   2114/2014 2316 62.5   2314/2014 0.01 61.7   2114/2014 2316 62.3   2314/2014 0.01 61.7   2114/2014 2316 62.3   2314/2014 0.01 61.7   2114/2014 2316 62.3   2314/2014 0.01 61.7   2114/2014 2316 62.3   2314/2014 0.01 61.7   2114/2014 2316 62.3   2314/2014 0.01 61.7   2114/2014 2316 62.3   2314/2014 0.01 61.7   2114/2014 2316 62.3   2314/2014 0.01 61.7   2114/2014 2316 62.3   2314/2014 0.01 61.7   2114/2014 2316 62.3   2314/2014 0.01 61.7   2114/2014 2316 62.2   2314/2014 0.01 61.7   2114/2014 2316 62.7   2114/2014 2316 62.2   2314/2014 0.01 61.7   2114/2014 2316 62.7   2114	17/4/2014 2:26 58.6	18/4/2014 3:31 55.9	19/4/2014 4:36 55.7	20/4/2014 5:41 55.8		22/4/2014 23:51 61.7
1714/2014 2-86 59.9   1814/2014 3-56 56.4   1914/2014 4-56 55.4   2014/2014 6-01 57.5   2114/2014 2-30 66.2   2314/2014 0-01 6.0   1714/2014 2-56 58.3   1814/2014 4-30 56.7   1914/2014 5-06 54.2   2014/2014 6-01 6.0   2114/2014 2-31 6.2   2314/2014 0-01 6.1   1714/2014 3-01 5.8   1814/2014 4-06 56.3   1914/2014 5-11 56.4   2014/2014 6-01 6.0   2114/2014 2-31 6.2   2314/2014 0-02 6.1   1714/2014 3-01 5.8   1814/2014 4-11 53.9   1914/2014 5-16 56.9   2014/2014 6-21 6.2   2114/2014 2-32 6.6 8.2   2314/2014 0-2 6.1   2114/2014 3-11 5.7   2114/2014 3-31 6.1   2314/2014 4-31 5.7   2014/2014 6-31 5.8   2014/2014 3-31 6.1   2314/2014 0-3 6.5   2014/2014 3-3 6.2   20	17/4/2014 2:36 59.3	18/4/2014 3:41 54.8	19/4/2014 4:46 54.9	20/4/2014 5:51 57.6	21/4/2014 6:56 59.8	23/4/2014 0:01 61.8
174/2014 3:66   58.3   184/2014 4:01   56.7   194/2014 5:01   56.9   204/2014 6:16   60.0   214/2014 3:21   62.2   234/2014 0:26   62.1   174/2014 3:06   56.3   184/2014 4:11   55.9   194/2014 5:16   56.9   204/2014 6:26   60.8   214/2014 23:26   62.8   234/2014 0:31   61.4   174/2014 3:16   57.0   184/2014 4:16   56.5   194/2014 5:21   57.0   204/2014 6:26   62.7   214/2014 23:36   62.8   234/2014 0:31   61.4   174/2014 3:16   57.0   184/2014 4:26   59.5   194/2014 5:26   57.0   204/2014 6:36   61.1   214/2014 23:36   62.7   234/2014 0:41   61.1   174/2014 3:36   58.4   184/2014 4:31   55.2   194/2014 5:31   55.7   204/2014 6:36   61.1   214/2014 23:46   62.5   234/2014 0:56   62.0   174/2014 3:36   58.4   184/2014 4:41   55.3   194/2014 5:41   58.5   204/2014 6:56   60.7   214/2014 23:56   61.4   234/2014 0:56   60.7   214/2014 23:56   61.4   234/2014 0:56   60.7   214/2014 23:56   61.4   234/2014 1:06   60.4   174/2014 3:36   58.5   184/2014 4:45   55.3   194/2014 5:56   57.2   204/2014 6:56   60.7   214/2014 23:56   61.4   234/2014 1:06   60.4   174/2014 3:36   58.5   184/2014 4:56   57.3   194/2014 5:56   57.2   204/2014 6:56   60.7   214/2014 23:56   61.4   234/2014 1:06   60.4   174/2014 3:36   58.5   184/2014 4:56   57.3   194/2014 5:56   57.2   204/2014 6:56   60.7   214/2014 23:56   61.4   234/2014 1:06   60.4   174/2014 3:36   58.5   184/2014 4:56   57.4   194/2014 6:01   60.5   59.4   204/2014 6:56   60.6   224/2014 0:01   61.5   234/2014 1:16   60.1   174/2014 3:36   65.5   184/2014 5:05   55.5   194/2014 6:01   60.1   204/2014 2:31   62.2   224/2014 0:06   61.5   234/2014 1:16   60.1   174/2014 3:06   62.5   234/2014 3:06   62.5   234/2014 3:06   62.5   234/2014 3:06   62.5   234/2014 3:06   62.5   234/2014 3:06   62.5   234/2014 3:06   62.5   234/2014 3:06   62.5   234/2014 3:06   62.5   234/2014 3:06   62.5   234/2014 3:06   62.5   234/2014 3:06   62.5   234/2014 3:06   62.5   234/2014 3:06   62.5   234/2014 3:06   62.5   234/2014 3:06   62.5   234/2014 3:06   62.5   234/2014 3:06   62.5   234	17/4/2014 2:46 59.9	18/4/2014 3:51 56.4	19/4/2014 4:56 55.4	20/4/2014 6:01 57.5	21/4/2014 23:06 62.9	23/4/2014 0:11 60.9
1714/2014 3:01 57.8						
171/2014 3:11 57.7	17/4/2014 3:01 57.8	18/4/2014 4:06 56.3	19/4/2014 5:11 56.4	20/4/2014 6:16 60.0	21/4/2014 23:21 62.2	23/4/2014 0:26 61.2
171/2014 3:21 58.5	17/4/2014 3:11 57.7	18/4/2014 4:16 56.7	19/4/2014 5:21 55.9	20/4/2014 6:26 62.7	21/4/2014 23:31 62.1	23/4/2014 0:36 59.7
17/4/2014 3:31 55.9	17/4/2014 3:21 58.5	18/4/2014 4:26 59.3	19/4/2014 5:31 52.4	20/4/2014 6:36 61.1	21/4/2014 23:41 61.7	23/4/2014 0:46 59.5
17/4/2014 3:41 54.8						
17/4/2014 3:46 55.0   18/4/2014 4:51 55.3   19/4/2014 5:66 57.2   20/4/2014 23:06 62.1   22/4/2014 0:06 61.5   23/4/2014 1:16 50.1						
17/4/2014 3:56 56.5	17/4/2014 3:46 55.0	18/4/2014 4:51 55.3	19/4/2014 5:56 57.2	20/4/2014 23:01 62.6	22/4/2014 0:06 61.5	23/4/2014 1:11 60.1
17/4/2014 4:06 56.3 18/4/2014 5:11 57.0 19/4/2014 6:16 61.1 20/4/2014 23:26 62.7 22/4/2014 0:26 60.9 23/4/2014 1:31 57.4 20/4/2014 23:36 62.3 22/4/2014 0:36 60.6 23/4/2014 1:31 57.4 20/4/2014 23:36 62.3 22/4/2014 0:31 60.6 23/4/2014 1:31 57.4 20/4/2014 23:31 62.3 22/4/2014 0:31 60.6 23/4/2014 1:31 58.0 21/4/2014 4:21 56.5 18/4/2014 5:31 56.1 18/4/2014 5:31 56.1 18/4/2014 5:31 56.1 18/4/2014 5:31 56.1 19/4/2014 6:31 59.8 20/4/2014 23:36 62.1 22/4/2014 0:41 59.8 23/4/2014 1:51 58.0 18/4/2014 5:31 56.1 19/4/2014 6:41 60.3 20/4/2014 23:41 62.0 22/4/2014 0:41 59.8 23/4/2014 1:51 58.0 19/4/2014 6:41 60.3 20/4/2014 23:46 61.8 22/4/2014 0:51 59.8 23/4/2014 1:56 57.1 17/4/2014 4:41 55.3 18/4/2014 5:46 58.6 19/4/2014 6:46 60.7 20/4/2014 23:56 61.5 22/4/2014 0:56 60.1 23/4/2014 2:06 58.5 18/4/2014 5:56 58.0 18/4/2014 5:56 58.0 19/4/2014 6:56 60.9 21/4/2014 0:06 61.5 22/4/2014 1:06 58.5 22/4/2014 1:06 58.5 23/4/2014 2:06 58.5 18/4/2014 5:56 61.1 19/4/2014 23:01 62.9 21/4/2014 0:06 62.5 22/4/2014 1:16 60.5 23/4/2014 2:01 58.3 17/4/2014 4:56 56.9 18/4/2014 6:01 61.9 19/4/2014 23:01 62.2 21/4/2014 0:01 61.2 22/4/2014 1:16 60.5 23/4/2014 2:01 58.5 18/4/2014 6:06 60.6 19/4/2014 23:01 62.2 21/4/2014 0:01 61.2 22/4/2014 1:16 60.5 23/4/2014 2:01 58.5 18/4/2014 6:01 61.9 19/4/2014 23:01 62.2 21/4/2014 0:01 61.2 22/4/2014 1:16 60.5 23/4/2014 2:01 58.5 18/4/2014 6:06 60.6 19/4/2014 23:01 62.2 21/4/2014 0:01 61.2 22/4/2014 1:16 60.5 23/4/2014 2:01 58.0 23/4/2014 2:0	17/4/2014 3:56 56.5	18/4/2014 5:01 55.5	19/4/2014 6:06 59.4	20/4/2014 23:11 62.2	22/4/2014 0:16 61.6	23/4/2014 1:21 58.9
17/4/2014 4:21 56.5						
17/4/2014 4:21 56.5						
17/4/2014 4:31 55.2	17/4/2014 4:21 56.5	18/4/2014 5:26 57.6	19/4/2014 6:31 59.8	20/4/2014 23:36 62.1	22/4/2014 0:41 59.8	23/4/2014 1:46 58.0
17/4/2014 4:41 55.3	17/4/2014 4:31 55.2	18/4/2014 5:36 58.6	19/4/2014 6:41 60.3	20/4/2014 23:46 61.8	22/4/2014 0:51 59.8	23/4/2014 1:56 57.1
17/4/2014 4:51 55.3	17/4/2014 4:41 55.3	18/4/2014 5:46 58.6	19/4/2014 6:51 60.6	20/4/2014 23:56 61.5	22/4/2014 1:01 60.5	23/4/2014 2:06 58.3
17/4/2014 5:06 5 7.4						
17/4/2014 5:06         56.9         18/4/2014 6:11         60.8         19/4/2014 23:16         62.2         21/4/2014 0:21         61.3         22/4/2014 1:26         58.6         23/4/2014 2:31         59.4           17/4/2014 5:16         56.6         18/4/2014 6:21         59.8         19/4/2014 23:26         62.7         21/4/2014 0:26         61.6         22/4/2014 1:31         57.8         23/4/2014 2:31         59.4           17/4/2014 5:21         58.3         18/4/2014 6:26         60.3         19/4/2014 23:31         62.5         21/4/2014 0:36         58.9         22/4/2014 1:41         58.8         23/4/2014 2:45         53.7           17/4/2014 5:31         56.1         18/4/2014 6:31         60.3         19/4/2014 23:36         62.9         21/4/2014 0:41         61.7         22/4/2014 1:46         57.5         23/4/2014 2:56         53.7           17/4/2014 5:36         56.1         18/4/2014 6:36         60.6         19/4/2014 23:41         62.4         21/4/2014 0:41         61.7         22/4/2014 1:46         57.5         23/4/2014 2:56         53.9           17/4/2014 5:36         58.6         18/4/2014 6:41         62.3         19/4/2014 23:46         62.4         21/4/2014 0:41         61.7         22/4/2014 1:56         57.6         23/4/2014 2:56	17/4/2014 4:56 57.4	18/4/2014 6:01 61.9	19/4/2014 23:06 62.6	21/4/2014 0:11 60.9	22/4/2014 1:16 60.5	23/4/2014 2:21 57.3
17/4/2014 5:16         56.6         18/4/2014 6:21         59.8         19/4/2014 23:26         62.7         21/4/2014 0:31         60.1         22/4/2014 1:36         57.7         23/4/2014 2:41         54.1           17/4/2014 5:26         57.6         18/4/2014 6:31         60.3         19/4/2014 23:36         62.9         21/4/2014 0:36         58.9         22/4/2014 1:41         58.8         23/4/2014 2:46         53.1           17/4/2014 5:31         56.1         18/4/2014 6:36         60.6         19/4/2014 23:41         62.4         21/4/2014 0:46         60.1         22/4/2014 1:51         56.8         23/4/2014 2:56         53.9           17/4/2014 5:36         58.6         18/4/2014 6:31         60.6         19/4/2014 23:41         62.4         21/4/2014 0:51         59.6         22/4/2014 1:51         56.8         23/4/2014 2:56         53.9           17/4/2014 5:46         58.0         18/4/2014 6:46         61.4         19/4/2014 23:51         62.4         21/4/2014 0:51         59.6         22/4/2014 1:56         57.6         23/4/2014 3:06         51.9           17/4/2014 5:46         58.6         18/4/2014 6:51         61.3         19/4/2014 23:56         61.9         21/4/2014 0:51         58.9         22/4/2014 2:06         55.1         23/4/2014 3:06	17/4/2014 5:06 56.9	18/4/2014 6:11 60.8	19/4/2014 23:16 62.2	21/4/2014 0:21 61.3	22/4/2014 1:26 58.6	23/4/2014 2:31 59.4
17/4/2014 5:21         58.3         18/4/2014 6:26         60.3         19/4/2014 23:31         62.5         21/4/2014 0:36         58.9         22/4/2014 1:41         58.8         23/4/2014 2:46         53.1           17/4/2014 5:36         56.1         18/4/2014 6:36         60.6         19/4/2014 23:41         62.4         21/4/2014 0:41         61.7         22/4/2014 1:46         55.5         23/4/2014 2:56         53.9           17/4/2014 5:36         58.6         18/4/2014 6:41         62.3         19/4/2014 23:46         62.4         21/4/2014 0:51         59.6         22/4/2014 1:56         57.6         23/4/2014 3:01         52.2           17/4/2014 5:40         58.6         18/4/2014 6:46         61.4         19/4/2014 23:56         61.9         21/4/2014 0:56         60.0         22/4/2014 2:01         57.8         23/4/2014 3:01         51.9           17/4/2014 5:46         58.6         18/4/2014 6:51         61.3         19/4/2014 23:56         61.9         21/4/2014 0:56         60.0         22/4/2014 2:01         57.8         23/4/2014 3:01         51.9           17/4/2014 5:56         58.6         18/4/2014 6:51         61.3         20/4/2014 0:01         62.8         21/4/2014 1:06         61.3         22/4/2014 2:01         55.9         22/4/2014 2:11         5	17/4/2014 5:16 56.6	18/4/2014 6:21 59.8	19/4/2014 23:26 62.7	21/4/2014 0:31 60.1	22/4/2014 1:36 57.7	23/4/2014 2:41 54.1
17/4/2014 5:31         56.1         18/4/2014 6:36         60.6         19/4/2014 23:41         62.4         21/4/2014 0:46         60.1         22/4/2014 1:51         56.8         23/4/2014 2:56         53.9           17/4/2014 5:36         58.6         18/4/2014 6:46         61.4         19/4/2014 23:51         62.2         21/4/2014 0:51         59.6         22/4/2014 1:56         57.6         23/4/2014 3:01         52.2           17/4/2014 5:46         58.6         18/4/2014 6:51         61.3         19/4/2014 23:56         61.9         21/4/2014 1:01         58.9         22/4/2014 2:06         55.1         23/4/2014 3:11         49.3           17/4/2014 5:56         58.0         18/4/2014 6:56         63.0         20/4/2014 0:01         62.8         21/4/2014 1:06         61.3         22/4/2014 2:16         55.2         23/4/2014 3:16         49.5           17/4/2014 5:56         61.1         18/4/2014 23:01         62.2         20/4/2014 0:01         62.8         21/4/2014 1:16         58.1         22/4/2014 2:16         52.9         23/4/2014 3:21         52.3           17/4/2014 6:01         61.9         18/4/2014 23:06         62.3         20/4/2014 0:01         62.3         21/4/2014 1:16         58.1         22/4/2014 2:16         52.9         23/4/2014 3:26         5						
17/4/2014 5:41     58.0     18/4/2014 6:46     61.4     19/4/2014 23:51     62.2     21/4/2014 0:56     60.0     22/4/2014 2:01     57.8     23/4/2014 3:06     51.9       17/4/2014 5:46     58.6     18/4/2014 6:51     61.3     19/4/2014 23:56     61.9     21/4/2014 1:01     58.9     22/4/2014 2:06     55.1     23/4/2014 3:11     49.5       17/4/2014 5:51     58.0     18/4/2014 6:56     63.0     20/4/2014 0:06     62.8     21/4/2014 1:06     61.3     22/4/2014 2:11     55.2     23/4/2014 3:16     49.5       17/4/2014 5:56     61.1     18/4/2014 23:01     62.2     20/4/2014 0:06     61.5     21/4/2014 1:11     59.4     22/4/2014 2:11     52.9     23/4/2014 3:21     52.3       17/4/2014 6:01     61.9     18/4/2014 23:06     62.3     20/4/2014 0:11     62.3     21/4/2014 1:16     58.1     22/4/2014 2:21     55.0     23/4/2014 3:26     52.3	17/4/2014 5:31 56.1	18/4/2014 6:36 60.6	19/4/2014 23:41 62.4	21/4/2014 0:46 60.1	22/4/2014 1:51 56.8	23/4/2014 2:56 53.9
17/4/2014 5:51     58.0     18/4/2014 6:56     63.0     20/4/2014 0:01     62.8     21/4/2014 1:06     61.3     22/4/2014 2:11     55.2     23/4/2014 3:16     49.5       17/4/2014 5:56     61.1     18/4/2014 23:01     62.2     20/4/2014 0:06     61.5     21/4/2014 1:11     59.4     22/4/2014 2:16     52.9     23/4/2014 3:21     52.3       17/4/2014 6:01     61.9     18/4/2014 23:06     62.3     20/4/2014 0:11     62.3     21/4/2014 1:16     58.1     22/4/2014 2:21     55.0     23/4/2014 3:26     52.3	17/4/2014 5:41 58.0	18/4/2014 6:46 61.4	19/4/2014 23:51 62.2	21/4/2014 0:56 60.0	22/4/2014 2:01 57.8	23/4/2014 3:06 51.9
17/4/2014 6:01 61.9 18/4/2014 23:06 62.3 20/4/2014 0:11 62.3 21/4/2014 1:16 58.1 22/4/2014 2:21 55.0 23/4/2014 3:26 52.3	17/4/2014 5:51 58.0	18/4/2014 6:56 63.0	20/4/2014 0:01 62.8	21/4/2014 1:06 61.3	22/4/2014 2:11 55.2	23/4/2014 3:16 49.5
						23/4/2014 3:26 52.3

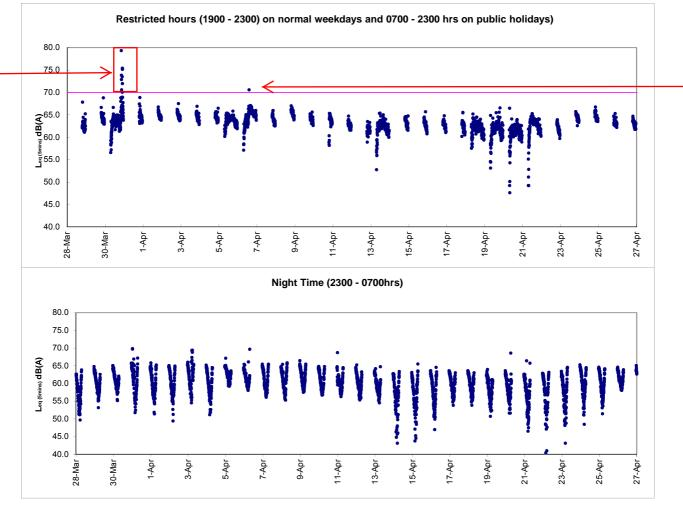
27/4/2014 23:56 61.5

Daal tima Naisa	D-4-	DTNO- /ll K F	·	- \		
Real-time Noise I 23/4/2014 3:36	49.6	RTN2a (Hong Kong E 24/4/2014 4:41	56.8	<u>25/4/2014 5:46</u>	59.8	26/4/2014 6:51 63.2
23/4/2014 3:41	48.1		57.2	25/4/2014 5:51	60.0	26/4/2014 6:56 63.9
23/4/2014 3:46 23/4/2014 3:51	51.6 48.6		56.0 55.6	25/4/2014 5:56 25/4/2014 6:01	60.3 59.5	26/4/2014 23:01 63.9 26/4/2014 23:06 63.7
23/4/2014 3:56	51.8	24/4/2014 5:01	56.7	25/4/2014 6:06	60.5	26/4/2014 23:11 63.6
23/4/2014 4:01 23/4/2014 4:06	53.8 56.6		59.2 61.0	25/4/2014 6:11 25/4/2014 6:16	60.9 61.5	26/4/2014 23:16 63.8 26/4/2014 23:21 65.1
23/4/2014 4:11	43.1		56.5	25/4/2014 6:21	61.3	26/4/2014 23:26 63.8
23/4/2014 4:16 23/4/2014 4:21	58.0 58.1		58.2 57.5	25/4/2014 6:26 25/4/2014 6:31	62.9 62.6	26/4/2014 23:31 64.4 26/4/2014 23:36 63.4
23/4/2014 4:26	57.5		57.8	25/4/2014 6:36	62.9	26/4/2014 23:41 63.2
23/4/2014 4:31	57.4		58.6	25/4/2014 6:41	63.8	26/4/2014 23:46 63.1
23/4/2014 4:36 23/4/2014 4:41	51.5 52.6		59.6 58.7	25/4/2014 6:46 25/4/2014 6:51	64.1 64.2	26/4/2014 23:51 63.2 26/4/2014 23:56 62.7
23/4/2014 4:46	58.0	24/4/2014 5:51	60.3	25/4/2014 6:56	64.0	27/4/2014 0:01 63.5
23/4/2014 4:51 23/4/2014 4:56	51.9 51.5		59.4 60.2	25/4/2014 23:01 25/4/2014 23:06	64.1 64.0	27/4/2014 0:06 63.3 27/4/2014 0:11 63.6
23/4/2014 5:01	55.2		60.2	25/4/2014 23:11	63.9	27/4/2014 0:16 62.9
23/4/2014 5:06 23/4/2014 5:11	56.0 50.3		60.7	25/4/2014 23:16 25/4/2014 23:21	64.3 64.2	27/4/2014 0:21 65.8 27/4/2014 0:26 62.8
23/4/2014 5:16	50.3 48.8		59.8 62.2	25/4/2014 23:26	64.6	27/4/2014 0:31 62.8
23/4/2014 5:21	55.9		62.7	25/4/2014 23:31	63.8	27/4/2014 0:36 63.1
23/4/2014 5:26 23/4/2014 5:31	54.8 53.2		63.1 62.7	25/4/2014 23:36 25/4/2014 23:41	63.6 63.5	27/4/2014 0:41 62.5 27/4/2014 0:46 61.9
23/4/2014 5:36	56.3	24/4/2014 6:41	64.1	25/4/2014 23:46	63.8	27/4/2014 0:51 62.3
23/4/2014 5:41 23/4/2014 5:46	57.6 59.4		64.2 63.8	25/4/2014 23:51 25/4/2014 23:56	63.1 63.6	27/4/2014 0:56 62.7 27/4/2014 1:01 61.4
23/4/2014 5:51	58.9		64.5	26/4/2014 0:01	63.0	27/4/2014 1:06 60.9
23/4/2014 5:56	59.0		64.2	26/4/2014 0:06	63.3	27/4/2014 1:11 61.5
23/4/2014 6:01 23/4/2014 6:06	58.1 59.7		64.5 64.3	26/4/2014 0:11 26/4/2014 0:16	63.4 63.6	27/4/2014 1:16 61.5 27/4/2014 1:21 61.4
23/4/2014 6:11	60.3	24/4/2014 23:16	64.6	26/4/2014 0:21	63.0	27/4/2014 1:26 61.0
23/4/2014 6:16 23/4/2014 6:21	60.3 61.2		64.3 63.8	26/4/2014 0:26 26/4/2014 0:31	63.6 62.2	27/4/2014 1:31 60.3 27/4/2014 1:36 60.9
23/4/2014 6:26	62.5		64.2	26/4/2014 0:36	63.1	27/4/2014 1:41 60.6
23/4/2014 6:31	63.0	24/4/2014 23:36		26/4/2014 0:41	62.7	27/4/2014 1:46 60.2
23/4/2014 6:36 23/4/2014 6:41	63.5 64.3	24/4/2014 23:41 24/4/2014 23:46	63.7 64.0	26/4/2014 0:46 26/4/2014 0:51	61.9 61.4	27/4/2014 1:51 60.9 27/4/2014 1:56 60.9
23/4/2014 6:46	64.2	24/4/2014 23:51	64.2	26/4/2014 0:56	61.9	27/4/2014 2:01 60.0
23/4/2014 6:51 23/4/2014 6:56	64.4 64.6		63.2 63.3	26/4/2014 1:01 26/4/2014 1:06	61.2 61.4	27/4/2014 2:06 60.2 27/4/2014 2:11 60.8
23/4/2014 23:01	65.3		63.3	26/4/2014 1:11	60.8	27/4/2014 2:16 60.6
23/4/2014 23:06	64.8		62.8	26/4/2014 1:16	61.3	27/4/2014 2:21 60.2
23/4/2014 23:11 23/4/2014 23:16	64.8 64.6		62.9 62.1	26/4/2014 1:21 26/4/2014 1:26	61.2 61.5	27/4/2014 2:26 60.8 27/4/2014 2:31 60.1
23/4/2014 23:21	64.7	25/4/2014 0:26	63.0	26/4/2014 1:31	61.2	27/4/2014 2:36 59.3
23/4/2014 23:26 23/4/2014 23:31	64.8 64.5		63.6 62.3	26/4/2014 1:36 26/4/2014 1:41	61.3 61.1	27/4/2014 2:41 59.3 27/4/2014 2:46 58.8
23/4/2014 23:36	64.2		62.5	26/4/2014 1:46	61.9	27/4/2014 2:51 58.8
23/4/2014 23:41	63.8		62.1	26/4/2014 1:51	61.0	27/4/2014 2:56 58.1
23/4/2014 23:46 23/4/2014 23:51	64.4 63.5		61.8 61.3	26/4/2014 1:56 26/4/2014 2:01	60.9 61.9	27/4/2014 3:01 59.2 27/4/2014 3:06 58.1
23/4/2014 23:56	63.6		61.1	26/4/2014 2:06	60.8	27/4/2014 3:11 59.7
24/4/2014 0:01 24/4/2014 0:06	64.1 63.5		61.6 62.4	26/4/2014 2:11 26/4/2014 2:16	60.8 60.7	27/4/2014 3:16 60.2 27/4/2014 3:21 58.1
24/4/2014 0:11	64.0		61.1	26/4/2014 2:21	60.4	27/4/2014 3:26 57.1
24/4/2014 0:16	63.2		61.4	26/4/2014 2:26 26/4/2014 2:31	60.6	27/4/2014 3:31 58.2 27/4/2014 3:36 58.0
24/4/2014 0:21 24/4/2014 0:26	63.3 62.9		61.1 61.2	26/4/2014 2:36	61.2 60.0	27/4/2014 3:36 58.0 27/4/2014 3:41 57.9
24/4/2014 0:31	63.7	25/4/2014 1:36	59.0	26/4/2014 2:41	61.2	27/4/2014 3:46 57.7
24/4/2014 0:36 24/4/2014 0:41	62.7 61.8		60.6 60.1	26/4/2014 2:46 26/4/2014 2:51	60.6 60.7	27/4/2014 3:51 58.2 27/4/2014 3:56 56.9
24/4/2014 0:46	62.9		59.1	26/4/2014 2:56	60.0	27/4/2014 4:01 57.1
24/4/2014 0:51 24/4/2014 0:56	62.1 62.0		59.4 59.1	26/4/2014 3:01 26/4/2014 3:06	60.6 59.1	27/4/2014 4:06 59.1 27/4/2014 4:11 57.6
24/4/2014 1:01	62.2		57.9	26/4/2014 3:11	59.4	27/4/2014 4:16 56.7
24/4/2014 1:06	61.8		58.0	26/4/2014 3:16	60.0	27/4/2014 4:21 59.6
24/4/2014 1:11 24/4/2014 1:16	60.6 60.9		57.4 58.4	26/4/2014 3:21 26/4/2014 3:26	59.3 59.7	27/4/2014 4:26 58.3 27/4/2014 4:31 58.0
24/4/2014 1:21	61.1	25/4/2014 2:26	59.2	26/4/2014 3:31	59.6	27/4/2014 4:36 58.2
24/4/2014 1:26 24/4/2014 1:31	62.3 60.6		58.8 56.5	26/4/2014 3:36 26/4/2014 3:41	60.8 58.3	27/4/2014 4:41 55.9 27/4/2014 4:46 56.6
24/4/2014 1:36	60.3	25/4/2014 2:41	58.5	26/4/2014 3:46	59.1	27/4/2014 4:51 56.2
24/4/2014 1:41	60.3		58.1	26/4/2014 3:51	59.4	27/4/2014 4:56 56.9
24/4/2014 1:46 24/4/2014 1:51	60.9 60.3		57.8 56.3	26/4/2014 3:56 26/4/2014 4:01	60.3 58.7	27/4/2014 5:01 56.2 27/4/2014 5:06 60.6
24/4/2014 1:56	60.1	25/4/2014 3:01	54.9	26/4/2014 4:06	59.6	27/4/2014 5:11 58.9
24/4/2014 2:01 24/4/2014 2:06	58.5 59.3		58.0 56.3	26/4/2014 4:11 26/4/2014 4:16	58.7 58.1	27/4/2014 5:16 58.9 27/4/2014 5:21 57.3
24/4/2014 2:11	58.6	25/4/2014 3:16	57.3	26/4/2014 4:21	60.0	27/4/2014 5:26 57.1
24/4/2014 2:16 24/4/2014 2:21	57.0 60.3		54.9 54.4	26/4/2014 4:26 26/4/2014 4:31	59.0 58.1	27/4/2014 5:31 57.3 27/4/2014 5:36 57.8
24/4/2014 2:26	59.5	25/4/2014 3:31	53.2	26/4/2014 4:36	58.3	27/4/2014 5:41 59.6
24/4/2014 2:31	58.2		58.1	26/4/2014 4:41	59.1	27/4/2014 5:46 58.5
24/4/2014 2:36 24/4/2014 2:41	58.1 58.8		56.2 58.2	26/4/2014 4:46 26/4/2014 4:51	58.6 58.6	27/4/2014 5:51 59.4 27/4/2014 5:56 58.0
24/4/2014 2:46	56.2	25/4/2014 3:51	54.0	26/4/2014 4:56	58.6	27/4/2014 6:01 58.3
24/4/2014 2:51 24/4/2014 2:56	58.6 59.1		51.5 57.4	26/4/2014 5:01 26/4/2014 5:06	59.1 58.7	27/4/2014 6:06 59.3 27/4/2014 6:11 58.6
24/4/2014 3:01	57.0		55.8	26/4/2014 5:11	60.0	27/4/2014 6:16 58.5
24/4/2014 3:06	55.8 56.4		55.3 54.7	26/4/2014 5:16	60.3 59.5	27/4/2014 6:21 59.6 27/4/2014 6:26 60.3
24/4/2014 3:11 24/4/2014 3:16	56.4 53.1		54.7 54.7	26/4/2014 5:21 26/4/2014 5:26	59.5 60.4	27/4/2014 6:26 60.3 27/4/2014 6:31 60.8
24/4/2014 3:21	54.9	25/4/2014 4:26	56.1	26/4/2014 5:31	60.3	27/4/2014 6:36 67.1
24/4/2014 3:26 24/4/2014 3:31	56.3 52.9		53.6 54.8	26/4/2014 5:36 26/4/2014 5:41	60.6 59.8	27/4/2014 6:41 66.3 27/4/2014 6:46 63.6
24/4/2014 3:36	56.8	25/4/2014 4:41	55.6	26/4/2014 5:46	61.7	27/4/2014 6:51 60.4
24/4/2014 3:41	51.2 56.1		55.2 56.5	26/4/2014 5:51 26/4/2014 5:56	61.2	27/4/2014 6:56 61.3
24/4/2014 3:46 24/4/2014 3:51	56.1 56.0		56.5 55.9	26/4/2014 5:56 26/4/2014 6:01	61.6 60.4	27/4/2014 23:01 62.1 27/4/2014 23:06 63.0
24/4/2014 3:56	55.1	25/4/2014 5:01	56.9	26/4/2014 6:06	61.3	27/4/2014 23:11 62.8
24/4/2014 4:01 24/4/2014 4:06	51.1 54.5		58.3 58.5	26/4/2014 6:11 26/4/2014 6:16	60.7 61.7	27/4/2014 23:16 62.5 27/4/2014 23:21 62.9
24/4/2014 4:11	53.8	25/4/2014 5:16	59.7	26/4/2014 6:21	62.0	27/4/2014 23:26 62.7
24/4/2014 4:16	54.9 51.9		58.6 59.3	26/4/2014 6:26	62.3	27/4/2014 23:31 62.1
24/4/2014 4:21 24/4/2014 4:26	51.9 53.0		59.3 57.4	26/4/2014 6:31 26/4/2014 6:36	63.1 63.4	27/4/2014 23:36 61.2 27/4/2014 23:41 62.2
24/4/2014 4:31	48.5	25/4/2014 5:36	57.9	26/4/2014 6:41	63.5	27/4/2014 23:46 61.1
24/4/2014 4:36	56.3	25/4/2014 5:41	59.1	26/4/2014 6:46	63.1	27/4/2014 23:51 60.8









After checking with contractor HY/2009/19, no construction works were conducted at the concerned location during the recorded period and the major contribution was considered to be contributed by the adverse weather condition during the hoisting period of Black Rainstorm Warning Signal and not related to Projects

After checking with contractor HY/2009/19, no construction works were conducted at the concerned location during the recorded period and the exceedances were non-continuous and contributed by nearby IEC and slip road traffic.

## Appendix 6.1

**Event Action Plans** 

### **Event/Action Plan for Construction Noise**

EVENT		A	CTION	
	ET	IEC	ER	CONTRACTOR
Action Level being exceeded	<ol> <li>Notify ER, IEC and Contractor;</li> <li>Carry out investigation;</li> <li>Report the results of investigation to the IEC, ER and Contractor;</li> <li>Discuss with the IEC and Contractor on remedial measures required;</li> <li>Increase monitoring frequency to check mitigation effectiveness.</li> <li>(The above actions should be taken within 2 working days after the exceedance is identified)</li> </ol>	<ol> <li>Review the investigation results submitted by the ET;</li> <li>Review the proposed remedial measures by the Contractor and advise the ER accordingly;</li> <li>Advise the ER on the effectiveness of the proposed remedial measures.</li> <li>(The above actions should be taken within 2 working days after the exceedance is identified)</li> </ol>	<ol> <li>Confirm receipt of notification of failure in writing;</li> <li>Notify Contractor;</li> <li>In consolidation with the IEC, agree with the Contractor on the remedial measures to be implemented;</li> <li>Supervise the implementation of remedial measures.</li> <li>(The above actions should be taken within 2 working days after the exceedance is identified)</li> </ol>	Submit noise mitigation proposals to IEC and ER;     Implement noise mitigation proposals.     (The above actions should be taken within 2 working days after the exceedance is identified)

Lam Ocotechnics En	am	Lam Geotechnics Liı
--------------------	----	---------------------

EVENT	ACTION													
	ET	IEC	ER	CONTRACTOR										
Limit Level being exceeded	<ol> <li>Inform IEC, ER, Contractor and EPD;</li> <li>Repeat measurements to confirm findings;</li> <li>Increase monitoring frequency;</li> <li>4. Identify source and investigate the cause of exceedance;</li> <li>5. Carry out analysis of Contractor's working procedures;</li> <li>6. Discuss with the IEC, Contractor and ER on remedial measures required;</li> <li>Assess effectiveness of Contractor's remedial actions and keep IEC, EPD and ER informed of the results;</li> <li>If exceedance stops, cease additional monitoring.</li> <li>(The above actions should be taken within 2 working days after the exceedance is identified)</li> </ol>	Discuss amongst ER, ET, and Contractor on the potential remedial actions;     Review Contractor's remedial actions whenever necessary to assure their effectiveness and advise the ER accordingly.  (The above actions should be taken within 2 working days after the exceedance is identified)	of failure in writing;  2. Notify Contractor;  3. In consolidation with the IEC, agree with the Contractor on the remedial measures to be implemented;  4. Supervise the implementation of remedial measures;	<ol> <li>Take immediate action to avoid further exceedance;</li> <li>Submit proposals for remedial actions to IEC and ER within 3 working days of notification;</li> <li>Implement the agreed proposals;</li> <li>Submit further proposal if problem still not under control;</li> <li>Stop the relevant portion of works as instructed by the ER until the exceedance is abated.</li> <li>(The above actions should be taken within 2 working days after the exceedance is identified)</li> </ol>										



Event / Action Dian for Construction Air Quality

EVENT		ACTION							
EVENI	ET	IEC	ER	CONTRACTOR					
ACTION LEVEL									
Exceedance for one sample	Identify source, investigate the causes of exceedance and propose remedial measures;     Inform IEC and ER;     Repeat measurement to confirm finding;     Increase monitoring frequency to daily.  (The above actions should be taken within 2 working days after the exceedance is identified)	Check monitoring data submitted by ET;     Check Contractor's working method.  (The above actions should be taken within 2 working days after the exceedance is identified)	Notify Contractor. (The above actions should be taken within 2 working days after the exceedance is identified)	Rectify any unacceptable practice;     Amend working methods if appropriate     (The above actions should be taken within 2     working days after the exceedance is     identified)					
2. Exceedance for two or more consecutive samples	1. Identify source; 2. Inform IEC and ER; 3. Advise the ER on the effectiveness of the proposed remedial measures; 4. Repeat measurements to confirm findings; 5. Increase monitoring frequency to daily; 6. Discuss with IEC and Contractor on remedial actions required; 7. If exceedance continues, arrange meeting with IEC and ER; 8. If exceedance stops, cease additional monitoring. (The above actions should be taken within 2 working days after the exceedance is identified)	Check monitoring data submitted by ET;     Check Contractor's working method;     Discuss with ET and Contractor on possible remedial measures;     Advise the ET on the effectiveness of the proposed remedial measures;     Supervise Implementation of remedial measures.  (The above actions should be taken within 2 working days after the exceedance is identified)	Confirm receipt of notification of failure in writing;     Notify Contractor;     Ensure remedial measures properly implemented.  (The above actions should be taken within 2 working days after the exceedance is identified)	Submit proposals for remedial to ER within 3 working days of notification;     Implement the agreed proposals;     Amend proposal if appropriate. (The above actions should be taken within 2 working days after the exceedance is identified)					
LIMIT LEVEL									
Exceedance for one sample	Identify source, investigate the causes of exceedance and propose remedial measures;     Inform ER, Contractor and EPD;     Repeat measurement to confirm finding;     Increase monitoring frequency to daily;     Assess effectiveness of Contractor's remedial actions and keep IEC, EPD and ER informed of the results.  (The above actions should be taken within 2 working days after the exceedance is identified)	Check monitoring data submitted by ET;     Check Contractor's working method;     Discuss with ET and Contractor on possible remedial measures;     Advise the ER on the effectiveness of the proposed remedial measures;     Supervise implementation of remedial measures.  (The above actions should be taken within 2 working days after the exceedance is identified)	Confirm receipt of notification of failure in writing;     Notify Contractor;     Ensure remedial measures properly implemented.  (The above actions should be taken within 2 working days after the exceedance is identified)	Take immediate action to avoid further exceedance;     Submit proposals for remedial actions IEC within 3 working days of notificatio IEC mithin 3 working days of notificatio Implement the agreed proposals;     Amend proposal if appropriate. (The above actions should be taken within 2 working days after the exceedance is identified)					
Exceedance for two or more consecutive samples	Notify IEC, ER, Contractor and EPD;     Identify source;     Repeat measurement to confirm findings;     Increase monitoring frequency to daily;     Carry out analysis of Contractor's working procedures to determine possible mitigation to be implemented;     Arrange meeting with IEC and ER to discuss the remedial actions to be taken;     Assess effectiveness of Contractor's remedial actions and keep IEC, EPD and ER informed of the results;     If exceedance stops, cease additional monitoring. (The above actions should be taken within 2 working days after the exceedance is identified)	Discuss amongst ER, ET, and Contractor on the potential remedial actions;     Review Contractor's remedial actions whenever necessary to assure their effectiveness and advise the ER accordingly;     Supervise the implementation of remedial measures.	Confirm receipt of notification of failure in writing;     Notify Contractor;     In consolidation with the IEC, agree with the Contractor on the remedial measures to be implemented;     Ensure remedial measures properly implemented;     If exceedance continues, consider what portion of the work is responsible and instruct the Contractor to stop that portion of work until the exceedance is abated. (The above actions should be taken within 2 working days after the exceedance is identified)	Take immediate action to avoid further exceedance;     Submit proposals for remedial actions IEC within 3 working days of notification Implement the agreed proposals;     Resubmit proposals if problem still not under control;     Stop the relevant portion of works as determined by the ER until the exceedance is abated. (The above actions should be taken within 2 workindays after the exceedance is identified)					

EVENT		ACTION		
	ET	IEC	ER	CONTRACTOR
Action level being exceeded by one sampling day	Repeat in-situ measurement to confirm findings; Identify source(s) of impact; Inform IEC and Contractor; Check monitoring data, all plant, equipment and Contractor's working methods; Discuss mitigation measures with IEC and Contractor; (The above actions should be taken within 1 working day after the exceedance is identified) Repeat measurement on next day of exceedance.	Discuss with ET and Contractor on the mitigation measures; Review proposals on mitigation measures submitted by Contractor and advise the ER accordingly; Assess the effectiveness of the implemented mitigation measures. (The above actions should be taken within 1 working day after the exceedance is identified)	Discuss with IEC on the proposed mitigation measures; Make agreement on the mitigation measures to be implemented. (The above actions should be taken within 1 working day after the exceedance is identified)	Inform the ER and confirm notification of the non-compliance in writing; Rectify unacceptable practice; Check all plant and equipment; Consider changes of working methods; Discuss with ET and IEC and propose mitigation measures to IEC and ER; Implement the agreemitigation measures. (The above actions should be taken within 1 working day after the exceedance is identified)
Action level being exceeded by more than one consecutive sampling days	Identify source(s) of impact; Inform IEC and Contractor; Check monitoring data, all plant, equipment and Contractor's working methods; Discuss mitigation measures with IEC and Contractor; Ensure mitigation measures are implemented; Prepare to increase the monitoring frequency to daily; (The above actions should be taken within 1 working day after the exceedance is identified) Repeat measurement on next working day of exceedance.	Discuss with ET and Contractor on the mitigation measures; Review proposals on mitigation measures submitted by Contractor and advise the ER accordingly; Assess the effectiveness of the implemented mitigation measures. (The above actions should be taken within 1 working day after the exceedance is identified)	Discuss with IEC on the proposed mitigation measures; Make agreement on the mitigation measures to be implemented; Assess the effectiveness of the implemented mitigation measures. (The above actions should be taken within 1 working day after the exceedance is identified)	Inform the Engineer and confirm notification of the non-compliance in writing; Rectify unacceptable practice; Check all plant and equipment; Consider changes of working methods; Discuss with ET and IEC and propose mitigation measures to IEC and ER within 3 working days; Implement the agreed mitigation measures. (The above actions should be taken within 1 working day after the exceedance is identified)

EVENT		ACTION		
	ET	IEC	ER	CONTRACTOR
Limit level being exceeded by one sampling day	Repeat in-situ measurement to confirm findings; Identify source(s) of impact; Inform IEC, contractor and EPD; Check monitoring data, all plant, equipment and Contractor's working methods; Discuss mitigation measures with IEC, ER and Contractor; Ensure mitigation measures are implemented; Increase the monitoring frequency to daily until no exceedance of Limit level. (The above actions should be taken within 1 working day after the exceedance is identified)	Discuss with ET and Contractor on the mitigation measures; Review proposals on mitigation measures submitted by Contractor and advise the ER accordingly; Assess the effectiveness of the implemented mitigation measures. (The above actions should be taken within 1 working day after the exceedance is identified)	Discuss with IEC, ET and Contractor on the proposed mitigation measures; Request Contractor to critically review the working methods; Make agreement on the mitigation measures to be implemented; Assess the effectiveness of the implemented mitigation measures. (The above actions should be taken within 1 working day after the exceedance is identified)	Inform the Engineer and confirm notification of the non-compliance in writing; Rectify unacceptable practice; Check all plant and equipment; Consider changes of working methods; Discuss with ET, IEC and ER and propose mitigation measures to IEC and ER within 3 working days Implement the agreed mitigation measures. (The above actions should be taken within 1 working day after the exceedance is identified)
Limit level being exceeded by more than one consecutive sampling days	Identify source(s) of impact; Inform IEC, contractor and EPD; Check monitoring data, all plant, equipment and Contractor's working methods; Discuss mitigation measures with IEC, ER and Contractor; Ensure mitigation measures are implemented; Increase the monitoring frequency to daily until no exceedance of Limit level for two consecutive days. (The above actions should be taken within 1 working day after the exceedance is identified)	Discuss with ET and Contractor on the mitigation measures; Review proposals on mitigation measures submitted by Contractor and advise the ER accordingly; Assess the effectiveness of the implemented mitigation measures. (The above actions should be taken within 1 working day after the exceedance is identified)	Discuss with IEC, ET and Contractor on the proposed mitigation measures; Request Contractor to critically review the working methods; Make agreement on the mitigation measures to be implemented; Assess the effectiveness of the implemented mitigation measures; Consider and instruct, if necessary, the Contractor to slow down or to stop all or part of the marine work until no exceedance of Limit level. (The above actions should be taken within 1 working day after the exceedance is identified)	Inform the ER and confirm notification of the non-compliance in writing; Rectify unacceptable practice; Check all plant and equipment; Consider changes of working methods; Discuss with ET, IEC and ER and propose mitigation measures to IEC and ER within 3working days Implement the agreed mitigation measures; As directed by the Engineer, to slow down or to stop all or part of the marine work or construction activities. (The above actions should be taken within 1 working day after the exceedance is identified)



### **Event and Action Plan for Odour Patrol**

Event		ACTION									
	Person-in-charge of Odour Monitoring	Implementation Agent Identified by CEDD									
Action Level											
Exceedance of Action Level	Identify source/reason of exceedance;     Repeat odour patrol to confirm finding.	<ol> <li>Carry out investigation to identify the source/reason of exceedance;</li> <li>Rectify any unacceptable practice</li> <li>Implement more mitigation measures if necessary;</li> <li>Inform EPD or MD if exceedance is considered to be caused by expedient connections or floating debris.</li> </ol>									
Limit Level											
Exceedance of Limit Level	1. Identify source / reason of exceedance; 2. Repeat odour patrol to confirm findings; 3. Increase odour patrol frequency; 4. If exceedance stops, cease additional odour patrol.	<ol> <li>Carry out investigation to identify the source/reason of exceedance. Investigation shall be completed within 2 weeks;</li> <li>Rectify any unacceptable practice;</li> <li>Formulate remedial actions;</li> <li>Ensure remedial actions properly implemented;</li> <li>If exceedance continues, consider what more/enhanced mitigation measures shall be implemented;</li> <li>Inform EPD or MD if exceedance is considered to be caused by expedient connections or floating debris.</li> </ol>									

## Appendix 6.2

Summary for Notification of Exceedance



Ref. No.	Date	Time	Location	Construction Noise Level	Unit	Action Level	Limit Level	Follow-up action	
X_10N160	2-Apr-14	10:30	M6 - HK Baptist Church Henrietta Secondary School	73	Leq(30-min)	when one documented complaint was received.	70	Remarks / Other Obs:	Traffic nearby was observed during monitoring and was considered as the major noise contribution.  Repeat measurement to confirm result and reviewed the trend of noise measurement. Analysis of contractor's working procedure.  Welding removal and bracket installtionworks at dolphin cap for Contract HY/2009/19 were conducted around the concerned location during the measurement. It was observed that traffic noise was a major noise source during monitoring. It is concluded that the exceedance was not due to project but to traffic noise nearby.



Ref. No.	Date	Time	Location	Construction Noise Level	Unit	Action Level	Limit Level	Follow-up action	
X_10N161	8-Apr-14	9:50	M6 - HK Baptist Church Henrietta Secondary School	74	Leq(30-min)	when one documented complaint was received.	65	Remarks / Other Obs:	Traffic nearby was observed during monitoring and was considered as the major noise contribution.  Repeat measurement to confirm result and reviewed the trend of noise measurement. Analysis of contractor's working procedure.  Bracket installtion works and dolphin works installation at dolphin cap for Contract HY/2009/19 were conducted around the concerned location during the measurement. It was observed that traffic noise was a major noise source during monitoring. It is concluded that the exceedance was not due to project but to traffic noise nearby.



Ref. No.	Date	Time	Location	Construction Noise Level	Unit	Action Level	Limit Level	Follow-up action	
X_10N162	15-Apr-14	9:10	M6 - HK Baptist Church Henrietta Secondary School	72	Leq(30-min)	when one documented complaint was received.	70	Possible reason:	Traffic nearby was observed during monitoring and was considered as the major noise contribution.
									Repeat measurement to confirm result and reviewed the trend of noise measurement. Analysis of contractor's working procedure.
								Remarks / Other Obs:	Bracket installtion works sealing works for dolphin cap; concreting works for crosshead for Contract HY/2009/19 were conducted around the concerned location during the measurement. It was observed that traffic noise was a major noise source during monitoring. It is concluded that the exceedance was not due to project but to traffic noise nearby.

Ref no.	Date	Tidal	Location	Parameters (Unit)	Measured	Action Leve	Limit Level	Follow-up action	
X_W562	28-Mar-13	Mid-Flood	WSD19	DO(mg/L)	5.81	3.17	2.63	Possible reason:	Natural variation or changes of water quality in the vicinity of the water quality monitoring station.
				Turbidity	10.10	10.01	_	Action taken / to be taken:	Immediate repeated in-situ measurements had conducted to confirm the exceedances. Checking with contractor's works. Checking with contractor's inspection record
				SS	7.50	16.26	19.74	Remarks / Other Obs:	Filling works with installed silt curtain was conducted by Contractor HK/2012/08 during monitoring. Mitigation meaures including framed silt curtain was confirmed in place. Silt screen was confirmed in order, the exceedances was considered not project related.
X_W563	28-Mar-13	Mid-Ebb	WSD19	DO(mg/L)	5.75	3.17	2.63	Possible reason:	Natural variation or changes of water quality in the vicinity of the water quality monitoring station.
				Turbidity	13.71	10.01	_	Action taken / to be taken:	Immediate repeated in-situ measurements had conducted to confirm the exceedances. Checking with contractor's works. Checking with contractor's inspection record.
				SS	7.00	16.26	19.74	Remarks / Other Obs:	Filling works with installed silt curtain was conducted by Contractor HK/2012/08 during monitoring. Mitigation meaures including framed silt curtain was confirmed in place. Silt screen was confirmed in order, the exceedances was considered not project related.
X_W564	2-Apr-13	Mid-Ebb	WSD19	DO(mg/L)	6.24	3.17	2.63	Possible reason:	Natural variation or changes of water quality in the vicinity of the water quality monitoring station.
				Turbidity	12.07	10.01	_	Action taken / to be taken:	Immediate repeated in-situ measurements had conducted to confirm the exceedances. Checking with contractor's works. Checking with contractor's inspection record.
				SS	6.50	16.26	19.74	Remarks / Other Obs:	Filling works with installed silt curtain was conducted by Contractor HK/2012/08 during monitoring. Mitigation meaures including framed silt curtain was confirmed in place. Silt screen was confirmed in order, the exceedances was considered not project related.

Ref no.	Date	Tidal	Location	Depth	Parameters (Unit)	Measured	Action Leve L	imit Level	Follow-up action	
X_10D407	4-Apr-13	Mid-Flood	Ex-WPCWA SW	Middle	DO(mg/l)	2.41	3.19		Possible reason:	Possible in relation to the accumulation of organic particles discharged from culvert near monitoring station
									Action taken / to be taken:	Repeated the measurement to confirm the result. No odour nuisance was noted during the DO monitoring. Checked with Contract works.
									Remarks / Other Obs:	In view that there was no marine activities at ex-WPCWA, it was considered not related to Project works.
X_10D408	4-Apr-13	Mid-Flood	Ex-WPCWA SE	Middle	DO(mg/l)	2.35	3.55	3.00	Possible reason:	Possible in relation to the accumulation of organic particles discharged from culvert near monitoring station
									Action taken / to be taken:	Repeated the measurement to confirm the result. No odour nuisance was noted during the DO monitoring. Checked with Contract works.
									Remarks / Other Obs:	In view that there was no marine activities at ex-WPCWA, it was considered not related to Project works.
X_10D409	7-Apr-13	Mid-Flood	Ex-WPCWA SW	Middle	DO(mg/l)	2.64	3.19	3.10	Possible reason:	Possible in relation to the accumulation of organic particles discharged from culvert near monitoring station
									Action taken / to be taken:	Repeated the measurement to confirm the result. No odour nuisance was noted during the DO monitoring. Checked with Contract works.
									Remarks / Other Obs:	In view that there was no marine activities at ex-WPCWA, it was considered not related to Project works.
X_10D410	7-Apr-13	Mid-Flood	Ex-WPCWA SE	Middle	DO(mg/l)	2.01	3.55	3.00	Possible reason:	Possible in relation to the accumulation of organic particles discharged from culvert near monitoring station
									Action taken / to be taken:	Repeated the measurement to confirm the result. No odour nuisance was noted during the DO monitoring. Checked with Contract works.
									Remarks / Other Obs:	In view that there was no marine activities at ex-WPCWA, it was considered not related to Project works.
X_10D411	9-Apr-13	Mid-Ebb	Ex-WPCWA SW	Middle	DO(mg/l)	1.79	3.19	3.10	Possible reason:	Possible in relation to the accumulation of organic particles discharged from culvert near monitoring station
									Action taken / to be taken:	Repeated the measurement to confirm the result. No odour nuisance was noted during the DO monitoring. Checked with Contract works.
									Remarks / Other Obs:	In view that there was no marine activities at ex-WPCWA and DO level restored to normal level on 14 April 2014, it was considered not related to Project works.
X_10D412	9-Apr-13	Mid-Ebb	Ex-WPCWA SE	Middle	DO(mg/l)	1.85	3.55	3.00	Possible reason:	Possible in relation to the accumulation of organic particles discharged from culvert near monitoring station
									Action taken / to be taken:	Repeated the measurement to confirm the result. No odour nuisance was noted during the DO monitoring. Checked with Contract works.
									Remarks / Other Obs:	In view that there was no marine activities at ex-WPCWA and DO level restored to normal level on 14 April 2014, it was considered not related to Project works.

Ref no.	Date	Tidal	Location	Depth	Parameters (Unit)	Measured	Action Leve	Limit Lev	/el F	Follow-up action	
X_10D413	11-Apr-13	Mid-Ebb	Ex-WPCWA SW	Middle	DO(mg/l)	1.05	3.19	3.1	10 F	Possible reason:	Possible in relation to the accumulation of organic particles discharged from culvert near monitoring station
										Action taken / to be taken:	Repeated the measurement to confirm the result. No odour nuisance was noted during the DO monitoring. Checked with Contract works.
									F	Remarks / Other Obs:	In view that there was no marine activities at ex-WPCWA and DO level restored to normal level on 14 April 2014, it was considered not related to Project works.
X_10D414	11-Apr-13	Mid-Ebb	Ex-WPCWA SE	Middle	DO(mg/l)	1.06	3.55	3.0	00 F	Possible reason:	Possible in relation to the accumulation of organic particles discharged from culvert near monitoring station
										Action taken / to be taken:	Repeated the measurement to confirm the result. No odour nuisance was noted during the DO monitoring. Checked with Contract works.
									F	Remarks / Other Obs:	In view that there was no marine activities at ex-WPCWA and DO level restored to normal level on 14 April 2014, it was considered not related to Project works.
X_10D415	18-Apr-13	Mid-Flood	Ex-WPCWA SW	Middle	DO(mg/l)	1.27	3.19	3.1	10 F	Possible reason:	Possible in relation to the accumulation of organic particles discharged from culvert near monitoring station
										Action taken / to be taken:	Repeated the measurement to confirm the result. No odour nuisance was noted during the DO monitoring. Checked with Contract works.
									F	Remarks / Other Obs:	In view that there was no marine activities at ex-WPCWA and DO level restored to normal level on 22 April 2014, it was considered not related to Project works.
X_10D416	18-Apr-13	Mid-Flood	Ex-WPCWA SE	Middle	DO(mg/l)	1.12	3.55	3.0	00 F	Possible reason:	Possible in relation to the accumulation of organic particles discharged from culvert near monitoring station
										Action taken / to be taken:	Repeated the measurement to confirm the result. No odour nuisance was noted during the DO monitoring. Checked with Contract works.
									F	Remarks / Other Obs:	In view that there was no marine activities at ex-WPCWA and DO level restored to normal level on 22 April 2014, it was considered not related to Project works.
X_10D417	18-Apr-13	Mid-Ebb	Ex-WPCWA SW	Middle	DO(mg/l)	1.51	3.19	3.1	10 F	Possible reason:	Possible in relation to the accumulation of organic particles discharged from culvert near monitoring station
										Action taken / to be taken:	Repeated the measurement to confirm the result. No odour nuisance was noted during the DO monitoring. Checked with Contract works.
									F	Remarks / Other Obs:	In view that there was no marine activities at ex-WPCWA and DO level restored to normal level on 22 April 2014, it was considered not related to Project works.

Ref no.	Date	Tidal	Location	Depth	Parameters (Unit)	Measured	Action Leve	Limit Level	Follow-up action	
X_10D418	18-Apr-13	Mid-Ebb	Ex-WPCWA SE	Middle	DO(mg/l)	1.44	3.55		Possible reason:	Possible in relation to the accumulation of organic particles discharged from culvert near monitoring station
									Action taken / to be taken:	Repeated the measurement to confirm the result. No odour nuisance was noted during the DO monitoring. Checked with Contract works.
									Remarks / Other Obs:	In view that there was no marine activities at ex-WPCWA and DO level restored to normal level on 22 April 2014, it was considered not related to Project works.
X_10D419	24-Apr-13	Mid-Ebb	Ex-WPCWA SW	Middle	DO(mg/l)	1.77	3.19	3.10	Possible reason:	Possible in relation to the accumulation of organic particles discharged from culvert near monitoring station
									Action taken / to be taken:	Repeated the measurement to confirm the result. No odour nuisance was noted during the DO monitoring. Checked with Contract works.
									Remarks / Other Obs:	In view that there was no marine activities at ex-WPCWA and DO level restored to normal level on 26 April 2014, it was considered not related to Project works.
X_10D420	24-Apr-13	Mid-Ebb	Ex-WPCWA SE	Middle	DO(mg/l)	2.05	3.55	3.00	Possible reason:	Possible in relation to the accumulation of organic particles discharged from culvert near monitoring station
									Action taken / to be taken:	Repeated the measurement to confirm the result. No odour nuisance was noted during the DO monitoring. Checked with Contract works.
									Remarks / Other Obs:	In view that there was no marine activities at ex-WPCWA and DO level restored to normal level on 26 April 2014, it was considered not related to Project works.

Appendix 9.1

Complaint Log

# Environmental Complaints Log

Complaint Log No.	Date of Complaint	Received From and Received By	Location of Complainant	Nature of Complaint	utcome	s	Status	
100321a	21/3/2010	ICC Case no. 1-224618029, Ms. Tsang	Location near Tin Hau	Complaint regarding the loud noise and dark smoke in the course of dredging works on 21 March 2010 (Sunday).	A valid Construction Noise Permit was granted from EPD since 18 <sup>th</sup> dredging works which carry out at Reclamation.	Feb. 2010 for the	Closed	
					Officer from Marine Department, Pol attended the scene for inspection and			
					The Contractor (CHEC-CRBC JV) s conditions in CNP and take all mi order to minimize the potential im sensitive receivers. A formal letter CHEC-CRBC JV and to explain the construction activities.	tigation measures in pacts to surrounding was issued out by		
					No limit level exceedance was rec measurement during day time and measurement on 23 March 2010. Ac noise monitoring at Causeway Bay Garden was conducted on 5 April 2 No limit level exceedance was record	evening time noise Iditional restrict hours Community and City 010 (Public Holiday).		
						No further complaints were received reporting month. The complaint is cor		
100321b	21/3/2010	Unknown	breakwater of the	regarding loud noises emanated from dredging activities on 21/3/2010 (Sunday) until 2220 hours and between 1920-1946 hours in the evening of 22 March	A valid Construction Noise Permit r was granted from EPD since 18 <sup>th</sup> dredging works at area for North Poir general holidays including Sunday hours and any day not being a gen 1900-2300hours. It is complied with the	Feb. 2010 for the nt Reclamation during between 0700-2300 eral holiday between	Closed	
				2010(Monday).	Officer from Marine Department, Pol attended the scene for inspection and			
					No limit level exceedance was rec measurement during day time and measurement on 23 March 2010. Ac noise monitoring at Causeway Bay Garden was conducted on 5 April 2 No limit level exceedance was record	evening time noise Iditional restrict hours Community and City 010 (Public Holiday).		
					No further complaints were receive month. The complaint is considered complaint is considered complaint.			



Complaint Log No.	Date of Complaint	Received From and Received By	Location of Complainant	Nature of Complaint	Out	come	Status															
100504	4/5/2010	Public complainant received by ICC (ICC case: 1-	Watson Road	Complaint on the noise nuisance due to the large scale of dredging machine (face to Island East Corridor) in particular the	,	Contractor for HY/2009/11 was granted valid Construction Noise Permit no. GW-RS0119-10 for their dredging works. Contractor has implemented mitigation measures to reduce the working hour not later than 2230.	Closed															
		233384048)		hours 1900 to 0800 and request to reduce the noise level.	2)	According to RSS 's record, no more daytime and night time dredging since the departure of the split hopper barge from the workplace on 29 April 2010 at 1900 hrs to 5 May 2010.																
					3)	No further complaints were received in the reporting month. The complaint is considered closed.																
100731	31/7/2010	Mr. Lee received by ICC (CC Case:		Complaint on the noise nuisance due to the dredging works.	'	Contractor for HY/2009/11 was granted valid Construction Noise Permit no. GW-RS0371-10 for their dredging works.	Closed															
		1-250702681)		Three construction plants were operated concurrently.	2)	There was only 1 grab dredger operated by Contractor within NPR project site area for dredging works.																
					3)	No noise exceedance was recorded at noise monitoring station at Victoria Centre on 27 July and 3 August 2010 during daytime and evening time period.																
																				4)	It is considered as invalid from the EP and CNP point of view. $ \\$	
100812	12/8/2010	Mr. Wong, Harbour Heights (Management) Ltd.	Harbour Heights	Management office received their resident complained on the noise nuisance from the dredging works at the marine		Contractor for HY/2009/11 was granted valid Construction Noise Permit no. GW-RS0371-10 for their dredging works. Contractor has implemented mitigation measures to reduce the working hour not later than 2230.	Closed															
				works area adjacent to the Harbour Height during the period from 0700 to 2200.		No noise exceedance was recorded at noise monitoring station at Victoria Centre on 10 and 17 August 2010 during daytime and evening time period.																
					3)	It is considered as invalid complaint. No further complaints were received in the reporting month. The complaint is considered closed.																



Complaint Log No.	Date of Complaint	Received From and Received By	Location of Complainant	Nature of Complaint	Out	come	Status
101108	8/11/2010	Mr. Nip received by ICC (CC Case)	Sai Wan Ho	Visual concern around the seaside silt screen outside the WSD freshwater intake pump at Sai Wan Ho (Monitoring station ref no WSD15)	1)	Contractor for HY/2009/11has been regular checked of condition and removal of trapped rubbish before the dismantling of the floating silt screen to be replaced by wall mount silt screen.	Closed
				data non non non	2)	Follow-up action had been immediately carried out to check and clear the floating refuse around the seaside silt screen after receipt of the complaint.	
					3)	Removal of seaside silt screen outside the WSD freshwater intake (WSD15) by contractor HY/2009/11 was checked and confirmed dated 9 November 2010. Silt screen has been deployed into the existing steel frame at WSD15 for the protection of WSD salt water intake.	
101110	10/11/2010	Mr. Wong, Harbour Heights (Management) Ltd.	Harbour Heights	Management office received their resident complained on the noise nuisance from the power mechanical equipment during the 0700 to 2200hrs		Contractor for HY/2009/11 was granted valid Construction Noise Permit no. GW-RS0870-10 for their dredging works during evening time. Contractor has implemented mitigation measures to reduce the working hour not later than 2230.	Closed
					2)	No noise exceedance was recorded at noise monitoring station at Victoria Centre on 4 and 10 November 2010 during daytime and evening time period.	
					3)	It is considered as invalid complaint. No further complaints were received in the reporting month. The complaint is considered closed.	
101203	3/12/2010, 01:45a.m.	The resident of Block 11, City Garden by ICC referral from Marine	North Point	Bad odour was generated from the dredging plant off North Point	1)	The first investigation was carried out by Marine Department patrol in the morning on 3 Dec 2010 at around 10:00 and revealed that a few working barges were anchoring in the vicinity without carrying out dredging work.	Closed
		Department			2)	A further specific investigation inspection on contractor's backhoe barge in the vicinity of City Garden was jointly conducted with Engineer Representatives (AECOM/RSS), and ET on 8 Dec 2010 at 11:30. No bad odour was noted during the investigation.	
					3)	Routine dredging operation of the backhoe barge was performed during the jointed investigation inspection and it was revealed that no bad odour was attributed by the dredged materials inspected.	
101206	6/12/2010	Ms Lui, the resident of 27/F, Block 10, City		Two barges were generating noise at 22:00 on 6 December 2010 in which the noise from	1)	ET confirmed the following information with resident site staff on the complaint:  • It was referred to the filling operation at North Point	Closed



Complaint Log No.	Date of Complaint	Received From and Received By	Location of Complainant	Nature of Complaint	Outcome	Status
	•	Garden by ICC (ICC case: 1- 266039336)		filling operation was louder than the traffic noise & visual impact was generated due to the spotlight pointing directly to the complainant flat, suspected the filling operation was part of Wanchai Development Phase II;  Complainant also raised the same complaint to District Councillor, Mr. Hui on 7 Dec 2010 regarding the night-time noise and suspected earlier start of work at 06:30. Complaint also requested for limiting the plant operating hours from 09:00-21:00.	Reclamation of Central Wan Chai Bypass site area instead of part of Wanchai Development Phase II;  • Two derrick barges were in operation at the time of complaint for placing 400 rockfill onto the excavation trench and for levelling the formation level to receive the pre-cast caisson seawall;  • Flood light on the control mast of derrick barge have no lighting shields for the prevention of glare of flood lights;  • No starting work on 7 Dec 2010 at 0630hours.  2) PME used in restricted hours were checked and confirmed compliant with valid CNP no. GW-RS0870-10. The noise level recorded on 6 Dec 2010 was complied with the noise criteria during restricted hour;  3) It was found that the occasional noise nuisance might be caused by the hitting or scratching onto the rock surface during loading down the grab onto the Grade 400 rockfill;  4) The absence of the lighting shields at flood light results in visual glare to the complainant at night-time.  5) Contractor was advised to minimize the finishing time of placing Grade 400 rockfill at 2100hrs and switch off all unnecessary flood lights apart from the light for the safety and security purpose;  6) No further complaint was received after implementation of proposed measures	
110415	15/04/2011	The resident, Mr Law at Victoria Centre by ICC (ICC#1- 281451236)	North Point	A dust generation and a concern of mosquitoes breeding complaint in which suspected the filling operation was part of North Point Reclamation.	<ol> <li>The concerned stockpile was a working stockpile under Contract HY/209/15 and was covered at night time after work.</li> <li>Water spraying on the haul road and potential dust generating material at least 4 times a day was conducted by contractor that complies with the requirement.</li> <li>It is considered invalid but preventive actions can be taken because the stockpile is relatively large and easily visible by complainant.</li> <li>It was recommended that increasing the frequency of water spraying shall be conducted to all potential dust generating materials and activities. Besides, Contractor should consider to cover the idle part of the stockpile</li> <li>The concern of mosquitoes breeding is out the scope of EM&amp;A, the follow-up action is not reported in this monthly EM&amp;A report.</li> </ol>	Closed



Complaint Log No.	Date of Complaint	Received From and Received By	Location of Complainant	Nature of Complaint	Outcome	Status
110419	19/04/2011	Ms Chiu at Victoria Centre at Victoria Centre by ICC (ICC# 1- 272874759)	North Point	The episode of night noise on 19/4/11 and 20/4/11 at 2:50 am and the noise lasted for 30 minutes per night.	According to the RSS's record, there was no construction works undertaken under the EP-356/2009 during the concern time period.     There was no abnormal real-time noise monitoring data recorded in RTN1 - FEHD Hong Kong Transport Section Whitefield Depot which is next to the Victoria Centre.     It is considered as invalid complaint under this Project.	Closed
110617	9/06/2011	Mr. Law from Victoria Centre Management Office	North Point	An odour nuisance suspected generating from the discharge point – Channel T at Watson Road in part of the site area was related to CWB under Contract no. HY/2009/11	The complaint was received by ET on 13 Jun 2011. During the weekly site inspection on 7 and 17 June 2011, there was no any odour impact detected in the site area.  2) According to the site record, there was muddy water discharged from the unknown source at upstream of Channel T during heavy rainstorm. No any site surface runoff to the Channel T and out of site boundary was observed in the inspection.	Closed
					3) In order to prevent muddy water washing out to the water body under heavy rainstorm, a silt curtain was installed at the outfall of the channel by Contractor. ET confirmed with the Resident Site Staff that a silt curtain was installed at the outfall of the channel to prevent muddy water washing out to the water body under heavy rainstorm. Besides, regular cleaning of refuse in the channel has been conducted by Contractor.	
					A further site investigation on 28 June 2011 revealed that no odour nuisance was detected at the upstream of the Channel T and no source of odour nuisance was identified at site. As such, it was concluded that the source of odour nuisance was not related to the Project works.	
					5) Although no source of odour nuisance was identified at site, the muddy water and dirt from the unknown source at upstream of Channel T may cause a potential smell during low tide and low water flow. Contractor was reminded to remove the silt curtain at the channel on non-rainy day so as to avoid the accumulation of the sediment and dirt in the water channel.	



Complaint Log No.	Date of Complaint	Received From and Received By	Location of Complainant	Nature of Complaint	Out	come	Status
110709	09/07/2011	Mr. Au from City Garden Management Office	North Point	A complaint letter to Contractor HY/2009/11 was raised by Cayley Property Management Limit on 9 July 2011 regarding a series of pump breakdown events at seawater intake of City Garden on 4, 6, 7 and 8 July 2011. A lot of rubbish such as plastic bags, nylon bags, nylonwire mesh was observed sucking from the seawater intake at the seawater front of Block 7 of City Garden affecting the operation of seawater pump plant.	2)	Contractor conducted formation works for installation of caisson seawall at C27, C28, C29 and C30 on 4, 6, 7 and 8 July 2011 and no dredging work was conducted during this time period  Water mitigation measures of an 80m long silt curtain at the site boundary in front of City Garden Relocation of silt curtain and silt curtain at the outfall of the channel were provided and maintained to accommodate the site works. All vessels are equipped with rubbish collection facilities and disposed the rubbish regularly. Also, daily cleaning actions had been taken by contractor to minimize floating refuse within the site boundary.  Moreover, it has been reported several times that discharged from outfall pipeline outside the site boundary near the intake of the pump maybe considered as another source of rubbish generation.	Closed
					4)	Referring to the record provided by Cayley Property Management Limit, the trapped rubbish was unlikely generated from the construction works. It was considered that complaint is invalid and not related to project.	
110710	09/07/2011	Complainant by ICC (ICC no. 1-301520309	North Point	It was received at 00:56 on 10 July 2011. There was complained a derrick barge unloading rockfill material off the shore facing the Harbour Grant HK Hotel causing noise nuisance.	',	ET confirmed with the Resident Site Staff that the complaint was referred to Contract HY/2009/15 for the loading and unloading of fill material at two barges operation in the sea at around 300m adjacent to Island Eastern Corridor (Oil Street Chainage) where is outside the Site of HY/2009/15 in the period of around 19:45 on 9 July to 1:00 on 10 July 2011.	Closed
					2)	The material loading and unloading operation processed in restricted hours was checked without a valid CNP. It was found that the operation was due to an unexpected water leakage of the hopper barge and considered an incident.	
					3)	According to the incident report provided from RSS on 20 July 2011, around 7:30 pm the barge S22 was inclined slightly and slightly water leakage might occur. Due to marine safety concern, the hopper barge would open the hopper to release the contained materials in order to reduce the weight and stabilize the barge. In consider of slight water leakage, the operator decided to use the nearby Derrick Barge ST32 to help for unload the general fill materials first and the unloading operation was started at around 7:45pm, and end at around 1:00 am. Contractor was reminder to provide frequent check of vessel condition	



Complaint Log No.	Date of Complaint	Received From and Received By	Location of Complainant	Nature of Complaint	Out	tcome	Status
						so as to prevent recurrent by barge defect	
110723a	23/07/2011	Ms. Law at Victoria Centre by ICC no. 1- 303887687	North Point	She concerned that Highways Department published a notice in their Management Office about construction works will be conducted from 0700 hours to 2300 hours during July to December 2011 including Saturday, Sunday and public holiday.	1) 2) 3)	It was referred by AECOM to ET on 28 July 2011  RSS confirmed that the notice was prepared by Victoria Centre's Management office to their resident and the advice was only given on the extension construction works (for Contract HY/2009/15) to 7am-9pm from Monday to Saturday except Public Holidays and Sundays.  As a mitigation measure to minimize the noise nuisance in the vicinity of the residents, rock breaking activities will be started at 8am and is expected to be completed by mid-August 2011.  No noise exceedance was recorded at construction noise monitoring station at Victoria Centre on 19 and 25 July 2011 during daytime while breaking and excavation works were undertaken during monitoring.	Closed
					5)	In conclusion, it was related to the construction works under Contract HY/2009/15 and mitigation measure was provided. The complainant was satisfied with the arrangement and no further complaint was received after proposed measures.	
110723b	23/07/2011	Ms. Yau at Block 2, Victoria Centre by ICC no. 1- 304013959	North Point	Reclamation work was conducted at Causeway Bay Typhoon Shelter at 7am on 23 July 2011. She complained that the works shall be started later to minimize the noise nuisance	1) 2)	It was referred by AECOM to ET on 8 August 2011 With reference to the construction noise monitoring at Vitoria Centre, no exceedance was recorded on 19 and 25 July 2011 during daytime while breaking and excavation works were undertaken during monitoring	
				to the vicinity of the residents in early morning	3)	As a mitigation measure to minimize the noise nuisance in the vicinity of the residents, rock breaking activities will be started at 8am and is expected to be completed by mid-August 2011.	Closed
					4)	In conclusion, it was related to the construction works under Contract HY/2009/15 and mitigation measure was provided. The complainant was satisfied with the arrangement and no further complaint was received after proposed measures.	
110727a	27/07/2011	Mr. Law from Victoria Centre Management Office by ICC no. 1-304616162	North Point	It was complained by Mr. Law from Victoria Centre Management Office on 27 July 2011 regarding construction noise generated by the construction operations of	1) 2) 3)	It was referred by AECOM to ET on 28 July 2011  RSS confirmed to start the rock breaking activities for Contract HY/2009/15 at 8am as a mitigation measure to minimize the noise nuisance in the vicinity of the residents.  No noise exceedance was recorded at construction noise	Closed



Complaint Log No.	Date of Complaint	Received From and Received By	Location of Complainant	Nature of Complaint	Out	come	Status
				Central-Wanchai Bypass at noon rather than in morning at 7am.		monitoring station at Victoria Centre on 25 July and 4 August 2011 during daytime while breaking and excavation works were undertaken during monitoring.	
					4)	In conclusion, it was related to the construction works under Contract HY/2009/15 and mitigation measure was provided. No further complaint from complainant was received after proposed the mitigation measure.	
110727b	27/07/2011	Ms. Chiu by ICC	North Point	Noise nuisance from the excavation works for the		It was referred by AECOM to ET on 28 July 2011	
		no.1-304615409		Highways Department adjacent to the Victoria Centre was conducted from 7am	2)	With reference to the construction noise monitoring at Vitoria Centre, no exceedance was recorded on 25 July and 4 and 10 August 2011 during daytime while breaking and excavation works were undertaken during monitoring.	
					3)	As a mitigation measure to minimize the noise nuisance in the vicinity of the residents, rock breaking activities will be started at 8am.	
	08/08/2011				4)	However, complainant did not satisfy with the response on the noise nuisance from the rock-breaking during morning in front of Victoria Centre and then further complaint via 1823 on 7 August 2011.	Closed
					5)	Highways contacted the complainant on 15 August 2011 that the noisy rock breaking operation had been completed.	
					Rer	marks: There will be counted as two complaints in this complaint log.	
110810	10/08/2011	Mr. Yip by ICC	North Point	Muddy water was discharged	1)	It was referred by AECOM to ET on 17 August 2011.	Closed
		no. 1 – 306740207		from work site to the seafront near Oil Street during heavy rain. The environmental protection measures were not good enough and are needed to rectify.		Confirmed with RE, Muddy water was caused by a heap of earth being washed to the sea by heavy rain. The heap of earth was referred as a small stockpile placed close to the seafront in front of Oil Street within the site area under handover transition period from contract HY/2009/11 to contract HY/2009/19. The necessary mitigation measures to protect the small stockpile against rainfall were missing at the time of complaint.	
					3)	Due to the missing of mitigation measures to protect the small stockpile during handover transition period, loose material was washed into the harbour when heavy rain came. Muddy water was formed and dispersed in the sea that caused the water quality and visual concern to the public. The complaint was considered as valid.  Contractors were advised to relocate the loose materials	



Complaint Log No.	Date of Complaint	Received From and Received By	Location of Complainant	Nature of Complaint	Out	come	Status
						away from the coastline as far as practicable. Any loose material placed which needed to be placed near the coastline shall be properly compacted or covered as appropriate. To avoid any further environmental deficiency, Contractors shall ensure all necessary environmental mitigation measures will not be missing during site area handover.	
110826	26/08/2011	Grand Hyatt and a complainant by ICC	Wan Chai	Construction noise and vibration nuisance generated from the works at Convention Avenue and inside the HKCEC1 reclamation area.	1)	Confirmed with the Resident Site Staff that the construction works were referred to the Contractor HK/2009/01.  The Excavator mounted breaker at Convention Avenue and Drilling rig at HKCEC1 reclamation area were the	
					3)	dominant construction noise source during this period.  The drilling rig at HKCEC1 reclamation area and excavator mounted breaker at Convention Avenue were then temporary suspended after received the complaint.	
					4)	Investigation revealed that the erected noise barrier (4m cantilevered movable noise barrier for the drilling rig and 1m movable noise barrier for the excavator mounted breaker) were not located close to the plants to provide adequate noise screening.	Closed
					5)	Contractor was advised to avoid concurrent operation of construction plants at site. Further enhancement of movable noise barriers at HKCEC1 and providing noise enclosure for the excavator mounted breaker at Convention Avenue are needed.	
					6)	Further site investigation and checking on 31 August and 7 September 2011 revealed that the implemented noise mitigation measures were in proper and minimize the noise impact.	
110826A	26/08/2011	A complaint letter from Mr. Au of Cayley Property of City Garden	North Point	Harbor front adjacent to their cooling water intake suction which caused 3 times of system breakdown of the sea water pump on 9, 22 and 25 August 2011.	1)	It was referred by AECOM to ET on 29 August 2011. Confirmed with the Resident Site Staff that the  construction works were referred to the Contractors HY/2009/11 and HY/2009/19.  The pump is located on the site area of HY/2009/19  A temporary garbage defender was installed on 23 July 2011 by HY/2009/11 and the shape of the defender was adjusted on 8 August 2011 in order to excluse the outfall.  An ad hoc inspection of the effectiveness of garbage	Closed



Complaint Log No.	Date of Complaint	Received From and Received By	Location of Complainant	Nature of Complaint	Out	come	Status
		,				team), contractor of HY/200911 and HY/2009/19 and IECon 29 August 2011. Inspection report of it was submitted to RSS on 19 September 2011.	
						<ul> <li>Daily cleaning near the water intake was conducted twice a day by contractor HY/2009/19.</li> </ul>	
						<ul> <li>In response to City Garden request, the contractors have set up the temporary garbage defender in function and collect the floating refuses, but cannot eliminate all refuses, in particular the refuse coming from the seabed</li> </ul>	
					2)	According to the complaint letter from Cayley Property, the outcomes of the preventive measures were not complying wih their expectation.	
					3)	During on-site inspection, floating refuses observed occasionally outside the garbage defender. No conclusion could be made for the source of these floating refuses. On the other hand, some of the refuses were observed floating behind the garbage defender during investigation.	
					4)	All daily cleaning actions had been taken by contractor to minimize floating refuse inside the construction site.	
					5)	It was noted that the cooling water intake was accessible to the public. As such, fish breeding and fishing activities were observed even though a notice has already hoisted. Also, tripping of rubbish by the passers-by could result in a lot of rubbish accumulated around the intake point.	
					6)	Referring to the record provided by CPML, there were a lot of nylon/ plastic bags and nylon wire mesh that matched those rubbishes generated from the public activities.	
					7)	Contractors have fulfilled the requirement of site cleanness and no exceedance was recorded during Water Quality Monitoring. It is consider the cause of this complaint is not related to project and environmental issue in this project as well. No more complaint received after ad-hoc inspection	
111014	14/10/2011	The complainant, Ms. Tam complained via hotline 1823	Wan Chai	The polluted fumes and exhaust from the excavation by sub-contractor of CEDD on pedestrian way outside no.25 Harbour Road (in front of the Harbour Centre)	1)	RSS notified ET to carry out investigation on 17 October 2011.  ET confirmed with the Resident Site Staff that the location of the excavator was within site area of Contract no. HK/2009/02 undertaking the water cooling main reprovision works along the Harbour Road. The plants including the excavator have been checked before using	Closed



Complaint Log No.	Date of Complaint	Received From and Received By	Location of Complainant	Nature of Complaint	Outcome	Status
					at the site. However, the polluted fumes and exhausted from the excavator was caused due to insufficient maintenance of the plant after using at site.  3) After receiving the complaint, the excavator was then removal off-site for checking and maintenance works on 17 October 2011.  4) Contractor was reminded to enhance regular checking and maintenance to all plants at site.  5) RSS has replied to the complainant on the arrangement of the measures taken on 17 October 2011. Complainant was satisfied with the response and follow-up action taken by the Contractor.	
111104	04/11/2011	Mr. Liu from LCSD complained via Contractor Complaint Hotline	Wan Chai	Complain about a tree near the site of pipe installation works outside Wan Chai Swimming Pool at Harbour Road, the status is not healthy and roof ball of two trees inside the site near Renaissance Hong Kong Harbour View Hotel at Convention Avenue were half cut.	<ol> <li>ET confirmed with the Resident Site Staff that         <ul> <li>A tree near the site of pipe installation works outside Wan Chai Swimming Pool at Harbour Road is the Tree no. TA1122 under Contract no. HK/2009/02. Leaves of a branch of this tree were shrivelled.</li> <li>Two trees inside the site near Renaissance Hong Kong Harbour View Hotel at Convention Avenue are the tree nos. A160 and A161 under Contract no. HK/2009/01. Part of roof ball of these two trees was covered by the metal plate.</li> </ul> </li> <li>Independent Tree Specialists for these two inspected the trees. Contractor HK/2009/01 has taken the measure as recommend downgrading the soil level around the trunk base. Reinstating of the ground works will be conducted in mid-December 2011. For the tree no. TA1122 under Contract no. HK/2009/02, the brown leaves were removed and fenced the tree with orange net is provided to prevent damage of tree trunk by construction works. The distance between the tree and the edge of the trench is kept approximate 2m. Two Contractors were reminded to carry out regular watering to the trees within their site area.</li> </ol>	Waiting RSS respond
111106	06/11/2011	Police officer	Wan Chai	Construction noise generated from the site at about 6:30 a.m on 6 November 2011 and require to stop the machine operation	According to the information reported by Contractor, one BC cutter and hoist were operated for Diaphragm Wall construction of Shatin-Central Link to inspect bentonite pipes and ensure no damages and all the joints are tightened in good position. Then, the subcontractor for Diaphragm wall, SAMBO Korean foreman stopped the engine of the BC cutter immediately. The police officer recorded the details and HKID number of the foreman and then left. Due to the different language communication between the police officer and the Korean foreman, no	Keep in view for three months from the date of complaint recevied



Complaint Log No.	Date of Complaint	Received From and Received By	Location of Complainant	Nature of Complaint	Dutcome	Status
					CNP was checked by the police officer.  ET confirmed with the Resident Site Staff that was also raised out by RSS at about 7:0 same day. Besides, it was confirmed that the Construction Noise Permit for the conducted works in the period between 2300 and 0700.	00a.m on the ere is no valid
					Due to insufficient communication between C HK/2009/01 and their Korean Sub-contractor Sub-contractor had not notified to Contractor carrying out the inspection of the BC cutter, I bentonite pipes at about 6:00a.m to ensure n and all the pipe joints should be tightened an position.	, Korean before noists and no damages
					Contractor was advised to enhance the comp between Contractor and sub-contractor and p sufficient environmental training to all forema operators on restricted hour operation. Futhe Construction Noise Permit should be checked place for the construction works during restrict.	orovide in and ormore, d and in
					This complaint was considered in relation to conducted construction works during restricte without valid Construction Noise Permit. No reconstruction works were conducted during niperiod. The construction works will be conducted accordance with the time period stated in val complaint will be kept in view of any follow-up the relevant government activities.	ed hours more ght time cted in id CNP. This
120405	05/04/2012	N/A	North Point	A complaint regarding excessive noise from construction sites of CBTS was observed daily before 7:30am except on public holidays, and the noise source was mainly from piling works. The complainant requested that construction works should start after 8:30am to avoid nuisance to nearby residents and a speedy follow-up and reply.	ET confirmed with the Resident Site Staff works were performed during the concerned After reviewing the results of noise monitor M3a), no exceedance was recorded during and the noise level was below 75dB(A). Site HY/2009/15 was conducted on 10 April condition of noise mitigation measures arou found satisfactory. RSS confirmed that no performed during the concerned period. Thincluded drilling, diaphragm wall consexcavations.	period. ring (M2b and daytime period inspection for 2012. The nd CBTS was pillings were e major works struction and
					HyD made a reply to the complainant on 16 1823. HyD replied that the current works a drilling, diaphragm wall construction excavations. In order to minimize the no	at CBTS were and deep



Complaint Date of Complaint		Received From and Received By	Location of Complainant	Nature of Complaint	Outcome	Status	
					from the above works, the Contractor had erected temporary noise barriers and provided noise blankets on plants. RSS would continue to work with the Contractor on the effectiveness of the environmental mitigation measures implemented on site. No further complaint was received after the response.		
130308	06/03/2013	ICC Case#1- 407181502	Tin Hau	A complaint regarding the dropping of fine rock material into surrounding waterbody was observed during rock breaking operation with two excavators in active operation at the Eastern Breakwater of Causeway Bay Typhoon Shelter near the North Point lighthouse.	1) RSS notified ET on 8 March 2013	Closed	

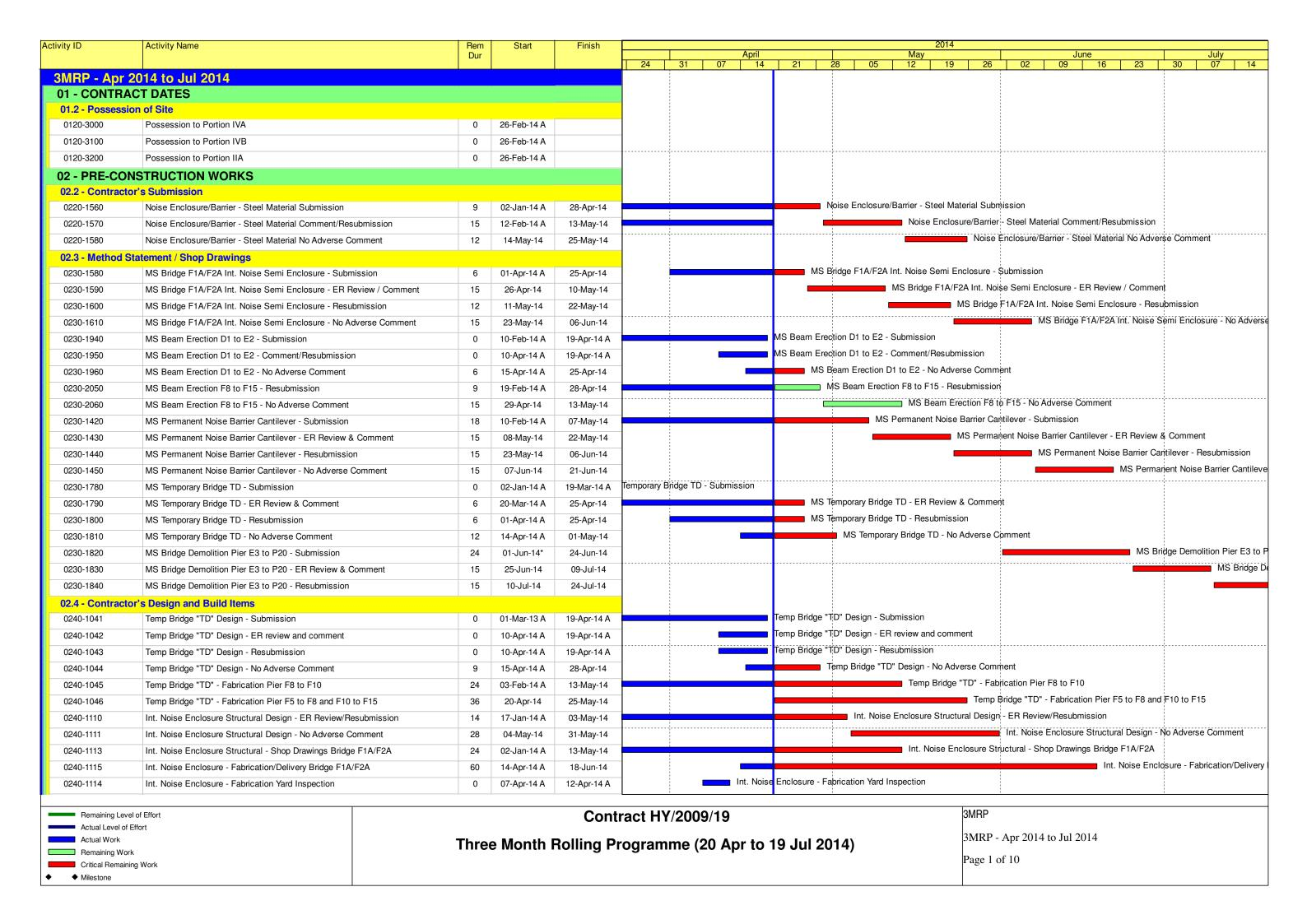
## Appendix 10.1

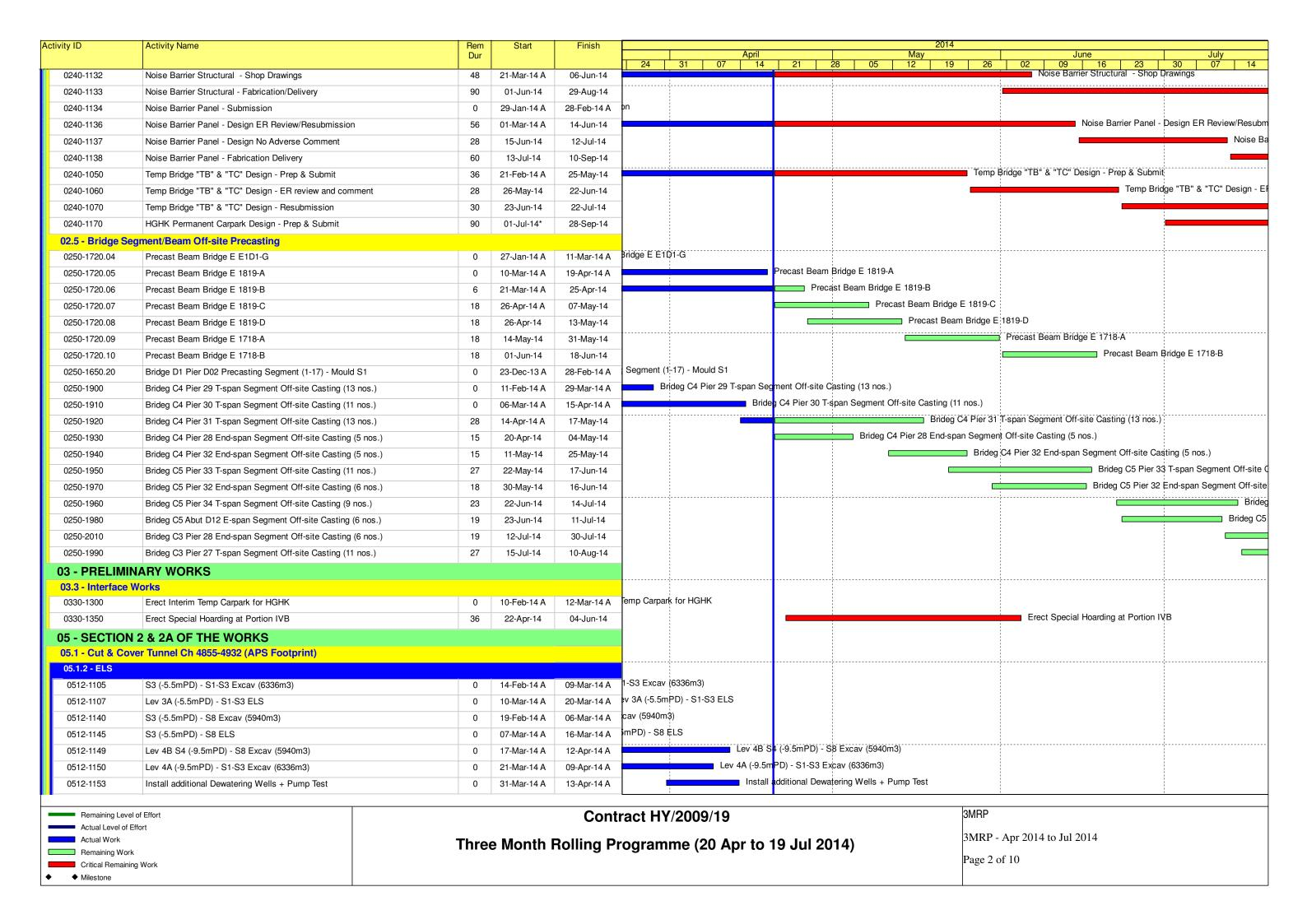
**Construction Programme of Individual Contracts** 

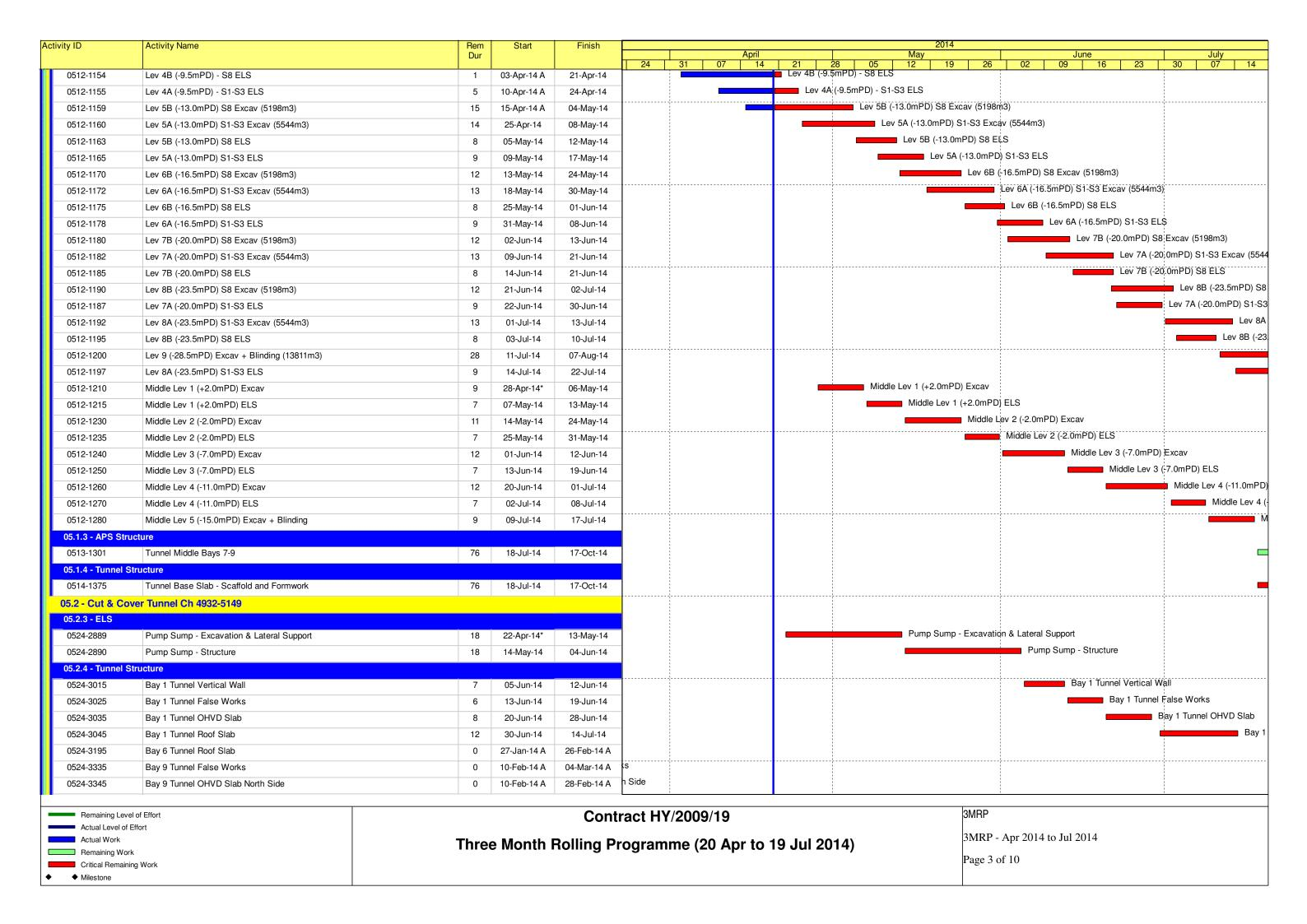
Contract No.: HK/2009/01
WAN CHAI DEVELOPMENT PHASE II
CENTRAL-WAN CHAI BYPASS AT HKCEC

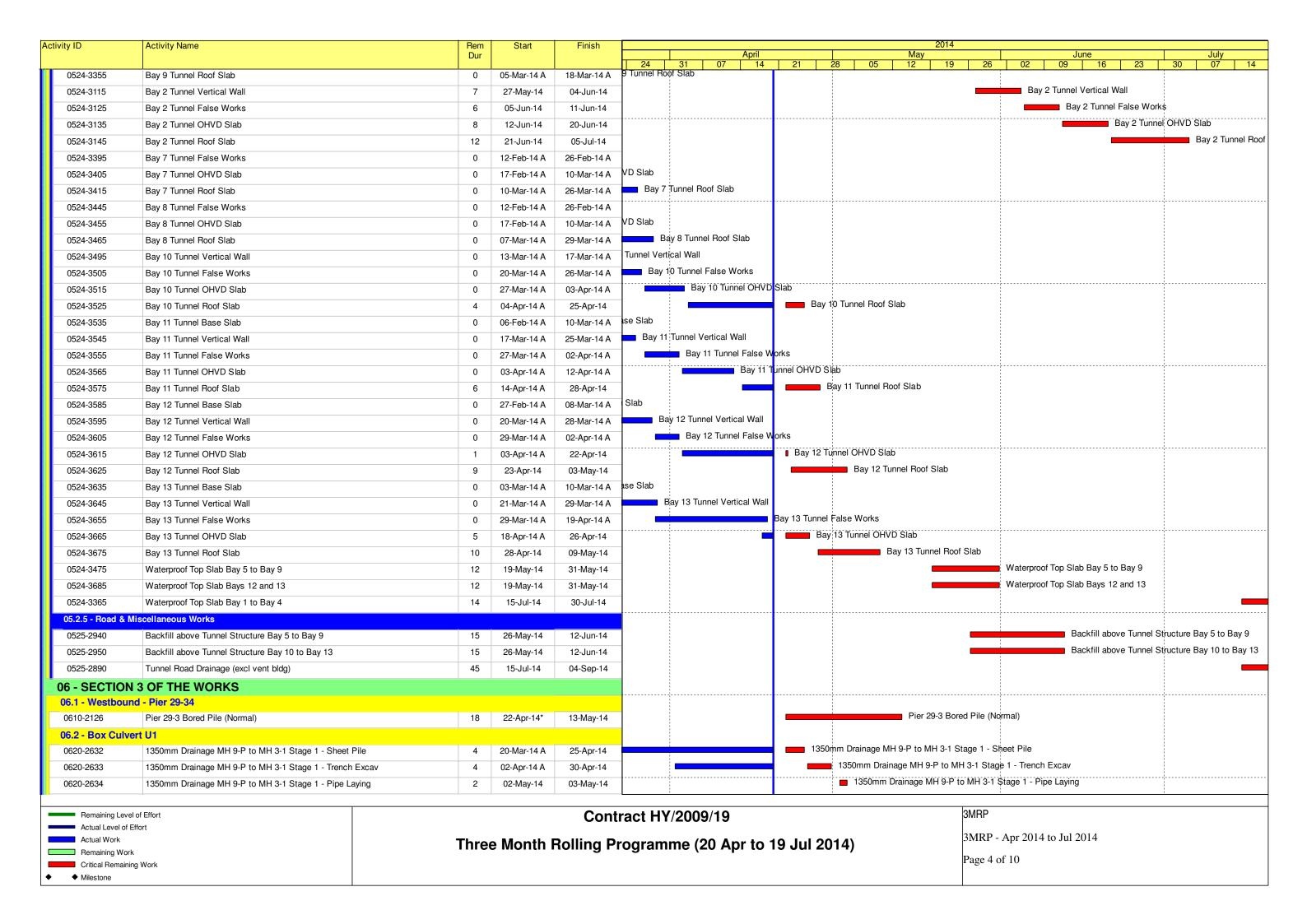
# **Working Programme for Marine Works (Dredging and Reclamation)**

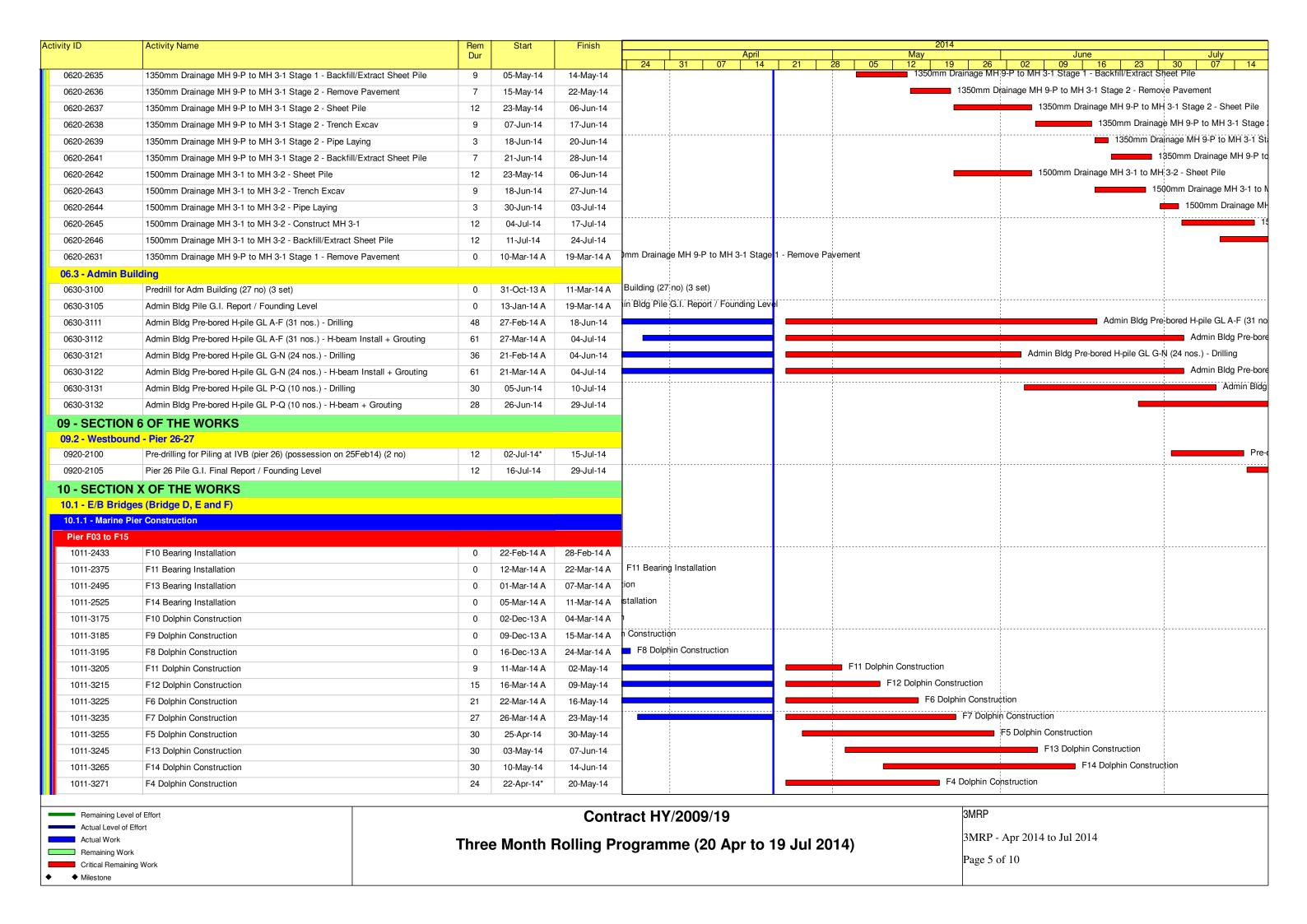
ACTIVITIES	START	FINISH	2014											
ACTIVITIES	SIAKI	START   FINISH	Jan	Feb	Mar	Apr	May	Jun	Jul	Aug	Sep	Oct	Nov	Dec
Cross Harbour Watermains (Rock Trimming)														
Wan Chai North	15/1/2014	15/2/2014												
Fairway	15/1/2014	15/2/2014												
TST (Subject to Handover of ASD)	1/3/2014	30/5/2014												
Reclamation Works at HKCEC Water Channel														
Dredging underneath Expo Drive East Bridge	29/8/2014	27/9/2014												
Backfilling underneath Expo Drive East Bridge	28/9/2014	27/10/2014												

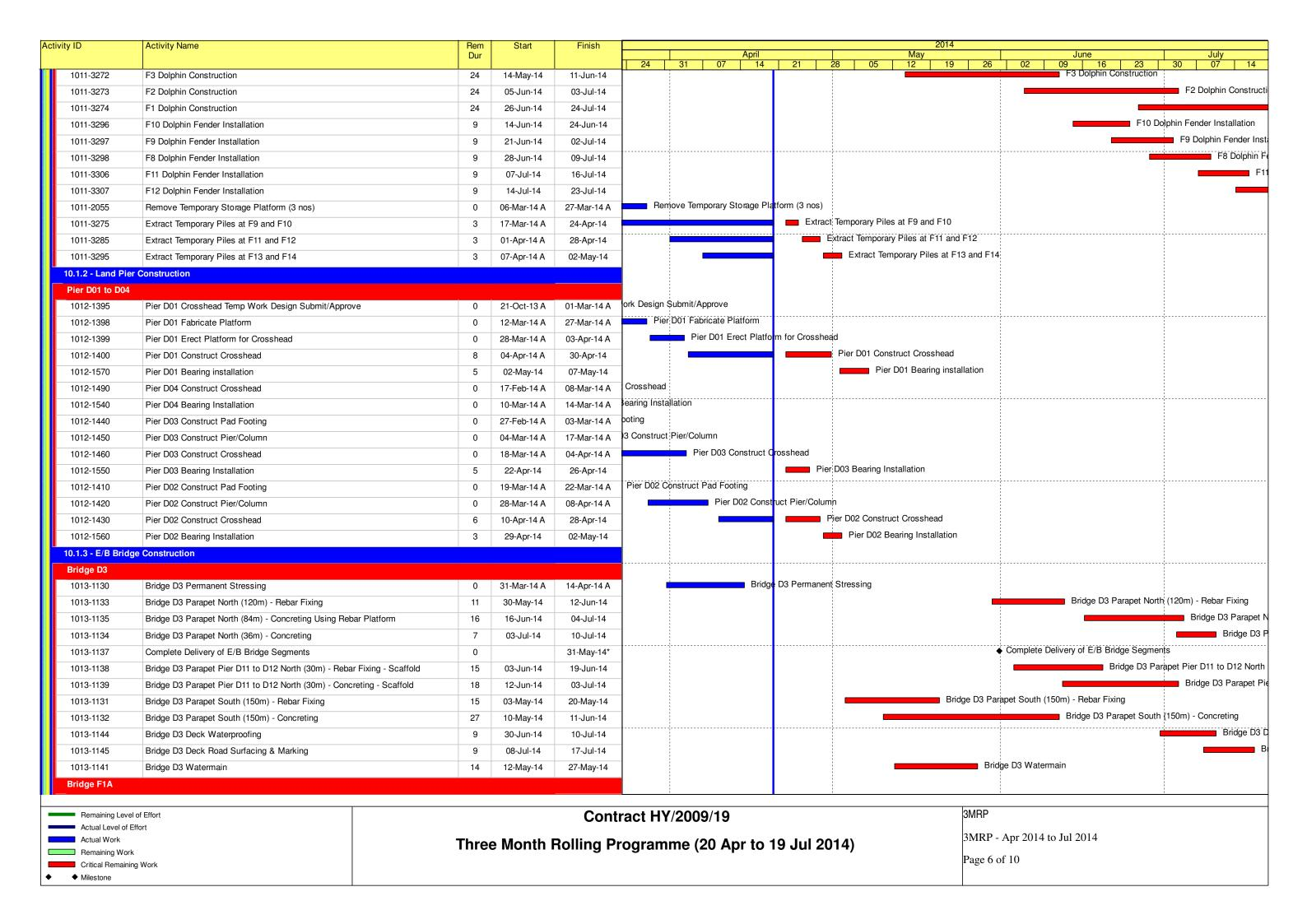


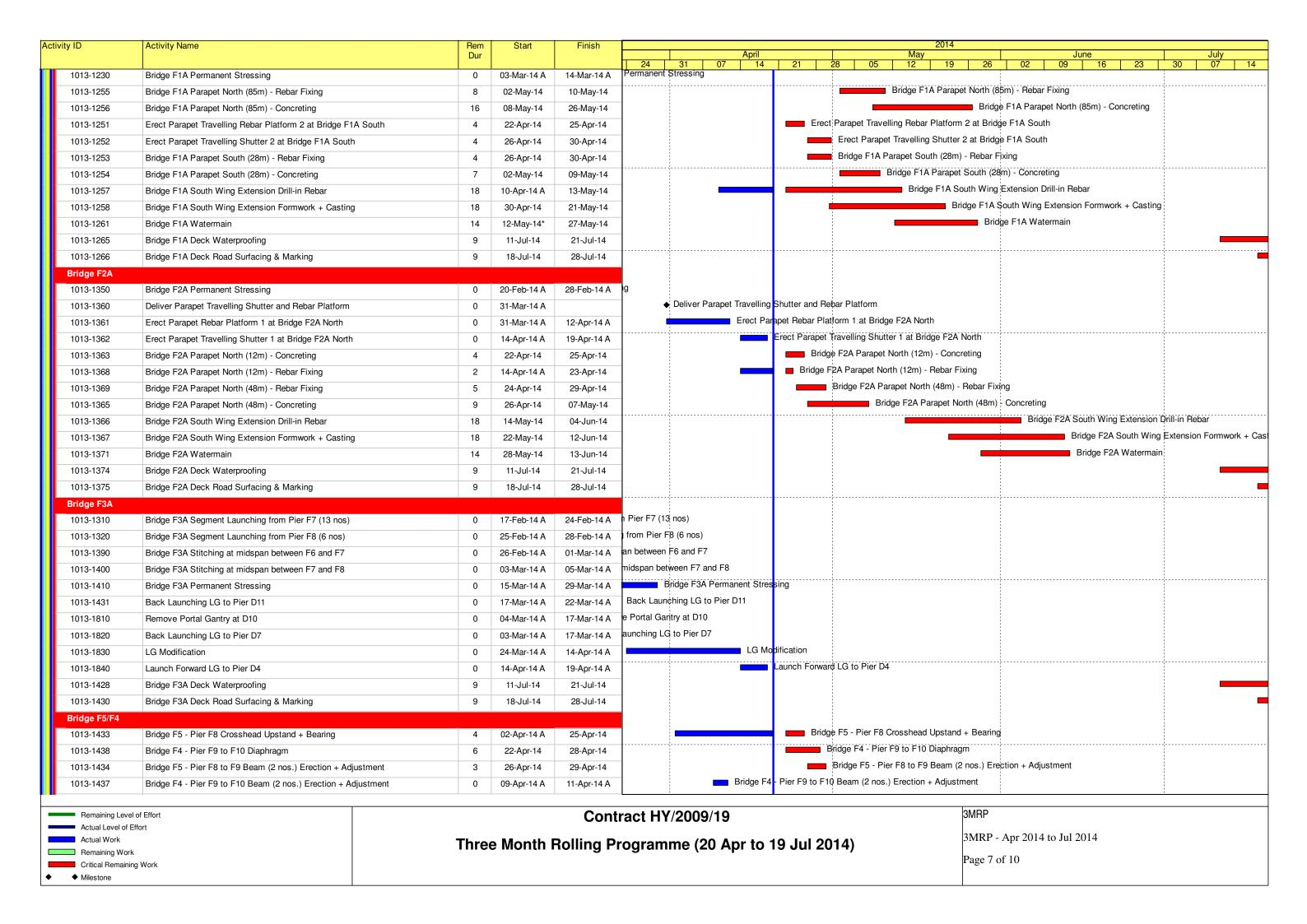


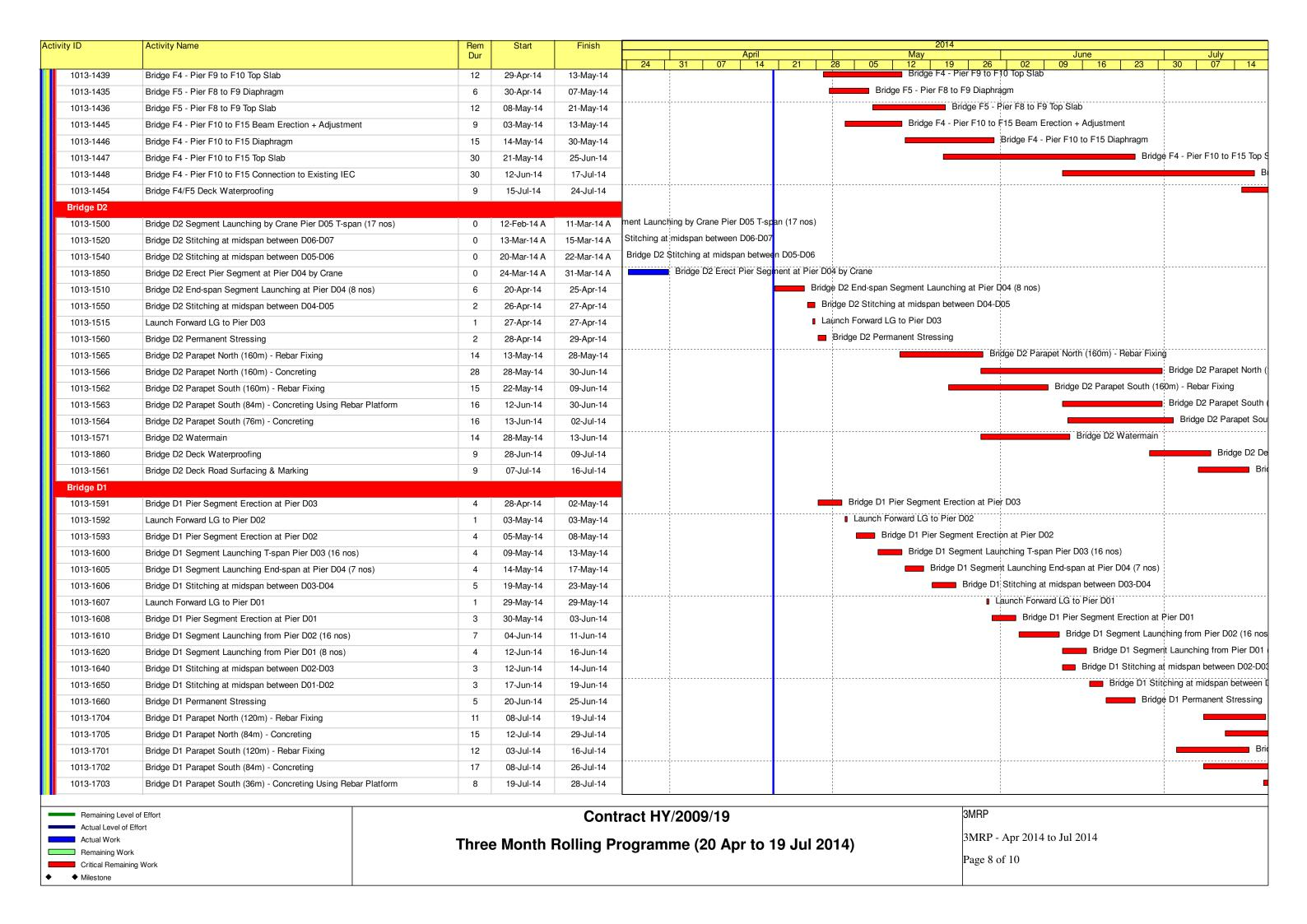


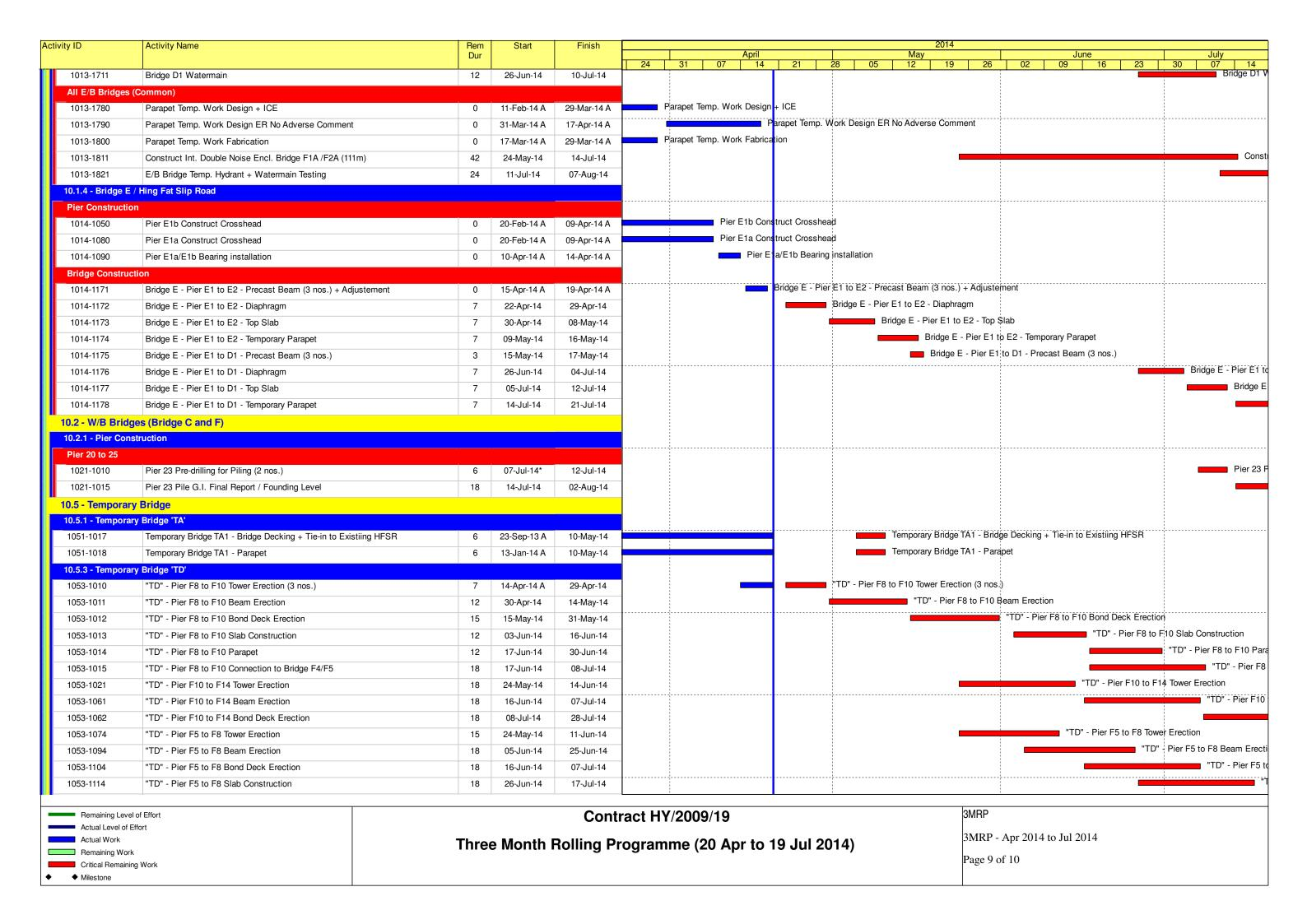


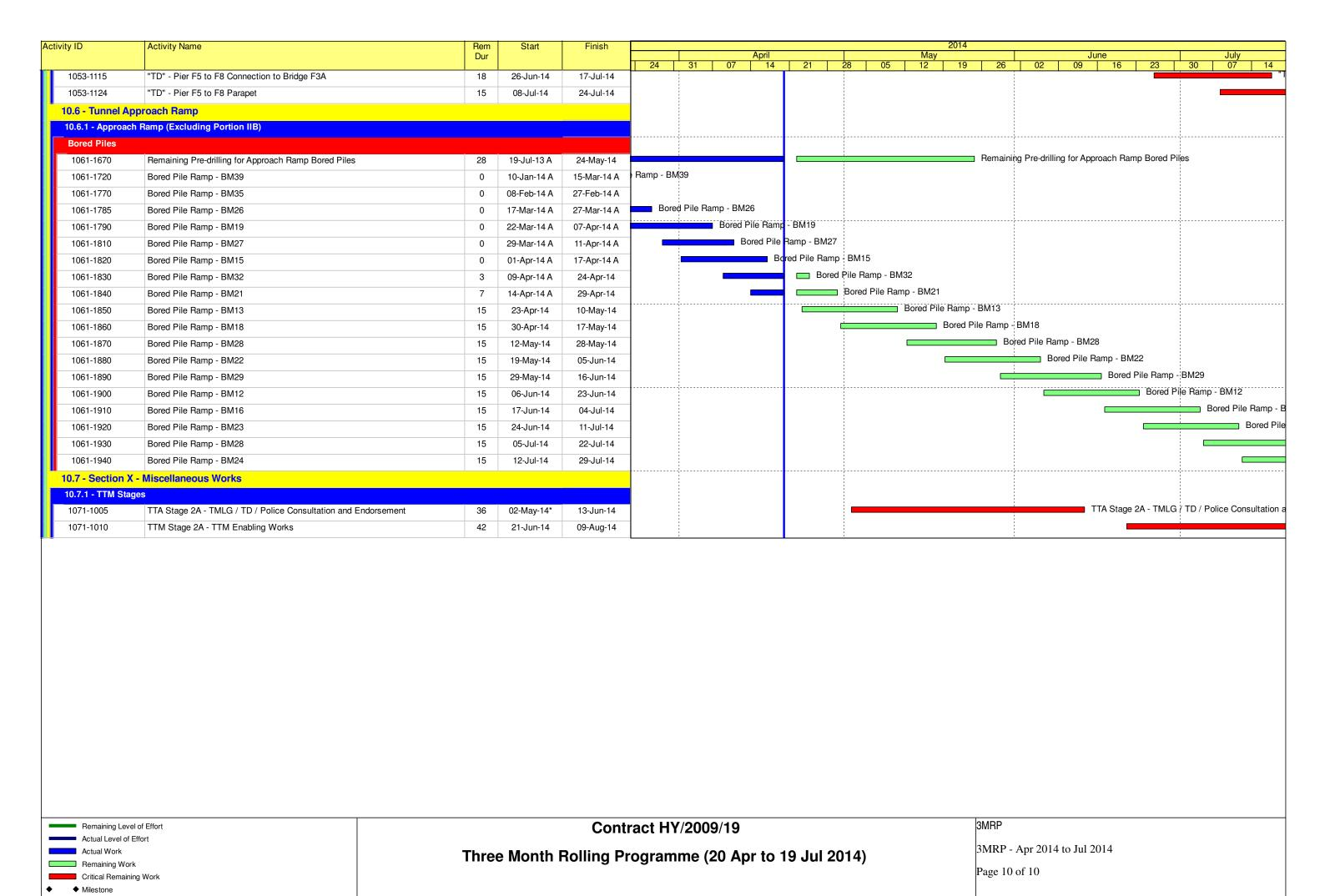


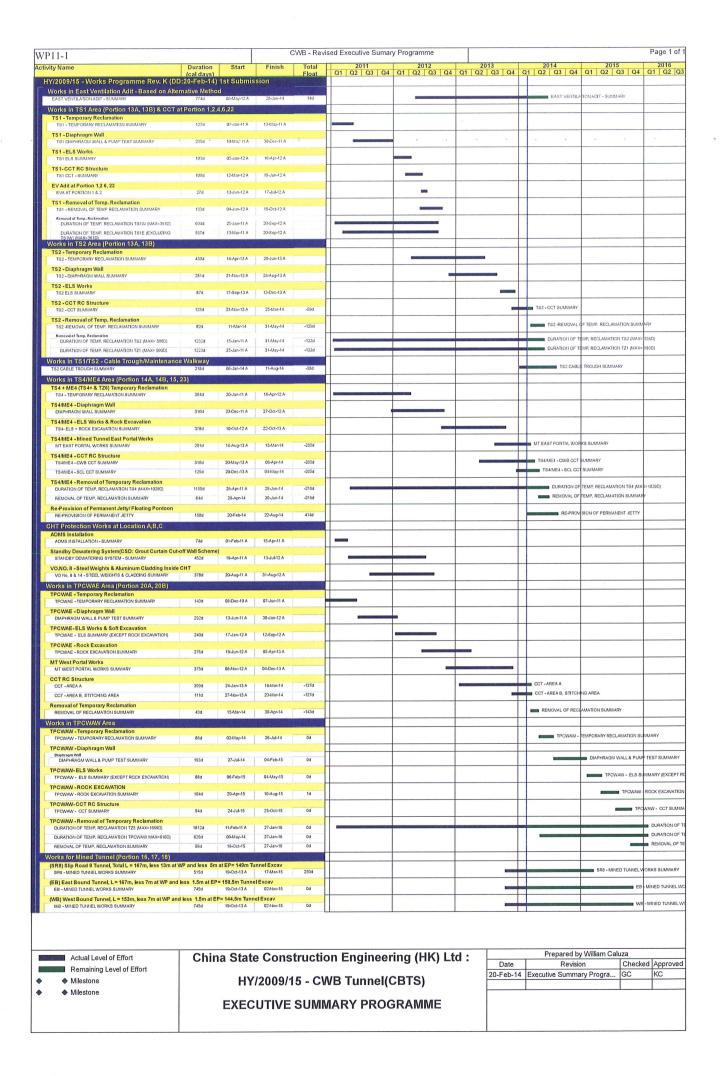


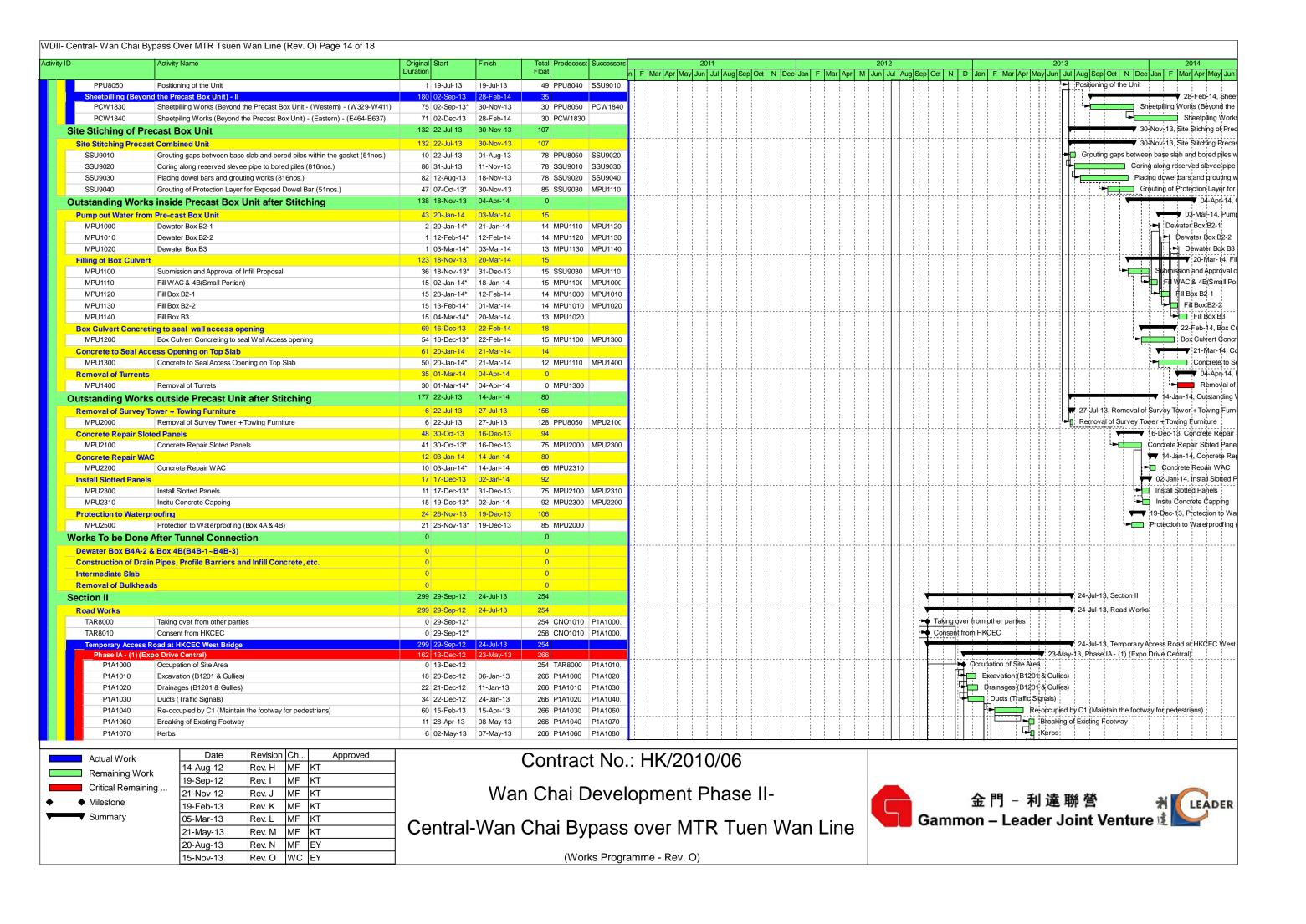








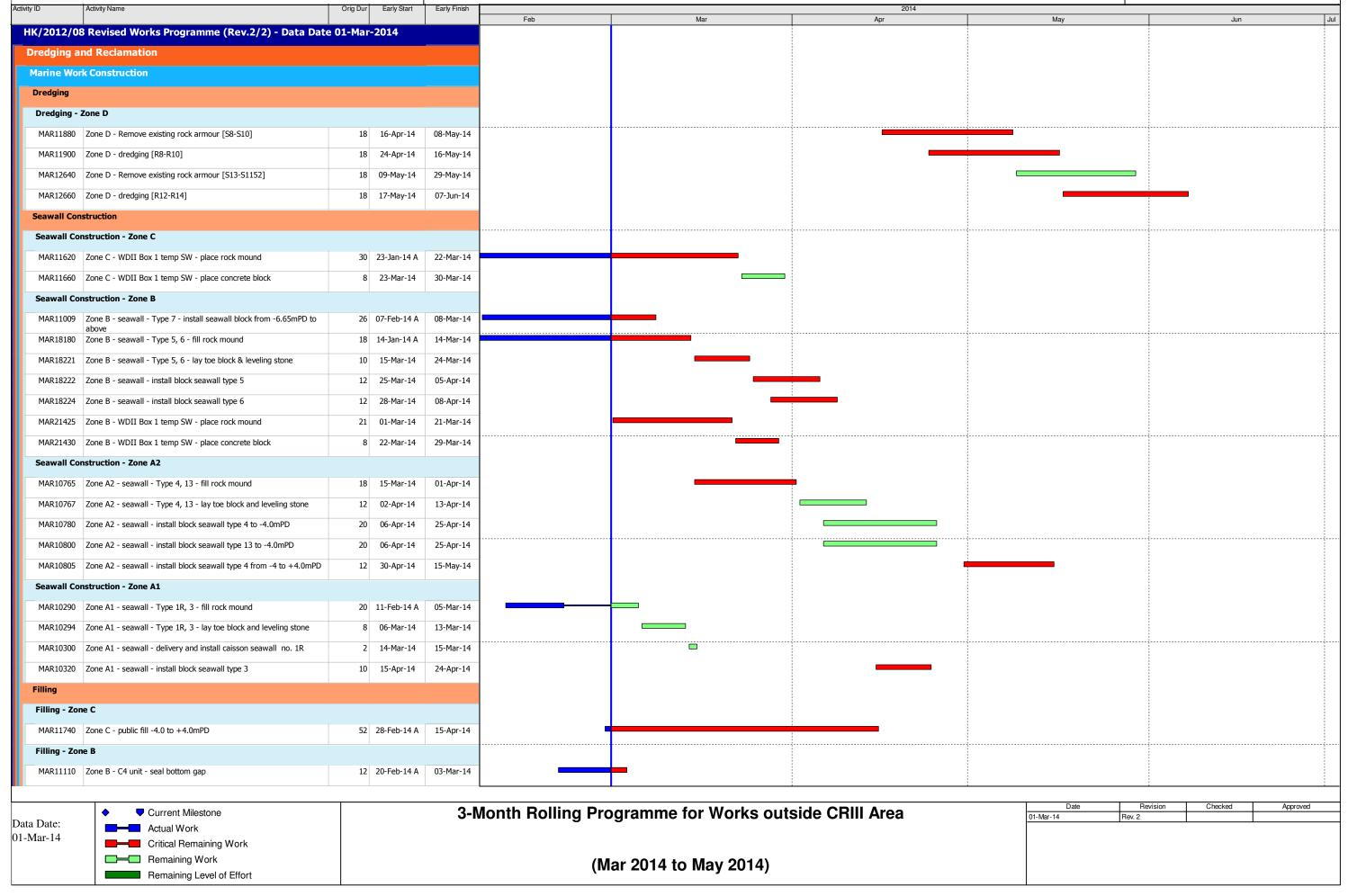






# CEDD Contract No. HK/2012/08 Wan Chai Development Phase II Central - Wan Chai Bypass at Wan Chai West

Page : 1 / 4



### CEDD Contract No. HK/2012/08 (LEADER 中國建築-利達聯營 Wan Chai Development Phase II CHINA STATE - LEADER JOINT VENTURE Central - Wan Chai Bypass at Wan Chai West Feb Mav MAR11120 Zone B - Public Fill (MTR) -10.0 to -4.0mPD 20 25-Feb-14 A 16-Mar-14 MAR11125 Zone B - Public Fill (MTR) -4.0 to +4.0mPD 30 17-Mar-14 15-Apr-14 MAR11140 Zone B - Sorted & Compacted Fill above MTR TWL 30 21-Mar-14 19-Apr-14 Filling - Zone A2 MAR10820 Zone A2 - public Fill -14.0 to -10.0mPD 22 17-Mar-14 07-Apr-14 MAR20340 Zone A2 - Public Fill -10.0 to -4.0mPD 22 08-Apr-14 29-Apr-14 MAR20360 Zone A2 - Public Fill -4.0 to +4.0mPD 29 30-Apr-14 28-May-14 Filling - Zone A1 MAR10440 Zone A1 - public fill -14.0 to -10.0mPD 22 17-Mar-14 07-Apr-14 MAR20380 Zone A1 - Public Fill -10.0 to -4.0mPD 08-Apr-14 29-Apr-14 MAR20400 Zone A1 - Public Fill -4.0 to +4.0mPD 30-Apr-14 12-Jun-14 MAR20420 Zone A1 & A2 - Form rock underlayer for temp channel 28 12-May-14 08-Jun-14 Abandoning Submarine Sewage Outfall and Cross Harbour Watermain MAR12477 abandoning watermain - seal up watermain and grout (portion to 17 21-Jan-14 A 15-Mar-14 south of CWB tunnel) MAR12480 13 01-Mar-14 15-Mar-14 abandoning watermain - remove existing cross harbour watermain pipelines & seal up cut opening **Works for Section Completion** Box Culvert La, L1 & FRP-L Construction Box Culvert L - Design, Submission and Approval CUL12360 Culvert L & K - Stage 2 DIA Report - prepare and submit to Eng 28 04-Feb-14 A 28-Mar-14 Sec VI A - Box Culvert La bay 1-3 and Roadwork Box Culvert La Bay 1-3 CUL10166 Sec VI A - Area 1 - Culvert L bay 1-3 - Installation of Sheetpile (total 12 23-Dec-13 A 04-Mar-14 110m long) CUL10170 Sec VI A - Area 1 - Culvert L bay 1-3 - grouting 10 20-Feb-14 A 05-Mar-14 CUL10480 Sec VI A - Area 1 - Culvert L bay 1-3 - excavation and ELS installation 17-Mar-14 10 06-Mar-14 CUL10520 Sec VI A - Area 1 - Culvert L bay 1-3 - construct bay 1 - base slab 29-Mar-14 11 18-Mar-14 CUL10540 Sec VI A - Area 1 - Culvert L bay 1-3 - construct bay 1 - wall 10-Apr-14 9 31-Mar-14 CUL10560 Sec VI A - Area 1 - Culvert L bay 1-3 - construct bay 1 - top slab 8 15-Apr-14 23-Apr-14 CUL10580 Sec VI A - Area 1 - Culvert L bay 1-3 - construct manhole DO-01; 20 24-Apr-14 19-May-14 CUL10600 Sec VI A - Area 1 - Culvert L bay 1-3 - construct bay 2 - base slab 24-Apr-14 08-May-14 CUL10620 Sec VI A - Area 1 - Culvert L bay 1-3 - construct bay 2 - wall 9 09-May-14 19-May-14 CUL10640 Sec VI A - Area 1 - Culvert L bay 1-3 - construct bay 2 - top slab 8 20-May-14 28-May-14 CUL10660 Sec VI A - Area 1 - Culvert L bay 1-3 - construct bay 3 - base slab 11-Jun-14 11 29-May-14 Box Culvert L1 & FRP-L - Bay 5 to 7 35 17-Mar-14 30-Apr-14 CUL10015 Culvert L - form temp opening at existing box culvert for temp flow diversion Section II - MVB Structure Section II - MVB Substructure - Design, Submission and Approval SII10100 Sec II - MVB - MS for bored pile construction - Eng comment and 28 02-Jan-14 A 22-Mar-14

SII10120

SII10260

and submit to ICE

& issue cert

Sec II - MVB - MS for Dwall construction - prepare and submit to ICE

Sec II - MVB - MS & temp work design for bulk exc & ELS - prepare

Sec II - MVB - MS & temp work design for bulk exc & ELS - ICE check

60 01-Aug-13 A

60 30-Mar-14

14 29-May-14

10-Mar-14

28-May-14

11-Jun-14



S0721040 Sec VI D - WD II Box 1 - temp work design - ICE check and issue

approve

S0721060 Sec VI D - WD II Box 1 - temp work design - Engineer comment and

28 24-Apr-14


28 22-May-14

21-May-14

18-Jun-14

## CEDD Contract No. HK/2012/08 Wan Chai Development Phase II

CHINA STATE - LEADER JOINT VENTURE Central - Wan Chai Bypass at Wan Chai West Feb Mav MVB Substructure - Diaphragm Wall and Sheetpile Wall SII10425 Sec II - MVB - Set up predrill rigs and preparation for predrilling 6 03-Mar-14 08-Mar-14 SII10430 Sec II - MVB - D-wall construction preparation and silo setup 08-Mar-14 20-Apr-14 102 05-Mar-14 SII10440 Sec II - MVB - predrilling and ground pretreatment for Dwall 10-Jul-14 SII10460 Sec II - MVB A - construct guide wall [P1-P13, P33-P41] 150 21-Mar-14 22-Sep-14 SII10480 Sec II - MVB A - construct Dwall [P1-P13, P33-P41] (1.5m thk on 150 21-Apr-14 20-Oct-14 SII10520 Sec II - MVB B - construct guide wall [P14-P32] 66 18-Mar-14 10-Jun-14 SII10540 Sec II - MVB B - construct Dwall [P14-P32] (1.5m thk on rock) 150 21-Apr-14 20-Oct-14 Section II A - CWB Tunnel & Slip Road Structures and Facilities Section II A - CWB Tunnel - Design, Submission and Approval SIIA10460 CWB Tunnel - MS for DWall Construction - Eng comment & approve 28 16-Jan-14 A 06-Mar-14 **CWB A2 & B** CWB A2 & B - Dwall Construction SIIA11460 | Sec II A - CWB B: Predrilling for Dwall & piles 78 29-Mar-14 07-Jul-14 SIIA11480 Sec II A - CWB B: Ground treatment 17-Apr-14 08-Sep-14 120 SIIA11500 Sec II A - CWB B: construct Guide Wall 04-Jul-14 60 22-Apr-14 SIIA11520 Sec II A - CWB B: construct DWall and barrette (1.2m thk on rock) 08-Sep-14 96 17-May-14 SIIA13340 Sec II A - CWB A2(1): Predrilling for Dwall & piles 50 16-May-14 15-Jul-14 SIIA13360 Sec II A - CWB A2(1): ground pretreatment 16-May-14 10-Jul-14 SIIA13380 Sec II A - CWB A2(1): Guide Wall 50 16-May-14 15-Jul-14 Section VI B - Area 8 Area 8 - Demolish Ex. Cooling Water Pumping Station SVIB10000 MS of cooling water pump station demolition Works - prepare and 60 03-Dec-13 A 26-Mar-14 SVIB10020 MS of cooling water pump station demolition - ICE check and issue 14 27-Mar-14 16-Apr-14 check cert SVIB10040 MS of cooling water pump station demolition Works - Eng comment 28 27-Mar-14 23-Apr-14 and approve SVIB10070 Sec VI B - site clearance, u/g utilities detection 12 16-Apr-14 29-Apr-14 SVIB10080 Sec VI B - demolish existing air duct 30 30-Apr-14 06-Jun-14 Section VI C - Area 3, 6, 8A & 8C Area 8A & 8C - Seawall Modification (Reviewed) **Design Submission & Approval** PRS-1000 Sec VI C - Temp Work Design for Seawall Modification - Prepare and 90 20-Nov-13 A 15-Mar-14 submit to ICE PRS-1002 Sec VI C - Temp Work Design for Seawall Modification & MTR Pump 14 17-Mar-14 01-Apr-14 Room Stabilization - ICE check and issue check cert. PRS-1004 Sec VI C - Temp Work Design for Seawall Modification & MTR Pump 28 17-Mar-14 22-Apr-14 Room Stabilization - Engineer / MTR comment and approve Tenders for Sub-contractor and Procurement Sub11040 Sec VI C - Prepare Sub-contract for Seawall Modification and 90 23-Apr-14 09-Aug-14 Procurement of Materials Section VI D - Area 8B & 10 WDII Box 1 Construction (Reviewed) WDII Box 1 Submission and Approval / Material Procurement S0721020 Sec VI D - WD II Box 1 - temp work design - prepare and submit 180 03-Jul-13 A 23-Apr-14

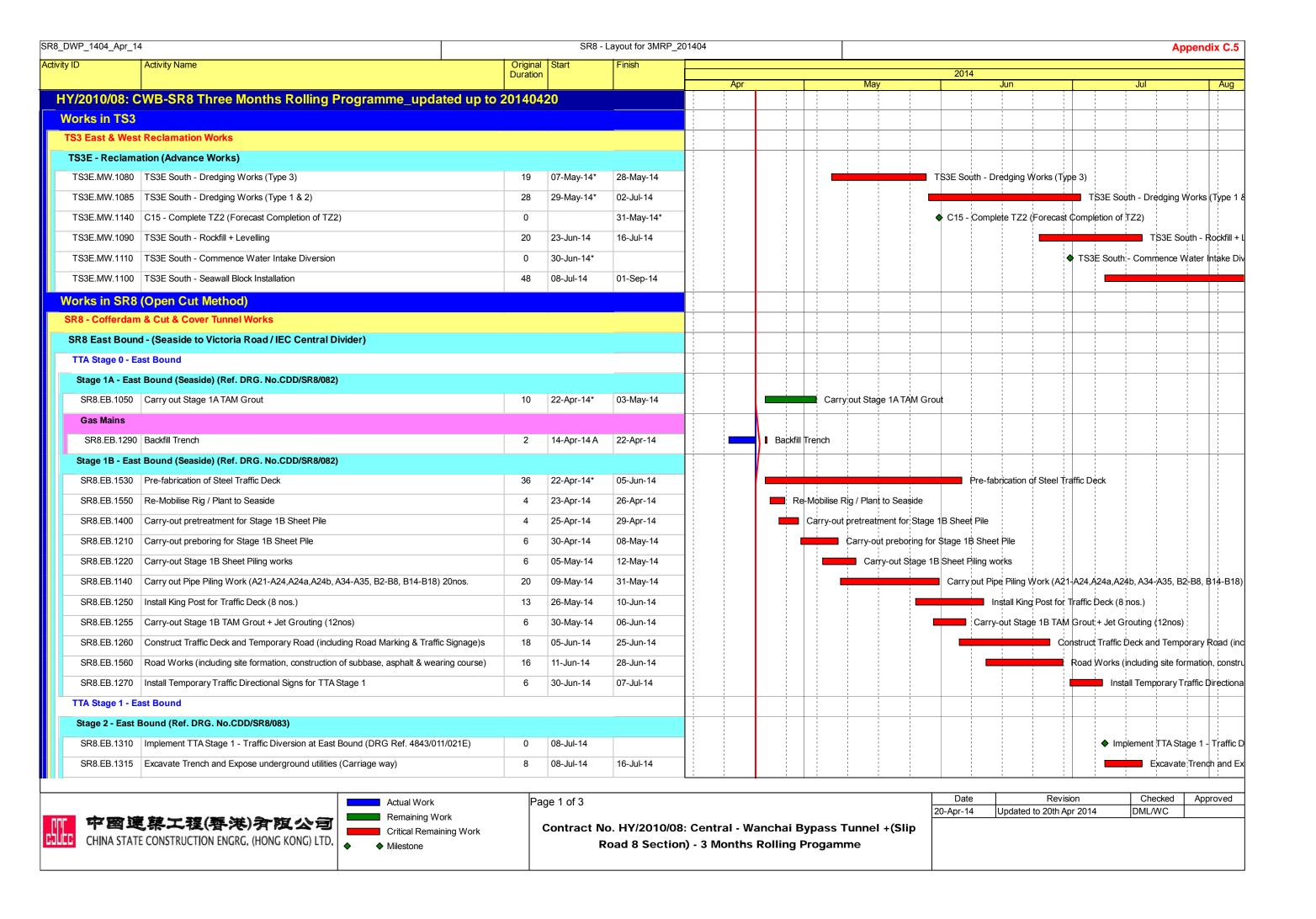


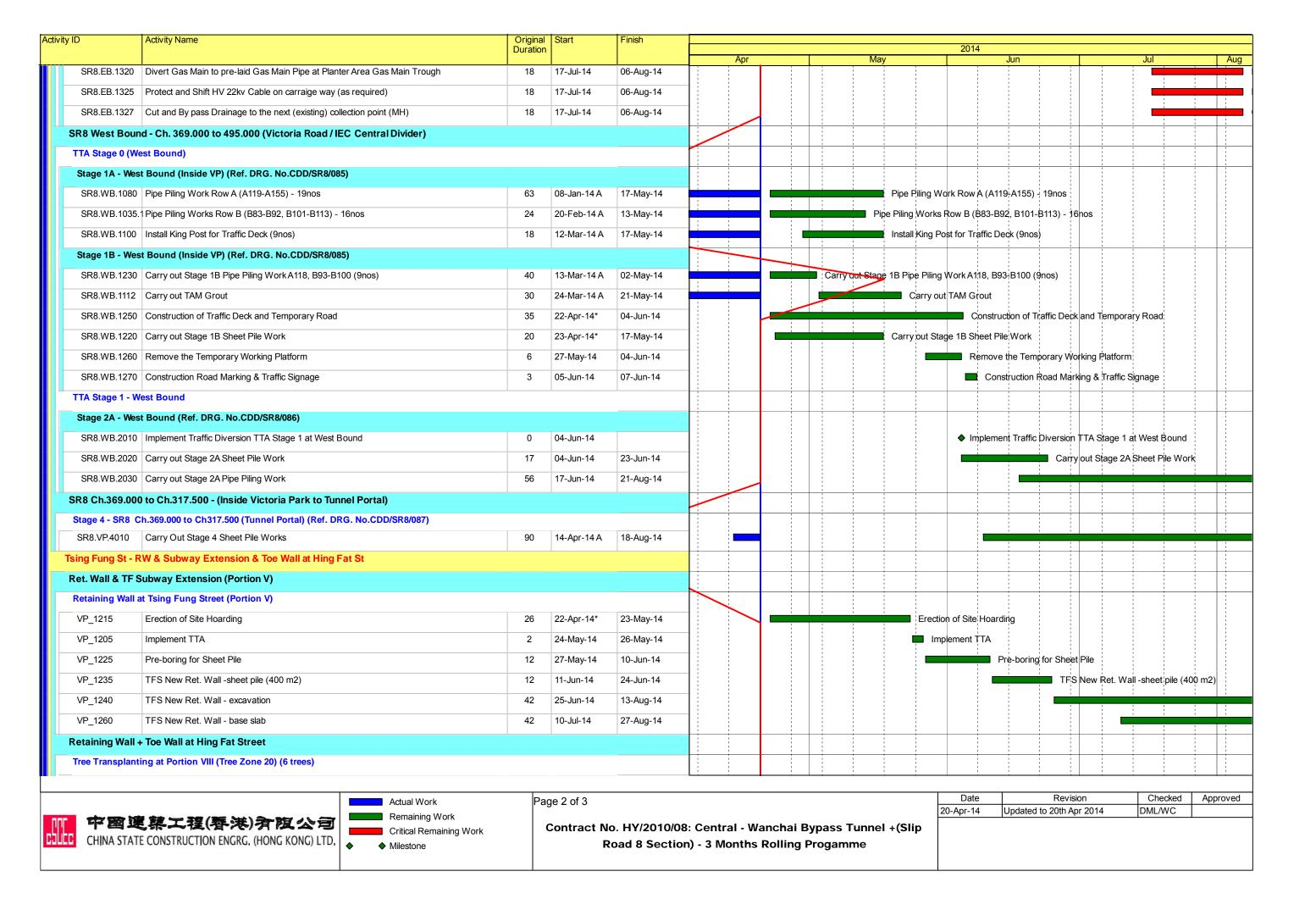
#### **CHUN WO - CRGL JOINT VENTURE** CEDD CONTRACT HK/2009/02 Float 1909 693 06-Mar-08 A Wan Chai Development Phase II - Central - Wan Chai Bypass at Wan Chai East (dd 20-Apr-14) 27-Aug-16 20-Apr-14 Programme Milestones (Revised up to EOTO No.10 Issued on 29-Nov-13) KDC0110 Section 7 Works (831 days) - Box Culvert N1 & Works at Aea 7 (7-May-12) 0 0 -712 Section 7 Works (831 days) - Box Culvert N1 & Works at Aea 7 (7-May-12) 20-Apr-14\* Calendar Day Section 8A Works (1003 days) - Wan Chai Ferry Pier Reprovisioning (25-Oct-12) Section 8B Works (1443 days) - Temp Covered Walkway to Reprovided Ferry Pier (10-Jan-14) KDC0120 Section 8A Works (1003 days) - Wan Chai Ferry Pier Reprovisioning (25-Oct-12) 0 n 20-Apr-14\* -541 Calendar Da KDC0130 Section 8B Works (1443 days) - Temp Covered Walkway to Reprovided Ferry Pier (10-Jan-14) 20-Apr-14\* -99 Calendar Day Soft Lan Section &C Works (1473 days) - Landscape Softworks in Area 8 (10-Feb-14) KDC0140 Section 8C Works (1473 days) - Landscape Softworks in Area 8 (10-Feb-14) 0 0 20-Apr-14\* -68 Calendar Day KDF0120 Section 8A Works (1003 days) - Wan Chai Ferry Pier Reprovisioning 0 0 08-May-14 -560 ection 8A Works (1,003 days) - Wan Chai Ferry Pier Reprovisioning Calendar Day 18-Jul-14 & Establishment Key Dates Soft Land KDF0140 Section 8C Works (1473 days) - Landscape Softworks in Area 8 0 0 18-.lul-14 -158 Calendar Day Section 8C Works (1473 day 180 25-May-137 PRE-SUB-1030B Temp Steel Bridge 3 Design for HHR Flyover Diversion Stage 2 - Design Approval 60 7 25-May-13 A 26-Apr-14 -367 Calendar Day Temp Steel Bridge 3 Design for HHR Flyover Diversion Stage 2 - Design Approva PRE-SUB-1000B Temp Covered Walkway Capping Beam - Design Approval 14 19-Jun-13 A 03-May-14 Calendar Day Temp Covered Walkway Capping Beam Design Approval PRE-SUB-1010A Temp Covered Walkway Cover System (PS30.5) - Design Submission & ICE Cert 90 15 18-Oct-13 A 04-May-14 Temp Covered Walkway Cover System (PS30.5) - Design Submission & CE Cert -411 Calendar Da Temp Covered Walkway Cover System (PS30.5) - Design Approval PRF-SUB-1010B Temp Covered Walkway Cover System (PS30.5) - Design Approval 30 30 05-May-14 03-Jun-14 \_411 Calendar Da CSD for CWB T PRE-CSD-3000B unnel Portion 3&4 - Redesigned Temp D-Wall Submission Approval by AECO M & GEO Tunnel Portion 3&4 - Redesigned Temp D-Wall Submission Approval by AECOM & GEO 10 08-Jun-13 A 29-Apr-14 -354 Calendar Da 30 Turnel Portion 2 Redes igned Temp D-Wall Supmission Approval by AECON & GEO PRE-CSD-2000B Tunnel Portion 2 - Redesigned Temp D-Wall Submission Approval by AECOM & GEO 30 19-Jul-13 A 26-Apr-14 1573 Calendar Day PRF-CSD-5000B Tunnel Portion 5 - Temp D-Wall Submission Approval by AECOM & GEO 60 15-Aug-13 A 18-Jun-14 -15 Calendar Day Tunnel Portion 5 - Temp D-Wall Submission Approval by A Tunnel Portion 2 - Redesigned CWB Tunnel Structure Design Submission Approval by AECOM Tunnel Partion 2 - Redes gned CWB Tunnel Structure Des PRE-CSD-2030B 60 16-Nov-13 A 18-Jun-14 233 Calendar Day PRE-CSD-3010B Tunnel Portion 3&4 - ELS Submission Approval by AECOM & GEO -77 Tunnel Portion 3&4 - ELS Submission Approva by AECOM 60 60 17-Jan-14 A 18-Jun-14 Calendar Day Tunnel Portion 2 - ELS Submission Approval by AECOM & GEO PRF-CSD-2010B Tunnel Portion 2 - ELS Submission Approval by AECOM & GEO 60 0 30-Jan-14 A 20-Apr-14 130 Calendar Da PRE-CSD-5010A Tunnel Portion 5 - ELS ICE Submission 120 120 20-Apr-14 17-Aug-14 -18 Calendar Day Tur nel Portion 5 - Pump Test & Monitoring ICE Submission Approval by AECOM & GEO PRE-CSD-5020B Tunnel Portion 5 - Pump Test & Monitoring ICE Submission Approval by AECOM & GEO 16 16 20-Apr-14 05-May-14 132 Calendar Day PRE-CSD-6010A Tunnel Portion 6 - ELS ICE Submission 120 120 20-Apr-14 17-Aug-14 215 Calendar Day PRF-CSD-5010B Tunnel Portion 5 - ELS Submission Approval by AECOM & GEO 60 60 18-Aug-14 16-Oct-14 -18 Calendar Day PRE-CSD-6010B Tunnel Portion 6 - ELS Submission Approval by AECOM & GEO 60 60 18-Aug-14 16-Oct-14 215 Calendar Day Fabrication of Temp Steel Bridge 3 for HHR Flyover Diversion Stage 2 PRF-PRO-1200C 30 30 20-Apr-14 19-May-14 -367 Calendar Day Fabrication of Temp Stee Bridge 3 for HHR Flyover Diversion Sta GRP Roof Panel for Temp Covered Walkwa PRE-PRO-1100A GRP Roof Panel for Temp Covered Walkway (Type 1) 05-May-14 03-Jul-14 Calendar Day PRE-PRO-1100B GRP Roof Panel for Temp Covered Walkway (Type 2) GRP Roof Panel for Temp Covered Walkwa 60 60 05-May-14 03-Jul-14 -381 Calendar Day Fabrication of Temp Steel Bridge 2 for HHR Fivover Divers PRF-PRO-1200B Fabrication of Temp Steel Bridge 2 for HHR Flyover Diversion Stage 2 30 30 20-May-14 18-.lun-14 -367 Calendar Day PRE-PRO-1200A Calendar Day Fabrication of Temp Steel Bridge 1 for HHR Flyover Diversion Stage 2 30 30 19-Jun-14 18-Jul-14 -367 Fabrication of Temp Steel Bri Reinstatement of armour rock, retaining walls & new covered walkway along Expo Drive East S3-0070-1499 254 28 11-Aug-12 A 26-May-14 1241 HK Working Day mour rock, retaining walls d walkway along Exp Section 4A of the Works - Cooling Water Pumping System for Sun Hung Kai Centre (P8) 365 302 16-Feb-14 A S4A-0900 Outstanding Works 15-Feb-15 1278 Calendar Da Section 4B of the Works - Cooling Water Pumping System for China Resources Building (P9 292 134 01-Oct-13 A Zone 4A Pipe Installation CHAI 080-160 6 6 22-Apr-14 28-Apr-14 HK Working Day S4B-0060-180 6 6 22-Apr-14 28-Apr-14 1263 Zone 4B-1& 4B-2 Pipe Installation CHAI 170-160 3 3 22-Apr-14 Reinstatement S4B-0060-300 3 3 22-Apr-14 24-Apr-14 1266 HK Working Day Reins S4B-0900 365 164 01-Oct-13 A 30-Sep-14 Outstanding Works 1416 Calendar Day Section 4C of the Works - Cooling Water Pumping System for Great Eagle Centre / Harbour Centre (P S4C-0060-150 Reinstatement 6 6 22-Apr-14 28-Apr-14 1263 HK Working Day Zone 4B-1& 4B-2 Pipe Installation CHAG 210-220 22-Apr-14 3 3 22-Apr-14 24-Apr-14 1266 S4C-0060 -240 Reinstatement HK Working Day ☐ Rei 365 215 21-Nov-13 A 20-Nov-14 1365 Outstanding Works Section 5 of the Works - WSD Salt Water Pumping Sy Builder and E&M works for WSD's pumping station 282 30 06-Jun-12 A 28-May-14 1239 HK Working Da S5-0060-1801 Metal Works & Misc. Works 282 30 06-Jun-12 A 28-May-14 1239 HK Working Day Metal Works & Misc. Works Bay 6 - Bay 18: Fx-Pet Garden & Hung Hing Road 23 7 20-Apr-13 A 29-Apr-14 S5-100-3333 Backfilling to Bay 6 to Bay 11 (2,000m3; 150m3/d) 23 7 20-Apr-13 A 29-Apr-14 -581 HK Working Da ackfilling to Bay 6 to Bay 11 (2,000m3; 150m3/d) 365 320 06-Mar-14 A 05-Mar-15 1260 S5-0900 Outstanding Works Calendar Day Date Checked Approved Remaining Work Summa. CEDD CONTRACT NO. HK/2009/02 Page 1 of 4 20-Apr-14 3MRP Actual Work TASK filter: 3-Month Rolling. Wan Chai Development Phase II - Central-Wan Chai Bypass at Wan 20-Feb-14 Baseline Prog 俊和-中國中鐵聯營 CHUN WO-CRGL JOINT VENTURE Summary Bar Print on: 27-Apr-14 12:40 Chai East (Contract 2) Critical Remaining Work 3-MONTH ROLLING PROGRAMME (dd 20-Apr-14) Milestone

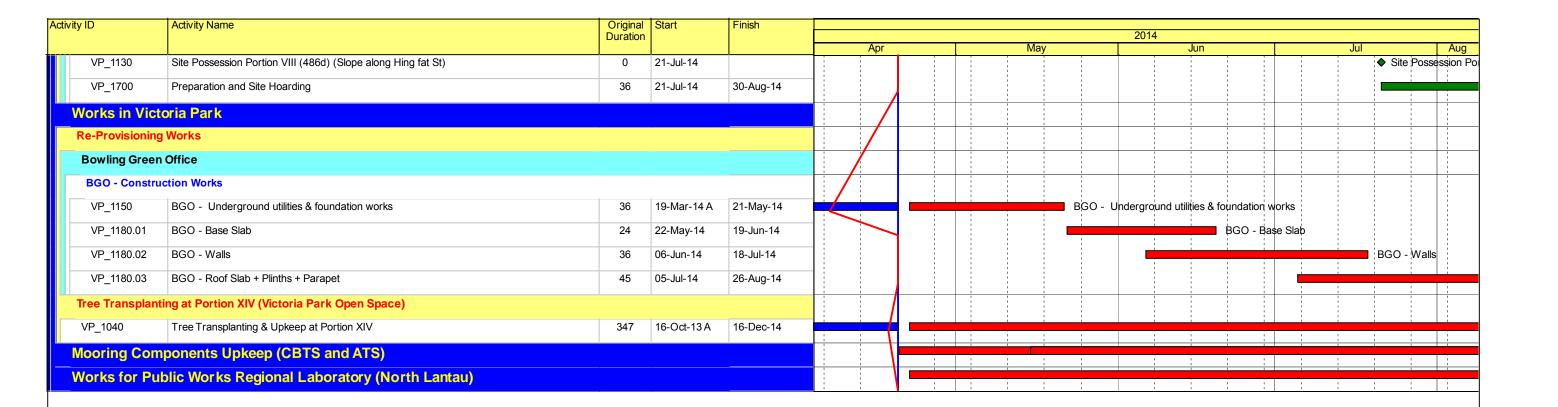
#### **CHUN WO - CRGL JOINT VENTURE** CEDD CONTRACT HK/2009/02 Float Section 7 of the Works - Box Culvert N1 & Flood Relief System 4 4 22-Apr-14 S7-191212-260 Backfilling for 1050mm FRP installation & Strut Removal 26-Apr-14 -213 HK Working Day Backfilling for 1050mm FRP installation & Strut Removal S7-1200 Strut S3 Removal 7 09-Apr-14 A 26-Apr-14 -1066 Calendar Day Strut S3 Re 14 14 27-Apr-14 S7-1000 Load Transfer for King Post to Completed Roof Slab 10-May-14 -1066 Calendar Day Load Transfer for King Post to Completed Roof Slab S7-1100 Tunnel Portion 1 Backfilling to Strut S3 Level (15,000m3; 2,000m3/d) 20-May-14 27-May-14 -1075 Calendar Day Tur nel Portion 1 Backfilling to Strut S3 Level (15,000m3; 2 000m3/c S7-1250 Backfill and SWIC Temp U/U Bridge Load Transfer (10.000m3; 2.000m3/d) 12 12 28-May-14 08-.lun-14 -1075Calendar Day ■ Backfill and SWIC Temp U/U Bridge Load Transfer (10.000m3: 2.000 S7-1300 Tunnel Portion 1 Backfilling to Strut S2 Level (15,000m3; 2,000m3/d) -1075 Calendar Day Tunnel Portion 1 Backfilling to Strut S2 Level (15 000m3; 2,00 09-Jun-14 16-Jun-14 17-Jun-14 Strut S2 Removal S7-1400 Strut S2 Remova 30-Jun-14 -1075 Calendar Day Sewage Outfall Temp U/U B idge Load S7-1420 Sewage Outfall Temp U/U Bridge Load Transfer 01-Jul-14 07-Jul-14 -1075 Calendar Day S7-1500 Tunnel Portion 1 Backfilling to Strut S1 Level (25,000m3; 2,000m3/d) 13 13 08-Jul-14 20-Jul-14 -1075 Calendar Day Tunnel Portion 1 Backfilling S7-1600 Strut S1 Removal 27-Jul-14 -1075 Calendar Day Strut S1 Removal Box Culvert N1 Tem S7-1620 Box Culvert N1 Temp U/U Bridge Load Transfer 21-Jul-14 27-Jul-14 -1075 Calendar Day Backfill and Cooling Mains Temp U/U Bridge Load Transfer (5,000m3; 2,000m3/d) S7-1640 7 -1075 Backfill and C 7 28-.lul-14 03-Aug-14 Calendar Day 04-Aug-14 S7-1700 D-Wall Trimming, Drain Installation & Backfilling to Ground Level (13,500m3; 1,000m3/d) 21 21 24-Aug-14 -1075 Calendar Day 21-Aug-14 Civil Works HK Working Da Lay 9 S7-TB-2000 Lay 500mm thk. Rubble Mound 2 11-Aug-14 12-Aug-14 -861 HK Working Day HK Working Day S7-TB-2010 Blinding Layer 13-Aug-14 13-Aug-14 -861 S7-TB-2020 Base Slab Construction (9.3m x 4.9m x 1m thick) 7 14-Aug-14 HK Working Day 21-Aug-14 -861 Section 84 of the Norks - Reprovisioning of Wan Chai Ferry Pier in Area 8 40 3 14-Feb-14 A S8A-RS-0400 Fender Flat Pads Preparation & Installation 24-Apr-14 -183 HK Working Da S8A-BS-0410 I Beam & Fender Panel Installation 42 29-Mar-14 A 12-Jun-14 -208 HK Working Day m & Fender Panel Instal 60 30 29-May-13 A E&M - ELV S8A-BS-0280B E&M - ELV System (Misc.) 60 30 29-May-13 A 19-May-14 -299 Calendar Da em (Misc 401 13 17-Dec-12 A 08-May-14 S8A-BS-1000 ABWF Works, Plumbing & E&M First Fix 132 7 17-Dec-12 A 29-Apr-14 -197 ABWF Works Plumbing & E&M First Fix HK Working Day E&M Final Fix S8A-BS-1070 E&M Final Fix 15 15 05-Sep-13 A 04-May-14 -376 Calendar Day S8A-BS-1860 ELV System Installation (Emergency Bell System) 5 08-Oct-13 A 24-Apr-14 -258 Calendar Day ELV System Installation (Emergency 14 25-Apr-14 S8A-BS-1870 T&C 14 08-May-14 -258 Calendar Day S8A-BS-1170 E&M Final Fix 14 05-Sep-13 A 03-May-14 -555 07-May-14 S8A-BS-1160 28 18 10-Jan-14 A Sanitary Equipment -257 Calendar Day ita v Equipment S8A-BS-1440 T&C 7 7 09-Jan-14 A 26-Apr-14 -267 Calendar Da 15 7 07-Aug-13 A 26-Apr-14 S8A-BS-1640 G3 Glass Panel Installation **⊲**Gβ Glass Pane I -246 Calendar Day \$S Balustrade Fost & Frame S8A-BS-1630 SS Balustrade Post & Frame Installation 3 17-Oct-13 A 22-Apr-14 -242 Calendar Da 401 14 06-Mar-08 A 09-May-14 -180 Level 2 123 14 17-Dec-12 A 09-May-14 -180 HK Working Da S8A-BS-2000 ABWF and E&M FIrst Fix at Level 2 @ +7.70mPD and E&M Flrst Fix at Level 2 @ +7.70mPD S8A-BS-2150 5 30-Aug-13 A -560 Sanitary Equipment 24-Apr-14 Calendar Day Sanitary Equip 14 25-Apr-14 S8A-BS-2160 E&M Final Fix 08-May-14 -560 Calendar Day 10 06-Mar-08 A -551 S8A-BS-2230 29-Apr-14 **≠6**3 Glass Pane l Installation dass curtain Wall (Non-FRF) Installation (12mm/19mm thk.) S8A-BS-2210 Glass Curtain Wall (Non-FRP) Installation (12mm/19mm thk.) 21 3 25-Jul-13 A 22-Apr-14 Calendar Day 14 14 20-Mar-14 A 03-May-14 -555 S8A-BS-3410 T&C Calendar Day 7 7 20-Apr-14 26-Apr-14 -548 S8A-BS-3620 T&C Calendar Da S8A-BS-4010 E&M Installation 2 10-Sep-13 A 28 21-Apr-14 -543 Calendar Da S8B-FP-01200 Aluminium Cladding 95 10 26-Mar-13 A 29-Apr-14 -109 Calendar Da S8B-FP-01100 Roof Finishes & Misc. ABWF Installation 120 45 28-Oct-13 A 03-Jun-14 -144 Calendar Day Roof Finis nes & Misc. ABWF Installati Handrail & Glass Balustrade Installation S8B-FP-01300 Handrail & Glass Balustrade Installation 45 14 21-Dec-13 A 03-May-14 -113 Calendar Day Fitting Out Works by Star Ferry (PS36.03(4)) S8A-TC-9000 180 176 16-Apr-14 A 12-Oct-14 -415 Calendar Day EMSID Inspection for Lift S8A-TC-1500 EMSD Inspection for Lift 17-May-14 -211 HK Working Day S8A-TC-8000 FLV System Installation (Misc.) 30 30 20-May-14 18-Jun-14 -299 Calendar Day ELV System Installation (Misc orks - Temporary Covered Walkway & Works in Area 8 S8B-TCW-01200B Temp Covered Walkway Footing & Drawpits - GL1-7 (Type 3) near New Ferry Pier (Remaining) 30 28 18-Nov-13 A 26-May-14 -299 HK Working Day Temp Covered Walkway Footing & Drawpits - GL1-7 (Type 3) hear New Ferry Pie Date Revision Checked Approved Remaining Work Summa. CEDD CONTRACT NO. HK/2009/02 Page 2 of 4 20-Apr-14 3MRP Actual Work TASK filter: 3-Month Rolling. Wan Chai Development Phase II - Central-Wan Chai Bypass at Wan 20-Feb-14 Baseline Prog 俊和-中國中鐵聯營 CHUN WO-CRGL JOINT VENTURE Summary Bar Print on: 27-Apr-14 12:40 Chai East (Contract 2) Critical Remaining Work 3-MONTH ROLLING PROGRAMME (dd 20-Apr-14) Milestone

#### **CHUN WO - CRGL JOINT VENTURE** CEDD CONTRACT HK/2009/02 Float pmp Covered Walk vay - GL7-23 (Type 2B);- Excavation along Bulkhead Wall to 2mPD S8B-TCW-01300 Temp Covered Walkway - GL7-23 (Type 2B) - Excavation along Bulkhead Wall to +2mPD 05-May-14 13-May-14 -336 HK Working Day S8B-TCW-01400 HK Working Day Temp Covered Walkway - GL7-23 (Type 2B) - D-Wall Trimm Temp Covered Walkway - GL7-23 (Type 2B) - D-Wall Trimming (50m@2m/d) 28 28 14-May-14 16-Jun-14 -336 S8B-TCW-01100 Temp Covered Walkway Footing & Drawpits - GL23-34 (Type 2A) at WCR2 28 28 26-May-14 27-Jun-14 -326 HK Working Day Temp Covered Walk vay Footing & Drawpits - GL2 Temp Covered Walkway GL7-23( emp Covered Walkway Footing & Drawp S8B-TCW-01500 Temp Covered Walkway - GL7-23 (Type 2B) - Capping Beam Construction (50m@1.5m/d) 30-May-14 10-Jul-14 -336 HK Working Day S8B-TCW-01000 Temp Covered Walkway Footing & Drawpits - GL34-GL53 (Type 1) at Convention Avenue Footpath 28 28 -332 HK Working Day 03-Jun-14 05-Jul-14 S8B-TCW-01700 Temp Covered Walkway - Steelworks Fixing 30 30 11-Jul-14 09-Aug-14 -418 Calendar Day Temp C S8B-TCW-01800 Temp Covered Walkway - Roof Panel Installation 30 -418 30 10-Aug-14 08-Sep-14 Calendar Day S8B-TCW-02000 Temp Covered Walkway - Paving Block Laying & Planter 30 10-Aug-14 08-Sep-14 -403 Calendar Day S8B-TCW-01850 Temp Covered Walkway - Drainage Installation -403 45 45 10-Aug-14 23-Sep-14 Calendar Day orks - CWB Tunnel Structure (CH3400 - CH379 64 22 05-Mar-14 A 19-May-14 CWB Structural V Roof Slab Crack Rectification & Testing Proposal Submission & Approval S9B-T1-5000 Roof Slab Crack Rectification & Testing Proposal Submission & Approval 7 06-Mar-14 A 26-Apr-14 Calendar Day 14 14 27-Apr-14 Crack Rectification & Testing for Roof Slab S9B-T1-5001 Crack Rectification & Testing for Roof Slab 10-May-14 -1075 Calendar Day 41 22 26-Mar-14 A 19-May-14 Roof - Scaffolding Dis mantling Roof - Water proofing S9B-T1-B1-1440 Roof - Scaffolding Dismantling 1 26-Mar-14 A 22-Apr-14 -834 HK Working Day S9B-T1-B1-1430 Roof - Water proofing HK Working Day 7 12-May-14 -862 19-May-14 Roof Concrete, Waterproofing & Scaffolding Ren 64 22 05-Mar-14 A 19-May-14 3 1 05-Mar-14 A S9B-T1-B2-1440 Roof - Scaffolding Dismantling 22-Apr-14 -834 HK Working Day Roof + Scaffolding Dismantling 7 12-May-14 S9B-T1-B2-1430 Roof - Water proofing 19-May-14 -862 HK Working Day Roof Concrete, Waterproofing & Scaffolding Rem 44 22 20-Mar-14 A S9B-T1-B3-1440 Roof - Scaffolding Dismantling 3 1 20-Mar-14 A 22-Apr-14 HK Working Day Roof - Scaffolding Dis mantling -834 S9B-T1-B3-1430 Roof - Water proofing 7 7 12-May-14 19-May-14 -862 HK Working Day Roof Concrete, Waterproofing & Scaffolding Removal 25 22 14-Apr-14 A 19-May-14 -855 3 2 14-Apr-14 A 7 7 12-May-14 23-Apr-14 HK Working Day S9B-T1-B4-1450 Roof - Scaffolding Dismantling -835 Roof:-Scaffo ding Dismanting S9B-T1-B4-1440 Roof - Water proofing 19-May-14 -862 HK Working Day Roof Concrete, Waterproofing & Scaffolding Removal 28 22 11-Apr-14 A 19-May-14 -855 Scaffo ding Dismanting Roof - Waterproofing S9B-T1-B4A-1450 Roof - Scaffolding Dismantling 2 11-Apr-14 A 23-Apr-14 -835 HK Working Day S9B-T1-B4A-1440 Roof - Water proofing 7 7 12-May-14 19-May-14 HK Working Day 20 20 24-Apr-14 Roof Concrete, Waterproofing & Scaffolding Removal 19-May-14 -855 Roof - Scaffolding Dismantling Roof - Water proporting S9B-T1-B5-1450 Roof - Scaffolding Dismantling 3 3 24-Apr-14 26-Apr-14 -838 HK Working Day S9B-T1-B5-1440 Roof - Water proofing 7 12-May-14 19-May-14 -862 HK Working Day 10 10 30-Apr-14 13-Mav-14 Wall (Middle Late Cast; - Rebar Fixing Wall (Middle Late Cast) - Formwork Wall (Middle Late Cast) - Concrete Wall (Middle Late Cast) - Curing & Formwork Removal S9B-T1-B6-1120 Wall (Middle Late Cast) - Rebar Fixing 05-May-14 436 S9B-T1-B6-1130A Wall (Middle Late Cast) - Formwork 3 07-May-14 09-May-14 436 HK Working Day 1 10-May-14 10-May-14 S9B-T1-B6-1130B | Wall (Middle Late Cast) - Concrete 436 HK Working Day Calendar Day S9B-T1-B6-1140 Wall (Middle Late Cast) - Curing & Formwork Removal 3 11-May-14 13-May-14 538 Roof Concrete, Waterproofing & Scaffolding Ren 3 3 22-Apr-14 7 7 12-May-14 S9B-T1-B6-1450 Roof - Scaffolding Dismantling 24-Apr-14 -836 HK Working Day Roof - Scaffolding Dismartling S9B-T1-B6-1440 Roof - Water proofing 19-May-14 -862 HK Working Day 22 22 22-Apr-14 19-May-14 Roof Concrete, Waterproofing & Scaffolding Removal S9B-T1-B7-1450 Roof - Scaffolding Dismantling 3 22-Apr-14 24-Apr-14 -836 HK Working Day 7 12-May-14 Roof - Water proofing S9B-T1-B7-1440 Roof - Water proofing 19-May-14 -862 HK Working Day 14 14 26-Apr-14 Roof Concrete, Waterproofing & Scaffolding Removal 14-May-14 3 3 26-Apr-14 S9B-T1-B8-1440 Roof - Scaffolding Dismantling 29-Apr-14 -840 HK Working Day Roof - Scaffolding Dismantling S9B-T1-B8-1430 Roof - Water proofing 3 12-May-14 14-May-14 -858 HK Working Day Roof - Water p cofir 51 51 26-Apr-14 stage 2 Bored Pile works - PS15 & PS16 (14d/ple; 1 rigs) S9B-T2-1030 Stage 2 Bored Pile works - PS15 & PS16 (14d/pile; 1 rigs) 28 26-Apr-14 30-May-14 HK Working Day 50 S9B-T2-1130 28 28 31-May-14 Tunnel portion 2 Pump Test Tunnel portion 2 Pump Test 27-Jun-14 Calendar Day CWB Structural HK Working Day SQR\_T2\_2000 Tunnel portion 2 ELSW excavation (62.500m3; 500m3/d) 125 125 11-Jul-14 06-Dec-14 41 Stage 2 - Southern Wall after HHR Flyover Diversion (Stage 1) (C130A-P131: P144-C154 Pre-grouting 8 Guidewall for F147-P154 S9B-T34-1230C Pre-grouting & Guidewall for P147-P154 28 25 11-Feb-14 A 14-May-14 -276 Calendar Da 1 1 S9B-T34-1270 Existing 450mm Stormwater Drain Diversion 21 21 17-Feb-14 A 17-May-14 -222 HK Working Day Existing 450nm \$tormwater Drain Diversion Bored Pile Construction (PS30-PS32; 14d/pile; 1 Rig) S9B-T34-1260B Bored Pile Construction (PS30-PS32: 14d/pile: 1 Rig) 42 41 16-Apr-14 A 30-May-14 -100 Calendar Day wall Construction along HHF slow lane (C130A-P131; 8d/Panel) S9B-T34-1250A D-wall Construction along HHR slow lane (C130A-P131; 8d/Panel) 24 24 20-Apr-14 13-May-14 -368 Calendar Day D-wall Construction n along HHF slow lane (P144-P146; 8d/Panel) S9B-T34-1250B D-wall Construction along HHR slow lane (P144-P146; 8d/Panel) 24 20-Apr-14 13-May-14 -368 D-wall Construction along HHR slow lane (P147-C154; 6d/Panel) S9B-T34-1250C 48 31-Jul-14 -353 48 16-Sep-14 Calendar Day Checked Approved Date Remaining Work Summa. CEDD CONTRACT NO. HK/2009/02 Page 3 of 4 20-Apr-14 3MRP Actual Work TASK filter: 3-Month Rolling. Wan Chai Development Phase II - Central-Wan Chai Bypass at Wan 20-Feb-14 Baseline Prog 俊和-中國中鐵聯營 CHUN WO-CRGL JOINT VENTURE Summary Bar Print on: 27-Apr-14 12:40 Chai East (Contract 2) Critical Remaining Work 3-MONTH ROLLING PROGRAMME (dd 20-Apr-14) Milestone

#### CEDD CONTRACT HK/2009/02 **CHUN WO - CRGL JOINT VENTURE** Float 35 2 11-Nov-13 A S9B-T34-1410 -89 Pre-drilling at TWCR4 21-Apr-14 Calendar Da Pre-grouting & Guide Wall Construction for P1 00-C105 S9B-T34-1420C Pre-grouting & Guide Wall Construction for P100-C105 21 14 19-Feb-14 A 03-May-14 -217 Calendar Da Pre-grouting & Guide Wall Construction for C88-P96 S9B-T34-1420B Pre-grouting & Guide Wall Construction for C88-P96 28 28-Mar-14 A 17-May-14 -333 Calendar Day D-wall Construction at TWCR4 (P97 P99 8d/Panel) S9B-T34-1430A D-wall Construction at TWCR4 (P97-P99; 8d/Panel) 24 14-May-14 -368 06-Jun-14 Calendar Day Calendar Day Sored Pile Construction (PN27; 14d/pile) S9B-T34-1440F Bored Pile Construction (PN27: 14d/pile) 14 14 31-May-14 13-Jun-14 -100 S9B-T34-1430B D-wall Construction at TWCR4 (C88-P96; 6d/Panel) 54 54 07-Jun-14 30-Jul-14 -353 Calendar Day 37 37 07-.lun-14 21-Jul-14 -294 S9B-TTA-1000 Excavation & D-Wall Modification for Supporting Bridge 1 21 07-Jun-14 02-Jul-14 -295 HK Working Day Excavation & D-Wall Modification for Suppor S9B-TTA-1100 Overall Excavation to +1mPD 03-Jul-14 10-Jul-14 -295 HK Working Day Overall Excavation to +1mPD nstallation of S1 Strut & Brac S9B-TTA-1300 Installation of S1 Strut & Bracing 11-Jul-14 HK Working Day 18-Jul-14 -295 S9B-TTA-1400 Installation of Bridge 1 spanning across CWB 3 19-Jul-14 21-.lul-14 -367 Calendar Da Installation of Bridge 1 spa 34 34 14-May-14 D-Wall Modification for Supporting Bridge 2 S9B-TTA-2000 D-Wall Modification for Supporting Bridge 2 14 14-May-14 29-May-14 -281 HK Working Day Excavation & Installation of S1 St S9B-TTA-2100 Excavation & Installation of S1 Strut 12 12 30-May-14 13-.lun-14 -281 HK Working Day S9B-TTA-2200 Installation of Bridge 2 spanning across CWB 5 19-Jun-14 23-Jun-14 -356 Calendar Da Installation of Bridge 2 spanning across CWB S9B-TTA-3400 30 28-Apr-14 Steel Supporting Frame Erection for Bridge ( Steel Supporting Frame Erection for Bridge 3 30 04-Jun-14 -281 HK Working Day S9B-TTA-3500 Installation of Bridge 3 connecting with Existing HHR Flyover 14 14 05-Jun-14 18-.lun-14 -351 Calendar Day Installation of Bridge 3 connecting with Existing HHR Flyov ncrete Deck & Steel Deck on Exiisting Box Culvert O Bay 17 - Bay 19 S9B-TTA-4150 Concrete Deck & Steel Deck on Exiisting Box Culvert O Bay 17 - Bay 19 35 35 22-Apr-14 04-Jun-14 -285 HK Working Day S9B-TTA-4100 At-Grade Temp Roadworks, Drainage & Furniture Installation in TWCR4 Area 45 45 07-Jun-14 30-Jul-14 -287 HK Working Day At-Graide Temp I S9B-TTA-4200 Road Furniture Installation & Pavement Works on Bridge 3 30 30 19-Jun-14 24-Jul-14 -282 HK Working Day Road Furniture Installa S9B-TTA-4000 Road Furniture In Road Furniture Installation & Pavement Works on Bridge 2 30 24-Jun-14 29-Jul-14 HK Working Day S9B-TTA-4300 Road Furniture Installation & Pavement Works on Bridge 1 15 15 22-Jul-14 07-Aug-14 -294 HK Working Day Road Fur Diversion S9R-TTA-4400 Diversion of Traffic to Steel Bridges & TWCR4 (Stage 2 TTA) 07-Aug-14 -366 Calendar Da S9B-TTA-4500 Demolish of Approach Ramp of Existing HHR Flyover for D-Wall Construction 24 08-Aug-14 HK Working Day 04-Sep-14 -294 S9B-TTA-4600 Utility Diversion for D-Wall near Existing HHR Flyover Approach Ramp 35 35 08-Aug-14 11-Sep-14 -347 Calendar Day ction 11 of the Works - Remainder of Works Removal of Existing SHK Pump House M&E equipment Removal of Existing SHK Pump House M&E equipment S11-R2-1600 7 5 09-Apr-14 A 24-Apr-14 -405 Calendar Day reclamation at WCR2 (Stage 2) - Remaining at WCR2 S11-R2-1800B Complete remaining reclamation at WCR2 (Stage 2) - Remaining at WCR2 30 25-Apr-14 24-May-14 -405 Calendar Day S11-R3-1100 Mobilisation of Dredger of 1st Stage Dredging Mobilisation of Dredger of 1st Stage Dredging 2 2 20-Apr-14 -300 Calendar Day 21-Apr-14 S11-R3-1200 Advanved Dredging at Permanent Seawall Area by Night Work (20,200m3 @ 250m3/d) 80 22-Apr-14 10-.lul-14 -300 Calendar Day Advanved Dredging at Permanent So S11-R3-1300 Advanced Rockfilling for Seawall by Night Work (24,000m3 @ 500m3/d) 48 11-Jul-14 04-Sep-14 HK Working Day S11-DEMO-1200 Advanced Works - Cutting Electricity Supply to existing WSD SWPS to HEC 42 42 20-Apr-14 31-May-14 -412 ed Works - Cutting Electricity Supply to existing WSD SWPS to HEC Calendar Day 861 24-Feb-10 A 90 90 20-Apr-14 18-Jul-14 -158 S8C-0010 Carry out landscape soft work on new ferry pier Calendar Day Carry out landscape soft wo S8D-0010 365 365 19-Jul-14 18-Jul-15 -158 Carry out establishment work on new ferry pier Calendar Day S12-0010 Protection and preservation of existing trees 2375 861 24-Feb-10 A 27-Aug-16 0 Calendar Day 97 97 20-May-14 CWB Tunnel Works in WCR1 SUM-CWB-14000 Backfilling for Tunnel Portion 1 97 97 20-May-14 24-Aug-14 -869 Calendar Day CWB Tunnel Works in WCR2 865 231 25-Jul-12 A 06-Dec-14 SUM-CWB-20000 Reclamation at WCR2 224 35 25-Jul-12 A Reclamation at WCR2 SUM-CWB-21000 Foundation for Tunnel Portion 2 41 27-Dec-12 A 30-May-14 61 Foundation for Tunnel Portion 2 366 Calendar Da SUM-CWB-22000 Pump Test & Excavation for Tunnel Portion 2 190 190 31-May-14 06-Dec-14 52 Calendar Da 30-Jun-15 SUM-CWB-30000 Reclamation at WCR3 & Ferry Pier Demolition (Except Water Channel Maintained for HK/2009/01) 435 435 22-Apr-14 Calendar Day CWB Tunnel Works in WCR4/TWCR4 457 321 11-Nov-13 A 06-Mar-15 SUM-CWB-41000B Foundation for Tunnel Portion 3&4 (except Eastern Bulkhead Wall) 457 321 11-Nov-13 A 06-Mar-15 Calendar Da -330 ning of Box Culvert N (Section 7) SUM-FAC-52000 VO116 - New Transformer Building to Ferry Pier 249 249 11-Aug-14 16-Apr-15 -1074 Calendar Day Van Chai Ferry Pier & Covered Walkway (Section 8A & 8B SUM-FAC-62000 Ferry Pier ABWF Works 155 10 17-Dec-12 A Ferry Pier ABWF Works 29-Apr-14 -19 Calendar Day SUM-FAC-65000 150 45 07-May-13 A ABWF Works on Observation Deck under Section 8B ABWF Works on Observation Deck under Section 8B 03-Jun-14 -144 Calendar Day SUM-FAC-66000 Temp Covered Walkway 217 179 10-Aug-13 A 15-Oct-14 -418 Calendar Day Date Revision Checked Approved Remaining Work Summa... CEDD CONTRACT NO. HK/2009/02 Page 4 of 4 20-Apr-14 3MRP Actual Work TASK filter: 3-Month Rolling. Wan Chai Development Phase II - Central-Wan Chai Bypass at Wan 20-Feb-14 Baseline Prog 俊和-中國中鐵聯營 CHUN WO-CRGL JOINT VENTURE Summary Bar Print on: 27-Apr-14 12:40 Chai East (Contract 2) Critical Remaining Work 3-MONTH ROLLING PROGRAMME (dd 20-Apr-14) Milestone







中国連謀工程(香港)有限公司 CHINA STATE CONSTRUCTION ENGRG. (HONG KONG) LTD.



Page 3 of 3

Contract No. HY/2010/08: Central - Wanchai Bypass Tunnel +(Slip Road 8 Section) - 3 Months Rolling Progamme

Date	Revision	Checked	Approved
20-Apr-14	Updated to 20th Apr 2014	DML/WC	
		'	•