CONTRACT NO: HK/2011/07

WANCHAI DEVELOPMENT PHASE II AND CENTRAL WANCHAI BYPASS SAMPLING, FIELD MEASUREMENT AND TESTING WORKS (STAGE 2)

ENVIRONMENTAL PERMIT NO. EP-356/2009, FURTHER EVIRONMENTAL PERMIT NOS. FEP-02/356/2009, FEP-03/356/2009, FEP-04/356/2009 , FEP-06/356/2009 AND FEP-07/356/2009

MONTHLY ENVIRONMENTAL MONITORING & AUDIT REPORT

- JANUARY 2015 -

CLIENTS:

Civil Engineering and Development Department

and

Highways Department

PREPARED BY:

Lam Geotechnics Limited

11/F Centre Point 181-185 Gloucester Road, Wanchai, H.K.

Telephone: (852) 2882-3939
Facsimile: (852) 2882-3331
E-mail: info@lamenviro.com
Website: http://www.lamenviro.com

CERTIFIED BY:

Raymond Dai

Environmental Team Leader

DATE:

13 February 2015



Ref.: AACWBIECEM00_0_6252L.15

13 February 2015

By Post and Fax (3912 3010)

AECOM Asia Company Limited Engineer's Representative's Office 25 Hung Hing Road, Causeway Bay, Hong Kong

Attention: Mr. Peter Poon

Dear Sir,

Re: Wan Chai Development Phase II and Central-Wan Chai Bypass Monthly Environmental Monitoring and Audit Report (January 2015) for EP-356/2009, FEP-02/356/2009, FEP-03/356/2009, FEP-04/356/2009, FEP-06/356/2009 and FEP-07/356/2009

Reference is made to the Environmental Team's submission of the captioned Updated Monthly Environmental Monitoring and Audit (EM&A) Report for January 2015 received by e-mail on 13 February 2015 for our review and comment.

Please be informed that we have no adverse comment on the captioned submission. We write to verify the captioned submission in accordance with Condition 3.4 in the captioned Environmental Permits.

Thank you very much for your kind attention and please do not hesitate to contact the undersigned should you have any queries.

Yours sincerely,

David Yeung

Independent Environmental Checker

c.c. HyD Mr. Bond Chow
CEDD Mr. Jason Cheung
AECOM Mr. Francis Leong / Mr. Stephen Lai
AECOM Mr. Conrad Ng
Lam Mr. Raymond Dai

by Fax: 2714 5289 by Fax: 2577 5040 by Fax: 2691 2649 by Fax: 2691 2649 by Fax: 2882 3331

Q:\Projects\AACWBIECEM00\Corr\AACWBIECEM00_0_6252L.15.doc



TABLE OF CONTENTS

EXE	XECUTIVE SUMMARY	4
1.	. INTRODUCTION	11
	1.1 Scope of the Report	
2.	. PROJECT BACKGROUND	14
	 2.1 Background	14 15
3.	. STATUS OF REGULATORY COMPLIANCE	20
	3.1 Status of Environmental Licensing and Permitting under the F	Project21
4.	. MONITORING REQUIREMENTS	30
	4.1 Noise Monitoring	34
5.	. MONITORING RESULTS	42
	5.1 Noise Monitoring Results	44 45 46
6.	. COMPLIANCE AUDIT	59
	 6.1 Noise Monitoring 6.2 Real-time noise Monitoring 6.3 Air Monitoring 6.4 Water Quality Monitoring 6.5 Review of the Reasons for and the Implications of Non-comple 6.6 Summary of action taken in the event of and follow-up on non 	
7.	. CUMULATIVE CONSTRUCTION IMPACT DUE TO THE CONCURR	ENT PROJECTS64
8.	. ENVIRONMENTAL SITE AUDIT	65
9.	. COMPLAINTS, NOTIFICATION OF SUMMONS AND PROSECUTIO	N67
10	0 CONCLUSION	71



LIST OF TABLES

Table I	Summary of Water Quality Monitoring Exceedances in Reporting Month
Table II	Summary of Enhanced Dissolved Oxygen Monitoring Exceedances in Reporting Month
Table 2.1	Schedule 2 Designated Projects under this Project
Table 2.2	Details of Individual Contracts under the Project
Table 2.3	Contact Details of Key Personnel
Table 3.1	Summary of the current status on licences and/or permits on environmental
	protection pertinent to the Project
Table 3.2	Cumulative Summary of Valid Licences and Permits under Contract no. HK/2009/01
Table 3.3	Summary of submission status under FEP-02/356/2009 Condition
Table 3.4	Cumulative Summary of Valid Licences and Permits under Contract no. HK/2009/02
Table 3.5	Summary of submission status under FEP-03/356/2009 Condition
Table 3.6	Cumulative Summary of Valid Licences and Permits under Contract no. HY/2009/15
Table 3.7	Summary of submission status under FEP-04/356/2009 Condition
Table 3.8	Cumulative Summary of Valid Licences and Permits under Contract no. HY/2009/19
Table 3.9	Cumulative Summary of Valid Licences and Permits under Contract no. HK/2012/08
Table 3.10	Summary of submission status under EP-356/2009 & FEP-06/356/2009 Condition
Table 3.11	Cumulative Summary of Valid Licences and Permits under Contract no. HY/2010/08
Table 3.12	Summary of submission status under EP-356/2009 and FEP-07/356/2009 Condition
Table 4.1	Noise Monitoring Station
Table 4.2	Real Time Noise Monitoring Station
Table 4.3	Air Monitoring Station
Table 4.4	Marine Water Quality Stations for Water Quality Monitoring
Table 4.5	Marine Water Quality Monitoring Frequency and Parameters
Table 4.6	Marine Water Quality Stations for Enhanced Water Quality Monitoring
Table 5.1	Noise Monitoring Station for Contract nos. HK/2009/01, HK/2009/02
Table 5.2	Noise Monitoring Station for Contract no. HY/2009/15
Table 5.3	Noise Monitoring Station for Contract no. HY/2009/19
Table 5.4	Noise Monitoring Station for Contract no. HY/2010/08
Table 5.5	Real Time Noise Monitoring Station for Contract no. HY/2009/19
Table 5.6	Air Monitoring Station for Contract no. HK/2009/01
Table 5.7	Air Monitoring Station for Contract no. HK/2009/02
Table 5.8	Air Monitoring Station for Contract no. HY/2009/15
Table 5.9	Air Monitoring Stations for Contract no. HY/2009/19
	Air Monitoring Stations for Contract no. HK/2012/08
	Air Monitoring Stations for Contract no. HY/2010/08
Table 5.12	Water Monitoring Stations for contracts with respect to remaining DP3 work areas after the completion of DP5 & DP6 in 2012 and intake diversion in 2013
Table 5.13	Water Monitoring Stations for Contract no. HK/2009/01
Table 5.14	Water Monitoring Stations for Contract no. HK/2009/02
<i>Table 5.15</i>	Water Monitoring Stations for Contract no. HK/2012/08
Table 5.16	Water Monitoring Stations for Contract no. HY/2009/15
Table 5.17	Summary of Water Quality Monitoring Exceedances in Reporting Month
Table 5.18	Summary of Enhanced Dissolved Oxygen Monitoring Exceedances in Reporting Month
<i>Table 5.19</i>	Details of Waste Disposal for Contract no. HK/2009/01
<i>Table 5.20</i>	Details of Waste Disposal for Contract no. HK/2009/02
Table 5.21	Details of Waste Disposal for Contract no. HY/2009/15
<i>Table 5.22</i>	Details of Waste Disposal for Contract no. HY/2009/19
<i>Table 5.23</i>	Details of Waste Disposal for Contract no. HK/2012/08
<i>Table 5.24</i>	Details of Waste Disposal for Contract no. HY/2010/08
Table 8 1	Summary of Environmental Inspections for Contract no. HK/2000/01



Lam Geotechnics Limited

Contract No. HK/2011/07 Wanchai Development Phase II and Central-Wanchai Bypass Sampling, Field Measurement and testing Works (Stage 2) Monthly EM&A Report (January 2015)

Table 8.2	Summary of Environmental Inspections for Contract no. HK/2009/02
Table 8.3	Summary of Environmental Inspections for Contract no. HY/2009/15
Table 8.4	Summary of Environmental Inspections for Contract no. HY/2009/19
Table 8.5	Summary of Environmental Inspections for Contract no. HK/2012/08
Table 8.6	Summary of Environmental Inspections for Contract no. HY/2010/08
Table 9.1	Cumulative Statistics on Complaints
Table 9.2	Cumulative Statistics on Successful Prosecutions
Table 10.1	Construction Activities and Recommended Mitigation Measures in Coming
	Reporting Month

LIST OF FIGURES

Figure 2.1	Project Layout
Figure 2.2	Project Organization Chart
Figure 4.1	Locations of Environmental Monitoring Stations

LIST OF APPENDICES

Appendix 3.1 Environmental Mitigation Implementation Schedule
Appendix 4.1 Action and Limit Level
Appendix 4.2 Copies of Calibration Certificates
Appendix 5.1 Monitoring Schedule for Reporting Month and Coming month
Appendix 5.2 Noise Monitoring Results and Graphical Presentations
Appendix 5.3 Air Quality Monitoring Results and Graphical Presentations
Appendix 5.4 Water Quality Monitoring Results and Graphical Presentations
Appendix 5.5 Real-time Noise Monitoring Results and Graphical Presentations
Appendix 6.1 Event Action Plans
Appendix 6.2 Summary for Notification of Exceedance
Appendix 9.1 Complaint Log
Appendix 10.1 Construction Programme of Individual Contracts



EXECUTIVE SUMMARY

i. This is the Environmental Monitoring and Audit (EM&A) Monthly Report – January 2015 for the Project of Wan Chai Development Phase II and Central-Wanchai Bypass under Environmental Permit no. EP-356/2009 and Further Environmental permit nos. FEP-02/356/2009, FEP-03/356/2009, FEP-04/356/2009, FEP-06/356/2009 and FEP-07/356/2009. This report presents the environmental monitoring findings and information recorded during the period December 2014 to January 2015. The cut-off date of reporting is at 27th of each reporting month.

Construction Activities for the Reported Period

- ii. During this reporting period, the major work activities for Contract no. HK/2009/01 included:
 - IHS for rock trimming works for cross harbour water main
- iii. During this reporting period, the major work activities for Contract no. HK/2009/02 included:
 - Works of covered walkway
 - Drainage work
 - ABWF work
 - Dredging and Reclamation at WCR3
- iv. During this reporting period, the major work activities for Contract no. HY/2009/15 included:
 - Temporary reclamation at TPCWAW
 - Maintenance dredging
 - Reinstatement of existing bermstone and seawall at TS4
 - Installation of seawall blocks and backfilling works for formation of TZ5
- v. During this reporting period, the major work activities for Contract no. HY/2009/19 included:
 - Nil
- vi. During this reporting period, the major work activities for Contract no. HK/2012/08 included:
 - ELS for box culvert L at Lung King Street
 - Placing of levelling stones
 - Dry dock construction
 - Installation of caisson seawall
 - Filling works
- vii. During this reporting period, the major work activities for Contract no. HY/2010/08.
 - Rock filling works
 - Dredging works
 - Seawall blocks installation
 - Sheet piling works, welding & struts installation works at Outfall Q



D-wall construction works

Noise Monitoring

- viii. No action or limit level exceedance was recorded in this reporting month.
- ix. Noise monitoring during daytime and restricted hour were conducted at the stations M1a, M2b, M3a, M4b, M5b and M6 on a weekly basis in the reporting month.

Real-time Noise Monitoring

- x. As the land-based piling and filling works- DP3 at Tin Hau had been completed on 3 September 2012 and confirmed by RSS, the real-time noise monitoring results at RTN1 -FEHD Hong Kong Transport Section Whitfield Depot was excluded under EP-356/2009 since 28 November 2012.
- xi. The real-time noise monitoring at RTN2-Oil Street Community Liaison Centre has been relocated to City Garden Electric Centre (RTN2a- Electric Centre) on 5 Oct 2012, which is a representative of noise sensitive receiver- City Garden. The baseline noise level of RTN2a will adopt the results derived from the baseline noise monitoring conducted in Electric Centre from 4 December 2009 to 17 December 2009.
- xii. 24-hour real time noise monitoring was conducted at RTN2a Hong Kong Electric Centre. No project related exceedance was recorded in the reporting month.

Air Quality Monitoring

- xiii. Due to electricity interruption, the following 24hr TSP monitoring events were rescheduled in the reporting month,
 - 24hr TSP monitoring at CMA3a was rescheduled from 27 January 2015 to 28 January 2015.
- xiv. With respect to the area handover, the air quality monitoring station CMA5a at Children Playgrounds opposite to the Pedestrian Plaza was relocated to the Pedestrian Plaza on 3 December 2014. The station reference and location ID of the air quality monitoring station CMA5a was updated as CMA5b and Pedestrian Plaza respectively
- xv. Due to extension of site boundary by contractor of HY/2009/19, location of air monitoring station CMA1b Oil Street Community Liaison Centre has been finely adjusted on 21 April 2012.
- xvi. The location ID of air monitoring station CMA1b was updated as Oil Street Site Office in April 2013
- xvii. 1-hour and 24-hour Total Suspended Particulates (TSP) monitoring were conducted at CMA1b Oil Street Site Office; CMA2a Causeway Bay Community Center; CMA3a CWB PRE Site Office Area; CMA4a Society for the Prevention of Cruelty to Animals; CMA5a Children Garden opposite to Pedestrian Plaza.

Water Quality Monitoring

xviii. Due to malfunctioning of the intake transfer pump and resulting unavailability of seawater supply to Windsor House cooling intake pump house at the designated water tank, the water quality monitoring at monitoring station C7 was cancelled on 8 Jan 2015 during flood tide and



ebb tide.

- xix. As informed by CWB RSS, the operation of the diverted Windsor House cooling intake was commenced on 20 Dec 2014 and the water quality monitoring at monitoring station C7 for Windsor House Cooling water intake was resumed on 22 Dec 2014.
- xx. With respect to the commencement of temporary reclamation works and seawall construction at Ex-PCWAW zone and diverted culvert extension, the location of the Enhance DO monitoring stations (Ex-PCWASW and Ex-PCWA SE) were finely adjusted to the PCWAE since 7 November 2014.
- xxi. With respect to the commencement of marine dredging works at WCR3 under contract HK/2009/02. The respective water quality monitoring station C1 were associated with HK/2009/01 and HK/2009/02.
- xxii. As confirmed by CWB RSS, the operation of the pump station for Windsor House Cooling Water was suspended from 22 Oct 2014 for the Windsor House intake cooling intake scheme and temporary supply of freshwater from WSD water mains was provided to cooling water intake The water quality monitoring for the respective cooling water intake at WQM station C7 was temporarily suspended from 22 Oct 2014.
- xxiii. With respect to the commencement of filling works at TS3 and the formation of TZ3 reclamation zone, the enhance DO monitoring at Enhance monitoring station C7 was temporarily suspended from 22 Oct 2014.
- xxiv. As confirmed by WDII RSS and IEC, the cross harbor dredging works have completed since 16 March 2012 while the dredging works for submarine outfall pipeline has completed since 29 November 2011, considering current construction stage and dredging Scenario, the water quality monitoring at stations WSD9 and WSD17 was temporarily suspended since 8 September 2014 flood tide.
- xxv. Action and Limit level of water quality monitoring was transited from wet season to dry season from 1 October 2014.
- xxvi. With respect to the switching over of cooling water intake location, the water quality monitoring at the relocated intake station RW21-P789 under HK/2009/02 was commenced since 29 July 2013 and monitoring station C5e and C5w were temporarily suspended and switched over to monitoring station RW21-P789 on 29 July 2013 due to suspension of pump house operation.
- xxvii. As advised by WDII RSS, the water quality monitoring for WSD21 pump station with respect to HK/2009/02 was switched over to the relocated location since 12 March 2014. According to the EM&A Manual, the water quality monitoring station WSD21 was relocated to station RW21-P789 and the water quality monitoring at station WSD21 was temporarily suspended since 12 March 2014.
- xxviii. With respect to the commencement of marine dredging works under contract HY/2010/08. The respective water quality monitoring station C7 were associated with HY/2009/15 and HY/2010/08.
- xxix. With respect to the commencement of marine dredging works under contract HK/2012/08/ The respective water quality monitoring station WSD19, P1, P3, P4, and P5 were associated with Contract HK/2012/08 Since September 2013.
- xxx. WQM events on 22 April 2013 at monitoring stations C2, C3, C4e and C4w were temporarily suspended. Upon confirmation with WDII RSS and the IEC, water quality monitoring at relocated intakes monitoring location P1, P3, P4 and P5 were commenced since 24 April 2013.

Lam Geotechnics Limited

Contract No. HK/2011/07 Wanchai Development Phase II and Central-Wanchai Bypass Sampling, Field Measurement and testing Works (Stage 2) Monthly EM&A Report (January 2015)

- xxxi. Due to the marine piling under Contract no. HY/2009/19 was completed on 4 March 2013, the temporary suspension of impact water quality monitoring at C8 and C9 from 4 March 2013 have been monitored for 4-week period after the completion of marine works to confirm no water deterioration.
- xxxii. As confirmed by CWB RSS, the marine pilling works under contract HY/2009/19 was confirmed completed by 4 March 2013. The water quality monitoring at the respective monitoring stations C8 and C9 were temporarily suspended since 30 March 2013.
- xxxiii. RSS confirmed that all Type III Dredging works under HK/2009/01 have been completed since Oct 2012.
- xxxiv. Due to the presence of obstacle within the inner silt curtain frame at sampling point, water quality point at C7 was finely adjusted to the outside of the inner silt curtain frame since 29 Dec 2012.
- xxxv. With respect to the trial dredging at WCR2 was scheduled on 20, 22, 24, 25 March and 1, 3, 11, 13, 15, 17, 19, 20 Apr and 3 May 2012, on-going water quality monitoring results at WSD21 during this period was checked and indicated that there was no contribution due to the trial dredging operation. Enhanced review of water quality around WCR2 was also implemented and no deterioration in the water quality was observed.
- xxxvi. Due to the access of water monitoring station at WSD19 was blocked by LCSD construction works from 3 April 2012 to 2 May 2012 and lead to the inaccessibility of sampling either land and marine, there is a fine adjustment of the sampling point of WSD 19 since 5 April 2012 to the closest accessible point prior to the completion of the construction activities.
- xxxvii. WDII/RSS advised that the dredging works for submarine pipeline at Victoria Harbour had been completed in January 2012. Therefore, the concurrent dredging activities at Sewage Pipeline Zone and reclamation shoreline zone TCBR under the EP-356/2009 scenario 2B no longer exist. As such, with reference to Table 5.39 of the EIA Report for Wan Chai Development Phase II and Central-Wan Chai Bypass, the application of silt screen for cooling water intakes for Queensway Government Offices was suspended and the others remain unchanged.
- Due to the dredging works for Cross Harbour Water Mains from Wan Chai to Tsim Sha Tsui-DP6 was completed on 26 March 2012, the temporary suspension of impact water quality monitoring at WSD7 and WSD20 after 27 April 2012 for the water quality monitoring at WSD7 and WSD20 have been monitored for 4-week period after the completion of DP6 to confirm no water deterioration. Water quality monitoring at WSD10 and WSD15 was temporary suspended while water quality monitoring at WSD9 and WSD17 was implemented with respect to HK/2009/02 from 8 Feb 12 onwards;
- xxxix. Based on the joint inspection on 4 Jan 2012 for the NPR area, the 4-week water quality monitoring at WSD9, WSD10, WSD15, WSD17, C8, C9 to confirm no water deterioration with respect to NPR was commenced since 7 Jan 2012 and it was completed on 6 February 2012.
 - xI. Based on the safety concern when external façade refurbishment was conducted by contractor employed by Provident Centre (C9) between 9 January 2012 to 30 July 2012 which caused to the inaccessibility of sampling either land and marine since 3 Feb 2012, there is a fine adjustment of the sampling location of water quality monitoring at C9 since 10 March 2012 to the closest accessible point prior to the completion of the external façade refurbishment work.
 - xli. Water quality monitoring at C8 and C9 have been implemented with respect to HY/2009/19 since the marine bore piling work started on 28 Jan 12.

Table I Summary of Water Quality Monitoring Exceedances in Reporting Month

	Water	Mid-flood				Mid-ebb							
Contract no.	Monitoring Station	D	0	Turb	idity	S	S	D	0	Turb	idity	S	S
		AL	LL	AL	LL	AL	LL	AL	LL	AL	LL	AL	LL
HK/2009/01 & HK/2009/02	C1	0	0	0	0	0	0	0	0	0	0	0	0
	WSD19	0	0	0	1	0	0	0	0	0	0	0	0
	P1	0	0	0	0	0	0	0	0	0	0	0	0
HK/2012/08	P3	0	0	0	0	0	0	0	0	0	0	0	0
	P4	0	0	0	0	0	0	0	0	0	0	0	0
	P5	0	0	0	0	0	0	0	0	0	0	0	0
HK/2009/02	RW21-P789	0	0	0	0	0	0	0	0	0	0	0	0
HY/2009/15 & HY/2010/08	C7	0	0	0	0	0	0	0	0	0	0	0	0
Total		0	0	0	1	0	0	0	0	0	0	0	0

Remarks: - The cessation of seawater intake operation for C6 was confirmed on 17 May 2011, the water monitoring at C6 was then terminated since 17 May 2011.

- WSD9 and WSD17 were implemented with respect to HK/2009/02 from 8 Feb 2012.
- 4-week water quality monitoring at WSD9, WSD10, WSD15, WSD17, C8 and C9 were completed on 6 Feb 2012.
- C8 and C9 were implemented with respect to HY/2009/19 from 28 Jan 2012.
- C8 & C9 was temporary suspended on 30 March 2013 due to the marine works for Contract no. HY/2009/19 had been completed on 4 March 2013
- WSD7 and WSD20 water quality monitoring were temporarily suspended from 27 Apr 2012.
- C2, C3 C4e and C4w water quality monitoring station was temporarily suspended since 24 Apr 2013
- C5e and C5w water quality monitoring station was temporarily suspended since 29 July 2013
- WSD21 water quality monitoring station was temporarily suspended since 12 March 2014
- Maintenance responsibility of silt screen C1, WSD19, P3, P4 and P5 are under Contract HK/2009/01.
- WSD9 and WSD17 water quality monitoring station was temporarily suspended since 8
 September 2014 flood tide.
- Water quality monitoring for Windsor House Cooling (Station Ref: C7) was temporarily suspended since 22 October 2014 with respect to the diversion scheme and was resumed since 22 December 2014.
- The water monitoring station C1 shall be associated with Contract No. HK/2009/02 upon commencement of marine works under DP3 at WCR3 area.
- xlii. There were no action level and 1 limit level exceedance of turbidity recorded in the reporting month. Investigation found that the exceedance was not related to Project works. The details of recorded exceedances can be referred to the **Section 6.4**.
- xliii. Enhanced DO monitoring at 4 monitoring stations in Causeway Bay Typhoon Shelter and Ex-Public Cargo Works Area was conducted three days per week during the reporting period. The action and limit level exceedances of water quality monitoring are summarized in *Table II*.

Table II Summary of Enhanced Dissolved Oxygen Monitoring Exceedances in Reporting Month

		Mid-f	lood	Mid-ebb		
Contract no.	Water Monitoring Station	DO		DO		
110.		AL	LL	AL	LL	
	C6	0	0	0	0	
HY/2009/15	C7	0	0	0	0	
H1/2009/15	Ex-WPCWA SW	0	0	0	0	
	Ex-WPCWA SE	0	0	0	1	
Total		0	0	0	1	

- xliv. There were no action level exceedances and 1 limit level exceedance of enhanced dissolved oxygen recorded in this reporting month. Investigation found that the exceedance was not related to the Project works. The details of the recorded exceedances can be referred to the **Section 6.4**.
- xIv. In response to the Condition 2.18 of the Environmental Permit no. EP-356/2009 requiring that a silt curtain / impermeable barrier system be installed to channel water discharge flow from Culvert L to locations outside the embayment area, a proposed replacement of the requirement with additional dissolved oxygen monitoring has been conducted at three monitoring stations, namely A, B and C between the eastern seawall of Central Reclamation Phase III and the HKCEC Extension since November 2011 under EP-356/2009 so that DO level between the eastern seawall of Central Reclamation Phase II and the HKCEC extension could be continuously monitored.
- xlvi. With respect to the commencement of dredging works under HK/2012/08 and the installation of MTR precast protection unit, the enhanced water quality monitoring for Culvert L was temporarily suspended since 24 July 2013.
- xlvii. With respect to the commencement of filling works at TS3 and the formation of TZ3 reclamation zone, the enhance DO monitoring at Enhance monitoring station C7 was temporarily suspended from 22 Oct 2014.
- xlviii. With respect to the commencement of temporary reclamation works and seawall construction at Ex-PCWAW zone and diverted culvert extension, the location of the Enhance DO monitoring stations (Ex-PCWASW and Ex-PCWA SE) were finely adjusted to the PCWAE since 7 November 2014.

Complaints, Notifications of Summons and Successful Prosecutions

- xlix. One environmental complaint was received in this reporting month.
 - I. A public complaint regarding air quality impact referred by EPD was received by ET on 27 January 2015 (EPD Case Ref.: H05/RS/00001725-15 dated 27 January 2015) and further information from EPD regarding the updated location under complaint was received by ET on 30 January 2015.
 - Ii. According to the relevant site records, breaking of seawall blocks and D-wall, concreting, grouting and drilling works and reclamation/ backfilling works were conducted under HY/2009/15 at TPCWAW. Dust mitigation measures including spraying haul road with water,



covering bagged cement with tarpaulin, providing three sided and top covering for grouting stations and water spraying to dusty activities such as breaking works were implemented by the Contractor of HY/2009/15 near the concerned location on 21 January 2015.

- lii. Follow-up investigation was conducted on 27 January 2015 during weekly environmental inspection, dust mitigation measures including water spraying for dusty haul road and major dust generation works; and provision of three sides and top covering for grouting station were confirmed in place.
- liii. In addition, based on the review of the monitoring data of the monitoring station located at the concerned location raised by the complainant, namely monitoring station CMA3a, no action or limit level exceedance was recorded during air quality monitoring conducted on 20 and 21 January 2015. Nevertheless, the Air Quality Health Index (AQHI) recorded by EPD across Western District and Eastern District on the complaint date was ranged from 4 to 10+ indicating a severely high concentration of ambient air pollutants.
- liv. As such, the site condition under Contract HY/2009/15 at the concerned location was considered to be generally satisfactory and no non-conformity related to cumulative air quality impact was observed. Nevertheless, in view of the public concern, the contractor was reminded to enhance the dust mitigation measures implemented to minimize potential nuisance to nearby public.

Site Inspections and Audit

- Iv. The Environmental Team (ET) conducted weekly site inspections for Contract nos. HK/2009/01, HK/2009/02, HY/2009/15, HY/2009/19, HK/2012/08 and HY/2010/08 under EP no. EP-356/2009 in the reporting month. Major observations and recommendations made during the audit sessions were rectified by the Contractors. No non-conformance was identified during the site inspections.
- Ivi. Construction works under HK/2010/06 was confirmed completed and the respective work area under FEP-05/356/2009 was handover and inspected under HK/2012/08 from 22 September 2014 onwards.

Future Key Issues

lvii. In coming reporting month, the principal work activities of individual contracts are anticipated as follows:

<u>Contract no. HK/2009/01 – Wan Chai Development Phase II – Central –Wanchai Bypass at HKCEC</u>

Nil

Contract no. HK/2009/02 – Wan Chai Development Phase II – Central – Wan Chai Bypass at Wan Chai East

- Seawall caisson fabrication at PRC
- Placing of levelling stones near the seawall trench

<u>Contract no. HY/2009/15 – Central-Wanchai Bypass – Tunnel (Causeway Bay Typhoon Shelter Section)</u>

- Temporary reclamation at TPCWAW
- Reinstatement of existing bermstone and seawall at TS4
- Installation of seawall blocks and backfilling works for formation of TZ5
- Reinstatement of existing seawall at TPCWAE

Contract no. HY/2009/19- Wan Chai Bypass Tunnel (North Point Section) and Island Eastern Corridor Link

Nil

<u>Contract no. HK/2012/08 – Wan Chai Development Phase II – Central- Wan Chai Bypass at Wan Chai West</u>

- ELS for box culvert L at Lung King Street
- Dry dock construction
- Filling works

Contract no. HY/2010/08 - Central - Wan Chai Bypass (CWB) - Tunnel (Slip Road 8)

- Rock filling works
- Dredging works
- D-wall construction works



1 Introduction

1.1 Scope of the Report

- 1.1.1. Lam Geotechnics Limited (LGL) has been appointed to work as the Environmental Team (ET) under Environmental Permit no. EP-356/2009 and Further Environmental permit nos. FEP-02/356/2009, FEP-03/356/2009, FEP-04/356/2009, FEP-06/356/2009 and FEP-07/356/2009 to implement the Environmental Monitoring and Audit (EM&A) programme as stipulated in the EM&A Manual of the approved Environmental Impact Assessment (EIA) Report for Wan Chai Development phase II and Central-Wan Chai Bypass (Register No.: AEIAR-125/2008) and in the EM&A Manual of the approved EIA Report for Central-Wan Chai Bypass and Island Eastern Corridor Link (Register No. AEIAR-014/2001).
- 1.1.2. This report presents the environmental monitoring and auditing work carried out in accordance to the Section 10.3 of EM&A Manual and "Environmental Monitoring and Audit Requirements" under Particular Specification Section 27.
- 1.1.3. This report documents the finding of EM&A works for Environmental Permit no. EP-356/2009, Further Environmental Permit no. FEP-02/356/2009, FEP-03/356/2009, FEP-04/356/2009, FEP-06/356/2009 and FEP-07/356/2009 during the period of December 2014 to January 2015. The cut-off date of reporting is at 27th of each reporting month.

1.2 Structure of the Report

- **Section 1** *Introduction* details the scope and structure of the report.
- **Section 2 Project Background** summarizes background and scope of the project, site description, project organization and contact details of key personnel during the reporting period.
- Section 3 Status of Regulatory Compliance summarizes the status of valid Environmental Permits / Licenses during the reporting period.
- **Section 4** *Monitoring Requirements* summarizes all monitoring parameters, monitoring methodology and equipment, monitoring locations, monitoring frequency, criteria and respective event and action plan and monitoring programmes.
- **Section 5** *Monitoring Results* summarizes the monitoring results obtained in the reporting period.
- **Section 6 Compliance Audit** summarizes the auditing of monitoring results, all exceedances environmental parameters.
- Section 7 Cumulative Construction Impact due to the Concurrent Projects summarizes the relevant cumulative construction impact due to the concurrent activities of the concurrent Projects.



Section 8	Environmental Site Audit - summarizes the findings of weekly site
	inspections undertaken within the reporting period, with a review of any
	relevant follow-up actions within the reporting period.

Section 9 Complaints, Notification of summons and Prosecution – summarizes the cumulative statistics on complaints, notification of summons and prosecution

Section 10 Conclusion

2 Project Background

2.1 Background

- 2.1.1. "Wan Chai Development phase II and Central-Wan Chai Bypass" and "Central-Wan Chai Bypass and Island Eastern Corridor Link" (hereafter called "the Project") are Designed Project (DP) under the Environmental Impact Assessment Ordinance (Cap. 499) (EIAO). The Environmental Impact Assessment (EIA) Reports for Central-Wan Chai Bypass and Island Eastern Corridor Link (Register No. AEIAR-041/2001) and Wan Chai Development phase II and Central-Wan Chai Bypass (Register No.: AEIAR-125/2008) have been approved on 31 August 2001 and 11 December 2008 respectively.
- 2.1.2. The key purpose of Wan Chai Development Phase II (WDII) is to provide land at Wan Chai North and North Point for construction of the Central-Wan Chai Bypass and Island Eastern Corridor Link (CWB). Land formed under the project will be developed as a world-class waterfront promenade joining that at the new Central waterfront for public enjoyment.
- 2.1.3. There is a compelling and present need for the CWB to provide relief to the very congested east-west Connaught Road Central/Harcourt Road / Gloucester Road Corridor (the Corridor) which is currently operating beyond its capacity. The CWB will provide relief to the existing congestion along the Corridor and cater for the anticipated growth of traffic on Hong Kong Island. Without the CWB and its access roads, there will not be sufficient capacity to serve the heavy traffic demands at both strategic and local levels.

2.2 Scope of the Project and Site Description

- 2.2.1. The Project is located mainly in Wan Chai North, Causeway Bay and North Point, and is demarcated by Gloucester Road and Victoria Park Road to the south, Fenwick Pier Street to the west and Tong Shui Road Interchange to the east, as shown in *Figure 2.1*.
- 2.2.2. The study area encompasses existing developments along the Wan Chai, Causeway Bay and North Point shorelines. Major land uses include the Hong Kong Convention & Exhibition Centre (HKCEC) Extension, the Wan Chai Ferry Pier, the ex-Wan Chai Public Cargo Working Area (ex-PCWA), the Royal Hong Kong Yacht Club (RHKYC), the Police Officers' Club, the Causeway Bay Typhoon Shelter (CBTS) and commercial and residential developments.

2.2.3. The scope of the Project comprises:

- Land formation for key transport infrastructure and facilities, including the Trunk Road
 (i.e. CWB) and the associated slip roads for connection to the Trunk Road and for
 through traffic from Central to Wan Chai and Causeway Bay. The land formed for the
 above transport infrastructure will provide opportunities for the development of an
 attractive waterfront promenade for the enjoyment of the public
- Reprovisioning / protection of the existing facilities and structures affected by the land formation works mentioned above
- Extension, modification, reprovisioning or protection of existing storm water drainage outfalls, sewerage outfalls and watermains affected by the revised land use and land formation works mentioned above

- Upgrading of hinterland storm water drainage system and sewerage system, which would be rendered insufficient by the land formation works mentioned above
- Provision of the ground level roads, flyovers, footbridges, necessary transport facilities and the associated utility services
- Construction of the new waterfront promenade, landscape works and the associated utility services
- The Trunk Road (i.e. CWB) within the study area and the associated slip roads for connection to the Trunk Road.
- 2.2.4. The project also contains various Schedule 2 DPs that, under the EIAO, require Environmental Permits (Eps) to be granted by the DEP before they may be either constructed or operated. *Table 2.1* summarises the five individual DPs under this Project. *Figure 2.1* shows the locations of these Schedule 2 DPs.

Table 2.1 Schedule 2 Designated Projects under this Project

Item	Designated Project	EIAO Reference	Reason for inclusion
DP1	Central-Wanchai Bypass (CWB) including its road tunnel and slip roads	Schedule 2, Part I, A.1 and A.7	Trunk road and road tunnel more than 800 m in length
DP2	Road P2 and other roads which are classified as primary/district distributor roads	Schedule 2, Part I, A.1	Primary / district distributor roads
DP3	Reclamation works including associated dredging works	Schedule 2, Part I, C.1 and C.12	Reclamation more than 5 ha in size and a dredging operation less than 100 m from a seawater intake point
DP5	Wan Chai East Sewage Outfall	Schedule 2, Part I, F.5 and F.6	Submarine sewage pipelines with a total diameter more than 1,200 mm and include a submarine sewage outfall
DP6	Dredging for the Cross-harbour Water Mains from Wan Chai to Tsim Sha Tsui	Schedule 2, Part I, C.12	A dredging operation less than 100 m from a seawater intake point

2.3 Division of the Project Responsibility

- 2.3.1. Due to the multi-contract nature of the Project, there are a number of contracts sub-dividing the whole works area into different work areas to be commenced. Contractors of individual contracts will be required by the EP holder to apply Further Environmental Permits (FEP) such that the impact monitoring stations are sub-divided accordingly to facilitate the implementation of EM&A programme and to streamline the EM&A reporting for individual FEP holders correspondingly.
- 2.3.2. The details of individual contracts are summarized in *Table 2.2*.

Table 2.2 Details of Individual Contracts under the Project

Contract No.	Contract Title	Associated DP(s)	Construction Commencement Date	
HK/2009/01	Wan Chai Development Phase II – Central –Wanchai Bypass at Hong	DP3, DP6	23 July 2010	
	Kong Convention and Exhibition Centre	DP1, DP2	25 August 2011	
HK/2009/02	Wan Chai Development Phase II – Central – Wan Chai Bypass at WanChai	DP3, DP5	5 July 2010	
	East	DP1	26 April 2011	
HY/2009/11	Wan Chai Development Phase II and Central – Wan Chai Bypass – North Point Reclamation	DP3	17 March 2010 (Completed)	
HY/2009/15	Central-Wanchai Bypass – Tunnel	DP3	10 November 2010	
	(Causeway Bay Typhoon Shelter Section)	DP1	13 July 2011	
HK/2010/06 Wan Chai Development Phase II-Central-Wan Chai Bypass over MTR Tsuen Wan Line		DP3	22 March 2011 (Completed)	
04/HY/2006	Reconstruction of Bus Terminus near Man Yiu Street and Man Kwong Street	DP1	September 2010 (Completed)	
HY/2009/17	Central – Wan Chai Bypass (CWB) at FEHD Whitfield Depot – Advanced piling works.	DP1	5 October 2010 (Completed)	
HY/2009/18	Central – Wan Chai Bypass (CWB) – Central Interchange	DP1	21 April 2011	
HY/2009/19	Central – Wanchai Bypass Tunnel (North Point Section) and Island Eastern Corridor Link	DP1	24 March 2011	
HK/2012/08	Wan Chai Development Phase II Central- Wan Chai Bypass at Wan Chai West	DP1,DP2, DP3	10 March 2014	
HY/2010/08	Central- Wanchai Bypass Tunnel – Tunnel (Slip Road 8)	DP1, DP2, DP3	21 March 2013	
HY/2011/08	Central-Wan Chai Bypass (CWB) – Tunnel Buildings, Systems and Fittings, and Works Associated with Tunnel Commissioning	DP1	8 October 2014	

2.4 Project Organization and Contact Personnel

- 2.4.1. Civil Engineering and Development Department and Highways Department are the overall project controllers for the Wan Chai Development Phase II and Central-Wan Chai Bypass respectively. For the construction phase of the Project, Project Engineer, Contractor(s), Environmental Team and Independent Environmental Checker are appointed to manage and control environmental issues.
- 2.4.2. The proposed project organization and lines of communication with respect to environmental protection works are shown in *Figure 2.2*. Key personnel and contact particulars are summarized in *Table 2.3*:

Table 2.3 Contact Details of Key Personnel

Party	Role	Post	Name	Contact No.	Contact Fax
AECOM	Engineer's Representative for WDII	Principal Resident Engineer	Mr. Frankie Fan	2587 1778	2587 1877
	Engineer's Representative for CWB	Principal Resident Engineer	Mr. Peter Poon	3912 3388	3912 3010
Chun Wo – Leader Joint	Contractor under Contract no. HK/2009/01	Joint Venture Board Representative	Mr. Simon Liu	9304 8355	2587 1878
Venture		Deputy Site Agent	Mr. Andy Yu	9648 4896	
		Construction Manager	Mr. Terry Wong	9757 9846	
		Construction Manager	Mr. Wyman Wong	9627 2467	
		Construction Manager	Mr. Kenneth Chan	9160 3850	
		Senior Environmental Engineer	Ms. Wendy Ng	9803 0057	
		Assistant Environmental Engineer	Miss. Connie Chan	6157 7057	
Chun Wo – CRGL	Contractor under Contract no.	Project Manager	Mr. Alfred Leung	3658-3022	2827 9996
Joint Venture	HK/2009/02	Quality & Environmental Manager	Mr. C.P. Ho	9191 8856	
China	Contractor under Contract no. HY/2009/15	Project Director	K C Cheung	3557 6399	2566 2192
State Constructi		Site Manager	J H Chen	3557 6368	
on Engineerin g (HK) Ltd.		Project Manager	Andrew Wong	3557 6358	
9 (1.117) 2101.		Contractor's Representative	Gene Cheung	3557 6395	
		Senior Project Manager	Eddie Tang	35576452	
		Environmental Officer	Andy Mak	3557 6347	
Chun Wo – CRGL – MBEC_	Contractor under Contract no. HY/2009/19	Project Manager	Mr. Rayland Lee	3758 8879	
Joint	11172009/19	Site Agent	Mr. Eric Yip	252902068	
Venture		Environmental Engineer	Mr. Calvin Leung	9286 9208	
		Environmental Manager /	Mr. M.H. Isa	9884 0810	
		Environmental Officer			



Party	Role	Post	Name	Contact No.	Contact Fax
		Construction Manager (Marine)	William Luk	9610 1101	
		Construction Manager (Land)	Patrick Cheung	9643 3012	
		Construction Manager (Land)	Eric Fong	6191 9337	
		Operation Manager (Land)	Yung Kwok Wah	9834 1010	
China	Contractor	Project Director	Andrew Tse	9137 1811	2877 1522
State- Leader JV	under Contract	Project Manager	Victor Wu	9193 8871	
Leader 3V	no. HK/2012/08	Deputy Project Manager	George Cheung	9268 1918	
		Site Agent	Paul Lui	9095 7922	
		Environmental Officer	James Ma	9130 9549	
		Environmental Supervisor	Ching Man, Chan	6050 4919	
China State	Contractor under Contract no. HY/2010/08	Project Director	Cheung Kit Cheung	3557 6399	2566 8061
		Project Manager	Chan Ying Lun	3418 3001	
		Deputy Project Manager	Chris Leung	3467 4299	
		Site Agent	Dave Chan	3467 4277	
		Environmental Officer	C.M. Wong	3557 6464	
		Environmental Supervisor	Desmond Ho Tsz Ho	3557 6466	
Leighton	Contractor under	Project Manager	Paul Evans	2823 1111	21406799
Joint Venture	Contract no. HY/2011/08	Site Agent	Colman Wong	9730 0806	
		Environmental Officer	David Hung	9765 6161	
		Environmental Supervisor	Penny Yiu	2214 7738	
ENVIRON Hong Kong Limited	Independent Environmental Checker (IEC)	Independent Environmental Checker (IEC)	Mr. David Yeung	3465 2888	3465 2899
Lam Geotechni cs Limited	Environmental Team (ET)	Environmental Team Leader (ETL)	Mr. Raymond Dai	2882 3939	2882 3331



- 2.4.3. For Contract no. HK/2009/01, the principal work activities in this reporting month included:
 - IHS for rock trimming works for cross harbour water main
- 2.4.4. For Contract no. HK/2009/02, the principal work activities in this reporting month included:
 - Works of covered walkway
 - Drainage work
 - ABWF work
 - Dredging and Reclamation at WCR3
- 2.4.5. For Contract no. HY/2009/15, the principal work activities in this reporting month included:
 - Temporary reclamation at TPCWAW
 - Maintenance dredging
 - Reinstatement of existing bermstone and seawall at TS4
 - Installation of seawall blocks and backfilling works for formation of TZ5
- 2.4.6. For Contract no. HY/2009/19, the principal work activity in this reporting month included:
 - Nil
- 2.4.7. For Contract no. HK/2012/08, the principal work activity in this reporting month included:
 - ELS for box culvert L at Lung King Street
 - · Placing of levelling stones
 - Dry dock construction
 - · Installation of caisson seawall
 - Filling works
- 2.4.8. For Contract no. HY/2010/08, no principal work activities this reporting month.
 - Rock filling works
 - Dredging works
 - · Seawall blocks installation
 - · Sheet piling works, welding & struts installation works at outfall Q
 - D-wall construction works

2.4.9. In coming reporting month, the principal work activities of individual contracts are anticipated as follows:

<u>Contract no. HK/2009/01 – Wan Chai Development Phase II – Central –Wanchai Bypass at</u> HKCEC

Nil

Contract no. HK/2009/02 – Wan Chai Development Phase II – Central – Wan Chai Bypass at Wan Chai East

- Dredging and Reclamation at WCR3
- Placing of levelling stone near the seawall trench

<u>Contract no. HY/2009/15 - Central-Wanchai Bypass - Tunnel (Causeway Bay Typhoon Shelter Section)</u>

- Temporary reclamation at TPCWAW
- Reinstatement of existing bermstone and seawall at TS4
- Installation of seawall blocks and backfilling works for formation of TZ5
- Reinstatement of existing seawall at TPCWAE

Contract no. HY/2009/19- Wan Chai Bypass Tunnel (North Point Section) and Island Eastern Corridor Link

Nil

<u>Contract no. HK/2012/08 – Wan Chai Development Phase II – Central- Wan Chai Bypass at Wan Chai West</u>

- ELS for box culvert L at Lung King Street
- Dry dock construction
- Filling works

Contract no. HY/2010/08 - Central - Wan Chai Bypass (CWB) - Tunnel (Slip Road 8)

- Rock filling works
- Seawall blocks installation
- D-wall construction works



3 Status of Regulatory Compliance

3.1 Status of Environmental Licensing and Permitting under the Project

3.1.1. A summary of the current status on licences and/or permits on environmental protection pertinent to the Project is shown in *Table 3.1*.

Table 3.1 Summary of the current status on licences and/or permits on environmental protection pertinent to the Project

Permits and/or Licences	Reference No.	Issued Date	Status
Environmental Permit	EP-356/2009	30 Jul 2009	Valid
Environmental Permit	EP-364/2009	17 Aug 2009	Superseded
Environmental Permit	EP-364/2009/A	4 Aug 2010	Superseded
Environmental Permit	EP-364/2009/B	20 Sep 2012	Superseded
Environmental Permit	EP-364/2009/C	11 Jul 2014	Valid
Environmental Permit	EP-376/2009	13 Nov 2010	Valid
Further Environmental Permit	FEP-01/356/2009	18 Feb 2010	Surrendered
Further Environmental Permit	FEP-02/356/2009	24 Mar 2010	Valid
Further Environmental Permit	FEP-03/356/2009	24 Mar 2010	Valid
Further Environmental Permit	FEP-04/356/2009	22 Nov 2010	Valid
Further Environmental Permit	FEP-05/356/2009	24 Mar 2011	Surrendered
Further Environmental Permit	FEP-01/364/2009	24 Mar 2010	Valid
Further Environmental Permit	FEP-02/364/2009	21 Apr 2010	Valid
Further Environmental Permit	FEP-03/364/2009	12 Jul 2010	Surrendered
Further Environmental Permit	FEP-04/364/2009/A	14 Oct 2010	Surrendered
Further Environmental Permit	FEP-05/364/2009/A	15 Nov 2010	Valid
Further Environmental Permit	FEP-06/364/2009/A	22 Nov 2010	Valid
Further Environmental Permit	FEP-07/364/2009/B	20 Sep 2012	Valid
Further Environmental Permit	FEP-08/364/2009/A	15 Jun 2012	Surrendered
Further Environmental Permit	FEP-06/356/2009	5 Mar 2013	Valid
Further Environmental Permit	FEP-07/356/2009	26 July 2013	Valid
Further Environmental Permit	FEP-10/364/2009/B	26 July 2013	Valid
Further Environmental Permit	FEP-11/362/2009/B	2 May 2014	Valid



- 3.1.2. Due to the multi-contract nature of the Project, the status of permits and/or licences under the individual contract(s) are presented as below:
 - Contract no. HK/2010/06 Wan Chai Development Phase II Central Wan Chai Bypass over MTR Tsuen Wan Line under FEP-05/356/2009
- 3.1.3. The construction works were completed and the FEP-05/356/2009 was surrendered by the Contractor on 3 October 2014.

<u>Contract no. HK/2009/01 – Wan Chai Development Phase II – Central –Wanchai Bypass at HKCEC</u>

3.1.4. Summary of the current status on licences and/or permits on environmental protection pertinent and submission for contract no. HK/2009/01 under FEP-02/356/2009 are shown in *Table 3.2* and *Table 3.3*.

Table 3.2 Cumulative Summary of Valid Licences and Permits under Contract no. HK/2009/01

Permits and/or Licences	Reference No.	Issued Date	Valid Period/ Expiry Date	Status
Further Environmental	FEP-02/356/2009	24 Mar 2010	N/A	Valid
Permit	FEP-02/364/2009	21 Apr 2010	N/A	Valid
Notification of Works Under APCO	313088	06 Jan 2010	N/A	Valid
Construction Noise Permit	GW-RS0765-14	30 Jul 2014	15 Aug 2014 to 14 Feb 2015	Valid
(CNP) for non-piling equipment	GW-RS0875-14	21 Aug 2014	23 Aug 2014 to 21 Feb 2015	Valid
equipment	GW-RS1056-14	29 Sept 2014	8 Oct 2014 to 7 April 2015	Valid
	GW-RS1274-14	17 Nov 2014	17 Nov 2014 to 16 May 2015	Valid
	GW-RS1051-14	29 Sept 2014	9 Oct 2014 to 8 April 2015	Valid
	GW-RS1222-14	05 Nov 2014	08 Nov 2014 to 07 May 2015	Valid
	GW-RS1309-14	24 Nov 2014	26 Nov 2014 to 25 May 2015	Valid
	GW-RS1472-14	2 Jan 2015	22 Jan 2015 to 21 Jul 2015	Valid
Discharge Licence	WT00018110-2014	6 Jan 2014	31 Mar 2015	Valid

Permits and/or Licences	Reference No.	Issued Date	Valid Period/ Expiry Date	Status
	WT00006220-2010	18 Mar 2010	31 Mar 2015	Superseded by WT0010110-2014
	WT00009641-2011	24 Jul 2011	31 Jul 2016	Valid
Billing account under Waste Disposal Ordinance	7010069	21 Jan 2010	N/A	Valid
Registration as a Chemical Waste Producer	WPN5213-134-C3585-01	21 Jan 2010	N/A	Valid
Dumping Permit (Type 1 – Open Sea Disposal (Dedicate Sites) & Type 2 – Confined Marine Disposal)	EP/MD/15-092	14 Jan 2015	16 Jan 2015 to 15 Feb 2015	Valid

Table 3.3 Summary of submission status under FEP-02/356/2009 Condition

EP Condition	Submission	Date of Submission
Condition 2.6	Management Organization of Main Construction Companies	13 Apr 2010
Condition 2.7	Works Schedule and Location Plan	8 Apr 2010
	Silt Curtain Deployment Plan (Rev. 5)	24 Aug 2012
Condition 2.8	Silt Curtain Deployment Plan (Rev. 4)	12 July 2012
Condition 2.6	Silt Curtain Deployment Plan (Rev. 3)	27 June 2012
	Silt Curtain Deployment Plan	19 Apr 2010
	Silt Screen Deployment Plan (Rev. 7)	21 Nov 2014
	Silt Screen Deployment Plan (Rev. 6)	20 Aug 2014
Condition 2.9	Silt Screen Deployment Plan (Rev.5)	24 Jul 2013
	Silt Screen Deployment Plan (Rev.4)	15 Nov 2012
	Silt Screen Deployment Plan	19 Apr 2010
Conditions 2.8 and 2.9	Supplementary Document on Silt Curtain and Silt Screen Deployment Plan	19 Jul 2010



EP Condition	Submission	Date of Submission
	Report on Field Testing for Silt Curtain	26 Aug 2010
	Report on Field Testing for Silt Curtain (Rev. A)	15 Nov 2010
Condition 2.12(d)	Alternative Proposal on Concurrent Dredging for Sewage Pipeline and Cross Harbour Water Mains	15 Apr 2011
Condition 2.17	Noise Management Plan	23 Apr 2010
Condition 2.18	Landscape Plan (Erection of Decorative Screen Hoarding along Construction Site around Hong Kong Exhibition and Convention Centre)	15 May 2010
	Landscape Plan (Night-time Lighting)	22 Oct 2010
	Landscape Plan (Rev. B)	15 Nov 2010
Condition 1.12	Notification of Commencement Date	20 Jun 2011
Condition 2.6 to 2.8	Management Organization, Works Schedule and Location Plan	18 May 2011
Condition 2.9	Silt Screen Deployment Plan	10 Jun 2011
Condition 2.18	Landscape Plan	31 Oct 2013

Contract no. HK/2009/02 - Wan Chai Development Phase II - Central - Wan Chai Bypass at WanChai East

3.1.5. Summary of the current status on licences and/or permits on environmental protection pertinent and submission for contract no. HK/2009/02 under FEP-03/356/2009 are shown in *Table 3.4* and *Table 3.5*.

Table 3.4 Cumulative Summary of Valid Licences and Permits under Contract no. HK/2009/02

Permits and/or Licences	Reference No.	Issued Date	Valid Period/ Expiry Date	Status
Further Environmental Permit	FEP-03/356/2009	24 Mar 2010	N/A	Valid
	FEP-01/364/2009	24 Mar 2010	N/A	Valid
Notification of Works Under APCO	313962	2 Feb 2010	N/A	Valid
Construction Noise Permit (CNP) for non-piling	GW-RS0637	26 Jun 2014	2 Jul 2014 to 1 Jan 2015	Expired

Permits and/or Licences	Reference No.	Issued Date	Valid Period/ Expiry Date	Status
equipment	GW-RS0742-14	25 Jul 2014	15 Aug 2014 to 14 Feb 2015	Valid
	GW-RS0745-14	25 Jul 2014	14 Aug 2014 to 13 Feb 2015	Valid
	GW-RS0840-14	18 Aug 2014	23 Aug 2014 to 12 Feb 2015	Valid
	GW-RS0889-14	29 Aug 2014	20 Sep 2014 to 19 Mar 2015	Valid
	GW-RS0910-14	29 Aug 2014	20 Sep 2014 to 19 Mar 2015	Valid
	GW-RS0965-14	12 Sep 2014	14 Sep 2014 to 11 Mar 2015	Valid
	GW-RS0970-14	12 Sep 2014	12 Sep 2014 to 9 Mar 2015	Valid
	GW-RS0946-14	10 Sep 2014	25 Sep 2014 to 24 Mar 2015	Valid
	GW-RS1060-14	30 Sep 2014	3 Oct 2014 to 25 Mar 2015	Valid
	GW-RS1061-14	30 Sep 2014	2 Oct 2014 to 28 Mar 2015	Valid
	GW-RS1110-14	13 Oct 2014	17 Oct 2014 to 16 Apr 2015	Valid
	GW-RS1109-14	13 Oct 2014	18 Oct 2014 to 17 Apr 2015	Valid
	GW-RS1148-14	21 Oct 2014	23 Oct 2014 to 9 Apr 2015	Valid
	GW-RS1189-14	31 Oct 2014	22 Nov 2014 to 21 May 2015	Valid
	GW-RS1190-14	31 Oct 2014	17 Nov 2014 to 16 May 2015	Valid
	GW-RS1192-14	31 Oct 2014	7 Nov 2014 to 6 May 2015	Valid
	GW-RS1199-14	31 Oct 2014	7 Nov 2014 to 6 May 2015	Valid
	GW-RS1208-14	31 Oct 2014	16 Nov 2014 to 3 May 2015	Valid
	GW-RS1218-14	5 Nov 2014	7 Nov 2014 to 2 May 2015	Valid
	GW-RS1321-14	21 Nov 2014	24 Nov 2014 to 16 May 2015	Valid
	GW-RS1442-14	24 Dec 2014	27 Dec 2014 to 23 Jun 2015	Valid
	GW-RS1425-14	23 Dec 2014	25 Dec 2014 to 21 Jun 2015	Valid
	GW-RS0066-15	21 Jan 2015	23 Jan 2015 to 15 Jul 2015	Valid



Permits and/or Licences	Reference No.	Issued Date	Valid Period/ Expiry Date	Status
	GW-RS0085-15	27 Jan 2015	14 Feb 2015 to 13 Aug 2015	Valid
	GW-RS0014-15	7 Jan 2015	8 Jan 2015 to 1 Jul 2015	Valid
	GW-RS0098-15	30 Jan 2015	1 Feb 2015 to 28 Jul 2015	Valid
	WT00006249-2010	22 Mar 2010	31 Mar 2015	Valid
	WT00006436-2010	15 Apr 2010	30 Apr 2015	Valid
	WT00006673-2010	14 May 2010	31 Mar 2015	Cancelled
Discharge Licence	WT00006757-2010	28 May 2010	31 May 2015	Valid
	WT00007129-2010	28 July 2010	31 Jul 2015	Valid
	WT00008982-2011	26 Apr 2011	30 April 2016	Valid
	WT00009691-2011	1 Aug 2011	31 July 2016	Valid
Billing Account under Waste Disposal Ordinance (Land)	7010255	10 Feb 2010	N/A	Valid
Billing Account under Waste Disposal Ordinance (Marine)	7011496	6 Oct 2010	N/A	Valid
Registration as Chemical Waste Producer (Wan Chai)	WPN5213-135-C3 593-01	10 Mar 2010	N/A	Valid
Registration as Chemical Waste Producer (TKO 137)	WPN5213-839-C3 593-02	22 Sep 2010	N/A	Valid
Dumping Permit (Type 1 – Open Sea Disposal)	EP/MD/15-046	24 Jun 2014	1 Jul 2014 to 31 Dec 2014	Expired
	EP/MD/15-181	29 Dec 2014	1 Jan 2015 to 30 Jun 2015	Valid
Dumping Permit (Type 2 – Confined Marine Disposal)	EP/MD/15-182	19 Dec 2014	23 Dec 2014 to 22 Jan 2015	Expired
	EP/MD15-204	21/01/2015	23 Jan 2015 to 22 Feb 2015	Valid

Table 3.5 Summary of submission status under FEP-03/356/2009 Condition

EP Condition	Submission	Date of Submission
Condition 1.12	Commencement Date of Construction of Marine Works	8 April 2010
Condition 2.6	Management Organization of Main Construction Companies	10 April 2010
Condition 2.7	Works Schedule and Location Plans	8 April 2010
Condition 2.8	Silt Curtain Deployment Plan (Revision A)	20 April 2010
Condition 2.6	Silt Curtain Deployment Plan (Revision B)	25 May 2010

EP Condition	Submission	Date of Submission
	Silt Curtain Deployment Plan (Revision C)	14 Jun 2010
	Silt Curtain Deployment Plan (Revision H)	15 Feb 2011
	Silt Curtain Deployment Plan (Revision I)	17 Nov 2011
	Silt Curtain Deployment Plan (Revision J)	15 Feb 2012
	Silt Curtain Deployment Plan (Revision K)	3 May 2012
	Silt Curtain Deployment Plan (Revision L)	25 Oct 2012
	Silt Curtain Deployment Plan (Revision M)	30 Nov 2012
	Silt Screen Deployment Plan	21 April 2010
0 111 00	Supplementary Information for Existing WSD Salt Water Intakes at Quarry Bay and Sai Wan Ho	5 Oct 2010
Condition 2.9	Silt Screen Deployment Plan (Revision B)	15 Feb 2012
	Silt Screen Deployment Plan (Revision C)	3 May 2012
	Silt Screen Deployment Plan (Revision D)	10 Dec 2012
Condition 2.17	Noise Management Plan	6 May 2010
	Landscape Plan (Decorative Screen Hoarding)	11 May 2010
Condition 2.18	Landscape Plan (Control of Night Time Lighting)	2 June 2010
Condition 2.10	Landscape Plan (Combined Version)	20 July 2011
	Landscape Plan (Combined Version)	5 Aug 2011
	Acknowledge of Submission	22 Aug 2011

<u>Contract no. HY/2009/15 – Central-Wanchai Bypass – Tunnel (Causeway Bay Typhoon Shelter Section)</u>

3.1.6. Summary of the current status on licences and/or permits on environmental protection pertinent and submission for contract no. HY/2009/15 under EP-356/2009 are shown in *Table* 3.6 and *Table* 3.7.

Table 3.6 Cumulative Summary of Valid Licences and Permits under Contract no. HY/2009/15

Permits and/or Licences	Reference No.	Issued Date	Valid Period/ Expiry Date	Status
Further Environmental Permit	FEP-04/356/2009	22 Nov 2010	N/A	Valid



Permits and/or Licences	Reference No.	Issued Date	Valid Period/ Expiry Date	Status
Notification of Works Under APCO	321822	24 Sep 2010	N/A	Valid
Construction Noise Permit (CNP) for concreting works at Eastern Breakwater of CBTS	GW-RS1306-14	21 Nov 2014	27 Nov 2014 to 26 May 2015	Valid
Construction Noise Permit (CNP) for D-wall cutting and seawall removal works at TS4/ME4	GW-RS0721-14	16 Jul 2014	18 Jul 2014 to 15 Jan 2015	Expired
Construction Noise Permit (CNP) for seawall removal works at TS4/ME4	GW-RS0021-15	13 Jan 2015	16 Jan 2015 to 15 Jul 2015	Valid
Construction Noise Permit (CNP) for maintenance dredging	GW-RS1183-14	31 Oct 2014	1 Nov 2014 to 30 Apr 2015	Valid
Construction Noise Permit (CNP) for reclamation and SI works at TPCWAW	GW-RS0944-14	8 Sep 2014	8 Sep 2014 to 7 Mar 2015	Cancelled
Construction Noise Permit (CNP) for reclamation and d-wall works at Ex-PCWA	GW-RS1454-14	24 Dec 2014	26 Dec 2014 to 22 Jun 2015	Valid
Registration as a Chemical Waste Producer	WPN5213-147-C116 9-35	15 Nov 2010	N/A	Valid
Billing Account under Waste Disposal Ordinance	7011553	30 Sep 2010	27 Sep 2010 to 27 Jan 2016	Valid
Billing Account under Waste Disposal Ordinance (Disposal by Vessel)	7011761	7 Oct 2014	17 Oct 2014 to 16 Jan 2015	Valid
Dumping Permit (Type 1 – Open Sea Disposal)	EP/MD/15-063	16 Jul 2014	28 Jul 2014 to 27 Jan 2015	Valid
Dumping Permit (Type 1 – Open Sea Disposal(Dedicated Site) and Type 2 – Confined Marine Disposal)	EP/MD/15-171	10 Dec 2014	15 Dec 2014 to 14 Jan 2015	Expired
	EP/MD/15-197	8 Jan 2015	15 Jan 2015 to 14 Feb 2015	Valid

Table 3.7 Summary of submission status under FEP-04/356/2009 Condition

FEP Condition	Submission	Date of Submission
Condition 2.6	Management Organization of Main Construction Companies	30 Sep 2010
	Amendment for Management Organization of Main Construction Companies	16 May 2011
Condition 2.7	Works Schedule and Location Plans	27 Oct 2010



FEP Condition	Submission	Date of Submission
	Amendment for Works Schedule and Location Plans	12 Nov 2010
Condition 2.8	Silt Curtain Deployment Plan	30 Nov 2010
	Amendment for Silt Curtain Deployment Plan	24 Feb 2011
	Amendment for Silt Curtain Deployment Plan	11 May 2011
	Amendment for Silt Curtain Deployment Plan	11 Sep 2012
	Amendment for Silt Curtain Deployment Plan	30 Oct 2012
Condition 2.9	Silt Screen Deployment Plan	19 Oct 2010
	Amendment for Silt Screen Deployment Plan	18 Feb 2011
	Amendment for Silt Screen Deployment Plan	15 Jun 2011
Condition 2.18	Proposal for the Removal of Odorous Sediment and Slime	13 Jan 2011
	Amendment for Proposal for the Removal of Odorous Sediment and Slime	8 Mar 2011
	Amendment for Proposal for the Removal of Odorous Sediment and Slime	2 Aug 2011
Condition 2.21	Landscape Plan	18 Feb 2011
Condition 2.22	Noise Management Plan	20 Oct 2010
Condition 2.23	Amendment for Noise Management Plan	27 Jan 2011

3.1.7. Implementation status of the recommended mitigation measures during this reporting period is presented in *Appendix 3.1*.

Contract no. HY/2009/19 – Central- Wan Chai Bypass Tunnel (North Point Section) and Island Eastern Corridor Link

3.1.8. Summary of the current status on licences and/or permits on environmental protection pertinent for contract no. HY/2009/19 is shown in *Table 3.8*

Table 3.8 Cumulative Summary of Valid Licences and Permits under Contract no. HY/2009/19

Permit / Licence / Notification / Approval	Reference No.	Issued Date	Valid Period / Expiry date	Status
Further Environmental Permit	FEP-07/364/2009/B	20 Sep 2012	Granted	Valid
Notification of Works Under APCO	326160	24 Jan 2011	Notified	Valid
Construction Noise Permit (CNP) (For Portion Vi Marine)	GW-RS1339-14	2 Dec 2014	30-May-15	Valid
Discharge License (Sea)	WT00010865-2011	03 Nov 2011	30-Nov-16	Valid
C&D Waste Disposal	7012306	10 Feb 2011	Registered	-
Vessel Disposal	7013285	21 July 2011	Registered	-
Registration as Chemical Waste Producer	5213-151-C3654-01	24 Mar 2011	Registered	-



<u>Contract no. HK/2012/08 – Wan Chai Development Phase II – Central- Wan Chai Bypass at Wan Chai West</u>

3.1.9. Summary of the current status on licences and/or permits on environmental protection pertinent and submission for contract no. HK/2012/08 under EP-356/2009 are shown in *Table* 3.9 and *Table* 3.10.

<u>Table 3.1</u>9 Cumulative Summary of Valid Licences and Permits under Contract no. HK/2012/08

Permits and/or Licences	Reference No.	Issued Date	Valid Period/ Expiry Date	Status
Further Environmental Permit	FEP-06/356/2009	5 Mar 2013	N/A	Valid
Notification of Works Under APCO	355439	4 Feb 2013	N/A	Valid
Registration as a Chemical Waste Producer	5213-134-C3790-01	8 Mar 2013	N/A	Valid
Billing Account under Waste Disposal Ordinance	7016883	18 Feb 2013	18 Jul 2017	Valid
Water Discharge Licence	WT00018223-2014	28 Jan 2014	31 Jan 2019	Valid
Construction Noise Permit	GW-RS0966-14	12 Sep 2014	27 Sep 2014 to 26 Mar 2015	Valid
	GW-RS0930-14	8 Sep 2014	10 Sep 2014 to 8 Mar 2015	Valid
	GW-RS0919-14	5 Sep 2014	7 Sep 2014 to 4 Mar 2015	Valid
	PP-RS0023-14	18 Sep 2014	20 Sep 2014 to 17 Mar 2015	Valid
	GW-RS1006-14	19 Sep 2014	1 Oct 2014 to 31 Mar 2015	Valid
Dumping Permit (Type 1 – Open Sea Disposal)	EP/MD/15-039	1 Jul 2014	31 Dec 2014	Expired

Table 3.10 Summary of submission status under EP-356/2009 and FEP-06/356/2009 Condition

FEP Condition	Submission Date of Submiss	
Condition 2.8	Silt Curtain Deployment Plan (Rev. 3) Submitted on 2 2013 was retu CSLJV by EPI	
Condition 2.9	Silt Screen Deployment Plan (Rev. 2)	Generally in order as commented by EPD on 19 Sep 2013
Condition 2.23	Noise Management Plan (Rev. 2)	Generally in order as commented by EPD on 15 Aug 2013

FEP Condition	Submission	Date of Submission
Condition 2.24	Landscape Plan (Rev. 3)	Generally in order as commented by EPD on 31 Oct 2013

Contract no. HY/2010/08 - Central - Wan Chai Bypass (CWB) - Tunnel (Slip Road 8)

3.1.10. Summary of the current status on licences and/or permits on environmental protection pertinent and submission for contract no. HY/2010/08 under EP-356/2009 are shown in Table 3.11 and Table 3.12.

Table 3.11 Cumulative Summary of Valid Licences and Permits under Contract no. HY/2010/08

Permits and/or Licences	Reference No.	Issued Date	Valid Period/ Expiry Date	Status
Further Environmental Permit	FEP-07/356/2009	26 Jul 2013	NA	Valid
	FEP-10/364/2009/B	26 Jul 2013	NA	Valid
Notification of Works Under APCO	357176	2 Apr 2013	NIL	Valid
Registration as a Chemical Waste Producer	WPN5213-147-C11 69-44	27 Mar 2013	NIL	Valid
Billing Account under Waste Disposal Ordinance	7017170	27 Mar 2013	NIL	Valid
Billing Account under Waste Disposal Ordinance (Dumping by Vessel)	7020947	22 Dec 2014	NIL	Valid.
Water Discharge Licence	WT00016561-2013	9 Jul 2013	31 Jul 2018	Valid
Construction Noise Permit	GW-RS0701-14	4 Jul 2014	5 Jul 2014 to 31 Dec 2014	Expired
	GW-RS1259-14	7 Nov 2014	9 Nov 2014 to 3 May 2015	Valid
Dumping Permit (Type 1 – Open Sea Disposal (Dedicate Sites) & Type 2 – Confined Marine disposal)	EP/MD/15-172	5 Jan 2014	7 Feb 2015	Valid
	EP/MD/15-215	3 Feb 2015	7 Mar 2015	Valid
Dumping Permit (Type 3) – Special Treatment	EP/MD/15-160	6 Dec 2014	31 Dec 2014	Expired
	EP/MD/15-194	5 Jan 2014	5 Feb 2015	Valid

Table 3.12 Summary of submission status under EP-356/2009 and FEP-07/356/2009 Condition

FEP Condition	Submission	Date of Submission
Condition 2.8	Silt Curtain Deployment Plan (rev03)	24 Dec 2014
Condition 2.9	Silt Screen Deployment Plan (rev01)	29 Nov 2013
Condition 2.23	Noise Management Plan (rev02)	25 Mar 2014
Condition 2.24	Landscape Plant (rev04)	23 Sep 2014



Monitoring Requirements

4.1 Noise Monitoring

NOISE MONITORING STATIONS

4.1.1. The noise monitoring stations for the Project are listed and shown in *Table 4.1* and *Figure 4.1*. *Appendix 4.1* shows the established Action/Limit Levels for the monitoring works.

Table 4.1 Noise Monitoring Station

Station	Description
M1a	Harbour Road Sports Centre
M2b	Noon Gun Area
МЗа	Tung Lo Wan Fire Station
M4b	Victoria Centre
M5b	City Garden
M6	HK Baptist Church Henrietta Secondary School

REAL-TIME NOISE MONITORING STATIONS

- 4.1.2. The real-time noise monitoring stations for the Project are listed and shown in *Table 4.2* and *Figure 4.1*. Appendix 4.1 shows the established Action/Limit Levels for the monitoring works.
- 4.1.3. The real-time noise monitoring at RTN2-Oil Street Community Liaison Centre has been relocated to City Garden Electric Centre (RTN2a- Electric Centre) on 5 Oct 2012, which is a representative of noise sensitive receiver- City Garden. The baseline noise level of RTN2a will adopt the results derived from the baseline noise monitoring conducted in Electric Centre from 4 December 2009 to 17 December 2009.
- 4.1.4. As the land-based piling and filling works- DP3 at Tin Hau had been completed on 3 September 2012 and confirmed by RSS, the real-time noise monitoring results at RTN1 -FEHD Hong Kong Transport Section Whitfield Depot was excluded under EP-356/2009 since 28 November 2012.

Table 4.2 Real Time Noise Monitoring Station

District	Station	Description	
North Point	RTN2	Oil Street Community Liaison Centre	
North Point	RTN2a	Electric Centre	

- Real time noise monitoring results and graphical presentation during night time period are for information only.
- RTN2 had been relocated to RTN2a since 5 Oct 2012

NOISE MONITORING PARAMETERS, FREQUENCY AND DURATION

4.1.5. The construction noise level shall be measured in terms of the A-weighted equivalent continuous sound pressure level (Leq). Leq (30 minutes) shall be used as the monitoring parameter for the time period between 0700 and 1900 hours on normal weekdays. For all other time



- periods, $L_{eq (5 \text{ minutes})}$ shall be employed for comparison with the Noise Control Ordinance (NCO) criteria. Supplementary information for data auditing, statistical results such as L10 and L90 shall also be obtained for reference.
- 4.1.6. Noise monitoring shall be carried out at all the designated monitoring stations. The monitoring frequency shall depend on the scale of the construction activities. The following is an initial guide on the regular monitoring frequency for each station on a weekly basis when noise generating activities are underway:
 - One set of measurements between 0700 and 1900 hours on normal weekdays.
- 4.1.7. If construction works are extended to include works during the hours of 1900 0700 as well as public holidays and Sundays, additional weekly impact monitoring shall be carried out during respective restricted hours periods. Applicable permits under NCO shall be obtained by the Contractor.

MONITORING EQUIPMENT

- 4.1.8. As referred to in the Technical Memorandum ™ issued under the NCO, sound level meters in compliance with the International Electrotechnical Commission Publications 651: 1979 (Type 1) and 804: 1985 (Type 1) specifications shall be used for carrying out the noise monitoring. Immediately prior to and following each noise measurement the accuracy of the sound level meter shall be checked using an acoustic calibrator generating a known sound pressure level at a known frequency. Measurements may be accepted as valid only if the calibration level from before and after the noise measurement agree to within 1.0 dB.
- 4.1.9. Noise measurements shall not be made in fog, rain, wind with a steady speed exceeding 5 m/s or wind with gusts exceeding 10 m/s. The wind speed shall be checked with a portable wind speed meter capable of measuring the wind speed in m/s.

4.2 Air Monitoring

AIR QUALITY MONITORING STATIONS

4.2.1. The air monitoring stations for the Project are listed and shown in *Table 4.3* and *Figure 4.1*. *Appendix 4.1* shows the established Action/Limit Levels for the monitoring works.

Table 4.3 Air Monitoring Station

Station ID	Monitoring Location	Description
CMA1b	Oil Street Site Office**	North Point
CMA2a	Causeway Bay Community Centre	Causeway Bay
CMA3a	CWB PRE Site Office *	Causeway Bay
CMA4a	Society for the Prevention of Cruelty to Animals	Wan Chai
CMA5b	Pedestrian Plaza***	Wan Chai
CMA6a	WDII PRE Site Office *	Wan Chai

Contract No. HK/2011/07 Wanchai Development Phase II and Central-Wanchai Bypass Sampling, Field Measurement and testing Works (Stage 2) Monthly EM&A Report (January 2015)

Remarks*: As per the ENPC meeting in March 2011, the monitoring stations CMA3a – Future CWB site office at Wanchai Waterfront Promenade was renamed as remark.

Remarks**: The location ID of monitoring station CMA1b was updated as "Oil Street Site Office" in April 2013.

Remarks***: The station ID and monitoring location was updated in December 2014 with respect to monitoring station relocation.

AIR MONITORING PARAMETERS, FREQUENCY AND DURATION

- 4.2.2. One-hour and 24-hour TSP levels should be measured to indicate the impacts of construction dust on air quality. The 24-hour TSP levels shall be measured by following the standard high volume sampling method as set out in the Title 40 of the Code of Federal Regulations, Chapter 1 (Part 50), Appendix B.
- 4.2.3. All relevant data including temperature, pressure, weather conditions, elapsed-time meter reading for the start and stop of the sampler, identification and weight of the filter paper, and any other local atmospheric factors affecting or affected by site conditions, etc., shall be recorded down in detail.
- 4.2.4. For regular impact monitoring, the sampling frequency of at least once in every six-days, shall be strictly observed at all the monitoring stations for 24-hour TSP monitoring. For 1-hour TSP monitoring, the sampling frequency of at least three times in every six-days should be undertaken when the highest dust impact occurs.

SAMPLING PROCEDURE AND MONITORING EQUIPMENT

- 4.2.5. High volume samplers (HVSs) in compliance with the following specifications shall be used for carrying out the 1-hour and 24-hour TSP monitoring:
 - 0.6 1.7 m3 per minute adjustable flow range;
 - equipped with a timing / control device with +/- 5 minutes accuracy for 24 hours operation;
 - installed with elapsed-time meter with +/- 2 minutes accuracy for 24 hours operation;
 - capable of providing a minimum exposed area of 406 cm2;
 - flow control accuracy: +/- 2.5% deviation over 24-hour sampling period;
 - equipped with a shelter to protect the filter and sampler;
 - incorporated with an electronic mass flow rate controller or other equivalent devices;
 - equipped with a flow recorder for continuous monitoring;
 - provided with a peaked roof inlet;
 - incorporated with a manometer;
 - able to hold and seal the filter paper to the sampler housing at horizontal position;
 - · easily changeable filter; and
 - capable of operating continuously for a 24-hour period.
- 4.2.6. Initial calibration of dust monitoring equipment shall be conducted upon installation and thereafter at bi-monthly intervals. The transfer standard shall be traceable to the internationally recognized primary standard and be calibrated annually. The concern parties such as IEC



shall properly document the calibration data for future reference. All the data should be converted into standard temperature and pressure condition.

LABORATORY MEASUREMENT / ANALYSIS

- 4.2.7. A clean laboratory with constant temperature and humidity control, and equipped with necessary measuring and conditioning instruments to handle the dust samples collected, shall be available for sample analysis, and equipment calibration and maintenance. The laboratory should be HOKLAS accredited.
- 4.2.8. An alternative non-HOKLAS accredited laboratory was set-up for carrying out the laboratory analysis, the laboratory equipment was approved by the ER on 8 February 2011 and the measurement procedures were witnessed by the IEC. Any measurement performed by the laboratory was be demonstrated to the satisfaction of the ER and IEC. IEC shall regularly audit to the measurement performed by the laboratory to ensure the accuracy of measurement results.
- 4.2.9. Filter paper of size 8" x 10" shall be labelled before sampling. It shall be a clean filter paper with no pinholes, and shall be conditioned in a humidity-controlled chamber for over 24-hours and be pre-weighed before use for the sampling.
- 4.2.10. After sampling, the filter paper loaded with dust shall be kept in a clean and tightly sealed plastic bag. The filter paper shall then be returned to the laboratory for reconditioning in the humidity controlled chamber followed by accurate weighing by an electronic balance with readout down to 0.1 mg. The balance shall be regularly calibrated against a traceable standard.
- 4.2.11. All the collected samples shall be kept in a good condition for 6 months before disposal.

IMPACT MONITORING FOR ODOUR PATROL

- 4.2.12. Odour patrols along the shorelines of Causeway Bay Typhoon Shelter and ex-Wan Chai Public Cargo Working Area when there is temporary reclamation in Causeway Bay Typhoon Shelter and/or in the ex-Wan Chai Public Cargo Working Area, or when there is dredging of the odorous sediment and slime at the south-western corner of the Causeway Bay Typhoon Shelter. Odour patrols will be carried out at bi-weekly intervals during July, August and September by a qualified person of the ET who shall:
 - be at least 16 years of age;
 - · be free from any respiratory illnesses; and
 - not be allowed to smoke, eat, drink (except water) or use chewing gum or sweets 30 min
 - before and during odour patrol
- 4.2.13. Odour patrol shall be conducted by independent trained personnel / competent persons patrolling and sniffing around the shore as shown in *Figure 4.1* to detect any odour at the concerned hours (afternoon is preferred for higher daily temperature).
- 4.2.14. The qualified person will use the nose (olfactory sensor) to sniff odours at different locations. The main odour emission sources and the areas to be affected by the odour nuisance will be identified.



- 4.2.15. The perceived odour intensity is to be divided into 5 levels which are ranked in the descending order as follows:
 - 0 Not detected. No odour perceived or an odour so weak that it cannot be easily characterized or described;
 - 1 Slight Identifiable odour, and slight chance to have odour nuisance;
 - 2 Moderate Identifiable odour, and moderate chance to have odour nuisance;
 - 3 Strong Identifiable, likely to have odour nuisance;
 - 4 Extreme Severe odour, and unacceptable odour level.
- 4.2.16. The findings including odour intensity, odour nature and possible odour sources, and also the local wind speed and direction at each location will be recorded. In addition, some relevant meteorological and tidal data such as daily average temperature, and daily average humidity, on that surveyed day will be obtained from the Hong Kong Observatory Station for reference. The Action and Limit levels for odour patrol are shown in *Appendix 6.1*.
- 4.2.17. The qualified odour patrol member has individual n-butanol thresholds complied with the requirement of European Standard Method of Air Quality – Determination of Odour Concentration by Dynamic Olfactometry (EN13725) in the range of 20 to 80 ppb.

4.3 Water Quality Monitoring

- 4.3.1. The EIA Report has identified that the key water quality impact would be associated with the dredging works during the construction phase. Marine water quality monitoring for dissolved oxygen (DO), suspended solid (SS) and turbidity is therefore recommended to be carried out at selected WSD flushing water intakes. The impact monitoring should be carried out during the proposed dredging works to ensure the compliance with the water quality standards.
- 4.3.2. The updated EM&A Manual for EP-356/2009 (Version in March 2011) is approval by EPD on 29 April 2011. As such, the Action Level and Limit Level for the wet season (April September) will be effected and applied to the water quality monitoring data from 30 April 2011.

Water Quality Monitoring Stations

4.3.3. It is proposed to monitor the water quality at 1 WSD salt water intakes and 9 cooling water intakes along the seafront of the Victoria Harbour. The proposed water quality monitoring stations of the Project are shown in *Table 4.4* and *Figure 4.1*. *Appendix 4.1* shows the established Action/Limit Levels for the monitoring works.

Table 4.4 Marine Water Quality Stations for Water Quality Monitoring

Station Ref.	Location	Easting	Northing
WSD Salt Water Intake			
WSD19	Sheung Wan	833415.0	816771.0
Cooling Water Intake			
C1	HKCEC Extension	835885.6	816223.0
C7	Windsor House	837193.7	816150.0
P1	HKCEC Phase I	835774.7	816179.4

Station Ref.	Location	ocation Easting Northing	
P3	The Academy of performing Arts	835824.6	816212.0
P4	Shui on Centre	835865.6	816220.0
P5	Government Buildings (Wanchai Tower / Revenue Tower / Immigration Tower)	835895.2	816215.2
Cooling Water Intake / WSD Salt Water Intake			
RW21-P789	Great Eagle Centre/ Sun Hung Kai Centre/ WSD Wanchai salt water intake	836268.0	816020.0

WATER QUALITY PARAMETERS

- 4.3.4. Monitoring of dissolved oxygen (DO), turbidity and suspended solids (SS) shall be carried out at WSD flushing water intakes and cooling water intakes. DO and Turbidity are measured in-situ while SS is determined in laboratory.
- 4.3.5. In association with the water quality parameters, other relevant data shall also be measured, such as monitoring location/position, time, sampling depth, water temperature, pH, salinity, dissolved oxygen (DO) saturation, weather conditions, sea conditions, tidal stage, and any special phenomena and work underway at the construction site etc.

SAMPLING PROCEDURES AND MONITORING EQUIPMENT

4.3.6. The interval between two sets of monitoring should not be less than 36 hours except where there are exceedances of Action and/or Limit Levels, in which case the monitoring frequency will be increased. *Table 4.5* shows the proposed monitoring frequency and water quality parameters. Duplicate in-situ measurements and water sampling should be carried out in each sampling event. For selection of tides for in-situ measurement and water sampling, tidal range of individual flood and ebb tides should be not less than 0.5m.

Table 4.5 Marine Water Quality Monitoring Frequency and Parameters

Activities	Monitoring Frequency ¹	Parameters ²
During the 4-week baseline monitoring period	Three days per week, at mid-flood and mid-ebb tides	Turbidity, Suspended Solids (SS), Dissolved Oxygen (DO), pH, Temperature, Salinity
During marine construction works	Three days per week, at mid-flood and mid-ebb tides	Turbidity, Suspended Solids (SS), Dissolved Oxygen (DO), pH, Temperature, Salinity
After completion of marine construction works	Three days per week, at mid-flood and mid-ebb tides	Turbidity, Suspended Solids (SS), Dissolved Oxygen (DO), pH, Temperature, Salinity

Notes:

- For selection of tides for in-situ measurement and water sampling, tidal range of individual flood and ebb tides should be not less than 0.5m.
- 2. Turbidity should be measured in situ whereas SS should be determined by laboratory.

DISSOLVED OXYGEN AND TEMPERATURE MEASURING EQUIPMENT

- 4.3.7. The instrument should be a portable, weatherproof dissolved oxygen measuring instrument complete with cable, sensor, comprehensive operation manuals, and use a DC power source. It should be capable of measuring:
 - a dissolved oxygen level in the range of 0-20 mg/l and 0-200% saturation
 - a temperature of 0-45 degree Celsius
- 4.3.8. It should have a membrane electrode with automatic temperature compensation complete with a cable. Sufficient stocks of spare electrodes and cables should be available for replacement where necessary. (e.g. YSI model 59 meter, YSI 5739 probe, YSI 5795A submersible stirrer with reel and cable or an approved similar instrument).
- 4.3.9. Should salinity compensation not be build-in in the DO equipment, in-situ salinity shall be measured to calibrate the DO equipment prior to each DO measurement.

TURBIDITY MEASUREMENT INSTRUMENT

4.3.10. The instrument should be a portable, weatherproof turbidity-measuring instrument complete with comprehensive operation manual. The equipment should use a DC power source. It should have a photoelectric sensor capable of measuring turbidity between 0-1000 NTU and be complete with a cable (e.g. Hach model 2100P or an approved similar instrument).

SAMPLER

4.3.11. A water sampler comprises a transparent PVC cylinder, with a capacity of not less than 2 litres, and can be effectively sealed with latex cups at both ends. The sampler should have a positive latching system to keep it open and prevent premature closure until released by a messenger when the sampler is at the selected water depth (e.g. Kahlsico Water Sampler or an approved similar instrument).

SAMPLE CONTAINER AND STORAGE

4.3.12. Water samples for suspended solids measurement should be collected in high-density polythene bottles, packed in ice (cooled to 4°C without being frozen), and delivered to ALS Technichem (HK) Pty Ltd. as soon as possible after collection for analysis.

WATER DEPTH DETECTOR

4.3.13. A portable, battery-operated echo sounder shall be used for the determination of water depth at each designated monitoring station. This unit can either be handheld or affixed to the bottom of the workboat, if the same vessel is to be used throughout the monitoring programme.

SALINITY

4.3.14. A portable salinometer capable of measuring salinity in the range of 0-40 ppt shall be provided for measuring salinity of the water at each of monitoring location.

MONITORING POSITION EQUIPMENT

4.3.15. A hand-held or boat-fixed type digital Global Positioning System (GPS) with waypoint bearing indication or other equivalent instrument of similar accuracy shall be provided and used during



monitoring to ensure the monitoring vessel is at the correct location before taking measurements.

CALIBRATION OF IN-SITU INSTRUMENTS

- 4.3.16. All in-situ monitoring instrument shall be checked, calibrated and certified by a laboratory accredited under HOKLAS or equivalent before use, and subsequently re-calibrated at 3 monthly intervals throughout all stages of the water quality monitoring. Responses of sensors and electrodes should be checked with certified standard solutions before each use. Wet bulb calibration for a DO meter shall be carried out before measurement at each monitoring location.
- 4.3.17. For the on site calibration of field equipment by the ET, the BS 127:1993, "Guide to Field and on-site test methods for the analysis of waters" should be observed.
- 4.3.18. Sufficient stocks of spare parts should be maintained for replacements when necessary. Backup monitoring equipment shall also be made available so that monitoring can proceed uninterrupted even when some equipment is under maintenance, calibration, etc.
- 4.3.19. Current calibration certificates of equipments are presented in **Appendix 4.2**.

LABORATORY MEASUREMENT / ANALYSIS

4.3.20. Analysis of suspended solids has been carried out in a HOKLAS accredited laboratory, ALS Technichem (HK) Pty Ltd. Water samples of about 1L shall be collected at the monitoring stations for carrying out the laboratory SS determination. The SS determination work shall start within 24 hours after collection of the water samples. The SS determination shall follow APHA 19ed or equivalent methods subject to the approval of IEC and EPD.

ENHANCED WATER QUALITY MONITORING IN THE EX-WAN CHAI PUBLIC CARGO WORKING AREA AND THE CAUSEWAY BAY TYPHOON SHELTER

- 4.3.21. The enhanced water quality monitoring and audit programme is to avoid aggravation of odour nuisance from seawater arising from temporary reclamation in the ex-Wan Chai Public Cargo Working Area and the Causeway Bay Typhoon Shelter.
- 4.3.22. Dissolved oxygen monitoring at the intakes C6 and C7 in Causeway Bay Typhoon Shelter when there is temporary reclamation in Causeway Bay Typhoon Shelter and at the south-western and south-eastern corners of the ex-Wan Chai Public Cargo Working Area. The proposed water quality monitoring stations of the Project are shown in *Table 4.6* and *Figure* 4.1.

Table 4.6 Marine Water Quality Stations for Enhanced Water Quality Monitoring

Station	Location
C6	Excelsior Hotel
C7	Windsor House
Ex-WPCWA-SW	South-western of the ex-Wan Chai Public Cargo Working Area
Ex-WPCWA-SE	South-eastern of the ex-Wan Chai Public Cargo Working Area

⁻ Water quality monitoring for Windsor House Cooling (Station Ref: C7) was temporarily suspended since 22 October 2014 with respect to the diversion scheme.



Lam Geotechnics Limited

Contract No. HK/2011/07 Wanchai Development Phase II and Central-Wanchai Bypass Sampling, Field Measurement and testing Works (Stage 2) Monthly EM&A Report (January 2015)

- Enhanced DO monitoring stations (Ex-PCWA SW and Ex-PCWA SE) was finely adjusted to the PCWAE since 7 November 2014.
- 4.3.23. The monitoring of dissolved oxygen are to be carried out 3 days per week, at mid-flood and mid-ebb tides for 3 water depths (1m below water surface, mid-depth and 1m above sea bed, except where the water depth less than 6m, the mid-depth may be omitted. If the water depth be equal to or less than 3m, only the mid-depth will be monitored).

DAILY SS MONITORING AND 24 HOURS TURBIDITY MONITORING SYSTEM

- 4.3.24. During dredging of the sediment at the south-western corner of the Causeway Bay Typhoon Shelter, daily monitoring of suspended solids and 24 hour monitoring of turbidity at the cooling water intakes (C6 and C7) shall be conducted.
- 4.3.25. The 24 hours monitoring of turbidty at the cooling water intakes (C6 and C7) shall be established by setting up a continuous water quality monitoring station in front of the intakes during the dredging activities. The monitoring system include the turbidity sensor and data logger which is capable of data capturing at every 5 minutes. The data sahll be downloaded daily and compared with the Action and Limit level determined during the baseline water quality monitoring at the cooling water intake locations.

ADDITIONAL DISSOVLED OXYGEN MONITORING FOR CULVERT L WATER DISCHARGE FLOW

- 4.3.26. In response to the Condition 2.18 of the Environmental Permit no. EP-356/2009 requiring that a silt curtain / impermeable barrier system be installed to channel water discharge flow from Culvert L to locations outside the embayment area, a proposed replacement of the requirement with additional dissolved oxygen monitoring has been conducted at three monitoring stations, namely A, B and C between the eastern seawall of Central Reclamation Phase III and the HKCEC Extension since November 2011 under EP-356/2009 so that DO level between the eastern seawall of Central Reclamation Phase II and the HKCEC extension could be continuously monitored.
- 4.3.27. With respect to the commencement of dredging works under HK/2012/08 and the installation of MTR precast protection unit, the enhanced water quality monitoring for Culvert L was temporarily suspended since 24 July 2013
- 4.3.28. The monitoring of dissolved oxygen are to be carried out once per week, at mid-flood and mid-ebb tides for 3 water depths (1m below water surface, mid-depth and 1m above sea bed, except where the water depth less than 6m, the mid-depth may be omitted. If the water depth be equal to or less than 3m, only the mid-depth will be monitored).



5. Monitoring Results

- 5.0.1. The environmental monitoring will be implemented based on the division of works areas of each designed project managed under different contracts with separate FEP applied by individual contractors. Overall layout showing work areas of various contracts, latest status of work commencement and monitoring stations is shown in <u>Figure 2.1</u> and <u>Figure 4.1</u>. The monitoring results are presented in according to the Individual Contract(s).
- 5.0.2. In the reporting month, the concurrent contracts are as follows:
 - Contract no. HK/2009/01 Wan Chai Development Phase II Central-Wan Chai Bypass at Hong Kong Convention and Exhibition Centre; and
 - Contract no. HK/2009/02 Wan Chai Development Phase II Central-Wan Chai Bypass at Wan Chai East
 - Contract no. HY/2009/15 Central-Wanchai Bypass Tunnel (Causeway Bay Typhoon Shelter Section)
 - Contract no. HY/2009/19- Central- Wan Chai Bypass Tunnel (North Point Section) and Island Eastern Corridor Link
 - Contract no. HK/2012/08 Wan Chai Development Phase II Central- Wan Chai Bypass at Wan Chai West
 - Contract no. HY/2010/08 Central- Wanchai Bypass Tunnel (Slip Road 8 Section)
- 5.0.3. The environment monitoring schedules for reporting month and coming month are presented in *Appendix 5.1*.

5.1 Noise Monitoring Results

Contract no. HK/2009/01 - Wan Chai Development Phase II - Central - Wanchai Bypass at HKCEC, Contract no. HK/2009/02 - Wan Chai Development Phase II - Central - Wan Chai Bypass at WanChai East

5.1.1. The proposed division of noise monitoring stations are summarized in *Table 5.1* below.

Table 5.1 Noise Monitoring Station for Contract nos. HK/2009/01 and HK/2009/02

Station	Description
M1a	Harbour Road Sports Centre

- 5.1.2. No action or limit level exceedance was recorded in this reporting month.
- 5.1.3. Noise monitoring results measured in this reporting period are reviewed and summarized. Details of noise monitoring results and graphical presentation can be referred in <u>Appendix</u> <u>5.2.</u>



<u>Contract no. HY/2009/15 - Central-Wanchai Bypass - Tunnel (Causeway Bay Typhoon Shelter Section)</u>

5.1.4. The noise monitoring for HY/2009/15 was commenced on 10 November 2010. The proposed division of noise monitoring stations are summarized in *Table 5.2* below.

Table 5.2 Noise Monitoring Station for Contract no. HY/2009/15

Station	Description	
M2b	Noon Gun Area	
МЗа	Tung Lo Wan Fire Station	

- 5.1.5. No action or limit level exceedance was recorded in this reporting month.
- 5.1.6. Noise monitoring results measured in this reporting period are reviewed and summarized. Details of noise monitoring results and graphical presentation can be referred in <u>Appendix</u> <u>5.2.</u>

<u>Contract no. HY/2009/19- Wan Chai Bypass Tunnel (North Point Section) and Island Eastern</u> <u>Corridor Link</u>

5.1.7. The proposed division of noise monitoring stations are summarized in *Table 5.3* below.

Table 5.3 Noise Monitoring Station for Contract no. HY/2009/19

Station	Description
M4b	Victoria Centre
M5b	City Garden
M6	HK Baptist Church Henrietta Secondary School

- 5.1.8. No action or limit level exceedance was recorded in this reporting month.
- 5.1.9. Noise monitoring results measured in this reporting period are reviewed and summarized. Details of noise monitoring results and graphical presentation can be referred in <u>Appendix</u> <u>5.2.</u>

Contract no. HY/2010/08-Central-Wanchi Bypass Tunnel (Slip Road 8 Section)

5.1.10. The proposed division of noise monitoring stations are summarized in **Table 5.4** below.

Table 5.4 Noise Monitoring Station for Contract no. HY/2010/08

Station	Description	
M2b	Noon Gun Area	
МЗа	Tung Lo Wan Fire Station	



- 5.1.11. No action or limit level exceedance was recorded in this reporting month.
- 5.1.12. Noise monitoring results measured in this reporting period are reviewed and summarized.

 Details of noise monitoring results and graphical presentation can be referred in <u>Appendix</u>

 5.2.

5.2 Real-time Noise Monitoring

Contract no. HY/2009/19 – Central- Wan Chai Bypass Tunnel (North Point Section) and Island Eastern Corridor Link

- 5.2.1 As the marine-based piling and filling works- DP3 at Tin Hau had been completed on 3 September 2012 and confirmed by RSS, the real-time noise monitoring results at FEHD Hong Kong Transport Section Whitfield Depot was excluded under EP-356/2009 since 28 November 2012.
- 5.2.2 The real-time noise monitoring at RTN2-Oil Street Community Liaison Centre has been relocated to City Garden Electric Centre (RTN2a- Electric Centre) on 5 Oct 2012, which is a representative of noise sensitive receiver- City Garden. The baseline noise level of RTN2a will adopt the results derived from the baseline noise monitoring conducted in Electric Centre from 4 December 2009 to 17 December 2009.
- 5.2.3 The major work activities for Contract no. HY/2009/11 was confirmed substantial complete by RSS on 4 January 2012. The construction site was handed over to contractor HY/2009/19 on 31 December 2011 and the FEP-01/356/2009 was surrendered on 22 Oct 2012.
- 5.2.4 Real-time noise monitoring at FEHD Hong Kong Transport Section Whitfield Depot commenced external wall renovation since 1 June 2012

Table 5.5 Real Time Noise Monitoring Station for Contract no. HY/2009/19

District	Station	Description
North Point	RTN2a	Electric Centre

- Real time noise monitoring results and graphical presentation during night time period are for information only.
- RTN2 had been relocated to RTN2a since 5 Oct 2012
- RTN1 monitoring had been finished on 28 Nov 2012
- 5.2.5 Limit level exceedances were recorded at RTN2a-Electric Centre during daytime on 10 and 14 January 2015 in the reporting month. After checking with Contractor of HY/2009/19, bored piling works were conducted at the concerned location during the recorded period and mitigation measures including erection of temporary noise blanket was implemented by Contractor. As the exceedances were non-continuous, the exceedances were considered to be non-Project related and contributed by nearby IEC traffic.
- 5.2.6 Details of real time noise monitoring results and graphical presentation can be referred to **Appendix 5.5.**



5.3 Air Monitoring Results

<u>Contract no. HK/2009/01 - Wan Chai Development Phase II - Central -Wanchai Bypass at HKCEC</u>

5.3.1. Air monitoring was commenced on 1 April 2011 in response to the commencement of the land-filling work for Contract no. HK/2009/01. The proposed divisions of air monitoring stations are summarized in *Table 5.6* below. No exceedance was recorded in the reporting month.

Table 5.6 Air Monitoring Stations for Contract no. HK/2009/01

Station	Description	
CMA5b	Pedestrian Plaza	
CMA6a	WDII PRE Site Office	

- 5.3.2. One limit level exceedance was recorded at CMA5b on 27 January 2015 during 24hr TSP monitoring in the reporting month.
- 5.3.3. After investigation, it was found that the high ambient air pollutant concentration was the major contribution to air quality impact and contractor dust mitigation measures were confirmed in place. As such, the exceedances were considered as non-project related.
- 5.3.4. Air quality monitoring results measured in this reporting period are reviewed and summarized. Details of air monitoring results and graphical presentation can be referred in *Appendix 5.3*.
 - <u>Contract no. HK/2009/02 Wan Chai Development Phase II Central Wan Chai Bypass at WanChai East</u>
- 5.3.5. Air monitoring was commenced in mid-January 2011 for the land-filling work for Contract no. HK/2009/02. The proposed division of air monitoring stations are summarized in *Table 5.7* below. No exceedance was recorded in the reporting month.

Table 5.7 Air Monitoring Station for Contract no. HK/2009/02

Station	Description
CMA4a	Society for the Prevention of Cruelty to Animals

- 5.3.6. One action level exceedance was recorded at CMA4a on 27 January 2015 during 24hr TSP monitoring in the reporting month.
- 5.3.7. After investigation, it was found that the high ambient air pollutant concentration was the major contribution to air quality impact and contractor dust mitigation measures were confirmed in place. As such, the exceedances were considered as non- project related.
- 5.3.8. Air quality monitoring results measured in this reporting period are reviewed and summarized.

 Details of air monitoring results and graphical presentation can be referred in *Appendix 5.3*.

<u>Contract no. HY/2009/15 - Central-Wanchai Bypass - Tunnel (Causeway Bay Typhoon Shelter Section)</u>

5.3.9. Air monitoring was commenced on 15 March 2011 for the land filling work for Contract no. HY/2009/15. The proposed division of air monitoring stations are summarized in *Table 5.8* below.

Table 5.8 Air Monitoring Station for Contract no. HY/2009/15

Station	Description
CMA3a	CWB PRE Site Office

5.3.10. No exceedance was recorded in the reporting month. Air quality monitoring results measured in this reporting period are reviewed and summarized. Details of air monitoring results and graphical presentation can be referred in <u>Appendix 5.3</u>.

<u>Contract no. HY/2009/19- Wan Chai Bypass Tunnel (North Point Section) and Island Eastern</u> <u>Corridor Link</u>

5.3.11. The proposed division of air monitoring stations are summarized in *Table 5.9* below. No exceedance was recorded in the reporting month.

Table 5.9 Air Monitoring Stations for Contract no. HY/2009/19

Station	Description				
CMA1b	Oil Street Site Office				
CMA2a	Causeway Bay Community Centre				

- 5.3.12. One action level exceedance was recorded at CMA1b and one action level exceedance was recorded at CMA2a on 27 January 2015 during 24hr TSP monitoring in the reporting month.
- 5.3.13. After investigation, it was found that the high ambient air pollutant concentration was the major contribution to air quality impact and contractor dust mitigation measures were confirmed in place. As such, the exceedances were considered as non-project related.
- 5.3.14. Air quality monitoring results measured in this reporting period are reviewed and summarized.

 Details of air monitoring results and graphical presentation can be referred in *Appendix 5.3*.



Contract no. HK/2012/08- Wan Chai Development Phase II – Central-Wan Chai Bypass at Wan Chai West

5.3.15. The proposed division of air monitoring stations are summarized in *Table 5.10* below. No exceedance was recorded in the reporting month.

Table 5.10 Air Monitoring Stations for Contract no. HK/2012/08

Station	Description
CMA5b	Pedestrian Plaza

- 5.3.16. One limit level exceedance was recorded at CMA5b on 27 January 2015 during 24hr TSP monitoring in the reporting month.
- 5.3.17. After investigation, it was found that the high ambient air pollutant concentration was the major contribution to air quality impact and contractor dust mitigation measures were confirmed in place. As such, the exceedances were considered as non- project related.
- 5.3.18. Air quality monitoring results measured in this reporting period are reviewed and summarized.

 Details of air monitoring results and graphical presentation can be referred in *Appendix 5.3*.

Contract no. HY/2010/08- Central-Wanchai Bypass Tunnel (Slip Road 8 Section)

5.3.19. The proposed division of air monitoring stations are summarized in *Table 5.11* below. No exceedance was recorded in the reporting month.

Table 5.11 Air Monitoring Stations for Contract no. HY/2010/08

Station	Description
CMA3a	CWB PRE Site Office

5.3.20. No exceedance was recorded in the reporting month. Air quality monitoring results measured in this reporting period are reviewed and summarized. Details of air monitoring results and graphical presentation can be referred in *Appendix 5.3*.

5.4 Water Monitoring Results.

- 5.4.1. Due to malfunctioning of the intake transfer pump and resulting unavailability of seawater supply to Windsor House cooling intake pump house at the designated water tank, the water quality monitoring at the monitoring station C7 was cancelled on 8 Jan 2015 during flood tide and ebb tide.
- 5.4.2. As informed by CWB RSS, the operation of the diverted Windsor House cooling intake was commenced on 20 Dec 2014 and the water quality monitoring at monitoring station C7 for Windsor House Cooling water intake was resumed on 22 Dec 2014
- 5.4.3. With respect to the commencement of temporary reclamation works and seawall construction at Ex-PCWAW zone and diverted culvert extension, the location of the Enhance DO



- monitoring stations (Ex-PCWASW and Ex-PCWA SE) were finely adjusted to the PCWAE since 7 November 2014.
- 5.4.4. With respect to the commencement of marine dredging works at WCR3 under contract HK/2009/02. The respective water quality monitoring station C1 were associated with HK/2009/01 and HK/2009/02.
- 5.4.5. As confirmed by CWB RSS, the operation of the pump station for Windsor House Cooling Water was suspended from 22 Oct 2014 for the Windsor House intake cooling intake scheme and temporary supply of freshwater from WSD water mains was provided to cooling water intake The water quality monitoring for the respective cooling water intake at WQM station C7 was temporarily suspended from 22 Oct 2014.
- 5.4.6. With respect to the commencement of filling works at TS3 and the formation of TZ3 reclamation zone, the enhance DO monitoring at Enhance monitoring station C7 was temporarily suspended from 22 Oct 2014.
- 5.4.7. As confirmed by WDII RSS and IEC, the cross harbour dredging works have completed since 16 March 2012 while the dredging works for submarine outfall pipeline has completed since 29 November 2011, considering current construction stage and dredging Scenario, the water quality monitoring at stations WSD9 and WSD17 was temporarily suspended since 8 September 2014 flood tide.
- 5.4.8. Action and Limit level of water quality monitoring was transited from wet season to dry season from 1 October 2014.
- 5.4.9. With respect to the switching over of cooling water intake location, the water quality monitoring at the relocated intake station RW21-P789 under HK/2009/02 was commenced since 29 July 2013 and monitoring station C5e and C5w were temporarily suspended and switched over to monitoring station RW21-P789 on 29 July 2013 due to suspension of pump house operation.
- 5.4.10. As advised by WDII RSS, the water quality monitoring for WSD21 pump station with respect to HK/2009/02 was switched over to the relocated location since 12 March 2014. According to the EM&A Manual, the water quality monitoring station WSD21 was relocated to station RW21-P789 and the water quality monitoring at station WSD21 was temporarily suspended since 12 March 2014.
- 5.4.11. With respect to the commencement of marine dredging works under contract HY/2010/08. The respective water quality monitoring station C7 were associated with HY/2009/15 and HY/2010/08.
- 5.4.12. With respect to the commencement of marine dredging works under contract HK/2012/08/ The respective water quality monitoring station WSD19, P1, P3, P4, and P5 were associated with Contract HK/2012/08 Since September 2013.
- 5.4.13. WQM events on 22 April 2013 at monitoring stations C2, C3, C4e and C4w were temporarily suspended. Upon confirmation with WDII RSS and the IEC, water quality monitoring at relocated intakes monitoring location P1, P3, P4 and P5 were commenced since 24 April 2013.



5.4.14. Due to the marine piling under Contract no. HY/2009/19 was completed on 4 March 2013, the temporary suspension of impact water quality monitoring at C8 and C9 from 4 March 2013 have been monitored for 4-week period after the completion of marine works to confirm no water deterioration.

Lam Geotechnics Limited

- 5.4.15. As confirmed by CWB RSS, the marine pilling works under contract HY/2009/19 was confirmed completed by 4 March 2013. The water quality monitoring at the respective monitoring stations C8 and C9 were temporarily suspended since 30 March 2013.
- 5.4.16. RSS confirmed that all Type III Dredging works under HK/2009/01 have been completed since Oct 2012.
- 5.4.17. Due to the presence of obstacle within the inner silt curtain frame at sampling point, water quality point at C7 was finely adjusted to the outside of the inner silt curtain frame since 29 Dec 2012.
- 5.4.18. With respect to the trial dredging at WCR2 was scheduled on 20, 22, 24, 25 March and 1, 3, 11, 13, 15, 17, 19, 20 Apr and 3 May 2012, on-going water quality monitoring results at WSD21 during this period was checked and indicated that there was no contribution due to the trial dredging operation. Enhanced review of water quality around WCR2 was also implemented and no deterioration in the water quality was observed.
- 5.4.19. Due to the access of water monitoring station at WSD19 was blocked by LCSD construction works from 3 April 2012 to 2 May 2012 and lead to the inaccessibility of sampling either land and marine, there is a fine adjustment of the sampling point of WSD 19 since 5 April 2012 to the closest accessible point prior to the completion of the construction activities.
- 5.4.20. WDII/RSS advised that the dredging works for submarine pipeline at Victoria Harbour had been completed in January 2012. Therefore, the concurrent dredging activities at Sewage Pipeline Zone and reclamation shoreline zone TCBR under the EP-356/2009 scenario 2B no longer exist. As such, with reference to Table 5.39 of the EIA Report for Wan Chai Development Phase II and Central-Wan Chai Bypass, the application of silt screen for cooling water intakes for Queensway Government Offices was suspended and the others remain unchanged.
- 5.4.21. Due to the dredging works for Cross Harbour Water Mains from Wan Chai to Tsim Sha Tsui-DP6 was completed on 26 March 2012, the temporary suspension of impact water quality monitoring at WSD7 and WSD20 after 27 April 2012 for the water quality monitoring at WSD7 and WSD20 have been monitored for 4-week period after the completion of DP6 to confirm no water deterioration. Water quality monitoring at WSD10 and WSD15 was temporary suspended while water quality monitoring at WSD9 and WSD17 was implemented with respect to HK/2009/02 from 8 Feb 12 onwards;
- 5.4.22. Based on the joint inspection on 4 Jan 2012 for the NPR area, the 4-week water quality monitoring at WSD9, WSD10, WSD15, WSD17, C8, C9 to confirm no water deterioration with respect to NPR was commenced since 7 Jan 2012 and it was completed on 6 February 2012.
- 5.4.23. Based on the safety concern when external façade refurbishment was conducted by contractor employed by Provident Centre (C9) between 9 January 2012 to 30 July 2012 which caused to the inaccessibility of sampling either land and marine since 3 Feb 2012, there is a fine



- adjustment of the sampling location of water quality monitoring at C9 since 10 March 2012 to the closest accessible point prior to the completion of the external façade refurbishment work.
- 5.4.24. Water quality monitoring at C8 and C9 have been implemented with respect to HY/2009/19 since the marine bore piling work started on 28 Jan 12.

Table 5.12 Water Monitoring Stations for contracts with respect to remaining DP3 work areas after the completion of DP5 & DP6 in 2012 and intake diversion in 2013

Contract No.	Remaining DP3 and work area(s)	Relevant Water Monitoring Stations,	Division of WQM w.r.t tentative works commenced / to be commenced
HK/2009/01	WCR3	C1 ¹	Apr 2013
HK/2009/02	WCR3, WCR4, TWCR4	RW21-P789 ¹ , C1 ¹	Apr 2013
HK/2012/08	HKCEC2W, HKCEC2E	WSD19, P1 ³ , P3 ³ , P4 ³ , P5 ³	Aug 2013
HY/2009/15	TCBR2, TCBR3, TCBR1W, TPCWAE, TPCWAW	C6 ⁴ , C7, Ex-WPCWA SW, Ex-WPCWA SE (plus enhanced DO monitoring)	Nov 2010
HY/2010/08	TCBR3, TCBR4	C6 ⁴ , C7 (plus enhanced DO monitoring)	Mar 2014

Remarks:

- -The water monitoring stations for WSD19, P1, P3, P4, P5 shall be associated with Contract No. HK/2009/01 prior to their transition to Contract HK/2012/08.
- -4 intakes (re-provisioned Wanchai WSD intake, Great Eagle Centre, China Resources Centre & Sun Hung Kai Centre constructed adjacent to each other) taken as a single group for silt screen protection and monitoring.
- -Re-provisioned intake reference: P1: HKCEC Phase 1; P3: APA, P4: Shui On; P5: Government Buildings (Wanchai Tower / Revenue Tower / Immigration Tower)
- -Enhanced DO Monitoring at C6 since the intake abandon in May 2011.
- The water monitoring station C1 shall be associated with Contract No. HK/2009/02 upon commencement of marine works under DP3 at WCR3 area.

<u>Contract no. HK/2009/01 - Wan Chai Development Phase II - Central -Wanchai Bypass at HKCEC</u>

5.4.25. Water monitoring for Contract no. HK/2009/01 was commenced on 23 July 2010. The proposed division of water monitoring stations are summarized in *Table 5.13* below.

Table 5.13 Water Monitoring Stations for Contract no. HK/2009/01

Station Ref.	Location	Easting	Northing			
Cooling Water Intake						
C1	HKCEC Extension	835885.6	816223.0			

Remarks:



- The water monitoring stations for the dredging works under Contract No. HK/2009/01 should also include WSD9, WSD17, WSD 21 and C5 if water quality monitoring at these locations have not been carried out by others. Similarly, the water monitoring stations for the dredging works under Contract No. HK/2009/02 should also include WSD7, WSD9, WSD17, WSD 19, C1, C2, C3 and C4 if water quality monitoring at these locations have not been carried out by others.
- WSD7 and WSD20 water quality monitoring were temporarily suspended since 27 Apr 2012.
- C2, C3 C4e and C4w water quality monitoring station was temporarily suspended since 24 Apr 2013

<u>Contract no. HK/2009/02 - Wan Chai Development Wan Chai Development Phase II – Central – Wan Chai Bypass at WanChai East</u>

5.4.26. Water monitoring for Contract no. HK/2009/02 was commenced on 8 July 2010. The proposed division of water monitoring stations are summarized in *Table 5.14* below.

Table 5.14 Water Monitoring Stations for Contract no. HK/2009/02

Station Ref.	Location	Easting	Northing	
Cooling Water Inta	ke			
C1	HKCEC Extension	835885.6	816223.0	
Cooling Water Intake / WSD Salt Water Intake				
RW21-P789	Great Eagle Centre/ Sun Hung Kai Centre/WSD Wanchai salt water intake	836268.0	816020.0	

Remarks:

- The water monitoring stations for the dredging works under Contract No. HK/2009/01 should also include WSD9, WSD17, WSD 21 and C5 if water quality monitoring at these locations have not been carried out by others. Similarly, the water monitoring stations for the dredging works under Contract No. HK/2009/02 should also include WSD7, WSD9, WSD17, WSD 19, C1, C2, C3 and C4 if water quality monitoring at these locations has not been carried out by others.
- Water quality monitoring at WSD9 and WSD 17 was implemented with respect to HK/2009/02 from 8
 Feb 2012.
- C5e and C5w water quality monitoring station was temporarily suspended since 29 July 2013
- WSD21 water quality monitoring station was temporarily suspended since 12 March 2014
- WSD9 and WSD17 water quality monitoring station was temporarily suspended since 8 September 2014 flood tide.
- The water monitoring station C1 shall be associated with Contract No. HK/2009/02 upon commencement of marine works under DP3 at WCR3 area.

Contract no. HK/2012/08 - Wan Chai Development Phase II - Central- Wan Chai Bypass at Wan Chai West

5.4.27. Water monitoring for Contract no. HK/2012/08 was commenced on 5 March 2013. The proposed division of water monitoring stations are summarized in *Table 5.15* below.

Table 5.15 Water Monitoring Stations for Contract no. HK/2012/08

Station Ref.	Location	Easting	Northing		
WSD Salt Water Intake					
WSD19	Sheung Wan	833415.0	816771.0		
Cooling Water Intake					

Station Ref.	Location	Easting	Northing
P1	HKCEC Phase I	835774.7	816179.4
P3	The Academy of performing Arts	835824.6	816212.0
P4	Shui on Centre	835865.6	816220.0
P5	Government Buildings (Wanchai Tower / Revenue Tower / Immigration Tower)	835895.2	816215.2

<u>Contract no. HY/2009/15 - Central-Wanchai Bypass – Tunnel (Causeway Bay Typhoon Shelter Section)</u>

- 5.4.28. As the removal of reclamation work of TS1 at CBTS has been completed, all procedures have been rectified and complied with the conditions set in EP-356/2009 and FEP-04/356/2009.
- 5.4.29. Due to the commencement of the maintenance dredging on 10 November 2010, water quality monitoring for Contract no. HY/2009/15 was commenced on 9 November 2010. The proposed division of water monitoring stations are summarized in Table 5.15 below.
- 5.4.30. Due to the presence of obstacle within the inner silt curtain frame at sampling point, water quality point at C7 was finely adjusted to the outside of the inner silt curtain frame since 29 Dec 2012.

Table 5.16 Water Monitoring Stations for Contract no. HY/2009/15

Station Ref.	Location	Easting	Northing			
Cooling Water Intake						
C7	Windsor House	837193.7	816150.0			

Remarks:

- The cessation of seawater intake operation for C6 was confirmed on 17 May 2011, the water monitoring at C6 was then terminated since 17 May 2011.
- Water quality monitoring for Windsor House Cooling (Station Ref: C7) was temporarily suspended since 22 October 2014 with respect to the diversion scheme.
- Water quality monitoring for Windsor House Cooling (Station Ref: C7) was resumed since 22 December 2014.

Contract no. HY/2009/19 – Central- Wan Chai Bypass Tunnel (North Point Section) and Island Eastern Corridor Link

- 5.4.31. Due to the commencement of the marine bored piling on 28 Jan 2012, water quality monitoring for Contract no. HY/2009/19 was commenced on 28 Jan 2012. The proposed division of water monitoring stations are summarized in *Table 5.16* below.
- 5.4.32. Due to the marine piling under Contract no. HY/2009/19 was completed on 4 March 2013, the temporary suspension of impact water quality monitoring at C8 and C9 from 4 March 2013 have been monitored for 4-week period after the completion of marine works to confirm no water deterioration.

- 5.4.33. Based on the safety concern when external façade refurbishment was conducted by contractor employed by Provident Center (C9) between 9 January 2012 to 30 July 2012 which caused to the inaccessibility of sampling either land and marine since 3 Feb 2012, there is a fine adjustment of the sampling location of water quality monitoring at C9 since 10 March 2012 to the closest accessible point prior to the completion of the external façade refurbishment work.
- 5.4.34. Due to the access of water monitoring station at WSD19 was blocked by LCSD construction works from 3 April 2012 to 2 May 2012 and lead to the inaccessibility of sampling either land and marine, there is a fine adjustment of the sampling point of WSD 19 since 5 April 2012 to the closest accessible point prior to the completion of the construction activities.
- 5.4.35. As per the meeting with the representative of Excelsior Hotel and World Trade Centre on 17 May 2011, they confirmed that the seawater intake for The Excelsior was no longer in use and replaced by the connected permanent water supply from WSD pipelines since 11 January 2011. Thus, the impact water quality monitoring for the cooling intake C6 was terminated effective from 26 May 2011.
- 5.4.36. 24 hours monitoring of turbidity at the cooling water intakes at C7 was conducted. With respect to the seawall collapsing at TS4 on 17 November 2011, the 24 hours turbidity monitoring and was kept in November 2011. Since the reinstating the seawall was completed on 13 January 2012 and no any water deterioration was performed, 24 hour turbidity monitoring was then suspended on 27 January 2012.
- 5.4.37. Water monitoring results measured in this reporting period are reviewed and summarized. Details of water quality monitoring results and graphical presentation can be referred in **Appendix 5.4**.



Table 5.17 Summary of Water Quality Monitoring Exceedances in Reporting Month

	Water	Vater Mid-flood						Mid-ebb					
Contract no.	Monitoring	D	0	Turb	idity	S	S	D	0	Turb	idity	S	S
	Station	AL	LL	AL	LL	AL	LL	AL	LL	AL	LL	AL	LL
HK/2009/01 & HK/2009/02	C1	0	0	0	0	0	0	0	0	0	0	0	0
	WSD19	0	0	0	1	0	0	0	0	0	0	0	0
	P1	0	0	0	0	0	0	0	0	0	0	0	0
HK/2012/08	P3	0	0	0	0	0	0	0	0	0	0	0	0
	P4	0	0	0	0	0	0	0	0	0	0	0	0
	P5	0	0	0	0	0	0	0	0	0	0	0	0
HK/2009/02	RW21-P789	0	0	0	0	0	0	0	0	0	0	0	0
HY/2009/15 & HY/2010/08	C7	0	0	0	0	0	0	0	0	0	0	0	0
Total		0	0	0	1	0	0	0	0	0	0	0	0

- Remarks: The cessation of seawater intake operation for C6 was confirmed on 17 May 2011, the water monitoring at C6 was then terminated since 17 May 2011.
 - WSD9 and WSD17 were implemented with respect to HK/2009/02 from 8 Feb 2012.
 - 4-week water quality monitoring at WSD9, WSD10, WSD15, WSD17, C8, C9 were completed on 6 Feb 2012.
 - C8 and C9 were implemented with respect to HY/2009/19 from 28 Jan 2012.
 - C8 & C9 was temporary suspended on 30 March 2013 due to the marine works for Contract no. HY/2009/19 had been completed on 4 March 2013
 - WSD7 and WSD20 were temporarily suspended from 27 Apr 2012
 - C2, C3 C4e and C4w water quality monitoring station was temporarily suspended since 24 Apr 2013
 - C5e and C5w water quality monitoring station was temporarily suspended since 29 July 2013
 - WSD21 water quality monitoring station was temporarily suspended since 12 March 2014
 - Maintenance responsibility of silt screen C1, WSD19, P3, P4 and P5 are under Contract HK/2009/01.
 - WSD9 and WSD17 water quality monitoring station was temporarily suspended since 8 September 2014 flood tide.
 - Water quality monitoring for Windsor House Cooling (Station Ref: C7) was temporarily suspended since 22 October 2014 with respect to the diversion scheme and was resumed since 22 December 2014.
 - The water monitoring station C1 shall be associated with Contract No. HK/2009/02 upon commencement of marine works under DP3 at WCR3 area
- 5.4.38. There were no action level and 1 limit level exceedance of turbidity recorded in the reporting month. Investigation found that the exceedance was not related to Project works. The details of recorded exceedances can be referred to the **Section 6.4**.
- 5.4.39. Enhanced DO monitoring at 4 monitoring stations in Causeway Bay Typhoon Shelter and Ex-Public Cargo Works Area was conducted three days per week during the reporting period. The action and limit level exceedances of water quality monitoring are summarized in *Table* 5.18.



Table 5.18 Summary of Enhanced Dissolved Oxygen Monitoring Exceedances in Reporting Month

		Mid-f	lood	Mid-ebb		
Contract no.	Water Monitoring Station	D(0	DO		
		AL	LL	AL	LL	
	C6 C7		0	0	0	
HY/2009/15			0	0	0	
111/2009/13	Ex-WPCWA SW	0	0	0	0	
	Ex-WPCWA SE	0	0	0	1	
Total		0	0	0	1	

- 5.4.40. There were no action level exceedance and 1 limit level exceedance of enhanced dissolved oxygen recorded in this reporting month. Investigation found that the exceedance was not related to the Project works. The details of the recorded exceedances can be referred to the Section 6.4.
- 5.4.41. In response to the Condition 2.18 of the Environmental Permit no. EP-356/2009 requiring that a silt curtain / impermeable barrier system be installed to channel water discharge flow from Culvert L to locations outside the embayment area, a proposed replacement of the requirement with additional dissolved oxygen monitoring has been conducted at three monitoring stations, namely A, B and C between the eastern seawall of Central Reclamation Phase III and the HKCEC Extension since November 2011 under EP-356/2009 so that DO level between the eastern seawall of Central Reclamation Phase II and the HKCEC extension could be continuously monitored. Details of additional DO monitoring results can be referred in Appendix 5.4.
- 5.4.42. With respect to the commencement of dredging works under HK/2012/08 and the installation of MTR precast protection unit, the enhanced water quality monitoring for Culvert L was temporarily suspended since 24 July 2013
- 5.4.43. With respect to the commencement of temporary reclamation works and seawall construction at Ex-PCWAW zone and diverted culvert extension, the location of the Enhance DO monitoring stations (Ex-PCWASW and Ex-PCWA SE) were finely adjusted to the PCWAE since 7 November 2014.



5.5 Waste Monitoring Results

<u>Contract no. HK/2009/01 - Wan Chai Development Phase II - Central -Wanchai Bypass at HKCEC</u>

5.5.1. No inert C&D waste and non- inert C&D waste disposed in this reporting month. Details of the waste flow table are summarized in *Table 5.19*.

Table 5.19 Details of Waste Disposal for Contract no. HK/2009/01

Waste Type	Quantity this month	Cumulative Quantity-to-Date	Disposal / Dumping Grounds
Inert C&D materials disposed, m ³	NIL	62116.405	TKO137, TM38
Inert C&D materials recycled, m ³	NIL	5856.5	N/A
Non-inert C&D materials disposed, m³	NIL	1673.69	SENT Landfill
Non-inert C&D materials recycled, kg	NIL	203993	N/A
Chemical waste disposed, kg	NIL	10250	N/A
Marine Sediment (Type 1 – Open Sea Disposal), m ³	NIL (Bulk Volume)	97428.2 (Bulk Volume)	South of Cheung Chau
Marine Sediment (Type 1 – Open Sea Disposal (Dedicate Sites) & Type 2 – Confined Marine Disposal), m ³	NIL (Bulk Volume)	52250 (Bulk Volume)	East of Cha Chau
Dredged Sediment Requiring Type 3 – Special Treatment / Disposal contained in Geosynthetic Containers	NIL (Bulk Volume)	6773 (Bulk Volume)	East of Cha Chau

5.5.2. There were no marine sediment Type 1- Open Sea Disposal and no marine sediments Type 1 - Open Sea Disposal (Dedicate Sites) & Type 2 - Confined Marine Disposal disposed in this reporting month.



Contract no. HK/2009/02 - Wan Chai Development Phase II - Central - Wan Chai Bypass at Wan Chai East

5.5.3. No inert C&D waste and Non-inert C&D waste disposed of in this reporting month. Details of the waste flow table are summarized in *Table 5.20*.

Table 5.20 Details of Waste Disposal for Contract no. HK/2009/02

Waste Type	Quantity this month	Cumulative Quantity-to-Date	Disposal / Dumping Grounds
Inert C&D materials disposed, m ³	NIL	276075.1	TKO137 / TM 38
Inert C&D materials recycled, m ³	NIL	18161	N/A
Non-inert C&D materials disposed, m³	NIL	1515.103	SENT Landfill
Non-inert C&D materials recycled, m ³	N/A	N/A	N/A
Chemical waste disposed, kg	NIL	13860	SENT Landfill
Marine Sediment (Type 1 – Open Sea Disposal), m ³ *	530	238488 (Bulk volume)	South of Cheung Chau
Marine Sediment (Type 1 – Open Sea Disposal (Dedicate Sites) & Type 2 – Confined Marine Disposal), m ³	1239	150052 (Bulk volume)	East of Sha Chau

^{*} Remarks: Contractor clarified the quantity of marine sediment – type 1 open sea disposal for December 2014 reporting month was 20771m³, hence the cumulative quantity is updated in January 2015 reporting month.

5.5.4. There were marine sediment Type 1 – Open Sea Disposal and Type 1 Open Sea Disposal & Type 2 – Confined Marine Disposal disposed in this reporting month.

<u>Contract no. HY/2009/15 - Central-Wanchai Bypass - Tunnel (Causeway Bay Typhoon Shelter Section)</u>

5.5.5. No Inert C&D waste and no non- inert C&D waste disposed of in this reporting month. Details of the waste flow table are summarized in *Table 5.21*

Table 5.21 Details of Waste Disposal for Contract no. HY/2009/15

Waste Type	Quantity this month	Cumulative Quantity-to-Date	Disposal / Dumping Grounds	Remarks
Inert C&D materials	NIL	141579.2	Tuen Mun Area 38	NIL



Waste Type	Quantity this month	Cumulative Quantity-to-Date	Disposal / Dumping Grounds	Remarks
disposed, m ³	NIL	65216	TKO137 FB	NIL
Inert C&D materials recycled, m ³	NIL	304	ex-PCWA	NIL
	NIL	111.9	TS4	NIL
Non-inert C&D materials disposed, m³	NIL	252.2	SENT Landfill	NIL
Non-inert C&D materials recycled, kg	NIL	299361.5	N/A	NIL
Chemical waste disposed, kg	NIL	8,200	N/A	NIL
Marine Sediment (Type 1 – Open Sea Disposal), m ³	10520 (Bulk Volume)	125208 (Bulk Volume)	Cheung Chau South	Dredging from TCBR1E / TCBR1W / TCBR2/ TCBR3 / TCBR4 / Maintenance dredging
Marine Sediment (Type 1 – Open Sea Disposal (Dedicate Sites) & Type 2 – Confined Marine Disposal), m ³	3714 (Bulk Volume)	287285 (Bulk Volume)	East of Sha Chau / South of the Brothers	Dredging from TCBR1E / TCBR1W / TCBR2/ TCBR3 / TCBR4 / Maintenance dredging
Marine Sediment (Type 3 – Special Treatment / Disposal contained in Geosynthetic Containers) m ³	NIL (Bulk Volume)	12640 (Bulk Volume)	East of Sha Chau / South of the Brothers	Dredging from TCBR1W / Maintenance dredging
Marine Sediment (Type 2 – Confined Marine Disposal), m³	NIL	9350 (Bulk Volume)	East of Sha Chau	Dredging from Eastern Breakwater of CBTS
Marine Sediment (Type 1 – Open Sea Disposal) , m3	NIL (Bulk Volume)	600 (Bulk Volume)	East Sha Chau / South of The Brothers	Dredging from Phase 3 Mooring Re-arrangement
Marine Sediment (Type 2– Confined Marine Disposal) , m3	NIL (Bulk Volume)	14,780 (Bulk Volume)	South of The Brothers	Dredging from Phase 3 Mooring Re-arrangemen t
Marine Sediment (Type 3 – Special Treatment / Disposal contained in Geosynehetic	NIL (Bulk Volume)	2,760 (Bulk Volume)	South of The Brothers	Dredging from Phase 3 Mooring Re-arrangemen t

Waste Type	Quantity this month	Cumulative Quantity-to-Date	Disposal / Dumping Grounds	Remarks
Containers) , m3				

5.5.6. There were Type 1 Open Sea Disposal and Type 1 Open Sea Disposal (Dedicate Sites) & Type 2 – Confined Marine Disposal disposed in this reporting month.

Contract no. HY/2009/19 –Central- WanChai Bypass Tunnel (North Point Section) and Island Eastern Corridor Link

5.5.7. No inert C&D waste and non-inert C&D waste disposed in this reporting month. Details of the waste flow table are summarized in *Table 5.22*.

Table 5.22 Details of Waste Disposal for Contract no. HY/2009/19

Waste Type	Quantity this month	Cumulative Quantity-to-Date	Disposal / Dumping Grounds
Inert C&D materials disposed, m ³	NIL	355921.04	TM38
Inert C&D materials recycled, m ³	NIL	59367	N/A
Non-inert C&D materials disposed, m ³	NIL	1068.6	N/A
Non-inert C&D materials recycled, kg	NIL	333.14	N/A
Chemical waste disposed, L	NIL	2.12	N/A
Marine Sediment (Type 1 – Open Sea Disposal), m ³	NIL	162	South Cheung Chau
Marine Sediment (Type 2 – Confined Marine Disposal) , m ³	NIL	681	East Sha Chau
Marine Sediment (Type 1 – Open Sea Disposal (Dedicate Sites) & Type 2 – Confined Marine Disposal) , m3	NIL	4976.00	

5.5.8. There was no marine sediment Type1- Open Sea Disposal and there was no Type 1 – Open Sea Disposal (Dedicate Sites) & Type 2 – Confined Marine Disposal generated were disposed in this reporting month.

Contract no. HK/2012/08 –Wan Chai Development Phase II – Central- Wan Chai Bypass at Wan Chai West

5.5.9. There was Inert C&D waste and no non-inert C&D waste disposed in this reporting month.

Details of the waste flow table are summarized in *Table 5.23*.

Table 5.23 Details of Waste Disposal for Contract no. HK/2012/08

Waste Type	Quantity this month	Cumulative Quantity-to-Date	Disposal / Dumping Grounds
Inert C&D materials disposed, m³	7	1800	TM38
Inert C&D materials recycled, m³	NIL	NIL	N/A
Non-inert C&D materials disposed, m ³	NIL	315	N/A
Non-inert C&D materials recycled, kg	NIL	NIL	N/A
Chemical waste disposed, L	NIL	NIL	N/A
Marine Sediment (Type 1 – Open Sea Disposal), m³	NIL (Bulk volume)	31759 (Bulk volume)	South of Cheung Chau
Marine Sediment (Type 1 – Open Sea Disposal (Dedicate Sites) & Type 2 – Confined Marine Disposal) , m3	NIL (Bulk volume)	108485 (Bulk volume)	South of The Brothers (from 27 Aug 2013 onwards)

5.5.10. No Marine Sediment Type 1 – Open Sea Disposal and no marine sediment Type 1 – Open Sea Disposal (Delicate Sites) & Type 2 – Confined Marine Disposal disposed in this reporting month.

Contract no. HY/2010/08 - Central - Wan Chai Bypass (CWB) - Tunnel (Slip Road 8)

5.5.11. No Inert C&D waste and non-inert C&D waste disposed in this reporting month. Details of the waste flow table are summarized in *Table 5.24*

Table 5.24 Details of Waste Disposal for Contract no. HY/2010/08

Waste Type	Quantity this month	Cumulative Quantity-to-Date	Disposal / Dumping Grounds
Inert C&D materials disposed, m³	NIL	NIL	N/A
Inert C&D materials recycled, m³	NIL	NIL	N/A
Non-inert C&D materials disposed, m ³	NIL	NIL	N/A
Non-inert C&D materials recycled, kg	NIL	NIL	N/A
Chemical waste disposed, L	NIL	NIL	N/A
Marine Sediment (Type 1 – Open Sea Disposal)	NIL	54580	South Cheung Chau
Marine Sediment (Type 1 – Open Sea Disposal (Dedicate Sites) & Type 2 – Confined Marine disposal)	2900	27760	Brothers Island
Marine Sediment (Type 3 – Special Treatment)	4000	7780	Brothers Island

Contract No. HK/2011/07 Wanchai Development Phase II and Central-Wanchai Bypass Sampling, Field Measurement and testing Works (Stage 2) Monthly EM&A Report (January 2015)

5.5.12. There was no Type 1 – Open Sea Disposal disposed in this reporting month. There were Type 3 – Special Treatment and Type 1 – Open Sea Disposal (Dedicate Sites) & Type 2 – Confined Marine Disposal disposed in this reporting month.



6. Compliance Audit

6.0.1. The Event Action Plan for construction noise, air quality and water quality are presented in *Appendix 6.1*.

6.1 Noise Monitoring

Contract no. HK/2009/01 - Wan Chai Development Phase II - Central - Wanchai Bypass at HKCEC

6.1.1 No exceedance was recorded in the reporting month.

Contract no. HK/2009/02 - Wan Chai Development Phase II – Central – Wan Chai Bypass at WanChai East

6.1.2 No exceedance was recorded in the reporting month.

<u>Contract no. HY/2009/15 - Central-Wanchai Bypass – Tunnel (Causeway Bay Typhoon Shelter Section)</u>

6.1.3 No exceedance was recorded in the reporting month.

Contract no. HY/2009/19 – Central – Wanchai Bypass Tunnel (North Point Section) and Island Eastern Corridor Link

6.1.4 No exceedance was recorded in the reporting month.

Contract no. HY/2010/08 - Central-Wanchai Bypass - Tunnel (Slip Raod 8 Section)

6.1.5 No exceedance was recorded in the reporting month.

6.2 Real-time noise Monitoring

<u>Contract no. HY/2009/19 – Central – Wanchai Bypass Tunnel (North Point Section) and Island</u> Eastern Corridor Link

6.2.1 Limit level exceedances were recorded at RTN2a-Electric Centre during daytime on 10 and 14 January 2015 in the reporting month. After checking with Contractor of HY/2009/19, bored piling works were conducted at the concerned location during the recorded period and mitigation measures including erection of temporary noise blanket was implemented by Contractor. As the exceedances were non-continuous, the exceedances were considered to be non-Project related and contributed by nearby IEC traffic.

6.3 Air Monitoring

<u>Contract no. HK/2009/01 - Wan Chai Development Phase II – Central –Wanchai Bypass at HKCEC</u>

6.3.1 One limit level exceedances were recorded at CMA5b- Pedestrian Plaza on 21 January 2015 during 24hr TSP monitoring in the reporting month. Ambient air pollutant concentration was considered as the contribution to air quality impact. As such, the exceedances were concluded as non-project related.

Contract no. HK/2009/02 – Wan Chai Development Phase II – Central – Wan Chai Bypass at Wan Chai East (CWB Tunnel)

6.3.2 One action level exceedances were recorded at CMA4a- Pedestrian Plaza on 21 January 2015 during 24hr TSP monitoring in the reporting month. Ambient air pollutant concentration was considered as the contribution to air quality impact. As such, the exceedances were concluded as non-project related.

<u>Contract no. HY/2009/15 - Central-Wanchai Bypass – Tunnel (Causeway Bay Typhoon Shelter Section)</u>

6.3.3 No exceedance was recorded in the reporting month.

<u>Contract no. HY/2009/19 – Central – Wanchai Bypass Tunnel (North Point Section) and Island Eastern Corridor Link</u>

6.2.1. One action level exceedance was recorded at CMA1b- Oil street site office and one action level exceedance was recorded at CMA2a – Causeway Bay Community Centre on 21 January 2015 during 24hr TSP monitoring in the reporting month. Ambient air pollutant concentration was considered as the contribution to air quality impact. As such, the exceedances were concluded as non-project related.

<u>Contract no. HK/2012/08 Wan Chai Development Phase II - Central-Wan Chai Bypass at Wan Chai West</u>

6.2.2. One limit level exceedances were recorded at CMA5b- Pedestrian Plaza on 21 January 2015 during 24hr TSP monitoring in the reporting month. Ambient air pollutant concentration was considered as the contribution to air quality impact. As such, the exceedances were concluded as non-project related.

Contract no. HY/2010/08 - Central-Wanchai Bypass - Tunnel (Slip Raod 8 Section)

6.2.3. No exceedance was recorded in the reporting month.

6.4 Water Quality Monitoring

<u>Contract no. HK/2009/01 - Wan Chai Development Phase II – Central –Wanchai Bypass at HKCEC</u>

6.4.1 No exceedance was recorded in this reporting month.

<u>Contract no. HK/2012/08 –Wan Chai Development Phase II – Central- Wan Chai Bypass at</u> Wan Chai West.

6.4.2 No exceedance was recorded in this reporting month.

Contract no. HK/2009/02 - Wan Chai Development Phase II - Central - Wan Chai Bypass at WanChai East

6.4.3 No exceedance was recorded in this reporting month.

Lam Geotechnics Limited

Contract No. HK/2011/07 Wanchai Development Phase II and Central-Wanchai Bypass Sampling, Field Measurement and testing Works (Stage 2) Monthly EM&A Report (January 2015)

<u>Contract no. HY/2009/15 - Central-Wanchai Bypass – Tunnel (Causeway Bay Typhoon Shelter Section)</u>

- 6.4.4 There were one DO exceedance at Ex-WPCWA SE recorded on 23 January 2015. No odour nuisance was noted during DO monitoring.
- 6.4.5 After checking with Contractor, no marine works were conducted at Ex-WPCWA on 23 January 2015. Upstream discharge at the concerned location were consistently observed. In view of no marine activities were conducted, it was considered the exceedances were not related to Project.
 - Contract no. HY/2009/19- Central- Wan Chai Bypass Tunnel (North Point Section) and Island Eastern Corridor Link
- 6.4.6 No exceedance was recorded in this reporting month.
 - <u>Contract no. HK/2012/08- Wan Chai Development Phase II Central- Wan Chai Bypass at Wan Chai West</u>
- 6.4.7 There one turbidity exceedance recorded at WSD19 monitoring station on 23 January 2015.
- 6.4.8 After checking with contractor, despite formation of rockbound was conducted on 23 January 2015, Contractor's mitigation measures including the use of silt curtain was generally in place and silt screen at monitoring station was generally in order. In view of the exceedance was not continuous, it was considered the exceedance was not related to Project.
 - Contract no. HY/2010/08 Central Wan Chai Bypass (CWB) Tunnel (Slip Road 8)
- 6.4.9 No exceedance was recorded in this reporting month.
- 6.5 Review of the Reasons for and the Implications of Non-compliance
- 6.5.1 There was no non-compliance from the site audits in the reporting period. The observations and recommendations made in each individual site audit session were presented in Section 8.
- 6.5.2 No non-compliances from monitoring was recorded in the reporting month.
- 6.6 Summary of action taken in the event of and follow-up on non-compliance
- 6.6.1 There was no particular action taken since no non-compliance was recorded from the site audits in the reporting period.

7. Cumulative Construction Impact due to the Concurrent Projects

- 7.0.1. According to Condition 3.4 of the EP-356/2009, this section addresses the relevant cumulative construction impact due to the concurrent activities of the current projects including the Central Reclamation Phase III, Central-Wanchai Bypass and Island Eastern Corridor Link projects.
- 7.0.2. According to the Final EM&A Report of Central Reclamation Phase III (CRIII) for Contract HK 12/02, the major construction activities were completed by end of January 2014 and no construction activities were undertaken thereafter and the water quality monitoring was completed in October 2011 and no Project-related exceedance was recorded for air and noise monitoring. It can be concluded that cumulative construction impact due to the concurrent activities of the current projects with the Central Reclamation Phase III (CRIII) was insignificant.
- 7.0.3. According to the construction programme of Central-Wanchai Bypass at Wanchai West at the Central Reclamation Phase III area, Diaphragm wall construction, pipe pile wall construction, removal of rock armour, and socket H piling works were performed in January 2015 reporting month. As no project related exceedance were recorded during the reporting period, cumulative construction impact due to the concurrent activities of the current projects with the Central Reclamation Phase III (CRIII) was considered as insignificant.
- 7.0.4. According to the construction programme of Wan Chai Development Phase II, Central-Wan Chai Bypass and Island Eastern Corridor Link projects, the major construction activities under Wan Chai Development Phase II were marine works at HKCEC areas, tunnel works and Wan Chai Ferry Pier demolition works at Wan Chai East and dredging works at Wan Chai West. The major construction activities under Central-Wan Chai Bypass and Island Eastern Corridor Link Projects were bridge construction and road works at Central Interchange, land base bored pilling works and ELS works at Victoria Park, segment launching works and tunnel works at North Point area. Marine-based construction activities were seawall construction and filling works at EX-PCWA and seawall construction and filling works at TS3 at Causeway Bay Typhoon Shelter in the reporting month.
- 7.0.5. No significant air impact from construction activities was anticipated in the reporting month. Besides, no project related exceedance was recorded during the air and noise environmental monitoring events in the reporting month. Thus, it is evaluated that the cumulative construction impact from the concurrent projects including Central Reclamation Phase III (CRIII), Wan Chai Development Phase II (WDII), Central-WanChai Bypass (CWB), Island Eastern Corridor Link projects (IECL) was insignificant.



8. Environmental Site Audit

- 8.0.1. During this reporting month, weekly environmental site audits were conducted for Contracts no. HK/2009/01, HK/2009/02, HY/2009/15, HY/2009/19, HK/2012/08 and HY/2010/08. No non-conformance was identified during the site audits.
- **8.0.2.** Four site inspections for Contract no. HK/2009/01 were conducted on 31 December 2014, 7, 16 and 22 January 2015 in reporting month. Results of these inspections and outcomes are summarized in *Table 8.1.*

Table 8.1 Summary of Environmental Inspections for Contract no. HK/2009/01

Item	Date	Observations	Action taken by Contractor	Outcome
141231_01	31-Dec-14	Drip tray shall be provided for oil container at Stage 2.	Drip tray was provided for oil container at Stage 2.	Completion as observed on 7 Jan 2015.
150107_01	7-Jan-15	Hole of Drip tray shall be covered at Stage 2.	The hole of drip tray was covered at Stage 2.	Completion as observed on 16 Jan 2015.
150122_01	22-Jan-15	Oil Stain on the ground shall be clean and treated at Stage 2.	Oil stain was cleaned at Stage 2.	Completion as observed on 28 Jan 2015.

8.0.3. Four site inspections for Contract no. HK/2009/02 were carried out on 2, 8, 14 and 21 January 2015 in reporting month. Results of these inspections and outcomes are summarized in *Table* 8.2.

Table 8.2 Summary of Environmental Inspections for Contract no. HK/2009/02

Item	Date	Observations	Action taken by Contractor	Outcome
150102_01	2-Jan-15	Drip tray shall be provided for oil containers at WCR2 Portion 2	Drip tray was provided	Completion as observed on 8 Jan 2015
150108_01	8-Jan-15	Drip tray shall be provided for oil containers at Portion 3&4	Drip tray was provided for oil containers at Portion 3&4.	Completion as observed on 14 Jan 2015
150114_01	14-Jan-15	Drip tray shall be provided for oil containers.	Drip tray was provided for oil containers	Completion as observed on 21 Jan 2015
150114_02	14-Jan-15	Tarpaulin sheet shall be provided between land and hopper barge to prevent falling down of materials into the sea at Portion 3 & 4	Tarpaulin sheeting was provided for excavated material transfer.	Completion as observed on 21 Jan 2015

8.0.4. Five site inspections for Contract no. HY/2009/15 were carried out on 30 December 2014, 6, 13, 20 and 27 January 2015 in reporting month. The results of these inspections and outcomes are summarized in *Table 8.3*.

Table 8.3 Summary of Environmental In	spections for Contract no. HY/2009/15
---------------------------------------	---------------------------------------

Item	Date	Observations	Action taken by Contractor	Outcome
150113_1	13-Jan-2015	Wastewater treatment shall be properly connected to prevent direct discharge of untreated water into nearby water (EX-PCWA)	Wastewater treatment unit functioned properly no further direct discharge was observed.	Completion as observed on 20 Jan 2015
150127_1	27-Jan-2015	Provide maintenance and cleaning of the drainage and provide silt trap to prevent contaminated discharge to nearby water. Floating scum shall be cleaned (EX-PCWA)	Maintenance and cleaning of the drainage was provided	Completion as observed on 3 Feb 2015

- 8.0.5. Four site inspections for Contract no. HY/2009/19 were carried out on 31 December 2014, 7, 14 and 21 January 2015 in reporting month. No particular finding was observed in the reporting month.
- 8.0.6. Five site inspections for Contract no. HK/2012/08 were carried out on 30 December 2014, 6, 13, 20 and 27 January 2015 in this reporting period. The results of these inspections and outcomes are summarized in *Table 8.5*

Table 8.5 Summary of Environmental Inspections for Contract no. HK/2012/08

Item	Date	Observations	Action taken by Contractor	Outcome
141230_01	30-Dec-14	Drip tray shall be provided for oil container at Portion 2.	Oil container was taken away	Completion as observed on 6 Jan 2015
150106_01	6-Jan-15	Provide drip tray or better storage to oil container	Oil container were placed on a drip tray.	Completion as observed on 13 Jan 2015
150113_01	13-Jan-15	Drip tray shall be provided for oil containers at Portion 2	Oil containers were taken away and disposed at Portion 2.	Completion as observed on 20 Jan 2015
150113_02		Breaker shall be covered with acoustic material to mitigate construction noise at Portion 2.	Breaker were covered with acoustic material at Portion 2.	Completion as observed on 20 Jan 2015
150120_01	20-Jan-15	Drip tray shall be provided for oil container at Portion 1A.	Oil container was taken away and disposed at Portion 1A.	Completion as observed on 27 Jan 2015

8.0.7. Four site inspections for Contract no. HY/2010/08 were carried out on 31 December 2014, 9, 15 and 22 January 2015 in this reporting period. The results of these inspections and outcomes are summarized in *Table 8.6*

Table 8.6 Summary of Environmental Inspections for Contract no. HY/2010/08

Item	Date	Observations	Action taken by Contractor	Outcome
150109_1	9-Jan-15	Provide three sides and top cover to mixing station (TS3)	Three side and top cover was provided to grouting station	Completion as observed on 5 Feb 2015
150115_1	15-Jan-15	Critically check the condition and integrity of silt curtain and impermeable barrier, any damage section or gap shall be rectified immediately to avoid muddy dispersion in nearby water (TS3)	The condition of the silt curtain and impermeable barrier was improved.	Completion as observed on 22 Jan 2015
150115_2	15-Jan-15	Frame type silt curtain shall be provided to rock placing works for seawall construction to prevent dispersion of particulates (TS3)	Frame type silt curtain was provided	Completion as observed on 22 Jan 2015
150115_3	15-Jan-15	Provide drip trap to chemical containers (TS3)	Chemical waste container have been removed	Completion as observed on 29 Jan 2015
150122_1	22-Jan-15	Drainage facilities shall be provided to prevent direct surface runoff into nearby waters (TS3)	Additional wastewater treatment plant was provided	Completion as observed on 29 Jan 2015

9. Complaints, Notification of Summons and Prosecution

- 9.0.1. One environmental complaint was received in the reporting month.
- 9.0.2. A public complaint regarding air quality impact referred by EPD was received by ET on 27 January 2015 (EPD Case Ref.: H05/RS/00001725-15 dated 27 January 2015) and further information from EPD regarding the updated location under complaint was received by ET on 30 January 2015.
- 9.0.3. According to the relevant site records, breaking of seawall blocks and D-wall, concreting, grouting and drilling works and reclamation/ backfilling works were conducted under HY/2009/15 at TPCWAW. Dust mitigation measures including spraying haul road with water, covering bagged cement with tarpaulin, providing three sided and top covering for grouting stations and water spraying to dusty activities such as breaking works were implemented by the Contractor of HY/2009/15 near the concerned location on 21 January 2015.
- 9.0.4. Follow-up investigation was conducted on 27 January 2015 during weekly environmental inspection, dust mitigation measures including water spraying for dusty haul road and major dust generation works; and provision of three sides and top covering for grouting station were confirmed in place. In addition, based on the review of the monitoring data of the monitoring station located at the concerned location raised by the complainant, namely monitoring station CMA3a, no action or limit level exceedance was recorded during air quality monitoring conducted on 20 and 21 January 2015. Nevertheless, the Air Quality Health Index (AQHI) recorded by EPD across Western District and Eastern District on the complaint date was ranged from 4 to 10+ indicating a severely high concentration of ambient air pollutants.
- 9.0.5. As such, the site condition under Contract HY/2009/15 at the concerned location was considered to be generally satisfactory and no non-conformity related to cumulative air quality impact was observed. Nevertheless, in view of the public concern, the contractor was reminded to enhance the dust mitigation measures implemented to minimize potential nuisance to nearby public.
- 9.0.6. The details of cumulative complaint log and updated summary of complaints are presented in *Appendix 9.1*
- 9.0.7. Cumulative statistic on complaints and successful prosecutions are summarized in *Table 9.1* and *Table 9.2* respectively.

Table 9.1 Cumulative Statistics on Complaints

Reporting Period	No. of Complaints
Commencement works (Mar 2010) to last reporting month	34
January 2015	1
Total	35

Table 9.2 Cumulative Statistics on Successful Prosecutions

Environmental Parameters	Cumulative No. Brought Forward	No. of Successful Prosecutions this month (Offence Date)	Cumulative No. Project-to-Date
Air	-	0	0
Noise	-	0	0
Water	-	0	0
Waste	-	0	0
Total	-	0	0

Contract No. HK/2011/07 Wanchai Development Phase II and Central-Wanchai Bypass Sampling, Field Measurement and testing Works (Stage 2) Monthly EM&A Report (January 2015)

10. Conclusion

- 10.0.1. The EM&A programme was carried out in accordance with the EM&A Manual requirements, minor alterations to the programme proposed were made in response to changing circumstances.
- 10.0.2. WDII/RSS advised that the dredging works for submarine pipeline at Victoria Harbour had been completed in January 2012. Therefore, the concurrent dredging activities at Sewage Pipeline Zone and reclamation shoreline zone TCBR under the EP-356/2009 scenario 2B no longer exist. As such, with reference to Table 5.39 of the EIA Report for Wan Chai Development Phase II and Central-Wan Chai Bypass, the application of silt screen for cooling water intakes for Queensway Government Offices was suspended and the others were remains unchanged.
- 10.0.3. As the marine-based piling and filling works- DP3 at Tin Hau had been completed on 3 September 2012 and confirmed by RSS, the real-time noise monitoring results at FEHD Hong Kong Transport Section Whitfield Depot was excluded under EP-356/2009 since 28 November 2012.
- 10.0.4. The real-time noise monitoring at RTN2-Oil Street Community Liaison Centre has been relocated to City Garden Electric Centre (RTN2a- Electric Centre) on 5 Oct 2012, which is a representative of noise sensitive receiver- City Garden. The baseline noise level of RTN2a will adopt the results derived from the baseline noise monitoring conducted in Electric Centre from 4 December 2009 to 17 December 2009.
- 10.0.5. Water quality monitoring at WSD10 and WSD15 will be temporary suspended while water quality monitoring at WSD9 and WSD17 were implemented with respect to HK/2009/02 for the water quality monitoring scheduled on 8 Feb 12 onwards;
- 10.0.6. Due to the marine piling under Contract no. HY/2009/19 was completed on 4 March 2013, the temporary suspension of impact water quality monitoring at C8 and C9 from 4 March 2013 have been monitored for 4-week period after the completion of marine works to confirm no water deterioration.
- 10.0.7. Water quality monitoring at C8 & C9 was temporary suspended on 30 March 2013 due to the marine works for Contract no. HY/2009/19 had been completed on 4 March 2013, and conclude if any water deterioration had been identified during the 4-week water quality monitoring.
- 10.0.8. Based on the safety concern when external façade refurbishment was conducted by contractor employed by Provident Centre (C9) between 9 January 2012 to 30 July 2012 which caused to the inaccessibility of sampling either land and marine since 3 Feb 2012, there is a fine adjustment of the sampling location of water quality monitoring at C9 since 10 March 2012 to the closest accessible point prior to the completion of the external façade refurbishment work.
- 10.0.9. Due to the access of water monitoring station at WSD19 was blocked by LCSD construction works from 3 April 2012 to 2 May 2012 and lead to the inaccessibility of sampling either land and marine, there is a fine adjustment of the sampling point of WSD 19 since 5 April 2012 to the closest accessible point prior to the completion of the construction activities.

Lam Geotechnics Limited



- 10.0.10. With respect to the trial dredging at WCR2 was scheduled on 20, 22, 24, 25 March and 1, 3, 11, 13, 15, 17, 19, 20 Apr and 3 May 2012, on-going water quality monitoring results at WSD21 during this period was checked and indicated that there was no contribution due to the trial dredging operation. Enhanced review of water quality around WCR2 was also implemented and no deterioration in the water quality was observed.
- 10.0.11. Due to the dredging works for Cross Harbour Water Mains from Wan Chai to Tsim Sha Tsui- DP6 was completed on 26 March 2012, the temporary suspension of impact water quality monitoring at WSD7 and WSD20 after 27 April 2012 for the water quality monitoring at WSD7 and WSD20 have been monitored for 4-week period after the completion of DP6 to confirm no water deterioration.
- 10.0.12. The scheduled construction activities and the recommended mitigation measures for the coming month are listed in *Table 10.1*.

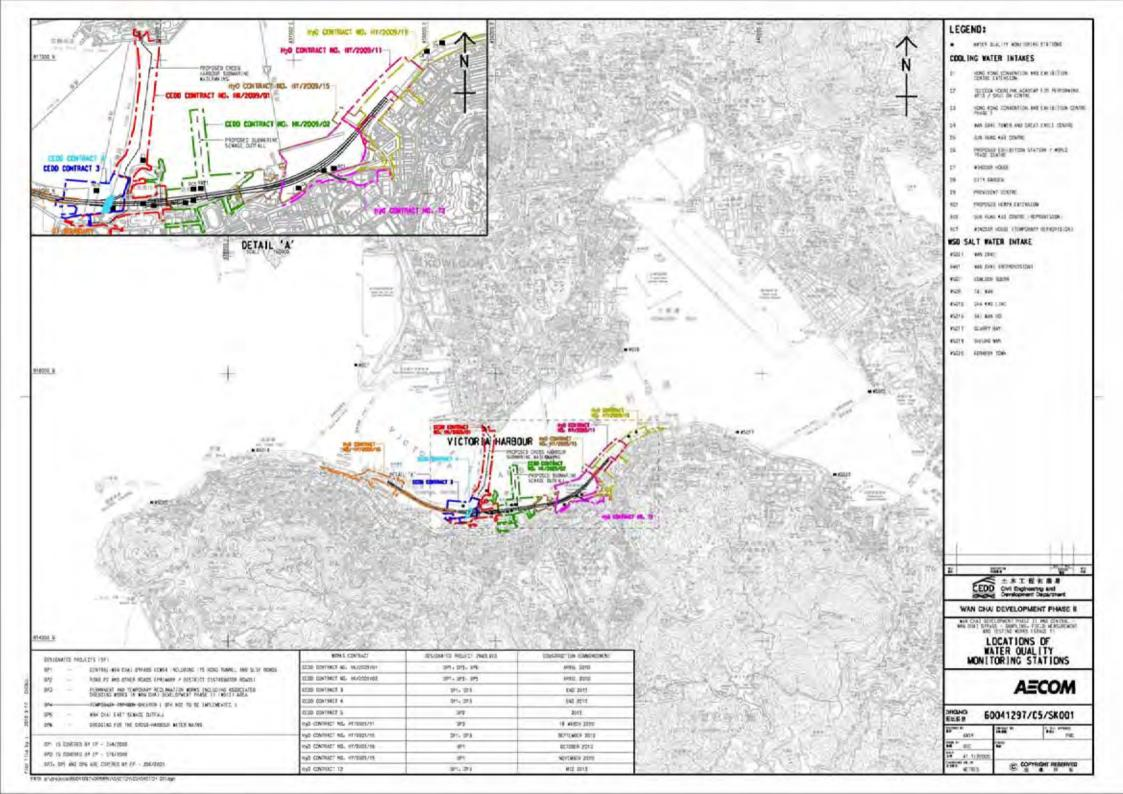
Table 10.1 Construction Activities and Recommended Mitigation Measures in Coming Reporting Month

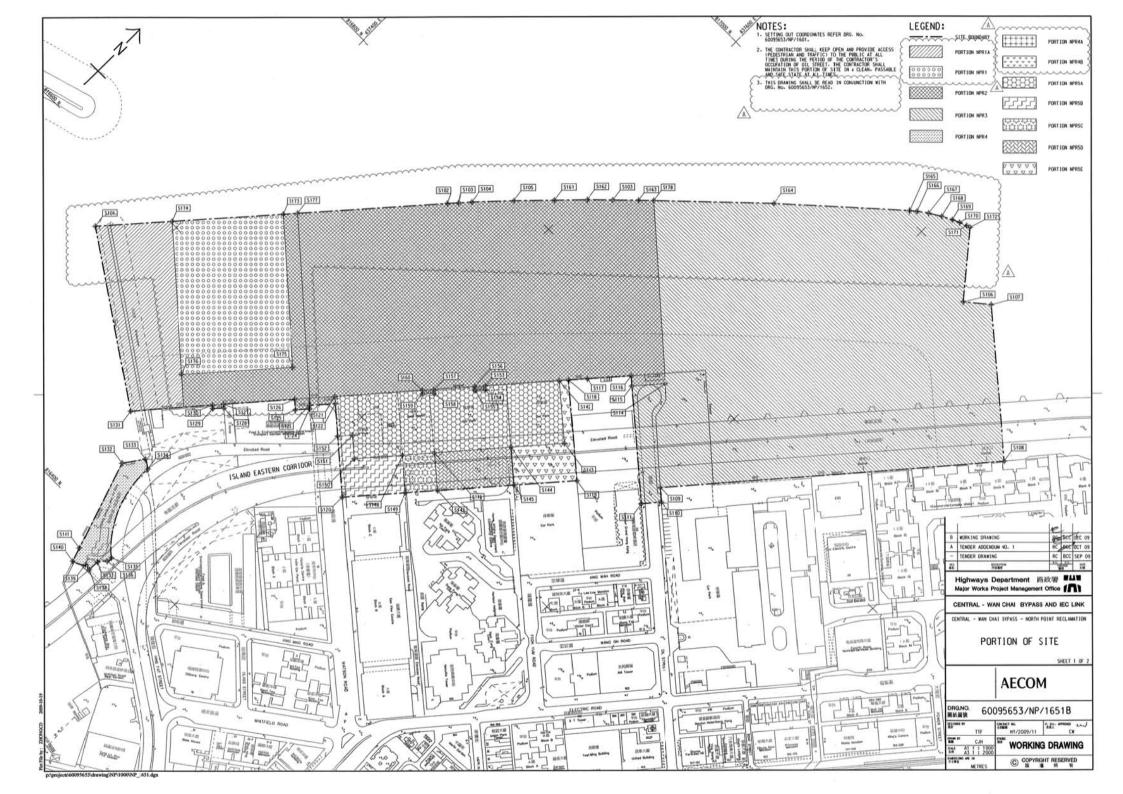
Contract No.	Key Construction Works	Recommended Mitigation Measures
HK/2009/01	• Nil	• Nil
HK/2009/02	 Seawall caisson fabrication at PRC Placing of levelling stones near the seawall trench 	 To well maintain the mechanical equipment/ machineries to avoid abnormal noise nuisance and dark smoke emission To conform the installation and setting as in the silt screen and silt curtain deployment plan Daily visual inspection of silt screen and silt curtain to ensure its operation properly Review silt screen deployment and silt curtain deployment and resubmit associate plans to EPD Implement silt screen and silt curtain in accordance with the associated plans submitted to EPD.
HY/2009/15	 Temporary reclamation at TPCWAW Reinstatement of existing bermstone and seawall at TS4 Installation of seawall blocks and backfilling works for formation of TZ5 Reinstatement of existing seawall at TPCWE 	 Daily visual inspection of silt screen and silt curtain to ensure its operation properly Implement silt curtain in accordance with the associated plans submitted to EPD.

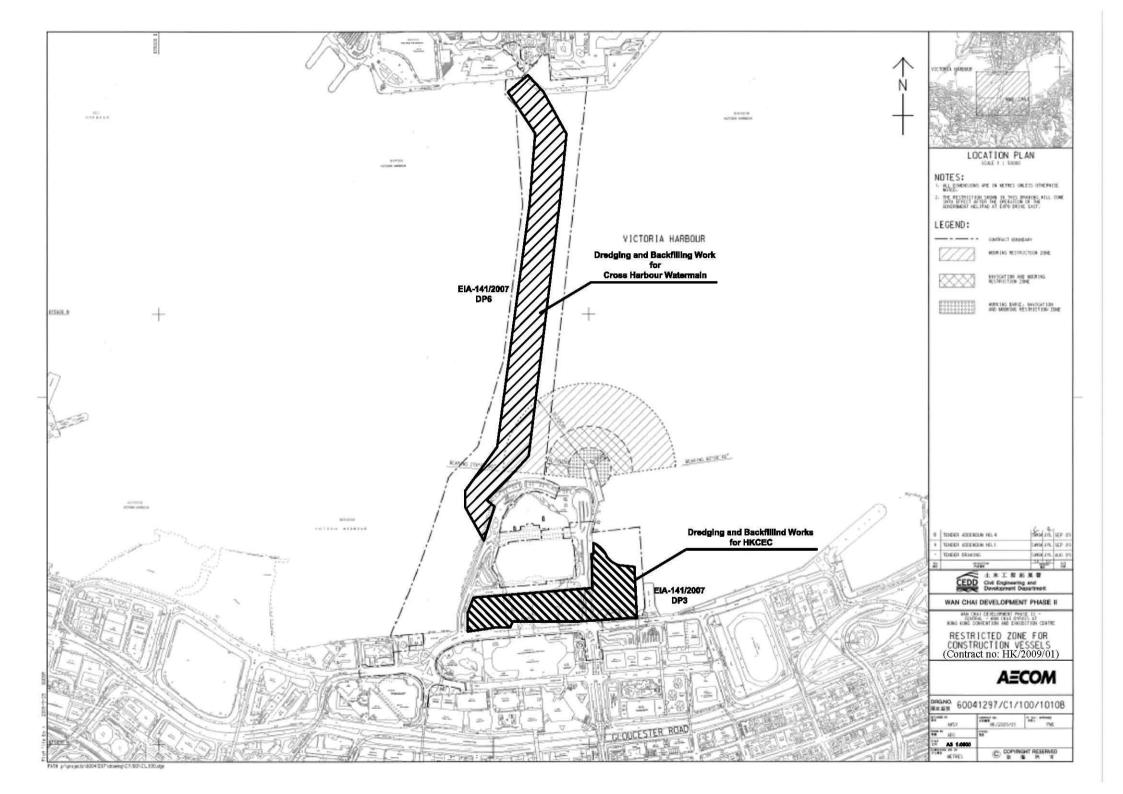
Contract No.	Key Construction Works	Recommended Mitigation Measures
HY/2009/19	• Nil	To space out noisy equipment and position as far as possible from sensitive receiver.
	 ELS for box culvert L at Lung King Street Dry dock construction 	To conform the installation and setting as in the silt screen and silt curtain deployment plan
HK/2012/08	Filling works	 To space out noisy equipment and position as far as possible from sensitive receiver.
		Daily visual inspection of silt screen and silt curtain to ensure its operation properly
	Rock filling works	To conform the installation and
	Seawall blocks installation	setting as in the silt screen and silt curtain deployment plan
HY/2010/08	D-wall construction works	Daily visual inspection of silt screen and silt curtain to ensure its operation properly

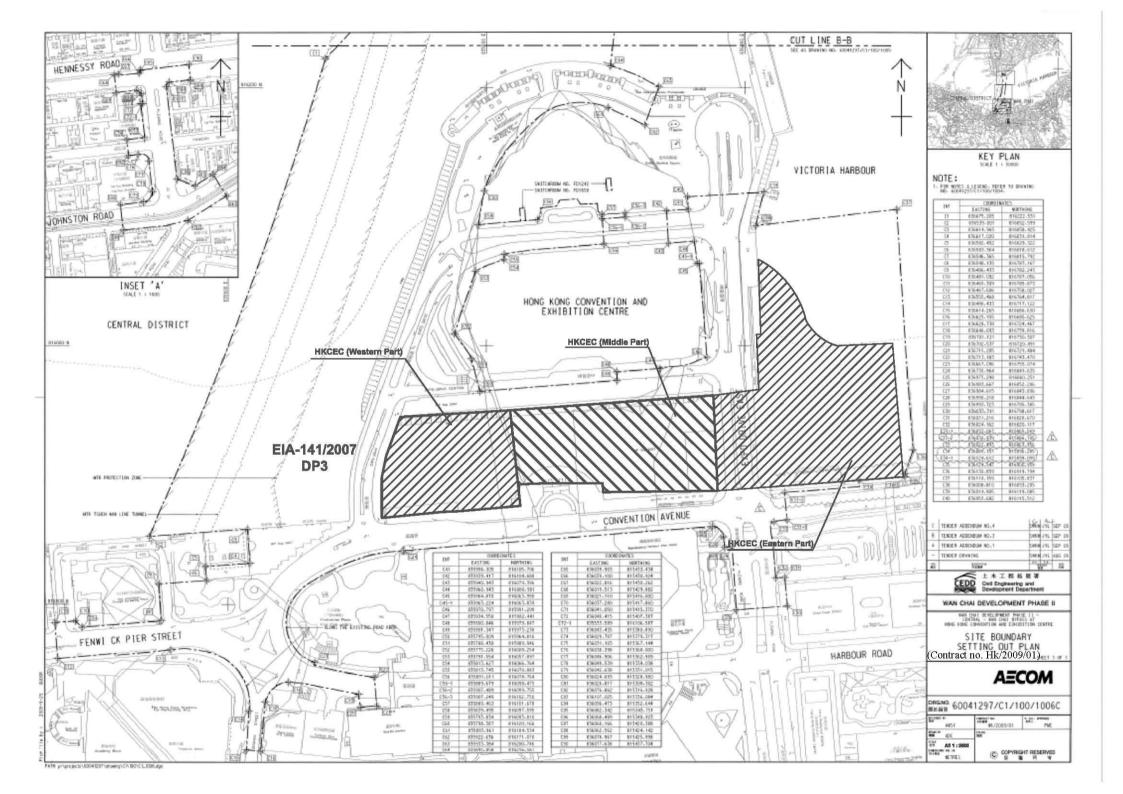
Figure 2.1

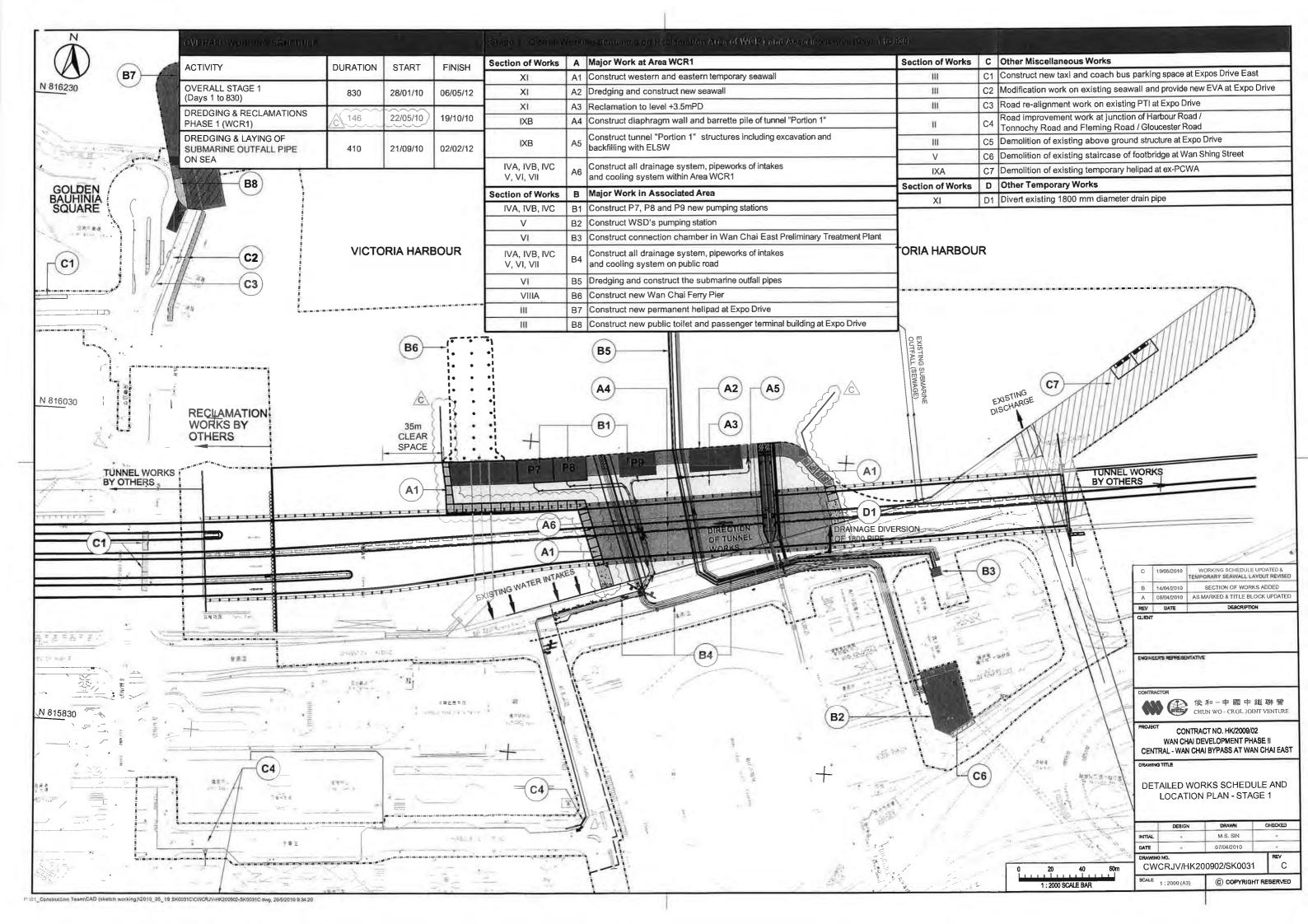
Project Layout

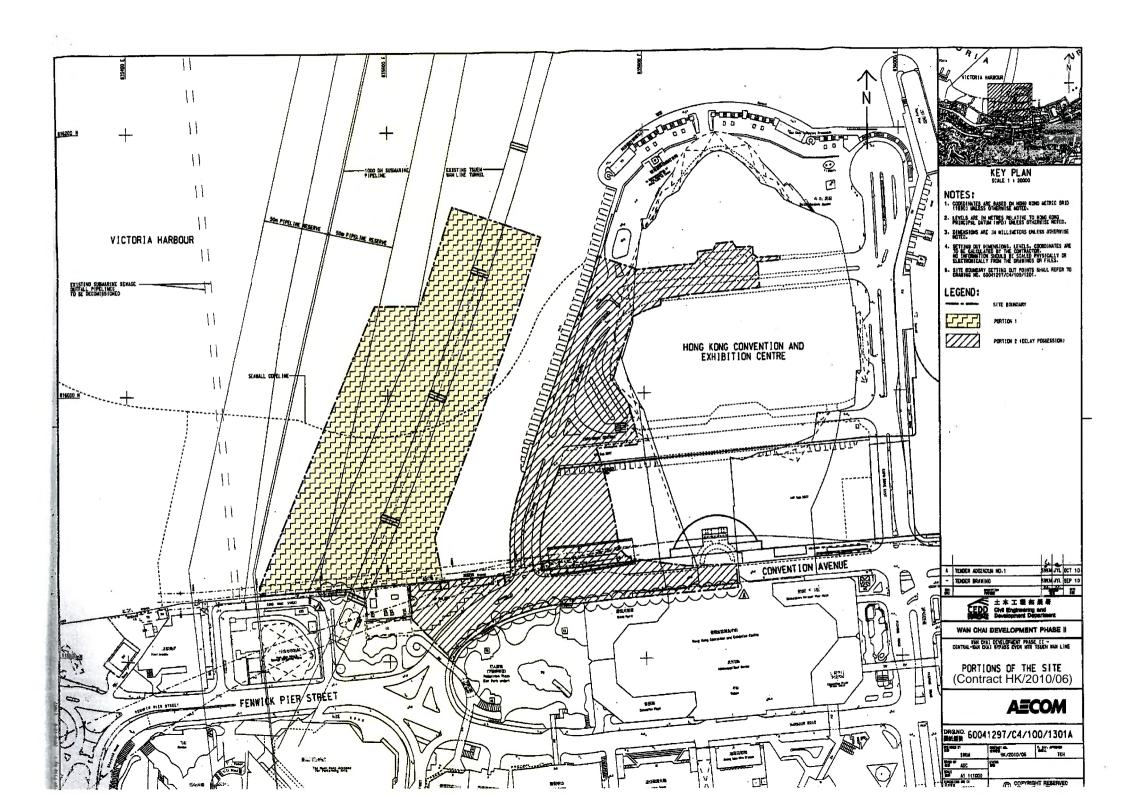


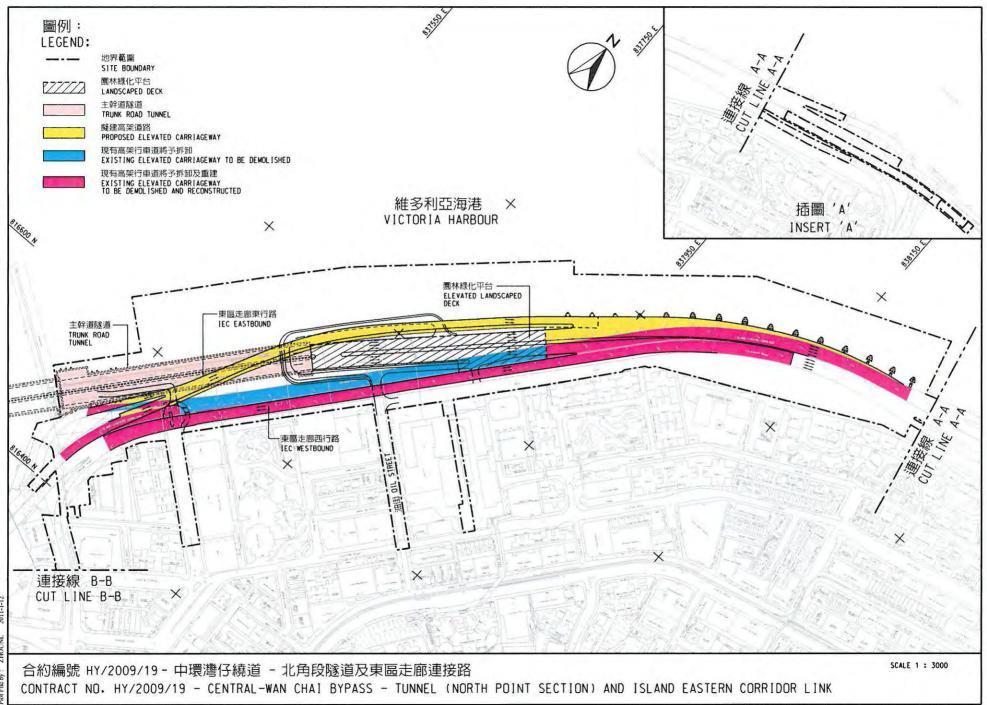


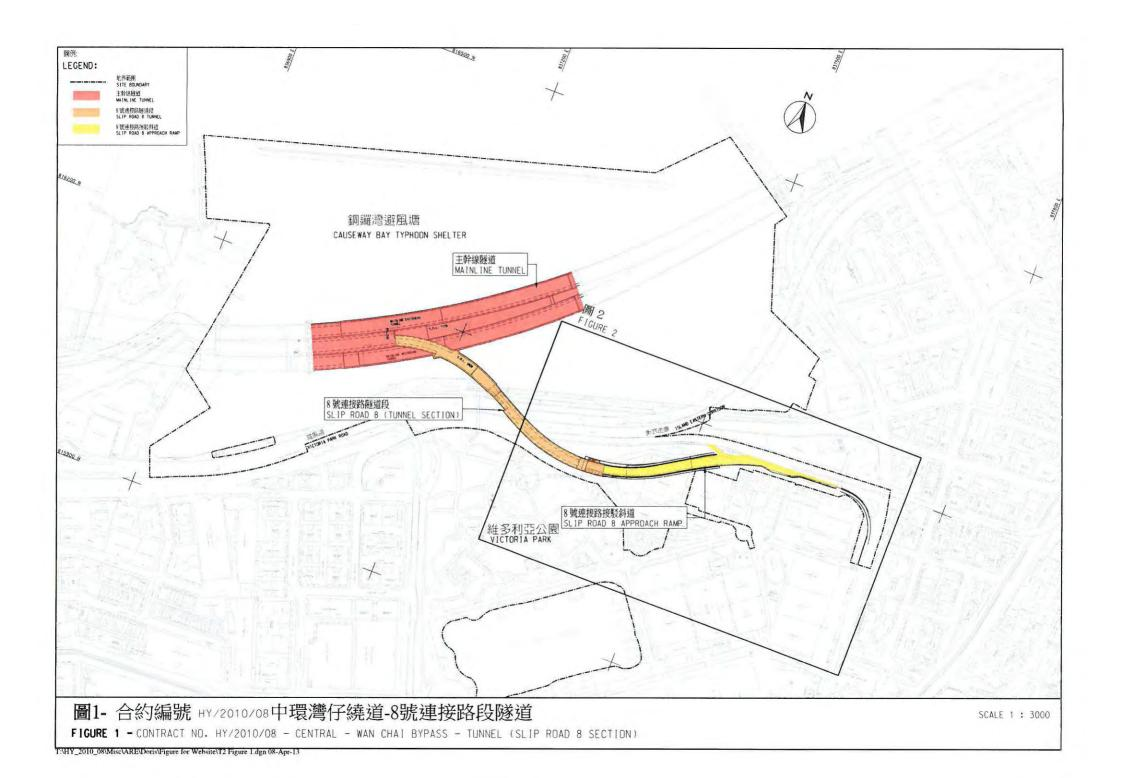


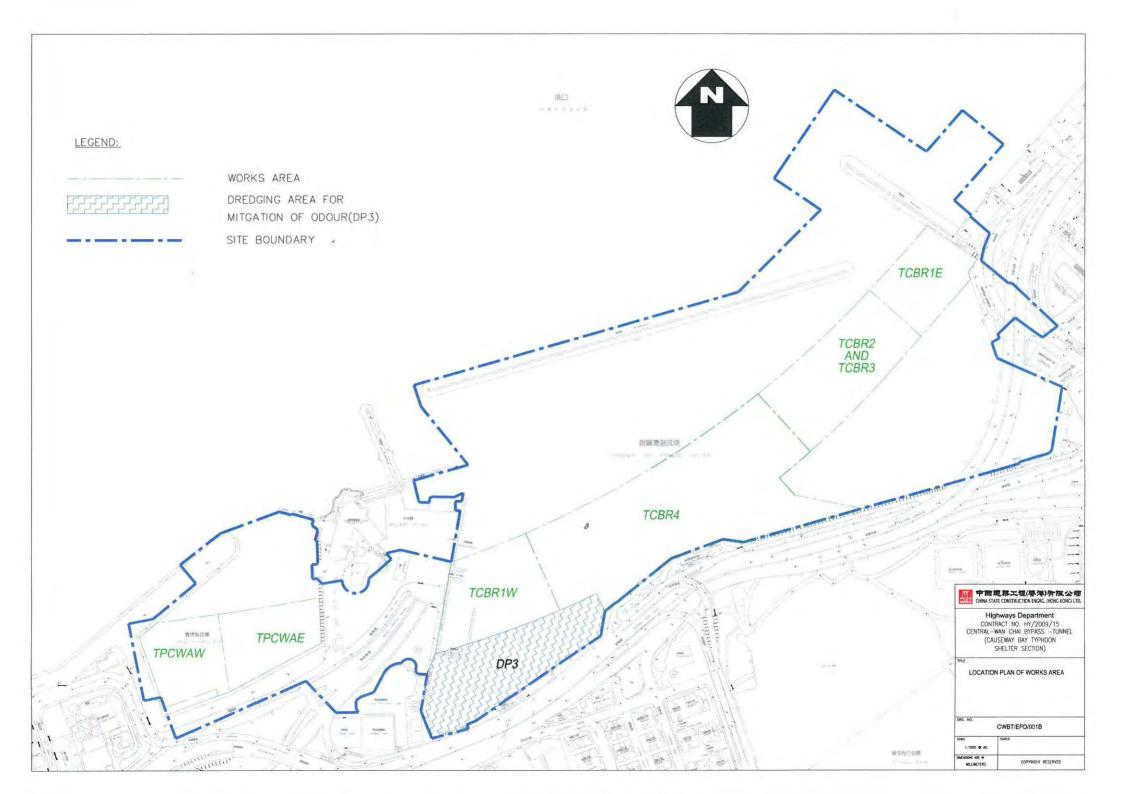












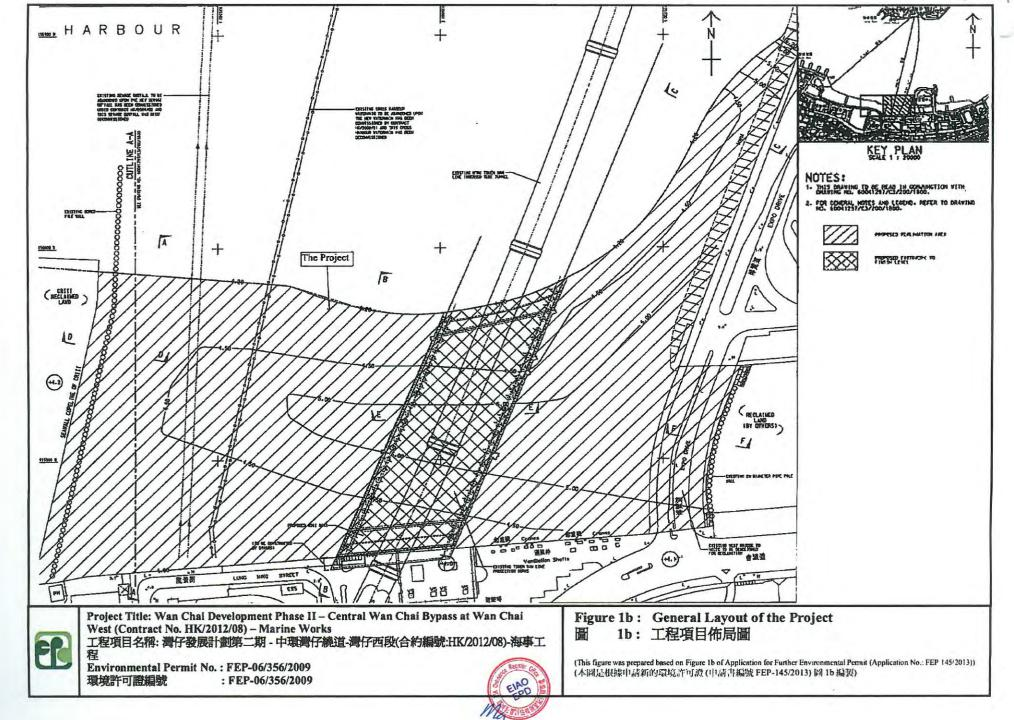


Figure 2.2

Project Organization Chart

Project Organization Chart

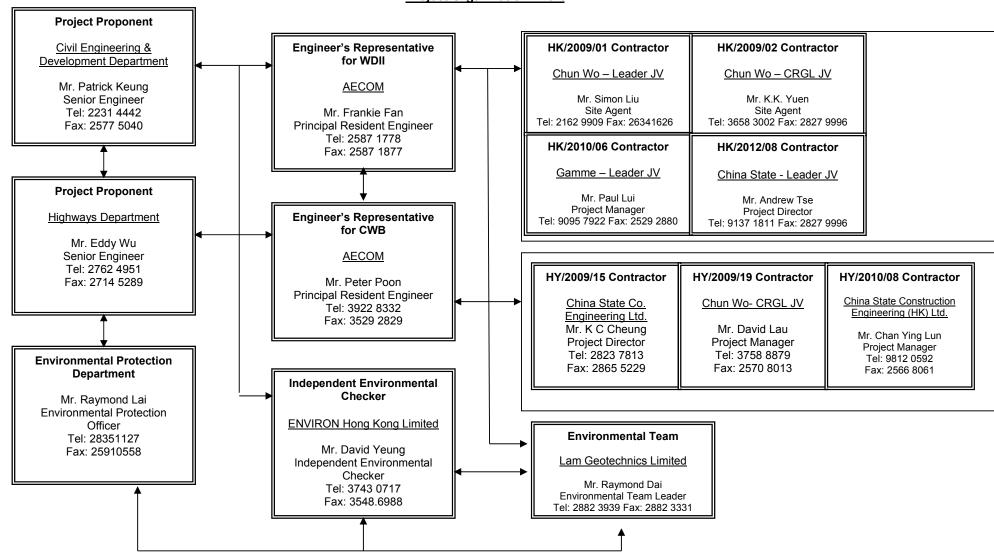
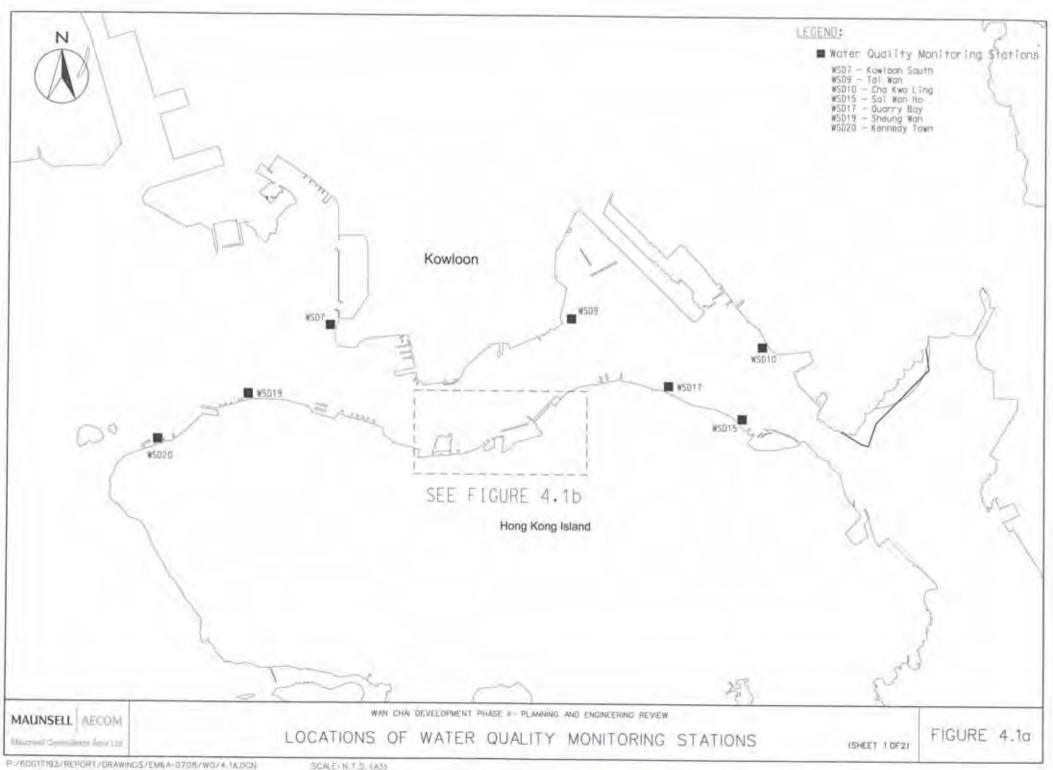
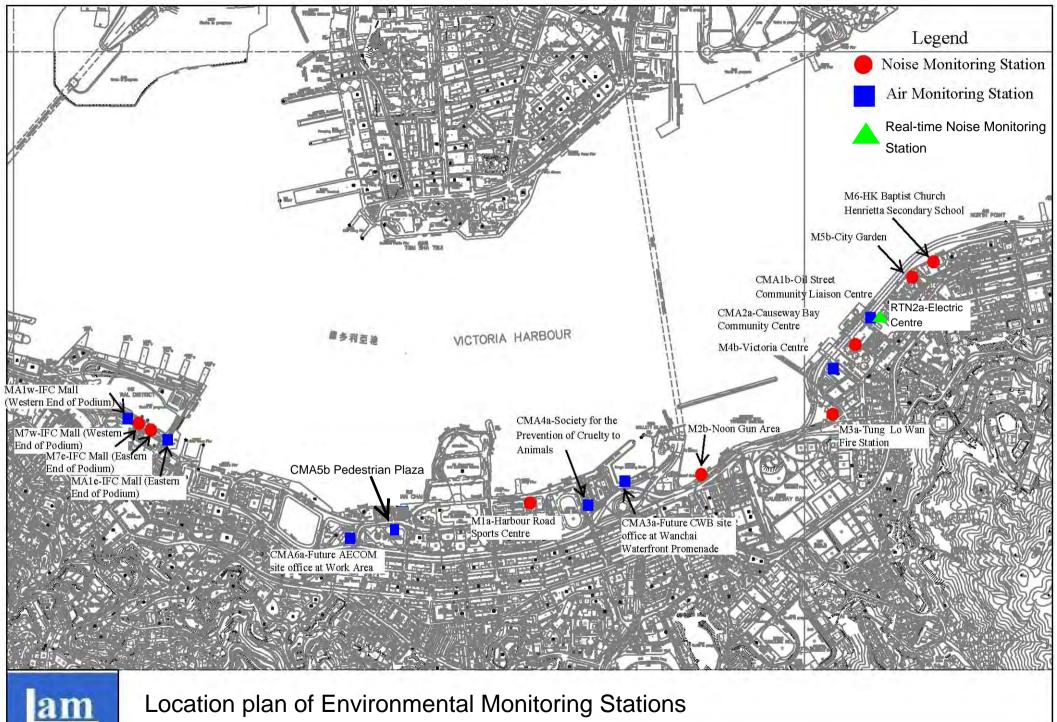


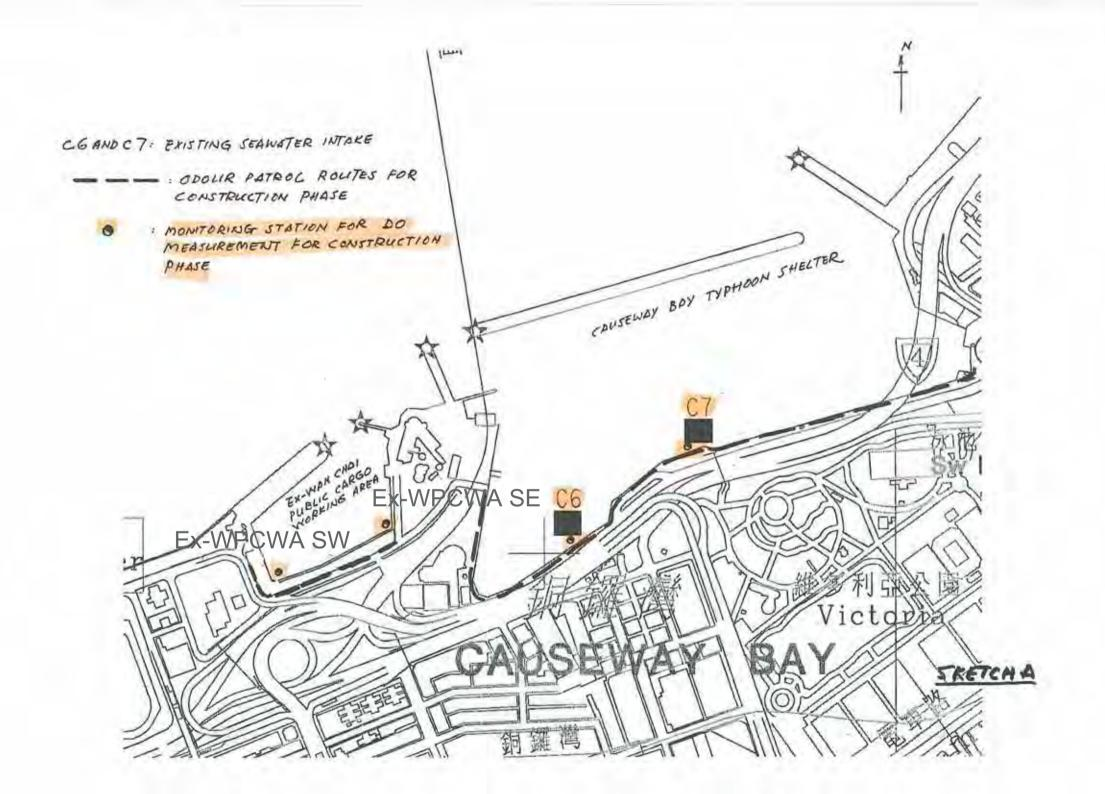
Figure 4.1

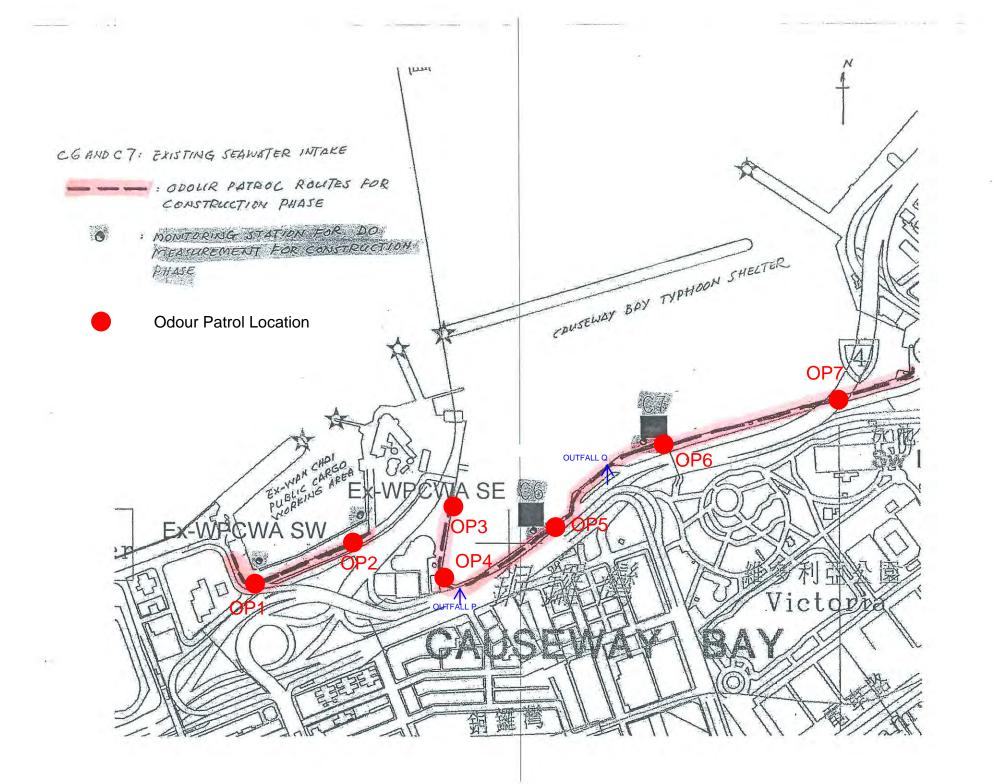
Locations of Monitoring Stations

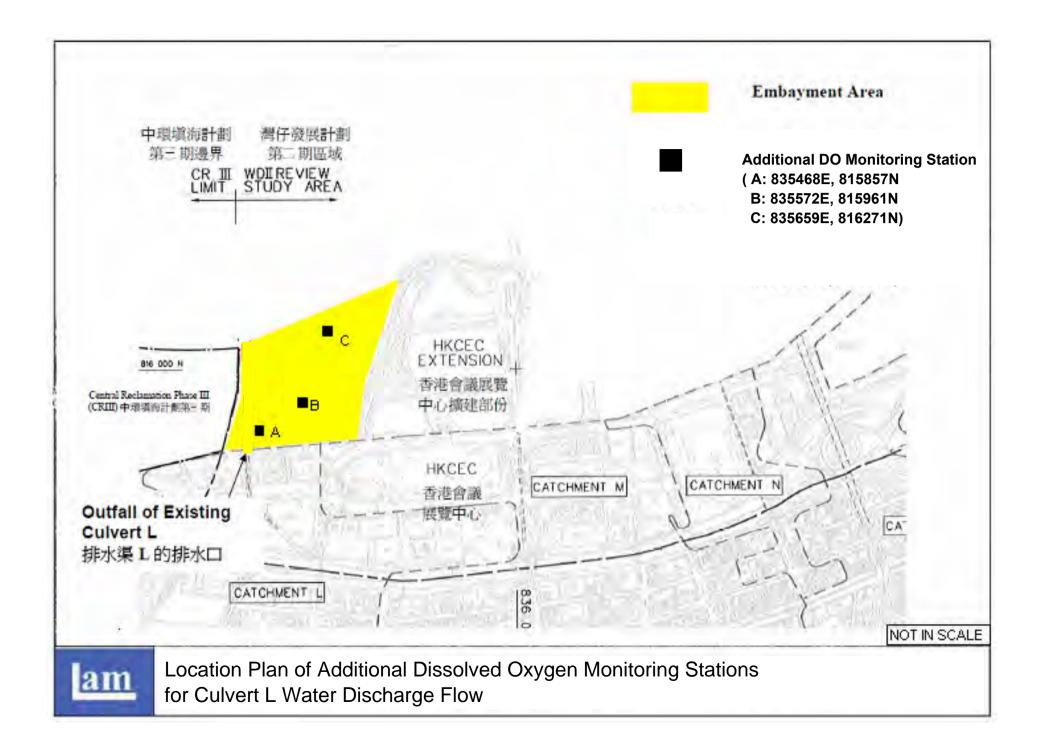


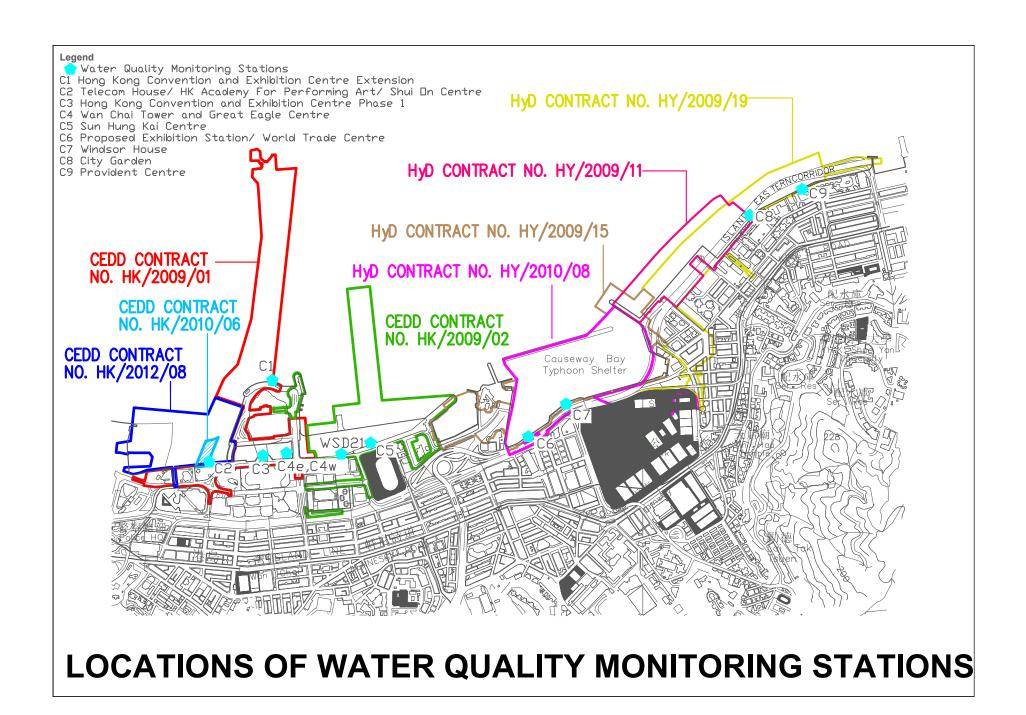


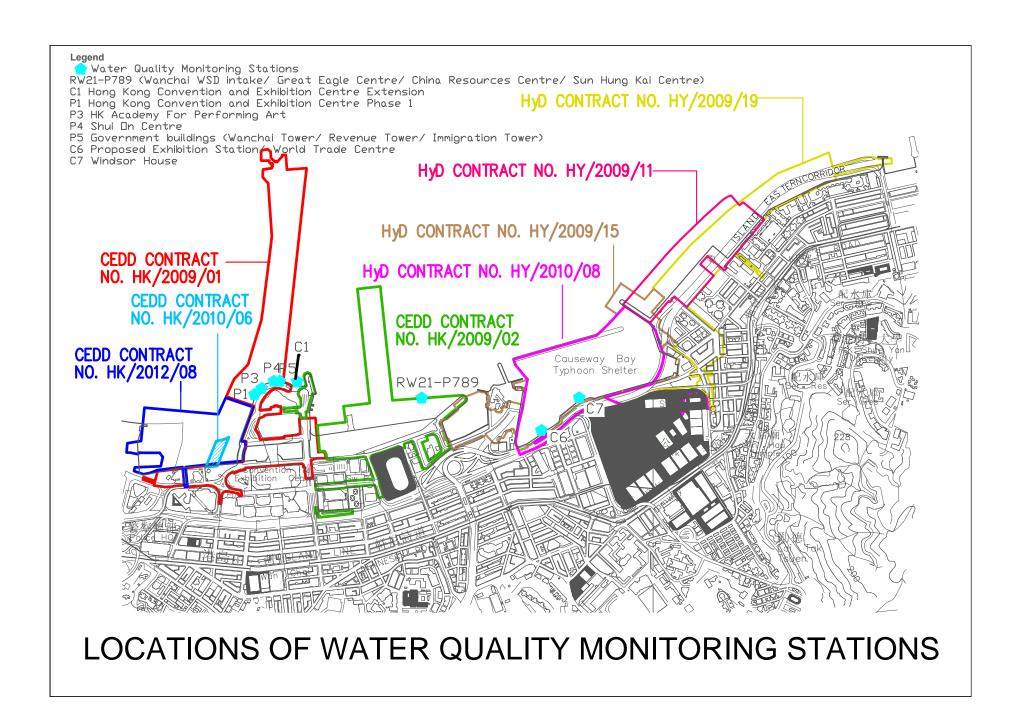
Location plan of Environmental Monitoring Stations

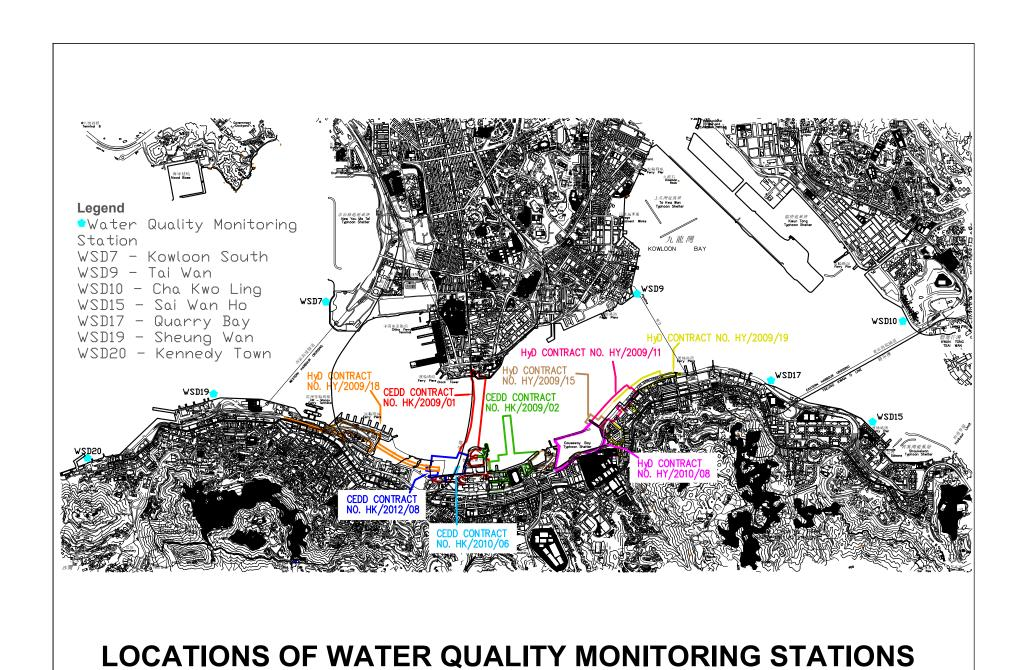


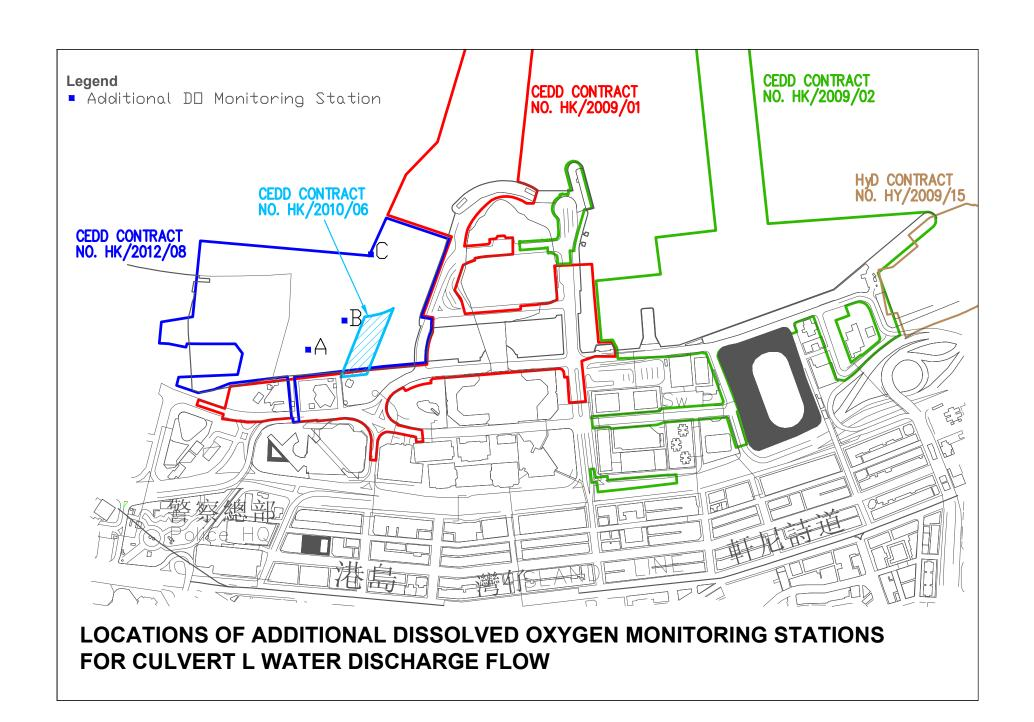












Appendix 3.1

Environmental Mitigation Implementation Schedule

Wan Chai Development Phase II and Central-Wanchai Bypass

- Sampling, Field Measurement and Testing Works (Stage 2)

Environmental Mitigation Implementation Schedule

Implementation Schedule for Air Quality Control

EIA Ref	Environmental Protection Measures / Mitigation Measures	Location / Timing	Implementation	Implementation Stages*				Relevant Legislation
		8	Agent	Des	C	o	Dec	and Guidelines
Constructio								
For the Who	ole Project							
S3.6.5	Four times a day watering of the work site with active operations.	Work site / during construction	Contractor		V			EIAO-TM
S3.8.1	Implementation of dust suppression measures stipulated in Air Pollution Control (Construction Dust) Regulation. The following mitigation measures, good site practices and a comprehensive dust monitoring and audit programme are recommended to minimise cumulative dust impacts. Strictly limit the truck speed on site to below 10 km per hour and water spraying to keep the haul roads in wet condition; Watering during excavation and material handling; Provision of vehicle wheel and body washing facilities at the exit points of the site, combined with cleaning of public roads where necessary; and Tarpaulin covering of all dusty vehicle loads transported to, from and between site locations.	Work site / during construction	Contractor		٨			

Appendix 3.1

Contract no. HK/2011/07

Wan Chai Development Phase II and Central-Wanchai Bypass

- Sampling, Field Measurement and Testing Works (Stage 2)

EIA Ref	Environmental Protection Measures / Mitigation Measures	Location / Timing	Implementation	In	nplem Sta	entati ges*	on	Relevant Legislation
2111111	22/10 omited to 1 occord 1/1 of 1/2 o	Doewion, Timing	Agent	Des	C	0	Dec	and Guidelines
\$3.5.6	For the dredging activities carried out in the vicinity of Police Officers' Club, the dredging operation will be restricted to only 1 small close grab dredger to minimise the odour impact during the dredging activity. The dredging rate should be reduced as much as practicable for the area in close proximity to the Police Officers' Club. The sediments contain highly contaminated mud which may be disposed with the use of geosynthetic containers (details shall refer to Section 6), grab dredger has to be used for filling up the geosynthetic containers on barges. the dredging rate for the removal of the sediments at the south-west corner of the typhoon shelter shall be slowed down or restricted to specific non-popular hours in weekdays when it is necessary during construction.	Corner of CBTS/implementation of harbour-front enhancement	CEDD <u>1</u>		√			EIAO-TM
S3.8.8	Carry out dredging at the corner of CBTS to remove the sediment and clean the slime attached on the CBTS shoreline seawall	Corner of CBTS & CBTS shoreline seawall/implementation of harbour-front enhancement	CEDD ²		√			EIAO-TM
Operation I	Phase	I	I	l	1	1	1	
For the Who	ole Project		·					·

¹ CEDD will identify an implementation agent.

 $^{^{\}rm 2}$ CEDD will identify an implementation agent.

Wan Chai Development Phase II and Central-Wanchai Bypass

- Sampling, Field Measurement and Testing Works (Stage 2)

EIA Ref	Environmental Protection Measures / Mitigation Measures	Location / Timing	Implementation	In	nplem Sta	entati ges*	on	Relevant Legislation
	Zarra ominina i i oceana vicuota co / vicuota co	Location, Timing	Agent	Des	C	0	Dec	and Guidelines
S3.10.2	Monthly (from July to September) monitoring of odour impacts, for a period of 5 years, is proposed during the operational phase of the Project to ascertain the effectiveness of the Enhancement Package over time, and to monitor any ongoing odour impacts at the ASRs.	Planned ASRs (CBTS Breakwater)/First 5-year period of operation phase	CEDD ¹			√		EIAO-TM
For DP1 - 0	CWB (Within the Project Boundary)							
S3.6.53 -	The design parameters of the East and Central Ventilation	East and Central	HyD			1		
S3.6.54	Buildings as set in Tables 3.10 and 3.11	Ventilation Buildings / During operation of the Trunk Road						
S3.10.2	Air quality monitoring for the operation performance of the East Ventilation Building and associated East Vent Shaft will be conducted.	East Vent Shaft / During operation of the East Ventilation Building and associated East Vent Shaft	HyD			1		EIAO-TM

• Des - Design, C - Construction, O - Operation, and Dec - Decommissioning

Appendix 3.1

Contract no. HK/2011/07

 $\label{thm:chain} \mbox{Wan Chai Development Phase II and Central-Wanchai Bypass}$

- Sampling, Field Measurement and Testing Works (Stage 2)

Monthly EM&A Report

Table A13.2 Implementation Schedule for Noise Control

Construction Phase	EIA Ref	Environmental Protection Measures / Mitigation Measures	Location / Timing	Implementation Agent	Des	1	entati ges* O	on Dec	Relevant Legislation and Guidelines
Constituction I mast	Constructio	n Phase							

Monthly EM&A Report

EIA Ref	Environmental Protection Measures / Mitigation Measures	Location / Timing	Implementation	In		entati ges*	on	Relevant Legislation
22.2.10.		Location / Timing	Agent	Des	C	0	Dec	and Guidelines
S4.9.4	 Good Site Practice: Only well-maintained plant shall be operated on-site and plant shall be serviced regularly during the construction program. Silencers or mufflers on construction equipment shall be utilized and shall be properly maintained during the construction program. Mobile plant, if any, shall be sited as far away from NSRs as possible. Machines and plant (such as trucks) that may be in intermittent use shall be shut down between works periods or shall be throttled down to a minimum. Plant known to emit noise strongly in one direction shall, wherever possible, be orientated so that the noise is directed away from the nearby NSRs. Material stockpiles and other structures shall be effectively utilized, wherever practicable, in screening noise from onsite construction activities. 	Work Sites / During Construction	Contractor		\ \ \ \ \ \ \ \ \ \ \ \ \ \ \ \ \ \ \			EIAO-TM, NCO
For DP1 –	CWB (Within the Project Boundary)							

Appendix 3.1

Contract no. HK/2011/07

Wan Chai Development Phase II and Central-Wanchai Bypass

- Sampling, Field Measurement and Testing Works (Stage 2)

EIA Ref	Environmental Protection Measures / Mitigation Measures	Location / Timing	Implementation	Implementation Stages*			on	Relevant Legislation
		g	Agent	Des	C	О	Dec	and Guidelines
S4.8.5 S4.8.5	Use of quiet powered mechanical equipment, movable noise barrier and temporary noise barrier for the following tasks: Slip road 8 tunnel Construction of diaphragm wall and substructures of the tunnel approach ramp Excavation Construction of slabs Backfill Demolition and construction of substructures for the IEC Demolition works of existing piers and crossheads of the marine section of the existing IEC Use of PME grouping for the following tasks: At-grade road construction Substructure for IECL connection	Work Sites / During Construction	Contractor		V			EIAO-TM, NCO
	WDII Major Roads (Road P2)							
S4.8.3 – S4.8.4	Use of quiet powered mechanical equipment, movable noise barrier and temporary noise barrier for the following tasks: Temporary road diversion Resurfacing At-grade roadwork	Work Sites / During Construction	Contractor		V			EIAO-TM, NCO
For DP3 -	Reclamation Works							
S4.8.3 – S4.8.4	Use of quiet powered mechanical equipment for the following task: Filling behind seawall Seawall construction	Work Sites / During Construction	Contractor		V			EIAO-TM, NCO

Monthly EM&A Report

EIA Ref	Environmental Protection Measures / Mitigation Measures	Location / Timing	Implementation	Ir	nplem Sta	entati ges*	on	Relevant Legislation
	8		Agent	Des	C	0	Dec	and Guidelines
For DP5 –	Wan Chai East Sewage Outfall							
S4.8.3 – S4.8.4	Use of quiet powered mechanical equipment for the following tasks: • Submarine pipelines (marine section) Use of quiet powered mechanical equipment and movable noise barrier for the following tasks: • Installation of a new pipeline (land section)	Work Sites / During Construction	Contractor		V			EIAO-TM, NCO
For DP6 -	Cross-Harbour Water Mains from Wan Chai to Tsim Sha Tsui							
S4.8.3 – S4.8.4	Use of quiet powered mechanical equipment for the following tasks: • Submarine pipelines (marine section) •	Work Sites / During Construction	Contractor		1			EIAO-TM, NCO

Appendix 3.1

Contract no. HK/2011/07

Wan Chai Development Phase II and Central-Wanchai Bypass

- Sampling, Field Measurement and Testing Works (Stage 2)

EIA Ref	Environmental Protection Measures / Mitigation Measures	s Location / Timing Implementation	In		entati ges*	on	Relevant Legislation	
			Agent	Des	C	0	Dec	and Guidelines
Operation 1	Phase							
For DP1 -	CWB (Within the Project Boundary)							

Monthly EM&A Report

EIA Ref	Environmental Protection Measures / Mitigation Measures	Location / Timing	Implementation	Ir	nplem Sta	entati ges*	on	Relevant Legislation
			Agent	Des	C	О	Dec	and Guidelines
S4.8.14 – S4.8.18	For Existing NSRs about 235m length of noise semi-enclosure with transparent panel covering the westbound slip road from the IEC about 230m length of noise semi-enclosure with transparent panel covering the main carriageways (eastbound and westbound) of the CWB and IEC about 135m length of 5.5m high cantilevered noise barrier with 3m cantilever inclined at 45° with transparent panel on the eastbound slip road to the IEC about 95m length of 5.5m high cantilevered noise barrier with 1m cantilever inclined at 45° with transparent panel	Near North Point / Before commencement of operation of road project	HyD	√ √	√	√		EIAO-TM
	on the eastbound slip road to the IEC about 350m length of 3.5m high vertical noise barrier with transparent panel on the eastbound slip road to the IEC low noise road surfacing for the trunk road (except tunnel section and beneath the landscaped deck at the eastern portal area) with speed limit of 70 km/hour For Future/Planned NSRs about 265m length of noise semi-enclosure with transparent panel covering the westbound slip road from the IEC	In between the Electric Centre (next to City Garden) and CDA(1) site / Before occupation of Planned NSRs in CDA and CDA(1) sites.	HyD	√	√#			

Appendix 3.1

Contract no. HK/2011/07

Wan Chai Development Phase II and Central-Wanchai Bypass

- Sampling, Field Measurement and Testing Works (Stage 2)

EIA Ref	Environmental Protection Measures / Mitigation Measures	Location / Timing	Implementation	In	nplem Sta		on	Relevant Legislation
		g	Agent	Des	C	О	Dec	and Guidelines
	• The openable windows of the temple, if any, should be	Near Causeway Bay Fire	Project	1				
	orientated so as to avoid direct line of sight to the existing	Station / During detailed	Proponent for					
	Victoria Park Road as far as practicable.	design of the re-	the					
		provisioned Tin Hau	re-provisioned					
		Temple	Tin Hau Temple					

^{*} Des - Design, C - Construction, O - Operation, and Dec - Decommissioning

[#] Only the steel frame for this section of noise semi-enclosure would be erected in advance during the construction of the westbound slip road.

Table A13.3 Implementation Schedule for Water Quality Control

EIA Ref	Environmental Protection Measures / Mitigation Measures	Location /	Implementation Agent	In	•	entati ges*	Relevant Legislation	
Listics	Environmental Protection Measures / Mitigation Measures	Timing		Des	C	0	Dec	and Guidelines
Construction	on Phase							
For DP3 - Boundary)	Reclamation Works, DP5 (Wan Chai East Sewage Outfall), DP6 (Cross-Harbo	our Water Mains	from Wan Chai to T	sim Sh	a Tsu	i), DP	1 – CW	B (within the Project
S5.8	A phased reclamation approach is planned for the WDII. Containment of fill within each of the reclamation phases by seawalls is proposed, with the seawall constructed first (above high water mark) with filling carried out behind the completed seawalls. Any gaps that may need to be provided for marine access will be shielded by silt curtains to control sediment plume dispersion away from the site. Filling for seawall construction should be carried out behind the silt curtain	Work site / During the construction period	Contractor		√			EIAO-TM, WPCO
S5.8	Dredging shall be carried out by closed grab dredger for the following works: Seawall construction in all the reclamation areas; Construction of the CWB Tunnel Construction of the proposed WSD water mains; and Construction of the proposed Wan Chai East sewage outfall pipelines.	Work site / During the construction period	Contractor		1			EIAO-TM, WPCO
S5.8, Figure 5.3	Dredging for the Wan Chai East sewage outfall pipelines shall not be carried out concurrently with the following activities: Dredging along the proposed cross-harbour water mains; Dredging along the seawall in the Wan Chai Reclamation (WCR) zone (area between HKCEC Extension and PCWA).	Work site / During the construction period	Contractor		1			EIAO-TM, WPCO

Appendix 3.1

Contract no. HK/2011/07

Wan Chai Development Phase II and Central-Wanchai Bypass

- Sampling, Field Measurement and Testing Works (Stage 2)

EIA Ref	Environmental Protection Measures / Mitigation Measures	Location /	Implementation	Ir	nplem Sta	entati ges*	Relevant Legislation						
		Environmental Protection Measures / Mitigation Measures				Timing Agent	Agent	Des	C	О	Dec	and Guidelines	
S5.8	The water body behir typhoon shelter shall			within the	Causeway Bay	Work site / During the construction period	Contractor		√			EIAO-TM, WPCO	
S5.8	As a mitigation meas within the tempor impermeable barrier	ary embayment be	tween C	RIII and	HKCEC1, an	Work site / During the construction	Contractor		√			EIAO-TM, WPCO	
	and extending down to the seabed, will be erected by the contractor before the HKCEC1 commences. The barrier will channel the stormwater discharge flows from Culvert L to the outside of the embayment. The contractor will maintain this barrier until the reclamation works in HKCEC2W are carried out and the new Culvert L extension is constructed.												
S5.8, Figure 5.3	The total dredging rates in each of the marine works zones shall not be more than the maximum production rates stated in the table below. These are the production rates without considering the effect of silt curtain.					Work site / During the construction period	Contractor		V			EIAO-TM, WPCO	
	Reclamation Area Reclamation Area Maximum Dredging Rate m³ per hour day (for 16 hrs (for 16 hrs) week)				Dredging Rate (m³ per								
	Drodging along convoli	per day)											
		Dredging along seawall or breakwater North Point Shoreline Zone (NPR) 6,00			42,000							ļ	
	Causeway Bay	TBW	1,500	375 94	10,500								
	Shoreline Zone	TCBR	6,000	375	42,000								
	PCWA Zone		5,000	313	35,000								

Monthly EM&A Report

EIA Ref	Environmental Protection Measures / Mitigation Measures	Location /	Implementation	In		entati ges*	Relevant Legislation	
		Timing	Agent	Des	C	O	Dec	and Guidelines
	Wan Chai Shoreline Zone (WCR) 6,000 375 42,000 HKCEC Shoreline Zone (HKCEC) HKCEC Stage 1 & 3 1,500 94 10,500 (HKCEC) HKCEC Stage 2 6,000 375 42,000 Cross Harbour Water Mains 1,500 94 10,500 Wan Chai East Submarine Sewage Pipeline 1,500 94 10,500							
	Note: 1,500 m ³ per day shall be applied for construction of the western seawall of WCR1.							
S5.8, Figure 5.3	Dredging along the seawall at WCR1 shall be undertaken initially at 1,500m³ per day for construction of the western seawall (which is in close proximity of the WSD intake), followed by partial seawall construction at the western seawall (above high water mark) to protect the adjacent intakes as much as possible from further dredging activities.	Work site / During the construction period	Contractor		1			EIAO-TM, WPCO
S5.8, Figure 5.3	For dredging within the Causeway Bay typhoon shelter, seawall shall be partially constructed to protect the nearby seawater intakes from further dredging activities. For example, at TCBRIW, the southern and eastern seawalls shall be constructed first (above high water mark) so that the seawater intakes at the inner water would be protected from the impacts from the remaining dredging activities along the northern boundary.	Work site / During the construction period	Contractor		√			EIAO-TM, WPCO
S5.8, Figure 5.3	Silt curtains shall be deployed around the closed grab dredgers during seawall dredging and seawall trench filling in the areas of HKCEC, WCR, TCBR and NP.	Work site / During the construction period	Contractor		1			EIAO-TM, WPCO
S5.8, Figure 5.3	Silt screens shall be applied to seawater intakes at interim construction stages as stated below: Interim Construction Location of Applications	Work site / During the construction period	Contractor		1			EIAO-TM, WPCO

Appendix 3.1

Contract no. HK/2011/07

Wan Chai Development Phase II and Central-Wanchai Bypass

- Sampling, Field Measurement and Testing Works (Stage 2)

EIA Ref	Environmental Protection Measures / Mitigation Measures	Location /	1		nplem Sta	entati ges*	Relevant Legislation	
		Timing	Agent	Des	C	О	Dec	and Guidelines
	TBW, NP and Water Mains Zone Convention and Exhibition Centre Phase I, Telecom House / HK Academy for Performing Arts / Shun On Centre, Wan Chai Tower / Revenue Tower / Immigration Tower and Sun Hung Kai Centre Scenario 2B in late 2009/2010 with concurrent dredging activities at Sewage Pipelines Zone and TCBR. Convention and Exhibition Centre Phase I, Telecom House / HK Academy for Performing Arts / Shun On Centre, Wan Chai Tower / Revenue Tower / Immigration Tower and Sun Hung Kai Centre WSD saltwater intakes at Sheung Wan, Wan Chai Cooling water intakes for Queensway Government Offices, Excelsior Hotel, World Trade Centre and Windsor House.							
	Scenario 2C in 2011 with concurrent dredging activities at HKCEC and TCBR. WSD saltwater intakes at Sheung Wan and Reprovisioned WSD Wan Chai saltwater intake. Cooling water intakes for MTR South, Excelsion Hotel & World Trade Centre and reprovisioned Windsor House.							
S5.8	Other mitigation measures include: • mechanical grabs, if used, shall be designed and maintained to avoid spillage and sealed tightly while being lifted. For dredging of an contaminated mud, closed watertight grabs must be used; • all vessels shall be sized so that adequate clearance is maintained between vessels and the seabed in all tide conditions, to ensure that undured the conditions of the seabed in all tide conditions, to ensure that undured the seabed in all tide conditions.	y construction period	Contractor		V			ProPECC PN 1/94; WPCO (TM-DSS)
	turbidity is not generated by turbulence from vessel movement of propeller wash; • all hopper barges and dredgers shall be fitted with tight fitting seals to	r						
	 their bottom openings to prevent leakage of material; construction activities shall not cause foam, oil, grease, scum, litter of other objectionable matter to be present on the water within the site of dumping grounds; 							
	loading of barges and hoppers shall be controlled to prevent splashing of dredged material into the surrounding water. Barges or hoppers shall not be filled to a level that will cause the overflow of materials or pollute water during loading or transportation; and	t						

EIA Ref	Environmental Protection Measures / Mitigation Measures	Location / Timing	Implementation Agent	Implementation Stages*				Relevant Legislation
				Des	C	o	Dec	and Guidelines
	before commencement of the reclamation works, the holder of Environmental Permit has to submit plans showing the phased construction of the reclamation, design and operation of the silt curtain.							
S5.8	Silt screens are recommended to be deployed at the seawater intakes during the reclamation works period. Installation of silt screens at the seawater intake points may cause a potential for accumulation and trapping of pollutants, floating debris and refuse behind the silt screens and may lead to potential water quality deterioration at the seawater intake points. Major sources of pollutants and floating refuse include the runoff and storm water discharges from the nearby coastal areas. As a mitigation measure to avoid the pollutant and refuse entrapment problems and to ensure that the impact monitoring results are representative, regular maintenance of the silt screens and refuse collection shall be performed at the monitoring stations at regular intervals on a daily basis. The Contractor shall be responsible for keeping the water behind the silt screen free from floating rubbish and debris during the impact monitoring period.	Work site / During the construction period	Contractor		V			EIAO-TM, WPCO

Appendix 3.1

Contract no. HK/2011/07 Wan Chai Development Phase II and Central-Wanchai Bypass

- Sampling, Field Measurement and Testing Works (Stage 2)

EIA Ref	Environmental Protection Measures / Mitigation Measures	Location /	Implementation Agent	In		entati ges*	Relevant Legislation	
22.7.10.7	Zinyi olimetikii 1 tottettoi intensii es / intensii es	Timing		Des	C	0	Dec	and Guidelines
\$5.8	Dredging of contaminated mud is recommended as a mitigation measures for control of operational odour impact from the Causeway Bay typhoon shelter. In recognition of the potential impacts caused by dredging activities close to the seawater intakes, only I small close grab dredger shall be operated within the typhoon shelter (for the dredging to mitigate odour impact) at any time to minimize the potential impact. Double silt curtains shall be deployed to fully enclose the closed grab dredger during the dredging operation. In addition, an impermeable barrier, suspended from a floating boom on the water surface and extended down to the seabed, shall be erected to isolate the adjacent intakes as much as possible from dredging activities. For example, if dredging is to be carried out at the southwest corner of the typhoon shelter, physical barriers shall be erected to west of the cooling water intake for Excelsior Hotel so that the intake would be shielded from most of the Sgenerated from the dredging operation to the west of the intake. For area in close proximity of the cooling water intake point, the dredging rate shall be reduced as much as practicable. Site audit and water quality monitoring shall be carried out at the seawater intakes during the dredging operations. Daily monitoring of SS at the cooling water intake shall be carried out, and 24 hour monitoring of turbidity at the intakes shall be implemented during the dredging activities. If the monitoring results indicate that the dredging operation has caused significant changes in water quality conditions at the seawater intakes, appropriate actions shall be taken to stop the dredging and mitigation measures such as slowing down the dredging rate shall be implemented.	Causeway Bay typhoon shelter/Imple mentation of harbour-front enhancement.	CEDD <u>3</u>		1			WPCO

Monthly EM&A Report

EIA Ref	Fr	nvironmental Protection Measures / Mitigation Measures	Location / Timing	Implementation Agent	In		entati ges*	on	Relevant Legislation and Guidelines
Liii Ku	121	2. The same of the			Des	C	0	Dec	
For the Wh	ole 1	Project							
S5.8	•	Construction Runoff and Drainage	Work site	Contractor		V			ProPECC PN 1/94; WPCO (TM-DSS)
	•	use of sediment traps, wheel washing facilities for vehicles leaving the site, and adequate maintenance of drainage systems to prevent flooding and overflow;	/ During the constructi on period						wico (im-bss)
	•	Permanent drainage channels shall incorporate sediment basins or traps and baffles to enhance deposition rates. The design of efficient silt removal facilities shall be based on the guidelines in Appendix A1 of ProPECC PN 1/94;							
	•	a sediment tank constructed from pre-formed individual cells of approximately 6 - 8 m3 capacity can be used for settling ground water prior to disposal;							
	•	oil interceptors shall be provided in the drainage system for the tunnels and regularly cleaned to prevent the release of oils and grease into the storm water drainage system after accidental spillages. The interceptor shall have a bypass to prevent flushing during periods of heavy rain;							
	•	precautions and actions to be taken when a rainstorm is imminent or forecast, and during or after rainstorms. Particular attention shall be paid to the control of any silty surface runoff during storm events;							
	•	on-site drainage system shall be installed prior to the commencement of other construction activities. Sediment traps shall be installed in order to minimise the sediment loading of the effluent prior to discharge;							
	•	All temporary and permanent drainage pipes and culverts provided to facilitate runoff discharge shall be adequately designed for the controlled release of storm flows. All sediment control measures shall be regularly inspected and maintained to ensure proper and efficient operation at all times and particularly following rain storms. The temporarily diverted drainage shall be reinstated to its original condition when the construction work is finished or the temporary diversion is no longer							

 $^{^{\}rm 3}$ CEDD will identify an implementation agent.

Appendix 3.1

Contract no. HK/2011/07

Wan Chai Development Phase II and Central-Wanchai Bypass

- Sampling, Field Measurement and Testing Works (Stage 2)

EIA Ref	Environmental Protection Measures / Mitigation Measures	Location /	Implementation Agent	Implementation Stages*				Relevant Legislation
	8	Timing		Des	C	О	Dec	and Guidelines
	required.							
	All fuel tanks and store areas shall be provided with locks and be sited on sealed areas, within bunds of a capacity equal to 110% of the storage capacity.							
	Minimum distances of 100 m shall be maintained between the storm water discharges and the existing or planned WSD flushing water intakes during construction phase.							
S5.8	Sewage from Construction Work Force Construction work force sewage discharges on site shall be connected to the existing trunk sewer or sewage treatment facilities. The construction sewage shall be handled by portable chemical toilets prior to the commission of the on-site sewer system. Appropriate numbers of portable toilets shall be provided by a licensed contractor to serve the large number of construction workers over the construction site. The Contractor shall also be responsible for waste disposal and maintenance practices.	Work site / During the construction period	Contractor		1			ProPECC PN 1/94; WPCO (TM-DSS)
S5.8	Floating Debris and Refuse Collection and removal of floating refuse shall be performed at regular intervals on a daily basis. The contractor shall be responsible for keeping the water within the site boundary and the neighbouring water free from rubbish.	Work site and adjacent water / During the construction period.	Contractor		V			WPCO

- Sampling, Field Measurement and Testing Works (Stage 2)

Monthly EM&A Report

EIA Ref	Environmental Protection Measures / Mitigation Measures	Location /	Implementation	Implementation Stages*				Relevant Legislation
	8	Timing	Agent	Des	C	О	Dec	and Guidelines
\$5.8	Storm Water Discharges Minimum distances of 100 m shall be maintained between the existing or planned stormwater discharges and the existing or planned WSD flushing water intakes.	Work site and adjacent water / During the design and construction period.	Contractor	√	√			WPCO
Operation	Phase							
DP1 – CW	B (within the Project Boundary)							
\$5.8	For the operation of CWB, a surface water drainage system would be provided to collect road runoff. The following operation stage mitigation measures are recommended to ensure road runoff would comply with the TM under the WPCO: The drainage from tunnel sections shall be directed through petrol interceptors to remove oil and grease before being discharged to the nearby foul water manholes.	CWB/During design and operational period	HyD/TD ³	√		√		WPCO
	Petrol interceptors shall be regularly cleaned and maintained in good working condition.							
	Oily contents of the petrol interceptors shall be properly handled and disposed of, in compliance with the requirements of the Waste Disposal Ordinance.							
	Sewage arising from ancillary facilities of CWB (for examples, car park,							

Appendix 3.1

Contract no. HK/2011/07

Wan Chai Development Phase II and Central-Wanchai Bypass

- Sampling, Field Measurement and Testing Works (Stage 2)

EIA Ref	Environmental Protection Measures / Mitigation Measures	Location / Timing	Implementation	Implementation Stages*				Relevant Legislation
	Zana omitoria a control a		Agent	Des	C	o	Dec	and Guidelines
	control room, ventilation and administration buildings and tunnel portals) shall be connected to public sewerage system. Sufficient capacity in public sewerage shall be made available to the proposed facilities. • Road drainage shall also be provided with adequately designed silt trap to minimize discharge of silty runoff. • The design of the operational stage mitigation measures for CWB shall take into account the guidelines published in ProPECC PN 5/93 "Drainage Plans subject to Comment by the EPD." All operational discharges from the CWB into drainage or sewerage systems are required to be licensed by EPD under the WPCO.							

^{*} Des - Design, C - Construction, O - Operation, and Dec - Decommissioning

 $^{^{3}\,\}mathrm{if}$ employ Management, Operation and Maintenance (MOM) Contract

Table A13.4 Implementation Schedule for Waste Management

EIA Ref	Environmental Protection Measures / Mitigation Measures	Location / Timing	Implementation	Ir	nplem Sta	entati ges*	on	Relevant Legislation and Guidelines	
			Agent	Des	C	О	Dec	and Guidelines	
Construction	on Phase								
For DP3 -	Reclamation Works								
	Marine Sediments	Work site / During the construction period	Contractor		1			ETWB TCW No. 34/2002	
S6.7.2	The dredged marine sediments would be loaded onto barges, transported to and disposed of at the designated disposal sites at South of Cheung Chau, East of Ninepin, East of Tung Lung Chau, South of Tsing Yi or East of Sha Chau to be allocated by the MFC depending on their level of contamination or at other disposal sites after consultation with the MFC and EPD. In accordance with the ETWB TCW No. 34/2002, the contaminated material must be dredged and transported with great care. The mitigation measures recommended in Section 5 of the EIA Report shall be incorporated. The dredged contaminated sediment must be effectively isolated from the environment upon final disposal and shall be disposed of at the Type 2 confined marine disposal contaminated mud pit.								
S6.7.3	Based on the biological screening results, the Category H (>10xLCEL) sediment which failed the biological testing would require Type 3 special disposal. The volume of Category H sediment from the Causeway Bay typhoon shelter which would require special disposal arrangements is estimated to be approximately 0.05 Mm³. A feasible containment method is proposed whereby the dredged sediments are sealed in geosynthetic containers and, at the disposal site, the containers would be dropped into the designated contaminated mud pit where they would be covered by further mud disposal and later by the mud pit capping, thereby meeting the requirements for fully confined mud disposal.								

Appendix 3.1

Contract no. HK/2011/07

Wan Chai Development Phase II and Central-Wanchai Bypass

- Sampling, Field Measurement and Testing Works (Stage 2)

EIA Ref	Environmental Protection Measures / Mitigation Measures	Location / Timing	Implementation	In		entati ges*	Relevant Legislation	
	23. To same that I receive the same of the	Economy 1 mmng	Agent	Des	C	0	Dec	and Guidelines
S6.7.5	It will be the responsibility of the Contractor to satisfy the appropriate authorities that the contamination levels of the marine sediment to be dredged have been analysed and recorded. According to the ETWB TCW No. 34/2002, this will involve the submission of a formal Sediment Quality Report to the DEP, at least 3 months prior to the dredging contract being tendered							
S6.7.6	During transportation and disposal of the dredged marine sediments requiring Type 1 and Type 2 disposal, the following measures shall be taken to minimise potential impacts on water quality: • Bottom opening of barges shall be fitted with tight fitting seals to prevent leakage of material. Excess material shall be cleaned from the decks and exposed fittings of barges and hopper dredgers before the vessel is moved.							

- Sampling, Field Measurement and Testing Works (Stage 2)

Monthly EM&A Report

EIA Ref	Environmental Protection Measures / Mitigation Measures	Location / Timing	Implementation	Implementation Stages*			Relevant Legislation	
		g	Agent	Des	C	o	Dec	and Guidelines
	Monitoring of the barge loading shall be conducted to ensure that loss of material does not take place during transportation. Transport barges or vessels shall be equipped with automatic self-monitoring devices as specified by the DEP. Barges or hopper barges shall not be filled to a level that would cause the overflow of materials or sediment laden water during loading or transportation.							
S6.6.12	Floating Refuse During the construction phase, the project proponent's contractor will be responsible for the collection of any refuse within their works area. Floating booms will be provided on the water surface to confine the refuse from the working barges as well as to avoid the accumulation of pollutants within temporary embayment as mentioned in Table 13.3.	Work site / During the construction period	Contractor		√			

Appendix 3.1

Contract no. HK/2011/07

Wan Chai Development Phase II and Central-Wanchai Bypass

- Sampling, Field Measurement and Testing Works (Stage 2)

EIA Ref	Environmental Protection Measures / Mitigation Measures	Location / Timing	Implementation	Implementation Stages*				Relevant Legislation
Ent itel	Environmental Protection Measures / Mitigation Measures	Document Timing	Agent	Des	C	О	Dec	and Guidelines
S6.7.7	Recommendations for good site practices during the construction activities include: nomination of an approved person, such as a site manager, to be responsible for good site practices, arrangements for collection and effective disposal to an appropriate facility, of all wastes generated at the site; training of site personnel in proper waste management and chemical waste handling procedures; provision of sufficient waste disposal points and regular collection for disposal; appropriate measures to minimise windblown litter and dust during transportation of waste by either covering trucks or by transporting wastes in enclosed containers; regular cleaning and maintenance programme for drainage systems, sumps and oil interceptors; and a recording system for the amount of wastes generated, recycled and disposed of (including the disposal sites).	Work site / During the construction period	Contractor		1			Waste Disposal Ordinance (Cap.354)

- Sampling, Field Measurement and Testing Works (Stage 2)

Monthly EM&A Report

EIA Ref	Environmental Protection Measures / Mitigation Measures	Location / Timing	Implementation Agent	Implementation Stages*				Relevant Legislation
		g	Agent	Des	C	О	Dec	and Guidelines
S6.7.8	Waste Reduction Measures Waste reduction is best achieved at the planning and design stage, as well as by ensuring the implementation of good site practices. Recommendations to achieve waste reduction include: • segregation and storage of different types of waste in different containers, skips or stockpiles to enhance reuse or recycling of materials and their proper disposal; • to encourage collection of aluminium cans, PET bottles and paper, separate labelled bins shall be provided to segregate these wastes from other general refuse generated by the work force; • any unused chemicals or those with remaining functional capacity shall be recycled; • use of reusable non-timber formwork, such as in casting the tunnel box sections, to reduce the amount of C&D material. • prior to disposal of C&D waste, it is recommended that wood, steel and other metals shall be separated for re-use and / or recycling to minimise the quantity of waste to be disposed of to landfill; • proper storage and site practices to minimise the potential for damage or contamination of construction materials; and • plan and stock construction materials carefully to minimise amount of waste generated and avoid unnecessary generation of waste.	Work site / During planning and design stage, and construction stage	Contractor	7	7			

Appendix 3.1

Contract no. HK/2011/07

Wan Chai Development Phase II and Central-Wanchai Bypass

- Sampling, Field Measurement and Testing Works (Stage 2)

EIA Ref	Environmental Protection Measures / Mitigation Measures	Location / Timing	Implementation	Implementation Stages*				Relevant Legislation and Guidelines
		_	Agent	Des	C	0	Dec	and Guidennes
S6.7.10	General Refuse General refuse shall be stored in enclosed bins or compaction units separate from C&D material. A licensed waste collector shall be employed by the contractor to remove general refuse from the site, separately from C&D material. A collection area shall be provided where wastes can be stored and loaded prior to removal from site. An enclosed and covered area is recommended to reduce the occurrence of 'wind blow' light material.	Work site / During the construction period	Contractor		V			Public Health and Municipal Services Ordinance (Cap. 132)
S6.7.11	Chemical Wastes After use, chemical wastes (for example, cleaning fluids, solvents, lubrication oil and fuel) shall be handled according to the Code of Practice on the Packaging, Labelling and Storage of Chemical Wastes. Spent chemicals shall be collected by a licensed collector for disposal at the CWTF or other licensed facility in accordance with the Waste Disposal (Chemical Waste) (General) Regulation.	Work site / During the construction period	Contractor		V			Waste Disposal (Chemical Waste) (General) Regulation Code of Practice on the Packaging, Labelling and Storage of Chemical Wastes
\$6.7.12	Construction and Demolition Material C&D material shall be sorted on-site into inert C&D material (that is, public fill) and C&D waste. All the suitable inert C&D material shall be broken down to 250 mm in size for reuse as public fill in the WDII reclamation. C&D waste, such as wood, glass, plastic, steel and other metals shall be reused or recycled and, as a last resort, disposed of to landfill. A suitable area shall be designated to facilitate the sorting process and a temporary stockpiling area will be required for the separated materials.	Work site / During the construction period	Contractor		1			ETWB TCW No. 33/2002, 31/2004, 19/2005

EIA Ref	Environmental Protection Measures / Mitigation Measures	Location / Timing	Implementation	Stages			on	Relevant Legislation
		g	Agent	Des	C	О	Dec	and Guidelines
S6.7.13	In order to monitor the disposal of public fill and C&D waste at public filling facilities and landfills, respectively, and to control fly tipping, a trip-ticket system shall be included as one of the contractual requirements and implemented by the Environmental Team undertaking the environmental monitoring and audit work. An Independent Environment Checker shall be responsible for auditing the results of the system.	Work site / During the construction period	Contractor and Independent Environmental Checker		1			ETWB TCW No. 31/2004
S6.7.14	Bentonite Slurry The disposal of residual used bentonite slurry shall follow the good practice guidelines stated in ProPECC PN 1/94 "Construction Site Drainage" and listed as follows:	Work site / During the construction period	Contractor		V			ProPECC PN 1/94
	If the disposal of a certain residual quantity cannot be avoided, the used slurry may be disposed of at the marine spoil grounds subject to obtaining a marine dumping licence from EPD on a case-by-case basis.							
	If the used bentonite slurry is intended to be disposed of through the public drainage system, it shall be treated to the respective effluent standards applicable to foul sewers, storm drains or the receiving waters as set out in the Technical Memorandum of Standards for Effluents Discharged into Drainage and Sewerage Systems, Inland and Coastal Waters.							
	If the used bentonite slurry is intended to be disposed to public fill reception facilities, it will be mixed with dry soil on site before disposal.							

^{*} Des - Design, C - Construction, O – Operation, and Dec - Decommissioning

Appendix 3.1

Contract no. HK/2011/07

Wan Chai Development Phase II and Central-Wanchai Bypass

- Sampling, Field Measurement and Testing Works (Stage 2)

Table A13.5 Implementation Schedule for Land Contamination

EIA Ref	Environmental Protection Measures / Mitigation Measures	Location / Timing	Implementation	In		entati ges*	on	Relevant Legislation
21.1101	23. To office the control of the con	Economy 11mmig	Agent	Des	C	0	Dec	and Guidelines
Construction	on Phase							
For the Wh	ole Project							
S.12.6	The contaminated site shall be cleaned up before commencement of site clearance and construction work at the concerned area which may disturb the ground.	A King Marine / Before commencement of construction activities at A King Marine.	Project proponent for the re- provisioned Tin Hau Temple	V				"Guidance Notes for Investigation and Remediation of Contaminated Sites of Petrol Filling Stations, Boatyards, and Car Repair/Dismantling Workshops" published by EPD, HKSAR EPD ProPECC Note No. 3/94
S7.10	During soil remediation works, the Contractor for the excavation works shall take note of the following points for excavation: • Excavation profiles must be properly designed and executed; • In case the soil to be excavated is situated beneath the groundwater table, it may be necessary to lower the groundwater table by installing well points or similar means; • Quantities of soil to be excavated must be estimated; • It maybe necessary to split quantities of soil according to soil type, degree and nature of contamination. • Temporary storage of soil at intermediate depot or on-site	A King Marine / During soil remediation works	Contractor	V				Air Pollution Control Ordinance Noise Control Ordinance Waste Disposal Ordinance Waste Disposal (Chemical Waste) (General) Regulation

- Sampling, Field Measurement and Testing Works (Stage 2)

Monthly EM&A Report

EIA Ref	Environmental Protection Measures / Mitigation Measures	Location / Timing	Implementation	Implementation Stages*				Relevant Legislation
			Agent	Des	C	o	Dec	and Guidelines
	maybe required. The storage site shall include protection facilities for leaching into the ground. eg. Liner maybe required.							
	Supply of suitable clean backfill materials is needed after excavation. Care must be taken of existing buildings and utilities. Precautions must be taken to control of ground settlement Speed controls for vehicles shall be imposed on dusty site areas. Vehicle wheel and body washing facilities at the site's exit points shall be established and used. The following environmental mitigation measures shall be strictly followed during the operation and/or maintenance of the CS/S facilities:							Water Pollution Control Ordinance

Appendix 3.1	٩pper	ıdix	3.	1
--------------	-------	------	----	---

Contract no. HK/2011/07

Wan Chai Development Phase II and Central-Wanchai Bypass

- Sampling, Field Measurement and Testing Works (Stage 2)

EIA Ref	Environmental Protection Measures / Mitigation Measures	Location / Timing	Implementation	In	nplem Sta	entati ges*	on	Relevant Legislation
2111101	Zarra omnorma i i soccioni rizonsmico / rizongmico rizonsmico	Document Timing	Agent	Des	C	O	Dec	and Guidelines
	Air Quality Mitigation Measures The loading, unloading, handling, transfer or storage of cement shall be carried out in an enclosed system. The loading, unloading, handling, transfer or storage of other materials which may generate airborne dust emissions such as untreated soil and oversize materials sorted out from the screening plant and stabilized soil stockpiled in the designated handling area, shall be carried out in such a manner to prevent or minimise dust emissions. These materials shall be adequately wetted prior to and during the loading, unloading and handling operations. All practicable measures, including speed controls for vehicles, shall be taken to prevent or minimize the dust emission caused by vehicle movement. Tarpaulin or low permeable sheet shall be put on dusty vehicle loads transported between site locations.							
	Noise Mitigation Measures The mixing facilities shall be sited as far as practicable to the nearby noise sensitive receivers. Simultaneous operation of mixing facilities and other equipment shall be avoided. Mixing process and other associated material handling activities shall be properly scheduled to minimise potential cumulative noise impact on the nearby noise sensitive receivers. Construction Noise Permit shall be applied for the operation of powered mechanical equipment during restricted hours (if any).							

EIA Ref	Environmental Protection Measures / Mitigation Measures	Location / Timing	Implementation Agent	In	nplem Sta	entati ges*	Relevant Legislation	
	Environmental Protection Measures / Mitigation Measures Location / Timing		Agent	Des	C	0	Dec	and Guidelines
	Water Quality Mitigation Measures Stockpile of untreated soil shall be covered as far as practicable to prevent the contaminated material from leaching out. The leachate shall be discharged following the requirements of WPCO. Waste Mitigation Measures Treated oversize materials will be used as filling material for backfilling within the site. Sorted materials of size smaller than 5 cm will be collected and transferred to the mixing plant for further decontamination treatment.							
	 Stabilized soils shall be broken into suitable size for backfilling or reuse on site. A high standard of housekeeping shall be maintained within the mixing plant area. If necessary, there shall be clear and separated areas for 							

^{*} Des - Design, C - Construction, O - Operation, and Dec - Decommissioning

Appendix 3.1

Contract no. HK/2011/07

Wan Chai Development Phase II and Central-Wanchai Bypass

- Sampling, Field Measurement and Testing Works (Stage 2)

Monthly EM&A Report

Table A13.6 Implementation Schedule for Marine Ecology

EIA Ref	Environmental Protection Measures / Mitigation Measures Location / Timing Imp	Implementation	Implementation Stages*			on	Relevant Legislation	
			Agent	Des	C	O	Dec	and Guidelines
Construction	on Phase							
For the Wh	ole Project - Schedule 3 DP							
S.9.7.2	Alternative design of the Trunk Road constructed in tunnel shall be adopted to avoid permanent reclamation in CBTS and ex-PWCA Basin.	-	CEDD/HyD	√				EIAO TM Annex 16 (Section 8.4) & EIAO Guidance Note No. 3/2002.
For DP3 -	Reclamation Works							
S.9.7.3	Translocation of those potentially affected coral colonies to the nearby suitable habitats such as Junk Bay is recommended. A detailed translocation plan (including translocation methodology, monitoring of transplanted corals, etc.) should be drafted and approval by AFCD during the detailed design stage of the Project.	Ex-PCWA Basin and along seawall next to a public pier which is about 250 m away from the CBTS	CEDD/HyD	1				EIAO TM Annex 16 (Section 8.4) & EIAO Guidance Note No. 3/2002.

- Sampling, Field Measurement and Testing Works (Stage 2)

Monthly EM&A Report

EIA Ref	Environmental Protection Measures / Mitigation Measures	Location / Timing	Implementation	In		entati ges*	on	Relevant Legislation
	Zivi oimona 1 Tottottoi Natala 1	Bookin, 1mmg	Agent	Des	C	0	Dec	and Guidelines
S.9.7.4	During dredging and filling operations, a number of mitigation measures to control water quality shall be adopted to confine sediment plume within reclamation area and protect marine fauna in proximity to the reclamation. The mitigation measures include the following: • Installation of silt curtains during dredging activities • Use of tightly-closed grab dredger • Reduction of dredging rate • Control of grab descending speed • Construction of leading edges of seawall in the early stages of the reclamation works	Work site / during construction phase	Contractor		√ 			EIAO TM Annex 16 (Section 8.4) & EIAO Guidance Note No. 3/2002.
_	Adoption of multiple-phase construction schedule							

Appendix 3.1

Contract no. HK/2011/07

Wan Chai Development Phase II and Central-Wanchai Bypass

- Sampling, Field Measurement and Testing Works (Stage 2)

EIA Ref	Environmental Protection Measures / Mitigation Measures	Location / Timing	Implementation	Iı	nplem Sta	entati ges*	ion	Relevant Legislation
2111101	Zaria ominera i rottotton i zenom co / riangunon i zenom co	Location / Timing	Agent	Des	C	О	Dec	and Guidelines
8.9.7.6	To minimize potential disturbance impacts on the foraging ardeid population in the CBTS, particularly in the area near the A King Shipyard, appropriate mitigation measures shall be adopted particularly during the construction phase. The following measures are recommended: • Use of Quiet Mechanical Plant during the construction phase shall be adopted wherever possible. • Adoption of multiple-phase construction schedule. • General measures to reduce noise generated during the construction phase (see noise impact assessment) shall be	Work site / during construction phase	Contractor		√ 			EIAO TM Annex 16 (Section 8.4) & EIAO Guidance Note No. 3/2002.
S.9.7.7	effectively implemented. Seawalls shall be constructed in advance around the reclamation areas within the area of the CBTS to screen adjacent feeding ground from construction phase activities, reduce noise disturbance to the associated seabirds and also to restrict access to this habitat adjacent to works areas by ship traffic.	Work site / during construction phase	Contractor		√			EIAO TM Annex 16 (Section 8.4) & EIAO Guidance Note No. 3/2002.
S.9.7.8	Loss of artificial seawall habitats shall be reinstated by the construction of about 1 km vertical wave absorbing seawall along the coastlines of the new reclamation around the HKCEC and at North Point. The new seawalls are expected to provide large area of hard substrata for settlement and recruitment of intertidal fauna similar to those previously recorded from existing intertidal habitats.	Work site / during construction phase	Contractor		√			EIAO TM Annex 16 (Section 8.4) & EIAO Guidance Note No. 3/2002.

^{*}Des - Design, C - Construction, O - Operation, and Dec - Decommissioning

Table A13.7 Implementation Schedule for Landscape and Visual

EIA Ref	Envir	onmental Protection Measures / Mitigation Measures	Location / Timing	Implementation Agent	Ir		entati ges*	on	Relevant Legislation and Guidelines
					Des	C	О	Dec	
Construction	Phase								•
For the Whole	Project								
Table 10.5	CM1	Topsoil, where identified, shall be stripped and stored for re-use in the construction of the soft landscape works, where practical.	Work site / During Construction Phase	Contractor	√	1			EIAO TM
Table 10.5	CM2	Existing trees to be retained on site shall be carefully protected during construction.	Work site / During Construction Phase	Contractor	√	√			EIAO TM
Table 10.5	CM3	Trees unavoidably affected by the works shall be transplanted where practical.	Work site / During Construction Phase	Contractor	√	√			EIAO TM
Table 10.5	CM4	Compensatory tree planting shall be provided to compensate for felled trees.	Work site / During Construction Phase	Contractor	√	√			EIAO TM
Table 10.5	CM5	Control of night-time lighting.	Work site / During Construction Phase	Contractor		√			EIAO TM
Table 10.5	CM6	Erection of decorative screen hoarding compatible with the surrounding setting.	Work site / During Construction Phase	Contractor		√			EIAO TM
For DP1 - CV	VB (With	in the Project Boundary)	1						
Table 10.5	CM1	Topsoil, where identified, shall be stripped and stored for re-use in the construction of the soft landscape works, where practical.	Work site / During Construction Phase	Contractor		V			EIAO TM
Table 10.5	CM2	Existing trees to be retained on site shall be carefully protected during construction.	Work site / During Construction Phase	Contractor	V	V			EIAO TM
Table 10.5	CM3	Trees unavoidably affected by the works shall be transplanted where practical.	Work site / During Construction Phase	Contractor	V	1			EIAO TM
Table 10.5	CM4	Compensatory tree planting shall be provided to compensate for felled trees.	Work site / During Construction Phase	Contractor	1	1			EIAO TM
Table 10.5	CM5	Control of night-time lighting.	Work site / During Construction Phase	Contractor		1			EIAO TM

Appendix 3.1

Contract no. HK/2011/07

Wan Chai Development Phase II and Central-Wanchai Bypass

- Sampling, Field Measurement and Testing Works (Stage 2)

EIA Ref	Envir	onmental Protection Measures / Mitigation Measures	Location / Timing	Implementation Agent	In	nplem Sta	entati ges*	ion	Relevant Legislation and Guidelines
					Des	C	О	Dec	
Table 10.5	CM6	Erection of decorative screen hoarding compatible with the surrounding setting.	Work site / During Construction Phase	Contractor		V			EIAO TM
For DP2 – WD	II Maio	or Roads (Road P2)							
Table 10.5		Topsoil, where identified, shall be stripped and stored for re-use in the construction of the soft landscape works, where practical.	Work site / During Construction Phase	Contractor	1	V			EIAO TM
Table 10.5	CM2	Existing trees to be retained on site shall be carefully protected during construction.	Work site / During Construction Phase	Contractor	V	V			EIAO TM
Table 10.5	CM3	Trees unavoidably affected by the works shall be transplanted where practical.	Work site / During Construction Phase	Contractor	1	V			EIAO TM
Table 10.5	CM4	Compensatory tree planting shall be provided to compensate for felled trees.	Work site / During Construction Phase	Contractor	1	V			EIAO TM
Table 10.5	CM5	Control of night-time lighting.	Work site / During Construction Phase	Contractor		V			EIAO TM
Table 10.5	CM6	Erection of decorative screen hoarding compatible with the surrounding setting.	Work site / During Construction Phase	Contractor		V			EIAO TM
For DP3 - Rec	lamatio	n Works							
Table 10.5	CM5	Control of night-time lighting.	Work site / During Construction Phase	Contractor		V			EIAO TM
Table 10.5	CM6	Erection of decorative screen hoarding compatible with the surrounding setting.	Work site / During Construction Phase	Contractor		V			EIAO TM
For DP5 - War	n Chai I	East Sewage Outfall							
Refer to EIA- 058/2001 Table 10.13	CM2	Minimisation of works areas.	Work site / During Construction Phase	Contractor		1			EIAO TM
Refer to EIA- 058/2001 Table 10.13	СМЗ	Erection of decorative hoardings.	Work site / During Construction Phase	Contractor		V			EIAO TM

Monthly EM&A Report

- Sampling, Field Measurement and Testing Works (Stage 2)

EIA Ref	Envir	onmental Protection Measures / Mitigation Measures	Location / Timing	Implementation Agent	In		entati ges*	on	Relevant Legislation and Guidelines
					Des	C	О	Dec	
Refer to EIA- 058/2001 Table 10.13	CM4	Control night-time lighting.	Work site / During Construction Phase	Contractor		V			EIAO TM
Refer to EIA- 058/2001 Table 10.13	CM5	Minimisation of disruption to public by effective programming of the works.	Work site / During Construction Phase	Contractor		√			EIAO TM
	ss-Harb	our Water Mains from Wan Chai to Tsim Sha Tsui							
Refer to EIA- 058/2001 Table 10.13		Minimisation of works areas.	Work site / During Construction Phase	Contractor		1			EIAO TM
Refer to EIA- 058/2001 Table 10.13	CM3	Erection of decorative hoardings.	Work site / During Construction Phase	Contractor		V			EIAO TM
Refer to EIA- 058/2001 Table 10.13	CM4	Control night-time lighting.	Work site / During Construction Phase	Contractor		V			EIAO TM
Refer to EIA- 058/2001 Table 10.13	CM5	Minimisation of disruption to public by effective programming of the works.	Work site / During Construction Phase	Contractor		V			EIAO TM
Operation Pha	se					-			
For the Whole	Project	- Schedule 3 DP							
Table 10.6, Figure 10.5.1- 10.5.5	OM1	Aesthetic design of buildings and road-related structures, including viaducts, vent buildings, subways, footbridges and noise barriers and enclosure.	Work site / During Design Stage and Operation Phases	CEDD/HyD	1	1	1		ETWB TCW 2/2004
Table 10.6, Figure 10.5.1- 10.5.5	OM2	Shrub and Climbing Plants to soften proposed structures.	Work site / During Design Stage and Operation Phases	CEDD/HyD	V	1	1		ETWB TCW 2/2004

Appendix 3.1

Contract no. HK/2011/07

Wan Chai Development Phase II and Central-Wanchai Bypass

- Sampling, Field Measurement and Testing Works (Stage 2)

EIA Ref	Enviro	onmental Protection Measures / Mitigation Measures	Location / Timing	Implementation Agent	In	nplem Sta	entat ges*	ion	Relevant Legislation and Guidelines
					Des	C	0	Dec	
Table 10.6,	OM3	Buffer Tree and Shrub Planting to screen proposed roads	Work site / During	CEDD/HyD/	√	√	√		ETWB TCW 2/2004
Figure 10.5.1- 10.5.5		and associated structures.	Design Stage and Operation Phases						
Table 10.6, Figure 10.5.1- 10.5.5	OM4	Aesthetic design of proposed waterfront promenade.	Work site / During Design Stage and Operation Phases	CEDD <u></u>	V	1	1		ETWB TCW 2/2004
Table 10.6, Figure 10.5.1- 10.5.5	OM5	Aesthetic streetscape design.	Work site / During Design Stage and Operation Phases	CEDD/HyD	√	√	1		ETWB TCW 2/2004
Table 10.6, Figure 10.5.1- 10.5.5	OM6	Aesthetic design of roadside amenity areas.	Work site / During Design Stage and Operation Phases	CEDD/HyD	1	1	1		ETWB TCW 2/2004
For DP1 - CW	B (Withi	in the Project Boundary)							
Table 10.6,	OM1	Aesthetic design of buildings and road-related structures,	Work site / During	HyD	√		√		ETWB TCW 2/2004
Figure 10.5.1- 10.5.5		including viaducts, vent buildings, subways, footbridges and noise barriers and enclosure.	Design Stage and Operation Phases						
Table 10.6, Figure 10.5.1- 10.5.5	OM2	Shrub and Climbing Plants to soften proposed structures	Work site / During Design Stage and Operation Phases	HyD	V	1	1		ETWB TCW 2/2004
Table 10.6, Figure 10.5.1- 10.5.5	OM3	Buffer Tree and Shrub Planting to screen proposed roads and associated structures.	Work site / During Design Stage and Operation Phases	HyD	1	1	1		ETWB TCW 2/2004
Table 10.6, Figure 10.5.1- 10.5.5	OM5	Aesthetic streetscape design.	Work site / During Design Stage and Operation Phases	HyD	1	1	1		ETWB TCW 2/2004
Table 10.6, Figure 10.5.1- 10.5.5	OM6	Aesthetic design of roadside amenity areas. *Roads (Road P2)	Work site / During Design Stage and Operation Phases	HyD	√	V	1		ETWB TCW 2/2004

⁴ CEDD will identify an implementation agent

- Sampling, Field Measurement and Testing Works (Stage 2)

Monthly EM&A Report

EIA Ref	Envir	onmental Protection Measures / Mitigation Measures	Location / Timing	Implementation Agent	In	nplem Sta	entati ges*	on	Relevant Legislation and Guidelines
					Des	C	0	Dec	
Table 10.6, Figure 10.5.1- 10.5.5	OM1	Aesthetic design of buildings and road-related structures, including viaducts, vent buildings, subways, footbridges and noise barriers and enclosure.	Work site / During Design Stage and Operation Phases	CEDD/HyD		V	1		ETWB TCW 2/2004
Table 10.6, Figure 10.5.1- 10.5.5	OM3	Buffer Tree and Shrub Planting to screen proposed roads and associated structures.	Work site / During Design Stage and Operation Phases	CEDD/HyD		1	1		ETWB TCW 2/2004
Table 10.6, Figure 10.5.1- 10.5.5	OM5	Aesthetic streetscape design.	Work site / During Design Stage and Operation Phases	CEDD/HyD		√	√		ETWB TCW 2/2004
Table 10.6, Figure 10.5.1- 10.5.5	OM6	Aesthetic design of roadside amenity areas	Work site / During Design Stage and Operation Phases	CEDD/HyD		V	1		ETWB TCW 2/2004
For DP3 - Rec	lamatio	n Works							
Table 10.6, Figure 10.5.1- 10.5.5	OM4	Aesthetic design of proposed waterfront promenade.	Work site / During Design Stage and Operation Phases	CEDD⁵_	√	V	√		ETWB TCW 2/2004

^{*}Des - Design, C - Construction, O - Operation, and Dec - Decommissioning

Appendix 3.1

 $^{^{\}rm 5}$ CEDD will identify an implementation agent

Appendix 4.1

Action and Limit Level

Lam Geotechnics Limited

Action and Limit Level

Action and Limit Level for Noise Monitoring

Time Period	Action Level	Limit Level
07:00 – 19:00 hours on normal weekdays	When one documented complaint is received.	75 dB(A) ^{Note 1}

Note 1:

- 70dB(A) and 65 dB(A) for schools during normal teaching periods and school examination periods, respectively.
- If works are to be carried out during the restricted hours, the conditions stipulated in the Construction Noise Permit (CNP) issued by the Noise Control Authority have to be followed.

Action and Limit Level for Air Monitoring

Monitoring Location	1-hour TSP Leve	l in μ g/m 3	24-hour TSP Le	evel in μ g/m 3
	Action Level	Limit Level	Action Level	Limit Level
CMA1b Note 2	320.1	500	176.7	260
CMA2a	323.4	500	169.5	260
CMA3a Note 2	311.3	500	171.0	260
CMA4a	312.5	500	171.2	260
CMA5a Note 2	332.0	500	181.0	260
CMA6a Note 2	300.1	500	187.3	260

Note 2:

- As per facing owner's rejection in allowing the implementation of long-term air quality impact monitoring at their premises, alternative monitoring stations and justification were proposed for IEC verification and EPD approval.
- The established Action and Limit Levels from the baseline air monitoring will be adopted to the alternative monitoring stations

Action and Limit Level for Water Monitoring

Parameters	Dry Season		Wet Season	
r ai ailletei s	Action	Limit	Action	Limit
WSD Salt Water In	take			
SS in mg L ⁻¹	13.00	14.43	16.26	19.74
Turbidity in NTU	8.04	9.49	10.01	11.54
DO in mg/L	3.66	3.28	3.17	2.63
Cooling Water Intake				
SS in mg L ⁻¹	15.00	22.13	18.42	27.54
Turbidity in NTU	9.10	10.25	11.35	12.71
DO in mg/L	3.36	2.73	3.02	2.44

Remarks:

 Action and Limit Level for the wet season are applied after the EPD approval of Updated EM&A Manual on 29 April 2011.

Action and Limit Levels for Odour Patrol

Parameters	Action	Limit
Odour Nuisance (from odour intensity analysis or odour patrol)	 When two documented complaint are received; or Odour Intensity of 2 is measured from odour intensity analysis. 	 Five or more consecutive genuine documented complaints within a week; or Odour Intensity of 3 or above is measured from odour intensity analysis.

Appendix 4.2

Copies of Calibration Certificates



Information supplied by customer:

CONTACT: DEREK LO WORK ORDER: HK1410350

CLIENT: LAM GEOTECHNICS LIMITED

DATE RECEIVED: 2014-11-25 DATE OF ISSUE: 2014-12-02

ADDRESS: 11/F, CENTRE POINT, 181-185, GLOUCESTER ROAD,

WANCHAI, HONG KONG

PROJECT: ---

METHOD OF PERFORMANCE CHECK/ CALIBRATION:

Ref: APHA22nd ed 2130B

COMMENTS

It is certified that the item under performance check/calibration has been calibrated/checked by corresponding calibrated equipment in the laboratory.

Maximum Tolerance and calibration frequency stated in the report, unless otherwise stated, the internal acceptance criteria of Pilot Testing Limited will be followed.

Scope of Test:	Turbidity	
Equipment Type:	Turbidimeter	
Brand Name:	Xin Rui	
Model No.:	WGZ-3B	
Serial No.:	1203010	
Equipment No.:		
Date of Calibration:	25-Nov-14	

Remarks

This is the Final Report. Results apply to sample(s) as submitted. All pages of this report have been checked and approved for release.

Mr. Peter Lee Director

cavan

Phone +852 2527 6691 | Email info@pilot-testing.com



WORK ORDER: HK1410350 **DATE OF ISSUE:** 2014-12-02

CLIENT: LAM GEOTECHNICS LIMITED

Equipment Type:	Turbidimeter	
Brand Name:	Xin Rui	
Model No.:	WGZ-3B	
Serial No.:	1203010	
Equipment No.:		
Date of Calibration:	25-Nov-14	
Date of next Calibation:	25-Feb-15	

Parameters:

Turbidity

Method Ref: APHA 22nd ed. 2130B

Expected Reading (NTU)	Display Reading (NTU)	Tolerance (%)	
0	0.00		
4	3.86	-3.5	
10	10.2	2.0	
40	39.1	-2.3	
100	104	4.0	
400	412	3.0	
1000	994	-0.6	
	Tolerance Limit (±%)	10.0	

Remark: "Displayed Reading" presents the figures shown on item under calibration/checking regardless of equipment precision or significant figures.



Information supplied by customer:

CONTACT: DEREK LO WORK ORDER: HK1410310

CLIENT: LAM GEOTECHNICS LIMITED

DATE RECEIVED: 9/10/2014 DATE OF ISSUE: 16/10/2014

ADDRESS: 11/F, CENTRE POINT, 181-185, GLOUCESTER ROAD,

WANCHAI, HONG KONG

PROJECT: ---

METHOD OF PERFORMANCE CHECK/ CALIBRATION:

Ref: APHA22nd ed 2130B

COMMENTS

It is certified that the item under performance check/calibration has been calibrated/checked by corresponding calibrated equipment in the laboratory.

Maximum Tolerance and calibration frequency stated in the report, unless otherwise stated, the internal acceptance criteria of Pilot Testing Limited will be followed.

Scope of Test:	Turbidity	
Equipment Type:	Turbidimeter	
Brand Name:	Xin Rui	
Model No.:	WGZ-3B	
Serial No.:	1203008	
Equipment No.:		
Date of Calibration:	09-Oct-14	

Remarks:

This is the Final Report. Results apply to sample(s) as submitted. All pages of this report have been checked and approved for release.

Mr. Peter Lee Director



WORK ORDER: HK1410310 **DATE OF ISSUE:** 16/10/2014

CLIENT: LAM GEOTECHNICS LIMITED

Equipment Type:	Turbidimeter	
Brand Name:	Xin Rui	
Model No.:	WGZ-3B	
Serial No.:	1203008	
Equipment No.:		
Date of Calibration:	09-Oct-14	
Date of next Calibation:	09-Jan-15	

Parameters:

Turbidity

Method Ref: APHA 22nd ed. 2130B

Expected Reading (NTU)	Display Reading (NTU)	Tolerance (%)	
0	0.00	177	
4	4.13	3.3	
10	10.3	3.0	
40	39.8	-0.5	
100	101	1.0	
400	380	-5.0	
1000	980	-2.0	
	Tolerance Limit (±%)	10.0	

Remark: "Displayed Reading" presents the figures shown on item under calibration/checking regardless of equipment precision or significant figures.



Information supplied by customer:

CONTACT: SAM LAM WORK ORDER: HK1510001

CLIENT: LAM GEOTECHNICS LIMITED

DATE RECEIVED: 06/01/2015 DATE OF ISSUE: 13/01/2015

ADDRESS: 11/F, CENTRE POINT, 181-185, GLOUCESTER ROAD,

WANCHAI, HONG KONG

PROJECT: ---

METHOD OF PERFORMANCE CHECK/ CALIBRATION:

Ref: APHA22nd ed 2130B

COMMENTS

It is certified that the item under performance check/calibration has been calibrated/checked by corresponding calibrated equipment in the laboratory.

Maximum Tolerance and calibration frequency stated in the report, unless otherwise stated, the internal acceptance criteria of Pilot Testing Limited will be followed.

Scope of Test:	Turbidity	
Equipment Type:	Turbidimeter	
Brand Name:	Xin Rui	
Model No.:	WGZ-3B	
Serial No.:	1203008	
Equipment No.:		
Date of Calibration:	08/01/2015	

Remarks:

This is the Final Report. Results apply to sample(s) as submitted. All pages of this report have been checked and approved for release.

Mr. Peter Lee Director

Canan

This report may not be reproduced except with prior written approval from Pilot Testing Limited.



WORK ORDER: HK1510001 **DATE OF ISSUE:** 13/01/2015

CLIENT: LAM GEOTECHNICS LIMITED

Equipment Type:	Turbidimeter	
Brand Name:	Xin Rui	
Model No.:	WGZ-3B	
Serial No.:	1203008	
Equipment No.:		
Date of Calibration:	08/01/2015	
Date of next Calibation:	08/04/2015	

Parameters:

Turbidity

Method Ref: APHA 22nd ed. 2130B

Expected Reading (NTU)	Display Reading (NTU)	Tolerance (%)	
0	0.01		
4	3.97	-0.7	
10	10.2	2.0	
40	38.5	-3.8	
100	101	1.0	
400	380	-5.0	
1000	982	-1.8	
	Tolerance Limit (±%)	10.0	

Remark: "Displayed Reading" presents the figures shown on item under calibration/checking regardless of equipment precision or significant figures.

This report may not be reproduced except with prior written approval from Pilot Testing Limited.



Information supplied by customer:

CONTACT: DEREK LO WORK ORDER: HK1410311

CLIENT: LAM GEOTECHNICS LIMITED

DATE RECEIVED: 9/10/2014 DATE OF ISSUE: 16/10/2014

ADDRESS: 11/F, CENTRE POINT, 181-185, GLOUCESTER ROAD,

WANCHAI, HONG KONG

PROJECT: --

METHOD OF PERFORMANCE CHECK/ CALIBRATION:

Ref: APHA22nd ed 2130B

COMMENTS

It is certified that the item under performance check/calibration has been calibrated/checked by corresponding calibrated equipment in the laboratory.

Maximum Tolerance and calibration frequency stated in the report, unless otherwise stated, the internal acceptance criteria of Pilot Testing Limited will be followed.

Scope of Test:	Turbidity	
Equipment Type:	Turbidimeter	
Brand Name:	Xin Rui	
Model No.:	WGZ-3B	
Serial No.:	1203015	
Equipment No.:		
Date of Calibration:	09-Oct-14	

Remarks:

This is the Final Report. Results apply to sample(s) as submitted. All pages of this report have been checked and approved for release.

Mr. Peter Lee Director

Liman



WORK ORDER: HK1410311 **DATE OF ISSUE:** 16/10/2014

CLIENT: LAM GEOTECHNICS LIMITED

Equipment Type:	Turbidimeter	
Brand Name:	Xin Rui	
Model No.:	WGZ-3B	
Serial No.:	1203015	
Equipment No.:		
Date of Calibration:	09-Oct-14	
Date of next Calibation:	09-Jan-15	

Parameters:

Turbidity

Method Ref: APHA 22nd ed. 2130B

Expected Reading (NTU)	Display Reading (NTU)	Tolerance (%)
0	0.00	
4	3.90	-2.5
10	10.2	2.0
40	39.3	-1.8
100	103	3.0
400	388	-3.0
1000	986	-1.4
	Tolerance Limit (±%)	10.0

Remark: "Displayed Reading" presents the figures shown on item under calibration/checking regardless of equipment precision or significant figures.



Information supplied by customer:

CONTACT: SAM LAM WORK ORDER: HK1510002

CLIENT: LAM GEOTECHNICS LIMITED

DATE RECEIVED: 06/01/2015 DATE OF ISSUE: 13/01/2015

ADDRESS: 11/F, CENTRE POINT, 181-185, GLOUCESTER ROAD,

WANCHAI, HONG KONG

PROJECT: ---

METHOD OF PERFORMANCE CHECK/ CALIBRATION:

Ref: APHA22nd ed 2130B

COMMENTS

It is certified that the item under performance check/calibration has been calibrated/checked by corresponding calibrated equipment in the laboratory.

Maximum Tolerance and calibration frequency stated in the report, unless otherwise stated, the internal acceptance criteria of Pilot Testing Limited will be followed.

Scope of Test:	Turbidity	
Equipment Type:	Turbidimeter	
Brand Name:	Xin Rui	
Model No.:	WGZ-3B	
Serial No.:	1203015	
Equipment No.:		
Date of Calibration:	08/01/2015	

Remarks:

This is the Final Report. Results apply to sample(s) as submitted. All pages of this report have been checked and approved for release.

Mr. Peter Lee Director

This report may not be reproduced except with prior written approval from Pilot Testing Limited.



WORK ORDER: HK1510002 **DATE OF ISSUE:** 13/01/2015

CLIENT: LAM GEOTECHNICS LIMITED

Equipment Type:	Turbidimeter	
Brand Name:	Xin Rui	
Model No.:	WGZ-3B	
Serial No.:	1203015	
Equipment No.:		
Date of Calibration:	08/01/2015	
Date of next Calibation:	08/04/2015	

Parameters:

Turbidity

Method Ref: APHA 22nd ed. 2130B

Expected Reading (NTU)	Display Reading (NTU)	Tolerance (%)	
0	0.00		
4	4.20	5.0	
10	9.80	-2.0	
40	41.0	2.5	
100	100	0.0	
400	420	5.0	
1000	990	-1.0	
	Tolerance Limit (±%)	10.0	

Remark: "Displayed Reading" presents the figures shown on item under calibration/checking regardless of equipment precision or significant figures.

This report may not be reproduced except with prior written approval from Pilot Testing Limited.



ALS Technichem (HK) Pty Ltd 11/F, Chung Shun Knitting Centre 1-3 Wing Yip Street Kwai Chung, N.T., Hong Kong

T: +852 2610 1044 F: +852 2610 2021 www.alsglobal.com

REPORT OF EQUIPMENT PERFORMANCE CHECK/CALIBRATION

CONTACT: MR ALAN LI

CLIENT: LAM GEOTECHNICS LIMITED ADDRESS: 11/F., CENTRE POINT,

181-185 GLOUCESTER ROAD, WAN CHAI, HONG KONG WORK ORDER: HK1436509

LABORATORY: HONG KONG DATE RECEIVED: 10/11/2014 DATE OF ISSUE: 17/11/2014

COMMENTS

The performance of the equipment stated in this report is checked with independent reference material and results compared against a calibrated secondary source.

The "Tolerance Limit" quoted is the acceptance criteria applicable for similar equipment used by the ALS Hong Kong laboratory or quoted from relevant international standards.

The "Next Calibration Date" is recommended according to best practice principals as practised by the ALS Hong Kong laboratory or quoted from relevant international standards.

Scope of Test: Dissolved Oxygen, pH, Salinity and Temperature

Equipment Type: Multifunctional Meter

Brand Name: YSI

Model No.: Professional Plus Serial No.: 11F100597

Equipment No.: -

Date of Calibration: 17 November, 2014

NOTES

This is the Final Report and supersedes any preliminary report with this batch number. Results apply to sample(s) as submitted. All pages of this report have been checked and approved for release.

Mr. Fung Lim Chee, Richard

General Manager

Work Order: HK1436509

Date of Issue: 17/11/2014

Client: LAM GEOTECHNICS LIMITED

Equipment Type: Multifunctional Meter

Brand Name: YS

Model No.: Professional Plus Serial No.: 11F100597

Equipment No.:

Date of Calibration: 17 November, 2014 Date of next Calibration: 17 February, 2015

Parameters:

Dissolved Oxygen Method Ref: APHA (21st edition), 45000: G

Expected Reading (mg/L)	Displayed Reading (mg/L)	Tolerance (mg/L)
3.60	3.57	-0.03
6.24	6.20	-0.04
8.06	8.03	-0.03
	Tolerance Limit (mg/L)	±0.20

pH Value Method Ref: APHA (21st edition), 4500H:B

Expected Reading (pH Unit)	Displayed Reading (pH Unit)	Tolerance (pH unit)
4.0	4.09	+0.09
7.0	7.19	+0.19
10.0	10.02	+0.02
	Tolerance Limit (pH unit)	±0.20

Salinity Method Ref: APHA (21st edition), 2520B

Expected Reading (ppt)	Displayed Reading (ppt)	Tolerance (%)
0	0.00	-
10	9.57	-4.3
20	19.70	-1.5
30	29.86	-0.5
	Tolerance Limit (%)	±10.0

Temperature

Method Ref: Section 6 of International Accreditation New Zealand Technical Guide No. 3 Second edition March 2008: Working Thermometer Calibration Procedure.

Expected Reading (°C)	Displayed Reading (°C)	Tolerance (°C)
11.0	11.4	+0.4
21.5	21.9	+0.4
38.0	38.3	+0.3
	Tolerance Limit (°C)	±2.0

Remark: "Displayed Reading" presents the figures shown on item under calibration / checking regardless of equipment precision or significant figures.

Mr. Fung Lim Chee, Richard

General Manager



ALS Technichem (HK) Ptv Ltd 11/F, Chung Shun Knitting Centre

1-3 Wing Yip Street

Kwai Chung, N.T., Hong Kong

T: +852 2610 1044 F: +852 2610 2021 www.alsglobal.com

REPORT OF EQUIPMENT PERFORMANCE CHECK/CALIBRATION

CONTACT:

MR ALAN LI

CLIENT:

LAM ENVIRONMENTAL SERVICES LTD

ADDRESS: 11/F., CENTRE POINT.

181-185 GLOUCESTER ROAD, WAN CHAI, HONG KONG

WORK ORDER:

HK1435131

LABORATORY: DATE RECEIVED: HONG KONG 29/10/2014

DATE OF ISSUE:

05/11/2014

COMMENTS

The performance of the equipment stated in this report is checked with independent reference material and results compared against a calibrated secondary source.

The "Tolerance Limit" quoted is the acceptance criteria applicable for similar equipment used by the ALS Hong Kong laboratory or quoted from relevant international standards.

The "Next Calibration Date" is recommended according to best practice principals as practised by the ALS Hong Kong laboratory or quoted from relevant international standards.

Scope of Test:

Dissolved Oxygen, pH, Salinity and Temperature

Equipment Type:

Multifunctional Meter

Brand Name:

YSI

Model No .:

Professional Plus

Serial No .:

14E100105

Equipment No.:

Date of Calibration: 31 October, 2014

NOTES

This is the Final Report and supersedes any preliminary report with this batch number. Results apply to sample(s) as submitted. All pages of this report have been checked and approved for release.

> Mr. Fung Lim Chee, Richard General Manager -

Work Order: HK1435131

Date of Issue: 05/11/2014

Client: LAM ENVIRONMENTAL SERVICES LTD



Equipment Type: Multifunctional Meter

Brand Name: YS

Model No.: Professional Plus Serial No.: 14E100105

Equipment No.: -

Date of Calibration: 31 October, 2014 Date of next Calibration: 31 January, 2015

Parameters:

Dissolved Oxygen Method Ref: APHA (21st edition), 45000: G

Expected Reading (mg/L)	Displayed Reading (mg/L)	Tolerance (mg/L)
2.46	2.58	+0.12
5.04	4.91	-0.13
8.02	7.92	-0.10
	Tolerance Limit (mg/L)	±0.20

pH Value Method Ref: APHA (21st edition), 4500H:B

Expected Reading (pH Unit)	Displayed Reading (pH Unit)	Tolerance (pH unit)
4.0	3.98	-0.02
7.0	6.98	-0.02
10.0	10.05	+0.05
	Tolerance Limit (pH unit)	±0.20

Salinity Method Ref: APHA (21st edition), 2520B

Expected Reading (ppt)	Displayed Reading (ppt)	Tolerance (%)
0	0.00	14.
10	9.58	-4.2
20	19.48	-2.6
30	30.32	+1.1
	Tolerance Limit (%)	±10.0

Temperature

Method Ref: Section 6 of International Accreditation New Zealand Technical Guide No. 3 Second edition March 2008: Working Thermometer Calibration Procedure.

Expected Reading (°C)	Displayed Reading (°C)	Tolerance (°C)
13.4	13.7	+0.3
23.8	24.0	+0.2
33.8	33.6	-0.2
100	Tolerance Limit (°C)	±2.0

Remark: "Displayed Reading" presents the figures shown on item under calibration / checking regardless of equipment precision or significant figures.

Mr. Fung Lim Chee, Richard

General Manager



EQUIPMENT PERFORMANCE CHECK / CALIBRATION REPORT

Report No. : HK1410306

Project Name : EQUIPMENT PERFORMANCE CHECK/CALIBRATION REPORT

Date of Issue : 16/10/2014

Customer : LAM GEOTECHNICS LIMITED

Address : 11/F., CENTRE POINT, 181-185 GLOUCESTER ROAD, WAN CHAI, HONG KONG

Calibration Job No. : HK1410306 Test Item No. : HK1410306-01

Test Item Details

Test Item Description : Multifunctional Meter

 Manufacturer
 : YSI

 Model No.
 : YSI 600XL

 Serial No.
 : 05C1607

 Test Item Receipt Date
 : 13-Oct-14

Test Period : 14/10/2014 - 15/10/2014

Notes: 1. This report shall not be reproduced, except in full, without prior approval from Pilot Testing Limited.

2. Results relate to item(s) as received.

Canana

Peter Lee (Director)

3. ± indicates the tolerance limit

4. N/A = Not applicable

 APHA - American Public Health Association, American Water Works Association and Water Environment Federation, Standard Methods for the Examination of Water and Wastewater, APHA-AWWA-WEF. USA

6. DO, salinity, pH and temperature performance check was subcontracted to FT Laboratories Ltd.

Approved Signatory

Issue Date:

16/10/2014



REPORT OF EQUIPMENT PERFORMANCE CHECK

WORK ORDER: HK1410306 DATE OF ISSUE: 16/10/2014

CLIENT: LAM GEOTECHNICS LIMITED

Equipment Type	Multifunctional Meter
Manufacturer	YSI
Model No.	YSI 600XL
Serial No.	05C1607
Date of Calibration	14-Oct-14
Date of next Calibation	14-Jan-15

Parameters:

Temperature (Method Ref: APHA 19e 2550B)

Reference Reading (°C)	Tempeature corretted of Thermometer (°C)	Display Reading (°C)	Deviation (°C)
10.21	10.37	10.33	-0.04
19.97	20.13	20.12	-0.01
30.02	30.18	30.16	-0.02
		Tolerance Limit	±0.50

pH Value (Method Ref: APHA 19e 4500-H. B)

Expected Reading (pH unit)	pH unit of buffer at 20 °C (pH unit)	Display Reading at 20 °C (pH unit)	Deviation (pH unit)
6.0	6.01	5.89	-0.12
9.0	9.02	8.85	-0.17
		Tolerance Limit	±0.20

Conductivity (Method Ref: APHA 19e 2520B)

KCl concentreation (mol/L)	Standard conductivity (ms/cm) at 25°C)	Reading of SpCond (ms/cm)	Deviation (%)
0.0000	0.00	0.00	Jee.
0.1000	12.89	12.82	-0.54
0.2000	24.8	24.78	-0.08
0.5000	58.67	58.43	-0.41
		Tolerance Limit	±2.0

Dissolved Oxygen (DO) (Method Ref: (APHA 19e 4500-O, C)

DO of water sample (mg/L)	of water sample (mg/L) DO reading od DO probe (mg/L)	
4.15	3.98	-0.17
6.24	6.14	-0.10
8.16	8.15	-0.01
	Tolerance Limit	±0.20

Remarks:

- (1) Maxium tolerance ans calibration frequency stated in the reprot, unless otherewisestated, the internal acceptance criteria of Pilot Testing Limited will be followed.
- (2) Displayed reading presents the figures shown on item under calibration/checking regardless of equipment precision or significant figures.
- (3) Because of high sensitivity and ease of measurement, the conductivity method (according to APHA 19e 2510) is used to determine salinity.

- End of Report -



EQUIPMENT PERFORMANCE CHECK / CALIBRATION REPORT

Report No. : HK1510022

Project Name : EQUIPMENT PERFORMANCE CHECK/CALIBRATION REPORT

Date of Issue : 26/01/2015

Customer : LAM GEOTECHNICS LIMITED

Address : 11/F., CENTRE POINT, 181-185 GLOUCESTER ROAD, WAN CHAI, HONG KONG

 Calibration Job No.
 : HK1510022

 Test Item No.
 : HK1510022-01

Test Item Details

Test Item Description : Multifunctional Meter

Manufacturer : YSI

Model No. : Professional Plus
Serial No. : 14M100277

Performance Method : Checked according to in-house method CAL005

(References: Temperature (Section 6 of Intermational Accreditation New Zealand Technical Guide

No. 3 Second edition March 2008: Working Thermometer Calibration Procedure), pH value

(APHA 21e 4500H:B), Salinity (Refer to Conductivity APHA 19e 2510B), Dissolved oxygen (APHA 19e 4500-O,C))

Test Item Receipt Date : 19-Jan-15
Test Item Calibration Date : 19-Jan-15

Test Period : 19/01/2015 - 26/01/2015

Notes: 1. This report shall not be reproduced, except in full, without prior approval from Pilot Testing Limited.

- 2. Results relate to item(s) as received.
- 3. ± indicates the tolerance limit
- 4. N/A = Not applicable
- APHA American Public Health Association, American Water Works Association and Water Environment Federation, Standard Methods for the Examination of Water and Wastewater, APHA-AWWA-WEF. USA
- 6. DO, pH, salinity and temperature performance check was conducted by Pilot Testing Limited.
- Because of high sensitivity and ease of measurement, the conductivity method (according to APHA 19e 2510) is used to determine salinity.

Approved Signatory

Mr. Péter Lee

Issue Date:

26/01/2015



WORK ORDER: HK1510022
DATE OF ISSUE: 26/01/2015

CLIENT: LAM GEOTECHNICS LIMITED

Equipment Type	Multifunctional Meter	
Manufacturer	YSI	
Model No.	Professional Plus	
Serial No.	14M100277	
Date of Calibration	19-Jan-15	
Date of next Calibation	19-Apr-15	

Parameters:

Temperature (Method Ref: Section 6 of International Accreditation New Zealand Technical Guide No.3 Second edition March 2008: Working Thermometer Calibration Procedure)

Reference Reading (°C)	Display Reading (°C)	Deviation (°C)
10.4	10.8	+0.4
19.9	20.1	+0.2
30.2	30.0	-0.2
T	olerance Limit	±2.0

pH Value (Method Ref: APHA21e, 4500H:B)

Expected Reading (pH unit)	Reference Reading (pH unit)	Display Reading (pH unit)	Deviation (pH unit)
4.0	4.05	4.07	+0.02
7.0	7.02	7.04	+0.02
10.0	9.99	10.18	+0.19
	Tolerance Limit		±0.20

Conductivity (Method Ref: APHA 19e, 2510)

KCl concentration (mol/L)	Reference Reading (ms/cm)	Display Reading (ms/cm)	Deviation (%)
0.0000	0.00	0.00	
0.1000	12.89	12.99	+0.74
0.2000	24.80	24.91	+0.43
0.5000	58.67	59.21	+0.93
	Tolerance Limit		±2.0

Dissolved Oxygen (DO) (Method Ref: APHA 19e, 4500-O, C)

Reference DO reading (mg/L)	DO reading od DO probe (mg/L)	Deviation (mg/L)
8.28	8.22	-0.06
4.67	4.59	-0.08
1.42	1.48	+0.06
	Tolerance Limit	±0.20

Remarks:

- (1) Maxium tolerance and calibration frequency stated in the report, unless otherewise stated, the internal acceptance criteria of Pilot Testing Limited will be followed.
- (2) Displayed reading presents the figures shown on item under calibration/checking regardless of equipment precision or significant figures.
- (3) Because of high sensitivity and ease of measurement, the conductivity method (according to APHA 19e 2510) is used to determine salinity.



TISCH ENVIRONMENTAL, INC. 145 SOUTH MIAMI AVE VILLAGE OF CLEVES, OH 45002 513.467.9000 877.263.7610 TOLL FREE 513.467.9009 FAX

ORIFICE TRANSFER STANDARD CERTIFICATION WORKSHEET TE-5025A

					METER	ORFICE
PLATE OR Run #	VOLUME START (m3)	VOLUME STOP (m3)	DIFF VOLUME (m3)	DIFF TIME (min)	DIFF Hg (mm)	DIFF H2O (in.)
1	NA	NA	1.00	1.3870	3.2	2.00
2	NA	NA	1.00	0.9830	6.4	4.0
3	NA	NA	1.00	0.8760	7.9	5.0
4	NA	NA	1.00	0.8340	8.8	5.5
5	NA	NA	1.00	0.6860	12.7	8.0

DATA TABULATION

Vstd	(x axis) Qstd	(y axis)		Va	(x axis) Qa	(y axis)
0.9817 0.9775 0.9754 0.9743 0.9692	0.7078 0.9944 1.1135 1.1683 1.4128	1.4042 1.9859 2.2203 2.3286 2.8084		0.9957 0.9915 0.9894 0.9882 0.9830	0.7179 1.0086 1.1294 1.1849 1.4330	0.8919 1.2613 1.4101 1.4790 1.7837
Qstd slo	t (b) =	1.99175 -0.00041 0.99991		Qa slop intercep coeffici	t (b) =	1.24720 -0.00026 0.99991
y axis =	SQRT [H2O (F	a/760) (298/7	[a)]	y axis =	SQRT[H2O(T	Ca/Pa)]

CALCULATIONS

Vstd = Diff. Vol[(Pa-Diff. Hg)/760](298/Ta)
Qstd = Vstd/Time

Va = Diff Vol [(Pa-Diff Hg)/Pa]
Qa = Va/Time

For subsequent flow rate calculations:

Qstd = $1/m\{ [SQRT(H2O(Pa/760)(298/Ta))] - b\}$ Qa = $1/m\{ [SQRT H2O(Ta/Pa)] - b\}$



Calibration Data for High Volume Sampler (TSP Sampler)

				_		-	-
Location : CMA1b					Calbratio	on Date	: 18-Dec-14
Equipment no.		EL452			Calbratio	on Due Date	: 18-Feb-15
CALIBRATION OF CON	ITINUOUS	FLOW R	CORDER				
				Ambient Condition			
Temperature, T _a		287		Kelvin Pressure , I	P _a	1	026 mmHg
			Orifice Tr	ansfer Standard Info	rmation	1	
Equipment No.		EL086		Slope, m _c 1.99		Intercept, bc	-0.00041
Last Calibration Date		14-Jul-1				3.3 x 298 /	
Next Calibration Date		14-Jul-1		=		$Q_{std} + b_c$	'a/
						- stu · · · · · ·	
0.11111				Calibration of TSP			
Calibration		nometer R	-	Q _{std}		ious Flow	IC
Point		inches of	-	(m ³ / min.)			(W(P _a /1013.3x298/T _a) ^{1/2} /35.31)
_	(up)	(down)	(difference)	X-axis	(CFM)		Y-axis
1	6.2	6.2	12.4	1.8130	65		66.6477
2	4.5	4.5	9.0	1.5446			56.3942
3	3.9	3.9	7.8	1.4380			51.2675
4	2.5	2.5	5.0	1.1513		42	43.0647
5	1.4	1.4	2.8	0.8616		31	31.7858
By Linear Regression of							
	Slope, m	=	36.00		itercept, b =	0.	7978 —————
	Correlation Coefficient*		0.99				
Calibration	Accepted	=	Yes/	\0 ^^			
* if Correlation Coefficier	nt < 0.990,	check and	d recalibration	n again.			
** Delete as appropriate.							
Бејете аз арргорнате.							
Remarks :							
Calibrated by		lenry Lau			Checked	l by	: Derek Lo
Date : 18-Dec-1		8-Dec-14			Date		: 18-Dec-14



Calibration Data for High Volume Sampler (TSP Sampler)

				_			-	-	
Location :				Calbratio	on Date	:	18-Dec-14		
Equipment no.	EL449					Calbratio	on Due Date	:	18-Feb-15
CALIBRATION OF CON	TINUOUS	S FLOW RI	CORDER						
				Ambient Co	ndition				
Temperature, T _a		287		Kelvin Pressure , P _a			1	026	mmHg
			Orifice Tr	ansfer Stan	dard Inforr	mation			
Equipment No.		EL086		Slope, mc	1.991		Intercept, bc	Т	-0.00041
Last Calibration Date		14-Jul-1					3.3 x 298 /	T -) 1/	
Next Calibration Date		14-Jul-1	5		=		$Q_{std} + b_c$	· a/	
				0 111 - 11	(TOD	C	- Stu - C		
0.171 - 17		. 5		Calibration		.	FI		10
Calibration		nometer R		Q _{std}		Continuous Flow		IC 4/2	
Point		inches of	-		/ min.) Recorder,			(W(P _a /10	13.3x298/T _a) ^{1/2} /35.31)
	(up)	(down)	(difference)	X-a		(CFM)			Y-axis
1	6.1	6.1	12.2	1.79		62			63.5717
2	4.9	4.9	9.8	1.6			55	56.3942	
3	3.7	3.7	7.4	1.40		49			50.2421
	2.3	2.3	4.6	1.10		40 32			41.0140
5 Du Linear Degraceion of	1.2	1.2	2.4	0.79	177	,	32		32.8112
By Linear Regression of		_	20.4	000	lmé		7	0704	
Correlation Co	Slope, m		0.99		III	ercept, b =	7.0	8731	
Correlation Coefficient* Calibration Accepted		=	Yes/						
Calibration	Accepted	_	1 65/1	10					
* if Correlation Coefficier	nt < 0.990,	, check and	l recalibration	n again.					
** Delete as appropriate.									
Remarks :									
						<u> </u>			
Calibrated by		lenry Lau				Checked	і ру	:	Derek Lo
Date :		8-Dec-14				Date		:	18-Dec-14



Calibration Data for High Volume Sampler (TSP Sampler)

				_			-	-	
Location :				Calbrati	on Date	:	18-Dec-14		
Equipment no. : EL333						Calbrati	on Due Date	:	18-Feb-15
CALIBRATION OF CON	TINUOUS	FLOW RI	CORDER						
				Ambient C	ondition				
Temperature, T _a		287		Kelvin	Pressure, P	a	1	1026	mmHg
			Orifice Tra	ansfer Sta	ndard Inforn	nation			
Equipment No.		EL086		Slope, m _c			Intercept, bc	Т	-0.00041
Last Calibration Date		14-Jul-1					3.3 x 298 /		
Next Calibration Date		14-Jul-1	5		=		$Q_{std} + b_c$	· a/	
				Calibratia	n of TCD		0.00		
Calibration	Mor	ometer D		Calibratio		Continu	ueus Eleve		IC
		nometer R		Q _{std} (m ³ / min.)		Continuous Flow		0N/D /4	013.3x298/T _a) ^{1/2} /35.31)
Point		inches of			axis			(VV(P _a /II	Y-axis
1	(up) 5.5	(down) 5.5	(difference)			(CFM) 56			57.4196
2		4.3							
3	4.3 3.2	3.2	8.6 6.4		5099 3026	47			48.1914
4		2.5	5.0			44			45.1154
5	2.5 1.2	1.2	2.4		1513 38 7977 25		25		38.9633 25.6337
By Linear Regression of		1.2	2.4	0.	1911		25		23.0337
By Emedi Negression of	Slope, m	=	33.6	450	Inte	ercept, b =	-0	.4658	
Correlation Co		=	0.99			o. oop (, o			
Calibration Accepted		=	Yes/						
* if Correlation Coefficier	nt < 0.990,	check and	l recalibration	n again.					
** Delete as appropriate.									
Remarks :									
	Н	lenry Lau				Checked	d bv	:	Derek Lo
Calibrated by		8-Dec-14				Date	•	:	18-Dec-14
Date									



Calibration Data for High Volume Sampler (TSP Sampler)

Location :		CMA4a				Calbrati	on Date	:	18-Dec-14
Equipment no.		EL390				Calbrati	on Due Date	:	18-Feb-15
CALIBRATION OF CON	TINUOUS	FLOW RE	CORDER						
				Ambient C	ondition				
Temperature, T _a		287		Kelvin	Pressure, P	a		1026	mmHg
			Orifice Tr	ansfer Sta	ndard Inforr	mation			
Equipment No.		EL086	Orifice Trans L086 Slo Jul-14 Jul-15	Slope, m _c	1.991	75	Intercept, bc		-0.00041
Last Calibration Date					(Hx	P _a / 10	13.3 x 298 /	′ T _a) 1/2
Next Calibration Date		14-Jul-15	5		=	m _c x	$Q_{std} + b_c$		
				Calibratio	n of TSP				
Calibration	Mar	nometer Re	ading	C	l _{std}	Continuous Flow			IC
Point	e 14-Jul-15 Manometer Readin H (inches of water	vater)	(m ³	/ min.)	Reco	order, W	(W(F	P _a /1013.3x298/T _a) ^{1/2} /35.31)	
	(up)	(down)	(difference)	X-	axis	(0	CFM)		Y-axis
1	6.0	6.0	12.0	1.7	7835		65		66.6477
2	4.7	4.7	9.4	1.5	5785		52		53.3182
3	3.5	3.5	7.0	1.3	3622		45		46.1407
4	2.2	2.2	4.4	1.0	0801		32		32.8112
5	1.4	1.4	2.8	0.8	3616		27		27.6844

if Correlation Coefficient < 0.990	, check and recalibration again.
------------------------------------	----------------------------------

Slope, m

Correlation Coefficient*

Calibration Accepted

^^	Delete	as	appro	priate	•

By Linear Regression of Y on X

Remarks :					
Calibrated by	:	Henry Lau	Checked by	:	Derek Lo
Date	:	18-Dec-14	Date	:	18-Dec-14

41.9297

0.9901

Yes/No**

-10.5801

Intercept, b =



Calibration Data for High Volume Sampler (TSP Sampler)

Location	:	CMA5b	Calbration Date	:	4-Dec-14
Equipment no.	:	EL222	Calbration Due Date	:	4-Mar-15
		_			

CALIBRATION OF CONTINUOUS FLOW RECORDER

		Ambient (Condition		
Temperature, T _a	288	Kelvin	Pressure, P _a	1021	mmHg

	Orifice Transfer Standard Information									
Equipment No.	EL086	Slope, m _c								
Last Calibration Date	14-Jul-14		(HxP _a /	1013.3 x 298 / T _e	a) ^{1/2}					
Next Calibration Date	14-Jul-15		$= m_c \times Q_{std} + b_c$							

				Calibration of TSP		
Calibration	Mar	nometer Re	eading	Q _{std}	Continuous Flow	IC
Point	H (inches of water)		(m ³ / min.)	Recorder, W	(W(P _a /1013.3x298/T _a) ^{1/2} /35.31)	
	(up)	(down)	(difference)	X-axis	(CFM)	Y-axis
1	5.8	5.8	11.6	1.7462	60	61.2642
2	4.6	4.6	9.2	1.5552	54	55.1378
3	3.5	3.5	7.0	1.3566	48	49.0114
4	2.3	2.3	4.6	1.0997	41	41.8639
5	1.4	1.4	2.8	0.8580	34	34.7164

By Linear	Regression	of	Υ	on	Χ
-----------	------------	----	---	----	---

Slope, m = 29.6907 Intercept, b = 9.1139

Correlation Coefficient* = 0.9997

Calibration Accepted = Yes/Ne**

**	Delete	as	appr	opr	iate.
----	--------	----	------	-----	-------

Remarks :

Calibrated by : Henry Lau Checked by : Derek Lo

^{*} if Correlation Coefficient < 0.990, check and recalibration again.



Calibration Data for High Volume Sampler (TSP Sampler)

Location :		CMA6a		•		Calbratio	on Date	:	18-Dec-14		
Equipment no.		EL448				Calbratio	on Due Date	:	18-Feb-15		
CALIBRATION OF CON	TINUOUS	FLOW RE	CORDER								
				Ambient Co	ondition						
Temperature, T _a		287		Kelvin P	Pressure, P	a	1	026	mmHg		
			Orifice Tr	ansfer Stan	ndard Inforr	mation					
Equipment No.		EL086		Slope, m _c	1.991	75	Intercept, bc		-0.00041		
Last Calibration Date		14-Jul-14	1		(Нх	P _a / 101	3.3 x 298 /	T _a)	1/2		
Next Calibration Date		14-Jul-1	5	$= m_c \times Q_{std} + b_c$							
				Calibration	of TSP						
Calibration	Manometer Reading		Q _{std}		Continuous Flow		IC				
Point		H (inches of water)		(m ³ /	min.)	Reco	rder, W	(W(Pa	/1013.3x298/T _a) ^{1/2} /35.31)		
	(up)	(down)	(difference)	X-a	xis	(C	CFM)		Y-axis		
1	6.1	6.1	12.2	1.79	983		55		56.3942		
2	5.3	5.3	10.6	1.67	763		49		50.2421		
3	3.5	3.5	7.0	1.36	622		41		42.0393		
4	2.2	2.2	4.4	1.08	801		36		36.9126		
5	1.2	1.2	2.4	0.79	977		25		25.6337		
By Linear Regression of	Y on X										
	Slope, m	=	28.5	508	Inte	ercept, b =	3.9	9029			
Correlation Co	pefficient*	=	0.99)12							
Calibration	Accepted	=	Yes/	√ 0**							
* if Correlation Coefficier	nt < 0.990,	check and	recalibration	n again.							
** Delete as appropriate.											
Remarks :											
Calibrated by	Н	lenry Lau				Checked	l by	:	Derek Lo		
Date	18	8-Dec-14				Date		:	18-Dec-14		

Appendix 5.1

Monitoring Schedules for Reporting Month and Coming Reporting Month

Contract No. HK/2011/07

Wan Chai Development Phase II and Central-Wan Chai Bypass Sampling, Field Measurement and Testing Works (Stage 2) Environmental Monitoring Schedule

nmental Monitoring S January 2015

	Monday		Tuesday		Wednesday		Thursday		Friday		Saturday	
28-Dec	l	29-Dec		30-Dec		31-Dec		1-Jan		2-Jan		3-J
	l											
	ł											
	l											
	ĺ											
	l											
	l											
	24hr TSP		1hr TSP								24hr TSP	
	Noise (Daytime)		Noise (Daytime)									
	(M1a, M2b, M3a, M4b, N	45b)	(M6)									
	Impact WQM	,	()		Impact WQM						Impact WQM	
	Mid-ebb	5:41			Mid-flood	14:24					Mid-flood	16:
	Mid-flood	12:40			Mid-ebb	21:29					Mid-ribbd Mid-ebb	23:
4-Jan	IVIIU-IIOOU		 	6-Jan	Wild-EDD	7-Jan		8-Jan		9-Jan	Wild-COD	10-Ja
4-Jan	l	5-Jan		0-Jan		7-Jan		o-Jan		9-Jan		10-3
	l											
	ĺ											
	l											
	ĺ											
	l											
	l											
	1hr TSP								24hr TSP		1hr TSP	
	Noise (Daytime)		Noise (Daytime)									
	(M1a, M2b, M3a, M4b)		(M5b, M6)									
	1		Impact WQM				Impact WQM				Impact WQM	
	l		Mid-ebb	0:55			Mid-ebb	1:59			Mid-ebb	2:
	ĺ		Mid-flood	7:53			Mid-flood	8:53			Mid-flood	9:
11-Jan	 	12-Jan	Wild-IIOOU	13-Jan		14-Jan	Wild-100d	15-Jan		16-Jan	IVIId-1100d	17-Ja
i i-Jali	ĺ	12-Jaii		13-3411		14-Jaii		10-Jaii		10-3411		17-06
	l											
	ĺ											
	l											
	l											
	l											
	ĺ											
	l						24hr TSP		1hr TSP			
	Noise (Daytime)		Noise (Daytime)									
	(M1a, M2b, M3a, M4b)		(M5b, M6)									
	Impact WQM		(MOD, MO)		Impact WQM				Impact WQM			
	Mid-ebb	2.26			Mid-flood	12.20			Mid-flood	14.10		
		3:36				12:39				14:16		
	Mid-flood	11:15	.		Mid-ebb	19:32			Mid-ebb	21:46		
18-Jan		19-Jan	1	20-Jan		21-Jan		22-Jan		23-Jan		24-J
	1											
	ļ											
					24br. TSD		the TSD					
			Noise (On time)		24hr TSP		1hr TSP					
			Noise (Daytime)	M51- M65			1hr TSP					
			Noise (Daytime) (M1a, M2b, M3a, M4b,	M5b, M6)	 		1hr TSP					
	Impact WQM		(M1a, M2b, M3a, M4b,	M5b, M6)) Impact WQM		1hr TSP		Impact WQM			
	Mid-flood		(M1a, M2b, M3a, M4b,	M5b, M6)	Impact WQM Mid-ebb	13:07	1hr TSP		Mid-flood	8:52		
			(M1a, M2b, M3a, M4b,	M5b, M6j) Impact WQM	13:07 18:33	1hr TSP					
25-Jan	Mid-flood	16:49	(M1a, M2b, M3a, M4b,	M5b, M6)	Impact WQM Mid-ebb		1hr TSP		Mid-flood	8:52		
	Mid-flood	16:49 23:47	(M1a, M2b, M3a, M4b,		Impact WQM Mid-ebb	18:33	1hr TSP		Mid-flood	8:52		
	Mid-flood	16:49 23:47	(M1a, M2b, M3a, M4b,		Impact WQM Mid-ebb	18:33	1hr TSP		Mid-flood	8:52		
	Mid-flood	16:49 23:47	(M1a, M2b, M3a, M4b,		Impact WQM Mid-ebb	18:33	1hr TSP		Mid-flood	8:52		
	Mid-flood	16:49 23:47	(M1a, M2b, M3a, M4b,		Impact WQM Mid-ebb	18:33	1hr TSP		Mid-flood	8:52		
	Mid-flood	16:49 23:47	(M1a, M2b, M3a, M4b,		Impact WQM Mid-ebb Mid-flood	18:33	1hr TSP		Mid-flood	8:52		
	Mid-flood	16:49 23:47	(M1a, M2b, M3a, M4b,		Impact WQM Mid-ebb Mid-flood	18:33	1hr TSP		Mid-flood	8:52		
	Mid-flood	16:49 23:47	(M1a, M2b, M3a, M4b,		Impact WQM Mid-ebb Mid-flood 24hr TSP (CMA3a)	18:33	1hr TSP		Mid-flood	8:52		
25-Jan	Mid-flood Mid-ebb	16:49 23:47	(M1a, M2b, M3a, M4b,		Impact WQM Mid-ebb Mid-flood	18:33	1hr TSP		Mid-flood	8:52		
25-Jan	Mid-flood	16:49 23:47	(M1a, M2b, M3a, M4b,		Impact WQM Mid-ebb Mid-flood 24hr TSP (CMA3a)	18:33	1hr TSP		Mid-flood	8:52		
25-Jan	Mid-flood Mid-ebb	16:49 23:47	(M1a, M2b, M3a, M4b, M3a, M3a, M4b, M3a, M3a, M3a, M3a, M3a, M3a, M3a, M3a		Impact WQM Mid-ebb Mid-flood 24hr TSP (CMA3a)	18:33	1hr TSP		Mid-flood	8:52		
25-Jan	Mid-flood Mid-ebb Noise (Daytime) (M1a, M2b)	16:49 23:47	(M1a, M2b, M3a, M4b,		Impact WQM Mid-ebb Mid-flood 24hr TSP (CMA3a)	18:33	1hr TSP		Mid-flood	8:52		
25-Jan	Mid-flood Mid-ebb	16:49 23:47	(M1a, M2b, M3a, M4b, 24hr TSP Noise (Daytime) (M3a, M4b, M5b, M6)		Impact WQM Mid-ebb Mid-flood 24hr TSP (CMA3a)	18:33	1hr TSP		Mid-flood	8:52		

Remarks: Due to maifunctioning of the intake transfer pump and resulting unavailability of seawater support to Windsor House cooling intake pump house, the WQM at monitoring station C7 was cancelled on 8 Jan 2015 during flood tide and ebb tide

Contract No. HK/2011/07

Wan Chai Development Phase II and Central-Wan Chai Bypass Sampling, Field Measurement and Testing Works (Stage 2)

Tentative Environmental Monitoring Schedule February 2015

							ruary 2						
Sunday		Monday		Tuesday		Wednesday		Thursday		Friday		Saturday	
							28-Jan		29-Jan		30-Jan		31-Jan
						Impact WQM				Impact WQM			
						Mid-flood	12:43			Mid-flood	14:33		
						Mid-ebb	20:01			Mid-ebb	22:11		
1-	Feb		2-Feb		3-Feb		4-Feb		5-Feb		6-Feb		7-Feb
	2	4hr TSP		1hr TSP								24hr TSP	
		oise (daytime)		Noise (daytime)									
	In	npact WQM		Impact WQM				Impact WQM				Impact WQM	
		.,						Mid-ebb	13:17			Mid-ebb	14:18
		lid-flood	17:07	Mid-ebb	0:05			Mid-flood	18:58			Mid-flood	20:08
		10-1000		Wild-EDD			44.5-1	Wild-HOOd			10 5.1	IVIIU-IIOOU	
8-	Feb		9-Feb		10-Feb		11-Feb		12-Feb		13-Feb		14-Feb
	1	nr TSP								24hr TSP		1hr TSP	
				Naine (destine)						24111 101		1111 101	
		oise (daytime)		Noise (daytime)									
		npact WQM				Impact WQM				Impact WQM			
		lid-ebb	15:33			Mid-flood	10:48			Mid-flood	12:22		
		id-flood	21:17			Mid-ebb	17:15			Mid-ebb	19:56		
15-	Feb		16-Feb		17-Feb		18-Feb		19-Feb		20-Feb		21-Feb
				24hr TSP		1hr TSP							
	N	oise (daytime)		24hr TSP Noise (daytime)		1hr TSP							
	N	oise (daytime)				1hr TSP							
										Impact WQM			
	In	npact WQM				Impact WQM	12:05			Impact WQM Mid-ebb	13:29		
	In N	npact WQM lid-flood	15:39			Impact WQM Mid-ebb	12:05 17:35			Mid-ebb	13:29 19:18		
22.	In M	npact WQM	15:39 22:42		24_Feh	Impact WQM	17:35		26.Feh		19:18		
22-	In M	npact WQM lid-flood	15:39		24-Feb	Impact WQM Mid-ebb			26-Feb	Mid-ebb			
22-	In M	npact WQM lid-flood	15:39 22:42		24-Feb	Impact WQM Mid-ebb	17:35		26-Feb	Mid-ebb	19:18		
22-	In M	npact WQM lid-flood	15:39 22:42		24-Feb	Impact WQM Mid-ebb	17:35		26-Feb	Mid-ebb	19:18		
22-	In M	npact WQM lid-flood	15:39 22:42		24-Feb	Impact WQM Mid-ebb	17:35		26-Feb	Mid-ebb	19:18		
22-	In M	npact WQM lid-flood	15:39 22:42		24-Feb	Impact WQM Mid-ebb	17:35		26-Feb	Mid-ebb	19:18		
22-	In M	npact WQM lid-flood	15:39 22:42		24-Feb	Impact WQM Mid-ebb	17:35		26-Feb	Mid-ebb	19:18		
22-	In M	npact WQM lid-flood	15:39 22:42		24-Feb	Impact WQM Mid-ebb	17:35		26-Feb	Mid-ebb	19:18		
22-	In N N Feb	npact WQM iid-flood iid-ebb	15:39 22:42	Noise (daytime)	24-Feb	Impact WQM Mid-ebb	17:35		26-Feb	Mid-ebb	19:18		
22-	In N N Feb	npact WQM lid-flood	15:39 22:42		24-Feb	Impact WQM Mid-ebb Mid-flood	17:35	Noise (davime)	26-Feb	Mid-ebb	19:18		
22-	In N N Feb	npact WQM iid-flood iid-ebb	15:39 22:42	Noise (daytime)	24-Feb	Impact WQM Mid-ebb	17:35	Noise (daytime)	26-Feb	Mid-ebb	19:18		
22-	In N N Feb	npact WQM iid-flood iid-ebb	15:39 22:42	Noise (daytime)	24-Feb	Impact WQM Mid-ebb Mid-flood	17:35		26-Feb	Mid-ebb	19:18		
22-	In N N Feb	npact WQM iid-flood iid-ebb	15:39 22:42	Noise (daytime) 1hr TSP Impact WQM		Impact WQM Mid-ebb Mid-flood	17:35	Impact WQM		Mid-ebb	19:18		
22-	In N N Feb	npact WQM iid-flood iid-ebb	15:39 22:42	Noise (daytime)	24-Feb 10:16 16:44	Impact WQM Mid-ebb Mid-flood	17:35		26-Feb	Mid-ebb	19:18		

Appendix 5.2

Noise Monitoring Results and Graphical Presentations



Noise Monitoring Result

Day Time (0700 - 1900hrs on normal weekdays)

Location: M1a - Harbour Road Sports Centre

			Measure	ement Noi	se Level	Baseline Level	Construction Noise Level	Limit Level
Date	Time	Weather	Leq	L10	L90	Leq	Leq	Leq
						Unit: df	B(A), (30-min)	
29/12/14	9:50	Fine	72.1 74.5 67.0		67.0	72	72	75
05/01/15	13:35	Fine	72.2	74.5	67.5	72	72	75
13/01/15	13:55	Cloudy	71.7	74.0	67.0	72	72	75
20/01/15	9:53	Fine	73.4 76.0 68.		68.5	72	67	75
26/01/15	13:50	Fine	73.7 76.5 69		69.5	72	68	75

Location: M2b - Noon-day gun area

		Measure	ement Noi	se Level		Baseline Level	Construction Noise Level	Limit Level
Date	Time	Weather	Leq	L10	L90	Leq	Leq	Leq
						Unit: dl	B(A), (30-min)	
29/12/14	10:45	Fine	69.9 72.0		66.0	68	66	75
05/01/15	14:18	Fine	67.1	68.0	64.5	68	67	75
13/01/15	14:37	Cloudy	68.9	70.0	67.0	68	63	75
20/01/15	10:40	Fine	68.9 70.5		66.5	68	63	75
26/01/15	14:35	Fine	70.6 73.5		66.5	68	68	75

Location: M3a - Tung Lo Wan Fire Station

			Measure	ement Noi	se Level	Baseline Level	Construction Noise Level	Limit Level
Date	Time	Weather	Leq	L10	L90	Leq	Leq	Leq
						Unit: dl	B(A), (30-min)	
29/12/14	14:30	Fine	64.3 65.5 62.0		62.0	69	64	75
05/01/15	15:00	Fine	65.2	66.0	62.5	69	65	75
13/01/15	15:17	Cloudy	66.0	67.5	63.5	69	66	75
20/01/15	13:48	Fine	64.6 66.0 62.0		62.0	69	65	75
27/01/15	14:25	Fine	67.0 67.5 62.5		69	67	75	

Location: M4b - Victoria Centre

			Measur	ement Noi	se Level	Baseline Noise Level	Construction Noise Level	Limit Level
Date	Time	Weather	Leq	L10	L90	Leq	Leq	Leq
						Unit: d	B(A), (30min)	
29/12/14	15:10	Fine	66.6 68.0		64.0	67	67	75
05/01/15	15:40	Fine	67.3	67.3 69.0 64.0 67		67	75	
13/01/15	15:57	Cloudy	69.2 70.5 66.5 67		65	75		
20/01/15	14:28	Fine	66.4 67.5		63.5	67	66	75
27/01/15	15:06	Fine	66.8 67.5 63.		63.5	67	67	75

Location: M5b - City Garden

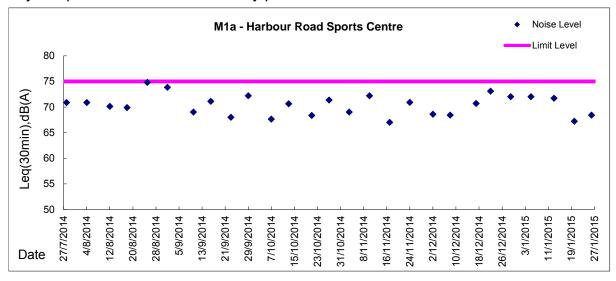
			Measur	ement Noi	se Level	Baseline Level	Construction Noise Level	Limit Level
Date	Time	Weather	Leq	L10	L90	Leq	Leq	Leq
						Unit: d	B(A), (30min)	
29/12/14	15:50	Fine	66.8 68.0		64.5	68	67	75
06/01/15	13:50	Fine	68.9 70.0 67.0 68		68	62	75	
14/01/15	13:20	Fine	69.7 71.0 66.0 68		65	75		
20/01/15	15:08	Fine	69.1 71.0		65.5	68	63	75
27/01/15	15:48	Fine	68.9 69.5 65.		65.0	68	62	75

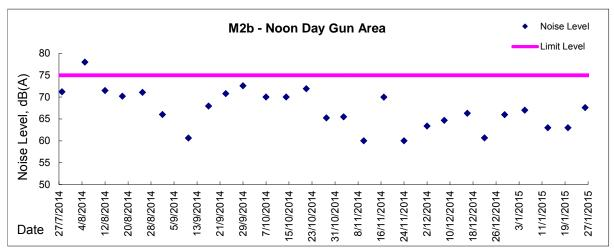
Location: M6 - HK Baptist Church Henrietta Secondary School

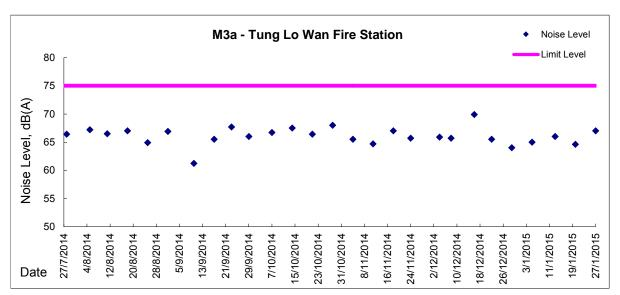
			Measur	ement Noi	se Level	Baseline Level	Construction Noise Level	Limit Level
Date	Time	Weather	Leq	L10	L90	Leq	Leq	Leq
						Unit: dl	B(A), (30-min)	
30/12/14	15:45	Cloudy	73.4 74.5 71.0			71	70	70
06/01/15	14:30	Fine	73.2	74.5	71.5	71	70	70
14/01/15	14:05	Fine	73.2	74.5	71.0	71	70	70
20/01/15	15:52	Fine	72.8 74.0 70.5		70.5	71	69	70
27/01/15	16:25	Fine	72.5	73.5	70.5	71	68	70



Graphic Presentation of Noise Monitoring Result Day Time (0700 - 1900hrs on normal weekdays)

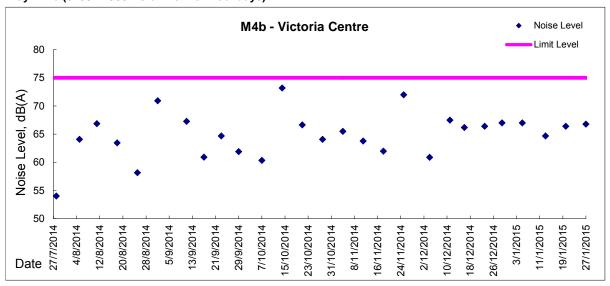


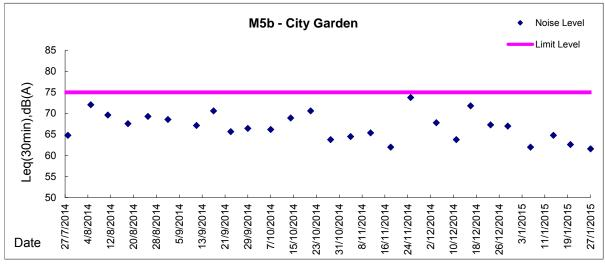


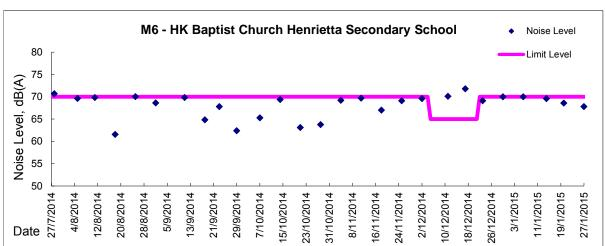




Graphic Presentation of Noise Monitoring Result Day Time (0700 - 1900hrs on normal weekdays)







Appendix 5.3

Air Quality Monitoring Results and Graphical Presentations, and odour Patrol Results



Location: CMA1b - Oil Street Site Office

Report on 24-hour TSP monitoring Action Level (μ g/m3) - 176.7 Limit Level (μ g/m3) - 260

Date	Sampling	Weather	Filter	Filter Weigh	nt, g	Elapse Time	e, hr	Sampling	Flo	w Rate, m ³ /i	min	Total	TSP Level,
	Time	Condition	paper no.	Initial	Final	Initial	Final	Time, hr	Initial, Q _{si}	Final, Q _{sf}	Average	Volume, m ³	μg/m³
29-Dec-14	8:00	Fine	010408	2.7607	2.8757	5650.47	5674.47	24.00	1.01	1.01	1.01	1457	78.9
3-Jan-15	8:00	Fine	010912	2.7728	2.9302	5677.47	5701.47	24.00	1.01	1.01	1.01	1452	108.0
9-Jan-15	8:00	Fine	010921	2.7352	2.9567	5704.47	5728.47	24.00	1.09	1.09	1.09	1574	140.7
15-Jan-15	8:00	Fine	010936	2.7486	2.9073	5731.47	5755.47	24.00	1.07	1.06	1.06	1533	103.5
21-Jan-15	8:00	Fine	010996	2.7584	3.1389	5758.47	5782.47	24.00	1.09	1.09	1.09	1569	242.5
27-Jan-15	8:00	Cloudy	010843	2.7644	2.9397	5785.47	5809.47	24.00	1.11	1.12	1.11	1605	109.2

Report on 1-hour TSP monitoring Action Level (μ g/m3) - 320.1 Limit Level (μ g/m3) - 500

Date	Sampling	Weather	Filter	Filter Weigh	nt, g	Elapse Time	e, hr	Sampling	Flo	w Rate, m³/	min	Total	TSP Level,
	Time	Condition	paper no.	Initial	Final	Initial	Final	Time, hr	Initial, Q _{si}	Final, Q _{sf}	Average	Volume, m ³	μg/m³
30-Dec-14	8:12	Fine	010411	2.7782	2.7838	5674.47	5675.47	1.00	1.07	1.07	1.07	64	87.6
30-Dec-14	9:25	Fine	010906	2.7743	2.7783	5675.47	5676.47	1.00	1.07	1.07	1.07	64	62.6
30-Dec-14	10:30	Fine	010909	2.7608	2.7678	5676.47	5677.47	1.00	1.07	1.07	1.07	64	109.5
5-Jan-15	8:15	Cloudy	010403	2.7609	2.7703	5701.47	5702.47	1.00	1.06	1.06	1.06	63	148.0
5-Jan-15	9:20	Cloudy	010405	2.7789	2.7896	5702.47	5703.47	1.00	1.06	1.06	1.06	63	169.0
5-Jan-15	10:31	Cloudy	010919	2.7564	2.7655	5703.47	5704.47	1.00	1.06	1.06	1.06	63	144.0
10-Jan-15	8:06	Fine	010923	2.7405	2.7545	5728.47	5729.47	1.00	1.12	1.12	1.12	67	208.4
10-Jan-15	9:10	Fine	010924	2.7483	2.7634	5729.47	5730.47	1.00	1.12	1.12	1.12	67	224.8
10-Jan-15	10:26	Fine	010926	2.7573	2.7693	5730.47	5731.47	1.00	1.12	1.12	1.12	67	178.6
16-Jan-15	8:14	Fine	010942	2.7503	2.7620	5755.47	5756.47	1.00	1.06	1.06	1.06	64	183.5
16-Jan-15	9:20	Fine	010992	2.7577	2.7644	5456.47	5457.47	1.00	1.06	1.06	1.06	64	105.1
16-Jan-15	10:33	Fine	010994	2.7496	2.7551	5457.47	5458.47	1.00	1.06	1.06	1.06	64	86.2
22-Jan-15	8:11	Fine	010849	2.7818	2.7888	5782.47	5783.47	1.00	1.06	1.06	1.06	64	109.8
22-Jan-15	9:18	Fine	010839	2.7803	2.7915	5783.47	5784.47	1.00	1.06	1.06	1.06	64	175.6
22-Jan-15	10:29	Fine	010841	2.7828	2.7928	5784.47	5785.47	1.00	1.06	1.06	1.06	64	156.8
28-Jan-15	8:06	Cloudy	010998	2.7588	2.7647	5809.47	5810.47	1.00	1.12	1.12	1.12	67	88.2
28-Jan-15	9:12	Cloudy	011000	2.7640	2.7691	5810.47	5811.47	1.00	1.12	1.12	1.12	67	76.2
28-Jan-15	10:25	Cloudy	011002	2.7671	2.7763	5811.47	5812.47	1.00	1.12	1.12	1.12	67	137.5



Location: CMA2a - Causeway Bay Community Centre

Report on 24-hour TSP monitoring Action Level (µg/m3) - 169.5 Limit Level (µg/m3) - 260

Date	Sampling	Weather	Filter	Filter Weigh	ıt, g	Elapse Time	e, hr	Sampling	Flo	w Rate, m³/ı	min	Total	TSP Level,
	Time	Condition	paper no.	Initial	Final	Initial	Final	Time, hr	Initial, Q _{si}	Final, Q _{sf}	Average	Volume, m ³	μg/m³
29-Dec-14	8:00	Fine	010409	2.7840	2.8740	15359.71	15383.71	24.00	1.03	1.03	1.03	1480	60.8
3-Jan-15	8:00	Fine	010911	2.7556	2.9144	15386.71	15410.71	24.00	1.09	1.08	1.09	1565	101.0
9-Jan-15	8:00	Fine	010922	2.7533	2.8671	15413.71	15437.71	24.00	0.96	0.96	0.96	1386	82.1
15-Jan-15	8:00	Fine	010937	2.7434	2.8550	15440.71	15464.71	24.00	1.09	1.09	1.09	1569	71.1
21-Jan-15	8:00	Fine	010997	2.7656	3.0959	15467.71	15491.71	24.00	1.12	1.12	1.12	1611	205.0
27-Jan-15	8:00	Cloudy	010844	2.7657	2.9422	15494.71	15518.71	24.00	0.99	1.02	1.00	1446	122.1

Report on 1-hour TSP monitoring Action Level (µg/m3) - 323.4 Limit Level (µg/m3) - 500

Date	Sampling	Weather	Filter	Filter Weigh	ıt, g	Elapse Time	e, hr	Sampling	Flo	w Rate, m³/r	min	Total	TSP Level,
	Time	Condition	paper no.	Initial	Final	Initial	Final	Time, hr	Initial, Q _{si}	Final, Q _{sf}	Average	Volume, m ³	μg/m³
30-Dec-14	8:03	Fine	010410	2.7750	2.7864	15383.71	15384.71	1.00	1.03	1.03	1.03	62	185.2
30-Dec-14	9:15	Fine	010905	2.7638	2.7743	15384.71	15385.71	1.00	1.09	1.09	1.09	65	160.5
30-Dec-14	10:20	Fine	010908	2.7714	2.7800	15385.71	15386.71	1.00	1.09	1.09	1.09	65	131.5
5-Jan-15	8:03	Cloudy	010404	2.7789	2.7896	15410.71	15411.71	1.00	1.08	1.08	1.08	65	165.0
5-Jan-15	9:10	Cloudy	010918	2.7681	2.7806	15412.71	15413.71	1.00	1.08	1.08	1.08	65	193.0
5-Jan-15	10:25	Cloudy	010920	2.7409	2.7510	15413.71	15414.71	1.00	1.08	1.08	1.08	65	156.0
10-Jan-15	8:03	Fine	010935	2.7521	2.7713	15437.71	15438.71	1.00	1.03	1.03	1.03	62	311.9
10-Jan-15	9:08	Fine	010925	2.7516	2.7702	15438.71	15439.71	1.00	1.03	1.03	1.03	62	302.2
10-Jan-15	10:15	Fine	010927	2.7574	2.7697	15439.71	15440.71	1.00	1.03	1.03	1.03	62	199.8
16-Jan-15	8:03	Fine	010934	2.7366	2.7423	15464.71	15465.71	1.00	1.09	1.09	1.09	65	87.4
16-Jan-15	9:06	Fine	010993	2.7486	2.7593	15465.71	15466.71	1.00	1.09	1.09	1.09	65	164.0
16-Jan-15	10:13	Fine	010995	2.7568	2.7661	15466.71	15467.71	1.00	1.09	1.09	1.09	65	142.5
22-Jan-15	8:06	Fine	010838	2.7822	2.7951	15491.71	15492.71	1.00	1.12	1.12	1.12	67	192.1
22-Jan-15	9:13	Fine	010840	2.7881	2.8045	15492.71	15493.71	1.00	1.09	1.09	1.09	65	251.4
22-Jan-15	10:22	Fine	010842	2.7656	2.7797	15493.71	15494.71	1.00	1.09	1.09	1.09	65	216.1
28-Jan-15	8:09	Cloudy	010999	2.7692	2.7750	15518.71	15519.71	1.00	1.02	1.02	1.02	61	94.6
28-Jan-15	9:14	Cloudy	011001	2.7564	2.7590	15519.71	15520.71	1.00	1.02	1.02	1.02	61	42.4
28-Jan-15	10:21	Cloudy	011003	2.7709	2.7786	15520.71	15521.71	1.00	1.02	1.02	1.02	61	125.6



Location: CMA3a - CWB PRE Site Office Area

Report on 24-hour TSP monitoring Action Level (μ g/m3) - 171 Limit Level (μ g/m3) - 260

Date	Sampling	Weather	Filter	Filter Weigh	nt, g	Elapse Time	e, hr	Sampling	Flo	w Rate, m³/ı	min	Total	TSP Level,
	Time	Condition	paper no.	Initial	Final	Initial	Final	Time, hr	Initial, Q _{si}	Final, Q_{sf}	Average	Volume, m ³	μg/m³
29-Dec-14	8:00	Fine	010815	2.7835	2.9282	2779.55	2803.55	24.00	1.23	1.23	1.23	1777	81.4
3-Jan-15	8:00	Fine	010979	2.7559	2.9059	2806.56	2830.56	24.00	1.23	1.23	1.23	1772	85.0
9-Jan-15	8:00	Fine	010615	2.8030	3.0266	2833.56	2857.56	24.00	1.14	1.14	1.14	1641	136.2
15-Jan-15	8:00	Fine	011035	2.7214	2.8550	2860.55	2884.55	24.00	1.23	1.23	1.23	1775	75.3
21-Jan-15	8:00	Fine	010893	2.7653	2.9373	2887.56	2911.56	24.00	1.18	1.18	1.18	1705	100.9
28-Jan-15	17:15	Cloudy	011058	2.7412	2.9264	2939.26	2963.26	24.00	1.18	1.18	1.18	1700	108.9

Remarks: Due to interruption of electricity, the 24hr TSP was rescheduled from 27 January 2015 to 28 January 2015.

Report on 1-hour TSP monitoring Action Level (µg/m3) - 311.3 Limit Level (µg/m3) - 500

Date	Sampling	Weather	Filter	Filter Weigh	nt, g	Elapse Time	e, hr	Sampling	Flo	w Rate, m³/ı	min	Total	TSP Level,
	Time	Condition	paper no.	Initial	Final	Initial	Final	Time, hr	Initial, Q _{si}	Final, Q_{sf}	Average	Volume, m ³	μ g /m³
30-Dec-14	9:19	Fine	010973	2.7528	2.7571	2803.55	2804.55	1.00	1.18	1.18	1.18	71	60.9
30-Dec-14	10:23	Fine	010975	2.7553	2.7599	2804.55	2805.55	1.00	1.18	1.18	1.18	71	65.1
30-Dec-14	13:00	Fine	010977	2.7613	2.7655	2805.55	2806.55	1.00	1.18	1.18	1.18	71	59.4
5-Jan-15	10:50	Cloudy	010612	2.7340	2.7427	2830.56	2831.56	1.00	1.23	1.23	1.23	74	118.0
5-Jan-15	14:40	Cloudy	010614	2.8047	2.8101	2831.56	2832.56	1.00	1.23	1.23	1.23	74	73.0
5-Jan-15	15:50	Cloudy	010622	2.7882	2.7957	2832.56	2833.56	1.00	1.23	1.23	1.23	74	102.0
10-Jan-15	13:00	Fine	011026	2.7134	2.7199	2857.56	2858.56	1.00	1.18	1.18	1.18	71	92.0
10-Jan-15	14:18	Fine	011028	2.7482	2.7541	2858.56	2859.56	1.00	1.18	1.18	1.18	71	83.5
10-Jan-15	15:30	Fine	011030	2.7344	2.7506	2859.56	2860.56	1.00	1.18	1.18	1.18	71	229.3
16-Jan-15	9:08	Fine	011037	2.7225	2.7245	2884.55	2885.55	1.00	1.18	1.18	1.18	71	28.4
16-Jan-15	10:13	Fine	011039	2.7404	2.7424	2885.55	2886.55	1.00	1.18	1.18	1.18	71	28.4
16-Jan-15	13:00	Fine	010837	2.7830	2.8037	2886.55	2887.55	1.00	1.18	1.18	1.18	71	293.6
22-Jan-15	9:08	Fine	010894	2.7666	2.7753	2911.56	2912.56	1.00	1.26	1.26	1.26	76	114.9
22-Jan-15	10:12	Fine	010896	2.7685	2.7704	2912.56	2913.56	1.00	1.12	1.12	1.12	67	28.3
22-Jan-15	13:00	Fine	010898	2.7627	2.7712	2913.56	2914.56	1.00	1.26	1.26	1.26	76	112.2
28-Jan-15	9:50	Cloudy	011054	2.7493	2.7559	2936.23	2937.26	1.03	1.17	1.17	1.17	73	91.0
28-Jan-15	14:55	Cloudy	011056	2.7585	2.7674	2637.26	2638.26	1.00	1.17	1.17	1.17	70	126.4
28-Jan-15	16:00	Cloudy	011057	2.7331	2.7400	2638.26	2639.26	1.00	1.17	1.17	1.17	70	98.0



Location: CMA4a - SPCA

Report on 24-hour TSP monitoring Action Level (μ g/m3) - 171.2 Limit Level (μ g/m3) - 260

Date	Sampling	Weather	Filter	Filter Weigh	nt, g	Elapse Time	e, hr	Sampling	Flo	w Rate, m³/ı	min	Total	TSP Level,
	Time	Condition	paper no.	Initial	Final	Initial	Final	Time, hr	Initial, Q _{si}	Final, Q _{sf}	Average	Volume, m ³	μg/m³
29-Dec-14	8:00	Fine	010814	2.7839	2.9294	19616.23	19640.23	24.00	1.19	1.19	1.19	1710	85.1
3-Jan-15	8:00	Fine	010978	2.7480	2.8878	19643.24	19667.24	24.00	1.19	1.18	1.18	1705	82.0
9-Jan-15	8:00	Fine	010610	2.8068	3.0333	19670.24	19694.24	24.00	1.19	1.19	1.19	1709	132.6
15-Jan-15	8:00	Fine	011036	2.7268	2.8835	19697.24	19721.24	24.00	1.19	1.18	1.19	1708	91.8
21-Jan-15	8:00	Fine	010892	2.7721	3.1861	19724.24	19748.24	24.00	1.18	1.18	1.18	1705	242.8
27-Jan-15	8:00	Cloudy	010870	2.7869	2.9448	19751.24	19775.24	24.00	1.18	1.18	1.18	1702	92.8

Report on 1-hour TSP monitoring Action Level (μ g/m3) - 312.5 Limit Level (μ g/m3) - 500

Date	Sampling	Weather	Filter	Filter Weigh	nt, g	Elapse Time	e, hr	Sampling	Flo	w Rate, m³/ı	min	Total	TSP Level,
	Time	Condition	paper no.	Initial	Final	Initial	Final	Time, hr	Initial, Q _{si}	Final, Q _{sf}	Average	Volume, m ³	μg/m³
30-Dec-14	9:07	Fine	010972	2.7520	2.7581	19640.24	19641.24	1.00	1.14	1.14	1.14	68	89.2
30-Dec-14	10:11	Fine	010974	2.7484	2.7530	19641.24	19642.24	1.00	1.19	1.19	1.19	71	64.6
30-Dec-14	13:00	Fine	010976	2.7493	2.7541	19642.24	19643.24	1.00	1.14	1.14	1.14	68	70.2
5-Jan-15	10:40	Cloudy	010623	2.7811	2.7870	19667.24	19668.24	1.00	1.18	1.18	1.18	71	83.0
5-Jan-15	14:25	Cloudy	010613	2.7325	2.7410	19668.24	19669.24	1.00	1.18	1.18	1.18	71	120.0
5-Jan-15	15:45	Cloudy	010621	2.7870	2.7939	19669.24	19670.24	1.00	1.18	1.18	1.18	71	98.0
10-Jan-15	13:00	Fine	011025	2.7407	2.7478	19694.24	19695.24	1.00	1.23	1.23	1.23	74	96.0
10-Jan-15	14:06	Fine	011027	2.7441	2.7517	19695.24	19696.24	1.00	1.23	1.23	1.23	74	102.7
10-Jan-15	15:20	Fine	011029	2.7428	2.7585	19696.24	19697.24	1.00	1.23	1.23	1.23	74	212.3
16-Jan-15	9:20	Fine	011038	2.7193	2.7261	19721.24	19722.24	1.00	1.18	1.18	1.18	71	95.7
16-Jan-15	10:25	Fine	011040	2.7335	2.7401	19722.24	19723.24	1.00	1.18	1.18	1.18	71	92.9
16-Jan-15	13:00	Fine	011043	2.7233	2.7370	19723.24	19724.24	1.00	1.18	1.18	1.18	71	192.8
22-Jan-15	9:20	Fine	010895	2.7411	2.7496	19748.24	19749.24	1.00	1.14	1.14	1.14	68	124.5
22-Jan-15	10:31	Fine	010897	2.7873	2.7957	19749.24	19750.24	1.00	1.14	1.14	1.14	68	123.1
22-Jan-15	13:00	Fine	010899	2.7749	2.7862	19750.24	19751.24	1.00	1.14	1.14	1.14	68	165.6
28-Jan-15	9:40	Cloudy	011044	2.7274	2.7334	19775.24	19776.24	1.00	1.18	1.18	1.18	71	84.5
28-Jan-15	14:40	Cloudy	011055	2.7656	2.7772	19776.24	19777.24	1.00	1.18	1.18	1.18	71	163.5
28-Jan-15	15:50	Cloudy	011045	2.7408	2.7452	19777.24	19778.24	1.00	1.18	1.18	1.18	71	62.0



Location: CMA5b - Pedestrian Plaza

 $\begin{array}{ccc} \text{Report on 24-hour TSP monitoring} \\ \text{Action Level } (\mu g/m3) - & 181 \\ \text{Limit Level } (\mu g/m3) - & 260 \\ \end{array}$

Date	Sampling	Weather	Filter	Filter Weigh	ıt, g	Elapse Time	e, hr	Sampling	Flo	w Rate, m³/ı	min	Total	TSP Level,
	Time	Condition	paper no.	Initial	Final	Initial	Final	Time, hr	Initial, Q _{si}	Final, Q _{sf}	Average	Volume, m ³	μg/m³
29-Dec-14	8:00	Fine	010831	2.7848	2.9423	4088.55	4112.55	24.00	1.08	1.08	1.08	1554	101.3
3-Jan-15	8:00	Fine	010965	2.7891	2.9619	4115.55	4139.55	24.00	0.95	0.94	0.94	1357	127.0
9-Jan-15	8:00	Fine	010834	2.7880	2.9674	4142.55	4166.55	24.00	0.95	0.95	0.95	1363	131.6
15-Jan-15	8:00	Fine	010941	2.7576	2.9673	4169.55	4193.55	24.00	1.01	1.01	1.01	1456	144.0
21-Jan-15	8:00	Fine	010886	2.7846	3.2095	4196.55	4220.55	24.00	1.07	1.07	1.07	1547	274.6
27-Jan-15	8:00	Cloudy	010901	2.7762	2.9751	4223.55	4247.55	24.00	1.04	1.04	1.04	1495	133.0

 $\begin{array}{ccc} \text{Report on 1-hour TSP monitoring} \\ \text{Action Level } (\mu\text{g/m3}) - & 332 \\ \text{Limit Level } (\mu\text{g/m3}) - & 500 \\ \end{array}$

Date	Sampling	Weather	Filter	Filter Weigh	nt, g	Elapse Time	e, hr	Sampling	Flo	w Rate, m³/ı	min	Total	TSP Level,
	Time	Condition	paper no.	Initial	Final	Initial	Final	Time, hr	Initial, Q _{si}	Final, Q _{sf}	Average	Volume, m ³	μ g /m³
30-Dec-14	8:38	Fine	010950	2.7621	2.7703	4112.55	4113.55	1.00	0.95	0.95	0.95	57	144.5
30-Dec-14	9:43	Fine	010971	2.7461	2.7508	4113.55	4114.55	1.00	0.95	0.95	0.95	57	82.8
30-Dec-14	10:49	Fine	010968	2.7814	2.7858	4114.55	4115.55	1.00	0.95	0.95	0.95	57	77.5
5-Jan-15	9:23	Cloudy	010964	2.7697	2.7747	4139.55	4140.55	1.00	0.93	0.93	0.93	56	89.0
5-Jan-15	10:26	Cloudy	010957	2.7761	2.7879	4140.55	4141.55	1.00	0.93	0.93	0.93	56	210.0
5-Jan-15	13:00	Cloudy	010954	2.7697	2.7784	4141.55	4142.55	1.00	0.93	0.93	0.93	56	155.0
10-Jan-15	9:34	Fine	010835	2.7876	2.7981	4166.56	4167.56	1.00	0.95	0.95	0.95	57	185.0
10-Jan-15	13:00	Fine	011024	2.7405	2.7505	4167.56	4168.56	1.00	0.95	0.95	0.95	57	176.2
10-Jan-15	14:05	Fine	010938	2.7519	2.7717	4168.56	4169.56	1.00	1.01	1.01	1.01	61	326.2
16-Jan-15	8:04	Fine	010991	2.7571	2.7676	4193.55	4194.55	1.00	1.01	1.01	1.01	61	173.4
16-Jan-15	13:00	Fine	010848	2.7718	2.7886	4194.55	4195.55	1.00	1.01	1.01	1.01	61	277.5
16-Jan-15	15:00	Fine	011022	2.7247	2.7330	4195.55	4196.55	1.00	1.01	1.01	1.01	61	137.1
22-Jan-15	13:00	Fine	010876	2.7591	2.7768	4220.55	4221.55	1.00	1.07	1.07	1.07	64	274.5
22-Jan-15	14:12	Fine	010879	2.7704	2.7837	4221.55	4222.55	1.00	1.01	1.01	1.01	61	219.7
22-Jan-15	15:16	Fine	010882	2.7755	2.7852	4222.55	4223.55	1.00	0.94	0.94	0.94	57	171.4
28-Jan-15	9:40	Cloudy	010850	2.7874	2.8007	4247.55	4248.55	1.00	1.01	1.01	1.01	60	220.1
28-Jan-15	10:43	Cloudy	010853	2.7727	2.7789	4248.55	4249.55	1.00	1.01	1.01	1.01	60	102.6
28-Jan-15	13:00	Cloudy	010856	2.7751	2.7904	4249.55	4250.55	1.00	1.01	1.01	1.01	60	253.2



Location: CMA6a - WD2 PRE Office

 $\begin{array}{ccc} \text{Report on 24-hour TSP monitoring} \\ \text{Action Level} & & 187.3 & \mu\text{g/m3} \\ \text{Limit Level} & & 260 & \mu\text{g/m3} \end{array}$

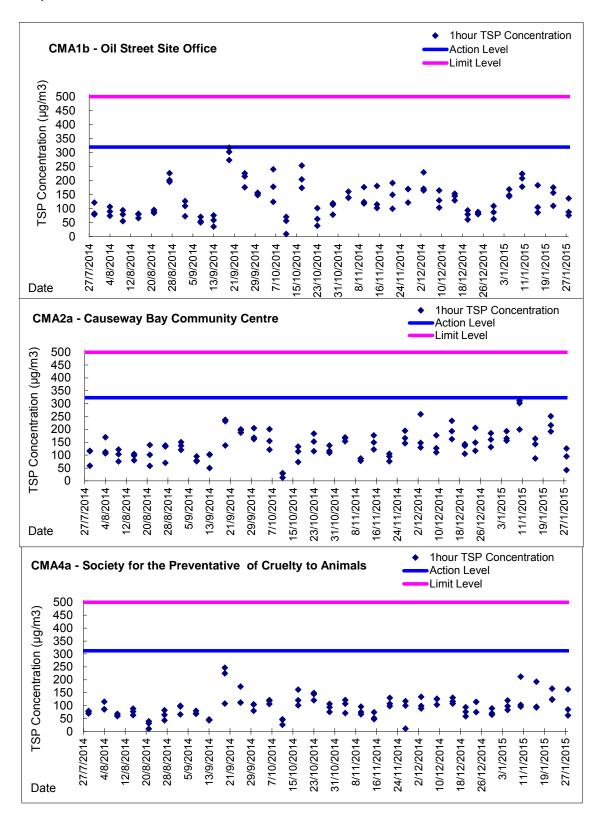
Date	Sampling	Weather	Filter	Filter Weigh	nt, g	Elapse Time	e, hr	Sampling	Flo	w Rate, m ³ /	min	Total	TSP Level,
	Time	Condition	paper no.	Initial	Final	Initial	Final	Time, hr	Initial, Q _{si}	Final, Q _{sf}	Average	Volume, m ³	μg/m³
29-Dec-14	8:00	Fine	010828	2.7614	2.8780	19191.70	19215.70	24.00	1.17	1.17	1.17	1681	69.3
3-Jan-15	8:00	Fine	010967	2.7575	2.8719	19218.71	19242.71	24.00	1.27	1.26	1.27	1822	63.0
9-Jan-15	8:00	Fine	010953	2.7708	2.8795	19245.71	19269.71	24.00	1.24	1.23	1.24	1779	61.1
15-Jan-15	8:00	Fine	010929	2.7460	2.8734	19272.71	19296.71	24.00	1.24	1.23	1.23	1777	71.7
21-Jan-15	8:00	Fine	010885	2.7699	3.0828	19299.71	19323.71	24.00	1.16	1.16	1.16	1675	186.8
27-Jan-15	8:00	Cloudy	010883	2.7856	2.9245	19326.71	19350.71	24.00	1.19	1.20	1.19	1720	80.8

Report on 1-hour TSP monitoring Action Level - 300.1 μ g/m³ Limit Level - 500 μ g/m3

Date	Sampling	Weather	Filter	Filter Weigh	nt, g	Elapse Time	e, hr	Sampling	Flo	w Rate, m³/r	min	Total	TSP Level,
	Time	Condition	paper no.	Initial	Final	Initial	Final	Time, hr	Initial, Q _{si}	Final, Q _{sf}	Average	Volume, m ³	μ g /m³
30-Dec-14	8:21	Fine	010830	2.7855	2.7937	19215.70	19216.70	1.00	1.17	1.17	1.17	70	117.2
30-Dec-14	9:25	Fine	010951	2.7546	2.7619	19216.70	19217.70	1.00	1.30	1.30	1.30	78	93.3
30-Dec-14	10:32	Fine	010970	2.7538	2.7587	19217.70	19218.70	1.00	1.17	1.17	1.17	70	70.0
5-Jan-15	9:07	Cloudy	010959	2.7863	2.7947	19242.71	19243.71	1.00	1.29	1.29	1.29	77	108.0
5-Jan-15	10:11	Cloudy	010962	2.7658	2.7739	19243.71	19244.71	1.00	1.22	1.22	1.22	73	110.0
5-Jan-15	13:00	Cloudy	010956	2.7703	2.7752	19244.71	19245.71	1.00	1.29	1.29	1.29	77	63.0
10-Jan-15	9:14	Fine	011019	2.7251	2.7354	19269.71	19270.71	1.00	1.23	1.23	1.23	74	139.0
10-Jan-15	13:00	Fine	010836	2.7845	2.7882	19270.71	19271.71	1.00	1.23	1.23	1.23	74	49.9
10-Jan-15	14:05	Fine	010940	2.7617	2.7724	19271.71	19272.71	1.00	1.23	1.23	1.23	74	144.4
16-Jan-15	8:09	Fine	010933	2.7490	2.7551	19296.71	19297.71	1.00	1.16	1.16	1.16	70	87.4
16-Jan-15	13:00	Fine	010846	2.7805	2.7893	19297.71	19298.71	1.00	1.23	1.23	1.23	74	119.1
16-Jan-15	14:20	Fine	011020	2.7298	2.7434	19298.71	19299.71	1.00	1.16	1.16	1.16	70	194.8
22-Jan-15	13:00	Fine	010845	2.7533	2.7604	19323.71	19324.71	1.00	1.23	1.23	1.23	74	96.1
22-Jan-15	14:06	Fine	010877	2.7612	2.7676	19324.71	19325.71	1.00	1.16	1.16	1.16	70	91.7
22-Jan-15	15:11	Fine	010880	2.7746	2.7817	19325.71	19326.71	1.00	1.16	1.16	1.16	70	101.7
28-Jan-15	9:22	Cloudy	010875	2.7616	2.7670	19350.71	19351.71	1.00	1.20	1.20	1.20	72	75.3
28-Jan-15	10:30	Cloudy	010851	2.7856	2.7916	19351.71	19352.71	1.00	1.20	1.20	1.20	72	83.6
28-Jan-15	13:00	Cloudy	010854	2.7691	2.7770	19352.71	19353.71	1.00	1.20	1.20	1.20	72	110.1

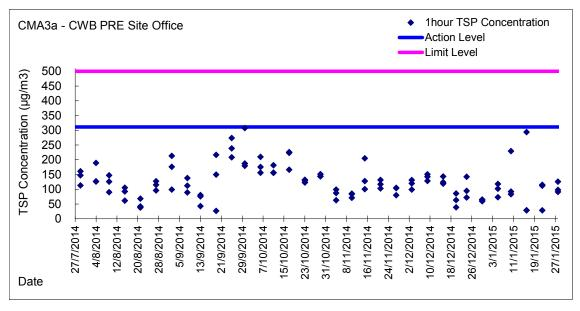


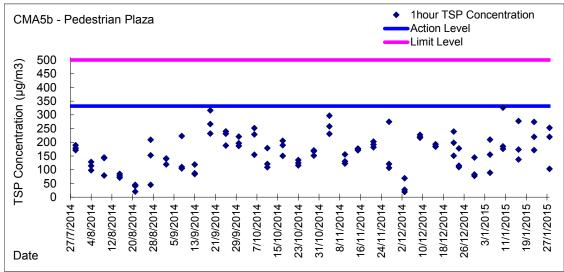
Graphic Presentation of 1 hour TSP Result

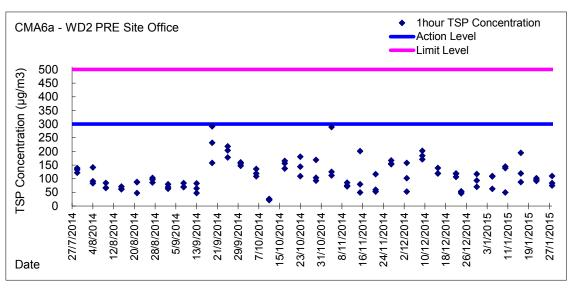




Graphic Presentation of 1 hour TSP Result

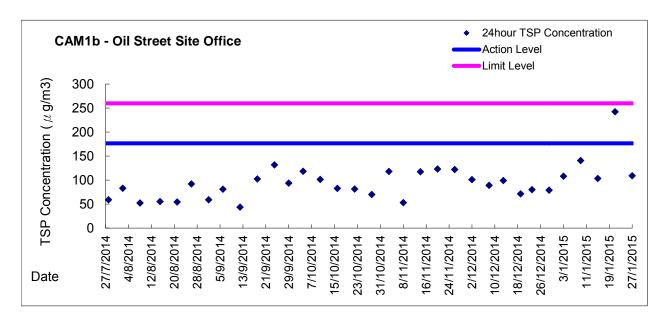


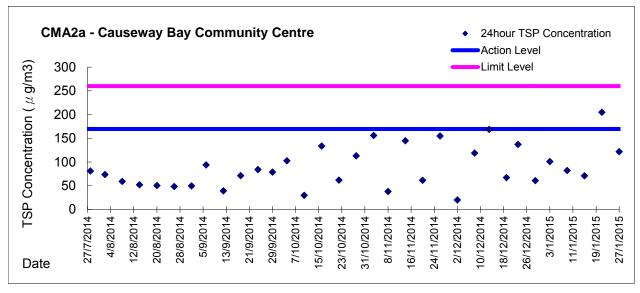


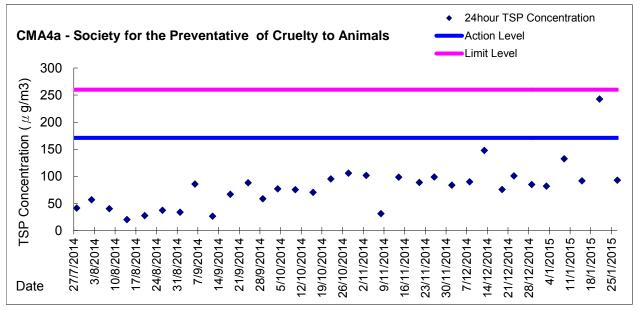




Graphic Presentation of 24 hour TSP Result

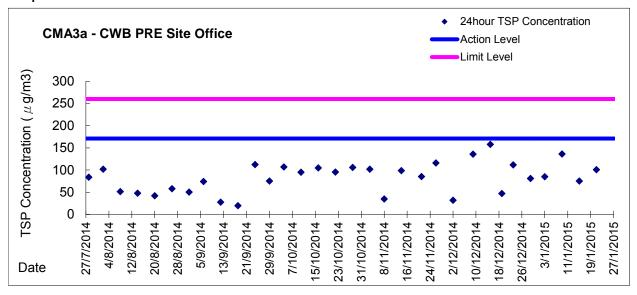


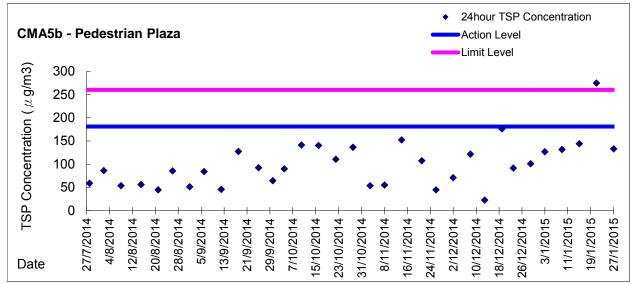


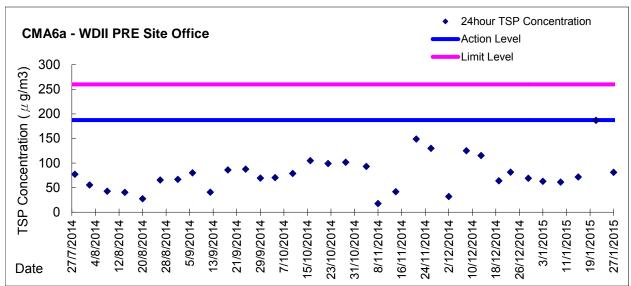




Graphic Presentation of 24 hour TSP Result







Appendix 5.4

Water Quality and Additional Dissolved Oxygen Monitoring Results and Graphical Presentations



Water Monitoring Result at C7 - Windsor House Mid-Flood Tide

Date	Time	Weater Condition		g Depth	Wa	ter Temp	erature		pН			Salini	ty	С	O Satur	ation		DO ma/L			Turbid	ity	Suspend	ed Solids
		Condition	r	n	Va	llue	Average	Va	lue	Average	Va	lue	Average	Va	lue	Average	Va	lue	Average	Va	alue	Average	Value	Average
29/12/2014	9:58	Fine	Middle	-	17.40	17.40	17.40	8.19	8.19	8.19	31.14	31.14	31.15	79.7	79.0	79.3	6.34	6.28	6.27	4.57	4.56	4.55	3	3.00
29/12/2014	10:00	rille	Middle	1	17.40	17.40	17.40	8.19	8.19	0.19	31.15	31.15	31.13	79.4	79.1	7 8.5	6.24	6.21	0.27	4.53	4.53	4.55	3	3.00
31/12/2014	14:58	Fine	Middle	-	18.60	18.60	18.70	8.12	8.12	8.12	31.35	31.35	31.35	88.1	88.3	88.5	6.82	6.84	6.85	3.50	3.52	3.52	4	4.00
31/12/2014	15:00	Fille	Middle	-	18.80	18.80	16.70	8.11	8.11	0.12	31.34	31.34	31.33	88.3	89.2	66.5	6.83	6.90	0.65	3.52	3.55	3.52	4	4.00
3/1/2015	17:29	Fine	Middle	-	17.50	17.50	17.55	8.31	8.31	8.29	31.37	31.37	31.37	77.2	76.5	75.9	6.11	6.06	6.01	2.43	2.42	2.42	3	3.50
3/1/2013	17:31	Tille	Middle	-	17.60	17.60	17.55	8.26	8.26	0.23	31.37	31.37	31.37	75.4	74.6	10.0	5.96	5.90	0.01	2.41	2.40	2.42	4	3.30
6/1/2015	9:30	Fine	Middle	-	18.90	18.90	18.95	8.17	8.17	8.17	31.41	31.41	31.41	87.0	87.3	87.2	6.70	6.73	6.72	3.40	3.41	3.41	2	2.00
0/1/2010	9:32	Tille	Middle	-	19.00	19.00	10.00	8.17	8.17	0.17	31.41	31.41	01.41	87.1	87.2	01.2	6.71	6.72	0.72	3.42	3.42	0.41	<2	2.00
8/1/2015	-	_	Middle	-	-	-	_	-	-		-	-		-	-		-	-		-	-	_	-	_
0/1/2010	-		Middle	-	-	-		-	-		-	-		-	-		-	-		-	-		-	
10/1/2015	7:50	Fine	Middle	-	17.20	17.20	17.15	8.15	8.15	8.15	31.12	31.12	31.13	79.0	79.6	79.5	6.31	6.36	6.35	3.42	3.43	3.44	<2	<2
	7:52		Middle	-	17.10	17.10		8.15	8.15		31.13	31.13	•	79.6	79.7		6.36	6.37		3.44	3.45		<2	
12/1/2015	10:25	Fine	Middle	-	17.60	17.60	17.60	8.13	8.13	8.12	31.04	31.04	31.05	75.0	77.1	76.5	5.97	6.11	6.07	5.76	5.77	5.65	4	5.00
	10:27		Middle	-	17.60	17.60		8.11	8.11	• • • •	31.05	31.05		77.1	76.9		6.11	6.10		5.56	5.49		6	
14/1/2015	14:50	Fine	Middle	-	17.90	17.90	17.95	7.96	7.96	7.96	31.26	31.26	31.29	74.7	75.0	74.6	5.86	5.89	5.85	6.94	6.54	6.60	3	4.00
	14:52		Middle	-	18.00	18.00		7.95	7.95		31.31	31.31		74.6	74.0		5.86	5.80		6.52	6.39		5	
16/1/2015	14:56	Fine	Middle	-	18.30	18.30	18.45	8.14	8.14	8.13	31.00	31.00	31.00	89.3	90.8	90.6	6.96	7.07	7.05	2.47	2.47	2.51	4	4.00
	14:58		Middle	-	18.60	18.60		8.12	8.12		30.99	30.99		91.3	90.8		7.11	7.07		2.54	2.55		4	
19/1/2015	17:10	Fine	Middle	-	17.90	17.90	18.00	8.05	8.05	8.05	30.81	30.81	30.82	85.6	84.6	83.7	6.74	6.67	6.60	4.08	4.10	4.11	4	3.50
	17:12		Middle	-	18.10	18.10		8.05	8.05		30.82	30.82		82.3	82.4		6.48	6.49		4.13	4.13		3	
21/1/2015	18:50	Fine	Middle	-	17.50	17.50	17.50	8.04	8.04	8.04	30.93	30.93	30.94	81.4	79.9	79.0	6.47	6.34	6.27	2.59	2.59	2.61	4	3.50
	18:52		Middle	-	17.50	17.50		8.04	8.04		30.95	30.95		77.1	77.4		6.12	6.14		2.62	2.65		3	<u> </u>
23/1/2015	10:10	Fine	Middle	-	17.00	17.00	17.00	8.04	8.04	8.04	31.07	31.07	31.07	82.0	83.2	82.3	6.57	6.67	6.59	3.38	3.34	3.35	6	5.50
	10:12		Middle	-	17.00	17.00		8.04	8.04		31.06	31.06		82.2	81.6		6.59	6.54		3.33	3.33		5	
26/1/2015	10:45	Fine	Middle	-	17.90	17.90	18.00	8.00	8.00	8.00	31.03	31.03	31.03	79.1	80.1	79.6	6.22	6.29	6.25	3.35	3.35	3.36	7	7.50
	10:47		Middle	-	18.10	18.10		8.00	8.00		31.02	31.02		79.8	79.4		6.27	6.23		3.37	3.37		8	

Remarks:
Single underline denotes exceedance over Action Level.
Double underline denotes exceedance over Limit Level.
Due to malfunctioning of the intake transfer pump and resulting unavailability of seawater supply to Windsor House cooling intake pump house at the designated water tank, the water quality monitoring at the monitoring station C7 was cancelled on 8 Jan 2015 during flood tide and ebb tide.



Water Monitoring Result at C1 - HKCEC Extension Mid-Flood Tide

Date	Time	Weater Condition		ng Depth	Wat	er Temp	erature		pH -			Salini	,	С	OO Satur	ation		DO ma/L			Turbid		Suspend	ed Solids
			r	m	Va	lue	Average	Va	lue	Average	Va	lue	Average	Va	lue	Average	Va	lue	Average	Va	lue	Average	Value	Average
29/12/2014	13:57	Fine	Middle	2.5	17.70	17.70	17.70	7.89	7.90	7.90	32.10	32.10	32.10	70.0	69.3	69.3	5.49	5.44	5.44	1.96	1.96	1.94	3	3.00
20/12/2011	13:59		Middle	2.5	17.70	17.70		7.90	7.90	7.00	32.09	32.09	02.10	69.0	69.0	00.0	5.42	5.42	0.11	1.93	1.91		3	0.00
31/12/2014	13:45	Fine	Middle	2.5	18.80	18.80	18.85	8.08	8.08	8.09	31.60	31.60	31.58	82.7	80.7	81.6	6.33	6.17	6.24	4.47	4.40	4.42	2	2.50
31/12/2014	13:47	T IIIC	Middle	2.5	18.90	18.90	10.00	8.09	8.09	0.00	31.56	31.56	31.30	81.7	81.2	01.0	6.26	6.21	0.24	4.40	4.40	7.72	3	2.50
3/1/2015	16:19	Fine	Middle	3.0	17.60	17.60	17.70	8.19	8.19	8.20	30.56	30.56	30.56	80.8	80.0	80.4	6.44	6.40	6.44	2.45	2.45	2.46	2	2.00
3/1/2013	16:21	Tille	Middle	3.0	17.80	17.80	17.70	8.20	8.20	0.20	30.56	30.56	30.30	80.2	80.7	00.4	6.42	6.51	0.44	2.45	2.47	2.40	<2	2.00
6/1/2015	8:33	Fine	Middle	3.0	18.50	18.50	18.60	8.16	8.16	8.17	31.60	31.60	31.60	84.7	83.5	83.4	6.56	6.46	6.46	2.93	2.89	2.93	4	4.00
0/1/2013	8:35	Tille	Middle	3.0	18.70	18.70	10.00	8.17	8.17	0.17	31.59	31.59	31.00	83.1	82.4	00.4	6.42	6.38	0.40	2.91	2.98	2.00	4	4.00
8/1/2015	9:34	Fine	Middle	2.5	18.10	18.10	18.05	7.50	7.50	7.48	35.63	35.63	35.06	73.8	72.2	72.0	5.62	5.00	5.38	6.04	5.94	5.89	3	3.00
0/1/2013	9:36	Tille	Middle	2.5	18.00	18.00	10.00	7.46	7.46	7.40	34.48	34.48	33.00	71.8	70.1	72.0	5.47	5.42	5.50	5.80	5.76	3.03	3	3.00
10/1/2015	10:32	Fine	Middle	3.0	17.70	17.70	17.70	7.56	7.56	7.57	32.59	32.59	32.59	63.6	63.1	63.0	4.93	4.88	4.89	3.15	3.27	3.25	2	2.50
10/1/2013	10:34	Tille	Middle	3.0	17.70	17.70	17.70	7.58	7.58	7.57	32.59	32.59	32.33	62.8	62.5	00.0	4.88	4.86	4.00	3.28	3.28	5.25	3	2.50
12/1/2015	11:17	Fine	Middle	3.0	17.60	17.60	17.65	7.43	7.43	7.51	31.68	31.72	31.72	68.2	68.1	68.3	5.37	5.37	5.38	3.48	3.45	3.44	4	3.50
12/1/2013	11:19	Tille	Middle	3.0	17.70	17.70	17.00	7.58	7.58	7.51	31.73	31.73	31.72	68.5	68.4	00.5	5.40	5.37	5.50	3.41	3.40	5.44	3	3.30
14/1/2015	13:47	Fine	Middle	2.5	18.30	18.30	18.45	7.84	7.84	7.85	31.72	31.72	31.72	82.1	85.8	85.2	6.61	6.65	6.67	2.93	2.94	2.94	3	3.00
141112010	13:49	7 1110	Middle	2.5	18.60	18.60	10.40	7.85	7.85	7.00	31.72	31.72	01.72	86.6	86.4	00.2	6.71	6.69	0.07	2.94	2.94	2.04	3	0.00
16/1/2015	14:16	Fine	Middle	3.0	17.30	17.30	17.35	7.77	7.77	7.82	31.63	31.63	31.65	71.0	70.3	70.8	5.64	5.59	5.62	1.90	1.97	1.92	4	4.00
10/1/2013	14:18	Tille	Middle	3.0	17.40	17.40	17.55	7.87	7.87	7.02	31.67	31.67	31.00	70.7	71.1	70.0	5.60	5.63	3.02	1.91	1.90	1.02	4	4.00
19/1/2015	15:05	Fine	Middle	3.0	17.80	17.80	13.40	8.05	8.05	8.05	31.04	31.04	31.03	87.8	87.8	87.4	6.92	6.92	6.89	4.06	4.07	4.05	5	5.00
10/1/2010	15:07	7 1110	Middle	3.0	0.00	18.00	10.40	8.05	8.05	0.00	31.02	31.02	01.00	86.1	88.0	07.4	6.77	6.93	0.00	4.04	4.02	4.00	5	0.00
21/1/2015	17:15	Fine	Middle	3.0	17.40	17.40	17.70	8.04	8.04	8.04	31.16	31.16	31.16	87.2	88.0	87.4	6.93	6.99	6.94	4.08	4.10	4.13	10	9.00
21/1/2010	17:18	1 110	Middle	3.0	18.00	18.00	17.70	8.03	8.03	0.07	31.16	31.16	51.10	87.3	87.2	57.7	6.93	6.92	0.04	4.17	4.17	7.10	8	0.00
23/1/2015	8:57	Fine	Middle	4.0	16.20	16.20	16.20	8.06	8.06	8.06	31.19	31.19	31.19	80.4	80.5	80.4	6.54	6.55	6.53	5.61	5.58	5.58	9	8.50
20. 1120.10	8:59		Middle	3.0	16.20	16.20		8.06	8.06	5.55	31.19	31.19		80.3	80.2		6.52	6.52	0.00	5.57	5.56	5.55	8	0.00
26/1/2015	10:53	Fine	Middle	2.5	17.50	17.60	17.73	8.35	8.33	8.27	31.26	31.21	31.21	77.3	78.6	78.5	6.08	6.19	6.18	5.66	5.57	5.58	7	7.00
20, 1/2010	10:55	1 110	Middle	2.5	17.90	17.90	17.75	8.19	8.19	0.21	31.18	31.18	01.21	79.6	78.3	70.0	6.27	6.16	0.10	5.48	5.61	0.00	7	7.50



Water Monitoring Result at P1 - HKCEC Phase I Mid-Flood Tide

Date	Time	Weater Condition		ng Depth	Wat	er Temp °C	erature		pH -			Salini	ty	С	OO Satur	ation		DO mg/L			Turbid		Suspend	ed Solids g/L
			I	n	Va	lue	Average	Va	llue	Average	Va	lue	Average	Va	llue	Average	Va	lue	Average	Va	alue	Average	Value	Average
29/12/2014	14:30	Fine	Middle	3.0	18.00	18.00	18.00	8.08	8.08	8.10	32.13	32.13	32.14	70.0	69.2	68.5	5.45	5.40	5.34	1.22	1.22	1.21	2	2.00
	14:32		Middle	3.0	18.00	18.00		8.12	8.12		32.14	32.14		67.6	67.1		5.27	5.23		1.21	1.19		2	
31/12/2014	14:10	Fine	Middle	2.5	18.50	18.50	18.65	8.07	8.07	8.07	31.64	31.64	31.62	77.1	77.1	77.1	5.97	5.98	5.97	2.99	2.95	2.96	4	3.50
0 11 12 12 0 11	14:12		Middle	2.5	18.80	18.80	10.00	8.06	8.06	0.01	31.60	31.60	01.02	76.8	77.4		5.93	5.99	0.01	2.94	2.96	2.00	3	0.00
3/1/2015	16:15	Fine	Middle	3.0	18.10	18.10	18.15	8.17	8.17	8.17	31.59	31.59	31.59	83.4	83.6	83.3	6.53	6.53	6.51	2.40	2.00	2.10	4	4.50
	16:17		Middle	3.0	18.20	18.20		8.17	8.17		31.59	31.59		82.9	83.2		6.47	6.50		2.01	1.97		5	
6/1/2015	8:36	Fine	Middle	3.0	18.30	18.30	18.35	8.15	8.15	8.15	31.50	31.50	31.54	78.8	77.2	76.7	6.13	6.01	5.97	4.49	4.51	4.36	5	4.50
	8:38		Middle	3.0	18.40	18.40		8.14	8.14		31.57	31.57		76.0	74.9		5.91	5.83		4.28	4.14		4	
8/1/2015	9:56	Fine	Middle	2.5	17.60	17.60	17.55	7.43	7.43	7.46	31.98	31.98	31.99	71.9	72.1	72.0	5.66	5.69	5.68	1.27	1.25	1.25	4	4.00
	9:58	-	Middle	2.5	17.50	17.50		7.49	7.49	-	31.99	31.99		72.3	71.7		5.70	5.66		1.24	1.22	_	4	
10/1/2015	11:10	Fine	Middle	3.0	17.70	17.70	17.65	7.68	7.68	7.69	31.93	31.93	31.93	66.2	65.7	65.9	5.21	5.18	5.19	1.38	1.37	1.37	<2	<2
	11:12		Middle	3.0	17.60	17.60		7.70	7.70		31.93	31.93		65.5	66.1		5.15	5.21		1.37	1.36		<2	<u> </u>
12/1/2015	11:41	Fine	Middle	3.0	17.50	17.50	17.50	7.70	7.70	7.72	31.72	31.72	31.75	65.4	64.4	64.2	5.17	5.09	5.08	1.86	1.86	1.86	4	3.50
	11:43		Middle	3.0	17.50	17.50		7.74	7.74		31.77	31.77		63.9	63.2		5.05	4.99		1.86	1.87		3	<u> </u>
14/1/2015	13:52	Fine	Middle	2.5	18.00	18.00	18.10	7.86	7.86	7.86	31.72	31.72	31.67	72.2	73.6	74.4	5.65	5.75	5.82	3.02	3.01	3.00	4	4.00
	13:54		Middle	2.5	18.20	18.20		7.86	7.86		31.61	31.61		75.8	76.1		5.92	5.94		2.98	2.97		4	<u> </u>
16/1/2015	14:54	Fine	Middle	3.0	17.60	17.60	17.60	7.93	7.93	7.95	31.76	31.76	31.77	79.0	76.4	76.0	6.23	6.03	6.00	1.04	1.07	1.06	2	2.00
	14:56		Middle	3.0	17.60	17.60		7.97	7.97		31.77	31.77		74.9	73.8		5.91	5.81		1.06	1.08		2	
19/1/2015	15:10	Fine	Middle	3.0	17.50	17.50	17.55	8.02	8.02	8.02	31.09	31.09	31.08	81.7	82.8	82.2	6.47	6.55	6.51	2.88	2.82	2.84	7	6.50
	15:12		Middle	3.0	17.60	17.60		8.01	8.01		31.07	31.07		82.2	82.0		6.51	6.49		2.84	2.81		6	
21/1/2015	17:20	Fine	Middle	3.0	17.20	17.20	17.25	8.01	8.01	8.01	31.21	31.21	31.21	81.7	82.2	82.1	6.51	6.55	6.54	3.41	3.45	3.45	6	7.00
	17:22		Middle	3.0	17.30	17.30		8.01	8.01	1	31.20	31.20		82.1	82.3		6.54	6.55		3.47	3.46		8	<u> </u>
23/1/2015	9:20	Fine	Middle	3.0	16.50	16.50	16.50	8.02	8.02	8.02	31.18	31.18	31.19	80.5	80.6	80.6	6.51	6.52	6.51	5.06	5.00	5.01	11	12.00
	9:21		Middle	3.0	16.50	16.50		8.02	8.02	<u> </u>	31.19	31.19		80.9	80.2		6.54	6.48		4.98	4.99		13	
26/1/2015	11:20	Fine	Middle	2.5	17.50	17.50	17.50	8.11	8.11	8.11	31.33	31.33	31.30	74.4	73.7	73.4	5.90	5.84	5.82	3.07	3.03	3.03	8	7.50
	11:22		Middle	2.5	17.50	17.50		8.10	8.10		31.27	31.27		73.0	72.5		5.78	5.74		3.01	3.00		7	<u> </u>



Water Monitoring Result at P3 - APA Mid-Flood Tide

Date	Time	Weater Condition		ng Depth	Wat	er Temp	perature		pH -			Salini	ty	С	O Satur	ation		DO mg/L	_		Turbid			ded Solids
			r	n	Va	lue	Average	Va	ılue	Average	Va	lue	Average	Va	lue	Average	Va	lue	Average	Va	alue	Average	Value	Average
29/12/2014	14:21	Fine	Middle	3.0	17.70	17.70	17.70	8.09	8.09	8.11	32.07	32.07	32.12	66.7	68.2	67.8	5.23	5.35	5.32	1.21	1.16	1.15	2	2.00
23/12/2014	14:23	TINC	Middle	3.0	17.70	17.70	17.70	8.12	8.12	0.11	32.16	32.16	32.12	68.0	68.1	07.0	5.34	5.34	3.32	1.11	1.11	1.10	2	2.00
31/12/2014	14:03	Fine	Middle	2.5	18.20	18.20	18.30	8.09	8.09	8.08	31.57	31.57	31.51	76.9	76.5	77.0	6.00	5.97	6.00	3.35	3.40	3.40	4	3.50
31/12/2014	14:05	TINC	Middle	2.5	18.40	18.40	10.00	8.07	8.07	0.00	31.45	31.45	31.31	77.3	77.4	77.0	6.02	6.02	0.00	3.41	3.44	3.40	3	3.30
3/1/2015	16:32	Fine	Middle	3.0	17.90	17.90	17.90	8.20	8.20	8.20	31.56	31.56	31.56	78.1	77.6	77.1	6.13	6.08	6.05	2.37	2.34	2.35	2	2.50
0/1/2010	16:34	1 1110	Middle	3.0	17.90	17.90	17.00	8.20	8.20	0.20	31.55	31.55	01.00	76.6	76.2	****	6.01	5.98	0.00	2.34	2.35	2.00	3	2.00
6/1/2015	8:39	Fine	Middle	3.0	18.30	18.30	18.30	8.14	8.14	8.14	31.60	31.60	31.60	81.8	81.6	81.4	6.37	6.35	6.34	3.27	3.18	3.24	3	3.50
0/1/2010	8:41	1 1110	Middle	3.0	18.30	18.30	10.00	8.13	8.13	0.14	31.60	31.60	01.00	80.9	81.2	01.4	6.30	6.32	0.04	3.23	3.27	0.24	4	0.00
8/1/2015	9:51	Fine	Middle	2.5	17.70	17.70	17.55	7.41	7.41	7.43	32.03	32.03	32.04	68.7	69.5	68.8	5.42	5.48	5.43	1.12	1.10	1.10	2	2.50
0.112010	9:53		Middle	2.5	17.40	17.40	17.00	7.45	7.45	7.10	32.04	32.04	02.01	68.6	68.4	00.0	5.41	5.40	5.10	1.09	1.09		3	2.00
10/1/2015	11:00	Fine	Middle	3.0	17.40	17.40	17.35	7.60	7.60	7.63	31.75	31.75	31.82	61.0	60.6	60.5	4.83	4.80	4.79	1.35	1.34	1.36	2	2.50
10/1/2010	11:02		Middle	3.0	17.30	17.30	17.00	7.66	7.66	7.00	31.88	31.88	01102	60.4	60.1	00.0	4.77	4.75	0	1.36	1.38	1.00	3	2.00
12/1/2015	11:34	Fine	Middle	3.0	17.60	17.60	17.55	7.69	7.69	7.70	31.83	31.83	31.84	63.7	62.8	62.2	5.03	4.96	4.91	1.96	1.91	1.89	2	2.00
12.7/2010	11:36		Middle	3.0	17.50	17.50	17.00	7.71	7.71		31.84	31.84	01.01	61.3	60.8	02.2	4.84	4.80		1.84	1.85	1.00	<2	2.00
14/1/2015	13:56	Fine	Middle	2.5	17.70	17.70	17.80	7.87	7.87	7.87	31.70	31.70	31.69	76.4	76.6	77.1	6.00	6.02	6.06	3.57	3.43	3.47	<2	<2
	13:58	-	Middle	2.5	17.90	17.90		7.87	7.87		31.68	31.68		77.4	78.1		6.08	6.13		3.43	3.45		<2	
16/1/2015	14:42	Fine	Middle	3.0	17.30	17.30	17.35	7.97	7.97	7.98	31.73	31.73	31.75	62.9	62.5	62.3	4.99	4.95	4.94	1.34	1.39	1.36	2	2.00
	14:44		Middle	3.0	17.40	17.40		7.98	7.98		31.77	31.77		62.0	61.8		4.91	4.91	-	1.37	1.32		2	
19/1/2015	15:16	Fine	Middle	3.0	17.70	17.70	17.70	8.02	8.02	8.02	31.05	31.05	31.05	82.1	82.2	81.9	6.49	6.50	6.47	3.34	3.32	3.32	5	4.50
	15:18	_	Middle	3.0	17.70	17.70		8.02	8.02		31.05	31.05		82.0	81.2		6.48	6.42	_	3.30	3.30		4	
21/1/2015	17:25	Fine	Middle	3.0	17.20	17.20	17.25	8.02	8.02	8.02	31.15	31.15	31.16	83.5	84.5	84.3	6.66	6.73	6.72	3.86	3.76	3.73	13	12.50
	17:27		Middle	3.0	17.30	17.30		8.02	8.02		31.16	31.16		84.8	84.5		6.76	6.74		3.64	3.64		12	<u> </u>
23/1/2015	9:15	Fine	Middle	3.0	16.30	16.30	16.30	8.02	8.02	8.02	31.17	31.17	31.18	81.4	80.9	80.8	6.61	6.57	6.56	3.62	3.56	3.53	10	10.00
	9:17		Middle	3.0	16.30	16.30		8.02	8.02		31.18	31.18		80.6	80.1		6.56	6.51		3.51	3.42		10	
26/1/2015	11:12	Fine	Middle	2.5	17.30	17.30	17.35	8.11	8.11	8.11	31.22	31.22	31.22	75.2	75.0	75.1	5.97	5.97	5.96	3.65	3.52	3.67	5	5.00
	11:14	-	Middle	2.5	17.40	17.40		8.10	8.10	-	31.21	31.21	-	75.3	74.7		5.98	5.93		3.69	3.80		5	



Water Monitoring Result at P4 - SOC Mid-Flood Tide

Date	Time	Weater Condition		ng Depth	Wat	er Temp	perature		pН			Salini	ty	D	O Satur	ation		DO ma/L			Turbid		Suspend	ded Solids
		Condition	r	n	Va	lue	Average	Va	lue	Average	Va	lue	Average	Va	lue	Average	Va	lue	Average	Va	lue	Average	Value	Average
29/12/2014	14:07	Fine	Middle	3.0	17.40	17.40	17.35	7.78	7.78	7.79	31.90	31.90	31.99	69.3	69.0	68.9	5.48	5.46	5.45	1.34	1.34	1.35	2	2.00
29/12/2014	14:09	TITIE	Middle	3.0	17.30	17.30	17.55	7.80	7.80	7.79	32.07	32.07	31.99	68.7	68.4	00.9	5.44	5.41	5.45	1.38	1.34	1.55	2	2.00
31/12/2014	13:53	Fine	Middle	2.5	18.20	18.20	18.25	8.08	8.08	8.08	31.56	31.56	31.55	76.3	76.8	76.3	5.95	5.99	5.95	3.27	3.17	3.14	3	3.00
0111212011	13:55		Middle	2.5	18.30	18.30	10.20	8.07	8.07	0.00	31.54	31.54	01.00	76.2	76.0	7 0.0	5.94	5.93	0.00	3.06	3.05	0	3	0.00
3/1/2015	16:27	Fine	Middle	3.0	17.30	17.30	17.30	8.21	8.21	8.21	31.38	31.38	31.38	83.5	82.9	82.6	6.65	6.59	6.57	2.51	2.54	2.49	3	3.00
	16:29	_	Middle	3.0	17.30	17.30		8.21	8.21		31.38	31.38		82.4	81.5		6.55	6.47		2.56	2.36		3	
6/1/2015	8:42	Fine	Middle	3.0	18.30	18.30	18.35	8.16	8.16	8.17	31.59	31.59	31.59	87.0	86.5	86.4	6.77	6.73	6.72	3.92	3.97	3.88	3	3.00
	8:44		Middle	3.0	18.40	18.40		8.18	8.18		31.58	31.58		86.2	85.7		6.71	6.67		3.82	3.81		3	
8/1/2015	9:46	Fine	Middle	2.5	17.70	17.70	17.60	7.38	7.38	7.41	32.02	32.02	32.03	74.9	74.7	74.6	5.89	5.88	5.87	1.69	1.68	1.68	3	3.00
	9:48		Middle	2.5	17.50	17.50		7.43	7.43		32.04	32.04		74.6	74.2		5.87	5.84		1.67	1.67		3	
10/1/2015	10:50	Fine	Middle	3.0	17.50	17.50	17.50	7.45	7.45	7.53	31.82	31.82	31.85	62.0	62.2	62.3	4.90	4.91	4.92	2.32	2.26	2.26	4	3.50
	10:52		Middle	3.0	17.50	17.50		7.61	7.61		31.87	31.87		62.6	62.5		4.94	4.93		2.24	2.21		3	
12/1/2015	11:27	Fine	Middle	3.0	17.40	17.40	17.45	7.68	7.68	7.69	31.84	31.84	31.84	62.7	61.6	61.9	4.96	4.87	4.90	1.86	1.83	1.82	4	3.00
	11:29		Middle	3.0	17.50	17.50	1	7.69	7.69		31.84	31.84		61.5	61.9		4.86	4.89		1.81	1.77	1	2	<u> </u>
14/1/2015	14:02	Fine	Middle	2.5	17.60	17.60	17.65	7.88	7.88	7.88	31.67	31.67	31.67	75.6	75.6	76.7	5.95	5.96	6.04	2.93.	2.70	2.72	3	3.50
	14:04		Middle	2.5	17.70	17.70		7.88	7.88		31.66	31.66		77.6	78.0		6.12	6.14		2.69	2.77		4	<u> </u>
16/1/2015	14:34	Fine	Middle	3.0	17.10	17.10	17.10	7.92	7.92	7.94	31.75	31.75	31.78	63.9	63.2	63.2	5.08	5.03	5.03	1.04	1.05	1.06	3	2.50
	14:36		Middle	3.0	17.10	17.10		7.96	7.96		31.80	31.80		63.0	62.6		5.01	4.98		1.08	1.05		2	
19/1/2015	15:21	Fine	Middle	3.0	17.30	17.30	17.35	8.04	8.04	8.04	31.03	31.03	31.03	84.2	84.6	83.8	6.70	6.73	6.67	4.23	4.10	4.11	5	5.00
	15:23		Middle	3.0	17.40	17.40		8.04	8.04		31.02	31.02		83.6	82.9		6.65	6.59		4.09	4.00		5	
21/1/2015	17:35	Fine	Middle	3.0	17.10	17.10	17.10	8.03	8.03	8.03	31.15	31.15	31.15	90.2	90.6	90.4	7.21	7.26	7.23	4.10	4.19	4.15	12	12.50
	17:38		Middle	3.0	17.10	17.10		8.03	8.03		31.15	31.15		90.7	89.9		7.27	7.18		4.21	4.11		13	
23/1/2015	9:10	Fine	Middle	3.0	16.00	16.00	16.00	8.05	8.05	8.05	31.17	31.17	31.17	84.7	84.8	84.9	6.91	6.92	6.93	5.70	5.66	5.64	9	8.50
	9:12		Middle	3.0	16.00	16.00		8.05	8.05		31.17	31.17		85.2	84.7		6.96	6.91		5.61	5.59			<u> </u>
26/1/2015	11:05	Fine	Middle	2.5	17.60	17.60	17.65	8.15	8.15	8.14	31.32	31.32	31.29	76.0 76.1	76.2	76.1	6.00	6.01	6.01	5.11	4.94	4.96	8	7.50
	11:07		Middle	2.5	17.70	17.70		8.13	8.13		31.26	31.26		70.1	76.1		0.01	6.01		4.88	4.90		ď	



Water Monitoring Result at P5 - WCT / RT / IT Mid-Flood Tide

Date	Time	Weater Condition		g Depth	Wat	ter Temp	erature		pH -			Salini ppt	ty	С	OO Satur	ation		DO mg/L			Turbid		Suspend	led Solids
		Condition	r	n	Va	lue	Average	Va	lue	Average	Va	lue	Average	Va	lue	Average	Va	lue	Average	Va	alue	Average	Value	Average
29/12/2014	14:12	Fine	Middle	3.0	17.50	17.50	17.35	8.09	8.09	8.11	31.84	31.84	31.99	73.3	72.2	71.8	5.81	5.72	5.70	1.44	1.44	1.44	5	4.00
20/12/2011	14:14	10	Middle	3.0	17.20	17.20		8.13	8.13	5.11	32.13	32.13	01.00	71.6	70.1	7 1.0	5.68	5.58	00	1.44	1.44		3	1.00
31/12/2014	13:58	Fine	Middle	2.5	18.10	18.10	18.10	8.11	8.11	8.11	31.51	31.51	31.51	75.3	76.3	76.1	5.90	5.98	5.96	3.29	3.35	3.38	3	3.00
	14:00		Middle	2.5	18.10	18.10		8.11	8.11	• • • • • • • • • • • • • • • • • • • •	31.50	31.50		76.5	76.3		5.99	5.97		3.41	3.45		3	
3/1/2015	16:23	Fine	Middle	3.0	17.30	17.30	17.35	8.21	8.21	8.21	31.55	31.55	31.54	79.6	79.0	78.5	6.32	6.28	6.23	2.76	2.72	2.72	3	3.50
	16:25		Middle	3.0	17.40	17.40		8.21	8.21		31.53	31.53		78.2	77.1		6.21	6.12		2.70	2.69		4	
6/1/2015	8:45	Fine	Middle	3.0	18.40	18.40	18.40	8.18	8.18	8.18	31.59	31.59	31.59	78.9	78.1	77.7	6.14	6.10	6.05	3.17	3.05	3.05	4	4.50
	8:47		Middle	3.0	18.40	18.40		8.18	8.18		31.58	31.58		76.9	76.8		5.98	5.98		3.00	2.97		5	
8/1/2015	9:40	Fine	Middle	2.5	18.00	18.00	17.95	7.37	7.37	7.39	31.58	31.58	31.82	76.4	74.9	75.0	5.96	5.87	5.87	1.86	1.86	1.86	5	5.50
	9:42		Middle	2.5	17.90	17.90		7.41	7.41		32.05	32.05		74.5	74.2		5.83	5.81		1.86	1.87		6	
10/1/2015	10:42	Fine	Middle	3.0	17.70	17.70	17.70	7.57	7.57	7.60	31.98	31.98	31.98	65.4	65.2	65.3	5.14	5.12	5.13	2.45	2.46	2.46	4	4.00
	10:44		Middle	3.0	17.70	17.70		7.62	7.62		31.97	31.97		65.1	65.6		5.12	5.15		2.46	2.47		4	
12/1/2015	11:24	Fine	Middle	3.0	17.50	17.50	17.50	7.60	7.60	7.63	31.84	31.84	31.86	65.6	65.4	65.5	5.18	5.17	5.17	2.87	2.89	2.90	5	4.50
	11:26		Middle	3.0	17.50	17.50		7.65	7.65		31.87	31.87		65.3	65.5		5.16	5.18		2.92	2.92		4	
14/1/2015	14:07	Fine	Middle	2.5	17.70	17.70	17.75	7.88	7.88	7.89	31.68	31.68	31.68	77.3	77.8	77.9	6.08	6.12	6.13	3.82	3.73	3.71	2	3.00
	14:09		Middle	2.5	17.80	17.80		7.89	7.89		31.67	31.67		78.5	78.0		6.18	6.14		3.66	3.63		4	
16/1/2015	14:24	Fine	Middle	3.0	17.30	17.30	17.30	7.94	7.94	7.95	31.77	31.77	31.67	68.0	67.7	67.9	5.39	5.37	5.39	1.14	1.17	1.16	6	5.50
	14:26		Middle	3.0	17.30	17.30		7.95	7.95		31.78	31.38		67.9	68.1		5.38	5.40		1.16	1.15		5	
19/1/2015	15:28	Fine	Middle	3.0	17.40	17.40	17.50	8.05	8.05	8.05	30.98	30.98	30.99	81.1	82.1	80.7	6.44	6.51	6.41	4.91	4.91	4.85	6	6.00
	15:30		Middle	3.0	17.60	17.60		8.05	8.05		30.99	30.99		80.7	79.0		6.40	6.27		4.84	4.75		6	
21/1/2015	17:42	Fine	Middle	3.0	17.10	17.10	17.10	8.05	8.05	8.05	31.14	31.14	31.14	83.8	83.7	83.5	6.70	6.69	6.68	4.16	4.10	4.16	8	9.00
	17:44		Middle	3.0	17.10	17.10		8.05	8.05	<u> </u>	31.14	31.14		83.1	83.5		6.64	6.68		4.15	4.22		10	<u> </u>
23/1/2015	9:05	Fine	Middle	3.0	16.10	16.10	16.10	8.07	8.07	8.07	31.19	31.19	31.19	79.9	80.1	80.2	6.50	6.52	6.53	5.92	5.92	5.92	13	13.00
	9:07		Middle	3.0	16.10	16.10		8.07	8.07		31.19	31.19		80.1	80.6		6.52	6.57		5.92	5.93		13	<u> </u>
26/1/2015	10:58	Fine	Middle	2.5	17.60	17.40	17.55	8.17	8.17	8.17	31.24	31.24	31.23	79.3	78.7	79.0	6.28	6.24	6.25	5.80	5.77	5.78	9	8.50
	11:00		Middle	2.5	17.60	17.60		8.16	8.16		31.22	31.22		79.0	78.8		6.26	6.23		5.76	5.79		8	



Water Monitoring Result at RW21-P789 - Sun Hung Kai Centre Mid-Flood Tide

Date	Time	Weater Condition		g Depth	Wat	er Temp	erature		pH -			Salini	ty	С	OO Satur	ation		DO ma/L			Turbio		Suspend	led Solids
		Condition	r	n	Va	lue	Average	Va	llue	Average	Va	lue	Average	Va	alue	Average	Va	lue	Average	Va	alue	Average	Value	Average
29/12/2014	9:25	Fine	Middle	3.0	16.50	16.50	16.40	8.18	8.18	8.19	31.93	31.93	31.95	79.3	80.3	80.5	6.40	6.48	6.50	2.13	2.16	2.16	3	2.50
20/12/2014	9:27	1 1110	Middle	3.0	16.30	16.30	10.40	8.19	8.19	0.10	31.96	31.96	01.00	81.5	81.0	00.0	6.58	6.54	0.00	2.17	2.18	2.10	2	2.00
31/12/2014	14:27	Fine	Middle	3.0	18.80	18.80	18.80	8.11	8.11	8.12	31.63	31.63	31.60	86.4	84.7	84.8	6.64	6.51	6.52	2.42	2.45	2.47	3	3.00
0171272014	14:29	1 1110	Middle	3.0	18.80	18.80	10.00	8.12	8.12	0.12	31.57	31.57	01.00	84.3	83.8	04.0	6.48	6.44	0.02	2.51	2.48	2.77	3	0.00
3/1/2015	16:58	Fine	Middle	3.0	17.70	17.70	17.70	8.21	8.21	8.22	31.59	31.59	31.59	84.9	84.7	84.5	6.70	6.68	6.67	2.69	2.72	2.73	3	3.50
0/1/2010	17:00		Middle	3.0	17.70	17.70		8.22	8.22	0.22	31.59	31.59	01.00	84.3	84.1	01.0	6.65	6.64	0.01	2.74	2.76	20	4	0.00
6/1/2015	8:53	Fine	Middle	3.0	18.30	18.30	18.35	8.17	8.17	8.15	31.63	31.63	31.61	81.5	81.1	80.8	6.35	6.32	6.29	3.42	3.42	3.42	2	2.50
	8:55	-	Middle	3.0	18.40	18.40		8.13	8.13		31.59	31.59		80.4	80.0		6.26	6.22		3.42	3.42		3	
8/1/2015	8:05	Fine	Middle	3.0	17.10	17.10	17.05	8.15	8.15	8.15	31.45	31.45	31.47	75.7	76.3	76.2	6.04	6.09	6.09	5.03	5.02	5.02	5	4.50
	8:07		Middle	3.0	17.00	17.00		8.15	8.15		31.48	31.48		76.4	76.4		6.10	6.11		5.02	5.02		4	
10/1/2015	7:20	Fine	Middle	3.0	16.70	16.70	16.55	8.19	8.19	8.18	31.12	31.12	31.14	78.7	78.7	78.1	6.35	6.35	6.31	4.37	4.30	4.22	<2	<u><2</u>
	7:22		Middle	3.0	16.40	16.40		8.17	8.17		31.15	31.15		77.6	77.4		6.27	6.25		4.13	4.08		<2	
12/1/2015	9:50	Fine	Middle	3.0	17.30	17.30	17.30	8.11	8.11	8.11	31.69	31.69	31.70	78.5	77.9	78.0	6.22	6.18	6.19	3.91	3.91	3.92	3	3.50
	9:52		Middle	3.0	17.30	17.30		8.10	8.10		31.70	31.70		77.8	77.9		6.18	6.18		3.92	3.92		4	
14/1/2015	14:15	Fine	Middle	3.0	17.70	17.70	17.75	7.92	7.92	7.92	32.50	32.50	32.59	71.0	71.3	72.1	5.59	5.61	5.67	4.01	4.01	4.04	3	3.50
	14:17		Middle	3.0	17.80	17.80		7.92	7.92		32.67	32.67		72.8	73.1		5.72	5.75		4.02	4.11		4	
16/1/2015	14:20	Fine	Middle	3.5	18.00	18.00	18.10	8.12	8.12	8.13	31.18	31.18	31.17	97.7	96.4	96.2	7.66	7.55	7.54	2.57	2.58	2.59	3	3.00
	14:22		Middle	3.5	18.20	18.20		8.13	8.13		31.16	31.16		96.1	94.7		7.54	7.41		2.59	2.63		3	
19/1/2015	15:50	Fine	Middle	2.5	17.80	17.80	17.95	8.05	8.05	8.05	31.05	31.05	31.05	82.2	84.1	83.5	6.47	6.61	6.57	3.19	3.18	3.18	5	5.00
	15:52		Middle	2.5	18.10	18.10		8.05	8.05		31.05	31.05		83.7	84.0		6.58	6.60		3.18	3.17		5	
21/1/2015	18:00	Fine	Middle	3.5	17.40	17.40	17.45	8.05	8.05	8.06	31.18	31.18	31.17	83.4	83.6	83.3	6.62	6.63	6.61	6.34	6.53	6.42	9	9.00
	18:02		Middle	3.5	17.50	17.50		8.06	8.06		31.15	31.15		83.2	83.0		6.61	6.59		6.53	6.28		9	
23/1/2015	9:35	Fine	Middle	4.0	16.60	16.60	16.60	8.05	8.05	8.06	31.23	31.23	31.24	80.6	82.0	81.2	6.50	6.61	6.55	6.41	6.34	6.28	9	9.50
	9:37		Middle	4.0	16.60	16.60		8.06	8.06		31.24	31.24		81.1	81.1		6.54	6.54		6.20	6.15		10	
26/1/2015	10:05	Fine	Middle	3.5	17.70	17.70	17.75	8.03	8.03	8.03	31.20	31.20	31.21	83.4	83.2	82.6	6.57	6.56	6.44	6.15	6.13	6.11	7	7.50
	10:07		Middle	3.5	17.80	17.80		8.03	8.03		31.22	31.22		82.2	81.4		6.48	6.14		6.08	6.06		8	



Water Monitoring Result at WSD19 - Sheung Wan Mid-Flood Tide

Date	Time	Weater Condition		g Depth	Wat	er Temp	erature		pH -			Salini	ty	С	O Satur	ation		DO ma/L			Turbid		Suspend	ed Solids
		Condition	r	n	Va	lue	Average	Va	lue	Average	Va	lue	Average	Va	lue	Average	Va		Average	Va	lue	Average	Value	Average
29/12/2014	13:40	Fine	Middle	3.5	17.90	17.90	17.90	8.21	8.21	8.41	31.62	31.62	31.62	81.5	80.9	81.2	6.40	6.35	6.38	3.72	3.76	3.73	4	3.50
23/12/2014	13:42	Tille	Middle	3.5	17.90	17.90	17.50	8.61	8.61	0.41	31.61	31.61	31.02	81.6	80.8	01.2	6.41	6.35	0.50	3.76	3.67	5.75	3	3.30
31/12/2014	11:20	Fine	Middle	3.0	17.50	17.50	17.45	8.14	8.14	8.16	31.57	31.57	31.63	78.4	78.4	78.2	6.21	6.21	6.21	5.77	5.67	5.70	3	3.50
	11:22		Middle	3.0	17.40	17.40		8.17	8.17	0.10	31.69	31.69	01.00	78.0	78.0	7 0.2	6.23	6.18	0.2.	5.71	5.64	5.70	4	0.00
3/1/2015	15:39	Fine	Middle	3.0	18.30	18.30	18.30	8.17	8.17	8.17	31.70	31.70	31.68	74.5	74.3	74.5	5.80	5.78	5.80	3.63	3.64	3.64	4	4.00
	15:41		Middle	3.0	18.30	18.30		8.16	8.16		31.65	31.65		74.5	74.7		5.80	5.81		3.65	3.64		4	
6/1/2015	7:37	Fine	Middle	3.0	18.40	18.40	18.45	8.27	8.27	8.26	31.75	31.75	31.74	8.08	80.0	79.1	6.27	6.21	6.14	1.71	1.71	1.71	4	5.00
	7:39		Middle	3.0	18.50	18.50		8.24	8.24		31.73	31.72		78.4	77.3		6.08	6.00		1.71	1.71		6	
8/1/2015	9:10	Fine	Middle	3.0	17.20	17.20	17.20	8.15	8.15	8.16	31.43	31.43	31.44	81.2	83.0	82.8	6.47	6.61	6.60	8.01	8.00	7.97	2	2.00
	9:12		Middle	3.0	17.20	17.20		8.16	8.16		31.45	31.45		83.6	83.3		6.66	6.64		7.89	7.99		<2	
10/1/2015	11:53	Fine	Middle	3.5	18.10	18.10	18.10	8.14	8.14	8.14	31.39	31.39	31.39	79.4	80.1	80.0	6.22	6.27	6.26	5.02	5.02	5.02	<2	<2
	11:55		Middle	3.5	18.10	18.10		8.14	8.14		31.39	31.39		80.4	79.9		6.30	6.26		5.02	5.03		<2	<u> </u>
12/1/2015	10:50	Fine	Middle	3.0	17.20	17.20	17.20	8.10	8.10	8.11	31.41	31.41	31.41	76.4	77.3	76.8	6.09	6.16	6.12	3.79	3.79	3.79	4	5.00
	10:52		Middle	3.0	17.20	17.20		8.11	8.11		31.41	31.41		76.9	76.5		6.13	6.10		3.79	3.78		6	
14/1/2015	10:35	Fine	Middle	3.0	17.10	17.10	17.10	7.63	7.63	7.64	31.57	31.57	31.57	75.8	75.1	75.3	6.05	6.00	6.01	4.63	4.63	4.62	5	4.50
	10:37		Middle	3.0	17.10	17.10		7.64	7.64		31.57	31.57		74.9	75.2		5.98	6.01		4.62	4.61		4	
16/1/2015	13:30	Fine	Middle	3.0	18.40	18.40	18.50	8.00	8.00	8.02	31.19	31.19	31.20	82.4	82.7	82.7	6.42	6.43	6.43	3.97	3.98	4.02	7	7.50
	13:32		Middle	3.0	18.60	18.60		8.03	8.03		31.20	31.20		82.8	82.7		6.44	6.43		4.02	4.10		8	
19/1/2015	14:40	Fine	Middle	3.0	18.50	18.50	18.70	7.98	7.98	7.98	31.06	31.06	31.05	82.3	80.7	81.1	6.37	6.26	6.28	3.39	3.39	3.43	6	6.00
	14:42		Middle	3.0	18.90	18.90		7.97	7.97		31.03	31.03		80.2	81.2		6.21	6.28		3.45	3.47		6	1
21/1/2015	16:50	Fine	Middle	3.5	18.60	18.60	18.65	8.03	8.03	8.03	31.22	31.22	31.22	81.9	81.6	81.3	6.36	6.35	6.31	7.59	7.74	7.73	12	12.00
	16:52		Middle	3.5	18.70	18.70		8.03	8.03		31.22	31.22		81.4	80.4		6.31	6.23		7.82	7.75		12	<u> </u>
23/1/2015	8:00	Fine	Middle	3.5	16.20	16.20	16.15	8.04	8.04	8.05	31.23	31.23	31.23	73.5	72.7	72.6	5.98	5.91	5.90	16.61	16.48	<u>16.48</u>	8	8.00
	8:02		Middle	3.5	16.10	16.10		8.05	8.05		31.23	31.23		71.9	72.2		5.84	5.88		16.40	16.44		8	<u> </u>
26/1/2015	11:10	Fine	Middle	3.5	18.10	18.10	18.10	8.00	8.00	8.00	31.25	31.25	31.24	80.0	80.5	80.2	6.26	6.29	6.27	7.58	7.63	7.61	10	10.00
	11:12		Middle	3.5	18.10	18.10		8.00	8.00		31.23	31.23		80.0	80.2		6.26	6.27		7.62	7.60		10	<u> </u>



Water Monitoring Result at C7 - Windsor House Mid-Ebb Tide

Date	Time	Weater Condition		g Depth	Wat	er Temp °C	erature		pH -			Salini	у	D	O Satur	ation		DO ma/L			Turbid		Suspend	ed Solids
		Condition	r	n	Va		Average	Va	lue	Average	Va	lue	Average	Va	lue	Average	Va		Average	Va	lue	Average	Value	Average
29/12/2014	3:10	Cloudy	Middle	-	15.30	15.30	15.25	7.80	7.80	7.81	31.32	31.32	31.36	89.8	89.6	89.7	7.43	7.43	7.43	2.10	2.08	2.11	2	2.00
23/12/2014	3:11	Cloudy	Middle	-	15.20	15.20	13.23	7.81	7.81	7.01	31.39	31.39	51.50	89.5	89.9	03.7	7.42	7.44	7.40	2.12	2.15	2.11	2	2.00
31/12/2014	20:02	Cloudy	Middle	-	18.00	18.00	18.00	8.11	8.11	8.12	31.25	31.25	31.27	76.0	76.4	76.4	5.97	6.00	6.00	2.76	2.71	2.69	3	3.00
	20:04	0.000,	Middle	-	18.00	18.00	10.00	8.13	8.13	02	31.29	31.29	01.2.	76.9	76.4		6.04	6.00	0.00	2.65	2.62	2.00	3	0.00
3/1/2015	22:52	Cloudy	Middle	-	17.20	17.20	17.20	7.83	7.83	7.83	31.30	31.30	31.30	90.3	90.4	90.7	7.19	7.21	7.22	2.07	2.04	2.02	2	2.00
	22:53		Middle	-	17.20	17.20		7.83	7.83		31.30	31.30		90.9	91.0		7.24	7.25		2.02	1.96		<2	
6/1/2015	0:03	Cloudy	Middle	-	18.80	18.80	18.80	7.72	7.72	7.73	31.34	31.35	31.35	92.1	92.3	92.2	7.12	7.13	7.12	1.29	1.32	1.34	2	2.00
	0:04		Middle	-	18.80	18.80		7.73	7.73		31.35	31.35		92.5	91.8		7.15	7.09		1.38	1.36		2	
8/1/2015	-	-	Middle	-	-	-	-	-	-	-	-	-	-	-	-	-	-	-	_	-	-	-	-	_
	-		Middle	-	-	-		-	-		-	-		-	-		-	-		-	-		-	
10/1/2015	0:11	Cloudy	Middle	-	16.90	16.90	16.90	7.88	7.88	7.88	31.28	31.28	31.27	87.4	87.2	87.7	7.05	6.99	7.05	3.28	3.36	3.35	<2	<2
	0:12		Middle	-	16.90	16.90		7.88	7.88		31.22	31.28		88.3	88.0		7.08	7.06		3.37	3.40		<2	
12/1/2015	2:02	Cloudy	Middle	-	17.30	17.30	17.30	7.83	7.83	7.84	31.16	31.16	31.17	87.8	89.3	89.5	6.99	7.11	7.13	3.06	2.83	2.79	<2	3.00
	2:03		Middle	-	17.30	17.30		7.84	7.84		31.17	31.17		89.9	90.9		7.16	7.24		2.59	2.66		3	
14/1/2015	20:25	Fine	Middle	-	15.80	15.80	15.80	7.95	7.95	7.96	30.18	30.18	30.48	84.7	84.5	84.3	6.96	6.95	6.93	3.57	3.53	3.52	<2	<2
	20:26		Middle	-	15.80	15.80		7.96	7.96		30.77	30.77		84.4	83.7		6.94	6.88		3.50	3.48		<2	
16/1/2015	20:32	Cloudy	Middle	-	17.60	17.60	17.55	7.79	7.79	7.79	30.34	30.34	30.67	89.4	91.4	90.8	7.14	7.25	7.22	3.75	3.55	3.64	<2	2.00
	20:33		Middle	-	17.50	17.50		7.79	7.79		30.99	30.99		91.0	91.3		7.22	7.26		3.64	3.60		2	
19/1/2015	23:05	Cloudy	Middle	-	16.20	16.20	16.20	7.90	7.90	7.90	31.06	31.07	31.06	89.5	89.6	90.4	7.29	7.30	7.36	5.42	5.44	5.56	5	4.50
	23:06		Middle	-	16.20	16.20		7.90	7.90		31.07	31.04		91.5	91.0		7.44	7.40		5.77	5.60		4	
21/1/2015	14:30	Fine	Middle	-	17.90	17.90	18.00	8.04	8.04	8.04	30.94	30.94	30.93	83.2	83.6	83.0	6.65	6.68	6.58	2.84	2.84	2.84	6	5.00
	14:32		Middle	-	18.10	18.10		8.04	8.04		30.92	30.92		82.6	82.4		6.50	6.49		2.83	2.83		4	<u> </u>
23/1/2015	15:30	Fine	Middle	-	18.00	18.00	18.10	8.02	8.02	8.02	31.06	31.06	31.06	79.8	79.8	79.4	6.26	6.26	6.21	2.37	2.42	2.42	8	8.50
	15:32		Middle	-	18.20	18.20		8.02	8.02		31.06	31.06		79.0	79.1		6.19	6.12		2.44	2.43		9	<u> </u>
26/1/2015	15:37	Fine	Middle	-	18.80	18.80	18.95	7.98	7.98	7.98	31.07	31.07	31.07	87.1	87.0	86.5	6.71	6.70	6.67	3.17	3.17	3.17	4	4.00
	15:39		Middle	-	19.10	19.10		7.98	7.98		31.07	31.07		86.7	85.3		6.68	6.57		3.18	3.14		4	

Remarks:
Single underline denotes exceedance over Action Level.
Double underline denotes exceedance over Limit Level.
Double to malfunctioning of the intake transfer pump and resulting unavailability of seawater supply to Windsor House cooling intake pump house at the designated water tank, the water quality monitoring at the monitoring station C7 was cancelled on 8 Jan 2015 during flood tide and ebb tide.



Water Monitoring Result at C1 - HKCEC Mid-Ebb Tide

Date	Time	Weater	Samplin	g Depth	Wat	er Temp	erature		рН			Salini	ty	С	O Satur	ation		DO			Turbid	,	Suspende	
2410		Condition	r	n	Va	lue	Average	Va	lue -	Average	Va	ppt ilue	Average	Va	% alue	Average	Va	mg/L lue	Average	Va	NTL alue	Average	mg Value	g/L Average
00/40/0044	6:15	01 1	Middle	2.5	15.70	15.70	15.05	7.92	7.92	7.00	30.96	30.96		85.9	86.8	00.0	7.08	7.15	7.44	1.47	1.39	4.45	3	0.00
29/12/2014	6:16	Cloudy	Middle	2.5	15.60	15.60	15.65	7.92	7.92	7.92	31.01	31.04	30.99	86.4	86.0	86.3	7.12	7.09	7.11	1.44	1.51	1.45	3	3.00
31/12/2014	19:10	Cloudy	Middle	3.0	17.80	17.80	17.80	8.09	8.09	8.09	31.50	31.50	31.50	71.1	70.7	70.7	5.59	5.55	5.56	2.31	2.29	2.30	3	3.50
31/12/2014	19:12	Cloudy	Middle	3.0	17.80	17.80	17.60	8.09	8.09	6.09	31.50	31.50	31.50	70.5	70.5	70.7	5.54	5.54	5.50	2.28	2.31	2.30	4	3.50
3/1/2015	2:48	Cloudy	Middle	2.0	16.80	16.80	16.80	7.94	7.94	7.94	30.73	30.73	30.73	81.0	81.5	81.5	6.54	6.57	6.57	2.14	2.11	2.09	<2	<2
3/1/2013	2:49	Cloudy	Middle	2.0	16.80	16.80	10.00	7.94	7.94	7.54	30.73	30.73	30.73	81.6	81.7	01.5	6.58	6.59	0.57	2.06	2.04	2.03	<2	
6/1/2015	4:03	Cloudy	Middle	2.0	18.30	18.30	18.30	7.74	7.74	7.75	31.52	31.52	31.52	86.1	85.8	85.9	6.71	6.69	6.70	1.85	1.71	1.70	3	3.00
0/1/2013	4:04	Cloudy	Middle	2.0	18.30	18.30	10.50	7.76	7.76	7.75	31.52	31.52	31.32	86.0	85.8	00.0	6.70	6.69	0.70	1.58	1.64	1.70	3	3.00
8/1/2015	2:56	Cloudy	Middle	2.0	17.00	17.00	16.98	7.86	7.86	7.87	31.45	31.46	31.46	81.7	81.9	81.6	6.54	6.55	6.53	1.95	1.98	1.95	8	8.00
3/1/2010	2:57	Cloudy	Middle	2.0	16.90	17.00	10.00	7.87	7.87	7.01	31.46	31.46	01.40	81.4	81.3	01.0	6.51	6.51	0.00	1.99	1.89	1.00	8	0.00
10/1/2015	4:03	Cloudy	Middle	2.5	16.80	16.80	16.75	7.91	7.91	7.91	31.27	31.27	31.27	78.8	79.1	78.7	6.34	6.37	6.33	2.24	2.26	2.27	<2	2.00
10/1/2010	4:04	Cloudy	Middle	2.5	16.70	16.70	10.70	7.91	7.91	7.01	31.27	31.28	01.27	78.9	77.8	70.7	6.35	6.27	0.00	2.30	2.28	2.21	2	2.00
12/1/2015	5:29	Cloudy	Middle	2.0	17.00	17.00	16.95	7.72	7.72	7.74	31.28	31.28	31.29	85.6	87.7	87.4	6.89	7.02	7.00	2.74	2.67	2.61	3	2.50
12/1/2013	5:30	Cloudy	Middle	2.0	16.90	16.90	10.55	7.75	7.75	7.14	31.30	31.30	31.23	88.0	88.2	07.4	7.04	7.06	7.00	2.53	2.50	2.01	2	2.50
14/1/2015	16:42	Fine	Middle	3.0	17.80	17.80	17.85	7.88	7.88	7.90	31.88	31.88	31.84	80.0	77.8	77.6	6.25	6.11	6.08	2.30	2.32	2.33	2	3.00
147 1720 10	16:44	1 1110	Middle	3.0	17.90	17.90	17.00	7.92	7.92	7.00	31.80	31.80	01.04	76.6	75.8	77.0	6.00	5.95	0.00	2.34	2.35	2.00	4	0.00
16/1/2015	22:17	Cloudy	Middle	3.0	16.90	16.90	16.90	7.96	7.96	7.96	29.92	29.50	29.99	78.7	78.6	79.3	6.31	6.30	6.36	5.39	5.27	5.23	4	4.00
10/1/2010	22:18	Cloudy	Middle	3.0	16.90	16.90	10.00	7.96	7.96	7.00	30.19	30.34	20.00	79.8	80.2	70.0	6.40	6.43	0.00	5.24	5.03	0.20	4	4.00
19/1/2015	2:54	Cloudy	Middle	2.0	15.60	15.60	15.55	7.94	7.94	7.95	31.05	31.05	31.08	85.4	85.5	85.6	7.05	7.05	7.06	4.34	4.14	4.15	4	3.50
19/1/2013	2:55	Cloudy	Middle	2.0	15.50	15.50	10.00	7.95	7.95	7.55	31.09	31.11	31.00	85.7	85.8	00.0	7.06	7.07	7.00	4.09	4.04	4.15	3	3.30
21/1/2015	13:15	Fine	Middle	3.0	18.60	18.60	18.75	8.05	8.05	8.05	31.33	31.33	31.28	87.2	87.8	87.3	6.73	6.77	6.73	4.81	5.07	4.91	13	12.50
21/1/2010	13:17	1 1110	Middle	3.0	18.90	18.90	10.70	8.05	8.05	0.00	31.23	31.23	01.20	87.2	86.9	07.0	6.72	6.69	0.70	4.91	4.86	4.01	12	12.00
23/1/2015	14:25	Fine	Middle	2.5	17.80	17.80	17.90	8.02	8.02	8.02	31.26	31.26	31.26	84.8	84.0	83.4	6.65	6.57	6.52	4.32	4.32	4.36	6	6.00
20,20 . 0	14:27	0	Middle	2.5	18.00	18.00		8.02	8.02	0.02	31.26	31.26	020	81.9	82.9		6.40	6.47	0.02	4.37	4.41		6	0.00
26/1/2015	16:30	Fine	Middle	3.0	18.40	18.40	18.55	8.03	8.03	8.03	31.27	31.27	31.27	83.5	84.0	84.1	6.48	6.52	6.52	6.39	6.14	6.21	8	8.00
20/1/2013	16:32	1 1116	Middle	3.0	18.70	18.70	10.33	8.03	8.03	0.00	31.26	31.26	31.21	84.1	84.9	07.1	6.52	6.56	0.32	6.14	6.15	0.21	8	0.00



Water Monitoring Result at P1 - HKCEC Phase I Mid-Ebb Tide

Date	Time	Weater Condition	·	g Depth	Wat	er Temp °C	erature		pH -			Salini	ty	С	O Satur	ation		DO ma/L			Turbid		Suspend	led Solids
		oonalaon.	r	n	Va		Average	Va	lue	Average	Va	lue	Average	Va	lue	Average	Va		Average	Va	lue	Average	Value	Average
29/12/2014	5:31	Cloudy	Middle	2.5	14.80	14.80	14.80	7.98	7.98	7.98	31.55	31.54	31.54	83.2	83.9	83.3	6.95	7.00	6.95	1.53	1.56	1.65	<2	<2
23/12/2014	5:32	Cloudy	Middle	2.5	14.80	14.80	14.00	7.98	7.98	7.50	31.54	31.54	31.34	83.3	82.9	00.0	6.95	6.91	0.55	1.71	1.80	1.00	<2	
31/12/2014	19:14	Cloudy	Middle	3.0	17.60	17.60	17.60	8.10	8.10	8.11	31.56	31.56	31.56	71.2	71.3	70.9	5.62	5.63	5.60	2.45	2.46	2.48	3	3.00
0 11 12 12 1 1	19:16	o.ouu,	Middle	3.0	17.60	17.60		8.11	8.11	0	31.55	31.55	01.00	70.9	70.3	7 0.0	5.59	5.55	0.00	2.50	2.49	2.10	3	0.00
3/1/2015	2:12	Cloudy	Middle	2.0	16.50	16.50	16.50	7.95	7.95	7.95	31.45	31.45	31.46	82.5	83.1	83.3	6.65	6.70	6.72	1.04	1.06	1.08	<2	<2
	2:13	,	Middle	2.0	16.50	16.50		7.95	7.95		31.46	31.46		83.1	84.5		6.71	6.82		1.09	1.11		<2	
6/1/2015	3:28	Cloudy	Middle	2.0	18.40	18.40	18.45	7.56	7.56	7.59	31.20	31.21	31.21	85.5	87.0	86.4	6.65	6.77	6.72	2.65	2.68	2.56	4	4.00
	3:29	,	Middle	2.0	18.50	18.50		7.61	7.61		31.22	31.22		86.7	86.4		6.75	6.72		2.78	2.14		4	<u> </u>
8/1/2015	2:15	Cloudy	Middle	2.0	16.70	16.70	16.65	7.77	7.77	7.79	31.47	31.47	31.48	84.9	85.8	85.4	6.85	6.91	6.88	1.75	1.90	1.94	7	7.50
	2:16	•	Middle	2.0	16.60	16.60		7.80	7.80		31.48	31.48		85.6	85.2		6.89	6.86		2.01	2.10		8	
10/1/2015	3:33	Cloudy	Middle	2.5	16.10	16.10	16.10	7.87	7.87	7.88	31.39	31.39	31.40	83.4	83.6	83.3	6.82	6.82	6.79	1.77	1.84	1.82	3	2.50
	3:34	-	Middle	2.5	16.10	16.10		7.88	7.88		31.40	31.40		82.4	83.7		6.71	6.81		1.75	1.90		2	
12/1/2015	4:45	Cloudy	Middle	2.0	16.70	16.70	16.70	7.78	7.78	7.78	31.37	31.37	31.37	84.3	83.9	84.0	6.78	6.75	6.75	2.33	2.37	2.26	3	2.50
	4:46		Middle	2.0	16.70	16.70		7.78	7.78		31.37	31.37		83.7	83.9		6.73	6.75		2.19	2.15		2	
14/1/2015	17:04	Fine	Middle	3.0	17.10	17.10	17.25	7.97	7.97	7.98	31.72	31.72	31.73	76.1	73.3	72.7	6.03	5.81	5.76	2.26	2.31	2.31	4	3.50
	17:06		Middle	3.0	17.40	17.40		7.98	7.98		31.74	31.74		71.0	70.3		5.62	5.57		2.32	2.33		3	
16/1/2015	21:25	Cloudy	Middle	3.0	16.80	16.80	16.80	7.85	7.85	7.85	28.61	28.61	28.60	85.1	85.3	85.4	6.95	6.97	6.97	9.19	9.09	9.10	7	7.50
	21:26		Middle	3.0	16.80	16.80		7.85	7.85		28.59	28.59		85.5	85.7		6.96	6.98		9.06	9.04		8	
19/1/2015	2:13	Cloudy	Middle	2.0	15.00	15.00	15.00	7.95	7.95	7.95	31.00	31.00	31.05	92.9	93.8	93.6	7.74	7.81	7.79	6.19	6.27	6.15	4	4.00
	2:14		Middle	2.0	15.00	15.00		7.95	7.95		31.07	31.11		93.7	93.9		7.80	7.82		6.10	6.05		4	1
21/1/2015	13:20	Fine	Middle	3.0	17.80	17.80	17.95	8.04	8.04	8.04	31.16	31.16	31.15	83.2	84.5	84.2	6.53	6.65	6.61	4.02	4.09	4.05	8	9.00
	13:22		Middle	3.0	18.10	18.10		8.04	8.04		31.13	31.13		84.2	84.7		6.61	6.65		4.09	4.00		10	
23/1/2015	14:50	Fine	Middle	2.5	17.80	17.80	17.90	8.03	8.03	8.03	31.23	31.23	31.23	83.2	84.0	83.5	6.54	6.60	6.56	6.17	6.16	6.07	11	11.50
	14:52		Middle	2.5	18.00	18.00		8.03	8.03		31.22	31.22		83.8	82.8		6.58	6.50		6.01	5.95		12	
26/1/2015	16:51	Fine	Middle	3.0	18.50	18.50	18.55	8.00	8.00	8.00	31.21	31.21	31.22	79.6	79.7	79.7	6.20	6.20	6.20	3.34	3.32	3.32	4	3.50
	16:52		Middle	3.0	18.60	18.60		8.00	8.00		31.22	31.22		79.8	79.6		6.21	6.19		3.30	3.30		3	



Water Monitoring Result at P3 - APA Mid-Ebb Tide

Date	Time	Weater Condition	Samplin	g Depth	Wat	er Temp	erature		рН			Salini	ty	С	O Satur	ation		DO ma/L			Turbid	ity	Suspende	
		Condition	r	n	Va	lue	Average	Va	lue	Average	Va	ılue	Average	Va	alue	Average	Va		Average	Va	lue	Average	Value	Average
29/12/2014	5:39	Olevedia	Middle	2.5	15.50	15.50	15.45	7.96	7.96	7.97	31.30	31.30	31.32	86.7	87.0	87.0	7.16	7.18	7.18	1.52	1.81	1.79	3	3.00
29/12/2014	5:40	Cloudy	Middle	2.5	15.40	15.40	15.45	7.97	7.97	7.97	31.34	31.33	31.32	87.1	87.2	67.0	7.19	7.19	7.10	1.89	1.92	1.79	3	3.00
31/12/2014	19:18	Cloudy	Middle	3.0	17.50	17.50	17.50	8.10	8.10	8.10	31.53	31.53	31.54	71.4	71.9	71.8	5.65	5.69	5.68	2.18	2.38	2.33	4	3.00
31/12/2014	19:20	Cloudy	Middle	3.0	17.50	17.50	17.30	8.09	8.09	0.10	31.54	31.54	31.34	71.9	71.9	71.0	5.69	5.69	3.00	2.40	2.35	2.55	2	3.00
3/1/2015	2:21	Cloudy	Middle	2.0	16.60	16.60	16.60	7.94	7.94	7.95	31.24	31.24	31.25	84.7	85.3	85.3	6.83	6.88	6.88	2.02	2.10	2.03	2	2.00
0.1.2010	2:22	Cicacy	Middle	2.0	16.60	16.60		7.95	7.95	7.00	31.25	31.25	01.20	85.6	85.4	00.0	6.91	6.89	0.00	2.00	1.98	2.00	2	2.00
6/1/2015	3:40	Cloudy	Middle	2.0	18.30	18.30	18.30	7.78	7.78	7.79	31.51	31.51	31.52	87.9	85.5	86.6	6.84	6.66	6.75	1.95	1.90	1.97	5	5.50
02010	3:41	0.000,	Middle	2.0	18.30	18.30	10.00	7.80	7.80	0	31.53	31.53	01102	86.3	86.7	00.0	6.73	6.75	00	1.99	2.03		6	0.00
8/1/2015	2:21	Cloudy	Middle	2.0	16.60	16.60	16.60	7.88	7.88	7.88	31.51	31.51	31.51	84.1	83.9	83.9	6.78	6.76	6.76	2.12	2.09	2.08	7	6.50
	2:22		Middle	2.0	16.60	16.60		7.88	7.88		31.51	31.51		83.8	83.7		6.75	6.75		2.06	2.03		6	
10/1/2015	3:40	Cloudy	Middle	2.5	16.40	16.40	16.40	7.93	7.93	7.93	31.37	31.37	31.38	82.0	81.9	81.8	6.68	6.64	6.64	2.02	1.99	1.97	3	2.50
	3:41		Middle	2.5	16.40	16.40		7.93	7.93		31.38	31.38		81.8	81.6		6.62	6.60		1.91	1.96		2	
12/1/2015	4:57	Cloudy	Middle	2.0	16.90	16.90	16.90	7.82	7.82	7.83	31.39	31.39	31.39	80.0	80.7	80.9	6.42	6.46	6.49	2.02	2.11	2.05	2	2.00
	4:58		Middle	2.0	16.90	16.90		7.83	7.83		31.39	31.39		81.3	81.7		6.52	6.57		2.08	1.98		<2	
14/1/2015	17:00	Fine	Middle	3.0	17.30	17.30	17.25	7.90	7.90	7.93	31.62	31.65	31.69	70.0	69.0	68.6	5.56	5.48	5.45	2.89	2.91	2.89	2	3.00
	17:02		Middle	3.0	17.20	17.20		7.96	7.96		31.74	31.74		68.1	67.1		5.41	5.33		2.90	2.87		4	
16/1/2015	23:33	Cloudy	Middle	3.0	16.60	16.60	16.60	7.90	7.90	7.91	28.46	28.46	28.86	90.2	89.2	88.9	7.35	7.28	7.25	5.02	5.25	5.05	5	4.50
	23:34		Middle	3.0	16.60	16.60		7.91	7.91		29.26	29.26		88.3	87.7		7.21	7.15		5.04	4.90		4	
19/1/2015	2:20	Cloudy	Middle	2.0	15.30	15.30	15.30	7.96	7.96	7.94	31.12	31.12	31.11	84.1	84.8	84.9	6.99	7.06	7.05	5.12	5.19	5.17	5	4.50
	2:21		Middle	2.0	15.30	15.30		7.92	7.92		31.13	31.07		85.3	85.4		7.07	7.08		5.24	5.14		4	
21/1/2015	13:25	Fine	Middle	2.5	17.80	17.80	17.75	8.04	8.04	8.04	31.15	31.15	31.15	83.2	83.8	82.9	6.58	6.62	6.55	5.67	5.64	5.65	10	10.00
	13:27		Middle	2.5	17.70	17.70		8.04	8.04		31.14	31.14	<u> </u>	82.4	82.0		6.51	6.48		5.64	5.63		10	<u> </u>
23/1/2015	14:40	Fine	Middle	2.5	17.50	17.50	17.60	8.03	8.03	8.03	31.26	31.26	31.26	80.4	80.5	80.4	6.37	6.37	6.36	5.94	5.71	5.75	8	8.00
	14:42		Middle	2.5	17.70	17.70		8.03	8.03		31.25	31.25	<u> </u>	80.7	80.0		6.38	6.33		5.75	5.58		8	<u> </u>
26/1/2015	16:47	Fine	Middle	3.0	18.10	18.10	18.10	8.00	8.00	8.00	31.26	31.26	31.26	80.3	80.5	80.8	6.30	6.31	6.33	3.85	3.76	3.79	4	4.50
	16:49		Middle	3.0	18.10	18.10		8.00	8.00		31.25	31.25		81.0	81.5		6.34	6.38		3.76	3.78		5	



Water Monitoring Result at P4 - SOC Mid-Ebb Tide

Date	Time	Weater	Samplin	g Depth	Wat	er Temp	erature		рН			Salini	ty	С	O Satur	ation		DO			Turbid	,	Suspende	
54.0		Condition	r	n	Va	lue	Average	Va	lue -	Average	Va	ppt ilue	Average	Va	% alue	Average	Va	mg/L lue	Average	Va	NTL ilue	Average	mg Value	g/L Average
00/40/0044	5:56	01	Middle	2.5	15.40	15.40	45.40	7.94	7.94	7.04	31.40	31.40	04.00	87.3	88.88	07.0	7.19	7.33	7.00	1.48	1.40	4.40	<2	-10
29/12/2014	5:57	Cloudy	Middle	2.5	15.40	15.40	15.40	7.94	7.94	7.94	31.23	31.23	31.32	86.8	88.7	87.9	7.18	7.32	7.26	1.51	1.46	1.46	<2	<2
31/12/2014	19:22	Cloudy	Middle	3.0	17.70	17.70	17.70	8.09	8.09	8.09	31.52	31.52	31.53	66.2	67.5	66.8	5.23	5.33	5.27	3.56	3.54	3.55	2	2.00
31/12/2014	19:24	Cloudy	Middle	3.0	17.70	17.70	17.70	8.09	8.09	6.09	31.54	31.54	31.53	67.0	66.5	00.0	5.29	5.24	5.27	3.53	3.56	3.55	2	2.00
3/1/2015	2:30	Cloudy	Middle	2.0	16.60	16.60	16.65	7.90	7.90	7.91	31.19	31.19	31.19	90.0	90.8	90.8	7.25	7.31	7.32	1.43	1.45	1.43	3	2.50
3/1/2013	2:31	Cloudy	Middle	2.0	16.70	16.70	10.00	7.91	7.91	7.51	31.19	31.19	31.13	91.1	91.3	30.0	7.34	7.36	7.52	1.51	1.32	1.40	2	2.50
6/1/2015	3:48	Cloudy	Middle	2.0	18.30	18.30	18.30	7.68	7.68	7.70	31.51	31.51	31.51	89.7	89.9	90.8	6.98	6.99	7.07	1.16	1.00	1.10	2	2.00
0/1/2013	3:49	Cloudy	Middle	2.0	18.30	18.30	10.50	7.71	7.71	7.70	31.50	31.50	31.31	91.8	91.9	30.0	7.15	7.17	7.07	1.08	1.14	1.10	2	2.00
8/1/2015	2:34	Cloudy	Middle	2.0	16.60	16.60	16.60	7.72	7.72	7.74	31.19	31.19	31.20	91.1	90.9	91.1	7.34	7.33	7.35	2.52	2.62	2.49	3	2.50
3/1/2010	2:35	Oloudy	Middle	2.0	16.60	16.60	10.00	7.76	7.76	7.7-	31.20	31.20	01.20	91.3	91.2	01.1	7.36	7.35	7.00	2.39	2.42	2.40	2	2.00
10/1/2015	3:50	Cloudy	Middle	2.5	16.20	16.20	16.20	7.83	7.83	7.85	31.11	31.11	31.14	89.1	89.6	88.8	7.25	7.29	7.22	1.85	1.77	1.81	<2	<2
10/1/2010	3:51	Oloudy	Middle	2.5	16.20	16.20	10.20	7.86	7.86	7.00	31.17	31.17	01.14	88.1	88.3	00.0	7.16	7.18	7.22	1.75	1.88	1.01	<2	
12/1/2015	5:09	Cloudy	Middle	2.0	16.60	16.60	16.65	7.80	7.80	7.81	31.41	31.41	31.41	88.0	88.3	88.7	7.08	7.11	7.14	1.66	1.40	1.49	<2	<2
12/1/2013	5:10	Cloudy	Middle	2.0	16.70	16.70	10.00	7.81	7.81	7.01	31.40	31.40	31.41	88.9	89.7	00.1	7.16	7.22	7.17	1.46	1.44	1.40	<2	12
14/1/2015	16:51	Fine	Middle	3.0	17.20	17.20	17.20	7.91	7.91	7.93	31.69	31.69	31.71	76.7	74.4	73.6	6.09	5.91	5.85	1.64	1.61	1.60	4	3.50
147 1720 10	16:53	Tille	Middle	3.0	17.20	17.20	17.20	7.95	7.95	7.00	31.72	31.72	01.71	72.5	70.9	70.0	5.76	5.63	0.00	1.58	1.57	1.00	3	0.00
16/1/2015	21:45	Cloudy	Middle	3.0	16.60	16.60	16.60	7.92	7.92	7.92	29.03	29.03	29.23	89.7	90.1	90.1	7.33	7.36	7.35	4.30	4.32	4.22	5	5.00
10/1/2010	21:46	Oloudy	Middle	3.0	16.60	16.60	10.00	7.92	7.92	7.02	29.42	29.42	20.20	90.3	90.1	00.1	7.36	7.35	7.00	4.12	4.14	7.22	5	0.00
19/1/2015	2:27	Cloudy	Middle	2.0	15.30	15.30	15.30	7.91	7.91	7.92	30.83	30.83	30.83	87.7	88.4	88.0	7.28	7.33	7.30	5.62	5.29	5.30	6	6.00
10/1/2010	2:28	Oloudy	Middle	2.0	15.30	15.30	10.00	7.92	7.92	7.02	30.83	30.83	00.00	88.0	87.9	00.0	7.29	7.29	7.00	5.22	5.06	0.00	6	0.00
21/1/2015	13:30	Fine	Middle	2.5	17.60	17.60	17.65	8.03	8.03	8.03	31.14	31.14	31.14	82.9	83.9	83.5	6.56	6.64	6.60	4.97	4.82	4.84	9	8.00
27772010	13:32		Middle	2.5	17.70	17.70		8.03	8.03	0.00	31.14	31.14	0	83.7	83.4	00.0	6.62	6.59	0.00	4.79	4.77		7	0.00
23/1/2015	14:35	Fine	Middle	2.5	17.50	17.50	17.60	8.02	8.02	8.02	31.19	31.19	31.20	76.0	76.4	76.5	6.02	6.05	6.06	4.45	4.57	4.48	5	5.50
	14:37		Middle	2.5	17.70	17.70		8.02	8.02		31.21	31.21		77.0	76.6		6.09	6.06		4.58	4.33		6	
26/1/2015	16:42	Fine	Middle	3.0	18.00	18.00	18.05	8.01	8.01	8.01	31.27	31.27	31.27	80.5	80.7	80.6	6.30	6.32	6.31	4.52	4.64	4.56	5	4.50
23. 7/2010	16:44		Middle	3.0	18.10	18.10	. 5.00	8.01	8.01	3.01	31.26	31.26	JE/	80.5	80.6	33.0	6.31	6.32	0.01	4.49	4.57		4	50



Water Monitoring Result at P5 - WCT / RT / IT Mid-Ebb Tide

Date	Time	Weater Condition	Samplin	· ·	Wat	er Temp	erature		pН			Salini	ty	С	O Satur	ation		DO mg/L			Turbid		Suspend	ded Solids
		Condition	n	n	Va	lue	Average	Va	lue	Average	Va	alue	Average	Va	ilue	Average	Va	lue	Average	Va	alue	Average	Value	Average
29/12/2014	6:04	Cloudy	Middle	2.5	15.80	15.80	15.80	7.89	7.89	7.90	31.53	31.53	31.50	81.2	80.8	81.0	6.65	6.61	6.63	1.13	1.07	1.14	<2	<2
29/12/2014	6:05	Cloudy	Middle	2.5	15.80	15.80	15.60	7.90	7.90	7.90	31.46	31.46	31.50	80.7	81.1	61.0	6.61	6.64	0.03	1.26	1.09	1.14	<2	\\\\\\\\\\\\\\\\\\\\\\\\\\\\\\\\\\\\\\
31/12/2014	19:26	Cloudy	Middle	3.0	17.60	17.60	17.70	8.11	8.11	8.12	31.53	31.53	31.53	69.3	68.7	68.4	5.47	5.42	5.40	2.49	2.46	2.46	2	2.00
01/12/2014	19:28	Cloudy	Middle	3.0	17.80	17.80	17.70	8.12	8.12	0.12	31.53	31.53	01.00	68.1	67.5	00.4	5.38	5.33	0.40	2.45	2.45	2.40	2	2.00
3/1/2015	2:36	Cloudy	Middle	2.0	16.90	16.90	16.85	7.92	7.92	7.93	30.98	30.98	30.98	84.4	85.1	84.9	6.79	6.84	6.83	1.78	1.85	1.82	<2	<2
	2:37		Middle	2.0	16.80	16.80		7.93	7.93		30.98	30.98		85.2	84.7		6.85	6.82		1.76	1.87		<2	
6/1/2015	3:55	Cloudy	Middle	2.0	18.30	18.30	18.30	7.81	7.81	7.81	31.45	31.45	31.47	84.3	84.6	84.8	6.57	6.59	6.61	1.52	1.54	1.50	2	2.00
	3:56		Middle	2.0	18.30	18.30		7.81	7.81		31.49	31.49		85.1	85.3		6.63	6.65		1.50	1.45		2	
8/1/2015	2:47	Cloudy	Middle	2.0	16.90	16.90	16.85	7.84	7.84	7.84	31.49	31.49	31.50	83.7	83.9	83.6	6.72	6.73	6.71	2.08	2.10	2.07	5	5.00
	2:48		Middle	2.0	16.80	16.80		7.84	7.84		31.51	31.51		82.9	84.0		6.65	6.74		2.12	1.98		5	
10/1/2015	3:57	Cloudy	Middle	2.5	16.40	16.40	16.40	7.94	7.94	7.95	31.20	31.20	31.27	83.3	82.8	82.4	6.73	6.70	6.66	2.11	2.13	2.20	<2	<2
	3:58		Middle	2.5	16.40	16.40		7.95	7.95		31.34	31.34		82.0	81.3		6.63	6.56		2.34	2.20		<2	
12/1/2015	5:21	Cloudy	Middle	2.0	16.60	16.60	16.60	7.84	7.84	7.85	31.70	31.70	31.67	83.0	84.1	84.2	6.67	6.77	6.78	2.39	2.49	2.51	2	2.00
	5:22		Middle	2.0	16.60	16.60		7.85	7.85		31.63	31.63		84.7	85.1		6.82	6.85		2.68	2.46		2	
14/1/2015	16:47	Fine	Middle	3.0	17.20	17.20	17.30	7.82	7.82	7.88	31.77	31.77	31.78	77.2	74.2	73.9	6.11	5.88	5.85	3.82	3.79	3.69	3	3.00
	16:49		Middle	3.0	17.40	17.40		7.93	7.93		31.78	31.78		72.3	71.8		5.73	5.68		3.63	3.53		3	
16/1/2015	21:58	Cloudy	Middle	3.0	16.80	16.80	16.80	7.93	7.93	7.93	28.25	28.24	28.25	83.0	83.2	83.4	6.97	6.92	6.92	5.55	5.33	5.31	6	5.50
	21:59		Middle	3.0	16.80	16.80		7.93	7.93		28.19	28.32		83.5 88.9	83.8		6.90	6.89 7.35		5.22	5.13		5	
19/1/2015	2:41	Cloudy	Middle Middle	2.0	15.50 15.50	15.50	15.50	7.93	7.93	7.94	31.11	31.11	31.12	89.4	89.1 89.6	89.3	7.33	7.35	7.36	4.83	4.87 5.02	4.92	5	5.00
	13:40		Middle	2.0	18.00	15.50 18.00		7.94 8.07	8.07		31.13	31.13		81.6	83.6		6.40	6.56		7.02	7.05		7	<u> </u>
21/1/2015	13:42	Fine	Middle	2.5	18.10	18.10	18.05	8.07	8.07	8.07	31.20	31.20	31.20	82.3	81.7	82.3	6.46	6.40	6.46	7.02	7.03	7.04	6	6.50
	14:31		Middle	2.5	17.50	17.50		8.02	8.02		31.23	31.23		82.7	83.7		6.53	6.64		5.44	5.36	<u> </u>	6	+
23/1/2015	14:33	Fine	Middle	2.5	17.90	17.90	17.70	8.03	8.03	8.03	31.21	31.21	31.22	82.8	82.7	83.0	6.53	6.52	6.56	5.54	5.30	5.41	6	6.00
	16:37		Middle	3.0	18.10	18.10		8.06	8.06		31.28	31.28		78.7	78.4		6.14	6.11		5.55	5.54		6	
26/1/2015	16:39	Fine	Middle	3.0	18.40	18.40	18.25	8.06	8.06	8.06	31.27	31.27	31.28	77.6	77.3	78.0	6.05	6.02	6.08	5.46	5.31	5.47	6	6.00



Water Monitoring Result at RW21-P789 - Sun Hung Kai Centre Mid-Ebb Tide

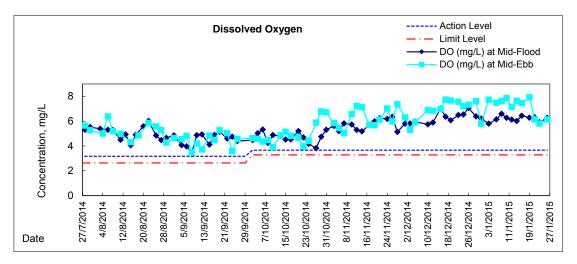
Date	Time	Weater Condition	·	g Depth	Wat	er Temp °C	erature		pH -			Salini	ty	С	O Satur	ation		DO ma/L			Turbid		Suspend	led Solids
		Condition	r	n	Va		Average	Va	llue	Average	Va	lue	Average	Va	lue	Average	Va		Average	Va	lue	Average	Value	Average
29/12/2014	4:00	Cloudy	Middle	3.5	15.00	15.00	15.00	7.84	7.84	7.86	30.41	30.42	30.43	79.8	81.7	81.3	6.67	6.84	6.81	2.74	2.72	2.71	2	2.00
23/12/2014	4:01	Cloudy	Middle	3.5	15.00	15.00	15.00	7.87	7.87	7.00	30.44	30.44	30.43	81.5	82.1	01.5	6.85	6.88	0.01	2.70	2.68	2.71	2	2.00
31/12/2014	19:35	Cloudy	Middle	3.0	17.70	17.70	17.70	8.12	8.12	8.13	31.53	31.53	31.54	75.2	74.9	74.4	5.93	5.86	5.85	2.68	2.68	2.68	3	3.00
	19:37	,	Middle	3.0	17.70	17.70		8.13	8.13		31.54	31.54		74.6	72.8		5.87	5.73		2.68	2.68		3	
3/1/2015	0:10	Cloudy	Middle	3.0	17.20	17.20	17.15	7.75	7.75	7.76	31.22	31.22	31.22	91.1	91.3	91.1	7.27	7.29	7.28	2.06	2.26	2.13	2	2.50
	0:11	•	Middle	3.0	17.10	17.10		7.77	7.77		31.22	31.22		90.9	91.2		7.26	7.29		2.12	2.08		3	
6/1/2015	1:20	Cloudy	Middle	3.0	18.70	18.70	18.75	7.68	7.68	7.69	31.46	31.46	31.50	82.4	83.9	84.0	6.37	6.48	6.49	1.64	1.69	1.69	4	3.50
	1:21		Middle	3.0	18.80	18.80		7.69	7.69		31.53	31.53		84.7	85.1		6.54	6.57		1.81	1.61		3	
8/1/2015	1:01	Cloudy	Middle	3.0	17.50	17.50	17.45	7.77	7.77	7.78	31.38	31.38	31.38	84.8	82.9	83.4	6.70	6.54	6.60	2.06	2.10	2.05	2	2.50
	1:02		Middle	3.0	17.40	17.40		7.78	7.78		31.38	31.38		82.4	83.4		6.54	6.62		2.03	2.00		3	
10/1/2015	1:28	Cloudy	Middle	3.5	16.80	16.80	16.80	7.85	7.85	7.86	31.26	31.26	31.27	85.3	85.8	84.9	6.85	6.89	6.81	1.90	1.75	1.86	<2	<u><2</u>
	1:29		Middle	3.5	16.80	16.80		7.86	7.86		31.28	31.28		84.1	84.2		6.75	6.76		1.84	1.95		<2	
12/1/2015	2:38	Cloudy	Middle	3.5	17.10	17.10	17.10	7.78	7.78	7.79	31.20	31.20	31.24	88.0	87.8	87.2	7.02	7.00	6.96	2.88	2.78	2.91	<2	2.00
	2:39		Middle Middle	3.5	17.10 15.80	17.10 15.80		7.80	7.80		31.27	31.27		85.9 81.7	87.2 81.6		6.86	6.97		2.95 4.63	3.02 4.71		3	<u> </u>
14/1/2015	19:51	Fine	Middle	3.5	15.80	15.80	15.80	7.96	7.96	7.96	31.11	31.11	31.09	82.2	81.5	81.8	6.75	6.69	6.72	4.59	4.71	4.62	2	2.50
	20:07		Middle	3.5	17.30	17.30		7.74	7.74		31.12	31.19		91.4	91.3		7.28	7.27		4.18	4.40		4	
16/1/2015	20:08	Cloudy	Middle	3.5	17.30	17.30	17.30	7.76	7.76	7.75	31.20	31.21	31.18	91.3	91.1	91.3	7.27	7.26	7.27	4.25	4.43	4.32	4	4.00
	0:15		Middle	3.0	16.10	16.10		7.87	7.87		31.02	31.02		89.3	89.9		7.36	7.37		6.10	6.01		3	
19/1/2015	0:16	Cloudy	Middle	3.0	16.10	16.10	16.10	7.87	7.87	7.87	31.03	31.03	31.03	88.0	87.7	88.7	7.28	7.16	7.29	6.04	5.99	6.04	3	3.00
	14:00		Middle	3.0	17.90	17.90		8.06	8.06		31.22	31.22		86.7	86.4		6.81	6.79		3.85	3.77		13	
21/1/2015	14:02	Fine	Middle	3.0	18.00	18.00	17.95	8.06	8.06	8.06	31.21	31.21	31.22	86.2	85.9	86.3	6.77	6.74	6.78	3.73	3.70	3.76	12	12.50
22/1/2015	15:00	Eino	Middle	3.5	18.00	18.00	19 10	8.05	8.05	9.05	31.28	31.28	31.28	81.3	81.9	91.6	6.37	6.42	6 20	4.09	4.09	4.13	7	7.50
23/1/2015	15:02	Fine	Middle	3.5	18.20	18.20	18.10	8.05	8.05	8.05	31.27	31.27	31.20	82.2	81.0	81.6	6.44	6.34	6.39	4.14	4.18	4.13	8	7.50
26/1/2015	17:05	Fine	Middle	3.0	17.90	17.90	18.00	8.00	8.00	8.00	31.25	31.25	31.25	78.0	79.4	78.9	6.12	6.23	6.19	3.30	3.30	3.28	5	5.00
20/1/2013	17:07	1 1116	Middle	3.0	18.10	18.10	10.00	8.00	8.00	0.00	31.24	31.24	31.23	79.0	79.1	70.9	6.20	6.21	0.15	3.24	3.27	3.20	5	3.00

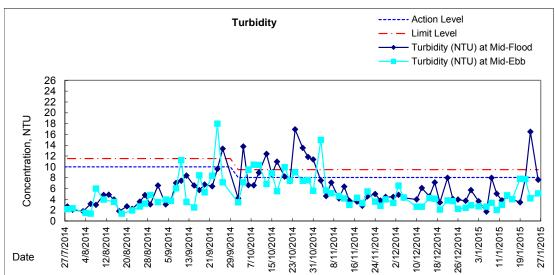


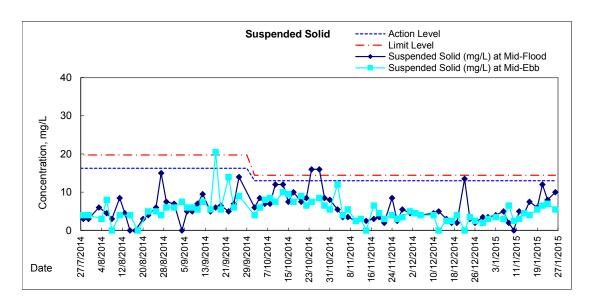
Water Monitoring Result at WSD19 - Sheung Wan Mid-Ebb Tide

Date	Time	Weater Condition	·	g Depth	Wat	er Temp °C	erature		pH -			Salini	ty	С	O Satur	ation		DO ma/L			Turbid		Suspend	led Solids
		00.10.001	r	n	Va		Average	Va	llue	Average	Va	lue	Average	Va	lue	Average	Va		Average	Va	alue	Average	Value	Average
29/12/2014	4:45	Cloudy	Middle	3.0	15.30	15.30	15.25	7.80	7.80	7.80	31.56	31.56	31.55	92.9	92.4	92.0	7.68	7.64	7.60	2.39	2.46	2.44	2	2.00
23/12/2014	4:46	Cloudy	Middle	3.0	15.20	15.20	13.23	7.80	7.80	7.00	31.53	31.53	31.55	90.7	91.8	32.0	7.50	7.59	7.00	2.48	2.41	2.44	2	2.00
31/12/2014	18:30	Cloudy	Middle	3.0	18.20	18.20	18.25	8.15	8.15	8.14	31.53	31.53	31.53	73.0	73.0	73.8	5.85	5.69	5.79	2.84	2.89	2.90	3	3.00
	18:32	o.ouu,	Middle	3.0	18.30	18.30	10.20	8.12	8.12	0	31.53	31.53	01.00	74.3	74.7	7 0.0	5.79	5.83	00	2.93	2.93	2.00	3	0.00
3/1/2015	1:25	Cloudy	Middle	2.5	17.10	17.10	17.10	7.68	7.68	7.69	31.25	31.27	31.27	97.1	96.9	96.9	7.75	7.73	7.73	2.74	2.79	2.68	3	3.50
	1:26		Middle	2.5	17.10	17.10		7.69	7.69		31.27	31.27	J	96.4	97.0		7.70	7.74		2.72	2.48		4	
6/1/2015	2:10	Cloudy	Middle	2.5	18.80	18.80	18.80	7.59	7.59	7.62	31.47	31.47	31.48	97.3	97.2	96.7	7.52	7.51	7.48	2.58	2.69	2.64	3	3.00
	2:11	,	Middle	2.5	18.80	18.80		7.64	7.64		31.48	31.48		96.7	95.7		7.47	7.40		2.73	2.56		3	<u> </u>
8/1/2015	1:37	Cloudy	Middle	2.5	17.40	17.40	17.40	7.67	7.67	7.68	31.27	31.27	31.26	95.5	96.8	96.1	7.58	7.68	7.62	3.37	3.43	3.35	7	6.50
	1:38	•	Middle	2.5	17.40	17.40		7.68	7.68		31.25	31.25		95.9	96.0		7.61	7.62		3.30	3.28		6	
10/1/2015	2:46	Cloudy	Middle	2.5	16.80	16.80	16.80	7.80	7.80	7.82	31.34	31.35	31.36	98.4	99.3	97.8	7.90	7.97	7.86	2.26	1.94	2.02	3	2.50
	2:47	-	Middle	2.5	16.80	16.80		7.83	7.83		31.38	31.38		97.0	96.6		7.79	7.76		1.84	2.02		2	
12/1/2015	3:35	Cloudy	Middle	2.5	17.10	17.10	17.10	7.84	7.84	7.85	31.39	31.39	31.39	88.5	89.4	89.5	7.06	7.13	7.14	2.97	2.89	2.98	3	3.00
	3:36		Middle	2.5	17.10	17.10		7.85	7.85		31.39	31.39		90.0	90.1		7.18	7.18		2.95	3.11		3	
14/1/2015	18:32	Fine	Middle	2.5	15.20	15.20	15.20	7.94	7.94	7.93	31.20	31.20	31.24	91.7	92.7	92.0	7.64	7.69	7.64	4.47	4.61	4.73	4	4.50
	18:33		Middle	2.5	15.20	15.20		7.92	7.92		31.28	31.28		91.6	91.8		7.61	7.62		4.88	4.95		5	
16/1/2015	19:09	Cloudy	Middle	2.5	17.30	17.30	17.30	7.66	7.66	7.67	30.96	30.96	30.98	92.0	91.5	93.6	7.33	7.30	7.46	4.04	4.12	4.04	4	4.00
	19:10		Middle	2.5	17.30	17.30		7.68	7.68		31.00	31.00		95.6	95.1		7.62	7.58		4.02	3.98		4	
19/1/2015	1:25	Cloudy	Middle	2.5	15.70	15.70	15.70	7.81	7.81	7.82	31.26	31.25	31.26	96.6	95.8	96.5	7.93	7.86	7.92	7.72	7.86	7.80	5	5.50
	1:26		Middle	2.5	15.70	15.70		7.82	7.82		31.25	31.28		97.3	96.3		7.98	7.90		7.78	7.82		6	
21/1/2015	11:15	Fine	Middle	3.0	17.40	17.40	17.45	8.04	8.04	8.04	31.15	31.15	31.16	77.6	77.5	77.3	6.16	6.15	6.14	7.89	7.60	7.74	7	6.50
	11:17		Middle	3.0	17.50	17.50		8.03	8.03		31.17	31.17		77.2	76.8		6.13	6.10		7.59	7.89		6	
23/1/2015	13:50	Fine	Middle	3.5	18.40	18.40	18.40	7.98	7.98	7.98	31.18	31.18	31.20	74.7	74.8	74.5	5.82	5.83	5.81	4.06	4.21	4.20	8	7.00
	13:52		Middle	3.5	18.40	18.40		7.98	7.98		31.21	31.21		74.3	74.2		5.80	5.79		4.25	4.26		6	<u> </u>
26/1/2015	15:50	Fine	Middle	3.5	18.30	18.30	18.45	7.96	7.96	7.96	31.20	31.20	31.20	78.6	79.3	78.8	6.12	6.17	6.13	5.12	5.13	5.09	5	5.50
	15:52		Middle	3.5	18.60	18.60		7.96	7.96		31.20	31.20		78.7	78.4		6.12	6.09		5.13	4.97		6	

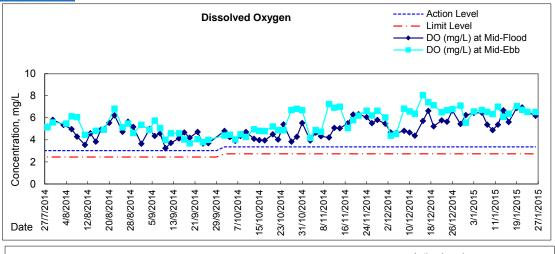
Graphic Presentation of Water Quality Result of WSD19 - Sheung Wan

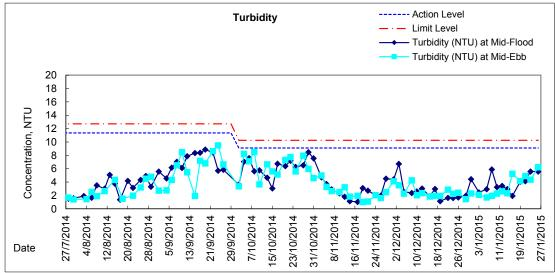


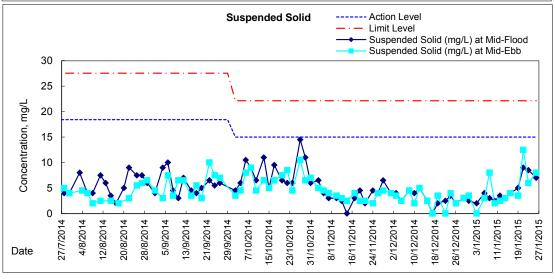




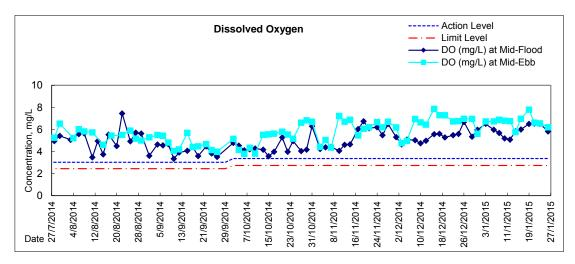
Graphic Presentation of Water Quality Result of C1 - HKCEC

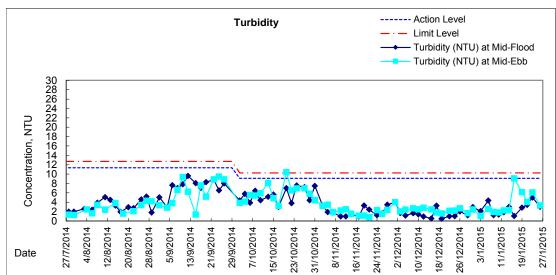


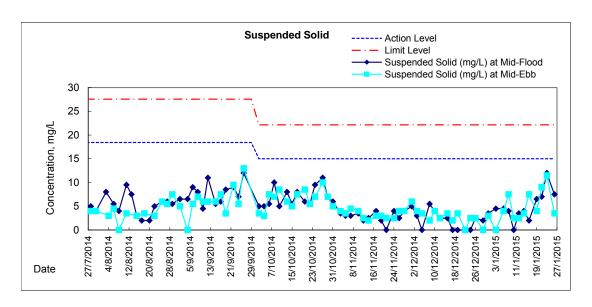




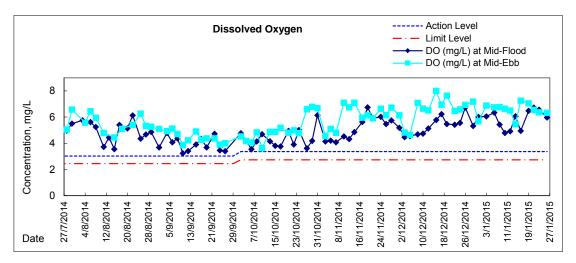
Graphic Presentation of Water Quality Result of P1 - HKCEC Phase I

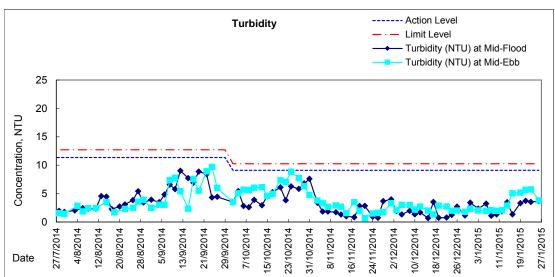


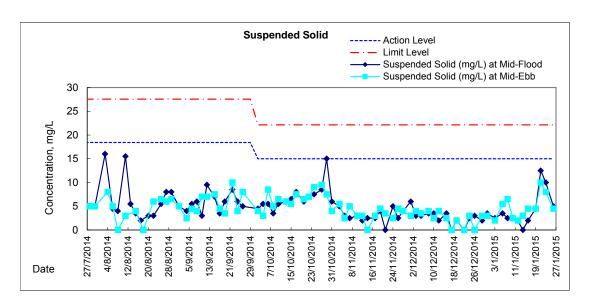




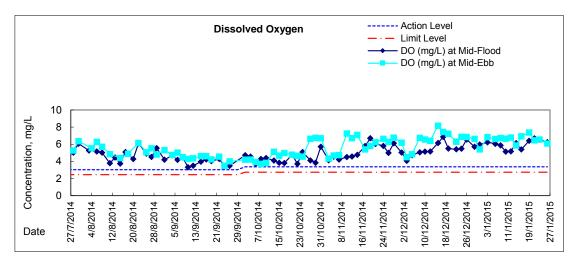


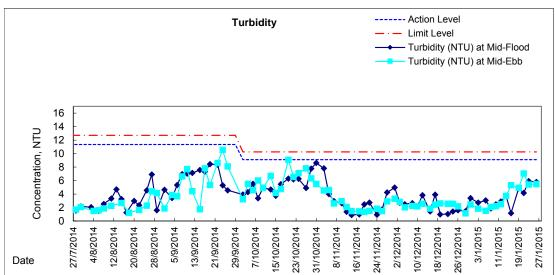


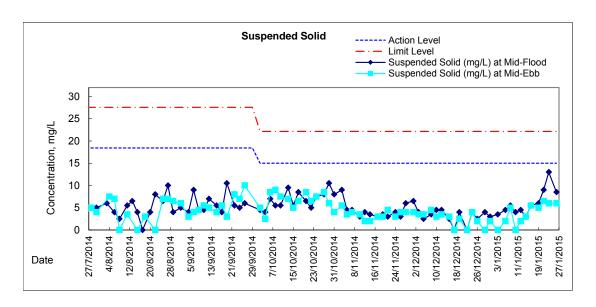




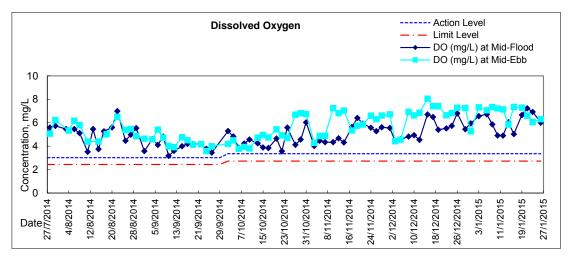
Graphic Presentation of Water Quality Result of P5 - WCT / RT / IT

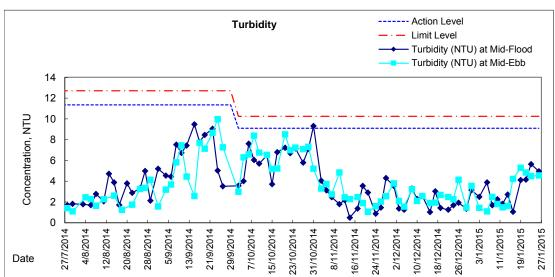


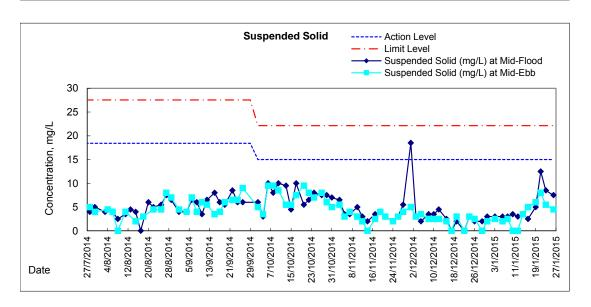




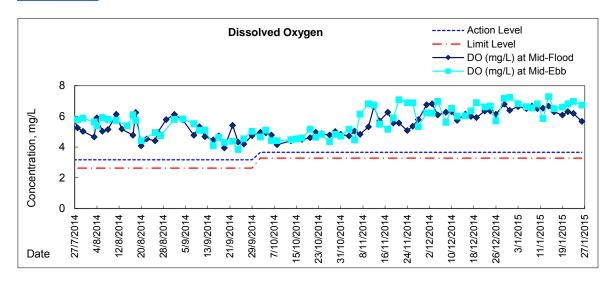
Graphic Presentation of Water Quality Result of P4 - SOC

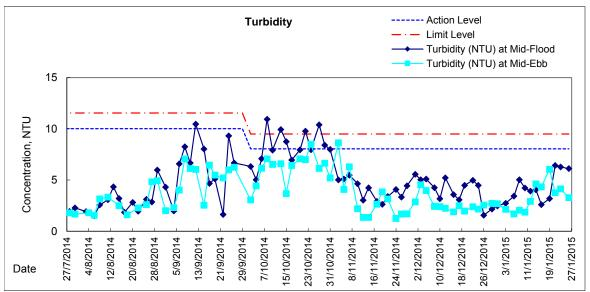


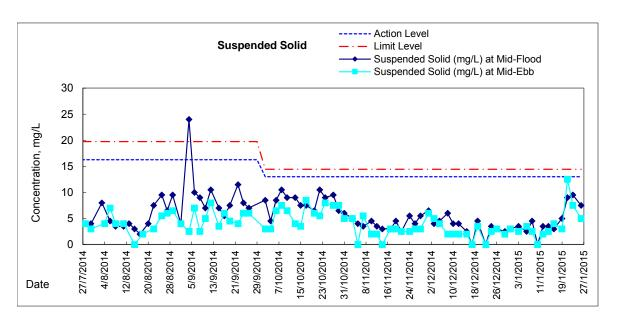




Graphic Presentation of Water Quality Result of RW21-P789 - GEC/CRC/SHK

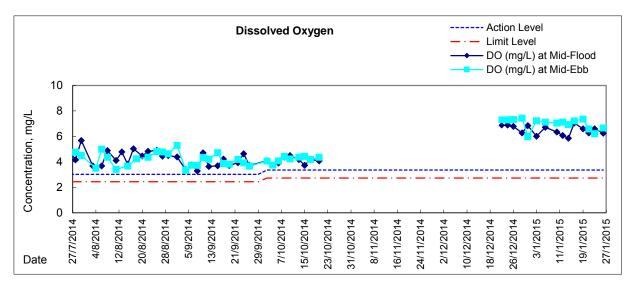


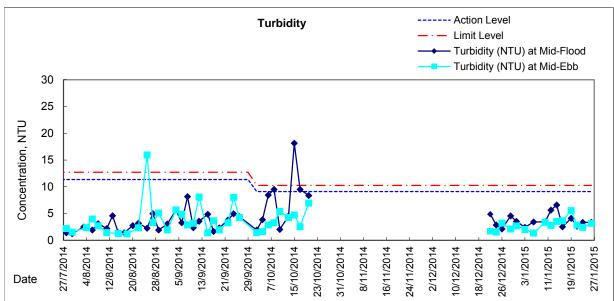


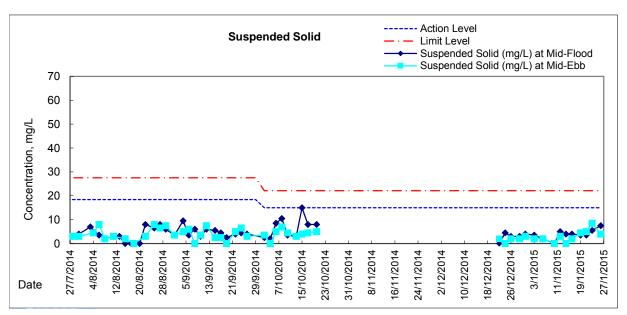




Graphic Presentation of Water Quality Result of C7 - Windsor House







Remark: Due to malfunctioning of the intake transfer pump and resulting unavailability of seawater supply to Windsor House cooling intake pump house at the designated water tank, the water quality monitoring at the monitoring station C7 was cancelled on 8 Jan 2015 during flood tide and ebb tide.



Water Monitoring Result at C6 - Excelsior Hotel Mid-Flood Tide

Date	Time	Weater	Samplin	ng Depth	Wat		perature		рН			Salini	ty	D	O Satur	ation		DO	
		Condition	r	n	Va	°C ilue	Average	Va	lue -	Average	Va	ppt lue	Average	Va	% lue	Average	Va	mg/L lue	Average
	-		Surface	-	-	-	-	-	-	-	-	-	-	-	-	-	-	-	-
29/12/2014	9:48	Fine	Middle	1.5	17.20	17.20	17.2	8.19	8.19	8.2	31.02	31.02	31.0	86.8	86.6	86.7	6.94	6.92	6.93
	-		Bottom	-	-	-	-	-	-	-	-	-	-	-	-	-	-	-	-
	-		Surface	-	-	-	-	-	-	-	-	-	-	-	-	-	-	-	-
31/12/2014	14:51	Fine	Middle	1.5	18.80	18.80	18.8	8.12	8.12	8.1	30.99	30.99	31.0	82.7	81.6	82.2	6.40	6.32	6.36
	-		Bottom	-	-	-	-	-	-	-	-	-	-	-	-	-	-	-	-
	-		Surface	-	-	-	-	-	-	-	-	-	-	-	-	-	-	-	-
3/1/2015	17:20	Fine	Middle	1.5	17.60	17.60	17.6	8.40	8.40	8.4	31.06	31.06	31.1	84.1	82.9	83.5	6.66	6.56	6.61
	-		Bottom	-	-	-	-	-	-	-	-	-	-	-	-	-	-	-	-
	-		Surface	-	-	-	-	-	-	-	-	-	-	-	-	-	-	-	-
6/1/2015	9:20	Fine	Middle	1.5	18.50	18.50	18.5	8.17	8.17	8.2	30.87	30.87	30.9	87.5	87.0	87.3	6.81	6.77	6.79
	-		Bottom	-	-	-	-	-	-	-	-	-	-	-	-	-	-	-	-
	-		Surface	-	-	-	-	-	-	-	-	-	-	-	-	-	-	-	-
8/1/2015	8:25	Fine	Middle	1.5	17.30	17.30	17.3	8.16	8.16	8.2	29.58	29.58	29.6	79.0	78.8	78.9	6.37	6.35	6.36
	-		Bottom	-	-	-	-	-	-	-	-	-	-	-	-	-	-	-	-
	-		Surface	-	-	-	-	-	-	-	-	-	-	-	-	-	-	-	-
10/1/2015	7:45	Fine	Middle	1.5	17.10	17.10	17.1	8.17	8.17	8.2	30.08	30.08	30.1	82.1	81.8	82.0	6.53	6.50	6.52
	-		Bottom	-	-	-	-	-	-	-	-	-	-	-	-	-	-	-	-
	-		Surface	-	-	-	-	-	-	-	-	-	-	-	-	-	-	-	-
12/1/2015	10:17	Fine	Middle	1.5	17.50	17.50	17.5	8.15	8.15	8.2	30.60	30.60	30.6	76.6	75.7	76.2	6.10	6.03	6.07
	-		Bottom	-	-	-	-	-	-	-	-	-	-	-	-	-	-	-	-
	-		Surface	-	-	-	-	-	-	-	-	-	-	-	-	-	-	-	-
14/1/2015	14:42	Fine	Middle	1.5	18.10	18.10	18.1	7.91	7.91	7.9	30.83	30.83	30.8	84.1	82.6	83.4	6.57	6.49	6.53
	-		Bottom	-	-	-	-	-	-	-	-	-	-	-	-	-	-	-	-
	-		Surface	-	-	-	-	-	-	-	-	-	-	-	-	-	-	-	-
16/1/2015	14:50	Fine	Middle	1.5	18.90	18.90	18.9	8.16	8.16	8.2	30.52	30.52	30.5	91.2	91.3	91.3	7.06	7.06	7.06
	-		Bottom	-	-	-	-	-	-	-	-	-	-	-	-	-	-	-	-
	-		Surface	-	-	-	-	-	-	-	-	-	-	-	-	-	-	-	-
19/1/2015	16:50	Fine	Middle	1.5	17.80	17.80	17.8	8.07	8.07	8.1	30.52	30.52	30.5	81.1	80.2	80.7	6.41	6.33	6.37
	-		Bottom	-	-	-	-	-	-	-	-	-	-	-	-	-	-	-	-
	-		Surface	-	-	-	-	-	-	-	-	-	-	-	-	-	-	-	-
21/1/2015	18:45	Fine	Middle	1.5	17.20	17.20	17.2	8.09	8.09	8.1	30.76	30.76	30.8	73.6	72.2	72.9	5.90	5.77	5.84
	-		Bottom	-	-	-	-	-	-	-	-	-	-	-	-	-	-	-	-
	-		Surface	-	-	-	-	-	-	-	-	-	-	-	-	-	-	-	-
23/1/2015	10:05	Fine	Middle	1.5	16.90	16.90	16.9	8.10	8.10	8.1	30.64	30.64	30.6	81.3	83.1	82.2	6.54	6.69	6.62
	-		Bottom	-	-	-	-	-	-	-	-	-	-	-	-	-	-	-	-
	-		Surface	-	-	-	-	-	-	-	-	-	-	-	-	-	-	-	-
26/1/2015	10:38	Fine	Middle	1.5	18.00	18.00	18.0	8.06	8.06	8.1	30.71	30.71	30.7	82.3	81.2	81.8	6.48	6.39	6.44
	-		Bottom	-	-	-	-	-	-	-	-	-	-	-	-	-	-	-	-



Water Monitoring Result at Ex-WPCWA SW - South-western corners of ex-Public Cargo Works Area Mid-Flood Tide

		ood ride																	
Date	Time	Weater Condition		ng Depth		er Temp °C			рН -			Salinit ppt			O Satur %			DO mg/L	
				n		lue	Average		lue	Average		lue	Average		lue	Average		lue	Average
29/12/2014	9:33	Fine	Surface Middle	1.0	17.40	17.40	17.4	8.20	8.20	8.2	28.66	28.66	28.7	69.3	68.4	68.9	5.60	5.53	5.57
25/12/2014	9:35	1110	Bottom	3.0	17.30	17.30	17.3	8.17	8.17	8.2	31.18	31.18	31.2	73.6	74.3	74.0	5.87	5.93	5.90
	14:36		Surface	1.0	18.80	18.80	18.8	8.14	8.14	8.1	28.85	28.85	28.9	72.6	71.4	72.0	5.69	5.60	5.65
31/12/2014	-	Fine	Middle	-	-	-	-	-	-	-	-	-	-	-	-	-	-	-	-
	14:38		Bottom	4.0	18.20	18.20	18.2	8.11	8.11	8.1	30.96	30.96	31.0	76.7	75.8	76.3	6.01	5.94	5.98
	17:00		Surface	1.0	17.70	17.70	17.7	8.35	8.35	8.4	31.00	31.00	31.0	74.7	75.5	75.1	5.90	5.96	5.93
3/1/2015	-	Fine	Middle	-	1	1	-	-	-	-	1	-	-	1	1	-	1	1	-
	17:02		Bottom	5.0	17.70	17.70	17.7	8.35	8.35	8.4	31.19	31.19	31.2	82.1	82.7	82.4	6.49	6.54	6.52
	9:02		Surface	1.0	18.80	18.80	18.8	8.12	8.12	8.1	25.56	25.56	25.6	63.5	63.7	63.6	5.08	5.09	5.09
6/1/2015	-	Fine	Middle	-	-	-	-	-	-	-	-	-	-	-	-	-	-	-	-
	9:04		Bottom	4.0	18.40	18.40	18.4	8.07	8.07	8.1	30.67	30.67	30.7	80.3	80.3	80.3	6.29	6.28	6.29
	8:10		Surface	1.0	17.60	17.60	17.6	8.17	8.17	8.2	31.02	31.02	31.0	75.9	76.0	76.0	6.02	6.03	6.03
8/1/2015	-	Fine	Middle	-	-	-	-	-	-	-	-	-	-	-	-	-			-
	8:12		Bottom	3.0	17.50	17.50	17.5	8.17	8.17	8.2	31.10	31.10	31.1	66.6	66.0	66.3	5.29	5.24	5.27
40/4/0045	7:28	Fig	Surface	1.0	17.00	17.00	17.0	8.16	8.16	8.2	31.25	31.25	31.3	71.4	71.0	71.2	5.72	5.70	5.71
10/1/2015	-	Fine	Middle	-	-	- 47.00	-	-	-	-	-	-	-	-	-	-	-	-	-
	7:30 9:58		Bottom Surface	3.0 1.0	17.20 17.50	17.20 17.50	17.2 17.5	8.18	8.18	8.2	31.21	31.21	31.2	78.1 74.1	78.0 74.3	78.1 74.2	6.24 5.90	6.23 5.91	6.24 5.91
12/1/2015	-	Fine	Middle	-	-	-	-	0.11	-	-	50.47	-	-		-	-	3.90	5.91	3.91
12 1120 10	9:56		Bottom	3.0	17.40	17.40	17.4	8.10	8.10	8.1	30.84	30.84	30.8	75.1	75.0	75.1	5.98	5.98	5.98
	14:15		Surface	1.0	17.70	17.70	17.7	7.93	7.93	7.9	29.68	29.68	29.7	67.3	67.0	67.2	5.36	5.33	5.35
14/1/2015	-	Fine	Middle	-	-	-	-	-	-	-	-	-	-	-	-	-	-	-	-
	14:17		Bottom	4.0	17.90	17.90	17.9	7.90	7.90	7.9	30.17	30.17	30.2	82.8	81.6	82.2	6.54	6.45	6.50
	14:30		Surface	1.0	18.20	18.20	18.2	8.14	8.14	8.1	28.45	28.45	28.5	87.1	85.1	86.1	6.91	6.76	6.84
16/1/2015	-	Fine	Middle	-	-	-	-	-	-	-	-	-	-	1	-	-	-	-	-
	14:32		Bottom	3.0	18.00	18.00	18.0	8.11	8.11	8.1	30.60	30.60	30.6	84.6	84.2	84.4	6.69	6.66	6.68
	16:22		Surface	1.0	17.80	17.80	17.8	8.07	8.07	8.1	30.44	30.44	30.4	81.9	82.1	82.0	6.48	6.50	6.49
19/1/2015	-	Fine	Middle	-	-	-	-	-	-	-	-	-	-	-	-	-	-	-	-
	16:24		Bottom	4.0	17.20	17.20	17.2	8.10	8.10	8.1	30.96	30.96	31.0	84.1	83.9	84.0	6.71	6.70	6.71
	18:12		Surface	1.0	17.50	17.50	17.5	8.08	8.08	8.1	30.17	30.17	30.2	76.1	75.6	75.9	6.07	6.03	6.05
21/1/2015	-	Fine	Middle	-	-	-	-	-	-	-	-	-	-	-	-	-	-	-	-
	18:14		Bottom	4.0	17.20	17.20	17.2	8.09	8.09	8.1	30.73	30.73	30.7	77.9	77.0	77.5	6.23	6.15	6.19
	9:47		Surface	1.0	17.00	17.00	17.0	8.06	8.06	8.1	27.36	27.36	27.4	70.9	70.2	70.6	6.81	6.75	6.78
23/1/2015	-	Fine	Middle	-	-	- 40.70		-	-	-	-	-	-	-	-	-	-	-	
	9:49		Bottom	4.0	16.70	16.70	16.7	8.08	8.08	8.1	30.89	30.89	30.9	76.5	76.5	76.5	6.17	6.17	6.17
26/4/2045	10:20	Ei	Surface	1.0	17.80	17.80	17.8	7.98	7.98	8.0	29.39	29.39	29.4	72.4	72.8	72.6	5.75	5.78	5.77
26/1/2015	10:22	Fine	Middle	- 20	17.60	17.60	17.6	- 0.00	- 0.02	- 0.0	20.77	- 20.77	20.0	- 02.0	- 02.2	- 92.7		- 6 E2	- 6 56
	10:22		Bottom	3.0	17.60	17.60	17.6	8.02	8.02	8.0	30.77	30.77	30.8	83.0	82.3	82.7	6.59	6.53	6.56



Water Monitoring Result at Ex-WPCWA SE - South-eastern corners of ex-Public Cargo Works Area Mid-Flood Tide

Date	Time	Weater	Samplin	g Depth	Wat		perature		рН			Salini	ty	D	O Satur	ation		DO	
Date		Condition	n	n	Va	°C lue	Average	Va	lue -	Average	Va	ppt lue	Average	Va	% lue	Average	Va	mg/L lue	Average
	9:38		Surface	1.0	17.40	17.40	17.4	8.20	8.20	8.2	30.68	30.68	30.7	79.9	80.4	80.2	6.37	6.42	6.40
29/12/2014	-	Fine	Middle	-	-	-	-	-	-	-	-	-	-	-	-	-	-	-	-
	9:40		Bottom	4.0	17.30	17.30	17.3	8.20	8.20	8.2	31.16	31.16	31.2	78.4	78.5	78.5	6.24	6.25	6.25
	14:40		Surface	1.0	18.40	18.40	18.4	8.15	8.15	8.2	30.50	30.50	30.5	77.4	76.5	77.0	6.05	5.98	6.02
31/12/2014	-	Fine	Middle	-	-	-	-	-	-	-	-	-	-	-	-	-	-	-	-
	14:42		Bottom	4.0	18.30	18.30	18.3	8.16	8.16	8.2	31.12	31.12	31.1	75.7	75.2	75.5	5.90	5.87	5.89
	17:09		Surface	1.0	17.60	17.60	17.6	8.70	8.70	8.7	30.98	30.98	31.0	79.2	79.1	79.2	6.28	6.27	6.28
3/1/2015	-	Fine	Middle	-	-	-	-	-	-	-	-	-	-	-	-	-	-	-	-
	17:11		Bottom	5.0	17.60	17.60	17.6	8.74	8.71	8.7	30.70	30.70	30.7	79.1	79.5	79.3	6.27	6.31	6.29
	9:09		Surface	1.0	18.70	18.70	18.7	8.16	8.16	8.2	30.16	30.16	30.2	77.3	75.3	76.3	6.03	5.87	5.95
6/1/2015	-	Fine	Middle	-	-	-	-	-	-	-	-	-	-	-	-	-	-	-	-
	9:11		Bottom	4.0	18.80	18.80	18.8	8.17	8.17	8.2	30.63	30.63	30.6	80.3	78.3	79.3	6.27	6.11	6.19
	8:15		Surface	1.0	17.70	17.70	17.7	8.17	8.17	8.2	30.67	30.67	30.7	74.3	75.3	74.8	5.89	5.98	5.94
8/1/2015	-	Fine	Middle	-	-	-	-	-	-	-	-	-	-	-	-	-	-	-	-
	8:17		Bottom	4.0	17.60	17.60	17.6	8.21	8.21	8.2	30.54	30.54	30.5	68.5	68.7	68.6	5.44	5.45	5.45
	7:32		Surface	1.0	17.30	17.30	17.3	8.18	8.18	8.2	31.26	31.26	31.3	69.1	69.5	69.3	5.51	5.54	5.53
10/1/2015	-	Fine	Middle	-	-	-	-	-	-	-	-	-	-	-	-	-	-	-	-
	7:34		Bottom	4.0	17.50	17.50	17.5	8.17	8.17	8.2	31.24	31.24	31.2	70.3	71.3	70.8	5.59	5.67	5.63
	10:05		Surface	1.0	17.60	17.60	17.6	8.12	8.12	8.1	30.69	30.69	30.7	69.4	71.0	70.2	5.52	5.64	5.58
12/1/2015	-	Fine	Middle	-	-	-	-	-	-	-	-	-	-	-	-	-	-	-	-
	10:03		Bottom	4.0	17.50	17.50	17.5	8.11	8.11	8.1	30.85	30.85	30.9	75.8	75.5	75.7	6.02	6.00	6.01
	14:27		Surface	1.0	17.80	17.80	17.8	7.96	7.96	8.0	29.47	29.47	29.5	64.9	65.3	65.1	5.15	5.21	5.18
14/1/2015	-	Fine	Middle	-	-	-	-	-	-	-	-	-	-	-	-	-	-	-	-
	14:29		Bottom	4.0	17.90	17.90	17.9	7.94	7.94	7.9	30.23	30.23	30.2	67.3	67.6	67.5	5.43	5.44	5.44
	14:35		Surface	1.0	18.70	18.70	18.7	8.19	8.19	8.2	26.41	26.41	26.4	72.2	74.4	73.3	5.76	5.93	5.85
16/1/2015	-	Fine	Middle	-	-	-	-	-	-	-	-	-	-	-	-	-	-	-	-
	14:37		Bottom	3.0	17.80	17.80	17.8	8.13	8.13	8.1	30.81	30.81	30.8	85.7	85.2	85.5	6.77	6.73	6.75
	16:30		Surface	1.0	17.40	17.40	17.4	8.09	8.09	8.1	30.72	30.72	30.7	79.2	78.4	78.8	6.30	6.24	6.27
19/1/2015	-	Fine	Middle	-	-	-	-	-	-	-	-	-	-	-	-	-	-	-	-
	16:32		Bottom	4.0	17.20	17.20	17.2	8.08	8.08	8.1	30.84	30.84	30.8	72.0	70.8	71.4	6.74	6.66	6.70
	18:16		Surface	1.0	17.30	17.30	17.3	8.12	8.12	8.1	29.27	29.27	29.3	73.8	73.4	73.6	6.94	6.90	6.92
21/1/2015	-	Fine	Middle	-	-	-	-	-	-	-	-	-	-	-	-	-	-	-	-
	18:18		Bottom	4.0	17.20	17.20	17.2	8.10	8.10	8.1	30.73	30.73	30.7	77.6	76.4	77.0	6.20	6.10	6.15
	9:51		Surface	1.0	16.80	16.80	16.8	8.08	8.08	8.1	30.96	30.96	31.0	75.5	74.2	74.9	6.07	5.98	6.03
23/1/2015	-	Fine	Middle	-	-	-	-	-	-	-	-	-	-	-	-	-	-	-	-
	9:53		Bottom	4.0	16.60	16.60	16.6	8.09	8.09	8.1	31.12	31.12	31.1	81.9	82.2	82.1	6.60	6.63	6.62
	10:25		Surface	1.0	18.00	18.00	18.0	7.86	7.86	7.9	26.70	26.70	26.7	68.9	69.3	69.1	5.55	5.58	5.57
26/1/2015	-	Fine	Middle	-	-	-	-	-	-	-	-	-	-	-	-	-	-	-	-
	10:27		Bottom	4.0	17.80	17.80	17.8	8.01	8.01	8.0	30.13	30.13	30.1	76.1	76.5	76.3	6.05	6.00	6.03



Water Monitoring Result at C6 - Excelsior Hotel Mid-Ebb Tide

Date Date Date Condition Sampling Deght Salimity DO Salim	
New Year New Year	
28/12/2014 3.20 Cloudy Middle 1.5 15.20 15.20 15.20 15.20 7.83 7.83 7.8 27.23 27.23 27.2 75.2 74.9 75.1 6.90 6.37	Average
Solition Solition	-
31/12/2014 2000 Fine Middle 1.5 17.80 17.80 17.80 17.8 8.13 8.13 8.1 30.70 30.70 30.70 75.1 73.1 74.1 5.93 5.77	6.38
31/12/2014 20:00 Fine Middle 1.5 17.80 17.80 17.80 17.8 8.13 8.13 8.1 30.70 30.70 30.7 75.1 73.1 74.1 5.93 5.77	-
Bottom - - - - - - - - -	-
Surface Cloudy Surface Cloudy Surface Cloudy Middle 1.0 17.20 17.20 17.2 7.91 7.91 7.9 30.14 30.14 30.1 82.7 83.1 82.9 6.64 6.67	5.85
3/1/2015 23.03 Cloudy Middle 1.0 17.20 17.20 17.2 7.91 7.91 7.9 30.14 30.14 30.1 82.7 83.1 82.9 6.64 6.67	-
Bottom Cloudy Middle 1.0 18.80 18.80 18.80 18.80 7.75 7.75 7.8 24.81 24.89 24.9 58.8 58.7 58.8 4.71 4.71	-
Surface - Surface - - - - - - -	6.66
6/1/2015	-
Bottom - - - - - - - - -	-
Surface - - Surface - - - - - - - - - - - - - - -	4.71
8/1/2015	-
Bottom - - - - - - - - -	-
10/1/2015 Cloudy	5.85
10/1/2015	-
Bottom - - - - - - - - -	-
12/1/2015 2:16 Cloudy Middle 1.5 17.20 17.20 17.2 7.76 7.76 7.8 25.30 25.30 25.3 55.2 55.1 55.2 4.57 4.56	6.10
12/1/2015	-
Bottom	-
14/1/2015 Fine Surface - - - - - - - - -	4.57
14/1/2015	-
- Bottom	-
	6.41
- Surface	-
	-
16/1/2015 20:42 Cloudy Middle 1.5 17.50 17.50 17.5 7.83 7.83 7.8 29.64 29.64 29.6 76.2 77.7 77.0 6.11 6.22	6.17
- Bottom	-
- Surface	-
19/1/2015 23:16 Cloudy Middle 1.5 16.10 16.10 16.1 7.96 7.96 8.0 30.46 30.46 30.5 83.2 82.7 83.0 6.81 6.75	6.78
- Bottom	-
- Surface	-
21/1/2015	6.38
- Bottom	-
- Surface	-
23/1/2015 15:27 Fine Middle 1.5 17.50 17.50 17.5 8.06 8.06 8.1 30.74 30.74 30.7 73.2 73.0 73.1 5.80 5.79	5.80
- Bottom	-
15:25 Surface 1.0 19.00 19.00 19.0 8.01 8.01 8.0 31.08 31.1 83.1 84.5 83.8 6.36 6.46	6.41
26/1/2015 - Fine Middle	-
15:27 Bottom 3.0 19.40 19.40 19.4 8.04 8.04 8.0 30.17 30.17 30.2 86.0 86.7 86.4 6.70 6.74	6.72



Water Monitoring Result at Ex-WPCWA SW - South-western corners of ex-Public Cargo Works Area Mid-Ebb Tide

Date	Time	Weater	Samplin	g Depth	Wat	er Temp	erature		рН			Salinit	ty	D	O Satur	ration		DO ma/l	
		Condition	n	n	Va	lue	Average	Va	lue	Average	Va	ppt alue	Average	Va	ilue %	Average	Va	mg/L ilue	Average
	4:20		Surface	1.0	15.40	15.40	15.4	7.94	7.94	7.9	22.30	22.32	22.3	71.8	71.4	71.6	6.25	6.23	6.24
29/12/2014	-	Cloudy	Middle	-	-	-	-	-	-	-	-	-	-	-	-	-	-	-	-
	4:22		Bottom	5.0	15.40	15.40	15.4	7.91	7.91	7.9	22.05	22.05	22.1	71.0	71.1	71.1	6.18	6.20	6.19
	19:44		Surface	1.0	17.90	17.90	17.9	8.13	8.13	8.1	31.21	31.21	31.2	74.9	73.7	74.3	5.89	5.80	5.85
31/12/2014	-	Fine	Middle	-	-	-	-	-	-	-	-	-	-	-	-	-	-	-	-
	19:46		Bottom	5.0	17.80	17.80	17.8	8.14	8.14	8.1	31.28	31.28	31.3	70.9	69.8	70.4	5.58	5.50	5.54
	0:32		Surface	1.0	17.20	17.20	17.2	8.00	8.00	8.0	23.55	23.55	23.6	65.2	65.1	65.2	5.44	5.43	5.44
3/1/2015	-	Cloudy	Middle	-	-	-	-	-	-	-	-	-	-	-	-	-	-	-	-
	0:34		Bottom	4.0	17.20	17.20	17.2	8.00	8.01	8.0	23.06	23.16	23.1	67.7	67.6	67.7	5.66	5.65	5.66
	1:35		Surface	1.0	18.80	18.80	18.8	7.82	7.82	7.8	20.76	20.76	20.8	51.3	51.3	51.3	4.22	4.22	4.22
6/1/2015	-	Cloudy	Middle	-	-	-	-	-	-	-	-	-	-	-	-	-	-	-	-
	1:37		Bottom	4.0	18.80	18.80	18.8	7.78	7.78	7.8	20.67	20.69	20.7	58.7	59.3	59.0	4.83	4.88	4.86
	1:15		Surface	1.0	17.30	17.40	17.4	7.92	7.92	7.9	23.81	23.81	23.8	61.8	61.9	61.9	5.13	5.15	5.14
8/1/2015	-	Cloudy	Middle	-	-	-	-	-	-	-	-	-	-	-	-	-	-	-	-
	1:17		Bottom	4.0	17.30	17.30	17.3	7.89	7.89	7.9	23.84	23.84	23.8	62.2	62.2	62.2	5.18	5.18	5.18
	2:15		Surface	1.0	16.90	16.90	16.9	8.01	8.01	8.0	24.36	24.38	24.4	65.2	64.4	64.8	5.46	5.42	5.44
10/1/2015	-	Cloudy	Middle	-	-	-	-	-	-	-	-	-	-	-	-	-	-	-	-
	2:17		Bottom	5.0	16.80	16.80	16.8	8.00	8.00	8.0	24.23	24.23	24.2	65.7	65.9	65.8	5.51	5.61	5.56
	3:03		Surface	1.0	17.30	17.30	17.3	7.91	7.91	7.9	22.38	22.38	22.4	56.4	56.6	56.5	4.73	4.75	4.74
12/1/2015	-	Cloudy	Middle	-	-	-	-	-	-	-	-	-	-	-	-	-	-	-	-
	3:05		Bottom	4.0	17.30	17.20	17.3	7.89	7.89	7.9	22.47	22.49	22.5	59.7	59.8	59.8	5.02	5.02	5.02
	20:05		Surface	1.0	15.70	15.70	15.7	7.97	7.97	8.0	24.03	24.03	24.0	67.5	66.1	66.8	5.82	5.67	5.75
14/1/2015	-	Fine	Middle	-	-	-	-	-	-	-	-	-	-	-	-	-	-	-	-
	20:07		Bottom	5.0	15.60	15.60	15.6	7.99	7.99	8.0	24.02	24.02	24.0	65.9	65.6	65.8	5.67	5.66	5.67
	20:17		Surface	1.0	17.40	17.40	17.4	7.91	7.91	7.9	25.57	25.60	25.6	66.2	66.7	66.5	5.68	5.68	5.68
16/1/2015	-	Cloudy	Middle	-	-	-	-	-	-	-	-	-	-	-	-	-	-	-	-
	20:19		Bottom	5.0	17.40	17.40	17.4	7.90	7.90	7.9	25.63	25.63	25.6	66.7	69.4	68.1	5.68	5.70	5.69
	0:32		Surface	1.0	16.00	16.00	16.0	8.04	8.04	8.0	23.89	23.90	23.9	68.5	66.9	67.7	5.83	5.71	5.77
19/1/2015	-	Cloudy	Middle	-	-	-	-	-	-	-	-	-	-	-	-	-	-	-	-
	0:34		Bottom	4.0	16.00	16.00	16.0	8.03	8.03	8.0	23.91	23.91	23.9	68.6	69.6	69.1	5.88	6.01	5.95
	14:14		Surface	1.0	17.60	17.60	17.6	8.07	8.07	8.1	29.89	29.89	29.9	76.9	76.6	76.8	6.14	6.11	6.13
21/1/2015	-	Fine	Middle	-	-	-	-	-	-	-	-	-	-	-	-	-	-	-	-
	14:12		Bottom	4.0	17.50	17.50	17.5	8.07	8.07	8.1	30.87	30.87	30.9	78.8	78.6	78.7	6.25	6.22	6.24
	15:13		Surface	1.0	17.70	17.70	17.7	8.06	8.06	8.1	28.84	28.84	28.8	71.1	70.9	71.0	6.68	6.67	6.68
23/1/2015	-	Fine	Middle	-	-	-	-	-	-	-	-	-	-	-	-	-	-	-	-
	15:15		Bottom	4.0	17.70	17.70	17.7	8.06	8.06	8.1	27.66	27.66	27.7	66.9	64.4	65.7	5.40	5.20	5.30
	17:30		Surface	1.0	17.70	17.70	17.7	8.01	8.01	8.0	30.41	30.41	30.4	77.5	76.7	77.1	6.14	6.08	6.11
26/1/2015	-	Fine	Middle	-	-	-	-	-	-	-	-	-	-	-	-	-	-	-	-
	17:32		Bottom	4.0	17.50	17.50	17.5	8.02	8.02	8.0	31.08	31.08	31.1	75.3	75.1	75.2	5.95	5.95	5.95

Remarks:



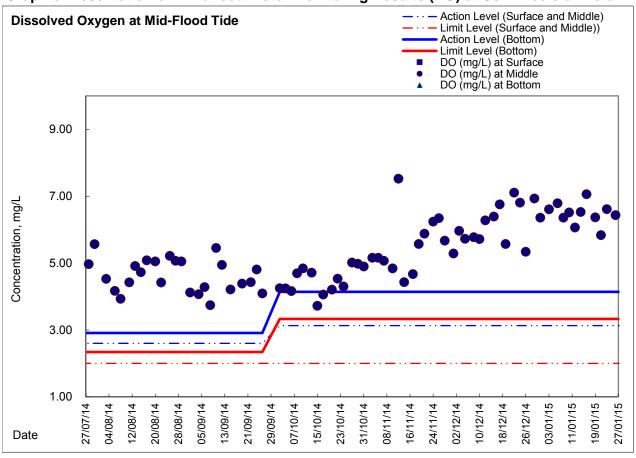
Water Monitoring Result at Ex-WPCWA SE - South-eastern corners of ex-Public Cargo Works Area Mid-Ebb Tide

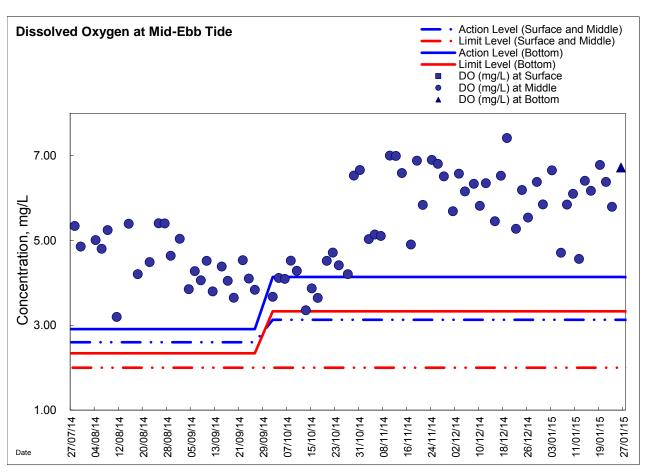
Date	Time	Weater	Samplin	g Depth	Wat		erature		рН			Salinit	ty	D	O Satur	ation		DO	
		Condition	n	n	Va	°C lue	Average	Va	lue	Average	Va	ppt alue	Average	Va	llue %	Average	Va	mg/L llue	Average
	4:26		Surface	1.0	15.30	15.30	15.3	7.92	7.92	7.9	21.77	21.77	21.8	70.0	69.5	69.8	6.12	6.08	6.10
29/12/2014	-	Cloudy	Middle		-	-	-	-	-	-	-	-	-	-	-	-	-	-	-
	4:28		Bottom	5.0	15.40	15.40	15.4	7.93	7.92	7.9	21.83	21.83	21.8	69.2	69.7	69.5	6.06	6.10	6.08
	19:48		Surface	1.0	17.90	17.90	17.9	8.15	8.15	8.2	31.29	31.29	31.3	72.3	71.9	72.1	5.70	5.67	5.69
31/12/2014	0:00	Fine	Middle	-	-	-	-	-	-	-	-	-	-	-	-	-	-	-	-
	19:50		Bottom	5.0	17.80	17.80	17.8	8.16	8.16	8.2	30.66	30.66	30.7	74.0	73.3	73.7	5.83	5.77	5.80
	0:38		Surface	1.0	17.20	17.20	17.2	7.99	7.99	8.0	23.27	23.33	23.3	62.0	62.4	62.2	5.18	5.22	5.20
3/1/2015	-	Cloudy	Middle	-	-	-	-	-	-	-	-	-	-	-	-	-	-	-	-
	0:40		Bottom	4.0	17.20	17.20	17.2	8.01	8.01	8.0	23.34	23.34	23.3	65.2	65.6	65.4	5.45	5.48	5.47
	1:39		Surface	1.0	18.80	18.80	18.8	7.74	7.74	7.7	20.54	20.59	20.6	53.2	54.2	53.7	4.39	4.46	4.43
6/1/2015	-	Cloudy	Middle	-	-	-	-	-	-	-	-	-	-	-	-	-	-	-	-
	1:41		Bottom	4.0	18.80	18.80	18.8	7.72	7.72	7.7	20.60	20.61	20.6	65.2	65.7	65.5	5.40	5.42	5.41
	1:21		Surface	1.0	17.30	17.30	17.3	7.86	7.86	7.9	23.08	23.08	23.1	57.9	59.0	58.5	4.84	4.93	4.89
8/1/2015	-	Cloudy	Middle	-	-	-	-	-	-	-	-	-	-	-	-	-	-	-	-
	1:23		Bottom	4.0	17.20	17.20	17.2	7.83	7.83	7.8	23.61	23.61	23.6	65.2	65.8	65.5	5.45	5.50	5.48
	2:24		Surface	1.0	16.80	16.80	16.8	7.98	7.98	8.0	24.17	24.16	24.2	65.2	65.1	65.2	5.46	5.45	5.46
10/1/2015	-	Cloudy	Middle	-	-	-	-	-	-	-	-	-	-	-	-	-	-	-	-
	2:26		Bottom	5.0	16.80	16.80	16.8	7.94	7.94	7.9	24.11	24.11	24.1	66.7	66.9	66.8	5.59	5.60	5.60
	3:08		Surface	1.0	17.20	17.20	17.2	7.85	7.85	7.9	22.22	22.22	22.2	55.9	56.2	56.1	4.70	4.73	4.72
12/1/2015	-	Cloudy	Middle	-	-	-	-	-	-	-	-	-	-	-	-	-	-	-	-
	3:10		Bottom	4.0	17.20	17.20	17.2	7.85	7.85	7.9	22.23	22.23	22.2	64.3	64.9	64.6	5.44	5.47	5.46
	20:11		Surface	1.0	15.70	15.70	15.7	8.01	8.01	8.0	23.93	23.93	23.9	62.5	63.9	63.2	5.40	5.50	5.45
14/1/2015	-	Fine	Middle	-	-	-	-	-	-	-	-	-	-	-	-	-	-	-	-
	20:13		Bottom	5.0	15.60	15.60	15.6	8.01	8.01	8.0	23.37	23.37	23.4	64.4	64.0	64.2	5.69	5.54	5.62
	20:22		Surface	1.0	17.40	17.40	17.4	7.89	7.89	7.9	25.15	25.15	25.2	65.0	65.2	65.1	5.36	5.36	5.36
16/1/2015	-	Cloudy	Middle	-	-	-	-	-	-	-	-	-	-	-	-	-	-	-	-
	20:24		Bottom	5.0	17.40	17.40	17.4	7.89	7.89	7.9	25.26	25.26	25.3	66.4	67.8	67.1	5.49	5.58	5.54
10/4/	0:39		Surface	1.0	15.90	15.90	15.9	8.03	8.03	8.0	23.03	23.03	23.0	67.7	68.0	67.9	5.82	5.84	5.83
19/1/2015	-	Cloudy	Middle	-	-	-	-	-	-	-	-	-	-	-	-	-	-	-	-
	0:41		Bottom	4.0	15.90	15.90	15.9	8.02	8.02	8.0	23.02	23.02	23.0	68.6	68.9	68.8	5.89	5.92	5.91
0.44405.=	14:16	<u>-</u> .	Surface	1.0	18.00	18.00	18.0	8.08	8.08	8.1	28.56	28.56	28.6	76.0	75.7	75.9	6.06	6.04	6.05
21/1/2015	-	Fine	Middle	-	-	-	-	-	-	-	-	-	-	-	-	-	-	-	-
	14:18		Bottom	4.0	17.60	17.60	17.6	8.00	8.00	8.0	30.70	30.70	30.7	76.1	75.6	75.9	6.05	6.01	6.03
0011105:-	15:17	<u>-</u> .	Surface	1.0	17.90	17.90	17.9	8.06	8.06	8.1	26.96	26.96	27.0	66.8	66.9	66.9	5.39	5.39	5.39
23/1/2015	-	Fine	Middle	-	-	-	-	-	-	-	-	-	-		-	-	-	-	-
	15:19		Bottom	4.0	17.70	17.70	17.7	8.06	8.06	8.1	27.55	27.55	27.6	65.2	65.0	65.1	5.25	5.20	<u>5.23</u>
00/4/2217	17:45	F:	Surface	1.0	17.70	17.70	17.7	8.10	8.10	8.1	29.01	29.01	29.0	73.8	73.3	73.6	5.90	5.86	5.88
26/1/2015	-	Fine	Middle	-	-	-	-	-	-	-	-	-	-	-	-	-	-	-	-
	17:47	<u> </u>	Bottom	4.0	17.60	17.60	17.6	8.10	8.10	8.1	30.10	30.10	30.1	74.1	73.3	73.7	5.90	5.84	5.87

Remarks:



Graphic Presentation of Enhanced Water Monitoring Results (DO) at C6 - Excelsior Hotel

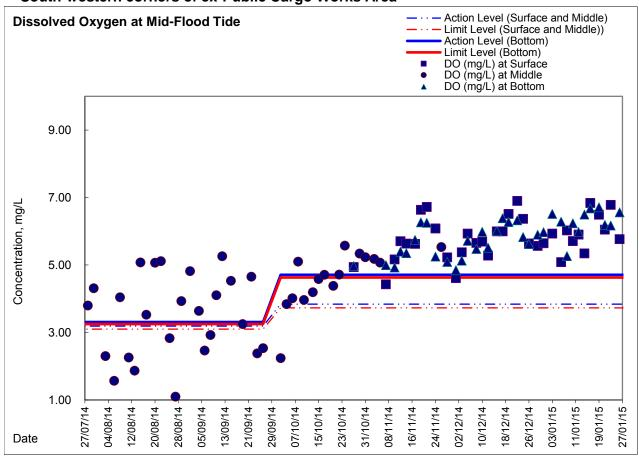


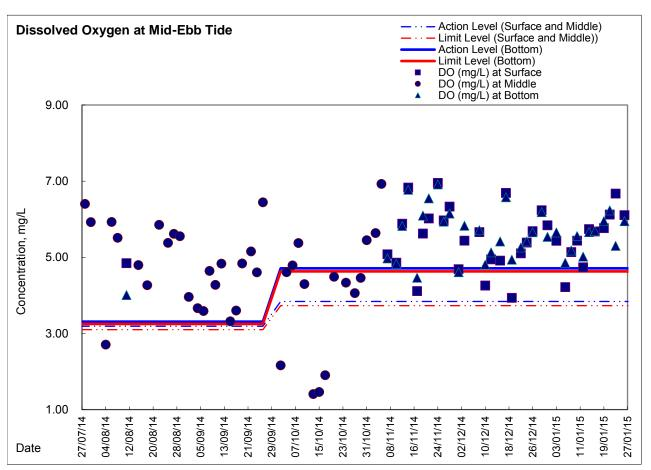




Graphic Presentation of Enhanced Water Monitoring Results (DO) at Ex-WPCWA SW

- South-western corners of ex-Public Cargo Works Area

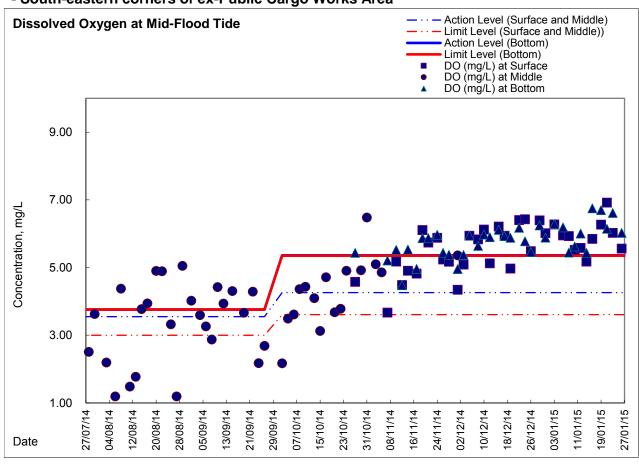


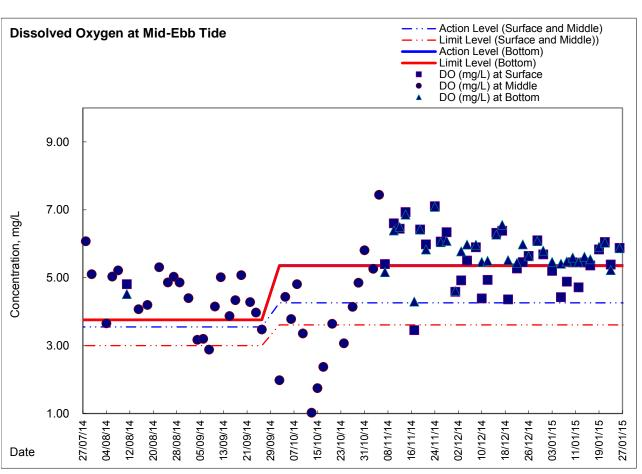




Graphic Presentation of Enhanced Water Monitoring Results (DO) at Ex-WPCWA SE

- South-eastern corners of ex-Public Cargo Works Area





Appendix 5.5

Real-time Noise Monitoring Results and Graphical Presentations

Peal time Noise Data	RTN2a (Hong Kong Electric Cent	79)			
Real-time Noise Data	3/1/2015 12:31 65.4	9/1/2015 7:01 63.9	14/1/2015 13:31 74.7	20/1/2015 8:01 56.9	24/1/2015 14:31 69.4
Normal Day 07:00-19:00	3/1/2015 13:01 57.9	9/1/2015 7:31 66.9	14/1/2015 14:01 74.6	20/1/2015 8:31 69.2	24/1/2015 15:01 68.4
29/12/2014 7:01 65.8	3/1/2015 13:31 65.9	9/1/2015 8:01 64.9	14/1/2015 14:31 73.5	20/1/2015 9:01 72.3	24/1/2015 15:31 67.2
29/12/2014 7:31 66.8	3/1/2015 14:01 66.0	9/1/2015 8:31 65.0	14/1/2015 15:01 74.2	20/1/2015 9:31 71.6	24/1/2015 16:01 69.0
29/12/2014 8:01 62.3	3/1/2015 14:31 64.6	9/1/2015 9:01 67.5	14/1/2015 15:31 71.8	20/1/2015 10:01 69.3	24/1/2015 16:31 69.7
29/12/2014 8:31 68.3	3/1/2015 15:01 65.9	9/1/2015 9:31 66.0	14/1/2015 16:01 73.1	20/1/2015 10:31 69.3	24/1/2015 17:01 69.3
29/12/2014 9:01 68.5	3/1/2015 15:31 65.3	9/1/2015 10:01 63.5	14/1/2015 16:31 73.0	20/1/2015 11:01 71.0	24/1/2015 17:31 65.5
29/12/2014 9:31 69.5	3/1/2015 16:01 59.0	9/1/2015 10:31 64.1	14/1/2015 17:01 76.0	20/1/2015 11:31 63.4	24/1/2015 18:01 66.1
29/12/2014 10:01 65.6	3/1/2015 16:31 63.6	9/1/2015 11:01 66.5	14/1/2015 17:31 67.4	20/1/2015 12:01 56.7	24/1/2015 18:31 65.0
29/12/2014 10:31 65.4	3/1/2015 17:01 62.6	9/1/2015 11:31 61.0	14/1/2015 18:01 66.5	20/1/2015 12:31 64.3	26/1/2015 7:01 64.5
29/12/2014 11:01 63.2	3/1/2015 17:31 50.4	9/1/2015 12:01 66.7	14/1/2015 18:31 65.2	20/1/2015 13:01 66.0	26/1/2015 7:31 27.4
29/12/2014 11:31 59.1	3/1/2015 18:01 65.9	9/1/2015 12:31 43.8	15/1/2015 7:01 65.4	20/1/2015 13:31 68.5	26/1/2015 8:01 65.0
29/12/2014 12:01 66.7	3/1/2015 18:31 65.1	9/1/2015 13:01 65.8	15/1/2015 7:31 56.8	20/1/2015 14:01 66.9	26/1/2015 8:31 68.4
29/12/2014 12:31 58.1	5/1/2015 7:01 63.8	9/1/2015 13:31 65.4	15/1/2015 8:01 63.0	20/1/2015 14:31 68.5	26/1/2015 9:01 68.7
29/12/2014 13:01 60.6	5/1/2015 7:31 65.9	9/1/2015 14:01 68.8	15/1/2015 8:31 66.6	20/1/2015 15:01 66.1	26/1/2015 9:31 71.4
29/12/2014 13:31 64.4	5/1/2015 8:01 63.3	9/1/2015 14:31 66.3	15/1/2015 9:01 67.8	20/1/2015 15:31 64.7	26/1/2015 10:01 74.1
29/12/2014 14:01 64.2	5/1/2015 8:31 67.4	9/1/2015 15:01 67.3	15/1/2015 9:31 69.3	20/1/2015 16:01 65.5	26/1/2015 10:31 68.8
29/12/2014 14:31 60.1	5/1/2015 9:01 62.4	9/1/2015 15:31 68.1	15/1/2015 10:01 71.7	20/1/2015 16:31 67.0	26/1/2015 11:01 68.8
29/12/2014 15:01 63.5	5/1/2015 9:31 62.6	9/1/2015 16:01 67.3	15/1/2015 10:31 66.3	20/1/2015 17:01 68.2	26/1/2015 11:31 67.1
29/12/2014 15:31 62.9	5/1/2015 10:01 62.9 5/1/2015 10:31 65.6	9/1/2015 16:31 67.4 9/1/2015 17:01 69.6	15/1/2015 11:01 66.9	20/1/2015 17:31 69.2	26/1/2015 12:01 66.8
29/12/2014 16:01 63.1 29/12/2014 16:31 66.1	5/1/2015 11:01 63.8	9/1/2015 17:31 68.5	15/1/2015 12:01 63.4	20/1/2015 18:01 66.6 20/1/2015 18:31 65.9	26/1/2015 12:31 66.7 26/1/2015 13:01 69.0
29/12/2014 17:01 65.4	5/1/2015 11:31 57.0	9/1/2015 18:01 66.4	15/1/2015 12:31 65.6	21/1/2015 7:01 64.6	26/1/2015 13:31 73.2
29/12/2014 17:31 58.2	5/1/2015 12:01 65.5	9/1/2015 18:31 65.9	15/1/2015 13:01 68.3	21/1/2015 7:31 60.8	26/1/2015 14:01 70.1
29/12/2014 18:01 66.9	5/1/2015 12:31 66.1	10/1/2015 7:01 63.6	15/1/2015 13:31 69.8	21/1/2015 8:01 64.6	26/1/2015 14:31 71.0
29/12/2014 18:31 65.6	5/1/2015 13:01 61.8	10/1/2015 7:31 66.4	15/1/2015 14:01 69.0	21/1/2015 8:31 68.3	26/1/2015 15:01 69.2
30/12/2014 7:01 65.2	5/1/2015 13:31 65.0	10/1/2015 8:01 66.3	15/1/2015 14:31 69.3	21/1/2015 9:01 70.8	26/1/2015 15:31 69.2
30/12/2014 7:31 66.1	5/1/2015 14:01 63.4	10/1/2015 8:31 66.4	15/1/2015 15:01 71.6	21/1/2015 9:31 69.5	26/1/2015 16:01 68.0
30/12/2014 8:01 64.8	5/1/2015 14:31 64.4	10/1/2015 9:01 68.1	15/1/2015 15:31 73.3	21/1/2015 10:01 69.5	26/1/2015 16:31 68.1
30/12/2014 8:31 65.7	5/1/2015 15:01 65.6	10/1/2015 9:31 68.0	15/1/2015 16:01 71.6	21/1/2015 10:31 69.6	26/1/2015 17:01 69.8
30/12/2014 9:01 63.8	5/1/2015 15:31 66.0	10/1/2015 10:01 67.1	15/1/2015 16:31 71.9	21/1/2015 11:01 68.4	26/1/2015 17:31 68.0
30/12/2014 9:31 67.2	5/1/2015 16:01 64.6	10/1/2015 10:31 65.3	15/1/2015 17:01 70.6	21/1/2015 11:31 61.2	26/1/2015 18:01 67.0
30/12/2014 10:01 65.6	5/1/2015 16:31 63.6	10/1/2015 11:01 65.9	15/1/2015 17:31 72.9	21/1/2015 12:01 45.5	26/1/2015 18:31 65.8
30/12/2014 10:31 64.8	5/1/2015 17:01 65.1	10/1/2015 11:31 77.0	15/1/2015 18:01 57.5	21/1/2015 12:31 58.4	27/1/2015 7:01 64.2
30/12/2014 11:01 66.4	5/1/2015 17:31 60.6	10/1/2015 12:01 66.9	15/1/2015 18:31 65.4	21/1/2015 13:01 67.7	27/1/2015 7:31 63.8
30/12/2014 11:31 58.8	5/1/2015 18:01 66.9	10/1/2015 12:31 66.7	16/1/2015 7:01 64.7	21/1/2015 13:31 70.1	27/1/2015 8:01 66.4
30/12/2014 12:01 66.2	5/1/2015 18:31 65.5	10/1/2015 13:01 65.9	16/1/2015 7:31 60.7	21/1/2015 14:01 69.2	27/1/2015 8:31 68.7
30/12/2014 12:31 65.7	6/1/2015 7:01 64.2	10/1/2015 13:31 67.7	16/1/2015 8:01 67.4	21/1/2015 14:31 68.2	27/1/2015 9:01 68.9
30/12/2014 13:01 64.3	6/1/2015 7:31 65.6	10/1/2015 14:01 65.0	16/1/2015 8:31 71.5	21/1/2015 15:01 68.5	27/1/2015 9:31 70.2
30/12/2014 13:31 66.1	6/1/2015 8:01 56.4	10/1/2015 14:31 65.5	16/1/2015 9:01 72.6	21/1/2015 15:31 68.2	27/1/2015 10:01 72.3
30/12/2014 14:01 65.3	6/1/2015 8:31 63.5	10/1/2015 15:01 67.8	16/1/2015 9:31 73.8	21/1/2015 16:01 69.8	27/1/2015 10:31 69.4
30/12/2014 14:31 69.0	6/1/2015 9:01 65.6	10/1/2015 15:31 64.8	16/1/2015 10:01 72.3	21/1/2015 16:31 69.1	27/1/2015 11:01 67.9
30/12/2014 15:01 66.9	6/1/2015 9:31 63.1	10/1/2015 16:01 62.6	16/1/2015 10:31 70.2	21/1/2015 17:01 64.6	27/1/2015 11:31 65.1
30/12/2014 15:31 62.9	6/1/2015 10:01 63.8	10/1/2015 16:31 65.2	16/1/2015 11:01 69.9	21/1/2015 17:31 65.3	27/1/2015 12:01 62.8
30/12/2014 16:01 66.8	6/1/2015 10:31 62.9	10/1/2015 17:01 65.1	16/1/2015 11:31 70.0	21/1/2015 18:01 66.1	27/1/2015 12:31 62.1
30/12/2014 16:31 60.8	6/1/2015 11:01 62.4	10/1/2015 17:31 63.9	16/1/2015 12:01 67.1	21/1/2015 18:31 65.5	27/1/2015 13:01 69.5
30/12/2014 17:01 62.4	6/1/2015 11:31 66.4	10/1/2015 18:01 66.2	16/1/2015 12:31 69.5	22/1/2015 7:01 64.2	27/1/2015 13:31 70.7
30/12/2014 17:31 62.1	6/1/2015 12:01 64.9	10/1/2015 18:31 65.2	16/1/2015 13:01 73.9	22/1/2015 7:31 60.4	27/1/2015 14:01 69.7
30/12/2014 18:01 67.1	6/1/2015 12:31 65.6	12/1/2015 7:01 63.3	16/1/2015 13:31 73.2	22/1/2015 8:01 63.1	27/1/2015 14:31 71.7
30/12/2014 18:31 66.5	6/1/2015 13:01 46.6	12/1/2015 7:31 65.2	16/1/2015 14:01 70.5	22/1/2015 8:31 65.8	27/1/2015 15:01 71.0
31/12/2014 7:01 66.3	6/1/2015 13:31 67.2	12/1/2015 8:01 66.9	16/1/2015 14:31 73.8	22/1/2015 9:01 67.3	27/1/2015 15:31 70.6
31/12/2014 7:31 48.6	6/1/2015 14:01 66.1	12/1/2015 8:31 65.8	16/1/2015 15:01 71.1	22/1/2015 9:31 66.9	27/1/2015 16:01 70.3
31/12/2014 8:01 62.2	6/1/2015 14:31 64.7	12/1/2015 9:01 64.2	16/1/2015 15:31 74.5	22/1/2015 10:01 66.0	27/1/2015 16:31 69.5
31/12/2014 8:31 66.0	6/1/2015 15:01 65.6	12/1/2015 9:31 65.7	16/1/2015 16:01 74.8	22/1/2015 10:31 66.1	27/1/2015 17:01 69.9
31/12/2014 9:01 65.5	6/1/2015 15:31 65.7	12/1/2015 10:01 66.6	16/1/2015 16:31 73.6	22/1/2015 11:01 68.3	27/1/2015 17:31 68.7
31/12/2014 9:31 66.3	6/1/2015 16:01 63.6	12/1/2015 10:31 65.7	16/1/2015 17:01 71.0	22/1/2015 11:31 60.4	27/1/2015 18:01 55.4
31/12/2014 10:01 65.4 31/12/2014 10:31 66.2	6/1/2015 16:31 67.3 6/1/2015 17:01 60.8	12/1/2015 11:31 57.1	16/1/2015 17:31 69.1 16/1/2015 18:01 66.6	22/1/2015 12:01 66.8 22/1/2015 12:31 53.7	27/1/2015 18:31 65.8
31/12/2014 11:01 63.1	6/1/2015 17:31 65.0	12/1/2015 12:01 66.1	16/1/2015 18:31 65.3	22/1/2015 13:01 64.0	Normal Day 19:00-23:00,
31/12/2014 11:31 57.0	6/1/2015 18:01 67.0	12/1/2015 12:31 66.9	17/1/2015 7:01 64.4	22/1/2015 13:31 66.4	Sunday & Holiday
31/12/2014 12:01 67.1	6/1/2015 18:31 65.7	12/1/2015 13:01 66.4	17/1/2015 7:31 55.6	22/1/2015 14:01 63.8	<u>07:00-23:00</u>
31/12/2014 12:31 54.7	7/1/2015 7:01 63.4	12/1/2015 13:31 66.3	17/1/2015 8:01 65.1	22/1/2015 14:31 64.9	28/12/2014 7:01 64.5
31/12/2014 13:01 64.8	7/1/2015 7:31 66.1	12/1/2015 14:01 64.7	17/1/2015 8:31 69.5	22/1/2015 15:01 65.8	
31/12/2014 13:31 64.4	7/1/2015 8:01 60.2	12/1/2015 14:31 67.7	17/1/2015 9:01 72.9	22/1/2015 15:31 63.6	28/12/2014 7:06 64.9
31/12/2014 14:01 64.0	7/1/2015 8:31 65.3	12/1/2015 15:01 69.6	17/1/2015 9:31 72.1	22/1/2015 16:01 69.4	28/12/2014 7:11 64.2
31/12/2014 14:31 67.2	7/1/2015 9:01 70.2	12/1/2015 15:31 62.6	17/1/2015 10:01 72.1	22/1/2015 16:31 70.4	28/12/2014 7:16 63.3
31/12/2014 15:01 61.8	7/1/2015 9:31 66.3	12/1/2015 16:01 64.5	17/1/2015 10:31 72.5	22/1/2015 17:01 70.6	28/12/2014 7:21 63.7
31/12/2014 15:31 62.3	7/1/2015 10:01 69.1	12/1/2015 16:31 65.1	17/1/2015 11:01 70.0	22/1/2015 17:31 69.5	28/12/2014 7:26 63.9
31/12/2014 16:01 59.9	7/1/2015 10:31 68.0	12/1/2015 17:01 66.9	17/1/2015 11:31 65.6	22/1/2015 18:01 67.3	28/12/2014 7:31 63.2
31/12/2014 16:31 64.0	7/1/2015 11:01 66.3	12/1/2015 17:31 63.8	17/1/2015 12:01 66.7	22/1/2015 18:31 66.2	28/12/2014 7:36 61.2
31/12/2014 17:01 64.3	7/1/2015 11:31 63.2	12/1/2015 18:01 56.1	17/1/2015 12:31 57.6	23/1/2015 7:01 64.2	28/12/2014 7:41 61.2
31/12/2014 17:31 67.0	7/1/2015 12:01 54.2	12/1/2015 18:31 67.0	17/1/2015 13:01 72.1	23/1/2015 7:31 67.8	28/12/2014 7:46 61.4
31/12/2014 18:01 65.7	7/1/2015 12:31 57.5	13/1/2015 7:01 65.4	17/1/2015 13:31 65.5	23/1/2015 8:01 69.3	28/12/2014 7:51 62.2
31/12/2014 18:31 65.3	7/1/2015 13:01 67.9	13/1/2015 7:31 61.6	17/1/2015 14:01 69.0	23/1/2015 8:31 70.8	28/12/2014 7:56 61.8
2/1/2015 7:01 64.4	7/1/2015 13:31 67.1	13/1/2015 8:01 63.7	17/1/2015 14:31 66.9	23/1/2015 9:01 70.5	28/12/2014 8:01 61.7
2/1/2015 7:31 65.5	7/1/2015 14:01 69.2	13/1/2015 8:31 66.4	17/1/2015 15:01 69.2	23/1/2015 9:31 66.4	28/12/2014 8:06 61.7
2/1/2015 8:01 50.1	7/1/2015 14:31 66.0	13/1/2015 9:01 68.5	17/1/2015 15:31 69.3	23/1/2015 10:01 66.0	28/12/2014 8:11 62.3
2/1/2015 8:31 63.8	7/1/2015 15:01 63.9	13/1/2015 9:31 69.0	17/1/2015 16:01 71.2	23/1/2015 10:31 66.2	28/12/2014 8:16 62.7
2/1/2015 9:01 65.5	7/1/2015 15:31 66.6	13/1/2015 10:01 68.1	17/1/2015 16:31 70.1	23/1/2015 11:01 64.7	28/12/2014 8:21 62.5
2/1/2015 9:31 66.3	7/1/2015 16:01 65.7	13/1/2015 10:31 69.0	17/1/2015 17:01 69.0	23/1/2015 11:31 63.4	28/12/2014 8:26 63.3
2/1/2015 10:01 63.2	7/1/2015 16:31 67.7	13/1/2015 11:01 68.2	17/1/2015 17:31 54.9	23/1/2015 12:01 65.5	28/12/2014 8:31 63.0
2/1/2015 10:31 64.0	7/1/2015 17:01 65.8	13/1/2015 11:31 65.4	17/1/2015 18:01 65.6	23/1/2015 12:31 66.6	28/12/2014 8:36 63.0
2/1/2015 11:01 60.7	7/1/2015 17:31 62.1	13/1/2015 12:01 59.1	17/1/2015 18:31 64.5	23/1/2015 13:01 66.5	28/12/2014 8:41 63.2
2/1/2015 11:31 56.7	7/1/2015 18:01 66.6	13/1/2015 12:31 65.3	19/1/2015 7:01 64.8	23/1/2015 13:31 70.4	28/12/2014 8:46 63.7
2/1/2015 12:01 66.0	7/1/2015 18:31 65.5	13/1/2015 13:01 68.4	19/1/2015 7:31 57.2	23/1/2015 14:01 68.2	28/12/2014 8:51 64.2
2/1/2015 12:31 65.3	8/1/2015 7:01 64.4	13/1/2015 13:31 69.8	19/1/2015 8:01 63.4	23/1/2015 14:31 68.2	28/12/2014 8:56 64.2
2/1/2015 13:01 59.5	8/1/2015 7:31 53.1	13/1/2015 14:01 68.2	19/1/2015 8:31 64.2	23/1/2015 15:01 69.3	28/12/2014 9:01 63.6
2/1/2015 13:31 64.9	8/1/2015 8:01 66.5	13/1/2015 14:31 67.0	19/1/2015 9:01 66.6	23/1/2015 15:31 66.6	28/12/2014 9:06 63.8
2/1/2015 14:01 67.9	8/1/2015 8:31 66.6	13/1/2015 15:01 69.6	19/1/2015 9:31 66.7	23/1/2015 16:01 68.2	28/12/2014 9:11 64.0
2/1/2015 14:31 69.5	8/1/2015 9:01 66.2	13/1/2015 15:31 70.7	19/1/2015 10:01 68.8	23/1/2015 16:31 68.1	28/12/2014 9:16 64.9
2/1/2015 15:01 70.9	8/1/2015 9:31 67.4	13/1/2015 16:01 70.3	19/1/2015 10:31 71.3	23/1/2015 17:01 67.6	28/12/2014 9:21 64.8
2/1/2015 15:31 64.9	8/1/2015 10:01 67.1	13/1/2015 16:31 69.4	19/1/2015 11:01 65.6	23/1/2015 17:31 68.9	28/12/2014 9:26 65.2
2/1/2015 16:01 70.0	8/1/2015 10:31 64.8	13/1/2015 17:01 70.9	19/1/2015 11:31 62.6	23/1/2015 18:01 61.3	28/12/2014 9:31 64.5
2/1/2015 16:31 71.1	8/1/2015 11:01 70.3	13/1/2015 17:31 70.7	19/1/2015 12:01 67.1	23/1/2015 18:31 65.4	28/12/2014 9:36 64.5
2/1/2015 17:01 66.4	8/1/2015 11:31 62.0	13/1/2015 18:01 67.2	19/1/2015 12:31 57.5	24/1/2015 7:01 63.4	28/12/2014 9:41 64.4
2/1/2015 17:31 64.2	8/1/2015 12:01 48.7	13/1/2015 18:31 67.1	19/1/2015 13:01 65.6	24/1/2015 7:31 66.5	28/12/2014 9:46 64.3
2/1/2015 18:01 65.3	8/1/2015 12:31 54.2	14/1/2015 7:01 65.2	19/1/2015 13:31 71.4	24/1/2015 8:01 68.5	28/12/2014 9:51 64.7
2/1/2015 18:31 64.8	8/1/2015 13:01 65.1	14/1/2015 7:31 53.8	19/1/2015 14:01 70.8	24/1/2015 8:31 70.6	28/12/2014 9:56 64.9
3/1/2015 7:01 63.5	8/1/2015 13:31 66.7	14/1/2015 8:01 66.7	19/1/2015 14:31 71.9	24/1/2015 9:01 69.3	28/12/2014 10:01 65.1
3/1/2015 7:31 65.4	8/1/2015 14:01 66.0	14/1/2015 8:31 69.3	19/1/2015 15:01 69.6	24/1/2015 9:31 71.3	28/12/2014 10:06 64.7
3/1/2015 8:01 70.0	8/1/2015 14:31 67.9	14/1/2015 9:01 69.7	19/1/2015 15:31 74.1	24/1/2015 10:01 71.0	28/12/2014 10:11 65.3
3/1/2015 8:31 70.7	8/1/2015 15:01 65.1	14/1/2015 9:31 67.5	19/1/2015 16:01 73.1	24/1/2015 10:31 69.2	28/12/2014 10:16 64.5
3/1/2015 9:01 65.2	8/1/2015 15:31 66.3	14/1/2015 10:01 70.6	19/1/2015 16:31 72.1	24/1/2015 11:01 68.6	28/12/2014 10:21 65.0
3/1/2015 9:31 58.1	8/1/2015 16:01 65.5	14/1/2015 10:31 71.5	19/1/2015 17:01 70.3	24/1/2015 11:31 66.6	28/12/2014 10:26 65.4
3/1/2015 10:01 66.5	8/1/2015 16:31 66.3	14/1/2015 11:01 75.0	19/1/2015 17:31 67.7	24/1/2015 12:01 65.5	28/12/2014 10:31 65.0
3/1/2015 10:31 61.0	8/1/2015 17:01 64.5	14/1/2015 11:31 67.4	19/1/2015 18:01 44.6	24/1/2015 12:31 65.6	28/12/2014 10:36 65.4
3/1/2015 11:01 62.2	8/1/2015 17:31 63.5	14/1/2015 12:01 67.0	19/1/2015 18:31 66.6	24/1/2015 13:01 68.1	28/12/2014 10:41 65.0
3/1/2015 11:31 66.8	8/1/2015 18:01 43.1	14/1/2015 12:31 66.9	20/1/2015 7:01 64.3	24/1/2015 13:31 69.7	28/12/2014 10:46 65.7
3/1/2015 12:01 65.3	8/1/2015 18:31 66.6	14/1/2015 13:01 74.6	20/1/2015 7:31 58.0	24/1/2015 14:01 69.5	28/12/2014 10:51 65.6

Real-time Noise Data 28/12/2014 10:56 65.8	RTN2a (Hong Kong Electric Cent 28/12/2014 20:01 65.4	re) 30/12/2014 21:06 63.6	1/1/2015 10:11 60.4	1/1/2015 19:16 60.5	3/1/2015 20:21 60.1
28/12/2014 11:01 64.8	28/12/2014 20:06 65.8	30/12/2014 21:11 63.2	1/1/2015 10:16 58.7	1/1/2015 19:21 62.5	3/1/2015 20:26 64.7
28/12/2014 11:06 65.3 28/12/2014 11:11 65.0	28/12/2014 20:11 65.3 28/12/2014 20:16 65.9	30/12/2014 21:16 63.7 30/12/2014 21:21 63.6	1/1/2015 10:21 57.6 1/1/2015 10:26 59.3	1/1/2015 19:26 61.1 1/1/2015 19:31 61.2	3/1/2015 20:31 59.9 3/1/2015 20:36 60.1
28/12/2014 11:16 65.4	28/12/2014 20:21 65.1	30/12/2014 21:26 63.7	1/1/2015 10:31 59.6	1/1/2015 19:36 58.9	3/1/2015 20:41 61.7
28/12/2014 11:21 65.1 28/12/2014 11:26 65.2	28/12/2014 20:26 65.0 28/12/2014 20:31 65.4	30/12/2014 21:31 64.2 30/12/2014 21:36 64.0	1/1/2015 10:36 58.8 1/1/2015 10:41 58.9	1/1/2015 19:41 60.9 1/1/2015 19:46 60.0	3/1/2015 20:46 60.8 3/1/2015 20:51 61.3
28/12/2014 11:31 65.3	28/12/2014 20:36 65.2	30/12/2014 21:41 64.5	1/1/2015 10:46 58.5	1/1/2015 19:51 60.8	3/1/2015 20:56 60.1
28/12/2014 11:36 65.3 28/12/2014 11:41 65.8	28/12/2014 20:41 65.6 28/12/2014 20:46 65.4	30/12/2014 21:46 63.7 30/12/2014 21:51 64.3	1/1/2015 10:51 62.2 1/1/2015 10:56 60.4	1/1/2015 19:56 59.9 1/1/2015 20:01 60.7	3/1/2015 21:01 60.5 3/1/2015 21:06 59.2
28/12/2014 11:46 65.4	28/12/2014 20:51 65.6	30/12/2014 21:56 64.0	1/1/2015 11:01 61.0	1/1/2015 20:06 59.8	3/1/2015 21:11 61.6
28/12/2014 11:51 64.4 28/12/2014 11:56 64.9	28/12/2014 20:56 65.0 28/12/2014 21:01 65.7	30/12/2014 22:01 63.8 30/12/2014 22:06 64.1	1/1/2015 11:06 60.1 1/1/2015 11:11 59.2	1/1/2015 20:11 59.9 1/1/2015 20:16 58.7	3/1/2015 21:16 59.9 3/1/2015 21:21 60.2
28/12/2014 12:01 65.0	28/12/2014 21:06 65.6	30/12/2014 22:11 63.9	1/1/2015 11:16 61.3	1/1/2015 20:21 60.3	3/1/2015 21:26 61.4
28/12/2014 12:06 64.4 28/12/2014 12:11 64.9	28/12/2014 21:11 65.5 28/12/2014 21:16 65.9	30/12/2014 22:16 63.9 30/12/2014 22:21 64.0	1/1/2015 11:21 60.5 1/1/2015 11:26 62.9	1/1/2015 20:26 58.3 1/1/2015 20:31 59.7	3/1/2015 21:31 60.7 3/1/2015 21:36 61.2
28/12/2014 12:16 64.9	28/12/2014 21:21 65.5	30/12/2014 22:26 63.7	1/1/2015 11:31 59.1	1/1/2015 20:36 58.4	3/1/2015 21:41 60.4
28/12/2014 12:21 65.2 28/12/2014 12:26 66.2	28/12/2014 21:26 65.6 28/12/2014 21:31 65.6	30/12/2014 22:31 64.5 30/12/2014 22:36 63.7	1/1/2015 11:36 60.9 1/1/2015 11:41 61.1	1/1/2015 20:41 60.9 1/1/2015 20:46 61.7	3/1/2015 21:46 59.2 3/1/2015 21:51 60.2
28/12/2014 12:31 65.0	28/12/2014 21:36 65.5	30/12/2014 22:41 64.9	1/1/2015 11:46 63.4	1/1/2015 20:51 59.7	3/1/2015 21:56 61.9
28/12/2014 12:36 66.2 28/12/2014 12:41 66.8	28/12/2014 21:41 65.8 28/12/2014 21:46 65.4	30/12/2014 22:46 63.6 30/12/2014 22:51 63.2	1/1/2015 11:51 59.1 1/1/2015 11:56 59.6	1/1/2015 20:56 59.5 1/1/2015 21:01 60.0	3/1/2015 22:01 63.0 3/1/2015 22:06 61.9
28/12/2014 12:46 66.7	28/12/2014 21:51 65.3	30/12/2014 22:56 63.7	1/1/2015 12:01 60.3	1/1/2015 21:06 60.7	3/1/2015 22:11 64.2
28/12/2014 12:51 66.9 28/12/2014 12:56 67.2	28/12/2014 21:56 65.1 28/12/2014 22:01 65.0	31/12/2014 19:01 63.1 31/12/2014 19:06 61.8	1/1/2015 12:06 61.0 1/1/2015 12:11 60.7	1/1/2015 21:11 59.9 1/1/2015 21:16 61.6	3/1/2015 22:16 61.1 3/1/2015 22:21 60.6
28/12/2014 13:01 67.9	28/12/2014 22:06 65.2	31/12/2014 19:11 61.9	1/1/2015 12:16 60.6	1/1/2015 21:21 60.5	3/1/2015 22:26 60.3
28/12/2014 13:06 66.8 28/12/2014 13:11 66.7	28/12/2014 22:11 65.2 28/12/2014 22:16 65.5	31/12/2014 19:16 60.9 31/12/2014 19:21 62.2	1/1/2015 12:21 59.9 1/1/2015 12:26 60.0	1/1/2015 21:26 60.6 1/1/2015 21:31 61.2	3/1/2015 22:31 60.4 3/1/2015 22:36 60.8
28/12/2014 13:16 67.1	28/12/2014 22:21 65.1	31/12/2014 19:26 61.6	1/1/2015 12:31 59.1	1/1/2015 21:36 61.4	3/1/2015 22:41 62.0
28/12/2014 13:21 66.6 28/12/2014 13:26 67.2	28/12/2014 22:26 65.0 28/12/2014 22:31 65.1	31/12/2014 19:31 61.4 31/12/2014 19:36 61.1	1/1/2015 12:36 59.5 1/1/2015 12:41 60.7	1/1/2015 21:41 59.7 1/1/2015 21:46 60.9	3/1/2015 22:46 60.7 3/1/2015 22:51 62.4
28/12/2014 13:31 68.0	28/12/2014 22:36 66.1	31/12/2014 19:41 60.5	1/1/2015 12:46 60.2	1/1/2015 21:51 60.6	3/1/2015 22:56 60.2
28/12/2014 13:36 67.6 28/12/2014 13:41 66.5	28/12/2014 22:41 64.9 28/12/2014 22:46 64.5	31/12/2014 19:46 61.7 31/12/2014 19:51 60.5	1/1/2015 12:51 60.3 1/1/2015 12:56 60.9	1/1/2015 21:56 59.2 1/1/2015 22:01 60.2	4/1/2015 7:01 61.5 4/1/2015 7:06 57.9
28/12/2014 13:46 67.0	28/12/2014 22:51 64.7	31/12/2014 19:56 61.0	1/1/2015 13:01 61.6	1/1/2015 22:06 62.2	4/1/2015 7:11 45.1
28/12/2014 13:51 66.8 28/12/2014 13:56 66.8	28/12/2014 22:56 64.5 29/12/2014 19:01 64.4	31/12/2014 20:01 60.9 31/12/2014 20:06 61.6	1/1/2015 13:06 61.7 1/1/2015 13:11 60.2	1/1/2015 22:11 60.2 1/1/2015 22:16 60.7	4/1/2015 7:16 61.3 4/1/2015 7:21 61.3
28/12/2014 14:01 66.6	29/12/2014 19:06 66.4	31/12/2014 20:11 61.7	1/1/2015 13:16 62.0	1/1/2015 22:21 59.7	4/1/2015 7:26 56.9
28/12/2014 14:06 66.0 28/12/2014 14:11 65.8	29/12/2014 19:11 64.4 29/12/2014 19:16 64.6	31/12/2014 20:16 59.4 31/12/2014 20:21 61.1	1/1/2015 13:21 61.4 1/1/2015 13:26 60.6	1/1/2015 22:26 59.9 1/1/2015 22:31 60.9	4/1/2015 7:31 61.9 4/1/2015 7:36 52.4
28/12/2014 14:16 65.8	29/12/2014 19:21 63.6	31/12/2014 20:26 59.1	1/1/2015 13:31 63.3	1/1/2015 22:36 61.7	4/1/2015 7:41 54.5
28/12/2014 14:21 66.9 28/12/2014 14:26 66.2	29/12/2014 19:26 63.7 29/12/2014 19:31 64.1	31/12/2014 20:31 60.6 31/12/2014 20:36 59.7	1/1/2015 13:36 61.0 1/1/2015 13:41 61.4	1/1/2015 22:41 60.7 1/1/2015 22:46 60.0	4/1/2015 7:46 54.3 4/1/2015 7:51 38.5
28/12/2014 14:31 66.1	29/12/2014 19:36 64.2	31/12/2014 20:41 60.7	1/1/2015 13:46 60.6	1/1/2015 22:51 59.5	4/1/2015 7:56 59.9
28/12/2014 14:36 66.1 28/12/2014 14:41 66.3	29/12/2014 19:41 64.3 29/12/2014 19:46 64.6	31/12/2014 20:46 60.8 31/12/2014 20:51 59.4	1/1/2015 13:51 60.2 1/1/2015 13:56 60.7	1/1/2015 22:56 60.5 2/1/2015 19:01 62.9	4/1/2015 8:01 57.3 4/1/2015 8:06 56.6
28/12/2014 14:46 66.3	29/12/2014 19:51 63.3	31/12/2014 20:56 60.8	1/1/2015 14:01 62.7	2/1/2015 19:06 63.4	4/1/2015 8:11 54.3
28/12/2014 14:51 66.6 28/12/2014 14:56 66.1	29/12/2014 19:56 63.3 29/12/2014 20:01 62.9	31/12/2014 21:01 59.6 31/12/2014 21:06 58.7	1/1/2015 14:06 61.6 1/1/2015 14:11 61.6	2/1/2015 19:11 62.8 2/1/2015 19:16 62.2	4/1/2015 8:16 60.1 4/1/2015 8:21 58.7
28/12/2014 15:01 66.4	29/12/2014 20:06 63.6	31/12/2014 21:11 58.7	1/1/2015 14:16 61.2	2/1/2015 19:21 62.3	4/1/2015 8:26 58.5
28/12/2014 15:06 66.2 28/12/2014 15:11 66.7	29/12/2014 20:11 62.0 29/12/2014 20:16 62.5	31/12/2014 21:16 59.6 31/12/2014 21:21 59.8	1/1/2015 14:21 60.9 1/1/2015 14:26 61.1	2/1/2015 19:26 62.4 2/1/2015 19:31 62.4	4/1/2015 8:31 58.9 4/1/2015 8:36 58.0
28/12/2014 15:16 66.5	29/12/2014 20:21 62.7	31/12/2014 21:26 59.5	1/1/2015 14:31 60.9	2/1/2015 19:36 63.4	4/1/2015 8:41 59.0
28/12/2014 15:21 66.4 28/12/2014 15:26 66.7	29/12/2014 20:26 62.9 29/12/2014 20:31 63.6	31/12/2014 21:31 58.6 31/12/2014 21:36 60.0	1/1/2015 14:36 61.4 1/1/2015 14:41 61.3	2/1/2015 19:41 62.8 2/1/2015 19:46 62.2	4/1/2015 8:46 61.5 4/1/2015 8:51 59.1
28/12/2014 15:31 65.6	29/12/2014 20:36 63.9	31/12/2014 21:41 59.5	1/1/2015 14:46 61.9	2/1/2015 19:51 63.1	4/1/2015 8:56 58.8
28/12/2014 15:36 65.4 28/12/2014 15:41 65.6	29/12/2014 20:41 63.1 29/12/2014 20:46 63.8	31/12/2014 21:46 59.8 31/12/2014 21:51 60.9	1/1/2015 14:51 61.3 1/1/2015 14:56 62.0	2/1/2015 19:56 62.2 2/1/2015 20:01 61.4	4/1/2015 9:01 60.3 4/1/2015 9:06 59.7
28/12/2014 15:46 66.2	29/12/2014 20:51 63.9	31/12/2014 21:56 60.4	1/1/2015 15:01 63.3	2/1/2015 20:06 60.9	4/1/2015 9:11 60.5
28/12/2014 15:51 65.9 28/12/2014 15:56 66.4	29/12/2014 20:56 63.4 29/12/2014 21:01 64.4	31/12/2014 22:01 65.0 31/12/2014 22:06 60.1	1/1/2015 15:06 62.3 1/1/2015 15:11 62.7	2/1/2015 20:11 61.7 2/1/2015 20:16 62.0	4/1/2015 9:16 61.7 4/1/2015 9:21 60.6
28/12/2014 16:01 66.1	29/12/2014 21:06 62.9	31/12/2014 22:11 59.6	1/1/2015 15:16 69.2	2/1/2015 20:21 61.6	4/1/2015 9:26 61.4
28/12/2014 16:06 65.9 28/12/2014 16:11 66.2	29/12/2014 21:11 64.1 29/12/2014 21:16 63.9	31/12/2014 22:16 60.9 31/12/2014 22:21 60.1	1/1/2015 15:21 62.2 1/1/2015 15:26 61.8	2/1/2015 20:26 61.9 2/1/2015 20:31 61.7	4/1/2015 9:31 63.0 4/1/2015 9:36 60.4
28/12/2014 16:16 66.1	29/12/2014 21:21 65.5	31/12/2014 22:26 60.5	1/1/2015 15:31 61.4	2/1/2015 20:36 61.9	4/1/2015 9:41 61.8
28/12/2014 16:21 66.3 28/12/2014 16:26 65.6	29/12/2014 21:26 63.0 29/12/2014 21:31 63.1	31/12/2014 22:31 60.2 31/12/2014 22:36 62.5	1/1/2015 15:36 61.8 1/1/2015 15:41 61.3	2/1/2015 20:41 61.1 2/1/2015 20:46 59.9	4/1/2015 9:46 60.7 4/1/2015 9:51 61.6
28/12/2014 16:31 65.9	29/12/2014 21:36 63.8	31/12/2014 22:41 62.5	1/1/2015 15:46 61.7	2/1/2015 20:51 60.8	4/1/2015 9:56 60.6
28/12/2014 16:36 65.8 28/12/2014 16:41 66.1	29/12/2014 21:41 62.9 29/12/2014 21:46 63.3	31/12/2014 22:46 61.5 31/12/2014 22:51 62.3	1/1/2015 15:51 61.9 1/1/2015 15:56 60.7	2/1/2015 20:56 59.8 2/1/2015 21:01 61.4	4/1/2015 10:01 61.0 4/1/2015 10:06 61.1
28/12/2014 16:46 66.1	29/12/2014 21:51 63.3	31/12/2014 22:56 59.8	1/1/2015 16:01 61.0	2/1/2015 21:06 60.1	4/1/2015 10:11 61.1
28/12/2014 16:51 66.2 28/12/2014 16:56 65.8	29/12/2014 21:56 63.4 29/12/2014 22:01 63.2	1/1/2015 7:01 51.1 1/1/2015 7:06 57.4	1/1/2015 16:06 62.1 1/1/2015 16:11 61.4	2/1/2015 21:11 60.3 2/1/2015 21:16 61.4	4/1/2015 10:16 59.1 4/1/2015 10:21 60.7
28/12/2014 17:01 66.2	29/12/2014 22:06 64.1 29/12/2014 22:11 63.5	1/1/2015 7:11 55.9	1/1/2015 16:16 62.0 1/1/2015 16:21 60.7	2/1/2015 21:21 60.1 2/1/2015 21:26 60.7	4/1/2015 10:26 62.8 4/1/2015 10:31 60.5
28/12/2014 17:06 66.0 28/12/2014 17:11 66.0	29/12/2014 22:16 63.5	1/1/2015 7:16 56.3 1/1/2015 7:21 51.9	1/1/2015 16:21 60.7	2/1/2015 21:26 60.7	4/1/2015 10:31 60.5
28/12/2014 17:16 66.0	29/12/2014 22:21 63.1 29/12/2014 22:26 63.1	1/1/2015 7:26 58.8	1/1/2015 16:31 62.0	2/1/2015 21:36 60.7	4/1/2015 10:41 61.0
28/12/2014 17:21 66.2 28/12/2014 17:26 66.0	29/12/2014 22:31 63.6	1/1/2015 7:31 68.9 1/1/2015 7:36 57.1	1/1/2015 16:36 63.0 1/1/2015 16:41 61.8	2/1/2015 21:41 61.4 2/1/2015 21:46 60.9	4/1/2015 10:46 61.2 4/1/2015 10:51 60.6
28/12/2014 17:31 66.4 28/12/2014 17:36 65.9	29/12/2014 22:36 63.5 29/12/2014 22:41 62.9	1/1/2015 7:41 53.0 1/1/2015 7:46 54.3	1/1/2015 16:46 61.9 1/1/2015 16:51 61.4	2/1/2015 21:51 61.0 2/1/2015 21:56 61.2	4/1/2015 10:56 61.9 4/1/2015 11:01 60.7
28/12/2014 17:41 66.0	29/12/2014 22:46 63.2	1/1/2015 7:51 55.1	1/1/2015 16:56 61.4	2/1/2015 22:01 61.6	4/1/2015 11:06 60.9
28/12/2014 17:46 66.2 28/12/2014 17:51 65.7	29/12/2014 22:51 62.8 29/12/2014 22:56 63.1	1/1/2015 7:56 55.2 1/1/2015 8:01 56.4	1/1/2015 17:01 61.1 1/1/2015 17:06 61.2	2/1/2015 22:06 61.0 2/1/2015 22:11 60.9	4/1/2015 11:11 60.9 4/1/2015 11:16 60.2
28/12/2014 17:56 66.0	30/12/2014 19:01 64.2	1/1/2015 8:06 55.0	1/1/2015 17:00 61.2	2/1/2015 22:16 61.2	4/1/2015 11:21 60.9
28/12/2014 18:01 65.8 28/12/2014 18:06 65.8	30/12/2014 19:06 65.4 30/12/2014 19:11 65.3	1/1/2015 8:11 47.9 1/1/2015 8:16 58.1	1/1/2015 17:16 61.1 1/1/2015 17:21 62.5	2/1/2015 22:21 61.1 2/1/2015 22:26 61.2	4/1/2015 11:26 62.2 4/1/2015 11:31 60.6
28/12/2014 18:11 65.6	30/12/2014 19:16 64.8	1/1/2015 8:21 57.2	1/1/2015 17:26 62.7	2/1/2015 22:31 60.4	4/1/2015 11:36 60.7
28/12/2014 18:16 65.9 28/12/2014 18:21 65.9	30/12/2014 19:21 64.9 30/12/2014 19:26 64.2	1/1/2015 8:26 56.6 1/1/2015 8:31 55.9	1/1/2015 17:31 61.0 1/1/2015 17:36 60.9	2/1/2015 22:36 61.4 2/1/2015 22:41 61.1	4/1/2015 11:41 61.7 4/1/2015 11:46 61.5
28/12/2014 18:26 66.7	30/12/2014 19:31 64.3	1/1/2015 8:36 54.3	1/1/2015 17:41 61.7	2/1/2015 22:46 60.8	4/1/2015 11:51 61.2
28/12/2014 18:31 65.9 28/12/2014 18:36 66.0	30/12/2014 19:36 64.6 30/12/2014 19:41 64.9	1/1/2015 8:41 58.9 1/1/2015 8:46 56.6	1/1/2015 17:46 61.9 1/1/2015 17:51 61.0	2/1/2015 22:51 61.1 2/1/2015 22:56 60.0	4/1/2015 11:56 60.2 4/1/2015 12:01 61.1
28/12/2014 18:41 66.1	30/12/2014 19:46 65.0	1/1/2015 8:51 59.0	1/1/2015 17:56 60.9	3/1/2015 19:01 61.8	4/1/2015 12:06 59.3
28/12/2014 18:46 66.2 28/12/2014 18:51 65.9	30/12/2014 19:51 64.6 30/12/2014 19:56 64.7	1/1/2015 8:56 55.7 1/1/2015 9:01 57.2	1/1/2015 18:01 60.7 1/1/2015 18:06 63.5	3/1/2015 19:06 62.8 3/1/2015 19:11 62.6	4/1/2015 12:11 60.1 4/1/2015 12:16 60.2
28/12/2014 18:56 65.4	30/12/2014 20:01 64.1	1/1/2015 9:06 58.8	1/1/2015 18:11 61.1	3/1/2015 19:16 62.9	4/1/2015 12:21 59.9
28/12/2014 19:01 66.3 28/12/2014 19:06 66.2	30/12/2014 20:06 64.0 30/12/2014 20:11 64.3	1/1/2015 9:11 56.8 1/1/2015 9:16 59.2	1/1/2015 18:16 61.3 1/1/2015 18:21 62.0	3/1/2015 19:21 63.1 3/1/2015 19:26 62.4	4/1/2015 12:26 60.2 4/1/2015 12:31 60.3
28/12/2014 19:11 65.7	30/12/2014 20:16 63.8	1/1/2015 9:21 58.9	1/1/2015 18:26 62.1	3/1/2015 19:31 62.2	4/1/2015 12:36 63.7
28/12/2014 19:16 65.4 28/12/2014 19:21 65.5	30/12/2014 20:21 64.3 30/12/2014 20:26 64.8	1/1/2015 9:26 59.2 1/1/2015 9:31 57.1	1/1/2015 18:31 61.0 1/1/2015 18:36 62.1	3/1/2015 19:36 61.6 3/1/2015 19:41 62.4	4/1/2015 12:41 60.7 4/1/2015 12:46 60.7
28/12/2014 19:26 65.5	30/12/2014 20:31 64.3	1/1/2015 9:36 57.6	1/1/2015 18:41 62.0	3/1/2015 19:46 61.7	4/1/2015 12:51 59.8
28/12/2014 19:31 65.6 28/12/2014 19:36 65.9	30/12/2014 20:36 64.0 30/12/2014 20:41 63.8	1/1/2015 9:41 58.7 1/1/2015 9:46 59.4	1/1/2015 18:46 61.7 1/1/2015 18:51 61.0	3/1/2015 19:51 63.0 3/1/2015 19:56 61.5	4/1/2015 12:56 60.2 4/1/2015 13:01 61.5
28/12/2014 19:41 65.2	30/12/2014 20:46 63.3	1/1/2015 9:51 57.5	1/1/2015 18:56 61.5	3/1/2015 20:01 61.3	4/1/2015 13:06 60.1
28/12/2014 19:46 65.6 28/12/2014 19:51 65.6	30/12/2014 20:51 64.0 30/12/2014 20:56 63.5	1/1/2015 9:56 58.2 1/1/2015 10:01 59.7	1/1/2015 19:01 61.3 1/1/2015 19:06 62.0	3/1/2015 20:06 61.9 3/1/2015 20:11 61.2	4/1/2015 13:11 60.6 4/1/2015 13:16 61.0
28/12/2014 19:56 65.6	30/12/2014 21:01 63.4	1/1/2015 10:06 59.3	1/1/2015 19:11 61.0	3/1/2015 20:16 61.2	4/1/2015 13:21 60.6

Real-time Noise Data 4/1/2015 13:26 60.5	RTN2a (Hong Kong Electric Cen 4/1/2015 22:31 59.4	tre) 7/1/2015 19:36 62.0	9/1/2015 20:41 64.6	11/1/2015 9:46 61.8	11/1/2015 18:51 61.6
4/1/2015 13:31 60.5	4/1/2015 22:36 59.0	7/1/2015 19:41 62.2	9/1/2015 20:46 61.5	11/1/2015 9:51 60.8	11/1/2015 18:56 61.9
4/1/2015 13:36 61.1	4/1/2015 22:41 60.8	7/1/2015 19:46 63.5	9/1/2015 20:51 61.1	11/1/2015 9:56 62.7	11/1/2015 19:01 60.7
4/1/2015 13:41 61.6	4/1/2015 22:46 60.0	7/1/2015 19:51 62.3	9/1/2015 20:56 61.0	11/1/2015 10:01 61.1	11/1/2015 19:06 61.8
4/1/2015 13:46 64.4	4/1/2015 22:51 59.9	7/1/2015 19:56 62.8	9/1/2015 21:01 60.4	11/1/2015 10:06 60.9	11/1/2015 19:11 60.9
4/1/2015 13:51 60.0	4/1/2015 22:56 59.6	7/1/2015 20:01 61.4	9/1/2015 21:06 60.5	11/1/2015 10:11 62.1	11/1/2015 19:16 62.1
4/1/2015 13:56 60.4	5/1/2015 19:01 62.4	7/1/2015 20:06 62.6	9/1/2015 21:11 61.0	11/1/2015 10:16 61.6	11/1/2015 19:21 61.4
4/1/2015 14:01 60.9	5/1/2015 19:06 61.7	7/1/2015 20:11 62.6	9/1/2015 21:16 61.0	11/1/2015 10:21 63.5	11/1/2015 19:26 61.6
4/1/2015 14:06 61.4	5/1/2015 19:11 62.4	7/1/2015 20:16 63.8	9/1/2015 21:21 61.5	11/1/2015 10:26 60.7	11/1/2015 19:31 60.6
4/1/2015 14:11 60.9	5/1/2015 19:16 61.0	7/1/2015 20:21 61.9	9/1/2015 21:26 61.6	11/1/2015 10:31 60.8	11/1/2015 19:36 61.0
4/1/2015 14:16 61.9	5/1/2015 19:21 61.5	7/1/2015 20:26 61.9	9/1/2015 21:31 61.3	11/1/2015 10:36 61.6	11/1/2015 19:41 60.3
4/1/2015 14:21 60.8	5/1/2015 19:26 61.8	7/1/2015 20:31 62.4	9/1/2015 21:36 60.0	11/1/2015 10:41 61.2	11/1/2015 19:46 59.7
4/1/2015 14:26 60.8	5/1/2015 19:31 62.0	7/1/2015 20:36 62.8	9/1/2015 21:41 60.8	11/1/2015 10:46 59.9	11/1/2015 19:51 61.0
4/1/2015 14:31 61.3	5/1/2015 19:36 62.4	7/1/2015 20:41 61.4	9/1/2015 21:46 60.0	11/1/2015 10:51 60.5	11/1/2015 19:56 60.3
4/1/2015 14:36 61.6	5/1/2015 19:41 61.3	7/1/2015 20:46 61.6	9/1/2015 21:51 61.3	11/1/2015 10:56 60.8	11/1/2015 19:50 60:5
4/1/2015 14:41 61.1	5/1/2015 19:46 62.4	7/1/2015 20:51 62.5	9/1/2015 21:56 61.4	11/1/2015 11:01 62.2	11/1/2015 20:06 59.5
4/1/2015 14:46 61.1	5/1/2015 19:51 63.2	7/1/2015 20:56 62.8	9/1/2015 22:01 61.6	11/1/2015 11:06 61.6	11/1/2015 20:11 59.2
4/1/2015 14:51 62.0	5/1/2015 19:56 61.1	7/1/2015 21:01 62.3	9/1/2015 22:06 61.3	11/1/2015 11:11 61.8	11/1/2015 20:16 59.8
4/1/2015 14:56 61.9	5/1/2015 20:01 61.9	7/1/2015 21:06 62.1	9/1/2015 22:11 60.9	11/1/2015 11:16 60.8	11/1/2015 20:21 60.9
4/1/2015 15:01 61.3	5/1/2015 20:06 63.3	7/1/2015 21:11 62.8	9/1/2015 22:16 61.6	11/1/2015 11:21 63.1	11/1/2015 20:26 59.4
4/1/2015 15:06 61.2	5/1/2015 20:11 62.2	7/1/2015 21:16 61.7	9/1/2015 22:21 60.1	11/1/2015 11:26 61.7	11/1/2015 20:31 60.5
4/1/2015 15:11 62.4	5/1/2015 20:16 61.8	7/1/2015 21:21 60.0	9/1/2015 22:26 60.2	11/1/2015 11:31 61.5	11/1/2015 20:36 59.7
4/1/2015 15:16 62.5	5/1/2015 20:21 61.7	7/1/2015 21:26 60.1	9/1/2015 22:31 62.2	11/1/2015 11:36 61.4	11/1/2015 20:41 59.3
4/1/2015 15:21 61.5	5/1/2015 20:26 60.6	7/1/2015 21:31 59.2	9/1/2015 22:36 60.2	11/1/2015 11:41 60.4	11/1/2015 20:46 59.4
4/1/2015 15:26 61.7	5/1/2015 20:31 61.8	7/1/2015 21:36 61.7	9/1/2015 22:41 60.0	11/1/2015 11:46 60.8	11/1/2015 20:51 61.2
4/1/2015 15:31 62.1	5/1/2015 20:36 60.5	7/1/2015 21:41 59.7	9/1/2015 22:46 62.8	11/1/2015 11:51 60.6	11/1/2015 20:56 61.5
4/1/2015 15:36 62.5	5/1/2015 20:41 62.8	7/1/2015 21:46 61.6	9/1/2015 22:51 61.5	11/1/2015 11:56 60.6	11/1/2015 21:01 59.5
4/1/2015 15:41 61.9	5/1/2015 20:46 62.6	7/1/2015 21:51 60.1	9/1/2015 22:56 61.4	11/1/2015 12:01 60.2	11/1/2015 21:06 59.1
4/1/2015 15:46 61.5	5/1/2015 20:51 60.4	7/1/2015 21:56 61.2	10/1/2015 19:01 61.8	11/1/2015 12:06 60.0	11/1/2015 21:11 59.9
4/1/2015 15:51 61.6	5/1/2015 20:56 60.2	7/1/2015 22:01 60.7	10/1/2015 19:06 61.4	11/1/2015 12:11 61.1	11/1/2015 21:16 59.4
4/1/2015 15:56 64.9	5/1/2015 21:01 60.7	7/1/2015 22:06 60.4	10/1/2015 19:11 61.7	11/1/2015 12:16 60.8	11/1/2015 21:21 61.1
4/1/2015 16:01 61.7	5/1/2015 21:06 60.2	7/1/2015 22:11 58.9	10/1/2015 19:16 60.4	11/1/2015 12:21 61.0	11/1/2015 21:26 60.9
4/1/2015 16:06 61.5	5/1/2015 21:11 60.2	7/1/2015 22:16 61.9	10/1/2015 19:21 63.5	11/1/2015 12:26 59.5	11/1/2015 21:31 60.7
4/1/2015 16:11 61.4	5/1/2015 21:16 59.7	7/1/2015 22:21 61.1	10/1/2015 19:26 62.6	11/1/2015 12:31 60.7	11/1/2015 21:36 60.1
4/1/2015 16:16 62.4	5/1/2015 21:21 61.7	7/1/2015 22:26 59.4	10/1/2015 19:31 65.0	11/1/2015 12:36 59.0	11/1/2015 21:41 61.0
4/1/2015 16:21 61.5	5/1/2015 21:26 61.1	7/1/2015 22:31 60.7	10/1/2015 19:36 62.1	11/1/2015 12:41 60.8	11/1/2015 21:46 60.8
4/1/2015 16:26 62.3	5/1/2015 21:31 61.2	7/1/2015 22:36 60.0	10/1/2015 19:41 61.7	11/1/2015 12:46 60.6	11/1/2015 21:51 61.1
4/1/2015 16:31 61.9	5/1/2015 21:36 61.1	7/1/2015 22:41 59.6	10/1/2015 19:46 62.1	11/1/2015 12:51 62.0	11/1/2015 21:56 59.9
4/1/2015 16:36 61.8	5/1/2015 21:41 60.0	7/1/2015 22:46 61.6	10/1/2015 19:51 63.4	11/1/2015 12:56 60.6	11/1/2015 22:01 59.7
4/1/2015 16:41 61.8	5/1/2015 21:46 60.1	7/1/2015 22:51 60.0	10/1/2015 19:56 61.1	11/1/2015 13:01 60.6	11/1/2015 22:06 60.4
4/1/2015 16:46 63.1	5/1/2015 21:51 59.6	7/1/2015 22:56 59.2	10/1/2015 20:01 61.1	11/1/2015 13:06 61.3	11/1/2015 22:11 60.2
4/1/2015 16:51 62.1	5/1/2015 21:56 60.4	8/1/2015 19:01 64.7	10/1/2015 20:06 61.0	11/1/2015 13:11 60.4	11/1/2015 22:16 60.9
4/1/2015 16:56 61.6	5/1/2015 22:01 61.6	8/1/2015 19:06 64.7	10/1/2015 20:11 62.2	11/1/2015 13:16 60.6	11/1/2015 22:21 59.5
4/1/2015 17:01 61.6	5/1/2015 22:06 61.2	8/1/2015 19:11 64.0	10/1/2015 20:16 60.9	11/1/2015 13:21 60.7	11/1/2015 22:26 59.7
4/1/2015 17:06 61.7	5/1/2015 22:11 60.1	8/1/2015 19:16 64.6	10/1/2015 20:21 62.8	11/1/2015 13:26 58.9	11/1/2015 22:31 59.4
4/1/2015 17:11 62.7	5/1/2015 22:16 59.6	8/1/2015 19:21 64.7	10/1/2015 20:26 61.4	11/1/2015 13:31 61.0	11/1/2015 22:36 59.4
4/1/2015 17:16 61.6	5/1/2015 22:21 60.3	8/1/2015 19:26 64.3	10/1/2015 20:31 61.3	11/1/2015 13:36 60.0	11/1/2015 22:41 58.5
4/1/2015 17:21 61.2	5/1/2015 22:26 60.0	8/1/2015 19:31 64.1	10/1/2015 20:36 61.5	11/1/2015 13:41 64.6	11/1/2015 22:46 58.3
4/1/2015 17:26 61.7	5/1/2015 22:31 62.3	8/1/2015 19:36 63.5	10/1/2015 20:41 60.3	11/1/2015 13:46 59.8	11/1/2015 22:51 58.9
4/1/2015 17:31 63.0	5/1/2015 22:36 59.9	8/1/2015 19:41 62.7	10/1/2015 20:46 59.8	11/1/2015 13:51 60.8	11/1/2015 22:56 57.1
4/1/2015 17:36 61.6	5/1/2015 22:41 59.5	8/1/2015 19:46 63.8	10/1/2015 20:51 60.7	11/1/2015 13:56 59.8	12/1/2015 19:01 65.4
4/1/2015 17:41 61.7	5/1/2015 22:46 59.4	8/1/2015 19:51 63.9	10/1/2015 20:56 60.2	11/1/2015 14:01 60.6	12/1/2015 19:06 65.5
4/1/2015 17:46 61.0	5/1/2015 22:51 59.6	8/1/2015 19:56 63.2	10/1/2015 21:01 61.1	11/1/2015 14:06 61.4	12/1/2015 19:11 65.6
4/1/2015 17:51 61.3	5/1/2015 22:56 60.5	8/1/2015 20:01 63.5	10/1/2015 21:06 62.8	11/1/2015 14:11 64.1	12/1/2015 19:16 65.3
4/1/2015 17:56 62.2	6/1/2015 19:01 62.4	8/1/2015 20:06 62.7	10/1/2015 21:11 62.3	11/1/2015 14:16 61.1	12/1/2015 19:21 65.8
4/1/2015 18:01 62.2	6/1/2015 19:06 62.5	8/1/2015 20:11 63.0	10/1/2015 21:16 61.4	11/1/2015 14:21 62.3	12/1/2015 19:26 65.9
4/1/2015 18:06 62.1	6/1/2015 19:11 62.2	8/1/2015 20:16 63.5	10/1/2015 21:21 61.4	11/1/2015 14:26 62.0	12/1/2015 19:31 65.4
4/1/2015 18:11 61.6	6/1/2015 19:16 62.6	8/1/2015 20:21 63.8	10/1/2015 21:26 60.8	11/1/2015 14:31 63.1	12/1/2015 19:36 65.9
4/1/2015 18:16 62.0	6/1/2015 19:21 62.1	8/1/2015 20:26 63.1	10/1/2015 21:31 61.6	11/1/2015 14:36 61.6	12/1/2015 19:41 66.1
4/1/2015 18:21 62.1	6/1/2015 19:26 62.1	8/1/2015 20:31 62.0	10/1/2015 21:36 61.6	11/1/2015 14:41 63.1	12/1/2015 19:46 65.3
4/1/2015 18:26 61.4	6/1/2015 19:31 61.9	8/1/2015 20:36 62.2	10/1/2015 21:41 61.4	11/1/2015 14:46 61.2	12/1/2015 19:51 65.1
4/1/2015 18:31 62.8	6/1/2015 19:36 63.3	8/1/2015 20:41 61.5	10/1/2015 21:46 62.5	11/1/2015 14:51 61.6	12/1/2015 19:56 65.2
4/1/2015 18:36 61.8	6/1/2015 19:41 62.4	8/1/2015 20:46 62.4	10/1/2015 21:51 62.4	11/1/2015 14:56 66.9	12/1/2015 20:01 65.1
4/1/2015 18:41 60.4	6/1/2015 19:46 62.3	8/1/2015 20:51 62.0	10/1/2015 21:56 61.5	11/1/2015 15:01 61.4	12/1/2015 20:06 65.2
4/1/2015 18:46 60.9	6/1/2015 19:51 65.3	8/1/2015 20:56 61.3	10/1/2015 22:01 64.2	11/1/2015 15:06 62.1	12/1/2015 20:11 65.4
4/1/2015 18:51 62.0	6/1/2015 19:56 62.6	8/1/2015 21:01 61.8	10/1/2015 22:06 61.9	11/1/2015 15:11 61.5	12/1/2015 20:16 64.8
4/1/2015 18:56 61.9	6/1/2015 20:01 61.1	8/1/2015 21:06 61.6	10/1/2015 22:11 61.8	11/1/2015 15:16 63.8	12/1/2015 20:21 65.0
4/1/2015 19:01 61.1	6/1/2015 20:06 62.1	8/1/2015 21:11 61.7	10/1/2015 22:16 61.7	11/1/2015 15:21 63.4	12/1/2015 20:26 64.8
4/1/2015 19:06 60.7	6/1/2015 20:11 61.3	8/1/2015 21:16 64.0	10/1/2015 22:21 60.9	11/1/2015 15:26 62.9	12/1/2015 20:31 64.7
4/1/2015 19:11 60.6	6/1/2015 20:16 61.9	8/1/2015 21:21 62.8	10/1/2015 22:26 61.9	11/1/2015 15:31 62.1	12/1/2015 20:36 64.4
4/1/2015 19:16 60.3	6/1/2015 20:21 60.9	8/1/2015 21:26 62.3	10/1/2015 22:31 61.4	11/1/2015 15:36 62.0	12/1/2015 20:41 64.3
4/1/2015 19:21 61.4	6/1/2015 20:26 61.4	8/1/2015 21:31 61.9	10/1/2015 22:36 60.6	11/1/2015 15:41 61.9	12/1/2015 20:46 63.9
4/1/2015 19:26 60.8	6/1/2015 20:31 62.0	8/1/2015 21:36 62.2	10/1/2015 22:41 62.1	11/1/2015 15:46 62.0	12/1/2015 20:51 64.4
4/1/2015 19:31 60.3	6/1/2015 20:36 62.4	8/1/2015 21:41 62.1	10/1/2015 22:46 60.6	11/1/2015 15:51 62.7	12/1/2015 20:56 64.3
4/1/2015 19:36 62.8	6/1/2015 20:41 62.5	8/1/2015 21:46 62.8	10/1/2015 22:51 60.9	11/1/2015 15:56 61.2	12/1/2015 21:01 64.1
4/1/2015 19:41 59.6	6/1/2015 20:46 61.5	8/1/2015 21:51 62.0	10/1/2015 22:56 58.9	11/1/2015 16:01 61.7	12/1/2015 21:06 64.7
4/1/2015 19:46 64.6	6/1/2015 20:51 59.8	8/1/2015 21:56 61.7	11/1/2015 7:01 61.2	11/1/2015 16:06 61.6	12/1/2015 21:11 64.0
4/1/2015 19:51 59.5	6/1/2015 20:56 63.1	8/1/2015 22:01 61.9	11/1/2015 7:06 61.9	11/1/2015 16:11 61.5	12/1/2015 21:16 64.3
4/1/2015 19:56 59.9	6/1/2015 21:01 61.1	8/1/2015 22:06 61.4	11/1/2015 7:11 58.1	11/1/2015 16:16 61.5	12/1/2015 21:21 64.5
4/1/2015 20:01 61.8	6/1/2015 21:06 60.8	8/1/2015 22:11 62.3	11/1/2015 7:16 54.5	11/1/2015 16:21 61.8	12/1/2015 21:26 64.4
4/1/2015 20:06 61.3	6/1/2015 21:11 61.1	8/1/2015 22:16 61.8	11/1/2015 7:21 46.0	11/1/2015 16:26 62.3	12/1/2015 21:31 64.5
4/1/2015 20:11 60.2	6/1/2015 21:16 61.0	8/1/2015 22:21 61.2	11/1/2015 7:26 60.1	11/1/2015 16:31 62.5	12/1/2015 21:36 64.5
4/1/2015 20:16 61.1	6/1/2015 21:21 61.5	8/1/2015 22:26 61.1	11/1/2015 7:31 60.8	11/1/2015 16:36 61.6	12/1/2015 21:41 65.0
4/1/2015 20:21 61.6	6/1/2015 21:26 60.8	8/1/2015 22:31 61.1	11/1/2015 7:36 58.6	11/1/2015 16:41 62.7	12/1/2015 21:46 64.4
4/1/2015 20:26 59.8	6/1/2015 21:31 61.0	8/1/2015 22:36 62.3	11/1/2015 7:41 56.5	11/1/2015 16:46 62.4	12/1/2015 21:51 63.8
4/1/2015 20:31 59.4	6/1/2015 21:36 61.3	8/1/2015 22:41 61.5	11/1/2015 7:46 59.3	11/1/2015 16:51 63.4	12/1/2015 21:56 64.2
4/1/2015 20:36 59.1	6/1/2015 21:41 60.8	8/1/2015 22:46 61.0	11/1/2015 7:51 59.1	11/1/2015 16:56 62.1	12/1/2015 22:01 63.8
4/1/2015 20:41 61.1	6/1/2015 21:46 60.7	8/1/2015 22:51 60.7	11/1/2015 7:56 61.0	11/1/2015 17:01 62.7	12/1/2015 22:06 63.9
4/1/2015 20:46 60.0	6/1/2015 21:51 61.6	8/1/2015 22:56 59.8	11/1/2015 8:01 60.2	11/1/2015 17:06 62.6	12/1/2015 22:11 63.7
4/1/2015 20:51 59.2	6/1/2015 21:56 60.2	9/1/2015 19:01 63.1	11/1/2015 8:06 59.1	11/1/2015 17:11 61.6	12/1/2015 22:16 64.1
4/1/2015 20:56 60.6	6/1/2015 22:01 60.6	9/1/2015 19:06 62.9	11/1/2015 8:11 59.5	11/1/2015 17:16 62.5	12/1/2015 22:21 63.7
4/1/2015 21:01 61.0	6/1/2015 22:06 61.8	9/1/2015 19:11 63.3	11/1/2015 8:16 60.9	11/1/2015 17:21 66.3	12/1/2015 22:26 63.6
4/1/2015 21:06 60.9	6/1/2015 22:11 61.5	9/1/2015 19:16 63.3	11/1/2015 8:21 60.4	11/1/2015 17:26 62.0	12/1/2015 22:31 63.2
4/1/2015 21:11 61.0	6/1/2015 22:16 59.5	9/1/2015 19:21 62.7	11/1/2015 8:26 60.9	11/1/2015 17:31 61.6	12/1/2015 22:36 63.3
4/1/2015 21:16 61.3	6/1/2015 22:21 59.8	9/1/2015 19:26 63.7	11/1/2015 8:31 62.0	11/1/2015 17:36 62.0	12/1/2015 22:41 63.5
4/1/2015 21:21 60.6	6/1/2015 22:26 61.0	9/1/2015 19:31 62.4	11/1/2015 8:36 60.1	11/1/2015 17:41 62.7	12/1/2015 22:46 61.3
4/1/2015 21:26 60.8	6/1/2015 22:31 61.4	9/1/2015 19:36 62.9	11/1/2015 8:41 60.7	11/1/2015 17:46 61.0	12/1/2015 22:51 63.7
4/1/2015 21:31 61.9	6/1/2015 22:36 58.8	9/1/2015 19:41 63.1	11/1/2015 8:46 61.7	11/1/2015 17:51 61.4	12/1/2015 22:56 63.4
4/1/2015 21:36 61.1	6/1/2015 22:41 59.6	9/1/2015 19:46 63.5	11/1/2015 8:51 62.1	11/1/2015 17:56 61.4	13/1/2015 19:01 65.0
4/1/2015 21:41 59.5	6/1/2015 22:46 59.2	9/1/2015 19:51 63.0	11/1/2015 8:56 61.4	11/1/2015 18:01 61.8	13/1/2015 19:06 64.8
4/1/2015 21:46 59.8	6/1/2015 22:51 59.9	9/1/2015 19:56 63.0	11/1/2015 9:01 62.1	11/1/2015 18:06 61.9	13/1/2015 19:11 66.9
4/1/2015 21:51 61.3	6/1/2015 22:56 58.5	9/1/2015 20:01 62.6	11/1/2015 9:06 62.0	11/1/2015 18:11 62.2	13/1/2015 19:16 64.7
4/1/2015 21:56 60.4	7/1/2015 19:01 62.4	9/1/2015 20:06 63.0	11/1/2015 9:11 60.8	11/1/2015 18:16 61.5	13/1/2015 19:21 64.7
4/1/2015 22:01 60.1	7/1/2015 19:06 62.3	9/1/2015 20:11 62.6	11/1/2015 9:16 62.6	11/1/2015 18:21 62.3	13/1/2015 19:26 65.5
4/1/2015 22:06 59.5	7/1/2015 19:11 61.9	9/1/2015 20:16 63.3	11/1/2015 9:21 62.6	11/1/2015 18:26 61.4	13/1/2015 19:31 65.3
4/1/2015 22:11 60.8	7/1/2015 19:16 62.4	9/1/2015 20:21 62.5	11/1/2015 9:26 63.6	11/1/2015 18:31 60.9	13/1/2015 19:36 65.2
4/1/2015 22:16 60.4	7/1/2015 19:21 61.7	9/1/2015 20:26 63.3	11/1/2015 9:31 62.5	11/1/2015 18:36 61.5	13/1/2015 19:41 64.7
4/1/2015 22:21 59.7	7/1/2015 19:26 63.2	9/1/2015 20:31 63.4	11/1/2015 9:36 62.2	11/1/2015 18:41 61.2	13/1/2015 19:46 64.5
4/1/2015 22:26 60.2	7/1/2015 19:31 62.6	9/1/2015 20:36 62.3	11/1/2015 9:41 61.8	11/1/2015 18:46 61.5	13/1/2015 19:51 64.8

Real-time Noise Data 13/1/2015 19:56 64.3	RTN2a (Hong Kong Electric Cent 15/1/2015 21:01 62.1	<u>re)</u> 17/1/2015 22:06 60.8	18/1/2015 15:11 61.7	19/1/2015 20:16 63.1	21/1/2015 21:21 61.0
13/1/2015 20:01 64.6	15/1/2015 21:06 61.3	17/1/2015 22:11 61.1	18/1/2015 15:16 62.1	19/1/2015 20:21 62.7	21/1/2015 21:26 61.9
13/1/2015 20:06 64.0 13/1/2015 20:11 63.4	15/1/2015 21:11 61.5 15/1/2015 21:16 62.4	17/1/2015 22:16 60.9 17/1/2015 22:21 62.2	18/1/2015 15:21 62.3 18/1/2015 15:26 62.0	19/1/2015 20:26 62.0 19/1/2015 20:31 64.1	21/1/2015 21:31 60.5 21/1/2015 21:36 60.6
13/1/2015 20:16 64.6	15/1/2015 21:21 62.3	17/1/2015 22:26 61.5	18/1/2015 15:31 62.5	19/1/2015 20:36 64.8	21/1/2015 21:41 60.0
13/1/2015 20:21 64.1 13/1/2015 20:26 64.0	15/1/2015 21:26 62.0 15/1/2015 21:31 62.6	17/1/2015 22:31 62.2 17/1/2015 22:36 62.6	18/1/2015 15:36 62.1 18/1/2015 15:41 61.8	19/1/2015 20:41 63.2 19/1/2015 20:46 61.0	21/1/2015 21:46 60.7 21/1/2015 21:51 60.2
13/1/2015 20:31 64.0	15/1/2015 21:36 61.3	17/1/2015 22:41 61.2	18/1/2015 15:46 62.3	19/1/2015 20:51 61.4	21/1/2015 21:56 59.9
13/1/2015 20:36 63.3	15/1/2015 21:41 61.4	17/1/2015 22:46 61.8	18/1/2015 15:51 62.1	19/1/2015 20:56 60.8	21/1/2015 22:01 60.6
13/1/2015 20:41 63.8 13/1/2015 20:46 63.9	15/1/2015 21:46 61.4 15/1/2015 21:51 61.9	17/1/2015 22:51 60.2 17/1/2015 22:56 61.1	18/1/2015 15:56 62.2 18/1/2015 16:01 62.8	19/1/2015 21:01 61.5 19/1/2015 21:06 61.6	21/1/2015 22:06 63.2 21/1/2015 22:11 60.7
13/1/2015 20:51 63.6	15/1/2015 21:56 60.9	18/1/2015 7:01 50.6	18/1/2015 16:06 63.1	19/1/2015 21:11 59.8	21/1/2015 22:16 60.6
13/1/2015 20:56 63.1 13/1/2015 21:01 62.6	15/1/2015 22:01 61.9 15/1/2015 22:06 61.3	18/1/2015 7:06 49.6 18/1/2015 7:11 50.7	18/1/2015 16:11 62.2 18/1/2015 16:16 63.1	19/1/2015 21:16 60.8 19/1/2015 21:21 61.4	21/1/2015 22:21 60.9 21/1/2015 22:26 60.5
13/1/2015 21:06 62.9	15/1/2015 22:11 60.9	18/1/2015 7:16 42.5	18/1/2015 16:21 62.5	19/1/2015 21:26 60.7	21/1/2015 22:31 59.2
13/1/2015 21:11 62.7 13/1/2015 21:16 63.2	15/1/2015 22:16 62.2 15/1/2015 22:21 61.9	18/1/2015 7:21 54.6 18/1/2015 7:26 55.0	18/1/2015 16:26 63.0 18/1/2015 16:31 62.5	19/1/2015 21:31 59.7 19/1/2015 21:36 60.4	21/1/2015 22:36 60.6 21/1/2015 22:41 61.8
13/1/2015 21:21 63.0	15/1/2015 22:26 62.5	18/1/2015 7:31 65.1	18/1/2015 16:36 62.5	19/1/2015 21:41 59.8	21/1/2015 22:46 60.6
13/1/2015 21:26 62.8 13/1/2015 21:31 63.3	15/1/2015 22:31 62.8 15/1/2015 22:36 61.3	18/1/2015 7:36 54.8 18/1/2015 7:41 55.6	18/1/2015 16:41 62.8 18/1/2015 16:46 61.7	19/1/2015 21:46 60.2 19/1/2015 21:51 61.2	21/1/2015 22:51 61.0 21/1/2015 22:56 61.3
13/1/2015 21:36 63.2	15/1/2015 22:41 62.0	18/1/2015 7:46 55.0	18/1/2015 16:51 62.3	19/1/2015 21:56 61.2	22/1/2015 19:01 63.1
13/1/2015 21:41 62.7 13/1/2015 21:46 62.2	15/1/2015 22:46 62.0 15/1/2015 22:51 60.9	18/1/2015 7:51 55.9 18/1/2015 7:56 58.2	18/1/2015 16:56 61.9 18/1/2015 17:01 62.3	19/1/2015 22:01 59.1 19/1/2015 22:06 61.4	22/1/2015 19:06 62.4 22/1/2015 19:11 61.7
13/1/2015 21:51 62.9	15/1/2015 22:56 61.9	18/1/2015 8:01 58.5	18/1/2015 17:01 62:3 18/1/2015 17:06 62:5	19/1/2015 22:00 61.4	22/1/2015 19:11 61.7 22/1/2015 19:16 62.3
13/1/2015 21:56 62.2	16/1/2015 19:01 62.7	18/1/2015 8:06 57.1	18/1/2015 17:11 62.6	19/1/2015 22:16 60.9	22/1/2015 19:21 62.8
13/1/2015 22:01 63.8 13/1/2015 22:06 62.8	16/1/2015 19:06 62.2 16/1/2015 19:11 62.7	18/1/2015 8:11 59.5 18/1/2015 8:16 60.3	18/1/2015 17:16 62.4 18/1/2015 17:21 62.1	19/1/2015 22:21 60.8 19/1/2015 22:26 60.9	22/1/2015 19:26 62.8 22/1/2015 19:31 62.7
13/1/2015 22:11 63.0	16/1/2015 19:16 63.4	18/1/2015 8:21 57.2	18/1/2015 17:26 62.3	19/1/2015 22:31 60.4	22/1/2015 19:36 62.4
13/1/2015 22:16 62.6 13/1/2015 22:21 62.6	16/1/2015 19:21 62.6 16/1/2015 19:26 62.8	18/1/2015 8:26 63.9 18/1/2015 8:31 58.4	18/1/2015 17:31 61.7 18/1/2015 17:36 61.9	19/1/2015 22:36 60.0 19/1/2015 22:41 59.2	22/1/2015 19:41 61.3 22/1/2015 19:46 61.2
13/1/2015 22:26 63.1	16/1/2015 19:31 62.9	18/1/2015 8:36 60.0	18/1/2015 17:41 61.8	19/1/2015 22:46 58.9	22/1/2015 19:51 61.6
13/1/2015 22:31 63.6 13/1/2015 22:36 63.4	16/1/2015 19:36 63.7 16/1/2015 19:41 63.5	18/1/2015 8:41 60.1 18/1/2015 8:46 59.6	18/1/2015 17:46 61.6 18/1/2015 17:51 62.0	19/1/2015 22:51 60.1 19/1/2015 22:56 60.2	22/1/2015 19:56 62.3 22/1/2015 20:01 61.8
13/1/2015 22:41 62.9	16/1/2015 19:46 62.4	18/1/2015 8:51 59.5	18/1/2015 17:56 62.1	20/1/2015 19:01 62.9	22/1/2015 20:06 61.8
13/1/2015 22:46 62.9	16/1/2015 19:51 62.7	18/1/2015 8:56 60.5 18/1/2015 9:01 58.1	18/1/2015 18:01 61.4 18/1/2015 18:06 61.7	20/1/2015 19:06 63.1	22/1/2015 20:11 61.0 22/1/2015 20:16 61.8
13/1/2015 22:51 62.5 13/1/2015 22:56 62.6	16/1/2015 19:56 61.6 16/1/2015 20:01 61.9	18/1/2015 9:01 58.1 18/1/2015 9:06 58.0	18/1/2015 18:06 61.7 18/1/2015 18:11 61.9	20/1/2015 19:11 62.6 20/1/2015 19:16 62.8	22/1/2015 20:10 61.6
14/1/2015 19:01 62.3	16/1/2015 20:06 62.5	18/1/2015 9:11 61.3	18/1/2015 18:16 61.7	20/1/2015 19:21 62.6	22/1/2015 20:26 61.7
14/1/2015 19:06 62.1 14/1/2015 19:11 65.8	16/1/2015 20:11 62.3 16/1/2015 20:16 63.1	18/1/2015 9:16 60.7 18/1/2015 9:21 60.2	18/1/2015 18:21 61.7 18/1/2015 18:26 61.1	20/1/2015 19:26 65.6 20/1/2015 19:31 63.1	22/1/2015 20:31 61.7 22/1/2015 20:36 61.7
14/1/2015 19:16 63.1	16/1/2015 20:21 62.0	18/1/2015 9:26 61.1	18/1/2015 18:31 61.5	20/1/2015 19:36 64.0	22/1/2015 20:41 60.9
14/1/2015 19:21 63.4 14/1/2015 19:26 63.5	16/1/2015 20:26 63.2 16/1/2015 20:31 62.1	18/1/2015 9:31 60.1 18/1/2015 9:36 59.0	18/1/2015 18:36 62.4 18/1/2015 18:41 61.7	20/1/2015 19:41 63.4 20/1/2015 19:46 62.2	22/1/2015 20:46 62.2 22/1/2015 20:51 60.8
14/1/2015 19:31 64.0	16/1/2015 20:36 62.5	18/1/2015 9:41 59.6	18/1/2015 18:46 62.0	20/1/2015 19:51 63.5	22/1/2015 20:56 59.9
14/1/2015 19:36 63.8 14/1/2015 19:41 63.4	16/1/2015 20:41 61.8 16/1/2015 20:46 61.1	18/1/2015 9:46 61.7 18/1/2015 9:51 59.9	18/1/2015 18:51 62.2 18/1/2015 18:56 61.2	20/1/2015 19:56 61.5 20/1/2015 20:01 65.1	22/1/2015 21:01 60.5 22/1/2015 21:06 59.2
14/1/2015 19:46 62.9	16/1/2015 20:51 61.6	18/1/2015 9:56 58.8	18/1/2015 18:50 61:2	20/1/2015 20:01 65:1	22/1/2015 21:11 61.3
14/1/2015 19:51 63.3	16/1/2015 20:56 60.4	18/1/2015 10:01 59.1	18/1/2015 19:06 61.0	20/1/2015 20:11 62.3	22/1/2015 21:16 61.6
14/1/2015 19:56 62.7 14/1/2015 20:01 63.2	16/1/2015 21:01 60.9 16/1/2015 21:06 60.6	18/1/2015 10:06 59.5 18/1/2015 10:11 57.1	18/1/2015 19:11 61.7 18/1/2015 19:16 61.1	20/1/2015 20:16 62.3 20/1/2015 20:21 62.2	22/1/2015 21:21 61.2 22/1/2015 21:26 60.9
14/1/2015 20:06 63.3	16/1/2015 21:11 61.3	18/1/2015 10:16 60.8	18/1/2015 19:21 61.4	20/1/2015 20:26 63.9	22/1/2015 21:31 61.3
14/1/2015 20:11 63.0 14/1/2015 20:16 62.7	16/1/2015 21:16 61.3 16/1/2015 21:21 60.8	18/1/2015 10:21 58.7 18/1/2015 10:26 60.4	18/1/2015 19:26 60.9 18/1/2015 19:31 61.1	20/1/2015 20:31 63.5 20/1/2015 20:36 61.4	22/1/2015 21:36 60.9 22/1/2015 21:41 61.2
14/1/2015 20:21 62.2	16/1/2015 21:26 62.0	18/1/2015 10:31 59.7	18/1/2015 19:36 60.2	20/1/2015 20:41 60.9	22/1/2015 21:46 60.6
14/1/2015 20:26 61.5 14/1/2015 20:31 61.8	16/1/2015 21:31 66.1 16/1/2015 21:36 60.5	18/1/2015 10:36 58.9 18/1/2015 10:41 59.3	18/1/2015 19:41 61.1 18/1/2015 19:46 60.9	20/1/2015 20:46 61.4 20/1/2015 20:51 61.9	22/1/2015 21:51 60.5 22/1/2015 21:56 60.0
14/1/2015 20:36 61.4	16/1/2015 21:41 61.0	18/1/2015 10:41 59:5	18/1/2015 19:51 60.2	20/1/2015 20:56 62.5	22/1/2015 22:01 60.6
14/1/2015 20:41 62.2	16/1/2015 21:46 60.9	18/1/2015 10:51 59.2	18/1/2015 19:56 61.1	20/1/2015 21:01 62.0 20/1/2015 21:06 61.3	22/1/2015 22:06 61.0
14/1/2015 20:46 62.3 14/1/2015 20:51 63.9	16/1/2015 21:51 60.2 16/1/2015 21:56 61.4	18/1/2015 10:56 60.3 18/1/2015 11:01 59.9	18/1/2015 20:01 60.0 18/1/2015 20:06 60.2	20/1/2015 21:00 61:3	22/1/2015 22:11 60.2 22/1/2015 22:16 61.9
14/1/2015 20:56 62.7	16/1/2015 22:01 61.9	18/1/2015 11:06 59.8	18/1/2015 20:11 60.7	20/1/2015 21:16 60.5	22/1/2015 22:21 61.6
14/1/2015 21:01 62.4 14/1/2015 21:06 61.1	16/1/2015 22:06 61.8 16/1/2015 22:11 61.1	18/1/2015 11:11 59.7 18/1/2015 11:16 59.6	18/1/2015 20:16 59.5 18/1/2015 20:21 60.4	20/1/2015 21:21 60.8 20/1/2015 21:26 61.8	22/1/2015 22:26 62.0 22/1/2015 22:31 61.2
14/1/2015 21:11 61.9	16/1/2015 22:16 61.8	18/1/2015 11:21 59.7	18/1/2015 20:26 60.9	20/1/2015 21:31 61.1	22/1/2015 22:36 61.2
14/1/2015 21:16 61.4 14/1/2015 21:21 62.1	16/1/2015 22:21 60.6 16/1/2015 22:26 62.2	18/1/2015 11:26 60.0 18/1/2015 11:31 61.1	18/1/2015 20:31 60.2 18/1/2015 20:36 60.1	20/1/2015 21:36 62.1 20/1/2015 21:41 61.1	22/1/2015 22:41 60.8 22/1/2015 22:46 60.8
14/1/2015 21:26 61.0	16/1/2015 22:31 62.1	18/1/2015 11:36 59.9	18/1/2015 20:41 60.0	20/1/2015 21:46 60.5	22/1/2015 22:51 62.0
14/1/2015 21:31 61.1 14/1/2015 21:36 61.7	16/1/2015 22:36 62.4 16/1/2015 22:41 62.1	18/1/2015 11:41 59.2 18/1/2015 11:46 59.6	18/1/2015 20:46 59.0 18/1/2015 20:51 59.1	20/1/2015 21:51 60.2 20/1/2015 21:56 60.7	22/1/2015 22:56 60.7 23/1/2015 19:01 62.4
14/1/2015 21:41 61.4	16/1/2015 22:46 62.3	18/1/2015 11:51 59.1	18/1/2015 20:56 60.0	20/1/2015 22:01 60.6	23/1/2015 19:06 62.8
14/1/2015 21:46 61.8	16/1/2015 22:51 60.8 16/1/2015 22:56 60.8	18/1/2015 11:56 63.5	18/1/2015 21:01 59.4	20/1/2015 22:06 64.5	23/1/2015 19:11 62.6
14/1/2015 21:51 61.2 14/1/2015 21:56 61.5	17/1/2015 22.56 60.6	18/1/2015 12:01 58.9 18/1/2015 12:06 58.2	18/1/2015 21:06 60.1 18/1/2015 21:11 60.1	20/1/2015 22:11 60.2 20/1/2015 22:16 61.7	23/1/2015 19:16 62.8 23/1/2015 19:21 63.3
14/1/2015 22:01 62.0	17/1/2015 19:06 61.8	18/1/2015 12:11 60.7	18/1/2015 21:16 59.4	20/1/2015 22:21 61.3	23/1/2015 19:26 63.8
14/1/2015 22:06 61.3 14/1/2015 22:11 60.9	17/1/2015 19:11 62.8 17/1/2015 19:16 62.4	18/1/2015 12:16 59.4 18/1/2015 12:21 59.3	18/1/2015 21:21 61.4 18/1/2015 21:26 59.9	20/1/2015 22:26 61.9 20/1/2015 22:31 62.0	23/1/2015 19:31 62.5 23/1/2015 19:36 63.0
14/1/2015 22:16 61.0	17/1/2015 19:21 63.3	18/1/2015 12:26 59.9	18/1/2015 21:31 61.3	20/1/2015 22:36 63.7	23/1/2015 19:41 62.7
14/1/2015 22:21 61.3 14/1/2015 22:26 61.3	17/1/2015 19:26 63.7 17/1/2015 19:31 62.2	18/1/2015 12:31 59.7 18/1/2015 12:36 59.4	18/1/2015 21:36 60.8 18/1/2015 21:41 60.0	20/1/2015 22:41 61.0 20/1/2015 22:46 62.6	23/1/2015 19:46 63.3 23/1/2015 19:51 63.0
14/1/2015 22:31 63.2	17/1/2015 19:36 61.3	18/1/2015 12:41 59.0	18/1/2015 21:46 61.0	20/1/2015 22:51 61.4	23/1/2015 19:56 62.9
14/1/2015 22:36 61.2 14/1/2015 22:41 61.3	17/1/2015 19:41 62.1 17/1/2015 19:46 61.8	18/1/2015 12:46 59.0 18/1/2015 12:51 60.0	18/1/2015 21:51 59.7 18/1/2015 21:56 60.5	20/1/2015 22:56 57.6 21/1/2015 19:01 62.3	23/1/2015 20:01 62.8 23/1/2015 20:06 62.3
14/1/2015 22:46 60.2	17/1/2015 19:51 61.9	18/1/2015 12:56 59.9	18/1/2015 22:01 58.7	21/1/2015 19:06 62.1	23/1/2015 20:11 62.1
14/1/2015 22:51 60.7	17/1/2015 19:56 61.7	18/1/2015 13:01 59.9	18/1/2015 22:06 59.0	21/1/2015 19:11 61.8	23/1/2015 20:16 61.5
14/1/2015 22:56 61.4 15/1/2015 19:01 62.6	17/1/2015 20:01 61.8 17/1/2015 20:06 61.1	18/1/2015 13:06 60.3 18/1/2015 13:11 62.1	18/1/2015 22:11 60.4 18/1/2015 22:16 59.2	21/1/2015 19:16 61.8 21/1/2015 19:21 61.7	23/1/2015 20:21 62.5 23/1/2015 20:26 61.9
15/1/2015 19:06 62.8	17/1/2015 20:11 61.1	18/1/2015 13:16 60.9	18/1/2015 22:21 59.5	21/1/2015 19:26 62.0	23/1/2015 20:31 62.2
15/1/2015 19:11 62.2 15/1/2015 19:16 63.4	17/1/2015 20:16 61.0 17/1/2015 20:21 61.1	18/1/2015 13:21 59.4 18/1/2015 13:26 59.5	18/1/2015 22:26 58.9 18/1/2015 22:31 59.5	21/1/2015 19:31 61.1 21/1/2015 19:36 62.8	23/1/2015 20:36 62.3 23/1/2015 20:41 61.9
15/1/2015 19:21 63.0	17/1/2015 20:26 60.9	18/1/2015 13:31 60.9	18/1/2015 22:36 62.1	21/1/2015 19:41 61.8	23/1/2015 20:46 61.7
15/1/2015 19:26 63.7 15/1/2015 19:31 63.4	17/1/2015 20:31 61.5 17/1/2015 20:36 60.0	18/1/2015 13:36 61.7 18/1/2015 13:41 60.4	18/1/2015 22:41 60.3 18/1/2015 22:46 58.9	21/1/2015 19:46 62.1 21/1/2015 19:51 62.0	23/1/2015 20:51 61.2 23/1/2015 20:56 60.9
15/1/2015 19:36 63.0	17/1/2015 20:41 60.4	18/1/2015 13:46 62.1	18/1/2015 22:51 58.4	21/1/2015 19:56 63.2	23/1/2015 21:01 61.5
15/1/2015 19:41 63.3 15/1/2015 19:46 63.1	17/1/2015 20:46 61.4 17/1/2015 20:51 60.6	18/1/2015 13:51 60.7 18/1/2015 13:56 59.7	18/1/2015 22:56 58.1 19/1/2015 19:01 63.4	21/1/2015 20:01 62.3 21/1/2015 20:06 62.7	23/1/2015 21:06 61.7 23/1/2015 21:11 60.1
15/1/2015 19:46 63.1	17/1/2015 20:51 60.6 17/1/2015 20:56 60.3	18/1/2015 14:01 60.0	19/1/2015 19:01 63.4	21/1/2015 20:06 62.7 21/1/2015 20:11 62.7	23/1/2015 21:16 60.9
15/1/2015 19:56 62.7	17/1/2015 21:01 62.0	18/1/2015 14:06 59.3	19/1/2015 19:11 63.8	21/1/2015 20:16 62.3	23/1/2015 21:21 61.9
15/1/2015 20:01 62.2 15/1/2015 20:06 62.8	17/1/2015 21:06 60.8 17/1/2015 21:11 61.2	18/1/2015 14:11 62.1 18/1/2015 14:16 61.3	19/1/2015 19:16 63.0 19/1/2015 19:21 63.2	21/1/2015 20:21 63.0 21/1/2015 20:26 60.1	23/1/2015 21:26 61.9 23/1/2015 21:31 61.3
15/1/2015 20:11 63.3	17/1/2015 21:16 62.4	18/1/2015 14:21 62.1	19/1/2015 19:26 62.9	21/1/2015 20:31 61.3	23/1/2015 21:36 61.0
15/1/2015 20:16 62.5 15/1/2015 20:21 63.8	17/1/2015 21:21 61.5 17/1/2015 21:26 60.8	18/1/2015 14:26 59.8 18/1/2015 14:31 59.7	19/1/2015 19:31 62.8 19/1/2015 19:36 62.9	21/1/2015 20:36 62.8 21/1/2015 20:41 60.2	23/1/2015 21:41 61.4 23/1/2015 21:46 60.6
15/1/2015 20:26 62.1	17/1/2015 21:31 62.1	18/1/2015 14:36 60.3	19/1/2015 19:41 62.4	21/1/2015 20:46 60.1	23/1/2015 21:51 62.1
15/1/2015 20:31 61.9 15/1/2015 20:36 61.8	17/1/2015 21:36 61.6 17/1/2015 21:41 61.3	18/1/2015 14:41 59.1 18/1/2015 14:46 60.8	19/1/2015 19:46 63.3 19/1/2015 19:51 62.3	21/1/2015 20:51 60.5 21/1/2015 20:56 62.3	23/1/2015 21:56 62.2 23/1/2015 22:01 60.9
15/1/2015 20:41 62.5	17/1/2015 21:46 60.7	18/1/2015 14:51 59.1	19/1/2015 19:56 61.5	21/1/2015 21:01 60.9	23/1/2015 22:06 61.5
15/1/2015 20:46 61.5 15/1/2015 20:51 61.9	17/1/2015 21:51 60.6 17/1/2015 21:56 62 3	18/1/2015 14:56 61.1 18/1/2015 15:01 59.2	19/1/2015 20:01 61.9	21/1/2015 21:06 60.2	23/1/2015 22:11 63.0 23/1/2015 22:16 61.9
15/1/2015 20:51 61.9 15/1/2015 20:56 62.2	17/1/2015 21:56 62.3 17/1/2015 22:01 61.6	18/1/2015 15:01 59.2 18/1/2015 15:06 62.0	19/1/2015 20:06 62.2 19/1/2015 20:11 62.0	21/1/2015 21:11 60.5 21/1/2015 21:16 59.8	23/1/2015 22:16 61.9 23/1/2015 22:21 60.2

Real-time Noise Data	RTN2a (Hong Kong Electric Centr				
23/1/2015 22:26 61.5	25/1/2015 11:31 59.5	25/1/2015 20:36 61.3	27/1/2015 21:41 62.6	28/12/2014 23:31 65.5	30/12/2014 0:36 63.1
23/1/2015 22:31 61.8	25/1/2015 11:36 61.7	25/1/2015 20:41 62.0	27/1/2015 21:46 61.7	28/12/2014 23:36 65.4	30/12/2014 0:41 62.3
23/1/2015 22:36 63.0	25/1/2015 11:41 62.2	25/1/2015 20:46 60.8	27/1/2015 21:51 60.8	28/12/2014 23:41 65.4	30/12/2014 0:46 62.3
23/1/2015 22:41 61.0	25/1/2015 11:46 61.8	25/1/2015 20:51 60.9	27/1/2015 21:56 61.8	28/12/2014 23:46 65.5	30/12/2014 0:51 62.6
23/1/2015 22:46 60.2	25/1/2015 11:51 60.5	25/1/2015 20:56 61.3	27/1/2015 22:01 61.1	28/12/2014 23:51 67.2	30/12/2014 0:56 61.9
23/1/2015 22:51 60.2	25/1/2015 11:56 59.2	25/1/2015 21:01 61.2	27/1/2015 22:06 60.9	28/12/2014 23:56 65.2	30/12/2014 1:01 62.1
23/1/2015 22:56 61.0	25/1/2015 12:01 57.7	25/1/2015 21:06 60.9	27/1/2015 22:11 62.6	29/12/2014 0:01 65.5	30/12/2014 1:06 61.7
24/1/2015 19:01 61.4	25/1/2015 12:06 60.0	25/1/2015 21:11 60.8	27/1/2015 22:16 62.4	29/12/2014 0:06 65.1	30/12/2014 1:11 62.1
24/1/2015 19:06 61.7	25/1/2015 12:11 60.6	25/1/2015 21:16 61.3	27/1/2015 22:21 60.8	29/12/2014 0:11 65.1	30/12/2014 1:16 62.1
24/1/2015 19:11 62.3	25/1/2015 12:16 62.9	25/1/2015 21:21 60.2	27/1/2015 22:26 60.6	29/12/2014 0:16 65.3	30/12/2014 1:21 62.2
24/1/2015 19:16 61.3	25/1/2015 12:21 61.2	25/1/2015 21:26 60.9	27/1/2015 22:31 60.7	29/12/2014 0:21 65.1	30/12/2014 1:26 61.7
24/1/2015 19:21 61.2	25/1/2015 12:26 64.0	25/1/2015 21:31 61.4	27/1/2015 22:36 60.8	29/12/2014 0:26 65.8	30/12/2014 1:31 61.2
24/1/2015 19:26 61.9	25/1/2015 12:31 61.4	25/1/2015 21:36 60.5	27/1/2015 22:41 60.7	29/12/2014 0:31 64.7	30/12/2014 1:36 60.8
24/1/2015 19:31 61.8	25/1/2015 12:36 61.2	25/1/2015 21:41 60.3	27/1/2015 22:46 59.7	29/12/2014 0:36 64.1	30/12/2014 1:41 61.6
24/1/2015 19:36 62.2	25/1/2015 12:41 61.2	25/1/2015 21:46 60.2	27/1/2015 22:51 60.0	29/12/2014 0:41 64.4	30/12/2014 1:46 61.6
24/1/2015 19:41 60.8	25/1/2015 12:46 61.6	25/1/2015 21:51 61.1	27/1/2015 22:56 59.9	29/12/2014 0:46 63.6	30/12/2014 1:51 61.0
24/1/2015 19:46 60.5	25/1/2015 12:51 61.3	25/1/2015 21:56 62.0		29/12/2014 0:51 64.0	30/12/2014 1:56 60.5
24/1/2015 19:51 61.1	25/1/2015 12:56 63.7	25/1/2015 22:01 60.5	Night time: 23:00-07:00	29/12/2014 0:56 63.5	30/12/2014 2:01 60.3
24/1/2015 19:56 62.3	25/1/2015 13:01 62.1	25/1/2015 22:06 61.1		29/12/2014 1:01 63.5	30/12/2014 2:06 60.5
24/1/2015 19:56 62:3	25/1/2015 13:06 62.2	25/1/2015 22:06 61.1	28/12/2014 0:01 64.5	29/12/2014 1:06 63.5	30/12/2014 2:06 60.5
24/1/2015 20:06 61.2	25/1/2015 13:11 62.0	25/1/2015 22:16 60.6	28/12/2014 0:06 64.3	29/12/2014 1:11 63.8	30/12/2014 2:16 60.6
24/1/2015 20:11 60.2	25/1/2015 13:16 60.9	25/1/2015 22:21 60.6	28/12/2014 0:11 64.5	29/12/2014 1:16 63.7	30/12/2014 2:21 60.2
24/1/2015 20:16 60.4	25/1/2015 13:21 62.1	25/1/2015 22:26 61.3	28/12/2014 0:16 64.5	29/12/2014 1:21 62.8	30/12/2014 2:26 59.7
24/1/2015 20:21 61.1	25/1/2015 13:26 61.7	25/1/2015 22:31 58.9	28/12/2014 0:21 64.1	29/12/2014 1:26 66.6	30/12/2014 2:31 60.3
24/1/2015 20:26 60.3	25/1/2015 13:31 62.8	25/1/2015 22:36 61.2	28/12/2014 0:26 64.1	29/12/2014 1:31 62.3	30/12/2014 2:36 59.1
24/1/2015 20:31 60.3	25/1/2015 13:36 61.9	25/1/2015 22:41 59.9	28/12/2014 0:31 63.6	29/12/2014 1:36 62.5	30/12/2014 2:41 60.7
24/1/2015 20:36 60.8	25/1/2015 13:41 62.0	25/1/2015 22:46 61.0	28/12/2014 0:36 63.5	29/12/2014 1:41 62.9	30/12/2014 2:46 59.2
24/1/2015 20:41 61.1	25/1/2015 13:46 61.7	25/1/2015 22:51 60.2	28/12/2014 0:41 63.8	29/12/2014 1:46 63.0	30/12/2014 2:51 60.0
24/1/2015 20:46 60.0	25/1/2015 13:51 62.6	25/1/2015 22:56 58.4	28/12/2014 0:46 63.5	29/12/2014 1:51 62.3	30/12/2014 2:56 60.0
24/1/2015 20:51 60.3	25/1/2015 13:56 61.7	26/1/2015 19:01 62.9	28/12/2014 0:51 64.0	29/12/2014 1:56 62.3	30/12/2014 3:01 59.0
24/1/2015 20:56 60.3	25/1/2015 14:01 61.5	26/1/2015 19:06 63.2	28/12/2014 0:56 63.5	29/12/2014 2:01 62.4	30/12/2014 3:06 59.9
24/1/2015 21:01 62.1	25/1/2015 14:06 61.8	26/1/2015 19:11 62.6	28/12/2014 1:01 63.2	29/12/2014 2:06 62.6	30/12/2014 3:11 59.9
24/1/2015 21:06 61.5	25/1/2015 14:11 62.3	26/1/2015 19:16 62.8	28/12/2014 1:06 62.9	29/12/2014 2:11 62.5	30/12/2014 3:16 58.4
24/1/2015 21:11 59.7	25/1/2015 14:16 62.5	26/1/2015 19:21 62.3	28/12/2014 1:11 63.6	29/12/2014 2:16 62.1	30/12/2014 3:21 59.0
24/1/2015 21:16 60.2	25/1/2015 14:21 62.6	26/1/2015 19:26 65.1	28/12/2014 1:16 63.2	29/12/2014 2:21 62.9	30/12/2014 3:26 60.2
24/1/2015 21:21 60.8	25/1/2015 14:26 62.8	26/1/2015 19:31 63.0	28/12/2014 1:21 63.3	29/12/2014 2:26 61.9	30/12/2014 3:31 58.3
24/1/2015 21:26 61.8	25/1/2015 14:31 62.6	26/1/2015 19:36 62.7	28/12/2014 1:26 63.5	29/12/2014 2:31 61.9	30/12/2014 3:36 59.2
24/1/2015 21:31 59.8	25/1/2015 14:36 61.9	26/1/2015 19:41 63.5	28/12/2014 1:31 63.2	29/12/2014 2:36 62.6	30/12/2014 3:41 59.3
24/1/2015 21:36 60.0	25/1/2015 14:41 62.4	26/1/2015 19:46 62.2	28/12/2014 1:36 63.3	29/12/2014 2:41 62.1	30/12/2014 3:46 57.8
24/1/2015 21:41 59.1	25/1/2015 14:46 62.4	26/1/2015 19:51 63.2	28/12/2014 1:41 63.2	29/12/2014 2:46 60.8	30/12/2014 3:51 58.7
24/1/2015 21:46 61.0	25/1/2015 14:51 62.7	26/1/2015 19:56 62.5	28/12/2014 1:46 63.7	29/12/2014 2:51 60.8	30/12/2014 3:56 58.7
24/1/2015 21:51 61.0	25/1/2015 14:56 62.1	26/1/2015 20:01 63.1	28/12/2014 1:51 63.4	29/12/2014 2:56 61.4	30/12/2014 4:01 58.4
24/1/2015 21:56 60.4	25/1/2015 15:01 62.3	26/1/2015 20:06 62.6	28/12/2014 1:56 63.4	29/12/2014 3:01 60.5	30/12/2014 4:06 57.7
24/1/2015 22:01 60.9	25/1/2015 15:06 64.8	26/1/2015 20:11 62.6	28/12/2014 2:01 63.4	29/12/2014 3:06 61.7	30/12/2014 4:11 58.6
24/1/2015 22:06 60.4	25/1/2015 15:11 61.5	26/1/2015 20:16 64.3	28/12/2014 2:06 62.5	29/12/2014 3:11 60.3	30/12/2014 4:16 58.6
24/1/2015 22:11 61.4	25/1/2015 15:16 62.3	26/1/2015 20:21 62.6	28/12/2014 2:11 63.0	29/12/2014 3:16 59.3	30/12/2014 4:21 58.4
24/1/2015 22:16 60.6	25/1/2015 15:21 62.1	26/1/2015 20:26 61.9	28/12/2014 2:16 63.9	29/12/2014 3:21 60.8	30/12/2014 4:26 59.0
24/1/2015 22:21 61.8	25/1/2015 15:26 62.8	26/1/2015 20:31 61.3	28/12/2014 2:21 63.3	29/12/2014 3:26 58.6	30/12/2014 4:31 58.8
24/1/2015 22:26 59.8	25/1/2015 15:31 62.3	26/1/2015 20:36 62.2	28/12/2014 2:26 63.3	29/12/2014 3:31 62.6	30/12/2014 4:36 59.0
24/1/2015 22:31 62.1	25/1/2015 15:36 61.9	26/1/2015 20:41 61.2	28/12/2014 2:31 63.5	29/12/2014 3:36 60.0	30/12/2014 4:41 57.9
24/1/2015 22:36 62.6	25/1/2015 15:41 63.1	26/1/2015 20:46 61.3	28/12/2014 2:36 62.9	29/12/2014 3:41 59.0	30/12/2014 4:46 58.2
24/1/2015 22:41 60.9	25/1/2015 15:46 62.7	26/1/2015 20:51 60.9	28/12/2014 2:41 63.6	29/12/2014 3:46 59.3	30/12/2014 4:51 58.7
24/1/2015 22:46 59.7	25/1/2015 15:51 62.1	26/1/2015 20:56 60.6	28/12/2014 2:46 63.4	29/12/2014 3:51 60.0	30/12/2014 4:56 58.0
24/1/2015 22:51 60.4	25/1/2015 15:56 62.9	26/1/2015 21:01 60.4	28/12/2014 2:51 63.9	29/12/2014 3:56 58.3	30/12/2014 5:01 59.1
24/1/2015 22:56 61.2	25/1/2015 16:01 62.6	26/1/2015 21:06 61.4	28/12/2014 2:56 64.3	29/12/2014 4:01 58.6	30/12/2014 5:06 58.5
25/1/2015 7:01 59.3	25/1/2015 16:06 62.3	26/1/2015 21:11 61.2	28/12/2014 3:01 64.1	29/12/2014 4:06 59.2	30/12/2014 5:11 57.9
25/1/2015 7:06 59.8	25/1/2015 16:11 62.1	26/1/2015 21:16 61.1	28/12/2014 3:06 64.4	29/12/2014 4:11 60.0	30/12/2014 5:16 59.3
25/1/2015 7:11 59.7	25/1/2015 16:16 61.5	26/1/2015 21:21 60.8	28/12/2014 3:11 63.9	29/12/2014 4:16 59.3	30/12/2014 5:21 59.2
25/1/2015 7:16 61.7	25/1/2015 16:21 62.4	26/1/2015 21:26 61.0	28/12/2014 3:16 63.1	29/12/2014 4:21 59.3	30/12/2014 5:26 59.7
25/1/2015 7:21 60.5	25/1/2015 16:26 61.8	26/1/2015 21:31 61.1	28/12/2014 3:21 63.5	29/12/2014 4:26 58.6	30/12/2014 5:31 59.7
25/1/2015 7:26 59.9	25/1/2015 16:31 62.1	26/1/2015 21:36 59.6	28/12/2014 3:26 63.4	29/12/2014 4:31 57.8	30/12/2014 5:36 60.0
25/1/2015 7:31 58.7	25/1/2015 16:36 62.0	26/1/2015 21:41 61.1	28/12/2014 3:31 64.7	29/12/2014 4:36 58.9	30/12/2014 5:41 59.8
25/1/2015 7:36 60.1	25/1/2015 16:41 62.7	26/1/2015 21:46 61.3	28/12/2014 3:36 63.3	29/12/2014 4:41 59.3	30/12/2014 5:46 60.0
25/1/2015 7:41 59.6	25/1/2015 16:46 62.8	26/1/2015 21:51 62.1	28/12/2014 3:41 63.9	29/12/2014 4:46 59.5	30/12/2014 5:51 60.2
25/1/2015 7:46 61.7	25/1/2015 16:51 62.5	26/1/2015 21:56 62.1	28/12/2014 3:46 64.3	29/12/2014 4:51 60.6	30/12/2014 5:56 60.2
25/1/2015 7:51 60.4	25/1/2015 16:56 61.8	26/1/2015 22:01 60.5	28/12/2014 3:51 64.1	29/12/2014 4:56 59.0	30/12/2014 6:01 60.7
25/1/2015 7:56 59.2	25/1/2015 17:01 61.2	26/1/2015 22:06 59.9	28/12/2014 3:56 63.5	29/12/2014 5:01 58.8	30/12/2014 6:06 60.6
25/1/2015 8:01 59.4	25/1/2015 17:06 61.0	26/1/2015 22:11 59.3	28/12/2014 4:01 63.6	29/12/2014 5:06 59.1	30/12/2014 6:11 60.5
25/1/2015 8:06 61.8	25/1/2015 17:11 60.9	26/1/2015 22:16 61.4	28/12/2014 4:06 64.0	29/12/2014 5:11 58.8	30/12/2014 6:16 61.1
25/1/2015 8:11 61.7	25/1/2015 17:16 61.4	26/1/2015 22:21 61.9	28/12/2014 4:11 63.1	29/12/2014 5:16 59.1	30/12/2014 6:21 61.8
25/1/2015 8:16 53.6	25/1/2015 17:21 62.6	26/1/2015 22:26 60.8	28/12/2014 4:16 63.6	29/12/2014 5:21 58.9	30/12/2014 6:26 61.6
25/1/2015 8:21 61.3	25/1/2015 17:26 61.5	26/1/2015 22:31 59.3	28/12/2014 4:21 63.4	29/12/2014 5:26 59.5	30/12/2014 6:31 61.9
25/1/2015 8:26 60.3	25/1/2015 17:31 62.8	26/1/2015 22:36 57.3	28/12/2014 4:26 63.3	29/12/2014 5:31 59.9	30/12/2014 6:36 62.4
25/1/2015 8:31 60.2	25/1/2015 17:36 61.7	26/1/2015 22:41 59.7	28/12/2014 4:31 62.8	29/12/2014 5:36 60.0	30/12/2014 6:41 62.7
25/1/2015 8:36 59.0	25/1/2015 17:41 61.9	26/1/2015 22:46 59.2	28/12/2014 4:36 63.0	29/12/2014 5:41 59.7	30/12/2014 6:46 63.0
25/1/2015 8:41 59.7	25/1/2015 17:46 61.7	26/1/2015 22:51 60.0	28/12/2014 4:41 63.7	29/12/2014 5:46 61.3	30/12/2014 6:51 63.7
25/1/2015 8:46 59.2	25/1/2015 17:51 61.6	26/1/2015 22:56 60.1	28/12/2014 4:46 63.8	29/12/2014 5:51 61.2	30/12/2014 6:56 64.1
25/1/2015 8:51 59.3	25/1/2015 17:56 63.6	27/1/2015 19:01 62.5	28/12/2014 4:51 64.2	29/12/2014 5:56 60.6	30/12/2014 23:01 64.9
25/1/2015 8:56 59.0	25/1/2015 18:01 62.0	27/1/2015 19:06 62.7	28/12/2014 4:56 64.1	29/12/2014 6:01 60.8	30/12/2014 23:06 64.8
25/1/2015 9:01 59.0	25/1/2015 18:06 62.7	27/1/2015 19:11 63.0	28/12/2014 5:01 62.8	29/12/2014 6:06 61.1	30/12/2014 23:11 65.0
25/1/2015 9:06 59.2	25/1/2015 18:11 62.0	27/1/2015 19:16 63.1	28/12/2014 5:06 62.5	29/12/2014 6:11 61.5	30/12/2014 23:16 65.2
25/1/2015 9:11 59.0	25/1/2015 18:16 63.4	27/1/2015 19:21 64.1	28/12/2014 5:11 62.1	29/12/2014 6:16 61.9	30/12/2014 23:21 64.5
25/1/2015 9:16 59.5	25/1/2015 18:21 62.0	27/1/2015 19:26 63.2	28/12/2014 5:16 63.5	29/12/2014 6:21 62.2	30/12/2014 23:26 64.8
25/1/2015 9:21 60.2	25/1/2015 18:26 61.3	27/1/2015 19:31 63.8 27/1/2015 19:36 62.6	28/12/2014 5:21 61.8	29/12/2014 6:26 62.1	30/12/2014 23:31 65.1
25/1/2015 9:26 58.8	25/1/2015 18:31 63.8	27/1/2015 19:41 63.0	28/12/2014 5:26 62.3	29/12/2014 6:31 62.4	30/12/2014 23:36 65.1
25/1/2015 9:31 59.2	25/1/2015 18:36 61.7		28/12/2014 5:31 63.3	29/12/2014 6:36 62.8	30/12/2014 23:41 64.9
25/1/2015 9:36 58.8	25/1/2015 18:41 61.2	27/1/2015 19:46 62.5	28/12/2014 5:36 63.9	29/12/2014 6:41 63.6	30/12/2014 23:46 66.5
25/1/2015 9:41 58.7	25/1/2015 18:46 60.7	27/1/2015 19:51 63.4	28/12/2014 5:41 64.0	29/12/2014 6:46 63.7	30/12/2014 23:51 65.1
25/1/2015 9:46 59.1 25/1/2015 9:51 59.3	25/1/2015 18:51 60.5 25/1/2015 18:56 59.1	27/1/2015 19:56 62.8 27/1/2015 20:01 62.3	28/12/2014 5:46 63.4	29/12/2014 6:51 64.2	30/12/2014 23:56 65.1 31/12/2014 0:01 64.6
25/1/2015 9:56 59.4	25/1/2015 19:01 60.9	27/1/2015 20:06 62.1	28/12/2014 5:51 63.3 28/12/2014 5:56 64.0	29/12/2014 6:56 64.4 29/12/2014 23:01 64.3	31/12/2014 0:06 65.7
25/1/2015 10:01 59.6	25/1/2015 19:06 62.3	27/1/2015 20:11 62.9	28/12/2014 6:01 63.2	29/12/2014 23:06 64.2	31/12/2014 0:11 64.9
25/1/2015 10:06 59.7	25/1/2015 19:11 61.0	27/1/2015 20:16 63.3	28/12/2014 6:06 63.5	29/12/2014 23:11 64.5	31/12/2014 0:16 66.6
25/1/2015 10:11 58.7	25/1/2015 19:16 61.2	27/1/2015 20:21 62.9	28/12/2014 6:11 64.0	29/12/2014 23:16 64.0	31/12/2014 0:21 64.6
25/1/2015 10:16 60.0	25/1/2015 19:21 61.0	27/1/2015 20:26 62.2	28/12/2014 6:16 63.9	29/12/2014 23:21 64.2	31/12/2014 0:26 64.7
25/1/2015 10:21 57.6	25/1/2015 19:26 61.3	27/1/2015 20:31 62.0	28/12/2014 6:21 64.2	29/12/2014 23:26 64.3	31/12/2014 0:31 64.7
25/1/2015 10:26 59.0	25/1/2015 19:31 62.0	27/1/2015 20:36 63.0	28/12/2014 6:26 64.1	29/12/2014 23:31 64.0	31/12/2014 0:36 64.6
25/1/2015 10:31 59.2	25/1/2015 19:36 60.9	27/1/2015 20:41 61.9	28/12/2014 6:31 64.6	29/12/2014 23:36 63.9	31/12/2014 0:41 64.3
25/1/2015 10:36 59.2	25/1/2015 19:41 61.1	27/1/2015 20:46 62.6	28/12/2014 6:36 64.5	29/12/2014 23:41 64.1	31/12/2014 0:46 64.2
25/1/2015 10:41 60.7	25/1/2015 19:46 62.1	27/1/2015 20:51 61.4	28/12/2014 6:41 64.6	29/12/2014 23:46 64.0	31/12/2014 0:51 63.8
25/1/2015 10:46 59.4	25/1/2015 19:51 60.6	27/1/2015 20:56 61.0	28/12/2014 6:46 65.5	29/12/2014 23:51 63.9	31/12/2014 0:56 63.9
25/1/2015 10:51 58.2	25/1/2015 19:56 60.9	27/1/2015 21:01 61.4	28/12/2014 6:51 65.4	29/12/2014 23:56 63.2	31/12/2014 1:01 64.1
25/1/2015 10:56 58.9	25/1/2015 20:01 61.8	27/1/2015 21:06 60.7	28/12/2014 6:56 65.2	30/12/2014 0:01 64.0	31/12/2014 1:06 64.1
25/1/2015 11:01 58.3	25/1/2015 20:06 61.4	27/1/2015 21:11 61.0	28/12/2014 23:01 65.2	30/12/2014 0:06 63.7	31/12/2014 1:11 63.9
25/1/2015 11:06 47.6	25/1/2015 20:11 59.5	27/1/2015 21:16 62.0	28/12/2014 23:06 66.0	30/12/2014 0:11 62.9	31/12/2014 1:16 65.2
25/1/2015 11:11 61.9	25/1/2015 20:16 60.8	27/1/2015 21:21 61.7	28/12/2014 23:11 65.4	30/12/2014 0:16 63.7	31/12/2014 1:21 63.5
25/1/2015 11:16 46.0	25/1/2015 20:21 61.8	27/1/2015 21:26 61.6	28/12/2014 23:16 66.0	30/12/2014 0:21 63.0	31/12/2014 1:26 64.2
25/1/2015 11:21 59.3	25/1/2015 20:26 60.7	27/1/2015 21:31 61.1	28/12/2014 23:21 65.7	30/12/2014 0:26 63.5	31/12/2014 1:31 63.6
25/1/2015 11:26 59.3	25/1/2015 20:31 61.1	27/1/2015 21:36 62.3	28/12/2014 23:26 65.6	30/12/2014 0:31 62.9	31/12/2014 1:36 63.5

Real-time Noise Data 31/12/2014 1:41 63.8	RTN2a (Hong Kong Electric Centr 1/1/2015 2:46 61.3	<u>e)</u> 2/1/2015 3:51 48.6	3/1/2015 4:56 54.0	4/1/2015 6:01 56.0	5/1/2015 23:06 62.6
31/12/2014 1:46 63.8	1/1/2015 2:51 63.6	2/1/2015 3:56 58.0	3/1/2015 5:01 53.2	4/1/2015 6:06 57.1	5/1/2015 23:11 62.6
31/12/2014 1:51 64.5	1/1/2015 2:56 60.9	2/1/2015 4:01 38.9	3/1/2015 5:06 56.9	4/1/2015 6:11 55.9	5/1/2015 23:16 62.4
31/12/2014 1:56 62.6	1/1/2015 3:01 60.3	2/1/2015 4:06 58.2	3/1/2015 5:11 55.7	4/1/2015 6:16 56.8	5/1/2015 23:21 62.7
31/12/2014 2:01 62.7	1/1/2015 3:06 63.0	2/1/2015 4:11 48.4	3/1/2015 5:16 54.1	4/1/2015 6:21 57.2	5/1/2015 23:26 61.8
31/12/2014 2:06 63.2	1/1/2015 3:11 61.2	2/1/2015 4:16 47.0	3/1/2015 5:21 57.4	4/1/2015 6:26 57.9	5/1/2015 23:31 62.1
31/12/2014 2:11 62.6	1/1/2015 3:16 60.7	2/1/2015 4:21 57.7	3/1/2015 5:26 59.1	4/1/2015 6:31 57.0	5/1/2015 23:36 62.5
31/12/2014 2:16 64.6	1/1/2015 3:21 60.6	2/1/2015 4:26 58.2	3/1/2015 5:31 58.2	4/1/2015 6:36 56.6	5/1/2015 23:41 61.1
31/12/2014 2:21 62.6	1/1/2015 3:26 61.4	2/1/2015 4:31 43.8	3/1/2015 5:36 58.0	4/1/2015 6:41 58.3	5/1/2015 23:46 62.5
31/12/2014 2:26 62.4	1/1/2015 3:31 60.3	2/1/2015 4:36 39.7	3/1/2015 5:41 57.7	4/1/2015 6:46 58.7	5/1/2015 23:51 61.4
31/12/2014 2:31 62.9	1/1/2015 3:36 60.5	2/1/2015 4:41 36.7	3/1/2015 5:46 57.6	4/1/2015 6:51 58.3	5/1/2015 23:56 61.4
31/12/2014 2:36 63.3	1/1/2015 3:41 59.4	2/1/2015 4:46 52.2	3/1/2015 5:51 57.8	4/1/2015 6:56 58.6	6/1/2015 0:01 60.8
31/12/2014 2:41 62.7	1/1/2015 3:46 62.2	2/1/2015 4:51 47.4	3/1/2015 5:56 58.7	4/1/2015 23:01 62.0	6/1/2015 0:06 61.8
31/12/2014 2:46 62.7	1/1/2015 3:51 59.9	2/1/2015 4:56 50.8	3/1/2015 6:01 56.9	4/1/2015 23:06 61.5	6/1/2015 0:11 60.4
31/12/2014 2:51 62.7	1/1/2015 3:56 61.2	2/1/2015 5:01 49.7	3/1/2015 6:06 58.3	4/1/2015 23:11 61.8	6/1/2015 0:16 60.7
31/12/2014 2:56 62.8	1/1/2015 4:01 59.8	2/1/2015 5:06 53.3	3/1/2015 6:11 57.1	4/1/2015 23:16 60.9	6/1/2015 0:21 61.1
31/12/2014 3:01 62.9	1/1/2015 4:06 64.9	2/1/2015 5:11 55.0	3/1/2015 6:16 59.2	4/1/2015 23:21 61.7	6/1/2015 0:26 60.8
31/12/2014 3:06 62.8	1/1/2015 4:11 58.7	2/1/2015 5:16 53.4	3/1/2015 6:21 59.0	4/1/2015 23:26 61.5	6/1/2015 0:31 59.9
31/12/2014 3:11 62.9	1/1/2015 4:16 59.8	2/1/2015 5:21 52.9	3/1/2015 6:26 60.0	4/1/2015 23:31 61.2	6/1/2015 0:36 59.3
31/12/2014 3:16 63.0	1/1/2015 4:21 60.2	2/1/2015 5:26 50.5	3/1/2015 6:31 59.2	4/1/2015 23:36 62.0	6/1/2015 0:41 59.8
31/12/2014 3:21 63.1	1/1/2015 4:26 59.8	2/1/2015 5:31 52.7	3/1/2015 6:36 60.0	4/1/2015 23:41 61.4	6/1/2015 0:46 59.7
31/12/2014 3:26 62.6	1/1/2015 4:31 58.8	2/1/2015 5:36 54.4	3/1/2015 6:41 60.6	4/1/2015 23:46 60.6	6/1/2015 0:51 58.8
31/12/2014 3:31 63.0	1/1/2015 4:36 59.5	2/1/2015 5:41 54.2	3/1/2015 6:46 60.4	4/1/2015 23:51 62.4	6/1/2015 0:56 57.9
31/12/2014 3:36 62.7	1/1/2015 4:41 59.0	2/1/2015 5:46 56.4	3/1/2015 6:51 61.0	4/1/2015 23:56 61.6	6/1/2015 1:01 59.1
31/12/2014 3:41 63.4	1/1/2015 4:46 58.5	2/1/2015 5:51 55.8	3/1/2015 6:56 61.4	5/1/2015 0:01 60.8	6/1/2015 1:06 58.4
31/12/2014 3:46 62.4	1/1/2015 4:51 58.3	2/1/2015 5:56 57.3	3/1/2015 23:01 63.4	5/1/2015 0:06 61.0	6/1/2015 1:11 57.3
31/12/2014 3:51 63.0	1/1/2015 4:56 59.0	2/1/2015 6:01 55.3	3/1/2015 23:06 62.4	5/1/2015 0:11 60.7	6/1/2015 1:16 57.9
31/12/2014 3:56 62.7	1/1/2015 5:01 59.2	2/1/2015 6:06 55.4	3/1/2015 23:11 62.9	5/1/2015 0:16 60.5	6/1/2015 1:21 57.0
31/12/2014 4:01 62.5	1/1/2015 5:06 59.2	2/1/2015 6:11 56.4	3/1/2015 23:16 63.0	5/1/2015 0:21 59.5	6/1/2015 1:26 57.1
31/12/2014 4:06 62.3	1/1/2015 5:11 60.2	2/1/2015 6:16 59.5	3/1/2015 23:21 62.9	5/1/2015 0:26 58.9	6/1/2015 1:31 57.1
31/12/2014 4:11 62.4	1/1/2015 5:16 58.5	2/1/2015 6:21 59.1	3/1/2015 23:26 62.3	5/1/2015 0:31 58.4	6/1/2015 1:36 55.0
31/12/2014 4:16 62.2	1/1/2015 5:21 59.4	2/1/2015 6:26 59.1	3/1/2015 23:31 62.8	5/1/2015 0:36 59.2	6/1/2015 1:41 56.2
31/12/2014 4:21 62.7	1/1/2015 5:26 58.0	2/1/2015 6:31 59.5	3/1/2015 23:36 62.5	5/1/2015 0:41 58.4	6/1/2015 1:46 55.5
31/12/2014 4:26 62.5	1/1/2015 5:31 58.5	2/1/2015 6:36 60.4	3/1/2015 23:41 63.1	5/1/2015 0:46 58.9	6/1/2015 1:51 55.9
31/12/2014 4:31 62.5	1/1/2015 5:36 59.4	2/1/2015 6:41 60.2	3/1/2015 23:46 61.7	5/1/2015 0:51 58.8	6/1/2015 1:56 53.5
31/12/2014 4:36 62.2	1/1/2015 5:41 58.8	2/1/2015 6:46 61.2	3/1/2015 23:51 62.7	5/1/2015 0:56 58.6	6/1/2015 2:01 55.7
31/12/2014 4:41 63.1	1/1/2015 5:46 59.5	2/1/2015 6:51 61.6	3/1/2015 23:56 62.4	5/1/2015 1:01 56.8	6/1/2015 2:06 51.8
31/12/2014 4:46 62.4	1/1/2015 5:51 59.0	2/1/2015 6:56 62.1	4/1/2015 0:01 62.0	5/1/2015 1:06 58.7	6/1/2015 2:11 53.2
31/12/2014 4:51 62.5	1/1/2015 5:56 59.3	2/1/2015 23:01 63.4	4/1/2015 0:06 61.5	5/1/2015 1:11 58.9	6/1/2015 2:16 55.3
31/12/2014 4:56 62.6	1/1/2015 6:01 58.9	2/1/2015 23:06 62.8	4/1/2015 0:11 62.0	5/1/2015 1:16 52.5	6/1/2015 2:21 56.4
31/12/2014 5:01 62.9	1/1/2015 6:06 59.2	2/1/2015 23:11 63.1	4/1/2015 0:16 61.5	5/1/2015 1:21 55.9	6/1/2015 2:26 54.0
31/12/2014 5:06 62.7	1/1/2015 6:11 59.8	2/1/2015 23:16 62.9	4/1/2015 0:21 61.9	5/1/2015 1:26 62.1	6/1/2015 2:31 53.0
31/12/2014 5:11 62.7	1/1/2015 6:16 58.6	2/1/2015 23:21 62.7	4/1/2015 0:26 59.8	5/1/2015 1:31 56.9	6/1/2015 2:36 45.2
31/12/2014 5:16 62.9	1/1/2015 6:21 59.5	2/1/2015 23:26 64.0	4/1/2015 0:31 62.6	5/1/2015 1:36 53.2	6/1/2015 2:41 53.5
31/12/2014 5:21 62.6	1/1/2015 6:26 61.9	2/1/2015 23:31 62.0	4/1/2015 0:36 61.0	5/1/2015 1:41 59.8	6/1/2015 2:46 54.4
31/12/2014 5:26 62.9	1/1/2015 6:31 59.1	2/1/2015 23:36 63.1	4/1/2015 0:41 60.6	5/1/2015 1:46 57.2	6/1/2015 2:51 53.9
31/12/2014 5:31 62.9	1/1/2015 6:36 61.3	2/1/2015 23:41 62.5	4/1/2015 0:46 60.0	5/1/2015 1:51 50.1	6/1/2015 2:56 47.5
31/12/2014 5:36 62.8	1/1/2015 6:41 60.0	2/1/2015 23:46 62.7	4/1/2015 0:51 61.1	5/1/2015 1:56 55.1	6/1/2015 3:01 48.8
31/12/2014 5:41 62.9	1/1/2015 6:46 60.5	2/1/2015 23:51 62.5	4/1/2015 0:56 60.4	5/1/2015 2:01 49.2	6/1/2015 3:06 53.6
31/12/2014 5:46 63.5	1/1/2015 6:51 61.4	2/1/2015 23:56 62.6	4/1/2015 1:01 62.0	5/1/2015 2:06 54.4	6/1/2015 3:11 50.9
31/12/2014 5:51 63.0	1/1/2015 6:51 61.4 1/1/2015 6:56 60.8	3/1/2015 0:01 63.2	4/1/2015 1:01 62.0 4/1/2015 1:06 61.8	5/1/2015 2:06 54.4 5/1/2015 2:11 39.7	6/1/2015 3:16 53.8
31/12/2014 5:56 63.4	1/1/2015 23:01 62.8	3/1/2015 0:06 62.6	4/1/2015 1:11 60.7	5/1/2015 2:16 54.9	6/1/2015 3:21 58.1
31/12/2014 6:01 62.7	1/1/2015 23:06 62.4	3/1/2015 0:11 62.7	4/1/2015 1:16 59.9	5/1/2015 2:21 48.1	6/1/2015 3:26 50.8
31/12/2014 6:06 63.8	1/1/2015 23:11 62.8	3/1/2015 0:16 62.7	4/1/2015 1:21 60.1	5/1/2015 2:26 47.3	6/1/2015 3:31 49.3
31/12/2014 6:11 63.9	1/1/2015 23:16 62.6	3/1/2015 0:21 62.5	4/1/2015 1:26 59.6	5/1/2015 2:31 57.6	6/1/2015 3:36 46.5
31/12/2014 6:16 63.6	1/1/2015 23:21 62.8	3/1/2015 0:26 62.1	4/1/2015 1:31 59.6	5/1/2015 2:36 50.8	6/1/2015 3:41 52.3
31/12/2014 6:21 63.7	1/1/2015 23:26 61.9	3/1/2015 0:31 61.8	4/1/2015 1:36 60.6	5/1/2015 2:41 58.1	6/1/2015 3:46 46.8
31/12/2014 6:26 63.7	1/1/2015 23:31 62.4	3/1/2015 0:36 61.5	4/1/2015 1:41 58.7	5/1/2015 2:46 58.2	6/1/2015 3:51 51.5
31/12/2014 6:31 64.1	1/1/2015 23:36 62.6	3/1/2015 0:41 61.4	4/1/2015 1:46 61.6	5/1/2015 2:51 57.8	6/1/2015 3:56 42.0
31/12/2014 6:36 64.1	1/1/2015 23:41 61.9	3/1/2015 0:46 63.1	4/1/2015 1:51 60.1	5/1/2015 2:56 57.9	6/1/2015 4:01 57.4
31/12/2014 6:41 64.4	1/1/2015 23:46 62.7	3/1/2015 0:51 61.6	4/1/2015 1:56 59.2	5/1/2015 3:01 57.7	6/1/2015 4:06 57.6
31/12/2014 6:46 64.3	1/1/2015 23:51 62.4	3/1/2015 0:56 61.2	4/1/2015 2:01 61.5	5/1/2015 3:06 45.5	6/1/2015 4:11 51.1
31/12/2014 6:51 65.1	1/1/2015 23:56 62.1	3/1/2015 1:01 60.6	4/1/2015 2:06 58.3	5/1/2015 3:11 57.9	6/1/2015 4:16 57.7
31/12/2014 6:56 65.0	2/1/2015 0:01 62.1	3/1/2015 1:06 61.8	4/1/2015 2:11 57.9	5/1/2015 3:16 57.6	6/1/2015 4:21 41.5
31/12/2014 23:01 63.2	2/1/2015 0:06 62.0	3/1/2015 1:11 60.5	4/1/2015 2:16 57.0	5/1/2015 3:21 38.0	6/1/2015 4:26 58.1
31/12/2014 23:06 62.5	2/1/2015 0:11 60.8	3/1/2015 1:16 61.0	4/1/2015 2:21 57.8	5/1/2015 3:26 57.7	6/1/2015 4:31 58.3
31/12/2014 23:11 62.8	2/1/2015 0:16 61.1	3/1/2015 1:21 60.3	4/1/2015 2:26 59.0	5/1/2015 3:31 58.2	6/1/2015 4:36 57.0
31/12/2014 23:16 63.3	2/1/2015 0:21 61.3	3/1/2015 1:26 62.7	4/1/2015 2:31 58.4	5/1/2015 3:36 57.7	6/1/2015 4:41 57.0
31/12/2014 23:21 64.2	2/1/2015 0:26 61.2	3/1/2015 1:31 60.8	4/1/2015 2:36 58.5	5/1/2015 3:41 57.7	6/1/2015 4:46 51.0
31/12/2014 23:26 64.2	2/1/2015 0:31 60.6	3/1/2015 1:36 60.3	4/1/2015 2:41 57.6	5/1/2015 3:46 57.8	6/1/2015 4:51 52.3
31/12/2014 23:31 62.6	2/1/2015 0:36 60.9	3/1/2015 1:41 61.0	4/1/2015 2:46 56.5	5/1/2015 3:51 58.2	6/1/2015 4:56 45.7
31/12/2014 23:36 62.3	2/1/2015 0:41 60.2	3/1/2015 1:46 60.2	4/1/2015 2:51 57.9	5/1/2015 3:56 57.3	6/1/2015 5:01 45.2
31/12/2014 23:41 62.3	2/1/2015 0:46 59.9	3/1/2015 1:51 60.2	4/1/2015 2:56 58.9	5/1/2015 4:01 56.5	6/1/2015 5:06 43.5
31/12/2014 23:46 62.0	2/1/2015 0:51 60.7	3/1/2015 1:56 59.5	4/1/2015 3:01 56.3	5/1/2015 4:06 58.0	6/1/2015 5:11 51.5
31/12/2014 23:51 60.0	2/1/2015 0:56 58.7	3/1/2015 2:01 60.0	4/1/2015 3:06 54.4	5/1/2015 4:11 43.1	6/1/2015 5:16 49.1
31/12/2014 23:56 60.9	2/1/2015 1:01 59.0	3/1/2015 2:06 59.0	4/1/2015 3:11 56.4	5/1/2015 4:16 44.6	6/1/2015 5:21 50.7
1/1/2015 0:01 76.4	2/1/2015 1:06 58.6	3/1/2015 2:11 59.7	4/1/2015 3:16 56.1	5/1/2015 4:21 57.5	6/1/2015 5:26 53.7
1/1/2015 0:06 80.1	2/1/2015 1:11 59.0	3/1/2015 2:16 59.9	4/1/2015 3:21 55.6	5/1/2015 4:26 56.9	6/1/2015 5:31 52.6
1/1/2015 0:11 75.1	2/1/2015 1:16 57.6	3/1/2015 2:21 59.0	4/1/2015 3:26 54.3	5/1/2015 4:31 52.7	6/1/2015 5:36 51.8
1/1/2015 0:16 61.6	2/1/2015 1:21 56.9	3/1/2015 2:26 59.5	4/1/2015 3:31 57.6	5/1/2015 4:36 57.3	6/1/2015 5:41 53.3
1/1/2015 0:21 62.9	2/1/2015 1:26 56.6	3/1/2015 2:31 58.2	4/1/2015 3:36 56.4	5/1/2015 4:41 57.1	6/1/2015 5:46 55.1
1/1/2015 0:26 62.8	2/1/2015 1:31 56.7	3/1/2015 2:36 59.4	4/1/2015 3:41 53.5	5/1/2015 4:46 57.9	6/1/2015 5:51 56.2
1/1/2015 0:31 63.8	2/1/2015 1:36 57.6	3/1/2015 2:41 59.3	4/1/2015 3:46 54.9	5/1/2015 4:51 52.5	6/1/2015 5:56 57.6
1/1/2015 0:36 63.4	2/1/2015 1:41 57.2	3/1/2015 2:46 59.6	4/1/2015 3:51 55.1	5/1/2015 4:56 46.7	6/1/2015 6:01 55.4
1/1/2015 0:41 62.4	2/1/2015 1:46 57.0	3/1/2015 2:51 59.6	4/1/2015 3:56 53.5	5/1/2015 5:01 50.4	6/1/2015 6:06 56.3
1/1/2015 0:46 63.4	2/1/2015 1:51 55.6	3/1/2015 2:56 58.1	4/1/2015 4:01 52.4	5/1/2015 5:06 58.1	6/1/2015 6:11 57.2
1/1/2015 0:51 63.6	2/1/2015 1:56 54.8	3/1/2015 3:01 58.7	4/1/2015 4:06 52.3	5/1/2015 5:11 42.0	6/1/2015 6:16 57.3
1/1/2015 0:56 64.4	2/1/2015 2:01 53.2	3/1/2015 3:06 57.5	4/1/2015 4:11 53.8	5/1/2015 5:16 58.0	6/1/2015 6:21 59.6
1/1/2015 1:01 63.3	2/1/2015 2:06 54.4	3/1/2015 3:11 57.8	4/1/2015 4:16 55.4	5/1/2015 5:21 52.2	6/1/2015 6:26 60.1
1/1/2015 1:06 63.9	2/1/2015 2:11 56.9	3/1/2015 3:16 57.7	4/1/2015 4:21 54.5	5/1/2015 5:26 52.4	6/1/2015 6:31 59.5
1/1/2015 1:11 63.7	2/1/2015 2:16 51.1	3/1/2015 3:21 57.6	4/1/2015 4:26 55.4	5/1/2015 5:31 52.0	6/1/2015 6:36 60.8
1/1/2015 1:16 63.0	2/1/2015 2:21 55.0	3/1/2015 3:26 59.0	4/1/2015 4:31 54.1	5/1/2015 5:36 54.1	6/1/2015 6:41 61.7
1/1/2015 1:21 63.6	2/1/2015 2:26 52.7	3/1/2015 3:31 57.1	4/1/2015 4:36 52.7	5/1/2015 5:41 54.9	6/1/2015 6:46 61.0
1/1/2015 1:26 63.0	2/1/2015 2:31 52.8	3/1/2015 3:36 58.0	4/1/2015 4:41 55.3	5/1/2015 5:46 55.8	6/1/2015 6:51 62.2
1/1/2015 1:31 63.1	2/1/2015 2:36 56.6	3/1/2015 3:41 55.5	4/1/2015 4:46 52.8	5/1/2015 5:51 56.4	6/1/2015 6:56 62.0
1/1/2015 1:36 62.9	2/1/2015 2:41 49.9	3/1/2015 3:46 55.3	4/1/2015 4:51 54.2	5/1/2015 5:56 57.5	6/1/2015 23:01 62.6
1/1/2015 1:41 62.5	2/1/2015 2:46 52.7	3/1/2015 3:51 56.0	4/1/2015 4:56 54.8	5/1/2015 6:01 55.7 5/1/2015 6:06 57.0	6/1/2015 23:06 62.9
1/1/2015 1:51 62.4	2/1/2015 2:51 50.7 2/1/2015 2:56 53.4	3/1/2015 4:01 55.7	4/1/2015 5:01 52.4 4/1/2015 5:06 52.4	5/1/2015 6:11 58.9	6/1/2015 23:16 62.2
1/1/2015 1:56 61.8	2/1/2015 3:01 52.5	3/1/2015 4:06 57.3	4/1/2015 5:11 52.2	5/1/2015 6:16 57.0	6/1/2015 23:21 62.5
1/1/2015 2:01 61.6	2/1/2015 3:06 47.5	3/1/2015 4:11 57.4	4/1/2015 5:16 54.1	5/1/2015 6:21 58.5	6/1/2015 23:26 62.0
1/1/2015 2:06 61.4	2/1/2015 3:11 48.1	3/1/2015 4:16 57.4	4/1/2015 5:21 51.3	5/1/2015 6:26 60.1	6/1/2015 23:31 64.0
1/1/2015 2:11 62.0	2/1/2015 3:16 46.7	3/1/2015 4:21 56.8	4/1/2015 5:26 55.6	5/1/2015 6:31 60.2	6/1/2015 23:36 62.3
1/1/2015 2:16 61.9	2/1/2015 3:21 57.9	3/1/2015 4:26 56.1	4/1/2015 5:31 55.2	5/1/2015 6:36 60.8	6/1/2015 23:41 61.8
1/1/2015 2:21 62.1	2/1/2015 3:26 57.4	3/1/2015 4:31 54.9	4/1/2015 5:36 54.0	5/1/2015 6:41 60.9	6/1/2015 23:46 61.9
1/1/2015 2:26 61.4	2/1/2015 3:31 50.2	3/1/2015 4:36 55.5	4/1/2015 5:41 54.9	5/1/2015 6:46 61.4	6/1/2015 23:51 61.2
1/1/2015 2:31 61.9	2/1/2015 3:36 52.7	3/1/2015 4:41 54.8	4/1/2015 5:46 55.2	5/1/2015 6:51 61.9	6/1/2015 23:56 60.8
1/1/2015 2:36 60.8	2/1/2015 3:41 53.5	3/1/2015 4:46 58.6	4/1/2015 5:51 56.4	5/1/2015 6:56 62.3	7/1/2015 0:01 60.4
1/1/2015 2:41 60.2	2/1/2015 3:46 34.9	3/1/2015 4:51 56.6	4/1/2015 5:56 56.2	5/1/2015 23:01 62.4	7/1/2015 0:06 60.0
1/ 1/2010 2.41 00.2	21112010 0.40 04.8	0/1/2010 4:01 00:0	7/1/2013 3.30 30.2	3/1/2013/23.01 02.4	1/1/2013 0.00 00.0

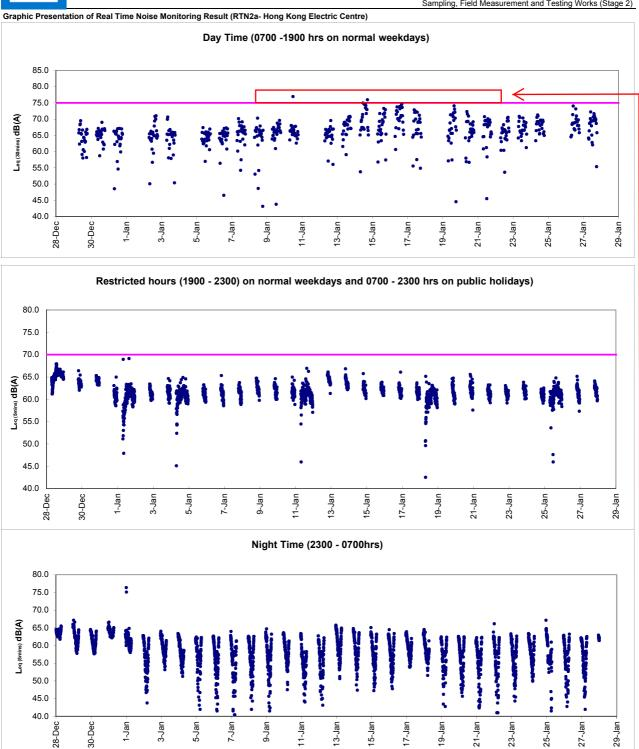
Real-time Noise Data 7/1/2015 0:11 60.0	RTN2a (Hong Kong Electric Cent 8/1/2015 1:16 58.3	<u>re)</u> 9/1/2015 2:21 54.2	10/1/2015 3:26 56.2	11/1/2015 4:31 49.2	12/1/2015 5:36 52.4
7/1/2015 0:16 59.2	8/1/2015 1:21 58.0	9/1/2015 2:26 58.7	10/1/2015 3:31 55.1	11/1/2015 4:36 54.2	12/1/2015 5:41 51.8
7/1/2015 0:21 57.7 7/1/2015 0:26 59.0	8/1/2015 1:26 59.2 8/1/2015 1:31 56.5	9/1/2015 2:31 51.9 9/1/2015 2:36 56.2	10/1/2015 3:36 56.7 10/1/2015 3:41 56.6	11/1/2015 4:41 48.4 11/1/2015 4:46 51.6	12/1/2015 5:46 54.5 12/1/2015 5:51 55.8
7/1/2015 0:31 60.2	8/1/2015 1:36 56.9	9/1/2015 2:41 54.4	10/1/2015 3:46 54.1	11/1/2015 4:51 44.0	12/1/2015 5:56 55.1
7/1/2015 0:36 57.2 7/1/2015 0:41 58.9	8/1/2015 1:41 56.2 8/1/2015 1:46 59.4	9/1/2015 2:46 55.7 9/1/2015 2:51 50.1	10/1/2015 3:51 55.3 10/1/2015 3:56 54.9	11/1/2015 4:56 52.5 11/1/2015 5:01 51.9	12/1/2015 6:01 54.3 12/1/2015 6:06 56.2
7/1/2015 0:46 57.8	8/1/2015 1:51 56.3	9/1/2015 2:56 53.0	10/1/2015 3:30 54:9	11/1/2015 5:06 51.9	12/1/2015 6:00 50.2
7/1/2015 0:51 57.8 7/1/2015 0:56 58.0	8/1/2015 1:56 55.6 8/1/2015 2:01 57.1	9/1/2015 3:01 48.8 9/1/2015 3:06 50.4	10/1/2015 4:06 53.0 10/1/2015 4:11 54.4	11/1/2015 5:11 51.4 11/1/2015 5:16 49.6	12/1/2015 6:16 57.5 12/1/2015 6:21 59.5
7/1/2015 0:56 58.0 7/1/2015 1:01 55.6	8/1/2015 2:01 57.1 8/1/2015 2:06 55.2	9/1/2015 3:06 50.4 9/1/2015 3:11 49.5	10/1/2015 4:11 54.4 10/1/2015 4:16 55.6	11/1/2015 5:16 49.6 11/1/2015 5:21 47.8	12/1/2015 6:21 59.5 12/1/2015 6:26 59.3
7/1/2015 1:06 57.0	8/1/2015 2:11 56.4	9/1/2015 3:16 58.1	10/1/2015 4:21 55.6	11/1/2015 5:26 49.2	12/1/2015 6:31 58.6
7/1/2015 1:11 56.4 7/1/2015 1:16 56.1	8/1/2015 2:16 51.8 8/1/2015 2:21 56.6	9/1/2015 3:21 45.7 9/1/2015 3:26 36.7	10/1/2015 4:26 56.6 10/1/2015 4:31 54.0	11/1/2015 5:31 51.8 11/1/2015 5:36 54.0	12/1/2015 6:36 60.3 12/1/2015 6:41 60.7
7/1/2015 1:21 55.7	8/1/2015 2:26 55.7	9/1/2015 3:31 43.8	10/1/2015 4:36 53.3	11/1/2015 5:41 52.3	12/1/2015 6:46 61.4
7/1/2015 1:26 56.3 7/1/2015 1:31 55.2	8/1/2015 2:31 55.3 8/1/2015 2:36 52.5	9/1/2015 3:36 49.2 9/1/2015 3:41 57.4	10/1/2015 4:41 53.0 10/1/2015 4:46 47.5	11/1/2015 5:46 49.7 11/1/2015 5:51 52.0	12/1/2015 6:51 61.4 12/1/2015 6:56 62.2
7/1/2015 1:36 54.7	8/1/2015 2:41 54.6	9/1/2015 3:46 57.7	10/1/2015 4:51 49.6	11/1/2015 5:56 55.8	12/1/2015 23:01 65.3
7/1/2015 1:41 54.6 7/1/2015 1:46 56.0	8/1/2015 2:46 45.2 8/1/2015 2:51 52.5	9/1/2015 3:51 42.8 9/1/2015 3:56 58.1	10/1/2015 4:56 53.2 10/1/2015 5:01 52.6	11/1/2015 6:01 54.1 11/1/2015 6:06 55.5	12/1/2015 23:06 65.8 12/1/2015 23:11 65.7
7/1/2015 1:51 51.9	8/1/2015 2:56 53.3	9/1/2015 4:01 53.6	10/1/2015 5:06 54.2	11/1/2015 6:00 53:3	12/1/2015 23:16 65.7
7/1/2015 1:56 52.3	8/1/2015 3:01 51.1	9/1/2015 4:06 56.7	10/1/2015 5:11 49.0	11/1/2015 6:16 56.8	12/1/2015 23:21 65.2
7/1/2015 2:01 55.9 7/1/2015 2:06 51.1	8/1/2015 3:06 54.3 8/1/2015 3:11 54.5	9/1/2015 4:11 48.7 9/1/2015 4:16 58.1	10/1/2015 5:16 55.1 10/1/2015 5:21 52.8	11/1/2015 6:21 56.3 11/1/2015 6:26 56.2	12/1/2015 23:26 64.7 12/1/2015 23:31 64.7
7/1/2015 2:11 57.9	8/1/2015 3:16 49.0	9/1/2015 4:21 41.5	10/1/2015 5:26 55.9	11/1/2015 6:31 56.7	12/1/2015 23:36 64.4
7/1/2015 2:16 42.0 7/1/2015 2:21 41.5	8/1/2015 3:21 49.5 8/1/2015 3:26 54.8	9/1/2015 4:26 58.0 9/1/2015 4:31 58.1	10/1/2015 5:31 56.2 10/1/2015 5:36 54.9	11/1/2015 6:36 54.5 11/1/2015 6:41 57.2	12/1/2015 23:41 64.5 12/1/2015 23:46 64.4
7/1/2015 2:26 49.7	8/1/2015 3:31 45.8	9/1/2015 4:36 57.7	10/1/2015 5:41 54.7	11/1/2015 6:46 58.3	12/1/2015 23:51 64.8
7/1/2015 2:31 58.3 7/1/2015 2:36 51.7	8/1/2015 3:36 54.1 8/1/2015 3:41 42.0	9/1/2015 4:41 58.2 9/1/2015 4:46 57.8	10/1/2015 5:46 55.4 10/1/2015 5:51 55.7	11/1/2015 6:51 56.9 11/1/2015 6:56 57.8	12/1/2015 23:56 64.5 13/1/2015 0:01 63.3
7/1/2015 2:41 49.8	8/1/2015 3:46 52.4	9/1/2015 4:51 51.1	10/1/2015 5:56 56.9	11/1/2015 23:01 62.7	13/1/2015 0:06 64.7
7/1/2015 2:46 45.7 7/1/2015 2:51 50.8	8/1/2015 3:51 52.9 8/1/2015 3:56 57.9	9/1/2015 4:56 42.4 9/1/2015 5:01 51.4	10/1/2015 6:01 55.3 10/1/2015 6:06 57.5	11/1/2015 23:06 62.7 11/1/2015 23:11 61.4	13/1/2015 0:11 63.9 13/1/2015 0:16 64.0
7/1/2015 2:56 46.7	8/1/2015 4:01 58.0	9/1/2015 5:06 46.5	10/1/2015 6:00 57:5	11/1/2015 23:11 01:4	13/1/2015 0:10 04.0
7/1/2015 3:01 58.2	8/1/2015 4:06 47.5	9/1/2015 5:11 52.2	10/1/2015 6:16 57.7	11/1/2015 23:21 61.5	13/1/2015 0:26 64.4
7/1/2015 3:06 46.7 7/1/2015 3:11 57.5	8/1/2015 4:11 53.6 8/1/2015 4:16 58.0	9/1/2015 5:16 48.8 9/1/2015 5:21 47.0	10/1/2015 6:21 57.6 10/1/2015 6:26 59.7	11/1/2015 23:26 61.0 11/1/2015 23:31 60.7	13/1/2015 0:31 63.7 13/1/2015 0:36 63.9
7/1/2015 3:16 57.8	8/1/2015 4:21 51.9	9/1/2015 5:26 52.4	10/1/2015 6:31 60.1	11/1/2015 23:36 61.6	13/1/2015 0:41 63.5
7/1/2015 3:21 58.0 7/1/2015 3:26 57.0	8/1/2015 4:26 57.3 8/1/2015 4:31 48.3	9/1/2015 5:31 51.4 9/1/2015 5:36 53.3	10/1/2015 6:36 59.1 10/1/2015 6:41 60.4	11/1/2015 23:41 61.1 11/1/2015 23:46 61.4	13/1/2015 0:46 63.0 13/1/2015 0:51 62.1
7/1/2015 3:31 57.8	8/1/2015 4:36 58.1	9/1/2015 5:41 51.9	10/1/2015 6:46 61.2	11/1/2015 23:51 61.0	13/1/2015 0:56 62.2
7/1/2015 3:36 50.8 7/1/2015 3:41 47.3	8/1/2015 4:41 49.1 8/1/2015 4:46 54.1	9/1/2015 5:46 54.0 9/1/2015 5:51 58.3	10/1/2015 6:51 61.3 10/1/2015 6:56 61.0	11/1/2015 23:56 61.6 12/1/2015 0:01 61.1	13/1/2015 1:01 62.6 13/1/2015 1:06 61.3
7/1/2015 3:46 57.4	8/1/2015 4:51 58.2	9/1/2015 5:56 55.9	10/1/2015 23:01 62.8	12/1/2015 0:06 61.0	13/1/2015 1:11 61.1
7/1/2015 3:51 57.5 7/1/2015 3:56 52.2	8/1/2015 4:56 44.3 8/1/2015 5:01 53.6	9/1/2015 6:01 56.7 9/1/2015 6:06 57.3	10/1/2015 23:06 63.4 10/1/2015 23:11 62.4	12/1/2015 0:11 60.4 12/1/2015 0:16 60.3	13/1/2015 1:16 61.3 13/1/2015 1:21 61.4
7/1/2015 3:50 52:2	8/1/2015 5:06 54.8	9/1/2015 6:00 57.3	10/1/2015 23:11 62:4	12/1/2015 0:16 60.3	13/1/2015 1:26 61.5
7/1/2015 4:06 58.2	8/1/2015 5:11 49.9	9/1/2015 6:16 59.0	10/1/2015 23:21 62.6	12/1/2015 0:26 59.2	13/1/2015 1:31 58.9
7/1/2015 4:11 57.7 7/1/2015 4:16 49.8	8/1/2015 5:16 49.1 8/1/2015 5:21 48.7	9/1/2015 6:21 59.5 9/1/2015 6:26 59.9	10/1/2015 23:26 62.5 10/1/2015 23:31 63.3	12/1/2015 0:31 60.2 12/1/2015 0:36 58.5	13/1/2015 1:36 60.1 13/1/2015 1:41 60.7
7/1/2015 4:21 40.4	8/1/2015 5:26 53.2	9/1/2015 6:31 60.6	10/1/2015 23:36 62.0	12/1/2015 0:41 58.0	13/1/2015 1:46 60.1
7/1/2015 4:26 57.8 7/1/2015 4:31 58.0	8/1/2015 5:31 53.4 8/1/2015 5:36 51.2	9/1/2015 6:36 61.4 9/1/2015 6:41 61.6	10/1/2015 23:41 62.2 10/1/2015 23:46 62.6	12/1/2015 0:46 57.7 12/1/2015 0:51 58.2	13/1/2015 1:51 59.4 13/1/2015 1:56 57.2
7/1/2015 4:36 57.6	8/1/2015 5:41 54.2	9/1/2015 6:46 61.9	10/1/2015 23:51 61.8	12/1/2015 0:56 55.6	13/1/2015 2:01 60.5
7/1/2015 4:41 40.4 7/1/2015 4:46 58.3	8/1/2015 5:46 56.6 8/1/2015 5:51 56.8	9/1/2015 6:51 61.6 9/1/2015 6:56 63.2	10/1/2015 23:56 61.9 11/1/2015 0:01 60.3	12/1/2015 1:01 57.6 12/1/2015 1:06 57.5	13/1/2015 2:06 57.5 13/1/2015 2:11 58.6
7/1/2015 4:51 46.8	8/1/2015 5:56 56.4	9/1/2015 23:01 63.3	11/1/2015 0:06 57.5	12/1/2015 1:11 57.3	13/1/2015 2:16 59.1
7/1/2015 4:56 58.1 7/1/2015 5:01 45.7	8/1/2015 6:01 55.4 8/1/2015 6:06 58.1	9/1/2015 23:06 63.1 9/1/2015 23:11 63.1	11/1/2015 0:11 59.0 11/1/2015 0:16 59.5	12/1/2015 1:16 56.3 12/1/2015 1:21 54.3	13/1/2015 2:21 58.4 13/1/2015 2:26 59.8
7/1/2015 5:06 59.5	8/1/2015 6:11 59.2	9/1/2015 23:16 63.2	11/1/2015 0:10 53:5	12/1/2015 1:21 54:3	13/1/2015 2:31 59.2
7/1/2015 5:11 47.1	8/1/2015 6:16 58.8	9/1/2015 23:21 63.4	11/1/2015 0:26 57.7	12/1/2015 1:31 51.8	13/1/2015 2:36 59.6
7/1/2015 5:16 51.1 7/1/2015 5:21 50.3	8/1/2015 6:21 59.7 8/1/2015 6:26 59.9	9/1/2015 23:26 63.2 9/1/2015 23:31 63.6	11/1/2015 0:31 57.5 11/1/2015 0:36 58.2	12/1/2015 1:36 54.8 12/1/2015 1:41 53.6	13/1/2015 2:41 58.8 13/1/2015 2:46 60.3
7/1/2015 5:26 52.0	8/1/2015 6:31 60.6	9/1/2015 23:36 63.3	11/1/2015 0:41 58.2	12/1/2015 1:46 58.4	13/1/2015 2:51 59.1
7/1/2015 5:31 50.2 7/1/2015 5:36 51.8	8/1/2015 6:36 61.5 8/1/2015 6:41 61.2	9/1/2015 23:41 63.0 9/1/2015 23:46 63.3	11/1/2015 0:46 57.6 11/1/2015 0:51 56.9	12/1/2015 1:51 47.0 12/1/2015 1:56 47.3	13/1/2015 2:56 58.3 13/1/2015 3:01 60.8
7/1/2015 5:41 50.7	8/1/2015 6:46 61.9	9/1/2015 23:51 63.1	11/1/2015 0:56 58.1	12/1/2015 2:01 51.8	13/1/2015 3:06 59.4
7/1/2015 5:46 52.1 7/1/2015 5:51 54.5	8/1/2015 6:51 62.5 8/1/2015 6:56 62.6	9/1/2015 23:56 63.4 10/1/2015 0:01 62.9	11/1/2015 1:01 57.0 11/1/2015 1:06 57.7	12/1/2015 2:06 52.1 12/1/2015 2:11 51.4	13/1/2015 3:11 57.7 13/1/2015 3:16 58.2
7/1/2015 5:56 53.5	8/1/2015 23:01 62.4	10/1/2015 0:06 62.9	11/1/2015 1:11 57.6	12/1/2015 2:16 50.7	13/1/2015 3:21 59.1
7/1/2015 6:01 55.1 7/1/2015 6:06 55.0	8/1/2015 23:06 63.5 8/1/2015 23:11 63.8	10/1/2015 0:11 62.0 10/1/2015 0:16 61.1	11/1/2015 1:16 56.8 11/1/2015 1:21 58.0	12/1/2015 2:21 50.9 12/1/2015 2:26 52.5	13/1/2015 3:26 58.5 13/1/2015 3:31 55.0
7/1/2015 6:11 57.3	8/1/2015 23:16 62.7	10/1/2015 0:21 62.1	11/1/2015 1:26 56.4	12/1/2015 2:31 48.5	13/1/2015 3:36 56.0
7/1/2015 6:16 57.3 7/1/2015 6:21 58.3	8/1/2015 23:21 63.1 8/1/2015 23:26 62.7	10/1/2015 0:26 61.7 10/1/2015 0:31 61.8	11/1/2015 1:31 54.9 11/1/2015 1:36 54.7	12/1/2015 2:36 58.1 12/1/2015 2:41 57.7	13/1/2015 3:41 56.0 13/1/2015 3:46 53.7
7/1/2015 6:26 59.4	8/1/2015 23:31 61.9	10/1/2015 0:36 62.2	11/1/2015 1:41 55.1	12/1/2015 2:46 58.0	13/1/2015 3:51 54.6
7/1/2015 6:31 59.2 7/1/2015 6:36 59.8	8/1/2015 23:36 61.9 8/1/2015 23:41 61.9	10/1/2015 0:41 61.2 10/1/2015 0:46 60.6	11/1/2015 1:46 55.8 11/1/2015 1:51 56.7	12/1/2015 2:51 48.6 12/1/2015 2:56 57.6	13/1/2015 3:56 56.2 13/1/2015 4:01 53.1
7/1/2015 6:41 59.3	8/1/2015 23:46 62.0	10/1/2015 0:51 60.7	11/1/2015 1:56 55.9	12/1/2015 3:01 58.3	13/1/2015 4:06 57.6
7/1/2015 6:46 61.2	8/1/2015 23:51 61.7	10/1/2015 0:56 60.6	11/1/2015 2:01 55.2	12/1/2015 3:06 57.3	13/1/2015 4:11 58.0
7/1/2015 6:51 61.2 7/1/2015 6:56 61.3	8/1/2015 23:56 61.5 9/1/2015 0:01 62.9	10/1/2015 1:01 60.4 10/1/2015 1:06 59.6	11/1/2015 2:06 53.9 11/1/2015 2:11 55.4	12/1/2015 3:11 57.8 12/1/2015 3:16 57.0	13/1/2015 4:16 54.8 13/1/2015 4:21 50.7
7/1/2015 23:01 62.1	9/1/2015 0:06 61.5	10/1/2015 1:11 60.0	11/1/2015 2:16 55.4	12/1/2015 3:21 57.5	13/1/2015 4:26 51.2
7/1/2015 23:06 62.1 7/1/2015 23:11 62.5	9/1/2015 0:11 64.7 9/1/2015 0:16 61.1	10/1/2015 1:16 60.0 10/1/2015 1:21 60.2	11/1/2015 2:21 53.3 11/1/2015 2:26 56.1	12/1/2015 3:26 57.0 12/1/2015 3:31 46.0	13/1/2015 4:31 53.5 13/1/2015 4:36 56.8
7/1/2015 23:16 62.3	9/1/2015 0:21 61.4	10/1/2015 1:26 60.2	11/1/2015 2:31 54.7	12/1/2015 3:36 58.1	13/1/2015 4:41 54.4
7/1/2015 23:21 62.6 7/1/2015 23:26 62.6	9/1/2015 0:26 61.5 9/1/2015 0:31 59.6	10/1/2015 1:31 58.9 10/1/2015 1:36 60.2	11/1/2015 2:36 53.3 11/1/2015 2:41 53.7	12/1/2015 3:41 57.9 12/1/2015 3:46 44.8	13/1/2015 4:46 54.1 13/1/2015 4:51 58.3
7/1/2015 23:31 62.3	9/1/2015 0:36 60.1	10/1/2015 1:41 60.0	11/1/2015 2:46 51.9	12/1/2015 3:51 58.0	13/1/2015 4:56 56.2
7/1/2015 23:36 62.5	9/1/2015 0:41 59.7	10/1/2015 1:46 58.8	11/1/2015 2:51 50.9	12/1/2015 3:56 57.6	13/1/2015 5:01 55.6
7/1/2015 23:41 61.5 7/1/2015 23:46 61.6	9/1/2015 0:46 59.6 9/1/2015 0:51 62.3	10/1/2015 1:51 59.0 10/1/2015 1:56 60.9	11/1/2015 2:56 55.1 11/1/2015 3:01 52.3	12/1/2015 4:01 57.4 12/1/2015 4:06 57.3	13/1/2015 5:06 56.0 13/1/2015 5:11 56.5
7/1/2015 23:51 61.1	9/1/2015 0:56 59.8	10/1/2015 2:01 58.6	11/1/2015 3:06 51.4	12/1/2015 4:11 57.4	13/1/2015 5:16 55.0
7/1/2015 23:56 61.1 8/1/2015 0:01 61.3	9/1/2015 1:01 58.4 9/1/2015 1:06 58.9	10/1/2015 2:06 59.4 10/1/2015 2:11 58.5	11/1/2015 3:11 49.0 11/1/2015 3:16 51.5	12/1/2015 4:16 58.3 12/1/2015 4:21 57.3	13/1/2015 5:21 58.7 13/1/2015 5:26 58.1
8/1/2015 0:06 61.6	9/1/2015 1:11 58.2	10/1/2015 2:16 58.7	11/1/2015 3:21 52.9	12/1/2015 4:26 56.9	13/1/2015 5:31 57.6
8/1/2015 0:11 61.4 8/1/2015 0:16 61.7	9/1/2015 1:16 57.9 9/1/2015 1:21 58.1	10/1/2015 2:21 58.5 10/1/2015 2:26 58.1	11/1/2015 3:26 52.9 11/1/2015 3:31 58.2	12/1/2015 4:31 57.5 12/1/2015 4:36 57.9	13/1/2015 5:36 58.3 13/1/2015 5:41 59.0
8/1/2015 0:21 61.7	9/1/2015 1:26 57.2	10/1/2015 2:31 57.1	11/1/2015 3:36 46.4	12/1/2015 4:41 58.2	13/1/2015 5:46 60.5
8/1/2015 0:26 62.3 8/1/2015 0:31 60.9	9/1/2015 1:31 56.1 9/1/2015 1:36 57.0	10/1/2015 2:36 57.5 10/1/2015 2:41 57.1	11/1/2015 3:41 51.9 11/1/2015 3:46 58.1	12/1/2015 4:46 45.0 12/1/2015 4:51 47.8	13/1/2015 5:51 61.8 13/1/2015 5:56 61.1
8/1/2015 0:36 60.6	9/1/2015 1:41 53.8	10/1/2015 2:46 56.9	11/1/2015 3:51 54.9	12/1/2015 4:56 57.9	13/1/2015 6:01 60.0
8/1/2015 0:41 59.7 8/1/2015 0:46 59.3	9/1/2015 1:46 56.6 9/1/2015 1:51 54.0	10/1/2015 2:51 56.4 10/1/2015 2:56 56.7	11/1/2015 3:56 44.3 11/1/2015 4:01 51.2	12/1/2015 5:01 58.1 12/1/2015 5:06 43.1	13/1/2015 6:06 60.2 13/1/2015 6:11 60.9
8/1/2015 0:51 60.2	9/1/2015 1:56 55.6	10/1/2015 3:01 58.2	11/1/2015 4:06 50.9	12/1/2015 5:11 50.9	13/1/2015 6:16 62.2
8/1/2015 0:56 61.1 8/1/2015 1:01 59.0	9/1/2015 2:01 56.7 9/1/2015 2:06 54.4	10/1/2015 3:06 56.4 10/1/2015 3:11 57.3	11/1/2015 4:11 34.9 11/1/2015 4:16 48.8	12/1/2015 5:16 48.3 12/1/2015 5:21 51.6	13/1/2015 6:21 61.7 13/1/2015 6:26 62.6
8/1/2015 1:06 59.9	9/1/2015 2:11 55.1	10/1/2015 3:16 57.3	11/1/2015 4:21 46.0	12/1/2015 5:26 52.9	13/1/2015 6:31 63.5
8/1/2015 1:11 58.2	9/1/2015 2:16 55.5	10/1/2015 3:21 56.5	11/1/2015 4:26 49.1	12/1/2015 5:31 52.7	13/1/2015 6:36 64.3

Real-time Noise Data 13/1/2015 6:41 64.4	RTN2a (Hong Kong Electric Central 14/1/2015 23:46 63.3	<u>e)</u> 16/1/2015 0:51 60.6	17/1/2015 1:56 59.5	18/1/2015 3:01 56.5	19/1/2015 4:06 57.0
13/1/2015 6:46 64.2	14/1/2015 23:51 63.1	16/1/2015 0:56 60.1	17/1/2015 2:01 59.7	18/1/2015 3:06 56.4	19/1/2015 4:11 58.0
13/1/2015 6:51 64.9	14/1/2015 23:56 62.9	16/1/2015 1:01 60.2	17/1/2015 2:06 59.5	18/1/2015 3:11 57.1	19/1/2015 4:16 57.7
13/1/2015 6:56 64.6	15/1/2015 0:01 62.6	16/1/2015 1:06 59.1	17/1/2015 2:11 59.0	18/1/2015 3:16 56.6	19/1/2015 4:21 58.2
13/1/2015 23:01 64.8	15/1/2015 0:06 62.4	16/1/2015 1:11 58.7	17/1/2015 2:16 59.1	18/1/2015 3:21 56.1	19/1/2015 4:26 57.3
13/1/2015 23:06 64.0	15/1/2015 0:11 63.2	16/1/2015 1:16 59.6	17/1/2015 2:21 59.3	18/1/2015 3:26 57.0	19/1/2015 4:31 57.8
13/1/2015 23:11 64.4	15/1/2015 0:16 62.5	16/1/2015 1:21 59.1	17/1/2015 2:26 59.8	18/1/2015 3:31 56.1	19/1/2015 4:36 58.3
13/1/2015 23:16 64.4	15/1/2015 0:26 62.1	16/1/2015 1:26 59.8	17/1/2015 2:31 59.5	18/1/2015 3:36 56.7	19/1/2015 4:41 57.7
13/1/2015 23:21 64.0		16/1/2015 1:31 58.3	17/1/2015 2:36 60.3	18/1/2015 3:41 55.5	19/1/2015 4:46 57.3
13/1/2015 23:26 63.9	15/1/2015 0:31 62.2	16/1/2015 1:36 58.2	17/1/2015 2:41 58.8	18/1/2015 3:46 57.0	19/1/2015 4:51 57.5
13/1/2015 23:31 63.9	15/1/2015 0:36 61.1	16/1/2015 1:41 59.0	17/1/2015 2:46 59.0	18/1/2015 3:51 55.4	19/1/2015 4:56 58.3
13/1/2015 23:36 63.7	15/1/2015 0:41 60.9	16/1/2015 1:46 57.7	17/1/2015 2:51 57.7	18/1/2015 3:56 56.7	19/1/2015 5:01 42.8
13/1/2015 23:41 64.0	15/1/2015 0:46 60.7	16/1/2015 1:51 58.8	17/1/2015 2:56 59.3	18/1/2015 4:01 55.2	19/1/2015 5:06 39.7
13/1/2015 23:46 63.6	15/1/2015 0:51 59.5	16/1/2015 1:56 55.9	17/1/2015 3:01 57.2	18/1/2015 4:06 55.9	19/1/2015 5:11 49.4
13/1/2015 23:51 63.5	15/1/2015 0:56 61.0	16/1/2015 2:01 57.2	17/1/2015 3:06 58.0	18/1/2015 4:11 57.8	19/1/2015 5:16 51.8
13/1/2015 23:56 63.3	15/1/2015 1:01 59.0	16/1/2015 2:06 56.2	17/1/2015 3:11 57.5	18/1/2015 4:16 55.2	19/1/2015 5:21 58.2
14/1/2015 0:01 63.4	15/1/2015 1:06 59.9	16/1/2015 2:11 56.3	17/1/2015 3:16 58.8	18/1/2015 4:21 55.3	19/1/2015 5:26 52.9
14/1/2015 0:06 62.9	15/1/2015 1:11 60.0	16/1/2015 2:16 55.7	17/1/2015 3:21 57.4	18/1/2015 4:26 56.2	19/1/2015 5:31 52.2
14/1/2015 0:11 62.4	15/1/2015 1:16 59.6	16/1/2015 2:21 55.8	17/1/2015 3:26 57.7	18/1/2015 4:31 56.0	19/1/2015 5:36 53.1
14/1/2015 0:16 62.7	15/1/2015 1:21 59.9	16/1/2015 2:26 57.4	17/1/2015 3:31 57.0	18/1/2015 4:36 56.3	19/1/2015 5:41 53.1
14/1/2015 0:21 62.5	15/1/2015 1:26 59.5	16/1/2015 2:31 57.0	17/1/2015 3:36 57.7	18/1/2015 4:41 53.6	19/1/2015 5:46 53.8
14/1/2015 0:26 62.2	15/1/2015 1:31 58.9	16/1/2015 2:36 54.1	17/1/2015 3:41 57.6	18/1/2015 4:46 52.9	19/1/2015 5:51 55.8
14/1/2015 0:31 62.1	15/1/2015 1:36 58.6	16/1/2015 2:41 54.4	17/1/2015 3:46 56.7	18/1/2015 4:51 51.5	19/1/2015 5:56 55.4
14/1/2015 0:36 61.8	15/1/2015 1:41 58.3	16/1/2015 2:46 53.7	17/1/2015 3:51 56.5	18/1/2015 4:56 55.7	19/1/2015 6:01 59.2
14/1/2015 0:41 61.3	15/1/2015 1:46 58.3	16/1/2015 2:51 55.8	17/1/2015 3:56 56.9	18/1/2015 5:01 55.3	19/1/2015 6:06 58.0
14/1/2015 0:46 61.6	15/1/2015 1:51 57.5	16/1/2015 2:56 52.4	17/1/2015 4:01 56.0	18/1/2015 5:06 56.1	19/1/2015 6:11 55.9
14/1/2015 0:51 61.2	15/1/2015 1:56 57.5	16/1/2015 3:01 54.8	17/1/2015 4:06 55.8	18/1/2015 5:11 53.6	19/1/2015 6:16 58.5
14/1/2015 0:56 61.5	15/1/2015 2:01 54.9	16/1/2015 3:06 52.8	17/1/2015 4:11 54.1	18/1/2015 5:16 55.9	19/1/2015 6:21 58.4
14/1/2015 1:01 63.7	15/1/2015 2:06 57.0	16/1/2015 3:11 52.2	17/1/2015 4:16 56.1	18/1/2015 5:21 57.2	19/1/2015 6:26 59.9
14/1/2015 1:06 60.8	15/1/2015 2:11 59.0	16/1/2015 3:16 50.5	17/1/2015 4:21 53.8	18/1/2015 5:26 57.0	19/1/2015 6:31 60.4
14/1/2015 1:11 60.9	15/1/2015 2:16 56.2	16/1/2015 3:21 54.3	17/1/2015 4:26 55.0	18/1/2015 5:31 54.9	19/1/2015 6:36 60.6
14/1/2015 1:16 59.7	15/1/2015 2:21 58.0	16/1/2015 3:26 49.7	17/1/2015 4:31 55.9	18/1/2015 5:36 55.2	19/1/2015 6:41 61.4
14/1/2015 1:21 60.7	15/1/2015 2:26 57.0	16/1/2015 3:31 53.1	17/1/2015 4:36 55.5	18/1/2015 5:41 56.8	19/1/2015 6:46 61.7
14/1/2015 1:26 60.7	15/1/2015 2:31 56.1	16/1/2015 3:36 52.1	17/1/2015 4:41 55.6	18/1/2015 5:46 57.0	19/1/2015 6:51 61.5
14/1/2015 1:31 59.1	15/1/2015 2:36 55.9	16/1/2015 3:41 52.7	17/1/2015 4:46 57.5	18/1/2015 5:51 57.7	19/1/2015 6:56 62.4
14/1/2015 1:36 59.7	15/1/2015 2:41 54.5	16/1/2015 3:46 53.9	17/1/2015 4:51 57.3	18/1/2015 5:56 56.2	19/1/2015 23:01 62.6
14/1/2015 1:41 59.0	15/1/2015 2:46 55.6	16/1/2015 3:51 50.2	17/1/2015 4:56 55.8	18/1/2015 6:01 57.5	19/1/2015 23:06 62.3
14/1/2015 1:46 57.9	15/1/2015 2:51 55.8	16/1/2015 3:56 52.8	17/1/2015 5:01 55.4	18/1/2015 6:06 56.6	19/1/2015 23:11 62.1
14/1/2015 1:51 58.2	15/1/2015 2:56 54.7	16/1/2015 4:01 48.5	17/1/2015 5:06 54.4	18/1/2015 6:11 58.2	19/1/2015 23:16 62.5
14/1/2015 1:56 58.7	15/1/2015 3:01 55.3	16/1/2015 4:06 51.0	17/1/2015 5:11 54.1	18/1/2015 6:16 56.9	19/1/2015 23:21 62.5
14/1/2015 2:01 57.4	15/1/2015 3:06 54.4	16/1/2015 4:11 50.5	17/1/2015 5:16 55.9	18/1/2015 6:21 58.4	19/1/2015 23:26 62.4
14/1/2015 2:06 58.7	15/1/2015 3:11 55.8	16/1/2015 4:16 51.9	17/1/2015 5:21 55.2	18/1/2015 6:26 57.6	19/1/2015 23:31 61.5
14/1/2015 2:11 59.3	15/1/2015 3:16 47.3	16/1/2015 4:21 52.2	17/1/2015 5:26 57.3	18/1/2015 6:31 57.9	19/1/2015 23:36 61.5
14/1/2015 2:16 58.0	15/1/2015 3:21 49.3	16/1/2015 4:26 53.3	17/1/2015 5:31 57.1	18/1/2015 6:36 58.3	19/1/2015 23:41 61.6
14/1/2015 2:21 57.5	15/1/2015 3:26 52.8	16/1/2015 4:31 56.3	17/1/2015 5:36 57.6	18/1/2015 6:41 61.3	19/1/2015 23:46 62.0
14/1/2015 2:26 58.1	15/1/2015 3:31 52.8	16/1/2015 4:36 47.8	17/1/2015 5:41 56.9	18/1/2015 6:46 59.0	19/1/2015 23:51 61.7
14/1/2015 2:31 56.3	15/1/2015 3:36 50.9	16/1/2015 4:41 57.8	17/1/2015 5:46 57.6	18/1/2015 6:51 58.9	19/1/2015 23:56 61.1
14/1/2015 2:36 54.7	15/1/2015 3:41 53.8	16/1/2015 4:46 53.4	17/1/2015 5:51 57.9	18/1/2015 6:56 58.5	20/1/2015 0:01 60.9
14/1/2015 2:41 55.9	15/1/2015 3:46 51.1	16/1/2015 4:51 52.1	17/1/2015 5:56 58.3	18/1/2015 23:01 61.9	20/1/2015 0:06 60.9
14/1/2015 2:46 56.4	15/1/2015 3:51 48.3	16/1/2015 4:56 53.4	17/1/2015 6:01 56.2	18/1/2015 23:06 61.9	20/1/2015 0:11 61.4
14/1/2015 2:51 57.3	15/1/2015 3:56 49.1	16/1/2015 5:01 53.4	17/1/2015 6:06 56.9	18/1/2015 23:11 62.0	20/1/2015 0:16 60.4
14/1/2015 2:56 55.5	15/1/2015 4:01 50.2	16/1/2015 5:06 51.1	17/1/2015 6:11 58.7	18/1/2015 23:16 61.8	20/1/2015 0:21 61.8
14/1/2015 3:01 55.7	15/1/2015 4:06 48.9	16/1/2015 5:11 54.0	17/1/2015 6:16 57.0	18/1/2015 23:21 61.9	20/1/2015 0:26 59.6
14/1/2015 3:06 53.2	15/1/2015 4:11 50.5	16/1/2015 5:16 52.4	17/1/2015 6:21 58.5	18/1/2015 23:26 62.2	20/1/2015 0:31 58.8
14/1/2015 3:11 54.6	15/1/2015 4:16 51.9	16/1/2015 5:21 55.2	17/1/2015 6:26 59.9	18/1/2015 23:31 60.9	20/1/2015 0:36 60.1
14/1/2015 3:16 53.0	15/1/2015 4:21 50.3	16/1/2015 5:26 52.9	17/1/2015 6:31 59.0	18/1/2015 23:36 62.5	20/1/2015 0:41 59.4
14/1/2015 3:21 48.9	15/1/2015 4:26 53.6	16/1/2015 5:31 54.9	17/1/2015 6:36 59.6	18/1/2015 23:41 61.3	20/1/2015 0:46 60.1
14/1/2015 3:26 54.3	15/1/2015 4:31 54.5	16/1/2015 5:36 53.5	17/1/2015 6:41 60.9	18/1/2015 23:46 61.0	20/1/2015 0:51 59.2
14/1/2015 3:31 53.9	15/1/2015 4:36 53.1	16/1/2015 5:41 56.0	17/1/2015 6:46 62.0	18/1/2015 23:51 60.9	20/1/2015 0:56 59.1
14/1/2015 3:36 56.0	15/1/2015 4:41 53.6	16/1/2015 5:46 56.8	17/1/2015 6:51 60.4	18/1/2015 23:56 61.3	20/1/2015 1:01 57.8
14/1/2015 3:41 54.7	15/1/2015 4:46 55.4	16/1/2015 5:51 54.9	17/1/2015 6:56 60.9	19/1/2015 0:01 61.4	20/1/2015 1:06 58.3
14/1/2015 3:46 54.3	15/1/2015 4:51 50.7	16/1/2015 5:56 58.8	17/1/2015 23:01 63.1	19/1/2015 0:06 61.0	20/1/2015 1:11 57.8
14/1/2015 3:51 53.1	15/1/2015 4:56 51.0	16/1/2015 6:01 57.1	17/1/2015 23:06 63.4	19/1/2015 0:11 60.5	20/1/2015 1:16 58.4
14/1/2015 3:56 55.2	15/1/2015 5:01 49.3	16/1/2015 6:06 57.1	17/1/2015 23:11 63.2	19/1/2015 0:16 60.9	20/1/2015 1:21 57.1
14/1/2015 4:01 50.4	15/1/2015 5:06 53.5	16/1/2015 6:11 57.3	17/1/2015 23:16 63.1	19/1/2015 0:21 60.2	20/1/2015 1:26 58.2
14/1/2015 4:06 54.9	15/1/2015 5:11 55.1	16/1/2015 6:16 58.7	17/1/2015 23:21 63.4	19/1/2015 0:26 60.5	20/1/2015 1:31 56.1
14/1/2015 4:11 52.0	15/1/2015 5:16 56.6	16/1/2015 6:21 59.7	17/1/2015 23:26 63.6	19/1/2015 0:31 59.0	20/1/2015 1:36 56.7
14/1/2015 4:16 51.2	15/1/2015 5:21 53.4	16/1/2015 6:26 60.7	17/1/2015 23:31 63.2	19/1/2015 0:36 58.9	20/1/2015 1:41 55.7
14/1/2015 4:21 54.8	15/1/2015 5:26 54.7	16/1/2015 6:31 60.5	17/1/2015 23:36 63.3	19/1/2015 0:41 58.5	20/1/2015 1:46 56.4
14/1/2015 4:26 51.3	15/1/2015 5:31 54.1	16/1/2015 6:36 61.3	17/1/2015 23:41 63.3	19/1/2015 0:46 58.7	20/1/2015 1:51 55.9
14/1/2015 4:31 54.0	15/1/2015 5:36 55.9	16/1/2015 6:41 62.1	17/1/2015 23:46 63.7	19/1/2015 0:51 56.2	20/1/2015 1:56 57.3
14/1/2015 4:36 53.6	15/1/2015 5:41 56.3	16/1/2015 6:46 61.7	17/1/2015 23:51 64.2	19/1/2015 0:56 58.4	20/1/2015 2:01 56.2
14/1/2015 4:41 47.4	15/1/2015 5:46 56.8	16/1/2015 6:51 62.4	17/1/2015 23:56 62.9	19/1/2015 1:01 58.2	20/1/2015 2:06 55.3
14/1/2015 4:46 54.0	15/1/2015 5:51 56.7	16/1/2015 6:56 63.4	18/1/2015 0:01 62.4	19/1/2015 1:06 56.3	20/1/2015 2:11 57.6
14/1/2015 4:51 55.9	15/1/2015 5:56 57.7	16/1/2015 23:01 62.8	18/1/2015 0:06 64.6	19/1/2015 1:11 57.5	20/1/2015 2:16 55.0
14/1/2015 4:56 53.7	15/1/2015 6:01 57.6	16/1/2015 23:06 63.2	18/1/2015 0:11 63.1	19/1/2015 1:16 56.2	20/1/2015 2:21 53.4
14/1/2015 5:01 53.7	15/1/2015 6:06 59.0	16/1/2015 23:11 63.2	18/1/2015 0:16 62.0	19/1/2015 1:21 55.7	20/1/2015 2:26 53.7
14/1/2015 5:06 54.7	15/1/2015 6:11 59.8	16/1/2015 23:16 63.6	18/1/2015 0:21 61.8	19/1/2015 1:26 56.6	20/1/2015 2:31 53.0
14/1/2015 5:11 53.8	15/1/2015 6:16 59.3	16/1/2015 23:21 63.2	18/1/2015 0:26 61.9	19/1/2015 1:31 55.5	20/1/2015 2:36 48.9
14/1/2015 5:16 57.1	15/1/2015 6:21 59.4	16/1/2015 23:26 63.1	18/1/2015 0:31 61.5	19/1/2015 1:36 52.9	20/1/2015 2:41 53.4
14/1/2015 5:21 58.0	15/1/2015 6:26 62.0	16/1/2015 23:31 63.3	18/1/2015 0:36 61.1	19/1/2015 1:41 53.8	20/1/2015 2:46 52.1
14/1/2015 5:26 56.0	15/1/2015 6:31 61.1	16/1/2015 23:36 62.7	18/1/2015 0:41 60.6	19/1/2015 1:46 54.1	20/1/2015 2:51 52.4
14/1/2015 5:31 57.6	15/1/2015 6:36 61.6	16/1/2015 23:41 63.2	18/1/2015 0:46 60.4	19/1/2015 1:51 52.7	20/1/2015 2:56 53.6
14/1/2015 5:36 57.7	15/1/2015 6:41 62.2	16/1/2015 23:46 63.7	18/1/2015 0:51 60.7	19/1/2015 1:56 50.7	20/1/2015 3:01 47.9
14/1/2015 5:41 57.7	15/1/2015 6:46 62.4	16/1/2015 23:51 62.8	18/1/2015 0:56 61.8	19/1/2015 2:01 52.9	20/1/2015 3:06 51.5
14/1/2015 5:46 57.5	15/1/2015 6:51 63.0	16/1/2015 23:56 62.9	18/1/2015 1:01 60.4	19/1/2015 2:06 57.1	20/1/2015 3:11 50.7
14/1/2015 5:51 59.0	15/1/2015 6:56 63.2	17/1/2015 0:01 63.9	18/1/2015 1:06 59.9	19/1/2015 2:11 49.0	20/1/2015 3:16 51.4
14/1/2015 5:56 57.0	15/1/2015 23:01 62.9	17/1/2015 0:06 63.3	18/1/2015 1:11 60.1	19/1/2015 2:16 51.5	20/1/2015 3:21 36.7
14/1/2015 6:01 58.1	15/1/2015 23:06 63.2	17/1/2015 0:11 62.5	18/1/2015 1:16 60.2	19/1/2015 2:21 49.2	20/1/2015 3:26 47.7
14/1/2015 6:06 59.1	15/1/2015 23:11 63.3	17/1/2015 0:16 63.0	18/1/2015 1:21 60.7	19/1/2015 2:26 43.5	20/1/2015 3:31 49.0
14/1/2015 6:11 59.4	15/1/2015 23:16 62.9	17/1/2015 0:21 62.5	18/1/2015 1:26 60.9	19/1/2015 2:31 46.2	20/1/2015 3:36 50.6
14/1/2015 6:16 60.6	15/1/2015 23:21 62.7	17/1/2015 0:26 62.5	18/1/2015 1:31 59.5	19/1/2015 2:36 53.4	20/1/2015 3:41 46.7
14/1/2015 6:21 60.9	15/1/2015 23:26 62.3	17/1/2015 0:31 62.2	18/1/2015 1:36 60.4	19/1/2015 2:41 48.4	20/1/2015 3:46 58.2
14/1/2015 6:26 61.4	15/1/2015 23:31 61.9	17/1/2015 0:36 61.5	18/1/2015 1:41 63.8	19/1/2015 2:46 49.1	20/1/2015 3:51 58.0
14/1/2015 6:31 61.8	15/1/2015 23:36 62.9	17/1/2015 0:41 61.7	18/1/2015 1:46 57.8	19/1/2015 2:51 50.7	20/1/2015 3:56 57.3
14/1/2015 6:36 62.2	15/1/2015 23:41 62.4	17/1/2015 0:46 61.8	18/1/2015 1:51 59.4	19/1/2015 2:56 48.6	20/1/2015 4:01 57.8
14/1/2015 6:41 63.2	15/1/2015 23:46 61.7	17/1/2015 0:51 61.1	18/1/2015 1:56 60.5	19/1/2015 3:01 57.2	20/1/2015 4:06 47.4
14/1/2015 6:46 62.9	15/1/2015 23:51 62.5	17/1/2015 0:56 61.6	18/1/2015 2:01 60.1	19/1/2015 3:06 57.7	20/1/2015 4:11 51.7
14/1/2015 6:51 63.0	15/1/2015 23:56 62.1	17/1/2015 1:01 61.3	18/1/2015 2:06 59.2	19/1/2015 3:11 57.6	20/1/2015 4:16 57.7
14/1/2015 6:56 63.6	16/1/2015 0:01 63.0	17/1/2015 1:06 61.3	18/1/2015 2:11 59.3	19/1/2015 3:16 58.1	20/1/2015 4:21 58.3
14/1/2015 23:01 63.0	16/1/2015 0:06 62.3	17/1/2015 1:11 61.1	18/1/2015 2:16 58.7	19/1/2015 3:21 53.3	20/1/2015 4:26 47.9
14/1/2015 23:06 63.2	16/1/2015 0:11 64.5	17/1/2015 1:16 61.0	18/1/2015 2:21 59.0	19/1/2015 3:26 54.2	20/1/2015 4:31 45.7
14/1/2015 23:11 65.1	16/1/2015 0:16 62.4	17/1/2015 1:21 60.8	18/1/2015 2:26 59.3	19/1/2015 3:31 57.7	20/1/2015 4:36 38.9
14/1/2015 23:16 63.8	16/1/2015 0:21 61.6	17/1/2015 1:26 60.7	18/1/2015 2:31 58.8	19/1/2015 3:36 57.7	20/1/2015 4:41 58.0
14/1/2015 23:21 63.2	16/1/2015 0:26 62.0	17/1/2015 1:31 60.2	18/1/2015 2:36 58.3	19/1/2015 3:41 58.3	20/1/2015 4:46 58.2
14/1/2015 23:26 63.4	16/1/2015 0:31 60.9	17/1/2015 1:36 60.8	18/1/2015 2:41 58.6	19/1/2015 3:46 57.7	20/1/2015 4:51 53.2
14/1/2015 23:31 62.7	16/1/2015 0:36 60.6	17/1/2015 1:41 60.9	18/1/2015 2:46 57.0	19/1/2015 3:51 57.2	20/1/2015 4:56 50.9
14/1/2015 23:36 63.4	16/1/2015 0:41 60.6	17/1/2015 1:46 60.9	18/1/2015 2:51 56.7	19/1/2015 3:56 57.1	20/1/2015 5:01 58.2
14/1/2015 23:41 63.2	16/1/2015 0:46 61.2	17/1/2015 1:51 60.9	18/1/2015 2:56 56.1	19/1/2015 4:01 57.2	20/1/2015 5:06 51.1

Real-time Noise Data 20/1/2015 5:11 49.9	RTN2a (Hong Kong Electric Cent 21/1/2015 6:16 59.0	re) 22/1/2015 23:21 62.0	24/1/2015 0:26 60.5	25/1/2015 1:31 59.9	26/1/2015 2:36 46.0
20/1/2015 5:16 51.2	21/1/2015 6:21 58.7	22/1/2015 23:26 60.8	24/1/2015 0:31 61.5	25/1/2015 1:36 57.1	26/1/2015 2:41 58.1
20/1/2015 5:21 49.6 20/1/2015 5:26 52.9	21/1/2015 6:26 59.0 21/1/2015 6:31 60.4	22/1/2015 23:31 61.4 22/1/2015 23:36 61.5	24/1/2015 0:36 60.3 24/1/2015 0:41 60.4	25/1/2015 1:41 56.0 25/1/2015 1:46 55.2	26/1/2015 2:46 49.4 26/1/2015 2:51 53.6
20/1/2015 5:31 52.8	21/1/2015 6:36 60.9	22/1/2015 23:41 61.9	24/1/2015 0:46 59.9	25/1/2015 1:51 55.6	26/1/2015 2:56 53.3
20/1/2015 5:36 48.7 20/1/2015 5:41 53.9	21/1/2015 6:41 61.1 21/1/2015 6:46 62.1	22/1/2015 23:46 61.0 22/1/2015 23:51 61.5	24/1/2015 0:51 59.5 24/1/2015 0:56 60.6	25/1/2015 1:56 56.1 25/1/2015 2:01 55.3	26/1/2015 3:01 53.6 26/1/2015 3:06 45.5
20/1/2015 5:46 56.7	21/1/2015 6:51 62.1	22/1/2015 23:56 61.2	24/1/2015 1:01 60.8	25/1/2015 2:06 56.7	26/1/2015 3:11 58.2
20/1/2015 5:51 54.4 20/1/2015 5:56 54.9	21/1/2015 6:56 62.3 21/1/2015 23:01 63.8	23/1/2015 0:01 61.9 23/1/2015 0:06 61.1	24/1/2015 1:06 58.8 24/1/2015 1:11 59.7	25/1/2015 2:11 55.7 25/1/2015 2:16 56.4	26/1/2015 3:16 58.2 26/1/2015 3:21 57.8
20/1/2015 6:01 55.0	21/1/2015 23:06 62.3	23/1/2015 0:11 60.5	24/1/2015 1:16 59.7	25/1/2015 2:21 56.2	26/1/2015 3:26 58.2
20/1/2015 6:06 58.7 20/1/2015 6:11 58.5	21/1/2015 23:11 62.7 21/1/2015 23:16 62.1	23/1/2015 0:16 60.3 23/1/2015 0:21 60.4	24/1/2015 1:21 60.0 24/1/2015 1:26 60.5	25/1/2015 2:26 56.4 25/1/2015 2:31 55.6	26/1/2015 3:31 57.8 26/1/2015 3:36 42.8
20/1/2015 6:16 58.7	21/1/2015 23:21 61.8	23/1/2015 0:26 60.3	24/1/2015 1:31 59.6	25/1/2015 2:36 55.6	26/1/2015 3:41 57.9
20/1/2015 6:21 59.5 20/1/2015 6:26 60.1	21/1/2015 23:26 62.1 21/1/2015 23:31 61.9	23/1/2015 0:31 59.2 23/1/2015 0:36 60.1	24/1/2015 1:36 60.3 24/1/2015 1:41 60.1	25/1/2015 2:41 56.4 25/1/2015 2:46 56.0	26/1/2015 3:46 57.6 26/1/2015 3:51 58.2
20/1/2015 6:31 61.3	21/1/2015 23:36 62.1	23/1/2015 0:41 61.8	24/1/2015 1:46 59.5	25/1/2015 2:51 57.1	26/1/2015 3:56 58.2
20/1/2015 6:36 61.1 20/1/2015 6:41 60.7	21/1/2015 23:41 61.8 21/1/2015 23:46 61.9	23/1/2015 0:46 58.5 23/1/2015 0:51 58.3	24/1/2015 1:51 58.4 24/1/2015 1:56 58.1	25/1/2015 2:56 53.4 25/1/2015 3:01 52.4	26/1/2015 4:01 57.5 26/1/2015 4:06 49.5
20/1/2015 6:46 62.5	21/1/2015 23:51 61.4	23/1/2015 0:56 57.8	24/1/2015 2:01 57.6	25/1/2015 3:06 55.4	26/1/2015 4:11 58.1
20/1/2015 6:51 62.0 20/1/2015 6:56 62.4	21/1/2015 23:56 60.8 22/1/2015 0:01 61.5	23/1/2015 1:01 58.0 23/1/2015 1:06 57.9	24/1/2015 2:06 58.4 24/1/2015 2:11 57.8	25/1/2015 3:11 55.6 25/1/2015 3:16 55.4	26/1/2015 4:16 58.2 26/1/2015 4:21 49.5
20/1/2015 23:01 60.9 20/1/2015 23:06 60.6	22/1/2015 0:06 61.5 22/1/2015 0:11 66.2	23/1/2015 1:11 57.2 23/1/2015 1:16 57.3	24/1/2015 2:16 58.3 24/1/2015 2:21 57.7	25/1/2015 3:21 55.3 25/1/2015 3:26 55.0	26/1/2015 4:26 58.0 26/1/2015 4:31 57.9
20/1/2015 23:11 61.4	22/1/2015 0:16 61.0	23/1/2015 1:10 57.3	24/1/2015 2:26 57.7	25/1/2015 3:20 55.0 25/1/2015 3:31 55.6	26/1/2015 4:31 57.9 26/1/2015 4:36 44.0
20/1/2015 23:16 61.1 20/1/2015 23:21 61.5	22/1/2015 0:21 62.4 22/1/2015 0:26 60.4	23/1/2015 1:26 58.2 23/1/2015 1:31 56.8	24/1/2015 2:31 58.5 24/1/2015 2:36 57.2	25/1/2015 3:36 56.0 25/1/2015 3:41 56.1	26/1/2015 4:41 58.1 26/1/2015 4:46 47.5
20/1/2015 23:26 60.9	22/1/2015 0:31 59.6	23/1/2015 1:36 59.8	24/1/2015 2:41 57.5	25/1/2015 3:46 55.2	26/1/2015 4:51 58.1
20/1/2015 23:31 61.1 20/1/2015 23:36 61.7	22/1/2015 0:36 60.0 22/1/2015 0:41 59.7	23/1/2015 1:41 55.7 23/1/2015 1:46 55.8	24/1/2015 2:46 58.1 24/1/2015 2:51 56.4	25/1/2015 3:51 55.3 25/1/2015 3:56 54.9	26/1/2015 4:56 48.9 26/1/2015 5:01 47.3
20/1/2015 23:41 60.8	22/1/2015 0:46 59.7	23/1/2015 1:51 56.2	24/1/2015 2:56 56.7	25/1/2015 4:01 55.4	26/1/2015 5:06 58.2
20/1/2015 23:46 61.2 20/1/2015 23:51 60.9	22/1/2015 0:51 58.5 22/1/2015 0:56 58.8	23/1/2015 1:56 55.8 23/1/2015 2:01 53.7	24/1/2015 3:01 56.2 24/1/2015 3:06 56.8	25/1/2015 4:06 54.9 25/1/2015 4:11 55.5	26/1/2015 5:11 46.5 26/1/2015 5:16 47.3
20/1/2015 23:56 62.2	22/1/2015 1:01 57.6	23/1/2015 2:06 53.2	24/1/2015 3:11 55.4	25/1/2015 4:16 54.7	26/1/2015 5:21 50.0
21/1/2015 0:01 59.7 21/1/2015 0:06 60.6	22/1/2015 1:06 58.1 22/1/2015 1:11 57.6	23/1/2015 2:11 54.1 23/1/2015 2:16 51.8	24/1/2015 3:16 54.8 24/1/2015 3:21 55.2	25/1/2015 4:21 55.0 25/1/2015 4:26 55.9	26/1/2015 5:26 54.2 26/1/2015 5:31 52.7
21/1/2015 0:11 60.9	22/1/2015 1:16 58.4	23/1/2015 2:21 54.4	24/1/2015 3:26 55.8	25/1/2015 4:20 55.8	26/1/2015 5:36 56.0
21/1/2015 0:16 60.1 21/1/2015 0:21 61.0	22/1/2015 1:21 57.8 22/1/2015 1:26 57.9	23/1/2015 2:26 53.4 23/1/2015 2:31 52.8	24/1/2015 3:31 55.9 24/1/2015 3:36 55.2	25/1/2015 4:36 55.7 25/1/2015 4:41 56.4	26/1/2015 5:41 53.2 26/1/2015 5:46 55.5
21/1/2015 0:26 60.3	22/1/2015 1:31 60.2	23/1/2015 2:36 54.1	24/1/2015 3:41 54.2	25/1/2015 4:46 55.4	26/1/2015 5:51 56.1
21/1/2015 0:31 60.0 21/1/2015 0:36 59.7	22/1/2015 1:36 56.7 22/1/2015 1:41 54.5	23/1/2015 2:41 51.8 23/1/2015 2:46 55.0	24/1/2015 3:46 52.2 24/1/2015 3:51 54.1	25/1/2015 4:51 56.0 25/1/2015 4:56 55.3	26/1/2015 5:56 55.9 26/1/2015 6:01 56.5
21/1/2015 0:41 58.7	22/1/2015 1:46 54.1	23/1/2015 2:51 51.6	24/1/2015 3:56 55.3	25/1/2015 5:01 56.5	26/1/2015 6:06 56.2
21/1/2015 0:46 58.4 21/1/2015 0:51 59.0	22/1/2015 1:51 54.9 22/1/2015 1:56 55.4	23/1/2015 2:56 53.2 23/1/2015 3:01 58.1	24/1/2015 4:01 51.2 24/1/2015 4:06 54.5	25/1/2015 5:06 56.3 25/1/2015 5:11 55.9	26/1/2015 6:11 59.4 26/1/2015 6:16 58.8
21/1/2015 0:56 59.0	22/1/2015 2:01 55.6	23/1/2015 3:06 52.4	24/1/2015 4:11 53.9	25/1/2015 5:16 57.4	26/1/2015 6:21 59.3
21/1/2015 1:01 58.2 21/1/2015 1:06 58.0	22/1/2015 2:06 54.7 22/1/2015 2:11 51.7	23/1/2015 3:11 53.0 23/1/2015 3:16 57.8	24/1/2015 4:16 52.8 24/1/2015 4:21 53.6	25/1/2015 5:21 56.6 25/1/2015 5:26 57.2	26/1/2015 6:26 60.0 26/1/2015 6:31 61.0
21/1/2015 1:11 57.3	22/1/2015 2:16 53.4	23/1/2015 3:21 45.7	24/1/2015 4:26 51.0	25/1/2015 5:31 57.0	26/1/2015 6:36 61.4
21/1/2015 1:16 57.1 21/1/2015 1:21 58.3	22/1/2015 2:21 53.6 22/1/2015 2:26 52.5	23/1/2015 3:26 49.2 23/1/2015 3:31 57.9	24/1/2015 4:31 54.7 24/1/2015 4:36 53.1	25/1/2015 5:36 58.0 25/1/2015 5:41 47.0	26/1/2015 6:41 61.8 26/1/2015 6:46 61.5
21/1/2015 1:26 57.7	22/1/2015 2:31 53.1	23/1/2015 3:36 34.9	24/1/2015 4:41 53.4	25/1/2015 5:46 58.6	26/1/2015 6:51 62.3
21/1/2015 1:31 56.6 21/1/2015 1:36 55.0	22/1/2015 2:36 51.8 22/1/2015 2:41 49.9	23/1/2015 3:41 51.6 23/1/2015 3:46 58.1	24/1/2015 4:46 49.9 24/1/2015 4:51 50.2	25/1/2015 5:51 54.8 25/1/2015 5:56 58.0	26/1/2015 6:56 63.2 26/1/2015 23:01 62.2
21/1/2015 1:41 55.5	22/1/2015 2:46 51.6	23/1/2015 3:51 48.7	24/1/2015 4:56 55.4	25/1/2015 6:01 58.0	26/1/2015 23:06 62.1
21/1/2015 1:46 56.9 21/1/2015 1:51 53.6	22/1/2015 2:51 49.8 22/1/2015 2:56 58.2	23/1/2015 3:56 56.5 23/1/2015 4:01 57.9	24/1/2015 5:01 51.6 24/1/2015 5:06 55.1	25/1/2015 6:06 44.8 25/1/2015 6:11 41.5	26/1/2015 23:11 61.7 26/1/2015 23:16 62.0
21/1/2015 1:56 56.5 21/1/2015 2:01 55.3	22/1/2015 3:01 46.8	23/1/2015 4:06 58.1 23/1/2015 4:11 58.2	24/1/2015 5:11 51.9	25/1/2015 6:16 61.0 25/1/2015 6:21 55.3	26/1/2015 23:21 61.9
21/1/2015 2:01 55.3 21/1/2015 2:06 55.1	22/1/2015 3:06 58.2 22/1/2015 3:11 57.7	23/1/2015 4:11 58.2 23/1/2015 4:16 58.3	24/1/2015 5:16 51.6 24/1/2015 5:21 56.4	25/1/2015 6:21 55.3 25/1/2015 6:26 53.8	26/1/2015 23:26 61.6 26/1/2015 23:31 61.4
21/1/2015 2:11 55.5 21/1/2015 2:16 54.3	22/1/2015 3:16 46.0 22/1/2015 3:21 58.1	23/1/2015 4:21 47.8 23/1/2015 4:26 44.3	24/1/2015 5:26 51.2 24/1/2015 5:31 55.2	25/1/2015 6:31 42.4 25/1/2015 6:36 52.8	26/1/2015 23:36 62.0 26/1/2015 23:41 61.8
21/1/2015 2:21 53.4	22/1/2015 3:26 57.9	23/1/2015 4:31 58.0	24/1/2015 5:36 54.5	25/1/2015 6:41 45.0	26/1/2015 23:46 61.6
21/1/2015 2:26 53.7 21/1/2015 2:31 52.6	22/1/2015 3:31 57.7 22/1/2015 3:36 50.6	23/1/2015 4:36 50.3 23/1/2015 4:41 49.6	24/1/2015 5:41 51.9 24/1/2015 5:46 60.5	25/1/2015 6:46 58.9 25/1/2015 6:51 55.4	26/1/2015 23:51 61.0 26/1/2015 23:56 61.3
21/1/2015 2:36 54.6	22/1/2015 3:41 41.0	23/1/2015 4:46 48.9	24/1/2015 5:51 57.3	25/1/2015 6:56 55.3	27/1/2015 0:01 61.0
21/1/2015 2:41 50.9 21/1/2015 2:46 52.0	22/1/2015 3:46 50.7 22/1/2015 3:51 38.0	23/1/2015 4:51 54.8 23/1/2015 4:56 58.2	24/1/2015 5:56 55.6 24/1/2015 6:01 55.9	25/1/2015 23:01 62.8 25/1/2015 23:06 62.5	27/1/2015 0:06 61.3 27/1/2015 0:11 61.6
21/1/2015 2:51 44.3	22/1/2015 3:56 57.5	23/1/2015 5:01 57.8	24/1/2015 6:06 57.4	25/1/2015 23:11 62.0	27/1/2015 0:16 61.1
21/1/2015 2:56 48.3 21/1/2015 3:01 51.7	22/1/2015 4:01 57.7 22/1/2015 4:06 58.1	23/1/2015 5:06 48.7 23/1/2015 5:11 52.3	24/1/2015 6:11 58.9 24/1/2015 6:16 59.0	25/1/2015 23:16 62.9 25/1/2015 23:21 62.2	27/1/2015 0:21 61.3 27/1/2015 0:26 60.8
21/1/2015 3:06 42.8	22/1/2015 4:11 58.2	23/1/2015 5:16 45.5	24/1/2015 6:21 58.7	25/1/2015 23:26 61.4	27/1/2015 0:31 59.8
21/1/2015 3:11 49.1 21/1/2015 3:16 58.3	22/1/2015 4:16 38.0 22/1/2015 4:21 57.7	23/1/2015 5:21 51.2 23/1/2015 5:26 51.9	24/1/2015 6:26 58.7 24/1/2015 6:31 58.8	25/1/2015 23:31 61.1 25/1/2015 23:36 62.7	27/1/2015 0:36 59.8 27/1/2015 0:41 59.8
21/1/2015 3:21 46.8 21/1/2015 3:26 42.4	22/1/2015 4:26 58.3 22/1/2015 4:31 57.8	23/1/2015 5:31 50.8	24/1/2015 6:36 59.8	25/1/2015 23:41 62.0	27/1/2015 0:46 60.0
21/1/2015 3:26 42.4 21/1/2015 3:31 50.9	22/1/2015 4:31 57.8 22/1/2015 4:36 57.7	23/1/2015 5:36 53.8 23/1/2015 5:41 51.8	24/1/2015 6:41 59.8 24/1/2015 6:46 61.0	25/1/2015 23:46 61.1 25/1/2015 23:51 61.6	27/1/2015 0:51 60.2 27/1/2015 0:56 59.7
21/1/2015 3:36 57.8 21/1/2015 3:41 58.1	22/1/2015 4:41 58.1 22/1/2015 4:46 43.8	23/1/2015 5:46 52.8 23/1/2015 5:51 59.3	24/1/2015 6:51 62.0 24/1/2015 6:56 62.6	25/1/2015 23:56 60.8 26/1/2015 0:01 60.7	27/1/2015 1:01 59.3 27/1/2015 1:06 59.4
21/1/2015 3:46 42.8	22/1/2015 4:51 58.0	23/1/2015 5:56 58.6	24/1/2015 23:01 67.1	26/1/2015 0:06 60.3	27/1/2015 1:11 59.6
21/1/2015 3:51 43.1 21/1/2015 3:56 57.7	22/1/2015 4:56 48.6 22/1/2015 5:01 48.8	23/1/2015 6:01 56.8 23/1/2015 6:06 57.1	24/1/2015 23:06 64.7 24/1/2015 23:11 64.3	26/1/2015 0:11 61.7 26/1/2015 0:16 60.2	27/1/2015 1:16 58.3 27/1/2015 1:21 58.6
21/1/2015 4:01 57.7	22/1/2015 5:06 41.0	23/1/2015 6:11 57.9	24/1/2015 23:16 64.6	26/1/2015 0:21 60.2	27/1/2015 1:26 58.4
21/1/2015 4:06 58.0 21/1/2015 4:11 57.9	22/1/2015 5:11 57.7 22/1/2015 5:16 47.4	23/1/2015 6:16 57.0 23/1/2015 6:21 58.3	24/1/2015 23:21 64.5 24/1/2015 23:26 64.8	26/1/2015 0:26 60.9 26/1/2015 0:31 58.4	27/1/2015 1:31 57.7 27/1/2015 1:36 56.7
21/1/2015 4:16 44.8	22/1/2015 5:21 48.9	23/1/2015 6:26 60.2	24/1/2015 23:31 64.2	26/1/2015 0:36 60.0	27/1/2015 1:41 56.0
21/1/2015 4:21 36.7 21/1/2015 4:26 58.0	22/1/2015 5:26 45.2 22/1/2015 5:31 45.2	23/1/2015 6:31 60.9 23/1/2015 6:36 59.7	24/1/2015 23:36 63.1 24/1/2015 23:41 63.4	26/1/2015 0:41 59.2 26/1/2015 0:46 58.7	27/1/2015 1:46 54.4 27/1/2015 1:51 54.3
21/1/2015 4:31 58.2	22/1/2015 5:36 51.2	23/1/2015 6:41 61.2	24/1/2015 23:46 62.9	26/1/2015 0:51 57.8	27/1/2015 1:56 55.7
21/1/2015 4:36 47.1 21/1/2015 4:41 57.2	22/1/2015 5:41 52.0 22/1/2015 5:46 45.8	23/1/2015 6:46 61.3 23/1/2015 6:51 61.9	24/1/2015 23:51 62.7 24/1/2015 23:56 63.0	26/1/2015 0:56 56.9 26/1/2015 1:01 56.9	27/1/2015 2:01 56.3 27/1/2015 2:06 53.0
21/1/2015 4:46 44.0	22/1/2015 5:51 53.8	23/1/2015 6:56 62.7	25/1/2015 0:01 62.2	26/1/2015 1:06 58.5	27/1/2015 2:11 52.3
21/1/2015 4:51 46.0 21/1/2015 4:56 53.3	22/1/2015 5:56 54.9 22/1/2015 6:01 55.2	23/1/2015 23:01 63.2 23/1/2015 23:06 63.4	25/1/2015 0:06 63.0 25/1/2015 0:11 62.9	26/1/2015 1:11 56.2 26/1/2015 1:16 55.4	27/1/2015 2:16 53.8 27/1/2015 2:21 57.2
21/1/2015 5:01 47.0	22/1/2015 6:06 56.6	23/1/2015 23:11 62.6 23/1/2015 23:16 62.2	25/1/2015 0:16 63.1 25/1/2015 0:21 62.9	26/1/2015 1:21 57.0	27/1/2015 2:26 54.6 27/1/2015 2:31 53.2
21/1/2015 5:11 53.1	22/1/2015 6:16 57.7	23/1/2015 23:21 62.3	25/1/2015 0:26 62.6	26/1/2015 1:31 57.8	27/1/2015 2:36 54.9
21/1/2015 5:16 47.0 21/1/2015 5:21 47.4	22/1/2015 6:21 58.7 22/1/2015 6:26 59.4	23/1/2015 23:26 61.8 23/1/2015 23:31 61.7	25/1/2015 0:31 62.9 25/1/2015 0:36 61.5	26/1/2015 1:36 54.8 26/1/2015 1:41 54.5	27/1/2015 2:41 52.8 27/1/2015 2:46 52.6
21/1/2015 5:26 47.7	22/1/2015 6:31 60.2	23/1/2015 23:36 61.5	25/1/2015 0:41 62.1	26/1/2015 1:46 53.3	27/1/2015 2:51 52.2
21/1/2015 5:31 51.8 21/1/2015 5:36 54.6	22/1/2015 6:36 60.9 22/1/2015 6:41 61.6	23/1/2015 23:41 62.2 23/1/2015 23:46 61.4	25/1/2015 0:46 61.8 25/1/2015 0:51 62.4	26/1/2015 1:51 55.9 26/1/2015 1:56 53.8	27/1/2015 2:56 51.0 27/1/2015 3:01 58.3
21/1/2015 5:41 55.3	22/1/2015 6:46 61.5	23/1/2015 23:51 63.2	25/1/2015 0:56 62.2	26/1/2015 2:01 53.5	27/1/2015 3:06 51.4
21/1/2015 5:46 54.8 21/1/2015 5:51 56.5	22/1/2015 6:51 62.3 22/1/2015 6:56 62.0	23/1/2015 23:56 60.9 24/1/2015 0:01 61.7	25/1/2015 1:01 61.1 25/1/2015 1:06 60.7	26/1/2015 2:06 58.3 26/1/2015 2:11 51.2	27/1/2015 3:11 51.9 27/1/2015 3:16 47.3
21/1/2015 5:56 57.4	22/1/2015 23:01 63.3	24/1/2015 0:06 61.2	25/1/2015 1:11 61.0	26/1/2015 2:16 48.4	27/1/2015 3:21 38.0
21/1/2015 6:01 55.7 21/1/2015 6:06 56.1	22/1/2015 23:06 62.8 22/1/2015 23:11 62.8	24/1/2015 0:11 61.0 24/1/2015 0:16 61.4	25/1/2015 1:16 60.1 25/1/2015 1:21 60.4	26/1/2015 2:21 50.5 26/1/2015 2:26 48.3	27/1/2015 3:26 52.4 27/1/2015 3:31 45.5
21/1/2015 6:11 57.7	22/1/2015 23:16 62.5	24/1/2015 0:21 61.2	25/1/2015 1:26 60.2	26/1/2015 2:31 49.3	27/1/2015 3:36 53.2

Real-time Noise I	Data	RTN2a (Hong Kong Electric Centre)
27/1/2015 3:41	51.9	
27/1/2015 3:46	47.9	
27/1/2015 3:51	58.3	
27/1/2015 3:56	51.1	
27/1/2015 4:01	45.8	
27/1/2015 4:06	47.3	
27/1/2015 4:11	58.1	
27/1/2015 4:16	46.4	
27/1/2015 4:21	48.3	
27/1/2015 4:26	57.9	
27/1/2015 4:31 27/1/2015 4:36	46.2 50.4	
27/1/2015 4:30	58.3	
27/1/2015 4:41	42.0	
27/1/2015 4:40	46.8	
27/1/2015 4:56	52.1	
27/1/2015 5:01	49.9	
27/1/2015 5:06	51.7	
27/1/2015 5:11	50.8	
27/1/2015 5:16	52.3	
27/1/2015 5:21	51.7	
27/1/2015 5:26	55.1	
27/1/2015 5:31	54.4	
27/1/2015 5:36	53.5	
27/1/2015 5:41	54.8	
27/1/2015 5:46	56.3	
27/1/2015 5:51	57.1	
27/1/2015 5:56	56.3	
27/1/2015 6:01	55.1	
27/1/2015 6:06	58.4	
27/1/2015 6:11	57.8	
27/1/2015 6:16	58.0	
27/1/2015 6:21	59.7	
27/1/2015 6:26	60.2	
27/1/2015 6:31	62.0	
27/1/2015 6:36	60.9	
27/1/2015 6:41	60.8	
27/1/2015 6:46	62.1	
27/1/2015 6:51	62.5	
27/1/2015 6:56	62.6	
27/1/2015 23:01 27/1/2015 23:06	62.9 62.0	
27/1/2015 23:00	62.7	
27/1/2015 23:16	62.2	
27/1/2015 23:10	62.4	
27/1/2015 23:26	62.5	
27/1/2015 23:20	61.7	
27/1/2015 23:36	61.9	
27/1/2015 23:41	61.4	
27/1/2015 23:46	62.1	
27/1/2015 23:51	61.5	
27/1/2015 23:56	62.2	





After checking with contractor HY/2009/19, bored piling was conducted during the recorded period, contractor mitigation measures including provision of temporary noise barrier were implemented. In view of the exceedances are non-continuous, the exceedances were considered to be non-Project related and contributed by nearby IEC traffic.

Appendix 6.1

Event Action Plans

Event/Action Plan for Construction Noise

EVENT	ACTION				
	ET	IEC	ER	CONTRACTOR	
Action Level being exceeded	 Notify ER, IEC and Contractor; Carry out investigation; Report the results of investigation to the IEC, ER and Contractor; Discuss with the IEC and Contractor on remedial measures required; Increase monitoring frequency to check mitigation effectiveness. (The above actions should be taken within 2 working days after the exceedance is identified) 	1. Review the investigation results submitted by the ET; 2. Review the proposed remedial measures by the Contractor and advise the ER accordingly; 3. Advise the ER on the effectiveness of the proposed remedial measures. (The above actions should be taken within 2 working days after the exceedance is identified)	 Confirm receipt of notification of failure in writing; Notify Contractor; In consolidation with the IEC, agree with the Contractor on the remedial measures to be implemented; Supervise the implementation of remedial measures. (The above actions should be taken within 2 working days after the exceedance is identified) 	Submit noise mitigation proposals to IEC and ER; Implement noise mitigation proposals. (The above actions should be taken within 2 working days after the exceedance is identified)	

am	Lam Geotechnics Limit

EVENT	ACTION					
	ET	IEC	ER	CONTRACTOR		
Limit Level being exceeded	 Inform IEC, ER, Contractor and EPD; Repeat measurements to confirm findings; Increase monitoring frequency; 4. Identify source and investigate the cause of exceedance; 5. Carry out analysis of Contractor's working procedures; 6. Discuss with the IEC, Contractor and ER on remedial measures required; Assess effectiveness of Contractor's remedial actions and keep IEC, EPD and ER informed of the results; If exceedance stops, cease additional monitoring. (The above actions should be taken within 2 working days after the exceedance is identified) 	Discuss amongst ER, ET, and Contractor on the potential remedial actions; Review Contractor's remedial actions whenever necessary to assure their effectiveness and advise the ER accordingly. (The above actions should be taken within 2 working days after the exceedance is identified)	 Confirm receipt of notification of failure in writing; Notify Contractor; In consolidation with the IEC, agree with the Contractor on the remedial measures to be implemented; Supervise the implementation of remedial measures; If exceedance continues, consider stopping the Contractor to continue working on that portion of work which causes the exceedance until the exceedance is abated. The above actions should be taken within 2 working days after the exceedance is identified) 	 Take immediate action to avoid further exceedance; Submit proposals for remedial actions to IEC and ER within 3 working days of notification; Implement the agreed proposals; Submit further proposal if problem still not under control; Stop the relevant portion of works as instructed by the ER until the exceedance is abated. (The above actions should be taken within 2 working days after the exceedance is identified) 		

Event / Action Dian for Construction Air Quality

EVENT		ACTION				
EVENI	ET	IEC	ER	CONTRACTOR		
ACTION LEVEL						
Exceedance for one sample	Identify source, investigate the causes of exceedance and propose remedial measures; Inform IEC and ER; Repeat measurement to confirm finding; Increase monitoring frequency to daily. (The above actions should be taken within 2 working days after the exceedance is identified)	Check monitoring data submitted by ET; Check Contractor's working method. (The above actions should be taken within 2 working days after the exceedance is identified)	Notify Contractor. (The above actions should be taken within 2 working days after the exceedance is identified)	Rectify any unacceptable practice; Amend working methods if appropriate (The above actions should be taken within 2 working days after the exceedance is identified)		
2. Exceedance for two or more consecutive samples	Identify source; Inform IEC and ER; Advise the ER on the effectiveness of the proposed remedial measures; Repeat measurements to confirm findings; Increase monitoring frequency to daily; Discuss with IEC and Contractor on remedial actions required; If exceedance continues, arrange meeting with IEC and ER; If exceedance stops, cease additional monitoring. (The above actions should be taken within 2 working days after the exceedance is identified)	Check monitoring data submitted by ET; Check Contractor's working method; Discuss with ET and Contractor on possible remedial measures; Advise the ET on the effectiveness of the proposed remedial measures; Supervise Implementation of remedial measures. (The above actions should be taken within 2 working days after the exceedance is identified)	Confirm receipt of notification of failure in writing; Notify Contractor; Ensure remedial measures properly implemented. (The above actions should be taken within 2 working days after the exceedance is identified)	Submit proposals for remedial to ER within 3 working days of notification; Implement the agreed proposals; Amend proposal if appropriate. (The above actions should be taken within 2 working days after the exceedance is identified)		
LIMIT LEVEL						
Exceedance for one sample	Identify source, investigate the causes of exceedance and propose remedial measures; Inform ER, Contractor and EPD; Repeat measurement to confirm finding; Increase monitoring frequency to daily; Assess effectiveness of Contractor's remedial actions and keep IEC, EPD and ER informed of the results. (The above actions should be taken within 2 working days after the exceedance is identified)	Check monitoring data submitted by ET; Check Contractor's working method; Discuss with ET and Contractor on possible remedial measures; Advise the ER on the effectiveness of the proposed remedial measures; Supervise implementation of remedial measures. (The above actions should be taken within 2 working days after the exceedance is identified)	Confirm receipt of notification of failure in writing; Notify Contractor; Ensure remedial measures properly implemented. (The above actions should be taken within 2 working days after the exceedance is identified)	Take immediate action to avoid further exceedance; Submit proposals for remedial actions IEC within 3 working days of notificatio 3. Implement the agreed proposals; Amend proposal if appropriate. (The above actions should be taken within 2 working days after the exceedance is identified)		
Exceedance for two or more consecutive samples	Notify IEC, ER, Contractor and EPD; Identify source; Repeat measurement to confirm findings; Increase monitoring frequency to daily; Carry out analysis of Contractor's working procedures to determine possible mitigation to be implemented; Arrange meeting with IEC and ER to discuss the remedial actions to be taken; Assess effectiveness of Contractor's remedial actions and keep IEC, EPD and ER informed of the results; If exceedance stops, cease additional monitoring, (The above actions should be taken within 2 working days after the exceedance is identified)	Discuss amongst ER, ET, and Contractor on the potential remedial actions; Review Contractor's remedial actions whenever necessary to assure their effectiveness and advise the ER accordingly; Supervise the implementation of remedial measures.	Confirm receipt of notification of failure in writing; Notify Contractor; In consolidation with the IEC, agree with the Contractor on the remedial measures to be implemented; Ensure remedial measures properly implemented; If exceedance continues, consider what portion of the work is responsible and instruct the Contractor to stop that portion of work until the exceedance is abated. (The above actions should be taken within 2 working days after the exceedance is identified)	Take immediate action to avoid further exceedance; Submit proposals for remedial actions t IEC within 3 working days of notification 3. Implement the agreed proposals; Resubmit proposals if problem still not under control; Stop the relevant portion of works as determined by the ER until the exceedance is abated. (The above actions should be taken within 2 workin days after the exceedance is identified)		



Event and Action Plan for Marine Water Quality

EVENT		ACTION		
	ET	IEC	ER	CONTRACTOR
Action level being exceeded by one sampling day	Repeat in-situ measurement to confirm findings; Identify source(s) of impact; Inform IEC and Contractor; Check monitoring data, all plant, equipment and Contractor's working methods; Discuss mitigation measures with IEC and Contractor; (The above actions should be taken within 1 working day after the exceedance is identified) Repeat measurement on next day of exceedance.	Discuss with ET and Contractor on the mitigation measures; Review proposals on mitigation measures submitted by Contractor and advise the ER accordingly; Assess the effectiveness of the implemented mitigation measures. (The above actions should be taken within 1 working day after the exceedance is identified)	Discuss with IEC on the proposed mitigation measures; Make agreement on the mitigation measures to be implemented. (The above actions should be taken within 1 working day after the exceedance is identified)	Inform the ER and confirm notification of the non-compliance in writing; Rectify unacceptable practice; Check all plant and equipment; Consider changes of working methods; Discuss with ET and IEC and propose mitigation measures to IEC and ER; Implement the agreed mitigation measures. (The above actions should be taken within 1 working day after the exceedance is identified)
Action level being exceeded by more than one consecutive sampling days	Identify source(s) of impact; Inform IEC and Contractor; Check monitoring data, all plant, equipment and Contractor's working methods; Discuss mitigation measures with IEC and Contractor; Ensure mitigation measures are implemented; Prepare to increase the monitoring frequency to daily; (The above actions should be taken within 1 working day after the exceedance is identified) Repeat measurement on next working day of exceedance.	Discuss with ET and Contractor on the mitigation measures; Review proposals on mitigation measures submitted by Contractor and advise the ER accordingly; Assess the effectiveness of the implemented mitigation measures. (The above actions should be taken within 1 working day after the exceedance is identified)	Discuss with IEC on the proposed mitigation measures; Make agreement on the mitigation measures to be implemented; Assess the effectiveness of the implemented mitigation measures. (The above actions should be taken within 1 working day after the exceedance is identified)	Inform the Engineer and confirm notification of the non-compliance in writing; Rectify unacceptable practice; Check all plant and equipment; Consider changes of working methods; Discuss with ET and IEC and propose mitigation measures to IEC and ER within 3 working days; Implement the agreed mitigation measures. (The above actions should be taken within 1 working day after the exceedance is identified)

EVENT		ACTION		
	ET	IEC	ER	CONTRACTOR
Limit level being exceeded by one sampling day	Repeat in-situ measurement to confirm findings; Identify source(s) of impact; Inform IEC, contractor and EPD; Check monitoring data, all plant, equipment and Contractor's working methods; Discuss mitigation measures with IEC, ER and Contractor; Ensure mitigation measures are implemented; Increase the monitoring frequency to daily until no exceedance of Limit level. (The above actions should be taken within 1 working day after the exceedance is identified)	Discuss with ET and Contractor on the mitigation measures; Review proposals on mitigation measures submitted by Contractor and advise the ER accordingly; Assess the effectiveness of the implemented mitigation measures. (The above actions should be taken within 1 working day after the exceedance is identified)	Discuss with IEC, ET and Contractor on the proposed mitigation measures; Request Contractor to critically review the working methods; Make agreement on the mitigation measures to be implemented; Assess the effectiveness of the implemented mitigation measures. (The above actions should be taken within 1 working day after the exceedance is identified)	Inform the Engineer and confirm notification of the non-compliance in writing; Rectify unacceptable practice; Check all plant and equipment; Consider changes of working methods; Discuss with ET, IEC and ER and propose mitigation measures to IEC and ER within 3 working days; Implement the agreed mitigation measures. (The above actions should be taken within 1 working day after the exceedance is identified)
Limit level being exceeded by more than one consecutive sampling days	Identify source(s) of impact; Inform IEC, contractor and EPD; Check monitoring data, all plant, equipment and Contractor's working methods; Discuss mitigation measures with IEC, ER and Contractor; Ensure mitigation measures are implemented; Increase the monitoring frequency to daily until no exceedance of Limit level for two consecutive days. (The above actions should be taken within 1 working day after the exceedance is identified)	Discuss with ET and Contractor on the mitigation measures; Review proposals on mitigation measures submitted by Contractor and advise the ER accordingly; Assess the effectiveness of the implemented mitigation measures. (The above actions should be taken within 1 working day after the exceedance is identified)	Discuss with IEC, ET and Contractor on the proposed mitigation measures; Request Contractor to critically review the working methods; Make agreement on the mitigation measures to be implemented; Assess the effectiveness of the implemented mitigation measures; Consider and instruct, if necessary, the Contractor to slow down or to stop all or part of the marine work until no exceedance of Limit level. (The above actions should be taken within 1 working day after the exceedance is identified)	Inform the ER and confirm notification of the non-compliance in writing; Rectify unacceptable practice; Check all plant and equipment; Consider changes of working methods; Discuss with ET, IEC and ER and propose mitigation measures to IEC and ER within 3working days; Implement the agreed mitigation measures; As directed by the Engineer, to slow down or to stop all or part of the marine work or construction activities. (The above actions should be taken within 1 working day after the exceedance is identified)

Event and Action Plan for Odour Patrol

Event		ACTION
	Person-in-charge of Odour Monitoring	Implementation Agent Identified by CEDD
Action Level		
Exceedance of Action Level	Identify source/reason of exceedance; Repeat odour patrol to confirm finding.	 Carry out investigation to identify the source/reason of exceedance; Rectify any unacceptable practice Implement more mitigation measures if necessary; Inform EPD or MD if exceedance is considered to be caused by expedient connections or floating debris.
Limit Level	·	
Exceedance of Limit Level	1. Identify source / reason of exceedance; 2. Repeat odour patrol to confirm findings; 3. Increase odour patrol frequency; 4. If exceedance stops, cease additional odour patrol.	 Carry out investigation to identify the source/reason of exceedance. Investigation shall be completed within 2 weeks; Rectify any unacceptable practice; Formulate remedial actions; Ensure remedial actions properly implemented; If exceedance continues, consider what more/enhanced mitigation measures shall be implemented; Inform EPD or MD if exceedance is considered to be caused by expedient connections or floating debris.

Appendix 6.2

Summary for Notification of Exceedance



Ref. No.	Date	Time	Location	Measured TSP Level	Unit	Action Level	Limit Level	Follow-up action	
X_15A001	21-Jan-15	8:00	CMA1b-Oil Street Site Office	242.5	24 hr TSP (ug/m³)	176.7	260	Possible reason: Action taken / to be taken:	High ambient air pollution level was observed during monitoring and was considered as the major contribution for air quality impact. Reviewed the trend of air quality measurement across monitoring stations. Analysis of contractor's working procedures. Mitigation measures including water spraying for haul road and covering of dusty stockpile were implemented by contractor of HY/2009/19 Although bored piling and sewage pipe construction were conducted under HY/2009/19 during monitoring, the air pollution level of ambient air quality was considered as the major contribution to air
									quality impact. The Air Quality Health Index (AQHI) recorded by EPD at Eastern District during the monitoring period was ranged from 4 to 10+ indicating a severly high concentration of air pollutants. In addition, similar construction activitities and mitigation measures were undertaken in previous monitoring, no exceedance was recorded. As such, the implemeted measures were considered effective and exceedance was considered as non-project related.



stockpile were implemented by contractor of HY/2009/19. Remarks / Other Obs: Although excavation and tunnel back filing works were conducted under HY/2009/19 during Milthough excavation and tunnel back filing works were conducted under HY/2009/19 during monitoring, the air pollution level of ambient air quality was considered as the major contribution to air quality impact. The Air Quality Health Index (AQHI) recorded by EPD at Eastern District during the	Ref. No.	Date	Time	Location	Measured TSP Level	Unit	Action Level	Limit Level	Follow-up action	
monitoring, no exceedance was recorded. As such, the implemeted measures were considered effective and exceedance was considered as non-project related.	X_15A00	21-Jan-15	8:00		205		176.7	260	Possible reason: Action taken / to be taken:	contribution for air quality impact. Reviewed the trend of air quality measurement across monitoring stations. Analysis of contractor's working procedures. Mitigation measures including water spraying for haul road and covering of dusty stockpile were implemented by contractor of HY/2009/19. Although excavation and tunnel back filling works were conducted under HY/2009/19 during monitoring, the air pollution level of ambient air quality was considered as the major contribution to air quality impact. The Air Quality Health Index (AQHI) recorded by EPD at Eastern District during the monitoring period was ranged from 4 to 10+ indicating a severly high concentration of air pollutants. In addition, similar construction activitities and mitigation measures were undertaken in previous monitoring, no exceedance was recorded. As such, the implemeted measures were considered



Ref. No.	Date	Time	Location	Measured TSP Level	Unit	Action Level	Limit Level	Follow-up action	
X_15A003	21-Jan-15	8:00	CMA4a-SPCA	242.8	24 hr TSP (ug/m³)	171.2	260	Possible reason:	High ambient air pollution level was observed during monitoring and was considered as the major contribution for air quality impact.
								Action taken / to be taken: Remarks / Other Obs:	Reviewed the trend of air quality measurement across monitoring stations. Analysis of contractor's working procedures. Mitigation measures including water spraying for haul road was implemented by contractor of HK/2009/02 Although D-wall construction, shear pin installation and ground investigation were conducted under
								Remarks / Other Obs:	Altitologii D-waii construction, shear jin installation and ground investigation were conducted under HK/2009/02 during monitoring, the air pollution level of ambient air quality was considered as the major contribution to air quality impact. The Air Quality Health Index (AQHI) recorded by EPD at Central/Western District during the monitoring period was ranged from 4 to 10+ indicating a severly high concentration of air pollutants. In addition, similar construction activitities and mitigation measures were undertaken in previous monitoring, no exceedance was recorded. As such, the implemeted measures were considered effective and exceedance was considered as non-project related.



Ref. No.	Date	Time	Location	Measured TSP Level	Unit	Action Level	Limit Level	Follow-up action	
X_15A004	21-Jan-15	8:00	CMA5b- Pedestrian Plaza	274.6	24 hr TSP (ug/m³)	181.0	260	Possible reason:	High ambient air pollution level was observed during monitoring and was considered as the major contribution for air quality impact.
					, ,				Reviewed the trend of air quality measurement across monitoring stations. Analysis of contractor's working procedures. Mitigation measures including water spraying for haul road and was implemented by contractor of HK/2009/01
									Although tunnel construction and retaining wall construction were conducted under HK/2009/01 during monitoring, the air pollution level of ambient air quality was considered as the major contribution to air quality impact. The Air Quality Health Index (AQHI) recorded by EPD at Central/Western District during the monitoring period was ranged from 4 to 10+ indicating a severly high concentration of air pollutants. In addition, similar construction activitities and mitigation measures were undertaken in previous monitoring, no exceedance was recorded. As such, the implemeted measures were considered effective and exceedance was considered as non-project related.



X_15A005 21-Jan-15 8:00 Plaza 274.6 (ug/m³) 181.0 260 contribution for air quality in Action taken / to be taken: Reviewed the trend of air quality in Action taken / to be taken:	
by contractor of HK/2012/0 Remarks / Other Obs: Although concreting works of ambient air quality was c Health Index (ApH) record ranged from 4 to 10+ indica construction activitities and	uality measurement across monitoring stations. Analysis of contractor's tion measures including water spraying for haul road and was implemented 8. were conducted under HK/2012/08 during monitoring, the air pollution level considered as the major contribution to air quality impact. The Air Quality led by EPD at Central/Western District during the monitoring period was sting a severly high concentration of air pollutants. In addition, similar mitigation measures were undertaken in previous monitoring, no As such, the implemeted measures were considered effective and



Lam Geotechnices Limited

Ref no.	Date	Tidal	Location	Parameters (Unit)	Measured	Action Level	Limit Level	Follow-up action	
X_W5189	23-Jan-15	Mid-flood	WSD19	DO(mg/l)	5.9	3.66	2.73	Possible reason:	Natural variation or changes of water quality in the vicinity of water quality monitoring station.
				Turbidity	16.48	8.04		Action taken/ to be taken:	Immediate repeated in-situ measurement to confirm the exceedances. Checking with Contractor works and review previous monitoring data.
				SS	8.00	13.00	14.43		Despite formation of rockbund was conducted under contract HK/2012/08 on the monitoring date, Contractor mitigation measures including the use of silt curtain was generally in place. Silt screen at monitoring station was generally in order. In view of the exceedance was not continous, it was considered that the exceedance was not project related.

am

Lam Geotechnices Limited

Ref no.	Date	Tidal	Location	Depth	Parameters (Unit)	Measured	Action Level	Limit Level	Follow-up action	
X_10D506	23-Jan-15	Mid-ebb	Ex-WPCWA SE	Bottom	DO(mg/l)	5.23	5.36	5.35	Possible reason:	Possible in relation to the upstream organic discharge.
									Action taken/ to be taken:	Repeated the measurement to confirm the result. No odour nuisance was noted during the DO
										monitoring. Checking with Contractor works and review previous monitoring data.
										No marine works were conducted at Ex-WPCWA on the monitoring date and upstream discharge at the concerned location were consistently observed. In view of no marine activities were conducted, it was considered the exceedance was not related to Project.

Appendix 9.1

Complaint Log

Environmental Complaints Log

Complaint Log No.	Date of Complaint	Received From and Received By	Location of Complainant	Nature of Complaint	Out	come	Status
100321a	21/3/2010	ICC Case no. 1-224618029, Ms. Tsang	Location near Tin Hau	Complaint regarding the loud noise and dark smoke in the course of dredging works on 21 March 2010 (Sunday).	'	A valid Construction Noise Permit no. GW-RS0119-10 was granted from EPD since 18 th Feb. 2010 for the dredging works which carry out at area for North Point Reclamation.	Closed
					2)	Officer from Marine Department, Police and EPD's officer attended the scene for inspection and investigation.	
					3)	The Contractor (CHEC-CRBC JV) strictly comply all the conditions in CNP and take all mitigation measures in order to minimize the potential impacts to surrounding sensitive receivers. A formal letter was issued out by CHEC-CRBC JV and to explain the status of the recent construction activities.	
					4)	No limit level exceedance was recorded on the noise measurement during day time and evening time noise measurement on 23 March 2010. Additional restrict hours noise monitoring at Causeway Bay Community and City Garden was conducted on 5 April 2010 (Public Holiday). No limit level exceedance was recorded in the monitoring.	
					5)	No further complaints were received from Mr. Tsang in the reporting month. The complaint is considered closed.	
100321b	21/3/2010	Unknown	breakwater of the	A public complaint and enquiry regarding loud noises emanated from dredging activities on 21/3/2010 (Sunday) until 2220 hours and between 1920-1946 hours in the evening of 22 March		A valid Construction Noise Permit no. GW-RS0119-10 was granted from EPD since 18 th Feb. 2010 for the dredging works at area for North Point Reclamation during general holidays including Sunday between 0700-2300 hours and any day not being a general holiday between 1900-2300hours. It is complied with the condition of CNP.	Closed
				2010(Monday).	2)	Officer from Marine Department, Police and EPD's officer attended the scene for inspection and investigation.	
					3)	No limit level exceedance was recorded on the noise measurement during day time and evening time noise measurement on 23 March 2010. Additional restrict hours noise monitoring at Causeway Bay Community and City Garden was conducted on 5 April 2010 (Public Holiday). No limit level exceedance was recorded in the monitoring.	
					4)	No further complaints were received in the reporting month. The complaint is considered closed.	

Complaint Log No.	Date of Complaint	Received From and Received By	Location of Complainant	Nature of Complaint	Ou	tcome	Status
100504	4/5/2010	Public complainant received by ICC (ICC case: 1-233384048)	Watson Road	Complaint on the noise nuisance due to the large scale of dredging machine (face to Island East Corridor) in particular the hours 1900 to 0800 and request to reduce the noise level.		Contractor for HY/2009/11 was granted valid Construction Noise Permit no. GW-RS0119-10 for their dredging works. Contractor has implemented mitigation measures to reduce the working hour not later than 2230. According to RSS 's record, no more daytime and night time dredging since the departure of the split hopper barge from the workplace on 29 April 2010 at 1900 hrs to 5 May 2010. No further complaints were received in the reporting month. The complaint is considered closed.	Closed
100731	31/7/2010	Mr. Lee received by ICC (CC Case: 1-250702681)		Complaint on the noise nuisance due to the dredging works. Three construction plants were operated concurrently.		Contractor for HY/2009/11 was granted valid Construction Noise Permit no. GW-RS0371-10 for their dredging works. There was only 1 grab dredger operated by Contractor within NPR project site area for dredging works. No noise exceedance was recorded at noise monitoring station at Victoria Centre on 27 July and 3 August 2010 during daytime and evening time period. It is considered as invalid from the EP and CNP point of view.	Closed
100812	12/8/2010	Mr. Wong, Harbour Heights (Management) Ltd.	Harbour Heights	Management office received their resident complained on the noise nuisance from the dredging works at the marine works area adjacent to the Harbour Height during the period from 0700 to 2200.		Contractor for HY/2009/11 was granted valid Construction Noise Permit no. GW-RS0371-10 for their dredging works. Contractor has implemented mitigation measures to reduce the working hour not later than 2230. No noise exceedance was recorded at noise monitoring station at Victoria Centre on 10 and 17 August 2010 during daytime and evening time period. It is considered as invalid complaint. No further complaints were received in the reporting month. The complaint is considered closed.	Closed



Complaint Log No.	Date of Complaint	Received From and Received By	Location of Complainant	Nature of Complaint	Ou	tcome	Status
101108	8/11/2010	Mr. Nip received by ICC (CC Case)	Sai Wan Ho	Visual concern around the seaside silt screen outside the WSD freshwater intake pump at Sai Wan Ho (Monitoring station ref no WSD15)	1)	Contractor for HY/2009/11has been regular checked of condition and removal of trapped rubbish before the dismantling of the floating silt screen to be replaced by wall mount silt screen. Follow-up action had been immediately carried out to	Closed
						check and clear the floating refuse around the seaside silt screen after receipt of the complaint.	
					3)	Removal of seaside silt screen outside the WSD freshwater intake (WSD15) by contractor HY/2009/11 was checked and confirmed dated 9 November 2010. Silt screen has been deployed into the existing steel frame at WSD15 for the protection of WSD salt water intake.	
101110	10/11/2010	Mr. Wong, Harbour Heights (Management) Ltd.	Harbour Heights	Management office received their resident complained on the noise nuisance from the power mechanical equipment during the 0700 to 2200hrs		Contractor for HY/2009/11 was granted valid Construction Noise Permit no. GW-RS0870-10 for their dredging works during evening time. Contractor has implemented mitigation measures to reduce the working hour not later than 2230.	Closed
					2)	No noise exceedance was recorded at noise monitoring station at Victoria Centre on 4 and 10 November 2010 during daytime and evening time period.	
					3)	It is considered as invalid complaint. No further complaints were received in the reporting month. The complaint is considered closed.	
101203	3/12/2010, 01:45a.m.	The resident of Block 11, City Garden by ICC referral from Marine	North Point	Bad odour was generated from the dredging plant off North Point	1)	The first investigation was carried out by Marine Department patrol in the morning on 3 Dec 2010 at around 10:00 and revealed that a few working barges were anchoring in the vicinity without carrying out dredging work.	Closed
		Department			2)	A further specific investigation inspection on contractor's backhoe barge in the vicinity of City Garden was jointly conducted with Engineer Representatives (AECOM/RSS), and ET on 8 Dec 2010 at 11:30. No bad odour was noted during the investigation.	
					3)	Routine dredging operation of the backhoe barge was performed during the jointed investigation inspection and it was revealed that no bad odour was attributed by the dredged materials inspected.	
101206	6/12/2010	Ms Lui, the resident of 27/F,	City Garden, North Point	Two barges were generating noise at 22:00 on 6 December 2010 in which the noise from	1)	ET confirmed the following information with resident site staff on the complaint:	Closed
		Block 10, City				• It was referred to the filling operation at North Point	



Complaint Log No.	Date of Complaint	Received From and Received By	Location of Complainant	Nature of Complaint	Outcome	Status
		Garden by ICC (ICC case: 1-266039336)		filling operation was louder than the traffic noise & visual impact was generated due to the spotlight pointing directly to the complainant flat, suspected the filling operation was part of Wanchai Development Phase II; Complainant also raised the same complaint to District Councillor, Mr. Hui on 7 Dec 2010 regarding the night-time noise and suspected earlier start of work at 06:30. Complaint also requested for limiting the plant operating hours from 09:00-21:00.	Reclamation of Central Wan Chai Bypass site area instead of part of Wanchai Development Phase II; Two derrick barges were in operation at the time of complaint for placing 400 rockfill onto the excavation trench and for levelling the formation level to receive the pre-cast caisson seawall; Flood light on the control mast of derrick barge have no lighting shields for the prevention of glare of flood lights; No starting work on 7 Dec 2010 at 0630hours. PME used in restricted hours were checked and confirmed compliant with valid CNP no. GW-RS0870-10. The noise level recorded on 6 Dec 2010 was complied with the noise criteria during restricted hour; It was found that the occasional noise nuisance might be caused by the hitting or scratching onto the rock surface during loading down the grab onto the Grade 400 rockfill; The absence of the lighting shields at flood light results in visual glare to the complainant at night-time. Contractor was advised to minimize the finishing time of placing Grade 400 rockfill at 2100hrs and switch off all unnecessary flood lights apart from the light for the safety and security purpose; No further complaint was received after implementation of proposed measures	
110415	15/04/2011	The resident, Mr Law at Victoria Centre by ICC (ICC#1- 281451236)	North Point	A dust generation and a concern of mosquitoes breeding complaint in which suspected the filling operation was part of North Point Reclamation.	 The concerned stockpile was a working stockpile under Contract HY/209/15 and was covered at night time after work. Water spraying on the haul road and potential dust generating material at least 4 times a day was conducted by contractor that complies with the requirement. It is considered invalid but preventive actions can be taken because the stockpile is relatively large and easily visible by complainant. It was recommended that increasing the frequency of water spraying shall be conducted to all potential dust generating materials and activities. Besides, Contractor should consider to cover the idle part of the stockpile The concern of mosquitoes breeding is out the scope of EM&A, the follow-up action is not reported in this monthly EM&A report. 	Closed



Complaint Log No.	Date of Complaint	Received From and Received By	Location of Complainant	Nature of Complaint		come	Status
110419	19/04/2011	Ms Chiu at Victoria Centre at Victoria Centre by ICC (ICC# 1-272874759)	North Point	The episode of night noise on 19/4/11 and 20/4/11 at 2:50 am and the noise lasted for 30 minutes per night.	2)	According to the RSS's record, there was no construction works undertaken under the EP-356/2009 during the concern time period. There was no abnormal real-time noise monitoring data recorded in RTN1 - FEHD Hong Kong Transport Section Whitefield Depot which is next to the Victoria Centre.	Closed
					3)	It is considered as invalid complaint under this Project.	
110617	9/06/2011	Mr. Law from Victoria Centre Management	North Point	An odour nuisance suspected generating from the discharge point – Channel T at Watson Road in part of the site area was	''	The complaint was received by ET on 13 Jun 2011. During the weekly site inspection on 7 and 17 June 2011, there was no any odour impact detected in the site area.	Closed
	re	related t	related to CWB under Contract no. HY/2009/11		According to the site record, there was muddy water discharged from the unknown source at upstream of Channel T during heavy rainstorm. No any site surface runoff to the Channel T and out of site boundary was observed in the inspection.		
			3)	In order to prevent muddy water washing out to the water body under heavy rainstorm, a silt curtain was installed at the outfall of the channel by Contractor. ET confirmed with the Resident Site Staff that a silt curtain was installed at the outfall of the channel to prevent muddy water washing out to the water body under heavy rainstorm. Besides, regular cleaning of refuse in the channel has been conducted by Contractor.			
				4)	A further site investigation on 28 June 2011 revealed that no odour nuisance was detected at the upstream of the Channel T and no source of odour nuisance was identified at site. As such, it was concluded that the source of odour nuisance was not related to the Project works.		
					5)	Although no source of odour nuisance was identified at site, the muddy water and dirt from the unknown source at upstream of Channel T may cause a potential smell during low tide and low water flow. Contractor was reminded to remove the silt curtain at the channel on non-rainy day so as to avoid the accumulation of the sediment and dirt in the water channel.	



Complaint Log No.	Date of Complaint	Received From and Received By	Location of Complainant	Nature of Complaint	Out	come	Status
110709	09/07/2011	Mr. Au from City Garden Management Office	North Point	A complaint letter to Contractor HY/2009/11 was raised by Cayley Property Management Limit on 9 July 2011 regarding a series of pump breakdown events at seawater intake of City Garden on 4, 6, 7 and 8 July 2011. A lot of rubbish such as plastic bags, nylon bags, nylonwire mesh was observed sucking from the seawater intake at the seawater front of Block 7 of City Garden affecting the operation of seawater pump plant.	2)	Contractor conducted formation works for installation of caisson seawall at C27, C28, C29 and C30 on 4, 6, 7 and 8 July 2011 and no dredging work was conducted during this time period Water mitigation measures of an 80m long silt curtain at the site boundary in front of City Garden Relocation of silt curtain and silt curtain at the outfall of the channel were provided and maintained to accommodate the site works. All vessels are equipped with rubbish collection facilities and disposed the rubbish regularly. Also, daily cleaning actions had been taken by contractor to minimize floating refuse within the site boundary. Moreover, it has been reported several times that discharged from outfall pipeline outside the site boundary near the intake of the pump maybe considered as another source of rubbish generation.	Closed
			4)	Referring to the record provided by Cayley Property Management Limit, the trapped rubbish was unlikely generated from the construction works. It was considered that complaint is invalid and not related to project.			
110710	09/07/2011	Complainant by ICC (ICC no. 1-301520309	North Point	It was received at 00:56 on 10 July 2011. There was complained a derrick barge unloading rockfill material off the shore facing the Harbour Grant HK Hotel causing noise nuisance.	'	ET confirmed with the Resident Site Staff that the complaint was referred to Contract HY/2009/15 for the loading and unloading of fill material at two barges operation in the sea at around 300m adjacent to Island Eastern Corridor (Oil Street Chainage) where is outside the Site of HY/2009/15 in the period of around 19:45 on 9 July to 1:00 on 10 July 2011.	Closed
					2)	The material loading and unloading operation processed in restricted hours was checked without a valid CNP. It was found that the operation was due to an unexpected water leakage of the hopper barge and considered an incident.	
					3)	According to the incident report provided from RSS on 20 July 2011, around 7:30 pm the barge S22 was inclined slightly and slightly water leakage might occur. Due to marine safety concern, the hopper barge would open the hopper to release the contained materials in order to reduce the weight and stabilize the barge. In consider of slight water leakage, the operator decided to use the nearby Derrick Barge ST32 to help for unload the general fill materials first and the unloading operation was started at around 7:45pm, and end at around 1:00 am. Contractor was reminder to provide frequent check of vessel condition	



Complaint Log No.	Date of Complaint	Received From and Received By	Location of Complainant	Nature of Complaint	Out	come	Status
						so as to prevent recurrent by barge defect	
110723a	Denartment nublished a notice l	1) 2)	It was referred by AECOM to ET on 28 July 2011 RSS confirmed that the notice was prepared by Victoria Centre's Management office to their resident and the advice was only given on the extension construction works (for Contract HY/2009/15) to 7am-9pm from Monday to Saturday except Public Holidays and Sundays.				
				Saturday, Sunday and public holiday.	3)	As a mitigation measure to minimize the noise nuisance in the vicinity of the residents, rock breaking activities will be started at 8am and is expected to be completed by mid- August 2011.	Closed
		4)	No noise exceedance was recorded at construction noise monitoring station at Victoria Centre on 19 and 25 July 2011 during daytime while breaking and excavation works were undertaken during monitoring.				
					5)	In conclusion, it was related to the construction works under Contract HY/2009/15 and mitigation measure was provided. The complainant was satisfied with the arrangement and no further complaint was received after proposed measures.	
110723b	23/07/2011	Ms. Yau at Block	North Point	Reclamation work was conducted at Causeway Bay	1)	It was referred by AECOM to ET on 8 August 2011	
		2, Victoria Centre by ICC no. 1- 304013959	Typ July the to r to ti	Typhoon Shelter at 7am on 23 July 2011. She complained that the works shall be started later to minimize the noise nuisance to the vicinity of the residents in early morning	2)	With reference to the construction noise monitoring at Vitoria Centre, no exceedance was recorded on 19 and 25 July 2011 during daytime while breaking and excavation works were undertaken during monitoring	
					3)	As a mitigation measure to minimize the noise nuisance in the vicinity of the residents, rock breaking activities will be started at 8am and is expected to be completed by mid-August 2011.	Closed
					4)	In conclusion, it was related to the construction works under Contract HY/2009/15 and mitigation measure was provided. The complainant was satisfied with the arrangement and no further complaint was received after proposed measures.	
110727a	27/07/2011	Mr. Law from Victoria Centre Management Office by ICC no. 1-304616162	North Point	It was complained by Mr. Law from Victoria Centre Management Office on 27 July 2011 regarding construction noise generated by the construction operations of	1) 2) 3)	It was referred by AECOM to ET on 28 July 2011 RSS confirmed to start the rock breaking activities for Contract HY/2009/15 at 8am as a mitigation measure to minimize the noise nuisance in the vicinity of the residents. No noise exceedance was recorded at construction noise	Closed



Complaint Log No.	Date of Complaint	Received From and Received By	Location of Complainant	Nature of Complaint	Out	tcome	Status
				Central-Wanchai Bypass at noon rather than in morning at 7am.		monitoring station at Victoria Centre on 25 July and 4 August 2011 during daytime while breaking and excavation works were undertaken during monitoring.	
					4)	In conclusion, it was related to the construction works under Contract HY/2009/15 and mitigation measure was provided. No further complaint from complainant was received after proposed the mitigation measure.	
110727b	27/07/2011	Ms. Chiu by ICC	North Point	Noise nuisance from the	1 1 1	It was referred by AECOM to ET on 28 July 2011	
	no.1-304615409		excavation works for the Highways Department adjacent to the Victoria Centre was conducted from 7am	2)	With reference to the construction noise monitoring at Vitoria Centre, no exceedance was recorded on 25 July and 4 and 10 August 2011 during daytime while breaking and excavation works were undertaken during monitoring.		
					3)	As a mitigation measure to minimize the noise nuisance in the vicinity of the residents, rock breaking activities will be started at 8am.	
	08/08/2011				4)	However, complainant did not satisfy with the response on the noise nuisance from the rock-breaking during morning in front of Victoria Centre and then further complaint via 1823 on 7 August 2011.	Closed
			5)	Highways contacted the complainant on 15 August 2011 that the noisy rock breaking operation had been completed.			
					Rer	marks: There will be counted as two complaints in this complaint log.	
110810	10/08/2011	Mr. Yip by ICC no. 1 – 306740207	North Point	Muddy water was discharged from work site to the seafront near Oil Street during heavy rain. The environmental protection measures were not good enough and are needed to rectify.	2)	It was referred by AECOM to ET on 17 August 2011. Confirmed with RE, Muddy water was caused by a heap of earth being washed to the sea by heavy rain. The heap of earth was referred as a small stockpile placed close to the seafront in front of Oil Street within the site area under handover transition period from contract HY/2009/11 to contract HY/2009/19. The necessary mitigation measures to protect the small stockpile against rainfall were missing at the time of complaint.	Closed
					3)	Due to the missing of mitigation measures to protect the small stockpile during handover transition period, loose material was washed into the harbour when heavy rain came. Muddy water was formed and dispersed in the sea that caused the water quality and visual concern to the public. The complaint was considered as valid. Contractors were advised to relocate the loose materials	



Complaint Log No.	Date of Complaint	Received From and Received By	Location of Complainant	Nature of Complaint	Out	tcome	Status	
						away from the coastline as far as practicable. Any loose material placed which needed to be placed near the coastline shall be properly compacted or covered as appropriate. To avoid any further environmental deficiency, Contractors shall ensure all necessary environmental mitigation measures will not be missing during site area handover.		
110826		Grand Hyatt and a complainant by ICC	nplainant by	Construction noise and vibration nuisance generated from the works at Convention Avenue and inside the HKCEC1 reclamation area.	')	Confirmed with the Resident Site Staff that the construction works were referred to the Contractor HK/2009/01. The Excavator mounted breaker at Convention Avenue and Drillian rise at HKCFC1 replanation area were the		
					3)	and Drilling rig at HKCEC1 reclamation area were the dominant construction noise source during this period. The drilling rig at HKCEC1 reclamation area and excavator mounted breaker at Convention Avenue were then temporary suspended after received the complaint.		
						4)	Investigation revealed that the erected noise barrier (4m cantilevered movable noise barrier for the drilling rig and 1m movable noise barrier for the excavator mounted breaker) were not located close to the plants to provide adequate noise screening.	Closed
			5)	Contractor was advised to avoid concurrent operation of construction plants at site. Further enhancement of movable noise barriers at HKCEC1 and providing noise enclosure for the excavator mounted breaker at Convention Avenue are needed.				
					6)	Further site investigation and checking on 31 August and 7 September 2011 revealed that the implemented noise mitigation measures were in proper and minimize the noise impact.		
110826A	26/08/2011	A complaint letter from Mr. Au of Cayley Property of City Garden	North Point	Harbor front adjacent to their cooling water intake suction which caused 3 times of system breakdown of the sea water pump on 9, 22 and 25 August 2011.	1)	It was referred by AECOM to ET on 29 August 2011. Confirmed with the Resident Site Staff that the construction works were referred to the Contractors HY/2009/11 and HY/2009/19. The pump is located on the site area of HY/2009/19 A temporary garbage defender was installed on 23 July 2011 by HY/2009/11 and the shape of the defender was adjusted on 8 August 2011 in order to excluse the outfall.	Closed	
						 An ad hoc inspection of the effectiveness of garbage defender was conducted with RSS (CWB project 		

Complaint Log No.	Date of Complaint	Received From and Received By	Location of Complainant	Nature of Complaint	Out	come	Status
	-					team), contractor of HY/200911 and HY/2009/19 and IECon 29 August 2011. Inspection report of it was submitted to RSS on 19 September 2011.	
						 Daily cleaning near the water intake was conducted twice a day by contractor HY/2009/19. 	
						 In response to City Garden request, the contractors have set up the temporary garbage defender in function and collect the floating refuses, but cannot eliminate all refuses, in particular the refuse coming from the seabed 	
					2)	According to the complaint letter from Cayley Property, the outcomes of the preventive measures were not complying wih their expectation.	
					3)	During on-site inspection, floating refuses observed occasionally outside the garbage defender. No conclusion could be made for the source of these floating refuses. On the other hand, some of the refuses were observed floating behind the garbage defender during investigation.	
					4)	All daily cleaning actions had been taken by contractor to minimize floating refuse inside the construction site.	
					5)	It was noted that the cooling water intake was accessible to the public. As such, fish breeding and fishing activities were observed even though a notice has already hoisted. Also, tripping of rubbish by the passers-by could result in a lot of rubbish accumulated around the intake point.	
					6)	Referring to the record provided by CPML, there were a lot of nylon/ plastic bags and nylon wire mesh that matched those rubbishes generated from the public activities.	
					7)	Contractors have fulfilled the requirement of site cleanness and no exceedance was recorded during Water Quality Monitoring. It is consider the cause of this complaint is not related to project and environmental issue in this project as well. No more complaint received after ad-hoc inspection	
111014	14/10/2011	The complainant, Ms. Tam complained via hotline 1823	Wan Chai	The polluted fumes and exhaust from the excavation by sub-contractor of CEDD on pedestrian way outside no.25 Harbour Road (in front of the Harbour Centre)	1) 2)	RSS notified ET to carry out investigation on 17 October 2011. ET confirmed with the Resident Site Staff that the location of the excavator was within site area of Contract no. HK/2009/02 undertaking the water cooling main reprovision works along the Harbour Road. The plants including the excavator have been checked before using	Closed



Complaint Log No.	Date of Complaint	Received From and Received By	Location of Complainant	Nature of Complaint	Outcome	Status
					at the site. However, the polluted fumes and exhausted from the excavator was caused due to insufficient maintenance of the plant after using at site. 3) After receiving the complaint, the excavator was then removal off-site for checking and maintenance works on 17 October 2011. 4) Contractor was reminded to enhance regular checking and maintenance to all plants at site. 5) RSS has replied to the complainant on the arrangement of the measures taken on 17 October 2011. Complainant was satisfied with the response and follow-up action taken by the Contractor.	
111104	04/11/2011	Mr. Liu from LCSD complained via Contractor Complaint Hotline	Wan Chai	Complain about a tree near the site of pipe installation works outside Wan Chai Swimming Pool at Harbour Road, the status is not healthy and roof ball of two trees inside the site near Renaissance Hong Kong Harbour View Hotel at Convention Avenue were half cut.	 ET confirmed with the Resident Site Staff that A tree near the site of pipe installation works outside Wan Chai Swimming Pool at Harbour Road is the Tree no. TA1122 under Contract no. HK/2009/02. Leaves of a branch of this tree were shrivelled. Two trees inside the site near Renaissance Hong Kong Harbour View Hotel at Convention Avenue are the tree nos. A160 and A161 under Contract no. HK/2009/01. Part of roof ball of these two trees was covered by the metal plate. Independent Tree Specialists for these two inspected the trees. Contractor HK/2009/01 has taken the measure as recommend downgrading the soil level around the trunk base. Reinstating of the ground works will be conducted in mid-December 2011. For the tree no. TA1122 under Contract no. HK/2009/02, the brown leaves were removed and fenced the tree with orange net is provided to prevent damage of tree trunk by construction works. The distance between the tree and the edge of the trench is kept approximate 2m. Two Contractors were reminded to carry out regular watering to the trees within their site area. 	Waiting RSS respond
111106	06/11/2011	Police officer	Wan Chai	Construction noise generated from the site at about 6:30 a.m on 6 November 2011 and require to stop the machine operation	1) According to the information reported by Contractor, one BC cutter and hoist were operated for Diaphragm Wall construction of Shatin-Central Link to inspect bentonite pipes and ensure no damages and all the joints are tightened in good position. Then, the subcontractor for Diaphragm wall, SAMBO Korean foreman stopped the engine of the BC cutter immediately. The police officer recorded the details and HKID number of the foreman and then left. Due to the different language communication between the police officer and the Korean foreman, no	Keep in view for three months from the date of complaint recevied

Complaint Log No.	Date of Complaint	Received From and Received By	Location of Complainant	Nature of Complaint	Out	come	Status
	•				2)	CNP was checked by the police officer. ET confirmed with the Resident Site Staff that same issue was also raised out by RSS at about 7:00a.m on the same day. Besides, it was confirmed that there is no valid Construction Noise Permit for the conducted construction works in the period between 2300 and 0700.	
					3)	Due to insufficient communication between Contractor HK/2009/01 and their Korean Sub-contractor, Korean Sub-contractor had not notified to Contractor before carrying out the inspection of the BC cutter, hoists and bentonite pipes at about 6:00a.m to ensure no damages and all the pipe joints should be tightened and in good position.	
					4)	Contractor was advised to enhance the communication between Contractor and sub-contractor and provide sufficient environmental training to all foreman and operators on restricted hour operation. Futhermore, Construction Noise Permit should be checked and in place for the construction works during restricted hour	
					5)	This complaint was considered in relation to the conducted construction works during restricted hours without valid Construction Noise Permit. No more construction works were conducted during night time period. The construction works will be conducted in accordance with the time period stated in valid CNP. This complaint will be kept in view of any follow-up action from the relevant government activities.	
120405	05/04/2012	N/A	North Point	A complaint regarding excessive noise from construction sites of CBTS was observed daily before 7:30am except on public holidays, and the noise source was mainly from piling works. The complainant requested that construction works should start after 8:30am to avoid nuisance to nearby residents and a speedy follow-up and reply.	2)	RSS notified ET on 5 April 2012. ET confirmed with the Resident Site Staff that no piling works were performed during the concerned period. After reviewing the results of noise monitoring (M2b and M3a), no exceedance was recorded during daytime period and the noise level was below 75dB(A). Site inspection for HY/2009/15 was conducted on 10 April 2012. The condition of noise mitigation measures around CBTS was found satisfactory. RSS confirmed that no pilings were performed during the concerned period. The major works included drilling, diaphragm wall construction and excavations. HyD made a reply to the complainant on 16 April 2012 via	Closed
						1823. HyD replied that the current works at CBTS were drilling, diaphragm wall construction and deep excavations. In order to minimize the noise generated	

am	Lam Geotechnics	Lin

Complaint Log No.	Date of Complaint	Received From and Received By	Location of Complainant	Nature of Complaint	Outcome	Status
	·		·		from the above works, the Contractor had erected temporary noise barriers and provided noise blankets on plants. RSS would continue to work with the Contractor on the effectiveness of the environmental mitigation measures implemented on site. No further complaint was received after the response.	
130308	06/03/2013	ICC Case#1- 407181502	Tin Hau	A complaint regarding the dropping of fine rock material into surrounding waterbody was observed during rock breaking operation with two excavators in active operation at the Eastern Breakwater of Causeway Bay Typhoon Shelter near the North Point lighthouse.	1) RSS notified ET on 8 March 2013 2) ET confirmed with RSS that excavation works, installation of buoy, flashing light and silt curtain and dredging works were undertaken at Eastern Breakwater during the concerned period on 6 March 2013. One backhoe equipped with breaker and one derrick barge were confirmed in operation while another backhoe was at idle during the concerned period on 6 March 2013. 3) Reviewing the photo record provided by RSS, the condition of the silt curtain deployed around the Eastern Breakwater on 6 March 2013 was found to be in good condition. It is considered that the silt curtain was properly in place during the concerned period and the concerned act of dropping of fine rock material was confined within the silt curtain boundary without adverse impact to the nearby water quality. Further follow up was conducted on 12 March 2013 during weekly environmental audit inspection, the silt curtain deployed around the concerned area was found to be maintained in good condition and the water quality at the concerned work area was generally satisfactory. No violation of the Environmental Permit condition was found. The contracotr was advised and committed to implement preventive meaures to miminize the potential impact of work including conducting regular diver check to ensure the integrity and the extend of silt curtain deployment and to provide adequtae back up stock of silt curtain for emergency use.	Closed
140612	12/06/2014	EPD ref: EP/860/F2/24 Annex IV	Wan Chai	The complaint is regarding to the water quality of the waterfront outside the Hong Kong Academy for Performing Arts Theatre Block, where a large piece of muddy water was found.	1) WSII RSS team notified ET on 12 June 2014; Notification letter from EPD (ref: EP/860/F2/24 Annex IV) was received by ET on 13 June 2014. 2) ET confirmed with RSS that neither marine construction works nor barge operation was conducted at the concerned location during the time of complaint. With respect to the complaint case, muddy dispersion was observed at HKCEC2W works area on 12 June 2014, and	Interim Report was submitted to EPD on 20 June 2014.

lam	
ann	Lam Geotechni

Complaint Log No.	Date of Complaint	Received From and Received By	Location of Complainant	Nature of Complaint	Out	tcome	Status
					3)	the dispersion was observed partly extended beyond the outermost layer silt curtain at 1000hrs. Immediate follow up action was requested. It is considered that Contractor's mitigation measures would require further review on the effectiveness to avoid seepage of muddy dispersion such as regular diver inspection check and daily visual checking of silt curtains. Additional silt curtain at marine access zone was installed by Contractor on 12 June 2014 and the double layer silt curtain were generally in order. Follow-up inspection was further conducted on 16 June 2014. The Contractor's investigation report on the complaint	
140723	21/07/2014	ICC Case Ref: 2-341537112	Works area opposite to Ngan Tao Building	The complaint is regarding to construction noise impact to the complainant who could not sleep due to work and machine at the project site opposite to the Ngan Tao Building.	2)	case was submitted to EPA via email on 18 June 2014. Construction noise impact referred by RSS was received by ET on 25 July 2014 ET confirmed with RSS that horizontal cutting and removal of D-wall at Eastern, Southern and Northern side of TS2 was undertaken by Contractor of HY/2009/15 within Causeway Bay Typhoon Shelter before 23:00hrs on 20 July 2014 that total 3 numbers of derrick lighter and 3 numbers of saw cut machine were in operation, and removal of D-wall at Panel S30A-1 of TS2 was undertaken by Contractor of HY/2009/15 within Causeway Bay Typhoon Shelter around 00:25hrs to 00:56hrs on 21 July 2014 that total 1 number of derrick lighter was in operation. According to the relevant site records under Contract HY/2009/15, before 23:00hrs on 20 July 2014, horizontal cutting and removal of Diaphragm Wall at Eastern,	Final report (Issue1) issued on 31 July 2014. Further to complainant follow-up, Final report (Issue2) Issued on 12 Aug 2014.
					4)	Southern and Northern side of TS2 was conducted under HY/2009/15 within Causeway Bay Typhoon Shelter. Total 3 nos. of derrick lighter and 3 nos. of saw cut machine were in operation at the above period. From around 00:25hrs to 00:56hrs on 21 July 2014, removal of D-wall at Panel S30A-1 of TS2 was undertaken by Contractor of HY/2009/15 within Causeway Bay Typhoon Shelter. Total 1 no. of derrick lighter was found operating at the above period It was considered the condition of CNP GW-RS0592-14 was not fulfilled by the Contractor of HY/2009/15. "From 00:25hrs to 00:57hrs on 21 July 2014, the PME(s) (1 no. of Derrick Lighter) on-site could not follow with any given PME grouping requirement(s) as stated in condition 3.a. and condition 3.d. in no. GW-RS0592-14."	



Complaint Log No.	Date of Complaint	Received From and Received By	Location of Complainant	Nature of Complaint	Outcome	Status
					Notwithstanding the above, according to the site recorded provided by the RSS, the derrick lighter was found malfunction at around 23:00hrs on 20 July 2014 while the diaphragm wall cutting procedure was incomplete. Under safety and navigation consideration, the completion of diaphragm wall removal was necessary and of imminent need. 5) The Contractor of HY/2009/15 was advised to review the construction sequence and emergency response procedure for construction activities during restricted hours and night time period to allow for sufficient buffer time for work completion such that the Construction Noise Permit would be followed. Furthermore, the Contractor of HY/2009/15 was suggested to conduct throughout checking of PME used on site prior to work commencement to minimize the potential malfunctioning of PME during the course of work which affect the duration of works.	
141016	14/10/2014	EPD Ref.: EP860/E2/24 Annex IV ICC complaint received by ET on 10 October 2014	Work site next to new Wan Chai Ferry Pier and opposite to Wan Chai Sports Ground.	Construction noise like piling works was heard on 14 October 2014 night until 23:45 hrs. It was suspected that the noise was emanated from the work site next to new Wan Chai Ferry Pier and opposite to Wan Chai Sports Ground.	A public complaint regarding construction noise impact referred by EPD was received by ET on 16 October 2014 (EPD Ref.: EP860/E2/24 Annex IV dated 16 October 2014). The complainant reported that construction noise like piling works was heard on 14 October 2014 night until 23:45 hrs. It was suspected that the noise was emanated from the work site next to new Wan Chai Ferry Pier and opposite to Wan Chai Sports Ground.	Interim investigation report submitted to EPD on 23 October 2014.
					ET confirmed with the Resident Site Staff that From 19:00hrs to 23:00hrs on 14 October 2014, dredging works was conducted under Contractor of HK/2009/02 at WCR3 Area. Total one grab dredger was in operation. Mitigation measures including provision of steel sheeting screening to the power generation part of the grab dredger was implemented by the Contractor of HK/2009/02. From 23:00 hrs to 05:00 hrs, dredging works was conducted under Contractor of HK/2009/02 at WCR3 Area. Total one grab dredger was in operation. Mitigation measures including provision of steel sheeting screening to the power generation part of the grab dredger was implemented by the Contractor of HK/2009/02.	Updated interim investigatio n with supplement ary information submitted to EPD on 17 November 2014

Complaint Log No.	Date of Complaint	Received From and Received By	Location of Complainant	Nature of Complaint	Outcome	Status
					From 23:00 hrs to 06:00hrs, panel replacement works was conducted under Contractor of HK/2009/02 at the Temporary Covered Walkway.	
					Total one scissor platform and two hand held drills (battery) were in operation.	
					From 23:00 hrs to 06:00hrs, trial pit works was conducted under Contractor of HK/2009/02 at Hung Hing Road.Total one crane lorry was in operation.	
					According to the relevant site records under Contract HK/2009/02, from 19:00hrs to 23:00hrs on 14 October 2014, dredging works was conducted under Contractor of HK/2009/02 at WCR3 Area. Total one grab dredger was in operation. Mitigation measures including provision of steel sheeting screening to the power generation part of the grab dredger was implemented by the Contractor of HK/2009/02. From 23:00 hrs to 05:00 hrs, dredging works was conducted under Contractor of HK/2009/02 at WCR3 Area.Total one grab dredger was in operation. Mitigation measures including provision of steel sheeting screening to the power generation part of the grab dredger was implemented by the Contractor of HK/2009/02.	
					From 23:00 hrs to 06:00hrs, panel replacement works was conducted under Contractor of HK/2009/02 at the Temporary Covered Walkway. Total one scissor platform and two hand held drills (battery) were in operation. From 23:00 hrs to 06:00hrs, trial pit works was conducted under Contractor of HK/2009/02 at Hung Hing Road. Total one crane lorry was in operation. In view of the above findings, no direct information associated with the noise concern was considered available.	



Complaint Log No.	Date of Complaint	Received From and Received By	Location of Complainant	Nature of Complaint	Outcome	Status
141110	07/11/2014	EPD Ref.: H05/RS/000278 15-14 EPD complaint received by ET on 10 November 2014	Construction site at old Wan Chai Ferry Pier	Malodour of construction plant exhaust from the construction site at old Wan Chai Ferry Pier was scented that affecting the swimmers at Wan Chai Swimming Pool.	A public complaint regarding odour concern referred by EPD was received by ET on 07 November 2014 (EPD Ref.: H05/RS/00027815-14 dated 10 November 2014). The complainant reported that Malodour of construction plant exhaust from the construction site at old Wan Chai Ferry Pier was scented that affecting the swimmers at Wan Chai Swimming Pool. ET confirmed with the Resident Site Staff that ELS works was conducted on 7 November 2014 during daytime at Portion 2 (Area oppsite to WanChai Swimming Pool). Total 3 nos. of excavators, 2 nos. of crawler cranes, 2 nos. of generator, 1 no. of crane lorry and 2 no. of dump trucks were operated. Demolition works was conducted on 7 November 2014 during daytime at West of old Wan Chai Ferry Pier. Total 2 nos. of excavators, 1 no. of derrick barge and 1 no. of tug boat were operated. Dredging works was conducted on 7 November 2014 during daytime at WCR3 (East of old Wan Chai Ferry Pier) Total 1 no .of dredger, 1 no. of hopper and 1 no. of tug boat were operated. According to the relevant site records under Contract HK/2009/02, ELS works was conducted on 7 November 2014 during daytime at Portion 2 (Area oppsite to WanChai Swimming Pool). Total 3 nos. of excavators, 2 nos. of crawler cranes, 2 nos. of generator, 1 no. of crane lorry and 2 no. of dump trucks were operated. Demolition works was conducted on 7 November 2014 during daytime at West of old Wan Chai Ferry Pier. Total 2 nos. of excavators, 1 no. of derrick barge and 1 no. of tug boat were operated. Follow-up inspection was conducted during weekly environmental inspection on 13 November 2014, no dark smoke emission was observed from the PMEs operating onsite. The condition of chemical waste storage was considered satisfactory and no malodour was identified, Despite no information related to malodour was identified, the Contractor was reminded to conduct regular checking on the condition of PMEs to ensure only well maintained PMEs are used on site.	Interim investigation report submitted to EPD on 17 November 2014. EPD advised no comment on the interim report and case closed on 1 Dec 2014.



Complaint Log No.	Date of Complaint	Received From and Received By	Location of Complainant	Nature of Complaint	Outcome	Status
					Based on the relevant information provided by RSS, despite no information associated with the malodour concern was identified after investigation, the Contractor was reminded to conduct regular checking on the condition of PME used on site to ensure only well maintained PME are used on site The interim report would be submitted to EPD on 17 November 2014.	
141113	12/11/2014	EPD Ref.: H05/RS/000282 53-14 EPD complaint received by ET on 13 November 2014	Construction site at old Wan Chai Ferry Pier	Malodour and dark smoke emission from an excavator located at the construction site at old Wan Chai Ferry Pier was observed that affecting the pedestrians.	A public complaint regarding odour concern referred by EPD was received by ET on 13 November 2014 (EPD Ref.: H05/RS/00028253-14 dated 13 November 2014). The complainant reported thatMalodour and dark smoke emission from an excavator located at the construction site at old Wan Chai Ferry Pier was observed that affecting the pedestrians. (Contract HK/2009/02) ET confirmed with the Resident Site Staff that demolition works was conducted under Contract HK/2009/02 on 12 November 2014 during daytime at old Wan Chai Ferry Pier. Total 2 nos. of excavators, 1 no. of derrick barge and 1 no. tug boat were operated. According to the relevant site records under Contract HK/2009/02, demolition works was conducted on 12 November 2014 during daytime at old Wan Chai Ferry Pier. Total 2 nos. of excavators, 1 no. of derrick barge and 1 no. tug boat were operated. In addition, investigation found that due to malfunctioning of one of the excavators deployed at old Wan Chai Ferry Pier, dark smoke was emitted from the defective excavator for a short period of approximately 30 seconds at around 15:00 hrs on 12 November 2014. The operation of excavator was immediately suspended and followed by repair works. The normal operation of the excavator was resumed after repair. Follow-up inspection was conducted during weekly environmental inspection on 13 November 2014, no dark smoke emission was observed from the PMEs operating onsite and the Contractor of HK/2009/02 was reminded to conduct regular checking on the condition of PMEs to ensure only well maintained PMEs are used on site.	Interim investigation report submitted to EPD on 19 November 2014. EPD advised no comment on the interim report and case closed on 8 Dec 2014.

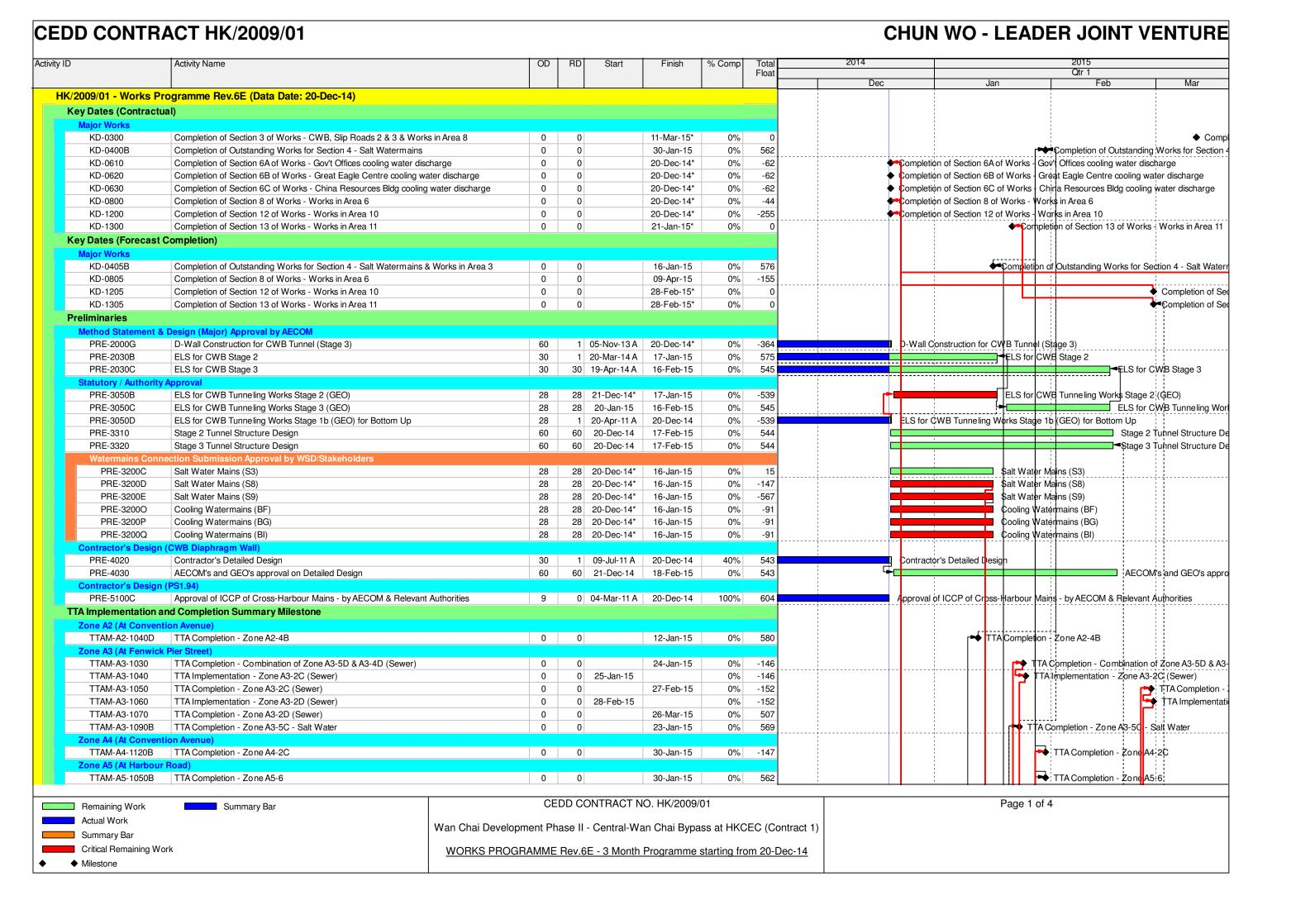


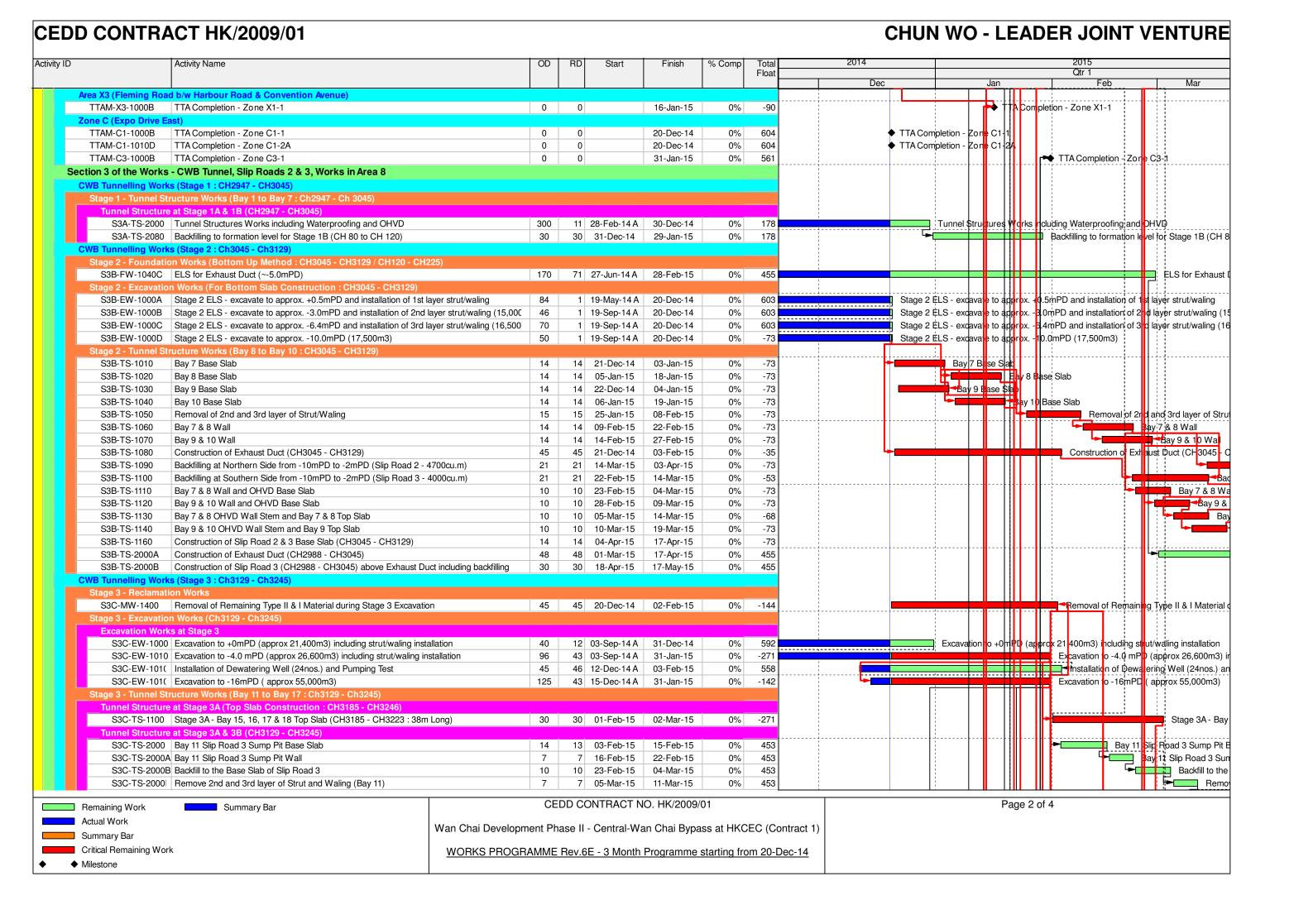
Complaint Log No.	Date of Complaint	Received From and Received By	Location of Complainant	Nature of Complaint	Outcome	Status
141121	Not Specified	EPD Ref: H08/RS/28263-14 EPD complaint information and findings was received by ET via email on 21 Nov 2014	Causeway Bay Typhoon Shelter	Resident in Hing Fat Street complaining about loud noise from dredging work in CBTS up to 10pm at night.	EPD received a construction noise complaint from dredging works at Causeway Bay Typhoon Shelter and a resident in Hing Fat Street complaining about loud noise from dredging work in CBTS up to 10pm at night. EPD investigation found that the operation of a derrick barge is covered by CNP no. GW-RS0701-14. EPD reminded the Contractor of HY/2011/08 to ensure the work strictly follow the permit conditions and endeavor to minimize the noise as so not to disturb the nearby residents.	Complaint case handled by EPD and relevant investigation findings was sent to ET on 21 November 2014
150127	21 Jan 2015	EPD complaint (EPD Ref.: H05/RS/00001 725-15) received by ET on 27 January 2015 and further information from EPD regarding the updated location under complaint was received by ET on 30 January 2015	A portion of Hung Hing Road immediately to the east of Marsh Road near SPCA	Construction dust and grit was emitted from the construction site to the carriageway causing nuisance to the public.	A public complaint regarding air quality impact referred by EPD was received by ET on 27 January 2015 (EPD Case Ref.: H05/RS/00001725-15 dated 27 January 2015) and further information from EPD regarding the updated location under complaint was received by ET on 30 January 2015. The complainant reported that construction dust and grit was emitted from the construction site to the carriageway causing nuisance to the public. ET confirmed with the Resident Site Staff that the major construction activities around the concerned location conducted on 21 January 2015 include breaking of seawall blocks and D-wall at TPCWAW; concreting, grouting and drilling works at TPCWAW Mitigation measures implemented by the Contractor for the above construction works include spraying haul road with water; covering bagged cement with tarpaulin; providing three sided and top covering for grouting stations; providing water spraying to dusty activities such as breaking works According to the relevant site records, breaking of seawall blocks and D-wall, concreting, grouting and drilling works and reclamation/ backfilling works were	

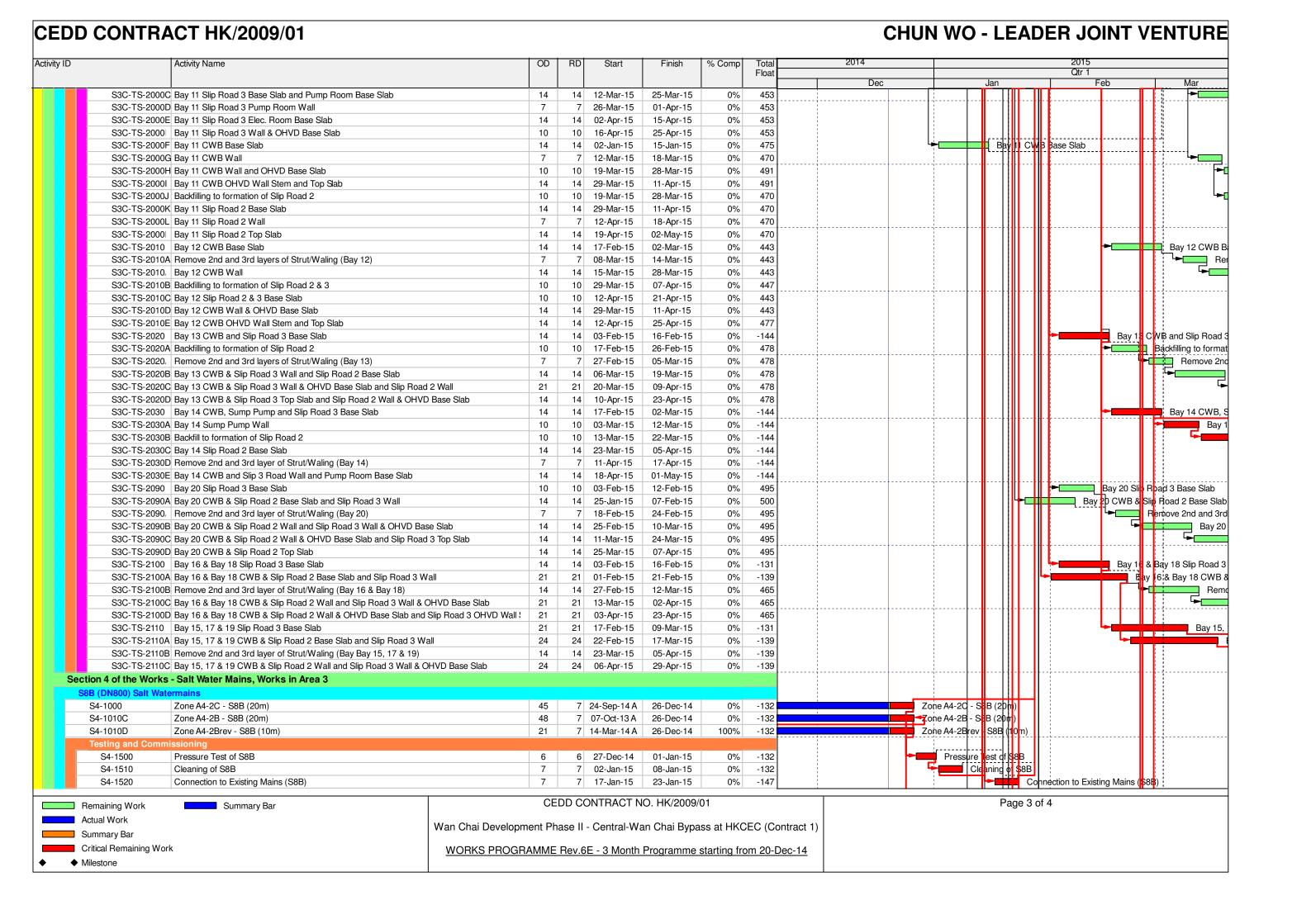
Complaint Log No.	Date of Complaint	Received From and Received By	Location of Complainant	Nature of Complaint	Outcome	Status
					conducted at TPCWAW. Dust mitigation measures including spraying haul road with water, covering bagged cement with tarpaulin, providing three sided and top covering for grouting stations and water spraying to dusty activities such as breaking works were implemented by the Contractor of HY/2009/15 near the concerned location on 21 January 2015.	
					Follow-up investigation was conducted on 27 January 2015 during weekly environmental inspection, dust mitigation measures including water spraying for dusty haul road and major dust generation works; and provision of three sides and top covering for grouting station were confirmed in place.	
					In addition, based on the review of the monitoring data of the monitoring station located at the concerned location raised by the complainant, namely monitoring station CMA3a, no action or limit level exceedance was recorded during air quality monitoring conducted on 20 and 21 January 2015. Nevertheless, the Air Quality Health Index (AQHI) recorded by EPD across Western District and Eastern District on the complaint date was ranged from 4 to 10+ indicating a severely high concentration of ambient air pollutants.	
					As such, the site condition under Contract HY/2009/15 at the concerned location was considered to be generally satisfactory and no non-conformity related to cumulative air quality impact was observed. Nevertheless, in view of the public concern, the contractor was reminded to enhance the dust mitigation measures implemented to minimize potential nuisance to nearby public.	

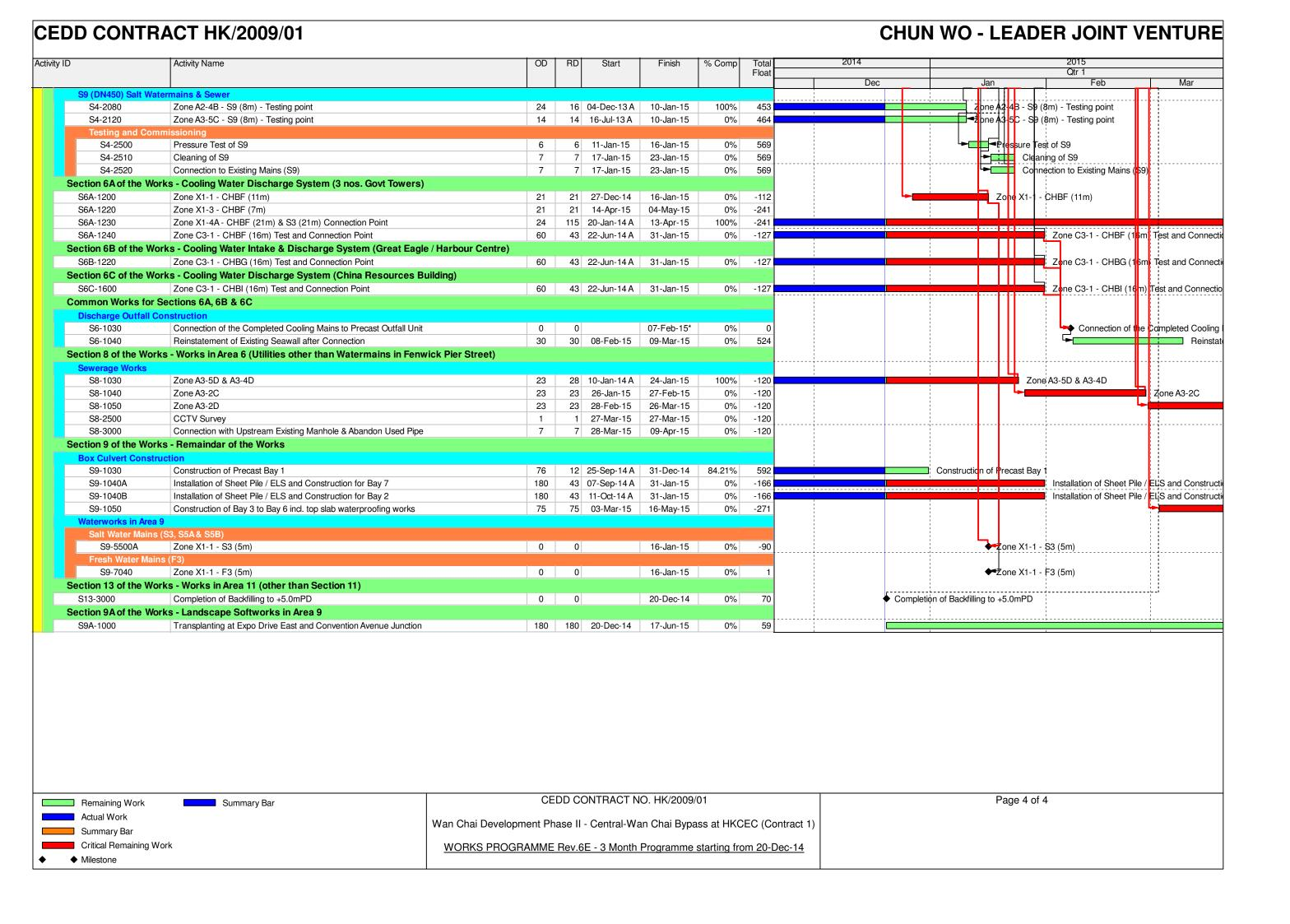
Appendix 10.1

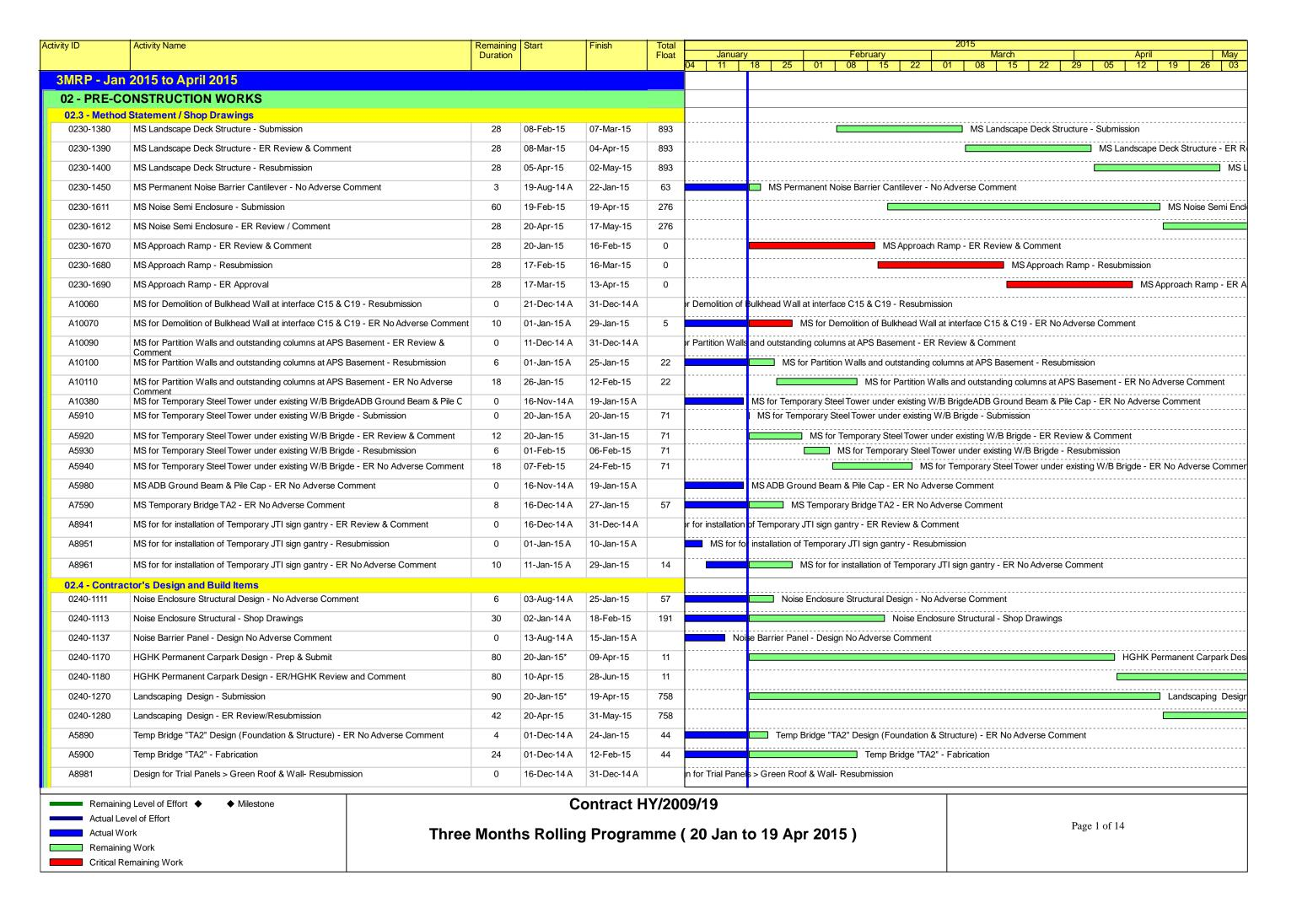
Construction Programme of Individual Contracts

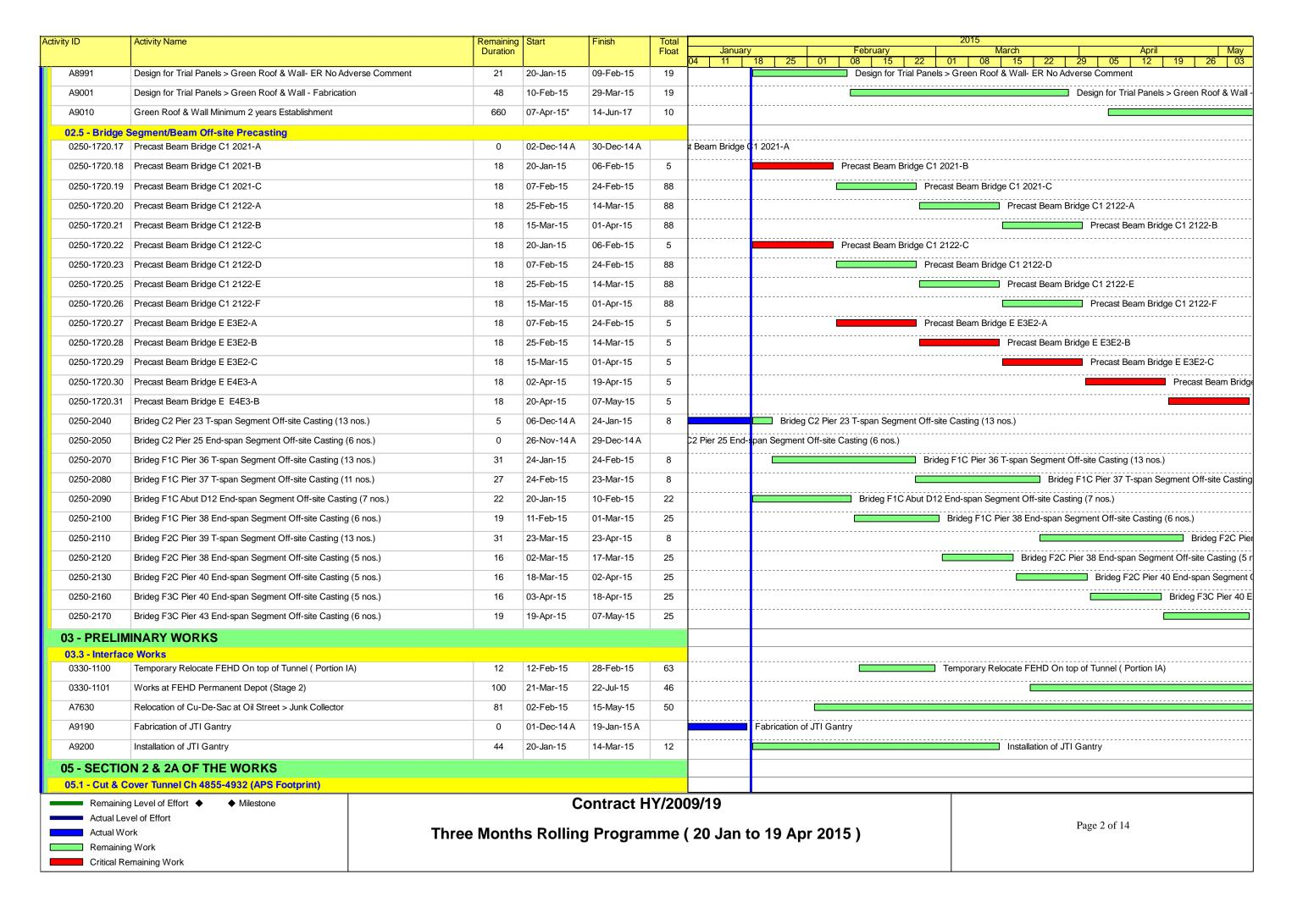


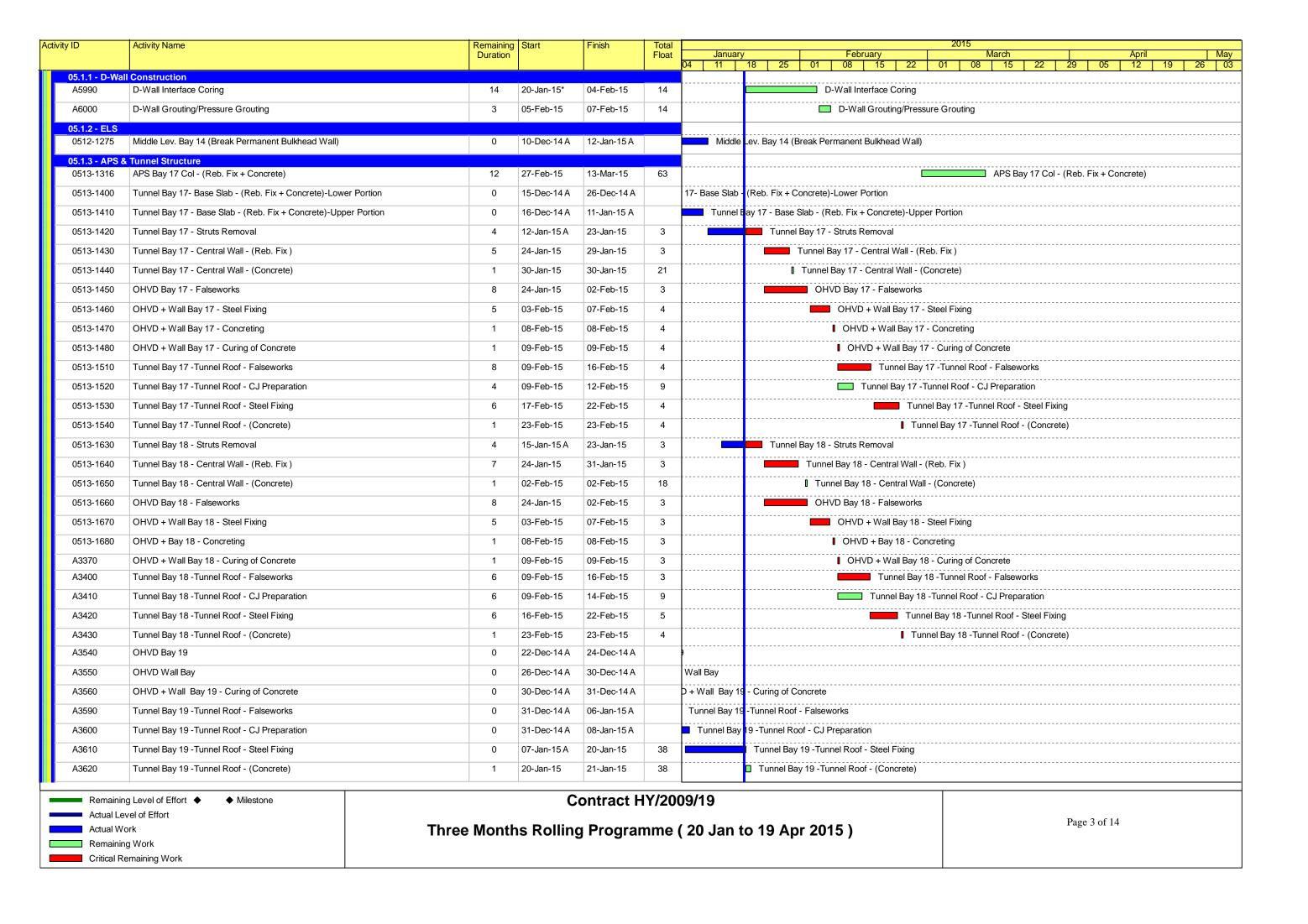


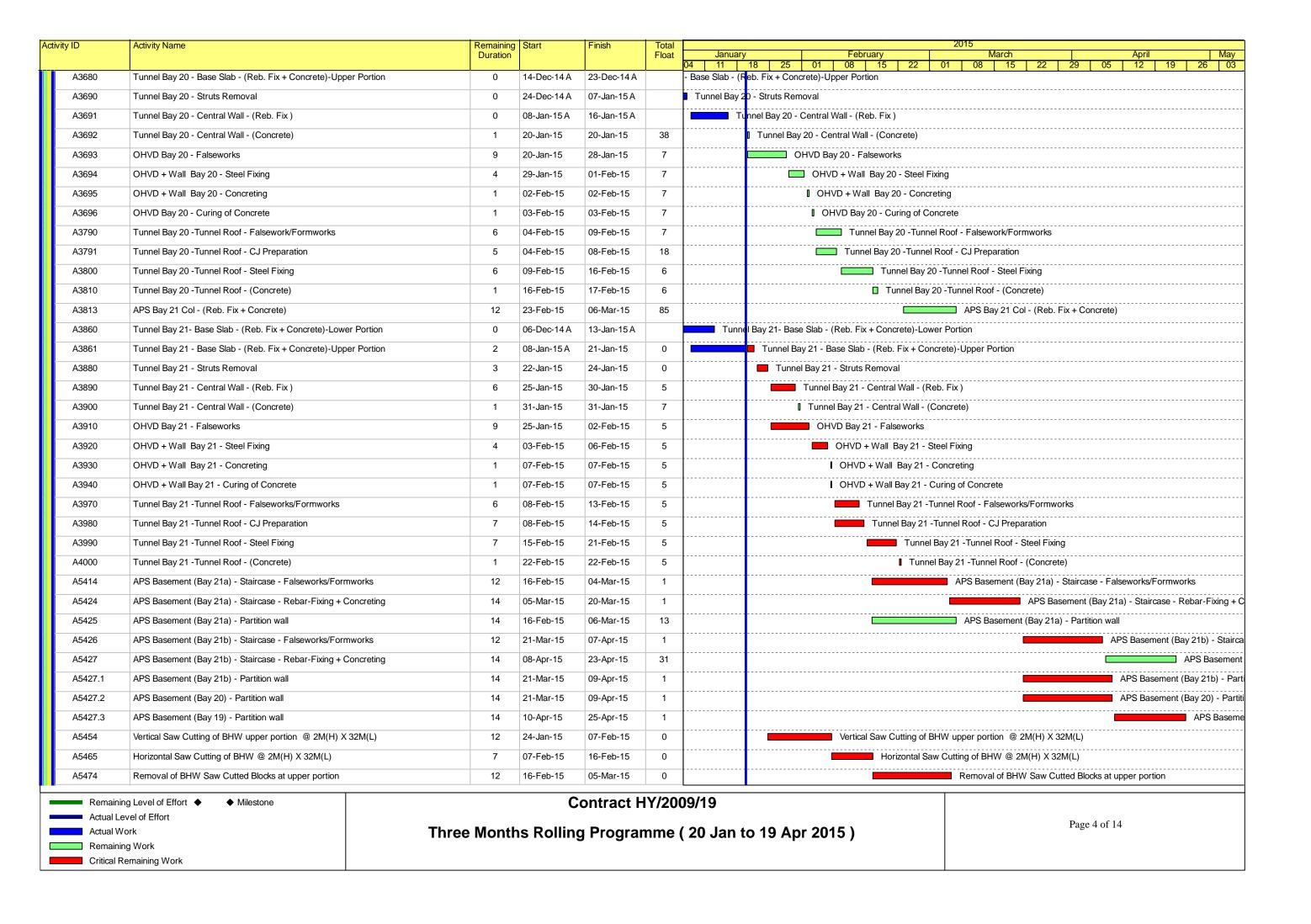


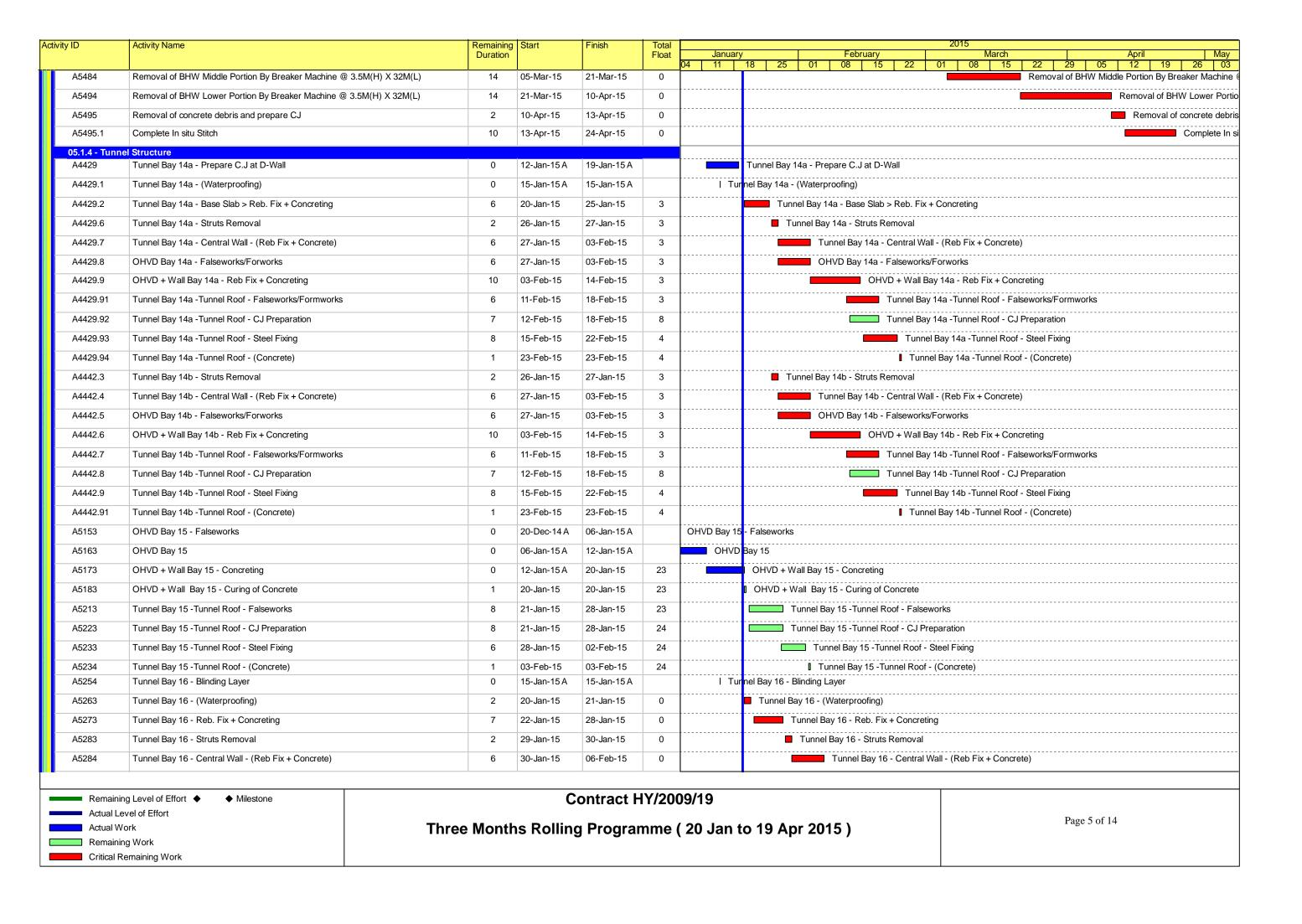


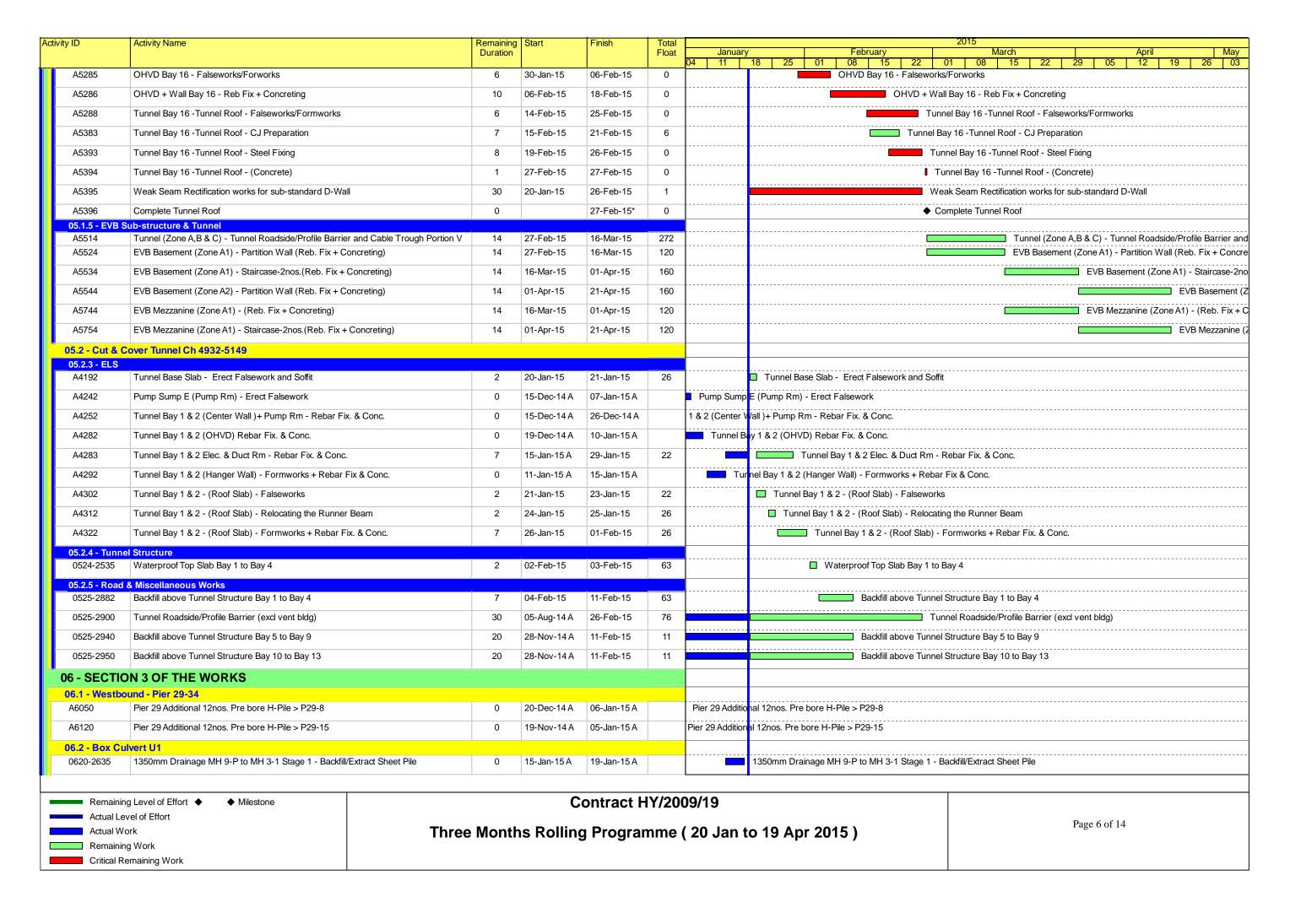


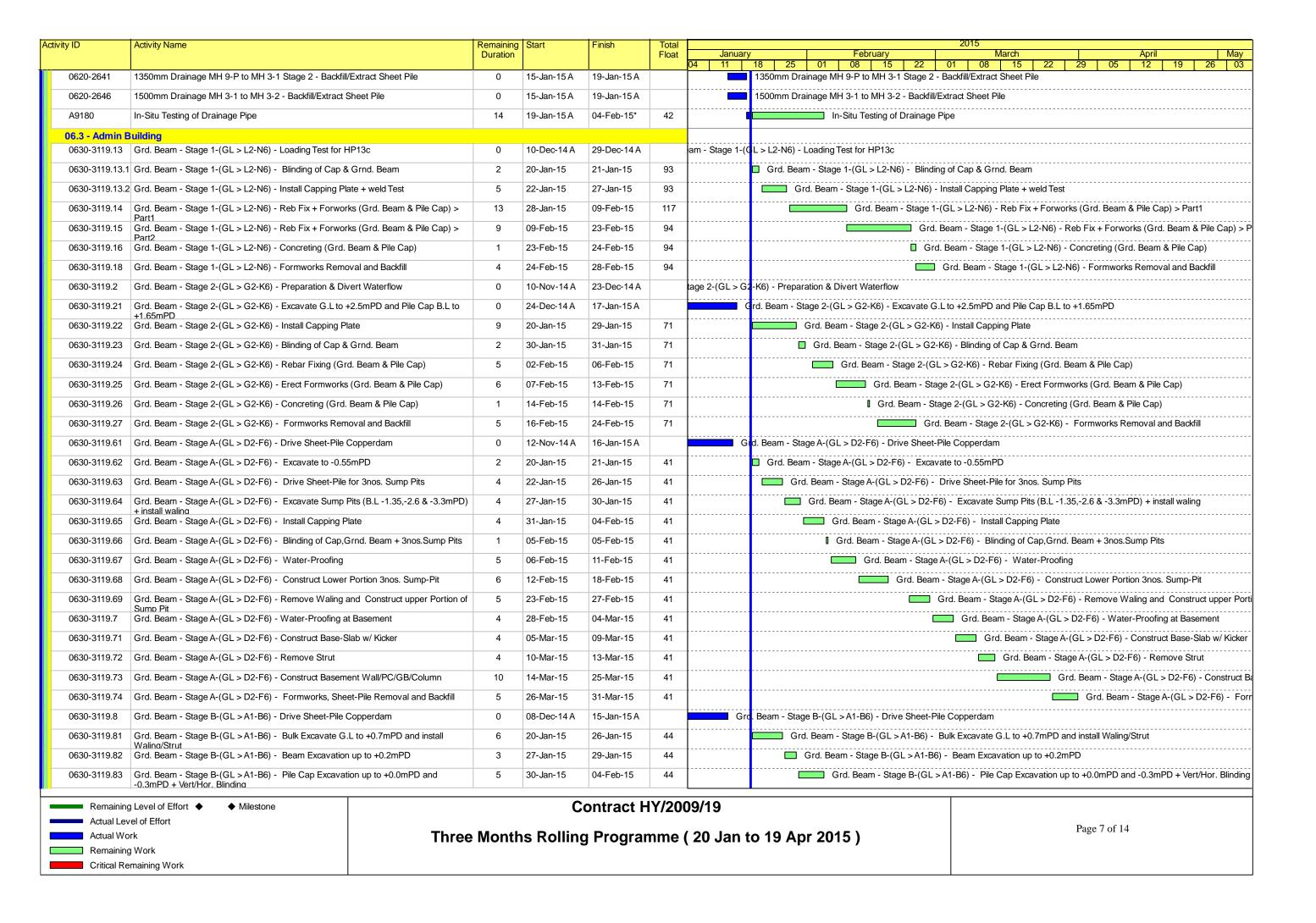


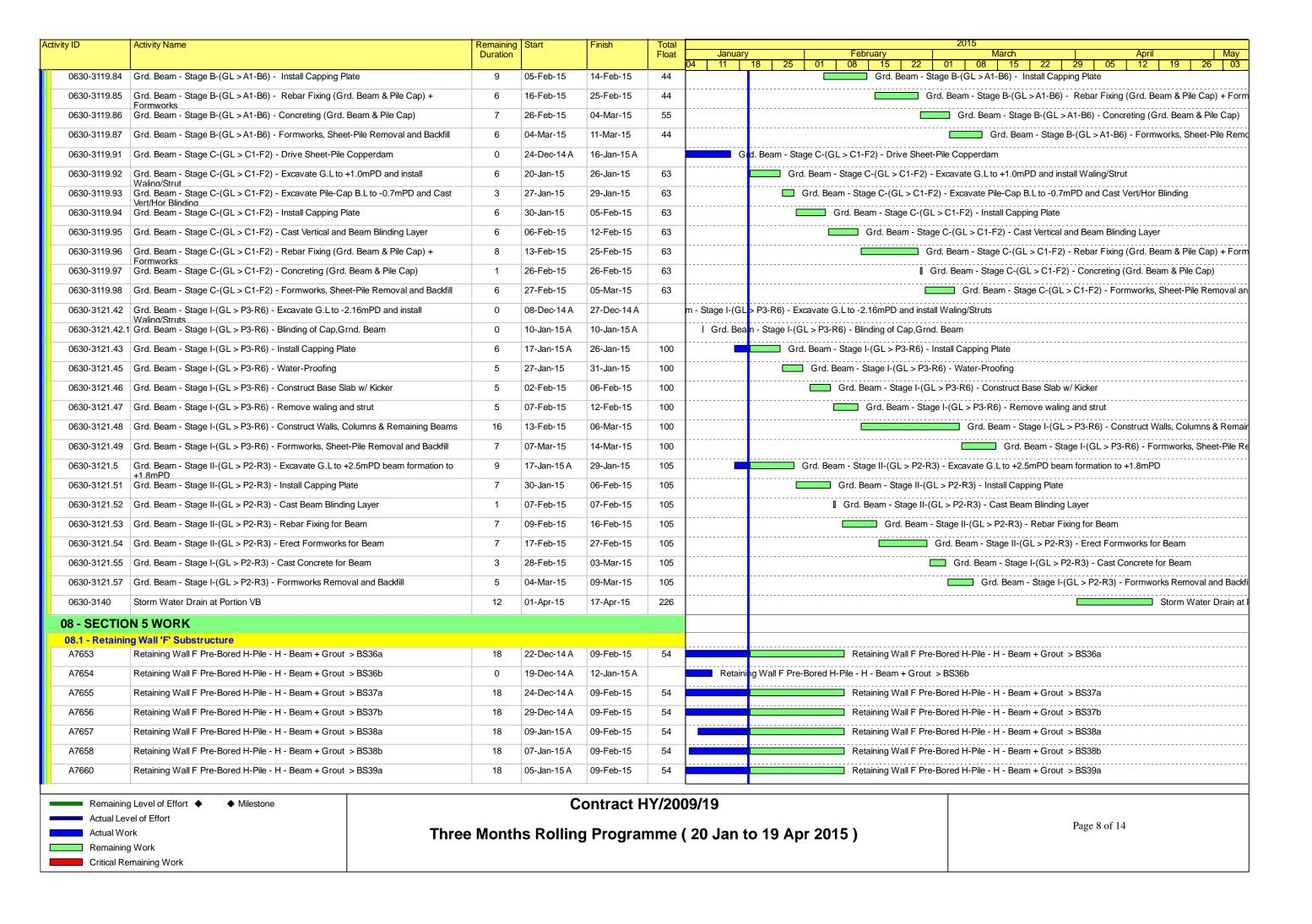


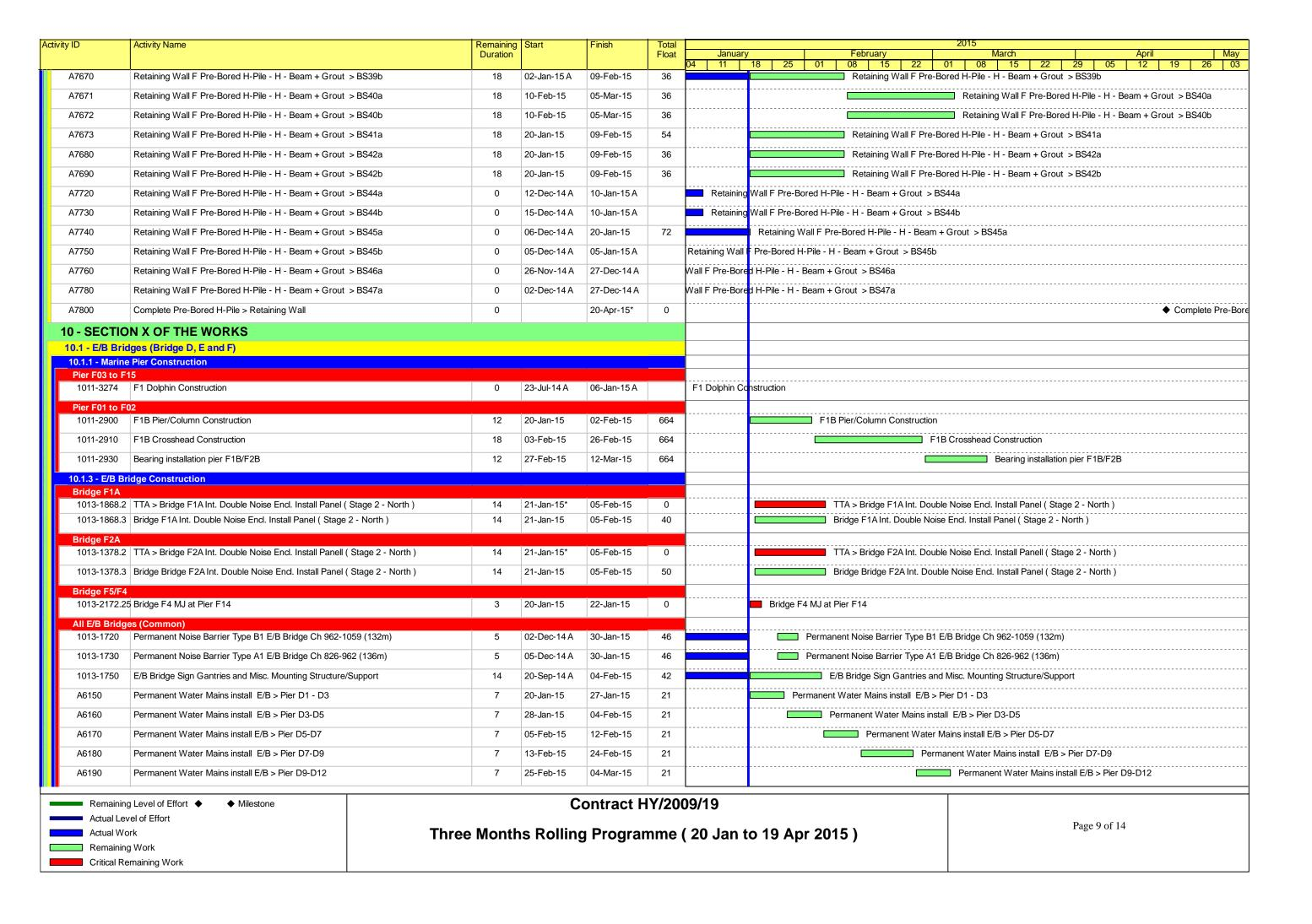


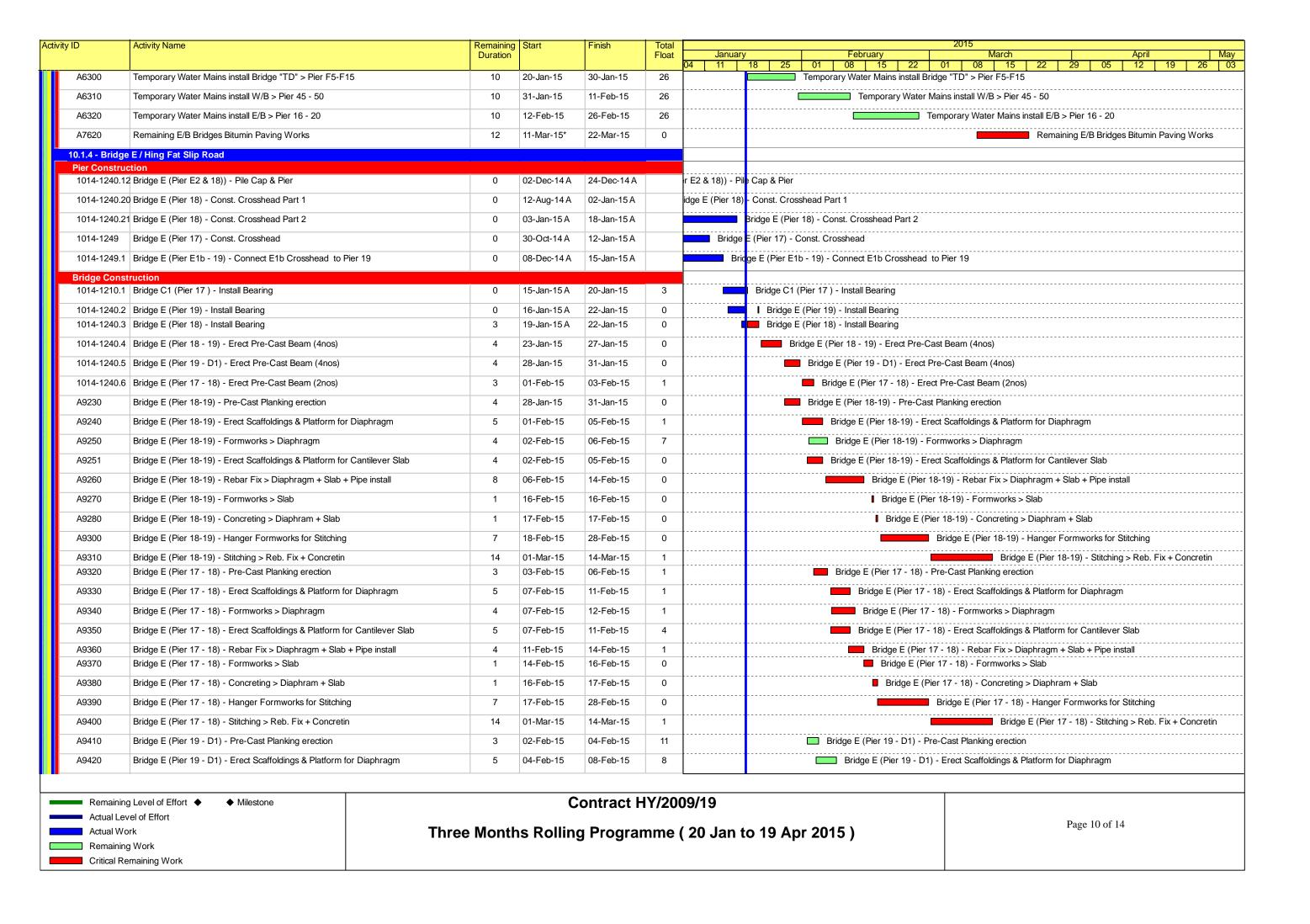


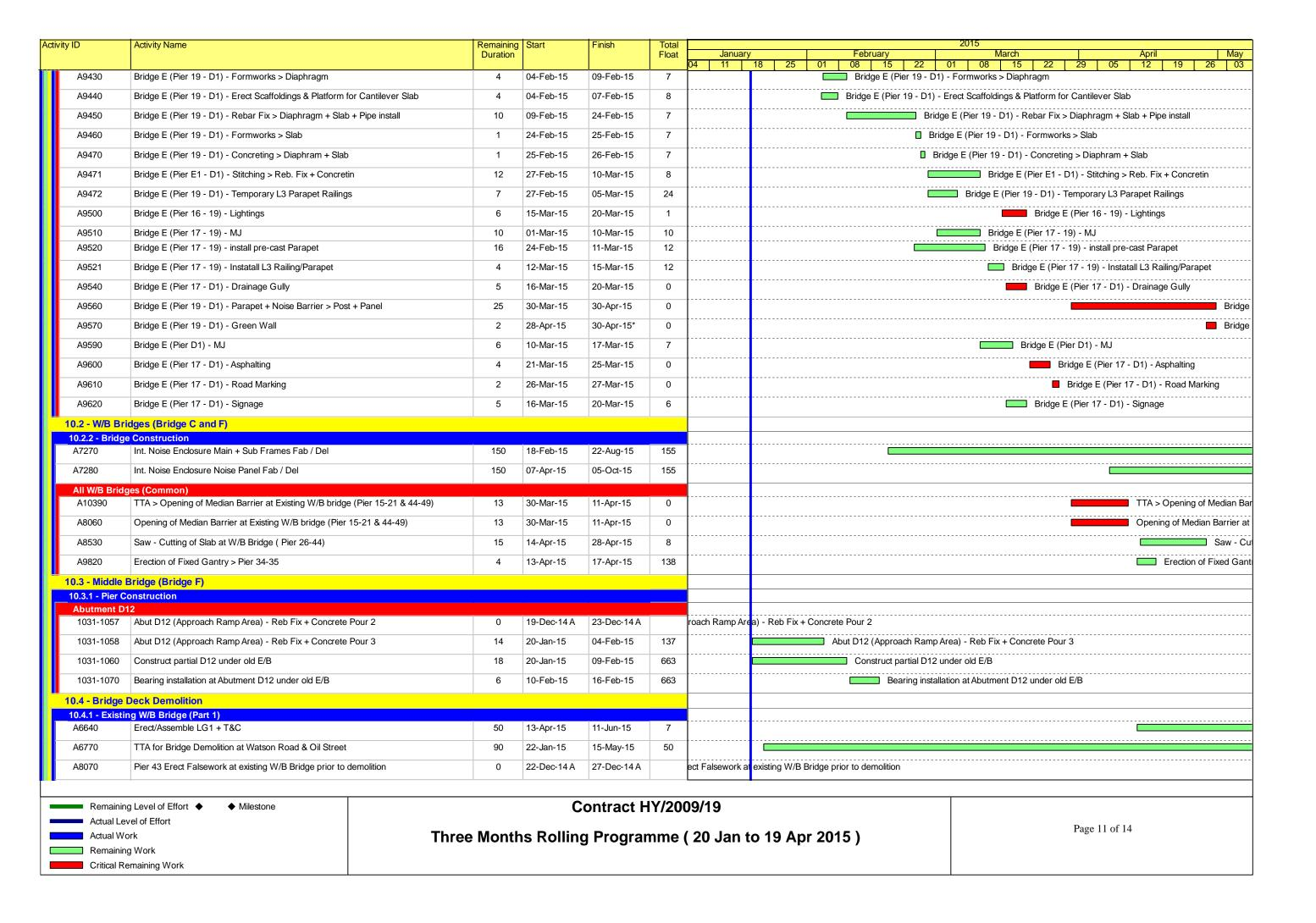


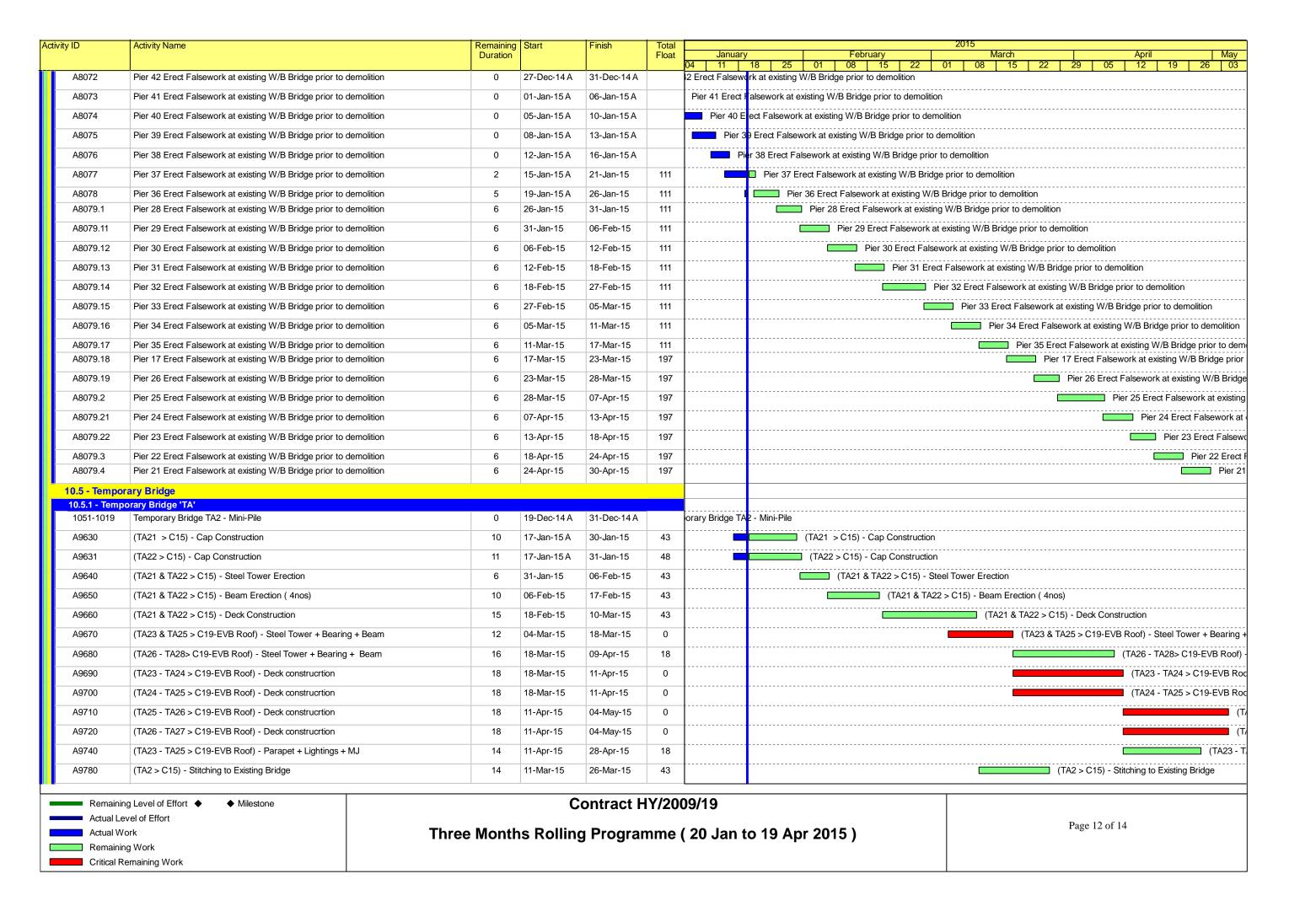


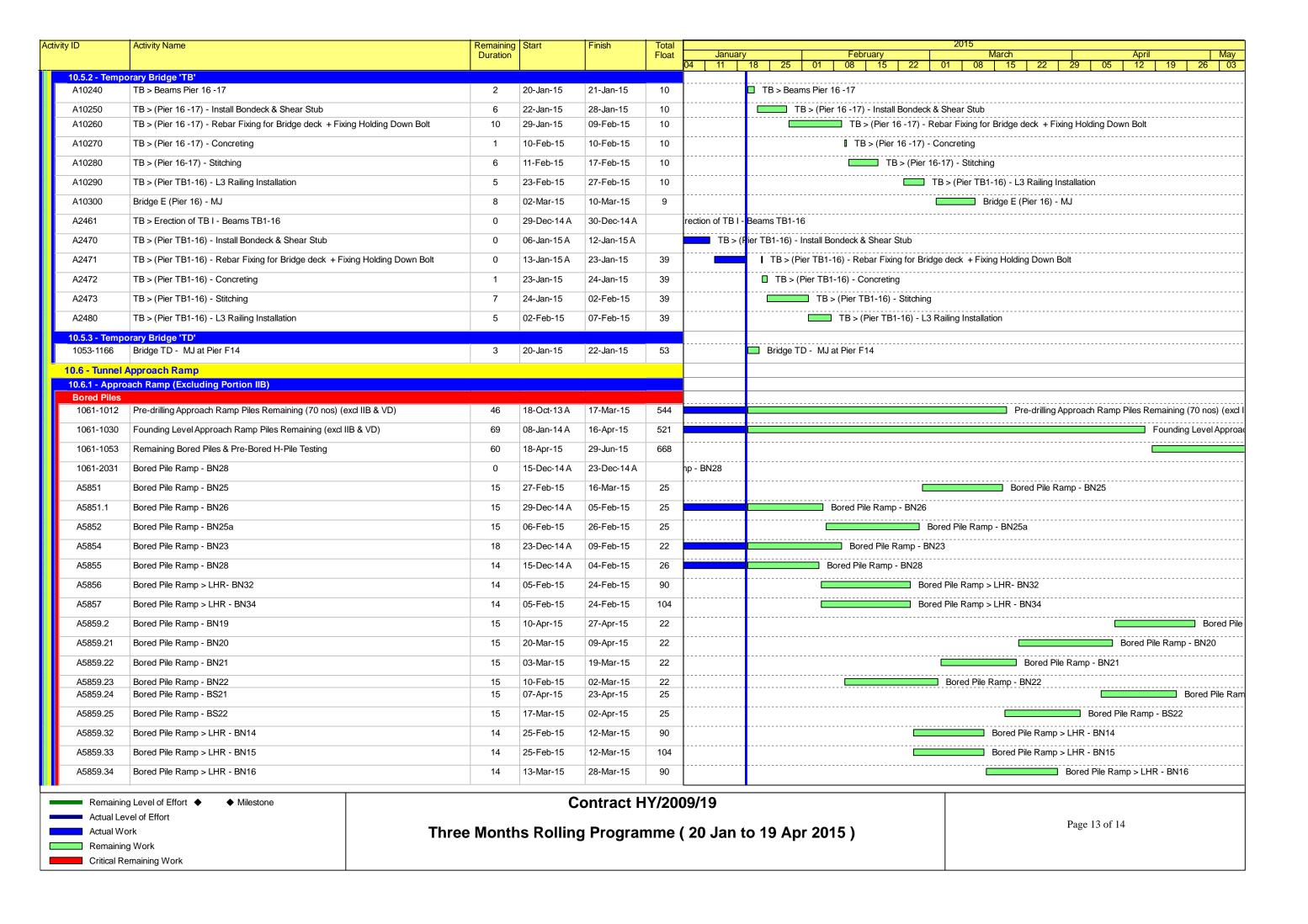


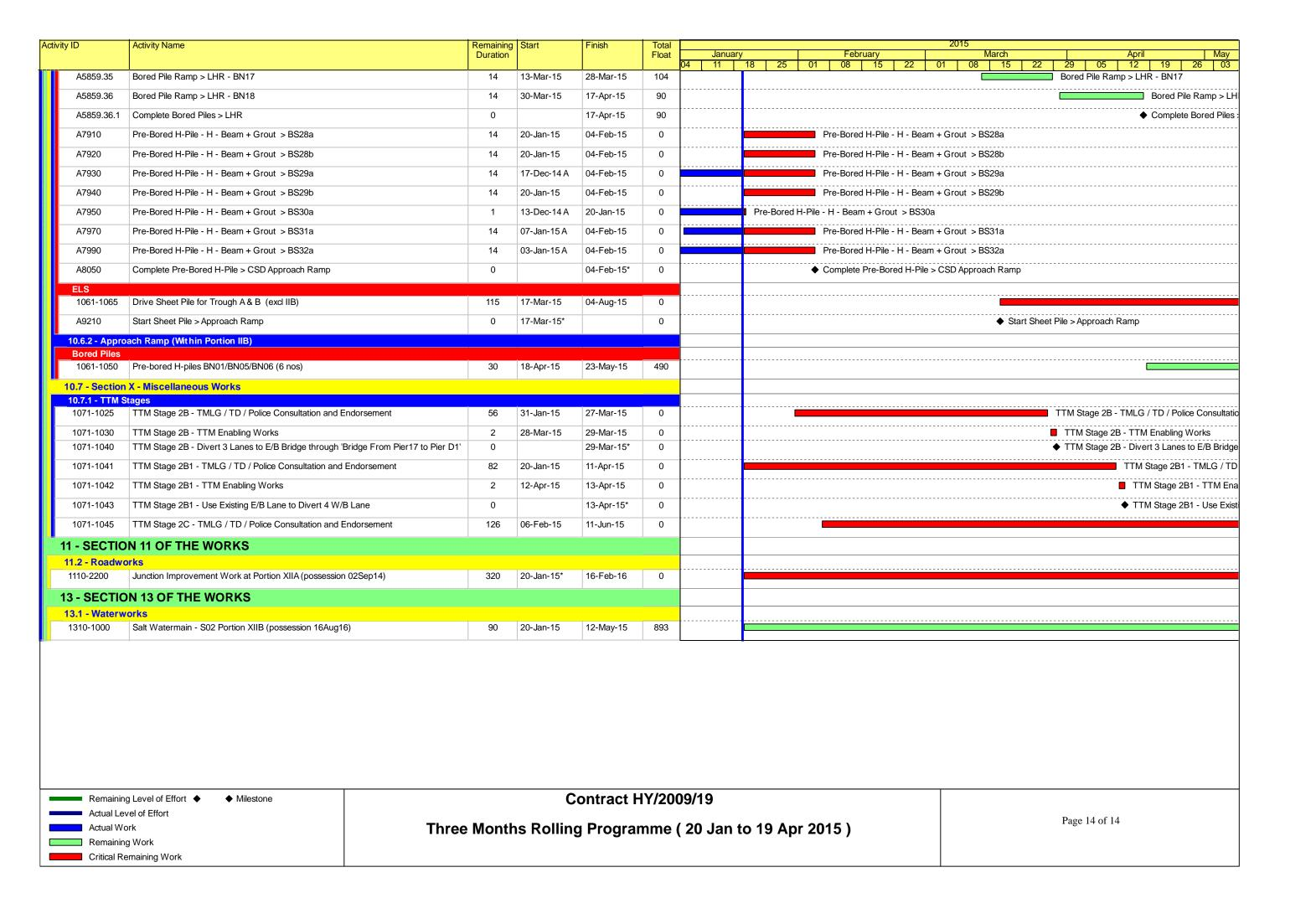












13-0				La	ayout: CWB - Wor	king Layo	ut for DV	VP Rev M						Date Prin	ited 26-Sep-14
ty ID	Activity Name	Calendar	Original Duration	Start	Finish	Total Float				170	015			2016	
1Y/2009/15	5 - Works Programme Rev. M (DD:20-Sep-12)					11001		Q4	Q1	Q2	Q3	Q4	Q1	Q2	Q3
Works in E	ast Ventilation Adit - Based on Alternative Meth	od					-								
	ent of Breakwater		-												
S3_54840	Reinstatement works -west side	7d/wk-1	60d	21-Feb-14 08 A	30-Sep-14 18	-85d	a F	Reinstatement v	orks -west side						
S3_60085	Reinstatement works east side	7d/wk-1	60d	31-May-14 08 A	30-Sep-14 18	-85d		Reinstatement v							
S3_54845	Completion of Section 3 (KD8) in EVA Area (Alternative Method)	7d/wk-2	0d		30-Sep-14 18	-86d	1			EVA Area (Alternat	ive Method)				
Works in T	S1/TS2 - OHVD and Cable Trough/Maintenance	Walkway	g men			THE RE		2011/00/04/05/05/05/05							
TS2 - OHVD	and Cable Trough/Maintenance Walkway	Marine Marine													
OHVD Slab a	and Cable Trough Construction					-									
S3_6210	TS2 - OHVD/ Cable trough	7d/wk-1	40d	20-May-14 08 A	30-Sep-14 18	-85d		TS2 - OHVD/ C	able trough						
S3_6212	Completion of Section 3 - TS1/TS2 Area (below-6mpd) KD8)	7d/wk-2	0d		30-Sep-14 18	-86d	• (Completion of S	ection 3 - TS1/TS	2 Area (below-6m	pd) KD8)				
Works in T	S4/ME4 Area (Portion 14A, 14B, 15, 23)	W. Ch	NA S		TO VALE							-			
TS4/ME4 - R	emoval of Temporary Reclamation		4645												
Remaining V	Vorks at TZ6														
Stage 4 - Se	eawall and Reclamation at TZ6	PEC SVE					H								-
A-2010	Installation of seawall blocks (Qty: 245 nos.)	7d/wk-2	6d	15-Sep-14 08 A	26-Sep-14 18	-332d	ı Ir	nstallation of sea	wall blocks (Qty:	245 nos.)					
A-2020	Soil Backfilling up to -2.45mPD (Qty:3,000 cu.m.)	7d/wk-2	2d	25-Sep-14 08	26-Sep-14 18	-332d	I S	Soil Backfilling up	to -2.45mPD (Q1	ty:3,000 cu.m.)					
A-2030	Utilities installation for Mined Tunnel	7d/wk-2	1d	27-Sep-14 08	27-Sep-14 18	-332d	1.0	Utilities installatio	n for Mined Tunne	el					
A-2040	Soil backfilling up to ground level (Qty:2,000 cu.m.)	7d/wk-2	2d	28-Sep-14 08	29-Sep-14 18	-332d	1 5	Soil backfilling up	to ground level (Qty:2,000 cu.m.)					
A-2050	Site clearance	7d/wk-2	1d	30-Sep-14 08	30-Sep-14 18	-305d	i s	Site clearance							
A-2060	Handover to MTR	7d/wk-2	0d		30-Sep-14 18	-305d	•	Handover to MT	R						
Removal of	Temporary Reclamation at TS4/ME4					1									
Stage 5 (Zo	nes A, D & F - TS4-D33 to D-26, SCL2 & ME4-D19 to D13)														
A-3000	D-Wall horizontal cutting (Qty: 62 pcs.)	7d/wk-2	21d	29-Aug-14 08 A	23-Sep-14 18	-340d	D D	-Wall horizontal	cutting (Qty: 62 p	ocs.)					
Stage 6 (Zo	ne C - P4, ME4-D12 to ME4-D10 & P3)			PROCESS.	No. of the last	3371									
A-3011	Marine removal of temporarly reclamation and seawall blocks (Zones C)	7d/wk-2	21d	31-Aug-14 08 A	02-Oct-14 18	-353d		Marine removal	of temporarly rec	lamation and seav	vall blocks (Zone	s¢)			
A-3030	D-Wall vertical cutting (Qty: 15 pcs.)	7d/wk-2	4d	03-Oct-14 08	06-Oct-14 18	-353d		D-Wall vertical	cutting (Qty: 15 p	ocs.)					
A-3040	D-Wall horizontal cutting (Qty: 20 pcs.)	7d/wk-2	5d	06-Oct-14 08	10-Oct-14 18	-352d	0	D-Wall horizon	ntal cutting (Qty: 2	20 pcs.)					
Summar	ry Bar 1 of 18				ul's					repared by William				4	*
	evel of Effort China Sta	te Constru	ction En	gineering (Hong	g Kong) Ltd				Sep 1st submis	Revision ssion	Checked A	-	-		
Actual V Remaini	ing Work Contract No. HY/2009/15 - Central V	Wan Chai F	ly Pass -	Tunnel / Cause	eway Bay Tyn	hoon St	elter S					COUE		工程(善港)	
	Remaining Work						CILCI S			1		DOUL	CHINA STATE CONSTI	EUCTION ENGINEERING	G (HONG KONG)
◆ Mileston	550 TO STORE	WORKS I	PROGR	AMME REV.	M										

ity ID	Activity Name	Calendar	Original Duration	Start	Finish	Total Float			281/10	15			2016	
Stage 7 (7 o	nes C & E - ME4-D06 to D01, SCL1 & TS4-D25)		Duration			rjoat	Q4	Q1	Q2	Q3	Q4	Q1	Q2	Q3
and the last the second											1			
A-4000	Marine removal of temporarly redamation and seawall blocks (Zones C & E)	7d/wk-2	18d	06-Sep-14 08 A	06-Oct-14 18	-353d	Marine remova	al of temporarly rec	lamation and seaw	vall blocks (Zone:	C & E)			
A-3090	Hole coring (Qty: 44 nos)	7d/wk-2	9d	20-Sep-14 08*	28-Sep-14 18	-346d	Hole coring (Qty	44 nos)						
A-4010	D-Wall vertical cutting (Qty: 27pcs.)	7d/wk-2	7d	07-Oct-14 08	13-Oct-14 18	-353d	■ D-Wall vertic	al cutting (Qty: 27p	cs,)		1			
A-4020	D-Wall horizontal cutting (Qty: 37 pcs.)	7d/wk-2	10d	11-Oct-14 08	20-Oct-14 18	-353d	D-Wall horiz	contal cutting (Qty:	37 pcs.)					
Stage 9 (Zo	ne I - TS4-D01 to TS4-D08)	Control of the last of the las									1			
A-3050	Remaining removal of temporary reclamation (Zone I)	7d/wk-2	28d	29-Aug-14 08 A	01-Oct-14 18	-342d	Remaining rem	oval of temporary r	eclamation (Zone I	15				
A-3060	Hole coring (Qty; 25 nos)	7d/wk-2	5d	02-Oct-14 08	06-Oct-14 18	-342d			edamation (2011e)	'1				A
A-3070	The second secon			E			Hole coring (Q							
	D-Wall vertical cutting (Qty: 14 pcs.)	7d/wk-2	3d	07-Oct-14 08	09-Oct-14 18	-342d	1	cutting (Qty: 14 p						į
A-3080	D-Wall horizontal cutting (Qty: 24 pcs.)	7d/wk-2	5d	21-Oct-14 08	25-Oct-14 18	-353d	D-Wall hor	zontal cutting (Qty	: 24 pcs.)					
Stage 8 (Zoi	nes G & K - TS4-D24 to TS4-D15)					THE S								
A-4040	Relocation of RHKYC floating pontoon	7d/wk-2	5d	22-Sep-14 08*	26-Sep-14 18	-338d	Relocation of RI	KYC floating ponto	oon		1			
A-4050	Hole coring (Qty: 27 nos)	7d/wk-2	6d	29-Sep-14 08	04-Oct-14 18	-346d	Hole coring (Q	ty: 27 nos)						
A-4060	Marine removal of temporary reclamation and seawall blocks	7d/wk-2	14d	11-Oct-14 08	24-Oct-14 18	-352d	Marine rem	oval of temporary	reclamation and se	eawall blocks (Zor	ne G & K)			
A-4070	(Zone G & K) D-Wall vertical cutting (Qty: 18pcs.)	7d/wk-2	4d	25-Oct-14 08	28-Oct-14 18	-352d	500 CONT. NO.	rtical cutting (Qty:		V V V V V V V V V V V V V V V V V V V				
A-4080	D-Wall horizontal cutting (Qty: 25 pcs.)	7d/wk-2	7d	26-Oct-14 08	01-Nov-14 18	-352d								
	The South Control of the Control of	70747-2	/4	20-014-14-00	01-1400-14-10	-3320	D-vvaii no	orizontal cutting (Q	y: 25 pcs.)					
2	one J - TS4-D09 to TS4-D14)													
A-4090	Land removal of temporary reclamation (Zone J)	7d/wk-2	10d	07-Oct-14 08	16-Oct-14 18	-344d	Land remove	al of temporary rec	lamation (Zone J)		1			
A-5000	Hole coring (Qty: 32 nos)	7d/wk-2	7d	17-Oct-14 08	23-Oct-14 18	-340d	Hole coring	(Qty: 32 nos)						
A-5010	Marine removal of temporary reclamation (Zone J)	7d/wk-2	7d	26-Oct-14 08	01-Nov-14 18	-353d	■ Marine re	moval of temporar	y reclamation (Zon	ie J)				
A-5020	D-Wall vertical cutting (Qty: 20 pcs.)	7d/wk-2	5d	02-Nov-14 08	06-Nov-14 18	-353d	D-Wall v	ertical cutting (Qty	: 20 pcs.)		1			
A-5030	D-Wall horizontal cutting (Qty: 26 pcs.)	7d/wk-2	7d	04-Nov-14 08	10-Nov-14 18*	-353d	■ D-Wall	norizontal cutting (Qty: 26 pcs,)					
Stage 13 - Ph	nase 3 Mooring		-	<u> </u>		_						-		
A-5050	Final trimming of sea bed level	7d/wk-2	4d	00 Nov. 14 00	05 No. 44 40	0.17-1								į
	I no sin rentanziate recente rentalistrate	387141212	1 222	02-Nov-14 08	05-Nov-14 18	-347d		nming of sea bed le	vei		1			
A-5060	Phase 3 Mooring	7d/wk-2	6d	06-Nov-14 08	11-Nov-14 18	-347d	■ Phase 3	Mooring						Á
A-5040	Reinstatement of exisiting seawall (Zones I & J)	7d/wk-2	7d	11-Nov-14 08	17-Nov-14 18	-353d	■ Reinst	atement of exisiting	seawall (Zones I	& J)				j
Stage 12 - Re	provisioning of Jetty													
S6_5258	Provision of Mobile Crane (until permanent re-provision of Jetty is completed)	7d/wk-1	160d	20-Feb-14 08 A	30-Dec-14 18	-335d		Provision of Mo	bile Crane (until pe	rmanent re-prov	ision of Jetty is o	ompleted)		
A-6010	BA8 submission and consent for commencement of	7d/wk-2	28d	20-Sep-14 08 A	16-Oct-14 18	-336d	BA8 submiss	ion and consent fo	r commencement of	of superstructure				
	superstructure 2 of 18					1			pared by William C		1			
Summar Actual Le	y bar	XXX 10 - 210 - 10 - 10 - 10 - 10 - 10 - 10					-		Revision	Checked Ap	proved			
Actual W	China Sta	ite Construc	tion Eng	ineering (Hong	g Kong) Ltd		26-	-Sep 1st submiss	sion			क्षेत्र कि के क	ア被(悪迷)を	- NO - 1
Remaini		Wan Chai B	y Pass -	Tunnel (Cause	way Bay Typ	hoon Sh	elter Section)			-	03020		に程(香港)う JCTION ENGINEERING	
	Remaining Work											Carry June Constan	CHOIL DIGINEERING	IO-10 NO/10/
 Milestone 	e	WURKSF	KUGR	AMME REV.	IVI			-						

vity ID	Activity Name	Calendar	Original	Start	Finish	Total				2015			2016	
A-6012	Submission of audiomass second	711	Duration			Float	Q4	Q1	Q2	Q3	Q4	Q1	Q2	Q3
A-OU1Z	Submission of performance report	7d/wk-2	1d	25-Oct-14 08*	25-Oct-14 18	-286d	Submission	of performance	report					
A-6020	Erection of working platform for jetty beams and reinstate the floating portoon	7d/wk-2	10d	02-Nov-14 08	11-Nov-14 18	-352d	■ Erection	of working plat	orm for jetty beam	s and reinstate th	e floating portoon			
A-6040	BA10 submission for authorized signatory and subcontractor	7d/wk-2	1d	12-Nov-14 08	12-Nov-14 18	-304d	I BA10 su	ibmission for au	thorized signatory	and subcontracto	r			
A-6030	Jetty beams construction	7d/wk-2	14d	12-Nov-14 08	25-Nov-14 18	-352d	Jetty	beams construc	tion					
A-6052	Construction of floating pontoon	7d/wk-2	14d	26-Nov-14 08	09-Dec-14 18	-331d	Co	enstruction of flo	ating pontoon					
A-6050	BA13 submission + 14-day cube test results	7d/wk-2	28d	26-Nov-14 08	23-Dec-14 18	-352d		BA13 submission	n + 14-day cube to	est results				
A-6060	E&M and accessories installation	7d/wk-2	7d	24-Dec-14 08	30-Dec-14 18	-352d		E&M and acc	essories installation	1				
A-6070	Handover to RHKYC	7d/wk-2	1d	31-Dec-14 08	31-Dec-14 18	-352d		Handover to	RHKYC					
Stage 11 - Co	onstruction of TZ4								+	1	-	12		
A-6080	South side - laying rockfill and levelling stone (Qty: 1,550 cu,m)	7d/wk-2	12d	24-Sep-14 08	05-Oct-14 18	-339d	South side - layi	ing rockfill and le	evelling stone (Qty	: 1,550 cu,m)				
A-6090	South side - install seawall blocks (Qty: 255 nos.)	7d/wk-2	6d	06-Oct-14 08	11-Oct-14 18	-339d	South side - in:							
A-7000	South side - general fill (Qty: 2,000 cu.m.)	7d/wk-2	2d	12-Oct-14 08	13-Oct-14 18	-339d	South side - ge							
A-7010	North side - laying rockfill and levelling stone (Qty: 1,550 cu.m)	7d/wk-2	12d	21-Od-14 08	01-Nov-14 18	-346d			and levelling stone	(Oty: 1.550 gum	n)			
A-7020	North side - install seawall blocks (Qty: 255 nos.)	7d/wk-2	6d	02-Nov-14 08	07-Nov-14 18	-346d			all blocks (Qty: 255		*			
A-7030	North side - general fill (Qty.2,000 cu.m.)	7d/wk-2	2d	08-Nov-14 08	09-Nov-14 18	-346d			Qty:2,000 cu,m.)					
A-7040	Handover to contract TS3/SR8	7d/wk-2	1d	10-Nov-14 08	10-Nov-14 18*	-346d		er to contract T						
TS4/ME4, Re	emoval of Temporary Reclamation				DESCRIPTION OF THE PARTY OF THE									
S26875	Completion of Section 2 (With ME4 option) (KD7)	7d/wk-2	Od		TORING TORING			W 125 S					-	
(11755 B/2015)	A STATE OF THE STA	300 000			17-Nov-14 18	-353d	• Comple	etion of Section	2 (With ME4 option	i):(KD7)				
S26890	Completion of Section 7B (ME4) (KD13)	7d/wk-2	Od		17-Nov-14 18	-353d	◆ Compte	etion of Section	7B (ME4) (KD13)					
TS4 - OHVD	/ Cable Trough													
S5_6185	TS4 (incl. TS4+) - OHVD Slab - Area C (access through temp. opening at TZ4)	7d/wk-1	36d	02-Jan-15 08*	06-Feb-15 18	195d		TS4 (ii	nd. TS4+) - OHVD	Slab - Area C (a	ccess through temp	o. opening at TZ4)		
S5_6190	TS4 (incl. TS4+) - Cable Trough (access through temp. opening at TZ4)	7d/wk-1	60d	07-Feb-15 08*	14-Apr-15 18	195d			TS4 (incl. T	S4+) - Cable Trou	ugh (access throug	h temp, opening at	TZ4)	
S5_59850	Completion of Section 5 - TS4/ME4 Area (KD10), below -20mPD	7d/wk-2	0d		02-Nov-15 18*	0d					♦ Compl	etion of Section 5 - 7	\$4/ME4 Area (KD	10), below -2
Works in T	PCWAE Area (Portion 20A, 20B)	100	50.	North His	A VALOR	-	1							
Removal of 1	Temporary Reclamation													
Removal of	Temporary Reclamation & Form TZ5													
S67670	Remove general fill /sea wall block	7d/wk-1	24d	20-May-14 08 A	08-Oct-14 18	-296d	Remove genera	al fill /sea wall b	ock					
S67675	Diaphragm wall saw cutting (1st D Wall cut on 23 Jun 2014)	7d/wk-1	31d	03-Sep-14 08 A	16-Oct-14 18	-306d	Diaphragm wa	all saw cutting (1st D Wall cut on 2	3 Jun 2014)				
S67755	Form TZ5	7d/wk-1	18d	25-Sep-14 08	14-Oct-14 18	-304d	Form TZ5							
Summar	ry Bar 3 of 18								repared by William	Caluza	1			
	avel of Effort			•			Di	ate	Revision	Checked A	Approved			
Actual W	China Stat	e Construc	tion Eng	ineering (Hong	Kong) Ltd		26-9	Sep 1st subm						
Remaini	ing Work Contract No. HY/2009/15 - Central V	/an Chai Bu	Pass - 1	Funnel (Cause	way Ray Tyni	noon She	elter Section)				69060		工程(善港)引	
	Remaining Work	Ontai Dy	. 435 -	anner (oduse	may bay Typi	ioon one	Site Section,		4		PAULU	CHINA STATE CONSTR	UCTION ENGINEERING	HONG KONG) I
◆ Mileston		VORKS P	ROGRA	AMME REV.	М		_							
173.132.332.74.132.73	PRIV.				18554[1]									

y ID	Activity Name	Calendar	Original Duration	Start	Finish	Total Float				2015				2016	
S67685	Achievement of KD5	7d/wk-2	0d		16-Oct-14 18	-323d	Q4 Achievemen	Q1	Q2		Q3	Q4	Q1	Q2	Q3
007007					100000000000000000000000000000000000000	-3230	Achievemen	of KD5							
S67687	Complete Reinstatement of Vertical Seawall (near PRE Office)	7d/wk-2	Od		27-Oct-14 18	-322d	◆ Complete	Reinstatement of	Vertical Seawa	l (near PR	E Office)				
Reinstate M	ucking Out Access Shaft "C"			1											-
S67240	Start reinstatement works (after completion of TPCWAW OHVD works)	6d/wk	0d	26-Mar-16 08		-102d								Start reinstate	ement works (af
S67225	Cast slab opening at top of CCT West bound (access shaft)	6d/wk	18d	28-Mar-16 08	16-Apr-16 18	-102d									opening at top
S67230	Removal of vertical shaft and backfilling	6d/wk	48d	11-Apr-16 08	04-Jun-16 18	-102d									D) 374 B
S67235	Reinstatement of pavement	6d/wk	12d	30-May-16 08											Removal of ver
		OUV	120	30-Way-16 06	11-Jun-16 18	-102d			1						Reinstatemer
IPCWAE - O	HVD / Cable Trough														
S5_7405	TPCWAE - Cable Trough (access through temp, opening at TZ5 & Portion 19)	6d/wk	48d	04-Sep-15 08	02-Nov-15 18	0d						TPCW	/AE - Cable Troug	h (access through	temp, opening
S5_7400	TPCWAE - OHVD Slab AT Area A (access through temp. opening at TZ5 & Portion 19)	6d/wk	48d	04-Sep-15 08	02-Nov-15 18	0d						TPCW	AE - OHVD Slab	AT Area A (access	through temp.
S5_59840	Completion of Section 5 - TPCWAE Area (KD10), below -20mPD	7d/wk-2	0d		02-Nov-15 18*	Od			Î				was some on a	- TPCWAE Area (
Vorks in T	PCWAW A rea	E CYMEN	TO S							-			+		
TPCWAW - T	Temporary Reclamation		Add to			Marie									
	Reclamation -											-			
A. 18.4															
S6_9440	TPCWAW - place levelling stone and tamping, South side	7d/wk-1	6d	15-Oct-14 08	20-Oct-14 18	-122d	■ TPCWAW -	place levelling st	one and tampin	g, South si	de				
S6_9450	TPCWAW - place seawall block to +4 at South side (Qty: 569 nos. @ 50 nos/day)	7d/wk-1	12d	21-Oct-14 08	01-Nov-14 18	-122d	■ TPCWAV	V - place seawall	block to +4 at S	outh side (Qty: 569 no:	s. @ 50 nos/day)		
S6_9465	TPCWAW - place levelling stone and tamping, North side	7d/wk-1	6d	02-Nov-14 08	07-Nov-14 18	-122d	■ TPCWA	WV - place levellin	; ng stone and tar	: nping, Nor	th side				
S6_9470	TPCWAW - place seawall blocks to +4 North side (Qty:672 nos	7d/wk-1	14d	08-Nov-14 08	21-Nov-14 18	-122d	■ TPC\	WAW - place sea	; wall blocks to +4	North side	(Qtv:672 n	os @ 50 nos/da	v)		
S6_9495	@ 50 nos/day) TPCWAW - General fill to +2 within the seawall	7d/wk-1	17d	15-Nov-14 08	01-Dec-14 18	-122d		CWAW - Genera		1	20.50				
S6_9490	TPCWAW - place seawall blocks to +4 at the temporary opening	7d/wk-1	7d	02-Dec-14 08	08-Dec-14 18	-122d				1					
S6_9475	TPCWAW - Remaining General fill to +4 within the seawall							PCWAW - place s				Perconstant			
	AND GOVERNMENT OF THE STATES OF THE SAME AND STATES AND STATES OF THE STATES OF THE SAME	7d/wk-1	10d	09-Dec-14 08	18-Dec-14 18	-122d	•	TPCWAW - Rem	naining General	fill to +4 w	thin the seav	vall			
rpcwaw - D	Diaphragm Wall														
Diaphragm V	Wall									1					
S6_9385	Site investigation	7d/wk-1	49d	01-Dec-14 08	21-Jan-15 18	-113d		Site invest	igation						
S6_8960	Install guide wall	7d/wk-1	40d	17-Dec-14 08	28-Jan-15 18	-120d		Install gu	ide wall						
S6_8955	Curtain grout along proposed diaphragm wall	7d/wk-1	40d	19-Dec-14 08	30-Jan-15 18	-122d			1	ocod dian					
S6_9382	Set up bentonite silo/plants and equipments	12000000	9355		100000000000000000000000000000000000000	100000000000000000000000000000000000000			grout along prop	1					
		7d/wk-1	30d	19-Dec-14 08	20-Jan-15 18	-112d		Set up ben	tonite silo/plants	and equip	ments				
S6_9345	Diaphragm wall construction (34 panels @ 3 panels/ week)	7d/wk-1	68d	30-Jan-15 08	14-Apr-15 18	-141d		the parties of	Diaphrag	m wall con	struction (34	panels @ 3 pa	nels/ week)		
S6_9350	Install shear pins on diaphragm wall	7d/wk-1	40d	14-Mar-15 08	26-Apr-15 18	-133d			Install s	hear pins	on diaphrag	n wall			
Summar	ry Bar 4 of 18							Pi	repared by Willia	am Caluza			1	1	100
	evel of Effort		·					Date	Revision	TALL DESCRIPTION OF THE PARTY O	ecked App	roved			
Actual W	Vork China Stat	e Construct	uon Eng	ineering (Hon	g Kong) Ltd		26-	Sep 1st submi	ssion				*******	- 30/= ***	/>-p
Remainin	The state of the s	/an Chai By	Pass -	Tunnel (Caus	eway Bay Typh	noon Shelf	ter Section)			_		00000		工程(香港	
	Remaining Work									-			CHINA SIATE CONS	TRUCTION ENGINEERIN	NG (HUNG KUNG)
 Milestone 	e V	VORKS P	ROGRA	AMME REV.	. M										

y ID	Activity Name	Calendar	Original Duration	Start	Finish	Total Float				2015			2016	
S6_9355	Install king posts	7d/wk-1	40d	14-Mar-15 08	26-Apr-15 18	-133d	Q4	Q1	Q2	Q3	Q4	Q1	Q2	Q3
S6_8970	Diaphragm Wall Pile test				100000000000000000000000000000000000000	100000			Install ki	7	1			
	-	7d/wk-1	40d	20-Mar-15 08	03-May-15 18	-129d			Diaphr	agm Wall Pile to	est			
S6_9375	Carry out contact/fissure grouting	7d/wk-1	29d	21-Mar-15 08	22-Apr-15 18	-141d		73	Carry ou	contact/fissure	grouting			
TPCWAW- EL	_S Works			.te	***									
ELS Works							1							
S6_9360	Install dewatering wells and piezometers	7d/wk-1	20d	30-Mar-15 08	22-Apr-15 18	-141d			Install de	watering wells a	ind piezometers		1	
S6_9365	Install inclinometers inside D-wall	7d/wk-1	20d	15-Apr-15 08	05-May-15 18	-141d			Install	nclinometers in:	side D-wall			Y
S6_8975	Carry out pumping tests	7d/wk-1	12d	23-Apr-15 08	05-May-15 18	-141d			■ Carry	out pumping tes	its			4 4 4 8
S6_8980	1st Layer - D Wall conc over break if any & Soft Excavation	7d/wk-1	10d	06-May-15 08	15-May-15 18	-141d			■ 1st L	ayer - D Wall o	conc over break if any	& Soft Excavation		
S6_9260	Submit pumping test report	7d/wk-1	1d	06-May-15 08	06-May-15 18	-137d			Submi	pumping test r	eport			
S6_8985	1st Layer - install lateral support	7d/wk-1	10d	16-May-15 08	26-May-15 18	-141d			■ 1s	Layer - install I	ateral support			
S6_8990	Install vibrating wire strain gauge	7d/wk-1	10d	16-May-15 08	26-May-15 18	-141d			■ In:	tall vibrating wi	re strain gauge			
S6_8995	2nd Layer - D Wall conc over break if any & Soft Excavation	7d/wk-1	10d	18-May-15 08	28-May-15 18	-141d			■ 2r	d Layer - D Wa	all conc over break if a	any & Soft Excavation	1	
S6_9000	2nd Layer - install lateral support	7d/wk-1	10d	29-May-15 08	07-Jun-15 18	-141d				2nd Layer - inst	all lateral support			
S6_9005	3rd Layer - D Wall conc over break if any & Soft Excavation	7d/wk-1	10d	31-May-15 08	09-Jun-15 18	-141d			•	3rd Layer - D V	Vall conc over break	f any & Soft Excavat	on	
S6_9010	3rd Layer - install lateral support	7d/wk-1	10d	10-Jun-15 08	19-Jun-15 18	-141d				3rd Layer - in	stall lateral support			
S6_9015	4th Layer - D Wall conc over break if any & Soft Excavation	7d/wk-1	10d	12-Jun-15 08	22-Jun-15 18	-141d				4th Layer - D	Wall conc over brea	k if any & Soft Excav	ation	
S6_9020	4th Layer - install lateral support	7d/wk-1	10d	23-Jun-15 08	03-Jul-15 18	-141d				4th Layer	- install lateral suppor	E		
S6_9025	5th Layer - D Wall conc over break if any & Soft Excavation	7d/wk-1	10d	25-Jun-15 08	05-Jul-15 18	-141d				5th Layer	- D Wall conc over b	reak if any & Soft Ex	cavation	
S6_9030	5th Layer - install lateral support	7d/wk-1	10d	27-Jun-15 08	07-Jul-15 18	-141d				5th Layer	- install lateral suppo	rt		
S6_9035	6th Layer - D Wall conc over break if any & Soft Excavation	7d/wk-1	10d	08-Jul-15 08	17-Jul-15 18	-141d				6th Lay	er - D Wall conc ove	r break if any & Soft	Excavation	
S6_9040	6th Layer - install lateral support	7d/wk-1	10d	18-Jul-15 08	27-Jul-15 18	-69d				■ 6th La	ayer - install lateral su	ppprt		
TPCWAW - R	OCK EXCAVATION				·					-				
S6_6180	Rock excavation to formation	7d/wk-1	112d	18-Jul-15 08	09-Nov-15 18	-141d					Rock	excavation to format	on	
S6_9370	Install tie back anchor to D- Walls (area on west side, near Portion 11)	7d/wk-1	25d	20-Jul-15 08	13-Aug-15 18	-69d				In:	stall tie back anchor to			tion 11)
S6_9415	Install tie back anchor to D- Walls (east area)	7d/wk-1	20d	20-Jul-15 08	08-Aug-15 18	-69d				1	tall tie back anchor to			
S6_9055	Provide Access to WDII Contractor for demolition of bulkhead at Portion 11	7d/wk-2	0d		10-Nov-15 18	-133d						de Access to WDII C		lition of bul
TPCWAW- CC	CT RC Structure				-				1			The second secon		
TPCWAW - CO	CT / OHVD						-		-					
Summan	V Rar 5 of 18		The same					1 -	ropered by take	0.00				
A STATE OF THE PARTY OF	y dai							Date	repared by Willian Revision		Approved			
Actual W	China Sta	te Construc	tion Engi	ineering (Hon	g Kong) Ltd			26-Sep 1st submi		Checked	Whbloked			
	OIK							10, 000111		-	DUL	中國連禁工	[[] [] [] [] []	す阻り
Remainin		van Chai By	Pass - 1	Tunnel (Cause	eway Bay Typh	oon She	Iter Section)				eaute	CHINA STATE CONSTRU		
	emaining Work	WODWG =			122									
 Milestone 	. 1	WORKS P	ROGR/	AMME REV.	. M									

tivity ID	Activity Name	Calendar	Original Duration	Start	Finish	Total Float				015			2016	
\$6_9070	TPCWAW Construct tunnel base slab	7d/wk-1	50d	23-Oct-15 08	11-Dec-15 18		Q4	Q1	Q2	Q3	Q4	Q1	Q2	Q3
1770		7 Q/WK-1	500	23-UG-15 U8	11-Dec-15 18	-141d						TPCWAW Constru	uct tunnel base sla	b
S6_9075	TPCWAW Construct tunnel wall + OHVD + roof slab	7d/wk-1	80d	13-Nov-15 08	02-Feb-16 18	-141d						TPCWA	Construct tunn	el wall + OHV
S6_9077	TPCWAW - external waterproofing on top of completed CCT box (incl. screeding)	7d/wk-1	26d	03-Feb-16 08	28-Feb-16 18	-120d				1		TP TP	: CWAW - external	waterproofing
S6_9076	TPCWAW King post load transfer	7d/wk-1	26d	03-Feb-16 08	28-Feb-16 18	-120d								
TPCWAW - P	Removal of Temporary Reclamation		1000000			1							CWAW King post	idad transfer
Removal of	Temporary Reclamation													
S6_9140	Backfilling/Removal of ELS/ Reinstatement of sea wall at Portion 11 (concurrent activities)	7d/wk-1	30d	17-Feb-16 08	17-Mar-16 18	-120d			*				Backfilling/Remov	al of ELS/ Re
S6_9105	Remove general fill/ seawall block (concurrent activities)	7d/wk-1	25d	06-Mar-16 08	30-Mar-16 18	-120d							Remove gener	al fill/ seawall
S6_9120	Saw cut diaphragm wall	7d/wk-1	63d	21-Mar-16 08	23-May-16 18	-120d							Saw	cut diaphragn
S6_7550	Completion of Section 6- (KD11), above - 20mPD	7d/wk-2	0d		23-May-16 18	-121d					-			
					Lo-May-10 10	-1214	1						♦ Con	npletion of Sec
	able Trough/ Maintenance Walkway													
S6_9085	TPCWAW - Cable Trough (access through temp. opening at Portion 19)	7d/wk-2	24d	02-Mar-16 08	25-Mar-16 18	-144d							TPCWAW - Cal	ble Trough (ac
S6_9135	Completion of Section 5 - TPCWAW Area (KD10), below -20mPD	7d/wk-2	0d		25-Mar-16 18	-144d							Completion of S	ection 5 - TPC
Works in W	Van Chai PCWA (Portion 11)	Contract to	10 90	SAC TRUE BY	NAME OF TAXABLE		-							
mental proper	& Utilities Works						-				İ		<u> </u>	
1.0000000000000000000000000000000000000	- Name and the second s			100										
S4_2810	Installation of Hoarding	7d/wk-1	24d	05-May-14 08 A	17-Oct-14 18	-58d	Installa	tion of Hoarding						
S4_2720	Remove existing rock mound	7d/wk-1	24d	21-Oct-14 08	13-Nov-14 18	-61d	R R	emove existing roc	k mound					
S4_2750	Carry out Site Investigation for BW1/BW2	7d/wk-1	12d	21-Oct-14 08	01-Nov-14 18	-61d	■ Can	y out Site Investiga	ation for BW1/BW2					
S4_2755	BW1/BW2 Engineers confirmation of provisional Barrettes	7d/wk-1	0d		07-Nov-14 18	-61d	♦ BV	/1/BV/2 Engineers	confirmation of provisi	onal Barrettes				
Allow Acces	s to WDII						-			1	-		-	
S4_2785	Complete Section 4 - Portion 11 (KD9)	746.4.0	0d	P	40.1145.40	1001								
	2 2	7d/wk-2			10-Nov-15 18	-132d				1 1 2 7	♦ Cor	nplete Section 4 - Por	tion 11 (KD9)	
S4_2775	Return Portion 11 to WDII	7d/wk-1	0d		10-Nov-15 18	-129d					♦ Ret	urn Portion 11 to WD	H.	İ
Works for I	Mined Tunnel (Portion 16, 17, 18)	Willey.	165	or or other		(D) (C)				1	1			
SR8 (Tunnel	Excavation + Lining)										1			1
From West (TPCWAE)						1	_		1	1			
	cavation (2d/m, 24h/day work shift, 7d/week, no work on statute	and the Edward	-											
													-	
A8676	SR8 Heading Excavation From West, CH 4095- 4107 = 8m @2d/m	7d/wk-1a	16d	03-Sep-14 08 A	28-Sep-14 18	164d	SR8 Headi	ng Excavation From	n West, CH 4095- 410	07 = 8m @2d/m	-			
Bench Exca	avation (1.5d-2d/m, 20m separation with heading)		770	WELL STATE		PS 5								
A8700	SR8 Bench Excavation From West, CH 4055- 4065 = 10m	7d/wk-1a	20d	08-Sep-14 08 A	24-Sep-14 18	148d	SR8 Bench	Excavation From V	West, CH 4055- 4065	= 10m				
	0/ Box 6 of 18			Y	100				Droppered by Mills	Column	1		1	1
Summar Actual L	aval of Effort	100 National States of the States						Date	Prepared by William Revision	Caluza Checked Ap	proved			
Actual V	l China Stat	e Constru	tion Eng	ineering (Hong	g Kong) Ltd			26-Sep 1st su				****	- 20/7E 241	- DC - 1
Remaini		Van Chai B	y Pass -	Tunnel (Cause	eway Bay Typi	hoon She	lter Section)				eSUEc	中国建築:		
	Remaining Work										Balantaini	CHIN MALE COROLE	OCTION ENGINEERING	along Nong/
 Mileston 	ne V	VORKS F	KUGR	AMME REV.	IVI									

y ID	Activity Name	Calendar	Original Duration	Start	Finish	Total Float	2015 2016 Q4 Q1 Q2 Q3 Q4 Q1 Q2 Q3
A8705	SR8 Bench Excavation From West, CH 4065- 4075 = 10m	7d/wk-1a	20d	25-Sep-14 08	15-Oct-14 18	148d	Q4 Q1 Q2 Q3 Q4 Q1 Q2 Q3 SR8 Bench Excavation From West, CH 4065- 4075 = 10m
A8685	SR8 Bench Excavation From West, CH 4075- 4085 = 10m	7d/wk-1a	20d	16-Oct-14 08	04-Nov-14 18	148d	SR8 Bench Excavation From West, CH 4075- 4085 = 10m
A8680	SR8 Bench Excavation From West, CH 4085- 4095 = 10m	7d/wk-1a	20d	05-Nov-14 08	24-Nov-14 18	148d	SR8 Bench Excavation:From West, CH 4085- 4095 = 10m
A8725	SR8 Bench Excavation From West, CH 4095- 4100 = 5m	7d/wk-1a	10d	25-Nov-14 08	04-Dec-14 18	148d	SRB Bench Excavation From West, CH 4095- 4100 = 5m
From East (T	S4)		***************************************	-	17		
Heading Exc	cavation (2d/m, 24h/day work shift, 7d/week, no work on statu	tory holiday)				an estimated in	
A8495	SR8 Heading Excavation From East CH 4115- 4107 = 8m @2d/m	7d/wk-1a	16d	15-Sep-14 08 A	28-Sep-14 18	10d	SR8 Heading Excavation From East CH 4115- 4107 = 8m @2d/m
Bench Exca	vation (1.5d/m, 20m separation with heading)		18-6			ESS	
A8455	SR8 Bench Excavation From East, CH 4147.5- 4135 = 12.5m	7d/wk-1a	19d	20-Sep-14 08	09-Oct-14 18	Od	SR8 Bench Excavation From East, CH 4147.5- 4135 = 12.5m
A8470	SR8 Bench Excavation From East. CH 4135- 4125 = 10m	7d/wk-1a	15d	10-Oct-14 08	24-Oct-14 18	0d	SR8 Bench Excavation From East, CH 4135- 4125 = 10m
A8460	SR8 Bench Excavation From East, CH 4125- 4115 = 10m	7d/wk-1a	15d	25-Oct-14 08	08-Nov-14 18	Od	SR8 Bench Excavation From East, CH 4125- 4115 = 10m
10000000000000000000000000000000000000		35.14-8.30-6	15000		100000000000000000000000000000000000000	23.5	
A8465	SR8 Bench Excavation From East, CH 4115- 4100 = 15m	7d/wk-1a	23d	09-Nov-14 08	01-Dec-14 18	0d	SR8 Bench Excavation From East, CH 4115- 4100 = 15m
Tunnel Linin	g Works			di-	ý	do:	
From West -	- Base Slab (10m/bay, 10m separation with benching excavation	n)	18 18 17		5X = 10 10 10 10 10 10 10 10 10 10 10 10 10	VACON'S	
A8525	SR8, From West, CH 4015 - 4025 = 10m/bay, base slab	7d/wk-1a	10d	15-Sep-14 08 A	04-Oct-14 18	137d	SR8, From West, CH 4015 - 4025 = 10m/bay, base slab
10.30-0.302335		M75-3803/3913	303000	The second secon	1 1000 1000 1000		The second secon
A8530	SR8, From West,CH 4025 - 4035 = 10m/bay, base slab	7d/wk-1a	10d	05-Oct-14 08	14-Oct-14 18	163d	■ SR8, From West,CH 4025 - 4035 = 10m/bay, base slab
A8535	SR8, From West,CH 4035 - 4045 = 10m/bay, base slab	7d/wk-1a	8d	15-Oct-14 08	22-Oct-14 18	165d	■ SR8, From West,CH 4035 - 4045 = 10m/bay, base slab
A8540	SR8, From West, CH 4045 - 4055 = 10m/bay, base slab	7d/wk-1a	8d	23-Oct-14 08	30-Oct-14 18	165d	■ SR8, From West, CH 4045 - 4055 = 10m/bay, base slab
A8545	SR8, From West, CH 4055 - 4065 = 10m/bay, base slab	7d/wk-1a	8d	05-Nov-14 08	12-Nov-14 18	160d	■ SR8, From West, CH 4055 - 4065 = 10m/bay, base slab
A8550	SR8, From West, CH 4065 - 4075 = 10m/bay, base slab	7d/wk-1a	8d	25-Nov-14 08	02-Dec-14 18	148d	■ SR\$, From West, CH 4065 - 4075 = 10m/bay, base slab
	37 37 37 37 37 37 37 37 37 37 37 37 37 3						
A8555	SR8, From West, CH 4075 - 4085 = 10m/bay, base slab	7d/wk-1a	8d	05-Dec-14 08	12-Dec-14 18	148d	SR8, From West, CH 4075 - 4085 = 10m/bay, base slab:
A8560	SR8, From West, CH 4085 - 4095 = 10m/bay, base slab	7d/wk-1a	8d	13-Dec-14 08	20-Dec-14 18	150d	■ SR8, From West, CH 4085 - 4095 = 10m/bay, base slab
A8561	SR8, From West, CH 4095 - 4105 = 10m/bay, base slab	7d/wk-1a	8d	21-Dec-14 08	29-Dec-14 18	152d	■ SR8, From West, CH 4095 - 4105 = 10m/bay, base slab
A8562	SR8, From West, CH 4105 - 4115 = 10m/bay, base slab	7d/wk-1a	8d	30-Dec-14 08	07-Jan-15 18	154d	■ SR8, From West, CH 4105 - 4115 = 10m/bay, base slab
Com Mont	- Lining (5m/bay, 10m separation with base slab)					DOM:	
A8575	SR8, From West, CH 3995 - 4000 = 1bay, lining	7d/wk-1a	9d	20-Sep-14 08	28-Sep-14 18	Dd	SR8, From West, CH 3995 - 4000 = 1bay, lining
A8580	SR8, From West, CH 4000 - 4005 = 1bay, lining	7d/wk-1a	9d	05-Oct-14 08	13-Oct-14 18	137d	SR8, From West, CH 4000 - 4005 = 1bay, lining
A8585	SR8, From West, CH 4005 - 4010 = 1bay, lining	7d/wk-1a	9d	14-Oct-14 08	22-Oct-14 18	137d	■ SR8, From West, CH 4005 - 4010 = 1bay, lining:
A8590	SR8, From West, CH 4010 - 4015 = 1bay, lining	7d/wk-1a	9d	23-Oct-14 08	31-Oct-14 18	137d	■ SR8, From West, CH 4010 - 4015 = 1bay, lining
	7 of 18						Prepared by William Caluza
Summai	aval of Effort				75 74.4		Date Revision Checked Approved
Actual V	Cnina St	ate Constru	ction En	gineering (Hon	g Kong) Ltd		28-Sep 1st submission 中国運禁工程(香港) 有限公
	ing Work Contract No. HY/2009/15 - Central	Wan Chai E	y Pass -	Tunnel (Caus	eway Bay Typ	hoon St	helter Section) CHINA STATE CONSTRUCTION BYGINERING (HONG KON
	Remaining Work	MODEC	DOOD	AMME REV	М		
Mileston	ne e	WUKKS	KUGR	CANING KEV	. IVI		

/ ID	Activity Name	Calendar	Original Duration	Start	Finish	Total Float		0.1	1 22	2015			-24		2016	
A8595	SR8, From West, CH 4015 - 4020 = 1	bay, lining 7d/wk-1a		01-Nov-14 08	09-Nov-14 18	137d	Q4 SR8, F	rpm West, CH	Q2 1015 - 4020 = 1		Q3		Q4	Q1	Q2	Q3
A8600	SR8, From West, CH 4020 - 4025 = 1	bay, lining 7d/wk-1a	9d	10-Nov-14 08	18-Nov-14 18	137d		From West, CI	;			-				
A8605	SR8, From West, CH 4025 - 4030 = 1		20800	19-Nov-14 08	23-Nov-14 18	137d	1		-			1				
				The second second				From West, C								
A8610	SR8, From West, CH 4030 - 4035 = 1		5d	24-Nov-14 08	28-Nov-14 18	137d	■ SR	8, From West,	H 4030 - 4035	5 = 1bay, lin	ning					
A8615	SR8, From West, CH 4035 - 4040 = 1	bay, lining 7d/wk-1a	5d	29-Nov-14 08	03-Dec-14 18	137d	II SF	RB, From West,	CH 4035 - 404	0 = 1bay, li	ining	-				
A8620	SR8, From West, CH 4040 - 4045 = 1	bay, lining 7d/wk-1a	5d	04-Dec-14 08	08-Dec-14 18	137d	∎ s	R8, From West	CH 4040 - 40	45 = 1bay,	lining					
A8625	SR8, From West, CH 4045 - 4050 = 1	bay, lining 7d/wk-1a	5d	09-Dec-14 08	13-Dec-14 18	137d		SR8, From We	t, CH 4045 - 4	050 = 1bay	, lining	1				
A8630	SR8, From West, CH 4050 - 4055 = 1	bay, lining 7d/wk-1a	5d	14-Dec-14 08	18-Dec-14 18	137d		SR8, From We	st, CH 4050 - 4	4055 = 1ba	ay, lining					
A8635	SR8, From West, CH 4055 - 4060 = 1	bay, lining 7d/wk-1a	5d	19-Dec-14 08	23-Dec-14 18	137d		SR8, From W	est CH 4055 -	4060 = 1b	ay, lining	1				
A8640	SR8, From West, CH 4060 - 4065 = 1	bay, lining 7d/wk-1a	5d	24-Dec-14 08	29-Dec-14 18	137d		SR8, From \	Vest, CH 4060	- 4065 = 1	bay, lining					
A8645	SR8, From West, CH 4065 - 4070 = 1	bay, lining 7d/wk-1a	5d	30-Dec-14 08	04-Jan-15 18	137d		SR8, From	West, CH 406	5 - 4070 =	1bay, lining					
A8647	SR8, From West, CH 4070 - 4075 = 1	bay, lining 7d/wk-1a	5d	05-Jan-15 08	09-Jan-15 18	137d			West, CH 407							
A8648	SR8, From West, CH 4075 - 4080 = 1	AND THE RESIDENCE OF THE PARTY		10-Jan-15 08	14-Jan-15 18	137d		The state of the s				-				
						1		De contractor	n West, CH 40							
A8649	SR8, From West, CH 4080 - 4085 = 1			15-Jan-15 08	19-Jan-15 18	137d			m West, CH 4		1.65					
A8651	SR8, From West, CH 4085 - 4090 = 1		1000000	20-Jan-15 08	24-Jan-15 18	137d		■ SR8, F	om West, CH	4085 - 409	90 = 1bay,	lining				
A8652	SR8, From West, CH 4090 - 4095 = 1	bay, lining 7d/wk-1a	5d	25-Jan-15 08	29-Jan-15 18	137d		■ SR8, I	rom West, CH	4090 - 40	195 = 1bay	lining				
A8653	SR8, From West, CH 4095 - 4100 = 1	bay, lining 7d/wk-1a	5d	30-Jan-15 08	03-Feb-15 18	137d		■ SR8,	From West, C	H 4095 - 4	100 = 1ba	y, lining				
A8654	SR8, From West, CH 4100 - 4105 = 1	bay, lining 7d/wk-1a	5d	04-Feb-15 08	08-Feb-15 18	137d		■ SR8	From West, C	CH 4100 - 4	4105 = 1ba	ay, lining				
From East -	Base Slab (10m/bay, 10m separation	with benching excavation)		arrenge.		1000										
A9775	SR8 From East, CH 4149.5- 4145 =	4.5m, base slab 7d/wk-1a	8d	02-Dec-14 08	09-Dec-14 18	Od	. 5	R8 From East	CH 4149,5- 4	145 = 4.5n	m, base sla	b				į
A9780	SR8 From East, CH 4145 - 4135 = 1	0m/bay, base slab 7d/wk-1a	8d	10-Dec-14 08	17-Dec-14 18	0d		SR8 From Ea	t, CH 4145 - 4	1135 = 10n	n/bay, base	e slab				
A9785	SR8 From East, CH 4135 - 4125 = 1	0m/bay, base slab 7d/wk-1a	8d	18-Dec-14 08	26-Dec-14 18	8d		SR8 From E	ast, CH 4135 -	4125 = 10	0m/bay, ba	se slab				
A9786	SR8 From East, CH 4125 - 4115 = 1	0m/bay, base slab 7d/wk-1a	8d	27-Dec-14 08	04-Jan-15 18	10d		SR8 From	East, CH 412	5 - 4115 =	10m/bay, b	ase slab				
From East -	Lining (5m/bay, 10m separation with	base slab)	100000	-	Name and Advantage of the Control of	-	1	Mar College Market		- 1007142	700125007-5615				-	-
A9820	From East, SR8 CH 4149.5 - 4145 = 4		5d	18-Dec-14 08	22-Dec-14 18	0d		From East, S	28 CH 4149 5	4145 = 4	5m 1 hav	lining				
A9815					28-Dec-14 18	6d				1		mining				
	From East, SR8 CH 4145 - 4140 = 1b		SAY,	23-Dec-14 08	accesses and the con-			From East, S							İ	
A9810	From East, SR8 CH 4140 - 4135 = 11	8. (8)		29-Dec-14 08	03-Jan-15 18	6d			SR8 CH 4140			- 1				1
A9805	From East, SR8 CH 4135 - 4130= 1b	ay, lining 7d/wk-1a	5d	04-Jan-15 08	08-Jan-15 18	6d		From Eas	SR8 CH 4135	5 - 4130= 1	bay, lining					i i
Summai	ry Bar 8 of 18								Prepared by V							
Actual L	evel of Effort	China State Constru	ction En	gineering (Hon	a Kona) I td		_	Date 1st out	Revision		Checked	Approved				
Actual V	Vork				, <u>_</u>		21	5-Sep 1st sub	THISSIUT				DOL	中國連算	李工程(春港)有阻公
		HY/2009/15 - Central Wan Chai I	By Pass -	Tunnel (Caus	eway Bay Typ	hoon Shelte	er Section)		1				epite		STRUCTION ENGINEER	
Critical I	Remaining Work															
◆ Mileston		MODIO		AMME REV	3.6											

rity ID	Activity Name	Calendar	Original Duration	Start	Finish	Total Float		20				2016	
A9870	From East, SR8 CH 4130 - 4125 = 1 bay, lining	7d/wk-1a	5d	09-Jan-15 08	13-Jan-15 18	6d	Q4	Q1 Q2 From East, SR8 CH 4130 - 412	Q3 5 = 1hay lining	Q4	Q1	Q2	Q3
A9800	From East, SR8 CH 4125 - 4120 = 1bay, lining	7d/wk-1a	5d	0.000 (0.000) (0.000) (0.000)	- Description of the Control of the	8888							
	Harania de la companya del companya de la companya del companya de la companya de			14-Jan-15 08	18-Jan-15 18	143d		From East, SR8 CH 4125 - 412	20 = 1bay, lining				
A9860	From East, SR8 CH 4120 - 4115 = 1bay, lining	7d/wk-1a	5d	19-Jan-15 08	23-Jan-15 18	143d		■ From East, SR8 CH 4120 - 41	115 = 1bay, lining				
A9855	From East, SR8 CH 4115 - 4110 = 1bay, lining	7d/wk-1a	5d	24-Jan-15 08	28-Jan-15 18	143d		■ From East, SR8 CH 4115 - 4	110 = 1bay, lining				
A9850	From East, SR8 CH 4110 - 4105 = 1bay, lining	7d/wk-1a	5d	29-Jan-15 08	02-Feb-15 18	143d		From East, SR8 CH 4110 -	4105 = 1bay, lining				
OHVD(10m.	/bay) / Utility Trough		000 C	THE ROLL AND	O TOTAL COME				-				
A8570	SR8 Tunnel OHVD and utility trough =, 167= 17 bays @ 10m/bay @ 7d/bay	7d/wk-1a	120d	09-Feb-15 08	13-Jun-15 18	137d		s s	R8 Tunnel OHVD and	utility trough	=, 167= 17 bays @	10m/bay @ 7d/bay	
EB Outer Tu	nnel Excavation			1					-		100000000000000000000000000000000000000		
From West (TPCWAE)												
Outer Benc	th Excavation (1,5d - 2d/m, 20m separation with heading)												
-									1				
A9550	EB, Outer Bench From West, CH 4035- 4045 = 10m	7d/wk-1a	30d	07-Aug-14 08 A	20-Oct-14 18	135d	EB, Oute	r Bench From West, CH 4035- 4045 = 1	10m				
A9555	EB, Outer Bench From West, CH 4045- 4055 = 10m (2d/m)	7d/wk-1a	20d	20-Oct-14 08	08-Nov-14 18	135d	EB, C	Outer Bench From West, CH 4045- 405	5 = 10m (2d/m)				
A9560	EB, Outer Bench From West, CH 4055- 4065 = 10m (2d/m)	7d/wk-1a	20d	09-Nov-14 08	28-Nov-14 18	135d	■ E	B, Outer Bench From West, CH 4055-	4065 = 10m (2d/m)				
A9565	EB, Outer Bench From West, CH 4065- 4075 = 10m (2d/m)	7d/wk-1a	20d	29-Nov-14 08	18-Dec-14 18	135d		EB, Outer Bench From West, CH 40	65- 4075 = 10m (2d/m)			
A9520	EB, Outer Bench From West, CH 4075- 4085 = 10m (2d/m)	7d/wk-1a	20d	19-Dec-14 08	09-Jan-15 18	135d		EB, Outer Bench From West, Ch	4 4075- 4085 = 10m (2	2d/m)			
A9545	EB, Outer Bench From West, CH 4085- 4095 = 10m 1.5d/m)	7d/wk-1a	15d	10-Jan-15 08	24-Jan-15 18	135d		EB, Outer Bench From West,	1.	27			
From East (M=3:	35.5321M 5.023	Telephonial Institute	1		ES, Guid Bendi Hom West,	011 4000- 4000 - 101	11.50/11)			
									į				
Outer Benc	ch Excavation (1.5d-2d/m, 20m separation with heading)												
A9605	EB, Outer Bench From East, CH 4147.5 - 4145 = 2.5m	7d/wk-1a	30d	20-Oct-14 08*	18-Nov-14 18	120d	EB,	Outer Bench From East, CH 4147.5 - 4	1145 = 2.5m				
A9610	EB, Outer Bench From East, CH 4145- 4135 = 10m (2d/m)	7d/wk-1a	20d	19-Nov-14 08	08-Dec-14 18	120d	_	EB, Outer Bench From East, CH 4145-	4135 = 10m (2d/m)				
A9615	EB, Outer Bench From East, CH 4135- 4125 = 10m (2d/m)	7d/wk-1a	20d	09-Dec-14 08	29-Dec-14 18	120d		EB, Outer Bench From East, CH 4	: 135- 4125 = 10m (2d/r	m)			
A9620	EB, Outer Bench From East, CH 4125- 4115 = 10m (2d/m)	7d/wk-1a	20d	30-Dec-14 08	19-Jan-15 18	120d		EB, Outer Bench From East, C	: H 4125- 4115 = 10m ((2d/m)			
A9625	EB, Outer Bench From East, CH 4115- 4105 = 10m (2d/m)	7d/wk-1a	20d	20-Jan-15 08	08-Feb-15 18	120d				10 m			
MARKET STATES	- Control Control - No control Control		1070-000					EB, Outer Bench From Ea					
A9630	EB, Outer Bench From East, CH 4105- 4095 = 10m (1.5d/m)	7d/wk-1a	15d	09-Feb-15 08	26-Feb-15 18	120d		EB, Outer Bench From	East, CH 4105- 4095	= 10m (1.5d/	nh)		
EB (Inner Tu	nnel Excavation + Lining)												
From West (TPCWAE)												
Inner Headi	ing Excavation (2d/m, 24h/day work shift, 7d/week, no work on	statutory holi	day)		TO SERVICE DE							 	
A8805	EB,Inner Heading From West, CH 3992- 4005 = 13m @3d/m	7d/wk-1a	39d	29-Sep-14 08	07-Nov-14 18	Od	EB,In	ner Heading From West, CH 3992- 400	5 = 13m @3d/m				
A8815	EB,Inner Heading From West, CH 4005- 4015 = 10m @2d/m	7d/wk-1a	20d	08-Nov-14 08	27-Nov-14 18	Od		B,Inner Heading From West, CH 4005					
	9 of 18												
Summa Actual L	evel of Effort							Prepared by William C	Checked Approve	ed			
Actual V	Cnina Sta	te Construc	tion Eng	ineering (Hon	g Kong) Ltd			26-Sep 1st submission			中国津 \$ -	アセ/電性)シ	- NET - 1
	ing Work Contract No. HY/2009/15 - Central	Wan Chai B	y Pass -	Tunnel (Cause	eway Bay Typi	hoon Shelf	ter Section)					に程(著港)剤 JCTION ENGINEERING (H	
	Remaining Work	WORKS	BOOD	A MANUE DEL	M							The second secon	NO.110
 Mileston 	ne .	WUKKS	KUGK	AMME REV.	IVI		- 1			- 1			

ity ID	Activity Name	Calendar	Original	Start	Finish	Total				2015			0045	
A8820	ED Inner Heading Favor Wood. Cl. 1917		Duration			Float	Q4	Q1	Q2	Q3	Q4	Q1	2016 Q2	Q3
M002U	EB,Inner Heading From West, , CH 4015- 4025 = 10m @2d/m	7d/wk-1a	20d	28-Nov-14 08	17-Dec-14 18	0d		B,Inner Headi	ng From West, , C	H 4015- 4025 =			QZ.	QS
A8780	EB,Inner Heading From West, CH 4025- 4035 = 10m @2d/m	7d/wk-1a	20d	18-Dec-14 08	08-Jan-15 18	0d		EB,Inner H	eading From Wes	t, CH 4025- 403	5 = 10m @2d/m			
A8810	EB,Inner Heading From West, , CH 4035- 4045 = 10m @2d/m	7d/wk-1a	20d	09-Jan-15 08	28-Jan-15 18	0d		EB,Inne	er Heading From V	Nest, , CH 4035-	4045 = 10m @2d/m			
A8785	EB,Inner Heading From West, , CH 4045- 4055 = 10m @2d/m	7d/wk-1a	20d	29-Jan-15 08	17-Feb-15 18	0d					045- 4055 = 10m @2			
A8790	EB,Inner Heading From West, CH 4055- 4065 = 10m @ 2d/m	7d/wk-1a	20d	18-Feb-15 08	12-Mar-15 18	Od				1	H 4055- 4065 = 10m			
A8795	EB,Inner Heading From West, , CH 4065- 4075 = 10m, @ 2d/m	7d/wk-1a	20d	13-Mar-15 08	01-Apr-15 18	0d			1	1	, CH 4065- 4075 =	7		
A8800	EB,Inner Heading From West, CH 4075- 4085 = 10m @ 2d/m	7d/wk-1a	20d	02-Apr-15 08	22-Apr-15 18	0d			1		Vest, CH 4075- 408	1		
A8825	EB,Inner Heading From West, CH 4085- 4095 = 10m @ 2d/m	7d/wk-1a	20d	23-Apr-15 08	13-May-15 18	0d	1			1		4095 = 10m @ 2d/m		
Inner Benc	th Excavation (1.5-2d/m, 20m separation with heading)				-				20,11	iner rieading rit	Jili Vyest, CH 4005- 4	1095 = 10m @ 20/m		
		-				Total Contract								
A8765	EB, Inner Bench From West, CH 3992- 4005 = 13m (2d/m)	7d/wk-1a	26d	08-Nov-14 08	03-Dec-14 18	23d		EB. Inner Bench F	rom West, CH 399	92-4005 = 13m (2d/m)			
A8770	EB, Inner Bench From West,CH 4005- 4015 = 10m	7d/wk-1a	15d	18-Dec-14 08	03-Jan-15 18	9d		EB, Inner Be	ench From West,C	H 4005- 4015 = 1	10m			
A8775	EB, Inner Bench From West,CH 4015- 4025 = 10m	7d/wk-1a	15d	09-Jan-15 08	23-Jan-15 18	4d		EB, Inne	r Bench From We	st,CH 4015- 402	5 = 10m			
A8735	EB, Inner Bench From West,CH 4025- 4035 = 10m	7d/wk-1a	15d	29-Jan-15 08	12-Feb-15 18	14d		EB,	Inner Bench From	West,CH 4025-	4035 = 10m			
A8740	EB, Inner Bench From West,CH 4035- 4045 = 10m	7d/wk-1a	15d	18-Feb-15 08	07-Mar-15 18	11d			EB, Inner Bench F	rom West,CH 40	035- 4045 = 10m			
A8745	EB, Inner Bench From West,CH 4045- 4055 = 10m	7d/wk-1a	15d	13-Mar-15 08	27-Mar-15 18	6d			EB, Inner Ben	ch From West,Cl	H 4045- 4055 = 10m			
A8750	EB, Inner Bench From West,CH 4055- 4065 = 10m	7d/wk-1a	15d	02-Apr-15 08	17-Apr-15 18	1d			EB, Inner	Bench From We	st,CH 4055- 4065 =	10m		
A8755	EB, Inner Bench From West,CH 4065- 4075 = 10m	7d/wk-1a	15d	18-Apr-15 08	03-May-15 18	1d			EB, Inn	ner Bench From	West,CH 4065- 4075	= 10m		
A8760	EB, Inner Bench From West,CH 4075- 4085 = 10m	7d/wk-1a	15d	05-May-15 08	19-May-15 18	0d			EB.	Inner Bench Fro	m West,CH 4075- 4	085 = 10m		
A8761	EB, Inner Bench From West,CH 4085- 4095 = 10m	7d/wk-1a	15d	20-May-15 08	03-Jun-15 18	0d				. i	From West, CH 4085			
From East (TS4)													
Inner Headi	ing Excavation (3d/m, 24h/day work shift, 7d/week, no work on s	tatutory holic	day)		A CONTRACTOR OF THE PARTY OF TH					-				
A8835	EB,Inner Heading From East, CH 4147.5 to 4145 = 2.5m, @	7d/wk-1a	8d	06-Jan-15 08	13-Jan-15 18	0d		ER lanes la	laadaa Faan Faa	0444754-4				
A8850	3d/m EB,Inner Heading From East, CH 4145- 4135 = 10m, @ 3d/m	7d/wk-1a	30d	14-Jan-15 08	12-Feb-15 18	Od			l.		145 = 2.5m, @ 3d/m	1		
A8830						1.050%		0.000	1	1	4135 = 10m, @ 3d/r			
1000000	EB,Inner Heading From East, CH 4135- 4125 = 10m @2d/m	7d/wk-1a	20d	13-Feb-15 08	07-Mar-15 18	Od			EB,Inner Heading	From East, CH 4	135- 4125 = 10m @	2d/m		
A8840	EB,Inner Heading From East, CH 4125- 4115 = 10m @2d/m	7d/wk-1a	20d	08-Mar-15 08	27-Mar-15 18	Od			EB,Inner Head	ling From East, C	CH 4125- 4115 = 10m	@2d/m		
A9910	EB,Inner Heading From East, CH 4115- 4105 = 10m @2d/m	7d/wk-1a	20d	28-Mar-15 08	17-Apr-15 18	Od			EB,Inner H	Heading From Ea	st, CH 4115- 4105 =	10m @2d/m		
A8845	EB,Inner Heading From East, CH 4105- 4095 = 10m @2d/m	7d/wk-1a	20d	18-Apr-15 08	08-May-15 18	0d			EB,Inr	ner Heading Fron	n East, CH 4105- 409	95 = 10m @2d/m		
Inner Bench	h Excavation (1.5d-2d/m, 20m separation with heading)				lists require	M,DO								
A8860	EB,Inner Bench From East, CH 4147.5 - 4145 = 2.5m	7d/wk-1a	4d	08-Mar-15 08	11-Mar-15 18	11d		1	EB,Inner Bench F	rom East, CH 41	47.5 - 4145 = 2.5m			
Summar	ry Bar 10 of 18						1		repared by William	n Column				
	aval of Effect			2 22	48 33.3		}	Date	Revision	n Caluza Checked	Approved			
Actual V	China Stat	e Construc	tion Engi	neering (Hong	g Kong) Ltd			26-Sep 1st subm	10.000.00000000000000000000000000000000					
Remaini	ing Work Contract No. HY/2009/15 - Central W	/an Chai By	Pass - T	unnel (Cause	eway Bay Typh	oon Shelte	r Section)				-515-	中國建築工		
Critical F	Remaining Work											CHINA STATE CONSTRUCT	ION ENGINEERING (I-	IONG KONG
 Mileston 			DOOD	MME REV.	B.6					1 1				

ty ID	Activity Name	Calendar	Original Duration	Start	Finish	Total				2	015			2016	
A8865	EB,Inner Bench From East, CH 4145- 4135 = 10m	7d/wk-1a	15d	12-Mar-15 08	26 Ma- 47 42	Float	Q4	Q1		Q2	Q3	Q4	Q1	Q2	Q3
COMMON COMM				I meaning the sec	26-Mar-15 18	11d				EB,Inner Bench	From East, CH 4	145- 4135 = 10m			
A8870	EB,Inner Bench From East, CH 4135- 4125 = 10m	7d/wk-1a	15d	28-Mar-15 08	12-Apr-15 18	10d				■ EB,Inner Ber	ch From East, C	H 4135- 4125 = 1	0m		
A8855	EB,Inner Bench From East, CH 4125- 4115 = 10m	7d/wk-1a	15d	18-Apr-15 08	03-May-15 18	5d				EB,Inner	Bench From Ea	st, CH 4125- 411	5 = 10m		
A8875	EB,Inner Bench From East, CH 4115- 4105 = 10m	7d/wk-1a	15d	09-May-15 08	23-May-15 18	0d				EB.Ir	ner Bench From	East, CH 4115-	4105 = 10m		
A9915	EB,Inner Bench From East, CH 4105- 4095 = 10m	7d/wk-1a	16d	24-May-15 08	08-Jun-15 18	0d					1	1			
Tunnel Linin	ng Warks			21 11111	00-0411-10-10	00				E	b,inner Bench Fi	om East, CH 410	5- 4095 = 10m		
Vergenze septembre son									1						
From West	Base Slab (10m/bay, 10m separation with benching excava	tion)													
A8900	EB From West, Base Slab CH 3990 - 3995 = 1 bay	7d/wk-1a	10d	04-Dec-14 08	13-Dec-14 18	33d		EB From W	est, Base	Slab CH 3990 -	3995 = 1 bay				
A8890	EB From West, Base Slab CH 3995 - 4005 = 10m/bay	7d/wk-1a	10d	04-Jan-15 08	13-Jan-15 18	14d		■ EB Fr	om Wes	t, Base Slab CH	: 3995 - 4005 = 10	m/bav			
A8905	EB From West, Base Slab CH 4005 - 4015 = 10m/bay	7d/wk-1a	10d	24-Jan-15 08	02-Feb-15 18	4d		E-003 - 4-502/18			: CH 4005 - 4015				
A8910	EB From West, Base Slab CH 4015 - 4025 = 10m/bay							1 1 1 1 1 1 1 1 1 1 1 1 1 1 1 1 1 1 1 1							
		7d/wk-1a	10d	13-Feb-15 08	25-Feb-15 18	14d			I EB Fr	om West, Base	Slab CH 4015 - 4	025 = 10m/bay			
A8915	EB From West, Base Slab CH 4025 - 4035 = 10m/bay	7d/wk-1a	10d	08-Mar-15 08	17-Mar-15 18	12d			■ E	B From West, Ba	ise Slab CH 402	5 - 4035 = 10m/b	ву		
A8920	EB From West, Base Slab CH 4035 - 4045 = 10m/bay	7d/wk-1a	10d	28-Mar-15 08	07-Apr-15 18	8d				EB From Wes	t, Base Slab CH	4035 - 4045 = 10	m/bay		
A8925	EB From West, Base Slab CH 4045 - 4055 = 10m/bay	7d/wk-1a	10d	18-Apr-15 08	27-Apr-15 18	4d				■ EB From	West, Base Slab	CH 4045 - 4055	= 10m/bay		
A8930	EB From West, Base Slab CH 4055 - 4065 = 10m/bay	7d/wk-1a	10d	04-May-15 08	13-May-15 18	5d				■ FR Fro	m Wast Base S	ab CH 4055 - 40	26 = 10m/hou		
A8880	EB From West, Base Slab CH 4065 - 4075 = 10m/bay	7d/wk-1a	10d	20-May-15 08	29-May-15 18	0.00						į			
			0222		29-May-10 18	5d				■ EB	From West, Base	Slab CH 4065 -	4075 = 10m/bay		
A8885	EB From West, Base Slab CH 4075 - 4085 = 10m/bay	7d/wk-1a	10d	04-Jun-15 08	13-Jun-15 18	0d				= E	B From West, B	ase Slab CH 407	5 - 4085 = 10m/bay		
A8895	EB From West, Base Slab CH 4085 - 4095 = 10m/bay	7d/wk-1a	10d	14-Jun-15 08	24-Jun-15 18	0d					EB From West,	Base Slab CH 4	085 - 4095 = 10m/bay	,	
From East I	Base Slab (10m/bay, 10m separation with benching excavat	ion)			THE RES							1		1	
A9905	EB From East, Base Slab CH 4149.5 - 4145 = 4.5m	7d/wk-1a	10d	13-Apr-15 08	22-Apr-15 18	26d				■ EB From E	ast, Base Slab C	H 4149.5 - 4145	= 4.5m		
A9900	EB From East, Base Slab CH 4145 - 4135 = 10m/bay	7d/wk-1a	10d	04-May-15 08	13-May-15 18	16d			:						
A9895	EB From East, Base Slab CH 4135 - 4125 = 10m/bay								1			b CH 4145 - 413	50.50 Section 50.50		
3310335		7d/wk-1a	10d	24-May-15 08	02-Jun-15 18	6d			1	■ EB	From East, Base	Slab CH 4135 -	4125 = 10m/bay		
A9890	EB From East, Base Slab CH 4125 - 4115 = 10m/bay	7d/wk-1a	10d	09-Jun-15 08	18-Jun-15 18	0d					EB From East, B	ase Slab CH 412	5 - 4115 = 10m/bay		
A9885	EB From East, Base Slab CH 4115 - 4105 = 10m/bay	7d/wk-1a	10d	19-Jun-15 08	29-Jun-15 18	0d			- 1		EB From East	Base Slab CH 4	115 - 4105 = 10m/bay	į.	
A9880	EB From East, Base Slab CH 4105 - 4095 = 10m/bay	7d/wk-1a	10d	30-Jun-15 08	10-Jul-15 18	0d			- 1		EB From Ea	st, Base Slab CH	4105 - 4095 = 10m/b	av	
Lining (5m/	/bay, 15m separation with base slab)												MALIM COMP TOMOTH		
A9065	EB From West, Lining CH 3990 - 3995 = 1bay	7dluk da	104	00 Feb 45 00	40.5-1-45.40										
		7d/wk-1a	10d	03-Feb-15 08	12-Feb-15 18	4d			B From	West, Lining Ch	3990 - 3995 =	Ibay			
A9005	EB From West, Lining CH 3995 - 4000 = 1bay	7d/wk-1a	10d	13-Feb-15 08	25-Feb-15 18	4d		-	EB Fr	om West, Lining	CH 3995 - 4000	= 1bay		1	
A9090	EB From West, Lining CH 4000 - 4005 = 1bay	7d/wk-1a	10d	26-Feb-15 08	07-Mar-15 18	4d			EB E	From West, Linin	g CH 4000 - 40	05 = 1bay			
Summar	ry Bar 11 of 18								Pren	ared by William	Caluza	3		1	
	evel of Effort	State Construc	tion Eng	ineering /Uc-	a Kona) I tel		1	Date	F	Revision	Checked A	oproved			
Actual W	Vork				-			26-Sep 1st	ubmissi	on		nap .	中國連禁二	r程/菲珠\	金田ノ
	ing Work Contract No. HY/2009/15 - Cent	ral Wan Chai By	Pass -	Tunnel (Caus	eway Bay Typh	oon Shelter	Section)				+	chucc	イー国連条列 CHINA STATE CONSTRU		
Critical F	Remaining Work			AMME REV								Thirt ship is	James Julie Constitu	CHOIL ENGINEERING	UTONG KONG
			PC 16-12	0.00000 P = V	- m#I		-								

			Original Duration	Start	Finish	Total Float		-		2015				2016	
A9050	EB From West, Lining CH 4005 - 4010 = 1bay	7d/wk-1a		08-Mar-15 08	17-Mar-15 18	4d	Q4	Q1	EB From	West, Lining CH	Q3 4005 - 4010	Q4 = 1bay	Q1	Q2	Q3
												9 530028			
A9055	EB From West, Lining CH 4010 - 4015 = 1bay	7d/wk-1a	10d	18-Mar-15 08	27-Mar-15 18	4d			EB From	n West, Lining CI	H 4010 - 40	115 = 1bay			
A9060	EB From West, Lining CH 4015 - 4020 = 1bay	7d/wk-1a	10d	26-Mar-15 08	05-Apr-15 18	4d			EB Fr	om West, Lining	CH 4015 - 4	4020 = 1bay	1		
A9070	EB From West, Lining CH 4020 - 4025 = 1bay	7d/wk-1a	10d	03-Apr-15 08	13-Apr-15 18	4d			■ EB F	rom West, Lining	CH 4020 -	- 4025 = 1bay			
A9075	EB From West, Lining CH 4025 - 4030 = 1bay	7d/wk-1a	10d	12-Apr-15 08	21-Apr-15 18	4d			■ E8	From West, Linin	ng CH 4025	5 - 4030 = 1ba	у		
A9080	EB From West, Lining CH 4030 - 4035 = 1bay	7d/wk-1a	10d	20-Apr-15 08	29-Apr-15 18	4d			.	B From West, Lir	ning CH 40	30 - 4035 = 1b	pay		
A9085	EB From West, Lining CH 4035 - 4040 = 1bay	7d/wk-1a	10d	28-Apr-15 08	08-May-15 18	4d		1		EB From West, I	Lining CH 40	035 - 4040 = 1	bay		
A9015	EB From West, Lining CH 4040 - 4045 = 1bay	7d/wk-1a	10d	07-May-15 08	16-May-15 18	4d				EB From West	Lining CH	4040 - 4045 :	= 1bay		
A9020	EB From West, Lining CH 4045 - 4050 = 1bay	7d/wk-1a	10d	15-May-15 08	24-May-15 18	4d				■ EB From We	st, Lining C	H 4045 - 4050) = 1bay		
A9025	EB From West, Lining CH 4050 - 4055 = 1bay	7d/wk-1a	10d	23-May-15 08	01-Jun-15 18	4d				■ EB From W	est, Lining	CH 4050 - 40	55 = 1bay		
A9030	EB From West, Lining CH 4055 - 4060 = 1bay	7d/wk-1a	10d	31-May-15 08	09-Jun-15 18	4d				■ EB From \	: West, Lining	CH 4055 - 4	060 = 1bay		
A9035	EB From West, Lining CH 4060 - 4065 = 1bay	7d/wk-1a	10d	07-Jun-15 08	16-Jun-15 18	4d				EB From	West, Linin	ng CH 4060 -	4065 = 1bay		
A9040	EB From West, Lining CH 4065 - 4070 = 1bay	7d/wk-1a	10d	14-Jun-15 08	24-Jun-15 18	4d				■ EB Fro	m West, Lin	ning CH 4065	- 4070 = 1bay		
A9045	EB From West, Lining CH 4070 - 4075 = 1bay	7d/wk-1a	10d	25-Jun-15 08	05-Jul-15 18	Od				EB F	rom West	Lining CH 40	70 - 4075 = 1bay		
A8955	EB From West, Lining CH 4075 - 4080 = 1bay	7d/wk-1a	10d	30-Jun-15 08	10-Jul-15 18	Od				EB I	From West,	Lining CH 40	75 - 4080 = 1bay		
A8960	EB From West, Lining CH 4080 - 4085 = 1bay	7d/wk-1a	353535	11-Jul-15 08	15-Jul-15 18	0d				1			080 - 4085 = 1bay		
A8970	EB From West, Lining CH 4085 - 4090 = 1bay	7d/wk-1a		16-Jul-15 08	20-Jul-15 18	0d			į				4085 - 4090 = 1bay		
A8975	EB From West, Lining CH 4090 - 4095 = 1bay	7d/wk-1a		21-Jul-15 08	25-Jul-15 18	Od					1		4090 - 4095 = 1bay		
	75 945 LD 40 00 40 00 00 00 00 00 00 00 00 00 00	CC WANNELON		V	30-Jul-15 18							200 T. S. S. S. S. S. S. S. S. S. S. S. S. S.			
A8980	EB From West, Lining CH 4095 - 4100 = 1bay	7d/wk-1a	1 222	26-Jul-15 08		Od					1		H 4095 - 4100 = 1bay		
A8985	EB From West, Lining CH 4100 - 4105 = 1bay	7d/wk-1a	5d	31-Jul-15 08	04-Aug-15 18	0d					EB From:\	West, Lining C	CH 4100 - 4105 = 1bay		
A8990	EB From West, Lining CH 4105 - 4110 = 1bay	7d/wk-1a	5d	05-Aug-15 08	09-Aug-15 18	0d					EB From	West, Lining	CH 4105 - 4110 = 1ba	′	
A8995	EB From West, Lining CH 4110 - 4115 = 1bay	7d/wk-1a	5d	10-Aug-15 08	14-Aug-15 18	0d					■ EB Fron	n West, Lining	CH 4110 - 4115 = 1b	у	
A9000	EB From West, Lining CH 4115 - 4120 = 1bay	7d/wk-1a	5d	15-Aug-15 08	19-Aug-15 18	0d					■ EB Fro	m West, Linin	g CH 4115 - 4120 = 1	ay	
A9010	EB From West, Lining CH 4120 - 4125 = 1bay	7d/wk-1a	5d	20-Aug-15 08	24-Aug-15 18	0d					B EB Fr	om West, Linir	ng CH 4120 - 4125 =	bay	
A8965	EB From West, Lining CH 4125 - 4130 = 1bay	7d/wk-1a	5d	25-Aug-15 08	29-Aug-15 18	Od					B EBF	rom West, Lin	ing CH 4125 - 4130 =	1bay	
A8935	EB From West, Lining CH 4130 - 4135 = 1bay	7d/wk-1a	5d	30-Aug-15 08	03-Sep-15 18	Od					B EB	From West, Li	ning CH 4130 - 4135	1bay	
A8940	EB From West, Lining CH 4135 - 4140 = 1bay	7d/wk-1a	5d	04-Sep-15 08	08-Sep-15 18	Od					■ EB	From West, I	ining CH 4135 - 4140	= 1bay	
A8945	EB From West, Lining CH 4140 - 4145 = 1bay	7d/wk-1a	5d	09-Sep-15 08	13-Sep-15 18	Od					3 EE	B From West,	Lining CH 4140 - 414	i = 1bay	
A8950	EB From West, Lining CH 4145 - 4149.5 = 4.5m	7d/wk-1a	5d	14-Sep-15 08	18-Sep-15 18	0d					0 8	B From West	, Lining CH 4145 - 41	9.5 = 4.5m	
	12 of 19			The second contention in			T		Prenared h	y William Caluza				acceptance (
Summar	ry bar						t	Date	Revisio		ecked Appr	roved			
Actual V	Chi	na State Constru	ction En	gineering (Hor	ng Kong) Ltd			26-Sep 1st	submission		48	nne	中國建築工	理(華漢)5	す明小
	ing Work Contract No. HY/2009/15 - Co	entral Wan Chai E	By Pass -	Tunnel (Caus	seway Bay Typ	hoon Shelter	Section)					chilee	CHINA STATE CONSTRU		
	Remaining Work														
♠ Mileston	TO SELECTION OF A PROPERTY OF THE PROPERTY OF	WORKS	PROGR	RAMME REV	/. M		1								

y ID	Activity Name	Calendar	Original Duration		Finish	Total Float		- 101		015			2016	
OHVD(10m	n/bay) / Utility Trough			Carlo Para		1 lout	Q4	Q1	Q2	Q3	Q4	Q1	Q2	Q3
A9095					processor and the									
20000000	EB From West OHVD and utility trough =, 167= 17 bays @ 10m/bay @ 7d/bay	7d/wk-1a	120d	03-Jul-15 08	02-Nov-15 18	0d					EB Fr	om West OHVD and	utility trough =, 16	67= 17 bays
/B Outer T	unnel Excavation													
From West	(TPCWAE)													
Outer Head	ding Excavation (2d/m, 24h/day work shift, 7d/week, no work or	n statutory hol	liday)			1000								
A9651	WB, Outer Heading From West, CH 4085- 4092.5 = 7.5m @	7d/wk-1a	15d	13-Sep-14 08 A	30-Sep-14 18	163d	WB, Outer Hea	ding From West /	H 4085, 4002 E -	7 5m @ 2d/m				
Outer Ben	2d/m ch Excavation (1.5d-2d/m, 20m separation with heading)			***************************************			The content of	raing From West,	011 4000= 4092,0 =	7.511 @ 20/11				
A9680			X 10 10 10 10 10 10 10 10 10 10 10 10 10			-					* · · · · · · · · · · · · · · · · · · ·			
	WB, Outer Bench From West, CH 4025- 4035 = 10m	7d/wk-1a	15d	12-Od-14 08	26-Oct-14 18	163d	WB, Oute	Bench From We	st, CH 4025- 4035	= 10m				
A9665	WB, Outer Bench From West, CH 4035- 4045 = 10m	7d/wk-1a	15d	27-Oct-14 08	10-Nov-14 18	163d	■ WB, O	ter Bench From \	West, CH 4035- 40	45 = 10m				
A9670	WB, Outer Bench From West, CH 4045- 4055 = 10m	7d/wk-1a	15d	11-Nov-14 08	25-Nov-14 18	163d	■ WB,	Outer Bench From	m West, CH 4045-	4055 = 10m				
A9675	WB, Outer Bench From West, CH 4055- 4065 = 10m	7d/wk-1a	15d	26-Nov-14 08	10-Dec-14 18	163d	- v	VB, Outer Bench F	rom West, CH 405	55- 4065 = 10m				
A9700	WB, Outer Bench From West, CH 4065- 4075 = 10m	7d/wk-1a	15d	11-Dec-14 08	26-Dec-14 18	163d		WB, Outer Bend	h From West, CH	4065- 4075 = 10m				
A9701	WB, Outer Bench From West, CH 4075- 4082.5 = 7.5m	7d/wk-1a	15d	27-Dec-14 08	11-Jan-15 18	163d			ench From West, (
From East (1000		WB, Outer B	ench From West, C	on 4075- 4082,5 ≡	7.5m			
	\$30\$0													
Outer Head	ding Excavation (2d/m, 24h/day work shift, 7d/week, no work or	n statutory hol	liday)											
A9730	WB, Outer Heading From East, CH 4105- 4092.5 = 12.5m @2d/m	7d/wk-1a	25d	30-Aug-14 08 A	30-Sep-14 18	168d	WB, Outer Hea	ding From East, C	; H 4105- 4092.5 =	: 12.5m @2d/m				
Outer Bene	ch Excavation (1.5d-2d/m, 20m separation with heading)					-						-		
A9740	WB, Outer Bench From East, CH 4136- 4135 = 1m	7d/wk-1a	2d	12-Oct-14 08	13-Oct-14 18	168d	I WB Outer B	ench From Fast (H 4136- 4135 = 1	m				1
A9770	WB, Outer Bench From East, CH 4135- 4125 = 10m	7d/wk-1a	15d	14-Oct-14 08	28-Oct-14 18	168d								
						5000000		- Province of the Contract of	t, CH 4135- 4125 :					
A9745	WB, Outer Bench From East, CH 4125- 4115 = 10m	7d/wk-1a	15d	28-Od-14 08	11-Nov-14 18	168d	WB, O	ter Bench From E	ast, CH 4125- 411	5 = 10m				
A9750	WB, Outer Bench From East, CH 4115- 4105 = 10m	7d/wk-1a	15d	11-Nov-14 08	25-Nov-14 18	168d	■ WB,	Outer Bench From	n East, CH 4115-4	105 = 10m				
A9755	WB, Outer Bench From East, CH 4105- 4095 = 10m	7d/wk-1a	15d	26-Nov-14 08	10-Dec-14 18	168d	- v	B, Outer Bench F	rom East, CH 410	: 5- 4095 = 10m				
A9760	WB, Outer Bench From East, CH 4095- 4082.5 = 12.5m	7d/wk-1a	25d	11-Dec-14 08	06-Jan-15 18	168d		WB, Outer Be	nch From East, CH	4095- 4082.5 = 1	2.5m			
NB (Inner T	unnel Excavation + Lining)													1
From West														
						-								
Inner Head	ing Excavation (2-3d/m, 24h/day work shift, 7d/week, no work of	on statutory ho	oliday)											
A9130	WB,Inner Heading From West, CH 3993- 4005 = 12m @3d/m	7d/wk-1a	50d	29-Sep-14 08	18-Nov-14 18	0d	WB,In	ner Heading From	West, CH 3993-	4005 = 12m @3d/r	n			
A9135	WB,Inner Heading From West,CH 4005- 4015 = 10m @2d/m	7d/wk-1a	20d	19-Nov-14 08	08-Dec-14 18	0d	- w	B,Inner Heading F	rom West,CH 400	: 5- 4015 = 10m @2	2d/m			
A9140	WB,Inner Heading From West, CH 4015- 4025 = 10m @2d/m	7d/wk-1a	20d	09-Dec-14 08	29-Dec-14 18	0d		WR Inner Head	ing From West, CH	4015-4025 = 10	n @2d/m			
				1				Trojimio rieda	ing r folil reco, or	14010-4020 - 101	ii @zwiii			
Summa	50						-	Pro Date	epared by William (Revision	- mysteria				
Actual I	evel of Effort China Sta	ate Construc	tion Eng	gineering (Hong	g Kong) Ltd			Sep 1st submis		Checked App	roved			
	MINIMAN DESCRIPTION OF THE PROPERTY OF THE PRO	Was Chai D	. D	T							רויך	中國連禁	工程(善港)	
	ING WORK CONTRACT NO HY/ZHII9/15 - Cantral													
Remain	ing Work Contract No. HY/2009/15 - Central Remaining Work	wan Chai B	y Pass -	Tunnel (Cause	eway Bay Typr	100n Sh	elter Section)				POLICO	CHINA STATE CONSTRU	UCTION ENGINEERING	G (HONG KONG

	Activity Name	Calendar	Original Duration	Start	Finish	Total	2015 2016
A9100	WB,Inner Heading From West, CH 4025- 4035 = 10m @2d/m	Zellade 4 a	and the second	20 Dec 14.00	10 les 15 10	Float	Q4 Q1 Q2 Q3 Q4 Q1 Q2
		7d/wk-1a	20d	30-Dec-14 08	19-Jan-15 18	0d	WB,Inner Heading From West, CH 4025- 4035 = 10m @2d/m
A9105	WB,Inner Heading From West, CH 4035- 4045 = 10m @2d/m	7d/wk-1a	20d	20-Jan-15 08	08-Feb-15 18	Od	WB,Inner Heading From West, CH 4035- 4045 = 10m @2d/m
A9110	WB,Inner Heading From West, CH 4045- 4055 = 10m @2d/m	7d/wk-1a	20d	09-Feb-15 08	03-Mar-15 18	0d	WB,Inner Heading From West, CH 4045- 4055 = 10m @2t/m
A9115	WB,Inner Heading From West, CH 4055- 4065 = 10m @ 2d/m	7d/wk-1a	20d	04-Mar-15 08	23-Mar-15 18	0d	WB,Inner Heading From West, CH 4055- 4065 = 10m @ 2d/m
A9120	WB,Inner Heading From West, CH 4065- 4075 = 10m, @ 2d/m	7d/wk-1a	20d	24-Mar-15 08	13-Apr-15 18	0d	WB,Inner Heading From West, CH 4065- 4075 = 0m, @ 2d/m
A9125	WB,Inner Heading From West, CH 4075- 4085 = 10m @ 2d/m	7d/wk-1a	20d	14-Apr-15 08	04-May-15 18	0d	WB,Inner Heading From West, CH 4075- 4085 = 10m @ 2d/m
Inner Benc	th Excavation (1.5d-2d/m, 20m separation with heading)		7			RES	
A9180	WB,Inner Bench From West, CH 3993- 4005 = 12m	7d/wk-1a	18d	30-Dec-14 08	17-Jan-15 18	27d	WB,Inner Bench From West, CH 3993- 4005 = 12m
A9205	WB,Inner Bench From West, CH 4005- 4015 = 10m	7d/wk-1a	15d	20-Jan-15 08	03-Feb-15 18	25d	WB,Inner Bench From West, CH 4005- 4015 = 10m
A9190	WB,Inner Bench From West, CH 4015- 4025 = 10m	7d/wk-1a	15d	09-Feb-15 08	26-Feb-15 18	20d	WB Inner Bench From West, CH 4015- 4025 = 10m
A9185	WB,Inner Bench From West, CH 4025- 4035 = 10m	7d/wk-1a	15d	04-Mar-15 08	18-Mar-15 18	15d	■ WB,Inner Bench From West, CH 4025- 4035 = 10m
A9155	WB,Inner Bench From West, CH 4035- 4045 = 10m	7d/wk-1a	15d	24-Mar-15 08	08-Apr-15 18	10d	WB,Inner Bench From West, CH 4035- 4045 = 10m
A9160	WB,Inner Bench From West, CH 4045- 4055 = 10m	7d/wk-1a	15d	14-Apr-15 08	28-Apr-15 18	5d	■ WB,Inner Bench From West, CH 4045- 4055 = 10m
A9165	WB,Inner Bench From West, CH 4055- 4065 = 10m	7d/wk-1a	15d	05-May-15 08	19-May-15 18	0d	■ WB.Inner Bench From West, CH 4055- 4065 = 10m
A9170	WB,Inner Bench From West, CH 4065- 4075 = 10m	7d/wk-1a	15d	20-May-15 08	03-Jun-15 18	0d	■ WB,Inner Bench From West, CH 4065- 4075 = 10m
A9175	WB,Inner Bench From West, CH 4075- 4085 = 10m	7d/wk-1a	15d	04-Jun-15 08	18-Jun-15 18	0d	WB,Inner Bench From West, CH 4075-4085 = 10m
From East ((TS4)		dahamadan				
Inner Head	ling Excavation (2d/m, 24h/day work shift, 7d/week, no work on	rtatuton, holi	daw				
		a Company					
A9210	WB,Inner Heading From East, CH 4135- 4125 = 10m @2d/m	7d/wk-1a	20d	14-Jan-15 08	02-Feb-15 18	6d	WB,Inner Heading From East, CH 4135- 4125 = 10m @2d/m
		7d/wk-1a	20d	03-Feb-15 08	25-Feb-15 18	6d	WB Inner Heading From East, CH 4125-4115 = 10m @2d/m
A9215	WB,Inner Heading From East, CH 4125- 4115 = 10m @2d/m						
A9215 A9230	WB,Inner Heading From East, CH 4125-4115 = 10m @2d/m WB,Inner Heading From East, CH 4115-4105 = 10m @2d/m	7d/wk-1a	20d	26-Feb-15 08	17-Mar-15 18	6d	WB,Inner Heading From East, CH 4115- 4105 = 10m @2d/m
			20d 20d	26-Feb-15 08 18-Mar-15 08	17-Mar-15 18 07-Apr-15 18	6d 6d	WB,Inner Heading From East, CH 4115- 4105 = 10m @2d/m WB,Inner Heading From East, CH 4105- 4095 = 10m @2d/m
A9230	WB,Inner Heading From East, CH 4115- 4105 = 10m @2d/m	7d/wk-1a					
A9230 A9232 A9225	WB,Inner Heading From East, CH 4115- 4105 = 10m @2d/m WB,Inner Heading From East, CH 4105- 4095 = 10m @2d/m	7d/wk-1a 7d/wk-1a	20d	18-Mar-15 08	07-Apr-15 18	6d	WB,Inner Heading From East, CH 4105-4095 = 10m @2d/m
A9230 A9232 A9225	WB,Inner Heading From East, CH 4115- 4105 = 10m @2d/m WB,Inner Heading From East, CH 4105- 4095 = 10m @2d/m WB,Inner Heading From East, CH 4095- 4085 = 10m @2d/m	7d/wk-1a 7d/wk-1a	20d	18-Mar-15 08	07-Apr-15 18	6d	WB,Inner Heading From East, CH 4105-4095 = 10m @2d/m
A9230 A9232 A9225 Inner Bence	WB,Inner Heading From East, CH 4115- 4105 = 10m @2d/m WB,Inner Heading From East, CH 4105- 4095 = 10m @2d/m WB,Inner Heading From East, CH 4095- 4085 = 10m @2d/m Sh Excavation (1.5d-2d/m, 20m separation with heading)	7d/wk-1a 7d/wk-1a 7d/wk-1a	20d 20d	18-Mar-15 08 08-Apr-15 08	07-Apr-15 18 27-Apr-15 18	6d 6d	WB,Inner Heading From East, CH 4105- 4095 = 10m @2d/m WB,Inner Heading From East, CH 4095- 4085 = 10m @2d/m
A9230 A9232 A9225 Inner Benc A9235	WB,Inner Heading From East, CH 4115- 4105 = 10m @2d/m WB,Inner Heading From East, CH 4105- 4095 = 10m @2d/m WB,Inner Heading From East, CH 4095- 4085 = 10m @2d/m Ch Excavation (1.5d-2d/m, 20m separation with heading) WB,Inner Bench From East, CH 4135- 4125 = 10m	7d/wk-1a 7d/wk-1a 7d/wk-1a 7d/wk-1a	20d 20d 15d	18-Mar-15 08 08-Apr-15 08 18-Mar-15 08	07-Apr-15 18 27-Apr-15 18 01-Apr-15 18	6d 6d 16d	WB,Inner Heading From East, CH 4105- 4095 = 10m @2d/m WB,Inner Heading From East, CH 4095- 4085 = 10m @2d/m WB,Inner Bench From East, CH 4135- 4125 = 10m
A9230 A9232 A9225 Inner Benc A9235 A9240	WB,Inner Heading From East, CH 4115- 4105 = 10m @2d/m WB,Inner Heading From East, CH 4105- 4095 = 10m @2d/m WB,Inner Heading From East, CH 4095- 4085 = 10m @2d/m Ch Excavation (1.5d-2d/m, 20m separation with heading) WB,Inner Bench From East, CH 4135- 4125 = 10m WB,Inner Bench From East, CH 4125- 4115 = 10m	7d/wk-1a 7d/wk-1a 7d/wk-1a 7d/wk-1a	20d 20d 15d	18-Mar-15 08 08-Apr-15 08 18-Mar-15 08 08-Apr-15 08	07-Apr-15 18 27-Apr-15 18 01-Apr-15 18 22-Apr-15 18	6d 6d 16d 11d	WB,Inner Heading From East, CH 4105- 4095 = 10m @2d/m WB,Inner Heading From East, CH 4095- 4085 = 10m @2d/m WB,Inner Bench From East, CH 4135- 4125 = 10m WB,Inner Bench From East, CH 4125- 4115 = 10m
A9230 A9232 A9225 Inner Benc A9235 A9240	WB,Inner Heading From East, CH 4115- 4105 = 10m @2d/m WB,Inner Heading From East, CH 4105- 4095 = 10m @2d/m WB,Inner Heading From East, CH 4095- 4085 = 10m @2d/m Ch Excavation (1.5d-2d/m, 20m separation with heading) WB,Inner Bench From East, CH 4135- 4125 = 10m WB,Inner Bench From East, CH 4115- 4115 = 10m WB,Inner Bench From East, CH 4115- 4105 = 10m	7d/wk-1a 7d/wk-1a 7d/wk-1a 7d/wk-1a 7d/wk-1a 7d/wk-1a	20d 20d 15d 15d 15d	18-Mar-15 08 08-Apr-15 08 18-Mar-15 08 08-Apr-15 08 28-Apr-15 08	07-Apr-15 18 27-Apr-15 18 01-Apr-15 18 22-Apr-15 18 13-May-15 18	6d 6d 16d 16d 11d 6d	WB,Inner Heading From East, CH 4105- 4095 = 10m @2d/m WB,Inner Heading From East, CH 4095- 4085 = 10m @2d/m WB,Inner Bench From East, CH 4135- 4125 = 10m WB,Inner Bench From East, CH 4125- 4115 = 10m WB,Inner Bench From East, CH 4115- 4105 = 10m
A9230 A9232 A9225 Inner Bene A9235 A9240 A9245 A9247 A9250	WB,Inner Heading From East, CH 4115- 4105 = 10m @2d/m WB,Inner Heading From East, CH 4105- 4095 = 10m @2d/m WB,Inner Heading From East, CH 4095- 4085 = 10m @2d/m WB,Inner Heading From East, CH 4095- 4085 = 10m @2d/m WB,Inner Bench From East, CH 4135- 4125 = 10m WB,Inner Bench From East, CH 4115- 4105 = 10m WB,Inner Bench From East, CH 4115- 4105 = 10m WB,Inner Bench From East, CH 4105- 4095 = 10m WB,Inner Bench From East, CH 4095- 4085 = 10m	7d/wk-1a 7d/wk-1a 7d/wk-1a 7d/wk-1a 7d/wk-1a 7d/wk-1a 7d/wk-1a	20d 20d 15d 15d 15d	18-Mar-15 08 08-Apr-15 08 18-Mar-15 08 08-Apr-15 08 08-Apr-15 08 14-May-15 08	07-Apr-15 18 27-Apr-15 18 01-Apr-15 18 22-Apr-15 18 13-May-15 18 28-May-15 18	6d 6d 11d 6d 6d	WB,Inner Heading From East, CH 4105- 4095 = 10m @2d/m WB,Inner Heading From East, CH 4095- 4085 = 10m @2d/m WB,Inner Bench From East, CH 4125- 4125 = 10m WB,Inner Bench From East, CH 4125- 4115 = 10m WB,Inner Bench From East, CH 4115- 4105 = 10m WB,Inner Bench From East, CH 4105- 4095 = 10m WB,Inner Bench From East, CH 4095- 4085 = 10m
A9230 A9232 A9225 Inner Bene A9235 A9240 A9245 A9247 A9250 Summa	WB,Inner Heading From East, CH 4115- 4105 = 10m @2d/m WB,Inner Heading From East, CH 4105- 4095 = 10m @2d/m WB,Inner Heading From East, CH 4095- 4085 = 10m @2d/m WB,Inner Heading From East, CH 4095- 4085 = 10m @2d/m WB,Inner Bench From East, CH 4135- 4125 = 10m WB,Inner Bench From East, CH 4125- 4115 = 10m WB,Inner Bench From East, CH 4105- 4095 = 10m WB,Inner Bench From East, CH 4095- 4085 = 10m WB,Inner Bench From East, CH 4095- 4085 = 10m WB,Inner Bench From East, CH 4095- 4085 = 10m	7d/wk-1a 7d/wk-1a 7d/wk-1a 7d/wk-1a 7d/wk-1a 7d/wk-1a 7d/wk-1a 7d/wk-1a	20d 20d 15d 15d 15d 15d	18-Mar-15 08 08-Apr-15 08 18-Mar-15 08 08-Apr-15 08 28-Apr-15 08 14-May-15 08	07-Apr-15 18 27-Apr-15 18 01-Apr-15 18 22-Apr-15 18 13-May-15 18 28-May-15 18 12-Jun-15 18	6d 6d 11d 6d 6d	WB,Inner Heading From East, CH 4105- 4095 = 10m @2d/m WB,Inner Heading From East, CH 4095- 4085 = 10m @2d/m WB,Inner Bench From East, CH 4135- 4125 = 10m WB,Inner Bench From East, CH 4125- 4115 = 10m WB,Inner Bench From East, CH 4115- 4105 = 10m WB,Inner Bench From East, CH 4105- 4095 = 10m
A9230 A9232 A9225 Inner Bene A9235 A9240 A9245 A9247 A9250 Summa	WB,Inner Heading From East, CH 4115- 4105 = 10m @2d/m WB,Inner Heading From East, CH 4105- 4095 = 10m @2d/m WB,Inner Heading From East, CH 4095- 4085 = 10m @2d/m Ch Excavation (1.5d-2d/m, 20m separation with heading) WB,Inner Bench From East, CH 4135- 4125 = 10m WB,Inner Bench From East, CH 4115- 4105 = 10m WB,Inner Bench From East, CH 4105- 4095 = 10m WB,Inner Bench From East, CH 4095- 4085 = 10m WB,Inner Bench From East, CH 4095- 4085 = 10m ary Bar Level of Effort China Sta	7d/wk-1a 7d/wk-1a 7d/wk-1a 7d/wk-1a 7d/wk-1a 7d/wk-1a 7d/wk-1a 7d/wk-1a	20d 20d 15d 15d 15d 15d	18-Mar-15 08 08-Apr-15 08 18-Mar-15 08 08-Apr-15 08 08-Apr-15 08 14-May-15 08	07-Apr-15 18 27-Apr-15 18 01-Apr-15 18 22-Apr-15 18 13-May-15 18 28-May-15 18 12-Jun-15 18	6d 6d 11d 6d 6d	WB,Inner Heading From East, CH 4105- 4095 = 10m @2d/m WB,Inner Heading From East, CH 4095- 4085 = 10m @2d/m WB,Inner Bench From East, CH 4125- 4125 = 10m WB,Inner Bench From East, CH 4125- 4115 = 10m WB,Inner Bench From East, CH 4115- 4105 = 10m WB,Inner Bench From East, CH 4105- 4095 = 10m WB,Inner Bench From East, CH 4095- 4085 = 10m Prepared by William Caluza Date Revision Checked Approved 28-Sep., 1st submission
A9230 A9232 A9225 Inner Bene A9235 A9240 A9245 A9247 A9250 Summa Actual V Actual V	WB,Inner Heading From East, CH 4115- 4105 = 10m @2d/m WB,Inner Heading From East, CH 4105- 4095 = 10m @2d/m WB,Inner Heading From East, CH 4095- 4085 = 10m @2d/m WB,Inner Heading From East, CH 4095- 4085 = 10m @2d/m WB,Inner Bench From East, CH 4135- 4125 = 10m WB,Inner Bench From East, CH 4125- 4115 = 10m WB,Inner Bench From East, CH 4115- 4105 = 10m WB,Inner Bench From East, CH 4105- 4095 = 10m WB,Inner Bench From East, CH 4095- 4085 = 10m WB,Inner Bench From East, CH 4095- 4085 = 10m WB,Inner Bench From East, CH 4095- 4085 = 10m China Sta	7d/wk-1a 7d/wk-1a 7d/wk-1a 7d/wk-1a 7d/wk-1a 7d/wk-1a 7d/wk-1a 7d/wk-1a	20d 20d 15d 15d 15d 15d 15d	18-Mar-15 08 08-Apr-15 08 18-Mar-15 08 08-Apr-15 08 28-Apr-15 08 14-May-15 08	07-Apr-15 18 27-Apr-15 18 01-Apr-15 18 22-Apr-15 18 13-May-15 18 28-May-15 18 12-Jun-15 18	6d 6d 16d 6d 6d	WB,Inner Heading From East, CH 4105- 4095 = 10m @2d/m WB,Inner Heading From East, CH 4095- 4085 = 10m @2d/m WB,Inner Bench From East, CH 4125- 4125 = 10m WB,Inner Bench From East, CH 4125- 4115 = 10m WB,Inner Bench From East, CH 4115- 4105 = 10m WB,Inner Bench From East, CH 4105- 4095 = 10m WB,Inner Bench From East, CH 4095- 4085 = 10m Prepared by William Caluza Date Revision Checked Approved 28-Sep 1st submission
A9230 A9232 A9225 Inner Bene A9235 A9240 A9247 A9247 A9250 Summa Actual V Remain	WB,Inner Heading From East, CH 4115- 4105 = 10m @2d/m WB,Inner Heading From East, CH 4105- 4095 = 10m @2d/m WB,Inner Heading From East, CH 4095- 4085 = 10m @2d/m WB,Inner Heading From East, CH 4095- 4085 = 10m @2d/m WB,Inner Bench From East, CH 4135- 4125 = 10m WB,Inner Bench From East, CH 4125- 4115 = 10m WB,Inner Bench From East, CH 4115- 4105 = 10m WB,Inner Bench From East, CH 4105- 4095 = 10m WB,Inner Bench From East, CH 4095- 4085 = 10m ary Bar Level of Effort Work Contract No. HY/2009/15 - Central No.	7d/wk-1a 7d/wk-1a 7d/wk-1a 7d/wk-1a 7d/wk-1a 7d/wk-1a 7d/wk-1a 7d/wk-1a	20d 20d 15d 15d 15d 15d 15d	18-Mar-15 08 08-Apr-15 08 18-Mar-15 08 08-Apr-15 08 28-Apr-15 08 14-May-15 08	07-Apr-15 18 27-Apr-15 18 01-Apr-15 18 22-Apr-15 18 13-May-15 18 28-May-15 18 12-Jun-15 18	6d 6d 16d 6d 6d	WB,Inner Heading From East, CH 4105- 4095 = 10m @2d/m WB,Inner Bench From East, CH 4135- 4125 = 10m WB,Inner Bench From East, CH 4125- 4115 = 10m WB,Inner Bench From East, CH 4115- 4105 = 10m WB,Inner Bench From East, CH 4105- 4095 = 10m WB,Inner Bench From East, CH 4095- 4085 = 10m Prepared by William Caluza Date Revision Checked Approved 28-Sep 1st submission
A9230 A9232 A9225 Inner Bene A9235 A9240 A9247 A9247 A9250 Summa Actual V Remain	WB,Inner Heading From East, CH 4115- 4105 = 10m @2d/m WB,Inner Heading From East, CH 4105- 4095 = 10m @2d/m WB,Inner Heading From East, CH 4095- 4085 = 10m @2d/m WB,Inner Heading From East, CH 4095- 4085 = 10m @2d/m WB,Inner Bench From East, CH 4125- 4125 = 10m WB,Inner Bench From East, CH 4125- 4115 = 10m WB,Inner Bench From East, CH 4105- 4095 = 10m WB,Inner Bench From East, CH 4095- 4085 = 10m WB,Inner Bench From East, CH 4095- 4085 = 10m Aury Bar Level of Effort Work Contract No. HY/2009/15 - Central Name in the contract of the contract	7d/wk-1a 7d/wk-1a 7d/wk-1a 7d/wk-1a 7d/wk-1a 7d/wk-1a 7d/wk-1a 7d/wk-1a	20d 20d 15d 15d 15d 15d 15d 15d 15d 17d 17d 17d 17d 17d 17d 17d 17d 17d 17	18-Mar-15 08 08-Apr-15 08 18-Mar-15 08 08-Apr-15 08 28-Apr-15 08 14-May-15 08	07-Apr-15 18 27-Apr-15 18 01-Apr-15 18 22-Apr-15 18 13-May-15 18 28-May-15 18 12-Jun-15 18 g Kong) Ltd eway Bay Typl	6d 6d 16d 6d 6d	WB,Inner Heading From East, CH 4105- 4095 = 10m @2d/m WB,Inner Heading From East, CH 4095- 4085 = 10m @2d/m WB,Inner Bench From East, CH 4125- 4125 = 10m WB,Inner Bench From East, CH 4125- 4115 = 10m WB,Inner Bench From East, CH 4115- 4105 = 10m WB,Inner Bench From East, CH 4105- 4095 = 10m WB,Inner Bench From East, CH 4095- 4085 = 10m Prepared by William Caluza Date Revision Checked Approved 28-Sep 1st submission

ty ID	Activity Name	Calendar	Original Duration	Start	Finish	Total Float	-				2015			2016	-
Tunnel Linin	ng Works		our audit		1	Fibat		Q4	Q1	Q2	Q3	Q4	Q1	Q2	Q3
	Base Slab (10m/bay, 10m separation with benching excavation)						4								
Marie Committee		-													
A9295	WB From West, Base Slab CH 3990 - 3995 = 5m bay	7d/wk-1a	10d	18-Jan-15 08	27-Jan-15 18	37d			■ WBF	rom West, Base Slat	CH 3990 - 3995 =	5m bay			
A9320	WB From West, Base Slab CH 3995 - 4005 = 10m/bay	7d/wk-1a	10d	04-Feb-15 08	13-Feb-15 18	30d			■ W	3 From West, Base S	Slab CH 3995 - 400	5 = 10m/bay			
A9255	WB From West, Base Slab CH 4005 - 4015 = 10m/bay	7d/wk-1a	10d	27-Feb-15 08	08-Mar-15 18	50d				WB From West, B	ase Slab CH 4005	4015 = 10m/bay			
A9260	WB From West, Base Slab CH 4015 - 4025 = 10m/bay	7d/wk-1a	10d	19-Mar-15 08	28-Mar-15 18	40d				WB From Wes	t, Base Slab CH 40	015 - 4025 = 10m	/bay		
A9265	WB From West, Base Slab CH 4025 - 4035 = 10m/bay	7d/wk-1a	10d	09-Apr-15 08	18-Apr-15 18	30d				■ WB From	West, Base Slab C	H 4025 - 4035 =	10m/bay		
A9300	WB From West, Base Slab CH 4035 - 4045 = 10m/bay	7d/wk-1a	10d	29-Apr-15 08	09-May-15 18	20d				■ WBF	om West, Base Sla	ab CH 4035 - 404	5 = 10m/bay		
A9325	WB From West, Base Slab CH 4045 - 4055 = 10m/bay	7d/wk-1a	.10d	20-May-15 08	29-May-15 18	10d				■ w	B From West, Base	: Slab CH 4045 -	4055 = 10m/bay		
A9305	WB From West, Base Slab CH 4055 - 4065 = 10m/bay	7d/wk-1a	10d	04-Jun-15 08	13-Jun-15 18	5d					WB From West, B	sase Slab CH 405	5 - 4065 = 10m/bay		
A9310	WB From West, Base Slab CH 4065 - 4075 = 10m/bay	7d/wk-1a	10d	19-Jun-15 08	29-Jun-15 18	0d					WB From Wes	t, Base Slab CH 4	4065 - 4075 = 10m/b	ay	
A9315	WB From West, Base Slab CH 4075 - 4080 = 5m	7d/wk-1a	10d	30-Jun-15 08	10-Jul-15 18	0d					WB From W	est, Base Slab Cl	1 4075 - 4080 = 5m	8 9 9	
From East I	Base Slab (10m/bay, 10m separation with benching excavation)	PET VET	1000			1015	Hi								
A9960	WB From East, Base Slab CH 4135 - 4125 = 10m/bay	7d/wk-1a	10d	23-Apr-15 08	03-May-15 18	26d				■ WB Fro	; om East, Base Slab	: CH 4135 - 4125	= 10m/bay		
A9955	WB From East, Base Slab CH 4125 - 4115 = 10m/bay	7d/wk-1a	10d	14-May-15 08	23-May-15 18	16d	1			■ WE	From East, Base S	: Slab CH 4125 - 4	115 = 10m/bay		
A9950	WB From East, Base Slab CH 4115 - 4105 = 10m/bay	7d/wk-1a	10d	29-May-15 08	07-Jun-15 18	11d	111				WB From East, Bas	se Slab CH 4115 -	- 4105 = 10m/bay		
A9945	WB From East, Base Slab CH 4105 - 4095 = 10m/bay	7d/wk-1a	10d	13-Jun-15 08	23-Jun-15 18	6d	1				WB From East,	Base Slab CH 41	05 - 4095 = 10m/bay	,	
A9940	WB From East, Base Slab CH 4095 - 4085 = 10m/bay	7d/wk-1a	10d	24-Jun-15 08	04-Jul-15 18	6d	1				WB From Eas	t, Base Slab CH	4095 - 4085 = 10m/b	ay	
A9941	WB From East, Base Slab CH 4085 - 4080 = 5m	7d/wk-1a	10d	05-Jul-15 08	14-Jul-15 18	6d					■ WB From E	ast, Base Slab Ch	H 4085 - 4080 = 5m		
Lining (5m/	/bay, 10m separation with base slab)						Hi								
A9430	WB From West, Lining CH 3990 - 3995 = 1bay	7d/wk-1a	7d	14-Feb-15 08	23-Feb-15 18	30d			= \	VB From West, Linin	g CH 3990 - 3995	= 1bay			
A9470	WB From West, Lining CH 3995 - 4000 = 1bay	7d/wk-1a	7d	24-Feb-15 08	02-Mar-15 18	30d	-			WB From West, Lin	ing CH 3995 - 4000) = 1bay			
A9435	WB From West, Lining CH 4000 - 4005 = 1bay	7d/wk-1a	7d	03-Mar-15 08	09-Mar-15 18	30d	-			WB From West, L	ining CH 4000 - 400	05 = 1bay			
A9360	WB From West, Lining CH 4005 - 4010 = 1bay	7d/wk-1a	7d	10-Mar-15 08	16-Mar-15 18	30d	-			■ WB From West,	Lining CH 4005 - 4	010 = 1bav			
A9365	WB From West, Lining CH 4010 - 4015 = 1bay	7d/wk-1a	7d	17-Mar-15 08	23-Mar-15 18	30d				■ WB From West	tipo t erminana n				
A9370	WB From West, Lining CH 4015 - 4020 = 1bay	7d/wk-1a	7d	24-Mar-15 08	30-Mar-15 18	30d	-				st, Lining CH 4015	1			
A9375	WB From West, Lining CH 4020 - 4025 = 1bay	7d/wk-1a	7d	31-Mar-15 08	07-Apr-15 18	30d				1	est, Lining CH 402	1			
A9380	WB From West, Lining CH 4025 - 4030 = 1bay	7d/wk-1a	7d	08-Apr-15 08	14-Apr-15 18	30d	-			1	Vest, Lining CH 40	1			
A9385	WB From West, Lining CH 4030 - 4035 = 1bay	7d/wk-1a		15-Apr-15 08	21-Apr-15 18	30d	-			3 140 (Area Care Care Care Care Care Care Care C	West, Lining CH 4				
	145-440									1		100		<u> </u>	1
Summai	evel of Effort								Date	Prepared by William Revision	Checked Ap	proved			
Actual L	China Star	te Construc	ction Eng	ineering (Hon	ng Kong) Ltd				26-Sep 1st sub	omission			-		
100000000000000000000000000000000000000	ing Work Contract No. HY/2009/15 - Central V	Van Chai D	v Pace	Tunnel / Cauc	eway Bay Tust	noon Ci	alter Ca	tion)				2005	中國建築		
	Remaining Work	vali Cilal D	y rass -	runner (Caus	eway bay Typi	10011 31	ieiter 3e	, don)				60101-5	CHINA STATE CONSTRU	ICTION ENGINEERING	(HONG KON
Mileston	4000 CO 000 000 CO 000	NORKS P	ROGR	AMME REV	M										
A Mileston		. 5111101		A THE PARTY OF A											

ity ID	Activity Name	Calendar	Original	Start	Finish	Total			2	015			2016	
100			Duration			Float	Q4	Q1	Q2	Q3	Q4	Q1	Q2	Q3
A9390	WB From West, Lining CH 4035 - 4040 = 1bay	7d/wk-1a	7d	22-Apr-15 08	28-Apr-15 18	30d			■ WB From	West, Lining C	H 4035 - 4040 = 1b	ay		
A9330	WB From West, Lining CH 4040 - 4045 = 1bay	7d/wk-1a	7d	29-Apr-15 08	06-May-15 18	30d			■ WB Fro	m West, Lining	CH 4040 - 4045 = 1	pay		
A9335	WB From West, Lining CH 4045 - 4050 = 1bay	7d/wk-1a	7d	07-May-15 08	13-May-15 18	30d			■ WB Fr	rom West, Lining	CH 4045 - 4050 =	1bay		
A9340	WB From West, Lining CH 4050 - 4055 = 1bay	7d/wk-1a	7d	14-May-15 08	20-May-15 18	30d			■ WB	From West, Linir	ng CH 4050 - 4055	= 1bay		
A9345	WB From West, Lining CH 4055 - 4060 = 1bay	7d/wk-1a	7d	21-May-15 08	27-May-15 18	30d			■ WB	From West, Lin	ing CH 4055 - 4060	= 1bay		
A9350	WB From West, Lining CH 4060 - 4065 = 1bay	7d/wk-1a	7d	28-May-15 08	03-Jun-15 18	30d			■ w	B From West, L	ining CH 4060 - 406	5 = 1bay		
A9355	WB From West, Lining CH 4065 - 4070 = 1bay	7d/wk-1a	5d	04-Jun-15 08	08-Jun-15 18	30d			■ V	VB From West,	Lining CH 4065 - 40	70 = 1bay		
A9415	WB From West, Lining CH 4070 - 4075 = 1bay	7d/wk-1a	5d	11-Jul-15 08	15-Jul-15 18	0d				■ WB From	West, Lining CH 40	70 - 4075 = 1bay		
A9475	WB From West, Lining CH 4075 - 4080 = 1bay	7d/wk-1a	5d	16-Jul-15 08	20-Jul-15 18	Od				■ WB From	n West, Lining CH 4	075 - 4080 = 1bay		
A9440	WB From West, Lining CH 4080 - 4085 = 1bay	7d/wk-1a	5d	21-Jul-15 08	25-Jul-15 18	0d				■ WB Fro	m West, Lining CH	4080 - 4085 = 1bay		
A9445	WB From West, Lining CH 4085 - 4090 = 1bay	7d/wk-1a	5d	26-Jul-15 08	30-Jul-15 18	0d				■ WB Fr	om West, Lining CH	4085 - 4090 = 1ba	y	
A9450	WB From West, Lining CH 4090 - 4095 = 1bay	7d/wk-1a	5d	31-Jul-15 08	04-Aug-15 18	0d			**************************************	■ WBF	rom West, Lining C	H 4090 - 4095 = 1b	ay	
A9455	WB From West, Lining CH 4095 - 4100 = 1bay	7d/wk-1a	5d	05-Aug-15 08	09-Aug-15 18	0d					From West, Lining (ſ	
A9420	WB From West, Lining CH 4100 - 4105 = 1bay	7d/wk-1a	5d	10-Aug-15 08	14-Aug-15 18	0d					From West, Lining			
A9425	WB From West, Lining CH 4105 - 4110 = 1bay	7d/wk-1a	33355	15-Aug-15 08	19-Aug-15 18	0d					B From West, Lining	2010/09/86 20 20/00/00		
A9460	WB From West, Lining CH 4110 - 4115 = 1bay	7d/wk-1a		20-Aug-15 08	24-Aug-15 18	Od					/B From West, Linin			
A9465	WB From West, Lining CH 4115 - 4120 = 1bay	7d/wk-1a		25-Aug-15 08	29-Aug-15 18	Od			7 1 2 8 6		WB From West, Lin		1	
A9395	WB From West, Lining CH 4120 - 4125 = 1bay	7d/wk-1a	(89.83)	30-Aug-15 08	03-Sep-15 18	Od			* * * * * * * * * * * * * * * * * * *		WB From West, Lin			
A9400	WB From West, Lining CH 4125 - 4130 = 1bay	7d/wk-1a		04-Sep-15 08	08-Sep-15 18	Od								
					- 8					1	WB From West, L			
A9405	WB From West, Lining CH 4130 - 4135 = 1bay	7d/wk-1a	900,000	09-Sep-15 08	13-Sep-15 18	Od					WB From West,			
A9410	WB From West, Lining CH 4135 - 4136.5 = 1bay	7d/wk-1a	5d	14-Sep-15 08	18-Sep-15 18	Od					WB From West,	Lining CH 4135 - 4	136.5 = 1bay	
OHVD(10m.	/bay) / Utility Trough												1	
A9480	WB From West OHVD and utility trough =, 153= 16 bays @ 10m/bay @ 7d/bay	7d/wk-1a	115d	08-Jul-15 08	02-Nov-15 18	Od					WBFn	west OHVD and	dutility trough =, 1	153= 16 bay
Completion	of KD10- Section 5												1	1
A8445	KD10- Section 2: Completion of Mined Tunnel Works (orig.	7d/wk-2	0d	T	02-Nov-15 18*	0d			1		♦ KD10-	Section 2: Completi	on of Mined Tunn	el Works (d
nterface w	Target KD10- 2 Nov 2015) vorks with other Contracts		Way.	TANK I	G2 155 RT									
S5_60115	Handover TZ6 to MTR	7d/wk-2	0d	ocetile	30-Sep-14 18	-249d	Handover TZ6 to	MTR						
S6_5283	Handover TZ4 to CWB(T2)	7d/wk-2	0d		10-Nov-14 18	-290d	♦ Handove	er TZ4 to CWB(T	2)				F	
S6_5275	Provide access to CWB (CC) Contractor-TS1 & TS2	7d/wk-2	Od		21-Nov-14 18*	-85d			(CC) Contractor	- TS1 & TS2				
S-12-7-12-7-12-7-12-7-12-7-12-7-12-7-12-	10 - C.O.	ditersive a	E BEING		1-19800000000000000000000000000000000000	3550%				1	- 1		1	İ
Summa							-	ate	epared by William Revision	Checked	Approved			
Actual L	Level of Effort China St	ate Constru	ction Eng	gineering (Hor	ng Kong) Ltd			Sep 1st submis				-		
	ning Work Contract No. HY/2009/15 - Centra	Wan Chai E	ly Page -	Tunnel / Caus	seway Bay Typ	hoon She	Iter Section)				2775	中國建築		
	Remaining Work	Trail Ollai E	, i uss =	, anner (Gaus	zeway bay ryp	Jon Gile	inc. occuping		-	_	20050	CHINA STATE CONSTR	ULTION ENGINEERIN	G HUNG KO
◆ Milestor		MODKE	DDUCD	AMME REV	/ B/I									

vity ID	Activity Name	Calendar	Original	Start	Finish	Total			20	15			2016	
3	- 1 Th		Duration			Float	Q4	Q1	Q2	Q3	Q4	Q1	Q2	Q3
36_5280	Provide access to CWB (CC) Contractor- TS4, TPCWA, Mined Tunnel	7d/wk-2	0d		31-Mar-16 18*	-124d							Provide access	to CWB (CC)
tage and	Section Completion	SAL TA			A SAME									
KD_5735	KD8 - Completion of Section 3, (1326d)	7d/wk-2	0d		30-Sep-14 18*	-86d	♦ KD8 - Completion	n of Section 3, (1	326d)					
CD_5720	KD5 - Achievement of Stage 5, (1152d)	7d/wk-2	0d		16-Od-14 18*	-323d	♦ KD5 - Achiev	ement of Stage 5	(1152d)					
KD_5760	KD13 - Completion of Section 7B, (1152d)	7d/wk-2	0d		17-Nov-14 18*	-353d	♦ KD13	Completion of S	ection 7B, (1152d)					
KD_5730	KD7 - Completion of Section 2, (1152d)	7d/wk-2	0d		17-Nov-14 18*	-297d	♦ KD7 -	Completion of Se	ction 2, (1152d)					
KD_5740	KD9 - Completion of Section 4, (1739d)	7d/wk-2	0d		10-Nov-15 18*	-132d					♦ KD9 -	Completion of Secti	on 4, (1739d)	
KD_5745	KD10 - Completion of Section 5, (1863d)	7d/wk-2	0d		25-Mar-16 18	-144d						•	KD10 - Complet	on of Section 5
KD_5750	KD11 - Completion of Section 6, (1949d)	7d/wk-2	Od		23-May-16 18*	-121d							♦ KD1	1 - Completion
Portion Ha	andover Date		S. S. S. S.											
CD_5685	Portion Handover - Portion IV(4), KD8 +28	7d/wk-2	Od		28-Oct-14 18*	-50d	◆ Portion Ha	andover - Portion	IV(4), KD8 +28					
CD_5680	Portion Handover - Portion V (5), KD8 +28	7d/wk-2	0d		28-Oct-14 18*	-50d	Portion H	andover - Portion	V (5), KD8 +28					
CD_5695	Portion Handover - Portion VI (6), KD8 +28	7d/wk-2	115301		28-Oct-14 18*	-50d	100000000000000000000000000000000000000	andover - Portion						
CD_5735	Portion Handover - Portion XIIIB (13B), KD8 +28	7d/wk-2			28-Oct-14 18*	-50d		1	XIIIB (13B), KD8 +	28				
525	Portion Handover - Portion XXII (22), KD8 +28	7d/wk-2			28-Oct-14 18*	-50d			XXII (22), KD8 +2					
CD_5790		70.00	000000		100000000000000000000000000000000000000	-50d		andover - Portion						
CD_5670	Portion Handover - Portion III (3), KD8 +28	7d/wk-2	Series:		28-Oct-14 18*		10			N 197 .00				
CD_5720	Portion Handover - Portion XIIIA (13A), KD7 +28	7d/wk-2			15-Dec-14 18*	-79d			- Portion XIIIA (13					
CD_5705	Portion Handover - Portion VIII (8), KD7 +28	7d/wk-2			15-Dec-14 18*	-79d			Portion VIII (8),				į	
CD_5730	Portion Handover - Portion XIVA (14A), KD7 +28	7d/wk-2	Od		15-Dec-14 18*	-79d	•	Portion Handover	Portion XIVA (14	A), KD7 +28				1
CD_5740	Portion Handover - Portion XV (15), KD7 +28	7d/wk-2	0d		15-Dec-14 18*	-79d	•	Portion Handover	Portion XV (15),	KD7 +28				
CD_5805	Portion Handover - Portion XXIII (23), KD7 +28	7d/wk-2	0d		15-Dec-14 18*	-79d	•	Portion Handover	Portion XXIII (23), KD7 +28				
CD_5775	Portion Handover - Portion XVIII (18), KD10 +28	7d/wk-2	Od		30-Nov-15 18*	0d					♦ Po	ortion Handover - P	ortion XVIII (18),	KD10 +28
CD_5710	Portion Handover - Portion XI (11), KD9 +28	7d/wk-2	0d		27-Dec-15 18*	Od						Portion Handov	er - Portion XI (11), KD9 +28
CD_5700	Portion Handover - Portion IX (9), KD10 +28	7d/wk-2	0d		22-Apr-16 18*	-52d				-			Portion Ha	ndover - Portio
CD_5745	Portion Handover - Portion XIVB (14B), KD10 +28	7d/wk-2	0d		22-Apr-16 18*	-52d							• Portion Ha	ndover - Portio
CD_5755	Portion Handover - Portion XVI (16), KD10 +28	7d/wk-2	Od		22-Apr-16 18*	-52d							Portion Ha	indover - Porti
CD_5750	Portion Handover - Portion XVII (17), KD10 +28	7d/wk-2	. Od		22-Apr-16 18*	-52d							Portion Ha	andover - Portio
CD_5760	Portion Handover - Portion XIX (19), KD10 +28	7d/wk-2	. Od		22-Apr-16 18*	-52d							Portion Ha	andover - Porti
CD_5780	Portion Handover - Portion XXB (20B), KD10 +28	7d/wk-2			22-Apr-16 18*	-52d							Portion Ha	andover - Porti
Summ	nary Bar 17 of 18 I Level of Effort China St.	ate Constru	ection End	gineering (Hong	Kong) Ltd		-	Date	repared by William Revision	Checked Ap	proved			1
Actual Remai	I Work ining Work Contract No. HY/2009/15 - Central	Wan Chai E	By Pass -		way Bay Typ	hoon Sh	oes as the early 7	6-Sep 1st subm	nsion		<u> </u>	中国建築 CHINA STATE CONSTR		

Activity Name	Calendar			Finish					2	015			2016	
		Duration			Float		Q4	Q1	Q2	Q3	Q4	Q1	Q2	Q3
Portion Handover - Portion VII (7), KD11 +28	7d/wk-2	0d		20-Jun-16 18	0d								•	Portion Handov
Portion Handover - Portion XII (12), KD11 +28	7d/wk-2	0d		20-Jun-16 18	0d								•	Portion Handov
Portion Handover - Portion X (10), KD11 +28	7d/wk-2	Od		20-Jun-16 18	0d								•	Portion Handov
Portion Handover - Portion XXA (20A), KD11 +28	7d/wk-2	0d		20-Jun-16 18	0d								•	Portion Handov
Portion Handover - Portion XXI (21), KD11 +28	7d/wk-2	0d		20-Jun-16 18	0d								٠	Portion Handov
	Portion Handover - Portion VII (7), KD11 +28 Portion Handover - Portion XII (12), KD11 +28 Portion Handover - Portion X (10), KD11 +28 Portion Handover - Portion XXA (20A), KD11 +28	Portion Handover - Portion VII (7), KD11 +28 7d/wk-2 Portion Handover - Portion XII (12), KD11 +28 7d/wk-2 Portion Handover - Portion X (10), KD11 +28 7d/wk-2 Portion Handover - Portion XXA (20A), KD11 +28 7d/wk-2	Duration	Duration	Duration	Duration Float	Duration Float	Duration Float Q4	Duration Float Q4 Q1	Duration Portion Handover - Portion VII (7), KD11 +28 7d/wk-2 0d 20-Jun-16 18 0d	Duration Float Q4 Q1 Q2 Q3	Duration Float Q4 Q1 Q2 Q3 Q4	Duration Float Q4 Q1 Q2 Q3 Q4 Q1	Duration Float Q4 Q1 Q2 Q3 Q4 Q1 Q2

_	Summary Bar
	Actual Level of Effort
No.	Actual Work
SAL.	Remaining Work
	Critical Remaining Work
	◆ Milestone

18 of 18

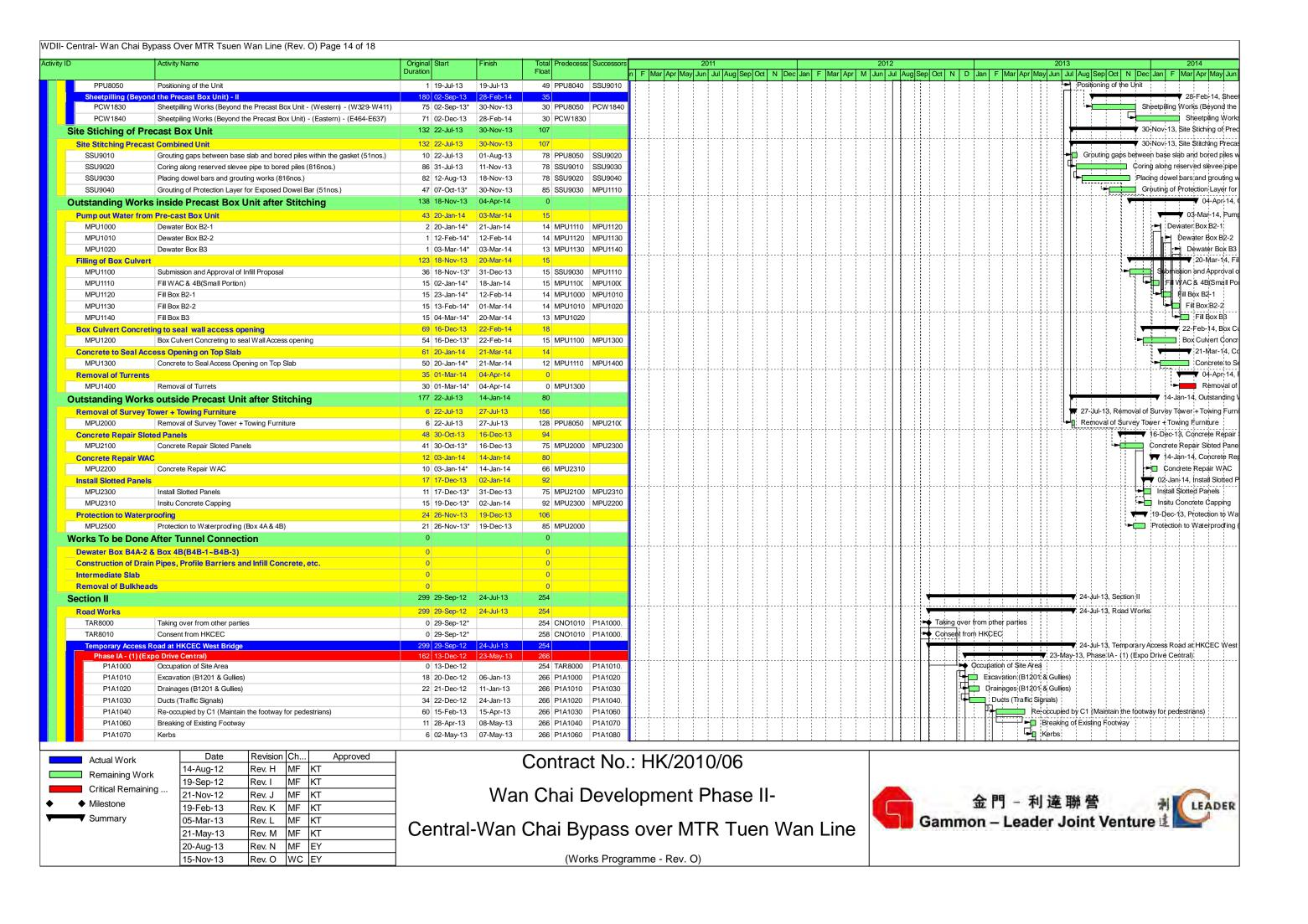
China State Construction Engineering (Hong Kong) Ltd

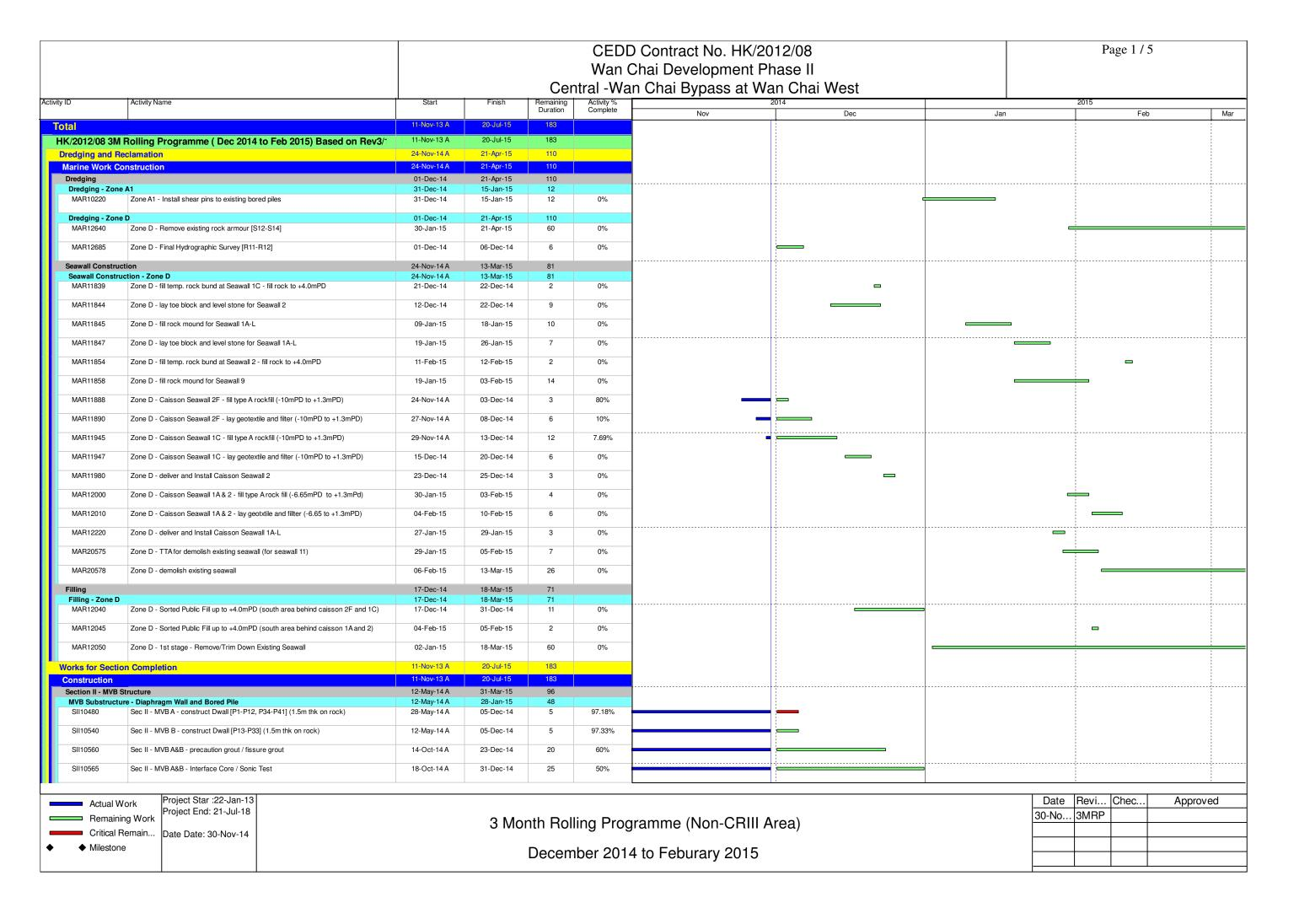
Contract No. HY/2009/15 - Central Wan Chai By Pass - Tunnel (Causeway Bay Typhoon Shelter Section)

WORKS PROGRAMME REV. M

Date	Revision	Checked	Approved
26-Sep	1st submission		4

中國建築工程(香港)角	阻公司
CHINA STATE CONSTRUCTION ENGINEERING (H)	ONG KONG) LTD





				Cor		onai Developmeni Proces et					
ivity ID	Activity Nama	Start	Finioh			n Chai Bypass at	wan Chai west		2015		
vity ID	Activity Name	Start	Finish	Remaining Duration	Activity % Complete	Nov	Dec	Jan	2015	Feb	Mar
SII10570	Sec II - MVB A&B - Install pumping well/observation well	01-Dec-14	05-Jan-15	28	0%						
SII10580	Sec II - MVB A&B - pumping test for Dwall	06-Jan-15	23-Jan-15	18	0%	-			=		
SII10600	Sec II - MVB A&B - pumping test for precaution grout curtain and fissure grout	06-Jan-15	23-Jan-15	18	0%				•		
SII10610	Sec II - MVB A&B - Install shear pin on Dwall panel P18-P33 & P33A	16-Oct-14 A	02-Jan-15	26	40%	-					
SII10615	Sec II - MVB A&B - Install king post	17-Dec-14	03-Jan-15	12	0%						
SII10620	Sec II - MVB C - Construct Guide Wall [P42-P43]	03-Dec-14	09-Dec-14	6	0%						
SII10622	Sec II - MVB C - construct Dwall [P42-P43] (1.5m thk on rock)	10-Dec-14	28-Jan-15	40	0%	-					
MVB Substruct	ture - Diaphragm Wall - Construction Sequences	14-Nov-14 A	13-Dec-14	12							
Group 1		28-Nov-14 A	13-Dec-14	12	F00/						
SII-10210	Sec II - MVB - Dwall P25	28-Nov-14 A	13-Dec-14	12	50%						
Group 2		17-Nov-14 A	09-Dec-14	8							
SII-10325	Sec II - MVB - Dwall P23	17-Nov-14 A	09-Dec-14	8	55%						
Group 3		14-Nov-14 A	08-Dec-14	6							
SII-10480	Sec II - MVB - Dwall P39	14-Nov-14 A	08-Dec-14	6	70%						
MVB Substructu	ure - Bored Pile and Prebored H-Pile	26-Jun-14 A	31-Mar-15	96							
SII10340	Sec II - MVB A&B - Construct bored piles	26-Jun-14 A	17-Dec-14	15	90%						
SII10360	Sec II - MVB A&B - bored pile sonic test, interface core & full core	04-Oct-14 A	10-Jan-15	33	63.33%						1
SII10380	Sec II - MVB C - predrilling for prebored H-piles	07-Jan-15	03-Feb-15	24	0%	-					
SII10400	Sec II - MVB C - construct prebored H-piles	25-Feb-15	31-Mar-15	30	0%	-					
	ture - Bored Pile - Construction Sequences	22-Nov-14 A	17-Dec-14	15	0,0						
Group 1	ture - Borea File - Construction Sequences	22-Nov-14 A	15-Dec-14	13							
SII-11200	Ssec II - MVB - Bored Pile BC7	01-Dec-14	15-Dec-14	13	0%						
SII-11210	Ssec II - MVB - Bored Pile BC9	01-Dec-14 A	13-Dec-14	11	25%	-					
SII-11240	Ssec II - MVB - Bored Pile BC18	22-Nov-14 A	08-Dec-14	7	55%						
Group 2		01-Dec-14	17-Dec-14	15					!		
SII-11160	Ssec II - MVB - Bored Pile BC15	01-Dec-14	17-Dec-14	15	0%						
MVB Substructu	ure - Structural Works for Portion A	12-Jan-15	27-Feb-15	36							
SII10820	Sec II - MVB A - Excavation down to +1.7mPD	12-Jan-15	19-Jan-15	7	0%						
SII10840	Sec II - MVB A - Install Strut L1 at +2.7mPD	20-Jan-15	29-Jan-15	9	0%			_			
SII10860	Sec II - MVB A - Excavation down to -1.5mPD	30-Jan-15	10-Feb-15	10	0%				:	=	
SII10880	Sec II - MVB A - Install Strut L2 at -1.0mPD	11-Feb-15	27-Feb-15	10	0%						-
	ure - Structural Works for Portion B	12-Jan-15	10-Mar-15	45							
SII11440	Sec II - MVB B: Excavation down to +1.7mPD	12-Jan-15	19-Jan-15	7	0%						
SII11460	Sec II - MVB B: Install Strut L1 at +2.7mPD	20-Jan-15	29-Jan-15	9	0%			_			
SII11480	Sec II - MVB B: Excavation down to -1.0mPD	30-Jan-15	07-Feb-15	8	0%						
SII11500	Sec II - MVB B: Install Strut L2 at 1.0mPD	09-Feb-15	24-Feb-15	9	0%						
SII11520	Sec II - MVB B: Excavation down to -5.5mPD	25-Feb-15	10-Mar-15	12	0%					-	- :
Section II A - CWI	B Tunnel & Slip Road Structures and Facilities	04-Aug-14 A	20-Jul-15	183							
	VB Tunnel - Design, Submission and Approval	08-Dec-14	03-Mar-15	86							
SIIA10500	CWB Tunnel - Temp work design for bulk exc & ELS - ICE check & issue check cert	08-Dec-14	02-Jan-15	26	0%						
SIIA10520	CWB Tunnel - Temp work design for bulk exc & ELS - Eng comment & approve	03-Jan-15	28-Jan-15	26	0%						
SIIA10540	CWB Tunnel - Temp work design for tunnel structural works - prepare & submit to ICE	08-Dec-14	05-Feb-15	60	0%						
SIIA10560	CWB Tunnel - Temp work design for tunnel structural works - ICE check & issue check cert	06-Feb-15	03-Mar-15	26	0%				_		
CWB CRIII & A1		22-Sep-14 A	15-Jun-15	155							
SIIA11120	1 - Dwall and Pile Construction Sec II A - CWBA1 - construct temporary DWall and temp bulk head wall	22-Sep-14 A 22-Sep-14 A	28-Jan-15 31-Dec-14	47 24	68%						
5117 11 11 12 0	222 St. St. St. St. St. St. St. St. St	Job 147	51 D00-14		5575						1

Page	3	/	5

SIIA11280 SIIA11300 CWB A2 & B CWB A2 & B - D SIIA11480	Activity Name Sec II A - CWB A1 - Construct pre-bored H-pile SIIA - CWB A1 - install shear pins to existing bored piles Sec II A - CWB A1 - D-wall Sonic test Sec II A - CWB A1 - install dewater/ recharge / observation well Sec II A - CWB A1 - pumping test (CRIII, A1) - Tunnel Structure Sec II A - CWB A1: Shoring & Excavation Sec II A - CWB A1: Roof slab (1st bay)	Start 31-Oct-14 A 31-Dec-14 15-Dec-14 13-Dec-14 15-Jan-15 24-Jan-15 24-Jan-15 17-Feb-15 10-Sep-14 A 10-Sep-14 A	Finish 10-Jan-15 15-Jan-15 09-Jan-15 15-Jan-15 28-Jan-15 15-Jun-15 15-Jun-15 03-Apr-15	Remaining Duration 33 12 20 25 11 111 111	Activity % Complete 43.1% 0% 0% 0% 0%	n Chai Bypass at Wa	Dec	Jan	2015	Feb	Mar
SIIA11140 SIIA11165 SIIA11220 SIIA11240 SIIA11255 CWB CRIII & A1 SIIA11280 SIIA11300 CWB A2 & B CWB A2 & B - D SIIA11480	Sec II A - CWBA1 - Construct pre-bored H-pile SIIA - CWB A1 - install shear pins to existing bored piles Sec II A - CWBA1 - D-wall Sonic test Sec II A - CWBA1 - install dewater/ recharge / observation well Sec II A - CWBA1 - pumping test (CRIII, A1) Tunnel Structure Sec II A - CWBA1: Shoring & Excavation Sec II A - CWBA1: Roof slab (1st bay)	31-Oct-14 A 31-Dec-14 15-Dec-14 13-Dec-14 15-Jan-15 24-Jan-15 17-Feb-15 10-Sep-14 A	10-Jan-15 15-Jan-15 09-Jan-15 15-Jan-15 28-Jan-15 15-Jun-15	Duration 33 12 20 25 11 111	43.1% 0% 0% 0% 0%						
SIIA11165 SIIA11220 SIIA11240 SIIA11255 CWB CRIII & A1 SIIA11280 SIIA11300 CWB A2 & B CWB A2 & B - D SIIA11480	SIIA - CWB A1 - install shear pins to existing bored piles Sec II A - CWB A1 - D-wall Sonic test Sec II A - CWB A1 - install dewater/ recharge / observation well Sec II A - CWB A1 - pumping test (CRIII, A1) - Tunnel Structure Sec II A - CWB A1: Shoring & Excavation Sec II A - CWB A1: Roof slab (1st bay)	31-Dec-14 15-Dec-14 13-Dec-14 15-Jan-15 24-Jan-15 24-Jan-15 17-Feb-15	15-Jan-15 09-Jan-15 15-Jan-15 28-Jan-15 15-Jun-15 15-Jun-15	12 20 25 11	0% 0% 0%						
SIIA11220 SIIA11240 SIIA11255 CWB CRIII & A1 SIIA11280 SIIA11300 CWB A2 & B CWB A2 & B SIIA11480	Sec II A - CWBA1 - D-wall Sonic test Sec II A - CWBA1 - install dewater/ recharge / observation well Sec II A - CWBA1- pumping test (CRIII, A1) - Tunnel Structure Sec II A - CWBA1: Shoring & Excavation Sec II A - CWBA1: Roof slab (1st bay)	15-Dec-14 13-Dec-14 15-Jan-15 24-Jan-15 24-Jan-15 17-Feb-15 10-Sep-14 A	09-Jan-15 15-Jan-15 28-Jan-15 15-Jun-15	20 25 11	0% 0% 0%						
SIIA11240 SIIA11255 CWB CRIII & A1 SIIA11280 SIIA11300 CWB A2 & B CWB A2 & B - D SIIA11480	Sec II A - CWB A1 - install dewater/ recharge / observation well Sec II A - CWB A1- pumping test (CRIII, A1) - Tunnel Structure Sec II A - CWB A1: Shoring & Excavation Sec II A - CWB A1: Roof slab (1st bay)	13-Dec-14 15-Jan-15 24-Jan-15 24-Jan-15 17-Feb-15	15-Jan-15 28-Jan-15 15-Jun-15 15-Jun-15	25 11 111	0%						
SIIA11255 CWB CRIII & A1 SIIA11280 SIIA11300 CWB A2 & B CWB A2 & B - D SIIA11480	Sec II A - CWB A1- pumping test (CRIII, A1) - Tunnel Structure Sec II A - CWB A1: Shoring & Excavation Sec II A - CWB A1: Roof slab (1st bay)	15-Jan-15 24-Jan-15 24-Jan-15 17-Feb-15 10-Sep-14 A	28-Jan-15 15-Jun-15 15-Jun-15	11	0%				_		
CWB CRIII & A1 SIIA11280 SIIA11300 CWB A2 & B CWB A2 & B - D SIIA11480	- Tunnel Structure Sec II A - CWB A1: Shoring & Excavation Sec II A - CWB A1: Roof slab (1st bay)	24-Jan-15 24-Jan-15 17-Feb-15 10-Sep-14 A	15-Jun-15 15-Jun-15	111							į
SIIA11280 SIIA11300 CWB A2 & B CWB A2 & B - D SIIA11480	Sec II A - CWB A1: Shoring & Excavation Sec II A - CWB A1: Roof slab (1st bay) wall Construction	24-Jan-15 17-Feb-15 10-Sep-14 A	15-Jun-15								;
SIIA11280 SIIA11300 CWB A2 & B CWB A2 & B - D SIIA11480	Sec II A - CWB A1: Shoring & Excavation Sec II A - CWB A1: Roof slab (1st bay) wall Construction	24-Jan-15 17-Feb-15 10-Sep-14 A	15-Jun-15								
CWB A2 & B CWB A2 & B - D SIIA11480	wall Construction	10-Sep-14 A	03-Apr-15		0%						
CWB A2 & B - D SIIA11480		· ·		35	0%						-
SIIA11480		10-Sep-14 A	01-Jun-15	143							
	Sec IIA - GWB B. ground treatment	10-Sep-14 A	01-Jun-15 05-Dec-14	143 5	91.67%						
		·									
SIIA11500	Sec II A - CWB B: construct Guide Wall	25-Oct-14 A	03-Dec-14	3	90%						
SIIA11520	Sec II A - CWB B: Construct Permanent DWall and barrette (1.2m thk on rock)	30-Oct-14 A	26-Feb-15	68	26.88%						a
SIIA11525	Sec II A - CWB B: Construct temp Dwall (1.2m thk)	29-Jan-15	24-Apr-15	65	0%						
SIIA11540	Sec II A - CWB B: Construct pre-bored H-pile	29-Jan-15	24-Apr-15	65	0%				<u> </u>		<u> </u>
SIIA11560	Sec II A - CWB B: Ground treatment to Stop End (MTR CWL)	27-Feb-15	02-Apr-15	30	0%						
SIIA11580	Sec II A - CWB B: Dwall sonic test / interface core	30-Dec-14	07-May-15	100	0%						
SIIA11600	Sec II A - CWB B: Dwall precaution grout / fissure grout / grout curtain	30-Dec-14	07-May-15	100	0%						- 1
SIIA11620	Sec II A - CWB B: Install dewatering/ recharging/ observation well	30-Dec-14	01-Jun-15	120	0%						
SIIA13340		01-Dec-14	04-Feb-15	54	0%						
	Sec II A - CWB A2(1): Predrilling for Dwall & piles										
SIIA13360	Sec II A - CWB A2(1): ground pretreatment	08-Dec-14	02-Feb-15	46	0%						
SIIA13380	Sec II A - CWB A2(1): Guide Wall	10-Dec-14	26-Feb-15	60	0%						2
SIIA13400	Sec II A - CWB A2(1): construct temp DWall (1.2m thk) and temp bulk head wall	12-Jan-15	11-May-15	93	0%						-
CWB C		04-Aug-14 A	30-May-15	142							
CWB C - Dwall (SIIA11880	Construction Sec II A - CWB CW: Predriling for Dwal & piles	04-Aug-14 A 04-Aug-14 A	30-May-15 13-Dec-14	142 12	82.86%						-
	Sec II A - CWB CW: ground Pre-treatment	01-Nov-14 A	13-Jan-15	35	42%						
SIIA11920	Sec II A - CWB CW: Guide Wall	29-Oct-14 A	31-Dec-14	25	58.33%						
SIIA11940	Sec II A - CWB CW: construct north DWall & barrette (1.5m thk) (on rock)	06-Dec-14	15-Apr-15	100	0%						
SIIA11945	Sec II A - CWB CW: construct south DWall (1.5m thk) (on rock)	08-Jan-15	27-Apr-15	85	0%						
SIIA12960	Sec II A - CWB CE: Predrilling for Dwall	18-Sep-14 A	17-Dec-14	15	83.33%						
SIIA12980	Sec II A - CWB CE: ground pre-treatment	05-Jan-15	29-Apr-15	90	0%						1
SIIA13000	Sec II A - CWB CE: construct Guide Wall	10-Jan-15	26-Mar-15	60	0%				!		
SIIA13010	Sec II A - CWB CE: construct barrette (1.2m thk)	16-Jan-15	30-May-15	105	0%	 					-
CWB C - Exhaus	t Duet	18-Dec-14	24-Jan-15	30							1
SIIA12820	Sec II A - Exhaust Duct at Slip Rd3: Predrilling for Piles	18-Dec-14	24-Jan-15	30	0%				-		
CWB D - Slip Roa	ad 1	11-Dec-14	20-Jul-15	174							
CWB D - Slip Ro	oad 1 - Dwall Construction	11-Dec-14	20-Jul-15	174	221					<u></u>	
SIIA12240	Sec II A - CWB SR1: Predrilling for Dwall & piles	11-Dec-14	03-Apr-15	90	0%						
SIIA12260	Sec II A - CWB SR1: ground pre-treatment	19-Dec-14	22-May-15	120	0%				<u> </u>		-
SIIA12280	Sec II A - CWB SR1: Guide Wall	06-Jan-15	13-May-15	100	0%						
SIIA12300	Sec II A - CWB SR1: construct permanent DWall (1.2m thk)	14-Jan-15	12-Mar-15	45	0%				<u> </u>		<u> </u>
SIIA12305	Sec II A - CWB SR1: construct temp DWall (1.2m thk)	23-Jan-15	20-Jul-15	140	0%						-

Page	4	/	4
1 ugc	•	,	٠

	Activity Name	Start	Finish	Remaining		Chai Bypass at Wai	1 OHAI VVESL		2015	
	Activity Name	Start	FINISH	Duration	Activity % Complete	Nov	Dec	Jan	Feb	
	x Culvert La, L1 & FRP-L Construction	11-Nov-13 A	10-Mar-15	78						
Sec VI A - Box Co Box Culvert La	ulvert La bay 1-3 and Roadwork	22-Oct-14 A 22-Oct-14 A	26-Jan-15 26-Jan-15	46 46						
CUL10570	Sec VI A - Area 1 - Culvert La bay 3 wall and roof slab - curing, backfill and remove upper layer of strut	22-Oct-14 A	10-Dec-14	9	1.99%					
CUL10703	Sec VIA - Area 1 - Culvert La bay 2 wall and roof slab - curing, backfill and remove upper layer of strut	29-Nov-14 A	03-Dec-14	3	50%	=	_			
CUL10705	Sec VI A - Area 1 - Culvert La bay 1-3 - construct manhole DO-01; IM-01	02-Dec-14	08-Dec-14	6	0%					
CUL10720	Sec VI A - Area 1 - Culvert La bay 1-3 - backfill to pavement formation	03-Dec-14	16-Dec-14	12	0%					
CUL10730	Sec VI A - Area 1 - Culvert La bay 1-3 - sub-base	10-Dec-14	16-Dec-14	6	0%					
CUL10740	Sec VI A - Area 1 - Culvert La bay 1-3 - road kerb	15-Dec-14	22-Dec-14	7	0%					
CUL10760	Sec VI A - Area 1 - Culvert La bay 1-3 - road paving	15-Dec-14	23-Dec-14	8	0%					
CUL10780	Sec VI A - Area 1 - Culvert La bay 1-3 - pedestrian way paving	24-Dec-14	05-Jan-15	8	0%					
CUL11680	Sec VI A - Area 1 - reinstatement of Kiosks	03-Jan-15	26-Jan-15*	20	0%					
CUL12380	Sec VI A - Area 1 - road marking and road sign	24-Dec-14	31-Dec-14	5	0%			_		
	rea 2 - Lung King Street Roadwork & Utilities	11-Nov-13 A	07-Jan-15	30						
SVIA10040	Sec VI A - Area 1 - Summary of Box Culvert La Construction	11-Nov-13 A	05-Jan-15	28	79.41%					
SVIA10080	Sec VI A - Area 2 - Reinstate the area	01-Dec-14	07-Jan-15	30	0%					
	ulvert La bay 4 and Roadwork	08-Dec-14	10-Mar-15	72						
CUL11570	Sec VI C - Culvert L - bay 4 - sheet pile & ELS	08-Dec-14	06-Jan-15	23	0%					
CUL11580	Sec VI C - Culvert L - bay 4 (south half) - construct base slab	07-Jan-15	13-Jan-15	6	0%					
CUL11600	Sec VI C - Culvert L - bay 4 (south half) - construct wall and roof	14-Jan-15	27-Jan-15	12	0%					
CUL11605	Sec VI C - Culvert L - bay 4 (south half) - curing and remove internal formwork	28-Jan-15	04-Feb-15	7	0%			_		
CUL11615	Sec VI C - Culvert L - bay 4 (south half) - contruct temp bulk head inside cells	05-Feb-15	24-Feb-15	12	0%					-
CUL11620	Sec VI C - Culvert L - bay 4 - construct top slab	25-Feb-15	10-Mar-15	12	0%				! ! !	1
CUL11645	Sec VI C - Culvert L - bay 4 (north half) - drive pipe pile	28-Jan-15	17-Feb-15	18	0%			_	 	
CUL11650	Sec VI C - Culvert L - bay 4 (north half) - demolish existing seawall	25-Feb-15	07-Mar-15	10	0%				·	
	FRP-L Construction (Bay 5 - Bay 13) § FRP-L - Bay 5 to 7	15-Aug-14 A 15-Aug-14 A	09-Jun-15 18-Mar-15	150 85						i
	Culvert L - form temp opening at existing box culvert Bay 4 for temp flow diversion	01-Dec-14	13-Jan-15	35	0%					
CUL10275	Sec VI C - Culvert L - bay 5,6,7 - erect temp platform for predrilling	03-Oct-14 A	17-Jan-15	39	40%					
CUL10280	Sec VI C - Culvert L - bay 5,6,7 - predrilling	01-Dec-14	19-Jan-15	40	0%					
CUL10800	Sec VI C - Culvert L - bay 7 - construct pre-bored H-pile	12-Dec-14	30-Jan-15	40	0%					
CUL10820	Sec VI C - Culvert L - bay 6 - construct pre-bored H-pile	29-Dec-14	13-Feb-15	40	0%		•			
CUL10840	Sec VI C - Culvert L - bay 5 - construct pre-bored H-pile	26-Jan-15	18-Mar-15	40	0%					
CUL10868	Sec VI C - Culvert L - bay 5-7 - Form Dry Dock for precast culvert units	15-Aug-14 A	28-Jan-15	48	35.14%					
CUL10870	Sec VI C - Culvert L - bay 5-7 - Construct bottom slabs for precast culvert units	29-Jan-15	28-Feb-15	22	0%			_		
CUL10940	Sec VI C - Culvert L - bay 5 - pile head treatment and construct pile cap	06-Dec-14	17-Dec-14	10	0%					
CUL10960	Sec VI C - Culvert L - bay 5 - construct base slab	18-Dec-14	02-Jan-15	11	0%			 		
CUL10980	Sec VI C - Culvert L - bay 5 - construct wall	03-Jan-15	16-Jan-15	12	0%					
CUL11000	Sec VI C - Culvert L - bay 5 - construct top slab	17-Jan-15	03-Feb-15	15	0%					
CUL11020	Sec VI C - Culvert L - bay 6 - pile head treatment and construct pile cap	18-Dec-14	31-Dec-14	10	0%					
CUL11040	Sec VI C - Culvert L - bay 6 - construct base slab	02-Jan-15	14-Jan-15	11	0%					
CUL11060	Sec VI C - Culvert L - bay 6 - construct wall	15-Jan-15	28-Jan-15	12	0%					

CEDD Contract No. HK/2012/08	
Wan Chai Development Phase II	
Central -Wan Chai Bypass at Wan Chai West	

Page 5 / 5

		an Chai West								
ID	Activity Name	Start	Finish	Remaining Duration	Activity % Complete	Nov	2014		2015 Feb	M
CUL11080	Sec VI C - Culvert L - bay 6 - construct top slab	29-Jan-15	14-Feb-15	15	0%	INOV	Dec	Jan	reb	IVI
CUL11090	Sec VI C - Culvert L - bay 5, 6 - dismantle formwork and curing	16-Feb-15	11-Mar-15	16	0%					
Day Outred Id	8 FDD L Day 04: 40	04 D 44	00 1 15	400						
CUL10120	& FRP-L - Bay 8 to 13 Culvert L - bay 8 - predrilling for pre-bored H-pile	31-Dec-14 31-Dec-14	09-Jun-15 15-Jan-15	126 12	0%					
00210120	Canant 2 Say o proarming for pro soroa in pile	01 200 14	10 0011 10		0,0					
CUL10180	Culvert L - bay 8 - construct pre-bored H-pile	08-Jan-15	12-Feb-15	30	0%					
CUL10260	Culvert L - Bay 8 - install sheetpile	12-Feb-15	07-Mar-15	15	0%					
CUL11690	CWBA1 - [Summary] Tunnel waterproofing and backfill for Culvert L construction	05-Feb-15	09-Jun-15	96	0%					
CUL12350	Culvert L - Bay 12 & 13 - Erect temp platform for predrill and pre-bored H-piles	13-Jan-15	02-Feb-15	18	0%				=	
CUL12352	Culvert L - Bay 12 & 13 - predrilling for pre-bored H-pile	03-Feb-15	03-Mar-15	20	0%					
OUL12332	Curvert L - Bay 12 & 13 - predriming for pre-bored n-pile	03-Feb-13	03-IVIAI - 13	20	076					
	rea 3, 6, 8A & 8C	01-Dec-14	23-May-15	137						
	Seawall Modification (Reviewed)	01-Dec-14	24-Mar-15	90						
Modification o		01-Dec-14	24-Mar-15	90	00/					
A11705	Sec VI C - pile head treatment	01-Dec-14	07-Jan-15	30	0%					
A11715	Sec VI C - southbound	16-Dec-14	22-Jan-15	30	0%	· · · · · · · · · · · · · · · · · · ·	-			
A4470E	Sec VI C - northbound	00 1 45	00 F-b 45	00	00/					
A11725	Sec VI C - Horthound	06-Jan-15	09-Feb-15	30	0%					
A11780	Sec VI C - drive pipe pile	01-Dec-14	24-Mar-15	90	0%					-
A11800	Sec VI C - seawall modification - bay 1	10-Feb-15	21-Mar-15	30	0%					
MTR Pump Roo	om Stabilization (Reviewed)	01-Dec-14	06-Mar-15	75						
PRS-1010	Sec VI C - Install props inside MTR pump house	15-Dec-14	19-Dec-14	5	0%					į
PRS-1020	Sec VI C - Place counter weight on top of MTR pump house	01-Dec-14*	30-Dec-14	24	0%					
	Soo Tro Trade Counter Hoger on top Crimini pain priodoc	0. 200	00 200		0,0					
PRS-1030	Sec VI C - Trim existing rubble mound	31-Dec-14	31-Jan-15	27	0%					
PRS-1040	Sec VI C - fill up voild under pump house	02-Feb-15	06-Mar-15	24	0%					
Area 6 - Box Cu		29-Jan-15	23-May-15	89						
SVIC10000	Sec VI C - [Summary] Construct Box Culvert Bay 5-6	29-Jan-15	23-May-15	89	0%					
Area 3 - Box Cu	ulvert bay 4 and Roadwork	08-Dec-14	30-Apr-15	112						
SVIC10220	Sec VI C - [Summary] Construct Box Culvert Bay 4 in Area 3	08-Dec-14	30-Apr-15	112	0%					
Costion VID A	700 OD 9 10	15 lon 15	04 00 15	00						
Section VI D - Ar	nstruction (Reviewed)	15-Jan-15 15-Jan-15	04-Apr-15 04-Apr-15	80 80						
	bmission and Approval / Material Procurement	15-Jan-15	04-Apr-15	80			-			
	Sec VI D - WD II Box 1 - Prepare Subcontract for Box 1 structure	16-Jan-15	18-Jan-15	3	0%			_		
S0721040	Sec VI D - WD II Box 1 - temp work design - ICE check and issue check cert	15-Jan-15	11-Feb-15	28	0%					
S0721060	Sec VI D - WD II Box 1 - temp work design - Engineer comment and approve	15-Jan-15	11-Feb-15	28	0%					
S0721070	Sec VI D - WD II Box 1 - method statement and temp work design - MTR comment and approve	12-Feb-15	04-Apr-15	52	0%					
S0721080	Sec VI D - WD II Box 1 - Prepare and submit method statement	12-Feb-15	11-Mar-15	28	0%					
Section VII - Ren		16-Jan-15	05-Feb-15	18						
Landing Steps		16-Jan-15	05-Feb-15	18	07/					
SVII11180	Sec VII - Landing Steps - form temporary access from landing steps to Fleet Acade	16-Jan-15	05-Feb-15	18	0%					
Section VIII - Lar	ndscape Softworks	20-Nov-13 A	11-Mar-15	79						
Soft Landscapi		20-Nov-13 A	11-Mar-15	79						
		20-Nov-13 A	11-Mar-15	79	12.22%	•	1.7			:

CHUN WO - CRGL JOINT VENTURE CEDD CONTRACT HK/2009/02 Wan Chai Development Phase II - Central - Wan Chai Bypass at Wan Chai East (dd 20-Jan-14) Programme Milestones (Revised up to EOTO No.10 Issued on 29-Nov-13) Section 7 Works (831 days) - Box Culvert N1 & Works at Area 7 (7-May-12) 0 0 Section 7 Works (831 days) - Box Culvert N1 & Works at Area 7 (7-May-12) KDC0110 20-Jan-15 18:00* -988 Calendar Day Soft Land & Establishment Key Dates 10-Feb-15 18:00 KDC0140 Section 8C Works (1473 days) - Landscape Softworks in Area 8 (10-Feb-14) 0 20-Jan-15 18:00* Calendar Da ection 8C Works (1473 days) - Landscape Softworks in Area 8 (10-Feb-14) KDC0150 Section 8D Works (1838 days) - Establishment Works in Area 8 (10-Feb-15) 0 10-Feb-15 18:00* Calendar Da ◆ Section 8D Works (1838 days) - Establishment Works in Area 8 (10-Feb-15) KDF0110 Section 7 Works (831 days) - Box Culvert N1 & Works at Area 7 0 0 11-Apr-15 18:00 -1069 Calendar Day ection 7 Works (8\$1 days) - Box Culver KDF0140 Section 8C Works (1473 days) - Landscape Softworks in Area 8 Section 8C Works (1473 days) - Landscape S 07-Apr-15 18:00 -421 Calendar Day 0 PS0090 Possession of Portion 9 - Western Bulkhead (By HK/2009/01) 0 0 07-May-15 08:00* -28 Calendar Day PRE0950 Permanent Diversion of Box Culvert M by HK/2009/01 0 0 31-Mar-15 18:00* -308 Calendar Day Permanent Diversion of Box Culvert M by HK/2009/01 PRF-SUB-1000B Temp Covered Walkway Capping Beam - Design Approval 30 7 19-Jun-13 08:00 A 27-Jan-15 18:00 1377 Calendar Da Temp Covered Walkway Capping Beam - Design Approval PRE-SUB-1010B Temp Covered Walkway Cover System (PS30.5) - Design Approval 7 12-Jun-14 08:00 A 27-Jan-15 18:00 30 Calendar Da Temp Covered Walkway Cover System (PS30.5) - Design Approval CSD for CWB Tu Tunnel Portion 2 - Redesigned CWB Tunnel Structure De sign Submission Approval by AECOM PRE-CSD-2030B Tunnel Portion 2 - Redesigned CWB Tunnel Structure Design Submission Approval by AECOM 60 30 16-Nov-13 08:00 A 19-Feb-15 18:00 -63 Calendar Day PRE-CSD-3000B Tunnel Portion 3&4 - Redesigned Temp D-Wall Submission Approval by AECOM & GEO 30 10 08-Jun-13 08:00 A 30-Jan-15 18:00 1374 Calendar Da Tunnel Portion 3&4 - Redesigned Temp D Wall Submission Approval by AECOM & GEO PRE-CSD-3010B Tunnel Fortion 3&4 - ELS Submission Approval by AECOM & GEO Tunnel Portion 3&4 - ELS Submission Approval by AECOM & GEO 30 17-Jan-14 08:00 A 19-Feb-15 18:00 Calendar Da Tunnel Fortion 5 - Temp D-Wall Submission Approval DVAECOM & GEO PRE-CSD-5000B Tunnel Portion 5 - Temp D-Wall Submission Approval by AECOM & GEO 30 15-Aug-13 08:00 A 19-Feb-15 18:00 -252 Calendar Da PRE-CSD-5010A Tunnel Portion 5 - ELS ICE Submission 120 120 21-Jan-15 08:00 20-May-15 18:00 -346 Calendar Da PRE-CSD-6010A Tunnel Portion 6 - ELS ICE Submission 120 21-Jan-15 08:00 20-May-15 18:00 Calendar Da GRP Roof Panel for Temp Covered Walkway (Type 2) GRP Roof Panel for Ternp Covered Walkway (Type 2) PRE-PRO-1100B 60 21 15-Jun-14 08:00 A 10-Feb-15 18:00 1363 Calendar Da S3-0070-1499 Reinstatement of armour rock, retaining walls & new covered walkway along Expo Drive East 25 11-Aug-12 08:00 A 18-Feb-15 18:00 1084 HK Working Da ock, retaining walls & new cove along Expo Dr<mark>i</mark>ve East walkway Section 4A of the Works - Cooling Water Pumping System for Sun Hung Kai Centre (P8) S4A-0900 365 73 16-Feb-14 08:00 A 03-Apr-15 18:00 1311 Outstanding Works Calendar Da Section 4B of the Works - Cooling Water Pumping System for China Resources Building (P9 S4B-0900 Outstanding Works 365 7 01-Oct-13 08:00 A 27-Jan-15 18:00 1377 Calendar Da Outstanding Works 7 21-Nov-13 08:00 A 27-Jan-15 18:00 Calendar D Section 4C of the Works - Cooling Water Pumping System for Great Eagle Centre / Harbour Centre (F S4C-0900 Outstanding Works 365 7 21-Nov-13 08:00 A 27-Jan-15 18:00 1377 Calendar Da Outstanding Works S5-0900 Outstanding Works 365 73 06-Mar-14 08:00 A 03-Apr-15 18:00 1311 Calendar Da the Works - Box Culvert N1 & Flood Relief System 34 21-Jan-15 08:00 07-Mar-15 18:00 Civil Works ■ Waterproof applicaion and testing for Roof Top Slab S7-TB-2065 Waterproof application and testing for Roof Top Slab 6 21-Jan-15 08:00 26-Jan-15 18:00 -1022 Calendar Day S7-TB-2080 Formwork Removal & Scaffolding Dismantling 4 04-Mar-15 08:00 07-Mar-15 18:00 HK Working Day Formwork Removal & Scaffolding Dis S7-TB-3000 ABWF Works 60 42 05-Jan-15 08:00 A 03-Mar-15 18:00 -1035 ABWF Works Calendar Day S7-TB-3100 Landscaping Works 30 30 04-Mar-15 08:00 02-Apr-15 18:00 -695 Calendar Da Lands caping Works S7-TB-4000 E&M Installation (with individual testing) 30 18-Dec-14 08:00 A 19-Feb-15 18:00 30 -1069 Calendar Da E&M Installation (with individual testing) 22kV Cable across HHR to Transformer Building by HEC S7-TB-4100 22kV Cable across HHR to Transformer Building by HEC 45 20 29-Oct-14 08:00 A 09-Feb-15 18:00 1364 Calendar Day LV Cable Laying to Ferry Pier S7-TB-4200 LV Cable Laying to Ferry Pier 30 29 02-Jan-15 08:00 A 18-Feb-15 13:30 -1068 Calendar Da S7-TB-4300 Transformer Installation by HEC 30 20-Feb-15 08:00 21-Mar-15 18:00 -1069 Calendar Day Trans former Installation by HEC S7-TB-4400 **Engerization of Transformer** 7 22-Mar-15 08:00 28-Mar-15 18:00 -1069 Calendar Day Engerization of Transform Overall Testi 51 20-Feb-15 08:00 11-Apr-15 18:00 Calendar Da S7-TB-9000 WSD Inspection & Water Cert Approval 14 20-Feb-15 08:00 05-Mar-15 18:00 -1046 W\$D Inspection & Water Cert Approva S7-TB-9100 FSD Inspection & Fire Cert Approval 14 29-Mar-15 08:00 11-Apr-15 18:00 FSD Inspection & Fire Cert Approval Calendar Day Section 8A of the Works - Reprovisioning of Wan Chai Ferry Pier in Area 212 36 10-Sep-13 08:00 A 25-Feb-15 18:00 1348 Calendar Da S8A-BS-4010 E&M Installation 10 10-Sep-13 08:00 A 30-Jan-15 18:00 1374 Calendar Da E&M Installation S8B-FP-01100 Roof Finishes & Misc. ABWF Installation 36 28-Oct-13 08:00 A 25-Feb-15 18:00 1348 ⊒≪Roof Finishes & Misc. ABWF Installation 120 Calendar Da 36 21-Dec-13 08:00 A 25-Feb-15 18:00 1348 S8B-FP-01300 Handrail & Glass Balustrade Installation 45 Calendar Day Handrail & Class Balustrade Installation 427 Date Checked Approved Remaining Work CEDD CONTRACT NO. HK/2009/02 Page 1 of 3 20-Jan-15... 3MRP Actual Work TASK filter: 3-Month Rolling. Wan Chai Development Phase II - Central-Wan Chai Bypass at Wan Chai 20-Sep-1... Revised WP 俊和-中國中鐵聯營 CHUN WO-CRGL JOINT VENTURE Summary Bar Print on: 23-Jan-15 14:59 East (Contract 2) Critical Remaining Work 3-MONTH ROLLING PROGRAMME (dd 20-Jan-15) Milestone

CEDD CONTRACT HK/2009/02 **CHUN WO - CRGL JOINT VENTURE** Bay 6 (For OHVD Base Slab & Side Wall, Combined to Bay ! S9B-T1-B6-1120 Wall (Middle Late Cast) - Rebar Fixing 4 06-Feb-15 08:00 10-Feb-15 18:00 HK Working Day Wall (Middle Late Cast) - Rebar Fixing 205 Wall (Middle Late Cast) - Formwork S9B-T1-B6-1130A Wall (Middle Late Cast) - Formwork 3 3 11-Feb-15 08:00 13-Feb-15 18:00 205 HK Working Day 14-Feb-15 18:00 Wall (Middle Late Cast) Concrete S9B-T1-B6-1130B Wall (Middle Late Cast) - Concrete 14-Feb-15 08:00 205 Wall Middle Late Cast) - Curing & Formwork Removal S9B-T1-B6-1140 Wall (Middle Late Cast) - Curing & Formwork Removal 3 15-Feb-15 08:00 17-Feb-15 18:00 259 Calendar Da 225 93 20-Aug-14 08:00 A 21-May-15 18:00 Tunnel portion 2 ELSW excavation (\$2,500m3; 500m3/d) Tunnel Portion 2 - Trim Bored Pile Head, Blinding S9B-T2-2000 Tunnel portion 2 ELSW excavation (62,500m3; 500m3/d) 125 13 20-Aug-14 08:00 A 04-Feb-15 13:30 11 HK Working Day S9B-T2-3000 HK Working Day Tunnel Portion 2 - Trim Bored Pile Head, Blinding 20 19-Jan-15 08:00 A 12-Feb-15 17:33 21 -31 S9B-T2-4000 Strut S5 Removal 7 28-Apr-15 08:00 06-May-15 18:00 -50 HK Working Da Strut S5 Ren Bulk Head Demolition between TP1 & TP2 @ CH3500 & Baseslab Stitching Bulk Head Demolit<mark>on bel</mark>ween TP1 & TP2 @ CH3500 & Baseslab Stitching S9B-T2-4200 14 16-Jan-15 08:00 A 05-Feb-15 18:00 HK Working Day S9B-T2-B1-1010 Base Slab - Waterproofing 4 26-Feb-15 08:00 02-Mar-15 18:00 HK Working Day -50 Rase Slab - Waterproofing S9B-T2-B1-1020 Base Slab - Formwork & Rebar Fixing 14 14 03-Mar-15 08:00 18-Mar-15 18:00 -38 HK Working Day Base Slab - Formwork & Rebar Fixing S9B-T2-B1-1030 Base Slab - Concrete & Curing 5 19-Mar-15 08:00 23-Mar-15 18:00 Calendar Day Base Slab - Concrete & Curing S9B-T2-B2-1010 Base Slab - Waterproofing 4 4 03-Mar-15 08:00 06-Mar-15 18:00 Base Sat - Waterproofing -50 HK Working Day rk & Rebar F S9B-T2-B2-1020 Base Slab - Formwork & Rebar Fixing 14 07-Mar-15 08:00 23-Mar-15 18:00 -28 HK Working Day 📕 Base Slab - Formwor S9B-T2-B2-1030 Base Slab - Concrete & Curing 5 24-Mar-15 08:00 28-Mar-15 18:00 Calendar Da Base Slab - Concrete & Curi -40 S9B-T2-B3-1010 Base Slab - Waterproofing 4 07-Mar-15 08:00 11-Mar-15 18:00 HK Working Day Base Slab - Waterproofing S9B-T2-B3-1020 Base Slab - Formwork & Rebar Fixing 14 19-Mar-15 08:00 08-Apr-15 18:00 HK Working Day ase Slab - Formwork & Rebar F x Base Slab - Concrete & Curing S9B-T2-B3-1030 Base Slab - Concrete & Curing 5 5 09-Apr-15 08:00 13-Apr-15 18:00 -56 Calendar Day S9R-T2-R3-3000 Wall (South) - Waterproofing 4 4 16-May-15 08:00 20-May-15 18:00 -50 HK Working Da S9B-T2-B3-3010 Wall (Middle) - Rebar Fixing 4 16-May-15 08:00 20-May-15 18:00 -47 HK Working Day S9B-T2-B3-3020 Wall (North) - Waterproofing 4 16-May-15 08:00 20-May-15 18:00 -50 HK Working Day S9B-T2-B4-1010 Base Slab - Waterproofing 4 4 12-Mar-15 08:00 16-Mar-15 18:00 -50 HK Working Day Base Slab - Waterproofin S9B-T2-B4-1020 Base Slab - Formwork & Rebar Fixing 14 17-Mar-15 08:00 01-Apr-15 18:00 HK Working Dav S9B-T2-B4-1030 Base Slab - Concrete & Curing 5 02-Apr-15 08:00 06-Apr-15 18:00 Base \$lab - Concrete & Curin 5 -49 Calendar Da Wall (South) - Waterproofing S9R-T2-R4-3000 4 12-May-15 08:00 15-May-15 18:00 -50 HK Working Day S9B-T2-B4-3010 Wall (Middle) - Rebar Fixing 4 12-May-15 08:00 15-May-15 18:00 -47 HK Working Day S9B-T2-B4-3020 4 12-May-15 08:00 15-May-15 18:00 HK Working Day Wall (North) - Waterproofing S9B-T2-B4-3030 Wall (South) - Rebar Fixing 3 16-May-15 08:00 19-May-15 18:00 -38 HK Working Day S9B-T2-B4-3040 Wall (North) - Rebar Fixing 16-May-15 08:00 19-May-15 18:00 -38 HK Working Day S9B-T2-B4-3050 Wall (Middle) - Formwork & Concrete 3 16-May-15 08:00 19-May-15 18:00 HK Working Day S9R-T2-R5-1010 4 17-Mar-15 08:00 20-Mar-15 18:00 Base Slab - Waterproofing HK Working Day Base Slab - Waterproofi 14 02-Apr-15 08:00 22-Apr-15 18:00 S9B-T2-B5-1020 Base Slab - Formwork & Rebar Fixing HK Working Day S9B-T2-B5-1030 5 23-Apr-15 08:00 27-Apr-15 18:00 -70 Calendar Day Base Slab - Concrete 8 Base Slab - Concrete & Curing Wall (S S9B-T2-B5-3000 Wall (South) - Waterproofing 4 07-May-15 08:00 11-May-15 18:00 -50 HK Working Da S9B-T2-B5-3010 Wall (Middle) - Rebar Fixing 4 07-May-15 08:00 11-May-15 18:00 -47 HK Working Day Wall (N S9B-T2-B5-3020 Wall (North) - Waterproofing 4 07-May-15 08:00 11-May-15 18:00 -50 HK Working Day Wall (N Wall Wall Wall Wall (South) - Rebar Fixing 3 12-May-15 08:00 14-May-15 18:00 HK Working Day S9B-T2-B5-3030 3 12-May-15 08:00 14-May-15 18:00 S9R-T2-R5-3040 Wall (North) - Rebar Fixing -34 HK Working Day S9B-T2-B5-3050 12-May-15 08:00 14-May-15 18:00 Wall (Middle) - Formwork & Concrete HK Working Day S9B-T2-B5-3060 Wall (South) - Formwork & Concrete 3 15-May-15 08:00 18-May-15 18:00 HK Working Day 3 15-May-15 08:00 18-May-15 18:00 S9B-T2-B5-3070 Wall (North) - Formwork & Concrete -34 HK Working Day S9B-T2-B5-3080 Wall (Middle) - Curing & Formwork Removal 15-May-15 08:00 17-May-15 18:00 -40 Calendar Day 19-May-15 08:00 21-May-15 18:00 S9B-T2-B5-3090 Wall (South) - Curing & Formwork Removal Calendar Day Wall (North) - Curing & Formwork Removal S9B-T2-B5-3100 3 19-May-15 08:00 21-May-15 18:00 -44 Calendar Day 169 108 31-Oct-14 08:00 A 08-May-15 17:43 -416 84 13 31-Oct-14 08:00 A 02-Feb-15 14:24 -349 I⊸D-wall Construction at TW¢R4 (C88-P94; P101-C105; 6d/Panel) S9B-T34-1430C D-wall Construction at TWCR4 (C88-P94; P101-C105; 6d/Panel) Calendar Day D-wall Construction at Original HHR Flyover Approach Ramp (P132-P143; 8d/Panel) S9B-T34-1640 80 08-Jan-15 08:00 A 10-Apr-15 17:43 Capping Beam Construction Between Tunnel Portion 1 and 3 &4 S9B-T34-1660 Capping Beam Construction Between Tunnel Portion 1 and 3 &4 14 13 21-Jan-15 14:24 A 03-Feb-15 10:42 Calendar Day S9B-T34-1670 Installation of Pump Well, Observation Well, Inclinometer and Piezometers 22 08-Jan-15 14:24 A 12-Feb-15 11:36 Calendar Day Installation of Pump Well, Observation Well, Inclinometer and Pezdmeters S9B-T34-1700 28 10-Apr-15 17:43 08-May-15 17:43 Tunnel Po Tunnel Portion 3 & 4 Pumping test Calendar Day 230 230 24-Apr-15 17:43 05-Feb-16 17:43 S9B-T34-2000 Tunnel Portion 3 & 4 Excavation (198,000m3 soil @1500m3/d; 2000m3 rock @100m3/d) & ELS 230 230 24-Apr-15 17:43 05-Feb-16 17:43 -333 HK Working Day WB Tunnel Struucture (CH3246 - CH340) Tunnel Portion 6 Bored Pile - 13nr. (3 sets @ 12d/pile) 52 52 07-May-15 08:00 09-Jul-15 18:00 -23 HK Working Day S10-T6-1020 Section 11 of the Works - Remainder of Works Date Checked Approved Remaining Work CEDD CONTRACT NO. HK/2009/02 Page 2 of 3 20-Jan-15... 3MRP Actual Work TASK filter: 3-Month Rolling Wan Chai Development Phase II - Central-Wan Chai Bypass at Wan Chai 20-Sep-1... Revised WP 俊和-中國中鐵聯營 CHUN WO-CRGL JOINT VENTURE Summary Bar Print on: 23-Jan-15 14:59 East (Contract 2) Critical Remaining Work 3-MONTH ROLLING PROGRAMME (dd 20-Jan-15) Milestone

CEDD CONTRACT HK/2009/02

CHUN WO - CRGL JOINT VENTURE

trivity ID Activity Name		OD	RD Start	Finish	Total	Calendar	2014				2015			
,				Float	·loat		Jan		Feb	Mar		Apr	May	
Manine Manine of MOD	20	404	400 05 Dec 44 00:00 A	00 May 45 40,00	400	Calandar Day		61		62	63		64 	65
Marine Works at WCR		184	123 05-Dec-14 08:00 A	•	-486	Calendar Day	į	i	į		and Online of One of the Control of		(I) (I) (I) (I) (I) (I) (I) (I) (I) (I)	
S11-R3-0500	Fabrication of Caisson Seawalls for WCR3 Reclamation (1st Stage - 5 Nos.)	60	30 05-Dec-14 08:00 A		-466	Calendar Day					on of Caisson Seawalls for WCR3 I	Reciamation	(1st Stage - 5 Nos.)	
S11-R3-1300	1st Stage Rockfilling for Seawall (24,000m3 @ 1000m3/d)	24	12 22-Dec-14 08:00 A		-486	Calendar Day			1\$	st Stage Rockfilling for Seaw				
S11-R3-1400	Placing leveling stones to -6.0mPD (1500m2 @ 40m2/d)	38	38 02-Feb-15 08:00		-486	Calendar Day							O (1500m2 @ 40m2/d)	
S11-R3-1500	Installation of Permanent Seawall (5 nos.) & Rockfilling behind seawall	16	16 12-Mar-15 08:00		-486	Calendar Day							ermanent Seawall (5 nos.	.) Rockfilling b
S11-R3-1600	2nd Stage Dredging incl. Existing Wan Chai Ferry Pier (20,000m3 @ 1,000m3/d)	20		06-Feb-15 18:00	-437	Calendar Day			-	2nd Stage Dredging inc	. Existing Wan Chai Ferry Pier (20,0)00m3 @ <mark>1</mark> ,0	00m3/d)	
S11-R3-1700	Reclamation from -14 mPD to -2.0mPD by Hopper (121,000m3 @ 3,000m3/d)	41	41 28-Mar-15 08:00	,	-486	Calendar Day					-		-	Reclamat
S11-R3-1800	Installation of Permanent Seawall & Rockfilling behind seawall	16	16 08-May-15 08:00		-486	Calendar Day					 			-
Soft Landscaping & I	Establishment Works	2375	587 24-Feb-10 18:00 A	29-Aug-16 18:00	0	Calendar Day								
Section 8C of the Wo	rks - Landscape Softworks in Area 8	90	77 07-Oct-14 08:00 A	07-Apr-15 18:00	-421	Calendar Day								
S8C-0010	Carry out landscape soft work on new ferry pier	90	77 07-Oct-14 08:00 A	07-Apr-15 18:00	-421	Calendar Day						Ca	rry out landscape soft wo	ork on new ferry
Section 8D of the Wo	rks - Establishment Works in Area 8	365	365 08-Apr-15 08:00	06-Apr-16 18:00	-421	Calendar Day						ГΙ		
S8D-0010	Carry out establishment work on new ferry pier	365	365 08-Apr-15 08:00	06-Apr-16 18:00	-421	Calendar Day						└ -		
Section 12 of the Wor	rks - Protection and Preservation of Existing Trees	2375	587 24-Feb-10 18:00 A	29-Aug-16 18:00	0	Calendar Day					;			
S12-0010	Protection and preservation of existing trees	2375	587 24-Feb-10 18:00 A	29-Aug-16 18:00	0	Calendar Day	-		-			1	1	
SUMMARYPROGRA	AMME	992	381 07-May-13 08:00 A	05-Feb-16 17:43	1003	Calendar Day								
CWB Tunnel Constru	action & Remaining Works (Section 9A, 9B, 10 & 11)	795	381 11-Nov-13 08:00 A	05-Feh-16 17:43	-158	Calendar Day								
CWB Tunnel Works i		396	285 17-Oct-14 08:00 A		-62	Calendar Day								
SUM-CWB-22000	Pump Test & Excavation for Tunnel Portion 2	134	15 17-Oct-14 08:00 A		13	Calendar Day			·	Pump Test & Excavation for	br Tunnel Portion 2			
SUM-CWB-23000	CWB Tunnel Portion 2 Construction	261	285 19-Jan-15 08:00 A		-62	Calendar Day		-	:	Tump Too t a Executation is	i ramen orden z			
CWB Tunnel Works i		314	170 30-Aug-14 08:00 A		-29	Calendar Day			- :					
SUM-CWB-30000	Reclamation at WCR3 & Ferry Pier Demolition (Except Water Channel Maintained for HK/2009)	209	158 30-Aug-14 08:00 A		-486	Calendar Day	1		1			!	1	
SUM-CWB-350000 SUM-CWB-35000B	` '	64	64 07-May-15 08:00		-29	Calendar Day	i							
CWB Tunnel Works i		705	381 11-Nov-13 08:00 A		-368	Calendar Day					 			
	Foundation for Tunnel Portion 3&4 (except Eastern Bulkhead Wall)	193	80 11-Nov-13 08:00 A		-67	Calendar Day							ــا Foundation for Tunnel Po	ortion 294 (over
	Pump Test & Excavation for Tunnel Portion 384	301	301 10-Apr-15 17:43	· .	-422	Calendar Day			- 1				Poundation for Turine Po	UI IIUII 304 (EXCE
	runip rest & excavation to Trumer Portion 3&4	754				Calendar Day Calendar Day								
		754			1303 -1069	Calendar Day Calendar Day						 		
	lox Culvert N (Section 7)	249	81 08-Oct-14 00:00 A	· ·							i h			D. 11.5 (F
SUM-FAC-52000	VO116 - New Transformer Building to Ferry Pier	249	81 08-Oct-14 00:00 A		-1069	Calendar Day	1		1				VO116 - New Transfor	mer Building to I
	Van Chai Ferry Pier & Covered Walkway (Section 8A & 8B)	150	36 07-May-13 08:00 A		1348	Calendar Day								
SUM-FAC-65000	ABWF Works on Observation Deck under Section 8B	150	36 07-May-13 08:00 A	25-Feb-15 18:00	1348	Calendar Day				A	BWF Works on Observation Deck	under Section	n 8B	

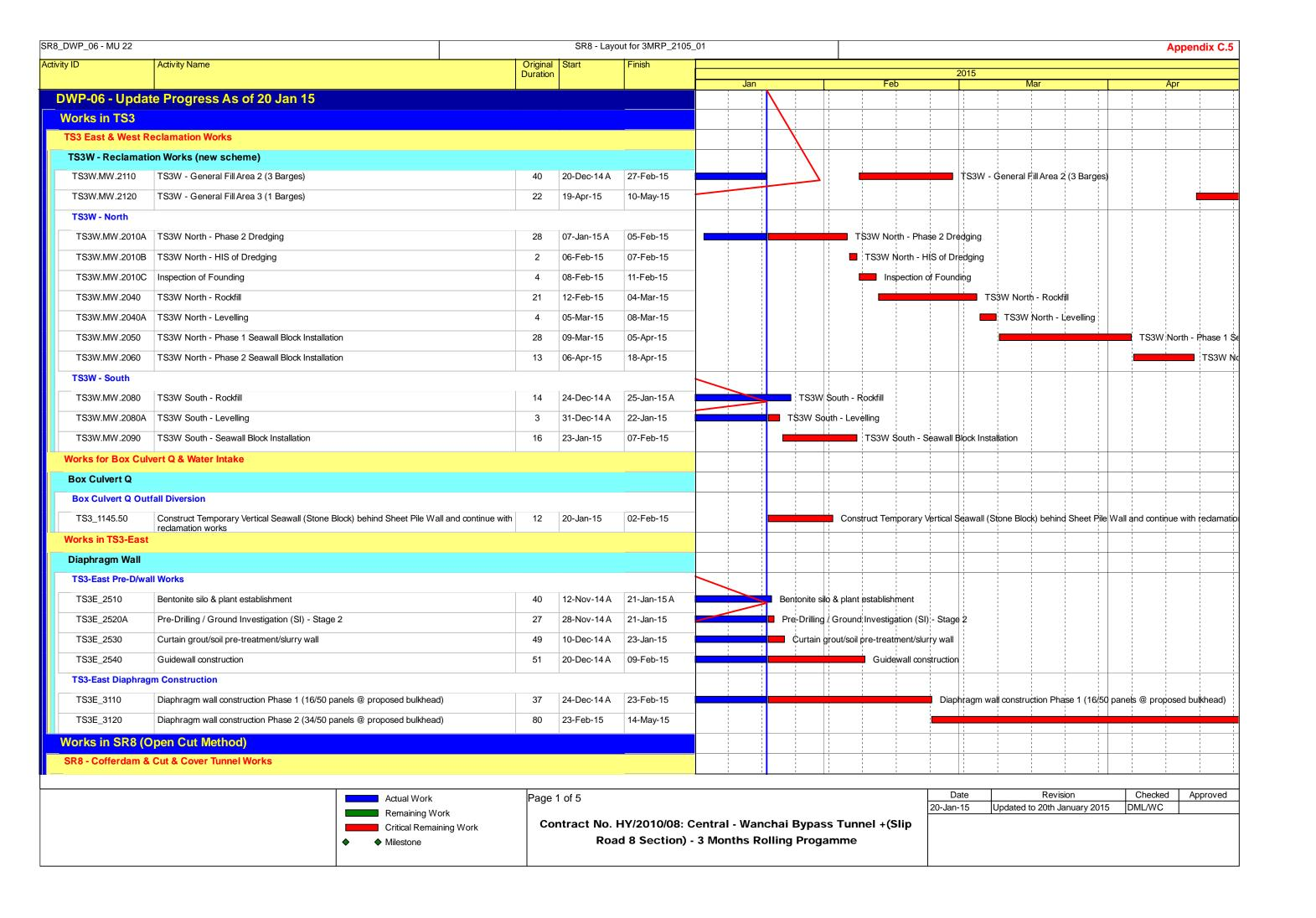
俊和-中國中鐵聯營 CHUN WO - CRGL JOINT VENTURE





CEDD CONTRACT NO. HK/2009/02
Wan Chai Development Phase II - Central-Wan Chai Bypass at Wan Chai
East (Contract 2)
3-MONTH ROLLING PROGRAMME (dd 20-Jan-15)

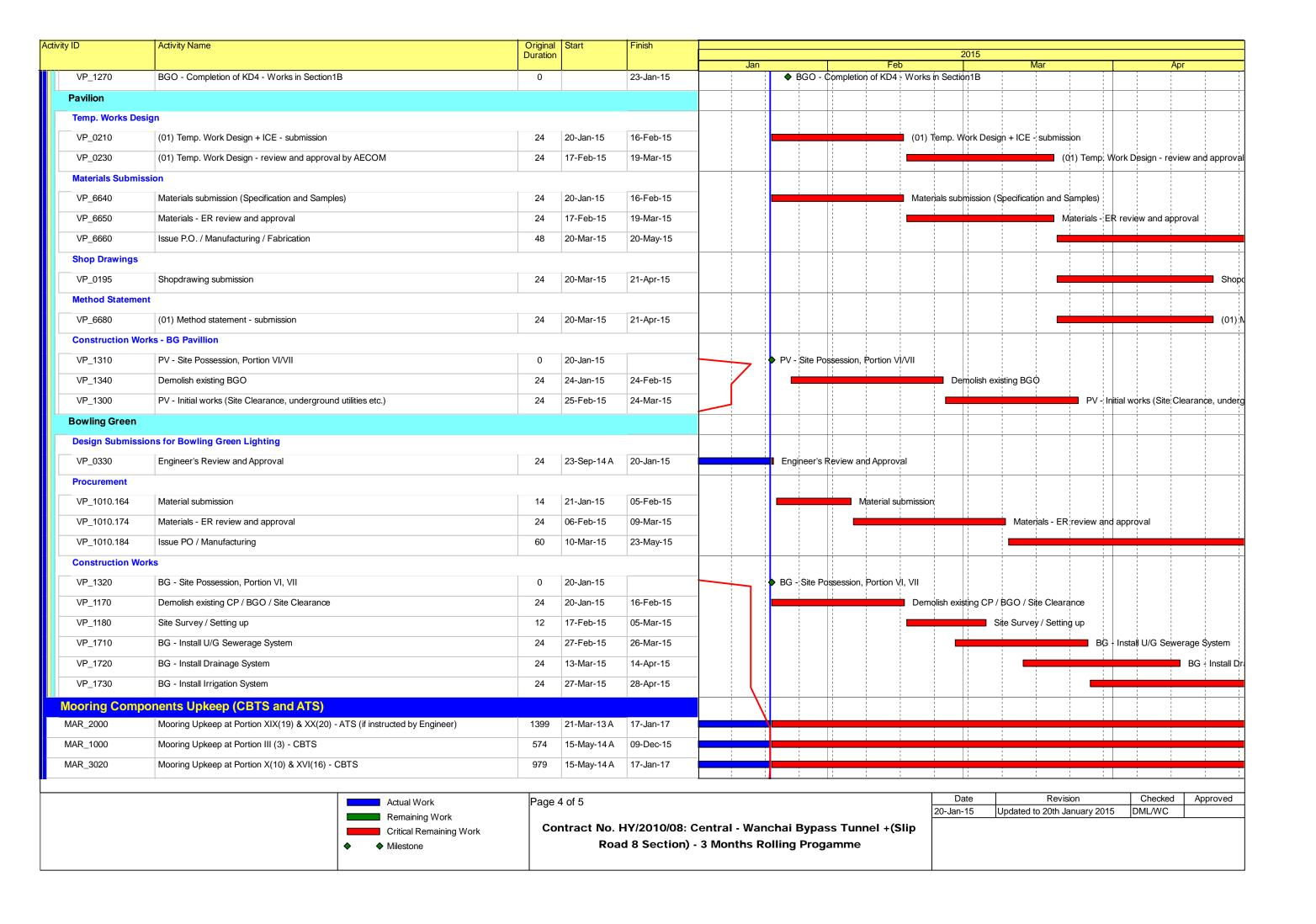
Date	Revision	Checked	Approved	
20-Jan-15	3MRP			
20-Sep-1	Revised WP			TASI
				Print

Page 3 of 3 ASK filter: 3-Month Rolling. int on: 23-Jan-15 14:59









Activity ID	Activity Name	Original Duration	Start	Finish				22:-				
		Duration			Jan		Feb	2015	Mar		Apr	
Works for Public	Works Regional Laboratory (North Lantau)							1 1	1 1			
	okeep of New PWRL (Portion XVII)									1 I	1 1	1 1
PWRL_1050	Maintenance/ Upkeep of New PWRL	1301	19-Jul-13 A	21-Nov-17								
						<u>N : </u>		1 1	1 1	i i i	1 1	- 1
	Actual Work	Page	5 of 5					Date	Revisi		Checked	Approved
	Remaining Work					_	_	20-Jan-15	Updated to 20th Ja	anuary 2015	DML/WC	
	Critical Remaining Work	Со					ss Tunnel +(Slip					
	◆ ◆ Milestone		Roa	d 8 Section) -	3 Months Re	olling Prog	amme					