CONTRACT NO: HK/2015/01

WANCHAI DEVELOPMENT PHASE II AND CENTRAL WANCHAI BYPASS
SAMPLING, FIELD MEASUREMENT AND TESTING WORKS (STAGE 3)

ENVIRONMENTAL PERMIT NO. EP-356/2009, FURTHER EVIRONMENTAL PERMIT NOS. FEP-02/356/2009, FEP-03/356/2009, FEP-04/356/2009 , FEP-06/356/2009 AND FEP-07/356/2009

MONTHLY ENVIRONMENTAL MONITORING & AUDIT REPORT

- OCTOBER 2016 -

CLIENTS:

Civil Engineering and Development Department

and

Highways Department

PREPARED BY:

Lam Geotechnics Limited

11/F Centre Point 181-185 Gloucester Road, Wanchai, H.K.

Telephone: (852) 2882-3939 Facsimile: (852) 2882-3331 E-mail: <u>info@lamenviro.com</u>

Website: http://www.lamenviro.com

CERTIFIED BY:

Raymond Dai

Environmental Team Leader

DATE:

9 November 2016



Ref.: AACWBIECEM00_0_8715L.16.docx

10 November 2016

By Post and Fax (3912 3010)

AECOM Asia Company Limited Engineer's Representative's Office 25 Hung Hing Road, Causeway Bay, Hong Kong

Attention: Mr. Peter Poon

Dear Mr. Poon,

Re: Contract No. HK/2015/01
Wan Chai Development Phase II - Central-Wan Chai Bypass
Sampling, Field Measurement and Testing Works (Stage 3)

Monthly Environmental Monitoring and Audit Report (October 2016) for EP-356/2009, FEP-02/356/2009, FEP-03/356/2009, FEP-04/356/2009 and FEP-07/356/2009

Reference is made to the Environmental Team's submission of the captioned Monthly Environmental Monitoring and Audit (EM&A) Report for October 2016 received by email on 9 November 2016 for our review and comment.

Please be informed that we have no adverse comment on the captioned submission. We write to verify the captioned submission in accordance with Condition 3.4 in the captioned Environmental Permits.

Thank you very much for your kind attention and please do not hesitate to contact the undersigned should you have any queries.

Yours sincerely,

David Yeung

Independent Environmental Checker

Encl.

Q:\Projects\AACWBIECEM00\Corr\AACWBIECEM00_0_8715L.16.docx

c.c.

HyDAttn: Mr. Eddy Wuby fax: 2714 5289CEDDAttn: Mr. Stephen Loby fax: 2577 5040AECOMAttn: Mr. Frankie Fanby fax: 2691 2649AECOMAttn: Mr. Conrad Ngby fax: 2691 2649LamAttn: Mr. Raymond Daiby fax: 2882 3331



TABLE OF CONTENTS

1	INT	RODUCTION	9
	1.1 1.2	Scope of the ReportStructure of the Report	
2	PR	OJECT BACKGROUND	11
	2.1 2.2 2.3 2.4	Background	11 12
3	ST	ATUS OF REGULATORY COMPLIANCE	18
	3.1	Status of Environmental Licensing and Permitting under the Project	18
4	MC	NITORING REQUIREMENTS	29
	4.1 4.2 4.3	Noise Monitoring Air Monitoring Water Quality Monitoring	30
5.	MON	TORING RESULTS	38
	5.1 5.2 5.3 5.4	Noise Monitoring Results Air Monitoring Results Water quality monitoring Results Waste Monitoring Results	41 43
6.	COM	PLIANCE AUDIT	55
	6.1 6.2 6.3 6.4 6.5	Noise Monitoring Air Monitoring Water Quality Monitoring Review of the Reasons for and the Implications of Non-compliance Summary of action taken in the event of and follow-up on non-compliance	55 56 59
7.	CUMI	JLATIVE CONSTRUCTION IMPACT DUE TO THE CONCURRENT PROJECTS	60
8.	ENVI	RONMENTAL SITE AUDIT	61
9. C	OMPL	AINTS, NOTIFICATION OF SUMMONS AND PROSECUTION	63
10.	CONG	CLUSION	64



LIST OF TABLES

Table I Table II	Summary of Water Quality Monitoring Exceedances in Reporting Month Summary of Enhanced Dissolved Oxygen Monitoring Exceedances in Reporting Month
Table 2.1	Schedule 2 Designated Projects under this Project
Table 2.1	
	Details of Individual Contracts under the Project
Table 2.3	Contact Details of Key Personnel
Table 3.1	Summary of the current status on licences and/or permits on environmental protection pertinent to the Project
Table 3.2	Cumulative Summary of Valid Licences and Permits under Contract no. HK/2009/01
Table 3.3	Summary of submission status under FEP-02/356/2009 Condition
Table 3.4	Cumulative Summary of Valid Licences and Permits under Contract no. HK/2009/02
Table 3.5	Summary of submission status under FEP-03/356/2009 Condition
Table 3.6	Cumulative Summary of Valid Licences and Permits under Contract no. HY/2009/15
Table 3.7	Summary of submission status under FEP-04/356/2009 Condition
Table 3.8	Cumulative Summary of Valid Licences and Permits under Contract no. HY/2009/19
Table 3.9	Cumulative Summary of Valid Licences and Permits under Contract no. HK/2012/08
Table 3.10	Summary of submission status under EP-356/2009 & FEP-06/356/2009 Condition
Table 3.11	Cumulative Summary of Valid Licences and Permits under Contract no. HY/2010/08
Table 3.12	Summary of submission status under EP-356/2009 and FEP-07/356/2009 Condition
Table 4.1	Noise Monitoring Station
Table 4.1	Air Monitoring Station
Table 4.2	Marine Water Quality Stations for Water Quality Monitoring
Table 4.4	Marine Water Quality Monitoring Frequency and Parameters
Table 4.5	Marine Water Quality Monitoring Frequency and Farameters Marine Water Quality Stations for Enhanced Water Quality Monitoring
Table 5.1	Noise Monitoring Station for Contract nos. HK/2009/01, HK/2009/02
Table 5.1	Noise Monitoring Station for Contract nos. HY/2009/01, HY/2009/02 Noise Monitoring Station for Contract no. HY/2009/15
Table 5.2	Noise Monitoring Station for Contract no. HY/2009/19
Table 5.4	Noise Monitoring Station for Contract no. HY/2010/08
Table 5.5	Air Monitoring Station for Contract no. HK/2009/01
Table 5.5	Air Monitoring Station for Contract no. HK/2009/02
Table 5.7	Air Monitoring Station for Contract no. HY/2009/02 Air Monitoring Station for Contract no. HY/2009/15
Table 5.7	Air Monitoring Stations for Contract no. HY/2009/19
Table 5.9	Air Monitoring Stations for Contract no. HK/2012/08
	Air Monitoring Stations for Contract no. HY/2010/08
Table 5.11	Water quality monitoring Stations for contracts with respect to remaining DP3 work
Table 5.11	areas after the completion of DP5 & DP6 in 2012 and intake diversion in 2013
Table 5 12	Water quality monitoring Stations for Contract no. HK/2009/01
Table 5.13	
Table 5.14	
	Water quality monitoring Stations for Contract no. HY/2009/15
Table 5.16	Enhanced Dissolved Oxygen Monitoring Stations for Contract no. HY/2009/15
Table 5.17	, ,
Table 5.18	Enhance Dissolved Oxygen Monitoring Stations for Contract no. HY/2010/08
Table 5.19	Details of Waste Disposal for Contract no. HK/2009/01
Table 5.20	Details of Waste Disposal for Contract no. HK/2009/02
Table 5.21	Details of Waste Disposal for Contract no. HY/2009/15
Table 5.22	Details of Waste Disposal for Contract no. HY/2009/19
Table 5.23	Details of Waste Disposal for Contract no. HK/2012/08
Table 5.24	Details of Waste Disposal for Contract no. HY/2010/08
Table 8.1	Summary of Environmental Inspections for Contract no. HK/2009/01
Table 8.2	Summary of Environmental Inspections for Contract no. HK/2009/02
Table 8.3	Summary of Environmental Inspections for Contract no. HY/2009/15
Table 8.4	Summary of Environmental Inspections for Contract no. HY/2009/19
Table 8.5	Summary of Environmental Inspections for Contract no. HK/2012/08
Table 8.6	Summary of Environmental Inspections for Contract no. HY/2012/08
Table 9.1	Cumulative Statistics on Complaints

2

- **Cumulative Statistics on Successful Prosecutions** Table 9.2
- Table 10.1 Construction Activities and Recommended Mitigation Measures in Coming **Reporting Month**

LIST OF FIGURES

Figure	2.1	Project	Layout
			_ , , , , ,

- Figure 2.2 Project Organization Chart
 Figure 4.1 Locations of Environmental Monitoring Stations

LIST OF APPENDICES

Appendix 3.1	Environmental Mitigation Implementation Schedule
Appendix 4.1	Action and Limit Level
Appendix 4.2	Copies of Calibration Certificates
Appendix 5.1	Monitoring Schedule for Reporting Month and Coming month
Appendix 5.2	Noise Monitoring Results and Graphical Presentations
Appendix 5.3	Air Quality Monitoring Results and Graphical Presentations, and Odour Patro
R	esults
Appendix 5.4	Water Quality Monitoring Results and Graphical Presentations
Appendix 6.1	Event Action Plans
Appendix 6.2	Summary for Notification of Exceedance



EXECUTIVE SUMMARY

i. This is the Environmental Monitoring and Audit (EM&A) Monthly Report – October 2016 for the Project of Wan Chai Development Phase II and Central-Wanchai Bypass under Environmental Permit no. EP-356/2009 and Further Environmental permit nos. FEP-02/356/2009, FEP-03/356/2009, FEP-04/356/2009, FEP-06/356/2009 and FEP-07/356/2009. This report presents the environmental monitoring findings and information recorded during the period of 27th September 2016 to 26th October 2016. The cut-off date of reporting is at 26th of each reporting month.

Construction Activities for the Reported Period

- ii. During this reporting period, the major work activities for Contract no. HK/2009/01 included:
 - Nil
- iii. During this reporting period, the major work activities for Contract no. HK/2009/02 included:
 - Nil
- iv. During this reporting period, the major work activities for Contract no. HY/2009/15 included:
 - Reinstatement of existing seawall at TPCWAE
 - Removal of temporary reclamation at TPCWAW
 - Diaphragm wall cutting works at TPCWAW
 - Reinstate the seawall at Portion XI
 - Reinstatement of Eastern Breakwater
- v. During this reporting period, the major work activities for Contract no. HY/2009/19 included:
 - Nil
- vi. During this reporting period, the major work activities for Contract no. HK/2012/08 included:
 - Precast unit construction for Box 1 inside Dry dock
 - Excavation for Box 1 installation
 - Construction of culvert L Bay 8
- vii. During this reporting period, the major work activities for Contract no. HY/2010/08.
 - Diversion pipe maintenance
 - Diaphragm Wall Removal Works

Noise Monitoring

- viii. With respect to the shift in major construction site portions at Wan Chai North, the noise monitoring station M1a Harbour Sports Centre was finely adjusted from East of Harbour Road Sports Centre to West of Harbour Road Sports Centre on 21 June 2016.
- ix. Two limit level exceedance were recorded at monitoring station M1a Harbour Road Sport Centre on 11 and 19 October 2016 in this reporting month. Investigation found that the exceedances recorded are not project related.
- x. Noise monitoring during daytime and restricted hour were conducted at the stations M1a, M2b, M3a, M4b, M5b and M6 on a weekly basis in the reporting month.

Air Quality Monitoring

- xi. Due to interruption of electricity supply, the 24hr was rescheduled as follows:
 CMA1b monitoring station was rescheduled from 5 and 11 October 2016 to 6 and 12 October 2016 respectively.
- xii. No action or limit level exceedance was recorded in this reporting month.
- xiii. 1-hour and 24-hour Total Suspended Particulates (TSP) monitoring were conducted at CMA1b Oil Street Site Office; CMA2a Causeway Bay Community Center; CMA3a CWB PRE Site Office Area; CMA4a Society for the Prevention of Cruelty to Animals; CMA5b Pedestrian Plaza; CMA6a WDII PRE Site Office in the reporting month.

Water Quality Monitoring

- xiv. Due to hoisting of No. 8 North West Gale Warning Signal, the scheduled water quality monitoring event on 21 October 2016 during ebb and flood tide was cancelled.
- xv. Due to hoisting of Amber Rainstorm Warning Signal, the scheduled water quality monitoring event on 19 October 2016 during ebb tide was cancelled.
- xvi. Due to hoisting of Strong Wind Warning Signal No. 3, the scheduled water quality monitoring event on 17 October 2016 during flood and ebb tide was cancelled.
- xvii. Due to blockage of access at sampling location of the Enhance DO monitoring station Ex-PCWA SW, the Enhance DO monitoring at monitoring station Ex-PCWA SW was cancelled on 11 October 2016 during ebb tide.
- xviii. Action and Limit level of water quality monitoring was transited from wet season to dry season from 1 October 2016.
- xix. As advised by the Contractor of HK/2009/01, all silt screen remains removal works at P1, P3, P4, P5 and C1 water quality monitoring stations were completed on 8 May 2016.
- xx. With respect to the marine works undertaken at WCR3 by Contract HK/2009/02, the respective water quality monitoring station C1 associated with Contract HK/2009/01 was updated as in association with Contract HK/2009/01 and Contract HK/2009/02.
- xxi. With respect to the marine works undertaken at CBTS by Contract HY/2010/08, the respective water quality monitoring station C7 associated with Contract HY/2009/15 was updated as in association with Contract HY/2009/15 and Contract HY/2010/08.
- xxii. With respect to the marine works undertaken at HKCEC2 by Contract HK/2012/08, the respective water quality monitoring station WSD19, P1, P3, P4, and P5 were associated with Contract HK/2012/08.

Table I Summary of Water Quality Monitoring Exceedances in Reporting Month

	Water quality			Mid-f	lood					Mid-	ebb	ebb				
Contract no.	monitoring Station	D	0	Turb	idity	S	S	D	0	Turb	idity	S	S			
		AL	LL	AL	LL	AL	LL	AL	LL	AL	LL	AL	LL			
HK/2009/01 & HK/2009/02	C1	0	0	1	0	1	0	0	0	0	0	0	0			
	WSD19	0	0	1	1	0	0	0	0	0	1	0	1			
	P1	0	0	0	0	0	0	1	0	0	0	0	0			
HK/2012/08	P3	0	0	0	0	0	0	0	0	0	0	0	0			
	P4	0	0	0	0	0	0	0	0	0	0	0	0			
	P5	0	0	0	0	0	0	0	0	0	0	0	0			
HK/2009/02	RW21-P789	0	0	1	0	0	1	0	0	0	0	0	0			
HY/2009/15 & HY/2010/08	C7	0	0	0	0	1	0	0	0	0	0	1	0			
Total		0	0	3	1	2	1	1	0	0	1	1	1			

- Remarks: The cessation of seawater intake operation for C6 was confirmed on 17 May 2011 and the water quality monitoring at C6 was then terminated since 17 May 2011.
 - 4-week post construction water quality monitoring at WSD9, WSD10, WSD15 and WSD17 were completed on 6 Feb 2012 and the water quality monitoring at WSD 10 and WSD15 were temporary suspended since 8 Feb 2012, and WSD9 and WSD17 was implemented with respect to HK/2009/02 from 8 Feb 2012 onwards.
 - C8 and C9 were implemented with respect to HY/2009/19 from 28 Jan 2012.
 - C8 & C9 were temporary suspended since 4 March 2013.
 - WSD7 and WSD20 water quality monitoring were temporarily suspended from 27 Apr 2012
 - C2, C3 C4e and C4w water quality monitoring station was temporarily suspended since 22 Apr 2013
 - P1, P3, P4 and P5 were commenced since 24 Apr 2013
 - C5e and C5w water quality monitoring station was temporarily suspended since 29 Jul
 2013
 - WSD21 water quality monitoring station was temporarily suspended since 12 Mar 2014
 - WSD9 and WSD17 water quality monitoring station was temporarily suspended since 8
 Sep 2014 flood tide.
 - The water quality monitoring station C1 shall be associated with Contract No. HK/2009/02 upon commencement of marine works under DP3 at WCR3 area.
- xxiii. There were 1 action level of DO exceedance, 3 action and 2 limit level of turbidity exceedances and 3 action and 2 limit level of suspended solid exceedances recorded in the reporting month.
- xxiv. Investigation found that the DO, turbidity and suspended solid exceedances recorded in this reporting month were not related to Project works. The details of the recorded exceedance can be referred to the **Section 6.4**.
- Enhanced DO monitoring at 3 monitoring stations in Causeway Bay Typhoon Shelter and Ex-Public Cargo Works Area was conducted three days per week during the reporting period. The action and limit level exceedances of water quality monitoring are summarized in *Table II*.



Table II Summary of Enhanced Dissolved Oxygen Monitoring Exceedances in Reporting Month

		Mid-flood		Mid-ebb	
Contract no.	Water quality monitoring Station	DO		DO	
	morning Station	AL	LL	AL	LL
HY/2009/15 & HY/2010/08	C6	1	0	0	0
HY/2009/15	Ex-WPCWA SW	0	1	0	1
	Ex-WPCWA SE	0	3	1	4
Tota	1	4	1	5	

Remarks:

- Enhanced DO monitoring at Windsor House Cooling (Station Ref: C7) was temporarily suspended since 22 October 2014 with respect to the formation of temporary reclamation zone TS3 and to be resumed upon removal of the respective temporary reclamation zone.
- Enhanced DO monitoring at Monitoring station at Ex-PCWAE was temporarily suspended from 31 August 2015 with respect to seawall reinstatement works and formation of active works area. The Enhance DO monitoring at Ex-PCWAE was resumed on 11 May 2016 due to completed section of seawall reinstatement works at Ex-PCWA.
- xxvi. There was 2 action level and 9 limit level exceedances recorded for enhanced dissolved oxygen monitoring in this reporting month. Investigation found that the exceedance was not related to Project works. The details of the recorded exceedances can be referred to the **Section 6.4**.

Complaints, Notifications of Summons and Successful Prosecutions

xxvii. There was no environmental complaint received in this reporting month.

Site Inspections and Audit

xxviii. The Environmental Team (ET) conducted weekly site inspections for Contract nos. HK/2009/01, HK/2009/02, HY/2009/15, HY/2009/19, HK/2012/08 and HY/2010/08 under EP no. EP-356/2009 in the reporting month. Major observations and recommendations made during the audit sessions were rectified by the Contractors. No non-conformance was identified during the site inspections.

Future Key Issues

xxix. In coming reporting month, the principal work activities of individual contracts are anticipated as follows:

<u>Contract no. HK/2009/01 – Wan Chai Development Phase II – Central –Wanchai Bypass at HKCEC</u>

Nil

<u>Contract no. HK/2009/02 – Wan Chai Development Phase II – Central – Wan Chai Bypass at Wan Chai East</u>

Nil



<u>Contract no. HY/2009/15 - Central-Wanchai Bypass - Tunnel (Causeway Bay Typhoon Shelter Section)</u>

- Removal of temporary reclamation at TPCWAW
- · Diaphragm wall cutting works at TPCWAW
- Reinstatement of Eastern Breakwater

Contract no. HY/2009/19- Wan Chai Bypass Tunnel (North Point Section) and Island Eastern Corridor Link

Nil

<u>Contract no. HK/2012/08 – Wan Chai Development Phase II – Central- Wan Chai Bypass at Wan Chai West</u>

- Construction of Box 1 unit in Dry Dock
- Excavation of Box 1 installation
- Construction of culvert L Bay 8

Contract no. HY/2010/08 - Central - Wan Chai Bypass (CWB) - Tunnel (Slip Road 8)

- Diversion pipe maintenance
- Diaphragm Wall Removal works



1 Introduction

1.1 Scope of the Report

- 1.1.1. Lam Geotechnics Limited (LGL) has been appointed to work as the Environmental Team (ET) under Environmental Permit no. EP-356/2009 and Further Environmental permit nos. FEP-02/356/2009, FEP-03/356/2009, FEP-04/356/2009, FEP-06/356/2009 and FEP-07/356/2009 to implement the Environmental Monitoring and Audit (EM&A) programme as stipulated in the EM&A Manual of the approved Environmental Impact Assessment (EIA) Report for Wan Chai Development phase II and Central-Wan Chai Bypass (Register No.: AEIAR-125/2008) and in the EM&A Manual of the approved EIA Report for Central-Wan Chai Bypass and Island Eastern Corridor Link (Register No. AEIAR-041/2001).
- 1.1.2. This report presents the environmental monitoring and auditing work carried out in accordance to the Section 10.3 of EM&A Manual and "Environmental Monitoring and Audit Requirements" under Particular Specification Section 27.
- 1.1.3. This report documents the finding of EM&A works for Environmental Permit no. EP-356/2009, Further Environmental Permit no. FEP-02/356/2009, FEP-03/356/2009, FEP-04/356/2009, FEP-06/356/2009 and FEP-07/356/2009 during the period of 27th September 2016 to 26th October 2016. The cut-off date of reporting is at 26th of each reporting month.

1.2 Structure of the Report

- **Section 1** *Introduction* details the scope and structure of the report.
- **Section 2** *Project Background* summarizes background and scope of the project, site description, project organization and contact details of key personnel during the reporting period.
- **Section 3 Status of Regulatory Compliance** summarizes the status of valid Environmental Permits / Licenses during the reporting period.
- **Section 4** *Monitoring Requirements* summarizes all monitoring parameters, monitoring methodology and equipment, monitoring locations, monitoring frequency, criteria and respective event and action plan and monitoring programmes.
- **Section 5 Monitoring Results** summarizes the monitoring results obtained in the reporting period.
- **Section 6 Compliance Audit** summarizes the auditing of monitoring results, all exceedances environmental parameters.
- Section 7 Cumulative Construction Impact due to the Concurrent Projects summarizes the relevant cumulative construction impact due to the concurrent activities of the concurrent Projects.



Section 8	Environmental Site Audit - summarizes the findings of weekly site
	inspections undertaken within the reporting period, with a review of any
	relevant follow-up actions within the reporting period.

Section 9 Complaints, Notification of summons and Prosecution – summarizes the cumulative statistics on complaints, notification of summons and prosecution

Section 10 Conclusion



2 Project Background

2.1 Background

- 2.1.1. "Wan Chai Development phase II and Central-Wan Chai Bypass" and "Central-Wan Chai Bypass and Island Eastern Corridor Link" (hereafter called "the Project") are Designed Project (DP) under the Environmental Impact Assessment Ordinance (Cap. 499) (EIAO). The Environmental Impact Assessment (EIA) Reports for Central-Wan Chai Bypass and Island Eastern Corridor Link (Register No. AEIAR-041/2001) and Wan Chai Development phase II and Central-Wan Chai Bypass (Register No.: AEIAR-125/2008) have been approved on 31 August 2001 and 11 December 2008 respectively.
- 2.1.2. The key purpose of Wan Chai Development Phase II (WDII) is to provide land at Wan Chai North and North Point for construction of the Central-Wan Chai Bypass and Island Eastern Corridor Link (CWB). Land formed under the project will be developed as a world-class waterfront promenade joining that at the new Central waterfront for public enjoyment.
- 2.1.3. There is a compelling and present need for the CWB to provide relief to the very congested east-west Connaught Road Central/Harcourt Road / Gloucester Road Corridor (the Corridor) which is currently operating beyond its capacity. The CWB will provide relief to the existing congestion along the Corridor and cater for the anticipated growth of traffic on Hong Kong Island. Without the CWB and its access roads, there will not be sufficient capacity to serve the heavy traffic demands at both strategic and local levels.

2.2 Scope of the Project and Site Description

- 2.2.1. The Project is located mainly in Wan Chai North, Causeway Bay and North Point, and is demarcated by Gloucester Road and Victoria Park Road to the south, Fenwick Pier Street to the west and Tong Shui Road Interchange to the east, as shown in *Figure 2.1*.
- 2.2.2. The study area encompasses existing developments along the Wan Chai, Causeway Bay and North Point shorelines. Major land uses include the Hong Kong Convention & Exhibition Centre (HKCEC) Extension, the Wan Chai Ferry Pier, the ex-Wan Chai Public Cargo Working Area (ex-PCWA), the Royal Hong Kong Yacht Club (RHKYC), the Police Officers' Club, the Causeway Bay Typhoon Shelter (CBTS) and commercial and residential developments.

2.2.3. The scope of the Project comprises:

- Land formation for key transport infrastructure and facilities, including the Trunk Road
 (i.e. CWB) and the associated slip roads for connection to the Trunk Road and for
 through traffic from Central to Wan Chai and Causeway Bay. The land formed for the
 above transport infrastructure will provide opportunities for the development of an
 attractive waterfront promenade for the enjoyment of the public
- Reprovisioning / protection of the existing facilities and structures affected by the land formation works mentioned above
- Extension, modification, reprovisioning or protection of existing storm water drainage outfalls, sewerage outfalls and watermains affected by the revised land use and land formation works mentioned above

Lam Geotechnics Limited

Contract No. HK/2015/01 Wanchai Development Phase II and Central-Wanchai Bypass Sampling, Field Measurement and testing Works (Stage 3) Monthly EM&A Report (October 2016)

- Upgrading of hinterland storm water drainage system and sewerage system, which would be rendered insufficient by the land formation works mentioned above
- Provision of the ground level roads, flyovers, footbridges, necessary transport facilities and the associated utility services
- Construction of the new waterfront promenade, landscape works and the associated utility services
- The Trunk Road (i.e. CWB) within the study area and the associated slip roads for connection to the Trunk Road.
- 2.2.4. The project also contains various Schedule 2 DPs that, under the EIAO, require Environmental Permits (Eps) to be granted by the DEP before they may be either constructed or operated. *Table 2.1* summarises the five individual DPs under this Project. *Figure 2.1* shows the locations of these Schedule 2 DPs.

Table 2.1 Schedule 2 Designated Projects under this Project

Item	Designated Project	EIAO Reference	Reason for inclusion
DP1	Central-Wanchai Bypass (CWB) including its road tunnel and slip roads	Schedule 2, Part I, A.1 and A.7	Trunk road and road tunnel more than 800 m in length
DP2	Road P2 and other roads which are classified as primary/district distributor roads	Schedule 2, Part I, A.1	Primary / district distributor roads
DP3	Reclamation works including associated dredging works	Schedule 2, Part I, C.1 and C.12	Reclamation more than 5 ha in size and a dredging operation less than 100 m from a seawater intake point
DP5	Wan Chai East Sewage Outfall	Schedule 2, Part I, F.5 and F.6	Submarine sewage pipelines with a total diameter more than 1,200 mm and include a submarine sewage outfall
DP6	Dredging for the Cross-harbour Water Mains from Wan Chai to Tsim Sha Tsui	Schedule 2, Part I, C.12	A dredging operation less than 100 m from a seawater intake point

2.3 Division of the Project Responsibility

- 2.3.1. Due to the multi-contract nature of the Project, there are a number of contracts sub-dividing the whole works area into different work areas to be commenced. Contractors of individual contracts will be required by the EP holder to apply Further Environmental Permits (FEP) such that the impact monitoring stations are sub-divided accordingly to facilitate the implementation of EM&A programme and to streamline the EM&A reporting for individual FEP holders correspondingly.
- 2.3.2. The details of individual contracts are summarized in *Table 2.2*.

Table 2.2 Details of Individual Contracts under the Project

Contract No.	Contract Title	Associated DP(s)	Construction Commencement Date
HK/2009/01	Wan Chai Development Phase II –	DP3, DP6	23 July 2010
	Central –Wanchai Bypass at Hong Kong Convention and Exhibition Centre	DP1, DP2	25 August 2011
HK/2009/02	Wan Chai Development Phase II –	DP3, DP5	5 July 2010
	Central – Wan Chai Bypass at WanChai East	DP1	26 April 2011
HY/2009/11	Wan Chai Development Phase II and Central – Wan Chai Bypass – North Point Reclamation	DP3	17 March 2010 (Completed)
HY/2009/15	Central-Wanchai Bypass – Tunnel	DP3	10 November 2010
	(Causeway Bay Typhoon Shelter Section)	DP1	13 July 2011
HK/2010/06	Wan Chai Development Phase II-Central-Wan Chai Bypass over MTR Tsuen Wan Line	DP3	22 March 2011 (Completed)
04/HY/2006	Reconstruction of Bus Terminus near Man Yiu Street and Man Kwong Street	DP1	September 2010 (Completed)
HY/2009/17	Central – Wan Chai Bypass (CWB) at FEHD Whitfield Depot – Advanced piling works.	DP1	5 October 2010 (Completed)
HY/2009/18	Central – Wan Chai Bypass (CWB) – Central Interchange	DP1	21 April 2011
HY/2009/19	Central – Wanchai Bypass Tunnel (North Point Section) and Island Eastern Corridor Link	DP1	24 March 2011
HK/2012/08	Wan Chai Development Phase II Central- Wan Chai Bypass at Wan Chai West	DP1,DP2, DP3	10 March 2014
HY/2010/08	Central- Wanchai Bypass Tunnel – Tunnel (Slip Road 8)	DP1, DP2, DP3	21 March 2013
HY/2011/08	Central-Wan Chai Bypass (CWB) – Tunnel Buildings, Systems and Fittings, and Works Associated with Tunnel Commissioning	DP1	8 October 2014

2.4 Project Organization and Contact Personnel

- 2.4.1. Civil Engineering and Development Department and Highways Department are the overall project controllers for the Wan Chai Development Phase II and Central-Wan Chai Bypass respectively. For the construction phase of the Project, Project Engineer, Contractor(s), Environmental Team and Independent Environmental Checker are appointed to manage and control environmental issues.
- 2.4.2. The proposed project organization and lines of communication with respect to environmental protection works are shown in *Figure 2.2*. Key personnel and contact particulars are summarized in *Table 2.3*:

Table 2.3 Contact Details of Key Personnel

Party	Role	Post	Name	Contact No.	Contact Fax	
AECOM	Engineer's Representative for WDII	Principal Resident Engineer	Mr. Frankie Fan	2587 1778	2587 1877	
	Engineer's Representative for CWB	Principal Resident Engineer	Mr. Peter Poon	3912 3388	3912 3010	
Chun Wo – Leader	Contractor under Contract no.	Project Manager	Mr. Simon Liu	9304 8355	2587 1878	
Joint Venture	HK/2009/01	Site Agent	Mr. Andy Yu	9648 4896		
		Construction Manager	Mr. Terry Wong	9757 9846		
		Construction Manager	Mr. Wyman Wong	9627 2467		
		Construction Manager	Mr. Terry Tsang	6683 9394		
		Environmental Officer	Ms. Wendy Ng	9803 0057		
		Assistant Environmental Engineer	Miss. Connie Chan	6157 7057		
Chun Wo –	Contractor under	Project Manager	Mr. Paul Yu	3658-3085	2827 9996	
CRGL Joint Venture	Contract no. HK/2009/02	Quality & Environmental Manager	Mr. C.P. Ho	9191 8856		
China	Contractor under	Project Director	Chris Leung	3557 6393	2566 2192	
State Constructi	Contract no. HY/2009/15	Site Manager	Y Huo	3557 6368		
on Engineerin g (HK) Ltd.		Contractor's Representative	Rex Lau	3557 6405		
9 (1117) 210.		Environmental Officer	Andy Mak	3557 6347		
Chun Wo – CRGL –	Contractor under	Project Manager	Rayland Lee	3758 6788	2570 8013	
MBEC_	Contract no. HY/2009/19	Site Agent	David Lau	3758 8879		
Joint Venture		Deputy Site Agent	Eric Fong	6191 9337		
Tomas o		Environmental Manager / Environmental	M.H. Isa	9884 0810		
		Officer				
		Construction Manager (Marine)	Andy Chan	9879 4325		
		Construction Manager (Land)	Bear Ding	6483 6198		
		Operation Manager (Land)	Yung Kwok Wah	9834 1010		
China	Contractor	Project Director	C. N. Lai	9106 5806	2877 1522	
State- Leader JV	under Contract	Project Manager	Eddie Chung	9189 8118		
	no. HK/2012/08	Site Agent	Keith Tse	9037 1839		

Party	Role	Post	Name	Contact No.	Contact Fax
		Environmental Officer	James Ma	9130 9549	
		Environmental Supervisor	Y. L. Ho	9856 5669	
China State	Contractor under Contract no. HY/2010/08	Project Director	Chris Leung	3467 4299	2566 8061
		Project Manager	Chan Ying Lun	3418 3001	
		Site Agent	Andrew Wong	3467 4371	
		Environmental Officer	Gabriel Wong	35576466	
		Environmental Supervisor	Desmond Ho Tsz Ho	3557 6466	
Leighton	Contractor under	Project Manager	Paul Evans	2823 1111	21406799
Joint Venture	Contract no. HY/2011/08	Site Agent	Colman Wong	9730 0806	
		Environmental Officer	David Hung	9765 6161	
		Environmental Supervisor	Penny Yiu	2214 7738	
Ramboll Environ Hong Kong Limited	Independent Environmental Checker (IEC)	Independent Environmental Checker (IEC)	Mr. David Yeung	3465 2888	3465 2899
Lam Geotechni cs Limited	Environmental Team (ET)	Environmental Team Leader (ETL)	Mr. Raymond Dai	2882 3939	2882 3331

- 2.4.3. For Contract no. HK/2009/01, the principal work activities in this reporting month included:
 - Nil
- 2.4.4. For Contract no. HK/2009/02, the principal work activities in this reporting month included:
 - Nil
- 2.4.5. For Contract no. HY/2009/15, the principal work activities in this reporting month included:
 - Reinstatement of existing seawall at TPCWAE
 - Removal of temporary reclamation at TPCWAW
 - Diaphragm wall cutting works at TPCWAW
 - Reinstate the seawall at Portion XI
 - Reinstatement of Eastern Breakwater



- 2.4.6. For Contract no. HY/2009/19, the principal work activity in this reporting month included:
 - Nil
- 2.4.7. For Contract no. HK/2012/08, the principal work activity in this reporting month included:
 - Precast unit construction for Box 1 inside Dry dock
 - Excavation for Box 1 installation
 - Construction of culvert L Bay 8
- 2.4.8. For Contract no. HY/2010/08, no principal work activities this reporting month.
 - · Diversion pipe maintenance
 - Diaphragm Wall Removal Works
- 2.4.9. In coming reporting month, the principal work activities of individual contracts are anticipated as follows:

<u>Contract no. HK/2009/01 – Wan Chai Development Phase II – Central –Wanchai Bypass at HKCEC</u>

Nil

<u>Contract no. HK/2009/02 – Wan Chai Development Phase II – Central – Wan Chai Bypass at Wan Chai East</u>

Nil

<u>Contract no. HY/2009/15 - Central-Wanchai Bypass - Tunnel (Causeway Bay Typhoon Shelter Section)</u>

- Removal of temporary reclamation at TPCWAW
- Reinstatement of existing seawall at TPCWAE
- · Diaphragm wall cutting works at TPCWAW
- · Reinstate the seawall at Portion XI

Contract no. HY/2009/19- Wan Chai Bypass Tunnel (North Point Section) and Island Eastern Corridor Link

Nil

<u>Contract no. HK/2012/08 – Wan Chai Development Phase II – Central- Wan Chai Bypass at Wan Chai West</u>

- Precast unit construction for Box 1 inside Dry dock
- Construction of culvert L Bay 8, Bay 12 and Bay 13

Contract no. HY/2010/08 - Central - Wan Chai Bypass (CWB) - Tunnel (Slip Road 8)

- Diversion pipe maintenance
- Diaphragm Wall Removal Works



3 Status of Regulatory Compliance

3.1 Status of Environmental Licensing and Permitting under the Project

3.1.1. A summary of the current status on licences and/or permits on environmental protection pertinent to the Project is shown in *Table 3.1*.

Table 3.1 Summary of the current status on licences and/or permits on environmental protection pertinent to the Project

Permits and/or Licences	Reference No.	Issued Date	Status
Environmental Permit	EP-356/2009	30 Jul 2009	Valid
Environmental Permit	EP-364/2009	17 Aug 2009	Superseded
Environmental Permit	EP-364/2009/A	4 Aug 2010	Superseded
Environmental Permit	EP-364/2009/B	20 Sep 2012	Superseded
Environmental Permit	EP-364/2009/C	11 Jul 2014	Superseded
Environmental Permit	EP-364/2009/D	24 Nov 2016	Valid
Environmental Permit	EP-376/2009	13 Nov 2010	Valid
Further Environmental Permit	FEP-01/356/2009	18 Feb 2010	Surrendered
Further Environmental Permit	FEP-02/356/2009	24 Mar 2010	Valid
Further Environmental Permit	FEP-03/356/2009	24 Mar 2010	Valid
Further Environmental Permit	FEP-04/356/2009	22 Nov 2010	Valid
Further Environmental Permit	FEP-05/356/2009	24 Mar 2011	Surrendered
Further Environmental Permit	FEP-01/364/2009	24 Mar 2010	Valid
Further Environmental Permit	FEP-02/364/2009	21 Apr 2010	Valid
Further Environmental Permit	FEP-03/364/2009	12 Jul 2010	Surrendered
Further Environmental Permit	FEP-04/364/2009/A	14 Oct 2010	Surrendered
Further Environmental Permit	FEP-05/364/2009/A	15 Nov 2010	Valid
Further Environmental Permit	FEP-06/364/2009/A	22 Nov 2010	Valid
Further Environmental Permit	FEP-07/364/2009/B	20 Sep 2012	Surrendered
Further Environmental Permit	FEP-07/364/2009/D	24 Nov 2015	Valid
Further Environmental Permit	FEP-08/364/2009/A	15 Jun 2012	Surrendered
Further Environmental Permit	FEP-06/356/2009	5 Mar 2013	Valid
Further Environmental Permit	FEP-07/356/2009	26 July 2013	Valid



Permits and/or Licences	Reference No.	Issued Date	Status
Further Environmental Permit	FEP-09/364/2009/B	5 March 2013	Valid
Further Environmental Permit	FEP-10/364/2009/B	26 July 2013	Valid
Further Environmental Permit	FEP-11/364/2009/B	2 May 2014	Valid

- 3.1.2. Due to the multi-contract nature of the Project, the status of permits and/or licences under the individual contract(s) are presented as below:
 - <u>Contract no. HK/2010/06 Wan Chai Development Phase II Central Wan Chai Bypass over MTR Tsuen Wan Line under FEP-05/356/2009</u>
- 3.1.3. The construction works were completed and the FEP-05/356/2009 was surrendered by the Contractor on 3 October 2014.

<u>Contract no. HK/2009/01 – Wan Chai Development Phase II – Central –Wanchai Bypass at HKCEC</u>

3.1.4. Summary of the current status on licences and/or permits on environmental protection pertinent and submission for contract no. HK/2009/01 under FEP-02/356/2009 are shown in *Table 3.2* and *Table 3.3*.

Table 3.2 Cumulative Summary of Valid Licences and Permits under Contract no. HK/2009/01

Permits and/or Licences	Reference No.	Issued Date	Valid Period/ Expiry Date	Status
Further	FEP-02/356/2009	24 Mar 2010	N/A	Valid
Environmental Permit	FEP-02/364/2009	21 Apr 2010	N/A	Valid
Notification of Works Under APCO	313088	06 Jan 2010	N/A	Valid
Construction Noise Permit	GW-RS0384-16	19 Apr 2016	22 Apr 2016 to 19 Oct 2016	Expired
(CNP) for non-piling equipment	GW-RS0435-16	03 May 2016	08 May 2016 to 07 Nov 2016	Valid
	GW-RS0482-16	17 May 2016	19 May 2016 to 18 Nov 2016	Valid
	GW-RS0486-16	17 May 2016	19 May 2016 to 18 Nov 2016	Valid
	GW-RS0488-16	17 May 2016	19 May 2016 to 18 Nov 2016	Valid



Permits and/or Licences	Reference No.	Issued Date	Valid Period/ Expiry Date	Status
	GW-RS0492-16	20 May 2016	23 May 2016 to 22 Nov 2016	Valid
	GW-RS0493-16	20 May 2016	23 May 2016 to 22 Nov 2016	Valid
	GW-RS0495-16	20 May 2016	19 May 2016 to 18 Nov 2016	Valid
	GW-RS0592-16	13 Jun 2016	15 Jun 2016 to 12 Dec 2016	Valid
	GW-RS0636-16	20 Jun 2016	21 Jun 2016 to 19 Dec 2016	Valid
	GW-RS1004-16	28 Sep 2016	29 Sep 2016 to 27 Mar 2017	Valid
	GW-RS1079-16	27 Oct 2016	27 Oct 2016 to 20 Apr 2017	Valid
Discharge Licence	WT00024952-2016	6 Jul 2016	31 Jul 2021	Valid
	WT00024844-2016	29 Jun 2016	31 Mar 2020	Valid
Billing account under Waste Disposal Ordinance	7010069	21 Jan 2010	N/A	Valid
Registration as a Chemical Waste Producer	WPN5213-134-C3585-01	21 Jan 2010	N/A	Valid
Dumping Permit (Type 1 – Open Sea Disposal)	EP/MD/16-094	08 Oct 2015	13 Oct 2015 to 12 Apr 2016	Valid
Dumping Permit (Type 1 – Open Sea Disposal (Dedicate Sites) & Type 2 – Confined Marine Disposal)	-	-	-	-

Table 3.3 Summary of submission status under FEP-02/356/2009 Condition

EP Condition	Submission	Date of Submission
Condition 2.6	Management Organization of Main Construction Companies	13 Apr 2010
Condition 2.7	Works Schedule and Location Plan	8 Apr 2010



EP Condition	Submission	Date of Submission
	Silt Curtain Deployment Plan (Rev. 5)	24 Aug 2012
Candition 2.0	Silt Curtain Deployment Plan (Rev. 4)	12 July 2012
Condition 2.8	Silt Curtain Deployment Plan (Rev. 3)	27 June 2012
	Silt Curtain Deployment Plan	19 Apr 2010
	Silt Screen Deployment Plan (Rev. 9)	5 Nov 2015
	Silt Screen Deployment Plan (Rev. 8)	7 Sep 2015
	Silt Screen Deployment Plan (Rev. 7)	21 Nov 2014
Condition 2.9	Silt Screen Deployment Plan (Rev. 6)	20 Aug 2014
	Silt Screen Deployment Plan (Rev.5)	24 Jul 2013
	Silt Screen Deployment Plan (Rev.4)	15 Nov 2012
	Silt Screen Deployment Plan	19 Apr 2010
0 1111	Supplementary Document on Silt Curtain and Silt Screen Deployment Plan	19 Jul 2010
Conditions 2.8 and 2.9	Report on Field Testing for Silt Curtain	26 Aug 2010
	Report on Field Testing for Silt Curtain (Rev. A)	15 Nov 2010
Condition 2.12(d)	Alternative Proposal on Concurrent Dredging for Sewage Pipeline and Cross Harbour Water Mains	15 Apr 2011
Condition 2.17	Noise Management Plan	23 Apr 2010
Condition 2.18	Landscape Plan (Erection of Decorative Screen Hoarding along Construction Site around Hong Kong Exhibition and Convention Centre)	15 May 2010
	Landscape Plan (Night-time Lighting)	22 Oct 2010
	Landscape Plan (Rev. B)	15 Nov 2010
Condition 1.12	Notification of Commencement Date	20 Jun 2011
Condition 2.6 to 2.8	Management Organization, Works Schedule and Location Plan	18 May 2011
Condition 2.9	Silt Screen Deployment Plan	10 Jun 2011
Condition 2.18	Landscape Plan	31 Oct 2013

<u>Contract no. HK/2009/02 – Wan Chai Development Phase II – Central – Wan Chai Bypass at WanChai East</u>

3.1.5. Summary of the current status on licences and/or permits on environmental protection pertinent and submission for contract no. HK/2009/02 under FEP-03/356/2009 are shown in *Table 3.4* and *Table 3.5*.

Table 3.4 Cumulative Summary of Valid Licences and Permits under Contract no. HK/2009/02

Permits and/or Licences	Reference No.	Issued Date	Valid Period/ Expiry Date	Status
Further Environmental Permit	FEP-03/356/2009	24 Mar 2010	N/A	Valid
	FEP-01/364/2009	24 Mar 2010	N/A	Valid
Notification of Works Under APCO	313962	2 Feb 2010	N/A	Valid
	GW-RS0399-16	27 Apr 2016	27 Apr 2016 to 26 Oct 2016	Cancelled
	GW-RS0593-16	13 Jun 2016	15 Jun 2016 to 12 Dec 2016	Valid
Construction Noise Permit	GW-RS0803-16	28 Jul 2016	30 Jul 2016 to 27 Jan 2017	Valid
(CNP) for non-piling equipment	GW-RS0926-16	5 Sep 2016	07 Sep 2016 to 04 Mar 2017	Valid
	GW-RS0985-16	19 Sep 2016	20 Sep 2016 to 18 Mar 2017	Valid
	GW-RS1047-16	13 Oct 2016	26 Oct 2016 to 25 Apr 2017	Valid
Discharge Licence	WT00022295-2015	12 Aug 2015	31 July 2020	Valid
	WT00025276-2016	19 Sep 2016	31 July 2021	Valid
Billing Account under Waste Disposal Ordinance (Land)	7010255	10 Feb 2010	N/A	Valid
Billing Account under Waste Disposal Ordinance (Marine)	7011496	6 Oct 2010	N/A	Valid
Registration as Chemical Waste Producer (Wan Chai)	WPN5213-135-C3 593-01	10 Mar 2010	N/A	Valid
Registration as Chemical Waste Producer (TKO 137)	WPN5213-839-C3 593-02	22 Sep 2010	N/A	Valid
Dumping Permit (Type 1 – Open Sea Disposal)	EP/MD/17-041	23 Jun 2017	01 Jul 2016 to 31 Dec 2016	Valid

Table 3.5 Summary of submission status under FEP-03/356/2009 Condition

EP Condition	Submission	Date of Submission
Condition 1.12	Commencement Date of Construction of Marine Works	8 April 2010

22



EP Condition	Submission	Date of Submission
Condition 2.6	Management Organization of Main Construction Companies	10 April 2010
Condition 2.7	Works Schedule and Location Plans	8 April 2010
	Silt Curtain Deployment Plan (Revision A)	20 April 2010
	Silt Curtain Deployment Plan (Revision B)	25 May 2010
	Silt Curtain Deployment Plan (Revision C)	14 Jun 2010
	Silt Curtain Deployment Plan (Revision H)	15 Feb 2011
Condition 2.8	Silt Curtain Deployment Plan (Revision I)	17 Nov 2011
	Silt Curtain Deployment Plan (Revision J)	15 Feb 2012
	Silt Curtain Deployment Plan (Revision K)	3 May 2012
	Silt Curtain Deployment Plan (Revision L)	25 Oct 2012
	Silt Curtain Deployment Plan (Revision M)	30 Nov 2012
	Silt Screen Deployment Plan	21 April 2010
	Supplementary Information for Existing WSD Salt Water Intakes at Quarry Bay and Sai Wan Ho	5 Oct 2010
Condition 2.9	Silt Screen Deployment Plan (Revision B)	15 Feb 2012
	Silt Screen Deployment Plan (Revision C)	3 May 2012
	Silt Screen Deployment Plan (Revision D)	10 Dec 2012
Condition 2.17	Noise Management Plan	6 May 2010
	Landscape Plan (Decorative Screen Hoarding)	11 May 2010
Condition 0.40	Landscape Plan (Control of Night Time Lighting)	2 June 2010
Condition 2.18	Landscape Plan (Combined Version)	20 July 2011
	Landscape Plan (Combined Version)	5 Aug 2011
	Acknowledge of Submission	22 Aug 2011



<u>Contract no. HY/2009/15 – Central-Wanchai Bypass – Tunnel (Causeway Bay Typhoon Shelter Section)</u>

3.1.6. Summary of the current status on licences and/or permits on environmental protection pertinent and submission for contract no. HY/2009/15 under FEP-04/356/2009 are shown in *Table 3.6* and *Table 3.7*.

Table 3.6 Cumulative Summary of Valid Licences and Permits under Contract no. HY/2009/15

Permits and/or Licences	Reference No.	Issued Date	Valid Period/ Expiry Date	Status
Further Environmental Permit	FEP-04/356/2009	22 Nov 2010	N/A	Valid
Notification of Works Under APCO	321822	24 Sep 2010	N/A	Valid
Construction Noise Permit (CNP) for concreting works at Eastern Breakwater of CBTS	GW-RS0889-16	23 Aug 2016	11 Sep 2016 to 10 Mar 2017	Valid
Construction Noise Permit (CNP) for reclamation and d-wall works at Ex-PCWA	GW-RS0884-16	23 Aug 2016	8 Sep 2016 to 7 Mar 2017	Valid
Registration as a Chemical Waste Producer	WPN5213-147-C116 9-35	15 Nov 2010	N/A	Valid
Billing Account under Waste Disposal Ordinance	7011553	30 Sep 2010	N/A	Valid
Billing Account under Waste Disposal Ordinance (Disposal by Vessel)	7011761	24 Oct 2016	24 Oct 2016 to 16 Jan 2016	Valid
Dumping Permit (Type 1 – Open Sea Disposal (Dedicated Site) and Type 2 – Confined Marine Disposal)	EP/MD/17-113	13 Oct 2016	15 Oct 2016 to 14 Nov 2016	Valid

Table 3.7 Summary of submission status under FEP-04/356/2009 Condition

FEP Condition	Submission	Date of Submission
Condition 2.6	Management Organization of Main Construction Companies	30 Sep 2010
	Amendment for Management Organization of Main Construction Companies	16 May 2011
Condition 2.7	Works Schedule and Location Plans	27 Oct 2010
	Amendment for Works Schedule and Location Plans	12 Nov 2010
Condition 2.8	Silt Curtain Deployment Plan	30 Nov 2010
	Amendment for Silt Curtain Deployment Plan	24 Feb 2011
	Amendment for Silt Curtain Deployment Plan	11 May 2011
	Amendment for Silt Curtain Deployment Plan	11 Sep 2012



FEP Condition	Submission	Date of Submission
	Amendment for Silt Curtain Deployment Plan	30 Oct 2012
Condition 2.9	Silt Screen Deployment Plan	19 Oct 2010
	Amendment for Silt Screen Deployment Plan	18 Feb 2011
	Amendment for Silt Screen Deployment Plan	15 Jun 2011
Condition 2.18	Proposal for the Removal of Odorous Sediment and Slime	13 Jan 2011
	Amendment for Proposal for the Removal of Odorous Sediment and Slime	8 Mar 2011
	Amendment for Proposal for the Removal of Odorous Sediment and Slime	2 Aug 2011
Condition 2.21	Landscape Plan	18 Feb 2011
Condition 2.23	Noise Management Plan	20 Oct 2010
Condition 2.23	Amendment for Noise Management Plan	27 Jan 2011

3.1.7. Implementation status of the recommended mitigation measures during this reporting period is presented in <u>Appendix 3.1.</u>

<u>Contract no. HY/2009/19 – Central- Wan Chai Bypass Tunnel (North Point Section) and Island Eastern Corridor Link</u>

3.1.8. Summary of the current status on licences and/or permits on environmental protection pertinent for contract no. HY/2009/19 is shown in *Table 3.8*

Table 3.8 Cumulative Summary of Valid Licences and Permits under Contract no. HY/2009/19

Permit / Licence / Notification / Approval	Reference No.	Issued Date	Valid Period / Expiry date	Status
Further Environmental Permit	FEP-07/364/2009/D	24 Nov 2015	Granted	Valid
Notification of Works Under APCO	326160	24 Jan 2011	Notified	Valid
Construction Noise Permit (CNP) (For Portion Vi Marine)	GW-RS0551-16	1 Jun 2016	18 Jun 2016 to 17 Dec 2016	Valid
Discharge License (Sea)	WT00010865-2011	03 Nov 2011	30-Nov-16	Valid
C&D Waste Disposal	7012306	10 Feb 2011	Registered	-
Vessel Disposal	7013285	21 July 2011	Registered	-
Registration as Chemical Waste Producer	5213-151-C3654-01	24 Mar 2011	Registered	-

<u>Contract no. HK/2012/08 – Wan Chai Development Phase II – Central- Wan Chai Bypass at Wan Chai West</u>

3.1.9. Summary of the current status on licences and/or permits on environmental protection pertinent and submission for contract no. HK/2012/08 under FEP-06/356/2009 are shown in *Table 3.9* and *Table 3.10*.

Table 3.9 Cumulative Summary of Valid Licences and Permits under Contract no. HK/2012/08

				_
Permits and/or Licences	Reference No.	Issued Date	Valid Period/ Expiry Date	Status
Further Environmental Permit	FEP-06/356/2009	5 Mar 2013	N/A	Valid
	FEP-08/356/2009	1 Aug 2016	N/A	Valid
Notification of Works Under APCO	355439	4 Feb 2013	N/A	Valid
Registration as a Chemical Waste Producer	5213-134-C3790-01	30 Jun 2016	N/A	Valid
Billing Account under Waste Disposal Ordinance	7016883	18 Feb 2013	18 Jul 2017	Valid
Water Discharge Licence	WT00020594-2014	22 Dec 2014	31 Jan 2019	Valid
Construction Noise Permit	GW-RS0726-16	12 Jul 2016	14 Jul 2016 to 12 Jan 2017	Valid
	GW-RS00739-16	12 Jul 2016	14 Jul 2016 to 12 Jan 2017	Valid
	GW-RS0733-16	12 Jul 2016	14 Jul 2016 to 12 Jan 2017	Valid
	GW-RS0746-16	12 Jul 2016	14 Jul 2016 to 12 Jan 2017	Valid
	GW-RS0909-16	23 Aug 2016	26 Aug 2016 to 1 Oct 2016	Expired
	GW-RS0902-16	24 Aug 2016	26 Aug 2016 to 25 Feb 2017	Valid
	GW-RS1076-16	14 Oct 2016	17 Oct 2016 to 31 Jan 2017	Valid
Dumping Permit (Type 1 – Open Sea Disposal)	EP/MD/17-052	28 Jun 2016	1 Jul 2016 to 31 Dec 2016	Valid
Dumping Permit (Type 1 – Open Sea Disposal (Dedicate Sites) & Type 2 – Confined Marine disposal)	EP/MD/17-091	6 Sep 2016	12 Sep 2016 to 11 Oct 2016	Expired
	EP/MD/17-111	7 Oct 2016	12 Oct 2016 to 11 Nov 2016	Valid

Table 3.10 Summary of submission status under EP-356/2009 and FEP-06/356/2009 Condition

FEP Condition	Submission	Date of Submission
Condition 2.8	Silt Curtain Deployment Plan (Rev. 3)	Submitted on 25 Nov 2013 was returned to CSLJV by EPD.
Condition 2.9	Silt Screen Deployment Plan (Rev. 2)	Generally in order as commented by EPD on 19 Sep 2013
Condition 2.23	Noise Management Plan (Rev. 2)	Generally in order as commented by EPD on 15 Aug 2013
Condition 2.24	Landscape Plan (Rev. 3)	Generally in order as commented by EPD on 31 Oct 2013

Contract no. HY/2010/08 - Central - Wan Chai Bypass (CWB) - Tunnel (Slip Road 8)

3.1.10. Summary of the current status on licences and/or permits on environmental protection pertinent and submission for contract no. HY/2010/08 under FEP-07/356/2009 are shown in Table 3.11 and Table 3.12.

Table 3.11 Cumulative Summary of Valid Licences and Permits under Contract no. HY/2010/08

Permits and/or Licences	Reference No.	Issued Date	Valid Period/ Expiry Date	Status
Further Environmental Permit	FEP-07/356/2009	26 Jul 2013	NA	Valid
	FEP-10/364/2009/B	26 Jul 2013	NA	Valid
Notification of Works Under APCO	357176	2 Apr 2013	NIL	Valid
Registration as a Chemical Waste Producer	WPN5213-147-C11 69-44	27 Mar 2013	NIL	Valid
Billing Account under Waste Disposal Ordinance	7017170	27 Mar 2013	NIL	Valid
Billing Account under Waste Disposal Ordinance (Dumping by Vessel)	7020947	22 Dec 2014	NIL	Valid.
Water Discharge Licence	WT00020753-2015	3 Feb 2015	28 Feb 2017	Valid
Construction Noise Permit	GW-RW-0240-16	5 May 2016	4 May 2016 to 28 Oct 2016	Valid
Dumping Permit (Type 1 – Open Sea Disposal)	EP-MD-17-003	2 Jun 2016	2 Jun 2016 to 1 Dec 2016	Valid

Lam Geotechnics Limited

Contract No. HK/2015/01 Wanchai Development Phase II and Central-Wanchai Bypass Sampling, Field Measurement and testing Works (Stage 3) Monthly EM&A Report (October 2016)

Permits and/or Licences	Reference No.	Issued Date	Valid Period/ Expiry Date	Status
Dumping Permit (Type 1 – Open Sea Disposal (Dedicate Sites) & Type 2 – Confined Marine disposal)				

Table 3.12 Summary of submission status under EP-356/2009 and FEP-07/356/2009 Condition

FEP Condition	Submission	Date of Submission
Condition 2.8	Silt Curtain Deployment Plan (rev03)	24 Dec 2014
Condition 2.9	Silt Screen Deployment Plan (rev02)	18 Feb 2015
Condition 2.23	Noise Management Plan (rev02)	25 Mar 2014
Condition 2.24	Landscape Plant (rev04)	23 Sep 2014

4 Monitoring Requirements

4.1 Noise Monitoring

NOISE MONITORING STATIONS

4.1.1. The noise monitoring stations for the Project are listed and shown in *Table 4.1* and *Figure 4.1*. *Appendix 4.1* shows the established Action/Limit Levels for the monitoring works.

Table 4.1 Noise Monitoring Station

Station	Description
M1a	Harbour Road Sports Centre
M2b	Noon Gun Area
МЗа	Tung Lo Wan Fire Station
M4b	Victoria Centre
M5b	City Garden
M6	HK Baptist Church Henrietta Secondary School

NOISE MONITORING PARAMETERS, FREQUENCY AND DURATION

- 4.1.2. The construction noise level shall be measured in terms of the A-weighted equivalent continuous sound pressure level (Leq). Leq (30 minutes) shall be used as the monitoring parameter for the time period between 0700 and 1900 hours on normal weekdays. For all other time periods, Leq (5 minutes) shall be employed for comparison with the Noise Control Ordinance (NCO) criteria. Supplementary information for data auditing, statistical results such as L10 and L90 shall also be obtained for reference.
- 4.1.3. Noise monitoring shall be carried out at all the designated monitoring stations. The monitoring frequency shall depend on the scale of the construction activities. The following is an initial guide on the regular monitoring frequency for each station on a weekly basis when noise generating activities are underway:
 - One set of measurements between 0700 and 1900 hours on normal weekdays.
- 4.1.4. If construction works are extended to include works during the hours of 1900 0700 as well as public holidays and Sundays, additional weekly impact monitoring shall be carried out during respective restricted hours periods. Applicable permits under NCO shall be obtained by the Contractor.

MONITORING EQUIPMENT

4.1.5. As referred to in the Technical Memorandum ™ issued under the NCO, sound level meters in compliance with the International Electrotechnical Commission Publications 651: 1979 (Type 1) and 804: 1985 (Type 1) specifications shall be used for carrying out the noise monitoring. Immediately prior to and following each noise measurement the accuracy of the sound level meter shall be checked using an acoustic calibrator generating a known sound pressure level



- at a known frequency. Measurements may be accepted as valid only if the calibration level from before and after the noise measurement agree to within 1.0 dB.
- 4.1.6. Noise measurements shall not be made in fog, rain, wind with a steady speed exceeding 5 m/s or wind with gusts exceeding 10 m/s. The wind speed shall be checked with a portable wind speed meter capable of measuring the wind speed in m/s.

4.2 Air Monitoring

AIR QUALITY MONITORING STATIONS

4.2.1. The air monitoring stations for the Project are listed and shown in *Table 4.2* and *Figure 4.1*. *Appendix 4.1* shows the established Action/Limit Levels for the monitoring works.

Table 4.2 Air Monitoring Station

Station ID	Monitoring Location	Description
CMA1b	Oil Street Site Office**	North Point
CMA2a	Causeway Bay Community Centre	Causeway Bay
CMA3a	CWB PRE Site Office *	Causeway Bay
CMA4a	Society for the Prevention of Cruelty to Animals	Wan Chai
CMA5b	Pedestrian Plaza***	Wan Chai
CMA6a	WDII PRE Site Office *	Wan Chai

Remarks*: As per the ENPC meeting in March 2011, the monitoring stations CMA3a – Future CWB site office at Wanchai Waterfront Promenade was renamed as remark.

Remarks**: The location ID of monitoring station CMA1b was updated as "Oil Street Site Office" in April 2013.

Remarks***: The station ID and monitoring location was updated in December 2014 with respect to monitoring station relocation.

AIR MONITORING PARAMETERS, FREQUENCY AND DURATION

- 4.2.2. One-hour and 24-hour TSP levels should be measured to indicate the impacts of construction dust on air quality. The 24-hour TSP levels shall be measured by following the standard high volume sampling method as set out in the Title 40 of the Code of Federal Regulations, Chapter 1 (Part 50), Appendix B.
- 4.2.3. All relevant data including temperature, pressure, weather conditions, elapsed-time meter reading for the start and stop of the sampler, identification and weight of the filter paper, and any other local atmospheric factors affecting or affected by site conditions, etc., shall be recorded down in detail.
- 4.2.4. For regular impact monitoring, the sampling frequency of at least once in every six-days, shall be strictly observed at all the monitoring stations for 24-hour TSP monitoring. For 1-hour TSP

monitoring, the sampling frequency of at least three times in every six-days should be undertaken when the highest dust impact occurs.

SAMPLING PROCEDURE AND MONITORING EQUIPMENT

- 4.2.5. High volume samplers (HVSs) in compliance with the following specifications shall be used for carrying out the 1-hour and 24-hour TSP monitoring:
 - 0.6 1.7 m3 per minute adjustable flow range;
 - equipped with a timing / control device with +/- 5 minutes accuracy for 24 hours operation;
 - installed with elapsed-time meter with +/- 2 minutes accuracy for 24 hours operation;
 - capable of providing a minimum exposed area of 406 cm2;
 - flow control accuracy: +/- 2.5% deviation over 24-hour sampling period;
 - equipped with a shelter to protect the filter and sampler;
 - incorporated with an electronic mass flow rate controller or other equivalent devices;
 - equipped with a flow recorder for continuous monitoring;
 - · provided with a peaked roof inlet;
 - incorporated with a manometer;
 - able to hold and seal the filter paper to the sampler housing at horizontal position;
 - easily changeable filter; and
 - capable of operating continuously for a 24-hour period.
- 4.2.6. Initial calibration of dust monitoring equipment shall be conducted upon installation and thereafter at bi-monthly intervals. The transfer standard shall be traceable to the internationally recognized primary standard and be calibrated annually. The concern parties such as IEC shall properly document the calibration data for future reference. All the data should be converted into standard temperature and pressure condition.

LABORATORY MEASUREMENT / ANALYSIS

- 4.2.7. A clean laboratory with constant temperature and humidity control, and equipped with necessary measuring and conditioning instruments to handle the dust samples collected, shall be available for sample analysis, and equipment calibration and maintenance. The laboratory should be HOKLAS accredited.
- 4.2.8. An alternative non-HOKLAS accredited laboratory was set-up for carrying out the laboratory analysis, the laboratory equipment was approved by the ER on 8 February 2011 and the measurement procedures were witnessed by the IEC. Any measurement performed by the laboratory was be demonstrated to the satisfaction of the ER and IEC. IEC shall regularly audit to the measurement performed by the laboratory to ensure the accuracy of measurement results.
- 4.2.9. Filter paper of size 8" x 10" shall be labelled before sampling. It shall be a clean filter paper with no pinholes, and shall be conditioned in a humidity-controlled chamber for over 24-hours and be pre-weighed before use for the sampling.



- 4.2.10. After sampling, the filter paper loaded with dust shall be kept in a clean and tightly sealed plastic bag. The filter paper shall then be returned to the laboratory for reconditioning in the humidity controlled chamber followed by accurate weighing by an electronic balance with readout down to 0.1 mg. The balance shall be regularly calibrated against a traceable standard.
- 4.2.11. All the collected samples shall be kept in a good condition for 6 months before disposal.

IMPACT MONITORING FOR ODOUR PATROL

- 4.2.12. Odour patrols along the shorelines of Causeway Bay Typhoon Shelter and ex-Wan Chai Public Cargo Working Area when there is temporary reclamation in Causeway Bay Typhoon Shelter and/or in the ex-Wan Chai Public Cargo Working Area, or when there is dredging of the odorous sediment and slime at the south-western corner of the Causeway Bay Typhoon Shelter. Odour patrols will be carried out at bi-weekly intervals during July, August and September by a qualified person of the ET who shall:
 - be at least 16 years of age;
 - · be free from any respiratory illnesses; and
 - not be allowed to smoke, eat, drink (except water) or use chewing gum or sweets 30 min
 - before and during odour patrol
- 4.2.13. Odour patrol shall be conducted by independent trained personnel / competent persons patrolling and sniffing around the shore as shown in *Figure 4.1* to detect any odour at the concerned hours (afternoon is preferred for higher daily temperature).
- 4.2.14. The qualified person will use the nose (olfactory sensor) to sniff odours at different locations. The main odour emission sources and the areas to be affected by the odour nuisance will be identified.
- 4.2.15. The perceived odour intensity is to be divided into 5 levels which are ranked in the descending order as follows:
 - 0 Not detected. No odour perceived or an odour so weak that it cannot be easily characterized or described;
 - 1 Slight Identifiable odour, and slight chance to have odour nuisance;
 - 2 Moderate Identifiable odour, and moderate chance to have odour nuisance;
 - 3 Strong Identifiable, likely to have odour nuisance;
 - 4 Extreme Severe odour, and unacceptable odour level.
- 4.2.16. The findings including odour intensity, odour nature and possible odour sources, and also the local wind speed and direction at each location will be recorded. In addition, some relevant meteorological and tidal data such as daily average temperature, and daily average humidity, on that surveyed day will be obtained from the Hong Kong Observatory Station for reference. The Action and Limit levels for odour patrol are shown in <u>Appendix 4.1.</u>
- 4.2.17. The qualified odour patrol member has individual n-butanol thresholds complied with the requirement of European Standard Method of Air Quality Determination of Odour Concentration by Dynamic Olfactometry (EN13725) in the range of 20 to 80 ppb.



4.3 Water Quality Monitoring

- 4.3.1. The EIA Report has identified that the key water quality impact would be associated with the dredging works during the construction phase. Marine water quality monitoring for dissolved oxygen (DO), suspended solid (SS) and turbidity is therefore recommended to be carried out at selected WSD flushing water intakes. The impact monitoring should be carried out during the proposed dredging works to ensure the compliance with the water quality standards.
- 4.3.2. The updated EM&A Manual for EP-356/2009 (Version in March 2011) is approval by EPD on 29 April 2011. As such, the Action Level and Limit Level for the wet season (April September) will be effected and applied to the water quality monitoring data from 30 April 2011.

Water Quality Monitoring Stations

4.3.3. Water quality monitoring was undertaken at 8 monitoring stations for WSD salt water intakes and cooling water intakes along the seafront of the Victoria Harbour in the reporting month. The proposed water quality monitoring stations of the Project are shown in *Table 4.3* and *Figure 4.1*. Appendix 4.1 shows the established Action/Limit Levels for the monitoring works.

Table 4.3 Marine Water Quality Stations for Water Quality Monitoring

Station Ref.	Location	Easting	Northing
WSD Salt Water Intake			
WSD19	Sheung Wan	833415.0	816771.0
Cooling Water In	take	•	
C1	HKCEC Extension	835885.6	816223.0
C7	Windsor House	837193.7	816150.0
P1	HKCEC Phase I	835774.7	816179.4
P3	The Academy of performing Arts	835824.6	816212.0
P4	Shui on Centre	835865.6	816220.0
P5	Government Buildings (Wanchai Tower / Revenue Tower / Immigration Tower)	835895.2	816215.2
Cooling Water In	take / WSD Salt Water Intake		
RW21-P789	Great Eagle Centre/ Sun Hung Kai Centre/ WSD Wanchai salt water intake / China Resources Building	836268.0	816020.0

Remarks: - The cessation of seawater intake operation for C6 was confirmed on 17 May 2011 and the water quality monitoring at C6 was then terminated since 17 May 2011.

- 4-week post construction water quality monitoring at WSD9, WSD10, WSD15 and WSD17 were completed on 6 Feb 2012 and the water quality monitoring at WSD 10 and WSD15 were temporary suspended since 8 Feb 2012, and WSD9 and WSD17 was implemented with respect to HK/2009/02 from 8 Feb 2012 onwards.
- C8 and C9 were implemented with respect to HY/2009/19 from 28 Jan 2012.
- C8 & C9 were temporary suspended since 4 March 2013.
- WSD7 and WSD20 water quality monitoring were temporarily suspended from 27 Apr 2012.
- C2, C3 C4e and C4w water quality monitoring station was temporarily suspended since 22 Apr 2013
- P1, P3, P4 and P5 were commenced since 24 Apr 2013
- C5e and C5w water quality monitoring station was temporarily suspended since 29 Jul 2013.

- WSD21 water quality monitoring station was temporarily suspended since 12 Mar 2014
- WSD9 and WSD17 water quality monitoring station was temporarily suspended since 8
 Sep 2014 flood tide.
- The water quality monitoring station C1 shall be associated with Contract No. HK/2009/02 upon commencement of marine works under DP3 at WCR3 area.

WATER QUALITY PARAMETERS

- 4.3.4. Monitoring of dissolved oxygen (DO), turbidity and suspended solids (SS) shall be carried out at WSD flushing water intakes and cooling water intakes. DO and Turbidity are measured in-situ while SS is determined in laboratory.
- 4.3.5. In association with the water quality parameters, other relevant data shall also be measured, such as monitoring location/position, time, sampling depth, water temperature, pH, salinity, dissolved oxygen (DO) saturation, weather conditions, sea conditions, tidal stage, and any special phenomena and work underway at the construction site etc.

SAMPLING PROCEDURES AND MONITORING EQUIPMENT

4.3.6. The interval between two sets of monitoring should not be less than 36 hours except where there are exceedances of Action and/or Limit Levels, in which case the monitoring frequency will be increased. *Table 4.4* shows the proposed monitoring frequency and water quality parameters. Duplicate in-situ measurements and water sampling should be carried out in each sampling event. For selection of tides for in-situ measurement and water sampling, tidal range of individual flood and ebb tides should be not less than 0.5m.

Table 4.4 Marine Water Quality Monitoring Frequency and Parameters

Activities	Monitoring Frequency ¹	Parameters ²
During the 4-week baseline monitoring period	Three days per week, at mid-flood and mid-ebb tides	Turbidity, Suspended Solids (SS), Dissolved Oxygen (DO), pH, Temperature, Salinity
During marine construction works	Three days per week, at mid-flood and mid-ebb tides	Turbidity, Suspended Solids (SS), Dissolved Oxygen (DO), pH, Temperature, Salinity
After completion of marine construction works	Three days per week, at mid-flood and mid-ebb tides	Turbidity, Suspended Solids (SS), Dissolved Oxygen (DO), pH, Temperature, Salinity

Notes:

- For selection of tides for in-situ measurement and water sampling, tidal range of individual flood and ebb tides should be not less than 0.5m.
- 2. Turbidity should be measured in situ whereas SS should be determined by laboratory.

DISSOLVED OXYGEN AND TEMPERATURE MEASURING EQUIPMENT

- 4.3.7. The instrument should be a portable, weatherproof dissolved oxygen measuring instrument complete with cable, sensor, comprehensive operation manuals, and use a DC power source. It should be capable of measuring:
 - a dissolved oxygen level in the range of 0-20 mg/l and 0-200% saturation
 - a temperature of 0-45 degree Celsius

- 4.3.8. It should have a membrane electrode with automatic temperature compensation complete with a cable. Sufficient stocks of spare electrodes and cables should be available for replacement where necessary. (e.g. YSI model 59 meter, YSI 5739 probe, YSI 5795A submersible stirrer with reel and cable or an approved similar instrument).
- 4.3.9. Should salinity compensation not be build-in in the DO equipment, in-situ salinity shall be measured to calibrate the DO equipment prior to each DO measurement.

TURBIDITY MEASUREMENT INSTRUMENT

4.3.10. The instrument should be a portable, weatherproof turbidity-measuring instrument complete with comprehensive operation manual. The equipment should use a DC power source. It should have a photoelectric sensor capable of measuring turbidity between 0-1000 NTU and be complete with a cable (e.g. Hach model 2100P or an approved similar instrument).

SAMPLER

4.3.11. A water sampler comprises a transparent PVC cylinder, with a capacity of not less than 2 litres, and can be effectively sealed with latex cups at both ends. The sampler should have a positive latching system to keep it open and prevent premature closure until released by a messenger when the sampler is at the selected water depth (e.g. Kahlsico Water Sampler or an approved similar instrument).

SAMPLE CONTAINER AND STORAGE

4.3.12. Water samples for suspended solids measurement should be collected in high-density polythene bottles, packed in ice (cooled to 4°C without being frozen), and delivered to ALS Technichem (HK) Pty Ltd. as soon as possible after collection for analysis.

WATER DEPTH DETECTOR

4.3.13. A portable, battery-operated echo sounder shall be used for the determination of water depth at each designated monitoring station. This unit can either be handheld or affixed to the bottom of the workboat, if the same vessel is to be used throughout the monitoring programme.

SALINITY

4.3.14. A portable salinometer capable of measuring salinity in the range of 0-40 ppt shall be provided for measuring salinity of the water at each of monitoring location.

MONITORING POSITION EQUIPMENT

4.3.15. A hand-held or boat-fixed type digital Global Positioning System (GPS) with waypoint bearing indication or other equivalent instrument of similar accuracy shall be provided and used during monitoring to ensure the monitoring vessel is at the correct location before taking measurements.

CALIBRATION OF IN-SITU INSTRUMENTS

4.3.16. All in-situ monitoring instrument shall be checked, calibrated and certified by a laboratory accredited under HOKLAS or equivalent before use, and subsequently re-calibrated at 3 monthly intervals throughout all stages of the water quality monitoring. Responses of sensors and electrodes should be checked with certified standard solutions before each use. Wet bulb



- calibration for a DO meter shall be carried out before measurement at each monitoring location.
- 4.3.17. For the on site calibration of field equipment by the ET, the BS 127:1993, "Guide to Field and on-site test methods for the analysis of waters" should be observed.
- 4.3.18. Sufficient stocks of spare parts should be maintained for replacements when necessary. Backup monitoring equipment shall also be made available so that monitoring can proceed uninterrupted even when some equipment is under maintenance, calibration, etc.
- 4.3.19. Current calibration certificates of equipments are presented in *Appendix 4.2*. LABORATORY MEASUREMENT / ANALYSIS

Lam Geotechnics Limited

4.3.20. Analysis of suspended solids has been carried out in a HOKLAS accredited laboratory, ALS Technichem (HK) Pty Ltd. Water samples of about 1L shall be collected at the monitoring stations for carrying out the laboratory SS determination. The SS determination work shall start within 24 hours after collection of the water samples. The SS determination shall follow APHA 19ed or equivalent methods subject to the approval of IEC and EPD.

ENHANCED WATER QUALITY MONITORING IN THE EX-WAN CHAI PUBLIC CARGO WORKING AREA AND THE CAUSEWAY BAY TYPHOON SHELTER

- 4.3.21. The enhanced water quality monitoring and audit programme is to avoid aggravation of odour nuisance from seawater arising from temporary reclamation in the ex-Wan Chai Public Cargo Working Area and the Causeway Bay Typhoon Shelter.
- 4.3.22. Dissolved oxygen monitoring at the intakes C6 and C7 in Causeway Bay Typhoon Shelter when there is temporary reclamation in Causeway Bay Typhoon Shelter and at the south-western and south-eastern corners of the ex-Wan Chai Public Cargo Working Area. The proposed water quality monitoring stations of the Project are shown in Table 4.5 and Figure <u>4.1.</u>

Table 4.5 Marine Water Quality Stations for Enhanced Water Quality Monitoring

Station	Location
C6	Excelsior Hotel
C7	Windsor House
Ex-WPCWA-SW	South-western of the ex-Wan Chai Public Cargo Working Area
Ex-WPCWA-SE	South-eastern of the ex-Wan Chai Public Cargo Working Area

Remarks:

- 1. Enhanced DO monitoring at Windsor House Cooling (Station Ref: C7) was temporarily suspended since 22 October 2014 with respect to the formation of temporary reclamation zone TS3 and to be resumed upon removal of the respective temporary reclamation zone.
- 2. Enhanced DO monitoring at Monitoring station at Ex-PCWAE was temporarily suspended from 31 August 2015 with respect to seawall reinstatement works and formation of active works area. The Enhance DO monitoring at Ex-PCWAE was resumed on 11 May 2016 due to completed section of seawall reinstatement works at Ex-PCWA.

Lam Geotechnics Limited

Contract No. HK/2015/01 Wanchai Development Phase II and Central-Wanchai Bypass Sampling, Field Measurement and testing Works (Stage 3) Monthly EM&A Report (October 2016)

4.3.23. The monitoring of dissolved oxygen are to be carried out 3 days per week, at mid-flood and mid-ebb tides for 3 water depths (1m below water surface, mid-depth and 1m above sea bed, except where the water depth less than 6m, the mid-depth may be omitted. If the water depth be equal to or less than 3m, only the mid-depth will be monitored).

DAILY SS MONITORING AND 24 HOURS TURBIDITY MONITORING SYSTEM

- 4.3.24. During dredging of the sediment at the south-western corner of the Causeway Bay Typhoon Shelter, daily monitoring of suspended solids and 24 hour monitoring of turbidity at the cooling water intakes (C6 and C7) shall be conducted.
- 4.3.25. The 24 hours monitoring of turbidty at the cooling water intakes (C6 and C7) shall be established by setting up a continuous water quality monitoring station in front of the intakes during the dredging activities. The monitoring system include the turbidity sensor and data logger which is capable of data capturing at every 5 minutes. The data sahll be downloaded daily and compared with the Action and Limit level determined during the baseline water quality monitoring at the cooling water intake locations.

ADDITIONAL DISSOVLED OXYGEN MONITORING FOR CULVERT L WATER DISCHARGE FLOW

- 4.3.26. In response to the Condition 2.18 of the Environmental Permit no. EP-356/2009 requiring that a silt curtain / impermeable barrier system be installed to channel water discharge flow from Culvert L to locations outside the embayment area, a proposed replacement of the requirement with additional dissolved oxygen monitoring has been conducted at three monitoring stations, namely A, B and C between the eastern seawall of Central Reclamation Phase III and the HKCEC Extension since November 2011 under EP-356/2009 so that DO level between the eastern seawall of Central Reclamation Phase II and the HKCEC extension could be continuously monitored.
- 4.3.27. With respect to the commencement of dredging works under HK/2012/08 and the installation of MTR precast protection unit, the enhanced water quality monitoring for Culvert L was temporarily suspended since 24 July 2013
- 4.3.28. The monitoring of dissolved oxygen are to be carried out once per week, at mid-flood and mid-ebb tides for 3 water depths (1m below water surface, mid-depth and 1m above sea bed, except where the water depth less than 6m, the mid-depth may be omitted. If the water depth be equal to or less than 3m, only the mid-depth will be monitored).



5. Monitoring Results

- 5.0.1. The environmental monitoring will be implemented based on the division of works areas of each designed project managed under different contracts with separate FEP applied by individual contractors. Overall layout showing work areas of various contracts, latest status of work commencement and monitoring stations is shown in <u>Figure 2.1</u> and <u>Figure 4.1</u>. The monitoring results are presented in according to the Individual Contract(s).
- 5.0.2. In the reporting month, the concurrent contracts are as follows:
 - Contract no. HK/2009/01 Wan Chai Development Phase II Central-Wan Chai Bypass at Hong Kong Convention and Exhibition Centre; and
 - Contract no. HK/2009/02 Wan Chai Development Phase II Central-Wan Chai Bypass at Wan Chai East
 - Contract no. HY/2009/15 Central-Wanchai Bypass Tunnel (Causeway Bay Typhoon Shelter Section)
 - Contract no. HY/2009/19- Central- Wan Chai Bypass Tunnel (North Point Section) and Island Eastern Corridor Link
 - Contract no. HK/2012/08 Wan Chai Development Phase II Central- Wan Chai Bypass at Wan Chai West
 - Contract no. HY/2010/08 Central- Wanchai Bypass Tunnel (Slip Road 8 Section)
- 5.0.3. The environment monitoring schedules for reporting month and coming month are presented in *Appendix 5.1*.

5.1 Noise Monitoring Results

Contract no. HK/2009/01 - Wan Chai Development Phase II - Central -Wanchai Bypass at HKCEC, Contract no. HK/2009/02 - Wan Chai Development Phase II - Central - Wan Chai Bypass at WanChai East

5.1.1. The proposed division of noise monitoring stations are summarized in *Table 5.1* below.

Table 5.1 Noise Monitoring Station for Contract nos. HK/2009/01 and HK/2009/02

Station	Description
M1a	Harbour Road Sports Centre

- 5.1.2. Two limit level exceedances were recorded at M1a Harbour Road Sports Centre on 11 and 19 October 2016 in this reporting month.
- 5.1.3. After checking with the contractor, defect rectification works within tunnel structure was conducted under Contract HK/2009/01 during the time of measurement on 11 and 19 October 2016, while operation of generator and air compressors opposite to the monitoring station under non WDII-CWB Contractor was observed as major noise contribution during monitoring. As such, the exceedances were considered as non-Project related.

38



- 5.1.4. Despite demolition of Ex-Wanchai WSD Pumping station and excavation at Portion 5 were conducted under Contract HK/2009/02 around the concerned location during the time of measurement on 11 and 19 October 2016. No major noise was observed from the above construction activities while operation of generator and air compressors opposite to the monitoring station under non WDII-CWB Contractor was observed as the major noise contribution during monitoring. As such, the exceedances were considered as non-Project related.
- 5.1.5. Noise monitoring results measured in this reporting period are reviewed and summarized. Details of noise monitoring results and graphical presentation can be referred in <u>Appendix</u> <u>5.2.</u>

<u>Contract no. HY/2009/15 - Central-Wanchai Bypass - Tunnel (Causeway Bay Typhoon Shelter Section)</u>

5.1.6. The noise monitoring for HY/2009/15 was commenced on 10 November 2010. The proposed division of noise monitoring stations are summarized in *Table 5.2* below.

Table 5.2 Noise Monitoring Station for Contract no. HY/2009/15

Station	Description
M2b	Noon Gun Area
МЗа	Tung Lo Wan Fire Station

- 5.1.7. No action or limit level exceedance was recorded in this reporting month.
- 5.1.8. Noise monitoring results measured in this reporting period are reviewed and summarized. Details of noise monitoring results and graphical presentation can be referred in <u>Appendix</u> <u>5.2.</u>

Contract no. HY/2009/19- Wan Chai Bypass Tunnel (North Point Section) and Island Eastern Corridor Link

5.1.9. The proposed division of noise monitoring stations are summarized in *Table 5.3* below.

Table 5.3 Noise Monitoring Station for Contract no. HY/2009/19

Station	Description
M4b	Victoria Centre
M5b	City Garden
M6	HK Baptist Church Henrietta Secondary School

- 5.1.10. No action or limit level exceedance was recorded in this reporting month.
- 5.1.11. Noise monitoring results measured in this reporting period are reviewed and summarized. Details of noise monitoring results and graphical presentation can be referred in <u>Appendix</u> <u>5.2.</u>

Contract no. HY/2010/08-Central-Wanchi Bypass Tunnel (Slip Road 8 Section)

5.1.12. The proposed division of noise monitoring stations are summarized in **Table 5.4** below.

Table 5.4 Noise Monitoring Station for Contract no. HY/2010/08

Station	Description
M2b	Noon Gun Area
МЗа	Tung Lo Wan Fire Station

- 5.1.13. No action or limit level exceedance was recorded in this reporting month.
- 5.1.14. Noise monitoring results measured in this reporting period are reviewed and summarized. Details of noise monitoring results and graphical presentation can be referred in <u>Appendix</u> <u>5.2.</u>

5.2 Air Monitoring Results

Contract no. HK/2009/01 - Wan Chai Development Phase II - Central -Wanchai Bypass at HKCEC

5.2.1 Air monitoring was commenced on 1 April 2011 in response to the commencement of the land-filling work for Contract no. HK/2009/01. The proposed divisions of air monitoring stations are summarized in *Table 5.5* below.

Table 5.5 Air Monitoring Stations for Contract no. HK/2009/01

Station	Description
CMA5b	Pedestrian Plaza
CMA6a	WDII PRE Site Office

5.2.2 No exceedance was recorded in the reporting month. Air quality monitoring results measured in this reporting period are reviewed and summarized. Details of air monitoring results and graphical presentation can be referred in *Appendix 5.3*.

<u>Contract no. HK/2009/02 - Wan Chai Development Phase II - Central - Wan Chai Bypass at WanChai East</u>

5.2.3 Air monitoring was commenced in mid-January 2011 for the land-filling work for Contract no. HK/2009/02. The proposed division of air monitoring stations are summarized in *Table 5.6* below.

Table 5.6 Air Monitoring Station for Contract no. HK/2009/02

Station	Description
CMA4a	Society for the Prevention of Cruelty to Animals

5.2.4 No exceedance was recorded in the reporting month. Air quality monitoring results measured in this reporting period are reviewed and summarized. Details of air monitoring results and graphical presentation can be referred in *Appendix 5.3*.

<u>Contract no. HY/2009/15 - Central-Wanchai Bypass - Tunnel (Causeway Bay Typhoon Shelter Section)</u>

5.2.5 Air monitoring was commenced on 15 March 2011 for the land filling work for Contract no. HY/2009/15. The proposed division of air monitoring stations are summarized in *Table 5.7* below.

Table 5.7 Air Monitoring Station for Contract no. HY/2009/15

Station	Description
СМАЗа	CWB PRE Site Office



5.2.6 No exceedance was recorded in the reporting month. Air quality monitoring results measured in this reporting period are reviewed and summarized. Details of air monitoring results and graphical presentation can be referred in *Appendix 5.3*.

Contract no. HY/2009/19- Wan Chai Bypass Tunnel (North Point Section) and Island Eastern Corridor Link

5.2.7 The proposed division of air monitoring stations are summarized in *Table 5.8* below.

Table 5.8 Air Monitoring Stations for Contract no. HY/2009/19

Station	Description
CMA1b	Oil Street Site Office
CMA2a	Causeway Bay Community Centre

5.2.8 No exceedance was recorded in the reporting month. Air quality monitoring results measured in this reporting period are reviewed and summarized. Details of air monitoring results and graphical presentation can be referred in *Appendix 5.3*.

<u>Contract no. HK/2012/08- Wan Chai Development Phase II – Central-Wan Chai Bypass at Wan Chai West</u>

5.2.9 The proposed division of air monitoring stations are summarized in *Table 5.9* below.

Table 5.9 Air Monitoring Stations for Contract no. HK/2012/08

Station	Description
CMA5b	Pedestrian Plaza

5.2.10 No exceedance was recorded in the reporting month. Air quality monitoring results measured in this reporting period are reviewed and summarized. Details of air monitoring results and graphical presentation can be referred in *Appendix 5.3*.

Contract no. HY/2010/08- Central-Wanchai Bypass Tunnel (Slip Road 8 Section)

The proposed division of air monitoring stations are summarized in *Table 5.10* below.

Table 5.10 Air Monitoring Stations for Contract no. HY/2010/08

Station	Description
CMA3a	CWB PRE Site Office

5.2.11 No exceedance was recorded in the reporting month. Air quality monitoring results measured in this reporting period are reviewed and summarized. Details of air monitoring results and graphical presentation can be referred in *Appendix 5.3*.



5.3 Water quality monitoring Results

- 5.3.1. Due to hoisting of No. 8 North West Gale Warning Signal, the scheduled water quality monitoring event on 21 October 2016 during ebb and flood tide was cancelled.
- 5.3.2. Due to hoisting of Amber Rainstorm Warning Signal, the scheduled water quality monitoring event on 19 October 2016 during ebb tide was cancelled.
- 5.3.3. Due to hoisting of Strong Wind Warning Signal No. 3, the scheduled water quality monitoring event on 17 October 2016 during flood and ebb tide was cancelled.
- 5.3.4. Due to blockage of access at sampling location of the Enhance DO monitoring station Ex-PCWA SW, the Enhance DO monitoring at monitoring station Ex-PCWA SW was cancelled on 11 October 2016 during ebb tide.
- 5.3.5. Action and Limit level of water quality monitoring was transited from wet season to dry season from 1 October 2016.
- 5.3.6. As advised by the Contractor of HK/2009/01, all silt screen remains removal works at P1, P3, P4, P5 and C1 water quality monitoring stations were completed on 8 May 2016.
- 5.3.7. With respect to the marine works undertaken at WCR3 by Contract HK/2009/02, the respective water quality monitoring station C1 associated with Contract HK/2009/01 was updated as in association with Contract HK/2009/01 and Contract HK/2009/02.
- 5.3.8. With respect to the marine works undertaken at CBTS by Contract HY/2010/08, the respective water quality monitoring station C7 associated with Contract HY/2009/15 was updated as in association with Contract HY/2009/15 and Contract HY/2010/08.
- 5.3.9. With respect to the marine works undertaken at HKCEC2 by Contract HK/2012/08, the respective water quality monitoring station WSD19, P1, P3, P4, and P5 were associated with Contract HK/2012/08.

Table 5.11 Water quality Monitoring Stations for contracts with respect to remaining DP3 work areas after the completion of DP5 & DP6 in 2012 and intake diversion in 2013

Contract No.	Remaining DP3 and work area(s)	Relevant Water quality monitoring Stations,	Division of WQM w.r.t tentative works commenced / to be commenced
HK/2009/01	WCR3	C1 ¹	Apr 2013
HK/2009/02	WCR3, WCR4, TWCR4	RW21-P789 ² , C1 ¹	Apr 2013
HK/2012/08	HKCEC2W, HKCEC2E	WSD19, P1 ³ , P3 ³ , P4 ³ , P5 ³	Aug 2013
HY/2009/15	TCBR2, TCBR3, TCBR1W, TPCWAE, TPCWAW	C6 ⁴ , C7, Ex-WPCWA SW, Ex-WPCWA SE (plus enhanced DO monitoring)	Nov 2010
HY/2010/08	TCBR3, TCBR4	C6 ⁴ , C7 (plus enhanced DO monitoring)	Mar 2014

Contract No. HK/2015/01 Wanchai Development Phase II and Central-Wanchai Bypass Sampling, Field Measurement and testing Works (Stage 3) Monthly EM&A Report (October 2016)

Remarks:

- 1. The water quality monitoring station C1 shall be associated with Contract No. HK/2009/02 upon commencement of marine works under DP3 at WCR3 area.
- 2. 4 intakes (re-provisioned Wanchai WSD intake, Great Eagle Centre, China Resources Centre & Sun Hung Kai Centre constructed adjacent to each other) taken as a single group for silt screen protection and monitoring. Re-provisioned intake reference: P1: HKCEC Phase 1; P3: APA, P4: Shui On; P5: Government Buildings (Wanchai Tower / Revenue Tower / Immigration Tower)
- 3. The water quality monitoring stations for WSD19, P1, P3, P4, P5 shall be associated with Contract No. HK/2009/01 prior to their transition to Contract HK/2012/08.
- 4. Enhanced DO Monitoring at C6 since the intake abandon in May 2011.

<u>Contract no. HK/2009/01 - Wan Chai Development Phase II - Central -Wanchai Bypass at HKCEC</u>

5.3.10 Water quality monitoring for Contract no. HK/2009/01 was commenced on 23 July 2010. The proposed division of water quality monitoring stations are summarized in *Table 5.12* below.

Table 5.12 Water quality monitoring Stations for Contract no. HK/2009/01

Station Ref.	Location	Easting	Northing
Cooling Water Intake			
C1	HKCEC Extension	835885.6	816223.0

- 5.3.11 There was 1 action level of turbidity exceedance recorded at C1 on 5 October 2016.
- 5.3.12 After checking with contractor, no marine activity was conducted on the monitoring date. In view of no marine activity was conducted and considering transition period from wet season to dry season, the turbidity exceedance was considered not related to project works.
- 5.3.13 There was 1 action level of suspended solid exceedance recorded at C1 on 5 October 2016.
- 5.3.14 After checking with contractor, no marine activity was conducted on the monitoring date. In view of no marine activity was conducted and considering transition period from wet season to dry season, the suspended solid exceedance was considered not related to project works.
- 5.3.15 Water quality monitoring results measured in this reporting period are reviewed and summarized. Details of water quality monitoring results and graphical presentation can be referred in *Appendix 5.4.*

<u>Contract no. HK/2009/02 - Wan Chai Development Wan Chai Development Phase II – Central – Wan Chai Bypass at WanChai East</u>

5.3.16 Water quality monitoring for Contract no. HK/2009/02 was commenced on 8 July 2010. The proposed division of water quality monitoring stations are summarized in *Table 5.13* below.

Table 5.13 Water quality Monitoring Stations for Contract no. HK/2009/02

Station Ref.	Location	Easting	Northing
Cooling Water Intake			

C1	HKCEC Extension	835885.6	816223.0
Cooling Water Intake / WSD Salt Water Intake			
RW21-P789	Great Eagle Centre/ Sun Hung Kai Centre/WSD Wanchai salt water intake / China Resources Building	836268.0	816020.0

- 5.3.17 There was 1 action level of turbidity exceedance recorded at C1 on 5 October 2016.
- 5.3.18 After checking with contractor, no marine activity was conducted on the monitoring date. In view of no marine activity was conducted and considering transition period from wet season to dry season, the turbidity exceedance was considered not related to project works.
- 5.3.19 There was 1 action level of suspended solid exceedance recorded at C1 on 5 October 2016.
- 5.3.20 After checking with contractor, no marine activity was conducted on the monitoring date. In view of no marine activity was conducted and considering transition period from wet season to dry season, the suspended solid exceedance was considered not related to project works.
- 5.3.21 There was 1 action level of turbidity exceedance recorded at RW21-P789 on 5 October 2016.
- 5.3.22 After checking with contractor, no marine activity was conducted on the monitoring date, and the installed silt screen was generally in order. In view of no marine activity was conducted and considering transition period from wet season to dry season, the turbidity exceedance was considered not related to project works.
- 5.3.23 There was 1 limit level of suspended solid exceedance recorded at RW21-P789 on 5 October 2016.
- 5.3.24 After checking with contractor, no marine activity was conducted on the monitoring date, and the installed silt screen was generally in order. In view of no marine activity was conducted and considering transition period from wet season to dry season, the suspended solid exceedance was considered not related to project works.
- 5.3.25 Water quality monitoring results measured in this reporting period are reviewed and summarized. Details of water quality monitoring results and graphical presentation can be referred in *Appendix 5.4.*

Contract no. HK/2012/08 - Wan Chai Development Phase II - Central- Wan Chai Bypass at Wan Chai West

5.3.26 Water quality monitoring for Contract no. HK/2012/08 was commenced on 5 March 2013. The proposed division of water quality monitoring stations are summarized in *Table 5.14* below.

Table 5.14 Water quality Monitoring Stations for Contract no. HK/2012/08

Station Ref.	Location	Easting	Northing
WSD Salt Water Intake			
WSD19	Sheung Wan	833415.0	816771.0
Cooling Water Intake			

Station Ref.	Location	Easting	Northing
P1	HKCEC Phase I	835774.7	816179.4
P3	The Academy of performing Arts	835824.6	816212.0
P4	Shui on Centre	835865.6	816220.0
P5	Government Buildings (Wanchai Tower / Revenue Tower / Immigration Tower)	835895.2	816215.2

- 5.3.27 There was 1 action level of DO exceedance recorded at P1 on 5 October 2016 in this reporting month.
- 5.3.28 After checking with the contractor, despite trimming of rock slop profile was conducted on 5 October 2016, contractor mitigation measures including the use of silt curtain was generally in place. In view of the above, the exceedance was considered not project related.
- 5.3.29 There were 1 action level and 2 limit level of turbidity exceedances recorded at WSD19 on 3, 5 and 19 October 2016 in this reporting month.
- 5.3.30 After checking with the contractor, despite trimming of rock slop profile was conducted on 5 October 2016, contractor mitigation measures including the use of silt curtain was generally in place. In view of the above and considering the transition period from wet season to dry season, the exceedance was considered not project related.
- 5.3.31 No marine activity was conducted on 3 and 19 October 2016. In view of no marine activity, the exceedances were considered not project related.
- 5.3.32 There was 1 limit level of suspended solid exceedance recorded at WSD19 on 3 October 2016 in this reporting month.
- 5.3.33 No marine activity was conducted on 3 October 2016. The location of the construction area was at downstream of monitoring station WSD19 during the monitoring period. In view of the above, the exceedance was considered not project related.
- 5.3.34 Water quality monitoring results measured in this reporting period are reviewed and summarized. Details of water quality monitoring results and graphical presentation can be referred in *Appendix 5.4.*

<u>Contract no. HY/2009/15 - Central-Wanchai Bypass – Tunnel (Causeway Bay Typhoon Shelter Section)</u>

5.3.35 Due to the commencement of the maintenance dredging on 10 November 2010, water quality monitoring for Contract no. HY/2009/15 was commenced on 9 November 2010. The proposed division of water quality monitoring stations are summarized in **Table 5.15** and **Table 5.16** below.

Table 5.15	Water quality	v monitorina	Stations for	Contract no.	HY/2009/15

Station Ref.	Location	Easting	Northing
Cooling Water Inta	ke		
C7	Windsor House	837193.7	816150.0

Remarks:

 The cessation of seawater intake operation for C6 was confirmed on 17 May 2011, the water quality monitoring at C6 was then terminated since 17 May 2011.

Table 5.16 Enhance Dissolved Oxygen Monitoring Stations for Contract no. HY/2009/15

Station Ref.	Location
C6	Excelsior Hotel
Ex-WPCWA SW	South-western of the ex-Wan Chai Public Cargo Working Area
Ex-WPCWA-SE	South-eastern of the ex-Wan Chai Public Cargo Working Area

Remarks:

- 1. Enhanced DO monitoring at Windsor House Cooling (Station Ref: C7) was temporarily suspended since 22 October 2014 with respect to the formation of temporary reclamation zone TS3 and to be resumed upon removal of the respective temporary reclamation zone.
- 5.3.36 There was 2 action level of suspended solid exceedances recorded at C7 on 11 and 26 October 2016.
- 5.3.37 After checking with the contractor, no marine activity was conducted at Causeway Bay Typhoon Shelter on 11 and 26 October 2016. In view of no marine construction activity, the exceedance was considered not related to project works.
- 5.3.38 There were 2 limit level of DO exceedance recorded at Ex-WPCWA-SW on 3 and 5 October 2016.
- 5.3.39 After checking with the contractor, no marine activity was conducted on 3 and 5 October 2016. In view of no marine construction activity, the exceedance was considered not related to project works.
- 5.3.40 There were 1 action level and 7 limit level of DO exceedance recorded at Ex-WPCWA-SE on 3, 5, 11, 13 and 15 October 2016.
- 5.3.41 After checking with the contractor, no marine activity was conducted on 3, 5, 11, 13 and 15 October 2016. In view of no marine construction activity, the exceedance was considered not related to project works.
- 5.3.42 There was 1 action level of DO exceedance recorded at C6 on 3 October 2016.
- 5.3.43 After checking with the contractor, no marine activity was conducted on 3 October 2016. In view of no marine construction activity and considering the transition period from wet season to dry season, the exceedance was considered not related to project works.
- 5.3.44 Water quality monitoring results measured in this reporting period are reviewed and summarized. Details of water quality monitoring results and graphical presentation can be referred in *Appendix 5.4.*



Contract no. HY/2010/08- Central-Wanchai Bypass Tunnel (Slip Road 8 Section)

5.3.45 The proposed division of water quality monitoring stations are summarized in *Table 5.17* and *Table 5.18* below:

Table 5.17 Water quality monitoring Stations for Contract no. HY/2010/08

Station Ref.	Location	Easting	Northing
Cooling Water Intake			
C7	Windsor House	837193.7	816150.0

Table 5.18 Enhance Dissolved Oxygen Monitoring Stations for Contract no. HY/2010/08

Station Ref.	Location
C6	Excelsior Hotel

Remarks:

- 1. Enhanced DO monitoring at Windsor House Cooling (Station Ref: C7) was temporarily suspended since 22 October 2014 with respect to the formation of temporary reclamation zone TS3 and to be resumed upon removal of the respective temporary reclamation zone.
- 5.3.46 There was 1 action level of DO exceedance recorded at C6 on 3 October 2016.
- 5.3.47 After checking with the contractor, no marine activity was conducted on 3 October 2016. In view of no marine construction activity and considering the transition period from wet season to dry season, the exceedance was considered not related to project works.
- 5.3.48 There was 2 action level of suspended solid exceedances recorded at C7 on 11 and 26 October 2016.
- 5.3.49 After checking with the contractor, no marine activity was conducted at Causeway Bay Typhoon Shelter on 11 and 26 October 2016 and the installed silt screen was in place. In view of no marine construction activity, the exceedance was considered not related to project works.
- 5.3.50 Water quality monitoring results measured in this reporting period are reviewed and summarized. Details of water quality monitoring results and graphical presentation can be referred in <u>Appendix 5.4</u>.

5.4 Waste Monitoring Results

<u>Contract no. HK/2009/01 - Wan Chai Development Phase II - Central -Wanchai Bypass at HKCEC</u>

5.4.1. No inert C&D waste and non- inert C&D waste disposed in this reporting month. Details of the waste flow table are summarized in *Table 5.19*.

Table 5.19 Details of Waste Disposal for Contract no. HK/2009/01

Waste Type	Quantity this month	Cumulative Quantity-to-Date	Disposal / Dumping Grounds
Inert C&D materials disposed, m ³	NIL	62116.405	TKO137, TM38
Inert C&D materials recycled, m ³	NIL	5856.5	N/A
Non-inert C&D materials disposed, m³	NIL	1673.69	SENT Landfill
Non-inert C&D materials recycled, kg	NIL	203993	N/A
Chemical waste disposed, kg	NIL	10250	N/A
Marine Sediment (Type 1 – Open Sea Disposal), m³	NIL (Bulk Volume)	97428.2 (Bulk Volume)	South of Cheung Chau
Marine Sediment (Type 1 – Open Sea Disposal (Dedicate Sites) & Type 2 – Confined Marine Disposal), m ³	NIL (Bulk Volume)	52250 (Bulk Volume)	East of Cha Chau
Dredged Sediment Requiring Type 3 – Special Treatment / Disposal contained in Geosynthetic Containers	NIL (Bulk Volume)	6773 (Bulk Volume)	East of Cha Chau

5.4.2. There were no marine sediment Type 1- Open Sea Disposal and no marine sediments Type 1 - Open Sea Disposal (Dedicate Sites) & Type 2 - Confined Marine Disposal disposed in this reporting month.

<u>Contract no. HK/2009/02 - Wan Chai Development Phase II – Central – Wan Chai Bypass at Wan Chai East</u>

5.4.3. No inert C&D waste and Non-inert C&D waste disposed of in this reporting month. Details of the waste flow table are summarized in *Table 5.20*.

Table 5.20 Details of Waste Disposal for Contract no. HK/2009/02

Waste Type	Quantity this month	Cumulative Quantity-to-Date	Disposal / Dumping Grounds
Inert C&D materials disposed, m ³	NIL	276075.1	TKO137 / TM 38
Inert C&D materials recycled, m ³	NIL	18161	N/A
Non-inert C&D materials disposed, m ³	NIL	1515.103	SENT Landfill
Non-inert C&D materials recycled, m ³	N/A	N/A	N/A
Chemical waste disposed, kg	NIL	13860	SENT Landfill
Marine Sediment (Type 1 – Open Sea Disposal), m ³	NIL	240222 (Bulk volume)	South of Cheung Chau
Marine Sediment (Type 1 – Open Sea Disposal (Dedicate Sites) & Type 2 – Confined Marine Disposal), m ³	NIL	146445 (Bulk volume)	East of Sha Chau

5.4.4. There were no marine sediment Type 1 – Open Sea Disposal and no Type 1 Open Sea Disposal (Dedicate Sties) & Type 2 – Confined Marine Disposal disposed in this reporting month.

<u>Contract no. HY/2009/15 - Central-Wanchai Bypass - Tunnel (Causeway Bay Typhoon Shelter Section)</u>

5.4.5. No Inert and non-inert C&D material was recycled in this reporting month. Details of the waste flow table are summarized in *Table 5.21*

Table 5.21 Details of Waste Disposal for Contract no. HY/2009/15

Waste Type	Quantity this month	Cumulative Quantity-to-Date	Disposal / Dumping Grounds	Remarks
Inert C&D materials disposed, m ³	NIL	141579.2	Tuen Mun Area 38	NIL
alopooda, iii	NIL	65216	TKO137 FB	NIL
Inert C&D materials recycled, m ³	NIL	8127.21	HY/2010/08	NIL
recycled, m	NIL	304	Ex-PCWA	NIL
	NIL	111.9	TS4	NIL
Non-inert C&D materials disposed, m³	NIL	252.2	SENT Landfill	NIL

Waste Type	Quantity this month	Cumulative Quantity-to-Date	Disposal / Dumping Grounds	Remarks
Non-inert C&D materials recycled, kg	NIL	299361.5	N/A	NIL
Chemical waste disposed, kg	NIL	8,200	N/A	NIL
Marine Sediment (Type 1 – Open Sea Disposal), m ³	NIL (Bulk Volume)	156909 (Bulk Volume)	Cheung Chau South	Dredging from TCBR1E / TCBR1W / TCBR2/ TCBR3 / TCBR4 / Maintenance dredging
Marine Sediment (Type 1 – Open Sea Disposal (Dedicate Sites) & Type 2 – Confined Marine Disposal), m ³	700 (Bulk Volume)	326496 (Bulk Volume)	East of Sha Chau / South of the Brothers	Dredging from TCBR1E / TCBR1W / TCBR2/ TCBR3 / TCBR4 / Maintenance dredging
Marine Sediment (Type 3 – Special Treatment / Disposal contained in Geosynthetic Containers) m ³	NIL (Bulk Volume)	12640 (Bulk Volume)	East of Sha Chau / South of the Brothers	Dredging from TCBR1W / Maintenance dredging
Marine Sediment (Type 2 – Confined Marine Disposal), m³	NIL	9350 (Bulk Volume)	East of Sha Chau	Dredging from Eastern Breakwater of CBTS
Marine Sediment (Type 1 – Open Sea Disposal) , m3	NIL (Bulk Volume)	600 (Bulk Volume)	East Sha Chau / South of The Brothers	Dredging from Phase 3 Mooring Re-arrangement
Marine Sediment (Type 2– Confined Marine Disposal) , m3	NIL (Bulk Volume)	14,780 (Bulk Volume)	South of The Brothers	Dredging from Phase 3 Mooring Re-arrangement
Marine Sediment (Type 3 – Special Treatment / Disposal contained in Geosynehetic Containers), m3	NIL (Bulk Volume)	2,760 (Bulk Volume)	South of The Brothers	Dredging from Phase 3 Mooring Re-arrangement

5.4.6. There was Type 1 Open Sea Disposal (Dedicate Sites) & Type 2 – Confined Marine Disposal disposed in this reporting month. No Type 1 Open Sea Disposal was disposed in this reporting month.



Contract no. HY/2009/19 –Central- WanChai Bypass Tunnel (North Point Section) and Island Eastern Corridor Link

5.4.7. No inert C&D waste and non-inert C&D waste disposed in this reporting month. Details of the waste flow table are summarized in *Table 5.22*.

Table 5.22 Details of Waste Disposal for Contract no. HY/2009/19

Waste Type	Quantity this month	Cumulative Quantity-to-Date	Disposal / Dumping Grounds
Inert C&D materials disposed, m ³	NIL	355921.04	TM38
Inert C&D materials recycled, m ³	NIL	59367	N/A
Non-inert C&D materials disposed, m ³	NIL	1068.6	N/A
Non-inert C&D materials recycled, kg	NIL	333.14	N/A
Chemical waste disposed, L	NIL	2.12	N/A
Marine Sediment (Type 1 – Open Sea Disposal), m³	NIL	162	South Cheung Chau
Marine Sediment (Type 2 – Confined Marine Disposal) , m ³	NIL	681	East Sha Chau
Marine Sediment (Type 1 – Open Sea Disposal (Dedicate Sites) & Type 2 – Confined Marine Disposal) , m3	NIL	4976.00	East Sha Chau

5.4.8. There was no marine sediment Type1- Open Sea Disposal and there was no Type 1 – Open Sea Disposal (Dedicate Sites) & Type 2 – Confined Marine Disposal disposed in this reporting month.

<u>Contract no. HK/2012/08 –Wan Chai Development Phase II – Central- Wan Chai Bypass at Wan Chai West</u>

5.4.9. There was no Inert C&D waste disposed and no non-inert C&D waste disposed in this reporting month. Details of the waste flow table are summarized in *Table 5.23*.

Table 5.23 Details of Waste Disposal for Contract no. HK/2012/08

Waste Type	Quantity this month	Cumulative Quantity-to-Date	Disposal / Dumping Grounds
Inert C&D materials disposed, m³ *	NIL	4131	TM38
	NIL	273	TKO137
Inert C&D materials recycled, m³	NIL	NIL	N/A

Waste Type	Quantity this month	Cumulative Quantity-to-Date	Disposal / Dumping Grounds
Non-inert C&D materials disposed, m ³	NIL	315	N/A
Non-inert C&D materials recycled, kg	NIL	NIL	N/A
Chemical waste disposed, L	NIL	NIL	N/A
Marine Sediment (Type 1 – Open Sea Disposal), m³	NIL (Bulk volume)	31759 (Bulk volume)	South of Cheung Chau
Marine Sediment (Type 1 – Open Sea Disposal (Dedicate Sites) & Type 2 – Confined Marine Disposal) , m3	NIL (Bulk volume)	108542 (Bulk volume)	South of The Brothers (from 27 Aug 2013 onwards)

^{*}Remarks: The details of waste disposal is recorded in calendar month period.

There was 35m³ of inert C&D materials disposed at TKO137 in August reporting month. The cumulative quantity of captioned inert C&D materials is updated in this reporting month.

5.4.10. There was no Marine Sediment Type 1 – Open Sea Disposal (Delicate Sites) & Type 2 – Confined Marine Disposal and Marine Sediment Type 1 – Open Sea Disposal disposed in this reporting month.

Contract no. HY/2010/08 - Central - Wan Chai Bypass (CWB) - Tunnel (Slip Road 8)

5.4.11. No inert C&D and no non-inert C&D waste disposed in this reporting month. Details of the waste flow table are summarized in *Table 5.24*

Table 5.24 Details of Waste Disposal for Contract no. HY/2010/08

Waste Type	Quantity this month	Cumulative Quantity-to-Date	Disposal / Dumping Grounds
Inert C&D materials disposed, m³	NIL	26849.2	TM38
	NIL	19739.4	TKO137
Inert C&D materials recycled, m³	NIL	NIL	N/A
Non-inert C&D materials disposed, m ³	NIL	NIL	N/A
Non-inert C&D materials recycled, kg	NIL	NIL	N/A
Chemical waste disposed, L	NIL	NIL	N/A
Marine Sediment (Type 1 – Open Sea Disposal)	NIL	62559.4	South Cheung Chau / Brothers Island *
Marine Sediment (Type 1 – Open Sea Disposal (Dedicate Sites) & Type 2 – Confined Marine disposal)	NIL	28309.2	Brothers Island
Marine Sediment (Type 3 – Special Treatment)	NIL	7780	Brothers Island

Contract No. HK/2015/01 Wanchai Development Phase II and Central-Wanchai Bypass Sampling, Field Measurement and testing Works (Stage 3) Monthly EM&A Report (October 2016)

5.4.12. There were no Type 1 – Open Sea Disposal and no Type 1 – Open Sea Disposal (Dedicate Sites) & Type 2 – Confined Marine Disposal disposed in this reporting month, and no Type 3-Special Treatment disposed in this reporting month.



6. Compliance Audit

6.0.1. The Event Action Plan for construction noise, air quality and water quality are presented in *Appendix 6.1*.

6.1 Noise Monitoring

<u>Contract no. HK/2009/01 - Wan Chai Development Phase II – Central –Wanchai Bypass at HKCEC</u>

- 6.1.1 Two limit level exceedances were recorded at M1a Harbour Road Sports Centre on 11 and 19 October 2016 in this reporting month.
- 6.1.2 After checking with the contractor, defect rectification works within tunnel structure was conducted under Contract HK/2009/01 during the time of measurement on 11 and 19 October 2016, while operation of generator and air compressors opposite to the monitoring station under non WDII-CWB Contractor was observed as major noise contribution during monitoring. As such, the exceedances were considered as non-Project related.
 - Contract no. HK/2009/02 Wan Chai Development Phase II Central Wan Chai Bypass at WanChai East
- 6.1.3 Two limit level exceedances were recorded at M1a Harbour Road Sports Centre on 11 and 19 October 2016 in this reporting month.
- 6.1.4 Despite demolition of Ex-Wanchai WSD Pumping station and excavation at Portion 5 were conducted under Contract HK/2009/02 around the concerned location during the time of measurement on 11 and 19 October 2016. No major noise was observed from the above construction activities while operation of generator and air compressors opposite to the monitoring station under non WDII-CWB Contractor was observed as the major noise contribution during monitoring. As such, the exceedances were considered as non-Project related.

Contract no. HY/2009/15 - Central-Wanchai Bypass - Tunnel (Causeway Bay Typhoon Shelter Section)

6.1.5 No exceedance was recorded in the reporting month.

<u>Contract no. HY/2009/19 – Central – Wanchai Bypass Tunnel (North Point Section) and Island</u> Eastern Corridor Link

6.1.6. No exceedance was recorded in the reporting month.

Contract no. HY/2010/08 - Central-Wanchai Bypass - Tunnel (Slip Road 8 Section)

6.1.7. No exceedance was recorded in the reporting month.

6.2 Air Monitoring

<u>Contract no. HK/2009/01 - Wan Chai Development Phase II – Central –Wanchai Bypass at HKCEC</u>

6.2.1 No exceedance was recorded in the reporting month.

<u>Contract no. HK/2009/02 – Wan Chai Development Phase II – Central – Wan Chai Bypass at</u> Wan Chai East (CWB Tunnel)

6.2.2 No exceedance was recorded in the reporting month.

<u>Contract no. HY/2009/15 - Central-Wanchai Bypass – Tunnel (Causeway Bay Typhoon Shelter Section)</u>

6.2.3 No exceedance was recorded in the reporting month.

<u>Contract no. HY/2009/19 – Central – Wanchai Bypass Tunnel (North Point Section) and Island Eastern Corridor Link</u>

6.3.4. No exceedance was recorded in the reporting month.

Contract no. HK/2012/08 Wan Chai Development Phase II - Central-Wan Chai Bypass at Wan Chai West

6.3.5. No exceedance was recorded in the reporting month.

Contract no. HY/2010/08 - Central-Wanchai Bypass - Tunnel (Slip Raod 8 Section)

6.3.6. No exceedance was recorded in the reporting month.

6.3 Water Quality Monitoring

<u>Contract no. HK/2009/01 - Wan Chai Development Phase II - Central - Wanchai Bypass at HKCEC</u>

- 6.3.1 There was 1 action level of turbidity exceedance recorded at C1 on 5 October 2016.
- 6.3.2 After checking with contractor, no marine activity was conducted on the monitoring date. In view of no marine activity was conducted and considering transition period from wet season to dry season, the turbidity exceedance was considered not related to project works.
- 6.3.3 There was 1 action level of suspended solid exceedance recorded at C1 on 5 October 2016.
- 6.3.4 After checking with contractor, no marine activity was conducted on the monitoring date. In view of no marine activity was conducted and considering transition period from wet season to dry season, the suspended solid exceedance was considered not related to project works.
 - <u>Contract no. HK/2009/02 Wan Chai Development Phase II Central Wan Chai Bypass at WanChai East</u>
- 6.3.5 There was 1 action level of turbidity exceedance recorded at C1 on 5 October 2016.
- 6.3.6 After checking with contractor, no marine activity was conducted on the monitoring date. In view of no marine activity was conducted and considering transition period from wet season to dry season, the turbidity exceedance was considered not related to project works.
- 6.3.7 There was 1 action level of suspended solid exceedance recorded at C1 on 5 October 2016.

- 6.3.8 After checking with contractor, no marine activity was conducted on the monitoring date. In view of no marine activity was conducted and considering transition period from wet season to dry season, the suspended solid exceedance was considered not related to project works.
- 6.3.9 There was 1 limit level of turbidity exceedance recorded at RW21-P789 on 5 October 2016.
- 6.3.10 After checking with contractor, no marine activity was conducted on the monitoring date, and the installed silt screen was generally in order. In view of no marine activity was conducted and considering transition period from wet season to dry season, the turbidity exceedance was considered not related to project works.
- 6.3.11 There was 1 action level of suspended solid exceedance recorded at RW21-P789 on 5 October 2016.
- 6.3.12 After checking with contractor, no marine activity was conducted on the monitoring date, and the installed silt screen was generally in order. In view of no marine activity was conducted and considering transition period from wet season to dry season, the suspended solid exceedance was considered not related to project works.
 - <u>Contract no. HY/2009/15 Central-Wanchai Bypass Tunnel (Causeway Bay Typhoon Shelter Section)</u>
- 6.3.13 There was 2 action level of suspended solid exceedances recorded at C7 on 11 and 26 October 2016.
- 6.3.14 After checking with the contractor, no marine activity was conducted at Causeway Bay Typhoon Shelter on 11 and 26 October 2016. In view of no marine construction activity, the exceedance was considered not related to project works.
- 6.3.15 There were 2 limit level of DO exceedance recorded at Ex-WPCWA-SW on 3 and 5 October 2016.
- 6.3.16 After checking with the contractor, no marine activity was conducted on 3 and 5 October 2016. In view of no marine construction activity, the exceedance was considered not related to project works.
- 6.3.17 There were 1 action level and 7 limit level of DO exceedance recorded at Ex-WPCWA-SE on 3, 5, 11, 13 and 15 October 2016.
- 6.3.18 After checking with the contractor, no marine activity was conducted on 3, 5, 11, 13 and 15 October 2016. In view of no marine construction activity, the exceedance was considered not related to project works.
- 6.3.19 There was 1 action level of DO exceedance recorded at C6 on 3 October 2016.
- 6.3.20 After checking with the contractor, no marine activity was conducted on 3 October 2016. In view of no marine construction activity and considering the transition period from wet season to dry season, the exceedance was considered not related to project works.

Contract no. HY/2009/19- Central- Wan Chai Bypass Tunnel (North Point Section) and Island Eastern Corridor Link

6.3.21 No action or limit level exceedance was recorded in this reporting month.

Contract no. HK/2012/08- Wan Chai Development Phase II – Central- Wan Chai Bypass at Wan Chai West

- 6.3.22 There was 1 action level of DO exceedance recorded at P1 on 5 October 2016 in this reporting month.
- 6.3.23 After checking with the contractor, despite trimming of rock slop profile was conducted on 5 October 2016, contractor mitigation measures including the use of silt curtain was generally in place. In view of the above, the exceedance was considered not project related.
- 6.3.24 There were 1 action level and 2 limit level of turbidity exceedances recorded at WSD19 on 3, 5 and 19 October 2016 in this reporting month.
- 6.3.25 After checking with the contractor, despite trimming of rock slop profile was conducted on 5 October 2016, contractor mitigation measures including the use of silt curtain was generally in place. In view of the above and considering the transition period from wet season to dry season, the exceedance was considered not project related.
- 6.3.26 No marine activity was conducted on 3 and 19 October 2016. In view of no marine activity, the exceedances were considered not project related.
- 6.3.27 There was 1 limit level of suspended solid exceedance recorded at WSD19 on 3 October 2016 in this reporting month.
- 6.3.28 No marine activity was conducted on 3 October 2016. The location of the construction area was at downstream of monitoring station WSD19 during the monitoring period. In view of the above, the exceedance was considered not project related.

Contract no. HY/2010/08 - Central - Wan Chai Bypass (CWB) - Tunnel (Slip Road 8)

- 6.3.29 There was 1 action level of DO exceedance recorded at C6 on 3 October 2016.
- 6.3.30 After checking with the contractor, no marine activity was conducted on 3 October 2016. In view of no marine construction activity and considering the transition period from wet season to dry season, the exceedance was considered not related to project works.
- 6.3.31 There was 2 action level of suspended solid exceedances recorded at C7 on 11 and 26 October 2016.
- 6.3.32 After checking with the contractor, no marine activity was conducted at Causeway Bay Typhoon Shelter on 11 and 26 October 2016 and the installed silt screen was in place. In view of no marine construction activity, the exceedance was considered not related to project works.

Lam Geotechnics Limited

Contract No. HK/2015/01 Wanchai Development Phase II and Central-Wanchai Bypass Sampling, Field Measurement and testing Works (Stage 3) Monthly EM&A Report (October 2016)

- 6.4 Review of the Reasons for and the Implications of Non-compliance
- 6.4.1 There was no non-compliance from the site audits in the reporting period. The observations and recommendations made in each individual site audit session were presented in Section 8.
- 6.4.2 No non-compliances from monitoring was recorded in reporting month.
- 6.5 Summary of action taken in the event of and follow-up on non-compliance
- 6.5.1 There was no particular action taken since no non-compliance was recorded from the site audit in the reporting period.

7. Cumulative Construction Impact due to the Concurrent Projects

- 7.0.1. According to Condition 3.4 of the EP-356/2009, this section addresses the relevant cumulative construction impact due to the concurrent activities of the current projects including the Central Reclamation Phase III, Central-Wanchai Bypass and Island Eastern Corridor Link projects.
- 7.0.2. According to the Final EM&A Report of Central Reclamation Phase III (CRIII) for Contract HK 12/02, the major construction activities were completed by end of January 2014 and no construction activities were undertaken thereafter and the water quality monitoring was completed in October 2011 and no Project-related exceedance was recorded for air and noise monitoring. It can be concluded that cumulative construction impact due to the concurrent activities of the current projects with the Central Reclamation Phase III (CRIII) was insignificant.
- 7.0.3. According to the construction programme of Central-Wanchai Bypass at Wanchai West at the Central Reclamation Phase III area include removal for bulkhead, road works and drainage works were performed in October 2016 reporting month. As no project related exceedance were recorded during the reporting period, cumulative construction impact due to the concurrent activities of the current projects with the Central Reclamation Phase III (CRIII) was considered as insignificant.
- 7.0.4. According to the construction programme of Wan Chai Development Phase II, Central-Wan Chai Bypass and Island Eastern Corridor Link projects, the major construction activities under Wan Chai Development Phase II were culvert reinstatement, road and drains, building demolition and tunnel works at Wan Chai East and tunnel construction and ELS works at Wan Chai West. The major construction activities under Central-Wan Chai Bypass and Island Eastern Corridor Link Projects were road works and ventilation building construction at Central Interchange, temporary reclamation removal works at Ex-PCWAW, ELS works and retaining wall construction at Victoria Park, ELS works and tunnel works at TS3, bridge construction, piling and tunnel works at North Point area in the reporting month. In addition, other non-Wan Chai Development Phase II, Central-Wan Chai Bypass and Island Eastern Corridor Link projects was observed undertaken at Wan Chai North and North Point area.
- 7.0.5. No significant air impact from construction activities was anticipated in the reporting month. Besides, no project related exceedance was recorded during the air and noise environmental monitoring events in the reporting month. Thus, it is evaluated that the cumulative construction impact from the concurrent projects including Central Reclamation Phase III (CRIII), Wan Chai Development Phase II (WDII), Central-WanChai Bypass (CWB), Island Eastern Corridor Link projects (IECL) was insignificant.



8. Environmental Site Audit

- 8.0.1. During this reporting month, weekly environmental site audits were conducted for Contracts no. HK/2009/01, HK/2009/02, HY/2009/15, HY/2009/19, HK/2012/08 and HY/2010/08. No non-conformance was identified during the site audits.
- 8.0.2. Five site inspections for Contract no. HK/2009/01 were conducted on 28 September 2016, 5, 14, 20 and 26 October 2016 in reporting month. Results of these inspections and outcomes are summarized in *Table 8.1*.

Table 8.1 Summary of Environmental Inspections for Contract no. HK/2009/01

Item	Date	Observations	Action taken by	Outcome
			Contractor	
161026_01	26 Oct 2016	Road cleaning at Gate V1	No effluents was	Completion as
		was observed. Washed	observed on the public	observed on 2
				November 2016.
		collected and treated before	was further observed in	
			the nearby existing	
		directly washed into existing	manhole.	
		manhole.		

8.0.3. Four site inspections for Contract no. HK/2009/02 were carried out on 29 September 2016, 6, 13 and 18 October 2016 in reporting month. Results of these inspections and outcomes are summarized in *Table 8.2*.

Table 8.2 Summary of Environmental Inspections for Contract no. HK/2009/02

Item	Date	Observations	Action taken by Contractor	Outcome
160929_01	·	Container containing chemical fluid in Portion 3&4 shall be properly handled and stored in a designated storage area.	The concerned chemical container has been removed in Portion 3&4.	Completion as observed on 6 October 2016
161013_01		The dust screen arrangement for the demolition of old WSD Wan Chai Salt Water Pumping Station shall be reviewed and shall follow the alignment arrangement as per the agreed Method Statement	The concerned wall has been demolished.	Completion as observed on 18 October 2016

\Four site inspections for Contract no. HY/2009/15 were carried out on 4, 11, 18 and 25 October 2016 in reporting month. The results of these inspections and outcomes are summarized in *Table 8.3*.

Table 8.3 Summary of Environmental Inspections for Contract no. HY/2009/15

Item	Date	Observations	Action taken by Contractor	Outcome
161018_2	18 Oct 2016	Oil inside the drainage shall be cleared as chemical waste (EX-PACWA North)	oli patch was cleaned	Completion as observed on 25 October 2016



8.0.4. Five site inspections for Contract no. HY/2009/19 were carried out on 28 September 2016, 5, 12, 19 and 26 October 2016 in reporting month. Results of these inspections and outcomes are summarized in *Table 8.4*.

Table 8.4 Summary of Environmental Inspections for Contract no. HY/2009/19

Item	Date	Observations	Action taken by Contractor	Outcome
160928_1	28 Sep 2016	Damage pipe of construction effluent shall be repaired immediately and leaked effluent shall be cleared immediately(Watan Road)	Damage pipe was repaired	Completion as observed on 5 October 2016

8.0.5. Five site inspections for Contract no. HK/2012/08 were carried out on 27 September 2016, 4, 11, 18 and 26 October 2016 in this reporting period. The results of these inspections and outcomes are summarized in *Table 8.5*

Table 8.5 Summary of Environmental Inspections for Contract no. HK/2012/08

Item	Date	Observations	Action taken by Contractor	Outcome
161018_01	18 Oct 2016	Drip tray shall be provided for oil container at Zone CE		Completion as observed on 26 October 2016
161018_02	18 Oct 2016	at Zone 1B to prevent potential surface runoff especially during heavy rainfall. Provision of bunding at the concerned area is	The silt was removed at the concerned location and provision of bunding was implemented and properly maintained.	Completion as observed on 26 October 2016

8.0.6. Five site inspections for Contract no. HY/2010/08 were carried out on 28 September 2016, 7, 11, 19 and 26 October 2016 in this reporting period. The results of these inspections and outcomes are summarized in *Table 8.6*

Table 8.6 Summary of Environmental Inspections for Contract no. HY/2010/08

Item	Date	Observations	Action taken by Contractor	Outcome
161026_1	26 Oct 2016	Contractor shall ensure the waste water treated properly prior to discharge (TS3 South West Corner)	Waste water treatment plant was observed in normal operation and condition	

9. Complaints, Notification of Summons and Prosecution

- 9.0.1. There was no environmental complaint received in this reporting month.
- 9.0.2. The details of cumulative complaint log and updated summary of complaints are presented in *Appendix* 9.1
- 9.0.3. Cumulative statistic on complaints and successful prosecutions are summarized in *Table 9.1* and *Table 9.2* respectively.

Table 9.1 Cumulative Statistics on Complaints

Reporting Period	No. of Complaints
Commencement works (Mar 2010) to last reporting month	47
October 2016	0
Total	47

Table 9.2 Cumulative Statistics on Successful Prosecutions

Environmental Parameters	Cumulative No. Brought Forward	No. of Successful Prosecutions this month (Offence Date)	Cumulative No. Project-to-Date
Air	-	0	0
Noise	-	0	0
Water	-	0	0
Waste	-	0	0
Total	-	0	0



10. Conclusion

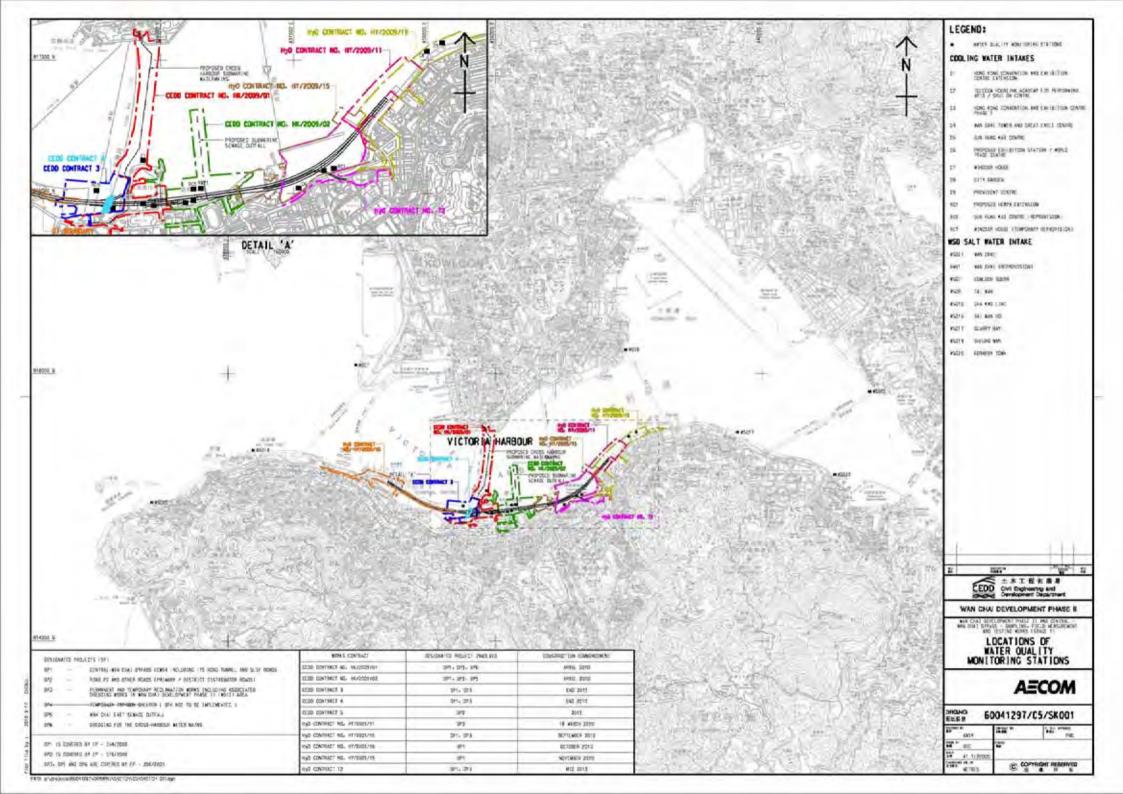
- 10.0.1. The EM&A programme was carried out in accordance with the EM&A Manual requirements, minor alterations to the programme proposed were made in response to changing circumstances.
- 10.0.2. The scheduled construction activities and the recommended mitigation measures for the coming month are listed in *Table 10.1*.

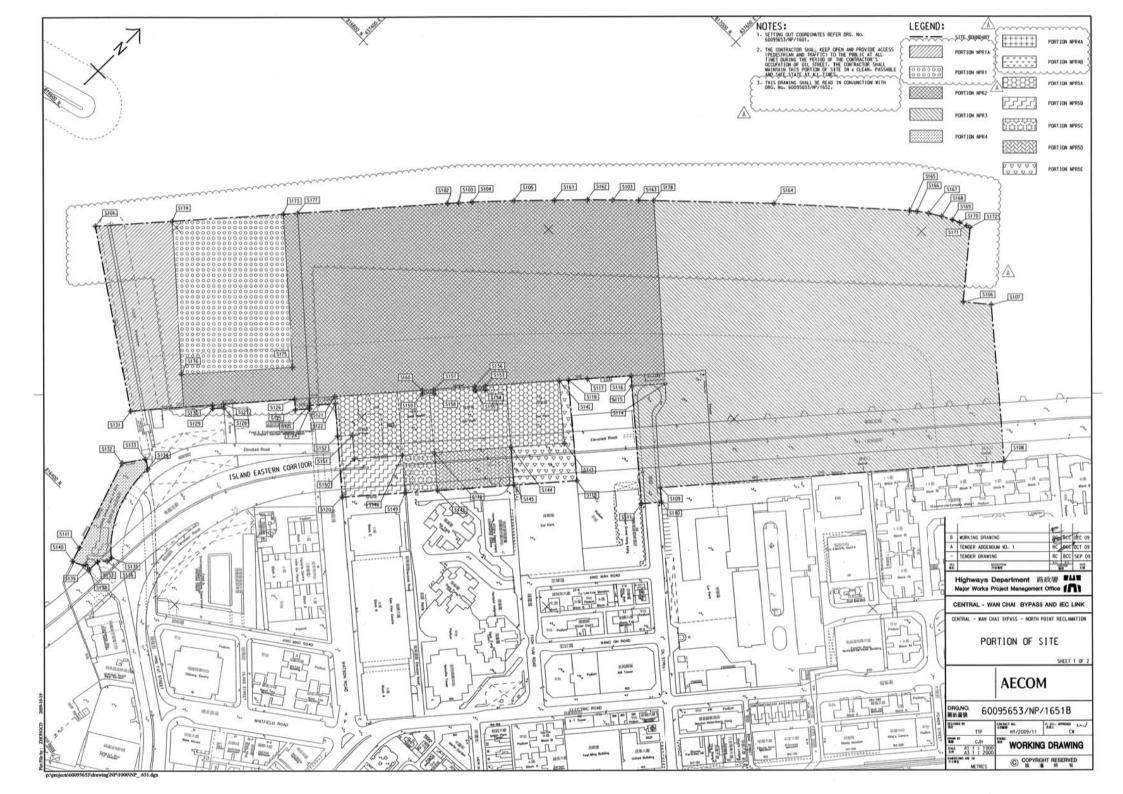
Table 10.1 Construction Activities and Recommended Mitigation Measures in Coming Reporting Month

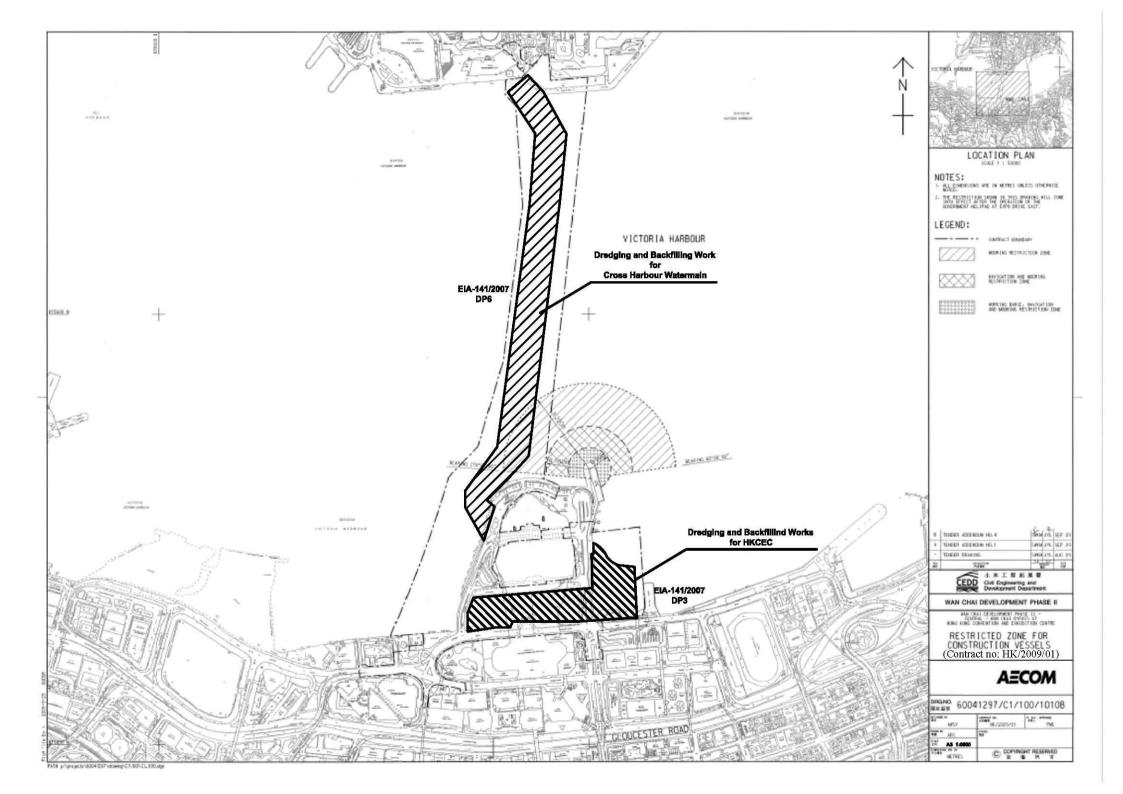
Contract No.	Key Construction Works	Recommended Mitigation Measures
HK/2009/01	• Nil	• Nil
HK/2009/02	• Nil	 Daily visual inspection of silt screen and silt curtain to ensure its operation properly. Implement silt curtain in accordance with the associated plans submitted to EPD.
	Removal of temporary reclamation at TPCWAW	Daily visual inspection of silt screen and silt curtain to ensure its
HY/2009/15	Diaphragm wall cutting works at TPCWAWReinstatement of Eastern	 operation properly Implement silt curtain in accordance with the associated plans submitted to EPD.
	Breakwater	
HY/2009/19	• Nil	• Nil
	Precast unit construction for Box 1 inside Dry dock	To conform the installation and setting as in the silt screen and silt curtain deployment plan
HK/2012/08	Excavation for Box 1 installationConstruction of culvert L Bay 8	 To space out noisy equipment and position as far as possible from sensitive receiver.
		 Daily visual inspection of silt screen and silt curtain to ensure its operation properly
HY/2010/08	Diversion pipe maintenanceDiaphragm Wall Removal Works	To conform the installation and setting as in the silt screen and silt curtain deployment plan
,23.13,30		 Daily visual inspection of silt screen and silt curtain to ensure its operation properly

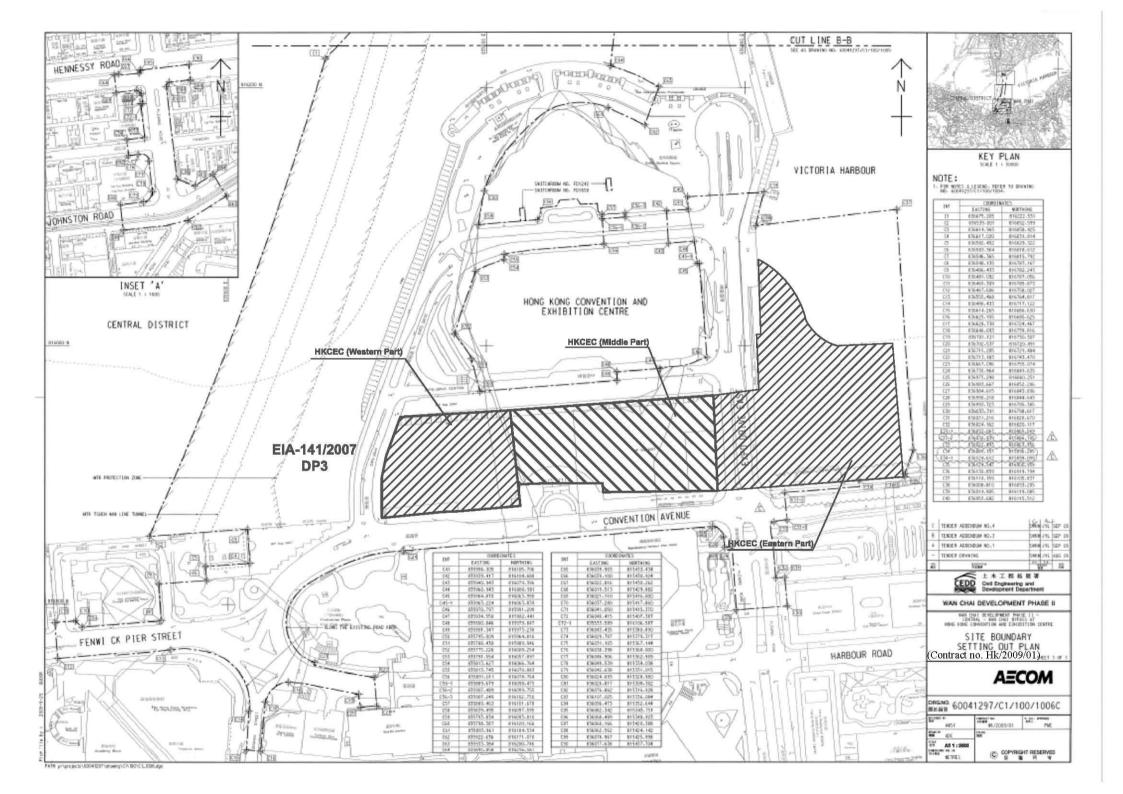
Figure 2.1

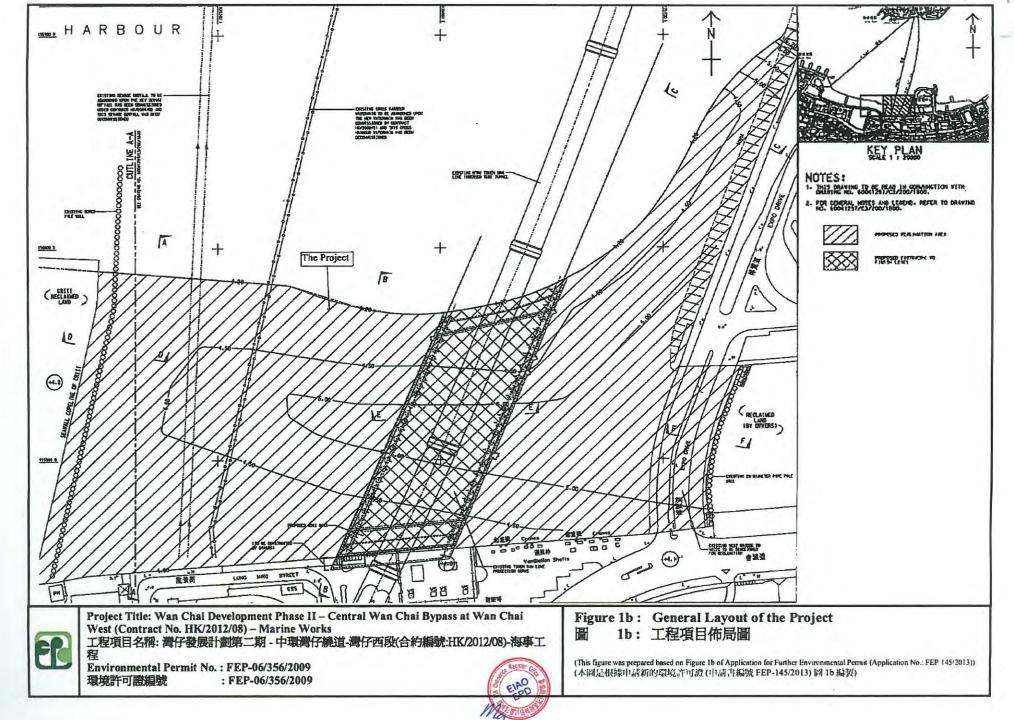
Project Layout



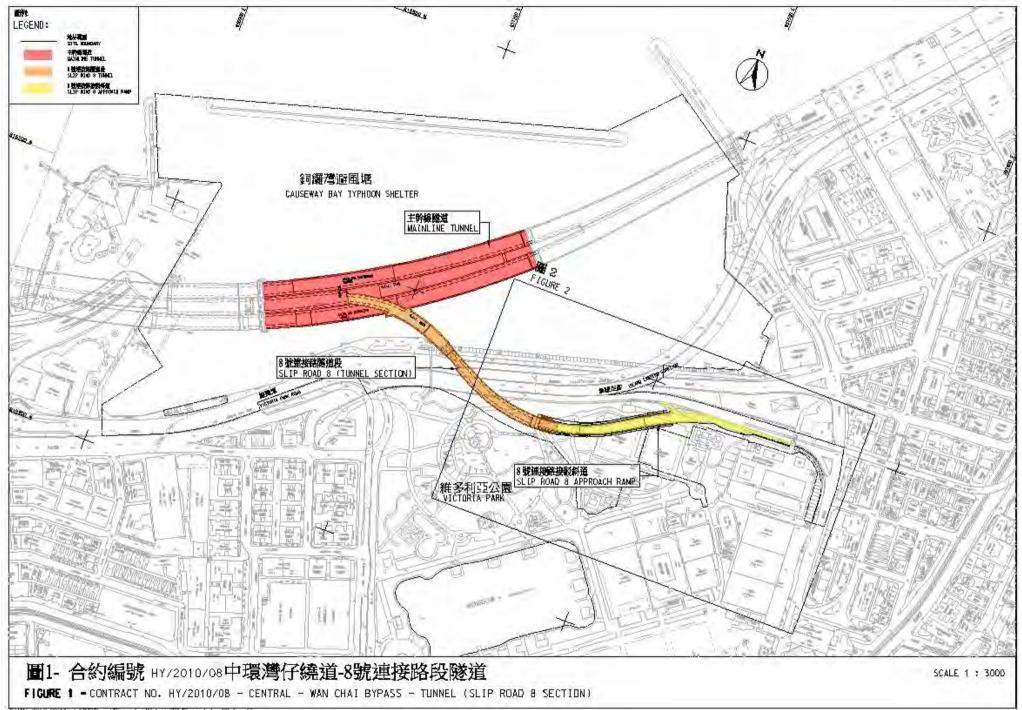


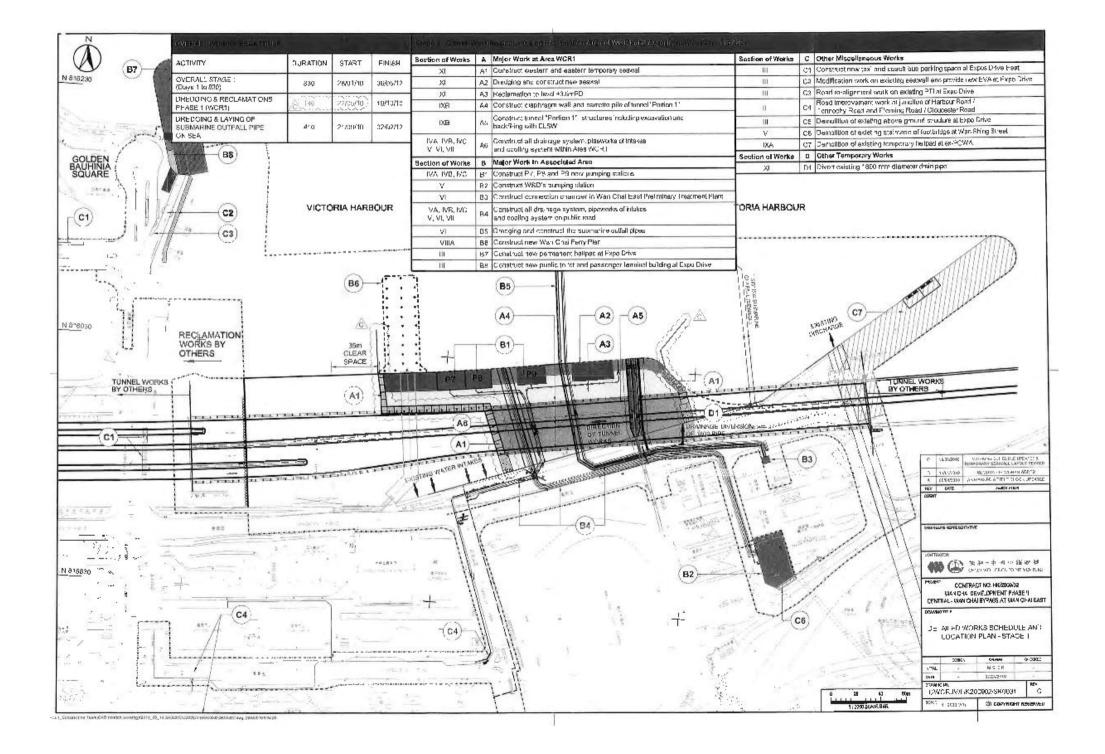












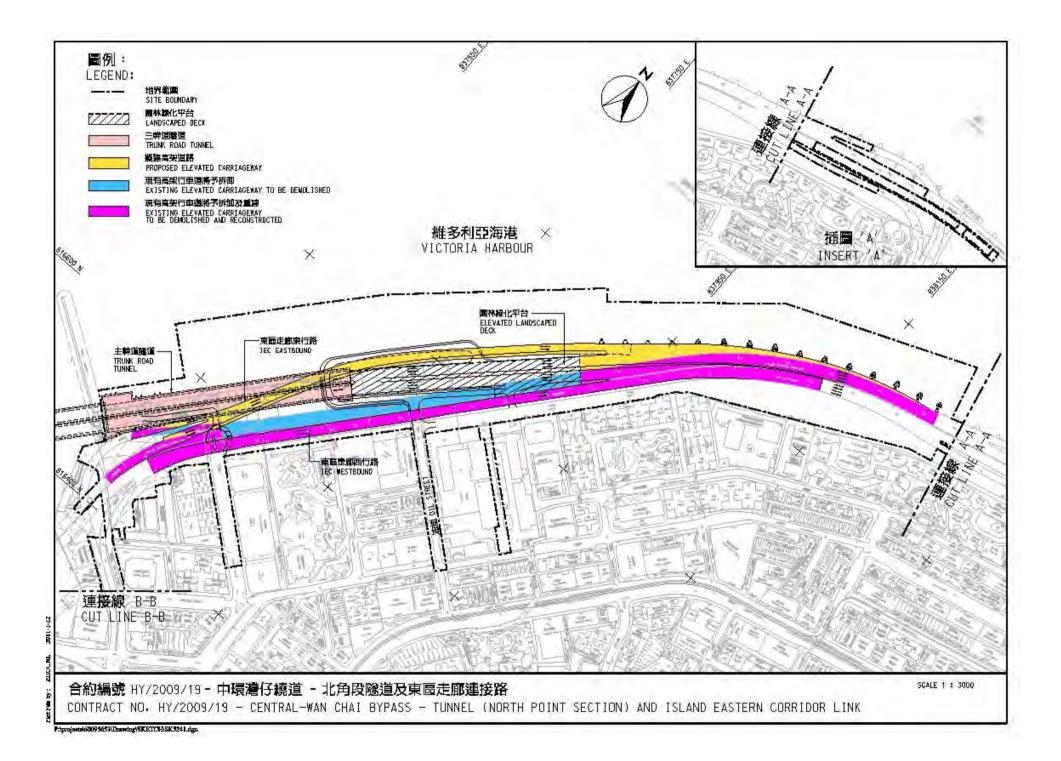


Figure 2.2

Project Organization Chart

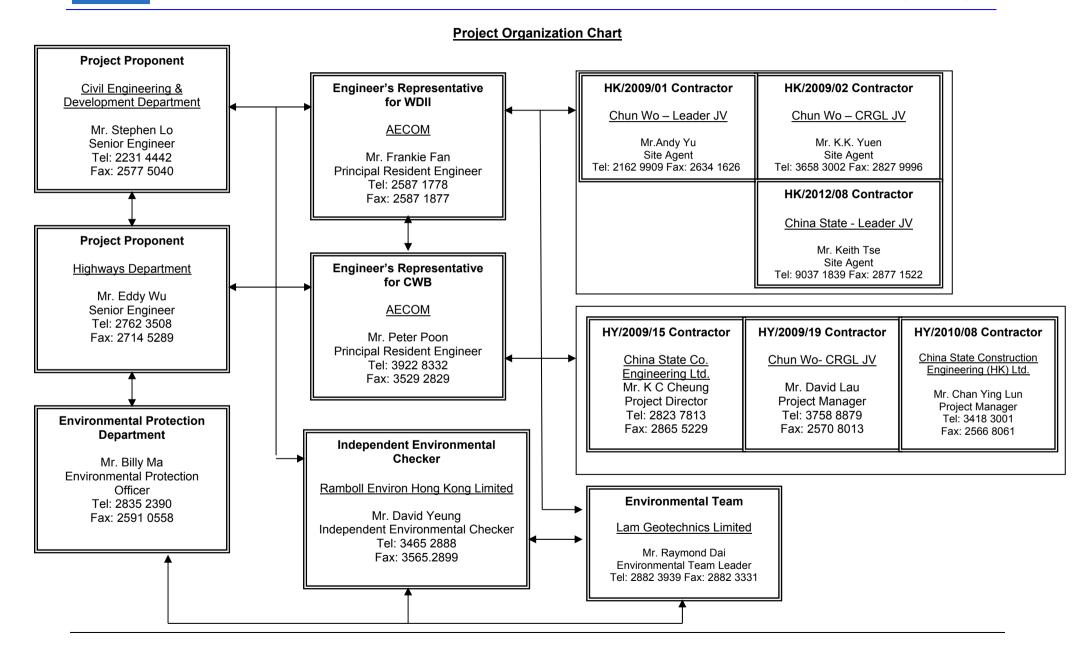
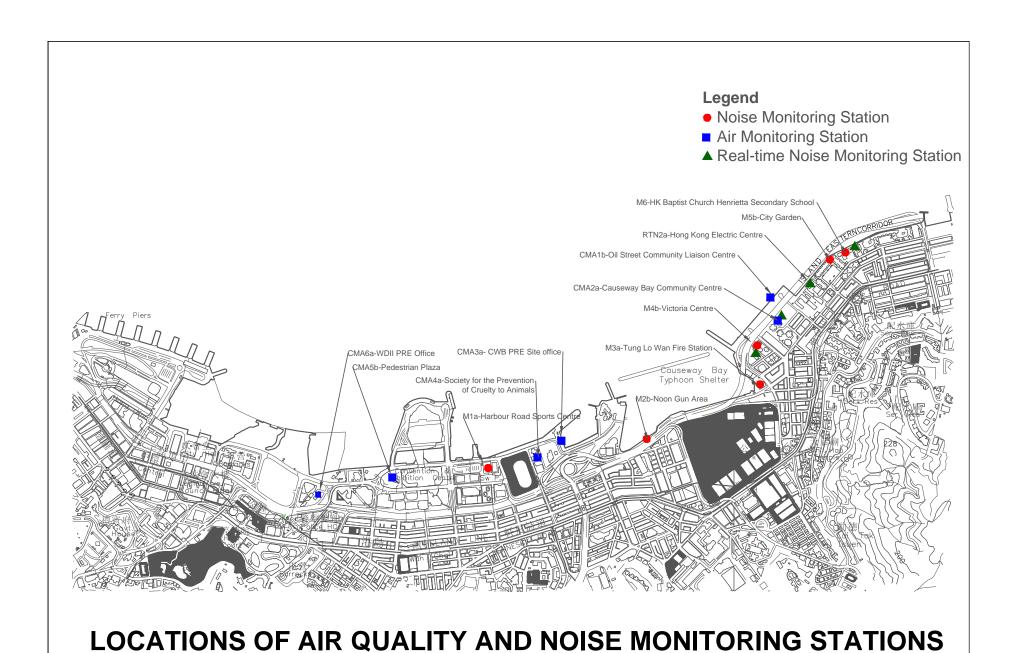
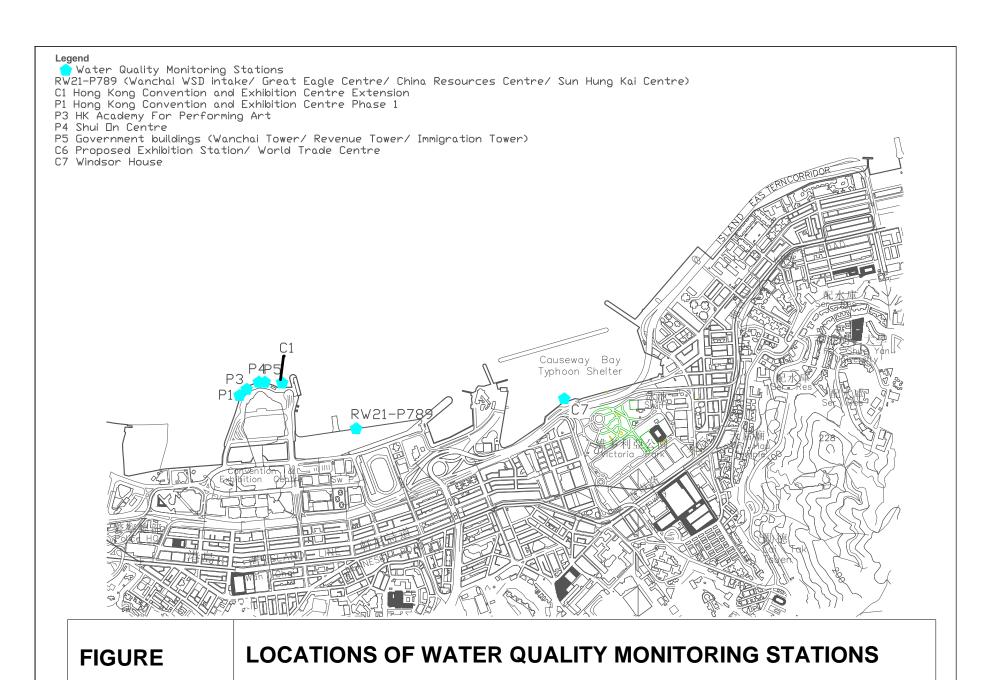
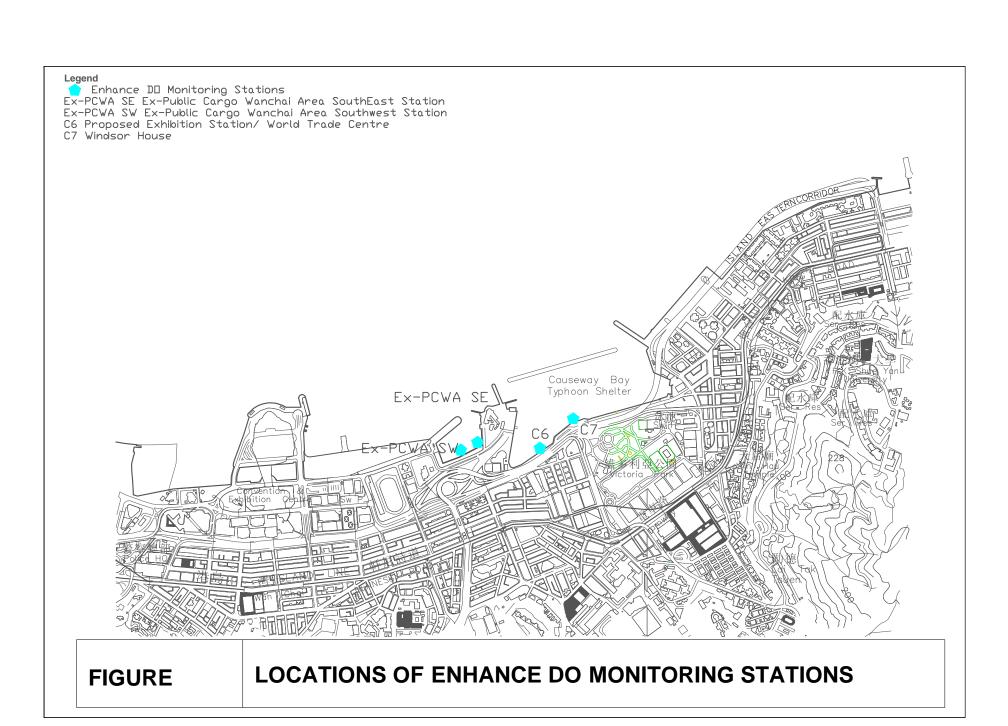


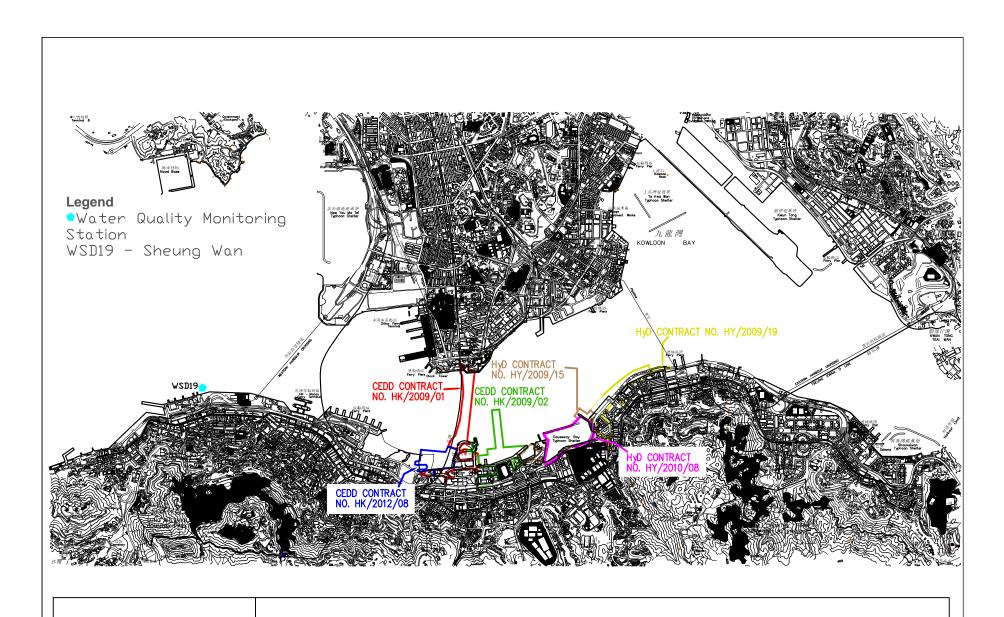
Figure 4.1

Locations of Monitoring Stations









FIGURE

LOCATIONS OF WATER QUALITY MONITORING STATIONS

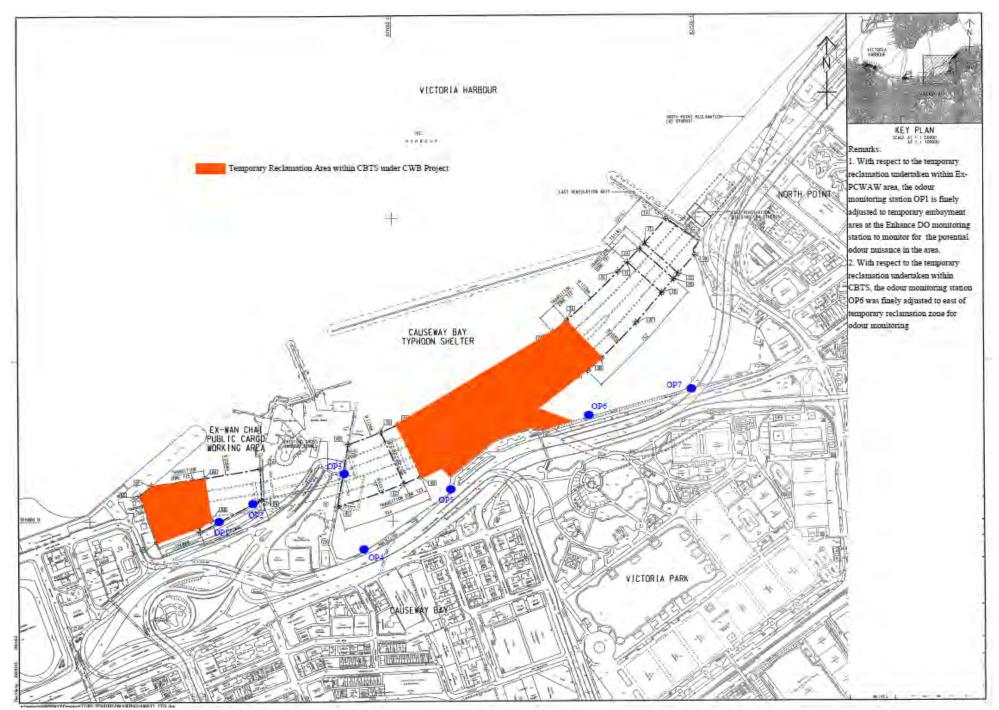


Figure: Locations of Odour Patrol Monitoring

Environmental Mitigation Implementation Schedule

Environmental Mitigation Implementation Schedule

Implementation Schedule for Air Quality Control

EIA Ref	Environmental Protection Measures / Mitigation Measures	Location / Timing	Implementation	In		entati ges*	on	Relevant Legislation
		Ü	Agent	Des	C	О	Dec	and Guidelines
Construction								
For the Wh	ole Project							
S3.6.5	Four times a day watering of the work site with active operations.	Work site / during construction	Contractor		√			EIAO-TM
\$3.8.1	Implementation of dust suppression measures stipulated in Air Pollution Control (Construction Dust) Regulation. The following mitigation measures, good site practices and a comprehensive dust monitoring and audit programme are recommended to minimise cumulative dust impacts. • Strictly limit the truck speed on site to below 10 km per hour and water spraying to keep the haul roads in wet condition; • Watering during excavation and material handling; • Provision of vehicle wheel and body washing facilities at the exit points of the site, combined with cleaning of public roads where necessary; and • Tarpaulin covering of all dusty vehicle loads transported to, from and between site locations.	construction	Contractor		٧			

Appendix 3.1

Contract no. HK/2015/01

Wan Chai Development Phase II and Central-Wanchai Bypass

- Sampling, Field Measurement and Testing Works (Stage 3)

EIA Ref	Environmental Protection Measures / Mitigation Measures	Location / Timing	Implementation Agent CEDD¹ Of	In	nplem Sta	entati ges*	on	Relevant Legislation
		s	Agent	Des	C	0	Dec	and Guidelines
S3.5.6	For the dredging activities carried out in the vicinity of Police Officers' Club, the dredging operation will be restricted to only 1 small close grab dredger to minimise the odour impact during the dredging activity. The dredging rate should be reduced as much as practicable for the area in close proximity to the Police Officers' Club. The sediments contain highly contaminated mud which may be disposed with the use of geosynthetic containers (details shall refer to Section 6), grab dredger has to be used for filling up the geosynthetic containers on barges. the dredging rate for the removal of the sediments at the south-west corner of the typhoon shelter shall be slowed down or restricted to specific non-popular hours in weekdays when it is necessary during construction.	Corner of CBTS/implementation of harbour-front enhancement	CEDD_		√			EIAO-TM
S3.8.8	Carry out dredging at the corner of CBTS to remove the sediment and clean the slime attached on the CBTS shoreline seawall	Corner of CBTS & CBTS shoreline seawall/implementation of harbour-front enhancement	CEDD ²		√			EIAO-TM
Operation I								

 $^{^{\}rm 1}$ CEDD will identify an implementation agent.

 $^{^{2}}$ CEDD will identify an implementation agent.

EIA Ref	Environmental Protection Measures / Mitigation Measures	Location / Timing	Implementation	Impleme Stage			on	Relevant Legislation
			Agent	Des	C	О	Dec	and Guidelines
S3.10.2	Monthly (from July to September) monitoring of odour impacts, for a period of 5 years, is proposed during the operational phase of the Project to ascertain the effectiveness of the Enhancement Package over time, and to monitor any ongoing odour impacts at the ASRs.	Planned ASRs (CBTS Breakwater)/First 5-year period of operation phase	CEDD ¹			1		EIAO-TM
For DP1 - 0	CWB (Within the Project Boundary)							
\$3.6.53 - \$3.6.54	The design parameters of the East and Central Ventilation Buildings as set in Tables 3.10 and 3.11	East and Central Ventilation Buildings / During operation of the Trunk Road	HyD			√		
S3.10.2	Air quality monitoring for the operation performance of the East Ventilation Building and associated East Vent Shaft will be conducted.	East Vent Shaft / During operation of the East Ventilation Building and associated East Vent Shaft	HyD			1		EIAO-TM

• Des - Design, C - Construction, O - Operation, and Dec - Decommissioning

Appendix 3.1

Contract no. HK/2015/01

Wan Chai Development Phase II and Central-Wanchai Bypass

- Sampling, Field Measurement and Testing Works (Stage 3)

Monthly EM&A Report

Table A13.2 Implementation Schedule for Noise Control

C t d m	EIA Ref	Environmental Protection Measures / Mitigation Measures	Location / Timing	Implementation Agent	Des	1.	entati ges* O	Dec	Relevant Legislation and Guidelines
Construction Phase	Constructio	n Phase							

oumpining, i ic	na measurement and resulting works (Glage 6)	
EIA Ref	Environmental Protection Measures / Mitigation Measures	Locatio

EIA Ref	Environmental Protection Measures / Mitigation Measures	Location / Timing	Implementation	In	nplem Sta	entati ges*	on	Relevant Legislation
		,	Agent	Des	C	0	Dec	and Guidelines
S4.9.4	Good Site Practice:	Work Sites / During	Contractor		V			EIAO-TM, NCO
	Only well-maintained plant shall be operated on-site and plant shall be serviced regularly during the construction program.	Construction						
	Silencers or mufflers on construction equipment shall be utilized and shall be properly maintained during the construction program.							
	Mobile plant, if any, shall be sited as far away from NSRs as possible.							
	Machines and plant (such as trucks) that may be in intermittent use shall be shut down between works periods or shall be throttled down to a minimum.							
	Plant known to emit noise strongly in one direction shall, wherever possible, be orientated so that the noise is directed away from the nearby NSRs.							
	Material stockpiles and other structures shall be effectively utilized, wherever practicable, in screening noise from on- site construction activities.							
For DP1 -	CWB (Within the Project Boundary)							

Appendix 3.1

Contract no. HK/2015/01

Wan Chai Development Phase II and Central-Wanchai Bypass

- Sampling, Field Measurement and Testing Works (Stage 3)

EIA Ref	Environmental Protection Measures / Mitigation Measures	Location / Timing	Implementation	In	nplem Sta	entati ges*	on	Relevant Legislation
EIA Kei	Environmental Protection Measures / Mitigation Measures	Location / Tilling	Agent	Des	С	0	Dec	and Guidelines
S4.8.5 S4.8.5	Use of quiet powered mechanical equipment, movable noise barrier and temporary noise barrier for the following tasks: Slip road 8 tunnel Construction of diaphragm wall and substructures of the tunnel approach ramp Excavation Construction of slabs Backfill Demolition and construction of substructures for the IEC Demolition works of existing piers and crossheads of the marine section of the existing IEC Use of PME grouping for the following tasks: At-grade road construction Substructure for IECL connection	Work Sites / During Construction	Contractor		√			EIAO-TM, NCO
For DP2 -	WDII Major Roads (Road P2)							
S4.8.3 – S4.8.4	Use of quiet powered mechanical equipment, movable noise barrier and temporary noise barrier for the following tasks: Temporary road diversion Resurfacing At-grade roadwork	Work Sites / During Construction	Contractor		√			EIAO-TM, NCO
For DP3 - I	Reclamation Works							
S4.8.3 – S4.8.4	Use of quiet powered mechanical equipment for the following task: Filling behind seawall Seawall construction	Work Sites / During Construction	Contractor		V			EIAO-TM, NCO

Monthly EM&A Report

EIA Ref	Environmental Protection Measures / Mitigation Measures	Location / Timing	Implementation	Ir	nplem Sta	entati ges*	on	Relevant Legislation
			Agent	Des	C	0	Dec	and Guidelines
For DP5 -	Wan Chai East Sewage Outfall							
S4.8.3 – S4.8.4	Use of quiet powered mechanical equipment for the following tasks: • Submarine pipelines (marine section) Use of quiet powered mechanical equipment and movable noise barrier for the following tasks: • Installation of a new pipeline (land section)	Work Sites / During Construction	Contractor		V			EIAO-TM, NCO
For DP6 -	Cross-Harbour Water Mains from Wan Chai to Tsim Sha Tsui							
S4.8.3 – S4.8.4	Use of quiet powered mechanical equipment for the following tasks: Submarine pipelines (marine section) •	Work Sites / During Construction	Contractor		٧			EIAO-TM, NCO

Appendix 3.1

Contract no. HK/2015/01

Wan Chai Development Phase II and Central-Wanchai Bypass

- Sampling, Field Measurement and Testing Works (Stage 3)

EIA Ref	Environmental Protection Measures / Mitigation Measures	Location / Timing	Implementation	Implementation Stages*			Relevant Legislation	
			Agent	Des	C	0	Dec	and Guidelines
Operation 1								
For DP1 - 0	CWB (Within the Project Boundary)							

EIA Ref	Environmental Protection Measures / Mitigation Measures	Location / Timing	Implementation	Implementation Stages*				Relevant Legislation
			Agent	Des	C	o	Dec	and Guidelines
S4.8.14 – S4.8.18	 For Existing NSRs about 235m length of noise semi-enclosure with transparent panel covering the westbound slip road from the IEC about 230m length of noise semi-enclosure with transparent panel covering the main carriageways (eastbound and westbound) of the CWB and IEC about 135m length of 5.5m high cantilevered noise barrier with 3m cantilever inclined at 45° with transparent panel on the eastbound slip road to the IEC about 95m length of 5.5m high cantilevered noise barrier with 1m cantilever inclined at 45° with transparent panel on the eastbound slip road to the IEC about 350m length of 3.5m high vertical noise barrier with transparent panel on the eastbound slip road to the IEC low noise road surfacing for the trunk road (except tunnel section and beneath the landscaped deck at the eastern portal area) with speed limit of 70 km/hour For Future/Planned NSRs about 265m length of noise semi-enclosure with transparent panel covering the westbound slip road from the IEC 	Near North Point / Before commencement of operation of road project In between the Electric Centre (next to City Garden) and CDA(1) site / Before occupation of Planned NSRs in CDA and CDA(1) sites.	HyD	√ √	\ \ \ \ \ \ \ \ \ \ \ \ \ \ \ \ \ \ \	\ \ \ \ \ \ \ \ \ \ \ \ \ \ \ \ \ \ \	Dec	EIAO-TM

Contract no. HK/2015/01

Wan Chai Development Phase II and Central-Wanchai Bypass

- Sampling, Field Measurement and Testing Works (Stage 3)

EIA Ref	Environmental Protection Measures / Mitigation Measures	Location / Timing Implementation		In	Implementation Stages*		on	Relevant Legislation
			Agent	Des	C	О	Dec	and Guidelines
	The openable windows of the temple, if any, should be	Near Causeway Bay Fire	Project	1				
	orientated so as to avoid direct line of sight to the existing	Station / During detailed	Proponent for					
	Victoria Park Road as far as practicable.	design of the re-	the					
		provisioned Tin Hau	re-provisioned					
		Temple	Tin Hau Temple					

^{*} Des - Design, C - Construction, O - Operation, and Dec - Decommissioning

[#] Only the steel frame for this section of noise semi-enclosure would be erected in advance during the construction of the westbound slip road.

Table A13.3 Implementation Schedule for Water Quality Control

EIA Ref	Environmental Protection Measures / Mitigation Measures	Location /	Implementation	In	Implementation Stages*			Relevant Legislation
LII KU	Environmental Protection Measures / Margarion Measures	Timing	Agent	Des	C	0	Dec	and Guidelines
Construction	on Phase							
For DP3 Boundary)	Reclamation Works, DP5 (Wan Chai East Sewage Outfall), DP6 (Cross-Harbo	our Water Mains	from Wan Chai to T	sim Sh	a Tsu	i), DP	1 – CW	B (within the Project
S5.8	A phased reclamation approach is planned for the WDII. Containment of fill within each of the reclamation phases by seawalls is proposed, with the seawall constructed first (above high water mark) with filling carried out behind the completed seawalls. Any gaps that may need to be provided for marine access will be shielded by silt curtains to control sediment plume dispersion away from the site. Filling for seawall construction should be carried out behind the silt curtain	Work site / During the construction period	Contractor		√			EIAO-TM, WPCO
S5.8	Dredging shall be carried out by closed grab dredger for the following works: Seawall construction in all the reclamation areas; Construction of the CWB Tunnel Construction of the proposed WSD water mains; and Construction of the proposed Wan Chai East sewage outfall pipelines.	Work site / During the construction period	Contractor		1			EIAO-TM, WPCO
S5.8, Figure 5.3	Dredging for the Wan Chai East sewage outfall pipelines shall not be carried out concurrently with the following activities: Dredging along the proposed cross-harbour water mains; Dredging along the seawall in the Wan Chai Reclamation (WCR) zone (area between HKCEC Extension and PCWA).	Work site / During the construction period	Contractor		V			EIAO-TM, WPCO

Contract no. HK/2015/01

Wan Chai Development Phase II and Central-Wanchai Bypass

- Sampling, Field Measurement and Testing Works (Stage 3)

EIA Ref	Environmental Protection Measures / Mitigation Measures		Location /	Implementation	Ir	nplem Sta	entati ges*	on	Relevant Legislation		
22.7.10.	Zarva ommentur a rocessom manusur es ,				Timing	Agent	Des	C	О	Dec	and Guidelines
S5.8	The water body behind the temporary re typhoon shelter shall not be fully enclose		s within the	Causeway Bay	Work site / During the construction period	Contractor		٧			EIAO-TM, WPCO
S5.8	As a mitigation measure, to avoid the ac within the temporary embayment b impermeable barrier, suspended from a and extending down to the seabed, will the HKCEC1 commences. The bar discharge flows from Culvert L to th contractor will maintain this barrier HKCEC2W are carried out and the new	floating be be erected will be outside until the	tween CRIII and HKCEC1, an Colloating boom on the water surface be erected by the contractor before ier will channel the stormwater outside of the embayment. The until the reclamation works in			Contractor		√			EIAO-TM, WPCO
S5.8, Figure 5.3	The total dredging rates in each of the marine works zones shall not be more than the maximum production rates stated in the table below. These are the production rates without considering the effect of silt curtain.			Work site / During the construction period	Contractor		1			EIAO-TM, WPCO	
	Reclamation Area		m Dredging Rate m³ per hour (for 16 hrs per day)	Maximum Dredging Rate (m³ per week)							
	Dredging along seawall or breakwater										
	North Point Shoreline Zone (NPR)	North Point Shoreline Zone (NPR) 6,000 375		42,000							
	Causeway Bay TBW	1,500	94	10,500							
	Shoreline Zone TCBR	6,000	375	42,000							
	PCWA Zone	5,000	313	35,000							

EIA Ref	Environmental Protection Measures / Mitigation Measures		Location /	Implementation	In	nplem Sta	entati ges*	on	Relevant Legislation	
22.7.40.				Timing	Agent	Des	C	0	Dec	and Guidelines
	Wan Chai Shoreline Zone (WCR) HKCEC Shoreline Zone HKCEC Stage 1 & 3 (HKCEC) HKCEC Stage 2 Cross Harbour Water Mains Wan Chai East Submarine Sewage Pipeline Note: 1,500 m³ per day shall be applie	6,000 375 1,500 94 6,000 375 1,500 94 1,500 94 ed for construction o	42,000 10,500 42,000 10,500 10,500 f the western							
S5.8, Figure 5.3	seawall of WCR1. Dredging along the seawall at WCR1 1,500m ³ per day for construction of the proximity of the WSD intake), followed b western seawall (above high water mark much as possible from further dredging at	western seawall (which y partial seawall const) to protect the adjace	ch is in close truction at the	Work site / During the construction period	Contractor		√			EIAO-TM, WPCO
S5.8, Figure 5.3	For dredging within the Causeway Bay partially constructed to protect the nea dredging activities. For example, at To seawalls shall be constructed first (abo seawater intakes at the inner water would the remaining dredging activities along the	rby seawater intakes CBR1W, the southern we high water mark be protected from the	from further and eastern) so that the	Work site / During the construction period	Contractor		V			EIAO-TM, WPCO
S5.8, Figure 5.3	Silt curtains shall be deployed around seawall dredging and seawall trench filli TCBR and NP.			Work site / During the construction period	Contractor		V			EIAO-TM, WPCO
S5.8, Figure 5.3	2009 with concurrent dredging activities at Cooling water		n Ho, Quarry South	Work site / During the construction period	Contractor		V			EIAO-TM, WPCO

Contract no. HK/2015/01

Wan Chai Development Phase II and Central-Wanchai Bypass

- Sampling, Field Measurement and Testing Works (Stage 3)

EIA Ref	Environmental Protection	Environmental Protection Measures / Mitigation Measures	Location /	Implementation	In		entati ges*	on	Relevant Legislation
			Timing	Agent	Des	C	0	Dec	and Guidelines
	TBW, NP and Water Mains Zone Scenario 2B in late 2009/2010 with concurrent dredging activities at Sewage Pipelines Zone and TCBR.	Convention and Exhibition Centre Phase I, Telecom House / HK Academy for Performing Arts / Shun On Centre, Wan Chai Tower / Revenue Tower / Immigration Tower and Sun Hung Kai Centre WSD saltwater intakes at Sheung Wan, Wan Chai Cooling water intakes for Queensway Government Offices, Excelsior Hotel, World Trade Centre and Windsor House.							
	Scenario 2C in 2011 with concurrent dredging activities at HKCEC and TCBR.	WSD saltwater intakes at Sheung Wan and Reprovisioned WSD Wan Chai saltwater intake. Cooling water intakes for MTR South, Excelsior Hotel & World Trade Centre and reprovisioned Windsor House.							
\$5.8	spillage and sealed ti contaminated mud, clos • all vessels shall be sized vessels and the seabe	include: used, shall be designed and maintained to avoid ghtly while being lifted. For dredging of any used watertight grabs must be used; I so that adequate clearance is maintained between d in all tide conditions, to ensure that undue used by turbulence from vessel movement or	Work site / During the construction period	Contractor		√			ProPECC PN 1/94; WPCO (TM-DSS)
	propeller wash; all hopper barges and their bottom openings to construction activities other objectionable madumping grounds;	dredgers shall be fitted with tight fitting seals to opervent leakage of material; shall not cause foam, oil, grease, scum, litter or tter to be present on the water within the site or							
	dredged material into the	oppers shall be controlled to prevent splashing of ne surrounding water. Barges or hoppers shall not will cause the overflow of materials or polluted transportation; and							

EIA Ref	Environmental Protection Measures / Mitigation Measures	Location /	Implementation Agent	In		entati ges*	on	Relevant Legislation
	g	Timing	Agent	Des	C	o	Dec	and Guidelines
	before commencement of the reclamation works, the holder of Environmental Permit has to submit plans showing the phased construction of the reclamation, design and operation of the silt curtain.							
S5.8	Silt screens are recommended to be deployed at the seawater intakes during the reclamation works period. Installation of silt screens at the seawater intake points may cause a potential for accumulation and trapping of pollutants, floating debris and refuse behind the silt screens and may lead to potential water quality deterioration at the seawater intake points. Major sources of pollutants and floating refuse include the runoff and storm water discharges from the nearby coastal areas. As a mitigation measure to avoid the pollutant and refuse entrapment problems and to ensure that the impact monitoring results are representative, regular maintenance of the silt screens and refuse collection shall be performed at the monitoring stations at regular intervals on a daily basis. The Contractor shall be responsible for keeping the water behind the silt screen free from floating rubbish and debris during the impact monitoring period.	Work site / During the construction period	Contractor		√			EIAO-TM, WPCO

Appendix 3.1

Contract no. HK/2015/01 Wan Chai Development Phase II and Central-Wanchai Bypass

- Sampling, Field Measurement and Testing Works (Stage 3)

EIA Ref	Environmental Protection Measures / Mitigation Measures	Location /	Implementation	In		entati ges*	on	Relevant Legislation
		Timing	Agent	Des	C	О	Dec	and Guidelines
\$5.8	Dredging of contaminated mud is recommended as a mitigation measures for control of operational odour impact from the Causeway Bay typhoon shelter. In recognition of the potential impacts caused by dredging activities close to the seawater intakes, only I small close grab dredger shall be operated within the typhoon shelter (for the dredging to mitigate odour impact) at any time to minimize the potential impact. Double silt curtains shall be deployed to fully enclose the closed grab dredger during the dredging operation. In addition, an impermeable barrier, suspended from a floating boom on the water surface and extended down to the seabed, shall be erected to isolate the adjacent intakes as much as possible from dredging activities. For example, if dredging is to be carried out at the southwest corner of the typhoon shelter, physical barriers shall be erected to west of the cooling water intake for Excelsior Hotel so that the intake would be shielded from most of the SS generated from the dredging operation to the west of the intake. For area in close proximity of the cooling water intake point, the dredging rate shall be reduced as much as practicable. Site audit and water quality monitoring shall be carried out at the seawater intakes during the dredging operations. Daily monitoring of SS at the cooling water intake shall be carried out, and 24 hour monitoring of turbidity at the intakes shall be implemented during the dredging activities. If the monitoring results indicate that the dredging operation has caused significant changes in water quality conditions at the seawater intakes, appropriate actions shall be taken to stop the dredging and mitigation measures such as slowing down the dredging rate shall be implemented.	Causeway Bay typhoon shelter/Imple mentation of harbour-front enhancement.	CEDD <u>3</u>		1			WPCO

EIA Ref	En	Environmental Protection Measures / Mitigation Measures	Location /	Implementation	In		entati ges*	on	Relevant Legislation			
EET RCI		Triommental Protection Preusures / Printigution Preusures	Timing	Agent	Des	C	0	Dec	and Guidelines			
For the Wh	ole l	Project			,			,				
S5.8	•	Construction Runoff and Drainage	Work site	Contractor		√			ProPECC PN 1/94; WPCO (TM-DSS)			
	•	use of sediment traps, wheel washing facilities for vehicles leaving the site, and adequate maintenance of drainage systems to prevent flooding and overflow;	/ During the constructi on period						WFCO (IM-DSS)			
	•	Permanent drainage channels shall incorporate sediment basins or traps and baffles to enhance deposition rates. The design of efficient silt removal facilities shall be based on the guidelines in Appendix A1 of ProPECC PN 1/94;	on period									
	•	a sediment tank constructed from pre-formed individual cells of approximately 6 - 8 m3 capacity can be used for settling ground water prior to disposal;										
	•	oil interceptors shall be provided in the drainage system for the tunnels and regularly cleaned to prevent the release of oils and grease into the storm water drainage system after accidental spillages. The interceptor shall have a bypass to prevent flushing during periods of heavy rain;										
	•	precautions and actions to be taken when a rainstorm is imminent or forecast, and during or after rainstorms. Particular attention shall be paid to the control of any silty surface runoff during storm events;										
	•	on-site drainage system shall be installed prior to the commencement of other construction activities. Sediment traps shall be installed in order to minimise the sediment loading of the effluent prior to discharge;										
	•	All temporary and permanent drainage pipes and culverts provided to facilitate runoff discharge shall be adequately designed for the controlled release of storm flows. All sediment control measures shall be regularly inspected and maintained to ensure proper and efficient operation at all times and particularly following rain storms. The temporarily diverted drainage shall be reinstated to its original condition when the construction work is finished or the temporary diversion is no longer										

 $^{^3}$ CEDD will identify an implementation agent.

Appendix 3.1

Contract no. HK/2015/01
Wan Chai Development Phase II and Central-Wanchai Bypass

- Sampling, Field Measurement and Testing Works (Stage 3)

EIA Ref	Environmental Protection Measures / Mitigation Measures	Location /	Implementation	In	ıplem Staş	entati ges*	on	Relevant Legislation
		Timing	Agent	Des	C	o	Dec	and Guidelines
	required.							
	All fuel tanks and store areas shall be provided with locks and be sited on sealed areas, within bunds of a capacity equal to 110% of the storage capacity.							
	Minimum distances of 100 m shall be maintained between the storm water discharges and the existing or planned WSD flushing water intakes during construction phase.							
S5.8	Sewage from Construction Work Force Construction work force sewage discharges on site shall be connected to the existing trunk sewer or sewage treatment facilities. The construction sewage shall be handled by portable chemical toilets prior to the commission of the on-site sewer system. Appropriate numbers of portable toilets shall be provided by a licensed contractor to serve the large number of construction workers over the construction site. The Contractor shall also be responsible for waste disposal and maintenance practices.	Work site / During the construction period	Contractor		1			ProPECC PN 1/94; WPCO (TM-DSS)
S5.8	Floating Debris and Refuse Collection and removal of floating refuse shall be performed at regular intervals on a daily basis. The contractor shall be responsible for keeping the water within the site boundary and the neighbouring water free from rubbish.	Work site and adjacent water / During the construction period.	Contractor		V			WPCO

EIA Ref	Environmental Protection Measures / Mitigation Measures	Location /	Implementation	In	nplem Sta	entati ges*	on	Relevant Legislation
222 202	23 TO STATE OF THE	Timing	Agent	Des	C	0	Dec	and Guidelines
\$5.8	Storm Water Discharges Minimum distances of 100 m shall be maintained between the existing or planned stormwater discharges and the existing or planned WSD flushing water intakes.	Work site and adjacent water / During the design and construction period.	Contractor	V	V			WPCO
Operation	Phase		I.					
	B (within the Project Boundary)							
\$5.8	For the operation of CWB, a surface water drainage system would be provided to collect road runoff. The following operation stage mitigation measures are recommended to ensure road runoff would comply with the TM under the WPCO: • The drainage from tunnel sections shall be directed through petrol interceptors to remove oil and grease before being discharged to the nearby foul water manholes.	CWB/During design and operational period	HyD/TD ³	√ 		√		WPCO
	Petrol interceptors shall be regularly cleaned and maintained in good working condition.							
	Oily contents of the petrol interceptors shall be properly handled and disposed of, in compliance with the requirements of the Waste Disposal Ordinance.							
ı	Sewage arising from ancillary facilities of CWB (for examples, car park,							

Contract no. HK/2015/01

Wan Chai Development Phase II and Central-Wanchai Bypass

- Sampling, Field Measurement and Testing Works (Stage 3)

EIA Ref	Environmental Protection Measures / Mitigation Measures	Location / Timing	Implementation Agent	In		entatio	on	Relevant Legislation
				Des	C	0	Dec	and Guidelines
	control room, ventilation and administration buildings and tunnel portals) shall be connected to public sewerage system. Sufficient capacity in public sewerage shall be made available to the proposed facilities. • Road drainage shall also be provided with adequately designed silt trap to minimize discharge of silty runoff. • The design of the operational stage mitigation measures for CWB shall take into account the guidelines published in ProPECC PN 5/93 "Drainage Plans subject to Comment by the EPD." All operational discharges from the CWB into drainage or sewerage systems are required to be licensed by EPD under the WPCO.							

^{*} Des - Design, C - Construction, O - Operation, and Dec - Decommissioning

 $^{^{3}\ \}text{if}$ employ Management, Operation and Maintenance (MOM) Contract

Table A13.4 Implementation Schedule for Waste Management

EIA Ref	Environmental Protection Measures / Mitigation Measures	Location / Timing	Implementation	Ir		entati ges*	on	Relevant Legislation and Guidelines
			Agent	Des	C	O	Dec	and Guidelines
Construction	on Phase							
For DP3 -	Reclamation Works							
	Marine Sediments	Work site / During the construction period	Contractor		V			ETWB TCW No. 34/2002
\$6.7.2	The dredged marine sediments would be loaded onto barges, transported to and disposed of at the designated disposal sites at South of Cheung Chau, East of Ninepin, East of Tung Lung Chau, South of Tsing Yi or East of Sha Chau to be allocated by the MFC depending on their level of contamination or at other disposal sites after consultation with the MFC and EPD. In accordance with the ETWB TCW No. 34/2002, the contaminated material must be dredged and transported with great care. The mitigation measures recommended in Section 5 of the EIA Report shall be incorporated. The dredged contaminated sediment must be effectively isolated from the environment upon final disposal and shall be disposed of at the Type 2 confined marine disposal contaminated mud pit.	·						
S6.7.3	Based on the biological screening results, the Category H (>10xLCEL) sediment which failed the biological testing would require Type 3 special disposal. The volume of Category H sediment from the Causeway Bay typhoon shelter which would require special disposal arrangements is estimated to be approximately 0.05 Mm³. A feasible containment method is proposed whereby the dredged sediments are sealed in geosynthetic containers and, at the disposal site, the containers would be dropped into the designated contaminated mud pit where they would be covered by further mud disposal and later by the mud pit capping, thereby meeting the requirements for fully confined mud disposal.							

Appendix 3.1

Contract no. HK/2015/01

Wan Chai Development Phase II and Central-Wanchai Bypass

- Sampling, Field Measurement and Testing Works (Stage 3)

EIA Ref	Environmental Protection Measures / Mitigation Measures	Location / Timing	Implementation	In		entati ges*	on	Relevant Legislation
			Agent	Des	C	o	Dec	and Guidelines
S6.7.5	It will be the responsibility of the Contractor to satisfy the appropriate authorities that the contamination levels of the marine sediment to be dredged have been analysed and recorded. According to the ETWB TCW No. 34/2002, this will involve the submission of a formal Sediment Quality Report to the DEP, at least 3 months prior to the dredging contract being tendered							
S6.7.6	During transportation and disposal of the dredged marine sediments requiring Type 1 and Type 2 disposal, the following measures shall be taken to minimise potential impacts on water quality: Bottom opening of barges shall be fitted with tight fitting seals to prevent leakage of material. Excess material shall be cleaned from the decks and exposed fittings of barges and hopper dredgers before the vessel is moved.							

Monthly EM&A Report

EIA Ref	Environmental Protection Measures / Mitigation Measures	Location / Timing	Implementation	In	nplem Sta	entati ges*	on	Relevant Legislation and Guidelines
			Agent	Des	C	o	Dec	
	Monitoring of the barge loading shall be conducted to ensure that loss of material does not take place during transportation. Transport barges or vessels shall be equipped with automatic self-monitoring devices as specified by the DEP. Barges or hopper barges shall not be filled to a level that would cause the overflow of materials or sediment laden water during loading or transportation.							
S6.6.12	Floating Refuse During the construction phase, the project proponent's contractor will be responsible for the collection of any refuse within their works area. Floating booms will be provided on the water surface to confine the refuse from the working barges as well as to avoid the accumulation of pollutants within temporary embayment as mentioned in Table 13.3.	Work site / During the construction period	Contractor		√			
For the Wh	ole Project	1	1					ı

Appendix 3.1

Contract no. HK/2015/01

Wan Chai Development Phase II and Central-Wanchai Bypass

- Sampling, Field Measurement and Testing Works (Stage 3)

EIA Ref	Environmental Protection Measures / Mitigation Measures	Location / Timing	Implementation	In		entati ges*	on	Relevant Legislation
22.7 10.7	Zaria omnesian a rotection racingues, ratinguitos	200mion, 1mmg	Agent	Des	С	0	Dec	and Guidelines
86.7.7	Recommendations for good site practices during the construction activities include: nomination of an approved person, such as a site manager, to be responsible for good site practices, arrangements for collection and effective disposal to an appropriate facility, of all wastes generated at the site; training of site personnel in proper waste management and chemical waste handling procedures; provision of sufficient waste disposal points and regular collection for disposal; appropriate measures to minimise windblown litter and dust during transportation of waste by either covering trucks or by transporting wastes in enclosed containers; regular cleaning and maintenance programme for drainage systems, sumps and oil interceptors; and a recording system for the amount of wastes generated, recycled and disposed of (including the disposal sites).	Work site / During the construction period	Contractor					Waste Disposal Ordinance (Cap.354)

Wan Chai Development Phase II and Central-Wanchai Bypass - Sampling, Field Measurement and Testing Works (Stage 3)

EIA Ref	Environmental Protection Measures / Mitigation Measures	Location / Timing	Implementation	In	Implementation Stages*		ion	Relevant Legislation
LIII KCI	Zara omiciani i roccion ricustics / intigation ricustics	Location / Thining	Agent	Des	C	0	Dec	and Guidelines
S6.7.8	Waste Reduction Measures Waste reduction is best achieved at the planning and design stage, as well as by ensuring the implementation of good site practices. Recommendations to achieve waste reduction include: • segregation and storage of different types of waste in different containers, skips or stockpiles to enhance reuse or recycling of materials and their proper disposal; • to encourage collection of aluminium cans, PET bottles and paper, separate labelled bins shall be provided to segregate these wastes from other general refuse generated	Work site / During planning and design stage, and construction stage	Contractor	1	√ ·			
	 by the work force; any unused chemicals or those with remaining functional capacity shall be recycled; use of reusable non-timber formwork, such as in casting the tunnel box sections, to reduce the amount of C&D material. prior to disposal of C&D waste, it is recommended that wood, steel and other metals shall be separated for re-use and / or recycling to minimise the quantity of waste to be disposed of to landfill; proper storage and site practices to minimise the potential for damage or contamination of construction materials; and plan and stock construction materials carefully to minimise amount of waste generated and avoid unnecessary generation of waste. 							

Appendix 3.1

Contract no. HK/2015/01

Wan Chai Development Phase II and Central-Wanchai Bypass

- Sampling, Field Measurement and Testing Works (Stage 3)

EIA Ref	Environmental Protection Measures / Mitigation Measures	Location / Timing	Implementation	In	nplem Sta	entati ges*	ion	Relevant Legislation
			Agent	Des	C	О	Dec	and Guidelines
S6.7.10	General Refuse General refuse shall be stored in enclosed bins or compaction units separate from C&D material. A licensed waste collector shall be employed by the contractor to remove general refuse from the site, separately from C&D material. A collection area shall be provided where wastes can be stored and loaded prior to removal from site. An enclosed and covered area is recommended to reduce the occurrence of 'wind blow' light material.	Work site / During the construction period	Contractor		V			Public Health and Municipal Services Ordinance (Cap. 132)
S6.7.11	Chemical Wastes After use, chemical wastes (for example, cleaning fluids, solvents, lubrication oil and fuel) shall be handled according to the Code of Practice on the Packaging, Labelling and Storage of Chemical Wastes. Spent chemicals shall be collected by a licensed collector for disposal at the CWTF or other licensed facility in accordance with the Waste Disposal (Chemical Waste) (General) Regulation.	Work site / During the construction period	Contractor		V			Waste Disposal (Chemical Waste) (General) Regulation Code of Practice on the Packaging, Labelling and Storage of Chemical Wastes
\$6.7.12	Construction and Demolition Material C&D material shall be sorted on-site into inert C&D material (that is, public fill) and C&D waste. All the suitable inert C&D material shall be broken down to 250 mm in size for reuse as public fill in the WDII reclamation. C&D waste, such as wood, glass, plastic, steel and other metals shall be reused or recycled and, as a last resort, disposed of to landfill. A suitable area shall be designated to facilitate the sorting process and a temporary stockpiling area will be required for the separated materials.	Work site / During the construction period	Contractor		V			ETWB TCW No. 33/2002, 31/2004, 19/2005

EIA Ref	Environmental Protection Measures / Mitigation Measures	Location / Timing	Implementation	In		entati ges*	on	Relevant Legislation
			Agent	Des	C	o	Dec	and Guidelines
S6.7.13	In order to monitor the disposal of public fill and C&D waste at public filling facilities and landfills, respectively, and to control fly tipping, a trip-ticket system shall be included as one of the contractual requirements and implemented by the Environmental Team undertaking the environmental monitoring and audit work. An Independent Environment Checker shall be responsible for auditing the results of the system.	Work site / During the construction period	Contractor and Independent Environmental Checker		V			ETWB TCW No. 31/2004
S6.7.14	Bentonite Slurry The disposal of residual used bentonite slurry shall follow the good practice guidelines stated in ProPECC PN 1/94 "Construction Site Drainage" and listed as follows: If the disposal of a certain residual quantity cannot be avoided, the used slurry may be disposed of at the marine spoil grounds subject to obtaining a marine dumping licence from EPD on a case-by-case basis. If the used bentonite slurry is intended to be disposed of through the public drainage system, it shall be treated to the respective effluent standards applicable to foul sewers, storm drains or the receiving waters as set out in the Technical Memorandum of Standards for Effluents Discharged into Drainage and Sewerage Systems, Inland and Coastal Waters. If the used bentonite slurry is intended to be disposed to public fill reception facilities, it will be mixed with dry soil on site before disposal.	Work site / During the construction period	Contractor		V			ProPECC PN 1/94

^{*} Des - Design, C - Construction, O - Operation, and Dec - Decommissioning

Contract no. HK/2015/01

Wan Chai Development Phase II and Central-Wanchai Bypass

- Sampling, Field Measurement and Testing Works (Stage 3)

Table A13.5 Implementation Schedule for Land Contamination

EIA Ref	Environmental Protection Measures / Mitigation Measures	Location / Timing	Implementation	In		entati ges*	on	Relevant Legislation
22.7 110.7	Zarra omnerana i rottomon rizonduros / rizonguros	Document Timing	Agent	Des	C	0	Dec	and Guidelines
Construction	on Phase							
For the Wh	ole Project							
S.12.6	The contaminated site shall be cleaned up before commencement of site clearance and construction work at the concerned area which may disturb the ground.	A King Marine / Before commencement of construction activities at A King Marine.	Project proponent for the re- provisioned Tin Hau Temple	1				"Guidance Notes for Investigation and Remediation of Contaminated Sites of Petrol Filling Stations, Boatyards, and Car Repair/Dismantling Workshops" published by EPD, HKSAR EPD ProPECC Note No. 3/94
S7.10	During soil remediation works, the Contractor for the excavation works shall take note of the following points for excavation: • Excavation profiles must be properly designed and executed; • In case the soil to be excavated is situated beneath the groundwater table, it may be necessary to lower the groundwater table by installing well points or similar means; • Quantities of soil to be excavated must be estimated; • It maybe necessary to split quantities of soil according to soil type, degree and nature of contamination. • Temporary storage of soil at intermediate depot or on-site	A King Marine / During soil remediation works	Contractor	1				Air Pollution Control Ordinance Noise Control Ordinance Waste Disposal Ordinance Waste Disposal (Chemical Waste) (General) Regulation

Monthly EM&A Report

EIA Ref	Environmental Protection Measures / Mitigation Measures	Location / Timing	Implementation	In	nplem Sta	entati ges*	on	Relevant Legislation
22.2.2.02	Zaria dimensia i i decendi ricada es / rianguada ricada es	g	Agent	Des	C	0	Dec	and Guidelines
	maybe required. The storage site shall include protection facilities for leaching into the ground. eg. Liner maybe required.							
	Supply of suitable clean backfill materials is needed after excavation. Care must be taken of existing buildings and utilities. Precautions must be taken to control of ground settlement Speed controls for vehicles shall be imposed on dusty site areas. Vehicle wheel and body washing facilities at the site's exit points shall be established and used. The following environmental mitigation measures shall be strictly followed during the operation and/or maintenance of the CS/S facilities:							Water Pollution Control Ordinance

Appendix 3.1

Contract no. HK/2015/01

Wan Chai Development Phase II and Central-Wanchai Bypass

- Sampling, Field Measurement and Testing Works (Stage 3)

EIA Ref	Environmental Protection Measures / Mitigation Measures	Location / Timing	Implementation	In		entati ges*	on	Relevant Legislation
			Agent	Des	C	0	Dec	and Guidelines
	Air Quality Mitigation Measures The loading, unloading, handling, transfer or storage of cement shall be carried out in an enclosed system. The loading, unloading, handling, transfer or storage of other materials which may generate airborne dust emissions such as untreated soil and oversize materials sorted out from the screening plant and stabilized soil stockpiled in the designated handling area, shall be carried out in such a manner to prevent or minimise dust emissions. These materials shall be adequately wetted prior to and during the loading, unloading and handling operations. All practicable measures, including speed controls for vehicles, shall be taken to prevent or minimize the dust emission caused by vehicle movement. Tarpaulin or low permeable sheet shall be put on dusty vehicle loads transported between site locations.							
	Noise Mitigation Measures The mixing facilities shall be sited as far as practicable to the nearby noise sensitive receivers. Simultaneous operation of mixing facilities and other equipment shall be avoided. Mixing process and other associated material handling activities shall be properly scheduled to minimise potential cumulative noise impact on the nearby noise sensitive receivers. Construction Noise Permit shall be applied for the operation of powered mechanical equipment during restricted hours (if any).							

EIA Ref	Environmental Protection Measures / Mitigation Measures	Location / Timing	Implementation	In	nplem Sta	entati ges*	on	Relevant Legislation
	8	g	Agent	Des	C	0	Dec	and Guidelines
	Water Quality Mitigation Measures Stockpile of untreated soil shall be covered as far as practicable to prevent the contaminated material from leaching out. The leachate shall be discharged following the requirements of WPCO. Waste Mitigation Measures Treated oversize materials will be used as filling material for backfilling within the site. Sorted materials of size smaller than 5 cm will be collected and transferred to the mixing plant for further decontamination treatment. Stabilized soils shall be broken into suitable size for backfilling or reuse on site. A high standard of housekeeping shall be maintained within the mixing plant area. If necessary, there shall be clear and separated areas for stockpiling of untreated and treated materials.							

^{*} Des - Design, C - Construction, O - Operation, and Dec - Decommissioning

Appendix 3.1

Contract no. HK/2015/01

Wan Chai Development Phase II and Central-Wanchai Bypass

- Sampling, Field Measurement and Testing Works (Stage 3)

Monthly EM&A Report

Table A13.6 Implementation Schedule for Marine Ecology

EIA Ref	Environmental Protection Measures / Mitigation Measures	easures Location / Timing *	Location / Timing Implementation Stages*						Relevant Legislation
22.7.10.	Zaria omiteriali i i otecino i izensures / i i inguistra	Document, Timing	Agent	Des	C	0	Dec	and Guidelines	
Construction	on Phase								
For the Wh	ole Project - Schedule 3 DP								
S.9.7.2	Alternative design of the Trunk Road constructed in tunnel shall be adopted to avoid permanent reclamation in CBTS and ex-PWCA Basin.	-	CEDD/HyD	1				EIAO TM Annex 16 (Section 8.4) & EIAO Guidance Note No. 3/2002.	
For DP3 -	Reclamation Works								
S.9.7.3	Translocation of those potentially affected coral colonies to the nearby suitable habitats such as Junk Bay is recommended. A detailed translocation plan (including translocation methodology, monitoring of transplanted corals, etc.) should be drafted and approval by AFCD during the detailed design stage of the Project.	Ex-PCWA Basin and along seawall next to a public pier which is about 250 m away from the CBTS	CEDD/HyD	1				EIAO TM Annex 16 (Section 8.4) & EIAO Guidance Note No. 3/2002.	

EIA Ref	Environmental Protection Measures / Mitigation Measures	Location / Timing	Implementation	In	•	entati ges*	on	Relevant Legislation
	Zaria olimentai 11 oceanon il zenom es y il languaren il zenom es	Eccusion, 1mmig	Agent	Des	C	0	Dec	and Guidelines
S.9.7.4	During dredging and filling operations, a number of mitigation measures to control water quality shall be adopted to confine sediment plume within reclamation area and protect marine fauna in proximity to the reclamation. The mitigation measures include the following: • Installation of silt curtains during dredging activities • Use of tightly-closed grab dredger • Reduction of dredging rate • Control of grab descending speed • Construction of leading edges of seawall in the early stages of the reclamation works	Work site / during construction phase	Contractor		~			EIAO TM Annex 16 (Section 8.4) & EIAO Guidance Note No. 3/2002.
	Adoption of multiple-phase construction schedule							

Contract no. HK/2015/01

Wan Chai Development Phase II and Central-Wanchai Bypass

- Sampling, Field Measurement and Testing Works (Stage 3)

EIA Ref	Environmental Protection Measures / Mitigation Measures	Location / Timing	Implementation	Iı		rages		Relevant Legislation
			Agent	Des	C	0	Dec	and Guidelines
S.9.7.6	To minimize potential disturbance impacts on the foraging ardeid population in the CBTS, particularly in the area near the A King Shipyard, appropriate mitigation measures shall be adopted particularly during the construction phase. The following measures are recommended: Use of Quiet Mechanical Plant during the construction phase shall be adopted wherever possible. Adoption of multiple-phase construction schedule.	Work site / during construction phase	Contractor		√ 			EIAO TM Annex 16 (Section 8.4) & EIAO Guidance Note No. 3/2002.
	General measures to reduce noise generated during the construction phase (see noise impact assessment) shall be effectively implemented.							
S.9.7.7	Seawalls shall be constructed in advance around the reclamation areas within the area of the CBTS to screen adjacent feeding ground from construction phase activities, reduce noise disturbance to the associated seabirds and also to restrict access to this habitat adjacent to works areas by ship traffic.	Work site / during construction phase	Contractor		V			EIAO TM Annex 16 (Section 8.4) & EIAO Guidance Note No. 3/2002.
S.9.7.8	Loss of artificial seawall habitats shall be reinstated by the construction of about 1 km vertical wave absorbing seawall along the coastlines of the new reclamation around the HKCEC and at North Point. The new seawalls are expected to provide large area of hard substrata for settlement and recruitment of intertidal fauna similar to those previously recorded from existing intertidal habitats.	Work site / during construction phase	Contractor		V			EIAO TM Annex 16 (Section 8.4) & EIAO Guidance Note No. 3/2002.

^{*}Des - Design, C - Construction, O - Operation, and Dec - Decommissioning

Table A13.7 Implementation Schedule for Landscape and Visual

EIA Ref	Environmental Protection Measures / Mitigation Measures	Location / Timing	Implementation Agent	Ir	nplem Sta	entati ges*	on	Relevant Legislation and Guidelines
				Des	C	О	Dec	
Construction	Phase	·						
For the Whole	Project							
Table 10.5	CM1 Topsoil, where identified, shall be stripped and stored re-use in the construction of the soft landscape wo where practical.		Contractor	√	√			EIAO TM
Table 10.5	CM2 Existing trees to be retained on site shall be caref protected during construction.	fully Work site / During Construction Phase	Contractor	1	√			EIAO TM
Table 10.5	CM3 Trees unavoidably affected by the works shall transplanted where practical.	be Work site / During Construction Phase	Contractor	1	√			EIAO TM
Table 10.5	CM4 Compensatory tree planting shall be provided compensate for felled trees.	to Work site / During Construction Phase	Contractor	1	V			EIAO TM
Table 10.5	CM5 Control of night-time lighting.	Work site / During Construction Phase	Contractor		V			EIAO TM
Table 10.5	CM6 Erection of decorative screen hoarding compatible with the surrounding setting.	with Work site / During Construction Phase	Contractor		V			EIAO TM
For DP1 - CV	WB (Within the Project Boundary)	•			•			
Table 10.5	CM1 Topsoil, where identified, shall be stripped and stored f re-use in the construction of the soft landscape works, where practical.	Work site / During Construction Phase	Contractor		1			EIAO TM
Table 10.5	CM2 Existing trees to be retained on site shall be caref protected during construction.	fully Work site / During Construction Phase	Contractor	1	V			EIAO TM
Table 10.5	CM3 Trees unavoidably affected by the works shall transplanted where practical.	be Work site / During Construction Phase	Contractor	1	V			EIAO TM
Table 10.5	CM4 Compensatory tree planting shall be provided compensate for felled trees.	to Work site / During Construction Phase	Contractor	V	V			EIAO TM
Table 10.5	CM5 Control of night-time lighting.	Work site / During Construction Phase	Contractor		V			EIAO TM

Contract no. HK/2015/01

Wan Chai Development Phase II and Central-Wanchai Bypass

- Sampling, Field Measurement and Testing Works (Stage 3)

EIA Ref	Environmental Protection Measures / Mitigation Measures		Location / Timing Im	Implementation Agent	Implementation Stages*			ion	Relevant Legislation and Guidelines
					Des	C	О	Dec	
Table 10.5	CM6	Erection of decorative screen hoarding compatible with the surrounding setting.	Work site / During Construction Phase	Contractor		V			EIAO TM
For DP2 – WD	II Majo	r Roads (Road P2)							
Table 10.5	CM1	Topsoil, where identified, shall be stripped and stored for re-use in the construction of the soft landscape works, where practical.	Work site / During Construction Phase	Contractor	1	1			EIAO TM
Table 10.5	CM2	Existing trees to be retained on site shall be carefully protected during construction.	Work site / During Construction Phase	Contractor	√	V			EIAO TM
Table 10.5	CM3	Trees unavoidably affected by the works shall be transplanted where practical.	Work site / During Construction Phase	Contractor	1	V			EIAO TM
Table 10.5	CM4	Compensatory tree planting shall be provided to compensate for felled trees.	Work site / During Construction Phase	Contractor	1	√			EIAO TM
Table 10.5	CM5	Control of night-time lighting.	Work site / During Construction Phase	Contractor		V			EIAO TM
Table 10.5	CM6	Erection of decorative screen hoarding compatible with the surrounding setting.	Work site / During Construction Phase	Contractor		V			EIAO TM
For DP3 - Rec	lamatio	n Works							
Table 10.5	CM5	Control of night-time lighting.	Work site / During Construction Phase	Contractor		V			EIAO TM
Table 10.5	CM6	Erection of decorative screen hoarding compatible with the surrounding setting.	Work site / During Construction Phase	Contractor		V			EIAO TM
For DP5 - Wa	n Chai I	East Sewage Outfall							
Refer to EIA- 058/2001 Table 10.13	CM2	Minimisation of works areas.	Work site / During Construction Phase	Contractor		1			EIAO TM
Refer to EIA- 058/2001 Table 10.13	CM3	Erection of decorative hoardings.	Work site / During Construction Phase	Contractor		V			EIAO TM

Monthly EM&A Report

- Sampling, Field Measurement and Testing Works (Stage 3)

EIA Ref	Environmental Protection Measures / Mitigation Measures		Location / Timing	Implementation Agent	Implementation Stages*			on	Relevant Legislation and Guidelines
					Des	C	О	Dec	
Refer to EIA- 058/2001 Table 10.13	CM4	Control night-time lighting.	Work site / During Construction Phase	Contractor		1			EIAO TM
Refer to EIA- 058/2001 Table 10.13	CM5	Minimisation of disruption to public by effective programming of the works.	Work site / During Construction Phase	Contractor		√			EIAO TM
	s-Harb	our Water Mains from Wan Chai to Tsim Sha Tsui							
Refer to EIA- 058/2001 Table 10.13		Minimisation of works areas.	Work site / During Construction Phase	Contractor		V			EIAO TM
Refer to EIA- 058/2001 Table 10.13	CM3	Erection of decorative hoardings.	Work site / During Construction Phase	Contractor		1			EIAO TM
Refer to EIA- 058/2001 Table 10.13	CM4	Control night-time lighting.	Work site / During Construction Phase	Contractor		1			EIAO TM
Refer to EIA- 058/2001 Table 10.13	CM5	Minimisation of disruption to public by effective programming of the works.	Work site / During Construction Phase	Contractor		1			EIAO TM
Operation Pha	se								
For the Whole	Project	- Schedule 3 DP							
Table 10.6, Figure 10.5.1- 10.5.5	OM1	Aesthetic design of buildings and road-related structures, including viaducts, vent buildings, subways, footbridges and noise barriers and enclosure.	Work site / During Design Stage and Operation Phases	CEDD/HyD	1	1	1		ETWB TCW 2/2004
Table 10.6, Figure 10.5.1- 10.5.5	OM2	Shrub and Climbing Plants to soften proposed structures.	Work site / During Design Stage and Operation Phases	CEDD/HyD	1	1	1		ETWB TCW 2/2004

Appendix 3.1

Contract no. HK/2015/01

Wan Chai Development Phase II and Central-Wanchai Bypass

- Sampling, Field Measurement and Testing Works (Stage 3)

EIA Ref	Enviro	nvironmental Protection Measures / Mitigation Measures	Location / Timing	Implementation Agent	Implementation Stages*			Relevant Legislation and Guidelines	
					Des	C	0	Dec	
Table 10.6,	OM3	Buffer Tree and Shrub Planting to screen proposed roads	Work site / During	CEDD/HyD/	√	√	V		ETWB TCW 2/2004
Figure 10.5.1-		and associated structures.	Design Stage and	-					
10.5.5			Operation Phases						
Table 10.6,	OM4	Aesthetic design of proposed waterfront promenade.	Work site / During	CEDD ⁴	√	√	√		ETWB TCW 2/2004
Figure 10.5.1-			Design Stage and	_					
10.5.5			Operation Phases						
Table 10.6,	OM5	Aesthetic streetscape design.	Work site / During	CEDD/HyD	√	√	√		ETWB TCW 2/2004
Figure 10.5.1-			Design Stage and	-					
10.5.5			Operation Phases						
Table 10.6,	OM6	Aesthetic design of roadside amenity areas.	Work site / During	CEDD/HyD	√		√		ETWB TCW 2/2004
Figure 10.5.1-			Design Stage and	-					
10.5.5			Operation Phases						
For DP1 - CW	B (Withi	n the Project Boundary)							
Table 10.6,	OM1	Aesthetic design of buildings and road-related structures,	Work site / During	HyD	√		√		ETWB TCW 2/2004
Figure 10.5.1-		including viaducts, vent buildings, subways, footbridges	Design Stage and						
10.5.5		and noise barriers and enclosure.	Operation Phases						
Table 10.6,	OM2	Shrub and Climbing Plants to soften proposed structures	Work site / During	HyD					ETWB TCW 2/2004
Figure 10.5.1-			Design Stage and						
10.5.5			Operation Phases						
Table 10.6,	OM3	Buffer Tree and Shrub Planting to screen proposed roads	Work site / During	HyD	√	√	√		ETWB TCW 2/2004
Figure 10.5.1-		and associated structures.	Design Stage and						
10.5.5			Operation Phases						
Table 10.6,	OM5	Aesthetic streetscape design.	Work site / During	HyD	√	\checkmark	√		ETWB TCW 2/2004
Figure 10.5.1-			Design Stage and						
10.5.5			Operation Phases						
Table 10.6,	OM6	Aesthetic design of roadside amenity areas.	Work site / During	HyD	√	√	√		ETWB TCW 2/2004
Figure 10.5.1-			Design Stage and						
10.5.5			Operation Phases						

⁴ CEDD will identify an implementation agent

EIA Ref	Environmental Protection Measures / Mitigation Measures		Location / Timing	Implementation Agent	Implementation Stages*			on	Relevant Legislation and Guidelines
					Des	С	0	Dec	
Table 10.6, Figure 10.5.1- 10.5.5	OM1	Aesthetic design of buildings and road-related structures, including viaducts, vent buildings, subways, footbridges and noise barriers and enclosure.	Work site / During Design Stage and Operation Phases	CEDD/HyD		1	V		ETWB TCW 2/2004
Table 10.6, Figure 10.5.1- 10.5.5	OM3	Buffer Tree and Shrub Planting to screen proposed roads and associated structures.	Work site / During Design Stage and Operation Phases	CEDD/HyD		1	V		ETWB TCW 2/2004
Table 10.6, Figure 10.5.1- 10.5.5	OM5	Aesthetic streetscape design.	Work site / During Design Stage and Operation Phases	CEDD/HyD		1	√		ETWB TCW 2/2004
Table 10.6, Figure 10.5.1- 10.5.5	OM6	Aesthetic design of roadside amenity areas	Work site / During Design Stage and Operation Phases	CEDD/HyD		1	V		ETWB TCW 2/2004
For DP3 - Rec	lamatio	n Works							
Table 10.6, Figure 10.5.1- 10.5.5	OM4	Aesthetic design of proposed waterfront promenade.	Work site / During Design Stage and Operation Phases	CEDD <u>⁵</u>	√	V	√		ETWB TCW 2/2004

^{*}Des - Design, C - Construction, O - Operation, and Dec - Decommissioning

 $^{^{\}rm 5}$ CEDD will identify an implementation agent

Action and Limit Level



Lam Geotechnics Limited

Action and Limit Level

Action and Limit Level for Noise Monitoring

Time Period	Action Level	Limit Level	
07:00 – 19:00 hours on normal weekdays	When one documented complaint is received.	75 dB(A) ^{Note 1}	

Note 1:

- 70dB(A) and 65 dB(A) for schools during normal teaching periods and school examination periods, respectively.
- If works are to be carried out during the restricted hours, the conditions stipulated in the Construction Noise Permit (CNP) issued by the Noise Control Authority have to be followed.

Action and Limit Level for Air Quality Monitoring

The state of the s							
Monitoring Location	1-hour TSP Level	in μ g/m 3	24-hour TSP Level in μ g/m ³				
	Action Level	Limit Level	Action Level	Limit Level			
CMA1b	320.1	500	176.7	260			
CMA2a	323.4	500	169.5	260			
CMA3a	311.3	500	171.0	260			
CMA4a	312.5	500	171.2	260			
CMA5b	332.0	500	181.0	260			
CMA6a	300.1	500	187.3	260			

Action and Limit Level for Water Quality Monitoring

Parameters	Dry S	eason	Wet Season					
Parameters	Action Limit		Action	Limit				
WSD Salt Water Intake								
SS in mg L ⁻¹	13.00	14.43	16.26	19.74				
Turbidity in NTU	8.04	9.49	10.01	11.54				
DO in mg/L	3.66	3.28	3.17	2.63				
Cooling Water Intake								
SS in mg L ⁻¹	15.00	22.13	18.42	27.54				
Turbidity in NTU	9.10	10.25	11.35	12.71				
DO in mg/L	3.36	2.73	3.02	2.44				

Remarks:

Action and Limit Level for Enhance DO Monitoring

Parameters	Depth	Dry S	Season	Wet Season		
Parameters		Action	Limit	Action	Limit	
C6	Surface and Middle	3.13	2.00	2.60	2.00	
Co	Bottom	4.14	3.33	2.91	2.34	
C7	Surface and Middle	3.87	3.09	3.31	2.57	
C/	Bottom	3.91	3.53	2.75	2.48	
Ex-WPCWA SW	Surface and Middle	3.84	3.73	3.19	3.10	
EX-VVPCVVA SVV	Bottom	4.71	4.63	3.31	3.25	
EV MDOMA CE	Surface and Middle	4.26	3.61	3.55	3.00	
Ex-WPCWA SE	Bottom	5.36	5.35	3.76	3.76	

Action and Limit Levels for Odour Patrol

Parameters	Action	Limit
Odour Nuisance (from odour intensity analysis or odour patrol)	 When two documented complaint are received; or Odour Intensity of 2 is measured from odour intensity analysis. 	 Five or more consecutive genuine documented complaints within a week; or Odour Intensity of 3 or above is measured from odour intensity analysis.

⁻ Action and Limit Level for the wet season are applied after the EPD approval of Updated EM&A Manual on 29 April 2011.

Appendix 4.2

Copies of Calibration Certificates



G/F., 9/F., 12/F., 13/F. & 20/F., Leader Centre, 37 Wong Chuk Hang Road, Aberdeen, Hong Kong. 香港 黃竹坑追37號利達中心地下,9樓,12樓,13樓及20樓 E-mail: smec@cigismec.com Website: www.cigismec.com

Tel: (852) 2873 6860 Fax: (852) 2555 7533



CERTIFICATE OF CALIBRATION

Certificate No.:

15CA1203 04-01

Page

of

2

Item tested

Description:

Sound Level Meter (Type 1)

Microphone

Expiry Date:

Manufacturer:

B&K

B&K

Type/Model No .:

2236

4188

Serial/Equipment No.:

2100736

2288941

Adaptors used:

Item submitted by

Customer Name:

Lam Geotechnics Limited

Address of Customer:

Request No.

Date of receipt:

03-Dec-2015

Date of test:

04-Dec-2015

Reference equipment used in the calibration

Description:

Signal generator

Signal generator

Multi function sound calibrator

Model: B&K 4226

DS 360

DS 360

Serial No. 2288444 33873

61227

19-Jun-2016 16-Apr-2016 16-Apr-2016

Traceable to:

CIGISMEC CEPREI CEPRE

Ambient conditions

Temperature:

Relative humidity: Air pressure:

22 ± 1 °C 50 ± 10 %

1010 ± 10 hPa

Test specifications

1, The Sound Level Meter has been calibrated in accordance with the requirements as specified in BS 7580: Part 1: 1997 and the lab calibration procedure SMTP004-CA-152

The electrical tests were performed using an electrical signal substituted for the microphone which was removed and 2, replaced by an equivalent capacitance within a tolerance of +20%

The acoustic calibration was performed using an B&K 4226 sound calibrator and corrections was applied for the difference 3, between the free-field and pressure responsess of the Sound Level Meter.

Test results

This is to certify that the Sound Level Meter conforms to BS 7580: Part 1: 1997 for the conditions under which the test was performed.

Details of the performed measurements are presented on page 2 of this certificate.

Huang Jian Min/Feng Jun Qi

Actual Measurement data are documented on worksheets.

Approved Signatory:

Date:

05-Dec-2015

Company Chop:

The results reported in this certificate refer to the condition of the instrument on the date of calibration and carry no implication regarding the long-term stability of the instrument.

C Soils & Materials Engineering Co., Ltd.

Form No.CARP152-1/Issue 1/Rev.C/01/02/2007



G/F, 9/F, 12/F, 13/F & 20/F, Leader Centre, 37 Wong Chuk Hang Road, Aberdeen, Hong Kong. 香港黃门坑道37號利達中心地下,9樓,12樓,13樓及20樓 E-mail: smec@cigismec.com Website: www.cigismec.com

Tel: (852) 2873 6860 Fax: (852) 2555 7533



CERTIFICATE OF CALIBRATION

(Continuation Page)

Certificate No.:

15CA1203 04-01

Page

2

2

1, Electrical Tests

The electrical tests were performed using an equivalent capacitance substituted for the microphone. The results are given in below with test status and the estimated uncertainties. The "Pass" means the result of the test is inside the tolerances stated in the test specifications. The "-" means the result of test is outside these tolerances.

Test:	Subtest:	Status:	Expanded Uncertanity (dB)	Coverage Factor
Self-generated noise	A	Pass	0.3	
3	C	Pass	1.0	2.1
	Lin	Pass	2.0	2.2
Linearity range for Leq	At reference range, Step 5 dB at 4 kHz	Pass	0.3	
	Reference SPL on all other ranges	Pass	0.3	
	2 dB below upper limit of each range	Pass	0.3	
	2 dB above lower limit of each range	Pass	0.3	
Linearity range for SPL	At reference range, Step 5 dB at 4 kHz	Pass	0.3	
Frequency weightings	A	Pass	0.3	
	C	Pass	0.3	
	Lin	Pass	0.3	
Time weightings	Single Burst Fast	Pass	0.3	
	Single Burst Slow	Pass	0.3	
Peak response	Single 100µs rectangular pulse	Pass	0.3	
R.M.S. accuracy	Crest factor of 3	Pass	0.3	
Time weighting I	Single burst 5 ms at 2000 Hz	Pass	0.3	
	Repeated at frequency of 100 Hz	Pass	0.3	
Time averaging	1 ms burst duty factor 1/103 at 4kHz	Pass	0.3	
	1 ms burst duty factor 1/104 at 4kHz	Pass	0.3	
Pulse range	Single burst 10 ms at 4 kHz	Pass	0.4	
Sound exposure level	Single burst 10 ms at 4 kHz	Pass	0.4	
Overload indication	SPL	Pass	0.3	
	Leq	Pass	0.4	

2, Acoustic tests

The complete sound level meter was calibrated on the reference range using a B&K 4226 acoustic calibrator with 1000Hz and SPL 94 dB. The sensitivity of the sound level meter was adjusted. The test result at 125 Hz and 8000 Hz are given in below with test status and the estimated uncertainties.

Test:	Subtest	Status	Expanded Uncertanity (dB)	Coverage Factor
Acoustic response	Weighting A at 125 Hz	Pass	0.3	
	Weighting A at 8000 Hz	Pass	0.5	

3, Response to associated sound calibrator

N/A

The expanded uncertainties have been calculated in accordance with the ISO Publication "Guide to the expression of uncertainty in measurement", and gives an interval estimated to have a level of confidence of 95%. A coverage factor of 2 is assumed unless explicitly stated.

Calibrated by:

Date:

Fung Chi Yip 04-Dec-2015 End

Checked by:

Date:

Lam Tze Wai 05-Dec-2015

The standard(s) and equipment used in the calibration are traceable to national or international recognised standards and are calibrated on a schedule to maintain the required accuracy level.

Soils & Materials Engineering Co., Ltd.

Form No.CARP152-2/Issue 1/Rev.C/01/02/2007



G/F., 9/F., 12/F., 13/F. & 20/F., Leader Centre, 37 Wong Chuk Hang Road, Aberdeen, Hong Kong. 香港黃竹坑道37號利達中心地下,9樓,12樓,13樓及20樓 E-mail: smec@cigismec.com Website: www.cigismec.com



CERTIFICATE OF CALIBRATION

Certificate No.:

16CA0413 02

Page

of

Tel: (852) 2873 6860

Fax: (852) 2555 7533

2

Item tested

Description:
Manufacturer:
Type/Model No.:

Sound Level Meter (Type 1)

Microphone B & K 4950 Preamp B & K ZC0032

Serial/Equipment No.: Adaptors used:

2250-L 2722310

2698702

13318

Item submitted by

Customer Name:

Lam Geotechnics Limited

Address of Customer:

Request No.:

42 4-- 0040

Date of receipt:

13-Apr-2016

Date of test:

09-May-2016

Reference equipment used in the calibration

Description:

Multi function sound calibrator

Model: B&K 4226 Serial No. 2288444 Expiry Date: 19-Jun-2016

Traceable to: CIGISMEC

Signal generator Signal generator

DS 360 DS 360 33873 61227 18-Apr-2017 18-Apr-2017 CEPREI

Ambient conditions

Temperature:

21 ± 1 °C

Relative humidity: Air pressure:

60 ± 10 % 1005 ± 5 hPa

Test specifications

 The Sound Level Meter has been calibrated in accordance with the requirements as specified in BS 7580: Part 1: 1997 and the lab calibration procedure SMTP004-CA-152.

 The electrical tests were performed using an electrical signal substituted for the microphone which was removed and replaced by an equivalent capacitance within a tolerance of +20%.

 The acoustic calibration was performed using an B&K 4226 sound calibrator and corrections was applied for the difference between the free-field and pressure responsess of the Sound Level Meter.

Test results

This is to certify that the Sound Level Meter conforms to BS 7580: Part 1: 1997 for the conditions under which the test was performed.

Details of the performed measurements are presented on page 2 of this certificate.

in/Fena Jun Qi

Actual Measurement data are documented on worksheets.

Huand

Approved Signatory:

Date:

10-May-2016

Company Chor

SENGMESSES COLLEGE STOS * OLL SENGM

Comments: The results reported in this certificate refer to the condition of the instrument on the date of calibration and carry no implication regarding the long-term stability of the instrument.

Soils & Materials Engineering Co. Ltd

Form No.CARP152-1/Issue 1/Rev C/01/02/2007



G/F, 9/F, 12/F, 13/F. & 20/F., Leader Centre, 37 Wong Chuk Hang Road, Aberdeen, Hong Kong. 香港 黄竹坑 道 3 7 號 利 達 中 心 地 下, 9 樓, 1 2 樓, 1 3 樓 及 2 0 樓 E-mail: smec@cigismec.com Website: www.cigismec.com Tel : (852) 2873 6860 Fax : (852) 2555 7533



CERTIFICATE OF CALIBRATION

(Continuation Page)

Certificate No.: 16CA0413 02 Page 2 of

1, Electrical Tests

The electrical tests were performed using an equivalent capacitance substituted for the microphone. The results are given in below with test status and the estimated uncertainties. The "Pass" means the result of the test is inside the tolerances stated in the test specifications. The "-" means the result of test is outside these tolerances.

Test:	Subtest:	Status:	Expanded Uncertanity (dB)	Coverage Factor
1000.	Gubicot.	otatus.	oniocitality (ab)	, dotor
Self-generated noise	Α	Pass	0.3	
	C	Pass	0.8	
	Lin	Pass	1.6	
Linearity range for Leq	At reference range, Step 5 dB at 4 kHz	Pass	0.3	
	Reference SPL on all other ranges	Pass	0.3	
	2 dB below upper limit of each range	Pass	0.3	
	2 dB above lower limit of each range	Pass	0.3	
Linearity range for SPL	At reference range, Step 5 dB at 4 kHz	Pass	0.3	
Frequency weightings	Α	Pass	0.3	
	С	Pass	0.3	
	Lin	Pass	0.3	
Time weightings	Single Burst Fast	Pass	0.3	
	Single Burst Slow	Pass	0.3	
Peak response	Single 100µs rectangular pulse	Pass	0.3	
R.M.S. accuracy	Crest factor of 3	Pass	0.3	
Time weighting I	Single burst 5 ms at 2000 Hz	Pass	0.3	
	Repeated at frequency of 100 Hz	Pass	0.3	
Time averaging	1 ms burst duty factor 1/103 at 4kHz	Pass	0.3	
	1 ms burst duty factor 1/104 at 4kHz	Pass	0.3	
Pulse range	Single burst 10 ms at 4 kHz	Pass	0.4	
Sound exposure level	Single burst 10 ms at 4 kHz	Pass	0.4	
Overload indication	SPL	Pass	0.3	
	Leq	Pass	0.4	

2, Acoustic tests

The complete sound level meter was calibrated on the reference range using a B&K 4226 acoustic calibrator with 1000Hz and SPL 94 dB. The sensitivity of the sound level meter was adjusted. The test result at 125 Hz and 8000 Hz are given in below with test status and the estimated uncertainties.

Status	Uncertanity (dB)	Factor
Pass	0.3	
Pass	0.5	
	Pass	Pass 0.3

3, Response to associated sound calibrator

N/A

The expanded uncertainties have been calculated in accordance with the ISO Publication "Guide to the expression of uncertainty in measurement", and gives an interval estimated to have a level of confidence of 95%. A coverage factor of 2 is assumed unless explicitly stated.

Calibrated by:

Date:

Fung Chi Yip 09-May-2016 End

Checked by:

Date:

J.Q. Feng 10-May-2016

The standard(s) and equipment used in the calibration are traceable to national or international recognised standards and are calibrated on a schedule to maintain the required accuracy level.

© Soils & Materials Engineering Co., Ltd.

Form No CARP152-2/Issue 1/Rev C/01/02/2007



Information supplied by customer:

CONTACT: MR. SAM LAM WORK ORDER: HK1610339

CLIENT: LAM GEOTECHNICS LIMITED

DATE RECEIVED: 05/07/2016 DATE OF ISSUE: 11/07/2016

ADDRESS: 11/F, CENTRE POINT, 181-185, GLOUCESTER ROAD,

WANCHAI, HONG KONG

PROJECT: --

METHOD OF PERFORMANCE CHECK/ CALIBRATION:

Ref: APHA22nd ed 2130B

COMMENTS

It is certified that the item under performance check/calibration has been calibrated/checked by corresponding calibrated equipment in the laboratory.

Maximum Tolerance and calibration frequency stated in the report, unless otherwise stated, the internal acceptance criteria of Pilot Testing Limited will be followed.

Scope of Test:	Turbidity	
Equipment Type:	Turbidimeter	
Brand Name:	Xin Rui	
Model No.:	WGZ-3B	
Serial No.:	1309192	
Equipment No.:		
Date of Calibration:	11/07/2016	

Remarks

This is the Final Report. Results apply to sample(s) as submitted. All pages of this report have been checked and approved for release.

Approved Signatory:

Ms. Wong Po Yan, Pauline

Testing Engineer

Issue Date:

11/07/2016



WORK ORDER: HK1610339 **DATE OF ISSUE:** 11/07/2016

CLIENT: LAM GEOTECHNICS LIMITED

Equipment Type:	Turbidimeter	
Brand Name:	Xin Rui	
Model No.:	WGZ-3B	
Serial No.:	1309192	
Equipment No.:		
Date of Calibration:	11/07/2016	
Date of next Calibation:	11/10/2016	

Parameters:

Turbidity

Method Ref: APHA 22nd ed. 2130B

Expected Reading (NTU)	Display Reading (NTU)	Tolerance	
0	0.00		
4	4.20	5.0%	
10	10.0	0.0%	
40	39.0	-2.5%	
100	100	0.0%	
400	390	-2.5%	
1000	990	-1.0%	
	Tolerance Limit (±)	10%	

Remark: "Displayed Reading" presents the figures shown on item under calibration/checking regardless of equipment precision or significant figures.



Information supplied by customer:

CONTACT: MR. SAM LAM WORK ORDER: HK1610364

CLIENT: LAM GEOTECHNICS LIMITED

DATE RECEIVED: 19/07/2016 DATE OF ISSUE: 19/07/2016

ADDRESS: 11/F, CENTRE POINT, 181-185, GLOUCESTER ROAD,

WANCHAI, HONG KONG

PROJECT: ---

METHOD OF PERFORMANCE CHECK/ CALIBRATION:

Ref: APHA22nd ed 2130B

COMMENTS

It is certified that the item under performance check/calibration has been calibrated/checked by corresponding calibrated equipment in the laboratory.

Maximum Tolerance and calibration frequency stated in the report, unless otherwise stated, the internal acceptance criteria of Pilot Testing Limited will be followed.

Scope of Test:	Turbidity	
Equipment Type:	Turbidimeter	
Brand Name:	Xin Rui	
Model No.:	WGZ-3B	_
Serial No.:	1512036	
Equipment No.:		
Date of Calibration:	19/07/2016	

Remarks:

This is the Final Report. Results apply to sample(s) as submitted. All pages of this report have been checked and approved for release.

Approved Signatory:

Ms. Wong Po Yan, Pauline

Issue Date: 19/07/2016

Testing Engineer



WORK ORDER: HK1610364 **DATE OF ISSUE:** 19/07/2016

CLIENT: LAM GEOTECHNICS LIMITED

Equipment Type:	Turbidimeter	
Brand Name:	Xin Rui	
Model No.:	WGZ-3B	
Serial No.:	1512036	
Equipment No.:		
Date of Calibration:	19/07/2016	
Date of next Calibation:	19/10/2016	

Parameters:

Turbidity

Method Ref: APHA 22nd ed. 2130B

Expected Reading (NTU)	Display Reading (NTU)	Tolerance	
0	0.00		
4	4.06	1.5%	
10	9.45	-5.5%	
40	41.1	2.8%	
100	99.3	-0.7%	
400	427	6.8%	
1000	992	-0.8%	
	Tolerance Limit (±)	10%	

Remark: "Displayed Reading" presents the figures shown on item under calibration/checking regardless of equipment precision or significant figures.



Information supplied by customer:

CONTACT: MR. SAM LAM WORK ORDER: HK1610507

CLIENT: LAM GEOTECHNICS LIMITED

DATE RECEIVED: 28/09/2016 DATE OF ISSUE: 29/09/2016

ADDRESS: 11/F, CENTRE POINT, 181-185, GLOUCESTER ROAD,

WANCHAI, HONG KONG

PROJECT: ---

METHOD OF PERFORMANCE CHECK/ CALIBRATION:

Ref: APHA22nd ed 2130B

COMMENTS

It is certified that the item under performance check/calibration has been calibrated/checked by corresponding calibrated equipment in the laboratory.

Maximum Tolerance and calibration frequency stated in the report, unless otherwise stated, the internal acceptance criteria of Pilot Testing Limited will be followed.

Scope of Test:	Turbidity	
Equipment Type:	Turbidimeter	
Brand Name:	Xin Rui	
Model No.:	WGZ-3B	
Serial No.:	1512036	
Equipment No.:		
Date of Calibration:	29/09/2016	

Remarks

This is the Final Report. Results apply to sample(s) as submitted. All pages of this report have been checked and approved for release.

Don't

Issue Date:

29/09/2016

Approved Signatory:

Ms. Wong Po Yan, Pauline

Testing Engineer



WORK ORDER: HK1610507
DATE OF ISSUE: 29/09/2016

CLIENT: LAM GEOTECHNICS LIMITED

Equipment Type:	Turbidimeter	
Brand Name:	Xin Rui	
Model No.:	WGZ-3B	
Serial No.:	1512036	
Equipment No.:		
Date of Calibration:	29/09/2016	~
Date of next Calibation:	29/12/2016	

Parameters:

Turbidity

Method Ref: APHA 22nd ed. 2130B

Expected Reading (NTU)	Display Reading (NTU)	Tolerance	
0	0.00		
4	3.99	-0.2%	
10	10.0	-0.4%	
40	40.0	0.0%	
100	101	1.0%	
400	400	0.0%	
1000	1000	0.0%	
	Tolerance Limit (±)	10%	

Remark: "Displayed Reading" presents the figures shown on item under calibration/checking regardless of equipment precision or significant figures.



Information supplied by customer:

CONTACT: MR. SAM LAM WORK ORDER: HK1610441

CLIENT:

LAM GEOTECHNICS LIMITED

DATE RECEIVED: 02/09/2016 DATE OF ISSUE:

05/09/2016

ADDRESS:

11/F, CENTRE POINT, 181-185, GLOUCESTER ROAD,

WANCHAI, HONG KONG

PROJECT:

METHOD OF PERFORMANCE CHECK/ CALIBRATION:

Ref: APHA22nd ed 2130B

COMMENTS

It is certified that the item under performance check/calibration has been calibrated/checked by corresponding calibrated equipment in the laboratory.

Maximum Tolerance and calibration frequency stated in the report, unless otherwise stated, the internal acceptance criteria of Pilot Testing Limited will be followed.

Scope of Test:	Turbidity	
Equipment Type:	Turbidimeter	
Brand Name:	Xin Rui	
Model No.:	WGZ-3B	
Serial No.:	1512046	
Equipment No.:		
Date of Calibration:	05/09/2016	

This is the Final Report. Results apply to sample(s) as submitted. All pages of this report have been checked and approved for release.

Approved Signatory:

Ms. Wong Po Yan, Pauline

Testing Engineer

Issue Date:

05/09/2016



WORK ORDER: HK1610441
DATE OF ISSUE: 05/09/2016

CLIENT: LAM GEOTECHNICS LIMITED

Equipment Type:	Turbidimeter	
Brand Name:	Xin Rui	
Model No.:	WGZ-3B	
Serial No.:	1512046	
Equipment No.:		
Date of Calibration:	05/09/2016	
Date of next Calibation:	05/12/2016	

Parameters:

Turbidity

Method Ref: APHA 22nd ed. 2130B

Expected Reading (NTU)	Display Reading (NTU)	Tolerance	
0	0.00		
4	4.10	2.5%	
10	10.1	1.0%	
40	41.2	3.0%	
100	109	9.0%	
400	407	1.8%	
1000	1000	0.0%	
	Tolerance Limit (±)	10%	

Remark: "Displayed Reading" presents the figures shown on item under calibration/checking regardless of equipment precision or significant figures.



EQUIPMENT PERFORMANCE CHECK / CALIBRATION REPORT

Report No. : HK1610344

Project Name : EQUIPMENT PERFORMANCE CHECK/CALIBRATION REPORT

Date of Issue : 11/7/16

Customer : LAM GEOTECHNICS LIMITED

Address : 11/F., CENTRE POINT, 181-185 GLOUCESTER ROAD, WAN CHAI, HONG KONG

Calibration Job No. : HK1610344
Test Item No. : HK1610344-01

Test Item Details

Test Item Description : Multifunctional Meter

Manufacturer : YSI
Model No. : Professional Plus
Serial No. : 14E100105

Performance Method : Checked according to in-house method CAL005

(References: Temperature (Section 6 of Intermational Accreditation New Zealand Technical Guide No. 3 Second edition March 2008: Working Thermometer Calibration Procedure), pH value

(APHA 21e 4500H:B), Salinity (Refer to Conductivity APHA 19e 2510B)

, Dissolved oxygen (APHA 19e 4500-O,C))

Test Item Receipt Date : 6-Jul-16
Test Item Calibration Date : 11-Jul-16

Notes: 1. This report shall not be reproduced, except in full, without prior approval from Pilot Testing Limited.

2. Results relate to item(s) as received.

3. ± indicates the tolerance limit

4. N/A = Not applicable

 APHA - American Public Health Association, American Water Works Association and Water Environment Federation, Standard Methods for the Examination of Water and Wastewater, APHA-AWWA-WEF. USA

6. DO, pH, salinity and temperature performance check was conducted by Pilot Testing Limited.

 Because of high sensitivity and ease of measurement, the conductivity method (according to APHA 19e 2510) is used to determine salinity.

Approved Signatory

My.

Ms. Wong Po Yan, Pauline (Testing Engineer) Issue Date:

11/7/16



WORK ORDER: HK1610344 DATE OF ISSUE: 11/7/16

CLIENT: LAM GEOTECHNICS LIMITED

Equipment Type	Multifunctional Meter	
Manufacturer	YSI	
Model No.	Professional Plus	
Serial No.	14E100105	
Date of Calibration	11-Jul-16	
Date of next Calibation	11-Oct-16	

Parameters:

Temperature (Method Ref: Section 6 of Intermational Accreditation New Zealand Technical Guide No.3 Second edition March 2008: Working Thermometer Calibration Procedure)

Reference Reading (°C)	Display Reading (°C)	Deviation (°C)
11.6	11.8	0.2
21.5	21.5	0.0
31.8	31.4	-0.4
T	olerance Limit	±2.0

pH Value (Method Ref: APHA21e, 4500H:B)

Expected Reading (pH unit)	Reference Reading (pH unit)	Display Reading (pH unit)	Deviation (pH unit)
4.0	4.04	3.99	-0.05
7.0	7.04	7.11	0.07
10.0	9.98	10.06	0.08
	Tolerance Limit		±0.20

Conductivity (Method Ref: APHA 19e, 2510)

KCI concentration (mol/L)	Reference Reading (ms/cm)	Display Reading (ms/cm)	Deviation (%)
0.0000	0.00	0.00	24,
0.1000	12.76	12.69	-0.55
0.2000	24.40	24.30	-0.41
0.5000	56.20	55.80	-0.71
	Tolerance Limit		±2.0

Dissolved Oxygen (DO) (Method Ref: APHA 19e, 4500-O, C)

Reference DO reading (mg/L)	DO reading od DO probe (mg/L)	Deviation (mg/L)
7.20	7.17	-0.03
5.10	4.94	-0.16
4.00	3.92	-0.08
	Tolerance Limit	±0.20

Remarks:

- (1) Maxium tolerance and calibration frequency stated in the report, unless otherewise stated, the internal acceptance criteria of Pilot Testing Limited will be followed.
- (2) Displayed reading presents the figures shown on item under calibration/checking regardless of equipment precision or significant figures.
- (3) Because of high sensitivity and ease of measurement, the conductivity method (according to APHA 19e 2510) is used to determine salinity.
- (4) Due to the malfuction of pH sensor, there is no reading shown on the multimeter's screen. pH parameter is failed to comply with the tolerence.

- End of Report -



EQUIPMENT PERFORMANCE CHECK / CALIBRATION REPORT

Report No. : HK1610502

Project Name : EQUIPMENT PERFORMANCE CHECK/CALIBRATION REPORT

Date of Issue : 29/09/2016

Customer : LAM GEOTECHNICS LIMITED

Address : 11/F., CENTRE POINT, 181-185 GLOUCESTER ROAD, WAN CHAI, HONG KONG

Calibration Job No. : HK1610502 Test Item No. : HK1610502-01

Test Item Details

Test Item Description : Multifunctional Meter

Manufacturer ; YSI

 Model No.
 : Professional Plus

 Serial No.
 : 14E100105

Performance Method : Checked according to in-house method CAL005

(References: Temperature (Section 6 of Intermational Accreditation New Zealand Technical Guide No. 3 Second edition March 2008: Working Thermometer Calibration Procedure), pH value

(APHA 21e 4500H:B), Salinity (Refer to Conductivity APHA 19e 2510B)

, Dissolved oxygen (APHA 19e 4500-O,C))

Test Item Receipt Date : 28-Sep-16
Test Item Calibration Date : 28-Sep-16

Notes: 1. This report shall not be reproduced, except in full, without prior approval from Pilot Testing Limited.

2. Results relate to item(s) as received.

3. ± indicates the tolerance limit

4. N/A = Not applicable

 APHA - American Public Health Association, American Water Works Association and Water Environment Federation, Standard Methods for the Examination of Water and Wastewater, APHA-AWWA-WEF. USA

6. DO, pH, salinity and temperature performance check was conducted by Pilot Testing Limited.

 Because of high sensitivity and ease of measurement, the conductivity method (according to APHA 19e 2510) is used to determine salinity.

Approved Signatory

post

Issue Date:

29/09/2016



WORK ORDER: HK1610502 DATE OF ISSUE: 29/09/2016

CLIENT: LAM GEOTECHNICS LIMITED

Equipment Type	Multifunctional Meter	
Manufacturer	YSI	
Model No.	Professional Plus	
Serial No.	14E100105	
Date of Calibration	28-Sep-16	
Date of next Calibation	28-Dec-16	

Parameters:

Temperature (Method Ref: Section 6 of Intermational Accreditation New Zealand Technical Guide No.3 Second edition March 2008: Working Thermometer Calibration Procedure)

Reference Reading (°C)	Display Reading (°C)	Deviation (°C)
15.7	16.7	1.0
24.5	24.3	-0.1
30.2	31.8	1.6
	olerance Limit	±2.0

pH Value (Method Ref: APHA21e, 4500H:B)

Expected Reading (pH unit)	Reference Reading (pH unit)	Display Reading (pH unit)	Deviation (pH unit)
4.0	4.00	4.13	0.13
7.0	7.03	7.16	0.13
10.0	9.90	10.07	0.17
	Tolerance Limit		±0.20

Conductivity (Method Ref: APHA 19e, 2510)

KCI concentration (mol/L)	Reference Reading (ms/cm)	Display Reading (ms/cm)	Deviation (%)
0.0000	0.00	0.00	
0.1000	13.17	12.92	-1.90
0.2000	25.03	24.82	-0.84
0.5000	58.02	57.30	-1.24
	Tolerance Limit		±2.0

Dissolved Oxygen (DO) (Method Ref: APHA 19e, 4500-O, C)

Reference DO reading (mg/L)	DO reading od DO probe (mg/L)	Deviation (mg/L)
8.53	8.51	-0.02
5.00	5.17	0.17
4.79	4.83	0.04
	Tolerance Limit	±0.20

Remarks:

- (1) Maxium tolerance and calibration frequency stated in the report, unless otherwwise stated, the internal acceptance criteria of Pilot Testing Limited will be followed.
- (2) Displayed reading presents the figures shown on item under calibration/checking regardless of equipment precision or significant figures.
- (3) Because of high sensitivity and ease of measurement, the conductivity method (according to APHA 19e 2510) is used to determine salinity.



EQUIPMENT PERFORMANCE CHECK / CALIBRATION REPORT

Report No. : HK1610365

Project Name : EQUIPMENT PERFORMANCE CHECK/CALIBRATION REPORT

Date of Issue : 19/07/2016

Customer : LAM GEOTECHNICS LIMITED

Address : 11/F., CENTRE POINT, 181-185 GLOUCESTER ROAD, WAN CHAI, HONG KONG

Calibration Job No. : HK1610365 Test Item No. : HK1610365-01

Test Item Details

Test Item Description : Multifunctional Meter

Manufacturer : YSI

Model No. : Professional Plus Serial No. : 14M100277

Performance Method : Checked according to in-house method CAL005

(References: Temperature (Section 6 of Intermational Accreditation New Zealand Technical Guide No. 3 Second edition March 2008: Working Thermometer Calibration Procedure), pH value

(APHA 21e 4500H:B), Salinity (Refer to Conductivity APHA 19e 2510B)

, Dissolved oxygen (APHA 19e 4500-O,C))

Test Item Receipt Date : 19-Jul-16
Test Item Calibration Date : 19-Jul-16

Notes: 1. This report shall not be reproduced, except in full, without prior approval from Pilot Testing Limited.

2. Results relate to item(s) as received.

3. ± indicates the tolerance limit

N/A = Not applicable

 APHA - American Public Health Association, American Water Works Association and Water Environment Federation, Standard Methods for the Examination of Water and Wastewater, APHA-AWWA-WEF. USA

6. DO, pH, salinity and temperature performance check was conducted by Pilot Testing Limited.

 Because of high sensitivity and ease of measurement, the conductivity method (according to APHA 19e 2510) is used to determine salinity.

Approved Signatory

Ms. Wong Po Yan, Pauline (Testing Engineer) Issue Date:

19/07/2016



WORK ORDER: HK1610365
DATE OF ISSUE: 19/07/2016

CLIENT: LAM GEOTECHNICS LIMITED

Equipment Type	Multifunctional Meter	
Manufacturer	YSI	
Model No.	Professional Plus	
Serial No.	14M100277	
Date of Calibration	19-Jul-16	
Date of next Calibation	19-Oct-16	

Parameters:

Temperature (Method Ref: Section 6 of International Accreditation New Zealand Technical Guide No.3 Second edition March 2008: Working Thermometer Calibration Procedure)

Reference Reading (°C)	Display Reading (°C)	Deviation (°C)
10.9	10.8	-0.1
20.8	20.7	-0.1
29.5	29.3	-0.2
	Folerance Limit	±2.0

pH Value (Method Ref: APHA21e, 4500H:B)

Expected Reading (pH unit)	Reference Reading (pH unit)	Display Reading (pH unit)	Deviation (pH unit)
4.0	4.23	4.22	-0.01
7.0	7.03	6.91	-0.12
10.0	10.04	9.93	-0.11
	Tolerance Limit		±0.20

Conductivity (Method Ref: APHA 19e, 2510)

KCl concentration (mol/L)	Reference Reading (ms/cm)	Display Reading (ms/cm)	Deviation (%)
0.0000	0.00	0.00	
0.1000	12.60	12.63	0.24
0.2000	24.30	24.40	0.41
0.5000	57.80	57.70	-0.17
7500 7.7.0	Tolerance Limit		±2.0

Dissolved Oxygen (DO) (Method Ref: APHA 19e, 4500-O, C)

Reference DO reading (mg/L)	DO reading od DO probe (mg/L)	Deviation (mg/L)	
8.23	8.34	0.11	
6.00	5.93	-0.07	
4.60	4.47	-0.13	
	Tolerance Limit	±0.20	

Remarks:

- (1) Maxium tolerance and calibration frequency stated in the report, unless otherwise stated, the internal acceptance criteria of Pilot Testing Limited will be followed.
- (2) Displayed reading presents the figures shown on item under calibration/checking regardless of equipment precision or significant figures.
- (3) Because of high sensitivity and ease of measurement, the conductivity method (according to APHA 19e 2510) is used to determine salinity.
- (4) Due to the malfuction of pH sensor, there is no reading shown on the multimeter's screen. pH parameter is failed to comply with the tolerence.



EQUIPMENT PERFORMANCE CHECK / CALIBRATION REPORT

Report No. : HK1610503

Project Name : EQUIPMENT PERFORMANCE CHECK/CALIBRATION REPORT

Date of Issue : 29/09/2016

Customer : LAM GEOTECHNICS LIMITED

Address : 11/F., CENTRE POINT, 181-185 GLOUCESTER ROAD, WAN CHAI, HONG KONG

 Calibration Job No.
 : HK1610503

 Test Item No.
 : HK1610503-01

Test Item Details

Test Item Description : Multifunctional Meter

Manufacturer : YSI

Model No. : Professional Plus Serial No. : 14M100277

Performance Method : Checked according to in-house method CAL005

(References: Temperature (Section 6 of Intermational Accreditation New Zealand Technical Guide No. 3 Second edition March 2008: Working Thermometer Calibration Procedure), pH value

(APHA 21e 4500H:B), Salinity (Refer to Conductivity APHA 19e 2510B)

, Dissolved oxygen (APHA 19e 4500-O,C))

Test Item Receipt Date : 28-Sep-16
Test Item Calibration Date : 28-Sep-16

Notes: 1. This report shall not be reproduced, except in full, without prior approval from Pilot Testing Limited,

2. Results relate to item(s) as received.

3. ± indicates the tolerance limit

4. N/A = Not applicable

 APHA - American Public Health Association, American Water Works Association and Water Environment Federation, Standard Methods for the Examination of Water and Wastewater, APHA-AWWA-WEF. USA

6. DO, pH, salinity and temperature performance check was conducted by Pilot Testing Limited.

Because of high sensitivity and ease of measurement, the conductivity method (according to APHA 19e 2510) is used to determine salinity.

32.1

Approved Signatory

Issue Date:

29/09/2016

Ms. Wong Po Yan, Pauline (Testing Engineer)



WORK ORDER:

HK1610503

DATE OF ISSUE:

29/09/2016

CLIENT:

LAM GEOTECHNICS LIMITED

Equipment Type	Multifunctional Meter	
Manufacturer	YSI	
Model No.	Professional Plus	
Serial No.	14M100277	
Date of Calibration	28-Sep-16	
Date of next Calibation	28-Dec-16	

Parameters:

Temperature (Method Ref: Section 6 of Intermational Accreditation New Zealand Technical

Guide No.3 Second edition March 2008: Working Thermometer Calibration Procedure)

Reference Reading (°C)	Display Reading (°C)	Deviation (°C)
14.7	13.5	-1.2
23.6	24.8	1.2
32.1	34.0	1.9
T	olerance Limit	±2.0

pH Value (Method Ref: APHA21e, 4500H:B)

Expected Reading (pH unit)	Reference Reading (pH unit)	Display Reading (pH unit)	Deviation (pH unit)
4.0	3.90	4.09	0.19
7.0	7.03	7.14	0.11
10.0	9.85	9.71	-0.14
	Tolerance Limit		±0.20

Conductivity (Method Ref: APHA 19e, 2510)

KCI concentration (mol/L)	Reference Reading (ms/cm)	Display Reading (ms/cm)	Deviation (%)
0.0000	0.00	0.00	
0.1000	13.17	13.03	-1.06
0.2000	25.03	25.02	-0.04
0.5000	58.02	58.20	0.31
	Tolerance Limit		±2.0

Dissolved Oxygen (DO) (Method Ref: APHA 19e, 4500-O, C)

Reference DO reading (mg/L)	DO reading od DO probe (mg/L)	Deviation (mg/L)
8.36	8.20	-0.16
5.21	5.06	-0.15
4.90	4.82	-0.08
	Tolerance Limit	±0.20

Remarks:

- (1) Maxium tolerance and calibration frequency stated in the report, unless otherewise stated, the internal acceptance criteria of Pilot Testing Limited will be followed.
- (2) Displayed reading presents the figures shown on item under calibration/checking regardless of equipment precision or significant figures.
- (3) Because of high sensitivity and ease of measurement, the conductivity method (according to APHA 19e 2510) is used to determine salinity.

32.1

- End of Report -



EQUIPMENT PERFORMANCE CHECK / CALIBRATION REPORT

Report No. : HK1610488

Project Name : EQUIPMENT PERFORMANCE CHECK/CALIBRATION REPORT

Date of Issue : 24/09/2016

Customer : LAM GEOTECHNICS LIMITED

Address : 11/F., CENTRE POINT, 181-185 GLOUCESTER ROAD, WAN CHAI, HONG KONG

 Calibration Job No.
 : HK1610488

 Test Item No.
 : HK1610488-01

Test Item Details Test Item Description

: Multifunctional Meter

 Manufacturer
 : YSI

 Model No.
 : YSI 600XL

 Serial No.
 : 05C1607

Performance Method : Checked according to in-house method CAL005

(References: Temperature (Section 6 of Intermational Accreditation New Zealand Technical Guide No. 3 Second edition March 2008: Working Thermometer Calibration Procedure), pH value

(APHA 21e 4500H:B), Salinity (Refer to Conductivity APHA 19e 2510B)

, Dissolved oxygen (APHA 19e 4500-O,C))

Test Item Receipt Date : 22-Sep-16
Test Item Calibration Date : 23-Sep-16

Notes: 1. This report shall not be reproduced, except in full, without prior approval from Pilot Testing Limited.

- 2. Results relate to item(s) as received.
- 3. ± indicates the tolerance limit
- 4. N/A = Not applicable
- APHA American Public Health Association, American Water Works Association and Water Environment Federation, Standard Methods for the Examination of Water and Wastewater, APHA-AWWA-WEF. USA

6. DO, pH, salinity and temperature performance check was conducted by Pilot Testing Limited.

Because of high sensitivity and ease of measurement, the conductivity method (according to APHA 19e 2510) is used to determine salinity.

Approved Signatory

Ms. Wong Po Yan, Pauline (Testing Engineer) Issue Date:

24/09/2016



WORK ORDER: HK1610488
DATE OF ISSUE: 24/09/2016

CLIENT: LAM GEOTECHNICS LIMITED

Equipment Type	Multifunctional Meter		
Manufacturer	YSI		
Model No.	YSI 600XL		
Serial No.	05C1607		
Date of Calibration	23-Sep-16		
Date of next Calibation	23-Dec-16		

Parameters:

Temperature (Method Ref: Section 6 of Intermational Accreditation New Zealand Technical Guide No.3 Second edition March 2008: Working Thermometer Calibration Procedure)

Reference Reading (°C)	Display Reading (°C)	Deviation (°C)
10.9	10.7	-0.2
17.0	16.9	-0.1
26.5	26.4	-0.1
To	olerance Limit	±2.0

pH Value (Method Ref: APHA21e, 4500H:B)

Expected Reading (pH unit)	Reference Reading (pH unit)	Display Reading (pH unit)	Deviation (pH unit)
4.0	4.00	4.01	0.01
7.0	7.00	6.88	-0.12
10.0	10.01	10.03	0.02
	Tolerance Limit		±0.20

Conductivity (Method Ref: APHA 19e, 2510)

KCI concentration (mol/L)	Reference Reading (ms/cm)	Display Reading (ms/cm)	Deviation (%)
0.0000	0.00	0.00	
0.1000	12.86	12.80	-0.47
0.2000	25.20	24.70	-1.98
0.5000	58.10	57.60	-0.86
	Tolerance Limit		±2.0

Dissolved Oxygen (DO) (Method Ref: APHA 19e, 4500-O, C)

Reference DO reading (mg/L)	DO reading od DO probe (mg/L)	Deviation (mg/L)
8.62	8.69	0.07
6.22	6.34	0.12
4.12	4.19	0.07
	Tolerance Limit	±0.20

Remarks:

- (1) Maxium tolerance and calibration frequency stated in the report, unless otherewise stated, the internal acceptance criteria of Pilot Testing Limited will be followed.
- (2) Displayed reading presents the figures shown on item under calibration/checking regardless of equipment precision or significant figures.
- (3) Because of high sensitivity and ease of measurement, the conductivity method (according to APHA 19e 2510) is used to determine salinity.
- (4) Due to the malfuction of pH sensor, there is no reading shown on the multimeter's screen. pH parameter is failed to comply with the tolerence.

- End of Report -



TISCH ENVIRONMENTAL, INC. 145 SOUTH MIAMI AVE VILLAGE OF CLEVES, OH 45002 513.467.9000 877.263.7610 TOLL FREE 513.467.9009 FAX

ORIFICE TRANSFER STANDARD CERTIFICATION WORKSHEET TE-5025A

Date - M Operator		Rootsmeter Orifice I.I		0438320 3166	Ta (K) - Pa (mm) -	293 748.03
PLATE OR Run #	VOLUME START (m3)	VOLUME STOP (m3)	DIFF VOLUME (m3)	DIFF TIME (min)	METER DIFF Hg (mm)	ORFICE DIFF H2O (in.)
1 2 3 4 5	NA NA NA NA	NA NA NA NA NA	1.00 1.00 1.00 1.00	1.4270 1.0220 0.9100 0.8730 0.7180	3.2 6.4 7.9 8.8 12.7	2.00 4.00 5.00 5.50 8.00

DATA TABULATION

Vstd	(x axis) Qstd	(y axis)	Va	(x axis) Qa	(y axis)
0.9967 0.9925 0.9904 0.9892 0.9840	0.6985 0.9711 1.0883 1.1332 1.3705	1.4150 2.0010 2.2372 2.3464 2.8299	0.9957 0.9915 0.9893 0.9882 0.9830	0.6977 0.9701 1.0872 1.1320 1.3691	0.8851 1.2517 1.3995 1.4678 1.7702
Qstd slo intercep coeffici y axis =	t (b) = ent (r) =	2.10714 -0.05158 0.99978 	Qa slop intercep coeffici	t (b) =	1.31946 -0.03226 0.99978

CALCULATIONS

Vstd = Diff. Vol[(Pa-Diff. Hg)/760](298/Ta)
Qstd = Vstd/Time

Va = Diff Vol [(Pa-Diff Hg)/Pa] Qa = Va/Time

For subsequent flow rate calculations:

Qstd = $1/m\{[SQRT(H2O(Pa/760)(298/Ta))] - b\}$ Qa = $1/m\{[SQRT H2O(Ta/Pa)] - b\}$



Location	1	CMA1b	Calbration Date	Ĭ.	12-Sep-16
Equipment no.	:	HVS001	Calbration Due Date		13-Nov-16

CALIBRATION OF CONTINUOUS FLOW RECORDER

emperature, T _a	302	Kelvin	Pressure, Pa	1010	mmH
	Oi	ifice Transfer Sta	indard Information		
Equipment No.	Ori002	Slope, m _c	2.10714	Intercept, bc	-0.05158
Last Calibration Date	20-May-16		(HxPa)	/1013.3 x 298 / T _a)	1/2
Next Calibration Date	20-May-17		= n	$n_c \times Q_{std} + b_c$	

				Calibration of TSP	No.		
	S11.4/20.15	lanometer F I (inches of (down)		Q _{std} (m ³ / min.) X-axis	Rec	uous Flow order, W CFM)	IC (W(P _a /1013.3x298/T _a) ^{1/2} /35.31) Y-axis
	1 1.2	1.2	2.4	0.7536		12	11.9008
	2 2.2	2.2	4.4	1.0117		20	19.8347
	3 3.5	3.5	7.0	1.2697		26	25.7852
	4 4.5	4.5	9.0	1.4364		30	29.7521
	5 5.5	5.5	11.0	1.5855		34	33.7190
3y Linear R	egression of Y on X Slope, Correlation Coefficien	t* =	25.720 0.9984	4	Intercept, b =		6.9594
	Calibration Accepte		Yes/Ne				

^{*} if Correlation Coefficient < 0.990, check and recalibration again.

Jackey MA

As per client's provided information, the equipment reference no. of the calibrated High Volume Sampler has been Remarks: re-assigned from EL452 to HVS001 with respect to the update in quality management system.

Checked by

Pauline Wong

Calibrated by 12-Sep-16 12-Sep-16 Date Date

^{**} Delete as appropriate.



Location		CMA2a	Calbration Date	1	12-Sep-16	
Equipment no.	:	HVS002	Calbration Due Date	1	13-Nov-16	

		Ambient C	ondition		
Temperature, T _a	302	Kelvin	Pressure, Pa		1010 mmH
	Orific	ce Transfer Sta	ndard Informati	on	
Equipment No.	Ori002	Slope, m _c	2.10714	Intercept, bo	-0.05158
Last Calibration Date	20-May-16		(Hx	P _a / 1013.3 x 298 /	$(T_a)^{1/2}$
Next Calibration Date	20-May-17		- ÷	$m_c \times Q_{std} + b_c$	
		Calibration	n of TSP		
Calibration	Manometer Reading	Q	std	Continuous Flow	ıc
Point	H (inches of water)	(m ³ /	min.)	Recorder, W	(W(PJ/1013.3x298/T ₄) ^{1/2} /35

	-			alibration of TSP		
Calibration Point		nometer Re (inches of v (down)		Q _{std} (m³ / min.) X-axis	Continuous Flow Recorder, W (CFM)	IC (W(P _e /1013.3x298/T _e) ^{1/2} /35.31 Y-axis
1	1.4	1.4	2.8	0.8120	28	27.7686
2	2.3	2.3	4.6	1.0339	34	33.7190
3	4.3	4.3	8.6	1.4047	44	43.6364
4	4.9	4.9	9.8	1.4979	48	47.6034
5	6.0	6.0	12.0	1.6549	56	55.5372

Regression of Y on X					
Slope, m	-	31.4606	Intercept, b =	1.3620	
Correlation Coefficient*	-	0.9900	-		
Calibration Accepted		Yes/Ne**			
	Correlation Coefficient*	Slope, m = Correlation Coefficient* =	Slope, m = 31.4606 Correlation Coefficient* = 0.9900	Slope, m = 31.4606 Intercept, b = Correlation Coefficient* = 0.9900	Slope, m = 31.4606 Intercept, b = 1.3620 Correlation Coefficient* = 0.9900

Jackey MA

**	De	lete	as	app	rop	riate.

As per client's provided information, the equipment reference no. of the calibrated High Volume Sampler has been Remarks: re-assigned from EL449 to HVS002 with respect to the update in quality management system.

Checked by

Pualine Wong

Calibrated by 12-Sep-16 Date 12-Sep-16 Date

^{*} if Correlation Coefficient < 0.990, check and recalibration again.



Location :	CMA3a		Call	bration Date	:	12-Sep-16
Equipment no. :	HVS012	o ·	Call	bration Due Date		13-Nov-16
CALIBRATION OF CONTIN	UOUS FLOW RECORDER	Ambient C	ondition			
Temperature, T _a	302	Kelvin	Pressure, Pa		1010	mmHg
	Orif	fice Transfer Star	ndard Information			
				The second second		-0.05158
Equipment No.	Ori002	Slope, m _c	2.10714	Intercept, bo	•	-0.00100
Equipment No. Last Calibration Date	Ori002 20-May-16	Slope, m _c		1013.3 x 298 /		

	T					
Calibration Point		(inches of (down)		Q _{std} (m ³ / min.) X-axis	Continuous Flow Recorder, W (CFM)	IC (W(P _a /1013.3x298/T _a) ^{1/2} /35.31) Y-axis
1	1.2	1.2	2.4	0.7536	24	23.8017
2	1.8	1.8	3.6	0.9175	32	31.7356
3	3.2	3.2	6.4	1.2152	40	39.6695
4	4.2	4.2	8.4	1.3886	45	44.6281
5	5.4	5.4	10.8	1.5712	50	49.5868
By Linear Regression o	Y on X					
	Slope, m	-	30.510	5	Intercept, b =	2.2112
Correlation	Coefficient*	=	0.9943			
Calibratio	on Accepted	=	Yes/Ne*	*		

if Correlation Coefficient < 0.990, check and recalibration a	gair	ain
---	------	-----

**	Delete	as	appropriate.	

Remarks:

Date

As per client's provided information, the equipment reference no. of the calibrated High Volume Sampler has been

re-assigned from EL333 to HVS012 with respect to the update in quality management system.

 Calibrated by
 :
 Jackey MA
 Checked by
 :
 Pauline Wong

 Date
 :
 12-Sep-16
 Date
 :
 12-Sep-16



Location :		CMA4a				Calbration Date	1	12-Sep-16		
Equipment no. :		HVS004				Calbration Due Date	:_	13-Nov-16		
CALIBRATION OF CONT	INUOUS F	LOW REC	CORDER							
				Ambient (Condition					
Temperature, T _a		30:	2	Kelvin	Pressure, Pa		1010	mmHg		
			Orifice	Transfer Sta	andard Informa	tion				
Equipment No.		Ori002		Slope, m _c	2.10714	Intercept, b	С	-0.05158		
Last Calibration Date		20-May-	16		(Hx	P _a / 1013.3 x 298	/T _a)	1/2		
Next Calibration Date		20-May-	17		=	$m_c \times Q_{std} + b_c$				
				Calibratio	on of TSP					
Calibration	Mai	nometer R	eading	Q	std	Continuous Flow		IC		
Point	н (H (inches of wa		(m ³ / min.)		(m³/min.) Record		n.) Recorder, W		P _a /1013.3x298/T _a) ^{1/2} /35.3 ⁻⁷
	(up)	(down)	(difference)	X-axis		(CFM)		Y-axis		
1	1.4	1.4	2.8	0.8120		22		21.8182		
2	2.2	2.2	4.4	1.0	117	32	117	31.7356		
3	3.4	3.4	6.8	1.2	518	44		43.6364		
4	4.4	4.4	8.8	1.4:	207	48		47.6034		
5	5.5	5.5	11.0	1.58	855	56		55.5372		
By Linear Regression of Y	on X									
	Slope, m	=	42.7	7983	Interd	cept, b =	11.9911			
Correlation C	oefficient*	=	0.9	952						
Calibration	Accepted	=	Yes/	'No**						
* if Correlation Coefficient	< 0.990. ch	neck and re	ecalibration aga	ain.						
* Delete as appropriate.										
Remarks : As per client	's provided	informatio	n, the equipme	ent reference	no. of the calib	rated High Volume Sampl	er has be	en		
re-assigned	from EL39	0 to HVS00	04 with respect	to the update	e in quality mana	agement system.				
Calibrated by	Ja	ackey MA				Checked by	;	Pauline Wong		
Date :	1:	2-Sep-16				Date	;	12-Sep-16		



Location	4	CMA5b	Calbration Date		12-Sep-16
Equipment no.	1	HVS010	Calbration Due Date	:	13-Nov-16

				Ambient Condition				
emperature, T _a		302	2	Kelvin Pressure,	Pa		1010	mmHg
			Orifica Tv	ansfer Standard Infor	motion			
Equipment No.		Ori002			0714	Intercept, bo	-0	.05158
Last Calibration Date		20-May-1	15			13.3 x 298 /		
							' a/	
Next Calibration Date		20-May-1	17		$= m_c$	$(Q_{std} + b_c)$		
				Calibration of TSP		10		
Calibration	Ma	nometer R	eading	Q std	Contin	uous Flow		С
								000 T 1/2 05 0
Point	н	(inches of	water)	(m ³ / min.)	Rec	order, W	(W(P _a /1013.3x	298/1 , 735.3
	(up)	(down)	(difference)	X-axis	(CFM)	Y-:	axis
1	1.4	1.4	2.8	0.8120		34	33.	7190
2	2.2	2.2	4.4	1.0117		42	41.	6529
3	3.4	3.4	6.8	1.2518	(FEET	50	49.	5868
4	4.4	4.4	8.8	1.4207		56	55.	5372
5	5.6	5.6	11.2	1.5996		61	60.	4959
y Linear Regression of Y	n X							
	Slope, m	=	34.048	35	Intercept, b =	6	.6876	
Correlation C	oefficient*	L ė.	0.998	5				
Calibration	Accepted	=	Yes/No	9**				

2.2	200			
**	Delete	as	appro	priate.

Remarks : As per client's provided information, the equipment reference no. of the calibrated High Volume Sampler has been

re-assigned from EL222 to HVS010 with respect to the update in quality management system

Checked by Pauline Wong Calibrated by Jackey MA 12-Sep-16 Date 12-Sep-16 Date



Location	:	CMA6a	Calbration Date		12-Sep-16
Equipment no.	1	HVS013	Calbration Due Date	1:	13-Nov-16

CALIBRATION OF CONTINUOUS FLOW RECORDER

Ambient Condition										
Temperature, T _a	302	Kelvin Pressure, Pa	1010	mmHg						

Orifice Transfer Standard Information											
Equipment No.	Ori002	Slope, m _c	2.10714	Intercept, bc	-0.05158						
Last Calibration Date	20-May-16		$(H \times P_a)$	(/ 1013.3 x 298 / T _a)	1/2						
Next Calibration Date	20-May-17		(E)	$m_c \times Q_{std} + b_c$							

			C	alibration of TSP		
Calibration Point	Y (nometer R (inches of (down)		Q _{std} (m ³ / min.) X-axis	Continuous Flow Recorder, W (CFM)	IC (W(P _a /1013.3x298/T _a) ^{1/2} /35.31 Y-axis
1	1.5	1.5	3.0	0.8397	31	30.7438
2	2.4	2.4	4.8	1.0556	39	38.6777
3	3.7	3.7	7.4	1.3048	48	47.6034
4	4.7	4.7	9.4	1.4675	53	52.5620
5	5.8	5.8	11.6	1.6275	60	59.5042
	Slope, m Coefficient*	=	35.8920 0.9992 Yes/No*		Intercept, b =	0.6298

^{*} if Correlation Coefficient < 0.990, check and recalibration again.

Remarks: As per client's provided information, the equipment reference no. of the calibrated High Volume Sampler has been

re-assigned from EL551 to HVS013 with respect to the update in quality management system.

 Calibrated by
 :
 Jackey MA
 Checked by
 :
 Pauline Wong

 Date
 :
 12-Sep-16
 Date
 :
 12-Sep-16

^{**} Delete as appropriate.

Appendix 5.1

Monitoring Schedules for Reporting Month and Coming Reporting Month

Contract No. HK/2015/01

Wan Chai Development Phase II and Central-Wan Chai Bypass Sampling, Field Measurement and Testing Works (Stage 3)

Environmental Monitoring Schedule October 2016

Sunday	Monday	Tuesday	Wednesday	Thursday	Friday	Saturday	
Junuay	monady	27-Sep	28-Sep	29-Sep	30-Sep		-Oct
				24hr TSP	1hr TSP		
		Noise (daytime)					
		(M1a, M2b, M3a, M4b, M5b, M6)					
	Impact WQM		Impact WQM		Impact WQM		
	Mid-ebb 9:07		Mid-ebb 10:45		Mid-ebb 12:03		
2-Oct	Mid-flood 16:18 3-Oc		Mid-flood 17:25 5-Oct	6-Oct	Mid-flood 18:16 7-Oct		-Oct
2-001	3-00	4-001	5-001	0-OCI	7-001	0-1	-00
				24hr TSP			
				(CMA1b)			
			24hr TSP	1hr TSP			
	Noise (daytime)	Noise (daytime)					
	(M1a, M2b)	(M2a, M4b, M5b, M6)					
	Impact WQM		Impact WQM			Impact WQM	
	Mid-flood 7:38	3	Mid-flood 8:56				4:12
	Mid-ebb 13:43	3	Mid-ebb 14:48				1:55
9-Oct	10-Oc	t 11-Oct	12-Oct	13-Oct	14-Oct	15-	-Oct
			24hr TSP				
		24hr TSP	(CMA1b)			24hr TSP	
		24nr 15P	1hr TSP			24nr 15P	
		Noise (daytime)	Noise (daytime)				
		(M1a)	(M2b, M3a, M4b, M5b, M6)				
		(WTa)	(WED, WIGH, WIFD, WIGD, WIG)				
		Impact WQM		Impact WQM		Impact WQM	
		Mid-ebb 7:58		Mid-ebb 9:47		Mid-ebb 11	1:26
		Mid-flood 15:45		Mid-flood 16:45			7:47
16-Oct	17-00	t 18-Oct	19-Oct	20-Oct	21-Oct	22-	-Oct
	1hr TSP				24hr TSP	1hr TSP	
			N1. t / ()	Material (designation)			
			Noise (daytime)	Noise (daytime)			
			(M1a, M2b, M3a)	(M4b, M5b, M6)			
	Impact WQM		Impact WQM		Impact WQM	Ì	
	Mid-ebb 12:58	3	Mid-flood 8:39		Mid-ebb 3:46		
	Mid-flood 18:58		Mid-ebb 14:29		Mid-flood 10:48		
23-Oct	24-Oc		26-Oct			İ	
						Ì	
						1	
						Ì	
						1	
						Ì	
	Noise (daytime)	Noise (daytime)				1	
	(M1a, M2b)	(M3a, M4b, M5b, M6)				1	
						Ì	
						1	
	Impact WQM		Impact WQM		Impact WQM	Ì	
		.1	Mid-ebb 9:30	I	N 62 - LL 44.00	ı	
	Mid-ebb 7:28 Mid-flood 14:57		Mid-flood 16:13		Mid-ebb 11:00 Mid-flood 17:10		

Remarks: Due to blockage of access at sampling location of Enhance DO monitoring at monitoring at monitoring at a monitoring at
Due to hoisting of Strong Wind No. 3 Warning Signal, the scheduled Water Quality Monitoring event on 17 October 2016 during flood and ebb tide was cancelled.

Due to hoisting of Amber Rainstorm Warning Signal, the scheduled Water Quality Monitoring event on 19 October 2016 during ebb tide was cancelled.

Due to hoisting of No. 8 North West Gale Warning Signal, the scheduled water quality monitoring event on 21 October 2016 during ebb and flood tide was cancelled.

Contract No. HK/2015/01

Wan Chai Development Phase II and Central-Wan Chai Bypass Sampling, Field Measurement and Testing Works (Stage 3)

Tentative Environmental Monitoring Schedule November 2016

Sunday	Monday	Tuesday	Wednesday	Thursday	Friday	Saturday
Cunday	monday	ruoouuy	rroundoddy	27-Oct		
				2, 000	20 000	25 05.
				24hr TSP	1hr TSP	
				2411 101	1111 101	
					Impact WQM	
					Mid-ebb 11:00	
					Mid-flood 17:10	
30-Oct	31-Oc	t 1-Nov	2-Nov	3-Nov	4-Nov	
30-001	31-00	1-1404	2-1100	3-1404	4-1107	3-1404
			24hr TSP	1hr TSP		
			24111 131	1111 131		
	Noise (daytime)	Noise (daytime)				
	Noise (daytime)	Noise (daytille)				
					Ì	
					Ì	
	Impact WQM		Impact WQM		Impact WQM	
	Mid-ebb 12:45	5	Mid-flood 8:05		Mid-ebb 1:58	i l
	Mid-flood 18:24	1	Mid-ebb 13:49		Mid-flood 9:30	,
6-Nov	7-Nov	/ 8-Nov	9-Nov	10-Nov	11-Nov	12-Nov
		041 700	4 700			
		24hr TSP	1hr TSP			
	Noise (daytime)	Noise (daytime)				
	Impact WQM		Impact WQM		Impact WQM	
	Mid-flood 17:00		Mid-flood 14:47		Mid-flood 15:57	
13-Nov	14-No	15-Nov	16-Nov	17-Nov	18-Nov	19-Nov
	24hr TSP	1hr TSP				24hr TSP
	Noise (daytime)	Noise (daytime)				
	,	,				
					l	
	Impact WQM		Impact WQM		Impact WQM	
	Mid-ebb 11:52		Mid-flood 7:43		Mid-ebb 2:36	
	Mid-flood 17:47		Mid-ebb 13:27		Mid-flood 9:38	
20-Nov	21-No	/ 22-Nov	23-Nov	24-Nov	25-Nov	26-Nov
					Ì	
					1	
					1	
	4h- TOD				0.4h TOD	41- TOD
	1hr TSP				24hr TSP	1hr TSP
					1	
	Noise (daytime)	Noise (daytime)			1	
					1	
					Ì	
					Ì	
		1	Impact WQM		Impact WQM	
	Impact WQM					
	Impact WQM		Mid-ebb 7:51 Mid-flood 14:47		Mid-ebb 9:44 Mid-flood 16:00	

Appendix 5.2

Noise Monitoring Results and Graphical Presentations



Noise Monitoring Result

Day Time (0700 - 1900hrs on normal weekdays)

Location: M1a - Harbour Road Sports Centre

			Measurement Noise Level			Baseline Level	Construction Noise Level	Limit Level
Date	Time	Weather	Leq	L10	L90	Leq	Leq	Leq
						Unit: dB(A), (30-min)		
27/9/2016	10:25	Fine	75.2	76.0	71.5	72	72	75
3/10/2016	10:15	Fine	74.6	76.0	72.0	72	71	75
11/10/2016	10:30	Fine	80.6	81.5	79.5	72	80	75
19/10/2016	13:30	Cloudy	81.3	82.0	80.0	72	81	75
24/10/2016	10:10	Fine	76.5	79.0	70.0	72	74	75

Location: M2b - Noon-day gun area

				ement Noi	se Level	Baseline Level	Construction Noise Level	Limit Level
Date	Time	Weather	Leq	L10	L90	Leq	Leq	Leq
					Unit: di	B(A), (30-min)		
27/9/2016	11:10	Fine	66.6	67.5	64.5	68	67	75
3/10/2016	11:00	Fine	67.3	68.5	65.5	68	67	75
12/10/2016	13:00	Fine	65.0	66.0	63.5	68	65	75
19/10/2016	10:15	Cloudy	70.2	71.5	67.5	68	67	75
24/10/2016	10:53	Fine	67.5	68.5	65.0	68	68	75

Location: M3a - Tung Lo Wan Fire Station

				Measurement Noise Level		Baseline Level	Construction Noise Level	Limit Level	
Date	Time	Weather	Leq	L10	L90	Leq	Leq	Leq	
						Unit: dl	(A), (30-min)		
27/9/2016	13:00	Fine	66.5	67.5	65.5	69	67	75	
4/10/2016	10:25	Fine	66.7	68.0	64.5	69	67	75	
12/10/2016	13:45	Fine	66.5	67.0	65.5	69	67	75	
19/10/2016	11:00	Cloudy	68.5	69.5	65.5	69	69	75	
25/10/2016	09:20	Fine	64.0	65.0	62.5	69	64	75	

Location: M4b - Victoria Centre

					Measur	ement Noi	se Level	Baseline Noise Level	Construction Noise Level	Limit Level
Date	Time	Weather	Leq	L10	L90	Leq	Leq	Leq		
						Unit: dE	B(A), (30min)			
27/9/2016	13:39	Fine	65.0	66.0	63.5	67	65	75		
4/10/2016	11:07	Fine	65.4	67.0	63.5	67	65	75		
12/10/2016	14:20	Fine	64.1	65.0	62.5	67	64	75		
20/10/2016	08:00	Cloudy	66.0	67.0	65.5	67	66	75		
25/10/2016	10:05	Fine	64.8	66.0	63.5	67	65	75		

Location: M5b - City Garden

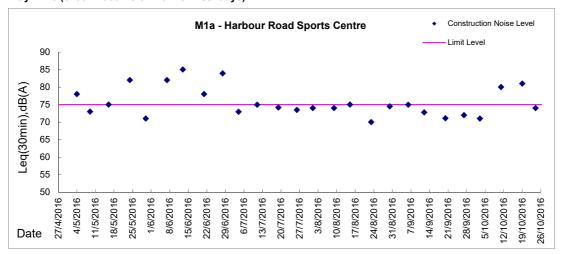
			Measur	ement Noi	se Level	Baseline Level	Construction Noise Level	Limit Level
Date	Time	Weather	Lea	L10	L90	Lea	Lea	Lea
							B(A), (30min)	
27/9/2016	14:19	Fine	69.4	69.5	68.5	68	64	75
4/10/2016	13:00	Fine	70.2	70.5	69.5	68	66	75
12/10/2016	15:00	Fine	70.0	71.0	68.0	68	66	75
20/10/2016	09:00	Cloudy	70.0	72.0	68.0	68	66	75
25/10/2016	10:45	Fine	71.5	72.5	70.0	68	69	75

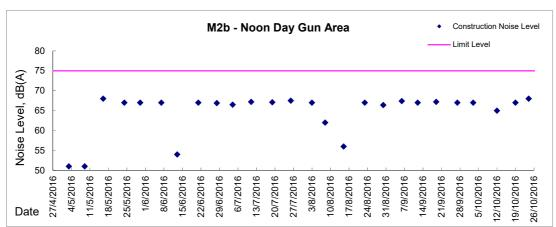
Location: M6 - HK Baptist Church Henrietta Secondary School

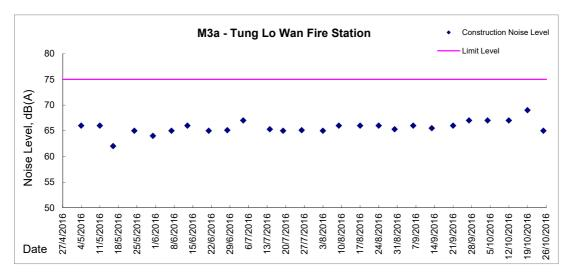
			Measurement Noise Level			Baseline Level	Construction Noise Level	Limit Level		
Date	Time	Weather	Leq	L10	L90	Leq	Leq	Leq		
			Unit: dB(A), (30-min)							
27/9/2016	15:00	Fine	70.1	71.0	68.0	71	70	70		
4/10/2016	13:40	Fine	70.3	71.0	68.5	71	70	70		
12/10/2016	15:37	Fine	68.7	71.0	65.5	71	69	70		
20/10/2016	09:40	Cloudy	67.0	68.0	66.5	71	67	70		
25/10/2016	11:20	Fine	67.6	68.5	66.0	71	68	70		



Graphic Presentation of Noise Monitoring Result Day Time (0700 - 1900hrs on normal weekdays)

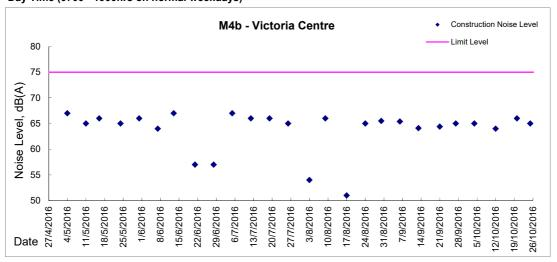


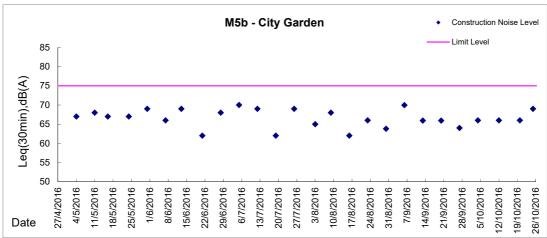


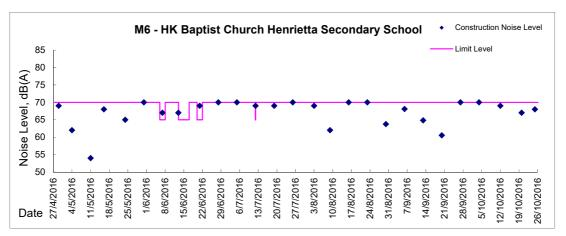




Graphic Presentation of Noise Monitoring Result Day Time (0700 - 1900hrs on normal weekdays)







Appendix 5.3

Air Quality Monitoring Results and Graphical Presentations, and Odour Patrol Results



Location: CMA1b - Oil Street Site Office

Report on 24-hour TSP monitoring Action Level (μ g/m3) - 176.7 Limit Level (μ g/m3) - 260

Date	Sampling	Weather	Filter paper	Filter Weigh	nt, g	Elapse Time	e, hr	Sampling	Flo	w Rate, m³/ı	min	Total	TSP Level,
	Time	Condition	no.	Initial	Final	Initial	Final	Time, hr	Initial, Q _{si}	Final, Q _{sf}	Average	Volume, m ³	μg/m³
29-Sep-16	8:00	Cloudy	16736	2.8065	3.0024	8833.00	8857.00	24.00	1.83	1.83	1.83	2637	74.3
6-Oct-16	14:02	Rainy	17473	2.8172	2.9116	8865.49	8889.49	24.00	1.83	1.83	1.83	2630	35.9
12-Oct-16	14:02	Cloudy	17517	2.7029	3.0217	8892.49	8916.49	24.00	1.84	1.84	1.84	2647	120.5
15-Oct-16	8:00	Fine	17527	2.7085	2.8926	8916.49	8940.49	24.00	1.83	1.83	1.83	2638	69.8
21-Oct-16	8:00	Rainy	16570	2.8497	2.9950	8943.50	8967.50	24.00	1.82	1.83	1.83	2629	55.3

Remarks: Due to interruption of electricity, the 24hr TSP was rescheduled from 5 and 11 October 2016 to 6 and 12 October 2016 respectively.

Report on 1-hour TSP monitoring Action Level (μ g/m3) - 320.1 Limit Level (μ g/m3) - 500

Date	Sampling	Weather	Filter paper	Filter Weigh	nt, g	Elapse Time	e, hr	Sampling	Flo	w Rate, m³/r	min	Total	TSP Level,
	Time	Condition	no.	Initial	Final	Initial	Final	Time, hr	Initial, Q _{si}	Final, Q _{sf}	Average	Volume, m ³	μg/m³
30-Sep-16	8:45	Fine	16726	2.8230	2.8384	8857.00	8858.00	1.00	2.43	2.43	2.43	146	105.6
30-Sep-16	10:45	Fine	17457	2.7968	2.8126	8858.00	8859.00	1.00	2.36	2.36	2.36	141	111.8
30-Sep-16	13:00	Fine	17451	2.7885	2.8318	8859.00	8860.00	1.00	2.39	2.39	2.39	144	301.5
6-Oct-16	9:35	Rainy	17490	2.8239	2.8350	8862.49	8863.49	1.00	1.83	1.83	1.83	110	101.3
6-Oct-16	10:40	Rainy	17491	2.8115	2.8186	8863.49	8864.49	1.00	1.83	1.83	1.83	110	64.8
6-Oct-16	13:00	Rainy	17471	2.8142	2.8218	8864.49	8865.49	1.00	1.83	1.83	1.83	110	69.4
12-Oct-16	9:00	Cloudy	17495	2.8095	2.8253	8889.49	8890.49	1.00	1.84	1.84	1.84	110	143.2
12-Oct-16	10:30	Cloudy	17511	2.7912	2.7985	8890.49	8891.49	1.00	1.84	1.84	1.84	110	66.2
12-Oct-16	13:00	Cloudy	17516	2.6965	2.7046	8891.49	8892.49	1.00	1.84	1.84	1.84	110	73.4
17-Oct-16	8:50	Rainy	16709	2.8926	2.9155	8940.49	8941.49	1.00	1.83	1.83	1.83	110	208.5
17-Oct-16	10:25	Rainy	16702	2.9166	2.9480	8941.49	8942.49	1.00	1.83	1.83	1.83	110	285.8
17-Oct-16	13:00	Rainy	16509	2.8715	2.8959	8942.49	8943.49	1.00	1.83	1.83	1.83	110	222.1
22-Oct-16	8:10	Cloudy	17575	2.7057	2.7130	8967.50	8968.50	1.00	1.83	1.83	1.83	110	66.6
22-Oct-16	9:47	Cloudy	17697	2.7261	2.7321	8968.50	8969.50	1.00	1.83	1.83	1.83	110	54.7
22-Oct-16	10:50	Cloudy	17692	2.7372	2.7510	8969.50	8970.50	1.00	1.83	1.83	1.83	110	125.8



Location: CMA2a - Causeway Bay Community Centre

Report on 24-hour TSP monitoring Action Level (μ g/m3) - 169.5 Limit Level (μ g/m3) - 260

Date	Sampling	Weather	Filter paper	Filter Weigh	nt, g	Elapse Time	e, hr	Sampling	Flo	w Rate, m³/ı	min	Total	TSP Level,
	Time	Condition	no.	Initial	Final	Initial	Final	Time, hr	Initial, Q _{si}	Final, Q _{sf}	Average	Volume, m ³	μg/m³
29-Sep-16	8:00	Cloudy	16735	2.8159	2.9232	18456.69	18480.69	24.00	1.11	1.11	1.11	1600	67.1
5-Oct-16	8:00	Cloudy	17450	2.8006	2.8883	18483.69	18507.69	24.00	1.11	1.11	1.11	1595	55.0
11-Oct-16	8:00	Cloudy	17631	2.7376	2.8136	18510.69	18534.69	24.00	1.12	1.12	1.12	1607	47.3
15-Oct-16	8:00	Fine	17526	2.7167	2.8870	18537.70	18561.70	24.00	1.11	1.11	1.11	1601	106.4
21-Oct-16	8:00	Rainy	17555	2.6985	2.7739	18584.89	18608.89	24.00	1.11	1.11	1.11	1594	47.3

Report on 1-hour TSP monitoring Action Level (µg/m3) - 323.4 Limit Level (µg/m3) - 500

Date	Sampling	Weather	Filter paper	Filter Weigh	nt, g	Elapse Tim	e, hr	Sampling	Flo	w Rate, m³/r	min	Total	TSP Level,
	Time	Condition	no.	Initial	Final	Initial	Final	Time, hr	Initial, Q _{si}	Final, Q _{sf}	Average	Volume, m ³	μg/m ³
30-Sep-16	8:50	Fine	16727	2.8065	2.8254	18480.69	18481.69	1.00	1.11	1.11	1.11	67	282.8
30-Sep-16	10:50	Fine	17458	2.7826	2.7865	18481.69	18482.69	1.00	1.11	1.11	1.11	67	58.4
30-Sep-16	13:00	Fine	17452	2.8014	2.8157	18482.69	18483.69	1.00	1.11	1.11	1.11	67	214.0
6-Oct-16	9:25	Rainy	17489	2.8158	2.8233	18507.69	18508.69	1.00	1.17	1.17	1.17	70	107.0
6-Oct-16	10:27	Rainy	17623	2.7741	2.7805	18508.69	18509.69	1.00	1.17	1.17	1.17	70	91.3
6-Oct-16	13:00	Rainy	17626	2.7380	2.7422	18509.69	18510.69	1.00	1.17	1.17	1.17	70	59.9
12-Oct-16	9:15	Cloudy	17478	2.8269	2.8347	18534.69	18535.69	1.00	1.12	1.12	1.12	67	116.4
12-Oct-16	10:35	Cloudy	17509	2.7884	2.7906	18535.69	18536.69	1.00	1.12	1.12	1.12	67	32.8
12-Oct-16	13:00	Cloudy	17515	2.6937	2.7004	18536.69	18537.69	1.00	1.12	1.12	1.12	67	100.0
17-Oct-16	8:05	Rainy	16710	2.8992	2.9074	18561.70	18562.70	1.00	1.11	1.11	1.11	67	123.0
17-Oct-16	9:10	Rainy	16703	2.9160	2.9270	18562.70	18563.70	1.00	1.11	1.11	1.11	67	165.0
17-Oct-16	13:08	Rainy	16688	2.9064	2.9148	18563.70	18564.70	1.00	1.20	1.20	1.20	72	116.5
22-Oct-16	8:05	Cloudy	17574	2.7039	2.7060	18608.89	18609.89	1.00	1.11	1.11	1.11	67	31.6
22-Oct-16	9:45	Cloudy	17698	2.7342	2.7364	18609.89	18610.89	1.00	1.11	1.11	1.11	67	33.1
22-Oct-16	10:50	Cloudy	17693	2.7603	2.7647	18610.89	18611.89	1.00	1.11	1.11	1.11	67	66.2



Location: CMA3a - CWB PRE Site Office Area

Report on 24-hour TSP monitoring Action Level (μ g/m3) - 171 Limit Level (μ g/m3) - 260

Date	Sampling	Weather	Filter paper	Filter Weigh	ıt, g	Elapse Time	e, hr	Sampling	Flo	w Rate, m³/ı	min	Total	TSP Level,
	Time	Condition	no.	Initial	Final	Initial	Final	Time, hr	Initial, Q _{si}	Final, Q _{sf}	Average	Volume, m ³	μg/m³
29-Sep-16	8:00	Cloudy	16739	2.8195	2.9849	5931.60	5955.60	24.00	1.18	1.18	1.18	1700	97.3
5-Oct-16	8:00	Cloudy	17446	2.8072	2.8879	5958.60	5982.60	24.00	1.24	1.24	1.24	1784	45.2
11-Oct-16	8:00	Cloudy	17472	2.8269	2.8978	5985.60	6009.60	24.00	1.25	1.25	1.25	1798	39.4
15-Oct-16	8:00	Fine	17524	2.7343	2.8212	6012.61	6036.61	24.00	1.25	1.24	1.24	1791	48.5
21-Oct-16	8:00	Rainy	15529	2.8335	2.9352	6039.61	6063.61	24.00	1.24	1.24	1.24	1784	57.0

Report on 1-hour TSP monitoring Action Level (µg/m3) - 311.3 Limit Level (µg/m3) - 500

Date	Sampling	Weather	Filter paper	Filter Weigh	nt, g	Elapse Time	e, hr	Sampling	Flo	w Rate, m³/ı	min	Total	TSP Level,
	Time	Condition	no.	Initial	Final	Initial	Final	Time, hr	Initial, Q _{si}	Final, Q _{sf}	Average	Volume, m ³	μg/m³
30-Sep-16	8:30	Fine	16729	2.8230	2.8322	5955.60	5956.60	1.00	1.12	1.12	1.12	67	136.8
30-Sep-16	10:05	Fine	16721	2.8190	2.8289	5956.60	5957.60	1.00	1.12	1.12	1.12	67	147.2
30-Sep-16	13:00	Fine	17453	2.8027	2.8161	5957.60	5958.60	1.00	1.12	1.12	1.12	67	199.3
6-Oct-16	9:10	Rainy	17488	2.8172	2.8208	5982.60	5983.60	1.00	1.24	1.24	1.24	74	48.4
6-Oct-16	10:30	Rainy	17492	2.8124	2.8160	5983.60	5984.60	1.00	1.24	1.24	1.24	74	48.4
6-Oct-16	13:00	Rainy	17470	2.8038	2.8076	5984.60	5985.60	1.00	1.24	1.24	1.24	74	51.1
12-Oct-16	8:40	Cloudy	17477	2.8169	2.8199	6009.60	6010.60	1.00	1.12	1.12	1.12	67	44.5
12-Oct-16	10:05	Cloudy	17484	2.8081	2.8104	6010.60	6011.60	1.00	1.12	1.12	1.12	67	34.1
12-Oct-16	13:00	Cloudy	17513	2.8127	2.8210	6011.60	6012.60	1.00	1.25	1.25	1.25	75	110.7
17-Oct-16	8:35	Rainy	16712	2.9095	2.9160	6036.61	6037.61	1.00	1.24	1.24	1.24	75	87.2
17-Oct-16	10:00	Rainy	16704	2.9213	2.9280	6037.61	6038.61	1.00	1.24	1.24	1.24	75	89.8
17-Oct-16	13:00	Rainy	16699	2.9360	2.9451	6038.61	6039.61	1.00	1.24	1.24	1.24	75	122.0
22-Oct-16	8:25	Cloudy	17577	2.7108	2.7159	6063.61	6064.61	1.00	1.24	1.24	1.24	74	68.5
22-Oct-16	9:30	Cloudy	17720	2.7532	2.7582	6064.61	6065.61	1.00	1.24	1.24	1.24	74	67.2
22-Oct-16	10:50	Cloudy	17690	2.7449	2.7534	6065.61	6066.61	1.00	1.24	1.24	1.24	74	114.2



Location: CMA4a - SPCA

Report on 24-hour TSP monitoring Action Level (μ g/m3) - 171.2 Limit Level (μ g/m3) - 260

Date	Sampling	Weather	Filter paper	Filter Weigh	ıt, g	Elapse Time	e, hr	Sampling	Flo	w Rate, m³/ı	min	Total	TSP Level,
	Time	Condition	no.	Initial	Final	Initial	Final	Time, hr	Initial, Q _{si}	Final, Q _{sf}	Average	Volume, m ³	μg/m³
29-Sep-16	8:00	Cloudy	16740	2.8335	2.9816	22715.26	22739.26	24.00	1.13	1.13	1.13	1625	91.1
5-Oct-16	8:00	Cloudy	17447	2.8060	2.8766	22742.27	22766.27	24.00	1.13	1.13	1.13	1621	43.5
11-Oct-16	8:00	Cloudy	17629	2.7563	2.8101	22769.27	22793.27	24.00	1.13	1.13	1.13	1631	33.0
15-Oct-16	8:00	Fine	17523	2.7413	2.8181	22796.28	22820.28	24.00	1.13	1.13	1.13	1626	47.2
21-Oct-16	8:00	Rainy	17551	2.7119	2.8072	22823.28	22847.28	24.00	1.12	1.13	1.13	1621	58.8

Report on 1-hour TSP monitoring
Action Level (µg/m3) - 312.5
Limit Level (µg/m3) - 500

Date	Sampling	Weather	Filter paper	Filter Weigh	nt, g	Elapse Time	e, hr	Sampling	Flo	w Rate, m³/	min	Total	TSP Level,
	Time	Condition	no.	Initial	Final	Initial	Final	Time, hr	Initial, Q _{si}	Final, Q _{sf}	Average	Volume, m ³	μg/m ³
30-Sep-16	8:35	Fine	16728	2.8113	2.8189	22739.26	22740.26	1.00	1.13	1.13	1.13	68	112.0
30-Sep-16	10:05	Fine	16722	2.8275	2.8366	22740.26	22741.26	1.00	1.15	1.15	1.15	69	131.5
30-Sep-16	13:00	Fine	17454	2.8034	2.8159	22741.26	22742.26	1.00	1.18	1.18	1.18	71	177.2
6-Oct-16	9:05	Rainy	17487	2.8180	2.8219	22766.27	22767.27	1.00	1.13	1.13	1.13	68	57.7
6-Oct-16	10:10	Rainy	17622	2.7686	2.7723	22767.27	22768.27	1.00	1.13	1.13	1.13	68	54.8
6-Oct-16	13:00	Rainy	17625	2.7700	2.7722	22768.27	22769.27	1.00	1.13	1.13	1.13	68	32.6
12-Oct-16	8:45	Cloudy	17476	2.8285	2.8304	22793.28	22794.28	1.00	1.13	1.13	1.13	68	28.0
12-Oct-16	10:10	Cloudy	17483	2.8183	2.8207	22794.28	22795.28	1.00	1.13	1.13	1.13	68	35.3
12-Oct-16	13:00	Cloudy	17512	2.8183	2.8235	22795.28	22796.28	1.00	1.13	1.13	1.13	68	76.5
17-Oct-16	8:05	Rainy	16711	2.9094	2.9156	22820.28	22821.28	1.00	1.13	1.13	1.13	68	91.6
17-Oct-16	9:10	Rainy	16705	2.9185	2.9245	22821.28	22822.28	1.00	1.13	1.13	1.13	68	88.6
17-Oct-16	13:00	Rainy	16689	2.9007	2.9078	22822.28	22823.28	1.00	1.17	1.17	1.17	70	100.9
22-Oct-16	8:25	Cloudy	17576	2.7179	2.7209	22847.28	22848.28	1.00	1.13	1.13	1.13	68	44.4
22-Oct-16	9:35	Cloudy	17719	2.7615	2.7646	22848.28	22849.28	1.00	1.13	1.13	1.13	68	45.9
22-Oct-16	10:50	Cloudy	17691	2.7394	2.7454	22849.28	22850.28	1.00	1.13	1.13	1.13	68	88.7



Location: CMA5b - Pedestrian Plaza

 $\begin{array}{ccc} \text{Report on 24-hour TSP monitoring} \\ \text{Action Level } (\mu\text{g/m3}) & & 181 \\ \text{Limit Level } (\mu\text{g/m3}) & & 260 \\ \end{array}$

Date	Sampling	Weather	Filter paper	Filter Weigh	nt, g	Elapse Time	e, hr	Sampling	Flo	w Rate, m³/ı	min	Total	TSP Level,
	Time	Condition	no.	Initial	Final	Initial	Final	Time, hr	Initial, Q _{si}	Final, Q _{sf}	Average	Volume, m ³	μg/m³
29-Sep-16	8:00	Cloudy	16742	2.8173	3.0255	7322.77	7346.77	24.00	0.98	0.99	0.98	1415	147.2
5-Oct-16	8:00	Cloudy	17448	2.7919	2.8387	7349.77	7373.77	24.00	0.87	0.87	0.87	1248	37.5
11-Oct-16	8:00	Cloudy	17627	2.7351	2.9089	7376.77	7400.77	24.00	0.99	0.99	0.99	1422	122.2
15-Oct-16	8:00	Fine	17646	2.7520	2.9585	7403.77	7427.77	24.00	0.96	0.95	0.96	1375	150.2
21-Oct-16	8:00	Rainy	17554	2.6961	2.7856	7430.77	7454.77	24.00	0.95	0.95	0.95	1369	65.4

Report on 1-hour TSP monitoring Action Level (µg/m3) - 332 Limit Level (µg/m3) - 500

Date	Sampling	Weather	Filter paper	Filter Weigh	nt, g	Elapse Tim	e, hr	Sampling	Flo	w Rate, m³/	min	Total	TSP Level,
	Time	Condition	no.	Initial	Final	Initial	Final	Time, hr	Initial, Q _{si}	Final, Q _{sf}	Average	Volume, m ³	μg/m³
30-Sep-16	8:15	Fine	16730	2.8162	2.8337	7346.77	7347.77	1.00	0.96	0.93	0.94	57	309.3
30-Sep-16	9:57	Fine	16723	2.8207	2.8310	7347.77	7348.77	1.00	0.87	0.87	0.87	52	196.7
30-Sep-16	13:00	Fine	17455	2.7971	2.8088	7348.77	7349.77	1.00	0.87	0.87	0.87	52	223.4
6-Oct-16	8:35	Rainy	17486	2.8115	2.8226	7373.77	7374.77	1.00	0.98	0.98	0.98	59	189.0
6-Oct-16	9:40	Rainy	17619	2.7605	2.7728	7374.77	7375.77	1.00	0.98	0.98	0.98	59	209.5
6-Oct-16	10:58	Rainy	17624	2.7639	2.7743	7375.77	7376.77	1.00	0.98	0.98	0.98	59	177.1
12-Oct-16	8:35	Cloudy	17475	2.8118	2.8237	7400.77	7401.77	1.00	0.88	0.88	0.88	53	226.6
12-Oct-16	9:45	Cloudy	17482	2.8196	2.8266	7401.77	7402.77	1.00	0.99	0.99	0.99	59	118.1
12-Oct-16	10:50	Cloudy	17644	2.7485	2.7622	7402.77	7403.77	1.00	0.96	0.96	0.96	58	237.8
17-Oct-16	8:05	Rainy	17557	2.6856	2.6982	7427.77	7428.77	1.00	0.95	0.95	0.95	57	220.1
17-Oct-16	9:10	Rainy	16707	2.9028	2.9213	7428.77	7429.77	1.00	0.95	0.95	0.95	57	323.1
17-Oct-16	10:30	Rainy	16701	2.9259	2.9447	7429.77	7430.77	1.00	0.98	0.98	0.98	59	319.0
22-Oct-16	8:05	Cloudy	17750	2.7531	2.7592	7454.77	7455.77	1.00	0.98	0.98	0.98	59	103.8
22-Oct-16	9:10	Cloudy	17701	2.7119	2.7138	7455.77	7456.77	1.00	0.92	0.87	0.90	54	35.3
22-Oct-16	10:50	Cloudy	17694	2.7597	2.7690	7456.77	7457.77	1.00	0.98	0.98	0.98	59	158.2



Location: CMA6a - WD2 PRE Office

 $\begin{array}{ccc} \text{Report on 24-hour TSP monitoring} \\ \text{Action Level -} & 187.3 & \mu\text{g/m3} \\ \text{Limit Level -} & 260 & \mu\text{g/m3} \end{array}$

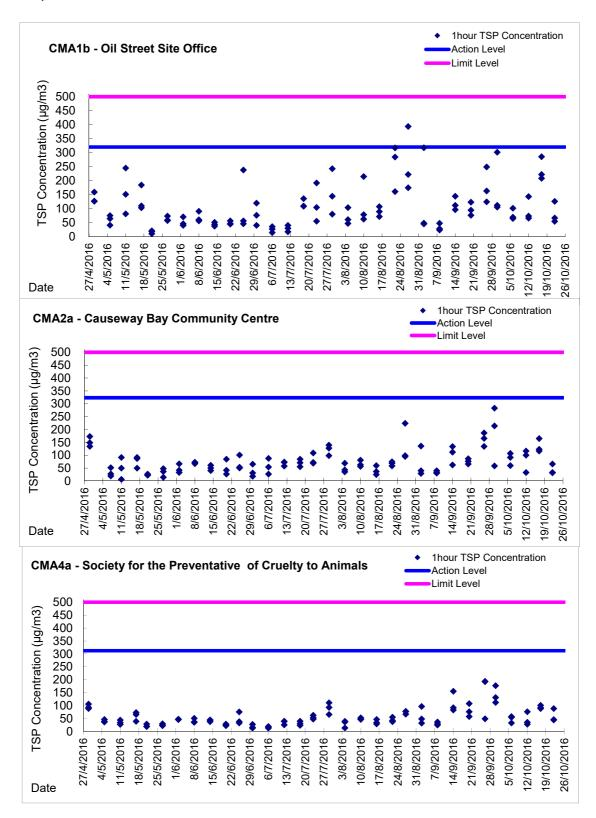
Date	Sampling	Weather	Filter paper	Filter Weigh	nt, g	Elapse Time	e, hr	Sampling	Flo	w Rate, m³/ı	min	Total	TSP Level,
	Time	Condition	no.	Initial	Final	Initial	Final	Time, hr	Initial, Q _{si}	Final, Q _{sf}	Average	Volume, m ³	μg/m³
29-Sep-16	8:00	Cloudy	17395	2.8161	2.9680	1008.45	1032.45	24.00	1.04	1.05	1.05	1508	100.7
5-Oct-16	8:00	Cloudy	16324	2.8461	2.8853	1035.47	1059.47	24.00	0.99	0.99	0.99	1427	27.5
11-Oct-16	8:00	Cloudy	17578	2.7060	2.7751	1062.47	1086.47	24.00	1.00	1.00	1.00	1438	48.0
15-Oct-16	8:00	Fine	17645	2.7573	2.8599	1089.48	1113.48	24.00	1.10	1.10	1.10	1586	64.7
21-Oct-16	8:00	Rainy	17552	2.7202	2.7982	1116.48	1140.48	24.00	1.10	1.10	1.10	1580	49.4

Report on 1-hour TSP monitoring Action Level - 300.1 μ g/m³ Limit Level - 500 μ g/m3

Date	Sampling	Weather	Filter paper	Filter Weigh	t, g	Elapse Time	e, hr	Sampling	Flo	w Rate, m³/r	min	Total	TSP Level,
	Time	Condition	no.	Initial	Final	Initial	Final	Time, hr	Initial, Q _{si}	Final, Q _{sf}	Average	Volume, m ³	μg/m³
30-Sep-16	8:05	Fine	16731	2.8053	2.8099	1032.45	1033.45	1.00	1.00	1.00	1.00	60	76.9
30-Sep-16	9:30	Fine	16724	2.8232	2.8262	1033.45	1034.45	1.00	1.00	1.00	1.00	60	50.2
30-Sep-16	13:00	Fine	17456	2.7786	2.7922	1034.45	1035.45	1.00	1.10	1.10	1.10	66	205.4
6-Oct-16	8:10	Rainy	17485	2.8184	2.8236	1059.47	1060.47	1.00	1.10	1.10	1.10	66	79.0
6-Oct-16	9:47	Rainy	17620	2.7592	2.7644	1060.47	1061.47	1.00	1.10	1.10	1.10	66	79.0
6-Oct-16	11:00	Rainy	17493	2.8102	2.8141	1061.47	1062.47	1.00	1.04	1.04	1.04	63	62.3
12-Oct-16	8:15	Cloudy	17474	2.8353	2.8391	1086.47	1087.47	1.00	1.08	1.08	1.08	65	58.7
12-Oct-16	9:45	Cloudy	17480	2.8312	2.8351	1087.47	1088.47	1.00	1.08	1.08	1.08	65	60.2
12-Oct-16	10:50	Cloudy	17642	2.7531	2.7580	1088.47	1089.47	1.00	1.11	1.11	1.11	66	73.8
17-Oct-16	8:15	Rainy	16713	2.9174	2.9242	1113.48	1114.48	1.00	0.99	0.99	0.99	60	114.0
17-Oct-16	9:40	Rainy	16706	2.9168	2.9210	1114.48	1115.48	1.00	0.99	0.99	0.99	60	70.4
17-Oct-16	10:45	Rainy	16690	2.8958	2.9012	1115.48	1116.48	1.00	1.10	1.10	1.10	66	81.8
22-Oct-16	8:02	Cloudy	17630	2.7510	2.7560	1140.48	1141.48	1.00	1.10	1.10	1.10	66	75.9
22-Oct-16	9:35	Cloudy	17699	2.7323	2.7358	1141.48	1142.48	1.00	1.10	1.10	1.10	66	53.1
22-Oct-16	10:50	Cloudy	17695	2.7578	2.7630	1142.48	1143.48	1.00	1.10	1.10	1.10	66	78.9

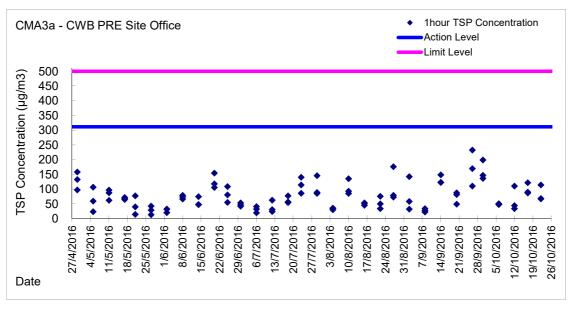


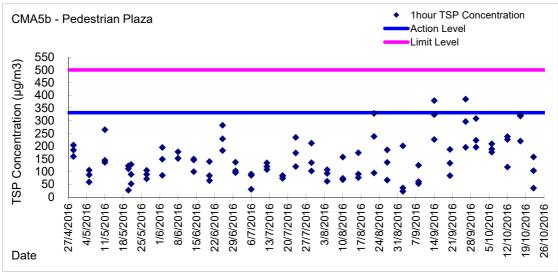
Graphic Presentation of 1 hour TSP Result

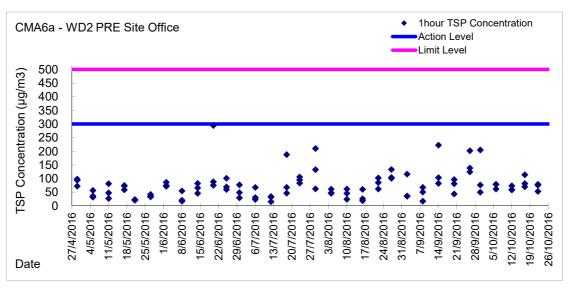




Graphic Presentation of 1 hour TSP Result

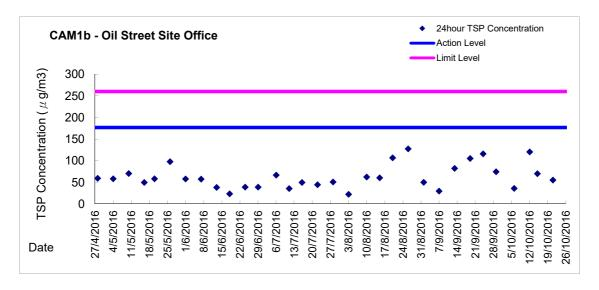


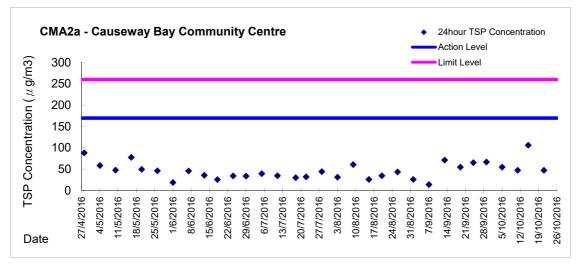


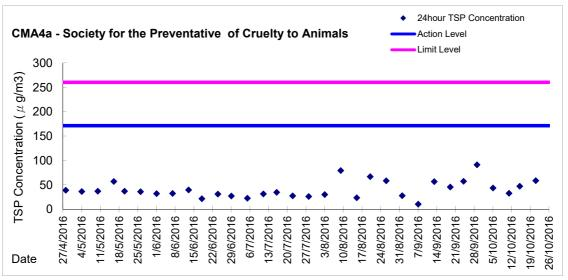




Graphic Presentation of 24 hour TSP Result

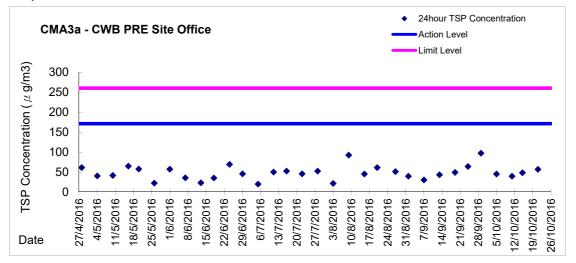


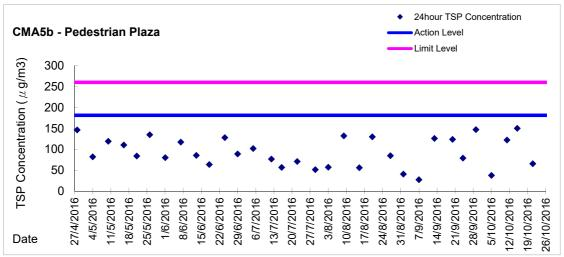


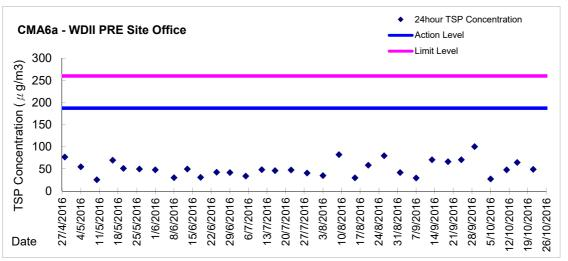




Graphic Presentation of 24 hour TSP Result







Appendix 5.4

Water Quality Monitoring Results and Graphical Presentations



Water Monitoring Result at C7 - Windsor House Mid-Flood Tide

Date	Tim		Weater	Samplin	g Depth	Wat	er Temp	perature		рН			Salinit	у	D	O Satur	ation		DO			Turbid			ded Solids
Date		(Condition	n	n	Va	°C lue	Average	Va	- ilue	Average	Va	ppt llue	Average	Va	% llue	Average	Va	mg/L lue	Average	Va	NTU lue	Average		g/L Average
28/9/2016	15:1	10	Fine	Middle	-	29.39	29.39	29.49	7.97	7.97	7.96	29.94	29.94	29.91	82.5	81.3	81.3	5.34	5.26	5.26	2.89	2.89	2.90	7	7.50
20/9/2010	15:1	12	rille	Middle	-	29.58	29.59	29.49	7.95	7.95	7.90	29.87	29.87	29.91	81.1	80.4	01.3	5.24	5.20	5.20	2.90	2.90	2.90	8	7.50
30/9/2016	20:4	40	Cloudy	Middle	-	27.20	27.20	27.20	7.69	7.69	7.74	31.24	31.24	31.27	77.4	77.6	76.8	5.16	5.17	5.12	5.56	5.52	5.47	7	13.00
30/9/2010	20:4	41	Cloudy	Middle	-	27.20	27.20	21.20	7.79	7.79	7.74	31.29	31.29	31.27	76.3	75.9	70.0	5.08	5.06	5.12	5.40	5.38	5.47	19	13.00



Water Monitoring Result at C1 - HKCEC Extension Mid-Flood Tide

Date	Time	Weater Condition	Samplin	•	Wat	er Temp °C	perature		pH -			Salinit	У	D	O Satur %	ation		DO mg/L			Turbid NTU	ity		ded Solids g/L
			n	n	Va	lue	Average	Va	llue	Average	Va	lue	Average	Va	lue	Average	Va	lue	Average	Va	lue	Average		Average
28/9/2016	16:44	Fine	Middle	3.0	28.33	28.33	28.35	8.03	8.03	8.04	29.98	29.98	29.98	81.6	81.5	81.2	5.37	5.37	5.35	4.30	4.21	4.23	14	14.50
26/9/2010	16:46	Fille	Middle	3.0	28.36	28.36	20.33	8.04	8.04	0.04	29.97	29.97	29.90	81.0	80.8	01.2	5.34	5.32	5.55	4.19	4.20	4.23	15	14.50
30/9/2016	18:15	Cloudy	Middle	3.0	27.00	27.00	26.98	7.77	7.77	7.78	31.44	31.44	31.44	82.8	81.9	82.1	5.54	5.48	5.49	7.68	7.66	7.64	7	8.50
30/3/2010	18:16	Cloudy	Middle	3.0	26.90	27.00	20.90	7.78	7.78	7.76	31.44	31.44	31.44	82.0	81.6	02.1	5.49	5.46	5.49	7.64	7.58	7.04	10	0.50



Water Monitoring Result at P1 - HKCEC Phase I Mid-Flood Tide

Date	Time	Weater Condition	Samplin	•	Wat	er Temp °C	oerature		pH -			Salinit	У	D	O Satur %	ation		DO mg/L			Turbidi NTU	,		led Solids g/L
			n	n	Va	lue	Average	Va	lue	Average	Va	lue	Average	Va	lue	Average	Va	lue	Average	Va	lue	Average	Value	Average
28/9/2016	16:28	Fine	Middle	3.0	28.87	28.87	28.98	7.97	7.97	7.98	29.98	29.98	29.97	77.4	77.5	77.3	5.04	5.05	5.03	3.74	3.72	3.75	7	7.00
26/9/2010	16:30	Fille	Middle	3.0	29.08	29.08	20.90	7.99	7.99	7.90	29.96	29.96	29.91	77.3	76.9	11.3	5.03	5.00	5.05	3.71	3.84	3.73	7	7.00
30/9/2016	17:47	Cloudy	Middle	3.0	26.90	26.90	26.85	7.57	7.57	7.61	31.24	31.24	31.24	82.1	82.4	81.8	5.49	5.53	5.47	6.24	6.28	6.26	3	3.50
30/9/2010	17:48	Cloudy	Middle	3.0	26.80	26.80	20.65	7.64	7.64	7.01	31.24	31.24	31.24	81.8	80.7	01.0	5.43	5.42	5.47	6.30	6.20	0.20	4	3.30



Water Monitoring Result at P3 - APA Mid-Flood Tide

Date	Time	Weater Condition	Samplin	•	Wat	er Temp °C	oerature		pH -			Salinit	У	D	O Satur %	ation		DO mg/L			Turbid NTU	ity		led Solids g/L
			n	n	Va	lue	Average	Va	lue	Average	Va	lue	Average	Va	lue	Average	Va	lue	Average	Va	lue	Average	Value	Average
28/9/2016	16:32	Fine	Middle	3.0	28.44	28.44	28.48	8.00	8.00	8.01	29.92	29.92	29.90	78.0	77.7	77.5	5.13	5.11	5.10	3.74	3.71	3.71	8	8.50
20/9/2010	16:34	rille	Middle	3.0	28.51	28.51	20.40	8.01	8.01	0.01	29.88	29.88	29.90	77.3	77.1	11.5	5.09	5.07	5.10	3.69	3.68	3.71	9	0.50
30/9/2016	17:52	Cloudy	Middle	3.0	27.00	27.00	27.00	7.63	7.63	7.73	31.44	31.44	31.44	76.0	76.2	76.4	5.08	5.10	5.11	5.65	5.48	5.55	11	8.00
30/9/2010	17:53	Cloudy	Middle	3.0	27.00	27.00	27.00	7.83	7.83	7.73	31.44	31.44	31.44	76.7	76.5	70.4	5.13	5.12	3.11	5.50	5.56	5.55	5	0.00



Water Monitoring Result at P4 - SOC Mid-Flood Tide

Date	Time	Weater Condition	Samplin	•	Wat	er Temp °C	oerature		pH -			Salinit	У	D	O Satur %	ation		DO mg/L			Turbid NTU	ity		led Solids g/L
			n	n	Va	lue	Average	Va	llue	Average	Va	lue	Average	Va	lue	Average	Va	lue	Average	Va	lue	Average		Average
28/9/2016	16:36	Fine	Middle	3.0	28.40	28.40	28.43	8.01	8.02	8.02	30.19	30.19	30.18	79.5	79.3	79.0	5.58	5.56	5.37	3.52	3.51	3.51	8	7.50
20/9/2010	16:38	rille	Middle	3.0	28.46	28.46	20.43	8.02	8.02	6.02	30.17	30.17	30.16	79.0	78.3	79.0	5.19	5.14	5.57	3.50	3.50	3.31	7	7.50
30/9/2016	17:58	Cloudy	Middle	3.0	26.90	26.90	26.90	7.86	7.86	7.86	31.44	31.44	31.44	73.8	74.4	74.3	4.93	4.98	4.97	7.04	7.07	7.01	13	9.50
30/3/2010	17:59	Cloudy	Middle	3.0	26.90	26.90	20.90	7.86	7.86	7.00	31.44	31.44	31.44	74.8	74.0	14.3	5.00	4.95	4.97	6.98	6.96	7.01	6	9.50



Water Monitoring Result at P5 - WCT / RT / IT Mid-Flood Tide

Date	Time	Weater	Samplin	g Depth	Wat	er Temp	erature		pН			Salinit	ту	D	O Satur	ation		DO			Turbic	,	Suspend	led Solids
Date		Condition	n	n	Va	°C ilue	Average	Va	- ilue	Average	Va	ppt lue	Average	Va	% lue	Average	Va	mg/L lue	Average	Va	NTU lue	J Average	mç Value	g/L Average
28/9/2016	16:40	Fine	Middle	3.0	28.36	28.36	28.38	8.02	8.02	8.03	29.81	29.81	29.81	81.5	81.2	81.3	5.73	5.70	5.71	4.12	4.14	4.09	8	8.50
26/9/2010	16:42	rille	Middle	3.0	28.40	28.40	20.30	8.03	8.03	6.03	29.80	29.80	29.01	81.2	81.1	01.3	5.70	5.69	5.71	4.07	4.01	4.09	9	6.50
30/9/2016	18:07	Cloudy	Middle	3.0	26.80	26.80	26.80	7.88	7.88	7.88	31.45	31.45	31.45	71.9	72.5	72.0	4.82	4.88	4.83	7.67	7.65	7.68	7	10.50
30/9/2010	18:08	Cloddy	Middle	3.0	26.80	26.80	20.00	7.88	7.88	7.00	31.45	31.45	31.40	71.9	71.5	12.0	4.82	4.78	4.03	7.70	7.69	1.00	14	10.50



Water Monitoring Result at RW21-P789 - Sun Hung Kai Centre Mid-Flood Tide

Date	Time	Weater	Samplin	g Depth	Wat	er Temp	erature		рН			Salinit	у	D	O Satu	ration		DO			Turbio	,		ed Solids
54.0		Condition	r	n	Va	ilue	Average	Va	ilue -	Average	Va	ppt lue	Average	Va	% lue	Average	Va	mg/L lue	Average	Va	NTL ilue	Average	Value	g/L Average
28/9/2016	16:45	Fine	Middle	4.0	28.49	28.49	28.54	8.05	8.05	8.05	29.72	29.72	29.72	78.8	77.8	77.8	5.18	5.11	5.11	6.17	6.10	6.10	10	11.00
26/9/2010	16:47	rille	Middle	4.0	28.59	28.59	20.54	8.05	8.05	6.05	29.72	29.72	29.72	77.4	77.1	11.0	5.08	5.07	5.11	6.07	6.06	0.10	12	11.00
30/9/2016	17:10	Cloudy	Middle	3.5	27.20	27.20	27.20	7.46	7.46	7.48	31.42	31.42	31.43	78.6	78.8	78.5	5.23	5.25	5.23	6.46	6.49	6.50	5	6.50
30/9/2010	17:11	Cloudy	Middle	3.5	27.20	27.20	21.20	7.49	7.49	7.40	31.44	31.44	31.43	78.6	77.9	76.5	5.23	5.19	5.25	6.53	6.50	0.50	8	0.50



Water Monitoring Result at WSD19 - Sheung Wan Mid-Flood Tide

Date	Time	Weater	Samplin	g Depth	Wat	er Temp	oerature		рН			Salinit	:y		O Satur	ation		DO			Turbid			led Solids
Date		Condition	n	n	Va	ilue	Average	Va	- ilue	Average	Va	ppt ilue	Average	Va	% lue	Average	Va	mg/L lue	Average	Va	NTU lue	Average		g/L Average
28/9/2016	15:45	Fine	Middle	3.5	28.74	28.74	28.85	7.92	7.92	7.93	29.45	29.45	29.42	92.5	91.1	90.4	6.06	5.97	5.91	6.52	6.50	6.61	11	10.50
26/9/2010	15:47	Fille	Middle	3.5	28.96	28.96	26.65	7.94	7.94	7.93	29.38	29.38	29.42	89.9	88.2	90.4	5.82	5.77	5.91	6.71	6.72	0.01	10	10.50
30/9/2016	18:50	Cloudy	Middle	3.5	27.50	27.50	27.50	7.42	7.42	7.42	31.21	31.21	31.21	71.2	72.3	71.3	4.73	4.80	4.74	6.78	6.74	6.73	9	8.50
30/9/2010	18:51	Cloudy	Middle	3.5	27.50	27.50	27.50	7.42	7.42	7.42	31.21	31.21	31.21	71.1	70.5	71.3	4.72	4.69	4.74	6.69	6.70	0.73	8	6.50



Water Monitoring Result at C7 - Windsor House Mid-Ebb Tide

Date	Time	Weater Condition		ng Depth	Wat	ter Temp	oerature		pH -			Salinit	ty	D	O Satur %	ation		DO mg/L			Turbid NTU	,	Suspend	led Solids q/L
			r	n	Va	lue	Average	Va	lue	Average	Va	lue	Average	Va	lue	Average	Va	lue	Average	Va	ılue	Average	Value	Average
28/9/2016	11:56	Fine	Middle	-	28.70	28.70	28.70	7.89	7.89	7.90	30.07	30.07	30.07	80.5	80.3	80.1	5.25	5.25	5.23	2.19	2.19	2.19	6	5.50
26/9/2010	11:58	rille	Middle	-	28.70	28.70	26.70	7.90	7.90	7.90	30.07	30.07	30.07	80.0	79.4	00.1	5.23	5.19	5.25	2.19	2.19	2.19	5	5.50
30/9/2016	10:30	Fine	Middle	-	28.40	28.40	28.42	7.99	7.99	8.00	29.87	29.87	29.93	78.1	77.6	78.0	5.14	5.11	5.14	5.45	5.46	5.45	10	11.00
30/9/2010	10:32	i iile	Middle	-	28.43	28.43	20.42	8.00	8.00	0.00	29.98	29.98	29.93	78.2	78.1	70.0	5.15	5.14	5.14	5.45	5.45	3.45	12	11.00



Water Monitoring Result at C1 - HKCEC Mid-Ebb Tide

Date	Time	Weater Condition	Samplin	g Depth	Wat	er Temp	perature		рН			Salini	У	D	O Satur	ation		DO mg/L			Turbid			led Solids
		Condition	r	n	Va	llue	Average	Va	lue	Average	Va	ilue	Average	Va	lue	Average	Va	lue	Average	Va	ilue	Average	Value	g/L Average
28/9/2016	11:10	Fine	Middle	2.5	28.30	28.30	28.28	8.05	8.03	8.21	30.04	30.04	30.10	86.9	86.7	86.1	5.73	5.71	5.67	5.91	5.71	5.66	13	13.50
26/9/2016	11:12	rine	Middle	2.5	28.25	28.25	20.20	8.38	8.38	0.21	30.15	30.15	30.10	86.4	84.4	00.1	5.69	5.56	5.07	5.62	5.38	5.00	14	13.50
30/9/2016	14:20	Fine	Middle	3.0	27.71	27.71	27.71	8.03	8.03	8.03	29.73	29.73	29.73	79.0	79.0	79.1	5.27	5.26	5.27	4.17	4.02	4.09	6	6.50
30/9/2010	14:22		Middle	3.0	27.70	27.70	21.11	8.03	8.03	6.03	29.73	29.73	29.73	79.0	79.2	79.1	5.27	5.28	5.21	4.12	4.05	4.09	7	0.50



Water Monitoring Result at P1 - HKCEC Phase I Mid-Ebb Tide

Date	Time	Weater	Samplin	g Depth	Wat	ter Temp	erature		pН			Salini	ty	D	O Satur	ation		DO			Turbid	,	Suspend	led Solids
Date		Condition	r	n	Va	°C alue	Average	Va	- ilue	Average	Va	ppt lue	Average	Va	% lue	Average	Va	mg/L llue	Average	Va	NTU ilue	J Average	mç Value	g/L Average
28/9/2016	10:45	Fine	Middle	2.5	28.41	28.41	28.31	7.98	7.98	8.00	31.06	31.06	30.99	80.2	79.9	79.7	5.27	5.25	5.23	3.59	3.59	3.59	9	8.50
26/9/2016	10:47	rine	Middle	2.5	28.21	28.21	20.31	8.01	8.01	6.00	30.92	30.92	30.99	79.5	79.1	79.7	5.22	5.19	5.23	3.59	3.60	3.59	8	6.50
30/9/2016	14:00	Fine	Middle	3.0	27.72	27.72	27.77	7.95	7.95	7.96	30.12	30.12	30.10	75.2	75.7	75.6	5.00	5.03	5.04	4.12	4.09	4.10	6	6.50
30/9/2010	14:02	rille	Middle	3.0	27.81	27.81	21.11	7.97	7.97	7.90	30.08	30.08	30.10	75.6	75.9	73.0	5.02	5.09	5.04	4.07	4.12	4.10	7	0.30



Water Monitoring Result at P3 - APA Mid-Ebb Tide

Date	Time	Weater	Samplin	ng Depth	Wat	ter Temp	erature		рН			Salini	ty	D	O Satur	ation		DO			Turbid	,	Suspend	ed Solids
Date		Condition	r	m	Va	°C alue	Average	Va	- alue	Average	Va	ppt lue	Average	Va	% lue	Average	Va	mg/L llue	Average	Va	NTL alue	Average	mç Value	g/L Average
28/9/2016	10:50	Fine	Middle	2.5	28.09	28.09	28.08	8.02	8.02	8.03	30.90	30.90	30.91	80.8	80.7	80.9	5.31	5.31	5.32	4.45	4.46	4.44	5	6.00
26/9/2016	10:52	rine	Middle	2.5	28.06	28.06	20.00	8.03	8.03	6.03	30.92	30.92	30.91	80.9	81.0	60.9	5.32	5.33	5.32	4.43	4.41	4.44	7	6.00
30/9/2016	14:05	Fine	Middle	3.0	27.60	27.60	27.62	7.98	7.98	7.99	29.97	29.97	29.93	76.4	75.4	75.9	5.08	5.03	5.06	4.75	4.65	4.71	7	7.00
30/9/2010	14:07	rine	Middle	3.0	27.64	27.64	21.02	8.00	8.00	7.99	29.88	29.88	29.93	76.1	75.6	73.9	5.08	5.04	5.00	4.77	4.66	4.71	7	7.00



Water Monitoring Result at P4 - SOC Mid-Ebb Tide

Date	Time	Weater Condition		ng Depth	Wat	er Temp	erature		pH -			Salini	ту	D	O Satur %	ation		DO mg/L			Turbid	,	Suspend	led Solids
		-	r	n	Va	lue	Average	Va	lue	Average	Va	lue	Average	Va	lue	Average	Va	lue	Average	Va	lue	Average	Value `	Average
28/9/2016	10:55	Fine	Middle	2.5	27.86	27.86	27.85	8.04	8.04	8.04	30.89	30.89	30.90	83.7	83.9	83.7	5.53	5.54	5.52	4.18	4.16	4.13	10	9.00
26/9/2010	10:57	rille	Middle	2.5	27.84	27.84	27.00	8.04	8.04	6.04	30.91	30.91	30.90	83.6	83.4	03.7	5.51	5.51	5.52	4.16	4.00	4.13	8	9.00
30/9/2016	14:10	Fine	Middle	3.0	27.58	27.58	27.57	8.01	8.01	8.02	29.66	29.66	29.72	75.5	75.0	74.9	5.04	5.01	5.00	4.52	4.58	4.58	8	7.50
30/9/2010	14:12	rille	Middle	3.0	27.56	27.56	21.51	8.02	8.02	6.02	29.78	29.78	29.72	74.7	74.4	74.9	4.99	4.97	5.00	4.61	4.59	4.56	7	7.50



Water Monitoring Result at P5 - WCT / RT / IT Mid-Ebb Tide

Date	Time	Weater	Samplin	g Depth	Wat	ter Temp	erature		pН			Salini	ту	D	O Satur	ation		DO			Turbid	,	Suspend	led Solids
Date		Condition	r	n	Va	°C alue	Average	Va	- lue	Average	Va	ppt lue	Average	Va	% lue	Average	Va	mg/L lue	Average	Va	NTL alue	Average	mç Value	g/L Average
28/9/2016	11:00	Fine	Middle	2.5	28.34	28.34	28.31	8.04	8.04	8.05	30.40	30.46	30.43	83.6	83.4	83.0	5.50	5.48	5.45	5.41	5.37	5.29	8	8.50
26/9/2016	11:02	rine	Middle	2.5	28.27	28.27	20.31	8.05	8.05	6.05	30.43	30.43	30.43	82.8	82.0	63.0	5.44	5.39	5.45	5.24	5.13	5.29	9	6.50
30/9/2016	14:15	Fine	Middle	3.0	27.46	27.46	27.46	8.03	8.03	8.03	30.05	30.05	30.05	80.6	81.2	81.2	5.40	5.43	5.44	4.46	4.31	4.36	9	9.50
30/9/2010	14:17	rille	Middle	3.0	27.46	27.46	21.40	8.03	8.03	0.03	30.05	30.05	30.03	81.6	81.3	01.2	5.46	5.46	J.44	4.31	4.34	4.30	10	9.50



Water Monitoring Result at RW21-P789 - Sun Hung Kai Centre Mid-Ebb Tide

Date	Time	Weater Condition	Samplin	ng Depth	Wat	er Temp	perature		рН			Salini	У	D	O Satur	ation		DO			Turbid			ded Solids
		Condition	r	n	Va	ilue	Average	Va	lue -	Average	Va	lue lue	Average	Va	lue	Average	Va	mg/L lue	Average	Va	ilue	Average	Value	g/L Average
28/9/2016	11:25	Fine	Middle	3.5	28.43	28.43	28.45	8.07	8.07	8.07	30.67	30.67	30.62	79.1	78.5	78.4	5.18	5.14	5.14	4.88	4.78	4.80	8	8.50
26/9/2016	11:27		Middle	3.5	28.46	28.46	20.45	8.07	8.07	6.07	30.57	30.57	30.02	78.1	77.8	70.4	5.12	5.10	5.14	4.77	4.77	4.00	9	- 6.50
30/9/2016	11:30	Fine	Middle	3.5	28.23	28.23	28.31	7.83	7.83	7.89	29.85	29.85	29.82	78.6	77.9	78.0	5.18	5.14	5.15	4.30	4.30	4.30	7	8.00
30/9/2010	11:32		Middle	3.5	28.39	28.39	20.31	7.94	7.94	7.09	29.79	29.79	29.62	77.8	77.8	76.0	5.13	5.13	5.15	4.30	4.31	4.30	9	8.00



Water Monitoring Result at WSD19 - Sheung Wan Mid-Ebb Tide

Date	Time	Weater	Samplin	g Depth	Wat	ter Temp	erature		рН			Salini	ty	D	O Satur	ation		DO			Turbid			led Solids
Buto		Condition	r	n	Va	alue	Average	Va	lue -	Average	Va	ppt lue	Average	Va	% lue	Average	Va	mg/L lue	Average	Va	NTU ilue	Average	mç Value	g/L Average
28/9/2016	9:45	Fine	Middle	4.0	28.76	28.76	28.85	7.64	7.64	7.71	30.92	30.92	30.89	93.4	91.7	91.6	6.01	5.96	5.94	6.40	6.27	6.30	8	9.00
26/9/2016	9:47	rine	Middle	4.0	28.93	28.93	20.00	7.77	7.77	7.71	30.86	30.86	30.69	91.0	90.1	91.0	5.92	5.85	5.94	6.26	6.28	0.30	10	9.00
30/9/2016	14:30	Fine	Middle	3.5	28.04	28.04	28.05	8.00	8.00	8.00	29.17	29.17	29.16	64.3	63.8	63.5	4.27	4.24	4.22	7.78	8.03	7.95	9	9.50
30/9/2010	14:32	rine	Middle	3.5	28.06	28.06	20.00	8.00	8.00	0.00	29.15	29.15	29.10	63.2	62.7	03.5	4.20	4.17	4.22	8.10	7.90	7.95	10	9.50



Water Monitoring Result at C7 - Windsor House Mid-Flood Tide

Date	Time	Weater Condition	'	ig Depth		°C	perature Average	Va	pH -	Average	Va	Salinit ppt llue	y Average		O Satur % llue	ation	Va	DO mg/L ue	Average	Va	Turbid NTU		, mo	led Solids g/L T Average
	4:40		Middle	_	27.70	27.70	rweiage	7.75	7.75	/ // orage		31.49	7 troinage	74.7	75.4	7.ve.age	4.93	4.98	, worago	4.17	4.15	7 troinings	3	, r.r.e.a.ge
3/10/2016	4:41	Cloudy	Middle	-	27.70	27.70	27.70	7.75	7.75	7.75	31.49	31.49	31.49	74.7	74.9	74.9	4.92	4.95	4.95	4.13	4.10	4.14	4	3.50
5/10/2016	9:30	Fine	Middle	-	28.56	28.56	28.53	8.00	8.00	8.01	30.16	30.16	30.16	59.2	60.1	59.3	3.89	3.95	3.89	4.78	4.67	4.76	10	10.00
3/10/2010	9:32	Tille	Middle	-	28.49	28.49	20.55	8.01	8.01	0.01	30.15	30.15	30.10	59.2	58.6	39.3	3.88	3.85	3.09	4.76	4.83	4.70	10	10.00
0/40/0040	10:05	F:	Middle	-	28.92	28.92	28.92	7.99	7.99	8.02	30.39	30.39	20.40	102.4	101.9	400.0	6.67	6.63	6.64	3.35	3.36	0.00	6	0.50
8/10/2016	10:07	Fine	Middle	-	28.91	28.91	28.92	8.04	8.04	8.02	30.40	30.40	30.40	101.7	101.8	102.0	6.62	6.63	6.64	3.37	3.37	3.36	7	6.50
4444040040	15:58	i	Middle	-	28.18	28.18	00.47	8.15	8.15	0.45	29.53	29.53	00.50	70.8	70.9	74.0	4.69	4.70	4.70	2.50	2.47	0.47	6	0.00
11/10/2016	16:00	Fine	Middle	-	28.15	28.15	28.17	8.15	8.15	8.15	29.53	29.53	29.53	71.0	71.2	71.0	4.70	4.72	4.70	2.45	2.45	2.47	6	6.00
	17:05		Middle	-	28.05	28.05		8.18	8.18		30.38	30.38		88.1	87.7		5.82	5.79		3.12	3.08		6	
13/10/2016	17:07	Fine	Middle	-	28.06	28.06	28.06	8.18	8.18	8.18	30.37	30.37	30.38	87.7	87.5	87.8	5.79	5.75	5.79	3.07	3.09	3.09	6	6.00
45/40/0040	18:17	F:	Middle	-	28.43	28.43	00.40	8.15	8.15	0.40	30.11	30.11	20.40	89.6	89.9	00.0	5.89	5.90	5.04	3.85	3.85	0.00	4	4.00
15/10/2016	18:19	Fine	Middle	-	28.48	28.48	28.46	8.16	8.16	8.16	30.08	30.08	30.10	90.0	90.3	90.0	5.92	5.93	5.91	3.94	3.95	3.90	4	4.00
17/10/2016	-	Strong Wind Warning	Middle	-	-	-		-	-		-	-		-	-		-	-		-	-		-	
17/10/2016	-	Signal No. 3	Middle	-	-	-		-	-		-	-		-	-		-	-	•	-	-		-]
40/40/0040	10:38	01	Middle	-	26.68	26.68	00.00	8.17	8.17	8.17	29.77	29.77	00.00	89.2	89.1	00.0	6.02	6.01	0.04	5.30	5.57	5.55	6	5.50
19/10/2016	10:40	Cloudy	Middle	-	26.92	26.92	26.80	8.17	8.17	0.17	29.82	29.82	29.80	88.9	88.9	89.0	6.00	6.00	6.01	5.70	5.62	5.55	5	5.50
24/10/2016	15:55	Fine	Middle	-	28.18	28.18	28.20	8.00	8.00	8.01	27.12	27.12	27.10	102.4	102.4	102.5	6.87	6.87	6.88	8.17	8.15	8.16	8	8.00
24/10/2010	15:57	FIIIE	Middle	-	28.22	28.22	20.20	8.01	8.01	0.01	27.08	27.08	21.10	102.5	102.8	102.5	6.88	6.88	0.00	8.15	8.16	0.10	8	6.00
26/10/2016	16:45	Fine	Middle	-	27.65	27.65	27.66	8.04	8.04	8.04	29.45	29.45	29.45	96.2	96.8	97.3	6.43	6.47	6.50	6.39	6.31	6.30	17	16.00
20/10/2010	16:47	I IIIC	Middle	-	27.66	27.66	21.00	8.04	8.04	0.04	29.44	29.44	25.43	97.8	98.2	91.5	6.54	6.56	0.50	6.27	6.23	0.50	15	10.00



Water Monitoring Result at C1 - HKCEC Extension Mid-Flood Tide

Date	Time	Weater Condition	Samplin	g Depth	Wat	er Temp	perature		pH -			Salinit ppt	ty	D	O Satur	ation		DO mg/L			Turbid NTU		Suspend	led Solids
		Condition	n	า	Va	lue	Average	Va	lue	Average	Va	lue	Average	Va	lue	Average	Va		Average	Va	lue	Average	Value	Average
3/10/2016	5:45	Cloudy	Middle	2.5	27.40	27.40	27.40	7.78	7.78	7.79	31.27	31.27	31.27	73.4	73.2	73.2	4.87	4.86	4.86	5.35	5.33	5.33	4	4.50
0/10/2010	5:46	Oloudy	Middle	2.5	27.40	27.40	27.40	7.80	7.80	7.70	31.27	31.27	01.27	73.0	73.1	10.2	4.85	4.86	4.00	5.32	5.32	0.00	5	4.00
5/10/2016	8:35	Fine	Middle	3.0	27.96	29.96	28.50	8.08	8.08	8.08	30.14	30.14	30.14	62.9	62.0	61.9	4.16	4.10	4.09	9.55	9.73	9.63	18	19.00
0/10/2010	8:37		Middle	3.0	28.03	28.03	20.00	8.08	8.08	0.00	30.14	30.14	00	61.6	61.0	01.0	4.07	4.04		9.68	9.54	<u> </u>	20	
8/10/2016	9:20	Fine	Middle	3.0	28.10	28.10	28.11	8.16	8.16	8.13	30.40	30.40	30.55	116.7	116.8	116.8	7.70	7.70	7.70	3.23	2.22	2.98	8	7.50
0/10/2010	9:22	1 1110	Middle	3.0	28.12	28.12	20.11	8.10	8.10	0.10	30.69	30.69	00.00	116.8	116.7	110.0	7.70	7.70	7.70	3.22	3.23	2.00	7	7.00
11/10/2016	15:25	Fine	Middle	3.0	27.84	27.84	27.84	8.22	8.22	8.22	30.26	30.26	30.27	75.2	75.3	75.3	4.99	4.99	5.00	3.09	3.03	3.06	7	6.50
11/10/2010	15:27	Tillo	Middle	3.0	27.83	27.83	27.04	8.22	8.22	0.22	30.27	30.27	30.27	75.4	75.4	70.0	5.00	5.00	3.00	3.05	3.08	3.00	6	0.50
13/10/2016	16:05	Fine	Middle	3.0	27.61	27.61	27.59	8.22	8.22	8.22	30.04	30.04	30.17	94.5	93.8	93.4	6.30	6.25	6.22	4.77	4.69	4.75	11	12.00
13/10/2010	16:07	Fille	Middle	3.0	27.56	27.56	27.59	8.22	8.22	0.22	30.29	30.29	30.17	92.3	92.9	95.4	6.15	6.19	0.22	4.76	4.77	4.75	13	12.00
15/10/2016	16:49	Fine	Middle	3.0	27.28	27.28	27.55	8.21	8.21	8.21	29.41	29.41	29.41	92.2	91.9	91.3	6.15	6.13	6.12	4.15	4.15	4.33	4	4.00
15/10/2010	16:51	Fille	Middle	3.0	27.81	27.81	27.55	8.21	8.21	0.21	29.40	29.40	29.41	91.7	89.5	91.3	6.11	6.10	0.12	4.62	4.41	4.33	4	4.00
17/10/2016	-	Strong Wind Warning	Middle	-	-	-		-	-		-	-		-	-		-	-		-	-		-	
17/10/2010	-	Signal No. 3	Middle	-	-	-		-	-		-	-		-	-		-	-		-	-		-	
19/10/2016	9:20	Cloudy	Middle	3.0	26.68	26.68	26.69	8.21	8.21	8.22	30.34	30.34	30.34	90.5	90.5	90.6	6.12	6.12	6.12	7.56	7.63	7.57	7	7.50
19/10/2010	9:22	Cloudy	Middle	3.0	26.69	26.69	20.09	8.22	8.22	0.22	30.34	30.34	30.34	90.5	90.7	90.0	6.12	6.13	0.12	7.58	7.50	7.57	8	7.50
24/10/2016	15:05	Fine	Middle	3.5	27.69	27.69	27.65	8.09	8.09	8.09	28.23	28.23	28.23	96.5	96.3	96.3	6.50	6.48	6.48	8.04	8.03	8.00	9	8.00
24/10/2016	15:07	Fille	Middle	3.5	27.61	27.61	27.00	8.09	8.09	0.09	28.23	28.23	20.23	96.1	96.1	90.3	6.47	6.47	0.40	8.00	7.93	0.00	7	0.00
00/40/0040	15:50	Fine	Middle	3.0	27.51	27.51	07.54	8.08	8.08	0.00	29.63	29.63	00.04	93.3	92.8	00.5	6.24	6.21	0.40	7.39	7.47	7.07	9	0.00
26/10/2016	15:52	Fine	Middle	3.0	27.51	27.51	27.51	8.09	8.09	8.09	29.65	29.65	29.64	92.0	92.0	92.5	6.16	6.16	6.19	7.32	7.31	7.37	7	8.00



Water Monitoring Result at P1 - HKCEC Phase I Mid-Flood Tide

Date	Time	Weater Condition	Samplin	g Depth	Wat	er Temp	erature		рН			Salini ppt	У	D	O Satur	ation		DO mg/L			Turbid NTU		Suspende	
		Condition	n	n	Va	ilue	Average	Va	ilue	Average	Va	lue	Average	Va	lue	Average	Va		Average	Va	lue	Average		Average
3/10/2016	5:25	Cloudy	Middle	2.5	27.30	27.30	27.30	7.90	7.90	7.91	31.28	31.28	31.28	78.7	79.4	78.2	5.24	5.29	5.21	5.57	5.55	5.46	4	3.50
3/10/2010	5:26	Cloudy	Middle	2.5	27.30	27.30	27.30	7.92	7.92	7.91	31.28	31.28	31.20	77.3	77.2	70.2	5.15	5.14	J.Z I	5.34	5.36	3.40	3	3.30
5/10/2016	8:15	Fine	Middle	3.0	27.96	27.96	28.01	8.10	8.10	8.10	29.78	29.78	29.78	66.7	65.9	65.3	4.42	4.37	4.32	5.10	5.10	5.05	7	7.50
0/10/2010	8:17	1 1110	Middle	3.0	28.05	28.05	20.01	8.09	8.09	0.10	29.77	29.77	20.70	64.5	63.9	00.0	4.27	4.23	4.02	5.00	5.00	0.00	8	7.00
8/10/2016	9:00	Fine	Middle	3.0	28.12	28.12	28.16	8.11	8.11	8.11	30.87	30.87	30.86	105.6	106.4	107.3	6.95	6.99	7.06	4.29	4.30	4.33	7	7.50
6/16/2016	9:02		Middle	3.0	28.20	28.20	20.10	8.11	8.11	0	30.85	30.85	00.00	108.1	109.1	101.0	7.11	7.17	7.00	4.36	4.36		8	7.00
11/10/2016	15:05	Fine	Middle	3.0	28.13	28.13	28.16	8.17	8.17	8.18	30.22	30.22	30.21	74.5	74.5	74.5	4.92	4.92	4.92	2.08	2.07	2.08	4	4.00
11/10/2010	15:07	1 1110	Middle	3.0	28.18	28.18	20.10	8.18	8.18	0.10	30.19	30.19	00.21	74.5	74.6	7 1.0	4.92	4.93		2.07	2.08	2.00	4	11.00
13/10/2016	15:45	Fine	Middle	3.0	28.29	28.29	28.32	8.17	8.17	8.18	30.52	30.52	30.41	92.3	92.6	93.6	6.07	6.09	6.15	4.47	4.46	4.47	8	8.50
10/10/2010	15:47	7 1110	Middle	3.0	28.35	28.35	20.02	8.19	8.19	0.10	30.29	30.29	00.41	93.8	95.8	00.0	6.17	6.28	0.10	4.45	4.51	7.77	9	0.00
15/10/2016	16:33	Fine	Middle	3.0	28.20	28.20	28.29	8.16	8.16	8.17	14.30	14.30	14.29	99.5	99.6	99.6	7.16	7.17	7.17	3.95	3.97	3.96	4	4.00
10/10/2010	16:35	1 1110	Middle	3.0	28.37	28.37	20.20	8.18	8.18	0	14.27	14.27	20	99.7	99.7	00.0	7.17	7.17		3.97	3.96	0.00	4	11.00
17/10/2016	-	Strong Wind Warning	Middle	-	-	-		-	-		-	-		-	-		-	-		-	-		-	
17710/2010	-	Signal No. 3	Middle	-	-	-		-	-		-	-		-	-		-	-		-	-		-	
19/10/2016	9:00	Cloudy	Middle	3.0	26.46	26.46	26.40	8.17	8.17	8.18	29.98	29.98	30.00	86.0	86.0	86.2	5.85	5.85	5.86	6.56	6.53	6.53	8	7.50
10/10/2010	9:02	Oloddy	Middle	3.0	26.34	26.34	20.40	8.19	8.19	0.10	30.01	30.01	00.00	86.1	86.5	00.2	5.86	5.89	0.00	6.52	6.52	0.00	7	7.00
24/10/2016	14:45	Fine	Middle	3.5	28.59	28.59	28.65	8.15	8.15	8.14	26.71	26.71	26.69	100.1	100.2	100.2	6.68	6.68	6.69	4.71	4.74	4.80	5	5.00
24/10/2010	14:47	Tillo	Middle	3.5	28.71	28.71	20.03	8.12	8.12	0.17	26.67	26.67	20.03	100.2	100.2	100.2	6.69	6.69	0.03	4.88	4.88	4.00	5	5.00
26/10/2016	15:30	Fine	Middle	3.0	28.18	28.18	28.24	8.08	8.08	8.08	29.09	29.09	29.09	99.5	99.5	99.6	6.60	6.60	6.60	4.40	4.42	4.42	3	3.50
20/10/2010	15:32	rine	Middle	3.0	28.29	28.29	20.24	8.08	8.08	0.06	29.09	29.09	29.09	99.6	99.6	99.0	6.60	6.61	0.00	4.44	4.42	4.42	4	3.30



Water Monitoring Result at P3 - APA Mid-Flood Tide

Date	Time	Weater Condition	Samplin	g Depth	Wat	er Temp °C	erature		pH -			Salinit	ту	D	O Satur	ation		DO mg/L			Turbid NTU		Suspend	led Solids
		Condition	n	n	Va	lue	Average	Va	lue	Average	Va	lue	Average	Va	lue	Average	Va		Average	Va	lue	Average	Value	Average
3/10/2016	5:30	Cloudy	Middle	2.5	27.20	27.20	27.25	7.93	7.93	7.94	31.29	31.29	31.29	74.5	75.2	74.5	4.96	5.01	4.96	4.98	4.99	5.01	4	4.50
0/10/2010	5:31	Oloddy	Middle	2.5	27.30	27.30	27.20	7.94	7.94	7.04	31.29	31.29	01.20	74.6	73.5	14.0	4.97	4.90	4.00	5.02	5.05	0.01	5	4.00
5/10/2016	8:20	Fine	Middle	3.0	27.78	27.78	27.80	8.09	8.09	8.08	29.89	29.89	29.16	63.8	62.9	62.1	4.24	4.18	4.14	5.59	5.46	5.25	11	10.00
0/10/2010	8:22		Middle	3.0	27.82	27.82	27.00	8.07	8.07	0.00	28.43	28.43	20.10	61.7	60.0	02.1	4.11	4.02		4.46	5.50	0.20	9	10.00
8/10/2016	9:05	Fine	Middle	3.0	27.91	27.91	27.94	8.11	8.11	8.11	29.99	29.99	30.01	113.2	113.4	113.6	7.47	7.48	7.49	4.35	4.32	4.27	6	6.00
0/10/2010	9:07	Tillo	Middle	3.0	27.97	27.97	27.54	8.11	8.11	0.11	30.02	30.02	50.01	113.7	114.0	110.0	7.50	7.52	7.43	4.19	4.20	4.21	6	0.00
11/10/2016	15:10	Fine	Middle	3.0	27.83	27.83	27.84	8.20	8.20	8.20	30.10	30.10	30.15	77.5	77.9	77.9	5.15	5.17	5.17	2.67	2.78	2.68	6	5.50
11/10/2010	15:12	Tille	Middle	3.0	27.84	27.84	27.04	8.20	8.20	0.20	30.20	30.20	30.13	78.0	78.0	11.9	5.18	5.18	3.17	2.73	2.55	2.00	5	3.30
13/10/2016	15:50	Fine	Middle	3.0	27.77	27.77	27.78	8.20	8.20	8.20	30.69	30.69	30.67	94.7	94.4	93.8	6.27	6.25	6.21	4.07	4.00	4.00	7	8.00
13/10/2016	15:52	rine	Middle	3.0	27.78	27.78	21.10	8.20	8.20	0.20	30.64	30.64	30.07	93.7	92.3	93.0	6.21	6.11	0.21	3.93	3.99	4.00	9	6.00
15/10/2016	16:37	Fine	Middle	3.0	27.86	27.86	27.90	8.20	8.20	8.20	29.79	29.79	29.75	99.2	99.3	99.2	6.59	6.60	6.62	3.77	3.99	3.91	5	4.50
15/10/2016	16:39	rine	Middle	3.0	27.93	27.93	27.90	8.20	8.20	0.20	29.70	29.70	29.75	99.2	99.2	99.2	6.59	6.69	0.02	3.95	3.94	3.91	4	4.50
17/10/2016	-	Strong Wind Warning	Middle	-	-	-		-	-		-	-		-	-		-	-		-	-		-	
17/10/2016	-	Signal No. 3	Middle	-	-	-		ı	-		ı	-		-	-		-	-					1	
19/10/2016	9:05	Claudy	Middle	3.0	26.58	26.58	26.54	8.19	8.19	8.20	30.09	30.09	30.11	90.3	90.4	90.8	6.12	6.13	6.16	6.03	6.00	5.97	5	5.00
19/10/2016	9:07	Cloudy	Middle	3.0	26.50	26.50	20.54	8.20	8.20	0.20	30.12	30.12	30.11	90.9	91.5	90.6	6.17	6.20	0.10	5.92	5.92	5.97	5	5.00
24/10/2016	14:50	Eino	Middle	3.5	28.15	28.15	20 17	8.12	8.12	8.11	26.67	26.67	26.69	100.1	99.3	99.3	6.71	6.68	6.67	4.88	4.91	4.01	5	4.50
24/10/2016	14:52	Fine	Middle	3.5	28.19	28.19	28.17	8.10	8.10	8.11	26.68	26.68	26.68	98.9	98.7	99.3	6.66	6.64	6.67	4.92	4.91	4.91	4	4.50
00/40/0045	15:35	F:	Middle	3.0	27.56	27.56	07.50	8.09	8.09		29.71	29.71	00.70	97.6	97.4	07.4	6.52	6.51	0.54	4.38	4.36	4.04	7	0.00
26/10/2016	15:37	Fine	Middle	3.0	27.61	27.61	27.59	8.09	8.09	8.09	29.69	29.69	29.70	97.3	97.1	97.4	6.50	6.49	6.51	4.30	4.19	4.31	5	6.00



Water Monitoring Result at P4 - SOC Mid-Flood Tide

Date	Time	Weater Condition	Samplin	g Depth	Wat	er Temp	perature		pН			Salinit	ту	D	O Satur	ation		DO ma/L			Turbid NTU		Suspend	led Solids
		o o a . a . a . a . a . a . a . a .	r	n	Va	llue	Average	Va	llue	Average	Va	lue	Average	Va	lue	Average	Va		Average	Va	lue	Average	Value	Average
3/10/2016	5:35	Cloudy	Middle	2.5	27.40	27.40	27.40	7.94	7.94	7.94	31.17	31.17	31.18	72.5	73.2	72.5	4.82	4.86	4.82	4.40	4.42	4.43	<2	3.00
0/10/2010	5:36	Cloudy	Middle	2.5	27.40	27.40	27.40	7.94	7.94	7.04	31.18	31.18	01.10	72.0	72.1	72.0	4.79	4.79	4.02	4.44	4.45	4.40	3	0.00
5/10/2016	8:25	Fine	Middle	3.0	27.84	27.84	27.89	8.07	8.07	8.08	29.89	29.89	29.87	63.9	65.5	64.3	4.26	4.39	4.30	6.17	6.10	6.09	10	10.50
0/10/2010	8:27	1 1110	Middle	3.0	27.94	27.94	27.00	8.08	8.08	0.00	29.84	29.84	20.01	64.6	63.1	04.0	4.33	4.21	4.00	5.99	6.08	0.00	11	10.00
8/10/2016	9:10	Fine	Middle	3.0	27.94	27.94	27.96	8.11	8.11	8.11	30.77	30.77	30.77	110.0	108.7	108.8	7.26	7.18	7.18	3.24	3.32	3.28	5	4.50
0/10/2010	9:12	1 1110	Middle	3.0	27.97	27.97	27.00	8.11	8.11	0.11	30.77	30.77	00.11	108.3	108.1	100.0	7.15	7.13	7.10	3.30	3.25	0.20	4	4.00
11/10/2016	15:15	Fine	Middle	3.0	27.72	27.72	27.74	8.21	8.21	8.22	28.91	28.91	28.98	74.8	74.8	74.7	5.00	5.00	5.00	2.90	2.90	2.90	7	6.50
11/10/2010	15:17	Tille	Middle	3.0	27.75	27.75	21.14	8.22	8.22	0.22	29.04	29.04	20.50	74.7	74.5	14.1	5.00	4.98	3.00	2.90	2.91	2.50	6	0.50
13/10/2016	15:55	Fine	Middle	3.0	27.47	27.47	27.49	8.21	8.21	8.22	30.11	30.11	30.12	95.8	95.5	95.5	6.40	6.38	6.38	4.46	4.48	4.50	10	10.00
10/10/2010	15:57	Tille	Middle	3.0	27.50	27.50	21.43	8.22	8.22	0.22	30.12	30.12	30.12	95.4	95.4	33.3	6.37	6.37	0.50	4.52	4.52	4.50	10	10.00
15/10/2016	16:41	Fine	Middle	3.0	27.68	27.68	27.71	8.20	8.20	8.20	30.19	30.19	30.18	95.2	94.8	94.7	6.33	6.31	6.30	4.51	4.59	4.53	6	5.00
13/10/2010	16:43	Tille	Middle	3.0	27.73	27.73	21.11	8.20	8.20	0.20	30.17	30.17	50.10	94.5	94.4	54.7	6.29	6.28	0.50	4.56	4.47	4.00	4	3.00
17/10/2016	-	Strong Wind Warning	Middle	-	-	-		,	-		1	-		-	-		-	-		-	-		,	
17/10/2010	-	Signal No. 3	Middle	•	-	-		•	-		1	1		-	-		-	-		•	•		,	
19/10/2016	9:10	Cloudy	Middle	3.0	26.57	26.57	26.57	8.20	8.20	8.21	30.29	30.29	30.30	92.8	93.1	93.4	6.28	6.30	6.33	8.49	8.56	8.51	8	7.50
19/10/2010	9:12	Cloudy	Middle	3.0	26.56	26.56	20.37	8.21	8.21	0.21	30.30	30.30	30.30	93.7	94.0	90.4	6.35	6.38	0.55	8.54	8.43	0.51	7	7.30
24/10/2016	14:55	Fine	Middle	3.5	27.77	27.77	27.80	8.10	8.10	8.10	28.36	28.36	28.35	95.7	95.6	95.4	6.42	6.41	6.40	6.34	6.37	6.25	7	6.50
24/10/2010	14:57	Fille	Middle	3.5	27.83	27.83	21.00	8.09	8.09	0.10	28.34	28.34	20.33	95.3	95.1	90.4	6.38	6.38	0.40	6.13	6.17	0.20	6	0.50
26/10/2016	15:40	Fine	Middle	3.0	27.53	27.53	27.54	8.09	8.09	8.09	29.70	29.70	29.70	92.4	92.4	92.3	6.19	6.18	6.18	6.52	6.65	6.78	10	10.00
20/10/2016	15:42	rine	Middle	3.0	27.55	27.55	21.54	8.08	8.08	0.09	29.69	29.69	29.70	92.2	92.1	92.3	6.17	6.16	0.10	6.96	6.99	0.70	10	10.00



Water Monitoring Result at P5 - WCT / RT / IT Mid-Flood Tide

Date	Time	Weater Condition	Samplin	g Depth	Wat	er Temp	erature		рН			Salinit	У	D	O Satur %	ation		DO mg/L			Turbid NTU		Suspend	
		Condition	n	n	Va	ilue	Average	Va	lue	Average	Va	lue	Average	Va	lue	Average	Va		Average	Va	lue	Average		Average
3/10/2016	5:41	Cloudy	Middle	2.5	27.40	27.40	27.40	7.94	7.94	7.94	31.28	31.28	31.28	70.2	71.5	70.7	4.66	4.73	4.69	5.08	5.06	5.10	2	2.00
3/10/2010	5:42	Cloudy	Middle	2.5	27.40	27.40	27.40	7.94	7.94	7.54	31.28	31.28	31.20	70.2	70.9	70.7	4.66	4.71	4.09	5.11	5.13	3.10	2	2.00
5/10/2016	8:30	Fine	Middle	3.0	27.90	27.90	27.92	8.08	8.08	8.08	28.52	28.82	28.61	65.2	66.4	66.2	4.36	4.44	4.43	8.49	8.50	8.53	14	13.00
0/10/2010	8:32	1 1110	Middle	3.0	27.93	27.93	27.02	8.08	8.08	0.00	28.54	28.54	20.01	66.5	66.8	00.2	4.45	4.46	4.40	8.54	8.57	0.00	12	10.00
8/10/2016	9:15	Fine	Middle	3.0	27.87	27.87	27.89	8.11	8.11	8.11	30.73	30.73	30.73	114.9	114.9	115.2	7.59	7.60	7.62	3.70	3.59	3.48	5	4.50
0/10/2010	9:17	1 1110	Middle	3.0	27.90	27.90	27.00	8.11	8.11	0.11	30.73	30.73	00.70	115.3	115.7	110.2	7.62	7.65	1.02	3.37	3.27	0.40	4	4.00
11/10/2016	15:20	Fine	Middle	3.0	27.81	27.81	27.82	8.21	8.21	8.22	30.22	30.22	30.23	75.0	74.7	74.7	4.98	4.96	4.96	3.54	3.37	3.38	6	6.00
11/10/2010	15:22	1 1110	Middle	3.0	27.82	27.82	27.02	8.22	8.22	U.ZZ	30.24	30.24	00.20	74.5	74.6	7-1.7	4.94	4.95	4.00	3.31	3.29	0.00	6	0.00
13/10/2016	16:00	Fine	Middle	3.0	27.64	27.64	27.59	8.22	8.22	8.22	30.59	30.59	30.59	90.7	90.9	91.0	6.02	6.04	6.04	4.93	4.84	4.85	8	9.50
10/10/2010	16:02	Tille	Middle	3.0	27.53	27.53	21.55	8.22	8.22	0.22	30.58	30.58	50.55	91.1	91.2	31.0	6.05	6.05	0.04	4.81	4.82	4.00	11	3.50
15/10/2016	16:45	Fine	Middle	3.0	27.72	27.72	27.74	8.20	8.20	8.21	29.97	29.97	29.97	92.9	92.6	92.2	6.18	6.16	6.15	4.03	4.00	4.00	4	5.00
13/10/2010	16:47	Tille	Middle	3.0	27.76	27.76	21.14	8.21	8.21	0.21	29.97	29.97	29.91	92.3	90.9	92.2	6.14	6.11	0.13	3.99	3.99	4.00	6	3.00
17/10/2016	-	Strong Wind Warning	Middle	-	-	-		1	-		-	-		-	-		-	-		-	-		-	
17/10/2010	-	Signal No. 3	Middle	-	-	-		1	-		-	-		-	-		-	-		-	-		-	
19/10/2016	9:15	Cloudy	Middle	3.0	26.67	26.67	26.66	8.21	8.21	8.21	30.33	30.33	30.33	90.9	90.9	90.8	6.15	6.14	6.14	8.19	8.21	8.16	6	6.00
19/10/2010	9:17	Cloudy	Middle	3.0	26.65	26.65	20.00	8.21	8.21	0.21	30.33	30.33	30.33	90.7	90.5	90.0	6.13	6.12	0.14	8.17	8.05	0.10	6	0.00
24/10/2016	15:00	Fine	Middle	3.5	27.68	27.68	27.70	8.09	8.09	8.09	28.32	28.32	28.32	96.0	95.9	95.8	6.45	6.44	6.44	6.75	6.78	6.78	6	7.00
24/10/2010	15:02	I IIIC	Middle	3.5	27.72	27.72	21.10	8.09	8.09	0.09	28.31	28.31	20.32	95.7	95.6	90.0	6.43	6.42	0.44	6.80	6.79	0.70	8	7.00
26/10/2016	15:45	Fine	Middle	3.0	27.47	27.47	27.48	8.09	8.09	8.09	29.60	29.60	29.60	96.2	96.1	96.1	6.44	6.44	6.43	6.47	6.50	6.46	10	10.50
20/10/2016	15:47	Fille	Middle	3.0	27.49	27.49	21.40	8.09	8.09	0.09	29.60	29.60	29.00	96.0	96.0	90.1	6.43	6.42	0.43	6.51	6.34	0.40	11	10.50



Water Monitoring Result at RW21-P789 - Sun Hung Kai Centre Mid-Flood Tide

Date	Time	Weater Condition	Samplin	g Depth	Wat	er Temp	erature		pH -			Salinit ppt	ту	D	O Satur	ation		DO ma/L			Turbid NTU		Suspend	led Solids
		o o manao m	r	n	Va	lue	Average	Va	lue	Average	Va	lue	Average	Va	lue	Average	Va		Average	Va	lue	Average	Value	Average
3/10/2016	5:56	Cloudy	Middle	3.0	27.20	27.20	27.20	7.85	7.85	7.85	30.51	30.51	30.51	82.1	81.8	81.5	5.50	5.48	5.46	5.39	5.24	5.24	<2	<u><2</u>
0/10/2010	5:57	Oloddy	Middle	3.0	27.20	27.20	27.20	7.85	7.85	7.00	30.51	30.51	00.01	81.2	80.8	01.0	5.44	5.41	0.40	5.19	5.13	0.24	<2	=
5/10/2016	9:00	Fine	Middle	3.5	28.17	28.17	28.18	8.07	8.07	8.08	30.25	30.25	30.27	56.8	56.0	55.9	3.75	3.69	3.69	9.13	9.13	9.10	16	15.50
0/10/2010	9:02	1 1110	Middle	3.5	28.18	28.18	20.10	8.08	8.08	0.00	30.28	30.28	00.27	55.5	55.4	00.0	3.66	3.66	0.00	9.12	9.02	0.10	15	10.00
8/10/2016	9:35	Fine	Middle	3.5	28.47	28.47	28.46	8.10	8.10	8.10	30.56	30.56	30.57	107.0	107.0	107.1	7.01	7.01	7.02	3.84	3.84	3.84	8	7.00
0/10/2010	9:37	1 1110	Middle	3.5	28.45	28.45	20.40	8.10	8.10	0.10	30.58	30.58	00.01	107.0	107.5	107.1	7.01	7.04	7.02	3.84	3.85	0.04	6	7.00
11/10/2016	15:40	Fine	Middle	4.0	27.96	27.96	27.95	8.20	8.20	8.21	30.25	30.25	30.24	76.2	76.2	76.1	5.04	5.04	5.04	2.96	2.85	2.89	8	8.50
11/10/2010	15:42	1 1110	Middle	4.0	27.94	27.94	27.00	8.21	8.21	0.21	30.23	30.23	00.24	76.1	76.0	70.1	5.04	5.03	0.04	2.87	2.89	2.00	9	0.00
13/10/2016	16:15	Fine	Middle	4.0	27.78	27.78	27.76	8.21	8.21	8.22	30.66	30.66	30.69	83.8	84.2	84.3	5.56	5.64	5.60	4.43	4.51	4.55	7	7.00
10/10/2010	16:17	1 1110	Middle	4.0	27.74	27.74	27.70	8.22	8.22	U.ZZ	30.72	30.72	00.00	84.5	84.7	04.0	5.60	5.61	0.00	4.65	4.62	4.00	7	7.00
15/10/2016	17:00	Fine	Middle	3.5	28.19	28.19	28.23	8.18	8.18	8.18	30.12	30.12	30.11	94.3	94.4	94.5	6.22	6.23	6.23	3.50	3.49	3.49	5	5.50
10/10/2010	17:02	1 1110	Middle	3.5	28.26	28.26	20.20	8.18	8.18	0.10	30.09	30.09	00.11	94.5	94.6	04.0	6.23	6.24	0.20	3.49	3.49	0.40	6	0.00
17/10/2016	-	Strong Wind Warning	Middle	1	-	-		1	-		1	-		-	-		1	-		1	1		1	
17/10/2010	-	Signal No. 3	Middle	-	-	-		-	-		-	-		-	-		-	-		-	-		-	
19/10/2016	9:35	Cloudy	Middle	3.0	26.74	26.74	26.70	8.21	8.21	8.22	27.21	27.21	27.40	84.6	84.5	84.5	5.82	5.82	5.82	6.39	6.37	6.38	9	8.00
13/10/2010	9:37	Oloddy	Middle	3.0	26.65	26.65	20.70	8.22	8.22	0.22	27.59	27.59	21.40	84.4	84.5	04.5	5.81	5.82	3.02	6.38	6.37	0.00	7	0.00
24/10/2016	15:20	Fine	Middle	3.5	27.91	27.91	27.93	8.08	8.08	8.09	28.17	28.17	28.17	102.3	102.4	102.5	6.86	6.86	6.87	5.60	5.58	5.53	6	6.50
24/10/2010	15;22	I IIIC	Middle	3.5	27.94	27.94	21.33	8.09	8.09	0.09	28.16	28.16	20.17	102.5	102.8	102.3	6.88	6.89	0.07	5.47	5.46	3.33	7	0.50
26/10/2016	16:10	Fine	Middle	4.0	27.70	27.70	27.71	8.09	8.09	8.09	29.65	29.65	29.64	95.9	96.4	96.9	6.39	6.47	6.47	7.10	7.10	7.09	6	7.00
20/10/2010	16:12	FIIIE	Middle	4.0	27.71	27.71	21.11	8.09	8.09	0.09	29.62	29.62	29.04	97.5	97.9	90.9	6.50	6.53	0.47	7.10	7.05	7.08	8	7.00



Water Monitoring Result at WSD19 - Sheung Wan Mid-Flood Tide

Date	Time	Weater Condition	Samplin	g Depth	Wat	er Temp	erature		pН			Salinit ppt	ту	В	O Satur	ation		DO ma/L			Turbid NTU		Suspend	led Solids
		Corrainon	n	n	Va	lue	Average	Va	lue	Average	Va	lue	Average	Va	lue	Average	Va	lue	Average	Va	lue	Average	Value	Average
3/10/2016	4:55	Cloudy	Middle	3.0	27.60	27.60	27.60	7.57	7.57	7.60	30.84	30.84	30.85	71.4	71.6	71.4	4.73	4.75	4.73	4.64	4.65	4.65	4	4.00
0/10/2010	4:56	Oloudy	Middle	3.0	27.60	27.60	27.00	7.62	7.62	7.00	30.86	30.86	00.00	71.3	71.2	71	4.73	4.72	4.70	4.62	4.67	4.00	4	4.00
5/10/2016	8:00	Fine	Middle	3.5	28.05	28.05	28.04	8.27	8.27	8.27	29.50	29.50	29.49	62.5	61.8	61.6	4.15	4.10	4.10	8.05	8.05	8.07	11	11.50
0/10/2010	8:02	1 1110	Middle	3.5	28.03	28.03	20.04	8.27	8.27	0.27	29.48	29.48	20.40	61.3	60.8	01.0	4.08	4.06	4.10	8.08	8.10	0.01	12	11.00
8/10/2016	8:35	Fine	Middle	3.5	28.52	28.52	28.57	8.40	8.40	8.32	30.90	30.90	30.89	85.2	85.6	87.5	5.56	5.58	5.74	6.57	6.63	6.62	7	7.50
0/10/2010	8:37	1 1110	Middle	3.5	28.61	28.61	20.01	8.24	8.24	0.02	30.88	30.88	00.00	88.4	90.9	07.0	5.87	5.93	0.14	6.63	6.63	0.02	8	7.00
11/10/2016	14:35	Fine	Middle	3.5	28.13	28.13	28.15	8.21	8.21	8.21	29.69	29.69	29.68	74.1	74.2	74.2	4.91	4.92	4.92	3.74	3.76	3.75	10	11.00
11/10/2010	14:37	Tillo	Middle	3.5	28.16	28.16	20.13	8.21	8.21	0.21	29.67	29.67	25.00	74.2	74.3	14.2	4.92	4.92	4.52	3.75	3.74	5.75	12	11.00
13/10/2016	15:00	Fine	Middle	4.0	28.66	28.66	28.73	8.29	8.29	8.27	30.69	30.69	30.69	81.6	81.3	83.1	5.32	5.30	5.42	4.56	4.60	4.57	12	11.00
10/10/2010	15:02	Tillo	Middle	4.0	28.80	28.80	20.73	8.24	8.24	0.27	30.68	30.68	50.05	84.3	85.3	00.1	5.49	5.55	0.42	4.60	4.53	4.01	10	11.00
15/10/2016	15:38	Fine	Middle	3.5	29.07	29.07	28.59	8.27	8.27	8.27	29.53	29.53	29.51	98.0	98.1	98.1	6.40	6.40	6.40	5.08	5.12	5.08	6	5.00
13/10/2010	15:40	Tillo	Middle	3.5	28.11	28.11	20.55	8.26	8.26	0.27	29.49	29.48	20.01	98.1	98.2	30.1	6.40	6.40	0.40	5.11	5.02	3.00	4	3.00
17/10/2016	-	Strong Wind Warning	Middle	-	-	-		1	-		1	-		-	-		-	-		-	-		,	
17/10/2010	-	Signal No. 3	Middle	•	-	-		,	-		1	-		-	-		1	1		-	•		,	
19/10/2016	8:00	Cloudy	Middle	3.5	24.33	24.33	24.35	7.90	7.90	7.92	30.54	30.54	30.51	75.8	76.4	76.8	5.13	5.17	5.20	10.07	10.16	10.20	12	12.00
19/10/2010	8:02	Cloudy	Middle	3.5	24.36	24.37	24.55	7.93	7.93	1.52	30.47	30.47	30.51	77.0	78.1	70.0	5.21	5.29	3.20	10.21	10.35	10.20	12	12.00
24/10/2016	13:30	Fine	Middle	3.5	28.06	28.06	28.32	8.44	8.44	8.40	29.17	29.17	29.17	82.4	82.7	83.1	5.43	5.45	5.47	6.64	6.64	6.60	7	7.00
24/10/2010	13:32	FIIIE	Middle	3.5	28.58	28.58	20.32	8.36	8.36	0.40	29.16	29.16	29.11	83.3	83.8	03.1	5.49	5.52	0.41	6.56	6.54	0.00	7	7.00
26/10/2016	14:45	Fine	Middle	3.5	28.67	28.67	28.70	8.20	8.20	8.18	29.76	29.76	29.76	89.1	89.0	89.0	5.93	5.92	5.87	6.85	6.88	7.00	9	9.00
20/10/2016	14:47	Fine	Middle	3.5	28.73	28.73	20.70	8.16	8.16	0.10	29.76	29.76	29.70	88.9	88.9	09.0	5.82	5.82	5.07	7.10	7.15	7.00	9	9.00



Water Monitoring Result at C7 - Windsor House Mid-Ebb Tide

Date	Time	Weater Condition	Samplin	g Depth	Wat	er Temp	perature		рН			Salini ppt	ty	D	O Satur	ation		DO mg/L			Turbid NTU		Suspend	
		Condition	n	n	Va	•	Average	Va	lue	Average	Va	alue	Average	Va	lue	Average	Va		Average	Va	ilue	Average		Average
3/10/2016	11:35	Cloudy	Middle	1	28.49	28.49	28.50	8.10	8.10	8.09	28.85	28.85	29.36	74.3	75.3	75.0	4.89	4.95	4.93	4.52	4.45	4.45	6	5.50
3/10/2010	11:37	Cloudy	Middle	-	28.50	28.50	20.50	8.08	8.08	0.09	29.86	29.86	29.30	75.1	75.1	73.0	4.94	4.94	4.93	4.43	4.41	4.43	5	3.30
5/10/2016	15:47	Fine	Middle	1	29.00	29.00	29.06	7.94	7.94	7.96	30.12	30.12	30.13	71.0	73.3	73.7	4.62	4.75	4.79	2.39	2.33	2.34	5	4.00
3/10/2010	15:49		Middle	-	29.12	29.12	20.00	7.98	7.98	7.00	30.13	30.13	00.10	74.5	75.9	7 0	4.85	4.93	0	2.31	2.31	2.01	3	
8/10/2016	2:45	Cloudy	Middle	-	27.90	27.90	27.90	8.08	8.08	8.08	31.87	31.87	31.87	73.6	74.7	74.0	4.83	4.90	4.86	5.38	5.47	5.43	3	3.00
6/16/2016	2:46	0.000,	Middle	-	27.90	27.90	27.00	8.08	8.08	0.00	31.87	31.87	01.01	74.2	73.4		4.88	4.82		5.45	5.40	0.10	3	0.00
11/10/2016	9:40	Fine	Middle	-	27.84	27.84	27.79	8.15	8.15	8.15	29.88	29.88	29.90	72.3	72.2	72.2	4.81	4.80	4.80	4.98	4.94	4.96	22	21.00
11,10,2010	9:42		Middle	-	27.74	27.74	27.110	8.15	8.15	5.10	29.92	29.92	20.00	72.1	72.1		4.79	4.79	1.00	4.95	4.97	1.00	20	
13/10/2016	10:35	Fine	Middle	-	28.11	28.11	28.09	8.14	8.14	8.15	30.54	30.54	30.56	69.0	69.8	70.5	4.55	4.60	4.65	2.78	2.81	2.85	9	9.50
10/10/2010	10:37	Tillo	Middle	-	28.07	28.07	20.00	8.15	8.15	0.10	30.58	30.58	00.00	71.2	71.9	70.0	4.70	4.74	4.00	2.85	2.96	2.00	10	0.00
15/10/2016	12:05	Fine	Middle	ı	28.39	28.39	28.41	8.16	8.16	8.17	28.42	28.42	28.44	88.4	88.6	88.8	5.88	5.89	5.90	3.37	3.28	3.35	3	3.00
10,10,2010	12:07		Middle	-	28.42	28.42	20	8.17	8.17	5.11	28.45	28.45	20	89.0	89.1	00.0	5.92	5.92	0.00	3.36	3.39	0.00	3	0.00
17/10/2016	-	Strong Wind Warning Signal	Middle	-	-	-		-	-		-	-		-	-		-	-		-	-		-	
17710/2010	-	No. 3	Middle	-	-	-		-	-		-	-		-	-		-	-		-	-		-	
19/10/2016	-	Amber Rainstorm	Middle	-	-	-		-	-		-	-		-	-		-	-		-	-		-	
10/10/2010	-	Warning	Middle	-	-	-		-	-		-	-		-	-		-	-		-	-		-	
24/10/2016	4:30	Cloudy	Middle	-	26.60	26.60	26.60	7.91	7.91	7.93	30.79	30.79	30.79	78.5	78.5	78.4	5.29	5.30	5.29	6.31	6.35	6.26	7	6.50
24/10/2010	4:31	Cloudy	Middle	-	26.60	26.60	20.00	7.94	7.94	1.55	30.79	30.79	30.73	78.0	78.6	70.4	5.26	5.30	J.29	6.24	6.12	0.20	6	0.50
26/10/2016	10:05	Fine	Middle	-	27.79	27.79	27.80	8.05	8.05	8.05	28.94	28.94	28.96	91.8	93.2	93.1	6.14	6.23	6.22	4.36	4.30	4.32	6	7.00
20/10/2010	10:07	FIIIE	Middle	-	27.80	27.80	27.00	8.05	8.05	0.00	28.98	28.98	20.90	93.6	93.7	93. I	6.25	6.25	0.22	4.30	4.30	4.32	8	7.00



Water Monitoring Result at C1 - HKCEC Mid-Ebb Tide

Date	Time	Weater Condition	Samplin	g Depth	Wat	er Temp °C	erature		рН			Salini ppt	ty	D	O Satur	ation		DO mg/L			Turbid NTU		Suspend	
		Condition	n	n	Va		Average	Va	ılue -	Average	Va	alue	Average	Va	lue	Average	Va		Average	Va	ilue	Average		Average
3/10/2016	14:56	Cloudy	Middle	2.5	28.14	28.14	28.15	8.06	8.06	8.06	30.05	30.05	30.05	61.8	61.6	61.6	4.08	4.07	4.07	5.63	5.59	5.50	8	7.00
3/10/2010	14:58	Cloudy	Middle	2.5	28.16	28.16	20.13	8.06	8.06	0.00	30.04	30.04	30.03	61.5	61.4	01.0	4.06	4.05	4.07	5.39	5.38	3.30	6	7.00
5/10/2016	15:01	Fine	Middle	3.0	28.71	28.71	28.73	8.07	8.07	8.07	30.70	30.70	30.69	66.7	77.0	75.6	4.35	5.02	4.93	4.15	4.71	4.48	7	7.50
0,10,2010	15:03		Middle	3.0	28.74	28.74	20.70	8.07	8.07	5.01	30.68	30.68	00.00	78.2	80.3	. 0.0	5.10	5.24		4.53	4.52	0	8	7.00
8/10/2016	4:38	Cloudy	Middle	3.0	27.70	27.70	27.70	7.86	7.86	7.87	31.22	31.22	31.22	74.0	74.2	73.6	4.90	4.90	4.87	4.22	4.20	4.21	4	3.50
	4:39		Middle	3.0	27.70	27.70		7.88	7.88		31.22	31.22	,	73.3	73.0		4.84	4.82		4.24	4.18		3	
11/10/2016	8:46	Fine	Middle	3.5	27.05	27.05	27.03	8.27	8.27	8.27	28.78	27.78	28.55	77.0	77.1	77.2	5.22	5.23	5.24	4.06	4.00	4.00	6	7.00
	8:48		Middle	3.5	27.01	27.01		8.26	8.26	5	28.81	28.81		77.3	77.5		5.24	5.25		3.97	3.96		8	
13/10/2016	9:50	Fine	Middle	3.0	27.60	27.60	27.59	8.24	8.24	8.24	30.72	30.72	30.73	88.3	88.2	88.2	5.86	5.86	5.86	5.63	5.70	5.72	10	10.00
	9:52		Middle	3.0	27.57	27.57		8.24	8.24		30.73	30.73		88.1	88.1		5.85	5.85		5.76	5.79	***-	10	
15/10/2016	11:05	Fine	Middle	3.0	27.93	27.93	27.93	8.23	8.23	8.23	30.26	30.26	30.27	88.5	88.3	88.2	5.86	5.84	5.84	5.21	5.22	5.17	5	5.50
	11:07		Middle	3.0	27.92	27.92		8.23	8.23		30.28	30.28		88.0	87.8		5.83	5.81		5.13	5.12	• • • • • • • • • • • • • • • • • • • •	6	
17/10/2016	-	Strong Wind Warning Signal	Middle	-	-	-		-	-		-	-		-	-		-	-		-	-		-	
,10,2010	-	No. 3	Middle	-	-	-		-	-		-	-		-	-		-	-		-	-		-	
19/10/2016	-	Amber Rainstorm	Middle	-	-	-		-	-		-	-		-	-		-	-		-	-		-	
10/10/2010	-	Warning	Middle	-	-	-		-	-		-	-		-	-		-	-		-	-		-	
24/10/2016	8:05	Cloudy	Middle	2.5	26.50	26.50	26.50	7.74	7.74	7.76	30.61	30.61	30.61	79.5	79.9	79.7	5.38	5.41	5.39	5.14	5.23	5.21	5	5.00
24/10/2010	8:06	Cioday	Middle	2.5	26.50	26.50	20.00	7.78	7.78	7.70	30.61	30.61	00.01	79.4	79.8	70.7	5.37	5.40	0.00	5.20	5.25	0.21	5	0.00
26/10/2016	9:10	Fine	Middle	2.5	27.25	27.25	27.25	8.10	8.10	8.10	29.34	29.34	29.33	93.6	93.5	93.5	6.30	6.30	6.30	4.53	4.52	4.56	5	6.00
20/10/2010	9:12	i iiie	Middle	2.5	27.24	27.24	21.20	8.09	8.09	0.10	29.31	29.31	29.00	93.5	93.4	90.J	6.30	6.29	0.30	4.52	4.65	4.50	7	0.00



Water Monitoring Result at P1 - HKCEC Phase I Mid-Ebb Tide

Date	Time	Weater Condition	Samplin	g Depth	Wat	er Temp	perature		рН			Salini ppt	ty	D	O Satur	ation		DO mg/L			Turbidi NTU		Suspend	
		Condition	n	n	Va	_	Average	Va	lue	Average	Va	alue	Average	Va	lue	Average	Va		Average	Va	ilue	Average		Average
3/10/2016	14:40	Cloudy	Middle	2.5	28.29	28.29	28.36	8.01	8.01	8.02	30.14	30.14	30.14	66.5	67.2	67.5	4.37	4.42	4.44	5.30	5.24	5.27	7	6.50
3/10/2010	14:42	Cloudy	Middle	2.5	28.42	28.42	26.30	8.03	8.03	6.02	30.14	30.14	30.14	67.8	68.6	07.5	4.45	4.51	4.44	5.24	5.28	5.21	6	0.50
5/10/2016	14:45	Fine	Middle	3.0	29.03	29.03	29.20	8.11	8.11	8.10	30.51	30.51	30.44	40.9	42.8	46.0	2.64	2.73	2.98	3.58	3.55	3.59	4	4.50
3/10/2010	14:47		Middle	3.0	29.37	29.37	20.20	8.09	8.09	5.10	30.37	30.37	00	49.9	50.4	10.0	3.22	3.31	2.00	3.57	3.67	0.00	5	
8/10/2016	4:06	Cloudy	Middle	3.0	27.60	27.60	27.65	8.00	8.00	8.00	31.83	31.83	31.83	75.4	75.8	75.4	4.97	5.00	4.97	4.46	4.44	4.47	3	3.00
6/16/2016	4:07	0.000,	Middle	3.0	27.70	27.70	27.00	8.00	8.01	0.00	31.83	31.83	01.00	75.1	75.3		4.95	4.96		4.51	4.47		3	0.00
11/10/2016	8:30	Fine	Middle	3.5	26.36	26.36	26.13	8.30	8.30	8.30	31.43	31.43	30.64	65.1	65.7	66.2	4.47	4.51	4.54	3.14	3.13	3.13	6	7.00
11,10,2010	8:32		Middle	3.5	25.89	25.89	20.10	8.29	8.29	0.00	29.84	29.84	00.01	66.7	67.1	00.2	4.58	4.61		3.13	3.12	0.10	8	1.00
13/10/2016	9:30	Fine	Middle	3.0	26.79	26.79	26.79	8.21	8.21	8.22	30.61	30.61	30.62	87.2	87.6	88.0	5.87	5.90	5.92	5.61	5.60	5.60	10	10.00
10/10/2010	9:32	Tillo	Middle	3.0	26.79	26.79	20.70	8.23	8.23	U.LL	30.62	30.62	00.02	88.4	88.6	00.0	5.95	5.97	0.02	5.59	5.59	0.00	10	10.00
15/10/2016	10:45	Fine	Middle	3.0	27.43	27.43	27.47	8.20	8.20	8.21	30.37	30.37	30.36	88.8	88.9	88.9	5.92	5.92	5.92	3.20	3.22	3.27	5	6.00
10,10,2010	10:47		Middle	3.0	27.51	27.51	2	8.21	8.21	0.21	30.35	30.35	00.00	88.8	88.9	00.0	5.92	5.92	0.02	3.24	3.40	0.21	7	0.00
17/10/2016	-	Strong Wind Warning Signal	Middle	-	-	-		-	-		-	-		-	-		-	-		-	-		-	
17710/2010	-	No. 3	Middle	-	-	-		-	-		-	-		-	-		-	-		-	-		-	
19/10/2016	-	Amber Rainstorm	Middle	-	-	-		-	-		-	-		-	-		-	-		-	-		-	
10/10/2010	-	Warning	Middle	-	-	-		-	-		-	-		-	-		-	-		-	-		-	
24/10/2016	6:02	Cloudy	Middle	2.5	26.60	26.60	26.60	7.99	7.99	7.99	30.82	30.82	30.82	80.4	80.8	80.4	5.43	5.44	5.42	4.45	4.40	4.30	3	3.00
24/10/2010	6:03	Cloudy	Middle	2.5	26.60	26.60	20.00	7.99	7.99	1.55	30.82	30.82	30.02	80.4	80.1	00.4	5.42	5.40	J.42	4.16	4.20	4.50	3	3.00
26/10/2016	8:50	Fine	Middle	2.5	27.36	27.36	27.36	8.09	8.09	8.07	29.55	29.55	29.55	83.2	86.5	85.9	5.59	5.78	5.76	4.17	4.17	4.17	5	4.50
20/10/2010	8:52	FIIIE	Middle	2.5	27.35	27.35	21.30	8.09	8.00	0.07	29.55	29.55	29.00	86.8	87.1	ov.9	5.83	5.84	5.70	4.17	4.18	4.17	4	4.50



Water Monitoring Result at P3 - APA Mid-Ebb Tide

Date	Time	Weater Condition	Samplin	g Depth	Wat	er Temp	perature		рН			Salini ppt		D	O Satur	ation		DO mg/L			Turbid NTU		Suspend	
		Condition	n	n	Va	_	Average	Va	lue	Average	Va	alue	Average	Va	lue	Average	Va		Average	Va	ilue	Average		Average
3/10/2016	14:44	Cloudy	Middle	2.5	28.06	28.06	28.08	8.04	8.04	8.05	30.13	30.13	30.12	64.2	65.1	64.6	4.24	4.30	4.28	5.82	5.82	5.80	6	6.00
3/10/2010	14:46	Cloudy	Middle	2.5	28.10	28.10	20.00	8.05	8.05	0.03	30.10	30.10	30.12	64.8	64.1	04.0	4.29	4.28	4.20	5.79	5.78	3.00	6	0.00
5/10/2016	14:49	Fine	Middle	3.0	28.70	28.70	28.79	8.09	8.09	8.09	30.18	30.18	30.15	62.2	62.6	63.3	4.00	4.09	4.12	4.67	4.45	4.49	5	5.50
3/10/2010	14:51		Middle	3.0	28.87	28.87	20.70	8.08	8.08	0.00	30.12	30.12	00.10	63.9	64.3	00.0	4.18	4.20	2	4.43	4.41	0	6	0.00
8/10/2016	4:12	Cloudy	Middle	3.0	27.40	27.40	27.45	8.02	8.02	8.02	31.82	31.82	31.83	79.3	80.8	81.0	5.25	5.35	5.34	4.31	4.28	4.27	3	2.50
6/16/2016	4:13	0.000,	Middle	3.0	27.50	27.50	277.10	8.02	8.02	0.02	31.83	31.83	01.00	81.0	82.8	01.0	5.30	5.44	0.0 .	4.30	4.20		2	2.00
11/10/2016	8:34	Fine	Middle	3.5	26.61	26.61	26.55	8.28	8.28	8.28	29.94	29.94	29.99	74.4	75.1	75.5	5.04	5.10	5.12	3.06	3.06	3.06	5	6.00
11,10,2010	8:36		Middle	3.5	26.48	26.48	20.00	8.28	8.28	0.20	30.04	30.04	20.00	75.8	76.7	. 0.0	5.14	5.21	02	3.06	3.07	0.00	7	0.00
13/10/2016	9:35	Fine	Middle	3.0	26.54	26.54	26.54	8.23	8.23	8.24	30.63	30.63	30.57	91.6	91.4	91.4	6.19	6.18	6.18	6.29	6.44	6.55	9	8.50
10/10/2010	9:37	Tillo	Middle	3.0	26.54	26.54	20.04	8.24	8.24	0.24	30.50	30.50	00.01	91.4	91.3	01.4	6.18	6.17	0.10	6.69	6.79	0.00	8	0.00
15/10/2016	10:50	Fine	Middle	3.0	27.10	27.10	27.12	8.22	8.22	8.23	30.34	30.34	30.34	93.1	92.9	93.0	6.25	6.24	6.24	4.46	4.45	4.42	5	4.00
10,10,2010	10:52		Middle	3.0	27.13	27.13	27.1.2	8.23	8.23	0.20	30.33	30.33	00.01	93.0	92.8	00.0	6.24	6.23	0.2	4.41	4.37	2	3	
17/10/2016	-	Strong Wind Warning Signal	Middle	-	-	-		-	-		-	-		-	-		-	-		-	-		-	
17710/2010	-	No. 3	Middle	-	-	-		-	-		-	-		-	-		-	-		-	-		-	
19/10/2016	-	Amber Rainstorm	Middle	-	-	-		-	-		-	-		-	-		-	-		-	-		-	
10/10/2010	-	Warning	Middle	-	-	-		-	-		-	-		-	-		-	-		-	-		-	
24/10/2016	6:10	Cloudy	Middle	2.5	26.50	26.50	26.55	8.00	8.00	8.01	30.87	30.87	30.88	78.0	78.7	78.0	5.26	5.32	5.27	4.63	4.60	4.58	4	3.50
24/10/2010	6:11	Cloudy	Middle	2.5	26.60	26.60	20.00	8.01	8.01	0.01	30.88	30.88	30.00	77.3	78.1	70.0	5.22	5.27	J.21	4.57	4.52	4.50	3	3.30
26/10/2016	8:55	Fine	Middle	2.5	27.16	27.16	27.18	8.10	8.10	8.10	29.78	29.78	29.78	95.1	95.1	95.2	6.39	6.40	6.40	5.12	5.11	5.11	3	4.00
20/10/2010	8:57	Fille	Middle	2.5	27.19	27.19	21.10	8.10	8.10	0.10	29.77	29.77	29.10	95.2	95.2	90.2	6.40	6.40	0.40	5.11	5.10	3.11	5	4.00



Water Monitoring Result at P4 - SOC Mid-Ebb Tide

Date	Time	Weater Condition	Samplin	g Depth	Wat	er Temp	perature		рН			Salini ppt	ty	D	O Satur	ation		DO mg/L			Turbid NTU		Suspend	
		Condition	n	n	Va	_	Average	Va	lue	Average	Va	alue	Average	Va	lue	Average	Va		Average	Va	ilue	Average		Average
3/10/2016	14:48	Cloudy	Middle	2.5	27.99	27.99	28.00	8.05	8.05	8.06	30.07	30.07	30.07	62.6	62.3	62.2	4.15	4.13	4.13	5.77	5.95	5.91	8	7.00
3/10/2010	14:50	Cloudy	Middle	2.5	28.01	28.01	26.00	8.06	8.06	6.00	30.07	30.07	30.07	62.1	61.9	02.2	4.13	4.10	4.13	5.92	5.99	5.91	6	7.00
5/10/2016	14:53	Fine	Middle	3.0	28.66	28.66	28.44	8.08	8.08	8.08	30.07	30.07	30.07	66.1	66.3	67.0	4.33	4.34	4.39	4.37	4.30	4.28	9	9.00
3, 10, 20 10	14:55		Middle	3.0	28.22	28.22	20	8.08	8.08	0.00	30.06	30.06	00.07	67.1	68.3	01.0	4.40	4.47		4.24	4.22	20	9	0.00
8/10/2016	4:21	Cloudy	Middle	3.0	27.60	27.60	27.60	8.02	8.02	8.02	31.83	31.83	31.83	77.2	76.9	75.6	5.09	5.07	4.99	4.12	4.14	4.10	3	2.50
3,10,2010	4:22	0.000,	Middle	3.0	27.60	27.60	27.00	8.02	8.02	0.02	31.83	31.83	01.00	74.3	73.8	7 0.0	4.90	4.89		4.09	4.06	0	2	2.00
11/10/2016	8:38	Fine	Middle	3.5	26.81	26.81	26.79	8.27	8.27	8.27	29.93	29.93	29.94	76.5	76.3	76.3	5.17	5.16	5.16	3.37	3.37	3.37	6	6.50
11,10,2010	8:40		Middle	3.5	26.77	26.77	20.70	8.27	8.27	0.27	29.94	29.94	20.01	76.2	76.1	7 0.0	5.15	5.14	0.10	3.37	3.37	0.01	7	0.00
13/10/2016	9:40	Fine	Middle	3.0	26.77	26.77	26.78	8.24	8.24	8.25	29.91	29.91	29.92	89.3	89.1	89.0	6.04	6.03	6.02	5.62	5.60	5.62	10	9.00
10/10/2010	9:42	Tillo	Middle	3.0	26.78	26.78	20.70	8.25	8.25	0.20	29.93	29.93	20.02	88.9	88.88	00.0	6.01	6.00	0.02	5.57	5.70	0.02	8	0.00
15/10/2016	10:55	Fine	Middle	3.0	27.13	27.13	27.16	8.23	8.23	8.23	30.15	30.15	30.16	90.8	91.0	91.0	6.09	6.11	6.10	4.06	4.13	4.16	7	6.50
10/10/2010	10:57		Middle	3.0	27.18	27.18	27110	8.23	8.23	0.20	30.17	30.17	00.10	91.0	91.0	01.0	6.10	6.10	0.10	4.16	4.30	0	6	0.00
17/10/2016	-	Strong Wind Warning Signal	Middle	-	-	-		-	-		-	-		-	-		-	-		-	-		-	
17710/2010	-	No. 3	Middle	-	-	-		-	-		-	-		-	-		-	-		-	-		-	
19/10/2016	-	Amber Rainstorm	Middle	-	-	-		-	-		-	-		-	-		-	-		-	-		-	
10/10/2010	-	Warning	Middle	-	-	-		-	-		-	-		-	-		-	-		-	-		-	
24/10/2016	6:18	Cloudy	Middle	2.5	26.60	26.60	26.60	7.97	7.97	7.98	30.85	30.85	30.85	75.7	76.7	76.4	5.11	5.18	5.14	4.50	4.38	4.42	3	3.50
24/10/2010	6:19	Cloudy	Middle	2.5	26.60	26.60	20.00	7.98	7.98	1.50	30.85	30.85	30.03	76.9	76.2	70.4	5.12	5.15	J. 14	4.36	4.45	4.42	4	3.30
26/10/2016	9:00	Fine	Middle	2.5	27.11	27.11	27.11	8.10	8.10	8.10	29.79	29.89	29.82	96.6	96.5	96.4	6.50	6.49	6.49	5.70	5.64	5.64	3	3.50
20/10/2010	9:02	Fille	Middle	2.5	27.11	27.11	21.11	8.09	8.09	0.10	29.79	29.79	29.02	96.3	96.2	90.4	6.48	6.48	0.49	5.62	5.60	0.04	4	3.30



Water Monitoring Result at P5 - WCT / RT / IT Mid-Ebb Tide

Date	Time	Weater Condition	Samplin	g Depth	Wat	er Temp	perature		рН			Salini ppt		D	O Satur	ation		DO mg/L			Turbidi NTU		Suspend	
		Condition	n	n	Va	•	Average	Va	lue	Average	Va	alue	Average	Va	lue	Average	Va		Average	Va	ilue	Average		Average
3/10/2016	14:52	Cloudy	Middle	2.5	28.02	28.02	28.04	8.06	8.06	8.06	30.13	30.13	30.12	63.6	63.9	64.5	4.21	4.23	4.27	5.89	5.84	5.88	7	7.00
3/10/2010	14:54	Cloudy	Middle	2.5	28.05	28.05	20.04	8.06	8.06	0.00	30.11	30.11	30.12	65.0	65.4	04.5	4.30	4.33	4.21	5.92	5.88	5.00	7	7.00
5/10/2016	14:57	Fine	Middle	3.0	28.67	28.67	28.69	8.08	8.08	8.08	30.57	30.57	30.32	73.6	75.3	75.7	4.81	4.92	4.95	4.09	4.03	4.23	10	9.00
	14:59		Middle	3.0	28.71	28.71		8.08	8.08		30.07	30.07		76.7	77.3		5.01	5.05		4.00	4.79		8	
8/10/2016	4:30	Cloudy	Middle	3.0	27.60	27.60	27.60	8.02	8.02	8.03	31.82	31.82	31.82	77.4	78.1	78.2	5.11	5.15	5.16	3.85	3.82	3.84	2	2.00
	4:31		Middle	3.0	27.60	27.60		8.03	8.03		31.82	31.82		78.4	79.0		5.17	5.22		3.80	3.87		<2	
11/10/2016	8:42	Fine	Middle	3.5	26.98	26.98	26.97	8.27	8.27	8.27	30.05	30.05	30.05	75.0	75.7	76.1	5.05	5.10	5.13	3.23	3.23	3.32	7	7.50
.,,,,,,	8:44		Middle	3.5	26.95	26.95		8.27	8.27		30.05	30.06		76.5	77.3		5.15	5.21		3.35	3.48	***-	8	
13/10/2016	9:45	Fine	Middle	3.0	27.26	27.26	27.25	8.24	8.24	8.24	30.69	30.69	30.71	89.4	89.3	89.3	5.97	5.97	5.97	5.81	5.91	5.98	9	10.00
10,10,2010	9:47		Middle	3.0	27.24	27.24	27.20	8.24	8.24	5.21	30.72	30.72	00.11	89.3	89.3	00.0	5.97	5.97	0.01	6.02	6.17	0.00	11	10.00
15/10/2016	11:00	Fine	Middle	3.0	27.46	27.46	27.47	8.23	8.23	8.23	29.69	29.69	29.71	92.5	92.8	92.8	6.19	6.21	6.21	4.66	4.52	4.54	5	5.00
	11:02		Middle	3.0	27.48	27.48		8.23	8.23		29.72	29.72		92.9	93.0		6.22	6.23		4.50	4.49		5	
17/10/2016	-	Strong Wind Warning Signal	Middle	-	-	-		-	-		-	-		-	-		-	-		-	-		-	
11710/2010	-	No. 3	Middle	-	-	-		-	-		-	-		-	-		-	-		-	-		-	
19/10/2016	-	Amber Rainstorm	Middle	-	-	-		-	-		-	-		-	-		-	-		-	-		-	
10/10/2010	-	Warning	Middle	-	-	-		-	-		-	-		-	-		-	-		-	-		-	
24/10/2016	6:27	Cloudy	Middle	2.5	26.50	26.50	26.50	7.91	7.91	7.93	30.83	30.83	30.83	82.0	81.7	81.9	5.54	5.52	5.53	4.66	4.61	4.65	5	5.50
24/10/2010	6:28	Oloudy	Middle	2.5	26.50	26.50	20.00	7.94	7.94	1.55	30.83	30.83	30.00	81.9	81.9	01.3	5.53	5.53	0.00	4.62	4.71	7.00	6	5.50
26/10/2016	9:05	Fine	Middle	2.5	27.23	27.23	27.23	8.10	8.10	8.10	29.76	29.76	29.76	94.9	94.8	94.9	6.38	6.38	6.38	6.39	6.39	6.39	4	4.00
20/10/2010	9:07	Fille	Middle	2.5	27.23	27.23	21.23	8.10	8.10	0.10	29.76	29.76	29.70	94.9	95.0	54.5	6.38	6.39	0.30	6.38	6.38	0.38	4	4.00



Water Monitoring Result at RW21-P789 - Sun Hung Kai Centre Mid-Ebb Tide

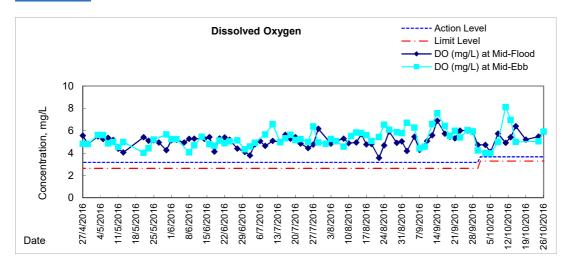
Date	Time	Weater Condition	Samplin	g Depth	Wat	er Temp °C	erature		рН			Salini ppt	ty	D	O Satur	ation		DO mg/L			Turbidi NTU		Suspend	
		Condition	n	n	Va	_	Average	Va	lue	Average	Va	lue	Average	Va	lue	Average	Va		Average	Va		Average		Average
3/10/2016	15:00	Cloudy	Middle	3.5	28.53	28.53	28.53	8.05	8.05	8.06	29.73	29.73	29.75	61.1	61.5	62.2	4.02	4.04	4.09	3.96	3.96	3.96	6	6.00
3/10/2010	15:02	Cloudy	Middle	3.5	28.53	28.53	20.33	8.06	8.06	0.00	29.77	29.77	29.73	62.6	63.5	02.2	4.11	4.17	4.09	3.96	3.95	3.90	6	0.00
5/10/2016	15:15	Fine	Middle	3.5	29.21	29.21	29.22	8.03	8.03	8.04	30.52	30.52	30.58	75.5	76.1	76.4	4.89	4.93	4.94	3.42	3.48	3.47	3	4.00
3/10/2010	15:17		Middle	3.5	29.23	29.23	20.22	8.05	8.05	0.01	30.68	30.58	00.00	76.8	77.0		4.97	4.98		3.49	3.49	0.11	5	
8/10/2016	1:45	Cloudy	Middle	3.5	27.80	27.80	27.80	8.01	8.01	8.01	31.87	31.87	31.87	74.5	74.4	74.3	4.90	4.89	4.88	4.04	4.02	4.01	2	2.00
6/16/2010	1:46	0.000,	Middle	3.5	27.80	27.80	27.00	8.01	8.01	0.0.	31.87	31.87	01.01	74.3	73.8		4.89	4.85		3.99	3.97		<2	2.00
11/10/2016	8:50	Fine	Middle	3.5	27.43	27.43	27.36	8.25	8.25	8.25	29.89	29.89	29.91	72.2	72.3	72.6	4.84	4.85	4.87	2.99	3.00	3.00	7	7.50
11,10,2010	8:52		Middle	3.5	27.28	27.28	21.00	8.24	8.24	0.20	29.93	29.93	20.01	72.8	72.9	. 2.0	4.88	4.89		3.00	3.00	0.00	8	1.00
13/10/2016	10:00	Fine	Middle	3.5	27.55	27.55	27.55	8.21	8.21	8.22	29.74	29.74	29.73	76.7	76.8	76.9	5.12	5.13	5.14	4.28	4.29	4.28	7	7.50
10/10/2010	10:02	Tillo	Middle	3.5	27.54	27.54	27.00	8.22	8.22	U.LL	29.71	29.71	20.70	76.9	77.1	70.0	5.14	5.15	0.14	4.24	4.29	4.20	8	7.00
15/10/2016	11:20	Fine	Middle	4.0	27.66	27.66	27.68	8.21	8.21	8.22	30.19	30.19	30.19	73.6	73.6	73.6	4.90	4.90	4.89	2.44	2.37	2.37	3	4.00
10,10,2010	11:22		Middle	4.0	27.69	27.69	21.00	8.22	8.22	0.22	30.18	30.18	00.10	73.6	73.4	. 0.0	4.89	4.88		2.33	2.34	2.07	5	
17/10/2016	-	Strong Wind Warning Signal	Middle	-	-	-		-	-		-	-		-	-		-	-		-	-		-	
17710/2010	-	No. 3	Middle	-	-	-		-	-		-	-		-	-		-	-		-	-		-	
19/10/2016	-	Amber Rainstorm	Middle	-	-	-		-	-		-	-		-	-		-	-		-	-		-	
10/10/2010	-	Warning	Middle	-	-	-		-	-		-	-		-	-		-	-		-	-		-	
24/10/2016	4:47	Cloudy	Middle	3.5	26.70	26.70	26.70	7.91	7.91	7.92	30.45	30.45	30.45	75.1	75.4	75.2	5.07	5.09	5.08	2.71	2.73	2.71	3	3.00
24/10/2010	4:48	Cloudy	Middle	3.5	26.70	26.70	20.70	7.92	7.92	1.52	30.45	30.45	30.43	75.3	75.0	13.2	5.08	5.06	5.00	2.70	2.68	2.11	3	3.00
26/10/2016	9:25	Fine	Middle	3.5	27.41	27.41	27.43	8.07	8.07	8.07	29.37	29.37	29.37	98.1	98.5	98.5	6.59	6.61	6.61	5.71	5.71	5.71	6	7.00
20/10/2010	9:27	Fille	Middle	3.5	27.44	27.44	21.43	8.07	8.07	0.07	29.36	29.36	29.31	98.7	98.7	90.0	6.62	6.62	0.01	5.70	5.70	3.71	8	7.00

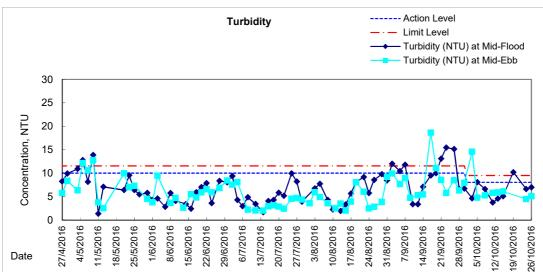


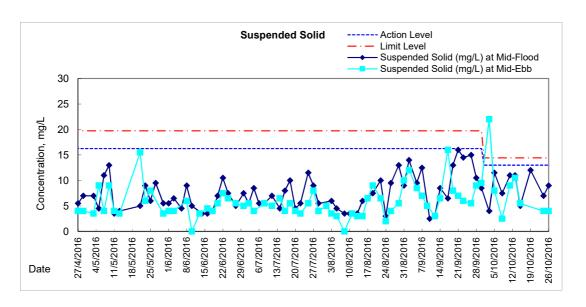
Water Monitoring Result at WSD19 - Sheung Wan Mid-Ebb Tide

Date	Time	Weater Condition	Samplin	g Depth	Wat	er Temp	perature		pН			Salini ppt		D	O Satur	ation		DO mg/L			Turbidi NTU		Suspend	
		Condition	n	n	Va	_	Average	Va	lue	Average	Va	alue	Average	Va	lue	Average	Va		Average	Va		Average		Average
3/10/2016	13:30	Cloudy	Middle	3.5	28.35	28.35	28.43	8.09	8.09	8.08	30.05	30.05	30.03	59.4	60.1	60.9	3.90	3.95	4.00	14.34	14.72	14.56	22	22.00
3/10/2010	13:32	Cloudy	Middle	3.5	28.51	28.51	20.40	8.07	8.07	0.00	30.01	30.01	30.03	60.9	63.1	00.5	4.00	4.15	4.00	14.60	14.57	14.50	22	22.00
5/10/2016	14:00	Fine	Middle	4.0	29.50	29.50	29.63	8.15	8.15	8.13	30.17	30.17	30.09	61.7	61.5	61.5	3.98	3.97	3.97	4.89	4.78	4.78	8	8.00
3/10/2010	14:02		Middle	4.0	29.76	29.76	20.00	8.10	8.10	5.10	30.00	30.00	00.00	61.4	61.3	01.0	3.96	3.95	0.01	4.77	4.69	0	8	0.00
8/10/2016	3:16	Cloudy	Middle	3.5	27.70	27.70	27.53	8.00	8.00	8.00	31.75	31.75	31.75	76.8	75.1	75.7	5.06	4.95	4.99	5.38	5.19	5.25	3	2.50
3,10,2010	3:17	0.0000	Middle	3.5	27.70	27.00	27.00	8.00	8.00	0.00	31.75	31.75	00	74.9	75.9	7 0	4.94	5.01		5.24	5.20	0.20	2	2.00
11/10/2016	7:30	Fine	Middle	3.5	27.14	27.14	26.98	8.45	8.45	8.42	31.69	31.69	31.73	120.2	120.8	121.2	8.03	8.08	8.11	5.81	5.80	5.80	8	9.00
11,10,2010	7:32		Middle	3.5	26.81	26.81	20.00	8.38	8.38	0.12	31.76	31.76	00	121.6	122.3	.22	8.13	8.18	0.11	5.79	5.80	0.00	10	0.00
13/10/2016	8:45	Fine	Middle	3.5	27.07	27.07	27.10	8.37	8.37	8.33	23.97	23.97	24.00	100.3	100.3	100.5	6.97	6.92	6.97	5.91	5.91	5.91	11	10.50
10/10/2010	8:47	Tille	Middle	3.5	27.12	27.12	27.10	8.29	8.29	0.00	24.03	24.03	24.00	100.6	100.6	100.0	6.99	7.00	0.07	5.92	5.89	0.01	10	10.00
15/10/2016	9:55	Fine	Middle	4.0	27.51	27.51	27.43	8.51	8.51	8.40	29.60	29.60	29.89	74.3	74.6	74.8	4.97	4.99	5.00	6.18	6.09	6.10	6	5.50
10,10,2010	9:57		Middle	4.0	27.34	27.34	277.10	8.28	8.28	0.10	30.17	30.17	20.00	74.9	75.2	7 1.0	5.01	5.03	0.00	6.06	6.05	0.10	5	0.00
17/10/2016	-	Strong Wind Warning Signal	Middle	-	-	-		-	-		-	-		-	-		-	-		-	-		-	
17710/2010	-	No. 3	Middle	-	-	-		-	-		-	-		-	-		-	-		-	-		-	
19/10/2016	-	Amber Rainstorm	Middle	-	-	-		-	-		-	-		-	-		-	-		-	-		-	
10/10/2010	-	Warning	Middle	-	-	-		-	-		-	-		-	-		-	-		-	-		-	
24/10/2016	5:21	Cloudy	Middle	3.5	26.60	26.60	26.60	7.87	7.87	7.88	30.55	30.55	30.56	75.4	75.3	74.6	5.09	5.09	5.04	4.52	4.49	4.47	4	4.00
24/10/2010	5:22	Cioudy	Middle	3.5	26.60	26.60	20.00	7.88	7.88	7.00	30.57	30.57	30.30	74.1	73.5	74.0	5.01	4.96	J.0 4	4.46	4.39	4.41	4	4.00
26/10/2016	8:00	Fine	Middle	3.5	27.14	27.14	27.13	8.36	8.36	8.33	29.82	29.82	29.80	84.8	86.9	87.9	5.71	5.85	5.92	5.07	5.09	5.09	4	4.00
20/10/2010	8:02	FILLE	Middle	3.5	27.12	27.12	21.13	8.29	8.29	0.33	29.77	29.77	29.00	88.4	91.3	61.9	5.95	6.15	0.92	5.09	5.09	5.09	4	4.00

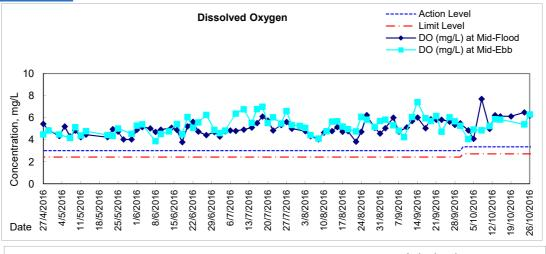
Graphic Presentation of Water Quality Result of WSD19 - Sheung Wan

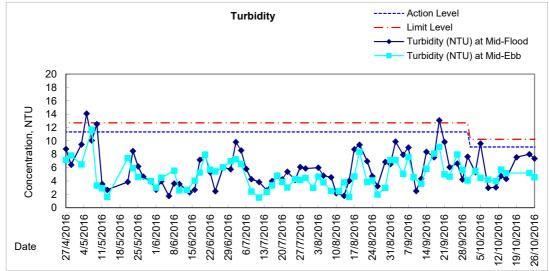


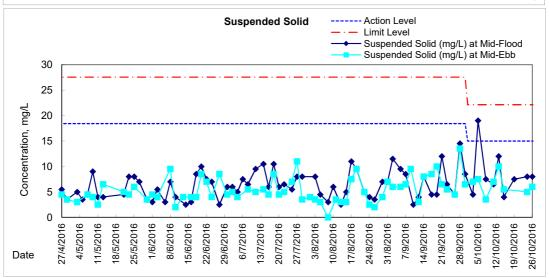




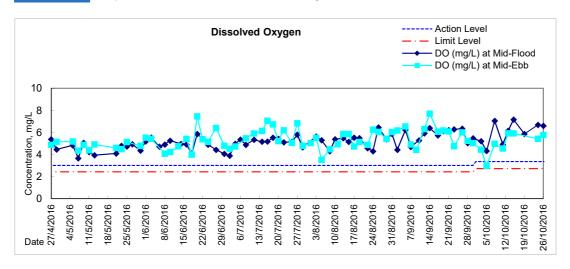
Graphic Presentation of Water Quality Result of C1 - HKCEC

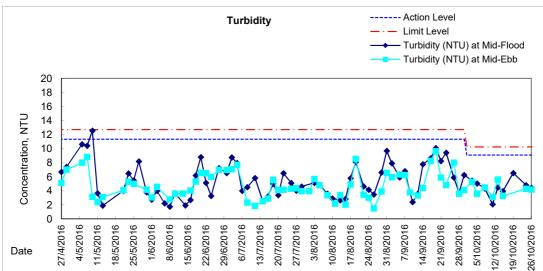


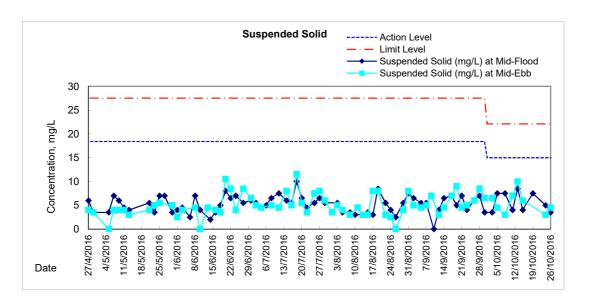




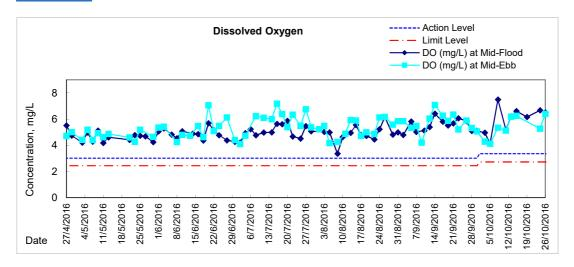
Graphic Presentation of Water Quality Result of P1 - HKCEC Phase I

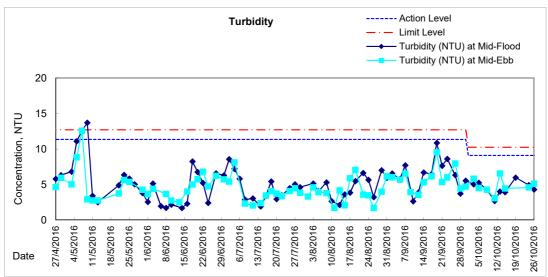


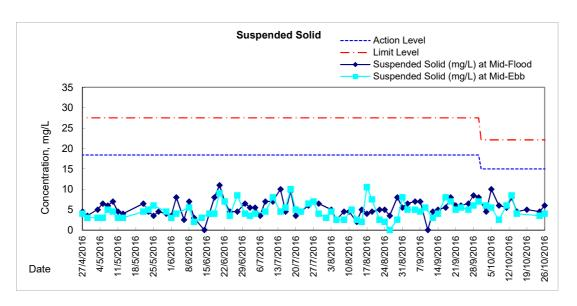




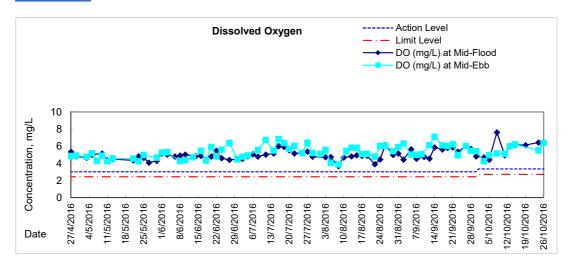


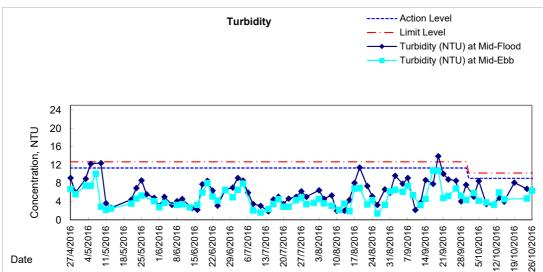


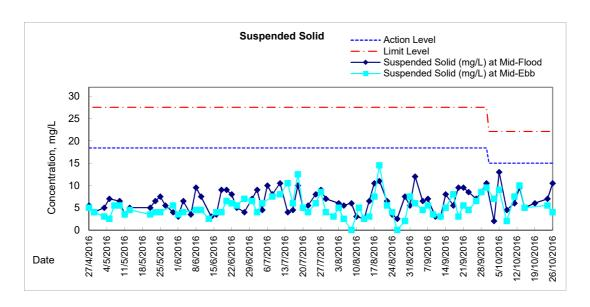




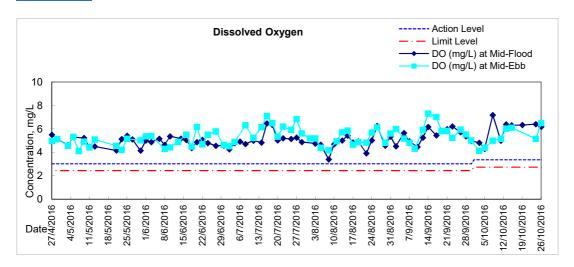
Graphic Presentation of Water Quality Result of P5 - WCT / RT / IT

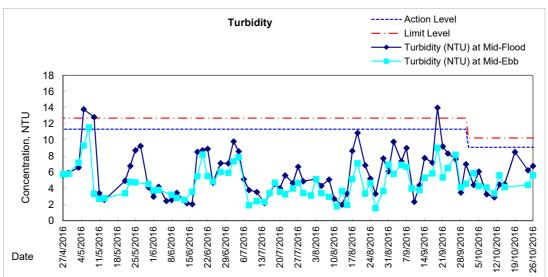


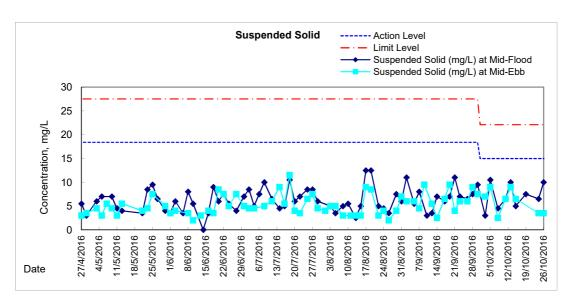




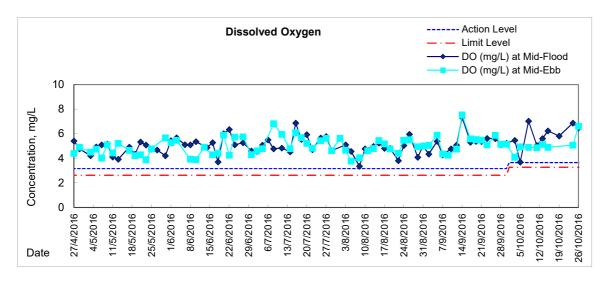
Graphic Presentation of Water Quality Result of P4 - SOC

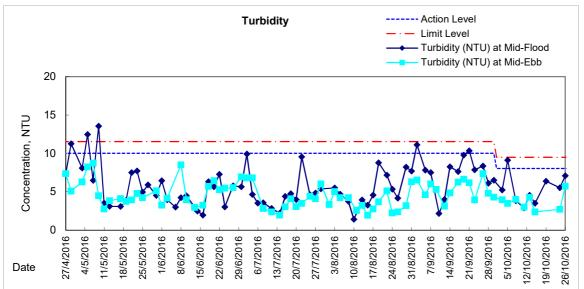


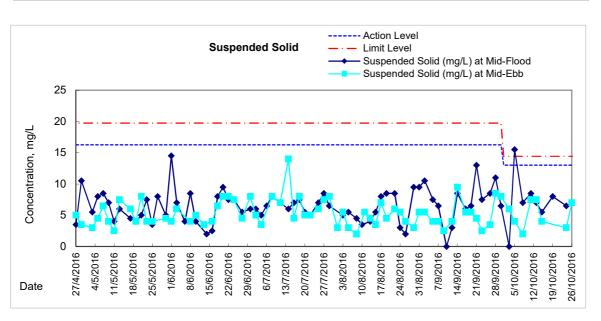




Graphic Presentation of Water Quality Result of RW21-P789 - GEC/CRC/SHK

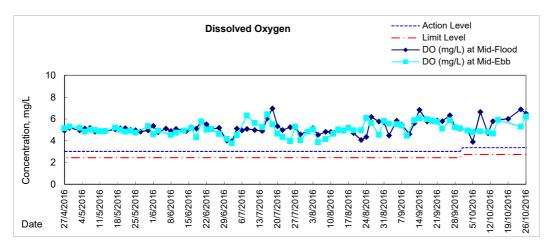


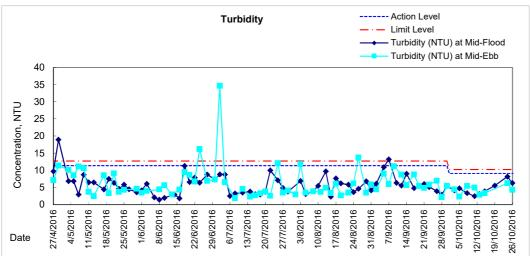


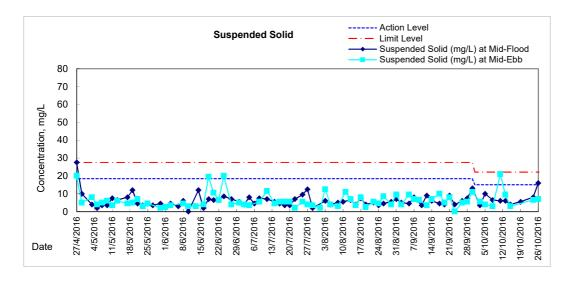




Graphic Presentation of Water Quality Result of C7 - Windsor House









Water Monitoring Result at C6 - Excelsior Hotel Mid-Flood Tide

Date	Time	Weater Condition	Samplin	•		°C	perature	Va	pH -	LAvorago	Va	Salinit ppt	,		O Satur %		Va	DO mg/l	
					va	lue	Average	Va	lue	Average	va	lue	Average	va	lue	Average	Va	llue	Average
	-		Surface	-	-	-	-	-	-	-	-	-	-	-	-	-	-	-	-
28/9/2016	15:23	Fine	Middle	1.5	28.18	28.18	28.2	7.95	7.95	8.0	28.44	28.44	28.4	80.9	80.6	80.8	5.33	5.32	5.33
	-		Bottom	-	-	-	-	-	-	-	-	-	-	-	-	-	-	-	-
	-		Surface	1	-	-	-	-	-	-	-	-	-	-	-	-	-	-	-
30/9/2016	20:55	Cloudy	Middle	1.5	26.90	26.90	26.9	7.88	7.88	7.9	30.32	30.32	30.3	70.9	71.7	71.3	4.78	4.83	4.81
	-		Bottom	1	-	-	-	-	-	-	-	-	-	-	-	-	-	-	-



Water Monitoring Result at Ex-WPCWA SW - South-western corners of ex-Public Cargo Works Area Mid-Flood Tide

Date	Time	Weater Condition	Samplir	ng Depth n		er Temp °C	perature Average	Va	pH - lue	Average	Va	Salini ppt lue	ty Average		O Satur % Ilue	ation Average	Va	DO mg/L	Average
28/9/2016	- 17:02	Fine	Surface Middle	- 1.5	- 28.36	- 28.38	28.4	- 8.05	- 8.05	- 8.1	- 27.41	- 27.41	27.4	79.9	- 80.2	- 80.1	5.33	- 5.36	5.35
20/3/2010	-	T IIIC	Bottom	-	-	-	-	-	-	-	-	-	-	-	-	-	-	-	-
30/9/2016	17:25	Cloudy	Surface Middle	1.5	26.90	26.90	26.9	7.74	7.74	7.7	25.04	25.04	25.0	- 51.0	- 51.2	- 51.1	3.54	3.55	3.55
	-		Bottom	-	-	-	-	-	-	-	-	-	-	-	-	-	-	-	-



Water Monitoring Result at Ex-WPCWA SE - South-eastern corners of ex-Public Cargo Works Area Mid-Flood Tide

D.4.	Time	Weater	Samplin	g Depth	Wat	er Temp	erature		рН			Salinit	ty	D	O Satur	ation		DO	
Date		Condition	n	n		°C			-			ppt			%			mg/l	
				11	Va	lue	Average	Va	lue	Average	Va	lue	Average	Va	lue	Average	Va	lue	Average
	16:58		Surface	1.0	28.41	28.41	28.4	8.10	8.10	8.1	25.18	25.18	25.2	71.6	66.4	69.0	4.86	4.47	4.67
28/9/2016	-	Fine	Middle	2.0	-	-	-	-	-	-	-	-	-	-	-	-	-	-	-
	17:00		Bottom	3.0	28.31	28.31	28.3	8.03	8.03	8.0	28.51	28.51	28.5	74.7	74.6	74.7	4.96	4.96	4.96
	17:29		Surface	1.0	26.90	26.90	26.9	7.66	7.66	7.7	25.06	25.06	25.1	53.4	53.9	53.7	3.70	3.74	3.72
30/9/2016	-	Cloudy	Middle	2.5	-	-	-	1	-	-	1	-	-	1	ı	-	1	-	-
	17:30		Bottom	4.0	26.90	26.90	26.9	7.64	7.64	7.6	25.06	25.06	25.1	56.3	56.6	56.5	3.90	3.93	3.92



Water Monitoring Result at C6 - Excelsior Hotel Mid-Ebb Tide

Date	Time	Weater Condition	Samplin			er Temp °C	perature	Va	pH - lue	Avorago	Va	Salinit ppt llue	,		O Satur % lue	ation Average	Va	DO mg/l	
					Va	liue	Average	va	iue	Average	va	lue	Average	Va	iue	Average	Va	liue	Average
	-		Surface	-	-	-	-	-	-	-	-	-	-	-	-	-	-	-	-
28/9/2016	11:54	Fine	Middle	2	28.14	28.14	28.1	7.92	7.92	7.9	26.79	26.79	26.8	77.3	76.5	76.9	5.20	5.14	5.17
	-		Bottom	-	ı	-	-	-	-	-	-	-	-	-	-	-	-	-	-
	10:35		Surface	1	27.56	27.56	27.6	8.10	8.10	8.1	22.94	22.94	22.9	81.1	78.5	79.8	5.62	5.44	5.53
30/9/2016	-	Fine	Middle	2	-	-	-	-	-	-	-	-	-	-	-	-	-	-	-
	10:37		Bottom	3	27.27	27.27	27.3	7.97	7.97	8.0	27.96	27.96	28.0	79.4	79.4	79.4	5.34	5.34	5.34



Water Monitoring Result at Ex-WPCWA SW - South-western corners of ex-Public Cargo Works Area Mid-Ebb Tide

Date	Time	Weater Condition	Samplin	•		er Temp °C	perature Average	Va	pH -	Average	Va	Salini ppt lue	y Average		O Satur % lue	ation Average	Va	DO mg/L	
	-		Surface	-	-	-	-	-	-	-	-	-	-	-	-	-	-	-	-
28/9/2016	11:42	Fine	Middle	1.5	27.76	27.76	27.8	8.15	8.15	8.2	20.29	20.29	20.3	69.4	66.4	67.9	4.87	4.66	4.77
	-		Bottom	1	-	-	-	-	-	-	-	-	-	1	-	-	-	-	-
	-		Surface	-	-	-	-	-	-	-	-	-	-	-	-	-	-	-	-
30/9/2016	10:10	Fine	Middle	1.5	28.26	28.26	28.3	8.06	8.06	8.1	28.15	28.15	28.2	72.2	71.3	71.8	4.80	4.74	4.77
	-		Bottom	1	-	-	-	-	-	-	-	-	-	-	-	-	-	-	-



Water Monitoring Result at Ex-WPCWA SE - South-eastern corners of ex-Public Cargo Works Area Mid-Ebb Tide

Date	Time	Weater Condition	Samplin	g Depth	Wat	er Temp °C	perature		рН			Salini ppt	ty	D	O Satur	ation		DO mg/L	
		Condition	n	n	Va	lue	Average	Va	lue	Average	Va	ilue	Average	Va	lue	Average	Va	lue	Average
	11:38		Surface	1.0	28.06	28.06	28.1	8.09	8.09	8.1	24.65	24.65	24.7	68.8	68.1	68.5	4.69	4.64	4.67
28/9/2016	-	Fine	Middle	2.0	-	-	-	-	-	-	-	-	-	-	-	-	-	-	-
	11:40		Bottom	3.0	28.14	28.14	28.1	8.00	8.00	8.0	28.31	28.31	28.3	77.4	77.1	77.3	5.16	5.14	5.15
	10:15		Surface	1.0	27.64	27.64	27.6	8.08	8.08	8.1	23.78	23.78	23.8	74.7	75.8	75.3	5.15	5.22	5.19
30/9/2016	-	Fine	Middle	2.0	-	-	-	-	-	-	-	-	-	-	-	-	-	-	-
	10:17		Bottom	3.0	27.66	27.66	27.7	7.96	7.96	8.0	28.96	28.96	29.0	85.1	84.8	85.0	5.71	5.69	5.70



Water Monitoring Result at C6 - Excelsior Hotel Mid-Flood Tide

100	- IVII CI-II	ood Hae																	
Date	Time	Weater Condition	Samplin	ng Depth	Wat	er Temp	perature		рН			Salini	ty	D	O Satur	ation		DO mg/L	
		Condition	n	n	Va	lue	Average	Va	lue	Average	Va	ppt ilue	Average	Va	lue	Average	Va	lue	Average
	-		Surface	-	-	-	-	-	-	-	-	-	-	-	-	-	-	-	-
3/10/2016	4:47	Cloudy	Middle	1.0	27.50	27.50	27.5	7.87	7.86	7.9	26.64	26.64	26.6	61.2	61.5	61.4	4.07	4.10	4.09
	-		Bottom	-	-	-	-	-	-	-	-	-	-	-	-	-	-	-	-
	-		Surface	-	-	-	-	-	-	-	-	-	-	-	-	-	-	-	-
5/10/2016	9:35	Fine	Middle	1.5	28.10	28.10	28.1	8.05	8.05	8.1	28.66	28.66	28.7	39.7	39.6	39.7	2.65	2.64	<u>2.65</u>
	-		Bottom	-	-	-	-	-	-	-	-	-	-	-	-	-	-	-	-
	-		Surface	-	-	-	-	-	-	-	-	-	-	-	-	-	-	-	-
8/10/2016	10:15	Fine	Middle	1.5	28.33	28.33	28.3	8.05	8.05	8.1	25.92	25.92	25.9	75.2	72.7	74.0	5.07	4.90	4.99
	-		Bottom	-	-	-	-	-	-	-	-	-	-	-	-	-	-	-	-
	-		Surface	-	-	-	-	-	-	-	-	-	-	-	-	-	-	-	-
11/10/2016	15:56	Fine	Middle	1.5	27.85	27.85	27.9	8.17	8.17	8.2	28.80	28.80	28.8	66.9	66.3	66.6	4.47	4.43	4.45
	-		Bottom	-	-	-	-	-	-	-	-	-	-	-	-	-	-	-	-
	-		Surface	-	-	-	-	-	-	-	-	-	-	-	-	-	-	-	-
13/10/2016	16:45	Fine	Middle	1.5	27.76	27.75	27.8	8.18	8.18	8.2	29.57	29.57	29.6	78.5	78.3	78.4	5.23	5.22	5.23
	-		Bottom	-	-	-	-	-	-	-	-	-	-	-	-	-	-	-	-
	-		Surface	-	-	-	-	-	-	-	-	-	-	-	-	-	-	-	-
15/10/2016	18:20	Fine	Middle	1.5	28.00	28.00	28.0	8.17	8.17	8.2	28.94	28.94	28.9	82.4	80.3	81.4	5.51	5.37	5.44
	-		Bottom	-	-	-	-	-	-	-	-	-	-	-	-	-	-	-	-
	-	Strong Wind	Surface	-	-	-	-	-	-	-	-	-	-	-	-	-	-	-	-
17/10/2016	-	Warning Signal No.	Middle	-	-	-	-	-	-	-	-	-	-	-	-	-	-	-	-
	-	3	Bottom	-	-	-	-	-	-	-	-	-	-	-	-	-	-	-	-
	10:30		Surface	1.0	26.34	26.34	26.3	8.27	8.27	8.3	24.58	24.58	24.6	86.2	86.0	86.1	6.05	6.04	6.05
19/10/2016	-	Cloudy	Middle	2.0	-	-	-	-	-	-	-	-	-	-	-	-	-	-	-
	10:32		Bottom	3.0	26.31	26.31	26.3	8.25	8.25	8.3	24.94	24.94	24.9	91.7	92.4	92.1	6.43	6.48	6.46
	-		Surface	-	-	-	-	-	-	-	-	-	-	-	-	-	-	-	-
24/10/2016	16:05	Fine	Middle	1.5	27.76	27.76	27.8	8.07	8.07	8.1	25.36	25.36	25.4	104.2	103.9	104.1	7.12	7.11	7.12
	-		Bottom	-	-	-	-	-	-	-	-	-	-	-	-	-	-	-	-
	-		Surface	-	-	-	-	-	-	-	-	-	-	-	-	-	-	-	-
26/10/2016	16:40	Fine	Middle	1.5	27.49	27.49	27.5	8.10	8.10	8.1	27.79	27.79	27.8	90.7	90.5	90.6	6.13	6.12	6.13
	-		Bottom	-	-	-	-	-	-	-	-	-	-	-	-	-	-	-	-



Water Monitoring Result at Ex-WPCWA SW - South-western corners of ex-Public Cargo Works Area Mid-Flood Tide

	- IVII CO	ood Hae																	
Date	Time	Weater	Samplin	g Depth	Wat	er Temp	perature		рН			Salinit	ту	D	O Satur	ation		DO	
		Condition	n	n	Va	lue	Average	Va	lue -	Average	Va	ppt lue	Average	Va	% lue	Average	Va	mg/L lue	Average
	-		Surface	-	-	-	-	-	-	-	-	-	-	-	-	-	-	-	-
3/10/2016	6:08	Cloudy	Middle	1.5	27.30	27.30	27.3	7.87	7.87	7.9	26.27	26.27	26.3	63.9	63.5	63.7	4.37	4.33	4.35
	-		Bottom	-	-	-	-	-	-	-	-	-	-	-	-	-	-	-	-
	-		Surface	-	-	-	-	-	-	-	-	-	-	-	-	-	,	-	-
5/10/2016	9:21	Fine	Middle	1.5	27.92	27.92	27.9	8.06	8.06	8.1	28.02	28.02	28.0	51.3	51.0	51.2	3.44	3.42	<u>3.43</u>
	-		Bottom	-	-	-	-	-	-	-	-	-	-	-	-	-	-	-	-
	-		Surface	-	-	-	-	-	-	-	-	-	-	-	-	-	-	-	-
8/10/2016	9:51	Fine	Middle	1.5	28.10	28.10	28.1	8.11	8.17	8.1	22.24	22.24	22.2	90.2	85.0	87.6	6.22	5.87	6.05
	-		Bottom	-	-	-	-	-	-	-	-	-	-	-	-	-	-	-	-
	-		Surface	-	-	-	-	-	-	-	-	-	-	-	-	-	•	-	-
11/10/2016	16:16	Fine	Middle	1.5	27.90	27.90	27.9	8.15	8.15	8.2	27.33	27.33	27.3	75.0	74.5	74.8	5.05	5.02	5.04
	-		Bottom	-	-	-	-	-	-	-	-	-	-	-	-	-	-	-	-
	-		Surface	-	-	-	-	-	-	-	-	-	-	-	-	-	•	-	-
13/10/2016	16:25	Fine	Middle	1.5	27.83	27.83	27.8	8.23	8.23	8.2	27.51	27.51	27.5	78.2	78.1	78.2	5.27	5.26	5.27
	-		Bottom	-	-	-	-	-	-	-	-	-	-	-	-	-	-	-	-
	-		Surface	-	-	-	-	-	-	-	-	-	-	-	-	-	-	-	-
15/10/2016	17:30	Fine	Middle	1.5	27.73	27.73	27.7	8.21	8.21	8.2	29.73	29.73	29.7	85.1	85.1	85.1	5.69	5.69	5.69
	-		Bottom	-	-	-	-	-	-	-	-	-	-	-	-	-	-	-	-
	-	Strong Wind	Surface	-	-	-	-	-	-	-	-	-	-	-	-	-	-	-	-
17/10/2016	-	Warning Signal No.	Middle	-	26.54	26.54	26.5	8.38	8.38	8.4	20.50	20.50	20.5	86.8	86.3	86.6	6.21	6.18	6.20
	-	3	Bottom	-	-	-	-	-	-	-	-	-	-	-	-	-	-	-	-
	-		Surface	-	-	-	-	-	-	-	-	-	-	-	-	-	-	-	-
19/10/2016	9:52	Cloudy	Middle	1.5	26.54	26.54	26.5	8.38	8.38	8.4	20.50	20.50	20.5	86.8	86.3	86.6	6.21	6.18	6.20
	-		Bottom	-	-	-	-	-	-	-	-	-	-	-	-	-	-	-	-
	-		Surface	-	-	-	-	-	-	-	-	-	-	-	-	-	-	-	-
24/10/2016	15:35	Fine	Middle	1.5	27.95	27.95	28.0	8.13	8.13	8.1	24.05	24.05	24.1	91.3	90.2	90.8	6.25	6.18	6.22
	-		Bottom	-	-	-	-	-	-	-	-	-	-	-	-	-	-	-	-
	-		Surface	-	-	-	-	-	-	-	-	-	-	-	-	-	-	-	-
26/10/2016	16:20	Fine	Middle	1.5	27.70	27.70	27.7	8.12	8.12	8.1	29.16	29.16	29.2	82.2	81.6	81.9	5.62	5.53	5.58
	-		Bottom	-	-	-	-	-	-	-	-	-	-	-	-	-	-	-	-



Water Monitoring Result at Ex-WPCWA SE - South-eastern corners of ex-Public Cargo Works Area Mid-Flood Tide

1.0	WIIU-FI	ood Tide																	
Date	Time	Weater	Samplin	g Depth	Wat		erature		рН			Salinit	ty	D	O Satur	ation		DO	
Bute		Condition	n	1	Va	°C lue	Average	Va	lue -	Average	Va	ppt ilue	Average	Va	% lue	Average	Va	mg/L lue	Average
	8:02		Surface	1.0	27.30	27.30	27.3	7.86	7.86	7.9	26.27	26.27	26.3	65.4	66.4	65.9	4.48	4.54	4.51
3/10/2016	-	Cloudy	Middle	2.5	-	-	-	-	-	-	-	-	-	-	-	-	-	-	-
	8:07		Bottom	4.0	27.30	27.30	27.3	7.86	7.86	7.9	26.26	26.26	26.3	80.9	80.3	80.6	5.43	5.39	5.41
	9:17		Surface	1.0	28.05	28.05	28.1	8.07	8.07	8.1	28.95	28.95	29.0	51.6	51.4	51.5	3.42	3.41	<u>3.42</u>
5/10/2016	-	Fine	Middle	2.0	-	-	-	-	-	-	-	-	-	-	-	-	-	-	-
	9:19		Bottom	3.0	27.92	27.92	27.9	8.06	8.06	8.1	28.32	28.32	28.3	58.7	58.9	58.8	3.91	3.92	<u>3.92</u>
	9:47		Surface	1.0	28.14	28.14	28.1	8.21	8.21	8.2	21.83	21.83	21.8	86.6	86.1	86.4	5.99	5.96	5.98
8/10/2016	-	Fine	Middle	2.0	-	-	-	-	-	-	-	-	-	-	-	-	-	-	-
	9:49		Bottom	3.0	28.19	28.19	28.2	8.09	8.09	8.1	26.40	26.40	26.4	95.6	95.2	95.4	6.44	6.41	6.43
	16:08		Surface	1.0	27.64	27.64	27.6	8.16	8.16	8.2	24.96	24.96	25.0	69.1	69.2	69.2	4.73	4.75	4.74
11/10/2016	-	Fine	Middle	2.0	-	-	1	,	-	-	-	-	1	,	1	-	,	-	-
	16:10		Bottom	3.0	27.57	27.57	27.6	8.11	8.11	8.1	28.37	28.37	28.4	74.7	75.0	74.9	5.03	5.05	<u>5.04</u>
	16:30		Surface	1.0	27.56	27.56	27.6	8.24	8.24	8.2	26.99	26.99	27.0	84.3	85.1	84.7	5.72	5.77	5.75
13/10/2016	-	Fine	Middle	2.0	-	-	-	-	-	-	-	-	-	-	-	-		-	-
	16:32		Bottom	3.0	27.42	27.42	27.4	8.21	8.21	8.2	28.62	28.62	28.6	87.3	87.5	87.4	5.89	5.90	5.90
	17:15		Surface	1.0	27.93	27.93	27.9	8.18	8.18	8.2	28.91	28.91	28.9	85.1	85.2	85.2	5.67	5.67	5.67
15/10/2016	-	Fine	Middle	2.0	-	-	1	1	-	-	-	-	1	1	1	-	1	-	-
	17:17		Bottom	3.0	27.66	27.66	27.7	8.20	8.20	8.2	29.84	29.84	29.8	88.4	88.5	88.5	5.89	5.90	5.90
	-	Strong Wind	Surface	-	-	-		-	-	-	-	-	-	-	-	-	1	-	-
17/10/2016	-	Warning Signal No.	Middle	-	-	-	1	1	-	-	-	-	1	1	1	-	1	-	-
	-	3	Bottom	-	-	-	-	-	-	-	-	-	-	-	-	-	-	-	-
	9:48		Surface	1.0	26.79	26.79	26.8	8.19	8.19	8.2	28.99	28.99	29.0	88.4	88.3	88.4	6.01	6.00	6.01
19/10/2016	-	Cloudy	Middle	2.0	-	-	1	1	-	-	-	-	1	1	1	-	1	-	-
	9:50		Bottom	3.0	26.70	26.70	26.7	8.21	8.21	8.2	26.18	28.18	27.2	90.4	90.5	90.5	6.16	6.17	6.17
	15:37		Surface	1.0	27.93	27.93	27.9	8.11	8.11	8.1	20.25	20.25	20.3	79.7	78.5	79.1	5.80	5.48	5.64
24/10/2016	-	Fine	Middle	2.0	-	-	-	-	-	-	-	-	-	-	-	-	-	-	-
	15:39		Bottom	3.0	27.73	27.73	27.7	8.00	8.00	8.0	24.32	24.32	24.3	89.6	89.4	89.5	6.16	6.14	6.15
	16:05		Surface	1.0	27.43	27.43	27.4	8.10	8.10	8.1	26.90	26.90	26.9	83.6	83.0	83.3	5.68	5.65	5.67
26/10/2016	-	Fine	Middle	2.0	-	-	-	-	-	-	-	-	-	-	-	-	-	-	-
	16:27		Bottom	3.0	27.39	27.39	27.4	8.07	8.07	8.1	28.12	28.12	28.1	91.0	91.0	91.0	6.16	6.16	6.16



Water Monitoring Result at C6 - Excelsior Hotel Mid-Ebb Tide

Date	Time	Weater Condition	Samplin	g Depth	Wat	er Temp °C	erature		pН			Salini ppt	ty	D	O Satur	ation		DO mg/L	
		Condition	n	n	Va	lue	Average	Va	lue -	Average	Va	alue	Average	Va	lue	Average	Va	ilue	Average
	11:25		Surface	1.0	28.50	28.50	28.5	8.34	8.34	8.3	29.08	29.08	29.1	71.6	73.6	72.6	4.72	4.85	4.79
3/10/2016	-	Cloudy	Middle	2.0	-	-	-	-	-	-	-	-	-	-	-	-	-	-	-
	11:27		Bottom	3.0	28.20	28.20	28.2	8.21	8.21	8.2	29.29	29.29	29.3	77.0	78.2	77.6	5.10	5.18	5.14
	-		Surface	-	-	-	-	-	-	-	-	-	-	-	-	-	-	-	-
5/10/2016	15:45	Fine	Middle	1.5	28.96	28.96	29.0	7.93	7.93	7.9	27.82	27.82	27.8	58.6	58.7	58.7	3.81	3.81	3.81
	-		Bottom	-	-	-	-	-	-	-	-	-	-	-	-	-	-	-	-
	-		Surface	-	-	-	-	-	-	-	-	-	-	-	-	-	-	-	-
8/10/2016	2:56	Cloudy	Middle	1.5	27.50	27.50	27.5	7.93	7.93	7.9	26.73	26.73	26.7	58.0	58.6	58.3	3.89	3.95	3.92
	-		Bottom	-	-	-	-	-	-	-	-	-	-	-	-	-	-	-	-
4444040	-		Surface	-	-	-	-		-	-	-	-	-	-	-	-	-	-	-
11/10/2016	9:45	Fine	Middle	1.5	27.42	27.42	27.4	8.17	8.17	8.2	25.66	25.66	25.7	62.9	61.3	62.1	4.31	4.20	4.26
	-		Bottom	-	-	-	-	-	-	-	-	-	-	-	-	-	-	-	-
13/10/2016	10:20	Fine	Surface Middle	-	27.52	27.52	27.5	8.13	8.13	- 0.4	29.06	29.06	29.1	64.4	66.3	65.4	4.32	- 4.45	4.39
13/10/2010	10:30	rille	Bottom	1.5	27.52	-	-	8.13	-	8.1	29.06	29.00	29.1	- 04.4	- 00.3	- 05.4	4.32	4.45	4.39
	12:10		Surface	1.0	28.05	28.05	28.1	8.20	8.20	8.2	24.93	24.93	24.9	73.1	70.4	71.8	5.00	4.81	4.91
15/10/2016	-	Fine	Middle	2.0	-	-	-	-	-	-	-	-	-	-	-	-	-	-	-
	12:12		Bottom	3.0	27.63	27.63	27.6	8.11	8.11	8.1	27.53	27.53	27.5	82.4	84.0	83.2	5.64	5.68	5.66
	-		Surface	-	-	-	-	-	-	-	-	-	-	-	-	-	-	-	-
17/10/2016	-	Strong Wind Warning	Middle	-	-	-	-	-	-	-	-	-	-	-	-	-	-	-	-
	-	Signal No. 3	Bottom	-	-	-	-	-	-	-	-	-	-	-	-	-	-	-	-
	-		Surface	-	-	-	-	-	-	-	-	-	-	-	-	-	-	-	-
19/10/2016	-	Amber Rainstorm Warning	Middle	1	-	-	i	ı	-	1	-	-	-	1	-	-		-	-
	-	Warning	Bottom		-	-	-	-	-	-	-	-	-	-	-	-	-	-	-
	-		Surface	-	-	-	-	-	-	-	-	-	-	-	-	-	-	-	-
24/10/2016	4:36	Cloudy	Middle	1.5	26.50	26.50	26.5	7.98	7.98	8.0	21.98	21.98	22.0	53.6	53.8	53.7	3.80	3.82	3.81
	-		Bottom	-	-	-	-	-	-	-	-	-	-	-	-	-	-	-	-
	-		Surface	-	-	-	-	-	-	-	-	-	-	-	-	-	-	-	-
26/10/2016	9:50	Fine	Middle	1.5	27.31	27.31	27.3	8.09	8.09	8.1	27.31	27.31	27.3	90.2	90.0	90.1	6.13	6.12	6.13
	-		Bottom	-	-	-	-	-	-	-	-	-	-	-	-	-	-	-	-



Water Monitoring Result at Ex-WPCWA SW - South-western corners of ex-Public Cargo Works Area Mid-Ebb Tide

Date	Time	Weater	Samplin	g Depth	Wat	er Temp	erature		pН			Salinit	у	D	O Satur	ation		DO	
		Condition	n	n	Va	lue	Average	Va	lue -	Average	Va	ppt alue	Average	Va	% lue	Average	Va	mg/L ilue	Average
	-		Surface	-	-	-	-	-	-	-	-	-	-	-	-	-	-	-	-
3/10/2016	15:15	Cloudy	Middle	1.5	27.95	27.95	28.0	8.07	8.07	8.1	21.73	21.73	21.7	53.0	52.5	52.8	3.38	3.31	3.35
	-		Bottom	-	-	-	-	-	-	-	-	-	-	-	-	-	-	-	-
	-		Surface	-	-	-	-	1	-	-	-	-	-	1	-	-	-	-	-
5/10/2016	15:33	Fine	Middle	1.5	28.25	28.25	28.3	8.06	8.06	8.1	25.45	25.45	25.5	59.8	58.8	59.3	4.04	3.98	4.01
	-		Bottom	-	-	-	-	-	-	-	-	-	-	-	-	-	-	-	-
	-		Surface	-	-	-	-	-	-	-	-	-	-	-	-	-	-	-	-
8/10/2016	2:25	Cloudy	Middle	1.5	27.50	27.60	27.6	7.97	7.97	8.0	25.22	25.22	25.2	57.2	57.8	57.5	3.92	3.96	3.94
	-		Bottom	-	-	-	-	-	-	-	-	-	-	-	-	-	-	-	-
	-		Surface	-	-	-	-	•	-	-	-	-	-	•	-	-	-	-	-
11/10/2016	-	Cancelled	Middle	-	-	-	-	-	-	-	-	-	-	-	-	-	-	-	-
	-		Bottom	-	-	-	-	-	-	-	-	-	-	-	-	-	-	-	-
	-		Surface	-	-	-	-	-	-	-	-	-	-	-	-	-	-	-	-
13/10/2016	10:15	Fine	Middle	1.5	27.32	27.32	27.3	8.20	8.20	8.2	25.94	25.94	25.9	70.3	69.6	70.0	4.82	4.77	4.80
	-		Bottom	-	-	-	-	-	-	-	-	-	-	-	-	-	-	-	-
	-		Surface	-	-	-	-	-	-	-	-	-	-	-	-	-	-	-	-
15/10/2016	11:30	Fine	Middle	1.5	27.59	27.59	27.6	8.23	8.23	8.2	25.25	25.25	25.3	62.0	61.2	61.6	4.24	4.19	4.22
	-		Bottom	-	-	-	-	-	-	-	-	-	-	-	-	-	-	-	-
	-	Strong Wind	Surface	-	-	-	-	-	-	-	-	-	-	-	-	-	-	-	-
17/10/2016	-	Warning Signal No. 3	Middle	-	-	-	-	•	-	-	-	-	-	•	-	-	-	-	-
	-		Bottom	-	-	-	-	-	-	-	-	-	-	-	-	-	-	-	-
	-	Amber	Surface	-	-	-	-	-	-	-	-	-	-	-	-	-	-	-	-
19/10/2016	-	Rainstorm Warning	Middle	-	-	-	-	-	-	-	-	-	-	-	-	-	-	-	-
	-		Bottom	-	-	-	-	-	-	-	-	-	-	-	-	-	-	-	-
	-	<u>.</u>	Surface	-	-	-	-	-	-	-	-	-	-	-	-	-	-	-	-
24/10/2016	5:02	Cloudy	Middle	1.5	26.60	26.60	26.6	8.04	8.04	8.0	24.76	24.76	24.8	69.0	69.5	69.3	4.82	4.86	4.84
	-		Bottom	-	-	-	-	-	-	-	-	-	-	-	-	-	-	-	-
00/46/2012	-	<u></u>	Surface	-	-	-	-	-	-	-	-	-	-	-	-	-	-	-	-
26/10/2016	9:38	Fine	Middle	1.5	27.33	27.33	27.3	8.13	8.13	8.1	26.35	26.35	26.4	84.4	85.2	84.8	5.77	5.83	5.80
	-		Bottom	-	-	-	-	-	-	-	-	-	-	-	-	-	-	-	-

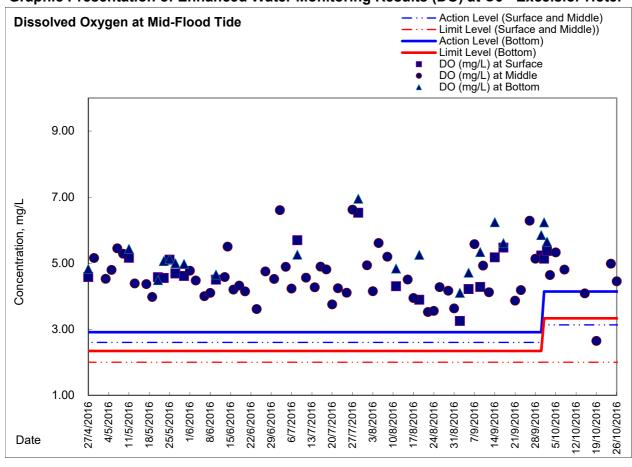


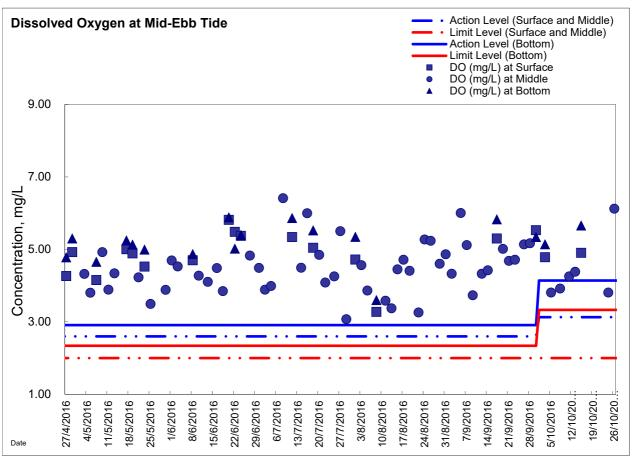
Water Monitoring Result at Ex-WPCWA SE - South-eastern corners of ex-Public Cargo Works Area Mid-Ebb Tide

Date	Time	Weater Condition	Samplin	ng Depth	Wat	er Temp	perature		рН			Salinit	ty	D	O Satur	ation		DO mg/L	
		Condition	r	n	Va	lue	Average	Va	lue	Average	Va	ppt ilue	Average	Va	lue	Average	Va	ilue	Average
	15:20		Surface	1.0	28.04	28.04	28.0	7.94	7.94	7.9	27.57	27.57	27.6	64.2	64.8	64.5	4.31	4.35	4.33
3/10/2016	-	Cloudy	Middle	2.0	-	-	-	-	-	-	-	-	-	-	-	-	-	-	-
	15:22		Bottom	3.0	28.12	28.12	28.1	7.96	7.96	8.0	29.52	29.52	29.5	74.6	74.3	74.5	4.93	4.92	<u>4.93</u>
	15:29		Surface	1.0	28.51	28.51	28.5	8.08	8.07	8.1	24.77	24.77	24.8	60.1	61.6	60.9	4.32	4.15	4.24
5/10/2016	-	Fine	Middle	2.0	-	-	-	-	-	-	-	-	-	-	-	-	-	-	-
	15:31		Bottom	3.0	28.56	28.56	28.6	8.00	8.00	8.0	29.26	29.26	29.3	70.9	72.2	71.6	4.67	4.76	<u>4.72</u>
	2:30		Surface	1.0	27.60	27.60	27.6	7.97	7.97	8.0	25.33	25.33	25.3	64.1	64.1	64.1	4.38	4.39	4.39
8/10/2016	-	Cloudy	Middle	2.5	-	-	-	-	-	-	-	-	-	-	-	-	-	-	-
	2:31		Bottom	4.0	27.60	27.60	27.6	7.97	7.97	8.0	25.33	25.33	25.3	81.6	81.8	81.7	5.38	5.40	5.39
	9:21		Surface	1.0	27.23	27.23	27.2	8.22	8.22	8.2	24.89	24.89	24.9	68.3	67.6	68.0	4.72	4.67	4.70
11/10/2016	-	Fine	Middle	2.0	-	-	-	-	-	-	-	-	-	-	-	-	-	-	-
	9:23		Bottom	3.0	27.44	27.44	27.4	8.14	8.14	8.1	26.86	28.86	27.9	94.8	94.7	94.8	6.39	6.38	6.39
	10:20		Surface	1.0	26.93	26.93	26.9	8.19	8.19	8.2	22.79	22.79	22.8	69.3	66.3	67.8	4.87	4.66	4.77
13/10/2016	-	Fine	Middle	2.0	-	-	-	-	-	-	-	-	-	-	-	-	-	-	-
	10:22		Bottom	3.0	26.98	26.98	27.0	8.12	8.12	8.1	27.65	27.65	27.7	77.1	77.2	77.2	5.27	5.27	<u>5.27</u>
	11:15		Surface	1.0	27.28	27.28	27.3	8.20	8.20	8.2	24.85	24.85	24.9	72.0	72.4	72.2	4.96	4.99	4.98
15/10/2016	-	Fine	Middle	2.0	-	-	-	-	-	-	-	-	-	-	-	-	-	-	-
	11:17		Bottom	3.0	27.22	27.22	27.2	8.17	8.17	8.2	27.68	27.68	27.7	76.8	76.9	76.9	5.20	5.21	<u>5.21</u>
	-	Strong Wind	Surface	-	-	-	-	-	-	-	-	-	-	-	-	-	-	-	-
17/10/2016	-	Warning Signal No. 3	Middle	-	-	-	-	-	-	-	-	-	-	-	-	-	-	-	-
	-		Bottom	-	-	-	-	-	-	-	-	-	-	-	-	-	-	-	-
	-	Amber	Surface	-	-	-	-	-	-	-	-	-	-	-	-	-	-	-	-
19/10/2016	-	Rainstorm Warning	Middle	-	-	-	-	-	-	-	-	-	-	-	-	-	-	-	-
	-		Bottom	-	-	-	-	-	-	-	-	-	-	-	-	-	-	-	-
	5:07		Surface	1.0	26.60	26.60	26.6	8.00	8.00	8.0	24.78	24.78	24.8	71.9	72.1	72.0	5.02	5.04	5.03
24/10/2016	-	Cloudy	Middle	2.5	-	-	-	-	-	-	-	-	-	-	-	-	-	-	-
	5:08		Bottom	4.0	26.60	26.60	26.6	7.99	7.98	8.0	24.78	24.78	24.8	77.6	78.0	77.8	5.42	5.44	5.43
	9:40		Surface	1.0	27.05	27.05	27.1	8.11	8.11	8.1	26.44	26.44	26.4	91.9	91.9	91.9	6.30	6.31	6.31
26/10/2016	-	Fine	Middle	2.0	-	-	-	-	-	-	-	-	-	-	-	-	-	-	-
	9:42		Bottom	3.0	27.07	27.07	27.1	8.07	8.07	8.1	28.47	28.47	28.5	97.0	96.8	96.9	6.58	6.57	6.58



Graphic Presentation of Enhanced Water Monitoring Results (DO) at C6 - Excelsior Hotel

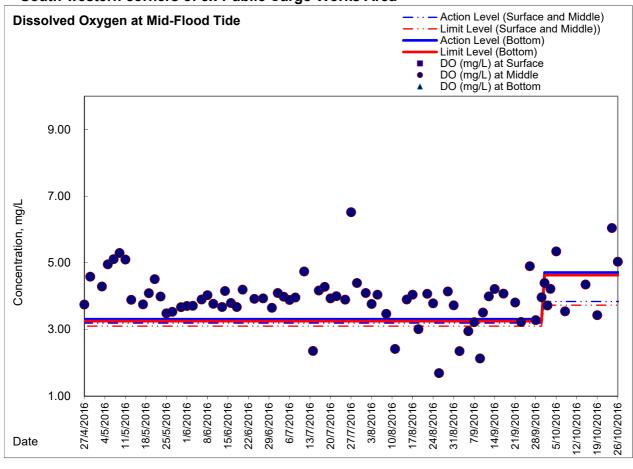


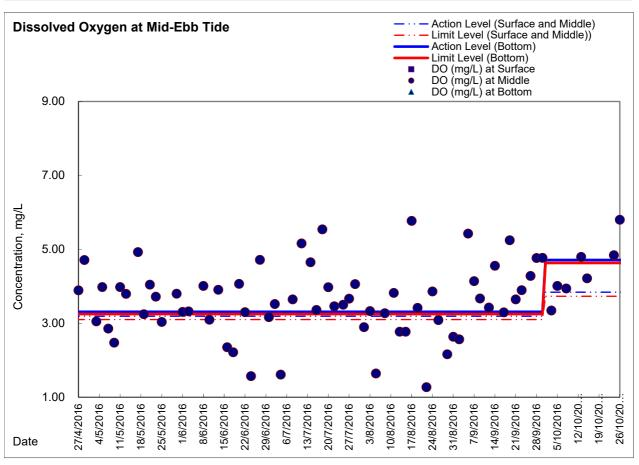




Graphic Presentation of Enhanced Water Monitoring Results (DO) at Ex-WPCWA SW

- South-western corners of ex-Public Cargo Works Area

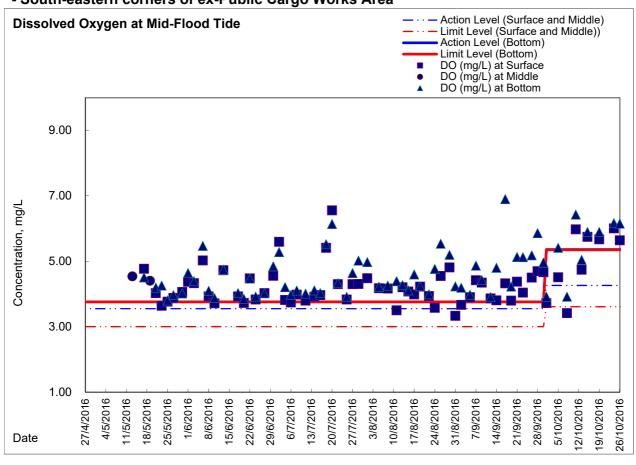


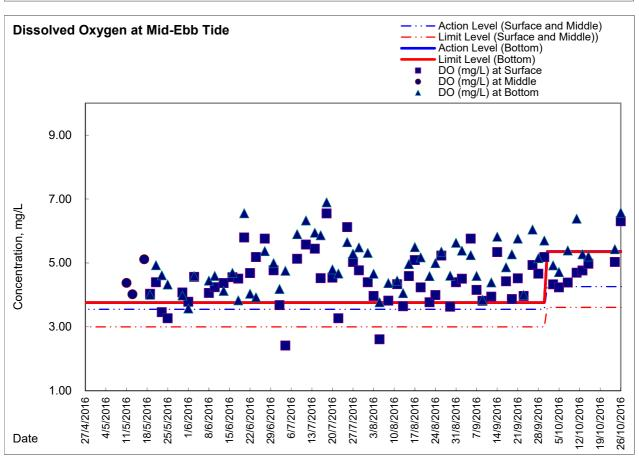




Graphic Presentation of Enhanced Water Monitoring Results (DO) at Ex-WPCWA SE

- South-eastern corners of ex-Public Cargo Works Area





Appendix 6.1

Event Action Plans

Event/Action Plan for Construction Noise

EVENT		AC	CTION	
	ET	IEC	ER	CONTRACTOR
Action Level being exceeded	 Notify ER, IEC and Contractor; Carry out investigation; Report the results of investigation to the IEC, ER and Contractor; Discuss with the IEC and Contractor on remedial measures required; Increase monitoring frequency to check mitigation effectiveness. (The above actions should be taken within 2 working days after the exceedance is identified) 	1. Review the investigation results submitted by the ET; 2. Review the proposed remedial measures by the Contractor and advise the ER accordingly; 3. Advise the ER on the effectiveness of the proposed remedial measures. (The above actions should be taken within 2 working days after the exceedance is identified)	 Confirm receipt of notification of failure in writing; Notify Contractor; In consolidation with the IEC, agree with the Contractor on the remedial measures to be implemented; Supervise the implementation of remedial measures. (The above actions should be taken within 2 working days after the exceedance is identified) 	Submit noise mitigation proposals to IEC and ER; Implement noise mitigation proposals. (The above actions should be taken within 2 working days after the exceedance is identified)



EVENT		AC	CTION	
	ET	IEC	ER	CONTRACTOR
Limit Level being exceeded	 Inform IEC, ER, Contractor and EPD; Repeat measurements to confirm findings; Increase monitoring frequency; 4. Identify source and investigate the cause of exceedance; 5. Carry out analysis of Contractor's working procedures; 6. Discuss with the IEC, Contractor and ER on remedial measures required; Assess effectiveness of Contractor's remedial actions and keep IEC, EPD and ER informed of the results; If exceedance stops, cease additional monitoring. (The above actions should be taken within 2 working days after the exceedance is identified) 	Discuss amongst ER, ET, and Contractor on the potential remedial actions; Review Contractor's remedial actions whenever necessary to assure their effectiveness and advise the ER accordingly. (The above actions should be taken within 2 working days after the exceedance is identified)	 Confirm receipt of notification of failure in writing; Notify Contractor; In consolidation with the IEC, agree with the Contractor on the remedial measures to be implemented; Supervise the implementation of remedial measures; If exceedance continues, consider stopping the Contractor to continue working on that portion of work which causes the exceedance until the exceedance is abated. The above actions should be taken within 2 working days after the exceedance is identified) 	 Take immediate action to avoid further exceedance; Submit proposals for remedial actions to IEC and ER within 3 working days of notification; Implement the agreed proposals; Submit further proposal if problem still not under control; Stop the relevant portion of works as instructed by the ER until the exceedance is abated. (The above actions should be taken within 2 working days after the exceedance is identified)

Event / Action Dian for Construction Air Quality

FVENT		ACTION		
EVENT	ET	IEC	ER	CONTRACTOR
ACTION LEVEL				
Exceedance for one sample	Identify source, investigate the causes of exceedance and propose remedial measures; Inform IEC and ER; Repeat measurement to confirm finding; Increase monitoring frequency to daily. (The above actions should be taken within 2 working days after the exceedance is identified)	Check monitoring data submitted by ET; Check Contractor's working method. (The above actions should be taken within 2 working days after the exceedance is identified)	Notify Contractor. (The above actions should be taken within 2 working days after the exceedance is identified)	Rectify any unacceptable practice; Amend working methods if appropriate (The above actions should be taken within 2 working days after the exceedance is identified)
2. Exceedance for two or more consecutive samples	1. Identify source; 2. Inform IEC and ER; 3. Advise the ER on the effectiveness of the proposed remedial measures; 4. Repeat measurements to confirm findings; 5. Increase monitoring frequency to daily; 6. Discuss with IEC and Contractor on remedial actions required; 7. If exceedance continues, arrange meeting with IEC and ER; 8. If exceedance stops, cease additional monitoring. (The above actions should be taken within 2 working days after the exceedance is identified)	Check monitoring data submitted by ET; Check Contractor's working method; Discuss with ET and Contractor on possible remedial measures; Advise the ET on the effectiveness of the proposed remedial measures; Supervise Implementation of remedial measures. (The above actions should be taken within 2 working days after the exceedance is identified)	Confirm receipt of notification of failure in writing; Notify Contractor; Ensure remedial measures properly implemented. (The above actions should be taken within 2 working days after the exceedance is identified)	Submit proposals for remedial to ER within 3 working days of notification; Implement the agreed proposals; Amend proposal if appropriate. (The above actions should be taken within 2 working days after the exceedance is identified)
LIMIT LEVEL				
Exceedance for one sample	Identify source, investigate the causes of exceedance and propose remedial measures; Inform ER, Contractor and EPD; Repeat measurement to confirm finding; Increase monitoring frequency to daily; Assess effectiveness of Contractor's remedial actions and keep IEC, EPD and ER informed of the results. (The above actions should be taken within 2 working days after the exceedance is identified)	Check monitoring data submitted by ET; Check Contractor's working method; Discuss with ET and Contractor on possible remedial measures; Advise the ER on the effectiveness of the proposed remedial measures; Supervise implementation of remedial measures. (The above actions should be taken within 2 working days after the exceedance is identified)	Confirm receipt of notification of failure in writing; Notify Contractor; Ensure remedial measures properly implemented. (The above actions should be taken within 2 working days after the exceedance is identified)	Take immediate action to avoid further exceedance; Submit proposals for remedial actions to IEC within 3 working days of notification 3. Implement the agreed proposals; Amend proposal if appropriate. (The above actions should be taken within 2 working days after the exceedance is identified)
Exceedance for two or more consecutive samples	Notify IEC, ER, Contractor and EPD; Identify source; Repeat measurement to confirm findings; Increase monitoring frequency to daily; Carry out analysis of Contractor's working procedures to determine possible mitigation to be implemented; Arrange meeting with IEC and ER to discuss the remedial actions to be taken; Assess effectiveness of Contractor's remedial actions and keep IEC, EPD and ER informed of the results; If exceedance stops, cease additional monitoring, (The above actions should be taken within 2 working days after the exceedance is identified)	Discuss amongst ER, ET, and Contractor on the potential remedial actions; Review Contractor's remedial actions whenever necessary to assure their effectiveness and advise the ER accordingly; Supervise the implementation of remedial measures.	Confirm receipt of notification of failure in writing; Notify Contractor; In consolidation with the IEC, agree with the Contractor on the remedial measures to be implemented; Ensure remedial measures properly implemented; If exceedance continues, consider what portion of the work is responsible and instruct the Contractor to stop that portion of work until the exceedance is abated. (The above actions should be taken within 2 working days after the exceedance is identified)	Take immediate action to avoid further exceedance; Submit proposals for remedial actions to IEC within 3 working days of notification 3. Implement the agreed proposals; Resubmit proposals if problem still not under control; Stop the relevant portion of works as determined by the ER until the exceedance is abated. (The above actions should be taken within 2 working days after the exceedance is identified)



Event and Action Dian for Marine Water Quality

EVENT		ACTION		
	ET	IEC	ER	CONTRACTOR
Action level being exceeded by one sampling day	Repeat in-situ measurement to confirm findings; Identify source(s) of impact; Inform IEC and Contractor; Check monitoring data, all plant, equipment and Contractor's working methods; Discuss mitigation measures with IEC and Contractor; (The above actions should be taken within 1 working day after the exceedance is identified) Repeat measurement on next day of exceedance.	Discuss with ET and Contractor on the mitigation measures; Review proposals on mitigation measures submitted by Contractor and advise the ER accordingly; Assess the effectiveness of the implemented mitigation measures. (The above actions should be taken within 1 working day after the exceedance is identified)	Discuss with IEC on the proposed mitigation measures; Make agreement on the mitigation measures to be implemented. (The above actions should be taken within 1 working day after the exceedance is identified)	Inform the ER and confirm notification of the non-compliance in writing; Rectify unacceptable practice; Check all plant and equipment; Consider changes of working methods; Discuss with ET and IEC and propose mitigation measures to IEC and ER; Implement the agree mitigation measures. (The above actions should be taken within 1 working day after the exceedance is identified)
Action level being exceeded by more than one consecutive sampling days	Identify source(s) of impact; Inform IEC and Contractor; Check monitoring data, all plant, equipment and Contractor's working methods; Discuss mitigation measures with IEC and Contractor; Ensure mitigation measures are implemented; Prepare to increase the monitoring frequency to daily; (The above actions should be taken within 1 working day after the exceedance is identified) Repeat measurement on next working day of exceedance.	Discuss with ET and Contractor on the mitigation measures; Review proposals on mitigation measures submitted by Contractor and advise the ER accordingly; Assess the effectiveness of the implemented mitigation measures. (The above actions should be taken within 1 working day after the exceedance is identified)	Discuss with IEC on the proposed mitigation measures; Make agreement on the mitigation measures to be implemented; Assess the effectiveness of the implemented mitigation measures. (The above actions should be taken within 1 working day after the exceedance is identified)	Inform the Engineer and confirm notification of the non-compliance in writing; Rectify unacceptable practice; Check all plant and equipment; Consider changes of working methods; Discuss with ET and IEC and propose mitigation measures to IEC and ER within 3 working days Implement the agreed mitigation measures. (The above actions should be taken within 1 working day after the exceedance is identified)

lam	
am	Lam Geotechnic

EVENT		ACTION		
	ET	IEC	ER	CONTRACTOR
Limit level being exceeded by one sampling day	Repeat in-situ measurement to confirm findings; Identify source(s) of impact; Inform IEC, contractor and EPD; Check monitoring data, all plant, equipment and Contractor's working methods; Discuss mitigation measures with IEC, ER and Contractor; Ensure mitigation measures are implemented; Increase the monitoring frequency to daily until no exceedance of Limit level. (The above actions should be taken within 1 working day after the exceedance is identified)	Discuss with ET and Contractor on the mitigation measures; Review proposals on mitigation measures submitted by Contractor and advise the ER accordingly; Assess the effectiveness of the implemented mitigation measures. (The above actions should be taken within 1 working day after the exceedance is identified)	Discuss with IEC, ET and Contractor on the proposed mitigation measures; Request Contractor to critically review the working methods; Make agreement on the mitigation measures to be implemented; Assess the effectiveness of the implemented mitigation measures. (The above actions should be taken within 1 working day after the exceedance is identified)	Inform the Engineer and confirm notification of the non-compliance in writing; Rectify unacceptable practice; Check all plant and equipment; Consider changes of working methods; Discuss with ET, IEC and ER and propose mitigation measures to IEC and ER within 3 working days; Implement the agreed mitigation measures. (The above actions should be taken within 1 working day after the exceedance is identified)
Limit level being exceeded by more than one consecutive sampling days	Identify source(s) of impact; Inform IEC, contractor and EPD; Check monitoring data, all plant, equipment and Contractor's working methods; Discuss mitigation measures with IEC, ER and Contractor; Ensure mitigation measures are implemented; Increase the monitoring frequency to daily until no exceedance of Limit level for two consecutive days. (The above actions should be taken within 1 working day after the exceedance is identified)	Discuss with ET and Contractor on the mitigation measures; Review proposals on mitigation measures submitted by Contractor and advise the ER accordingly; Assess the effectiveness of the implemented mitigation measures. (The above actions should be taken within 1 working day after the exceedance is identified)	Discuss with IEC, ET and Contractor on the proposed mitigation measures; Request Contractor to critically review the working methods; Make agreement on the mitigation measures to be implemented; Assess the effectiveness of the implemented mitigation measures; Consider and instruct, if necessary, the Contractor to slow down or to stop all or part of the marine work until no exceedance of Limit level. (The above actions should be taken within 1 working day after the exceedance is identified)	Inform the ER and confirm notification of the non-compliance in writing; Rectify unacceptable practice; Check all plant and equipment; Consider changes of working methods; Discuss with ET, IEC and ER and propose mitigation measures to IEC and ER within 3working days; Implement the agreed mitigation measures; As directed by the Engineer, to slow down or to stop all or part of the marine work or construction activities. (The above actions should be taken within 1 working day after the exceedance is identified)

Event and Action Plan for Odour Patrol

Event		ACTION
	Person-in-charge of Odour Monitoring	Implementation Agent Identified by CEDD
Action Level		
Exceedance of Action Level	Identify source/reason of exceedance; Repeat odour patrol to confirm finding.	 Carry out investigation to identify the source/reason of exceedance; Rectify any unacceptable practice Implement more mitigation measures if necessary; Inform EPD or MD if exceedance is considered to be caused by expedient connections or floating debris.
Limit Level	·	· · · · · · · · · · · · · · · · · · ·
Exceedance of Limit Level	Identify source / reason of exceedance; Repeat odour patrol to confirm findings; Increase odour patrol frequency; If exceedance stops, cease additional odour patrol.	 Carry out investigation to identify the source/reason of exceedance. Investigation shall be completed within 2 weeks; Rectify any unacceptable practice; Formulate remedial actions; Ensure remedial actions properly implemented; If exceedance continues, consider what more/enhanced mitigation measures shall be implemented; Inform EPD or MD if exceedance is considered to be caused by expedient connections or floating debris.

Appendix 6.2

Summary for Notification of Exceedance

Ref. No.	Date	Time	Location	Construction Noise Level, dB(A)	Parameter	Action Level	Limit Level dB(A)	Follow-up action	
X_16N053	11-Oct-16	10:30	M1a-Harbour Road Sports Centre	80	Leq(30min)	when one documented complaint was received.	75	Possible reason:	Operation of generator and air compressors opposite to the monitoring statoin was observed as the major noise contribution under non WDII-CWB Contractor.
								Action taken / to be taken:	A repeat measurement was conducted to confirm result and reviewed the trend of previous noise monitoring and Contractor's working procedure.
								Remarks / Other Obs:	Demolition of Ex-WanChai WSD Pumping Station by hydraudlic grab and excavation at Portion 5 were conducted under Contract HK/2009/02 around the concerned location during the time of measurement. No major noise was observed from the above construction activities while operation of generator and air compressors opposite to the monitoring station under non WDII-CWB Contractor was observed as the major noise contribution during monitoring. As such, the exceedance was considered as non-Project related.
X_16N054	11-Oct-16	10:30	M1a-Harbour Road Sports Centre	80	Leq(30min)	when one documented complaint was received.	75	Possible reason:	Operation of generator and air compressors opposite to the monitoring statoin was observed as the major noise contribution under non WDII-CWB Contractor.
								Action taken / to be taken:	A repeat measurement was conducted to confirm result and reviewed the trend of previous noise monitoring and Contractor's working procedure.
								Remarks / Other Obs:	Defect rectification works within tunnel structure was conducted under Contract HK/2009/01 during the time of measurement while operation of generator and air compressors opposite to monitoring station
									under non WDII-CWB Contractor was observed as the major noise contribution during monitoring. As such, the exceedance was considered as non-Project related.
X_16N056	19-Oct-16	13:30	M1a-Harbour Road Sports Centre	81	Leq(30min)	when one documented complaint was received.	75	Possible reason:	Operation of generator and air compressors opposite to the monitoring statoin was observed as the major noise contribution under non WDII-CWB Contractor.
								Action taken / to be taken:	A repeat measurement was conducted to confirm result and reviewed the trend of previous noise monitoring and Contractor's working procedure.
								Remarks / Other Obs:	Demolition of Ex-WanChai WSD Pumping Station and excavation at Portion 5 were conducted under Contract HK/2009/02 around the concerned location during the time of measurement. No major noise was observed from the above construction activities while operation of generator and air compressors opposite to the monitoring station under non WDII-CWB Contractor was observed as the major noise contribution during monitoring. As such, the exceedance was considered as non-Project related.
X_16N057	19-Oct-16	13:30	M1a-Harbour Road Sports Centre	81	Leq(30min)	when one documented complaint was received.	75	Possible reason:	Operation of generator and air compressors opposite to the monitoring statoin was observed as the major noise contribution under non WDII-CWB Contractor.
								Action taken / to be taken:	A repeat measurement was conducted to confirm result and reviewed the trend of previous noise monitoring and Contractor's working procedure.
								Remarks / Other Obs:	Defect rectification works within tunnel structure was conducted under Contract HK/2009/01 during the time of measurement while operation of generator and air compressors opposite to monitoring station under non WDII-CWB Contractor was observed as the major noise contribution during monitoring. As such, the exceedance was considered as non-Project related.

Ref no.	Date	Tidal	Location	Parameters (Unit)	Measured	Action Level	Limit Level	Follow-up action	
X_16C045	5-Oct-16	Mid-flood	C1	DO(mg/l)	4.09	3.36	2.73	Possible reason:	Natural variation or changes of water quality in the vicinity of water abstraction location for the water quality monitoring station. Transition of action and limit level from wet season.
				Turbidity	9.63	9.10	10.25	Action taken/ to be taken:	Immediate repeated in-situ measurement had conducted to confirm the exceedances. Checking with contractor works and review previous monitoring data.
				SS	19.00	15.00	22.13	Remarks/ Other Obs:	No marine activity was conducted under Contract HK/2009/01 on the monitoring date. In view of no marine construction activity and considering transition period from wet season to dry season, the exceedance was considered not related to Contract HK/2009/01 construction works. No marine activity was conducted under Contract HK/2009/02 on the monitoring date. In view of no marine construction activity and considering transition period from wet season to dry season, the exceedance was considered not related to Contract HK/2009/02 construction works. No exceedance was recorded on the subsequent monitoring on 5 October 2016 ebb tide.
X_16C046	5-Oct-16	Mid-ebb	P1	DO(mg/l)	2.98	3.36	2.73	Possible reason:	Natural variation or changes of water quality in the vicinity of water abstraction location for the water quality monitoring station.
				Turbidity	3.59	9.10	10.25	Action taken/ to be taken:	Immediate repeated in-situ measurement had conducted to confirm the exceedances. Checking with contractor works and review previous monitoring data.
				ss	4.50	15.00	22.13	Remarks/ Other Obs:	Trimming of rock slope profile was conducted under Contract HK/2012/08 on the monitoring date. Contractor mitigation measures including the use of silt curtain was generally in place. In view of the above, the exceedance was considered not project related. No exceedance was recorded on the subsequent monitoring on 8 October 2016 ebb tide.
X_16C047	11-Oct-16	Mid-ebb	C7	DO(mg/l)	4.80	3.36	2.73	Possible reason:	Natural variation or changes of water quality in the vicinity of water abstraction location for the water quality monitoring station.
				Turbidity	4.96	9.10	10.25	Action taken/ to be taken:	Immediate repeated in-situ measurement had conducted to confirm the exceedances. Checking with contractor works and review previous monitoring data.
				SS	21.00	15.00	22.13	Remarks/ Other Obs:	No marine activity was conducted under Contract HY/2009/15 at Causeway Bay Typhoon Shelter on the monitoring date. In view of no marine construction activity, the exceedance was considered not related to Contract HY/2009/15 construction works. No marine activity was conducted under Contract HY/2010/08 on the monitoring date, and the installed silt screen was in place. In view of the above, it was considered that the exceedance was not project related. No exceedance was recorded on the subsequent monitoring.

Ref no.	Date	Tidal	Location	Parameters (Unit)	Measured	Action Level	Limit Level	Follow-up action	
X_16C048	26-Oct-16	Mid-flood	C7	DO(mg/l)	6.50	3.36	2.73	Possible reason:	Natural variation or changes of water quality in the vicinity of water abstraction location for the water quality monitoring station. Transition of action and limit level from wet season.
				Turbidity	6.30	9.10	10.25	Action taken/ to be taken:	Immediate repeated in-situ measurement had conducted to confirm the exceedances. Checking with contractor works and review previous monitoring data.
				SS	16.00	15.00	22.13	Remarks/ Other Obs:	No marine activity was conducted under Contract HY/2009/15 at Causeway Bay Typhoon Shelter on the monitoring date. In view of no marine construction activity and considering transition period from wet season to dry season, the exceedance was considered not related to Contract HY/2009/15 construction works. No marine activity was conducted under Contract HY/2010/08 on the monitoring date, and the installed silt screen was in place. In view of the above and considering transition period from wet season to dry season, it was considered that the exceedance was not project related. No exceedance was recorded on the subsequent monitoring.



Ref no.	Date	Tidal	Location	Parameters (Unit)	Measured	Action Level	Limit Level	Follow-up action	
X_16W056	3-Oct-16		WSD19	DO(mg/l)	4.00	3.66		Possible reason:	Natural variation or changes of water quality in the vicinity of water quality monitoring station.
				Turbidity	14.56	8.04	9.49	Action taken/ to be taken:	Immediate repeated in-situ measurement to confirm the exceedances. Checking with Contractor works and review previous monitoring data.
				ss	22.00	13.00	14.43	Remarks/ Other Obs:	No marine activity was conducted under Contract HK/2012/08 on the monitoring date. The location of the construction area was at downstream of monitoring station WSD19 during monitoring period. In view of the above, the exceedances of turbidity and suspended solid were considered not project related.
X_16W057	5-Oct-16	Mid-flood	WSD19	DO(mg/l)	4.10	3.66	3.28	Possible reason:	Natural variation or changes of water quality in the vicinity of water quality monitoring station. Transition of action and limit level from wet season.
				Turbidity	8.07	8.04	9.49	Action taken/ to be taken:	Immediate repeated in-situ measurement to confirm the exceedances. Checking with Contractor works and review previous monitoring data.
				SS	11.50	13.00	14.43	Remarks/ Other Obs:	Trimming of rock slope profile was conducted under Contract HK/2012/08 on the monitoring date. Contractor mitigation measures including the use of silt curtain was generally in place. In view of the above and considering the transition period from wet season to dry season, the exceedance was considered not project related. No exceedance was recorded on the subsequent monitoring on 5 October 2016 during ebb tide.
X_16W058	5-Oct-16	Mid-flood	RW21-P789	DO(mg/l)	3.69	3.66	3.28	Possible reason:	Natural variation or changes of water quality in the vicinity of water quality monitoring station. Transition of action and limit level from wet season.
				Turbidity	9.10	8.04	9.49	Action taken/ to be taken:	Immediate repeated in-situ measurement to confirm the exceedances. Checking with Contractor works and review previous monitoring data.
				ss	15.50	13.00	14.43	Remarks/ Other Obs:	No marine activity was conducted under Contract HK/2009/02 on the monitoring date and the installed silt screen was generally in order. In view of no marine activity was conducted and considering the transition period from wet season to dry season, the exceedances of turbidity and suspended solid were considered not project related. No exceedance was recorded on the subsequent monitoring on 5 October 2016 during ebb tide.
X_16W059	19-Oct-16	Mid-flood	WSD19	DO(mg/l)	5.2	3.66	3.28	Possible reason:	Natural variation or changes of water quality in the vicinity of water quality monitoring station. Transition of action and limit level from wet season.
				Turbidity	10.20	8.04	9.49	Action taken/ to be taken:	Immediate repeated in-situ measurement to confirm the exceedances. Checking with Contractor works and review previous monitoring data.
				SS	12.00	13.00	14.43	Remarks/ Other Obs:	No marine activity was conducted under Contract HK/2012/08 on the monitoring date. In view of no marine activity and considering transition period from wet season to dry season, the exceedance was considered not project related. No exceedance was recorded on the subsequent monitoring on 19 October 2016 ebb tide.

-	1-		T	T	T	т	1	D		
Ref no.	Date	Tidal	Location	Depth	Parameters (Unit)		Action Level	Limit Level	Follow-up action	
X_16D0040	3-Oct-16	Mid-ebb	Ex-WPCWA SE	Bottom	DO(mg/I)	4.93	5.36	5.35	Possible reason:	Possible in relation to the upstream organic discharge and variation of water quality within Ex-PCWA area. Transition of action and limit level from wet season.
									Action taken/ to be taken:	Repeated the measurement to confirm the result. No odour nuisance was noted during the DO monitoring. Checking with Contractor works and review previous monitoring data.
									Remarks/ Other Obs:	No marine construction activity was conducted under Contract HY/2009/15 on the monitoring date. Upstream discharge from nearby culvert was noted. In view of the above and considering the transition period from wet season to dry season, the exceedance was considered not related to Project works.
X_16D0041	3-Oct-16	Mid-ebb	Ex-WPCWA SW	Middle	DO(mg/I)	3.35	3.84	3.73	Possible reason:	Possible in relation to the upstream organic discharge and variation of water quality within Ex-PCWA area. Transition of action and limit level from wet season.
									Action taken/ to be taken:	Repeated the measurement to confirm the result. No odour nuisance was noted during the DO monitoring. Checking with Contractor works and review previous monitoring data.
									Remarks/ Other Obs:	No marine construction activity was conducted under Contract HY/2009/15 on the monitoring date. Upstream discharge from nearby culvert was noted. In view of the above and considering the transition period from wet season to dry season, the exceedance was considered not related to Project works.
X_16D0042	5-Oct-16	Mid-flood	C6	Middle	DO(mg/I)	2.65	3.13	2.00	Possible reason:	Possible in relation to the upstream organic discharge and variation of water quality within Ex-PCWA area. Transition of action and limit level from wet season.
									Action taken/ to be taken:	Repeated the measurement to confirm the result. No odour nuisance was noted during the DO monitoring. Checking with Contractor works and review previous monitoring data.
									Remarks/ Other Obs:	No marine construction activity was conducted under Contract HY/2009/15 on the monitoring date. In view of no marine construction activity and considering the transition period from wet season to dry season, the exceedance was considered not realted to HY/2009/15 project works. No marine construction activity was conducted under Contract HY/2010/08 on the monitoring date. In view of no marine construction activity and considering the transition period from wet season to dry season, the exceedance was considered not related to HY/2010/08 project works. No exceedance was recorded on the subsequent monitoring on 5 October 2016 ebb tide.
X_16D0043	5-Oct-16	Mid-flood	Ex-WPCWA SE	Surface	DO(mg/l)	3.42	4.26	3.61	Possible reason:	Possible in relation to the upstream organic discharge and variation of water quality within Ex-PCWA area.
									Action taken/ to be taken:	Repeated the measurement to confirm the result. No odour nuisance was noted during the DO monitoring. Checking with Contractor works and review previous monitoring data.
									Remarks/ Other Obs:	No marine construction activity was conducted under Contract HY/2009/15 on the monitoring date. Upstream discharge from nearby culvert was noted. In view of the above, the exceedance was considered not related to Project works.
L						1				

Ref no.	Date	Tidal	Location	Depth	Parameters (Unit)	Measured	Action Level	Limit Level	Follow-up action	
										Possible in relation to the upstream organic discharge and variation of water quality within Ex-PCWA
X_16D0044	5-Oct-16	Mia-flood	Ex-WPCWA SE	Bottom	DO(mg/l)	3.92	5.36	5.35	Possible reason:	area. Transition of action and limit level from wet season.
									Action taken/ to be taken:	Repeated the measurement to confirm the result. No odour nuisance was noted during the DO monitoring. Checking with Contractor works and review previous monitoring data.
									Remarks/ Other Obs:	No marine construction activity was conducted under Contract HY/2009/15 on the monitoring date. Upstream discharge from nearby culvert was noted. In view of the above and considering the transition period from wet season to dry season, the exceedance was considered not related to Project works.
X_16D0045	5-Oct-16	Mid-flood	Ex-WPCWA SW	Middle	DO(mg/l)	3.43	3.84	3.73	Possible reason:	Possible in relation to the upstream organic discharge and variation of water quality within Ex-PCWA area. Transition of action and limit level from wet season.
									Action taken/ to be taken:	Repeated the measurement to confirm the result. No odour nuisance was noted during the DO monitoring. Checking with Contractor works and review previous monitoring data.
									Remarks/ Other Obs:	No marine construction activity was conducted under Contract HY/2009/15 on the monitoring date. Upstream discharge from nearby culvert was noted. In view of the above and considering the transition period from wet season to dry season, the exceedance was considered not related to Project works. No exceedance was recorded on the subsequent monitoring on 5 October 2016 ebb tide.
X_16D0046	5-Oct-16	Mid-ebb	Ex-WPCWA SE	Surface	DO(mg/l)	4.24	4.26	3.61	Possible reason:	Possible in relation to the upstream organic discharge and variation of water quality within Ex-PCWA
										area. Transition of action and limit level from wet season.
									Action taken/ to be taken:	Repeated the measurement to confirm the result. No odour nuisance was noted during the DO monitoring. Checking with Contractor works and review previous monitoring data.
									Remarks/ Other Obs:	No marine construction activity was conducted under Contract HY/2009/15 on the monitoring date. Upstream discharge from nearby culvert was noted. In view of the above and considering the transition
										period from wet season to dry season, the exceedance was considered not related to Project works. No exceedance was recorded on the subsequent monitoring on 8 October 2016 ebb tide.
X_16D0047	5-Oct-16	Mid-ebb	Ex-WPCWA SE	Bottom	DO(mg/l)	4.72	5.36	5.35	Possible reason:	Possible in relation to the upstream organic discharge and variation of water quality within Ex-PCWA area. Transition of action and limit level from wet season.
									Action taken/ to be taken:	Repeated the measurement to confirm the result. No odour nuisance was noted during the DO monitoring. Checking with Contractor works and review previous monitoring data.
									Remarks/ Other Obs:	No marine construction activity was conducted under Contract HY/2009/15 on the monitoring date. Upstream discharge from nearby culvert was noted. In view of the above and considering the transition period from wet season to dry season, the exceedance was considered not related to Project works. No exceedance was recorded on the subsequent monitoring on 8 October 2016 ebb tide.

Ref no.	Date	Tidal	Location	Depth			Action Level		Follow-up action	
X_16D0048	11-Oct-16	Mid-flood	Ex-WPCWA SE	Bottom	DO(mg/l)	5.04	5.36	5.35	Possible reason:	Possible in relation to the upstream organic discharge and variation of water quality within Ex-PCWA area. Transition of action and limit level from wet season.
									Action taken/ to be taken:	Repeated the measurement to confirm the result. No odour nuisance was noted during the DO monitoring. Checking with Contractor works and review previous monitoring data.
									Remarks/ Other Obs:	No marine construction activity was conducted under Contract HY/2009/15 on the monitoring date. Upstream discharge from nearby culvert was noted. In view of the above and considering the transition period from wet season to dry season, the exceedance was considered not related to Project works.
X_16D0049	13-Oct-16	Mid-ebb	Ex-WPCWA SE	Bottom	DO(mg/l)	5.27	5.36	5.35	Possible reason:	Possible in relation to the upstream organic discharge and variation of water quality within Ex-PCWA area. Transition of action and limit level from wet season.
									Action taken/ to be taken:	Repeated the measurement to confirm the result. No odour nuisance was noted during the DO monitoring. Checking with Contractor works and review previous monitoring data.
									Remarks/ Other Obs:	No marine construction activity was conducted under Contract HY/2009/15 on the monitoring date. Upstream discharge from nearby culvert was noted. In view of the above and considering the transition period from wet season to dry season, the exceedance was considered not related to Project works. No exceedance was recorded on the subsequent monitoring on 13 October 2016 flood tide.
X_16D0050	15-Oct-16	Mid-ebb	Ex-WPCWA SE	Bottom	DO(mg/l)	5.21	5.36	5.35	Possible reason:	Possible in relation to the upstream organic discharge and variation of water quality within Ex-PCWA area. Transition of action and limit level from wet season.
									Action taken/ to be taken:	Repeated the measurement to confirm the result. No odour nuisance was noted during the DO monitoring. Checking with Contractor works and review previous monitoring data.
									Remarks/ Other Obs:	No marine construction activity was conducted under Contract HY/2009/15 on the monitoring date. Upstream discharge from nearby culvert was noted. In view of the above and considering the transition period from wet season to dry season, the exceedance was considered not related to Project works. No exceedance was recorded on the subsequent monitoring on 15 October 2016 flood tide.

Appendix 9.1

Complaint Log

Environmental Complaints Log

Complaint Log No.	Date of Complaint	Received From and Received By	Location of Complainant	Nature of Complaint	Out	tcome	Status
100321a	21/3/2010	ICC Case no. 1-224618029, Ms. Tsang	Location near Tin Hau	Complaint regarding the loud noise and dark smoke in the course of dredging works on 21 March 2010 (Sunday).	'/	A valid Construction Noise Permit no. GW-RS0119-10 was granted from EPD since 18 th Feb. 2010 for the dredging works which carry out at area for North Point Reclamation.	Closed
					2)	Officer from Marine Department, Police and EPD's officer attended the scene for inspection and investigation.	
					3)	The Contractor (CHEC-CRBC JV) strictly comply all the conditions in CNP and take all mitigation measures in order to minimize the potential impacts to surrounding sensitive receivers. A formal letter was issued out by CHEC-CRBC JV and to explain the status of the recent construction activities.	
					4)	No limit level exceedance was recorded on the noise measurement during day time and evening time noise measurement on 23 March 2010. Additional restrict hours noise monitoring at Causeway Bay Community and City Garden was conducted on 5 April 2010 (Public Holiday). No limit level exceedance was recorded in the monitoring.	
					5)	No further complaints were received from Mr. Tsang in the reporting month. The complaint is considered closed.	
100321b	21/3/2010	Unknown	breakwater of the	A public complaint and enquiry regarding loud noises emanated from dredging activities on 21/3/2010 (Sunday) until 2220 hours and between 1920-1946 hours in the evening of 22 March		A valid Construction Noise Permit no. GW-RS0119-10 was granted from EPD since 18 th Feb. 2010 for the dredging works at area for North Point Reclamation during general holidays including Sunday between 0700-2300 hours and any day not being a general holiday between 1900-2300hours. It is complied with the condition of CNP.	Closed
				2010(Monday).	2)	Officer from Marine Department, Police and EPD's officer attended the scene for inspection and investigation.	
					3)	No limit level exceedance was recorded on the noise measurement during day time and evening time noise measurement on 23 March 2010. Additional restrict hours noise monitoring at Causeway Bay Community and City Garden was conducted on 5 April 2010 (Public Holiday). No limit level exceedance was recorded in the monitoring.	
					4)	No further complaints were received in the reporting month. The complaint is considered closed.	



Complaint Log No.	Date of Complaint	Received From and Received By	Location of Complainant	Nature of Complaint	Out	come	Status
100504	4/5/2010	complainant received by ICC (ICC case: 1-	ninant ed by ICC case: 1-	Complaint on the noise nuisance due to the large scale of dredging machine (face to Island East Corridor) in particular the	,	Contractor for HY/2009/11 was granted valid Construction Noise Permit no. GW-RS0119-10 for their dredging works. Contractor has implemented mitigation measures to reduce the working hour not later than 2230.	Closed
		233384048)		hours 1900 to 0800 and request to reduce the noise level.	2)	According to RSS 's record, no more daytime and night time dredging since the departure of the split hopper barge from the workplace on 29 April 2010 at 1900 hrs to 5 May 2010.	
					3)	No further complaints were received in the reporting month. The complaint is considered closed.	
100731	31/7/2010	Mr. Lee received by ICC (CC Case:		Complaint on the noise nuisance due to the dredging works.	'	Contractor for HY/2009/11 was granted valid Construction Noise Permit no. GW-RS0371-10 for their dredging works.	Closed
		1-250702681)		operated concurrently.	2)	There was only 1 grab dredger operated by Contractor within NPR project site area for dredging works.	
					3)	No noise exceedance was recorded at noise monitoring station at Victoria Centre on 27 July and 3 August 2010 during daytime and evening time period.	
					4)	It is considered as invalid from the EP and CNP point of view. $ \\$	
100812	12/8/2010	Mr. Wong, Harbour Heights (Management) Ltd.	Harbour Heights	Management office received their resident complained on the noise nuisance from the dredging works at the marine	,	Contractor for HY/2009/11 was granted valid Construction Noise Permit no. GW-RS0371-10 for their dredging works. Contractor has implemented mitigation measures to reduce the working hour not later than 2230.	Closed
			works area adjacent to the Harbour Height during the period from 0700 to 2200.		No noise exceedance was recorded at noise monitoring station at Victoria Centre on 10 and 17 August 2010 during daytime and evening time period.		
					3)	It is considered as invalid complaint. No further complaints were received in the reporting month. The complaint is considered closed.	



Complaint Log No.	Date of Complaint	Received From and Received By	Location of Complainant	Nature of Complaint	Out	come	Status			
101108	8/11/2010	Mr. Nip received by ICC (CC Case)	Sai Wan Ho	Visual concern around the seaside silt screen outside the WSD freshwater intake pump at Sai Wan Ho (Monitoring station ref no WSD15)	1)	Contractor for HY/2009/11has been regular checked of condition and removal of trapped rubbish before the dismantling of the floating silt screen to be replaced by wall mount silt screen.	Closed			
				,	2)	Follow-up action had been immediately carried out to check and clear the floating refuse around the seaside silt screen after receipt of the complaint.				
					3)	Removal of seaside silt screen outside the WSD freshwater intake (WSD15) by contractor HY/2009/11 was checked and confirmed dated 9 November 2010. Silt screen has been deployed into the existing steel frame at WSD15 for the protection of WSD salt water intake.				
101110	10/11/2010	Mr. Wong, Harbour Heights (Management) Ltd.	Harbour Heights	Management office received their resident complained on the noise nuisance from the power mechanical equipment during the 0700 to 2200hrs		Contractor for HY/2009/11 was granted valid Construction Noise Permit no. GW-RS0870-10 for their dredging works during evening time. Contractor has implemented mitigation measures to reduce the working hour not later than 2230.	Closed			
								2)	No noise exceedance was recorded at noise monitoring station at Victoria Centre on 4 and 10 November 2010 during daytime and evening time period.	
					3)	It is considered as invalid complaint. No further complaints were received in the reporting month. The complaint is considered closed.				
101203	3/12/2010, 01:45a.m.	The resident of Block 11, City Garden by ICC referral from Marine	North Point	Bad odour was generated from the dredging plant off North Point	1)	The first investigation was carried out by Marine Department patrol in the morning on 3 Dec 2010 at around 10:00 and revealed that a few working barges were anchoring in the vicinity without carrying out dredging work.	Closed			
		Department			2)	A further specific investigation inspection on contractor's backhoe barge in the vicinity of City Garden was jointly conducted with Engineer Representatives (AECOM/RSS), and ET on 8 Dec 2010 at 11:30. No bad odour was noted during the investigation.				
					3)	Routine dredging operation of the backhoe barge was performed during the jointed investigation inspection and it was revealed that no bad odour was attributed by the dredged materials inspected.				
101206	6/12/2010	Ms Lui, the resident of 27/F, Block 10, City	City Garden, North Point	Two barges were generating noise at 22:00 on 6 December 2010 in which the noise from	1)	ET confirmed the following information with resident site staff on the complaint: • It was referred to the filling operation at North Point	Closed			



Complaint Log No.	Date of Complaint	Received From and Received By	Location of Complainant	Nature of Complaint	Outcome	Status
	•	Garden by ICC (ICC case: 1- 266039336)	•	filling operation was louder than the traffic noise & visual impact was generated due to the spotlight pointing directly to the complainant flat, suspected the filling operation was part of Wanchai Development Phase II; Complainant also raised the same complaint to District Councillor, Mr. Hui on 7 Dec 2010 regarding the night-time noise and suspected earlier start of work at 06:30. Complaint also requested for limiting the plant operating hours from 09:00-21:00.	Reclamation of Central Wan Chai Bypass site area instead of part of Wanchai Development Phase II; • Two derrick barges were in operation at the time of complaint for placing 400 rockfill onto the excavation trench and for levelling the formation level to receive the pre-cast caisson seawall; • Flood light on the control mast of derrick barge have no lighting shields for the prevention of glare of flood lights; • No starting work on 7 Dec 2010 at 0630hours. 2) PME used in restricted hours were checked and confirmed compliant with valid CNP no. GW-RS0870-10. The noise level recorded on 6 Dec 2010 was complied with the noise criteria during restricted hour; 3) It was found that the occasional noise nuisance might be caused by the hitting or scratching onto the rock surface during loading down the grab onto the Grade 400 rockfill; 4) The absence of the lighting shields at flood light results in visual glare to the complainant at night-time. 5) Contractor was advised to minimize the finishing time of placing Grade 400 rockfill at 2100hrs and switch off all unnecessary flood lights apart from the light for the safety and security purpose; 6) No further complaint was received after implementation of proposed measures	
110415	15/04/2011	The resident, Mr Law at Victoria Centre by ICC (ICC#1- 281451236)	North Point	A dust generation and a concern of mosquitoes breeding complaint in which suspected the filling operation was part of North Point Reclamation.	 The concerned stockpile was a working stockpile under Contract HY/209/15 and was covered at night time after work. Water spraying on the haul road and potential dust generating material at least 4 times a day was conducted by contractor that complies with the requirement. It is considered invalid but preventive actions can be taken because the stockpile is relatively large and easily visible by complainant. It was recommended that increasing the frequency of water spraying shall be conducted to all potential dust generating materials and activities. Besides, Contractor should consider to cover the idle part of the stockpile The concern of mosquitoes breeding is out the scope of EM&A, the follow-up action is not reported in this monthly EM&A report. 	Closed



Complaint Log No.	Date of Complaint	Received From and Received By	Location of Complainant	Nature of Complaint	Out	come	Status
110419	19/04/2011	Ms Chiu at Victoria Centre at Victoria Centre by ICC (ICC# 1- 272874759)	North Point	The episode of night noise on 19/4/11 and 20/4/11 at 2:50 am and the noise lasted for 30 minutes per night.	''	According to the RSS's record, there was no construction works undertaken under the EP-356/2009 during the concern time period. There was no abnormal real-time noise monitoring data recorded in RTN1 - FEHD Hong Kong Transport Section Whitefield Depot which is next to the Victoria Centre. It is considered as invalid complaint under this Project.	Closed
110617	9/06/2011	Mr. Law from Victoria Centre Management Office	North Point	An odour nuisance suspected generating from the discharge point – Channel T at Watson Road in part of the site area was related to CWB under Contract no. HY/2009/11	1)	The complaint was received by ET on 13 Jun 2011. During the weekly site inspection on 7 and 17 June 2011, there was no any odour impact detected in the site area. According to the site record, there was muddy water discharged from the unknown source at upstream of Channel T during heavy rainstorm. No any site surface runoff to the Channel T and out of site boundary was observed in the inspection.	Closed
			3)	In order to prevent muddy water washing out to the water body under heavy rainstorm, a silt curtain was installed at the outfall of the channel by Contractor. ET confirmed with the Resident Site Staff that a silt curtain was installed at the outfall of the channel to prevent muddy water washing out to the water body under heavy rainstorm. Besides, regular cleaning of refuse in the channel has been conducted by Contractor.			
			4)	A further site investigation on 28 June 2011 revealed that no odour nuisance was detected at the upstream of the Channel T and no source of odour nuisance was identified at site. As such, it was concluded that the source of odour nuisance was not related to the Project works.			
					5)	Although no source of odour nuisance was identified at site, the muddy water and dirt from the unknown source at upstream of Channel T may cause a potential smell during low tide and low water flow. Contractor was reminded to remove the silt curtain at the channel on non-rainy day so as to avoid the accumulation of the sediment and dirt in the water channel.	



Complaint Log No.	Date of Complaint	Received From and Received By	Location of Complainant	Nature of Complaint	Out	come	Status
110709	09/07/2011	Mr. Au from City Garden Management Office	North Point	A complaint letter to Contractor HY/2009/11 was raised by Cayley Property Management Limit on 9 July 2011 regarding a series of pump breakdown events at seawater intake of City Garden on 4, 6, 7 and 8 July 2011. A lot of rubbish such as plastic bags, nylon bags, nylonwire mesh was observed sucking from the seawater intake at the seawater front of Block 7 of City Garden affecting the operation of seawater pump plant.	2)	Contractor conducted formation works for installation of caisson seawall at C27, C28, C29 and C30 on 4, 6, 7 and 8 July 2011 and no dredging work was conducted during this time period Water mitigation measures of an 80m long silt curtain at the site boundary in front of City Garden Relocation of silt curtain and silt curtain at the outfall of the channel were provided and maintained to accommodate the site works. All vessels are equipped with rubbish collection facilities and disposed the rubbish regularly. Also, daily cleaning actions had been taken by contractor to minimize floating refuse within the site boundary. Moreover, it has been reported several times that discharged from outfall pipeline outside the site boundary near the intake of the pump maybe considered as another source of rubbish generation.	Closed
					4)	Referring to the record provided by Cayley Property Management Limit, the trapped rubbish was unlikely generated from the construction works. It was considered that complaint is invalid and not related to project.	
110710	09/07/2011	Complainant by ICC (ICC no. 1-301520309	North Point	It was received at 00:56 on 10 July 2011. There was complained a derrick barge unloading rockfill material off the shore facing the Harbour Grant HK Hotel causing noise nuisance.	',	ET confirmed with the Resident Site Staff that the complaint was referred to Contract HY/2009/15 for the loading and unloading of fill material at two barges operation in the sea at around 300m adjacent to Island Eastern Corridor (Oil Street Chainage) where is outside the Site of HY/2009/15 in the period of around 19:45 on 9 July to 1:00 on 10 July 2011.	Closed
					2)	The material loading and unloading operation processed in restricted hours was checked without a valid CNP. It was found that the operation was due to an unexpected water leakage of the hopper barge and considered an incident.	
					3)	According to the incident report provided from RSS on 20 July 2011, around 7:30 pm the barge S22 was inclined slightly and slightly water leakage might occur. Due to marine safety concern, the hopper barge would open the hopper to release the contained materials in order to reduce the weight and stabilize the barge. In consider of slight water leakage, the operator decided to use the nearby Derrick Barge ST32 to help for unload the general fill materials first and the unloading operation was started at around 7:45pm, and end at around 1:00 am. Contractor was reminder to provide frequent check of vessel condition	



Complaint Log No.	Date of Complaint	Received From and Received By	Location of Complainant	Nature of Complaint	Out	tcome	Status
						so as to prevent recurrent by barge defect	
110723a	Department published a notice l		It was referred by AECOM to ET on 28 July 2011 RSS confirmed that the notice was prepared by Victoria Centre's Management office to their resident and the advice was only given on the extension construction works (for Contract HY/2009/15) to 7am-9pm from Monday to Saturday except Public Holidays and Sundays.				
					3)	As a mitigation measure to minimize the noise nuisance in the vicinity of the residents, rock breaking activities will be started at 8am and is expected to be completed by mid- August 2011.	Closed
		4)	No noise exceedance was recorded at construction noise monitoring station at Victoria Centre on 19 and 25 July 2011 during daytime while breaking and excavation works were undertaken during monitoring.				
				5	5)	In conclusion, it was related to the construction works under Contract HY/2009/15 and mitigation measure was provided. The complainant was satisfied with the arrangement and no further complaint was received after proposed measures.	
110723b	23/07/2011	Ms. Yau at Block	North Point	Reclamation work was conducted at Causeway Bay	1)	It was referred by AECOM to ET on 8 August 2011	
		2, Victoria Centre by ICC no. 1- 304013959		Typhoon Shelter at 7am on 23 July 2011. She complained that the works shall be started later to minimize the noise nuisance	2)	With reference to the construction noise monitoring at Vitoria Centre, no exceedance was recorded on 19 and 25 July 2011 during daytime while breaking and excavation works were undertaken during monitoring	
				to the vicinity of the residents in early morning	3)	As a mitigation measure to minimize the noise nuisance in the vicinity of the residents, rock breaking activities will be started at 8am and is expected to be completed by mid-August 2011.	Closed
					4)	In conclusion, it was related to the construction works under Contract HY/2009/15 and mitigation measure was provided. The complainant was satisfied with the arrangement and no further complaint was received after proposed measures.	
110727a	27/07/2011	Mr. Law from Victoria Centre Management Office by ICC no. 1-304616162	North Point	It was complained by Mr. Law from Victoria Centre Management Office on 27 July 2011 regarding construction noise generated by the construction operations of	1) 2) 3)	It was referred by AECOM to ET on 28 July 2011 RSS confirmed to start the rock breaking activities for Contract HY/2009/15 at 8am as a mitigation measure to minimize the noise nuisance in the vicinity of the residents. No noise exceedance was recorded at construction noise	Closed



Complaint Log No.	Date of Complaint	Received From and Received By	Location of Complainant	Nature of Complaint	Outcome	Status
				Central-Wanchai Bypass at noon rather than in morning at 7am.	monitoring station at Victoria Centre on 25 July and 4 August 2011 during daytime while breaking and excavation works were undertaken during monitoring.	
					 In conclusion, it was related to the construction works under Contract HY/2009/15 and mitigation measure was provided. No further complaint from complainant was received after proposed the mitigation measure. 	
110727b	27/07/2011	Ms. Chiu by ICC	North Point	Noise nuisance from the excavation works for the	1) It was referred by AECOM to ET on 28 July 2011	
		no.1-304615409		Highways Department adjacent to the Victoria Centre was conducted from 7am	With reference to the construction noise monitoring at Vitoria Centre, no exceedance was recorded on 25 July and 4 and 10 August 2011 during daytime while breaking and excavation works were undertaken during monitoring.	
	08/08/2011		 As a mitigation measure to minimize the noise nuisance in the vicinity of the residents, rock breaking activities will be started at 8am. 			
		However, complainant did not satisfy with the response on the noise nuisance from the rock-breaking during morning in front of Victoria Centre and then further complaint via 1823 on 7 August 2011.	Closed			
					5) Highways contacted the complainant on 15 August 2011 that the noisy rock breaking operation had been completed.	
					Remarks: There will be counted as two complaints in this complaint log.	
110810	10/08/2011	Mr. Yip by ICC no. 1 – 306740207	North Point	Muddy water was discharged from work site to the seafront near Oil Street during heavy rain. The environmental protection measures were not good enough and are needed to rectify.	1) It was referred by AECOM to ET on 17 August 2011. 2) Confirmed with RE, Muddy water was caused by a heap of earth being washed to the sea by heavy rain. The heap of earth was referred as a small stockpile placed close to the seafront in front of Oil Street within the site area under handover transition period from contract HY/2009/11 to contract HY/2009/19. The necessary mitigation measures to protect the small stockpile against rainfall were missing at the time of complaint.	Closed
					3) Due to the missing of mitigation measures to protect the small stockpile during handover transition period, loose material was washed into the harbour when heavy rain came. Muddy water was formed and dispersed in the sea that caused the water quality and visual concern to the public. The complaint was considered as valid. 4) Contractors were advised to relocate the loose materials	



Complaint Log No.	Date of Complaint	Received From and Received By	Location of Complainant	Nature of Complaint	Out	tcome	Status
						away from the coastline as far as practicable. Any loose material placed which needed to be placed near the coastline shall be properly compacted or covered as appropriate. To avoid any further environmental deficiency, Contractors shall ensure all necessary environmental mitigation measures will not be missing during site area handover.	
110826	110826 26/08/2011	Grand Hyatt and a complainant by ICC	Wan Chai	Construction noise and vibration nuisance generated from the works at Convention Avenue and inside the HKCEC1 reclamation area.	1)	Confirmed with the Resident Site Staff that the construction works were referred to the Contractor HK/2009/01. The Excavator mounted breaker at Convention Avenue and Drilling rig at HKCEC1 reclamation area were the dominant construction noise source during this period.	
				3)	The drilling rig at HKCEC1 reclamation area and excavator mounted breaker at Convention Avenue were then temporary suspended after received the complaint.		
					4)	Investigation revealed that the erected noise barrier (4m cantilevered movable noise barrier for the drilling rig and 1m movable noise barrier for the excavator mounted breaker) were not located close to the plants to provide adequate noise screening.	Closed
					5)	Contractor was advised to avoid concurrent operation of construction plants at site. Further enhancement of movable noise barriers at HKCEC1 and providing noise enclosure for the excavator mounted breaker at Convention Avenue are needed.	
					6)	Further site investigation and checking on 31 August and 7 September 2011 revealed that the implemented noise mitigation measures were in proper and minimize the noise impact.	
110826A	26/08/2011	A complaint letter from Mr. Au of Cayley Property of City Garden	North Point	Harbor front adjacent to their cooling water intake suction which caused 3 times of system breakdown of the sea water pump on 9, 22 and 25 August 2011.	1)	It was referred by AECOM to ET on 29 August 2011. Confirmed with the Resident Site Staff that the • construction works were referred to the Contractors HY/2009/11 and HY/2009/19. • The pump is located on the site area of HY/2009/19. • A temporary garbage defender was installed on 23 July 2011 by HY/2009/11 and the shape of the defender was adjusted on 8 August 2011 in order to excluse the outfall.	Closed
						 An ad hoc inspection of the effectiveness of garbage defender was conducted with RSS (CWB project 	



Complaint Log No.	Date of Complaint	Received From and Received By	Location of Complainant	Nature of Complaint	Out	come	Status
						team), contractor of HY/200911 and HY/2009/19 and IECon 29 August 2011. Inspection report of it was submitted to RSS on 19 September 2011. • Daily cleaning near the water intake was conducted	
						 twice a day by contractor HY/2009/19. In response to City Garden request, the contractors have set up the temporary garbage defender in function and collect the floating refuses, but cannot eliminate all refuses, in particular the refuse coming from the seabed 	
					2)	According to the complaint letter from Cayley Property, the outcomes of the preventive measures were not complying wih their expectation.	
					3)	During on-site inspection, floating refuses observed occasionally outside the garbage defender. No conclusion could be made for the source of these floating refuses. On the other hand, some of the refuses were observed floating behind the garbage defender during investigation.	
					4)	All daily cleaning actions had been taken by contractor to minimize floating refuse inside the construction site.	
					5)	It was noted that the cooling water intake was accessible to the public. As such, fish breeding and fishing activities were observed even though a notice has already hoisted. Also, tripping of rubbish by the passers-by could result in a lot of rubbish accumulated around the intake point.	
					6)	Referring to the record provided by CPML, there were a lot of nylon/ plastic bags and nylon wire mesh that matched those rubbishes generated from the public activities.	
					7)	Contractors have fulfilled the requirement of site cleanness and no exceedance was recorded during Water Quality Monitoring. It is consider the cause of this complaint is not related to project and environmental issue in this project as well. No more complaint received after ad-hoc inspection	
111014	14/10/2011	The complainant, Ms. Tam complained via hotline 1823	Wan Chai	The polluted fumes and exhaust from the excavation by sub-contractor of CEDD on pedestrian way outside no.25 Harbour Road (in front of the Harbour Centre)	1)	RSS notified ET to carry out investigation on 17 October 2011. ET confirmed with the Resident Site Staff that the location of the excavator was within site area of Contract no. HK/2009/02 undertaking the water cooling main reprovision works along the Harbour Road. The plants including the excavator have been checked before using	Closed



Complaint Log No.	Date of Complaint	Received From and Received By	Location of Complainant	Nature of Complaint	Outcome	Status
					at the site. However, the polluted fumes and exhausted from the excavator was caused due to insufficient maintenance of the plant after using at site.	
					After receiving the complaint, the excavator was then removal off-site for checking and maintenance works on 17 October 2011.	
					Contractor was reminded to enhance regular checking and maintenance to all plants at site.	
					5) RSS has replied to the complainant on the arrangement of the measures taken on 17 October 2011. Complainant was satisfied with the response and follow-up action taken by the Contractor.	
111104	04/11/2011	Mr. Liu from LCSD complained via Contractor Complaint Hotline	Wan Chai	Complain about a tree near the site of pipe installation works outside Wan Chai Swimming Pool at Harbour Road, the status is not healthy and roof ball of two trees inside the site near Renaissance Hong Kong Harbour View Hotel at Convention Avenue were half cut.	 ET confirmed with the Resident Site Staff that A tree near the site of pipe installation works outside Wan Chai Swimming Pool at Harbour Road is the Tree no. TA1122 under Contract no. HK/2009/02. Leaves of a branch of this tree were shrivelled. Two trees inside the site near Renaissance Hong Kong Harbour View Hotel at Convention Avenue are the tree nos. A160 and A161 under Contract no. HK/2009/01. Part of roof ball of these two trees was covered by the metal plate. Independent Tree Specialists for these two inspected the trees. Contractor HK/2009/01 has taken the measure as recommend downgrading the soil level around the trunk base. Reinstating of the ground works will be conducted in mid-December 2011. For the tree no. TA1122 under Contract no. HK/2009/02, the brown leaves were removed and fenced the tree with orange net is provided to prevent damage of tree trunk by construction works. The distance between the tree and the edge of the trench is kept approximate 2m. Two Contractors were reminded to carry out regular watering to the trees within their site area. 	Closed
111106	06/11/2011	Police officer	Wan Chai	Construction noise generated from the site at about 6:30 a.m on 6 November 2011 and require to stop the machine operation	1) According to the information reported by Contractor, one BC cutter and hoist were operated for Diaphragm Wall construction of Shatin-Central Link to inspect bentonite pipes and ensure no damages and all the joints are tightened in good position. Then, the subcontractor for Diaphragm wall, SAMBO Korean foreman stopped the engine of the BC cutter immediately. The police officer recorded the details and HKID number of the foreman and then left. Due to the different language communication between the police officer and the Korean foreman, no	Closed



Complaint Log No.	Date of Complaint	Received From and Received By	Location of Complainant	Nature of Complaint	Out	come	Status
-					2)	CNP was checked by the police officer. ET confirmed with the Resident Site Staff that same issue was also raised out by RSS at about 7:00a.m on the same day. Besides, it was confirmed that there is no valid Construction Noise Permit for the conducted construction works in the period between 2300 and 0700.	
					3)	Due to insufficient communication between Contractor HK/2009/01 and their Korean Sub-contractor, Korean Sub-contractor had not notified to Contractor before carrying out the inspection of the BC cutter, hoists and bentonite pipes at about 6:00a.m to ensure no damages and all the pipe joints should be tightened and in good position.	
					4)	Contractor was advised to enhance the communication between Contractor and sub-contractor and provide sufficient environmental training to all foreman and operators on restricted hour operation. Futhermore, Construction Noise Permit should be checked and in place for the construction works during restricted hour	
					5)	This complaint was considered in relation to the conducted construction works during restricted hours without valid Construction Noise Permit. No more construction works were conducted during night time period. The construction works will be conducted in accordance with the time period stated in valid CNP. This complaint will be kept in view of any follow-up action from the relevant government activities.	
120405	05/04/2012	N/A	North Point	A complaint regarding excessive noise from construction sites of CBTS was observed daily before 7:30am except on public holidays, and the noise source was mainly from piling works. The complainant requested that construction works should start after 8:30am to avoid nuisance to nearby residents and a speedy follow-up and reply.	3)	RSS notified ET on 5 April 2012. ET confirmed with the Resident Site Staff that no piling works were performed during the concerned period. After reviewing the results of noise monitoring (M2b and M3a), no exceedance was recorded during daytime period and the noise level was below 75dB(A). Site inspection for HY/2009/15 was conducted on 10 April 2012. The condition of noise mitigation measures around CBTS was found satisfactory. RSS confirmed that no pilings were performed during the concerned period. The major works included drilling, diaphragm wall construction and excavations. HyD made a reply to the complainant on 16 April 2012 via 1823. HyD replied that the current works at CBTS were drilling, diaphragm wall construction and deep	Closed



Complaint Log No.	Date of Complaint	Received From and Received By	Location of Complainant	Nature of Complaint	Outcome	Status
					from the above works, the Contractor had erected temporary noise barriers and provided noise blankets on plants. RSS would continue to work with the Contractor on the effectiveness of the environmental mitigation measures implemented on site. No further complaint was received after the response.	
130308	06/03/2013	ICC Case#1- 407181502	Tin Hau	A complaint regarding the dropping of fine rock material into surrounding waterbody was observed during rock breaking operation with two excavators in active operation at the Eastern Breakwater of Causeway Bay Typhoon Shelter near the North Point lighthouse.	RSS notified ET on 8 March 2013 ET confirmed with RSS that excavation works, installation of buoy, flashing light and silt curtain and dredging works were undertaken at Eastern Breakwater during the concerned period on 6 March 2013. One backhoe equipped with breaker and one derrick barge were confirmed in operation while another backhoe was at idle during the concerned period on 6 March 2013.	Closed
140612	12/06/2014	EPD ref: EP/860/F2/24 Annex IV	Wan Chai	The complaint is regarding to the water quality of the waterfront outside the Hong Kong Academy for Performing Arts Theatre Block, where a large piece of muddy water was found.	letter from EPD (ref: EP/860/F2/24 Annex IV) was received by ET on 13 June 2014.	Closed



Complaint Log No.	Date of Complaint	Received From and Received By	Location of Complainant	Nature of Complaint	Out	tcome	Status
209 110.	Somplaint	and Nocerveu By	Сотрыны		3)	the dispersion was observed partly extended beyond the outermost layer silt curtain at 1000hrs. Immediate follow up action was requested. It is considered that Contractor's mitigation measures would require further review on the effectiveness to avoid seepage of muddy dispersion such as regular diver inspection check and daily visual checking of silt curtains. Additional silt curtain at marine access zone was installed by Contractor on 12 June 2014 and the double layer silt curtain were generally in order. Follow-up inspection was further conducted on 16 June 2014. The Contractor's investigation report on the complaint	
140723	21/07/2014	ICC Case Ref: 2-341537112	Works area opposite to Ngan Tao Building	The complaint is regarding to construction noise impact to the complainant who could not sleep due to work and machine at the project site opposite to the Ngan Tao Building.		case was submitted to EPA via email on 18 June 2014. Construction noise impact referred by RSS was received by ET on 25 July 2014 ET confirmed with RSS that horizontal cutting and removal of D-wall at Eastern, Southern and Northern side of TS2 was undertaken by Contractor of HY/2009/15 within Causeway Bay Typhoon Shelter before 23:00hrs on 20 July 2014 that total 3 numbers of derrick lighter and 3 numbers of saw cut machine were in operation, and removal of D-wall at Panel S30A-1 of TS2 was undertaken by Contractor of HY/2009/15 within Causeway Bay Typhoon Shelter around 00:25hrs to 00:56hrs on 21 July 2014 that total 1 number of derrick lighter was in operation. According to the relevant site records under Contract HY/2009/15, before 23:00hrs on 20 July 2014, horizontal cutting and removal of Diaphragm Wall at Eastern, Southern and Northern side of TS2 was conducted under HY/2009/15 within Causeway Bay Typhoon Shelter. Total 3 nos. of derrick lighter and 3 nos. of saw cut machine were in operation at the above period. From around 00:25hrs to 00:56hrs on 21 July 2014, removal of D-wall at Panel S30A-1 of TS2 was undertaken by Contractor of HY/2009/15 within Causeway Bay Typhoon Shelter. Total 1 no. of derrick lighter was found operating at the above period	Final report (Issue1) issued on 31 July 2014. Further to complainant follow-up, Final report (Issue2) Issued on 12 Aug 2014.
					4)	It was considered the condition of CNP GW-RS0592-14 was not fulfilled by the Contractor of HY/2009/15. "From 00:25hrs to 00:57hrs on 21 July 2014, the PME(s) (1 no. of Derrick Lighter) on-site could not follow with any given PME grouping requirement(s) as stated in condition 3.a. and condition 3.d. in no. GW-RS0592-14."	



Complaint Log No.	Date of Complaint	Received From and Received By	Location of Complainant	Nature of Complaint	Outcome	Status
					Notwithstanding the above, according to the site recorded provided by the RSS, the derrick lighter was found malfunction at around 23:00hrs on 20 July 2014 while the diaphragm wall cutting procedure was incomplete. Under safety and navigation consideration, the completion of diaphragm wall removal was necessary and of imminent need. 5) The Contractor of HY/2009/15 was advised to review the construction sequence and emergency response procedure for construction activities during restricted hours and night time period to allow for sufficient buffer time for work completion such that the Construction Noise Permit would be followed. Furthermore, the Contractor of HY/2009/15 was suggested to conduct throughout checking of PME used on site prior to work commencement to minimize the potential malfunctioning of PME during the course of work which affect the duration of works.	
141016	14/10/2014	EPD Ref.: EP860/E2/24 Annex IV ICC complaint received by ET on 10 October 2014	Work site next to new Wan Chai Ferry Pier and opposite to Wan Chai Sports Ground.	Construction noise like piling works was heard on 14 October 2014 night until 23:45 hrs. It was suspected that the noise was emanated from the work site next to new Wan Chai Ferry Pier and opposite to Wan Chai Sports Ground.	A public complaint regarding construction noise impact referred by EPD was received by ET on 16 October 2014 (EPD Ref.: EP860/E2/24 Annex IV dated 16 October 2014). The complainant reported that construction noise like piling works was heard on 14 October 2014 night until 23:45 hrs. It was suspected that the noise was emanated from the work site next to new Wan Chai Ferry Pier and opposite to Wan Chai Sports Ground.	Interim investigation report submitted to EPD on 23 October 2014.
					ET confirmed with the Resident Site Staff that From 19:00hrs to 23:00hrs on 14 October 2014, dredging works was conducted under Contractor of HK/2009/02 at WCR3 Area. Total one grab dredger was in operation. Mitigation measures including provision of steel sheeting screening to the power generation part of the grab dredger was implemented by the Contractor of HK/2009/02. From 23:00 hrs to 05:00 hrs, dredging works was conducted under Contractor of HK/2009/02 at WCR3 Area. Total one grab dredger was in operation. Mitigation measures including provision of steel sheeting screening to the power generation part of the grab dredger was implemented by the Contractor of HK/2009/02.	Updated interim investigatio n with supplement ary information submitted to EPD on 17 November 2014



Complaint Log No.	Date of Complaint	Received From and Received By	Location of Complainant	Nature of Complaint	Outcome	Status
					From 23:00 hrs to 06:00hrs, panel replacement works was conducted under Contractor of HK/2009/02 at the Temporary Covered Walkway.	advised no further comment
					Total one scissor platform and two hand held drills (battery) were in operation.	on the updated interim
					From 23:00 hrs to 06:00hrs, trial pit works was conducted under Contractor of HK/2009/02 at Hung Hing Road.Total one crane lorry was in operation.	report and case closed on 27 Nov 2014.
					According to the relevant site records under Contract HK/2009/02, from 19:00hrs to 23:00hrs on 14 October 2014, dredging works was conducted under Contractor of HK/2009/02 at WCR3 Area. Total one grab dredger was in operation. Mitigation measures including provision of steel sheeting screening to the power generation part of the grab dredger was implemented by the Contractor of HK/2009/02.	
					From 23:00 hrs to 05:00 hrs, dredging works was conducted under Contractor of HK/2009/02 at WCR3 Area. Total one grab dredger was in operation. Mitigation measures including provision of steel sheeting screening to the power generation part of the grab dredger was implemented by the Contractor of HK/2009/02.	
					From 23:00 hrs to 06:00hrs, panel replacement works was conducted under Contractor of HK/2009/02 at the Temporary Covered Walkway. Total one scissor platform and two hand held drills (battery) were in operation.	
					From 23:00 hrs to 06:00hrs, trial pit works was conducted under Contractor of HK/2009/02 at Hung Hing Road. Total one crane lorry was in operation.	
					In view of the above findings, no direct information associated with the noise concern was considered available.	



Complaint Log No.	Date of Complaint	Received From and Received By	Location of Complainant	Nature of Complaint	Outcome	Status
141110	07/11/2014	EPD Ref.: H05/RS/000278 15-14 EPD complaint received by ET on 10 November 2014	Construction site at old Wan Chai Ferry Pier	Malodour of construction plant exhaust from the construction site at old Wan Chai Ferry Pier was scented that affecting the swimmers at Wan Chai Swimming Pool.	A public complaint regarding odour concern referred by EPD was received by ET on 07 November 2014 (EPD Ref.: H05/RS/00027815-14 dated 10 November 2014). The complainant reported that Malodour of construction plant exhaust from the construction site at old Wan Chai Ferry Pier was scented that affecting the swimmers at Wan Chai Swimming Pool. ET confirmed with the Resident Site Staff that ELS works was conducted on 7 November 2014 during daytime at Portion 2 (Area oppsite to WanChai Swimming Pool). Total 3 nos. of excavators, 2 nos. of crawler cranes, 2 nos. of generator, 1 no. of crane lorry and 2 no. of dump trucks were operated. Demolition works was conducted on 7 November 2014 during daytime at West of old Wan Chai Ferry Pier. Total 2 nos. of excavators, 1 no. of derrick barge and 1 no. of tug boat were operated. Dredging works was conducted on 7 November 2014 during daytime at WCR3 (East of old Wan Chai Ferry Pier) Total 1 no .of dredger, 1 no. of hopper and 1 no. of tug boat were operated. According to the relevant site records under Contract HK/2009/02, ELS works was conducted on 7 November 2014 during daytime at Portion 2 (Area oppsite to WanChai Swimming Pool). Total 3 nos. of excavators, 2 nos. of crawler cranes, 2 nos. of generator, 1 no. of crane lorry and 2 no. of dump trucks were operated. Demolition works was conducted on 7 November 2014 during daytime at West of old Wan Chai Ferry Pier. Total 2 nos. of excavators, 1 no. of derrick barge and 1 no. of tug boat were operated. Follow-up inspection was conducted during weekly environmental inspection on 13 November 2014, no dark smoke emission was observed from the PMEs operating onsite. The condition of chemical waste storage was considered satisfactory and no malodour was identified. Despite no information related to malodour was identified, the Contractor was reminded to conduct regular checking on the condition of PMEs to ensure only well maintained PMEs are used on site.	Interim investigation report submitted to EPD on 17 November 2014. EPD advised no comment on the interim report and case closed on 1 Dec 2014.



Complaint Log No.	Date of Complaint	Received From and Received By	Location of Complainant	Nature of Complaint	Outcome	Status
					Based on the relevant information provided by RSS, despite no information associated with the malodour concern was identified after investigation, the Contractor was reminded to conduct regular checking on the condition of PME used on site to ensure only well maintained PME are used on site The interim report would be submitted to EPD on 17 November 2014.	
141113	12/11/2014	EPD Ref.: H05/RS/000282 53-14 EPD complaint received by ET on 13 November 2014	Construction site at old Wan Chai Ferry Pier	Malodour and dark smoke emission from an excavator located at the construction site at old Wan Chai Ferry Pier was observed that affecting the pedestrians.	A public complaint regarding odour concern referred by EPD was received by ET on 13 November 2014 (EPD Ref.: H05/RS/00028253-14 dated 13 November 2014). The complainant reported thatMalodour and dark smoke emission from an excavator located at the construction site at old Wan Chai Ferry Pier was observed that affecting the pedestrians. (Contract HK/2009/02) ET confirmed with the Resident Site Staff that demolition works was conducted under Contract HK/2009/02 on 12 November 2014 during daytime at old Wan Chai Ferry Pier. Total 2 nos. of excavators, 1 no. of derrick barge and 1 no. tug boat were operated. According to the relevant site records under Contract HK/2009/02, demolition works was conducted on 12 November 2014 during daytime at old Wan Chai Ferry Pier. Total 2 nos. of excavators, 1 no. of derrick barge and 1 no. tug boat were operated. In addition, investigation found that due to malfunctioning of one of the excavators deployed at old Wan Chai Ferry Pier, dark smoke was emitted from the defective excavator for a short period of approximately 30 seconds at around 15:00 hrs on 12 November 2014. The operation of excavator was immediately suspended and followed by repair works. The normal operation of the excavator was resumed after repair. Follow-up inspection was conducted during weekly environmental inspection on 13 November 2014, no dark smoke emission was observed from the PMEs operating onsite and the Contractor of HK/2009/02 was reminded to conduct regular checking on the condition of PMEs to ensure only well maintained PMEs are used on site.	Interim investigation report submitted to EPD on 19 November 2014. EPD advised no comment on the interim report and case closed on 8 Dec 2014.



Complaint Log No.	Date of Complaint	Received From and Received By	Location of Complainant	Nature of Complaint	Outcome	Status
141121	Not Specified	EPD Ref: H08/RS/28263-14 EPD complaint information and findings was received by ET via email on 21 Nov 2014	Causeway Bay Typhoon Shelter	Resident in Hing Fat Street complaining about loud noise from dredging work in CBTS up to 10pm at night.	EPD received a construction noise complaint from dredging works at Causeway Bay Typhoon Shelter and a resident in Hing Fat Street complaining about loud noise from dredging work in CBTS up to 10pm at night. EPD investigation found that the operation of a derrick barge is covered by CNP no. GW-RS0701-14. EPD reminded the Contractor of HY/2011/08 to ensure the work strictly follow the permit conditions and endeavor to minimize the noise as so not to disturb the nearby residents.	Complaint case handled by EPD and relevant investigation findings was sent to ET on 21 November 2014
150127	21 Jan 2015	EPD complaint (EPD Ref.: H05/RS/00001 725-15) received by ET on 27 January 2015 and further information from EPD regarding the updated location under complaint was received by ET on 30 January 2015	A portion of Hung Hing Road immediately to the east of Marsh Road near SPCA	Construction dust and grit was emitted from the construction site to the carriageway causing nuisance to the public.	A public complaint regarding air quality impact referred by EPD was received by ET on 27 January 2015 (EPD Case Ref.: H05/RS/00001725-15 dated 27 January 2015) and further information from EPD regarding the updated location under complaint was received by ET on 30 January 2015. The complainant reported that construction dust and grit was emitted from the construction site to the carriageway causing nuisance to the public. ET confirmed with the Resident Site Staff that the major construction activities around the concerned location conducted on 21 January 2015 include breaking of seawall blocks and D-wall at TPCWAW; concreting, grouting and drilling works at TPCWAW Mitigation measures implemented by the Contractor for the above construction works include spraying haul road with water; covering bagged cement with tarpaulin; providing three sided and top covering for grouting stations; providing water spraying to dusty activities such as breaking works According to the relevant site records, breaking of seawall blocks and D-wall, concreting, grouting and drilling works and reclamation/ backfilling works were	Interim report submitted to EPD on 9 February 2015, EPD advised no comment on 27 February 2016 on the interim report submitted and case closed.

lam	
Estit	Lam Geotechnics

Complaint Log No.	Date of Complaint	Received From and Received By	Location of Complainant	Nature of Complaint	Outcome	Status
					conducted at TPCWAW. Dust mitigation measures including spraying haul road with water, covering bagged cement with tarpaulin, providing three sided and top covering for grouting stations and water spraying to dusty activities such as breaking works were implemented by the Contractor of HY/2009/15 near the concerned location on 21 January 2015.	
					Follow-up investigation was conducted on 27 January 2015 during weekly environmental inspection, dust mitigation measures including water spraying for dusty haul road and major dust generation works; and provision of three sides and top covering for grouting station were confirmed in place.	
					In addition, based on the review of the monitoring data of the monitoring station located at the concerned location raised by the complainant, namely monitoring station CMA3a, no action or limit level exceedance was recorded during air quality monitoring conducted on 20 and 21 January 2015. Nevertheless, the Air Quality Health Index (AQHI) recorded by EPD across Western District and Eastern District on the complaint date was ranged from 4 to 10+ indicating a severely high concentration of ambient air pollutants.	
					As such, the site condition under Contract HY/2009/15 at the concerned location was considered to be generally satisfactory and no non-conformity related to cumulative air quality impact was observed. Nevertheless, in view of the public concern, the contractor was reminded to enhance the dust mitigation measures implemented to minimize potential nuisance to nearby public.	
150622	18 June 2015	EPD Ref.:H05/RS/ 00015054-15 dated 8 June	A mooring location near shore and at location outside Wan Chai Sports	Dark smoke and malodour emission was observed from a hopper barge moored near shore and	A public complaint regarding dark smoke and malodour concern referred by EPD was received by ET on 22 June 2015 (EPD Ref.: H05/RS/00015054-15 dated 22 June 2015). The complainant reported that dark smoke and malodour emission was observed from a hopper barge	Interim report submitted to EPD on 29 June 2015 and EPD



Complaint Log No.	Date of Complaint	Received From and Received By	Location of Complainant	Nature of Complaint	Outcome	Status
		2015	Ground	other construction plants under operation from the reclamation construction site	moored near shore and other construction plants under operation from the reclamation construction site with Contract no. HK/2009/02 at location outside Wan Chai Sports Ground caused air pollution. The complainant alleged that the said situation had been observed for a prolonged period.	advised no comment on 20 July 2016 on the interim report submitted and case closed.
					ET confirmed with the Resident Site Staff that reinforced bar fixing and concreting work (on 17 June 2015 only) were conducted at Portion 2 from 15 June 2015 to 19 June 2015. Total 3 nos. of mobile crane were in operation. On 17 June 2015, one no. of concrete pump truck and two nos. of concrete mixer were in operation. Excavation and Lateral Support was conducted at Portions 3 & 4 from 15 June 2015 to 19 June 2015. Total 4 nos. of excavator, 2 nos. of truck and 2 nos. of crawler crane were in operation. In addition, on 15 June 2015, 17 June 2015 and 19 June 2015, 1 no. of derrick barge was moored near Portions 3 & 4 for transportation of the excavated material away from site. According to the relevant site records under Contract HK/2009/02, from 15 June 2015 to 19 June 2015, reinforced bar fixing and concreting work (on 17 June 2015 only) were conducted at Portion 2 and total 3 nos. of mobile crane, one no. of concrete pump truck (on 17 June 2015 only) and two nos. of concrete mixer (on 17 June 2015 only) were in operation; excavation and lateral support was conducted at Portions 3 & 4 and total 4 nos. of excavator, 2 nos. of truck and 2 nos. of crawler crane were in operation. Based on relevant site record, no hopper barge was moored under Contract HK/2009/02 around the concerned location while 1 no. of derrick barge was moored under Contract HK/2009/02 near Portions 3 & 4 for transportation of the excavated material from Portions 3 & 4 away from site on 15 June 2015,17 June 2015 and 19 June 2015 respectively.	ciosed.
					Follow-up inspection was conducted during weekly	



Complaint Log No.	Date of Complaint	Received From and Received By	Location of Complainant	Nature of Complaint	Outcome	Status
					environmental inspection on 25 June 2015, no dark smoke and malodour emission was observed from the PMEs operating on-site. A derrick barge was observed moored near Portions 3 & 4 and excavated material was transferred to the derrick barge by the excavators on land without barge operation and no particular dark smoke and malodour emission was observed. Nevertheless, the Contractor was reminded to conduct regular checking on the condition of the derrick barge and other PMEs deployed on site to ensure only well maintained PMEs are used to avoid potential dark smoke and maldour emission affecting nearby public.	
150723	20 July 2015	EPD Ref.:H05/RS/ 00018040-15 dated 23 July 2015	Ex-Wanchai Ferry Pier near 720 & & 722 Bus stop	Malodour from marine sediment	A public complaint regarding malodour referred by EPD was received by ET on 23 July 2015 (EPD Ref.: H05/RS/00018040-15 dated 23 July 2015). The complainant reported that malodour from marine sediment was scented at ex-Wanchai ferry pier near route 720 & 722 bus stop. (Contract HK/2009/02). ET confirmed with the Resident Site Staff that Rockfill placing works was conducted by one derrick barge at the concerned location (WCR3) under Contract HK/2009/02 on 20 July 2015. No marine sediment was stored or placed on site at the concerned location under Contract HK/2009/02 on 20 July 2015. According to the relevant site records under Contract HK/2009/02, rockfill placing works was conducted by one derrick barge at WCR3 area on 20 July 2015 and no marine sediment was stored or placed on site at the concerned location on the concerned date. Follow-up inspection was conducted during weekly environmental inspection on 29 July 2015. No marine sediment was observed stored or placed at the concerned location while it was noted that a culvert outfall with potential odour concern is located adjacent to the concerned location.	Interim report submitted to EPD on 30 July 2015. EPD advised no comment on 17 August 2015 on the interim report submitted and case closed.



Complaint Log No.	Date of Complaint	Received From and Received By	Location of Complainant	Nature of Complaint	Outcome	Status
					Nevertheless, the Contractor was reminded to review the handling procedures in case of any future marine sediment handling at the concerned location and to consider the implementation of mitigation measures as appropriate to minimize potential malodour impact to nearby public.	
150904	01 Sept 2015	EPD Ref.: H05/RS/0002 2241-15 dated 04 September 2015 received by ET on 4 September 2015	East of New WanChai Ferry Pier	Dropping of excavated material from land to sea during laoding of material	A public complaint regarding dropping of excavated material from land to sea referred by EPD was received by ET on 04 September 2015 (EPD Ref.: H05/RS/00022241-15 dated 04 September 2015). The complainant reported that dropping of excavated materials from land to sea during loading of materials by excavator at the construction site to work boat. (Contract HK/2009/02) ET confirmed with the Resident Site Staff that transferring of C&D materials from land to hopper barge by excavator at seaside along CWB Tunnel Portions 3 and 4 was undertaken by Contract HK/2009/02 on 01 September 2015. Mitigation measure including providing tarpaulin sheet to cover the gap between seawall and the hopper barge to prevent dropping of material to the sea was implemented by the Contractor. According to the relevant site records under Contract HK/2009/02, transferring of C&D materials from land to hopper barge by excavator at seaside along CWB Tunnel Portions 3 and 4 was carried out on 01 September 2015 and mitigation measures including provision of tarpaulin sheet between seawall and the hopper barge was implemented by the Contractor of HK/2009/02 on the concerned date. Follow-up inspection was conducted during weekly environmental inspection on 10 September 2015. Transferring of C&D materials from land to barge by excavator was observed at the concerned location and mitigation measures including provision of tarpaulin sheet between seawall and hopper	Interim report submitted to EPD on 14 September 2015. EPD advised no comment on 5 October 2015 on the interim report submitted and case closed



Complaint Log No.	Date of Complaint	Received From and Received By	Location of Complainant	Nature of Complaint	Outcome	Status
					barge and the material transfer works was generally in order. Nevertheless, the Contractor of HK/2009/02 was reminded to maintain the handling procedure for C&D materials transfer from land to hopper barge and regularly inspect the condition of the tarpaulin sheet provided to ensure the nearby water quality are not affected by the loading and unloading of material from land side to hopper barge. The Contractor was reminded to maintain the handling procedure for C&D materials transfer from land to hopper barge and regularly inspect the condition of the tarpaulin sheet provided to ensure the nearby water quality are not affected by the loading and unloading of material from land side to hopper barge.	
150904	02 Sept 2015	EPD Ref.: H04/RS/0002 2385-15 dated 04 September 2015 received by ET on 04 September 2015	Location outside Fleet Arcade	Construction noise was generated from the construction site of HK/2012/08 at location outside Fleet Arcade during night time on weekdays and daytime during General Holidays. The complainant also concerned construction dust and exhaust emission from derrick barges during transporting C&D material at the site.	A public complaint regarding construction noise and dust and exhaust emission referred by EPD was received by ET on 04 September 2015 (EPD Ref.: H04/RS/00022385-15 dated 04 September 2015). The complainant reported that construction noise was generated from the construction site of HK/2012/08 at location outside Fleet Arcade during night time on weekdays and daytime during General Holidays. The complainant also concerned construction dust and exhaust emission from derrick barges during transporting C&D material at the site. (Contract HK/2012/08) ET confirmed with the Resident Site Staff that from 0800 hrs to 1800 hrs on 30 August 2015, removal of scaffold and timber and installation of bulkhead was undertaken by the Contractor of HK/2012/08 at the concerned location. Total one generator and one circular saw were in operation. From 1900hrs on 30 August 2015 to 0700 on 31 August 2015, no construction works was undertaken by the Contractor of HK/2012/08 at the concerned location.	Interim report submitted to EPD on 14 September 2015. 2nd interim report submitted to EPD on 17 Dec 2015 3rd interim report submitted to EPD on 31 Dec 2015

am	Lam Geotechnics

Complaint Log No.	Date of Complaint	Received From and Received By	Location of Complainant	Nature of Complaint	Outcome	Status
					From 1900hrs on 31 August 2015 to 0700hrs on 01 September 2015, no construction works was undertaken by the Contractor of HK/2012/08 at the concerned location. From 1900hrs to 2115 hrs on 01 September 2015, unloading of soil was undertaken by the Contractor of HK/2012/08 at the concerned location. Total one derrick barge was in operation. From 2300hrs on 01 September 2015 to 0700hrs on 02 September 2015, no construction works was undertaken by the Contractor of HK/2012/08 at the concerned location. One derrick barge was deployed for unloading of soil on 02 September 2015 during daytime under Contract HK/2012/08 at the concerned location.	
					Based on the relevant site records, from 0800 hrs to 1800 hrs on 30 August 2015, removal of scaffold and timber and installation of bulkhead was undertaken by the Contractor of HK/2012/08 at the concerned location. Total one generator and one circular saw were in operation and the relevant Construction Noise Permit GW-RS0296-15 for the concerned operation was confirmed in place.	
					From 1900hrs on 30 August 2015 to 0700 on 31 August 2015, no construction works was undertaken by the Contractor of HK/2012/08 at the concerned location and from 1900hrs on 31 August 2015 to 0700hrs on 01 September 2015, no construction works was undertaken by the Contractor of HK/2012/08 at the concerned location.	
					From 1900hrs to 2115 hrs on 01 September 2015, unloading of soil was undertaken by the Contractor of HK/2012/08 at the concerned location. Total one derrick barge was in operation and the Construction Noise Permit GW-RS0296-15 for the concerned operation was confirmed in place.	



Complaint Log No.	Date of Complaint	Received From and Received By	Location of Complainant	Nature of Complaint	Outcome	Status
					From 2300hrs on 01 September 2015 to 0700hrs on 02 September 2015, no construction works was undertaken by the Contractor of HK/2012/08 at the concerned location. In view of the above, the construction activities conducted under Contract HK/2012/08 during the concerned period was in compliance with the statutory requirement.	
					In addition, one derrick barge was deployed for unloading of soil on 02 September 2015 during daytime under Contract HK/2012/08 at the concerned location. Follow-up inspection was conducted during weekly environmental inspection on 08 September 2015 and no dark smoke emission was observed from the derrick barge moored outside the concerned location. Nevertheless, the Contractor of HK/2012/08 was reminded to conduct regular checking on the condition of the all derrick barges deployed on site to ensure only well maintained equipment are used to avoid potential dark smoke emission affecting nearby public and the Contractor of HK/2012/08 was reminded to upkeep the site control system for construction works carrying out at restricted hours and night time for Construction Noise Permit compliance.	
					The Contractor was reminded to conduct regular checking on the condition of derrick barges deployed on site to ensure only well maintained equipments are used on site to avoid potential dark smoke emission affecting nearby public.	
					The Contractor of HK/2012/08 was reminded to upkeep the site control system for construction works carrying out at restricted hours and night time for Construction Noise Permit compliance.	
150917	17 Sep 2015	A public complaint regarding water quality referred by EPD was	Central and Wan Chai Reclamation coastline (between LUNG WUI ROAD to LUNG WO ROAD,	Silt from Central and Wan Chai Reclamation was spotted along the coastline (between LUNG WUI ROAD to LUNG WO ROAD, Central & Wan	Based on the site records confirmed by RSS, removal of seawall blocks by derrick barge was undertaken by Contract HK/2012/08 at Central Reclamation Phase III works area while mitigation measures including provision of silt curtain implemented by the Contractor of HK/2012/08 during the	Interim investigation report submitted to EPD on 25



Complaint Log No.	Date of Complaint	Received From and Received By	Location of Complainant	Nature of Complaint	Outcome	Status
		received by ET on 17 September 2015	Central & Wan Chai, Hong Kong)	Chai, Hong Kong)	seawall block removal works. According to relevant record, muddy dispersion at HKCEC2W (area opposite to Lung King Street) was observed by the Environmental Team on 14 September 2015 afternoon. The muddy patch was observed dispersing outside the outer layer silt curtain deployed by the Contractor of HK/2012/08 towards the Central Reclamation Phase III area while the outer layer silt curtain was observed partially opened.	September 2015. EPD advised no comment on 14 October 2015 and case closed.
					In view of the above observations, the Contractor was advised to rectify any environmental deficiencies such that adequate protection such as silt curtain shall be provided for exposed soil slope to mitigate for potential runoff related water quality impact to the surrounding waters; outer layer silt curtain deployed shall be entirely closed during works to safeguard the surrounding water quality. Any opening for marine vessel shall be closed promptly after passage and localized silt curtain deployed on site shall be properly maintained to avoid any gap or opening to effectively safeguard the nearby waters.	
151015	11 Oct 2015	A public complaint regarding direct discharge of muddy effluent referred by RSS was received by ET on 14 October 2015	Seafront opposite to Watson Road adjacent to Eastern Breakwater	Pink fluid was observed discharged into marine waters at seafront opposite to Watson Road adjacent to the Eastern Breakwater on 11 October 2015.	Based on the site records confirmed by RSS, no construction activity near the seaside between Eastern Breakwater and the Dumping Jetty was undertaken by Contract HY/2009/19 while at site area away from the seawall, construction of EVB substructure, EVB and APS structure was undertaken on 11 October 2015. In addition, no works involving the use of paint was carried out at the concerned site area (Site Portion between Eastern Breakwater and the Dumping Jetty) and along the alignment of the Culvert T1 under Contract HY/2009/19 and no temporary storage of paint was located at the concerned site area and along the alignment of the Culvert T1 under HY/2009/19 on 11 October 2015.	HyD will consolidate all input from relevant parties to form a reply to ICC.
					Follow-up inspection was conducted during weekly environmental inspection on 14 October 2015. No construction works involving the use of paint was observed undertaken at the concerned location while a few number of small containers of paint was observed placed around the concerned location and the paint containers were sealed and no sign of leakage was observed. The few containers were further checked and was found not matching the pink fluid observed on the complaint date. On the other hand, a culvert discharge outfall was found located within the concerned area where the pink fluid was observed. Based on the above, no direct information indicating the pink	



Complaint Log No.	Date of Complaint	Received From and Received By	Location of Complainant	Nature of Complaint	Outcome	Status
					fluid was originated from the worksarea under HY/2009/19 was considered available. Nevertheless, the Contractor was reminded that paints stored on site shall be properly labelled and stored in sealed container at weather proof location to avoid potential spillage.	
151028	26 Oct 2015	A public complaint regarding construction noise impact referred by EPD was received by ET on 28 October 2015 (EPD Ref:H05/RS/00 027330-15 Dated 28 October 2015)	Construction Site next to ex-Wan Chai Ferry Pier	Operation of grab dredger at construction site near the ex-Wan Chai Ferry Pier from around 0100 to 0400 hours on 26 October 2015 caused noise nuisance.	According to the relevant site records under Contract HK/2009/02, from 01:00hrs to 04:00hrs on 26 October 2015, rock filling was conducted under Contractor of HK/2009/02 at WCR3 Area. Total one grab dredger was in operation. Mitigation measures including provision of steel sheeting screening to the power generation part of the grab dredger was implemented by the Contractor of HK/2009/02 and the relevant Construction Noise Permit GW-RS1121-15 for the concerned construction works was in place. The construction activity conducted under Contract HK/2009/02 during the concerned period was in compliance with the statutory requirement. Nevertheless, the Contractor was reminded to upkeep the site control system for construction works carrying out at restricted hours and night time for Construction Noise Permit compliance in view of the nearby public concern.	The interim report would be submitted to EPD on 05 November 2015 and EPD advised no comment on 16 November 2016 and case closed.
151116	13 November 2015	A public complaint regarding water quality referred by EPD was received by ET on 16 November 2015 (EPD Ref: H05/RS/000291 26-15)	Construction Site at HKCEC and seafront outside Lung Wo Road	Muddy water was discharged from the construction site at HKCEC and dispersed to seafront outside Lung Wo Road on 13 November 2015 afternoon. The complainant also alleged that the deployment of the silt curtain did not follow the design requirement under the environmental permit that the curtain should be hanged to seabed level	Based on the site records, rock mound trimming works was conducted under Contract HK/2012/08 at HKECE2 area on 13 November 2015 and mitigation measures including provision of localized silt curtain around the works area was implemented by the Contractor. Follow-up inspection was conducted during weekly environmental inspection on 17 November 2015, both outer layer silt curtain and localized layer of silt curtain around the active works area were observed deployed while the localized silt curtain deployed around the marine works area was observed partially opened for marine access. Despite no muddy dispersion was generated around the localized silt curtain enclosed area, the Contractor was advised to promptly improve the condition of the silt curtain to ensure the effectiveness of the mitigation measure deployed and to ensure the silt curtain is closed after marine vessel movement. Based on further review on the current construction stage at HKECE2, the dredging works and trench filling works were completed and filling works were conducted behind seawall or temporarily seawall in form of rockbund, the outer layer of silt curtain currently serves as the additional mitigation measure to	The interim investigation report would be submitted to EPD on 1 December 2015 and record of diving inspection conducted on 27 November 2016 was forwarded to EPD on 4 Dec 2016. EPD advised no further comment on 14 Dec 2015 and case closed.



Complaint Log No.	Date of Complaint	Received From and Received By	Location of Complainant	Nature of Complaint	Outcome	Status
					the required silt curtain deployment for safeguarding the water quality in the area. To clarify for the current silt curtain arrangement, the Contractor was advised to submit an updated silt curtain deployment plan with respect to the latest silt curtain arrangement for the current construction stage. In addition, contaminated discharge at Culvert L originating from upstream locations was intermittently observed based on previous site records. Nevertheless, in view of the public concern, the Contractor was reminded to conduct regular checking on the condition and maintenance for the silt curtain deployed on site to ensure the effectiveness of the mitigation measure. A joint meeting for the complaint was held amongst the EPD, WDII RSS team, the ET and the Contractor of HK/2012/08 on 24 November 2015 and a joint silt curtain diver inspection check amongst EPD, ET, IEC, WDII RSS and the Contractor was conducted on 27 November 2015 to confirm the silt curtain condition and the silt curtain deployed at the HKCEC2 water channel was found generally in order.	
160413 (HK20120 8)	13 April 2016	A public complaint referred by EPD was received by ET on 13 April 2016 (EPD Ref.: H05/RS/00008 367-16 dated 13 April 2016)	Outside the Hong Kong Academy for Performing Arts	Muddy water discharge from construction site	A public complaint regarding muddy water discharge referred by EPD was received by ET on 13 April 2016 (EPD Ref.: H05/RS/00008367-16 dated 13 April 2016). The complainant reported that muddy water was discharged from the construction work of Contract HK/2012/08 to the sea outside the Hong Kong Academy for Performing Arts on 13 April 2016 morning. ET confirmed with the Resident Site Staff that internal transport of soil to the hopper barge for storage via landing barge was conducted by Contractor of HK/2012/08 during 0800 hours to 1000 hours on 13 April 2016 at the sea outside the concerned location and 3 nos. of dump trucks were deployed for the operation. Protection measure including provision of sandbag bunding along the side of the landing barge was implemented by the Contractor of HK/2012/08. According to the relevant site records provided by RSS, internal transport of soil to the hopper barge for storage via landing barge was conducted by Contractor of HK/2012/08 during 0800 hours to 1000 hours on 13	Interim investigation report was submitted to the EPD on 21 April 2016. EPD advised no further comment on 6 June 2016 on the interim report submitted and case closed.



Complaint Log No.	Date of Complaint	Received From and Received By	Location of Complainant	Nature of Complaint	Outcome	Status
					April 2016 at the sea outside the concerned location and 3 nos. of dump trucks were deployed for the operation. Protection measure including provision of sandbag bunding along the side of the landing barge was implemented by the Contractor of HK/2012/08. In addition, amber rainstorm warning signal was hoisted from 0630 hours to 1200 hours on 13 April 2016 and during the above time period, muddy water was observed from the upstream of culvert L outside the HK/2012/08 site.	
					Follow up inspection was conducted on 19 April 2016, protection measures including provision of sandbag bunding along the side of the landing barge was implemented and no mud or soil deposition was observed along the seawall and no discharge point was located within the temporary water channel connecting the Culvert L outfall location to the Victoria Harbour. In addition, piling works was observed at the north side of Zone A1 on 19 April 2016 and construction effluent collection from piling work via sedimentation tank to wastewater treatment facility was implemented and steel barrier was installed around the piling works area to mitigate against potential surface runoff related impact.	
					Nevertheless, in view of the public concern, the Contractor was reminded to maintain adequate perimeter embankment protection along the seawall boundary and maintain proper construction effluent collection system to avoid potential runoff related impact to nearby waters.	
160706	30 June 2016	A public complaint referred by EPD was received by ET on 06 July	Construction area near Royal Hong Kong Yacht Club	Derrick barge moored near Royal Hong Kong Yacht Club emitted dark smoke since mid of June 2016.	A public complaint referred by EPD was received by ET on 06 July 2016 (Case Ref.: H05/RS/0016226-16). The complainant reported that a derrick barge in green colour under Contract HY/2009/15 moored near Royal Hong Kong Yacht Club emitted dark smoke since mid of June 2016.	Interim report was submitted to EPD on 14 July 2016.



Complaint Log No.	Date of Complaint	Received From and Received By	Location of Complainant	Nature of Complaint	Outcome	Status
		2016 (Case Ref:. H05/RS/00016 226-16),			ET confirmed with Resident Site Staff that the concerned green derrick barge was identified as Yue Fat 206 (YF 206) and the concerned green derrick barge was operated within the Ex-PCWA area for excavation works intermittently across the period from 15 June 2016 to 30 June 2016. The concerned green derrick barge YF206 within Ex-PCWA area was no longer deployed under Contract HY/2009/15 after 02 July 2016. Follow-up inspection was conducted on 11 July 2016, the concerned derrick barge YF206 was not deployed at the concerned location and no dark smoke was observed from other derrick barge operating on-site. Nevertheless, in view of the public concern, the Contractor of HY/2009/15 was reminded to conduct regular checking and maintenance of all derrick barges deployed on site to ensure only well maintained equipment is used to avoid potential dark smoke emission affect nearby surroundings.	EPD advised no further comment on 20 September 2016 on the interim report submitted and case closed.



A public complaint	
2016 complaint referred by EPD was received by ET on 25 August 2016 (Case Ref.: H08/RS/00012 592-16) Reclamation Zone TS3, Causeway Bay Typhoon Shelter ET confirmed with 1 construction activiti location at East of within Causeway Bay Typhoon Shelter ET confirmed with 1 construction activiti location at East of within Causeway Bay Typhoon Shelter ET confirmed with 1 construction activiti location at East of within Causeway Bay Typhoon Shelter ET confirmed with 1 construction activiti location at East of within Causeway Bay Typhoon Shelter ET confirmed with 1 construction activiti location at East of within Causeway Bay Typhoon Shelter ET confirmed with 1 construction activiti location at East of within Causeway Bay Typhoon Shelter ET confirmed with 1 construction activiti location at East of within Causeway Bay Typhoon Shelter ET confirmed with 1 construction activiti location at East of within Causeway Bay Typhoon Shelter ET confirmed with 1 construction activiti location at East of within Causeway Bay Typhoon Shelter ET confirmed with 1 construction activities activities activities Samplin conducted by the results complete with Licence. Visual ir effluent were or Supervisors and a sandbag bunds perimeter of TS3 to iii) Piping with idl accidental discharge inspection for silt of was conducted on slopes were sho tarpaulin sheets. conducted by the representatives on mitigation measure. Based on the c exposed soil slope were observed produble layer of implications.	referred by EPD was received on 25 referred by EPD was received on 25 referred. H08/RS/00012592-16). The distribution that muddy water was observed at conson Shelter. The Interim investigation report was submitted to EPD on 2 septembers were undertaken at the concerned Temporary Reclamation Zone TS3 y Typhoon Shelther from 14:00hrs to lay 2016. Site control measures wing were implemented by the (2010/08 around the concerned I measures including i) Wastewater AquaSed) were installed at TS3 for vater generated during construction of effluent from AquaSed was Contractor of HY/2010/08 and all the requirements in the Discharge spection and pH measurement of aducted daily by Environmental I results passed. ii) Brick/ earth/tere installed alongside the site prevent muddy runoff into the seal dends were removed to prevent of untreated wastewater. iv) Divertains and/or impermeable barriers an ad-hoc basis. vii) Temporary cut creted or properly covered with viii) Regular inspections were SS and Contractor's environmental regular basis on the conditions of implemented on site. The Interim investigation report was submitted to EPD on 2 September 2016. EPD advised no further comment on 31 October 2016 on the interim report submitted and case closed.

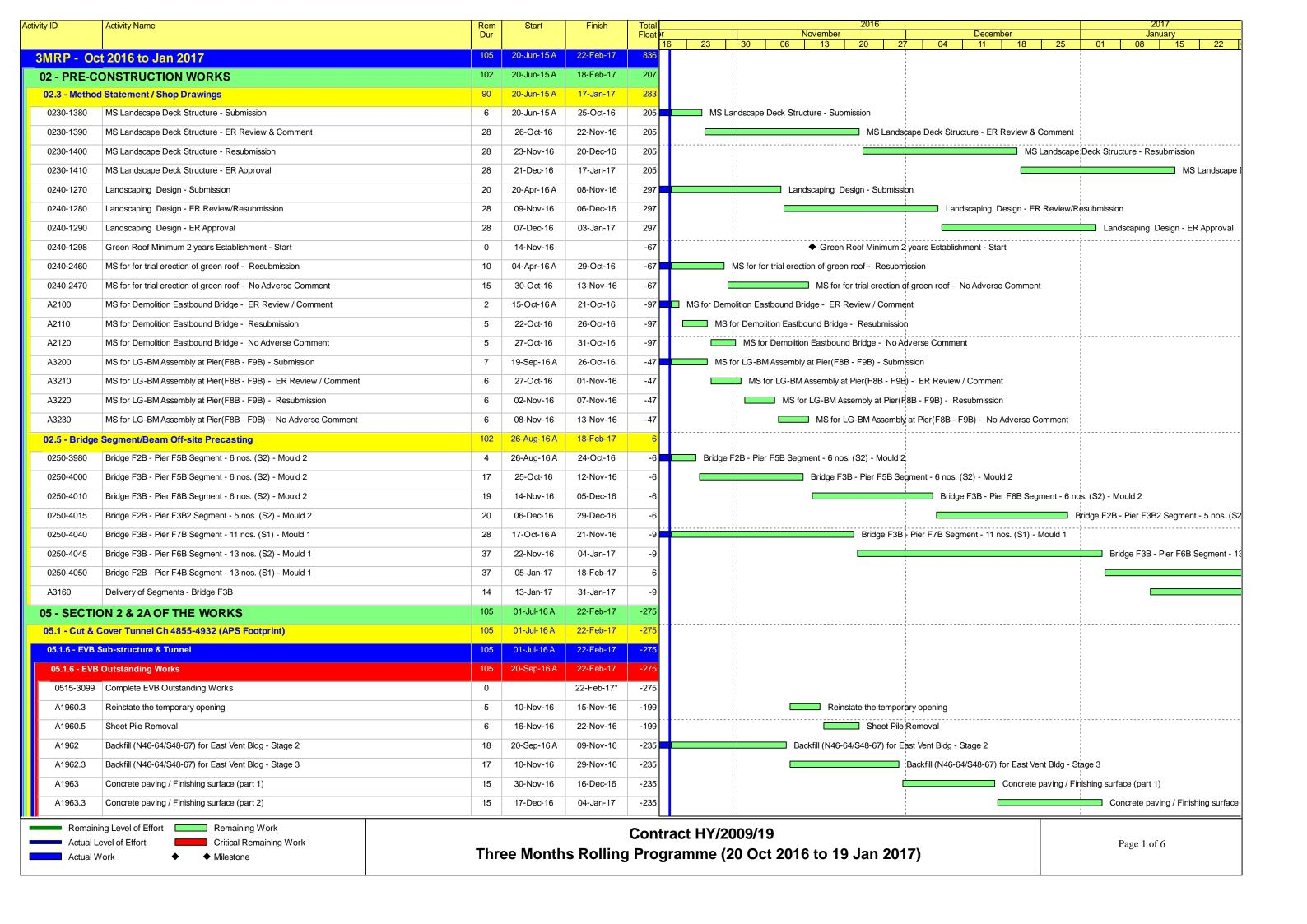
аш	Lam Ge	eotechnics Limi	ted
Complaint Log No.	Date of Complaint	Received From and Received By	Location Complai

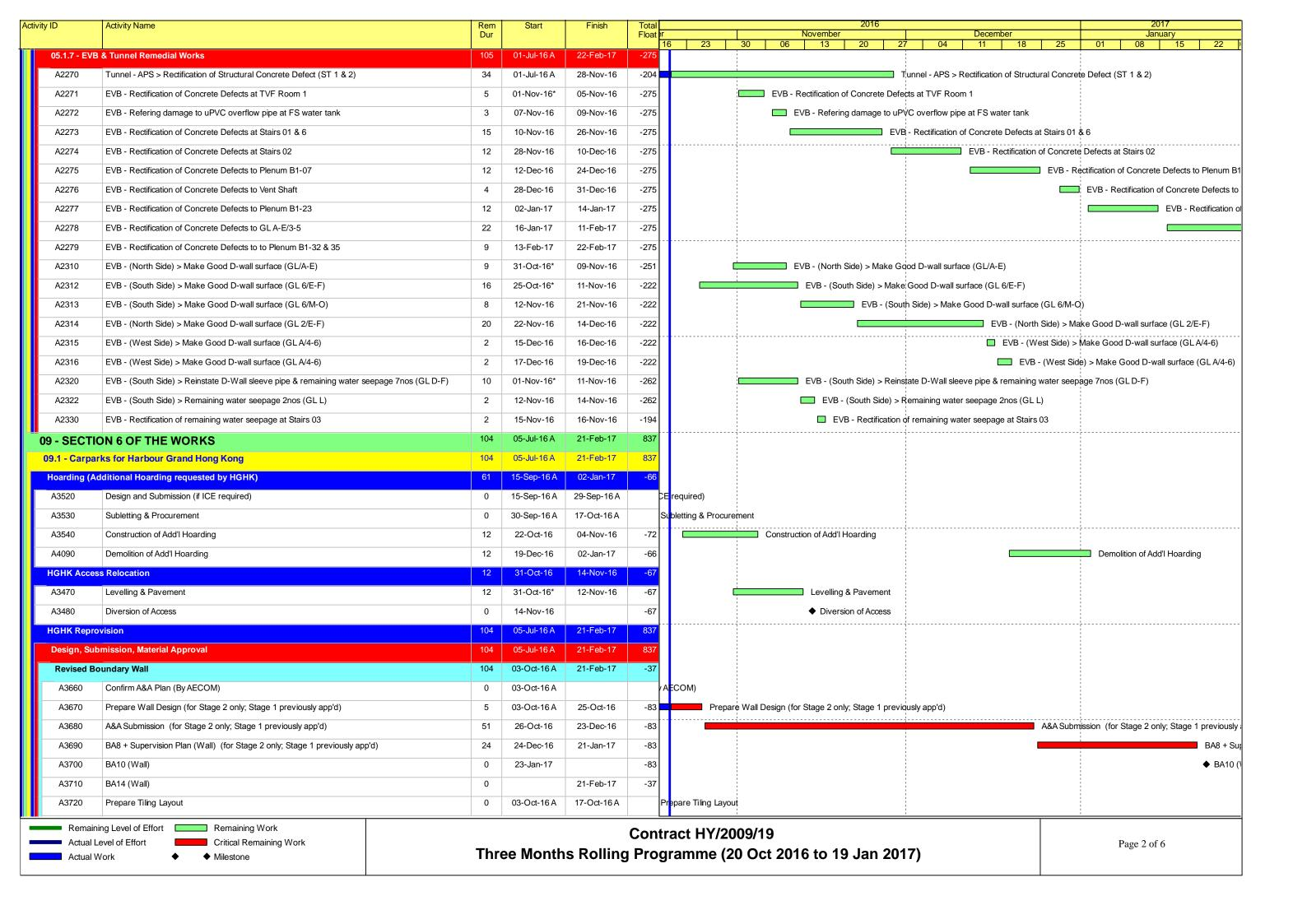
Complaint Log No.	Date of Complaint	Received From and Received By	Location of Complainant	Nature of Complaint	Outcome	Status
					be ebb-tide while non construction works marine vessel movements around the identified muddy plume within Causeway Bay Typhoon Shelter was observed in the complainant photo information.	
					Based on review on relevant records, no contaminated surface runoff and no contaminated discharge was identified at the concerned location during the environmental site inspection conducted on 25 May 2016. Follow up inspection was conducted on 31 August 2016 and seawall construction and filing works at the Temporary Reclamation Zone TS3 was observed completed. No contaminated discharge and no contaminated surface runoff was found.	
					Nevertheless, the contractor of HY/2010/08 was reminded to maintain appropriate bunding at seawall boundary for protection against potential surface runoff related impact. Also, the Contractor of HY/2010/08 was reminded to maintain proper site drainage for effluent collection and treatment system to ensure the compliance with relevant discharge license.	

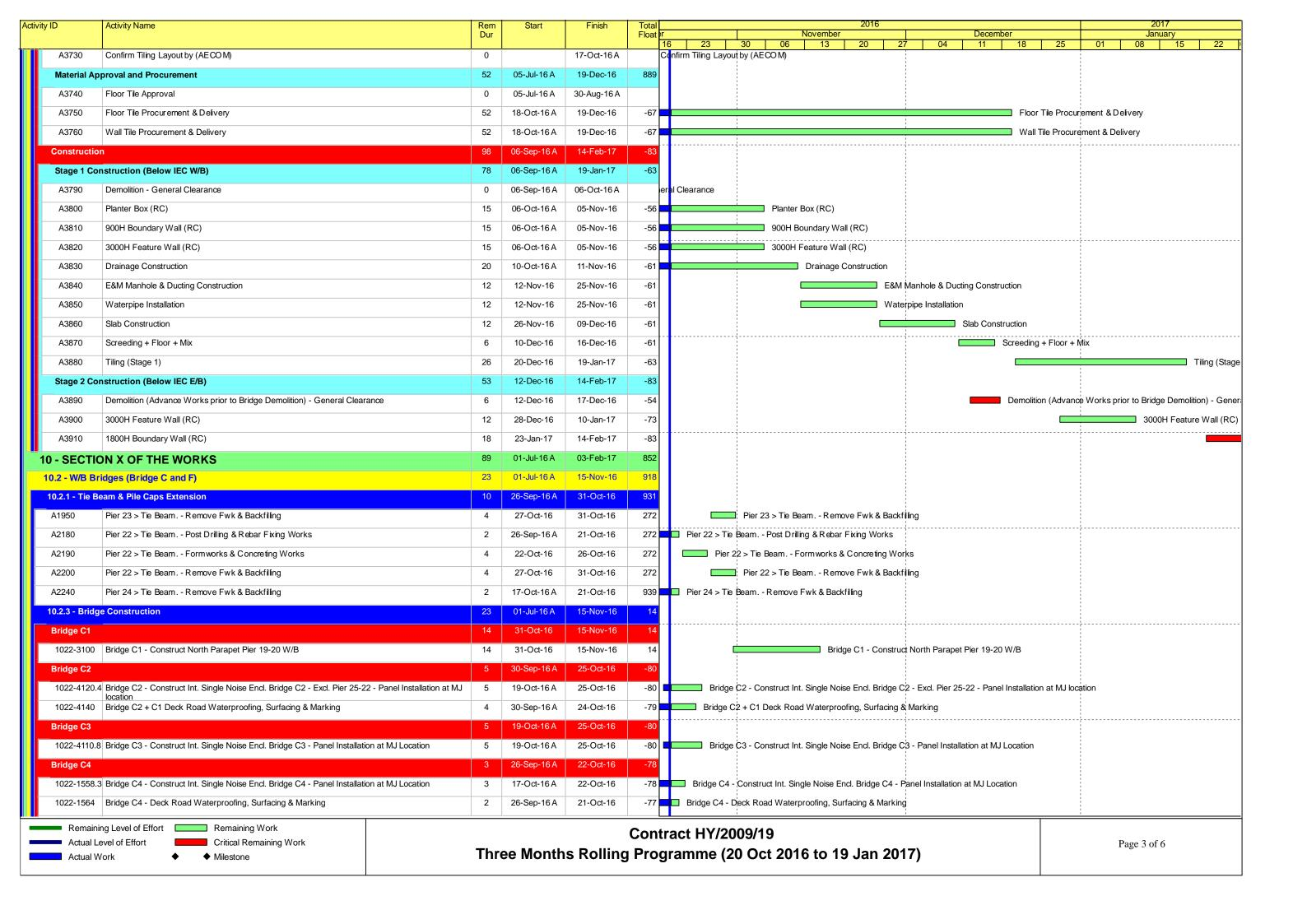
Appendix 10.1

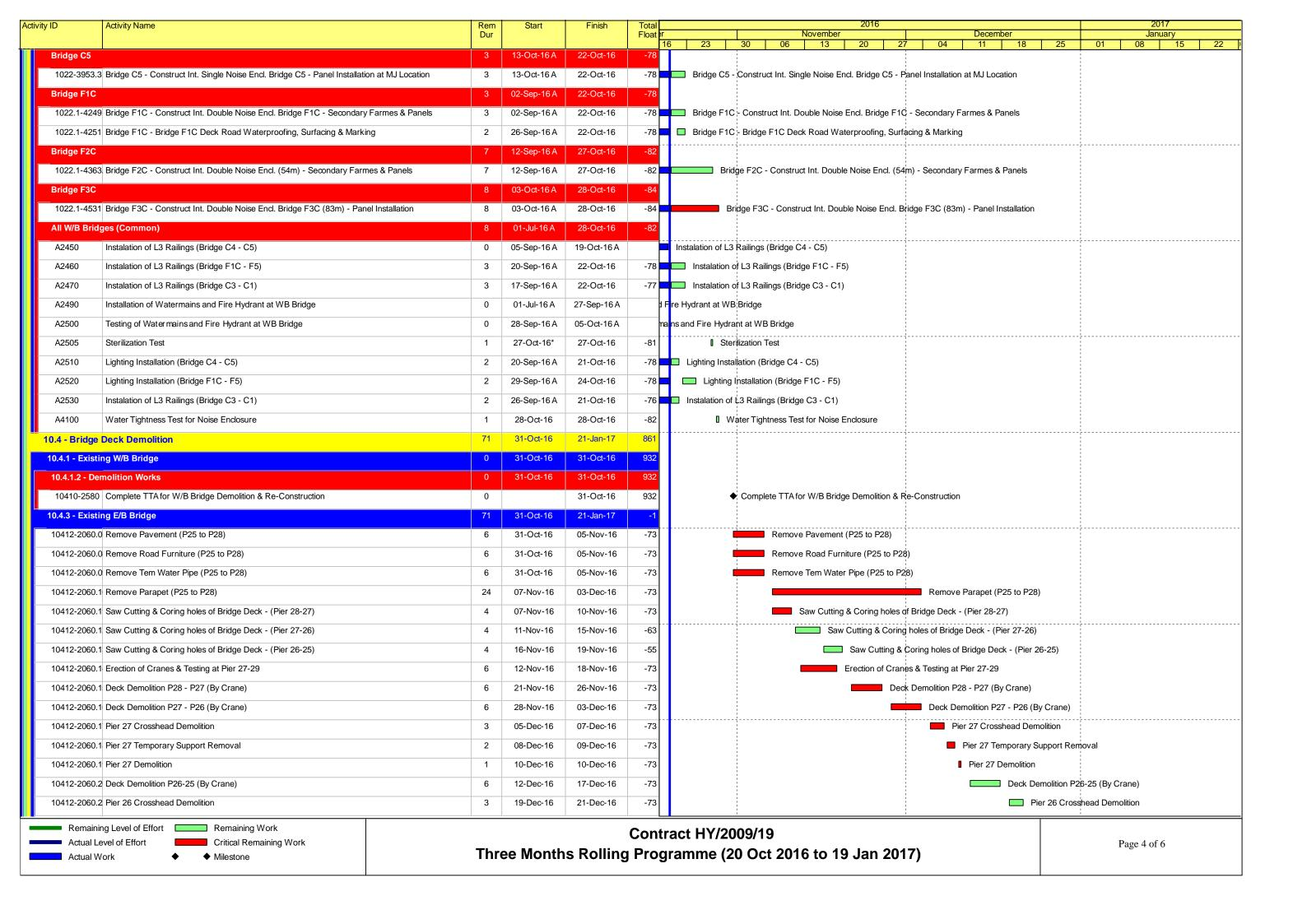
Construction Programme of Individual Contracts

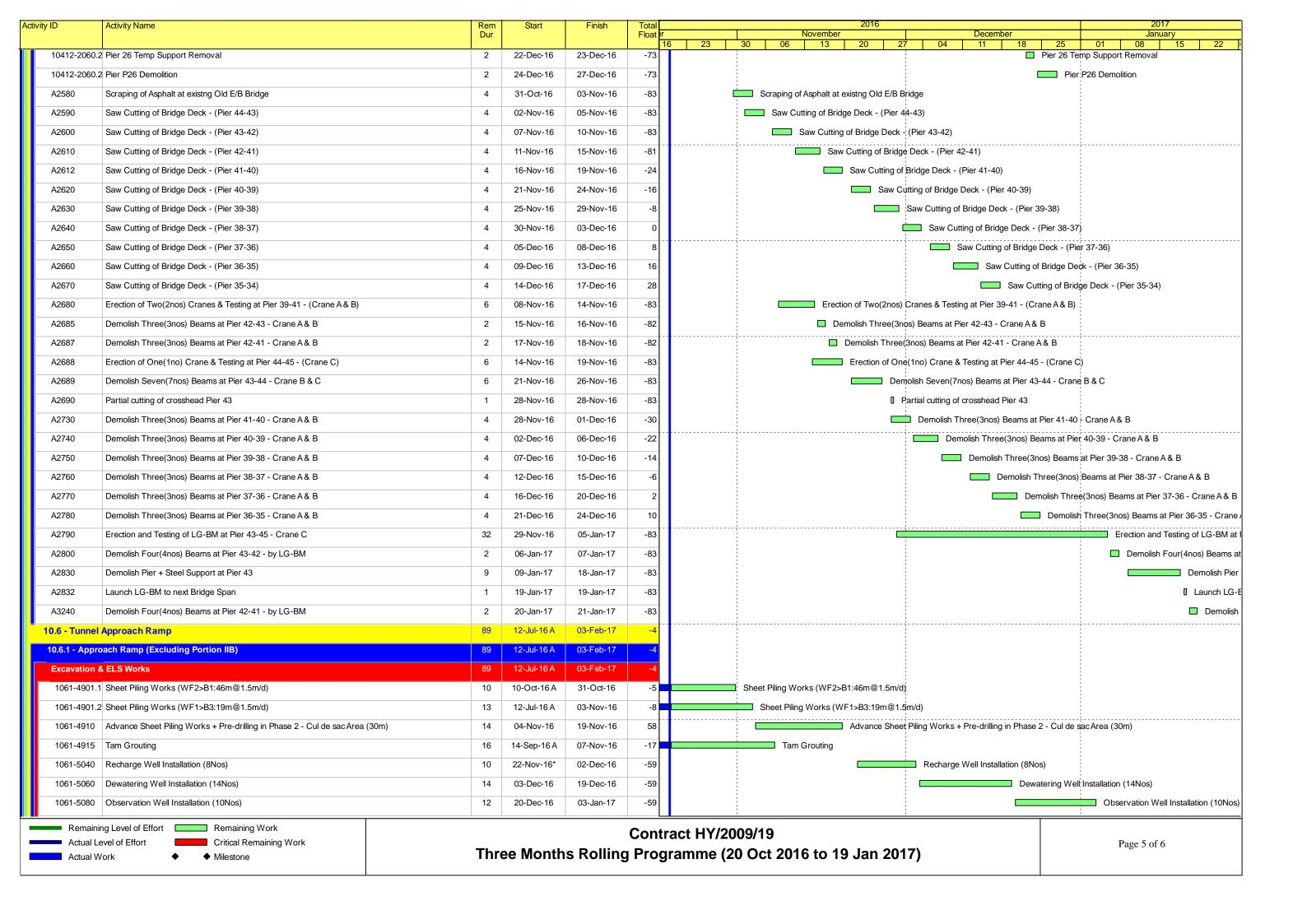
																									g-16)						
ork activity	4 5	5 6		100	12 13	14 15	16 []	18 19	20 21	72 23	24 2	5 26 2	7 25 2	29 30	16 1	1 2	3	5	5 1		9 10	11 17	(3)				20 21	12 23	24 25	20 27	10 25	30 11	3 3	2 3 1	1 5 3	6 7	8 9 9	10 11	12 13	14 15	16 17		M 2	122	23 24	15 2	6 27	78
cecuation te clearance		\Box	Ħ	+					H	H	H	H	H	t	H	H	\pm			+	H	+	H	H	+	\mathbb{H}	+	+	+	H	+	H	+	+	₩	H	H	+	Н	\mathbb{H}	H	Н	+	$^{+}$	+	Н	+	H
surfine erection nos Temporary public light relocation		H		H	Н	₩	₩	н	Н	Н	H	Н	H	+	H	H	+	H	+	H	\mathbb{H}	+	Н	H	H	H	\blacksquare	Н	-	1	H	H	H	H	H	H	H	H	H	F	F		II	П	\Box	П	₽	F
heel washing bay demolition.		H	П	П			П	П	П	П	П	П	П	Ŧ	П	П	T	П	T	П	П	1	Ħ	Ħ	Ħ	П	П	П		Ш		1	Ħ	#	#	#	#	\pm	ш	ш	T,		#	Ш		II.	ľ	t
	-	#	П	\Box			#				Ħ	Ħ	#	İ		Н	\pm	Ħ	Τ		Н			Ħ	11		Н					1	H	1	Ħ	#	Ħ	\pm				+	H	H	+	H	Н	H
ewerage	\perp	Н	Ш	П	Ш	Ш	Ш		Ш	Ш	Ц	Ц	Ш		Ш	Ш		Ш		Ц	Ц			Ц	Ш	Ш	Ш	Ш		Ш			Ш			П	П						П	П	17	Π	П	Г
worsee F1.1 -F1.2 ial Pit Escavation for machole F1.1		Ħ	++	H	H	+	H	H			H	H	H	+	+	Н	+	Н	+	Н	Н	+	H	H	Н	Н	+	+	+	Н	Н	₩	₩	₩	++	₩	₩	+	Н	Н	ш	Н	+	Н	+	H	H	H
manhole construction (F.1.1).	-	#	Н	Н	Н	1	H	H	П			П	14	т		П	1	П	1	П	Ц		П	Ħ	П	I	11	#	1	ш			\perp	#	#	\pm	\pm	\pm	ш	ш	ш		Ħ	\pm	\pm		Ħ	t
pe laying			\Box	Ħ							Ħ	Ħ	Ħ	t		H	t	П		Н	П		H	H	H	H	++	Н		H	H	H	H	H	++	H	+	+	H	+	H	+	+	+	+	H	Н	H
ckfilling and road reinstatement	\rightarrow	H	H	H	H	H	H	F	Н	Н	H	П	П	Ŧ	П	H	Ŧ	H	Ŧ	П	П	1	H	П	П	П	П	П	Ŧ	П	T.	\Box	H	#	#	#	#	\blacksquare	Ш	П	\Box	П	#	\Box	$^{\pm}$	巾	T	F
werare F1.2 -F1.3	-	Ħ	Ħ	Ħ			Ħ					#	#			Ħ	1	Ц			Ц		Ц	Ц	Ш	Ш	Ш	Ш							\pm	廿	#	\pm	Ш	Ш	Ш		#	\pm	\pm	Ħ	H	t
ench excavation		1	H	H	H	Н	H	Н	Н	H	H	H	H	+	H	Н	+	H	۲	Н	Н	+	Н	₩	Н	Н	Н	Н	+	Н	+	+	+	H	H	#	$^{+}$	H	Н	+	F	-	H	H	Ŧ	H	F	F
manhole construction (F.1.2) ckfilling and rood rainstatement	=	H	H	H	1	H		П	1			Ħ	Ħ	T		Ħ	#	Ħ	#	П	Ħ		ш	Ц	\Box	Ħ	ш	\pm		Ш	ш	世	Ħ	#	#	#	#	\pm	\pm	\pm	ш		#	#			Ħ	t
	=#		H	Ħ								H	H	+	+	H		H	+	H	Н	+	Н	Ħ	+	Н	+			H	+	+	H	++	+	++	++	$^{+}$	Н	Н	Н	H	1	H	+1	H	H	H
werage F1,3F1,4 ench excavation		H	Н	Н	11	Н		Н	Н		П	П	П	П		П	Ŧ	П	T	П	П		П	П	П	\Box	П	П		П	T	I	I	#	#	#	#	#	Ш	$^{\pm}$	ш		#	#	却	Ф	IJ	I
ne tavine	\exists	#	\Box	Ħ	\pm							Ħ	ш	±		Ħ	\pm	Н			П		H	H	1	Н	+	+		H	+	+	+	H	+	+	++	+	+		Н	H	+	₩	+	H	H	H
manhole construction (F.1.3) ckfillior and road reinstatement	-11	H	++	Н	+	+	Н	Н	H	Н	Н	H	++	+	H	H	+	H	+	H	Н	+	H	H	Ŧ	ч	Π	Н	#	H	H	H	-	H	H	H	H	\blacksquare	Ш	\blacksquare	F	I	H	H	T	H	P	F
		\Box	П	П	1		ш						11			Ħ	1	Ħ			Ħ		Ħ	Ħ	11	П	†	11		Н	Н	H	1	1	#	\pm	11	+		+	H		+	+	\forall	1	+	
werage F1.4 ~F1.5 ench excavation		H	H	H			+	Н	Н	+	H	++	H	Н	+	H	+	Н	+	Н	Н	+	Н	н	н	Н	++	₩	+	Н	1	H	+	11	11	+	H	+	H	\mathcal{H}	Н	1	$^{+}$	H	+	1	H	H
to laying manhole construction (F1.4)			H	H	H	1	F	F				H	H	T		H	-	Ħ		П	Ħ	1	I	Ħ	П	П	П	Ħ		П	T	I	I	1	I	I	#	井	П	H			#	Ħ	T	1	Ħ	F
ckfilling and read reinstatement		П	1		1		1		1			Ħ		+	1	H	1	H		1	11				+	H	1	1		Н	H	1	+	+	#	++	++	H	+	+	Н	+	++	+	+	+	H	H
werage Fl.4 - existing menhole	+	+	1	1	+	+	H	1	+		H	H	H	H	H	H	F	H	F	T	H	F	H	П	П	П	П	Ħ	Ŧ	F	T	F	T	T	H	H	H	4	H	T	P		H	Ħ	T	#	Ħ	F
ench excavation		1			#		Ш						Ш			П	1	Ħ	1	Ш	Ħ			Ħ	Ħ	b	H	Ħ	+			1	#	1	#	#	#	+	+			+	#	+	+	+	H	H
ne laying manhole construction (E.I.A)		H	+	+	+	+	+	H	+	1	H	H	H	+	+	H	F	H	+	H	H	F	H	H	H	H	H	H	F	H	F	H	F	I	IF	H	H	H	11	F	F		1	H	H	F	F	F
ekfilling and road remaindement		H	H		H		#				1	Ħ	Ħ	\parallel		#	1	Ħ	#		Ħ	#		Ħ	Ħ	#	#	Ħ	T	Ш	ш	1	1		#	#	#	#					1	Ħ	\pm	#	Ħ	H
sting		1	1	1			1	+			+	H	+	+	+	H	1	H	+1	H	H	+	1	H	H	H	+1	1	F	H			I	H	1	1	1	11		+1	+		H	H	H	F	H	F
TV r Test			H	П	П			T	F		П	H	H	П		Ħ	1	Ħ	T	I	Ħ	1		Ħ	Ħ	#	#	#	#			ш	H	1	#	#	#	#	#	H	Ш		#	Ħ	$^{\sharp}$	I	U	E
		Н	Ш	Ħ							H	H	H	Н	Н	H	+	Н	+	1	H		Н	H	H	Н	++	+	+	Н	P		H	+	#	H	₩	+	+	+	Н	H	1	H	+1	H	H	H
nnection woman permanent diversion	-11	+	Н	H	H	-	Н		1	1	H	H	H	Н	H	П	Ŧ	H	Ŧ	H	H	-	H	Н	\Box	П	Π	H		П	T	П	I	\blacksquare	\blacksquare	H	\Box	\blacksquare	\Box	П	П	Т	\Box	П	\Box	П	I	Г
inholes benching medification (FL1 and existing manhole)	-11	H	Ħ	\Box							1	Ħ	††			Ħ	+	Ħ	1	1	Ħ			H	Ħ	Ħ	Ħ	11	+					1	#	1	1	\pm	#		+		1	H	+	1	H	
ormuster Drainage	-	H	Н	H	+	Н	Н	Н	Н	Н	Н	₩	₩	Н	Н	Н	+	Н	+	Н	Н	+	Н	H	$^{\rm H}$	\mathbb{H}	$^{++}$	+	+	Ш	F	P	+	\Box	$^{+}$	H	H	\mp	\blacksquare	П	П	\mp	H	H	Π	Ŧ	\Box	P
cormwater Drainage	-	H	H	H	H	H	H	H	H	H	+	H	Н	+	H	H	+	Н	+	H	H	+	4	H	₩	+	++	++	+	Ш	Ш	ш	+	#	11	#	#	44	11	+1	Ш	1	11	11	\perp	4	Ш	Ш
ench excavation		I	П	П								П	П			П	1	П		Ħ	Ħ		\pm	Ħ	Ħ	Ħ	Ħ	11		Ш	Ш					#	+	++		\pm	Н	+	H	Ħ	+	1	H	Н
8 laying manhale construction (M1000)	-	H	1	H	Н	+	H	+	Н	Н	+	Н	Н	Н	H	Н	+	Н	+	+	Н	+	H	H	+	+	+	+	+	Н	Н	Н	+	+	H	4	-	+	+	+	Н	4	H	H	H	1	H	P
es, gully installation ckfilling and road reinstatement	-11	H	H	П			H				I	Ħ	П	П		П	#	П		1	Ħ		I	П	Ħ	Ħ	#	\Box		ш	#	Ш	#	ш	#				#	ш	ш	1	Ħ	Ħ	\pm		П	
		11		Ш								Н	Н	П	+	H	+	H	Н	+	Н	+	Н	Н	++	H	++	+	+	H	\mathbb{H}		+	H	+	₩	H	+	+	+	Н	+	+	H	+	+	H	Н
nuwater M1001 ~ M1502	=	H	H	H	Ш	H	H		-		H	H		\Box	4	П	1	H	T	Ţ	П	Ŧ	I	П	\Box	П	\Box	П		Ш	\Box		Т			#	#	#	井	\Box	Ш	1	\perp	\Box	\pm	\pm	Ħ	Γ
re laying												\pm		\pm		Ħ		Н	H	\pm	Н		Н	H	H	H	+	+	+	+	Н	Н		-	+	Н	н	++	+	+	Н	+	+	H	+	+	H	H
manhole construction (MICOI) os. pully installation	-	H	H	Н	Н	Н	Н	-		H	Н	H	Н	Π	+	Н	+	П	T		П		П	П	П	П	П	П	П	П	H	П	П	П	H	H		#		\blacksquare	П	#	H	Ħ	\blacksquare	Ŧ	Ħ	F
ckfilling and road reinstatement		П	I	Ħ					\pm			#	Ħ	Ħ		П	Ξ	Ħ	Ħ	\pm	Ħ			Ħ	Ħ	\pm	H	H	Н	Ш	Н	Н	+	+	+	H	1	Ħ			+	+	H	H	+	+	Н	Н
am.water M1302 - M130)		+	H	H	Н		+	+	+	-	-	H	H	\mathbb{H}	4	Н	Ŧ	П	Ŧ	Ŧ	Н	\perp		П	П	П	H	П	П	Π	T		I	F	I	II	H	\prod	\blacksquare	I	Ш	1	I	Ħ	\Box	#	П	П
ench excavation	=	T.		Ħ								\Box	11	Π		П	1	Ц			Н			Ħ	ш	Ħ	Ħ	\pm	\pm	Ш		\Box				1	1	†	+	+	+			+	+	1	H	H
c laying manhole construction (M1301)	=	1	+	Н	Н		+		-		+	H	H	Н	+	Н	+	Н	H	+	H	+	+	Н	H	H	H	H	+	+	+	\mathbb{H}	+	-	+	+		-	-	+	+	-	+	H	\mathbb{H}	+	H	Н
os, gully installation ckfilling and road reinstatement		1		H		4		4	-	4	1	Н	Н	\Box	1	П	1	П	П	1	П			П	П	Ħ	\Box			Ш	\perp	Ш	Ф	П	\perp	\Box		Ħ			ш			Ħ	#	\pm	Ħ	Π
										Н	1	Н	Н	H		H	+	Н	H	+	H		+	Н	H	H	H	H	Н	Н	Н	Н	H	H	H	+	1	+	+	+		+	+	H	+	H	H	H
emwater M1302 - M1303 - cicli excayition		Ŧ	Н	H		-	Ŧ			-	1	H	H	H	-	П	T	П	H	Ŧ	П		Ŧ	П	Н	Ħ	11	\Box	\Box	П	\perp	ш	T	ш		#	\Box	#	#	\Box	ш		\perp	\Box	#	\pm	Ħ	П
e leving.														Ħ		Ħ	1	Ħ	#		Н					Ħ	Ħ	H	Н							-	H	$^{++}$	+	+	Н	+	H	H	+	+	Н	Н
manhole construction (M1302) os. sully installation	-11	1		11	H		+	+			H	H	Н	H	+	H	Ŧ	H	H	Ŧ	H	Ŧ	Ŧ	H	H	H	H	H	\blacksquare	П	\blacksquare	H	Ŧ	\Box	\blacksquare		4	#	#	#	#	#	1	Ħ	#	#	Ħ	Д
drilling and read reinstatement	\exists	F	1	1	ш	#	1	#	-	4		Ħ	#	Ħ		Ħ	1		Ħ		Ħ			Ħ	\Box	Ħ	†	Ħ				Ш			#	#		7		#		+	H	Ħ	H	1	H	H
conwater M1303 - M1304	+H		H	Н	Н	+	+	+		-	+	Н	H	\mathbb{H}	+	H	+	H	H	+	Н		+	H	H	Н	H	H	Н	+	+	\mathbb{H}	+	+	-	+	\mathbf{H}	Π	\blacksquare	П	П	4	H	П	П	Ŧ	П	П
ench excavation c laving				П	П	Ŧ						П	Ħ	Ħ		П		Ħ		1	Ħ		1		11	#	#	†		\forall							1	#	\pm	#	#		H	$\pm \pm$	\pm	\pm	Ħ	d
manhole construction (M1303)				+		_	_		+				+	Н		H	+	Н	Н	-	Н	+	+	H	++	H	H	H	\mathbb{H}	Н	+	Н	+	+		H	-	H		+	+	+	+	H	+	+	H	Н
on milly installation defilling and road rejustatement			ш						\blacksquare	-	4	П	П	П	-	П	1	П	П		П		1	I	Ħ	П	Ħ	\Box	\parallel	Д	\pm	Ш	巾			1.1		1		11				П	#	1	Ħ	
						4.0	1				1	Ħ		Ħ		Н	t	H	H	+	H		+	+	H	H	++	H	+	H	+	Н	H	Н	Н	+	H	H				+	+	H	+	+	Н	Н
numater M1304 ~ Tunnel Carrier Drain	-111	+	1	H	H			+	+	+	+		H			H			H		H	+	+	Н	H	Н	H	Н	\mathbb{H}	\mathbf{H}	\perp	Ш				H	1	\Box		\mathbf{I}	\blacksquare		H	\Box	H	T	П	П
e laying	$\perp \downarrow \downarrow$	1		П							1	Ħ	\Box	П		П		П	П	1			\pm	\Box	Ħ	Ħ	11	Ħ	Н	ш		Ш								+	+		1	H	1	+	H	Н
manhole construction (M1304) kfilling and road reinstatement	-111	H	Н	Н	11	+			+	-	+	Н	H	\mathbb{H}	+	Н	+	Н	Н	+	Н	1	+	Н	Н	Н	H	H	+	+	+	Ш	+							Н	\blacksquare	-	H	H	H	-	H	П
sline	- 111	H	П	H	Щ	4			\mp		#		H	Ħ	#	Ħ	t	Ħ	Ħ	#	Ħ		#		Ħ	Ħ	#	\Box		#	\pm	ш		ш	\Box	#		11				1		Ш			Ц	
TV					Н	Н		+	+	Н	$^{+}$	H	H	Н	÷	Н	t	Н	H	+	H	Н	+	1	H	Н	++	H	+	+	Н	Н	H	+	+	+	H	H		+				\mathbf{H}	+	+	H	H
Test	-	F	H	I	П	-	\mp	Ŧ	+		+	П	H	H	Ŧ	Ħ	T	H	Ħ	+	H	T	1	Ħ	Ħ	Ħ	Ħ	Ħ	#	#	H	H	T)	H	I	H	I		#					Ħ	#	#	Ħ	
oad side barrier and K1 Kerb along SR02		+	1	H	H	H	+	+	+	H	+	1	#	+	+	H	+	+	+	+	+	1	+	+	1	H	H	H	+	+	+	+	+	H	+	+	+	+	+	+1	+	+	+	+	+	+	H	
ravalion .					Ш			\pm	#		+		1	+	+	H	+	+	+	+	+	+	+	1	+	H	+	H	+	+	+	H	H	H	#	H	1	#	+	+	+1	+	+	+	+	+	H	Н
cast Kerb installation along SR02 ad side burier along sr02	$+\Box$	H	H	H		F	F	H	-		-		1	H	F	H	F	П	H	T	П		1	1	H	П	П	П	T	#	1	П	П	П	П	H	Ħ	#	T	11	T	1		IT	#	Ť	H	Ħ
	111	#		1	Ш			H			+	1	1	Ħ	\pm	Ħ	1	+	Ħ	Ť			1	1	H	\pm	1	H	\pm	+	+			H	+	+	#	+	+	+	+	+	1	H	+	+	H	Н
iblic Lighting and hammer head island		1			Ш				Ш							П			17						\prod	\prod	\prod	I		П	П							T	T	T	T				П	T	П	1
ds laving at west hummer head and precent drawoit installation	+H	H	1		H	+	+	+	+	-	+	1	H	H	1	H	+	П	H	+	H	H	T	H	H	П	П	П	П	Π	T	H	П	F	F	T	T.	H	#	T.	#	T	F	T.	#	T	Ħ	d
one ducts laving		T	115			Ш	#			†	İ	П		17		П	#		Ħ		H			H		H	#	H	H	+	11	\mathbb{H}	H	Н		1	H	+	+	+	-	1	1	+	++	+	H	Н
cts laving at east humaner head and precent showest contailation bling by others		+	H			+	+	H	+		Ŧ	H	H	H	+			H	H	F	H	H	Ŧ	H	H	H	H	H	H	-	H	H	F	F	F	I	F	H	1	1	7		I	T	H	Ŧ	H	F
olic Lighting Installation	\Box	H	T	1		H		П	T					Ħ		İ	T		Ħ	T	Ħ		1			Ħ	\Box	\Box	Ш	#		Ш	ш	Ш	Ш		Ш	11	#	1	11				Ħ		H	
cast Kerb Installation at west hammer head cast Kerb installation at east hammer head									Н			1		1	+	H	+	H	H	+	H	+	+	H	H	H	H	H	H	H	H	H	+	H	F	F	H	H	#	H	Π	F	-	H	H	Ŧ	H	-
cast Kerb installation at Central island	\mp	H	-	_	П	Ŧ	-	\blacksquare	Ħ		1	H		Ħ	1		T	I	Ħ	1	Ħ		1	I	Ħ	Ħ	Ħ	#	Ħ	#	#	#	ш	Ш	Ш		I	H	#	#	\pm	#		ď	#	+	Ħ	
		1	1	-	\Box	\perp	\perp	11	1				r I :	1.1	1.	1.1	1.1					Ш	1			11	11	11	11	\perp	\Box		4.7		1.1.7	4.1	1.1	1.1	1.1	11.1	1.1		Π	11	TT	1	П	
oad Pavement	1111	1 1						11			П	П	П	П		П			\mathbf{T}		П	┰	T		ш	П		т	\mathbf{T}	\mathbf{T}	\neg				\Box	+	++	++	++	++	++	+		1	1		1.1	Ŋ.

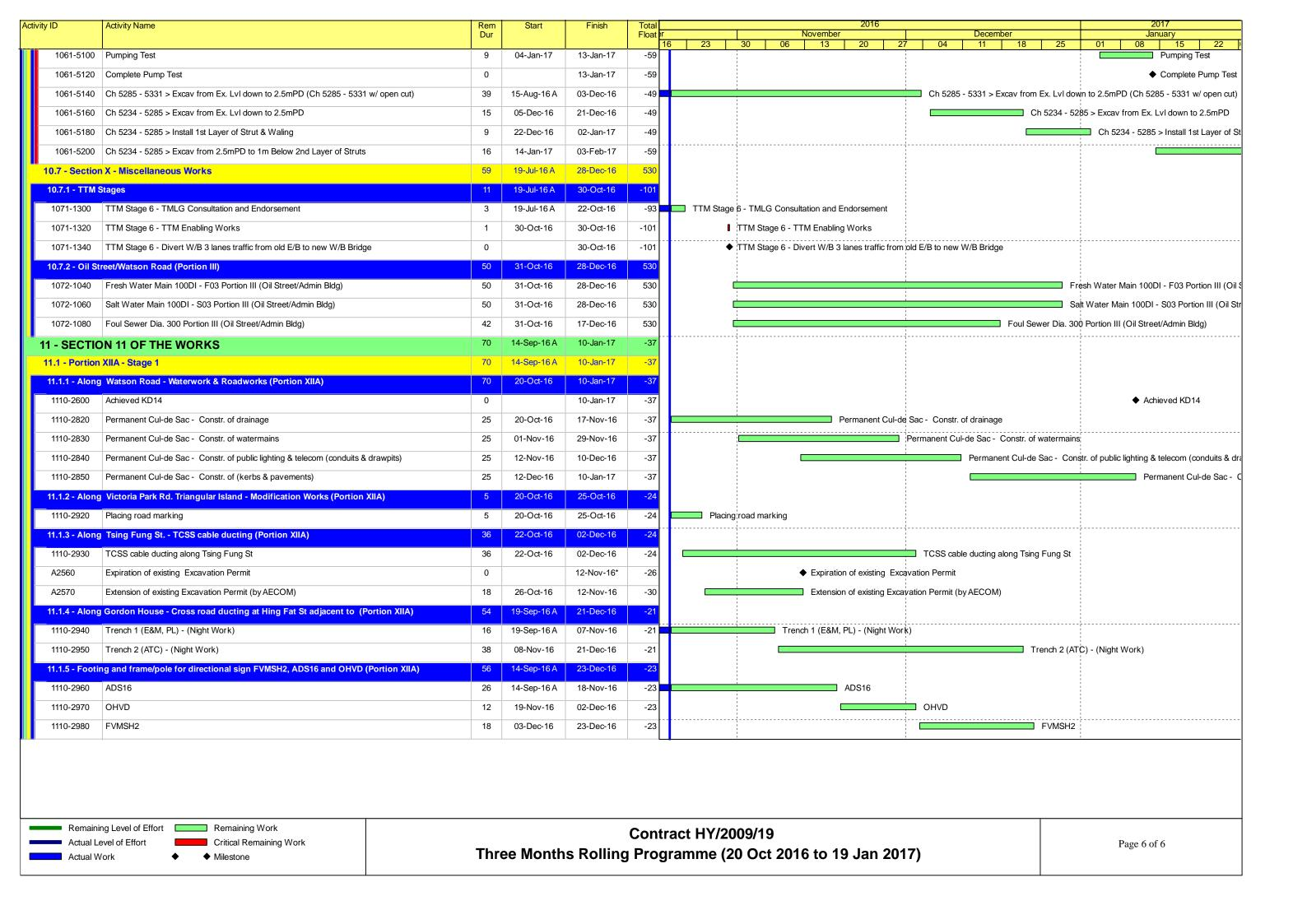


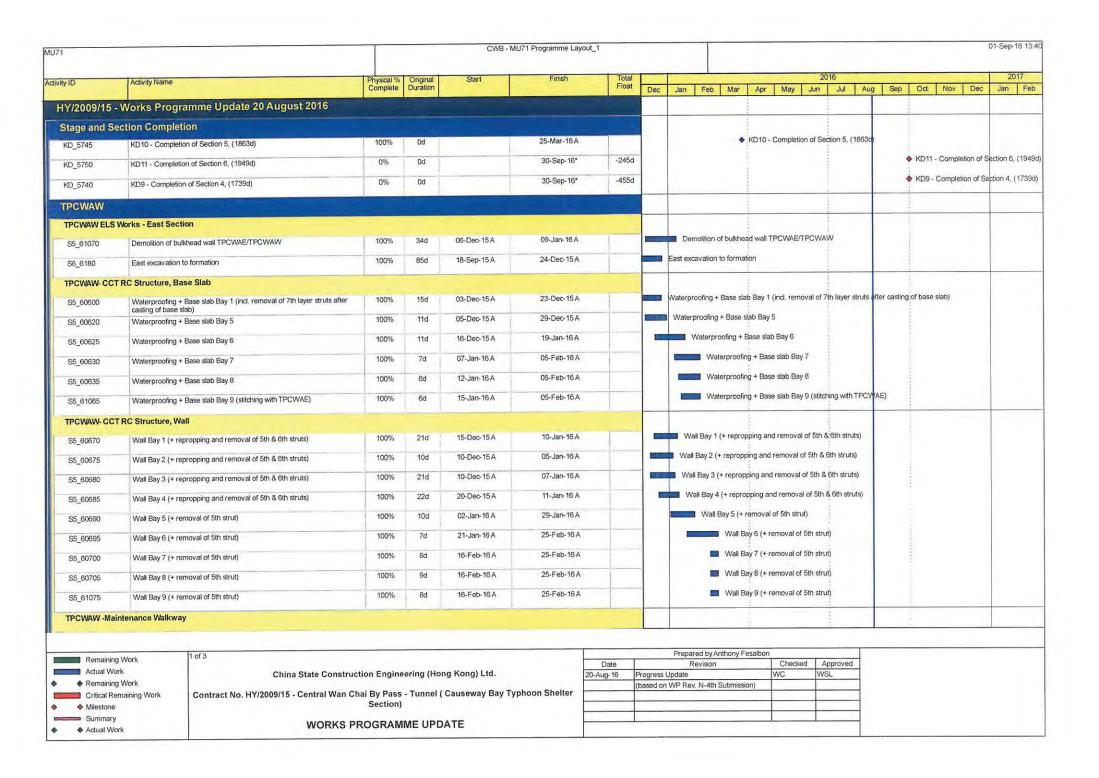


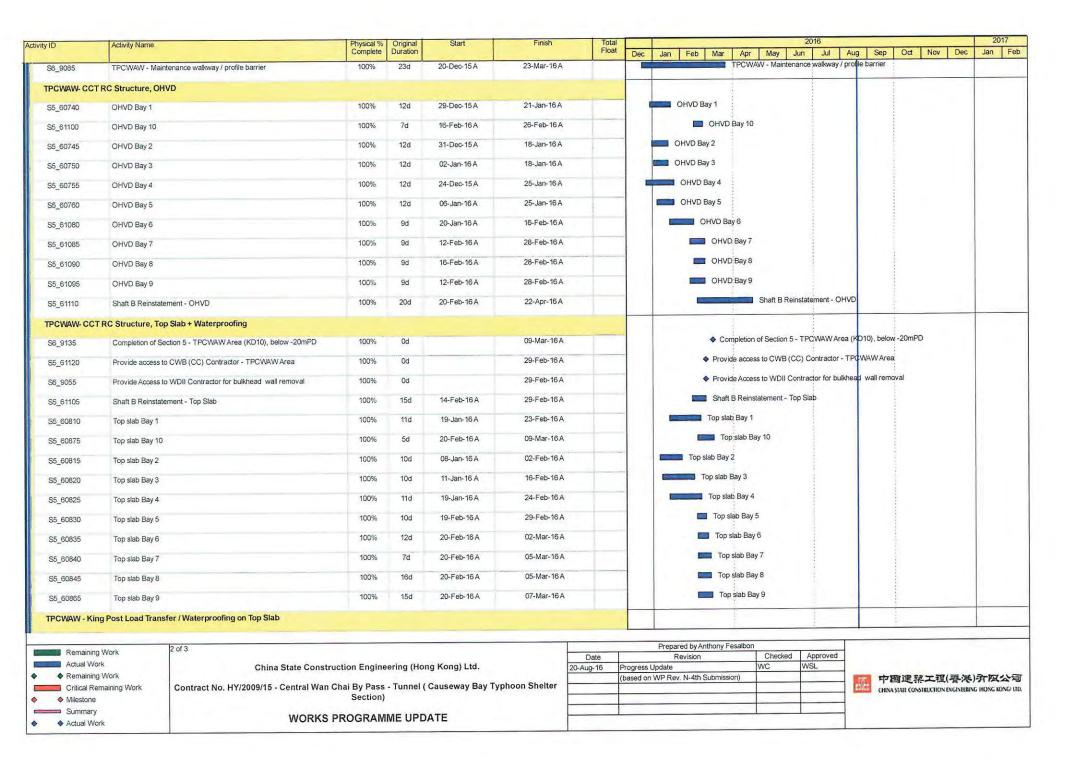












	The de Market	Physical %	Original	Start	Finish	Total									2016							_	2017
vity ID	Activity Name	Complete	Duration			Float	Dec	Jan	Feb	Ma		Apr	May	Ju		V	Aug	Sep	Od	Nov	Dec	Jai	n Fe
S5_61115	TPCWAW waterproofing - Bay 10	100%	2d	09-Mar-16 A	10-Mar-16 A					1	- 1		****		- Bay 1								
\$6_9076	TPCWAW King post load transfer + waterproofing (except Bay 10)	100%	26d	04-Mar-16 A	29-Mar-16 A						TF	PCW	AW Kin	g pos	load tra	nsfer +	waterp	roofing	(except	Bay 10	E .		
TPCWAW Ren	noval of Temporary Reclamation																						
S6_9140	Backfilling/Removal of ELS + Re charge water	100%	25d	30-Mar-16 A	04-Jul-16 A										- 8	Backfillin	ng/Rem				e water	1	
\$6_7550	Completion of Section 6- (KD11), above - 20mPD	0%	0d	Water Charles Co. F. C.	30-Sep-16*	-245d									1				♦ Com	pletion o	f Section	6- (KD	011), abo
S6_9105	Remove general fill/ seawall block (concurrent activities)	0%	25d	28-May-16 A	30-Sep-16	Od													Rem	ove ger	eral fill/s	eawall I	block (co
\$6_9120	Saw cut diaphragm wall	44%	75d	20-Jul-16 A	30-Sep-16*	-244d					1					-			Saw	cut diap	hragm w	all	
Works in Port	ion 11 under KD9 (incl. Reinstatement of Vertical Seawall)	- Company of the Comp									4												
S6_9148	Completion of KD9- Works in Portion 11	0%	0d		30-Sep-16	-455d												- 4					n Portion
S6_9147	Reinstate ground level at Portion 11	10%	40d	26-Jul-16 A	30-Sep-16	-385d													Rein	state gr	ound leve	el at Po	ortion 11
S6_9144	Reinstate vertical seawall (by marine plant)	0%	21d	23-Jul-16 A	30-Sep-16	-384d									-	200		2 773	Rein	state ve	rtical sea	wall (by	y marine

Remaining Work Actual Work Remaining Work Critical Remaining Work Milestone Summary Actual Work

3 of 3

China State Construction Engineering (Hong Kong) Ltd.

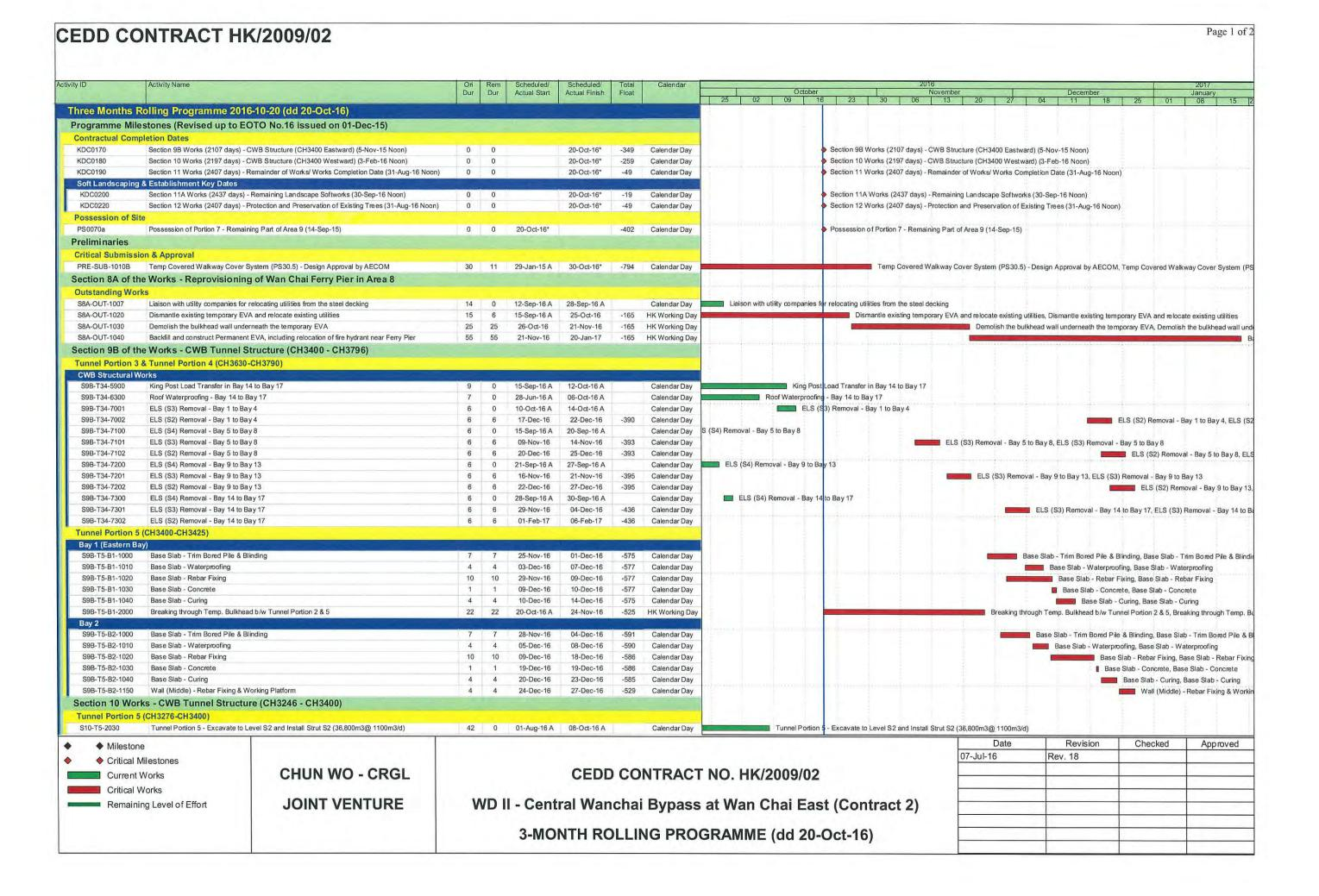
Contract No. HY/2009/15 - Central Wan Chai By Pass - Tunnel (Causeway Bay Typhoon Shelter Section)

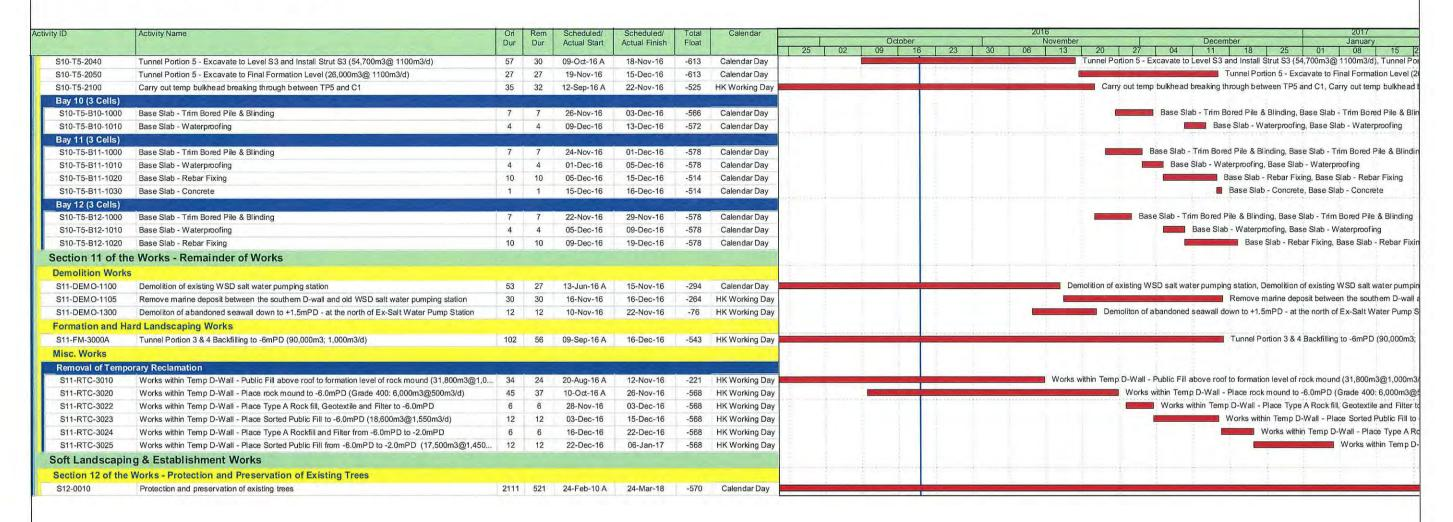
WORKS PROGRAMME UPDATE

Date	Revision	Checked	Approved
20-Aug-16	Progress Update	WC	WSL
	(based on WP Rev. N-4th Submission)		



中國連架工程(香港)有限公司 CHINA STATE CONSTRUCTION ENGINEERING (HONG KONG) LID.





•	 Milestone
•	 Critical Milestones
	Current Works
	Critical Works
_	Remaining Level of Effort

CHUN WO - CRGL JOINT VENTURE

CEDD CONTRACT NO. HK/2009/02

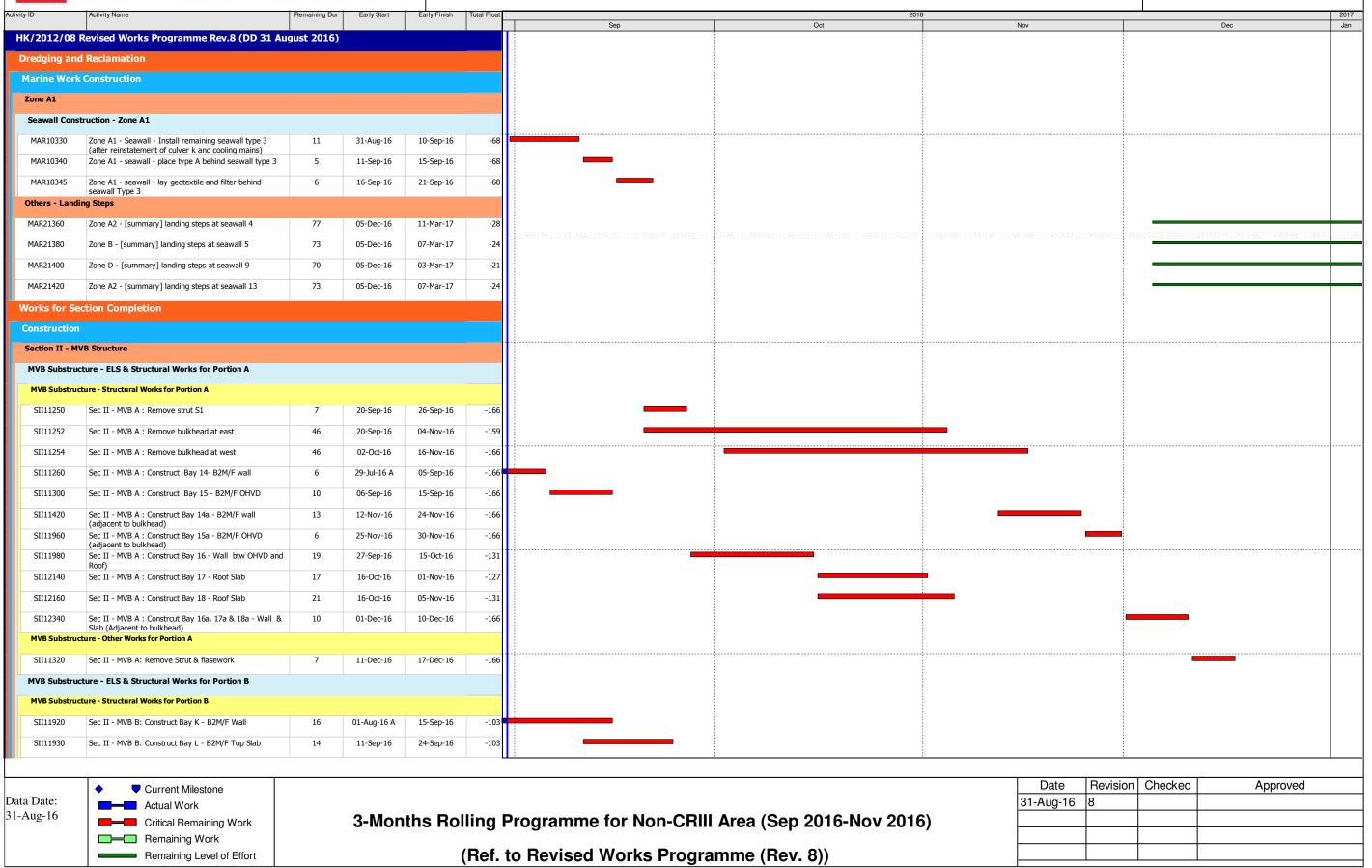
WD II - Central Wanchai Bypass at Wan Chai East (Contract 2)
3-MONTH ROLLING PROGRAMME (dd 20-Oct-16)

Date	Revision	Checked	Approved
07-Jul-16	Rev. 18		
		10	



CEDD Contract No. HK/2012/08 Wan Chai Development Phase II Central - Wan Chai Bypass at Wan Chai West

Page: 1 / 9





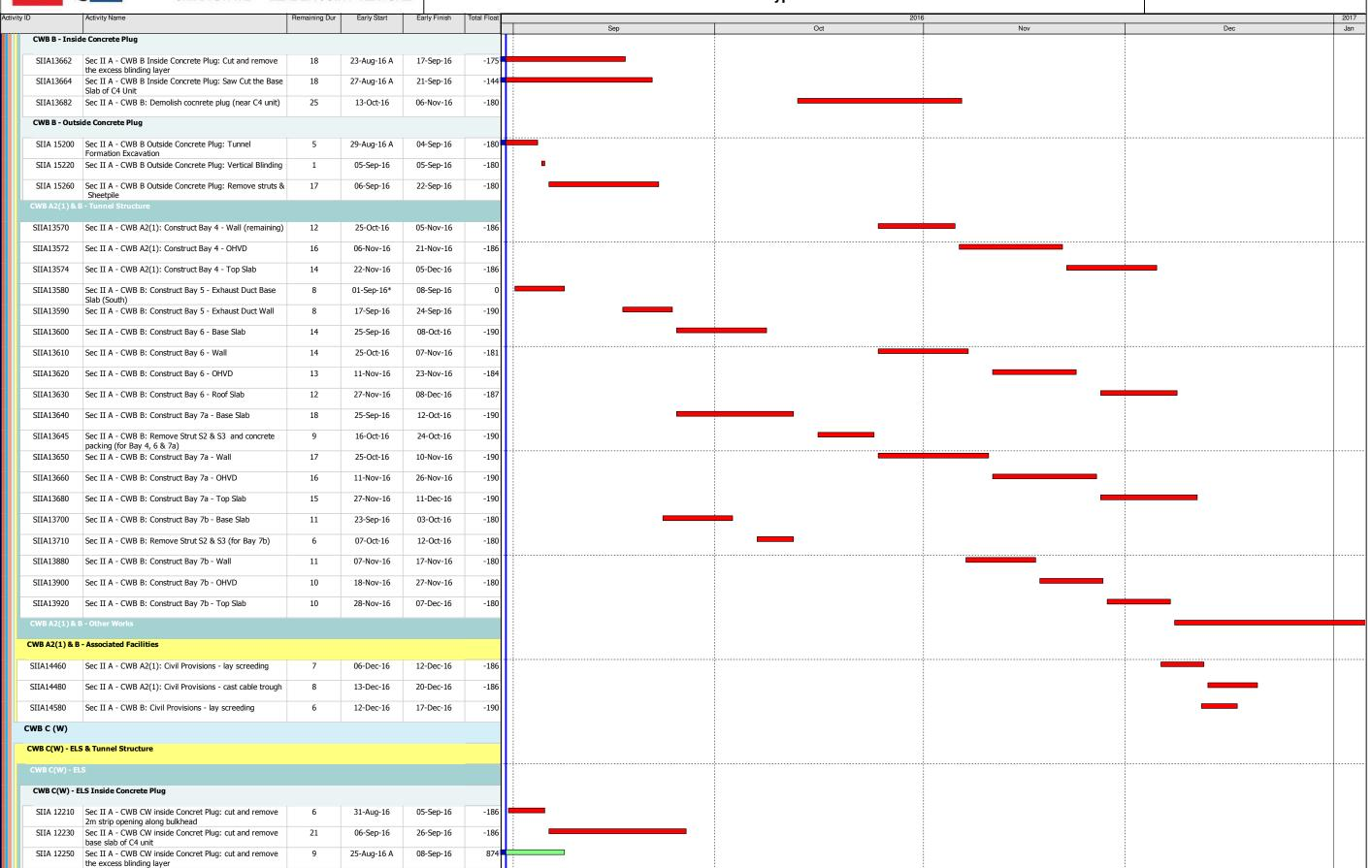
CEDD Contract No. HK/2012/08 Wan Chai Development Phase II Central - Wan Chai Bypass at Wan Chai West Page : 2 / 9

MAMPA	CHINA STATE - LEA	ADER JOIN	II VENTURE	=		Central - wan Chal Bypass at wan Chal West	
Activity ID	Activity Name	Remaining Dur	Early Start	Early Finish	Total Float	2016 Sep Oct Nov	2017 ov Dec Jan
SII11940	Sec II - MVB B: Remove Strut SL1 & Concrete Backing	8	28-Sep-16	05-Oct-16	-103	oop our not	y See Sun
SII12080	Sec II - MVB B: Saw cut southern diaphragm wall	8	06-Oct-16	13-Oct-16	-103		
SII12360	Sec II - MVB B: Construct Bay M - B1/F Wall	26	14-Oct-16	08-Nov-16	-103		
SII12420	Sec II - MVB B: Construct Bay M - B1/F Top Slab	8	09-Nov-16	16-Nov-16	-103		
MVB Substru	ture - Other Works for Portion B						
SII12100	Sec III - MVB B: remove strut and flasework	12	17-Nov-16	30-Nov-16	-85		
SII12120	Sec II - MVB B: seal up temp access openings	12	01-Dec-16	12-Dec-16	-103		
	ture - Diaphragm Wall for Portion C						
	pile Installation				_		
SII10670	Sec II - MVB C - sheetpile wall installation	5	13-Aug-16 A	04-Sep-16	-112		
	cture - ELS & Structural Works for Portion C	3	13 Aug 10 A	01 Scp 10	112		
	ture - ELS for Portion C						
			11.0 10	16.5 15	440		
SII12020	Sec II - MVB C: Excavation down to +1.7mPD	6	11-Sep-16	16-Sep-16	-112		
SII12040	Sec II - MVB C : Install Strut S1	5	17-Sep-16	21-Sep-16	-112		
SII12060	Sec II - MVB C : Excavation down to formation (-1.8mPD/-3.0mPD)	7	22-Sep-16	28-Sep-16	-112		
SII12180	Sec II - MVB C : Cast Blinding layer & pile head treatment	8	29-Sep-16	06-Oct-16	-112		
SII12380	Sec III - MVB C : Remove bulhead wall between MVB plant room and Zone CW	20	14-Oct-16	02-Nov-16	-112		
SII12400	Sec III - MVB C : Remove bulhead wall between MVB plant room and MVB south	20	03-Nov-16	22-Nov-16	-112		
MVB Substru	ture - Structural Works for Portion C				·		
SII12200	Sec II - MVB C : Construct Slab B1/F	7	07-Oct-16	13-Oct-16	-112		
SII12220	Sec II - MVB C : Remove Strut S1	3	23-Nov-16	25-Nov-16	-112		_
SII12240	Sec II - MVB C : Construct Wall of B1/F	9	26-Nov-16	04-Dec-16	-112		
SII12260	Sec II - MVB C : Construct Floor Slab of G/F	5	05-Dec-16	09-Dec-16	-112		
MVB Substru	ture - Other Works for Portion C						
SII12280	Sec II - MVB C : Remove all struts and Falsework	6	10-Dec-16	15-Dec-16	-112		
SII12300	Sec II - MVB C : seal up temp access openings	12	10-Dec-16	21-Dec-16	-112		
Section II A -	CWB Tunnel & Slip Road Structures and Facilities						
CWB A2(2)							
CWB A2 (2) -	ELS & Tunnel Structure						
CWB A2 - Tu	nnel Structure						
SIIA11700	Sec II A - CWB A2(2): base, wall, OHVD & roof (bay 1	15	11-Jun-16 A	14-Sep-16	-97		
SIIA11750	-Adjancent to A1) Sec II A - CWB A2(2): base, wall, OHVD & roof (bay 2)	4	12-May-16 A	03-Sep-16	-93	 	
CWB A2 - Otl							
	Sec II A - CWB A2(2) : waterproofing and backfill to	45	15-Sep-16	29-Oct-16	-92		
	+4.0mPD Associated Facilities	-					
	Sec II A - CWB A2(2): Civil Provisions - lay screeding	7	08-Sep-16	14-Sep-16	-97		
SIIA11320 SIIA14430	Sec II A - CWB A2(2): Civil Provisions - cast cable trough	8	15-Sep-16	22-Sep-16	-97		
CWB B & A2(ŭ	15 5cp 10	22 SCP 10			
 	Tunnel Structure						
_							
CWB B - ELS							



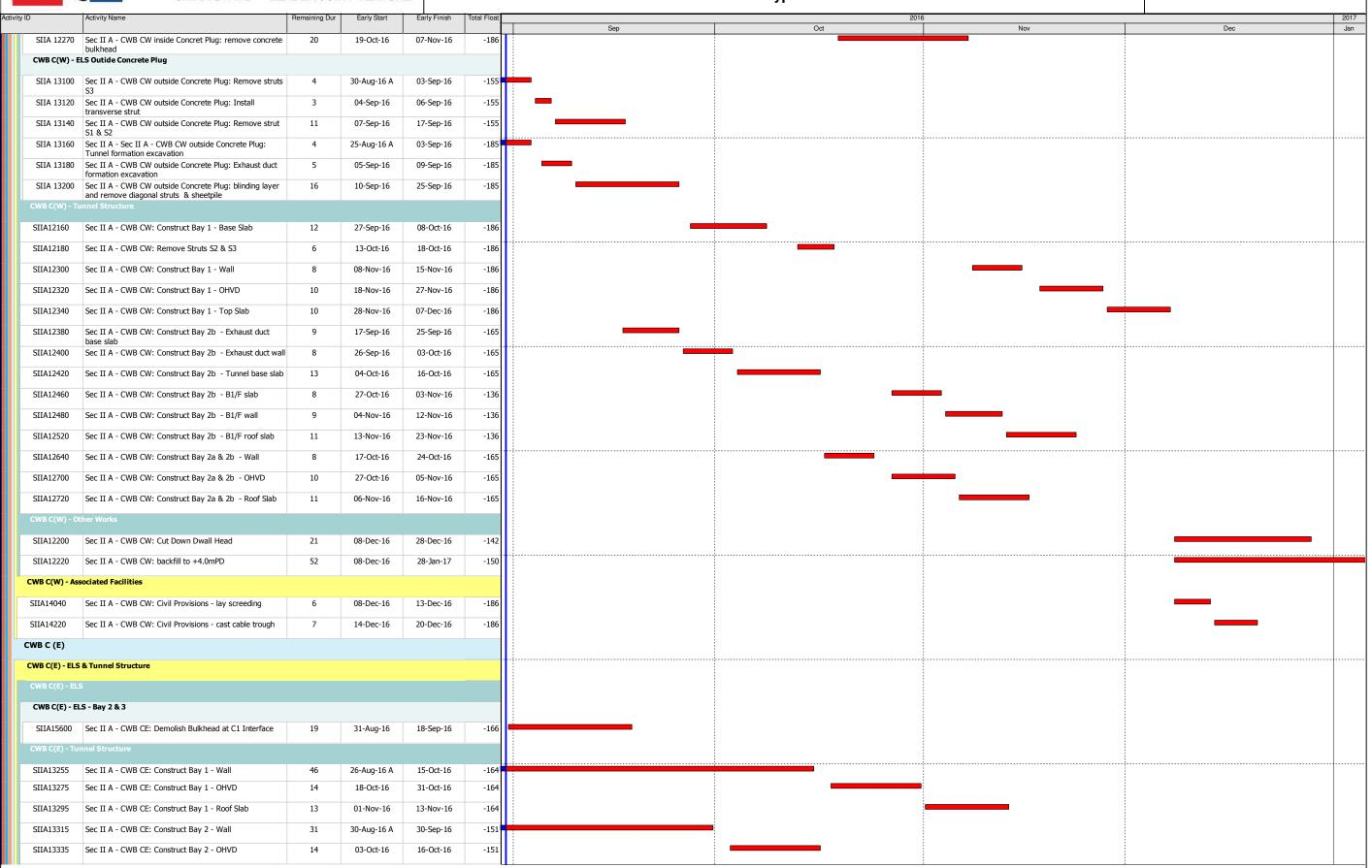
利 (LEADER 中國建築-利達聯營 CHINA STATE - LEADER JOINT VENTURE

CEDD Contract No. HK/2012/08 **Wan Chai Development Phase II** Central - Wan Chai Bypass at Wan Chai West Page: 3 / 9





CEDD Contract No. HK/2012/08 **Wan Chai Development Phase II** Central - Wan Chai Bypass at Wan Chai West Page: 4/9





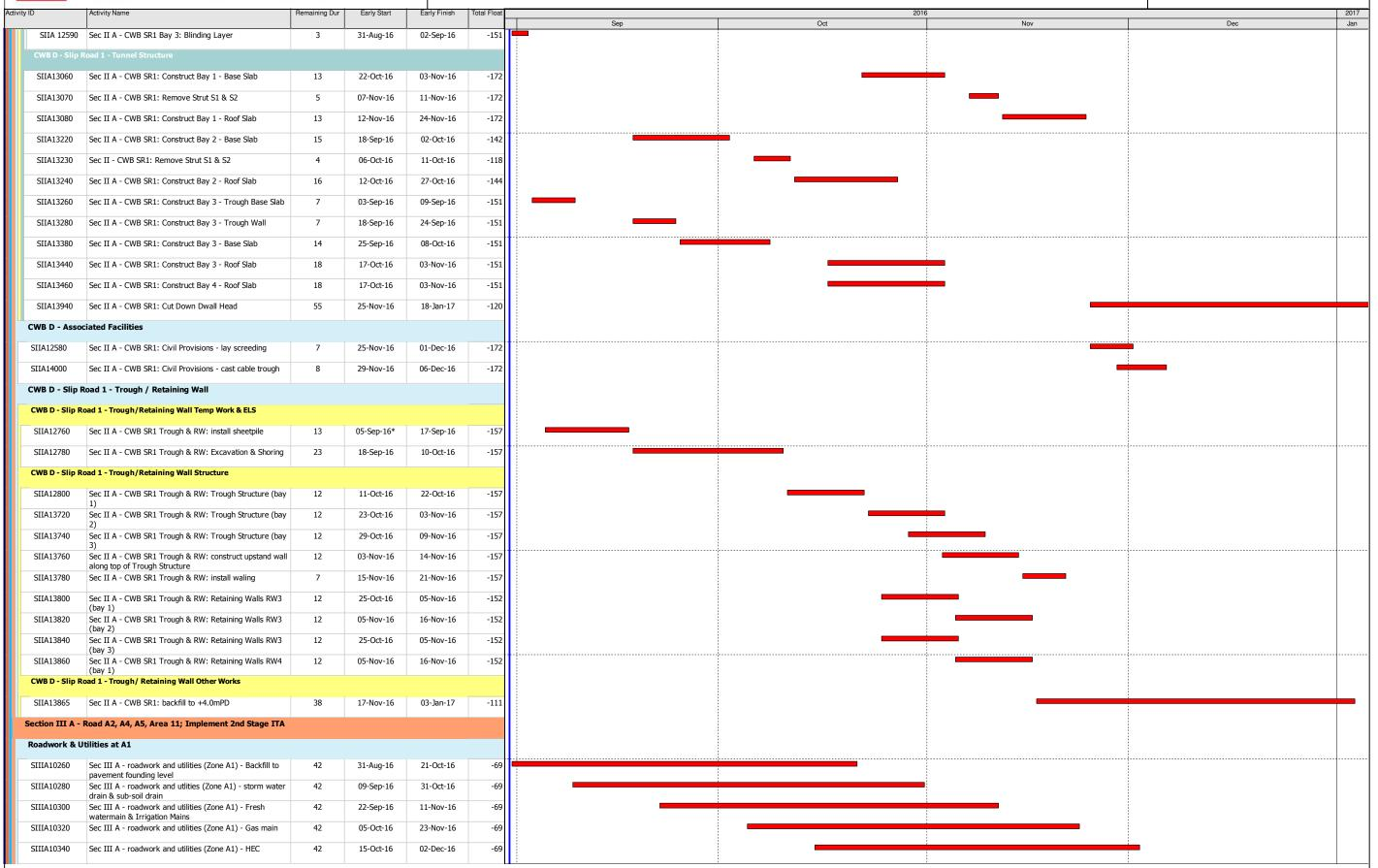
CEDD Contract No. HK/2012/08 Wan Chai Development Phase II Central - Wan Chai Bypass at Wan Chai West

Page : 5 / 9

		OIIIIA OTATE E						Onai Bypass at Wan Onai W			
Activity ID		Activity Name	Remaining Dur	Early Start	Early Finish	Total Float	Sep	2016 Oct	Nov	Dec	2017 Jan
	SIIA13355	Sec II A - CWB CE: Construct Bay 2 - Roof Slab	15	17-Oct-16	31-Oct-16	-151					
	SIIA13375	Sec II A - CWB CE: Construct Bay 3 - Base Slab	8	19-Sep-16	26-Sep-16	-166					
	SIIA13395	Sec II A - CWB CE: Remove Strut S2 & S3 (for Bay 3)	5	27-Sep-16	01-Oct-16	-166	<u> </u>				
	SIIA13415	Sec II A - CWB CE: Construct Bay 3 - Wall	22	02-Oct-16	23-Oct-16	-166	-				
Ш	SIIA13435	Sec II A - CWB CE: Construct Bay 3 - OHVD	11	26-Oct-16	05-Nov-16	-166					
Ш	SIIA13455	Sec II A - CWB CE: Construct Bay 3 - Roof Slab	10	06-Nov-16	15-Nov-16	-166					
	CWB C(E) - O	ther Works									
	SIIA13300	Sec II A - CWB CE: Dismantle Scaffolding	24	16-Nov-16	09-Dec-16	-123					
Ш	SIIA13320	Sec II A - CWB CE: Cut Down Dwall Head	45	16-Nov-16	30-Dec-16	-144					
Ш	SIIA13325	Sec II A - CWB CE: backfill to +4.0mPD	47	16-Nov-16	01-Jan-17	-146					
С	WB C(E) - Ass	sociated Facilities									
5	SIIA14222	Sec II A - CWB CE: Civil Provisions - lay screeding	7	16-Nov-16	22-Nov-16	-166					
9	SIIA14280	Sec II A - CWB CE: Civil Provisions - cast cable trough	8	23-Nov-16	30-Nov-16	-166					
C	WB C - Exha	aust Duct									
С	WB C - Exhau	ust Duct Temp Work & ELS									
9	SIIA12900	Sec II A - Exhaust Duct at Slip Rd3: Excavation & Shorin - Bay 1	ng 20	19-Sep-16*	08-Oct-16	-165					
9	SIIA12910	Sec II A - Exhaust Duct at Slip Rd3: Excavation & Shorin - Bay 2	ng 15	19-Sep-16	03-Oct-16	-150		•			
9	SIIA12920	Sec II A - Exhaust Duct at Slip Rd3: Excavation & Shorin - Bay 3	ng 10	07-Oct-16	16-Oct-16	-150					
С	WB C - Exhau	ust Duct Structural Work									
5	SIIA12938	Sec II A - Exhaust Duct at Slip Rd3: Construt Bay 1 - bas	se 5	09-Oct-16	13-Oct-16	-165					
9	SIIA12939	Sec II A - Exhaust Duct at Slip Rd 3: Demolish bulkhead between MVB south and exhaust duct	1 21	19-Oct-16	08-Nov-16	-165					
9	SIIA12940	Sec II A - Exhaust Duct at Slip Rd3: Construt Bay 1 - wa	all 13	09-Nov-16	21-Nov-16	-165					
9	SIIA13480	Sec II A - Exhaust Duct at Slip Rd3: Construt Bay 1 - rootslab	of 8	22-Nov-16	29-Nov-16	-165					
9	SIIA13520	Sec II A - Exhaust Duct at Slip Rd3: Construt Bay 2 - bas slab	se 5	04-Oct-16	08-Oct-16	-122					
S	SIIA13540	Sec II A - Exhaust Duct at Slip Rd3: Construt Bay 2 - wa & roof slab	all 9	09-Oct-16	17-Oct-16	-122					
5	SIIA13560	Sec II A - Exhaust Duct at Slip Rd3: Construt Bay 3 - bas slab	se 5	17-Oct-16	21-Oct-16	-150					
5	SIIA13575	Sec II A - Exhust Duct at Slaip Rd 3: Demolish bulkhead at C1	i 15	22-Oct-16	05-Nov-16	-150					
9	SIIA13960	Sec II A - Exhaust Duct at Slip Rd3: Construt Bay 3 - wa & roof slab	all 9	06-Nov-16	14-Nov-16	-150					
С	WB C - Exhau	ust Duct Others									
5	SIIA12950	Sec II A - Exhaust Duct at Slip Rd3: curing and dismantle formwork / falsework	le 12	15-Nov-16	26-Nov-16	-93					
9	SIIA12952	Sec II A - Exhaust Duct at Slip Rd3: Backfilling	15	18-Nov-16	02-Dec-16	-93				_	
CV	WB D - Slip	Road 1									
С	WB D - Slip F	Road 1 - ELS & Tunnel Structure									
	CWB D - Slip	Road 1 - ELS									
	CWB D - SR1	1 - ELS - Bay 1 & 2									
	SIIA 12582	Sec II A - CWB SR1 Concrete Plug: Saw cut to formation	n 26	31-Aug-16	25-Sep-16	-172					
	SIIA 12584	Sec II A - CWB SR1 Concrete Plug: Remove concrete bulkhead	26	26-Sep-16	21-Oct-16	-172					
	SIIA 12622	Sec II A - CWB SR1 Bay 1&2: 2nd layer excavation & strutting	9	24-Aug-16 A	08-Sep-16	-142					
	SIIA 12642	Sec II A - CWB SR1 Bay 1&2: Formation excavation	9	09-Sep-16	17-Sep-16	-142					
	CWB D - SR1	L - ELS - Bay 3									
							<u> </u>	<u> </u>	<u> </u>		



CEDD Contract No. HK/2012/08 **Wan Chai Development Phase II** Central - Wan Chai Bypass at Wan Chai West Page: 6 / 9





CEDD Contract No. HK/2012/08 Wan Chai Development Phase II Central - Wan Chai Bypass at Wan Chai West

Page: 7 / 9

	Offina of ATE		ILITION			Ochtral - Wan Onai Bypass at Wan Onai		
Activity ID	Activity Name	Remaining Dur	Early Start	Early Finish	Total Float	Sep Oct	2016 Nov	Dec Ja
SIIIA10360	Sec III A - roadwork and utilities (Zone A1) - sub-base	42	25-Oct-16	12-Dec-16	-69		1.01	
SIIIA10380	Sec III A - roadwork and utilities (Zone A1) - road kerb	42	05-Nov-16	23-Dec-16	-69			
SIIIA10400	Sec III A - roadwork and utilities (Zone A1) - flexible	42	22-Nov-16	12-Jan-17	-62			
SIIIA10420	pavement Sec III A - roadwork and utilities (Zone A1) - construct	42	05-Nov-16	23-Dec-16	-58			
SIIIA10440	u-channel Sec III A - roadwork and utilities (Zone A1) - pave	42	02-Dec-16	23-Jan-17	-69		•	
SIIIA10460	footpath concrete Sec III A - roadwork and utilities (Zone A1) - Road	40	12-Dec-16	03-Feb-17	-69			
SIIIA10480	Lighting, TCSS Ducts &Traffic Signs Sec III A - roadwork and utilities (Zone A1) - lay footpath	45	17-Nov-16	11-Jan-17	-60			
SIIIA10500	paving block Sec III A - roadwork and utilities (Zone A1) - Road sign	40	03-Dec-16	21-Jan-17	-62			
Roadwork &	and road marking Utilities at A2							
SIIIA10580	Sec III A - roadwork and utilities (Zone A2) - Backfill to	40	11-Oct-16	25-Nov-16	-76			
SIIIA10600	pavement founding level Sec III A - roadwork and utilities (Zone A2) - storm water	40	20-Oct-16	05-Dec-16	-76			
SIIIA10620	drain & sub-soil drain Sec III A - roadwork and utilities (Zone A2) - Fresh	40	01-Nov-16	16-Dec-16	-76			
SIIIA10640	watermain & Irrigation Mains Sec III A - roadwork and utilities (Zone A2) - Gas main	40	08-Nov-16	23-Dec-16	-76			
SIIIA10660	Sec III A - roadwork and utilities (Zone A2) - HEC	40	15-Nov-16	03-Jan-17	-76			
SIIIA10680	Sec III A - roadwork and utilities (Zone A2) - sub-base	40	22-Nov-16	10-Jan-17	-76			
SIIIA10700	Sec III A - roadwork and utilities (Zone A2) - road kerb	40	01-Dec-16	19-Jan-17	-76			
SIIIA10720	Sec III A - roadwork and utilities (Zone A2) - flexible	50	10-Dec-16	14-Feb-17	-76			
SIIIA10740	pavement Sec III A - roadwork and utilities (Zone A2) - construct	50	29-Nov-16	02-Feb-17	-68			
SIIIA10760	u-channel Sec III A - roadwork and utilities (Zone A2) - pave	40	08-Dec-16	26-Jan-17	-74			
SIIIA10800	footpath concrete Sec III A - roadwork and utilities (Zone A2) - lay footpath	-	10-Dec-16	02-Feb-17	-74			
Roadwork &	paving block		10 200 10	02 1 05 17	1.			
SIIIA11090	Sec III A - roadwork and utilities (Zone D) - backfill to	50	08-Dec-16	11-Feb-17	-111			
SIIIA11100	pavement founding level Sec III A - roadwork and utilities (Zone D) - storm water	50	14-Dec-16	17-Feb-17	-111			
SIIIA11110	drain & sub-soil drain Sec III A - roadwork and utilities (Zone D) - Fresh	50	14-Dec-16	17-Feb-17	-107			
SIIIA11110	watermain & Irrigation Mains Sec III A - roadwork and utilities (Zone D) - Gas main	50	14-Dec-16	17-Feb-17	-103			
SIIIA11120 SIIIA11130	Sec III A - roadwork and utilities (Zone D) - Gas main	50	14-Dec-16	17-Feb-17	-103			
		50	14-Dec-16	17-Feb-17	-103			
	1 & FRP-L - Bay 8							
	L1 & FRP-L - Bay 8 Structure							
CUL11320	Culvert L - bay 8 - construct pile cap	23	25-Jul-16 A	22-Sep-16	6			
CUL11322	Culvert L - bay 8 - construct base slab	26	23-Sep-16	18-Oct-16	6			
CUL11326	Culvert L - Bay 8 - construct wall	21	19-Oct-16	08-Nov-16	6			
CUL11328	Culvert L - bay 8 - construt top slab	11	09-Nov-16	19-Nov-16	6			
Box Culvert L	L1 & FRP-L - Bay 8 Others				_			
CUL11340	Culvert L - bay 8 - backfill above box section	12	21-Nov-16	03-Dec-16	5			
Section VI D -	- Area 8B & 10							
WDII Box 1 C	Construction							
WDII Box 1 E	xisting Pile Head and Dry Dock							
WD-C3054	Sec VID - Install rebar & formwork at Wall 12	24	09-Sep-16*	02-Oct-16	-175			
WD-C3056	Sec VID - Install rebar & formwork at Wall BH	24	16-Sep-16	09-Oct-16	-168			



CEDD Contract No. HK/2012/08 Wan Chai Development Phase II Central - Wan Chai Bypass at Wan Chai West

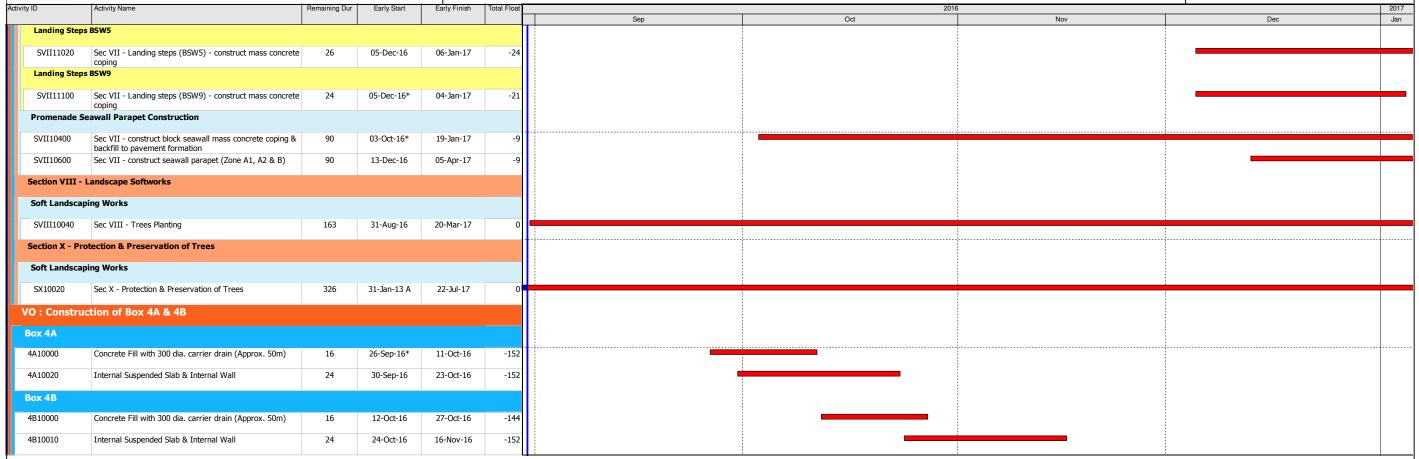
Page: 8 / 9

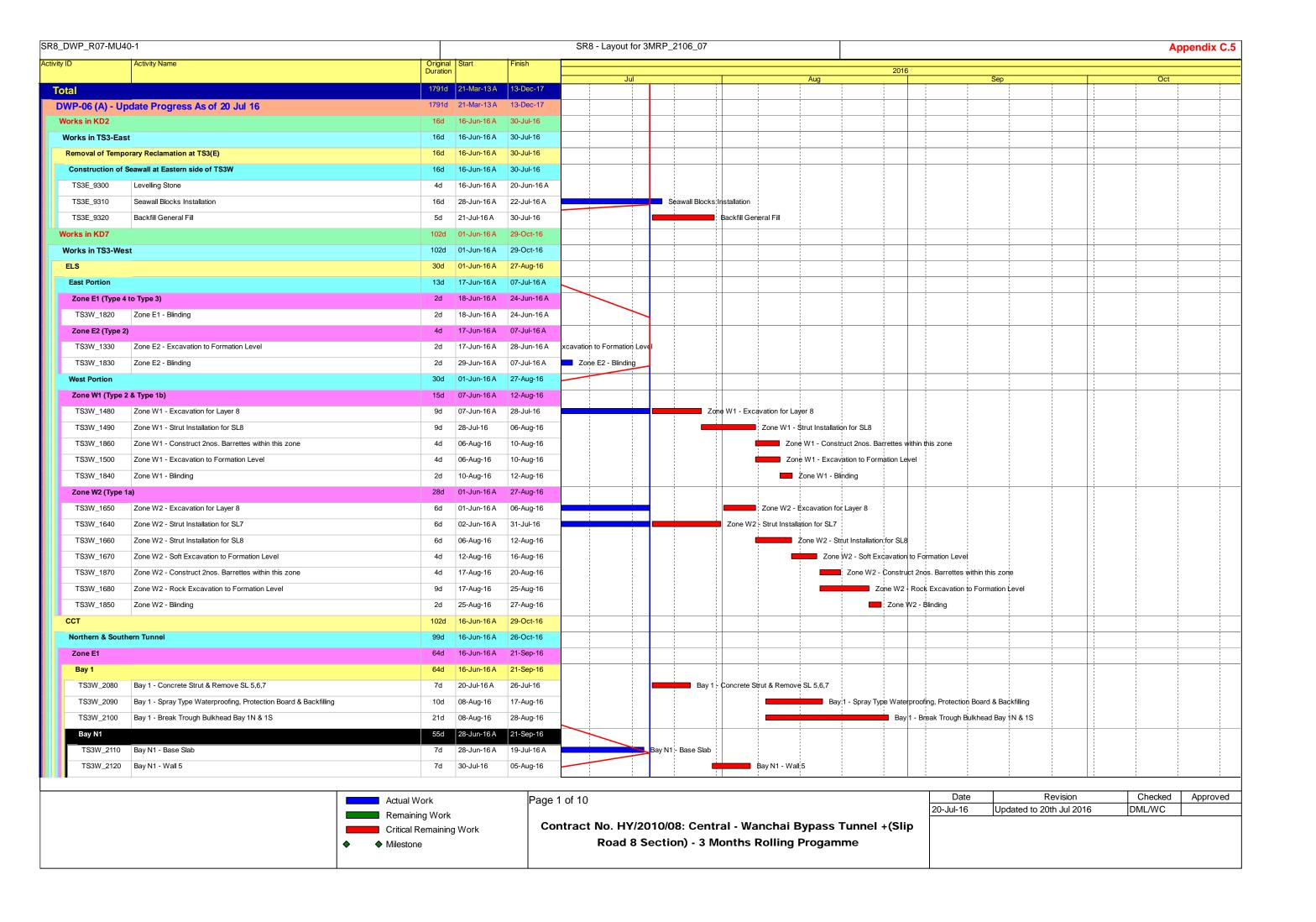
Activity ID WD-C307	Activity Name 2 Sec VID - Formwork striking, tie bolt hole and	Remaining Dur	Early Start	Early Finish	Total Float		2016	Nov	Dee	2017
WD-C307	Coc VID Formwork striking tip holt hole and					Sep	Oct	1404	Dec	Jan
	waterproofing	20	18-Aug-16 A	19-Sep-16	-178					
WD-C309		9	22-Sep-16	30-Sep-16	-178					
WD-C311	2 Sec VID - Install buoyancy tank	9	01-Oct-16	09-Oct-16	-178	_				
WD-C313	2 Sec VID - Install ballast tanks inside precast box I and internal strut S2	10	10-Oct-16	19-Oct-16	-178					
WDII Box	· ·									
WD-C399	Sec VIC - Install middle strut S2 at -6.5mPD	14	30-Aug-16 A	13-Sep-16	-179	-				
WD-C406	Sec VIC - Excavation of rock fill down to -11.5mPD	8	14-Sep-16	21-Sep-16	-179					
WD-C407	Sec VIC - Install waling WB4 at -10.6mPD	7	22-Sep-16	28-Sep-16	-179					
WD-C408	Sec VIC - 3rd Layer of Strut	9	29-Sep-16	07-Oct-16	-179	-				
WD-C412	Sec VIC - Joint Survey of excavated level	2	08-Oct-16	09-Oct-16	-179		-			
WD-C414	Sec VIC - Tremie concrete at bottom level	5	10-Oct-16	14-Oct-16	-179					
WD-C416	Sec VIC - Joint Survey of concrete level	2	15-Oct-16	16-Oct-16	-179		_			
WD-C418	Sec VIC - Remove Strut S2	2	17-Oct-16	18-Oct-16	-179		_			
WD-C419	Sec VIC - Cut bored pile casing	2	19-Oct-16	20-Oct-16	-179		_			
WDII Box	1 Bottom Slab									
WD-C504	Sec VI D - tow bottom slab to position	2	21-Oct-16	22-Oct-16	-179		_			
WDII Box	1 Remaining Structure									
WD-C604	Sec VID - Concreting Wall 12, 13, 15 & 16 and Wall BH	4	23-Oct-16	26-Oct-16	-179		_			
WD-C606	O Sec VID - Construct roof slab	10	27-Oct-16	05-Nov-16	-179					
WD-C608	D Sec VID - Extension of sacarifical wall (2.3m)	17	06-Nov-16	22-Nov-16	-179					
WD-C610	D Sec VID - Balasting and final sink Box I to -10.0mPD	3	23-Nov-16	25-Nov-16	-179					
WD-C612		8	26-Nov-16	03-Dec-16	-179				_	
WD-C614		3	04-Dec-16	06-Dec-16	-179				_	
WD-C616		16	07-Dec-16	22-Dec-16	-179					
Section IV	- Slip Road 3									
	& Utilities (Lung King Street)									
SIV11000	Sec IV - Stage 1: Roadwork & Utilities (MH1.2 to MH1.3)	1	09-May-16 A	31-Aug-16	-64					
SIV11020	Sec IV - Stage 2: Roadwork & Utilities (MH1.3 to MH1.4)		01-Sep-16	08-Oct-16	-64					
SIV11060	Sec IV - Stage 3: Roadwork & Utilities (MH1.4 to MH1.5)		11-Oct-16	25-Oct-16	-64					
	- Remainder Works	15	11 000 10	25 500 25	0.					
	Wall RW5 Construction									
SVII10660		18	07-Nov-16	26-Nov-16	-18					
SVII10680	slab and wall		28-Nov-16	17-Dec-16	-18					
SVII10800	and wall		07-Nov-16	26-Nov-16	-18					
SVII10800	and wall		28-Nov-16	17-Dec-16	-18					
	and wall	10	20 NOV-10	1, 260-10	-10					
	teps BSW13									
		26	OF Dog 16	06 lon 17	30					
SVII1070	concrete coping	26	05-Dec-16	06-Jan-17	-28				-	
	teps BSW4	25	0F.D. 15	06.1 17	26					
SVII1094	Sec VII - Landing steps (BSW4) - construct mass concrete coping	te 26	05-Dec-16	06-Jan-17	-28					




CEDD Contract No. HK/2012/08 Wan Chai Development Phase II Central - Wan Chai Bypass at Wan Chai West

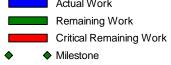
Page: 9 / 9










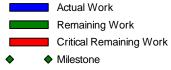


Contract No. HY/2010/08: Central - Wanchai Bypass Tunnel +(Slip Road 8 Section) - 3 Months Rolling Progamme

Date	Revision	Спескеа	Approved
20-Jul-16	Updated to 20th Jul 2016	DML/WC	







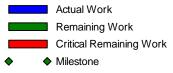
Page 3 of 10

Contract No. HY/2010/08: Central - Wanchai Bypass Tunnel +(Slip Road 8 Section) - 3 Months Rolling Progamme

Date	Revision	Checked	Approved
20-Jul-16	Updated to 20th Jul 2016	DML/WC	

ctivity II)	Activity Name	Original		Finish				-00	016		
			Duration			Jul		Au	ug 20	Sep		Oct
	TS3W_2940	Bay S6 - Utility Trough	4d	15-Sep-16	19-Sep-16						Bay S6 - Utility Trough	
	TS3W_2950	Bay S6 - OHVD Slab & Hanger Wall	11d	05-Oct-16	16-Oct-16							Bay S6 - OH\
	TS3W_2960	Bay S6 - Roof Slab	10d	16-Oct-16	26-Oct-16							
	Bay SR6		7d	25-Sep-16	02-Oct-16							
	SR8_S_1250	SR8 - Bay SR6 Base Slab	7d	25-Sep-16	02-Oct-16						SF	R8 - Bay SR6 Base Slab
	Zone W2		58d	27-Aug-16	24-Oct-16		1					
Ш-	Bay 7			27-Aug-16	24-Oct-16		1					
Ш	TS3W_3220	Bay 7 - Waterproofing (Include SR8 - Bay SR7)		27-Aug-16	30-Aug-16	_				₿ ₿ay 7 - Waterproofing (Include S	P8 - Ray SP7)	
				_	_					bay 7 - Waterprooning (include 3		01 C 7 C
	TS3W_3230	Bay 7 - Concrete Strut & Remove SL 6,7,8	7d	15-Sep-16	22-Sep-16					_	Bay 7 - Concrete Str	
	TS3W_3240	Bay 7 - Spray Type Waterproofing, Protection Board & Backfilling	10d	29-Sep-16	09-Oct-16							Bay 7 - Spray Type Waterp
	Bay N7		55d	30-Aug-16	24-Oct-16							
	TS3W_3250	Bay N7 - Base Slab	7d	30-Aug-16	06-Sep-16				1	Bay N7 - Base Slab		
	TS3W_3260	Bay N7 - Wall 5 & 1	7d	22-Sep-16	29-Sep-16						Bay N7	- Wall 5 & 1
	TS3W_3270	Bay N7 - Utility Trough	4d	29-Sep-16	03-Oct-16						ļ ļ ,	Bay N7 - Utility Trough
	TS3W_3280	Bay N7 - OHVD	11d	03-Oct-16	14-Oct-16						=	Bay N7 - OHVD
	TS3W_3290	Bay N7 - Roof Slab	10d	14-Oct-16	24-Oct-16	-						
	Bay S7	· ·	46d	08-Sep-16	24-Oct-16		1					
		Bay S7 - Base Slab		08-Sep-16	15-Sep-16					R.	ay S7 - Base Slab	
		Bay S7 - Wall 6 & 2		22-Sep-16	29-Sep-16	-						- Wall 6 & 2
		· ·	7d	·								
		Bay S7 - Utility Trough	4d	29-Sep-16	03-Oct-16							Bay S7 - Utility Trough
		Bay S7 - OHVD	11d	03-Oct-16	14-Oct-16						-	Bay S7 - OHVD
	TS3W_3340	Bay S7 - Roof Slab	10d	14-Oct-16	24-Oct-16							
	Bay SR7		46d	08-Sep-16	24-Oct-16							
	SR8_S_1300	SR8 - Bay SR7 - Base Slab	7d	08-Sep-16	15-Sep-16					S	R8 - Bay SR7 - Base Slab	
	SR8_S_1310	SR8 - Bay SR7 - Wall	7d	22-Sep-16	29-Sep-16						\$R8 - B	ay SR7 - Wall
	SR8_S_1320	SR8 - Bay SR7 - Utility Trough	4d	29-Sep-16	03-Oct-16						<u> </u>	SR8 - Bay SR7 - Utility Trough
	SR8_S_1330	SR8 - Bay SR7 - OHVD	11d	03-Oct-16	14-Oct-16						-	\$R8 - Bay SR7 - 0
	SR8 S 1340	SR8 - Bay SR7 - Roof Slab	10d	14-Oct-16	24-Oct-16	-						
	Bay 8	,	54d	30-Aug-16	23-Oct-16							
Ш		Pay 9 Waterproofing (Include CD9 Pay CD9)		30-Aug-16		_				Pay 9 Waterproofing (Incl	uido SDO Poy SDO)	
		Bay 8 - Waterproofing (Include SR8 - Bay SR8)			02-Sep-16					Bay 8 - Waterproofing (Incl		to Ctrut & Domestic Ol C.7.0
	TS3W_3410	Bay 8 - Concrete Strut & Remove SL 6,7,8	7d	18-Sep-16	25-Sep-16						Bay 8 - Concre	ete Strut & Remove SL 6,7,8
	TS3W_3420	Bay 8 - Spray Type Waterproofing, Protection Board & Backfilling	10d	02-Oct-16	12-Oct-16						_	Bay 8 - Spray Type W
	TS3W_3430	Bay 8 - Break Trough Bulkhead Bay 8N, 8S & SR8	21d	02-Oct-16	23-Oct-16		i					
	Bay N8		34d	02-Sep-16	06-Oct-16							
	TS3W_3440	Bay N8 - Base Slab	7d	02-Sep-16	09-Sep-16					Bay N8 - Bas	e Slab	
	TS3W_3450	Bay N8 - Wall 5 & 1	7d	25-Sep-16	02-Oct-16						Ba	ay N8 - Wall 5 & 1
	TS3W_3460	Bay N8 - Utility Trough	4d	02-Oct-16	06-Oct-16							Bay N8 - Utility Trough
	Bay S8		25d	11-Sep-16	06-Oct-16							
	TS3W_3490	Bay S8 - Base Slab		11-Sep-16	18-Sep-16	•					Bay S8 - Base Slab	
		· ·		25-Sep-16	02-Oct-16	-						ay S8 - Wall 6 & 2
		·	4d	02-Oct-16	06-Oct-16	-						Bay S8 - Utility Trough
		Day do Otility Hough										bay 55 - Otility (100g)1
	Bay SR8	070 P. 070 P. 014		11-Sep-16	06-Oct-16						000 0	
		SR8 - Bay SR8 - Base Slab		11-Sep-16	18-Sep-16						SR8 - Bay SR8 - Base Slab	
		SR8 - Bay SR8 - Wall	7d	25-Sep-16	02-Oct-16	1 1	1 i	i i i	i i	i je od i	SE	R8 - Bay SR8 - Wall






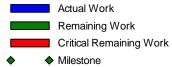
Page 4 of 10

Contract No. HY/2010/08: Central - Wanchai Bypass Tunnel +(Slip Road 8 Section) - 3 Months Rolling Progamme

Date	Revision	Checked	Approved
20-Jul-16	Updated to 20th Jul 2016	DML/WC	







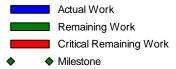
Page 5 of 10

Contract No. HY/2010/08: Central - Wanchai Bypa	ss Tunnel +(Slip
Road 8 Section) - 3 Months Rolling Prog	jamme

Date	Revision	Checked	Approved
20-Jul-16	Updated to 20th Jul 2016	DML/WC	

Activity ID	Activity Name	Original Duration		Finish					2016	•				
000 0 4470				10.0 . 10	Ju	ul		Aug			Sep			Oct
SR8_S_1170	SR8 - Bay SR4 - Utility Trough		14-Oct-16	18-Oct-16										SR8 - Bay Sf
SR8_S_1180	SR8 - Bay SR4 - OHVD Slab & Hanger Wall		18-Oct-16	29-Oct-16					1		!	1		
Bay SR5 (Withir		21d	30-Sep-16	21-Oct-16			i 							
SR8_S_1200	SR8 - Bay SR5 - Base Slab	10d	30-Sep-16	10-Oct-16									•	SR8 - Bay SR5 - Base Slab
SR8_S_1210	SR8 - Bay SR5 - Wall	7d	10-Oct-16	17-Oct-16			1							SR8 - Bay SR5
SR8_S_1220	SR8 - Bay SR5 - Utility Trough	4d	17-Oct-16	21-Oct-16										SR8 - E
Waterproofing t	to Roof Slab	9d	31-Aug-16	08-Sep-16			1							
SR8_S_1400	Waterproof to Roof Slab - Bay SR1	4d	31-Aug-16	03-Sep-16					•	Waterpro	of to Roof Slab	Bay SR1		
SR8_S_1410	Waterproof to Roof Slab - Bay SR2	4d	05-Sep-16	08-Sep-16			 				Waterproof to	Roof Slab - Ba	y SR2	
Works in KD8		35d	12-Sep-16	17-Oct-16			1		-		1	1		
Removal of Temp	porary Reclamation at TS3W	35d	12-Sep-16	17-Oct-16					1		1	1		
Preparation Work	is	35d	12-Sep-16	17-Oct-16			1		1					
Zone Type 4		15d	02-Oct-16	17-Oct-16					1			1		
TS3W_4510	Type 4 - King Post Load Transfer to Roof Slab	7d	02-Oct-16	08-Oct-16										Type 4 - King Post Load Transfe
TS3W_4520	Type 4 - Re-prop SL6 after Wall Waterproofing Completion		02-Oct-16	08-Oct-16	-									Type 4 - Re+prop SL6 after Wall
TS3W_4530	Type 4 - Backfill to -12.5mPD	4d	09-Oct-16	13-Oct-16	-		į							Type 4 - Backfill to -12.
TS3W_4540	Type 4 - Remove Strut SL4	4d	13-Oct-16	17-Oct-16	-		 							Type 4 - Remov
	Type 4 - Nelliove Strut SE4						1		1		1			Type 4 - Remov
Zone Type 3	T 0 D 00 6 W W W	24d	12-Sep-16	06-Oct-16			i 					<u></u>		
TS3W_4560	Type 3 - Re-prop SL6 after Wall Waterproofing Completion	7d	12-Sep-16	18-Sep-16			 						1	after Wall Waterproofing Completion
TS3W_4570	Type 3 - Backfill to -17.5mPD	2d	19-Sep-16	20-Sep-16								Type :	3 - Backfill to	
TS3W_4580	Type 3 - Remove Strut SL5		20-Sep-16	27-Sep-16									1	3 - Remove Strut SL5
TS3W_4590	Type 3 - Backfill to -14.0mPD	2d	27-Sep-16	29-Sep-16			i 							ype 3 - Backfill to -14.0mPD
TS3W_4600	Type 3 - Remove Strut SL4	7d	29-Sep-16	06-Oct-16			! ! !							Type 3 - Remove Strut SL4
Works in KD6		190d	19-Apr-16 A	25-Oct-16			1							
Works in SR8 (Op	pen Cut Method)	190d	19-Apr-16 A	25-Oct-16			1							
SR8 - Cofferdam	& Cut & Cover Tunnel Works	190d	19-Apr-16 A	25-Oct-16			1 1 1							
SR8 (Zone C) - C	Ch. 528 to Ch. 368	86d	15-Jun-16 A	25-Oct-16			1		1					
ELS - Excavatio	on & Struts Installation	71d	15-Jun-16 A	10-Oct-16			1		1					
Area A (CH384	to CH462) / (78m) - Victoria Park to Steel Deck WB + IEC)	21d	16-Sep-16	07-Oct-16					1		1			
SR8_ZC_1170	Area A - Strut & Waling Installation for Layer 6 (SL5)	8d	16-Sep-16*	24-Sep-16			i ! !				_		Area A - S	trut & Waling Installation for Layer 6 (SL5)
SR8_ZC_1180	Area A - Bracing Installation for Layer 2 (Bottom Horizontal & Diagonal)	3d	24-Sep-16	27-Sep-16									Area	A - Bracing Installation for Layer 2 (Bottom Horize
SR8_ZC_1190	Area A - Excavate Further Down for Replacement of Rock Fill	3d	27-Sep-16	30-Sep-16			 							Area A - Excavate Further Down for Replacemen
SR8_ZC_1200	Area A - Rock Fill	6d	30-Sep-16	06-Oct-16	-									Area A - Rock Fill
SR8 ZC 1210	Area A - Blinding		06-Oct-16	07-Oct-16	-									Area A - Blinding
	2 to Ch.525) / (63m) - IEC + Steel Deck EB + SR8/TS3 Interface		15-Jun-16 A	10-Oct-16			1		-		1		1	
	Area B - Excavation to Layer 5	4d	15-Jun-16 A	21-Jun-16 A	iyer 5									
	Area B - Strut & Waling Installation for Layer 5 (SL4)	4d	16-Sep-16*	21-Sep-16	,5.0		!				_	Aros	B - Strut 8	Waling Installation for Layer 5 (SL4)
	Area B - Strut & Walling Installation for Layer 5 (5L4) Area B - Excavation to Layer 6 (Fromation Level)		21-Sep-16	29-Sep-16	-		1				•	Alec	1	Area B - Excavation to Layer 6 (Fromation Level)
	· · · · · · · · · · · · · · · · · · ·				-		! ! !							
	Area B - Strut & Waling Installation for Layer 6 (SL5)		29-Sep-16	05-Oct-16	_									Area B - Strut & Waling Installation for I
	Area B - Bracing Installation for Layer 2 (Bottom Horizontal & Diagonal)		05-Oct-16	06-Oct-16										Area B - Bracing Installation for Laye
	Area B - Excavate Further Down for Replacement of Rock Fill	2d	06-Oct-16	08-Oct-16			1							Area B - Excavate Further Down
	Area B - Rock Fill		08-Oct-16	09-Oct-16			-							Area B - Rock Fill
SR8_ZC_1420	Area B - Blinding	1d	09-Oct-16	10-Oct-16			!							Area B - Blinding
Tunnel Structur	re	18d	07-Oct-16	25-Oct-16								<u> </u>		
						•							'	





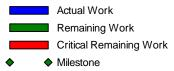
Page 6 of 10

Contract No. HY/2010/08: Central - Wanchai Bypass Tunnel +(Slip
Road 8 Section) - 3 Months Rolling Progamme

Date	Revision	Checked	Approved
20-Jul-16	Updated to 20th Jul 2016	DML/WC	

ctivity ID	Activity Name	Original Start Duration	Finish			2016			
D 04			24.0-+40	Jul	Aug		Sep	:	Oct
Bay C1		17d 07-Oct-16	24-Oct-16						
	Bay C1 - Concrete for Gap of Base Slab & Waterproofing	3d 07-Oct-16	10-Oct-16						Bay C1 - Concrete for Gap
	40 Bay C1 - Base Slab & Drinage Pipe	5d 10-Oct-16	15-Oct-16						Bay C1 - Base SI
	Bay C1 - Remove Strut SL5	3d 15-Oct-16	18-Oct-16						Bay C1 - R
	60 Bay C1 - Install T-Grid Waterproofing for Wall & Vertical Blinding	6d 18-Oct-16	24-Oct-16						
Bay C2		10d 10-Oct-16	20-Oct-16						
	Bay C2 - Concrete for Gap of Base Slab & Waterproofing	3d 10-Oct-16	13-Oct-16						Bay C2 - Concrete for
	80 Bay C2 - Base Slab & Drinage Pipe	5d 15-Oct-16	20-Oct-16						Bay C2
Bay C3		17d 07-Oct-16	24-Oct-16						
	10 Bay C3 - Concrete for Gap of Base Slab & Waterproofing	3d 07-Oct-16	10-Oct-16						Bay C3 - Concrete for Gap
	20 Bay C3 - Base Slab & Drinage Pipe	5d 10-Oct-16	15-Oct-16						Bay C3 - Base Si
	30 Bay C3 - Remove Strut SL5	3d 15-Oct-16	18-Oct-16						Bay C3 - R
	40 Bay C3 - Install T-Grid Waterproofing for Wall & Vertical Blinding	6d 18-Oct-16	24-Oct-16						
Bay C4		13d 10-Oct-16	23-Oct-16						
	50 Bay C4 - Concrete for Gap of Base Slab & Waterproofing	3d 10-Oct-16	13-Oct-16						Bay C4 - Concrete for
SR8_ZC_18	60 Bay C4 - Base Slab & Drinage Pipe	4d 19-Oct-16	23-Oct-16						E
Bay C5		12d 10-Oct-16	22-Oct-16						
SR8_ZC_20	800 Bay C5 - Concrete for Gap of Base Slab & Waterproofing	3d 10-Oct-16	13-Oct-16						Bay C5 - Concrete for
SR8_ZC_20	110 Bay C5 - Base Slab & Drinage Pipe	6d 13-Oct-16	19-Oct-16						Bay C5 -
SR8_ZC_20	20 Bay C5 - Remove Strut SL5	3d 19-Oct-16	22-Oct-16						Bay
Bay C6		12d 13-Oct-16	25-Oct-16						
SR8_ZC_21	20 Bay C6 - Waterproofing	2d 13-Oct-16	15-Oct-16						Bay C6 - Water
SR8_ZC_21	30 Bay C6 - Base Slab & Drinage Pipe	6d 19-Oct-16	25-Oct-16						
SR8 (Zone B)	- Ch.385.000 to Ch.317.500 - (Inside Victoria Park to Tunnel Portal)	185d 19-Apr-16 A	20-Oct-16						
SR8 (Zone B)	Tunnel - ELS / CCT / BF Works (7 Bays Ch. 385.000 to Ch.317.500)	185d 19-Apr-16 A	20-Oct-16						
Portal Struct	ture	185d 19-Apr-16 A	20-Oct-16						
Roof Slab (Construction	4d 08-Jun-16 A	20-Jun-16 A					1	
Bay B3 (CI	H351.8 to CH368)	4d 08-Jun-16 A	20-Jun-16 A						
SR8_ZB_	B3 - Remove Upper Struts inside Tunnel Box	4d 08-Jun-16 A	20-Jun-16 A	inside Tunnel Box					
Backfill & R	demove Struts	128d 19-Apr-16 A	24-Aug-16						
SR8_ZB_1:	Zone B - Backfill Gap between Structural Wall & Pipe Piles	4d 19-Apr-16 A	05-Aug-16		Zone B - Backfill Gap between	een Structural Wall & Pipe Piles			
SR8_ZB_1:	360 Zone B - Remove Remaining Struts near Ground Level	8d 06-Aug-16	15-Aug-16		Zone B	Remove Remaining Struts near 0	round Level		
SR8_ZB_1:	Zone B - Remove Top Layer of Strut for Pump House Shaft Construction	8d 15-Aug-16	24-Aug-16			Zone B - Remove Top La	er of Strut for Pump House Sha	t Construct	on
OHVD		34d 17-Sep-16	20-Oct-16						
Bay B2 (CI	H338.625 to CH351.8)	34d 17-Sep-16	20-Oct-16						
SR8_ZB_	Zone B - OHVD Bay 2 - Erect Scaffolding & Soffit Formwork	6d 17-Sep-16*	23-Sep-16]				Żone B - Oŀ	IVD Bay 2 - Erect Scaffolding & Soffit Formwor
SR8_ZB_	Zone B - OHVD Bay 2 - Rebar Fixing for Slab of OHVD	3d 24-Sep-16	27-Sep-16	1			•	Zone	B - OHVD Bay 2 - Rebar Fixing for Slab of Oh
SR8_ZB_ ²	Zone B - OHVD Concrete of Slab of OHVD	1d 28-Sep-16	28-Sep-16	1				■ Zo	ne B - OHVD Concrete of Slab of OHVD
SR8_ZB_	1420 Zone B - OHVD Rebar Fixing to Wall	1d 29-Sep-16	29-Sep-16	1				•	Zone B - OHVD Rebar Fixing to Wall
SR8_ZB_ ²	Zone B - OHVD Erect Wall Formwork for OHVD	2d 30-Sep-16	03-Oct-16	1					Zone B OHVD Erect Wall Formwork f
SR8_ZB_ ²	Zone B - OHVD Concrete Hanger Wall of OHVDV	1d 04-Oct-16	04-Oct-16	1					Zone B - OHVD Concrete Hanger Wa
SR8_ZB_	1450 Zone B - OHVD Curing Period for OHVD Slab	10d 04-Oct-16	14-Oct-16	1					Zone B - OHVD C
SR8_ZB_	200 Zone B - OHVD Remove Soffit Formwork & Scaffolding	5d 14-Oct-16	20-Oct-16	1					Zone E
Bay B3 (CI	H351.8 to CH368)	13d 05-Oct-16	20-Oct-16						






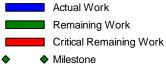
Page 7 of 10

Contract No. HY/2010/08: Central - Wanchai Bypass Tunnel +(Slip Road 8 Section) - 3 Months Rolling Progamme

Date	Revision	Checked	Approved
20-Jul-16	Updated to 20th Jul 2016	DML/WC	

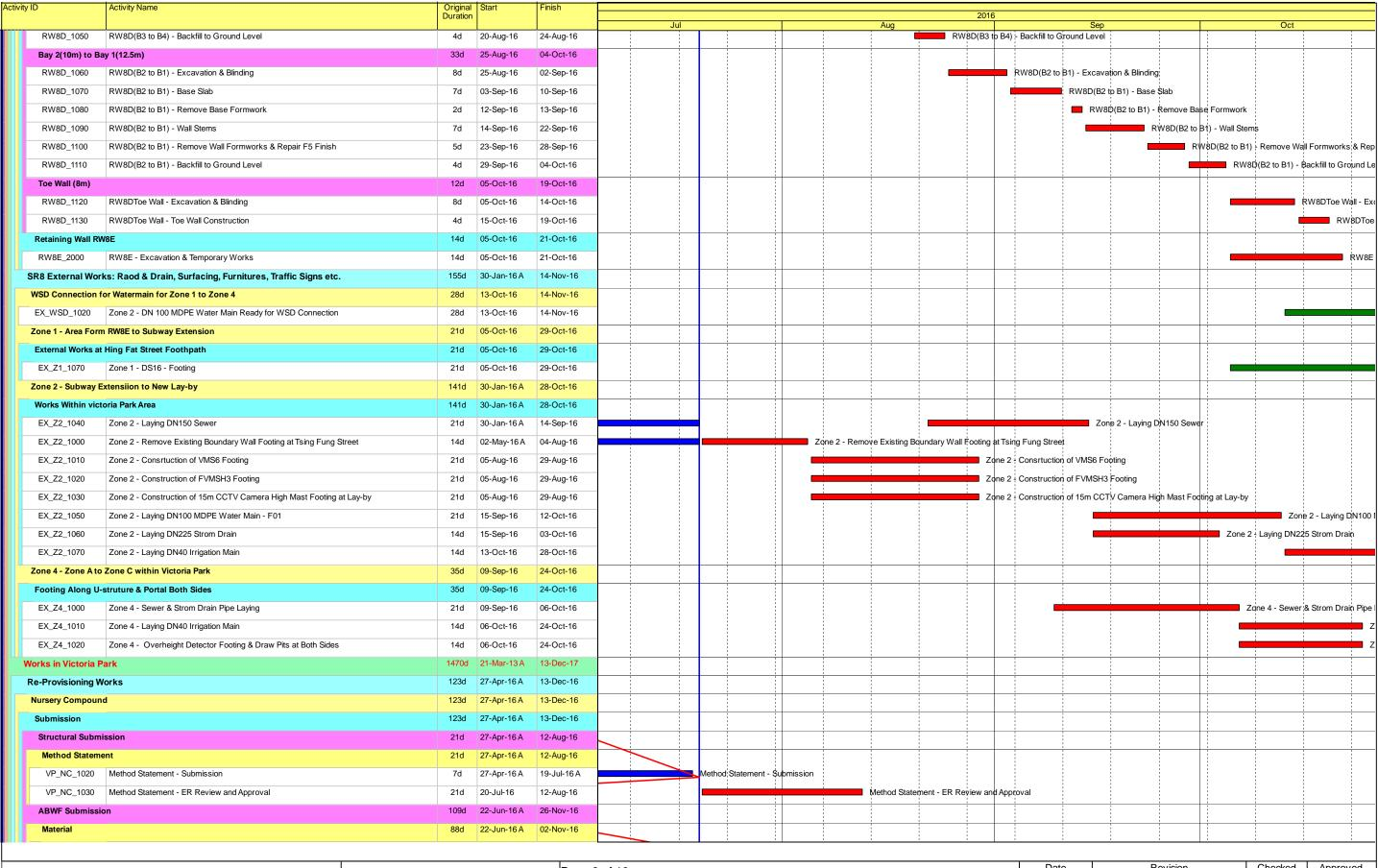




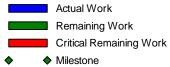


Contract No. HY/2010/08: Central - Wanchai Bypass Tunnel +(Slip Road 8 Section) - 3 Months Rolling Progamme

Date	Revision	Checked	Approved
20-Jul-16	Updated to 20th Jul 2016	DML/WC	



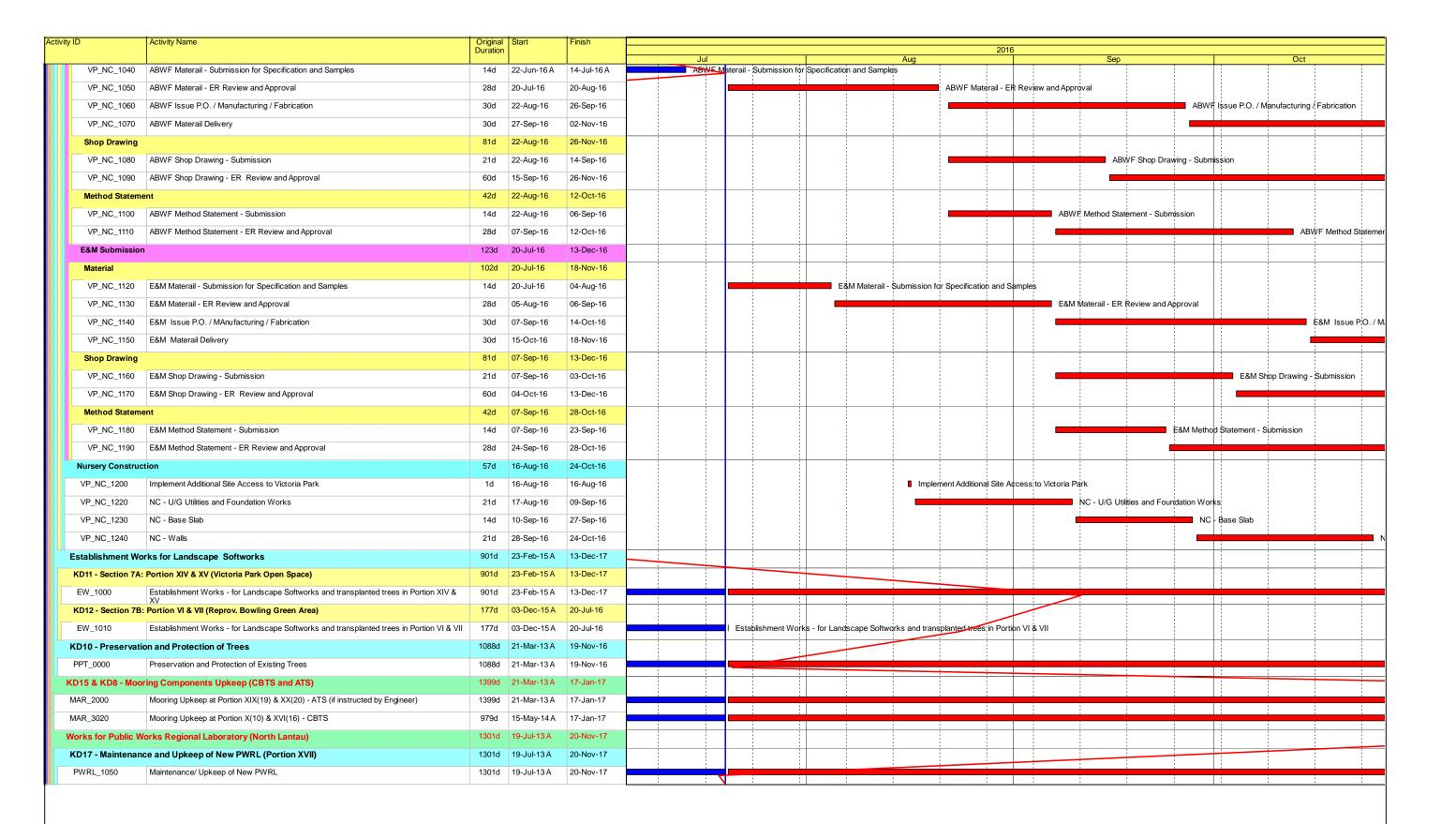




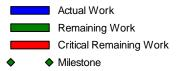
Page 9 of 10

Contract No. HY/2010/08: Central - Wanchai Bypass Tunnel +(Slip
Road 8 Section) - 3 Months Rolling Progamme

Date	Revision	Спескеа	Approved
20-Jul-16	Updated to 20th Jul 2016	DML/WC	







Page 10 of 10

Contract No. HY/2010/08: Central - Wanchai Bypass Tunnel +(Slip
Road 8 Section) - 3 Months Rolling Progamme

Date	Revision	Спескеа	Approvea
20-Jul-16	Updated to 20th Jul 2016	DML/WC	