CONTRACT NO: HK/2015/01

WANCHAI DEVELOPMENT PHASE II AND CENTRAL WANCHAI BYPASS SAMPLING, FIELD MEASUREMENT AND TESTING WORKS (STAGE 3)

ENVIRONMENTAL PERMIT NO. EP-356/2009, FURTHER EVIRONMENTAL PERMIT NOS. FEP-02/356/2009, FEP-03/356/2009, FEP-04/356/2009 , FEP-06/356/2009, FEP-07/356/2009 AND FEP-08/356/2009

## **MONTHLY ENVIRONMENTAL MONITORING & AUDIT REPORT**

MAY 2017 -

**CLIENTS:** 

Civil Engineering and Development Department

and

**Highways Department** 

PREPARED BY:

Lam Geotechnics Limited

11/F Centre Point 181-185 Gloucester Road, Wanchai, H.K.

Telephone: (852) 2882-3939 Facsimile: (852) 2882-3331 E-mail: info@lamenviro.com

Website: http://www.lamenviro.com

**CERTIFIED BY:** 

Raymond Dai

Environmental Team Leader

DATE:

13 June 2017



Ref.: AACWBIECEM00 0 9442L.17

13 June 2017

By Post and Fax (3912 3010)

AECOM Asia Company Limited Engineer's Representative's Office 25 Hung Hing Road, Causeway Bay, Hong Kong

Attention: Mr. Peter Poon

Dear Mr. Poon,

Re: Contract No. HK/2015/01
Wan Chai Development Phase II - Central-Wan Chai Bypass
Sampling, Field Measurement and Testing Works (Stage 3)

Monthly Environmental Monitoring and Audit Report (May 2017) for EP-356/2009, FEP-02/356/2009, FEP-03/356/2009, FEP-04/356/2009, FEP-06/356/2009, FEP-07/356/2009 and FEP-08/356/2009

Reference is made to the Environmental Team's submission of the captioned Monthly Environmental Monitoring and Audit (EM&A) Report for May 2017 received by e-mail on 13 June 2017 for our review and comment.

Please be informed that we have no adverse comment on the captioned submission. We write to verify the captioned submission in accordance with Condition 3.4 in the captioned Environmental Permits.

Thank you very much for your kind attention and please do not hesitate to contact the undersigned should you have any queries.

Yours sincerely,

David Yeung

Independent Environmental Checker

Q:\Projects\AACWBIECEM00\Corr\AACWBIECEM00\_0\_9442L.17.docx

Encl. c.c.

HyD Attn: Mr. Tony Cheung by fax: 2714 5289 CEDD Attn: Mr. L K Tsang by fax: 2577 5040 AECOM Attn: Mr. Frankie Fan by fax: 2691 2649 AECOM Attn: Mr. Conrad Ng by fax: 2691 2649 Lam Attn: Mr. Raymond Dai by fax: 2882 3331



# **TABLE OF CONTENTS**

1	INT	RODUCTION	9
	1.1 1.2	Scope of the ReportStructure of the Report	
2	PR	OJECT BACKGROUND	11
	2.1 2.2 2.3 2.4	Background	11 12
3	ST	ATUS OF REGULATORY COMPLIANCE	17
	3.1	Status of Environmental Licensing and Permitting under the Project	17
4	MC	NITORING REQUIREMENTS	27
	4.1 4.2 4.3	Noise Monitoring Air Monitoring Water Quality Monitoring	28
5.	MON	TORING RESULTS	36
	5.1 5.2 5.3 5.4	Noise Monitoring Results Air Monitoring Results Water quality monitoring Results Waste Monitoring Results	39 41
6.	COM	PLIANCE AUDIT	51
	6.1 6.2 6.3 6.4 6.5	Noise Monitoring  Air Monitoring  Water Quality Monitoring  Review of the Reasons for and the Implications of Non-compliance  Summary of action taken in the event of and follow-up on non-compliance	51 52 53
7.	CUM	JLATIVE CONSTRUCTION IMPACT DUE TO THE CONCURRENT PROJECTS	55
8.	ENVI	RONMENTAL SITE AUDIT	56
9. C	OMPL	AINTS, NOTIFICATION OF SUMMONS AND PROSECUTION	58
10.	CON	CLUSION	59



# **LIST OF TABLES**

Table I	Summary of Water Quality Monitoring Exceedances in Reporting Month
Table II	Summary of Enhanced Dissolved Oxygen Monitoring Exceedances in Reporting Month
Table 2.1	Schedule 2 Designated Projects under this Project
Table 2.2	Details of Individual Contracts under the Project
Table 2.3	Contact Details of Key Personnel
Table 3.1	Summary of the current status on licences and/or permits on environmental protection pertinent to the Project
Table 3.2	Cumulative Summary of Valid Licences and Permits under Contract no. HK/2009/01
Table 3.3	Summary of submission status under FEP-02/356/2009 Condition
Table 3.4	Cumulative Summary of Valid Licences and Permits under Contract no. HK/2009/02
Table 3.5	Summary of submission status under FEP-03/356/2009 Condition
Table 3.6	Cumulative Summary of Valid Licences and Permits under Contract no. HY/2009/15
Table 3.7	Summary of submission status under FEP-04/356/2009 Condition
Table 3.8	Cumulative Summary of Valid Licences and Permits under Contract no. HY/2009/19
Table 3.9	Cumulative Summary of Valid Licences and Permits under Contract no. HK/2012/08
Table 3.10	Summary of submission status under EP-356/2009 & FEP-06/356/2009 Condition
Table 3.11	Cumulative Summary of Valid Licences and Permits under Contract no. HY/2010/08
Table 3.12	Summary of submission status under EP-356/2009 and FEP-07/356/2009 Condition
Table 4.1	Noise Monitoring Station
Table 4.2	Air Monitoring Station
Table 4.3	Marine Water Quality Stations for Water Quality Monitoring
Table 4.4	Marine Water Quality Monitoring Frequency and Parameters
Table 4.5	Marine Water Quality Stations for Enhanced Water Quality Monitoring
Table 5.1	Noise Monitoring Station for Contract nos. HK/2009/01, HK/2009/02
Table 5.2	Noise Monitoring Station for Contract no. HY/2009/15
Table 5.3	Noise Monitoring Station for Contract no. HY/2009/19
Table 5.4	Noise Monitoring Station for Contract no. HY/2010/08
Table 5.5	Air Monitoring Station for Contract no. HK/2009/01
Table 5.6	Air Monitoring Station for Contract no. HK/2009/02
Table 5.7	Air Monitoring Station for Contract no. HY/2009/15
Table 5.8	Air Monitoring Stations for Contract no. HY/2009/19
Table 5.9	Air Monitoring Stations for Contract no. HK/2012/08
Table 5.10	Air Monitoring Stations for Contract no. HY/2010/08
Table 5.11	Water quality monitoringStations for contracts with respect to remaining DP3 work areas after the completion of DP5 & DP6 in 2012 and intake diversion in 2013
Table 5.12	Water quality monitoringStations for Contract no. HK/2009/01
Table 5.13	Water quality monitoringStations for Contract no. HK/2009/02
Table 5.14	Water quality monitoringStations for Contract no. HK/2012/08
Table 5.15	Water quality monitoringStations for Contract no. HY/2009/15
Table 5.16	Enhanced Dissolved Oxygen Monitoring Stations for Contract no. HY/2009/15
Table 5.17	Water quality monitoring Station for Contract no. HY/2010/08
Table 5.18	Enhance Dissolved Oxygen Monitoring Stations for Contract no. HY/2010/08
Table 5.19	Details of Waste Disposal for Contract no. HK/2009/01  Details of Waste Disposal for Contract no. HK/2009/02
<i>Table 5.20</i> Table 5.21	Details of Waste Disposal for Contract no. HV/2009/02  Details of Waste Disposal for Contract no. HY/2009/15
Table 5.21	•
Table 5.22	Details of Waste Disposal for Contract no. HY/2009/19 Details of Waste Disposal for Contract no. HK/2012/08
Table 5.23	Details of Waste Disposal for Contract no. HY/2010/08
Table 3.24	Summary of Environmental Inspections for Contract no. HK/2009/02
Table 8.5	Summary of Environmental Inspections for Contract no. HK/2012/08
Table 8.6	Summary of Environmental Inspections for Contract no. HY/2012/08
Table 9.1	Cumulative Statistics on Complaints
Table 9.1	Cumulative Statistics on Successful Prosecutions
Table 3.2	Construction Activities and Recommended Mitigation Measures in Coming
. 40.0 10.1	Reporting Month



# **LIST OF FIGURES**

<b>Figure</b>	2.1	<b>Project</b>	Layout
---------------	-----	----------------	--------

Figure 2.2

Project Organization Chart Locations of Environmental Monitoring Stations Figure 4.1

# **LIST OF APPENDICES**

Environmental Mitigation Implementation Schedule
Action and Limit Level
Copies of Calibration Certificates
Monitoring Schedule for Reporting Month and Coming month
Noise Monitoring Results and Graphical Presentations
Air Quality Monitoring Results and Graphical Presentations
<b>Water Quality Monitoring Results and Graphical Presentations</b>
Event Action Plans
Summary for Notification of Exceedance
Complaint Log
Construction Programme of Individual Contracts



## **EXECUTIVE SUMMARY**

i. This is the Environmental Monitoring and Audit (EM&A) Monthly Report – May 2017 for the Project of Wan Chai Development Phase II and Central-Wanchai Bypass under Environmental Permit no. EP-356/2009 and Further Environmental permit nos. FEP-02/356/2009, FEP-03/356/2009, FEP-04/356/2009, FEP-06/356/2009, FEP-07/356/2009 and FEP-08/356/2009. This report presents the environmental monitoring findings and information recorded during the period of 27<sup>th</sup> April 2017 to 26<sup>th</sup> May 2017. The cut-off date of reporting is at 26<sup>th</sup> of each reporting month.

## Construction Activities for the Reported Period

- ii. During this reporting period, the major work activities for Contract no. HK/2009/01 included:
  - Nil
- iii. During this reporting period, the major work activities for Contract no. HK/2009/02 included:
  - Nil
- iv. During this reporting period, the major work activities for Contract no. HY/2009/15 included:
  - Nil
- v. During this reporting period, the major work activities for Contract no. HY/2009/19 included:
  - Nil
- vi. During this reporting period, the major work activities for Contract no. HK/2012/08 included:
  - Construction of Box 1 unit
- vii. During this reporting period, the major work activities for Contract no. HY/2010/08.
  - Diversion pipe maintenance
  - Diaphragm Wall Removal Works
  - Removal of reclamation at TS3W

## **Noise Monitoring**

- viii. With respect to the shift in major construction site portions at Wan Chai North, the noise monitoring station M1a Harbour Sports Centre was finely adjusted from East of Harbour Road Sports Centre to West of Harbour Road Sports Centre on 21 June 2016.
- ix. With respect to the demolition of Ex-Harbour Road Sports Centre, the respective noise monitoring station M1a Harbour Road Sports Centre were finely adjusted on 16 and 25 May 2017 and thereafter to the Footbridge for Harbour Road Sports for noise monitoring.
- x. Two limit level exceedances were recorded at M1a Footbridge for Ex-Harbour Road Sports Centre on 16 and 25 May 2017 in the reporting month. The exceedances were concluded as non-Project related.

xi. Noise monitoring during daytime and restricted hour were conducted at the stations M1a, M2b, M3a, M4b, M5b and M6 on a weekly basis in the reporting month.

#### Air Quality Monitoring

- xii. Due to electricity supply interruption, the TSP monitoring in the reporting month were rescheduled as follow:
  - 24 TSP monitoring at CMA4a was rescheduled from 28 April 2017 to 29 April 2017 24 TSP monitoring at CMA5b was rescheduled from 16 May 2017 to 13 and 17 May 2017
- xiii. With respect to the proposed demolition of eastern podium of Oil Street Site Office, the respective air quality monitoring station CMA1b Oil Street Site Office was finely adjusted from East podium of the Oil Street Site Office to the West podium of the Oil Street Site Office on 21 December 2016.
- xiv. 1-hour and 24-hour Total Suspended Particulates (TSP) monitoring were conducted at CMA1b Oil Street Site Office; CMA2a Causeway Bay Community Center; CMA3a CWB PRE Site Office Area; CMA4a Society for the Prevention of Cruelty to Animals; CMA5b Pedestrian Plaza; CMA6a WDII PRE Site Office in the reporting month.

## Water Quality Monitoring

- xv. Due to the hoisting of amber rainstorm warning signal, the scheduled water quality monitoring event on 24 May 2017 during both ebb and flood tide were cancelled.
- xvi. Referring to CWB RSS confirmation on the completion of marine construction activities within the Ex-PCWA area and the completion of the post construction water quality monitoring, the respective Enhance DO Monitoring within Ex-PCWA for monitoring station Ex-PCWA SE and Ex-PCWA SW was temporarily suspended since 07 March 2017 ebb tide onwards.
- xvii. With respect to the reinstatement of the silt screen system for Cooling Water Intakes P7, P8, P9 and WSD Water Intake RW21, the respective water quality monitoring was reverted to the previous monitoring location for Water Quality Monitoring Station RW21-P789 from water quality stations RW21-P789 East (RW21-P789E) and RW21-P789 West (RW21-P789W) from 25 January 2017 onwards.
- xviii. With respect to the removal of silt screen at WQM station RW21-P789 on 26 November 2016, the respective water quality monitoring at RW21-P789 was adjusted to RW21-P789E and RW21-P789W since 28 November 2016 ebb-tide.
- xix. With respect to the temporarily suspension of marine construction works at WCR3 Area by Contract HK/2009/02, the installed silt screen for intake group (P7, P8, P9 and WSD21) was removed on 26 November 2016.
- xx. As advised by the Contractor of HK/2009/01, all silt screen remains removal works at P1, P3, P4, P5 and C1 water quality monitoring stations were completed on 8 May 2016.
- xxi. With respect to the marine works undertaken at WCR3 by Contract HK/2009/02, the respective water quality monitoring station C1 associated with Contract HK/2009/01 was updated as in association with Contract HK/2009/01 and Contract HK/2009/02.
- xxii. With respect to the marine works undertaken at CBTS by Contract HY/2010/08, the respective water quality monitoring station C7 associated with Contract HY/2009/15 was updated as in association with Contract HY/2009/15 and Contract HY/2010/08.

xxiii. With respect to the marine works undertaken at HKCEC2 by Contract HK/2012/08, the respective water quality monitoring station WSD19, P1, P3, P4, and P5 were associated with Contract HK/2012/08.

Table I Summary of Water Quality Monitoring Exceedances in Reporting Month

	Water quality	Mid-flood					Mid-ebb						
Contract no.	monitoring	D	0	Turb	idity	S	S	D	0	Turb	idity	S	S
	Station	AL	LL	AL	LL	AL	LL	AL	LL	AL	LL	AL	LL
HK/2009/01 & HK/2009/02	C1	0	0	0	0	0	0	0	0	0	0	0	0
	WSD19	0	0	0	0	0	0	0	0	0	1	0	0
	P1	0	0	0	0	0	0	0	0	0	0	0	0
HK/2012/08	P3	0	0	0	0	0	0	0	0	0	0	0	0
	P4	0	0	0	0	0	0	0	0	0	0	0	0
	P5	0	0	0	0	0	0	0	0	0	0	0	0
HK/2009/02	RW21-P789	0	0	0	0	0	0	0	0	0	0	0	0
HY/2009/15 & HY/2010/08	C7	0	0	0	0	0	0	0	0	0	1	0	1
Total		0	0	0	0	0	0	0	0	0	2	0	1

Remarks: - The cessation of seawater intake operation for C6 was confirmed on 17 May 2011 and the water quality monitoring at C6 was then terminated since 17 May 2011.

- 4-week post construction water quality monitoring at WSD9, WSD10, WSD15 and WSD17 were completed on 6 Feb 2012 and the water quality monitoring at WSD 10 and WSD15 were temporary suspended since 8 Feb 2012, and WSD9 and WSD17 was implemented with respect to HK/2009/02 from 8 Feb 2012 onwards.
- C8 and C9 were implemented with respect to HY/2009/19 from 28 Jan 2012.
- C8 & C9 were temporary suspended since 4 March 2013.
- WSD7 and WSD20 water quality monitoring were temporarily suspended from 27 Apr 2012
- C2, C3 C4e and C4w water quality monitoring station was temporarily suspended since
   22 Apr 2013
- P1, P3, P4 and P5 were commenced since 24 Apr 2013
- C5e and C5w water quality monitoring station was temporarily suspended since 29 Jul 2013.
- WSD21 water quality monitoring station was temporarily suspended since 12 Mar 2014
- WSD9 and WSD17 water quality monitoring station was temporarily suspended since 8
   Sep 2014 flood tide.
- The water quality monitoring station C1 shall be associated with Contract No. HK/2009/02 upon commencement of marine works under DP3 at WCR3 area.
- The water quality monitoring station RW21-P789 was adjusted to RW21-P789E and RW21-P789W since 28 November 2016 ebb-tide.
- The water quality monitoring was reverted to previous monitoring station RW21-P789 from PW21-P789E and RW21-P789W from 25 January 2017 onwards.
- xxiv. There were two limit level of turbidity exceedances and one limit level of suspended solid exceedance were recorded in this reporting month.
- xxv. Investigation found that the turbidity and suspended solid exceedances were not related to Project works. The details of the recorded exceedances can be referred to the **Section 6.3**.
- xxvi. Enhanced DO monitoring at 3 monitoring stations in Causeway Bay Typhoon Shelter and Ex-Public Cargo Works Area was conducted three days per week during the reporting period.



The action and limit level exceedances of water quality monitoring are summarized in *Table II*.

Table II Summary of Enhanced Dissolved Oxygen Monitoring Exceedances in Reporting Month

	Contract no.  Water quality monitoring Station	Mid-f	lood	Mid-ebb		
Contract no.		DO		DO		
		AL	LL	AL	LL	
HY/2009/15 & HY/2010/08	C6	0	0	0	0	
Tota	0	0	0	0		

#### Remarks:

- Enhanced DO monitoring at Windsor House Cooling (Station Ref: C7) was temporarily suspended since 22 October 2014 with respect to the formation of temporary reclamation zone TS3 and to be resumed upon removal of the respective temporary reclamation zone.
- Enhanced DO monitoring at Monitoring station Ex-WPCWA SE was temporarily suspended from 31 August 2015 with respect to seawall reinstatement works and formation of active works area. The Enhance DO monitoring at Ex-WPCWA SE was resumed on 11 May 2016 due to completed section of seawall reinstatement works at Ex-PCWA.
- xxvii. No action or limit level exceedance for enhanced dissolved oxygen monitoring recorded in this reporting month.

#### Complaints, Notifications of Summons and Successful Prosecutions

xxviii. There was no environmental complaint received in this reporting month.

## Site Inspections and Audit

xxix. The Environmental Team (ET) conducted weekly site inspections for Contract nos. HK/2009/01, HK/2009/02, HY/2009/15, HY/2009/19, HK/2012/08 and HY/2010/08 under EP no. EP-356/2009 in the reporting month. Major observations and recommendations made during the audit sessions were rectified by the Contractors. No non-conformance was identified during the site inspections.

## Future Key Issues

xxx. In coming reporting month, the principal work activities of individual contracts are anticipated as follows:

Contract no. HK/2009/01 - Wan Chai Development Phase II - Central -Wanchai Bypass at HKCEC

Nil

Contract no. HK/2009/02 – Wan Chai Development Phase II – Central – Wan Chai Bypass at



# Wan Chai East

Nil

<u>Contract no. HY/2009/15 - Central-Wanchai Bypass - Tunnel (Causeway Bay Typhoon Shelter Section)</u>

Nil

Contract no. HY/2009/19- Wan Chai Bypass Tunnel (North Point Section) and Island Eastern Corridor Link

Nil

<u>Contract no. HK/2012/08 – Wan Chai Development Phase II – Central- Wan Chai Bypass at Wan Chai West</u>

• Construction of Box 1 unit

Contract no. HY/2010/08 - Central - Wan Chai Bypass (CWB) - Tunnel (Slip Road 8)

- Diversion pipe maintenance
- Diaphragm Wall Removal works
- · Removal of reclamation at TS3W



#### 1 Introduction

# 1.1 Scope of the Report

- 1.1.1. Lam Geotechnics Limited (LGL) has been appointed to work as the Environmental Team (ET) under Environmental Permit no. EP-356/2009 and Further Environmental permit nos. FEP-02/356/2009, FEP-03/356/2009, FEP-04/356/2009, FEP-06/356/2009, FEP-07/356/2009 and FEP-08/356/2009 to implement the Environmental Monitoring and Audit (EM&A) programme as stipulated in the EM&A Manual of the approved Environmental Impact Assessment (EIA) Report for Wan Chai Development phase II and Central-Wan Chai Bypass (Register No.: AEIAR-125/2008) and in the EM&A Manual of the approved EIA Report for Central-Wan Chai Bypass and Island Eastern Corridor Link (Register No. AEIAR-041/2001).
- 1.1.2. This report presents the environmental monitoring and auditing work carried out in accordance to the Section 10.3 of EM&A Manual and "Environmental Monitoring and Audit Requirements" under Particular Specification Section 27.
- 1.1.3. This report documents the finding of EM&A works for Environmental Permit no. EP-356/2009, Further Environmental Permit no. FEP-02/356/2009, FEP-03/356/2009, FEP-04/356/2009, FEP-06/356/2009, FEP-07/356/2009 and FEP-08/356/2009 during the period of 27<sup>th</sup> April 2017 to 26<sup>th</sup> May 2017. The cut-off date of reporting is at 26<sup>th</sup> of each reporting month.

# 1.2 Structure of the Report

- **Section 1** *Introduction* details the scope and structure of the report.
- **Section 2 Project Background** summarizes background and scope of the project, site description, project organization and contact details of key personnel during the reporting period.
- Section 3 Status of Regulatory Compliance summarizes the status of valid Environmental Permits / Licenses during the reporting period.
- **Section 4** *Monitoring Requirements* summarizes all monitoring parameters, monitoring methodology and equipment, monitoring locations, monitoring frequency, criteria and respective event and action plan and monitoring programmes.
- **Section 5** *Monitoring Results* summarizes the monitoring results obtained in the reporting period.
- **Section 6 Compliance Audit** summarizes the auditing of monitoring results, all exceedances environmental parameters.
- Section 7 Cumulative Construction Impact due to the Concurrent Projects summarizes the relevant cumulative construction impact due to the concurrent activities of the concurrent Projects.



Section 8	Environmental Site Audit - summarizes the findings of weekly site
	inspections undertaken within the reporting period, with a review of any
	relevant follow-up actions within the reporting period.

**Section 9** *Complaints, Notification of summons and Prosecution* – summarizes the cumulative statistics on complaints, notification of summons and prosecution

Section 10 Conclusion



# 2 Project Background

# 2.1 Background

- 2.1.1. "Wan Chai Development phase II and Central-Wan Chai Bypass" and "Central-Wan Chai Bypass and Island Eastern Corridor Link" (hereafter called "the Project") are Designed Project (DP) under the Environmental Impact Assessment Ordinance (Cap. 499) (EIAO). The Environmental Impact Assessment (EIA) Reports for Central-Wan Chai Bypass and Island Eastern Corridor Link (Register No. AEIAR-041/2001) and Wan Chai Development phase II and Central-Wan Chai Bypass (Register No.: AEIAR-125/2008) have been approved on 31 August 2001 and 11 December 2008 respectively.
- 2.1.2. The key purpose of Wan Chai Development Phase II (WDII) is to provide land at Wan Chai North and North Point for construction of the Central-Wan Chai Bypass and Island Eastern Corridor Link (CWB). Land formed under the project will be developed as a world-class waterfront promenade joining that at the new Central waterfront for public enjoyment.
- 2.1.3. There is a compelling and present need for the CWB to provide relief to the very congested east-west Connaught Road Central/Harcourt Road / Gloucester Road Corridor (the Corridor) which is currently operating beyond its capacity. The CWB will provide relief to the existing congestion along the Corridor and cater for the anticipated growth of traffic on Hong Kong Island. Without the CWB and its access roads, there will not be sufficient capacity to serve the heavy traffic demands at both strategic and local levels.

# 2.2 Scope of the Project and Site Description

- 2.2.1. The Project is located mainly in Wan Chai North, Causeway Bay and North Point, and is demarcated by Gloucester Road and Victoria Park Road to the south, Fenwick Pier Street to the west and Tong Shui Road Interchange to the east, as shown in *Figure 2.1*.
- 2.2.2. The study area encompasses existing developments along the Wan Chai, Causeway Bay and North Point shorelines. Major land uses include the Hong Kong Convention & Exhibition Centre (HKCEC) Extension, the Wan Chai Ferry Pier, the ex-Wan Chai Public Cargo Working Area (ex-PCWA), the Royal Hong Kong Yacht Club (RHKYC), the Police Officers' Club, the Causeway Bay Typhoon Shelter (CBTS) and commercial and residential developments.

## 2.2.3. The scope of the Project comprises:

- Land formation for key transport infrastructure and facilities, including the Trunk Road
  (i.e. CWB) and the associated slip roads for connection to the Trunk Road and for
  through traffic from Central to Wan Chai and Causeway Bay. The land formed for the
  above transport infrastructure will provide opportunities for the development of an
  attractive waterfront promenade for the enjoyment of the public
- Reprovisioning / protection of the existing facilities and structures affected by the land formation works mentioned above
- Extension, modification, reprovisioning or protection of existing storm water drainage outfalls, sewerage outfalls and watermains affected by the revised land use and land formation works mentioned above

#### Lam Geotechnics Limited

Contract No. HK/2015/01 Wanchai Development Phase II and Central-Wanchai Bypass Sampling, Field Measurement and testing Works (Stage 3) Monthly EM&A Report (May 2017)

- Upgrading of hinterland storm water drainage system and sewerage system, which would be rendered insufficient by the land formation works mentioned above
- Provision of the ground level roads, flyovers, footbridges, necessary transport facilities and the associated utility services
- Construction of the new waterfront promenade, landscape works and the associated utility services
- The Trunk Road (i.e. CWB) within the study area and the associated slip roads for connection to the Trunk Road.
- 2.2.4. The project also contains various Schedule 2 DPs that, under the EIAO, require Environmental Permits (Eps) to be granted by the DEP before they may be either constructed or operated. *Table 2.1* summarises the five individual DPs under this Project. *Figure 2.1* shows the locations of these Schedule 2 DPs.

Table 2.1 Schedule 2 Designated Projects under this Project

Item	Designated Project	EIAO Reference	Reason for inclusion
DP1	Central-Wanchai Bypass (CWB) including its road tunnel and slip roads	Schedule 2, Part I, A.1 and A.7	Trunk road and road tunnel more than 800 m in length
DP2	Road P2 and other roads which are classified as primary/district distributor roads	Schedule 2, Part I, A.1	Primary / district distributor roads
DP3	Reclamation works including associated dredging works	Schedule 2, Part I, C.1 and C.12	Reclamation more than 5 ha in size and a dredging operation less than 100 m from a seawater intake point
DP5	Wan Chai East Sewage Outfall	Schedule 2, Part I, F.5 and F.6	Submarine sewage pipelines with a total diameter more than 1,200 mm and include a submarine sewage outfall
DP6	Dredging for the Cross-harbour Water Mains from Wan Chai to Tsim Sha Tsui	Schedule 2, Part I, C.12	A dredging operation less than 100 m from a seawater intake point

## 2.3 Division of the Project Responsibility

- 2.3.1. Due to the multi-contract nature of the Project, there are a number of contracts sub-dividing the whole works area into different work areas to be commenced. Contractors of individual contracts will be required by the EP holder to apply Further Environmental Permits (FEP) such that the impact monitoring stations are sub-divided accordingly to facilitate the implementation of EM&A programme and to streamline the EM&A reporting for individual FEP holders correspondingly.
- 2.3.2. The details of individual contracts are summarized in *Table 2.2*.



Table 2.2 Details of Individual Contracts under the Project

Contract No.	Contract Title	Associated DP(s)	Construction Commencement Date	
HK/2009/01	Wan Chai Development Phase II – Central –Wanchai Bypass at Hong	DP3, DP6	23 July 2010	
	Kong Convention and Exhibition Centre	DP1, DP2	25 August 2011	
HK/2009/02	IK/2009/02 Wan Chai Development Phase II – Central – Wan Chai Bypass at WanChai		5 July 2010	
Central – Wan Chai Bypass at WanChai East		DP1	26 April 2011	
HY/2009/11	Wan Chai Development Phase II and Central – Wan Chai Bypass – North Point Reclamation	DP3	17 March 2010 (Completed)	
HY/2009/15	HY/2009/15 Central-Wanchai Bypass – Tunnel (Causeway Bay Typhoon Shelter Section)		10 November 2010	
			13 July 2011	
HK/2010/06	Wan Chai Development Phase II-Central-Wan Chai Bypass over MTR Tsuen Wan Line	DP3	22 March 2011 (Completed)	
04/HY/2006	Reconstruction of Bus Terminus near Man Yiu Street and Man Kwong Street	DP1	September 2010 (Completed)	
HY/2009/17	Central – Wan Chai Bypass (CWB) at FEHD Whitfield Depot – Advanced piling works.	DP1	5 October 2010 (Completed)	
HY/2009/18	Central – Wan Chai Bypass (CWB) – Central Interchange	DP1	21 April 2011	
HY/2009/19	Central – Wanchai Bypass Tunnel (North Point Section) and Island Eastern Corridor Link	DP1	24 March 2011	
HK/2012/08	Wan Chai Development Phase II Central- Wan Chai Bypass at Wan Chai West	DP1,DP2, DP3	10 March 2014	
HY/2010/08	Central- Wanchai Bypass Tunnel – Tunnel (Slip Road 8)	DP1, DP2, DP3	21 March 2013	
HY/2011/08	Central-Wan Chai Bypass (CWB) – Tunnel Buildings, Systems and Fittings, and Works Associated with Tunnel Commissioning	DP1	8 October 2014	

# 2.4 Project Organization and Contact Personnel

- 2.4.1. Civil Engineering and Development Department and Highways Department are the overall project controllers for the Wan Chai Development Phase II and Central-Wan Chai Bypass respectively. For the construction phase of the Project, Project Engineer, Contractor(s), Environmental Team and Independent Environmental Checker are appointed to manage and control environmental issues.
- 2.4.2. The proposed project organization and lines of communication with respect to environmental protection works are shown in *Figure 2.2*. Key personnel and contact particulars are summarized in *Table 2.3*:

Table 2.3 Contact Details of Key Personnel

Party	Role	Post	Name	Contact No.	Contact Fax
AECOM	Engineer's Representative for WDII	Principal Resident Engineer	Mr. Frankie Fan	2587 1778	2587 1877
	Engineer's Representative for CWB	Principal Resident Engineer	Mr. Peter Poon	3912 3388	3912 3328
Chun Wo – Leader	Contractor under Contract no.	Project Manager	Mr. Simon Liu	9304 8355	2587 1878
Joint Venture	HK/2009/01	Site Agent	Mr. Andy Yu	9648 4896	
		Construction Manager	Mr. Wyman Wong	9627 2467	
		Environmental Officer	Mr. Terry Tsang	6683 9394	
Chun Wo –	Contractor under	Project Manager	Mr. Paul Yu	3658-3085	2827 9996
CRGL Joint Venture	Contract no. HK/2009/02	Quality & Environmental Manager	Mr. C.P. Ho	9191 8856	
China	Contractor under	Project Director	Chris Leung	3557 6393	2566 2192
State Constructi on	Contract no. HY/2009/15	Senior Site Manager	Y Huo	3557 6368	
Engineerin g (HK) Ltd.		Contractor's Representative	Rex Lau	3557 6405	
		Environmental Officer	Andy Mak	3557 6347	
Chun Wo –	Contractor under	Project Manager	Rayland Lee	3758 6788	3757 8901
CRGL – MBEC_	Contract no. HY/2009/19	Site Agent	David Lau	3758 8879	
Joint Venture		Deputy Site Agent	Andy Chan	9879 4325	
		Environmental Manager / Environmental	M.H. Isa	9884 0810	
		Officer  Construction Manager (Marine)	Wingo Wong	9300 2625	
		Construction Manager (Land)	Ivan Wong	9200 7552	
China State-	Contractor	Project Director	C. N. Lai	9106 5806	2877 1522
State- Build King	under Contract no. HK/2012/08	Project Manager	Eddie Chung	9189 8118	
Joint	110.1117/2012/00	Site Agent	Keith Tse	9037 1839	
Venture		Environmental Officer	James Ma	9130 9549	
China State	Contractor under Contract no. HY/2010/08	Project Director	Chris Leung	9210 7116	2566 8061
		Deputy Project Director	Thomas Lui	3557 6452	



Party	Role	Post	Name	Contact No.	Contact Fax
		Project Manager	Chan Ying Lun	3418 3001	
		Site Agent	Francis Suen	3557 6407	
		Environmental Officer	Gabriel Wong	35576466	
		Environmental Supervisor	Desmond Ho Tsz Ho	3557 6466	
Ramboll Environ Hong Kong Limited	Independent Environmental Checker (IEC)	Independent Environmental Checker (IEC)	Mr. David Yeung	3465 2888	3465 2899
Lam Geotechni cs Limited	Environmental Team (ET)	Environmental Team Leader (ETL)	Mr. Raymond Dai	2882 3939	2882 3331

- 2.4.3. For Contract no. HK/2009/01, the principal work activities in this reporting month included:
  - Nil
- 2.4.4. For Contract no. HK/2009/02, the principal work activities in this reporting month included:
  - Nil
- 2.4.5. For Contract no. HY/2009/15, the principal work activities in this reporting month included:
  - Nil
- 2.4.6. For Contract no. HY/2009/19, the principal work activity in this reporting month included:
  - Nil
- 2.4.7. For Contract no. HK/2012/08, the principal work activity in this reporting month included:
  - Construction of Box 1 unit
- 2.4.8. For Contract no. HY/2010/08, no principal work activities this reporting month.
  - Diversion pipe maintenance
  - Diaphragm Wall Removal Works
  - Removal of reclamation at TS3W

Contract No. HK/2015/01 Wanchai Development Phase II and Central-Wanchai Bypass Sampling, Field Measurement and testing Works (Stage 3) Monthly EM&A Report (May 2017)

2.4.9. In coming reporting month, the principal work activities of individual contracts are anticipated as follows:

<u>Contract no. HK/2009/01 – Wan Chai Development Phase II – Central –Wanchai Bypass at HKCEC</u>

Nil

Contract no. HK/2009/02 – Wan Chai Development Phase II – Central – Wan Chai Bypass at Wan Chai East

Nil

<u>Contract no. HY/2009/15 - Central-Wanchai Bypass - Tunnel (Causeway Bay Typhoon Shelter Section)</u>

Nil

Contract no. HY/2009/19- Wan Chai Bypass Tunnel (North Point Section) and Island Eastern Corridor Link

Nil

Contract no. HK/2012/08 - Wan Chai Development Phase II - Central- Wan Chai Bypass at Wan Chai West

• Construction of Box 1 unit

Contract no. HY/2010/08 - Central - Wan Chai Bypass (CWB) - Tunnel (Slip Road 8)

- Diversion pipe maintenance
- Diaphragm Wall Removal Works
- Removal of reclamation at TS3W

# 3 Status of Regulatory Compliance

# 3.1 Status of Environmental Licensing and Permitting under the Project

3.1.1. A summary of the current status on licences and/or permits on environmental protection pertinent to the Project is shown in *Table 3.1*.

Table 3.1 Summary of the current status on licences and/or permits on environmental protection pertinent to the Project

Permits and/or Licences	Reference No.	Issued Date	Status
Environmental Permit	EP-356/2009	30 Jul 2009	Valid
Environmental Permit	EP-364/2009	17 Aug 2009	Superseded
Environmental Permit	EP-364/2009/A	4 Aug 2010	Superseded
Environmental Permit	EP-364/2009/B	20 Sep 2012	Superseded
Environmental Permit	EP-364/2009/C	11 Jul 2014	Superseded
Environmental Permit	EP-364/2009/D	24 Nov 2016	Superseded
Environmental Permit	EP-364/2009/E	22 Dec 2016	Valid
Environmental Permit	EP-376/2009	13 Nov 2010	Valid
Further Environmental Permit	FEP-01/356/2009	18 Feb 2010	Surrendered
Further Environmental Permit	FEP-02/356/2009	24 Mar 2010	Valid
Further Environmental Permit	FEP-03/356/2009	24 Mar 2010	Valid
Further Environmental Permit	FEP-04/356/2009	22 Nov 2010	Valid
Further Environmental Permit	FEP-05/356/2009	24 Mar 2011	Surrendered
Further Environmental Permit	FEP-01/364/2009	24 Mar 2010	Valid
Further Environmental Permit	FEP-02/364/2009	21 Apr 2010	Valid
Further Environmental Permit	FEP-03/364/2009	12 Jul 2010	Surrendered
Further Environmental Permit	FEP-04/364/2009/A	14 Oct 2010	Surrendered
Further Environmental Permit	FEP-05/364/2009/A	15 Nov 2010	Valid
Further Environmental Permit	FEP-06/364/2009/A	22 Nov 2010	Valid
Further Environmental Permit	FEP-07/364/2009/B	20 Sep 2012	Surrendered
Further Environmental Permit	FEP-07/364/2009/D	24 Nov 2015	Valid
Further Environmental Permit	FEP-08/364/2009/A	15 Jun 2012	Surrendered
Further Environmental Permit	FEP-06/356/2009	5 Mar 2013	Valid



Permits and/or Licences	Reference No.	Issued Date	Status	
Further Environmental Permit	FEP-07/356/2009	26 July 2013	Valid	
Further Environmental Permit	FEP-09/364/2009/B	5 March 2013	Valid	
Further Environmental Permit	FEP-10/364/2009/B	26 July 2013	Valid	
Further Environmental Permit	FEP-11/364/2009/B	2 May 2014	Superseded	
Further Environmental Permit	FEP-08/356/2009	1 Aug 2016	Valid	
Further Environmental Permit	FEP-11/364/2009/E	22 Dec 2016	Valid	

- 3.1.2. Due to the multi-contract nature of the Project, the status of permits and/or licences under the individual contract(s) are presented as below:
  - <u>Contract no. HK/2010/06 Wan Chai Development Phase II Central Wan Chai Bypass over MTR Tsuen Wan Line under FEP-05/356/2009</u>
- 3.1.3. The construction works were completed and the FEP-05/356/2009 was surrendered by the Contractor on 3 October 2014.
  - <u>Contract no. HK/2009/01 Wan Chai Development Phase II Central –Wanchai Bypass at HKCEC</u>
- 3.1.4. Summary of the current status on licences and/or permits on environmental protection pertinent and submission for contract no. HK/2009/01 under FEP-02/356/2009 are shown in *Table 3.2* and *Table 3.3*.

Table 3.2 Cumulative Summary of Valid Licences and Permits under Contract no. HK/2009/01

Permits and/or Licences	Reference No.	Issued Date	Valid Period/ Expiry Date	Status
Further	FEP-02/356/2009	24 Mar 2010	N/A	Valid
Environmental Permit	FEP-02/364/2009	21 Apr 2010	N/A	Valid
Notification of Works Under APCO	313088	06 Jan 2010	N/A	Valid
Construction Noise Permit (CNP) for	GW-RS1241-16	12 Dec 2016	15 Dec 2016 to 6 Jun 2017	Valid
non-piling equipment	GW-RS1240-16	12 Dec 2016	13 Dec 2016 to 6 Jun 2017	Valid
	GW-RS1233-16	12 Dec 2016	14 Dec 2016 to 6 Jun 2017	Valid



Permits and/or Licences	Reference No.	Issued Date	Issued Date Valid Period/ Expiry Date	
	GW-RS1234-16	12 Dec 2016	20 Dec 2016 to 19 Jun 2017	Valid
Discharge Licence	WT00024952-2016	6 Jul 2016	31 Jul 2021	Valid
	WT00024844-2016	29 Jun 2016	31 Mar 2020	Valid
Billing account under Waste Disposal Ordinance	7010069	21 Jan 2010	N/A	Valid
Registration as a Chemical Waste Producer	WPN5213-134-C3585-01	21 Jan 2010	N/A	Valid

Table 3.3 Summary of submission status under FEP-02/356/2009 Condition

EP Condition	Submission	Date of Submission
Condition 2.6	Management Organization of Main Construction Companies	13 Apr 2010
Condition 2.7	Works Schedule and Location Plan	8 Apr 2010
	Silt Curtain Deployment Plan (Rev. 5)	24 Aug 2012
Condition 2.8	Silt Curtain Deployment Plan (Rev. 4)	12 July 2012
Condition 2.8	Silt Curtain Deployment Plan (Rev. 3)	27 June 2012
	Silt Curtain Deployment Plan	19 Apr 2010
	Silt Screen Deployment Plan (Rev. 9)	5 Nov 2015
	Silt Screen Deployment Plan (Rev. 8)	7 Sep 2015
	Silt Screen Deployment Plan (Rev. 7)	21 Nov 2014
Condition 2.9	Silt Screen Deployment Plan (Rev. 6)	20 Aug 2014
	Silt Screen Deployment Plan (Rev.5)	24 Jul 2013
	Silt Screen Deployment Plan (Rev.4)	15 Nov 2012
	Silt Screen Deployment Plan	19 Apr 2010
	Supplementary Document on Silt Curtain and Silt Screen Deployment Plan	19 Jul 2010
Conditions 2.8 and 2.9	Report on Field Testing for Silt Curtain	26 Aug 2010
	Report on Field Testing for Silt Curtain (Rev. A)	15 Nov 2010



EP Condition	Submission	Date of Submission
Condition 2.12(d)	Alternative Proposal on Concurrent Dredging for Sewage Pipeline and Cross Harbour Water Mains	15 Apr 2011
Condition 2.17	Noise Management Plan	23 Apr 2010
Condition 2.18	Landscape Plan (Erection of Decorative Screen Hoarding along Construction Site around Hong Kong Exhibition and Convention Centre)	15 May 2010
	Landscape Plan (Night-time Lighting)	22 Oct 2010
	Landscape Plan (Rev. B)	15 Nov 2010
Condition 1.12	Notification of Commencement Date	20 Jun 2011
Condition 2.6 to 2.8	Management Organization, Works Schedule and Location Plan	18 May 2011
Condition 2.9	Silt Screen Deployment Plan	10 Jun 2011
Condition 2.18	Landscape Plan	31 Oct 2013

Contract no. HK/2009/02 - Wan Chai Development Phase II - Central - Wan Chai Bypass at WanChai East

3.1.5. Summary of the current status on licences and/or permits on environmental protection pertinent and submission for contract no. HK/2009/02 under FEP-03/356/2009 are shown in *Table 3.4* and *Table 3.5*.

Table 3.4 Cumulative Summary of Valid Licences and Permits under Contract no. HK/2009/02

Permits and/or Licences	Reference No.	Issued Date	Valid Period/ Expiry Date	Status
Further Environmental Permit	FEP-03/356/2009	24 Mar 2010	N/A	Valid
	FEP-01/364/2009	24 Mar 2010	N/A	Valid
Notification of Works Under APCO	313962	2 Feb 2010	N/A	Valid
	GW-RS1140-16	11 Nov 2016	14 Nov 2016 to 9 May 2017	Expired
Construction Noise Permit (CNP) for non-piling equipment	GW-RS1297-16	15 Dec 2016	16 Dec 2016 to 14 Jun 2017	Cancelled
	GW-RS0289-17	31 Mar 2017	2 Apr 2017 to 2 Jul 2017	Valid
	GW-RS0314-17	7 Apr 2017	11 Apr 2017 to 4 Oct 2017	Valid

Permits and/or Licences	Reference No.	Issued Date	Valid Period/ Expiry Date	Status
	GW-RS0338-17	13 Apr 2017	28 May 2017 to 27 Aug 2017	Valid
	GW-RS0334-17	18 Apr 2017	21 Apr 2017 to 6 Oct 2017	Cancelled
	GW-RS0348-17	18 Apr 2017	25 Apr 2017 to 24 Oct 2017	Valid
Discharge Licence	WT00022295-2015	12 Aug 2015	31 July 2020	Valid
	WT00025276-2016	19 Sep 2016	31 July 2021	Valid
Billing Account under Waste Disposal Ordinance (Land)	7010255	10 Feb 2010	N/A	Valid
Billing Account under Waste Disposal Ordinance (Marine)	7011496	6 Oct 2010	N/A	Valid
Registration as Chemical Waste Producer (Wan Chai)	WPN5213-135-C3 593-01	10 Mar 2010	N/A	Valid
Registration as Chemical Waste Producer (TKO 137)	WPN5213-839-C3 593-02	22 Sep 2010	N/A	Valid

Table 3.5 Summary of submission status under FEP-03/356/2009 Condition

EP Condition	Submission	Date of Submission
Condition 1.12	Commencement Date of Construction of Marine Works	8 April 2010
Condition 2.6	Management Organization of Main Construction Companies	10 April 2010
Condition 2.7	Works Schedule and Location Plans	8 April 2010
	Silt Curtain Deployment Plan (Revision A)	20 April 2010
	Silt Curtain Deployment Plan (Revision B)	25 May 2010
	Silt Curtain Deployment Plan (Revision C)	14 Jun 2010
	Silt Curtain Deployment Plan (Revision H)	15 Feb 2011
Condition 2.8	Silt Curtain Deployment Plan (Revision I)	17 Nov 2011
	Silt Curtain Deployment Plan (Revision J)	15 Feb 2012
	Silt Curtain Deployment Plan (Revision K)	3 May 2012
	Silt Curtain Deployment Plan (Revision L)	25 Oct 2012
	Silt Curtain Deployment Plan (Revision M)	30 Nov 2012
	Silt Screen Deployment Plan	21 April 2010
Condition 2.9	Supplementary Information for Existing WSD Salt Water Intakes at Quarry Bay and Sai Wan Ho	5 Oct 2010



EP Condition	Submission	Date of Submission
	Silt Screen Deployment Plan (Revision B)	15 Feb 2012
	Silt Screen Deployment Plan (Revision C)	3 May 2012
	Silt Screen Deployment Plan (Revision D)	10 Dec 2012
	Silt Screen Deployment Plan (Revision E)	6 May 2013
	Silt Screen Deployment Plan (Revision F)	23 Nov 2016
Condition 2.17	Noise Management Plan	6 May 2010
	Landscape Plan (Decorative Screen Hoarding)	11 May 2010
Condition 2.18	Landscape Plan (Control of Night Time Lighting)	2 June 2010
Condition 2.18	Landscape Plan (Combined Version)	20 July 2011
	Landscape Plan (Combined Version)	5 Aug 2011
	Acknowledge of Submission	22 Aug 2011

# <u>Contract no. HY/2009/15 – Central-Wanchai Bypass – Tunnel (Causeway Bay Typhoon Shelter Section)</u>

3.1.6. Summary of the current status on licences and/or permits on environmental protection pertinent and submission for contract no. HY/2009/15 under FEP-04/356/2009 are shown in *Table 3.6* and *Table 3.7*.

Table 3.6 Cumulative Summary of Valid Licences and Permits under Contract no. HY/2009/15

Permits and/or Licences	Reference No.	Issued Date	Valid Period/ Expiry Date	Status
Further Environmental Permit	FEP-04/356/2009	22 Nov 2010	N/A	Valid
Notification of Works Under APCO	321822	24 Sep 2010	N/A	Valid
Registration as a Chemical Waste Producer	WPN5213-147-C116 9-35	15 Nov 2010	N/A	Valid
Billing Account under Waste Disposal Ordinance	7011553	30 Sep 2010	N/A	Valid

Table 3.7 Summary of submission status under FEP-04/356/2009 Condition

FEP Condition	Submission	Date of Submission
Condition 2.6	Management Organization of Main Construction Companies	30 Sep 2010
	Amendment for Management Organization of Main Construction Companies	16 May 2011
Condition 2.7	Works Schedule and Location Plans	27 Oct 2010
	Amendment for Works Schedule and Location Plans	12 Nov 2010
Condition 2.8	Silt Curtain Deployment Plan	30 Nov 2010
	Amendment for Silt Curtain Deployment Plan	24 Feb 2011
	Amendment for Silt Curtain Deployment Plan	11 May 2011
	Amendment for Silt Curtain Deployment Plan	11 Sep 2012
	Amendment for Silt Curtain Deployment Plan	30 Oct 2012
Condition 2.9	Silt Screen Deployment Plan	19 Oct 2010
	Amendment for Silt Screen Deployment Plan	18 Feb 2011
	Amendment for Silt Screen Deployment Plan	15 Jun 2011
Condition 2.18	Proposal for the Removal of Odorous Sediment and Slime	13 Jan 2011
	Amendment for Proposal for the Removal of Odorous Sediment and Slime	8 Mar 2011
	Amendment for Proposal for the Removal of Odorous Sediment and Slime	2 Aug 2011
Condition 2.21	Landscape Plan	18 Feb 2011
0	Noise Management Plan	20 Oct 2010
Condition 2.23	Amendment for Noise Management Plan	27 Jan 2011

# <u>Contract no. HY/2009/19 – Central- Wan Chai Bypass Tunnel (North Point Section) and Island Eastern Corridor Link</u>

3.1.7. Summary of the current status on licences and/or permits on environmental protection pertinent for contract no. HY/2009/19 is shown in *Table 3.8* 

Table 3.8 Cumulative Summary of Valid Licences and Permits under Contract no. HY/2009/19

Permit / Licence / Notification / Approval	Reference No.	Issued Date	Valid Period / Expiry date	Status
Further Environmental Permit	FEP-07/364/2009/D	24 Nov 2015	Granted	Valid
Notification of Works Under APCO	326160	24 Jan 2011	Notified	Valid
Construction Noise Permit (CNP) (For Portion Vi Marine)	GW-RS1251-16	7 Dec 2016	18 Dec 2016 to 17 Jun 2017	Valid



Permit / Licence / Notification / Approval	Reference No.	Issued Date	Valid Period / Expiry date	Status
C&D Waste Disposal	7012306	10 Feb 2011	Registered	-
Vessel Disposal	7013285	21 July 2011	Registered	-
Registration as Chemical Waste Producer	5213-151-C3654-01	24 Mar 2011	Registered	-

# <u>Contract no. HK/2012/08 – Wan Chai Development Phase II – Central- Wan Chai Bypass at Wan Chai West</u>

3.1.8. Summary of the current status on licences and/or permits on environmental protection pertinent and submission for contract no. HK/2012/08 under FEP-08/356/2009 are shown in *Table 3.9* and *Table 3.10*.

Table 3.9 Cumulative Summary of Valid Licences and Permits under Contract no. HK/2012/08

Permits and/or Licences	Reference No.	Issued Date	Valid Period/ Expiry Date	Status
Further Environmental Permit	FEP-06/356/2009	5 Mar 2013	N/A	Valid
	FEP-08/356/2009	1 Aug 2016	N/A	Valid
Notification of Works Under APCO	355439	4 Feb 2013	N/A	Valid
Registration as a Chemical Waste Producer	5213-134-C3790-01	30 Jun 2016	N/A	Valid
Billing Account under Waste Disposal Ordinance	7016883	18 Feb 2013	18 Jul 2017	Valid
Water Discharge Licence	WT00020594-2014	22 Dec 2014	31 Jan 2019	Valid
Construction Noise Permit	GW-RS1335-16	29 Dec 2016	13 Jan 2017 to 12 Jul 2017	Valid
	GW-RS1340-16	23 Dec 2016	13 Jan 2017 to 12 Jul 2017	Superseded by GW-RS038 5-17
	GW-RS1336-16	29 Dec 2016	13 Jan 2017 to 12 Jul 2017	Valid
	GW-RS1349-16	23 Dec 2016	13 Jan 2017 to 12 Jul 2017	Valid
	GW-RS0098-17	1 Feb 2017	26 Feb 2017 to 25 Aug 2017	Valid
	GW-RS0385-17	27 Apr 2017	5 May 2017 to 4 Nov 2017	Valid
Dumping Permit (Type 1 – Open Sea Disposal)	EP/MD/17-160	6 Feb 2017	8 Feb 2017 to 30 Jun 2017	Valid

Table 3.10 Summary of submission status under EP-356/2009 and FEP-06/356/2009 Condition

FEP Condition	Submission	Date of Submission
Condition 2.8	Silt Curtain Deployment Plan (Rev. 3)	Submitted on 25 Nov 2013 was returned to CSLJV by EPD.
Condition 2.9	Silt Screen Deployment Plan (Rev. 2)	Generally in order as commented by EPD on 19 Sep 2013
Condition 2.23	Noise Management Plan (Rev. 2)	Generally in order as commented by EPD on 15 Aug 2013
Condition 2.24	Landscape Plan (Rev. 3)	Generally in order as commented by EPD on 31 Oct 2013

# Contract no. HY/2010/08 - Central - Wan Chai Bypass (CWB) - Tunnel (Slip Road 8)

3.1.9. Summary of the current status on licences and/or permits on environmental protection pertinent and submission for contract no. HY/2010/08 under FEP-07/356/2009 are shown in Table 3.11 and Table 3.12.

Table 3.11 Cumulative Summary of Valid Licences and Permits under Contract no. HY/2010/08

Permits and/or Licences	Reference No.	Issued Date	Valid Period/ Expiry Date	Status
Further Environmental Permit	FEP-07/356/2009	26 Jul 2013	NA	Valid
	FEP-10/364/2009/B	26 Jul 2013	NA	Valid
Notification of Works Under APCO	357176	2 Apr 2013	NIL	Valid
Registration as a Chemical Waste Producer	WPN5213-147-C11 69-44	27 Mar 2013	NIL	Valid
Billing Account under Waste Disposal Ordinance	7017170	27 Mar 2013	NIL	Valid
Billing Account under Waste Disposal Ordinance (Dumping by Vessel)	7020947	22 Dec 2014	NIL	Valid.
Water Discharge Licence	WT00020753-2015	3 Feb 2015	28 Feb 2017	Valid
Construction Noise Permit	GW-RS0289-17	31 Mar 2017	2 Apr 2017 to 2 Jul 2017	Valid

Contract No. HK/2015/01 Wanchai Development Phase II and Central-Wanchai Bypass Sampling, Field Measurement and testing Works (Stage 3) Monthly EM&A Report (May 2017)

Permits and/or Licences	Reference No.	Issued Date	Valid Period/ Expiry Date	Status
	GW-RS0347-17	27 Apr 2017	27 Apr 2017 to 18 Oct 2017	Valid

Table 3.12 Summary of submission status under EP-356/2009 and FEP-07/356/2009 Condition

FEP Condition	Submission	Date of Submission
Condition 2.8	Silt Curtain Deployment Plan (rev03)	24 Dec 2014
Condition 2.9	Silt Screen Deployment Plan (rev02)	18 Feb 2015
Condition 2.23	Noise Management Plan (rev02)	25 Mar 2014
Condition 2.24	Landscape Plant (rev04)	23 Sep 2014



# 4 Monitoring Requirements

## 4.1 Noise Monitoring

## NOISE MONITORING STATIONS

4.1.1. The noise monitoring stations for the Project are listed and shown in *Table 4.1* and *Figure 4.1*. *Appendix 4.1* shows the established Action/Limit Levels for the monitoring works.

Table 4.1 Noise Monitoring Station

Station	Description
M1a	Footbridge for Ex-Harbour Road Sports Centre*
M2b	Noon Gun Area
МЗа	Tung Lo Wan Fire Station
M4b	Victoria Centre
M5b	City Garden
M6	HK Baptist Church Henrietta Secondary School

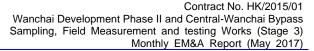
Remarks\*: With respect to the demolition of Ex-Harbour Road Sports Centre, the respective noise monitoring station M1a – Harbour Road Sports Centre were finely adjusted on 16 and 25 May 2017 and thereafter to the Footbridge for Harbour Road Sports for noise monitoring

## NOISE MONITORING PARAMETERS, FREQUENCY AND DURATION

- 4.1.2. The construction noise level shall be measured in terms of the A-weighted equivalent continuous sound pressure level (Leq). Leq (30 minutes) shall be used as the monitoring parameter for the time period between 0700 and 1900 hours on normal weekdays. For all other time periods, Leq (5 minutes) shall be employed for comparison with the Noise Control Ordinance (NCO) criteria. Supplementary information for data auditing, statistical results such as L10 and L90 shall also be obtained for reference.
- 4.1.3. Noise monitoring shall be carried out at all the designated monitoring stations. The monitoring frequency shall depend on the scale of the construction activities. The following is an initial guide on the regular monitoring frequency for each station on a weekly basis when noise generating activities are underway:
  - One set of measurements between 0700 and 1900 hours on normal weekdays.
- 4.1.4. If construction works are extended to include works during the hours of 1900 0700 as well as public holidays and Sundays, additional weekly impact monitoring shall be carried out during respective restricted hours periods. Applicable permits under NCO shall be obtained by the Contractor.

# MONITORING EQUIPMENT

4.1.5. As referred to in the Technical Memorandum ™ issued under the NCO, sound level meters in compliance with the International Electrotechnical Commission Publications 651: 1979 (Type 1) and 804: 1985 (Type 1) specifications shall be used for carrying out the noise monitoring. Immediately prior to and following each noise measurement the accuracy of the sound level





meter shall be checked using an acoustic calibrator generating a known sound pressure level at a known frequency. Measurements may be accepted as valid only if the calibration level from before and after the noise measurement agree to within 1.0 dB.

4.1.6. Noise measurements shall not be made in fog, rain, wind with a steady speed exceeding 5 m/s or wind with gusts exceeding 10 m/s. The wind speed shall be checked with a portable wind speed meter capable of measuring the wind speed in m/s.

#### 4.2 Air Monitoring

## **AIR QUALITY MONITORING STATIONS**

4.2.1. The air monitoring stations for the Project are listed and shown in *Table 4.2* and *Figure 4.1*. *Appendix 4.1* shows the established Action/Limit Levels for the monitoring works.

Table 4.2 Air Monitoring Station

Station ID	Monitoring Location	Description
CMA1b	Oil Street Site Office**	North Point
CMA2a	Causeway Bay Community Centre	Causeway Bay
CMA3a	CWB PRE Site Office *	Causeway Bay
CMA4a	Society for the Prevention of Cruelty to Animals	Wan Chai
CMA5b	Pedestrian Plaza***	Wan Chai
CMA6a	WDII PRE Site Office *	Wan Chai

Remarks\*: As per the ENPC meeting in March 2011, the monitoring stations CMA3a – Future CWB site office at Wanchai Waterfront Promenade was renamed as remark.

Remarks\*\*: The location ID of monitoring station CMA1b was updated as "Oil Street Site Office" in April 2013.

Remarks\*\*\*: The station ID and monitoring location was updated in December 2014 with respect to monitoring station relocation.

# AIR MONITORING PARAMETERS, FREQUENCY AND DURATION

- 4.2.2. One-hour and 24-hour TSP levels should be measured to indicate the impacts of construction dust on air quality. The 24-hour TSP levels shall be measured by following the standard high volume sampling method as set out in the Title 40 of the Code of Federal Regulations, Chapter 1 (Part 50), Appendix B.
- 4.2.3. All relevant data including temperature, pressure, weather conditions, elapsed-time meter reading for the start and stop of the sampler, identification and weight of the filter paper, and any other local atmospheric factors affecting or affected by site conditions, etc., shall be recorded down in detail.
- 4.2.4. For regular impact monitoring, the sampling frequency of at least once in every six-days, shall be strictly observed at all the monitoring stations for 24-hour TSP monitoring. For 1-hour TSP

Contract No. HK/2015/01 Wanchai Development Phase II and Central-Wanchai Bypass Sampling, Field Measurement and testing Works (Stage 3) Monthly EM&A Report (May 2017)

monitoring, the sampling frequency of at least three times in every six-days should be undertaken when the highest dust impact occurs.

#### SAMPLING PROCEDURE AND MONITORING EQUIPMENT

- 4.2.5. High volume samplers (HVSs) in compliance with the following specifications shall be used for carrying out the 1-hour and 24-hour TSP monitoring:
  - 0.6 1.7 m3 per minute adjustable flow range;
  - equipped with a timing / control device with +/- 5 minutes accuracy for 24 hours operation;
  - installed with elapsed-time meter with +/- 2 minutes accuracy for 24 hours operation;
  - capable of providing a minimum exposed area of 406 cm2;
  - flow control accuracy: +/- 2.5% deviation over 24-hour sampling period;
  - equipped with a shelter to protect the filter and sampler;
  - incorporated with an electronic mass flow rate controller or other equivalent devices;
  - equipped with a flow recorder for continuous monitoring;
  - · provided with a peaked roof inlet;
  - incorporated with a manometer;
  - able to hold and seal the filter paper to the sampler housing at horizontal position;
  - · easily changeable filter; and
  - capable of operating continuously for a 24-hour period.
- 4.2.6. Initial calibration of dust monitoring equipment shall be conducted upon installation and thereafter at bi-monthly intervals. The transfer standard shall be traceable to the internationally recognized primary standard and be calibrated annually. The concern parties such as IEC shall properly document the calibration data for future reference. All the data should be converted into standard temperature and pressure condition.

# LABORATORY MEASUREMENT / ANALYSIS

- 4.2.7. A clean laboratory with constant temperature and humidity control, and equipped with necessary measuring and conditioning instruments to handle the dust samples collected, shall be available for sample analysis, and equipment calibration and maintenance. The laboratory should be HOKLAS accredited.
- 4.2.8. An alternative non-HOKLAS accredited laboratory was set-up for carrying out the laboratory analysis, the laboratory equipment was approved by the ER on 8 February 2011 and the measurement procedures were witnessed by the IEC. Any measurement performed by the laboratory was be demonstrated to the satisfaction of the ER and IEC. IEC shall regularly audit to the measurement performed by the laboratory to ensure the accuracy of measurement results.
- 4.2.9. Filter paper of size 8" x 10" shall be labelled before sampling. It shall be a clean filter paper with no pinholes, and shall be conditioned in a humidity-controlled chamber for over 24-hours and be pre-weighed before use for the sampling.



- 4.2.10. After sampling, the filter paper loaded with dust shall be kept in a clean and tightly sealed plastic bag. The filter paper shall then be returned to the laboratory for reconditioning in the humidity controlled chamber followed by accurate weighing by an electronic balance with readout down to 0.1 mg. The balance shall be regularly calibrated against a traceable standard.
- 4.2.11. All the collected samples shall be kept in a good condition for 6 months before disposal.

## IMPACT MONITORING FOR ODOUR PATROL

- 4.2.12. Odour patrols along the shorelines of Causeway Bay Typhoon Shelter and ex-Wan Chai Public Cargo Working Area when there is temporary reclamation in Causeway Bay Typhoon Shelter and/or in the ex-Wan Chai Public Cargo Working Area, or when there is dredging of the odorous sediment and slime at the south-western corner of the Causeway Bay Typhoon Shelter. Odour patrols will be carried out at bi-weekly intervals during July, August and September by a qualified person of the ET who shall:
  - be at least 16 years of age;
  - · be free from any respiratory illnesses; and
  - not be allowed to smoke, eat, drink (except water) or use chewing gum or sweets 30 min
  - · before and during odour patrol
- 4.2.13. Odour patrol shall be conducted by independent trained personnel / competent persons patrolling and sniffing around the shore as shown in *Figure 4.1* to detect any odour at the concerned hours (afternoon is preferred for higher daily temperature).
- 4.2.14. The qualified person will use the nose (olfactory sensor) to sniff odours at different locations. The main odour emission sources and the areas to be affected by the odour nuisance will be identified.
- 4.2.15. The perceived odour intensity is to be divided into 5 levels which are ranked in the descending order as follows:
  - 0 Not detected. No odour perceived or an odour so weak that it cannot be easily characterized or described;
  - 1 Slight Identifiable odour, and slight chance to have odour nuisance;
  - 2 Moderate Identifiable odour, and moderate chance to have odour nuisance;
  - 3 Strong Identifiable, likely to have odour nuisance;
  - 4 Extreme Severe odour, and unacceptable odour level.
- 4.2.16. The findings including odour intensity, odour nature and possible odour sources, and also the local wind speed and direction at each location will be recorded. In addition, some relevant meteorological and tidal data such as daily average temperature, and daily average humidity, on that surveyed day will be obtained from the Hong Kong Observatory Station for reference. The Action and Limit levels for odour patrol are shown in <u>Appendix 4.1.</u>
- 4.2.17. The qualified odour patrol member has individual n-butanol thresholds complied with the requirement of European Standard Method of Air Quality Determination of Odour Concentration by Dynamic Olfactometry (EN13725) in the range of 20 to 80 ppb.



# 4.3 Water Quality Monitoring

- 4.3.1. The EIA Report has identified that the key water quality impact would be associated with the dredging works during the construction phase. Marine water quality monitoring for dissolved oxygen (DO), suspended solid (SS) and turbidity is therefore recommended to be carried out at selected WSD flushing water intakes. The impact monitoring should be carried out during the proposed dredging works to ensure the compliance with the water quality standards.
- 4.3.2. The updated EM&A Manual for EP-356/2009 (Version in March 2011) is approval by EPD on 29 April 2011. As such, the Action Level and Limit Level for the wet season (April September) will be effected and applied to the water quality monitoring data from 30 April 2011.

#### Water Quality Monitoring Stations

4.3.3. Water quality monitoring was undertaken at 8 monitoring stations for WSD salt water intakes and cooling water intakes along the seafront of the Victoria Harbour in the reporting month. The proposed water quality monitoring stations of the Project are shown in *Table 4.3* and *Figure 4.1*. Appendix 4.1 shows the established Action/Limit Levels for the monitoring works.

Table 4.3 Marine Water Quality Stations for Water Quality Monitoring

Station Ref.	Location	Easting	Northing		
WSD Salt Water In	WSD Salt Water Intake				
WSD19	Sheung Wan	833415.0	816771.0		
Cooling Water Inta	ke	•			
C1	HKCEC Extension	835885.6	816223.0		
C7	Windsor House	837193.7	816150.0		
P1	HKCEC Phase I	835774.7	816179.4		
P3	The Academy of performing Arts	835824.6	816212.0		
P4	Shui on Centre	835865.6	816220.0		
P5	Government Buildings (Wanchai Tower / Revenue Tower / Immigration Tower)	835895.2	816215.2		
Cooling Water Intake / WSD Salt Water Intake					
RW21-P789	Great Eagle Centre/ Sun Hung Kai Centre/ WSD Wanchai salt water intake / China Resources Building	836268.0	816020.0		

Remarks: - The cessation of seawater intake operation for C6 was confirmed on 17 May 2011 and the water quality monitoring at C6 was then terminated since 17 May 2011.

- 4-week post construction water quality monitoring at WSD9, WSD10, WSD15 and WSD17 were completed on 6 Feb 2012 and the water quality monitoring at WSD 10 and WSD15 were temporary suspended since 8 Feb 2012, and WSD9 and WSD17 was implemented with respect to HK/2009/02 from 8 Feb 2012 onwards.
- C8 and C9 were implemented with respect to HY/2009/19 from 28 Jan 2012.
- C8 & C9 were temporary suspended since 4 March 2013.
- WSD7 and WSD20 water quality monitoring were temporarily suspended from 27 Apr 2012.
- C2, C3 C4e and C4w water quality monitoring station was temporarily suspended since 22 Apr 2013
- P1, P3, P4 and P5 were commenced since 24 Apr 2013
- C5e and C5w water quality monitoring station was temporarily suspended since 29 Jul 2013.

#### Lam Geotechnics Limited

Contract No. HK/2015/01 Wanchai Development Phase II and Central-Wanchai Bypass Sampling, Field Measurement and testing Works (Stage 3) Monthly EM&A Report (May 2017)

- WSD21 water quality monitoring station was temporarily suspended since 12 Mar 2014
- WSD9 and WSD17 water quality monitoring station was temporarily suspended since 8
   Sep 2014 flood tide.
- The water quality monitoring station C1 shall be associated with Contract No. HK/2009/02 upon commencement of marine works under DP3 at WCR3 area.
- The water quality monitoring station RW21-P789 was adjusted to RW21-P789E and RW21-P789W since 28 November 2016 ebb-tide.
- The water quality monitoring was reverted to previous monitoring station RW21-P789 from PW21-P789E and RW21-P789W from 25 January 2017 onwards.

## WATER QUALITY PARAMETERS

- 4.3.4. Monitoring of dissolved oxygen (DO), turbidity and suspended solids (SS) shall be carried out at WSD flushing water intakes and cooling water intakes. DO and Turbidity are measured in-situ while SS is determined in laboratory.
- 4.3.5. In association with the water quality parameters, other relevant data shall also be measured, such as monitoring location/position, time, sampling depth, water temperature, pH, salinity, dissolved oxygen (DO) saturation, weather conditions, sea conditions, tidal stage, and any special phenomena and work underway at the construction site etc.

#### SAMPLING PROCEDURES AND MONITORING EQUIPMENT

4.3.6. The interval between two sets of monitoring should not be less than 36 hours except where there are exceedances of Action and/or Limit Levels, in which case the monitoring frequency will be increased. *Table 4.4* shows the proposed monitoring frequency and water quality parameters. Duplicate in-situ measurements and water sampling should be carried out in each sampling event. For selection of tides for in-situ measurement and water sampling, tidal range of individual flood and ebb tides should be not less than 0.5m.

Table 4.4 Marine Water Quality Monitoring Frequency and Parameters

Activities	Monitoring Frequency <sup>1</sup>	Parameters <sup>2</sup>
During the 4-week baseline monitoring period	Three days per week, at mid-flood and mid-ebb tides	Turbidity, Suspended Solids (SS), Dissolved Oxygen (DO), pH, Temperature, Salinity
During marine construction works	Three days per week, at mid-flood and mid-ebb tides	Turbidity, Suspended Solids (SS), Dissolved Oxygen (DO), pH, Temperature, Salinity
After completion of marine construction works	Three days per week, at mid-flood and mid-ebb tides	Turbidity, Suspended Solids (SS), Dissolved Oxygen (DO), pH, Temperature, Salinity

#### Notes:

- For selection of tides for in-situ measurement and water sampling, tidal range of individual flood and ebb tides should be not less than 0.5m.
- 2. Turbidity should be measured in situ whereas SS should be determined by laboratory.

# DISSOLVED OXYGEN AND TEMPERATURE MEASURING EQUIPMENT

- 4.3.7. The instrument should be a portable, weatherproof dissolved oxygen measuring instrument complete with cable, sensor, comprehensive operation manuals, and use a DC power source. It should be capable of measuring:
  - a dissolved oxygen level in the range of 0-20 mg/l and 0-200% saturation
  - a temperature of 0-45 degree Celsius
- 4.3.8. It should have a membrane electrode with automatic temperature compensation complete with a cable. Sufficient stocks of spare electrodes and cables should be available for replacement where necessary. (e.g. YSI model 59 meter, YSI 5739 probe, YSI 5795A submersible stirrer with reel and cable or an approved similar instrument).
- 4.3.9. Should salinity compensation not be build-in in the DO equipment, in-situ salinity shall be measured to calibrate the DO equipment prior to each DO measurement.

## **TURBIDITY MEASUREMENT INSTRUMENT**

4.3.10. The instrument should be a portable, weatherproof turbidity-measuring instrument complete with comprehensive operation manual. The equipment should use a DC power source. It should have a photoelectric sensor capable of measuring turbidity between 0-1000 NTU and be complete with a cable (e.g. Hach model 2100P or an approved similar instrument).

## **SAMPLER**

4.3.11. A water sampler comprises a transparent PVC cylinder, with a capacity of not less than 2 litres, and can be effectively sealed with latex cups at both ends. The sampler should have a positive latching system to keep it open and prevent premature closure until released by a messenger when the sampler is at the selected water depth (e.g. Kahlsico Water Sampler or an approved similar instrument).

#### SAMPLE CONTAINER AND STORAGE

4.3.12. Water samples for suspended solids measurement should be collected in high-density polythene bottles, packed in ice (cooled to 4°C without being frozen), and delivered to ALS Technichem (HK) Pty Ltd. as soon as possible after collection for analysis.

#### WATER DEPTH DETECTOR

4.3.13. A portable, battery-operated echo sounder shall be used for the determination of water depth at each designated monitoring station. This unit can either be handheld or affixed to the bottom of the workboat, if the same vessel is to be used throughout the monitoring programme.

#### SALINITY

4.3.14. A portable salinometer capable of measuring salinity in the range of 0-40 ppt shall be provided for measuring salinity of the water at each of monitoring location.

## MONITORING POSITION EQUIPMENT

4.3.15. A hand-held or boat-fixed type digital Global Positioning System (GPS) with waypoint bearing indication or other equivalent instrument of similar accuracy shall be provided and used during



monitoring to ensure the monitoring vessel is at the correct location before taking measurements.

#### CALIBRATION OF IN-SITU INSTRUMENTS

- 4.3.16. All in-situ monitoring instrument shall be checked, calibrated and certified by a laboratory accredited under HOKLAS or equivalent before use, and subsequently re-calibrated at 3 monthly intervals throughout all stages of the water quality monitoring. Responses of sensors and electrodes should be checked with certified standard solutions before each use. Wet bulb calibration for a DO meter shall be carried out before measurement at each monitoring location.
- 4.3.17. For the on site calibration of field equipment by the ET, the BS 127:1993, "Guide to Field and on-site test methods for the analysis of waters" should be observed.
- 4.3.18. Sufficient stocks of spare parts should be maintained for replacements when necessary. Backup monitoring equipment shall also be made available so that monitoring can proceed uninterrupted even when some equipment is under maintenance, calibration, etc.
- 4.3.19. Current calibration certificates of equipments are presented in Appendix 4.2.

# LABORATORY MEASUREMENT / ANALYSIS

4.3.20. Analysis of suspended solids has been carried out in a HOKLAS accredited laboratory, ALS Technichem (HK) Pty Ltd. Water samples of about 1L shall be collected at the monitoring stations for carrying out the laboratory SS determination. The SS determination work shall start within 24 hours after collection of the water samples. The SS determination shall follow APHA 19ed or equivalent methods subject to the approval of IEC and EPD.

# ENHANCED WATER QUALITY MONITORING IN THE EX-WAN CHAI PUBLIC CARGO WORKING AREA AND THE CAUSEWAY BAY TYPHOON SHELTER

- 4.3.21. The enhanced water quality monitoring and audit programme is to avoid aggravation of odour nuisance from seawater arising from temporary reclamation in the ex-Wan Chai Public Cargo Working Area and the Causeway Bay Typhoon Shelter.
- 4.3.22. Dissolved oxygen monitoring at the intakes C6 and C7 in Causeway Bay Typhoon Shelter when there is temporary reclamation in Causeway Bay Typhoon Shelter and at the south-western and south-eastern corners of the ex-Wan Chai Public Cargo Working Area. The proposed water quality monitoring stations of the Project are shown in *Table 4.5* and *Figure* 4.1.

Table 4.5 Marine Water Quality Stations for Enhanced Water Quality Monitoring

Station	Location			
C6	Excelsior Hotel			
C7	Windsor House			
Ex-WPCWA-SW	South-western of the ex-Wan Chai Public Cargo Working Area			
Ex-WPCWA-SE	South-eastern of the ex-Wan Chai Public Cargo Working Area			

#### Remarks:

- Enhanced DO monitoring at Windsor House Cooling (Station Ref: C7) was temporarily suspended since 22 October 2014 with respect to the formation of temporary reclamation zone TS3 and to be resumed upon removal of the respective temporary reclamation zone.
- Enhanced DO monitoring at Monitoring station Ex-WPCWA SE was temporarily suspended from 31 August 2015 with respect to seawall reinstatement works and formation of active works area. The Enhance DO monitoring at Ex-WPCWA SE was resumed on 11 May 2016 due to completed section of seawall reinstatement works at Ex-PCWA.
- 4.3.23. The monitoring of dissolved oxygen are to be carried out 3 days per week, at mid-flood and mid-ebb tides for 3 water depths (1m below water surface, mid-depth and 1m above sea bed, except where the water depth less than 6m, the mid-depth may be omitted. If the water depth be equal to or less than 3m, only the mid-depth will be monitored).

#### DAILY SS MONITORING AND 24 HOURS TURBIDITY MONITORING SYSTEM

- 4.3.24. During dredging of the sediment at the south-western corner of the Causeway Bay Typhoon Shelter, daily monitoring of suspended solids and 24 hour monitoring of turbidity at the cooling water intakes (C6 and C7) shall be conducted.
- 4.3.25. The 24 hours monitoring of turbidty at the cooling water intakes (C6 and C7) shall be established by setting up a continuous water quality monitoring station in front of the intakes during the dredging activities. The monitoring system include the turbidity sensor and data logger which is capable of data capturing at every 5 minutes. The data sahll be downloaded daily and compared with the Action and Limit level determined during the baseline water quality monitoring at the cooling water intake locations.

# ADDITIONAL DISSOVLED OXYGEN MONITORING FOR CULVERT L WATER DISCHARGE FLOW

- 4.3.26. In response to the Condition 2.18 of the Environmental Permit no. EP-356/2009 requiring that a silt curtain / impermeable barrier system be installed to channel water discharge flow from Culvert L to locations outside the embayment area, a proposed replacement of the requirement with additional dissolved oxygen monitoring has been conducted at three monitoring stations, namely A, B and C between the eastern seawall of Central Reclamation Phase III and the HKCEC Extension since November 2011 under EP-356/2009 so that DO level between the eastern seawall of Central Reclamation Phase II and the HKCEC extension could be continuously monitored.
- 4.3.27. With respect to the commencement of dredging works under HK/2012/08 and the installation of MTR precast protection unit, the enhanced water quality monitoring for Culvert L was temporarily suspended since 24 July 2013
- 4.3.28. The monitoring of dissolved oxygen are to be carried out once per week, at mid-flood and mid-ebb tides for 3 water depths (1m below water surface, mid-depth and 1m above sea bed, except where the water depth less than 6m, the mid-depth may be omitted. If the water depth be equal to or less than 3m, only the mid-depth will be monitored).



## 5. Monitoring Results

- 5.0.1. The environmental monitoring will be implemented based on the division of works areas of each designed project managed under different contracts with separate FEP applied by individual contractors. Overall layout showing work areas of various contracts, latest status of work commencement and monitoring stations is shown in <u>Figure 2.1</u> and <u>Figure 4.1</u>. The monitoring results are presented in according to the Individual Contract(s).
- 5.0.2. In the reporting month, the concurrent contracts are as follows:
  - Contract no. HK/2009/01 Wan Chai Development Phase II Central-Wan Chai Bypass at Hong Kong Convention and Exhibition Centre; and
  - Contract no. HK/2009/02 Wan Chai Development Phase II Central-Wan Chai Bypass at Wan Chai East
  - Contract no. HY/2009/15 Central-Wanchai Bypass Tunnel (Causeway Bay Typhoon Shelter Section)
  - Contract no. HY/2009/19- Central- Wan Chai Bypass Tunnel (North Point Section) and Island Eastern Corridor Link
  - Contract no. HK/2012/08 Wan Chai Development Phase II Central- Wan Chai Bypass at Wan Chai West
  - Contract no. HY/2010/08 Central- Wanchai Bypass Tunnel (Slip Road 8 Section)
- 5.0.3. The environment monitoring schedules for reporting month and coming month are presented in *Appendix 5.1*.

## 5.1 Noise Monitoring Results

Contract no. HK/2009/01 - Wan Chai Development Phase II - Central -Wanchai Bypass at HKCEC, Contract no. HK/2009/02 - Wan Chai Development Phase II - Central - Wan Chai Bypass at WanChai East

5.1.1. The proposed division of noise monitoring stations are summarized in *Table 5.1* below.

Table 5.1 Noise Monitoring Station for Contract nos. HK/2009/01 and HK/2009/02

Station	Description		
M1a	Footbridge for Ex-Harbour Road Sports Centre		

- 5.1.2. Two limit level exceedances were recorded at M1a Footbridge for Ex-Harbour Road Sports Centre on 16 and 25 May 2017 in the reporting month.
- 5.1.3. No Construction works was conducted under Contract HK/2009/01 around the monitoring station on 16 and 25 May 2017, non WDII-CWB Projects breaking and drilling works was observed on 16 May 2017 and non WDII-CWB Project bored pilling works was conducted on 25 May 2017 during monitoring period and observed as the major noise contribution. Hence, the exceedances were considered as non-Project related.



- 5.1.4. Despite rebar fixing, and formwork fixing works was conducted on 16 May 2017 and rebar fixing was conducted on 25 May 2017 under Contract HK/2009/02, non WDII-CWB Projects breaking and drilling works was observed on 16 May 2017 and non WDII-CWB Project bored pilling works was conducted on 25 May 2017 during monitoring period and observed as the major noise contribution. Hence, the exceedances were considered as non-Project related.
- 5.1.5. Noise monitoring results measured in this reporting period are reviewed and summarized. Details of noise monitoring results and graphical presentation can be referred in <u>Appendix</u> <u>5.2.</u>

<u>Contract no. HY/2009/15 - Central-Wanchai Bypass - Tunnel (Causeway Bay Typhoon Shelter Section)</u>

5.1.6. The noise monitoring for HY/2009/15 was commenced on 10 November 2010. The proposed division of noise monitoring stations are summarized in *Table 5.2* below.

Table 5.2 Noise Monitoring Station for Contract no. HY/2009/15

Station	Description		
M2b	Noon Gun Area		
МЗа	Tung Lo Wan Fire Station		

- 5.1.7. No action or limit level exceedance was recorded in this reporting month.
- 5.1.8. Noise monitoring results measured in this reporting period are reviewed and summarized. Details of noise monitoring results and graphical presentation can be referred in <u>Appendix</u> <u>5.2.</u>

Contract no. HY/2009/19- Wan Chai Bypass Tunnel (North Point Section) and Island Eastern Corridor Link

5.1.9. The proposed division of noise monitoring stations are summarized in *Table 5.3* below.

Table 5.3 Noise Monitoring Station for Contract no. HY/2009/19

Station	Description
M4b	Victoria Centre
M5b	City Garden
M6	HK Baptist Church Henrietta Secondary School

- 5.1.10. No action or limit level exceedance was recorded in this reporting month.
- 5.1.11. Noise monitoring results measured in this reporting period are reviewed and summarized. Details of noise monitoring results and graphical presentation can be referred in <u>Appendix</u> <u>5.2.</u>

### **Lam Geotechnics Limited**

Contract No. HK/2015/01 Wanchai Development Phase II and Central-Wanchai Bypass Sampling, Field Measurement and testing Works (Stage 3) Monthly EM&A Report (May 2017)

## Contract no. HY/2010/08-Central-Wanchi Bypass Tunnel (Slip Road 8 Section)

5.1.12. The proposed division of noise monitoring stations are summarized in **Table 5.4** below.

Table 5.4 Noise Monitoring Station for Contract no. HY/2010/08

Station	Description
M2b	Noon Gun Area
МЗа	Tung Lo Wan Fire Station

- 5.1.13. No action or limit level exceedance was recorded in this reporting month.
- 5.1.14. Noise monitoring results measured in this reporting period are reviewed and summarized. Details of noise monitoring results and graphical presentation can be referred in <u>Appendix</u> <u>5.2.</u>

## 5.2 Air Monitoring Results

Contract no. HK/2009/01 - Wan Chai Development Phase II - Central -Wanchai Bypass at HKCEC

5.2.1 Air monitoring was commenced on 1 April 2011 in response to the commencement of the land-filling work for Contract no. HK/2009/01. The proposed divisions of air monitoring stations are summarized in *Table 5.5* below.

Table 5.5 Air Monitoring Stations for Contract no. HK/2009/01

Station	Description
CMA5b	Pedestrian Plaza
CMA6a	WDII PRE Site Office

- 5.2.2 No action or limit level was recorded in this reporting month.
- 5.2.3 Air quality monitoring results measured in this reporting period are reviewed and summarized.

  Details of air monitoring results and graphical presentation can be referred in *Appendix 5.3*.

Contract no. HK/2009/02 - Wan Chai Development Phase II - Central - Wan Chai Bypass at WanChai East

5.2.4 Air monitoring was commenced in mid-January 2011 for the land-filling work for Contract no. HK/2009/02. The proposed division of air monitoring stations are summarized in *Table 5.6* below.

Table 5.6 Air Monitoring Station for Contract no. HK/2009/02

Station	Description
CMA4a	Society for the Prevention of Cruelty to Animals

- 5.2.5 No action or limit level recorded in this reporting month.
- 5.2.6 Air quality monitoring results measured in this reporting period are reviewed and summarized.

  Details of air monitoring results and graphical presentation can be referred in *Appendix 5.3*.

<u>Contract no. HY/2009/15 - Central-Wanchai Bypass - Tunnel (Causeway Bay Typhoon Shelter Section)</u>

5.2.7 Air monitoring was commenced on 15 March 2011 for the land filling work for Contract no. HY/2009/15. The proposed division of air monitoring stations are summarized in *Table 5.7* below.

Table 5.7 Air Monitoring Station for Contract no. HY/2009/15

Station	Description
CMA3a	CWB PRE Site Office



5.2.8 No exceedance was recorded in the reporting month. Air quality monitoring results measured in this reporting period are reviewed and summarized. Details of air monitoring results and graphical presentation can be referred in *Appendix 5.3*.

Contract no. HY/2009/19- Wan Chai Bypass Tunnel (North Point Section) and Island Eastern Corridor Link

5.2.9 The proposed division of air monitoring stations are summarized in *Table 5.8* below.

Table 5.8 Air Monitoring Stations for Contract no. HY/2009/19

Station	Description		
CMA1b	Oil Street Site Office		
CMA2a	Causeway Bay Community Centre		

- 5.2.10 No action or limit level was recorded in this reporting month.
- 5.2.11 Air quality monitoring results measured in this reporting period are reviewed and summarized.

  Details of air monitoring results and graphical presentation can be referred in *Appendix 5.3*.

<u>Contract no. HK/2012/08- Wan Chai Development Phase II – Central-Wan Chai Bypass at Wan Chai West</u>

5.2.12 The proposed division of air monitoring stations are summarized in *Table 5.9* below.

Table 5.9 Air Monitoring Stations for Contract no. HK/2012/08

Station	Description
CMA5b	Pedestrian Plaza

- 5.2.13 No action or limit level recorded in this reporting month.
- 5.2.14 Air quality monitoring results measured in this reporting period are reviewed and summarized.

  Details of air monitoring results and graphical presentation can be referred in *Appendix 5.3*.

Contract no. HY/2010/08- Central-Wanchai Bypass Tunnel (Slip Road 8 Section)

The proposed division of air monitoring stations are summarized in *Table 5.10* below.

Table 5.10 Air Monitoring Stations for Contract no. HY/2010/08

Station	Description
CMA3a	CWB PRE Site Office

5.2.15 No exceedance was recorded in the reporting month. Air quality monitoring results measured in this reporting period are reviewed and summarized. Details of air monitoring results and graphical presentation can be referred in *Appendix 5.3*.



## 5.3 Water quality monitoring Results

- 5.3.1. Due to the hoisting of amber rainstorm warning signal, the scheduled water quality monitoring event on 24 May 2017 during both ebb and flood tide were cancelled.
- 5.3.2. Referring to CWB RSS confirmation on the completion of marine construction activities within the Ex-PCWA area and the completion of the post construction water quality monitoring, the respective Enhance DO Monitoring within Ex-PCWA for monitoring station Ex-PCWA SE and Ex-PCWA SW was temporarily suspended since 07 March 2017 ebb tide onwards.
- 5.3.3. With respect to the reinstatement of the silt screen system for Cooling Water Intakes P7, P8, P9 and WSD Water Intake RW21, the respective water quality monitoring was reverted to the previous monitoring location for Water Quality Monitoring Station RW21-P789 from water quality stations RW21-P789 East (RW21-P789E) and RW21-P789 West (RW21-P789W) from 25 January 2017 onwards.
- 5.3.4. With respect to the temporarily suspension of marine construction works at WCR3 Area by Contract HK/2009/02, the installed silt screen for intake group (P7, P8, P9 and WSD21) was removed on 26 November 2016.
- 5.3.5. As advised by the Contractor of HK/2009/01, all silt screen remains removal works at P1, P3, P4, P5 and C1 water quality monitoring stations were completed on 8 May 2016.
- 5.3.6. With respect to the marine works undertaken at WCR3 by Contract HK/2009/02, the respective water quality monitoring station C1 associated with Contract HK/2009/01 was updated as in association with Contract HK/2009/01 and Contract HK/2009/02.
- 5.3.7. With respect to the marine works undertaken at CBTS by Contract HY/2010/08, the respective water quality monitoring station C7 associated with Contract HY/2009/15 was updated as in association with Contract HY/2009/15 and Contract HY/2010/08.
- 5.3.8. With respect to the marine works undertaken at HKCEC2 by Contract HK/2012/08, the respective water quality monitoring station WSD19, P1, P3, P4, and P5 were associated with Contract HK/2012/08.

Table 5.11 Water quality Monitoring Stations for contracts with respect to remaining DP3 work areas after the completion of DP5 & DP6 in 2012 and intake diversion in 2013

Contract No.	Remaining DP3 and work area(s)	Relevant Water quality monitoring Stations,	Division of WQM w.r.t tentative works commenced / to be commenced
HK/2009/01	WCR3	C1 <sup>1</sup>	Apr 2013
HK/2009/02	WCR3, WCR4, TWCR4	RW21-P789 <sup>2</sup> , C1 <sup>1</sup>	Apr 2013
HK/2012/08	HKCEC2W, HKCEC2E	WSD19, P1 <sup>3</sup> , P3 <sup>3</sup> , P4 <sup>3</sup> , P5 <sup>3</sup>	Aug 2013
HY/2009/15	TCBR2, TCBR3, TCBR1W, TPCWAE, TPCWAW	C6 <sup>4</sup> , C7, Ex-WPCWA SW, Ex-WPCWA SE (plus enhanced DO monitoring)	Nov 2010

#### Lam Geotechnics Limited

Contract No. HK/2015/01 Wanchai Development Phase II and Central-Wanchai Bypass Sampling, Field Measurement and testing Works (Stage 3) Monthly EM&A Report (May 2017)

HY/2010/08 TCBR3, TCBR4	C6 <sup>4</sup> , C7 (plus enhanced DO monitoring)	Mar 2014
-------------------------	--	----------

#### Remarks:

- 1. The water quality monitoring station C1 shall be associated with Contract No. HK/2009/02 upon commencement of marine works under DP3 at WCR3 area.
- 2. 4 intakes (re-provisioned Wanchai WSD intake, Great Eagle Centre, China Resources Centre & Sun Hung Kai Centre constructed adjacent to each other) taken as a single group for silt screen protection and monitoring. Re-provisioned intake reference: P1: HKCEC Phase 1; P3: APA, P4: Shui On; P5: Government Buildings (Wanchai Tower / Revenue Tower / Immigration Tower)
- 3. The water quality monitoring stations for WSD19, P1, P3, P4, P5 shall be associated with Contract No. HK/2009/01 prior to their transition to Contract HK/2012/08.
- 4. Enhanced DO Monitoring at C6 since the intake abandon in May 2011.
- With respect to the removal of silt screen at WQM station RW21-P789 on 26 November 2016, the respective water quality monitoring at RW21-P789 was adjusted to RW21-P789E and RW21-P789W since 28 November 2016 ebb-tide.

Contract no. HK/2009/01 - Wan Chai Development Phase II - Central -Wanchai Bypass at HKCEC

5.3.10 Water quality monitoring for Contract no. HK/2009/01 was commenced on 23 July 2010. The proposed division of water quality monitoring stations are summarized in *Table 5.12* below.

Table 5.12 Water quality monitoring Stations for Contract no. HK/2009/01

Station Ref.	Location	Easting	Northing	
Cooling Water Intake				
C1	HKCEC Extension	835885.6	816223.0	

- 5.3.11 No action or limit level was recorded in this reporting month.
- 5.3.12 Water quality monitoring results measured in this reporting period are reviewed and summarized. Details of water quality monitoring results and graphical presentation can be referred in <u>Appendix 5.4.</u>

<u>Contract no. HK/2009/02 - Wan Chai Development Wan Chai Development Phase II – Central – Wan Chai Bypass at WanChai East</u>

5.3.13 Water quality monitoring for Contract no. HK/2009/02 was commenced on 8 July 2010. The proposed division of water quality monitoring stations are summarized in *Table 5.13* below.

Table 5.13 Water quality Monitoring Stations for Contract no. HK/2009/02

Station Ref.	Location	Easting	Northing
Cooling Water Intake			
C1	HKCEC Extension	835885.6	816223.0
Cooling Water Intake / WSD Salt Water Intake			
RW21-P789	Great Eagle Centre/ Sun Hung Kai Centre/ WSD Wanchai salt	836268.0	816020.0

#### Lam Geotechnics Limited

Contract No. HK/2015/01 Wanchai Development Phase II and Central-Wanchai Bypass Sampling, Field Measurement and testing Works (Stage 3) Monthly EM&A Report (May 2017)

Station Ref.	Location	Easting	Northing
Cooling Water Intake			
C1	HKCEC Extension	835885.6	816223.0
water intake / China Resources Building			

- 5.3.14 No action or limit level exceedance was recorded in this reporting month.
- 5.3.15 Water quality monitoring results measured in this reporting period are reviewed and summarized. Details of water quality monitoring results and graphical presentation can be referred in *Appendix 5.4.*

Contract no. HK/2012/08 - Wan Chai Development Phase II - Central- Wan Chai Bypass at Wan Chai West

5.3.16 Water quality monitoring for Contract no. HK/2012/08 was commenced on 5 March 2013. The proposed division of water quality monitoring stations are summarized in *Table 5.14* below.

Table 5.14 Water quality Monitoring Stations for Contract no. HK/2012/08

Station Ref.	Location	Easting	Northing		
WSD Salt Water Int	WSD Salt Water Intake				
WSD19	Sheung Wan	833415.0	816771.0		
Cooling Water Inta	ke		•		
P1	HKCEC Phase I	835774.7	816179.4		
P3	The Academy of performing Arts	835824.6	816212.0		
P4	Shui on Centre	835865.6	816220.0		
P5	Government Buildings (Wanchai Tower / Revenue Tower / Immigration Tower)	835895.2	816215.2		

- 5.3.17 There was one limit level of turbidity exceedance recorded at WSD19 on 28 April 2017 in this reporting month.
- 5.3.18 After checking with Contractor, no marine construction activity was conducted on the monitoring date. Location of the construction area was at downstream of monitoring station WSD19 during the monitoring period. In view of the above, the exceedance was considered not project related.
- 5.3.19 Water quality monitoring results measured in this reporting period are reviewed and summarized. Details of water quality monitoring results and graphical presentation can be referred in *Appendix 5.4.*

# <u>Contract no. HY/2009/15 - Central-Wanchai Bypass – Tunnel (Causeway Bay Typhoon Shelter</u> Section)

5.3.20 Due to the commencement of the maintenance dredging on 10 November 2010, water quality monitoring for Contract no. HY/2009/15 was commenced on 9 November 2010. The proposed division of water quality monitoring stations are summarized in **Table 5.15** and **Table 5.16** below.

Table 5.15 Water quality monitoring Stations for Contract no. HY/2009/15

Station Ref.	Location	Easting	Northing	
Cooling Water Intake				
C7	Windsor House	837193.7	816150.0	

#### Remarks:

 The cessation of seawater intake operation for C6 was confirmed on 17 May 2011, the water quality monitoring at C6 was then terminated since 17 May 2011.

Table 5.16 Enhance Dissolved Oxygen Monitoring Stations for Contract no. HY/2009/15

Station Ref.	Location
C6	Excelsior Hotel

#### Remarks:

- 1. Enhanced DO monitoring at Windsor House Cooling (Station Ref: C7) was temporarily suspended since 22 October 2014 with respect to the formation of temporary reclamation zone TS3 and to be resumed upon removal of the respective temporary reclamation zone.
- 5.3.21 There was one limit level of turbidity exceedance recorded at C7 on 17 May 2017 in this reporting month.
- 5.3.22 After checking with Contractor, no marine activity was conducted at Causeway Bay Typhoon Shelter on the monitoring date. In view of no marine construction activity, the exceedance was considered not related to project works.
- 5.3.23 There was one limit level of suspended solid exceedance recorded at C7 on 17 May 2017 in this reporting month.
- 5.3.24 After checking with Contractor, no marine activity was conducted at Causeway Bay Typhoon Shelter on the monitoring date. In view of no marine construction activity, the exceedance was considered not related to project works.
- 5.3.25 Water quality monitoring results measured in this reporting period are reviewed and summarized. Details of water quality monitoring results and graphical presentation can be referred in *Appendix 5.4*.

#### Contract no. HY/2010/08- Central-Wanchai Bypass Tunnel (Slip Road 8 Section)

5.3.26 The proposed division of water quality monitoring stations are summarized in *Table 5.17* and *Table 5.18* below:

44

Table 5.17 Water quality monitoring Stations for Contract no. HY/2010/08

Station Ref.	Location	Easting	Northing	
Cooling Water Intake				
C7	Windsor House	837193.7	816150.0	

#### Table 5.18 Enhance Dissolved Oxygen Monitoring Stations for Contract no. HY/2010/08

Station Ref.	Location
C6	Excelsior Hotel

#### Remarks:

- 1. Enhanced DO monitoring at Windsor House Cooling (Station Ref: C7) was temporarily suspended since 22 October 2014 with respect to the formation of temporary reclamation zone TS3 and to be resumed upon removal of the respective temporary reclamation zone.
- 5.3.27 There was one limit level of turbidity exceedance recorded at C7 on 17 May 2017 in this reporting month.
- 5.3.28 After checking with Contractor, despite removal of TS3 temporary reclamation at SW area was conducted on the monitoring date, Contractor mitigation measures including the use of impermeable barrier and silt curtain was in place and the installed silt screen was in place. No particular observation regarding water quality impact found in the vicinity of the monitoring station during the monitoring period. In view of the above, it was considered that the exceedance was not related to project works.
- 5.3.29 There was one limit level of suspended solid exceedance recorded at C7 on 17 May 2017 in this reporting month.
- 5.3.30 After checking with Contractor, despite removal of TS3 temporary reclamation at SW area was conducted on the monitoring date, Contractor mitigation measures including the use of impermeable barrier and silt curtain was in place and the installed silt screen was in place. No particular observation regarding water quality impact found in the vicinity of the monitoring station during the monitoring period. In view of the above, it was considered that the exceedance was not related to project works.
- 5.3.31 Water quality monitoring results measured in this reporting period are reviewed and summarized. Details of water quality monitoring results and graphical presentation can be referred in **Appendix 5.4**.

## 5.4 Waste Monitoring Results

<u>Contract no. HK/2009/01 - Wan Chai Development Phase II - Central -Wanchai Bypass at HKCEC</u>

5.4.1. No inert C&D waste and non- inert C&D waste disposed in this reporting month. Details of the waste flow table are summarized in *Table 5.19*.

Table 5.19 Details of Waste Disposal for Contract no. HK/2009/01

Waste Type	Quantity this month	Cumulative Quantity-to-Date	Disposal / Dumping Grounds
Inert C&D materials disposed, m <sup>3</sup>	NIL	62116.405	TKO137, TM38
Inert C&D materials recycled, m <sup>3</sup>	NIL	5856.5	N/A
Non-inert C&D materials disposed, m³	NIL	1673.69	SENT Landfill
Non-inert C&D materials recycled, kg	NII 203		N/A
Chemical waste disposed, kg	NIL	10250	N/A
Marine Sediment (Type 1 – Open Sea Disposal), m³	(Type 1 – Open Sea (Bulk Volume)		South of Cheung Chau
Marine Sediment (Type 1 – Open Sea Disposal (Dedicate Sites) & Type 2 – Confined Marine Disposal) , m <sup>3</sup>	Type 1 – Open Sea Disposal (Dedicate Sites) & Type 2 – Confined Marine		East of Cha Chau
Dredged Sediment Requiring Type 3 – Special Treatment / Disposal contained in Geosynthetic Containers	NIL (Bulk Volume)	6773 (Bulk Volume)	East of Cha Chau

5.4.2. There were no marine sediment Type 1- Open Sea Disposal and no marine sediments Type 1 - Open Sea Disposal (Dedicate Sites) & Type 2 - Confined Marine Disposal disposed in this reporting month.

<u>Contract no. HK/2009/02 - Wan Chai Development Phase II – Central – Wan Chai Bypass at Wan Chai East</u>

5.4.3. No inert C&D waste and Non-inert C&D waste disposed of in this reporting month. Details of the waste flow table are summarized in *Table 5.20*.

Table 5.20 Details of Waste Disposal for Contract no. HK/2009/02

Waste Type	Quantity this month	Cumulative Quantity-to-Date	Disposal / Dumping Grounds
Inert C&D materials disposed, m <sup>3</sup>	NIL	276075.1	TKO137 / TM 38
Inert C&D materials recycled, m <sup>3</sup>	NIL	18161	N/A
Non-inert C&D materials disposed, m <sup>3</sup>	NIL	1515.103	SENT Landfill
Non-inert C&D materials recycled, m <sup>3</sup>	N/A	N/A	N/A
Chemical waste disposed, kg	NIL	13860	SENT Landfill
Marine Sediment (Type 1 – Open Sea Disposal), m <sup>3</sup>	NIL	240222 (Bulk volume)	South of Cheung Chau
Marine Sediment (Type 1 – Open Sea Disposal (Dedicate Sites) & Type 2 – Confined Marine Disposal), m <sup>3</sup>	NIL	146445 (Bulk volume)	East of Sha Chau

5.4.4. There were no marine sediment Type 1 – Open Sea Disposal and no Type 1 Open Sea Disposal (Dedicate Sties) & Type 2 – Confined Marine Disposal disposed in this reporting month.

<u>Contract no. HY/2009/15 - Central-Wanchai Bypass - Tunnel (Causeway Bay Typhoon Shelter Section)</u>

5.4.5. No Inert and non-inert C&D material was recycled in this reporting month. Details of the waste flow table are summarized in *Table 5.21* 

Table 5.21 Details of Waste Disposal for Contract no. HY/2009/15

Waste Type	Quantity this month	Cumulative Quantity-to-Date	Disposal / Dumping Grounds	Remarks
Inert C&D materials disposed, m <sup>3</sup>	NIL	141579.2	Tuen Mun Area 38	NIL
diopossa, iii	NIL	65216	TKO137 FB	NIL
Inert C&D materials recycled, m <sup>3</sup>	NIL	8127.21	HY/2010/08	NIL
recycled, iii	NIL	304	Ex-PCWA	NIL
	NIL	111.9	TS4	NIL
Non-inert C&D materials disposed, m³	NIL	252.2	SENT Landfill	NIL



Waste Type	Quantity this month	Cumulative Quantity-to-Date	Disposal / Dumping Grounds	Remarks
Non-inert C&D materials recycled, kg	NIL	299361.5	N/A	NIL
Chemical waste disposed, kg	NIL	8,200	N/A	NIL
Marine Sediment (Type 1 – Open Sea Disposal), m <sup>3</sup>	NIL (Bulk Volume)	156909 (Bulk Volume)	Cheung Chau South	Dredging from TCBR1E / TCBR1W / TCBR2/ TCBR3 / TCBR4 / Maintenance dredging
Marine Sediment (Type 1 – Open Sea Disposal (Dedicate Sites) & Type 2 – Confined Marine Disposal) , m <sup>3</sup>	NIL (Bulk Volume)	327746 (Bulk Volume)	East of Sha Chau / South of the Brothers	Dredging from TCBR1E / TCBR1W / TCBR2/ TCBR3 / TCBR4 / Maintenance dredging
Marine Sediment (Type 3 – Special Treatment / Disposal contained in Geosynthetic Containers) m <sup>3</sup>	NIL (Bulk Volume)	12640 (Bulk Volume)	East of Sha Chau / South of the Brothers	Dredging from TCBR1W / Maintenance dredging
Marine Sediment (Type 2 – Confined Marine Disposal), m³	NIL	9350 (Bulk Volume)	East of Sha Chau	Dredging from Eastern Breakwater of CBTS
Marine Sediment (Type 1 – Open Sea Disposal) , m3	NIL (Bulk Volume)	600 (Bulk Volume)	East Sha Chau / South of The Brothers	Dredging from Phase 3 Mooring Re-arrangement
Marine Sediment (Type 2– Confined Marine Disposal) , m3	NIL (Bulk Volume)	14,780 (Bulk Volume)	South of The Brothers	Dredging from Phase 3 Mooring Re-arrangement
Marine Sediment (Type 3 – Special Treatment / Disposal contained in Geosynehetic Containers), m3	NIL (Bulk Volume)	2,760 (Bulk Volume)	South of The Brothers	Dredging from Phase 3 Mooring Re-arrangement

5.4.6. There was no Type 1 Open Sea Disposal (Dedicate Sites) & Type 2 - Confined Marine Disposal and Type 1 Open Sea Disposal disposed in this reporting month.

# Contract no. HY/2009/19 - Central- WanChai Bypass Tunnel (North Point Section) and Island Eastern Corridor Link

5.4.7. No inert C&D waste and non-inert C&D waste disposed in this reporting month. Details of the waste flow table are summarized in *Table 5.22*.

Table 5.22 Details of Waste Disposal for Contract no. HY/2009/19

Waste Type	Quantity this month	Cumulative Quantity-to-Date	Disposal / Dumping Grounds
Inert C&D materials disposed, m³	NIL	355921.04	TM38
Inert C&D materials recycled, m³	NIL	59367	N/A
Non-inert C&D materials disposed, m <sup>3</sup>	NIL	1068.6	N/A
Non-inert C&D materials recycled, kg	NIL	333.14	N/A
Chemical waste disposed, L	NIL	2.12	N/A
Marine Sediment (Type 1 – Open Sea Disposal), m³	NIL	162	South Cheung Chau
Marine Sediment (Type 2 – Confined Marine Disposal) , m³	NIL	681	East Sha Chau
Marine Sediment (Type 1 – Open Sea Disposal (Dedicate Sites) & Type 2 – Confined Marine Disposal) , m3	NIL	4976.00	East Sha Chau

5.4.8. There was no marine sediment Type1- Open Sea Disposal and there was no Type 1 – Open Sea Disposal (Dedicate Sites) & Type 2 – Confined Marine Disposal disposed in this reporting month.

<u>Contract no. HK/2012/08 –Wan Chai Development Phase II – Central- Wan Chai Bypass at Wan Chai West</u>

5.4.9. There was no Inert C&D waste disposed and no non-inert C&D waste disposed in this reporting month. Details of the waste flow table are summarized in *Table 5.23*.

Table 5.23 Details of Waste Disposal for Contract no. HK/2012/08

Waste Type	Quantity this month	Cumulative Quantity-to-Date	Disposal / Dumping Grounds
Inert C&D materials disposed, m <sup>3</sup> *	NIL	4131	TM38
	NIL	273	TKO137
Inert C&D materials recycled, m³	NIL	NIL	N/A



Waste Type	Quantity this month	Cumulative Quantity-to-Date	Disposal / Dumping Grounds
Non-inert C&D materials disposed, m <sup>3</sup>	NIL	315	N/A
Non-inert C&D materials recycled, kg	NIL	NIL	N/A
Chemical waste disposed, L	NIL	NIL	N/A
Marine Sediment (Type 1 – Open Sea Disposal), m <sup>3</sup>	NIL (Bulk volume)	31759 (Bulk volume)	South of Cheung Chau
Marine Sediment (Type 1 – Open Sea Disposal (Dedicate Sites) & Type 2 – Confined Marine Disposal) , m3	NIL (Bulk volume)	108542 (Bulk volume)	South of The Brothers (from 27 Aug 2013 onwards)

5.4.10. There was no Marine Sediment Type 1 – Open Sea Disposal (Delicate Sites) & Type 2 – Confined Marine Disposal and Marine Sediment Type 1 – Open Sea Disposal disposed in this reporting month.

Contract no. HY/2010/08 - Central - Wan Chai Bypass (CWB) - Tunnel (Slip Road 8)

5.4.11. Inert C&D waste was disposed in this reporting month, while no non-inert C&D waste disposed in this reporting month. Details of the waste flow table are summarized in *Table 5.24* 

Table 5.24 Details of Waste Disposal for Contract no. HY/2010/08

Waste Type	Quantity this month	Cumulative Quantity-to-Date	Disposal / Dumping Grounds
Inert C&D materials disposed, m³	3320.3	44406.6	TM38
	NIL	19739.4	TKO137
Inert C&D materials recycled, m³	NIL	NIL	N/A
Non-inert C&D materials disposed, m <sup>3</sup>	NIL	NIL	N/A
Non-inert C&D materials recycled, kg	NIL	NIL	N/A
Chemical waste disposed, L	NIL	NIL	N/A
Marine Sediment (Type 1 – Open Sea Disposal)	NIL	62559.4	South Cheung Chau / Brothers Island *
Marine Sediment (Type 1 – Open Sea Disposal (Dedicate Sites) & Type 2 – Confined Marine disposal)	NIL	28309.2	Brothers Island
Marine Sediment (Type 3 – Special Treatment)	NIL	7780	Brothers Island

5.4.12. There were no Type 1 – Open Sea Disposal and no Type 1 – Open Sea Disposal (Dedicate Sites) & Type 2 – Confined Marine Disposal disposed in this reporting month, and no Type 3-Special Treatment disposed in this reporting month.



## 6. Compliance Audit

6.0.1. The Event Action Plan for construction noise, air quality and water quality are presented in *Appendix 6.1*.

## 6.1 Noise Monitoring

<u>Contract no. HK/2009/01 - Wan Chai Development Phase II – Central –Wanchai Bypass at HKCEC</u>

- 6.1.1 Two limit level exceedances were recorded at M1a Footbridge for Ex-Harbour Road Sports Centre on 16 and 25 May 2017 in the reporting month.
- 6.1.2 No Construction works was conducted under Contract HK/2009/01 around the monitoring station on 16 and 25 May 2017, non WDII-CWB Projects breaking and drilling works was observed on 16 May 2017 and non WDII-CWB Project bored pilling works was conducted on 25 May 2017 during monitoring period and observed as the major noise contribution. Hence, the exceedances were considered as non-Project related.
  - Contract no. HK/2009/02 Wan Chai Development Phase II Central Wan Chai Bypass at WanChai East
- 6.1.3 Two limit level exceedances were recorded at M1a Footbridge for Ex-Harbour Road Sports Centre on 16 and 25 May 2017 in the reporting month.
- 6.1.4 Despite rebar fixing, and formwork fixing works was conducted on 16 May 2017 and rebar fixing was conducted on 25 May 2017 under Contract HK/2009/02, non WDII-CWB Projects breaking and drilling works was observed on 16 May 2017 and non WDII-CWB Project bored pilling works was conducted on 25 May 2017 during monitoring period and observed as the major noise contribution. Hence, the exceedances were considered as non-Project related.
  - <u>Contract no. HY/2009/15 Central-Wanchai Bypass Tunnel (Causeway Bay Typhoon Shelter Section)</u>
- 6.1.5 No exceedance was recorded in the reporting month.
  - Contract no. HY/2009/19 Central Wanchai Bypass Tunnel (North Point Section) and Island Eastern Corridor Link
- 6.1.6. No exceedance was recorded in this reporting month.
  - Contract no. HY/2010/08 Central-Wanchai Bypass Tunnel (Slip Road 8 Section)
- 6.1.7. No exceedance was recorded in the reporting month.

### 6.2 Air Monitoring

Contract no. HK/2009/01 - Wan Chai Development Phase II - Central - Wanchai Bypass at HKCEC

6.2.1 No action or limit level exceedance was recorded in this reporting month.

Contract No. HK/2015/01 Wanchai Development Phase II and Central-Wanchai Bypass Sampling, Field Measurement and testing Works (Stage 3) Monthly EM&A Report (May 2017)

<u>Contract no. HK/2009/02 – Wan Chai Development Phase II – Central – Wan Chai Bypass at</u> Wan Chai East (CWB Tunnel)

6.2.2 No action or limit level exceedance was recorded in this reporting month.

<u>Contract no. HY/2009/15 - Central-Wanchai Bypass – Tunnel (Causeway Bay Typhoon Shelter Section)</u>

6.2.3 No exceedance was recorded in the reporting month.

Contract no. HY/2009/19 - Central - Wanchai Bypass Tunnel (North Point Section) and Island Eastern Corridor Link

6.2.4 No action or limit level exceedance was recorded in this reporting month.

Contract no. HK/2012/08 Wan Chai Development Phase II - Central-Wan Chai Bypass at Wan Chai West

6.2.5 No action or limit level exceedance was recorded in this reporting month.

Contract no. HY/2010/08 - Central-Wanchai Bypass - Tunnel (Slip Raod 8 Section)

6.2.6 No action or limit level exceedance was recorded in the reporting month.

## 6.3 Water Quality Monitoring

<u>Contract no. HK/2009/01 - Wan Chai Development Phase II - Central - Wanchai Bypass at HKCEC</u>

6.3.1 No action or limit level exceedance was recorded in this reporting month.

<u>Contract no. HK/2009/02 - Wan Chai Development Phase II – Central – Wan Chai Bypass at WanChai East</u>

6.3.2 No action or limit level exceedance was recorded in this reporting month.

Contract no. HY/2009/15 - Central-Wanchai Bypass - Tunnel (Causeway Bay Typhoon Shelter Section)

- 6.3.3 There was one limit level of turbidity exceedance recorded at C7 on 17 May 2017 in this reporting month.
- 6.3.4 After checking with Contractor, no marine activity was conducted at Causeway Bay Typhoon Shelter on the monitoring date. In view of no marine construction activity, the exceedance was considered not related to project works.
- 6.3.5 There was one limit level of suspended solid exceedance recorded at C7 on 17 May 2017 in this reporting month.



6.3.6 After checking with Contractor, no marine activity was conducted at Causeway Bay Typhoon Shelter on the monitoring date. In view of no marine construction activity, the exceedance was considered not related to project works.

Contract no. HY/2009/19- Central- Wan Chai Bypass Tunnel (North Point Section) and Island Eastern Corridor Link

6.3.7 No action or limit level exceedance was recorded in this reporting month.

Contract no. HK/2012/08- Wan Chai Development Phase II – Central- Wan Chai Bypass at Wan Chai West

- 6.3.8 There was one limit level of turbidity exceedance recorded at WSD19 on 28 April 2017 in this reporting month.
- 6.3.9 After checking with Contractor, no marine construction activity was conducted on the monitoring date. Location of the construction area was at downstream of monitoring station WSD19 during the monitoring period. In view of the above, the exceedance was considered not project related.

Contract no. HY/2010/08 - Central - Wan Chai Bypass (CWB) - Tunnel (Slip Road 8)

- 6.3.10 There was one limit level of turbidity exceedance recorded at C7 on 17 May 2017 in this reporting month.
- 6.3.11 After checking with Contractor, despite removal of TS3 temporary reclamation at SW area was conducted on the monitoring date, Contractor mitigation measures including the use of impermeable barrier and silt curtain was in place and the installed silt screen was in place. No particular observation regarding water quality impact found in the vicinity of the monitoring station during the monitoring period. In view of the above, it was considered that the exceedance was not related to project works.
- 6.3.12 There was one limit level of suspended solid exceedance recorded at C7 on 17 May 2017 in this reporting month.
- 6.3.13 After checking with Contractor, despite removal of TS3 temporary reclamation at SW area was conducted on the monitoring date, Contractor mitigation measures including the use of impermeable barrier and silt curtain was in place and the installed silt screen was in place. No particular observation regarding water quality impact found in the vicinity of the monitoring station during the monitoring period. In view of the above, it was considered that the exceedance was not related to project works.

## 6.4 Review of the Reasons for and the Implications of Non-compliance

6.4.1 There was no non-compliance from the site audits in the reporting period. The observations and recommendations made in each individual site audit session were presented in Section 8.

## **Lam Geotechnics Limited**

Contract No. HK/2015/01 Wanchai Development Phase II and Central-Wanchai Bypass Sampling, Field Measurement and testing Works (Stage 3) Monthly EM&A Report (May 2017)

- 6.4.2 No non-compliance from monitoring was recorded in reporting month.
- 6.5 Summary of action taken in the event of and follow-up on non-compliance
- 6.5.1 There was no particular action taken since no non-compliance was recorded from the site audit in the reporting period.

Contract No. HK/2015/01 Wanchai Development Phase II and Central-Wanchai Bypass Sampling, Field Measurement and testing Works (Stage 3) Monthly EM&A Report (May 2017)

## 7. Cumulative Construction Impact due to the Concurrent Projects

- 7.0.1. According to Condition 3.4 of the EP-356/2009, this section addresses the relevant cumulative construction impact due to the concurrent activities of the current projects including the Central Reclamation Phase III, Central-Wanchai Bypass and Island Eastern Corridor Link projects.
- 7.0.2. According to the Final EM&A Report of Central Reclamation Phase III (CRIII) for Contract HK 12/02, the major construction activities were completed by end of January 2014 and no construction activities were undertaken thereafter and the water quality monitoring was completed in October 2011 and no Project-related exceedance was recorded for air and noise monitoring. It can be concluded that cumulative construction impact due to the concurrent activities of the current projects with the Central Reclamation Phase III (CRIII) was insignificant.
- 7.0.3. According to the construction programme of Central-Wanchai Bypass at Wanchai West at the Central Reclamation Phase III area include road and drain works, backfilling works and reinstatement of Culvert and Cooling mains were performed in May 2017 reporting month. As no project related exceedance were recorded during the reporting period, cumulative construction impact due to the concurrent activities of the current projects with the Central Reclamation Phase III (CRIII) was considered as insignificant.
- 7.0.4. According to the construction programme of Wan Chai Development Phase II, Central-Wan Chai Bypass and Island Eastern Corridor Link projects, the major construction activities under Wan Chai Development Phase II were, road and drains construction, tunnel construction, backfilling works, road and drains works at Wan Chai West and Wan Chai East. The major construction activities under Central-Wan Chai Bypass and Island Eastern Corridor Link Projects were drainage works and ventilation building construction at Central; backfilling and temporary reclamation removal works at Causeway Bay, road works and side wall construction at Victoria Park; bridge construction, piling works and tunnel works at North Point area in the reporting month. In addition, other non-Wan Chai Development Phase II, Central-Wan Chai Bypass and Island Eastern Corridor Link projects was observed undertaken at Wan Chai North and North Point area.
- 7.0.5. No significant air impact from construction activities was anticipated in the reporting month. Besides, no project related exceedance was recorded during the air and noise environmental monitoring events in the reporting month. Thus, it is evaluated that the cumulative construction impact from the concurrent projects including Central Reclamation Phase III (CRIII), Wan Chai Development Phase II (WDII), Central-WanChai Bypass (CWB), Island Eastern Corridor Link projects (IECL) was insignificant.



#### 8. Environmental Site Audit

- 8.0.1. During this reporting month, weekly environmental site audits were conducted for Contracts no. HK/2009/01, HK/2009/02, HY/2009/15, HY/2009/19, HK/2012/08 and HY/2010/08. No non-conformance was identified during the site audits.
- **8.0.2.** Four site inspections for Contract no. HK/2009/01 were conducted on 2, 10, 18 and 25 May 2017 in reporting month. There was no particular findings observed in this reporting month.
- 8.0.3. Five site inspections for Contract no. HK/2009/02 were carried out on 27 April 2017, 4, 10, 17 and 25 May 2017 in reporting month. Results of these inspections and outcomes are summarized in *Table 8.2*.

Table 8.2 Summary of Environmental Inspections for Contract no. HK/2009/02

Item	Date	Observations	Action taken by Contractor	Outcome
170517_01	·	Several unknown containers of suspected chemical waste or used chemical were observed and required proper disposal or storage in chemical waste store prior to disposal.	The chemical containers were observed removed on site.	Completion as observed on 25 May 2017

- 8.0.4. Four site inspections for Contract no. HY/2009/15 were carried out on 2, 9, 16 and 23 May 2017 in reporting month. There was no particular findings observed in this reporting month.
- 8.0.5. Four site inspections for Contract no. HY/2009/19 were carried out on 2, 9, 17 and 24 May 2017 in reporting month. There was no particular findings observed in this reporting month.
- 8.0.6. Four site inspections for Contract no. HK/2012/08 were carried out on 2, 9, 17 and 23 May 2017 in this reporting period. Results of these inspections and outcomes are summarized in Table 8.5.

Table 8.5 Summary of Environmental Inspections for Contract no. HK/2012/08

Item	Date	Observations	Action taken by	Outcome
			Contractor	
170502_01	2-May-17	Breaker at Zone CE shall be	Breaker was	Completion as
		covered with acoustic	covered with	observed on 9
		material.	acoustic material at	May 2017
			Zone CE.	-
170502_02	2-May-17	Drip tray shall be provided for	Oil container at	Completion as
		oil container at Zone A2.	Zone A2 was	observed on 9
			observed removed.	May 2017



8.0.7. Four site inspections for Contract no. HY/2010/08 were carried out on 2, 12, 17 and 24 May 2017 in this reporting period. Results of these inspections and outcomes are summarized in **Table 8.6**.

Table 8.6 Summary of Environmental Inspections for Contract no. HY/2010/08

Item	Date	Observations	Action taken by Contractor	Outcome
170502_1	2 May 2017	Impermeable barrier shall be deployed and enclose the works area for underwater excavation from -4.5 to -7mPD to avoid muddy dispersion (TS3 North East)	No further underwater excavation works was observed	Completion as observed on 12 May 2017
170502_2	2 May 2017	Mud / Silt sitting on the edge of seawall shall be cleaned regularly to avoid potential drop off (TS3 East)	Mud / Silt was cleaned at the concerned location	Completion as observed on 12 May 2017
170512_1	12 May 2017	Drip tray shall be provided to chemical containers (Victoria Park)	Drip tray was provided to chemical containers	Completion as observed on 17 May 2017
170524_1	24 May 2017	For exposed surface, embankment shall be deployed and reinforced to avoid surface runoff during heavy raining (TS3, Victoria Park)	The embankment protection have been improved.	Completion as observed on 31 May 2017



## 9. Complaints, Notification of Summons and Prosecution

- 9.0.1. There was no environmental complaint received in this reporting month.
- 9.0.2. The details of cumulative complaint log and updated summary of complaints are presented in *Appendix 9.1*
- 9.0.3. Cumulative statistic on complaints and successful prosecutions are summarized in *Table 9.1* and *Table 9.2* respectively.

**Table 9.1 Cumulative Statistics on Complaints** 

Reporting Period	No. of Complaints
Commencement works (Mar 2010) to last reporting month	47
May 2017	0
Total	47

Table 9.2 Cumulative Statistics on Successful Prosecutions

Environmental Parameters	Cumulative No. Brought Forward	No. of Successful Prosecutions this month (Offence Date)	Cumulative No. Project-to-Date
Air	-	0	0
Noise	-	0	0
Water	-	0	0
Waste	-	0	0
Total	-	0	0



### 10. Conclusion

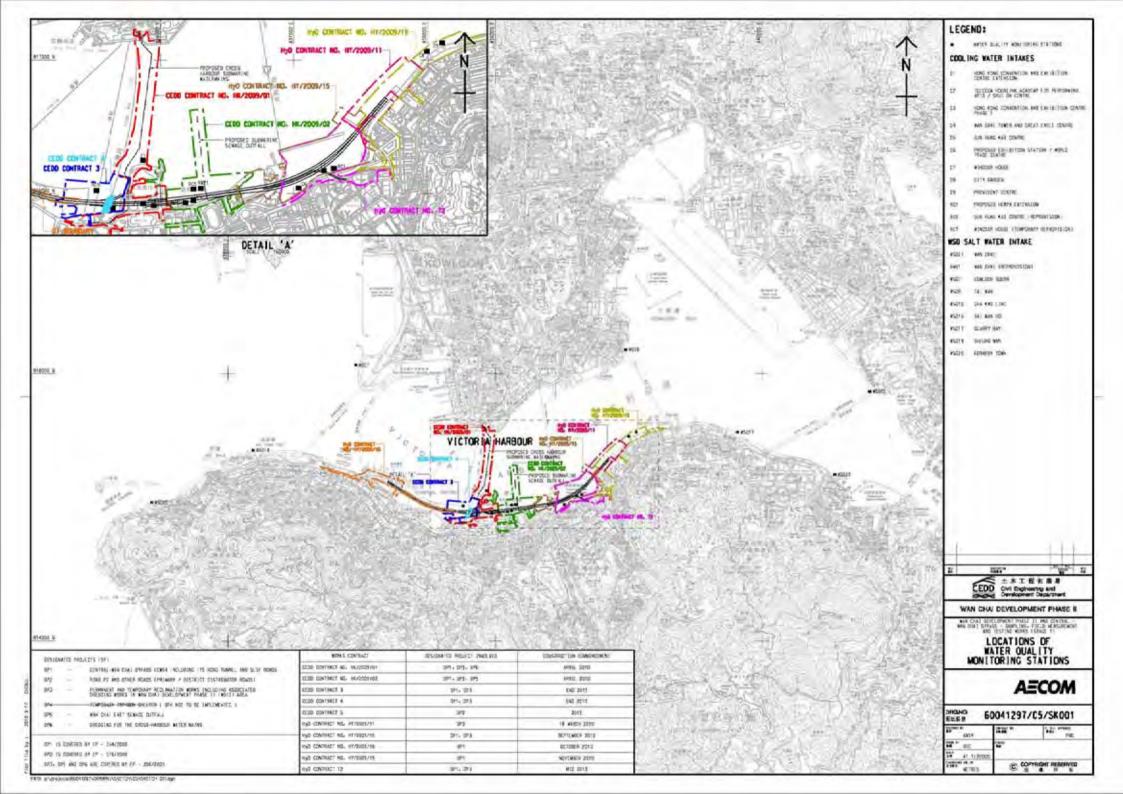
- 10.0.1. The EM&A programme was carried out in accordance with the EM&A Manual requirements, minor alterations to the programme proposed were made in response to changing circumstances.
- 10.0.2. The scheduled construction activities and the recommended mitigation measures for the coming month are listed in *Table 10.1*.

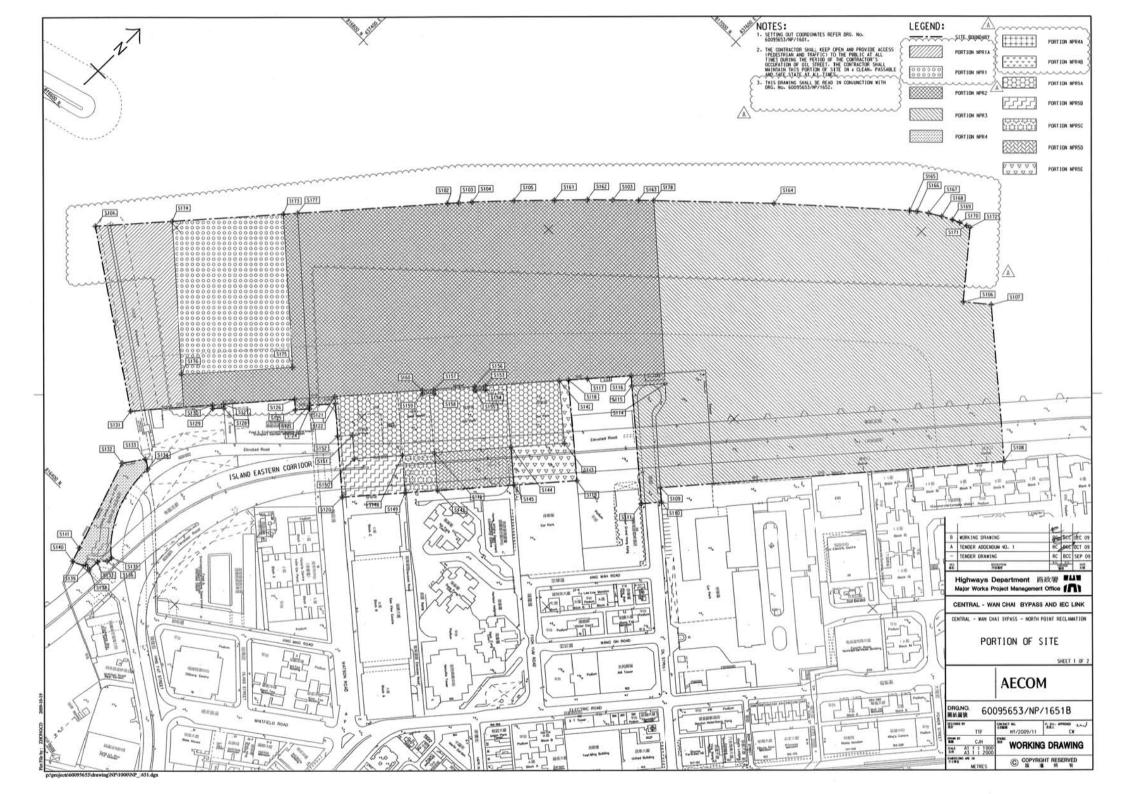
Table 10.1 Construction Activities and Recommended Mitigation Measures in Coming Reporting Month

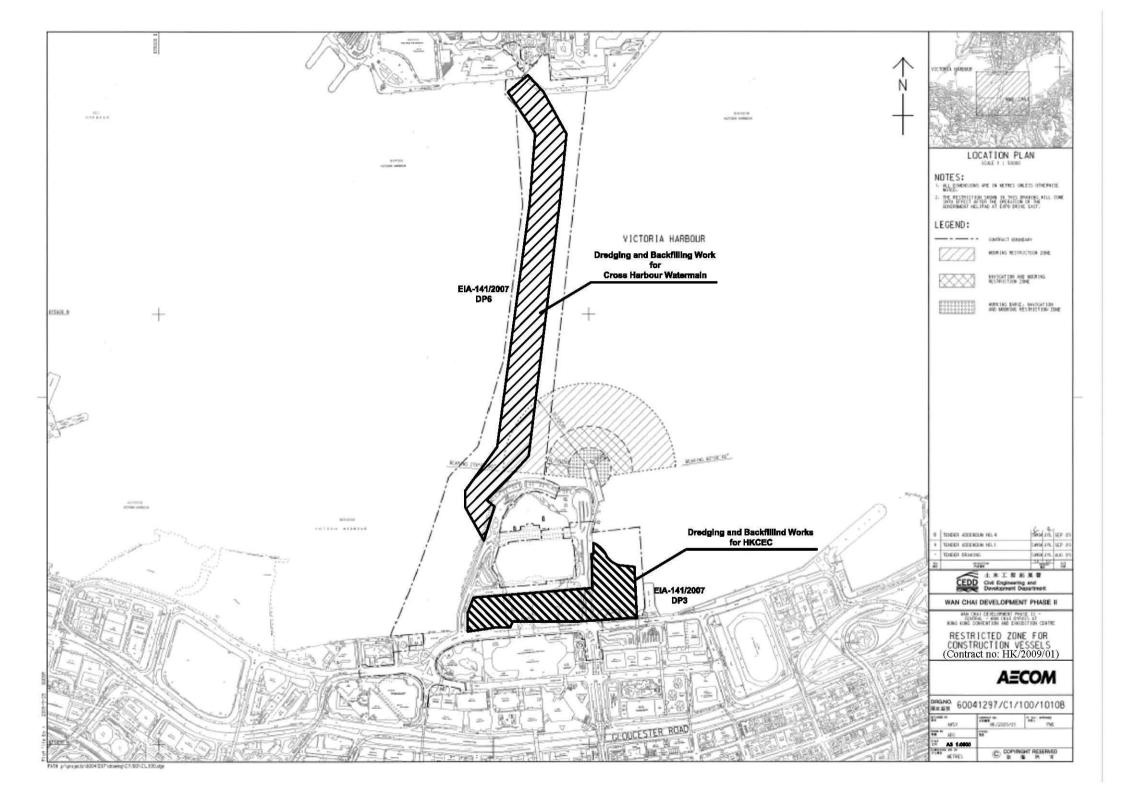
Contract No.	Key Construction Works	Recommended Mitigation Measures
HK/2009/01	• Nil	• Nil
HK/2009/02	• Nil	<ul> <li>Daily visual inspection of silt screen and silt curtain to ensure its operation properly.</li> <li>Implement silt curtain in accordance with the associated plans submitted to EPD.</li> </ul>
HY/2009/15	• Nil	<ul> <li>Daily visual inspection of silt screen and silt curtain to ensure its operation properly</li> <li>Implement silt curtain in accordance with the associated plans submitted to EPD.</li> </ul>
HY/2009/19	• Nil	• Nil
HK/2012/08	Construction of Box 1 unit	<ul> <li>To conform the installation and setting as in the silt screen and silt curtain deployment plan</li> <li>To space out noisy equipment and position as far as possible from sensitive receiver.</li> <li>Daily visual inspection of silt screen and silt curtain to ensure its operation properly</li> </ul>
HY/2010/08	<ul> <li>Diversion pipe maintenance</li> <li>Diaphragm Wall Removal Works</li> <li>Removal of reclamation at TS3W</li> </ul>	<ul> <li>To conform the installation and setting as in the silt screen and silt curtain deployment plan</li> <li>Daily visual inspection of silt screen and silt curtain to ensure its operation properly</li> </ul>

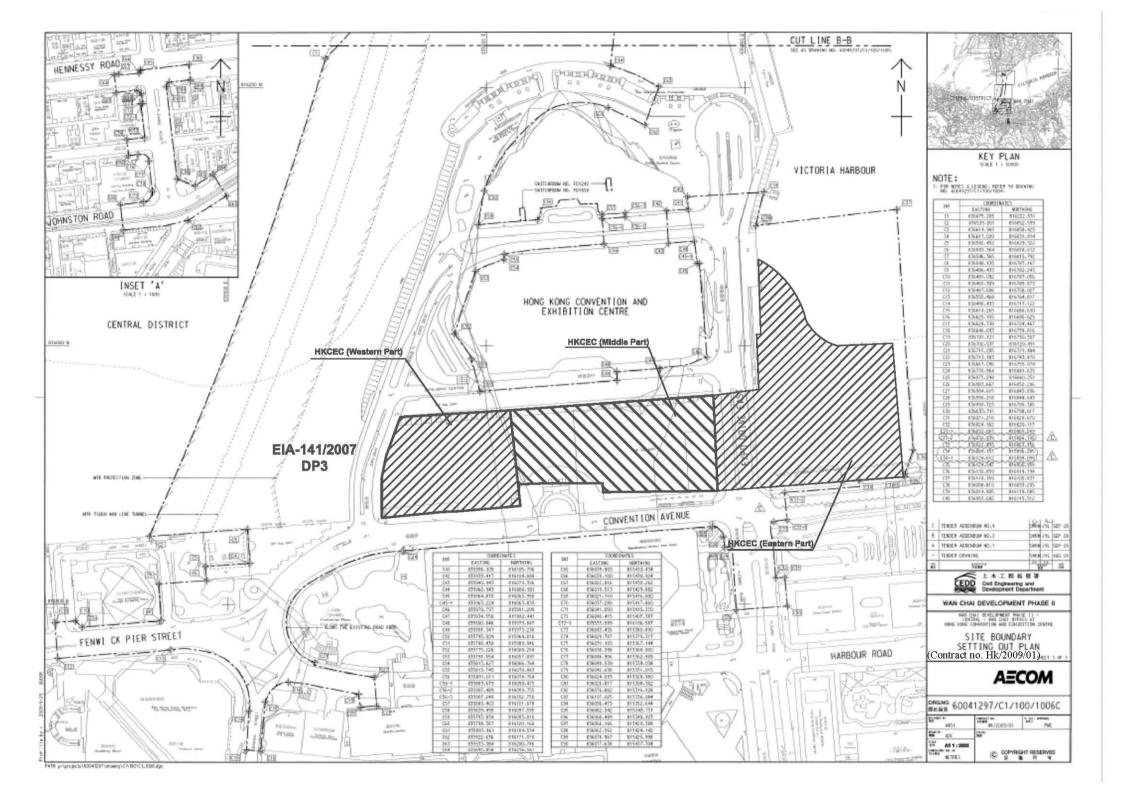
Figure 2.1

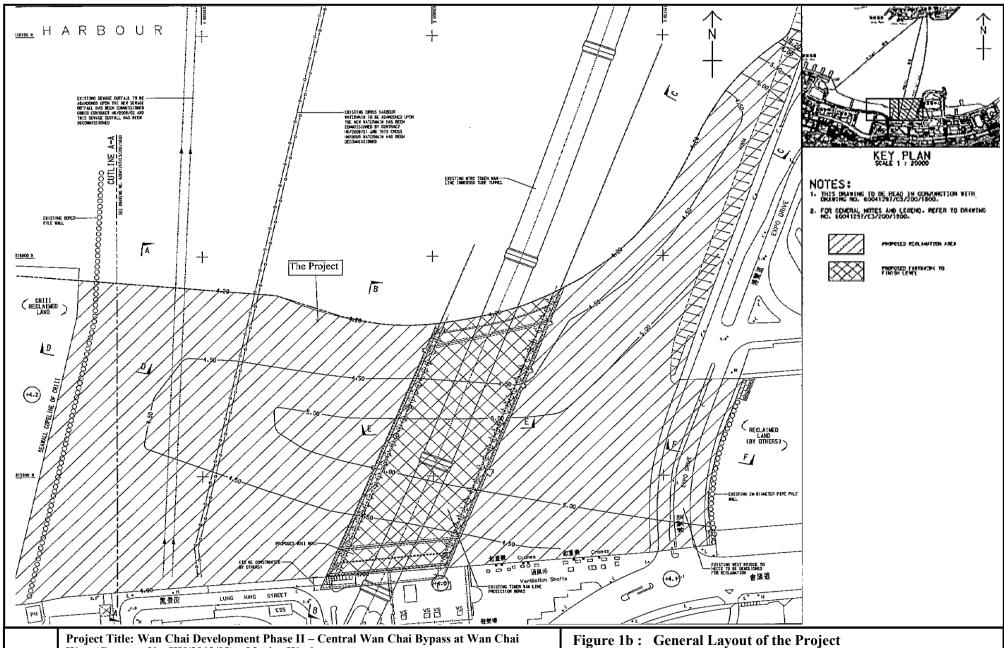
**Project Layout** 











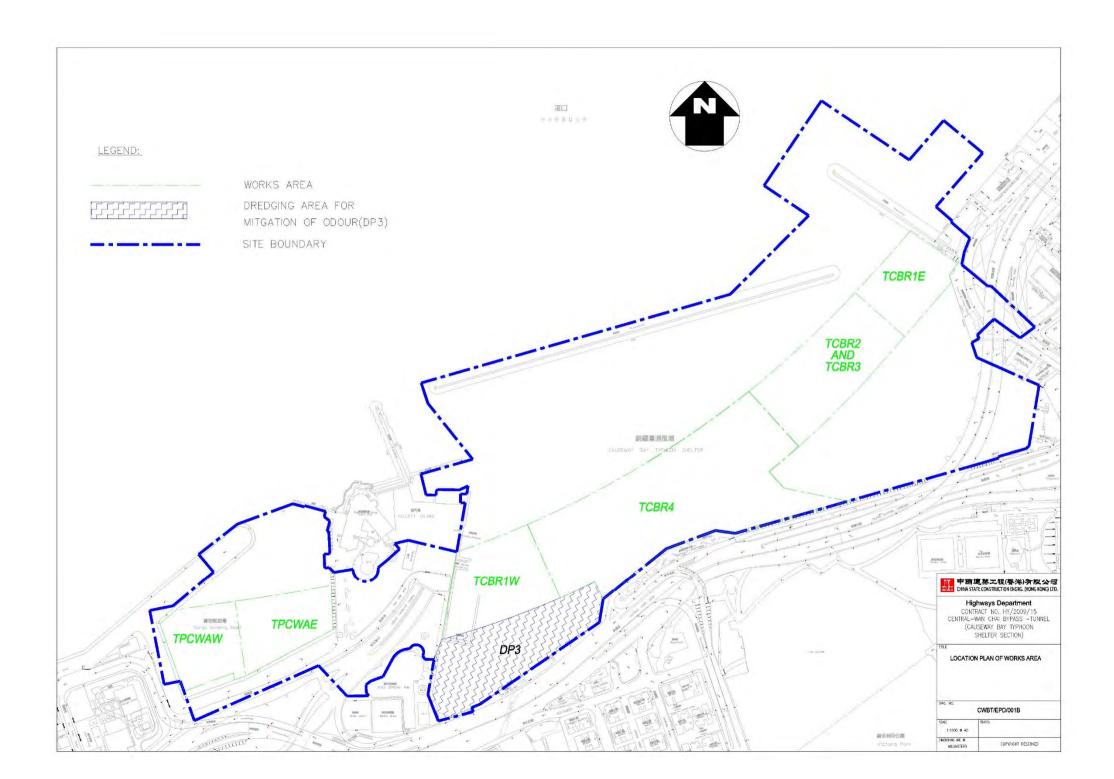


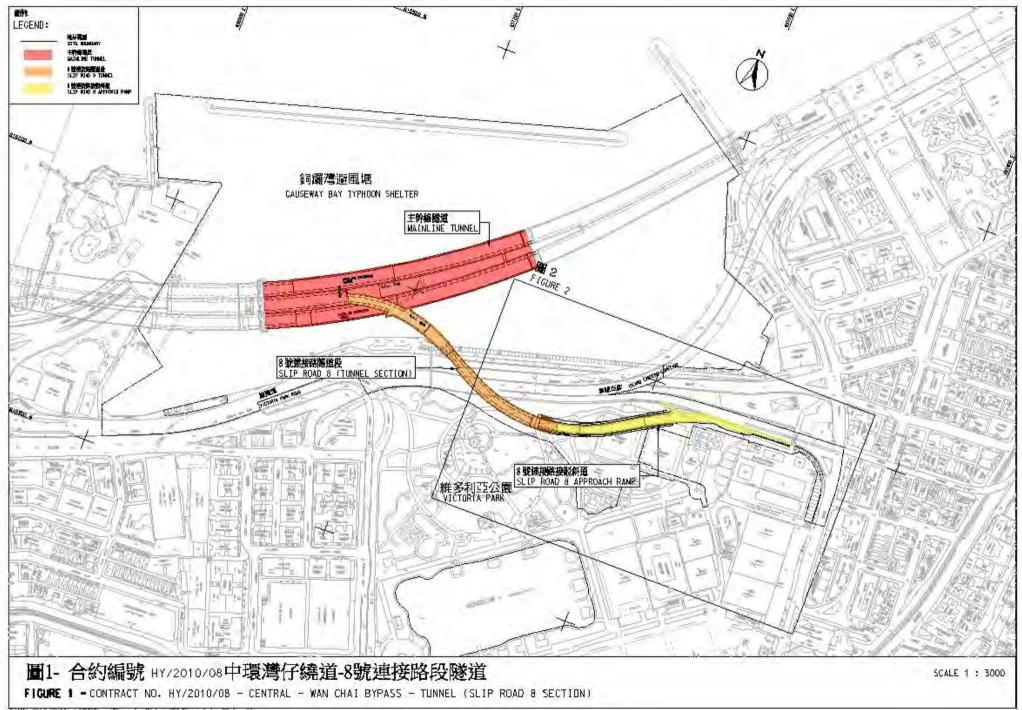
West (Contract No. HK/2012/08) – Marine Works

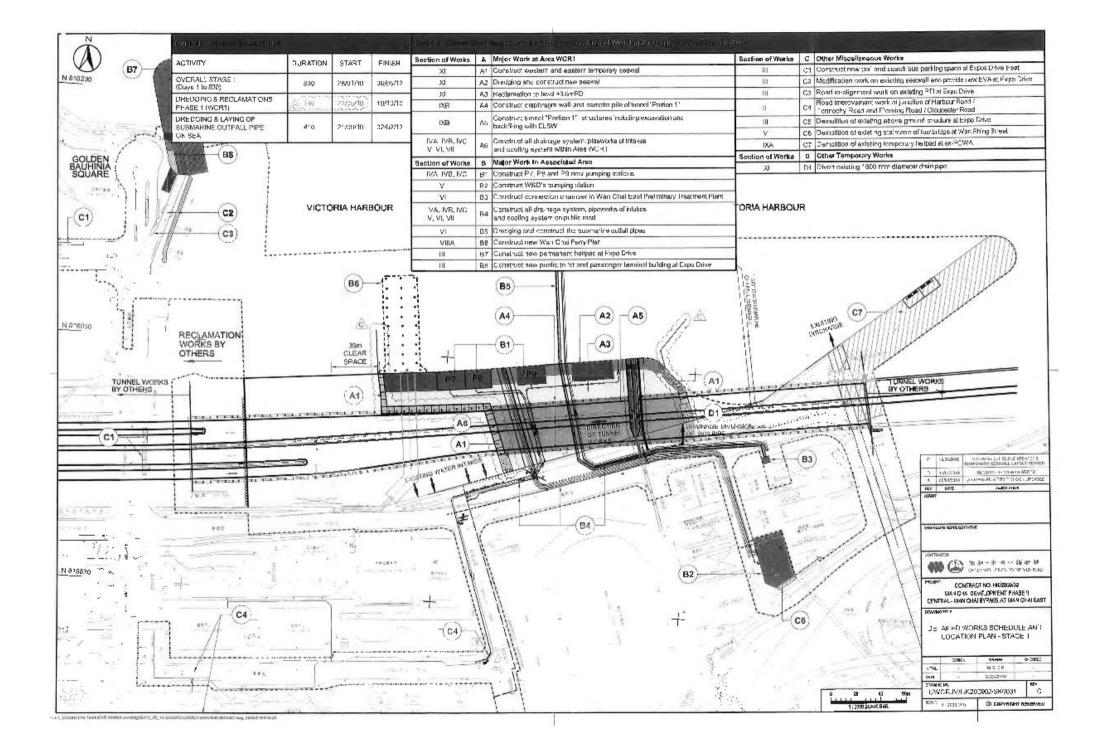
工程項目名稱: 灣仔發展計劃第二期 - 中環灣仔繞道-灣仔西段(合約編號:HK/2012/08)-海事工

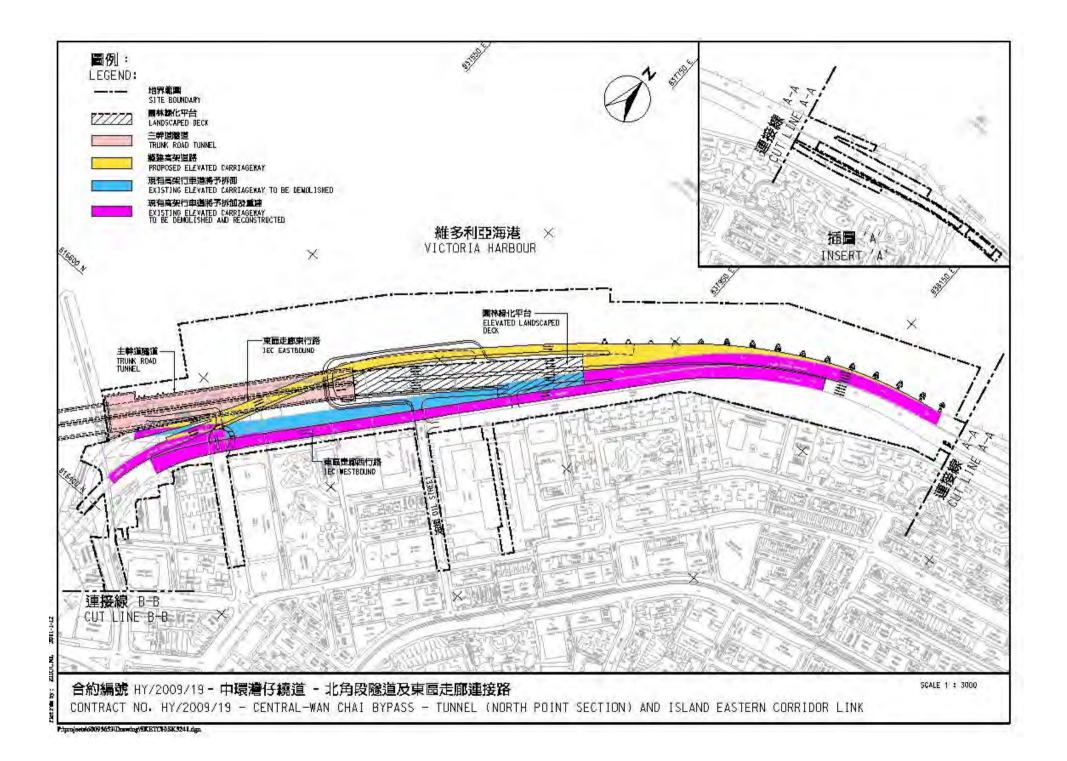
Environmental Permit No.: FEP-08/356/2009 環境許可證編號 : FEP-08/356/2009 1b: 工程項目佈局圖

(This figure was prepared based on Figure 1b of Application for Further Environmental Permit (Application No.: FEP 172/2016)) (本圖是根據申請新的環境許可證 (申請書編號 FEP-172/2016) 圖 1b 編製)





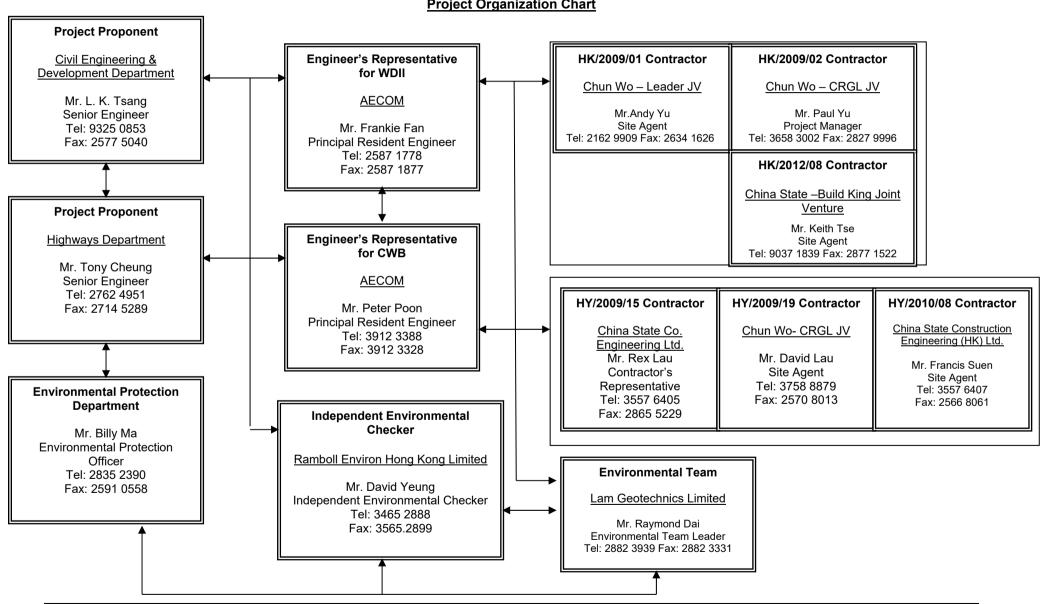




# Figure 2.2

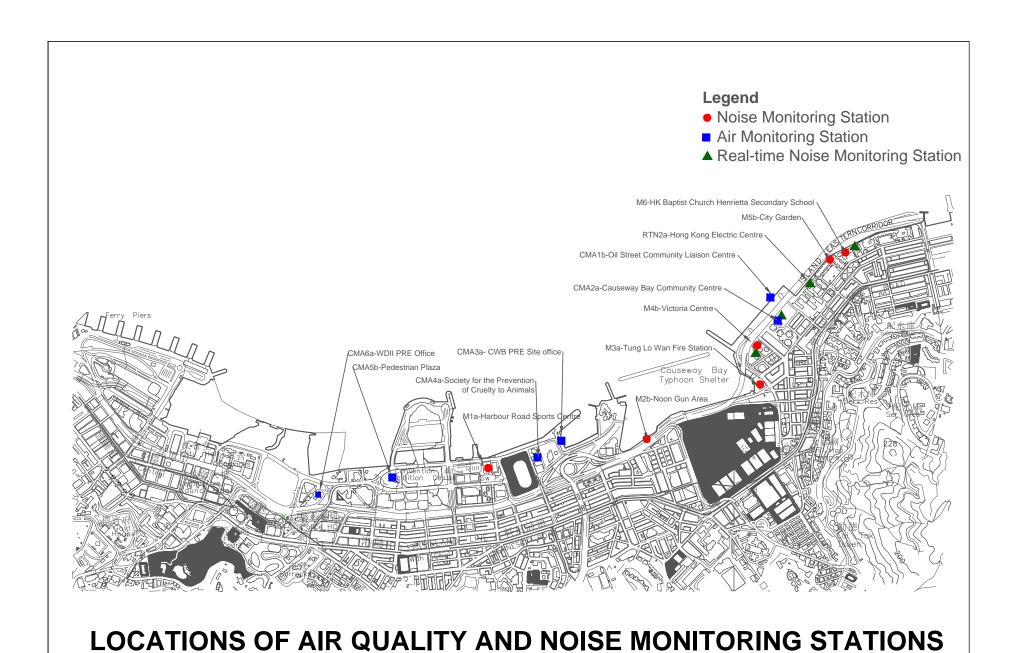
**Project Organization Chart** 

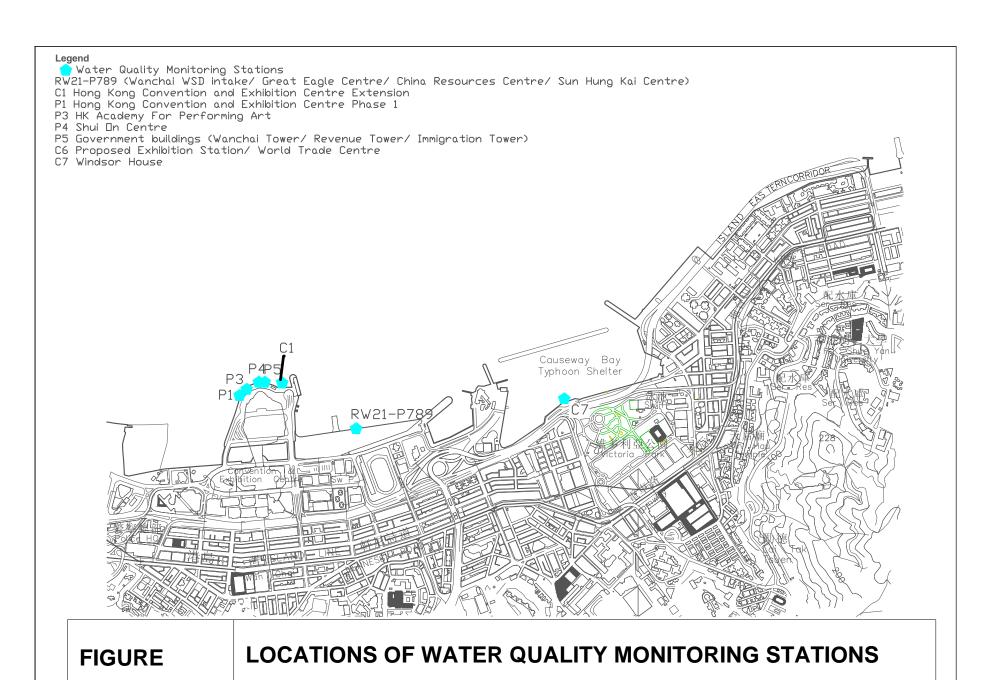
### **Project Organization Chart**

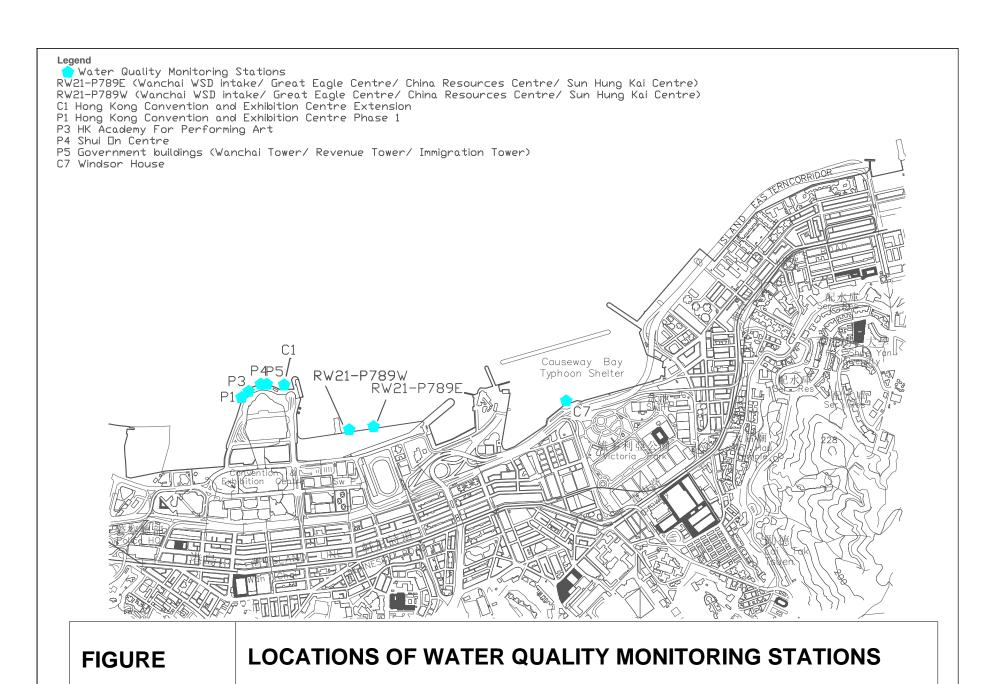


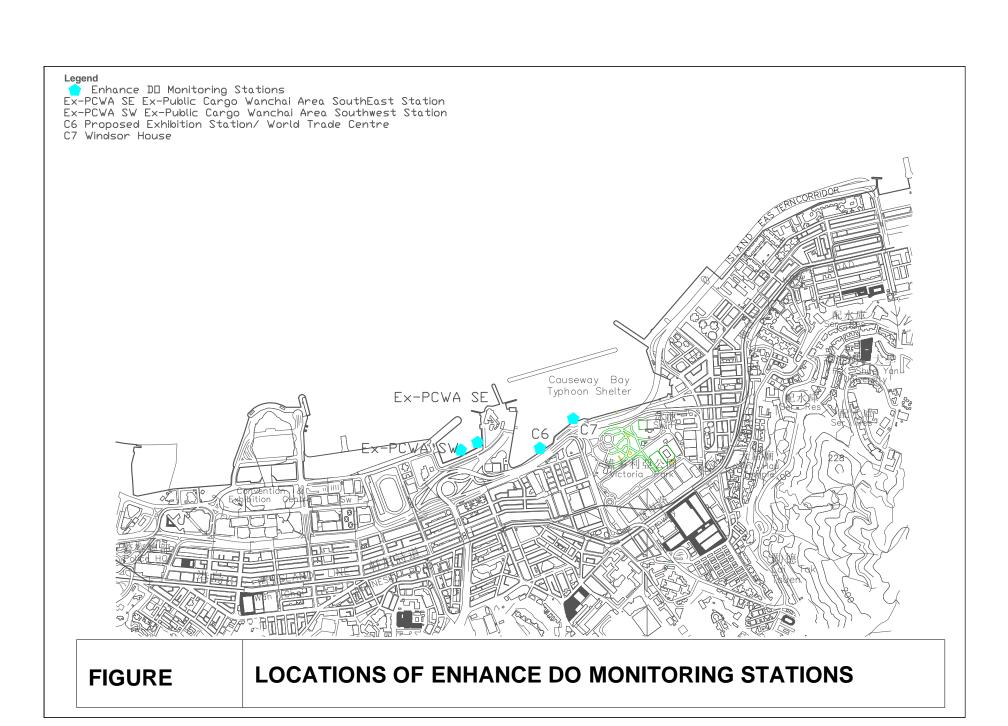
# Figure 4.1

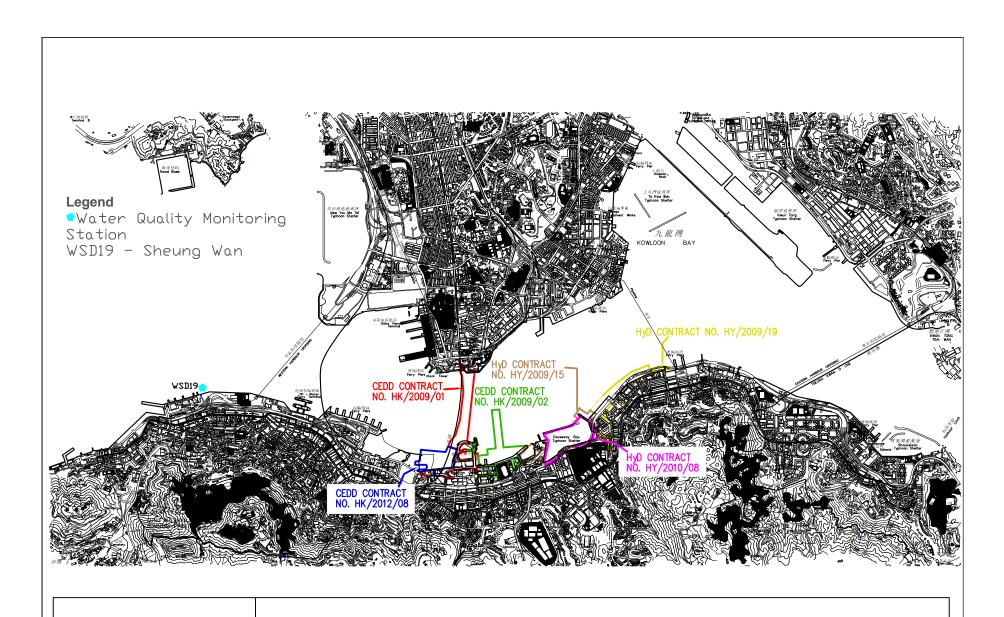
## **Locations of Monitoring Stations**











**FIGURE** 

**LOCATIONS OF WATER QUALITY MONITORING STATIONS** 

# Appendix 3.1

**Environmental Mitigation Implementation Schedule** 

Environmental Mitigation Implementation Schedule

### Implementation Schedule for Air Quality Control

EIA Ref	Environmental Protection Measures / Mitigation Measures	es Location / Timing Implementation Agent	In		entati ges*	on	Relevant Legislation	
			Agent	Des	C	0	Dec	and Guidelines
Constructio								
For the Who	9							·
S3.6.5	Four times a day watering of the work site with active operations.	Work site / during construction	Contractor		√			EIAO-TM
S3.8.1	Implementation of dust suppression measures stipulated in Air Pollution Control (Construction Dust) Regulation. The following mitigation measures, good site practices and a comprehensive dust monitoring and audit programme are recommended to minimise cumulative dust impacts.  • Strictly limit the truck speed on site to below 10 km per hour and water spraying to keep the haul roads in wet condition;  • Watering during excavation and material handling;  • Provision of vehicle wheel and body washing facilities at the exit points of the site, combined with cleaning of public roads where necessary; and  • Tarpaulin covering of all dusty vehicle loads transported to, from and between site locations.	Work site / during construction	Contractor		٧			

Appendix 3.1

Contract no. HK/2015/01

Wan Chai Development Phase II and Central-Wanchai Bypass

- Sampling, Field Measurement and Testing Works (Stage 3)

EIA Ref	Environmental Protection Measures / Mitigation Measures	Location / Timing	Implementation	In		entati ges*	on	Relevant Legislation
ZIII Kei	Division in the state of the st	Docution / Thinning	Agent	Des	С	0	Dec	and Guidelines
		ı	1		,			
S3.5.6	For the dredging activities carried out in the vicinity of Police Officers' Club, the dredging operation will be restricted to only 1 small close grab dredger to minimise the odour impact during the dredging activity. The dredging rate should be reduced as much as practicable for the area in close proximity to the Police Officers' Club. The sediments contain highly contaminated mud which may be disposed with the use of geosynthetic containers (details shall refer to Section 6), grab dredger has to be used for filling up the geosynthetic containers on barges. the dredging rate for the removal of the sediments at the south-west corner of the typhoon shelter shall be slowed down or restricted to specific non-popular hours in weekdays when it is necessary during construction.	Corner of CBTS/implementation of harbour-front enhancement	CEDD <u>'</u>		V			EIAO-TM
S3.8.8	Carry out dredging at the corner of CBTS to remove the sediment and clean the slime attached on the CBTS shoreline seawall	Corner of CBTS & CBTS shoreline seawall/implementation of harbour-front enhancement	CEDD <sup>2</sup>		V			EIAO-TM
Operation I	Phase							
For the Who	ole Project		·					

 $<sup>^{\</sup>rm 1}$  CEDD will identify an implementation agent.

 $<sup>^{2}</sup>$  CEDD will identify an implementation agent.

EIA Ref	Environmental Protection Measures / Mitigation Measures	Location / Timing	Implementation	In	nplem Sta	entati ges*	on	Relevant Legislation
			Agent	Des	C	O	Dec	and Guidelines
S3.10.2	Monthly (from July to September) monitoring of odour impacts, for a period of 5 years, is proposed during the operational phase of the Project to ascertain the effectiveness of the Enhancement Package over time, and to monitor any ongoing odour impacts at the ASRs.	Planned ASRs (CBTS Breakwater)/First 5-year period of operation phase	CEDD <sup>1</sup>			√		EIAO-TM
	CWB (Within the Project Boundary)	T	1	r			T	T
S3.6.53 – S3.6.54	The design parameters of the East and Central Ventilation Buildings as set in Tables 3.10 and 3.11	East and Central Ventilation Buildings / During operation of the Trunk Road	HyD			V		
S3.10.2	Air quality monitoring for the operation performance of the East Ventilation Building and associated East Vent Shaft will be conducted.	East Vent Shaft / During operation of the East Ventilation Building and associated East Vent Shaft	HyD			1		EIAO-TM

• Des - Design, C - Construction, O - Operation, and Dec - Decommissioning

Appendix 3.1

Contract no. HK/2015/01

Wan Chai Development Phase II and Central-Wanchai Bypass

- Sampling, Field Measurement and Testing Works (Stage 3)

Monthly EM&A Report

### Table A13.2 Implementation Schedule for Noise Control

EIA Ref	Environmental Protection Measures / Mitigation Measures	Location / Timing	Implementation	Implementation Stages*				Relevant Legislation
		_	Agent	Des	C	О	Dec	and Guidelines
Construction	n Phase							
For the Who	ole Project							

Wan Chai Development Phase II and Central-Wanchai Bypass

- Sampling	Field Measuremen	t and Testing	Works (Stage 3)	

EIA Ref	Environmental Protection Measures / Mitigation Measures	Location / Timing	Implementation	In	nplem Sta	entati ges*	on	Relevant Legislation
			Agent	Des	C	o	Dec	and Guidelines
S4.9.4	Good Site Practice:	Work Sites / During	Contractor		√			EIAO-TM, NCO
	Only well-maintained plant shall be operated on-site and plant shall be serviced regularly during the construction program.	Construction						
	Silencers or mufflers on construction equipment shall be utilized and shall be properly maintained during the construction program.							
	Mobile plant, if any, shall be sited as far away from NSRs as possible.							
	Machines and plant (such as trucks) that may be in intermittent use shall be shut down between works periods or shall be throttled down to a minimum.							
	Plant known to emit noise strongly in one direction shall, wherever possible, be orientated so that the noise is directed away from the nearby NSRs.							
	Material stockpiles and other structures shall be effectively utilized, wherever practicable, in screening noise from on- site construction activities.							
For DP1 -	CWB (Within the Project Boundary)							

Appendix 3.1

Contract no. HK/2015/01

Wan Chai Development Phase II and Central-Wanchai Bypass

- Sampling, Field Measurement and Testing Works (Stage 3)

EIA Ref	Environmental Protection Measures / Mitigation Measures	Location / Timing	Implementation	In	nplem Sta	entati ges*	on	Relevant Legislation
EIA Kei	Environmental Protection Measures / Mitigation Measures	Location / Tilling	Agent	Des	С	0	Dec	and Guidelines
S4.8.5 S4.8.5	Use of quiet powered mechanical equipment, movable noise barrier and temporary noise barrier for the following tasks:  Slip road 8 tunnel  Construction of diaphragm wall and substructures of the tunnel approach ramp  Excavation  Construction of slabs  Backfill  Demolition and construction of substructures for the IEC  Demolition works of existing piers and crossheads of the marine section of the existing IEC  Use of PME grouping for the following tasks:  At-grade road construction  Substructure for IECL connection	Work Sites / During Construction	Contractor		√			EIAO-TM, NCO
For DP2 -	WDII Major Roads (Road P2)							
S4.8.3 – S4.8.4	Use of quiet powered mechanical equipment, movable noise barrier and temporary noise barrier for the following tasks:  Temporary road diversion Resurfacing At-grade roadwork	Work Sites / During Construction	Contractor		√			EIAO-TM, NCO
For DP3 - I	Reclamation Works							
S4.8.3 – S4.8.4	Use of quiet powered mechanical equipment for the following task:  Filling behind seawall Seawall construction	Work Sites / During Construction	Contractor		V			EIAO-TM, NCO

Monthly EM&A Report

EIA Ref	Environmental Protection Measures / Mitigation Measures	Location / Timing	Implementation	Ir	nplem Sta	entati ges*	on	Relevant Legislation
		<b>_</b>	Agent	Des	C	О	Dec	and Guidelines
For DP5 –	Wan Chai East Sewage Outfall							
S4.8.3 – S4.8.4	Use of quiet powered mechanical equipment for the following tasks:  • Submarine pipelines (marine section)  Use of quiet powered mechanical equipment and movable noise	Work Sites / During Construction	Contractor		1			EIAO-TM, NCO
	barrier for the following tasks:  Installation of a new pipeline (land section)							
For DP6 -	Cross-Harbour Water Mains from Wan Chai to Tsim Sha Tsui							
S4.8.3 – S4.8.4	Use of quiet powered mechanical equipment for the following tasks:  • Submarine pipelines (marine section) •	Work Sites / During Construction	Contractor					EIAO-TM, NCO

Appendix 3.1

Contract no. HK/2015/01

Wan Chai Development Phase II and Central-Wanchai Bypass

- Sampling, Field Measurement and Testing Works (Stage 3)

EIA Ref	Environmental Protection Measures / Mitigation Measures	Location / Timing	Implementation	Implementation Stages*			on	Relevant Legislation
	Ü	0	Agent	Des	C	O	Dec	and Guidelines
0 " "								
Operation I								
For DP1 - 0	CWB (Within the Project Boundary)							

Wan Chai Development Phase II and Central-Wanchai Bypass

- Sampling, Field Measurement and Testing Works (Stage 3)

EIA Ref	Environmental Protection Measures / Mitigation Measures	Location / Timing	Implementation	In	Implementation Stages*		ion	Relevant Legislation	
	Ziviromatika 11000000 integration integration integration	Zocaron, Timing	Agent	Des	C	0	Dec	and Guidelines	
S4.8.14 – S4.8.18	<ul> <li>For Existing NSRs</li> <li>about 235m length of noise semi-enclosure with transparent panel covering the westbound slip road from the IEC</li> <li>about 230m length of noise semi-enclosure with transparent panel covering the main carriageways (eastbound and westbound) of the CWB and IEC</li> <li>about 135m length of 5.5m high cantilevered noise barrier with 3m cantilever inclined at 45° with transparent panel on the eastbound slip road to the IEC</li> <li>about 95m length of 5.5m high cantilevered noise barrier with 1m cantilever inclined at 45° with transparent panel on the eastbound slip road to the IEC</li> <li>about 350m length of 3.5m high vertical noise barrier with transparent panel on the eastbound slip road to the IEC</li> <li>low noise road surfacing for the trunk road (except tunnel section and beneath the landscaped deck at the eastern portal area) with speed limit of 70 km/hour</li> <li>For Future/Planned NSRs</li> <li>about 265m length of noise semi-enclosure with transparent panel covering the westbound slip road from the IEC</li> </ul>	Near North Point / Before commencement of operation of road project  In between the Electric Centre (next to City Garden) and CDA(1) site / Before occupation of Planned NSRs in CDA and CDA(1) sites.	HyD	Des	V #		Dec	EIAO-TM	

Appendix 3.1

Contract no. HK/2015/01

Wan Chai Development Phase II and Central-Wanchai Bypass

- Sampling, Field Measurement and Testing Works (Stage 3)

EIA Ref	Environmental Protection Measures / Mitigation Measures	Location / Timing Im	Implementation	In	Implementation Stages*		on	Relevant Legislation
			Agent	Des	C	0	Dec	and Guidelines
	• The openable windows of the temple, if any, should be	Near Causeway Bay Fire	Project	1				
	orientated so as to avoid direct line of sight to the existing	Station / During detailed	Proponent for					
	Victoria Park Road as far as practicable.	design of the re-	the					
		provisioned Tin Hau	re-provisioned					
		Temple	Tin Hau Temple					

<sup>\*</sup> Des - Design, C - Construction, O - Operation, and Dec - Decommissioning

<sup>#</sup> Only the steel frame for this section of noise semi-enclosure would be erected in advance during the construction of the westbound slip road.

Table A13.3 Implementation Schedule for Water Quality Control

EIA Ref	Environmental Protection Measures / Mitigation Measures	Location /	Implementation	In		entati ges*	on	Relevant Legislation
		Timing	Agent	Des	C	О	Dec	and Guidelines
Construction	on Phase							
For DP3 Boundary)	Reclamation Works, DP5 (Wan Chai East Sewage Outfall), DP6 (Cross-Harbo	our Water Mains	from Wan Chai to T	sim Sh	a Tsu	i), DP	1 – CW	B (within the Project
\$5.8	A phased reclamation approach is planned for the WDII. Containment of fill within each of the reclamation phases by seawalls is proposed, with the seawall constructed first (above high water mark) with filling carried out behind the completed seawalls. Any gaps that may need to be provided for marine access will be shielded by silt curtains to control sediment plume dispersion away from the site. Filling for seawall construction should be carried out behind the silt curtain	Work site / During the construction period	Contractor		V			EIAO-TM, WPCO
S5.8	Dredging shall be carried out by closed grab dredger for the following works:  Seawall construction in all the reclamation areas;  Construction of the CWB Tunnel  Construction of the proposed WSD water mains; and  Construction of the proposed Wan Chai East sewage outfall pipelines.	Work site / During the construction period	Contractor		1			EIAO-TM, WPCO
S5.8, Figure 5.3	Dredging for the Wan Chai East sewage outfall pipelines shall not be carried out concurrently with the following activities:  Dredging along the proposed cross-harbour water mains;  Dredging along the seawall in the Wan Chai Reclamation (WCR) zone (area between HKCEC Extension and PCWA).	Work site / During the construction period	Contractor		V			EIAO-TM, WPCO

Appendix 3.1

Contract no. HK/2015/01

Wan Chai Development Phase II and Central-Wanchai Bypass

- Sampling, Field Measurement and Testing Works (Stage 3)

EIA Ref	Environmental Pro	tection Measures / I	Mitigatio	n Measures		Location /	Implementation	In	nplem Sta	entati ges*	on	Relevant Legislation	
			_			Timing	Agent	Des	C	О	Dec	and Guidelines	
\$5.8		ind the temporary red I not be fully enclosed		s within the	Causeway Bay	Work site / During the construction period	Contractor		٧			EIAO-TM, WPCO	
S5.8	As a mitigation measure, to avoid the accumulation of water borne pollutants within the temporary embayment between CRIII and HKCEC1, an impermeable barrier, suspended from a floating boom on the water surface and extending down to the seabed, will be erected by the contractor before the HKCEC1 commences. The barrier will channel the stormwater discharge flows from Culvert L to the outside of the embayment. The contractor will maintain this barrier until the reclamation works in HKCEC2W are carried out and the new Culvert L extension is constructed.			Work site / During the construction period	Contractor		1			EIAO-TM, WPCO			
S5.8, Figure 5.3	than the maximum	ates in each of the m production rates state hout considering the	ed in the	table below.		Work site / During the construction period	Contractor		√			EIAO-TM, WPCO	
	Reclama	ation Area		m Dredging Rate  m³ per hour (for 16 hrs per day)	Maximum Dredging Rate (m³ per week)	redging Rate m³ per							
		Dredging along seawall or breakwater											
	North Point Shoreline Z Causeway Bay Shoreline Zone	one (NPR) TBW TCBR	6,000 1,500 6,000	375 94 375	42,000 10,500 42,000								
	PCWA Zone	•	5,000	313	35,000								

EIA Ref	Environmental Protection Measures / M	litigation Measures		Location /	Implementation	In	nplem Sta	entati ges*	on	Relevant Legislation
22.7.40.				Timing	Agent	Des	C	0	Dec	and Guidelines
	Wan Chai Shoreline Zone (WCR)  HKCEC Shoreline Zone HKCEC Stage 1 & 3 (HKCEC) HKCEC Stage 2  Cross Harbour Water Mains  Wan Chai East Submarine Sewage Pipeline  Note: 1,500 m³ per day shall be applied	6,000 375 1,500 94 6,000 375 1,500 94 1,500 94 ed for construction o	42,000 10,500 42,000 10,500 10,500 f the western							
S5.8, Figure 5.3	seawall of WCR1.  Dredging along the seawall at WCR1 1,500m <sup>3</sup> per day for construction of the proximity of the WSD intake), followed b western seawall (above high water mark much as possible from further dredging at	western seawall (which y partial seawall const ) to protect the adjace	ch is in close truction at the	Work site / During the construction period	Contractor		√			EIAO-TM, WPCO
S5.8, Figure 5.3	For dredging within the Causeway Bay partially constructed to protect the nea dredging activities. For example, at To seawalls shall be constructed first (abo seawater intakes at the inner water would the remaining dredging activities along the	rby seawater intakes CBR1W, the southern we high water mark be protected from the	from further and eastern ) so that the	Work site / During the construction period	Contractor		<b>V</b>			EIAO-TM, WPCO
S5.8, Figure 5.3	Silt curtains shall be deployed around seawall dredging and seawall trench filli TCBR and NP.			Work site / During the construction period	Contractor		V			EIAO-TM, WPCO
S5.8, Figure 5.3	2009 with concurrent dredging activities at Cooling water		n Ho, Quarry South	Work site / During the construction period	Contractor		V			EIAO-TM, WPCO

Appendix 3.1

Contract no. HK/2015/01

Wan Chai Development Phase II and Central-Wanchai Bypass

- Sampling, Field Measurement and Testing Works (Stage 3)

EIA Ref	Environmental Protection	Measures / Mitigation Measures	Location /	Implementation	In		entati ges*	on	Relevant Legislation
			Timing	Agent	Des	C	o	Dec	and Guidelines
	TBW, NP and Water Mains Zone  Scenario 2B in late 2009/2010 with concurrent dredging activities at Sewage Pipelines Zone and TCBR.	Convention and Exhibition Centre Phase I, Telecom House / HK Academy for Performing Arts / Shun On Centre, Wan Chai Tower / Revenue Tower / Immigration Tower and Sun Hung Kai Centre WSD saltwater intakes at Sheung Wan, Wan Chai Cooling water intakes for Queensway Government Offices, Excelsior Hotel, World Trade Centre and Windsor House.							
	Scenario 2C in 2011 with concurrent dredging activities at HKCEC and TCBR.	WSD saltwater intakes at Sheung Wan and Reprovisioned WSD Wan Chai saltwater intake. Cooling water intakes for MTR South, Excelsior Hotel & World Trade Centre and reprovisioned Windsor House.							
\$5.8	Other mitigation measures include:  • mechanical grabs, if used, shall be designed and maintained to avoid spillage and sealed tightly while being lifted. For dredging of any contaminated mud, closed watertight grabs must be used;  • all vessels shall be sized so that adequate clearance is maintained between vessels and the seabed in all tide conditions, to ensure that undue	Work site / During the construction period	Contractor		√ 			ProPECC PN 1/94; WPCO (TM-DSS)	
	propeller wash;  • all hopper barges and their bottom openings to	rated by turbulence from vessel movement or dredgers shall be fitted with tight fitting seals to o prevent leakage of material;							
		shall not cause foam, oil, grease, scum, litter or tter to be present on the water within the site or							
ı	dredged material into the	oppers shall be controlled to prevent splashing of ne surrounding water. Barges or hoppers shall not will cause the overflow of materials or polluted transportation; and							

Wan Chai Development Phase II and Central-Wanchai Bypass

- Sampling, Field Measurement and Testing Works (Stage 3)

EIA Ref	Environmental Protection Measures / Mitigation Measures	Location / Timing	Implementation Agent	In		entati ges*	Relevant Legislation	
		Timing	Agent	Des	C	0	Dec	and Guidelines
	before commencement of the reclamation works, the holder of Environmental Permit has to submit plans showing the phased construction of the reclamation, design and operation of the silt curtain.							
\$5.8	Silt screens are recommended to be deployed at the seawater intakes during the reclamation works period. Installation of silt screens at the seawater intake points may cause a potential for accumulation and trapping of pollutants, floating debris and refuse behind the silt screens and may lead to potential water quality deterioration at the seawater intake points. Major sources of pollutants and floating refuse include the runoff and storm water discharges from the nearby coastal areas. As a mitigation measure to avoid the pollutant and refuse entrapment problems and to ensure that the impact monitoring results are representative, regular maintenance of the silt screens and refuse collection shall be performed at the monitoring stations at regular intervals on a daily basis. The Contractor shall be responsible for keeping the water behind the silt screen free from floating rubbish and debris during the impact monitoring period.	Work site / During the construction period	Contractor		√			EIAO-TM, WPCO

Appendix 3.1

Contract no. HK/2015/01 Wan Chai Development Phase II and Central-Wanchai Bypass

- Sampling, Field Measurement and Testing Works (Stage 3)

EIA Ref	Environmental Protection Measures / Mitigation Measures	Location /	Implementation	Implementation Stages*				Relevant Legislation
		Timing	Agent	Des	C	О	Dec	and Guidelines
\$5.8	Dredging of contaminated mud is recommended as a mitigation measures for control of operational odour impact from the Causeway Bay typhoon shelter. In recognition of the potential impacts caused by dredging activities close to the seawater intakes, only I small close grab dredger shall be operated within the typhoon shelter (for the dredging to mitigate odour impact) at any time to minimize the potential impact. Double silt curtains shall be deployed to fully enclose the closed grab dredger during the dredging operation. In addition, an impermeable barrier, suspended from a floating boom on the water surface and extended down to the seabed, shall be erected to isolate the adjacent intakes as much as possible from dredging activities. For example, if dredging is to be carried out at the southwest corner of the typhoon shelter, physical barriers shall be erected to west of the cooling water intake for Excelsior Hotel so that the intake would be shielded from most of the SS generated from the dredging operation to the west of the intake. For area in close proximity of the cooling water intake point, the dredging rate shall be reduced as much as practicable. Site audit and water quality monitoring shall be carried out at the seawater intakes during the dredging operations. Daily monitoring of SS at the cooling water intake shall be carried out, and 24 hour monitoring of turbidity at the intakes shall be implemented during the dredging activities. If the monitoring results indicate that the dredging operation has caused significant changes in water quality conditions at the seawater intakes, appropriate actions shall be taken to stop the dredging and mitigation measures such as slowing down the dredging rate shall be implemented.	Causeway Bay typhoon shelter/Imple mentation of harbour-front enhancement.	CEDD <u>3</u>		1			WPCO

EIA Ref	Er	Environmental Protection Measures / Mitigation Measures	Location /	Implementation	In		entati ges*	on	Relevant Legislation
			Timing	Agent	Des	C	0	Dec	and Guidelines
For the Wh	ole l	Project							
S5.8	•	Construction Runoff and Drainage	Work site	Contractor		√			ProPECC PN 1/94; WPCO (TM-DSS)
	•	use of sediment traps, wheel washing facilities for vehicles leaving the site, and adequate maintenance of drainage systems to prevent flooding and overflow;	/ During the constructi on period						wico (im-bss)
	•	Permanent drainage channels shall incorporate sediment basins or traps and baffles to enhance deposition rates. The design of efficient silt removal facilities shall be based on the guidelines in Appendix A1 of ProPECC PN 1/94;	•						
	•	a sediment tank constructed from pre-formed individual cells of approximately 6 - 8 m3 capacity can be used for settling ground water prior to disposal;							
	•	oil interceptors shall be provided in the drainage system for the tunnels and regularly cleaned to prevent the release of oils and grease into the storm water drainage system after accidental spillages. The interceptor shall have a bypass to prevent flushing during periods of heavy rain;							
	•	precautions and actions to be taken when a rainstorm is imminent or forecast, and during or after rainstorms. Particular attention shall be paid to the control of any silty surface runoff during storm events;							
	•	on-site drainage system shall be installed prior to the commencement of other construction activities. Sediment traps shall be installed in order to minimise the sediment loading of the effluent prior to discharge;							
	•	All temporary and permanent drainage pipes and culverts provided to facilitate runoff discharge shall be adequately designed for the controlled release of storm flows. All sediment control measures shall be regularly inspected and maintained to ensure proper and efficient operation at all times and particularly following rain storms. The temporarily diverted drainage shall be reinstated to its original condition when the construction work is finished or the temporary diversion is no longer							

 $<sup>^3</sup>$  CEDD will identify an implementation agent.

Appendix 3.1

Contract no. HK/2015/01

Wan Chai Development Phase II and Central-Wanchai Bypass

- Sampling, Field Measurement and Testing Works (Stage 3)

EIA Ref	Environmental Protection Measures / Mitigation Measures	Location /	Implementation	In	ıplem Staş	entati ges*	on	Relevant Legislation
		Timing	Agent	Des	C	o	Dec	and Guidelines
	required.							
	All fuel tanks and store areas shall be provided with locks and be sited on sealed areas, within bunds of a capacity equal to 110% of the storage capacity.							
	Minimum distances of 100 m shall be maintained between the storm water discharges and the existing or planned WSD flushing water intakes during construction phase.							
S5.8	Sewage from Construction Work Force  Construction work force sewage discharges on site shall be connected to the existing trunk sewer or sewage treatment facilities. The construction sewage shall be handled by portable chemical toilets prior to the commission of the on-site sewer system. Appropriate numbers of portable toilets shall be provided by a licensed contractor to serve the large number of construction workers over the construction site. The Contractor shall also be responsible for waste disposal and maintenance practices.	Work site / During the construction period	Contractor		V			ProPECC PN 1/94; WPCO (TM-DSS)
S5.8	Floating Debris and Refuse  Collection and removal of floating refuse shall be performed at regular intervals on a daily basis. The contractor shall be responsible for keeping the water within the site boundary and the neighbouring water free from rubbish.	Work site and adjacent water / During the construction period.	Contractor		V			WPCO

Monthly EM&A Report

EIA Ref	Environmental Protection Measures / Mitigation Measures	Location /	Implementation	In		entati ges*	on	Relevant Legislation
		Timing	Agent	Des	C	o	Dec	and Guidelines
\$5.8	Storm Water Discharges  Minimum distances of 100 m shall be maintained between the existing or planned stormwater discharges and the existing or planned WSD flushing water intakes.	Work site and adjacent water / During the design and construction period.	Contractor	1	√			WPCO
Operation 1	Phase							1
	(within the Project Boundary)							
S5.8	For the operation of CWB, a surface water drainage system would be provided to collect road runoff. The following operation stage mitigation measures are recommended to ensure road runoff would comply with the TM under the WPCO:  The drainage from tunnel sections shall be directed through petrol interceptors to remove oil and grease before being discharged to the nearby foul water manholes.	CWB/During design and operational period	HyD/TD <sup>3</sup>	V		√		WPCO
	Petrol interceptors shall be regularly cleaned and maintained in good working condition.							
	Oily contents of the petrol interceptors shall be properly handled and disposed of, in compliance with the requirements of the Waste Disposal Ordinance.							
	Sewage arising from ancillary facilities of CWB (for examples, car park,							

Appendix 3.1

Contract no. HK/2015/01

Wan Chai Development Phase II and Central-Wanchai Bypass

- Sampling, Field Measurement and Testing Works (Stage 3)

EIA Ref	Environmental Protection Measures / Mitigation Measures	Location / Timing	Implementation Agent	In		entatio	on	Relevant Legislation and Guidelines
				Des	C	0	Dec	
	control room, ventilation and administration buildings and tunnel portals) shall be connected to public sewerage system. Sufficient capacity in public sewerage shall be made available to the proposed facilities.  • Road drainage shall also be provided with adequately designed silt trap to minimize discharge of silty runoff.  • The design of the operational stage mitigation measures for CWB shall take into account the guidelines published in ProPECC PN 5/93 "Drainage Plans subject to Comment by the EPD." All operational discharges from the CWB into drainage or sewerage systems are required to be licensed by EPD under the WPCO.							

<sup>\*</sup> Des - Design, C - Construction, O - Operation, and Dec - Decommissioning

 $<sup>^{3}\,\</sup>mathrm{if}$  employ Management, Operation and Maintenance (MOM) Contract

Table A13.4 Implementation Schedule for Waste Management

EIA Ref	Environmental Protection Measures / Mitigation Measures	Location / Timing	Implementation	Stages				Relevant Legislation and Guidelines
			Agent	Des	C	О	Dec	and Guidelines
Construction	on Phase							
For DP3 -	Reclamation Works							
	Marine Sediments	Work site / During the construction period	Contractor		<b>V</b>			ETWB TCW No. 34/2002
S6.7.2	The dredged marine sediments would be loaded onto barges, transported to and disposed of at the designated disposal sites at South of Cheung Chau, East of Ninepin, East of Tung Lung Chau, South of Tsing Yi or East of Sha Chau to be allocated by the MFC depending on their level of contamination or at other disposal sites after consultation with the MFC and EPD. In accordance with the ETWB TCW No. 34/2002, the contaminated material must be dredged and transported with great care. The mitigation measures recommended in Section 5 of the EIA Report shall be incorporated. The dredged contaminated sediment must be effectively isolated from the environment upon final disposal and shall be disposed of at the Type 2 confined marine disposal contaminated mud pit.							
S6.7.3	Based on the biological screening results, the Category H (>10xLCEL) sediment which failed the biological testing would require Type 3 special disposal. The volume of Category H sediment from the Causeway Bay typhoon shelter which would require special disposal arrangements is estimated to be approximately 0.05 Mm³. A feasible containment method is proposed whereby the dredged sediments are sealed in geosynthetic containers and, at the disposal site, the containers would be dropped into the designated contaminated mud pit where they would be covered by further mud disposal and later by the mud pit capping, thereby meeting the requirements for fully confined mud disposal.							

Appendix 3.1

Contract no. HK/2015/01

Wan Chai Development Phase II and Central-Wanchai Bypass

- Sampling, Field Measurement and Testing Works (Stage 3)

EIA Ref	Environmental Protection Measures / Mitigation Measures	Location / Timing	Implementation Agent	Implementation Stages*				Relevant Legislation
			Agent	Des	C	o	Dec	and Guidelines
S6.7.5	It will be the responsibility of the Contractor to satisfy the appropriate authorities that the contamination levels of the marine sediment to be dredged have been analysed and recorded. According to the ETWB TCW No. 34/2002, this will involve the submission of a formal Sediment Quality Report to the DEP, at least 3 months prior to the dredging contract being tendered							
S6.7.6	During transportation and disposal of the dredged marine sediments requiring Type 1 and Type 2 disposal, the following measures shall be taken to minimise potential impacts on water quality:  Bottom opening of barges shall be fitted with tight fitting seals to prevent leakage of material. Excess material shall be cleaned from the decks and exposed fittings of barges and hopper dredgers before the vessel is moved.							

Monthly EM&A Report

EIA Ref	Environmental Protection Measures / Mitigation Measures	Location / Timing	Implementation	In	nplem Sta	entati ges*	on	Relevant Legislation and Guidelines
		g	Agent	Des	C	o	Dec	
	Monitoring of the barge loading shall be conducted to ensure that loss of material does not take place during transportation. Transport barges or vessels shall be equipped with automatic self-monitoring devices as specified by the DEP.      Barges or hopper barges shall not be filled to a level that would cause the overflow of materials or sediment laden water during loading or transportation.							
S6.6.12	Floating Refuse During the construction phase, the project proponent's contractor will be responsible for the collection of any refuse within their works area. Floating booms will be provided on the water surface to confine the refuse from the working barges as well as to avoid the accumulation of pollutants within temporary embayment as mentioned in Table 13.3.	Work site / During the construction period	Contractor		√			

Appendix 3.1

Contract no. HK/2015/01

Wan Chai Development Phase II and Central-Wanchai Bypass

- Sampling, Field Measurement and Testing Works (Stage 3)

EIA Ref	Environmental Protection Measures / Mitigation Measures	Location / Timing	Implementation	In		entati ges*	on	Relevant Legislation
	8		Agent	Des	Des C O Dec	and Guidelines		
86.7.7	Recommendations for good site practices during the construction activities include:  nomination of an approved person, such as a site manager, to be responsible for good site practices, arrangements for collection and effective disposal to an appropriate facility, of all wastes generated at the site; training of site personnel in proper waste management and chemical waste handling procedures; provision of sufficient waste disposal points and regular collection for disposal; appropriate measures to minimise windblown litter and dust during transportation of waste by either covering trucks or by transporting wastes in enclosed containers; regular cleaning and maintenance programme for drainage systems, sumps and oil interceptors; and a recording system for the amount of wastes generated, recycled and disposed of (including the disposal sites).	Work site / During the construction period	Contractor		1			Waste Disposal Ordinance (Cap.354)

Monthly EM&A Report

EIA Ref	Environmental Protection Measures / Mitigation Measures	Location / Timing	Implementation	In		entati ges*	on	Relevant Legislation
		g	Agent	Des	C	О	Dec	and Guidelines
S6.7.8	Waste Reduction Measures  Waste reduction is best achieved at the planning and design stage, as well as by ensuring the implementation of good site practices. Recommendations to achieve waste reduction include:  • segregation and storage of different types of waste in different containers, skips or stockpiles to enhance reuse or recycling of materials and their proper disposal;  • to encourage collection of aluminium cans, PET bottles and paper, separate labelled bins shall be provided to segregate these wastes from other general refuse generated by the work force;  • any unused chemicals or those with remaining functional capacity shall be recycled;  • use of reusable non-timber formwork, such as in casting the tunnel box sections, to reduce the amount of C&D material.  • prior to disposal of C&D waste, it is recommended that wood, steel and other metals shall be separated for re-use and / or recycling to minimise the quantity of waste to be disposed of to landfill;  • proper storage and site practices to minimise the potential for damage or contamination of construction materials; and  • plan and stock construction materials carefully to minimise amount of waste generated and avoid unnecessary generation of waste.	Work site / During planning and design stage, and construction stage	Contractor	Jes V			Dec	
İ	generation of waste.							

Appendix 3.1

Contract no. HK/2015/01

Wan Chai Development Phase II and Central-Wanchai Bypass

- Sampling, Field Measurement and Testing Works (Stage 3)

EIA Ref	Environmental Protection Measures / Mitigation Measures	Location / Timing	Implementation	Ir		entati ges*	on	Relevant Legislation and Guidelines
		_	Agent	Des	C	О	Dec	and Guidelines
S6.7.10	General Refuse  General refuse shall be stored in enclosed bins or compaction units separate from C&D material. A licensed waste collector shall be employed by the contractor to remove general refuse from the site, separately from C&D material.  A collection area shall be provided where wastes can be stored and loaded prior to removal from site. An enclosed and covered area is recommended to reduce the occurrence of 'wind blow' light material.	Work site / During the construction period	Contractor		V			Public Health and Municipal Services Ordinance (Cap. 132)
\$6.7.11	Chemical Wastes  After use, chemical wastes (for example, cleaning fluids, solvents, lubrication oil and fuel) shall be handled according to the Code of Practice on the Packaging, Labelling and Storage of Chemical Wastes. Spent chemicals shall be collected by a licensed collector for disposal at the CWTF or other licensed facility in accordance with the Waste Disposal (Chemical Waste) (General) Regulation.	Work site / During the construction period	Contractor		V			Waste Disposal (Chemical Waste) (General) Regulation Code of Practice on the Packaging, Labelling and Storage of Chemical Wastes
\$6.7.12	Construction and Demolition Material  C&D material shall be sorted on-site into inert C&D material (that is, public fill) and C&D waste. All the suitable inert C&D material shall be broken down to 250 mm in size for reuse as public fill in the WDII reclamation. C&D waste, such as wood, glass, plastic, steel and other metals shall be reused or recycled and, as a last resort, disposed of to landfill. A suitable area shall be designated to facilitate the sorting process and a temporary stockpiling area will be required for the separated materials.	Work site / During the construction period	Contractor		1			ETWB TCW No. 33/2002, 31/2004, 19/2005

EIA Ref	Environmental Protection Measures / Mitigation Measures	Location / Timing	Implementation	In		entati ges*	on	Relevant Legislation
22.7 110.7	23. To office and 12 constants of 12 constants	200min, 1mmg	Agent	Des	C	О	Dec	and Guidelines
S6.7.13	In order to monitor the disposal of public fill and C&D waste at public filling facilities and landfills, respectively, and to control fly tipping, a trip-ticket system shall be included as one of the contractual requirements and implemented by the Environmental Team undertaking the environmental monitoring and audit work. An Independent Environment Checker shall be responsible for auditing the results of the system.	Work site / During the construction period	Contractor and Independent Environmental Checker		V			ETWB TCW No. 31/2004
S6.7.14	Bentonite Slurry  The disposal of residual used bentonite slurry shall follow the good practice guidelines stated in ProPECC PN 1/94  "Construction Site Drainage" and listed as follows:  If the disposal of a certain residual quantity cannot be avoided, the used slurry may be disposed of at the marine spoil grounds subject to obtaining a marine dumping licence from EPD on a case-by-case basis.  If the used bentonite slurry is intended to be disposed of through the public drainage system, it shall be treated to the respective effluent standards applicable to foul sewers,	Work site / During the construction period	Contractor		<b>V</b>			ProPECC PN 1/94
	storm drains or the receiving waters as set out in the Technical Memorandum of Standards for Effluents Discharged into Drainage and Sewerage Systems, Inland and Coastal Waters.  • If the used bentonite slurry is intended to be disposed to public fill reception facilities, it will be mixed with dry soil on site before disposal.							

<sup>\*</sup> Des - Design, C - Construction, O – Operation, and Dec - Decommissioning

Appendix 3.1

Contract no. HK/2015/01

Wan Chai Development Phase II and Central-Wanchai Bypass

- Sampling, Field Measurement and Testing Works (Stage 3)

Table A13.5 Implementation Schedule for Land Contamination

EIA Ref	Environmental Protection Measures / Mitigation Measures	Location / Timing	Implementation	In		entati ges*	on	Relevant Legislation
22.7 2.07	23. To office and 12 consulted 7 to the grander of	Document Timing	Agent	Des	C	0	Dec	and Guidelines
Construction	v== =							
For the Wh	ole Project							
S.12.6	The contaminated site shall be cleaned up before commencement of site clearance and construction work at the concerned area which may disturb the ground.	A King Marine / Before commencement of construction activities at A King Marine.	Project proponent for the re- provisioned Tin Hau Temple	<b>V</b>				"Guidance Notes for Investigation and Remediation of Contaminated Sites of Petrol Filling Stations, Boatyards, and Car Repair/Dismantling Workshops" published by EPD, HKSAR  EPD ProPECC Note No. 3/94
S7.10	During soil remediation works, the Contractor for the excavation works shall take note of the following points for excavation:  • Excavation profiles must be properly designed and executed;  • In case the soil to be excavated is situated beneath the groundwater table, it may be necessary to lower the groundwater table by installing well points or similar means;  • Quantities of soil to be excavated must be estimated;  • It maybe necessary to split quantities of soil according to soil type, degree and nature of contamination.  • Temporary storage of soil at intermediate depot or on-site	A King Marine / During soil remediation works	Contractor	<b>V</b>				Air Pollution Control Ordinance Noise Control Ordinance Waste Disposal Ordinance Waste Disposal (Chemical Waste) (General) Regulation

Monthly EM&A Report

EIA Ref	Environmental Protection Measures / Mitigation Measures	Location / Timing	Implementation Agent	In	nplem Sta	entati ges*	on	Relevant Legislation and Guidelines
				Des	C	o	Dec	
	maybe required. The storage site shall include protection facilities for leaching into the ground. eg. Liner maybe required.							
	Supply of suitable clean backfill materials is needed after excavation.     Care must be taken of existing buildings and utilities.     Precautions must be taken to control of ground settlement     Speed controls for vehicles shall be imposed on dusty site areas.     Vehicle wheel and body washing facilities at the site's exit points shall be established and used.  The following environmental mitigation measures shall be strictly followed during the operation and/or maintenance of the CS/S facilities:							Water Pollution Control Ordinance

Appendix 3.1

Contract no. HK/2015/01

Wan Chai Development Phase II and Central-Wanchai Bypass

- Sampling, Field Measurement and Testing Works (Stage 3)

EIA Ref	Environmental Protection Measures / Mitigation Measures	Location / Timing	Implementation	In		entati ges*	on	Relevant Legislation
		g	Agent	Des	C	O	Dec	and Guidelines
	<ul> <li>Air Quality Mitigation Measures</li> <li>The loading, unloading, handling, transfer or storage of cement shall be carried out in an enclosed system.</li> <li>The loading, unloading, handling, transfer or storage of other materials which may generate airborne dust emissions such as untreated soil and oversize materials sorted out from the screening plant and stabilized soil stockpiled in the designated handling area, shall be carried out in such a manner to prevent or minimise dust emissions. These materials shall be adequately wetted prior to and during the loading, unloading and handling operations.</li> <li>All practicable measures, including speed controls for vehicles, shall be taken to prevent or minimize the dust emission caused by vehicle movement.</li> <li>Tarpaulin or low permeable sheet shall be put on dusty vehicle loads transported between site locations.</li> </ul>							
	Noise Mitigation Measures     The mixing facilities shall be sited as far as practicable to the nearby noise sensitive receivers.     Simultaneous operation of mixing facilities and other equipment shall be avoided.     Mixing process and other associated material handling activities shall be properly scheduled to minimise potential cumulative noise impact on the nearby noise sensitive receivers.     Construction Noise Permit shall be applied for the operation of powered mechanical equipment during restricted hours (if any).							

EIA Ref	Environmental Protection Measures / Mitigation Measures	Location / Timing	Implementation	Ir	nplem Sta	entati ges*	on	Relevant Legislation and Guidelines
	8		Agent	Des	C	0	Dec	
	Water Quality Mitigation Measures     Stockpile of untreated soil shall be covered as far as practicable to prevent the contaminated material from leaching out. The leachate shall be discharged following the requirements of WPCO.      Waste Mitigation Measures     Treated oversize materials will be used as filling material for backfilling within the site. Sorted materials of size smaller than 5 cm will be collected and transferred to the mixing plant for further decontamination treatment.     Stabilized soils shall be broken into suitable size for backfilling or reuse on site.     A high standard of housekeeping shall be maintained							
	within the mixing plant area.  If necessary, there shall be clear and separated areas for stockpiling of untreated and treated materials.							

<sup>\*</sup> Des - Design, C - Construction, O - Operation, and Dec - Decommissioning

Appendix 3.1

Contract no. HK/2015/01

Wan Chai Development Phase II and Central-Wanchai Bypass

- Sampling, Field Measurement and Testing Works (Stage 3)

Monthly EM&A Report

### Table A13.6 Implementation Schedule for Marine Ecology

EIA Ref	Environmental Protection Measures / Mitigation Measures	Location / Timing	Implementation Agent	In	nplem Sta	entati ges*	ion	Relevant Legislation
22.7.40.		Document, Timing		Des	C	0	Dec	and Guidelines
Construction	on Phase							
For the Wh	ole Project - Schedule 3 DP							
S.9.7.2	Alternative design of the Trunk Road constructed in tunnel shall be adopted to avoid permanent reclamation in CBTS and ex-PWCA Basin.	-	CEDD/HyD	1				EIAO TM Annex 16 (Section 8.4) & EIAO Guidance Note No. 3/2002.
For DP3 -	Reclamation Works							
S.9.7.3	Translocation of those potentially affected coral colonies to the nearby suitable habitats such as Junk Bay is recommended. A detailed translocation plan (including translocation methodology, monitoring of transplanted corals, etc.) should be drafted and approval by AFCD during the detailed design stage of the Project.	Ex-PCWA Basin and along seawall next to a public pier which is about 250 m away from the CBTS	CEDD/HyD	√				EIAO TM Annex 16 (Section 8.4) & EIAO Guidance Note No. 3/2002.

Wan Chai Development Phase II and Central-Wanchai Bypass

- Sampling, Field Measurement and Testing Works (Stage 3)

EIA Ref	Environmental Protection Measures / Mitigation Measures	Location / Timing	Implementation	In	nplem Sta	entatio ges*	on	Relevant Legislation and Guidelines
	Zininginia Troccioi Measures / Mangaron Measures	Document, 1mmig	Agent	Des	C	0	Dec	
S.9.7.4	During dredging and filling operations, a number of mitigation measures to control water quality shall be adopted to confine sediment plume within reclamation area and protect marine fauna in proximity to the reclamation. The mitigation measures include the following:  • Installation of silt curtains during dredging activities  • Use of tightly-closed grab dredger  • Reduction of dredging rate  • Control of grab descending speed  • Construction of leading edges of seawall in the early stages of the reclamation works	Work site / during construction phase	Contractor		√ ·			EIAO TM Annex 16 (Section 8.4) & EIAO Guidance Note No. 3/2002.
	Adoption of multiple-phase construction schedule							

Appendix 3.1

Contract no. HK/2015/01

Wan Chai Development Phase II and Central-Wanchai Bypass

- Sampling, Field Measurement and Testing Works (Stage 3)

EIA Ref	Environmental Protection Measures / Mitigation Measures	Location / Timing	Implementation	Ir	nplem Sta	entati ges*	on	Relevant Legislation
22.7.10.7	Zarra omnerana a rottomon racustato y ranaganton racustato	20cavion, 1mmg	Agent	Des	C	О	Dec	and Guidelines
S.9.7.6	To minimize potential disturbance impacts on the foraging ardeid population in the CBTS, particularly in the area near the A King Shipyard, appropriate mitigation measures shall be adopted particularly during the construction phase. The following measures are recommended:  • Use of Quiet Mechanical Plant during the construction phase shall be adopted wherever possible.  • Adoption of multiple-phase construction schedule.  • General measures to reduce noise generated during the construction phase (see noise impact assessment) shall be	Work site / during construction phase	Contractor		√			EIAO TM Annex 16 (Section 8.4) & EIAO Guidance Note No. 3/2002.
S.9.7.7	effectively implemented.  Seawalls shall be constructed in advance around the reclamation areas within the area of the CBTS to screen adjacent feeding ground from construction phase activities, reduce noise disturbance to the associated seabirds and also to restrict access to this habitat adjacent to works areas by ship traffic.	Work site / during construction phase	Contractor		<b>√</b>			EIAO TM Annex 16 (Section 8.4) & EIAO Guidance Note No. 3/2002.
S.9.7.8	Loss of artificial seawall habitats shall be reinstated by the construction of about 1 km vertical wave absorbing seawall along the coastlines of the new reclamation around the HKCEC and at North Point. The new seawalls are expected to provide large area of hard substrata for settlement and recruitment of intertidal fauna similar to those previously recorded from existing intertidal habitats.	Work site / during construction phase	Contractor		V			EIAO TM Annex 16 (Section 8.4) & EIAO Guidance Note No. 3/2002.

<sup>\*</sup>Des - Design, C - Construction, O - Operation, and Dec - Decommissioning

Table A13.7 Implementation Schedule for Landscape and Visual

EIA Ref	Envir	onmental Protection Measures / Mitigation Measures	Location / Timing	Implementation Agent	Ir	nplem Sta	entati ges*	ion	Relevant Legislation and Guidelines
					Des	C	O	Dec	
Construction	Phase								
For the Whole	Project								
Table 10.5	CM1	Topsoil, where identified, shall be stripped and stored for re-use in the construction of the soft landscape works, where practical.	Work site / During Construction Phase	Contractor	√	1			EIAO TM
Table 10.5	CM2	Existing trees to be retained on site shall be carefully protected during construction.	Work site / During Construction Phase	Contractor	<b>V</b>	<b>√</b>			EIAO TM
Table 10.5	СМЗ	Trees unavoidably affected by the works shall be transplanted where practical.	Work site / During Construction Phase	Contractor	<b>V</b>	<b>√</b>			EIAO TM
Table 10.5	CM4	Compensatory tree planting shall be provided to compensate for felled trees.	Work site / During Construction Phase	Contractor	<b>V</b>	<b>√</b>			EIAO TM
Table 10.5	CM5	Control of night-time lighting.	Work site / During Construction Phase	Contractor		√			EIAO TM
Table 10.5	CM6	Erection of decorative screen hoarding compatible with the surrounding setting.	Work site / During Construction Phase	Contractor		√			EIAO TM
For DP1 - CV	B (With	in the Project Boundary)	•						
Table 10.5	CM1	Topsoil, where identified, shall be stripped and stored for re-use in the construction of the soft landscape works, where practical.	Work site / During Construction Phase	Contractor		V			EIAO TM
Table 10.5	CM2	Existing trees to be retained on site shall be carefully protected during construction.	Work site / During Construction Phase	Contractor	<b>V</b>	<b>V</b>			EIAO TM
Table 10.5	CM3	Trees unavoidably affected by the works shall be transplanted where practical.	Work site / During Construction Phase	Contractor	<b>V</b>	1			EIAO TM
Table 10.5	CM4	Compensatory tree planting shall be provided to compensate for felled trees.	Work site / During Construction Phase	Contractor	<b>V</b>	1			EIAO TM
Table 10.5	CM5	Control of night-time lighting.	Work site / During Construction Phase	Contractor		1			EIAO TM

Appendix 3.1

Contract no. HK/2015/01

Wan Chai Development Phase II and Central-Wanchai Bypass

- Sampling, Field Measurement and Testing Works (Stage 3)

EIA Ref	Environmental Protection Measures / Mitigation Measures L		Location / Timing	Implementation Agent	In	nplem Sta	entati ges*	ion	Relevant Legislation and Guidelines
					Des	C	O	Dec	
Table 10.5	CM6	Erection of decorative screen hoarding compatible with the surrounding setting.	Work site / During Construction Phase	Contractor		V			EIAO TM
For DP2 - WD	II Majo	r Roads (Road P2)							
Table 10.5	CM1	Topsoil, where identified, shall be stripped and stored for re-use in the construction of the soft landscape works, where practical.	Work site / During Construction Phase	Contractor	1	1			EIAO TM
Table 10.5	CM2	Existing trees to be retained on site shall be carefully protected during construction.	Work site / During Construction Phase	Contractor	√	V			EIAO TM
Table 10.5	CM3	Trees unavoidably affected by the works shall be transplanted where practical.	Work site / During Construction Phase	Contractor	1	V			EIAO TM
Table 10.5	CM4	Compensatory tree planting shall be provided to compensate for felled trees.	Work site / During Construction Phase	Contractor	1	<b>√</b>			EIAO TM
Table 10.5	CM5	Control of night-time lighting.	Work site / During Construction Phase	Contractor		V			EIAO TM
Table 10.5	CM6	Erection of decorative screen hoarding compatible with the surrounding setting.	Work site / During Construction Phase	Contractor		V			EIAO TM
For DP3 - Rec	lamatio	n Works							
Table 10.5	CM5	Control of night-time lighting.	Work site / During Construction Phase	Contractor		V			EIAO TM
Table 10.5	CM6	Erection of decorative screen hoarding compatible with the surrounding setting.	Work site / During Construction Phase	Contractor		V			EIAO TM
For DP5 - Wa	n Chai I	East Sewage Outfall							
Refer to EIA- 058/2001 Table 10.13	CM2	Minimisation of works areas.	Work site / During Construction Phase	Contractor		1			EIAO TM
Refer to EIA- 058/2001 Table 10.13	CM3	Erection of decorative hoardings.	Work site / During Construction Phase	Contractor		1			EIAO TM

Monthly EM&A Report

- Sampling, Field Measurement and Testing Works (Stage 3)

EIA Ref	Envir	onmental Protection Measures / Mitigation Measures	Location / Timing	Implementation Agent	In	nplem Sta	entati ges*	on	Relevant Legislation and Guidelines
					Des	C	О	Dec	
Refer to EIA- 058/2001 Table 10.13	CM4	Control night-time lighting.	Work site / During Construction Phase	Contractor		√			EIAO TM
Refer to EIA- 058/2001	CM5	Minimisation of disruption to public by effective programming of the works.	Work site / During Construction Phase	Contractor		√			EIAO TM
Table 10.13		programming of the works.	Construction I hase						
For DP6 - Cro	ss-Harb	our Water Mains from Wan Chai to Tsim Sha Tsui					•		
Refer to EIA- 058/2001 Table 10.13	CM2	Minimisation of works areas.	Work site / During Construction Phase	Contractor		V			EIAO TM
Refer to EIA- 058/2001 Table 10.13	CM3	Erection of decorative hoardings.	Work site / During Construction Phase	Contractor		1			EIAO TM
Refer to EIA- 058/2001 Table 10.13	CM4	Control night-time lighting.	Work site / During Construction Phase	Contractor		V			EIAO TM
Refer to EIA- 058/2001 Table 10.13	CM5	Minimisation of disruption to public by effective programming of the works.	Work site / During Construction Phase	Contractor		V			EIAO TM
Operation Pha	se								
	Project	- Schedule 3 DP							
Table 10.6, Figure 10.5.1- 10.5.5	OM1	Aesthetic design of buildings and road-related structures, including viaducts, vent buildings, subways, footbridges and noise barriers and enclosure.	Work site / During Design Stage and Operation Phases	CEDD/HyD	1	√	√		ETWB TCW 2/2004
Table 10.6, Figure 10.5.1- 10.5.5	OM2	Shrub and Climbing Plants to soften proposed structures.	Work site / During Design Stage and Operation Phases	CEDD/HyD	<b>V</b>	V	V		ETWB TCW 2/2004

Appendix 3.1

Contract no. HK/2015/01

Wan Chai Development Phase II and Central-Wanchai Bypass

- Sampling, Field Measurement and Testing Works (Stage 3)

EIA Ref	Environmental Protection Measures / Mitigation Measures	Location / Timing	Implementation Agent	Implementation Stages*			Relevant Legislation and Guidelines		
					Des	C	0	Dec	
Table 10.6,	OM3	Buffer Tree and Shrub Planting to screen proposed roads	Work site / During	CEDD/HyD/	√	√	<b>√</b>		ETWB TCW 2/2004
Figure 10.5.1-		and associated structures.	Design Stage and						
10.5.5			Operation Phases						
Table 10.6,	OM4	Aesthetic design of proposed waterfront promenade.	Work site / During	$CEDD_{\underline{}}^{4}$	√	√			ETWB TCW 2/2004
Figure 10.5.1-			Design Stage and						
10.5.5			Operation Phases						
Table 10.6,	OM5	Aesthetic streetscape design.	Work site / During	CEDD/HyD	√	√	√		ETWB TCW 2/2004
Figure 10.5.1-		. 0	Design Stage and						
10.5.5			Operation Phases						
Table 10.6,	OM6	Aesthetic design of roadside amenity areas.	Work site / During	CEDD/HyD	√	√	√		ETWB TCW 2/2004
Figure 10.5.1-			Design Stage and	-					
10.5.5			Operation Phases						
For DP1 - CWI	B (Withi	n the Project Boundary)							
Table 10.6,	OM1	Aesthetic design of buildings and road-related structures,	Work site / During	HyD	√	√	<b>√</b>		ETWB TCW 2/2004
Figure 10.5.1-		including viaducts, vent buildings, subways, footbridges	Design Stage and						
10.5.5		and noise barriers and enclosure.	Operation Phases						
Table 10.6,	OM2	Shrub and Climbing Plants to soften proposed structures	Work site / During	HyD		√			ETWB TCW 2/2004
Figure 10.5.1-			Design Stage and						
10.5.5			Operation Phases						
Table 10.6,	OM3	Buffer Tree and Shrub Planting to screen proposed roads	Work site / During	HyD	√	√	√		ETWB TCW 2/2004
Figure 10.5.1-		and associated structures.	Design Stage and						
10.5.5			Operation Phases						
Table 10.6,	OM5	Aesthetic streetscape design.	Work site / During	HyD	√	√	√		ETWB TCW 2/2004
Figure 10.5.1-			Design Stage and						
10.5.5			Operation Phases						
Table 10.6,	OM6	Aesthetic design of roadside amenity areas.	Work site / During	HyD	√	√	√		ETWB TCW 2/2004
Figure 10.5.1-			Design Stage and						
10.5.5			Operation Phases						

<sup>&</sup>lt;sup>4</sup> CEDD will identify an implementation agent

EIA Ref	Envir	Environmental Protection Measures / Mitigation Measures Lo		Implementation Agent	*			on	Relevant Legislation and Guidelines
				_	Des	С	0	Dec	
Table 10.6, Figure 10.5.1- 10.5.5	OM1	Aesthetic design of buildings and road-related structures, including viaducts, vent buildings, subways, footbridges and noise barriers and enclosure.	Work site / During Design Stage and Operation Phases	CEDD/HyD		V	V		ETWB TCW 2/2004
Table 10.6, Figure 10.5.1- 10.5.5	OM3	Buffer Tree and Shrub Planting to screen proposed roads and associated structures.	Work site / During Design Stage and Operation Phases	CEDD/HyD		V	V		ETWB TCW 2/2004
Table 10.6, Figure 10.5.1- 10.5.5	OM5	Aesthetic streetscape design.	Work site / During Design Stage and Operation Phases	CEDD/HyD		√	√		ETWB TCW 2/2004
Table 10.6, Figure 10.5.1- 10.5.5	OM6	Aesthetic design of roadside amenity areas	Work site / During Design Stage and Operation Phases	CEDD/HyD		V	V		ETWB TCW 2/2004
For DP3 - Reci	lamatio	n Works							
Table 10.6, Figure 10.5.1- 10.5.5	OM4	Aesthetic design of proposed waterfront promenade.	Work site / During Design Stage and Operation Phases	CEDD <sup>5</sup>	√	1	1		ETWB TCW 2/2004

<sup>\*</sup>Des - Design, C - Construction, O - Operation, and Dec - Decommissioning

 $<sup>^{\</sup>rm 5}$  CEDD will identify an implementation agent

# Appendix 4.1

Action and Limit Level



### **Lam Geotechnics Limited**

### **Action and Limit Level**

Action and Limit Level for Noise Monitoring

Time Period	Action Level	Limit Level
07:00 – 19:00 hours on normal weekdays	When one documented complaint is received.	75 dB(A) <sup>Note 1</sup>

### Note 1:

- 70dB(A) and 65 dB(A) for schools during normal teaching periods and school examination periods, respectively.
- If works are to be carried out during the restricted hours, the conditions stipulated in the Construction Noise Permit (CNP) issued by the Noise Control Authority have to be followed.

Action and Limit Level for Air Quality Monitoring

riotion and Emilia Ectorio rin Adding monitoring								
Monitoring Location	1-hour TSP Level	in $\mu$ g/m $^3$	24-hour TSP Level	el in $\mu$ g/m $^3$				
	Action Level	Limit Level	Action Level	Limit Level				
CMA1b	320.1	500	176.7	260				
CMA2a	323.4	500	169.5	260				
CMA3a	311.3	500	171.0	260				
CMA4a	312.5	500	171.2	260				
CMA5b	332.0	500	181.0	260				
CMA6a	300.1	500	187.3	260				

### Action and Limit Level for Water Quality Monitoring

Parameters	Dry S	eason	Wet S	Season			
Parameters	Action	Action Limit		Limit			
WSD Salt Water Intake							
SS in mg L <sup>-1</sup>	13.00	14.43	16.26	19.74			
Turbidity in NTU	8.04	9.49	10.01	11.54			
DO in mg/L	3.66	3.28	3.17	2.63			
Cooling Water Inta	ke						
SS in mg L <sup>-1</sup>	15.00	22.13	18.42	27.54			
Turbidity in NTU	9.10	10.25	11.35	12.71			
DO in mg/L	3.36	2.73	3.02	2.44			

### Remarks:

### Action and Limit Level for Enhance DO Monitoring

Parameters	Depth	Dry S	Season	Wet Season		
Parameters		Action	Limit	Action	Limit	
C6	Surface and Middle	3.13	2.00	2.60	2.00	
Co	Bottom	4.14	3.33	2.91	2.34	
C7	Surface and Middle	3.87	3.09	3.31	2.57	
C/	Bottom	3.91	3.53	2.75	2.48	
Ex-WPCWA SW	Surface and Middle	3.84	3.73	3.19	3.10	
EX-VVPCVVA SVV	Bottom	4.71	4.63	3.31	3.25	
EV MDOMA CE	Surface and Middle	4.26	3.61	3.55	3.00	
Ex-WPCWA SE	Bottom	5.36	5.35	3.76	3.76	

### Action and Limit Levels for Odour Patrol

Parameters	Action	Limit
Odour Nuisance (from odour intensity analysis or odour patrol)	<ul> <li>When two documented complaint are received; or</li> <li>Odour Intensity of 2 is measured from odour intensity analysis.</li> </ul>	<ul> <li>Five or more consecutive genuine documented complaints within a week; or</li> <li>Odour Intensity of 3 or above is measured from odour intensity analysis.</li> </ul>

<sup>-</sup> Action and Limit Level for the wet season are applied after the EPD approval of Updated EM&A Manual on 29 April 2011.

## Appendix 4.2

**Copies of Calibration Certificates** 



# 綜合試驗有限公司 SOILS & MATERIALS ENGINEERING CO., LTD.

港 黃 竹 坑 道 3 7 號 利 達 中 心 1 2 樓 12/F., Leader Centre, 37 Wong Chuk Hang Road, Aberdeen, Hong Kong. E-mail: smec@cigismec.com Website: www.cigismec.com

Tel: (852) 2873 6860 Fax: (852) 2555 7533



### CERTIFICATE OF CALIBRATION

Certificate No.:

16CA1117 01-01

Page

Item tested

Description: Manufacturer: Type/Model No .: Sound Level Meter (Type 1)

**B&K** 

2236 2100736

Microphone **B&K** 

4188 2288941

Adaptors used:

Item submitted by

Serial/Equipment No.:

Customer Name:

Lam Geotechnics Limited

Address of Customer:

Request No .:

Date of receipt:

17-Nov-2016

Date of test:

18-Nov-2016

Reference equipment used in the calibration

Description:

Multi function sound calibrator

Model: B&K 4226 Serial No.

Expiry Date:

Traceable to:

Signal generator Signal generator

DS 360 DS 360

2288444 33873

61227

18-Jun-2017 18-Apr-2017 18-Apr-2017 CIGISMEC CEPREI CEPREI

Ambient conditions

Temperature:

23 ± 1 °C

Relative humidity:

50 ± 10 % 1005 ± 5 hPa

Air pressure:

#### Test specifications

The Sound Level Meter has been calibrated in accordance with the requirements as specified in BS 7580: Part 1: 1997 1, and the lab calibration procedure SMTP004-CA-152.

2, The electrical tests were performed using an electrical signal substituted for the microphone which was removed and replaced by an equivalent capacitance within a tolerance of +20%.

3. The acoustic calibration was performed using an B&K 4226 sound calibrator and corrections was applied for the difference between the free-field and pressure responsess of the Sound Level Meter.

### Test results

This is to certify that the Sound Level Meter conforms to BS 7580: Part 1: 1997 for the conditions under which the test was performed.

Details of the performed measurements are presented on page 2 of this certificate.

Huang Jian Min/Feng Jun Qi

Actual Measurement data are documented on worksheets

Approved Signatory:

Date:

21-Nov-2016

Company Chop:

Comments: The results reported in this certificate refer to the condition of the instrument on the date of calibration and carry no implication regarding the long-term stability of the instrument.

O Soils & Materials Engineering Co., Ltd

Form No.CARP152-1/Issue 1/Rev.C/01/02/2007



## 綜合試驗有限公司 SOILS & MATERIALS ENGINEERING CO., LTD.

香港黃竹坑道37號利達中心12樓 12/F., Leader Centre, 37 Wong Chuk Hang Road, Aberdeen, Hong Kong. E-mail: smec@cigismec.com Website: www.cigismec.com Tel: (852) 2873 6860 Fax: (852) 2555 7533



# CERTIFICATE OF CALIBRATION

(Continuation Page)

Certificate No.:

16CA1117 01-01

Page

C

2

1. Electrical Tests

The electrical tests were performed using an equivalent capacitance substituted for the microphone. The results are given in below with test status and the estimated uncertainties. The "Pass" means the result of the test is inside the tolerances stated in the test specifications. The "-" means the result of test is outside these tolerances.

			Expanded	Coverage
Test:	Subtest:	Status:	Uncertanity (dB)	Factor
Self-generated noise	Α	Pass	0.3	
3	C	Pass	1.0	2.1
	Lin	Pass	2.0	2.2
Linearity range for Leq	At reference range, Step 5 dB at 4 kHz	Pass	0.3	
, ,	Reference SPL on all other ranges	Pass	0.3	
	2 dB below upper limit of each range	Pass	0.3	
	2 dB above lower limit of each range	Pass	0.3	
Linearity range for SPL	At reference range, Step 5 dB at 4 kHz	Pass	0.3	
Frequency weightings	A	Pass	0.3	
	C	Pass	0.3	
	Lin	Pass	0.3	
Time weightings	Single Burst Fast	Pass	0.3	
	Single Burst Slow	Pass	0.3	
Peak response	Single 100µs rectangular pulse	Pass	0.3	
R.M.S. accuracy	Crest factor of 3	Pass	0.3	
Time weighting I	Single burst 5 ms at 2000 Hz	Pass	0.3	
	Repeated at frequency of 100 Hz	Pass	0.3	
Time averaging	1 ms burst duty factor 1/10 <sup>3</sup> at 4kHz	Pass	0.3	
	1 ms burst duty factor 1/104 at 4kHz	Pass	0.3	
Pulse range	Single burst 10 ms at 4 kHz	Pass	0.4	
Sound exposure level	Single burst 10 ms at 4 kHz	Pass	0.4	
Overload indication	SPL	Pass	0.3	
	Leq	Pass	0.4	
	C-10 #3			

### 2, Acoustic tests

The complete sound level meter was calibrated on the reference range using a B&K 4226 acoustic calibrator with 1000Hz and SPL 94 dB. The sensitivity of the sound level meter was adjusted. The test result at 125 Hz and 8000 Hz are given in below with test status and the estimated uncertainties.

Test:	Subtest	Status	Expanded Uncertanity (dB)	Coverage Factor
Acoustic response	Weighting A at 125 Hz	Pass	0.3	
* 99	Weighting A at 8000 Hz	Pass	0.5	

3, Response to associated sound calibrator

N/A

The expanded uncertainties have been calculated in accordance with the ISO Publication "Guide to the expression of uncertainty in measurement", and gives an interval estimated to have a level of confidence of 95%. A coverage factor of 2 is assumed unless explicitly stated.

Calibrated by:

NX

Checked by:

Lam Tze Wai

Date:

Fung Chi Yip 18-Nov-2016

Date:

21-Nov-2016

The standard(s) and equipment used in the calibration are traceable to national or international recognised standards and are calibrated on a schedule to maintain the required accuracy level.

O Soils & Materials Engineering Co . Ltd

Form No.CARP152-2/Issue 1/Rev.C/01/02/2007



# 綜合試驗有限公司 SOILS & MATERIALS ENGINEERING CO., LTD.

香港黄竹坑道37號利達中心12樓 12/F., Leader Centre, 37 Wong Chuk Hang Road, Aberdeen, Hong Kong. E-mail: smec@cigismec.com Website: www.cigismec.com

Tel: (852) 2873 6860 Fax: (852) 2555 7533



# CERTIFICATE OF CALIBRATION

Certificate No.:

16CA0513 01-02

Page:

to:

Item tested

Description:

Acoustical Calibrator (Class 1)

Manufacturer:

Rion Co., Ltd.

Type/Model No.:

NC-73

Serial/Equipment No.:

10465798

Adaptors used:

Item submitted by

Curstomer:

Lam Geotechnics Ltd.

Address of Customer:

Request No Date of receipt:

13-May-2016

Date of test:

17-May-2016

## Reference equipment used in the calibration

Description: Lab standard microphone Preamplifier Measuring amplifier Signal generator Digital multi-meter Audio analyzer Universal counter	Model: B&K 4180 B&K 2673 B&K 2610 DS 360 34401A 8903B 53132A	Serial No. 2412857 2239857 2346941 61227 US36087050 GB41300350 MY40003662	Expiry Date: 14-Apr-2017 28-Apr-2017 26-Apr-2017 18-Apr-2017 18-Apr-2017 19-Apr-2017	Traceable SCL CEPREI CEPREI CEPREI CEPREI CEPREI
---	---	--	--	--

### Ambient conditions

Temperature:

22 ± 1 °C

Relative humidity:

55 ± 10 %

Air pressure:

1010 ± 5 hPa

### Test specifications

- The Sound Calibrator has been calibrated in accordance with the requirements as specified in IEC 60942 1997 Annex B 1, and the lab calibration procedure SMTP004-CA-156.
- The calibrator was tested with its axis vertical facing downwards at the specific frequency using insert voltage technique. 2,
- The results are rounded to the nearest 0.01 dB and 0.1 Hz and have not been corrected for variations from a reference pressure of 1013.25 hectoPascals as the maker's information indicates that the instrument is insensitive to pressure changes

### Test results

This is to certify that the sound calibrator conforms to the requirements of annex B of IEC 60942: 1997 for the conditions under which the test was performed. This does not imply that the sound calibrator meets IEC 60942 under any other conditions.

Details of the performed measurements are presented on page 2 of this certificate.

Approved Signatory:

Date:

18-May-2016

Company Chop:

Comments: The results reported in this certificate refer to the condition of the instrument on the date of calibration and carry no implication regarding the long-term stability of the instrument

© Soils & Materials Engineering Co. Ltd

Form No CARP156-1/Issue 1/Rev.D/01/03/2007



# 綜 合 試 驗 有 限 公 司 SOILS & MATERIALS ENGINEERING CO., LTD.

香港黄竹坑道37號利達中心12樓 12/F., Leader Centre, 37 Wong Chuk Hang Road, Aberdeen, Hong Kong. E-mail: smec@cigismec.com Website: www.cigismec.com

Tel: (852) 2873 6860 Fax: (852) 2555 7533



# CERTIFICATE OF CALIBRATION

(Continuation Page)

Certificate No.:

16CA0513 01-02

of

2

#### 1, Measured Sound Pressure Level

The output Sound Pressure Level in the calibrator head was measured at the setting and frequency shown using a calibrated laboratory standard microphone and insert voltage technique. The results are given in below with the estimated uncertainties.

Frequency	Output Sound Pressure	Measured Output	(Output level in dB re 20 µPa
Shown	Level Setting	Sound Pressure Level	Estimated Expanded
Hz	dB	dB	Uncertainty
1000	94.00	93.96	0.10

#### 2, Sound Pressure Level Stability - Short Term Fluctuations

The Short Term Fluctuations was determined by measuring the maximum and minimum of the fast weighted DC output of the B&K 2610 measuring amplifier over a 20 second time interval as required in the standard. The Short Term Fluctuation was found to be:

At 1000 Hz

STF = 0.001 dB

Estimated expanded uncertainty

0.005 dB

#### 3, **Actual Output Frequency**

The determination of actual output frequency was made using a B&K 4180 microphone together with a B&K 2673 preamplifier connected to a B&K 2610 measuring amplifier. The AC output of the B&K 2610 was taken to an universal counter which was used to determine the frequency averaged over 20 second of operation as required by the standard. The actual output frequency at 1 KHz was:

At 1000 Hz

Actual Frequency = 967.3 Hz

Estimated expanded uncertainty

0.1 Hz

Coverage factor k = 2.2

#### 4. **Total Noise and Distortion**

For the Total Noise and Distortion measurement, the unfiltered AC output of the B&K 2610 measuring amplifier was connected to an Agilent Type 8903 B distortion analyser. The TND result at 1 KHz was:

At 1000 Hz

TND = 0.8 %

Estimated expanded uncertainty

07%

The expanded uncertainties have been calculated in accordance with the ISO Publication "Guide to the expression of uncertainty in measurement", and gives an interval estimated to have a level of confidence of 95%. A coverage factor of 2 is assumed unless explicitly stated.

Calibrated by:

End

Date:

Fung Chi Yip 17-May-2016 Checked by:

Lam Tze Wa

Date:

18-May-2016

The standard(s) and equipment used in the calibration are traceable to national or international recognised standards and are calibrated on a schedule to maintain the required accuracy level.

© Soils & Materials Engineering Co., Ltd

Form No CARP156-2/Issue 1/Rev C/01/05/2005



# 綜合試驗有限公司 SOILS & MATERIALS ENGINEERING CO., LTD.

港黄竹坑道37號利達中心12樓 12/F., Leader Centre, 37 Wong Chuk Hang Road, Aberdeen, Hong Kong. E-mail: smec@cigismec.com Website: www.cigismec.com

Tel: (852) 2873 6860 Fax: (852) 2555 7533



### CERTIFICATE OF CALIBRATION

Certificate No.:

16CA1117 01-02

Page:

2

Item tested

Description:

Acoustical Calibrator (Class 1)

Manufacturer:

Rion Co., Ltd. NC-73

Type/Model No.: Serial/Equipment No.:

10707358

Adaptors used:

Item submitted by

Curstomer:

Lam Geotechnics Ltd

Address of Customer:

Request No.:

Date of receipt:

17-Nov-2016

Date of test:

18-Nov-2016

#### Reference equipment used in the calibration

Description: Lab standard microphone Preamplifier	Model: B&K 4180 B&K 2673	Serial No. 2412857 2239857	Expiry Date: 14-Apr-2017 28-Apr-2017	Traceable to: SCL CEPREI
Measuring amplifier	B&K 2610	2346941	26-Apr-2017	CEPREI
Signal generator	DS 360	61227	18-Apr-2017	CEPREI
Digital multi-meter	34401A	US36087050	18-Apr-2017	CEPREI
Audio analyzer	8903B	GB41300350	19-Apr-2017	CEPREI
Universal counter	53132A	MY40003662	19-Apr-2017	CEPREI

#### Ambient conditions

Temperature:

23 ± 1 °C

Relative humidity: Air pressure:

50 ± 10 % 1005 ± 5 hPa

#### Test specifications

- The Sound Calibrator has been calibrated in accordance with the requirements as specified in IEC 60942 1997 Annex B 1, and the lab calibration procedure SMTP004-CA-156
- 2. The calibrator was tested with its axis vertical facing downwards at the specific frequency using insert voltage technique.
- The results are rounded to the nearest 0.01 dB and 0.1 Hz and have not been corrected for variations from a reference 3, pressure of 1013.25 hectoPascals as the maker's information indicates that the instrument is insensitive to pressure changes.

#### Test results

This is to certify that the sound calibrator conforms to the requirements of annex B of IEC 60942: 1997 for the conditions under which the test was performed. This does not imply that the sound calibrator meets IEC 60942 under any other conditions.

Details of the performed measurements are presented on page 2 of this certificate.

Huang Jian Min/Feng Jun Qi

Approved Signatory:

Date: 21-Nov-2016

Company Chop:

Comments: The results reported in this certificate refer to the condition of the instrument on the date of calibration and carry no implication regarding the long-term stability of the instrument.

Soils & Materials Engineering Co., Ltd

Form No CARP156-1/Issue 1/Rev.D/01/03/2007



# 綜合試驗有限公司 SOILS & MATERIALS ENGINEERING CO., LTD.

香港黃竹坑道37號利達中心12樓 12/F., Leader Centre, 37 Wong Chuk Hang Road, Aberdeen, Hong Kong. E-mail: smec@cigismec.com Website: www.cigismec.com Tel: (852) 2873 6860 Fax: (852) 2555 7533



# CERTIFICATE OF CALIBRATION

(Continuation Page)

Certificate I	No .:
---------------	-------

16CA1117 01-02

Page:

C

2

1, Measured Sound Pressure Level

The output Sound Pressure Level in the calibrator head was measured at the setting and frequency shown using a calibrated laboratory standard microphone and insert voltage technique. The results are given in below with the estimated uncertainties.

			(Output level in dB re 20 μPa)	
Frequency Shown Hz	Output Sound Pressure Level Setting dB	Measured Output Sound Pressure Level dB	Estimated Expanded Uncertainty dB	
1000	94.00	94.12	0.10	

2, Sound Pressure Level Stability - Short Term Fluctuations

The Short Term Fluctuations was determined by measuring the maximum and minimum of the fast weighted DC output of the B&K 2610 measuring amplifier over a 20 second time interval as required in the standard. The Short Term Fluctuation was found to be:

At 1000 Hz

STF = 0.002 dB

Estimated expanded uncertainty

0.005 dB

3, Actual Output Frequency

The determination of actual output frequency was made using a B&K 4180 microphone together with a B&K 2673 preamplifier connected to a B&K 2610 measuring amplifier. The AC output of the B&K 2610 was taken to an universal counter which was used to determine the frequency averaged over 20 second of operation as required by the standard. The actual output frequency at 1 KHz was:

At 1000 Hz

Actual Frequency = 991.6 Hz

Estimated expanded uncertainty

0.1 Hz

Coverage factor k = 2.2

4, Total Noise and Distortion

For the Total Noise and Distortion measurement, the unfiltered AC output of the B&K 2610 measuring amplifier was connected to an Agilent Type 8903 B distortion analyser. The TND result at 1 KHz was:

At 1000 Hz

TND = 0.6 %

Estimated expanded uncertainty

0.7 %

The expanded uncertainties have been calculated in accordance with the ISO Publication "Guide to the expression of uncertainty in measurement", and gives an interval estimated to have a level of confidence of 95%. A coverage factor of 2 is assumed unless explicitly stated.

- End

Calibrated by:

Funa Chi Yip

Checked by:

Lam Tze Wai

Date:

18-Nov-2016

Date:

21-Nov-2016

The standard(s) and equipment used in the calibration are traceable to national or international recognised standards and are calibrated on a schedule to maintain the required accuracy level.

Soils & Materials Engineering Co., Ltd.

Form No.CARP156-2/Issue 1/Rev.C/01/05/2005



#### **EQUIPMENT PERFORMANCE CHECK / CALIBRATION REPORT**

Report No. : HK1710077

**Project Name EQUIPMENT PERFORMANCE CHECK/CALIBRATION REPORT** 

Date of Issue 27/01/2017

LAM GEOTECHNICS LIMITED Customer

Address 11/F., CENTRE POINT, 181-185 GLOUCESTER ROAD, WAN CHAI, HONG KONG

Calibration Job No. HK1710077 Test Item No. : HK1710077-01 **Test Item Details** 

**Test Item Description** 

Sonde Manufacturer YSI Model No. Professional Plus Serial No. 14E100105

**Performance Method** Checked according to in-house method CAL005

(References: Temperature (Section 6 of Intermational Accreditation New Zealand Technical Guide No. 3 Second edition March 2008: Working Thermometer Calibration Procedure), pH value

(APHA 21e 4500H:B), Salinity (Refer to Conductivity APHA 19e 2510B)

Dissolved oxygen (APHA 19e 4500-O,C))

**Test Item Receipt Date** 25/01/2017 **Test Item Calibration Date** 26/01/2017

1. This report shall not be reproduced, except in full, without prior approval from Pilot Testing Limited.

- 2. Results relate to item(s) as received.
- 3. ± indicates the tolerance limit
- 4. N/A = Not applicable
- 5. APHA American Public Health Association, American Water Works Association and Water Environment Federation, Standard Methods for the Examination of Water and Wastewater, APHA-AWWA-WEF. USA

6. DO, pH, salinity and temperature performance check was conducted by Pilot Testing Limited.

7. Because of high sensitivity and ease of measurement, the conductivity method (according to APHA 19e 2510) is used to determine salinity.

Approved Signatory

Ms. Wong Po Yan, Pauline (Testing Engineer)

Issue Date:

27/01/2017



**WORK ORDER:** HK1710077 **DATE OF ISSUE:** 27/01/2017

CLIENT: LAM GEOTECHNICS LIMITED

Equipment Type	Sonde
Manufacturer	YSI
Model No.	Professional Plus
Serial No.	14E100105
Date of Calibration	26-Jan-17
Date of next Calibation	26-Apr-17

#### Parameters:

Temperature (Method Ref: Section 6 of Intermational Accreditation New Zealand Technical Guide No.3 Second edition March 2008: Working Thermometer Calibration Procedure)

Reference Reading (°C)	Display Reading (°C)	Deviation (°C)
7.2	7.2	0.0
14.9	15.1	0.2
29.4	29.0	-0.4
	Tolerance Limit	±2.0

pH Value (Method Ref: APHA21e, 4500H:B)

Expected Reading (pH unit)	Reference Reading (pH unit)	Display Reading (pH unit)	Deviation (pH unit)
4.0	3.97	3.90	-0.07
7.0	7.00	7.17	0.17
10.0	10.00	9.95	-0.05
	Tolerance Limit		±0.20

Conductivity (Method Ref: APHA 19e, 2510)

KCI concentration (mol/L)	Reference Reading (ms/cm)	Display Reading (ms/cm)	Deviation (%)
0.0000	0.00	0.00	
0.1000	11.82	11.59	-1.95
0.2000	22.60	22.35	-1.11
0.5000	51.30	50.50	-1.56
	Tolerance Limit		±2.0

Dissolved Oxygen (DO) (Method Ref: APHA 19e, 4500-O, C)

Reference DO reading (mg/L)	DO reading od DO probe (mg/L)	Deviation (mg/L)
9.90	9.98	0.08
8.30	8.17	-0.13
7.68	7.57	-0.11
	Tolerance Limit	±0.20

Remarks:

- (1) Maxium tolerance and calibration frequency stated in the report, unless otherewise stated, the internal acceptance criteria of Pilot Testing Limited will be followed.
- (2) Displayed reading presents the figures shown on item under calibration/checking regardless of equipment precision or significant figures.
- (3) Because of high sensitivity and ease of measurement, the conductivity method (according to APHA 19e 2510) is used to determine salinity.



#### **EQUIPMENT PERFORMANCE CHECK / CALIBRATION REPORT**

Report No. : HK1710303

Project Name : EQUIPMENT PERFORMANCE CHECK/CALIBRATION REPORT

Date of Issue : 08/05/2017

Customer : LAM ENVIRONMENTAL SERVICES LIMITED

: Sonde

Address : 11/F., CENTRE POINT, 181-185 GLOUCESTER ROAD, WAN CHAI, HONG KONG

 Calibration Job No.
 : HK1710303

 Test Item No.
 : HK1710303-01

 Test Item Details

Test Item Description Manufacturer

 Manufacturer
 : YSI

 Model No.
 : Professional Plus

 Serial No.
 : 14E100105

Performance Method : 14E100105
: Checked according to in-house method CAL005

(References: Temperature (Section 6 of Intermational Accreditation New Zealand Technical Guide No. 3 Second edition March 2008: Working Thermometer Calibration Procedure), pH value

(APHA 21e 4500H:B), Salinity (Refer to Conductivity APHA 19e 2510B)

, Dissolved oxygen (APHA 19e 4500-O,C))

Test Item Receipt Date : 26/04/2017 Test Item Calibration Date : 08/05/2017

Notes: 1. This report shall not be reproduced, except in full, without prior approval from Pilot Testing Limited.

- 2. Results relate to item(s) as received.
- 3. ± indicates the tolerance limit
- 4. N/A = Not applicable
- APHA American Public Health Association, American Water Works Association and Water Environment Federation, Standard Methods for the Examination of Water and Wastewater, APHA-AWWA-WEF. USA

6. DO, pH, salinity and temperature performance check was conducted by Pilot Testing Limited.

Because of high sensitivity and ease of measurement, the conductivity method (according to APHA 19e 2510) is used to determine salinity.

Approved Signatory

Ms. Wong Po Yan, Pauline (Testing Engineer) Issue Date:

08/05/2017



WORK ORDER: HK1710303 DATE OF ISSUE: 08/05/2017

CLIENT: LAM ENVIRONMENTAL SERVICES LIMITED

Equipment Type	Sonde	
Manufacturer	YSI	
Model No.	Professional Plus	
Serial No.	14E100105	
Date of Calibration	08-May-17	
Date of next Calibation	08-Aug-17	

#### Parameters:

Temperature (Method Ref: Section 6 of Intermational Accreditation New Zealand Technical Guide No.3 Second edition March 2008: Working Thermometer Calibration Procedure)

Reference Reading (°C)	Display Reading (°C)	Deviation (°C)
5.0	5.1	0.1
14.2	14.1	-0.1
23.8	23.4	-0.4
T	olerance Limit	±2.0

pH Value (Method Ref: APHA21e, 4500H:B)

Expected Reading (pH unit)	Reference Reading (pH unit)	Display Reading (pH unit)	Deviation (pH unit)
4.0	3.88	3.84	-0.04
7.0	6.95	6.88	-0.07
10.0	9.91	9.94	0.03
	Tolerance Limit		±0.20

Conductivity (Method Ref: APHA 19e, 2510)

KCI concentration (mol/L)	Reference Reading (ms/cm)	Display Reading (ms/cm)	Deviation (%)
0.0000	0.00	0.00	
0.1000	13.3	13.2	-0.75
0.2000	24.3	23.9	-1.65
0.5000	57.3	56.5	-1.40
	Tolerance Limit		±2.0

Dissolved Oxygen (DO) (Method Ref: APHA 19e, 4500-O, C)

Reference DO reading (mg/L)	DO reading od DO probe (mg/L)	Deviation (mg/L)
7.95	8.10	0.15
6.30	6.25	-0.05
5.61	5.53	-0.08
	Tolerance Limit	±0.20

Remarks:

- (1) Maxium tolerance and calibration frequency stated in the report, unless otherewise stated, the internal acceptance criteria of Pilot Testing Limited will be followed.
- (2) Displayed reading presents the figures shown on item under calibration/checking regardless of equipment precision or significant figures.
- (3) Because of high sensitivity and ease of measurement, the conductivity method (according to APHA 19e 2510) is used to determine salinity.



#### **EQUIPMENT PERFORMANCE CHECK / CALIBRATION REPORT**

Report No. : HK1710208

Project Name : EQUIPMENT PERFORMANCE CHECK/CALIBRATION REPORT

Date of Issue : 17/03/2017

Customer : LAM GEOTECHNICS LIMITED

Address : 11/F., CENTRE POINT, 181-185 GLOUCESTER ROAD, WAN CHAI, HONG KONG

 Calibration Job No.
 : HK1710208

 Test Item No.
 : HK1710208-01

**Test Item Details** 

Test Item Description : Sonde Manufacturer : YSI

Model No. : Professional Plus Serial No. : 14M100277

Performance Method : Checked according to in-house method CAL005

(References: Temperature (Section 6 of Intermational Accreditation New Zealand Technical Guide No. 3 Second edition March 2008: Working Thermometer Calibration Procedure), pH value

(APHA 21e 4500H:B), Salinity (Refer to Conductivity APHA 19e 2510B)

, Dissolved oxygen (APHA 19e 4500-O,C))

Test Item Receipt Date : 15/03/2017 Test Item Calibration Date : 17/03/2017

Notes: 1. This report shall not be reproduced, except in full, without prior approval from Pilot Testing Limited.

2. Results relate to item(s) as received.

3. ± indicates the tolerance limit

4. N/A = Not applicable

 APHA - American Public Health Association, American Water Works Association and Water Environment Federation, Standard Methods for the Examination of Water and Wastewater, APHA-AWWA-WEF. USA

6. DO, pH, salinity and temperature performance check was conducted by Pilot Testing Limited.

 Because of high sensitivity and ease of measurement, the conductivity method (according to APHA 19e 2510) is used to determine salinity.

Approved Signatory

Issue Date:

17/03/2017

Ms. Wong Po Yan, Pauline (Testing Engineer)



WORK ORDER: HK1710208 DATE OF ISSUE: 17/03/2017

CLIENT: LAM GEOTECHNICS LIMITED

Equipment Type	Sonde	
Manufacturer	YSI	
Model No.	Professional Plus	
Serial No.	14M100277	
Date of Calibration	17-Mar-17	
Date of next Calibation	17-Jun-17	

#### Parameters:

Temperature (Method Ref: Section 6 of International Accreditation New Zealand Technical Guide No.3 Second edition March 2008: Working Thermometer Calibration Procedure)

Reference Reading (°C)	Display Reading (°C)	Deviation (°C)
6.3	6.4	0.1
14.6	14.6	0.0
21.1	20.7	-0.4
Т	olerance Limit	±2.0

pH Value (Method Ref: APHA21e, 4500H:B)

Expected Reading (pH unit)	Reference Reading (pH unit)	Display Reading (pH unit)	Deviation (pH unit)
4.0	3.96	4.08	0.12
7.0	6.91	7.06	0.15
10.0	9.99	9.80	-0.19
	Tolerance Limit		±0.20

Conductivity (Method Ref: APHA 19e, 2510)

KCI concentration (mol/L)	Reference Reading (ms/cm)	Display Reading (ms/cm)	Deviation (%)
0.0000	0.00	0.00	-
0.1000	11.92	11.85	-0.59
0.2000	22.90	22.74	-0.70
0.5000	54.20	53.40	-1.48
	Tolerance Limit		±2.0

Dissolved Oxygen (DO) (Method Ref: APHA 19e, 4500-O, C)

Reference DO reading (mg/L)	DO reading od DO probe (mg/L)	Deviation (mg/L)
8.85	8.68	-0.17
6.24	6.36	0.12
5.70	5.85	0.15
	Tolerance Limit	±0.20

Remarks:

- (1) Maxium tolerance and calibration frequency stated in the report, unless otherewise stated, the internal acceptance criteria of Pilot Testing Limited will be followed.
- (2) Displayed reading presents the figures shown on item under calibration/checking regardless of equipment precision or significant figures.
- (3) Because of high sensitivity and ease of measurement, the conductivity method (according to APHA 19e 2510) is used to determine salinity.



#### **EQUIPMENT PERFORMANCE CHECK / CALIBRATION REPORT**

Report No. : HK1710300

Project Name : EQUIPMENT PERFORMANCE CHECK/CALIBRATION REPORT

Date of Issue : 26/04/2017

Customer : LAM ENVIRONMENTAL SERVICES LIMITED

Sonde

Address : 11/F., CENTRE POINT, 181-185 GLOUCESTER ROAD, WAN CHAI, HONG KONG

Calibration Job No. : HK1710300
Test Item No. : HK1710300-01
Test Item Details

Test Item Description

Manufacturer : YSI
Model No. : Professional Plus
Serial No. : 16H100298

Serial No. : 16H100298

Performance Method : Checked according to in-house method CAL005

(References: Temperature (Section 6 of Intermational Accreditation New Zealand Technical Guide No. 3 Second edition March 2008: Working Thermometer Calibration Procedure), pH value

(APHA 21e 4500H:B), Salinity (Refer to Conductivity APHA 19e 2510B)

, Dissolved oxygen (APHA 19e 4500-O,C))

Test Item Receipt Date : 24/04/2017 Test Item Calibration Date : 25/04/2017

1. This report shall not be reproduced, except in full, without prior approval from Pilot Testing Limited.

2. Results relate to item(s) as received.

3.  $\pm$  indicates the tolerance limit

4. N/A = Not applicable

 APHA - American Public Health Association, American Water Works Association and Water Environment Federation, Standard Methods for the Examination of Water and Wastewater, APHA-AWWA-WEF. USA

6. DO, pH, salinity and temperature performance check was conducted by Pilot Testing Limited.

 Because of high sensitivity and ease of measurement, the conductivity method (according to APHA 19e 2510) is used to determine salinity.

Approved Signatory

Ms. Wong Po Yan, Pauline

(Testing Engineer)

Issue Date:

26/04/2017



WORK ORDER: HK1710300 DATE OF ISSUE: 26/04/2017

CLIENT: LAM ENVIRONMENTAL SERVICES LIMITED

Equipment Type	Sonde	
Manufacturer	YSI	
Model No.	Professional Plus	
Serial No.	16H100298	
Date of Calibration	25-Apr-17	
Date of next Calibation	25-Jul-17	

#### Parameters:

Temperature (Method Ref: Section 6 of Intermational Accreditation New Zealand Technical

Guide No.3 Second edition March 2008: Working Thermometer Calibration Procedure)

Reference Reading (°C)	Display Reading (°C)	Deviation (°C)
5.7	5.9	0.2
14.0	14.1	0.1
23.0	22.6	-0.4
	olerance Limit	±2.0

pH Value (Method Ref: APHA21e, 4500H:B)

Expected Reading (pH unit)	Reference Reading (pH unit)	Display Reading (pH unit)	Deviation (pH unit)
4.0	4.15	4.21	0.06
7.0	7.17	7.35	0.18
10.0	10.21	10.31	0.10
	Tolerance Limit		±0.20

Conductivity (Method Ref: APHA 19e, 2510)

KCI concentration (mol/L)	Reference Reading (ms/cm)	Display Reading (ms/cm)	Deviation (%)
0.0000	0.00	0.00	(12)
0.1000	12.6	12.6	0.00
0.2000	23.8	23.8	0.00
0.5000	57.0	56.5	-0.88
V.122.031C	Tolerance Limit		±2.0

Dissolved Oxygen (DO) (Method Ref: APHA 19e, 4500-O, C)

Reference DO reading (mg/L)	DO reading od DO probe (mg/L)	Deviation (mg/L)
7.90	7.93	0.03
6.92	6.95	0.03
5.83	5.87	0.04
	Tolerance Limit	±0.20

Remarks:

- (1) Maxium tolerance and calibration frequency stated in the report, unless otherewise stated, the internal acceptance criteria of Pilot Testing Limited will be followed.
- (2) Displayed reading presents the figures shown on item under calibration/checking regardless of equipment precision or significant figures.
- (3) Because of high sensitivity and ease of measurement, the conductivity method (according to APHA 19e 2510) is used to determine salinity.

- End of Report -



Information supplied by customer:

CONTACT: MR. SAM LAM WORK ORDER: HK1710287

CLIENT: LAM GEOTECHNICS LIMITED

DATE RECEIVED: 20/4/2017 DATE OF ISSUE: 21/4/2017

ADDRESS: 11/F, CENTRE POINT, 181-185, GLOUCESTER ROAD,

WANCHAI, HONG KONG

PROJECT: --

#### METHOD OF PERFORMANCE CHECK/ CALIBRATION:

Ref: APHA22nd ed 2130B

#### COMMENTS

It is certified that the item under performance check/calibration has been calibrated/checked by corresponding calibrated equipment in the laboratory.

Maximum Tolerance and calibration frequency stated in the report, unless otherwise stated, the internal acceptance criteria of Pilot Testing Limited will be followed.

Scope of Test:	Turbidity	
Equipment Type:	Turbidimeter	
Brand Name:	Xin Rui	
Model No.:	WGZ-3B	
Serial No.:	1309192	
Equipment No.:		
Date of Calibration:	20/04/2017	

Remarks:

This is the Final Report. Results apply to sample(s) as submitted. All pages of this report have been checked and approved for release.

DMJ.

Approved Signatory:

Issue Date:

21/4/2017

Ms. Wong Po Yan, Pauline Testing Engineer



**WORK ORDER:** HK1710287 **DATE OF ISSUE:** 21/4/2017

CLIENT: LAM GEOTECHNICS LIMITED

Equipment Type:	Turbidimeter		
Brand Name:	Xin Rui		
Model No.:	WGZ-3B		
Serial No.:	1309192		
Equipment No.:			
Date of Calibration:	20/04/2017		
Date of next Calibation:	20/07/2017		

#### Parameters:

Turbidity

Method Ref: APHA 22nd ed. 2130B

Expected Reading (NTU)	Display Reading (NTU)	Tolerance		
0	0.00	4		
4	3.88	-3.0%		
10	10.3	2.9%		
40	41.0	2.5%		
100	98.0	-2.0%		
400	400	0.0%		
1000	1000	0.0%		
	Tolerance Limit (±)	10%		

Remark: "Displayed Reading" presents the figures shown on item under calibration/checking regardless of equipment precision or significant figures.



Information supplied by customer:

CONTACT: MR. SAM LAM

WORK ORDER: HK1710202

CLIENT:

LAM GEOTECHNICS LIMITED

DATE RECEIVED: 14/3/2017 DATE OF ISSUE: 15/3/2017

ADDRESS: 15/3/20

11/F, CENTRE POINT, 181-185, GLOUCESTER ROAD,

WANCHAI, HONG KONG

PROJECT: -

#### METHOD OF PERFORMANCE CHECK/ CALIBRATION:

Ref: APHA22nd ed 2130B

#### COMMENTS

It is certified that the item under performance check/calibration has been calibrated/checked by corresponding calibrated equipment in the laboratory.

Maximum Tolerance and calibration frequency stated in the report, unless otherwise stated, the internal acceptance criteria of Pilot Testing Limited will be followed.

Scope of Test:	Turbidity	
Equipment Type:	Turbidimeter	
Brand Name:	Xin Rui	
Model No.:	WGZ-3B	
Serial No.:	1512036	
Equipment No.:		
Date of Calibration:	15/03/2017	

Remarks:

This is the Final Report. Results apply to sample(s) as submitted. All pages of this report have been checked and approved for release.

Approved Signatory:

Ms. Wong Po Yan, Pauline

Testing Engineer

Issue Date:

15/3/2017



WORK ORDER: HK1710202 DATE OF ISSUE: 15/3/2017

CLIENT: LAM GEOTECHNICS LIMITED

Equipment Type:	Turbidimeter	
Brand Name:	Xin Rui	
Model No.:	WGZ-3B	
Serial No.:	1512036	
Equipment No.:		
Date of Calibration:	15/03/2017	
Date of next Calibation:	15/06/2017	

#### Parameters:

Turbidity

Method Ref: APHA 22<sup>nd</sup> ed. 2130B

Expected Reading (NTU)	Display Reading (NTU)	Tolerance		
0	0.00			
4	3.99	-0.2%		
10	9.70	-3.0%		
40	40.4	1.0%		
100	95.0	-5.0%		
400	404	1.0%		
1000	1000	0.0%		
	Tolerance Limit (±)	10%		

Remark: "Displayed Reading" presents the figures shown on item under calibration/checking regardless of equipment precision or significant figures.

1/2



#### REPORT OF EQUIPMENT PERFORMANCE CHECK / CALIBRATION

Information supplied by customer:

CONTACT: MR. SAM LAM WORK ORDER: HK1710175

CLIENT: LAM GEOTECHNICS LIMITED

DATE RECEIVED: 3/3/2017 DATE OF ISSUE: 6/3/2017

ADDRESS: 11/F, CENTRE POINT, 181-185, GLOUCESTER ROAD,

WANCHAI, HONG KONG

PROJECT: --

#### METHOD OF PERFORMANCE CHECK/ CALIBRATION:

Ref: APHA22nd ed 2130B

#### COMMENTS

It is certified that the item under performance check/calibration has been calibrated/checked by corresponding calibrated equipment in the laboratory.

Maximum Tolerance and calibration frequency stated in the report, unless otherwise stated, the internal acceptance criteria of Pilot Testing Limited will be followed.

Scope of Test:	Turbidity
Equipment Type:	Turbidimeter
Brand Name:	Xin Rui
Model No.:	WGZ-3B
Serial No.:	1408039
Equipment No.:	<u></u> )
Date of Calibration:	04/03/2017

Remarks:

This is the Final Report. Results apply to sample(s) as submitted. All pages of this report have been checked and approved for release.

Approved Signatory:

Ms. Wong Po Yan, Pauline

Testing Engineer

Issue Date: 6/3/2017



**WORK ORDER:** HK1710175 **DATE OF ISSUE:** 6/3/2017

CLIENT: LAM GEOTECHNICS LIMITED

Equipment Type:	Turbidimeter		
Brand Name:	Xin Rui		
Model No.:	WGZ-3B		
Serial No.:	1408039		
Equipment No.:			
Date of Calibration:	04/03/2017		
Date of next Calibation:	04/06/2017		

# Parameters:

Turbidity

Method Ref: APHA 22nd ed. 2130B

Expected Reading (NTU)	Display Reading (NTU)	Tolerance	
0	0.00		
4	4.14	3.5%	
10	10.0	0.0%	
40	40.0	0.0%	
100	99.6	-0.4%	
400	380	-5.0%	
1000	1000	0.0%	
	Tolerance Limit (±)	10%	

Remark: "Displayed Reading" presents the figures shown on item under calibration/checking regardless of equipment precision or significant figures.



TISCH ENVIRONMENTAL, INC. 145 SOUTH MIAMI AVE VILLAGE OF CLEVES, OH 45002 513.467.9000 877.263.7610 TOLL FREE 513.467.9009 FAX

#### ORIFICE TRANSFER STANDARD CERTIFICATION WORKSHEET TE-5025A

Date - M Operator		Rootsmeter Orifice I.I		0438320 3166	Ta (K) - Pa (mm) -	293 748.03
PLATE OR Run #	VOLUME START (m3)	VOLUME STOP (m3)	DIFF VOLUME (m3)	DIFF TIME (min)	METER DIFF Hg (mm)	ORFICE DIFF H2O (in.)
1 2 3 4 5	NA NA NA NA	NA NA NA NA NA	1.00 1.00 1.00 1.00	1.4270 1.0220 0.9100 0.8730 0.7180	3.2 6.4 7.9 8.8 12.7	2.00 4.00 5.00 5.50 8.00

#### DATA TABULATION

Vstd	(x axis) Qstd	(y axis)	Va	(x axis) Qa	(y axis)
0.9967 0.9925 0.9904 0.9892 0.9840	0.6985 0.9711 1.0883 1.1332 1.3705	1.4150 2.0010 2.2372 2.3464 2.8299	0.9957 0.9915 0.9893 0.9882 0.9830	0.6977 0.9701 1.0872 1.1320 1.3691	0.8851 1.2517 1.3995 1.4678 1.7702
Qstd slo intercep coeffici y axis =	t (b) = ent (r) =	2.10714 -0.05158 0.99978 	Qa slop intercep coeffici	t (b) =	1.31946 -0.03226 0.99978

#### CALCULATIONS

Vstd = Diff. Vol[(Pa-Diff. Hg)/760](298/Ta)
Qstd = Vstd/Time

Va = Diff Vol [(Pa-Diff Hg)/Pa] Qa = Va/Time

For subsequent flow rate calculations:

Qstd =  $1/m\{[SQRT(H2O(Pa/760)(298/Ta))] - b\}$ Qa =  $1/m\{[SQRT H2O(Ta/Pa)] - b\}$ 



CALIBRATION OF CONTIN	IUOUS FL	OW RECO	RDER				
				Ambient Con	dition		
emperature, T <sub>a</sub>		293	1	Kelvin Pr	essure, P <sub>a</sub>		1017 mmHg
			Orifice	Transfer Standa	rd Information		
Equipment No.		Ori002		Slope, m <sub>c</sub>	2.10714	Intercept, bc	-0.05158
Last Calibration Date		20-May-1	6		(HxP	a / 1013.3 x 298 /	$T_a$ ) $^{1/2}$
Next Calibration Date		20-May-1	7			$m_c \times Q_{std} + b_c$	
				Calibration of	TSP		
Calibration	Mai	nometer R	eading	Q <sub>std</sub>		Continuous Flow	IC
Point	н (	inches of	water)	(m³ / mir	(m³/min.) Recorde		(W(P <sub>a</sub> /1013.3x298/T <sub>a</sub> ) <sup>1/2</sup> /35.
	(up)	(down)	(difference)	X-axis	3 11	(CFM)	Y-axis
1	1.6	1.6	3.2	0.8822		30	30.3101
2	2.9	2.9	5.8	1.1792		38	38.3928
3	3.8	3.8	7.6	1.3463		46	46.4755
4	4.8	4.8	9.6	1.5101		52	52.5375
5	6.4	6.4	12.8	1.7399		58	58.5995
y Linear Regression of Y or Correlation Co Calibration A	Slope, m	=	34.2 0.99 Yes/4	948	Intercep	t, b =	3651
f Correlation Coefficient < (	).990, che	ck and reca	alibration agai	n.			
Dili							
Delete as appropriate.  As per client's permarks:	provided in	nformation,	the equipmen	t reference no. o	f the calibrated	High Volume Sampler h	as been
emarks : As per client's p				t reference no. o			as been

11.1467

Intercept, b =



# Calibration Data for High Volume Sampler (TSP Sampler)

Location :		CMA2a		Calibration Date : 13-			13-Apr-17	
Equipment no.		HVS002				Calibration Due Date	1_	13-Jun-17
CALIBRATION OF CONT	INUOUS FI	OW RECO	ORDER .	Ambient C	ondition			
Temperature, T <sub>a</sub>		29	3		Pressure, Pa		1017	mmHg
			Orifice 1	Transfer Sta	ndard Informat	ion		
Equipment No.		Ori002	2	Slope, m <sub>c</sub>	2.10714	Intercept,	bc	-0.05158
Last Calibration Date	20-May-16			$(H \times P_a / 1013.3 \times 298 / T_a)^{1/2}$				
Next Calibration Date		20-May-	17	$= m_c \times Q_{sld} + b_c$				
				Calibration	n of TSP			
Calibration Point		nometer R		1 1	std min.)	Continuous Flow Recorder, W	(W(	IC P <sub>a</sub> /1013.3x298/T <sub>a</sub> ) <sup>1/2</sup> /35.31)
	(up)	(down)	(difference)	X-a	axis			Y-axis
1	1.5	1.5	3.0	0.8	550 32			32.3307
2	2.3	2.3	4.6	1.0	529	40		40.4134
3	3.8	3.8	7.6	1.3	3463 46			46.4755
4	5.1	5.1	10.2	1.5	558	52		52.5375
5	6.5	6.5	13.0	1.7	533	56		56.5788

Slope, m

Correlation Coefficient\*

Calibration Accepted

**	Delete	200	annr	opriate.

By Linear Regression of Y on X

Remarks:

As per client's provided information, the equipment reference no. of the calibrated High Volume Sampler has been

re-assigned from EL449 to HVS002 with respect to the update in quality management system.

Calibrated by:

Jackey MA

Checked by: Pualine Wong

26.2984

0.9934 Yes/No\*\*

<sup>\*</sup> if Correlation Coefficient < 0.990, check and recalibration again.



Location	:	СМАЗа	Calibration Date	:	20-Apr-17
Equipment no.	:	HVS012	Calibration Due Date	:	20-Jun-17

#### CALIBRATION OF CONTINUOUS FLOW RECORDER

Ambient Condition									
Temperature, T <sub>a</sub>	perature, T <sub>a</sub> 299 Kelvin Pressure, P <sub>a</sub>		101	0 mmHg					
Orifice Transfer Standard Information									
Equipment No.	Ori002	Slope, m <sub>c</sub>	2.10714	Intercept, bc	-0.05158				
Last Calibration Date	20-May-16		$(Hx P_a / 1013.3 x 298 / T_a)^{1/2}$						
Next Calibration Date		$= m_c \times Q_{std} + b_c$							

Calibration of TSP									
Calibration	Mai	nometer Re	eading	Q <sub>std</sub>	Continuous Flow	IC			
Point	H (inches of water)		(m <sup>3</sup> / min.)	Recorder, W	(W(P <sub>a</sub> /1013.3x298/T <sub>a</sub> ) <sup>1/2</sup> /35.31)				
	(up)	(down)	(difference)	X-axis	(CFM)	Y-axis			
1	1.3	1.3	2.6	0.7872	31	30.8977			
2	2.2	2.2	4.4	1.0167	36	35.8812			
3	3.5	3.5	7.0	1.2759	43	42.8581			
4	4.5	4.5	9.0	1.4435	48	47.8416			
5	5.3	5.3	10.6	1.5645	54	53.8218			
y Linear Regression of Y on X									
	Slope, m	=	28.6	680 I	ntercept, b =	7.3550			

Slope, m = 28.6680 Intercept, b = 7.3550

Correlation Coefficient\* = 0.9911

Calibration Accepted = Yes/Ne\*\*

Remarks : As per client's provided information, the equipment reference no. of the calibrated High Volume Sampler has been

re-assigned from EL333 to HVS012 with respect to the update in quality management system.

 Calibrated by
 :
 Jackey MA
 Checked by
 :
 Pauline Wong

 Date
 :
 20-Apr-17
 Date
 :
 20-Apr-17

<sup>\*</sup> if Correlation Coefficient < 0.990, check and recalibration again.

<sup>\*\*</sup> Delete as appropriate.



Location	:	CMA4a	Calibration Date	:	20-Apr-17
Equipment no.	:	HVS004	Calibration Due Date	:	20-Jun-17

#### **CALIBRATION OF CONTINUOUS FLOW RECORDER**

Ambient Condition							
Temperature, T <sub>a</sub>	299	Kelvin	Pressure, P <sub>a</sub>	1010	mmHg		

Orifice Transfer Standard Information								
Equipment No.	Ori002	Slope, m <sub>c</sub>	2.10714	Intercept, bc	-0.05158			
Last Calibration Date	20-May-16	$(HxP_a/1013.3x298/T_a)^{1/2}$						
Next Calibration Date	20-May-17	$= m_c \times Q_{std} + b_c$						

Calibration of TSP									
Calibration	Ma	nometer Re	eading	Q <sub>std</sub>	Continuous Flow	IC			
Point	H (inches of water)		(m <sup>3</sup> / min.)	Recorder, W	(W(P <sub>a</sub> /1013.3x298/T <sub>a</sub> ) <sup>1/2</sup> /35.31)				
	(up)	(down)	(difference)	X-axis	(CFM)	Y-axis			
1	1.2	1.2	2.4	0.7573	35	34.8845			
2	1.8	1.8	3.6	0.9220	41	40.8647			
3	2.9	2.9	5.8	1.1636	48	47.8416			
4	3.8	3.8	7.6	1.3285	53	52.8251			
5	5.0	5.0	10.0	1.5203	57	56.8119			
By Linear Pagression of V	on V	•				•			

Slope, m = 28.8782 Intercept, b = 13.7729

Correlation Coefficient\* = 0.9965

Calibration Accepted = Yes/Ne\*\*

Remarks : As per client's provided information, the equipment reference no. of the calibrated High Volume Sampler has been

re-assigned from EL390 to HVS004 with respect to the update in quality management system.

Calibrated by : Jackey MA Checked by : Pauline Wong

 Date
 20-Apr-17
 Date
 : 20-Apr-17

<sup>\*</sup> if Correlation Coefficient < 0.990, check and recalibration again.

<sup>\*\*</sup> Delete as appropriate.



Location	:	CMA5b	Calibration Date	:	21-Apr-17
Equipment no.	: -	HVS010	Calibration Due Date		21-Jun-17

#### CALIBRATION OF CONTINUOUS FLOW RECORDER

Ambient Condition							
Temperature, T <sub>a</sub>	299	Kelvin	Pressure, P <sub>a</sub>	1008	mmHg		

Orifice Transfer Standard Information								
Equipment No.	Ori002	Slope, m <sub>c</sub>	2.10714	Intercept, bc	-0.05158			
Last Calibration Date	20-May-16	$(HxP_a/1013.3x298/T_a)^{1/2}$						
Next Calibration Date	20-May-17		= <i>n</i>	$n_c \times Q_{std} + b_c$				

	Calibration of TSP												
Calibration	tion Manometer Reading Q <sub>std</sub>				Continuous Flow	IC							
Point	Н (	inches of v	water)	(m <sup>3</sup> / min.)	Recorder, W	(W(P <sub>a</sub> /1013.3x298/T <sub>a</sub> ) <sup>1/2</sup> /35.31)							
	(up)	(down)	(difference)	X-axis	(CFM)	Y-axis							
1	1.4	1.4	2.8	0.8152	38	37.8371							
2	2.1	2.1	4.2	0.9929	44	43.8113							
3	3.3	3.3	6.6	1.2385	52	51.7770							
4	4.3	4.3	8.6	1.4102	57	56.7556							
5	5.5	5.5	11.0	1.5917	62	61.7341							
By Linear Regression of \	on X												
	Slope, m	=	30.8	3725 In	tercept, b = 13	.0364							
Correlation	Coefficient*	=	0.9	991									

Corre	elation Coefficient*	=	0.9991
Ca	alibration Accepted	=	Yes/ <del>No</del> **

Remarks: As per client's provided information, the equipment reference no. of the calibrated High Volume Sampler has been

re-assigned from EL222 to HVS010 with respect to the update in quality management system.

 Calibrated by Date
 :
 Jackey MA
 Checked by Date
 :
 Pauline Wong

 Date
 :
 21-Apr-17
 21-Apr-17
 21-Apr-17

 $<sup>\</sup>ensuremath{^*}$  if Correlation Coefficient < 0.990, check and recalibration again.

<sup>\*\*</sup> Delete as appropriate.



Location	:	CMA6a	Calibration Date	: _	21-Apr-17
Equipment no.	:	HVS013	Calibration Due Date	: _	21-Jun-17

#### **CALIBRATION OF CONTINUOUS FLOW RECORDER**

Ambient Condition										
Temperature, T <sub>a</sub>	299	Kelvin <b>Pressure</b> , <b>P</b> <sub>a</sub>	1008	mmHg						

Orifice Transfer Standard Information											
Equipment No.         Ori002         Slope, m <sub>c</sub> 2.10714         Intercept, bc         -0.05158											
Last Calibration Date	20-May-16	$(H \times P_a / 1013.3 \times 298 / T_a)^{1/2}$									
Next Calibration Date	20-May-17		= <i>m</i>	$_{c}$ $\times$ $Q_{std} + b_{c}$							

	Calibration of TSP													
Calibration	Mai	nometer Re	eading	Q <sub>std</sub>	Continuous Flow	IC								
Point	H (inches of water)		H (inches of water)		(m <sup>3</sup> / min.)	Recorder, W	(W(P <sub>a</sub> /1013.3x298/T <sub>a</sub> ) <sup>1/2</sup> /35.31)							
	(up)	(down)	(difference)	X-axis	(CFM)	Y-axis								
1	1.4	1.4	2.8	0.8152	38	37.8371								
2	2.3	2.3	4.6	1.0380	44	43.8113								
3	3.6	3.6	7.2	1.2924	52	51.7770								
4	4.8	4.8	9.6	1.4886	56	55.7599								
5	6.1	6.1	12.2	1.6750	64	63.7256								

By Linear Regression of Y or	١X
------------------------------	----

5	Slope, m	=	29.3004	Intercept, b =	13.6098
---	----------	---	---------	----------------	---------

Correlation Coefficient\* = 0.9957

Calibration Accepted = Yes/No\*\*

Remarks: As per client's provided information, the equipment reference no. of the calibrated High Volume Sampler has been

re-assigned from EL551 to HVS013 with respect to the update in quality management system.

 Calibrated by Date
 : Jackey MA
 Checked by Date
 : Pauline Wong

 Date
 : 21-Apr-17
 21-Apr-17

<sup>\*</sup> if Correlation Coefficient < 0.990, check and recalibration again.

<sup>\*\*</sup> Delete as appropriate.

# Appendix 5.1

Monitoring Schedules for Reporting Month and Coming Reporting Month

#### Contract No. HK/2015/01 Wan Chai Development Phase II and Central-Wan Chai Bypass Sampling, Field Measurement and Testing Works (Stage 3) Environmental Monitoring Schedule May 2017

			IVIAY 20 I				
Sunday	Monday	Tuesday	Wednesday	Thursday	Friday	Saturday	
				27-Apr	28-Apr	29-A	
						24hr TSP	
						(CMA4a)	
					24hr TSP	1hr TSP	
					Impact WQM		
					Mid-ebb 13:41		
30-Api	r 1-Ma	/ 2-May	3-May	4-May	Mid-flood 20:16 5-May	6-M	
30-Api	1-ivia	Z-iviay	J-iviay	4-ividy	J-ivia)	0-141	
				24hr TSP	1hr TSP		
		Noise (daytime)		Noise (daytime)			
		Impact WQM		Impact WQM	Impact WQM	Impact WQM	
		Mid-flood 10:05 Mid-ebb 17:26		10.55	1516-1	Mid-flood 15: Mid-ebb 21:	
7-May	/ 8-Ma	/ Mid-ebb 17:26 / 9-May	10-May	Mid-ebb 19:55 11-May	Mid-flood 3:04 12-May	/ 13-M	
, maj	, o ma	, o ma,	10 may	T May	12 May	10 111	
			24hr TSP	1hr TSP			
	Noise (daytime)	Noise (daytime)					
	Impact WQM		Impact WQM		Impact WQM		
	Mid-ebb 11:0 Mid-flood 17:1		Mid-ebb 12:09 Mid-flood 18:41		Mid-ebb 13:11 Mid-flood 19:57		
14-May				18-May	Mid-flood 19:5/ 19-May		
14-Way	i S-ivia	i o-iviay	17-iviay	10-way	10-Way	20-111	
			24hr TSP				
			(CMA5b)				
		24hr TSP	1hr TSP				
	Noise (daytime)	Noise (daytime)					
	Impact WQM Mid-flood 7:4		Impact WQM Mid-flood 8:50		Impact WQM	Impact WQM	
	Mid-ebb 14:3		Mid-ebb 8:50		Mid-ebb 18:17	Mid-flood 2:	
21-May				25-May	26-May		
2 i-way	ZZ-IVIG	25-iviay	Z4-Way	25-way	ZO-IWA		
	24hr TSP	1hr TSP					
	Noise (daytime)	Noise (daytime)	1				
			1				
			1				
	Impact WQM		Impact WQM				
	Mid-ebb 9:5		Mid-ebb 11:12				
	Mid-flood 15:3	4	Mid-flood 17:33	1	I		

Mid-flood 15:34 Mid-flood 17:33

Remarks: Due to hoisting of Amber Rainstorm Warning Signal, the scheduled water quality monitoring event on 24 May 2017 during both flood and ebb tide were cancelled.

# Contract No. HK/2015/01 Wan Chai Development Phase II and Central-Wan Chai Bypass Sampling, Field Measurement and Testing Works (Stage 3)

# Tentative Environmental Monitoring Schedule June 2017

Sunday	Monday	Tuesday	Wednesday	Thursday	Friday	Saturday
		,			,	27-May
						ĺ
						24hr TSP
28-May	29-May	30-May	31-May	1-Jun	2-Jun	3-Jun
	1hr TSP				24hr TSP	1hr TSP
	IIII IOF				24111 1 3 5	III 13F
	Noise (daytime)		Noise (daytime)			
	Impact WQM		Impact WQM		Impact WQM	Impact WQM
	Mid-flood 8:11		Mid-flood 9:53		1	
	Mid-ebb 15:09		Mid-ebb 17:04		Mid-ebb 19:16	Mid-flood 2:11
4-Jun	5-Jun	6-Jun	7-Jun	8-Jun	9-Jun	10-Jun
				24hr TSP	1hr TSP	
	Noise (daytime)	Noise (daytime)				
	. , ,	, , ,				
	Impact WQM		Impact WQM		Impact WQM	
	Mid-ebb 10:09		Mid-ebb 11:19		Mid-ebb 12:19	
	Mid-flood 16:19		Mid-flood 17:55		Mid-flood 19:16	
11-Jun	12-Jun	13-Jun	14-Jun	15-Jun	16-Jun	17-Jun
			24hr TSP	1hr TSP		
	Noise (daytime)	Noise (daytime)				
	. , ,	, , ,				
	Impact WQM		Impact WQM		Impact WQM	
	Mid-flood 7:01		Mid-flood 8:10		Mid-flood 9:49	
	Mid-ebb 13:55		Mid-ebb 15:10		Mid-ebb 16:41	
18-Jun	19-Jun	20-Jun	21-Jun	22-Jun	23-Jun	24-Jun
10 0411	15 5411	25 501	21001	LL dui	20 0011	2-7 50.11
		24hr TSP	1hr TSP			
	Noise (daytime)	Noise (daytime)				
	' ' '	' ' '				
	Impact WQM		Impact WQM		Impact WQM	
	Mid-ebb 8:24		Mid-ebb 10:05		Mid-ebb 11:39	
	Mid-flood 14:05		Mid-flood 16:27		Mid-flood 18:24	
25-Jun	26-Jun	27-Jun	10.27		10.24	
	24hr TSP	1hr TSP				
	Noise (daytime)					
	Impact WQM					
	Mid-flood 7:10					
	Mid-ebb 14:05					

# Appendix 5.2

Noise Monitoring Results and Graphical Presentations



# **Noise Monitoring Result**

# Day Time (0700 - 1900hrs on normal weekdays)

Location: M1a - Harbour Road Sports Centre

								Measure	ement Noi	se Level	Baseline Level	Construction Noise Level	Limit Level
Date	Time	Weather	Leq	L10	L90	Leq	Leq	Leq					
				Unit: dB(A), (30-min)									
2/5/2017	13:30	Fine	75.5	77.0	73.0	72	73	75					
8/5/2017	14:48	Fine	75.5	76.1	70.5	72	73	75					
16/5/2017	13:48	Cloudy	78.0	80.5	73.3	72	77	75					
25/5/2017	10:45	Fine	78.2	79.5	75.7	72	77	75					

Location: M2b - Noon-day gun area

			Measur	ement Noi	se Level	Baseline Level	Construction Noise Level	Limit Level
Date	Time	Weather	Leq	L10	L90	Leq	Leq	Leq
							B(A), (30-min)	
2/5/2017	14:11	Fine	69.2	71.0	66.5	68	64	75
8/5/2017	15:37	Fine	70.5	72.0	65.5	68	67	75
18/5/2017	14:00	Cloudy	68.5	70.5	65.5	68	61	75
26/5/2017	14:00	Fine	69.3	70.9	66.9	68	64	75

Location: M3a - Tung Lo Wan Fire Station

Ī				Measur	ement Noi	se Level	Baseline Level	Construction Noise Level	Limit Level
	Date	Time	Weather	Leq	L10	L90	Leq	Leq	Leq
L							Unit: dE	3(A), (30-min)	
Ī	2/5/2017	14:55	Fine	66.1	67.0	64.5	69	66	75
	9/5/2017	10:00	Fine	66.4	67.5	63.5	69	66	75
	15/5/2017	15:00	Fine	Fine 71.4 73.0 62.5		62.5	69	68	75
Ī	25/5/2017	13:20	Fine	66.5	67.5	65.3	69	67	75

Location: M4b - Victoria Centre

			Measure	ement Nois	se Level	Baseline Noise Level	Construction Noise Level	Limit Level
Date	Time	Weather	Leq	L10	L90	Leq	Leq	Leq
						Unit: dE	3(A), (30min)	
4/5/2017	15:27	Cloudy	64.8 66.0 62.5			67	65	75
9/5/2017	10:50	Fine	66.1	67.0	63.5	67	66	75
16/5/2017	15:45	Fine	65.3 66.5 63.0		67	65	75	
25/5/2017	14:05	Fine	71.6	75.1	66.7	67	70	75

Location: M5b - City Garden

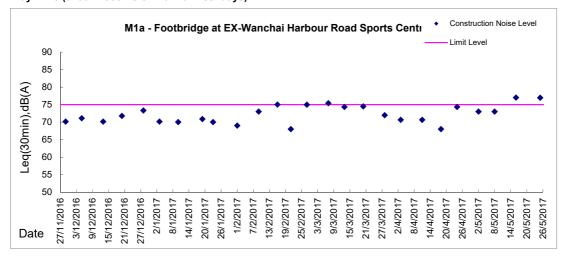
			Measure	ement Noi	se Level	Baseline Level	Construction Noise Level	Limit Level
Date	Time	Weather	Leq	L10	L90	Leq	Leq	Leq
						Unit: d	B(A), (30min)	
4/5/2017	16:10	Cloudy	70.5 74.0 67.5		68	67	75	
10/5/2017	10:05	Fine	72.8	74.5	67.5	68	71	75
18/5/2017	15:40	Fine	73.1 74.0 69.0		68	71	75	
25/5/2017	14:55	Fine	74.9 76.1 71.0		68	74	75	

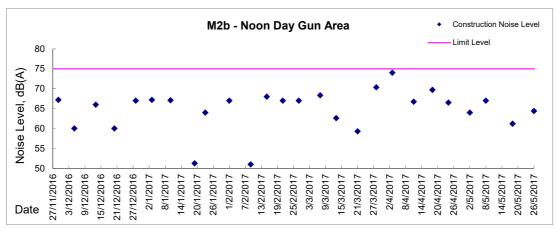
Location: M6 - HK Baptist Church Henrietta Secondary School

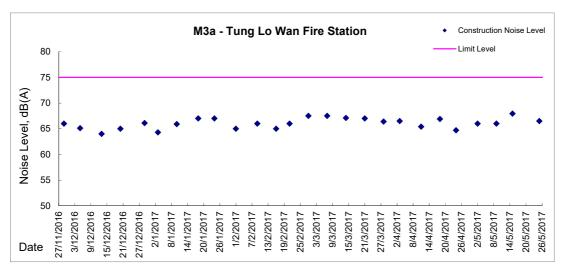
			Measur	ement Noi	se Level	Baseline Level	Construction Noise Level	Limit Level
Date	Time	Weather	Leq	L10	L90	Leq	Leq	Leq
						Unit: dl	3(A), (30-min)	
4/5/2017	16:55	Cloudy	66.8	66.8 67.5 65.0		71	67	70
10/5/2017	10:45	Fine	68.4	69.5	65.3	71	68	70
18/5/2017	15:00	Fine	69.8 70.5 66.5		71	70	70	
25/5/2017	15:30	Fine	64.4	65.8	62.3	71	64	70



Graphic Presentation of Noise Monitoring Result Day Time (0700 - 1900hrs on normal weekdays)

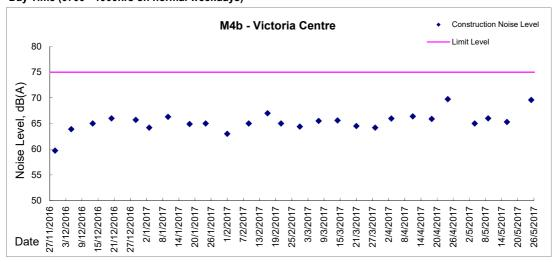


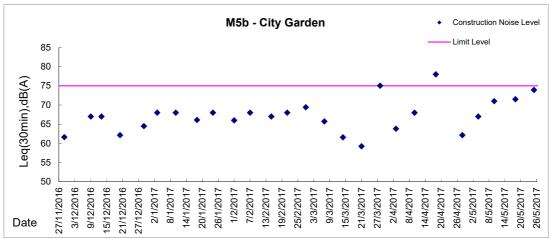


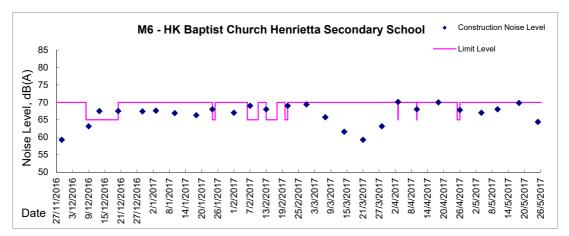




Graphic Presentation of Noise Monitoring Result Day Time (0700 - 1900hrs on normal weekdays)







# Appendix 5.3

Air Quality Monitoring Results and Graphical Presentations



Location: CMA1b - Oil Street Site Office

Report on 24-hour TSP monitoring Action Level (  $\mu$  g/m3) - 176.7 Limit Level (  $\mu$  g/m3) - 260

Date	Sampling	Weather	Filter paper				e, hr	Sampling	Flo	w Rate, m³/r	min	Total	TSP Level,
	Time	Condition	no.	Initial	Final	Initial	Final	Time, hr	Initial, Q <sub>si</sub>	Final, Q <sub>sf</sub>	Average	Volume, m <sup>3</sup>	μg/m³
28-Apr-17	8:00	Fine	20179	2.5737	2.7272	9867.84	9891.84	24.00	1.14	1.14	1.14	1637	93.8
4-May-17	8:00	Rainy	20281	2.5669	2.6705	9894.86	9918.86	24.00	1.19	1.19	1.19	1709	60.6
10-May-17	8:00	Fine	20364	2.9426	3.1379	9921.87	9945.87	24.00	1.13	1.13	1.13	1624	120.2
16-May-17	8:00	Cloudy	20420	2.8407	2.9583	9948.87	9972.87	24.00	1.18	1.18	1.18	1706	68.9
22-May-17	8:00	Cloudy	20403	2.8484	2.9709	9975.87	9999.87	24.00	1.18	1.18	1.18	1705	71.9

Report on 1-hour TSP monitoring Action Level (  $\mu$  g/m3) - 320.1 Limit Level (  $\mu$  g/m3) - 500

Date	Sampling	Weather	Filter paper	Filter Weigh	nt, g	Elapse Time	e, hr	Sampling	Flo	w Rate, m³/r	min	Total	TSP Level,
	Time	Condition	no.	Initial	Final	Initial	Final	Time, hr	Initial, Q <sub>si</sub>	Final, Q <sub>sf</sub>	Average	Volume, m <sup>3</sup>	μg/m³
29-Apr-17	8:45	Fine	20174	2.5705	2.5843	9891.84	9892.84	1.00	1.19	1.19	1.19	72	193.0
29-Apr-17	9:58	Fine	20295	2.5510	2.5669	9892.84	9893.84	1.00	1.19	1.19	1.19	72	222.3
29-Apr-17	11:00	Fine	20288	2.5763	2.5867	9893.84	9894.84	1.00	1.19	1.19	1.19	72	145.4
5-May-17	9:30	Fine	20328	2.8960	2.9045	9918.87	9919.87	1.00	1.19	1.19	1.19	71	119.4
5-May-17	11:00	Fine	20251	2.5800	2.5876	9919.87	9920.87	1.00	1.19	1.19	1.19	71	106.8
5-May-17	15:25	Fine	20369	2.8962	2.9083	9920.87	9921.87	1.00	1.19	1.19	1.19	71	170.0
11-May-17	9:05	Fine	20384	2.8443	2.8551	9945.87	9946.87	1.00	1.07	1.07	1.07	64	168.0
11-May-17	10:30	Fine	20385	2.8518	2.8604	9946.87	9947.87	1.00	1.18	1.18	1.18	71	121.2
11-May-17	13:00	Fine	20424	2.5001	2.5073	9947.87	9948.87	1.00	1.18	1.18	1.18	71	101.4
17-May-17	9:30	Fine	20395	2.8546	2.8634	9972.87	9973.87	1.00	1.18	1.18	1.18	71	123.9
17-May-17	11:00	Fine	20409	2.8425	2.8476	9973.87	9974.87	1.00	1.18	1.18	1.18	71	71.8
17-May-17	13:00	Fine	20406	2.8662	2.8758	9974.87	9975.87	1.00	1.18	1.18	1.18	71	135.1
23-May-17	9:25	Cloudy	20620	2.5496	2.5545	9999.87	10000.87	1.00	1.18	1.18	1.18	71	69.0
23-May-17	11:00	Cloudy	20614	2.5822	2.5861	10000.87	10001.87	1.00	1.18	1.18	1.18	71	54.9
23-May-17	13:00	Cloudy	20603	2.5252	2.5322	10001.87	10002.87	1.00	1.18	1.18	1.18	71	98.6



Location: CMA2a - Causeway Bay Community Centre

Report on 24-hour TSP monitoring Action Level ( $\mu$ g/m3) - 169.5 Limit Level ( $\mu$ g/m3) - 260

Date	Sampling	Weather	Filter paper	Filter Weigh	nt, g	Elapse Tim	e, hr	Sampling	Flo	w Rate, m³/ı	min	Total	TSP Level,
	Time	Condition	no.	Initial	Final	Initial	Final	Time, hr	Initial, Q <sub>si</sub>	Final, Q <sub>sf</sub>	Average	Volume, m <sup>3</sup>	μg/m³
28-Apr-17	8:00	Fine	19989	2.8681	2.9012	19477.15	19501.15	24.00	0.97	0.97	0.97	1397	23.7
4-May-17	8:00	Rainy	20283	2.5741	2.6533	19504.15	19528.15	24.00	1.04	1.04	1.04	1491	53.1
10-May-17	8:00	Fine	20365	2.9174	3.0895	19531.15	19555.15	24.00	1.03	1.03	1.03	1486	115.8
16-May-17	8:00	Cloudy	19711	2.8331	2.8950	19558.16	19582.16	24.00	0.96	0.96	0.96	1382	44.8
22-May-17	8:00	Cloudy	20402	2.8425	2.9315	19585.16	19609.16	24.00	0.96	0.96	0.96	1381	64.4

Report on 1-hour TSP monitoring Action Level (µg/m3) - 323.4 Limit Level (µg/m3) - 500

Date	Sampling	Weather	Filter paper	Filter Weigh	nt, g	Elapse Time	e, hr	Sampling	Flo	w Rate, m³/r	min	Total	TSP Level,
	Time	Condition	no.	Initial	Final	Initial	Final	Time, hr	Initial, Q <sub>si</sub>	Final, Q <sub>sf</sub>	Average	Volume, m <sup>3</sup>	μg/m³
29-Apr-17	8:30	Fine	20175	2.5861	2.5904	19501.15	19502.15	1.00	0.97	0.97	0.97	58	74.0
29-Apr-17	10:10	Fine	20168	2.5179	2.5212	19502.15	19503.15	1.00	0.97	0.97	0.97	58	56.8
29-Apr-17	13:00	Fine	20289	2.5573	2.5628	19503.15	19504.15	1.00	0.97	0.97	0.97	58	94.6
5-May-17	9:45	Fine	20327	2.9134	2.9179	19528.15	19529.15	1.00	0.96	0.96	0.96	58	77.9
5-May-17	13:00	Fine	20331	2.8938	2.9010	19529.15	19530.15	1.00	0.96	0.96	0.96	58	124.7
5-May-17	15:21	Fine	20333	2.8930	2.9038	19530.15	19531.15	1.00	0.96	0.96	0.96	58	187.0
11-May-17	9:10	Fine	20361	2.9211	2.9260	19555.15	19556.15	1.00	0.96	0.96	0.96	57	85.2
11-May-17	10:30	Fine	20431	2.4988	2.5036	19556.15	19557.15	1.00	1.10	1.10	1.10	66	72.5
11-May-17	13:00	Fine	20425	2.5083	2.5140	19557.15	19558.15	1.00	1.03	1.03	1.03	62	92.2
17-May-17	9:35	Fine	20394	2.8437	2.8484	19582.16	19583.16	1.00	0.96	0.96	0.96	58	81.6
17-May-17	11:00	Fine	20396	2.8482	2.8498	19583.16	19584.16	1.00	0.96	0.96	0.96	58	27.8
17-May-17	13:00	Fine	20405	2.8426	2.8468	19584.16	19585.16	1.00	0.96	0.96	0.96	58	72.9
23-May-17	9:25	Cloudy	20621	2.6321	2.6344	19609.16	19610.16	1.00	1.10	1.10	1.10	66	34.7
23-May-17	11:00	Cloudy	20615	2.5761	2.5779	19610.16	19611.16	1.00	1.10	1.10	1.10	66	27.2
23-May-17	13:00	Cloudy	20604	2.5405	2.5427	19611.16	19612.16	1.00	0.96	0.96	0.96	57	38.3



Location: CMA3a - CWB PRE Site Office Area

Report on 24-hour TSP monitoring Action Level ( $\mu$ g/m3) - 171 Limit Level ( $\mu$ g/m3) - 260

Date	Sampling	Weather	Filter paper	Filter Weigh	ıt, g	Elapse Time	e, hr	Sampling	Flo	w Rate, m³/ı	min	Total	TSP Level,
	Time	Condition	no.	Initial	Final	Initial	Final	Time, hr	Initial, Q <sub>si</sub>	Final, Q <sub>sf</sub>	Average	Volume, m <sup>3</sup>	μg/m³
28-Apr-17	8:00	Fine	19987	2.8477	2.9375	6967.72	6991.72	24.00	1.16	1.16	1.16	1666	53.9
4-May-17	8:00	Rainy	20248	2.5766	2.6827	6994.72	7018.72	24.00	1.15	1.15	1.15	1655	64.1
10-May-17	8:00	Fine	20334	2.9015	3.0965	7021.73	7045.73	24.00	1.15	1.14	1.15	1650	118.2
16-May-17	8:00	Cloudy	20387	2.8635	2.9145	7049.74	7073.74	24.00	1.15	1.15	1.15	1651	30.9
22-May-17	8:00	Cloudy	20401	2.8539	2.9298	7076.74	7100.74	24.00	1.15	1.14	1.15	1650	46.0

Report on 1-hour TSP monitoring Action Level (µg/m3) - 311.3 Limit Level (µg/m3) - 500

Date	Sampling	Weather	Filter paper	Filter Weigh	nt, g	Elapse Time	e, hr	Sampling	Flo	w Rate, m³/r	min	Total	TSP Level,
	Time	Condition	no.	Initial	Final	Initial	Final	Time, hr	Initial, Q <sub>si</sub>	Final, $Q_{sf}$	Average	Volume, m <sup>3</sup>	μg/m³
29-Apr-17	8:30	Fine	20176	2.5786	2.5864	6991.72	6992.72	1.00	1.16	1.16	1.16	69	112.5
29-Apr-17	9:50	Fine	20169	2.5736	2.5809	6992.72	6993.72	1.00	1.16	1.16	1.16	69	105.3
29-Apr-17	10:52	Fine	20290	2.5718	2.5790	6993.72	6994.72	1.00	1.16	1.16	1.16	69	103.8
5-May-17	9:20	Fine	20254	2.5598	2.5693	7018.73	7019.73	1.00	1.15	1.15	1.15	69	137.8
5-May-17	10:50	Fine	20252	2.5842	2.5964	7019.73	7020.73	1.00	1.15	1.15	1.15	69	177.0
5-May-17	14:50	Fine	20371	2.9154	2.9316	7020.73	7021.73	1.00	1.15	1.15	1.15	69	235.0
11-May-17	8:50	Fine	20421	2.4998	2.5038	7045.74	7046.74	1.00	1.14	1.14	1.14	69	58.2
11-May-17	13:00	Fine	20426	2.5076	2.5131	7046.74	7047.74	1.00	1.14	1.14	1.14	69	80.1
11-May-17	17:00	Fine	20383	2.8463	2.8518	7047.74	7048.74	1.00	1.14	1.14	1.14	69	80.1
17-May-17	9:15	Fine	20392	2.8505	2.8535	7073.74	7074.74	1.00	1.01	1.01	1.01	61	49.4
17-May-17	10:35	Fine	20410	2.8295	2.8339	7074.74	7075.74	1.00	1.15	1.15	1.15	69	64.0
17-May-17	13:00	Fine	20399	2.8384	2.8419	7075.74	7076.74	1.00	1.15	1.15	1.15	69	50.9
23-May-17	9:02	Cloudy	20624	2.6311	2.6334	7100.74	7101.74	1.00	1.14	1.14	1.14	69	33.5
23-May-17	10:50	Cloudy	20617	2.5264	2.5293	7101.74	7102.74	1.00	1.14	1.14	1.14	69	42.2
23-May-17	13:00	Cloudy	20606	2.5990	2.6025	7102.74	7103.74	1.00	1.14	1.14	1.14	69	51.0



Location: CMA4a - SPCA

Report on 24-hour TSP monitoring Action Level (µg/m3) - 171.2 Limit Level (µg/m3) - 260

Date	Sampling	Weather	Filter paper	Filter Weigh	ilter Weight, g		e, hr	Sampling	Flo	w Rate, m³/ı	min	Total	TSP Level,
	Time	Condition	no.	Initial	Final	Initial	Final	Time, hr	Initial, Q <sub>si</sub>	Final, Q <sub>sf</sub>	Average	Volume, m <sup>3</sup>	μg/m³
29-Apr-17	13:00	Fine	20284	2.5574	2.6429	23768.27	23792.27	24.00	0.92	0.92	0.92	1330	64.3
4-May-17	8:00	Rainy	20259	2.5827	2.6645	23792.27	23816.27	24.00	0.92	0.92	0.92	1323	61.8
10-May-17	8:00	Fine	20367	2.9088	3.0387	23819.29	23843.29	24.00	0.92	0.91	0.92	1318	98.6
16-May-17	8:00	Cloudy	20432	2.5155	2.5525	23846.29	23870.29	24.00	0.85	0.85	0.85	1224	30.2
22-May-17	8:00	Cloudy	20400	2.8468	2.9035	23873.29	23897.29	24.00	0.78	0.78	0.78	1127	50.3

Remarks: Due to interruption of electricity, the 24hr TSP was rescheduled from 28 April 2017 to 29 April 2017.

Report on 1-hour TSP monitoring Action Level ( $\mu$ g/m3) - 312.5 Limit Level ( $\mu$ g/m3) - 500

Date	Sampling	Weather	Filter paper	Filter Weigh	nt, g	Elapse Time	e, hr	Sampling	Flo	w Rate, m³/ı	min	Total	TSP Level,
	Time	Condition	no.	Initial	Final	Initial	Final	Time, hr	Initial, Q <sub>si</sub>	Final, Q <sub>sf</sub>	Average	Volume, m <sup>3</sup>	μg/m <sup>3</sup>
29-Apr-17	8:30	Fine	20247	2.5861	2.5938	23765.27	23766.27	1.00	0.92	0.92	0.92	55	138.8
29-Apr-17	9:55	Fine	20170	2.5724	2.5777	23766.27	23767.27	1.00	0.92	0.92	0.92	55	95.5
29-Apr-17	11:00	Fine	20293	2.5688	2.5737	23767.27	23768.27	1.00	0.92	0.92	0.92	55	88.3
5-May-17	9:25	Fine	20326	2.9080	2.9144	23816.28	23817.28	1.00	0.79	0.79	0.79	47	135.8
5-May-17	13:00	Fine	20330	2.9119	2.9192	23817.28	23818.28	1.00	0.79	0.79	0.79	47	154.9
5-May-17	14:30	Fine	20249	2.5733	2.5810	23818.28	23819.28	1.00	0.79	0.79	0.79	47	163.4
11-May-17	8:50	Fine	20362	2.9258	2.9332	23843.29	23844.29	1.00	0.91	0.91	0.91	55	134.9
11-May-17	10:15	Fine	20356	2.9070	2.9150	23844.29	23845.29	1.00	0.91	0.91	0.91	55	145.9
11-May-17	13:00	Fine	20427	2.5323	2.5364	23845.29	23846.29	1.00	0.91	0.91	0.91	55	74.8
17-May-17	9:15	Fine	20393	2.8553	2.8589	23870.29	23871.29	1.00	0.92	0.92	0.92	55	65.5
17-May-17	10:30	Fine	20412	2.8200	2.8225	23871.29	23872.29	1.00	0.92	0.92	0.92	55	45.5
17-May-17	13:00	Fine	20407	2.8600	2.8630	23872.29	23873.29	1.00	0.92	0.92	0.92	55	54.6
23-May-17	9:00	Cloudy	20623	2.6474	2.6484	23897.30	23898.30	1.00	0.78	0.78	0.78	47	21.3
23-May-17	10:50	Cloudy	20618	2.5606	2.5622	23898.30	23899.30	1.00	0.78	0.78	0.78	47	34.1
23-May-17	13:00	Cloudy	20607	2.5765	2.5783	23899.30	23900.30	1.00	0.78	0.78	0.78	47	38.4



Location: CMA5b - Pedestrian Plaza

Report on 24-hour TSP monitoring Action Level ( $\mu$ g/m3) - 181 Limit Level ( $\mu$ g/m3) - 260

Date	Sampling	Weather	Filter paper	Filter Weigh	ıt, g	Elapse Time, hr		Sampling	Flow Rate, m³/min			Total	TSP Level,
	Time	Condition	no.	Initial	Final	Initial	Final	Time, hr	Initial, Q <sub>si</sub>	Final, Q <sub>sf</sub>	Average	Volume, m <sup>3</sup>	μg/m³
28-Apr-17	8:00	Fine	19990	2.8503	2.9953	8322.75	8346.75	24.00	0.77	0.76	0.77	1102	131.6
4-May-17	8:00	Rainy	20287	2.5761	2.6398	8349.75	8373.75	24.00	0.76	0.76	0.76	1093	58.3
10-May-17	8:00	Fine	20370	2.8924	3.1178	8376.75	8400.75	24.00	0.88	0.88	0.88	1267	177.9
17-May-17	16:20	Fine	20550	2.5669	2.7077	8406.76	8430.76	24.00	0.82	0.82	0.82	1179	119.4
22-May-17	8:00	Cloudy	20536	2.5506	2.6304	8430.79	8454.79	24.00	0.79	0.79	0.79	1133	70.4

Remarks: Due to interruption of electricity, the 24hr TSP was rescheduled from 16 May 2017 to 17 May 2017.

Report on 1-hour TSP monitoring Action Level (μg/m3) - 332 Limit Level (μg/m3) - 500

Date	Sampling	Weather	Filter paper	Filter Weight, g		Elapse Time, hr		Sampling	Flow Rate, m <sup>3</sup> /min			Total	TSP Level,
	Time	Condition	no.	Initial	Final	Initial	Final	Time, hr	Initial, Q <sub>si</sub>	Final, Q <sub>sf</sub>	Average	Volume, m <sup>3</sup>	μg/m³
29-Apr-17	8:30	Fine	20178	2.5946	2.6054	8346.75	8347.75	1.00	0.76	0.76	0.76	46	235.6
29-Apr-17	9:33	Fine	20173	2.5757	2.5886	8347.75	8348.75	1.00	0.76	0.76	0.76	46	281.4
29-Apr-17	10:40	Fine	20294	2.5919	2.6010	8348.75	8349.75	1.00	0.89	0.89	0.89	53	170.6
5-May-17	8:05	Fine	20262	2.5573	2.5696	8373.75	8374.75	1.00	0.76	0.76	0.76	46	270.2
5-May-17	10:04	Fine	20329	2.8965	2.9095	8374.75	8375.75	1.00	0.76	0.76	0.76	46	285.6
5-May-17	13:00	Fine	20374	2.8945	2.9125	8375.75	8376.75	1.00	0.91	0.91	0.91	55	328.2
11-May-17	8:30	Fine	20263	2.5582	2.5647	8400.76	8401.76	1.00	0.82	0.82	0.82	49	132.6
11-May-17	9:45	Fine	20360	2.8952	2.9005	8401.76	8402.76	1.00	0.75	0.75	0.75	45	117.0
11-May-17	13:00	Fine	20430	2.4996	2.5082	8402.76	8403.76	1.00	0.88	0.88	0.88	53	163.1
17-May-17	8:30	Fine	20537	2.5667	2.5757	8403.76	8404.76	1.00	0.76	0.76	0.76	45	198.3
17-May-17	13:00	Fine	20408	2.8443	2.8535	8404.76	8405.76	1.00	0.76	0.76	0.76	45	202.8
17-May-17	14:28	Fine	20551	2.5723	2.5860	8405.76	8406.76	1.00	0.76	0.76	0.76	45	301.9
23-May-17	8:25	Cloudy	20578	2.5833	2.5855	8454.80	8455.80	1.00	0.76	0.76	0.76	45	48.6
23-May-17	10:00	Cloudy	20619	2.5447	2.5482	8455.80	8456.80	1.00	0.82	0.82	0.82	49	71.4
23-May-17	13:00	Cloudy	20584	2.5931	2.6002	8456.80	8457.80	1.00	0.79	0.82	0.80	48	147.6



Location: CMA6a - WD2 PRE Office

 $\begin{array}{ccc} \text{Report on 24-hour TSP monitoring} \\ \text{Action Level -} & 187.3 & \mu\text{g/m3} \\ \text{Limit Level -} & 260 & \mu\text{g/m3} \end{array}$ 

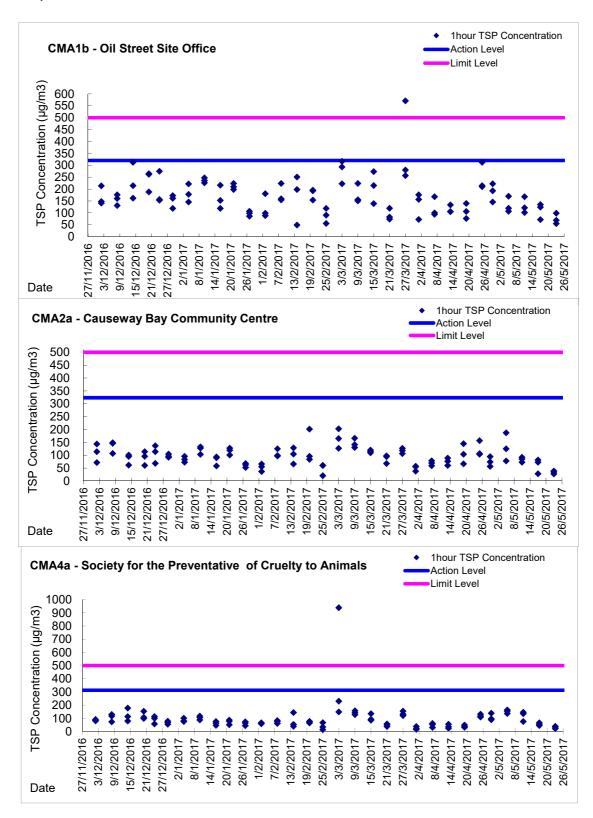
Date	Sampling	Weather	Filter paper	Filter Weigh	nt, g	Elapse Time	e, hr	Sampling	Flo	w Rate, m³/ı	min	Total	TSP Level,
	Time	Condition	no.	Initial	Final	Initial	Final	Time, hr	Initial, Q <sub>si</sub>	Final, Q <sub>sf</sub>	Average	Volume, m <sup>3</sup>	μg/m³
28-Apr-17	8:00	Fine	19981	2.8497	2.9358	2010.31	2034.31	24.00	0.92	0.92	0.92	1323	65.1
4-May-17	8:00	Rainy	20286	2.5364	2.6165	2037.32	2061.32	24.00	0.81	0.81	0.81	1170	68.4
10-May-17	8:00	Fine	20366	2.9221	3.0915	2064.34	2088.34	24.00	0.91	0.91	0.91	1307	129.6
16-May-17	8:00	Cloudy	20423	2.5004	2.5644	2091.34	2115.34	24.00	0.91	0.91	0.91	1308	48.9
22-May-17	8:00	Cloudy	18475	2.8613	2.9445	2118.36	2142.36	24.00	0.91	0.91	0.91	1307	63.7

Report on 1-hour TSP monitoring Action Level - 300.1  $\mu$  g/m $^3$  Limit Level - 500  $\mu$  g/m $^3$ 

Date	Sampling	Weather	Filter paper	Filter Weigh	ıt, g	Elapse Time	e, hr	Sampling	Flo	w Rate, m³/r	min	Total	TSP Level,
	Time	Condition	no.	Initial	Final	Initial	Final	Time, hr	Initial, Q <sub>si</sub>	Final, Q <sub>sf</sub>	Average	Volume, m <sup>3</sup>	μg/m³
29-Apr-17	8:02	Fine	29246	2.5713	2.5803	2034.31	2035.31	1.00	0.79	0.79	0.79	47	191.0
29-Apr-17	9:25	Fine	20172	2.5715	2.5776	2035.31	2036.31	1.00	0.79	0.79	0.79	47	129.4
29-Apr-17	10:28	Fine	20292	2.5779	2.5860	2036.31	2037.31	1.00	0.79	0.79	0.79	47	171.9
5-May-17	8:30	Fine	20260	2.5939	2.5988	2061.32	2062.32	1.00	0.91	0.91	0.91	55	89.7
5-May-17	10:05	Fine	20266	2.5958	2.6017	2062.32	2063.32	1.00	0.91	0.91	0.91	55	108.0
5-May-17	13:00	Fine	20372	2.9109	2.9241	2063.32	2064.32	1.00	0.91	0.91	0.91	55	241.6
11-May-17	8:10	Fine	20365	2.5548	2.5582	2088.34	2089.34	1.00	0.91	0.91	0.91	54	62.5
11-May-17	9:45	Fine	20359	2.9082	2.9164	2089.34	2090.34	1.00	0.91	0.91	0.91	54	150.8
11-May-17	13:00	Fine	20429	2.5001	2.5059	2090.34	2091.34	1.00	0.91	0.91	0.91	54	106.6
17-May-17	8:20	Fine	20391	2.8631	2.8645	2115.34	2116.34	1.00	0.78	0.78	0.78	47	30.0
17-May-17	10:10	Fine	20411	2.8417	2.8432	2116.34	2117.34	1.00	0.78	0.78	0.78	47	32.2
17-May-17	13:00	Fine	20398	2.8472	2.8503	2117.34	2118.34	1.00	0.91	0.91	0.91	54	56.9
23-May-17	8:35	Cloudy	20625	2.6310	2.6342	2142.36	2143.36	1.00	0.91	0.91	0.91	54	58.8
23-May-17	10:00	Cloudy	20580	2.5589	2.5624	2143.36	2144.36	1.00	0.91	0.91	0.91	54	64.3
23-May-17	13:00	Cloudy	20613	2.5312	2.5348	2144.36	2145.36	1.00	0.91	0.91	0.91	54	66.2

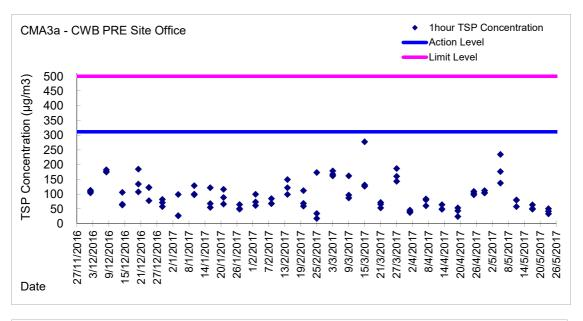


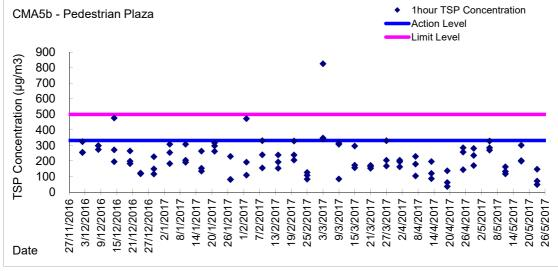
**Graphic Presentation of 1 hour TSP Result** 

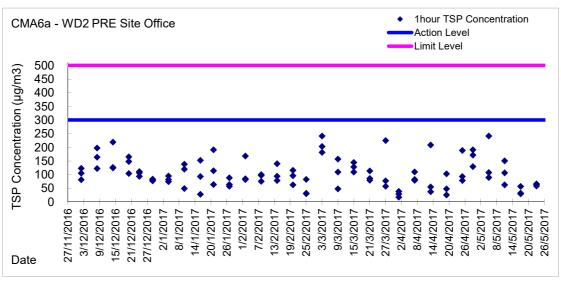




#### **Graphic Presentation of 1 hour TSP Result**

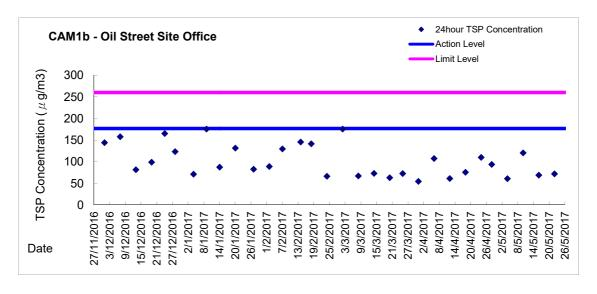


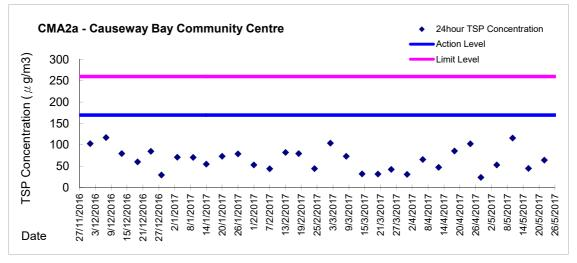


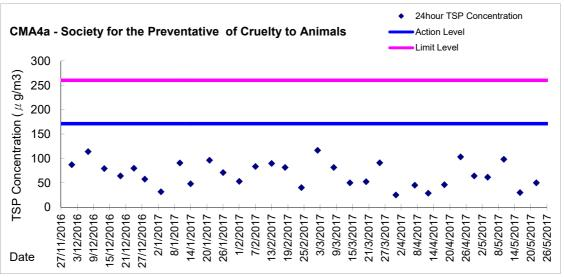




**Graphic Presentation of 24 hour TSP Result** 

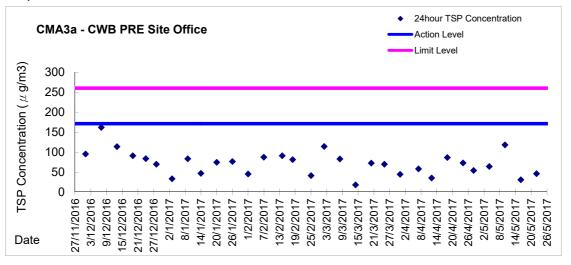


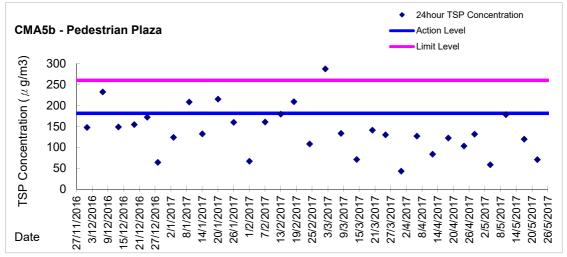


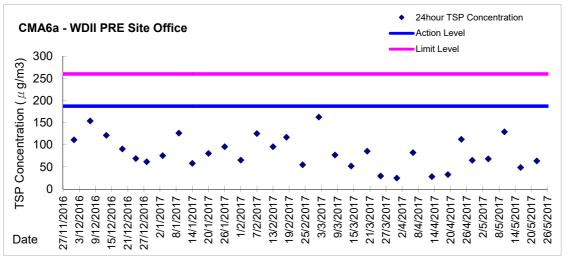




**Graphic Presentation of 24 hour TSP Result** 







# Appendix 5.4

Water Quality Monitoring Results and Graphical Presentations



#### Water Monitoring Result at C7 - Windsor House Mid-Flood Tide

Date	Time	Weater Condition	Samplin	g Depth	Wat	er Temp	erature		pН			Salini ppt	ty	D	O Satur	ation		DO mg/L			Turbid		Suspend	
		Condition	r	n	Va		Average	Va	lue	Average	Va		Average	Va	lue	Average	Va		Average	Va		Average		Average
28/4/2017	19:40	Cloudy	Middle	-	22.80	22.80	22.80	8.11	8.11	8.12	31.43	31.43	31.45	75.8	75.9	75.6	5.44	5.44	5.42	5.21	5.05	5.10	3	3.50
20/4/2017	19:41	Cloudy	Middle	-	22.80	22.80	22.00	8.12	8.12	0.12	31.46	31.46	31.43	75.2	75.4	75.0	5.40	5.41	3.42	5.11	5.03	3.10	4	3.30
2/5/2017	10:00	Fine	Middle	-	25.30	25.30	25.45	8.30	8.30	8.30	31.20	31.20	31.19	90.9	91.1	90.7	6.24	6.25	6.22	4.02	4.06	4.07	<2	<2
2/0/2011	10:02	1 1110	Middle	-	25.60	25.60	20.40	8.30	8.30	0.00	31.18	31.18	01.10	90.7	90.0	00.1	6.23	6.17	0.22	4.09	4.12	4.07	<2	
5/5/2017	0:57	Cloudy	Middle	-	24.80	24.80	24.80	8.10	8.10	8.10	30.06	30.06	30.06	75.1	75.5	75.4	5.15	5.21	5.19	4.22	4.08	4.13	3	4.00
0,0,2011	0:58	Cicacy	Middle	-	24.80	24.80	21.00	8.10	8.10	0.10	30.06	30.06	00.00	76.1	74.7	7 0	5.25	5.15	0.10	4.10	4.13	0	5	1.00
6/5/2017	14:20	Fine	Middle	-	26.50	26.50	26.80	8.23	8.23	8.24	30.82	30.82	30.79	94.1	93.1	93.3	6.32	6.25	6.26	4.09	4.14	4.11	2	3.00
	14:22		Middle	-	27.10	27.10		8.24	8.24		30.76	30.76		93.3	92.6		6.26	6.21		4.12	4.09		4	
8/5/2017	16:05	Fine	Middle	-	26.40	26.40	26.50	8.32	8.32	8.32	31.71	31.71	31.71	90.1	90.0	89.8	6.07	6.05	6.04	3.51	3.54	3.51	5	4.00
	16:07		Middle	-	26.60	26.60		8.32	8.32		31.71	31.71		89.5	89.5		6.02	6.02		3.49	3.49		3	
10/5/2017	18:00	Cloudy	Middle	-	26.40	26.40	26.40	8.01	8.01	8.01	30.74	30.74	30.74	75.3	75.4	75.1	4.93	4.94	4.92	1.55	1.54	1.55	2	2.00
	18:01		Middle	-	26.40	26.40		8.01	8.01		30.74	30.74		75.0	74.6		4.91	4.89		1.57	1.53		<2	
12/5/2017	18:25	Cloudy	Middle	-	26.80	26.80	26.80	8.04	8.04	8.05	30.65	30.65	30.65	75.7	75.1	75.4	5.10	5.06	5.08	4.86	4.64	4.78	5	5.00
	18:26		Middle	-	26.80	26.80		8.06	8.06		30.65	30.65		75.6	75.2		5.09	5.06		4.70	4.91		<2	
15/5/2017	7:55	Cloudy	Middle	-	25.80	25.80	25.85	7.92	7.92	7.93	30.49	30.49	30.49	83.0	83.4	83.2	5.68	5.71	5.70	3.50	3.51	3.53	<2	2.00
	7:57		Middle	-	25.90	25.90		7.93	7.93		30.49	30.49		82.9	83.6		5.68	5.72		3.54	3.55		2	
17/5/2017	11:30	Fine	Middle	-	26.60	26.60	26.70	7.92	7.92	7.93	30.87	30.87	30.88	84.9	85.1	84.8	5.72	5.73	5.71	5.94	5.93	5.93	5	4.50
	11:32		Middle	-	26.80	26.80		7.94	7.94		30.88	30.88		84.6	84.7		5.70	5.70		5.92	5.92		4	
20/5/2017	22:51	Cloudy	Middle	-	25.20	25.20	25.20	8.13	8.13	8.13	31.85	31.85	31.85	71.1	71.7	71.8	4.88	4.93	4.93	2.85	2.82	2.80	<2	3.00
	22:52		Middle	-	25.20	25.20		8.13	8.13		31.85	31.85		72.9	71.3		5.01	4.90		2.78	2.75		3	
22/5/2017	15:50	Cloudy	Middle	-	25.60	25.60	25.60	8.00	8.00	8.01	31.30	31.30	31.30	85.8	85.9	85.5	5.87	5.88	5.85	4.96	4.99	5.00	4	3.50
	15:52	Amber	Middle Middle	-	25.60	25.60		8.02	8.02		31.30	31.30		85.5	84.8		5.86	5.80		5.05	5.00		3	
24/5/2017		Rainstorm Warning	Middle				-	-		-			-			-			-	_		-	-	-
	18:30	Sginal	Middle		25.90	25.90		8.02	8.02		30.46	30.46		72.8	73.0		4.97	4.99		4.51	4.53		3	
26/5/2017	18:31	Cloudy	Middle		25.90	25.90	25.90	8.00	8.00	8.01	30.47	30.47	30.47	72.8	73.5	73.0	4.99	5.03	5.00	4.49	4.42	4.49	<2	3.00
	10.31		iviluule	-	20.90	20.90		0.00	6.00		30.47	30.47		12.0	13.5		4.99	5.03		4.49	4.42		~2	



#### Water Monitoring Result at C1 - HKCEC Extension Mid-Flood Tide

Date	Time	Weater Condition	Samplin	g Depth	Wat	er Temp	erature		pН			Salinit	ту	D	O Satur	ration		DO mg/L			Turbid NTU		Suspend	
		Condition	n	n	Va	lue	Average	Va	lue	Average	Va		Average	Va	alue	Average	Va		Average	Va	ilue	Average		Average
28/4/2017	21:57	Cloudy	Middle	2.5	22.10	22.10	22.05	8.16	8.16	8.18	31.90	31.90	31.91	76.1	76.0	76.1	5.63	5.60	5.62	6.98	6.68	6.77	5	5.50
20/4/2017	21:58	Cloudy	Middle	2.5	22.00	22.00	22.05	8.19	8.19	0.10	31.91	31.91	31.91	76.0	76.2	70.1	5.62	5.64	5.02	6.70	6.72	0.77	6	5.50
2/5/2017	11:25	Fine	Middle	2.5	24.40	24.40	24.45	8.38	8.38	8.38	31.46	31.46	31.47	88.7	88.7	88.6	6.19	6.18	6.18	4.10	4.00	4.02	2	2.50
2/3/2011	11:27	Tille	Middle	2.5	24.50	24.50	24.43	8.38	8.38	0.50	31.47	31.47	51.47	88.7	88.3	00.0	6.18	6.15	0.10	4.00	3.98	4.02	3	2.50
5/5/2017	0:46	Cloudy	Middle	2.5	24.80	24.80	24.85	7.87	7.88	7.89	30.09	30.09	30.09	76.9	77.9	77.9	5.36	5.43	5.43	5.54	5.50	5.47	2	2.50
3/3/2017	0:47	Cloudy	Middle	2.5	24.90	24.90	24.03	7.90	7.89	7.09	30.09	30.09	30.09	78.5	78.2	11.9	5.47	5.45	3.43	5.45	5.40	5.47	3	2.50
6/5/2017	16:05	Fine	Middle	3.0	25.80	25.80	25.85	8.36	8.36	8.36	31.11	31.11	31.11	83.8	84.1	84.0	5.73	5.74	5.74	2.96	2.90	2.93	7	7.50
0/3/2017	16:07	Tille	Middle	3.0	25.90	25.90	20.00	8.36	8.36	0.50	31.10	31.10	31.11	84.0	84.0	04.0	5.74	5.73	5.14	2.93	2.94	2.55	8	7.50
8/5/2017	17:55	Fine	Middle	3.0	25.30	25.30	25.30	8.39	8.39	8.39	31.48	31.48	31.51	83.8	83.9	82.7	5.76	5.77	5.68	3.95	3.94	3.88	4	3.50
0/0/2011	17:57	1 1110	Middle	3.0	25.30	25.30	20.00	8.39	8.39	0.00	31.54	31.54	01.01	81.4	81.5	02.1	5.59	5.60	0.00	3.85	3.78	0.00	3	0.00
10/5/2017	20:03	Cloudy	Middle	2.5	27.00	27.00	27.00	7.84	7.84	7.86	31.03	31.03	31.04	74.4	75.4	75.4	4.91	4.98	4.98	3.68	3.49	3.55	4	3.50
10/0/2011	20:04	Oloudy	Middle	2.5	27.00	27.00	27.00	7.87	7.87	7.00	31.04	31.04	01.01	76.1	75.6	70	5.02	4.99	1.00	3.42	3.61	0.00	3	0.00
12/5/2017	19:53	Cloudy	Middle	2.5	25.80	25.80	25.80	8.14	8.14	8.15	30.37	30.37	30.37	71.0	71.6	71.4	4.85	4.88	4.87	4.97	4.91	4.99	6	5.50
	19:54	J ,	Middle	2.5	25.80	25.80		8.15	8.15		30.37	30.38		71.4	71.6		4.87	4.89		5.06	5.03		5	
15/5/2017	10:20	Cloudy	Middle	3.0	25.50	25.50	25.50	8.04	8.04	8.04	30.50	30.50	30.50	82.9	83.1	83.0	5.71	5.73	5.72	2.67	2.50	2.50	2	2.00
	10:22	,	Middle	3.0	25.50	25.50		8.04	8.04		30.50	30.50		82.9	83.0		5.72	5.73		2.42	2.42		2	
17/5/2017	10:50	Fine	Middle	3.0	25.90	25.90	25.90	7.97	7.97	7.98	31.02	31.02	31.02	86.4	86.5	86.5	5.89	5.90	5.90	2.34	2.22	2.23	<2	2.00
	10:52		Middle	3.0	25.90	25.90		7.98	7.98		31.02	31.02		86.6	86.3		5.90	5.89		2.19	2.17		2	
20/5/2017	23:38	Cloudy	Middle	2.5	26.30	26.30	#REF!	7.98	7.98	7.97	30.79	30.79	30.79	73.3	74.9	74.2	4.99	5.09	5.05	1.03	1.04	1.06	<2	3.00
	23:39	,	Middle	2.5	#REF!	26.20		7.95	7.95		30.79	30.79		75.1	73.3		5.11	4.99		1.08	1.09		3	
22/5/2017	15:20	Cloudy	Middle	3.0	25.30	25.30	25.30	8.05	8.05	8.05	31.18	31.18	31.18	81.9	81.3	81.9	5.65	5.60	5.66	4.80	4.82	4.78	4	4.50
	15:22	j	Middle	3.0	25.30	25.30		8.05	8.05		31.18	31.18		82.2	82.3		5.70	5.67		4.76	4.73		5	
24/5/2017	-	Amber Rainstorm	Middle	-	-	-	_	-	-	_	-	-	_	-	-	_	-	-	_	-	-	-	-	_
	-	Warning Sginal	Middle	-	-	-		-	-		-	-		-	-		-	-		-	-		-	
26/5/2017	20:05	Cloudy	Middle	2.5	25.00	25.00	25.00	8.18	8.18	8.18	30.79	30.79	30.79	80.7	80.8	80.5	5.60	5.60	5.58	2.88	2.95	2.96	5	5.00
	20:06	- ,	Middle	2.5	25.00	25.00		8.18	8.18		30.79	30.79		80.3	80.2		5.57	5.56		2.99	3.02		5	



#### Water Monitoring Result at P1 - HKCEC Phase I Mid-Flood Tide

Date	Time	Weater Condition		g Depth	Wat	er Temp	perature		pH -			Salinit	ту	D	OO Satur	ation		DO mg/L			Turbid NTU		Suspend	
		Condition	r	n	Va	lue	Average	Va	llue	Average	Va	lue	Average	Va	alue	Average	Va	lue	Average	Va	llue	Average		Average
28/4/2017	21:30	Cloudy	Middle	2.5	22.20	22.20	22.20	8.24	8.24	8.24	31.46	31.46	31.46	80.1	79.4	79.5	5.92	5.85	5.86	5.95	5.99	5.94	3	3.00
20/4/2011	21:31	Oloudy	Middle	2.5	22.20	22.20	ZZ.ZO	8.24	8.24	0.24	31.46	31.46	01.40	79.5	78.8	70.0	5.86	5.82	0.00	6.00	5.83	0.04	3	0.00
2/5/2017	11:05	Fine	Middle	2.5	25.20	25.20	25.30	8.36	8.36	8.38	31.31	31.31	31.32	90.6	90.5	90.4	6.23	6.22	6.22	3.24	3.23	3.23	3	4.00
2/0/2011	11:07	1 1110	Middle	2.5	25.40	25.40	20.00	8.39	8.39	0.00	31.32	31.32	01.02	90.0	90.5	00.4	6.19	6.22	U.EE	3.23	3.23	0.20	5	4.00
5/5/2017	0:13	Cloudy	Middle	2.5	24.80	24.80	24.85	8.08	8.08	8.09	30.39	30.39	30.39	75.2	77.4	76.3	5.24	5.39	5.31	4.07	4.03	3.97	3	3.00
	0:14	,	Middle	2.5	24.90	24.90		8.09	8.09		30.39	30.39		75.2	77.2		5.23	5.37		3.93	3.86		3	
6/5/2017	15:45	Fine	Middle	3.0	26.50	26.50	26.70	8.36	8.36	8.38	31.07	31.07	31.07	94.0	94.3	94.0	6.32	6.34	6.32	1.99	1.88	1.94	10	9.00
	15:47		Middle	3.0	26.90	26.90		8.39	8.39		31.06	31.06		94.0	93.7		6.32	6.29		1.94	1.94		8	
8/5/2017	17:35	Fine	Middle	3.0	25.60	25.60	25.70	8.32	8.32	8.34	31.64	31.64	31.64	83.3	82.8	82.2	5.68	5.65	5.60	3.53	3.50	3.44	3	3.50
	17:37		Middle	3.0	25.80	25.80		8.35	8.35		31.63	31.63		80.2	82.5		5.46	5.61		3.41	3.30		4	
10/5/2017	19:30	Cloudy	Middle	2.5	27.00	27.00	27.00	8.06	8.06	8.07	31.03	31.03	31.03	78.7	78.1	77.7	5.22	5.18	5.15	4.44	4.30	4.27	4	3.50
	19:31	,	Middle	2.5	27.00	27.00		8.08	8.08		31.02	31.02		76.8	77.2		5.09	5.11		4.22	4.11		3	
12/5/2017	19:30	Cloudy	Middle	2.5	26.00	26.00	26.05	8.16	8.16	8.17	30.51	30.51	30.51	73.4	76.9	76.6	5.00	5.24	5.22	4.04	3.70	3.73	4	4.00
	19:31	-	Middle	2.5	26.10	26.10		8.17	8.17		30.51	30.51		78.2	78.0		5.32	5.31		3.53	3.66		4	
15/5/2017	10:00	Cloudy	Middle	3.0	25.40	25.40	25.40	7.94	7.94	7.98	30.49	30.49	30.50	82.0	82.0	82.2	5.66	5.66	5.67	2.78	2.72	2.72	<2	<2
	10:02		Middle	3.0	25.40	25.40		8.01	8.01		30.50	30.50		82.2	82.5		5.67	5.70		2.70	2.68		<2	
17/5/2017	10:30	Fine	Middle	3.0	26.40	26.40	26.55	7.84	7.84	7.87	31.19	31.19	31.19	84.2	84.0	84.7	5.67	5.65	5.61	2.74	2.72	2.72	2	2.50
	10:32		Middle	3.0	26.70	26.70		7.90	7.90		31.18	31.18		87.9	82.8		5.56	5.57		2.71	2.69		3	
20/5/2017	23:10	Cloudy	Middle	2.5	26.00	26.00	25.93	7.94	7.95	7.96	31.14	31.14	31.14	72.6	74.7	73.7	4.95	5.09	5.02	1.88	1.94	1.83	<2	<2
	23:11		Middle	2.5	25.90	25.80		7.97	7.97		31.14	31.14		74.0	73.5		5.04	5.01		1.71	1.80		<2	
22/5/2017	15:00	Cloudy	Middle	3.0	25.20	25.20	25.20	7.98	7.98	7.99	31.36	31.36	31.37	85.5	85.1	85.0	5.89	5.87	5.86	3.27	3.23	3.23	3	3.00
	15:02	Amber	Middle	3.0	25.20	25.20		7.99	7.99		31.37	31.37		85.1	84.3	 	5.87	5.81		3.21	3.19		3	
24/5/2017	-	Rainstorm Warning	Middle	-	-	-	-	-	-	-	-	-	-	-	-	-	-	-	-	-	-	-	-	
	-	Sginal	Middle	-	-	-		-	-		-	-		-	-		-	-		-	-		-	
26/5/2017	19:35	Cloudy	Middle	2.5	25.10	25.10	25.10	8.14	8.14	8.14	30.98	30.98	30.98	82.5	83.2	82.7	5.71	5.76	5.72	7.30	7.18	7.13	3	3.00
	19:36		Middle	2.5	25.10	25.10		8.14	8.14		30.98	30.98		82.0	83.1		5.67	5.74		6.98	7.06		<2	



#### Water Monitoring Result at P3 - APA Mid-Flood Tide

Date	Time	Weater Condition	Samplin	g Depth	Wat	er Temp	perature		pH -			Salinit	ту	D	OO Satur	ation		DO mg/L			Turbid NTU		Suspend	led Solids
		Condition	r	n	Va	-	Average	Va	lue	Average	Va		Average	Va		Average	Va		Average	Va		Average		Average
28/4/2017	21:35	Cloudy	Middle	2.5	22.00	22.00	22.00	8.25	8.25	8.25	31.46	31.46	31.46	80.0	81.1	80.4	5.93	6.02	5.96	6.68	6.54	6.60	3	2.50
20/4/2017	21:36	Oloudy	Middle	2.5	22.00	22.00	22.00	8.25	8.25	0.20	31.46	31.46	31.40	80.0	80.3	00.4	5.92	5.95	0.00	6.56	6.62	0.00	2	2.50
2/5/2017	11:10	Fine	Middle	2.5	24.60	24.60	24.70	8.38	8.38	8.38	31.29	31.29	31.29	86.9	87.3	86.7	6.04	6.07	6.03	2.83	2.78	2.81	<2	<2
2/3/2011	11:12	TING	Middle	2.5	24.80	24.80	24.70	8.38	8.38	0.00	31.29	31.29	31.23	87.1	85.6	00.7	6.05	5.94	0.00	2.77	2.86	2.01	<2	٠,٢
5/5/2017	0:20	Cloudy	Middle	2.5	24.90	24.90	24.90	8.15	8.15	8.16	30.40	30.40	30.40	80.7	81.4	81.7	5.62	5.66	5.68	5.71	5.73	5.70	2	2.00
3/3/2017	0:21	Oloudy	Middle	2.5	24.90	24.90	24.50	8.16	8.16	0.10	30.40	30.40	30.40	82.4	82.2	01.7	5.73	5.72	5.00	5.66	5.69	5.70	2	2.00
6/5/2017	15:50	Fine	Middle	3.0	25.80	25.80	25.90	8.40	8.40	8.40	31.01	31.01	31.00	91.0	91.2	90.6	6.21	6.22	6.18	1.78	1.77	1.77	10	9.00
0/0/2017	15:52	1 1110	Middle	3.0	26.00	26.00	20.00	8.40	8.40	0.40	30.99	30.99	01.00	90.0	90.3	00.0	6.14	6.15	0.10	1.77	1.77	1.77	8	0.00
8/5/2017	17:40	Fine	Middle	3.0	25.40	25.40	25.40	8.37	8.37	8.37	31.60	31.60	31.60	82.3	82.7	82.3	5.65	5.67	5.65	3.45	3.44	3.42	2	2.00
5/5/25 11	17:42		Middle	3.0	25.40	25.40	20.10	8.37	8.37	0.01	31.60	31.60	01.00	81.5	82.7	02.0	5.59	5.67	0.00	3.40	3.39	02	<2	2.00
10/5/2017	19:36	Cloudy	Middle	2.5	27.00	27.10	27.05	8.10	8.10	8.11	31.06	31.06	31.06	76.2	77.1	76.6	5.06	5.12	5.09	4.79	4.91	4.85	4	3.50
10,0,2011	19:37	Cicacy	Middle	2.5	27.10	27.00	27.00	8.11	8.11	0	31.06	31.06	01.00	76.8	76.2	7 0.0	5.10	5.06	0.00	4.89	4.82		3	0.00
12/5/2017	19:37	Cloudy	Middle	2.5	25.80	25.80	25.85	8.18	8.18	8.18	30.48	30.48	30.48	71.0	73.5	73.6	4.99	5.02	5.06	4.87	4.85	4.86	5	5.50
	19:38	,	Middle	2.5	25.90	25.90		8.17	8.17		30.48	30.48		74.9	74.8		5.12	5.11		4.84	4.86		6	
15/5/2017	10:05	Cloudy	Middle	3.0	25.50	25.50	25.50	8.04	8.04	8.04	30.35	30.35	30.35	82.1	81.7	81.6	5.66	5.64	5.63	2.14	2.17	2.17	<2	<2
	10:07	,	Middle	3.0	25.50	25.50		8.04	8.04		30.35	30.35		81.7	80.7		5.64	5.57		2.18	2.18		<2	
17/5/2017	10:35	Fine	Middle	3.0	26.00	26.90	26.28	7.92	7.92	7.93	30.88	30.88	30.88	82.0	82.0	82.0	5.58	5.58	5.58	2.17	2.19	2.19	<2	<2
	10:37		Middle	3.0	26.10	26.10		7.94	7.94		30.88	30.88		81.7	82.1		5.56	5.59		2.21	2.20		<2	
20/5/2017	23:17	Cloudy	Middle	2.5	25.90	25.90	25.90	7.96	7.96	7.97	31.11	31.11	31.11	74.4	74.4	73.8	5.07	5.07	5.03	1.12	1.14	1.09	<2	2.00
	23:18	,	Middle	2.5	25.90	25.90		7.97	7.97		31.11	31.11		73.4	73.0		5.01	4.98		1.04	1.06		2	
22/5/2017	15:05	Cloudy	Middle	3.0	25.10	25.10	25.10	8.02	8.02	8.03	31.35	31.35	31.36	84.3	84.7	84.5	5.82	5.85	5.84	3.46	3.44	3.44	3	3.00
	15:07	Í	Middle	3.0	25.10	25.10		8.03	8.03		31.36	31.36		84.6	847		5.84	5.85		3.44	3.43		3	
24/5/2017	-	Amber Rainstorm	Middle	-	-	-	-	-	-	_	-	-	_	-	-	_	-	-	_	-	-	_	-	
	-	Warning Sginal	Middle	-	-	-		-	-		-	-		-	-		-	-		-	-		-	<u> </u>
26/5/2017	19:42	Cloudy	Middle	2.5	25.00	25.00	25.00	8.19	8.19	8.19	30.79	30.79	30.79	74.1	75.3	74.5	5.14	5.22	5.17	4.62	4.50	4.50	3	4.50
	19:43	,	Middle	2.5	25.00	25.00		8.19	8.19		30.79	30.80		74.4	74.0		5.16	5.14		4.49	4.40		6	



#### Water Monitoring Result at P4 - SOC Mid-Flood Tide

Date	Time	Weater Condition		g Depth	Wat	er Temp	perature		pH -			Salinit	ту	D	O Satur	ation		DO mg/L			Turbid NTU		Suspend	
		Condition	r	n	Va	lue	Average	Va	lue	Average	Va	lue	Average	Va	lue	Average	Va	lue	Average	Va	llue	Average		Average
28/4/2017	21:43	Cloudy	Middle	2.5	22.10	22.10	22.10	8.17	8.17	8.17	31.84	31.84	31.84	78.3	79.8	79.7	5.78	5.88	5.89	7.37	7.36	7.32	5	5.00
20/4/2011	21:44	Oloudy	Middle	2.5	22.10	22.10	22.10	8.17	8.17	0.17	31.84	31.84	01.04	80.8	80.0	70.7	5.97	5.91	0.00	7.24	7.30	7.02	5	0.00
2/5/2017	11:15	Fine	Middle	2.5	24.50	24.50	24.55	8.39	8.39	8.39	31.40	31.40	31.40	85.1	85.6	85.0	5.93	5.96	5.92	3.59	3.76	3.72	3	3.50
2/0/2011	11:17	1 1110	Middle	2.5	24.60	24.60	24.00	8.39	8.39	0.00	31.40	31.40	01.40	84.2	85.2	00.0	5.86	5.93	0.02	3.74	3.77	0.72	4	0.00
5/5/2017	0:29	Cloudy	Middle	2.5	24.80	24.80	24.85	8.17	8.17	8.17	30.38	30.38	30.38	80.6	80.7	80.6	5.62	5.63	5.62	3.40	3.24	3.30	<2	3.00
	0:30	,	Middle	2.5	24.90	24.90		8.17	8.17		30.38	30.38		80.3	80.7		5.61	5.62		3.27	3.30		3	
6/5/2017	15:55	Fine	Middle	3.0	25.50	25.50	25.60	8.38	8.38	8.38	31.19	31.19	31.19	85.2	84.9	84.9	5.84	5.81	5.81	2.86	2.89	2.83	10	10.00
	15:57		Middle	3.0	25.70	25.70		8.38	8.38		31.18	31.18		84.9	84.6		5.81	5.79		2.78	2.78		10	
8/5/2017	17:45	Fine	Middle	3.0	25.10	25.10	25.15	8.38	8.38	8.38	31.61	31.61	31.61	79.5	81.4	80.0	5.48	5.60	5.51	3.74	3.90	3.85	4	3.50
	17:47		Middle	3.0	25.20	25.20		8.38	8.38		31.61	31.61		80.1	79.1		5.51	5.44		3.89	3.88		3	
10/5/2017	19:42	Cloudy	Middle	2.5	27.00	27.00	27.00	8.11	8.11	8.11	31.22	31.22	31.22	77.5	77.7	77.4	5.13	5.14	5.12	4.91	4.71	4.86	4	4.00
	19:43	,	Middle	2.5	27.00	27.00		8.11	8.11		31.22	31.22		77.4	77.1		5.12	5.10		4.89	4.91		4	
12/5/2017	19:42	Cloudy	Middle	2.5	25.80	25.80	25.80	8.17	8.17	8.17	30.41	30.41	30.42	72.1	73.0	72.5	4.93	4.99	4.96	5.95	5.72	5.71	5	5.00
	19:43	-	Middle	2.5	25.80	25.80		8.16	8.16		30.42	30.42		72.7	72.1		4.97	4.93		5.72	5.44		5	
15/5/2017	10:10	Cloudy	Middle	3.0	25.50	25.50	25.50	8.04	8.04	8.04	30.35	30.35	30.35	81.9	82.1	81.6	5.65	5.66	5.63	2.65	2.54	2.59	<2	<2
	10:12		Middle	3.0	25.50	25.50		8.04	8.04		30.35	30.35		81.4	81.1		5.61	5.60		2.54	2.61		<2	
17/5/2017	10:40	Fine	Middle	3.0	25.90	25.90	25.95	7.94	7.94	7.95	30.92	30.92	30.92	82.3	82.2	82.2	5.62	5.61	5.61	2.53	2.53	2.53	2	3.00
	10:42		Middle	3.0	26.00	26.00		7.96	7.96		30.92	30.92		82.0	82.3		5.60	5.62		2.53	2.52		4	
20/5/2017	23:24	Cloudy	Middle	2.5	26.10	26.10	26.10	8.01	8.01	8.02	31.12	31.12	31.12	74.5	75.2	75.2	5.06	5.11	5.11	1.15	1.22	1.20	<2	<2
	23:25		Middle	2.5	26.10	26.10		8.02	8.02		31.12	31.12		76.4	74.7		5.20	5.08		1.23	1.20		<2	
22/5/2017	15:10	Cloudy	Middle	3.0	25.20	25.20	25.20	8.03	8.03	8.03	31.30	31.30	31.30	79.4	79.7	79.6	5.47	5.49	5.49	4.05	4.03	4.02	2	2.50
	15:12	Amber	Middle	3.0	25.20	25.20		8.03	8.03		31.30	31.30		79.7	79.7		5.50	5.50		4.00	3.98		3	<u> </u>
24/5/2017	-	Rainstorm Warning	Middle	-	-	-	-	-	-	-	-	-	-	-	-	-	-	-	_	-	-	-	-	
	-	Sginal	Middle	-	-	-		-	-		-	-		-	-		-	-		-	-		-	<u> </u>
26/5/2017	19:52	Cloudy	Middle	2.5	25.00	25.00	25.00	8.20	8.20	8.20	31.02	31.02	31.02	71.0	72.2	71.9	4.92	5.00	4.98	6.56	6.51	6.40	5	5.50
	19:53		Middle	2.5	25.00	25.00		8.20	8.20		31.02	31.02		72.0	72.3		4.99	5.01		6.29	6.25		6	



#### Water Monitoring Result at P5 - WCT / RT / IT Mid-Flood Tide

Date	Time	Weater Condition		g Depth	Wat	er Temp	perature		pH -			Salinit	ту	D	OO Satur	ation		DO mg/L			Turbid		Suspend	
		Condition	r	n	Va	lue	Average	Va	llue	Average	Va	lue	Average	Va	alue	Average	Va	lue	Average	Va	lue	Average	Value	Average
28/4/2017	21:50	Cloudy	Middle	2.5	22.30	22.30	22.30	8.21	8.21	8.22	31.90	31.90	31.90	81.7	81.5	80.9	6.05	6.03	5.98	7.97	7.98	7.86	4	4.00
20/4/2017	21:51	Oloudy	Middle	2.5	22.30	22.30	22.00	8.22	8.22	0.22	31.90	31.90	01.00	80.0	80.3	00.0	5.91	5.94	0.00	7.76	7.74	7.00	4	4.00
2/5/2017	11:20	Fine	Middle	2.5	24.40	24.40	24.45	8.38	8.38	8.38	31.45	31.45	31.46	85.4	84.7	85.2	5.96	5.91	5.95	4.26	4.24	4.25	2	2.50
2/0/2011	11:22	1 1110	Middle	2.5	24.50	24.50	24.40	8.38	8.38	0.00	31.46	31.46	01.40	85.6	85.0	00.2	5.97	5.94	0.00	4.24	4.25	4.20	3	2.00
5/5/2017	0:37	Cloudy	Middle	2.5	24.90	24.90	24.90	8.18	8.18	8.18	30.22	30.22	30.22	76.3	77.3	76.6	5.32	5.38	5.34	3.48	3.54	3.74	<2	3.00
	0:38	J ,	Middle	2.5	24.90	24.90		8.18	8.18		30.22	30.22		76.5	76.4		5.33	5.33		3.95	3.99		3	
6/5/2017	16:00	Fine	Middle	3.0	25.40	25.40	25.55	8.36	8.36	8.36	31.20	31.20	31.20	78.9	79.5	79.6	5.38	5.45	5.45	2.36	2.33	2.33	4	4.00
	16:02		Middle	3.0	25.70	25.70		8.36	8.36		31.20	31.20		79.9	80.1		5.48	5.49		2.31	2.31		4	
8/5/2017	17:50	Fine	Middle	3.0	25.20	25.20	25.25	8.39	8.39	8.39	31.56	31.56	31.58	85.1	84.7	84.6	5.85	5.83	5.82	3.59	3.63	3.65	4	4.00
	17:52		Middle	3.0	25.30	25.30		8.39	8.39		31.59	31.59		83.7	85.0		5.75	5.84		3.65	3.73		4	
10/5/2017	19:51	Cloudy	Middle	2.5	27.00	27.00	27.05	8.00	8.00	8.01	31.15	31.15	31.15	73.5	76.3	75.4	4.65	5.04	4.93	4.15	4.18	4.11	4	3.50
	19:52	,	Middle	2.5	27.10	27.10		8.01	8.01		31.15	31.15		75.7	76.1		5.00	5.03		4.09	4.02		3	
12/5/2017	19:47	Cloudy	Middle	2.5	25.70	25.70	25.75	8.17	8.17	8.17	30.42	30.42	30.42	76.8	78.3	77.6	5.27	5.37	5.32	7.90	7.59	7.62	5	5.00
	19:48		Middle	2.5	25.80	25.80		8.17	8.17		30.42	30.42		78.0	77.2		5.35	5.29		7.51	7.48		5	
15/5/2017	10:15	Cloudy	Middle	3.0	25.40	25.40	25.40	8.04	8.04	8.04	30.63	30.63	30.63	73.0	73.4	73.3	5.04	5.06	5.05	2.33	2.22	2.24	<2	<2
	10:17		Middle	3.0	25.40	25.40		8.04	8.04		30.63	30.63		73.4	73.2		5.06	5.05		2.22	2.20		<2	
17/5/2017	10:45	Fine	Middle	3.0	25.70	25.70	25.75	7.96	7.96	7.97	30.99	30.99	31.05	84.1	84.4	84.2	5.75	5.77	5.75	2.59	2.59	2.64	2	2.00
	10:47		Middle	3.0	25.80	25.80		7.97	7.97		31.11	31.11		84.4	83.8		5.76	5.72		2.58	2.78		<2	
20/5/2017	23:32	Cloudy	Middle	2.5	26.00	26.00	26.00	8.05	8.05	8.06	31.07	31.07	31.07	75.8	75.6	76.0	5.16	5.15	5.18	1.31	1.33	1.30	<2	<2
	23:33		Middle	2.5	26.00	26.00		8.07	8.07		31.07	31.07		76.5	76.0		5.22	5.18		1.28	1.27		<2	
22/5/2017	15:15	Cloudy	Middle	3.0	25.20	25.20	25.20	8.04	8.04	8.04	31.31	31.31	31.32	78.4	78.6	78.2	5.40	5.41	5.39	4.70	4.68	4.60	4	3.50
	15:17	Amber	Middle	3.0	25.20	25.20		8.04	8.04		31.32	31.32		78.6	77.2		5.42	5.32		4.53	4.48		3	
24/5/2017	-	Rainstorm Warning	Middle	-	-	-	-	-	-	-	-	-	-	-	-	-	-	-	_	-	-	-	-	
	-	Sginal	Middle	-	-	-		-	-		-	-		-	-		-	-		-	-		-	<u> </u>
26/5/2017	19:58	Cloudy	Middle	2.5	24.90	24.90	24.90	8.21	8.21	8.21	30.99	30.99	30.99	79.1	79.5	79.4	5.49	5.52	5.51	7.27	7.20	7.20	6	6.00
	19:59		Middle	2.5	24.90	24.90		8.21	8.21		30.99	30.99		79.5	79.4		5.52	5.51		7.18	7.13		6	



#### Water Monitoring Result at RW21-P789 - GEC/CRB/SHK Mid-Flood Tide

Date	Time	Weater Condition		g Depth	Wat	er Temp	erature		pH -			Salini ppt	ty	D	O Satur	ation		DO mg/L			Turbid			led Solids
		Corraition	r	n	Va		Average	Va	llue	Average	Va		Average	Va	lue	Average	Va		Average	Va		Average		Average
28/4/2017	20:13	Cloudy	Middle	3.5	22.60	22.60	22.60	8.14	8.14	8.15	31.42	31.42	31.42	72.7	73.2	72.7	5.24	5.28	5.24	6.36	6.27	6.23	4	4.00
20/4/2017	20:14	Oloudy	Middle	3.5	22.60	22.60	22.00	8.16	8.16	0.10	31.42	31.42	31.42	72.6	72.4	12.1	5.23	5.21	5.24	6.15	6.14	0.23	4	4.00
2/5/2017	9:45	Fine	Middle	4.0	24.90	24.90	25.05	8.31	8.31	8.31	31.14	31.13	31.12	79.9	81.1	80.3	5.53	5.60	5.54	3.94	4.02	3.87	2	3.00
2/0/2011	9:47		Middle	4.0	25.20	25.20	20.00	8.30	8.30	0.0 .	31.10	31.11	02	80.4	79.9	00.0	5.54	5.50	0.0 .	3.77	3.75	0.01	4	0.00
5/5/2017	23:45	Cloudy	Middle	3.5	24.80	24.80	24.85	8.16	8.16	8.16	30.18	30.18	30.18	76.5	76.6	76.2	5.34	5.34	5.31	3.33	3.29	3.25	4	3.00
	23:46	,	Middle	3.5	24.90	24.90		8.16	8.16		30.18	30.18		76.1	75.4		5.31	5.26		3.15	3.24	0.20	2	
6/5/2017	14:00	Fine	Middle	3.5	27.50	27.50	27.75	8.22	8.22	8.23	31.01	31.01	30.99	84.4	85.3	84.6	5.58	5.63	5.58	3.00	3.00	2.99	4	3.50
	14:02		Middle	3.5	28.00	28.00		8.23	8.23		30.96	30.96		84.2	84.3		5.56	5.56		2.96	2.99		3	
8/5/2017	18:00	Fine	Middle	4.0	25.30	25.30	25.35	8.32	8.32	8.34	31.63	61.63	39.13	89.5	88.88	88.8	6.14	6.09	6.09	4.48	4.57	4.60	5	6.00
	18:02		Middle	4.0	25.40	25.40		8.36	8.36		31.62	31.62		88.5	88.4		6.07	6.07		4.62	4.73		7	
10/5/2017	18:30	Cloudy	Middle	3.5	26.30	26.30	26.30	8.01	8.01	8.02	30.86	30.86	30.86	76.7	76.5	76.6	5.03	5.02	5.03	4.41	4.30	4.28	3	4.50
	18:31	-	Middle	3.5	26.30	26.30		8.02	8.02		30.86	30.86		76.5	76.6		5.02	5.03		4.25	4.14		6	
12/5/2017	18:52	Cloudy	Middle	2.5	26.30	26.30	26.35	8.11	8.11	8.12	30.37	30.37	30.37	76.7	77.4	77.1	5.21	5.25	5.23	6.14	6.65	6.55	4	4.00
	18:53		Middle	2.5	26.40	26.40		8.12	8.12		30.37	30.37		77.7	76.5		5.27	5.19		6.71	6.69		4	
15/5/2017	7:15	Cloudy	Middle	4.0	26.30	26.30	26.40	7.90	7.90	7.92	30.36	30.36	30.36	78.2	78.0	77.7	5.31	5.30	5.28	3.49	3.49	3.47	3	3.00
	7:17		Middle	4.0	26.50	26.50		7.93	7.93		30.35	30.35		77.2	77.4		5.24	5.25		3.49	3.42		3	
17/5/2017	11:15	Fine	Middle	4.0	26.10	26.10	26.15	7.92	7.92	7.95	31.24	31.24	31.25	84.4	84.3	84.1	5.72	5.71	5.70	2.42	2.38	2.38	4	3.50
	11:17		Middle	4.0	26.20	26.20		7.97	7.97		31.25	31.25		84.0	83.8		5.70	5.68		2.36	2.34		3	
20/5/2017	22:40	Cloudy	Middle	3.5	25.60	25.60	25.60	8.09	8.09	8.09	31.28	31.28	31.28	78.3	78.5	77.7	5.36	5.38	5.32	1.60	1.62	1.58	4	4.00
	22:41		Middle	3.5	25.60	25.60		8.09	8.09		31.28	31.28		76.7	77.1		5.26	5.29		1.52	1.58		<2	
22/5/2017	15:30	Cloudy	Middle	3.5	25.30	25.30	25.30	8.03	8.03	8.03	31.34	31.34	31.34	82.4	82.6	82.5	5.67	5.68	5.68	3.38	3.39	3.37	3	4.00
	15:32	Amber	Middle	3.5	25.30	25.30		8.03	8.03		31.34	31.34		82.6	82.4		5.68	5.67		3.36	3.34		5	
24/5/2017	-	Rainstorm Warning	Middle	-	-	-	-	-	-	-	-	-	-	-	-	-	-	-	-	-	-	-	-	_
	-	Sginal	Middle	-	-	-		-	-		-	-		-	-		-	-		-	-		-	
26/5/2017	19:15	Cloudy	Middle	3.5	25.40	25.40	25.40	8.07	8.07	8.08	30.82	30.82	30.82	71.8	72.9	72.5	4.94	5.03	4.99	6.17	6.22	6.14	6	5.50
	19:16		Middle	3.5	25.40	25.40		8.09	8.09		30.82	30.82		73.1	72.2		5.03	4.97		6.10	6.07		5	



#### Water Monitoring Result at WSD19 - Sheung Wan Mid-Flood Tide

Date	Time	Weater Condition		g Depth	Wat	er Temp	erature		pH -			Salinit	ту	D	OO Satur	ation		DO mg/L			Turbid NTU		Suspend	led Solids
		Condition	r	n	Va	lue	Average	Va	llue	Average	Va	lue	Average	Va	alue	Average	Va	lue	Average	Va	llue	Average	Value	Average
28/4/2017	20:35	Cloudy	Middle	3.5	22.40	22.40	22.40	8.18	8.18	8.19	31.47	31.47	31.47	72.1	72.5	72.6	5.21	5.25	5.25	7.87	7.62	7.78	4	4.50
20/4/2011	20:36	Oloudy	Middle	3.5	22.40	22.40	22.40	8.19	8.19	0.10	31.47	31.47	01.47	73.1	72.7	72.0	5.29	5.25	0.20	7.84	7.80	7.70	5	4.00
2/5/2017	10:30	Fine	Middle	4.0	24.90	24.90	25.05	8.27	8.27	8.30	30.96	30.96	30.96	90.6	90.5	89.7	6.27	6.26	6.20	5.30	5.20	5.30	4	3.50
2/0/2011	10:32		Middle	4.0	25.20	25.20	20.00	8.33	8.33	0.00	30.95	30.95	00.00	88.9	88.7	00.1	6.14	6.13	0.20	5.28	5.41	0.00	3	0.00
5/5/2017	1:25	Cloudy	Middle	3.5	24.20	24.20	24.20	8.14	8.14	8.14	29.92	29.92	29.92	77.1	78.6	78.1	5.45	5.53	5.50	4.23	4.32	4.18	4	4.00
	1:26	,	Middle	3.5	24.20	24.20		8.14	8.14		29.92	29.92		78.0	78.5		5.50	5.53		4.06	4.10		4	
6/5/2017	14:47	Fine	Middle	4.0	25.60	25.60	25.80	8.33	8.33	8.34	30.88	30.88	30.87	88.7	89.4	88.8	6.07	6.11	6.07	2.41	2.46	2.42	5	4.50
	14:49		Middle	4.0	26.00	26.00		8.34	8.34		30.85	30.85		89.4	87.8		6.11	6.00		2.42	2.39		4	
8/5/2017	16:35	Fine	Middle	4.0	25.80	25.80	25.95	8.31	8.31	8.32	31.47	31.47	31.46	96.2	96.9	96.5	6.53	6.58	6.54	3.25	3.24	3.31	4	4.50
	16:37		Middle	4.0	26.10	26.10		8.32	8.32		31.45	31.45		96.3	96.6		6.54	6.49		3.37	3.37		5	
10/5/2017	18:45	Cloudy	Middle	3.5	26.10	26.10	26.10	8.06	8.06	8.06	31.12	31.12	31.12	78.2	78.4	78.2	5.14	5.15	5.14	7.91	7.80	7.75	7	6.50
	18:46	,	Middle	3.5	26.10	26.10		8.06	8.06		31.12	31.12		78.0	78.2		5.12	5.13		7.68	7.60		6	
12/5/2017	20:43	Cloudy	Middle	3.5	26.20	26.20	26.20	8.07	8.07	8.07	31.02	31.02	31.02	70.2	70.1	70.2	4.77	4.76	4.77	2.47	2.46	2.56	4	4.00
	20:44	-	Middle	3.5	26.20	26.20		8.07	8.07		31.02	31.02		70.0	70.3		4.76	4.78		2.60	2.71		4	
15/5/2017	8:30	Cloudy	Middle	4.0	25.60	25.60	25.60	7.92	7.92	7.95	29.87	29.87	29.87	89.2	89.0	88.3	6.16	6.15	6.10	3.71	3.74	3.69	2	2.00
	8:32		Middle	4.0	25.60	25.60		7.98	7.98		29.87	29.87		87.7	87.4		6.06	6.03		3.65	3.64		<2	
17/5/2017	7:30	Fine	Middle	3.5	25.50	25.50	25.55	7.66	7.66	7.74	30.48	30.48	30.48	89.2	88.7	88.4	6.14	6.10	6.08	2.54	2.56	2.58	<2	2.00
	7:32		Middle	3.5	25.60	25.60		7.82	7.82		30.47	30.47		88.2	87.4		6.07	6.02		2.57	2.66		2	
20/5/2017	0:13	Cloudy	Middle	3.5	25.40	25.40	25.40	7.64	7.64	7.64	30.32	30.32	30.32	72.9	73.5	73.1	5.04	5.08	5.05	1.47	1.62	1.57	3	4.00
	0:14		Middle	3.5	25.40	25.40		7.64	7.64		30.32	30.32		73.1	72.7		5.06	5.03		1.57	1.60		5	
22/5/2017	13:50	Cloudy	Middle	3.5	25.30	25.30	25.30	7.98	7.98	7.99	31.05	31.05	31.06	85.2	85.6	85.3	5.87	5.90	5.88	5.44	5.46	5.44	8	8.00
	13:52	Amhar	Middle	3.5	25.30	25.30		7.99	7.99		31.06	31.06		85.3	85.0		5.88	5.86		5.46	5.41		8	
24/5/2017	-	Amber Rainstorm Warning	Middle	-	-	-	-	-	-	-	-	-	-	-	-	-	-	-	-	-	-	-	-	
	-	Sginal	Middle	-	-	-		-	-		-	-		-	-		-	-		-	-		-	
26/5/2017	20:40	Cloudy	Middle	4.0	25.10	25.10	25.10	8.15	8.15	8.16	30.86	30.86	30.86	73.8	73.2	74.5	5.10	5.05	5.15	8.26	8.76	8.65	6	6.00
	20:41		Middle	4.0	25.10	25.10		8.16	8.16		30.86	30.86		75.4	75.7		5.22	5.23		8.80	8.77		6	



#### Water Monitoring Result at C7 - Windsor House Mid-Ebb Tide

Date	Time	Weater Condition	Samplin	g Depth	Wat	er Temp	erature		pН			Salinit ppt	у	D	O Satur	ation		DO mg/L			Turbidi		Suspend	
		Condition	n	n	Va	llue	Average	Va	lue	Average	Va	lue	Average	Va	lue	Average	Va	lue	Average	Va		Average		Average
28/4/2017	15:10	Fine	Middle	-	23.60	23.60	23.70	8.26	8.26	8.29	31.58	31.58	31.70	90.1	90.0	90.4	6.35	6.34	6.37	3.22	3.14	3.18	2	2.50
20/ 1/20 11	15:12		Middle	-	23.80	23.80	20.70	8.32	8.32	0.20	31.82	31.82	01.70	90.8	90.6		6.39	6.38	0.07	3.14	3.22	0.10	3	2.00
2/5/2017	18:02	Fine	Middle	-	25.40	25.40	25.45	8.22	8.22	8.26	31.07	31.07	31.07	91.5	91.6	91.9	6.34	6.29	6.33	5.00	5.09	5.06	2	2.00
	18:04		Middle	-	25.50	25.50		8.29	8.29		31.07	31.07		92.4	92.2		6.34	6.33		5.09	5.05		<2	
4/5/2017	19:36	Cloudy	Middle	-	24.30	24.30	24.35	8.02	8.02	8.03	30.19	30.19	30.19	74.5	74.7	74.6	5.24	5.25	5.24	4.17	4.21	4.18	3	5.50
	19:37		Middle	-	24.40	24.40		8.03	8.03		30.19	30.19		74.7	74.4		5.25	5.23		4.18	4.15		8	
6/5/2017	19:20	Cloudy	Middle	-	26.40	26.40	26.40	7.98	7.98	7.99	30.63	30.63	30.64	75.5	77.6	76.1	5.14	5.25	5.16	5.03	5.00	4.91	<2	4.00
	19:21		Middle	-	26.40	26.40		7.99	7.99		30.64	30.64		76.2	75.0		5.16	5.07		4.79	4.82		4	
8/5/2017	11:40	Cloudy	Middle	-	25.90	26.00	26.03	8.32	8.32	8.33	31.88	31.89	31.88	87.2	86.0	86.5	5.90	5.82	5.85	5.28	5.33	5.36	4	3.50
	11:42		Middle	-	26.10	26.10		8.33	8.34		31.86	31.87		86.1	86.6		5.82	5.84		5.39	5.42		3	
10/5/2017	14:25	Cloudy	Middle	-	26.20	26.20	26.30	7.92	7.92	7.93	30.79	30.79	30.79	87.4	87.5	87.2	5.94	5.93	5.92	5.15	5.10	5.14	5	6.00
	14:27		Middle	-	26.40	26.40		7.93	7.93		30.78	30.78		87.1	86.9		5.91	5.89		5.14	5.16		7	
12/5/2017	15:25	Fine	Middle	-	27.40	27.40	27.45	7.89	7.89	7.92	30.80	30.80	30.80	87.6	87.8	87.8	5.82	5.84	5.84	3.30	3.30	3.30	<2	2.00
	15:27		Middle Middle	-	27.50	27.50 25.80		7.94 7.96	7.94 7.96		30.80	30.80		87.8 82.5	87.8		5.84	5.84		3.30 2.49	3.30 2.49		2 <2	
15/5/2017	15:42	Cloudy	Middle	-	25.80 25.70	25.70	25.75	7.96	7.96	7.96	30.22	30.22	30.22	82.6	82.2	82.6	5.67	5.65	5.68	2.49	2.49	2.49	<2	<2
	15:30		Middle	_	26.80	26.80		7.94	7.94		30.92	30.92		81.3	81.6		5.46	5.48		36.00	35.98		30	
17/5/2017	15:32	Fine	Middle	-	26.90	26.90	26.85	7.97	7.97	7.96	30.92	30.92	30.92	81.7	87.0	82.9	5.48	5.50	5.48	35.97	35.97	<u>35.98</u>	26	<u>28.13</u>
	17:30		Middle	-	25.40	25.40		8.03	8.03		31.46	31.46		73.0	73.5		5.00	5.04		5.30	5.27		3	
19/5/2017	17:31	Cloudy	Middle	-	25.50	25.50	25.45	8.03	8.03	8.03	31.46	31.46	31.46	72.2	72.1	72.7	4.94	4.93	4.98	5.25	5.22	5.26	5	4.00
	11:10		Middle	-	25.40	25.40		7.95	7.95		31.54	31.54		87.4	86.9		5.99	5.96		5.60	5.63		5	
22/5/2017	11:12	Cloudy	Middle	-	25.50	25.50	25.45	8.00	8.00	7.98	31.53	31.53	31.54	86.1	85.2	86.4	5.90	5.84	5.92	5.64	5.69	5.64	4	4.50
04/5/0045	-	Amber Rainstorm	Middle	-	-	-		-	-		-	-		-	-		-	-		-	-		-	
24/5/2017	-	Warning Sginal	Middle	-	-	-	-	-	-	-	-	-	-	-	-	-	-	-	-	-	-	-	-	-
26/5/2017	14:05	Eino	Middle	-	26.30	26.30	26.20	8.00	8.00	9.00	30.75	30.75	20.75	79.9	81.9	92.1	5.42	5.55	E E 7	7.31	7.33	7 22	10	0.00
20/3/2017	14:07	Fine	Middle	-	26.30	26.30	26.30	8.00	8.00	8.00	30.75	30.75	30.75	83.2	83.2	82.1	5.64	5.68	5.57	7.34	7.31	7.32	8	9.00



#### Water Monitoring Result at C1 - HKCEC Mid-Ebb Tide

Date	Time	Weater Condition	Samplin	g Depth	Wat	ter Temp	perature		рН			Salinit	ty	D	O Satur	ation		DO mg/L			Turbid		Suspend	
		Condition	n	n	Va	_	Average	Va	lue -	Average	Va	alue	Average	Va	lue	Average	Va		Average	Va	lue	Average		Average
28/4/2017	14:25	Fig	Middle	2.5	23.10	23.10	23.10	8.38	8.38	8.38	31.82	31.82	31.83	81.4	81.6	04.5	5.81	5.81	5.81	4.50	4.56	4.00	6	0.00
20/4/2017	14:27	Fine	Middle	2.5	23.10	23.10	23.10	8.38	8.38	0.30	31.83	31.83	31.03	81.4	81.5	81.5	5.80	5.82	5.61	4.62	4.73	4.60	6	6.00
2/5/2017	17:20	Fine	Middle	2.5	24.70	24.70	24.75	8.38	8.38	8.38	30.91	30.91	30.91	89.2	89.4	89.1	6.21	6.22	6.20	3.49	3.42	3.38	<2	<2
2/3/2017	17:22	Tille	Middle	2.5	24.80	24.80	24.75	8.38	8.38	0.00	30.91	30.91	50.51	89.0	88.9	00.1	6.19	6.18	0.20	3.31	3.31	3.30	<2	-2
4/5/2017	21:13	Cloudy	Middle	2.5	24.20	24.20	24.25	8.04	8.04	8.06	30.06	30.06	30.06	79.4	79.6	79.4	5.60	5.61	5.60	3.37	3.31	3.40	<2	2.00
4/3/2017	21:14	Cloudy	Middle	2.5	24.30	24.30	24.23	8.08	8.08	0.00	30.06	30.06	30.00	79.3	79.2	75.4	5.59	5.58	3.00	3.32	3.60	3.40	2	2.00
6/5/2017	22:20	Cloudy	Middle	3.0	25.30	25.30	25.30	8.13	8.13	8.13	31.28	31.28	31.28	76.6	76.0	76.4	5.27	5.22	5.25	1.60	1.69	1.75	2	2.50
0/3/2017	22:21	Cloudy	Middle	3.0	25.30	25.30	25.50	8.13	8.13	0.10	31.28	31.28	31.20	76.2	76.8	70.4	5.24	5.28	5.25	1.75	1.94	1.75	3	2.50
8/5/2017	10:40	Cloudy	Middle	2.5	25.10	25.10	25.10	8.40	8.39	8.39	31.72	31.72	31.72	80.4	80.0	79.8	5.54	5.51	5.51	3.65	3.57	3.51	2	2.00
5/5/2017	10:42	Oloudy	Middle	2.5	25.10	25.10	20.10	8.39	8.39	0.00	31.72	31.72	01.72	78.6	80.2	70.0	5.46	5.52	0.01	3.42	3.41	0.01	2	2.00
10/5/2017	14:05	Cloudy	Middle	2.5	25.60	25.60	25.60	8.01	8.01	8.02	30.44	30.44	30.45	85.9	85.7	86.0	5.91	5.90	5.92	3.05	3.05	3.05	4	5.00
10/0/2011	14:07		Middle	2.5	25.60	25.60	20.00	8.02	8.02	0.02	30.45	30.45	00.10	86.0	86.3	00.0	5.92	5.94	0.02	3.03	3.07	0.00	6	0.00
12/5/2017	14:35	Fine	Middle	3.0	26.40	26.40	26.40	8.05	8.05	8.06	30.23	30.23	30.24	85.9	86.0	85.8	5.84	5.84	5.83	3.94	3.98	3.96	4	4.50
	14:37		Middle	3.0	26.40	26.40		8.06	8.06		30.24	30.24		85.8	85.6		5.83	5.82		3.97	3.96		5	
15/5/2017	15:15	Cloudy	Middle	2.5	25.60	25.60	25.60	8.09	8.09	8.09	29.54	29.54	29.54	83.8	83.9	83.7	5.79	5.79	5.78	2.69	2.58	2.59	3	2.50
	15:17		Middle	2.5	25.60	25.60		8.09	8.09		29.54	29.54		83.6	83.5		5.78	5.77		2.55	2.52		2	
17/5/2017	17:05	Fine	Middle	2.5	25.70	25.70	25.70	8.07	8.07	8.08	30.52	30.52	30.52	87.8	88.0	87.7	6.03	6.04	6.03	2.52	2.58	2.57	6	5.00
	17:07		Middle	2.5	25.70	25.70		8.08	8.08		30.52	30.52		87.8	87.3		6.03	6.00		2.59	2.58		4	
19/5/2017	20:16	Cloudy	Middle	3.0	25.40	25.40	25.40	8.02	8.02	8.03	31.20	31.20	31.20	75.0	75.9	76.9	5.15	5.22	5.29	3.32	3.37	3.25	3	3.00
	20:17		Middle	3.0	25.40	25.40		8.03	8.03		31.20	31.20		78.9	77.9		5.43	5.36		3.17	3.13		3	
22/5/2017	10:35	Cloudy	Middle	2.5	25.20	25.20	25.20	8.03	8.03	8.03	31.36	31.36	31.38	81.5	82.0	81.8	5.61	5.64	5.62	3.90	3.81	3.71	3	4.00
	10:37		Middle	2.5	25.20	25.20		8.03	8.03		31.40	31.40		81.9	81.7		5.64	5.60		3.54	3.57		5	
24/5/2017	-	Amber Rainstorm	Middle	-	-	-	-	-	-	-	-	-	-	-	-	-	-	-	-	-	-		-	_
	-	Warning Sginal	Middle	-	-	-		-	-		-	-		-	-		-	-		-	-		-	
26/5/2017	11:40	Fine	Middle	2.5	25.60	25.60	25.60	8.05	8.05	8.05	30.56	30.56	30.56	83.5	83.4	83.4	5.74	5.73	5.73	4.60	4.80	4.81	7	6.00
	11:42		Middle	2.5	25.60	25.60		8.05	8.05		30.55	30.55		83.5	83.3		5.73	5.72		4.90	4.92		5	



#### Water Monitoring Result at P1 - HKCEC Phase I Mid-Ebb Tide

Date	Time	Weater Condition	Samplin	•	Wat	er Temp	erature		pH -			Salinit ppt	ty	D	O Satur	ation		DO mg/L			Turbid		Suspend	ded Solids
		Condition	n	n	Va	llue	Average	Va	lue	Average	Va	lue	Average	Va	lue	Average	Va		Average	Va		Average		Average
28/4/2017	14:05	Fine	Middle	2.5	23.20	23.20	23.30	8.33	8.33	8.36	31.89	31.89	31.89	87.6	87.9	87.3	6.22	6.24	6.19	5.77	5.81	5.83	8	8.50
20, 1,2011	14:07		Middle	2.5	23.40	23.40	20.00	8.38	8.38	0.00	31.88	31.88	01.00	86.8	86.7	01.0	6.15	6.15	0.10	5.90	5.83	0.00	9	0.00
2/5/2017	17:00	Fine	Middle	2.5	25.60	25.60	25.75	8.35	8.35	8.36	31.00	31.00	31.00	91.5	91.9	91.2	6.25	6.27	6.22	3.25	2.24	2.99	2	2.00
	17:02		Middle	2.5	25.90	25.90		8.37	8.37		30.99	30.99		91.3	89.9		6.23	6.12		3.23	3.23		<2	
4/5/2017	20:47	Cloudy	Middle	2.5	24.20	24.20	24.25	8.15	8.15	8.16	30.20	30.20	30.20	80.4	80.8	80.6	5.66	5.69	5.67	3.09	3.00	2.99	<2	<2
	20:48		Middle	2.5	24.30	24.30		8.16	8.16		30.20	30.20		80.4	80.7		5.66	5.68		2.96	2.92		<2	
6/5/2017	20:51	Cloudy	Middle	3.0	25.10	25.10	25.10	8.15	8.15	8.15	31.19	31.19	31.19	73.4	74.2	73.4	5.07	5.12	5.07	1.01	1.09	1.05	<2	<2
	20:52		Middle	3.0	25.10	25.10		8.15	8.15		31.20	31.19		73.6	72.5		5.08	5.01		1.06	1.03		<2	
8/5/2017	10:20	Cloudy	Middle	2.5	25.20	25.20	25.40	8.35	8.35	8.37	31.69	31.69	31.69	84.7	85.0	83.7	5.80	5.81	5.73	2.79	2.81	2.80	<2	<2
	10:22		Middle	2.5	25.60	25.60		8.38	8.38		31.68	31.68		82.4	82.8		5.63	5.66		2.81	2.80		<2	
10/5/2017	13:45	Cloudy	Middle	2.5	25.30	25.30	25.55	7.89	7.89	7.93	30.63	30.63	30.62	96.4	96.4	95.7	6.52	6.52	6.48	4.08	4.00	3.98	5	4.00
	13:47		Middle	2.5	25.80	25.80		7.96	7.96		30.61	30.61		96.0	94.1		6.49	6.39		3.90	3.94		3	
12/5/2017	14:15	Fine	Middle	3.0	27.30	27.30	27.55	8.02	8.02	8.01	30.31	30.31	30.32	93.8	92.9	92.7	6.24	6.17	6.16	3.51	3.53	3.50	6	5.00
	14:17		Middle	3.0	27.80	27.80		8.00	8.00		30.32	30.32		92.2	91.9		6.12	6.10		3.53	3.41		4	
15/5/2017	14:55	Cloudy	Middle Middle	2.5	25.60 25.70	25.60 25.70	25.65	7.96 8.02	7.96 8.02	7.99	29.54	29.54	29.54	88.2 87.8	88.3 86.7	87.8	6.09	6.10 5.99	6.06	2.78	2.78	2.78	<2 <2	<2
	16:45		Middle	2.5	25.70	25.70		7.91	7.91		30.61	30.61		93.8	93.3		6.40	6.36		3.06	3.05		4	
17/5/2017	16:47	Fine	Middle	2.5	26.10	26.10	26.00	7.99	7.99	7.95	30.61	30.61	30.61	92.5	92.4	93.0	6.31	6.30	6.34	3.05	3.05	3.05	5	4.50
	19:45		Middle	3.0	24.70	24.70		8.09	8.09		31.41	31.41		80.1	80.0		5.56	5.55		2.15	2.17		<2	<u> </u>
19/5/2017	19:46	Cloudy	Middle	3.0	24.70	24.70	24.70	8.10	8.10	8.10	31.41	31.41	31.41	79.2	79.9	79.8	5.50	5.54	5.54	2.10	2.14	2.14	2	2.00
	10:15		Middle	2.5	25.20	25.20		7.89	7.89		31.42	31.42		86.6	85.8		5.96	5.91		4.34	4.27		2	
22/5/2017	10:17	Cloudy	Middle	2.5	25.30	25.30	25.25	7.86	7.86	7.88	31.41	31.41	31.42	85.3	84.5	85.6	5.87	5.81	5.89	4.17	4.03	4.20	5	3.50
	-	Amber Rainstorm	Middle	-	-	-		-	-		-	-		-	-		-	-		-	-		-	
24/5/2017	-	Warning Sginal	Middle	-	-	-	-	-	-	-	-	-	-	-	-	-	-	-	-	-	-	-	-	-
2017/2017	11:20	3	Middle	2.5	26.30	26.30		8.06	8.06		30.63	30.63		84.0	84.3		5.70	5.72		4.81	4.76		6	
26/5/2017	11:22	Fine	Middle	2.5	26.40	26.40	26.35	8.05	8.05	8.06	30.63	30.63	30.63	83.7	84.1	84.0	5.63	5.71	5.69	4.79	4.84	4.80	5	5.50



#### Water Monitoring Result at P3 - APA Mid-Ebb Tide

Date	Time	Weater Condition	Samplin	g Depth	Wat	er Temp	perature		pН			Salinit	ty	D	O Satur	ation		DO ma/L			Turbidi NTU		Suspend	
		Condition	n	n	Va	-	Average	Va	lue -	Average	Va	alue	Average	Va	lue	Average	Va	lue	Average	Va		Average		Average
28/4/2017	14:10	Fine	Middle	2.5	23.00	23.00	23.00	8.39	8.39	8.39	31.86	31.86	31.86	84.6	85.0	04.6	6.04	6.07	6.04	6.25	6.24	6.06	8	7.00
20/4/2017	14:12	Fine	Middle	2.5	23.00	23.00	23.00	8.39	8.39	0.39	31.86	31.86	31.00	84.6	84.2	84.6	6.04	6.01	6.04	6.27	6.27	6.26	6	7.00
2/5/2017	17:05	Fine	Middle	2.5	25.00	25.00	25.10	8.39	8.39	8.39	30.84	30.84	30.84	90.3	90.8	90.3	6.25	6.29	6.25	2.82	2.78	2.84	<2	<2
2/3/2017	17:07	Tille	Middle	2.5	25.20	25.20	25.10	8.39	8.39	0.00	30.83	30.83	30.04	90.1	89.8	30.3	6.24	6.21	0.20	2.86	2.88	2.04	<2	~~
4/5/2017	20:53	Cloudy	Middle	2.5	24.30	24.30	24.30	8.18	8.18	8.18	30.17	30.17	30.17	82.6	82.0	82.1	5.82	5.77	5.78	3.25	3.31	3.38	<2	<2
4/3/2017	20:54	Cloudy	Middle	2.5	24.30	24.30	24.50	8.18	8.18	0.10	30.17	30.17	30.17	81.7	82.2	02.1	5.75	5.79	5.76	3.32	3.63	3.30	<2	~2
6/5/2017	20:57	Cloudy	Middle	3.0	25.20	25.20	25.20	8.14	8.14	8.14	31.22	31.22	31.22	75.6	77.6	77.1	5.21	5.35	5.31	1.28	1.26	1.25	<2	<2
0/3/2017	20:58	Cloudy	Middle	3.0	25.20	25.20	25.20	8.14	8.14	0.14	31.22	31.22	31.22	77.8	77.3	77.1	5.36	5.33	5.51	1.23	1.21	1.25	<2	-2
8/5/2017	10:25	Cloudy	Middle	2.5	24.90	24.90	24.95	8.39	8.39	8.39	31.64	31.64	31.64	84.7	85.0	84.7	5.85	5.87	5.84	2.99	2.90	2.88	<2	<2
0/0/2017	10:27	Oloudy	Middle	2.5	25.00	25.00	24.00	8.39	8.39	0.00	31.63	31.63	01.04	84.4	84.5	04.1	5.82	5.83	0.04	2.82	2.80	2.00	<2	
10/5/2017	13:50	Cloudy	Middle	2.5	25.70	25.70	25.80	7.97	7.97	7.98	30.41	30.41	30.41	88.2	88.3	87.9	6.05	6.05	6.02	3.40	3.54	3.52	3	3.00
10/0/2011	13:52	0.000,	Middle	2.5	25.90	25.90	20.00	7.99	7.99	7.00	30.41	30.41	00	88.2	86.9	01.0	6.04	5.95	0.02	3.58	3.57	0.02	3	0.00
12/5/2017	14:20	Fine	Middle	3.0	26.60	26.60	26.65	8.01	8.01	8.02	30.23	30.23	30.23	89.8	87.9	88.5	5.94	5.94	5.95	3.91	3.93	3.94	5	5.50
	14:22		Middle	3.0	26.70	26.70		8.03	8.03		30.22	30.22		88.1	88.0		5.95	5.95		3.94	3.97		6	
15/5/2017	15:00	Cloudy	Middle	2.5	25.60	25.60	25.60	8.04	8.04	8.05	29.60	29.60	29.60	83.9	84.1	84.2	5.60	5.82	5.77	2.70	2.70	2.69	<2	<2
	15:02	,	Middle	2.5	25.60	25.60		8.06	8.06		29.60	29.60		84.3	84.3		5.83	5.83		2.69	2.68		<2	
17/5/2017	16:50	Fine	Middle	2.5	25.50	25.50	25.60	8.02	8.02	8.03	30.58	30.58	30.59	87.1	87.1	87.2	5.99	5.99	5.99	2.58	2.59	2.62	3	4.00
	16:52		Middle	2.5	25.70	25.70		8.04	8.04		30.59	30.59		87.1	87.3		5.99	6.00		2.64	2.66		5	
19/5/2017	19:53	Cloudy	Middle	3.0	24.70	24.70	24.70	8.14	8.14	8.15	31.42	31.42	31.42	79.8	79.3	79.4	5.54	5.51	5.52	1.83	1.87	1.83	2	2.00
	19:54	,	Middle	3.0	24.70	24.70		8.15	8.15		31.42	31.42		78.9	79.5		5.49	5.53		1.89	1.73		<2	
22/5/2017	10:20	Cloudy	Middle	2.5	25.10	25.10	25.10	7.98	7.98	7.99	31.37	31.37	31.38	83.8	84.1	84.0	5.78	5.80	5.79	3.59	3.58	3.61	3	3.00
	10:22	,	Middle	2.5	25.10	25.10		8.00	8.00		31.39	31.39		84.2	83.8		5.81	5.78		3.61	3.65		3	
24/5/2017	-	Amber Rainstorm	Middle	-	-	-	-	-	-	-	-	-	-	-	-	-	-	-	_	-	-		-	
	-	Warning Sginal	Middle	-	-	-		-	-		-	-		-	-		-	-		-	-		-	
26/5/2017	11:25	Fine	Middle	2.5	25.50	25.50	25.50	8.06	8.06	8.06	30.54	30.54	30.54	87.3	87.7	87.1	6.01	6.04	6.00	4.74	4.68	4.71	4	3.00
	11:27		Middle	2.5	25.50	25.50		8.06	8.06		30.54	30.54		86.7	86.7		5.97	5.97		4.74	4.68		2	



#### Water Monitoring Result at P4 - SOC Mid-Ebb Tide

Date	Time	Weater Condition	Samplin	g Depth	Wat	ter Temp	erature		pН			Salinit	ty	D	O Satur	ation		DO ma/L			Turbidi		Suspend	
		Condition	n	n	Va	_	Average	Va	lue -	Average	Va	alue	Average	Va	lue	Average	Va	lue	Average	Va		Average		Average
28/4/2017	14:15	Fina	Middle	2.5	22.90	22.90	22.90	8.39	8.39	8.39	31.85	31.85	31.86	81.4	82.1	04.0	5.82	5.87	5.85	5.28	5.28	F 04	6	5.50
20/4/2017	14:17	Fine	Middle	2.5	22.90	22.90	22.90	8.39	8.39	0.39	31.86	31.86	31.00	81.9	82.2	81.9	5.85	5.87	5.65	5.33	5.34	5.31	5	5.50
2/5/2017	17:10	Fine	Middle	2.5	24.80	24.80	24.85	8.39	8.39	8.39	30.86	30.86	30.85	90.1	90.2	90.2	6.26	6.27	6.27	3.32	3.25	3.26	<2	<2
2/3/2017	17:12	Tille	Middle	2.5	24.90	24.90	24.00	8.39	8.39	0.00	30.84	30.84	30.03	90.2	90.4	30.2	6.27	6.28	0.27	3.23	3.23	5.20	<2	
4/5/2017	20:57	Cloudy	Middle	2.5	24.20	24.20	24.25	8.19	8.19	8.19	30.18	30.18	30.18	80.0	80.0	79.8	5.64	5.64	5.62	2.72	2.75	2.79	3	3.00
4/3/2017	20:58	Cloudy	Middle	2.5	24.30	24.30	24.23	8.19	8.19	0.19	30.18	30.18	30.10	79.7	79.4	79.0	5.62	5.59	3.02	2.78	2.90	2.19	<2	3.00
6/5/2017	21:03	Cloudy	Middle	3.0	25.30	25.30	25.30	8.09	8.09	8.10	31.31	31.31	31.31	78.1	79.2	77.9	5.37	5.45	5.37	1.02	1.00	1.03	3	3.00
0/3/2017	21:04	Cloudy	Middle	3.0	25.30	25.30	25.50	8.11	8.11	0.10	31.31	31.31	31.31	77.5	76.9	11.5	5.33	5.32	3.37	1.03	1.06	1.03	<2	3.00
8/5/2017	10:30	Cloudy	Middle	2.5	24.90	24.90	24.95	8.39	8.39	8.39	31.63	31.63	31.63	81.9	81.8	81.1	5.66	5.66	5.61	2.68	2.68	2.68	<2	<2
0/3/2017	10:32	Cloudy	Middle	2.5	25.00	25.00	24.00	8.39	8.39	0.00	31.63	31.63	31.03	80.2	80.6	01.1	5.54	5.57	5.01	2.69	2.68	2.00	<2	
10/5/2017	13:55	Cloudy	Middle	2.5	25.60	25.60	25.65	7.98	7.98	7.99	30.42	30.42	30.44	88.0	87.8	87.7	6.05	6.03	6.03	3.77	3.93	3.86	3	2.50
10/0/2017	13:57	Oloudy	Middle	2.5	25.70	25.70	20.00	7.99	7.99	7.00	30.45	30.45	00.44	87.7	87.4	01.1	6.03	6.01	0.00	3.85	3.89	0.00	2	2.00
12/5/2017	14:25	Fine	Middle	3.0	26.40	26.40	26.40	8.02	8.02	8.03	30.23	30.23	30.24	93.0	93.2	92.8	6.32	6.33	6.30	3.94	3.94	3.90	2	2.50
12/0/2011	14:27		Middle	3.0	26.40	26.40	20.10	8.03	8.03	0.00	30.24	30.24	00.2	92.5	92.3	02.0	6.29	6.27	0.00	3.85	3.85	0.00	3	2.00
15/5/2017	15:05	Cloudy	Middle	2.5	25.60	25.60	25.60	8.07	8.07	8.08	29.49	29.49	29.52	84.0	84.0	83.9	5.81	5.81	5.80	2.50	2.49	2.46	<2	<2
	15:07		Middle	2.5	25.60	25.60		8.08	8.08		29.56	29.55		83.7	83.8		5.79	5.80		2.42	2.42		<2	
17/5/2017	16:55	Fine	Middle	2.5	25.80	25.80	25.75	8.05	8.05	8.06	30.58	30.58	30.59	89.7	89.1	89.2	6.16	6.12	6.12	2.33	2.31	2.31	4	5.00
	16:57		Middle	2.5	25.70	25.70		8.06	8.06		30.59	30.59		88.88	89.0		6.09	6.11		2.30	2.31		6	
19/5/2017	19:58	Cloudy	Middle	3.0	24.90	24.90	24.90	8.16	8.16	8.16	31.34	31.34	31.34	79.6	79.7	79.0	5.52	5.55	5.49	2.46	3.04	2.68	<2	<2
	19:59	,	Middle	3.0	24.90	24.90		8.16	8.16		31.34	31.34		78.1	78.7		5.42	5.46		2.35	2.88		<2	
22/5/2017	10:25	Cloudy	Middle	2.5	25.20	25.20	25.20	8.01	8.01	8.02	31.38	31.38	31.38	84.4	84.4	84.3	5.82	5.82	5.81	3.70	3.62	3.66	4	4.00
	10:27		Middle	2.5	25.20	25.20		8.02	8.02		31.38	31.38		84.3	84.2		5.81	5.80		3.65	3.67		4	
24/5/2017	-	Amber Rainstorm	Middle	-	-	-	-	-	-	-	-	-	-	-	-	-	-	-	-	-	-	_	-	-
	-	Warning Sginal	Middle	-	-	-		-	-		-	-		-	-		-	-		-	-		-	
26/5/2017	11:30	Fine	Middle	2.5	25.50	25.50	25.50	8.05	8.05	8.05	30.63	30.63	30.59	85.2	85.3	85.1	5.86	5.87	5.86	3.74	3.87	3.84	3	3.00
	11:32		Middle	2.5	25.50	25.50		8.05	8.05		30.54	30.54		84.9	85.0		5.84	5.85		3.88	3.88		3	



#### Water Monitoring Result at P5 - WCT / RT / IT Mid-Ebb Tide

Date	Time	Weater Condition	Samplin	g Depth	Wat	er Temp	erature		рН			Salinit	ty	D	O Satur	ation		DO ma/L			Turbidi		Suspend	
		Condition	n	n	Va	-	Average	Va	lue -	Average	Va	alue	Average	Va	lue	Average	Va	lue	Average	Va		Average		Average
00/4/0047	14:20	<u>-</u> .	Middle	2.5	22.90	22.90	22.25	8.39	8.39	2.00	31.79	31.79	04.00	83.0	83.6	20.4	5.93	5.97	5.05	4.93	4.85	4.00	5	
28/4/2017	14:22	Fine	Middle	2.5	23.00	23.00	22.95	8.39	8.39	8.39	31.85	31.85	31.82	82.8	84.0	83.4	5.91	5.99	5.95	4.84	4.82	4.86	6	5.50
2/5/2017	17:15	Fine	Middle	2.5	24.70	24.70	24.75	8.39	8.39	8.39	30.86	30.86	30.87	89.7	90.3	89.7	6.24	6.28	6.24	3.13	3.22	3.20	<2	<2
2/3/2011	17:17	i ilie	Middle	2.5	24.80	24.80	24.73	8.39	8.39	0.55	30.87	30.87	30.07	89.8	88.88	09.1	6.25	6.17	0.24	3.22	3.22	3.20	<2	~2
4/5/2017	21:05	Cloudy	Middle	2.5	24.20	24.20	24.25	8.20	8.20	8.20	30.21	30.21	30.21	77.8	78.7	77.5	5.48	5.54	5.45	4.20	4.30	4.07	3	2.50
4/3/2017	21:06	Cloudy	Middle	2.5	24.30	24.30	24.23	8.20	8.20	0.20	30.21	30.21	30.21	76.9	76.4	11.5	5.41	5.38	3.43	4.41	3.37	4.07	2	2.30
6/5/2017	21:11	Cloudy	Middle	3.0	25.40	25.40	25.35	8.04	8.04	8.02	31.25	31.25	31.25	77.7	79.5	78.2	5.34	5.45	5.37	1.07	1.09	1.07	3	3.00
0/3/2017	21:12	Cloudy	Middle	3.0	25.30	25.30	20.00	8.00	8.00	0.02	31.25	31.25	31.23	77.5	78.1	70.2	5.33	5.37	5.57	1.03	1.09	1.07	<2	3.00
8/5/2017	10:35	Cloudy	Middle	2.5	25.00	25.00	25.05	8.40	8.40	8.40	31.66	31.68	31.68	83.1	84.0	83.2	5.73	5.79	5.74	2.92	2.93	2.97	3	2.50
5/5/2011	10:37	Oloudy	Middle	2.5	25.10	25.10	20.00	8.40	8.40	0.40	31.68	31.69	01.00	82.0	83.8	00.2	5.65	5.77	0.74	3.00	3.04	2.07	2	2.00
10/5/2017	14:00	Cloudy	Middle	2.5	25.60	25.60	25.65	8.00	8.00	8.01	30.45	30.45	30.46	88.2	88.4	88.0	6.07	6.08	6.05	3.40	3.30	3.41	3	4.00
10/0/2011	14:02		Middle	2.5	25.70	25.70	20.00	8.01	8.01	0.0 .	30.46	30.46	00.10	88.0	87.5	00.0	6.04	6.00	0.00	3.52	3.41	0.11	5	1.00
12/5/2017	14:30	Fine	Middle	3.0	26.20	26.20	26.25	8.04	8.04	8.05	30.21	30.21	30.22	90.3	90.4	90.3	6.16	6.17	6.16	3.55	3.56	3.56	3	2.50
	14:32		Middle	3.0	26.30	26.30		8.06	8.06		30.22	30.22		90.1	90.3		6.14	6.16		3.56	3.58		2	
15/5/2017	15:10	Cloudy	Middle	2.5	25.60	25.60	25.60	8.08	8.08	8.09	29.53	29.53	29.54	84.5	85.1	84.9	5.83	5.88	5.86	2.86	2.86	2.89	<2	<2
	15:12		Middle	2.5	25.60	25.60		8.09	8.09		29.54	29.54		84.8	85.0		5.86	5.88		2.86	2.99		<2	
17/5/2017	17:00	Fine	Middle	2.5	25.80	25.80	25.75	8.07	8.07	8.07	30.47	30.47	30.53	86.6	87.0	86.9	5.94	5.97	5.96	2.52	2.45	2.46	2	2.00
	17:02		Middle	2.5	25.70	25.70		8.07	8.07		30.58	30.58		87.0	86.8		5.97	5.96		2.42	2.44		2	
19/5/2017	20:11	Cloudy	Middle	3.0	24.80	24.80	24.80	8.16	8.16	8.16	31.43	31.43	31.43	78.6	78.3	78.1	5.45	5.43	5.42	2.21	2.19	2.18	<2	<2
	20:12		Middle	3.0	24.80	24.80		8.16	8.16		31.43	31.43		78.0	77.3		5.42	5.36		2.17	2.16		<2	
22/5/2017	10:30	Cloudy	Middle	2.5	25.20	25.20	25.20	8.02	8.02	8.03	31.39	31.39	31.40	83.6	83.7	83.6	5.76	5.76	5.76	4.05	4.10	4.15	5	6.00
	10:32	A	Middle	2.5	25.20	25.20		8.03	8.03		31.40	31.40		83.3	83.6		5.74	5.76		4.21	4.22		7	
24/5/2017	-	Amber Rainstorm	Middle	-	-	-	-	-	-	-	-	-	-	-	-	-	-	-	-	-	-		-	_
	-	Warning Sginal	Middle	-	-	-		-	-		-	-		-	-		-	-		-	-		-	
26/5/2017	11:35	Fine	Middle	2.5	25.70	25.70	25.70	8.05	8.05	8.05	30.53	30.53	30.53	84.3	84.7	84.2	5.79	5.81	5.78	4.05	4.08	4.09	2	2.00
	11:37		Middle	2.5	25.70	25.70		8.05	8.05		30.52	30.52		84.3	83.6		5.78	5.73		4.10	4.11		2	



#### Water Monitoring Result at RW21-P789 - GEC/CRB/SHK Mid-Ebb Tide

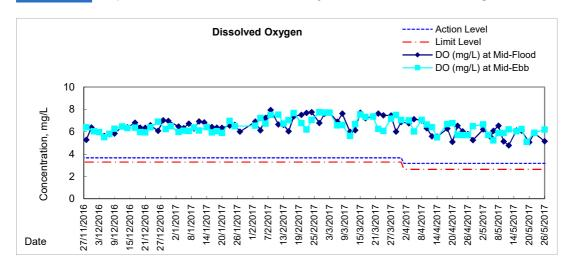
Date	Time	Weater Condition	Samplin	•	Wat	er Temp	erature		pH -			Salinit ppt	ty	D	O Satur	ation		DO mg/L			Turbid NTU	ity	Suspend	led Solids
		Condition	n	n	Va	lue	Average	Va	llue	Average	Va	lue	Average	Va	lue	Average	Va		Average	Va		Average		Average
28/4/2017	14:45	Fine	Middle	3.5	23.20	23.20	23.25	8.34	8.34	8.35	31.90	31.90	31.90	83.3	83.3	83.3	5.91	5.91	5.90	4.00	4.11	4.09	6	6.00
20/ 1/20 11	14:47		Middle	3.5	23.30	23.30	20.20	8.35	8.35	0.00	31.89	31.89	01.00	83.5	83.0	00.0	5.93	5.83	0.00	4.13	4.12		6	0.00
2/5/2017	17:30	Fine	Middle	3.5	24.70	24.70	24.75	8.35	8.35	8.36	31.22	31.22	31.21	93.4	92.3	92.1	6.49	6.41	6.40	3.49	3.30	3.36	2	2.00
	17:32		Middle	3.5	24.80	24.80		8.36	8.36		31.20	31.20		91.9	90.7		6.39	6.30		3.26	3.38		<2	
4/5/2017	19:05	Cloudy	Middle	4.0	24.50	24.50	24.55	8.11	8.11	8.11	30.42	30.42	30.42	77.9	77.0	77.2	5.45	5.38	5.40	3.24	3.20	3.17	<2	<2
	19:06		Middle	4.0	24.60	24.60		8.10	8.10		30.42	30.42		77.1	76.8		5.39	5.37		3.10	3.12		<2	
6/5/2017	19:40	Cloudy	Middle	4.0	26.20	26.20	26.20	8.05	8.05	8.05	31.20	31.20	31.20	77.0	79.7	78.7	5.22	5.41	5.34	2.16	2.24	2.24	2	2.00
	19:41		Middle	4.0	26.20	26.20		8.05	8.05		31.20	31.20		79.0	79.1		5.36	5.36		2.29	2.26		2	
8/5/2017	11:10	Cloudy	Middle	3.5	25.30	25.30	25.40	8.36	8.36	8.37	32.02	32.02	32.01	78.8	79.6	78.0	5.39	5.45	5.33	2.80	2.79	2.79	4	4.00
	11:12		Middle	3.5	25.50	25.50		8.37	8.37		32.00	32.00		76.7	76.9		5.24	5.25		2.78	2.79		4	<u> </u>
10/5/2017	14:15	Cloudy	Middle	3.5	25.90	25.90	25.45	7.94	7.94	7.96	30.76	30.76	30.76	83.8	83.8	83.4	5.72	5.72	5.69	2.80	2.79	2.75	3	3.00
	14:17		Middle	3.5	25.00	25.00		7.97	7.97		30.76	30.76		83.2	82.8		5.68	5.65		2.71	2.70		3	
12/5/2017	14:45	Fine	Middle	3.0	26.20	26.20	26.20	8.01	8.01	8.02	30.44	30.44	30.44	82.9	82.9	82.8	5.65	5.65	5.64	4.11	4.10	4.16	4	4.00
	14:47		Middle	3.0	26.20	26.20		8.02	8.02		30.44	30.44		82.7	82.6		5.63	5.62		4.17	4.25		4	
15/5/2017	15:30 15:32	Cloudy	Middle Middle	3.5	25.70 25.60	25.70 25.60	25.65	8.00	8.00	8.00	29.74	29.74	29.74	82.6 82.3	82.5 82.2	82.4	5.70	5.70	5.69	2.78	2.78	2.80	2 <2	2.00
	14:55		Middle	3.5	27.10	27.10		7.94	7.94		31.38	31.38		81.6	81.3		5.42	5.40		2.10	2.07		2	
17/5/2017	14:57	Fine	Middle	3.5	27.50	27.50	27.30	8.01	8.01	7.98	31.38	31.38	31.38	80.7	80.5	81.0	5.35	5.34	5.38	2.07	2.00	2.06	3	2.50
	18:05		Middle	4.0	25.10	25.10		8.03	8.03		32.02	32.02		73.6	73.3		5.06	5.04		3.34	3.24		3	
19/5/2017	18:06	Cloudy	Middle	4.0	25.10	25.10	25.10	8.03	8.03	8.03	32.02	32.02	32.02	72.5	72.9	73.1	4.99	5.01	5.03	3.30	3.40	3.32	3	3.00
	10:50		Middle	3.5	25.40	25.40		7.94	7.94		31.56	31.56		85.1	83.4		5.83	5.72		4.03	4.00		5	
22/5/2017	10:52	Cloudy	Middle	3.5	25.40	25.40	25.40	8.01	8.01	7.98	31.56	31.56	31.56	83.4	83.0	83.7	5.72	5.69	5.74	3.91	3.89	3.96	5	5.00
21/2/2015	-	Amber Rainstorm	Middle	-	-	-		-	-		-	-		-	-		-	-		-	-		-	
24/5/2017	-	Warning Sginal	Middle	-	-	-	-	-	-	-	-	-	-	-	-	-	-	-	-	-	-	-	-	-
00/5/0047	13:40	3	Middle	3.5	26.40	26.40	00.45	8.06	8.06	0.04	30.67	30.67	00.07	85.9	85.8	05.5	5.82	5.81	F 70	5.60	5.31	5.00	2	0.50
26/5/2017	13:42	Fine	Middle	3.5	26.50	26.50	26.45	8.02	8.02	8.04	30.67	30.67	30.67	85.5	84.6	85.5	5.79	5.73	5.79	5.30	5.31	5.38	3	2.50

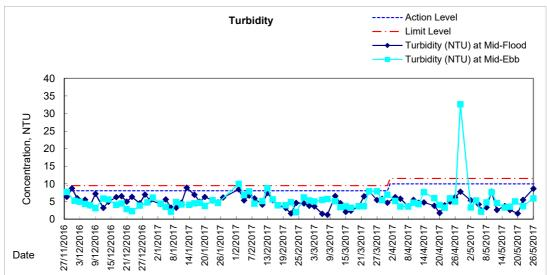


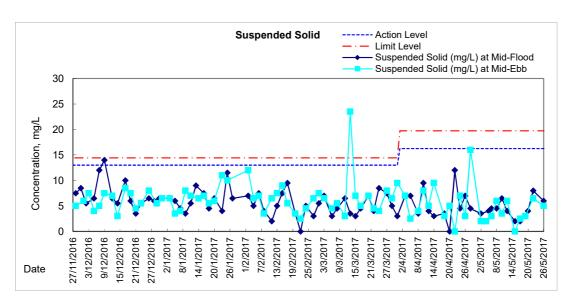
#### Water Monitoring Result at WSD19 - Sheung Wan Mid-Ebb Tide

Date	Time	Weater	Samplin	g Depth	Wat	er Temp	perature		рН			Salini	ty	D	O Satur	ation		DO			Turbidi		Suspend	
Bato		Condition	n	n	Va	lue	Average	Va	lue -	Average	Va	ppt ilue	Average	Va	lue %	Average	Va	mg/L ue	Average	Va	NTU ilue	Average	mç Value	g/L Average
00/4/0047	13:10	<u>-</u> .	Middle	3.5	23.60	23.60	20.00	8.34	8.34	0.00	31.90	31.90	04.05	92.3	92.2	00.0	6.51	6.51	0.40	32.50	32.68	00.04	16	40.00
28/4/2017	13:12	Fine	Middle	3.5	23.60	23.60	23.60	8.38	8.38	8.36	32.00	32.00	31.95	92.0	91.3	92.0	6.49	6.45	6.49	32.60	32.67	<u>32.61</u>	16	16.00
2/5/2017	16:05	Fine	Middle	3.5	25.60	25.60	25.75	8.43	8.43	8.43	30.59	30.59	30.59	97.7	98.0	97.1	6.69	6.70	6.65	3.28	3.27	3,26	2	2.00
2/3/2017	16:07	Tille	Middle	3.5	25.90	25.90	25.75	8.43	8.43	0.40	30.59	30.59	30.33	96.1	96.7	57.1	6.58	6.61	0.00	3.25	3.24	0.20	2	2.00
4/5/2017	20:00	Cloudy	Middle	4.0	24.40	24.40	24.45	8.08	8.08	8.09	29.89	29.89	29.89	81.3	81.2	81.0	5.72	5.71	5.70	5.23	5.25	5.26	<2	2.00
17072011	20:01	Cicacy	Middle	4.0	24.50	24.50	20	8.10	8.10	0.00	29.88	29.88	20.00	80.6	80.8	01.0	5.69	5.69	0.10	5.26	5.28	0.20	2	2.00
6/5/2017	20:11	Cloudy	Middle	4.0	25.90	25.90	25.93	8.03	8.03	8.03	29.97	29.97	29.97	74.5	75.8	76.0	5.10	5.26	5.22	2.04	2.06	2.06	<2	3.00
0/0/2011	20:12	Oloudy	Middle	4.0	26.00	25.90	20.00	8.03	8.03	0.00	29.97	29.97	20.01	77.4	76.4	70.0	5.29	5.23	0.22	2.03	2.10	2.00	3	0.00
8/5/2017	10:00	Cloudy	Middle	3.5	25.70	25.70	25.75	8.36	8.36	8.35	31.79	31.79	31.79	88.9	88.1	86.6	6.05	5.99	5.88	4.71	4.72	4.72	6	6.00
	10:02		Middle	3.5	25.80	25.80		8.34	8.34		31.79	31.79		84.4	84.8		5.73	5.75		4.73	4.73		6	
10/5/2017	11:15	Cloudy	Middle	3.5	26.40	26.40	26.55	7.76	7.76	7.82	30.94	30.94	30.93	87.4	87.8	87.4	5.90	5.93	5.90	7.59	7.56	7.57	4	3.50
	11:17		Middle	3.5	26.70	26.70		7.87	7.87		30.92	30.92		86.6	87.6		5.84	5.91		7.56	7.57		3	
12/5/2017	11:00	Fine	Middle	3.0	27.30	27.30	27.55	7.69	7.69	7.78	31.09	31.09	31.08	94.3	94.0	93.7	6.25	6.22	6.20	4.55	4.56	4.54	7	6.00
	11:02		Middle	3.0	27.80	27.80		7.87	7.87		31.07	31.07		93.6	92.8		6.19	6.14		4.54	4.52		5	
15/5/2017	13:20	Cloudy	Middle	3.5	25.60	25.60	25.60	8.05	8.05	8.06	29.56	29.56	29.56	88.7	88.0	87.2	6.14	6.08	6.03	3.30	3.28	3.27	<2	<2
	13:22		Middle	3.5	25.60	25.60		8.06	8.06		29.56	29.56		86.2	85.7		5.96	5.93		3.25	3.24		<2	
17/5/2017	16:05	Fine	Middle	3.5	26.70	26.70	26.80	7.90	7.90	7.95	30.32	30.32	30.32	93.5	92.8	92.5	6.30	6.25	6.23	3.49	3.45	3.48	2	2.50
	16:07		Middle	3.5	26.90	26.90		7.99	7.99		30.32	30.32		92.2	91.4		6.21	6.16		3.49	3.50		3	
19/5/2017	18:30	Cloudy	Middle	4.0	25.10	25.10	25.10	8.08	8.08	8.09	30.96	30.96	30.96	73.4	73.6	73.5	5.08	5.12	5.09	5.05	5.02	4.97	3	3.00
	18:31		Middle	4.0	25.10	25.10		8.09	8.09		30.96	30.96		73.2	73.7		5.07	5.10		4.92	4.88		3	
22/5/2017	9:15	Cloudy	Middle	3.5	25.90	25.90	25.95	7.85	7.85	7.88	31.43	31.42	31.43	87.1	86.9	86.8	5.92	5.91	5.90	3.59	3.68	3.64	6	6.50
	9:17	Ab	Middle	3.5	26.00	26.00		7.91	7.91		31.44	31.44		86.9	86.2		5.91	5.86		3.60	3.69		7	<u> </u>
24/5/2017	-	Amber Rainstorm	Middle	-	-	-	-	-	-	-	-	-	-	-	-	-	-	-	-	-	-	-	-	
	-	Warning Sginal	Middle	-	-	-		-	-		-	-		-	-		-	-		-	-		-	<u> </u>
26/5/2017	10:05	Fine	Middle	4.0	26.30	26.30	26.35	8.21	8.21	8.21	30.53	30.53	30.55	91.4	90.8	91.3	6.20	6.16	6.19	5.78	5.81	5.86	5	5.00
	10:07		Middle	4.0	26.40	26.40		8.20	8.20		30.57	30.57		91.9	91.2		6.23	6.18		5.94	5.92		5	

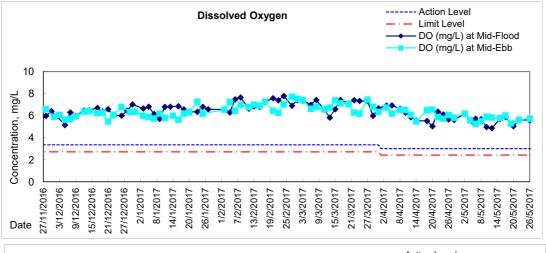
# Graphic Presentation of Water Quality Result of WSD19 - Sheung Wan

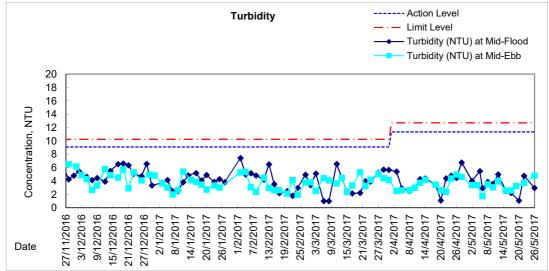


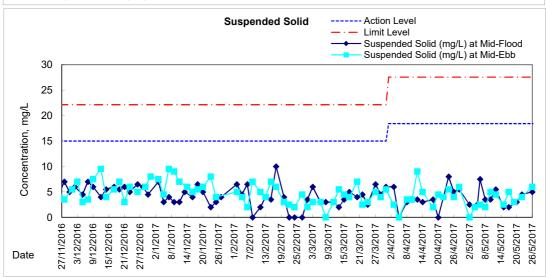




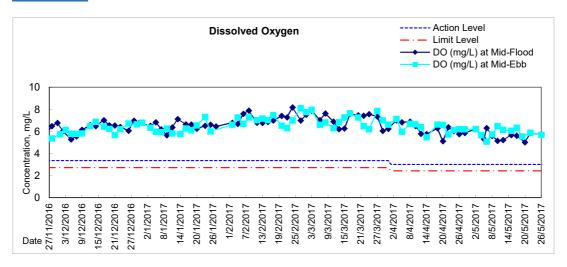
## Graphic Presentation of Water Quality Result of C1 - HKCEC

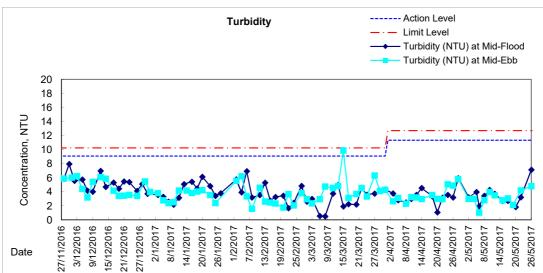


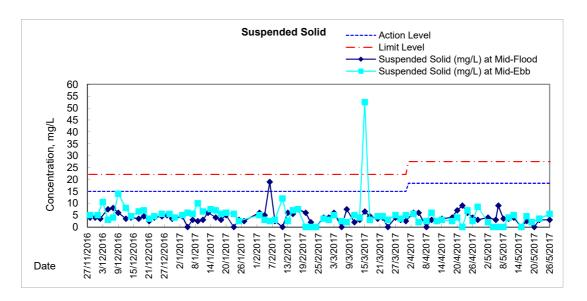




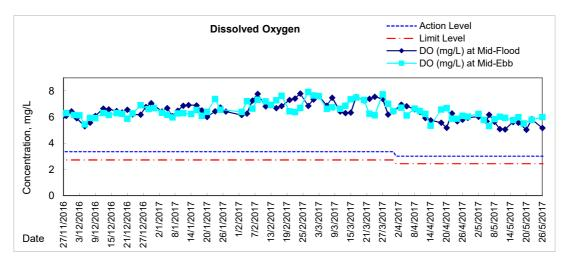
# Graphic Presentation of Water Quality Result of P1 - HKCEC Phase I

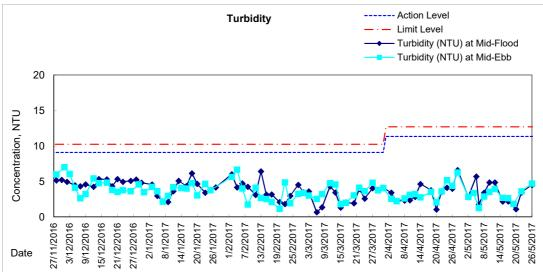


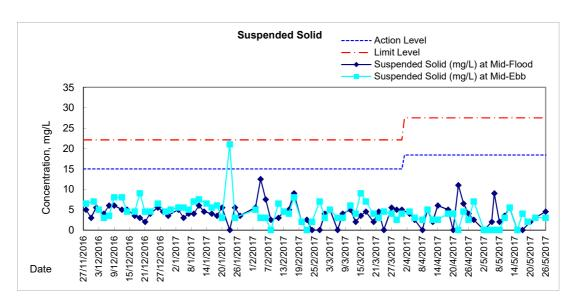




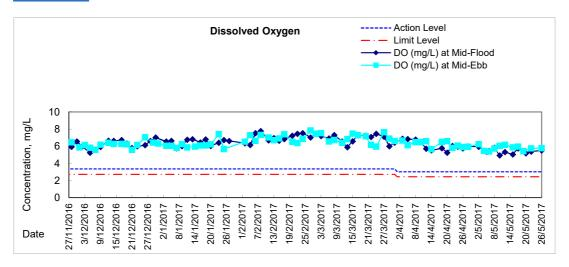
## Graphic Presentation of Water Quality Result of P3 - APA

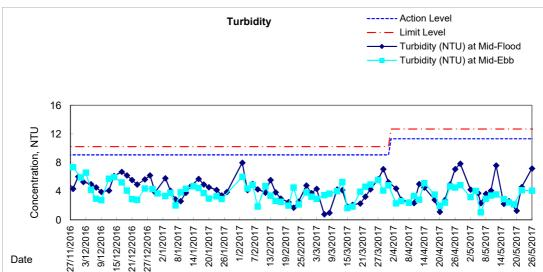


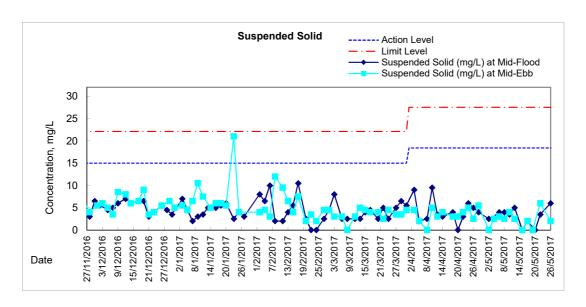




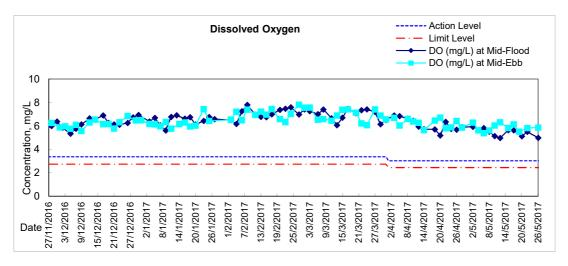
## Graphic Presentation of Water Quality Result of P5 - WCT / RT / IT

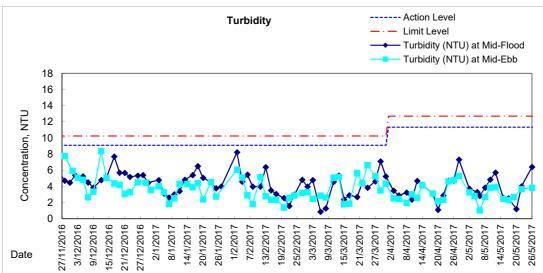


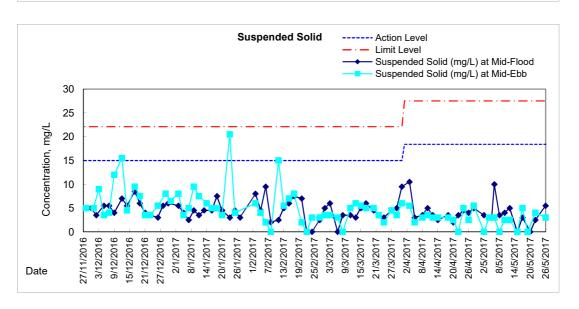




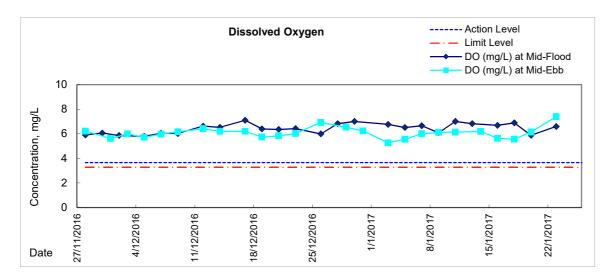
## Graphic Presentation of Water Quality Result of P4 - SOC

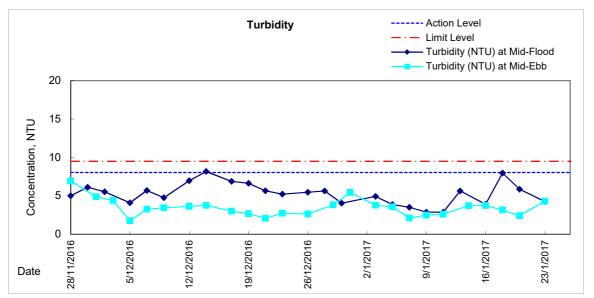


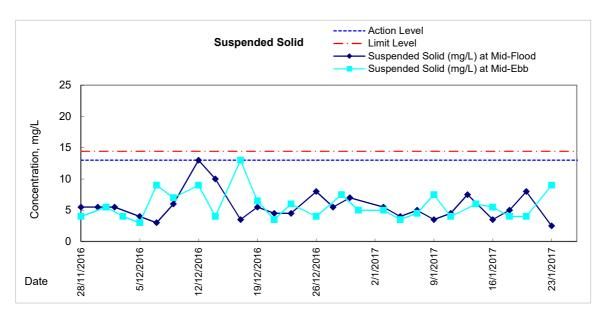




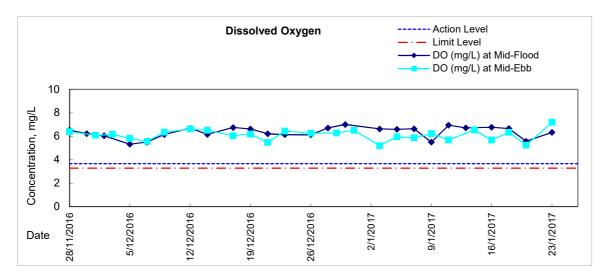
# Graphic Presentation of Water Quality Result of RW21-P789W - GEC/CRC/SHK

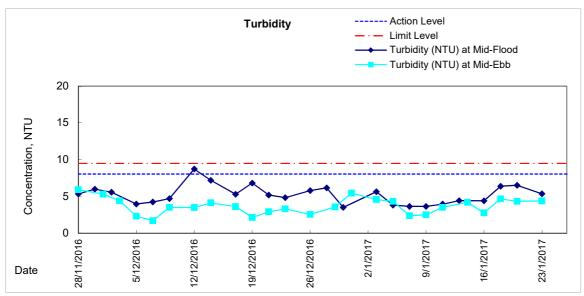


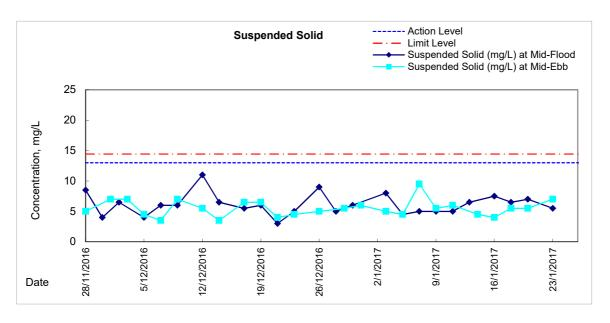




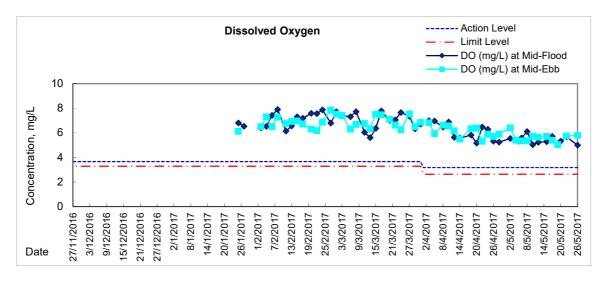
# Graphic Presentation of Water Quality Result of RW21-P789E - GEC/CRC/SHK

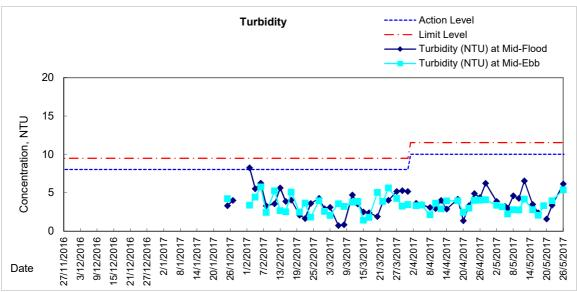


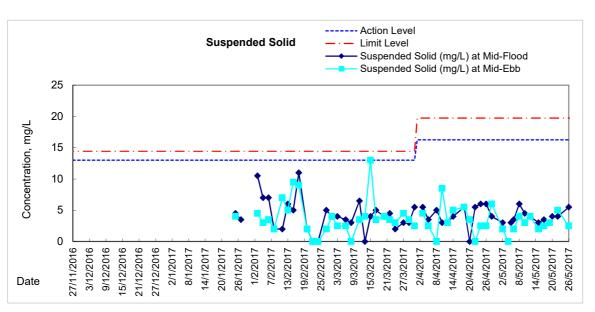




# Graphic Presentation of Water Quality Result of RW21-P789 - GEC/CRC/SHK



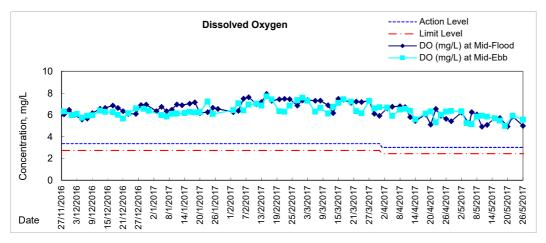


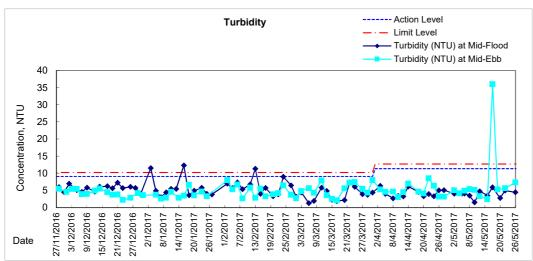


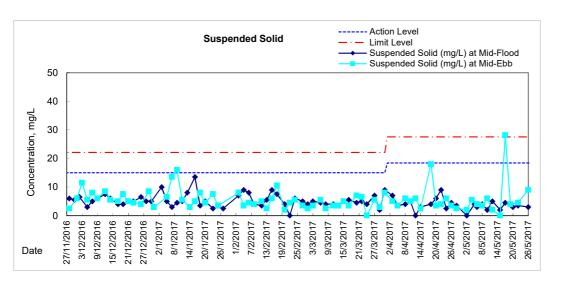
Remarks: With respect to the removal of silt screen system for Cooling Water Intakes P7, P8, P9 and WSD Water Intake RW21, the respective water quality monitoring at monitoring station RW21-P789 was adjusted to RW21-P789 East (RW21-P789E) and RW21-P789 West (RW21-P789W) from 28 November 2016 ebb tide. Due to the reinstatement of the captioned silt screen system, the respective water quality monitoring was reverted to previous monitoring station RW21-P789 from 25 January 2017 onwards.



### Graphic Presentation of Water Quality Result of C7 - Windsor House









# Water Monitoring Result at C6 - Excelsior Hotel Mid-Flood Tide

Ditt	Time	Weater	Samplin	ng Depth	Wat	er Temp	perature		pН			Salinit	ty	D	O Satur	ation		DO	
Date		Condition		n		°C llue	Average	Va	lue -	Average	Va	ppt ilue	Average		% lue	Average	Va	mg/L lue	Average
	-		Surface	-	-	-	-	-	-	-	-	-	-	-	-	-	-	-	-
28/4/2017	19:51	Cloudy	Middle	1.0	22.50	22.50	22.5	8.13	8.13	8.1	30.32	30.32	30.3	58.9	59.5	59.2	4.28	4.33	4.31
	-		Bottom	-	-	-	-	-	-	-	-	-	-	-	-	-	-	-	-
	10:05		Surface	1.0	25.10	25.10	25.1	8.28	8.28	8.3	30.18	30.18	30.2	66.9	67.6	67.3	4.64	4.69	4.67
2/5/2017	-	Fine	Middle	2.0	-	-	-	-	-	-	-	-	-	-	-	-	-	-	-
	10:07		Bottom	3.0	25.30	25.30	25.3	8.28	8.28	8.3	30.56	30.56	30.6	91.8	91.8	91.8	6.38	6.38	6.38
	-		Surface	-	-	-	-	-	-	-	-	-	-	-	-	-	-	-	-
5/5/2017	1:11	Cloudy	Middle	1.0	25.10	25.10	25.1	7.88	7.88	7.9	26.16	26.16	26.2	51.1	51.3	51.2	3.55	3.56	3.56
	-		Bottom	-	-	-	-	-	-	-	-	-	-	-	-	-	-	-	-
0/5/0047	14:25		Surface	1.0	26.40	26.40	26.4	8.21	8.21	8.2	29.34	29.34	29.3	54.4	54.9	54.7	3.71	3.74	3.73
6/5/2017	- 44.07	Fine	Middle	2.0	-	- 00.40	- 00.4	- 0.47	- 0.47	-	- 00.04	- 00.04	-	- 04.7	- 00.0	- 00.5			-
	14:27		Bottom	3.0	26.10	26.10	26.1	8.17	8.17	8.2	29.31	29.31	29.3	81.7	83.2	82.5	5.60	5.70	5.65
8/5/2017	15:55	Fine	Middle	1.5	26.10	26.10	26.1	30.98	30.98	31.0	31.38	31.38	31.4	91.3	93.3	92.3	6.18	6.28	6.23
3/3/2017	-	1 1110	Bottom	-	-	-	-	-	-	-	-	-	-	-	-	92.3	-	-	-
	-		Surface	-	_	_	-	_	_	-	_	-	-	-	_	-	-	_	-
10/5/2017	18:10	Cloudy	Middle	1.0	26.40	26.40	26.4	8.04	8.04	8.0	30.20	30.20	30.2	54.2	54.3	54.3	3.55	3.57	3.56
	-		Bottom	-	-	-	-	-	-	-	-	-	-	-	-	-	-	-	-
	-		Surface	-	-	-	-	-	-	-	-	-	-	-	-	-	-	-	-
12/5/2017	18:34	Cloudy	Middle	1.0	26.50	26.50	26.5	8.07	8.07	8.1	29.97	29.97	30.0	62.8	63.1	63.0	4.25	4.28	4.27
	-		Bottom	-	-	-	-	-	-	-	-	-	-	-	-	-	-	-	-
	7:45		Surface	1.0	25.90	25.90	25.9	7.91	7.91	7.9	29.98	29.98	30.0	66.1	65.7	65.9	4.53	4.50	4.52
15/5/2017	-	Cloudy	Middle	2.0	-	-	-	-	-	-	-	-	-	-	-	-	-	-	-
	7:47		Bottom	3.0	25.80	25.80	25.8	7.92	7.92	7.9	29.88	29.88	29.9	80.1	80.2	80.2	5.50	5.51	5.51
	-		Surface	-	-	-	-	-	-	-	-	-	-	-	-	-	-	-	-
17/5/2017	11:40	Fine	Middle	1.5	26.00	26.00	26.0	7.96	7.96	8.0	30.76	30.76	30.8	70.4	70.6	70.5	4.79	4.80	4.80
	-		Bottom	-	-	-	-	-	-	-	-	-	-	-	-	-	-	-	-
	-		Surface	-	-	-	-	-	-	-	-	-	-	-	-	-	-	-	-
20/5/2017	22:57	Cloudy	Middle	1.0	25.00	25.00	25.0	8.15	8.15	8.2	29.56	29.57	29.6	57.5	57.9	57.7	4.02	4.05	4.04
	-		Bottom	-	-	-	-	-	-	-	-	-	-	-	-	-	-	-	-
22/5/2017	15:40	Cloudy	Surface Middle	1.5	25.20	25.20	25.2	7.99	7.99	8.0	30.43	30.43	30.4	79.0	78.0	78.5	5.47	5.40	5.44
221312011	15:40	Cloudy	Bottom	1.5	25.20	25.20	25.2	7.99	7.99	6.0	30.43	30.43	30.4	79.0	76.0	76.5	J.41 -	5.40	5.44
	_		Surface	_	_		-		-	-	-	_	-	-	-	-   -			-
24/5/2017	-	Amber Rainstorm	Middle	-	-	-	-	-	-	-	-	-	-	-	-	-	-	_	-
	-	Warning Sginal	Bottom	-	-	-	-	-	-	-	-	-	-	-	-	-	-	-	-
	-		Surface	-	-	-	_	-	-	-	-	-	-	-	-	_	-	-	-
26/5/2017	18:42	Cloudy	Middle	1.0	25.20	25.20	25.2	8.04	8.04	8.0	30.39	30.39	30.4	76.8	76.6	76.7	5.31	5.29	5.30
	-		Bottom	-	-	-	-	-	-	-	-	-	-	-	-	-	-	-	-
		<u> </u>		<u> </u>	<u> </u>	<u> </u>		<u> </u>	<u> </u>				<u> </u>					<u> </u>	<u> </u>

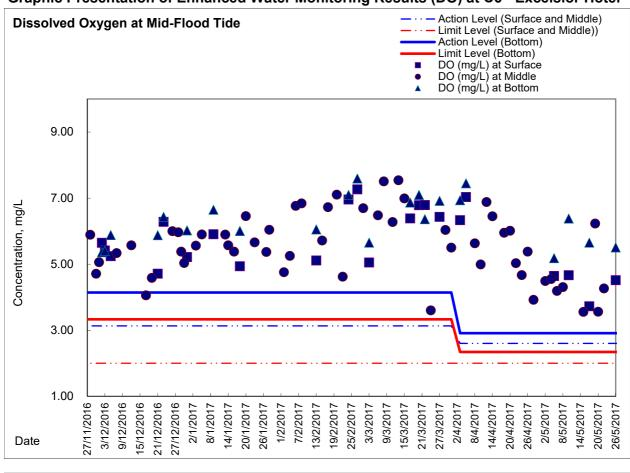


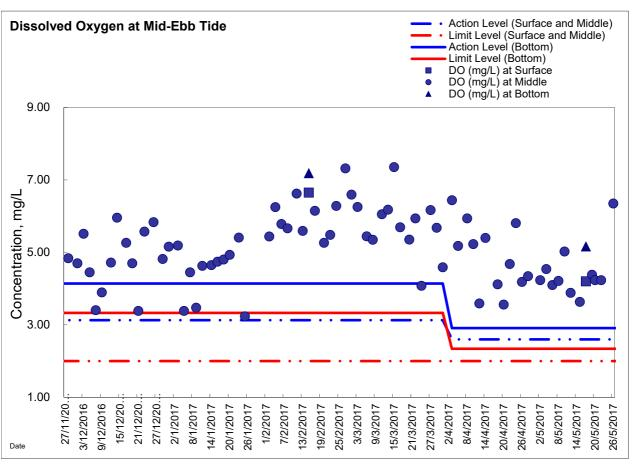
# Water Monitoring Result at C6 - Excelsior Hotel Mid-Ebb Tide

	Time	Weater	Samplin	g Depth	Wat	er Temr	perature		pН			Salinit	v		O Satur	ation		DO	
Date	1 11110	Condition		n Depuil		°C		1/-	-	Ανοτοπο	17-	ppt			%		\/-	mg/L	
	_		Surface	_	Va -	lue -	Average	Va	lue -	Average	- Va	lue -	Average	Va -	lue -	Average	Va -	lue -	Average -
28/4/2017	15:00	Fine	Middle	2	23.50	23.50	23.5	8.24	8.24	8.2	29.76	29.76	29.8	60.5	60.9	60.7	4.33	4.36	4.35
	-		Bottom	-	-	-	-	-	-	-	-	-	-	-	-	-	-	-	-
	-		Surface	-	-	-	-	-	-	-	-	-	-	-	-	-	-	-	-
2/5/2017	17:40	Fine	Middle	2	24.70	24.70	24.7	8.13	8.13	8.1	25.19	25.19	25.2	59.1	59.1	59.1	4.24	4.23	4.24
	-		Bottom	-	-	-	-	1	-	-	1	-	-	1	-	-	-	-	-
	-		Surface	-	-	-	-	-	-	-	-	-	-	-	-	-	-	-	-
4/5/2017	19:27	Cloudy	Middle	2	24.20	24.20	24.2	8.09	8.09	8.1	25.97	25.93	26.0	63.6	64.5	64.1	4.52	4.56	4.54
	-		Bottom	-	-	-	-	-	-	-	-	-	-	-	-	-	-	-	-
	-		Surface	-	-	-	-	-	-	-	-	-	-	-	-	-	-	-	-
6/5/2017	19:30	Cloudy	Middle	2	26.10	26.10	26.1	8.01	8.01	8.0	29.96	29.96	30.0	59.7	60.2	60.0	4.08	4.12	4.10
	-		Bottom	-	-	-	-	-	-	-	-	-	-	-	-	-	-	-	-
	-		Surface	-	-	-	-	-	-	-	-	-	-	-	-	-	-	-	-
8/5/2017	11:45	Cloudy	Middle	2	25.70	25.70	25.7	8.21	8.21	8.2	27.49	27.49	27.5	67.7	67.5	67.6	4.22	4.21	4.22
	-		Bottom	-	-	-	-	-	-	-	-	-	-	-	-	-	-	-	-
	-		Surface	-	-	-	-	-	-	-	-	-	-	-	-	-	-	-	-
10/5/2017	14:30	Cloudy	Middle	2	25.60	25.60	25.6	7.94	7.94	7.9	30.36	30.36	30.4	73.0	73.4	73.2	5.01	5.04	5.03
	-		Bottom	-	-	-	-	-	-	-	-	-	-	-	-	-	-	-	-
12/5/2017	15:30	Fine	Surface Middle	2	26.70	26.70	26.7	7.95	7.95	8.0	28.97	28.97	29.0	56.9	57.4	- 57.2	3.87	3.90	3.89
12/3/2017	-	Tille	Bottom	-	-	-	20.7	7.95	7.95	-	-	20.91	-	50.9	-	-	3.01	3.90	3.09
	_		Surface				_			_		_				_	_		_
15/5/2017	15:55	Cloudy	Middle	2	25.80	25.80	25.8	7.95	7.95	8.0	23.57	23.57	23.6	51.1	51.9	51.5	3.65	3.62	3.64
	-	,	Bottom	_	-	-	_	-	-	_	-	-	-	-	-	-	-	-	-
	15:25		Surface	1	26.50	26.50	26.5	7.98	7.98	8.0	27.58	27.58	27.6	60.9	61.2	61.1	4.19	4.21	4.20
17/5/2017	-	Fine	Middle	2	-	-	-	-	-	-	-	-	-	-	-	-	-	-	-
	15:27		Bottom	3	26.30	26.30	26.3	7.93	7.93	7.9	27.92	27.92	27.9	75.1	75.0	75.1	5.17	5.16	5.17
	-		Surface	-	-	-	-	-	-	-	-	-	-	-	-	-	-	-	-
19/5/2017	17:45	Cloudy	Middle	2	25.10	25.10	25.1	7.96	7.96	8.0	30.95	30.95	31.0	63.2	63.6	63.4	4.37	4.40	4.39
	-		Bottom	-	-	-	-	-	-	-	-	-	-	-	-	-	-	-	-
	-		Surface	-	-	-	-	-	-	-	-	-	-	-	-	-	-	-	-
22/5/2017	11:15	Cloudy	Middle	2	25.30	25.30	25.3	8.04	8.04	8.0	28.95	28.95	29.0	60.4	61.2	60.8	4.21	4.26	4.24
	-		Bottom	-	-	-	-	-	-	-	-	-	-	-	-	-	-	-	-
	-	Amber	Surface	-	-	-	-	-	-	-	-	-	-	-	-	-	-	-	-
24/5/2017	-	Rainstorm Warning	Middle	-	-	-	-	-	-	-	-	-	-	-	-	-	-	-	-
	-	Sginal	Bottom	-	-	-	-	-	-	-	-	-	=	-	-	-	-	-	-
	-		Surface	-	-	-	-	-	-	-	-	-	-	-	-	-	-	-	-
26/5/2017	14:10	Fine	Middle	2	26.00	26.00	26.0	7.95	7.95	8.0	28.52	28.52	28.5	92.3	91.7	92.0	6.37	6.33	6.35
	-		Bottom	-	-	-	-	-	-	-	-	-	-	-	-	-	-	-	-



# Graphic Presentation of Enhanced Water Monitoring Results (DO) at C6 - Excelsior Hotel





# Appendix 6.1

**Event Action Plans** 

## **Event/Action Plan for Construction Noise**

EVENT		AC	CTION	
	ET	IEC	ER	CONTRACTOR
Action Level being exceeded	<ol> <li>Notify ER, IEC and Contractor;</li> <li>Carry out investigation;</li> <li>Report the results of investigation to the IEC, ER and Contractor;</li> <li>Discuss with the IEC and Contractor on remedial measures required;</li> <li>Increase monitoring frequency to check mitigation effectiveness.</li> <li>(The above actions should be taken within 2 working days after the exceedance is identified)</li> </ol>	1. Review the investigation results submitted by the ET; 2. Review the proposed remedial measures by the Contractor and advise the ER accordingly; 3. Advise the ER on the effectiveness of the proposed remedial measures.  (The above actions should be taken within 2 working days after the exceedance is identified)	<ol> <li>Confirm receipt of notification of failure in writing;</li> <li>Notify Contractor;</li> <li>In consolidation with the IEC, agree with the Contractor on the remedial measures to be implemented;</li> <li>Supervise the implementation of remedial measures.</li> <li>(The above actions should be taken within 2 working days after the exceedance is identified)</li> </ol>	Submit noise mitigation proposals to IEC and ER;     Implement noise mitigation proposals.     (The above actions should be taken within 2 working days after the exceedance is identified)



EVENT		AC	CTION	
	ET	IEC	ER	CONTRACTOR
Limit Level being exceeded	<ol> <li>Inform IEC, ER, Contractor and EPD;</li> <li>Repeat measurements to confirm findings;</li> <li>Increase monitoring frequency;</li> <li>4. Identify source and investigate the cause of exceedance;</li> <li>5. Carry out analysis of Contractor's working procedures;</li> <li>6. Discuss with the IEC, Contractor and ER on remedial measures required;</li> <li>Assess effectiveness of Contractor's remedial actions and keep IEC, EPD and ER informed of the results;</li> <li>If exceedance stops, cease additional monitoring.</li> <li>(The above actions should be taken within 2 working days after the exceedance is identified)</li> </ol>	Discuss amongst ER, ET, and Contractor on the potential remedial actions;     Review Contractor's remedial actions whenever necessary to assure their effectiveness and advise the ER accordingly.  (The above actions should be taken within 2 working days after the exceedance is identified)	<ol> <li>Confirm receipt of notification of failure in writing;</li> <li>Notify Contractor;</li> <li>In consolidation with the IEC, agree with the Contractor on the remedial measures to be implemented;</li> <li>Supervise the implementation of remedial measures;</li> <li>If exceedance continues, consider stopping the Contractor to continue working on that portion of work which causes the exceedance until the exceedance is abated.</li> <li>The above actions should be taken within 2 working days after the exceedance is identified)</li> </ol>	<ol> <li>Take immediate action to avoid further exceedance;</li> <li>Submit proposals for remedial actions to IEC and ER within 3 working days of notification;</li> <li>Implement the agreed proposals;</li> <li>Submit further proposal if problem still not under control;</li> <li>Stop the relevant portion of works as instructed by the ER until the exceedance is abated.</li> <li>(The above actions should be taken within 2 working days after the exceedance is identified)</li> </ol>

Event / Action Dian for Construction Air Quality

EVENT		ACTION		
EVENI	ET	IEC	ER	CONTRACTOR
ACTION LEVEL				
Exceedance for one sample	Identify source, investigate the causes of exceedance and propose remedial measures;     Inform IEC and ER;     Repeat measurement to confirm finding;     Increase monitoring frequency to daily.  (The above actions should be taken within 2 working days after the exceedance is identified)	Check monitoring data submitted by ET;     Check Contractor's working method.  (The above actions should be taken within 2 working days after the exceedance is identified)	Notify Contractor. (The above actions should be taken within 2 working days after the exceedance is identified)	Rectify any unacceptable practice;     Amend working methods if appropriate (The above actions should be taken within 2 working days after the exceedance is identified)
2. Exceedance for two or more consecutive samples	1. Identify source; 2. Inform IEC and ER; 3. Advise the ER on the effectiveness of the proposed remedial measures; 4. Repeat measurements to confirm findings; 5. Increase monitoring frequency to daily; 6. Discuss with IEC and Contractor on remedial actions required; 7. If exceedance continues, arrange meeting with IEC and ER; 8. If exceedance stops, cease additional monitoring. (The above actions should be taken within 2 working days after the exceedance is identified)	Check monitoring data submitted by ET;     Check Contractor's working method;     Discuss with ET and Contractor on possible remedial measures;     Advise the ET on the effectiveness of the proposed remedial measures;     Supervise Implementation of remedial measures.     (The above actions should be taken within 2 working days after the exceedance is identified)	Confirm receipt of notification of failure in writing;     Notify Contractor;     Ensure remedial measures properly implemented.  (The above actions should be taken within 2 working days after the exceedance is identified)	Submit proposals for remedial to ER within 3 working days of notification;     Implement the agreed proposals;     Amend proposal if appropriate.     (The above actions should be taken within 2 working days after the exceedance is identified)
LIMIT LEVEL				
Exceedance for one sample	Identify source, investigate the causes of exceedance and propose remedial measures;     Inform ER, Contractor and EPD;     Repeat measurement to confirm finding;     Increase monitoring frequency to daily;     Assess effectiveness of Contractor's remedial actions and keep IEC, EPD and ER informed of the results.  (The above actions should be taken within 2 working days after the exceedance is identified)	Check monitoring data submitted by ET;     Check Contractor's working method;     Discuss with ET and Contractor on possible remedial measures;     Advise the ER on the effectiveness of the proposed remedial measures;     Supervise implementation of remedial measures.  (The above actions should be taken within 2 working days after the exceedance is identified)	Confirm receipt of notification of failure in writing;     Notify Contractor;     Ensure remedial measures properly implemented.  (The above actions should be taken within 2 working days after the exceedance is identified)	Take immediate action to avoid further exceedance;     Submit proposals for remedial actions to IEC within 3 working days of notification 3. Implement the agreed proposals;     Amend proposal if appropriate. (The above actions should be taken within 2 working days after the exceedance is identified)
Exceedance for two or more consecutive samples	Notify IEC, ER, Contractor and EPD;     Identify source;     Repeat measurement to confirm findings;     Increase monitoring frequency to daily;     Carry out analysis of Contractor's working procedures to determine possible mitigation to be implemented;     Arrange meeting with IEC and ER to discuss the remedial actions to be taken;     Assess effectiveness of Contractor's remedial actions and keep IEC, EPD and ER informed of the results;     If exceedance stops, cease additional monitoring, (The above actions should be taken within 2 working days after the exceedance is identified)	Discuss amongst ER, ET, and Contractor on the potential remedial actions;     Review Contractor's remedial actions whenever necessary to assure their effectiveness and advise the ER accordingly;     Supervise the implementation of remedial measures.	Confirm receipt of notification of failure in writing;     Notify Contractor;     In consolidation with the IEC, agree with the Contractor on the remedial measures to be implemented;     Ensure remedial measures properly implemented;     If exceedance continues, consider what portion of the work is responsible and instruct the Contractor to stop that portion of work until the exceedance is abated. (The above actions should be taken within 2 working days after the exceedance is identified)	Take immediate action to avoid further exceedance;     Submit proposals for remedial actions to IEC within 3 working days of notification 3. Implement the agreed proposals;     Resubmit proposals if problem still not under control;     Stop the relevant portion of works as determined by the ER until the exceedance is abated. (The above actions should be taken within 2 working days after the exceedance is identified)



Event and Action Dian for Marine Water Quality

EVENT		ACTION		
	ET	IEC	ER	CONTRACTOR
Action level being exceeded by one sampling day	Repeat in-situ measurement to confirm findings; Identify source(s) of impact; Inform IEC and Contractor; Check monitoring data, all plant, equipment and Contractor's working methods; Discuss mitigation measures with IEC and Contractor; (The above actions should be taken within 1 working day after the exceedance is identified) Repeat measurement on next day of exceedance.	Discuss with ET and Contractor on the mitigation measures; Review proposals on mitigation measures submitted by Contractor and advise the ER accordingly; Assess the effectiveness of the implemented mitigation measures. (The above actions should be taken within 1 working day after the exceedance is identified)	Discuss with IEC on the proposed mitigation measures; Make agreement on the mitigation measures to be implemented. (The above actions should be taken within 1 working day after the exceedance is identified)	Inform the ER and confirm notification of the non-compliance in writing; Rectify unacceptable practice; Check all plant and equipment; Consider changes of working methods; Discuss with ET and IEC and propose mitigation measures to IEC and ER; Implement the agree mitigation measures. (The above actions should be taken within 1 working day after the exceedance is identified)
Action level being exceeded by more than one consecutive sampling days	Identify source(s) of impact; Inform IEC and Contractor; Check monitoring data, all plant, equipment and Contractor's working methods; Discuss mitigation measures with IEC and Contractor; Ensure mitigation measures are implemented; Prepare to increase the monitoring frequency to daily; (The above actions should be taken within 1 working day after the exceedance is identified) Repeat measurement on next working day of exceedance.	Discuss with ET and Contractor on the mitigation measures; Review proposals on mitigation measures submitted by Contractor and advise the ER accordingly; Assess the effectiveness of the implemented mitigation measures. (The above actions should be taken within 1 working day after the exceedance is identified)	Discuss with IEC on the proposed mitigation measures; Make agreement on the mitigation measures to be implemented; Assess the effectiveness of the implemented mitigation measures. (The above actions should be taken within 1 working day after the exceedance is identified)	Inform the Engineer and confirm notification of the non-compliance in writing; Rectify unacceptable practice; Check all plant and equipment; Consider changes of working methods; Discuss with ET and IEC and propose mitigation measures to IEC and ER within 3 working days Implement the agreed mitigation measures. (The above actions should be taken within 1 working day after the exceedance is identified)

lam	
am	Lam Geotechnic

EVENT		ACTION		
	ET	IEC	ER	CONTRACTOR
Limit level being exceeded by one sampling day	Repeat in-situ measurement to confirm findings; Identify source(s) of impact; Inform IEC, contractor and EPD; Check monitoring data, all plant, equipment and Contractor's working methods; Discuss mitigation measures with IEC, ER and Contractor; Ensure mitigation measures are implemented; Increase the monitoring frequency to daily until no exceedance of Limit level. (The above actions should be taken within 1 working day after the exceedance is identified)	Discuss with ET and Contractor on the mitigation measures; Review proposals on mitigation measures submitted by Contractor and advise the ER accordingly; Assess the effectiveness of the implemented mitigation measures. (The above actions should be taken within 1 working day after the exceedance is identified)	Discuss with IEC, ET and Contractor on the proposed mitigation measures; Request Contractor to critically review the working methods; Make agreement on the mitigation measures to be implemented; Assess the effectiveness of the implemented mitigation measures. (The above actions should be taken within 1 working day after the exceedance is identified)	Inform the Engineer and confirm notification of the non-compliance in writing; Rectify unacceptable practice; Check all plant and equipment; Consider changes of working methods; Discuss with ET, IEC and ER and propose mitigation measures to IEC and ER within 3 working days; Implement the agreed mitigation measures. (The above actions should be taken within 1 working day after the exceedance is identified)
Limit level being exceeded by more than one consecutive sampling days	Identify source(s) of impact; Inform IEC, contractor and EPD; Check monitoring data, all plant, equipment and Contractor's working methods; Discuss mitigation measures with IEC, ER and Contractor; Ensure mitigation measures are implemented; Increase the monitoring frequency to daily until no exceedance of Limit level for two consecutive days. (The above actions should be taken within 1 working day after the exceedance is identified)	Discuss with ET and Contractor on the mitigation measures; Review proposals on mitigation measures submitted by Contractor and advise the ER accordingly; Assess the effectiveness of the implemented mitigation measures. (The above actions should be taken within 1 working day after the exceedance is identified)	Discuss with IEC, ET and Contractor on the proposed mitigation measures; Request Contractor to critically review the working methods; Make agreement on the mitigation measures to be implemented; Assess the effectiveness of the implemented mitigation measures; Consider and instruct, if necessary, the Contractor to slow down or to stop all or part of the marine work until no exceedance of Limit level. (The above actions should be taken within 1 working day after the exceedance is identified)	Inform the ER and confirm notification of the non-compliance in writing; Rectify unacceptable practice; Check all plant and equipment; Consider changes of working methods; Discuss with ET, IEC and ER and propose mitigation measures to IEC and ER within 3working days; Implement the agreed mitigation measures; As directed by the Engineer, to slow down or to stop all or part of the marine work or construction activities. (The above actions should be taken within 1 working day after the exceedance is identified)

## **Event and Action Plan for Odour Patrol**

Event		ACTION
	Person-in-charge of Odour Monitoring	Implementation Agent Identified by CEDD
Action Level		
Exceedance of Action Level	Identify source/reason of exceedance;     Repeat odour patrol to confirm finding.	<ol> <li>Carry out investigation to identify the source/reason of exceedance;</li> <li>Rectify any unacceptable practice</li> <li>Implement more mitigation measures if necessary;</li> <li>Inform EPD or MD if exceedance is considered to be caused by expedient connections or floating debris.</li> </ol>
Limit Level	·	· · · · · · · · · · · · · · · · · · ·
Exceedance of Limit Level	Identify source / reason of exceedance;     Repeat odour patrol to confirm findings;     Increase odour patrol frequency;     If exceedance stops, cease additional odour patrol.	<ol> <li>Carry out investigation to identify the source/reason of exceedance. Investigation shall be completed within 2 weeks;</li> <li>Rectify any unacceptable practice;</li> <li>Formulate remedial actions;</li> <li>Ensure remedial actions properly implemented;</li> <li>If exceedance continues, consider what more/enhanced mitigation measures shall be implemented;</li> <li>Inform EPD or MD if exceedance is considered to be caused by expedient connections or floating debris.</li> </ol>

## Appendix 6.2

Summary for Notification of Exceedance

Ref. No.	Date	Time	Location	Construction Noise Level, dB(A)	Parameter	Action Level	Limit Level dB(A)	Follow-up action	
X_16N068	16-May-17	13:48	M1a-Harbour Road Sports Centre	77	Leq(30min)	when one documented complaint was received.	75	Possible reason:	Breaking and drilling operation next to the monitoring statoin under non WDII-CWB Contractor was observed as the major noise contribution.
								Action taken / to be taken: Remarks / Other Obs:	A repeat measurement was conducted to confirm result and reviewed the trend of previous noise monitoring and Contractor's working procedure.  Re-bar and formwork fixing at Portion 5 were conducted under Contract HK/2009/02 around the concerned location during the time of measurement. No major noise was observed from the above construction activities while breaking and drilling operation next to the monitoring station under non WDII-CWB Contractor was observed as the major noise contribution during monitoring. As such, the exceedance was considered as non-Project related.
X_16N069	16-May-17	13:48	M1a-Harbour Road Sports Centre	77	Leq(30min)	when one documented complaint was received.	75	Possible reason:	Breaking and drilling next to the monitoring statoin under non WDII-CWB Contractor was observed as the major noise contribution.
								Action taken / to be taken:	A repeat measurement was conducted to confirm result and reviewed the trend of previous noise monitoring and Contractor's working procedure.
								Remarks / Other Obs:	No construction works was conducted under Contract HK/2009/01 during the time of measurement while breaking and drilling operation next to the monitoring station under non WDII-CWB Contractor was observed as the major noise contribution during monitoring. As such, the exceedance was considered as non-Project related.
X_16N071	25-May-17	10:45	M1a-Harbour Road Sports Centre	77	Leq(30min)	when one documented complaint was received.	75	Possible reason:	Bored piling works next to the monitoring statoin under non WDII-CWB Contractor was observed as the major noise contribution.
								Action taken / to be taken:	A repeat measurement was conducted to confirm result and reviewed the trend of previous noise monitoring and Contractor's working procedure.
								Remarks / Other Obs:	Re-bar fixing at Portion 5 was conducted under Contract HK/2009/02 around the concerned location during the time of measurement. No major noise was observed from the above construction activities while bored piling works next to the monitoring station under non WDII-CWB Contractor was observed as the major noise contribution during monitoring. As such, the exceedance was considered as non-Project related.
X_16N072	25-May-17	10:45	M1a-Harbour Road Sports Centre	77	Leq(30min)	when one documented complaint was received.	75	Possible reason:	Bored piling works next to the monitoring statoin under non WDII-CWB Contractor was observed as the major noise contribution.
								Action taken / to be taken:	A repeat measurement was conducted to confirm result and reviewed the trend of previous noise monitoring and Contractor's working procedure.
								Remarks / Other Obs:	No construction works was conducted under Contract HK/2009/01 during the time of measurement while bored piling works next to the monitoring station under non WDII-CWB Contractor was observed as the major noise contribution during monitoring. As such, the exceedance was considered as non-Project related.

Lam Geotechnics Limited

Ref no.	Date	Tidal	Location	Parameters (Unit)	Measured	Action Level	Limit Level	Follow-up action	
X_16W083	28-Apr-17	Mid-ebb	WSD19	DO(mg/l)	6.49	3.17	2.63	Possible reason:	Natural variation or changes of water quality in the vicinity of water quality monitoring
									station.
				Turbidity	32.61	10.01	_		Immediate repeated in-situ measurement to confirm the exceedances. Checked with Contractor works and reviewed previous monitoring data.
				SS	16.00	16.26	19.74		No marine construction activity under Contract HK/2012/08 was conducted on the monitoring date. Location of the construction area was at downstream of monitoring station WSD19 during the monitoring period. In view of the above, the exceedance was considered not project related. No exceedance was recorded on the subsequent monitoring on 28 April 2017 flood tide.

Lam Geotechnics Limited

Ref no.	Date	Tidal	Location	Parameters (Unit)	Measured	Action Level	Limit Level	Follow-up action	
X_16C073	17-May-17	Mid-ebb	C7	DO(mg/l)	5.48	3.36	2.73		Natural variation or changes of water quality in the vicinity of water abstraction location for the water quality monitoring station.
				Turbidity	35.98	9.10	10.25	Action taken/ to be taken:	Repeated the measurement to confirm the result. Checked with Contractor works and reviewed previous monitoring data.
				ss	28.13	15.00	22.13		No marine activity was conducted under Contract HY/2009/15 at Causeway Bay Typhoon Shelter on the monitoring date. In view of no marine construction activity, the exceedance was considered not related to Contract HY/2009/15 construction works. Despite removal of TS3 temporary reclamation at SW area was conducted under Contract HY/2010/08 on the monitoring date, Contractor mitigation measures including the use of impermeable barrier and silt curtain was in place and the installed silt screen was in place. No particular observation regarding water quality impact found in the vicinity of the monitoring station during the monitoring period. In view of the above, it was considered that the turbidity and suspended solid exceedances were not project related. No turbidity and suspended solid exceedance were recorded on the subsequent monitoring on 19 May 2017 ebb tide.

Appendix 9.1

Complaint Log

## **Environmental Complaints Log**

Complaint Log No.	Date of Complaint	Received From and Received By	Location of Complainant	Nature of Complaint	Out	tcome	Status
100321a	21/3/2010	ICC Case no. 1-224618029, Ms. Tsang	Location near Tin Hau	Complaint regarding the loud noise and dark smoke in the course of dredging works on 21 March 2010 (Sunday).	'/	A valid Construction Noise Permit no. GW-RS0119-10 was granted from EPD since 18 <sup>th</sup> Feb. 2010 for the dredging works which carry out at area for North Point Reclamation.	Closed
					2)	Officer from Marine Department, Police and EPD's officer attended the scene for inspection and investigation.	
					3)	The Contractor (CHEC-CRBC JV) strictly comply all the conditions in CNP and take all mitigation measures in order to minimize the potential impacts to surrounding sensitive receivers. A formal letter was issued out by CHEC-CRBC JV and to explain the status of the recent construction activities.	
					4)	No limit level exceedance was recorded on the noise measurement during day time and evening time noise measurement on 23 March 2010. Additional restrict hours noise monitoring at Causeway Bay Community and City Garden was conducted on 5 April 2010 (Public Holiday). No limit level exceedance was recorded in the monitoring.	
					5)	No further complaints were received from Mr. Tsang in the reporting month. The complaint is considered closed.	
100321b	21/3/2010	Unknown	breakwater of the	A public complaint and enquiry regarding loud noises emanated from dredging activities on 21/3/2010 (Sunday) until 2220 hours and between 1920-1946 hours in the evening of 22 March		A valid Construction Noise Permit no. GW-RS0119-10 was granted from EPD since 18 <sup>th</sup> Feb. 2010 for the dredging works at area for North Point Reclamation during general holidays including Sunday between 0700-2300 hours and any day not being a general holiday between 1900-2300hours. It is complied with the condition of CNP.	Closed
				2010(Monday).	2)	Officer from Marine Department, Police and EPD's officer attended the scene for inspection and investigation.	
					3)	No limit level exceedance was recorded on the noise measurement during day time and evening time noise measurement on 23 March 2010. Additional restrict hours noise monitoring at Causeway Bay Community and City Garden was conducted on 5 April 2010 (Public Holiday). No limit level exceedance was recorded in the monitoring.	
					4)	No further complaints were received in the reporting month. The complaint is considered closed.	



Complaint Log No.	Date of Complaint	Received From and Received By	Location of Complainant	Nature of Complaint	Out	come	Status
100504	complainant due to the large scale of received by ICC dredging machine (face to Island (ICC case: 1-		,	Contractor for HY/2009/11 was granted valid Construction Noise Permit no. GW-RS0119-10 for their dredging works. Contractor has implemented mitigation measures to reduce the working hour not later than 2230.	Closed		
	hours 1900 to 0800 and reques to reduce the noise level.	2)	According to RSS 's record, no more daytime and night time dredging since the departure of the split hopper barge from the workplace on 29 April 2010 at 1900 hrs to 5 May 2010.				
					3)	No further complaints were received in the reporting month. The complaint is considered closed.	
100731	31/7/2010	Mr. Lee received by ICC (CC Case:		Complaint on the noise nuisance due to the dredging works.	<b>'</b>	Contractor for HY/2009/11 was granted valid Construction Noise Permit no. GW-RS0371-10 for their dredging works.	Closed
		1-250702681)		Thurs sometime allower williams	2)	There was only 1 grab dredger operated by Contractor within NPR project site area for dredging works.	
					3)	No noise exceedance was recorded at noise monitoring station at Victoria Centre on 27 July and 3 August 2010 during daytime and evening time period.	
					4)	It is considered as invalid from the EP and CNP point of view. $ \\$	
100812	12/8/2010	Mr. Wong, Harbour Heights (Management) Ltd.	Harbour Heights	Management office received their resident complained on the noise nuisance from the dredging works at the marine	,	Contractor for HY/2009/11 was granted valid Construction Noise Permit no. GW-RS0371-10 for their dredging works. Contractor has implemented mitigation measures to reduce the working hour not later than 2230.	Closed
				works area adjacent to the Harbour Height during the period from 0700 to 2200.		No noise exceedance was recorded at noise monitoring station at Victoria Centre on 10 and 17 August 2010 during daytime and evening time period.	
					3)	It is considered as invalid complaint. No further complaints were received in the reporting month. The complaint is considered closed.	



Complaint Log No.	Date of Complaint	Received From and Received By	Location of Complainant	Nature of Complaint	Out	come	Status
101108	8/11/2010	Mr. Nip received by ICC (CC Case)	Sai Wan Ho	Visual concern around the seaside silt screen outside the WSD freshwater intake pump at Sai Wan Ho (Monitoring station ref no WSD15)	1)	Contractor for HY/2009/11has been regular checked of condition and removal of trapped rubbish before the dismantling of the floating silt screen to be replaced by wall mount silt screen.	Closed
				,	2)	Follow-up action had been immediately carried out to check and clear the floating refuse around the seaside silt screen after receipt of the complaint.	
					3)	Removal of seaside silt screen outside the WSD freshwater intake (WSD15) by contractor HY/2009/11 was checked and confirmed dated 9 November 2010. Silt screen has been deployed into the existing steel frame at WSD15 for the protection of WSD salt water intake.	
101110	10/11/2010	Mr. Wong, Harbour Heights (Management) Ltd.	Harbour Heights	Management office received their resident complained on the noise nuisance from the power mechanical equipment during the 0700 to 2200hrs		Contractor for HY/2009/11 was granted valid Construction Noise Permit no. GW-RS0870-10 for their dredging works during evening time. Contractor has implemented mitigation measures to reduce the working hour not later than 2230.	Closed
			2)	No noise exceedance was recorded at noise monitoring station at Victoria Centre on 4 and 10 November 2010 during daytime and evening time period.			
					3)	It is considered as invalid complaint. No further complaints were received in the reporting month. The complaint is considered closed.	
101203	3/12/2010, 01:45a.m.	The resident of Block 11, City Garden by ICC referral from Marine	North Point	Bad odour was generated from the dredging plant off North Point	1)	The first investigation was carried out by Marine Department patrol in the morning on 3 Dec 2010 at around 10:00 and revealed that a few working barges were anchoring in the vicinity without carrying out dredging work.	Closed
		Department			2)	A further specific investigation inspection on contractor's backhoe barge in the vicinity of City Garden was jointly conducted with Engineer Representatives (AECOM/RSS), and ET on 8 Dec 2010 at 11:30. No bad odour was noted during the investigation.	
					3)	Routine dredging operation of the backhoe barge was performed during the jointed investigation inspection and it was revealed that no bad odour was attributed by the dredged materials inspected.	
101206	6/12/2010	Ms Lui, the resident of 27/F, Block 10, City	City Garden, North Point	Two barges were generating noise at 22:00 on 6 December 2010 in which the noise from	1)	ET confirmed the following information with resident site staff on the complaint:  • It was referred to the filling operation at North Point	Closed



Complaint Log No.	Date of Complaint	Received From and Received By	Location of Complainant	Nature of Complaint	Outcome	Status
	•	Garden by ICC (ICC case: 1- 266039336)	•	filling operation was louder than the traffic noise & visual impact was generated due to the spotlight pointing directly to the complainant flat, suspected the filling operation was part of Wanchai Development Phase II;  Complainant also raised the same complaint to District Councillor, Mr. Hui on 7 Dec 2010 regarding the night-time noise and suspected earlier start of work at 06:30. Complaint also requested for limiting the plant operating hours from 09:00-21:00.	Reclamation of Central Wan Chai Bypass site area instead of part of Wanchai Development Phase II;  • Two derrick barges were in operation at the time of complaint for placing 400 rockfill onto the excavation trench and for levelling the formation level to receive the pre-cast caisson seawall;  • Flood light on the control mast of derrick barge have no lighting shields for the prevention of glare of flood lights;  • No starting work on 7 Dec 2010 at 0630hours.  2) PME used in restricted hours were checked and confirmed compliant with valid CNP no. GW-RS0870-10. The noise level recorded on 6 Dec 2010 was complied with the noise criteria during restricted hour;  3) It was found that the occasional noise nuisance might be caused by the hitting or scratching onto the rock surface during loading down the grab onto the Grade 400 rockfill;  4) The absence of the lighting shields at flood light results in visual glare to the complainant at night-time.  5) Contractor was advised to minimize the finishing time of placing Grade 400 rockfill at 2100hrs and switch off all unnecessary flood lights apart from the light for the safety and security purpose;  6) No further complaint was received after implementation of proposed measures	
110415	15/04/2011	The resident, Mr Law at Victoria Centre by ICC (ICC#1- 281451236)	North Point	A dust generation and a concern of mosquitoes breeding complaint in which suspected the filling operation was part of North Point Reclamation.	<ol> <li>The concerned stockpile was a working stockpile under Contract HY/209/15 and was covered at night time after work.</li> <li>Water spraying on the haul road and potential dust generating material at least 4 times a day was conducted by contractor that complies with the requirement.</li> <li>It is considered invalid but preventive actions can be taken because the stockpile is relatively large and easily visible by complainant.</li> <li>It was recommended that increasing the frequency of water spraying shall be conducted to all potential dust generating materials and activities. Besides, Contractor should consider to cover the idle part of the stockpile</li> <li>The concern of mosquitoes breeding is out the scope of EM&amp;A, the follow-up action is not reported in this monthly EM&amp;A report.</li> </ol>	Closed



Complaint Log No.	Date of Complaint	Received From and Received By	Location of Complainant	Nature of Complaint	Out	come	Status
110419	19/04/2011	Ms Chiu at Victoria Centre at Victoria Centre by ICC (ICC# 1- 272874759)	North Point	The episode of night noise on 19/4/11 and 20/4/11 at 2:50 am and the noise lasted for 30 minutes per night.	''	According to the RSS's record, there was no construction works undertaken under the EP-356/2009 during the concern time period.  There was no abnormal real-time noise monitoring data recorded in RTN1 - FEHD Hong Kong Transport Section Whitefield Depot which is next to the Victoria Centre.  It is considered as invalid complaint under this Project.	Closed
110617	9/06/2011	Mr. Law from Victoria Centre Management Office	North Point	An odour nuisance suspected generating from the discharge point – Channel T at Watson Road in part of the site area was related to CWB under Contract no. HY/2009/11	1)	The complaint was received by ET on 13 Jun 2011. During the weekly site inspection on 7 and 17 June 2011, there was no any odour impact detected in the site area.  According to the site record, there was muddy water discharged from the unknown source at upstream of Channel T during heavy rainstorm. No any site surface runoff to the Channel T and out of site boundary was observed in the inspection.	Closed
			3)	In order to prevent muddy water washing out to the water body under heavy rainstorm, a silt curtain was installed at the outfall of the channel by Contractor. ET confirmed with the Resident Site Staff that a silt curtain was installed at the outfall of the channel to prevent muddy water washing out to the water body under heavy rainstorm. Besides, regular cleaning of refuse in the channel has been conducted by Contractor.			
			4)	A further site investigation on 28 June 2011 revealed that no odour nuisance was detected at the upstream of the Channel T and no source of odour nuisance was identified at site. As such, it was concluded that the source of odour nuisance was not related to the Project works.			
					5)	Although no source of odour nuisance was identified at site, the muddy water and dirt from the unknown source at upstream of Channel T may cause a potential smell during low tide and low water flow. Contractor was reminded to remove the silt curtain at the channel on non-rainy day so as to avoid the accumulation of the sediment and dirt in the water channel.	



Complaint Log No.	Date of Complaint	Received From and Received By	Location of Complainant	Nature of Complaint	Out	come	Status
110709	09/07/2011	Mr. Au from City Garden Management Office	North Point	A complaint letter to Contractor HY/2009/11 was raised by Cayley Property Management Limit on 9 July 2011 regarding a series of pump breakdown events at seawater intake of City Garden on 4, 6, 7 and 8 July 2011. A lot of rubbish such as plastic bags, nylon bags, nylonwire mesh was observed sucking from the seawater intake at the seawater front of Block 7 of City Garden affecting the operation of seawater pump plant.	2)	Contractor conducted formation works for installation of caisson seawall at C27, C28, C29 and C30 on 4, 6, 7 and 8 July 2011 and no dredging work was conducted during this time period  Water mitigation measures of an 80m long silt curtain at the site boundary in front of City Garden Relocation of silt curtain and silt curtain at the outfall of the channel were provided and maintained to accommodate the site works. All vessels are equipped with rubbish collection facilities and disposed the rubbish regularly. Also, daily cleaning actions had been taken by contractor to minimize floating refuse within the site boundary.  Moreover, it has been reported several times that discharged from outfall pipeline outside the site boundary near the intake of the pump maybe considered as another source of rubbish generation.	Closed
					4)	Referring to the record provided by Cayley Property Management Limit, the trapped rubbish was unlikely generated from the construction works. It was considered that complaint is invalid and not related to project.	
110710	09/07/2011	Complainant by ICC (ICC no. 1-301520309	North Point	It was received at 00:56 on 10 July 2011. There was complained a derrick barge unloading rockfill material off the shore facing the Harbour Grant HK Hotel causing noise nuisance.	',	ET confirmed with the Resident Site Staff that the complaint was referred to Contract HY/2009/15 for the loading and unloading of fill material at two barges operation in the sea at around 300m adjacent to Island Eastern Corridor (Oil Street Chainage) where is outside the Site of HY/2009/15 in the period of around 19:45 on 9 July to 1:00 on 10 July 2011.	Closed
					2)	The material loading and unloading operation processed in restricted hours was checked without a valid CNP. It was found that the operation was due to an unexpected water leakage of the hopper barge and considered an incident.	
					3)	According to the incident report provided from RSS on 20 July 2011, around 7:30 pm the barge S22 was inclined slightly and slightly water leakage might occur. Due to marine safety concern, the hopper barge would open the hopper to release the contained materials in order to reduce the weight and stabilize the barge. In consider of slight water leakage, the operator decided to use the nearby Derrick Barge ST32 to help for unload the general fill materials first and the unloading operation was started at around 7:45pm, and end at around 1:00 am. Contractor was reminder to provide frequent check of vessel condition	



Complaint Log No.	Date of Complaint	Received From and Received By	Location of Complainant	Nature of Complaint	Out	tcome	Status
						so as to prevent recurrent by barge defect	
110723a	Victoria Centre by ICC no. 1-303887687  Department published a notice in their Management Office about construction works will be conducted from 0700 hours to 2300 hours during July to December 2011 including	Victoria Centre by ICC no. 1-	Victoria Centre by ICC no. 1-303887687			It was referred by AECOM to ET on 28 July 2011 RSS confirmed that the notice was prepared by Victoria Centre's Management office to their resident and the advice was only given on the extension construction works (for Contract HY/2009/15) to 7am-9pm from Monday to Saturday except Public Holidays and Sundays.	
				Saturday, Sunday and public holiday.	3)	As a mitigation measure to minimize the noise nuisance in the vicinity of the residents, rock breaking activities will be started at 8am and is expected to be completed by mid- August 2011.	Closed
		4)	No noise exceedance was recorded at construction noise monitoring station at Victoria Centre on 19 and 25 July 2011 during daytime while breaking and excavation works were undertaken during monitoring.				
					5)	In conclusion, it was related to the construction works under Contract HY/2009/15 and mitigation measure was provided. The complainant was satisfied with the arrangement and no further complaint was received after proposed measures.	
110723b	23/07/2011	Ms. Yau at Block	North Point	Reclamation work was conducted at Causeway Bay	1)	It was referred by AECOM to ET on 8 August 2011	
		2, Victoria Centre by ICC no. 1- 304013959		Typhoon Shelter at 7am on 23 July 2011. She complained that the works shall be started later to minimize the noise nuisance	2)	With reference to the construction noise monitoring at Vitoria Centre, no exceedance was recorded on 19 and 25 July 2011 during daytime while breaking and excavation works were undertaken during monitoring	
				to the vicinity of the residents in early morning	3)	As a mitigation measure to minimize the noise nuisance in the vicinity of the residents, rock breaking activities will be started at 8am and is expected to be completed by mid-August 2011.	Closed
					4)	In conclusion, it was related to the construction works under Contract HY/2009/15 and mitigation measure was provided. The complainant was satisfied with the arrangement and no further complaint was received after proposed measures.	
110727a	27/07/2011	Mr. Law from Victoria Centre Management Office by ICC no. 1-304616162	North Point	It was complained by Mr. Law from Victoria Centre Management Office on 27 July 2011 regarding construction noise generated by the construction operations of	1) 2) 3)	It was referred by AECOM to ET on 28 July 2011 RSS confirmed to start the rock breaking activities for Contract HY/2009/15 at 8am as a mitigation measure to minimize the noise nuisance in the vicinity of the residents. No noise exceedance was recorded at construction noise	Closed



Complaint Log No.	Date of Complaint	Received From and Received By	Location of Complainant	Nature of Complaint	Outcome	Status
				Central-Wanchai Bypass at noon rather than in morning at 7am.	monitoring station at Victoria Centre on 25 July and 4 August 2011 during daytime while breaking and excavation works were undertaken during monitoring.	
					<ol> <li>In conclusion, it was related to the construction works under Contract HY/2009/15 and mitigation measure was provided. No further complaint from complainant was received after proposed the mitigation measure.</li> </ol>	
110727b	27/07/2011	Ms. Chiu by ICC	North Point	Noise nuisance from the excavation works for the	1) It was referred by AECOM to ET on 28 July 2011	
		no.1-304615409		Highways Department adjacent to the Victoria Centre was conducted from 7am	With reference to the construction noise monitoring at Vitoria Centre, no exceedance was recorded on 25 July and 4 and 10 August 2011 during daytime while breaking and excavation works were undertaken during monitoring.	
					<ol> <li>As a mitigation measure to minimize the noise nuisance in the vicinity of the residents, rock breaking activities will be started at 8am.</li> </ol>	
	08/08/2011	However, complainant did not satisfy with the response on the noise nuisance from the rock-breaking during morning in front of Victoria Centre and then further complaint via 1823 on 7 August 2011.	Closed			
				5) Highways contacted the complainant on 15 August 2011 that the noisy rock breaking operation had been completed.		
					Remarks: There will be counted as two complaints in this complaint log.	
110810	10/08/2011	Mr. Yip by ICC no. 1 – 306740207	North Point	Muddy water was discharged from work site to the seafront near Oil Street during heavy rain. The environmental protection measures were not good enough and are needed to rectify.	1) It was referred by AECOM to ET on 17 August 2011. 2) Confirmed with RE, Muddy water was caused by a heap of earth being washed to the sea by heavy rain. The heap of earth was referred as a small stockpile placed close to the seafront in front of Oil Street within the site area under handover transition period from contract HY/2009/11 to contract HY/2009/19. The necessary mitigation measures to protect the small stockpile against rainfall were missing at the time of complaint.	Closed
					3) Due to the missing of mitigation measures to protect the small stockpile during handover transition period, loose material was washed into the harbour when heavy rain came. Muddy water was formed and dispersed in the sea that caused the water quality and visual concern to the public. The complaint was considered as valid.  4) Contractors were advised to relocate the loose materials	



Complaint Log No.	Date of Complaint	Received From and Received By	Location of Complainant	Nature of Complaint	Out	tcome	Status
						away from the coastline as far as practicable. Any loose material placed which needed to be placed near the coastline shall be properly compacted or covered as appropriate. To avoid any further environmental deficiency, Contractors shall ensure all necessary environmental mitigation measures will not be missing during site area handover.	
110826	26/08/2011	Grand Hyatt and a complainant by ICC	Wan Chai	Construction noise and vibration nuisance generated from the works at Convention Avenue and inside the HKCEC1 reclamation area.	1)	Confirmed with the Resident Site Staff that the construction works were referred to the Contractor HK/2009/01.  The Excavator mounted breaker at Convention Avenue and Drilling rig at HKCEC1 reclamation area were the dominant construction noise source during this period.	
		3)	The drilling rig at HKCEC1 reclamation area and excavator mounted breaker at Convention Avenue were then temporary suspended after received the complaint.				
		4)	Investigation revealed that the erected noise barrier (4m cantilevered movable noise barrier for the drilling rig and 1m movable noise barrier for the excavator mounted breaker) were not located close to the plants to provide adequate noise screening.	Closed			
					5)	Contractor was advised to avoid concurrent operation of construction plants at site. Further enhancement of movable noise barriers at HKCEC1 and providing noise enclosure for the excavator mounted breaker at Convention Avenue are needed.	
					6)	Further site investigation and checking on 31 August and 7 September 2011 revealed that the implemented noise mitigation measures were in proper and minimize the noise impact.	
110826A	26/08/2011	A complaint letter from Mr. Au of Cayley Property of City Garden	North Point	Harbor front adjacent to their cooling water intake suction which caused 3 times of system breakdown of the sea water pump on 9, 22 and 25 August 2011.	1)	It was referred by AECOM to ET on 29 August 2011. Confirmed with the Resident Site Staff that the  • construction works were referred to the Contractors HY/2009/11 and HY/2009/19.  • The pump is located on the site area of HY/2009/19.  • A temporary garbage defender was installed on 23 July 2011 by HY/2009/11 and the shape of the defender was adjusted on 8 August 2011 in order to excluse the outfall.	Closed
						<ul> <li>An ad hoc inspection of the effectiveness of garbage defender was conducted with RSS (CWB project</li> </ul>	



Complaint Log No.	Date of Complaint	Received From and Received By	Location of Complainant	Nature of Complaint	Out	come	Status
						team), contractor of HY/200911 and HY/2009/19 and IECon 29 August 2011. Inspection report of it was submitted to RSS on 19 September 2011.  Daily cleaning near the water intake was conducted	
						<ul> <li>twice a day by contractor HY/2009/19.</li> <li>In response to City Garden request, the contractors have set up the temporary garbage defender in function and collect the floating refuses, but cannot eliminate all refuses, in particular the refuse coming from the seabed</li> </ul>	
					2)	According to the complaint letter from Cayley Property, the outcomes of the preventive measures were not complying wih their expectation.	
					3)	During on-site inspection, floating refuses observed occasionally outside the garbage defender. No conclusion could be made for the source of these floating refuses. On the other hand, some of the refuses were observed floating behind the garbage defender during investigation.	
					4)	All daily cleaning actions had been taken by contractor to minimize floating refuse inside the construction site.	
					5)	It was noted that the cooling water intake was accessible to the public. As such, fish breeding and fishing activities were observed even though a notice has already hoisted. Also, tripping of rubbish by the passers-by could result in a lot of rubbish accumulated around the intake point.	
					6)	Referring to the record provided by CPML, there were a lot of nylon/ plastic bags and nylon wire mesh that matched those rubbishes generated from the public activities.	
					7)	Contractors have fulfilled the requirement of site cleanness and no exceedance was recorded during Water Quality Monitoring. It is consider the cause of this complaint is not related to project and environmental issue in this project as well. No more complaint received after ad-hoc inspection	
111014	14/10/2011	The complainant, Ms. Tam complained via hotline 1823	Wan Chai	The polluted fumes and exhaust from the excavation by sub-contractor of CEDD on pedestrian way outside no.25 Harbour Road (in front of the Harbour Centre)	1)	RSS notified ET to carry out investigation on 17 October 2011.  ET confirmed with the Resident Site Staff that the location of the excavator was within site area of Contract no. HK/2009/02 undertaking the water cooling main reprovision works along the Harbour Road. The plants including the excavator have been checked before using	Closed



Complaint Log No.	Date of Complaint	Received From and Received By	Location of Complainant	Nature of Complaint	Outcome	Status
					at the site. However, the polluted fumes and exhausted from the excavator was caused due to insufficient maintenance of the plant after using at site.	
					After receiving the complaint, the excavator was then removal off-site for checking and maintenance works on 17 October 2011.	
					Contractor was reminded to enhance regular checking and maintenance to all plants at site.	
					5) RSS has replied to the complainant on the arrangement of the measures taken on 17 October 2011. Complainant was satisfied with the response and follow-up action taken by the Contractor.	
111104	04/11/2011	Mr. Liu from LCSD complained via Contractor Complaint Hotline	Wan Chai	Complain about a tree near the site of pipe installation works outside Wan Chai Swimming Pool at Harbour Road, the status is not healthy and roof ball of two trees inside the site near Renaissance Hong Kong Harbour View Hotel at Convention Avenue were half cut.	<ol> <li>ET confirmed with the Resident Site Staff that         <ul> <li>A tree near the site of pipe installation works outside Wan Chai Swimming Pool at Harbour Road is the Tree no. TA1122 under Contract no. HK/2009/02. Leaves of a branch of this tree were shrivelled.</li> <li>Two trees inside the site near Renaissance Hong Kong Harbour View Hotel at Convention Avenue are the tree nos. A160 and A161 under Contract no. HK/2009/01. Part of roof ball of these two trees was covered by the metal plate.</li> </ul> </li> <li>Independent Tree Specialists for these two inspected the trees. Contractor HK/2009/01 has taken the measure as recommend downgrading the soil level around the trunk base. Reinstating of the ground works will be conducted in mid-December 2011. For the tree no. TA1122 under Contract no. HK/2009/02, the brown leaves were removed and fenced the tree with orange net is provided to prevent damage of tree trunk by construction works. The distance between the tree and the edge of the trench is kept approximate 2m. Two Contractors were reminded to carry out regular watering to the trees within their site area.</li> </ol>	Closed
111106	06/11/2011	Police officer	Wan Chai	Construction noise generated from the site at about 6:30 a.m on 6 November 2011 and require to stop the machine operation	1) According to the information reported by Contractor, one BC cutter and hoist were operated for Diaphragm Wall construction of Shatin-Central Link to inspect bentonite pipes and ensure no damages and all the joints are tightened in good position. Then, the subcontractor for Diaphragm wall, SAMBO Korean foreman stopped the engine of the BC cutter immediately. The police officer recorded the details and HKID number of the foreman and then left. Due to the different language communication between the police officer and the Korean foreman, no	Closed



Complaint Log No.	Date of Complaint	Received From and Received By	Location of Complainant	Nature of Complaint	Out	come	Status
-					2)	CNP was checked by the police officer.  ET confirmed with the Resident Site Staff that same issue was also raised out by RSS at about 7:00a.m on the same day. Besides, it was confirmed that there is no valid Construction Noise Permit for the conducted construction works in the period between 2300 and 0700.	
					3)	Due to insufficient communication between Contractor HK/2009/01 and their Korean Sub-contractor, Korean Sub-contractor had not notified to Contractor before carrying out the inspection of the BC cutter, hoists and bentonite pipes at about 6:00a.m to ensure no damages and all the pipe joints should be tightened and in good position.	
					4)	Contractor was advised to enhance the communication between Contractor and sub-contractor and provide sufficient environmental training to all foreman and operators on restricted hour operation. Futhermore, Construction Noise Permit should be checked and in place for the construction works during restricted hour	
					5)	This complaint was considered in relation to the conducted construction works during restricted hours without valid Construction Noise Permit. No more construction works were conducted during night time period. The construction works will be conducted in accordance with the time period stated in valid CNP. This complaint will be kept in view of any follow-up action from the relevant government activities.	
120405	05/04/2012	N/A	North Point	A complaint regarding excessive noise from construction sites of CBTS was observed daily before 7:30am except on public holidays, and the noise source was mainly from piling works. The complainant requested that construction works should start after 8:30am to avoid nuisance to nearby residents and a speedy follow-up and reply.	3)	RSS notified ET on 5 April 2012. ET confirmed with the Resident Site Staff that no piling works were performed during the concerned period. After reviewing the results of noise monitoring (M2b and M3a), no exceedance was recorded during daytime period and the noise level was below 75dB(A). Site inspection for HY/2009/15 was conducted on 10 April 2012. The condition of noise mitigation measures around CBTS was found satisfactory. RSS confirmed that no pilings were performed during the concerned period. The major works included drilling, diaphragm wall construction and excavations.  HyD made a reply to the complainant on 16 April 2012 via 1823. HyD replied that the current works at CBTS were drilling, diaphragm wall construction and deep	Closed



Complaint Log No.	Date of Complaint	Received From and Received By	Location of Complainant	Nature of Complaint	Outcome	Status
-					from the above works, the Contractor had erected temporary noise barriers and provided noise blankets on plants. RSS would continue to work with the Contractor on the effectiveness of the environmental mitigation measures implemented on site. No further complaint was received after the response.	
130308	06/03/2013	ICC Case#1- 407181502	Tin Hau	A complaint regarding the dropping of fine rock material into surrounding waterbody was observed during rock breaking operation with two excavators in active operation at the Eastern Breakwater of Causeway Bay Typhoon Shelter near the North Point lighthouse.	RSS notified ET on 8 March 2013     ET confirmed with RSS that excavation works, installation of buoy, flashing light and silt curtain and dredging works were undertaken at Eastern Breakwater during the concerned period on 6 March 2013. One backhoe equipped with breaker and one derrick barge were confirmed in operation while another backhoe was at idle during the concerned period on 6 March 2013.	Closed
140612	12/06/2014	EPD ref: EP/860/F2/24 Annex IV	Wan Chai	The complaint is regarding to the water quality of the waterfront outside the Hong Kong Academy for Performing Arts Theatre Block, where a large piece of muddy water was found.	letter from EPD (ref: EP/860/F2/24 Annex IV) was received by ET on 13 June 2014.	Closed



Complaint Log No.	Date of Complaint	Received From and Received By	Location of Complainant	Nature of Complaint	Out	tcome	Status
209 110.	Somplaint	and Nocerveu By	Сотрыны		3)	the dispersion was observed partly extended beyond the outermost layer silt curtain at 1000hrs. Immediate follow up action was requested.  It is considered that Contractor's mitigation measures would require further review on the effectiveness to avoid seepage of muddy dispersion such as regular diver inspection check and daily visual checking of silt curtains.  Additional silt curtain at marine access zone was installed by Contractor on 12 June 2014 and the double layer silt curtain were generally in order. Follow-up inspection was further conducted on 16 June 2014.  The Contractor's investigation report on the complaint	
140723	21/07/2014	ICC Case Ref: 2-341537112	Works area opposite to Ngan Tao Building	The complaint is regarding to construction noise impact to the complainant who could not sleep due to work and machine at the project site opposite to the Ngan Tao Building.		case was submitted to EPA via email on 18 June 2014.  Construction noise impact referred by RSS was received by ET on 25 July 2014  ET confirmed with RSS that horizontal cutting and removal of D-wall at Eastern, Southern and Northern side of TS2 was undertaken by Contractor of HY/2009/15 within Causeway Bay Typhoon Shelter before 23:00hrs on 20 July 2014 that total 3 numbers of derrick lighter and 3 numbers of saw cut machine were in operation, and removal of D-wall at Panel S30A-1 of TS2 was undertaken by Contractor of HY/2009/15 within Causeway Bay Typhoon Shelter around 00:25hrs to 00:56hrs on 21 July 2014 that total 1 number of derrick lighter was in operation.  According to the relevant site records under Contract HY/2009/15, before 23:00hrs on 20 July 2014, horizontal cutting and removal of Diaphragm Wall at Eastern, Southern and Northern side of TS2 was conducted under HY/2009/15 within Causeway Bay Typhoon Shelter. Total 3 nos. of derrick lighter and 3 nos. of saw cut machine were in operation at the above period. From around 00:25hrs to 00:56hrs on 21 July 2014, removal of D-wall at Panel S30A-1 of TS2 was undertaken by Contractor of HY/2009/15 within Causeway Bay Typhoon Shelter. Total 1 no. of derrick lighter was found operating at the above period	Final report (Issue1) issued on 31 July 2014. Further to complainant follow-up, Final report (Issue2) Issued on 12 Aug 2014.
					4)	It was considered the condition of CNP GW-RS0592-14 was not fulfilled by the Contractor of HY/2009/15. "From 00:25hrs to 00:57hrs on 21 July 2014, the PME(s) (1 no. of Derrick Lighter) on-site could not follow with any given PME grouping requirement(s) as stated in condition 3.a. and condition 3.d. in no. GW-RS0592-14."	



Complaint Log No.	Date of Complaint	Received From and Received By	Location of Complainant	Nature of Complaint	Outcome	Status
					Notwithstanding the above, according to the site recorded provided by the RSS, the derrick lighter was found malfunction at around 23:00hrs on 20 July 2014 while the diaphragm wall cutting procedure was incomplete. Under safety and navigation consideration, the completion of diaphragm wall removal was necessary and of imminent need.  5) The Contractor of HY/2009/15 was advised to review the construction sequence and emergency response procedure for construction activities during restricted hours and night time period to allow for sufficient buffer time for work completion such that the Construction Noise Permit would be followed. Furthermore, the Contractor of HY/2009/15 was suggested to conduct throughout checking of PME used on site prior to work commencement to minimize the potential malfunctioning of PME during the course of work which affect the duration of works.	
141016	14/10/2014	EPD Ref.: EP860/E2/24 Annex IV ICC complaint received by ET on 10 October 2014	Work site next to new Wan Chai Ferry Pier and opposite to Wan Chai Sports Ground.	Construction noise like piling works was heard on 14 October 2014 night until 23:45 hrs. It was suspected that the noise was emanated from the work site next to new Wan Chai Ferry Pier and opposite to Wan Chai Sports Ground.	A public complaint regarding construction noise impact referred by EPD was received by ET on 16 October 2014 (EPD Ref.: EP860/E2/24 Annex IV dated 16 October 2014). The complainant reported that construction noise like piling works was heard on 14 October 2014 night until 23:45 hrs. It was suspected that the noise was emanated from the work site next to new Wan Chai Ferry Pier and opposite to Wan Chai Sports Ground.	Interim investigation report submitted to EPD on 23 October 2014.
					ET confirmed with the Resident Site Staff that From 19:00hrs to 23:00hrs on 14 October 2014, dredging works was conducted under Contractor of HK/2009/02 at WCR3 Area.  Total one grab dredger was in operation. Mitigation measures including provision of steel sheeting screening to the power generation part of the grab dredger was implemented by the Contractor of HK/2009/02.  From 23:00 hrs to 05:00 hrs, dredging works was conducted under Contractor of HK/2009/02 at WCR3 Area.  Total one grab dredger was in operation. Mitigation measures including provision of steel sheeting screening to the power generation part of the grab dredger was implemented by the Contractor of HK/2009/02.	Updated interim investigatio n with supplement ary information submitted to EPD on 17 November 2014

lam	
	Lam Geotechnics Limi

Complaint Log No.	Date of Complaint	Received From and Received By	Location of Complainant	Nature of Complaint	Outcome	Status
					From 23:00 hrs to 06:00hrs, panel replacement works was conducted under Contractor of HK/2009/02 at the Temporary Covered Walkway.	advised no further comment
					Total one scissor platform and two hand held drills (battery) were in operation.	on the updated interim
					From 23:00 hrs to 06:00hrs, trial pit works was conducted under Contractor of HK/2009/02 at Hung Hing Road.Total one crane lorry was in operation.	report and case closed on 27 Nov 2014.
					According to the relevant site records under Contract HK/2009/02, from 19:00hrs to 23:00hrs on 14 October 2014, dredging works was conducted under Contractor of HK/2009/02 at WCR3 Area. Total one grab dredger was in operation. Mitigation measures including provision of steel sheeting screening to the power generation part of the grab dredger was implemented by the Contractor of HK/2009/02.	
					From 23:00 hrs to 05:00 hrs, dredging works was conducted under Contractor of HK/2009/02 at WCR3 Area. Total one grab dredger was in operation. Mitigation measures including provision of steel sheeting screening to the power generation part of the grab dredger was implemented by the Contractor of HK/2009/02.	
					From 23:00 hrs to 06:00hrs, panel replacement works was conducted under Contractor of HK/2009/02 at the Temporary Covered Walkway. Total one scissor platform and two hand held drills (battery) were in operation.	
					From 23:00 hrs to 06:00hrs, trial pit works was conducted under Contractor of HK/2009/02 at Hung Hing Road. Total one crane lorry was in operation.	
					In view of the above findings, no direct information associated with the noise concern was considered available.	



Complaint Log No.	Date of Complaint	Received From and Received By	Location of Complainant	Nature of Complaint	Outcome	Status
141110	07/11/2014	EPD Ref.: H05/RS/000278 15-14  EPD complaint received by ET on 10 November 2014	Construction site at old Wan Chai Ferry Pier	Malodour of construction plant exhaust from the construction site at old Wan Chai Ferry Pier was scented that affecting the swimmers at Wan Chai Swimming Pool.	A public complaint regarding odour concern referred by EPD was received by ET on 07 November 2014 (EPD Ref.: H05/RS/00027815-14 dated 10 November 2014).  The complainant reported that Malodour of construction plant exhaust from the construction site at old Wan Chai Ferry Pier was scented that affecting the swimmers at Wan Chai Swimming Pool.  ET confirmed with the Resident Site Staff that  ELS works was conducted on 7 November 2014 during daytime at Portion 2 (Area oppsite to WanChai Swimming Pool).  Total 3 nos. of excavators, 2 nos. of crawler cranes, 2 nos. of generator, 1 no. of crane lorry and 2 no. of dump trucks were operated.  Demolition works was conducted on 7 November 2014 during daytime at West of old Wan Chai Ferry Pier.  Total 2 nos. of excavators, 1 no. of derrick barge and 1 no. of tug boat were operated.  Dredging works was conducted on 7 November 2014 during daytime at WCR3 (East of old Wan Chai Ferry Pier)  Total 1 no .of dredger, 1 no. of hopper and 1 no. of tug boat were operated.  According to the relevant site records under Contract HK/2009/02, ELS works was conducted on 7 November 2014 during daytime at Portion 2 (Area oppsite to WanChai Swimming Pool). Total 3 nos. of excavators, 2 nos. of crawler cranes, 2 nos. of generator, 1 no. of crane lorry and 2 no. of dump trucks were operated. Demolition works was conducted on 7 November 2014 during daytime at West of old Wan Chai Ferry Pier. Total 2 nos. of excavators, 1 no. of derrick barge and 1 no. of tug boat were operated.  Follow-up inspection was conducted during weekly environmental inspection on 13 November 2014, no dark smoke emission was observed from the PMEs operating onsite. The condition of chemical waste storage was considered satisfactory and no malodour was identified. Despite no information related to malodour was identified, the Contractor was reminded to conduct regular checking on the condition of PMEs to ensure only well maintained PMEs are used on site.	Interim investigation report submitted to EPD on 17 November 2014.  EPD advised no comment on the interim report and case closed on 1 Dec 2014.



Complaint Log No.	Date of Complaint	Received From and Received By	Location of Complainant	Nature of Complaint	Outcome	Status
					Based on the relevant information provided by RSS, despite no information associated with the malodour concern was identified after investigation, the Contractor was reminded to conduct regular checking on the condition of PME used on site to ensure only well maintained PME are used on site The interim report would be submitted to EPD on 17 November 2014.	
141113	12/11/2014	EPD Ref.: H05/RS/000282 53-14 EPD complaint received by ET on 13 November 2014	Construction site at old Wan Chai Ferry Pier	Malodour and dark smoke emission from an excavator located at the construction site at old Wan Chai Ferry Pier was observed that affecting the pedestrians.	A public complaint regarding odour concern referred by EPD was received by ET on 13 November 2014 (EPD Ref.: H05/RS/00028253-14 dated 13 November 2014). The complainant reported thatMalodour and dark smoke emission from an excavator located at the construction site at old Wan Chai Ferry Pier was observed that affecting the pedestrians. (Contract HK/2009/02)  ET confirmed with the Resident Site Staff that demolition works was conducted under Contract HK/2009/02 on 12 November 2014 during daytime at old Wan Chai Ferry Pier. Total 2 nos. of excavators, 1 no. of derrick barge and 1 no. tug boat were operated.  According to the relevant site records under Contract HK/2009/02, demolition works was conducted on 12 November 2014 during daytime at old Wan Chai Ferry Pier. Total 2 nos. of excavators, 1 no. of derrick barge and 1 no. tug boat were operated.  In addition, investigation found that due to malfunctioning of one of the excavators deployed at old Wan Chai Ferry Pier, dark smoke was emitted from the defective excavator for a short period of approximately 30 seconds at around 15:00 hrs on 12 November 2014. The operation of excavator was immediately suspended and followed by repair works. The normal operation of the excavator was resumed after repair.  Follow-up inspection was conducted during weekly environmental inspection on 13 November 2014, no dark smoke emission was observed from the PMEs operating onsite and the Contractor of HK/2009/02 was reminded to conduct regular checking on the condition of PMEs to ensure only well maintained PMEs are used on site.	Interim investigation report submitted to EPD on 19 November 2014.  EPD advised no comment on the interim report and case closed on 8 Dec 2014.



Complaint Log No.	Date of Complaint	Received From and Received By	Location of Complainant	Nature of Complaint	Outcome	Status
141121	Not Specified	EPD Ref: H08/RS/28263-14 EPD complaint information and findings was received by ET via email on 21 Nov 2014	Causeway Bay Typhoon Shelter	Resident in Hing Fat Street complaining about loud noise from dredging work in CBTS up to 10pm at night.	EPD received a construction noise complaint from dredging works at Causeway Bay Typhoon Shelter and a resident in Hing Fat Street complaining about loud noise from dredging work in CBTS up to 10pm at night.  EPD investigation found that the operation of a derrick barge is covered by CNP no. GW-RS0701-14.  EPD reminded the Contractor of HY/2011/08 to ensure the work strictly follow the permit conditions and endeavor to minimize the noise as so not to disturb the nearby residents.	Complaint case handled by EPD and relevant investigation findings was sent to ET on 21 November 2014
150127	21 Jan 2015	EPD complaint (EPD Ref.: H05/RS/00001 725-15) received by ET on 27 January 2015 and further information from EPD regarding the updated location under complaint was received by ET on 30 January 2015	A portion of Hung Hing Road immediately to the east of Marsh Road near SPCA	Construction dust and grit was emitted from the construction site to the carriageway causing nuisance to the public.	A public complaint regarding air quality impact referred by EPD was received by ET on 27 January 2015 (EPD Case Ref.: H05/RS/00001725-15 dated 27 January 2015) and further information from EPD regarding the updated location under complaint was received by ET on 30 January 2015. The complainant reported that construction dust and grit was emitted from the construction site to the carriageway causing nuisance to the public.  ET confirmed with the Resident Site Staff that the major construction activities around the concerned location conducted on 21 January 2015 include breaking of seawall blocks and D-wall at TPCWAW; concreting, grouting and drilling works at TPCWAW Mitigation measures implemented by the Contractor for the above construction works include spraying haul road with water; covering bagged cement with tarpaulin; providing three sided and top covering for grouting stations; providing water spraying to dusty activities such as breaking works  According to the relevant site records, breaking of seawall blocks and D-wall, concreting, grouting and drilling works and reclamation/ backfilling works were	Interim report submitted to EPD on 9 February 2015, EPD advised no comment on 27 February 2016 on the interim report submitted and case closed.



Complaint Log No.	Date of Complaint	Received From and Received By	Location of Complainant	Nature of Complaint	Outcome	Status
					conducted at TPCWAW. Dust mitigation measures including spraying haul road with water, covering bagged cement with tarpaulin, providing three sided and top covering for grouting stations and water spraying to dusty activities such as breaking works were implemented by the Contractor of HY/2009/15 near the concerned location on 21 January 2015.	
					Follow-up investigation was conducted on 27 January 2015 during weekly environmental inspection, dust mitigation measures including water spraying for dusty haul road and major dust generation works; and provision of three sides and top covering for grouting station were confirmed in place.	
					In addition, based on the review of the monitoring data of the monitoring station located at the concerned location raised by the complainant, namely monitoring station CMA3a, no action or limit level exceedance was recorded during air quality monitoring conducted on 20 and 21 January 2015. Nevertheless, the Air Quality Health Index (AQHI) recorded by EPD across Western District and Eastern District on the complaint date was ranged from 4 to 10+ indicating a severely high concentration of ambient air pollutants.	
					As such, the site condition under Contract HY/2009/15 at the concerned location was considered to be generally satisfactory and no non-conformity related to cumulative air quality impact was observed.  Nevertheless, in view of the public concern, the contractor was reminded to enhance the dust mitigation measures implemented to minimize potential nuisance to nearby public.	
150622	18 June 2015	EPD Ref.:H05/RS/ 00015054-15 dated 8 June	A mooring location near shore and at location outside Wan Chai Sports	Dark smoke and malodour emission was observed from a hopper barge moored near shore and	A public complaint regarding dark smoke and malodour concern referred by EPD was received by ET on 22 June 2015 (EPD Ref.: H05/RS/00015054-15 dated 22 June 2015). The complainant reported that dark smoke and malodour emission was observed from a hopper barge	Interim report submitted to EPD on 29 June 2015 and EPD



Complaint Log No.	Date of Complaint	Received From and Received By	Location of Complainant	Nature of Complaint	Outcome	Status
		2015	Ground	other construction plants under operation from the reclamation construction site	moored near shore and other construction plants under operation from the reclamation construction site with Contract no. HK/2009/02 at location outside Wan Chai Sports Ground caused air pollution. The complainant alleged that the said situation had been observed for a prolonged period.	advised no comment on 20 July 2016 on the interim report submitted and case closed.
					ET confirmed with the Resident Site Staff that reinforced bar fixing and concreting work (on 17 June 2015 only) were conducted at Portion 2 from 15 June 2015 to 19 June 2015. Total 3 nos. of mobile crane were in operation. On 17 June 2015, one no. of concrete pump truck and two nos. of concrete mixer were in operation. Excavation and Lateral Support was conducted at Portions 3 & 4 from 15 June 2015 to 19 June 2015. Total 4 nos. of excavator, 2 nos. of truck and 2 nos. of crawler crane were in operation. In addition, on 15 June 2015, 17 June 2015 and 19 June 2015, 1 no. of derrick barge was moored near Portions 3 & 4 for transportation of the excavated material away from site.  According to the relevant site records under Contract HK/2009/02, from 15 June 2015 to 19 June 2015, reinforced bar fixing and concreting work (on 17 June 2015 only) were conducted at Portion 2 and total 3 nos. of mobile crane, one no. of concrete pump truck (on 17 June 2015 only) and two nos. of concrete mixer (on 17 June 2015 only) were in operation; excavation and lateral support was conducted at Portions 3 & 4 and total 4 nos. of excavator, 2 nos. of truck and 2 nos. of crawler crane were in operation. Based on relevant site record, no hopper barge was moored under Contract HK/2009/02 around the concerned location while 1 no. of derrick barge was moored under Contract HK/2009/02 near Portions 3 & 4 for transportation of the excavated material from Portions 3 & 4 away from site on 15 June 2015,17 June 2015 and 19 June 2015 respectively.	ciosed.
					Follow-up inspection was conducted during weekly	



Complaint Log No.	Date of Complaint	Received From and Received By	Location of Complainant	Nature of Complaint	Outcome	Status
					environmental inspection on 25 June 2015, no dark smoke and malodour emission was observed from the PMEs operating on-site. A derrick barge was observed moored near Portions 3 & 4 and excavated material was transferred to the derrick barge by the excavators on land without barge operation and no particular dark smoke and malodour emission was observed. Nevertheless, the Contractor was reminded to conduct regular checking on the condition of the derrick barge and other PMEs deployed on site to ensure only well maintained PMEs are used to avoid potential dark smoke and maldour emission affecting nearby public.	
150723	20 July 2015	EPD Ref.:H05/RS/ 00018040-15 dated 23 July 2015	Ex-Wanchai Ferry Pier near 720 & & 722 Bus stop	Malodour from marine sediment	A public complaint regarding malodour referred by EPD was received by ET on 23 July 2015 (EPD Ref.: H05/RS/00018040-15 dated 23 July 2015).  The complainant reported that malodour from marine sediment was scented at ex-Wanchai ferry pier near route 720 & 722 bus stop. (Contract HK/2009/02).  ET confirmed with the Resident Site Staff that Rockfill placing works was conducted by one derrick barge at the concerned location (WCR3) under Contract HK/2009/02 on 20 July 2015. No marine sediment was stored or placed on site at the concerned location under Contract HK/2009/02 on 20 July 2015.  According to the relevant site records under Contract HK/2009/02, rockfill placing works was conducted by one derrick barge at WCR3 area on 20 July 2015 and no marine sediment was stored or placed on site at the concerned location on the concerned date. Follow-up inspection was conducted during weekly environmental inspection on 29 July 2015. No marine sediment was observed stored or placed at the concerned location while it was noted that a culvert outfall with potential odour concern is located adjacent to the concerned location.	Interim report submitted to EPD on 30 July 2015. EPD advised no comment on 17 August 2015 on the interim report submitted and case closed.



Complaint Log No.	Date of Complaint	Received From and Received By	Location of Complainant	Nature of Complaint	Outcome	Status
					Nevertheless, the Contractor was reminded to review the handling procedures in case of any future marine sediment handling at the concerned location and to consider the implementation of mitigation measures as appropriate to minimize potential malodour impact to nearby public.	
150904	01 Sept 2015	EPD Ref.: H05/RS/0002 2241-15 dated 04 September 2015 received by ET on 4 September 2015	East of New WanChai Ferry Pier	Dropping of excavated material from land to sea during laoding of material	A public complaint regarding dropping of excavated material from land to sea referred by EPD was received by ET on 04 September 2015 (EPD Ref.: H05/RS/00022241-15 dated 04 September 2015). The complainant reported that dropping of excavated materials from land to sea during loading of materials by excavator at the construction site to work boat. (Contract HK/2009/02)  ET confirmed with the Resident Site Staff that transferring of C&D materials from land to hopper barge by excavator at seaside along CWB Tunnel Portions 3 and 4 was undertaken by Contract HK/2009/02 on 01 September 2015.  Mitigation measure including providing tarpaulin sheet to cover the gap between seawall and the hopper barge to prevent dropping of material to the sea was implemented by the Contractor.  According to the relevant site records under Contract HK/2009/02, transferring of C&D materials from land to hopper barge by excavator at seaside along CWB Tunnel Portions 3 and 4 was carried out on 01 September 2015 and mitigation measures including provision of tarpaulin sheet between seawall and the hopper barge was implemented by the Contractor of HK/2009/02 on the concerned date. Follow-up inspection was conducted during weekly environmental inspection on 10 September 2015. Transferring of C&D materials from land to barge by excavator was observed at the concerned location and mitigation measures including provision of tarpaulin sheet between seawall and hopper	Interim report submitted to EPD on 14 September 2015. EPD advised no comment on 5 October 2015 on the interim report submitted and case closed



Complaint Log No.	Date of Complaint	Received From and Received By	Location of Complainant	Nature of Complaint	Outcome	Status
					barge and the material transfer works was generally in order. Nevertheless, the Contractor of HK/2009/02 was reminded to maintain the handling procedure for C&D materials transfer from land to hopper barge and regularly inspect the condition of the tarpaulin sheet provided to ensure the nearby water quality are not affected by the loading and unloading of material from land side to hopper barge.  The Contractor was reminded to maintain the handling procedure for C&D materials transfer from land to hopper barge and regularly inspect the condition of the tarpaulin sheet provided to ensure the nearby water quality are not affected by the loading and unloading of material from land side to hopper barge.	
150904	02 Sept 2015	EPD Ref.: H04/RS/0002 2385-15 dated 04 September 2015 received by ET on 04 September 2015	Location outside Fleet Arcade	Construction noise was generated from the construction site of HK/2012/08 at location outside Fleet Arcade during night time on weekdays and daytime during General Holidays. The complainant also concerned construction dust and exhaust emission from derrick barges during transporting C&D material at the site.	A public complaint regarding construction noise and dust and exhaust emission referred by EPD was received by ET on 04 September 2015 (EPD Ref.: H04/RS/00022385-15 dated 04 September 2015). The complainant reported that construction noise was generated from the construction site of HK/2012/08 at location outside Fleet Arcade during night time on weekdays and daytime during General Holidays. The complainant also concerned construction dust and exhaust emission from derrick barges during transporting C&D material at the site. (Contract HK/2012/08) ET confirmed with the Resident Site Staff that from 0800 hrs to 1800 hrs on 30 August 2015, removal of scaffold and timber and installation of bulkhead was undertaken by the Contractor of HK/2012/08 at the concerned location. Total one generator and one circular saw were in operation.  From 1900hrs on 30 August 2015 to 0700 on 31 August 2015, no construction works was undertaken by the Contractor of HK/2012/08 at the concerned location.	Interim report submitted to EPD on 14 September 2015.  2nd interim report submitted to EPD on 17 Dec 2015  3rd interim report submitted to EPD on 31 Dec 2015

am	Lan
	Laii

Complaint Log No.	Date of Complaint	Received From and Received By	Location of Complainant	Nature of Complaint	Outcome	Status
					From 1900hrs on 31 August 2015 to 0700hrs on 01 September 2015, no construction works was undertaken by the Contractor of HK/2012/08 at the concerned location. From 1900hrs to 2115 hrs on 01 September 2015, unloading of soil was undertaken by the Contractor of HK/2012/08 at the concerned location. Total one derrick barge was in operation. From 2300hrs on 01 September 2015 to 0700hrs on 02 September 2015, no construction works was undertaken by the Contractor of HK/2012/08 at the concerned location. One derrick barge was deployed for unloading of soil on 02 September 2015 during daytime under Contract HK/2012/08 at the concerned location.	
					Based on the relevant site records, from 0800 hrs to 1800 hrs on 30 August 2015, removal of scaffold and timber and installation of bulkhead was undertaken by the Contractor of HK/2012/08 at the concerned location. Total one generator and one circular saw were in operation and the relevant Construction Noise Permit GW-RS0296-15 for the concerned operation was confirmed in place.	
					From 1900hrs on 30 August 2015 to 0700 on 31 August 2015, no construction works was undertaken by the Contractor of HK/2012/08 at the concerned location and from 1900hrs on 31 August 2015 to 0700hrs on 01 September 2015, no construction works was undertaken by the Contractor of HK/2012/08 at the concerned location.	
					From 1900hrs to 2115 hrs on 01 September 2015, unloading of soil was undertaken by the Contractor of HK/2012/08 at the concerned location. Total one derrick barge was in operation and the Construction Noise Permit GW-RS0296-15 for the concerned operation was confirmed in place.	



Complaint Log No.	Date of Complaint	Received From and Received By	Location of Complainant	Nature of Complaint	Outcome	Status
					From 2300hrs on 01 September 2015 to 0700hrs on 02 September 2015, no construction works was undertaken by the Contractor of HK/2012/08 at the concerned location. In view of the above, the construction activities conducted under Contract HK/2012/08 during the concerned period was in compliance with the statutory requirement.	
					In addition, one derrick barge was deployed for unloading of soil on 02 September 2015 during daytime under Contract HK/2012/08 at the concerned location. Follow-up inspection was conducted during weekly environmental inspection on 08 September 2015 and no dark smoke emission was observed from the derrick barge moored outside the concerned location. Nevertheless, the Contractor of HK/2012/08 was reminded to conduct regular checking on the condition of the all derrick barges deployed on site to ensure only well maintained equipment are used to avoid potential dark smoke emission affecting nearby public and the Contractor of HK/2012/08 was reminded to upkeep the site control system for construction works carrying out at restricted hours and night time for Construction Noise Permit compliance.	
					The Contractor was reminded to conduct regular checking on the condition of derrick barges deployed on site to ensure only well maintained equipments are used on site to avoid potential dark smoke emission affecting nearby public.	
					The Contractor of HK/2012/08 was reminded to upkeep the site control system for construction works carrying out at restricted hours and night time for Construction Noise Permit compliance.	
150917	17 Sep 2015	A public complaint regarding water quality referred by EPD was	Central and Wan Chai Reclamation coastline (between LUNG WUI ROAD to LUNG WO ROAD,	Silt from Central and Wan Chai Reclamation was spotted along the coastline (between LUNG WUI ROAD to LUNG WO ROAD, Central & Wan	Based on the site records confirmed by RSS, removal of seawall blocks by derrick barge was undertaken by Contract HK/2012/08 at Central Reclamation Phase III works area while mitigation measures including provision of silt curtain implemented by the Contractor of HK/2012/08 during the	Interim investigation report submitted to EPD on 25



Complaint Log No.	Date of Complaint	Received From and Received By	Location of Complainant	Nature of Complaint	Outcome	Status
		received by ET on 17 September 2015	Central & Wan Chai, Hong Kong)	Chai, Hong Kong)	seawall block removal works. According to relevant record, muddy dispersion at HKCEC2W (area opposite to Lung King Street) was observed by the Environmental Team on 14 September 2015 afternoon. The muddy patch was observed dispersing outside the outer layer silt curtain deployed by the Contractor of HK/2012/08 towards the Central Reclamation Phase III area while the outer layer silt curtain was observed partially opened.	September 2015. EPD advised no comment on 14 October 2015 and case closed.
					In view of the above observations, the Contractor was advised to rectify any environmental deficiencies such that adequate protection such as silt curtain shall be provided for exposed soil slope to mitigate for potential runoff related water quality impact to the surrounding waters; outer layer silt curtain deployed shall be entirely closed during works to safeguard the surrounding water quality. Any opening for marine vessel shall be closed promptly after passage and localized silt curtain deployed on site shall be properly maintained to avoid any gap or opening to effectively safeguard the nearby waters.	
	11 Oct 2015	A public complaint regarding direct discharge of muddy effluent referred by RSS was received by ET on 14 October 2015	Seafront opposite to Watson Road adjacent to Eastern Breakwater	Pink fluid was observed discharged into marine waters at seafront opposite to Watson Road adjacent to the Eastern Breakwater on 11 October 2015.	Based on the site records confirmed by RSS, no construction activity near the seaside between Eastern Breakwater and the Dumping Jetty was undertaken by Contract HY/2009/19 while at site area away from the seawall, construction of EVB substructure, EVB and APS structure was undertaken on 11 October 2015. In addition, no works involving the use of paint was carried out at the concerned site area (Site Portion between Eastern Breakwater and the Dumping Jetty) and along the alignment of the Culvert T1 under Contract HY/2009/19 and no temporary storage of paint was located at the concerned site area and along the alignment of the Culvert T1 under HY/2009/19 on 11 October 2015.	HyD will consolidate all input from relevant parties to form a reply to ICC.
					Follow-up inspection was conducted during weekly environmental inspection on 14 October 2015. No construction works involving the use of paint was observed undertaken at the concerned location while a few number of small containers of paint was observed placed around the concerned location and the paint containers were sealed and no sign of leakage was observed. The few containers were further checked and was found not matching the pink fluid observed on the complaint date. On the other hand, a culvert discharge outfall was found located within the concerned area where the pink fluid was observed.  Based on the above, no direct information indicating the pink	



Complaint Log No.	Date of Complaint	Received From and Received By	Location of Complainant	Nature of Complaint	Outcome	Status
					fluid was originated from the worksarea under HY/2009/19 was considered available. Nevertheless, the Contractor was reminded that paints stored on site shall be properly labelled and stored in sealed container at weather proof location to avoid potential spillage.	
151028 2:	26 Oct 2015	A public complaint regarding construction noise impact referred by EPD was received by ET on 28 October 2015 (EPD Ref:H05/RS/00 027330-15 Dated 28 October 2015)	Construction Site next to ex-Wan Chai Ferry Pier	Operation of grab dredger at construction site near the ex-Wan Chai Ferry Pier from around 0100 to 0400 hours on 26 October 2015 caused noise nuisance.	According to the relevant site records under Contract HK/2009/02, from 01:00hrs to 04:00hrs on 26 October 2015, rock filling was conducted under Contractor of HK/2009/02 at WCR3 Area. Total one grab dredger was in operation. Mitigation measures including provision of steel sheeting screening to the power generation part of the grab dredger was implemented by the Contractor of HK/2009/02 and the relevant Construction Noise Permit GW-RS1121-15 for the concerned construction works was in place.  The construction activity conducted under Contract HK/2009/02 during the concerned period was in compliance with the statutory requirement. Nevertheless, the Contractor was reminded to upkeep the site control system for construction works carrying out at restricted hours and night time for Construction Noise Permit compliance in view of the nearby public concern.	The interim report would be submitted to EPD on 05 November 2015 and EPD advised no comment on 16 November 2016 and case closed.
151116	13 November 2015	A public complaint regarding water quality referred by EPD was received by ET on 16 November 2015 (EPD Ref: H05/RS/000291 26-15)	Construction Site at HKCEC and seafront outside Lung Wo Road	Muddy water was discharged from the construction site at HKCEC and dispersed to seafront outside Lung Wo Road on 13 November 2015 afternoon. The complainant also alleged that the deployment of the silt curtain did not follow the design requirement under the environmental permit that the curtain should be hanged to seabed level	Based on the site records, rock mound trimming works was conducted under Contract HK/2012/08 at HKECE2 area on 13 November 2015 and mitigation measures including provision of localized silt curtain around the works area was implemented by the Contractor. Follow-up inspection was conducted during weekly environmental inspection on 17 November 2015, both outer layer silt curtain and localized layer of silt curtain around the active works area were observed deployed while the localized silt curtain deployed around the marine works area was observed partially opened for marine access. Despite no muddy dispersion was generated around the localized silt curtain enclosed area, the Contractor was advised to promptly improve the condition of the silt curtain to ensure the effectiveness of the mitigation measure deployed and to ensure the silt curtain is closed after marine vessel movement.  Based on further review on the current construction stage at HKECE2, the dredging works and trench filling works were completed and filling works were conducted behind seawall or temporarily seawall in form of rockbund, the outer layer of silt curtain currently serves as the additional mitigation measure to	The interim investigation report would be submitted to EPD on 1 December 2015 and record of diving inspection conducted on 27 November 2016 was forwarded to EPD on 4 Dec 2016. EPD advised no further comment on 14 Dec 2015 and case closed.



Complaint Log No.	Date of Complaint	Received From and Received By	Location of Complainant	Nature of Complaint	Outcome	Status
					the required silt curtain deployment for safeguarding the water quality in the area. To clarify for the current silt curtain arrangement, the Contractor was advised to submit an updated silt curtain deployment plan with respect to the latest silt curtain arrangement for the current construction stage. In addition, contaminated discharge at Culvert L originating from upstream locations was intermittently observed based on previous site records. Nevertheless, in view of the public concern, the Contractor was reminded to conduct regular checking on the condition and maintenance for the silt curtain deployed on site to ensure the effectiveness of the mitigation measure.  A joint meeting for the complaint was held amongst the EPD, WDII RSS team, the ET and the Contractor of HK/2012/08 on 24 November 2015 and a joint silt curtain diver inspection check amongst EPD, ET, IEC, WDII RSS and the Contractor was conducted on 27 November 2015 to confirm the silt curtain condition and the silt curtain deployed at the HKCEC2 water channel was found generally in order.	
160413 (HK20120 8)	13 April 2016	A public complaint referred by EPD was received by ET on 13 April 2016 (EPD Ref.: H05/RS/00008 367-16 dated 13 April 2016)	Outside the Hong Kong Academy for Performing Arts	Muddy water discharge from construction site	A public complaint regarding muddy water discharge referred by EPD was received by ET on 13 April 2016 (EPD Ref.: H05/RS/00008367-16 dated 13 April 2016). The complainant reported that muddy water was discharged from the construction work of Contract HK/2012/08 to the sea outside the Hong Kong Academy for Performing Arts on 13 April 2016 morning. ET confirmed with the Resident Site Staff that internal transport of soil to the hopper barge for storage via landing barge was conducted by Contractor of HK/2012/08 during 0800 hours to 1000 hours on 13 April 2016 at the sea outside the concerned location and 3 nos. of dump trucks were deployed for the operation. Protection measure including provision of sandbag bunding along the side of the landing barge was implemented by the Contractor of HK/2012/08.  According to the relevant site records provided by RSS, internal transport of soil to the hopper barge for storage via landing barge was conducted by Contractor of HK/2012/08 during 0800 hours to 1000 hours on 13	Interim investigation report was submitted to the EPD on 21 April 2016.  EPD advised no further comment on 6 June 2016 on the interim report submitted and case closed.



Complaint Log No.	Date of Complaint	Received From and Received By	Location of Complainant	Nature of Complaint	Outcome	Status
					April 2016 at the sea outside the concerned location and 3 nos. of dump trucks were deployed for the operation. Protection measure including provision of sandbag bunding along the side of the landing barge was implemented by the Contractor of HK/2012/08. In addition, amber rainstorm warning signal was hoisted from 0630 hours to 1200 hours on 13 April 2016 and during the above time period, muddy water was observed from the upstream of culvert L outside the HK/2012/08 site.	
					Follow up inspection was conducted on 19 April 2016, protection measures including provision of sandbag bunding along the side of the landing barge was implemented and no mud or soil deposition was observed along the seawall and no discharge point was located within the temporary water channel connecting the Culvert L outfall location to the Victoria Harbour. In addition, piling works was observed at the north side of Zone A1 on 19 April 2016 and construction effluent collection from piling work via sedimentation tank to wastewater treatment facility was implemented and steel barrier was installed around the piling works area to mitigate against potential surface runoff related impact.	
					Nevertheless, in view of the public concern, the Contractor was reminded to maintain adequate perimeter embankment protection along the seawall boundary and maintain proper construction effluent collection system to avoid potential runoff related impact to nearby waters.	
160706	30 June 2016	A public complaint referred by EPD was received by ET on 06 July	Construction area near Royal Hong Kong Yacht Club	Derrick barge moored near Royal Hong Kong Yacht Club emitted dark smoke since mid of June 2016.	A public complaint referred by EPD was received by ET on 06 July 2016 (Case Ref.: H05/RS/0016226-16). The complainant reported that a derrick barge in green colour under Contract HY/2009/15 moored near Royal Hong Kong Yacht Club emitted dark smoke since mid of June 2016.	Interim report was submitted to EPD on 14 July 2016.



Complaint Log No.	Date of Complaint	Received From and Received By	Location of Complainant	Nature of Complaint	Outcome	Status
		2016 (Case Ref:. H05/RS/00016 226-16),			ET confirmed with Resident Site Staff that the concerned green derrick barge was identified as Yue Fat 206 (YF 206) and the concerned green derrick barge was operated within the Ex-PCWA area for excavation works intermittently across the period from 15 June 2016 to 30 June 2016. The concerned green derrick barge YF206 within Ex-PCWA area was no longer deployed under Contract HY/2009/15 after 02 July 2016.  Follow-up inspection was conducted on 11 July 2016, the concerned derrick barge YF206 was not deployed at the concerned location and no dark smoke was observed from other derrick barge operating on-site. Nevertheless, in view of the public concern, the Contractor of HY/2009/15 was reminded to conduct regular checking and maintenance of all derrick barges deployed on site to ensure only well maintained equipment is used to avoid potential dark smoke emission affect nearby surroundings.	EPD advised no further comment on 20 September 2016 on the interim report submitted and case closed.



A public complaint	
2016 complaint referred by EPD was received by ET on 25 August 2016 (Case Ref.: H08/RS/00012 592-16)  Reclamation Zone TS3, Causeway Bay Typhoon Shelter  ET confirmed with 1 construction activiti location at East of within Causeway Bay Typhoon Shelter  ET confirmed with 1 construction activiti location at East of within Causeway Bay Typhoon Shelter  ET confirmed with 1 construction activiti location at East of within Causeway Bay Typhoon Shelter  ET confirmed with 1 construction activiti location at East of within Causeway Bay Typhoon Shelter  ET confirmed with 1 construction activiti location at East of within Causeway Bay Typhoon Shelter  ET confirmed with 1 construction activiti location at East of within Causeway Bay Typhoon Shelter  ET confirmed with 1 construction activiti location at East of within Causeway Bay Typhoon Shelter  ET confirmed with 1 construction activiti location at East of within Causeway Bay Typhoon Shelter  ET confirmed with 1 construction activiti location at East of within Causeway Bay Typhoon Shelter  ET confirmed with 1 construction activities activities activities Samplin conducted by the results complete with Licence. Visual ir effluent were or Supervisors and a sandbag bunds perimeter of TS3 to iii) Piping with idl accidental discharge inspection for silt of was conducted on slopes were sho tarpaulin sheets. conducted by the representatives on mitigation measure.  Based on the c exposed soil slope were observed produble layer of implications.	referred by EPD was received on 25 referred by EPD was received on 25 referred. H08/RS/00012592-16). The distribution that muddy water was observed at conson Shelter.  The Interim investigation report was submitted to EPD on 2 septembers were undertaken at the concerned Temporary Reclamation Zone TS3 y Typhoon Shelther from 14:00hrs to lay 2016. Site control measures wing were implemented by the (2010/08 around the concerned I measures including i) Wastewater AquaSed) were installed at TS3 for vater generated during construction of effluent from AquaSed was Contractor of HY/2010/08 and all the requirements in the Discharge spection and pH measurement of aducted daily by Environmental I results passed. ii) Brick/ earth/tere installed alongside the site prevent muddy runoff into the seal dends were removed to prevent of untreated wastewater. iv) Divertains and/or impermeable barriers an ad-hoc basis. vii) Temporary cut creted or properly covered with viii) Regular inspections were SS and Contractor's environmental regular basis on the conditions of implemented on site.  The Interim investigation report was submitted to EPD on 2 September 2016.  EPD advised no further comment on 31 October 2016 on the interim report submitted and case closed.

аш	Lam Ge	eotechnics Limi	ted
Complaint Log No.	Date of Complaint	Received From and Received By	Location Complai

Complaint Log No.	Date of Complaint	Received From and Received By	Location of Complainant	Nature of Complaint	Outcome	Status
					be ebb-tide while non construction works marine vessel movements around the identified muddy plume within Causeway Bay Typhoon Shelter was observed in the complainant photo information.	
					Based on review on relevant records, no contaminated surface runoff and no contaminated discharge was identified at the concerned location during the environmental site inspection conducted on 25 May 2016. Follow up inspection was conducted on 31 August 2016 and seawall construction and filing works at the Temporary Reclamation Zone TS3 was observed completed. No contaminated discharge and no contaminated surface runoff was found.	
					Nevertheless, the contractor of HY/2010/08 was reminded to maintain appropriate bunding at seawall boundary for protection against potential surface runoff related impact. Also, the Contractor of HY/2010/08 was reminded to maintain proper site drainage for effluent collection and treatment system to ensure the compliance with relevant discharge license.	

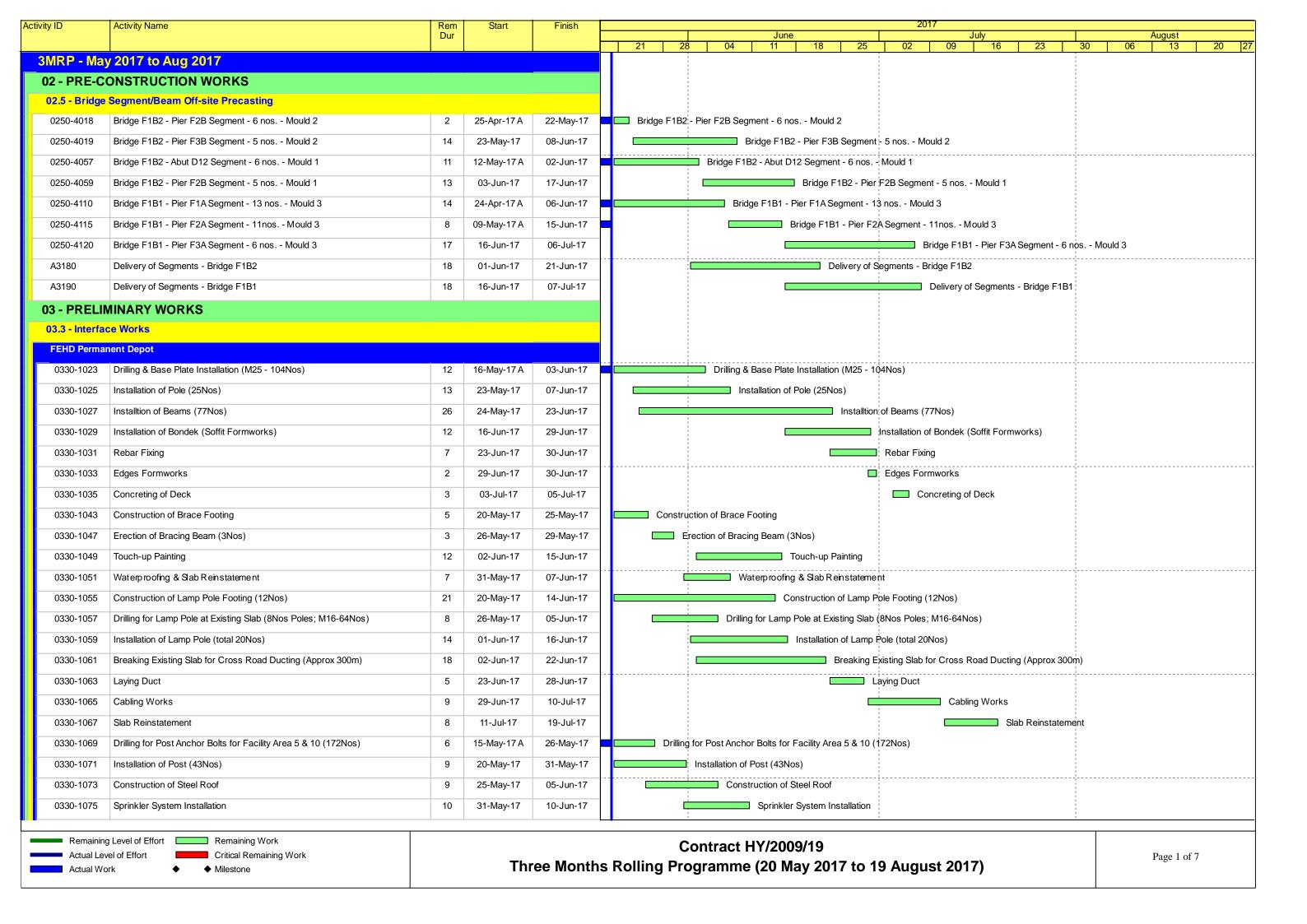
#### Appendix 10.1

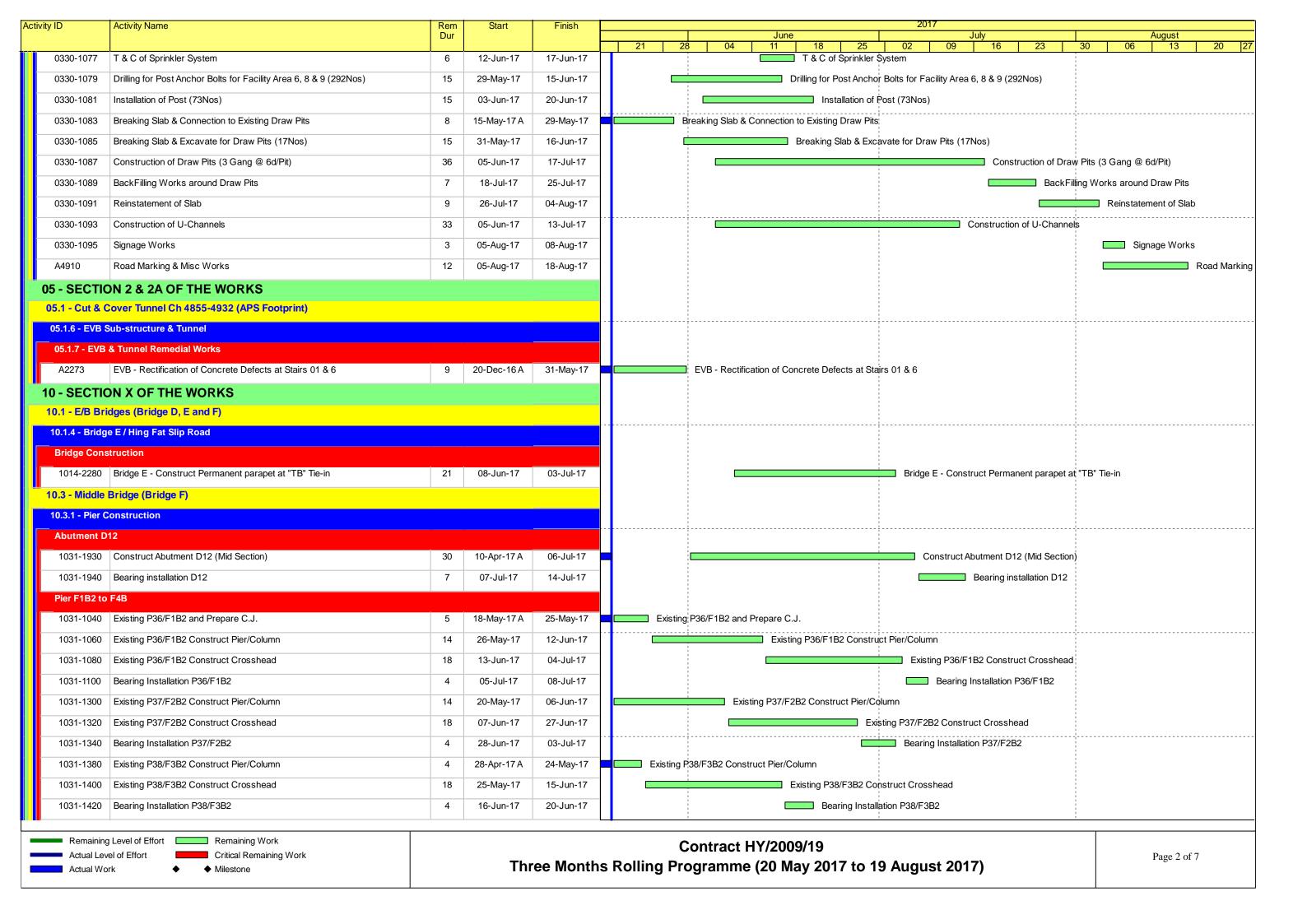
**Construction Programme of Individual Contracts** 


Contract No. HK/2009/01 Wan Chai Development Phase II – Central -Wan Chai Bypass at Hong Kong Convention and Exhibition Centre

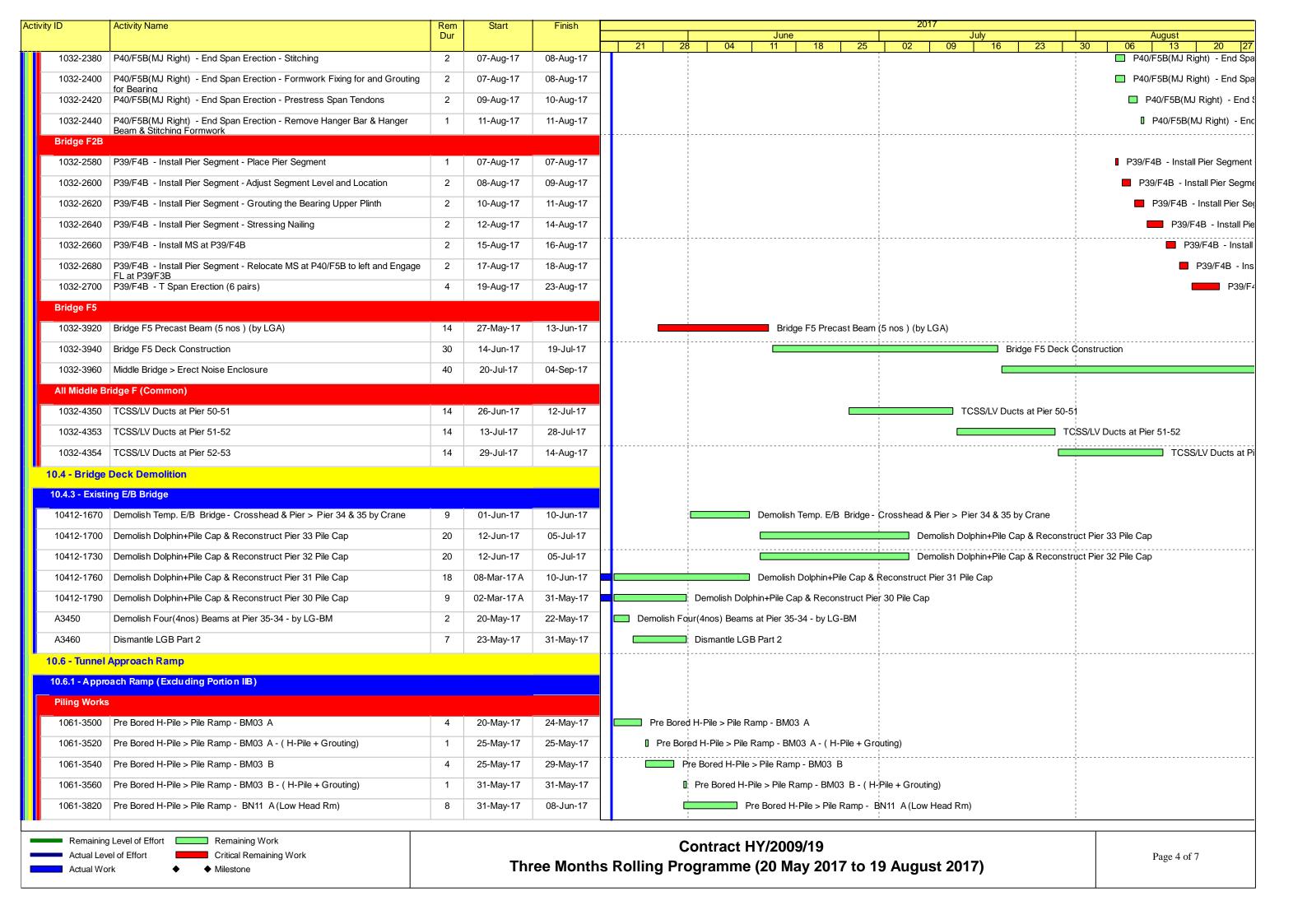
# **Construction Activities for Three Months Rolling**

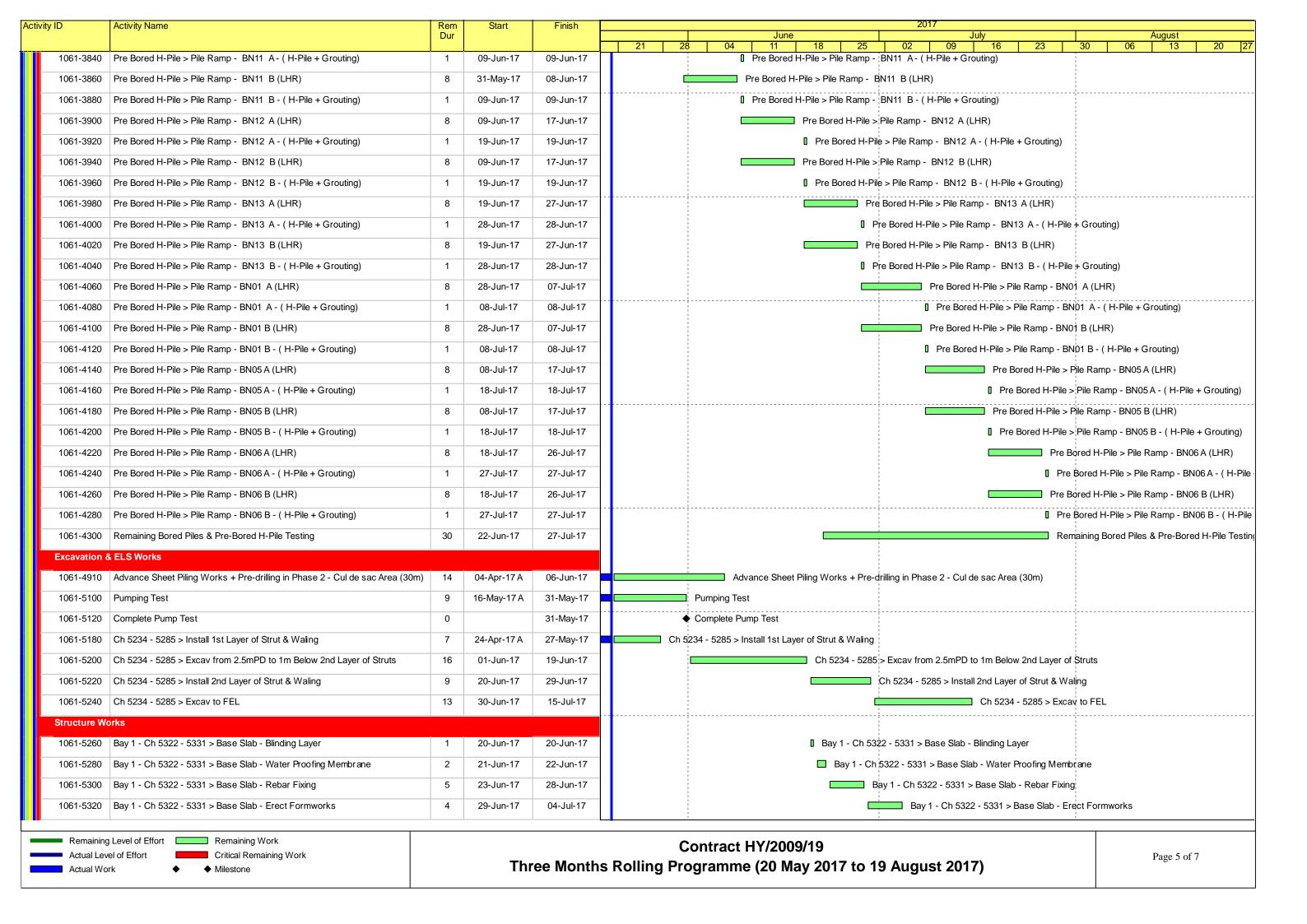
Construction Activities	May 2017	June 2017	July 2017
Reinstatement of Amenity Area			
Road and Drain Works			

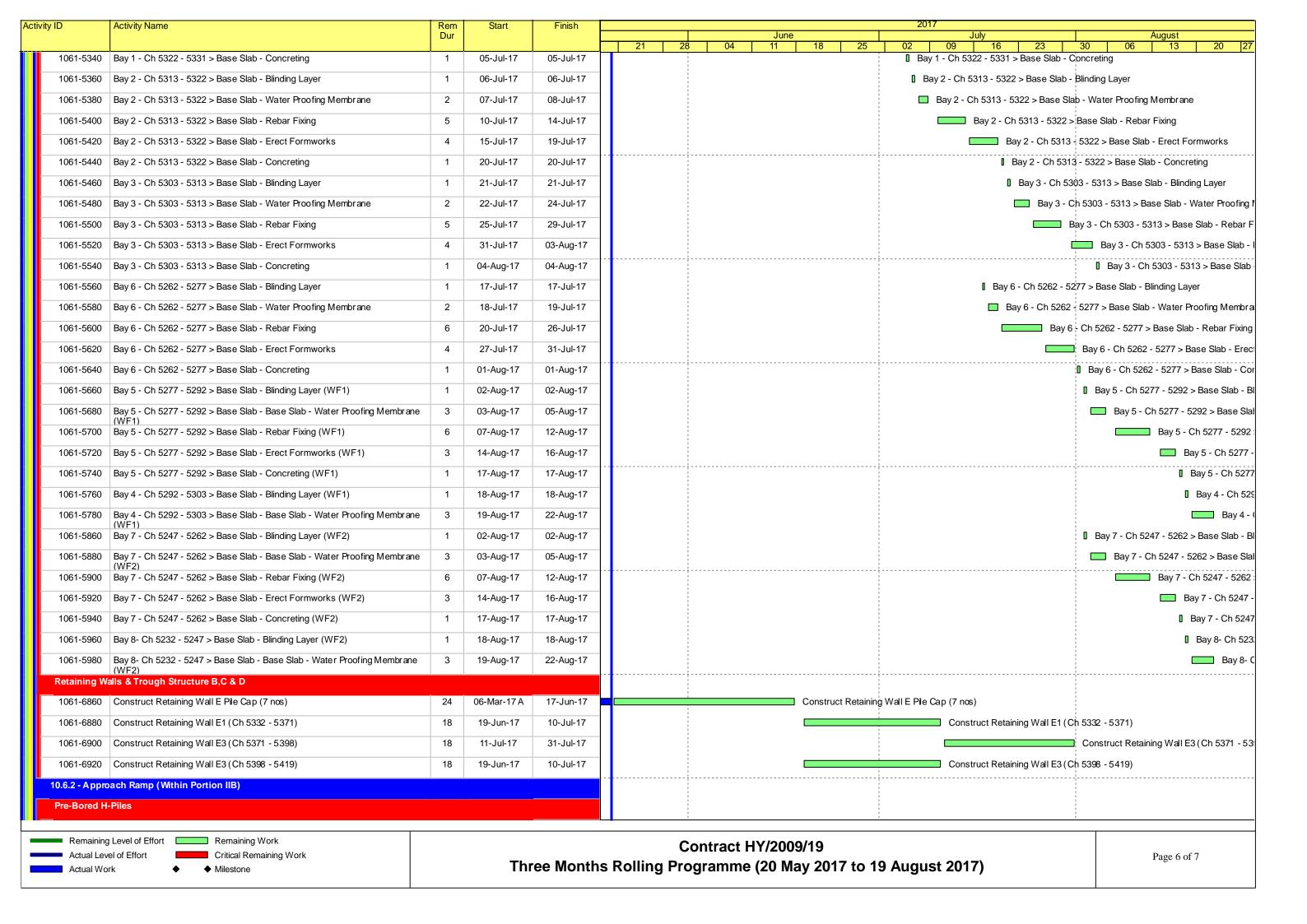















# China State Construction Engineering (Hong Kong) Ltd. Contract No. HY/2009/15 - Central Wan Chai By Pass - Tunnel (Causeway Bay Typhoon Shelter Section)

A ativity Name	Road Resurfacing 1/6/2017 30/6/2017	2017				
<u> </u>	Start	FIIIISII	Apr	May	Jun	
Hung Hing Road Resurfacing	1/6/2017	30/6/2017				
Defect works inside tunnel	1/4/2017	30/9/2017				


Ori	June			July										
		Dul	Dui	Actual Glaft	Actual Fillisti	1 IVat				8 04		25 02		
	olling Programme 2017-04-20 (dd 20-Apr-17)													
	stones (Revised up to EOTO No.21)													
Contractual Comple														
	Section 9B Works (2134 days) - CWB Structure (CH3400 Eastward) (2-Dec-15 Noon)	0	0		20-Apr-17*	-504	Calendar Day	Section 9B Works (2134 days	í 1 i		i ' '			
	Section 10 Works (2469 days) - CWB Structure (CH3400 Westward) (31-Oct-16)	0	0		20-Apr-17*	-170	Calendar Day	Section 10 Works (2469 days			- 4 4	h- of Morke / Mo	de Comple	
KDC0190	Section 11 Works (2673 days) - Remainder of Works/ Works Completion Date (23-May-17)  Establishment Key Dates	0	0		23-May-17*	0	Calendar Day		Section	II WOIKS (267	73 days) - Remaind	ar or works/ wor	ks Compi	lellon
	Section 11A Works (2440 days) - Remaining Landscape Softworks (03-Oct-16 Noon)	0	0		20-Apr-17*	-198	Calendar Day	Section 11A Works (2440 day	s) - Remaining Landsca	ne Softworks	(03-Oct-16 Noon)			
	Section 12 Works (2672 days) - Protection and Preservation of Existing Trees (22-May-17 Noon)	0	0		20-Apr-17 22-May-17*	0	Calendar Day	333,011 17,000,000 (2440 da)	1 1 7 1 1		2 days) - Protection	and Preservation	n of Existir	tina T
	Works - Reprovisioning of Wan Chai Ferry Pier in Area 8	0	Ū		ZZ Widy 17	- U	Guidhadi Bay						4. 2	9
	, , , , , , , , , , , , , , , , , , , ,											<del></del>		
<mark>utstanding Works</mark> 88A-OUT-1040	Relocation of fire hydrant near Ferry Pier	10	10	14-Jul-17	25-Jul-17	-58	HK Working Day							
	Reinstatement works of the flooring inside the rooms under staircase ST-01 of the Ferry Pier	12	12	03-Jul-17	25-Jul-17 14-Jul-17	-58	HK Working Day						- !	F
	Reinstatement works of the flooring under the temporary covered walkway	6	6	14-Jul-17	20-Jul-17	-54	HK Working Day							
	Works - Temporary Covered Walkway & Works in Area 8	0	U	14-5ul-17	20-3ul-17	-34	The Working Day						'	Ŧ
emporary Covered	• • •						-							
	Temp Covered Walkway - Construct the remaining Type 4 Covered Walkway at west wing	36	36	17-Jun-17	27-Jul-17	60	HK Working Day						ļ	
	, , , , , , , , , , , , , , , , , , , ,	30	30	17-Juli-17	27-Jul-17	-00	HK WORKING Day						ļ	
	e Works - CWB Tunnel Structure (CH3400 - CH3796)													
nnel Portion 1 (C	•													
WB Structural Wo									<del>       </del>	·		<del></del>		
Outstanding Works S9B-T1-OUT-1010	TB1 - Remedial works of the cross road ducts	25	0	12-Oct-16 A	15-Apr-17 A		Calendar Day	TB1 - Remedial works of the cross r	gad ducts					
	TB1 - Remedial works against water leakage identified inside the OHVD cells	30	0	14-Mar-17 A	12-Apr-17 A		Calendar Day	TB1 - Remedial works against water leal	the state of the s	OHVD cells				
nnel Portion 2 (C	, and the second	00			1276		- Calonida Day							
VB Structural Wo	•												1	
utstanding Works							-					ł		
	TB2 - Remedial works of the cross road ducts	25	7	12-Oct-16 A	26-Apr-17	-511	Calendar Day	TB2 - Remedial worl	s of the cross road ducts	s, TB2 - Rem	edial works of the c	ross road ducts		
S9B-T2-OUT-1020	TB2 - Remedial works against water leakage identified inside the OHVD cells	25	5	12-Oct-16 A	24-Apr-17	29	Calendar Day	TB2 - Remedial works	against water leakage ide	entified inside t	the OHVD cells			
	Tunnel Portion 4 (CH3630-CH3790)													
CWB Structural Wo	orks													
S9B-T34-7400	ELS (S1) Removal - Bay 1 to Bay 8	28	28	08-Jun-17	06-Jul-17	-503	Calendar Day		jj	_	<u> </u>		ELS (S1)	I) F
nnel Portion 5 (C	CH3400-CH3425)									į			į	
ay 13 (Eastern En	d Bay)												į	
S9B-T5-B13-1020	Base Slab - Rebar Fixing	10	0	11-Feb-17 A	30-Mar-17 A		Calendar Day	Base Slab - Rebar Fixing						
S9B-T5-B13-1030	Base Slab - Concrete	1	0	31-Mar-17 A	31-Mar-17 A		Calendar Day	Base Slab - Concrete			<u> </u>	1		
S9B-T5-B13-1040	Base Slab - Curing	4	0	01-Apr-17 A	04-Apr-17 A		Calendar Day	Base Slab - Curing						
S9B-T5-B13-1050	Wall (North) - Waterproofing & Working Platform	4	0	10-Apr-17 A	14-Apr-17 A		Calendar Day	Wall (North) - Waterproofing & Workin	g Platform	į			į	
	Wall (North) - Rebar Fixing	3	0	15-Apr-17 A	17-Apr-17 A		Calendar Day	Wall (North) - Rebar Fixing						
	Wall (North) - Formwork	2	0	18-Apr-17 A	19-Apr-17 A		Calendar Day	■ Wall (North) - Formwark						
	Wall (North) - Concrete	1	1	20-Apr-17	20-Apr-17	-546	Calendar Day	■ Wall (North) - Concrete, Wa	42			<u> </u>		
S9B-T5-B13-1090	Wall (North) - Curing & Formwork Dismanting	3	3	21-Apr-17	23-Apr-17	-546	Calendar Day	Wall (North) - Curing & F	1 10	all (North) - C	uring & Formwork I	Dismantling	į	
S9B-T5-B13-1100	Wall (South) - Waterproofing & Working Platform	4	0	10-Apr-17 A	13-Apr-17 A		Calendar Day	Wall (Sbuth) - Waterproofing & Working Wall (Sbuth) - Rebar Fixing	Platform				į	
S9B-T5-B13-1110	Wall (South) - Rebar Fixing	3	0	14-Apr-17 A	16-Apr-17 A		Calendar Day	Wall (South) - Repair Fixing  Wall (South) - Formwork						
S9B-T5-B13-1120 S9B-T5-B13-1130	Wall (South) - Formwork  Wall (South) - Concrete	1	0	17-Apr-17 A	18-Apr-17 A		Calendar Day  Calendar Day	Wall (South) - Concrete						
S9B-T5-B13-1140	Wall (South) - Curing & Formwork Dismantling	3	3	19-Apr-17 A 20-Apr-17	19-Apr-17 A 22-Apr-17	-549	Calendar Day	Wall (South) - Curing & Fo	hrmwork Dismantlind Wa	all (South) - Cu	uting & Fotmwork C	)ismantlind		
S9B-T5-B13-1150	Wall (Middle) - Rebar Fixing & Working Platform	4	0	12-Mar-17 A	12-Apr-17 A	-343	Calendar Day	Wall (Middle) - Rebar Fixing & Working F	1 1 1	(050)	ing a rommond	iornariang	į	
S9B-T5-B13-1160	Wall (Middle) - Formwork	2	0	13-Apr-17 A	14-Apr-17 A		Calendar Day	■ Wall (Middle) - Formwork						
S9B-T5-B13-1170	Wall (Middle) - Concrete	1	0	15-Apr-17 A	15-Apr-17 A		Calendar Day	Wall (Middle) - Concrete						
S9B-T5-B13-1180	Wall (Middle) - Curing & Formwork Dismantling	3	0	16-Apr-17 A	19-Apr-17 A		Calendar Day	Wall (Middle) - Curing & Formv	ork Dismantling					
S9B-T5-B13-1185	Construct Roadside Barriers	6	2	12-Apr-17 A	21-Apr-17	-549	Calendar Day	Construct Roadside Barrier		sarriers	<u> </u>			
S9B-T5-B13-1230	OHVD Base Slab (North) - Scaffolding Erection	10	10	22-Apr-17	01-May-17	-549	Calendar Day		Slab (North) - Scaffolding	1	IVD Base Slab (Nor	th) - Scaffolding !	Erection	
S9B-T5-B13-1240	OHVD Base Slab (North) - Formwork & Rebar Fixing	7	7	29-Apr-17	05-May-17	-546	Calendar Day		Base Slab (North) - Form	1	1 1	1		٤&
S9B-T5-B13-1250	OHVD Base Slab (North) - Concrete & Curing	2	2	06-May-17	07-May-17	-546	Calendar Day	ohvi	D Base Slab (North) - Co	ncrete & Curi	ng, OHVD Base Sk	b (North) - Conc	rete & Cur	urin
		-									<del></del>			_
									Data		$\overline{}$	Object 1		_
◆ Milestone									Date	Revision		Checked	Арр	orc
<ul><li>◆ Milestone</li><li>◆ Critical Mile</li></ul>	estones CHUN WO - CRGL						NO. HK/			Revision ogramme (0		Checked	Арр	orc

JOINT VENTURE

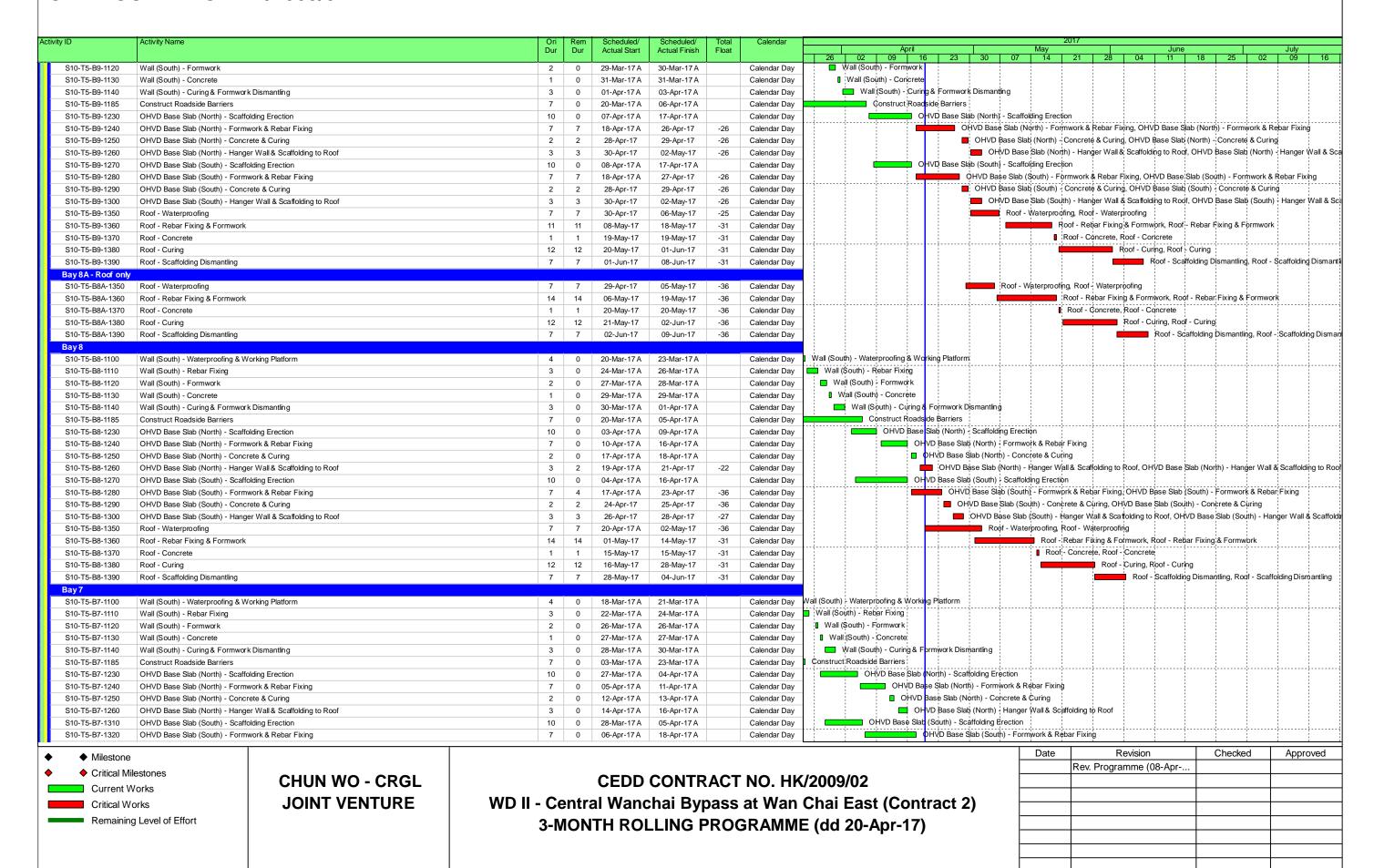
Critical WorksRemaining Level of Effort

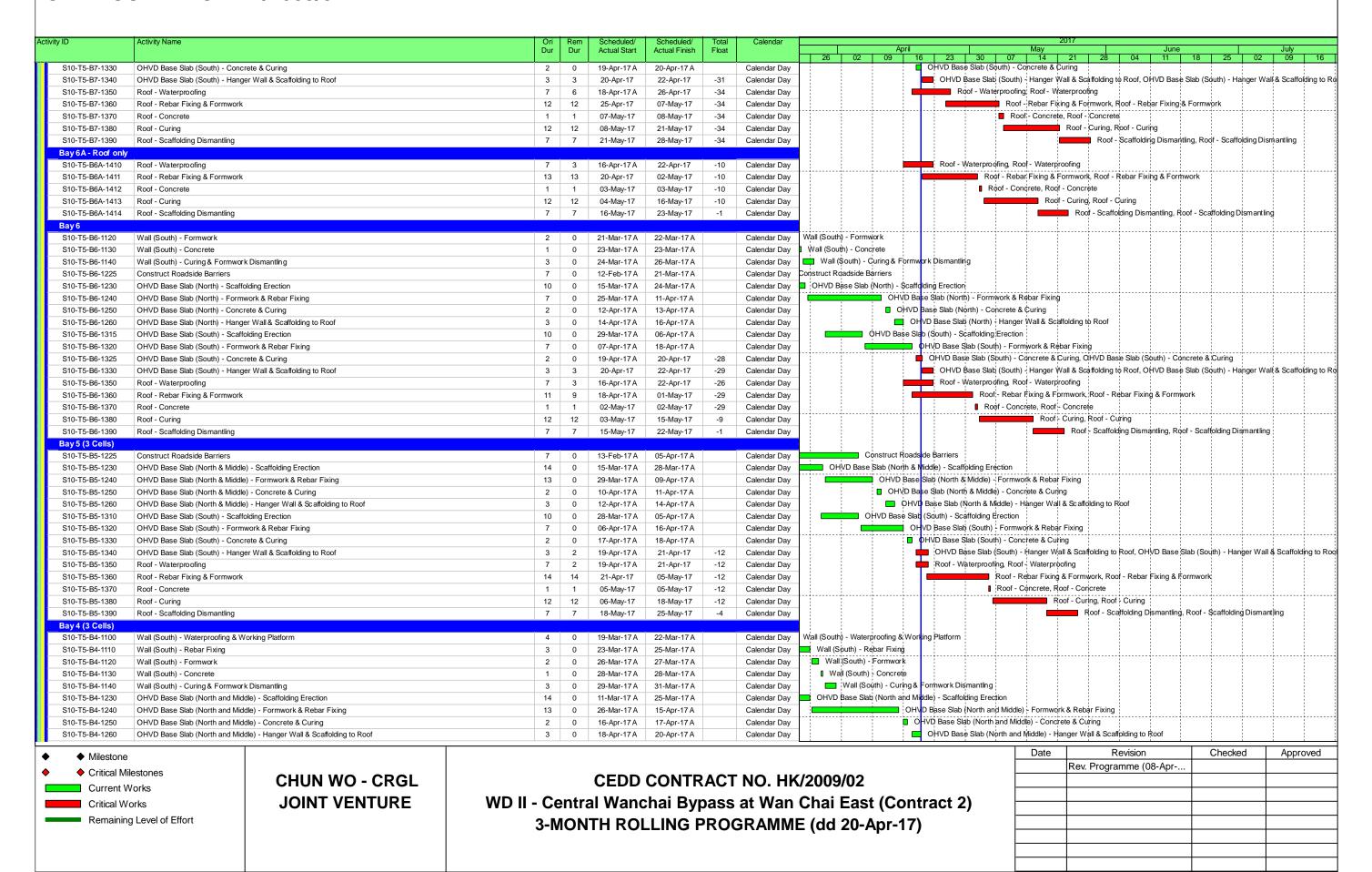
WD II - Central Wanchai Bypass at Wan Chai East (Contract 2)
3-MONTH ROLLING PROGRAMME (dd 20-Apr-17)

Rev. Programme (08-Apr	

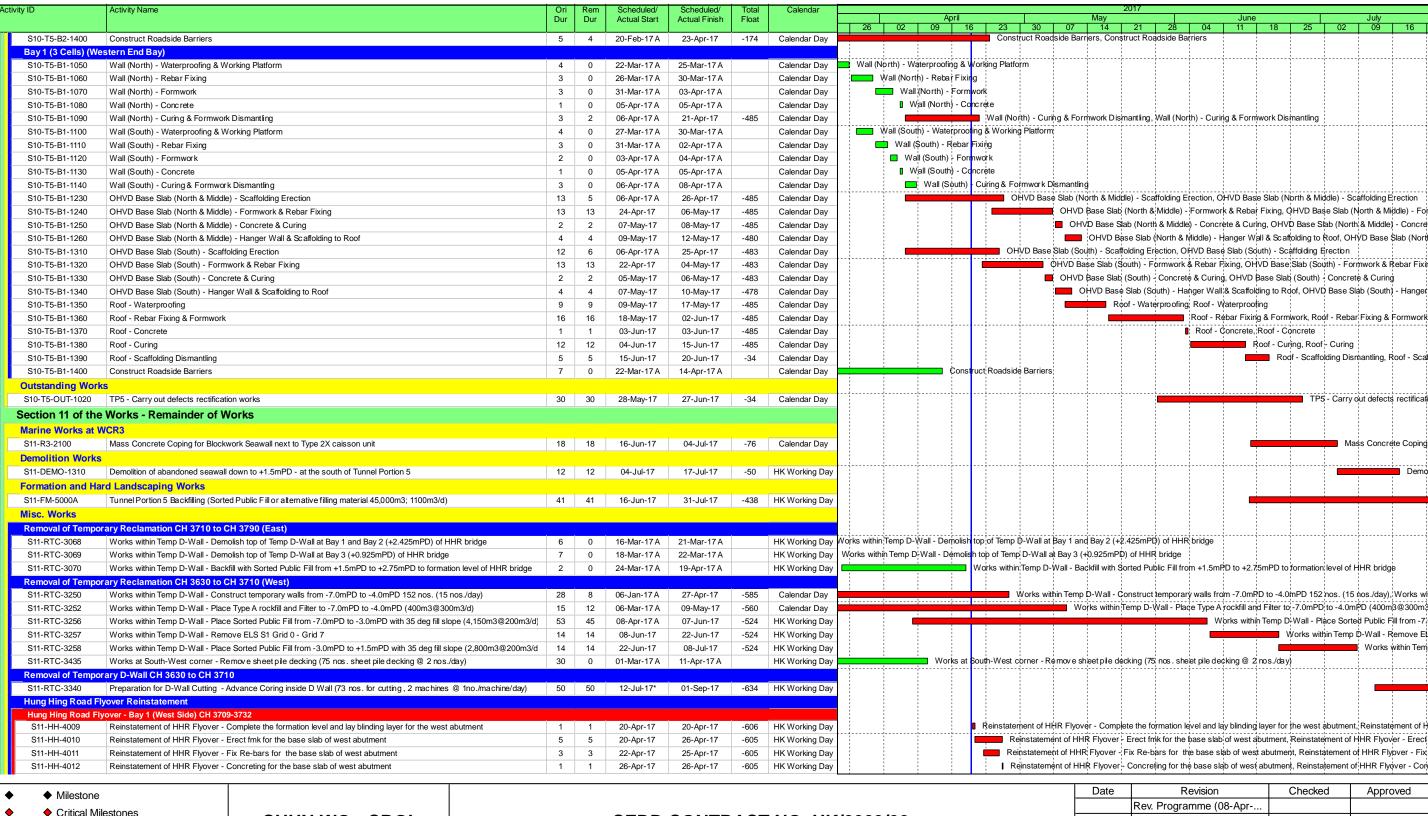


ity ID	Activity Name	D	ur Dur	Scheduled/ Actual Start	Scheduled/ Actual Finish	Float	Calendar	April   May   June   July
S10-T5-7110	Reinstate Temporary Access Opening in Bay 6	1	2 12	03-Jul-17	15-Jul-17	-52	Calendar Day	26 02 09 16 23 30 07 14 21 28 04 11 18 25 02 09
S10-T5-8000	Tunnel Portion 5 Tunnel Structure - Cut down D-wall to +1.50mPD		0 10	16-Jul-17	26-Jul-17	-224	Calendar Day	i
Bay 11							,	
S10-T5-B11-1050	Wall (North) - Waterproofing & Working Platform	4	1 0	18-Mar-17 A	21-Mar-17 A		Calendar Day	Wall (North) , Waterproofing & Working Platform
S10-T5-B11-1060	Wall (North) - Rebar Fixing	3	3 0	22-Mar-17 A	24-Mar-17 A		Calendar Day	■ Wall (Nofth) - Rebar Fixing
S10-T5-B11-1070	Wall (North) - Formwork	2	2 0	25-Mar-17 A	26-Mar-17 A		Calendar Day	□ Wall (North) - Formwork
S10-T5-B11-1080	Wall (North) - Concrete	•	0	27-Mar-17 A	27-Mar-17 A		Calendar Day	Wall (North) - Concrete
S10-T5-B11-1090	Wall (North) - Curing & Formwork Dismantling	3	3 0	28-Mar-17 A	30-Mar-17 A		Calendar Day	
S10-T5-B11-1100	Wall (South) - Waterproofing & Working Platform		3 0	28-Mar-17 A	30-Mar-17 A		Calendar Day	
S10-T5-B11-1110	Wall (South) - Rebar Fixing			31-Mar-17 A	02-Apr-17 A		Calendar Day	
S10-T5-B11-1120	Wall (South) - Formwork		2 0	03-Apr-17 A	04-Apr-17 A		Calendar Day	
S10-T5-B11-1130	Wall (South) - Concrete		-	05-Apr-17 A	05-Apr-17 A		Calendar Day	
S10-T5-B11-1140	Wall (South) - Curing & Formwork Dismantling		3 0	06-Apr-17 A	08-Apr-17 A		Calendar Day	
S10-T5-B11-1180 S10-T5-B11-1185	Wall (Middle) - Curing & Formwork Dismantling	3		20-Mar-17 A 21-Mar-17 A	22-Mar-17 A		Calendar Day	
S10-T5-B11-1183	Construct Roadside Barriers  OHVD Base Slab (North) - Scaffolding Erection		0 10	20-Apr-17	10-Apr-17 A 29-Apr-17	-543	Calendar Day Calendar Day	
S10-T5-B11-1240	OHVD Base Slab (North) - Scandiding Election  OHVD Base Slab (North) - Formwork & Rebar Fixing		7 7	25-Apr-17	02-May-17	-543	Calendar Day	
S10-T5-B11-1250	OHVD Base Slab (North) - Concrete & Curing	2	_	02-May-17	04-May-17	-543	Calendar Day	
S10-T5-B11-1260	OHVD Base Slab (North) - Hanger Wall & Scaffolding to Roof		3 3	04-May-17	07-May-17	-541	Calendar Day	
S10-T5-B11-1270	OHVD Base Slab (South) - Scaffolding Erection		0 10	20-Apr-17	29-Apr-17	-542	Calendar Day	
S10-T5-B11-1280	OHVD Base Slab (South) - Formwork & Rebar Fixing		7 7	25-Apr-17	02-May-17	-543	Calendar Day	
S10-T5-B11-1290	OHVD Base Slab (South) - Concrete & Curing	2	2 2	02-May-17	04-May-17	-543	Calendar Day	
S10-T5-B11-1300	OHVD Base Slab (South) - Hanger Wall & Scaffolding to Roof	3	3 3	04-May-17	07-May-17	-541	Calendar Day	OHVD Base Slab (South): Hanger Wall & Scaffolding to Roof, OHVD Base Slab (South) - Ha
S10-T5-B11-1350	Roof - Waterproofing	6	6	04-May-17	10-May-17	-543	Calendar Day	Roof - Waterproofing, Roof - Waterproofing
S10-T5-B11-1360	Roof - Rebar Fixing & Formwork	1	4 14	09-May-17	23-May-17	-543	Calendar Day	Roof - Rebar Fixing & Formwork, Roof - Rebar Fixing & Formwork
S10-T5-B11-1370	Roof - Concrete	•	1	23-May-17	24-May-17	-72	Calendar Day	■ Roof - Concrete, Roof - Concrete
S10-T5-B11-1380	Roof - Curing	1	2 12	24-May-17	06-Jun-17	-72	Calendar Day	Roof - Curing, Roof - Curing
S10-T5-B11-1390	Roof - Scaffolding Dismantling		5 5	06-Jun-17	11-Jun-17	-39	Calendar Day	Roof - Scaffolding Dismantling, Roof - Scaffol
Bay 10								
S10-T5-B10-1060	Wall (North) - Rebar Fixing	(	3 0	19-Mar-17 A	21-Mar-17 A		Calendar Day	Wall (North) + Rebar Fixing
S10-T5-B10-1070	Wall (North) - Formwork		2 0	22-Mar-17 A	23-Mar-17 A		Calendar Day	
S10-T5-B10-1080	Wall (North) - Concrete		0	24-Mar-17 A	24-Mar-17 A		Calendar Day	
S10-T5-B10-1090	Wall (North) - Curing & Formwork Dismantling		3 0	25-Mar-17 A	27-Mar-17 A		Calendar Day	
S10-T5-B10-1100	Wall (South) - Waterproofing & Working Platform			25-Mar-17 A	27-Mar-17 A		Calendar Day	
S10-T5-B10-1110	Wall (South) - Rebar Fixing			28-Mar-17 A	30-Mar-17 A		Calendar Day	
S10-T5-B10-1120	Wall (South) - Formwork		2 0	31-Mar-17 A	01-Apr-17 A		Calendar Day	
S10-T5-B10-1130	Wall (South) - Concrete		-	02-Apr-17 A	02-Apr-17 A		Calendar Day	
S10-T5-B10-1140	Wall (South) - Curing & Formwork Dismantling	3	-	03-Apr-17 A	05-Apr-17 A		Calendar Day	
S10-T5-B10-1185 S10-T5-B10-1230	Construct Roadside Barriers  OHVD Base Slab (North) - Scaffolding Erection		0 0	20-Mar-17 A 08-Apr-17 A	06-Apr-17 A 17-Apr-17 A		Calendar Day  Calendar Day	
S10-T5-B10-1240	OHVD Base Slab (North) - Scandiding Election  OHVD Base Slab (North) - Formwork & Rebar Fixing	<u> </u>	7 7	17-Apr-17 A	26-Apr-17	-73	Calendar Day	
S10-T5-B10-1250	OHVD Base Slab (North) - Concrete & Curing		2 2	03-May-17	04-May-17	-73	Calendar Day	<u> </u>
S10-T5-B10-1260	OHVD Base Slab (North) - Hanger Wall & Scaffolding to Roof		3 3	05-May-17	07-May-17	-70	Calendar Day	
S10-T5-B10-1270	OHVD Base Slab (South) - Scaffolding Erection		0 0	10-Apr-17 A	19-Apr-17 A	,,,	Calendar Day	
S10-T5-B10-1280	OHVD Base Slab (South) - Formwork & Rebar Fixing		7 8	20-Apr-17 A	02-May-17	-73	Calendar Day	
S10-T5-B10-1290	OHVD Base Slab (South) - Concrete & Curing		_	03-May-17	04-May-17	-73	Calendar Day	
S10-T5-B10-1300	OHVD Base Slab (South) - Hanger Wall & Scaffolding to Roof	3	3 3	05-May-17	07-May-17	-70	Calendar Day	OHVD Base Slab (South) - Hanger Wall & Scatfolding to Roof, OHVD Base Slab (South) - Ha
S10-T5-B10-1350	Roof - Waterproofing	7	7 7	05-May-17	12-May-17	-73	Calendar Day	Roof - Waterproofing, Roof - Waterproofing
S10-T5-B10-1360	Roof - Rebar Fixing & Formwork	1	4 14	10-May-17	24-May-17	-73	Calendar Day	Roof - Rebar Fixing & Formwork, Roof - Rebar Fixing & Formwork
S10-T5-B10-1370	Roof - Concrete	•	1	24-May-17	25-May-17	-73	Calendar Day	Roof - Concrete, Roof - Concrete
S10-T5-B10-1380	Roof - Curing	1	2 12	25-May-17	07-Jun-17	-73	Calendar Day	Roof - Curing, Roof - Curing
S10-T5-B10-1390	Roof - Scaffolding Dismantling		7 7	07-Jun-17	14-Jun-17	-41	Calendar Day	Rdof - Scaffolding Dismantling, Roof - Sca
Bay 9								
S10-T5-B9-1090	Wall (North) - Curing & Formwork Dismantling		3 0	21-Mar-17 A	23-Mar-17 A		Calendar Day	
S10-T5-B9-1100	Wall (South) - Waterproofing & Working Platform	4		22-Mar-17 A	25-Mar-17 A		Calendar Day	
S10-T5-B9-1110	Wall (South) - Rebar Fixing		3 0	26-Mar-17 A	28-Mar-17 A		Calendar Day	Wall (South) - Rebar Fixing
<b>▲</b> 8.49 - 7								Date Revision Checked Appro
<ul><li>Milestone</li></ul>								Rev. Programme (08-Apr
Critical Mile	estones CHUN WO - CRGL			CEDD	CONTR	$\lambda \wedge T$	NO U	K/2009/02
	orks CHUN WO - CRGL			CEDD	CONTR	KACI	NO. H	N/2003/02
Current W		1 145 11 4						
	orks JOINT VENTURE	WINII	Canti	'al Wan <i>t</i>	thai Rw	nace	at Wan	Chai Fast (Contract 2)
Critical Wo		1			, ,	•		Chai East (Contract 2)
Critical Wo	JOINT VENTURE g Level of Effort	1			, ,	•		Thai East (Contract 2) IE (dd 20-Apr-17)





	Activity Name	Ori Dur	Rem Dur	Scheduled/ Actual Start	Scheduled/ Actual Finish	Total Float	Calendar	2017 April May June July
		Dur	Dur	Actual Start	Actual Finish	Float		26   02   09   16   23   30   07   14   21   28   04   11   18   25   02   09
S10-T5-B4-1310	OHVD Base Slab (South) - Scaffolding Erection	8	0	18-Mar-17 A	25-Mar-17 A		Calendar Day	OHVD Base Slab (South) - Scalfolding Erection
S10-T5-B4-1320	OHVD Base Slab (South) - Formwork & Rebar Fixing	7	0	26-Mar-17 A	18-Apr-17 A		Calendar Day	OHVD Base Slab (South) - Formwork & Rébar Fixing
S10-T5-B4-1330	OHVD Base Slab (South) - Concrete & Curing	2	0	19-Apr-17 A	20-Apr-17 A		Calendar Day	OHVD Base Slab (South) - Concrete & Curing
S10-T5-B4-1340	OHVD Base Slab (South) - Hanger Wall & Scaffolding to Roof	3	5	20-Apr-17 A	24-Apr-17	-466	Calendar Day	OHVD Base Slab (South) - Hanger Wall & Scaffolding to Roof, OHVD Base Slab (South) - Hanger Wall & Scaffo
S10-T5-B4-1350	Roof - Waterproofing	6	6	25-Apr-17	30-Apr-17	-466	Calendar Day	Roof -¡Waterproofing, Roof - Waterproofing
S10-T5-B4-1360	Roof - Rebar Fixing & Formwork	11	11	01-May-17	11-May-17	-466	Calendar Day	Roof - Rebar Fixing & Formwork, Roof - Rebar Fixing & Formwork
S10-T5-B4-1370	Roof - Concrete	1	1	12-May-17	12-May-17	-466	Calendar Day	■ Roof - Concrete, Roof - Concrete
S10-T5-B4-1380	Roof - Curing	12	12	13-May-17	25-May-17	-466	Calendar Day	Roof - Curing, Roof - Curing
S10-T5-B4-1390	Roof - Scaffolding Dismantling	3	3	25-May-17	28-May-17	-221	Calendar Day	Roof - Scaffolding Dismantling, Roof - Scaffolding Dismantling
S10-T5-B4-1400	Construct Roadside Barriers	5	13	10-Feb-17 A	10-Jun-17	-221	Calendar Day	Construct Roadside Barriers, Construct Roads
Bay 3 (3 Cells)								
S10-T5-B3-1070	Wall (North) - Formwork	3	0	20-Mar-17 A	21-Mar-17 A		Calendar Day	Wall (North) - Formwork
S10-T5-B3-1080	Wall (North) - Concrete	1	0	22-Mar-17 A	22-Mar-17 A		Calendar Day	Wall (North) - Concrete
S10-T5-B3-1090	Wall (North) - Curing & Formwork Dismanting	3	0	23-Mar-17 A	25-Mar-17 A		Calendar Day	Wall (North) - Curing & Formwork Dismanting
S10-T5-B3-1100	Wall (South) - Waterproofing & Working Platform	4	0	20-Mar-17 A	23-Mar-17 A		Calendar Day	Wall (South) - Waterproofing & Working Platform
S10-T5-B3-1110	Wall (South) - Rebar Fixing	3	0	24-Mar-17 A	26-Mar-17 A		Calendar Day	
S10-T5-B3-1120	Wall (South) - Formwork	3	0	27-Mar-17 A	29-Mar-17 A		Calendar Day	Wall (South) - Formwork
S10-T5-B3-1130	Wall (South) - Concrete	1	0	30-Mar-17 A	30-Mar-17 A		Calendar Day	Wall (South) - Concrete
S10-T5-B3-1140	Wall (South) - Curing & Formwork Dismanting	3	0	31-Mar-17 A	02-Apr-17 A		Calendar Day	Wall (\$outh) - Curing& Formwork Dismantling
	, , ,		0		· ·		,	OHVD Base Slab (North & Middle) - Scaffolding Erection
S10-T5-B3-1230	OHVD Base Slab (North & Middle) - Scaffolding Erection	14	10	30-Mar-17 A	11-Apr-17 A	400	Calendar Day	OHVD Base Slab (North & Middle) - Scallolding Erection  OHVD Base Slab (North & Middle) - Formwork & Rebar Fixing, OHVD Base Slab (North & Middle) - Formwork &
S10-T5-B3-1240	OHVD Base Slab (North & Middle) - Formwork & Rebar Fixing	13	2	12-Apr-17 A	23-Apr-17	-469	Calendar Day	OHVD Base Slab (North & Middle) - Formwork & Rebar Fixing, OHVD Base Slab (North & Middle) - Formwork & Rebar Fixing, OHVD Base Slab (North & Middle) - Concrete & Curing, OHVD Base Slab (North & Middle) - Concrete & Curing
S10-T5-B3-1250	OHVD Base Slab (North & Middle) - Concrete & Curing	2	2	24-Apr-17	25-Apr-17	-469	Calendar Day	
S10-T5-B3-1260	OHVD Base Slab (North & Middle) - Hanger Wall & Scaffolding to Roof	3	3	26-Apr-17	28-Apr-17	-465	Calendar Day	OHVD Base Slab (North & Middle) - Hanger Wall & Sc affolding to Roof, OHVD Base Slab (North & Middle)
S10-T5-B3-1310	OHVD Base Slab (South) - Scaffolding Erection	8	0	05-Apr-17 A	13-Apr-17 A		Calendar Day	OHVD Base Slab (South) - Scaffolding Frection
S10-T5-B3-1320	OHVD Base Slab (South) - Formwork & Rebar Fixing	7	2	14-Apr-17 A	21-Apr-17	-467	Calendar Day	OHVD Base Slab (South) - Formwork & Rebar Fixing, OHVD Base Slab (South) - Formwork & Rebar Fixing
S10-T5-B3-1330	OHVD Base Slab (South) - Concrete & Curing	2	2	24-Apr-17	25-Apr-17	-469	Calendar Day	OHVD Base Slab (South) - Concrete & Curing, OHVD Base Slab (South) - Concrete & Curing
S10-T5-B3-1340	OHVD Base Slab (South) - Hanger Wall & Scaffolding to Roof	3	3	26-Apr-17	28-Apr-17	-465	Calendar Day	OHVD Base Slab (South) - Hanger Wall & Scaffolding to Roof, OHVD Base Slab (South) - Hanger Wall &
S10-T5-B3-1350	Roof - Waterproofing	7	7	26-Apr-17	02-May-17	-469	Calendar Day	Roof - Waterproofing, Roof - Waterproofing
S10-T5-B3-1360	Roof - Rebar Fixing & Formwork	13	13	03-May-17	15-May-17	-469	Calendar Day	Roof- Rebar Fixing & Formwork, Roof - Rebar Fixing & Formwork
S10-T5-B3-1370	Roof - Concrete	1	1	16-May-17	16-May-17	-469	Calendar Day	■ Roof - Concrete, Roof - Concrete
S10-T5-B3-1380	Roof - Curing	12	12	17-May-17	29-May-17	-469	Calendar Day	Roof - Curing, Roof - Curing
S10-T5-B3-1390	Roof - Scaffolding Dismantling	3	3	29-May-17	31-May-17	-212	Calendar Day	Roof - Scaffolding Dismantling, Roof - Scaffolding Dismantling
S10-T5-B3-1400	Construct Roadside Barriers	5	0	21-Feb-17 A	01-Apr-17 A	-212	Calendar Day	Construct Roadside Barriers
Bay 2 (3 Cells)	Construct Roadside Barriers	3	U	21-1 eb-17 A	01-Api-17 A		Calefidal Day	Octobrilla Nacional Delinio
S10-T5-B2-1070	Wall (North) - Rebar Fixing	3	0	20-Mar-17 A	22-Mar-17 A		Calendar Day	Wall (North) - Rebar Fixing
S10-T5-B2-1070	Wall (North) - Formwork	3	0	-	24-Mar-17 A		Calendar Day	Wall (North) - Formwork
		-	0	23-Mar-17 A				
S10-T5-B2-1090	Wall (North) - Concrete	1	0	25-Mar-17 A	25-Mar-17 A		Calendar Day	Wall (North) - Curing & Formwork Dismanting
S10-T5-B2-1100			0	26-Mar-17 A	28-Mar-17 A		Calendar Day	
	Wall (North) - Curing & Formwork Dismantling	3	-		-			
S10-T5-B2-1110	Wall (South) - Waterproofing & Working Platform	4	0	24-Mar-17 A	27-Mar-17 A		Calendar Day	Wall (South) - Waterproofing & Working Platform
S10-T5-B2-1110 S10-T5-B2-1120	· · · · · · · · · · · · · · · · · · ·		0		-		Calendar Day Calendar Day	Wall (South) - Waterproofing & Working Platform  Wall (South) - Rebar Fixing
	Wall (South) - Waterproofing & Working Platform	4	0 0	24-Mar-17 A	27-Mar-17 A			Wall (South) - Waterproofing & Working Platform  Wall (South) - Rebar Fixing  Wall (\$outh) - Formwork
S10-T5-B2-1120	Wall (South) - Waterproofing & Working Platform Wall (South) - Rebar Fixing	4 3	0 0 0	24-Mar-17 A 28-Mar-17 A	27-Mar-17 A 30-Mar-17 A		Calendar Day	Wall (South) - Waterproofing & Working Platform  Wall (South) - Rebar Fixing
S10-T5-B2-1120 S10-T5-B2-1130	Wall (South) - Waterproofing & Working Platform Wall (South) - Rebar Fixing Wall (South) - Formwork	3 3	-	24-Mar-17 A 28-Mar-17 A 31-Mar-17 A	27-Mar-17 A 30-Mar-17 A 02-Apr-17 A		Calendar Day Calendar Day	Wall (South) - Waterproofing & Working Platform  Wall (South) - Rebar Fixing  Wall (\$outh) - Formwork
S10-T5-B2-1120 S10-T5-B2-1130 S10-T5-B2-1140	Wall (South) - Waterproofing & Working Platform Wall (South) - Rebar Fixing Wall (South) - Formwork Wall (South) - Concrete	3 3 1	0	24-Mar-17 A 28-Mar-17 A 31-Mar-17 A 03-Apr-17 A	27-Mar-17 A 30-Mar-17 A 02-Apr-17 A 03-Apr-17 A	-481	Calendar Day Calendar Day Calendar Day	Wall (South) - Waterproofing & Working Platform  Wall (South) - Rebar Fixing  Wall (\$outh) - Formwork  Wall (South) - Concrete
\$10-T5-B2-1120 \$10-T5-B2-1130 \$10-T5-B2-1140 \$10-T5-B2-1150	Wall (South) - Waterproofing & Working Platform  Wall (South) - Rebar Fixing  Wall (South) - Formwork  Wall (South) - Concrete  Wall (South) - Curing & Formwork Dismantling	3 3 1 1 3	0	24-Mar-17 A 28-Mar-17 A 31-Mar-17 A 03-Apr-17 A 04-Apr-17 A	27-Mar-17 A 30-Mar-17 A 02-Apr-17 A 03-Apr-17 A 06-Apr-17 A	-481 -481	Calendar Day Calendar Day Calendar Day Calendar Day	Wall (South) - Waterproofing & Working Platform  Wall (South) - Rebat Fixing  Wall (South) - Formwork  Wall (South) - Concrete  Wall (South) - Curing & Formwork Dismanting
\$10-T5-B2-1120 \$10-T5-B2-1130 \$10-T5-B2-1140 \$10-T5-B2-1150 \$10-T5-B2-1240	Wall (South) - Waterproofing & Working Platform  Wall (South) - Rebar Fixing  Wall (South) - Formwork  Wall (South) - Concrete  Wall (South) - Curing & Formwork Dismantling  OHVD Base Slab (North & Middle) - Scaffolding Erection	4 3 3 1 1 3 14	0 0 3	24-Mar-17 A 28-Mar-17 A 31-Mar-17 A 03-Apr-17 A 04-Apr-17 A 30-Mar-17 A	27-Mar-17 A 30-Mar-17 A 02-Apr-17 A 03-Apr-17 A 06-Apr-17 A 24-Apr-17		Calendar Day Calendar Day Calendar Day Calendar Day Calendar Day	Wall (South) - Waterproofing & Working Platform   Wall (South) - Rebat Fixing   Wall (\$outh) - Formwork   Wall (South) - Concrete   Wall (South) - Concrete   Wall (South) - Ouring & Formwork Dismanting   OHVD Base Sab (North & Middle) - Scaffolding Erection, OHVD Base Slab (North & Middle) - Scaffolding Ere
\$10-T5-B2-1120 \$10-T5-B2-1130 \$10-T5-B2-1140 \$10-T5-B2-1150 \$10-T5-B2-1240 \$10-T5-B2-1250 \$10-T5-B2-1250	Wall (South) - Waterproofing & Working Platform  Wall (South) - Rebar Fixing  Wall (South) - Formwork  Wall (South) - Concrete  Wall (South) - Curing & Formwork Dismantling  OHVD Base Slab (North & Middle) - Scaffolding Erection  OHVD Base Slab (North & Middle) - Formwork & Rebar Fixing  OHVD Base Slab (North & Middle) - Concrete & Curing	4 3 3 1 1 3 14 13	0 0 3 13	24-Mar-17 A 28-Mar-17 A 31-Mar-17 A 03-Apr-17 A 04-Apr-17 A 30-Mar-17 A 25-Apr-17 08-May-17	27-Mar-17 A 30-Mar-17 A 02-Apr-17 A 03-Apr-17 A 06-Apr-17 A 24-Apr-17 07-May-17 09-May-17	-481 -481	Calendar Day	Wall (South) - Waterproofing & Working Platform   Wall (South) - Rebar Fixing   Wall (South) - Formwork   Wall (South) - Formwork   Wall (South) - Concrete   Wall (South) - Concrete   Wall (South) - Curing & Formwork Dismantling   Wall (South) - Curing & Formwork Dismantling   OHVD Base Slab (North & Middle) - Scaffolding Erection, OHVD Base Slab (North & Middle) - Formwork & Rebar Fixing, OHVD Base Slab (North & Middle)
\$10-T5-B2-1120 \$10-T5-B2-1130 \$10-T5-B2-1140 \$10-T5-B2-1150 \$10-T5-B2-1240 \$10-T5-B2-1250 \$10-T5-B2-1250 \$10-T5-B2-1260 \$10-T5-B2-1270	Wall (South) - Waterproofing & Working Platform  Wall (South) - Rebar Fixing  Wall (South) - Formwork  Wall (South) - Concrete  Wall (South) - Curing & Formwork Dismantling  OHVD Base Slab (North & Middle) - Scaffolding Erection  OHVD Base Slab (North & Middle) - Formwork & Rebar Fixing  OHVD Base Slab (North & Middle) - Concrete & Curing  OHVD Base Slab (North & Middle) - Hanger Wall & Scaffolding to Roof	4 3 3 1 1 3 14 13 2	0 0 3 13 2	24-Mar-17 A 28-Mar-17 A 31-Mar-17 A 03-Apr-17 A 04-Apr-17 A 30-Mar-17 A 25-Apr-17 08-May-17 10-May-17	27-Mar-17 A 30-Mar-17 A 02-Apr-17 A 03-Apr-17 A 06-Apr-17 A 24-Apr-17 07-May-17 09-May-17 12-May-17	-481 -481 -477	Calendar Day	Wall (South) - Waterproofing & Working Platform  Wall (South) - Rebar Fixing  Wall (\$outh) - Formwork  Wall (\$outh) - Concrete  Wall (\$outh) - Concrete  Wall (South) - Curing & Formwork Dismantling  OHVD Base Slab (North & Middle) - Scaffolding Erection, OHVD Base \$lab (North & Middle) - Scaffolding Erection, OHVD Base \$lab (North & Middle) - Formwork & Rebar Fixing, OHVD Base \$lab (North & Middle)  OHVD Base \$lab (North & Middle) - Concrete & Curing, OHVD Base \$lab (North & Middle)  OHVD Base \$lab (North & Middle) - Hanger Wall & Scaffolding to Roof, OHVD Base \$lab (North & Middle)
\$10-T5-B2-1120 \$10-T5-B2-1130 \$10-T5-B2-1140 \$10-T5-B2-1150 \$10-T5-B2-1240 \$10-T5-B2-1250 \$10-T5-B2-1250 \$10-T5-B2-1260 \$10-T5-B2-1270 \$10-T5-B2-1280	Wall (South) - Waterproofing & Working Platform  Wall (South) - Rebar Fixing  Wall (South) - Formwork  Wall (South) - Concrete  Wall (South) - Curing & Formwork Dismantling  OHVD Base Slab (North & Middle) - Scaffolding Erection  OHVD Base Slab (North & Middle) - Formwork & Rebar Fixing  OHVD Base Slab (North & Middle) - Concrete & Curing  OHVD Base Slab (North & Middle) - Hanger Wall & Scaffolding to Roof  OHVD Base Slab (South) - Scaffolding Erection	4 3 3 1 3 14 13 2 3 8	0 0 3 13 2 3 3	24-Mar-17 A 28-Mar-17 A 31-Mar-17 A 03-Apr-17 A 04-Apr-17 A 30-Mar-17 A 25-Apr-17 08-May-17 10-May-17 06-Apr-17 A	27-Mar-17 A 30-Mar-17 A 02-Apr-17 A 03-Apr-17 A 06-Apr-17 A 24-Apr-17 07-May-17 09-May-17 12-May-17 22-Apr-17	-481 -481 -477 -473	Calendar Day	Wall (South) - Waterproofing & Working Platform  Wall (South) - Rebar Fixing  Wall (South) - Formwork  Wall (South) - Formwork  Wall (South) - Concrete  Wall (South) - Curing & Formwork Dismantling  OHVD Base Slab (North & Middle) - Scaffolding Erection, OHVD Base Slab (North & Middle) - Scaffolding Erection, OHVD Base Slab (North & Middle) - Formwork & Rebar Fixing, OHVD Base Slab (North & Middle)  OHVD Base Slab (North & Middle) - Concrete & Curing, OHVD Base Slab (North & Middle)  OHVD Base Slab (North & Middle) - Hanger Wall & Scaffolding to Roof, OHVD Base Slab (South) - Scaffolding Erection
\$10-T5-B2-1120 \$10-T5-B2-1130 \$10-T5-B2-1140 \$10-T5-B2-1150 \$10-T5-B2-1240 \$10-T5-B2-1250 \$10-T5-B2-1260 \$10-T5-B2-1270 \$10-T5-B2-1280 \$10-T5-B2-1290	Wall (South) - Waterproofing & Working Platform  Wall (South) - Rebar Fixing  Wall (South) - Formwork  Wall (South) - Concrete  Wall (South) - Curing & Formwork Dismantling  OHVD Base Slab (North & Middle) - Scaffolding Erection  OHVD Base Slab (North & Middle) - Formwork & Rebar Fixing  OHVD Base Slab (North & Middle) - Concrete & Curing  OHVD Base Slab (North & Middle) - Hanger Wall & Scaffolding to Roof  OHVD Base Slab (South) - Scaffolding Erection  OHVD Base Slab (South) - Formwork & Rebar Fixing	4 3 3 1 3 14 13 2 3 8 7	0 0 3 13 2 3 3 7	24-Mar-17 A 28-Mar-17 A 31-Mar-17 A 03-Apr-17 A 04-Apr-17 A 30-Mar-17 A 25-Apr-17 08-May-17 10-May-17 06-Apr-17 A 23-Apr-17	27-Mar-17 A 30-Mar-17 A 02-Apr-17 A 03-Apr-17 A 06-Apr-17 A 24-Apr-17 07-May-17 09-May-17 12-May-17 22-Apr-17 29-Apr-17	-481 -481 -477 -473 -473	Calendar Day	Wall (South) - Waterproofing & Working Platform  Wall (South) - Rebar Fixing  Wall (South) - Formwork  Wall (South) - Formwork  Wall (South) - Concrete  Wall (South) - Curing & Formwork Dismantling  OHVD Base Slab (North & Middle) - Scaffolding Erection, OHVD Base Slab (North & Middle) - Scaffolding Erection  OHVD Base Slab (North & Middle) - Formwork & Rebar Fixing, OHVD Base Slab (North & Middle)  OHVD Base Slab (North & Middle) - Hanger Wall & Scaffolding to Roof, OHVD Base Slab (North & Middle)  OHVD Base Slab (South) - Scaffolding Erection  OHVD Base Slab (South) - Formwork & Rebar Fixing, OHVD Base Slab (South) - Formwork & Rebar Fi
\$10-T5-B2-1120 \$10-T5-B2-1130 \$10-T5-B2-1140 \$10-T5-B2-1150 \$10-T5-B2-1240 \$10-T5-B2-1250 \$10-T5-B2-1260 \$10-T5-B2-1270 \$10-T5-B2-1280 \$10-T5-B2-1290 \$10-T5-B2-1300	Wall (South) - Waterproofing & Working Platform  Wall (South) - Rebar Fixing  Wall (South) - Formwork  Wall (South) - Concrete  Wall (South) - Curing & Formwork Dismantling  OHVD Base Slab (North & Middle) - Scaffolding Erection  OHVD Base Slab (North & Middle) - Formwork & Rebar Fixing  OHVD Base Slab (North & Middle) - Concrete & Curing  OHVD Base Slab (North & Middle) - Hanger Wall & Scaffolding to Roof  OHVD Base Slab (South) - Scaffolding Erection  OHVD Base Slab (South) - Formwork & Rebar Fixing  OHVD Base Slab (South) - Formwork & Rebar Fixing  OHVD Base Slab (South) - Concrete & Curing	4 3 3 1 3 14 13 2 3 8 7	0 0 3 13 2 3 3 7	24-Mar-17 A 28-Mar-17 A 31-Mar-17 A 03-Apr-17 A 04-Apr-17 A 30-Mar-17 A 25-Apr-17 08-May-17 10-May-17 06-Apr-17 A 23-Apr-17 08-May-17	27-Mar-17 A 30-Mar-17 A 02-Apr-17 A 03-Apr-17 A 06-Apr-17 A 24-Apr-17 07-May-17 09-May-17 12-May-17 22-Apr-17 29-Apr-17 09-May-17	-481 -481 -477 -473 -473 -481	Calendar Day	Wall (South) - Waterproofing & Working Platform  Wall (South) - Rebar Fixing  Wall (South) - Formwork  Wall (South) - Formwork  Wall (South) - Concrete  Wall (South) - Concrete  Wall (South) - Curing & Formwork Dismantling  OHVD Base Slab (North & Middle) - Scaffolding Erection, OHVD Base Slab (North & Middle) - Scaffolding Erection  OHVD Base Slab (North & Middle) - Formwork & Rebar Fixing, OHVD Base Slab (North & Middle)  OHVD Base Slab (North & Middle) - Concrete & Curing, OHVD Base Slab (North & Middle)  OHVD Base Slab (North & Middle) - Hanger Wall & Scaffolding Erection  OHVD Base Slab (South) - Scaffolding Erection  OHVD Base Slab (South) - Formwork & Rebar Fixing, OHVD Base Slab (South) - Formwork & Rebar Fixing, OHVD Base Slab (South) - Formwork & Rebar Fixing, OHVD Base Slab (South) - Concrete & Curing, OHVD Base Slab (South) - Concrete
\$10-T5-B2-1120 \$10-T5-B2-1130 \$10-T5-B2-1140 \$10-T5-B2-1150 \$10-T5-B2-1240 \$10-T5-B2-1250 \$10-T5-B2-1260 \$10-T5-B2-1270 \$10-T5-B2-1280 \$10-T5-B2-1290 \$10-T5-B2-1300 \$10-T5-B2-1310	Wall (South) - Waterproofing & Working Platform  Wall (South) - Rebar Fixing  Wall (South) - Formwork  Wall (South) - Concrete  Wall (South) - Curing & Formwork Dismantling  OHVD Base Slab (North & Middle) - Scaffolding Erection  OHVD Base Slab (North & Middle) - Formwork & Rebar Fixing  OHVD Base Slab (North & Middle) - Concrete & Curing  OHVD Base Slab (North & Middle) - Hanger Wall & Scaffolding to Roof  OHVD Base Slab (South) - Scaffolding Erection  OHVD Base Slab (South) - Formwork & Rebar Fixing  OHVD Base Slab (South) - Formwork & Rebar Fixing  OHVD Base Slab (South) - Hanger Wall & Scaffolding to Roof	4 3 3 1 1 3 14 13 2 3 8 7 2 3	0 0 3 13 2 3 3 7 2	24-Mar-17 A 28-Mar-17 A 31-Mar-17 A 03-Apr-17 A 04-Apr-17 A 30-Mar-17 A 25-Apr-17 08-May-17 10-May-17 06-Apr-17 A 23-Apr-17 08-May-17 10-May-17	27-Mar-17 A 30-Mar-17 A 02-Apr-17 A 03-Apr-17 A 06-Apr-17 A 24-Apr-17 07-May-17 12-May-17 22-Apr-17 29-Apr-17 09-May-17 12-May-17 12-May-17	-481 -481 -477 -473 -473 -481 -477	Calendar Day	Wall (South) - Waterproofing & Working Platform  Wall (South) - Rebar Fixing  Wall (South) - Formwork  Wall (South) - Concrete  Wall (South) - Concrete  Wall (South) - Curing & Formwork Dismantling  OHVD Base Slab (North & Middle) - Scaffolding Erection, OHVD Base Slab (North & Middle) - Scaffolding Erection  OHVD Base Slab (North & Middle) - Formwork & Rebar Fixing, OHVD Base Slab (North & Middle)  OHVD Base Slab (North & Middle) - Concrete & Curing, OHVD Base Slab (North & Middle)  OHVD Base Slab (North & Middle) - Hanger Wall & Scaffolding Erection  OHVD Base Slab (South) - Formwork & Rebar Fixing, OHVD Base Slab (South) - Formwork & Rebar Fixing, OHVD Base Slab (South) - Formwork & Rebar Fixing, OHVD Base Slab (South) - Concrete & Curing, OHVD Base Slab (S
\$10-T5-B2-1120 \$10-T5-B2-1130 \$10-T5-B2-1140 \$10-T5-B2-1150 \$10-T5-B2-1240 \$10-T5-B2-1250 \$10-T5-B2-1260 \$10-T5-B2-1270 \$10-T5-B2-1280 \$10-T5-B2-1290 \$10-T5-B2-1300 \$10-T5-B2-1310 \$10-T5-B2-1320	Wall (South) - Waterproofing & Working Platform  Wall (South) - Rebar Fixing  Wall (South) - Formwork  Wall (South) - Concrete  Wall (South) - Curing & Formwork Dismantling  OHVD Base Slab (North & Middle) - Scaffolding Erection  OHVD Base Slab (North & Middle) - Formwork & Rebar Fixing  OHVD Base Slab (North & Middle) - Concrete & Curing  OHVD Base Slab (North & Middle) - Hanger Wall & Scaffolding to Roof  OHVD Base Slab (South) - Scaffolding Erection  OHVD Base Slab (South) - Formwork & Rebar Fixing  OHVD Base Slab (South) - Formwork & Rebar Fixing  OHVD Base Slab (South) - Hanger Wall & Scaffolding to Roof  Roof - Waterproofing	4 3 3 1 1 3 14 13 2 3 8 7	0 0 3 13 2 3 3 7 2 2 3	24-Mar-17 A 28-Mar-17 A 31-Mar-17 A 03-Apr-17 A 04-Apr-17 A 30-Mar-17 A 25-Apr-17 08-May-17 10-May-17 08-May-17 10-May-17 10-May-17 10-May-17	27-Mar-17 A 30-Mar-17 A 02-Apr-17 A 03-Apr-17 A 06-Apr-17 A 24-Apr-17 07-May-17 12-May-17 22-Apr-17 29-Apr-17 12-May-17 12-May-17 12-May-17 12-May-17 16-May-17	-481 -481 -477 -473 -473 -481 -477 -481	Calendar Day	Wall (South) - Waterproofing & Working Platform  Wall (South) - Rebar Fixing  Wall (South) - Formwork  Wall (South) - Formwork  Wall (South) - Concrete  Wall (South) - Concrete  Wall (South) - Curing & Formwork Dismantling  OHVD Base Slab (North & Middle) - Scaffolding Erection, OHVD Base Slab (North & Middle) - Scaffolding Erection  OHVD Base Slab (North & Middle) - Formwork & Rebar Fixing, OHVD Base Slab (North & Middle)  OHVD Base Slab (North & Middle) - Concrete & Curing, OHVD Base Slab (North & Middle)  OHVD Base Slab (North & Middle) - Hanger Wall & Scaffolding Erection  OHVD Base Slab (South) - Formwork & Rebar Fixing, OHVD Base Slab (South) - Formwork & Rebar Fixing, OHVD Base Slab (South) - Concrete & Curing, OHVD Base Slab (South) - Concrete & Curing, OHVD Base Slab (South) - Concrete & Curing, OHVD Base Slab (South) - Hanger Wall & Scaffolding to Roof, OHVD Base Slab (South)  Roof - Waterproofing, Roof - Waterproofing
\$10-T5-B2-1120 \$10-T5-B2-1130 \$10-T5-B2-1140 \$10-T5-B2-1150 \$10-T5-B2-1240 \$10-T5-B2-1250 \$10-T5-B2-1260 \$10-T5-B2-1270 \$10-T5-B2-1280 \$10-T5-B2-1290 \$10-T5-B2-1300 \$10-T5-B2-1310	Wall (South) - Waterproofing & Working Platform  Wall (South) - Rebar Fixing  Wall (South) - Formwork  Wall (South) - Concrete  Wall (South) - Curing & Formwork Dismantling  OHVD Base Slab (North & Middle) - Scaffolding Erection  OHVD Base Slab (North & Middle) - Formwork & Rebar Fixing  OHVD Base Slab (North & Middle) - Concrete & Curing  OHVD Base Slab (North & Middle) - Hanger Wall & Scaffolding to Roof  OHVD Base Slab (South) - Scaffolding Erection  OHVD Base Slab (South) - Formwork & Rebar Fixing  OHVD Base Slab (South) - Formwork & Rebar Fixing  OHVD Base Slab (South) - Hanger Wall & Scaffolding to Roof	4 3 3 1 1 3 14 13 2 3 8 7 2 3	0 0 3 13 2 3 3 7 2	24-Mar-17 A 28-Mar-17 A 31-Mar-17 A 03-Apr-17 A 04-Apr-17 A 30-Mar-17 A 25-Apr-17 08-May-17 10-May-17 06-Apr-17 A 23-Apr-17 08-May-17 10-May-17	27-Mar-17 A 30-Mar-17 A 02-Apr-17 A 03-Apr-17 A 06-Apr-17 A 24-Apr-17 07-May-17 12-May-17 22-Apr-17 29-Apr-17 09-May-17 12-May-17 12-May-17	-481 -481 -477 -473 -473 -481 -477	Calendar Day	Wall (South) - Waterproofing & Working Platform  Wall (South) - Rebar Fixing  Wall (South) - Formwork  Wall (South) - Formwork  Wall (South) - Concrete  Wall (South) - Concrete  Wall (South) - Curing & Formwork Dismantling  OHVD Base Slab (North & Middle) - Scaffolding Erection, OHVD Base Slab (North & Middle) - Scaffolding Erection  OHVD Base Slab (North & Middle) - Formwork & Rebar Fixing, OHVD Base Slab (North & Middle)  OHVD Base Slab (North & Middle) - Concrete & Curing, OHVD Base Slab (North & Middle)  OHVD Base Slab (North & Middle) - Hanger Wall & Scaffolding Erection  OHVD Base Slab (South) - Formwork & Rebar Fixing, OHVD Base Slab (South) - Formwork & Rebar Fixing, OHVD Base Slab (South) - Concrete & Curing, OHVD Base Slab (South) - Roof - Waterproofing  Roof - Waterproofing Roof - Waterproofing
\$10-T5-B2-1120 \$10-T5-B2-1130 \$10-T5-B2-1140 \$10-T5-B2-1150 \$10-T5-B2-1240 \$10-T5-B2-1250 \$10-T5-B2-1260 \$10-T5-B2-1270 \$10-T5-B2-1270 \$10-T5-B2-1280 \$10-T5-B2-1290 \$10-T5-B2-1310 \$10-T5-B2-1310 \$10-T5-B2-1320	Wall (South) - Waterproofing & Working Platform  Wall (South) - Rebar Fixing  Wall (South) - Formwork  Wall (South) - Concrete  Wall (South) - Curing & Formwork Dismantling  OHVD Base Slab (North & Middle) - Scaffolding Erection  OHVD Base Slab (North & Middle) - Formwork & Rebar Fixing  OHVD Base Slab (North & Middle) - Concrete & Curing  OHVD Base Slab (North & Middle) - Hanger Wall & Scaffolding to Roof  OHVD Base Slab (South) - Scaffolding Erection  OHVD Base Slab (South) - Formwork & Rebar Fixing  OHVD Base Slab (South) - Formwork & Rebar Fixing  OHVD Base Slab (South) - Hanger Wall & Scaffolding to Roof  Roof - Waterproofing	4 3 3 1 1 3 14 13 2 3 8 7	0 0 3 13 2 3 3 7 2 2 3	24-Mar-17 A 28-Mar-17 A 31-Mar-17 A 03-Apr-17 A 04-Apr-17 A 30-Mar-17 A 25-Apr-17 08-May-17 10-May-17 08-May-17 10-May-17 10-May-17 10-May-17	27-Mar-17 A 30-Mar-17 A 02-Apr-17 A 03-Apr-17 A 06-Apr-17 A 24-Apr-17 07-May-17 12-May-17 22-Apr-17 29-Apr-17 12-May-17 12-May-17 12-May-17 12-May-17 16-May-17	-481 -481 -477 -473 -473 -481 -477 -481	Calendar Day	Wall (South) - Waterproofing & Working Platform  Wall (South) - Rebar Fixing  Wall (South) - Formwork  Wall (South) - Formwork  Wall (South) - Concrete  Wall (South) - Concrete  Wall (South) - Curing & Formwork Dismantling  OHVD Base Slab (North & Middle) - Scaffolding Erection, OHVD Base Slab (North & Middle) - Scaffolding Erection  OHVD Base Slab (North & Middle) - Formwork & Rebar Fixing, OHVD Base Slab (North & Middle)  OHVD Base Slab (North & Middle) - Concrete & Curing, OHVD Base Slab (North & Middle)  OHVD Base Slab (North & Middle) - Hanger Wall & Scaffolding Erection  OHVD Base Slab (South) - Formwork & Rebar Fixing, OHVD Base Slab (South) - Formwork & Rebar Fixing, OHVD Base Slab (South) - Concrete & Curing, OHVD Base Slab (South) - Concrete & Curing, OHVD Base Slab (South) - Concrete & Curing, OHVD Base Slab (South) - Hanger Wall & Scaffolding to Roof, OHVD Base Slab (South)  Roof - Waterproofing, Roof - Waterproofing
\$10-T5-B2-1120 \$10-T5-B2-1130 \$10-T5-B2-1140 \$10-T5-B2-1150 \$10-T5-B2-1240 \$10-T5-B2-1250 \$10-T5-B2-1250 \$10-T5-B2-1270 \$10-T5-B2-1270 \$10-T5-B2-1280 \$10-T5-B2-1290 \$10-T5-B2-1310 \$10-T5-B2-1310 \$10-T5-B2-1320 \$10-T5-B2-1330	Wall (South) - Waterproofing & Working Platform  Wall (South) - Rebar Fixing  Wall (South) - Formwork  Wall (South) - Concrete  Wall (South) - Curing & Formwork Dismantling  OHVD Base Slab (North & Middle) - Scaffolding Erection  OHVD Base Slab (North & Middle) - Formwork & Rebar Fixing  OHVD Base Slab (North & Middle) - Concrete & Curing  OHVD Base Slab (North & Middle) - Hanger Wall & Scaffolding to Roof  OHVD Base Slab (South) - Scaffolding Erection  OHVD Base Slab (South) - Formwork & Rebar Fixing  OHVD Base Slab (South) - Formwork & Rebar Fixing  OHVD Base Slab (South) - Hanger Wall & Scaffolding to Roof  Roof - Waterproofing  Roof - Rebar Fixing & Formwork	4 3 3 1 1 3 14 13 2 3 8 7 2 3 7 13	0 0 3 13 2 3 3 7 2 2 3	24-Mar-17 A 28-Mar-17 A 31-Mar-17 A 03-Apr-17 A 04-Apr-17 A 30-Mar-17 A 25-Apr-17 08-May-17 10-May-17 06-Apr-17 A 23-Apr-17 08-May-17 10-May-17 10-May-17 10-May-17 17-May-17	27-Mar-17 A 30-Mar-17 A 02-Apr-17 A 03-Apr-17 A 06-Apr-17 A 24-Apr-17 09-May-17 12-May-17 22-Apr-17 09-May-17 12-May-17 12-May-17 12-May-17 12-May-17 12-May-17 12-May-17	-481 -481 -477 -473 -473 -481 -477 -481	Calendar Day	Wall (South) - Waterproofing & Working Platform  Wall (South) - Rebar Fixing  Wall (South) - Formwork  Wall (South) - Formwork  Wall (South) - Concrete  Wall (South) - Concrete  Wall (South) - Curing & Formwork Dismantling  OHVD Base Slab (North & Middle) - Scaffolding Erection, OHVD Base Slab (North & Middle) - Scaffolding Erection  OHVD Base Slab (North & Middle) - Formwork & Rebar Fixing, OHVD Base Slab (North & Middle)  OHVD Base Slab (North & Middle) - Concrete & Curing, OHVD Base Slab (North & Middle)  OHVD Base Slab (North & Middle) - Hanger Wall & Scaffolding Erection  OHVD Base Slab (South) - Formwork & Rebar Fixing, OHVD Base Slab (South) - Formwork & Rebar Fixing, OHVD Base Slab (South) - Concrete & Curing, OHVD Base Slab (South) - Roof - Waterproofing  Roof - Waterproofing Roof - Waterproofing
\$10-T5-B2-1120 \$10-T5-B2-1130 \$10-T5-B2-1140 \$10-T5-B2-1150 \$10-T5-B2-1240 \$10-T5-B2-1250 \$10-T5-B2-1260 \$10-T5-B2-1270 \$10-T5-B2-1270 \$10-T5-B2-1280 \$10-T5-B2-1290 \$10-T5-B2-1310 \$10-T5-B2-1310 \$10-T5-B2-1320 \$10-T5-B2-1330 \$10-T5-B2-1330	Wall (South) - Waterproofing & Working Platform  Wall (South) - Rebar Fixing  Wall (South) - Formwork  Wall (South) - Concrete  Wall (South) - Curing & Formwork Dismantling  OHVD Base Slab (North & Middle) - Scaffolding Erection  OHVD Base Slab (North & Middle) - Formwork & Rebar Fixing  OHVD Base Slab (North & Middle) - Concrete & Curing  OHVD Base Slab (North & Middle) - Hanger Wall & Scaffolding to Roof  OHVD Base Slab (South) - Scaffolding Erection  OHVD Base Slab (South) - Formwork & Rebar Fixing  OHVD Base Slab (South) - Formwork & Rebar Fixing  OHVD Base Slab (South) - Hanger Wall & Scaffolding to Roof  Roof - Waterproofing  Roof - Rebar Fixing & Formwork  Roof - Concrete	4 3 3 1 1 3 14 13 2 3 8 7 13 1	0 0 3 13 2 3 3 7 2 3 7	24-Mar-17 A 28-Mar-17 A 31-Mar-17 A 03-Apr-17 A 04-Apr-17 A 30-Mar-17 A 25-Apr-17 08-May-17 10-May-17 06-Apr-17 A 23-Apr-17 08-May-17 10-May-17 10-May-17 10-May-17 10-May-17 30-May-17	27-Mar-17 A 30-Mar-17 A 02-Apr-17 A 03-Apr-17 A 06-Apr-17 A 24-Apr-17 09-May-17 12-May-17 22-Apr-17 09-May-17 12-May-17 12-May-17 12-May-17 12-May-17 13-May-17 13-May-17 130-May-17	-481 -481 -477 -473 -473 -481 -477 -481 -481	Calendar Day	Wall (South) - Waterproofing & Working Platform  Wall (South) - Rebar Fixing  Wall (South) - Formwork  Wall (South) - Formwork  Wall (South) - Concrete  Wall (South) - Concrete  Wall (South) - Curing & Formwork Dismantling  OHVD Base Slab (North & Middle) - Scaffolding Erection, OHVD Base Slab (North & Middle) - Scaffolding Erection  OHVD Base Slab (North & Middle) - Formwork & Rebar Fixing, OHVD Base Slab (North & Middle)  OHVD Base Slab (North & Middle) - Hanger Wall & Scaffolding to Roof, OHVD Base Slab (South) - Scaffolding Erection  OHVD Base Slab (South) - Formwork & Rebar Fixing, OHVD Base Slab (South) - Formwork & Rebar Fixing & Formwork, Roof - Waterproofing  Roof - Waterproofing & Formwork, Roof - Rebar Fixing & Formwork, Roof - Concrete
\$10-T5-B2-1120 \$10-T5-B2-1130 \$10-T5-B2-1140 \$10-T5-B2-1150 \$10-T5-B2-1240 \$10-T5-B2-1250 \$10-T5-B2-1260 \$10-T5-B2-1270 \$10-T5-B2-1280 \$10-T5-B2-1280 \$10-T5-B2-1300 \$10-T5-B2-1310 \$10-T5-B2-1320 \$10-T5-B2-1330 \$10-T5-B2-1340 \$10-T5-B2-1350 \$10-T5-B2-1360	Wall (South) - Waterproofing & Working Platform  Wall (South) - Rebar Fixing  Wall (South) - Formwork  Wall (South) - Concrete  Wall (South) - Curing & Formwork Dismantling  OHVD Base Slab (North & Middle) - Scaffolding Erection  OHVD Base Slab (North & Middle) - Formwork & Rebar Fixing  OHVD Base Slab (North & Middle) - Concrete & Curing  OHVD Base Slab (North & Middle) - Hanger Wall & Scaffolding to Roof  OHVD Base Slab (South) - Scaffolding Erection  OHVD Base Slab (South) - Formwork & Rebar Fixing  OHVD Base Slab (South) - Formwork & Rebar Fixing  OHVD Base Slab (South) - Hanger Wall & Scaffolding to Roof  Roof - Waterproofing  Roof - Rebar Fixing & Formwork  Roof - Concrete  Roof - Curing  Roof - Scaffolding Dismantling	4 3 3 1 1 3 14 13 2 3 8 7 2 3 7 13 1	0 0 3 13 2 3 3 7 2 3 7 13 13 11 12	24-Mar-17 A 28-Mar-17 A 31-Mar-17 A 03-Apr-17 A 04-Apr-17 A 30-Mar-17 A 25-Apr-17 08-May-17 10-May-17 08-May-17 10-May-17 10-May-17 10-May-17 10-May-17 11-May-17 17-May-17 30-May-17 31-May-17	27-Mar-17 A 30-Mar-17 A 02-Apr-17 A 03-Apr-17 A 06-Apr-17 A 24-Apr-17 09-May-17 12-May-17 22-Apr-17 09-May-17 12-May-17 29-May-17	-481 -481 -477 -473 -473 -481 -477 -481 -481 -481	Calendar Day	Wall (South) - Waterproofing & Working Platform  Wall (South) - Rebar Fixing  Wall (South) - Formwork  Wall (South) - Concrete  Wall (South) - Concrete  Wall (South) - Curing & Formwork Dismantling  OHVD Base Slab (North & Middle) - Scaffolding Erection, OHVD Base Slab (North & Middle) - Formwork & Rebar Fixing, OHVD Base Slab (North & Middle)  OHVD Base Slab (North & Middle) - Formwork & Rebar Fixing, OHVD Base Slab (North & Middle)  OHVD Base Slab (North & Middle) - Hanger Wall & Scaffolding to Roof, OHVD Base Slab (North & Middle)  OHVD Base Slab (South) - Scaffolding Erection, OHVD Base Slab (South) - Formwork & Rebar Fixing, OHVD Ba
\$10-T5-B2-1120 \$10-T5-B2-1130 \$10-T5-B2-1140 \$10-T5-B2-1150 \$10-T5-B2-1240 \$10-T5-B2-1250 \$10-T5-B2-1260 \$10-T5-B2-1270 \$10-T5-B2-1280 \$10-T5-B2-1290 \$10-T5-B2-1310 \$10-T5-B2-1310 \$10-T5-B2-1320 \$10-T5-B2-1330 \$10-T5-B2-1330 \$10-T5-B2-1340 \$10-T5-B2-1350	Wall (South) - Waterproofing & Working Platform  Wall (South) - Rebar Fixing  Wall (South) - Formwork  Wall (South) - Concrete  Wall (South) - Curing & Formwork Dismantling  OHVD Base Slab (North & Middle) - Scaffolding Erection  OHVD Base Slab (North & Middle) - Formwork & Rebar Fixing  OHVD Base Slab (North & Middle) - Concrete & Curing  OHVD Base Slab (North & Middle) - Hanger Wall & Scaffolding to Roof  OHVD Base Slab (South) - Scaffolding Erection  OHVD Base Slab (South) - Formwork & Rebar Fixing  OHVD Base Slab (South) - Formwork & Rebar Fixing  OHVD Base Slab (South) - Hanger Wall & Scaffolding to Roof  Roof - Waterproofing  Roof - Rebar Fixing & Formwork  Roof - Concrete  Roof - Curing  Roof - Scaffolding Dismantling	4 3 3 1 1 3 14 13 2 3 8 7 2 3 7 13 1	0 0 3 13 2 3 3 7 2 3 7 13 13 11 12	24-Mar-17 A 28-Mar-17 A 31-Mar-17 A 03-Apr-17 A 04-Apr-17 A 30-Mar-17 A 25-Apr-17 08-May-17 10-May-17 08-May-17 10-May-17 10-May-17 10-May-17 10-May-17 110-May-17	27-Mar-17 A 30-Mar-17 A 02-Apr-17 A 03-Apr-17 A 06-Apr-17 A 24-Apr-17 09-May-17 12-May-17 22-Apr-17 09-May-17 12-May-17 29-May-17	-481 -481 -477 -473 -473 -481 -477 -481 -481 -481	Calendar Day	Wall (South) - Waterproofing & Working Platform  Wall (South) - Rebar Fixing  Wall (South) - Formwork  Wall (South) - Concrete  Wall (South) - Concrete  Wall (South) - Concrete  Wall (South) - Curing & Formwork Dismantling  OHVD Base Slab (North & Middle) - Scaffolding Erection, OHVD Base \$lab (North & Middle) - Scaffolding Erection, OHVD Base \$lab (North & Middle) - Concrete & Curing, OHVD Base \$lab (North & Middle)  OHVD Base Slab (North & Middle) - Hanger Wall & Scaffolding to Roof, OHVD Base \$lab (North & Middle)  OHVD Base Slab (South) - Scaffolding Erection, OHVD Base Slab (South) - Scaffolding Erection  OHVD Base Slab (South) - Formwork & Rebar Fixing, OHVD Base Slab (South) - Formwork & Rebar Fixing, OHVD Base Slab (South) - Concrete & Curing, OHVD Base Slab (South) - Concrete & Curing, OHVD Base Slab (South) - Roof - Waterproofing, Roof - Waterproofing, Roof - Rebar Fixing & Formwork, Roof - Rebar Fixing & Formwork, Roof - Concrete  Roof - Concrete, Roof - Concrete  Roof - Concrete, Roof - Curing, Roof - Scaffolding Dismantling,
\$10-T5-B2-1120 \$10-T5-B2-1130 \$10-T5-B2-1140 \$10-T5-B2-1150 \$10-T5-B2-1240 \$10-T5-B2-1250 \$10-T5-B2-1260 \$10-T5-B2-1270 \$10-T5-B2-1280 \$10-T5-B2-1290 \$10-T5-B2-1300 \$10-T5-B2-1310 \$10-T5-B2-1320 \$10-T5-B2-1330 \$10-T5-B2-1340 \$10-T5-B2-1350 \$10-T5-B2-1360	Wall (South) - Waterproofing & Working Platform  Wall (South) - Rebar Fixing  Wall (South) - Formwork  Wall (South) - Concrete  Wall (South) - Curing & Formwork Dismantling  OHVD Base Slab (North & Middle) - Scaffolding Erection  OHVD Base Slab (North & Middle) - Formwork & Rebar Fixing  OHVD Base Slab (North & Middle) - Concrete & Curing  OHVD Base Slab (North & Middle) - Hanger Wall & Scaffolding to Roof  OHVD Base Slab (South) - Scaffolding Erection  OHVD Base Slab (South) - Formwork & Rebar Fixing  OHVD Base Slab (South) - Formwork & Rebar Fixing  OHVD Base Slab (South) - Concrete & Curing  OHVD Base Slab (South) - Hanger Wall & Scaffolding to Roof  Roof - Waterproofing  Roof - Rebar Fixing & Formwork  Roof - Concrete  Roof - Curing  Roof - Scaffolding Dismantling	4 3 3 1 1 3 14 13 2 3 8 7 2 3 7 13 1	0 0 3 13 2 3 3 7 2 3 7 13 13 11 12	24-Mar-17 A 28-Mar-17 A 31-Mar-17 A 03-Apr-17 A 04-Apr-17 A 30-Mar-17 A 25-Apr-17 08-May-17 10-May-17 08-May-17 10-May-17 10-May-17 10-May-17 10-May-17 17-May-17 30-May-17 31-May-17 31-May-17	27-Mar-17 A 30-Mar-17 A 02-Apr-17 A 03-Apr-17 A 06-Apr-17 A 24-Apr-17 09-May-17 12-May-17 29-Apr-17 12-May-17 12-May-17 12-May-17 12-May-17 12-May-17 12-May-17 12-May-17 12-Jun-17 14-Jun-17	-481 -481 -477 -473 -473 -481 -477 -481 -481 -481 -481 -22	Calendar Day	Wall (South) - Waterpropfing & Working Platform  Wall (South) - Rebar Fixing  Wall (South) - Formwork  Wall (South) - Concrete  Wall (South) - Concrete  Wall (South) - Ouring & Formwork Dismantling  OHVD Base Slab (North & Middle) - Scaffolding Erection, OHVD Base Slab (North & Middle) - Scaffolding Erection, OHVD Base Slab (North & Middle) - Formwork & Rebar Fixing, OHVD Base Slab (North & Middle) - OHVD Base Slab (North & Middle) - Concrete & Curing, OHVD Base Slab (North & Middle) - Hanger Wall & Scaffolding Erection  OHVD Base Slab (South) - Scaffolding Erection, OHVD Base Slab (South) - Formwork & Rebar Fixing, OHVD Base Slab (South) - Formwork & Rebar Fixing, OHVD Base Slab (South) - Concrete & Curing, OHVD Bas
\$10-T5-B2-1120 \$10-T5-B2-1130 \$10-T5-B2-1140 \$10-T5-B2-1150 \$10-T5-B2-1240 \$10-T5-B2-1250 \$10-T5-B2-1260 \$10-T5-B2-1270 \$10-T5-B2-1280 \$10-T5-B2-1290 \$10-T5-B2-1300 \$10-T5-B2-1310 \$10-T5-B2-1320 \$10-T5-B2-1330 \$10-T5-B2-1340 \$10-T5-B2-1350 \$10-T5-B2-1350 \$10-T5-B2-1360 ◆ Milestone ◆ Critical Mile	Wall (South) - Waterproofing & Working Platform  Wall (South) - Rebar Fixing  Wall (South) - Formwork  Wall (South) - Concrete  Wall (South) - Curing & Formwork Dismantling  OHVD Base Slab (North & Middle) - Scaffolding Erection  OHVD Base Slab (North & Middle) - Formwork & Rebar Fixing  OHVD Base Slab (North & Middle) - Concrete & Curing  OHVD Base Slab (North & Middle) - Hanger Wall & Scaffolding to Roof  OHVD Base Slab (South) - Scaffolding Erection  OHVD Base Slab (South) - Formwork & Rebar Fixing  OHVD Base Slab (South) - Formwork & Rebar Fixing  OHVD Base Slab (South) - Concrete & Curing  OHVD Base Slab (South) - Hanger Wall & Scaffolding to Roof  Roof - Waterproofing  Roof - Rebar Fixing & Formwork  Roof - Concrete  Roof - Curing  Roof - Scaffolding Dismantling	4 3 3 1 1 3 14 13 2 3 8 7 2 3 7 13 1	0 0 3 13 2 3 3 7 2 3 7 13 13 11 12	24-Mar-17 A 28-Mar-17 A 31-Mar-17 A 03-Apr-17 A 04-Apr-17 A 30-Mar-17 A 25-Apr-17 08-May-17 10-May-17 08-May-17 10-May-17 10-May-17 10-May-17 10-May-17 17-May-17 30-May-17 31-May-17 31-May-17	27-Mar-17 A 30-Mar-17 A 02-Apr-17 A 03-Apr-17 A 06-Apr-17 A 24-Apr-17 09-May-17 12-May-17 29-Apr-17 12-May-17 12-May-17 12-May-17 12-May-17 12-May-17 12-May-17 12-May-17 12-Jun-17 14-Jun-17	-481 -481 -477 -473 -473 -481 -477 -481 -481 -481 -481 -22	Calendar Day	Wall (South) - Waterproofing & Working Platform  Wall (South) - Rebar Fixing  Wall (South) - Formwork  Wall (South) - Concrete  Wall (South) - Concrete  Wall (South) - Concrete  Wall (South) - Curing & Formwork Dismantling  OHVD Base Slab (North & Middle) - Scaffolding Erection, OHVD Base \$lab (North & Middle) - Scaffolding Erection, OHVD Base \$lab (North & Middle) - Concrete & Curing, OHVD Base \$lab (North & Middle)  OHVD Base Slab (North & Middle) - Hanger Wall & Scaffolding to Roof, OHVD Base \$lab (North & Middle)  OHVD Base Slab (South) - Scaffolding Erection, OHVD Base Slab (South) - Scaffolding Erection  OHVD Base Slab (South) - Formwork & Rebar Fixing, OHVD Base Slab (South) - Formwork & Rebar Fixing, OHVD Base Slab (South) - Concrete & Curing, OHVD Base Slab (South) - Concrete & Curing, OHVD Base Slab (South) - Roof - Waterproofing, Roof - Waterproofing, Roof - Rebar Fixing & Formwork, Roof - Rebar Fixing & Formwork, Roof - Concrete  Roof - Concrete, Roof - Concrete  Roof - Concrete, Roof - Curing, Roof - Scaffolding Dismantling,
\$10-T5-B2-1120 \$10-T5-B2-1130 \$10-T5-B2-1140 \$10-T5-B2-1150 \$10-T5-B2-1240 \$10-T5-B2-1250 \$10-T5-B2-1260 \$10-T5-B2-1270 \$10-T5-B2-1280 \$10-T5-B2-1290 \$10-T5-B2-1300 \$10-T5-B2-1310 \$10-T5-B2-1320 \$10-T5-B2-1330 \$10-T5-B2-1340 \$10-T5-B2-1350 \$10-T5-B2-1360	Wall (South) - Waterproofing & Working Platform  Wall (South) - Rebar Fixing  Wall (South) - Formwork  Wall (South) - Concrete  Wall (South) - Curing & Formwork Dismantling  OHVD Base Slab (North & Middle) - Scaffolding Erection  OHVD Base Slab (North & Middle) - Formwork & Rebar Fixing  OHVD Base Slab (North & Middle) - Concrete & Curing  OHVD Base Slab (North & Middle) - Hanger Wall & Scaffolding to Roof  OHVD Base Slab (South) - Scaffolding Erection  OHVD Base Slab (South) - Formwork & Rebar Fixing  OHVD Base Slab (South) - Formwork & Rebar Fixing  OHVD Base Slab (South) - Concrete & Curing  OHVD Base Slab (South) - Hanger Wall & Scaffolding to Roof  Roof - Waterproofing  Roof - Rebar Fixing & Formwork  Roof - Concrete  Roof - Curing  Roof - Scaffolding Dismantling	4 3 3 1 1 3 14 13 2 3 8 7 2 3 7 13 1 12 3	0 0 3 13 2 3 3 7 2 3 7 13 1 12 3	24-Mar-17 A 28-Mar-17 A 31-Mar-17 A 03-Apr-17 A 04-Apr-17 A 30-Mar-17 A 25-Apr-17 08-May-17 10-May-17 08-May-17 10-May-17 10-May-17 10-May-17 17-May-17 30-May-17 31-May-17 31-May-17	27-Mar-17 A 30-Mar-17 A 02-Apr-17 A 03-Apr-17 A 06-Apr-17 A 24-Apr-17 09-May-17 12-May-17 29-Apr-17 12-May-17 12-May-17 12-May-17 12-May-17 12-May-17 12-May-17 12-Jun-17 14-Jun-17	-481 -481 -477 -473 -473 -481 -477 -481 -481 -481 -22	Calendar Day	Wall (South) - Waterproofing & Working Platform  Wall (South) - Rebar Fixing  Wall (South) - Formwork  Wall (South) - Concrete  Wall (South) - Concrete  Wall (South) - Curing & Formwork Dismantling  OHVD Base Slab (North & Middle) - Scaffolding Erection, OHVD Base Slab (North & Middle) - Scaffolding Erection, OHVD Base Slab (North & Middle) - Formwork & Rebar Fixing, OHVD Base Slab (North & Middle) - Hanger Wall & Scaffolding to Roof, OHVD Base Slab (North & Middle) - Hanger Wall & Scaffolding Erection, OHVD Base Slab (South) - Formwork & Rebar Fixing, OHVD Base Slab (South) - Formwork & R
\$10-T5-B2-1120 \$10-T5-B2-1130 \$10-T5-B2-1140 \$10-T5-B2-1150 \$10-T5-B2-1240 \$10-T5-B2-1250 \$10-T5-B2-1260 \$10-T5-B2-1270 \$10-T5-B2-1280 \$10-T5-B2-1290 \$10-T5-B2-1300 \$10-T5-B2-1310 \$10-T5-B2-1320 \$10-T5-B2-1330 \$10-T5-B2-1340 \$10-T5-B2-1350 \$10-T5-B2-1350 \$10-T5-B2-1360 ◆ Milestone ◆ Critical Mile	Wall (South) - Waterproofing & Working Platform  Wall (South) - Rebar Fixing  Wall (South) - Formwork  Wall (South) - Concrete  Wall (South) - Curing & Formwork Dismantling  OHVD Base Slab (North & Middle) - Scaffolding Erection  OHVD Base Slab (North & Middle) - Formwork & Rebar Fixing  OHVD Base Slab (North & Middle) - Concrete & Curing  OHVD Base Slab (North & Middle) - Hanger Wall & Scaffolding to Roof  OHVD Base Slab (South) - Scaffolding Erection  OHVD Base Slab (South) - Formwork & Rebar Fixing  OHVD Base Slab (South) - Formwork & Rebar Fixing  OHVD Base Slab (South) - Concrete & Curing  OHVD Base Slab (South) - Hanger Wall & Scaffolding to Roof  Roof - Waterproofing  Roof - Rebar Fixing & Formwork  Roof - Concrete  Roof - Curing  Roof - Scaffolding Dismantling	4 3 3 1 1 3 14 13 2 3 8 7 2 3 7 13 1 12 3	0 0 3 13 2 3 3 7 2 3 7 13 1 12 3	24-Mar-17 A 28-Mar-17 A 31-Mar-17 A 03-Apr-17 A 04-Apr-17 A 30-Mar-17 A 25-Apr-17 08-May-17 10-May-17 08-May-17 10-May-17 10-May-17 10-May-17 17-May-17 30-May-17 31-May-17 31-May-17	27-Mar-17 A 30-Mar-17 A 02-Apr-17 A 03-Apr-17 A 06-Apr-17 A 24-Apr-17 09-May-17 12-May-17 29-Apr-17 12-May-17 12-May-17 12-May-17 12-May-17 12-May-17 12-May-17 12-Jun-17 14-Jun-17	-481 -481 -477 -473 -473 -481 -477 -481 -481 -481 -22	Calendar Day	Wall (South) - Waterproofing & Working Platform  Wall (South) - Rebar Fixing  Wall (South) - Formwork  Wall (South) - Concrete  Wall (South) - Concrete  Wall (South) - Curing & Formwork Dismantling  OHVD Base Slab (North & Middle) - Scaffolding Erection, OHVD Base Slab (North & Middle) - Scaffolding Erection, OHVD Base Slab (North & Middle) - Formwork & Rebar Fixing, OHVD Base Slab (North & Middle) - Hanger Wall & Scaffolding to Roof, OHVD Base Slab (North & Middle) - Hanger Wall & Scaffolding Erection, OHVD Base Slab (South) - Formwork & Rebar Fixing, OHVD Base Slab (South) - Formwork & R
\$10-T5-B2-1120 \$10-T5-B2-1130 \$10-T5-B2-1140 \$10-T5-B2-1150 \$10-T5-B2-1240 \$10-T5-B2-1250 \$10-T5-B2-1260 \$10-T5-B2-1270 \$10-T5-B2-1280 \$10-T5-B2-1280 \$10-T5-B2-1300 \$10-T5-B2-1310 \$10-T5-B2-1320 \$10-T5-B2-1320 \$10-T5-B2-1330 \$10-T5-B2-1340 \$10-T5-B2-1360  Milestone Current W Critical Mile	Wall (South) - Waterproofing & Working Platform  Wall (South) - Rebar Fixing  Wall (South) - Formwork  Wall (South) - Concrete  Wall (South) - Concrete  Wall (South) - Curing & Formwork Dismantling  OHVD Base Slab (North & Middle) - Scaffolding Erection  OHVD Base Slab (North & Middle) - Formwork & Rebar Fixing  OHVD Base Slab (North & Middle) - Concrete & Curing  OHVD Base Slab (North & Middle) - Hanger Wall & Scaffolding to Roof  OHVD Base Slab (South) - Scaffolding Erection  OHVD Base Slab (South) - Formwork & Rebar Fixing  OHVD Base Slab (South) - Formwork & Rebar Fixing  OHVD Base Slab (South) - Hanger Wall & Scaffolding to Roof  Roof - Waterproofing  Roof - Rebar Fixing & Formwork  Roof - Concrete  Roof - Curing  Roof - Scaffolding Dismantling  CHUN WO - CRGL  JOINT VENTURE	4 3 3 1 1 3 14 13 2 3 8 7 2 3 7 13 1 12 3	0 0 3 13 2 3 3 7 2 3 7 13 1 12 3	24-Mar-17 A 28-Mar-17 A 31-Mar-17 A 03-Apr-17 A 04-Apr-17 A 30-Mar-17 A 25-Apr-17 06-Apr-17 A 23-Apr-17 10-May-17 10-May-17 10-May-17 10-May-17 110-May-17 110-May-17 117-May-17 31-May-17 31-May-17 12-Jun-17	27-Mar-17 A 30-Mar-17 A 02-Apr-17 A 03-Apr-17 A 06-Apr-17 A 24-Apr-17 09-May-17 12-May-17 29-Apr-17 12-May-17 12-May-17 12-May-17 12-May-17 12-May-17 12-May-17 12-May-17 14-Jun-17 14-Jun-17	-481 -481 -477 -473 -473 -481 -477 -481 -481 -481 -481 -22	Calendar Day	Wall (South) - Waterpropfing & Working Platform  Wall (South) - Rebar Fixing  Wall (South) - Formwork  Wall (South) - Concrete  Wall (South) - Curing & Formwork Dismantling  OHVD Base Slab (North & Middle) - Scaffolding Erection, OHVD Base Slab (North & Middle) - Scaffolding Erection, OHVD Base Slab (North & Middle) - Scaffolding Erection, OHVD Base Slab (North & Middle) - Concrete & Curing, OHVD Base Slab (North & Middle) - Working Base Slab (North & Middle) - Concrete & Curing, OHVD Base Slab (South) - Scaffolding Erection, OHVD Base Slab (South) - Formwork & Rebar Fixing, OHVD Base Slab
\$10-T5-B2-1120 \$10-T5-B2-1130 \$10-T5-B2-1140 \$10-T5-B2-1150 \$10-T5-B2-1240 \$10-T5-B2-1250 \$10-T5-B2-1250 \$10-T5-B2-1260 \$10-T5-B2-1270 \$10-T5-B2-1280 \$10-T5-B2-1290 \$10-T5-B2-1300 \$10-T5-B2-1310 \$10-T5-B2-1320 \$10-T5-B2-1330 \$10-T5-B2-1340 \$10-T5-B2-1350 \$10-T5-B2-1360 ◆ Milestone ◆ Critical Mile Current W	Wall (South) - Waterproofing & Working Platform  Wall (South) - Rebar Fixing  Wall (South) - Formwork  Wall (South) - Concrete  Wall (South) - Curing & Formwork Dismantling  OHVD Base Slab (North & Middle) - Scaffolding Erection  OHVD Base Slab (North & Middle) - Formwork & Rebar Fixing  OHVD Base Slab (North & Middle) - Concrete & Curing  OHVD Base Slab (North & Middle) - Hanger Wall & Scaffolding to Roof  OHVD Base Slab (South) - Scaffolding Erection  OHVD Base Slab (South) - Formwork & Rebar Fixing  OHVD Base Slab (South) - Formwork & Rebar Fixing  OHVD Base Slab (South) - Concrete & Curing  OHVD Base Slab (South) - Hanger Wall & Scaffolding to Roof  Roof - Waterproofing  Roof - Rebar Fixing & Formwork  Roof - Concrete  Roof - Curing  Roof - Scaffolding Dismantling	4 3 3 1 1 3 14 13 2 3 8 7 2 3 7 13 1 12 3	0 0 3 13 2 3 3 7 2 3 7 13 1 12 3	24-Mar-17 A 28-Mar-17 A 31-Mar-17 A 03-Apr-17 A 04-Apr-17 A 30-Mar-17 A 25-Apr-17 06-Apr-17 A 23-Apr-17 10-May-17 10-May-17 10-May-17 10-May-17 110-May-17 110-May-17 117-May-17 31-May-17 31-May-17 12-Jun-17	27-Mar-17 A 30-Mar-17 A 02-Apr-17 A 03-Apr-17 A 06-Apr-17 A 24-Apr-17 09-May-17 12-May-17 29-Apr-17 12-May-17 12-May-17 12-May-17 12-May-17 12-May-17 12-May-17 12-May-17 14-Jun-17 14-Jun-17	-481 -481 -477 -473 -473 -481 -477 -481 -481 -481 -481 -22	Calendar Day	Wall (South) - Waterpropfing & Working Platform  Wall (South) - Rebar Fixing  Wall (South) - Formwork  Wall (South) - Concrete  Wall (South) - Curing & Formwork Dismantling  OHVD Base Slab (North & Middle) - Scaffolding Erection, OHVD Base Slab (North & Middle) - Scaffolding Erection, OHVD Base Slab (North & Middle) - Scaffolding Erection, OHVD Base Slab (North & Middle) - Concrete & Curing, OHVD Base Slab (North & Middle) - Working Base Slab (North & Middle) - Concrete & Curing, OHVD Base Slab (South) - Scaffolding Erection, OHVD Base Slab (South) - Formwork & Rebar Fixing, OHVD Base Slab
\$10-T5-B2-1120 \$10-T5-B2-1130 \$10-T5-B2-1140 \$10-T5-B2-1150 \$10-T5-B2-1240 \$10-T5-B2-1250 \$10-T5-B2-1250 \$10-T5-B2-1260 \$10-T5-B2-1270 \$10-T5-B2-1280 \$10-T5-B2-1290 \$10-T5-B2-1310 \$10-T5-B2-1320 \$10-T5-B2-1320 \$10-T5-B2-1340 \$10-T5-B2-1360  Milestone Current W Critical Mile	Wall (South) - Waterproofing & Working Platform  Wall (South) - Rebar Fixing  Wall (South) - Formwork  Wall (South) - Concrete  Wall (South) - Concrete  Wall (South) - Curing & Formwork Dismantling  OHVD Base Slab (North & Middle) - Scaffolding Erection  OHVD Base Slab (North & Middle) - Formwork & Rebar Fixing  OHVD Base Slab (North & Middle) - Concrete & Curing  OHVD Base Slab (North & Middle) - Hanger Wall & Scaffolding to Roof  OHVD Base Slab (South) - Scaffolding Erection  OHVD Base Slab (South) - Formwork & Rebar Fixing  OHVD Base Slab (South) - Formwork & Rebar Fixing  OHVD Base Slab (South) - Hanger Wall & Scaffolding to Roof  Roof - Waterproofing  Roof - Rebar Fixing & Formwork  Roof - Concrete  Roof - Curing  Roof - Scaffolding Dismantling  CHUN WO - CRGL  JOINT VENTURE	4 3 3 1 1 3 14 13 2 3 8 7 2 3 7 13 1 12 3	0 0 3 13 2 3 3 7 2 3 7 13 1 12 3	24-Mar-17 A 28-Mar-17 A 31-Mar-17 A 03-Apr-17 A 04-Apr-17 A 30-Mar-17 A 25-Apr-17 06-Apr-17 A 23-Apr-17 10-May-17 10-May-17 10-May-17 10-May-17 110-May-17 110-May-17 117-May-17 31-May-17 31-May-17 12-Jun-17	27-Mar-17 A 30-Mar-17 A 02-Apr-17 A 03-Apr-17 A 06-Apr-17 A 24-Apr-17 09-May-17 12-May-17 29-Apr-17 12-May-17 12-May-17 12-May-17 12-May-17 12-May-17 12-May-17 12-May-17 14-Jun-17 14-Jun-17	-481 -481 -477 -473 -473 -481 -477 -481 -481 -481 -481 -22	Calendar Day	Wall (South) - Waterproofing & Working Platform  Wall (South) - Rebar Fixing  Wall (South) - Formwork  Wall (South) - Concrete  Wall (South) - Concrete  Wall (South) - Curing & Formwork Dismantling  OHVD Base Slab (North & Middle) - Scaffolding Erection, OHVD Base Slab (North & Middle) - Scaffolding Erection, OHVD Base Slab (North & Middle) - Formwork & Rebar Fixing, OHVD Base Slab (North & Middle) - Hanger Wall & Scaffolding to Roof, OHVD Base Slab (North & Middle) - Hanger Wall & Scaffolding Erection, OHVD Base Slab (South) - Formwork & Rebar Fixing, OHVD Base Slab (South) - Formwork & R
\$10-T5-B2-1120 \$10-T5-B2-1130 \$10-T5-B2-1140 \$10-T5-B2-1150 \$10-T5-B2-1240 \$10-T5-B2-1250 \$10-T5-B2-1260 \$10-T5-B2-1270 \$10-T5-B2-1280 \$10-T5-B2-1290 \$10-T5-B2-1310 \$10-T5-B2-1320 \$10-T5-B2-1320 \$10-T5-B2-1340 \$10-T5-B2-1360  Milestone Current W Critical Mile	Wall (South) - Waterproofing & Working Platform  Wall (South) - Rebar Fixing  Wall (South) - Formwork  Wall (South) - Concrete  Wall (South) - Concrete  Wall (South) - Curing & Formwork Dismantling  OHVD Base Slab (North & Middle) - Scaffolding Erection  OHVD Base Slab (North & Middle) - Formwork & Rebar Fixing  OHVD Base Slab (North & Middle) - Concrete & Curing  OHVD Base Slab (North & Middle) - Hanger Wall & Scaffolding to Roof  OHVD Base Slab (South) - Scaffolding Erection  OHVD Base Slab (South) - Formwork & Rebar Fixing  OHVD Base Slab (South) - Formwork & Rebar Fixing  OHVD Base Slab (South) - Hanger Wall & Scaffolding to Roof  Roof - Waterproofing  Roof - Rebar Fixing & Formwork  Roof - Concrete  Roof - Curing  Roof - Scaffolding Dismantling  CHUN WO - CRGL  JOINT VENTURE	4 3 3 1 1 3 14 13 2 3 8 7 2 3 7 13 1 12 3	0 0 3 13 2 3 3 7 2 3 7 13 1 12 3	24-Mar-17 A 28-Mar-17 A 31-Mar-17 A 03-Apr-17 A 04-Apr-17 A 30-Mar-17 A 25-Apr-17 06-Apr-17 A 23-Apr-17 10-May-17 10-May-17 10-May-17 10-May-17 110-May-17 110-May-17 117-May-17 31-May-17 31-May-17 12-Jun-17	27-Mar-17 A 30-Mar-17 A 02-Apr-17 A 03-Apr-17 A 06-Apr-17 A 24-Apr-17 09-May-17 12-May-17 29-Apr-17 12-May-17 12-May-17 12-May-17 12-May-17 12-May-17 12-May-17 12-May-17 14-Jun-17 14-Jun-17	-481 -481 -477 -473 -473 -481 -477 -481 -481 -481 -481 -22	Calendar Day	Wall (South) - Waterpropfing & Working Platform  Wall (South) - Rebar Fixing  Wall (South) - Formwork  Wall (South) - Concrete  Wall (South) - Curing & Formwork Dismantling  OHVD Base Slab (North & Middle) - Scaffolding Erection, OHVD Base Slab (North & Middle) - Scaffolding Erection, OHVD Base Slab (North & Middle) - Scaffolding Erection, OHVD Base Slab (North & Middle) - Concrete & Curing, OHVD Base Slab (North & Middle) - Working Base Slab (North & Middle) - Concrete & Curing, OHVD Base Slab (South) - Scaffolding Erection, OHVD Base Slab (South) - Formwork & Rebar Fixing, OHVD Base Slab



◆ ◆ Critical Milestones

Current Works

Critical Works

Remaining Level of Effort

CHUN WO - CRGL JOINT VENTURE CEDD CONTRACT NO. HK/2009/02
WD II - Central Wanchai Bypass at Wan Chai East (Contract 2)
3-MONTH ROLLING PROGRAMME (dd 20-Apr-17)

Date	110101011	Onlocator	, ,pp. 0 10 u
	Rev. Programme (08-Apr		

vity ID	Activity Name	Ori	Rem	Scheduled/	Scheduled/	Iotal	Calendar	2017		Lot.
		Dur	Dur	Actual Start	Actual Finish	Float		April   May   June   June   26   02   09   16   23   30   07   14   21   28   04   11   18	8 25 02	July 09
S11-HH-4016	Reinstatement of HHR Flyover - Erect falsework and formwork for the walls of west abutment	4	4	26-Apr-17	02-May-17	-605	HK Working Day	Reinstatement of HHR Flyover - Erect falsework and formwork for		
S11-HH-4017	Reinstatement of HHR Flyover - Fix Re-bars for the walls of west abutment	3	3	27-Apr-17	02-May-17	-587	HK Working Day	Reinstatement of HHR Flyover - Fix Re-bars for the walls of west	abutment, Reinstatem	ment of HHR F
S11-HH-4018	Reinstatement of HHR Flyover - Concreting for the walls of west abutment	1	1	02-May-17	04-May-17	-587	HK Working Day	Reinstatement of HHR Flyover - Concreting for the walls of wes		
S11-HH-4019	Reinstatement of HHR Flyover - Formwork stripping for the walls of west abutment	1	1	04-May-17	04-May-17	-587	HK Working Day	Reinstatement of HHR Flyover - Formwork stripping for the wal	1 1	1 1
	vover - Bay 2 (Middle) CH 3732-3747			ov may	or may m		The transfer of the transfer o			
S11-HH-5039	Reinstatement of HHR Flyover - Lay blinding layer for the bay 2 of HHR	1	1	20-Apr-17	20-Apr-17	-606	HK Working Day	Reinstatement of HHR Flyover - Lay blinding layer for the bay 2 of HHR, Reinstater	ment of HHR Flyover	- Lay blinding
	Reinstatement of HHR Flyover - Erect fmk for the base slab of bay 2 of HHR	5	5	29-Apr-17	06-May-17	-605	HK Working Day	Reinstatement of HHR Flyover - Erect fmk for the base slab	1 11	
S11-HH-5049	Reinstatement of HHR Flyover - Fix Re-bars for the base slab of bay 2 of HHR	3	3	04-May-17	06-May-17	-605	HK Working Day	Reinstatement of HHR Flyover - Fix Re-bars for the base sk		
S11-HH-5050	Reinstatement of HHR Flyover - Concreting for the base slab of bay 2 of HHR	1	1	06-May-17	-	-605	HK Working Day	Reinstatement of HHR Flyover - Concreting for the base s		1 1
	, , ,	4	4		08-May-17			Reinstatement of HHR Flyover - Erect falsework and f		
S11-HH-5071	Reinstatement of HHR Flyover - Erect falsework and formwork for bay 2 of HHR		-	08-May-17	11-May-17	-605	HK Working Day		1 1 1	1.0
S11-HH-5072	Reinstatement of HHR Flyover - Fix Re-bars for the walls of bay 2 of HHR	3	3	09-May-17	11-May-17	-605	HK Working Day	Reinstatement of HHR Flyover - Fix Re-bars for the w		1 1
S11-HH-5073	Reinstatement of HHR Flyover - Concreting for the walls of bay 2 of HHR	1	1	11-May-17	12-May-17	-605	HK Working Day	Reinstatement of HHR Flyover - Concreting for the w		
S11-HH-5075	Reinstatement of HHR Flyover - Formwork stripping for the walls of bay 2 of HHR	2	2	13-May-17	16-May-17	-605	HK Working Day	Reinstatement of HHR Flyover - Formwork strip	i i	1
S11-HH-5077	Reinstatement of HHR Flyover - Filling inside structure and install sub-soil drain	5	5	16-May-17	20-May-17	-605	HK Working Day	Reinstatement of HHR Flyover - Filling ins	: :	
S11-HH-5080	Reinstatement of HHR Flyover - Lay blinding layer for the transition slab	1	1	20-May-17	20-May-17	-605	HK Working Day	Reinstatement of HHR Flyover - Lay blind	ing layer for the transit	ition slab, Rei
S11-HH-5085	Reinstatement of HHR Flyover - Erect formwork for the transition slab	2	2	20-May-17	23-May-17	-605	HK Working Day	Reinstatement of HHR Flyover - Erec	t formwork for the tran	nsition slab, F
S11-HH-5086	Reinstatement of HHR Flyover - Fix Re-bars for the transition slab	2	2	22-May-17	24-May-17	-605	HK Working Day	Reinstatement of HHR Flyover - Fix	Re-bars for the transi	ition slab, Re
S11-HH-5087	Reinstatement of HHR Flyover - Concreting for the transition slab	1	1	24-May-17	25-May-17	-605	HK Working Day	Reinstatement of HHR Flyover - Co	oncreting for the transi	sition slab, Re
Hung Hing Road Flye	over - Bay 3 (East Side) CH 3747-3770				<u></u> _					
S11-HH-5140	Reinstatement of HHR Flyover - Lay blinding layer for the east abutment	1	1	20-Apr-17	20-Apr-17	-606	HK Working Day	Reinstatement of HHR Flyover - Lay blinding layer for the east abutment, Reinstate	ment of HHR Flyover	r - Lay blindih
S11-HH-5159	Reinstatement of HHR Flyover - Erect fmk for the base slab of east abutment	7	7	20-Apr-17	28-Apr-17	-606	HK Working Day	Reinstatement of HHR Flyover - Erect fmk for the base slab of east abut	ment, Reinstatement	of HHR Flyb
S11-HH-5160	Reinstatement of HHR Flyover - Fix Re-bars for the base slab of east abutment	5	5	22-Apr-17	28-Apr-17	-606	HK Working Day	Reinstatement of HHR Flyover - Fix Re-bars for the base slab of east a	butment, Reinstateme	ent of HHR F
S11-HH-5161	Reinstatement of HHR Flyover - Concreting for the base slab of east abutment	1	1	28-Apr-17	28-Apr-17	-606	HK Working Day	Reinstatement of HHR Flyover - Concreting for the base slab of east ab	outment, Reinstatemer	nt of HHR FI
S11-HH-5172	Reinstatement of HHR Flyover - Erect falsework and formwork for the walls of east abutment	8	8	28-Apr-17	09-May-17	-606	HK Working Day	Reinstatement of HHR Flyover - Erect falsework and form	mwork for the walls of	f east abutme
S11-HH-5173	Reinstatement of HHR Flyover - Fix Re-bars for the walls of east abutment	6	6	02-May-17	09-May-17	-606	HK Working Day	Reinstatement of HHR/Flyover - Fix Re-bars for the wall	i i	i i
S11-HH-5174	Reinstatement of HHR Flyover - Concreting for the walls of east abutment	1	1	09-May-17	10-May-17	-606	HK Working Day	Reinstatement of HHR Flyover - Concreting for the wall		- 1
S11-HH-5176		2	2	10-May-17	-	_	HK Working Day	Reinstatement of HHR Flyover - Formwork stripping	1 1	1 1
	Reinstatement of HHR Flyover - Formwork stripping for the walls of east abutment vover - Deck Construction			10-iviay-17	12-May-17	-606	TIK WORKING Day	items augment of the first hover a form work stripping	ior the wais of east at	
	Reinstatement of HHR Flyover - Erect falsework and fmk for the bridge decking	10	10	12-May-17	23-May-17	-606	HK Working Day	Reinstatement of HHR Flyover - Erect	t falsework and fmk fo	or the bridge o
S11-HH-4032	·	10	10					Reinstatement of HHR Flyover - Fig	1 1	
	Reinstatement of HHR Flyover - Fix Re-bars for the bridge decking	0	0	17-May-17	25-May-17	-606	HK Working Day		1 1	- 1
S11-HH-4037	Reinstatement of HHR Flyover - Concreting for the bridge decking	1	1	25-May-17	26-May-17	-606	HK Working Day	Reinstatement of HHR Flyover - C	1 7 1	- 1
	Reinstatement of HHR Flyover - Curing for the bridge decking	3	3	26-May-17	29-May-17	-672	Calendar Day	Reinstatement of HHR Flyove		J-1
S11-HH-4047	Reinstatement of HHR Flyover - Dismantle falsework and fmk for the bridge decking	3	3	26-May-17	29-May-17	-606	HK Working Day	Reinstatement of HHR Flyove	r - Dismantle falsewo	ork and tmk to
	rover - Traffic Diversion and Road Furniture					1				
S11-HH-4052	Reinstatement of HHR Flyover - Cover up all utilities	4	4	29-May-17	02-Jun-17	-672	Calendar Day	Reinstatement of HHR F	· i i i	i i
S11-HH-4055	Reinstatement of HHR Flyover - Lay drainage works and corss road ducts for the bridge	4	4	05-May-17	08-May-17	-653	Calendar Day	Reinstatement of HHR Flyover - L'ay drainage works and d	1 1	
S11-HH-4056	Reinstatement of HHR Flyover - Place sub-base for the bridge	3	3	08-May-17	10-May-17	-653	Calendar Day	Reinstatement of HHR Flyover - Place sub-base for the	bridge, Reinstatemer	nt of HHR Fly
S11-HH-4057	Reinstatement of HHR Flyover - Lay asphalt and road markings	3	3	09-May-17	11-May-17	-653	Calendar Day	Reinstatement of HHR Flyover - Lay as phalt and road	:	
S11-HH-4059	Reinstatement of HHR Flyover - Install Road Furnitures for the bridge	4	4	27-May-17	30-May-17	-671	Calendar Day	Reinstatement of HHR Flyo	er - Install Road Furn	nitures for the
S11-HH-4063	Reinstatement of HHR Flyover - Final Inspection of bridge and carry out traffic diversion	2	2	31-May-17	02-Jun-17	-672	Calendar Day	Reinstatement of HHR F	- 1	
S11-HH-4064	Reinstatement of HHR Flyover - Traffic Diversion to reinstated bridge	0	0	02-Jun-17		-672	Calendar Day	◆ Reinstatement of HHR F	lyover - Traffic Divers	sion to reinsta
S11-HH-4066	Reinstatement of HHR Flyover - Reinstate a drainage pipe along Temp Steel Bridges	25	25	05-Jun-17	03-Jul-17	-253	HK Working Day		Reir	instatement o
S11-HH-4068	Reinstatement of HHR Flyover - Remove Temp Steel Bridge No. 1	43	43	05-Jun-17	21-Jul-17	-605	HK Working Day			
	Reinstatement of HHR Flyover - Remove Temp Steel Bridge No. 2	32	32	08-Jul-17	10-Aug-17		HK Working Day			
S11-HH-4072	Reinstatement of HHR Flyover - Remove Temp Steel Bridge No. 3		31	05-Jun-17	08-Jul-17	-	HK Working Day			Reinstate
Reinstatement of Bo							3 .9			
	truction (Tunnel Section) - Bay 15A and Bay 16A									
	Box Culvert O Reinstatement - Construct 2m thk G200 rockfill bedding and blinding	6	0	01-Mar-17 A	06-Mar-17 A		HK Working Day ate	etement - Construct 2m thk G200 rockfill bedding and blinding		
	truction (South Portion) - Bay 12 to Bay 14						J.			
-	Box Culvert O Reinstatement - Fabricate Precast Units about 60 nos. (Construction Details liaising with AECOM)	90	90	03-Aug-17	01-Nov-17	-269	Calendar Day			
Wan Shing Street Se	,	30		g	21.1.01					
	TTA Scheme at Wan Shing Street - Endorsement by ER	12	5	16-Mar-17 A	24-Apr-17	-231	HK Working Day	TTA Scheme at Wan Shing Street - Endorsement by ER, TTA Scheme at Wai	n Shing Street - Endor	rsement by F
			-				-	TTA Preparation Works - Removal of Hoarding and paving temp		
S11-SW-1032	TTA Preparation Works - Removal of Hoarding and paving temporary road at Hung Hing Street with road marking and sig	20	12	12-Apr-17 A	04-May-17		HK Working Day		i i	i i
S11-SW-1040	Apply TTA for open trench excavation at Wan Shiing Street	1	1	04-May-17	04-May-17		HK Working Day	Apply TTA/for open trench excavation at Wan Shiing Street, App	ny Fira ioi open tiencr	ar excavation
S11-SW-1060	Implement TTA Stage 1	2	2	04-May-17	05-May-17		HK Working Day	Implement TTA Stage 1, Implement TTA Stage 1		
S11-SW-1062	UU detection and excavate trial pit TH-HHR-04 at Wan Shiing Street	4	4	12-May-17	17-May-17	-239	HK Working Day	UU detection and excavate trial pit TH-HHR-0	4 at wan Shiing Stree	et, UU detection

◆ ◆ Critical Milestones

Current Works

Critical Works

Remaining Level of Effort

CHUN WO - CRGL JOINT VENTURE CEDD CONTRACT NO. HK/2009/02

WD II - Central Wanchai Bypass at Wan Chai East (Contract 2) 3-MONTH ROLLING PROGRAMME (dd 20-Apr-17)

Date	110101011	0110010	7 tpp: 0 v 0 u
	Rev. Programme (08-Apr		

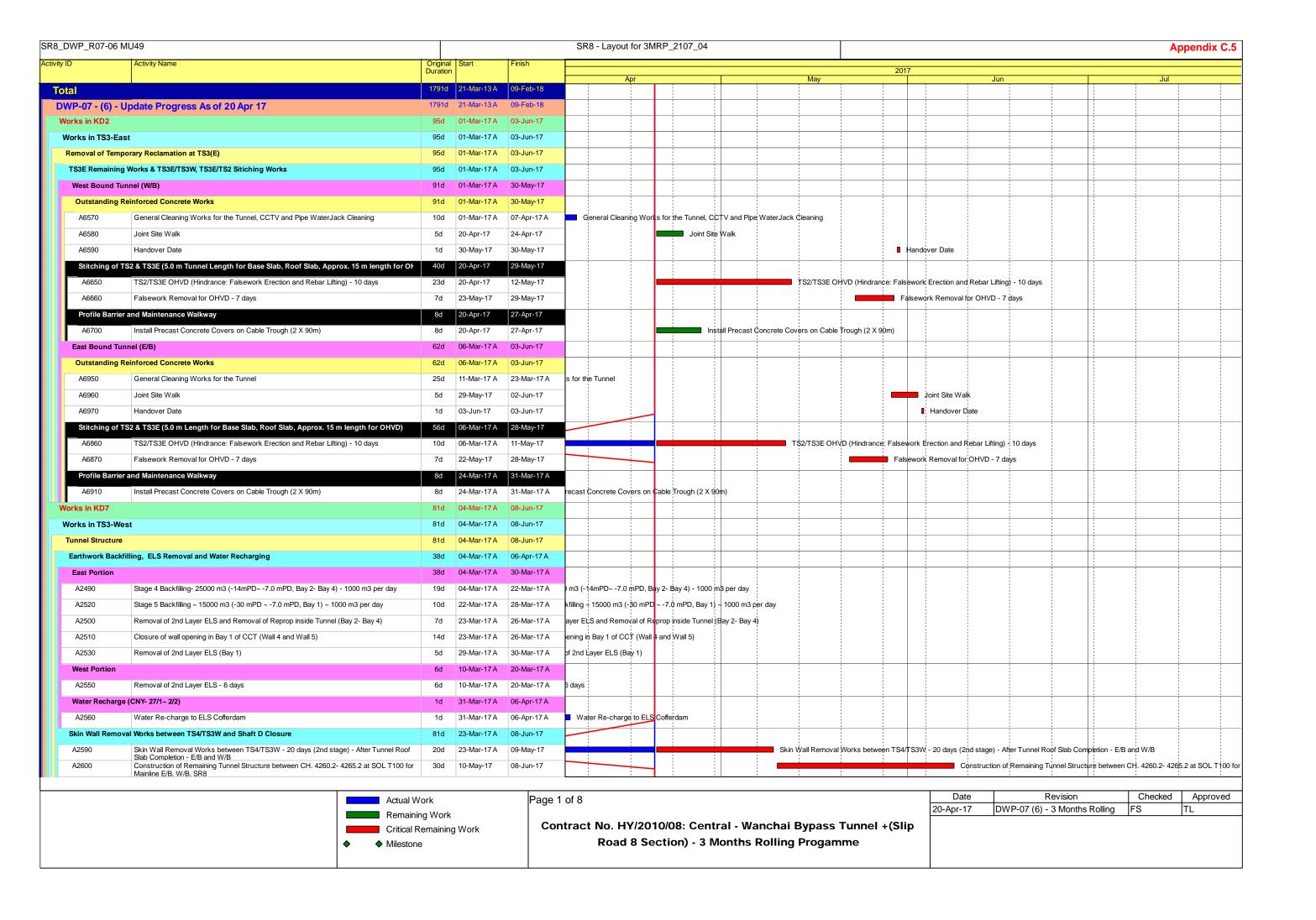
Page 9 of 9

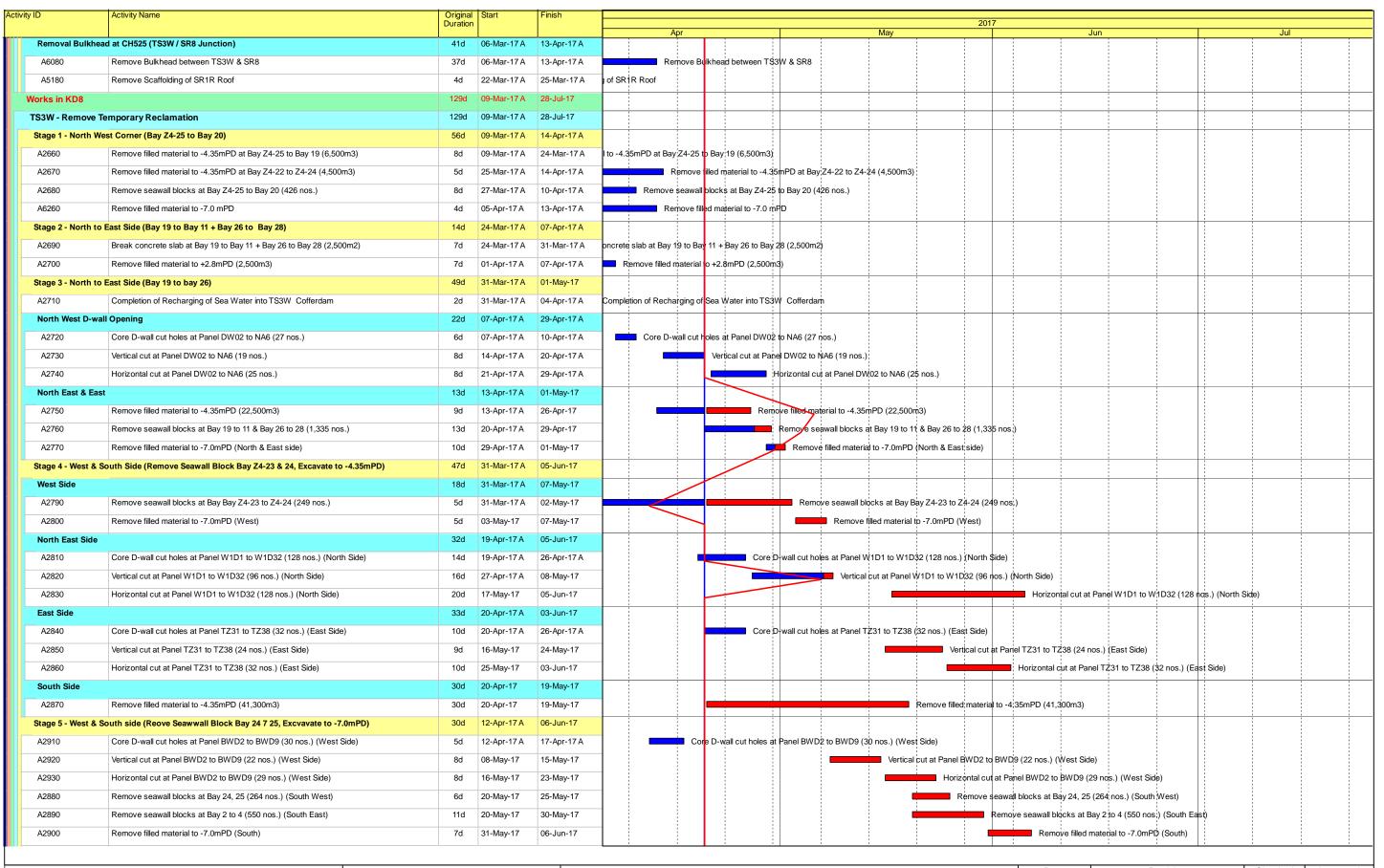
Activity ID	Activity Name	Ori	Rem	Scheduled/	Scheduled/	Total	Calendar							2017												
		Dur	Dur	Actual Start	Actual Finish	Float			April			May				June July			ly							
								26	02	09	16	23	30	07		14	21	2	8	04	11	18	25	02	0	9 16
S11-SW-1064	Liaison with UU companies	7	7	17-May-17	24-May-17	-239	HK Working Day		1									Liaisor	with U	J compa	anies, L	iaison w	rith UU cor	mpanies		
S11-SW-1066	Backfill the trench (300mm/layer) and reinstate the pavement at Wan Shiing Street	21	21	24-May-17	15-Jun-17	-239	HK Working Day		-				1				_					Backfill t	ne trench	(3 <mark>00mm</mark>	ı/layer) a	and reinstate
S11-SW-1080	Implement TTA Stage 2	1	1	17-Jun-17	17-Jun-17	-239	HK Working Day								-							lmple Imple	ment TT/	A Stage 2	, Implem	nent †TA Sta
S11-SW-1081	UU detection and excavate trial pit TH-HHR-04 at Wan Shiing Street	4	4	17-Jun-17	22-Jun-17	-239	HK Working Day	į							Ì	į							ŲU dete	ection and	d excava	ate trial pit T
S11-SW-1082	Liaison with UU companies	7	7	22-Jun-17	29-Jun-17	-239	HK Working Day																<b>سب</b>	Liaison	with UU	J companies
S11-SW-1083	Trench ex cavation and shoring instalation at Wan Shiing Street	12	12	29-Jun-17	14-Jul-17	-239	HK Working Day									- 1						}	r	-		Trench
S11-SW-1084	Divert existing DN500 from MH 17 to MH 19 and removal of D300 pvc pipe at Wan Shiing Street	6	6	14-Jul-17	20-Jul-17	-239	HK Working Day		-	-						·										
Soft Landscapi	ing & Establishment Works								}		}	-			-							1			ļ	
Section 12 of the	e Works - Protection and Preservation of Existing Trees										-				-										-	
S12-0010	Protection and preservation of existing trees	2111	476	24-Feb-10 A	08-Aug-18	-443	Calendar Day	-	-	-		-			<u> </u>			_				<u> </u>				

♦ Milestone
 ♦ Critical Milestones
 Current Works
 Critical Works
 Remaining Level of Effort

CHUN WO - CRGL JOINT VENTURE CEDD CONTRACT NO. HK/2009/02
WD II - Central Wanchai Bypass at Wan Chai East (Contract 2)
3-MONTH ROLLING PROGRAMME (dd 20-Apr-17)

Date	Revision	Checked	Approved
	Rev. Programme (08-Apr		





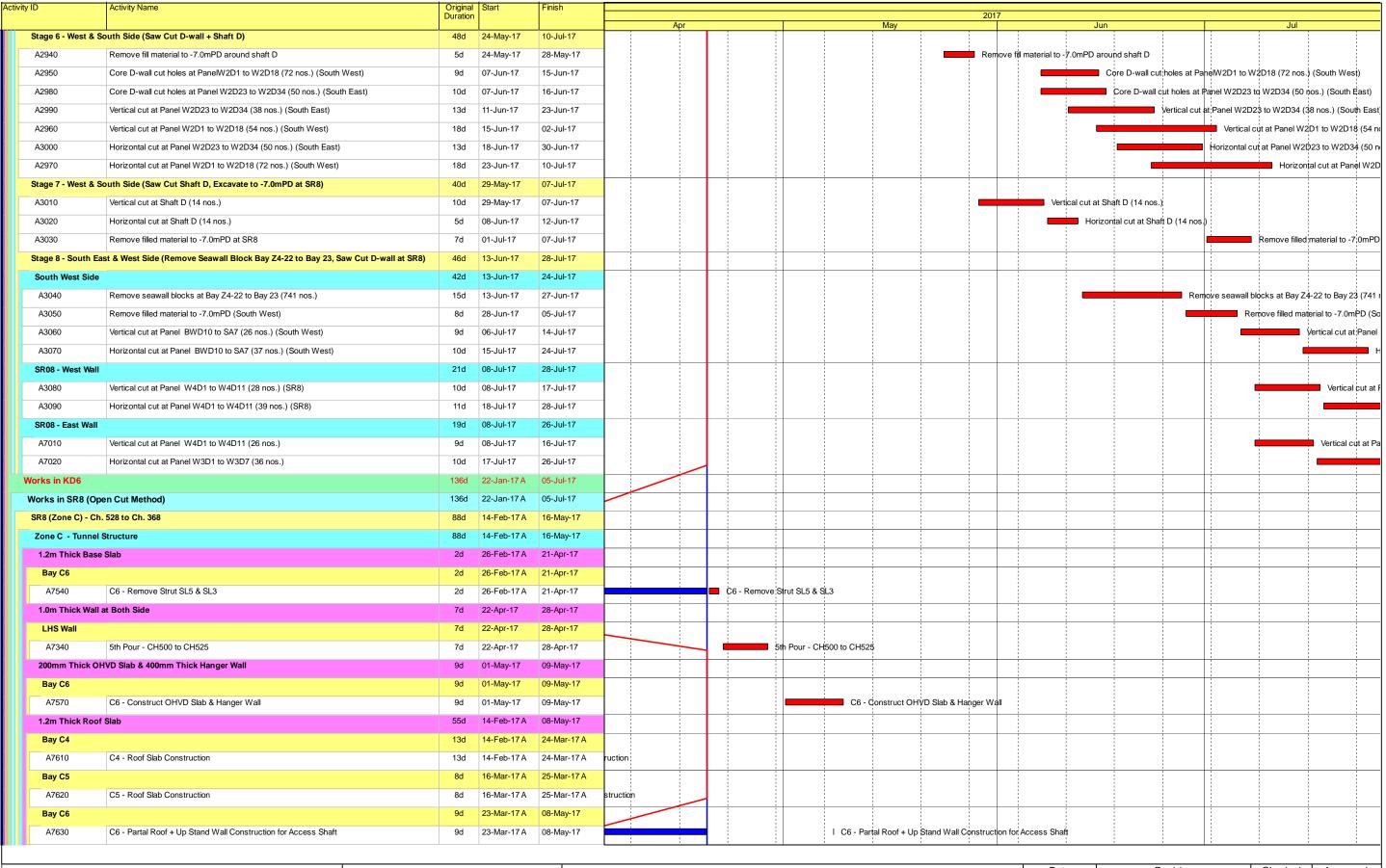




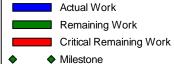
Page 2 of 8

Contract No. HY/2010/08: Central - Wanchai Bypass Tunnel +(Slip Road 8 Section) - 3 Months Rolling Progamme

Date	Revision	Checked	Approved
20-Apr-17	DWP-07 (6) - 3 Months Rolling	FS	TL



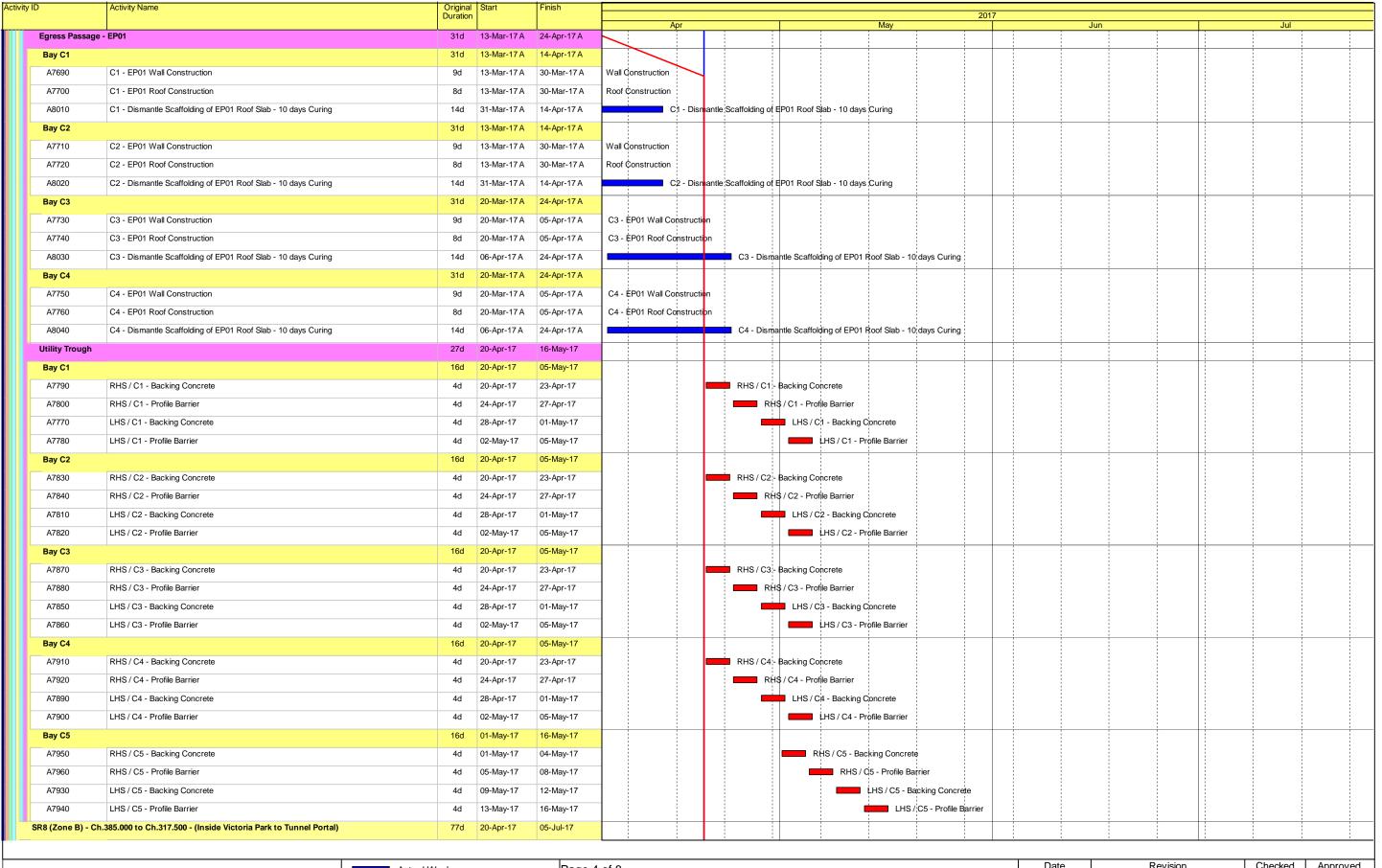




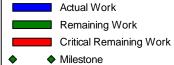
Page 3 of 8

Contract No. HY/2010/08: Central - Wanchai Bypass Tunnel +(Slip Road 8 Section) - 3 Months Rolling Progamme

Date	Revision	Checked	Approved		
20-Apr-17	DWP-07 (6) - 3 Months Rolling	FS	TL		



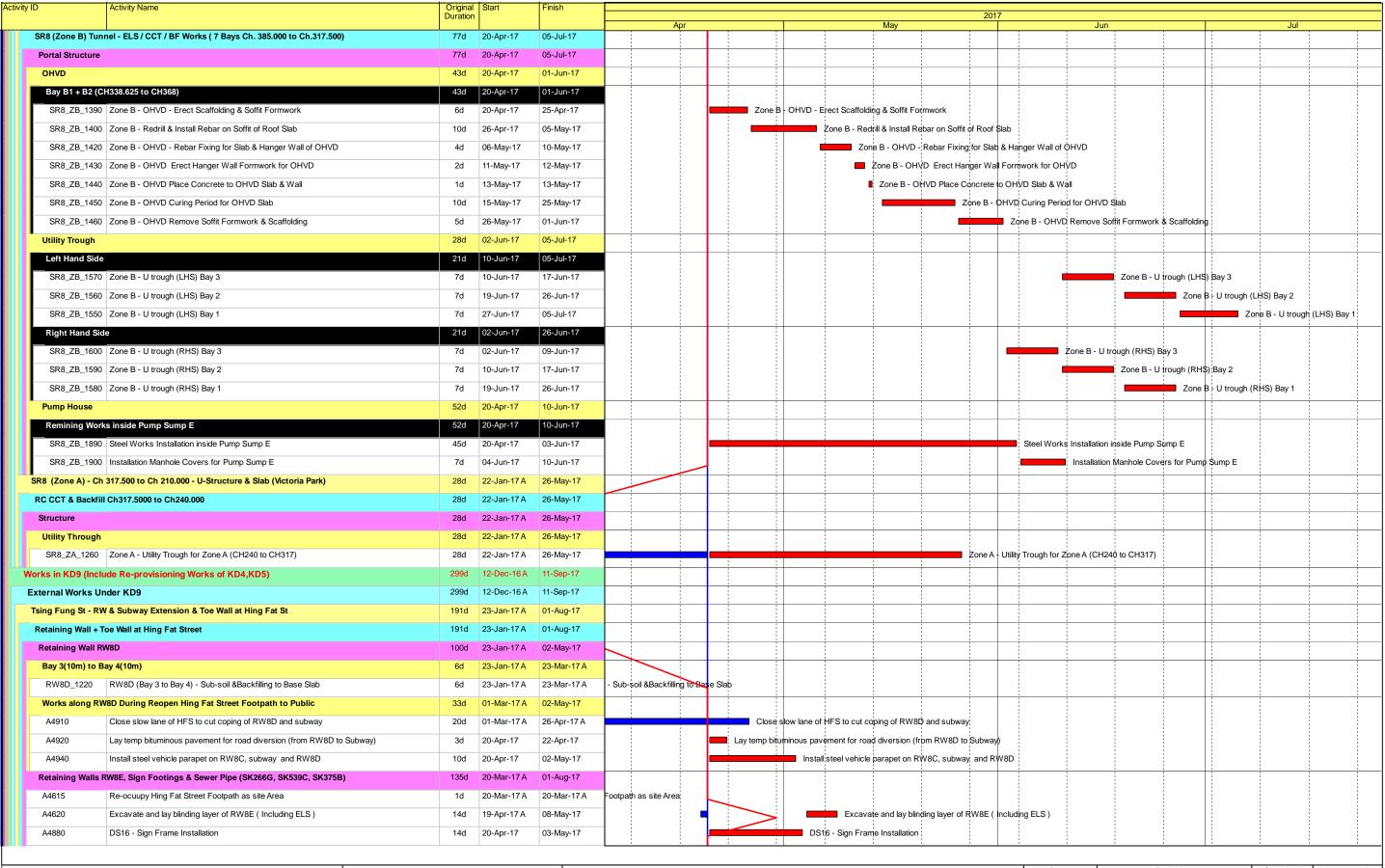




Page 4 of 8

Contract No. HY/2010/08: Centr	al - Wanchai Bypass Tunnel +(Slip
Road 8 Section) - 3 M	onths Rolling Progamme

Date	Revision	Cnecked	Approved
20-Apr-17	DWP-07 (6) - 3 Months Rolling	FS	TL



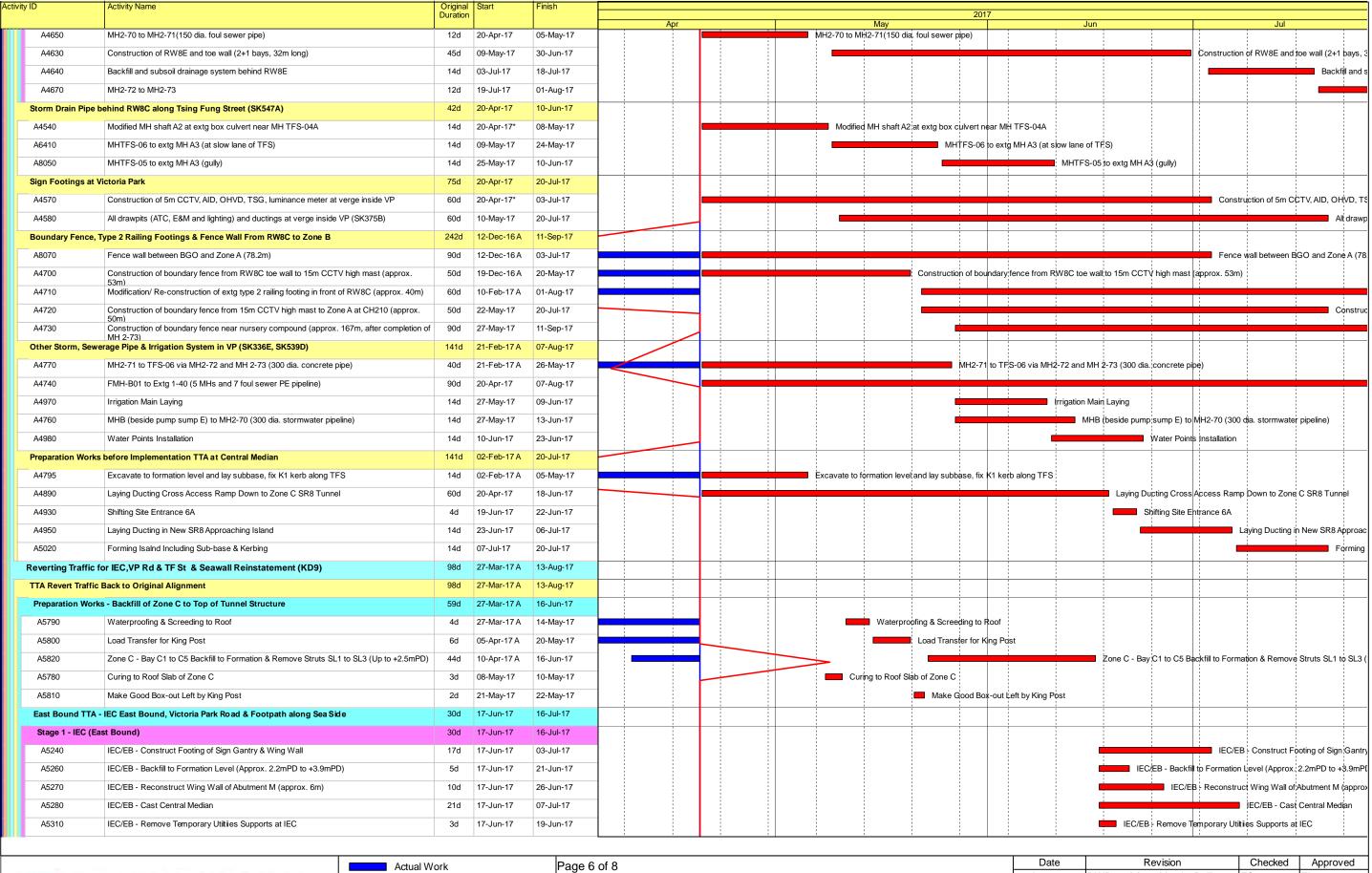




Page 5 of 8

Contract No. HY/2010/08: Central - Wanchai Bypass Tunnel +(Slip
Road 8 Section) - 3 Months Rolling Progamme

Date	Revision	Checked	Approved
20-Apr-17	DWP-07 (6) - 3 Months Rolling	FS	TL





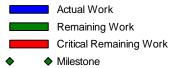


Contract No. HY/2010/08: Central - Wanchai Bypass Tunnel +(Slip
Road 8 Section) - 3 Months Rolling Progamme

Date	Revision	Спескеа	Approved
20-Apr-17	DWP-07 (6) - 3 Months Rolling	FS	TL

tivity ID	Activity Name	Original Start Duration	Finish			2017				
1000			00 1 17	Apr	May	2017	Jun	150/50		Jul
A3285	IEC/EB - Cut and Remove Pipe Pile (2m Below Ground Level)	7d 17-Jun-17	23-Jun-17					IEC/EB - Ct	1	Pipe Pile (2m Below Ground
A5320	IEC/EB - Reinstate Existing Drainage System	14d 20-Jun-17	03-Jul-17							Reinstate Existing Drainag
A3286	IEC/EB - Cut and Remove Sheet Pile (2m Below Ground Level)	7d 24-Jun-17	30-Jun-17							and Remove Sheet Pile (2m
A5290	IEC/EB - Street Lighting Cable Duct & Poles	3d 01-Jul-17	03-Jul-17							Street Lighting Cable Duct
A5250	IEC/EB - Install A Frame of Sign Gantry	4d 04-Jul-17	07-Jul-17							EC/EB - Install A Frame of
A5300	IEC/EB - TOC of Street Lightings	2d 04-Jul-17	05-Jul-17						1	EB - TOC of Street Lighting
A5330	IEC/EB - Backfill Drainage Tranch Up to Formnation (+2.5mPd to +3.9mPD)	5d 04-Jul-17	08-Jul-17							IEC/EB - Backfill Drainage
A5340	IEC/EB - Laying Sub-base	2d 09-Jul-17	10-Jul-17							■ IEC/EB - Laying Sub-b
A5350	IEC/EB - Laying Asphlat Pavement	3d 11-Jul-17	13-Jul-17							IEC/EB - Laying
A5360	IEC/EB - Road Mark & Traffic Signs	3d 14-Jul-17	16-Jul-17							IEC/EB - R
West Bound - IE	C West Bound & Tsing Fung Street	58d 17-Jun-17	13-Aug-17							
Stage 1 - IEC (W	Vest Bound)	30d 17-Jun-17	16-Jul-17							
A5690	IEC/WB - Cut pipe pile - 1 week	7d 17-Jun-17	23-Jun-17				•	IEC/WB - C	ut pipe pile - 1 v	veek
A5710	IEC/WB - Removal of pedestrian decking	11d 17-Jun-17	27-Jun-17				•	IEC/	WB - Removal	of pedestrian decking
A3785	IEC/WB - Reconstruct Wing Wall of Abutment M (approx. 6m)	10d 17-Jun-17	26-Jun-17				•	IEC/W	B - Reconstruc	t Wing Wall of Abutment M
A5700	IEC/WB - Cut sheetpile - 1 week	7d 24-Jun-17	30-Jun-17						EC/WB - Cut	sheetpile - 1 week
A5720	IEC/WB - Remove temporary utilities support 3 days	3d 28-Jun-17	30-Jun-17					_	EC/WB - Ren	nove temporary utilities supr
A5730	IEC/WB - Backfill up to Formation under Asphalt (from +2.5mPD to +3.9mPD) 5 days	5d 01-Jul-17	05-Jul-17						IEC/	WB - Backfill up to Formatic
A5740	IEC/WB - Subbase Laying 2 days	2d 06-Jul-17	07-Jul-17						_	EC/WB - Subbase Laying 2
A5750	IEC/WB - Asphalt (Road Base, Base Course, Wearing Course) 5 days	5d 08-Jul-17	12-Jul-17							IEC/WB - Asphalt
A5760	IEC/WB - Road Marking/Traffic Sign 3 days	3d 13-Jul-17	15-Jul-17							IEC/WB - Ro
A5840	IEC/WB - Implement TTM	1d 16-Jul-17	16-Jul-17							■ IEC/WB-
Stage 2 - Tsing		28d 17-Jul-17	13-Aug-17							
A5850	Decking /Footing Removal - 2 weeks	14d 17-Jul-17	30-Jul-17						1	
A5880	Light Weight Conc. Ramp Rem. 4 weeks	28d 17-Jul-17	13-Aug-17							
A5890	Trench Excavation for Towngas - 4 weeks	28d 17-Jul-17	13-Aug-17							
	xisting Slopping & Vertical Sea Wall	55d 17-Jun-17	10-Aug-17						1	
	ment Works for Seawall Reinstatement	55d 17-Jun-17	10-Aug-17						1	
	oval of Remaining Pipe Pile Wall, Sheet Pile Wall & D-wall	55d 17-Jun-17	10-Aug-17							
A7030	Backfill upto +2.5mPD at all bay of SR8	1d 17-Jun-17	17-Jun-17					Backfill upto +2.5mPD a	t all bay of SR8	
A7040	Cut pipe pile wall at A1 - A14	14d 18-Jun-17	01-Jul-17						Cut pipe pile	wall at A1 - A14
A7050	Under water cut sheet pile wall (36 nos.)	40d 02-Jul-17	10-Aug-17							
Works in Victoria	a Park (KD4, KD5, KD9)	184d 20-Jan-17 A	06-Sep-17							
Re-Provisioning \	Works	184d 20-Jan-17 A	06-Sep-17							
Nursery Compou	und	184d 20-Jan-17 A	06-Sep-17							
Submission		124d 20-Jan-17 A	27-Jun-17						1	
ABWF Submis	ssion	99d 01-Feb-17 A	02-Jun-17							
Material		99d 01-Feb-17 A	12-May-17						1	
VP_NC_1060	ABWF Issue P.O. / Manufacturing / Fabrication	14d 01-Feb-17 A	18-Apr-17 A	ABWF Issue P.O. / Manufac	cturing / Fabrication					
VP_NC_1070	ABWF Materail Delivery	21d 19-Apr-17 A	12-May-17		ABWF Materail Delivery					
Shop Drawing	g	14d 03-Feb-17 A	02-Jun-17						1	
	ABWF Shop Drawing - ER Review and Approval	14d 03-Feb-17 A				ABWF SI	nop Drawing - ER	Review and Approval		
							,	17.		
									1	
E&M Submissi  Material		14d 03-Feb-17 A  124d 20-Jan-17 A  124d 20-Jan-17 A	27-Jun-17			ABWF SI	prawing - ER יים	keview and Approval		





Page 7 of 8

Contract No. HY/2010/08: Central - Wanchai Bypass Tunnel +(Slip Road 8 Section) - 3 Months Rolling Progamme

Date	Revision	Checked	Approved
20-Apr-17	DWP-07 (6) - 3 Months Rolling	FS	TL

Activity ID Activity Name		Original Start Duration	Finish	2017					
		Duration		Apr	·	Jul			
VP_NC_1	1140 E&M Issue P.O. / Manufacturing / Fabrication	15d 20-Jan-1	7 A 22-May-17		E&M Issue P.O. / Manufacturing / Fabrication				
VP_NC_1	1150 E&M Materail Delivery	30d 23-May-	7 27-Jun-17		E&M Materail Delivery				
Shop Drav	awing	30d 20-Apr-1	7 26-May-17						
VP_NC_1	1170 E&M Shop Drawing - ER Review and Approval	30d 20-Apr-1	7 26-May-17		E&M Shop Drawing - ER Review and Approval				
Nursery cor	mpound	125d 09-Mar-1	7 A 06-Sep-17						
A4410	Concreting of two concrete plinths, 150 thick curbs and 1450H parapet wall above roof slab	7d 09-Mar-1	7 A 30-Mar-17 A	g of two concrete plinths, 150	thick curbs and 1450H parapet wall above ropf slab				
A4420	ABWF, Plumbering Works, waterproofing and E&M works	60d 05-Apr-1	7 A 06-Sep-17		<u>,                                    </u>	_			
KD11, KD12, K	KD13, KD18 Establishment Works for Landscape Softworks	1087d 23-Feb-1	5 A 09-Feb-18						
KD11 - Section	on 7A: Portion XIV & XV (Victoria Park Open Space)	885d 23-Feb-1	5 A 09-Feb-18						
EW_1000	Establishment Works - for Landscape Softworks and transplanted trees in Portion XIV &	901d 23-Feb-1	5 A 09-Feb-18			<del></del>			
KD12 - Section	on 7B: Portion VI & VII (Reprov. Bowling Green Area)	177d 03-Dec-	5 A 20-Apr-17						
EW_1010	Establishment Works - for Landscape Softworks and transplanted trees in Portion VI & VII	177d 03-Dec-	5 A 20-Apr-17		Establishment Works - for Landscape Softworks and transplanted trees in Portion VI & VII				
KD10 - Preser	rvation and Protection of Trees	1088d 21-Mar-1	3 A 20-Apr-17						
PPT_0000	Preservation and Protection of Existing Trees	1088d 21-Mar-1	3 A 20-Apr-17		Preservation and Protection of Existing Trees				
KD15 & KD8 -	- Mooring Components Upkeep (CBTS and ATS)	980d 15-May-	4 A 20-Apr-17						
MAR_3020	Mooring Upkeep at Portion X(10) & XVI(16) - CBTS	979d 15-May-	4 A 20-Apr-17		I Mooring Upkeep at Portion X(10) & XVI(16) - CBTS				
Works for Pub	blic Works Regional Laboratory (North Lantau) - KD1,KD16,KD17)	1301d 19-Jul-13	3A 21-Nov-17						
KD17 - Mainte	tenance and Upkeep of New PWRL (Portion XVII)	1301d 19-Jul-13	3A 21-Nov-17						
PWRL_1050	Maintenance/ Upkeep of New PWRL	1301d 19-Jul-13	3A 21-Nov-17						





Page 8 of 8

Contract No. HY/2010/08: Central - Wanchai Bypass Tunnel +(Slip
Road 8 Section) - 3 Months Rolling Progamme


Date	Revision	Checked	Approved
20-Apr-17	DWP-07 (6) - 3 Months Rolling	FS	TL



# 中國建築-利達聯營 CHINA STATE - LEADER JOINT VENTURE

#### CEDD Contract No. HK/2012/08 Wan Chai Development Phase II Central - Wan Chai Bypass at Wan Chai West

Page: 1/3

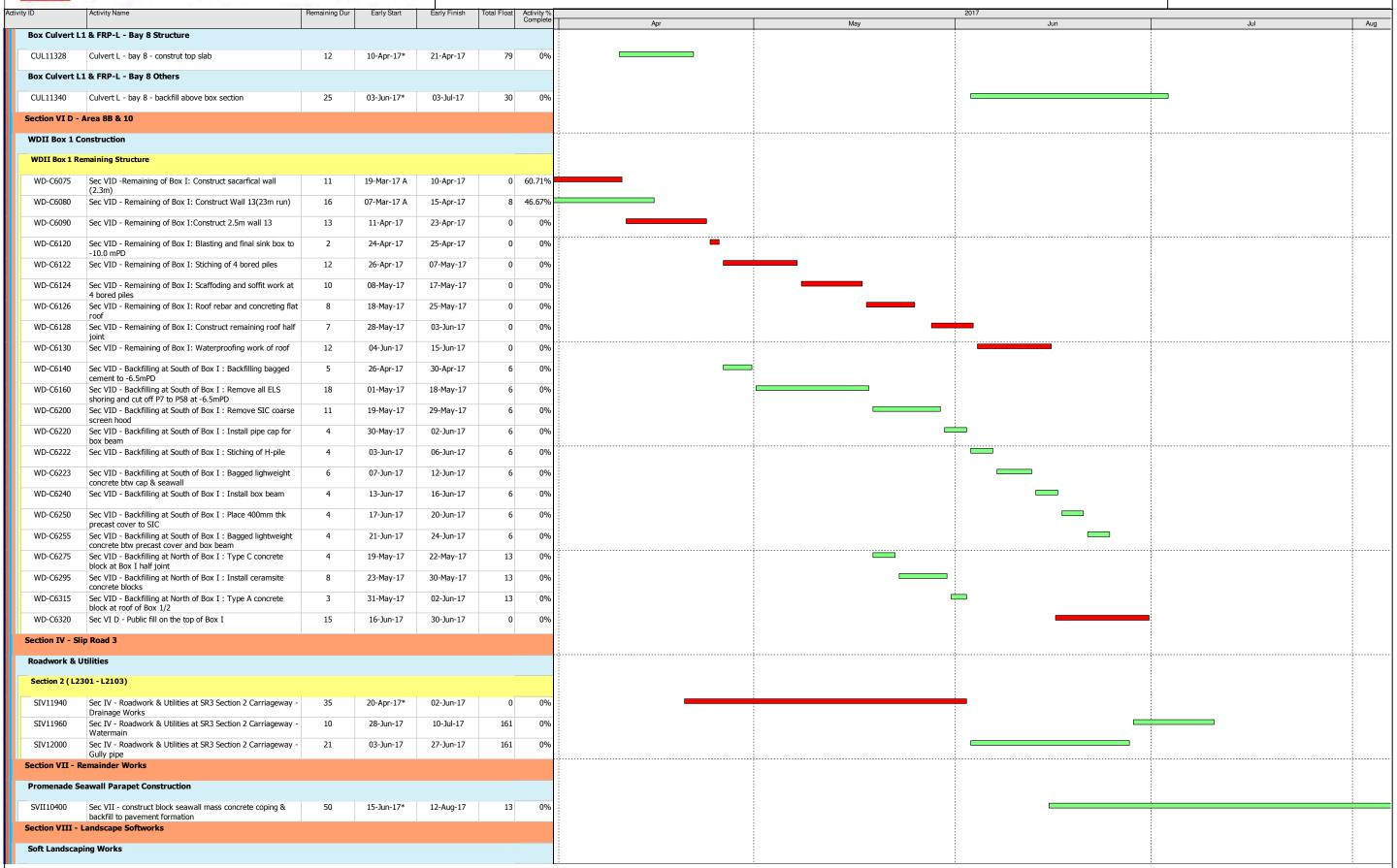






#### CEDD Contract No. HK/2012/08 Wan Chai Development Phase II Central - Wan Chai Bypass at Wan Chai West

Page: 2/3





# 中國建築-利達聯營 CHINA STATE - LEADER JOINT VENTURE

### CEDD Contract No. HK/2012/08 Wan Chai Development Phase II Central - Wan Chai Bypass at Wan Chai West

Page : 3 / 3

ctivity ID	Activity Name	Remaining Dur	Early Start	Early Finish	Total Float	Activity %	_	<u> </u>	2017	_	
						Complete	Apr	May	Jun	Jul	Aug
SVIII10040	Sec VIII - Trees Planting	118	31-Mar-17	24-Aug-17	0	0%					
Section X - Pro	otection & Preservation of Trees										
Soft Landscap	oing Works										
SX10020	Sec X - Protection & Preservation of Trees	234	31-Jan-13 A	19-Nov-17	0	85.66%					