CONTRACT NO: HK/2015/01

WANCHAI DEVELOPMENT PHASE II AND CENTRAL
WANCHAI BYPASS
SAMPLING, FIELD MEASUREMENT AND TESTING WORKS
(STAGE 3)

ENVIRONMENTAL PERMIT NO. EP-356/2009, FURTHER EVIRONMENTAL PERMIT NOS. FEP-03/356/2009, FEP-04/356/2009 , FEP-06/356/2009, FEP-07/356/2009 AND FEP-08/356/2009

MONTHLY ENVIRONMENTAL MONITORING & AUDIT REPORT

SEPTEMBER 2018 -

CLIENTS:

Civil Engineering and Development Department

and

Highways Department

PREPARED BY:

Lam Geotechnics Limited

11/F Centre Point 181-185 Gloucester Road, Wanchai, H.K.

Telephone: (852) 2882-3939 Facsimile: (852) 2882-3331 E-mail: <u>info@lamenviro.com</u> Website: <u>http://www.lamenviro.com</u>

CERTIFIED BY:

Raymond Dai

Environmental Team Leader

DATE:

October 2018



Ref.: AACWBIECEM00_0_10781L.18

12 October 2018

By Post and Fax (3912 3010)

AECOM Asia Company Limited Engineer's Representative's Office 25 Hung Hing Road, Causeway Bay, Hong Kong

Attention: Mr. Peter Poon

Dear Mr. Poon,

Re: Contract No. HK/2015/01
Wan Chai Development Phase II - Central-Wan Chai Bypass
Sampling, Field Measurement and Testing Works (Stage 3)

Monthly Environmental Monitoring and Audit Report (September 2018) for EP-356/2009, FEP-02/356/2009, FEP-03/356/2009, FEP-04/356/2009, FEP-06/356/2009, FEP-07/356/2009 and FEP-08/356/2009

Reference is made to the Environmental Team's submission of the captioned Monthly Environmental Monitoring and Audit (EM&A) Report for September 2018 received by e-mail on 12 October 2018 for our review and comment.

Please be informed that we have no adverse comment on the captioned submission. We write to verify the captioned submission in accordance with Condition 3.4 in the captioned Environmental Permits.

Thank you very much for your kind attention and please do not hesitate to contact the undersigned should you have any queries.

Yours sincerely,

David Yeung Independent Environmental Checker

Q:\Projects\AACWBIECEM00\Corr\AACWBIECEM00_0_10781L.18.docx

Encl.

HyD Attn: Mr. Tony Cheung by fax: 2714 5289 CEDD Attn: Mr. Henry Tsang by fax: 2577 5040 AECOM Attn: Mr. Frankie Fan by fax: 2691 2649 AECOM Attn: Mr. Conrad Ng by fax: 2691 2649 Lam Attn: Mr. Raymond Dai by fax: 2882 3331



TABLE OF CONTENTS

1	IN	TRODUCTION	8
	1.1 1.2	Scope of the Report	
2	PI	ROJECT BACKGROUND	11
	2.1 2.2 2.3 2.4	Background	11
3	ST	TATUS OF REGULATORY COMPLIANCE	18
	3.1	Status of Environmental Licensing and Permitting under the Project	18
4	MON	ITORING REQUIREMENTS	29
	4.1 4.2 4.3	Noise MonitoringAir MonitoringWater Quality Monitoring	30
5.	MON	ITORING RESULTS	40
	5.1 5.2 5.3 5.4	Noise Monitoring Results Air Monitoring Results Water quality monitoring Results Waste Monitoring Results	42 44
6.	COM	PLIANCE AUDIT	56
	6.1 6.2 6.3 6.4 6.5	Noise Monitoring	56 57
7. PR		ULATIVE CONSTRUCTION IMPACT DUE TO THE CONCURRENT	
8.	ENVI	RONMENTAL SITE AUDIT	59
9. (COMPI	LAINTS, NOTIFICATION OF SUMMONS AND PROSECUTION	60
10.	CON	CLUSION	61



LIST OF TABLES

Table I	Summary of Water Quality Monitoring Exceedances in Reporting Month
Table II	Summary of Enhanced Dissolved Oxygen Monitoring Exceedances in Reporting Month
Table 2.1	Schedule 2 Designated Projects under this Project
Table 2.2	Details of Individual Contracts under the Project
Table 2.3	Contact Details of Key Personnel
Table 3.1	Summary of the current status on licences and/or permits on environmental protection pertinent to the Project
Table 3.2	Cumulative Summary of Valid Licences and Permits under Contract no. HK/2009/01
Table 3.3	Summary of submission status under FEP-02/356/2009 Condition
Table 3.4	Cumulative Summary of Valid Licences and Permits under Contract no. HK/2009/02
Table 3.5	Summary of submission status under FEP-03/356/2009 Condition
Table 3.6	Cumulative Summary of Valid Licences and Permits under Contract no. HY/2009/15
Table 3.7	Summary of submission status under FEP-04/356/2009 Condition
Table 3.8	Cumulative Summary of Valid Licences and Permits under Contract no. HY/2009/19
Table 3.9	Cumulative Summary of Valid Licences and Permits under Contract no. HK/2012/08
Table 3.10	Summary of submission status under EP-356/2009 & FEP-06/356/2009 Condition
Table 3.11	Cumulative Summary of Valid Licences and Permits under Contract no. HY/2010/08
Table 3.12	Summary of submission status under EP-356/2009 and FEP-07/356/2009 Condition
Table 4.1	Noise Monitoring Station
Table 4.2	Air Monitoring Station
Table 4.3	Marine Water Quality Stations for Water Quality Monitoring
Table 4.4	Marine Water Quality Monitoring Frequency and Parameters
Table 4.5	Marine Water Quality Stations for Enhanced Water Quality Monitoring
Table 5.1	Noise Monitoring Station for Contract nos. HK/2009/01, HK/2009/02
Table 5.2	Noise Monitoring Station for Contract no. HY/2009/15
Table 5.3	Noise Monitoring Station for Contract no. HY/2009/19
Table 5.4	Noise Monitoring Station for Contract no. HY/2010/08
Table 5.5	Air Monitoring Station for Contract no. HK/2009/01
Table 5.6	Air Monitoring Station for Contract no. HK/2009/02
Table 5.7	Air Monitoring Station for Contract no. HY/2009/15
Table 5.8	Air Monitoring Stations for Contract no. HY/2009/19
Table 5.9	Air Monitoring Stations for Contract no. HK/2012/08
Table 5.10	Air Monitoring Stations for Contract no. HY/2010/08
Table 5.11	Water quality monitoring Stations for contracts with respect to remaining DP3 work
	areas after the completion of DP5 & DP6 in 2012 and intake diversion in 2013
Table 5.12	Water quality monitoringStations for Contract no. HK/2009/01
<i>Table 5.13</i>	Water quality monitoringStations for Contract no. HK/2009/02
Table 5.14	Water quality monitoringStations for Contract no. HK/2012/08
Table 5.15	Water quality monitoring Station for Contract no. HY/2010/08
Table 5.16	Enhance Dissolved Oxygen Monitoring Stations for Contract no. HY/2010/08
Table 5.17	Details of Waste Disposal for Contract no. HK/2009/01
<i>Table 5.18</i>	Details of Waste Disposal for Contract no. HK/2009/02
Table 5.19	Details of Waste Disposal for Contract no. HY/2009/15
<i>Table 5.20</i>	Details of Waste Disposal for Contract no. HY/2009/19
Table 5.21	Details of Waste Disposal for Contract no. HK/2012/08
Table 5.22	Details of Waste Disposal for Contract no. HY/2010/08
Table 8.2	Summary of Environmental Inspections for Contract no. HK/2009/02
Table 8.3	Summary of Environmental Inspections for Contract no. HY/2009/19
Table 8.5	Summary of Environmental Inspections for Contract no. HK/2012/08
Table 8.6	Summary of Environmental Inspections for Contract no. HY/2010/08
Table 9.1	Cumulative Statistics on Complaints
Table 9.2	Cumulative Statistics on Successful Prosecutions
Table 10.1	Construction Activities and Recommended Mitigation Measures in Coming Reporting Month

LIST OF FIGURES

Figure	2.1	Project	Layout
---------------	-----	---------	--------

Figure 2.2 Figure 4.1

Project Organization Chart Locations of Environmental Monitoring Stations

LIST OF APPENDICES

Environmental Mitigation Implementation Schedule
Action and Limit Level
Copies of Calibration Certificates
Monitoring Schedule for Reporting Month and Coming month
Noise Monitoring Results and Graphical Presentations
Air Quality Monitoring Results and Graphical Presentations
Water Quality Monitoring Results and Graphical Presentations
Event Action Plans
Summary for Notification of Exceedance
Complaint Log
Construction Programme of Individual Contracts

3



EXECUTIVE SUMMARY

- i. This is the Environmental Monitoring and Audit (EM&A) Monthly Report September 2018 for the Project of Wan Chai Development Phase II and Central-Wanchai Bypass under Environmental Permit no. EP-356/2009 and Further Environmental permit nos. FEP-02/356/2009, FEP-03/356/2009, FEP-04/356/2009, FEP-06/356/2009, FEP-06/356/2009, FEP-07/356/2009 and FEP-08/356/2009. This report presents the environmental monitoring findings and information recorded during the period of 27 August 2018 to 26 September 2018. The cut-off date of reporting is at 26th of each reporting month.
- ii. In the reporting month, the principal work activities of individual contracts conducted are as follow:

Contract no. HK/2009/02 – Wan Chai Development Phase II – Central – Wan Chai Bypass at Wan Chai East

Removal of TWCR4

Contract no. HY/2009/19- Wan Chai Bypass Tunnel (North Point Section) and Island Eastern Corridor Link

Nil

<u>Contract no. HK/2012/08 – Wan Chai Development Phase II – Central- Wan Chai Bypass at Wan Chai West</u>

• Nil

Contract no. HY/2010/08 - Central - Wan Chai Bypass (CWB) - Tunnel (Slip Road 8)

Nil

Noise Monitoring

- With respect to the shift in major construction site portions at Wan Chai North, the noise monitoring station M1a – Harbour Sports Centre was finely adjusted from East of Harbour Road Sports Centre to West of Harbour Road Sports Centre on 21 June 2016.
- iv. With respect to the demolition of Ex-Harbour Road Sports Centre, the respective noise monitoring station M1a – Harbour Road Sports Centre were finely adjusted on 16 and 25 May 2017 and thereafter to the Footbridge for Harbour Road Sports for noise monitoring.
- v. No action or limit level exceedance was recorded in the reporting period.
- vi. Noise monitoring during daytime and restricted hour were conducted at the stations M1a, M2b, M3a, M4b, M5b and M6 on a weekly basis in the reporting month.



Air Quality Monitoring

- vii. No action or limit level exceedance was recorded in the reporting period.
- viii. With respect to the proposed demolition of the Oil Street Site Office, the respective air quality monitoring station CMA1b Oil Street Site Office was finely adjusted from the Oil Street Site Office to Harbour Grand Hotel Boundary Wall from 05 June 2017 onwards.
- ix. With respect to the proposed demolition of eastern podium of Oil Street Site Office, the respective air quality monitoring station CMA1b Oil Street Site Office was finely adjusted from East podium of the Oil Street Site Office to the West podium of the Oil Street Site Office on 21 December 2016.
- x. 1-hour and 24-hour Total Suspended Particulates (TSP) monitoring were conducted at CMA1b Oil Street Site Office; CMA2a Causeway Bay Community Center; CMA3a CWB PRE Site Office Area; CMA4a Society for the Prevention of Cruelty to Animals; CMA5b Pedestrian Plaza; CMA6a WDII PRE Site Office in the reporting month.

Water Quality Monitoring

- xi. Action and Limit level of water quality monitoring was transited from dry season to wet season from 01 April 2018.
- xii. With respect to the reinstatement of the silt screen system for Cooling Water Intakes P7, P8, P9 and WSD Water Intake RW21, the respective water quality monitoring was reverted to the previous monitoring location for Water Quality Monitoring Station RW21-P789 from water quality stations RW21-P789 East (RW21-P789E) and RW21-P789 West (RW21-P789W) from 25 January 2017 onwards.
- xiii. With respect to the removal of silt screen at WQM station RW21-P789 on 26 November 2016, the respective water quality monitoring at RW21-P789 was adjusted to RW21-P789E and RW21-P789W since 28 November 2016 ebb-tide.
- xiv. With respect to the temporarily suspension of marine construction works at WCR3 Area by Contract HK/2009/02, the installed silt screen for intake group (P7, P8, P9 and WSD21) was removed on 26 November 2016.
- xv. As advised by the Contractor of HK/2009/01, all silt screen remains removal works at P1, P3, P4, P5 and C1 water quality monitoring stations were completed on 8 May 2016.
- xvi. With respect to the marine works undertaken at WCR3 by Contract HK/2009/02, the respective water quality monitoring station C1 associated with Contract HK/2009/01 was updated as in association with Contract HK/2009/01 and Contract HK/2009/02.
- xvii. With respect to the marine works undertaken at CBTS by Contract HY/2010/08, the respective water quality monitoring station C7 associated with Contract HY/2009/15 was updated as in association with Contract HY/2009/15 and Contract HY/2010/08.

Lam Geotechnics Limited

- xviii. With respect to the marine works undertaken at HKCEC2 by Contract HK/2012/08, the respective water quality monitoring station WSD19, P1, P3, P4, and P5 were associated with Contract HK/2012/08.
- xix. As confirmed by WDII RSS, the marine construction works under Contract HK/2009/01 have been completed since 24 July 2017, the monitoring association with Contract HK/2009/01 and relevant reporting has been ceased in the reporting month.
- xx. Enhanced DO monitoring at Windsor House Cooling (Station Ref: C7) was temporarily suspended since 22 October 2014 with respect to the formation of temporary reclamation zone TS3
- xxi. Referring to CWB RSS confirmation on the completion of marine construction activities within the Ex-PCWA area and the completion of the post construction water quality monitoring, the respective Enhance DO Monitoring within Ex-PCWA for monitoring station Ex-PCWA SE and Ex-PCWA SW was temporarily suspended since 07 March 2017 ebb tide onwards.
- xxii. Water quality monitoring station C7 and Enhance DO monitoring station C6 shall be associated with Contract HY/2010/08, upon confirmation of marine construction works completion under Contract HY/2009/15 at CBTS area and Ex-PCWA area since 19 June 2017.
- xxiii. Enhanced DO monitoring at Windsor House Cooling (Station Ref: C7) was resumed from 1 February 2018 onwards with respect to the completion of removal of temporary reclamation zone.
- xxiv. Referring to CWB RSS confirmation on the completion of marine construction activities within the TS3 area and the completion of the post construction water quality monitoring, the respective Enhance DO Monitoring within TS3 for monitoring station C6 and C7 was temporarily suspended since 05 March 2018 onwards.

Table I Summary of Water Quality Monitoring Exceedances in Reporting Month

	Water quality			Mid-f	lood					Mid-	ebb		
Contract no.	monitoring	D	0	Turb	idity	S	S	D	0	Turb	idity	S	S
	Station	AL	LL	AL	LL	AL	LL	AL	LL	AL	LL	AL	LL
HK/2009/02	C1	0	0	0	0	0	0	0	0	0	0	0	0
	WSD19	0	0	0	1	0	0	0	0	1	0	0	0
	P1	0	0	0	0	0	0	0	0	1	1	0	0
HK/2012/08	P3	0	0	0	0	0	0	0	0	0	0	0	0
	P4	0	0	0	0	0	0	0	0	1	0	0	0
	P5	0	0	0	0	0	0	0	0	0	0	0	0
HK/2009/02	RW21-P789	0	0	1	0	0	0	0	0	3	1	1	0
HY/2010/08	C7	0	0	0	0	0	0	0	0	0	0	0	0
То	tal	0	0	1	1	0	0	0	0	6	2	1	0

Remarks:

- 1. The cessation of seawater intake operation for C6 was confirmed on 17 May 2011 and the water quality monitoring at C6 was then terminated since 17 May 2011.
- 4-week post construction water quality monitoring at WSD9, WSD10, WSD15 and WSD17 were completed on 6 Feb 2012 and the water quality monitoring at WSD 10 and WSD15 were temporary suspended since 8 Feb 2012, and WSD9 and WSD17 was implemented with respect to HK/2009/02 from 8 Feb 2012 onwards.
- 3. C8 and C9 were implemented with respect to HY/2009/19 from 28 Jan 2012.
- 4. C8 & C9 were temporary suspended since 4 March 2013.
- 5. WSD7 and WSD20 water quality monitoring were temporarily suspended from 27 Apr 2012.
- 6. C2, C3 C4e and C4w water quality monitoring station was temporarily suspended since 22 Apr 2013
- 7. P1, P3, P4 and P5 were commenced since 24 Apr 2013
- 8. C5e and C5w water quality monitoring station was temporarily suspended since 29 Jul 2013.
- 9. WSD21 water quality monitoring station was temporarily suspended since 12 Mar 2014
- 10. WSD9 and WSD17 water quality monitoring station was temporarily suspended since 8 Sep 2014 flood tide.
- 11. The water quality monitoring station C1 shall be associated with Contract No. HK/2009/02 upon commencement of marine works under DP3 at WCR3 area.
- 12. The water quality monitoring station RW21-P789 was adjusted to RW21-P789E and RW21-P789W since 28 November 2016 ebb-tide.
- 13. The water quality monitoring was reverted to previous monitoring station RW21-P789 from PW21-P789E and RW21-P789W from 25 January 2017 onwards.
- xxv. Due to the hoisting of Amber Rainstorm Warning Signal, the water quality monitoring event on 29 August 2018 during flood and ebb tide and 24 September 2018 during ebb tide were cancelled.
- xxvi. Due to the hoisting of Tropical Storm Signal No. 3, the water quality monitoring event on 12 September 2018 during flood and ebb tide were cancelled.
- xxvii. Due to the hoisting of Tropical Storm Signal No. 3 and No.8, the water quality monitoring event on 17 September 2018 during flood and ebb tide were cancelled.
- xxviii. Due to the access restriction and safety concern, the water quality monitoring station C1, P1, P3, P4 and P5 were temporary suspended from 19 September 2018 onward (P1 and P3 resumed on 24 September 2018; C1, P4 and P5 resumed on 28 September 2018).
- xxix. Total 7 action level exceedance of turbidity, 4 limit level exceedance of turbidity, 1 action level exceedance of SS and 1 limit level of SS were recorded in the reporting period. After the investigation, the exceedances recorded were considered as non-project related. The details of the recorded exceedances can be referred to Section 6.4.

Complaints, Notifications of Summons and Successful Prosecutions

xxx. No environmental complaint was received in the reporting period.

Lam Geotechnics Limited

Site Inspections and Audit

xxxi. The Environmental Team (ET) conducted weekly site inspections for Contract nos. HK/2009/02, HY/2009/19, HK/2012/08 and HY/2010/08 under EP no. EP-356/2009 in the reporting month. Major observations and recommendations made during the audit sessions were rectified by the Contractors. No non-conformance was identified during the site inspections.

Future Key Issues

xxxii. In coming reporting month, the principal work activities of individual contracts are anticipated as follows:

<u>Contract no. HK/2009/02 – Wan Chai Development Phase II – Central – Wan Chai Bypass at</u> Wan Chai East

Removal of TWCR4

<u>Contract no. HY/2009/19- Wan Chai Bypass Tunnel (North Point Section) and Island Eastern</u> <u>Corridor Link</u>

Nil

Contract no. HK/2012/08 – Wan Chai Development Phase II – Central- Wan Chai Bypass at Wan Chai West

Nil

Contract no. HY/2010/08 - Central - Wan Chai Bypass (CWB) - Tunnel (Slip Road 8)

Nil

1 Introduction

1.1 Scope of the Report

- 1.1.1. Lam Geotechnics Limited (LGL) has been appointed to work as the Environmental Team (ET) under Environmental Permit no. EP-356/2009 and Further Environmental permit nos. FEP-02/356/2009, FEP-03/356/2009, FEP-04/356/2009, FEP-06/356/2009, FEP-07/356/2009 and FEP-08/356/2009 to implement the Environmental Monitoring and Audit (EM&A) programme as stipulated in the EM&A Manual of the approved Environmental Impact Assessment (EIA) Report for Wan Chai Development phase II and Central-Wan Chai Bypass (Register No.: AEIAR-125/2008) and in the EM&A Manual of the approved EIA Report for Central-Wan Chai Bypass and Island Eastern Corridor Link (Register No. AEIAR-041/2001).
- 1.1.2. This report presents the environmental monitoring and auditing work carried out in accordance to the Section 10.3 of EM&A Manual and "Environmental Monitoring and Audit Requirements" under Particular Specification Section 27.
- 1.1.3. This report documents the finding of EM&A works for Environmental Permit no. EP-356/2009, Further Environmental Permit no. FEP-02/356/2009, FEP-03/356/2009, FEP-04/356/2009, FEP-06/356/2009, FEP-07/356/2009 and FEP-08/356/2009 during the period of 27 August 2018 to 26 September 2018. The cut-off date of reporting is at 26th of each reporting month.

1.2 Structure of the Report

- **Section 1** *Introduction* details the scope and structure of the report.
- **Section 2 Project Background** summarizes background and scope of the project, site description, project organization and contact details of key personnel during the reporting period.
- Section 3 Status of Regulatory Compliance summarizes the status of valid Environmental Permits / Licenses during the reporting period.
- **Section 4** *Monitoring Requirements* summarizes all monitoring parameters, monitoring methodology and equipment, monitoring locations, monitoring frequency, criteria and respective event and action plan and monitoring programmes.
- **Section 5** *Monitoring Results* summarizes the monitoring results obtained in the reporting period.
- **Section 6 Compliance Audit** summarizes the auditing of monitoring results, all exceedances environmental parameters.
- Section 7 Cumulative Construction Impact due to the Concurrent Projects summarizes the relevant cumulative construction impact due to the concurrent activities of the concurrent Projects.
- **Section 8 Environmental Site Audit** summarizes the findings of weekly site inspections undertaken within the reporting period, with a review of any relevant follow-up actions within the reporting period.
- Section 9 Complaints, Notification of summons and Prosecution summarizes the cumulative statistics on complaints, notification of summons and prosecution
- Section 10 Conclusion



2 Project Background

2.1 Background

- 2.1.1. "Wan Chai Development phase II and Central-Wan Chai Bypass" and "Central-Wan Chai Bypass and Island Eastern Corridor Link" (hereafter called "the Project") are Designed Project (DP) under the Environmental Impact Assessment Ordinance (Cap. 499) (EIAO). The Environmental Impact Assessment (EIA) Reports for Central-Wan Chai Bypass and Island Eastern Corridor Link (Register No. AEIAR-041/2001) and Wan Chai Development phase II and Central-Wan Chai Bypass (Register No.: AEIAR-125/2008) have been approved on 31 August 2001 and 11 December 2008 respectively.
- 2.1.2. The key purpose of Wan Chai Development Phase II (WDII) is to provide land at Wan Chai North and North Point for construction of the Central-Wan Chai Bypass and Island Eastern Corridor Link (CWB). Land formed under the project will be developed as a world-class waterfront promenade joining that at the new Central waterfront for public enjoyment.
- 2.1.3. There is a compelling and present need for the CWB to provide relief to the very congested east-west Connaught Road Central/Harcourt Road / Gloucester Road Corridor (the Corridor) which is currently operating beyond its capacity. The CWB will provide relief to the existing congestion along the Corridor and cater for the anticipated growth of traffic on Hong Kong Island. Without the CWB and its access roads, there will not be sufficient capacity to serve the heavy traffic demands at both strategic and local levels.

2.2 Scope of the Project and Site Description

- 2.2.1. The Project is located mainly in Wan Chai North, Causeway Bay and North Point, and is demarcated by Gloucester Road and Victoria Park Road to the south, Fenwick Pier Street to the west and Tong Shui Road Interchange to the east, as shown in <u>Figure 2.1.</u>
- 2.2.2. The study area encompasses existing developments along the Wan Chai, Causeway Bay and North Point shorelines. Major land uses include the Hong Kong Convention & Exhibition Centre (HKCEC) Extension, the Wan Chai Ferry Pier, the ex-Wan Chai Public Cargo Working Area (ex-PCWA), the Royal Hong Kong Yacht Club (RHKYC), the Police Officers' Club, the Causeway Bay Typhoon Shelter (CBTS) and commercial and residential developments.

2.2.3. The scope of the Project comprises:

• Land formation for key transport infrastructure and facilities, including the Trunk Road (i.e. CWB) and the associated slip roads for connection to the Trunk Road and for through traffic from Central to Wan Chai and Causeway Bay. The land formed for the above transport infrastructure will provide opportunities for the development of an attractive waterfront promenade for the enjoyment of the public



- Reprovisioning / protection of the existing facilities and structures affected by the land formation works mentioned above
- Extension, modification, reprovisioning or protection of existing storm water drainage outfalls, sewerage outfalls and watermains affected by the revised land use and land formation works mentioned above
- Upgrading of hinterland storm water drainage system and sewerage system, which would be rendered insufficient by the land formation works mentioned above
- Provision of the ground level roads, flyovers, footbridges, necessary transport facilities and the associated utility services
- Construction of the new waterfront promenade, landscape works and the associated utility services
- The Trunk Road (i.e. CWB) within the study area and the associated slip roads for connection to the Trunk Road.
- 2.2.4. The project also contains various Schedule 2 DPs that, under the EIAO, require Environmental Permits (Eps) to be granted by the DEP before they may be either constructed or operated. *Table 2.1* summarises the five individual DPs under this Project. *Figure 2.1* shows the locations of these Schedule 2 DPs.

Table 2.1 Schedule 2 Designated Projects under this Project

Item	Designated Project	EIAO Reference	Reason for inclusion
DP1	Central-Wanchai Bypass (CWB) including its road tunnel and slip roads	Schedule 2, Part I, A.1 and A.7	Trunk road and road tunnel more than 800 m in length
DP2	Road P2 and other roads which are classified as primary/district distributor roads	Schedule 2, Part I, A.1	Primary / district distributor roads
DP3	Reclamation works including associated dredging works	Schedule 2, Part I, C.1 and C.12	Reclamation more than 5 ha in size and a dredging operation less than 100 m from a seawater intake point
DP5	Wan Chai East Sewage Outfall	Schedule 2, Part I, F.5 and F.6	Submarine sewage pipelines with a total diameter more than 1,200 mm and include a submarine sewage outfall
DP6	Dredging for the Cross-harbour Water Mains from Wan Chai to Tsim Sha Tsui	Schedule 2, Part I, C.12	A dredging operation less than 100 m from a seawater intake point



2.3 Division of the Project Responsibility

- 2.3.1. Due to the multi-contract nature of the Project, there are a number of contracts sub-dividing the whole works area into different work areas to be commenced. Contractors of individual contracts will be required by the EP holder to apply Further Environmental Permits (FEP) such that the impact monitoring stations are sub-divided accordingly to facilitate the implementation of EM&A programme and to streamline the EM&A reporting for individual FEP holders correspondingly.
- 2.3.2. The details of individual contracts are summarized in *Table 2.2*.

Table 2.2 Details of Individual Contracts under the Project

Contract No.	Contract Title	Associated DP(s)	Construction Commencement Date
HK/2009/01	Wan Chai Development Phase II – Central –Wanchai Bypass at Hong Kong Convention and Exhibition Centre	DP3, DP6	23 July 2010 (Completed)
	Convention and Exhibition Centre	DP1, DP2	25 August 2011 (Completed)
HK/2009/02	Wan Chai Development Phase II – Central –	DP3, DP5	5 July 2010
	Wan Chai Bypass at WanChai East		26 April 2011
HY/2009/11	Wan Chai Development Phase II and Central – Wan Chai Bypass – North Point Reclamation	DP3	17 March 2010 (Completed)
HY/2009/15	Central-Wanchai Bypass – Tunnel (Causeway Bay Typhoon Shelter Section)	DP3	10 November 2010 (Completed)
		DP1	13 July 2011 (Completed)
HK/2010/06	Wan Chai Development Phase II-Central-Wan Chai Bypass over MTR Tsuen Wan Line	DP3	22 March 2011 (Completed)
04/HY/2006	Reconstruction of Bus Terminus near Man Yiu Street and Man Kwong Street	DP1	September 2010 (Completed)
HY/2009/17	Central – Wan Chai Bypass (CWB) at FEHD Whitfield Depot – Advanced piling works.	DP1	5 October 2010 (Completed)
HY/2009/18	Central – Wan Chai Bypass (CWB) – Central Interchange	DP1	21 April 2011 (Completed)
HY/2009/19	Central – Wanchai Bypass Tunnel (North Point Section) and Island Eastern Corridor Link	DP1	24 March 2011

Lam Geotechnics Limited

Contract No. HK/2015/01 Wanchai Development Phase II and Central-Wanchai Bypass Sampling, Field Measurement and testing Works (Stage 3) Monthly EM&A Report (September 2018)

Contract No.	Contract Title	Associated DP(s)	Construction Commencement Date
HK/2012/08	Wan Chai Development Phase II Central- Wan Chai Bypass at Wan Chai West	DP1,DP2, DP3	10 March 2014
HY/2010/08	Central- Wanchai Bypass Tunnel – Tunnel (Slip Road 8)	DP1, DP2, DP3	21 March 2013
HY/2011/08	Central-Wan Chai Bypass (CWB) – Tunnel Buildings, Systems and Fittings, and Works Associated with Tunnel Commissioning	DP1	8 October 2014

2.4 Project Organization and Contact Personnel

- 2.4.1. Civil Engineering and Development Department and Highways Department are the overall project controllers for the Wan Chai Development Phase II and Central-Wan Chai Bypass respectively. For the construction phase of the Project, Project Engineer, Contractor(s), Environmental Team and Independent Environmental Checker are appointed to manage and control environmental issues.
- 2.4.2. The proposed project organization and lines of communication with respect to environmental protection works are shown in *Figure 2.2*. Key personnel and contact particulars are summarized in *Table 2.3*:

Table 2.3 Contact Details of Key Personnel

Party	Role	Post	Name	Contact No.	Contact Fax
AECOM	Engineer's Representative for WDII	Chief Resident Engineer	Ms. Gloria Tang	2587 1778	2587 1877
	Engineer's Representative for CWB	Principal Resident Engineer	Mr. Peter Poon	3912 3388	3912 3328
Chun Wo –	Contractor under	Project Manager	Mr. Paul Yu	3658 3085	2827 9996
CRGL Joint Venture	Contract no. HK/2009/02	Quality & Environmental Manager	Mr. C.P. Ho	9191 8856	
China State	Contractor under	Project Director	Mr. Chris Leung	3557 6393	2566 2192
Construction Engineering	Contract no. HY/2009/15	Site Agent	Mr. Patrick Ho	3557 6405	
(HK) Ltd.	11172900710	Construction Manager	Mr. Tom Tong	3557 6415	
		Environmental Officer	Mr. Desmond Ho	3557 6347	
		Environmental Supervisor	Mr. Gordon Lai	6145 6365	
Chun Wo –	Contractor under	Project Manager	Mr. David Lau	3758 8879	3757 8901
CRGL – MBEC_Joint	Contract no. HY/2009/19	Site Agent	Mr. William Luk	3758 6868	
Venture	111/2003/13	Deputy Site Agent	Mr. Andy Chan	9879 4325	



Lam Geotechnics Limited

Contract No. HK/2015/01 Wanchai Development Phase II and Central-Wanchai Bypass Sampling, Field Measurement and testing Works (Stage 3) Monthly EM&A Report (September 2018)

Party	Role	Post	Name	Contact No.	Contact Fax
Lam	Environmental	Environmental	Mr. Raymond Dai	2882 3939	2882 3331
Geotechnics	Team (ET)	Team Leader			
Limited		(ETL)			

2.4.3. In the reporting month, the principal work activities of individual contracts conducted are as follow:

Contract no. HK/2009/02 – Wan Chai Development Phase II – Central – Wan Chai Bypass at Wan Chai East

Removal of TWCR4

Contract no. HY/2009/19- Wan Chai Bypass Tunnel (North Point Section) and Island Eastern Corridor Link

Ni

Contract no. HK/2012/08 – Wan Chai Development Phase II – Central- Wan Chai Bypass at Wan Chai West

Nil

Contract no. HY/2010/08 - Central - Wan Chai Bypass (CWB) - Tunnel (Slip Road 8)

- Nil
- 2.4.4. In coming reporting month, the principal work activities of individual contracts are anticipated as follows:

Contract no. HK/2009/02 – Wan Chai Development Phase II – Central – Wan Chai Bypass at Wan Chai East

Removal of TWCR4

Contract no. HY/2009/19- Wan Chai Bypass Tunnel (North Point Section) and Island Eastern Corridor Link

Nil

<u>Contract no. HK/2012/08 – Wan Chai Development Phase II – Central- Wan Chai Bypass at Wan Chai West</u>

Nil

Contract no. HY/2010/08 -Central - Wan Chai Bypass (CWB) -Tunnel (Slip Road 8)

Nil



3 Status of Regulatory Compliance

3.1 Status of Environmental Licensing and Permitting under the Project

3.1.1. A summary of the current status on licences and/or permits on environmental protection pertinent to the Project is shown in *Table 3.1*.

Table 3.1 Summary of the current status on licences and/or permits on environmental protection pertinent to the Project

Permits and/or Licences	Reference No.	Issued Date	Status
Environmental Permit	EP-356/2009	30 Jul 2009	Valid
Environmental Permit	EP-364/2009/E	22 Dec 2016	Valid
Environmental Permit	EP-376/2009	13 Nov 2010	Valid
Further Environmental Permit	FEP-01/356/2009	18 Feb 2010	Surrendered
Further Environmental Permit	FEP-02/356/2009	24 Mar 2010	Surrendered
Further Environmental Permit	FEP-03/356/2009	24 Mar 2010	Valid
Further Environmental Permit	FEP-04/356/2009	22 Nov 2010	Valid
Further Environmental Permit	FEP-05/356/2009	24 Mar 2011	Surrendered
Further Environmental Permit	FEP-01/364/2009	24 Mar 2010	Valid
Further Environmental Permit	FEP-02/364/2009	21 Apr 2010	Valid
Further Environmental Permit	FEP-03/364/2009	12 Jul 2010	Surrendered
Further Environmental Permit	FEP-04/364/2009/A	14 Oct 2010	Surrendered
Further Environmental Permit	FEP-05/364/2009/A	15 Nov 2010	Valid
Further Environmental Permit	FEP-06/364/2009/A	22 Nov 2010	Valid
Further Environmental Permit	FEP-07/364/2009/B	20 Sep 2012	Surrendered
Further Environmental Permit	FEP-07/364/2009/D	24 Nov 2015	Valid
Further Environmental Permit	FEP-08/364/2009/A	15 Jun 2012	Surrendered
Further Environmental Permit	FEP-06/356/2009	5 Mar 2013	Valid

Permits and/or Licences	Reference No.	Issued Date	Status
Further Environmental Permit	FEP-07/356/2009	26 July 2013	Valid
Further Environmental Permit	FEP-09/364/2009/B	5 March 2013	Valid
Further Environmental Permit	FEP-10/364/2009/B	26 July 2013	Valid
Further Environmental Permit	FEP-08/356/2009	1 Aug 2016	Valid
Further Environmental Permit	FEP-11/364/2009/E	22 Dec 2016	Valid





- 3.1.2. Due to the multi-contract nature of the Project, the status of permits and/or licences under the individual contract(s) are presented as below:
 - <u>Contract no. HK/2009/02 Wan Chai Development Phase II Central Wan Chai Bypass at WanChai East</u>
- 3.1.3. Summary of the current status on licences and/or permits on environmental protection pertinent and submission for contract no. HK/2009/02 under FEP-03/356/2009 are shown in *Table 3.4* and *Table 3.5*.

Table 3.4 Cumulative Summary of Valid Licences and Permits under Contract no. HK/2009/02

Permits and/or Licences	Reference No.	Issued Date	Valid Period/ Expiry Date	Status
Further Environmental	FEP-03/356/2009	24 Mar 2010	N/A	Valid
Permit	FEP-01/364/2009	24 Mar 2010	N/A	Valid
Notification of Works Under APCO	313962	2 Feb 2010	N/A	Valid
	GW-RS0296-18	10 Apr 2018	23 Apr 2018 to 22 Oct 2018	Valid
Construction Noise Permit (CNP) for non-piling	GW-RS0647-18	26 Jul 2018	28 Jul 2018 to 22 Oct 2018	Valid
equipment	GW-RS0674-18	31 Jul 2018	2 Aug 2018 to 31 Jan 2018	Valid
	GW-RS0713-18	14 Aug 2018	16 Aug 2018 to 14 Feb 2019	Valid
Discharge Licence	WT00022295-2015	12 Aug 2015	31 July 2020	Valid
Diconarge Licence	WT00025276-2016	19 Sep 2016	31 July 2021	Valid
Billing Account under Waste Disposal Ordinance (Land)	7010255	10 Feb 2010	N/A	Valid
Billing Account under Waste Disposal Ordinance (Marine)	7011496	6 Oct 2010	N/A	Valid
Registration as Chemical Waste Producer (Wan Chai)	WPN5213-135-C3593-01	10 Mar 2010	N/A	Valid
Registration as Chemical Waste Producer (TKO 137)	WPN5213-839-C3593-02	22 Sep 2010	N/A	Valid

Table 3.5 Summary of submission status under FEP-03/356/2009 Condition

EP Condition	Submission	Date of Submission
Condition 1.12	Commencement Date of Construction of Marine Works	8 April 2010
Condition 2.6	Management Organization of Main Construction Companies	10 April 2010
Condition 2.7	Works Schedule and Location Plans	8 April 2010
Condition 2.8	Silt Curtain Deployment Plan (Revision O)	24 May 2018
	Silt Screen Deployment Plan	21 April 2010
Condition 2.9	Supplementary Information for Existing WSD Salt Water Intakes at Quarry Bay and Sai Wan Ho	5 Oct 2010
	Silt Screen Deployment Plan (Revision F)	23 Nov 2016
Condition 2.17	Noise Management Plan	6 May 2010
	Landscape Plan (Decorative Screen Hoarding)	11 May 2010
Condition 2.18	Landscape Plan (Control of Night Time Lighting)	2 June 2010
	Landscape Plan (Combined Version)	20 July 2011
	Landscape Plan (Combined Version)	5 Aug 2011
	Acknowledge of Submission	22 Aug 2011



<u>Contract no. HY/2009/15 – Central-Wanchai Bypass – Tunnel (Causeway Bay Typhoon Shelter Section)</u>

3.1.4. Summary of the current status on licences and/or permits on environmental protection pertinent and submission for contract no. HY/2009/15 under FEP-04/356/2009 are shown in *Table 3.6* and *Table 3.7*.

Table 3.6 Cumulative Summary of Valid Licences and Permits under Contract no. HY/2009/15

Permits and/or Licences	Reference No.	Issued Date	Valid Period/ Expiry Date	Status
Further Environmental Permit	FEP-04/356/2009	22 Nov 2010	N/A	Valid
Notification of Works Under APCO	321822	24 Sep 2010	N/A	Valid
Registration as a Chemical Waste Producer	WPN5213-147-C1169-35	15 Nov 2010	N/A	Valid
Billing Account under Waste Disposal Ordinance	7011553	30 Sep 2010	N/A	Valid

Table 3.7 Summary of submission status under FEP-04/356/2009 Condition

FEP Condition	Submission	Date of
		Submission
Condition 2.6	Management Organization of Main Construction Companies	30 Sep 2010
	Amendment for Management Organization of Main Construction Companies	16 May 2011
Condition 2.7	Works Schedule and Location Plans	27 Oct 2010
	Amendment for Works Schedule and Location Plans	12 Nov 2010
Condition 2.8	Silt Curtain Deployment Plan	30 Nov 2010
	Amendment for Silt Curtain Deployment Plan	24 Feb 2011
	Amendment for Silt Curtain Deployment Plan	11 May 2011
	Amendment for Silt Curtain Deployment Plan	11 Sep 2012
	Amendment for Silt Curtain Deployment Plan	30 Oct 2012
Condition 2.9	Silt Screen Deployment Plan	19 Oct 2010
	Amendment for Silt Screen Deployment Plan	18 Feb 2011
	Amendment for Silt Screen Deployment Plan	15 Jun 2011
Condition 2.18	Proposal for the Removal of Odorous Sediment and Slime	13 Jan 2011
	Amendment for Proposal for the Removal of Odorous Sediment and Slime	8 Mar 2011
	Amendment for Proposal for the Removal of Odorous Sediment and Slime	2 Aug 2011
Condition 2.21	Landscape Plan	18 Feb 2011
Condition 2.23	Noise Management Plan	20 Oct 2010
Solidition 2.20	Amendment for Noise Management Plan	27 Jan 2011



<u>Contract no. HY/2009/19 – Central- Wan Chai Bypass Tunnel (North Point Section) and Island</u> <u>Eastern Corridor Link</u>

3.1.5. Summary of the current status on licences and/or permits on environmental protection pertinent for contract no. HY/2009/19 is shown in *Table 3.8*

Table 3.8 Cumulative Summary of Valid Licences and Permits under Contract no. HY/2009/19

Permit / Licence / Notification / Approval	Reference No.	Issued Date	Valid Period / Expiry date	Status
Further Environmental Permit	FEP-07/364/2009/D	24 Nov 2015	N/A	Valid
Notification of Works Under APCO	326160	24 Jan 2011	N/A	Valid
Notification of Works (further proposed change to the particulars) Under APCO	415587	11 Apr 2017	N/A	Valid
Construction Noise Permit (CNP) for piling equipment	-	-	-	-
Construction Noise Permit (CNP) (IEC Road Modification for Middle Section)	GW-RS0702-18	9 Aug 2018	12 Aug 2018 to 31 Oct 2018	Valid
Construction Noise Permit (CNP) (For IEC Westbound)	GW-RS0870-18	24 Sep 2018	26 Sep 2018 to 30 Nov 2018	Valid
Construction Noise Permit (CNP) (For IEC Westbound)	GW-RS0679-18	3 Aug 2018	6 Aug 2018 to 25 Sep 2018	Valid
C&D Waste Disposal	7012306	10 Feb 2011	N/A	-
Vessel Disposal	7013285	21 July 2011	N/A	-
Registration as Chemical Waste Producer	5213-151-C3654-01	24 Mar 2011	N/A	-



<u>Contract no. HK/2012/08 – Wan Chai Development Phase II – Central- Wan Chai Bypass at Wan Chai West</u>

3.1.6. Summary of the current status on licences and/or permits on environmental protection pertinent and submission for contract no. HK/2012/08 under FEP-08/356/2009 are shown in *Table 3.9* and *Table 3.10*.

Table 3.9 Cumulative Summary of Valid Licences and Permits under Contract no. HK/2012/08

Permits and/or Licences	Reference No.	Issued Date	Valid Period/ Expiry Date	Status
Further Environmental	FEP-06/356/2009	5 Mar 2013	N/A	Valid
Permit	FEP-08/356/2009	1 Aug 2016	N/A	Valid
Notification of Works Under APCO	355439	4 Feb 2013	N/A	Valid
Registration as a Chemical Waste Producer	5213-134-C3790-01	30 Jun 2016	N/A	Valid
Billing Account under Waste Disposal Ordinance	7016883	18 Feb 2013	N/A	Valid
Water Discharge Licence	WT00020594-2014	22 Dec 2014	31 Jan 2019	Valid
	GW-RS0732-18	17 Aug 2018	26 Aug 2018 to 25 Feb 2019	Valid
Construction Noise Permit	GW-RS0597-18	10 Jul 2018	13 Jul 2018 to 12 Jan 2019	Valid
	GW-RS0600-18	10 Jul 2018	12 Jul 2018 to 11 Jan 2019	Valid
	GW-RS0243-18	27 Mar 2018	5 Apr 2018 to 4 Oct 2018	Valid

Table 3.10 Summary of submission status under EP-356/2009 and FEP-06/356/2009 Condition

FEP Condition	Submission	Date of Submission
Condition 2.8	Silt Curtain Deployment Plan (Rev. 3)	Submitted on 25 Nov 2013 was returned to CSLJV by EPD.
Condition 2.9	Silt Screen Deployment Plan (Rev. 3)	Generally in order as commented by EPD on 19 Sep 2013
Condition 2.23	Noise Management Plan (Rev. 2)	Generally in order as commented by EPD on 15 Aug 2013
Condition 2.24	Landscape Plan (Rev. 3)	Generally in order as commented by EPD on 31 Oct 2013

Contract no. HY/2010/08 - Central - Wan Chai Bypass (CWB) - Tunnel (Slip Road 8)

3.1.7. Summary of the current status on licences and/or permits on environmental protection pertinent and submission for contract no. HY/2010/08 under FEP-07/356/2009 are shown in Table 3.11 and Table 3.12.

Table 3.11 Cumulative Summary of Valid Licences and Permits under Contract no. HY/2010/08

Permits and/or Licences	Reference No.	Issued Date	Valid Period/ Expiry Date	Status
Further Environmental Permit	FEP-07/356/2009	26 Jul 2013	NA	Valid
Tartier Environmentari ennic	FEP-10/364/2009/B	26 Jul 2013	NA	Valid
Notification of Works Under APCO	357176	2 Apr 2013	N/A	Valid
Registration as a Chemical Waste Producer	WPN5213-147-C1169-44	27 Mar 2013	N/A	Valid
Billing Account under Waste Disposal Ordinance	7017170	27 Mar 2013	N/A	Valid
Billing Account under Waste Disposal Ordinance (Dumping by Vessel)	7020947	22 Dec 2014	N/A	Valid.
Water Discharge Licence	WT00031281-2018	31 Jul 2018	31 Jul 2018 to 31 Jul 2023	Valid
Trace District Election	WT00028744-2017	4 Aug 2017	4 Aug 2017 to 31 Aug 2019	Valid
Construction Noise Permit	GW-RS0812-18	7 Sep 2018	12 Sep 2018 to 10 Mar 2019	Valid

Table 3.12 Summary of submission status under EP-356/2009 and FEP-07/356/2009 Condition

FEP Condition	Submission	Date of Submission
Condition 2.8	Silt Curtain Deployment Plan (Rev 3)	24 Dec 2014
Condition 2.9	Silt Screen Deployment Plan (Rev 3)	21 Nov 2017
Condition 2.23	Noise Management Plan (Rev 2)	25 Mar 2014
Condition 2.24	Landscape Plant (Rev 2)	23 Sep 2014



4 Monitoring Requirements

4.1 Noise Monitoring

NOISE MONITORING STATIONS

4.1.1. The noise monitoring stations for the Project are listed and shown in *Table 4.1* and *Figure 4.1*.

**Appendix 4.1 shows the established Action/Limit Levels for the monitoring works.

Table 4.1 Noise Monitoring Station

Station	Description
M1a	Footbridge for Ex-Harbour Road Sports Centre*
M2b	Noon Gun Area
МЗа	Tung Lo Wan Fire Station
M4b	Victoria Centre
M5b	City Garden
M6	HK Baptist Church Henrietta Secondary School

Remarks*: With respect to the demolition of Ex-Harbour Road Sports Centre, the respective noise monitoring station M1a – Harbour Road Sports Centre were finely adjusted on 16 and 25 May 2017 and thereafter to the Footbridge for Harbour Road Sports for noise monitoring

NOISE MONITORING PARAMETERS, FREQUENCY AND DURATION

- 4.1.2. The construction noise level shall be measured in terms of the A-weighted equivalent continuous sound pressure level (L_{eq}). L_{eq (30 minutes)} shall be used as the monitoring parameter for the time period between 0700 and 1900 hours on normal weekdays. For all other time periods, L_{eq (5 minutes)} shall be employed for comparison with the Noise Control Ordinance (NCO) criteria. Supplementary information for data auditing, statistical results such as L10 and L90 shall also be obtained for reference.
- 4.1.3. Noise monitoring shall be carried out at all the designated monitoring stations. The monitoring frequency shall depend on the scale of the construction activities. The following is an initial guide on the regular monitoring frequency for each station on a weekly basis when noise generating activities are underway:
 - One set of measurements between 0700 and 1900 hours on normal weekdays.
- 4.1.4. If construction works are extended to include works during the hours of 1900 0700 as well as public holidays and Sundays, additional weekly impact monitoring shall be carried out during



respective restricted hours periods. Applicable permits under NCO shall be obtained by the Contractor.

MONITORING EQUIPMENT

- 4.1.5. As referred to in the Technical Memorandum ™ issued under the NCO, sound level meters in compliance with the International Electrotechnical Commission Publications 651: 1979 (Type 1) and 804: 1985 (Type 1) specifications shall be used for carrying out the noise monitoring. Immediately prior to and following each noise measurement the accuracy of the sound level meter shall be checked using an acoustic calibrator generating a known sound pressure level at a known frequency. Measurements may be accepted as valid only if the calibration level from before and after the noise measurement agree to within 1.0 dB.
- 4.1.6. Noise measurements shall not be made in fog, rain, wind with a steady speed exceeding 5 m/s or wind with gusts exceeding 10 m/s. The wind speed shall be checked with a portable wind speed meter capable of measuring the wind speed in m/s.

4.2 Air Monitoring

AIR QUALITY MONITORING STATIONS

4.2.1. The air monitoring stations for the Project are listed and shown in *Table 4.2* and *Figure 4.1*. *Appendix 4.1* shows the established Action/Limit Levels for the monitoring works.

Table 4.2 Air Monitoring Station

Station ID	Monitoring Location	Description
CMA1b	Harbour Grand Hotel Boundary Wall**	North Point
CMA2a	Causeway Bay Community Centre	Causeway Bay
CMA3a	CWB PRE Site Office *	Causeway Bay
CMA4a	Society for the Prevention of Cruelty to Animals	Wan Chai
CMA5b	Pedestrian Plaza***	Wan Chai
CMA6a	WDII PRE Site Office *	Wan Chai

Remarks*: As per the ENPC meeting in March 2011, the monitoring stations CMA3a – Future CWB site office at Wanchai Waterfront Promenade was renamed as remark.

Remarks**: The location ID of monitoring station CMA1b was updated as "Harbour Grand Hotel Boundary Wall" from 05 June 2017 onwards.



Lam Geotechnics Limited

Remarks***: The station ID and monitoring location was updated in December 2014 with respect to monitoring station relocation.

AIR MONITORING PARAMETERS, FREQUENCY AND DURATION

- 4.2.2. One-hour and 24-hour TSP levels should be measured to indicate the impacts of construction dust on air quality. The 24-hour TSP levels shall be measured by following the standard high volume sampling method as set out in the Title 40 of the Code of Federal Regulations, Chapter 1 (Part 50), Appendix B.
- 4.2.3. All relevant data including temperature, pressure, weather conditions, elapsed-time meter reading for the start and stop of the sampler, identification and weight of the filter paper, and any other local atmospheric factors affecting or affected by site conditions, etc., shall be recorded down in detail.
- 4.2.4. For regular impact monitoring, the sampling frequency of at least once in every six-days, shall be strictly observed at all the monitoring stations for 24-hour TSP monitoring. For 1-hour TSP monitoring, the sampling frequency of at least three times in every six-days should be undertaken when the highest dust impact occurs.

SAMPLING PROCEDURE AND MONITORING EQUIPMENT

- 4.2.5. High volume samplers (HVSs) in compliance with the following specifications shall be used for carrying out the 1-hour and 24-hour TSP monitoring:
 - 0.6 1.7 m3 per minute adjustable flow range;
 - equipped with a timing / control device with +/- 5 minutes accuracy for 24 hours operation;
 - installed with elapsed-time meter with +/- 2 minutes accuracy for 24 hours operation;
 - capable of providing a minimum exposed area of 406 cm2;
 - flow control accuracy: +/- 2.5% deviation over 24-hour sampling period;
 - equipped with a shelter to protect the filter and sampler;
 - incorporated with an electronic mass flow rate controller or other equivalent devices;
 - equipped with a flow recorder for continuous monitoring;
 - provided with a peaked roof inlet;
 - incorporated with a manometer;
 - able to hold and seal the filter paper to the sampler housing at horizontal position;
 - · easily changeable filter; and
 - capable of operating continuously for a 24-hour period.
- 4.2.6. Initial calibration of dust monitoring equipment shall be conducted upon installation and thereafter at bi-monthly intervals. The transfer standard shall be traceable to the internationally recognized primary standard and be calibrated annually. The concern parties such as IEC



shall properly document the calibration data for future reference. All the data should be converted into standard temperature and pressure condition.

LABORATORY MEASUREMENT / ANALYSIS

- 4.2.7. A clean laboratory with constant temperature and humidity control, and equipped with necessary measuring and conditioning instruments to handle the dust samples collected, shall be available for sample analysis, and equipment calibration and maintenance. The laboratory should be HOKLAS accredited.
- 4.2.8. An alternative non-HOKLAS accredited laboratory was set-up for carrying out the laboratory analysis, the laboratory equipment was approved by the ER on 8 February 2011 and the measurement procedures were witnessed by the IEC. Any measurement performed by the laboratory was be demonstrated to the satisfaction of the ER and IEC. IEC shall regularly audit to the measurement performed by the laboratory to ensure the accuracy of measurement results.
- 4.2.9. Filter paper of size 8" x 10" shall be labelled before sampling. It shall be a clean filter paper with no pinholes, and shall be conditioned in a humidity-controlled chamber for over 24-hours and be pre-weighed before use for the sampling.
- 4.2.10. After sampling, the filter paper loaded with dust shall be kept in a clean and tightly sealed plastic bag. The filter paper shall then be returned to the laboratory for reconditioning in the humidity controlled chamber followed by accurate weighing by an electronic balance with readout down to 0.1 mg. The balance shall be regularly calibrated against a traceable standard.
- 4.2.11. All the collected samples shall be kept in a good condition for 6 months before disposal.

IMPACT MONITORING FOR ODOUR PATROL

- 4.2.12. Odour patrols along the shorelines of Causeway Bay Typhoon Shelter and ex-Wan Chai Public Cargo Working Area when there is temporary reclamation in Causeway Bay Typhoon Shelter and/or in the ex-Wan Chai Public Cargo Working Area, or when there is dredging of the odorous sediment and slime at the south-western corner of the Causeway Bay Typhoon Shelter. Odour patrols will be carried out at bi-weekly intervals during July, August and September by a qualified person of the ET who shall:
 - be at least 16 years of age;
 - be free from any respiratory illnesses; and
 - not be allowed to smoke, eat, drink (except water) or use chewing gum or sweets 30 min
 - before and during odour patrol



- 4.2.13. Odour patrol shall be conducted by independent trained personnel / competent persons patrolling and sniffing around the shore as shown in *Figure 4.1* to detect any odour at the concerned hours (afternoon is preferred for higher daily temperature).
- 4.2.14. The qualified person will use the nose (olfactory sensor) to sniff odours at different locations. The main odour emission sources and the areas to be affected by the odour nuisance will be identified.
- 4.2.15. The perceived odour intensity is to be divided into 5 levels which are ranked in the descending order as follows:
 - 0 Not detected. No odour perceived or an odour so weak that it cannot be easily characterized or described:
 - 1 Slight Identifiable odour, and slight chance to have odour nuisance;
 - 2 Moderate Identifiable odour, and moderate chance to have odour nuisance;
 - 3 Strong Identifiable, likely to have odour nuisance;
 - 4 Extreme Severe odour, and unacceptable odour level.
- 4.2.16. The findings including odour intensity, odour nature and possible odour sources, and also the local wind speed and direction at each location will be recorded. In addition, some relevant meteorological and tidal data such as daily average temperature, and daily average humidity, on that surveyed day will be obtained from the Hong Kong Observatory Station for reference. The Action and Limit levels for odour patrol are shown in *Appendix 4.1*.
- 4.2.17. The qualified odour patrol member has individual n-butanol thresholds complied with the requirement of European Standard Method of Air Quality Determination of Odour Concentration by Dynamic Olfactometry (EN13725) in the range of 20 to 80 ppb.

4.3 Water Quality Monitoring

- 4.3.1. The EIA Report has identified that the key water quality impact would be associated with the dredging works during the construction phase. Marine water quality monitoring for dissolved oxygen (DO), suspended solid (SS) and turbidity is therefore recommended to be carried out at selected WSD flushing water intakes. The impact monitoring should be carried out during the proposed dredging works to ensure the compliance with the water quality standards.
- 4.3.2. The updated EM&A Manual for EP-356/2009 (Version in March 2011) is approval by EPD on 29 April 2011. As such, the Action Level and Limit Level for the wet season (April – September) will be effected and applied to the water quality monitoring data from 30 April 2011.

Water Quality Monitoring Stations

4.3.3. Water quality monitoring was undertaken at 8 monitoring stations for WSD salt water intakes and cooling water intakes along the seafront of the Victoria Harbour in the reporting month.



The proposed water quality monitoring stations of the Project are shown in *Table 4.3* and *Figure 4.1*. Appendix 4.1 shows the established Action/Limit Levels for the monitoring works.

Table 4.3 Marine Water Quality Stations for Water Quality Monitoring

Station Ref.	Location	Easting	Northing
WSD Salt Water Intake			
WSD19	Sheung Wan	833415.0	816771.0
Cooling Water Int	ake	1	
C1	HKCEC Extension	835885.6	816223.0
C7	Windsor House	837193.7	816150.0
P1	HKCEC Phase I	835774.7	816179.4
P3	The Academy of performing Arts	835824.6	816212.0
P4	Shui on Centre	835865.6	816220.0
P5	Government Buildings	835895.2	816215.2
	(Wanchai Tower / Revenue		
	Tower / Immigration Tower)		
Cooling Water Intake / WSD Salt Water Intake			
RW21-P789	Great Eagle Centre/ Sun Hung Kai	836268.0	816020.0
	Centre/ WSD Wanchai salt water		
	intake / China Resources Building		

- Remarks: The cessation of seawater intake operation for C6 was confirmed on 17 May 2011 and the water quality monitoring at C6 was then terminated since 17 May 2011.
 - 4-week post construction water quality monitoring at WSD9, WSD10, WSD15 and WSD17 were completed on 6 Feb 2012 and the water quality monitoring at WSD 10 and WSD15 were temporary suspended since 8 Feb 2012, and WSD9 and WSD17 was implemented with respect to HK/2009/02 from 8 Feb 2012 onwards.
 - C8 and C9 were implemented with respect to HY/2009/19 from 28 Jan 2012.
 - C8 & C9 were temporary suspended since 4 March 2013.
 - WSD7 and WSD20 water quality monitoring were temporarily suspended from 27 Apr 2012.
 - C2, C3 C4e and C4w water quality monitoring station was temporarily suspended since
 22 Apr 2013
 - P1, P3, P4 and P5 were commenced since 24 Apr 2013
 - C5e and C5w water quality monitoring station was temporarily suspended since 29 Jul 2013.
 - WSD21 water quality monitoring station was temporarily suspended since 12 Mar 2014
 - WSD9 and WSD17 water quality monitoring station was temporarily suspended since 8
 Sep 2014 flood tide.



- The water quality monitoring station C1 shall be associated with Contract No.
 HK/2009/02 upon commencement of marine works under DP3 at WCR3 area.
- The water quality monitoring station RW21-P789 was adjusted to RW21-P789E and RW21-P789W since 28 November 2016 ebb-tide.
- The water quality monitoring was reverted to previous monitoring station RW21-P789 from PW21-P789E and RW21-P789W from 25 January 2017 onwards.

WATER QUALITY PARAMETERS

- 4.3.4. Monitoring of dissolved oxygen (DO), turbidity and suspended solids (SS) shall be carried out at WSD flushing water intakes and cooling water intakes. DO and Turbidity are measured in-situ while SS is determined in laboratory.
- 4.3.5. In association with the water quality parameters, other relevant data shall also be measured, such as monitoring location/position, time, sampling depth, water temperature, pH, salinity, dissolved oxygen (DO) saturation, weather conditions, sea conditions, tidal stage, and any special phenomena and work underway at the construction site etc.

SAMPLING PROCEDURES AND MONITORING EQUIPMENT

4.3.6. The interval between two sets of monitoring should not be less than 36 hours except where there are exceedances of Action and/or Limit Levels, in which case the monitoring frequency will be increased. *Table 4.4* shows the proposed monitoring frequency and water quality parameters. Duplicate in-situ measurements and water sampling should be carried out in each sampling event. For selection of tides for in-situ measurement and water sampling, tidal range of individual flood and ebb tides should be not less than 0.5m.

Table 4.4 Marine Water Quality Monitoring Frequency and Parameters

Activities	Monitoring Frequency ¹	Parameters ²
During the 4-week baseline monitoring period	Three days per week, at mid-flood and mid-ebb tides	Turbidity, Suspended Solids (SS), Dissolved Oxygen (DO), pH, Temperature, Salinity
During marine construction works	Three days per week, at mid-flood and mid-ebb tides	Turbidity, Suspended Solids (SS), Dissolved Oxygen (DO), pH, Temperature, Salinity
After completion of marine construction works	Three days per week, at mid-flood and mid-ebb tides	Turbidity, Suspended Solids (SS), Dissolved Oxygen (DO), pH, Temperature, Salinity

Notes:

- 1. For selection of tides for in-situ measurement and water sampling, tidal range of individual flood and ebb tides should be not less than 0.5m.
- 2. Turbidity should be measured in situ whereas SS should be determined by laboratory.



DISSOLVED OXYGEN AND TEMPERATURE MEASURING EQUIPMENT

- 4.3.7. The instrument should be a portable, weatherproof dissolved oxygen measuring instrument complete with cable, sensor, comprehensive operation manuals, and use a DC power source. It should be capable of measuring:
 - a dissolved oxygen level in the range of 0-20 mg/l and 0-200% saturation
 - a temperature of 0-45 degree Celsius

Lam Geotechnics Limited

- 4.3.8. It should have a membrane electrode with automatic temperature compensation complete with a cable. Sufficient stocks of spare electrodes and cables should be available for replacement where necessary. (e.g. YSI model 59 meter, YSI 5739 probe, YSI 5795A submersible stirrer with reel and cable or an approved similar instrument).
- 4.3.9. Should salinity compensation not be build-in in the DO equipment, in-situ salinity shall be measured to calibrate the DO equipment prior to each DO measurement.

TURBIDITY MEASUREMENT INSTRUMENT

4.3.10. The instrument should be a portable, weatherproof turbidity-measuring instrument complete with comprehensive operation manual. The equipment should use a DC power source. It should have a photoelectric sensor capable of measuring turbidity between 0-1000 NTU and be complete with a cable (e.g. Hach model 2100P or an approved similar instrument).

SAMPLER

4.3.11. A water sampler comprises a transparent PVC cylinder, with a capacity of not less than 2 litres, and can be effectively sealed with latex cups at both ends. The sampler should have a positive latching system to keep it open and prevent premature closure until released by a messenger when the sampler is at the selected water depth (e.g. Kahlsico Water Sampler or an approved similar instrument).

SAMPLE CONTAINER AND STORAGE

4.3.12. Water samples for suspended solids measurement should be collected in high-density polythene bottles, packed in ice (cooled to 4°C without being frozen), and delivered to ALS Technichem (HK) Pty Ltd. as soon as possible after collection for analysis.

WATER DEPTH DETECTOR

4.3.13. A portable, battery-operated echo sounder shall be used for the determination of water depth at each designated monitoring station. This unit can either be handheld or affixed to the bottom of the workboat, if the same vessel is to be used throughout the monitoring programme.

SALINITY

4.3.14. A portable salinometer capable of measuring salinity in the range of 0-40 ppt shall be provided for measuring salinity of the water at each of monitoring location.



MONITORING POSITION EQUIPMENT

4.3.15. A hand-held or boat-fixed type digital Global Positioning System (GPS) with waypoint bearing indication or other equivalent instrument of similar accuracy shall be provided and used during monitoring to ensure the monitoring vessel is at the correct location before taking measurements.

CALIBRATION OF IN-SITU INSTRUMENTS

- 4.3.16. All in-situ monitoring instrument shall be checked, calibrated and certified by a laboratory accredited under HOKLAS or equivalent before use, and subsequently re-calibrated at 3 monthly intervals throughout all stages of the water quality monitoring. Responses of sensors and electrodes should be checked with certified standard solutions before each use. Wet bulb calibration for a DO meter shall be carried out before measurement at each monitoring location.
- 4.3.17. For the on site calibration of field equipment by the ET, the BS 127:1993, "Guide to Field and on-site test methods for the analysis of waters" should be observed.
- 4.3.18. Sufficient stocks of spare parts should be maintained for replacements when necessary.

 Backup monitoring equipment shall also be made available so that monitoring can proceed uninterrupted even when some equipment is under maintenance, calibration, etc.
- 4.3.19. Current calibration certificates of equipments are presented in Appendix 4.2.

LABORATORY MEASUREMENT / ANALYSIS

4.3.20. Analysis of suspended solids has been carried out in a HOKLAS accredited laboratory, ALS Technichem (HK) Pty Ltd. Water samples of about 1L shall be collected at the monitoring stations for carrying out the laboratory SS determination. The SS determination work shall start within 24 hours after collection of the water samples. The SS determination shall follow APHA 19ed or equivalent methods subject to the approval of IEC and EPD.

ENHANCED WATER QUALITY MONITORING IN THE EX-WAN CHAI PUBLIC CARGO WORKING AREA AND THE CAUSEWAY BAY TYPHOON SHELTER

- 4.3.21. The enhanced water quality monitoring and audit programme is to avoid aggravation of odour nuisance from seawater arising from temporary reclamation in the ex-Wan Chai Public Cargo Working Area and the Causeway Bay Typhoon Shelter.
- 4.3.22. Dissolved oxygen monitoring at the intakes C6 and C7 in Causeway Bay Typhoon Shelter when there is temporary reclamation in Causeway Bay Typhoon Shelter and at the south-western and south-eastern corners of the ex-Wan Chai Public Cargo Working Area. The proposed water quality monitoring stations of the Project are shown in *Table 4.5* and *Figure* 4.1.



Table 4.5 Marine Water Quality Stations for Enhanced Water Quality Monitoring

Station	Location
C6	Excelsior Hotel
C7	Windsor House
Ex-WPCWA-SW	South-western of the ex-Wan Chai Public Cargo Working Area
Ex-WPCWA-SE	South-eastern of the ex-Wan Chai Public Cargo Working Area

Remarks:

- Enhanced DO monitoring at Windsor House Cooling (Station Ref: C7) was temporarily suspended since 22 October 2014 with respect to the formation of temporary reclamation zone TS3 and was resumed from 1 February 2018 onwards with respect to the completion of removal of temporary reclamation zone.
- Enhanced DO monitoring at Monitoring station Ex-WPCWA SE was temporarily suspended from 31 August 2015 with respect to seawall reinstatement works and formation of active works area. The Enhance DO monitoring at Ex-WPCWA SE was resumed on 11 May 2016 due to completed section of seawall reinstatement works at Ex-PCWA.
- 4.3.23. The monitoring of dissolved oxygen are to be carried out 3 days per week, at mid-flood and mid-ebb tides for 3 water depths (1m below water surface, mid-depth and 1m above sea bed, except where the water depth less than 6m, the mid-depth may be omitted. If the water depth be equal to or less than 3m, only the mid-depth will be monitored).

DAILY SS MONITORING AND 24 HOURS TURBIDITY MONITORING SYSTEM

- 4.3.24. During dredging of the sediment at the south-western corner of the Causeway Bay Typhoon Shelter, daily monitoring of suspended solids and 24 hour monitoring of turbidity at the cooling water intakes (C6 and C7) shall be conducted.
- 4.3.25. The 24 hours monitoring of turbidty at the cooling water intakes (C6 and C7) shall be established by setting up a continuous water quality monitoring station in front of the intakes during the dredging activities. The monitoring system include the turbidity sensor and data logger which is capable of data capturing at every 5 minutes. The data sahll be downloaded daily and compared with the Action and Limit level determined during the baseline water quality monitoring at the cooling water intake locations.

ADDITIONAL DISSOVLED OXYGEN MONITORING FOR CULVERT L WATER DISCHARGE FLOW

4.3.26. In response to the Condition 2.18 of the Environmental Permit no. EP-356/2009 requiring that a silt curtain / impermeable barrier system be installed to channel water discharge flow from Culvert L to locations outside the embayment area, a proposed replacement of the requirement with additional dissolved oxygen monitoring has been conducted at three monitoring stations, namely A, B and C between the eastern seawall of Central Reclamation Phase III and the HKCEC Extension since November 2011 under EP-356/2009 so that DO level between the eastern seawall of Central Reclamation Phase II and the HKCEC extension could be continuously monitored.

- 4.3.27. With respect to the commencement of dredging works under HK/2012/08 and the installation of MTR precast protection unit, the enhanced water quality monitoring for Culvert L was temporarily suspended since 24 July 2013
- 4.3.28. The monitoring of dissolved oxygen are to be carried out once per week, at mid-flood and mid-ebb tides for 3 water depths (1m below water surface, mid-depth and 1m above sea bed, except where the water depth less than 6m, the mid-depth may be omitted. If the water depth be equal to or less than 3m, only the mid-depth will be monitored).

5. Monitoring Results

- 5.0.1. The environmental monitoring will be implemented based on the division of works areas of each designed project managed under different contracts with separate FEP applied by individual contractors. Overall layout showing work areas of various contracts, latest status of work commencement and monitoring stations is shown in <u>Figure 2.1</u> and <u>Figure 4.1</u>. The monitoring results are presented in according to the Individual Contract(s).
- 5.0.2. In the reporting month, the concurrent contracts are as follows:
 - Contract no. HK/2009/02 Wan Chai Development Phase II Central-Wan Chai Bypass at Wan Chai East
 - Contract no. HY/2009/19- Central- Wan Chai Bypass Tunnel (North Point Section) and Island Eastern Corridor Link
 - Contract no. HK/2012/08 Wan Chai Development Phase II Central- Wan Chai Bypass at Wan Chai West
 - Contract no. HY/2010/08 Central- Wanchai Bypass Tunnel (Slip Road 8 Section)
- 5.0.3. As confirmed by WDII RSS, the marine construction works under Contract HK/2009/01 have been completed since 24 July 2017, the monitoring association with Contract HK/2009/01 and relevant reporting has been ceased in the reporting month.
- 5.0.4. As confirmed by CWB RSS, the marine construction works under Contract HY/2009/15 and relevant reporting have been completed by 19 June 2017, the monitoring association with Contract HY/2009/15 and relevant reporting has been ceased in the reporting month.
- 5.0.5. The environment monitoring schedules for reporting month and coming month are presented in *Appendix 5.1*.

5.1 Noise Monitoring Results

<u>Contract no. HK/2009/02 - Wan Chai Development Phase II – Central – Wan Chai Bypass at WanChai East</u>

5.1.1. The proposed division of noise monitoring stations are summarized in *Table 5.1* below.

Table 5.1 Noise Monitoring Station for Contract nos. HK/2009/02

Station	Description
M1a	Footbridge for Ex-Harbour Road Sports Centre

5.1.2. No action or limit level exceedance was recorded in the reporting period



5.0.1. Noise monitoring results measured in this reporting period are reviewed and summarized. Details of noise monitoring results and graphical presentation can be referred in <u>Appendix</u> <u>5.2.</u>

Contract no. HY/2009/19- Wan Chai Bypass Tunnel (North Point Section) and Island Eastern Corridor Link

5.0.2. The proposed division of noise monitoring stations are summarized in *Table 5.3* below.

Table 5.3 Noise Monitoring Station for Contract no. HY/2009/19

Station	Description
M4b	Victoria Centre
M5b	City Garden
M6	HK Baptist Church Henrietta Secondary School

- 5.0.3. No action or limit level exceedance was recorded in the reporting period.
- 5.0.4. Noise monitoring results measured in this reporting period are reviewed and summarized. Details of noise monitoring results and graphical presentation can be referred in <u>Appendix</u> <u>5.2.</u>

Contract no. HY/2010/08-Central-Wanchi Bypass Tunnel (Slip Road 8 Section)

5.0.5. The proposed division of noise monitoring stations are summarized in **Table 5.4** below.

Table 5.4 Noise Monitoring Station for Contract no. HY/2010/08

Station	Description
M2b	Noon Gun Area
М3а	Tung Lo Wan Fire Station

- 5.0.6. No action or limit level exceedance was recorded in the reporting period.
- 5.0.7. Noise monitoring results measured in this reporting period are reviewed and summarized.
 Details of noise monitoring results and graphical presentation can be referred in <u>Appendix</u>
 5.2.



5.2 Air Monitoring Results

Contract no. HK/2009/02 - Wan Chai Development Phase II - Central - Wan Chai Bypass at WanChai East

5.2.1 Air monitoring was commenced in mid-January 2011 for the land-filling work for Contract no. HK/2009/02. The proposed division of air monitoring stations are summarized in *Table 5.6* below.

Table 5.6 Air Monitoring Station for Contract no. HK/2009/02

Station	Description
CMA3a	CWB PRE Site Office
CMA4a	Society for the Prevention of Cruelty to Animals

- 5.2.2 No action or limit level exceedance was recorded in the reporting period.
- 5.2.3 Air quality monitoring results measured in this reporting period are reviewed and summarized.

 Details of air monitoring results and graphical presentation can be referred in *Appendix 5.3*.

Contract no. HY/2009/19- Wan Chai Bypass Tunnel (North Point Section) and Island Eastern Corridor Link

5.2.4 The proposed division of air monitoring stations are summarized in *Table 5.8* below.

Table 5.8 Air Monitoring Stations for Contract no. HY/2009/19

Station	Description
CMA1b	Harbour Grand Hotel Boundary Wall
CMA2a	Causeway Bay Community Centre

- 5.2.5 No action or limit level exceedance was recorded in the reporting period.
- 5.2.6 Air quality monitoring results measured in this reporting period are reviewed and summarized.

 Details of air monitoring results and graphical presentation can be referred in *Appendix 5.3*.



Contract no. HK/2012/08- Wan Chai Development Phase II – Central-Wan Chai Bypass at Wan Chai West

5.2.7 The proposed division of air monitoring stations are summarized in *Table 5.9* below.

Table 5.9 Air Monitoring Stations for Contract no. HK/2012/08

Station	Description
CMA5b	Pedestrian Plaza
CMA6a	WDII PRE Site Office

- 5.2.8 No action or limit level exceedance was recorded in the reporting period.
- 5.2.9 Air quality monitoring results measured in this reporting period are reviewed and summarized.

 Details of air monitoring results and graphical presentation can be referred in *Appendix 5.3*.

Contract no. HY/2010/08- Central-Wanchai Bypass Tunnel (Slip Road 8 Section)

The proposed division of air monitoring stations are summarized in *Table 5.10* below.

Table 5.10 Air Monitoring Stations for Contract no. HY/2010/08

Station	Description
CMA3a	CWB PRE Site Office

- 5.2.10 No action or limit level exceedance was recorded in the reporting period.
- 5.2.11 Air quality monitoring results measured in this reporting period are reviewed and summarized.

 Details of air monitoring results and graphical presentation can be referred in *Appendix 5.3*.



5.3 Water quality monitoring Results

- 5.3.1 Action and Limit level of water quality monitoring was transited from dry season to wet season from 01 April 2018.
- 5.3.2 Water quality monitoring station C7 and Enhance DO monitoring station C6 shall be associated with Contract HY/2010/08, upon confirmation of marine construction works completion under Contract HY/2009/15 at CBTS area and Ex-PCWA area since 19 June 2017.
- 5.3.3 Referring to CWB RSS confirmation on the completion of marine construction activities within the Ex-PCWA area and the completion of the post construction water quality monitoring, the respective Enhance DO Monitoring within Ex-PCWA for monitoring station Ex-PCWA SE and Ex-PCWA SW was temporarily suspended since 07 March 2017 ebb tide onwards.
- 5.3.4 With respect to the reinstatement of the silt screen system for Cooling Water Intakes P7, P8, P9 and WSD Water Intake RW21, the respective water quality monitoring was reverted to the previous monitoring location for Water Quality Monitoring Station RW21-P789 from water quality stations RW21-P789 East (RW21-P789E) and RW21-P789 West (RW21-P789W) from 25 January 2017 onwards.
- 5.3.5 With respect to the temporarily suspension of marine construction works at WCR3 Area by Contract HK/2009/02, the installed silt screen for intake group (P7, P8, P9 and WSD21) was removed on 26 November 2016.
- 5.3.6 As advised by the Contractor of HK/2009/01, all silt screen remains removal works at P1, P3, P4, P5 and C1 water quality monitoring stations were completed on 8 May 2016.
- 5.3.7 With respect to the marine works undertaken at WCR3 by Contract HK/2009/02, the respective water quality monitoring station C1 associated with Contract HK/2009/01 was updated as in association with Contract HK/2009/01 and Contract HK/2009/02.
- 5.3.8 With respect to the marine works undertaken at CBTS by Contract HY/2010/08, the respective water quality monitoring station C7 associated with Contract HY/2009/15 was updated as in association with Contract HY/2009/15 and Contract HY/2010/08.
- 5.3.9 With respect to the marine works undertaken at HKCEC2 by Contract HK/2012/08, the respective water quality monitoring station WSD19, P1, P3, P4, and P5 were associated with Contract HK/2012/08.
- 5.3.10 As confirmed by WDII RSS, the marine construction works under Contract HK/2009/01 have been completed since 24 July 2017, the monitoring association with Contract HK/2009/01 and relevant reporting has been ceased in the reporting month.
- 5.3.11 As confirmed by CWB RSS, the marine construction works under Contract HY/2009/15 and relevant reporting have been completed by 19 June 2017, the monitoring association with Contract HY/2009/15 and relevant reporting has been ceased in the reporting month.

Table 5.11 Water quality Monitoring Stations for contracts with respect to remaining DP3 work areas after the completion of DP5 & DP6 in 2012 and intake diversion in 2013

Contract No.	Remaining DP3 and work area(s)	Relevant Water quality monitoring Stations,	Division of WQM w.r.t tentative works commenced / to be commenced
HK/2009/02	WCR3, WCR4, TWCR4	RW21-P789 ² , C1 ¹	Apr 2013
HK/2012/08	HKCEC2W, HKCEC2E	WSD19, P1 ³ , P3 ³ , P4 ³ , P5 ³	Aug 2013
HY/2010/08	TCBR3, TCBR4	C6 ⁴ , C7 ⁴ (plus enhanced DO monitoring)	Mar 2014

Remarks:

- 1. The water quality monitoring station C1 shall be associated with Contract No. HK/2009/02 upon commencement of marine works under DP3 at WCR3 area.
- 2. 4 intakes (re-provisioned Wanchai WSD intake, Great Eagle Centre, China Resources Centre & Sun Hung Kai Centre constructed adjacent to each other) taken as a single group for silt screen protection and monitoring. Re-provisioned intake reference: P1: HKCEC Phase 1; P3: APA, P4: Shui On; P5: Government Buildings (Wanchai Tower / Revenue Tower / Immigration Tower)
- 3. The water quality monitoring stations for WSD19, P1, P3, P4, P5 shall be associated with Contract No. HK/2009/01 prior to their transition to Contract HK/2012/08.
- 4. Enhance DO monitoring station C6 and water quality monitoring station C7 shall be associated with Contract HY/2010/08, upon confirmation of marine construction works completion under Contract HY/2009/15 at CBTS area and Ex-PCWA area since 19 June 2017.
- Referring to CWB RSS confirmation on the completion of marine construction activities within
 the TS3 area and the completion of the post construction water quality monitoring, the
 respective Enhance DO Monitoring within TS3 for monitoring station C6 and C7 was temporarily
 suspended since 05 March 2018 onwards.
- 6. With respect to WDII RSS confirmation on the completion of marine works under Contract HK/2009/01 since 24 July 2017, the association of WQM station C1 under Contract HK/2009/01 has been ceased in the November 2017 reporting month.



Contract no. HK/2009/02 - Wan Chai Development Wan Chai Development Phase II – Central – Wan Chai Bypass at WanChai East

5.3.12 Water quality monitoring for Contract no. HK/2009/02 was commenced on 8 July 2010. The proposed division of water quality monitoring stations are summarized in *Table 5.13* below.

Table 5.13 Water quality Monitoring Stations for Contract no. HK/2009/02

Station Ref.	Location	Easting	Northing
Cooling Water Intake			
C1	HKCEC Extension	835885.6	816223.0
Cooling Water Intake / WSD Salt Water Intake			
RW21-P789	Great Eagle Centre/ Sun Hung Kai Centre/ WSD Wanchai salt water intake / China Resources Building	836268.0	816020.0

- 5.3.13 4 action level exceedance of turbidity, 1 limit level exceedance of turbidity and 1 action level exceedance of SS were recorded at RW21-P789 in the reporting period.
- 5.3.14 1 action level exceedance of turbidity and 1 action level exceedance of SS was recorded at RW21-P789 on 31 August 2018 during ebb tide in the reporting period. Removal of TWCR4 under Contract HK/2009/02 was conducted on the monitoring date. Location of the construction area was at downstream of monitoring station RW21-P789 during the monitoring period and contractor mitigation measure including the use of silt curtain and installation of silt screen was general in order. In view of the above and considering transition period from wet season to dry season, it is considered the exceedance was not related to Project work. No exceedance was recorded on the subsequent monitoring on 31 August 2018 Flood tide.
- 5.3.15 1 action level exceedance of turbidity was recorded at RW21-P789 on 19 September 2018 during ebb tide in the reporting period. Saw cutting of D-Wall at TWCR under Contract HK/2009/02 was conducted on the monitoring date. Location of the construction area was at downstream of monitoring station RW21-P789 during the monitoring period and contractor mitigation measure including the use of silt curtain and installation of silt screen was general in order. In view of the above and considering transition period from wet season to dry season, it is considered the exceedance was not related to Project work. No exceedance was recorded on the subsequent monitoring on 19 September 2018 Flood tide.
- 5.3.16 1 action level exceedance of turbidity was recorded at RW21-P789 on 21 September 2018 during ebb tide in the reporting period. Saw cutting of D-Wall at TWCR under Contract HK/2009/02 was conducted on the monitoring date. Location of the construction area was at downstream of monitoring station RW21-P789 during the monitoring period and contractor mitigation measure including the use of silt curtain and installation of silt screen was general in

order. In view of the above and considering transition period from wet season to dry season, it is considered the exceedance was not related to Project work. No exceedance was recorded on the subsequent monitoring on 21 September 2018 Flood tide.

- 5.3.17 1 action level exceedance of turbidity was recorded at RW21-P789 on 24 September 2018 during flood tide in the reporting period. Saw cutting of D-Wall at TWCR under Contract HK/2009/02 was conducted on the monitoring date and contractor mitigation measure including the use of silt curtain and installation of silt screen was general in order. In view of the above and considering transition period from wet season to dry season, it is considered the exceedance was not related to Project work.
- 5.3.18 1 limit level exceedance of turbidity was recorded at RW21-P789 on 26 September 2018 during ebb tide in the reporting period. Saw cutting of D-Wall at TWCR under Contract HK/2009/02 was conducted on the monitoring date. Location of the construction area was at downstream of monitoring station RW21-P789 during the monitoring period and contractor mitigation measure including the use of silt curtain and installation of silt screen was general in order. In view of the above and considering transition period from wet season to dry season, it is considered the exceedance was not related to Project work. No exceedance was recorded on the subsequent monitoring on 26 September 2018 Flood tide.
- 5.3.19 Water quality monitoring results measured in this reporting period are reviewed and summarized. Details of water quality monitoring results and graphical presentation can be referred in *Appendix 5.4*.



Contract no. HK/2012/08 - Wan Chai Development Phase II – Central- Wan Chai Bypass at Wan Chai West

5.3.20 Water quality monitoring for Contract no. HK/2012/08 was commenced on 5 March 2013. The proposed division of water quality monitoring stations are summarized in *Table 5.14* below.

Table 5.14 Water quality Monitoring Stations for Contract no. HK/2012/08

Station Ref.	Location	Easting	Northing				
WSD Salt Wat	WSD Salt Water Intake						
WSD19	Sheung Wan	833415.0	816771.0				
Cooling Wate	r Intake						
P1	HKCEC Phase I	835774.7	816179.4				
P3	The Academy of performing Arts	835824.6	816212.0				
P4	Shui on Centre	835865.6	816220.0				
P5	Government Buildings (Wanchai Tower / Revenue Tower / Immigration Tower)	835895.2	816215.2				

- 5.3.21 3 action level exceedance of turbidity and 2 limit level exceedance of turbidity were recorded in the reporting period.
- 5.3.22 1 action level exceedance of turbidity was recorded at P1 on 14 September 2018 during ebb tide in the reporting period. No marine construction activity was conducted under Contract HK/2012/08 on the monitoring date. In view of the above and considering transition period from wet season to dry season, it is considered that the exceedance was not related to Project works.
- 5.3.23 1 action level exceedance of turbidity was recorded at P4 on 14 September 2018 during ebb tide in the reporting period. No marine construction activity was conducted under Contract HK/2012/08 on the monitoring date. In view of the above and considering transition period from wet season to dry season, it is considered that the exceedance was not related to Project works.
- 5.3.24 1 action level exceedance of turbidity was recorded at WSD19 on 21 September 2018 during ebb tide in the reporting period. No marine construction activity under Contract HK/2012/08 was conducted on the monitoring date. In view of the above and considering transition period from wet season to dry season, it is considered the exceedance was not related to Project work.
- 5.3.25 1 limit level exceedance of turbidity was recorded at WSD19 on 21 September 2018 during flood tide in the reporting period. No marine construction activity under Contract HK/2012/08 was conducted on the monitoring date. In view of the above and considering transition period



from wet season to dry season, it is considered the exceedance was not related to Project work.

- 5.3.26 1 limit level exceedance of turbidity was recorded at P1 on 26 September 2018 during ebb tide in the reporting period. No marine construction activity was conducted under Contract HK/2012/08 on the monitoring date. In view of the above and considering transition period from wet season to dry season, it is considered that the exceedance was not related to Project works.
- 5.3.27 Water quality monitoring results measured in this reporting period are reviewed and summarized. Details of water quality monitoring results and graphical presentation can be referred in <u>Appendix 5.4.</u>

Contract no. HY/2010/08- Central-Wanchai Bypass Tunnel (Slip Road 8 Section)

5.3.28 The proposed division of water quality monitoring stations are summarized in *Table 5.15* and *Table 5.16* below:

Table 5.15 Water quality monitoring Stations for Contract no. HY/2010/08

Station Ref.	Location	Easting	Northing			
Cooling Water Int	Cooling Water Intake					
C7	Windsor House	837193.7	816150.0			

5.3.29 No action or limit level exceedance was recorded in the reporting period

Table 5.16 Enhance Dissolved Oxygen Monitoring Stations for Contract no. HY/2010/08

Station Ref.	Location
C6	Excelsior Hotel
C7	Windsor House Cooling

Remarks:

Enhanced DO monitoring at Windsor House Cooling (Station Ref: C7) was temporarily suspended since 22 October 2014 with respect to the formation of temporary reclamation zone TS3 and was resumed from 1 February 2018 onwards with respect to the completion of removal of temporary reclamation zone.

With respect to the completion of the removal of the temporary reclamation at TS3 area confirmed by the CWB RSS and the completion of the 4-weeks post construction water quality monitoring at the associated Enhanced DO monitoring stations, the respective Enhance DO monitoring at Monitoring Station C6 and C7 were temporarily suspended from 5 March 2018 ebb tide onwards

5.4 Waste Monitoring Results

<u>Contract no. HK/2009/02 - Wan Chai Development Phase II – Central – Wan Chai Bypass at Wan Chai East</u>

5.3.30 Details of the waste disposal in the reporting period are summarized in *Table 5.18*.

Table 5.18 Details of Waste Disposal for Contract no. HK/2009/02

Waste Type	Quantity this month	Cumulative Quantity-to-Date	Disposal / Dumping Grounds
Inert C&D materials disposed, m ³	4377.9	305943.8	TKO137 / TM 38
Inert C&D materials recycled, m ³	NIL	18161	N/A
Non-inert C&D materials disposed, m ³	NIL	1515.103	SENT Landfill
Non-inert C&D materials recycled, m ³	N/A	N/A	N/A
Chemical waste disposed, kg	NIL	13860	SENT Landfill
Marine Sediment (Type 1 – Open Sea Disposal), m³	NIL	240222 (Bulk volume)	South of Cheung Chau
Marine Sediment (Type 1 – Open Sea Disposal (Dedicate Sites) & Type 2 – Confined Marine Disposal), m ³	NIL	146445 (Bulk volume)	East of Sha Chau



<u>Contract no. HY/2009/15 - Central-Wanchai Bypass - Tunnel (Causeway Bay Typhoon Shelter Section)</u>

5.3.31 Details of the waste disposal in the reporting period are summarized in Table 5.19

Table 5.19 Details of Waste Disposal for Contract no. HY/2009/15

Waste Type	Quantity this month	Cumulative Quantity-to-Date	Disposal / Dumping Grounds	Remarks
Inert C&D materials	NIL	141579.2	Tuen Mun Area 38	NIL
disposed, m ³	NIL	65216	TKO137 FB	NIL
Inert C&D materials	NIL	8127.21	HY/2010/08	NIL
recycled, m ³	NIL	304	Ex-PCWA	NIL
	NIL	111.9	TS4	NIL
Non-inert C&D materials disposed, m ³	NIL	252.2	SENT Landfill	NIL
Non-inert C&D materials recycled, kg	NIL	299361.5	N/A	NIL
Chemical waste disposed, kg	NIL	8,200	N/A	NIL
Marine Sediment (Type 1 – Open Sea Disposal), m³	NIL (Bulk Volume)	156909 (Bulk Volume)	Cheung Chau South	Dredging from TCBR1E / TCBR1W / TCBR2/ TCBR3 / TCBR4 / Maintenance dredging
Marine Sediment (Type 1 – Open Sea Disposal (Dedicate Sites) & Type 2 – Confined Marine Disposal), m ³	NIL (Bulk Volume)	327746 (Bulk Volume)	East of Sha Chau / South of the Brothers	Dredging from TCBR1E / TCBR1W / TCBR2/ TCBR3 / TCBR4 / Maintenance dredging
Marine Sediment (Type 3 – Special Treatment / Disposal contained in Geosynthetic Containers) m³	NIL (Bulk Volume)	12640 (Bulk Volume)	East of Sha Chau / South of the Brothers	Dredging from TCBR1W / Maintenance dredging
Marine Sediment (Type 2 – Confined Marine Disposal), m ³	NIL	9350 (Bulk Volume)	East of Sha Chau	Dredging from Eastern Breakwater of CBTS

51

EP-356/2009

Contract No. HK/2015/01 Wanchai Development Phase II and Central-Wanchai Bypass Sampling, Field Measurement and testing Works (Stage 3) Monthly EM&A Report (September 2018)

Waste Type	Quantity this month	Cumulative Quantity-to-Date	Disposal / Dumping Grounds	Remarks
Marine Sediment (Type 1 – Open Sea Disposal) , m3	NIL (Bulk Volume)	600 (Bulk Volume)	East Sha Chau / South of The Brothers	Dredging from Phase 3 Mooring Re-arrangement
Marine Sediment (Type 2- Confined Marine Disposal), m3	NIL (Bulk Volume)	14,780 (Bulk Volume)	South of The Brothers	Dredging from Phase 3 Mooring Re-arrangement
Marine Sediment (Type 3 – Special Treatment / Disposal contained in Geosynehetic Containers), m3	NIL (Bulk Volume)	2,760 (Bulk Volume)	South of The Brothers	Dredging from Phase 3 Mooring Re-arrangement

Contract no. HY/2009/19 —Central- WanChai Bypass Tunnel (North Point Section) and Island Eastern Corridor Link

5.3.32 Details of the waste disposal in the reporting period are summarized in *Table 5.20*.

Table 5.20 Details of Waste Disposal for Contract no. HY/2009/19

Waste Type	Quantity this month	Cumulative Quantity-to-Date	Disposal / Dumping Grounds
Inert C&D materials disposed, m ³	NIL	355921.04	TM38
Inert C&D materials recycled, m ³	NIL	59367	N/A
Non-inert C&D materials disposed, m ³	NIL	1068.6	N/A
Non-inert C&D materials recycled, kg	NIL	333.14	N/A
Chemical waste disposed, L	NIL	2.12	N/A
Marine Sediment (Type 1 – Open Sea Disposal), m ³	NIL	162	South Cheung Chau
Marine Sediment (Type 2 – Confined Marine Disposal) , m³	NIL	681	East Sha Chau
Marine Sediment (Type 1 – Open Sea Disposal (Dedicate Sites) & Type 2 – Confined Marine Disposal), m3	NIL	4976.00	East Sha Chau



<u>Contract no. HK/2012/08 –Wan Chai Development Phase II – Central- Wan Chai Bypass at Wan Chai West</u>

5.3.33 Details of the waste disposal in the reporting period are summarized in *Table 5.21*.

Table 5.21 Details of Waste Disposal for Contract no. HK/2012/08

Waste Type	Quantity this month	Cumulative Quantity-to-Date	Disposal / Dumping Grounds
Inert C&D materials disposed, m ³ *	NIL	4131	TM38
	NIL	273	TKO137
Inert C&D materials recycled, m ³	NIL	NIL	N/A
Non-inert C&D materials disposed, m ³	NIL	400	SENT
Non-inert C&D materials recycled, kg	NIL	NIL	N/A
Chemical waste disposed, L	NIL	NIL	N/A
Marine Sediment (Type 1 – Open Sea Disposal), m³	NIL (Bulk volume)	31759 (Bulk volume)	South of Cheung Chau
Marine Sediment (Type 1 – Open Sea Disposal (Dedicate Sites) & Type 2 – Confined Marine Disposal), m3	NIL (Bulk volume)	108542 (Bulk volume)	South of The Brothers (from 27 Aug 2013 onwards)

Contract no. HY/2010/08 - Central - Wan Chai Bypass (CWB) - Tunnel (Slip Road 8)

5.3.34 Details of the waste disposal in the reporting period are summarized in *Table 5.22*

Table 5.22 Details of Waste Disposal for Contract no. HY/2010/08

Waste Type	Quantity this month	Cumulative Quantity-to-Date	Disposal / Dumping Grounds
Inert C&D materials disposed, m ³	NIL NIL	95094.759 19739.4	TM38 TKO137
Inert C&D materials recycled, m ³	NIL	NIL	N/A
Non-inert C&D materials disposed, m ³	NIL	NIL	N/A
Non-inert C&D materials recycled, kg	NIL	NIL	N/A
Chemical waste disposed, L	NIL	NIL	N/A
Marine Sediment (Type 1 – Open Sea Disposal)	NIL	62559.4	South Cheung Chau / Brothers Island *
Marine Sediment (Type 1 – Open Sea Disposal (Dedicate Sites) & Type 2 – Confined Marine disposal)	NIL	28309.2	Brothers Island
Marine Sediment (Type 3 – Special Treatment)	NIL	7780	Brothers Island



6. Compliance Audit

6.0.1. The Event Action Plan for construction noise, air quality and water quality are presented in **Appendix 6.1**.

6.1 Noise Monitoring

Contract no. HK/2009/02 - Wan Chai Development Phase II - Central - Wan Chai Bypass at WanChai East

6.1.1 No action or limit level exceedance was recorded in the reporting period.

Contract no. HY/2009/19 – Central – Wanchai Bypass Tunnel (North Point Section) and Island

Eastern Corridor Link

6.1.2 No action or limit level exceedance was recorded in the reporting period.

Contract no. HY/2010/08 - Central-Wanchai Bypass - Tunnel (Slip Road 8 Section)

6.1.3 No action or limit level exceedance was recorded in the reporting period.

6.2 Air Monitoring

<u>Contract no. HK/2009/02 – Wan Chai Development Phase II – Central – Wan Chai Bypass at Wan Chai East (CWB Tunnel)</u>

6.2.1 No action or limit level exceedance was recorded in the reporting period.

<u>Contract no. HY/2009/19 – Central – Wanchai Bypass Tunnel (North Point Section) and Island</u> <u>Eastern Corridor Link</u>

6.2.2 No action or limit level exceedance was recorded in the reporting period.

<u>Contract no. HK/2012/08 Wan Chai Development Phase II - Central-Wan Chai Bypass at Wan Chai West</u>

6.2.3 No action or limit level exceedance was recorded in the reporting period.

Contract no. HY/2010/08 - Central-Wanchai Bypass - Tunnel (Slip Raod 8 Section)

6.2.4 No action or limit level exceedance was recorded in the reporting period.

6.3 Water Quality Monitoring

- 6.3.1 Due to the hoisting of Amber Rainstorm Warning Signal, the water quality monitoring event on 29 August 2018 during flood and ebb tide and 24 September 2018 during ebb tide were cancelled.
- 6.3.2 Due to the hoisting of Tropical Storm Signal No. 3, the water quality monitoring event on 12 September 2018 during flood and ebb tide were cancelled.
- 6.3.3 Due to the hoisting of Tropical Storm Signal No. 3 and No.8, the water quality monitoring event on 17 September 2018 during flood and ebb tide were cancelled.
- 6.3.4 Due to the access restriction and safety concern, the water quality monitoring station C1, P1, P3, P4 and P5 were temporary suspended from 19 September 2018 onward (P1 and P3 resumed on 24 September 2018; C1, P4 and P5 resumed on 28 September 2018)
 - <u>Contract no. HK/2009/02 Wan Chai Development Phase II Central Wan Chai Bypass at Wan Chai East</u>
- 6.3.5 4 action level exceedance of turbidity, 1 limit level exceedance of turbidity and 1 action level exceedance of SS were recorded in the reporting period. After the investigation, the exceedances were concluded as non-project related.
 - Contract no. HK/2012/08- Wan Chai Development Phase II Central- Wan Chai Bypass at Wan Chai West
- 6.3.6 3 action level exceedance of turbidity and 2 limit level exceedance of turbidity were recorded in the reporting period. After the investigation, the exceedances were concluded as non-project related.
 - Contract no. HY/2010/08 Central Wan Chai Bypass (CWB) Tunnel (Slip Road 8)
- 6.3.7 No action or limit level exceedance was recorded in the reporting period.
- 6.4 Review of the Reasons for and the Implications of Non-compliance
- 6.4.1 There was no non-compliance from the site audits in the reporting period. The observations and recommendations made in each individual site audit session were presented in Section 8.
- 6.5 Summary of action taken in the event of and follow-up on non-compliance
- 6.5.1 There was no particular action taken since no non-compliance was recorded from the site audits in the reporting period.



7. Cumulative Construction Impact due to the Concurrent Projects

- 7.0.1. According to Condition 3.4 of the EP-356/2009, this section addresses the relevant cumulative construction impact due to the concurrent activities of the current projects including the Central Reclamation Phase III, Central-Wanchai Bypass and Island Eastern Corridor Link projects.
- 7.0.2. According to the Final EM&A Report of Central Reclamation Phase III (CRIII) for Contract HK 12/02, the major construction activities were completed by end of January 2014 and no construction activities were undertaken thereafter and the water quality monitoring was completed in October 2011 and no Project-related exceedance was recorded for air and noise monitoring. It can be concluded that cumulative construction impact due to the concurrent activities of the current projects with the Central Reclamation Phase III (CRIII) was insignificant.
- 7.0.3. According to the construction programme of Central-Wanchai Bypass at Wanchai West at the Central Reclamation Phase III area include roadworks, drainage and seawall coping were performed in September 2018 reporting period. As no project related exceedance were recorded during the reporting period, cumulative construction impact due to the concurrent activities of the current projects with the Central Reclamation Phase III (CRIII) was considered as insignificant.
- 7.0.4. According to the construction programme of Wan Chai Development Phase II, Central-Wan Chai Bypass and Island Eastern Corridor Link projects, the major construction activities under Wan Chai Development Phase II were road and drains construction and removal of temporary reclamation at Wan Chai. The major construction activities under Central-Wan Chai Bypass and Island Eastern Corridor Link Projects were ventilation building construction junction modification at Central; reinstatement works along Causeway Bay Typhoon Shelter, road works and landscape works at Victoria Park; bridge construction, approach ramp construction, landscape deck construction, drainage construction and ventilation building construction at North Point area in the reporting period. In addition, other non-Wan Chai Development Phase II, Central-Wan Chai Bypass and Island Eastern Corridor Link projects were observed undertaken at Wan Chai North and North Point area.
- 7.0.5. No significant air impact from construction activities was anticipated in the reporting month. Besides, no project related exceedance was recorded during the air and noise environmental monitoring events in the reporting month. Thus, it is evaluated that the cumulative construction impact from the concurrent projects including Central Reclamation Phase III (CRIII), Wan Chai Development Phase II (WDII), Central-WanChai Bypass (CWB), Island Eastern Corridor Link projects (IECL) was insignificant.



8. Environmental Site Audit

- 8.0.1. During this reporting month, weekly environmental site audits were conducted for Contracts no. HK/2009/02, HY/2009/19, HK/2012/08 and HY/2010/08. No non-conformance was identified during the site audits.
- 8.0.1. Site inspections for Contract no. HK/2009/02 were conducted in the reporting period. The results of these inspections and outcomes are summarized in *Table 8.2*.

Table 8.2 Summary of Environmental Inspections for Contract no. HK/2009/02

Item	Date	Observations	Action taken by Contractor	Completion date
180830_1	30 August 2018	Silt curtain shall be extend and enclose the marine works area. The damaged silt section of silt curtain shall be repair to avoid muddy dispersion. (Portion 3&4)	Marine works was suspended	Completed as observed on 6 September 2018
180906_1	6 September 2018	Contractor shall seal the hole at gate B.	The hole at gate B was sealed.	Completed as observed on 12 September 2018

8.0.2. Site inspections for Contract no. HY/2009/19 were carried out in the reporting period. The results of these inspections and outcomes are summarized in *Table 8.3.*

Table 8.3 Summary of Environmental Inspections for Contract no. HY/2009/19

Item	Date	Observations	Action taken by Contractor	Completion date
180829_1	29 August 2018	Contractor shall tighten or extend the silt curtains to avoid muddy dispersion (Area near EVB)	Silt curtains was tighten and no further muddy dispersion was observed	Completion as observed on 5 September 2018

8.0.3. Site inspections for Contract no. HK/2012/08 were carried out in the reporting period. The results of these inspections and outcomes are summarized in **Table 8.5**.

Table 8.5 Summary of Environmental Inspections for Contract no. HK/2012/08

Item	Date	Observations	Action taken by Contractor	Outcome
180926_1	26 September 2018	Contractor shall keep the public road clean.	The site access was cleaned properly.	Completion as observed on 2 October 2018

8.0.4. Site inspections for Contract no. HY/2010/08 were conducted in the reporting month. No observation was found in the reporting month.

9. Complaints, Notification of Summons and Prosecution

- 9.0.1. No environmental complaint was received in the reporting period.
- 9.0.2. The details of cumulative complaint log and updated summary of complaints are presented in <u>Appendix 9.1</u>
- 9.0.3. Cumulative statistic on complaints and successful prosecutions are summarized in *Table 9.1* and *Table 9.2* respectively.

Table 9.1 Cumulative Statistics on Complaints

Reporting Period	No. of Complaints	
Commencement works (Mar 2010) to last reporting month	49	
September 2018	0	
Total	49	

Table 9.2 Cumulative Statistics on Successful Prosecutions

Environmental Parameters	Cumulative No. Brought Forward	No. of Successful Prosecutions this month (Offence Date)	Cumulative No. Project-to-Date
Air	-	0	0
Noise	-	0	0
Water	-	0	0
Waste	-	0	0
Total	-	0	0



10. Conclusion

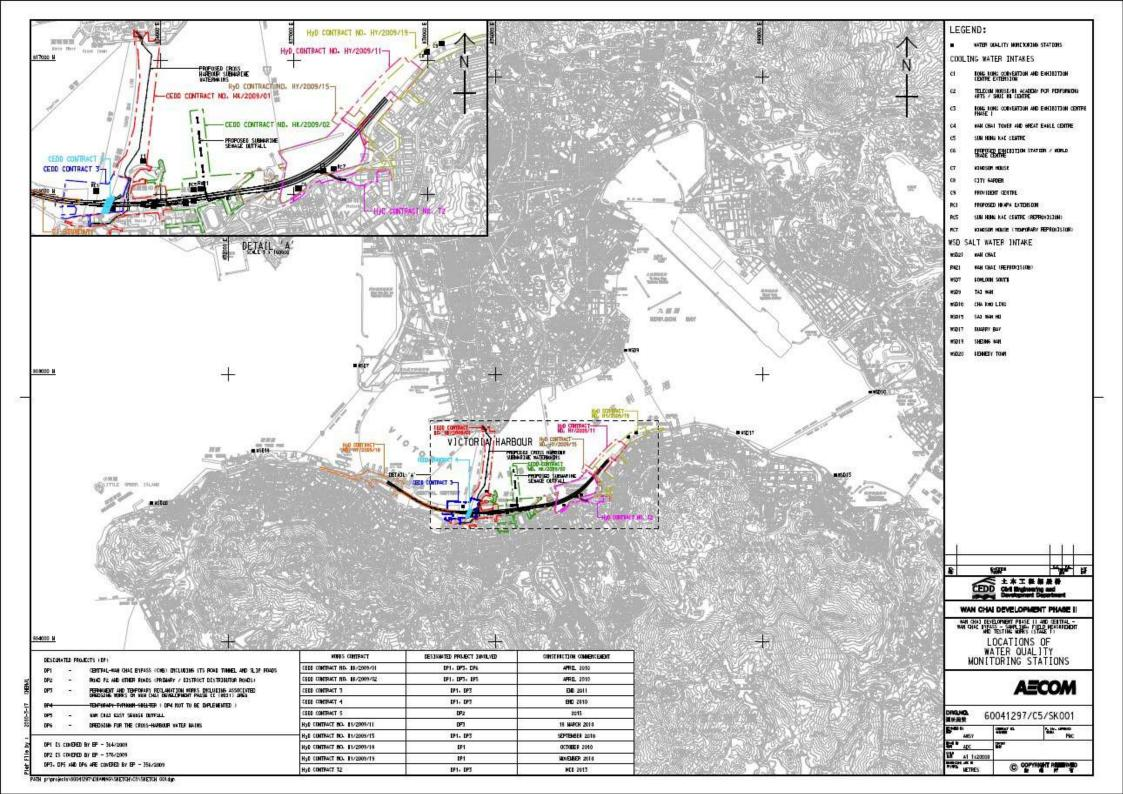
- 10.0.1. The EM&A programme was carried out in accordance with the EM&A Manual requirements, minor alterations to the programme proposed were made in response to changing circumstances.
- 10.0.2. The scheduled construction activities and the recommended mitigation measures for the coming month are listed in *Table 10.1*.

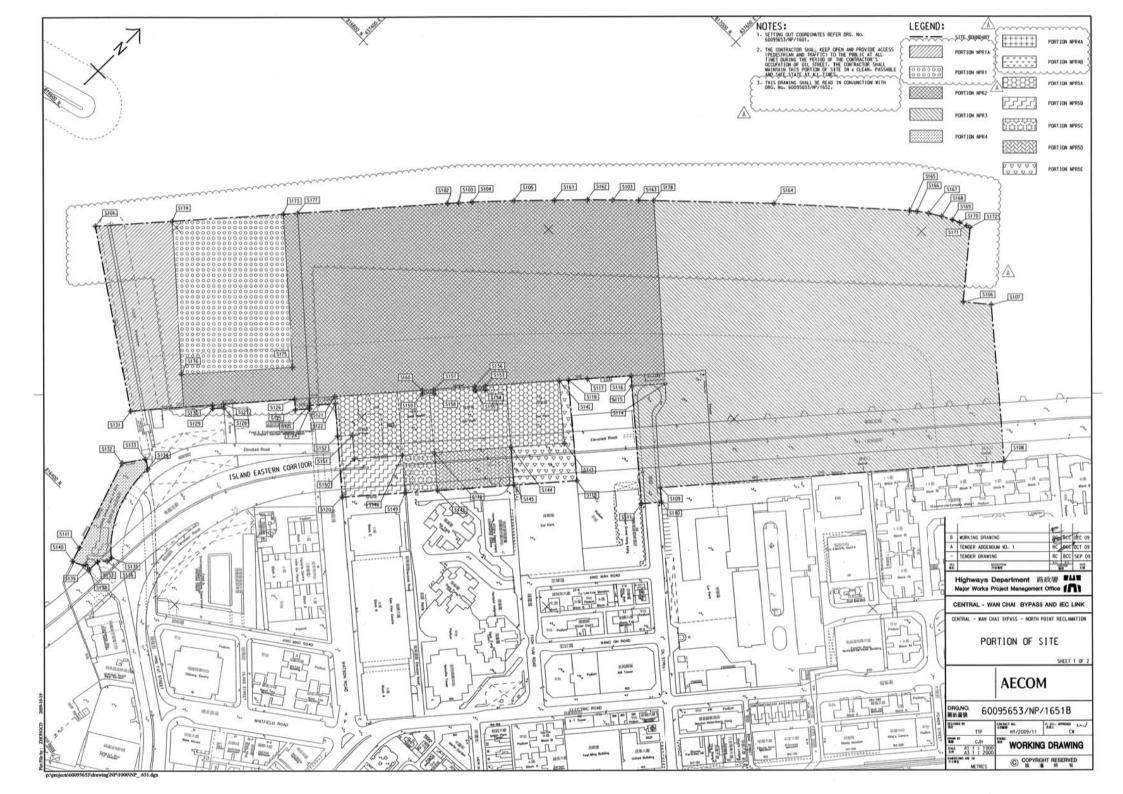
Table 10.1 Construction Activities and Recommended Mitigation Measures in Coming Reporting Month

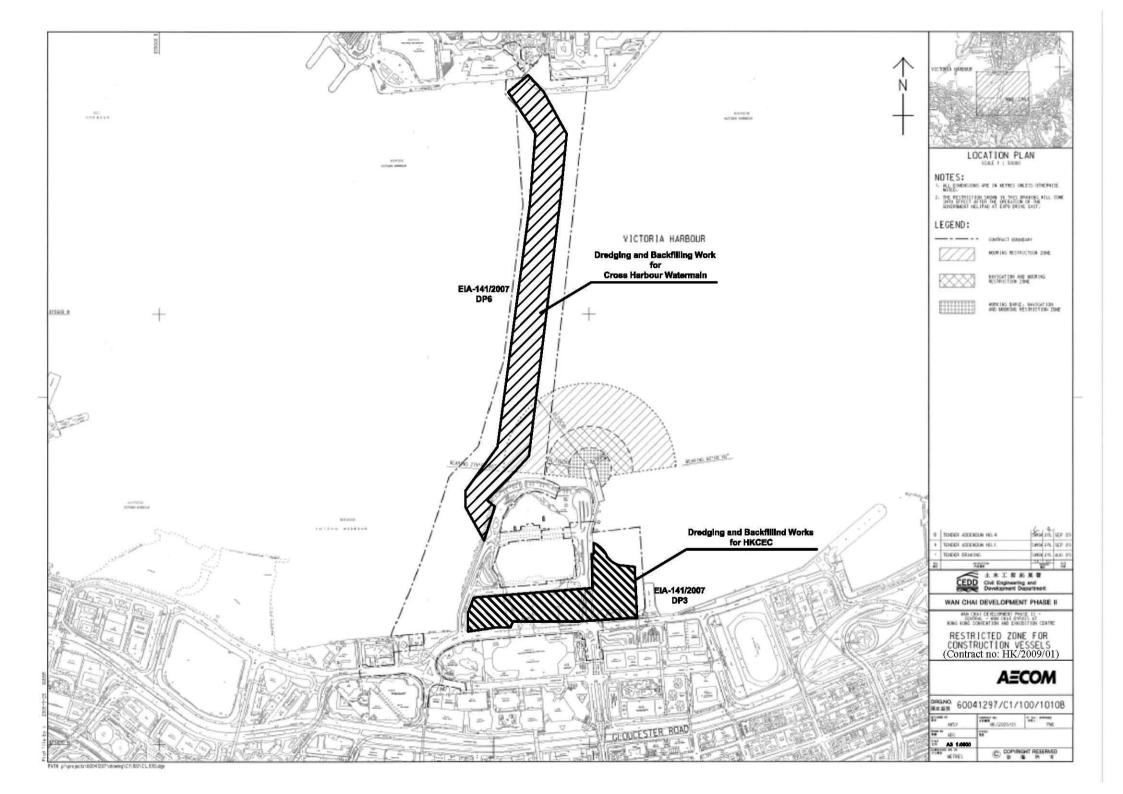
Contract No.	Key Construction Works	Recommended Mitigation Measures	
HK/2009/02	Removal of TWCR4	 Daily visual inspection of silt screen to ensure the integrity and condition of silt screen. Implement silt screen in accordance with the associated plans submitted to EPD. Ensure proper deployment of silt curtain around marine construction works area. 	
HY/2009/19	• Nil	• Nil	
HK/2012/08	• Nil	• Nil	
HY/2010/08	• Nil	• Nil	

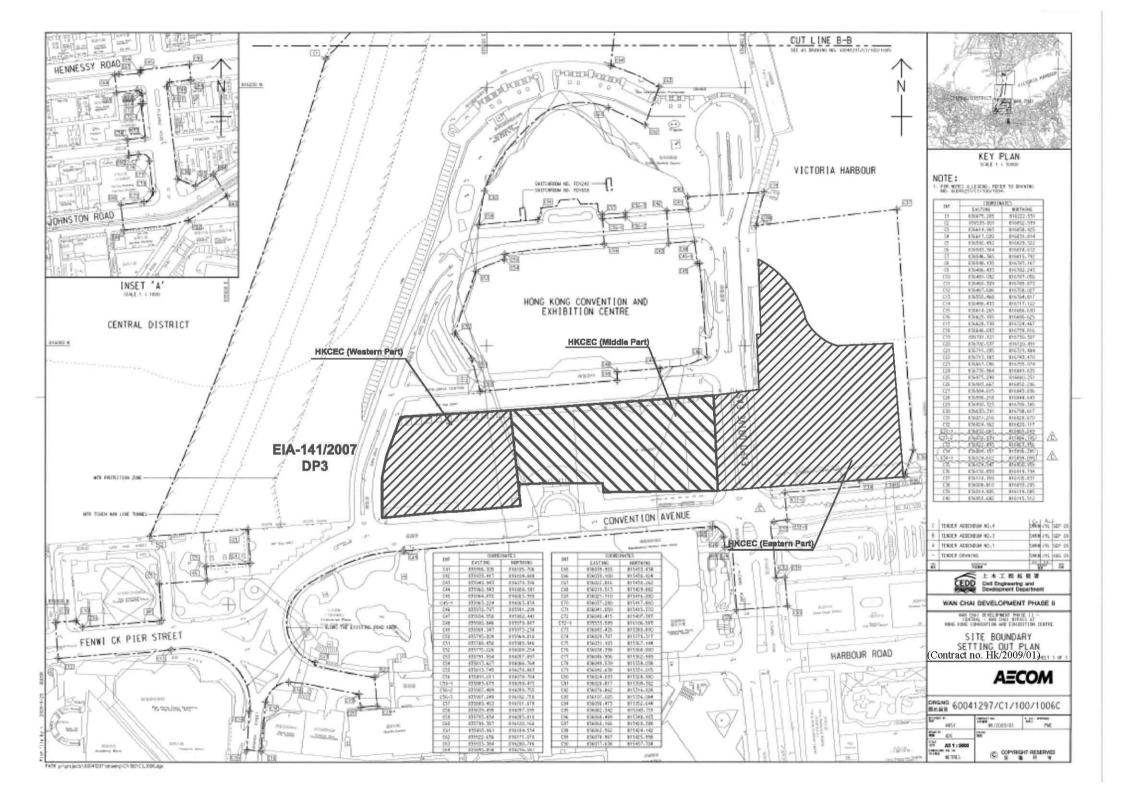
Figure 2.1

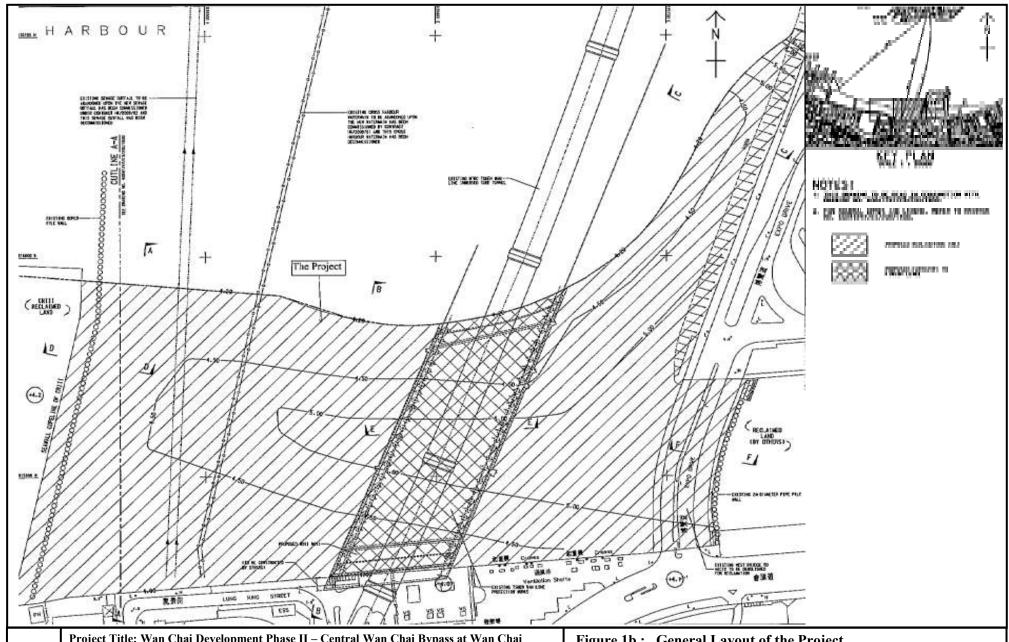
Project Layout













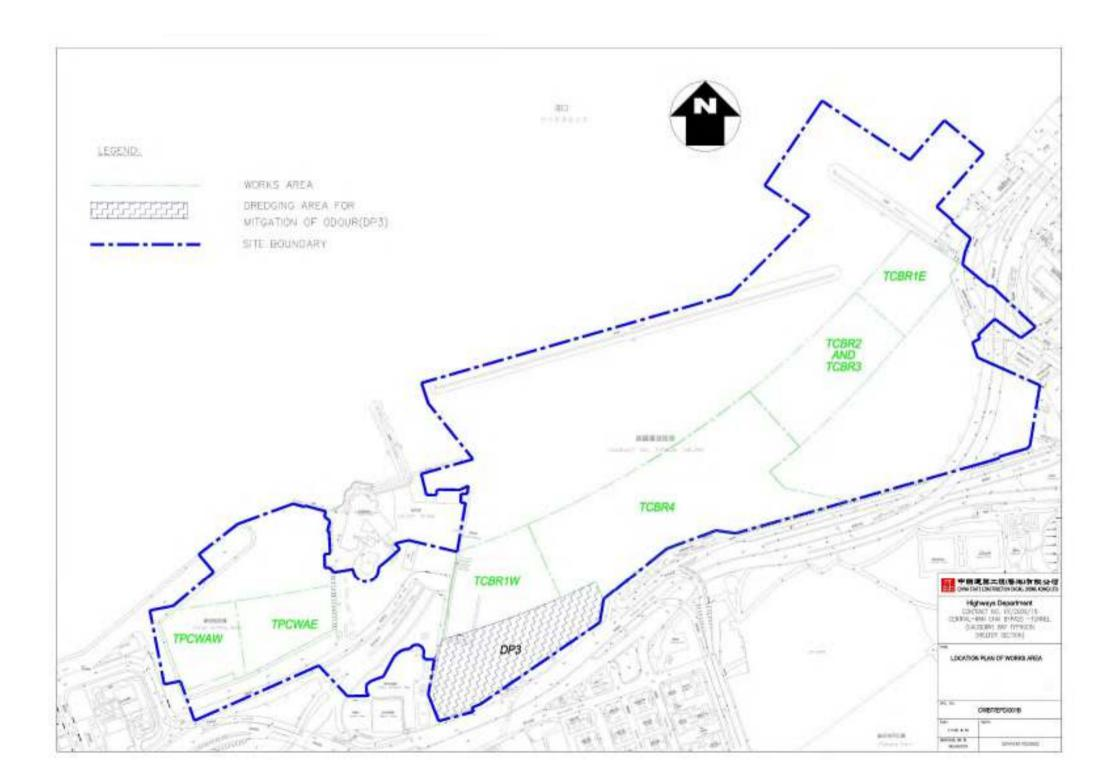
Project Title: Wan Chai Development Phase II – Central Wan Chai Bypass at Wan Chai West (Contract No. HK/2012/08) – Marine Works

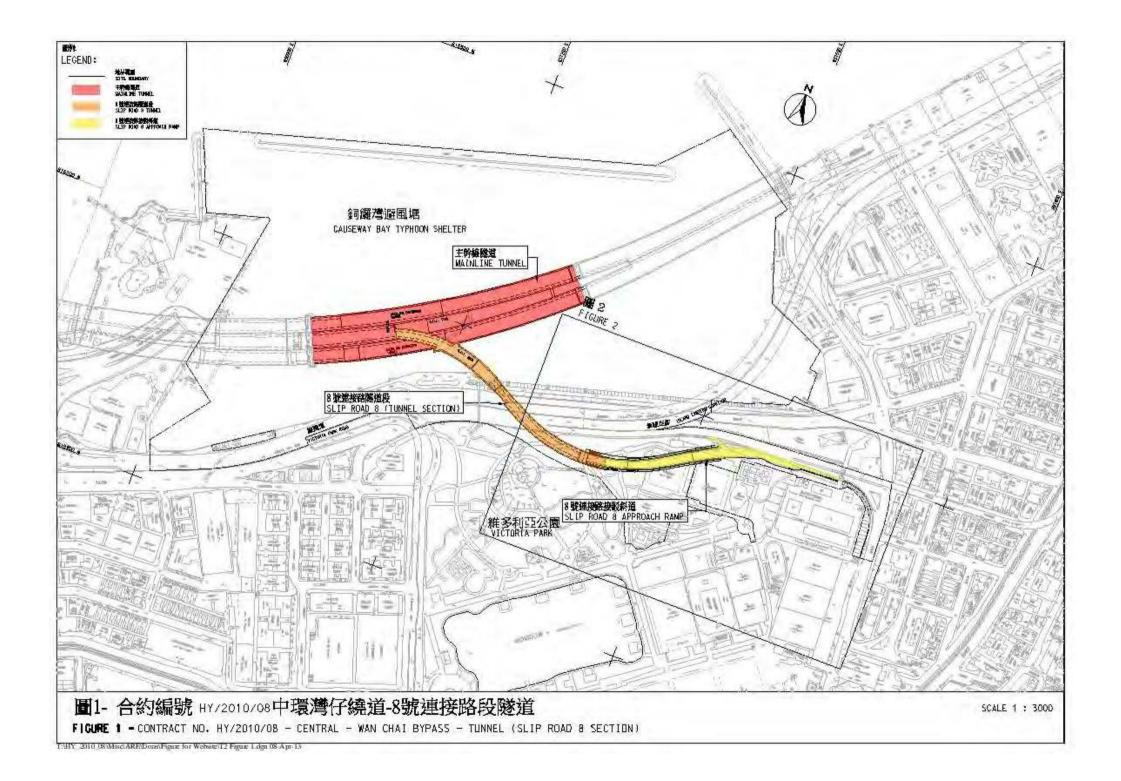
工程項目名稱: 灣仔發展計劃第二期 - 中環灣仔繞道-灣仔西段(合約編號:HK/2012/08)-海事工

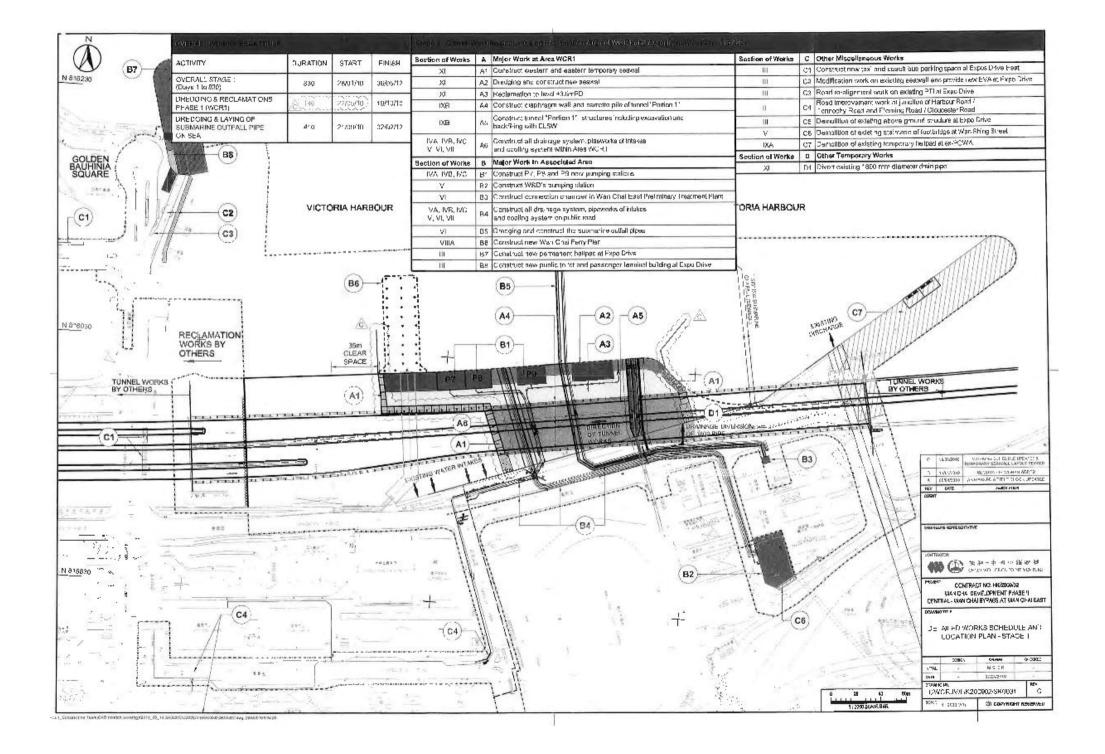
Environmental Permit No.: FEP-08/356/2009 環境許可證編號 : FEP-08/356/2009 Figure 1b: General Layout of the Project

1b: 工程項目佈局圖

(This figure was prepared based on Figure 1b of Application for Further Environmental Permit (Application No.: FEP 172/2016)) (本圖是根據申請新的環境許可證 (申請書編號 FEP-172/2016) 圖 1b 編製)







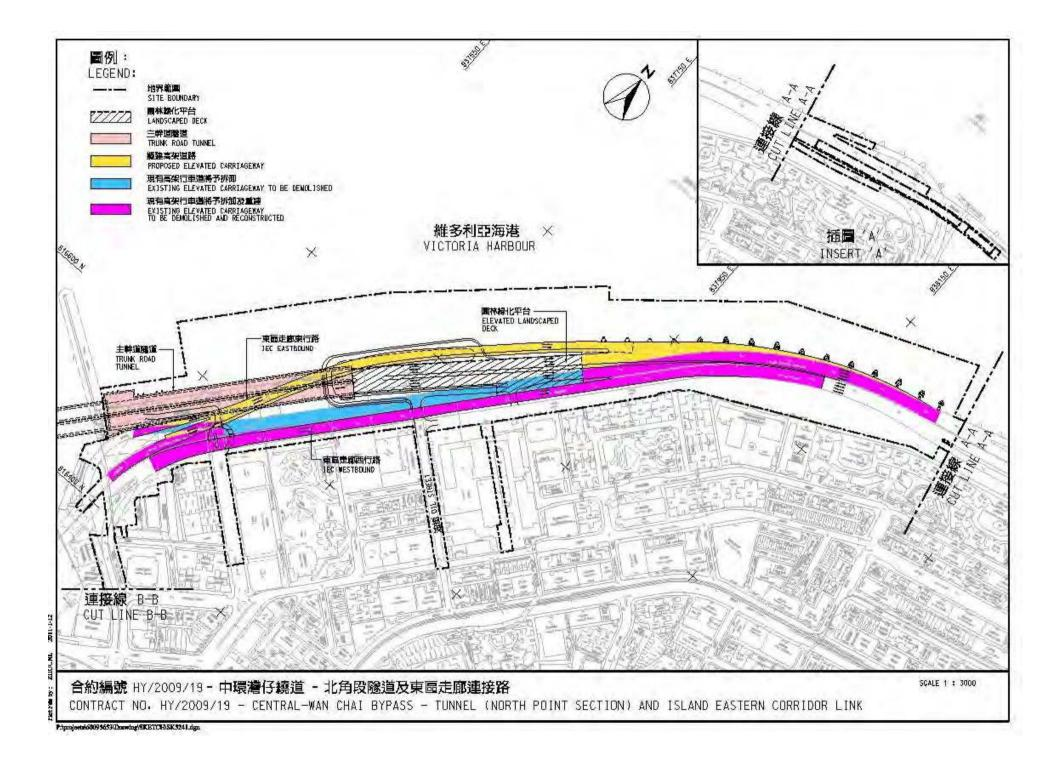


Figure 2.2

Project Organization Chart

Project Organization Chart

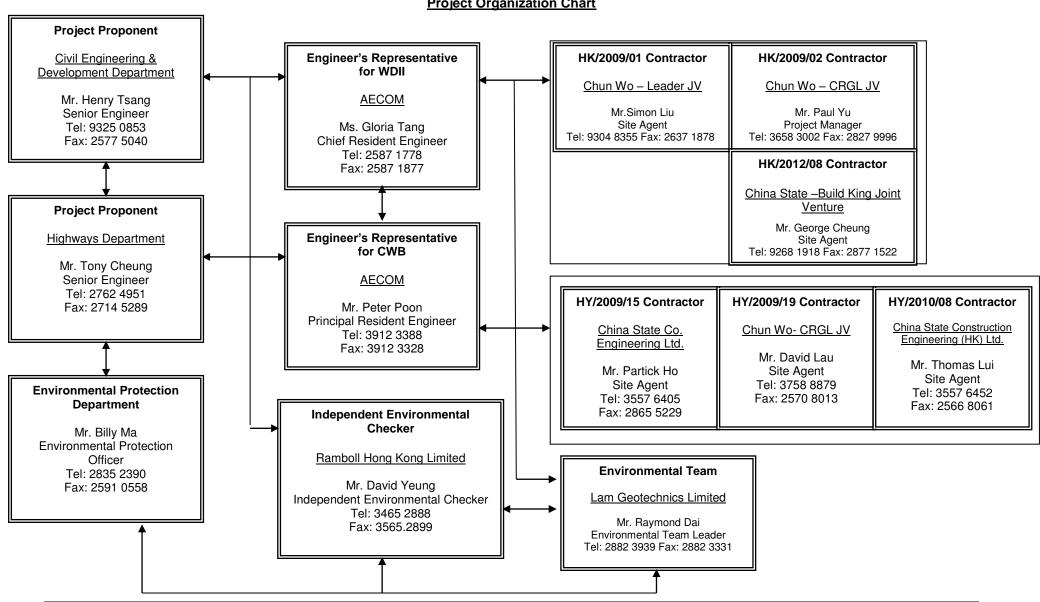
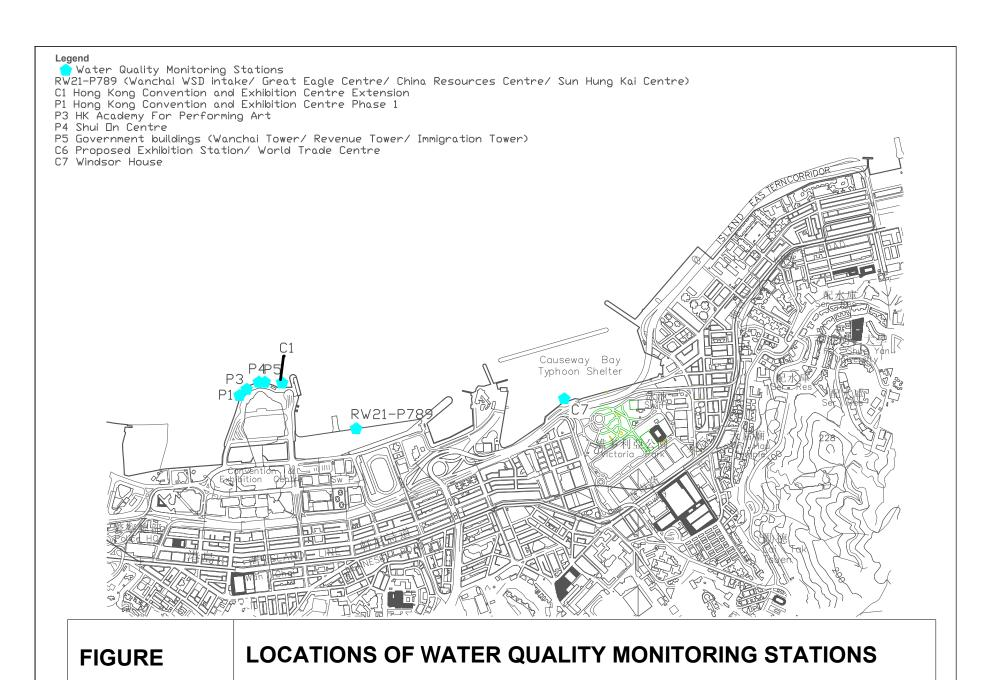
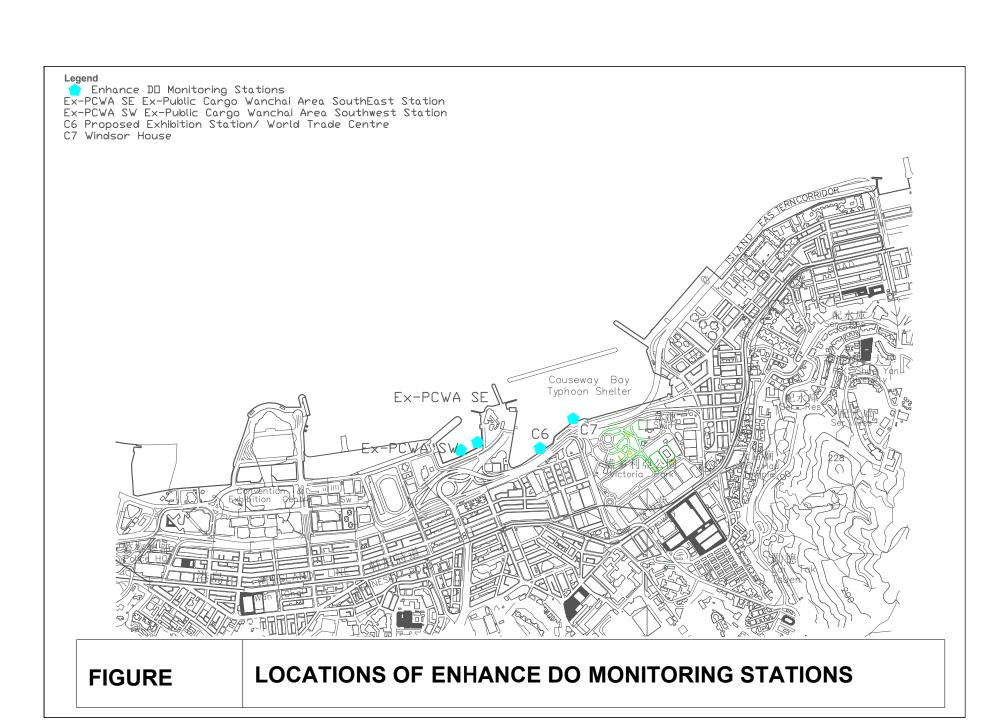
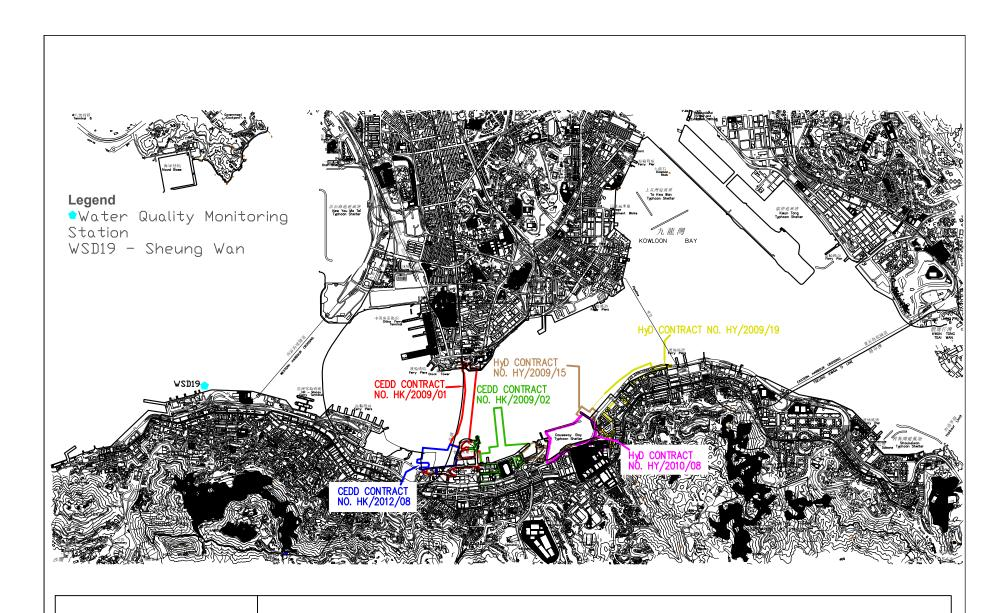


Figure 4.1

Locations of Monitoring Stations







FIGURE

LOCATIONS OF WATER QUALITY MONITORING STATIONS

Legend Noise Monitoring Station Air Monitoring Station M6-HK Baptist Church Henrietta Secondary School M5b-City Garden CMA1b-Harbour Grad Hotel Boundary Wall CMA2a-Causeway Bay Community Centre M4b-Victoria Centre M3a-Tung Lo Wan Fire Station CMA3a- CWB PRE Site office CMA6a-WDII PRE Office CMA5b-Pedestrian Plaza Causeway Bay Typhoon Shelter CMA4a-Society for the Prevention of Cruelty to Animals M2b-Noon Gun Area LOCATIONS OF AIR QUALITY AND NOISE MONITORING STATIONS

Appendix 3.1

Environmental Mitigation Implementation Schedule

Environmental Mitigation Implementation Schedule

Implementation Schedule for Air Quality Control

EIA Ref	Environmental Protection Measures / Mitigation Measures	Location / Timing	Implementation	In		entati ges*	Relevant Legislation	
			Agent	Des	C	0	Dec	and Guidelines
Constructio	****							
For the Who	y .							
S3.6.5	Four times a day watering of the work site with active operations.	Work site / during construction	Contractor		√			EIAO-TM
S3.8.1	Implementation of dust suppression measures stipulated in Air Pollution Control (Construction Dust) Regulation. The following mitigation measures, good site practices and a comprehensive dust monitoring and audit programme are recommended to minimise cumulative dust impacts. Strictly limit the truck speed on site to below 10 km per hour and water spraying to keep the haul roads in wet condition; Watering during excavation and material handling; Provision of vehicle wheel and body washing facilities at the exit points of the site, combined with cleaning of public roads where necessary; and Tarpaulin covering of all dusty vehicle loads transported to, from and between site locations.	Work site / during construction	Contractor		٧			

Appendix 3.1

Contract no. HK/2015/01

Wan Chai Development Phase II and Central-Wanchai Bypass

- Sampling, Field Measurement and Testing Works (Stage 3)

EIA Ref	Environmental Protection Measures / Mitigation Measures	Location / Timing	Implementation	In		entati ges*	on	Relevant Legislation
22.7 1107	221 TO STATE OF THE STATE OF TH	Docaviour, Timing	Agent	Des	C	0	Dec	and Guidelines
								T
S3.5.6	For the dredging activities carried out in the vicinity of Police Officers' Club, the dredging operation will be restricted to only 1 small close grab dredger to minimise the odour impact during the dredging activity. The dredging rate should be reduced as much as practicable for the area in close proximity to the Police Officers' Club. The sediments contain highly contaminated mud which may be disposed with the use of geosynthetic containers (details shall refer to Section 6), grab dredger has to be used for filling up the geosynthetic containers on barges. the dredging rate for the removal of the sediments at the south-west corner of the typhoon shelter shall be slowed down or restricted to specific non-popular hours in weekdays when it is necessary during construction.	Corner of CBTS/implementation of harbour-front enhancement	CEDD <u>'</u>		V			EIAO-TM
S3.8.8	Carry out dredging at the corner of CBTS to remove the sediment and clean the slime attached on the CBTS shoreline seawall	Corner of CBTS & CBTS shoreline seawall/implementation of harbour-front enhancement	CEDD ²		V			EIAO-TM
Operation I	Phase		I		1	1		I
For the Who	ole Project							

 $^{^{\}rm 1}$ CEDD will identify an implementation agent.

 $^{^{2}}$ CEDD will identify an implementation agent.

Monthly EM&A Report

EIA Ref	Environmental Protection Measures / Mitigation Measures	Location / Timing	Implementation	In		entati ges*	on	Relevant Legislation
			Agent	Des	C	О	Dec	and Guidelines
S3.10.2	Monthly (from July to September) monitoring of odour impacts, for a period of 5 years, is proposed during the operational phase of the Project to ascertain the effectiveness of the Enhancement Package over time, and to monitor any ongoing odour impacts at the ASRs.	Breakwater)/First 5-year period of operation phase	CEDD ¹			1		EIAO-TM
	CWB (Within the Project Boundary)	I	T				Т	T
S3.6.53 – S3.6.54	The design parameters of the East and Central Ventilation Buildings as set in Tables 3.10 and 3.11	East and Central Ventilation Buildings / During operation of the Trunk Road	HyD			V		
S3.10.2	Air quality monitoring for the operation performance of the East Ventilation Building and associated East Vent Shaft will be conducted.	East Vent Shaft / During operation of the East Ventilation Building and associated East Vent Shaft	HyD			V		EIAO-TM

• Des - Design, C - Construction, O - Operation, and Dec - Decommissioning

Appendix 3.1

Contract no. HK/2015/01

Wan Chai Development Phase II and Central-Wanchai Bypass

- Sampling, Field Measurement and Testing Works (Stage 3)

Monthly EM&A Report

Table A13.2 Implementation Schedule for Noise Control

EIA Ref	Environmental Protection Measures / Mitigation Measures	Location / Timing	Implementation Agent	In	nplem Sta	entati ges*	Relevant Legislation	
				Des	C	О	Dec	and Guidelines
Construction	on Phase							
For the Who	ole Project							

Wan Chai Development Phase II and Central-Wanchai Bypass - Sampling, Field Measurement and Testing Works (Stage 3)

Environmental Protection Measures / Mitigation Measures	Location / Timing	Implementation	111	ıplem Staş	entati ges*	Relevant Legislation													
8		Agent	Des	C	o	Dec	and Guidelines												
Good Site Practice:	Work Sites / During	Contractor		√			EIAO-TM, NCO												
 Only well-maintained plant shall be operated on-site and plant shall be serviced regularly during the construction program. 	Construction	Construction																	
 Silencers or mufflers on construction equipment shall be utilized and shall be properly maintained during the construction program. Mobile plant, if any, shall be sited as far away from NSRs as possible. Machines and plant (such as trucks) that may be in 																			
							1												
 Machines and plant (such as trucks) that may be in intermittent use shall be shut down between works periods or shall be throttled down to a minimum. 																			
 Plant known to emit noise strongly in one direction shall, wherever possible, be orientated so that the noise is directed away from the nearby NSRs. 																			
Material stockpiles and other structures shall be effectively utilized, wherever practicable, in screening noise from onsite construction activities.																			
	 Only well-maintained plant shall be operated on-site and plant shall be serviced regularly during the construction program. Silencers or mufflers on construction equipment shall be utilized and shall be properly maintained during the construction program. Mobile plant, if any, shall be sited as far away from NSRs as possible. Machines and plant (such as trucks) that may be in intermittent use shall be shut down between works periods or shall be throttled down to a minimum. Plant known to emit noise strongly in one direction shall, wherever possible, be orientated so that the noise is directed away from the nearby NSRs. Material stockpiles and other structures shall be effectively utilized, wherever practicable, in screening noise from on- 	 Only well-maintained plant shall be operated on-site and plant shall be serviced regularly during the construction program. Silencers or mufflers on construction equipment shall be utilized and shall be properly maintained during the construction program. Mobile plant, if any, shall be sited as far away from NSRs as possible. Machines and plant (such as trucks) that may be in intermittent use shall be shut down between works periods or shall be throttled down to a minimum. Plant known to emit noise strongly in one direction shall, wherever possible, be orientated so that the noise is directed away from the nearby NSRs. Material stockpiles and other structures shall be effectively utilized, wherever practicable, in screening noise from on- 	 Only well-maintained plant shall be operated on-site and plant shall be serviced regularly during the construction program. Silencers or mufflers on construction equipment shall be utilized and shall be properly maintained during the construction program. Mobile plant, if any, shall be sited as far away from NSRs as possible. Machines and plant (such as trucks) that may be in intermittent use shall be shut down between works periods or shall be throttled down to a minimum. Plant known to emit noise strongly in one direction shall, wherever possible, be orientated so that the noise is directed away from the nearby NSRs. Material stockpiles and other structures shall be effectively utilized, wherever practicable, in screening noise from on- 	Good Site Practice: Only well-maintained plant shall be operated on-site and plant shall be serviced regularly during the construction program. Silencers or mufflers on construction equipment shall be utilized and shall be properly maintained during the construction program. Mobile plant, if any, shall be sited as far away from NSRs as possible. Machines and plant (such as trucks) that may be in intermittent use shall be shut down between works periods or shall be throttled down to a minimum. Plant known to emit noise strongly in one direction shall, wherever possible, be orientated so that the noise is directed away from the nearby NSRs. Material stockpiles and other structures shall be effectively utilized, wherever practicable, in screening noise from on-	Only well-maintained plant shall be operated on-site and plant shall be serviced regularly during the construction program. Silencers or mufflers on construction equipment shall be utilized and shall be properly maintained during the construction program. Mobile plant, if any, shall be sited as far away from NSRs as possible. Machines and plant (such as trucks) that may be in intermittent use shall be shut down between works periods or shall be throttled down to a minimum. Plant known to emit noise strongly in one direction shall, wherever possible, be orientated so that the noise is directed away from the nearby NSRs. Material stockpiles and other structures shall be effectively utilized, wherever practicable, in screening noise from on-	Only well-maintained plant shall be operated on-site and plant shall be serviced regularly during the construction program. Silencers or mufflers on construction equipment shall be utilized and shall be properly maintained during the construction program. Mobile plant, if any, shall be sited as far away from NSRs as possible. Machines and plant (such as trucks) that may be in intermittent use shall be shut down between works periods or shall be throttled down to a minimum. Plant known to emit noise strongly in one direction shall, wherever possible, be orientated so that the noise is directed away from the nearby NSRs. Material stockpiles and other structures shall be effectively utilized, wherever practicable, in screening noise from on-	Only well-maintained plant shall be operated on-site and plant shall be serviced regularly during the construction program. Silencers or mufflers on construction equipment shall be utilized and shall be properly maintained during the construction program. Mobile plant, if any, shall be sited as far away from NSRs as possible. Machines and plant (such as trucks) that may be in intermittent use shall be shut down between works periods or shall be throttled down to a minimum. Plant known to emit noise strongly in one direction shall, wherever possible, be orientated so that the noise is directed away from the nearby NSRs. Material stockpiles and other structures shall be effectively utilized, wherever practicable, in screening noise from on-												

Appendix 3.1

Contract no. HK/2015/01

Wan Chai Development Phase II and Central-Wanchai Bypass

- Sampling, Field Measurement and Testing Works (Stage 3)

For DP1 - CWB (Within the Project Boundary)

EIA Ref	Environmental Protection Measures / Mitigation Measures	Location / Timing	Implementation	In	nplem Sta	entati ges*	on	Relevant Legislation
EIA Kei	Environmental Protection Weasures / Witigation Weasures	Location / Tilling	Agent	Des	С	0	Dec	and Guidelines
S4.8.5 - S4.8.5	Use of quiet powered mechanical equipment, movable noise barrier and temporary noise barrier for the following tasks: Slip road 8 tunnel Construction of diaphragm wall and substructures of the tunnel approach ramp Excavation Construction of slabs Backfill Demolition and construction of substructures for the IEC Demolition works of existing piers and crossheads of the marine section of the existing IEC Use of PME grouping for the following tasks: At-grade road construction Substructure for IECL connection	Work Sites / During Construction	Contractor		√			EIAO-TM, NCO
For DP2 -	WDII Major Roads (Road P2)							
S4.8.3 – S4.8.4	Use of quiet powered mechanical equipment, movable noise barrier and temporary noise barrier for the following tasks: Temporary road diversion Resurfacing At-grade roadwork	Work Sites / During Construction	Contractor		√			EIAO-TM, NCO
For DP3 - I	Reclamation Works							
S4.8.3 – S4.8.4	Use of quiet powered mechanical equipment for the following task: • Filling behind seawall • Seawall construction	Work Sites / During Construction	Contractor		1			EIAO-TM, NCO

Monthly EM&A Report

EIA Ref	Environmental Protection Measures / Mitigation Measures	Location / Timing	Implementation	In	nplem Sta	entati ges*	Relevant Legislation	
LITTE	Environmental Protection Wedsures / Minigation Wedsures	Document / Timing	Agent	Des	С	0	Dec	and Guidelines
For DP5 –	Wan Chai East Sewage Outfall							
S4.8.3 – S4.8.4	Use of quiet powered mechanical equipment for the following tasks: • Submarine pipelines (marine section)	Work Sites / During Construction	Contractor		1			EIAO-TM, NCO
	Use of quiet powered mechanical equipment and movable noise barrier for the following tasks: Installation of a new pipeline (land section)							
For DP6 -	Cross-Harbour Water Mains from Wan Chai to Tsim Sha Tsui							
\$4.8.3 – \$4.8.4	Use of quiet powered mechanical equipment for the following tasks: • Submarine pipelines (marine section) •	Work Sites / During Construction	Contractor		N			EIAO-TM, NCO

Appendix 3.1

Contract no. HK/2015/01

Wan Chai Development Phase II and Central-Wanchai Bypass

- Sampling, Field Measurement and Testing Works (Stage 3)

EIA Ref	Environmental Protection Measures / Mitigation Measures	Location / Timing	Implementation	In		entati ges*	on	Relevant Legislation and Guidelines
			Agent	Des	C	0	Dec	
Operation 1								
For DP1 - 0	CWB (Within the Project Boundary)							

EIA Ref	Environmental Protection Measures / Mitigation Measures	Location / Timing	Implementation	Ir	nplem Sta	entati ges*	ion	Relevant Legislation
			Agent	Des	C	О	Dec	and Guidelines
S4.8.14 – S4.8.18	For Existing NSRs about 235m length of noise semi-enclosure with transparent panel covering the westbound slip road from the IEC	Near North Point / Before commencement of operation of road project	HyD	1	1	1		EIAO-TM
	about 230m length of noise semi-enclosure with transparent panel covering the main carriageways (eastbound and westbound) of the CWB and IEC	In between the Electric Centre (next to City						
	about 135m length of 5.5m high cantilevered noise barrier with 3m cantilever inclined at 45° with transparent panel on the eastbound slip road to the IEC							
	about 95m length of 5.5m high cantilevered noise barrier with 1m cantilever inclined at 45° with transparent panel on the eastbound slip road to the IEC							
	about 350m length of 3.5m high vertical noise barrier with transparent panel on the eastbound slip road to the IEC							
	low noise road surfacing for the trunk road (except tunnel section and beneath the landscaped deck at the eastern portal area) with speed limit of 70 km/hour For Future/Planned NSRs		HyD	√	√#			
	about 265m length of noise semi-enclosure with transparent panel covering the westbound slip road from the IEC							

Appendix 3.1

Contract no. HK/2015/01

Wan Chai Development Phase II and Central-Wanchai Bypass

- Sampling, Field Measurement and Testing Works (Stage 3)

EIA Ref	Environmental Protection Measures / Mitigation Measures	Location / Timing In	Implementation Agent	In	nplem Sta	entatio	Relevant Legislation	
				Des	C	О	Dec	and Guidelines
	• The openable windows of the temple, if any, should be	Near Causeway Bay Fire	Project					
	orientated so as to avoid direct line of sight to the existing	Station / During detailed	Proponent for					
	Victoria Park Road as far as practicable.	design of the re-	the					
		provisioned Tin Hau	re-provisioned					
		Temple	Tin Hau Temple					

^{*} Des - Design, C - Construction, O - Operation, and Dec - Decommissioning

[#] Only the steel frame for this section of noise semi-enclosure would be erected in advance during the construction of the westbound slip road.

Table A13.3 Implementation Schedule for Water Quality Control

EIA Ref	Environmental Protection Measures / Mitigation Measures	Location /	Implementation	In	•	entati ges*	on	Relevant Legislation
		Timing	Agent	Des	C	0	Dec	and Guidelines
Construction	on Phase							
For DP3 Boundary)	Reclamation Works, DP5 (Wan Chai East Sewage Outfall), DP6 (Cross-Harbo	our Water Mains	from Wan Chai to T	sim Sh	a Tsu	i), DP	1 – CW	B (within the Project
\$5.8	A phased reclamation approach is planned for the WDII. Containment of fill within each of the reclamation phases by seawalls is proposed, with the seawall constructed first (above high water mark) with filling carried out behind the completed seawalls. Any gaps that may need to be provided for marine access will be shielded by silt curtains to control sediment plume dispersion away from the site. Filling for seawall construction should be carried out behind the silt curtain	Work site / During the construction period	Contractor		√			EIAO-TM, WPCO
S5.8	Dredging shall be carried out by closed grab dredger for the following works: Seawall construction in all the reclamation areas; Construction of the CWB Tunnel Construction of the proposed WSD water mains; and Construction of the proposed Wan Chai East sewage outfall pipelines.	Work site / During the construction period	Contractor		V			EIAO-TM, WPCO
S5.8, Figure 5.3	Dredging for the Wan Chai East sewage outfall pipelines shall not be carried out concurrently with the following activities: Dredging along the proposed cross-harbour water mains; Dredging along the seawall in the Wan Chai Reclamation (WCR) zone (area between HKCEC Extension and PCWA).	Work site / During the construction period	Contractor		1			EIAO-TM, WPCO

Appendix 3.1

Contract no. HK/2015/01

Wan Chai Development Phase II and Central-Wanchai Bypass

- Sampling, Field Measurement and Testing Works (Stage 3)

EIA Ref	Environmental Pro	tection Measures / N	Aitigatio	n Measures		Location /	Implementation	In	nplem Sta	entat ges*	ion	Relevant Legislation
						Timing	Agent	Des	C	О	Dec	and Guidelines
\$5.8	The water body behind the temporary reclamations within the Causeway Bay typhoon shelter shall not be fully enclosed.			Work site / During the construction period	Contractor		√			EIAO-TM, WPCO		
S5.8	within the temporary embayment between CRIII and HKCEC1, an impermeable barrier, suspended from a floating boom on the water surface				Work site / During the construction period	Contractor		√			EIAO-TM, WPCO	
	and extending down to the seabed, will be erected by the contractor before the HKCEC1 commences. The barrier will channel the stormwater discharge flows from Culvert L to the outside of the embayment. The contractor will maintain this barrier until the reclamation works in HKCEC2W are carried out and the new Culvert L extension is constructed.				period							
S5.8, Figure 5.3	The total dredging rathan the maximum production rates with	production rates state	d in the	table below.		Work site / During the construction period	Contractor		V			EIAO-TM, WPCO
	Reclama	tion Area		m Dredging Rate m³ per hour (for 16 hrs per day)	Maximum Dredging Rate (m³ per week)							
		Dredging along seawall or breakwater										
	North Point Shoreline Zo		6,000	375	42,000							
	Causeway Bay Shoreline Zone	TBW TCBR	1,500 6,000	94 375	10,500 42,000							
	SHOTEHINE ZONE	PCWA Zone 5,000 375 42,000 PCWA Zone 5,000 313 35,000								1	1	

EIA Ref	Environmental Protection Measures / Mitigation Measures		Location /	Implementation	In	nplem Sta	entati ges*	on	Relevant Legislation	
22.7.40.				Timing	Agent	Des	C	0	Dec	and Guidelines
	Wan Chai Shoreline Zone (WCR) HKCEC Shoreline Zone HKCEC Stage 1 & 3 (HKCEC) HKCEC Stage 2 Cross Harbour Water Mains Wan Chai East Submarine Sewage Pipeline Note: 1,500 m³ per day shall be applie	6,000 375 1,500 94 6,000 375 1,500 94 1,500 94 ed for construction o	42,000 10,500 42,000 10,500 10,500 f the western							
S5.8, Figure 5.3	seawall of WCR1. Dredging along the seawall at WCR1 1,500m ³ per day for construction of the proximity of the WSD intake), followed b western seawall (above high water mark much as possible from further dredging at	western seawall (which y partial seawall const) to protect the adjace	ch is in close truction at the	Work site / During the construction period	Contractor		√			EIAO-TM, WPCO
S5.8, Figure 5.3	For dredging within the Causeway Bay partially constructed to protect the nea dredging activities. For example, at To seawalls shall be constructed first (abo seawater intakes at the inner water would the remaining dredging activities along the	rby seawater intakes CBR1W, the southern we high water mark be protected from the	from further and eastern) so that the	Work site / During the construction period	Contractor		V			EIAO-TM, WPCO
S5.8, Figure 5.3	Silt curtains shall be deployed around seawall dredging and seawall trench filli TCBR and NP.			Work site / During the construction period	Contractor		V			EIAO-TM, WPCO
S5.8, Figure 5.3	2009 with concurrent dredging activities at Cooling water		n Ho, Quarry South	Work site / During the construction period	Contractor		V			EIAO-TM, WPCO

Appendix 3.1

Contract no. HK/2015/01

Wan Chai Development Phase II and Central-Wanchai Bypass

- Sampling, Field Measurement and Testing Works (Stage 3)

EIA Ref	Environmental Protection	n Measures / Mitigation Measures	Location /	Implementation	In		entati ges*	on	Relevant Legislation
		J	Timing	Agent	Des	C	О	Dec	and Guidelines
	TBW, NP and Water Mains Zone Scenario 2B in late 2009/2010 with concurrent dredging activities at Sewage Pipelines Zone and TCBR.	Convention and Exhibition Centre Phase I, Telecom House / HK Academy for Performing Arts / Shun On Centre, Wan Chai Tower / Revenue Tower / Immigration Tower and Sun Hung Kai Centre WSD saltwater intakes at Sheung Wan, Wan Chai Cooling water intakes for Queensway Government Offices, Excelsior Hotel, World Trade Centre and Windsor House.							
	Scenario 2C in 2011 with concurrent dredging activities at HKCEC and TCBR.	WSD saltwater intakes at Sheung Wan and Reprovisioned WSD Wan Chai saltwater intake. Cooling water intakes for MTR South, Excelsior Hotel & World Trade Centre and reprovisioned Windsor House.							
S5.8	spillage and sealed ti	include: used, shall be designed and maintained to avoid ghtly while being lifted. For dredging of any sed watertight grabs must be used;	Work site / During the construction period	Contractor		V			ProPECC PN 1/94; WPCO (TM-DSS)
	vessels and the seabe	d so that adequate clearance is maintained between d in all tide conditions, to ensure that undue rated by turbulence from vessel movement or							
		dredgers shall be fitted with tight fitting seals to o prevent leakage of material;							
		shall not cause foam, oil, grease, scum, litter or tter to be present on the water within the site or							
	dredged material into the	noppers shall be controlled to prevent splashing of the surrounding water. Barges or hoppers shall not that will cause the overflow of materials or polluted transportation; and							

Wan Chai Development Phase II and Central-Wanchai Bypass - Sampling, Field Measurement and Testing Works (Stage 3)

EIA Ref	Environmental Protection Measures / Mitigation Measures	Location /	Implementation	In		entati ges*	on	Relevant Legislation
		Timing	Agent	Des	C	o	Dec	and Guidelines
	before commencement of the reclamation works, the holder of Environmental Permit has to submit plans showing the phased construction of the reclamation, design and operation of the silt curtain.							
\$5.8	Silt screens are recommended to be deployed at the seawater intakes during the reclamation works period. Installation of silt screens at the seawater intake points may cause a potential for accumulation and trapping of pollutants, floating debris and refuse behind the silt screens and may lead to potential water quality deterioration at the seawater intake points. Major sources of pollutants and floating refuse include the runoff and storm water discharges from the nearby coastal areas. As a mitigation measure to avoid the pollutant and refuse entrapment problems and to ensure that the impact monitoring results are representative, regular maintenance of the silt screens and refuse collection shall be performed at the monitoring stations at regular intervals on a daily basis. The Contractor shall be responsible for keeping the water behind the silt screen free from floating rubbish and debris during the impact monitoring period.	Work site / During the construction period	Contractor		V			EIAO-TM, WPCO

Appendix 3.1

Contract no. HK/2015/01 Wan Chai Development Phase II and Central-Wanchai Bypass

- Sampling, Field Measurement and Testing Works (Stage 3)

EIA Ref	Environmental Protection Measures / Mitigation Measures	Location /	Implementation	In		entati ges*	Relevant Legislation	
		Timing	Agent	Des	C	О	Dec	and Guidelines
\$5.8	Dredging of contaminated mud is recommended as a mitigation measures for control of operational odour impact from the Causeway Bay typhoon shelter. In recognition of the potential impacts caused by dredging activities close to the seawater intakes, only I small close grab dredger shall be operated within the typhoon shelter (for the dredging to mitigate odour impact) at any time to minimize the potential impact. Double silt curtains shall be deployed to fully enclose the closed grab dredger during the dredging operation. In addition, an impermeable barrier, suspended from a floating boom on the water surface and extended down to the seabed, shall be erected to isolate the adjacent intakes as much as possible from dredging activities. For example, if dredging is to be carried out at the southwest corner of the typhoon shelter, physical barriers shall be erected to west of the cooling water intake for Excelsior Hotel so that the intake would be shielded from most of the SS generated from the dredging operation to the west of the intake. For area in close proximity of the cooling water intake point, the dredging rate shall be reduced as much as practicable. Site audit and water quality monitoring shall be carried out at the seawater intakes during the dredging operations. Daily monitoring of SS at the cooling water intake shall be carried out, and 24 hour monitoring of turbidity at the intakes shall be implemented during the dredging activities. If the monitoring results indicate that the dredging operation has caused significant changes in water quality conditions at the seawater intakes, appropriate actions shall be taken to stop the dredging and mitigation measures such as slowing down the dredging rate shall be implemented.	Causeway Bay typhoon shelter/Imple mentation of harbour-front enhancement.	CEDD3_		1			WPCO

EIA Ref	Er	Environmental Protection Measures / Mitigation Measures	Location /	Implementation	Implementation Stages*				Relevant Legislation			
			Timing	Agent	Des	C	О	Dec	and Guidelines			
For the Wh	ole I	Project										
S5.8	•	Construction Runoff and Drainage	Work site	Contractor					ProPECC PN 1/94; WPCO (TM-DSS)			
	•	use of sediment traps, wheel washing facilities for vehicles leaving the site, and adequate maintenance of drainage systems to prevent flooding and overflow;	/ During the constructi on period						WPCO (IM-DSS)			
	•	Permanent drainage channels shall incorporate sediment basins or traps and baffles to enhance deposition rates. The design of efficient silt removal facilities shall be based on the guidelines in Appendix A1 of ProPECC PN 1/94;										
	•	a sediment tank constructed from pre-formed individual cells of approximately 6 - 8 m3 capacity can be used for settling ground water prior to disposal;										
	•	oil interceptors shall be provided in the drainage system for the tunnels and regularly cleaned to prevent the release of oils and grease into the storm water drainage system after accidental spillages. The interceptor shall have a bypass to prevent flushing during periods of heavy rain;										
	•	precautions and actions to be taken when a rainstorm is imminent or forecast, and during or after rainstorms. Particular attention shall be paid to the control of any silty surface runoff during storm events;										
	•	on-site drainage system shall be installed prior to the commencement of other construction activities. Sediment traps shall be installed in order to minimise the sediment loading of the effluent prior to discharge;										
	•	All temporary and permanent drainage pipes and culverts provided to facilitate runoff discharge shall be adequately designed for the controlled release of storm flows. All sediment control measures shall be regularly inspected and maintained to ensure proper and efficient operation at all times and particularly following rain storms. The temporarily diverted drainage shall be reinstated to its original condition when the construction work is finished or the temporary diversion is no longer										

 $^{^3}$ CEDD will identify an implementation agent.

Appendix 3.1

Contract no. HK/2015/01

Wan Chai Development Phase II and Central-Wanchai Bypass

- Sampling, Field Measurement and Testing Works (Stage 3)

EIA Ref	Environmental Protection Measures / Mitigation Measures	Location /	Implementation	Implementation Stages*				Relevant Legislation
		Timing	Agent	Des	C	o	Dec	and Guidelines
	required.							
	All fuel tanks and store areas shall be provided with locks and be sited on sealed areas, within bunds of a capacity equal to 110% of the storage capacity.							
	Minimum distances of 100 m shall be maintained between the storm water discharges and the existing or planned WSD flushing water intakes during construction phase.							
S5.8	Sewage from Construction Work Force Construction work force sewage discharges on site shall be connected to the existing trunk sewer or sewage treatment facilities. The construction sewage shall be handled by portable chemical toilets prior to the commission of the on-site sewer system. Appropriate numbers of portable toilets shall be provided by a licensed contractor to serve the large number of construction workers over the construction site. The Contractor shall also be responsible for waste disposal and maintenance practices.	Work site / During the construction period	Contractor		V			ProPECC PN 1/94; WPCO (TM-DSS)
S5.8	Floating Debris and Refuse Collection and removal of floating refuse shall be performed at regular intervals on a daily basis. The contractor shall be responsible for keeping the water within the site boundary and the neighbouring water free from rubbish.	Work site and adjacent water / During the construction period.	Contractor		V			WPCO

Monthly EM&A Report

EIA Ref	Environmental Protection Measures / Mitigation Measures	Location /	Implementation	In		entati ges*	on	Relevant Legislation
		Timing	Agent	Des	C	o	Dec	and Guidelines
\$5.8	Storm Water Discharges Minimum distances of 100 m shall be maintained between the existing or planned stormwater discharges and the existing or planned WSD flushing water intakes.	Work site and adjacent water / During the design and construction period.	Contractor	\ 	√ ·			WPCO
Operation l	Phase	•	•					•
	(within the Project Boundary)		_				,	
\$5.8	For the operation of CWB, a surface water drainage system would be provided to collect road runoff. The following operation stage mitigation measures are recommended to ensure road runoff would comply with the TM under the WPCO: The drainage from tunnel sections shall be directed through petrol interceptors to remove oil and grease before being discharged to the nearby foul water manholes.	CWB/During design and operational period	HyD/TD ³	V		1		WPCO
	Petrol interceptors shall be regularly cleaned and maintained in good working condition.							
	Oily contents of the petrol interceptors shall be properly handled and disposed of, in compliance with the requirements of the Waste Disposal Ordinance.							
	Sewage arising from ancillary facilities of CWB (for examples, car park,							

Appendix 3.1

Contract no. HK/2015/01

Wan Chai Development Phase II and Central-Wanchai Bypass

- Sampling, Field Measurement and Testing Works (Stage 3)

EIA Ref	Environmental Protection Measures / Mitigation Measures	Location /	Implementation	In		entatio	on	Relevant Legislation and Guidelines
		Timing	Agent	Des	C	О	Dec	
	control room, ventilation and administration buildings and tunnel portals) shall be connected to public sewerage system. Sufficient capacity in public sewerage shall be made available to the proposed facilities. • Road drainage shall also be provided with adequately designed silt trap to minimize discharge of silty runoff. • The design of the operational stage mitigation measures for CWB shall take into account the guidelines published in ProPECC PN 5/93 "Drainage Plans subject to Comment by the EPD." All operational discharges from the CWB into drainage or sewerage systems are required to be licensed by EPD under the WPCO.							

^{*} Des - Design, C - Construction, O - Operation, and Dec - Decommissioning

 $^{^{3}\,\}mathrm{if}$ employ Management, Operation and Maintenance (MOM) Contract

Wan Chai Development Phase II and Central-Wanchai Bypass

- Sampling, Field Measurement and Testing Works (Stage 3)

Table A13.4 Implementation Schedule for Waste Management

EIA Ref	Environmental Protection Measures / Mitigation Measures	Location / Timing	Implementation	Ir		entati ges*	on	Relevant Legislation
			Agent	Des	C	O	Dec	and Guidelines
Construction	on Phase							
For DP3 -	Reclamation Works							
	Marine Sediments	Work site / During the construction period	Contractor		V			ETWB TCW No. 34/2002
\$6.7.2	The dredged marine sediments would be loaded onto barges, transported to and disposed of at the designated disposal sites at South of Cheung Chau, East of Ninepin, East of Tung Lung Chau, South of Tsing Yi or East of Sha Chau to be allocated by the MFC depending on their level of contamination or at other disposal sites after consultation with the MFC and EPD. In accordance with the ETWB TCW No. 34/2002, the contaminated material must be dredged and transported with great care. The mitigation measures recommended in Section 5 of the EIA Report shall be incorporated. The dredged contaminated sediment must be effectively isolated from the environment upon final disposal and shall be disposed of at the Type 2 confined marine disposal contaminated mud pit.	·						
S6.7.3	Based on the biological screening results, the Category H (>10xLCEL) sediment which failed the biological testing would require Type 3 special disposal. The volume of Category H sediment from the Causeway Bay typhoon shelter which would require special disposal arrangements is estimated to be approximately 0.05 Mm³. A feasible containment method is proposed whereby the dredged sediments are sealed in geosynthetic containers and, at the disposal site, the containers would be dropped into the designated contaminated mud pit where they would be covered by further mud disposal and later by the mud pit capping, thereby meeting the requirements for fully confined mud disposal.							

Appendix 3.1

Contract no. HK/2015/01

Wan Chai Development Phase II and Central-Wanchai Bypass

- Sampling, Field Measurement and Testing Works (Stage 3)

EIA Ref	Environmental Protection Measures / Mitigation Measures	Location / Timing	Implementation	In	nplem Sta	entati ges*	Relevant Legislation	
		g	Agent	Des	C	0	Dec	and Guidelines
S6.7.5	It will be the responsibility of the Contractor to satisfy the appropriate authorities that the contamination levels of the marine sediment to be dredged have been analysed and recorded. According to the ETWB TCW No. 34/2002, this will involve the submission of a formal Sediment Quality Report to the DEP, at least 3 months prior to the dredging contract being tendered							
S6.7.6	During transportation and disposal of the dredged marine sediments requiring Type 1 and Type 2 disposal, the following measures shall be taken to minimise potential impacts on water quality: Bottom opening of barges shall be fitted with tight fitting seals to prevent leakage of material. Excess material shall be cleaned from the decks and exposed fittings of barges and hopper dredgers before the vessel is moved.							

Monthly EM&A Report

EIA Ref	Environmental Protection Measures / Mitigation Measures	Location / Timing	Implementation	In	nplem Sta	entati ges*	Relevant Legislation	
			Agent	Des	C	o	Dec	and Guidelines
	Monitoring of the barge loading shall be conducted to ensure that loss of material does not take place during transportation. Transport barges or vessels shall be equipped with automatic self-monitoring devices as specified by the DEP. Barges or hopper barges shall not be filled to a level that would cause the overflow of materials or sediment laden water during loading or transportation.							
S6.6.12	Floating Refuse During the construction phase, the project proponent's contractor will be responsible for the collection of any refuse within their works area. Floating booms will be provided on the water surface to confine the refuse from the working barges as well as to avoid the accumulation of pollutants within temporary embayment as mentioned in Table 13.3.	Work site / During the construction period	Contractor		√			

Appendix 3.1

Contract no. HK/2015/01

Wan Chai Development Phase II and Central-Wanchai Bypass

- Sampling, Field Measurement and Testing Works (Stage 3)

EIA Ref	Environmental Protection Measures / Mitigation Measures	Location / Timing	Implementation	In		entati ges*	Relevant Legislation	
		g	Agent	Des	C	0	Dec	and Guidelines
S6.7.7	Recommendations for good site practices during the construction activities include: nomination of an approved person, such as a site manager, to be responsible for good site practices, arrangements for collection and effective disposal to an appropriate facility, of all wastes generated at the site; training of site personnel in proper waste management and chemical waste handling procedures; provision of sufficient waste disposal points and regular collection for disposal; appropriate measures to minimise windblown litter and dust during transportation of waste by either covering trucks or by transporting wastes in enclosed containers; regular cleaning and maintenance programme for drainage systems, sumps and oil interceptors; and a recording system for the amount of wastes generated, recycled and disposed of (including the disposal sites).	Work site / During the construction period	Contractor		1			Waste Disposal Ordinance (Cap.354)

EIA Ref	Environmental Protection Measures / Mitigation Measures	Location / Timing	Implementation	In	nplem Sta	entati ges*	on	Relevant Legislation
DIT KEI	Environmental Processor Nicusares / Mitagation Nicusares	Location / Timing	Agent	Des	С	0	Dec	and Guidelines
S6.7.8	Waste Reduction Measures Waste reduction is best achieved at the planning and design stage, as well as by ensuring the implementation of good site practices. Recommendations to achieve waste reduction include: • segregation and storage of different types of waste in different containers, skips or stockpiles to enhance reuse or recycling of materials and their proper disposal;	Work site / During planning and design stage, and construction stage	Contractor	V	√			
	to encourage collection of aluminium cans, PET bottles and paper, separate labelled bins shall be provided to segregate these wastes from other general refuse generated by the work force;							
	any unused chemicals or those with remaining functional capacity shall be recycled;							
	use of reusable non-timber formwork, such as in casting the tunnel box sections, to reduce the amount of C&D material.							
	prior to disposal of C&D waste, it is recommended that wood, steel and other metals shall be separated for re-use and / or recycling to minimise the quantity of waste to be disposed of to landfill;							
	proper storage and site practices to minimise the potential for damage or contamination of construction materials; and							
	plan and stock construction materials carefully to minimise amount of waste generated and avoid unnecessary generation of waste.							

Appendix 3.1

Contract no. HK/2015/01

Wan Chai Development Phase II and Central-Wanchai Bypass

- Sampling, Field Measurement and Testing Works (Stage 3)

EIA Ref	Environmental Protection Measures / Mitigation Measures	Location / Timing	Implementation	In	nplem Sta	entati ges*	on	Relevant Legislation
		5	Agent	Des	C	О	Dec	and Guidelines
S6.7.10	General Refuse General refuse shall be stored in enclosed bins or compaction units separate from C&D material. A licensed waste collector shall be employed by the contractor to remove general refuse from the site, separately from C&D material. A collection area shall be provided where wastes can be stored and loaded prior to removal from site. An enclosed and covered area is recommended to reduce the occurrence of 'wind blow' light material.	Work site / During the construction period	Contractor		V			Public Health and Municipal Services Ordinance (Cap. 132)
S6.7.11	Chemical Wastes After use, chemical wastes (for example, cleaning fluids, solvents, lubrication oil and fuel) shall be handled according to the Code of Practice on the Packaging, Labelling and Storage of Chemical Wastes. Spent chemicals shall be collected by a licensed collector for disposal at the CWTF or other licensed facility in accordance with the Waste Disposal (Chemical Waste) (General) Regulation.	Work site / During the construction period	Contractor		√			Waste Disposal (Chemical Waste) (General) Regulation Code of Practice on the Packaging, Labelling and Storage of Chemical Wastes
\$6.7.12	Construction and Demolition Material C&D material shall be sorted on-site into inert C&D material (that is, public fill) and C&D waste. All the suitable inert C&D material shall be broken down to 250 mm in size for reuse as public fill in the WDII reclamation. C&D waste, such as wood, glass, plastic, steel and other metals shall be reused or recycled and, as a last resort, disposed of to landfill. A suitable area shall be designated to facilitate the sorting process and a temporary stockpiling area will be required for the separated materials.	Work site / During the construction period	Contractor		V			ETWB TCW No. 33/2002, 31/2004, 19/2005

EIA Ref	Environmental Protection Measures / Mitigation Measures	Location / Timing	Implementation	In		entati ges*	on	Relevant Legislation
22.7 110.7	Zaria vamenta i rottettori racastres / rangutori racastres	200mion, 1mmg	Agent	Des	C	О	Dec	and Guidelines
S6.7.13	In order to monitor the disposal of public fill and C&D waste at public filling facilities and landfills, respectively, and to control fly tipping, a trip-ticket system shall be included as one of the contractual requirements and implemented by the Environmental Team undertaking the environmental monitoring and audit work. An Independent Environment Checker shall be responsible for auditing the results of the system.	Work site / During the construction period	Contractor and Independent Environmental Checker		1			ETWB TCW No. 31/2004
S6.7.14	Bentonite Slurry The disposal of residual used bentonite slurry shall follow the good practice guidelines stated in ProPECC PN 1/94 "Construction Site Drainage" and listed as follows: If the disposal of a certain residual quantity cannot be avoided, the used slurry may be disposed of at the marine spoil grounds subject to obtaining a marine dumping licence from EPD on a case-by-case basis. If the used bentonite slurry is intended to be disposed of through the public drainage system, it shall be treated to the respective effluent standards applicable to foul sewers, storm drains or the receiving waters as set out in the Technical Memorandum of Standards for Effluents	Work site / During the construction period	Contractor		√			ProPECC PN 1/94
	Discharged into Drainage and Sewerage Systems, Inland and Coastal Waters. If the used bentonite slurry is intended to be disposed to public fill reception facilities, it will be mixed with dry soil on site before disposal.							

^{*} Des - Design, C - Construction, O – Operation, and Dec - Decommissioning

Appendix 3.1

Contract no. HK/2015/01

Wan Chai Development Phase II and Central-Wanchai Bypass

- Sampling, Field Measurement and Testing Works (Stage 3)

Table A13.5 Implementation Schedule for Land Contamination

EIA Ref	Environmental Protection Measures / Mitigation Measures	Location / Timing	Implementation	In		entati ges*	on	Relevant Legislation
	23 TO SIMPLE OF THE SAME OF TH	Document Timing	Agent	Des	C	0	Dec	and Guidelines
Constructi	on Phase							
For the Wh	ole Project							
S.12.6	The contaminated site shall be cleaned up before commencement of site clearance and construction work at the concerned area which may disturb the ground.	A King Marine / Before commencement of construction activities at A King Marine.	Project proponent for the re- provisioned Tin Hau Temple	1				"Guidance Notes for Investigation and Remediation of Contaminated Sites of Petrol Filling Stations, Boatyards, and Car Repair/Dismantling Workshops" published by EPD, HKSAR EPD ProPECC Note No. 3/94
S7.10	During soil remediation works, the Contractor for the excavation works shall take note of the following points for excavation: • Excavation profiles must be properly designed and executed; • In case the soil to be excavated is situated beneath the groundwater table, it may be necessary to lower the groundwater table by installing well points or similar means; • Quantities of soil to be excavated must be estimated; • It maybe necessary to split quantities of soil according to soil type, degree and nature of contamination. • Temporary storage of soil at intermediate depot or on-site	A King Marine / During soil remediation works	Contractor	1				Air Pollution Control Ordinance Noise Control Ordinance Waste Disposal Ordinance Waste Disposal (Chemical Waste) (General) Regulation

Monthly EM&A Report

- Sampling, Field Measurement and Testing Works (Stage 3)

EIA Ref	Environmental Protection Measures / Mitigation Measures	Location / Timing	Implementation Agent	In	nplem Sta	entati ges*	Relevant Legislation	
		g		Des	C	o	Dec	and Guidelines
	maybe required. The storage site shall include protection facilities for leaching into the ground. eg. Liner maybe required.							
	Supply of suitable clean backfill materials is needed after excavation. Care must be taken of existing buildings and utilities. Precautions must be taken to control of ground settlement Speed controls for vehicles shall be imposed on dusty site areas. Vehicle wheel and body washing facilities at the site's exit points shall be established and used. The following environmental mitigation measures shall be strictly followed during the operation and/or maintenance of the CS/S facilities:							Water Pollution Control Ordinance

Appendix 3.1

Contract no. HK/2015/01

Wan Chai Development Phase II and Central-Wanchai Bypass

 $\underline{\text{-Sampling}, Field Measurement and Testing Works (Stage 3)}\\$

EIA Ref	Environmental Protection Measures / Mitigation Measures	Location / Timing	Implementation	In		entati ges*	on	Relevant Legislation
	C	Ü	Agent	Des	C	О	Dec	and Guidelines
	Air Quality Mitigation Measures The loading, unloading, handling, transfer or storage of cement shall be carried out in an enclosed system. The loading, unloading, handling, transfer or storage of other materials which may generate airborne dust emissions such as untreated soil and oversize materials sorted out from the screening plant and stabilized soil stockpiled in the designated handling area, shall be carried out in such a manner to prevent or minimise dust emissions. These materials shall be adequately wetted prior to and during the loading, unloading and handling operations. All practicable measures, including speed controls for vehicles, shall be taken to prevent or minimize the dust emission caused by vehicle movement. Tarpaulin or low permeable sheet shall be put on dusty vehicle loads transported between site locations.							
	Noise Mitigation Measures The mixing facilities shall be sited as far as practicable to the nearby noise sensitive receivers. Simultaneous operation of mixing facilities and other equipment shall be avoided. Mixing process and other associated material handling activities shall be properly scheduled to minimise potential cumulative noise impact on the nearby noise sensitive receivers. Construction Noise Permit shall be applied for the operation of powered mechanical equipment during restricted hours (if any).							

EIA Ref	Environmental Protection Measures / Mitigation Measures	Location / Timing	Implementation	In	nplem Sta	entati ges*	Relevant Legislation	
	8	g	Agent	Des	C	0	Dec	and Guidelines
	Water Quality Mitigation Measures Stockpile of untreated soil shall be covered as far as practicable to prevent the contaminated material from leaching out. The leachate shall be discharged following the requirements of WPCO. Waste Mitigation Measures Treated oversize materials will be used as filling material for backfilling within the site. Sorted materials of size							
	 smaller than 5 cm will be collected and transferred to the mixing plant for further decontamination treatment. Stabilized soils shall be broken into suitable size for backfilling or reuse on site. A high standard of housekeeping shall be maintained within the mixing plant area. If necessary, there shall be clear and separated areas for stockpiling of untreated and treated materials. 							

^{*} Des - Design, C - Construction, O - Operation, and Dec - Decommissioning

Appendix 3.1

Contract no. HK/2015/01

Wan Chai Development Phase II and Central-Wanchai Bypass

- Sampling, Field Measurement and Testing Works (Stage 3)

Monthly EM&A Report

Table A13.6 Implementation Schedule for Marine Ecology

EIA Ref	Environmental Protection Measures / Mitigation Measures	Location / Timing	Implementation Agent	In	nplem Sta	entati ges*	on	Relevant Legislation
22.7 110.7	23. To similar a constant of a standard of a	Document, Timing		Des	C	0	Dec	and Guidelines
Construction	on Phase							
For the Wh	ole Project - Schedule 3 DP							
S.9.7.2	Alternative design of the Trunk Road constructed in tunnel shall be adopted to avoid permanent reclamation in CBTS and ex-PWCA Basin.	-	CEDD/HyD	1				EIAO TM Annex 16 (Section 8.4) & EIAO Guidance Note No. 3/2002.
For DP3 -	Reclamation Works							
S.9.7.3	Translocation of those potentially affected coral colonies to the nearby suitable habitats such as Junk Bay is recommended. A detailed translocation plan (including translocation methodology, monitoring of transplanted corals, etc.) should be drafted and approval by AFCD during the detailed design stage of the Project.	Ex-PCWA Basin and along seawall next to a public pier which is about 250 m away from the CBTS	CEDD/HyD	1				EIAO TM Annex 16 (Section 8.4) & EIAO Guidance Note No. 3/2002.

EIA Ref	Environmental Protection Measures / Mitigation Measures	Location / Timing	Implementation	In	nplem Sta	entati ges*	on	Relevant Legislation
22.7 10.7	Zininginia Troccioi Measures / Mangaron Measures	Boomion / Timing	Agent	Des	C	0	Dec	and Guidelines
S.9.7.4	During dredging and filling operations, a number of mitigation measures to control water quality shall be adopted to confine sediment plume within reclamation area and protect marine fauna in proximity to the reclamation. The mitigation measures include the following: • Installation of silt curtains during dredging activities • Use of tightly-closed grab dredger • Reduction of dredging rate • Control of grab descending speed • Construction of leading edges of seawall in the early stages of the reclamation works	Work site / during construction phase	Contractor		√			EIAO TM Annex 16 (Section 8.4) & EIAO Guidance Note No. 3/2002.
	Adoption of multiple-phase construction schedule							

Appendix 3.1

Contract no. HK/2015/01

Wan Chai Development Phase II and Central-Wanchai Bypass

- Sampling, Field Measurement and Testing Works (Stage 3)

EIA Ref	Environmental Protection Measures / Mitigation Measures	Location / Timing	Implementation	Ir	nplem Sta		on	Relevant Legislation
			Agent	Des	C	o	Dec	and Guidelines
S.9.7.6	To minimize potential disturbance impacts on the foraging ardeid population in the CBTS, particularly in the area near the A King Shipyard, appropriate mitigation measures shall be adopted particularly during the construction phase. The following measures are recommended: • Use of Quiet Mechanical Plant during the construction phase shall be adopted wherever possible. • Adoption of multiple-phase construction schedule. • General measures to reduce noise generated during the construction phase (see noise impact assessment) shall be effectively implemented.	Work site / during construction phase	Contractor		√			EIAO TM Annex 16 (Section 8.4) & EIAO Guidance Note No. 3/2002.
S.9.7.7	Seawalls shall be constructed in advance around the reclamation areas within the area of the CBTS to screen adjacent feeding ground from construction phase activities, reduce noise disturbance to the associated seabirds and also to restrict access to this habitat adjacent to works areas by ship traffic.	Work site / during construction phase	Contractor		√			EIAO TM Annex 16 (Section 8.4) & EIAO Guidance Note No. 3/2002.
S.9.7.8	Loss of artificial seawall habitats shall be reinstated by the construction of about 1 km vertical wave absorbing seawall along the coastlines of the new reclamation around the HKCEC and at North Point. The new seawalls are expected to provide large area of hard substrata for settlement and recruitment of intertidal fauna similar to those previously recorded from existing intertidal habitats.	Work site / during construction phase	Contractor		√			EIAO TM Annex 16 (Section 8.4) & EIAO Guidance Note No. 3/2002.

^{*}Des - Design, C - Construction, O - Operation, and Dec - Decommissioning

Table A13.7 Implementation Schedule for Landscape and Visual

EIA Ref	Envir	onmental Protection Measures / Mitigation Measures	Location / Timing	Implementation Agent	Ir		entat ges*	ion	Relevant Legislation and Guidelines
					Des	С	0	Dec	
Construction	Phase								
For the Whole	e Project								
Table 10.5	CM1	Topsoil, where identified, shall be stripped and stored for re-use in the construction of the soft landscape works, where practical.	Work site / During Construction Phase	Contractor	√	V			EIAO TM
Table 10.5	CM2	Existing trees to be retained on site shall be carefully protected during construction.	Work site / During Construction Phase	Contractor	V	√			EIAO TM
Table 10.5	CM3	Trees unavoidably affected by the works shall be transplanted where practical.	Work site / During Construction Phase	Contractor	V	1			EIAO TM
Table 10.5	CM4	Compensatory tree planting shall be provided to compensate for felled trees.	Work site / During Construction Phase	Contractor	V	1			EIAO TM
Table 10.5	CM5	Control of night-time lighting.	Work site / During Construction Phase	Contractor		1			EIAO TM
Table 10.5	CM6	Erection of decorative screen hoarding compatible with the surrounding setting.	Work site / During Construction Phase	Contractor		√			EIAO TM
For DP1 - CV	WB (With	in the Project Boundary)		•					
Table 10.5	CM1	Topsoil, where identified, shall be stripped and stored for re-use in the construction of the soft landscape works, where practical.	Work site / During Construction Phase	Contractor		V			EIAO TM
Table 10.5	CM2	Existing trees to be retained on site shall be carefully protected during construction.	Work site / During Construction Phase	Contractor	1	1			EIAO TM
Table 10.5	CM3	Trees unavoidably affected by the works shall be transplanted where practical.	Work site / During Construction Phase	Contractor	V	1			EIAO TM
Table 10.5	CM4	Compensatory tree planting shall be provided to compensate for felled trees.	Work site / During Construction Phase	Contractor	V	1			EIAO TM
Table 10.5	CM5	Control of night-time lighting.	Work site / During Construction Phase	Contractor		1			EIAO TM

Appendix 3.1

Contract no. HK/2015/01

Wan Chai Development Phase II and Central-Wanchai Bypass

- Sampling, Field Measurement and Testing Works (Stage 3)

EIA Ref	Envir	onmental Protection Measures / Mitigation Measures	Location / Timing	Implementation Agent	In	nplem Sta	entati ges*	ion	Relevant Legislation and Guidelines
					Des	C	О	Dec	
Table 10.5	CM6	Erection of decorative screen hoarding compatible with the surrounding setting.	Work site / During Construction Phase	Contractor		V			EIAO TM
For DP2 - WD	II Majo	r Roads (Road P2)							
Table 10.5	CM1	Topsoil, where identified, shall be stripped and stored for re-use in the construction of the soft landscape works, where practical.	Work site / During Construction Phase	Contractor	1	1			EIAO TM
Table 10.5	CM2	Existing trees to be retained on site shall be carefully protected during construction.	Work site / During Construction Phase	Contractor	√	V			EIAO TM
Table 10.5	CM3	Trees unavoidably affected by the works shall be transplanted where practical.	Work site / During Construction Phase	Contractor	1	V			EIAO TM
Table 10.5	CM4	Compensatory tree planting shall be provided to compensate for felled trees.	Work site / During Construction Phase	Contractor	√	V			EIAO TM
Table 10.5	CM5	Control of night-time lighting.	Work site / During Construction Phase	Contractor		V			EIAO TM
Table 10.5	CM6	Erection of decorative screen hoarding compatible with the surrounding setting.	Work site / During Construction Phase	Contractor		1			EIAO TM
For DP3 - Rec	lamatio	n Works							
Table 10.5	CM5	Control of night-time lighting.	Work site / During Construction Phase	Contractor		√			EIAO TM
Table 10.5	CM6	Erection of decorative screen hoarding compatible with the surrounding setting.	Work site / During Construction Phase	Contractor		1			EIAO TM
For DP5 - Wa	n Chai I	East Sewage Outfall							
Refer to EIA- 058/2001 Table 10.13		Minimisation of works areas.	Work site / During Construction Phase	Contractor		1			EIAO TM
Refer to EIA- 058/2001 Table 10.13	CM3	Erection of decorative hoardings.	Work site / During Construction Phase	Contractor		1			EIAO TM

Monthly EM&A Report

- Sampling, Field Measurement and Testing Works (Stage 3)

EIA Ref En		onmental Protection Measures / Mitigation Measures	Location / Timing	Implementation Agent	Implementation Stages*			on	Relevant Legislation and Guidelines
					Des	C	О	Dec	
Refer to EIA- 058/2001 Table 10.13	CM4	Control night-time lighting.	Work site / During Construction Phase	Contractor		√			EIAO TM
Refer to EIA- 058/2001	CM5	Minimisation of disruption to public by effective programming of the works.	Work site / During Construction Phase	Contractor		√			EIAO TM
Table 10.13		programming of the works.	Construction I hase						
For DP6 - Cro	ss-Harb	our Water Mains from Wan Chai to Tsim Sha Tsui					•		
Refer to EIA- 058/2001 Table 10.13	CM2	Minimisation of works areas.	Work site / During Construction Phase	Contractor		V			EIAO TM
Refer to EIA- 058/2001 Table 10.13	CM3	Erection of decorative hoardings.	Work site / During Construction Phase	Contractor		V			EIAO TM
Refer to EIA- 058/2001 Table 10.13	CM4	Control night-time lighting.	Work site / During Construction Phase	Contractor		V			EIAO TM
Refer to EIA- 058/2001 Table 10.13	CM5	Minimisation of disruption to public by effective programming of the works.	Work site / During Construction Phase	Contractor		1			EIAO TM
Operation Pha							•		
	Project	- Schedule 3 DP							
Table 10.6, Figure 10.5.1- 10.5.5	OM1	Aesthetic design of buildings and road-related structures, including viaducts, vent buildings, subways, footbridges and noise barriers and enclosure.	Work site / During Design Stage and Operation Phases	CEDD/HyD	1	1	V		ETWB TCW 2/2004
Table 10.6, Figure 10.5.1- 10.5.5	OM2	Shrub and Climbing Plants to soften proposed structures.	Work site / During Design Stage and Operation Phases	CEDD/HyD	V	V	V		ETWB TCW 2/2004

Appendix 3.1

Contract no. HK/2015/01

Wan Chai Development Phase II and Central-Wanchai Bypass

- Sampling, Field Measurement and Testing Works (Stage 3)

EIA Ref	Environmental Protection Measures / Mitigation Measures		Location / Timing	Implementation Agent	Implementation Stages*				Relevant Legislation and Guidelines
					Des	C	0	Dec	
Table 10.6,	OM3	Buffer Tree and Shrub Planting to screen proposed roads	Work site / During	CEDD/HyD/	√	√	V		ETWB TCW 2/2004
Figure 10.5.1-		and associated structures.	Design Stage and	_					
10.5.5			Operation Phases						
Table 10.6,	OM4	Aesthetic design of proposed waterfront promenade.	Work site / During	$CEDD_{\underline{}}^{4}$	√				ETWB TCW 2/2004
Figure 10.5.1-			Design Stage and	_					
10.5.5			Operation Phases						
Table 10.6,	OM5	Aesthetic streetscape design.	Work site / During	CEDD/HyD	√	√	√		ETWB TCW 2/2004
Figure 10.5.1-			Design Stage and	-					
10.5.5			Operation Phases						
Table 10.6,	OM6	Aesthetic design of roadside amenity areas.	Work site / During	CEDD/HyD	√		√		ETWB TCW 2/2004
Figure 10.5.1-			Design Stage and						
10.5.5			Operation Phases						
For DP1 - CW	B (Withi	n the Project Boundary)							
Table 10.6,	OM1	Aesthetic design of buildings and road-related structures,	Work site / During	HyD					ETWB TCW 2/2004
Figure 10.5.1-		including viaducts, vent buildings, subways, footbridges	Design Stage and						
10.5.5		and noise barriers and enclosure.	Operation Phases						
Table 10.6,	OM2	Shrub and Climbing Plants to soften proposed structures	Work site / During	HyD	√				ETWB TCW 2/2004
Figure 10.5.1-			Design Stage and						
10.5.5			Operation Phases						
Table 10.6,	OM3	Buffer Tree and Shrub Planting to screen proposed roads	Work site / During	HyD	√				ETWB TCW 2/2004
Figure 10.5.1-		and associated structures.	Design Stage and						
10.5.5			Operation Phases						
Table 10.6,	OM5	Aesthetic streetscape design.	Work site / During	HyD	√	\checkmark	√		ETWB TCW 2/2004
Figure 10.5.1-			Design Stage and						
10.5.5			Operation Phases						
Table 10.6,	OM6	Aesthetic design of roadside amenity areas.	Work site / During	HyD	√	\checkmark	√		ETWB TCW 2/2004
Figure 10.5.1-			Design Stage and						
10.5.5			Operation Phases						

⁴ CEDD will identify an implementation agent

EIA Ref	Envir	onmental Protection Measures / Mitigation Measures	Location / Timing Implementation Agent		Implementation Stages*				Relevant Legislation and Guidelines
				_	Des	С	О	Dec	
Table 10.6, Figure 10.5.1- 10.5.5	OM1	Aesthetic design of buildings and road-related structures, including viaducts, vent buildings, subways, footbridges and noise barriers and enclosure.	Work site / During Design Stage and Operation Phases	CEDD/HyD		1	V		ETWB TCW 2/2004
Table 10.6, Figure 10.5.1- 10.5.5	OM3	Buffer Tree and Shrub Planting to screen proposed roads and associated structures.	Work site / During Design Stage and Operation Phases	CEDD/HyD		1	V		ETWB TCW 2/2004
Table 10.6, Figure 10.5.1- 10.5.5	OM5	Aesthetic streetscape design.	Work site / During Design Stage and Operation Phases	CEDD/HyD		1	V		ETWB TCW 2/2004
Table 10.6, Figure 10.5.1- 10.5.5	OM6	Aesthetic design of roadside amenity areas	Work site / During Design Stage and Operation Phases	CEDD/HyD		1	1		ETWB TCW 2/2004
For DP3 - Reci	lamatio	n Works							
Table 10.6, Figure 10.5.1- 10.5.5	OM4	Aesthetic design of proposed waterfront promenade.	Work site / During Design Stage and Operation Phases	CEDD <u>⁵</u>	√	V	√		ETWB TCW 2/2004

^{*}Des - Design, C - Construction, O - Operation, and Dec - Decommissioning

 $^{^{\}rm 5}$ CEDD will identify an implementation agent

Appendix 4.1

Action and Limit Level



Action and Limit Level

Action and Limit Level for Noise Monitoring

Time Period	Action Level	Limit Level
07:00 – 19:00 hours on normal weekdays	When one documented complaint is received.	75 dB(A) ^{Note 1}

Note 1:

- 70dB(A) and 65 dB(A) for schools during normal teaching periods and school examination periods, respectively.
- If works are to be carried out during the restricted hours, the conditions stipulated in the Construction Noise Permit (CNP) issued by the Noise Control Authority have to be followed.

Action and Limit Level for Air Quality Monitoring

· · · · · · · · · · · · · · · · · · ·							
Monitoring Location	1-hour TSP Level	1-hour TSP Level in μ g/m ³		I in μ g/m 3			
	Action Level	Limit Level	Action Level	Limit Level			
CMA1b	320.1	500	176.7	260			
CMA2a	323.4	500	169.5	260			
CMA3a	311.3	500	171.0	260			
CMA4a	312.5	500	171.2	260			
CMA5b	332.0	500	181.0	260			
CMA6a	300.1	500	187.3	260			

Action and Limit Level for Water Quality Monitoring

Parameters	Dry S	eason	Wet S	Season
Parameters	Action	Limit	Action	Limit
WSD Salt Water Int	ake			
SS in mg L ⁻¹	13.00	14.43	16.26	19.74
Turbidity in NTU	8.04	9.49	10.01	11.54
DO in mg/L	3.66	3.28	3.17	2.63
Cooling Water Inta	ke			
SS in mg L ⁻¹	15.00	22.13	18.42	27.54
Turbidity in NTU	9.10	10.25	11.35	12.71
DO in mg/L	3.36	2.73	3.02	2.44

Remarks:

Action and Limit Level for Enhance DO Monitoring

Doromotoro	Depth	Dry Season		Wet S	Season
Parameters		Action	Limit	Action	Limit
C6	Surface and Middle	3.13	2.00	2.60	2.00
Co	Bottom	4.14	3.33	2.91	2.34
C7	Surface and Middle	3.87	3.09	3.31	2.57
C7	Bottom	3.91	3.53	2.75	2.48
Ex-WPCWA SW	Surface and Middle	3.84	3.73	3.19	3.10
EX-VVPCVVA SVV	Bottom	4.71	4.63	3.31	3.25
EV MDOMA CE	Surface and Middle 4.26 3.61 3.5	3.55	3.00		
Ex-WPCWA SE	Bottom	5.36	5.35	3.76	3.76

Action and Limit Levels for Odour Patrol

Parameters	Action	Limit
Odour Nuisance (from odour intensity analysis or odour patrol)	 When two documented complaint are received; or Odour Intensity of 2 is measured from odour intensity analysis. 	 Five or more consecutive genuine documented complaints within a week; or Odour Intensity of 3 or above is measured from odour intensity analysis.

⁻ Action and Limit Level for the wet season are applied after the EPD approval of Updated EM&A Manual on 29 April 2011.

Appendix 4.2

Copies of Calibration Certificates



RECALIBRATION DUE DATE:

January 24, 2019

Certificate of Calibration

Calibration Certification Information

Cal. Date: January 24, 2018

Rootsmeter S/N: 438320

Ta: 293 Pa: 756.9 °K

Operator: Jim Tisch

Calibration Model #: TE-5025A

Calibrator S/N: 3166

mm Hg

Run	Vol. Init (m3)	Vol. Final (m3)	ΔVol. (m3)	ΔTime (min)	ΔP (mm Hg)	ΔH (in H2O)
1	1	2	1	1.4430	3.2	2.00
2	3	4	1	1.0270	6.4	4.00
3	5	6	1	0.9220	7.9	5.00
4	7	8	1	0.8780	8.7	5.50
5	9	10	1	0.7270	12.6	8.00

		Data Tabulat	ion		
Vstd (m3)	Qstd (x-axis)	$\sqrt{\Delta H \left(\frac{Pa}{Pstd} \right) \left(\frac{Tstd}{Ta} \right)}$ (y-axis)	Va	Qa (x-axis)	√∆H(Ta/Pa)
1.0087	0.6990	1.4233	0.9958	0.6901	0.8799
1.0044	0.9780	2.0129	0.9915	0.9655	1.2443
1.0024	1.0872	2.2505	0.9896	1.0733	1.3912
1.0013	1.1404	2.3603	0.9885	1.1259	1.4591
0.9961	1.3701	2.8467	0.9834	1.3526	1.7598
	m=	2.12231		m=	1.32895
QSTD	b=	-0.06016	QA	b=	-0.03719
	r=	0.99999	~.	r=	0.99999

	Calculation	ıs	
Vstd=	ΔVol((Pa-ΔP)/Pstd)(Tstd/Ta)	Va=	ΔVol((Pa-ΔP)/Pa)
Qstd= Vstd/ΔTime Qa= Va/ΔTime			
	For subsequent flow rat	e calculatio	ns:
Qstd=	$1/m\left(\left(\sqrt{\Delta H\left(\frac{Pa}{Pstd}\left(\frac{Tstd}{Ta}\right)\right)-b}\right)$	Qa=	1/m ((√ΔH(Ta/Pa))-b

	Standard Conditions
Tstd:	298.15 °K
Pstd:	760 mm Hg
	Key
ΔH: calibrator	manometer reading (in H2O)
	er manometer reading (mm Hg)
Ta: actual abs	olute temperature (°K)
	ometric pressure (mm Hg)
b: intercept	
m: slope	

RECALIBRATION

US EPA recommends annual recalibration per 1998 40 Code of Federal Regulations Part 50 to 51, Appendix B to Part 50, Reference Method for the Determination of Suspended Particulate Matter in the Atmosphere, 9.2.17, page 30



Calibration Data for High Volume Sampler (TSP Sampler)

TESTING								,	
Location :		CMA1b		Calibration Date				: 23-Aug-18	
Equipment no.		HVS001				Calibration	on Due Date	: 23-Oct-18	
CALIBRATION OF CONTIN	UOUS FL	OW RECO	RDER						
				Ambient C	ondition				
Temperature, T _a	300.7 Kelvin Pressure, P _a				011 mmHg				
			Orifice	Transfer Sta	ndard Informa	ation			
Equipment No.	Ori002			Slope, m _c	2.12231		Intercept, bc	-0.06016	
Last Calibration Date	19-Jan-18			(HxP _a /1013.3 x 298/T _a) ^{1/2}					
Next Calibration Date	19-Jan-19				$m_c \times Q_{std} + b_c$				
				Calibratio	n of TSP				
Calibration	Manometer Reading			Q _{std}		Continuous Flow		IC	
Point	Н (inches of v	vater)	(m ³ / min.)		Recorder, W		(W(P _a /1013.3x298/T _a) ^{1/2} /35.31)	
	(up)	(down)	(difference)	X-axis		(CFM)		Y-axis	
1	1.5	1.5	3.0	0.8397		24		23.8602	
2	2.5	2.5	5.0	1.0758		32		31.8135	
3	3.9	3.9	7.8	1.3366		42		41.7553	
4	5.0	5.0	10.0	1.5097		48		47.7203	
5	6.1	6.1	12.2	1.6	1.6645		53	52.6912	
By Linear Regression of Y or									
· ·			3840	Int -	ercept, b =	-5.	9099		
			996	-					
Calibration A	Accepted	=	Yes	/ No **	-				
* if Correlation Coefficient <	0.990, che	eck and rec	alibration aga	in.					

^^ Delete as appropriate.										
Remarks :	As per client's provided information, the equipment reference no. of the calibrated High Volume Sampler has been									
	re-assigned from EL452 to HVS001 with respect to the update in quality management system.									
Calibrated by	; y	Ray Lee	Checked by	:	Pauline Wong					
Date	:	23-Aug-18	Date	:	23-Aug-18					



TESTING	Calibr	ation D	ata for F	ııgn vol	ume Sam	ipier (18	P Sampler)	1		
Location	:				Calibration Date			: 23-Aug-18		
Equipment no.	:				on Due Date	: 23	23-Oct-18			
CALIBRATION OF COM	NTINUOUS FL	OW RECO	RDER							
				Ambient C	ondition					
Temperature, T _a		300.	7	Kelvin	Pressure, Pa	ı	10	mmHg		
			Orifice 7	Transfer Sta	ndard Inform	ation				
Equipment No.	T	Ori002		Slope, m _c 2.12231			Intercept, bc	-0.06016		
Last Calibration Dat	e	e 19-Jan-18			(HxP _a /1013.3 x 298/T _a) ^{1/2}					
Next Calibration Dat	te	19-Jan-19								
				Calibration	n of TSP					
Calibration	Mai	nometer Re	eading	Q _{std}		Continuous Flow		IC		
Point	Н (inches of v	water)	(m³ / min.) X-axis		Recorder, W		(W(P _a /1013.3x298/T _a) ^{1/2} /35.31)		
	(up)	(down)	(difference)			(CFM)		Y-axis		
1	1.6	1.6	3.2	0.8663		28		27.8368		
2	2.2	2.2	4.4	1.0110		35		34.7961		
3	3.7	3.7	7.4	1.3026		44		43.7436		
4	4.6	4.6	9.2	1.4	492	51		50.7028		
5	5.9	5.9	11.8	1.6	375	54		53.6854		
By Linear Regression of	f Y on X									
Slope, m = 34			34.0	0314	Int	tercept, b =	-0.4	1992		
Correlation Coefficient* =			0.9	0.9914						
Calibration Accepted = Yes/				/ No **	<u>-</u>					
* if Correlation Coefficie	nt < 0.990, che	eck and rec	alibration aga	in.						
** Delete as appropriate										
Remarks : As per clie	ent's provided i	ntormation	the equipme	nt reference	no. of the cali	brated High \	olume Sampler h	as been		
re-assigne	ed from EL449	to HVS002	with respect	to the update	in quality ma	nagement sys	stem.			
Calibrated by	:	Ray Lee				Checked	by	: Pua	line Wong	
Date	: 2	23-Aug-18			Date :				: 23-Aug-18	



Location	:	CMA3a	Calibration Date	:	23-Aug-18
Equipment no.	:	HVS012	Calibration Due Date	:	23-Oct-18

CALIBRATION OF CONTINUOUS FLOW RECORDER

Temperature, T _a	300.7	Kelvin P ı	ressure, P _a	101	1 mmHg
	Orifice	Transfer Standa	ard Information		
Equipment No.	Ori002	Slope, m _c	2.12231	Intercept, bc	-0.06016

Ambient Condition

Orifice Transfer Standard Information										
Equipment No. Ori002 Slope, m _c 2.12231 Intercept, bc -0.06016										
Last Calibration Date	19-Jan-18		(H x P _a / 1	013.3 x 298 / T	a) ^{1/2}					
Next Calibration Date 19-Jan-19 m _c x Q _{std} + b _c										

Calibration of TSP										
Calibration	Maı	nometer Re	eading	Q _{std}	Continuous Flow	IC				
Point	Н (inches of v	vater)	(m ³ / min.)	Recorder, W	(W(P _a /1013.3x298/T _a) ^{1/2} /35.31)				
	(up)	(down)	(difference)	X-axis	(CFM)	Y-axis				
1	1.3	1.3	2.6	0.7837	28	27.8368				
2	2.3	2.3	4.6	1.0330	35	34.7961				
3	3.2	3.2	6.4	1.2134	41	40.7611				
4	4.2	4.2	8.4	1.3860	47	46.7261				
5	5.4	5.4	10.8	1.5678	52	51.6970				
By Linear Regression of Y	on X									
	Slope, m	=	30.9	9858 Int	tercept, b =	3.2800				
Correlation C	oefficient*	=	0.99	991						
Calibration	Accepted	=	Yes/	No**						

^{*} if Correlation Coefficient < 0.990, check and recalibration again.

As per client's provided information, the equipment reference no. of the calibrated High Volume Sampler has been Remarks:

re-assigned from EL333 to HVS012 with respect to the update in quality management system.

Checked by Pauline Wong Ray Lee Calibrated by 23-Aug-18 23-Aug-18 Date Date

^{**} Delete as appropriate.



Location	:	CMA4a	Calibration Date	: _	23-Aug-18
Equipment no.	: =	HVS004	Calibration Due Date	: _	23-Oct-18

Ambient Condition

CALIBRATION OF CONTINUOUS FLOW RECORDER

Temperature, T _a	300.7	Kelvin	Pressure, P _a	1011	mmHg				
Orifice Transfer Standard Information									
Equipment No.	Ori002	Slope, m _c	2.12231	Intercept, bc	-0.06016				
Last Calibration Date	19-Jan-18		(HxP _a /1013.3 x 298/T _a) ^{1/2}						
Next Calibration Date	19-Jan-19		$m_c \times Q_{std} + b_c$						

Calibration of TSP									
Calibration	Manometer Reading		Q _{std}	Continuous Flow	IC				
Point	H (inches of water)		(m ³ / min.)	Recorder, W	(W(P _a /1013.3x298/T _a) ^{1/2} /35.31)				
	(up)	(down)	(difference)	X-axis	(CFM)	Y-axis			
1	1.4	1.4	2.8	0.8122	22	21.8718			
2	2.0	2.0	4.0	0.9652	29	28.8310			
3	3.6	3.6	7.2	1.2853	42	41.7553			
4	4.7	4.7	9.4	1.4646	48	47.7203			
5	5.8	5.8	11.6	1.6238	54	53.6854			
By Linear Regression of Y	on X								
	Slope, m	=	38.	9454 In	tercept, b = -	9.1384			
Correlation C	oefficient*	=	0.9	9990					
Calibration	Accepted	=	Yes	/ No **					

^{*} if Correlation Coefficient < 0.990, check and recalibration again.

Remarks :

As per client's provided information, the equipment reference no. of the calibrated High Volume Sampler has been

re-assigned from EL390 to HVS004 with respect to the update in quality management system.

Calibrated by : Ray Lee Checked by : Pauline Wong

Date Date Checked by : 23-Aug-18

^{**} Delete as appropriate.



Location	:	CMA5b	Calibration Date	:	23-Aug-18
Equipment no.	:	HVS010	Calibration Due Date	: -	23-Oct-18

CALIBRATION OF CONTINUOUS FLOW RECORDER

		Ambient Co	ondition		
Temperature, T _a	300.7	Kelvin	Pressure, P _a	1011	mmHg

Orifice Transfer Standard Information										
Equipment No.	Ori002	Slope, m _c	2.12231	Intercept, bc	-0.06016					
Last Calibration Date	19-Jan-18	(HxP _a /1013.3 x 298/T _a) ^{1/2}								
Next Calibration Date	19-Jan-19		= n	$n_c \times Q_{std} + b_c$						

Calibration Manometer Reading Q _{std} Continuous Flow IC										
Calibration	Mai	nometer Re	eading	Q_{std}	Continuous Flow	IC				
Point	Н ((inches of v	water)	(m ³ / min.)	Recorder, W	(W(P _a /1013.3x298/T _a) ^{1/2} /35.31				
	(up)	(down)	(difference)	X-axis	(CFM)	Y-axis				
1	1.5	1.5	3.0	0.8397	34	33.8019				
2	2.1	2.1	4.2	0.9884	40	39.7669				
3	3.4	3.4	6.8	1.2499	48	47.7203				
4	4.4	4.4	8.8	1.4180	54	53.6854				
5	5.6	5.6	11.2	1.5960	59	58.6562				

Slope, m = 32.7067 Intercept, b = 6.8765

Correlation Coefficient* = 0.9988

Calibration Accepted = Yes/Ne**

Remarks: As per client's provided information, the equipment reference no. of the calibrated High Volume Sampler has been

re-assigned from EL222 to HVS010 with respect to the update in quality management system.

 Calibrated by Date
 :
 Ray Lee Pauline Wong
 :
 Pauline Wong

 Date
 :
 23-Aug-18
 :
 23-Aug-18

 $[\]ensuremath{^*}$ if Correlation Coefficient < 0.990, check and recalibration again.

^{**} Delete as appropriate.



Location	:	CMA6a	Calibration Date	: _	23-Aug-18
Equipment no.	:	HVS013	Calibration Due Date	: _	23-Oct-18

CALIBRATION OF CONTINUOUS FLOW RECORDER

Ambient Condition						
Temperature, T _a	300.7	Kelvin	Pressure, P _a	1011	mmHg	

Orifice Transfer Standard Information					
Equipment No. Ori002 Slope, m _c 2.12231 Intercept, bc -0.06016					
Last Calibration Date	19-Jan-18	(H x P _a / 1013.3 x 298 / T _a) ^{1/2}			
Next Calibration Date	19-Jan-19		= m	$_{\rm c}$ x Q $_{\rm std}$ + $_{\rm c}$	

Calibration of TSP						
Calibration	Mai	nometer Re	eading	Q _{std}	Continuous Flow	IC
Point	Н (inches of v	water)	(m ³ / min.)	Recorder, W	(W(P _a /1013.3x298/T _a) ^{1/2} /35.31)
	(up)	(down)	(difference)	X-axis	(CFM)	Y-axis
1	1.5	1.5	3.0	0.8397	32	31.8135
2	2.3	2.3	4.6	1.0330	39	38.7728
3	3.3	3.3	6.6	1.2318	44	43.7436
4	4.4	4.4	8.8	1.4180	50	49.7087
5	4.9	4.9	9.8	1.4948	54	53.6854
By Linear Regression of Y on X						
	Slope, m	=	31.9	490 In	stercept, b = 5.	0955
Correlation (Coefficient*	=	0.99	965		

Calibration Accepted = Yes/No**

Remarks: As per client's provided information, the equipment reference no. of the calibrated High Volume Sampler has been

re-assigned from EL551 to HVS013 with respect to the update in quality management system.

 Calibrated by Date
 : Ray Lee
 Checked by Date
 : Pauline Wong

 Date
 23-Aug-18
 Date
 : 23-Aug-18

^{*} if Correlation Coefficient < 0.990, check and recalibration again.

^{**} Delete as appropriate.



港黄竹坑道37號利達中心12樓 12/F., Leader Centre, 37 Wong Chuk Hang Road, Aberdeen, Hong Kong. E-mail: smec@cigismec.com Website: www.cigismec.com

Tel: (852) 2873 6860 Fax: (852) 2555 7533



CERTIFICATE OF CALIBRATION

Certificate No.:

18CA0322 01

Page

of

2

Item tested

Description

Sound Level Meter (Type 1)

Microphone

Manufacturer: Type/Model No.: Larson Davis

PCB

Serial/Equipment No.:

LxT1 0003737 377B02 171529

Adaptors used:

Item submitted by

Customer Name:

Lam Geotechnics Ltd.

Address of Customer:

Request No.

Date of receipt:

22-Mar-2018

Date of test:

28-Mar-2018

Reference equipment used in the calibration

Description:

Model:

Serial No.

Expiry Date:

Traceable to:

Multi function sound calibrator Signal generator

B&K 4226 DS 360

2288444 61227

08-Sep-2018 01-Apr-2018

CIGISMEC CEPREL

Ambient conditions

Temperature:

21 ± 1 °C

Relative humidity: Air pressure:

50 ± 10 % 1005 ± 5 hPa

Test specifications

The Sound Level Meter has been calibrated in accordance with the requirements as specified in BS 7580: Part 1: 1997 and the lab calibration procedure SMTP004-CA-152

2. The electrical tests were performed using an electrical signal substituted for the microphone which was removed and replaced by an equivalent capacitance within a tolerance of +20%

3. The acoustic calibration was performed using an B&K 4226 sound calibrator and corrections was applied for the difference between the free-field and pressure responsess of the Sound Level Meter.

Test results

This is to certify that the Sound Level Meter conforms to BS 7580: Part 1: 1997 for the conditions under which the test was performed.

Details of the performed measurements are presented on page 2 of this certificate.

Feng Jun Qi

Actual Measurement data are documented on worksheets

Approved Signatory:

Date:

06-Apr-2018

Company Chop:

The results reported in this certificate refer to the condition of the instrument on the date of calibration and carry no implication regarding the long-term stability of the instrument.

© Soils & Materials Engineering Co. Ltd.

Form No CARP157-1/Issue 1/Rev C/01/02/2007



港 黄 竹 坑 道 3 7 號 利 達 中 心 1 2 樓 12/F., Leader Centre, 37 Wong Chuk Hang Road, Aberdeen, Hong Kong. E-mail: smec@cigismec.com Website: www.cigismec.com

Tel: (852) 2873 6860 Fax: (852) 2555.7533



CERTIFICATE OF CALIBRATION

(Continuation Page)

Certificate No.:

18CA0322 01

Page

1. **Electrical Tests**

The electrical tests were performed using an equivalent capacitance substituted for the microphone. The results are given in below with test status and the estimated uncertainties. The "Pass" means the result of the test is inside the tolerances stated in the test specifications. The "-" means the result of test is outside these tolerances.

Test:	Subtest:	Status:	Expanded Uncertanity (dB)	Coverage Factor
Self-generated noise	Α	Pass	0.3	
	A C	Pass	0.8	2.1
	Lin	Pass	1.6	2.2
Linearity range for Leq	At reference range . Step 5 dB at 4 kHz	Pass	0.3	
	Reference SPL on all other ranges	Pass	0.3	
	2 dB below upper limit of each range	Pass	0.3	
	2 dB above lower limit of each range	Pass	0.3	
Linearity range for SPL	At reference range, Step 5 dB at 4 kHz	Pass	0.3	
Frequency weightings	A	Pass	0.3	
	A C	Pass	0.3	
	Lin	Pass	0.3	
Time weightings	Single Burst Fast	Pass	0.3	
	Single Burst Slow	Pass	0.3	
Peak response	Single 100µs rectangular pulse	N/A	N/A	
R.M.S. accuracy	Crest factor of 3	Pass	0.3	
Time weighting I	Single burst 5 ms at 2000 Hz	Pass	0.3	
	Repeated at frequency of 100 Hz	Pass	0.3	
Time averaging	1 ms burst duty factor 1/103 at 4kHz	Pass	0.3	
	1 ms burst duty factor 1/104 at 4kHz	Pass	0.3	
Pulse range	Single burst 10 ms at 4 kHz	Pass	0.4	
Sound exposure level	Single burst 10 ms at 4 kHz	Pass	0.4	
Overload indication	SPL	Pass	0.3	
	Leq	Pass	0.4	

2, Acoustic tests

The complete sound level meter was calibrated on the reference range using a B&K 4226 acoustic calibrator with 1000Hz and SPL 94 dB. The sensitivity of the sound level meter was adjusted. The test result at 125 Hz and 8000 Hz are given in below with test status and the estimated uncertainties.

Test:	Subtest	Status	Expanded Uncertanity (dB)	Coverage Factor
Acoustic response	Weighting A at 125 Hz Weighting A at 8000 Hz	Pass Pass	0.3 0.5	

3, Response to associated sound calibrator

N/A

The expanded uncertainties have been calculated in accordance with the ISO Publication "Guide to the expression of uncertainty in measurement", and gives an interval estimated to have a level of confidence of 95%. A coverage factor of 2 is assumed unless explicitly stated

Calibrated by:

End

Fung Chi Yip

Checked by:

Lam Tze Wai

Date: 28-Mar-2018

Date:

06-Apr-2018

The standard(s) and equipment used in the calibration are traceable to national or international recognised standards and are calibrated on a schedule to maintain the required accuracy level.

C Soils & Materials Engineering Co. Ltd.

Form No CARP 152-2/16 sue 1/Rev C/01/02/2007



港黄竹坑道37號利達中心12樓 12/F., Leader Centre, 37 Wong Chuk Hang Road, Aberdeen, Hong Kong. E-mail: smec@cigismec.com Website: www.cigismec.com

Tel: (852) 2873 6860 Fax: (852) 2555 7533



CERTIFICATE OF CALIBRATION

Certificate No.:

18CA0309 02

Page:

Item tested

Description:

Acoustical Calibrator (Class 1)

Manufacturer: Type/Model No.:

Larson Davis CAL200

Serial/Equipment No.: Adaptors used:

13098

Item submitted by

Curstomer:

Lam Environmental Service Ltd.

Address of Customer:

Request No .: Date of receipt:

09-Mar-2018

Date of test:

12-Mar-2018

Reference equipment used in the calibration

Description:	Model:	Serial No.	Expiry Date:	Traceable to:
Lab standard microphone	B&K 4180	2341427	11-Apr-2018	SCL
Preamplifier	B&K 2673	2239857	05-May-2018	CEPREI
Measuring amplifier	B&K 2610	2346941	03-May-2018	CEPREI
Signal generator	DS 360	61227	01-Apr-2018	CEPREI
Digital multi-meter	34401A	US36087050	25-Apr-2018	CEPREI
Audio analyzer	8903B	GB41300350	21-Apr-2018	CEPREI
Universal counter	53132A	MY40003662	22-Apr-2018	CEPREI

Ambient conditions

Temperature:

21 ± 1 °C

Relative humidity:

50 ± 10 %

Air pressure:

1000 ± 5 hPa

Test specifications

- The Sound Calibrator has been calibrated in accordance with the requirements as specified in IEC 60942 1997 Annex B and the lab calibration procedure SMTP004-CA-156.
- 2. The calibrator was tested with its axis vertical facing downwards at the specific frequency using insert voltage technique.
- The results are rounded to the nearest 0.01 dB and 0.1 Hz and have not been corrected for variations from a reference pressure of 1013.25 hectoPascals as the maker's information indicates that the instrument is insensitive to pressure changes

Test results

This is to certify that the sound calibrator conforms to the requirements of annex B of IEC 60942, 1997 for the conditions under which the test was performed. This does not imply that the sound calibrator meets IEC 60942 under any other conditions.

Details of the performed measurements are presented on page 2 of this certificate.

Feng Jun Q

carry no implication regarding the long term stability of the instrument.

Approved Signatory:

Date:

12-Mar-2018

Company Chop:

Comments: The results reported in this conficate refer to the condition of the instrument on the date of calibration and

© Soils & Materials Engineering Co., Ltd.

Form No. CARP155-1/Issue 1/Rev C/01/03/2007



香港黃竹坑道37號利達中心12樓 12/F., Leader Centre, 37 Wong Chuk Hang Road, Aberdeen, Hong Kong. E-mail; smec@cigismec.com Website: www.cigismec.com Tel: (852) 2873 6860 Fax: (852) 2555 7533



CERTIFICATE OF CALIBRATION

(Continuation Page)

Certificate No.:

18CA0309 02

Page:

2

2

1, Measured Sound Pressure Level

The output Sound Pressure Level in the calibrator head was measured at the setting and frequency shown using a calibrated laboratory standard microphone and insert voltage technique. The results are given in below with the estimated uncertainties.

Frequency	Output Sound Pressure	Measured Output	Estimated Expanded
Shown	Level Setting	Sound Pressure Level	Uncertainty
Hz	dB	dB	dB
1000	94.0	93.81	0.10

2, Sound Pressure Level Stability - Short Term Fluctuations

The Short Term Fluctuations was determined by measuring the maximum and minimum of the fast weighted DC output of the B&K 2610 measuring amplifier over a 20 second time interval as required in the standard. The Short Term Fluctuation was found to be:

At 1000 Hz

STF = 0.011 dB

Estimated expanded uncertainty

0.005 dB

Actual Output Frequency

The determination of actual output frequency was made using a B&K 4180 microphone together with a B&K 2673 preamplifier connected to a B&K 2610 measuring amplifier. The AC output of the B&K 2610 was taken to an universal counter which was used to determine the frequency averaged over 20 second of operation as required by the standard. The actual output frequency at 1 KHz was:

At 1000 Hz

Actual Frequency = 1000.0 Hz

Estimated expanded uncertainty

0.1 Hz

Coverage factor k = 2.2

4, Total Noise and Distortion

For the Total Noise and Distortion measurement, the unfiltered AC output of the B&K 2610 measuring amplifier was connected to an Agilent Type 8903 B distortion analyser. The TND result at 1 KHz was:

At 1000 Hz

TND = 0.6 %

Estimated expanded uncertainty

0.7 %

The expanded uncertainties have been calculated in accordance with the ISO Publication "Guide to the expression of uncertainty in measurement", and gives an interval estimated to have a level of confidence of 95%. A coverage factor of 2 is assumed unless explicitly stated.

Calibrated by:

End

Cambrated by.

Fung Chi Yip

Checked by:

Lam Tze Wai

Date:

12-Mar-2018

Date:

12-Mar-2018

The standard(s) and equipment used in the calibration are traceable to national or international recognised standards and are calibrated on a schedule to maintain the required accuracy level.

© Soils & Materials Engineering Co. Ltd.

Form No CARP 156-2/Issue 1/Rev C/01/05/2005



Information supplied by customer:

CONTACT:

MR. SAM LAM

WORK ORDER: HK1810527

CLIENT:

LAM GEOTECHNICS LIMITED

DATE RECEIVED 31/05/2018 DATE OF ISSUE: 04/06/2018

ADDRESS:

11/F, CENTRE POINT, 181-185, GLOUCESTER ROAD,

WANCHAI, HONG KONG

PROJECT:

METHOD OF PERFORMANCE CHECK/ CALIBRATION:

Ref: APHA22nd ed 2130B

COMMENTS

It is certified that the item under performance check/calibration has been calibrated/checked by corresponding calibrated equipment in the laboratory.

Maximum Tolerance and calibration frequency stated in the report, unless otherwise stated, the internal acceptance criteria of Pilot Testing Limited will be followed.

Scope of Test:	Turbidity	
Equipment Type:	Turbidimeter	
Brand Name:	Xin Rui	
Model No.:	WGZ-3B	
Serial No.:	1403009	
Equipment No.:		
Date of Calibration:	1/6/2018	

Remarks

This is the Final Report. Results apply to sample(s) as submitted. All pages of this report have been checked and approved for release.

Approved Signatory:

Ms. Wong Po Yan, Pauline Assistant Laboratory Manager Issue Date:

04/06/2018



WORK ORDER: HK1810527 DATE OF ISSUE: 04/06/2018

CLIENT: LAM GEOTECHNICS LIMITED

Equipment Type:	Turbidimeter	
Brand Name:	Xin Rui	
Model No.:	WGZ-3B	
Serial No.:	1403009	
Equipment No.:		
Date of Calibration:	1/6/2018	
Date of next Calibation:	1/9/2018	

Parameters:

Turbidity

Method Ref: APHA 22nd ed. 2130B

Expected Reading (NTU)	Display Reading (NTU)	Tolerance
0	0.00	
4	3.82	-4.5%
10	9.99	-0.1%
40	37.7	-5.7%
100	100	0.0%
400	414	3.5%
1000	926	-7.4%
	Tolerance Limit (±)	10%

Remark: "Displayed Reading" presents the figures shown on item under calibration/checking regardless of equipment precision or significant figures.

This report may not be reproduced except with prior written approval from Pilot Testing Limited.



Information supplied by customer:

CONTACT: MR. SAM LAM WORK ORDER: HK1810875

CLIENT: LAM GEOTECHNICS LIMITED

DATE RECEIVED: 29/08/2018 DATE OF ISSUE: 31/08/2018

ADDRESS: 11/F, CENTRE POINT, 181-185, GLOUCESTER ROAD,

WANCHAL HONG KONG

PROJECT: ---

METHOD OF PERFORMANCE CHECK/ CALIBRATION:

Ref: APHA22nd ed 2130B

COMMENTS

It is certified that the item under performance check/calibration has been calibrated/checked by corresponding calibrated equipment in the laboratory.

Maximum Tolerance and calibration frequency stated in the report, unless otherwise stated, the internal acceptance criteria of Pilot Testing Limited will be followed.

Scope of Test:	Turbidity	
Equipment Type:	Turbidimeter	
Brand Name:	Xin Rui	
Model No.:	WGZ-3B	
Serial No.:	1403009	
Equipment No.:		
Date of Calibration:	30/08/2018	

Remarks

This is the Final Report. Results apply to sample(s) as submitted. All pages of this report have been checked and approved for release.

Approved Signatory:

Ms. Wong Po Yan, Pauline Assistant Laboratory Manager Issue Date:

31/08/2018



WORK ORDER: HK1810875 DATE OF ISSUE: 31/08/2018

CLIENT: LAM GEOTECHNICS LIMITED

Equipment Type:	Turbidimeter	
Brand Name:	Xin Rui	
Model No.:	WGZ-3B	
Serial No.:	1403009	
Equipment No.:		
Date of Calibration:	30/08/2018	
Date of next Calibation:	30/11/2018	

Parameters:

Turbidity

Method Ref: APHA 22nd ed. 2130B

Expected Reading (NTU)	Display Reading (NTU)	Tolerance
0	0.00	
4	3.90	-2.5%
10	10.28	2.8%
40	41.1	2.8%
100	101	1.2%
400	396	-1.0%
1000	1001	0.1%
territoria de la compansión de la compan	Tolerance Limit (±)	10%

Remark: "Displayed Reading" presents the figures shown on item under calibration/checking regardless of equipment precision or significant figures.

This report may not be reproduced except with prior written approval from Pilot Testing Limited.



Information supplied by customer:

CONTACT: MR. SAM LAM WORK ORDER: HK1810676

CLIENT: LAM GEOTECHNICS LIMITED

DATE RECEIVED: 10/07/2018 DATE OF ISSUE: 12/07/2018

ADDRESS: 11/F, CENTRE POINT, 181-185, GLOUCESTER ROAD,

WANCHAI, HONG KONG

PROJECT: -

METHOD OF PERFORMANCE CHECK/ CALIBRATION:

Ref: APHA22nd ed 2130B

COMMENTS

It is certified that the item under performance check/calibration has been calibrated/checked by corresponding calibrated equipment in the laboratory.

Maximum Tolerance and calibration frequency stated in the report, unless otherwise stated, the internal acceptance criteria of Pilot Testing Limited will be followed.

Scope of Test:	Turbidity	
Equipment Type:	Turbidity Meter	
Brand Name:	PCE Instruments	
Model No.:	PCE-TUM 20	
Serial No.:	Q942542	
Equipment No.:		
Date of Calibration:	11/07/2018	

Remarks

This is the Final Report. Results apply to sample(s) as submitted. All pages of this report have been checked and approved for release.

Approved Signatory:

Ms. Wong Po Yan, Pauline Assistant Laboratory Manager Issue Date:

12/07/2018



WORK ORDER: HK1810676 DATE OF ISSUE: 12/07/2018

CLIENT: LAM GEOTECHNICS LIMITED

Equipment Type:	Turbidity Meter	
Brand Name:	PCE Instruments	
Model No.:	PCE-TUM 20	
Serial No.:	Q942542	
Equipment No.:		
Date of Calibration:	11/07/2018	
Date of next Calibation:	11/10/2018	

Parameters:

Turbidity

Method Ref: APHA 22nd ed. 2130B

Expected Reading (NTU)	Display Reading (NTU)	Tolerance
0	0.00	
4	4.20	5.0%
20	19.92	-0.4%
40	36.00	-10.0%
100	98	-2.0%
400	383	-4.3%
300	726	-9.3%
F-7-7	Tolerance Limit (±)	10%

Remark: "Displayed Reading" presents the figures shown on item under calibration/checking regardless of equipment precision or significant figures.



EQUIPMENT PERFORMANCE CHECK / CALIBRATION REPORT

Report No. : HK1810678

Project Name : EQUIPMENT PERFORMANCE CHECK/CALIBRATION REPORT

Date of Issue : 12/7/2018

Customer : LAM ENVIRONMENTAL SERVICES LIMITED

Address : 11/F., CENTRE POINT, 181-185 GLOUCESTER ROAD, WAN CHAI, HONG KONG

Calibration Job No. : HK1810678 Test Item No. : HK1810678-01

Test Item Details

Test Item Description : Sonde Manufacturer : YSI

Model No. : Professional Plus Serial No. : 14K100322

Performance Method : Checked according to in-house method CAL005

(References: Temperature (Section 6 of Intermational Accreditation New Zealand Technical Gi No. 3 Second edition March 2008: Working Thermometer Calibration Procedure), pH value

(APHA 21e 4500H:B), Salinity (Refer to Conductivity APHA 19e 2510B)

Dissolved oxygen (APHA 19e 4500-O,C))

Test Item Receipt Date : 10/7/2018 Test Item Calibration Date : 11/7/2018

Notes: 1. This report shall not be reproduced, except in full, without prior approval from Pilot Testing Limited.

Results relate to item(s) as received.

3. ± indicates the tolerance limit

4. N/A = Not applicable

 APHA - American Public Health Association, American Water Works Association and Water Environment Federation, Standard Methods for the Examination of Water and Wastewater, APHA-AWWA-WEF, USA

6. DO, pH, salinity and temperature performance check was conducted by Pilot Testing Limited.

 Because of high sensitivity and ease of measurement, the conductivity method (according to APHA 19e 2510) is used to determine salinity.

Approved Signatory

Ms. Wong Po Yan, Pauline (Assistant Laboratory Manager) Issue Date:

12/7/2018



WORK ORDER: HK1810678 DATE OF ISSUE: 12/7/2018

CLIENT: LAM ENVIRONMENTAL SERVICES LIMITED

Equipment Type	Sonde	
Manufacturer	YSI	
Model No.	Professional Plus	
Serial No.	14K100322	
Date of Calibration	11-Jul-18	
Date of next Calibation	11-Oct-18	

Parameters:

Temperature (Method Ref: Section 6 of Intermational Accreditation New Zealand Technical Guide No.3 Second edition March 2008: Working Thermometer Calibration Procedure)

Reference Reading (°C)	Display Reading (°C)	Deviation (°C)	
7.1	7.0	-0.1	
13.8	13.9	0.1	
27.0	26.8	-0.2	
	olerance Limit	±2.0	

pH Value (Method Ref: APHA21e, 4500H:B)

Expected Reading (pH unit)	Reference Reading (pH unit)	Display Reading (pH unit)	Deviation (pH unit)
4.0	4.08	4.04	-0.04
7.0	7.02	7.16	0.14
10.0	10.00	10.01	0.01
, , , ,	Tolerance Limit		±0.20

Conductivity (Method Ref: APHA 19e, 2510)

KCI concentration (mol/L)	Reference Reading (ms/cm)	Display Reading (ms/cm)	Deviation (%)
0.0000	0.00	0.00	-
0.1000	12.8	12.8	-0.62
0.2000	23.7	23.7	0.17
0.5000	57.3	56.9	-0.70
0.0000	Tolerance Limit		±2.0

Dissolved Oxygen (DO) (Method Ref: APHA 19e, 4500-O, C)

Reference DO reading (mg/L)	DO reading od DO probe (mg/L)	Deviation (mg/L)
7.22	7.14	-0.08
6.69	6.75	0.06
5.80	5.93	0.13
0.00	Tolerance Limit	±0.20

Remarks:

- (1) Maxium tolerance and calibration frequency stated in the report, unless otherewise stated, the internal acceptance criteria of Pilot Testing Limited will be followed.
- (2) Displayed reading presents the figures shown on item under calibration/checking regardless of equipment precision or significant figures.
- (3) Because of high sensitivity and ease of measurement, the conductivity method (according to APHA 19e 2510) is used to determine salinity.

- End of Report -



EQUIPMENT PERFORMANCE CHECK / CALIBRATION REPORT

Report No.

HK1810679

Project Name

EQUIPMENT PERFORMANCE CHECK/CALIBRATION REPORT

Date of Issue

Customer

: LAM ENVIRONMENTAL SERVICES LIMITED

Address

: 11/F., CENTRE POINT, 181-185 GLOUCESTER ROAD, WAN CHAI, HONG KONG

Calibration Job No. Test Item No.

HK1810679 : HK1810679-01

Test Item Details Test Item Description

Sonde YSI

Manufacturer Model No. Serial No.

Professional Plus 14M100277

Performance Method

Checked according to in-house method CAL005

(References: Temperature (Section 6 of Intermational Accreditation New Zealand Technical Gr No. 3 Second edition March 2008: Working Thermometer Calibration Procedure), pH value

(APHA 21e 4500H:B), Salinity (Refer to Conductivity APHA 19e 2510B)

Test Item Receipt Date

Dissolved oxygen (APHA 19e 4500-O,C)) 10/7/2018

Test Item Calibration Date 11/7/2018

Notes: 1. This report shall not be reproduced, except in full, without prior approval from Pilot Testing Limited.

2. Results relate to item(s) as received.

3. ± indicates the tolerance limit

4. N/A = Not applicable

5. APHA - American Public Health Association, American Water Works Association and Water Environment Federation, Standard Methods for the Examination of Water and Wastewater, APHA-AWWA-WEF, USA

6. DO, pH, salinity and temperature performance check was conducted by Pilot Testing Limited.

Because of high sensitivity and ease of measurement, the conductivity method (according to APHA 19e 2510) is used to determine salinity.

Approved Signatory

Ms. Wong Po Yan, Pauline

(Assistant Laboratory Manager)

Issue Date:

11/7/2018



WORK ORDER: **DATE OF ISSUE: 11/7/2018**

HK1810679

CLIENT:

LAM ENVIRONMENTAL SERVICES LIMITED

Equipment Type	Sonde	
Manufacturer	YSI	
Model No.	Professional Plus	
Serial No.	14M100277	
Date of Calibration	11-Jul-18	
Date of next Calibation	11-Oct-18	

Temperature (Method Ref: Section 6 of Intermational Accreditation New Zealand Technical Guide No. 3 Second edition March 2008: Working Thermometer Calibration Procedure)

Reference Reading (°C)	Display Reading (°C)	Deviation (*C)
6.4	6.4	0.0
13.5	13.4	-0.1
26.9	26.7	-0.2
	olerance Limit	±2.0

TO VICE TO THE STATE OF A DUADA A STANLEY

Expected Reading (pH unit)	Reference Reading (pH unit)	Display Reading (pH unit)	Deviation (pH unit)
4.0	4.08	4.06	-0.02
7.0	7.02	7.13	0.11
10.0	10.00	9.97	-0.03
10.0	Tolerance Limit		±0.20

Conductivity (Method Ref: APHA 19e, 2510)

KCI concentration (mol/L)	Reference Reading (ms/cm)	Display Reading (ms/cm)	Deviation (%)
0.0000	0.00	0.00	-
0.1000	12.8	12.6	-1.87
0.1000	23.7	23.6	-0.34
0.5000	57.3	56.8	-0.87
0.000	Tolerance Limit		±2.0

Dissolved Ovegen (DO) (Method Ref: APHA 19e, 4500-O, C)

Reference DO reading (mg/L)	DO reading od DO probe (mg/L)	Deviation (mg/L)			
7.37	7.49	0.12			
6.41	6.49	0.08			
5.55	5.68	0.13			
0.00	Tolerance Limit	±0.20			

- (1) Maxium tolerance and calibration frequency stated in the report, unless otherewise stated, the internal acceptance criteria of Pilot Testing Limited will be followed.
- (2) Displayed reading presents the figures shown on item under calibration/checking regardless of equipment precision or significant figures.
- (3) Because of high sensitivity and ease of measurement, the conductivity method (according to APHA 19e 2510) is used to determine salinity.

Appendix 5.1

Monitoring Schedules for Reporting Month and Coming Reporting Month

Contract No. HK/2015/01

Wan Chai Development Phase II and Central-Wan Chai Bypass Sampling, Field Measurement and Testing Works (Stage 3) Environmental Monitoring Schedule September 2018

Sunday Notice 12-24-up 20-Aug 20-Aug 20-Aug 30-Aug 31-Aug	C.m.da	Manday	Tuesday	Septembe			Friday	Catuari	
24tr TSP (CMA1b, CMA2a, CMA5a)	Sunday	Monday 27-∆uc	Tuesday 28-Aug	Wednesday	Δυα	Thursday	Friday	Saturday	1-Sep
CMASa, CMA4a, CMA6a) Impact W CM Mid-leb 10		27-Aug	20-Aug	29%	Aug	30-Aug	31-Aug		1-3ep
CMA3a_CMA4a_CMA6a) thread W CM Mid-leb 12.55 Mid-Rood 19-44 11h TSP Noise (daylima) (M3a, M4b) Noise (daylima) (M3a, M4b) Noise (daylima) (M1a, M2b, M5b, M6b, M6d-leb Nid-Rood 19-44 11h TSP Noise (daylima) (M3a, M4b) Noise (daylima) (M3a, M4b) Noise (daylima) (M3a, M6b, M6b, M6b, M6d-leb Nid-Rood 19-44 11h TSP Noise (daylima) (M3a, M4b) Noise (daylima) (M3a, M6b, M6b, M6b, M6d-leb Nid-Rood 19-44 Noise (daylima) (M3a, M4b, M5b, M6b, M6b, M6d-leb Nid-Rood 19-44 Noise (daylima) (M3a, M4b, M5b, M6b, M6d-leb Nid-Rood 19-44 Noise (daylima) (M3a, M4b, M5b, M6b, M6d-leb Nid-Rood 19-44 Noise (daylima) (M3a, M4b, M5b, M6b, M6d-leb Nid-Rood 19-44 Noise (daylima) (M3a, M4b, M5b, M6b, M6d-leb Nid-Rood 19-14 Noise (daylima) (M3a, M4b, M5b, M6d-leb Nid-Rood 19-14 Noise (daylima) (M5a, M6d-leb Nid-Rood 19-14 Noise (daylima) (M5a, M6d-leb Nid-Rood 19-14 Noise (daylima) (M5a, M6b, M6d-leb Nid-Rood 19-14 Noise (daylima) (M5a, M6b, M6d-leb Nid-Rood 19-14 Noise (daylima) (M5a, M6b, M6b, M6b, M6b, M6b, M6b, M6b, M6d-leb Nid-Rood 19-14 Noise (daylima) (M5a, M6b, M6b, M6b, M6b, M6b, M6b, M6b, M6b									
CMASa, CMA4a, CMA6a) Impact W CM Mid-leb 10									
CMASa, CMA4a, CMA6a) Impact W CM Mid-leb 10									
CMASa, CMA4a, CMA6a) Impact W CM Mid-leb 10									
CMASa, CMA4a, CMA6a) Impact W CM Mid-leb 10			24by TCD (CMAEb)						
Noise (dayfime) (MSa, M4b) Noise (dayfime		CMA3a CMA4a CMA6a)						Odby TCD	
Impact WOM Mid-lebb 12.55 Mid-lebb 12.55 Mid-lebb 15.16			III 13F	Noine (doutime) (M2n M4h)				2411 135	
Impact WOM Mode deb 12.55 Mode flood 19.44 Mode deb 19.74 Mode flood 15.16 Mode flood 15.26				INDISE (daytime) (MSa, M4D)			Noise (daytime) (M1a, M2b, M5b, M6)		
Mode Mode 12-55 Mode Mode 12-55 Mode Mode 15-15		Impact WOM							
Mod Hood									
2 Sep 3 Sep 4 Sep 5 Sep 6 Sep 7 Sep 8 Sep 7 Sep 8 Sep									
1hr TSP Noise (dayline) (M3a, M4b) Noise (dayline) (M1a, M2b, M5b, M6) Impact WOM Mid-ebb 5:51 Mid-lood 15:46 Mid-lood 17:29 9-Sep 10-Sep 11-Sep 11-Sep 12-Sep 13-Sep 11-FSP Noise (dayline) (M3a, M4b, M5b, M6) Impact WOM Mid-ebb 12:44 Mid-lood 15:46 Mid-lood 15:48 Mid-lood 15:48 Mid-lood 15:48 Mid-lood 15:49 18-Sep 19-Sep 20-Sep 21-Sep	2.000				Con				8-Sep
Impact WOM Imp	2-3ep	3-3eL	4-3ep	3-	oep	6-3ep	7-Зер		0-26h
Noise (daylime) (M3a, M4b) Impact WOM Mid-lebb 5-51 Mid-flood 12-32 9-Sep 10-Sep 11-Sep 11-Sep 12-4e Mid-lebb 12-4e Mid-									
Noise (daylime) (M3a, M4b) Impact WOM Mid-lebb 5-51 Mid-flood 12-32 9-Sep 10-Sep 11-Sep 11-Sep 12-4e Mid-lebb 12-4e Mid-									
Noise (daylime) (M3a, M4b) Noise (daylime) (M3a, M4b) Noise (daylime) (M1a, M2b, M5b, M6) Impact WOM Mid-lobb 5-51 Mid-flood 12-32 Mid-flood 15-46 Mid-flood 15-46 9-Sep 11-Sep									
Noise (daylime) (M3a, M4b) Noise (daylime) (M3a, M4b) Noise (daylime) (M1a, M2b, M5b, M6) Impact WOM Mid-lobb 5-51 Mid-flood 12-32 Mid-flood 15-46 Mid-flood 15-46 9-Sep 11-Sep									
Noise (daylime) (M3a, M4b) Impact WOM Mid-lebb 5-51 Mid-flood 12-32 9-Sep 10-Sep 11-Sep 11-Sep 12-4e Mid-lebb 12-4e Mid-								İ	
Noise (daylime) (M3a, M4b) Noise (daylime) (M3a, M4b) Noise (daylime) (M1a, M2b, M5b, M6) Impact WOM Mid-lobb 5-51 Mid-flood 12-32 Mid-flood 15-46 Mid-flood 15-46 9-Sep 11-Sep		Ab- TOD					OAL-TOD	4b. TOD	
Impact WOM		Inr ISP	Naire (decidere) (MOs MAI)				24nr ISP	Inr ISP	
Impact WOM Mid-lebb 5.51 Mid-lebb 8.21 Mid-lebb 10.19 Mid-lebb 14-Sep Mid-lebb 14-Sep Mid-lebb 14-Sep Mid-lebb Mid-lebb 12-44 Mid-lebb 12-44 Mid-lebb 19.14 Mid-lebb 19.14 Mid-lebb 19.14 Mid-lebb 19.26 Mid-lebb 19.26 Mid-lebb 19.26 Mid-lebb 19.26 Mid-lebb 19.26 Mid-lebb 19.26 Mid-lebb 17-Sep 18-Sep 19-Sep 20-Sep 21-Sep 21-Sep Mid-lebb 17-Sep Mid-lebb 19.26 Mid-lebb 19.2			ivoise (daytime) (M3a, M4b)	Noise (daytime) (M1a, M2b, M5	ib,			İ	
Mid-ebb 5.51 Mid-ebb 8.21 Mid-lood 15.46 Mid-lood 17.28 9-Sep 10-Sep 11-Sep 11-Sep 12-Sep 13-Sep 14-Sep 14-Sep 14-Sep 14-Sep 15-Sep 15-Sep 14-Sep 14-Sep 16-Sep 16									
Mid-flood 12-32 Mid-flood 15-46 Mid-flood 17-28 9-Sep 10-Sep 11-Sep 12-Sep 13-Sep 14-Sep Noise (daytime) (M3a, M4b, M5b, M6b) Mid-flood 17-28 Impact WOM Mid-sbb 12-44 Mid-flood 19-14 Mid-flood 19-14 16-Sep 17-Sep 18-Sep 19-Sep 20-Sep 21-Sep 24hr TSP (CMA1b, CMA2a, CMA4a, CMA5b, CMA6a) 1hr TSP (CMA1b, CMA2a, CMA3a, CMA4a, CMA5b, CMA6a) 1hr TSP (CMA1b, CMA2a, CMA3a, CMA4a, CMA5b, CMA6a) 1hr TSP (CMA1b, CMA2a, CMA5b, CMA6a) 1hr TSP (CMA1b, CMA2a, CMA5a, CMA4a, CMA5b, CMA6a) 1hr TSP (CMA1b, CMA2a, CMA5a, CMA5b, CMA6a) 1hr TSP (CMA1b, CMA2a, CMA5a, CMA5b, CMA6a) 1hr TSP (CMA1b, CMA2a, CMA5b, CMA6a, CMA5b, CMA6a, CMA5b, CMA6a, CMA5b, CMA6a, CMA5b, CMA6a, CMA6a, CMA6a, CMA6a,									
9-Sep 10-Sep 11-Sep 12-Sep 13-Sep 14-Sep 14-Sep 11-Sep 11-								1	
Noise (daylime) (M3a, M4b, M5b, M6)									
Impact WCM Imp	9-Sep	10-Sep	11-Sep	12-	Sep	13-Sep	14-Sep	1	15-Sep
Impact WCM Imp									
Noise (daylime) (M3a, M4b, M5b, M6) Noise (daylime) (M1a, M2b)									
Noise (daylime) (M3a, M4b, M5b, M6) Noise (daylime) (M1a, M2b)									
Noise (daylime) (M3a, M4b, M5b, M6) Noise (daylime) (M1a, M2b)									
Impact WCM Imp									
Noise (daylime) (M3a, M4b, M5b, M6) Noise (daylime) (M1a, M2b)									
Impact WOM Impact WOM Impact WOM Impact WOM Mid-ebb 12:44 Mid-flood 19:14 Mid-flood 15:31 16-Sep 17-Sep 18-Sep 19-Sep 20-Sep 21-Sep 24hr TSP (CMA1b, CMA2a, CMA4a, CMA5b, CMA6a) 1hr TSP					24	4hr TSP	1hr TSP		
Impact WOM			Noise (daytime) (M3a, M4b, M5b,		No	oise (daytime) (M1a, M2b)			
Mid-ebb 12:44 Mid-llood 19:14 16-Sep 17-Sep 18-Sep 19-Sep 20-Sep 21-Sep 24hr TSP (CMA1b, CMA2a, CMA3a, CMA4a, CMA5b, CMA6a) 1hr TSP			M6)						
Mid-flood 19:14		Impact WQM					Impact WQM		
16-Sep 17-Sep 18-Sep 19-Sep 20-Sep 21-Sep 21-Sep 24hr TSP (CMA1b, CMA2a, CMA4a, CMA5b, CMA6a) 1hr TSP		Mid-ebb 12:44					Mid-ebb 9:26		
24hr TSP (CMA1b, CMA2a, CMA3a, CMA5b, CMA6a) 1hr TSP									
CMA3a, CMA4a, CMA5b, CMA6a) 1hr TSP	16-Sep	17-Sep	18-Sep	19-	Sep	20-Sep	21-Sep		22-Sep
CMA3a, CMA4a, CMA5b, CMA6a) 1hr TSP									
CMA3a, CMA4a, CMA5b, CMA6a) 1hr TSP									
CMA3a, CMA4a, CMA5b, CMA6a) 1hr TSP									
CMA3a, CMA4a, CMA5b, CMA6a) 1hr TSP									
CMA3a, CMA4a, CMA5b, CMA6a) 1hr TSP					24	4hr TSP (CMA1h, CMA2a			
					CN	MA3a, CMA4a, CMA5b, CMA6a)			
					1hi	hr TSP		1	
Maria Maria Maci. Maci. Maria					1		Noise (daytime) (M1a M2h M2a	1	
MHO, NIOU, MIO)							M4b, M5b, M6)	1	
Impact WOM Impact WOM				Impact WOM				İ	
inpat. vv.cm inpat. vv.cm Mid-ebb 9:59 Mid-ebb 9:59					8:24			J	
Mil-flood 16:39 Mil-flood 17:30								1	
23-Sep 24-Sep 25-Sep 26-Sep 27-Sep	no Pan	04 Con	DE Pan			07 Con	17:30	1	
20'08) 21'08) 21'08)	23-5ep	24-5ep	25-5ep	20-	ooh	21-5ep		I	
								1	
								I	
								1	
								1	
								1	
24hr TSP (CMA1b, CMA2a, CMA5b, CMA6a) 24hr TSP (CMA3a) CMA4a, CMA5b, CMA6a) 1hr TSP		24hr TSP (CMA1b, CMA2a,						1	
		CIVIA4a, CMADD, CMADA)						1	
Noise (daytime) (M1a) Noise (daytime) (M2b, M3a, M4b,				Noise (daytime) (M1a)	No	oise (daytime) (M2b, M3a, M4b,		1	
M5b, M6)					M5	IDD, Mb)		I	
Impact WQM Impact WQM		Impact WQM						1	
Mid-ebb 13:04								I	
Mid-flood 18:35 Mid-flood 19:19		Mid-flood 18:35		Mid-flood 19	9:19			<u> </u>	

Remark:

Hemanx:

Due to the hoisting of Amber Rainstorm Warning Signal, the water quality monitoring event on 29 August 2018 during flood and ebb tide and 24 September 2018 during ebb tide were cancelled.

Due to the hoisting of Tropical Storm Signal No. 3, the water quality monitoring event on 12 September 2018 during flood and ebb tide were cancelled.

Due to the hoisting of Tropical Storm Signal No. 3 and No.8, the water quality monitoring event on 17 September 2018 during flood and ebb tide were cancelled.

Due to the access restriction and safety concern, the water quality monitoring stations C1, P1, P3, P4 and P5 were temporary suspended from 19 September 2018 onwards (P1 and P3 resumed on 24 September 2018; C1, P4 and P5 resumed on 28 September 2018).

Contract No. HK/2015/01

Wan Chai Development Phase II and Central-Wan Chai Bypass Sampling, Field Measurement and Testing Works (Stage 3) Tentative Environmental Monitoring Schedule

0	nct	1	he	r	20	11	5

Sunday	Monday	Tuesday	Wednesday	Thursday	Friday	Saturday
				27-Sep	28-Sep	29-Sep
						24hr TSP
					Impact WQM	
					Mid-ebb 14:17 Mid-flood 20:17	
30-Sep	1-Oct	2-Oct	3-Oct	4-Oct		6-Oct
55 55		2 000	0 00.			0 000
		1hr TSP			24hr TSP	1hr TSP
		Noise (daytime)	Noise (daytime)			
		Impact WQM Mid-ebb 5:08		Impact WQM Mid-ebb 7:57		Impact WQM Mid-ebb 10:02
		Mid-flood 12:34		Mid-flood 15:36		Mid-flood 16:57
7-Oct	8-Oct	9-Oct	10-Oct	11-Oct		13-Oct
1 00	0 00.	0 000	10 000	11 001	12 000	10 001
				24hr TSP	1hr TSP	
	Noise (daytime)	Noise (daytime)				
	Impact WQM		Impact WQM		Impact WQM	
	Mid-ebb 11:40		Mid-ebb 13:05		Mid-flood 8:27	
	Mid-flood 18:02		Mid-flood 19:04		Mid-ebb 14:24	
14-Oct		16-Oct	17-Oct	18-Oct		20-Oct
		24hr TSP		1hr TSP		
	Noise (daytime)	Noise (daytime)				
	Impact WQM			Impact WQM		Impact WQM
	Impact WQM Mid-ebb 3:55			Mid-ebb 7:27	1	Impact WQM Mid-ebb 9:14
	Mid-flood 11:25			Mid-flood 16:01		Mid-flood 16:45
21-Oct		23-Oct	24-Oct	25-Oct		10.40
	24hr TSP	1hr TSP				
	Noise (daytime)	Noise (daytime)				
	Impact WQM		Impact WQM		Impact WQM	
	Mid-ebb 10:41		Mid-ebb 12:00		Mid-ebb 13:16	
	Mid-flood 17:25		Mid-flood 18:08		Mid-flood 19:06	

Appendix 5.2

Noise Monitoring Results and Graphical Presentations



Noise Monitoring Result

Day Time (0700 - 1900hrs on normal weekdays)

Location: M1a - Footbridge at EX-Wanchai Harbour Road Sports Centre

			Measur	ement Noi	se Level	Baseline Level	Construction Noise Level	Limit Level
Date	Time	Weather	Leq	Leq L10		Leq	Leq	Leq
				70.0 70.0 00		Unit: dB	(A), (30-min)	
31/8/18	13:00	Cloudy	70.9	70.9 73.9 66.3		72	71	75
5/9/18	11:07	Fine	72.8	75.3	68.4	72	64	75
13/9/18	10:50	Cloudy	65.9	68.3	62.6	72	66	75
21/9/18	14:30	Fine	71.4 74.2 66.		66.5	72	71	75
26/9/18	11:05	Fine	71.0 73.7 66.1		66.1	72	71	75



Noise Monitoring Result

Day Time (0700 - 1900hrs on normal weekdays)

Location: M2b - Noon-day gun area

			Measurement Noise Level			Baseline Level	Construction Noise Level	Limit Level	
Date	Time	Weather	Leq	Leq L10		eq L10 L90 Leq Leq		Leq	Leq
					Unit: dB(
31/8/18	13:40	Cloudy	66.5 68.4 64.4		68	67	75		
5/9/18	13:00	Fine	65.6	65.6 67.2 63.6		68	66	75	
13/9/18	11:25	Cloudy	66.5 67.7 64.8		64.8	68	67	75	
21/9/18	15:25	Fine	65.0 66.6 62.5		68	65	75		
27/9/18	10:05	Fine	66.5 68.2 64.4		68	67	75		

Location: M3a - Tung Lo Wan Fire Station

			Measur	ement Noi	se Level	Baseline Level	Construction Noise Level	Limit Level
Date	Time	Weather	Leq L10 L90		Leq L10 L90		Leq	Leq
					Unit: dB			
29/8/18	09:50	Fine	65.9	65.9 68.0 64.5		69	66	75
4/9/18	10:40	Fine	66.9	69.4	62.3	69	67	75
11/9/18	09:25	Fine	65.9	67.0	64.0	69	66	75
21/9/18	10:05	Fine	67.2	69.6	65.3	69	67	75
27/9/18	10:40	Fine	64.7 66.2 62.8		69	65	75	



Noise Monitoring Result

Day Time (0700 - 1900hrs on normal weekdays)

Location: M4b - Victoria Centre

		Measure	ement Noi				Construction Noise Level	Limit Level			
Date	Time	Weather	Leq	Leq L10				Leq	Leq	Leq	
						Unit: dB(dB(A), (30min)		
29/8/18	10:30	Fine	66.0	66.0 69.3		67	66	75			
4/9/18	11:17	Fine	66.2	66.2 67.7		67	66	75			
11/9/18	08:45	Fine	65.6	67.2	63.1	67	66	75			
21/9/18	10:40	Fine	65.4 66.8 63.6		67	65	75				
27/9/18	11:00	Fine	66.5 69.8 62.4		67	67	75				

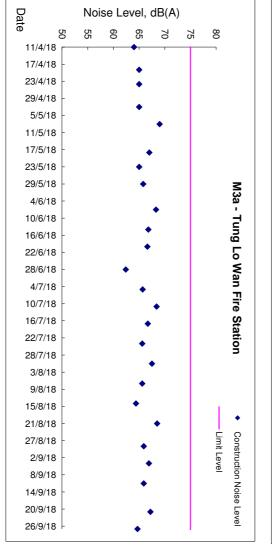
Location: M5b - City Garden

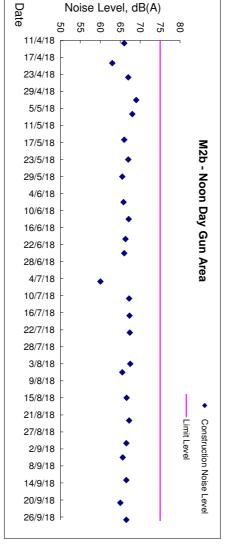
			Measur	ement Noi	se Level	Baseline Level	Construction Noise Level	Limit Level
Date	Time	Weather	Leq	Leq L10		Leq	Leq	Leq
					Unit: dB	(A), (30min)		
31/8/18	08:55	Cloudy	71.0 73.4 68.7		68	68	75	
5/9/18	09:23	Fine	71.4 72.5 69.4		68	69	75	
11/9/18	11:15	Fine	69.8 71.0 68.3		68	65	75	
21/9/18	08:40	Fine	69.5 70.5 68.4		68	64	75	
27/9/18	13:00	Fine	70.4			68	67	75

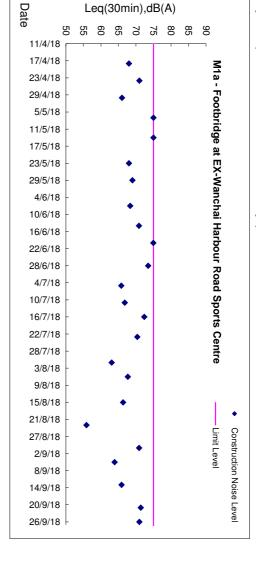
Location: M6 - HK Baptist Church Henrietta Secondary School

			Magaur	ement Noi	اميره ا مم	Baseline Level	Construction Noise Level	Limit Level
			ivieasur			baseline Level	Construction Noise Level	Limit Level
Date	Time	Weather	Leq	L10	L90	Leq	Leq	Leq
				64.0 66.4 60.6		Unit: dB	(A), (30-min)	
31/8/18	09:35	Cloudy	64.9			71	65	70
5/9/18	08:48	Fine	68.1	68.1 69.2 66.8		71	68	70
11/9/18	10:35	Fine	67.0	68.2	65.5	71	67	70
21/9/18	09:15	Fine	66.0 67.3 64.6		71	66	70	
27/9/18	13:35	Fine	67.1 68.2 65.7		71	67	70	

Day Time (0700 - 1900hrs on normal weekdays) **Graphic Presentation of Noise Monitoring Result**

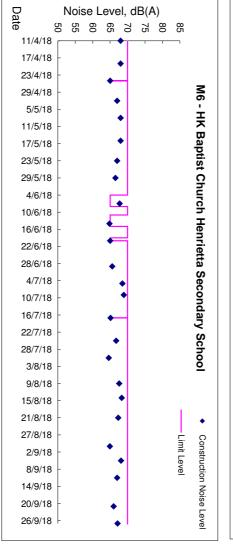


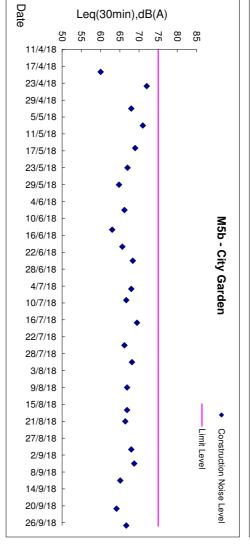


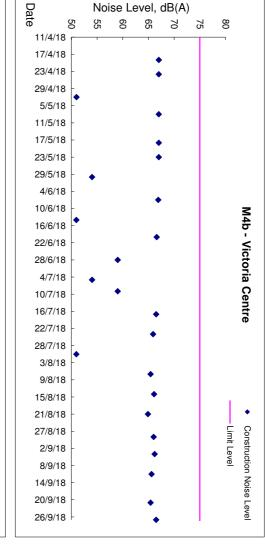




Graphic Presentation of Noise Monitoring Result Day Time (0700 - 1900hrs on normal weekdays)







Appendix 5.3

Air Quality Monitoring Results and Graphical Presentations

1719

24.4

1.19



Location: CMA1b - Harbour Grand Hotel Boundary Wall

Rainy

Report on 24-hour TSP monitoring Action Level (μ g/m3) - 176.7 Limit Level (μ g/m3) - 260

Filter paper Filter Weight, g Date Weather Elapse Time, hr Sampling Flow Rate, m³/min Total TSP Level, Sampling no. Final, Q_{sf} Time Condition Initial Final Initial Final Time, hr Initial, Qs Average Volume, m³ $\mu g/m^3$ Rainy 2.7284 27-Aug-18 8:00 27012 2.6763 12324.78 12348.78 24.00 1.19 1.19 1.19 1714 30.4 1-Sep-18 8:00 Cloudy 27245 2.6504 2.6812 12351.78 12375.78 24.00 1.20 1.19 1.19 1718 17.9 7-Sep-18 8:00 Cloudy 27198 2.6884 2.7641 12378.78 12402.78 24.00 1.19 1.19 1.19 1715 44.1 13-Sep-18 8:00 Cloudy 27328 2.6997 2.7555 12405.78 12429.78 24.00 1.19 1.19 1.19 1715 32.5 20-Sep-18 Cloudy 2.7121 13:00 27437 2.6459 12436.89 12460.89 24.00 1.19 1.19 1.19 1715 38.6

12460.89 12484.89

24.00

1.19

1.19

24-Sep-18 Remarks: Due to interruption of electricity, the 24hr TSP was rescheduled from 19 September 2018 to 20 September 2018.

2.6318

2.6738

27440

Report on 1-hour TSP monitoring Action Level (μ g/m3) - 320.1 Limit Level (μ g/m3) - 500

8:00

Date	Sampling	Weather	Filter paper	Filter Weigh	nt, g	Elapse Time	e, hr	Sampling	Flo	w Rate, m ³ /ı	min	Total	TSP Level,
	Time	Condition	no.	Initial	Final	Initial	Final	Time, hr	Initial, Q _{si}	Final, Q _{sf}	Average	Volume, m ³	μg/m³
28-Aug-18	8:15	Rainy	26855	2.6679	2.6701	12348.78	12349.78	1.00	1.19	1.19	1.19	71	30.8
28-Aug-18	9:17	Rainy	26799	2.6877	2.6902	12349.78	12350.78	1.00	1.19	1.19	1.19	71	35.0
28-Aug-18	13:00	Rainy	27094	2.6762	2.6823	12350.78	12351.78	1.00	1.19	1.19	1.19	71	85.3
3-Sep-18	9:00	Cloudy	27192	2.6938	2.6955	12375.78	12376.78	1.00	1.19	1.19	1.19	71	23.8
3-Sep-18	10:07	Cloudy	27233	2.6458	2.6488	12376.78	12377.78	1.00	1.19	1.19	1.19	71	42.0
3-Sep-18	13:00	Cloudy	27231	2.6385	2.6415	12377.78	12378.78	1.00	1.19	1.19	1.19	71	42.0
8-Sep-18	8:03	Rainy	27344	2.6719	2.6746	12402.78	12403.78	1.00	1.19	1.19	1.19	72	37.7
8-Sep-18	9:05	Rainy	27341	2.6946	2.7044	12403.78	12404.78	1.00	1.19	1.19	1.19	72	136.9
8-Sep-18	10:08	Rainy	27339	2.6922	2.6996	12404.78	12405.78	1.00	1.19	1.19	1.19	72	103.4
14-Sep-18	9:05	Cloudy	27457	2.6500	2.6527	12429.78	12430.78	1.00	1.19	1.19	1.19	71	37.8
14-Sep-18	10:15	Cloudy	27450	2.6491	2.6523	12430.78	12431.78	1.00	1.19	1.19	1.19	71	44.8
14-Sep-18	14:05	Cloudy	27123	2.6927	2.6951	12431.78	12432.78	1.00	1.19	1.19	1.19	71	33.6
20-Sep-18	8:00	Cloudy	27490	2.6534	2.6568	12433.89	12434.89	1.00	1.19	1.19	1.19	71	47.6
20-Sep-18	9:10	Cloudy	27524	2.6514	2.6560	12434.89	12435.89	1.00	1.19	1.19	1.19	71	64.4
20-Sep-18	10:45	Cloudy	27431	2.6351	2.6388	12435.89	12436.89	1.00	1.19	1.19	1.19	71	51.8
26-Sep-18	9:25	Rainy	27553	2.6555	2.6585	12484.89	12485.89	1.00	1.19	1.19	1.19	72	41.9
26-Sep-18	10:40	Rainy	27583	2.6712	2.6750	12485.89	12486.89	1.00	1.19	1.19	1.19	72	53.1
26-Sep-18	13:00	Rainy	27560	2.6457	2.6494	12486.89	12487.89	1.00	1.30	1.30	1.30	78	47.4



Location: CMA2a - Causeway Bay Community Centre

Report on 24-hour TSP monitoring Action Level (µg/m3) - 169.5 Limit Level (µg/m3) - 260

Date	Sampling	Weather	Filter	Filter Weight, g El		Elapse Time, hr		Sampling	Flow Rate, m ³ /min			Total	TSP Level,
	Time	Condition	paper no.	Initial	Final	Initial	Final	Time, hr	Initial, Q _{si}	Final, Q _{sf}	Average	Volume, m ³	μg/m³
27-Aug-18	8:00	Rainy	27011	2.6676	2.7539	21898.48	21922.48	24.00	1.19	1.19	1.19	1714	50.3
1-Sep-18	8:00	Cloudy	27243	2.6454	2.7125	21925.48	21949.48	24.00	1.20	1.19	1.19	1719	39.0
7-Sep-18	8:00	Cloudy	27197	2.6858	2.8494	21952.48	21976.48	24.00	1.19	1.19	1.19	1715	95.4
13-Sep-18	8:00	Cloudy	27327	2.7071	2.8022	21979.48	22003.48	24.00	1.19	1.19	1.19	1715	55.4
20-Sep-18	11:50	Cloudy	27436	2.6460	2.7461	22010.47	22034.47	24.00	1.19	1.19	1.19	1716	58.3
24-Sep-18	8:00	Rainy	27439	2.6523	2.7260	22034.47	22058.47	24.00	1.20	1.19	1.19	1721	42.8

Remarks: Due to interruption of electricity, the 24hr TSP was rescheduled from 19 September 2018 to 20 September 2018.

Report on 1-hour TSP monitoring Action Level (µg/m3) - 323.4 Limit Level (µg/m3) - 500

Date	Sampling	Weather	Filter	Filter Weigh	nt, g	Elapse Time, h	ır	Sampling	Flo	w Rate, m ³ /r	min	Total	TSP Level,
	Time	Condition	paper no.	Initial	Final	Initial	Final	Time, hr	Initial, Qsi	Final, Q _{sf}	Average	Volume, m ³	μg/m ³
28-Aug-18	8:07	Rainy	26856	2.6759	2.6815	21922.48	21923.48	1.00	1.19	1.19	1.19	71	78.3
28-Aug-18	9:30	Rainy	27088	2.6817	2.6874	21923.48	21924.48	1.00	1.19	1.19	1.19	71	79.7
28-Aug-18	13:00	Rainy	27102	2.6839	2.6940	21924.48	21925.48	1.00	1.19	1.19	1.19	71	141.3
3-Sep-18	8:55	Cloudy	27238	2.6405	2.6439	21949.48	21950.48	1.00	1.19	1.19	1.19	71	47.6
3-Sep-18	10:02	Cloudy	27232	2.6677	2.6732	21950.48	21951.48	1.00	1.19	1.19	1.19	71	77.0
3-Sep-18	13:00	Cloudy	27235	2.6554	2.6604	21951.48	21952.48	1.00	1.19	1.19	1.19	71	70.0
8-Sep-18	8:10	Rainy	27343	2.6920	2.7023	21976.48	21977.48	1.00	1.19	1.19	1.19	72	143.8
8-Sep-18	9:12	Rainy	27342	2.6956	2.7102	21977.48	21978.48	1.00	1.19	1.19	1.19	72	203.8
8-Sep-18	10:15	Rainy	27340	2.6961	2.7087	21978.48	21979.48	1.00	1.19	1.19	1.19	72	175.9
14-Sep-18	8:55	Cloudy	27458	2.6532	2.6600	22003.48	22004.48	1.00	1.19	1.19	1.19	71	95.2
14-Sep-18	10:15	Cloudy	27451	2.6431	2.6513	22004.48	22005.48	1.00	1.19	1.19	1.19	71	114.8
14-Sep-18	14:10	Cloudy	27121	2.6907	2.6954	22005.48	22006.48	1.00	1.19	1.19	1.19	71	65.8
20-Sep-18	8:00	Cloudy	27491	2.6469	2.6532	22007.47	22008.47	1.00	1.19	1.19	1.19	71	88.1
20-Sep-18	9:10	Cloudy	27414	2.6787	2.6902	22008.47	22009.47	1.00	1.19	1.19	1.19	71	160.9
20-Sep-18	10:45	Cloudy	27432	2.6417	2.6513	22009.47	22010.47	1.00	1.19	1.19	1.19	71	134.3
26-Sep-18	9:30	Rainy	27586	2.6526	2.6580	22058.47	22059.47	1.00	1.19	1.19	1.19	72	75.3
26-Sep-18	10:50	Rainy	27580	2.6642	2.6713	22059.47	22060.47	1.00	1.19	1.19	1.19	72	99.1
26-Sep-18	13:00	Rainy	27561	2.6588	2.6669	22060.47	22061.47	1.00	1.19	1.19	1.19	72	113.0



Location: CMA3a - CWB PRE Site Office Area

Report on 24-hour TSP monitoring Action Level (μ g/m3) - 171 Limit Level (μ g/m3) - 260

Date	Sampling	Weather	Filter	Filter Weigh	Filter Weight, g El		Elapse Time, hr		Flow Rate, m ³ /min			Total	TSP Level,
	Time	Condition	paper no.	Initial	Final	Initial	Final	Time, hr	Initial, Q _{si}	Final, Q _{sf}	Average	Volume, m ³	μg/m³
27-Aug-18	8:00	Rainy	27049	2.7030	2.7802	9320.49	9344.49	24.00	1.12	1.13	1.12	1619	47.7
1-Sep-18	8:00	Cloudy	27244	2.6447	2.6798	9347.49	9371.49	24.00	1.07	1.06	1.07	1535	22.9
7-Sep-18	8:00	Cloudy	26447	2.6695	2.7729	9374.49	9398.49	24.00	1.06	1.07	1.06	1531	67.5
13-Sep-18	8:00	Cloudy	27331	2.6828	2.7389	9401.49	9425.49	24.00	1.06	1.06	1.06	1531	36.6
20-Sep-18	11:50	Cloudy	27526	2.6631	2.7385	9438.48	9462.48	24.00	1.06	1.06	1.06	1532	49.2
26-Sep-18	15:15	Rainy	27566	2.6615	2.7694	9474.57	9498.57	24.00	1.13	1.13	1.13	1625	66.4

Remarks: Due to interruption of electricity, the 24hr TSP was rescheduled from 19 and 24 September 2018 to 20 and 26 September 2018 respectively.

Report on 1-hour TSP monitoring Action Level (μ g/m3) - 311.3 Limit Level (μ g/m3) - 500

Date	Sampling	Weather	Filter	Filter Weigh	nt, g	Elapse Tim	e, hr	Sampling	Flo	w Rate, m ³ /i	min	Total	TSP Level,
	Time	Condition	paper no.	Initial	Final	Initial	Final	Time, hr	Initial, Q _{si}	Final, Q _{sf}	Average	Volume, m ³	μg/m ³
28-Aug-18	9:45	Rainy	26802	2.6655	2.6699	9344.49	9345.49	1.00	1.13	1.13	1.13	68	65.2
28-Aug-18	13:00	Rainy	27100	2.6892	2.6918	9345.49	9346.49	1.00	1.13	1.13	1.13	68	38.5
28-Aug-18	14:05	Rainy	27097	2.6836	2.6905	9346.49	9347.49	1.00	1.13	1.13	1.13	68	102.2
3-Sep-18	8:45	Cloudy	27240	2.6464	2.6497	9371.49	9372.49	1.00	1.06	1.06	1.06	64	51.7
3-Sep-18	10:00	Cloudy	27028	2.6810	2.6822	9372.49	9373.49	1.00	1.06	1.06	1.06	64	18.8
3-Sep-18	13:00	Cloudy	27220	2.6816	2.6827	9373.49	9374.49	1.00	1.06	1.06	1.06	64	17.2
8-Sep-18	13:00	Rainy	27337	2.6757	2.6802	9398.49	9399.49	1.00	1.07	1.07	1.07	64	70.4
8-Sep-18	14:17	Rainy	27334	2.6844	2.6879	9399.49	9400.49	1.00	1.07	1.07	1.07	64	54.7
8-Sep-18	15:20	Rainy	27333	2.6748	2.6820	9400.49	9401.49	1.00	1.07	1.07	1.07	64	112.6
14-Sep-18	8:45	Cloudy	27400	2.6966	2.6990	9425.49	9426.49	1.00	1.06	1.06	1.06	64	37.7
14-Sep-18	10:05	Cloudy	27452	2.6421	2.6451	9426.49	9427.49	1.00	1.06	1.06	1.06	64	47.1
14-Sep-18	13:00	Cloudy	27403	2.6962	2.6982	9427.49	9428.49	1.00	1.06	1.06	1.06	64	31.4
20-Sep-18	8:00	Cloudy	27410	2.6727	2.6767	9435.48	9436.48	1.00	1.06	1.06	1.06	64	62.7
20-Sep-18	9:15	Cloudy	27590	2.6607	2.6656	9436.48	9437.48	1.00	1.06	1.06	1.06	64	76.8
20-Sep-18	10:47	Cloudy	27430	2.6337	2.6384	9437.48	9438.48	1.00	1.06	1.06	1.06	64	73.7
26-Sep-18	9:05	Rainy	27551	2.6678	2.6717	9471.57	9472.57	1.00	1.19	1.19	1.19	71	54.6
26-Sep-18	10:30	Rainy	27556	2.6508	2.6558	9472.57	9473.57	1.00	1.19	1.19	1.19	71	70.0
26-Sep-18	13:00	Rainy	27577	2.6479	2.6518	9473.57	9474.57	1.00	1.19	1.19	1.19	71	54.6



Location: CMA4a - SPCA

Report on 24-hour TSP monitoring Action Level (µg/m3) - 171.2 Limit Level (µg/m3) - 260

Date	Sampling	Weather	Filter	Filter Weigh	ilter Weight, g Ela		Elapse Time, hr S		Flow Rate, m ³ /min			Total	TSP Level,
	Time	Condition	paper no.	Initial	Final	Initial	Final	Time, hr	Initial, Q _{si}	Final, Q_{sf}	Average	Volume, m ³	μg/m³
27-Aug-18	8:00	Rainy	27050	2.6878	2.7514	26148.04	26172.04	24.00	1.26	1.26	1.26	1817	35.0
1-Sep-18	8:00	Cloudy	27096	2.7031	2.7552	26175.04	26199.04	24.00	1.27	1.26	1.26	1821	28.6
7-Sep-18	8:00	Cloudy	27195	2.6942	2.7934	26202.04	26226.04	24.00	1.26	1.27	1.26	1818	54.6
13-Sep-18	8:00	Cloudy	27332	2.6859	2.7286	26229.04	26253.04	24.00	1.26	1.26	1.26	1818	23.5
20-Sep-18	11:32	Cloudy	27525	2.6511	2.7204	26266.13	26290.13	24.00	1.26	1.26	1.26	1819	38.1
24-Sep-18	8:00	Rainy	27537	2.6525	2.6984	26290.13	26314.13	24.00	1.27	1.27	1.27	1823	25.2

Remarks: Due to interruption of electricity, the 24hr TSP was rescheduled from 19 September 2018 to 20 September 2018.

 $\begin{array}{ccc} \text{Report on 1-hour TSP monitoring} \\ \text{Action Level } (\mu\text{g/m3}) - & 312.5 \\ \text{Limit Level } (\mu\text{g/m3}) - & 500 \end{array}$

Date	Sampling	Weather	Filter	Filter Weigh	nt, g	Elapse Time	e, hr	Sampling	Flo	w Rate, m³/r	min	Total	TSP Level,
	Time	Condition	paper no.	Initial	Final	Initial	Final	Time, hr	Initial, Qsi	Final, Q _{sf}	Average	Volume, m ³	μg/m ³
28-Aug-18	10:12	Rainy	27234	2.6604	2.6637	26172.04	26173.04	1.00	1.26	1.26	1.26	76	43.5
28-Aug-18	13:00	Rainy	27101	2.6675	2.6805	26173.04	26174.04	1.00	1.26	1.26	1.26	76	171.5
28-Aug-18	14:37	Rainy	27095	2.6938	2.6985	26174.04	26175.04	1.00	1.26	1.26	1.26	76	62.0
3-Sep-18	8:48	Cloudy	27030	2.6619	2.6638	26199.04	26200.04	1.00	1.26	1.26	1.26	76	25.1
3-Sep-18	9:50	Cloudy	27029	2.6770	2.6803	26200.04	26201.04	1.00	1.26	1.26	1.26	76	43.6
3-Sep-18	13:00	Cloudy	27194	2.6822	2.6841	26201.04	26202.04	1.00	1.26	1.26	1.26	76	25.1
8-Sep-18	13:00	Rainy	27338	2.6733	2.6778	26226.04	26227.04	1.00	1.27	1.27	1.27	76	59.3
8-Sep-18	14:03	Rainy	27336	2.6858	2.6884	26227.04	26228.04	1.00	1.27	1.27	1.27	76	34.3
8-Sep-18	15:10	Rainy	27335	2.6891	2.6922	26228.04	26229.04	1.00	1.27	1.27	1.27	76	40.8
14-Sep-18	8:40	Cloudy	27399	2.6991	2.7029	26253.04	26254.04	1.00	1.26	1.26	1.26	76	50.2
14-Sep-18	10:00	Cloudy	27453	2.6556	2.6599	26254.04	26255.04	1.00	1.26	1.26	1.26	76	56.8
14-Sep-18	13:00	Cloudy	27448	2.6484	2.6526	26255.04	26256.04	1.00	1.26	1.26	1.26	76	55.5
20-Sep-18	8:00	Cloudy	27409	2.6693	2.6746	26263.13	26264.13	1.00	1.26	1.26	1.26	76	69.9
20-Sep-18	9:03	Cloudy	27523	2.6563	2.6635	26264.13	26265.13	1.00	1.26	1.26	1.26	76	95.0
20-Sep-18	10:30	Cloudy	27417	2.6908	2.6983	26265.13	26266.13	1.00	1.26	1.26	1.26	76	99.0
26-Sep-18	8:50	Rainy	27550	2.6685	2.6718	26314.13	26315.13	1.00	1.27	1.27	1.27	76	43.5
26-Sep-18	10:25	Rainy	27555	2.6477	2.6532	26315.13	26316.13	1.00	1.27	1.27	1.27	76	72.4
26-Sep-18	13:00	Rainy	27558	2.6639	2.6691	26316.13	26317.13	1.00	1.27	1.27	1.27	76	68.5



Location: CMA5b - Pedestrian Plaza

Report on 24-hour TSP monitoring Action Level (µg/m3) - 181 Limit Level (µg/m3) - 260

Date	Sampling	Weather	Filter paper	0,70		Elapse Time	Elapse Time, hr		Flow Rate, m ³ /min			Total	TSP Level,
	Time	Condition	no.	Initial	Final	Initial	Final	Time, hr	Initial, Q_{si}	Final, Q_{sf}	Average	Volume, m ³	μg/m ³
28-Aug-18	14:30	Rainy	27093	2.6854	2.7166	10744.46	10768.46	24.00	0.90	0.90	0.90	1292	24.1
1-Sep-18	8:00	Cloudy	27176	2.6855	2.7240	10768.46	10792.46	24.00	0.90	0.90	0.90	1296	29.7
7-Sep-18	8:00	Cloudy	27201	2.6739	2.7647	10795.46	10819.46	24.00	0.89	0.90	0.90	1292	70.3
13-Sep-18	8:00	Cloudy	27313	2.6477	2.7116	10822.46	10846.46	24.00	0.90	0.90	0.90	1292	49.4
20-Sep-18	12:30	Cloudy	27527	2.6523	2.7890	10876.49	10900.49	24.00	1.01	1.01	1.01	1461	93.6
24-Sep-18	8:00	Rainy	26912	2.6646	2.7385	10900.49	10924.49	24.00	1.02	1.02	1.02	1465	50.4

Remarks: Due to interruption of electricity, the 24hr TSP was rescheduled from 27 August 2018 and 19 September 2018 to 28 August 2018 and 20 September 2018 respectively.

Report on 1-hour TSP monitoring Action Level (μ g/m3) - 332 Limit Level (μ g/m3) - 500

Date	Sampling	Weather	Filter paper	Filter Weigh	nt, g	Elapse Time	e, hr	Sampling	Flo	w Rate, m ³ /ı	min	Total	TSP Level,
	Time	Condition	no.	Initial	Final	Initial	Final	Time, hr	Initial, Q _{si}	Final, Q_{sf}	Average	Volume, m ³	μg/m³
28-Aug-18	9:50	Rainy	26750	2.6784	2.6921	10741.46	10742.46	1.00	0.90	0.90	0.90	54	254.3
28-Aug-18	10:53	Rainy	27103	2.6858	2.6891	10742.46	10743.46	1.00	0.90	0.90	0.90	54	61.3
28-Aug-18	13:00	Rainy	27092	2.6716	2.6736	10743.46	10744.46	1.00	0.90	0.90	0.90	54	37.1
3-Sep-18	8:00	Cloudy	27181	2.6523	2.6556	10792.46	10793.46	1.00	0.90	0.90	0.90	54	61.3
3-Sep-18	10:55	Cloudy	27237	2.6313	2.6345	10793.46	10794.46	1.00	0.90	0.90	0.90	54	59.4
3-Sep-18	13:00	Cloudy	27219	2.6750	2.6769	10794.46	10795.46	1.00	0.90	0.90	0.90	54	35.3
8-Sep-18	13:00	Rainy	27295	2.6504	2.6530	10819.46	10820.46	1.00	0.90	0.90	0.90	54	48.2
8-Sep-18	15:24	Rainy	27293	2.6557	2.6594	10820.46	10821.46	1.00	0.90	0.90	0.90	54	68.5
8-Sep-18	16:56	Rainy	27316	2.6403	2.6482	10821.46	10822.46	1.00	0.90	0.90	0.90	54	146.3
14-Sep-18	8:15	Cloudy	27462	2.6501	2.6527	10846.46	10847.46	1.00	0.90	0.90	0.90	54	48.3
14-Sep-18	9:40	Cloudy	27456	2.6400	2.6428	10847.46	10848.46	1.00	0.90	0.90	0.90	54	52.1
14-Sep-18	10:42	Cloudy	27401	2.6959	2.7008	10848.46	10849.46	1.00	0.90	0.90	0.90	54	91.1
20-Sep-18	8:10	Cloudy	27522	2.6308	2.6383	10873.49	10874.49	1.00	0.90	0.90	0.90	54	139.3
20-Sep-18	9:35	Cloudy	27416	2.6998	2.7087	10874.49	10875.49	1.00	0.90	0.90	0.90	54	165.3
20-Sep-18	10:50	Cloudy	27433	2.6334	2.6409	10875.49	10876.49	1.00	0.90	0.90	0.90	54	139.3
26-Sep-18	8:06	Rainy	27548	2.6644	2.6693	10924.49	10925.49	1.00	1.02	1.02	1.02	61	80.3
26-Sep-18	10:00	Rainy	27554	2.6629	2.6702	10925.49	10926.49	1.00	1.02	1.02	1.02	61	119.6
26-Sep-18	15:25	Rainy	27567	2.6582	2.6677	10926.49	10927.49	1.00	1.02	1.02	1.02	61	155.6



Location: CMA6a - WD2 PRE Office

 $\begin{array}{ccc} \text{Report on 24-hour TSP monitoring} \\ \text{Action Level -} & 187.3 & \mu\text{g/m3} \\ \text{Limit Level -} & 260 & \mu\text{g/m3} \end{array}$

Date	Sampling	Weather	Filter	i iitoi troigitti g		Elapse Time	Elapse Time, hr		Flow Rate, m ³ /min			Total	TSP Level,
	Time	Condition	paper no.	Initial	Final	Initial	Final	Time, hr	Initial, Q _{si}	Final, Q _{sf}	Average	Volume, m ³	μg/m³
27-Aug-18	8:00	Rainy	27051	2.6723	2.7054	4444.44	4468.44	24.00	0.97	0.97	0.97	1402	23.6
1-Sep-18	8:00	Cloudy	27026	2.6856	2.7309	4471.44	4495.44	24.00	1.01	1.00	1.01	1450	31.3
7-Sep-18	8:00	Cloudy	27217	2.6831	2.7524	4498.44	4522.44	24.00	0.97	0.98	0.97	1403	49.4
13-Sep-18	8:00	Cloudy	27314	2.6520	2.7107	4525.44	4549.44	24.00	1.01	1.00	1.00	1446	40.6
20-Sep-18	13:00	Cloudy	27434	2.6575	2.7110	4561.04	4585.04	24.00	0.97	0.98	0.97	1404	38.1
24-Sep-18	8:00	Rainy	27023	2.6923	2.7252	4585.04	4609.04	24.00	0.98	0.98	0.98	1408	23.4

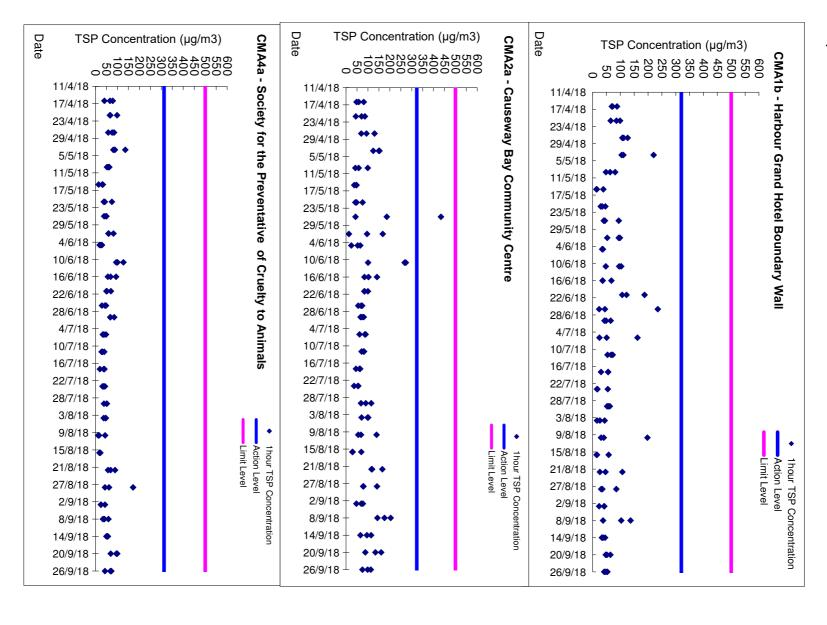
Remarks: Due to interruption of electricity, the 24hr TSP was rescheduled from 19 September 2018 to 20 September 2018.

Report on 1-hour TSP monitoring Action Level - 300.1 μ g/m³ Limit Level - 500 μ g/m3

Date	Sampling	Weather	Filter	Filter Weigh	nt, g	Elapse Time	e, hr	Sampling	Flo	w Rate, m ³ /ı	min	Total	TSP Level,
	Time	Condition	paper no.	Initial	Final	Initial	Final	Time, hr	Initial, Q _{si}	Final, Q _{sf}	Average	Volume, m ³	μg/m³
28-Aug-18	9:20	Rainy	26800	2.6821	2.6847	4468.44	4469.44	1.00	0.97	0.97	0.97	58	44.5
28-Aug-18	10:50	Rainy	27090	2.6838	2.6852	4469.44	4470.44	1.00	0.97	0.97	0.97	58	23.9
28-Aug-18	13:00	Rainy	27098	2.7051	2.7068	4470.44	4471.44	1.00	0.97	0.97	0.97	58	29.1
3-Sep-18	8:10	Cloudy	27180	2.6539	2.6568	4495.44	4496.44	1.00	1.00	1.00	1.00	60	48.1
3-Sep-18	9:30	Cloudy	27193	2.6844	2.6871	4496.44	4497.44	1.00	1.03	1.03	1.03	62	43.5
3-Sep-18	10:33	Cloudy	27239	2.6437	2.6462	4497.44	4498.44	1.00	0.97	0.97	0.97	58	42.8
8-Sep-18	13:00	Rainy	27318	2.6625	2.6659	4522.44	4523.44	1.00	0.98	0.98	0.98	59	58.0
8-Sep-18	14:22	Rainy	27294	2.6575	2.6609	4523.44	4524.44	1.00	0.98	0.98	0.98	59	58.0
8-Sep-18	15:41	Rainy	27291	2.6381	2.6452	4524.44	4525.44	1.00	0.98	0.98	0.98	59	121.1
14-Sep-18	8:30	Cloudy	27398	2.7013	2.7050	4549.44	4550.44	1.00	1.00	1.00	1.00	60	61.5
14-Sep-18	9:45	Cloudy	27454	2.6410	2.6436	4550.44	4551.44	1.00	0.97	0.97	0.97	58	44.5
14-Sep-18	10:50	Cloudy	27402	2.6881	2.6917	4551.44	4552.44	1.00	1.03	1.03	1.03	62	58.1
20-Sep-18	8:00	Cloudy	27025	2.6871	2.6918	4558.04	4559.04	1.00	0.97	0.97	0.97	58	80.4
20-Sep-18	9:05	Cloudy	27413	2.6839	2.6892	4559.04	4560.04	1.00	0.97	0.97	0.97	58	90.6
20-Sep-18	10:40	Cloudy	27419	2.6823	2.6853	4560.04	4561.04	1.00	0.97	0.97	0.97	58	51.3
26-Sep-18	8:30	Rainy	27549	2.6707	2.6747	4609.04	4610.04	1.00	1.10	1.10	1.10	66	60.8
26-Sep-18	10:05	Rainy	27585	2.6620	2.6719	4610.04	4611.04	1.00	1.10	1.10	1.10	66	150.4
26-Sep-18	13:00	Rainy	27557	2.6402	2.6456	4611.04	4612.04	1.00	1.10	1.10	1.10	66	82.0

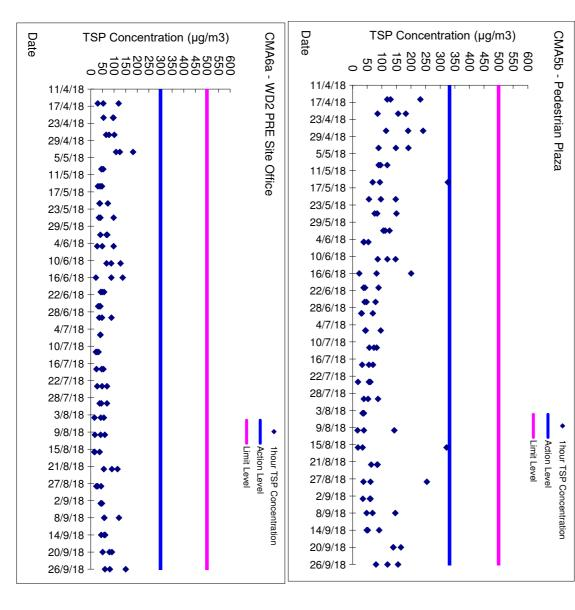
3)

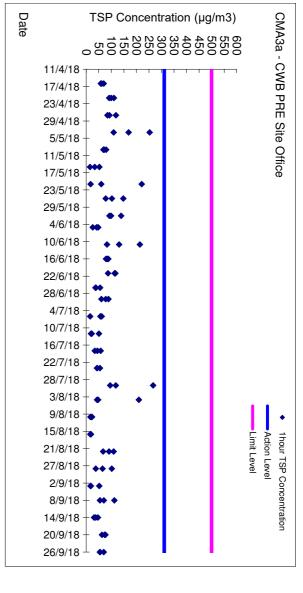
Graphic Presentation 1 hour TSP Result



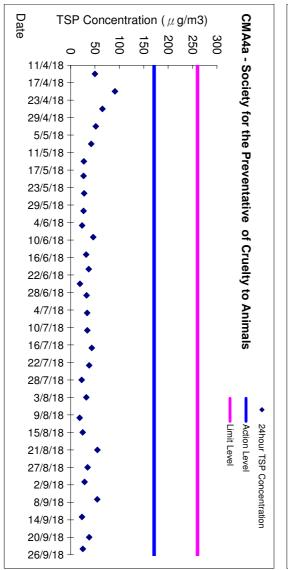
Contract no. HK/2015/01
Wanchai Development Phase II and Central Wanchai Bypass
Sampling, Field Measurement and Testing Works (Stage 3)

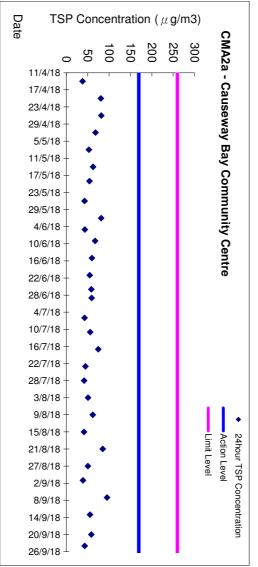
Graphic Presentation of 1 hour TSP Result

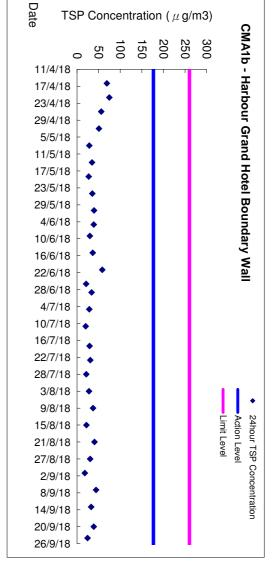




Graphic Presentation of 24 hour TSP Result

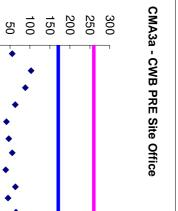


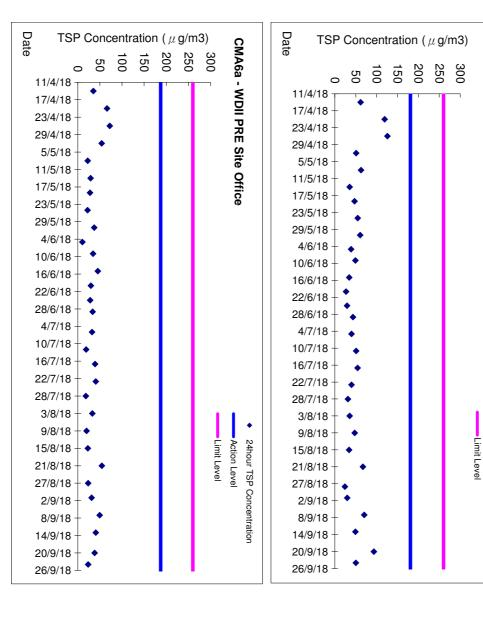


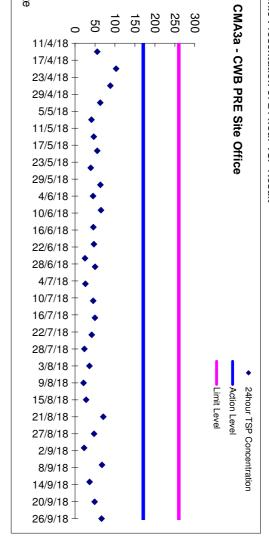


Wanchai Development Phase II and Central Wanchai Bypass Sampling, Field Measurement and Testing Works (Stage 3) Contract no. HK/2015/01

Graphic Presentation of 24 hour TSP Result







TSP Concentration (μ g/m3)

CMA5b -

Pedestrian

Plaza

•

24hour TSP Concentration

Action Level

Appendix 5.4

Water Quality Monitoring Results and Graphical Presentations



Water Monitoring Result at C7 - Windsor House Mid-Flood Tide

Date	Time	Weater Condition	Samplin	g Depth	Wat	er Temp	erature		рН			Salini	ту	D	O Satur	ation		DO mg/L			Turbid NTU			ded Solids a/L
		Condition	n	n	Va	lue	Average	Va	lue -	Average	Va	ppt lue	Average	Va	lue	Average	Va	lue	Average	Va	alue	Average	Value	Average
27/8/18	20:05	Cloudy	Middle	1.5	25.80	25.80	25.80	8.04	8.04	8.04	29.64	29.64	29.64	72.0	72.8	72.9	4.96	5.01	5.02	1.19	1.26	1.25	<2	- <2
	20:06	Cloudy	Middle	1.5	25.80	25.80	23.00	8.04	8.04	0.04	29.64	29.64	29.04	73.4	73.2	72.5	5.06	5.04	5.02	1.24	1.31	1.25	<2	
29/8/18	-	Amber Rainstorm	Middle	-	-	-	-	-	-	-	1	-	_	1	-	_	1	-	-	-	-	_	-	_
	-	Warning Signal	Middle	-	-	-		-	-		-	-		-	-		-	-		-	-		-	
31/8/18	13:45	Cloudy	Middle	1.5	27.40	27.40	27.45	7.94	7.94	7.93	28.49	28.49	28.49	73.0	74.2	73.9	4.98	5.00	4.99	4.39	4.45	4.48	11	10.50
	13:47	,	Middle	1.5	27.50	27.50		7.92	7.92		28.49	28.49		74.1	74.2		4.99	4.99		4.50	4.56		10	
3/9/18	11:25	Cloudy	Middle	1.5	27.40	27.40	27.45	7.86	7.86	7.85	27.28	27.28	27.28	68.4	68.3	68.6	4.64	4.64	4.65	4.43	4.43	4.43	8	8.50
	11:27		Middle	1.5	27.50	27.50		7.84	7.84		27.28	27.28		68.8	68.7		4.66	4.66		4.42	4.43		9	
5/9/18	13:05	Fine	Middle	1.5	29.30	29.30	29.40	7.91	7.91	7.91	26.14	26.14	26.14	70.2	70.1	70.1	4.62	4.63	4.62	6.56	6.52	6.51	3	3.00
	13:07		Middle	1.5	29.50	29.50		7.91	7.91		26.14	26.14		69.7	70.2		4.60	4.63		6.48	6.47		3	
7/9/18	15:41	Fine	Middle	1.5	27.30	27.30	27.35	8.06	8.06	8.08	29.15	29.15	29.32	58.8	59.0	59.0	3.95	3.96	3.96	6.49	6.52	6.51	5	5.00
	15:43		Middle	1.5	27.40	27.40		8.09	8.09		29.49	29.49		59.5	58.7		4.00	3.94		6.52	6.49		5	
10/9/18	20:53	Cloudy	Middle	1.5	27.90	27.90	27.90	7.84	7.84	7.84	29.49	29.49	29.49	73.0	75.2	74.6	4.50	4.64	4.60	1.16	1.24	1.21	<2	<2
;	20:54	Tuenical	Middle	1.5	27.90	27.90		7.84	7.84		29.49	29.49		75.1	75.2		4.63	4.64		1.22	1.20		<2	
12/9/18	-	Tropical Storm Signal No.	Middle	-	-	-	-	-	-	-	-	-	-	-	-		-	-	-	-	-	-	-	
	-	3	Middle	-	-	-		-	-		-	-		-	-		-	-		-	-		-	<u> </u>
14/9/18	14:30	Fine	Middle	2.0	28.70	28.70	28.80	7.83	7.83	7.85	30.29	30.29	30.29	69.9	69.9	70.0	4.56	4.56	4.56	6.46	6.46	6.46	7	7.00
	14:32	Tropical	Middle	2.0	28.90	28.90		7.86	7.86		30.29	30.29		69.9	70.2		4.55	4.58		6.46	6.45		7	<u> </u>
17/9/18	-	Storm Signal No.	Middle	-	-	-	-		-	-		-	-	1	-	-	,	-	-	-	-	-	-	-
	14.55	3	Middle	- 1.5	- 00.50	- 00.50		7.00	7.00		00.01	00.01		71.0	70.0		4.70	4.00		7.00	7.00		-	
19/9/18	14:55	Fine	Middle Middle	1.5	28.50	28.50	28.55	7.90	7.90 7.91	7.91	29.31	29.31	29.31	71.6	72.8 73.4	72.9	4.73	4.80 4.83	4.81	7.23	7.26	7.26	3	3.00
+	15:40		Middle	1.5	30.40	30.40		7.89	7.89		30.00	30.00		70.3	70.4		4.49	4.50		6.81	6.82		3	
21/9/18	15:42	Fine	Middle	1.5	30.60	30.60	30.50	7.89	7.89	7.89	30.00	30.00	30.00	70.8	70.4	70.4	4.52	4.51	4.51	6.74	6.76	6.78	4	3.50
+	18:00		Middle	1.5	28.20	28.20		8.03	8.03		24.91	24.91		78.9	79.3		5.35	5.38		8.93	8.93		5	
24/9/18	18:02	Cloudy	Middle	1.5	28.20	28.20	28.20	8.02	8.02	8.03	24.91	24.91	24.91	79.4	79.9	79.4	5.39	5.41	5.38	8.94	8.93	8.93	4	4.50
	22:03		Middle	1.5	25.50	25.50		8.13	8.13		28.86	28.86		72.1	72.8		5.01	5.06		1.68	1.58		2	
26/9/18	22:05	Cloudy	Middle	1.5	25.50	25.50	25.50	8.13	8.13	8.13	28.86	28.86	28.86	72.7	71.1	72.2	5.05	4.94	5.02	1.34	1.27	1.47	3	2.50



Water Monitoring Result at C1 - HKCEC Extension Mid-Flood Tide

Date	Time	Weater Condition		ng Depth	Wa	ter Temp	perature		pH -			Salini ppt	ty	D	O Satur	ration		DO mg/L			Turbid		Suspend	led Solids a/L
			r	n	Va	lue	Average	Va	ılue	Average	Va	ılue	Average	Va	lue	Average	Va	lue	Average	Va	alue	Average		Average
27/8/18	21:45	Cloudy	Middle	3.0	26.30	26.30	26.30	7.95	7.95	7.95	30.96	30.96	30.96	74.2	74.6	73.9	5.03	5.06	5.01	2.31	1.99	2.16	4	4.50
	21:46	,	Middle	3.0	26.30	26.30		7.95	7.95		30.96	30.96		73.1	73.7		4.96	5.00		2.12	2.22		5	
29/8/18	-	Amber Rainstorm Warning	Middle	-	-	-	-	-	-	-	-	-	-	-	-	-	-	-	-	-	-	-	-	-
	-	Signal	Middle	-	-	-		-	-		-	-		-	-		-	-		-	-		-	
31/8/18	16:05	Cloudy	Middle	3.0	27.10	27.10	27.10	8.01	8.01	8.01	28.39	28.39	28.39	76.1	76.2	76.5	5.16	5.17	5.19	6.05	6.05	6.05	16	16.00
	16:07		Middle	3.0	27.10	27.10		8.01	8.01		28.38	28.38		76.6	77.1		5.20	5.23		6.04	6.04		16	
3/9/18	13:20	Cloudy	Middle	3.0	26.70	26.70	26.70	7.91	7.91	7.91	29.03	29.03	29.03	74.2	74.4	75.1	5.08	5.07	5.12	6.47	6.46	6.46	4	4.00
	13:22		Middle	3.0	26.70	26.70		7.91	7.91		29.03	29.03		75.9	75.9		5.16	5.17		6.46	6.45		4	
5/9/18	15:50 15:52	Fine	Middle Middle	3.0	28.10	28.10	28.10	8.02	8.02	8.02	28.00	28.00	28.00	82.1 82.6	82.6 82.5	82.5	5.49	5.52	5.51	6.04	6.02	6.02	4	4.00
	17:39		Middle	3.0 2.5	28.10	28.10		8.16	8.02 8.16		29.49	28.00		64.6	64.8		4.34	4.36		9.28	9.26		8	
7/9/18	17:41	Fine	Middle	2.5	27.30	27.30	27.30	8.17	8.17	8.17	29.50	29.50	29.50	64.4	63.4	64.3	4.33	4.26	4.32	9.41	9.20	9.29	8	8.00
	20:41		Middle	3.0	28.30	28.30		7.91	7.91		30.50	30.56		72.4	76.0		4.41	4.66		6.61	6.65		6	
10/9/18	20:42	Cloudy	Middle	3.0	28.30	28.30	28.30	7.91	7.91	7.91	30.56	30.56	30.55	76.5	77.7	75.7	4.68	4.73	4.62	6.28	6.19	6.43	6	6.00
	-	Tropical Storm	Middle	-	-	-		-	-		-	-		-	-		-	-		-	-		-	
12/9/18	-	Signal No.	Middle	-	-	-	-	-	-	-	-	-	-	-	-	-	-	-	-	-	-	-	-	-
14/9/18	16:25	Fine	Middle	3.0	27.10	27.10	27.10	8.03	8.03	8.03	30.74	30.74	30.75	79.5	79.4	78.8	5.32	5.32	5.33	8.93	8.94	8.96	10	10.00
14/9/18	16:27	rine	Middle	3.0	27.10	27.10	27.10	8.02	8.02	8.03	30.75	30.75	30.75	76.6	79.7	78.8	5.33	5.33	5.33	8.97	8.98	8.96	10	10.00
17/9/18	-	Tropical Storm	Middle	-	-	-	_	1	-	_	-	-	_	-	-	_	1	-	_	-	-	_	-	_
1773/10	-	Signal No. 3	Middle	-	-	-		-	-		-	-		-	-		-	-		-	-		-	
19/9/18	-	Fine	Middle	-	-	-	-	-	-	_	-	-	-	-	-	-	-	-	-	-	-	_	=	
	-		Middle	-	-	-		-	-		-	-		-	-		-	=		-	-		-	
21/9/18	-	Fine	Middle	-	-	-	=	-	-	-	-	-	-	-	-	-	-	-	=	-	-	-	-	
	-		Middle	-	-	-		-	-		-	-		-	-		-	-		-	-		-	
24/9/18	-	Cloudy	Middle	=	-	-	-	-	-	-	-	-	-	-	-	-	-	-	-	-	-	-	-	-
	-		Middle	-	-	-		-	-		-	-		-	-			-		-	-		-	
26/9/18	-	Cloudy	Middle	-	-	-	-	-	-	-	-	-	-	-	-	-	-	-	-	-	-	-	-	-
	-		Middle	-	-	l -		-	-		-	-		-	-		-	-		-	-		-	



Water Monitoring Result at P1 - HKCEC Phase I Mid-Flood Tide

Date	Time	Weater Condition	Samplin	•	Wat	ter Temp	erature		pH -			Salinit ppt	у	D	O Satur %	ation		DO mg/L			Turbid NTU			ded Solids g/L
			r		Va	llue	Average	Va	lue	Average	Va	lue	Average	Va	lue	Average	Va	lue	Average	Va	lue	Average	Value	Average
27/8/18	21:20	Cloudy	Middle	3.0	26.20	26.20	26.20	8.05	8.05	8.05	31.22	31.22	31.22	77.2	77.4	77.6	5.23	5.25	5.26	4.19	4.24	4.17	5	5.00
	21:21	Amber	Middle	3.0	26.20	26.20		8.05	8.05		31.22	31.22		78.2	77.7		5.30	5.27		4.16	4.09		5	
29/8/18	-	Rainstorm Warning	Middle	-	-	-	-	-	-	-	-	-	-	-	-	-	-	-	-	-	-	-	-	=
	45:45	Signal	Middle	-	- 07.50	- 07.50		7.00	7.00		- 00.40	- 00.40		- 04.5	-		-			- 0.40	-		-	
31/8/18	15:45	Cloudy	Middle	3.0	27.50	27.50	27.50	7.98	7.98	7.99	28.40	28.40	28.41	81.5	81.8	81.8	5.50	5.51	5.52	6.49	6.50	6.52	6	6.00
	15:47 13:00		Middle Middle	3.0	27.50	27.50 27.60		7.99 7.83	7.99 7.83		28.41	28.41		82.2 75.9	81.6 75.9		5.59	5.49 5.07		6.53	6.54		6 3	
3/9/18	13:02	Cloudy	Middle	3.0	27.80	27.80	27.70	7.84	7.84	7.84	29.16	29.16	29.16	76.5	76.0	76.1	5.06	5.05	5.06	6.02	6.02	6.02	3	3.00
	15:30		Middle	3.0	30.60	30.60		7.92	7.92		28.18	28.18		77.0	79.8		4.98	5.15		5.82	5.79		4	
5/9/18	15:32	Fine	Middle	3.0	30.20	30.20	30.40	7.93	7.96	7.93	28.20	28.20	28.19	80.8	80.8	79.6	5.21	5.21	5.14	5.75	5.74	5.78	4	4.00
	17:23		Middle	2.5	28.70	28.70		8.07	8.07		29.14	29.14		61.3	60.1		4.03	3.95		7.29	7.42		6	
7/9/18	17:25	Fine	Middle	2.5	28.90	28.90	28.80	8.10	8.10	8.09	29.08	29.08	29.11	60.0	59.7	60.3	3.93	3.92	3.96	7.43	7.38	7.38	7	6.50
	20:13		Middle	3.0	27.70	27.70		8.00	8.00		30.60	30.60		80.1	81.8		4.98	5.09		3.36	3.19		5	
10/9/18	20:14	Cloudy	Middle	3.0	27.70	27.70	27.70	8.00	8.00	8.00	30.60	30.60	30.60	79.7	79.1	80.2	4.96	4.92	4.99	3.21	3.18	3.24	6	5.50
	-	Tropical Storm	Middle	-	-	-		-	-		-	-		-	-		-	-		-	-		-	
12/9/18	-	Signal No.	Middle	-	-	-	-	-	-	-	-	-	-	-	-	-	-	-	-	-	-	-	-	=
14/9/18	16:05	Fine	Middle	3.0	28.00	28.00	28.05	7.98	7.98	7.99	30.83	30.83	30.84	82.0	83.0	83.0	5.40	5.46	5.46	8.78	8.71	8.68	8	8.50
14/9/10	16:05	11116	Middle	3.0	28.10	28.10	20.03	7.99	7.99	7.55	30.84	30.84	30.04	83.3	83.6	03.0	5.48	5.50	5.40	8.63	8.60	0.00	9	0.30
17/9/18	-	Tropical Storm	Middle	-	-	-	=	-	-	_	-	-	-	-	-	. =	-	-	-	-	-	_	-	_
	-	Signal No. 3	Middle	-	-	-		-	-		-	-		-	-		-	-		-	-		-	
19/9/18	-	Fine	Middle	-	-	-	-	-	-	_	-	-	-	-	-		-	-	-	-	-	_	-	_
	-		Middle	-	-	-		-	-		-	-		-	-		-	-		-	-		-	<u> </u>
21/9/18	-	Fine	Middle	-	-	-	-	-	-	-	-	-	-	-	-		-	-	-	-	-	-	-	_
	-		Middle	-	-	-		-	-		-	-		-	-		-	-		-	-		=	<u> </u>
24/9/18	16:50	Cloudy	Middle	3.0	28.20	28.20	28.25	8.01	8.01	8.02	29.26	29.26	29.25	80.8	78.5	80.3	5.35	5.30	5.36	8.43	8.46	8.48	5	5.50
	16:52		Middle	3.0	28.30	28.30		8.03	8.03		29.26	29.20		81.4	80.5		5.39	5.38		8.52	8.51		6	
26/9/18	21:25	Cloudy	Middle	3.0	25.70	25.70	25.70	8.00	8.00	8.00	30.03	30.03	30.03	75.5	79.6	77.5	5.20	5.48	5.34	9.27	9.40	9.52	7	7.00
	21:26		Middle	3.0	25.70	25.70		8.00	8.00		30.03	30.03		76.4	78.5		5.26	5.40		9.85	9.57		7	



Water Monitoring Result at P3 - APA Mid-Flood Tide

Date	Time	Weater Condition	Samplin	g Depth	Wat	er Temp	erature		рН			Salinit ppt	ty	D	O Satur	ation		DO mg/L			Turbid NTL			ded Solids
		Condition	r	n	Va	lue	Average	Va	lue	Average	Va	lue	Average	Va	lue	Average	Va	lue	Average	Va	alue	Average	Value	Average
27/8/18	21:25	Cloudy	Middle	3.0	26.40	26.40	26.40	8.07	8.07	8.07	31.26	31.26	31.26	80.9	80.1	80.6	5.46	5.41	5.44	3.38	3.21	3.25	5	5.00
2770/10	21:26	Oloudy	Middle	3.0	26.40	26.40	20.40	8.07	8.07	0.07	31.26	31.26	01.20	80.8	80.5	00.0	5.45	5.43	0.44	3.23	3.16	0.20	5	0.00
29/8/18	-	Amber Rainstorm	Middle	-	-	-	-	-	-	_	-	-	-	-	-		-	-	-	-	-	_	-	_
	-	Warning Signal	Middle	-	-	-		-	-		-	-		-	-		-	-		-	-		-	
31/8/18	15:50	Cloudy	Middle	3.0	27.10	27.10	27.15	8.00	8.00	8.00	28.39	28.39	28.39	78.4	79.5	79.2	5.31	5.38	5.35	6.62	6.64	6.65	11	11.50
	15:52		Middle	3.0	27.20	27.20		8.00	8.00		28.39	28.39		79.4	79.6		5.39	5.30		6.66	6.67		12	
3/9/18	13:05	Cloudy	Middle	3.0	26.80	26.80	26.85	7.87	7.87	7.88	29.14	29.14	29.14	71.9	72.3	72.6	4.88	4.90	4.92	6.13	6.14	6.14	10	10.00
	13:07		Middle	3.0	26.90	26.90		7.88	7.88		29.14	29.14		72.8	73.4		4.93	4.97		6.14	6.13		10	
5/9/18	15:35	Fine	Middle	3.0	28.60	28.60	28.70	7.94	7.94	7.95	28.34	28.34	28.34	75.8	76.7	77.0	5.01	5.06	5.10	6.00	6.01	6.02	3	3.50
	15:37		Middle	3.0	28.80	28.80		7.95	7.95		28.34	28.34		77.5	77.9		5.15	5.18		6.02	6.03		4	<u> </u>
7/9/18	17:27	Fine	Middle	2.5	27.90	27.90	27.95	8.13	8.13	8.14	28.90	28.90	28.89	66.1	65.3	66.2	4.41	4.35	4.41	6.63	6.57	6.59	6	6.00
	17:29		Middle	2.5	28.00	28.00		8.14	8.14		28.88	28.88		64.8	68.5		4.32	4.57		6.57	6.57		6	<u> </u>
10/9/18	20:21	Cloudy	Middle	3.0	27.50	27.50	27.50	8.01	8.01	8.01	30.60	30.60	30.60	79.3	81.8	80.1	4.88	5.02	4.93	5.02	4.47	4.74	6	6.00
	20:22	Tropical	Middle	3.0	27.50	27.50		8.01	8.01		30.60	30.60		78.5	80.8		4.83	4.99		4.82	4.66		6	<u> </u>
12/9/18	-	Storm Signal No.	Middle	-	-	-	-	-	-	-	-	-	-	-	-	-	-	-	-	-	-	-	-	-
	16:10	3	Middle Middle	3.0	27.20	27.20		8.01	8.01		30.85	30.85		78.8	78.3		5.26	5.22		10.09	10.07		- 11	
14/9/18	16:12	Fine	Middle	3.0	27.30	27.30	27.25	8.01	8.01	8.01	30.85	30.85	30.85	79.6	79.5	79.1	5.20	5.30	5.27	10.09	10.07	10.07	11	11.00
	-	Tropical	Middle	-	-	-		-	-		-	-			-		-	-		-	-			
17/9/18	-	Storm Signal No. 3	Middle	-	-	_	-	=	-	-	_	_	-	_	_	-	-	-	-	-	-	-	-	-
	-	3	Middle	-	-	-		-	-		-	-		-	-		-	-		-	-		-	
19/9/18	-	Fine	Middle	-	-	-	-	-	-	-	-	-	-	-	-	-	_	-	-	-	-	-	-	_
04/5/15	-	<u>-</u> .	Middle	-	-	-		-	-		-	-		-	-		-	-		-	-		-	
21/9/18	-	Fine	Middle	-	-	-	-	=	-	-	-	-	-	-	-	-	-	-	-	-	-	-	=	=
24/0/19	16:55	Claudy	Middle	3.0	27.80	27.80	27.05	8.05	8.05	9.05	29.09	29.09	20.00	83.2	83.6	92 E	5.58	5.60	E E0	8.20	8.21	9.00	6	E E0
24/9/18	16:57	Cloudy	Middle	3.0	27.90	27.90	27.85	8.05	8.05	8.05	29.09	29.09	29.09	83.4	83.8	83.5	5.57	5.59	5.59	8.22	8.23	8.22	5	5.50
26/9/18	21:34	Cloudy	Middle	3.0	25.70	25.70	25.70	8.11	8.11	8.11	30.18	30.18	30.18	78.4	78.9	78.1	5.39	5.43	5.37	8.41	8.64	8.49	6	6.50
20,0,10	21:35	0.000	Middle	3.0	25.70	25.70	20.70	8.11	8.11	J	30.18	30.18	000	77.6	77.3		5.34	5.32	0.07	8.39	8.50	5.10	7	0.00



Water Monitoring Result at P4 - SOC Mid-Flood Tide

Date	Time	Weater Condition		g Depth	Wa	ter Temp	erature		pH -			Salinit	ty	D	O Satur	ration		DO mg/L			Turbid		Suspend	led Solids a/L
			r	n	Va	ılue	Average	Va	ılue	Average	Va	ılue	Average	Va	lue	Average	Va	lue	Average	Va	alue	Average		Average
27/8/18	21:34	Cloudy	Middle	3.0	26.30	26.30	26.30	8.08	8.08	8.08	31.30	31.30	31.30	77.6	77.8	77.2	5.26	5.26	5.22	4.44	4.52	4.39	5	4.50
	21:35	Amber	Middle	3.0	26.30	26.30		8.08	8.08	l	31.30	31.30		75.4	77.9		5.10	5.27		4.21	4.37	l	4	<u> </u>
29/8/18	-	Rainstorm Warning	Middle	-	-	-	=	=	-	-	-	-	-	-	-	-	-	-	-	-	-	-	-	-
	-	Signal	Middle	-	-	-		-	-		-	-		-	-		-			-	-		-	
31/8/18	15:55 15:57	Cloudy	Middle	3.0	27.10	27.10	27.10	8.01	8.01	8.01	28.40	28.40	28.41	78.5	80.0	79.9	5.32	5.42	5.42	6.16	6.22	6.22	8	8.00
	13:10		Middle Middle	3.0	27.10	27.10		7.88	7.88		28.41	28.41		80.5 73.1	73.2		5.46 4.98	5.46 4.99		6.23	6.26		12	<u> </u>
3/9/18	13:12	Cloudy	Middle	3.0	26.50	26.50	26.55	7.88	7.88	7.88	29.28	29.28	29.28	73.0	73.5	73.2	4.98	5.01	4.99	6.45	6.46	6.46	12	12.00
	15:40		Middle	3.0	28.10	28.10		7.98	7.98		27.93	27.93		81.4	81.4		5.44	5.43		6.21	6.15		4	
5/9/18	15:42	Fine	Middle	3.0	28.20	28.20	28.15	7.99	7.99	7.99	27.93	27.93	27.93	81.6	81.6	81.5	5.45	5.44	5.44	6.15	6.17	6.17	3	3.50
	17:31		Middle	2.5	27.60	27.60		8.15	8.15		29.15	29.15		64.9	63.5		4.35	4.25		7.21	7.14		7	
7/9/18	17:33	Fine	Middle	2.5	27.60	27.60	27.60	8.16	8.16	8.16	29.15	29.15	29.15	61.4	60.2	62.5	4.11	4.03	4.19	7.13	7.28	7.19	8	7.50
10/9/18	20:27	Cloudy	Middle	3.0	27.00	27.00	27.00	8.01	8.01	8.01	30.61	30.61	30.61	81.5	82.7	81.5	5.04	5.12	5.05	4.80	4.65	4.71	5	5.00
10/0/10	20:28	•	Middle	3.0	27.00	27.00	27.00	8.01	8.01	0.01	30.61	30.61	00.01	79.5	82.4	01.0	4.93	5.10	0.00	4.77	4.62	4.71	5	0.00
12/9/18	-	Tropical Storm	Middle	-	-	-	=	-	-	-	-	-	-	-	-	-	-	-	-	-	-	-	-	
	-	Signal No.	Middle	-	-	-		-	-		-	-		-	-		-	-		-	-		-	<u> </u>
14/9/18	16:15	Fine	Middle	3.0	26.90	26.90	26.95	8.02	8.02	8.02	30.87	30.87	30.87	68.4	69.1	69.3	4.59	4.63	4.65	9.63	9.63	9.64	12	12.50
	16:17	Tropical	Middle	3.0	27.00	27.00		8.01	8.01		30.87	30.87		69.9	69.9		4.68	4.68		9.64	9.65		13	
17/9/18	-	Storm Signal No.	Middle Middle	-	-	-	-	-	-	-	-	-	-	-	-	-	-	-	-	-	-	-	-	-
	-	3	Middle		_	_		-	_			_		_				-		-	-			
19/9/18	-	Fine	Middle	-	-	-	-	-	-	-	_	-	-	-	_	-	-	-	-	-	-	-	-	-
	-		Middle	-	-	-		-	-	<u> </u>	-	-		-	-		-	-		-	-		-	<u> </u>
21/9/18	-	Fine	Middle	-	-	-	-	-	-	-	-	-	-	-	-	-	-	-	-	-	-	-	-	-
04/0/10	-	Claudis	Middle	-	-	-		=	-		-	-		-	-		-	=		-	-		-	
24/9/18	-	Cloudy	Middle	-	-			-			-	-		-			-	-		-	-		-	-
26/9/18	ı	Cloudy	Middle	-	-	-	_	-	-	_	-	-	_	-	-	_	-	-	_	-	-	_	-	
	-	,	Middle	-	-	-		-	-		-	-		-	-		-	-		-	-		-	



Water Monitoring Result at P5 - WCT / RT / IT Mid-Flood Tide

Date	Time	Weater Condition	Samplin	g Depth	Wat	ter Temp	erature		рН			Salini ppt	ty	D	O Satur	ration		DO mg/L			Turbid NTU			ded Solids a/L
		Condition	r	n	Va	llue	Average	Va	lue	Average	Va	ılue	Average	Va	lue	Average	Va	lue	Average	Va	alue	Average	Value	Average
27/8/18	21:40	Cloudy	Middle	3.0	26.30	26.30	26.30	8.09	8.09	8.09	31.18	31.18	31.18	80.6	80.3	79.7	5.46	5.44	5.40	2.74	2.49	2.58	4	4.00
2770/10	21:41	Oloudy	Middle	3.0	26.30	26.30	20.00	8.09	8.09	0.00	31.18	31.18	01.10	78.5	79.3	70.7	5.31	5.37	0.40	2.57	2.52	2.00	4	4.00
29/8/18	-	Amber Rainstorm	Middle	-	-	-	-	-	-	-	-	-	-	-	-	_	-	-	-	-	-	-	-	-
	-	Warning Signal	Middle	-	-	-		-	-		-	-		-	-		-	-		-	-		-	
31/8/18	16:00	Cloudy	Middle	3.0	27.10	27.10	27.10	8.01	8.01	8.01	28.39	28.39	28.39	79.2	79.4	79.8	5.38	5.39	5.42	6.14	6.14	6.14	9	9.50
	16:02		Middle	3.0	27.10	27.10		8.01	8.01		28.39	28.39		80.3	80.3		5.45	5.45		6.14	6.13		10	
3/9/18	13:15	Cloudy	Middle	3.0	26.40	26.40	26.45	7.90	7.90	7.91	29.08	29.08	29.08	70.6	71.5	70.6	4.84	4.89	4.83	6.20	6.22	6.22	6	6.50
	13:17		Middle	3.0	26.50	26.50		7.91	7.91		29.08	29.08		70.0	70.2		4.79	4.79		6.21	6.23		7	<u> </u>
5/9/18	15:45	Fine	Middle	3.0	28.30	28.30	28.35	8.01	8.01	8.02	27.79	27.79	27.79	82.8	82.9	83.5	5.52	5.53	5.57	5.84	5.86	5.83	4	4.00
	15:47		Middle	3.0	28.40	28.40		8.02	8.02		27.79	27.79		84.2	84.2		5.61	5.61		5.82	5.80		4	
7/9/18	17:35	Fine	Middle	2.5	27.40	27.40	27.40	8.16	8.16	8.16	29.31	29.31	29.29	63.8	62.5	62.0	4.29	4.20	4.16	7.06	7.08	7.06	7	7.00
	17:37		Middle	2.5	27.40	27.40		8.16	8.16		29.26	29.26		61.2	60.3		4.11	4.05		7.08	7.00		7	
10/9/18	20:31	Cloudy	Middle	3.0	27.80	27.80	27.80	8.00	8.00	8.00	30.70	30.70	30.70	79.2	80.7	80.1	4.71	4.80	4.77	7.12	7.84	7.41	6	6.00
	20:32	Tropical	Middle	3.0	27.80	27.80		8.00	8.00		30.70	30.70		80.2	80.3		4.78	4.78		7.43	7.25		6	
12/9/18	-	Storm Signal No.	Middle	-	-	-	-	-	-	-	-	-	-	-	-	-	-	-	-	-	-	-	-	-
	16:20	3	Middle Middle	3.0	26.90	26.90		8.02	8.02		30.30	30.30		- 75.5	75.0		5.07	5.09		9.67	9.65		- 11	
14/9/18	16:22	Fine	Middle	3.0	26.90	26.90	26.90	8.02	8.02	8.02	30.85	30.85	30.58	76.4	76.9	76.0	5.12	5.14	5.11	9.63	9.63	9.65	11	11.00
	-	Tropical	Middle	-	-	-		-	-		-	-		-	-		-	-		-	-		-	<u> </u>
17/9/18	_	Storm Signal No. 3	Middle	-	-	-	-	-	-	-	-	-	-	-	-	-	-	-	-	-	-	-	-	-
	-		Middle	-	-	-		-	-		-	-		-	-		-	-		-	-		-	
19/9/18	-	Fine	Middle	-	-	-	-	-	-	-	-	-	-	-	-	-	-	-	-	-	-	-	-	-
	-		Middle	-	-	-		-	-		-	-		-	-		-	-		-	-		-	
21/9/18	-	Fine	Middle	-	-	-	-	-	-	-	-	-	-	-	-	-	-	-	-	-	-	-	-	-
04/0/40	-	Clavidia	Middle	-	-	-		-	-		-	-		-	-		-	-		-	-		-	
24/9/18	_	Cloudy	Middle	í	-			1	-		1	-		-	-	_	1	-		-	-		ı	-
26/9/18	-	Cloudy	Middle	-	-	-	_	-	-	_	-1	=	_	-	-		-	-		=	-		-	_
20/3/10	-	Cioudy	Middle	-	-	-	-	-	-	_	-	-	_	-	-	_	-	-	-	-	-	-	-	



Water Monitoring Result at RW21-P789 - GEC/CRB/SHK Mid-Flood Tide

Date	Time	Weater Condition	Samplin	g Depth	Wat	er Temp	erature		рН			Salinit ppt	ty	D	O Satur	ation		DO mg/L			Turbid NTU			ded Solids
		Condition	r	n	Va	lue	Average	Va	lue	Average	Va	lue	Average	Va	lue	Average	Va	lue	Average	Va	alue	Average	Value	Average
27/8/18	19:15	Cloudy	Middle	3.5	25.80	25.80	25.80	8.10	8.10	8.10	31.26	31.26	31.26	78.0	77.4	77.1	5.31	5.27	5,25	3.18	3.53	3.30	6	6.00
2770/10	19:16	Oloudy	Middle	3.5	25.80	25.80	20.00	8.10	8.10	0.10	31.26	31.26	01.20	76.5	76.4	77.1	5.21	5.21	0.20	3.24	3.24	0.00	6	0.00
29/8/18	-	Amber Rainstorm	Middle	-	-	-	-	-	-	-	-	-	_	-	-	_	1	-	-	1	-	_	-	_
	-	Warning Signal	Middle	-	-	-		-	-		-	-		-	-		-	-		-	-		-	
31/8/18	13:05	Cloudy	Middle	3.5	27.20	27.20	27.30	7.95	7.95	7.96	29.68	29.68	29.68	74.6	75.3	76.4	5.00	5.05	5.12	8.05	8.01	8.01	12	12.00
	13:07		Middle	3.5	27.40	27.40		7.96	7.96		29.68	29.68		77.7	77.9		5.21	5.22		8.00	7.99		12	<u> </u>
3/9/18	11:55	Cloudy	Middle	4.0	27.00	27.00	27.00	7.87	7.87	7.87	28.83	28.83	28.83	80.0	80.0	79.7	5.41	5.40	5.38	6.18	6.20	6.17	6	6.00
	11:57		Middle	4.0	27.00	27.00		7.87	7.87		28.82	28.82		79.5	79.2		5.37	5.35		6.14	6.14		6	
5/9/18	16:20	Fine	Middle	4.0	28.30	28.30	28.35	8.00	8.00	8.01	27.83	27.83	27.83	90.4	90.2	89.6	6.02	6.00	5.97	6.42	6.46	6.44	2	2.00
	16:22		Middle	4.0	28.40	28.40		8.01	8.01		27.83	27.83		89.0	88.9		5.92	5.92		6.46	6.42		2	
7/9/18	15:20	Fine	Middle	3.5	29.70	29.70	29.75	7.85	7.85	7.89	27.16	27.16	27.17	71.1	69.1	67.8	4.64	4.51	4.42	2.31	2.31	2.31	5	5.00
	15:22		Middle	3.5	29.80	29.80		7.93	7.93		27.18	27.18		66.0	64.8		4.31	4.23		2.31	2.31		5	<u> </u>
10/9/18	18:40	Cloudy	Middle	3.5	28.30	28.30	28.30	7.92	7.92	7.92	30.64	30.64	30.64	79.9	80.9	80.8	4.92	4.99	5.71	8.51	8.79	8.62	14	14.00
	18:41	Tropical	Middle	3.5	28.30	28.30		7.92	7.92		30.64	30.64		81.7	80.7		8.02	4.90		8.61	8.55		14	
12/9/18	-	Storm Signal No.	Middle	-	-	-	-	-	-	-	-	-	-	-	-	-	-	-	-	1	-	-	-	= =
	-	3	Middle	-	-	-			-		-	-			-			-		-	-		-	1
14/9/18	16:55	Fine	Middle	4.0	27.60	27.60	27.65	7.97	7.97	7.95	30.83	30.83	30.83	81.7	81.2	81.0	5.42	5.39	5.37	8.64	8.67	8.66	9	8.50
	16:57	Tropical	Middle Middle	4.0	27.70	27.70		7.93	7.93		30.83	30.83		80.5	80.4		5.33	5.32		8.67	8.64		8	1
17/9/18		Storm Signal No.	Middle	_	_	_	=		_	-			-		_	-			-			-		=
	14:25	3	Middle	4.0	28.80	28.80		7.91	7.91		30.93	30.93		78.0	78.0		5.07	5.07		8.94	8.93		9	<u> </u>
19/9/18	14:27	Fine	Middle	4.0	28.90	28.90	28.85	7.93	7.93	7.92	30.92	30.92	30.93	76.7	76.8	77.4	4.97	4.98	5.02	8.93	8.94	8.94	9	9.00
	14:55		Middle	4.0	30.90	30.90		7.93	7.93		30.04	30.04		81.7	81.6		5.16	5.14		8.98	8.99		4	<u> </u>
21/9/18	14:57	Fine	Middle	4.0	31.10	31.10	31.00	7.97	7.97	7.95	30.05	30.06	30.05	81.0	80.7	81.3	5.09	5.08	5.12	8.95	8.95	8.97	4	4.00
	17:10		Middle	4.0	28.10	28.10		8.04	8.04		28.36	28.36		80.6	81.2		5.39	5.42		10.49	10.49		7	
24/9/18	17:12	Cloudy	Middle	4.0	28.10	28.10	28.10	8.05	8.05	8.05	28.36	28.36	28.36	81.4	81.4	81.2	5.43	5.43	5.42	10.49	10.48	<u>10.49</u>	8	7.50
00/0/10	21:44	Claudis	Middle	4.0	25.60	25.60	05.00	8.14	8.14	0.14	30.31	30.31	20.21	80.2	81.0	90.0	5.52	5.57	F F0	8.25	8.21	0.00	6	0.50
26/9/18	21:45	Cloudy	Middle	4.0	25.60	25.60	25.60	8.14	8.14	8.14	30.31	30.31	30.31	79.4	80.0	80.2	5.46	5.51	5.52	8.30	8.27	8.26	7	6.50



Water Monitoring Result at WSD19 - Sheung Wan Mid-Flood Tide

Date	Time	Weater Condition	Samplin	g Depth	Wat	er Temp	erature		рН			Salini ppt	ty	D	O Satur	ation		DO mg/L			Turbid NTU			ded Solids g/L
		Condition	r	n	Va	lue	Average	Va	lue	Average	Va	lue	Average	Va	lue	Average	Va	lue	Average	Va	alue	Average	Value	Average
27/8/18	20:37	Cloudy	Middle	4.0	25.90	25.90	25.90	8.16	8.16	8.16	30.19	30.19	30.19	75.0	77.1	77.4	5.13	5.28	5.30	4.66	4.31	4.50	6	6.00
27/0/10	20:38	Oloudy	Middle	4.0	25.90	25.90	20.00	8.16	8.16	0.10	30.19	30.19	30.13	79.9	77.7	77.4	5.48	5.31	5.50	4.62	4.39	4.50	6	0.00
29/8/18	-	Amber Rainstorm	Middle	-	-	-	-	-	-	=	-	-	_	-	-		-	-	-	-	-	_	1	_
20/0/10	-	Warning Signal	Middle	-	-	-		-	-		-	-		-	-		-	-		-	-		-	
31/8/18	14:45	Cloudy	Middle	4.0	27.60	27.60	27.65	7.90	7.90	7.94	27.41	27.41	27.42	82.9	83.0	83.0	5.61	5.61	5.61	6.47	6.50	6.51	7	7.00
	14:47	,	Middle	4.0	27.70	27.70		7.97	7.97		27.42	27.42		83.1	82.9		5.61	5.60		6.52	6.54		7	
3/9/18	10:05	Cloudy	Middle	3.5	26.80	26.80	26.85	7.80	7.80	7.84	28.58	28.58	28.58	77.4	77.3	77.0	5.26	5.26	5.23	8.26	8.24	8.28	4	4.00
3,3,10	10:07	Cidady	Middle	3.5	26.90	26.90	20.00	7.87	7.87	7.01	28.58	28.58	20.00	76.6	76.5	77.0	5.20	5.19	0.20	8.25	8.35	0.20	4	
5/9/18	13:50	Fine	Middle	3.5	28.90	28.90	29.05	7.97	7.97	7.98	27.29	27.29	27.29	84.4	84.4	84.4	5.57	5.57	5.56	6.47	6.46	6.46	4	4.00
3,3,10	13:52		Middle	3.5	29.20	29.20	20.00	7.99	7.99	7.00	27.29	27.29	27.20	84.5	84.1	•	5.57	5.54	0.00	6.44	6.45	0.10	4	
7/9/18	19:07	Fine	Middle	3.5	27.30	27.30	27.35	8.06	8.06	8.08	29.15	29.15	29.32	58.8	59.0	59.0	3.95	3.96	3.96	6.49	6.52	6.51	4	4.00
175/10	19:09	Tillo	Middle	3.5	27.40	27.40	27.00	8.09	8.09	0.00	29.49	29.49	20.02	59.5	58.7	00.0	4.00	3.94	0.00	6.52	6.49	0.01	4	4.00
10/9/18	19:30	Cloudy	Middle	3.5	27.60	27.60	27.60	7.82	7.82	7.82	30.12	30.12	30.12	78.3	79.0	79.5	4.98	5.06	5.06	4.51	4.87	4.72	7	7.00
10/0/10	19:31	Cidady	Middle	3.5	27.60	27.60	27.00	7.82	7.82	7.02	30.12	30.12	00.12	79.8	80.9	7 0.0	5.07	5.14	0.00	4.89	4.62	2	7	7.00
12/9/18	-	Tropical Storm	Middle	-	-	-	=	-	-	_	-	-	_	-	-		-	-	_	-	-	_	-	_
12/0/10	-	Signal No.	Middle	-	-	-		-	-		-	-		-	-		-	-		-	-		-	
14/9/18	15:25	Fine	Middle	4.0	27.50	27.50	27.55	7.94	7.94	7.95	30.60	30.60	30.60	71.3	71.5	71.5	4.74	4.76	4.76	6.27	6.28	6.30	4	4.50
	15:27		Middle	4.0	27.60	27.60		7.95	7.95		30.60	30.60		71.6	71.6	_	4.76	4.76		6.30	6.33		5	
17/9/18	-	Tropical Storm	Middle	-	-	-	-	-	-	_	-	-	_	-	-		-	-	_	-	-	_	-	_
	-	Signal No. 3	Middle	-	-	-		-	-		-	-		-	-		-	-		-	-		-	
19/9/18	16:25	Fine	Middle	4.0	28.60	28.60	28.70	7.92	7.92	7.93	31.02	31.02	31.02	83.2	83.6	83.4	5.41	5.43	5.42	6.66	6.66	6.66	15	15.00
	16:27	-	Middle	4.0	28.80	28.80		7.93	7.93		31.02	31.02		83.3	83.4		5.42	5.42	_	6.66	6.64		15	
21/9/18	16:50	Fine	Middle	4.0	28.60	28.60	28.75	7.89	7.89	7.90	30.76	30.76	30.76	78.1	77.9	78.6	5.08	5.06	5.11	13.49	13.38	13.40	8	8.00
	16:52		Middle	4.0	28.90	28.90	- " -	7.90	7.90		30.75	30.75		79.4	79.1		5.14	5.15		13.32	13.39		8	
24/9/18	16:00	Cloudy	Middle	3.5	28.00	28.00	28.00	8.08	8.08	8.09	29.42	29.42	29.42	79.4	80.2	80.1	5.28	5.32	5.32	9.12	9.12	9.11	4	4.50
	16:02	,	Middle	3.5	28.00	28.00		8.10	8.10		29.42	29.42		80.5	80.3		5.33	5.33		9.10	9.09		5	
26/9/18	18:55	Cloudy	Middle	3.5	25.60	25.60	25.60	8.11	8.11	8.11	29.92	29.92	29.92	80.0	79.0	79.2	5.52	5.45	5.46	6.92	6.98	6.67	7	7.00
	18:56	,	Middle	3.5	25.60	25.60		8.11	8.11	-	29.92	29.92		78.3	79.5	-	5.40	5.48		6.28	6.48		7	



Water Monitoring Result at C7 - Windsor House Mid-Ebb Tide

Date	Time	Weater Condition	Samplin	•	Wat	er Temp	erature		pН			Salinit	ty	С	O Satur	ation		DO mg/L			Turbid NTU	ity	Suspend	
		Condition	n	1	Va	lue	Average	Va	lue	Average	Va	lue	Average	Va	lue	Average	Va	lue	Average	Va	alue	Average	Value	Average
27/8/18	13:10	Cloudy	Middle	2	28.20	28.20	28.25	7.93	7.93	7.94	29.02	29.02	29.03	77.8	77.9	77.9	5.16	5.16	5.16	4.96	4.95	4.96	5	5.00
27/0/10	13:12	Cloudy	Middle	2	28.30	28.30	20.23	7.95	7.95	7.54	29.03	29.03	20.00	77.8	78.1	11.5	5.15	5.17	5.10	4.95	4.97	4.50	5	3.00
29/8/18	-	Amber Rainstorm	Middle	-	-	-	ı.	i	-	=	1	-	_	-	-	_	i	-	_	-	-	_	-	
20/0/10	-	Warning Signal	Middle	-	-	-		-	-		-	-		-	-		-			-	-		-	
31/8/18	8:10	Cloudy	Middle	2	26.70	26.70	26.70	7.95	7.95	7.95	28.60	28.60	28.64	72.9	72.6	72.1	4.97	4.95	4.92	5.63	5.62	5.63	8	8.50
01/0/10	8:12	Cloudy	Middle	2	26.70	26.70	20.70	7.94	7.94	7.00	28.67	28.67	20.04	71.4	71.6	, 2	4.87	4.88	4.02	5.62	5.63	0.00	9	0.00
3/9/18	3:30	Cloudy	Middle	2	28.40	28.40	27.40	7.80	7.80	7.80	26.95	26.95	26.95	52.0	52.7	52.8	3.44	3.47	3.48	1.11	1.16	1.16	<2	- <2
3/3/10	3:31	Cloudy	Middle	2	26.40	26.40	27.40	7.80	7.80	7.00	26.95	26.95	20.55	53.2	53.2	32.0	3.50	3.50	0.40	1.18	1.20	1.10	<2	
5/9/18	8:00	Fine	Middle	2	28.00	28.00	28.10	7.77	7.77	7.79	26.99	26.99	26.99	78.5	78.0	77.7	5.28	5.25	5.29	5.19	5.16	5.19	2	2.00
5/5/10	8:02	10	Middle	2	28.20	28.20	20.10	7.80	7.80	7.170	26.99	26.99	20.00	77.3	76.8		5.49	5.15	0.20	5.19	5.22	0.10	<2	2.00
7/9/18	11:10	Fine	Middle	2	27.70	27.70	27.80	8.15	8.15	8.16	28.60	28.60	28.58	68.1	66.9	65.5	4.56	4.48	4.39	5.27	5.24	5.23	3	3.00
176710	11:12	10	Middle	2	27.90	27.90	27.00	8.16	8.16	0.10	28.55	28.55	20.00	64.7	62.4	00.0	4.33	4.18		5.21	5.20	0.20	3	0.00
10/9/18	13:10	Fine	Middle	2	26.60	26.60	26.75	8.01	8.01	8.01	30.23	30.23	30.23	80.6	80.5	79.9	5.43	5.43	5.40	5.19	5.19	5.19	6	6.00
	13:12		Middle	2	26.90	26.90		8.01	8.01		30.23	30.23	00.20	79.2	79.4		5.33	5.40		5.19	5.20	00	6	
12/9/18	-	Tropical Storm	Middle	-	-	-	_	1	-	_	-	-	_	-	-	-	-	-	_	-	-	-	-	_
	-	Signal No. 3	Middle	-	-	-		-	-		-	-		-	-		-	-		-	-		-	
14/9/18	8:50	Fine	Middle	2	27.10	27.10	27.35	7.79	7.79	7.80	30.65	30.65	30.66	72.6	73.4	73.4	4.83	4.84	4.86	6.53	6.53	6.53	4	4.50
	8:52		Middle	2	27.60	27.60		7.81	7.81		30.66	30.66		74.0	73.5		4.92	4.85		6.52	6.53		5	
17/9/18	-	Tropical Storm	Middle	-	-	-	-	ī	-		-	-	-	-	-	_	-	-	_	-	-	-	-	-
	-	Signal No. 8	Middle	-	-	-		-	-		-	-		-	-		-	-		-	-		-	<u> </u>
19/9/18	8:05	Fine	Middle	2	27.10	27.10	27.15	7.98	7.98	7.98	29.20	29.20	29.20	74.4	74.9	74.8	5.02	5.05	5.04	6.72	6.72	6.72	3	3.00
	8:07		Middle	2	27.20	27.20	-	7.98	7.98		29.20	29.20		74.9	74.9		5.05	5.05		6.72	6.71		3	
21/9/18	10:45	Fine	Middle	2	28.60	28.60	28.70	7.84	7.84	7.84	28.40	28.40	28.41	60.8	60.7	60.6	4.01	4.01	4.00	9.85	9.85	9.86	3	3.00
	10:47		Middle	2	28.80	28.80		7.83	7.83		28.41	28.41		60.3	60.5		3.98	3.99		9.86	9.86		3	
24/9/18	-	Amber Rainstorm	Middle	-	-	-	-	-	-	_	-	-	-	-	-	-	-	-	_	-	-	_	-	_
	-	Warning Signal	Middle	=	-	-		-	-		-	-		-	-		-	-		-	-		-	
26/9/18	12:25	Fine	Middle	2	27.70	27.70	27.75	7.94	7.94	7.96	30.20	30.20	30.20	83.5	83.3	82.8	5.54	5.53	5.49	7.64	7.64	7.68	6	6.00
	12:27		Middle	2	27.80	27.80		7.97	7.97		30.20	30.20		82.2	82.2		5.45	5.45	20	7.68	7.74		6	



Water Monitoring Result at C1 - HKCEC Mid-Ebb Tide

Date	Time	Weater Condition	Samplin	g Depth	Wat	er Temp	erature		рН			Salini	у	D	OO Satur	ation		DO mg/L			Turbid NTU		Suspend	
		Condition	n	n	Va	lue	Average	Va	lue	Average	Va	ppt alue	Average	Va	alue	Average	Va		Average	Va	alue	Average	Value	Average
27/8/18	15:20	Cloudy	Middle	2.5	26.70	26.70	26.75	8.07	8.07	8.07	31.55	31.55	31.55	76.1	76.2	76.5	5.11	5.11	5.14	7.71	7.63	7.68	7	7.00
27/0/10	15:22	Cloudy	Middle	2.5	26.80	26.80	20.73	8.07	8.07	6.07	31.55	31.55	31.33	76.9	76.9	70.5	5.16	5.16	5.14	7.70	7.68	7.00	7	7.00
29/8/18	-	Amber Rainstorm	Middle	-	-	-	_	-	-	_	-	-		1	-	_	-	-	_	-	-	_	-	_
23/0/10	-	Warning Signal	Middle	-	-	-		-	-		-	-		1	-		ı	-		-	-		-	
31/8/18	9:40	Cloudy	Middle	2.5	26.60	26.60	26.60	7.97	7.97	7.97	29.42	29.42	29.42	69.3	69.5	69.3	4.71	4.72	4.76	6.80	6.80	6.81	8	8.00
31/0/10	9:42	Oloddy	Middle	2.5	26.60	26.60	20.00	7.96	7.96	7.57	29.42	29.42	25.42	68.8	69.7	00.0	4.86	4.74	4.70	6.82	6.80	0.01	8	0.00
3/9/18	5:30	Cloudy	Middle	2.5	28.60	28.60	28.60	7.73	7.73	7.73	27.51	27.51	27.51	71.0	70.9	70.9	4.65	4.64	4.64	1.42	1.20	1.36	<2	<2
3/3/10	5:31	Oloddy	Middle	2.5	28.60	28.60	20.00	7.73	7.73	7.70	27.51	27.51	27.51	71.1	70.4	70.5	4.66	4.61	4.04	1.37	1.46	1.50	<2	
5/9/18	8:50	Fine	Middle	2.5	27.30	27.30	27.30	8.00	8.00	8.00	26.52	26.52	26.52	77.6	78.0	77.9	5.30	5.33	5.32	5.68	5.67	5.70	<2	<2
0/0/10	8:52	Tille	Middle	2.5	27.30	27.30	27.00	8.00	8.00	0.00	26.52	26.52	20.02	78.0	78.0	77.0	5.33	5.32	0.02	5.68	5.76	0.70	<2	
7/9/18	10:48	Fine	Middle	2.5	27.90	27.90	27.90	8.29	8.29	8.30	27.74	27.74	27.74	72.0	70.2	69.8	4.83	4.72	4.69	5.42	5.30	5.36	<2	<2
773/10	10:50	Tille	Middle	2.5	27.90	27.90	27.50	8.30	8.30	0.50	27.73	27.73	27.74	68.8	68.2	03.0	4.62	4.58	4.03	5.35	5.38	3.50	<2	\Z
10/9/18	11:20	Fine	Middle	3.0	25.90	25.90	25.90	8.13	8.13	8.13	31.95	31.95	31.96	75.5	76.8	76.2	5.13	5.21	5.17	9.85	9.86	9.85	6	6.00
10/0/10	11:22	0	Middle	3.0	25.90	25.90	20.00	8.12	8.12	5.10	31.96	31.96	01.00	76.3	76.1	7 0.12	5.18	5.16	0	9.84	9.85	0.00	6	0.00
12/9/18	-	Tropical Storm	Middle	-	-	-	-	-	-	_	-	-	-	-	-	-	-	-	-	-	-	_	=	
	-	Signal No. 3	Middle	-	-	-		-	-		-	-		-	-		-	-		-	-		-	
14/9/18	11:50	Fine	Middle	3.0	27.30	27.30	27.35	8.00	8.00	8.03	31.14	31.14	31.14	80.4	80.5	80.4	5.36	5.37	5.34	9.67	9.69	9.70	12	12.00
	11:52		Middle	3.0	27.40	27.40		8.05	8.05		31.14	31.14		80.0	80.8		5.34	5.30		9.68	9.76		12	
17/9/18	-	Tropical Storm	Middle	-	-	-	-	-	-	-	-	-	-	-	-	-	-	-	-	-	-	-	-	_
	-	Signal No. 8	Middle	-	-	-		-	-		-	-		-	-		-	-		-	-		-	
19/9/18	-	Fine	Middle	-	-	-	-	-	-	-	-	-	-	-	-	-	-	-	-	-	-	-	-	_
	-	1	Middle	-	-	-		-	-		-	-		-	-		-	-		-	-		-	
21/9/18	-	Fine	Middle	-	-	-	-	-	-	-	-	-	-	-	-	-	-	-	-	-	-	-	-	_
	-		Middle	-	-	-		-	-		-	-		-	-		-	-		-	-		-	
24/9/18	-	Amber Rainstorm	Middle	-	-	-	-	-	-	-	-	-	-	-	-	-	-	-	-	-	-	-	-	-
	-	Warning Signal	Middle	-	-	-		-	-		-	-		-	-		-	-		-	-		-	
26/9/18	-	Fine	Middle	-	-	-	-	-	-	-	-	-	-	-	-	-	-	-	-	-	-	-	-	-
	-		Middle	=	-	=		=	-		-	-		-	-		-	=		-	-		=	



Water Monitoring Result at P1 - HKCEC Phase I Mid-Ebb Tide

Date	Time	Weater	Samplin	g Depth	Wat	er Temp	erature		рН			Salinit	ty	С	O Satur	ation		DO			Turbid		Suspend	
Date		Condition	n	n	Va	lue °C	Average	Va	lue -	Average	Va	ppt llue	Average	Va	% alue	Average	Va	mg/L lue	Average	Va	NTL alue	Average	mç Value	g/L Average
	15:00		Middle	2.5	28.00	28.00		8.04	8.04		31.78	31.78		78.1	79.2		5.11	5.19	-	7.90	7.89		8	
27/8/18	15:02	Cloudy	Middle	2.5	28.20	28.20	28.10	8.04	8.04	8.04	31.78	31.78	31.78	79.3	79.4	79.0	5.19	5.19	5.17	7.89	7.89	7.89	8	8.00
29/8/18	-	Amber Rainstorm	Middle	-	-	-		-	-		-	-		-	-		-	-		-	-		-	
29/0/10	-	Warning Signal	Middle	-	-	-	i	-	-	-	-	-	-	-	-	i	-	-	i	-	-	-	=	
31/8/18	9:20	Cloudy	Middle	2.5	27.00	27.00	27.05	7.92	7.92	7.93	29.37	29.37	29.38	74.2	74.0	73.6	5.01	4.99	4.97	7.65	7.65	7.65	10	10.50
31/0/10	9:22	Cloudy	Middle	2.5	27.10	27.10	27.03	7.93	7.93	7.95	29.38	29.38	29.30	73.0	73.0	73.0	4.93	4.93	4.57	7.65	7.66	7.03	11	10.30
3/9/18	5:05	Cloudy	Middle	2.5	28.30	28.30	28.30	7.85	7.85	7.85	27.63	27.63	27.63	74.2	74.0	74.6	4.88	4.86	4.90	1.24	1.29	1.23	<2	- <2
0/0/10	5:06	Cloudy	Middle	2.5	28.30	28.30	20.00	7.85	7.85	7.00	27.63	27.63	27.00	74.5	75.7	74.0	4.89	4.97	4.00	1.18	1.20	1.20	<2	
5/9/18	8:30	Fine	Middle	2.5	28.30	28.30	28.35	7.95	7.95	7.95	26.45	26.45	26.46	79.5	81.9	81.0	5.33	5.50	5.44	5.81	5.80	5.79	<2	<2
	8:32		Middle	2.5	28.40	28.40		7.95	7.95		26.46	26.46		80.9	81.6		5.45	5.49		5.78	5.76		<2	
7/9/18	10:32	Fine	Middle	2.5	28.50	28.50	28.50	8.16	8.16	8.16	28.23	28.23	28.22	60.8	64.6	66.0	4.04	4.29	4.38	5.94	5.93	5.93	<2	<2
	10:34		Middle	2.5	28.50	28.50		8.19	8.14		28.21	28.21		69.0	69.6		4.58	4.62		5.92	5.93		<2	
10/9/18	11:00	Fine	Middle	3.0	26.50	26.50	26.60	8.04	8.04	8.05	32.08	32.08	32.09	80.8	81.7	81.4	5.41	5.47	5.45	10.35	10.33	10.31	8	8.50
	11:02		Middle	3.0	26.70	26.70		8.06	8.06		32.09	32.09		81.8	81.3		5.47	5.44		10.29	10.26		9	
12/9/18	-	Tropical Storm Signal No. 3	Middle	=	-	-	-	-	-	-	-	-	-	-	-	-	-	-	-	-	-	-	-	
	-	Signal No. 3	Middle	-	-	-		-	-		-	-		-	-		-	-		-	-		-	
14/9/18	11:30	Fine	Middle	3.0	27.80	27.80	27.95	7.97	7.97	7.98	31.05	31.05	31.05	81.2	81.4	81.6	5.34	5.36	5.36	11.95	12.00	<u>11.95</u>	14	14.00
	11:32		Middle	3.0	28.10	28.10		7.98	7.98		31.05	31.05		82.4	81.3		5.42	5.33		11.92	11.93		14	
17/9/18	-	Tropical Storm Signal No. 8	Middle	-	-	-	-	-	-	-	-	-	-	-	-	-	-	-	-	-	-	-	-	.
	-	I signar i tor o	Middle	-	-	-		-	-		-	-		-	-		-	-		-	-		-	
19/9/18	-	Fine	Middle	-	-	-	-	-	-	-	-	-	-	-	-	-	-	-	-	-	-	-	-	
	-	<u> </u>	Middle	-	-	-		-	-		-	-		-	-		-	-		-	-		-	
21/9/18	-	Fine	Middle	-	-	-	-	-	-	=	-	-	-	-	-	-	-	-	-	-	-	-	-	-
	-	Amber	Middle	-	-	-		-	-		-	-		-	-		-	-		-	-		-	
24/9/18	-	Rainstorm Warning	Middle	-	-	-	-	-	-	-	-	-	-	-	-	-	-	-	-	-	-	-	-	-
	- 11.05	Signal	Middle	-	07.40	- 07.40		7.00	7.00		- 01.40	- 01.40		- 00.0	- 00.0			-		- 15.00	15.07		- 14	
26/9/18	11:25	Fine	Middle	3.0	27.40	27.40	27.40	7.92	7.92	7.94	31.42	31.42	31.42	83.8	83.9	83.7	5.57	5.54	5.55	15.28	15.27	<u>15.26</u>	14	14.00
	11:27		Middle	3.0	27.40	27.40		7.96	7.96		31.42	31.42		83.6	83.4		5.55	5.53		15.27	15.22		14	



Water Monitoring Result at P3 - APA Mid-Ebb Tide

Date	Time	Weater Condition	Samplin	g Depth	Wat	er Temp °C	erature		рН			Salinit	ty	С	OO Satur	ation		DO mg/L			Turbid NTU		Suspend	
		Condition	n	n	Va	lue	Average	Va	lue	Average	Va	ppt llue	Average	Va	alue	Average	Va	lue	Average	Va	lue	Average	Value	Average
27/8/18	15:05	Cloudy	Middle	2.5	27.10	27.10	27.05	8.05	8.05	8.05	31.75	31.75	31.76	79.5	79.8	79.5	5.30	5.32	5.29	7.89	7.78	7.82	8	8.00
21/0/10	15:07	Cloudy	Middle	2.5	27.00	27.00	27.03	8.05	8.05	8.03	31.76	31.76	31.70	79.2	79.3	79.5	5.27	5.28	3.29	7.79	7.80	7.02	8	8.00
29/8/18	-	Amber Rainstorm	Middle	-	-	-	1	-	-	_	-	-	-	-	-	i	-	-	-	-	-	_	-	_
23/3/10	-	Warning Signal	Middle	-	-	-		-	-		-	-		-	-		-	-		-	-		-	
31/8/18	9:25	Cloudy	Middle	2.5	26.70	26.70	26.75	7.95	7.95	7.95	29.16	29.16	29.09	73.2	72.7	73.3	4.98	4.94	4.98	7.71	7.72	7.72	15	14.50
0.10.10	9:27		Middle	2.5	26.80	26.80		7.95	7.95		29.02	29.02		73.7	73.7		5.00	5.00		7.73	7.73		14	
3/9/18	5:11	Cloudy	Middle	2.5	27.90	27.90	27.90	7.87	7.87	7.87	27.62	27.62	27.62	71.0	70.2	71.5	4.69	4.64	4.72	1.12	1.15	1.14	<2	<2
0/0/10	5:12	Cicady	Middle	2.5	27.90	27.90	27.00	7.87	7.87	7.07	27.62	27.62	27.02	72.5	72.1	7 1.0	4.79	4.76	2	1.17	1.10		<2	
5/9/18	8:35	Fine	Middle	2.5	27.60	27.60	27.65	7.99	7.99	7.99	26.43	26.43	26.43	80.0	80.6	80.5	5.43	5.48	5.46	5.20	5.21	5.22	<2	<2
0/0/10	8:37	0	Middle	2.5	27.70	27.70	27.00	7.99	7.99	7.00	26.43	26.43	20.10	80.5	80.7	00.0	5.46	5.47	0.10	5.22	5.23	0.22	<2	
7/9/18	10:36	Fine	Middle	2.5	28.10	28.10	28.15	8.24	8.24	8.25	27.62	27.62	27.62	77.6	78.2	78.0	5.20	5.24	5.22	6.03	6.03	6.05	3	3.00
770/10	10:38	Tille	Middle	2.5	28.20	28.20	20.10	8.26	8.26	0.20	27.61	27.61	27.02	77.8	78.2	70.0	5.19	5.24	U.LL	6.06	6.07	0.00	3	0.00
10/9/18	11:05	Fine	Middle	3.0	26.90	26.90	26.65	8.09	8.09	8.10	31.95	31.95	31.96	78.3	79.1	78.7	5.31	5.36	5.34	10.92	10.95	10.95	10	10.00
10/0/10	11:07	0	Middle	6.0	26.80	26.00	20.00	8.10	8.10	50	31.96	31.96	01.00	78.7	78.7	7 0.7	5.34	5.34	0.0 .	10.95	10.96	10.00	10	10.00
12/9/18	-	Tropical Storm	Middle	=	-	-	_	-	-	_	-	-	_	-	-	-	-	-	-	-	-	_	=	_
12/6/10	-	Signal No. 3	Middle	-	-	-		-	-		-	-		-	-		-	-		-	-		-	
14/9/18	11:35	Fine	Middle	3.0	27.30	27.30	27.35	8.00	8.00	8.00	31.01	31.01	31.01	78.3	78.8	79.1	5.21	5.26	5.26	10.17	10.23	10.19	13	13.00
	11:37		Middle	3.0	27.40	27.40		8.00	8.00		31.01	31.01		79.5	79.7	-	5.28	5.30		10.16	10.18		13	
17/9/18	-	Tropical Storm	Middle	-	-	-	_	-	-	_	-	-	_	-	-	-	-	-	_	-	-	_	-	_
	-	Signal No. 8	Middle	-	-	-		-	-		-	-		-	-		-	-		-	-		-	
19/9/18	-	Fine	Middle	-	-	-	_	-	-	_	-	-	-	-	-	-	-	-	_	-	-	_	-	_
	-		Middle	-	-	-		-	-		-	-		-	-		-	-		-	-		-	
21/9/18	-	Fine	Middle	=	-	-	_	-	-	_	-	-	-	-	-	-	-	-	-	-	-	_	-	_
- 1.57 . 5	-		Middle	-	-	-		-	-		-	-		-	-		-	-		-	-		-	
24/9/18	-	Amber Rainstorm	Middle	=	-	-	_	1	-	_	-	-	-	-	-	_	-	-	-	-	-	_	-	_
	-	Warning Signal	Middle	=	-	-		-	-		-	-		-	-		-	-		-	-		-	
26/9/18	11:30	Fine	Middle	3.0	27.40	27.40	27.40	8.03	8.03	8.03	30.63	30.63	30.63	82.6	82.8	82.8	5.51	5.52	5.52	11.00	10.91	10.95	7	7.50
	11:32	-	Middle	3.0	27.40	27.40	-	8.02	8.02		30.63	30.63		82.9	82.7		5.52	5.51		10.92	10.95		8	



Water Monitoring Result at P4 - SOC Mid-Ebb Tide

Date	Time	Weater Condition		g Depth	Wat	er Temp	erature		pH -			Salinit	у	D	O Satur	ation		DO mg/L			Turbid		Suspende	
			r	n	Va	ılue	Average	Va	llue	Average	Va	alue	Average	Va	lue	Average	Va	lue	Average	Va	alue	Average	Value	Average
27/8/18	15:10	Cloudy	Middle	2.5	26.80	26.80	26.75	8.06	8.06	8.03	31.75	31.75	31.76	75.8	75.9	76.3	5.09	5.09	5.11	7.90	7.92	7.94	8	8.00
	15:12	Amber	Middle	2.5	26.70	26.70		8.00	8.00		31.76	31.76		76.6	76.7		5.13	5.14		7.96	7.98		8	
29/8/18	-	Rainstorm Warning	Middle	-	-	-	-	-	-	-	-	-	-	-	-	-	-	-	-	-	-	-	=	-
	-	Signal	Middle	-	-	-		-	-		-	-		-	-		-	-		-	-		-	
31/8/18	9:30	Cloudy	Middle	2.5	26.70	26.70	26.70	7.96	7.96	7.96	29.26	29.26	29.26	72.2	72.4	72.6	4.91	4.92	4.94	6.80	6.80	6.83	13	13.50
	9:32	1	Middle	2.5	26.70	26.70		7.96	7.96		29.26	29.26		72.9	72.9		4.96	4.96		6.83	6.89		14	
3/9/18	5:20	Cloudy	Middle	2.5	28.40	28.40	28.40	7.95	7.95	7.95	27.63	27.63	27.63	74.1	74.4	74.0	4.87	4.89	4.86	1.50	1.79	1.61	<2	2.00
	5:21		Middle	2.5	28.40	28.40		7.95	7.95		27.63	27.63		73.9	73.5		4.85	4.83		1.55	1.60		2	1
5/9/18	8:40 8:42	Fine	Middle Middle	2.5	27.60	27.60 27.70	27.65	8.00	8.00	8.00	26.45	26.45	26.46	79.2 80.4	79.8 80.6	80.0	5.39	5.43	5.43	5.08	5.01 4.99	5.02	<2 <2	<2
	10:40		Middle	2.5	28.20	28.20		8.27	8.27		27.61	27.61		78.0	77.2		5.20	5.45		5.83	5.81		4	<u> </u>
7/9/18	10:42	Fine	Middle	2.5	28.20	28.20	28.20	8.28	8.28	8.28	27.61	27.61	27.61	77.2	75.5	77.0	5.17	5.05	5.15	5.79	5.81	5.81	4	4.00
	11:10		Middle	3.0	25.60	25.60		8.11	8.11		31.94	31.94		78.1	78.0		6.30	6.30		10.22	10.16		12	
10/9/18	11:12	Fine	Middle	3.0	25.60	25.60	25.60	8.12	8.12	8.12	31.94	31.94	31.94	76.3	76.3	77.2	5.18	5.18	5.74	10.16	10.17	10.18	12	12.00
	-	Tropical Storm	Middle	-	-	-		-	-		-	-		-	-		-	-		-	-		=	
12/9/18	-	Signal No. 3	Middle	-	-	-	-	-	-	-	-	-	-	-	-	-	-	-	-	-	-	-	-	-
14/9/18	11:40	Fine	Middle	3.0	27.10	27.10	27.15	8.02	8.02	8.03	31.14	31.14	31.14	76.3	76.4	75.9	5.09	5.10	5.06	11.41	11.42	11.40	13	13.00
14/9/18	11:42	Fine	Middle	3.0	27.20	27.20	27.15	8.03	8.03	8.03	31.14	31.14	31.14	75.7	75.1	75.9	5.04	5.00	5.06	11.43	11.43	<u>11.42</u>	13	13.00
17/9/18	-	Tropical Storm	Middle	-	-	-		-	-		-	-	_	-	-	_	-	-	_	-	-		-	
1775/10	-	Signal No. 8	Middle	-	-	-		-	-		-	-		-	-		-	-		-	-		-	
19/9/18	-	Fine	Middle	-	-	-	_	-	-	_	-	-	_	-	-	_	-	-	-	-	-	_	-	_
	-		Middle	-	-	-		-	-		-	-		-	-		-	-		-	-		-	
21/9/18	-	Fine	Middle	-	-	-	-	-	-	_	-	-	-	-	-	-	-	-	-	-	-	-	-	
	-	Ambay	Middle	-	-	-		-	-		-	-		-	-		-	-		-	-		=	
24/9/18	-	Amber Rainstorm Warning	Middle	-	-	-	-	-	-	-	-	-	-	-	-	-	-	-	-	-	-	-	-	
	-	Signal	Middle	-	-	-		-	-		-	-		-	-		-	-		-	-		-	
26/9/18	-	Fine	Middle	-	-	-	-	-	-	-	-	-	-	-	-	-	-	-	-	-	-	-	-	-
	-		Middle	-	-	-		-	-		-	-		-	-		-	-		-	-		-	<u> </u>



Water Monitoring Result at P5 - WCT / RT / IT Mid-Ebb Tide

Date	Time	Weater	Samplin	g Depth	Wat	er Temp	erature		рН			Salinit	ту	D	O Satur	ation		DO			Turbid		Suspend	
Date		Condition	n	n	Va	lue °C	Average	Va	lue -	Average	Va	ppt llue	Average	Va	% alue	Average	Va	mg/L lue	Average	Va	NTL alue	Average	mç Value	g/L Average
	15:15		Middle	2.5	26.70	26.70		8.07	8.07		31.70	31.70		73.9	74.1		4.95	4.97		8.20	8.30		7	
27/8/18	15:17	Cloudy	Middle	2.5	26.70	26.70	26.70	8.07	8.07	8.07	31.70	31.70	31.70	73.7	73.8	73.9	4.95	4.94	4.95	8.24	8.24	8.25	8	7.50
29/8/18	-	Amber Rainstorm	Middle	-	-	-		-	-		-	-		-	-		-	-		-	-		-	
29/8/18	-	Warning Signal	Middle	-	-	-	-	-	-	-	-	-	-	-	-	-	-	-	-	-	-	-	-	-
31/8/18	9:35	Cloudy	Middle	2.5	26.60	26.60	26.60	7.97	7.97	7.97	29.42	29.42	29.42	72.6	73.2	73.3	4.94	4.98	4.98	7.00	7.00	7.01	13	13.50
31/0/10	9:37	Cloudy	Middle	2.5	26.60	26.60	20.00	7.97	7.97	7.97	29.42	29.42	23.42	73.6	73.6	73.3	5.00	5.01	4.90	7.01	7.02	7.01	14	13.30
3/9/18	5:26	Cloudy	Middle	2.5	28.60	28.60	28.60	7.92	7.92	7.92	27.65	27.65	27.65	75.7	76.0	75.4	4.95	4.97	4.93	1.87	1.29	1.54	<2	<2
0/0/10	5:27	Cloudy	Middle	2.5	28.60	28.60	20.00	7.92	7.92	7.02	27.65	27.65	27.00	75.1	74.6	70.4	4.91	4.88	4.00	1.30	1.68	1.04	<2	
5/9/18	8:45	Fine	Middle	2.5	27.20	27.20	27.20	8.00	8.00	8.00	27.35	27.35	27.35	77.4	77.5	77.5	5.27	5.28	5.28	6.46	6.51	6.27	2	2.00
	8:47		Middle	2.5	27.20	27.20	-	8.00	8.00		27.35	27.35		77.5	77.6	-	5.28	5.28		5.61	6.51		<2	
7/9/18	10:44	Fine	Middle	2.5	28.20	28.20	28.15	8.28	8.28	8.29	27.50	27.50	27.60	76.8	74.3	74.6	5.14	4.97	4.99	6.43	6.16	6.19	2	2.00
	10:46	-	Middle	2.5	28.10	28.10		8.29	8.29		27.70	27.70		73.4	73.8		4.92	4.94		6.09	6.06		2	
10/9/18	11:15	Fine	Middle	3.0	25.70	25.70	25.75	8.12	8.12	8.12	31.95	31.95	31.96	79.7	79.8	80.4	5.45	5.46	5.49	8.15	8.11	8.13	11	11.50
	11:17		Middle	3.0	25.80	25.80		8.12	8.12		31.96	31.96		8.08	81.4		5.51	5.53		8.11	8.16		12	
12/9/18	-	Tropical Storm Signal No. 3	Middle	-	-	-	-	-	-	-	-	-	-	-	-	-	-	-	-	-	-	-	-	-
	-	Signal No. 3	Middle	-	-	-		-	-		-	-		-	-		-	-		-	-		-	
14/9/18	11:45	Fine	Middle	3.0	27.00	27.00	27.05	8.04	8.04	8.04	31.13	31.13	31.13	76.9	77.7	77.4	5.16	5.20	5.18	9.88	9.79	9.88	9	9.00
	11:47		Middle	3.0	27.10	27.10		8.04	8.04		31.12	31.12		77.5	77.6		5.18	5.18		9.93	9.91		9	
17/9/18	-	Tropical Storm Signal No. 8	Middle	-	-	-	-	-	-	-	-	-	-	-	-	-	-	-	-	-	-	-	-	-
	-	3	Middle	-	-	-		-	-		-	-		-	-		-	-		-	-		-	
19/9/18	-	Fine	Middle	=	-	-	-	-	-	-	-	-	-	-	-	-	-	-	-	-	-	-	-	-
	-		Middle	=	-	-		-	-		-	-		-	-		-	-		-	-		-	
21/9/18	-	Fine	Middle Middle	-	-	-	-	-	-	-	-	-	-	-	-	-	-	-	-	-	-	-	-	-
		Amber	Middle		_	_			_		_	_			_		-			_				
24/9/18		Rainstorm Warning	Middle		_	_	-		_	-	_	_	-			-	-		-			-		-
	-	Signal	Middle		_	-		_	_		_	_		_	_		-			_	-			
26/9/18	_	Fine	Middle	_	_	_	-	_	_	-	_	_	-	_	_	-	_	_	-	_	_	-	-	-
			wiidale																				-	1



Water Monitoring Result at RW21-P789 - GEC/CRB/SHK Mid-Ebb Tide

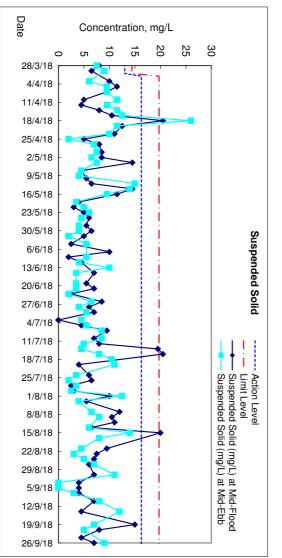
Date	Time	Weater	Samplin	g Depth	Wat	er Temp	erature		рН			Salinit	ty	С	O Satur	ation		DO			Turbid		Suspende	
24.0		Condition	n	า	Va	lue °C	Average	Va	lue -	Average	Va	ppt llue	Average	Va	llue %	Average	Va	mg/L lue	Average	Va	NTL alue	Average	mg Value	g/L Average
07/0/40	11:50	01 1	Middle	4.0	26.70	26.70	-	7.98	7.98		31.84	31.84		79.8	80.7	-	5.34	5.40	-	8.12	8.14		9	
27/8/18	11:52	Cloudy	Middle	4.0	26.80	26.80	26.75	7.99	7.99	7.99	31.82	31.82	31.83	78.6	77.7	79.2	5.25	5.19	5.30	8.19	8.16	8.15	9	9.00
29/8/18	-	Amber Rainstorm	Middle	-	-	-		-	-		-	-		-	-		-	-		-	-		-	
29/0/10	-	Warning Signal	Middle	=	-	-	-	-	-	-	-	-	-	-	-	i	-	-	-	-	-	-	-	_
31/8/18	8:00	Cloudy	Middle	4.0	26.60	26.60	26.60	7.95	7.95	7.96	29.30	29.30	29.31	71.6	71.6	72.2	4.88	4.87	4.92	10.54	10.54	10.54	17	17.00
31/0/10	8:02	Cloudy	Middle	4.0	26.60	26.60	20.00	7.97	7.97	7.90	29.31	29.31	29.51	72.7	72.8	12.2	4.95	4.96	4.32	10.54	10.53	10.34	17	17.00
3/9/18	4:21	Cloudy	Middle	4.0	28.30	28.30	28.30	7.79	7.79	7.79	27.80	27.80	27.80	75.1	76.6	74.8	4.98	5.02	4.91	1.49	1.36	1.41	<2	<2
0/3/10	4:22	Cloudy	Middle	4.0	28.30	28.30	20.50	7.79	7.79	7.75	27.80	27.80	27.00	73.6	73.9	74.0	4.81	4.83	4.51	1.40	1.38	1.41	<2	
5/9/18	9:15	Fine	Middle	3.5	27.70	27.70	27.75	7.95	7.95	7.95	26.93	26.93	26.93	79.7	79.5	79.6	5.39	5.38	5.38	5.21	5.20	5.20	2	2.00
0,0,10	9:17	10	Middle	3.5	27.80	27.80	270	7.95	7.95	7.00	26.93	26.93	20.00	79.4	79.6	7 0.0	5.37	5.38	0.00	5.20	5.20	0.20	2	2.00
7/9/18	10:57	Fine	Middle	3.5	27.60	27.60	27.70	8.22	8.22	8.23	28.32	28.22	28.25	69.4	69.1	67.7	4.67	4.64	4.56	6.11	6.12	6.10	3	3.50
.,,,,,	10:59		Middle	3.5	27.80	27.80		8.24	8.24	5.20	28.22	28.22		67.8	64.6		4.56	4.35		6.08	6.07	0.10	4	
10/9/18	9:55	Fine	Middle	4.0	25.90	25.90	25.95	7.95	7.95	7.95	31.83	31.83	31.84	76.6	76.4	76.5	5.20	5.19	5.19	8.41	8.38	8.38	6	6.00
	9:57		Middle	4.0	26.00	26.00		7.95	7.95		31.84	31.84		76.4	76.7		5.18	5.20		8.37	8.36		6	
12/9/18	-	Tropical Storm	Middle	-	-	-	-	-	-	-	-	-	-	-	-	-	-	-	-	-	-	-	-	-
	-	Signal No. 3	Middle	=	-	-		-	-		-	-		-	-		-	-		-	-		-	
14/9/18	12:05	Fine	Middle	4.0	27.20	27.20	27.25	8.00	8.00	8.01	31.20	31.20	31.20	83.2	82.8	82.6	5.53	5.51	5.50	9.66	9.66	9.66	9	9.50
	12:07		Middle	4.0	27.30	27.30		8.01	8.01		31.20	31.20		82.3	82.0		5.47	5.47		9.67	9.64		10	
17/9/18	-	Tropical Storm Signal No. 8	Middle	-	-	-	-	-	-	-	-	-	-	-	-	-	-	-	-	-	-	-	-	-
	-	Signal No. 6	Middle	-	-	-		-	-		-	-		-	-		-	-		-	-		-	
19/9/18	7:50	Fine	Middle	4.0	27.60	27.60	27.70	7.84	7.84	7.87	31.43	31.43	31.45	73.8	74.5	74.1	4.88	4.92	4.90	10.49	10.49	10.49	6	6.50
	7:52		Middle	4.0	27.80	27.80		7.89	7.89		31.46	31.46		73.9	74.1		4.89	4.90		10.49	10.48		7	
21/9/18	10:10	Fine	Middle	4.0	28.70	28.70	28.70	7.87	7.87	7.88	29.98	29.98	29.98	78.2	78.3	78.8	5.12	5.12	5.16	10.33	10.32	<u>10.31</u>	9	9.50
	10:12	Amhar	Middle	4.0	28.70	28.70		7.89	7.89		29.98	29.98		79.4	79.2		5.20	5.19		10.29	10.28		10	
24/9/18	-	Amber Rainstorm Warning	Middle	-	-	-	-	-	-	-	-	-	-	-	-	-	-	-	-	-	-	-	-	-
	-	Signal	Middle	-	-	-		-	-		-	-		-	-		-	-		-	-		-	
26/9/18	12:05	Fine	Middle	4.0	27.40	27.40	27.40	8.04	8.04	8.04	30.84	30.84	30.84	75.6	75.9	75.4	5.03	5.05	5.02	12.95	12.95	<u>12.95</u>	10	10.50
	12:07		Middle	4.0	27.40	27.40		8.04	8.04		30.83	30.83		74.9	75.2		4.99	5.01		12.94	12.94		11	

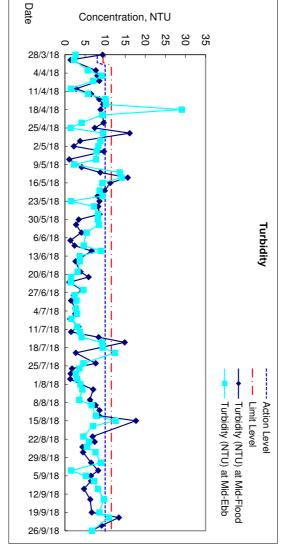


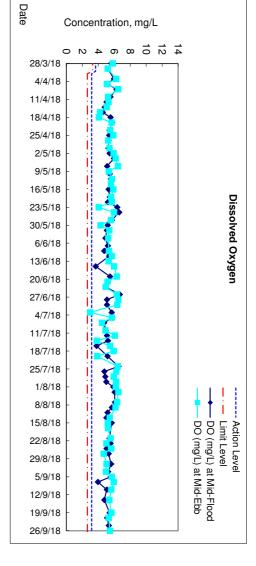
Water Monitoring Result at WSD19 - Sheung Wan Mid-Ebb Tide

Date	Time	Weater	Samplin	g Depth	Wat	er Temp	erature		рН			Salinit	у	D	O Satur	ation		DO			Turbid		Suspende	
24.0		Condition	n	n	Va	lue °C	Average	Va	lue -	Average	Va	ppt llue	Average	Va	% alue	Average	Va	mg/L lue	Average	Va	NTL alue	Average	mç Value	g/L Average
07/0/40	11:05	01 1	Middle	4.0	27.10	27.10	-	7.63	7.63		30.87	30.87		70.1	70.3	-	4.69	4.70	-	7.62	7.66		7	
27/8/18	11:07	Cloudy	Middle	4.0	27.20	27.20	27.15	7.71	7.71	7.67	30.87	30.87	30.87	70.1	70.0	70.1	4.68	4.67	4.69	7.58	7.59	7.61	7	7.00
29/8/18	-	Amber Rainstorm	Middle	-	-	-		-	-		-	-		-	-		-	-		-	-		-	
29/0/10	-	Warning Signal	Middle	-	-	-	-	-	-	-	-	-	-	1	-	i	-	-	-	-	-	-	-	-
31/8/18	10:35	Cloudy	Middle	3.5	27.10	27.10	27.10	7.92	7.92	7.91	29.51	29.51	29.51	74.3	74.2	74.7	5.01	5.00	5.04	8.90	8.91	8.91	11	11.00
31/0/10	10:37	Gloudy	Middle	3.5	27.10	27.10	27.10	7.90	7.90	7.91	29.50	29.50	29.51	75.1	75.2	74.7	5.06	5.07	5.04	8.92	8.92	0.91	11	11.00
3/9/18	5:40	Cloudy	Middle	4.0	28.60	28.60	28.60	7.99	7.99	8.00	27.30	27.30	27.30	75.7	76.5	75.6	4.97	5.02	4.96	1.50	1.52	1.55	<2	<2
3/9/10	5:41	Cloudy	Middle	4.0	28.60	28.60	20.00	8.00	8.00	0.00	27.30	27.30	27.50	75.8	74.3	75.0	4.97	4.87	4.30	1.61	1.58	1.55	<2	ζ2
5/9/18	10:00	Fine	Middle	3.5	28.20	28.20	28.30	7.91	7.91	7.92	26.86	26.86	26.86	84.4	84.7	84.5	5.67	5.68	5.67	5.19	5.19	5.19	<2	<2
3/3/10	10:02	Tille	Middle	3.5	28.40	28.40	20.50	7.93	7.93	7.52	26.86	26.86	20.00	84.5	84.4	04.5	5.67	5.67	3.07	5.19	5.20	3.13	<2	
7/9/18	9:40	Fine	Middle	3.5	27.90	27.90	27.95	8.11	8.11	8.13	28.14	28.14	28.12	56.7	57.7	58.6	5.80	5.87	5.93	6.89	7.50	7.24	3	3.00
773/10	9:42	Tille	Middle	3.5	28.00	28.00	27.55	8.15	8.15	0.10	28.09	28.09	20.12	59.3	60.8	30.0	5.97	6.08	5.55	7.32	7.23	7.24	3	0.00
10/9/18	11:45	Fine	Middle	4.0	28.10	28.10	28.10	8.11	8.11	8.12	31.85	31.85	31.85	83.3	83.6	83.1	5.64	5.66	5.63	8.27	8.24	8.22	8	8.00
10/0/10	11:47	Tille	Middle	4.0	28.10	28.10	20.10	8.13	8.13	0.12	31.85	31.85	01.00	83.0	82.6	00.1	5.62	5.58	0.00	8.21	8.17	0.22	8	0.00
12/9/18	-	Tropical Storm	Middle	-	-	-	_	-	-	. =	-	-	-	-	-	-	-	-	_	-	-	-	-	_
	-	Signal No. 3	Middle	-	-	-		-	-		-	-		-	-		-	-		-	-		-	
14/9/18	10:20	Fine	Middle	4.0	27.60	27.60	27.75	7.32	7.32	7.34	30.82	30.82	30.83	81.7	81.5	81.1	5.41	5.39	5.38	9.72	9.69	9.67	12	12.00
	10:22		Middle	4.0	27.90	27.90		7.35	7.35		30.83	30.83		80.7	80.6		5.37	5.36		9.63	9.64		12	
17/9/18	-	Tropical Storm	Middle	-	-	-	-	-	-	-	-	-	-	-	-	-	-	-	-	-	-	-	-	-
	-	Signal No. 8	Middle	-	-	-		-	-		-	-		-	-		-	-		-	-		-	
19/9/18	9:00	Fine	Middle	3.5	27.70	27.70	27.75	7.71	7.71	7.74	30.70	30.70	30.70	85.6	85.2	85.2	5.67	5.65	5.64	8.54	8.53	8.58	7	7.00
	9:02		Middle	3.5	27.80	27.80		7.76	7.76		30.70	30.70		84.9	84.9		5.62	5.62		8.60	8.63		7	
21/9/18	9:00	Fine	Middle	4.0	28.50	28.50	28.65	7.65	7.65	7.66	30.03	30.03	30.03	80.6	80.9	80.9	5.28	5.29	5.29	10.97	10.96	10.96	5	5.00
	9:02		Middle	4.0	28.80	28.80		7.67	7.67		30.03	30.03		81.0	81.0		5.29	5.29		10.95	10.94		5	
24/9/18	-	Amber Rainstorm	Middle	-	-	-	-	-	-	-	-	-	-	-	-	-	-	-	-	-	-	-	-	-
	-	Warning Signal	Middle	-	-	-		-	-		-	-		-	-		-	-		-	-		-	
26/9/18	15:45	Fine	Middle	4.0	27.90	27.90	27.90	7.96	7.96	7.97	29.43	29.43	104.42	73.8	74.9	73.8	4.92	4.92	4.89	9.90	9.83	9.82	9	9.00
	15:47		Middle	4.0	27.90	27.90		7.97	7.97		29.40	329.43		73.4	73.0		4.88	4.85		9.79	9.77		9	

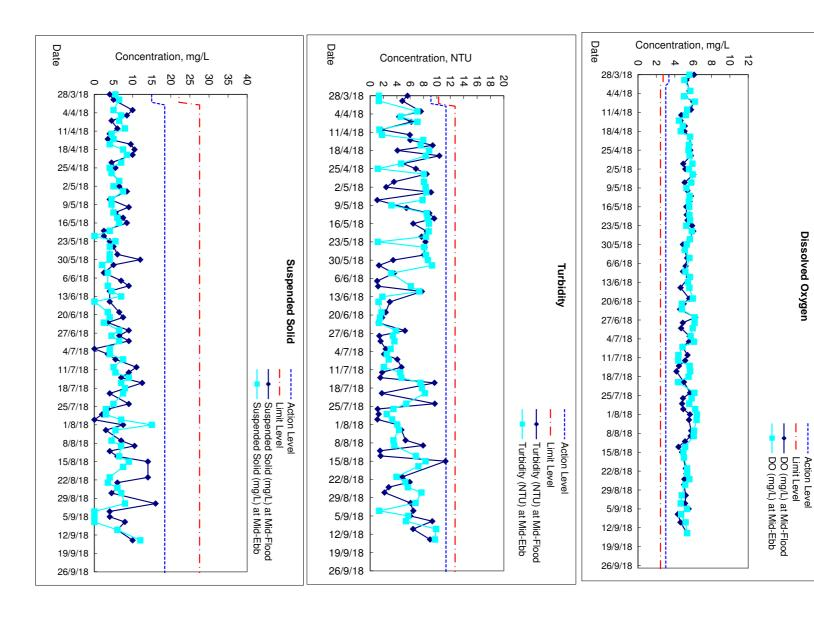
Graphic Presentation of Water Quality Result of WSD19 - Sheung Wan





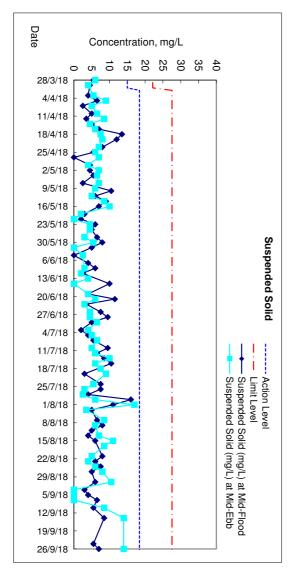


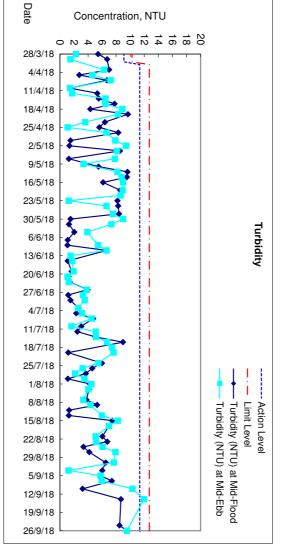
Graphic Presentation of Water Quality Result of C1 - HKCEC

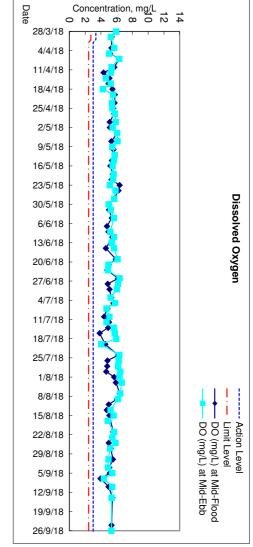




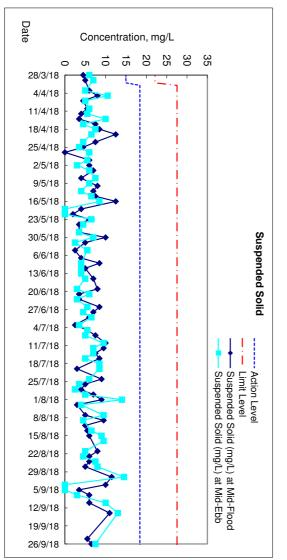
Graphic Presentation of Water Quality Result of P1 - HKCEC Phase I

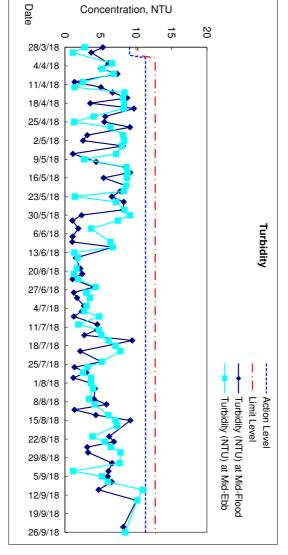


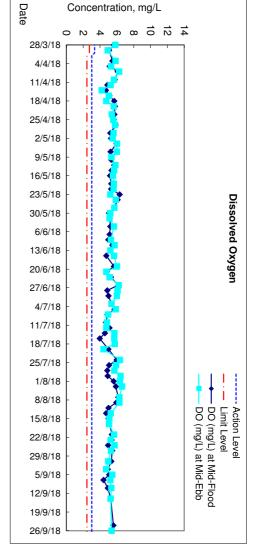




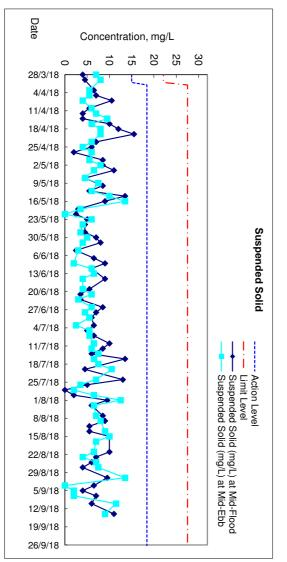
Graphic Presentation of Water Quality Result of P3 - APA

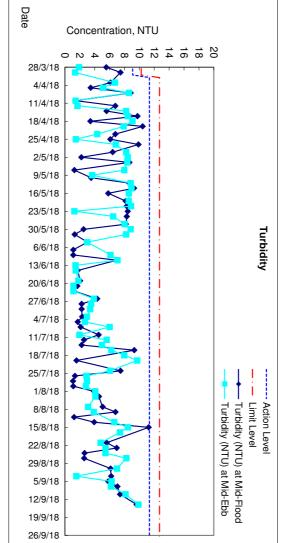


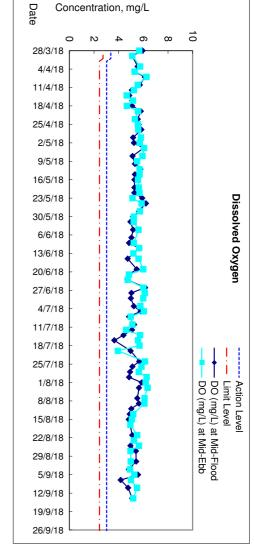




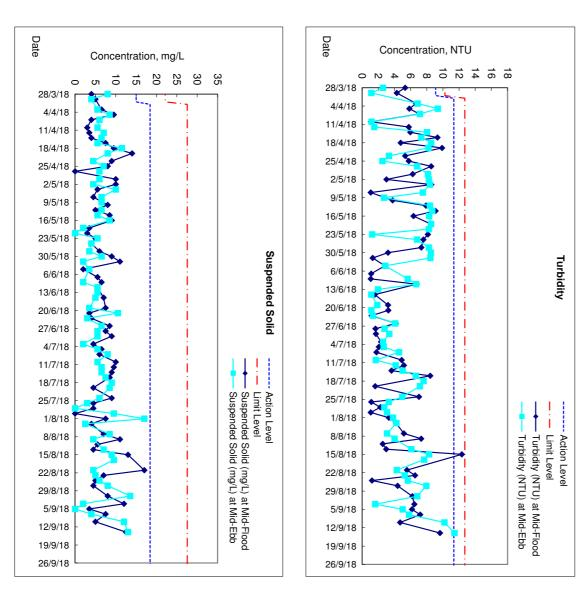
Graphic Presentation of Water Quality Result of P5 - WCT / RT / IT

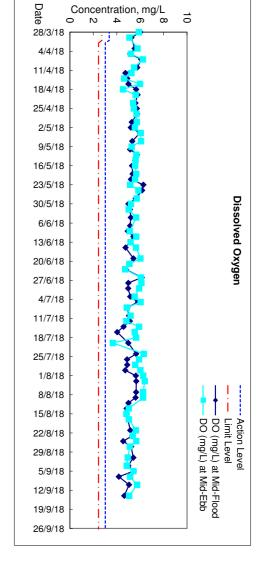




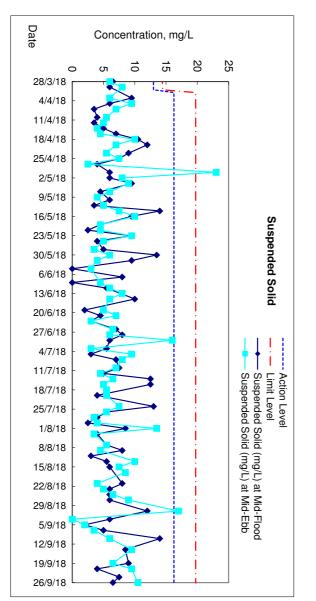


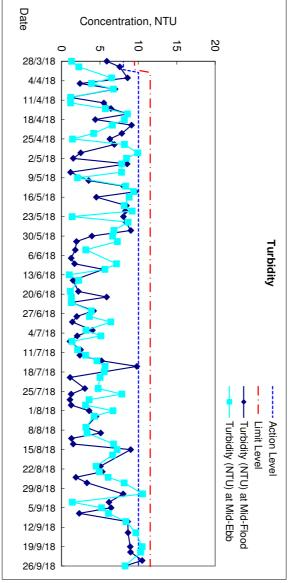
Graphic Presentation of Water Quality Result of P4 - SOC

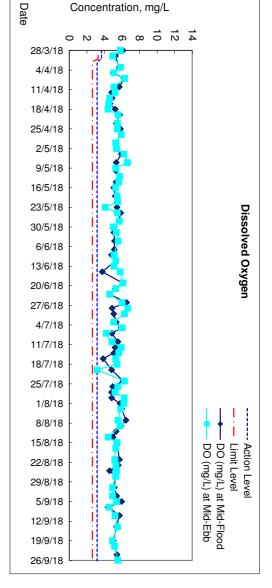




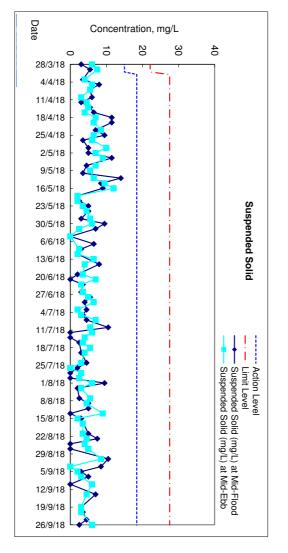
Graphic Presentation of Water Quality Result of RW21-P789 - GEC/CRC/SHK

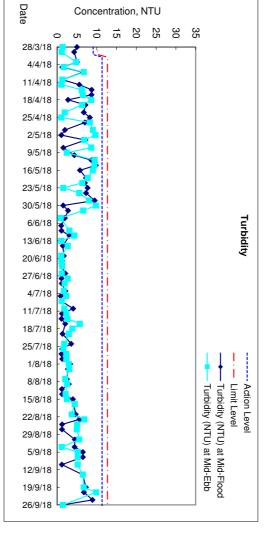


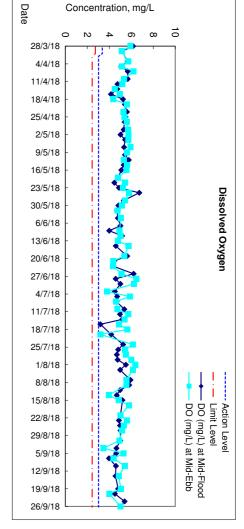




Graphic Presentation of Water Quality Result of C7 - Windsor House







Appendix 6.1

Event Action Plans

Event/Action Plan for Construction Noise

EVENT		AG	CTION	
	ET	IEC	ER	CONTRACTOR
Action Level being exceeded	 Notify ER, IEC and Contractor; Carry out investigation; Report the results of investigation to the IEC, ER and Contractor; Discuss with the IEC and Contractor on remedial measures required; Increase monitoring frequency to check mitigation effectiveness. (The above actions should be taken within 2 working days after the exceedance is identified) 	1. Review the investigation results submitted by the ET; 2. Review the proposed remedial measures by the Contractor and advise the ER accordingly; 3. Advise the ER on the effectiveness of the proposed remedial measures. (The above actions should be taken within 2 working days after the exceedance is identified)	 Confirm receipt of notification of failure in writing; Notify Contractor; In consolidation with the IEC, agree with the Contractor on the remedial measures to be implemented; Supervise the implementation of remedial measures. (The above actions should be taken within 2 working days after the exceedance is identified) 	Submit noise mitigation proposals to IEC and ER; Implement noise mitigation proposals. (The above actions should be taken within 2 working days after the exceedance is identified)

lam	
COLL	Lam Geotechnics Limite

EVENT		AC	CTION	
	ET	IEC	ER	CONTRACTOR
Limit Level being exceeded	 Inform IEC, ER, Contractor and EPD; Repeat measurements to confirm findings; Increase monitoring frequency; 4. Identify source and investigate the cause of exceedance; 5. Carry out analysis of Contractor's working procedures; 6. Discuss with the IEC, Contractor and ER on remedial measures required; Assess effectiveness of Contractor's remedial actions and keep IEC, EPD and ER informed of the results; If exceedance stops, cease additional monitoring. (The above actions should be taken within 2 working days after the exceedance is identified) 	Discuss amongst ER, ET, and Contractor on the potential remedial actions; Review Contractor's remedial actions whenever necessary to assure their effectiveness and advise the ER accordingly. (The above actions should be taken within 2 working days after the exceedance is identified)	 Confirm receipt of notification of failure in writing; Notify Contractor; In consolidation with the IEC, agree with the Contractor on the remedial measures to be implemented; Supervise the implementation of remedial measures; If exceedance continues, consider stopping the Contractor to continue working on that portion of work which causes the exceedance until the exceedance is abated. The above actions should be taken within 2 working days after the exceedance is identified) 	 Take immediate action to avoid further exceedance; Submit proposals for remedial actions to IEC and ER within 3 working days of notification; Implement the agreed proposals; Submit further proposal if problem still not under control; Stop the relevant portion of works as instructed by the ER until the exceedance is abated. (The above actions should be taken within 2 working days after the exceedance is identified)

Event / Action Plan for Construction Air Quality

EVENT		ACTION		
EVENT	ET	IEC	ER	CONTRACTOR
ACTION LEVEL				
Exceedance for one sample	Identify source, investigate the causes of exceedance and propose remedial measures; Inform IEC and ER; Repeat measurement to confirm finding; Increase monitoring frequency to daily. (The above actions should be taken within 2 working days after the exceedance is identified)	Check monitoring data submitted by ET; Check Contractor's working method. (The above actions should be taken within 2 working days after the exceedance is identified)	Notify Contractor. (The above actions should be taken within 2 working days after the exceedance is identified)	Rectify any unacceptable practice; Amend working methods if appropriate (The above actions should be taken within 2 working days after the exceedance is identified)
2. Exceedance for two or more consecutive samples	1. Identify source; 2. Inform IEC and ER; 3. Advise the ER on the effectiveness of the proposed remedial measures; 4. Repeat measurements to confirm findings; 5. Increase monitoring frequency to daily; 6. Discuss with IEC and Contractor on remedial actions required; 7. If exceedance continues, arrange meeting with IEC and ER; 8. If exceedance stops, cease additional monitoring. (The above actions should be taken within 2 working days after the exceedance is identified)	Check monitoring data submitted by ET; Check Contractor's working method; Discuss with ET and Contractor on possible remedial measures; Advise the ET on the effectiveness of the proposed remedial measures; Supervise Implementation of remedial measures. (The above actions should be taken within 2 working days after the exceedance is identified)	Confirm receipt of notification of failure in writing; Notify Contractor; Ensure remedial measures properly implemented. (The above actions should be taken within 2 working days after the exceedance is identified)	Submit proposals for remedial to ER within 3 working days of notification; Implement the agreed proposals; Amend proposal if appropriate. (The above actions should be taken within 2 working days after the exceedance is identified)
LIMIT LEVEL				
Exceedance for one sample	Identify source, investigate the causes of exceedance and propose remedial measures; Inform ER, Contractor and EPD; Repeat measurement to confirm finding; Increase monitoring frequency to daily; Assess effectiveness of Contractor's remedial actions and keep IEC, EPD and ER informed of the results. (The above actions should be taken within 2 working days after the exceedance is identified)	Check monitoring data submitted by ET; Check Contractor's working method; Discuss with ET and Contractor on possible remedial measures; Advise the ER on the effectiveness of the proposed remedial measures; Supervise implementation of remedial measures. (The above actions should be taken within 2 working days after the exceedance is identified)	Confirm receipt of notification of failure in writing; Notify Contractor; Ensure remedial measures properly implemented. (The above actions should be taken within 2 working days after the exceedance is identified)	Take immediate action to avoid further exceedance; Submit proposals for remedial actions IEC within 3 working days of notificatio 3. Implement the agreed proposals; Amend proposal if appropriate. (The above actions should be taken within 2 working days after the exceedance is identified)
Exceedance for two or more consecutive samples	Notify IEC, ER, Contractor and EPD; Identify source; Repeat measurement to confirm findings; Increase monitoring frequency to daily; Carry out analysis of Contractor's working procedures to determine possible mitigation to be implemented; Arrange meeting with IEC and ER to discuss the remedial actions to be taken; Assess effectiveness of Contractor's remedial actions and keep IEC, EPD and ER informed of the results; If exceedance stops, cease additional monitoring. (The above actions should be taken within 2 working days after the exceedance is identified)	Discuss amongst ER, ET, and Contractor on the potential remedial actions; Review Contractor's remedial actions whenever necessary to assure their effectiveness and advise the ER accordingly; Supervise the implementation of remedial measures.	Confirm receipt of notification of failure in writing; Notify Contractor; In consolidation with the IEC, agree with the Contractor on the remedial measures to be implemented; Ensure remedial measures properly implemented; If exceedance continues, consider what portion of the work is responsible and instruct the Contractor to stop that portion of work until the exceedance is abated. (The above actions should be taken within 2 working days after the exceedance is identified)	Take immediate action to avoid further exceedance; Submit proposals for remedial actions to IEC within 3 working days of notification implement the agreed proposals; Resubmit proposals if problem still not under control; Stop the relevant portion of works as determined by the ER until the exceedance is abated. (The above actions should be taken within 2 workin days after the exceedance is identified)

Event and Action Plan for Marine Water Quality

EVENT		ACTION		
	ET	IEC	ER	CONTRACTOR
Action level being exceeded by one sampling day	Repeat in-situ measurement to confirm findings; Identify source(s) of impact; Inform IEC and Contractor; Check monitoring data, all plant, equipment and Contractor's working methods; Discuss mitigation measures with IEC and Contractor; (The above actions should be taken within 1 working day after the exceedance is identified) Repeat measurement on next day of exceedance.	Discuss with ET and Contractor on the mitigation measures; Review proposals on mitigation measures submitted by Contractor and advise the ER accordingly; Assess the effectiveness of the implemented mitigation measures. (The above actions should be taken within 1 working day after the exceedance is identified)	Discuss with IEC on the proposed mitigation measures; Make agreement on the mitigation measures to be implemented. (The above actions should be taken within 1 working day after the exceedance is identified)	Inform the ER and confirm notification of the non-compliance in writing; Rectify unacceptable practice; Check all plant and equipment; Consider changes of working methods; Discuss with ET and IEC and propose mitigation measures to IEC and ER; Implement the agree mitigation measures. (The above actions should be taken within 1 working day after the exceedance is identified)
Action level being exceeded by more than one consecutive sampling days	Identify source(s) of impact; Inform IEC and Contractor; Check monitoring data, all plant, equipment and Contractor's working methods; Discuss mitigation measures with IEC and Contractor; Ensure mitigation measures are implemented; Prepare to increase the monitoring frequency to daily; (The above actions should be taken within 1 working day after the exceedance is identified) Repeat measurement on next working day of exceedance.	Discuss with ET and Contractor on the mitigation measures; Review proposals on mitigation measures submitted by Contractor and advise the ER accordingly; Assess the effectiveness of the implemented mitigation measures. (The above actions should be taken within 1 working day after the exceedance is identified)	Discuss with IEC on the proposed mitigation measures; Make agreement on the mitigation measures to be implemented; Assess the effectiveness of the implemented mitigation measures. (The above actions should be taken within 1 working day after the exceedance is identified)	Inform the Engineer and confirm notification of the non-compliance in writing; Rectify unacceptable practice; Check all plant and equipment; Consider changes of working methods; Discuss with ET and IEC and propose mitigation measures to IEC and ER within 3 working days Implement the agreed mitigation measures. (The above actions should be taken within 1 working day after the exceedance is identified)

EVENT		ACTION		
	ET	IEC	ER	CONTRACTOR
Limit level being exceeded by one sampling day	Repeat in-situ measurement to confirm findings; Identify source(s) of impact; Inform IEC, contractor and EPD; Check monitoring data, all plant, equipment and Contractor's working methods; Discuss mitigation measures with IEC, ER and Contractor; Ensure mitigation measures are implemented; Increase the monitoring frequency to daily until no exceedance of Limit level. (The above actions should be taken within 1 working day after the exceedance is identified)	Discuss with ET and Contractor on the mitigation measures; Review proposals on mitigation measures submitted by Contractor and advise the ER accordingly; Assess the effectiveness of the implemented mitigation measures. (The above actions should be taken within 1 working day after the exceedance is identified)	Discuss with IEC, ET and Contractor on the proposed mitigation measures; Request Contractor to critically review the working methods; Make agreement on the mitigation measures to be implemented; Assess the effectiveness of the implemented mitigation measures. (The above actions should be taken within 1 working day after the exceedance is identified)	Inform the Engineer and confirm notification of the non-compliance in writing; Rectify unacceptable practice; Check all plant and equipment; Consider changes of working methods; Discuss with ET, IEC and ER and propose mitigation measures to IEC and ER within 3 working days; Implement the agreed mitigation measures. (The above actions should be taken within 1 working day after the exceedance is identified)
Limit level being exceeded by more than one consecutive sampling days	Identify source(s) of impact; Inform IEC, contractor and EPD; Check monitoring data, all plant, equipment and Contractor's working methods; Discuss mitigation measures with IEC, ER and Contractor; Ensure mitigation measures are implemented; Increase the monitoring frequency to daily until no exceedance of Limit level for two consecutive days. (The above actions should be taken within 1 working day after the exceedance is identified)	Discuss with ET and Contractor on the mitigation measures; Review proposals on mitigation measures submitted by Contractor and advise the ER accordingly; Assess the effectiveness of the implemented mitigation measures. (The above actions should be taken within 1 working day after the exceedance is identified)	Discuss with IEC, ET and Contractor on the proposed mitigation measures; Request Contractor to critically review the working methods; Make agreement on the mitigation measures to be implemented; Assess the effectiveness of the implemented mitigation measures; Consider and instruct, if necessary, the Contractor to slow down or to stop all or part of the marine work until no exceedance of Limit level. (The above actions should be taken within 1 working day after the exceedance is identified)	Inform the ER and confirm notification of the non-compliance in writing; Rectify unacceptable practice; Check all plant and equipment; Consider changes of working methods; Discuss with ET, IEC and ER and propose mitigation measures to IEC and ER within 3working days; Implement the agreed mitigation measures; As directed by the Engineer, to slow down or to stop all or part of the marine work or construction activities. (The above actions should be taken within 1 working day after the exceedance is identified)

Event and Action Plan for Odour Patrol

Event		ACTION
	Person-in-charge of Odour Monitoring	Implementation Agent Identified by CEDD
Action Level		
Exceedance of Action Level	Identify source/reason of exceedance; Repeat odour patrol to confirm finding.	 Carry out investigation to identify the source/reason of exceedance; Rectify any unacceptable practice Implement more mitigation measures if necessary; Inform EPD or MD if exceedance is considered to be caused by expedient connections or floating debris.
Limit Level	·	· · · · · · · · · · · · · · · · · · ·
Exceedance of Limit Level	Identify source / reason of exceedance; Repeat odour patrol to confirm findings; Increase odour patrol frequency; If exceedance stops, cease additional odour patrol.	 Carry out investigation to identify the source/reason of exceedance. Investigation shall be completed within 2 weeks; Rectify any unacceptable practice; Formulate remedial actions; Ensure remedial actions properly implemented; If exceedance continues, consider what more/enhanced mitigation measures shall be implemented; Inform EPD or MD if exceedance is considered to be caused by expedient connections or floating debris.

Appendix 6.2

Summary for Notification of Exceedance

Lam Geotechnics Limited

Ref no.	Date	Tidal	Location	Parameters (Unit)	Measured	Action Level	Limit Level	Follow-up action	
X_18W029			RW21-P789	DO(mg/L)	4.92	3.17		Possible reason:	Natural variation or changes of water quality in the vicinity of water quality monitoring station. Transition of action and limit level from wet season to dry season.
				Turbidity(NTU)	10.54	10.01	11.54	Action taken/ to be taken:	Immediate repeated in-situ measurement to confirm the exceedances. Checked with Contractor works and reviewed previous monitoring data.
				SS(mg/L)	17.00	16.26		Remarks/ Other Obs:	Removal of TWCR4 under Contract HK/2009/02 was conducted on the monitoring date. Location of the construction area was at downstream of monitoring station RW21-P789 during the monitoring period and contractor mitigation measure including the use of slit curtain and installation of slit screen was general in order. In view of the above and considering transition period from wet season to dry season, it is considered the exceedance was not related to Project work. No exceedance was recorded on the subsequent monitoring on 31 August 2018 Floot disk.
X 18W030	19-Sep-18	Mid-ebb	RW21-P789	DO(mg/L)	4.90	3.17	2.63	Possible reason:	Natural variation or changes of water quality in the vicinity of water quality monitoring station. Transition of action and limit level from wet season to dry season.
				Turbidity(NTU)	10.49	10.01	11.54	Action taken/ to be taken:	Immediate repeated in-situ measurement to confirm the exceedances. Checked with Contractor works and reviewed previous monitoring data.
				SS(mg/L)	6.50	16.26		Remarks/ Other Obs:	Saw cutting of D-Wall at TWCR under Contract HK/2009/02 was conducted on the monitoring date. Location of the construction area was at downstream of monitoring station RW21-P789 during the monitoring period and contractor mitigation measure including the use of silt curtain and installation of silt screen was general in order. In view of the above and considering transition period from wet season to dry season, it is considered the exceedance was not related to Project work. No exceedance was recorded on the subsequent monitoring on 19 September 2018 Flood tie.
X 18W031	21-Sep-18	Mid-ebb	RW21-P789	DO(mg/L)	5.16	3.17	2.63	Possible reason:	Natural variation or changes of water quality in the vicinity of water quality monitoring station. Transition of action and limit level from wet season to dry season.
				Turbidity(NTU)	10.31	10.01	11.54	Action taken/ to be taken:	Immediate repeated in-situ measurement to confirm the exceedances. Checked with Contractor works and reviewed previous monitoring data.
				SS(mg/L)	9.50	16.26	19.74	Remarks/ Other Obs:	Saw cutting of D-Wall at TWCR under Contract HK/2009/02 was conducted on the monitoring date. Location of the construction area was at downstream of monitoring station RW21-P789 during the monitoring period and contractor mitigation measure including the use of silk curtain and installation of silk screen was general in order. In view of the above and considering transition period from wet season to day season, it is considered the exceedance was not related to Project work. No exceedance was recorded on the subsequent monitoring on 21 September 2018 Flood tide.
X 18W032	21-Sep-18	Mid-ebb	WSD19	DO(mg/L)	5.29	3.17	2.63	Possible reason:	Natural variation or changes of water quality in the vicinity of water quality monitoring station. Transition of action and limit level from wet season to dry season.
				Turbidity(NTU)	10.96	10.01	11.54	Action taken/ to be taken:	Immediate repeated in-situ measurement to confirm the exceedances. Checked with Contractor works and reviewed previous monitoring data.
				SS(mg/L)	5.00	16.26	19.74	Remarks/ Other Obs:	No marine construction activity under Contract HK/2012/08 was conducted on the monitoring date. In view of the above and considering transition period from wet season to dry season, it is considered the exceedance was not related to Project work.
X_18W033	21-Sep-18	Mid-flood	WSD19	DO(mg/L)	5.11	3.17	2.63	Possible reason:	Natural variation or changes of water quality in the vicinity of water quality monitoring station. Transition of action and limit level from wet season to dry season.
				Turbidity(NTU)	13.40	10.01	11.54	Action taken/ to be taken:	Immediate repeated in-situ measurement to confirm the exceedances. Checked with Contractor works and reviewed previous monitoring data.
				SS(mg/L)	8.00	16.26	19.74	Remarks/ Other Obs:	No marine construction activity under Contract HK/2012/08 was conducted on the monitoring date. In view of the above and considering transition period from wet season to dry season, it is considered the exceedance was not related to Project work.
X_18W034	24-Sep-18	Mid-flood	RW21-P789	DO(mg/L)	5.42	3.17	2.63	Possible reason:	Natural variation or changes of water quality in the vicinity of water quality monitoring station. Transition of action and limit level from wet season to dry season.
				Turbidity(NTU)	10.49	10.01	11.54	Action taken/ to be taken:	Immediate repeated in-situ measurement to confirm the exceedances. Checked with Contractor works and reviewed previous monitoring data.
				SS(mg/L)	7.50	16.26	19.74	Remarks/ Other Obs:	Saw cutting of D-Wall at TWCR under Contract HK/2009/02 was conducted on the monitoring date and contractor mitigation measure including the use of silt curtain and installation of silt screen was general in order. In view of the above and considering transition period from wet season to dry season, it is considered the exceedance was not related to Project work.
X 18W035	26-Sep-18	Mid-ebb	RW21-P789	DO(mg/L)	5.02	3.17	2.63	Possible reason:	Natural variation or changes of water quality in the vicinity of water quality monitoring station. Transition of action and limit level from wet season to dry season.
				Turbidity(NTU)	12.95	10.01	11.54	Action taken/ to be taken:	Immediate repeated in-situ measurement to confirm the exceedances. Checked with Contractor works and reviewed previous monitoring data.
				SS(mg/L)	10.50	16.26	19.74	Remarks/ Other Obs:	Saw cutting of D-Wall at TWCR under Contract HK/2009/02 was conducted on the monitoring date. Location of the construction area was at downstream of monitoring station RW21-P789 during the monitoring period and contractor mitigation measure including the use of silt curtain and installation of silt screen was general in order. In view of the above and considering transition period from wet season to dry season, it is considered the exceedance was not related to Project work. No exceedance was recorded on the subsequent monitoring on 26 September 2018 Flood tide.



Lam Geotechnics Limited

- ·	ls .		l	In	l			le u e	
Ref no.	Date	Tidal	Location	, ,				Follow-up action	
X_18C004	14-Sep-18	Mid-ebb	P1	DO (mg/L)	5.36	3.02	2.44	Possible reason:	Natural variation or changes of water quality in the vicinity of water quality monitoring station. Transition of action and limit level from wet season to dry season.
				Turbidity (NTU)	11.95	11.35	12.71	Action taken/ to be taken:	Immediate repeated in-situ measurement to confirm the exceedances. Checked with Contractor works and reviewed previous monitoring data.
				SS (mg/L)	14.00	18.42		Remarks/ Other Obs:	No marine construction activity was conducted under Contract HK/2012/08 on the monitoring date. In view of the above and considering transition period from wet season to dry season, it is considered that the exceedance was not related to Project works.
X_18C005	14-Sep-18	Mid-ebb	P4	DO (mg/L)	5.06	3.02	2.44	Possible reason:	Natural variation or changes of water quality in the vicinity of water quality monitoring station. Transition of action and limit level from wet season to dry season.
				Turbidity (NTU)	11.42	11.35	12.71	Action taken/ to be taken:	Immediate repeated in-situ measurement to confirm the exceedances. Checked with Contractor works and reviewed previous monitoring data.
				SS (mg/L)	13.00	18.42	27.54	Remarks/ Other Obs:	No marine construction activity was conducted under Contract HK/2012/08 on the monitoring date. In view of the above and considering transition period from wet season to dry season, it is considered that the exceedance was not related to Project works.
X_18C006	26-Sep-18	Mid-ebb	P1	DO (mg/L)	5.55	3.02	2.44	Possible reason:	Natural variation or changes of water quality in the vicinity of water quality monitoring station. Transition of action and limit level from wet season to dry season.
				Turbidity (NTU)	15.26	11.35	12.71	Action taken/ to be taken:	Immediate repeated in-situ measurement to confirm the exceedances. Checked with Contractor works and reviewed previous monitoring data.
				SS (mg/L)	14.00	18.42	27.54	Remarks/ Other Obs:	No marine construction activity was conducted under Contract HK/2012/08 on the monitoring date. In view of the above and considering transition period from wet season to dry season, it is considered that the exceedance was not related to Project works.

Appendix 9.1

Complaint Log

Environmental Complaints Log

Complaint Log No.	Date of Complaint	Received From and Received By	Location of Complainant	Nature of Complaint	Out	tcome	Status
100321a	21/3/2010	ICC Case no. 1-224618029, Ms. Tsang	Location near Tin Hau	Complaint regarding the loud noise and dark smoke in the course of dredging works on 21 March 2010 (Sunday).	1)	A valid Construction Noise Permit no. GW-RS0119-10 was granted from EPD since 18 th Feb. 2010 for the dredging works which carry out at area for North Point Reclamation.	Closed
					2)	Officer from Marine Department, Police and EPD's officer attended the scene for inspection and investigation.	
					3)	The Contractor (CHEC-CRBC JV) strictly comply all the conditions in CNP and take all mitigation measures in order to minimize the potential impacts to surrounding sensitive receivers. A formal letter was issued out by CHEC-CRBC JV and to explain the status of the recent construction activities.	
					4)	No limit level exceedance was recorded on the noise measurement during day time and evening time noise measurement on 23 March 2010. Additional restrict hours noise monitoring at Causeway Bay Community and City Garden was conducted on 5 April 2010 (Public Holiday). No limit level exceedance was recorded in the monitoring.	
					5)	No further complaints were received from Mr. Tsang in the reporting month. The complaint is considered closed.	
100321b	21/3/2010	Unknown	breakwater of the	A public complaint and enquiry regarding loud noises emanated from dredging activities on 21/3/2010 (Sunday) until 2220 hours and between 1920-1946 hours in the evening of 22 March		A valid Construction Noise Permit no. GW-RS0119-10 was granted from EPD since 18 th Feb. 2010 for the dredging works at area for North Point Reclamation during general holidays including Sunday between 0700-2300 hours and any day not being a general holiday between 1900-2300hours. It is complied with the condition of CNP.	Closed
				2010(Monday).	2)	Officer from Marine Department, Police and EPD's officer attended the scene for inspection and investigation.	
					3)	No limit level exceedance was recorded on the noise measurement during day time and evening time noise measurement on 23 March 2010. Additional restrict hours noise monitoring at Causeway Bay Community and City Garden was conducted on 5 April 2010 (Public Holiday). No limit level exceedance was recorded in the monitoring.	
					4)	No further complaints were received in the reporting month. The complaint is considered closed.	

am	Lam Gootochnic
-	Lam Geotechnic

Complaint Log No.	Date of Complaint	Received From and Received By	Location of Complainant	Nature of Complaint	Out	tcome	Status
100504	4/5/2010	Public complainant received by ICC (ICC case: 1-	Watson Road	Complaint on the noise nuisance due to the large scale of dredging machine (face to Island East Corridor) in particular the	,	Contractor for HY/2009/11 was granted valid Construction Noise Permit no. GW-RS0119-10 for their dredging works. Contractor has implemented mitigation measures to reduce the working hour not later than 2230.	Closed
		233384048)		hours 1900 to 0800 and request to reduce the noise level.	2)	According to RSS 's record, no more daytime and night time dredging since the departure of the split hopper barge from the workplace on 29 April 2010 at 1900 hrs to 5 May 2010.	
				3)	No further complaints were received in the reporting month. The complaint is considered closed.		
100731 31/7	31/7/2010	Mr. Lee received by ICC (CC Case: 1-250702681)		due to the dredging works.	1)	Contractor for HY/2009/11 was granted valid Construction Noise Permit no. GW-RS0371-10 for their dredging works.	Closed
				operated concurrently.	2)	There was only 1 grab dredger operated by Contractor within NPR project site area for dredging works.	
					3)	No noise exceedance was recorded at noise monitoring station at Victoria Centre on 27 July and 3 August 2010 during daytime and evening time period.	
					4)	It is considered as invalid from the EP and CNP point of view. $ \\$	
100812	12/8/2010	Mr. Wong, Harbour Heights (Management) Ltd.	rbour Heights anagement)	Management office received their resident complained on the noise nuisance from the dredging works at the marine	1)	Contractor for HY/2009/11 was granted valid Construction Noise Permit no. GW-RS0371-10 for their dredging works. Contractor has implemented mitigation measures to reduce the working hour not later than 2230.	Closed
				works area adjacent to the Harbour Height during the period from 0700 to 2200.	2)	No noise exceedance was recorded at noise monitoring station at Victoria Centre on 10 and 17 August 2010 during daytime and evening time period.	
						It is considered as invalid complaint. No further complaints were received in the reporting month. The complaint is considered closed.	



Complaint Log No.	Date of Complaint	Received From and Received By	Location of Complainant	Nature of Complaint	Out	tcome	Status
101108	8/11/2010	Mr. Nip received by ICC (CC Case)	Sai Wan Ho	Visual concern around the seaside silt screen outside the WSD freshwater intake pump at Sai Wan Ho (Monitoring station ref no WSD15)	1)	Contractor for HY/2009/11has been regular checked of condition and removal of trapped rubbish before the dismantling of the floating silt screen to be replaced by wall mount silt screen.	Closed
				Station fer no w3D13)	2)	Follow-up action had been immediately carried out to check and clear the floating refuse around the seaside silt screen after receipt of the complaint.	
					3)	Removal of seaside silt screen outside the WSD freshwater intake (WSD15) by contractor HY/2009/11 was checked and confirmed dated 9 November 2010. Silt screen has been deployed into the existing steel frame at WSD15 for the protection of WSD salt water intake.	
101110	10/11/2010	Mr. Wong, Harbour Heights (Management) Ltd.	Harbour Heights	Management office received their resident complained on the noise nuisance from the power mechanical equipment during the 0700 to 2200hrs		Contractor for HY/2009/11 was granted valid Construction Noise Permit no. GW-RS0870-10 for their dredging works during evening time. Contractor has implemented mitigation measures to reduce the working hour not later than 2230.	Closed
					2)	No noise exceedance was recorded at noise monitoring station at Victoria Centre on 4 and 10 November 2010 during daytime and evening time period.	
					3)	It is considered as invalid complaint. No further complaints were received in the reporting month. The complaint is considered closed.	
101203	3/12/2010, 01:45a.m.	2010, The resident of	North Point	Bad odour was generated from the dredging plant off North Point	1)	The first investigation was carried out by Marine Department patrol in the morning on 3 Dec 2010 at around 10:00 and revealed that a few working barges were anchoring in the vicinity without carrying out dredging work.	Closed
			ent		2)	A further specific investigation inspection on contractor's backhoe barge in the vicinity of City Garden was jointly conducted with Engineer Representatives (AECOM/RSS), and ET on 8 Dec 2010 at 11:30. No bad odour was noted during the investigation.	
					3)	Routine dredging operation of the backhoe barge was performed during the jointed investigation inspection and it was revealed that no bad odour was attributed by the dredged materials inspected.	
101206	6/12/2010	Ms Lui, the resident of 27/F, Block 10, City	City Garden, North Point	Two barges were generating noise at 22:00 on 6 December 2010 in which the noise from	1)	ET confirmed the following information with resident site staff on the complaint: • It was referred to the filling operation at North Point	Closed



Complaint Log No.	Date of Complaint	Received From and Received By	Location of Complainant	Nature of Complaint	Outcome	Status
		Garden by ICC (ICC case: 1-266039336)		filling operation was louder than the traffic noise & visual impact was generated due to the spotlight pointing directly to the complainant flat, suspected the filling operation was part of Wanchai Development Phase II; Complainant also raised the same complaint to District Councillor, Mr. Hui on 7 Dec 2010 regarding the night-time noise and suspected earlier start of work at 06:30. Complaint also requested for limiting the plant operating hours from 09:00-21:00.	Reclamation of Central Wan Chai Bypass site area instead of part of Wanchai Development Phase II; • Two derrick barges were in operation at the time of complaint for placing 400 rockfill onto the excavation trench and for levelling the formation level to receive the pre-cast caisson seawall; • Flood light on the control mast of derrick barge have no lighting shields for the prevention of glare of flood lights; • No starting work on 7 Dec 2010 at 0630hours. 2) PME used in restricted hours were checked and confirmed compliant with valid CNP no. GW-RS0870-10. The noise level recorded on 6 Dec 2010 was complied with the noise criteria during restricted hour; 3) It was found that the occasional noise nuisance might be caused by the hitting or scratching onto the rock surface during loading down the grab onto the Grade 400 rockfill; 4) The absence of the lighting shields at flood light results in visual glare to the complainant at night-time. 5) Contractor was advised to minimize the finishing time of placing Grade 400 rockfill at 2100hrs and switch off all unnecessary flood lights apart from the light for the safety and security purpose; 6) No further complaint was received after implementation of proposed measures	
110415	15/04/2011	The resident, Mr Law at Victoria Centre by ICC (ICC#1- 281451236)	North Point	A dust generation and a concern of mosquitoes breeding complaint in which suspected the filling operation was part of North Point Reclamation.	 The concerned stockpile was a working stockpile under Contract HY/209/15 and was covered at night time after work. Water spraying on the haul road and potential dust generating material at least 4 times a day was conducted by contractor that complies with the requirement. It is considered invalid but preventive actions can be taken because the stockpile is relatively large and easily visible by complainant. It was recommended that increasing the frequency of water spraying shall be conducted to all potential dust generating materials and activities. Besides, Contractor should consider to cover the idle part of the stockpile The concern of mosquitoes breeding is out the scope of EM&A, the follow-up action is not reported in this monthly EM&A report. 	Closed



Complaint Log No.	Date of Complaint	Received From and Received By	Location of Complainant	Nature of Complaint	Out	come	Status
110419	19/04/2011	Ms Chiu at Victoria Centre at Victoria Centre by ICC (ICC# 1- 272874759)	North Point	The episode of night noise on 19/4/11 and 20/4/11 at 2:50 am and the noise lasted for 30 minutes per night.	''	According to the RSS's record, there was no construction works undertaken under the EP-356/2009 during the concern time period. There was no abnormal real-time noise monitoring data recorded in RTN1 - FEHD Hong Kong Transport Section	Closed
					3)	Whitefield Depot which is next to the Victoria Centre. It is considered as invalid complaint under this Project.	
110617	9/06/2011	Mr. Law from Victoria Centre Management	North Point	An odour nuisance suspected generating from the discharge point - Channel T at Watson	''	The complaint was received by ET on 13 Jun 2011. During the weekly site inspection on 7 and 17 June 2011, there was no any odour impact detected in the site area.	Closed
		Office		Road in part of the site area was related to CWB under Contract no. HY/2009/11	2)	According to the site record, there was muddy water discharged from the unknown source at upstream of Channel T during heavy rainstorm. No any site surface runoff to the Channel T and out of site boundary was observed in the inspection.	
					3)	In order to prevent muddy water washing out to the water body under heavy rainstorm, a silt curtain was installed at the outfall of the channel by Contractor. ET confirmed with the Resident Site Staff that a silt curtain was installed at the outfall of the channel to prevent muddy water washing out to the water body under heavy rainstorm. Besides, regular cleaning of refuse in the channel has been conducted by Contractor.	
					4)	A further site investigation on 28 June 2011 revealed that no odour nuisance was detected at the upstream of the Channel T and no source of odour nuisance was identified at site. As such, it was concluded that the source of odour nuisance was not related to the Project works.	
						Although no source of odour nuisance was identified at site, the muddy water and dirt from the unknown source at upstream of Channel T may cause a potential smell during low tide and low water flow. Contractor was reminded to remove the silt curtain at the channel on non-rainy day so as to avoid the accumulation of the sediment and dirt in the water channel.	



Complaint Log No.	Date of Complaint	Received From and Received By	Location of Complainant	Nature of Complaint	Out	come	Status
110709	09/07/2011	Mr. Au from City Garden Management Office	North Point	A complaint letter to Contractor HY/2009/11 was raised by Cayley Property Management Limit on 9 July 2011 regarding a series of pump breakdown events at seawater intake of City Garden on 4, 6, 7 and 8 July 2011. A lot of rubbish such as plastic bags, nylon bags, nylonwire mesh was observed sucking from the seawater intake at the seawater front of Block 7 of City Garden affecting the operation of seawater pump plant.	1) 2) 3)	Contractor conducted formation works for installation of caisson seawall at C27, C28, C29 and C30 on 4, 6, 7 and 8 July 2011 and no dredging work was conducted during this time period Water mitigation measures of an 80m long silt curtain at the site boundary in front of City Garden Relocation of silt curtain and silt curtain at the outfall of the channel were provided and maintained to accommodate the site works. All vessels are equipped with rubbish collection facilities and disposed the rubbish regularly. Also, daily cleaning actions had been taken by contractor to minimize floating refuse within the site boundary. Moreover, it has been reported several times that discharged from outfall pipeline outside the site boundary near the intake of the pump maybe considered as another source of rubbish generation.	Closed
					4)	Referring to the record provided by Cayley Property Management Limit, the trapped rubbish was unlikely generated from the construction works. It was considered that complaint is invalid and not related to project.	
110710	09/07/2011	Complainant by ICC (ICC no. 1-301520309	North Point	It was received at 00:56 on 10 July 2011. There was complained a derrick barge unloading rockfill material off the shore facing the Harbour Grant HK Hotel causing noise nuisance.	1)	ET confirmed with the Resident Site Staff that the complaint was referred to Contract HY/2009/15 for the loading and unloading of fill material at two barges operation in the sea at around 300m adjacent to Island Eastern Corridor (Oil Street Chainage) where is outside the Site of HY/2009/15 in the period of around 19:45 on 9 July to 1:00 on 10 July 2011.	Closed
					2)	The material loading and unloading operation processed in restricted hours was checked without a valid CNP. It was found that the operation was due to an unexpected water leakage of the hopper barge and considered an incident.	
					3)	According to the incident report provided from RSS on 20 July 2011, around 7:30 pm the barge S22 was inclined slightly and slightly water leakage might occur. Due to marine safety concern, the hopper barge would open the hopper to release the contained materials in order to reduce the weight and stabilize the barge. In consider of slight water leakage, the operator decided to use the nearby Derrick Barge ST32 to help for unload the general fill materials first and the unloading operation was started at around 7:45pm, and end at around 1:00 am. Contractor was reminder to provide frequent check of vessel condition	



Complaint Log No.	Date of Complaint	Received From and Received By	Location of Complainant	Nature of Complaint	Out	come	Status
						so as to prevent recurrent by barge defect	
110723a	23/07/2011	Ms. Law at Victoria Centre by ICC no. 1- 303887687	Department published a notice in their Management Office about construction works will be conducted from 0700 hours to 2300 hours during July to December 2011 including	Saturday, Sunday and public	1) 2) 3)	It was referred by AECOM to ET on 28 July 2011 RSS confirmed that the notice was prepared by Victoria Centre's Management office to their resident and the advice was only given on the extension construction works (for Contract HY/2009/15) to 7am-9pm from Monday to Saturday except Public Holidays and Sundays. As a mitigation measure to minimize the noise nuisance in the vicinity of the residents, rock breaking activities will be	
					4)	started at 8am and is expected to be completed by mid-August 2011. No noise exceedance was recorded at construction noise monitoring station at Victoria Centre on 19 and 25 July 2011 during daytime while breaking and excavation works were undertaken during monitoring.	Closed
		5)	In conclusion, it was related to the construction works under Contract HY/2009/15 and mitigation measure was provided. The complainant was satisfied with the arrangement and no further complaint was received after proposed measures.				
110723b	23/07/2011	Ms. Yau at Block	North Point	Reclamation work was conducted at Causeway Bay	1)	It was referred by AECOM to ET on 8 August 2011	
		2, Victoria Centre by ICC no. 1- 304013959		conducted at Causeway Bay Typhoon Shelter at 7am on 23 July 2011. She complained that the works shall be started later to minimize the noise nuisance	2)	With reference to the construction noise monitoring at Vitoria Centre, no exceedance was recorded on 19 and 25 July 2011 during daytime while breaking and excavation works were undertaken during monitoring	
				to the vicinity of the residents in early morning	3)	As a mitigation measure to minimize the noise nuisance in the vicinity of the residents, rock breaking activities will be started at 8am and is expected to be completed by mid- August 2011.	Closed
					4)	In conclusion, it was related to the construction works under Contract HY/2009/15 and mitigation measure was provided. The complainant was satisfied with the arrangement and no further complaint was received after proposed measures.	
110727a	27/07/2011	Mr. Law from Victoria Centre Management Office by ICC no. 1-304616162	North Point	It was complained by Mr. Law from Victoria Centre Management Office on 27 July 2011 regarding construction noise generated by the construction operations of	1) 2) 3)	It was referred by AECOM to ET on 28 July 2011 RSS confirmed to start the rock breaking activities for Contract HY/2009/15 at 8am as a mitigation measure to minimize the noise nuisance in the vicinity of the residents. No noise exceedance was recorded at construction noise	Closed



Complaint Log No.	Date of Complaint	Received From and Received By	Location of Complainant	Nature of Complaint	Out	come	Status
				Central-Wanchai Bypass at noon rather than in morning at 7am.		monitoring station at Victoria Centre on 25 July and 4 August 2011 during daytime while breaking and excavation works were undertaken during monitoring.	
					4)	In conclusion, it was related to the construction works under Contract HY/2009/15 and mitigation measure was provided. No further complaint from complainant was received after proposed the mitigation measure.	
110727b	27/07/2011	Ms. Chiu by ICC	North Point	Noise nuisance from the excavation works for the	1)	It was referred by AECOM to ET on 28 July 2011	
		no.1-304615409		excavation works for the Highways Department adjacent to the Victoria Centre was conducted from 7am	2)	With reference to the construction noise monitoring at Vitoria Centre, no exceedance was recorded on 25 July and 4 and 10 August 2011 during daytime while breaking and excavation works were undertaken during monitoring.	
_		2011			3)	As a mitigation measure to minimize the noise nuisance in the vicinity of the residents, rock breaking activities will be started at 8am.	
	08/08/2011					4)	However, complainant did not satisfy with the response on the noise nuisance from the rock-breaking during morning in front of Victoria Centre and then further complaint via 1823 on 7 August 2011.
					5)	Highways contacted the complainant on 15 August 2011 that the noisy rock breaking operation had been completed.	
					Ren	marks: There will be counted as two complaints in this complaint log.	
110810	10/08/2011	Mr. Yip by ICC	North Point	Muddy water was discharged	1)	It was referred by AECOM to ET on 17 August 2011.	Closed
		no. 1 – 306740207	rain. The environment protection measures were n	near Oil Street during heavy rain. The environmental protection measures were not good enough and are needed to	2)	Confirmed with RE, Muddy water was caused by a heap of earth being washed to the sea by heavy rain. The heap of earth was referred as a small stockpile placed close to the seafront in front of Oil Street within the site area under handover transition period from contract HY/2009/11 to contract HY/2009/19. The necessary mitigation measures to protect the small stockpile against rainfall were missing at the time of complaint.	
					3)	Due to the missing of mitigation measures to protect the small stockpile during handover transition period, loose material was washed into the harbour when heavy rain came. Muddy water was formed and dispersed in the sea that caused the water quality and visual concern to the public. The complaint was considered as valid. Contractors were advised to relocate the loose materials	



Complaint Log No.	Date of Complaint	Received From and Received By	Location of Complainant	Nature of Complaint	Out	tcome	Status
						away from the coastline as far as practicable. Any loose material placed which needed to be placed near the coastline shall be properly compacted or covered as appropriate. To avoid any further environmental deficiency, Contractors shall ensure all necessary environmental mitigation measures will not be missing during site area handover.	
110826	26/08/2011	Grand Hyatt and a complainant by	Wan Chai	Construction noise and vibration nuisance generated from the works at Convention Avenue and inside the HKCEC1		Confirmed with the Resident Site Staff that the construction works were referred to the Contractor HK/2009/01.	
		ICC		reclamation area.	2) The and	The Excavator mounted breaker at Convention Avenue and Drilling rig at HKCEC1 reclamation area were the dominant construction noise source during this period.	
			mounted breaker at Convention Avenue were temporary suspended after received the complaint. 4) Investigation revealed that the erected noise barric cantilevered movable noise barrier for the drilling the movable noise barrier for the excavator movable noise barrier for the excavator movable noise screening. 5) Contractor was advised to avoid concurrent operation construction plants at site. Further enhancement of movable noise barriers at HKCEC1 and providing not enclosure for the excavator mounted breaker at Convention Avenue are needed. 6) Further site investigation and checking on 31 August 7 September 2011 revealed that the implemented not mitigation measures were in proper and minimize the		3)	The drilling rig at HKCEC1 reclamation area and excavator mounted breaker at Convention Avenue were then temporary suspended after received the complaint.	
					4)	Investigation revealed that the erected noise barrier (4m cantilevered movable noise barrier for the drilling rig and 1m movable noise barrier for the excavator mounted breaker) were not located close to the plants to provide adequate noise screening.	Closed
				movable noise barriers at HKCEC1 and providing noise enclosure for the excavator mounted breaker at			
					6)	Further site investigation and checking on 31 August and 7 September 2011 revealed that the implemented noise mitigation measures were in proper and minimize the noise impact.	
110826A	26/08/2011	A complaint letter from Mr.	North Point	Harbor front adjacent to their cooling water intake suction which caused 3 times of	1)	It was referred by AECOM to ET on 29 August 2011. Confirmed with the Resident Site Staff that the	Closed
		Au of Cayley Property of City		system breakdown of the sea water pump on 9, 22 and 25		 construction works were referred to the Contractors HY/2009/11 and HY/2009/19. 	
		Garden		August 2011.		The pump is located on the site area of HY/2009/19	
						 A temporary garbage defender was installed on 23 July 2011 by HY/2009/11 and the shape of the defender was adjusted on 8 August 2011 in order to excluse the outfall. 	
						 An ad hoc inspection of the effectiveness of garbage defender was conducted with RSS (CWB project 	

Complaint Log No.	Date of Complaint	Received From and Received By	Location of Complainant	Nature of Complaint	Out	come	Status
						team), contractor of HY/200911 and HY/2009/19 and IECon 29 August 2011. Inspection report of it was submitted to RSS on 19 September 2011.	
						 Daily cleaning near the water intake was conducted twice a day by contractor HY/2009/19. 	
						 In response to City Garden request, the contractors have set up the temporary garbage defender in function and collect the floating refuses, but cannot eliminate all refuses, in particular the refuse coming from the seabed 	
					2)	According to the complaint letter from Cayley Property, the outcomes of the preventive measures were not complying wih their expectation.	
					3)	During on-site inspection, floating refuses observed occasionally outside the garbage defender. No conclusion could be made for the source of these floating refuses. On the other hand, some of the refuses were observed floating behind the garbage defender during investigation.	
					4)	All daily cleaning actions had been taken by contractor to minimize floating refuse inside the construction site.	
					5)	It was noted that the cooling water intake was accessible to the public. As such, fish breeding and fishing activities were observed even though a notice has already hoisted. Also, tripping of rubbish by the passers-by could result in a lot of rubbish accumulated around the intake point.	
					6)	Referring to the record provided by CPML, there were a lot of nylon/ plastic bags and nylon wire mesh that matched those rubbishes generated from the public activities.	
					7)	Contractors have fulfilled the requirement of site cleanness and no exceedance was recorded during Water Quality Monitoring. It is consider the cause of this complaint is not related to project and environmental issue in this project as well. No more complaint received after ad-hoc inspection	
111014	14/10/2011	The complainant,	Wan Chai	The polluted fumes and exhaust from the excavation by	1)	RSS notified ET to carry out investigation on 17 October 2011.	Closed
		Ms. Tam complained via hotline 1823		sub-contractor of CEDD on pedestrian way outside no.25 Harbour Road (in front of the Harbour Centre)	2)	ET confirmed with the Resident Site Staff that the location of the excavator was within site area of Contract no. HK/2009/02 undertaking the water cooling main reprovision works along the Harbour Road. The plants including the excavator have been checked before using	

Complaint Log No.	Date of Complaint	Received From and Received By	Location of Complainant	Nature of Complaint	Outcome	Status
					at the site. However, the polluted fumes and exhausted from the excavator was caused due to insufficient maintenance of the plant after using at site. 3) After receiving the complaint, the excavator was then removal off-site for checking and maintenance works on 17 October 2011. 4) Contractor was reminded to enhance regular checking and maintenance to all plants at site. 5) RSS has replied to the complainant on the arrangement of the measures taken on 17 October 2011. Complainant was satisfied with the response and follow-up action taken by the Contractor.	
111104	04/11/2011	Mr. Liu from LCSD complained via Contractor Complaint Hotline	Wan Chai	Complain about a tree near the site of pipe installation works outside Wan Chai Swimming Pool at Harbour Road, the status is not healthy and roof ball of two trees inside the site near Renaissance Hong Kong Harbour View Hotel at Convention Avenue were half cut.	 ET confirmed with the Resident Site Staff that A tree near the site of pipe installation works outside Wan Chai Swimming Pool at Harbour Road is the Tree no. TA1122 under Contract no. HK/2009/02. Leaves of a branch of this tree were shrivelled. Two trees inside the site near Renaissance Hong Kong Harbour View Hotel at Convention Avenue are the tree nos. A160 and A161 under Contract no. HK/2009/01. Part of roof ball of these two trees was covered by the metal plate. Independent Tree Specialists for these two inspected the trees. Contractor HK/2009/01 has taken the measure as recommend downgrading the soil level around the trunk base. Reinstating of the ground works will be conducted in mid-December 2011. For the tree no. TA1122 under Contract no. HK/2009/02, the brown leaves were removed and fenced the tree with orange net is provided to prevent damage of tree trunk by construction works. The distance between the tree and the edge of the trench is kept approximate 2m. Two Contractors were reminded to carry out regular watering to the trees within their site area. 	Closed
111106	06/11/2011	Police officer	Wan Chai	Construction noise generated from the site at about 6:30 a.m on 6 November 2011 and require to stop the machine operation	According to the information reported by Contractor, one BC cutter and hoist were operated for Diaphragm Wall construction of Shatin-Central Link to inspect bentonite pipes and ensure no damages and all the joints are tightened in good position. Then, the subcontractor for Diaphragm wall, SAMBO Korean foreman stopped the engine of the BC cutter immediately. The police officer recorded the details and HKID number of the foreman and then left. Due to the different language communication between the police officer and the Korean foreman, no	Closed

Date of Complaint	Received From and Received By	Location of Complainant	Nature of Complaint	Out	come	Status
				2)	CNP was checked by the police officer. ET confirmed with the Resident Site Staff that same issue was also raised out by RSS at about 7:00a.m on the same day. Besides, it was confirmed that there is no valid Construction Noise Permit for the conducted construction works in the period between 2300 and 0700.	
				3)	Due to insufficient communication between Contractor HK/2009/01 and their Korean Sub-contractor, Korean Sub-contractor had not notified to Contractor before carrying out the inspection of the BC cutter, hoists and bentonite pipes at about 6:00a.m to ensure no damages and all the pipe joints should be tightened and in good position.	
				4)	Contractor was advised to enhance the communication between Contractor and sub-contractor and provide sufficient environmental training to all foreman and operators on restricted hour operation. Futhermore, Construction Noise Permit should be checked and in place for the construction works during restricted hour	
				5)	This complaint was considered in relation to the conducted construction works during restricted hours without valid Construction Noise Permit. No more construction works were conducted during night time period. The construction works will be conducted in accordance with the time period stated in valid CNP. This complaint will be kept in view of any follow-up action from the relevant government activities.	
05/04/2012	N/A	North Point	noise from construction sites of CBTS was observed daily before	2)	RSS notified ET on 5 April 2012. ET confirmed with the Resident Site Staff that no piling works were performed during the concerned period. After reviewing the results of noise monitoring (M2b and M3a), no exceedance was recorded during daytime period and the noise level was below 75dB(A). Site inspection for HY/2009/15 was conducted on 10 April 2012. The condition of noise mitigation measures around CBTS was found satisfactory. RSS confirmed that no pilings were performed during the concerned period. The major works included drilling, diaphragm wall construction and excavations. HyD made a reply to the complainant on 16 April 2012 via	Closed
	Complaint	Complaint and Received By	Complaint and Received By Complainant	O5/04/2012 N/A North Point A complaint regarding excessive noise from construction sites of CBTs was observed daily before 7:30am except on public holidays, and the noise source was mainly from piling works. The complainant requested that construction works should start after 8:30am to avoid nuisance to nearby residents and a	Complaint and Received By Complainant 2) 3) 05/04/2012 N/A North Point A complaint regarding excessive noise from construction sites of CBTS was observed daily before 7:30am except on public holidays, and the noise source was mainly from piling works. The complainant requested that construction works should start after 8:30am to avoid nuisance to nearby residents and a speedy follow-up and reply.	CNP was checked by the police officer.

Complaint Log No.	Date of Complaint	Received From and Received By	Location of Complainant	Nature of Complaint	Outcome	Status
,	·				from the above works, the Contractor had erected temporary noise barriers and provided noise blankets on plants. RSS would continue to work with the Contractor on the effectiveness of the environmental mitigation measures implemented on site. No further complaint was received after the response.	
130308	06/03/2013	ICC Case#1- 407181502	Tin Hau	A complaint regarding the dropping of fine rock material into surrounding waterbody was observed during rock breaking operation with two excavators in active operation at the Eastern Breakwater of Causeway Bay Typhoon Shelter near the North Point lighthouse.	1) RSS notified ET on 8 March 2013	Closed
140612	12/06/2014	EPD ref: EP/860/F2/24 Annex IV	Wan Chai	The complaint is regarding to the water quality of the waterfront outside the Hong Kong Academy for Performing Arts Theatre Block, where a large piece of muddy water was found.	letter from EPD (ref: EP/860/F2/24 Annex IV) was received by ET on 13 June 2014.	Closed

Complaint Log No.	Date of Complaint	Received From and Received By	Location of Complainant	Nature of Complaint	Out	come	Status
	·		•		3)	the dispersion was observed partly extended beyond the outermost layer silt curtain at 1000hrs. Immediate follow up action was requested. It is considered that Contractor's mitigation measures would require further review on the effectiveness to avoid seepage of muddy dispersion such as regular diver inspection check and daily visual checking of silt curtains. Additional silt curtain at marine access zone was installed by Contractor on 12 June 2014 and the double layer silt curtain were generally in order. Follow-up inspection was further conducted on 16 June 2014.	
140723	21/07/2014	ICC Case Ref:	Works area opposite to	The complaint is regarding to	1)	case was submitted to EPA via email on 18 June 2014. Construction noise impact referred by RSS was received	Final report
140/23	21/07/2014	2-341537112	Works area opposite to Ngan Tao Building	construction noise impact to the complainant who could not sleep due to work and machine at the project site opposite to the Ngan Tao Building.	3)	ET confirmed with RSS that horizontal cutting and removal of D-wall at Eastern, Southern and Northern side of TS2 was undertaken by Contractor of HY/2009/15 within Causeway Bay Typhoon Shelter before 23:00hrs on 20 July 2014 that total 3 numbers of derrick lighter and 3 numbers of saw cut machine were in operation, and removal of D-wall at Panel S30A-1 of TS2 was undertaken by Contractor of HY/2009/15 within Causeway Bay Typhoon Shelter around 00:25hrs to 00:56hrs on 21 July 2014 that total 1 number of derrick lighter was in operation. According to the relevant site records under Contract HY/2009/15, before 23:00hrs on 20 July 2014, horizontal cutting and removal of Diaphragm Wall at Eastern, Southern and Northern side of TS2 was conducted under HY/2009/15 within Causeway Bay Typhoon Shelter. Total 3 nos. of derrick lighter and 3 nos. of saw cut machine were in operation at the above period. From around 00:25hrs to 00:56hrs on 21 July 2014, removal of D-wall at Panel S30A-1 of TS2 was undertaken by Contractor of HY/2009/15 within Causeway Bay Typhoon Shelter. Total 1 no. of derrick lighter was found operating at the above period	(Issue1) issued on 31 July 2014. Further to complainant follow-up, Final report (Issue2) Issued on 12 Aug 2014.
					4)	It was considered the condition of CNP GW-RS0592-14 was not fulfilled by the Contractor of HY/2009/15. "From 00:25hrs to 00:57hrs on 21 July 2014, the PME(s) (1 no. of Derrick Lighter) on-site could not follow with any given PME grouping requirement(s) as stated in condition 3.a. and condition 3.d. in no. GW-RS0592-14."	



Complaint Log No.	Date of Complaint	Received From and Received By	Location of Complainant	Nature of Complaint	Outcome	Status
					Notwithstanding the above, according to the site recorded provided by the RSS, the derrick lighter was found malfunction at around 23:00hrs on 20 July 2014 while the diaphragm wall cutting procedure was incomplete. Under safety and navigation consideration, the completion of diaphragm wall removal was necessary and of imminent need. 5) The Contractor of HY/2009/15 was advised to review the construction sequence and emergency response procedure for construction activities during restricted hours and night time period to allow for sufficient buffer time for work completion such that the Construction Noise Permit would be followed. Furthermore, the Contractor of HY/2009/15 was suggested to conduct throughout checking of PME used on site prior to work commencement to minimize the potential malfunctioning of PME during the course of work which affect the duration of works.	
141016	14/10/2014	EPD Ref.: EP860/E2/24 Annex IV ICC complaint received by ET on 10 October 2014	Work site next to new Wan Chai Ferry Pier and opposite to Wan Chai Sports Ground.	Construction noise like piling works was heard on 14 October 2014 night until 23:45 hrs. It was suspected that the noise was emanated from the work site next to new Wan Chai Ferry Pier and opposite to Wan Chai Sports Ground.	A public complaint regarding construction noise impact referred by EPD was received by ET on 16 October 2014 (EPD Ref.: EP860/E2/24 Annex IV dated 16 October 2014). The complainant reported that construction noise like piling works was heard on 14 October 2014 night until 23:45 hrs. It was suspected that the noise was emanated from the work site next to new Wan Chai Ferry Pier and opposite to Wan Chai Sports Ground.	Interim investigation report submitted to EPD on 23 October 2014.
					ET confirmed with the Resident Site Staff that From 19:00hrs to 23:00hrs on 14 October 2014, dredging works was conducted under Contractor of HK/2009/02 at WCR3 Area. Total one grab dredger was in operation. Mitigation measures including provision of steel sheeting screening to the power generation part of the grab dredger was implemented by the Contractor of HK/2009/02. From 23:00 hrs to 05:00 hrs, dredging works was conducted under Contractor of HK/2009/02 at WCR3 Area. Total one grab dredger was in operation. Mitigation measures including provision of steel sheeting screening to the power generation part of the grab dredger was implemented by the Contractor of HK/2009/02.	Updated interim investigatio n with supplement ary information submitted to EPD on 17 November 2014

Complaint Log No.	Date of Complaint	Received From and Received By	Location of Complainant	Nature of Complaint	Outcome	Status
					From 23:00 hrs to 06:00hrs, panel replacement works was conducted under Contractor of HK/2009/02 at the Temporary Covered Walkway.	advised no further comment
					Total one scissor platform and two hand held drills (battery) were in operation.	on the updated interim
					From 23:00 hrs to 06:00hrs, trial pit works was conducted under Contractor of HK/2009/02 at Hung Hing Road.Total one crane lorry was in operation.	report and case closed on 27 Nov 2014.
					According to the relevant site records under Contract HK/2009/02, from 19:00hrs to 23:00hrs on 14 October 2014, dredging works was conducted under Contractor of HK/2009/02 at WCR3 Area. Total one grab dredger was in operation. Mitigation measures including provision of steel sheeting screening to the power generation part of the grab dredger was implemented by the Contractor of HK/2009/02.	
					From 23:00 hrs to 05:00 hrs, dredging works was conducted under Contractor of HK/2009/02 at WCR3 Area. Total one grab dredger was in operation. Mitigation measures including provision of steel sheeting screening to the power generation part of the grab dredger was implemented by the Contractor of HK/2009/02.	
					From 23:00 hrs to 06:00hrs, panel replacement works was conducted under Contractor of HK/2009/02 at the Temporary Covered Walkway. Total one scissor platform and two hand held drills (battery) were in operation. From 23:00 hrs to 06:00hrs, trial pit works was conducted under Contractor of HK/2009/02 at Hung Hing Road. Total one crane lorry was in operation.	
					In view of the above findings, no direct information associated with the noise concern was considered available.	

Complaint Log No.	Date of Complaint	Received From and Received By	Location of Complainant	Nature of Complaint	Outcome	Status
141110	07/11/2014	EPD Ref.: H05/RS/000278 15-14	Construction site at old Wan Chai Ferry Pier	Malodour of construction plant exhaust from the construction site at old Wan Chai Ferry Pier	A public complaint regarding odour concern referred by EPD was received by ET on 07 November 2014 (EPD Ref.: H05/RS/00027815-14 dated 10 November 2014).	Interim investigation report
		EPD complaint received by ET on 10 November		swimmers at Wan Chai Swimming Pool.	The complainant reported that Malodour of construction plant exhaust from the construction site at old Wan Chai Ferry Pier was scented that affecting the swimmers at Wan Chai Swimming Pool.	submitted to EPD on 17 November 2014.
		2014			ET confirmed with the Resident Site Staff that	
					ELS works was conducted on 7 November 2014 during daytime at Portion 2 (Area oppsite to WanChai Swimming Pool).	EPD advised no comment on the interim
1					Total 3 nos. of excavators, 2 nos. of crawler cranes, 2 nos. of generator, 1 no. of crane lorry and 2 no. of dump trucks were operated.	report and case closed on 1 Dec 2014.
					Demolition works was conducted on 7 November 2014 during daytime at West of old Wan Chai Ferry Pier.	
					Total 2 nos. of excavators, 1 no. of derrick barge and 1 no. of tug boat were operated.	
					Dredging works was conducted on 7 November 2014 during daytime at WCR3 (East of old Wan Chai Ferry Pier)	
					Total 1 no .of dredger, 1 no. of hopper and 1 no. of tug boat were operated.	
					According to the relevant site records under Contract HK/2009/02, ELS works was conducted on 7 November 2014 during daytime at Portion 2 (Area oppsite to WanChai Swimming Pool). Total 3 nos. of excavators, 2 nos. of crawler cranes, 2 nos. of generator, 1 no. of crane lorry and 2 no. of dump trucks were operated. Demolition works was conducted on 7 November 2014 during daytime at West of old Wan Chai Ferry Pier. Total 2 nos. of excavators, 1 no. of derrick barge and 1 no. of tug boat were operated.	
					Follow-up inspection was conducted during weekly environmental inspection on 13 November 2014, no dark smoke emission was observed from the PMEs operating onsite. The condition of chemical waste storage was considered satisfactory and no malodour was identified. Despite no information related to malodour was identified, the Contractor was reminded to conduct regular checking on the condition of PMEs to ensure only well maintained PMEs are used on site.	

Complaint Log No.	Date of Complaint	Received From and Received By	Location of Complainant	Nature of Complaint	Outcome	Status
					Based on the relevant information provided by RSS, despite no information associated with the malodour concern was identified after investigation, the Contractor was reminded to conduct regular checking on the condition of PME used on site to ensure only well maintained PME are used on site The interim report would be submitted to EPD on 17 November 2014.	
141113	12/11/2014	EPD Ref.: H05/RS/000282 53-14 EPD complaint received by ET on 13 November 2014	Construction site at old Wan Chai Ferry Pier	Malodour and dark smoke emission from an excavator located at the construction site at old Wan Chai Ferry Pier was observed that affecting the pedestrians.	A public complaint regarding odour concern referred by EPD was received by ET on 13 November 2014 (EPD Ref.: H05/RS/00028253-14 dated 13 November 2014). The complainant reported thatMalodour and dark smoke emission from an excavator located at the construction site at old Wan Chai Ferry Pier was observed that affecting the pedestrians. (Contract HK/2009/02) ET confirmed with the Resident Site Staff that demolition works was conducted under Contract HK/2009/02 on 12 November 2014 during daytime at old Wan Chai Ferry Pier. Total 2 nos. of excavators, 1 no. of derrick barge and 1 no. tug boat were operated. According to the relevant site records under Contract HK/2009/02, demolition works was conducted on 12 November 2014 during daytime at old Wan Chai Ferry Pier. Total 2 nos. of excavators, 1 no. of derrick barge and 1 no. tug boat were operated. In addition, investigation found that due to malfunctioning of one of the excavators deployed at old Wan Chai Ferry Pier, dark smoke was emitted from the defective excavator for a short period of approximately 30 seconds at around 15:00 hrs on 12 November 2014. The operation of excavator was immediately suspended and followed by repair works. The normal operation of the excavator was resumed after repair. Follow-up inspection was conducted during weekly environmental inspection on 13 November 2014, no dark smoke emission was observed from the PMEs operating onsite and the Contractor of HK/2009/02 was reminded to conduct regular checking on the condition of PMEs to ensure only well maintained PMEs are used on site.	Interim investigation report submitted to EPD on 19 November 2014. EPD advised no comment on the interim report and case closed on 8 Dec 2014.



Complaint Log No.	Date of Complaint	Received From and Received By	Location of Complainant	Nature of Complaint	Outcome	Status
141121	Not Specified	EPD Ref: H08/RS/28263-14 EPD complaint information and findings was received by ET via email on 21 Nov 2014	Causeway Bay Typhoon Shelter	Resident in Hing Fat Street complaining about loud noise from dredging work in CBTS up to 10pm at night.	EPD received a construction noise complaint from dredging works at Causeway Bay Typhoon Shelter and a resident in Hing Fat Street complaining about loud noise from dredging work in CBTS up to 10pm at night. EPD investigation found that the operation of a derrick barge is covered by CNP no. GW-RS0701-14. EPD reminded the Contractor of HY/2011/08 to ensure the work strictly follow the permit conditions and endeavor to minimize the noise as so not to disturb the nearby residents.	Complaint case handled by EPD and relevant investigation findings was sent to ET on 21 November 2014
150127	21 Jan 2015	EPD complaint (EPD Ref.: H05/RS/00001 725-15) received by ET on 27 January 2015 and further information from EPD regarding the updated location under complaint was received by ET on 30 January 2015	A portion of Hung Hing Road immediately to the east of Marsh Road near SPCA	Construction dust and grit was emitted from the construction site to the carriageway causing nuisance to the public.	A public complaint regarding air quality impact referred by EPD was received by ET on 27 January 2015 (EPD Case Ref.: H05/RS/00001725-15 dated 27 January 2015) and further information from EPD regarding the updated location under complaint was received by ET on 30 January 2015. The complainant reported that construction dust and grit was emitted from the construction site to the carriageway causing nuisance to the public. ET confirmed with the Resident Site Staff that the major construction activities around the concerned location conducted on 21 January 2015 include breaking of seawall blocks and D-wall at TPCWAW; concreting, grouting and drilling works at TPCWAW include works at TPCWAW; reclamation/backfilling works at TPCWAW. Mitigation measures implemented by the Contractor for the above construction works include spraying haul road with water; covering bagged cement with tarpaulin; providing three sided and top covering for grouting stations; providing water spraying to dusty activities such as breaking works According to the relevant site records, breaking of seawall blocks and D-wall, concreting, grouting and drilling works and reclamation/backfilling works were	Interim report submitted to EPD on 9 February 2015, EPD advised no comment on 27 February 2016 on the interim report submitted and case closed.

Complaint Log No.	Date of Complaint	Received From and Received By	Location of Complainant	Nature of Complaint	Outcome	Status
					conducted at TPCWAW. Dust mitigation measures including spraying haul road with water, covering bagged cement with tarpaulin, providing three sided and top covering for grouting stations and water spraying to dusty activities such as breaking works were implemented by the Contractor of HY/2009/15 near the concerned location on 21 January 2015.	
					Follow-up investigation was conducted on 27 January 2015 during weekly environmental inspection, dust mitigation measures including water spraying for dusty haul road and major dust generation works; and provision of three sides and top covering for grouting station were confirmed in place.	
					In addition, based on the review of the monitoring data of the monitoring station located at the concerned location raised by the complainant, namely monitoring station CMA3a, no action or limit level exceedance was recorded during air quality monitoring conducted on 20 and 21 January 2015. Nevertheless, the Air Quality Health Index (AQHI) recorded by EPD across Western District and Eastern District on the complaint date was ranged from 4 to 10+ indicating a severely high concentration of ambient air pollutants.	
					As such, the site condition under Contract HY/2009/15 at the concerned location was considered to be generally satisfactory and no non-conformity related to cumulative air quality impact was observed. Nevertheless, in view of the public concern, the contractor was reminded to enhance the dust mitigation measures implemented to minimize potential nuisance to nearby public.	
150622	18 June 2015	EPD Ref.:H05/RS/ 00015054-15 dated 8 June	A mooring location near shore and at location outside Wan Chai Sports	Dark smoke and malodour emission was observed from a hopper barge moored near shore and	A public complaint regarding dark smoke and malodour concern referred by EPD was received by ET on 22 June 2015 (EPD Ref.: H05/RS/00015054-15 dated 22 June 2015). The complainant reported that dark smoke and malodour emission was observed from a hopper barge	Interim report submitted to EPD on 29 June 2015 and EPD

Complaint Log No.	Date of Complaint	Received From and Received By	Location of Complainant	Nature of Complaint	Outcome	Status
		2015	Ground	other construction plants under operation from the reclamation construction site	moored near shore and other construction plants under operation from the reclamation construction site with Contract no. HK/2009/02 at location outside Wan Chai Sports Ground caused air pollution. The complainant alleged that the said situation had been observed for a prolonged period. ET confirmed with the Resident Site Staff that reinforced	advised no comment on 20 July 2016 on the interim report submitted and case closed.
					bar fixing and concreting work (on 17 June 2015 only) were conducted at Portion 2 from 15 June 2015 to 19 June 2015. Total 3 nos. of mobile crane were in operation. On 17 June 2015, one no. of concrete pump truck and two nos. of concrete mixer were in operation. Excavation and Lateral Support was conducted at Portions 3 & 4 from 15 June 2015 to 19 June 2015. Total 4 nos. of excavator, 2 nos. of truck and 2 nos. of crawler crane were in operation. In addition, on 15 June 2015, 17 June 2015 and 19 June 2015, 1 no. of derrick barge was moored near Portions 3 & 4 for transportation of the excavated material away from site.	
					According to the relevant site records under Contract HK/2009/02, from 15 June 2015 to 19 June 2015, reinforced bar fixing and concreting work (on 17 June 2015 only) were conducted at Portion 2 and total 3 nos. of mobile crane, one no. of concrete pump truck (on 17 June 2015 only) and two nos. of concrete mixer (on 17 June 2015 only) were in operation; excavation and lateral support was conducted at Portions 3 & 4 and total 4 nos. of excavator, 2 nos. of truck and 2 nos. of crawler crane were in operation. Based on relevant site record, no hopper barge was moored under Contract HK/2009/02 around the concerned location while 1 no. of derrick barge was moored under Contract HK/2009/02 near Portions 3 & 4 for transportation of the excavated material from Portions 3 & 4 away from site on 15 June 2015,17 June 2015 and 19 June 2015 respectively.	

Complaint Log No.	Date of Complaint	Received From and Received By	Location of Complainant	Nature of Complaint	Outcome	Status
					environmental inspection on 25 June 2015, no dark smoke and malodour emission was observed from the PMEs operating on-site. A derrick barge was observed moored near Portions 3 & 4 and excavated material was transferred to the derrick barge by the excavators on land without barge operation and no particular dark smoke and malodour emission was observed. Nevertheless, the Contractor was reminded to conduct regular checking on the condition of the derrick barge and other PMEs deployed on site to ensure only well maintained PMEs are used to avoid potential dark smoke and maldour emission affecting nearby public.	
150723	20 July 2015	EPD Ref.:H05/RS/ 00018040-15 dated 23 July 2015	Ex-Wanchai Ferry Pier near 720 & & 722 Bus stop	Malodour from marine sediment	A public complaint regarding malodour referred by EPD was received by ET on 23 July 2015 (EPD Ref.: H05/RS/00018040-15 dated 23 July 2015). The complainant reported that malodour from marine sediment was scented at ex-Wanchai ferry pier near route 720 & 722 bus stop. (Contract HK/2009/02). ET confirmed with the Resident Site Staff that Rockfill placing works was conducted by one derrick barge at the concerned location (WCR3) under Contract HK/2009/02 on 20 July 2015. No marine sediment was stored or placed on site at the concerned location under Contract HK/2009/02 on 20 July 2015. According to the relevant site records under Contract HK/2009/02, rockfill placing works was conducted by one derrick barge at WCR3 area on 20 July 2015 and no marine sediment was stored or placed on site at the concerned location on the concerned date. Follow-up inspection was conducted during weekly environmental inspection on 29 July 2015. No marine sediment was observed stored or placed at the concerned location while it was noted that a culvert outfall with potential odour concern is located adjacent to the concerned location.	Interim report submitted to EPD on 30 July 2015. EPD advised no comment on 17 August 2015 on the interim report submitted and case closed.



Complaint Log No.	Date of Complaint	Received From and Received By	Location of Complainant	Nature of Complaint	Outcome	Status
					Nevertheless, the Contractor was reminded to review the handling procedures in case of any future marine sediment handling at the concerned location and to consider the implementation of mitigation measures as appropriate to minimize potential malodour impact to nearby public.	
150904	01 Sept 2015	EPD Ref.: H05/RS/0002 2241-15 dated 04 September 2015 received by ET on 4 September 2015	East of New WanChai Ferry Pier	Dropping of excavated material from land to sea during laoding of material	A public complaint regarding dropping of excavated material from land to sea referred by EPD was received by ET on 04 September 2015 (EPD Ref.: H05/RS/00022241-15 dated 04 September 2015). The complainant reported that dropping of excavated materials from land to sea during loading of materials by excavator at the construction site to work boat. (Contract HK/2009/02) ET confirmed with the Resident Site Staff that transferring of C&D materials from land to hopper barge by excavator at seaside along CWB Tunnel Portions 3 and 4 was undertaken by Contract HK/2009/02 on 01 September 2015. Mitigation measure including providing tarpaulin sheet to cover the gap between seawall and the hopper barge to prevent dropping of material to the sea was implemented by the Contractor. According to the relevant site records under Contract HK/2009/02, transferring of C&D materials from land to hopper barge by excavator at seaside along CWB Tunnel Portions 3 and 4 was carried out on 01 September 2015 and mitigation measures including provision of tarpaulin sheet between seawall and the hopper barge was implemented by the Contractor of HK/2009/02 on the concerned date. Follow-up inspection was conducted during weekly environmental inspection on 10 September 2015. Transferring of C&D materials from land to barge by excavator was observed at the concerned location and mitigation measures including provision of tarpaulin sheet between seawall and hopper	Interim report submitted to EPD on 14 September 2015. EPD advised no comment on 5 October 2015 on the interim report submitted and case closed

lam	
ann	Lam (

Complaint Log No.	Date of Complaint	Received From and Received By	Location of Complainant	Nature of Complaint	Outcome	Status
					barge and the material transfer works was generally in order. Nevertheless, the Contractor of HK/2009/02 was reminded to maintain the handling procedure for C&D materials transfer from land to hopper barge and regularly inspect the condition of the tarpaulin sheet provided to ensure the nearby water quality are not affected by the loading and unloading of material from land side to hopper barge. The Contractor was reminded to maintain the handling procedure for C&D materials transfer from land to hopper barge and regularly inspect the condition of the tarpaulin sheet provided to ensure the nearby water quality are not affected by the loading and unloading of material from land side to hopper barge.	
150904	02 Sept 2015	EPD Ref.: H04/RS/0002 2385-15 dated 04 September 2015 received by ET on 04 September 2015	Location outside Fleet Arcade	Construction noise was generated from the construction site of HK/2012/08 at location outside Fleet Arcade during night time on weekdays and daytime during General Holidays. The complainant also concerned construction dust and exhaust emission from derrick barges during transporting C&D material at the site.	A public complaint regarding construction noise and dust and exhaust emission referred by EPD was received by ET on 04 September 2015 (EPD Ref.: H04/RS/00022385-15 dated 04 September 2015). The complainant reported that construction noise was generated from the construction site of HK/2012/08 at location outside Fleet Arcade during night time on weekdays and daytime during General Holidays. The complainant also concerned construction dust and exhaust emission from derrick barges during transporting C&D material at the site. (Contract HK/2012/08) ET confirmed with the Resident Site Staff that from 0800 hrs to 1800 hrs on 30 August 2015, removal of scaffold and timber and installation of bulkhead was undertaken by the Contractor of HK/2012/08 at the concerned location. Total one generator and one circular saw were in operation. From 1900hrs on 30 August 2015 to 0700 on 31 August 2015, no construction works was undertaken by the Contractor of HK/2012/08 at the concerned location.	Interim report submitted to EPD on 14 September 2015. 2nd interim report submitted to EPD on 17 Dec 2015 3rd interim report submitted to EPD on 31 Dec 2015

Complaint Log No.	Date of Complaint	Received From and Received By	Location of Complainant	Nature of Complaint	Outcome	Status
					From 1900hrs on 31 August 2015 to 0700hrs on 01 September 2015, no construction works was undertaken by the Contractor of HK/2012/08 at the concerned location. From 1900hrs to 2115 hrs on 01 September 2015, unloading of soil was undertaken by the Contractor of HK/2012/08 at the concerned location. Total one derrick barge was in operation. From 2300hrs on 01 September 2015 to 0700hrs on 02 September 2015, no construction works was undertaken by the Contractor of HK/2012/08 at the concerned location. One derrick barge was deployed for unloading of soil on 02 September 2015 during daytime under Contract HK/2012/08 at the concerned location.	
					Based on the relevant site records, from 0800 hrs to 1800 hrs on 30 August 2015, removal of scaffold and timber and installation of bulkhead was undertaken by the Contractor of HK/2012/08 at the concerned location. Total one generator and one circular saw were in operation and the relevant Construction Noise Permit GW-RS0296-15 for the concerned operation was confirmed in place.	
					From 1900hrs on 30 August 2015 to 0700 on 31 August 2015, no construction works was undertaken by the Contractor of HK/2012/08 at the concerned location and from 1900hrs on 31 August 2015 to 0700hrs on 01 September 2015, no construction works was undertaken by the Contractor of HK/2012/08 at the concerned location.	
					From 1900hrs to 2115 hrs on 01 September 2015, unloading of soil was undertaken by the Contractor of HK/2012/08 at the concerned location. Total one derrick barge was in operation and the Construction Noise Permit GW-RS0296-15 for the concerned operation was confirmed in place.	

Complaint Log No.	Date of Complaint	Received From and Received By	Location of Complainant	Nature of Complaint	Outcome	Status
					From 2300hrs on 01 September 2015 to 0700hrs on 02 September 2015, no construction works was undertaken by the Contractor of HK/2012/08 at the concerned location. In view of the above, the construction activities conducted under Contract HK/2012/08 during the concerned period was in compliance with the statutory requirement.	
					In addition, one derrick barge was deployed for unloading of soil on 02 September 2015 during daytime under Contract HK/2012/08 at the concerned location. Follow-up inspection was conducted during weekly environmental inspection on 08 September 2015 and no dark smoke emission was observed from the derrick barge moored outside the concerned location. Nevertheless, the Contractor of HK/2012/08 was reminded to conduct regular checking on the condition of the all derrick barges deployed on site to ensure only well maintained equipment are used to avoid potential dark smoke emission affecting nearby public and the Contractor of HK/2012/08 was reminded to upkeep the site control system for construction works carrying out at restricted hours and night time for Construction Noise Permit compliance.	
					The Contractor was reminded to conduct regular checking on the condition of derrick barges deployed on site to ensure only well maintained equipments are used on site to avoid potential dark smoke emission affecting nearby public.	
					The Contractor of HK/2012/08 was reminded to upkeep the site control system for construction works carrying out at restricted hours and night time for Construction Noise Permit compliance.	
150917	17 Sep 2015	A public complaint regarding water quality referred by EPD was	Central and Wan Chai Reclamation coastline (between LUNG WUI ROAD to LUNG WO ROAD,	Silt from Central and Wan Chai Reclamation was spotted along the coastline (between LUNG WUI ROAD to LUNG WO ROAD, Central & Wan	Based on the site records confirmed by RSS, removal of seawall blocks by derrick barge was undertaken by Contract HK/2012/08 at Central Reclamation Phase III works area while mitigation measures including provision of silt curtain implemented by the Contractor of HK/2012/08 during the	Interim investigation report submitted to EPD on 25



Complaint Log No.	Date of Complaint	Received From and Received By	Location of Complainant	Nature of Complaint	Outcome	Status
		received by ET on 17 September 2015	Central & Wan Chai, Hong Kong)	Chai, Hong Kong)	seawall block removal works. According to relevant record, muddy dispersion at HKCEC2W (area opposite to Lung King Street) was observed by the Environmental Team on 14 September 2015 afternoon. The muddy patch was observed dispersing outside the outer layer silt curtain deployed by the Contractor of HK/2012/08 towards the Central Reclamation Phase III area while the outer layer silt curtain was observed partially opened.	September 2015. EPD advised no comment on 14 October 2015 and case closed.
					In view of the above observations, the Contractor was advised to rectify any environmental deficiencies such that adequate protection such as silt curtain shall be provided for exposed soil slope to mitigate for potential runoff related water quality impact to the surrounding waters; outer layer silt curtain deployed shall be entirely closed during works to safeguard the surrounding water quality. Any opening for marine vessel shall be closed promptly after passage and localized silt curtain deployed on site shall be properly maintained to avoid any gap or opening to effectively safeguard the nearby waters.	
151015	11 Oct 2015	A public complaint regarding direct discharge of muddy effluent referred by RSS was received by ET on 14 October 2015	Seafront opposite to Watson Road adjacent to Eastern Breakwater	Pink fluid was observed discharged into marine waters at seafront opposite to Watson Road adjacent to the Eastern Breakwater on 11 October 2015.	Based on the site records confirmed by RSS, no construction activity near the seaside between Eastern Breakwater and the Dumping Jetty was undertaken by Contract HY/2009/19 while at site area away from the seawall, construction of EVB substructure, EVB and APS structure was undertaken on 11 October 2015. In addition, no works involving the use of paint was carried out at the concerned site area (Site Portion between Eastern Breakwater and the Dumping Jetty) and along the alignment of the Culvert T1 under Contract HY/2009/19 and no temporary storage of paint was located at the concerned site area and along the alignment of the Culvert T1 under HY/2009/19 on 11 October 2015.	HyD will consolidate all input from relevant parties to form a reply to ICC.
					Follow-up inspection was conducted during weekly environmental inspection on 14 October 2015. No construction works involving the use of paint was observed undertaken at the concerned location while a few number of small containers of paint was observed placed around the concerned location and the paint containers were sealed and no sign of leakage was observed. The few containers were further checked and was found not matching the pink fluid observed on the complaint date. On the other hand, a culvert discharge outfall was found located within the concerned area where the pink fluid was observed. Based on the above, no direct information indicating the pink	



Complaint Log No.	Date of Complaint	Received From and Received By	Location of Complainant	Nature of Complaint	Outcome	Status
					fluid was originated from the worksarea under HY/2009/19 was considered available. Nevertheless, the Contractor was reminded that paints stored on site shall be properly labelled and stored in sealed container at weather proof location to avoid potential spillage.	
151028	26 Oct 2015	A public complaint regarding construction noise impact referred by EPD was received by ET on 28 October 2015 (EPD Ref:H05/RS/00 027330-15 Dated 28 October 2015)	Construction Site next to ex-Wan Chai Ferry Pier	Operation of grab dredger at construction site near the ex-Wan Chai Ferry Pier from around 0100 to 0400 hours on 26 October 2015 caused noise nuisance.	According to the relevant site records under Contract HK/2009/02, from 01:00hrs to 04:00hrs on 26 October 2015, rock filling was conducted under Contractor of HK/2009/02 at WCR3 Area. Total one grab dredger was in operation. Mitigation measures including provision of steel sheeting screening to the power generation part of the grab dredger was implemented by the Contractor of HK/2009/02 and the relevant Construction Noise Permit GW-RS1121-15 for the concerned construction works was in place. The construction activity conducted under Contract HK/2009/02 during the concerned period was in compliance with the statutory requirement. Nevertheless, the Contractor was reminded to upkeep the site control system for construction works carrying out at restricted hours and night time for Construction Noise Permit compliance in view of the nearby public concern.	The interim report would be submitted to EPD on 05 November 2015 and EPD advised no comment on 16 November 2016 and case closed.
151116	13 November 2015	A public complaint regarding water quality referred by EPD was received by ET on 16 November 2015 (EPD Ref: H05/RS/000291 26-15)	Construction Site at HKCEC and seafront outside Lung Wo Road	Muddy water was discharged from the construction site at HKCEC and dispersed to seafront outside Lung Wo Road on 13 November 2015 afternoon. The complainant also alleged that the deployment of the silt curtain did not follow the design requirement under the environmental permit that the curtain should be hanged to seabed level	Based on the site records, rock mound trimming works was conducted under Contract HK/2012/08 at HKECE2 area on 13 November 2015 and mitigation measures including provision of localized silt curtain around the works area was implemented by the Contractor. Follow-up inspection was conducted during weekly environmental inspection on 17 November 2015, both outer layer silt curtain and localized layer of silt curtain around the active works area were observed deployed while the localized silt curtain deployed around the marine works area was observed partially opened for marine access. Despite no muddy dispersion was generated around the localized silt curtain enclosed area, the Contractor was advised to promptly improve the condition of the silt curtain to ensure the effectiveness of the mitigation measure deployed and to ensure the silt curtain is closed after marine vessel movement. Based on further review on the current construction stage at HKECE2, the dredging works and trench filling works were completed and filling works were conducted behind seawall or temporarily seawall in form of rockbund, the outer layer of silt curtain currently serves as the additional mitigation measure to	The interim investigation report would be submitted to EPD on 1 December 2015 and record of diving inspection conducted on 27 November 2016 was forwarded to EPD on 4 Dec 2016. EPD advised no further comment on 14 Dec 2015 and case closed.



Complaint Log No.	Date of Complaint	Received From and Received By	Location of Complainant	Nature of Complaint	Outcome	Status
					the required silt curtain deployment for safeguarding the water quality in the area. To clarify for the current silt curtain arrangement, the Contractor was advised to submit an updated silt curtain deployment plan with respect to the latest silt curtain arrangement for the current construction stage. In addition, contaminated discharge at Culvert L originating from upstream locations was intermittently observed based on previous site records. Nevertheless, in view of the public concern, the Contractor was reminded to conduct regular checking on the condition and maintenance for the silt curtain deployed on site to ensure the effectiveness of the mitigation measure. A joint meeting for the complaint was held amongst the EPD, WDII RSS team, the ET and the Contractor of HK/2012/08 on 24 November 2015 and a joint silt curtain diver inspection check amongst EPD, ET, IEC, WDII RSS and the Contractor was conducted on 27 November 2015 to confirm the silt curtain condition and the silt curtain deployed at the HKCEC2 water channel was found generally in order.	
160413 (HK20120 8)	13 April 2016	A public complaint referred by EPD was received by ET on 13 April 2016 (EPD Ref.: H05/RS/00008 367-16 dated 13 April 2016)	Outside the Hong Kong Academy for Performing Arts	Muddy water discharge from construction site	A public complaint regarding muddy water discharge referred by EPD was received by ET on 13 April 2016 (EPD Ref.: H05/RS/00008367-16 dated 13 April 2016). The complainant reported that muddy water was discharged from the construction work of Contract HK/2012/08 to the sea outside the Hong Kong Academy for Performing Arts on 13 April 2016 morning. ET confirmed with the Resident Site Staff that internal transport of soil to the hopper barge for storage via landing barge was conducted by Contractor of HK/2012/08 during 0800 hours to 1000 hours on 13 April 2016 at the sea outside the concerned location and 3 nos. of dump trucks were deployed for the operation. Protection measure including provision of sandbag bunding along the side of the landing barge was implemented by the Contractor of HK/2012/08. According to the relevant site records provided by RSS, internal transport of soil to the hopper barge for storage via landing barge was conducted by Contractor of HK/2012/08 during 0800 hours to 1000 hours on 13	Interim investigation report was submitted to the EPD on 21 April 2016. EPD advised no further comment on 6 June 2016 on the interim report submitted and case closed.

Complaint Log No.	Date of Complaint	Received From and Received By	Location of Complainant	Nature of Complaint	Outcome	Status
					April 2016 at the sea outside the concerned location and 3 nos. of dump trucks were deployed for the operation. Protection measure including provision of sandbag bunding along the side of the landing barge was implemented by the Contractor of HK/2012/08. In addition, amber rainstorm warning signal was hoisted from 0630 hours to 1200 hours on 13 April 2016 and during the above time period, muddy water was observed from the upstream of culvert L outside the HK/2012/08 site.	
					Follow up inspection was conducted on 19 April 2016, protection measures including provision of sandbag bunding along the side of the landing barge was implemented and no mud or soil deposition was observed along the seawall and no discharge point was located within the temporary water channel connecting the Culvert L outfall location to the Victoria Harbour. In addition, piling works was observed at the north side of Zone A1 on 19 April 2016 and construction effluent collection from piling work via sedimentation tank to wastewater treatment facility was implemented and steel barrier was installed around the piling works area to mitigate against potential surface runoff related impact.	
					Nevertheless, in view of the public concern, the Contractor was reminded to maintain adequate perimeter embankment protection along the seawall boundary and maintain proper construction effluent collection system to avoid potential runoff related impact to nearby waters.	
160706	30 June 2016	A public complaint referred by EPD was received by ET on 06 July	Construction area near Royal Hong Kong Yacht Club	Derrick barge moored near Royal Hong Kong Yacht Club emitted dark smoke since mid of June 2016.	A public complaint referred by EPD was received by ET on 06 July 2016 (Case Ref.: H05/RS/0016226-16). The complainant reported that a derrick barge in green colour under Contract HY/2009/15 moored near Royal Hong Kong Yacht Club emitted dark smoke since mid of June 2016.	Interim report was submitted to EPD on 14 July 2016.



Complaint Log No.	Date of Complaint	Received From and Received By	Location of Complainant	Nature of Complaint	Outcome	Status
		2016 (Case Ref:. H05/RS/00016 226-16),			ET confirmed with Resident Site Staff that the concerned green derrick barge was identified as Yue Fat 206 (YF 206) and the concerned green derrick barge was operated within the Ex-PCWA area for excavation works intermittently across the period from 15 June 2016 to 30 June 2016. The concerned green derrick barge YF206 within Ex-PCWA area was no longer deployed under Contract HY/2009/15 after 02 July 2016. Follow-up inspection was conducted on 11 July 2016, the concerned derrick barge YF206 was not deployed at the concerned location and no dark smoke was observed from other derrick barge operating on-site. Nevertheless, in view of the public concern, the Contractor of HY/2009/15 was reminded to conduct regular checking and maintenance of all derrick barges deployed on site to ensure only well maintained equipment is used to avoid potential dark smoke emission affect nearby surroundings.	EPD advised no further comment on 20 September 2016 on the interim report submitted and case closed.



Complaint Log No.	Date of Complaint	Received From and Received By	Location of Complainant	Nature of Complaint	Outcome	Status
160825	25 August 2016	A public complaint referred by EPD was received by ET on 25 August 2016 (Case Ref.: H08/RS/00012 592-16)	East of Temporary Reclamation Zone TS3, Causeway Bay Typhoon Shelter	Muddy water was observed at Causeway Bay Typhoon Shelter	A public complaint referred by EPD was received on 25 August 2016 (Case Ref.: H08/RS/00012592-16). The complainant reported that muddy water was observed at Causeway Bay Typhoon Shelter. ET confirmed with the Resident Site Staff that no marine construction activities were undertaken at the concerned location at East of Temporary Reclamation Zone TS3 within Causeway Bay Typhoon Shelther from 14:00hrs to 17:00hrs on 25 May 2016. Site control measures including the following were implemented by the Contractor of HY/2010/08 around the concerned location. Site control measures including i) Wastewater treatment facilities (AquaSed) were installed at TS3 for treatment of wastewater generated during construction activities. Sampling of effluent from AquaSed was conducted by the Contractor of HY/2010/08 and all results complied with the requirements in the Discharge Licence. Visual inspection and pH measurement of effluent were conducted daily by Environmental Supervisors and all results passed. ii) Brick/ earth/ sandbag bunds were installed alongside the site perimeter of TS3 to prevent muddy runoff into the sea. iii) Piping with idled ends were removed to prevent accidental discharge of untreated wastewater. iv) Diver inspection for silt curtains and/ or impermeable barriers was conducted on an ad-hoc basis. vii) Temporary cut slopes were shotcreted or properly covered with tarpaulin sheets. viii) Regular inspections were conducted by the RSS and Contractor's environmental representatives on regular basis on the conditions of mitigation measures implemented on site. Based on the complainant photo information, the exposed soil slope at Temporary Reclamation Zone TS3 were observed protected by covering and enclosed by double layer of impermeable barrier/ silt curtain and no contaminated discharge was identified. In addition, based on information from Hong Kong Observatory, the tidal condition on 25 May 2016 afternoon was found to	2016 on the interim report submitted and case closed.

Complaint Log No.	Date of Complaint	Received From and Received By	Location of Complainant	Nature of Complaint	Outcome	Status
					be ebb-tide while non construction works marine vessel movements around the identified muddy plume within Causeway Bay Typhoon Shelter was observed in the complainant photo information.	
					Based on review on relevant records, no contaminated surface runoff and no contaminated discharge was identified at the concerned location during the environmental site inspection conducted on 25 May 2016. Follow up inspection was conducted on 31 August 2016 and seawall construction and filing works at the Temporary Reclamation Zone TS3 was observed completed. No contaminated discharge and no contaminated surface runoff was found.	
					Nevertheless, the contractor of HY/2010/08 was reminded to maintain appropriate bunding at seawall boundary for protection against potential surface runoff related impact. Also, the Contractor of HY/2010/08 was reminded to maintain proper site drainage for effluent collection and treatment system to ensure the compliance with relevant discharge license.	



Complaint Log No.	Date of Complaint	Received From and Received By	Location of Complainant	Nature of Complaint	Outcome	Status
180625	5 June 2018	An EPD complaint was referred to the ET on 25 June 2018 (CASE Ref: H05/RS/00001 5459-18)	Site outside Lung Wo Road	Muddy water discharge was found at the site outside Lung Wo Road on 5 June 2018 afternoon.	An EPD complaint was referred to the ET on 25 June 2018 (CASE Ref: H05/RS/000015459-18). The complainant reported that muddy water discharge was found at the site outside Lung Wo Road on 5 June 2018 afternoon. ET confirmed with the Resident Site Staff that installation of metal formwork at seawall was carried out on 5 June 2018 afternoon and mitigation measure including placing rock fill material on slope surface was implemented at the concerned location to reduce surface runoff. Follow up site inspection was conducted by the Environmental Team on 26 June 2018, no muddy water discharge or surface runoff related water quality impact was observed at construction area under HK/2012/08 near the concerned area Nevertheless, in view of the public concern, the Contractor of HK/2012/08 was reminded to provide addition tarpaulin covering to the slope surface along the seawall around the concerned location to reduce the potential surface runoff and maintain regular checking on the embankment condition to ensure no gap / void to avoid potential seepage / surface runoff to nearby water	The interim report will be submitted to EPD on 4 July 2018. EPD advised no comment on 28 September 2018 on the interim investigation report and case closed.



Complaint Log No.	Date of Complaint	Received From and Received By	Location of Complainant	Nature of Complaint	Outcome	Status
180625	11 June 2018	An EPD complaint was referred to the ET on 25 June 2018 (CASE Ref: H05/RS/00015 954-18).	Construction Site near Wan Chai Pier	Construction dust and muddy water discharge was found at the site near Wan Chai Pier on 11 June 2018 afternoon.	ET confirmed with the Resident Site Staff that marine construction activity of removal of TWCR4 and stockpile of fill material at WCR3 Area were conducted under the Contractor of HK/2009/02 on 11 June 2018 afternoon. The Contractor of HK/2009/02 reported that double silt curtain was in place as mitigation measures during the marine activity and regular spraying water was provided as dust mitigation measures at WCR3 Area. Follow-up inspection was conducted on 28 June 2018, excavation works was observed at WCR3 Area and mitigation measures including watering during excavation was generally in place. Other dust mitigation measure includes covering the stockpile material and watering the dusty surface and haul road were generally in place. No particular dust impact was observed. No muddy water discharge or surface runoff related water quality monitoring impact was observed at Contract HK/2009/02 site area. Mitigation measures for marine activity includes providing double layers of silt curtain to enclose the marine activity area was generally in place and additional tarpaulin was provided to cover the temporary cut slope to avoid the potential surface runoff. In view of the public concern, the Contractor of HK/2009/02 was reminded to keep review the performance of dust mitigation measures including watering during excavation and material handling, covering the stockpile material and watering the dusty surface and haul road to avoid potential dust impact and minimize any potential dust impact to the surroundings. The Contractor of HK/2009/02 was also reminded to maintain regular checking on the embankment, silt curtain and tarpaulin condition to ensure no gap / void to avoid potential water quality related impact.	The interim report will be submitted to EPD on 4 July 2018. EPD advised no comment on 28 September 2018 on the interim investigation report and case closed.

Appendix 10.1

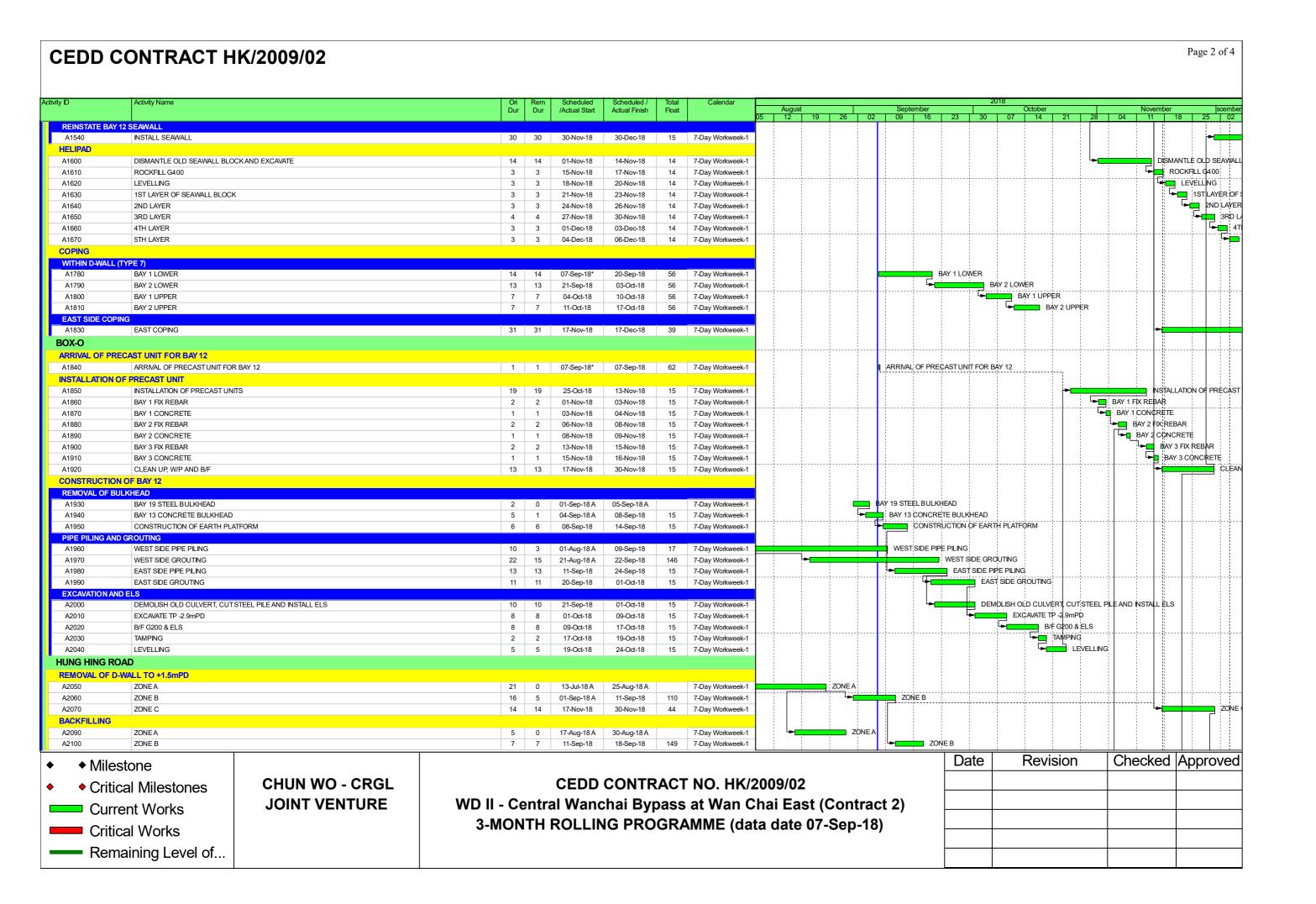
Construction Programme of Individual Contracts

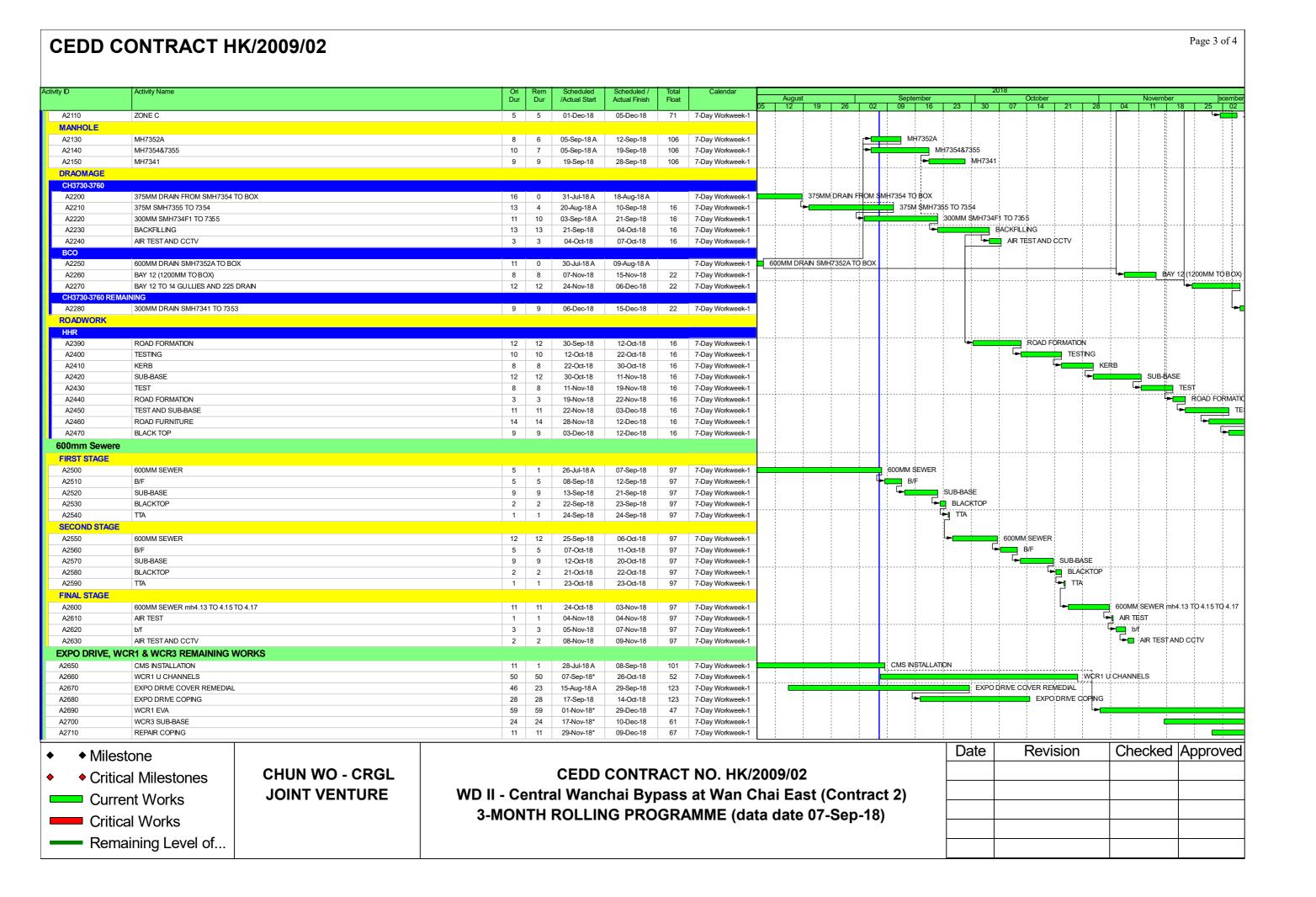
Page 1 of 4 CEDD CONTRACT HK/2009/02 3 MONTHS ROLLING PROGRAMME OF WORKS PROGRAMME REVIEWED 8 AUG 2018 (DD 7-9-18) **EXCAVATION TWCR4 AND CONSTRUCTION OF WCR4 EXCAVATE TWCR4 AND INSTALL SEAWALL** 10 10 30-Oct-18 08-Nov-18 32 HK Working Day TRANSPORT OF P5 FILL MATERIAL A1000 TRANSPORT OF P5 FILL MATERIAL TO P34 MARINE EXCAVATION WEST SIDE EXC FOR G400 (1600M3) & 0.5TARMOUR WEST SIDE EXC FOR G400 (1600M3) 8 0.5TARMOUR, WEST SIDE EXC FOR G400 (1600N A1030 20 07-Sep-18* 26-Sep-18 7-Day Workweek-ARRIVAL OF G400 A1040 ARRIVAL OF G400 17-Sep-18 17-Sep-18 143 7-Day Workweek-1 ARRIVAL OF ARMOUR A1050 ARRIVAL OF ARMOUR 21-Sep-18 22-Sep-18 134 HK Working Day **CUTTING D-WALL** EAST SIDE CORE HOLES 01-Sep-18 A 07-Sep-18 7-Day Workweek-EAST SIDE CORE HOLES A1080 WEST SIDE CORE HOLES A1090 WEST SIDE CORE HOLES 05-Sep-18 A 7-Day Workweek-5 12-Sep-18 16 A1100 20 VERTICAL CUT 05-Sep-18 A 11-Sep-18 13 7-Day Workweek-1 HÓRIZONTÁL CUT A1110 HORIZONTAL CUT 20 20 07-Sep-18 26-Sep-18 7-Day Workweek-REMOVAL OF D-WALL A1120 REMOVAL OF D-WALL 20 20 07-Sep-18 26-Sep-18 7-Day Workweek-1 **INSTALL SEAWALL** MANUFACTURE OF SEAWALL BLOCK MANUFACTURE OF SEAWALL BLOCK 27-Jul-18 A MANUFACTURE OF SEAWALL BLOCK A1125 43 19-Oct-18 40 86 7-Day Workweek-1 MANUFACTURE OF FACING STONE A1127 MANUFACTURE OF FACING STONE 15 15 20-Oct-18 03-Nov-18 103 7-Day Workweek-1 1ST DELIVERY 1 1ST DELIVERY A1130 13-Sep-18* 19 7-Day Workweek-13-Sep-18 A1140 2ND DELIVERY 06-Oct-18* 06-Oct-18 7-Day Workweek-1 2ND DELIVERY 3RD DELIVERY A1150 3RD DELIVERY 17 12-Oct-18* 12-Oct-18 7-Day Workweek-A1160 4TH DELIVERY 19-Oct-18 4TH DEL VERY 19-Oct-18* 7-Day Workweek-5TH DELWERY A1170 5TH DELIVERY 27-Oct-18* 27-Oct-18 7-Day Workweek-6TH DELIVERY 6TH DELIVERY 02-Nov-18* 7-Day Workweek-1 7TH DELIVERY A1190 7TH DELIVERY 09-Nov-18* 09-Nov-18 7-Day Workweek-1 A1200 8TH DELIVERY - ► 8TH DELIVERY 15-Nov-18* 15-Nov-18 14 7-Day Workweek-1 INSTALL AST SIDE SEAWALL BLOC MOUNTING ROCK BEDDING MOUNTING ROCK BEDDING 19-Sep-18 24-Sep-18 A1210 7-Day Workweek-LEVELLING A1220 LEVELLING 25-Sep-18 27-Sep-18 19 7-Day Workweek-1 —■ М9 BLOCK A1230 M9 BLOCK 2 2 28-Sep-18 29-Sep-18 19 7-Day Workweek-A1240 LEVELLING LEVELLING 30-Sep-18 04-Oct-18 19 7-Day Workweek-1 IST LAYER OF BLOCK A1250 1ST LAYER OF BLOCK 05-Oct-18 08-Oct-18 19 7-Day Workweek-2ND LAYER A1260 2ND LAYER 09-Oct-18 11-Oct-18 7-Day Workweek-1 **⇒** βRD LAYER A1270 3RD LAYER 3 12-Oct-18 14-Oct-18 19 7-Day Workweek-A1280 4TH LAYER 19 4TH LAYER 15-Oct-18 17-Oct-18 7-Day Workweek-► 5TH LAYE A1290 5TH LAYER 3 18-Oct-18 20-Oct-18 19 7-Day Workweek-1 6TH LAYER 6TH LAYER A1300 3 19 7-Day Workweek-21-Oct-18 23-Oct-18 TYPE A A1310 TYPE A 24-Oct-18 27-Oct-18 19 7-Day Workweek-1 GEOTEXTILE AND FILTER GEOTEXTILE AND FILTER A1320 4 28-Oct-18 31-Oct-18 19 7-Day Workweek-A1330 B/F SOIL (5000m3) 01-Nov-18 08-Nov-18 19 7-Day Workweek-1 B/F SOIL (5000m3) PLACE CONC CUBES AND PLACE CONC CUBES AND PARTLY B/F TO +3.5mPD (1000m3) A1340 09-Nov-18 14-Nov-18 19 7-Day Workweek-WEST SIDE SEAWALL BLOCK INSTALL MOUNTING ROCK BEDDING TYPE 12A & 12B MOUNTING ROCK BEDDING TYPE 12A & 12B, MOUNTING ROCK BEDD A1370 15 15 27-Sep-18 11-Oct-18 0 7-Day Workweek-1 A1380 LEVELLING 12-Oct-18 15-Oct-18 📺 LEVELLING, LEVELLING 7-Day Workweek-M9 BLOCK, M9 BLÖCK A1390 M9 BLOCK 16-Oct-18 18-Oct-18 7-Day Workweek-1 LEVELLING, LEVELLING LEVELLING A1400 19-Oct-18 25-Oct-18 7-Day Workweek-A1410 1ST LAYER OF BLOCK 26-Oct-18 7-Day Workweek-1 1ST LAYER OF BLOCK, 1ST LAYER OF BLOCK 31-Oct-18 2ND LAYER, 2ND LAYER A1420 2ND LAYER 5 01-Nov-18 05-Nov-18 7-Day Workweek-A1430 3RD LAYER 3RD LAYER, 3RD LAYER 06-Nov-18 7-Day Workweek-1 4TH LAYER, 4TH LAYER A1440 4TH LAYER 11-Nov-18 15-Nov-18 7-Day Workweek-5TH LAYER, 5TH LA A1450 5TH LAYER 16-Nov-18 7-Day Workweek-1 6TH LAYER, 6TH A1460 6TH LAYER 3 3 20-Nov-18 22-Nov-18 7-Day Workweek-1 TYPEA, TY TYPE A 23-Nov-18 26-Nov-18 7-Day Workweek-FILTER A1480 FILTER 4 27-Nov-18 30-Nov-18 7-Day Workweek-1 A1490 B/F TO +2.8mPD 6 01-Dec-18 06-Dec-18 0 7-Day Workweek-1 Revision Checked Approved Milestone **CHUN WO - CRGL** CEDD CONTRACT NO. HK/2009/02 Critical Milestones **JOINT VENTURE** Current Works

Critical Works Remaining Level of..

WD II - Central Wanchai Bypass at Wan Chai East (Contra	ct 2)
3-MONTH ROLLING PROGRAMME (data date 07-Sep-18	3)

Date	Revision	Checked	Approved





CEDDC	ONTRACT HK/2009/02
	UNIRAGI MN/ZUU9/UZ

Page 4 of 4

Activity ID	Activity Name	Ori	Rem	Scheduled	Scheduled /	Total	Calendar									201	8							
		Dur	Dur	/Actual Start	Actual Finish	Float			Augus	t			Sept	ember			С	october				November		ecember
								05	12	19	26	02	09	16	23	30	07	14	21	28	04	11 18	25	02
A2720	WCR1&3 ARMOUR SLOPE PROFILE	31	31	01-Dec-18*	31-Dec-18	45	7-Day Workweek-1																	
A2740	REINSTATE WCR3 EXIT	23	23	24-Sep-18*	16-Oct-18	121	7-Day Workweek-1	1					i				-	RE	NSTATE V	VCR3 EXT	г		į	
A2750	WCR3 FENCING	23	23	09-Nov-18*	01-Dec-18	75	7-Day Workweek-1	1							:		1		:		<u></u>	1	_	WCR

•	◆ Milestone
•	Critical Milestones
	Current Works
	Critical Works
_	Remaining Level of

CHUN WO - CRGL JOINT VENTURE CEDD CONTRACT NO. HK/2009/02 WD II - Central Wanchai Bypass at Wan Chai East (Contract 2) 3-MONTH ROLLING PROGRAMME (data date 07-Sep-18)

Date	Revision	Checked	Approved

by by ID	Activity Name	Remaining Dur	Early Start	Early Finish	Arthurby S.				Centr	Wan	D Con Chai I an Cha	Develo ai Byp	opme	nt Ph	ase II	i Wes	t						20.00	Pa	ge:1/7		
120000	Revised Works Programme Rev.12.0(DD 20 No	CALADA CALADA CALADA	-chioarus	and their	Activity % Complete	Jan	Feb	Mar	Арг	May	Jun 20		Aug	Sep	Oct	Nov	Dec	Jan	Feb	Mar	Apr		2019 Jun	Jul	Aug	Sep	Oct
	nd Milestone Dates	vember 20	17)	West of																			10				
	Norks Completion (Included Not Granted EOT Enti	Hement of T	he Contractor)																								
KD10840	Completion of Section IIIA	n	ine contraction	08-Sep-18*	0%																						
KD10860	Complection of Section IV	0		30-Aug-18*	0%			1																			
KD10880	Completion of Section V	0		26-Sep-18*	0%																						
KD11010	Completion of Section VII	0		14-Sep-18*	0%																						
KD11020	Completion of Section VIII	0		21-Sep-18*	0%												9										
KD11040	Completion of Section IX	0		21-Sep-19*	0%																						
KD11060	Completion of Section X	0		21-Sep-18*	0%																					•	
Planned Sec	tions of Works Completion			Here des		+																					
KD10080	Planned Section IIIA Completion - Road A2,A4, A5	0		08-Sep-18	0%																						
KD10100	Planned Section IV Completion - Slip Road 3	0		30-Aug-18	0%														1								
KD10140	Planned Section V Completion - Remaining At-Grade Road	0		26-Sep-18	0%																			1			
KD10280	Planned Section VII Completion - Remainder Works	0		14-Sep-18	0%	1																					
KD10300	Planned Section VIII Completion - Landscape Softwork	0		21-Sep-18	0%	1																					
KD10320	Planned Section IX Completion - Establishment Works	0		21-Sep-19	0%			1																			
KD10340	Planned Section X Completion - Tree Protection & Preservation	0		21-Sep-18	0%									*					İ							•	
	d Reclamation Construction																										
Zone CRIII					100																						
Seawall Cons	struction - Zone CRIII																										
Zone CRIII S	eawall- 2nd Stage																	1	1					1			
Seawort 2 S					aluth)								8						1					3			
MAR21371	Zone CRIII - seawall 2 & 12 - Backfilling remaining portion (type A, geotextile and filter)	0	19-Jan-18 A	27-Jan-18 A	100%	-							į					1			1						
Zone D																		1		i			-1				
	truction - Zone D																				1						
Seawall 10 &																		Ī			1						
MAR20630	Zone D - Seawall 10 & 11: Install remaining seawall block	14	20-Feb-18*	05-Mar-18	0%		F	-																			
MAR20650	Zone D - Seawall 10 & 11: Backfill Type A	7	06-Mar-18	12-Mar-18	0%																						
MAR20670	Zone D - Seawall 10 & 11: Lay geotextile and filter	7	13-Mar-18	19-Mar-18	0%			-					***************************************	***************************************		***********						***********			WWW.WSZA		
	ection Completion																	i			İ						
Construction		PRESI:											1					Ī									
	Road A2, A4 & A5																		1					1			
Roadwork &	Utilities - Section 1 (L1806 - L1801)																										
ata Date:	Current Milestone				930		0.500	(52)	4.0										Date			Chec	ked		Approv	ed	
)-Feb-18	Actual Work Critical Remaining Work Remaining Work Remaining Level of Effort				Up (Ref	dated to R	d Wo	orks 2 as	Prog of 20	Feb:	e Reurary	v.12 2018	3)						20-Feb-	-18 1	2						

Page: 2/7

rity ID	Activity Name	Remaining Dur	Early Start	Early Finish	Activity % Complete			-			018				_							2019				
SIIIA10279c	Sec III A - section 1 carriageway - sewerage pipe from M/H	0	02-Jan-18 A	03-Feb-18 A	100%	Jan F	eb Mar	Apr	May	Jun	Jul	Aug	Sep	Oct	Nov	Dec	Jan	Feb	Mar	Apr	May	Jun	Jul	Aug	Sep	Oct
SIIIA10293	8C to F88 (night time): construct sewerage pipe Sec III A - section 1 carriageway - sewerage pipe from M/H F8B - F8A (night time)	6	05-Feb-18 A	26-Feb-18	0%	_	-																			
SIIIA10294	Sec III A - section 1 carriageway - sewerage pipe from M/H F8A - F8	8	17-Jan-18 A	28-Feb-18	27.27%																					
SIIIA10295	Sec III A - carriageway - works prrior TTA stage 5: excavation and duct laying of TCSS and public lighting	7	18-Jan-18 A	27-Feb-18	0%																					
SIIIA10298	Sec III A - section 1 carriageway - works prifor TTA stage 5: road kerb	5	28-Feb-18	05-Mar-18	0%		-																			
SHIA10301	Sec III A - section 1 carriageway - works prrior TTA stage S: road formation	2	06-Mar-18	07-Mar-18	0%		1																			
SIIIA10302	Sec III A - section 1 carriageway - works prrior TTA stage 5: laying asphalt	5	08-Mar-18	13-Mar-18	0%		-																			
SIIIA10303	Sec III A - section 1 carriageway - works prrior TTA stage 5: road marking & preparation works	3	14-Mar-18	16-Mar-18	0%																					
SIIIA10310	Sec III A - section 1 carriageway - TTA stage 5: Implementation of TTA Stage 5	1	17-Mar-18	17-Mar-18	0%		Y																			
SIIIA10310a	Sec III A - section 1 carriageway - TTA stage 5: remaining sewerage pipe for N/H F8A - M/H F8	12	19-Mar-18	04-Apr-18	0%		=	-																		
SIIIA10310b	Sec III A - section 1 carriageway - TTA stage 5: remaining sewerage pipe for N/H F8A - M/H F8B	18	06-Apr-18	26-Apr-18	0%		***************************************	-		in reterented		C11111111111														
SIIIA10310c	Sec III A - section 1 carriageway - TTA stage 5: SR1 at-grade road- remove sheetpile at U-trough west	5	19-Mar-18	23-Mar-18	0%																					
SIIIA10310d		21	24-Mar-18	21-Apr-18	0%																					
SIIIA10310e	Sec III A - section 1 carriageway - TTA stage 5: SR1 at-grade road -construct upstand wall above Dwall	25	23-Apr-18	23-May-18	0%												1									
SIIIA10310f	Sec III A - section 1 carriageway - TTA stage 5: SR1 at-grade road - roadside barrier	14	24-May-18	08-Jun-18	0%				-																	
SIIIA10310g	Sec III A - section 1 carriageway - TTA stage 5: SR1 at-grade road - road formation	7	09-Jun-18	16-Jun-18	0%																					
SIIIA10310h	Sec III A - section 1 carriageway - TTA stage 5: SR1 at-grade road - laying asphalt with transition slab	14	19-Jun-18	05-Jul-18	0%																					
SIIIA10312	Sec III A - roadwork and utities section 1 carriageway - Drainage works (12202 - 12201)	15	19-Mar-18	09-Apr-18	0%		-																			
SIIIA10312a	Sec III A - roadwork and utilities section 1 carriageway - Drainage works (L1805 - L1801)	15	10-Apr-18	26-Apr-18	0%		į	-	I .																	
SIIIA10312b	Sec III A - roadwork and utilities section 1 carriageway - Drainage works (L1805-1807)	12	27-Apr-18	11-May-18	0%																					
SIIIA10313	Sec III A - roadwork and utilities section 1 carriageway - gully pipe (L1807 - L1801)	14	07-May-18	23-May-18	0%																					
SIIIA10320	Sec III A - roadwork and utilities section 1 carriageway - fresh watermain	7	24-May-18	31-May-18	0%				-																	
SIIIA10340	Sec III A - roadwork and utilities section 1 carriageway - utilities: HEC (80m) along carriageway	14	01-Jun-18	16-Jun-18	0%																					
SIIIA10360	Sec III A - roadwork and utilities section 1 carriageway - road kerb & formation	14	19-Jun-18	05-Jul-18	0%					-													- 1			
SIIIA10400	Sec III A - roadwork and utilities section 1 carriageway - black top	7	06-Jul-18	13-Jul-18	0%		1	1			=															
SIIIA10420	Sec III A - Implementation of TTA Stage 7P (Closure of U-turn at Expo Drive)	1	14-Jul-18	14-Jul-18	0%						1															
SIIIA10440	Sec III A - roadwork and utilities section 1 carriageway : breaking existing asphalt	10	16-Jul-18	26-Jul-18	0%																					
SIIIA10460	Sec III A - roadwork and utilities section 1 carriageway: road kerb and formation	14	27-Jul-18	11-Aug-18	0%												3									
SIIIA10480	Sec III A - roadwork and utilities section 1 carriageway : black top	10	13-Aug-18	23-Aug-18	0%			1				1000														
SIIIA10500	Sec III A - roadwork and utilities section 1 carriageway : roadmarking and road furniture	14	24-Aug-18	08-Sep-18	096			1	1																	
Roadwork &	Utilities - Section 2 (L1810 - L1807)																						i			
SIIIA12590	Sec III A - roadwork and utilities section 2 carriageway - black top	0	20-Jan-18 A	27-Jan-18 A	100%	-																				
Roadwork &	Utilities - Section 3 (L1808 - L1102)																	İ								
SIIIA12770	Sec III A - roadwork and utilities section 3 carriageway - utilities: HEC ducting (60m) & crossroad duct (PCCW & HGC)	0	20-Jan-18 A	07-Feb-18 A	100%			1																		
SIIIA12790	Sec III A - roadwork and utilities section 3 carriageway - road kerb & formation	17	08-Feb-18 A	10-Mar-18	0%	-		1																		
SIIIA12810	Sec III A - roadwork and utilities section 3 carriageway - black top	7	12-Mar-18	19-Mar-18	0%						2001120011200														''''''''''''''''''''''''''''''''''''') (min) (m
Roadwork &	Utilities - Section 6 (L1102 - L1411)																									
SIIIA13399	Sec III A - roadwork and utilities section 6 carriageway - gully pipe (L1101 -L1102)	0	12-Jan-18 A	26-Jan-18 A	100%			1																		
SIIIA13444	Sec III A - roadwork and utities section 6 carriageway - watermain (road crossing)	0	27-Jan-18 A	03-Feb-18 A	100%	-												1					1			
SIIIA13445	Sec III A - roadwork and utities section 6 carriageway - utilities; crossed duct(HEC , HGC, PCCW)	13	05-Feb-18 A	06-Mar-18	0%	-																				

Page: 3 / 7

N/ID	Activity Name	Remaining Dur	Early Start	Early Finish	Activity % I	_					raii Cii	018											50.05				
	States and Co.	V1000000000000000000000000000000000000		SOURCE STATE	Activity % Complete	Jan	Feb	Mac	Apr	May	Jun	-	Aug	Sep	Oct	Nov	Dec	Ján	Feb	Mar	Apr	May	2019 Jun	Jul	Aug	Sep	Oct
SIIIA13450	Sec III A - roadwork and utitites section 6 carniageway - road kerb & formation	18	07-Mar-18	27-Mar-18	0%											1	9										
SIIIA13470	Sec III A - roadwork and utilities section 6 carriageway - black top	7	28-Mar-18	09-Apr-18	0%													1		1							
SIIIA13570	Achievement of Section IIIA of the Works	0		08-Sep-18	0%													1				I					
Section V - Re	maining At-Grade Road & Road P2				1																	1					
Roadwork &	Utilities				-					İ											1						
Section 1 (L1:	504 - L1900)													1				-									
SV12456	Sec V-Roadwork & Utilities Section 1 - implementation of	0	20-Feb-18*	20-Feb-18	0%																						
SV12460	TTA stage 5E (closure of slow lane at northbound of Expo Sec V - Roadwork & Utilities Section 1 - drinage works	15	20-Feb-18	08-Mar-18	0%														l	į							
SV12462	(L1902 - L1900) Sec V - Roadwork & Utilities Section I - guilly pipe (L1902 -	6	09-Mar-18	15-Mar-18	0%									1											li l		
SV12464	L1900) Sec V - Roadwork & Utilities Section 1 - temp. reinstatement.	14	16-Mar-18	04-Apr-18	0%															-							
SV12466	to match with existing Expo Drive Sec V - Section 1 - Modification to 2nd stage ITA (V.O. 50) :	1	14-Jul-18	14-Jul-18	0%			ļ		ļ									ļ	ļ	ļ	ļ		<u> </u>	ļ		
	closure of northbound and maintain one lane at southbound				. 73.3							_															
SV12468	Sec V - Roadwork & Utilities Section 1 Carriageway - breaking existing asphalt	,	16-Jul-18	23-Jul-18	0%							-															
SV12490	Sec V - Roadwork & Utilities Section 1 Carriageway - Road kerb & formation	10	24-Jul-18	03-Aug-18	0%														1			i					
5V12520	Sec V - Roadwork & Utilities Section 1 Carriageway - Black top	7	04-Aug-18	11-Aug-18	0%																	1					
SV12522	Sec V - Section 1 - Implementation of TTA for road closure of northbound and southbound of Expo Drive	3	13-Aug-18	15-Aug-18	0%								a														
SV12524	Sec V - Section 1 - Northbound & Southbound of Expo Drive : breaking asphalt	14	16-Aug-18	31-Aug-18	0%																İ	İ					
SV12526	Sec V - Section 1 - Northbound & Southbound of Expo Drive : road kerb & formation	14	01-Sep-18	17-Sep-18	0%																						
SV12528	Sec V - Section 1 - Northbound & Southbound of Expo Drive : black top	7	18-Sep-18	26-Sep-18	0%		1																				
SV12570	Sec V - Roadwork & Utilities Section 1 footpath - utilities: TCSS	12	29-Dec-17 A	05-Mar-18	60%	-		-																			
SV12580	Sec V - Roadwork & Utilities Section 1 footpath - paving	29	06-Mar-18	12-Apr-18	0%		1		_																		
Section 2 (L1	block 510 - L1504)					1												-	-	-	-						
SV12624	Sec V - Roadwork & Utilities Section 1 Carriageway - road	0	04-Jan-18 A	30-Jan-18 A	100%		.															1					
SV12626	kerb & formation Sec V - Roadwork & Utilities Section 1 Carriageway - black	13	31-Jan-18 A	06-Mar-18	0%														į								
SV12692	top Sec V - Roadwork & Utilities Section 2 footpath - U channel	11	17-Jan-18 A	03-Mar-18	21.43%																						
					0.000																						
SV12695	Sec V - Roadwork & Utilities Section 2 footpath - Watermain	13	05-Mar-18	19-Mar-18	0%																						
SV12700	Sec V - Roadwork & Utilities Section 2 footpath - utilities: TCSS	16	20-Mar-18	11-Apr-18	0%			"																			
SV12740	Sec V - Roadwork & Utilities Section 2 footpath - paving block	18	12-Apr-18	03-May-18	0%																						
Section 3 (Ca	Ivert L - L1510)																								i)		
SIV12860	Sec V - Roadwork & Utilities Section 3 footpath - Utilities; TCSS, HGC, PCCW)	30	16-Jan-18 A	26-Mar-18	11.76%														1								
SIV12880	Sec V - Roadwork & Utilities Section 3 footpath - Paving block	21	27-Mar-18	24-Apr-18	0%		-															į					
Section 4 (K1	106 - Culvert L)					(**************************************	1									4	·			ļ							he
SIV12282	Sec V - Roadwork & Utilities Section 4 Carriageway -	10	20-Feb-18	02-Mar-18	0%		-	-											1		1						
SIV12300	Drainage Works (L1311 - Culvert L, L1201 - Culvert L) Sec V - Roadwork & Utilities Section 4 Carriageway - Gully	7	03-Mar-18	10-Mar-18	0%		1	-																			
SIV12302	pipe (L1301 - Culvert L, L1201 - Culvert L) Sec V - Roadwork & Utilities Section 4 Carriageway -	6	12-Mar-18	17-Mar-18	0%																						
SIV12305	watermain Sec V - Roadwork & Utilities Section 4 Carriageway - utilities	7	19-Mar-18	26-Mar-18	0%		1	-																			
SIV12310	: cross road duct Sec V - Roadwork & Utilities Section 4 Carriageway - Road	15	27-Mar-18	17-Apr-18	0%	-	-	1			ļ					ļ.,,,,,,			ļ		ļ		ļ	ļ			
SIV12320	kerb & formation : between culvert K and culvert L Sec V - Roadwork & Utilities Section 4 Carriageway - Black	10	18-Apr-18	28-Apr-18	0%		1		_	1									1								
	top : between culvert K and culvert L				15/53																						
SIV12340	Sec V - Roadwork & Utilities Section 4 Carriageway - Black top : at west of culvert K	7	20-Feb-18	27-Feb-18	0%					İ									ĺ								
SIV12422	Sec V - Roadwork & Utilities Section 4 footpath - Utilities : TCSS	20	20-Feb-18	14-Mar-18	0%																						
SIV12440	Sec V - Roadwork & Utilities Section 4 footpath - Utilities : HGC & PCCW	8	15-Mar-18	23-Mar-18	0%																						

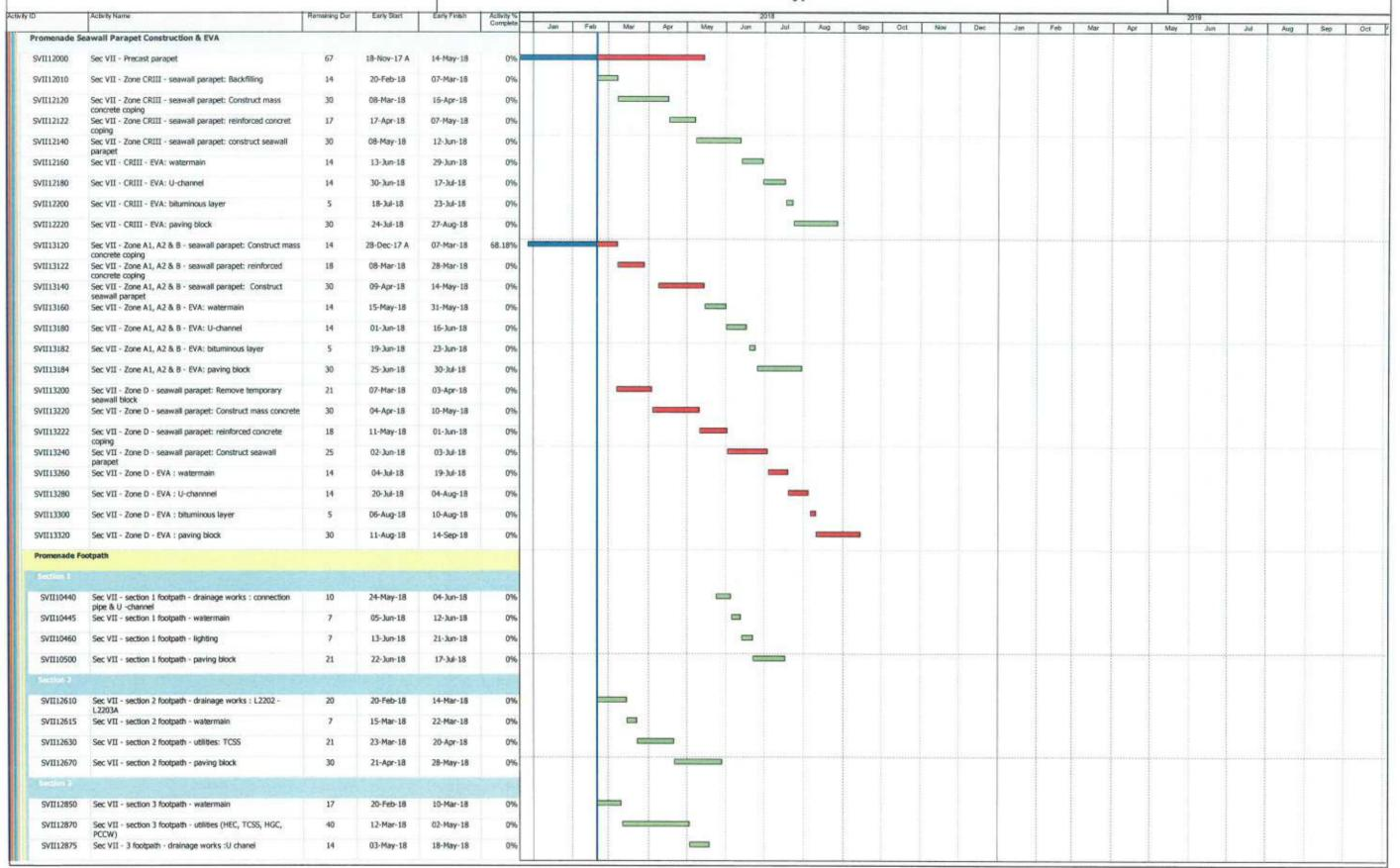
Page: 4/7



n	2		F	1	7	
P	aq	е:	D	1	1	

Vity ID	Activity Name	Remaining Dur	Early Start	Early Finish	Activity %.	Central - Wan Chai Bypass at Wan Chai West	
WEIGHT	100000000000000000000000000000000000000		Cong Story	Salyraisi	Activity % Complete	Jan Feb Mar Api May Jun Jul Aug Sep Oct Núv Déc Jan Feb Mar Apr May Jun Jul	Aug Sep Oct
SIV12121	Sec IV - Roadwork & Utilities at SR3 Section 3 Carriageway - Drainage Works (M1.6-C1.1-C1.2): Backfilling & shift lane	6	16-May-18	23-May-18	0%		Any sep oc
SIV12122	Sec IV - Roadwork & Utilities at SR3 Section 3 Carriageway - Drainage Works (M1.6-C1.1-C1.2): Construct MH C1.2	5	24-May-18	29-May-18	0%		
SIV12140	Sec IV - Roadwork & Utilities at SR3 Section 3 Carriageway - Gully pipe (M/H 1.7 - L2301)	32	10-Apr-18	17-May-18	0%		
STV12150	Sec IV - Roadwork & Utilities at SR3 Section 3 Carriageway -	14	18-May-18	04-Jun-18	0%		
SIV12155	Road kerb Sec IV - Roadwork & Utilities at SR3 Section 3 Carriageway - formation	10	05-Jun-18	15-Jun-18	0%		
SIV12160	Sec IV - Roadwork & Utilities at SR3 Section 3 Carriageway - Black top	7	16-Jun-18	25-Jun-18	0%		
SIV12170	Sec IV - Roadwork & Utilities at SR3 Section 3 footpath - Utilities: TCSS	21	10-May-18	04-Jun-18	0%		
SIV12180	Sec IV - Roadwork & Utilities at SR3 Section 3 footpath - U channel	10	05-Jun-18	15-Jun-18	0%		
SIV12220	Sec IV - Roadwork & Utilities at SR3 Section 3 footpath - Paving block	25	16-Jun-18	17-Jul-18	0%		
SIV12222	Achievement of Section IV of the Works	0		30-Aug-18	0%		
Section VII - Re	emainder Works						
Road & Draina	ge Works (Culvert L - M/H1.7, Adjacent to SR3)						
SVII11600	Sec IV - Roadwork & Utilities at SR3 Section 4 Carriageway -	48	08-Jan-18 A	20-Apr-18	18.64%		
SVII11620	Drainage Works (Culvert L -MH1.7) Sec TV - Roadwork & Utilities at SR3 Section 4 Carriageway :	3	21-Apr-18	24-Apr-18	0%		
SVII11640	traffic diversion at Lung King Street Sec IV - Roadwork & Utilities at SR3 Section 4 Carriageway -	27	25-Apr-18	28-May-18	0%		
SVII11650	Gully pipe (Culvert L -MH1.7) Sec IV - Roadwork & Utilities at SR3 Section 4 Carriageway -	7	29-May-18	05-Jun-18	0%		
SVII11654	TCSS duct Sec IV - Roadwork & Utilities at SR3 Section 4 Carriageway -	14	06-Jun-18	22-Jun-18	0%		
SVII11660	road kerb & formation Sec IV - Roadwork & Utilities at SR3 Section 4 Carriageway -	6	23-Jun-18	29-Jun-18	0%		
SVII11680	Black top Sec IV - Roadwork & Utilities at SR3 Section 4 footpath - U	14	29-May-18	13-Jun-18	0%		
SVII11700	channel Sec IV - Roadwork & Utilities at SR3 Section 4 footpath -	14	14-Jun-18	30-Jun-18	0%		
SVII11720	utilities: TCSS Sec IV - Roadwork & Utilities at SR3 Section 4 footpath -	14	03-Jul-18	18-Jul-18	0%		
Retaining Wall	paving block RWS Construction						
SVII10660	Sec VII - Retaining Wall RW5 (bay 1) - construct base slab	22	20-Mar-18	18-Apr-18	0%		
SVII10680	and wall Sec VII - Retaining wall RW5 (bay 2) - construct base slab	22	19-Apr-18	15-May-18	0%		
SVII10800	and wall Sec VII - Retaining wall RW5 (bay 3) - construct base slab	22	20-Mar-18	18-Apr-18	0%		
SVII10820	and wall Sec VII - Retaining wall RW5 (bay 4) - construct base slab	22	19-Apr-18		0%		
SVII10860	and wall Sec VII - Retaining wall RW5 - curing, removal formwork		TO SECURE A SECURE	15-May-18	0000		
			16-May-18	25-May-18	0%		
Landing Steps							
Landing Steps	BSW13						
SVII10900	Sec VII - Landing steps (8SW13) - install vertical fender / step fender	15	15-May-18	01-Jun-18	0%		
SVII10920	Sec VII - Landing steps (BSW13) - install s.s. handrail / tactile / sign board / bollard	25	02-Jun-18	03-Jul-18	0%		
Landing Steps							
SVII10980	Sec VII - Landing steps (BSW4) - install vertical fender / step fender	15	20-Jun-18	07-Jul-18	0%		
SVII11000	Sec VII - Landing steps (BSW4) - Install s.s. handrall / tactile / sign board / bollard	25	09-Jul-18	06-Aug-18	0%		
Landing Steps							
SVII11060	Sec VII - Landing steps (BSW5) - install vertical fender / step	15	25-Jul-18	10-Aug-18	0%		
SVII11080	fender Sec VII - Landing steps (BSW5) - install s.s. handrail / tactile	25	11-Aug-18	08-Sep-18	0%		
Landing Steps	/ sign board / bollard BSW9						
SVII11140	Sec VII - Landing steps (BSW9) - install vertical fender / step	15	13-Jun-18	30-Jun-18	0%		
SVII11160	fender Sec VII - Landing steps (BSW9) - install s.s. handrail / factile	25	03-Jul-18	31-Jul-18	0%		
21111100	/ sign board / bollard	4	03-Jul-18	31-MH-18	U%		

Page: 6/7



Page:7/7

