Civil Engineering and Development Department

Contract No. ED/2018/04

Trunk Road T2 and Infrastructure Works for **Developments at the Former South Apron**

Monthly Environmental Monitoring and Audit Report

April 2020

(Version 1)

Approved By

(Environmental Team Leader:

Mr. KS Lee)

REMARKS:

The information supplied and contained within this report is, to the best of our knowledge, correct at the time of printing.

CINOTECH accepts no responsibility for changes made to this report by third parties

CINOTECH CONSULTANTS LTD

Room 1710, Technology Park, 18 On Lai Street, Shatin, NT, Hong Kong Tel: (852) 2151 2083 Fax: (852) 3107 1388

Email: info@cinotech.com.hk



Ref.: CEDKTDT2EM00 0 0050L.20

15 May 2020

By Post and E-mail

Hyder-Meinhardt Joint Venture 17/F, Two Harbour Square 180 Wai Yip Street, Kwun Tong Kowloon, Hong Kong

Attention: Mr. Edwin Ching

Dear Mr. Ching,

Re: Agreement No. EDO 01/2019
Independent Environmental Checker for
Contract No. ED/2018/04 – Trunk Road T2 and Infrastructure Works for
Developments at the Former South Apron

Monthly EM&A Report for April 2020

Reference is made to the Environmental Team's submission of the Monthly EM&A Report for April 2020 (Version 1) certified by the ET Leader and provided to us via email on 15 May 2020.

We are pleased to inform you that we have no further comments on the captioned submission. We write to verify the captioned submission in accordance with Condition 3.4 of EP-451/2013.

The ET Leader is reminded that it is the ET's responsibility to ensure the report be timely submitted to the Director of Environmental Protection and the reported information be true, valid and correct as per Conditions 3.4 and 3.5 of EP-451/2013.

Thank you for your attention. Please do not hesitate to contact the undersigned should you have any queries.

Yours sincerely,
For and on behalf of
Ramboll Hong Kong Limited

Rav Yan

Independent Environmental Checker

Q:\Projects\CEDKTDT2EM00\02 Proj_Mgt\02 Corr\CEDKTDT2EM00_0_0050L.20.doc

c.c. CEDD Attn.: Mr. Tommy Wong Fax: 2739 0076
BTP Attn.: Mr. Ivan Chau Fax: 2293 7499

Cinotech Attn.: Mr. K S Lee Fax: 3107 1388

TABLE OF CONTENTS

БV	VECTURISTE CUINANA A DAV	Page
ΕX	XECUTIVE SUMMARY	
	Introduction	
	Summary of Main Works Undertaken and Key Measures Implemented	
	Complaint Handling, Prosecution and Public Engagement	
	Future Key Issues	
1	INTRODUCTION	
	Background	Δ
	Purpose of the Report	
	Project Organizations	
	Construction Activities undertaken during the Reporting Month	
	Summary of EM&A Requirements	
	Status of Environmental Licensing and Permitting	
2	AIR QUALITY	8
	Monitoring Requirement	
	Monitoring Locations	
	Monitoring Parameters and Frequency Monitoring Equipment	
	Monitoring Methodology	
	Results and Observations	
	Comparison of EM&A Result with EIA Prediction	12
3	NOISE	14
	Monitoring Requirements	14
	Monitoring Locations	14
	Monitoring Parameters, Frequency and Duration	
	Monitoring Equipment	
	Monitoring Methodology and QA/QC Procedure	
	Results and Observations	
	Comparison of EM&A Result with EIA Prediction	17
4	WATER QUALITY	19
	Monitoring Requirement	19
5	MARINE ECOLOGY	19
6	FISHERIES	19
7	LANDSCAPE AND VISUAL	20
8	CULTURAL HERITAGE	23
9	WASTE MANAGEMENT	23
10	ENVIDONMENTAL AUDIT	24

Iı	nplementation Status of Environmental Mitigation Measures 24	
	nplementation Status of Event and Action Plans	
	NVIRONMENTAL NON-CONFORMANCE27	
	ummary of Complaint, Warning, Notification of any Summons and Successful Prosecution27	
	ummary of Exceedance	
12 F	UTURE KEY ISSUES27	
N	Ionitoring Schedule27	
13 C	ONCLUSIONS AND RECOMMENDATIONS28	
C	onclusions	
R	ecommendations	
LIST (OF TABLES	
Table I	Summary of Complaint/Summons/Prosecution in the Reporting Month	
Table I	The state of the s	
Table 1	·	
Table 1	· v	
Table 2	.1 Air Quality Monitoring Locations	
Table 2	.2 Frequency and Parameters of Air Quality Monitoring	
Table 2		
Table 2	\mathcal{E}	
Table 2		
Table 2		
Table 3	\boldsymbol{c}	
Table 3		
Table 3	0 1 1	
Table 3	5	
Table 3	ĕ	
Table 3		
Table 7		
Table 7 Table 1	1	
Table 1		
LIST (OF FIGURES	
Figure	1.1 Layout Plan of the Project Site	
Figure	· · · · · · · · · · · · · · · · · · ·	
Figure		

LIST OF APPENDICES

Appendix A	Action and Limit Levels
Appendix B	Environmental Monitoring Schedules
Appendix C	Copies of Calibration Certificates for Air Quality Monitoring
Appendix D	Weather Information
Appendix E	1-hour TSP Monitoring Results and Graphical Presentations (Not used)
Appendix F	24-hour TSP Monitoring Results and Graphical Presentations
Appendix G	Copies of Calibration Certificates for Noise Monitoring
Appendix H	Noise Monitoring Results and Graphical Presentations
Appendix I	Site Audit Summary
Appendix J	Event and Action Plans
Appendix K	Environmental Mitigation Implementation Schedule (EMIS)
Appendix L	Summaries of Environmental Complaint, Warning, Summon and Notification of
	Successful Prosecution
Appendix M	Summary of Exceedance
Appendix N	Tentative Construction Programme

EXECUTIVE SUMMARY

Introduction

1. This is the 2nd Environmental Monitoring and Audit (EM&A) Report prepared by the Environmental Team (ET), Cinotech Consultants Ltd., for Contract No. ED/2018/04 "Trunk Road T2 and Infrastructure Works for Developments at the Former South Apron". This report summarized the monitoring results and audits findings of the EM&A programme under the issued Environmental Permit (EP) No. EP-451/2013 and in accordance with the EM&A Manual (AEIAR-174/2013) during the reporting month of April 2020.

Summary of Main Works Undertaken and Key Measures Implemented

2. The main works undertaken during the reporting period are as follows:

Kai Tak:

- Contractor's and SOR (Modular Integrated Construction(MIC)) Site Offices in Portion A3:
- CLC building fabrication;
- GI Works for the D-wall works at the Depressed Road;
- Depressed Road Sheet Piling;
- Depressed Road Diaphragm Wall;
- Launching Shaft / C&C Tunnel CSM; and
- Launching Shaft / C&C Tunnel Diaphragm Wall

Cha Kwo Ling:

- East Portal temporary support for Tunnel Portal
- 3. Implementation of the key mitigation measures during the reporting period are as follows:

Air Quality

- Water spraying on haul road and unpaved area was done to minimize dust generation.
- Stockpiles were covered by impervious sheets.

Noise

• The idle equipment should be turned off to minimize noise nuisance.

Water Quality

- Areas of earthworks were surrounded by bunds for flood protection.
- Temporary ditches were provided for runoff discharge into appropriate watercourse.

Landscape and Visual

• Decorative screen hoarding was erected.

Chemical and Waste Management

• Drip trays with adequate capacity were provided and well maintained.

Summary of Exceedances, Investigation and Follow-up

4. Exceedance of Action/Limit levels during the reporting month (April 2020) and the investigation results and/or follow-up actions:

Air Quality Monitoring

• No Action/Limit Level exceedance for 24-hour TSP was recorded.

Construction Noise Monitoring

• No Action/Limit Level exceedance for day time construction noise monitoring was recorded in the reporting month.

Landscape and Visual Monitoring and Audit

• No non-compliance of the landscape and visual impact was recorded in the reporting month. The implementation of landscape and visual and mitigation measures was checked by a Registered Landscape Architect during the environmental site inspections.

Complaint Handling, Prosecution and Public Engagement

Table I Summary of Complaint/Summons/Prosecution in the Reporting Month

E4	Event Details		Follow-up/ Remedial	Status/
Event	Number	Brief Description	Actions	Remarks
Complaints Received	0	-	-	-
Notification of Summons and Prosecutions Received	0	-	-	-
Public Engagement Activities	0	-	-	-

Reporting Changes

5. In the reporting month, monitoring location KTD2b was relocated to location KTD2c, the proposal of such relocation was submitted to EPD on 24 March 2020 and was approved by EPD on 6 April 2020 (EPD reference: () in EP2/K19/A/21 pt.7). The aforementioned relocation was effective from 9 April 2020.

Future Key Issues

6. The key works or activities will be anticipated in the next reporting period are as follows:

Monthly EM&A Report – April 2020

Table II Summary Table for Site Activities in the next Reporting Period

Site Activities (May 2020)	Key Environmental Issues
CKL Junction Improvement works	
2. 132kV substation ELS and Structure Construction at	
Portion M1	(A) / (B) / (C) / (D)
3. Road S20 – Road & Drain	(A)/(B)/(C)/(D)
4. East Portal – Blast Door Installation	
5. East Portal - Horizontal Ground Investigation	

Note:

- (A) Dust generation from haul road, stockpile of dusty materials, exposed site area, excavation works and rock breaking activities;
- (B) Noisy construction activity such as rock-breaking activities and piling works;
- (C) Runoff from exposed slope or site area; and
- (D) Wastewater and runoff discharge from site.

Monthly EM&A Report – April 2020

1 INTRODUCTION

Background

- 1.1 In 2009, Civil Engineering and Development Department (CEDD) commissioned a Kai Tak Development (KTD) Trunk Road T2 and Infrastructure at South Apron Investigation. The assignment covers the provision of the Trunk Road T2 and its connections with the Central Kowloon Route (CKR) at the north apron area and the Tseung Kwan O Lam Tin Tunnel (TKOLTT) to the south in the Cha Kwo Ling area.
- 1.2 The Trunk Road T2 Project is one of the designated Projects under Schedule 2 of the EIAO proposed in the KTD. CEDD submitted the Project Profile (No. PP-379/2009) on 24 March 2009 for application for an EIA study brief for the Trunk Road T2 Project under the EIAO. Accordingly, an EIA Study Brief (ESB-203/2009) for the Trunk Road T2 Project was issued on 30 April 2009. The Environmental Impact Assessment (EIA) Report for the Trunk Road T2 Project was approved under the Environmental Impact Assessment Ordinance (EIAO) on 19 September 2013. The corresponding Environmental Permit (EP) was issued on 19 September 2013 (EP no.: EP-451/2013).
- 1.3 The Contract No. ED/2018/04 is the main contract of Trunk Road T2 ("T2 Main Works") which comprises mainly the design and construction of a dual two-lane trunk road of approximately 3.0km long with about 2.7km of the trunk road in form of tunnel; ventilation and administration buildings, environmental protection and mitigation works and etc. The EM&A programme under this Contract is governed by the two EPs (EP-451/2013 and EP-458/2013/C) and two EM&A Manuals (AEIAR-174/2013 and AEIAR-173/2013). The work areas of the T2 Main Works are shown in **Figure 1** and the works to be executed under this Contract and corresponding EPs are summarized as follows:

Environmental Permit	Works Description	
EP-451/2013 – Trunk Road T2	<u>Trunk Road T2</u>	
	Construction of highway and sub-sea tunnel connecting between	
	Central Kowloon Route and Cha Kwo Ling Tunnel	
	Western & Eastern Ventilation Buildings	
EP-458/2013/C - Tseung Kwan O -	Cha Kwo Ling Tunnel	
Lam Tin Tunnel (TKOLTT) and	Construction of Cha Kwo Ling Tunnel from the end of Trunk Road T2	
Associated Works	to the TKOLTT at the Eastern Ventilation Building	

Monitoring Works in Kai Tak under EP-451/2013

1.4 Under Contract No. KL/2014/03 - Kai Tak Development - Stage 3 Infrastructure Works for Development at the Southern Part of the Former Runway ("T2 Advance Works"), the baseline monitoring works in Kai Tak under the EM&A Manual (AEIAR-174/2013) were conducted by the Environmental Team (ET) for the Contract No. KL/2014/03 at the approved relocated monitoring locations (EPD reference: EP2/K19/A/21 pt.5), namely KTD1a, KTD2a & KER1a. During the impact monitoring period, monitoring locations KTD 2a and KER 1a were relocated to new locations, i.e. KTD 2b and KER 1b (EPD reference: () in EP2/K19/A/21 pt. 6 and () in EP2/K19/A/21 pt. 5) respectively. Location KTD2b was then further relocated to location KTD2c, the proposal of such relocation was submitted to EPD on 24 March 2020 and was approved by EPD on 6 April 2020 (EPD reference: () in EP2/K19/A/21 pt.7). The aforementioned relocation was effective from 9 April 2020. Impact monitoring within the Kai

Tak area shall be conducted by the ET of Contract No. ED/2018/04 upon cessation of such monitoring by Contract No. KL/2014/03. The data obtained from the impact monitoring works

Monitoring Works in Cha Kwo Ling under EP-451/2013

1.5 The environmental impact of the remaining works in Cha Kwo Ling, under EP-451/2013, shall be monitored at the two proposed stations, namely CKL1, CKL2, in accordance to the EM&A Manual (AEIAR-174/2013). The impact monitoring for the two proposed stations shall be conducted by the ET of T2 Main Works.

completed by the ET of Contract No. KL/2014/03 will be adopted in this report.

1.6 Cinotech Consultants Ltd. was designated as the Environmental Team (ET) to undertake the EM&A works for "Trunk Road T2 and Infrastructure Works for Developments at the Former South Apron" (hereinafter called the "Project").

Purpose of the Report

1.7 This is the 2nd Monthly EM&A Report which summarises the impact monitoring results and audit findings for the EM&A programme during the reporting period in April 2020.

Project Organizations

- 1.8 Different Parties with different levels of involvement in the Project organization include:
 - Permit Holder Civil Engineering and Development Department (CEDD)
 - Supervisor Representative Hyder-Meinhardt Joint Venture (HMJV)
 - Environmental Team (ET) Cinotech Consultants Limited (Cinotech)
 - Independent Environmental Checker (IEC) Ramboll Hong Kong Limited (Ramboll)
 - Contractor Bouygues Travaux Publics (BTP)
- 1.9 The key contacts of the Project are shown in **Table 1.1**.

Table 1.1 Key Project Contacts

Party	Role	Contact Person	Phone No.
CEDD	Permit Holder	Mr. Wong Chi Wai, Tommy	3842 7111
HMJV	Supervisor Representative	Mr. Joe Nam	3742 3820
G' 1	Environmental Tages	Mr. KS Lee (ETL)	2151 2091
Cinotech	Environmental Team	Ms. Karina Chan	2157 3880
Ramboll	Independent Environmental Checker	Mr. Ray Yan	3465 2836
BTP	Contractor	Mr. Bryan Lee	5588 3891

1.10 The Organizational Structure for Environmental Management is shown in **Figure 1.2**.

Construction Activities undertaken during the Reporting Month

1.11 The major site activities undertaken in the reporting month included:

Kai Tak:

- Contractor's and SOR (Modular Integrated Construction(MIC)) Site Offices in Portion A3:
- CLC building fabrication;
- GI Works for the D-wall works at the Depressed Road;
- Depressed Road Sheet Piling;
- Depressed Road Diaphragm Wall;
- Launching Shaft / C&C Tunnel CSM; and
- Launching Shaft / C&C Tunnel Diaphragm Wall

Cha Kwo Ling:

• East Portal – temporary support for Tunnel Portal

Summary of EM&A Requirements

- 1.12 The EM&A programme requires construction noise, air quality monitoring and environmental site audit, etc. The EM&A requirements for each parameter are described in the following sections, including:
 - All monitoring parameters;
 - Action and Limit levels for all environmental parameters;
 - Event Action Plans:
 - Environmental mitigation measures, as recommended in the Project EIA Report.
- 1.13 The advice on the implementation status of environmental protection and pollution control/mitigation measures is summarized in **Section 10** of this report.
- 1.14 This report presents the monitoring results, observations, locations, equipment, period, methodology and QA/QC procedures of the monitoring parameters of the required environmental monitoring works and audit works for the Project in April 2020.

Status of Environmental Licensing and Permitting

1.15 All permits/licenses obtained for the Project are summarized in **Table 1.3**.

Table 1.3 Summary of Environmental License and Permit

Dawnik / Licanga No	Valid Period		Ctatas
Permit / License No.	From	To	Status
Environmental Permit (EP)			
EP-451/2013	19 Sep 2013	N/A	Valid
EP-458/2013/C	20 Jan 2017	N/A	Valid
Notification pursuant to Air Pollution (Construction Dust) Regulation			
Ref. No.: 451120	20 Nov 2019	N/A	Valid
Billing Account for Construction Waste Disposal			
A/C No.: 7036016	09 Dec 2019	N/A	Valid
Construction Noise Permit			
CNP No.: GW-RE0287-20	28 Apr 2020	24 Oct 2020	Valid
CNP No.: GW-RE0293-20	28 Apr 2020	25 Oct 2020	Valid

Monthly EM&A Report – April 2020

Downit / License No.	Valid P	Valid Period		
Permit / License No.	From	To	Status	
Wastewater Discharge License				
Nil				
Chemical Waste Producer License				
WPN: 5213-286-B2557-03	09 Mar 2020	N/A	Valid	

2 AIR QUALITY

Monitoring Requirement

2.1 According to the EM&A Manual (AEIAR-174/2013), 24-hour Total Suspended Particulates (TSP) monitoring was conducted to monitor the air quality for this Project. For regular impact monitoring, a sampling frequency of at least once in every six days at all of the monitoring stations for 24-hour TSP monitoring. In case of complaints, 1-hour TSP monitoring should be conducted at least three times in every six days when the highest dust impacts are likely to occur. **Appendix A** shows the established Action/Limit Levels for the environmental monitoring works.

Monitoring Locations

- 2.2 Five designated monitoring stations were selected for air quality monitoring programme. **Table 2.1** describes the air quality monitoring locations, which are also depicted in **Figure 2**.
- 2.3 According to the approved alternative baseline air quality monitoring locations (EPD reference: EP2/K19/A/21 pt.5), the original monitoring locations (KTD1, KTD2 and KER1) are proposed to be replaced by alternative monitoring locations (KTD1a, KTD2a and KER1a) for air quality monitoring. During the impact monitoring period, monitoring locations KTD 2a and KER 1a were relocated to new locations, i.e. KTD2b and KER 1b (EPD reference: () in EP2/K19/A/21 pt. 6 and () in EP2/K19/A/21 pt. 5) respectively. Location KTD2b was then further relocated to location KTD2c, the proposal of such relocation was submitted to EPD on 24 March 2020 and was approved by EPD on 6 April 2020 (EPD reference: () in EP2/K19/A/21 pt.7). The aforementioned relocation was effective from 9 April 2020.

Table 2.1 Air Quality Monitoring Locations

Monitoring Stations Location	
KTD1a Centre of Excellence in Paediatrics (Children's Hospital)	
KTD2b* G/IC Zone next to Kwun Tong Bypass (Next to the site of the N Hospital)	
KTD2c	G/IC Zone next to Kwun Tong Bypass (Next to the Kowloon Bay Sewage Interception Station)
KER1b	Site Boundary at Cheung Yip Street
CKL1	Flat 121 Cha Kwo Ling Village
CKL2	Flat 103 Cha Kwo Ling Village

^{*}KTD 2b was relocated to KTD 2c on 8 April 2020.

Monitoring Parameters and Frequency

2.4 **Table 2.2** summarizes the monitoring parameters, monitoring period and frequencies of impact air quality monitoring. The monitoring schedule is shown in **Appendix B**.

Table 2.2 Frequency and Parameters of Air Quality Monitoring

Monitoring Stations	Parameter	Period	Frequency
KTD1a, KTD2b, KTD2c, KER1b, CKL1 & CKL2	1-hour TSP	0700 – 1900	3 times per 6 days (as required in case of complaints)
KTD1a, KTD2b, KTD2c, KER1b, CKL1 & CKL2	24-hour TSP	24 hours	Once every 6 days

Monitoring Equipment

- 2.5 High Volume Samplers (HVS) in compliance with the specification stipulated in the EM&A Manual (AEIAR-174/2013), Section 2.2.1.4, were used to carry out 24-hour TSP monitoring. Direct reading dust meter were also used to measure 1-hour average TSP levels. The 1-hour sampling was determined by HVS to check the validity and accuracy of the results measured by direct reading method.
- 2.6 Wind data monitoring equipment was set at rooftop (about 41/F) of Yau Lai Estate Bik Lai House, Lam Tin for logging wind speed and wind direction such that the wind sensors were clear of obstructions or turbulence caused by building. The wind data monitoring equipment was re-calibrated at least once every six months and the wind directions were divided into 16 sectors of 22.5 degrees each. Wind data is attached in **Appendix D**.
- 2.7 **Table 2.3** summarizes the equipment used for air quality monitoring by the ET for Contract No. KL/2014/03 and ED/2018/04. Copies of calibration certificates are attached in **Appendix** C.

Table 2.3 Air Quality Monitoring Equipment

Equipment	Model	Quantity
1-hour TSP Dust Meter	Sibata Model No. LD-3B/ LD-5R	N/A ⁽¹⁾
HVS Sampler	TISCH Model: TE-5170	5
Calibrator	TISCH Model: TE-5025A	2
Wind Anemometer	Davis Weather Monitor II, Model no. 7440	1

Remarks:

Monitoring Methodology

1-hour TSP Monitoring

Measuring Procedures

2.8 The measuring procedures of the 1-hour dust meter are in accordance with the Manufacturer's Instruction Manual as follows:

(Sibata Model No.: LD-3B/LD-5R)

- The 1-hour dust meter is placed at least 1.3 meters above ground.
- Set POWER to "ON" and make sure that the battery level was not flash or in low level.
- Allow the instrument to stand for about 3 minutes and then the cap of the air sampling inlet has been released.
- Push the knob at MEASURE position.

⁽¹⁾ As no complaint of air quality was received, no impact 1-hour TSP monitoring was conducted.

- Set time/mode setting to [BG] by pushing the time setting switch. Then, start the background measurement by pushing the start/stop switch once. It will take 6 sec. to complete the background measurement.
- Push the time setting switch to change the time setting display to [MANUAL] at the bottom left of the liquid crystal display. Finally, push the start/stop switch to stop the measuring after 1 hour sampling.
- Information such as sampling date, time, count value and site condition were recorded during the monitoring period.

Maintenance/Calibration

- 2.9 The following maintenance/calibration is required for the 1-hour dust meter:
 - Check and calibrate the meter by HVS to check the validity and accuracy of the results measured by direct reading method at 2-month intervals throughout all stages of the air quality monitoring.

24-hour TSP Monitoring

Instrumentation

- 2.10 High volume samplers (HVS) (TISCH Model: TE-5170) complete with appropriate sampling inlets was employed for 24-hour TSP monitoring. The sampler was composed of a motor, a filter holder, a flow controller and a sampling inlet and its performance specification complied with that required by USEPA Standard Title 40, Code of Federation Regulations Chapter 1 (Part 50). Moreover, the HVS also met all the requirements in Section 2.2 of the Annex II Specification.
- 2.11 The positioning of the HVS samplers are as follows:
 - A horizontal platform with appropriate support to secure the samplers against gusty wind shall be provided;
 - No two samplers shall be placed less than 2 meter apart;
 - The distance between the sampler and an obstacle, such as buildings, must be at least twice the height that the obstacle protrudes above the sampler;
 - A minimum of 2 metres of separation from walls, parapets and penthouses is required for rooftop samplers;
 - A minimum of 2 metres of separation from any supporting structure, measured horizontally is required;
 - No furnace or incinerator flue is nearby;
 - Airflow around the sampler is unrestricted;
 - The sampler is more than 20 metres from the dripline;
 - Any wire fence and gate, to protect the sampler, shall not cause any obstruction during monitoring;
 - Permission must be obtained to set up the samplers and to obtain access to the monitoring stations; and
 - A secured supply of electricity is needed to operate the samplers.

Operating/analytical procedures for the operation of HVS

- 2.12 Operating/analytical procedures for the air quality monitoring are highlighted as follows:
 - Prior to the commencement of the dust sampling, the flow rate of the high volume sampler was properly set (between 0.6 m³/min. and 1.7 m³/min.) in accordance with the EM&A manual (AEIAR-174/2013). The flow rate shall be indicated on the flow rate chart.
 - For TSP sampling, fiberglass filters with a collection efficiency of > 99% for particles of 0.3µm diameter were used.
 - The power supply was checked to ensure the sampler worked properly. On sampling, the sampler was operated for 5 minutes to establish thermal equilibrium before placing any filter media at the designated air monitoring station.
 - The filter holding frame was then removed by loosening the four nuts and a weighted and conditioned filter was carefully centered with the stamped number upwards, on a supporting screen.
 - The filter was aligned on the screen so that the gasket formed an airtight seal on the outer edges of the filter. Then the filter holding frame was tightened to the filter holder with swing bolts. The applied pressure should be sufficient to avoid air leakage at the edges.
 - The shelter lid was closed and secured with the aluminum strip.
 - The timer was then programmed. Information was recorded on the record sheet, which included the starting time, the weather condition and the filter number (the initial weight of the filter paper can be found out by using the filter number).
 - After sampling, the filter was removed and sent to the HOKLAS laboratory (ALS Technichem (HK) Pty Ltd. and Wellab Ltd.) for weighing. The elapsed time was also recorded.
 - Before weighing, all filters were equilibrated in a conditioning environment for 24 hours. The conditioning environment temperature should be between 25°C and 30°C and not vary by more than ± 3 °C; the relative humidity (RH) should be < 50% and not vary by more than $\pm 5\%$. A convenient working RH is 40%.

Maintenance/Calibration

- 2.13 The following maintenance/calibration is required for the HVS:
 - The high volume motors and their accessories were properly maintained. Appropriate maintenance such as routine motor brushes replacement and electrical wiring checking were made to ensure that the equipment and necessary power supply are in good working condition.
 - High volume samplers were calibrated at bi-monthly intervals using TE-5025A Calibration Kit throughout all stages of the air quality monitoring.

Results and Observations

- 2.14 The impact monitoring works for air quality monitoring locations KTD1a, KTD2b, KTD2c and KER1b are completed by the ET of Contract No. KL/2014/03, and the data will be adopted in this report.
- 2.15 Impact air quality monitoring was conducted at five monitoring stations as scheduled. As the construction works in Cha Kwo Ling was commenced on 27 April 2020, all scheduled monitoring works prior to 27 April 2020 for monitoring locations CKL1 and CKL2 were suspended. The monitoring schedule is shown in **Appendix B**.
- 2.16 As no complaint of air quality was received in the reporting month, no impact 1-hour TSP

monitoring was conducted.

- 2.17 No Action/Limit Level exceedance was recorded for all 24-hour TSP monitoring in the reporting month.
- 2.18 The air temperature, relative humidity, and the precipitation data were obtained from daily extracts of Hong Kong Observatory Climate Information Service. This weather information for the reporting month is summarized in **Appendix D**.
- 2.19 The monitoring data and graphical presentations of 24-hour TSP monitoring results are shown in **Appendix F**.
- 2.20 According to field observations by ET for Contract No. KL/2014/03 and ED/2018/04 in the reporting period, the major dust source identified at the designated air quality monitoring stations are as follows:

Table 2.4 Major Dust Source during Air Quality Monitoring

Monitoring Stations	Major Dust Source
KTD1a - Centre of Excellence in Paediatrics (Children's Hospital) KTD2b - G/IC Zone next to Kwun Tong Bypass (Next to the site of the New Acute Hospital) KTD 2c - G/IC Zone next to Kwun Tong Bypass (Next to the Kowloon Bay Sewage Interception Station) KER1b - Site Boundary at Cheung Yip Street	 Loading and unloading of C&D wastes in the site of Contract No. KL/2014/03; Vehicles movement in the site of Contract No. KL/2014/03; Construction activities at the nearby construction sites of New Acute Hospital and Trunk Road T2; and Road traffic along Shing Fung Road, Shing Cheong Road, Cheung Yip Street and the Kwun Tong By-pass.
CKL1 - Flat 121 Cha Kwo Ling Village	Road Traffic along Cha Kwo Ling Road
CKL2 - Flat 103 Cha Kwo Ling Village	Road Traffic along Cha Kwo Ling Road

Comparison of EM&A Result with EIA Prediction

2.21 The air monitoring data was compared with the predictions in Table 4.14 of EIA Report, AEIAR-174/2013 (as approved in 2013) as summarised in **Table 2.6**.

Table 2.6 Comparison of 24-hr TSP Monitoring Data with Predictions in EIA Report

Monitoring Stations	ASR ID	Predicted Maximum 24-hr TSP Concentration in EIA Report (AEIAR- 174/2013), μg/m ³	Maximum 24-hr TSP Concentration in the Reporting Month (April 2020), μg/m³
KTD1a - Centre of Excellence in Paediatrics (Children's Hospital)	KTD3	126	176

Monthly EM&A Report – April 2020

Monitoring Stations	ASR ID	Predicted Maximum 24-hr TSP Concentration in EIA Report (AEIAR- 174/2013), μg/m ³	Maximum 24-hr TSP Concentration in the Reporting Month (April 2020), μg/m ³
KTD2b - G/IC Zone next to Kwun Tong Bypass (Next to the site of the New Acute Hospital)	N/A ⁽¹⁾	N/A ⁽¹⁾	25
KTD2c - G/IC Zone next to Kwun Tong Bypass (Next to the Kowloon Bay Sewage Interception Station)	N/A ⁽¹⁾	N/A ⁽¹⁾	137
KER1b - Site Boundary at Cheung Yip Street	KTD6	169	148
CKL1 - Flat 121 Cha Kwo Ling Village	N/A ⁽¹⁾	N/A ⁽¹⁾	116.2
CKL2 - Flat 103 Cha Kwo Ling Village	N/A ⁽¹⁾	N/A ⁽¹⁾	70.3

Remarks:

2.22 In the reporting month, the 24-hour TSP concentration at KTD1a was higher than the prediction in the EIA Report, AEIAR-174/2013 (as approved in 2013) due to dust generated from the non-project related construction activities near the monitoring station and the road traffic along Shing Fung Road. The 24-hour TSP concentration at KER1b was lower than such EIA report prediction. No Action/Limit level exceedance was recorded in the reporting period.

⁽¹⁾ No 24-hr TSP concentration was predicted in EIA Report (AEIAR-174/2013)

3 NOISE

Monitoring Requirements

3.1 According to the EM&A Manual (AEIAR-174/2013), construction noise monitoring was conducted to monitor the construction noise arising from the construction activities. The regular monitoring frequency for each monitoring station shall be on a weekly basis and conduct one set of measurements between 0700 and 1900 hours on normal weekdays. **Appendix A** shows the established Action and Limit Levels for the environmental monitoring works.

Monitoring Locations

- 3.2 Noise monitoring was conducted at five designated monitoring stations, namely KTD1a, KTD2b, KTD2c, KER1b, CKL1 and CKL2 in the reporting period. **Table 3.1** and **Figure 2** show the locations of these stations.
- 3.3 According to the approved alternative baseline noise monitoring locations (EPD reference: EP2/K19/A/21 pt.5), the original monitoring locations (KTD1, KTD2 and KER1) are proposed to be replaced by alternative monitoring locations (KTD1a, KTD2a and KER1a) for noise monitoring. During the impact monitoring period, monitoring locations KTD 2a and KER 1a were relocated to new locations, i.e. KTD 2b and KER 1b (EPD reference: () in EP2/K19/A/21 pt. 6 and () in EP2/K19/A/21 pt. 5) respectively. Location KTD2b was then further relocated to location KTD2c, the proposal of such relocation was submitted to EPD on 24 March 2020 and was approved by EPD on 6 April 2020 (EPD reference: () in EP2/K19/A/21 pt.7).

Table 3.1 Noise Monitoring Stations

Monitoring Stations	Location	
KTD1a	Centre of Excellence in Paediatrics (Children's Hospital)	
KTD2b*	G/IC Zone next to Kwun Tong Bypass (Next to the site of the New Acute Hospital)	
KTD2c	G/IC Zone next to Kwun Tong Bypass (Next to the Kowloon Bay Sewage Interception Station)	
KER1b	Site Boundary at Cheung Yip Street	
CKL1	Flat 121 Cha Kwo Ling Village	
CKL2	Flat 103 Cha Kwo Ling Village	

^{*}KTD 2b was relocated to KTD 2c on 8 April 2020.

Monitoring Parameters, Frequency and Duration

Table 3.2 summarizes the monitoring parameters, frequency and total duration of monitoring. The noise monitoring schedule is shown in **Appendix B**.

Table 3.2 Frequency and Parameters of Noise Monitoring

Monitoring Stations	Time Period	Duration	Frequency	Parameter	Measurement	
KTD1a					Façade Measurement	
KTD2b				L ₁₀ (30 min.) dB(A)	Free Field Measurement	
KTD2c	0700-1900 hrs	30 minutes	Once per	L ₉₀ (30 min.)	Free Field Measurement	
KER1b	on normal weekdays		30 minutes	week	dB(A)	Free Field Measurement
CKL1				$\begin{array}{c} L_{eq}(30 \text{ min.}) \\ dB(A) \end{array}$	Free Field Measurement	
CKL2					Free Field Measurement	

Monitoring Equipment

3.5 Integrating Sound Level Meter was used for impact noise monitoring. The meters were Type 1 sound level meter capable of giving a continuous readout of the noise level readings including equivalent continuous sound pressure level (L_{eq}) and percentile sound pressure level (L_x) that also complied with International Electrotechnical Commission Publications 651:1979 (Type 1) and 804:1985 (Type 1) specifications. **Table 3.3** summarizes the noise monitoring equipment being used by the ET for Contract No. KL/2014/03 and ED/2018/04 within the reporting period. Copies of calibration certificates are attached in **Appendix G**.

Table 3.3 Noise Monitoring Equipment

0		
Equipment	Model	Quantity
Integrating Cound Lavel Mater	Casella CEL-63X Series	2
Integrating Sound Level Meter	SVAN 957	1
Calibrator	Casella CEL-120/1	2
Cambrator	SV30A	1

Monitoring Methodology and QA/QC Procedure

- 3.6 The monitoring procedures are as follows:
 - The monitoring station was normally be at a point 1m from the exterior of the sensitive receivers building façade and be at a position 1.2m above the ground.
 - For free field measurement, the meter was positioned away from any nearby reflective surfaces. All records for free field noise levels were adjusted with a correction of +3 dB(A).
 - The battery condition was checked to ensure the correct functioning of the meter.
 - Parameters such as frequency weighting, the time weighting and the measurement time were set as follows:
 - Frequency weighting: A
 - Time weighting: Fast

- Time measurement: 30 minutes
- Prior to and after each noise measurement, the meter was calibrated using a Calibrator for 94.0 dB at 1000 Hz. If the difference in the calibration level before and after measurement was more than 1.0 dB, the measurement would be considered invalid and repeat of noise measurement would be required after re-calibration or repair of the equipment.
- The wind speed was frequently checked with the portable wind meter.
- At the end of the monitoring period, the L_{eq}, L₉₀ and L₁₀ were recorded. In addition, site conditions and noise sources were recorded on a standard record sheet.
- Noise monitoring would be cancelled in the presence of fog, rain, and wind with a steady speed exceeding 5 m/s, or wind with gusts exceeding 10 m/s. Supplementary monitoring would be provided to ensure sufficient data would be obtained.

Maintenance and Calibration

- 3.7 The microphone head of the sound level meter and calibrator were cleaned with a soft cloth at quarterly intervals.
- 3.8 The sound level meter and calibrator were checked and calibrated at yearly intervals.
- 3.9 Immediately prior to and following each noise measurement the accuracy of the sound level meter was checked using an acoustic calibrator generating a known sound pressure level at a known frequency. Measurements were accepted as valid only if the calibration levels from before and after the noise measurement agree to within 1.0 dB.

Results and Observations

- 3.10 The data obtained from the impact monitoring works completed by the ET of Contract No. KL/2014/03 will be adopted in this report for noise monitoring locations KTD1a, KTD2b, KTD2c and KER1b.
- 3.11 Impact noise monitoring was conducted at five monitoring stations as scheduled. As the construction works in Cha Kwo Ling was commenced on 27 April 2020, all scheduled monitoring works prior to 27 April 2020 for monitoring locations CKL1 and CKL2 were suspended. The monitoring schedule is shown in **Appendix B**. No Action/Limit Level exceedance was recorded for all construction noise monitoring in the reporting month.
- 3.12 Noise monitoring results and graphical presentations are shown in **Appendix H**.
- 3.13 According to field observations by ET for Contract No. KL/2014/03 and ED/2018/04 in the reporting period, the major noise sources identified at the noise monitoring stations are shown in **Table 3.4**.

Table 3.4 Other Noise Source Identified during Noise Monitoring

Monitoring Stations	Major Noise Source
KTD1a	 Construction activities (Loading and unloading of C&D waste, travel of vehicles, use of PME and other plants, and other construction activities) in the site of Contract No. KL/2014/03; and Road traffic along Shing Fung Road and Shing Cheong Road.

Monitoring Stations	Major Noise Source
	 Road traffic along the Kwun Tong By-pass; and
KTD2b / KTD2c	 Non-project related construction activities at the nearby
	construction site of New Acute Hospital.
	 Construction activities (Loading and unloading of C&D waste,
	travel of vehicles, use of PME and other plants, and other
KER1b	construction activities) in the site of Contract No. KL/2014/03;
KEKIU	 Road traffic along Cheung Yip Street; and
	 Construction activities at the nearby construction sites of New
	Acute Hospital and Trunk Road T2.
CKL1	Road Traffic along Cha Kwo Ling Road
CKL2	Road Traffic along Cha Kwo Ling Road

3.14 The baseline noise level and the Noise Limit Level at each designated noise monitoring station are presented in **Table 3.5**.

Table 3.5 Baseline Noise Level and Noise Limit Level for Monitoring Stations

Monitoring Stations	Baseline Noise Level, dB (A) (at 0700 – 1900 hrs on normal weekdays)	Noise Limit Level, dB (A) (at 0700 – 1900 hrs on normal weekdays)
KTD1a	78	
KTD2b/ KTD2c	64	
KER1b	65	75
CKL1	72.4	
CKL2	71.4	

Comparison of EM&A Result with EIA Prediction

3.15 The noise monitoring data was compared with the predictions in Table 5.13 of EIA Report (AEIAR-174/2013) as summarised in **Table 3.6**.

Table 3.6 Maximum Predicted Mitigated Construction Noise Levels in EIA Report

Monitoring Stations	NSR ID	Maximum Predicted Mitigated Construction Noise Levels in EIA Report (AEIAR- 174/2013), dB(A)	Maximum Construction Noise Levels in the Reporting Month (April 2020), Leq (30min) dB(A)
KTD1a - Centre of Excellence in Paediatrics (Children's Hospital)	KTD1	74	71
KTD2b - G/IC Zone next to Kwun Tong Bypass (Next to the site of the New Acute Hospital)	KTD2	75	68
KTD2c - G/IC Zone next to Kwun Tong Bypass (Next to the Kowloon Bay Sewage Interception Station)	N/A ⁽¹⁾	N/A ⁽¹⁾	75

Monthly EM&A Report – April 2020

Monitoring Stations	NSR ID	Maximum Predicted Mitigated Construction Noise Levels in EIA Report (AEIAR- 174/2013), dB(A)	Maximum Construction Noise Levels in the Reporting Month (April 2020), Leq (30min) dB(A)
KER1b - Site Boundary at Cheung Yip Street	KER1	75	74
CKL1 - Flat 121 Cha Kwo Ling Village	CKL4	71	68.9
CKL2 - Flat 103 Cha Kwo Ling Village	CKL5	69	67.7

Remarks:

3.16 The results at KTD1a, KTD2b, KER1b, CKL1 and CKL2 were lower than the maximum predicted mitigated construction noise level in the EIA Report, AEIAR-174/2013 (as approved in 2013). No Action / Limit level exceedance was recorded in the reporting period.

⁽¹⁾ No Maximum Predicted Mitigated Construction Noise Levels was predicted in EIA Report (AEIAR-174/2013)

4 WATER QUALITY

Monitoring Requirement

- 4.1 According to Section 4.3.1.1 of EM&A Manual (AEIAR-174/2013), no water quality monitoring is required during the construction phase.
- 4.2 According to Section 4.3.1.5 of EM&A Manual (AEIAR-174/2013), compliance site audits are to be undertaken by the Engineer and ET and escorted by the Contractor to ensure that a valid discharge license has been issued by the EPD prior to the discharge of the effluent from the construction activities of the Project site. Monitoring of the quality of the treated effluent from the works areas should be carried out in accordance with the Water Pollution Control Ordinance (WPCO) license. The audit results reflect whether the effluent quality is in compliance with the discharge license requirements, the summaries of site audits are attached in **Appendix I**.
- 4.3 In the event of non-compliance the responsibilities of the relevant parties is detailed in the Event / Action plan attached in **Appendix J**.

5 MARINE ECOLOGY

- 5.1 According to Section 5.3.1.1 of EM&A Manual (AEIAR-174/2013), ET will be required to undertake audit of good site practice for habitat protection as detailed below. The summaries of site audits are attached in **Appendix I**.
 - Avoid damage and disturbance to the remaining and surrounding natural habitat;
 - Ensure placement of equipment is within designated areas within the existing disturbed land;
 - Ensure construction activities are restricted to within the proposed works boundary;
 - Ensure spoil heaps are be covered at all times;
 - Ensure that disturbed areas are reinstated immediately after completion of the works; and
 - Ensure enhancement planting works undertaken.

6 FISHERIES

- 6.1 According to Section 6.3.1.2 of EM&A Manual (AEIAR-174/2013), no specific fisheries monitoring and audit programme is required during the construction phase.
- 6.2 The implementation of the water quality mitigation measures stated in the Water Quality Impact Assessment (Refer to Section 6 of the EIA Report (AEIAR-174/2013)) will be audited as part of the EM&A procedures during the construction period and the details are presented in **Section 4.2** of this Report. The summaries of site audits are attached in **Appendix I**.

Monthly EM&A Report – April 2020

7 LANDSCAPE AND VISUAL

7.1 According to the EM&A Manual (AEIAR-174/2013), a series of mitigation measures were recommended to ameliorate the landscape and visual impacts of the Project. The mitigation measures for construction stage are summarized in **Table 7.1** below and provided in **Appendix K**:

Table 7.1 Construction Phase Landscape and Visual Mitigation Measures

ID No.	Landscape and Visual Mitigation Measure
CM1	All works shall be carefully designed to minimize impacts on existing landscape resources and visually sensitive receivers. Existing trees within works area shall be retained and protected.
CM2	Existing trees of good quality and condition that are unavoidably affected by the works should be transplanted.
CM3	Not used.
CM4	Not used.
CM5	Large temporary stockpiles of excavated material shall be covered with unobtrusive sheeting to prevent dust and dirt spreading to adjacent landscape areas and vegetation, and to create a neat and tidy visual appearance.
CM6	Construction plant and building material shall be orderly and carefully stored in order to create a neat and tidy visual appearance
CM7	Erection of decorative screen hoarding should be designed to be compatible with the existing urban context.
CM8	All lighting in construction site shall be carefully controlled to minimize light pollution and night-time glare to nearby residences and GIC user. The contractor shall consider other security measures, which shall minimize the visual impacts.

- 7.2 A specialist Landscape Sub-Contractor should be employed by the Contractor for the implementation of landscape construction works and subsequent maintenance operations during the establishment period. It is proposed that the planting works will be on-site and the planting should be completed during the construction contract. The monitoring of the planting establishment should be undertaken for a 12 month period which could extend throughout the Contractor's one-year maintenance period, which will be within the first operational year of the Project.
- 7.3 All measures undertaken by both the Contractor and the specialist Landscape Sub-Contractor during the construction phase and first year of the operational phase shall be audited by a Registered Landscape Architect (RLA), as a member of the Environmental Team (ET), on a regular basis to ensure compliance with the intended aims of the measures. To fulfil the aforementioned requirements, on-site landscape and visual mitigation measures were audited

by RLA on 29 April 2020.

- 7.4 According to Section 7.3.1.2 of the EM&A Manual (AEIAR-174/2013), site audits shall be undertaken at least once every two weeks throughout the construction period to monitor and audit the timely implementation of landscape and visual mitigation measures within the site boundaries of this Project.
- 7.5 The broad scope of the audit is detailed below but should also be undertaken with reference to the more specific checklist provided in **Table 7.2**. The summaries of site audits are attached in **Appendix I**:
 - The extent of the agreed works areas should be regularly checked during the construction phase. Any trespass by the Contractor outside the limit of the works, including any damage to existing trees and soft landscape areas shall be prohibited;
 - the progress of the engineering works should be regularly reviewed on site to identify the earliest practical opportunities for the landscape works to be undertaken;
 - all existing trees and vegetation within the study area which are not directly affected by the works are retained and protected;
 - the methods of protecting existing vegetation proposed by the Contractor are acceptable and enforced;
 - preparation, lifting transport and re-planting operations for any transplanted trees;
 - all landscaping works are carried out in accordance with the specifications;
 - the planting of new trees, shrubs, groundcover, climbers, ferns, grasses and other plans, together with the replanting of any transplanted trees are carried out properly and within the right season; and
 - all necessary horticultural operations and replacement planting are undertaken throughout the Establishment Period to ensure the healthy establishment and growth of both transplanted trees and all newly established plants.

Table 7.2 Construction Phase Audit Checklist for Landscape and Visual Mitigation Measures

Area of Works	Items to be Monitored
Advance planting	Monitoring of implementation and maintenance of planting, and against possible incursion, physical damage, fire, pollution, surface erosion, etc.

Area of Works	Items to be Monitored	
Protection of all trees and existing soft landscape areas to be retained	Identification and demarcation of trees / vegetation to be retained, erection of physical protection (e.g. fencing), monitoring against possible incursion, physical damage, fire, pollution, surface erosion, etc.	
Clearance of existing vegetation	Identification and demarcation of trees / vegetation to be cleared, checking of extent of works to minimise damage, monitoring of adjacent areas against possible incursion, physical damage, fire, pollution, surface erosion, etc.	
Pruning of trees	Identification and demarcation of trees / vegetation to be pruned, monitoring of extent of pruning to minimise damage, timing of operations, implementation of all stages of preparatory and pruning works, and maintenance of pruned vegetation, etc.	
Plant supply	Monitoring of operations relating to the supply of specialist plant material (including the collecting, germination and growth of plants from seed) to ensure that plants will be available in time to be used within the construction works.	
Soiling, planting, etc.	Monitoring of implementation and maintenance of soiling and planting works and against possible incursion, physical damage, fire, pollution, surface erosion, etc.	
Site fencing and hoarding	Implementation and maintenance, to ensure compliance with agreed designs and check that it matches the surrounding environment and does not cause visual intrusion.	
Architectural treatment of engineering works.	Implementation and maintenance of mitigation measures, to ensure compliance with agreed designs as applicable.	
Establishment Works	Monitoring of implementation of maintenance operations during Establishment Period.	

- 7.6 In the event of non-compliance the responsibilities of the relevant parties is detailed in the Event / Action plan attached in **Appendix J**.
- 7.7 No non-compliance of the landscape and visual mitigation measures was recorded in the reporting month.

8 CULTURAL HERITAGE

- 8.1 According to Section 8.3.1.1 of EM&A Manual (AEIAR-174/2013), as a precautionary measure, it is recommended that if any antiquity or supposed antiquity is discovered during the course of the excavation works undertaken by the Contractor, the discovery shall be reported to the AMO immediately and all necessary measures taken to preserve it.
- 8.2 According to Section 8.3.1.2 of EM&A Manual (AEIAR-174/2013), no EM&A is required during the construction and operational phase.

9 WASTE MANAGEMENT

- 9.1 According to Section 9.3.1.1 of EM&A Manual (AEIAR-174/2013), the effective management of waste arisings during the construction phase will be monitored through the site audit programme. Regular audits and site inspections should be carried out by the Engineer, ET and Contractor to ensure that the recommended good site practices and other mitigation measures are implemented by the Contractor. The summaries of site audits are attached in **Appendix I**.
- 9.2 According to Sections 9.3.1.3 and 9.3.1.4 of EM&A Manual (AEIAR-174/2013), documents including licenses, permits, disposal and recycling records should be reviewed and audited during site audits for the compliance with the legislation and contract requirements to ensure proper records are being maintained and procedures undertaken in accordance with the Waste Management Plan.

10 ENVIRONMENTAL AUDIT

Site Audits

- 10.1 Site audits were carried out on a weekly basis to monitor the timely implementation of proper environmental management practices and mitigation measures in the Project site. The summaries of site audits are attached in **Appendix I**.
- 10.2 Site audits were conducted on 2, 9, 16, 23 & 29 April 2020 in the reporting month. Site inspection of the IEC was conducted on 16 April 2020. No non-compliance was observed during the site audit.

Implementation Status of Environmental Mitigation Measures

- 10.3 According to Environmental Permits, the approved EIA Reports (Register No.: AEIAR-174/2013 and AEIAR-173/2013), and the EM&A Manuals of the Project (AEIAR-174/2013 and AEIAR-173/2013), the mitigation measures detailed in the documents are recommended to be implemented during the construction phase. An Environmental Mitigation Implementation Schedule (EMIS) is provided in **Appendix K**.
- 10.4 The ET weekly site inspections were carried out during the reporting month and the observations and recommendations are summarized in **Table 10.1**. Refer to **Appendix I** for the site inspection summary reports in the reporting month.

Table 10.1 Observations and Recommendations of Site Audit

Parameters	Date	Observations and Recommendations	Follow-up	
Air Quality	20 Mar 2020	Wheel washing bay should be provided at every site exit.	Wheel washing bay was provided on 9 Apr 2020.	
	23 Apr 2020	Wheel washing bay should be provided at every site exit.	Wheel washing bay was provided on 29 Apr 2020.	
	29 Apr 2020	Construction areas should be watered regularly.	Follow-up action will be investigated in the future audit session.	
Noise 20 Mar 2020		PME should be shielded by appropriate material.	The PME was removed on 2 Apr 2020.	
Water Quality	20 Mar 2020	Wheel washing bay should be provided at every site exit.	Wheel washing bay was provided on 9 Apr 2020.	
	20 Mar 2020	Sedimentation tank should be provided for settling the muddy water prior to discharge.	A wetsep was provided for settling muddy water on 9 Apr 2020.	

Parameters	Date	Observations and Recommendations	Follow-up
	2 Apr 2020	Berm or spill kit should be provided to prevent muddy runoff discharge to the nearby waterbody.	Berm was provided on 9 Apr 2020.
	9 Apr 2020	Excavated dusty materials should be covered by impervious materials in launching shaft area.	Excavated dust materials were removed on 23 Apr 2020.
Ecology	N/A	There was no observation in the reporting period.	N/A
Landscape and Visual N/A		There was no observation in the reporting period.	N/A
Waste / Chemical Management	2 Apr 2020	Drip tray should be well maintained.	The drip tray was removed on 9 Apr 2020.
	2 Apr 2020	Oil leakage from construction equipment should be prevented.	The oil spill was cleared on 9 Apr 2020.
	2 Apr 2020	Scattered oil bottles were found on the ground surface, a designated storage area for oil bottles should be provided.	Oil bottles were removed on 9 Apr 2020.
Permits /Licences	N/A	There was no observation in the reporting period.	N/A

Implementation Status of Event and Action Plans

10.5 The Event and Action Plans for air quality, construction noise, and landscape and visual are presented in **Appendix J**.

Air Quality Monitoring

• No Action/Limit Level exceedance for 24-hour TSP monitoring was recorded.

Construction Noise Monitoring

- No documented complaint on construction noise was received; no Action Level exceedance for construction noise was recorded.
- No Action/Limit Level exceedance for construction noise monitoring was recorded in the reporting month.

Landscape and Visual

• No landscape and visual non-conformity was recorded.

Status of Required Submission under Environmental Permit

10.6 According the Section 11.3.2.1 (c) of the EM&A Manual (AEIAR-174/2013), status of required submission under EP-451/2013 and EP-458/2013/C during the reporting period are

summarized in Table 10.2.

Table 10.2 Status of Required Submission under Environmental Permit

EP Condition	Submission	Submission Date		
EP-451/2013				
Condition 2.3	Management Organization of Main Construction Companies	20 January 2020		
Condition 2.4	Design Drawing of the Project	20 January 2020		
Condition 2.5	Landscape Mitigation Plan(s)	26 February 2020		
Condition 2.10 (a)	Supplementary Contamination Assessment Plan	18 December 2015		
Condition 2.10 (b)	Supplementary Contamination Assessment Report	6 December 2016		
Condition 3.3	Baseline Monitoring Report (at Kai Tak Area)	22 February 2016		
Condition 3.3	Baseline Monitoring Report (at Cha Kwo Ling Area)	3 April 2020		
Condition 3.4	Monthly EM&A Report (March 2020)	29 April 2020		
EP-458/2013/C				
Condition 2.4	Management Organization of Main Construction Companies	3 March 2020		
Condition 2.5	Noise Mitigation Plan	29 April 2020		
Condition 2.6	Waste Management Plan	25 April 2020		
Condition 2.7	Landscape Mitigation Plan	26 February 2020		
Condition 2.10	Construction Programme	3 March 2020		
Condition 4.3	Baseline Monitoring Report	27 October 2016		

11 ENVIRONMENTAL NON-CONFORMANCE

Summary of Complaint, Warning, Notification of any Summons and Successful Prosecution

11.1 The summaries of environmental complaint, warning, summon and notification of successful prosecution for the Project is presented in **Appendix L**.

Summary of Exceedance

- 11.2 The summary of exceedance record in the reporting month is shown in **Appendix M**.
- 11.3 No non-conformity was recorded for landscape and visual inspections conducted in the reporting month.

12 FUTURE KEY ISSUES

Tentative construction programmes for the next three months are provided in **Appendix N**.

- 12.1 Major site activities undertaken for the coming months are summarized as follows:
 - CKL Junction Improvement works;
 - 132kV substation ELS and Structure Construction at Portion M1;
 - Road S20 Road & Drain;
 - East Portal Blast Door Installation; and
 - East Portal Horizontal Ground Investigation
- 12.2 Key environmental issues in the coming months include:
 - Wheel washing bay at site exits;
 - Temporary noise barriers for PMEs;
 - Sedimentation tank for settling muddy water;
 - Make sure open stockpiles are covered during rainstorm; and
 - Make sure bypass is provided in the drainage system to prevent flooding during periods of heavy rain.

Monitoring Schedule

12.3 The tentative environmental monitoring schedule for the next three months are shown in **Appendix B**.

13 CONCLUSIONS AND RECOMMENDATIONS

Conclusions

13.1 This is the 2nd Monthly EM&A Report which presents the EM&A works undertaken during the reporting month in accordance with the EM&A Manual (AEIAR-174/2013) and the requirement under EP.

Air Quality Monitoring

13.2 No Action/Limit Level exceedance was recorded for 24-hour TSP monitoring in the reporting month.

Construction Noise Monitoring

13.3 No Action/Limit Level exceedance was recorded for all noise monitoring in the reporting month.

Site Audit

13.4 5 ET joint weekly environmental site inspections were conducted in the reporting month.

Complaint, Notification of Summons and Successful Prosecution

13.5 No environmental complaints, notifications of summons and successful prosecutions were received in the reporting month.

Recommendations

13.6 According to the environmental audit performed in the reporting month, the following recommendations were made:

Air Quality

- Wheel washing bay should be provided at every site exit; and
- Construction areas should be watered regularly.

Noise

• PME should be shielded by appropriate material.

Water Quality

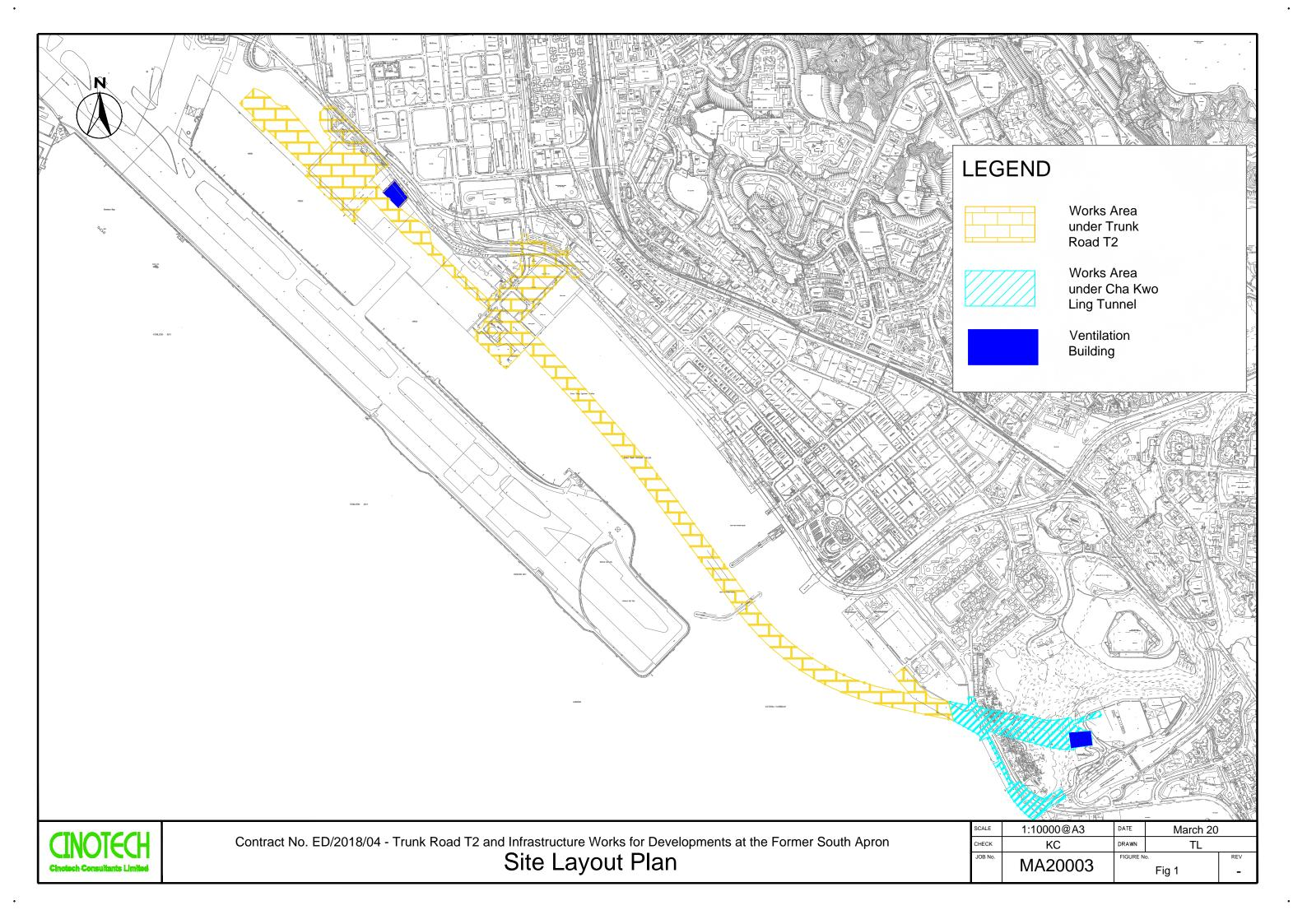
- Wheel washing bay should be provided at every site exit;
- Sedimentation tank should be provided for settling the muddy water prior to discharge;
- Excavated dusty materials should be covered by impervious materials; and
- Berm or spill kit should be provided to prevent muddy runoff discharge to the nearby waterbody.

Waste/ Chemical Management

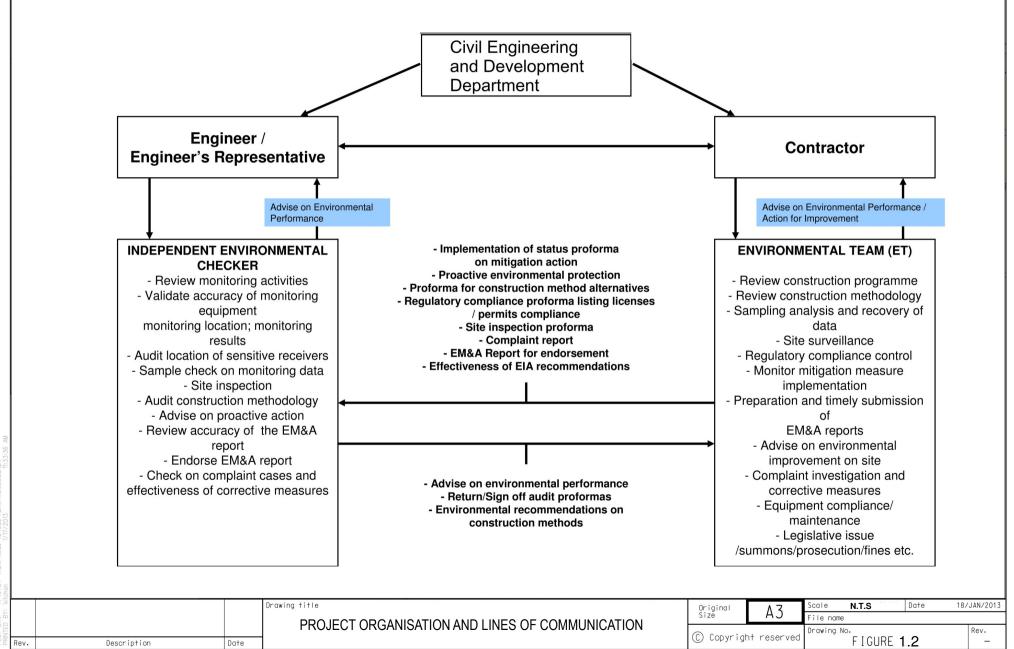
• Drip tray should be well maintained;

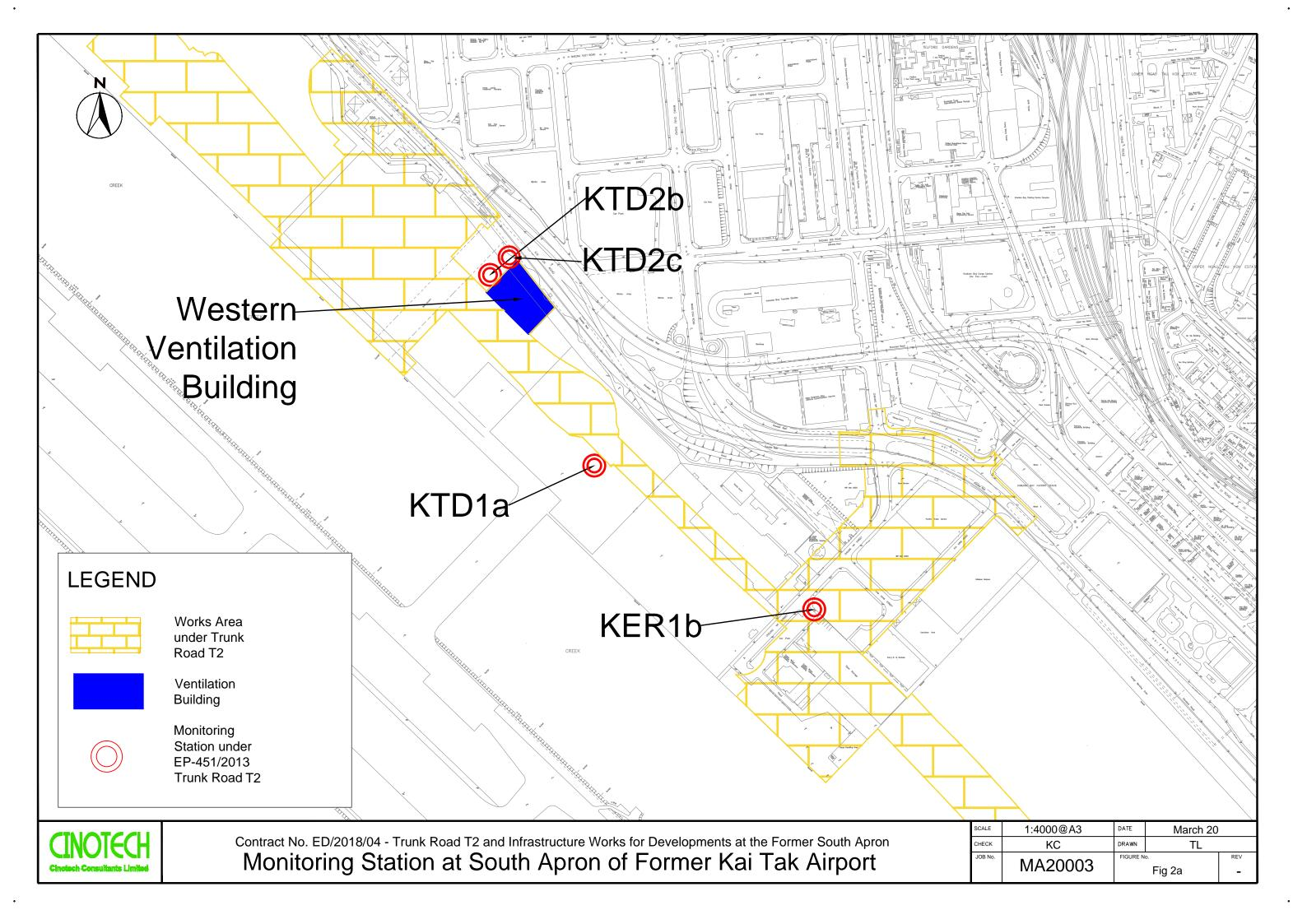
- Oil leakage from construction equipment should be prevented; and
- Designated storage area for oil bottles should be provided.

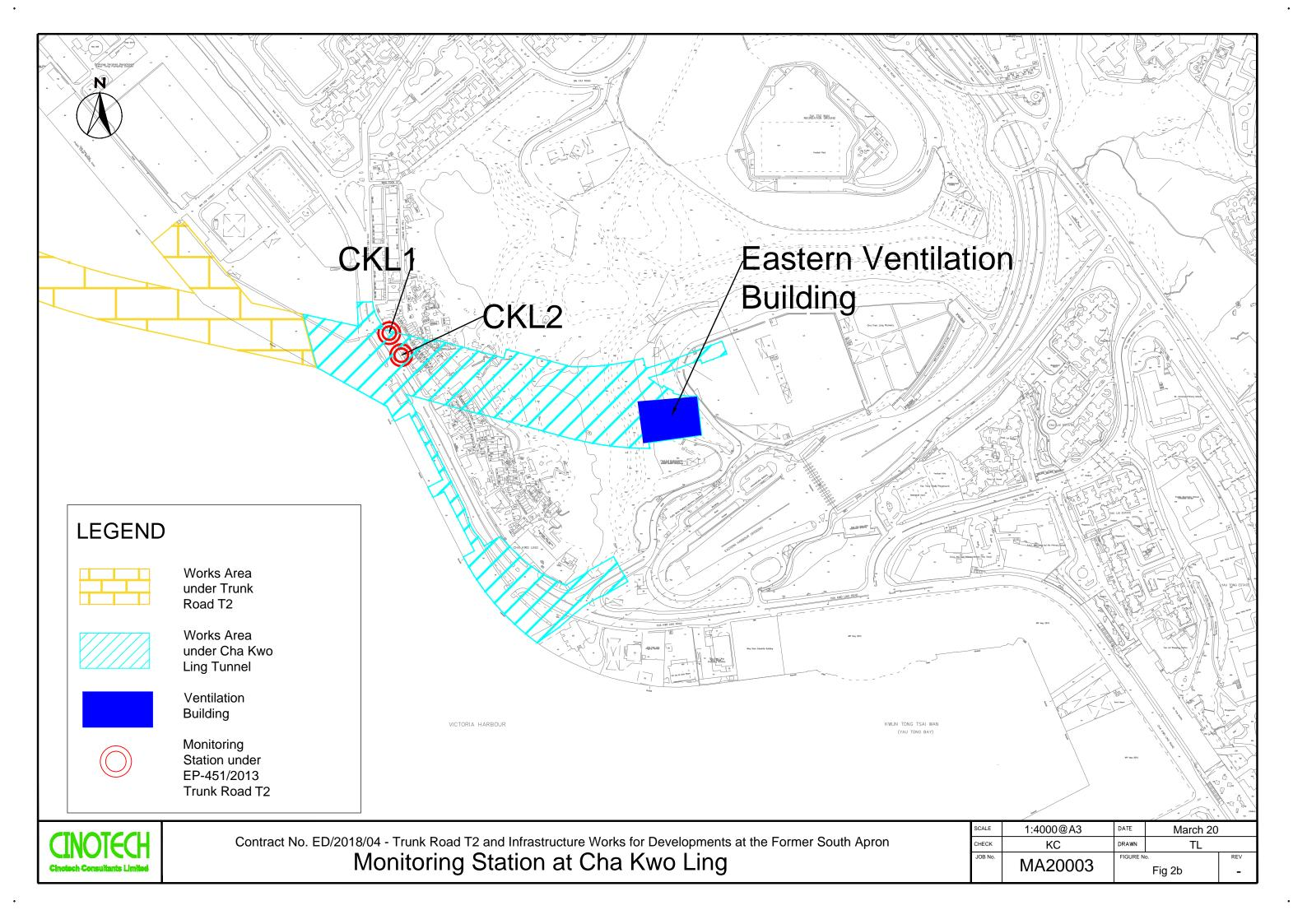
FIGURES











APPENDIX A ACTION AND LIMIT LEVELS

Appendix A - Action and Limit Levels

Table A-1 Action and Limit Levels for 1-hour TSP (in case of complaints)

Location	Action Level, μg/m³	Limit Level, μg/m³
KTD1a	285	
KTD2b / KTD2c	279	
KER1b	295	500
CKL1	323	
CKL2	327	

Table A-2 Action and Limit Levels for 24-hour TSP

Location	Action Level, μg/m ³	Limit Level, μg/m³
KTD1a	177	
KTD2b / KTD2c	157	
KER1b	172	260
CKL1	191	
CKL2	183	

Table A-3 Action and Limit Levels for Noise during Construction Period

Time Period	Action Level	Limit Level
0700-1900 hrs on normal weekdays	When one documented complaint is received	75 dB(A) ⁽¹⁾

Note:

⁽¹⁾ If works are to be carried out during restricted hours, the conditions stipulated in the Construction Noise Permit (CNP) issued by the Noise Control Authority have to be followed.

APPENDIX B ENVIRONMENTAL MONITORING SCHEDULES

Trunk Road T2 and Infrastructure Works for Developments at the Former South Apron Impact Air and Noise Monitoring Schedule (April 2020)

Sunday	Monday	Tuesday	Wednesday	Thursday	Friday	Saturday
			1-Apr	2-Apr	3-Apr	4-Apr
					24-hr TSP (KT*) Noise (KT)	
5-Apr	6-Apr	7-Apr	8-Apr	9-Apr	10-Apr	11-Apr
				24-hr TSP (KT) Noise (KT)		
12-Apr	13-Apr	14-Apr	15-Apr	16-Apr	17-Apr	18-Apr
			24-hr TSP (KT) Noise (KT)			
19-Apr	20-Apr	21-Apr	22-Apr	23-Apr	24-Apr	25-Apr
		24-hr TSP (KT) Noise (KT)				
26-Apr	27-Apr	28-Apr	29-Apr	30-Apr		
	24-hr TSP (KT) Noise (KT & CKL**)		24-hr TSP (CKL)			

The schedule may be changed due to unforeseen circumstances (adverse weather, safety concerns, etc.)

KTD 2b was relocated to KTD2c on 8 April 2020

*KT: Monitoring works in Kai Tak (KTD1a, KTD2b, KTD2c and KER1b)

**CKL: Monitoring works in Cha Kwo Ling (CKL1, CKL2)

Air Quality Monitoring Station

24-hr TSP

KTD1a - Centre of Excellence in Paediatrics (Children's Hospital)

KTD2b - G/IC Zone next to Kwun Tong Bypass (Next to the site of the New Acute Hospital)

KTD2c - G/IC Zone next to Kwun Tong Bypass (Next to the Kowloon Bay Sewage Interception Station)

KER1b - Site Boundary at Cheung Yip Street

CKL1 - Flat 121 Cha Kwo Ling Village

CKL2 - Flat 103 Cha Kwo Ling Village

Noise Monitoring Station

KTD1a - Centre of Excellence in Paediatrics (Children's Hospital)

KTD2b - G/IC Zone next to Kwun Tong Bypass (Next to the site of the New Acute Hospital)

 $KTD2c - G/IC\ Zone\ next\ to\ Kwun\ Tong\ Bypass\ (Next\ to\ the\ Kowloon\ Bay\ Sewage\ Interception\ Station)$

KER1b - Site Boundary at Cheung Yip Street CKL1 - Flat 121 Cha Kwo Ling Village

Trunk Road T2 and Infrastructure Works for Developments at the Former South Apron Tentative Impact Air and Noise Monitoring Schedule (May 2020)

Sunday	Monday	Tuesday	Wednesday	Thursday	Friday	Saturday
					1-May	2-May
						24-hr TSP (KT) Noise (KT)
3-May	4-May	5-May	6-May	7-May	8-May	9-May
5 334,		24-hr TSP (CKL)	Noise (CKL)	,	24-hr TSP (KT) Noise (KT)	Juny
10-May	11-May	12-May	13-May	14-May	15-May	16-May
	24-hr TSP (CKL)	Noise (CKL)		24-hr TSP (KT) Noise (KT)		24-hr TSP (CKL)
17-May	18-May	19-May	20-May	21-May	22-May	23-May
	Noise (CKL)		24-hr TSP (KT) Noise (KT)		24-hr TSP (CKL)	
24-May	25-May	26-May	27-May	28-May	29-May	30-May
·	·	24-hr TSP (KT) Noise (KT)	·	24-hr TSP (CKL)	Noise (CKL)	
31-May						
·						

The schedule may be changed due to unforeseen circumstances (adverse weather, safety concerns, etc.)

KTD 2b was relocated to KTD2c on 8 April 2020

*KT: Monitoring works in Kai Tak (KTD1a, KTD2c and KER1b)

**CKL: Monitoring works in Cha Kwo Ling (CKL1, CKL2)

Air Quality Monitoring Station

24-hr TSP

KTD1a - Centre of Excellence in Paediatrics (Children's Hospital)

KTD2c - G/IC Zone next to Kwun Tong Bypass (Next to the Kowloon Bay Sewage Interception Station)

KER1b - Site Boundary at Cheung Yip Street CKL1 - Flat 121 Cha Kwo Ling Village

CKL2 - Flat 103 Cha Kwo Ling Village

Noise Monitoring Station

KTD1a - Centre of Excellence in Paediatrics (Children's Hospital)

KTD2c - G/IC Zone next to Kwun Tong Bypass (Next to the Kowloon Bay Sewage Interception Station)

KER1b - Site Boundary at Cheung Yip Street CKL1 - Flat 121 Cha Kwo Ling Village

Trunk Road T2 and Infrastructure Works for Developments at the Former South Apron Tentative Impact Air and Noise Monitoring Schedule (June 2020)

Sunday	Monday	Tuesday	Wednesday	Thursday	Friday	Saturday
	1-Jun	2-Jun	3-Jun	4-Jun	5-Jun	6-Jun
	24-hr TSP (KT) Noise (KT)		24-hr TSP (CKL)	Noise (CKL)		24-hr TSP (KT) Noise (KT)
7-Jun	8-Jun	9-Jun	10-Jun	11-Jun	12-Jun	13-Jun
		24-hr TSP (CKL)	Noise (CKL)		24-hr TSP (KT) Noise (KT)	
14-Jun	15-Jun	16-Jun	17-Jun	18-Jun	19-Jun	20-Jun
	24-hr TSP (CKL)	Noise (CKL)		24-hr TSP (KT) Noise (KT)		24-hr TSP (CKL)
21-Jun	22-Jun	23-Jun	24-Jun	25-Jun	26-Jun	27-Jun
	Noise (CKL)		24-hr TSP (KT) Noise (KT)		24-hr TSP (CKL)	
28-Jun	29-Jun	30-Jun				
		24-hr TSP (KT) Noise (KT)				

The schedule may be changed due to unforeseen circumstances (adverse weather, safety concerns, etc.)

KTD 2b was relocated to KTD2c on 8 April 2020

*KT: Monitoring works in Kai Tak (KTD1a, KTD2b, KTD2c and KER1b)

**CKL: Monitoring works in Cha Kwo Ling (CKL1, CKL2)

Air Quality Monitoring Station

24-hr TSP

KTD1a - Centre of Excellence in Paediatrics (Children's Hospital)

KTD2c - G/IC Zone next to Kwun Tong Bypass (Next to the Kowloon Bay Sewage Interception Station)

KER1b - Site Boundary at Cheung Yip Street

CKL1 - Flat 121 Cha Kwo Ling Village

CKL2 - Flat 103 Cha Kwo Ling Village

Noise Monitoring Station

KTD1a - Centre of Excellence in Paediatrics (Children's Hospital)

KTD2c - G/IC Zone next to Kwun Tong Bypass (Next to the Kowloon Bay Sewage Interception Station)

KER1b - Site Boundary at Cheung Yip Street

CKL1 - Flat 121 Cha Kwo Ling Village

Trunk Road T2 and Infrastructure Works for Developments at the Former South Apron Tentative Impact Air and Noise Monitoring Schedule (July 2020)

Sunday	Monday	Tuesday	Wednesday	Thursday	Friday	Saturday
			1-Jul	2-Jul	3-Jul	4-Jul
				Noise (CKL) 24-hr TSP (CKL)		
5-Jul	6-Jul	7-Jul	8-Jul	9-Jul	10-Jul	11-Jul
	24-hr TSP (KT) Noise (KT)		Noise (CKL) 24-hr TSP (CKL)			24-hr TSP (KT) Noise (KT)
12-Jul	13-Jul	14-Jul	15-Jul	16-Jul	17-Jul	18-Jul
		Noise (CKL) 24-hr TSP (CKL)			24-hr TSP (KT) Noise (KT)	
19-Jul	20-Jul	21-Jul	22-Jul	23-Jul	24-Jul	25-Jul
	Noise (CKL) 24-hr TSP (CKL)			24-hr TSP (KT) Noise (KT)		24-hr TSP (CKL)
26-Jul	27-Jul	28-Jul	29-Jul	30-Jul	31-Jul	
			24-hr TSP (KT) Noise (KT)		Noise (CKL) 24-hr TSP (CKL)	

The schedule may be changed due to unforeseen circumstances (adverse weather, safety concerns, etc.)

KTD 2b was relocated to KTD2c on 8 April 2020

*KT: Monitoring works in Kai Tak (KTD1a, KTD2b, KTD2c and KER1b)

**CKL: Monitoring works in Cha Kwo Ling (CKL1, CKL2)

Air Quality Monitoring Station

24-hr TSP

KTD1a - Centre of Excellence in Paediatrics (Children's Hospital)

KTD2c - G/IC Zone next to Kwun Tong Bypass (Next to the Kowloon Bay Sewage Interception Station)

KER1b - Site Boundary at Cheung Yip Street CKL1 - Flat 121 Cha Kwo Ling Village CKL2 - Flat 103 Cha Kwo Ling Village

Noise Monitoring Station

KTD1a - Centre of Excellence in Paediatrics (Children's Hospital)

KTD2c - G/IC Zone next to Kwun Tong Bypass (Next to the Kowloon Bay Sewage Interception Station)

KER1b - Site Boundary at Cheung Yip Street CKL1 - Flat 121 Cha Kwo Ling Village

APPENDIX C
COPIES OF CALIBRATION
CERTIFICATES FOR AIR QUALITY
MONITORING



RECALIBRATION DUE DATE:

October 21, 2020

Certificate of Calibration

Calibration Certification Information

Cal. Date: October 21, 2019

Rootsmeter S/N: 438320

Ta: 295

Pa: 744.2

°K

Operator: Jim Tisch Calibration Model #:

HISCH

TE-5025A

Calibrator S/N: 2456

mm Hg

Run	Vol. Init (m3)	Vol. Final (m3)	ΔVol. (m3)	ΔTime (min)	ΔP (mm Hg)	ΔH (in H2O)
1	1	2	1	1.4200	3.2	2.00
2	3	4	1	1.0180	6.3	4.00
3	5	6	1	0.9030	7.9	5.00
4	7	8	1	0.8620	8.8	5.50
5	9	10	1	0.7120	12.6	8.00

	Data Tabulation							
Vstd	Qstd	$\sqrt{\Delta H \left(\frac{Pa}{Pstd}\right) \left(\frac{Tstd}{Ta}\right)}$		Qa	√∆H(Ta/Pa)			
(m3)	(x-axis)	(y-axis)	Va	(x-axis)	(y-axis)			
0.9849	0.6936	1.4066	0.9957	0.7012	0.8904			
0.9808	0.9635	1.9892	0.9915	0.9740	1.2592			
0.9787	1.0838	2.2240	0.9894	1.0957	1.4078			
0.9775	1.1340	2.3325	0.9882	1.1464	1.4765			
0.9724	1.3658	2.8131	0.9831	1.3807	1.7808			
	m=	2.08799		m=	1.30746			
QSTD[b=	-0.03545	QA	b=	-0.02244			
	r=	0.99989		r=	0.99989			

	Calculation	ons		
Vstd=	ΔVol((Pa-ΔP)/Pstd)(Tstd/Ta)	Va=	ΔVol((Pa-ΔP)/Pa)	
Qstd=	Vstd/ΔTime	Qa= Va/ΔTime		
	For subsequent flow ra	ate calculatio	ns:	
Qstd=	$1/m\left(\left(\sqrt{\Delta H\left(\frac{Pa}{Pstd}\right)\left(\frac{Tstd}{Ta}\right)}\right)-b\right)$	Qa=	$1/m\left(\left(\sqrt{\Delta H(Ta/Pa)}\right)-b\right)$	

	Standard Conditions
Tstd:	298.15 °K
Pstd:	760 mm Hg
	Key
ΔH: calibrator	manometer reading (in H2O)
ΔP: rootsmete	er manometer reading (mm Hg)
Ta: actual abs	olute temperature (°K)
Pa: actual bar	ometric pressure (mm Hg)
b: intercept	
m: slone	

RECALIBRATION

US EPA recommends annual recalibration per 1998 40 Code of Federal Regulations Part 50 to 51, Appendix B to Part 50, Reference Method for the Determination of Suspended Particulate Matter in the Atmosphere, 9.2.17, page 30

FAX: (513)467-9009

Room 723 & 725, 7/F, Block B, Profit Industrial Building, 1-15 Kwai Fung Crescent, Kwai Fong,

Hong Kong.

: +852 2450 8238 Tel : +852 2450 8032 Fax E-mail : mcl@fugro.com Website: www.fugro.com



TSP SAMPLER CALIBRATION CALCULATION SPREADSHEET

Project: Environmantal Monitoring Works For Contract No. KLN/2015/07 Date of Calibration: 18-Feb-20

Location: KER1b

Next Calibration Date: 17-May-20

Brand: Tisch Technician: Tony Wan

TE-5170 Model: S/N: 3482

CONDITIONS

Sea Level Pressure (hPa): 1026.4 Corrected Pressure (mm Hg): 770

Temperature (°C): 14.7 Temperature (K): 288

CALIBRATION ORIFICE

Make: Tisch **Qstd Slope:** 2.08799 TE-5025A Model: **Qstd Intercept:** -0.03545

Calibration Date: 21-Oct-19 **Expiry Date:** 21-Oct-20

S/N: 2456

	CALIBRATION								
Plate No.	H2O (L)	H2O (R)	H2O	Qstd	I	IC		LINEAR	
Flate No.	(in)	(in)	(in)	(m³/min)	(chart)	(corrected)	F	REGRESSION	
18	4.60	-7.90	12.500	1.751	51.00	52.24	Slope =	24.2236	
13	3.40	-6.10	9.500	1.529	45.00	46.09	Intercept =	9.1388	
10	2.40	-5.20	7.600	1.369	40.00	40.97	Corr. coeff.=	0.9953	
7	1.00	-4.10	5.100	1.125	36.00	36.88			
5	0.30	-2.80	3.100	0.881	30.00	30.73			

Calculations:

Qstd = 1/m[Sqrt(H2O(Pa/Pstd)(Tstd/Ta))-b]

IC = I[Sqrt(Pa/Pstd)(Tstd/Ta)]

Qstd = standard flow rate

IC = corrected chart response

I = actual chart response

m = calibrator Qstd slope

b = calibrator Qstd intercept

Ta = actual temperature during calibration (deg K)

Pa = actual pressure during calibration (mm Hg)

Tstd = 298 deg K

Pstd = 760 mm Hg

For subsequent calculation of sampler flow:

1/m((I)[Sqrt(298/Tav)(Pav/760)]-b)

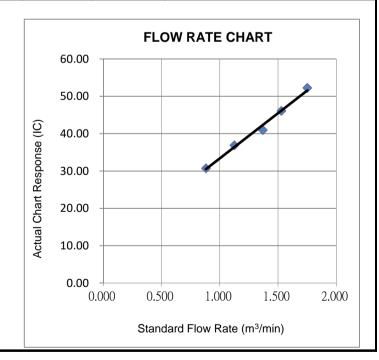
m = sampler slope

b = sampler intercept

I = chart response

Tav = daily average temperature

Pav = daily average pressure





Wan Ka Ho

Project Consultant

Report Date: 20/2/2020

Room 723 & 725, 7/F, Block B, Profit Industrial Building, 1-15 Kwai Fung Crescent, Kwai Fong,

: +852 2450 8032 Fax E-mail : mcl@fugro.com Website: www.fugro.com Hong Kong.



TSP SAMPLER CALIBRATION CALCULATION SPREADSHEET

Project: Environmantal Monitoring Works For Contract No. KLN/2015/07 Date of Calibration: 18-Feb-20

Location: KTD1a

Next Calibration Date: 17-May-20

Tisch Brand: Technician: Tony Wan

Model: TE-5170 S/N: 4037

Tel

: +852 2450 8238

CONDITIONS

Sea Level Pressure (hPa): 1026.4 Corrected Pressure (mm Hg): 770

Temperature (K): Temperature (°C): 14.7 288

CALIBRATION ORIFICE

Qstd Slope: Make: Tisch 2.08799

TE-5025A Model: **Qstd Intercept:** -0.03545 Calibration Date: 21-Oct-19 **Expiry Date:** 21-Oct-20

S/N: 2456

CALIBRATION

Plate No.	H2O (L)	H2O (R)	H2O	Qstd	I	IC		LINEAR	
Flate No.	(in)	(in)	(in)	(m³/min)	(chart)	(corrected)	R	REGRESSION	
18	5.00	-7.00	12.000	1.716	50.00	51.22	Slope =	25.1765	
13	3.10	-6.90	10.000	1.568	46.00	47.12	Intercept =	7.5773	
10	1.80	-5.40	7.200	1.333	40.00	40.97	Corr. coeff.=	0.9971	
7	0.90	-4.20	5.100	1.125	34.00	34.83			
5	0.20	-2.40	2.600	0.808	28.00	28.68			

Calculations:

Qstd = 1/m[Sqrt(H2O(Pa/Pstd)(Tstd/Ta))-b]

IC = I[Sqrt(Pa/Pstd)(Tstd/Ta)]

Qstd = standard flow rate

IC = corrected chart response

I = actual chart response

m = calibrator Qstd slope

b = calibrator Qstd intercept

Ta = actual temperature during calibration (deg K)

Pa = actual pressure during calibration (mm Hg)

Tstd = 298 deg K

Pstd = 760 mm Hg

For subsequent calculation of sampler flow:

1/m((I)[Sqrt(298/Tav)(Pav/760)]-b)

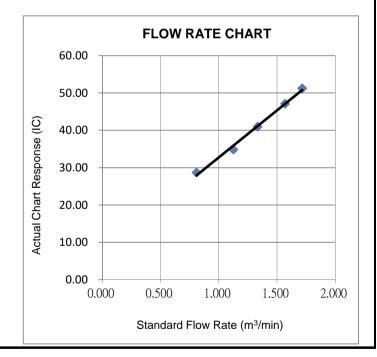
m = sampler slope

b = sampler intercept

I = chart response

Tav = daily average temperature

Pav = daily average pressure





Wan Ka Ho

Project Consultant

Report Date: 20/2/2020

Room 723 & 725, 7/F, Block B, Profit Industrial Building, 1-15 Kwai Fung Crescent, Kwai Fong,

: +852 2450 8238 Tel +852 2450 8032 Fax E-mail : mcl@fugro.com Website: www.fugro.com Hong Kong.

TE-5170



TSP SAMPLER CALIBRATION CALCULATION SPREADSHEET

Project: Environmantal Monitoring Works For Contract No. KLN/2015/07 Date of Calibration: 9-Apr-20

Location: KTD1a

Model:

Next Calibration Date: 8-Jul-20

Tisch Brand:

Technician: Mike Kan

763

295

CONDITIONS

4037

Sea Level Pressure (hPa): 1017.5 Corrected Pressure (mm Hg):

S/N:

Temperature (K): Temperature (°C): 21.6

CALIBRATION ORIFICE

Qstd Slope: Make: Tisch 2.08799

TE-5025A Model: **Qstd Intercept:** -0.03545 Calibration Date: 21-Oct-19 **Expiry Date:** 21-Oct-20

S/N: 2456

CALIBRATION

Plate No.	H2O (L)	H2O (R)	H2O	Qstd	I	IC		LINEAR	
Flate No.	(in)	(in)	(in)	(m³/min)	(chart)	(corrected)	F	REGRESSION	
18	10.80	-3.10	13.900	1.817	56.00	56.44	Slope =	26.0899	
13	9.20	-1.80	11.000	1.618	50.00	50.39	Intercept =	8.3490	
10	8.40	-0.60	9.000	1.465	45.00	45.35	Corr. coeff.=	0.9964	
7	6.60	1.40	5.200	1.118	38.00	38.30			
5	5.20	1.70	3.500	0.920	32.00	32.25			

Calculations:

Qstd = 1/m[Sqrt(H2O(Pa/Pstd)(Tstd/Ta))-b]

IC = I[Sqrt(Pa/Pstd)(Tstd/Ta)]

Qstd = standard flow rate

IC = corrected chart response

I = actual chart response

m = calibrator Qstd slope

b = calibrator Qstd intercept

Ta = actual temperature during calibration (deg K)

Pa = actual pressure during calibration (mm Hg)

Tstd = 298 deg K

Pstd = 760 mm Hg

For subsequent calculation of sampler flow:

1/m((I)[Sqrt(298/Tav)(Pav/760)]-b)

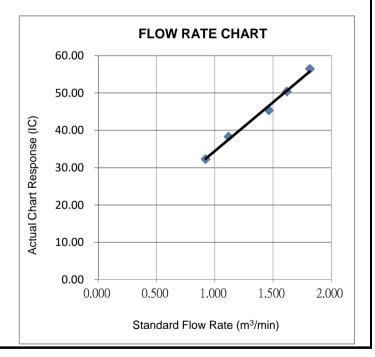
m = sampler slope

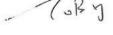
b = sampler intercept

I = chart response

Tav = daily average temperature

Pav = daily average pressure





Wan Ka Ho

Project Consultant

Report Date: 14/4/2020

Tel

Room 723 & 725, 7/F, Block B, Profit Industrial Building, 1-15 Kwai Fung Crescent, Kwai Fong,

: +852 2450 8032 Fax E-mail : mcl@fugro.com Website: www.fugro.com Hong Kong.



TSP SAMPLER CALIBRATION CALCULATION SPREADSHEET

Project: Environmantal Monitoring Works For Contract No. KLN/2015/07 Date of Calibration: 18-Feb-20

Location: KTD2b

Next Calibration Date: 17-May-20 Technician: Tony Wan

288

Brand: Tisch Model: TE-5170 S/N: 3838

: +852 2450 8238

CONDITIONS

Sea Level Pressure (hPa): 1026.4 Corrected Pressure (mm Hg): 770

Temperature (K): Temperature (°C): 14.7

CALIBRATION ORIFICE

Qstd Slope: Make: Tisch 2.08799

TE-5025A Model: **Qstd Intercept:** -0.03545 Calibration Date: 21-Oct-19 **Expiry Date:** 21-Oct-20

S/N: 2456

CALIBRATION

	O/LIBIO/(IIO)								
Plate No.	H2O (L)	H2O (R)	H2O	Qstd	I	IC		LINEAR	
Plate No.	(in)	(in)	(in)	(m³/min)	(chart)	(corrected)	F	REGRESSION	
18	5.40	-4.90	10.300	1.591	49.00	50.19	Slope =	28.4808	
13	4.20	-3.80	8.000	1.405	46.00	47.12	Intercept =	5.4872	
10	3.10	-3.00	6.100	1.229	39.00	39.95	Corr. coeff.=	0.9927	
7	2.00	-1.50	3.500	0.935	30.00	30.73			
5	1.20	-0.80	2.000	0.711	26.00	26.63			

Calculations:

Qstd = 1/m[Sqrt(H2O(Pa/Pstd)(Tstd/Ta))-b]

IC = I[Sqrt(Pa/Pstd)(Tstd/Ta)]

Qstd = standard flow rate

IC = corrected chart response

I = actual chart response

m = calibrator Qstd slope

b = calibrator Qstd intercept

Ta = actual temperature during calibration (deg K)

Pa = actual pressure during calibration (mm Hg)

Tstd = 298 deg K

Pstd = 760 mm Hg

For subsequent calculation of sampler flow:

1/m((I)[Sqrt(298/Tav)(Pav/760)]-b)

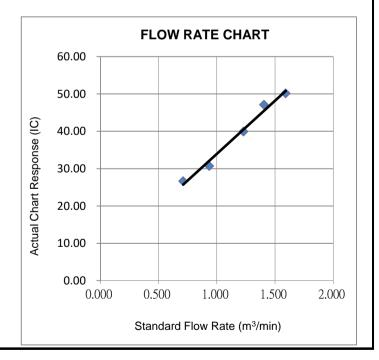
m = sampler slope

b = sampler intercept

I = chart response

Tav = daily average temperature

Pav = daily average pressure





Wan Ka Ho

Project Consultant

Report Date: 20/2/2020

Room 723 & 725, 7/F, Block B, Profit Industrial Building, 1-15 Kwai Fung Crescent, Kwai Fong,

: +852 2450 8238 Tel +852 2450 8032 Fax E-mail : mcl@fugro.com Website: www.fugro.com Hong Kong.



TSP SAMPLER CALIBRATION CALCULATION SPREADSHEET

Project: Environmantal Monitoring Works For Contract No. KLN/2015/07 Date of Calibration: 9-Apr-20

Location: KTD2c

Next Calibration Date: 8-Jul-20

Brand: Tisch Technician: Mike Kan

Model: TE-5170

CONDITIONS

3838

Sea Level Pressure (hPa):

1017.5 Corrected Pressure (mm Hg): 763

Temperature (°C): 21.6 Temperature (K): 295

CALIBRATION ORIFICE

Make:

Tisch

Qstd Slope:

2.08799

Model: Calibration Date: TE-5025A

Qstd Intercept:

-0.03545

21-Oct-19

Expiry Date:

21-Oct-20

S/N:

2456

S/N:

CALIBRATION

				0.11					
Plate No.	H2O (L)	H2O (R)	H2O	Qstd	I	IC		LINEAR	
Plate No.	(in)	(in)	(in)	(m³/min)	(chart)	(corrected)	F	REGRESSION	
18	8.30	-5.20	13.500	1.791	59.00	59.46	Slope =	25.0637	
13	6.80	-3.10	9.900	1.536	52.00	52.41	Intercept =	13.9296	
10	5.90	-2.20	8.100	1.391	47.00	47.37	Corr. coeff.=	0.9960	
7	4.30	-0.40	4.700	1.063	41.00	41.32			
5	3.40	0.70	2.700	0.810	34.00	34.27			

Calculations:

Qstd = 1/m[Sqrt(H2O(Pa/Pstd)(Tstd/Ta))-b]

IC = I[Sqrt(Pa/Pstd)(Tstd/Ta)]

Qstd = standard flow rate

IC = corrected chart response

I = actual chart response

m = calibrator Qstd slope

b = calibrator Qstd intercept

Ta = actual temperature during calibration (deg K)

Pa = actual pressure during calibration (mm Hg)

Tstd = 298 deg K

Pstd = 760 mm Hg

For subsequent calculation of sampler flow:

1/m((I)[Sqrt(298/Tav)(Pav/760)]-b)

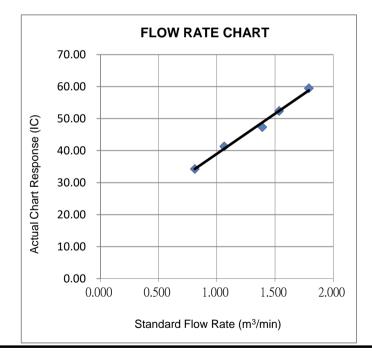
m = sampler slope

b = sampler intercept

I = chart response

Tav = daily average temperature

Pav = daily average pressure





Wan Ka Ho

Project Consultant

14/4/2020 **Report Date:**

High-Volume TSP Sampler

5-POINT CALIBRATION DATA SHEET



9 March 2020

Date:

File No. MA20003/18/0001 Project No. CKL 1 - Flat 121 Cha Kwo Ling Village 9-Mar-20 Next Due Date: 9-May-20 Operator: SK Date: Equipment No.: <u>A-01-1</u>8 TE 5170 _____ Serial No. ____ 0723 Model No.: **Ambient Condition** 295.9 755.4 Temperature, Ta (K) Pressure, Pa (mmHg) **Orifice Transfer Standard Information** Serial No. 3746 Slope, mc 0.0592 Intercept, bc -0.0274 mc x Qstd + bc = $[\Delta H \times (Pa/760) \times (298/Ta)]^{1/2}$ Last Calibration Date: 17-Jan-20 Qstd = $\{ [\Delta H \times (Pa/760) \times (298/Ta)]^{1/2} -bc \} / mc$ Next Calibration Date: 17-Jan-21 **Calibration of TSP Sampler** Orfice HVS Calibration ΔH (orifice), $[\Delta W \times (Pa/760) \times (298/Ta)]^{1/2}$ Qstd (CFM) ΔW (HVS), in. Point $[\Delta H \times (Pa/760) \times (298/Ta)]^{1/2}$ in. of water X - axis of water Y-axis 8.9 2.98 1 13.0 3.61 61.40 2 9.5 3.08 52.55 5.9 2.43 4.9 7.2 2.68 45.81 2.21 3 3.2 4.7 2.17 4 37.10 1.79 5 3.1 1.76 30.22 2.0 1.41 By Linear Regression of Y on X Slope , mw = _____0.0487 Correlation coefficient* = *If Correlation Coefficient < 0.990, check and recalibrate. **Set Point Calculation** From the TSP Field Calibration Curve, take Qstd = 43 CFM From the Regression Equation, the "Y" value according to mw x Qstd + bw = $[\Delta W \times (Pa/760) \times (298/Ta)]^{1/2}$ Therefore, Set Point; W = $(mw \times Qstd + bw)^2 \times (760 / Pa) \times (Ta / 298) =$ 4.20 Remarks: Conducted by: SK Wong Signature: Date: 9 March 2020

Checked by: Henry Leung Signature:

High-Volume TSP Sampler

5-POINT CALIBRATION DATA SHEET



Date:

9 March 2020

File No. MA20003/55/0001 Project No. CKL 2 - Flat 103 Cha Kwo Ling Village 9-Mar-20 Next Due Date: 9-May-20 Operator: SK Date: Equipment No.: A-01-55 TE 5170 Serial No. 1956 Model No.: **Ambient Condition** 295.9 755.4 Temperature, Ta (K) Pressure, Pa (mmHg) **Orifice Transfer Standard Information** Serial No. 3746 Slope, mc 0.0592 Intercept, bc -0.0274 mc x Qstd + bc = $[\Delta H \times (Pa/760) \times (298/Ta)]^{1/2}$ 17-Jan-20 Last Calibration Date: Qstd = $\{ [\Delta H \times (Pa/760) \times (298/Ta)]^{1/2} -bc \} / mc$ Next Calibration Date: 17-Jan-21 **Calibration of TSP Sampler** Orfice HVS Calibration ΔH (orifice), $[\Delta W \times (Pa/760) \times (298/Ta)]^{1/2}$ Qstd (CFM) ΔW (HVS), in. Point $[\Delta H \times (Pa/760) \times (298/Ta)]^{1/2}$ in. of water X - axis of water Y-axis 12.9 8.9 2.98 1 3.59 61.16 2 10.0 3.16 53.91 7.4 2.72 7.3 2.70 46.13 6.3 2.51 3 4.4 35.91 4.9 2.21 4 2.10 5 2.6 1.61 27.71 3.8 1.95 By Linear Regression of Y on X Slope , mw = ______0.0303 Intercept, bw : 1.1142 Correlation coefficient* = *If Correlation Coefficient < 0.990, check and recalibrate. **Set Point Calculation** From the TSP Field Calibration Curve, take Qstd = 43 CFM From the Regression Equation, the "Y" value according to mw x Qstd + bw = $[\Delta W \times (Pa/760) \times (298/Ta)]^{1/2}$ Therefore, Set Point; $W = (mw \times Qstd + bw)^2 \times (760 / Pa) \times (Ta / 298) = 5.84$ Remarks: Conducted by: SK Wong Signature: 9 March 2020 Date:

Checked by: Henry Leung Signature:



RECALIBRATION DUE DATE:

January 17, 2021

Certificate of Calibration

Calibration Certification Information

Cal. Date: January 17, 2020

Rootsmeter S/N: 438320

Ta: 295 **Pa:** 744.2

°K

Operator: Jim Tisch

Calibrator S/N: 3746

mm Hg

Calibration Model #: TE-5025A

Vol. Init Vol. Final ΔVol. ΔTime ΔΡ ΔH Run (m3)(m3)(in H2O) (m3)(min) (mm Hg) 2 1.4340 1 1 3.2 2.00 2 3 4 1 1.0180 6.4 4.00 3 5 6 1 0.9080 7.9 5.00 4 7 8 1 0.8700 8.7 5.50 5 10 1 0.7150 12.6 8.00

	Data Tabulation						
Vstd	Qstd	$\sqrt{\Delta H \left(\frac{Pa}{Pstd}\right) \left(\frac{Tstd}{Ta}\right)}$		Qa	$\sqrt{\Delta H (Ta/Pa)}$		
(m3)	(x-axis)	(y-axis)	Va	(x-axis)	(y-axis)		
0.9849	0.6868	1.4066	0.9957	0.6944	0.8904		
0.9807	0.9633	1.9892	0.9914	0.9739	1.2592		
0.9787	1.0779	2.2240	0.9894	1.0896	1.4078		
0.9776	1.1237	2.3325	0.9883	1.1360	1.4765		
0.9724	1.3601	2.8131	0.9831	1.3749	1.7808		
	m=	2.09221		m=	1.31010		
QSTD	b=	-0.02779	QA	b=	-0.01759		
	r=	0.99994	,	r=	0.99994		

Calculations							
Vstd=	ΔVol((Pa-ΔP)/Pstd)(Tstd/Ta)	Va=	ΔVol((Pa-ΔP)/Pa)				
Qstd=	Vstd/∆Time	Qa= Va/ΔTime					
	For subsequent flow rate calculations:						
Qstd=	$1/m\left(\left(\sqrt{\Delta H\left(\frac{Pa}{Pstd}\right)\left(\frac{Tstd}{Ta}\right)}\right)-b\right)$	Qa=	$1/m\left(\left(\sqrt{\Delta H(Ta/Pa)}\right)-b\right)$				

Standard Conditions						
Tstd:	298.15 °K					
Pstd:	760 mm Hg					
	Key					
ΔH: calibrate	or manometer reading (in H2O)					
ΔP: rootsme	ter manometer reading (mm Hg)					
Ta: actual ab	solute temperature (°K)					
Pa: actual barometric pressure (mm Hg)						
b: intercept						
m· slone						

RECALIBRATION

US EPA recommends annual recalibration per 1998
40 Code of Federal Regulations Part 50 to 51,
Appendix B to Part 50, Reference Method for the
Determination of Suspended Particulate Matter in
the Atmosphere, 9.2.17, page 30

FAX: (513)467-9009



Cerificate of Calibration - Wind Monitoring Station

Description: Yau Lai Estate, Bik Lai House

Manufacturer: <u>Davis Instruments</u>

Model No.: <u>Davis7440</u>

Serial No.: <u>MC01010A44</u>

Equipment No.: <u>SA-03-04</u>

Date of Calibration <u>21-Feb-2020</u>

Next Due Date <u>21-Aug-2020</u>

1. Performance check of Wind Speed

Wind Sp	peed, m/s	Difference D (m/s)	
Wind Speed Reading (V1)	Anemometer Value (V1)	D = V1 - V2	
0.0	0.0	0.0	
1.2	1.3	-0.1	
2.0	2.1	-0.1	
3.0	3.2	-0.2	

2. Performance check of Wind Direction

Wind Di	rection (°)	Difference D (°)
Wind Direction Reading (V1)	Marine Compass Value (V1)	D = W1 - W2
0	0	0.0
90	90	0.0
180	180	0.0
270	270	0.0

Test Specification:

- 1. Performance Wind Speed Test The wind meter was on-site calibrated against the anemometer
- 2. Performance Wind Direction Test The wind meter was on-site calibrated against the marine compass at four direction

Calibrated by:		Approved by:	Leng Many
	Wong Shing Kwai		Henry Leung

APPENDIX D WEATHER INFORMATION

Appendix D - Weather Conditions During Impact Monitoring Period

Date	Mean Air Temperature (°C) ¹	Mean Relative Humidity	Precipitation (mm) ³
		$(\%)^2$	•
1-Apr-20	19.7	91	0.2
2-Apr-20	19.9	86	0.4
3-Apr-20	20.4	88	0.6
4-Apr-20	20.8	89	1.1
5-Apr-20	18.2	88	4.6
6-Apr-20	17.1	92	21.5
7-Apr-20	19.1	86	Trace
8-Apr-20	20.6	71	0.0
9-Apr-20	21.6	69	0.0
10-Apr-20	21.7	73	0.0
11-Apr-20	22.5	88	20.5
12-Apr-20	20.8	59	0.4
13-Apr-20	20.2	44	0.0
14-Apr-20	21.1	65	0.0
15-Apr-20	22.2	66	0.0
16-Apr-20	23.3	77	0.0
17-Apr-20	24.1	79	0.0
18-Apr-20	24.4	81	Trace
19-Apr-20	25.9	80	0.0
20-Apr-20	26.4	81	0.0
21-Apr-20	26.7	82	0.0
22-Apr-20	22.1	94	25.8
23-Apr-20	20.6	89	1.3
24-Apr-20	19.4	84	0.6
25-Apr-20	20.5	83	0.1
26-Apr-20	23.1	75	0.7
27-Apr-20	24.4	65	0.0
28-Apr-20	24.3	64	0.0
29-Apr-20	24.2	72	0.0
30-Apr-20	25.3	74	0.0

(Reporting Month: April 2020)

Remarks:

Source - Hong Kong Observatory

¹⁻³Retrieved from Manned Weather Station (Hong Kong Observatory) (22°18'07" N, 114°10'27" E)

April 2020							
	Wind Speed and Directions						
Date	Time	Wind Speed m-s	Direction				
1 Apr 2020	1:00 AM	0.9	NNW				
1 Apr 2020	2:00 AM	0.9	NNE				
1 Apr 2020	3:00 AM	0.9	NNE				
1 Apr 2020	4:00 AM	0.9	NNW				
1 Apr 2020	5:00 AM	0.4	ENE				
1 Apr 2020	6:00 AM	0.4	NNW				
1 Apr 2020	7:00 AM	0	NNW				
1 Apr 2020	8:00 AM	0.4	NNW				
1 Apr 2020	9:00 AM	0	NNW				
1 Apr 2020	10:00 AM	0.4	NNW				
1 Apr 2020	11:00 AM	0.4	N				
1 Apr 2020	12:00 PM	0.9	Е				
1 Apr 2020	1:00 PM	1.8	Е				
1 Apr 2020	2:00 PM	2.7	ESE				
1 Apr 2020	3:00 PM	3.1	ESE				
1 Apr 2020	4:00 PM	1.8	SE				
1 Apr 2020	5:00 PM	1.3	NW				
1 Apr 2020	6:00 PM	1.8	WNW				
1 Apr 2020	7:00 PM	1.8	WNW				
1 Apr 2020	8:00 PM	1.3	WNW				
1 Apr 2020	9:00 PM	1.8	NNW				
1 Apr 2020	10:00 PM	0.9	NNW				
1 Apr 2020	11:00 PM	1.3	WNW				
2 Apr 2020	12:00 AM	1.3	NW				
2 Apr 2020	1:00 AM	1.3	NNW				
2 Apr 2020	2:00 AM	1.3	NNW				
2 Apr 2020	3:00 AM	1.8	NNW				
2 Apr 2020	4:00 AM	0.9	NNW				
2 Apr 2020	5:00 AM	1.3	NNW				
2 Apr 2020	6:00 AM	0.9	NNW				
2 Apr 2020	7:00 AM	0.9	NNE				
2 Apr 2020	8:00 AM	0.9	NNE				
2 Apr 2020	9:00 AM	0.9	NNW				
2 Apr 2020	10:00 AM	0.4	ENE				
2 Apr 2020	11:00 AM	0.4	NNW				
2 Apr 2020	12:00 PM	0	NNW				
2 Apr 2020	1:00 PM	0.4	NNW				
2 Apr 2020	2:00 PM	0	NNW				
2 Apr 2020	3:00 PM	0.4	NNW				
2 Apr 2020	4:00 PM	0.4	N				
2 Apr 2020	5:00 PM	0	NNW				
2 Apr 2020	6:00 PM	0	NNW				
2 Apr 2020	7:00 PM	0.4	NE				

April 2020				
Wind Speed and Directions				
Date	Time	Wind Speed m-s	Direction	
2 Apr 2020	8:00 PM	1.8	NNW	
2 Apr 2020	9:00 PM	1.8	NW	
2 Apr 2020	10:00 PM	1.3	NW	
2 Apr 2020	11:00 PM	0.9	WNW	
3 Apr 2020	12:00 AM	0.9	NW	
3 Apr 2020	1:00 AM	0.9	WNW	
3 Apr 2020	2:00 AM	0.4	WNW	
3 Apr 2020	3:00 AM	0.9	WNW	
3 Apr 2020	4:00 AM	0.4	WNW	
3 Apr 2020	5:00 AM	0.4	WNW	
3 Apr 2020	6:00 AM	0.4	WNW	
3 Apr 2020	7:00 AM	0.9	NNW	
3 Apr 2020	8:00 AM	0.9	NNW	
3 Apr 2020	9:00 AM	0.9	NNW	
3 Apr 2020	10:00 AM	1.3	NNW	
3 Apr 2020	11:00 AM	1.8	NNW	
3 Apr 2020	12:00 PM	2.7	NNW	
3 Apr 2020	1:00 PM	2.7	NNW	
3 Apr 2020	2:00 PM	1.8	NNW	
3 Apr 2020	3:00 PM	1.8	SE	
3 Apr 2020	4:00 PM	2.2	SE	
3 Apr 2020	5:00 PM	1.8	ESE	
3 Apr 2020	6:00 PM	2.2	ESE	
3 Apr 2020	7:00 PM	1.3	ESE	
3 Apr 2020	8:00 PM	1.8	SE	
3 Apr 2020	9:00 PM	1.8	ESE	
3 Apr 2020	10:00 PM	0.4	ESE	
3 Apr 2020	11:00 PM	0.4	ESE	
4 Apr 2020	12:00 AM	0.4	ESE	
4 Apr 2020	1:00 AM	0.9	ESE	
4 Apr 2020	2:00 AM	0.4	SE	
4 Apr 2020	3:00 AM	0.4	ESE	
4 Apr 2020	4:00 AM	0.4	ESE	
4 Apr 2020	5:00 AM	0.4	ESE	
4 Apr 2020	6:00 AM	0.4	ESE	
4 Apr 2020	7:00 AM	0.4	SE	
4 Apr 2020	8:00 AM	0.4	SE	
4 Apr 2020	9:00 AM	0	NNW	
4 Apr 2020	10:00 AM	0.9	NNW	
4 Apr 2020	11:00 AM	0.4	NNW	
4 Apr 2020	12:00 PM	0.4	WNW	
4 Apr 2020	1:00 PM	0.4	WNW	
4 Apr 2020	2:00 PM	0.9	SE	

April 2020				
Wind Speed and Directions				
Date	Time	Wind Speed m-s	Direction	
4 Apr 2020	3:00 PM	0.9	ESE	
4 Apr 2020	4:00 PM	0.9	W	
4 Apr 2020	5:00 PM	0.9	SE	
4 Apr 2020	6:00 PM	1.3	WNW	
4 Apr 2020	7:00 PM	1.3	SE	
4 Apr 2020	8:00 PM	1.3	SE	
4 Apr 2020	9:00 PM	1.8	SSE	
4 Apr 2020	10:00 PM	1.3	Е	
4 Apr 2020	11:00 PM	0.9	Е	
5 Apr 2020	12:00 AM	0.4	NNW	
5 Apr 2020	1:00 AM	0.4	WNW	
5 Apr 2020	2:00 AM	0.4	WNW	
5 Apr 2020	3:00 AM	0.4	WNW	
5 Apr 2020	4:00 AM	0.4	NW	
5 Apr 2020	5:00 AM	0.4	NW	
5 Apr 2020	6:00 AM	0.4	WNW	
5 Apr 2020	7:00 AM	1.8	NNW	
5 Apr 2020	8:00 AM	0.9	NNW	
5 Apr 2020	9:00 AM	0.9	WNW	
5 Apr 2020	10:00 AM	0.9	WNW	
5 Apr 2020	11:00 AM	1.3	NNW	
5 Apr 2020	12:00 PM	0.9	WNW	
5 Apr 2020	1:00 PM	2.2	WNW	
5 Apr 2020	2:00 PM	1.3	NW	
5 Apr 2020	3:00 PM	1.3	NW	
5 Apr 2020	4:00 PM	1.8	NNW	
5 Apr 2020	5:00 PM	1.8	NNW	
5 Apr 2020	6:00 PM	1.3	NNW	
5 Apr 2020	7:00 PM	0.9	WNW	
5 Apr 2020	8:00 PM	0.9	NNW	
5 Apr 2020	9:00 PM	0.4	NW	
5 Apr 2020	10:00 PM	0.4	NNW	
5 Apr 2020	11:00 PM	0.9	NNW	
6 Apr 2020	12:00 AM	1.8	WNW	
6 Apr 2020	1:00 AM	1.3	WNW	
6 Apr 2020	2:00 AM	2.2	WNW	
6 Apr 2020	3:00 AM	1.8	WNW	
6 Apr 2020	4:00 AM	1.8	WNW	
6 Apr 2020	5:00 AM	1.3	SSW	
6 Apr 2020	6:00 AM	1.3	SSW	
6 Apr 2020	7:00 AM	1.3	WNW	
6 Apr 2020	8:00 AM	0.9	NNW	
6 Apr 2020	9:00 AM	1.3	NNW	

April 2020				
Wind Speed and Directions				
Date	Time	Wind Speed m-s	Direction	
6 Apr 2020	10:00 AM	1.3	NNW	
6 Apr 2020	11:00 AM	0.9	WNW	
6 Apr 2020	12:00 PM	0.9	WNW	
6 Apr 2020	1:00 PM	0.4	NW	
6 Apr 2020	2:00 PM	0.4	NW	
6 Apr 2020	3:00 PM	0.9	NW	
6 Apr 2020	4:00 PM	1.8	WNW	
6 Apr 2020	5:00 PM	1.3	WNW	
6 Apr 2020	6:00 PM	2.2	W	
6 Apr 2020	7:00 PM	1.8	WNW	
6 Apr 2020	8:00 PM	1.8	WNW	
6 Apr 2020	9:00 PM	1.3	SSW	
6 Apr 2020	10:00 PM	1.3	S	
6 Apr 2020	11:00 PM	1.3	SSW	
7 Apr 2020	12:00 AM	0.9	SSW	
7 Apr 2020	1:00 AM	2.2	NW	
7 Apr 2020	2:00 AM	1.3	WSW	
7 Apr 2020	3:00 AM	1.3	SW	
7 Apr 2020	4:00 AM	0.9	WNW	
7 Apr 2020	5:00 AM	2.2	W	
7 Apr 2020	6:00 AM	1.3	W	
7 Apr 2020	7:00 AM	1.3	WNW	
7 Apr 2020	8:00 AM	1.8	SSW	
7 Apr 2020	9:00 AM	1.8	SW	
7 Apr 2020	10:00 AM	0	SW	
7 Apr 2020	11:00 AM	0	WSW	
7 Apr 2020	12:00 PM	0	WSW	
7 Apr 2020	1:00 PM	0.4	WNW	
7 Apr 2020	2:00 PM	0.9	WNW	
7 Apr 2020	3:00 PM	0.4	S	
7 Apr 2020	4:00 PM	0.9	ESE	
7 Apr 2020	5:00 PM	0.4	SE	
7 Apr 2020	6:00 PM	0	SSW	
7 Apr 2020	7:00 PM	0	WSW	
7 Apr 2020	8:00 PM	0	WSW	
7 Apr 2020	9:00 PM	0	W	
7 Apr 2020	10:00 PM	0	SSW	
7 Apr 2020	11:00 PM	0.4	SSW	
8 Apr 2020	12:00 AM	0.4	SSW	
8 Apr 2020	1:00 AM	0.4	SSW	
8 Apr 2020	2:00 AM	1.8	SSW	
8 Apr 2020	3:00 AM	0.9	SW	
8 Apr 2020	4:00 AM	1.3	SW	

April 2020				
Wind Speed and Directions				
Date	Time	Wind Speed m-s	Direction	
8 Apr 2020	5:00 AM	0.9	SW	
8 Apr 2020	6:00 AM	0.4	NW	
8 Apr 2020	7:00 AM	1.3	NW	
8 Apr 2020	8:00 AM	1.3	SE	
8 Apr 2020	9:00 AM	1.3	SE	
8 Apr 2020	10:00 AM	0.4	SE	
8 Apr 2020	11:00 AM	0.4	SSE	
8 Apr 2020	12:00 PM	3.6	WNW	
8 Apr 2020	1:00 PM	3.6	WNW	
8 Apr 2020	2:00 PM	3.6	WNW	
8 Apr 2020	3:00 PM	2.2	WNW	
8 Apr 2020	4:00 PM	1.8	WNW	
8 Apr 2020	5:00 PM	1.3	WNW	
8 Apr 2020	6:00 PM	0.9	WNW	
8 Apr 2020	7:00 PM	1.8	WNW	
8 Apr 2020	8:00 PM	0.9	WNW	
8 Apr 2020	9:00 PM	0.4	WNW	
8 Apr 2020	10:00 PM	0.9	W	
8 Apr 2020	11:00 PM	0.4	WNW	
9 Apr 2020	12:00 AM	0.4	WNW	
9 Apr 2020	1:00 AM	0.4	WNW	
9 Apr 2020	2:00 AM	0.4	WNW	
9 Apr 2020	3:00 AM	0.4	W	
9 Apr 2020	4:00 AM	0.9	WNW	
9 Apr 2020	5:00 AM	0.9	WNW	
9 Apr 2020	6:00 AM	1.3	WNW	
9 Apr 2020	7:00 AM	1.8	WNW	
9 Apr 2020	8:00 AM	1.8	W	
9 Apr 2020	9:00 AM	1.3	WSW	
9 Apr 2020	10:00 AM	2.2	WSW	
9 Apr 2020	11:00 AM	4	WSW	
9 Apr 2020	12:00 PM	2.7	WSW	
9 Apr 2020	1:00 PM	2.2	W	
9 Apr 2020	2:00 PM	0.9	WSW	
9 Apr 2020	3:00 PM	0.9	WSW	
9 Apr 2020	4:00 PM	1.3	WSW	
9 Apr 2020	5:00 PM	0.9	WSW	
9 Apr 2020	6:00 PM	0.9	WNW	
9 Apr 2020	7:00 PM	0.9	ENE	
9 Apr 2020	8:00 PM	1.8	Е	
9 Apr 2020	9:00 PM	1.3	ENE	
9 Apr 2020	10:00 PM	1.3	ENE	
9 Apr 2020	11:00 PM	1.3	ENE	

April 2020				
Wind Speed and Directions				
Date	Time	Wind Speed m-s	Direction	
10 Apr 2020	12:00 AM	1.3	ENE	
10 Apr 2020	1:00 AM	0.9	Е	
10 Apr 2020	2:00 AM	0.9	ESE	
10 Apr 2020	3:00 AM	1.3	Е	
10 Apr 2020	4:00 AM	1.8	ENE	
10 Apr 2020	5:00 AM	1.8	ESE	
10 Apr 2020	6:00 AM	1.3	ENE	
10 Apr 2020	7:00 AM	1.3	ESE	
10 Apr 2020	8:00 AM	1.8	Е	
10 Apr 2020	9:00 AM	1.8	ENE	
10 Apr 2020	10:00 AM	1.8	ESE	
10 Apr 2020	11:00 AM	1.8	ENE	
10 Apr 2020	12:00 PM	1.3	SE	
10 Apr 2020	1:00 PM	0.4	ENE	
10 Apr 2020	2:00 PM	0.9	ENE	
10 Apr 2020	3:00 PM	0.9	ESE	
10 Apr 2020	4:00 PM	1.8	SE	
10 Apr 2020	5:00 PM	0.4	ENE	
10 Apr 2020	6:00 PM	0.9	SW	
10 Apr 2020	7:00 PM	0.9	ENE	
10 Apr 2020	8:00 PM	0.9	Е	
10 Apr 2020	9:00 PM	1.8	SW	
10 Apr 2020	10:00 PM	0.9	ENE	
10 Apr 2020	11:00 PM	0.4	ENE	
11 Apr 2020	12:00 AM	0	SW	
11 Apr 2020	1:00 AM	0.9	SW	
11 Apr 2020	2:00 AM	0.4	SSW	
11 Apr 2020	3:00 AM	0.9	SW	
11 Apr 2020	4:00 AM	2.2	SW	
11 Apr 2020	5:00 AM	2.2	SW	
11 Apr 2020	6:00 AM	1.3	ENE	
11 Apr 2020	7:00 AM	1.3	ENE	
11 Apr 2020	8:00 AM	2.2	ENE	
11 Apr 2020	9:00 AM	2.7	ENE	
11 Apr 2020	10:00 AM	1.3	ENE	
11 Apr 2020	11:00 AM	1.3	ENE	
11 Apr 2020	12:00 PM	1.3	ENE	
11 Apr 2020	1:00 PM	1.8	ENE	
11 Apr 2020	2:00 PM	1.3	ENE	
11 Apr 2020	3:00 PM	1.3	ENE	
11 Apr 2020	4:00 PM	1.8	ENE	
11 Apr 2020	5:00 PM	2.2	ESE	
11 Apr 2020	6:00 PM	2.2	ESE	

April 2020				
Wind Speed and Directions				
Date	Time	Wind Speed m-s	Direction	
11 Apr 2020	7:00 PM	2.2	ENE	
11 Apr 2020	8:00 PM	0.9	ENE	
11 Apr 2020	9:00 PM	1.3	ENE	
11 Apr 2020	10:00 PM	0.9	ENE	
11 Apr 2020	11:00 PM	0.9	SW	
12 Apr 2020	12:00 AM	0.9	SW	
12 Apr 2020	1:00 AM	0.9	SW	
12 Apr 2020	2:00 AM	0.4	SW	
12 Apr 2020	3:00 AM	0	SSW	
12 Apr 2020	4:00 AM	0.9	SW	
12 Apr 2020	5:00 AM	0.9	SW	
12 Apr 2020	6:00 AM	1.3	SW	
12 Apr 2020	7:00 AM	1.3	SSW	
12 Apr 2020	8:00 AM	0.9	Е	
12 Apr 2020	9:00 AM	0.9	Е	
12 Apr 2020	10:00 AM	1.3	ENE	
12 Apr 2020	11:00 AM	1.8	ENE	
12 Apr 2020	12:00 PM	0.9	NNE	
12 Apr 2020	1:00 PM	1.8	ENE	
12 Apr 2020	2:00 PM	1.3	ENE	
12 Apr 2020	3:00 PM	1.3	ENE	
12 Apr 2020	4:00 PM	1.3	ENE	
12 Apr 2020	5:00 PM	1.3	WNW	
12 Apr 2020	6:00 PM	1.3	Е	
12 Apr 2020	7:00 PM	0.9	ENE	
12 Apr 2020	8:00 PM	0.9	Е	
12 Apr 2020	9:00 PM	1.8	Е	
12 Apr 2020	10:00 PM	1.8	Е	
12 Apr 2020	11:00 PM	1.3	NW	
13 Apr 2020	12:00 AM	0.9	W	
13 Apr 2020	1:00 AM	0.4	W	
13 Apr 2020	2:00 AM	0.4	W	
13 Apr 2020	3:00 AM	1.8	ESE	
13 Apr 2020	4:00 AM	1.3	Е	
13 Apr 2020	5:00 AM	1.3	WSW	
13 Apr 2020	6:00 AM	0.4	Е	
13 Apr 2020	7:00 AM	0.9	ESE	
13 Apr 2020	8:00 AM	0.4	W	
13 Apr 2020	9:00 AM	0.4	WSW	
13 Apr 2020	10:00 AM	0.4	W	
13 Apr 2020	11:00 AM	0.4	ESE	
13 Apr 2020	12:00 PM	0.4	ENE	
13 Apr 2020	1:00 PM	0.4	NNE	

April 2020				
Wind Speed and Directions				
Date	Time	Wind Speed m-s	Direction	
13 Apr 2020	2:00 PM	0.4	ENE	
13 Apr 2020	3:00 PM	0.4	NNW	
13 Apr 2020	4:00 PM	0.4	W	
13 Apr 2020	5:00 PM	0.4	W	
13 Apr 2020	6:00 PM	0.4	NW	
13 Apr 2020	7:00 PM	0.4	NW	
13 Apr 2020	8:00 PM	0.9	NW	
13 Apr 2020	9:00 PM	1.3	NW	
13 Apr 2020	10:00 PM	1.8	W	
13 Apr 2020	11:00 PM	1.8	NW	
14 Apr 2020	12:00 AM	2.7	NW	
14 Apr 2020	1:00 AM	1.8	W	
14 Apr 2020	2:00 AM	1.3	W	
14 Apr 2020	3:00 AM	1.8	NW	
14 Apr 2020	4:00 AM	1.8	W	
14 Apr 2020	5:00 AM	1.3	W	
14 Apr 2020	6:00 AM	0.9	W	
14 Apr 2020	7:00 AM	0.9	WSW	
14 Apr 2020	8:00 AM	0.4	ESE	
14 Apr 2020	9:00 AM	0.4	W	
14 Apr 2020	10:00 AM	1.3	NE	
14 Apr 2020	11:00 AM	0.4	NW	
14 Apr 2020	12:00 PM	0.4	WNW	
14 Apr 2020	1:00 PM	0.4	W	
14 Apr 2020	2:00 PM	1.8	W	
14 Apr 2020	3:00 PM	0.9	NW	
14 Apr 2020	4:00 PM	1.3	WNW	
14 Apr 2020	5:00 PM	0.9	WNW	
14 Apr 2020	6:00 PM	1.3	NW	
14 Apr 2020	7:00 PM	1.3	W	
14 Apr 2020	8:00 PM	0.9	NW	
14 Apr 2020	9:00 PM	0.9	WNW	
14 Apr 2020	10:00 PM	1.8	WNW	
14 Apr 2020	11:00 PM	1.8	WNW	
15 Apr 2020	12:00 AM	1.3	WNW	
15 Apr 2020	1:00 AM	0.9	NE	
15 Apr 2020	2:00 AM	0.4	ENE	
15 Apr 2020	3:00 AM	1.8	ENE	
15 Apr 2020	4:00 AM	1.8	WNW	
15 Apr 2020	5:00 AM	2.2	WSW	
15 Apr 2020	6:00 AM	1.8	SE	
15 Apr 2020	7:00 AM	2.2	SE	
15 Apr 2020	8:00 AM	1.3	ESE	

April 2020				
Wind Speed and Directions				
Date	Time	Wind Speed m-s	Direction	
15 Apr 2020	9:00 AM	1.8	ESE	
15 Apr 2020	10:00 AM	1.8	ESE	
15 Apr 2020	11:00 AM	0.4	SE	
15 Apr 2020	12:00 PM	0.4	ESE	
15 Apr 2020	1:00 PM	0.4	ESE	
15 Apr 2020	2:00 PM	0.9	ESE	
15 Apr 2020	3:00 PM	0.4	ESE	
15 Apr 2020	4:00 PM	0.4	ESE	
15 Apr 2020	5:00 PM	0.4	SE	
15 Apr 2020	6:00 PM	0.4	ESE	
15 Apr 2020	7:00 PM	0.4	ESE	
15 Apr 2020	8:00 PM	0.4	ESE	
15 Apr 2020	9:00 PM	0	ESE	
15 Apr 2020	10:00 PM	0.9	SE	
15 Apr 2020	11:00 PM	0.9	WNW	
16 Apr 2020	12:00 AM	0.9	NNW	
16 Apr 2020	1:00 AM	1.3	WNW	
16 Apr 2020	2:00 AM	0.9	WNW	
16 Apr 2020	3:00 AM	2.2	NW	
16 Apr 2020	4:00 AM	1.3	NW	
16 Apr 2020	5:00 AM	1.3	NNW	
16 Apr 2020	6:00 AM	1.8	NNW	
16 Apr 2020	7:00 AM	1.8	WNW	
16 Apr 2020	8:00 AM	1.3	WNW	
16 Apr 2020	9:00 AM	0.9	NW	
16 Apr 2020	10:00 AM	1.3	WNW	
16 Apr 2020	11:00 AM	0.4	NNW	
16 Apr 2020	12:00 PM	1.3	NW	
16 Apr 2020	1:00 PM	0.9	NNW	
16 Apr 2020	2:00 PM	1.3	NNW	
16 Apr 2020	3:00 PM	1.8	NNW	
16 Apr 2020	4:00 PM	1.3	NNW	
16 Apr 2020	5:00 PM	0.9	WSW	
16 Apr 2020	6:00 PM	1.3	SSW	
16 Apr 2020	7:00 PM	0.9	S	
16 Apr 2020	8:00 PM	0.4	SSW	
16 Apr 2020	9:00 PM	0.4	SW	
16 Apr 2020	10:00 PM	0.4	WSW	
16 Apr 2020	11:00 PM	0.4	SW	
17 Apr 2020	12:00 AM	0.4	SW	
17 Apr 2020	1:00 AM	0	SW	
17 Apr 2020	2:00 AM	0	SSW	
17 Apr 2020	3:00 AM	0.4	ENE	

April 2020				
Wind Speed and Directions				
Date	Time	Wind Speed m-s	Direction	
17 Apr 2020	4:00 AM	0.4	SW	
17 Apr 2020	5:00 AM	0.4	Е	
17 Apr 2020	6:00 AM	0.4	Е	
17 Apr 2020	7:00 AM	0.4	SSW	
17 Apr 2020	8:00 AM	0.9	SW	
17 Apr 2020	9:00 AM	0.9	NNE	
17 Apr 2020	10:00 AM	0.9	WSW	
17 Apr 2020	11:00 AM	0.4	Е	
17 Apr 2020	12:00 PM	0.9	Е	
17 Apr 2020	1:00 PM	0.9	SE	
17 Apr 2020	2:00 PM	0.9	SSW	
17 Apr 2020	3:00 PM	1.3	WSW	
17 Apr 2020	4:00 PM	1.3	SSW	
17 Apr 2020	5:00 PM	0.9	SSW	
17 Apr 2020	6:00 PM	0.4	SW	
17 Apr 2020	7:00 PM	0.4	WSW	
17 Apr 2020	8:00 PM	0.4	SSW	
17 Apr 2020	9:00 PM	0	W	
17 Apr 2020	10:00 PM	0	SSW	
17 Apr 2020	11:00 PM	0	Е	
18 Apr 2020	12:00 AM	0	S	
18 Apr 2020	1:00 AM	0	SSW	
18 Apr 2020	2:00 AM	0	Е	
18 Apr 2020	3:00 AM	0		
18 Apr 2020	4:00 AM	0		
18 Apr 2020	5:00 AM	0		
18 Apr 2020	6:00 AM	0	ENE	
18 Apr 2020	7:00 AM	0	ENE	
18 Apr 2020	8:00 AM	0	ENE	
18 Apr 2020	9:00 AM	0.4	NNE	
18 Apr 2020	10:00 AM	0.4	Е	
18 Apr 2020	11:00 AM	0.4	S	
18 Apr 2020	12:00 PM	0.9	WSW	
18 Apr 2020	1:00 PM	0.9	SSW	
18 Apr 2020	2:00 PM	0.9	S	
18 Apr 2020	3:00 PM	0.4	SE	
18 Apr 2020	4:00 PM	0.4	SSW	
18 Apr 2020	5:00 PM	0.4	S	
18 Apr 2020	6:00 PM	0.4	SSW	
18 Apr 2020	7:00 PM	0.4	SSW	
18 Apr 2020	8:00 PM	0.4	SW	
18 Apr 2020	9:00 PM	0.4	S	
18 Apr 2020	10:00 PM	0.4	SW	

April 2020				
Wind Speed and Directions				
Date	Time	Wind Speed m-s	Direction	
18 Apr 2020	11:00 PM	0.4	SW	
19 Apr 2020	12:00 AM	0	SW	
19 Apr 2020	1:00 AM	0	SE	
19 Apr 2020	2:00 AM	0.4	Е	
19 Apr 2020	3:00 AM	0		
19 Apr 2020	4:00 AM	0		
19 Apr 2020	5:00 AM	0	SW	
19 Apr 2020	6:00 AM	0	Е	
19 Apr 2020	7:00 AM	0	Е	
19 Apr 2020	8:00 AM	0		
19 Apr 2020	9:00 AM	0		
19 Apr 2020	10:00 AM	0.4	SE	
19 Apr 2020	11:00 AM	0.4	SE	
19 Apr 2020	12:00 PM	0.4	Е	
19 Apr 2020	1:00 PM	0.4	SW	
19 Apr 2020	2:00 PM	0.4	Е	
19 Apr 2020	3:00 PM	0.9	ESE	
19 Apr 2020	4:00 PM	1.3	WSW	
19 Apr 2020	5:00 PM	1.3	SW	
19 Apr 2020	6:00 PM	0.9	SW	
19 Apr 2020	7:00 PM	1.8	SW	
19 Apr 2020	8:00 PM	1.3	WSW	
19 Apr 2020	9:00 PM	0.9	WSW	
19 Apr 2020	10:00 PM	1.3	W	
19 Apr 2020	11:00 PM	1.3	W	
20 Apr 2020	12:00 AM	1.3	W	
20 Apr 2020	1:00 AM	0.9	W	
20 Apr 2020	2:00 AM	0.9	W	
20 Apr 2020	3:00 AM	0.9	W	
20 Apr 2020	4:00 AM	0.9	W	
20 Apr 2020	5:00 AM	0.9	WSW	
20 Apr 2020	6:00 AM	0.4	W	
20 Apr 2020	7:00 AM	0.4	WSW	
20 Apr 2020	8:00 AM	0.9	WSW	
20 Apr 2020	9:00 AM	0.9	WSW	
20 Apr 2020	10:00 AM	0.9	W	
20 Apr 2020	11:00 AM	1.3	WSW	
20 Apr 2020	12:00 PM	1.8	WSW	
20 Apr 2020	1:00 PM	1.8	WSW	
20 Apr 2020	2:00 PM	1.8	SW	
20 Apr 2020	3:00 PM	1.3	SW	
20 Apr 2020	4:00 PM	1.8	SSW	
20 Apr 2020	5:00 PM	1.3	SSW	

April 2020				
Wind Speed and Directions				
Date	Time	Wind Speed m-s	Direction	
20 Apr 2020	6:00 PM	0.9	SSW	
20 Apr 2020	7:00 PM	0.9	SW	
20 Apr 2020	8:00 PM	0.4	SSW	
20 Apr 2020	9:00 PM	0.4	SSW	
20 Apr 2020	10:00 PM	0	WSW	
20 Apr 2020	11:00 PM	0	S	
21 Apr 2020	12:00 AM	0	SSW	
21 Apr 2020	1:00 AM	0.4	S	
21 Apr 2020	2:00 AM	0	ESE	
21 Apr 2020	3:00 AM	0	SSE	
21 Apr 2020	4:00 AM	0	S	
21 Apr 2020	5:00 AM	0	Е	
21 Apr 2020	6:00 AM	0	S	
21 Apr 2020	7:00 AM	0	S	
21 Apr 2020	8:00 AM	0	W	
21 Apr 2020	9:00 AM	0.4	SSW	
21 Apr 2020	10:00 AM	0.9	SSW	
21 Apr 2020	11:00 AM	0.9	SSW	
21 Apr 2020	12:00 PM	0.9	SW	
21 Apr 2020	1:00 PM	1.3	WSW	
21 Apr 2020	2:00 PM	1.3	SW	
21 Apr 2020	3:00 PM	1.3	Е	
21 Apr 2020	4:00 PM	0.9	Е	
21 Apr 2020	5:00 PM	0.4	Е	
21 Apr 2020	6:00 PM	0.9	SSW	
21 Apr 2020	7:00 PM	0.4	SSW	
21 Apr 2020	8:00 PM	0.4	SSE	
21 Apr 2020	9:00 PM	0.4	SW	
21 Apr 2020	10:00 PM	0.4	SSE	
21 Apr 2020	11:00 PM	0.4	S	
22 Apr 2020	12:00 AM	0.4	SSW	
22 Apr 2020	1:00 AM	0	SSW	
22 Apr 2020	2:00 AM	0	WSW	
22 Apr 2020	3:00 AM	0	SSW	
22 Apr 2020	4:00 AM	0.4	SW	
22 Apr 2020	5:00 AM	0.4	SW	
22 Apr 2020	6:00 AM	0.9	SSW	
22 Apr 2020	7:00 AM	0.9	SW	
22 Apr 2020	8:00 AM	0.9	Е	
22 Apr 2020	9:00 AM	0.9	ENE	
22 Apr 2020	10:00 AM	0.9	ENE	
22 Apr 2020	11:00 AM	1.3	ENE	
22 Apr 2020	12:00 PM	1.3	SW	

April 2020											
	Wind Speed	and Directions									
Date	Time	Wind Speed m-s	Direction								
22 Apr 2020	1:00 PM	1.3	SW								
22 Apr 2020	2:00 PM	0.9	NNE								
22 Apr 2020	3:00 PM	0.9	ENE								
22 Apr 2020	4:00 PM	1.3	NE								
22 Apr 2020	5:00 PM	0.9	SE								
22 Apr 2020	6:00 PM	0.9	ENE								
22 Apr 2020	7:00 PM	1.3	SW								
22 Apr 2020	8:00 PM	1.8	ENE								
22 Apr 2020	9:00 PM	0.9	ESE								
22 Apr 2020	10:00 PM	0.4	WSW								
22 Apr 2020	11:00 PM	0.4	WSW								
23 Apr 2020	12:00 AM	0.9	WSW								
23 Apr 2020	1:00 AM	2.2	WSW								
23 Apr 2020	2:00 AM	2.2	SW								
23 Apr 2020	3:00 AM	1.8	WSW								
23 Apr 2020	4:00 AM	0.4	Е								
23 Apr 2020	5:00 AM	0.4	SE								
23 Apr 2020	6:00 AM	0.4	ENE								
23 Apr 2020	7:00 AM	0.4	SE								
23 Apr 2020	8:00 AM	0.4	W								
23 Apr 2020	9:00 AM	0.4	NE								
23 Apr 2020	10:00 AM	0.9	NE								
23 Apr 2020	11:00 AM	0.4	NE								
23 Apr 2020	12:00 PM	0.4	NNE								
23 Apr 2020	1:00 PM	0.9	Е								
23 Apr 2020	2:00 PM	0.9	SW								
23 Apr 2020	3:00 PM	0.9	ENE								
23 Apr 2020	4:00 PM	0.4	NE								
23 Apr 2020	5:00 PM	0.4	ESE								
23 Apr 2020	6:00 PM	0.4	NE								
23 Apr 2020	7:00 PM	0.4	ENE								
23 Apr 2020	8:00 PM	0.4	SW								
23 Apr 2020	9:00 PM	0.4	S								
23 Apr 2020	10:00 PM	0.4	NE								
23 Apr 2020	11:00 PM	0.4	NE								
24 Apr 2020	12:00 AM	0.4	ENE								
24 Apr 2020	1:00 AM	0.4	ENE								
24 Apr 2020	2:00 AM	0.4	NE								
24 Apr 2020	3:00 AM	0.4	W								
24 Apr 2020	4:00 AM	0.4	ENE								
24 Apr 2020	5:00 AM	0.4	ENE								
24 Apr 2020	6:00 AM	0.4	WSW								
24 Apr 2020	7:00 AM	0.4	WNW								

April 2020										
	Wind Speed a	and Directions								
Date	Time	Wind Speed m-s	Direction							
24 Apr 2020	8:00 AM	0.4	WNW							
24 Apr 2020	9:00 AM	0.9	WSW							
24 Apr 2020	10:00 AM	0.9	WNW							
24 Apr 2020	11:00 AM	0.4	W							
24 Apr 2020	12:00 PM	0.4	NE							
24 Apr 2020	1:00 PM	0.9	WNW							
24 Apr 2020	2:00 PM	0.4	W							
24 Apr 2020	3:00 PM	0.4	W							
24 Apr 2020	4:00 PM	0.4	WNW							
24 Apr 2020	5:00 PM	0.4	NE							
24 Apr 2020	6:00 PM	0.4	NE							
24 Apr 2020	7:00 PM	0.4	W							
24 Apr 2020	8:00 PM	0	SSE							
24 Apr 2020	9:00 PM	0.4	WNW							
24 Apr 2020	10:00 PM	0.4	ENE							
24 Apr 2020	11:00 PM	0.4	W							
25 Apr 2020	12:00 AM	0.4	NE							
25 Apr 2020	1:00 AM	0.4	NE							
25 Apr 2020	2:00 AM	0.4	ENE							
25 Apr 2020	3:00 AM	0	W							
25 Apr 2020	4:00 AM	0	ENE							
25 Apr 2020	5:00 AM	0.4	NE							
25 Apr 2020	6:00 AM	0.4	W							
25 Apr 2020	7:00 AM	0.4	W							
25 Apr 2020	8:00 AM	0	ENE							
25 Apr 2020	9:00 AM	0.4	NE							
25 Apr 2020	10:00 AM	0.4	ENE							
25 Apr 2020	11:00 AM	0.4	NE							
25 Apr 2020	12:00 PM	0.9	NE							
25 Apr 2020	1:00 PM	0.4	NE							
25 Apr 2020	2:00 PM	0.4	NE							
25 Apr 2020	3:00 PM	0.4	ENE							
25 Apr 2020	4:00 PM	0.4	NNE							
25 Apr 2020	5:00 PM	0	NE							
25 Apr 2020	6:00 PM	0	SE							
25 Apr 2020	7:00 PM	0	ESE							
25 Apr 2020	8:00 PM	0.4	SSW							
25 Apr 2020	9:00 PM	0	SSW							
25 Apr 2020	10:00 PM	0.9	WSW							
25 Apr 2020	11:00 PM	0.9	WSW							
26 Apr 2020	12:00 AM	0.9	W							
26 Apr 2020	1:00 AM	0.9	W							
26 Apr 2020	2:00 AM	0.4	WSW							
20 Apr 2020	2.00 / 11VI	0.7	11011							

April 2020											
	Wind Speed a	and Directions									
Date	Time	Wind Speed m-s	Direction								
26 Apr 2020	3:00 AM	0.9	WSW								
26 Apr 2020	4:00 AM	0	W								
26 Apr 2020	5:00 AM	0	W								
26 Apr 2020	6:00 AM	0	W								
26 Apr 2020	7:00 AM	0	W								
26 Apr 2020	8:00 AM	0	W								
26 Apr 2020	9:00 AM	0	SSE								
26 Apr 2020	10:00 AM	0.4	SE								
26 Apr 2020	11:00 AM	0.4	SW								
26 Apr 2020	12:00 PM	0.4	ESE								
26 Apr 2020	1:00 PM	0.4	ESE								
26 Apr 2020	2:00 PM	0.9	SW								
26 Apr 2020	3:00 PM	0.9	SSW								
26 Apr 2020	4:00 PM	0.9	SSW								
26 Apr 2020	5:00 PM	0.4	SSW								
26 Apr 2020	6:00 PM	0	SSW								
26 Apr 2020	7:00 PM	0	ESE								
26 Apr 2020	8:00 PM	0	SW								
26 Apr 2020	9:00 PM	0.4	W								
26 Apr 2020	10:00 PM	0.4	WSW								
26 Apr 2020	11:00 PM	0.4	WSW								
27 Apr 2020	12:00 AM	0	SW								
27 Apr 2020	1:00 AM	0	SW								
27 Apr 2020	2:00 AM	0	SW								
27 Apr 2020	3:00 AM	0	WSW								
27 Apr 2020	4:00 AM	0	WSW								
27 Apr 2020	5:00 AM	0	WSW								
27 Apr 2020	6:00 AM	0	WSW								
27 Apr 2020	7:00 AM	0.4	SW								
27 Apr 2020	8:00 AM	0.4	NE								
27 Apr 2020	9:00 AM	0.4	SSW								
27 Apr 2020	10:00 AM	0.4	NE								
27 Apr 2020	11:00 AM	1.3	WSW								
27 Apr 2020	12:00 PM	1.8	NE								
27 Apr 2020	1:00 PM	1.8	NE								
27 Apr 2020	2:00 PM	1.3	SW								
27 Apr 2020	3:00 PM	0.9	Е								
27 Apr 2020	4:00 PM	0.9	Е								
27 Apr 2020	5:00 PM	0.9	ESE								
27 Apr 2020	6:00 PM	0.4	NNE								
27 Apr 2020	7:00 PM	0.4	S								
27 Apr 2020	8:00 PM	0	SSE								
27 Apr 2020	9:00 PM	0	ENE								

	April	2020	
	Wind Speed a	and Directions	
Date	Time	Wind Speed m-s	Direction
27 Apr 2020	10:00 PM	0.4	ENE
27 Apr 2020	11:00 PM	0.4	ENE
28 Apr 2020	12:00 AM	0.4	NE
28 Apr 2020	1:00 AM	0.4	ENE
28 Apr 2020	2:00 AM	0	NE
28 Apr 2020	3:00 AM	0.4	ENE
28 Apr 2020	4:00 AM	0.4	W
28 Apr 2020	5:00 AM	0.4	WSW
28 Apr 2020	6:00 AM	0.4	WSW
28 Apr 2020	7:00 AM	0.4	ENE
28 Apr 2020	8:00 AM	0.4	NE
28 Apr 2020	9:00 AM	0.9	ENE
28 Apr 2020	10:00 AM	1.3	Е
28 Apr 2020	11:00 AM	1.3	Е
28 Apr 2020	12:00 PM	1.8	NE
28 Apr 2020	1:00 PM	2.2	WSW
28 Apr 2020	2:00 PM	1.3	WSW
28 Apr 2020	3:00 PM	1.3	WSW
28 Apr 2020	4:00 PM	1.8	SW
28 Apr 2020	5:00 PM	1.8	WSW
28 Apr 2020	6:00 PM	1.3	SW
28 Apr 2020	7:00 PM	1.3	SW
28 Apr 2020	8:00 PM	0.9	SW
28 Apr 2020	9:00 PM	1.3	NE
28 Apr 2020	10:00 PM	1.3	Е
28 Apr 2020	11:00 PM	1.3	SSW
29 Apr 2020	12:00 AM	0.9	Е
29 Apr 2020	1:00 AM	0.4	ENE
29 Apr 2020	2:00 AM	0.9	ENE
29 Apr 2020	3:00 AM	1.3	WSW
29 Apr 2020	4:00 AM	0.9	SW
29 Apr 2020	5:00 AM	0.9	NE
29 Apr 2020	6:00 AM	0.9	ENE
29 Apr 2020	7:00 AM	0.9	ENE
29 Apr 2020	8:00 AM	0.9	ENE
29 Apr 2020	9:00 AM	0.9	SSW
29 Apr 2020	10:00 AM	1.3	SW
29 Apr 2020	11:00 AM	2.2	W
29 Apr 2020	12:00 PM	2.2	NE
29 Apr 2020	1:00 PM	1.3	NE
29 Apr 2020	2:00 PM	0.9	Е
29 Apr 2020	3:00 PM	0.9	Е
29 Apr 2020	4:00 PM	0.9	S

	April 2020										
	Wind Speed	and Directions									
Date	Time	Wind Speed m-s	Direction								
29 Apr 2020	5:00 PM	0.9	NNE								
29 Apr 2020	6:00 PM	0.9	NE								
29 Apr 2020	7:00 PM	0.4	SSW								
29 Apr 2020	8:00 PM	0	SW								
29 Apr 2020	9:00 PM	0	NNE								
29 Apr 2020	10:00 PM	0	ENE								
29 Apr 2020	11:00 PM	0	ESE								
30 Apr 2020	12:00 AM	0	ESE								
30 Apr 2020	1:00 AM	0	ENE								
30 Apr 2020	2:00 AM	0	NE								
30 Apr 2020	3:00 AM	0.4	NE								
30 Apr 2020	4:00 AM	0	NNE								
30 Apr 2020	5:00 AM	0	NE								
30 Apr 2020	6:00 AM	0	NE								
30 Apr 2020	7:00 AM	0	NE								
30 Apr 2020	8:00 AM	0.4	ENE								
30 Apr 2020	9:00 AM	0.4	NE								
30 Apr 2020	10:00 AM	0.4	ENE								
30 Apr 2020	11:00 AM	0.4	NW								
30 Apr 2020	12:00 PM	0.4	ENE								
30 Apr 2020	1:00 PM	0.9	Е								
30 Apr 2020	2:00 PM	1.3	SW								
30 Apr 2020	3:00 PM	1.3	NE								
30 Apr 2020	4:00 PM	0.9	SSW								
30 Apr 2020	5:00 PM	0.9	WSW								
30 Apr 2020	6:00 PM	0.9	SW								
30 Apr 2020	7:00 PM	0.4	SSW								
30 Apr 2020	8:00 PM	0	SSW								
30 Apr 2020	9:00 PM	0	WNW								
30 Apr 2020	10:00 PM	0	SW								
30 Apr 2020	11:00 PM	0	SW								
1 May 2020	12:00 AM	0	SW								

APPENDIX F 24-HOUR TSP MONITORING RESULTS AND GRAPHICAL PRESENTATIONS

Appendix F - 24-hour TSP Impact Monitoring Results

Location KTD1a - Centre of Excellence in Paediatrics (Children's Hospital)

Start Date	Weather	Air Temp.	Atmospheric Pressure,	Filter W	eight (g)	Particulate	Sampling	Flow Rate	(m³/min.)	Av. Flow	Total vol.	Conc.	Action Level	Limit Level
Start Date	Condition	(K)	Pa (mmHg)	Initial	Final	weight (g)	Time (hrs.)	Initial	Final	(m ³ /min)	(m ³)	(µg/m³)	(µg/m³)	(µg/m³)
3-Apr-20	Fine	293.4	763.0	2.7072	2.7720	0.0648	24.0	1.30	1.29	1.30	1865.6	35		
9-Apr-20	Fine	294.6	763.2	2.7109	2.8163	0.1054	24.0	1.23	1.21	1.22	1755.6	60		
15-Apr-20	Fine	295.2	761.6	2.7084	3.1397	0.4313	24.0	1.68	1.71	1.70	2445.2	176	177.0	260.0
21-Apr-20	Fine	299.7	759.4	2.6941	2.8711	0.1770	24.0	1.51	1.52	1.52	2184.2	81		
27-Apr-20	Fine	297.4	762.9	2.6874	2.8929	0.2055	24.0	1.45	1.52	1.48	2137.0	96		
											Min	35.0		
											Max	176.0		
											Average	89.6		

Location KTD2b - G/IC Zone next to Kwun Tong Bypass (Next to the site of the New Acute Hospital) /
Location KTD2c - G/IC Zone next to Kwun Tong Bypass (Next to the Kowloon Bay Sewage Interception Station)

Start Date	Weather	Air Temp.	Atmospheric Pressure,	Filter W	eight (g)	Particulate	Sampling	Flow Rate	(m³/min.)	Av. Flow	Total vol.	Conc.	Action Level	Limit Level
Start Date	Condition	(K)	Pa (mmHg)	Initial	Final	weight (g)	Time (hrs.)	Initial	Final	(m ³ /min)	(m ³)	(µg/m ³)	(µg/m³)	(µg/m³)
3-Apr-20	Fine	293.4	763.0	2.6935	2.7427	0.0492	24.0	1.36	1.34	1.35	1941.5	25		
9-Apr-20	Fine	294.6	763.2	2.7177	2.8480	0.1303	24.0	1.21	1.20	1.21	1737.6	75		
15-Apr-20	Fine	295.2	761.6	2.6804	2.9189	0.2385	24.0	1.21	1.20	1.20	1735.0	137	157.0	260.0
21-Apr-20	Fine	299.7	759.4	2.7052	2.8400	0.1348	24.0	1.43	1.44	1.44	2067.7	65		
27-Apr-20	Fine	297.4	762.9	2.6823	2.8858	0.2035	24.0	1.44	1.44	1.44	2076.6	98		
											Min	25.0		
											Max	137.0		
											Average	80.0	1	

Location KER1b - Site Boundary at Cheung Yip Street

Start Date	Weather	Air Temp.	Atmospheric Pressure,	Filter W	eight (g)	Particulate	Sampling	Flow Rate	e (m³/min.)	Av. Flow	Total vol.	Conc.	Action Level	Limit Level
Start Date	Condition	(K)	Pa (mmHg)	Initial	Final	weight (g)	Time (hrs.)	Initial	Final	(m ³ /min)	(m ³)	(µg/m³)	(µg/m³)	(µg/m³)
3-Apr-20	Fine	293.4	763.0	2.6862	2.7948	0.1086	24.0	1.19	1.17	1.18	1697.8	64		
9-Apr-20	Fine	294.6	763.2	2.7367	2.8540	0.1173	24.0	1.18	1.17	1.18	1695.9	69		
15-Apr-20	Fine	295.2	761.6	2.6905	2.8300	0.1395	24.0	1.18	1.17	1.18	1764.5	79	172.0	260.0
21-Apr-20	Fine	299.7	759.4	2.6984	2.9331	0.2347	24.0	1.24	1.24	1.24	1782.2	132		
27-Apr-20	Fine	297.4	762.9	2.7053	2.9840	0.2787	24.0	1.31	1.31	1.31	1885.9	148		
											Min	64.0		
											N 4 -	4400		

Average

*Remarks: Location KTD2b was relocated to Location KTD2c on 8 April 2020

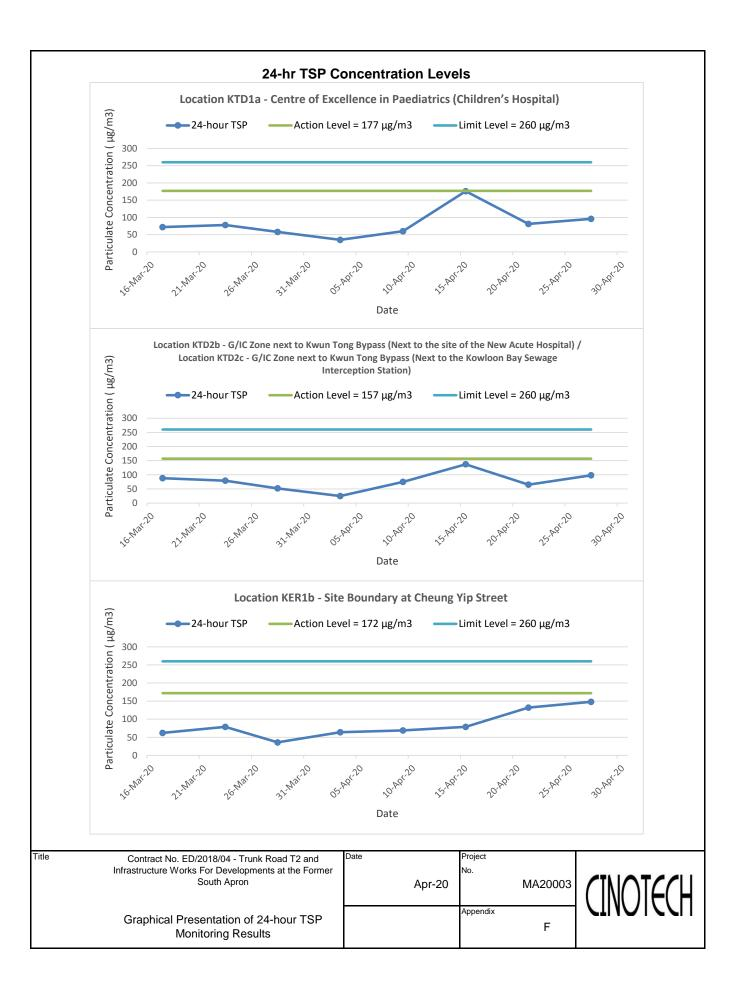
Appendix F - 24-hour TSP Baseline Monitoring Results

Location CKL1 - Flat 121 Cha Kwo Ling Village

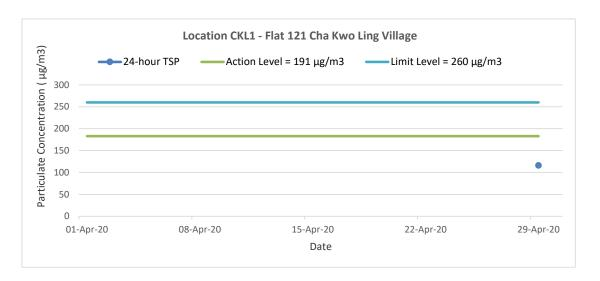
	\\\ \ \	A: T	Atas a sala sala Dasa sana	Filter W	eight (g)	Dantianiata	Elapse	e Time	0	Flow Rate	e (m³/min.)	Av. Flow	Total vol.	Conc.	Action	Limit
Start Date	Weather Condition	Air Temp. (K)	Atmospheric Pressure, Pa (mmHg)	Initial	Final	Particulate weight (g)	Initial	Final	Sampling Time (hrs.)	Initial	Final	(m ³ /min)		(µg/m³)	Level (µg/m3)	Level (µg/m3)
29-Apr-20	Sunny	297.8	763.1	3.5704	3.7745	0.2041	663.1	687.1	24.0	1.22	1.22	1.22	1756.2	116.2	191.0	260.0
			-						-			-	Min	116.2		
													Max	116.2		
													Average	116.2		

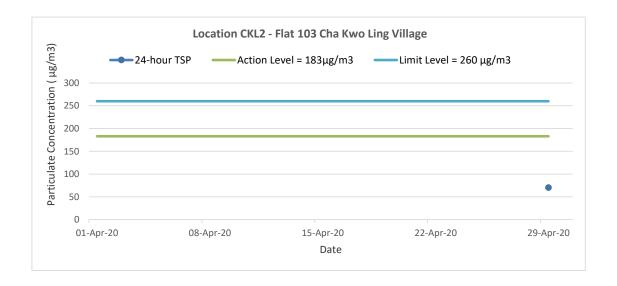
Location CKL2 - Flat 103 Cha Kwo Ling Village

	Weather	Air Temp.	Atmoonharia Draggura	Filter W	eight (g)	Particulate	Elaps	e Time	Compling	Flow Rate	e (m³/min.)	Av. Flow	Total vol	Conc.	Action	Limit
Start Date	Condition	(K)	Atmospheric Pressure, Pa (mmHg)	Initial	Final	weight (g)	Initial	Final	Sampling Time (hrs.)	Initial	Final	(m ³ /min)		(μg/m ³)	Level (µg/m3)	Level (µg/m3)
29-Apr-20	Sunny	297.8	763.1	3.5299	3.6536	0.1237	12800.3	12824.3	24.0	1.23	1.22	1.22	1759.7	70.3	183.0	260.0
<u>-</u>	•	•			-	<u>-</u>			_	3	•	-	Min	70.3		
													Max	70.3		
													Average	70.3		



24-hr TSP Concentration Levels





Title	Trunk Road T2 and Infrastructure Works for Developments at the Former South Apron	Date Apr-20	Project No.	MA20003	CINOTCCII
	Graphical Presentation of 24-hour TSP Monitoring Results		Appendix	F	CINOIECH

APPENDIX G COPIES OF CALIBRATION CERTIFICATES FOR NOISE MONITORING



Fugro Development Centre 5 Lok Yi Street, Tai Lam Tuen Mun. NT Hong Kong

Page 1 of 1

Report no.: 183057CA196490

CALIBRATION CERTIFICATE OF SOUND LEVEL METER

Client Supplied Information

Client: Fugro Technical Services Ltd.

Project: Calibration Services **Details of Unit Under Test, UUT**

Description

Sound Level Meter

Manufacturer

Casella

Model No.

Serial No.

Equipment ID Next Calibration Date N/A

02-Dec-2020

Specification Limit

EN 61672: 2003 Type 1

Meter

CEL-63X

1488304

Laboratory Information

Details of Reference Equipment -

Description

B & K Acoustic Multifunction Calibrator 4226 (Traditional free field setting)

Microphone

CE-251

02695

Equipment ID.

R-108-1

Date of Calibration:

03-Dec-2019

Calibration Location:

Calibration Laboratory of FTS

Ambient Temperature:

°C 22

Preamplifier

CEL-495

003984

Method Used

By direct comparison

Calibration Results:

Parame	ters	Mean Value (dB)	Specification Limit(dB)				
	4000Hz	0.8	2.6	to	-0.6		
	2000Hz	1.8	2.8	to	-0.4		
PLE COMMING	1000Hz	1.0	1.1	to	-1.1		
A-weigthing	500Hz	-2.2	-1.8	to	-4.6		
frequency response	250Hz	-7.6	-7.2	to	-10.0		
rooponioo	125Hz	-15.0	-14.6	to	-17.6		
	63Hz	-25.1	-24.7	to	-27.7		
	31.5Hz	-38.0	-37.4	to	-41.4		
Differential level	94dB-104dB	0.0		± 0.6	3		
linearity	104dB-114dB	0.0	± 0.6				

Remarks:

- 1. The equipment used in this calibration is traceable to recognized National Standards.
- 2. The mean value is the average of four measurements.
- 3. For calibration: Reference SPL are 94, 104 & 114dB, range setting is 20-140dB & time weighting is fast
- 4. The UUT complies with EN 61672: 2003 Type 1 sound level meter for the above measurement.
- 5 The values given in this Calibration Certificate only relate to the values at the time of the test and any uncertainties will not include allowance for the equipment long term drift, variations with environment changes, vibration and shock during tranportation, overloading, mis-handling or the capability of any other laboratory to repeat the measurement.

** End of Report **

The copyright of this report is owned by Fugro Technical Services Limited. This report shall not be reproduced except in full.



Fugro Development Centre 5 Lok Yi Street, Tai Lam Tuen Mun, NT Hong Kong

Report no.: 183057CA196552(2)

Page 1 of 1

CALIBRATION CERTIFICATE OF SOUND LEVEL METER

Client Supplied Information

Client: Fugro Technical Services Ltd.

Project: Calibration Services Details of Unit Under Test, UUT

Description

Sound Level Meter

Manufacturer

Casella

Model No.

Serial No.

Microphone Preamplifier Meter CEL-63X CEL-495 CE-251 1488306 03999 002748

Equipment ID

Next Calibration Date

N-56

19-Dec-2020

Specification Limit

EN 61672: 2003 Type 1

Laboratory Information

Details of Reference Equipment -

Description

B & K Acoustic Multifunction Calibrator 4226 (Traditional free field setting)

Equipment ID.

R-108-1

Date of Calibration:

20-Dec-2019

Calibration Location: Calibration Laboratory of FTS

Ambient Temperature:

°C 22

Method Used

By direct comparison

Calibration Results:

Parame	ters	Mean Value (dB)	Specification Limit(dB)		Limit(dB)
	4000Hz	1.3	2.6	to	-0.6
	2000Hz	1.3	2.8	to	-0.4
Men there was us	1000Hz	0.0	1.1	to	-1.1
A-weigthing frequency response	500Hz	-3.4	-1.8	to	-4.6
	250Hz	-8.8	-7.2	to	-10.0
	125Hz	-16.2	-14.6	to	-17.6
	63Hz	-26.3	-24.7	to	-27.7
	31.5Hz	-39.3	-37.4	to	-41.4
Differential level	94dB-104dB	0.0		± 0.6	,
linearity	104dB-114dB	0.0		± 0.6	ì

Remarks:

- 1. The equipment used in this calibration is traceable to recognized National Standards.
- 2. The mean value is the average of four measurements.
- 3. For calibration: Reference SPL are 94, 104 & 114dB, range setting is 20-140dB & time weighting is fast
- 4. The UUT complies with EN 61672: 2003 Type 1 sound level meter for the above measurement.
- 5 The values given in this Calibration Certificate only relate to the values at the time of the test and any uncertainties will not include allowance for the equipment long term drift, variations with environment changes, vibration and shock during tranportation, overloading, mis-handling or the capability of any other laboratory to repeat the measurement.

** End of Report **



Fugro Development Centre 5 Lok Yi Street, Tai Lam Tuen Mun, NT Hong Kong

Report no.: 183057CA200018(1)

Page 1 of 1

CALIBRATION CERTIFICATE OF SOUND CALIBRATOR

Client Supplied Information

Client: Fugro Technical Services Ltd.

Project : Calibration Services Details of Unit Under Test, UUT

Description

Sound Calibrator

Manufacturer

Casella (Model CEL-120/1)

Serial No.

2383884

Equipment ID

N/A

Next Calibration Date :

12-Jan-2021

Specification Limit

: EN 60942: 2003 Type 1

Laboratory Information

Description

Reference Sound level meter

Equipment ID.

R-119-1

Date of Calibration:

13-Jan-2020

Ambient Temperature: 22

°C

Calibration Location: Calibration Laboratory of FTS

Method Used :

By direct comparison

Calibration Results:

Parameters (Setting of UUT)	Mean Value (error of measurement)	Specification Limit(dB)	
94dB	-0.2 dB	10.44B	
114dB	-0.1 dB	±0.4dB	

Remarks:

- 1. The equipment used in this calibration is traceable to recognized National Standards.
- 2. The mean value is the average of four measurements.
- 3. The equipment does comply with the specification limit.
- 4. The values given in this Calibration Certificate only relate to the values at the time of the test and any uncertainties will not include allowance for the equipment long term drift, variations with environment changes, vibration and shock during tranportation, overloading, mis-handling or the capability of any other laboratory to repeat the measurement.

Checked by :	William	Date :	20-1-2020	_ Certified by :_	KIToung	Date: 2/-/-202	-1
CA-R-297 (22/07/20	09)			Leun	Kwok Tai (Assist	ant Manager)	

** End of Report **

Fugro Development Centre, 5 Lok Yi Street, Tai Lam, Tuen Mun, N.T., Hong Kong.

+852 2450 8233 Fax : +852 2450 6138 E-mail: matlab@fugro.com Website: www.fugro.com



Report no.: 183057CA195873

Page 1 of 1

CALIBRATION CERTIFICATE OF SOUND CALIBRATOR

Client Supplied Information

Client: Fugro Technical Services Ltd.

Project: Calibration Services Details of Unit Under Test, UUT

Description

Sound Calibrator

Manufacturer

Casella (Model CEL-120/1)

Serial No.

4358289

Equipment ID

N-35

Next Calibration Date

25-Jul-2020

Specification Limit

EN 60942: 2003 Type 1

Laboratory Information

Description

Reference Sound level meter

Equipment ID. :

R-119-1

Date of Calibration:

26-Jul-2019

Ambient Temperature: 22 °C

Calibration Location:

Calibration Laboratory of FTS

Method Used

By direct comparison

Calibration Results:

Parameters (Setting of UUT)	Mean Value (error of measurement)	Specification Limit(dB)
94dB	0.1 dB	10.4dB
114dB	0.0 dB	±0.4dB

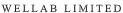
Remarks:

- 1. The equipment used in this calibration is traceable to recognized National Standards.
- 2. The mean value is the average of four measurements.
- 3. The equipment does comply with the specification limit.
- 4. The values given in this Calibration Certificate only relate to the values at the time of the test and any uncertainties will not include allowance for the equipment long term drift, variations with environment changes, vibration and shock during tranportation, overloading, mis-handling or the capability of any other laboratory to repeat the measurement.

Checked by: William Date: 36-7-2019 Certified by: RT Louis Date: 16-7-2019 CA-R-297 (22/07/2009)

Leung Kwok Tai (Assistant Manager)

** End of Report **



1 of 1



Rms 1214, 1502, 1516, 1701 & 1716, Technology Park, 18 On Lai Street, Shatin, N.T., Hong Kong. Tel: 2898 7388 Fax: 2898 7076 Website: www.wellab.com.hk

TEST REPORT

APPLICANT: Cinotech Consultants Limited

Room 1710, Technology Park,

18 On Lai Street,

Shatin, NT, Hong Kong

 Test Report No.:
 32151

 Date of Issue:
 2019-09-27

 Date Received:
 2019-09-26

 Date Tested:
 2019-09-26

 Date Completed:
 2019-09-27

 Next Due Date:
 2020-09-26

ATTN: Mr. Henry Leung Page:

Certificate of Calibration

Item for calibration:

Description : 'SVANTEK' Integrating Sound Level Meter

Manufacturer : SVANTEK
Model No. : SVAN 957
Serial No. : 21455
Microphone No. : 43730
Equipment No. : N-08-07

Test conditions:

Room Temperatre : 17-22 degree Celsius

Relative Humidity : 40-70%

Test Specifications:

Performance checking at 94 and 114 dB

Methodology:

In-house method, according to manufacturer instruction manual

Results:

Reference Set Point, dB	Instrument Readings, dB
94	94.0
114	114.0

PREPARED AND CHECKED BY:

For and On Behalf of WELLAB Ltd.

PATRICK TSE
Laboratory Manager



Calibration Certificate

0023002

Customer: Cinotech Consultants Limited RM 1710, Technology Park, 18 On Lai Street, Shatin, N.T. Hong Kong	Object 1: SV30A sound calibrator Serial No. /Ref. No.: 10965 / N-09-02 Object 2: Serial No. /Ref. No.:
Customer Code : SVEC09005	Manufacturer: Svantek
Date of calibration: 19/12/2019 Date of the recommended re-calibration: 19/12/2020	002002

Measuring results

Reference value	Indication value	Deviation	Allowed deviation	Object
94.0dB	93.9dB	-0.1dB	+/- 0.3dB	1
114.0dB	114.2dB	+0.2dB	+/- 0.3dB	1

Measuring equipment

index	Calibrator / Master	Traceability
1	Master Sound Meter, SVAN949,sn:8571	IEC61672
2	Sound Calibrator, SV30A sn:32580	IEC60942

Ambient conditions

Temperature (20...26)°C

Humidity (20...60)%RH

Measuring procedure

Calibrated by Type 1 Sound Level Meter and 1kHz Sound Source .

Uncertainty

+/- 0.2 dB for probability not less than 95%.

Conformity

- 1.The resulted values were those obtained at the time of test and applies only to the item calibrated.
- 2. The measurement uncertainty was calculated according to the regulations of GUM with the coverage factor k=2 and contains the uncertainty of the measuring procedure and the uncertainty of the measuring system.
- 3. The equipment being used in this calibration are regularly calibrated by laboratory according to ISO/IEC17025.
- 4.HKAS has accredited this laboratory (HOKLAS 267) for specific calibration activities as listed in the HOKLAS directory of accredited laboratories.
- 5. The calibrations certificate may not be reproduced.

Measured value(s)	within	the allowable deviation
-------------------	--------	-------------------------

Performed by

Calibration Technician

Approved by

Quality Manager

APPENDIX H NOISE MONITORING RESULTS AND GRAPHICAL PRESENTATIONS

Appendix H - Noise Monitoring Results

(0700-1900 hrs on Normal Weekdays)

KTD1a - Centre of Excellence in Paediatrics (Children's Hospital)							
				Į	Jnit: dB (A) (30-min)	
Date	Time Weather		Meas	sured Noise I	Level	Baseline Level	
Date	Time	Weather	L _{eq}	L ₁₀	L 90	L _{eq}	
3-Apr-20	15:20	Cloudy	71	72	67	78	
9-Apr-20	09:00	Fine	69	70	66	78	
15-Apr-20	09:08	Fine	69	72	66	78	
21-Apr-20	10:47	Sunny	68	70	65	78	
27-Apr-20	09:30	Sunny	68	71	63	78	

KTD2b - G/IC Zone next to Kwun Tong Bypass (Next to the site of the New Acute Hospital) /	
KTD 2c: G/IC Zone next to Kwun Tong Bypass (Next to the Kowloon Bay Sewage Interception Station)	

			Unit: dB (A) (30-min)				
Date	Time	Weather	Meas	Measured Noise Level		Baseline Level	
Date		Weather	L _{eq}	L ₁₀	L 90	L _{eq}	
3-Apr-20	15:59	Cloudy	68	70	64	64	
9-Apr-20	10:31	Fine	75	76	72	64	
15-Apr-20	10:43	Fine	73	74	71	64	
21-Apr-20	09:51	Sunny	70	72	66	64	
27-Apr-20	11:04	Sunny	68	69	67	64	

KER1b - Site B	KER1b - Site Boundary at Cheung Yip Street					
			Unit: dB (A) (30-min)			
Date	Time	Weather	Measured Noise Level			Baseline Level
Date			L _{eq}	L ₁₀	L 90	L _{eq}
3-Apr-20	14:45	Cloudy	69	72	66	65
9-Apr-20	09:42	Fine	71	72	66	65
15-Apr-20	09:48	Fine	74	79	70	65
21-Apr-20	11:26	Sunny	68	69	67	65
27-Apr-20	10:12	Sunny	72	75	69	65

MA20003/App H - Noise Cinotech

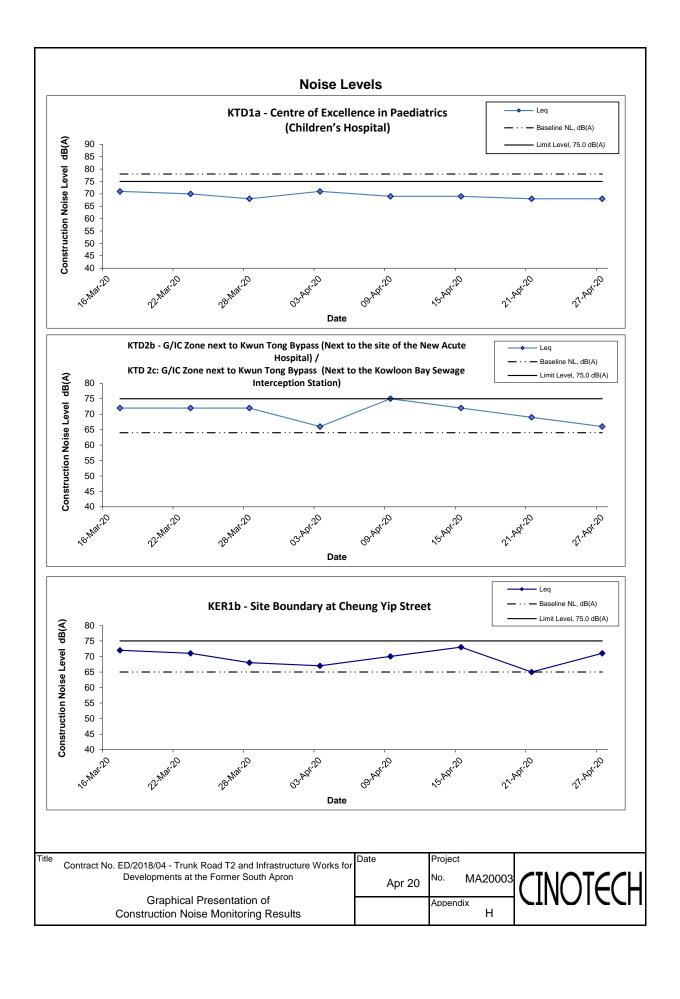
Appendix H - Noise Monitoring Results

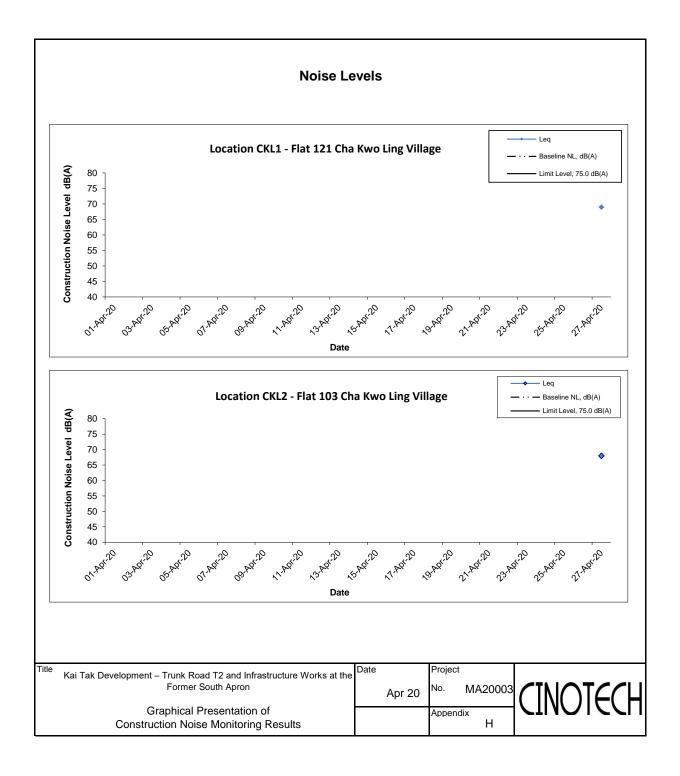
(0700-1900 hrs on Normal Weekdays)

L	Location CKL1 - Flat 121 Cha Kwo Ling Village						
					Unit: dB	(A) (30-min)	
	Date	Time	Weather	Meas	sured Noise I	_evel	Baseline Level
	Date	Time	VVCatrici			-	
				∟ _{eq}	L ₁₀	L 90	L _{eq}
	27-Apr-20	14:00	Sunny	68.9	71.6	63.6	72.4

Location CKL2 - Flat 103 Cha Kwo Ling Village						
				Unit: dB	(A) (30-min)	
Date	Time	Weather	Meas	sured Noise I	Level	Baseline Level
Date	Time	VVCatrici				
			∟ _{eq}	L ₁₀	∟ 90	∟ _{eq}
27-Apr-20	14:50	Sunny	67.7	70.5	54.7	71.4

MA16034/App G - Noise Cinotech





APPENDIX I SITE AUDIT SUMMARY

Environmental Team for Trunk Road T2 and Infrastructure Works at the Former South Apron

Weekly Site Inspection Record Summary Inspection Information

Checklist Reference Number	200402
Date	02 April 2020 (Thursday)
Time	09:30 - 11:15

Ref. No.	Non-Compliance	Related Item No.
-	None identified	-

Ref. No.	Remarks/Observations	Related Item No.
	B. Water Quality	
200402 – R4	It is observed that muddy runoff was discharged to the nearby waterbody. Berm or spill kit should be provided to prevent such accidence.	B2
	C. Air Quality	
	No environmental deficiency was identified during site inspection.	
	D. Construction Noise Impact	
	No environmental deficiency was identified during site inspection.	
	E. Waste/Chemical Management	
200402 - R1	A hole is found on the drip trap. Contractor is reminded that drip tray should be provided with well maintained.	E9
200402 - R2	Oil spill is observed near the drip tray. Oil leakage from the equipment should be avoided.	E8
200402 - R3	Oil bottle without a suitable storage area is found.	E3iii
	F. Visual and Landscape	
	No environmental deficiency was identified during site inspection.	
	G. Permits/Licences	
	No environmental deficiency was identified during site inspection.	
	H. Marine Ecology	
	No environmental deficiency was identified during site inspection.	
	I. Others	
	• Follow-up on previous audit session (Ref No.:200326), follow-up actions are needed to be	
	reviewed for items 200320 – R1& 200320 – R2. Items 200320 – R3 has been rectified.	

	Name	Signature	Date
Recorded by	Tim Lui	Cyli	3 April 2020
Checked by	Karina Chan	Jalle	3 April 2020

Environmental Team for Trunk Road T2 and Infrastructure Works at the Former South Apron

Weekly Site Inspection Record Summary Inspection Information

Checklist Reference Number	200409
Date	09 April 2020 (Thursday)
Time	15:00 - 16:00

Ref. No.	Non-Compliance	Related Item No.
-	None identified	-

Ref. No.	Remarks/Observations	Related Item No.
	B. Water Quality	
200409 - R1	• In launching shaft area, the excavated dusty materials should be covered by imperious materials.	B5
	C. Air Quality	
	No environmental deficiency was identified during site inspection.	
	D. Construction Noise Impact	
	No environmental deficiency was identified during site inspection.	
	E. Waste/Chemical Management	
	No environmental deficiency was identified during site inspection.	
	F. Visual and Landscape	
	No environmental deficiency was identified during site inspection.	
	G. Permits/Licences	
	No environmental deficiency was identified during site inspection.	
	H. Marine Ecology	
	No environmental deficiency was identified during site inspection.	
	I. Others	
	• Follow-up on previous audit sessions (Ref No.:200320, 200402), all items has been rectified.	

	Name	Signature	Date
Recorded by	Tim Lui	Cyli	14 April 2020
Checked by	Karina Chan	Zalle	14 April 2020

Environmental Team for Trunk Road T2 and Infrastructure Works at the Former South Apron

Weekly Site Inspection Record Summary Inspection Information

Checklist Reference Number	200416
Date	16 April 2020 (Thursday)
Time	09:30 - 10:30

Ref. No.	Non-Compliance	Related Item No.
-	None identified	-

Ref. No.	Remarks/Observations	Related Item No.
	B. Water Quality	
	No environmental deficiency was identified during site inspection.	
	C. Air Quality	
	No environmental deficiency was identified during site inspection.	
	D. Construction Noise Impact	
	No environmental deficiency was identified during site inspection.	
	E. Waste/Chemical Management	
	No environmental deficiency was identified during site inspection.	
	F. Visual and Landscape	
	No environmental deficiency was identified during site inspection.	
	G. Permits/Licences	
	No environmental deficiency was identified during site inspection.	
	H. Marine Ecology	
	No environmental deficiency was identified during site inspection.	
	I. Others	
	• Follow-up on previous audit session (Ref No.:200409), all items has been rectified.	

	Name	Signature	Date
Recorded by	Tim Lui	Cyli	17 April 2020
Checked by	Karina Chan	Zall	17 April 2020

Environmental Team for Trunk Road T2 and Infrastructure Works at the Former South Apron

Weekly Site Inspection Record Summary Inspection Information

Checklist Reference Number	200423
Date	23 April 2020 (Thursday)
Time	09:30 - 11:30

Ref. No.	Non-Compliance	Related Item No.
-	None identified	-

Ref. No.	Remarks/Observations	Related Item No.
	B. Water Quality	
	No environmental deficiency was identified during site inspection.	
	C. Air Quality	
200423 - R1	Dump trunk exit from the mud pit area without using the wheel wash facility is observed.	C10
	D. Construction Noise Impact	
	No environmental deficiency was identified during site inspection.	
	The same and selection was administed during one imposition	
	E. Waste/Chemical Management	
	No environmental deficiency was identified during site inspection.	
	F. Visual and Landscape	
	No environmental deficiency was identified during site inspection.	
	G. Permits/Licences	
	No environmental deficiency was identified during site inspection.	
	H. Marine Ecology	
	No environmental deficiency was identified during site inspection.	
	I. Others	
	• Follow-up on previous audit session (Ref No.:200409), all items has been rectified.	

	Name	Signature	Date
Recorded by	Tim Lui	Cyli	24 April 2020
Checked by	Karina Chan	Zall	24 April 2020

Environmental Team for Trunk Road T2 and Infrastructure Works at the Former South Apron

Weekly Site Inspection Record Summary Inspection Information

Checklist Reference Number	200429
Date	29 April 2020 (Wednesday)
Time	09:30 - 11:30

Ref. No.	Non-Compliance	Related Item No.
-	None identified	-

Ref. No.	Remarks/Observations	Related Item No.
	B. Water Quality No environmental deficiency was identified during site inspection.	
200429 - R1	 C. Air Quality Watering should be provided 12 times per day to avoid dust generation. 	CI
	 D. Construction Noise Impact No environmental deficiency was identified during site inspection. 	
	 E. Waste/Chemical Management No environmental deficiency was identified during site inspection. 	
	 F. Visual and Landscape No environmental deficiency was identified by Registered Landscape Architect during site inspection. 	
	 G. Permits/Licences No environmental deficiency was identified during site inspection. 	
	 H. Marine Ecology No environmental deficiency was identified during site inspection. 	
	 I. Others Follow-up on previous audit session (Ref No.:200423), all items has been rectified. 	

	Name	Signature	Date
Recorded by	Tim Lui	Cyli	4 May 2020
Checked by	Karina Chan	Zalle	4 May 2020

APPENDIX J EVENT AND ACTION PLANS

Table J-1 Event/Action Plan for Air Construction Dust Monitoring

Table J-1	Event/Action Fian for Air Construction Dust Monitoring			
Event	Action			
Event	ET	IEC	ER	Contractor
Action Level				
1. Exceedance for	1. Identify source, investigate	Check monitoring data	1. Notify Contractor.	1. Rectify any unacceptable
one sample	the causes of complaint and	submitted by ET;		practice;
	propose remedial measures;	2. Check Contractor's working		2. Amend working methods
	2. Inform IEC and ER;	method.		agreed with the ER as
	3. Repeat measurement to			appropriate.
	confirm finding;			
	4. Increase monitoring			
	frequency.			
2. Exceedance by	1. Identify source;	Check monitoring data	1. Notify Contractor;	1. Submit proposals for
two or more	2. Inform IEC and ER;	submitted by ET;	2. Ensure remedial measures	remedial actions to IEC
consecutive	3. Advise the ER on the	2. Check Contractor's working	properly implemented.	within three working days of
samples	effectiveness of the proposed	method;		notification;
	remedial measures;	3. Discuss with ET, ER and		2. Implement the agreed
	4. Repeat measurements to	Contractor on possible		proposals;
	confirm findings;	remedial measures if		3. Amend proposal if
	5. Increase monitoring	required;		appropriate.
	frequency to daily;	4. Advise the ER on the		
	6. Discuss with IEC, ER and	effectiveness of the proposed		
	Contractor on remedial	remedial measures;		
	actions required;			

E	Action			
Event	ET	IEC	ER	Contractor
Limit level 1. Exceedance for one sample	 If exceedance continues, arrange meeting with IEC, Contractor and ER; If exceedance stops, cease additional monitoring. Identify source, investigate the causes of exceedance and propose remedial measures; Inform the IEC, ER, and Contractor; Repeat measurement to confirm finding; Increase monitoring frequency to daily; Assess effectiveness of Contractor's remedial actions and keep IEC and ER 	 Check monitoring data submitted by ET; Check Contractor's working method; Discuss with ET, ER and Contractor on possible remedial measures; Advise the ER and ET on the effectiveness of the proposed remedial measures; Supervise implementation of remedial measures. 	Confirm receipt of notification of exceedance in writing; Notify Contractor; Ensure remedial measures properly implemented.	 Take immediate action to avoid further exceedance; Submit proposals for remedial actions to the ER and copy to the ET and IEC within three working days of notification; Implement the agreed proposals; Amend proposal if appropriate.
	informed of the results.			
2. Exceedance for	1. Notify IEC, ER and	1. Discuss amongst ER, ET, and	1. Confirm receipt of	1. Take immediate action to
two or more	Contractor;	Contractor on the potential	notification of exceedance in	avoid further exceedance;
consecutive	2. Identify source;	remedial actions;	writing;	2. Submit proposals for remedial

Errord	Action			
Event	ET	IEC ER	Contractor	
samples	3. Repeat measurement to	2. Review Contractor's 2. Notify Contractor;	actions to ER and copy to the	
	confirm findings;	remedial actions whenever 3. In consolidation with the IEC	IEC and ET within three	
	4. Increase monitoring	necessary to assure their and ET, agree with the	working days of notification;	
	frequency to daily;	effectiveness and advise the Contractor on the remedial	3. Implement the agreed	
	5. Carry out analysis of	ER and ET accordingly; measures to be implemented;	proposals;	
	Contractor's working	3. Supervise the 4. Ensure remedial measures	4. Resubmit proposals if	
	procedures with the ER to	implementation of remedial properly implemented;	problem still not under	
	determine possible mitigation	measures. 5. If exceedance continues,	control;	
	to be implemented;	consider what portion of the	5. Stop the relevant portion of	
	6. Arrange meeting with IEC	work is responsible and	works as determined by the	
	and ER to discuss the	instruct the Contractor to	ER until the exceedance is	
	remedial actions to be taken;	stop that portion of work	abated.	
	7. Assess effectiveness of	until the exceedance is		
	Contractor's remedial actions	abated.		
	and keep IEC, EPD and ER			
	informed of the results;			
	8. If exceedance stops, cease			
	additional monitoring.			

Table J-2 Event/Action Plan for Construction Noise Monitoring

TO 4	Action				
Event	ET	IEC ER	Contractor		
Action Level	1. Notify IEC, ER and	1. Review the monitoring data 1. Notify Contractor;	1. Submit noise mitigation		
	Contractor;	submitted by the ET; 2. Require Contractor to propose	proposals to the ER and copy		
	2. Carry out investigation;	2. Review the construction remedial measures for	to the IEC and ET;		
	3. Report the results of	methods and proposed redial implementation if required.	2. Implement noise mitigation		
	investigation to the IEC and	measures by the Contractor,	proposals.		
	Contractor;	and advise the ET and ER if			
	4. Discuss jointly with the ER	the proposed remedial			
	and formulate remedial	measures would be			
	measures;	sufficient.			
	5. Increase monitoring				
	frequency to check				
	mitigation effectiveness.				
Limit Level	1. Notify IEC, ER and	1. Discuss amongst ER, ET, and 1. Confirm receipt of	1. Take immediate action to		
	Contractor;	Contractor on the potential notification of failure in	avoid further exceedance;		
	2. Identify source;	remedial actions; writing;	2. Submit proposals for		
	3. Repeat measurements to	2. Review the Contractor's 2. Notify Contractor;	remedial actions to the ER		
	confirm findings;	remedial actions whenever 3. Require Contractor to	and copy to the ET and IEC		
	4. Carry out analysis of	necessary to assure their propose remedial measures	within 3 working days of		
	Contractor's working	effectiveness and advise the for the analysed noise	notification;		

E4	Action			
Event	ET	IEC	ER	Contractor
	procedures to determine	ER accordingly;	problem;	3. Implement the agreed
	possible mitigation to be	3. Supervise the	4. Ensure remedial measures	proposals;
	implemented;	implementation of remedial	properly implemented;	4. Resubmit proposals if
	5. Record the causes and action	measures.	5. If exceedance continues,	problem still not under
	taken for the exceedances;		consider what portion of the	control;
	6. Increase the monitoring		work is responsible and	5. Stop the relevant portion of
	frequency;		instruct the Contractor to stop	works as determined by the
	7. Assess the effectiveness of		that portion of work until the	ER until the exceedance is
	the Contractor's remedial		exceedance is abated.	abated.
	action with the ER and keep			
	the IEC informed of the			
	results;			
	8. If exceedance stops, cease			
	additional monitoring.			

Table J-3 Event/Action Plan for Landscape and Visual

Event	Action			
	ET	IEC	ER	Contractor
Non-conformity	1. Identify Source;	1. Check report;	1. Notify Contractor;	1. Amend working methods;
on one occasion	2. Inform the IEC and the ER;	2. Check Contractor's working	2. Ensure remedial measures	2. Rectify damage and undertake
	3. Discuss remedial actions with	method;	are properly implemented.	any necessary replacement.
	IEC, ER and Contractor	3. Discuss with ET and the		
	4. Monitor remedial actions until	Contractor on possible		
	rectification has been	remedial measures;		
	completed.	4. Advise ER on effectiveness		
		of proposed remedial		
		measures;		
		5. Check implementation of		
		remedial measures		

Event	Action		
	ET	IEC	ER Contractor
Repeated	1. Identify source;	1. Check monitoring report; 1. Notify	Contractor; 1. Amend working methods;
Non-conformity	2. Inform the IEC and the ER;	2. Check Contractor's working 2. Ensure	remedial measures 2. Rectify damage and undertake
	3. Increase monitoring frequency;	method; are pro	perly implemented. any necessary replacement.
	4. Discuss remedial actions with	3. Discuss with ET and the	
	the IEC, the ER and the	Contractor on possible	
	Contractor;	remedial measures;	
	5. Monitor remedial actions until	4. Advise ER on effectiveness	
	rectification has been	of proposed remedial	
	completed;	measures;	
	6. If exceedance stops, cease	5. Check implementation of	
	additional monitoring.	remedial measures	

APPENDIX K ENVIRONMENTAL MITIGATION IMPLEMENTATION SCHEDULE (EMIS)

EM&A Ref.	Recommended Mitigation Measures	Objectives of the Recommended Measures & Main Concern to Address	Location/Timing	Implementation Agent	Relevant Standard or Requirement			n Stages	Status
						D	С	0	
Air Quality Imp	act								
\$2.3.1.1	The specific mitigation comprises the following: watering of the construction areas 12 times per day to reduce dust emissions by 91.7%, with reference to the "Control of Open Fugitive Dust Sources" (USEPA AP-42). The amount of water to be applied would be 0.91L/m² for the respective watering frequency;	To minimize dust emission during construction works	All relevant works sites, conveyor belts and stockpiles	Contractor and Sub- contractors	APCO / EIAO	Y	Y		#
	Dust enclosures with watering would be provided along the loading ramps and conveyor belts for unloading the C&D materials to the barge for dust suppression; and 3-sided barriers around the stockpiling areas WA3 and WA4.								٨
S2.3.1.2		To minimize dust emission during construction works	All relevant works sites	Contractor and Sub- contractors	APCO / EIAO	Y	Y		۸
	Use of frequent watering for particularly dusty construction areas and areas close to ASRs; Side enclosure and covering of any aggregate or dusty material storage piles to reduce emissions. Where this is not practicable owing to frequent usage, watering shall be applied to aggregate fines; Open stockpiles shall be avoided or covered. Prevent placing dusty material								^ *
	Open stockplies snail be avoided or covered. Frevent placing dusty material storage piles near ASRs; Tarpaulin covering of all dusty vehicle loads transported to, from and between site locations;								٨

EM&A Ref.	Recommended Mitigation Measures	Objectives of the Recommended Measures & Main Concern to Address	Location/Timing	Implementation Agent	Relevant Standard or Requirement			Implementation Stages	
						D	С	0	
	Establishment and use of vehicle wheel and body washing facilities at the exit points of the site;								*
	Imposition of speed controls for vehicles on unpaved site roads, 8 km per hour is the recommended limit;								۸
	Routing of vehicles and position of construction plant should be at the maximum possible distance from ASRs;								۸
	Every stock of more than 20 bags of cement or dry pulverised fuel ash (PFA) should be covered entirely by impervious sheeting or placed in an area sheltered on the top and the 3 sides;								۸
	Cement or dry PFA delivered in bulk should be stored in a closed silo fitted with an audible high level alarm which is interlocked with the material filling line and no overfilling is allowed; and								۸
	Loading, unloading, transfer, handling or storage of bulk cement or dry PFA should be carried out in a totally enclosed system or facility, and any vent or exhaust should be fitted with an effective fabric filter or equivalent air pollution control system.								۸

EM&A Ref.	Recommended Mitigation Measures	Objectives of the Recommended Measures & Main Concern to Address	Location/Timing	Implementation Agent	Relevant Standard or Requirement				Status
						D	С	0	
Noise Impact									
\$3.4.1.1	The use of quieter plant, including Quality Powered Mechanical Equipment (QPME) is specified for the list of equipment: - Concrete lorry mixer - Dump Truck, 5.5 tonne < gross vehicle weight ≤ 38 tonne - Generator, Super Silenced, 70 dB(A) at 7m - Poker, vibratory, Hand-held (electric) - Water Pump, Submersible (Electric) - Mobile Crane - KOBELCO CKS900 - Excavator, wheeled/tracked - HYUNDAI R80CR-9	To minimise airborne noise impacts	All relevant works sites	Contractor and Sub- contractors	NCO / EIAO		Y		۸
S3.4.1.1	Use of temporary or fixed noise barriers with a surface density of at least 10kg/m^2 to screen noise from movable and stationary plant.	To minimise air- borne noise impacts	All relevant works sites	Contractor and Sub- contractors	NCO / EIAO		Y		۸
S3.4.1.1	Use of enclosures with covers at top and three sides and a surface density of at least 10kg/m^2 to screen noise from generally static noisy plant such as air compressors.	To minimise air- borne noise impacts	All relevant works sites	Contractor and Sub- contractors	NCO / EIAO		Y		N/A(1)
S3.4.1.1	Use of acoustic fabric for the silent piling system, drill rigs, rock drills etc.	To minimise air- borne noise impacts	All relevant works sites	Contractor and Sub-contractors	NCO / EIAO		Y		N/A(1)
S3.4.1.1	Proper fitting of silencers and mufflers on the ventilation fans.	To minimise air- borne noise impacts	All relevant works sites	Contractor and Sub-contractors	NCO / EIAO		Y		N/A(1)
S3.4.1.1	Implementation of good site practice: Only well-maintained plant should be operated on-site and plants should be serviced regularly during the construction period; Mobile plant, if any, should be sited as far from NSRs as possible; Plant known to emit noise strongly in one direction should, wherever possible, be properly orientated so that the noise is directed away from the nearby NSRs; Use of site hoarding as a noise barrier to screen noise at low level NSRs; Machines and plant that may be in intermittent use should be shut down between works periods or should be throttled down to a minimum; and	To minimise airborne noise impacts	All relevant works sites	Contractor and Sub- contractors	NCO / EIAO		Y		^ ^

EM&A Ref.	Recommended Mitigation Measures	Objectives of the Recommended Measures & Main Concern to Address	Location/Timing	Implementation Agent	Relevant Standard or Requirement			mplementation Stages	
						D	С	0	
	Any material stockpiles and other structures should be effectively utilised, wherever practicable, to screen the noise from on-site construction activities.								N/A(1)
	The advancing speed of the TBM should be restricted to $2m/hr$ in order to ensure compliance with the daytime ground-borne noise limits.								N/A(1)
Water Quality						<u> </u>			
S4.2.1.1	In accordance with the Practice Note for Professional Persons on Construction Site Drainage, Environmental Protection Department, 1994 (ProPECC PN 1/94), construction phase mitigation measures shall include the following: Surface run-off from the construction site, including all Works Areas, will be discharged into storm drains via adequately designed sand/silt removal facilities such as sand traps, silt traps and sedimentation basins. At the establishment of works sites and works areas including the barging point, perimeter cut-off drains to direct off-site water around the site should be constructed with internal drainage works and erosion and sedimentation control facilities implemented. Channels (both temporary and permanent drainage pipes and culverts), earth bunds or sand bag barriers should be provided to divert the storm water to the silt removal facilities. The design of the temporary on-site drainage system will be undertaken by the Contractor prior to the commencement of construction and the catch-pits and perimeter channels would be constructed in advance of site formation works and earthworks;	To control water quality impact from construction site runoff and general construction activities	All works sites	Contractor and Sub- contractors	Water Pollution Control Ordinance / ProPECC PN 1/94		Y		*
	Dikes or embankments for flood protection should be implemented around the boundaries of earthwork areas and Works Areas. Temporary ditches should be provided to facilitate the runoff discharge into an appropriate watercourse, through a site/sediment trap;								*
	The design of efficient silt removal facilities should be based on the guidelines in Appendix A1 of ProPECC PN 1/94, which states that the retention time for silt/sand traps should be 5 minutes under maximum flow conditions. The sizes may vary depending upon the flow rate, but for a flow rate of $0.1 \text{m}^3/\text{s}$, a sedimentation basin of 30m^3 would be required and for a flow rate of $0.5 \text{m}^3/\text{s}$ the basin would be 150m^3 . All effluent discharged from the construction site should comply with the standards stipulated in the TM-DSS. The detailed design of the sand/silt traps shall be undertaken by the Contractor prior to the commencement of construction;								N/A(1)

EM&A Ref.	Recommended Mitigation Measures	Objectives of the Recommended Measures & Main Concern to Address	Location/Timing	Implementation Agent	Relevant Standard or Requirement			Implementation Stages	
						D	С	0	
	In accordance with ProPECC PN 1/94, the construction works should be programmed to minimise surface excavation works during rainy seasons (April to September), as far as practicable. All exposed earth areas should be completed and vegetated as soon as possible after the earthworks have been completed, or alternatively, within 14 days of the cessation of earthworks where practicable. If excavation of soil cannot be avoided during the rainy season, or at any time of year when rainstorms are likely, exposed slope surfaces should be covered by tarpaulin or other means;								^
	The overall slope of works sites should be kept to a minimum to reduce the erosive potential of surface water flows, and all trafficked areas and access roads should be protected by coarse stone ballast. An additional advantage accruing from the use of crushed stone is the positive traction gained during the prolonged periods of inclement weather and the reduction of surface sheet flows;								۸
	All drainage facilities and erosion and sediment control structures should be regularly inspected and maintained to ensure their proper and efficient operation at all times particularly following rainstorms. Deposited silts and grits should be removed regularly and disposed of by spreading evenly over stable, vegetated areas;								۸
	Measures should be taken to minimise the ingress of site drainage into excavations. If the excavation of trenches in wet season is inevitable, they should be dug and backfilled in short sections wherever practicable. The water pumped out from trenches or foundation excavations should be discharged into storm drains via silt removal facilities;								N/A(1)
	Open stockpiles of construction materials (for example, aggregates, sand and fill material) should be covered with tarpaulin or similar fabric during rainstorms. Measures should be taken to prevent the washing away of construction materials, soil, silt or debris into any drainage system;								۸

EM&A Ref.	Recommended Mitigation Measures	Objectives of the Recommended Measures & Main Concern to Address	Location/Timing	Implementation Agent	Relevant Standard or Requirement			Implementation Stages	
						D	С	0	
	Manholes (including newly constructed ones) should always be adequately covered and temporarily sealed so as to prevent silt, construction materials or debris being washed into the drainage system and storm runoff being directed into foul sewers;								N/A(1)
	Precautions to be taken at any time of the year when rainstorms are likely, actions to be taken when a rainstorm is imminent or forecasted and during or after rainstorms, are summarised in Appendix A2 of ProPECC PN 1/94. Particular attention should be paid to the control of silty surface runoff during storm events;								N/A(1)
	All vehicles and plant should be cleaned before leaving a construction site to ensure no earth, mud, debris and the like is deposited by them on roads. An adequately designed and sited wheel washing facilities should be provided at the exit of every construction site where practicable. Wash- water should have sand and silt settled out and removed at least on a weekly basis to ensure the continued efficiency of the process. The section of access road leading to, and exiting from, the wheel-washing bay to public roads should be paved with sufficient backfall toward the wheel- washing bay to prevent vehicle tracking of soil and silty water to public roads and drains;								*
	Oil interceptors should be provided in the drainage system downstream of any oil/fuel pollution sources, specifically Works Areas WA1, WA2, WA4 and WA5 where plant maintenance is proposed. Oil interceptors should be emptied and cleaned regularly to prevent the release of oil and grease into the storm water drainage system after accidental spillage. A bypass should be provided for oil interceptors to prevent flushing during heavy rain;								N/A(1)
	The construction solid waste, debris and rubbish on-site should be collected, handled and disposed of properly to avoid causing any water quality impacts. The requirements for solid waste management are detailed in Section 11 Waste Management of this EIA report; and								۸
	All fuel tanks and storage areas should be provided with locks and sited on sealed areas, within bunds of a capacity equal to 110% of the storage capacity of the largest tank to prevent spilled fuel oils from reaching the nearby WSRs.								*

EM&A Ref.	Recommended Mitigation Measures	Objectives of the Recommended Measures & Main Concern to Address	mended Agent or	Relevant Standard or Requirement				Status	
						D	С	0	
S4.2.1.1 and 4.3.1.5	There is a need to apply to the EPD for a discharge licence for discharge of effluent from the construction site under the WPCO. The discharge quality must meet the requirements specified in the discharge licence. All the runoff and wastewater generated from the works areas should be treated so that it satisfies all the standards listed in the TM-DSS. Minimum distances of 100m should be maintained between the discharge points of construction site effluent and the existing seawater intakes. The beneficial uses of the treated effluent for other on-site activities such as dust suppression, wheel washing and general cleaning etc, can minimise water consumption and reduce the effluent discharge volume. If monitoring of the treated effluent quality from the works areas is required during the construction phase of the Project, the monitoring should be carried out in accordance with the WPCO license	To control water quality impact from effluent discharge from construction site	All works sites	Contractor and Sub- contractors	Water Pollution Control Ordinance		Y		N/A(1)
S4.2.1.1	Specific mitigation measures for the tunnelling works using TBM, soft ground and mechanical excavation techniques should include the following: The cut-and-cover tunnelling works should be conducted sequentially as far as practicable to limit the amount of construction wastewater generated from the exposed areas during the wet season (April to September);	To minimize construction water quality impact from tunnelling and excavation works	All tunnelling and excavation portion	Contractor and Sub- contractors	TMEIA TMwater ProPECC PN 1/94 WPCO		Y		N/A
	Uncontaminated discharge should pass through settlement tanks prior to discharge;	-							N/A
	discharge of groundwater is found during the course of the works, no direct discharge of groundwater from contaminated areas should be adopted. Any contaminated groundwater should be properly treated in compliance with the requirements of the TM-DSS. If wastewater treatment is to be deployed for treating the contaminated groundwater, the wastewater treatment unit should deploy suitable treatment processes (e.g. oil interceptor/activated carbon) to reduce the pollution level to an acceptable standard and remove any prohibited substances (such as TPH) to an undetectable range;								N/A
	If groundwater recharging wells are deployed, recharging wells should be installed as appropriate for recharging the contaminated groundwater back into the ground. The recharging wells should be selected at places where the groundwater quality will not be affected by the recharge operation as indicated in the Section 2.3 of TM-DSS;								N/A

EM&A Ref.	Recommended Mitigation Measures	Objectives of the Recommended Measures & Main Concern to Address	Location/Timing	Implementation Agent	Relevant Standard or Requirement	Implem	Implementation Stages				Status
						D	С	0			
	The baseline groundwater quality shall be determined prior to the selection of the recharge wells, and submit a working plan (including the laboratory analytical results showing the quality of groundwater at the proposed recharge location(s) as well as the pollutant levels of groundwater to be recharged) to EPD for agreement. Pollution levels of groundwater to be recharged shall not be higher than pollutant levels of ambient groundwater at the recharge well. Prior to recharge, any prohibited substances such as TPH products should be removed as necessary by installing the petrol interceptor;								N/A		
	The wastewater with high concentrations of SS should be treated such as by settlement in tanks with sufficient retention time before discharge. Oil interceptors would also be required to remove the oil, lubricants and grease from the wastewater.								N/A		
S4.2.1.1	In order to prevent any accidental release of bentonite slurry from getting into the surrounding environment, the following specific control measures shall be followed to reduce the risk and impacts of accidental spillage: All bentonite slurry should be stored in a container that resistant to corrosion, maintained in good conditions and securely closed; The container should be labelled in English and Chinese and note that the container is for storage of bentonite slurry only; The storage container should be placed on an area of impermeable flooring and bunded with capacity to accommodate 110% of the volume of the container size or 20% by volume stored in the area and enclosed with at least 3 sides;	To control water quality impact from bentonite slurry	All relevant works sites	Contractor and Sub- contractors	WPCO		Y		N/A(1) N/A(1) N/A(1)		
	The storage container should be sufficiently covered to prevent rainfall entering the container or bunded area (water collected within the bund must be tested and disposed of as chemical waste, if necessary);								N/A(1)		
	An emergency clean up kit shall be readily available where bentonite fluid will be stored or used; and								N/A(1)		

EM&A Ref.	Recommended Mitigation Measures	Objectives of the Recommended Measures & Main Concern to Address	Location/Timing	Implementation Agent	Relevant Standard or Requirement			n Stages	Status
						D	С	0	
	The handling and disposal of bentonite slurries should be undertaken in accordance within ProPECC PN 1/94. Surplus bentonite slurries used in construction works shall be reconditioned and reused wherever practicable. Residual bentonite slurry shall be disposed of from the site as soon as possible as stipulated in Clause 8.56 of the General Specification for Civil Engineering Works. The Contractor should explore alternative disposal outlets for the residual bentonite slurry (dewatered bentonite slurry to be disposed to a public filling area and liquid bentonite slurry, if mixed with inert fill material, to be disposed to a public filling area) and disposal at landfill should be the last resort.								N/A(1)
S4.2.1.1	The proposed barging point at South Apron will not involve marine works like dredging or modifying the submerged portion of the existing seawall. As such, no direct adverse water quality impacts are anticipated during its construction or operation. However, mitigation measures as outlined above should be applied to minimise water quality impacts from site run-off and temporary open stockpiles of spoil at the proposed barging point, where appropriate. Other good site practices include: All vessels should be sized so that adequate clearance is maintained between vessels and the seabed in all tide conditions, to ensure that undue turbidity is not generated by turbulence from vessel movement or propeller wash;	To minimize construction water quality impact from barging point	Barging Point	Contractor and Sub- contractors	EIAO-TM WPCO		Y		N/A(1)
	All hopper barges should be fitted with tight fitting seals to their bottom openings to prevent leakage of material;								N/A(1)
	Construction activities should not cause foam, oil, grease, scum, litter or other objectionable matter to be present on the water within the site; and								N/A(1)
	Loading of barges and hoppers should be controlled to prevent splashing of material into the surrounding water. Barges or hoppers should not be filled to a level that will cause the overflow of materials or polluted water during loading or transportation.								N/A(1)
S4.2.1.1	If chemical toilets and sewage holding tanks are required for handling sewage generated by the construction workforce, a licensed contractor should be employed to provide appropriate and adequate portable toilets and be responsible for appropriate disposal and maintenance.	To minimize construction water quality impact from sewage and effluent	All works sites	Contractor	WPCO		Y		۸

EM&A Ref.	Recommended Mitigation Measures	Objectives of the Recommended Measures & Main Concern to Address		Implementation Agent	Relevant Standard or Requirement				
						D	C	0	
S4.2.1.1	In order to protect against impacts to the surrounding marine waters of the KTTS and Victoria Harbour in the event of an accidental spillage of fuel or oil, the Contractor will be required to prepare a spill response plan to the satisfaction of AFCD, EPD, FSD, Police, TD and WSD to define procedures for the control, containment and clean-up of any spillage that could occur on the construction site.	To control water quality impact from accidental chemical spillage	All works sites	Contractor	EIAO-TM WPCO WDO		Y		N/A(1)
S4.2.1.1	The Contractor must, also, register as a chemical waste producer if chemical wastes would be produced from the construction activities. The Waste Disposal Ordinance (Cap 354) and its subsidiary regulations in particular the Waste Disposal (Chemical Waste) (General) Regulation should be observed and complied with for control of chemical wastes.	To control water quality impact from accidental chemical spillage	All works sites	Contractor	EIAO-TM WPCO WDO		Y		N/A(1)
S4.2.1.1	Any service shop and maintenance facilities should be located on hard standings within a bunded area, and sumps and oil interceptors should be provided. Maintenance of vehicles and equipment involving activities with potential for leakage and spillage should only be undertaken within the areas appropriately equipped to control these discharges.	To control water quality impact from accidental chemical spillage	All works sites	Contractor	EIAO-TM WPCO WDO		Y		N/A(1)
S4.2.1.1	Disposal of chemical wastes should be carried out in compliance with the Waste Disposal Ordinance. The Code of Practice on the Packaging, Labelling and Storage of Chemical Wastes published under the Waste Disposal Ordinance details the requirements to deal with chemical wastes. General requirements are given as follows:	To control water quality impact from accidental chemical spillage	All works sites	Contractor	EIAO-TM WPCO WDO		Y		N/A(1)
	Suitable containers should be used to hold the chemical wastes to avoid leakage or spillage during storage, handling and transport;								
	Chemical waste containers should be suitably labelled, to notify and warn the personnel who are handling the wastes, to avoid accidents; and								N/A(1)
	Storage area should be selected at a safe location on site and adequate space should be allocated to the storage area.	-						=	N/A(1)

EM&A Ref.	Recommended Mitigation Measures	Objectives of the Recommended Measures & Main Concern to Address	Location/Timing	Implementation Agent	Relevant Standard or Requirement	Implementation Stages		n Stages	Status
						D	С	0	
S4.2.1.1	The road drainage in the tunnel should pass through oil interceptors to remove oil, and grease before being discharged into the public storm water drainage system;	To mitigate runoff from tunnel during the operational phase	Tunnel	CEDD	WPCO			Y	N/A
	Silt traps and oil interceptors should be cleaned and maintained regularly; and								N/A
	The oily contents of oil interceptors should be transferred to an appropriate disposal facility, or to be collected for reuse, if possible.								N/A
Marine Ecology		I	T		1	T		T T	
\$5.3.1.1	Good construction practice measures have been recommended to be implemented as follows:	Minimize waste generation during construction	Contractor	Work Sites	Construction phase of Main Works Stage 1, Stage 2 and Stage 3		Y		N/A(1)
	Avoid damage and disturbance to the remaining and surrounding natural habitat;								
	Placement of equipment in designated areas within the existing disturbed land;								N/A(1)
	Spoil heaps should be covered at all times;								N/A(1)
	Construction activities should be restricted to the designated works areas; and								N/A(1)
	Disturbed areas to be reinstated immediately after completion of the works.								N/A(1)
Fisheries									
S6.2.1.2	No fisheries specific mitigation measures.								

EM&A Ref.	Recommended Mitigation Measures	Objectives of the Recommended Measures & Main Concern to Address	Agent	Implementation Agent	n Relevant Standard or Requirement	Implem	nentatio	n Stages	Status
						D	С	0	
Landscape and	Visual		l.	<u> </u>				ı	
\$7.2.1.2	All works shall be carefully designed to minimize impacts on existing landscape resources and visually sensitive receivers. Existing trees within works area shall be retained and protected.	To minimise impact on existing trees	All relevant works sites	CEDD's Contractor	EIAO TM	Y	Y		N/A(1)
S7.2.1.2	Existing trees of good quality and condition that are unavoidably affected by the works should be transplanted.	To minimise impact on existing trees	All relevant works sites	CEDD's Contractor	EIAO TM	Y	Y		N/A(1)
\$7.2.1.2	Large temporary stockpiles of excavated material shall be covered with unobtrusive sheeting to prevent dust and dirt spreading to adjacent landscape areas and vegetation, and to create a neat and tidy visual appearance.	To prevent unnecessary dust and dirt contaminating the air and adjacent areas.	All relevant works sites	CEDD's Contractor	EIAO TM		Y		N/A(1)
S7.2.1.2	Construction plant and building material shall be orderly and carefully stored in order to create a neat and tidy visual appearance.	To mitigate potential visually obtrusive areas	All relevant works sites	CEDD's Contractor	EIAO TM		Y		۸
\$7.2.1.2	Erection of decorative screen hoarding should be designed to be compatible with the existing urban context.	To mitigate and screen any potential visually obtrusive areas and enhance urban environment	All relevant works sites	CEDD's Contractor	EIAO TM		Y		۸
S7.2.1.2	All lighting in construction site shall be carefully controlled to minimize light pollution and night-time glare to nearby residences and GIC user. The contractor shall consider other security measures, which shall minimize the visual impacts.	To mitigate light pollution and adverse visual impacts on surrounding environment	All relevant works sites	CEDD's Contractor	EIAO TM		Y		N/A(1)
S7.2.1.2	Compensatory tree planting shall be incorporated along all roadside amenity areas affected by the construction works. The required numbers and locations of compensatory trees shall be determined and agreed with the Government during Tree Removal Application process under ETWB TCW No. 3/2006.	To reinstate and maximise compensatory tree numbers to equal or greater conditions	All relevant works sites	CEDD's Contractor	EIAO TM		Y		N/A(1)

EM&A Ref.	Recommended Mitigation Measures	Objectives of the Recommended Measures & Main Concern to Address	Location/Timing	Implementation Agent	Relevant Standard or Requirement				Status
						D	С	0	
\$7.2.1.2	Compensatory tree planting shall be incorporated by the Project. The required numbers of compensatory trees shall follow the requirements of ETWB TCW No. 3/2006. Loss of amenity area adjacent to the Kwun Tong By-pass and planting areas in KTD South Apron will be mitigated by the creation of the Kai Tak South Apron: Amenity Area, which will be equal to or larger than the current provision.	To reinstate and maximise compensatory tree	All relevant works sites	CEDD's Contractor	EIAO TM		Y		N/A(1)
\$7.2.1.2	Trees and shrubs and climbers etc. shall be planted to soften and screen proposed roads, central strip and associated structure, and to enhance streetscape greening effect where appropriate.	To mitigate hard surfaces and hard standing landscape areas and to soften and enhance proposed design features	All relevant works sites	CEDD's Contractor	EIAO TM	Y		Y	N/A
\$7.2.1.2	All works area, excavated area and disturbed area for tunnel construction and temporary road diversion or any other proposed works shall be reinstated to former conditions or better, with reasonable landscape treatment and to the satisfaction of the relevant Government departments.	To reinstate and maximise hard and soft landscape areas to equal or greater conditions	All relevant works sites	CEDD's Contractor	EIAO TM	Y		Y	N/A
\$7.2.1.2	Tunnel portals and all above ground structures shall be sensitively designed to ensure the element with colour, texture and tonal quality being compatible to the existing urban context. Trees and shrub planting to minimize the potential adverse landscape and visual impacts shall be included where space permits. Roof top greening and vertical greening shall also be provided.	To mitigate hard surfaces and hard standing landscape areas and to soften and enhance proposed design features	All relevant works sites	CEDD's Contractor	EIAO TM	Y		Y	N/A
S7.2.1.2	All works shall be carefully designed to minimize impacts on existing landscape resources and visually sensitive receivers. Existing trees within works area shall be retained and protected.	To minimise impact on existing trees	All relevant works sites	CEDD's Contractor	EIAO TM	Y		Y	N/A
S7.2.1.2	Existing trees of good quality and condition that are unavoidably affected by the works should be transplanted.	To minimise impact on existing trees	All relevant works sites	CEDD's Contractor	EIAO TM	Y		Y	N/A
Cultural Heritag	ge								
\$8.2.1.1 and 8.2.1.2	No culture heritage specific mitigation measures								

EM&A Ref.	Recommended Mitigation Measures	Objectives of the Recommended Measures & Main Concern to Address	Location/Timing	Implementation Agent	Relevant Standard or Requirement	Implementation Stages		Status	
						D	С	0	
Waste Managem	nent Implication								
S9.2.1.2	The requirements as stipulated in the ETWB TC(W) No.19/2005 Environmental Management on Construction Sites and the other relevant guidelines should be included in the Particular Specification for the future contractor as appropriate.	To keep trace of the generation, minimization, reuse and disposal of C&D materials	All areas / throughout construction period	Contractor	ETWB TC(W) No.19/2005		Y		N/A
\$9.2.1.2	The future contractor should be requested to submit an outline Waste Management Plan (WMP) prior to the commencement of construction work, in accordance with the ETWB TC(W) No.19/2005 so as to provide an overall framework of waste management and reduction. The WMP should include: - Waste management policy; - Record of generated waste; - Waste reduction target; - Waste reduction programme; - Role and responsibility of waste management team; - Benefit of waste management; - Analysis of waste materials; - Reuse, recycling and disposal plans; - Transportation process of waste products; and - Monitoring and action plan.	To keep trace of the generation, minimization, reuse and disposal of C&D	All areas / throughout construction period	Contractor	ETWB TC(W) No.19/2005		Y		N/A(1)
S9.2.1.2	The waste management hierarchy should be strictly followed. This hierarchy should be adopted to evaluate the waste management options in order to maximise the extent of waste reduction and cost reduction. The records of quantities of waste generated, recycled and disposed (locations) should be properly documented.	To keep trace of the generation, minimization, reuse and disposal of C&D	All areas / throughout construction period	Contractor	ETWB TC(W) No.19/2005		Y		N/A(1)
\$9.2.1.2	A trip-ticket system should be established in accordance with DevB TC(W) No. 6/2010 and Waste Disposal (Charges for Disposal of Construction Waste) Regulation to monitor the disposal of public fill and solid wastes at public filling facilities and landfills, and to control fly-tipping. A trip-ticket system would be included as one of the contractual requirements for the future contractor to strictly implement. The Engineer would also regularly audit the effectiveness of the system.	To monitor disposal of waste and control fly-tipping	All areas / throughout construction period	Contractor	DEVB TC(W) No. 6/2010		Y		N/A(1)

EM&A Ref.	Recommended Mitigation Measures	Objectives of the Recommended Measures & Main Concern to Address	Location/Timing	Implementation Agent	2	-	Relevant Standard or Requirement	Implem	mplementation Stages		Status
						D	С	0			
\$9.2.1.2	A recording system for the amount of waste generated, recycled and disposed (locations) should be established. The future contractor should also provide proper training to workers regarding the appropriate concepts of site cleanliness and waste management procedures, e.g. waste reduction, reuse and recycling all the time.	To monitor disposal of waste and control fly-tipping	All areas / throughout construction period	Contractor	DEVB TC(W) No. 6/2010		Y		N/A(1)		
S9.2.1.2	The CEDD should be timely notified of the estimated spoil volumes to be generated and the PFC should be notified and agreement sort on the disposal of surplus inert C&D materials e.g. good quality rock during detailed design of the Trunk Road T2 Project. Wherever practicable, C&D materials should be segregated from other wastes to avoid contamination and to ensure acceptability at public filling areas or reclamation sites.	To monitor disposal of waste and control fly-tipping	All areas / throughout construction period	Contractor	DEVB TC(W) No. 6/2010		Y		N/A(1)		
S9.2.1.2	The extent of cutting operation should be optimised where possible. Earth retaining structures and bored pile walls should be proposed to minimise the extent of cutting.	To minimize, reuse and disposal of C&D materials	All areas / throughout construction period	Contractor	DevB TC(W) No.6/2010		Y		N/A(1)		
S9.2.1.2	Inert C&D materials from road pavement would be reused for backfilling where possible	To minimize, reuse and disposal of C&D materials	All areas / throughout construction period	Contractor	DevB TC(W) No.6/2010		Y		N/A(1)		
S9.2.1.2	TBM generated alluvium and other C&D materials should be treated at a slurry treatment plant prior to transferring to Public Fill Reception Facilities.	To minimize, reuse and disposal of C&D materials	TMB works area / during TBM works	Contractor	DevB TC(W) No.6/2010		Y		N/A(1)		
S9.2.1.2	The site and surroundings should be kept tidy and litter free.	To implement good site practice for handling, sorting reuse and recycling of wastes	All areas / throughout construction period	Contractor	WDO, Land (Miscellaneous Provisions) Ordinance, DevB TC(W) No. 6/2010		Y		۸		

EM&A Ref.	Recommended Mitigation Measures	Objectives of the Recommended Measures & Main Concern to Address	Location/Timing	Implementation Agent	Relevant Standard or Requirement	Implementation Stages		Status	
						D	С	0	
S9.2.1.2	No waste is allowed to be burnt on site.	To implement good site practice for handling, sorting reuse and recycling of wastes	All areas / throughout construction period	Contractor	WDO, Land (Miscellaneous Provisions) Ordinance, DevB TC(W) No. 6/2010		Y		۸
S9.2.1.2	aggregates where appropriate.	To implement good site practice for handling, sorting reuse and recycling of wastes	Detailed Design	Design Consultant	WDO, Land (Miscellaneous Provisions) Ordinance, DevB TC(W) No. 6/2010	Y			N/A(1)
S9.2.1.2	Prohibit the future contractor to dispose of C&D materials at any sensitive locations e.g. natural habitat, etc. The future contractor should propose the final disposal sites in the WMP for approval before implementation.	To implement good site practice for handling, sorting reuse and recycling of wastes	All areas / throughout construction period	Contractor	WDO, Land (Miscellaneous Provisions) Ordinance, DevB TC(W) No. 6/2010		Y		N/A(1)
S9.2.1.2	Stockpiled C&D materials should be covered by tarpaulin and/or watered as appropriate to prevent windblown dust and surface run off.	To implement good site practice for handling, sorting reuse and recycling of wastes	All areas / throughout construction period	Contractor	WDO, Land (Miscellaneous Provisions) Ordinance, DevB TC(W) No. 6/2010		Y		۸
\$9.2.1.2	Excavated C&D materials in trucks should be covered by tarpaulins to reduce the potential for spillage and dust generation.	To implement good site practice for handling, sorting reuse and recycling of wastes	All areas / throughout construction period	Contractor	WDO, Land (Miscellaneous Provisions) Ordinance, DevB TC(W) No. 6/2010		Y		۸
S9.2.1.2	Wheel washing facilities should be used by all trucks leaving the site to prevent transferring mud trails onto public roads.	To implement good site practice for handling, sorting reuse and recycling of wastes	All areas / throughout construction period	Contractor	WDO, Land (Miscellaneous Provisions) Ordinance, DevB TC(W) No. 6/2010		Y		*
S9.2.1.2	Excavated marine deposit (sediment) should be disposed of in a gazetted marine disposal ground under the requirements of the DASO or treated for backfilling.	To ensure proper disposal of marine sediment	All areas / throughout construction period	Contractor	ETWB TC(W) No.34/2002		Y		N/A(1)

EM&A Ref.	Recommended Mitigation Measures	Objectives of the Recommended Measures & Main Concern to Address	Location/Timing	Implementation Agent	Relevant Standard or Requirement	Implen	nentatio	n Stages	Status
						D	С	0	
S9.2.1.2	Standard formwork or pre-fabrication should be used as far as practicable to minimise the C&D materials arising. The use of more durable formwork or plastic facing for construction works should also be considered. The use of wooden hoardings should be avoided and metal hoarding should be used to facilitate recycling. Purchasing of construction materials should be carefully planned in order to avoid over-ordering and wastage.	To minimize, reuse and disposal of C&D materials	All areas / throughout construction period	Contractor	WDO, Land (Miscellaneous Provisions) Ordinance, DevB TC(W) No. 6/2010		Y		N/A(1)
89.2.1.2		To minimize, reuse and disposal of C&D materials	All areas / throughout construction period	Contractor	WDO, Land (Miscellaneous Provisions) Ordinance, DevB TC(W) No. 6/2010		Y		۸
S9.2.1.2	All falsework should be steel instead of wood as far as practicable.	To minimize, reuse and disposal of C&D materials	All areas / throughout construction period	Contractor	DevB TC(W) No.6/2010		Y		N/A(1)

EM&A Ref.	Recommended Mitigation Measures	Objectives of the Recommended Measures & Main Concern to Address	Location/Timing	Implementation Agent	Relevant Standard or Requirement	Implem	mplementation Stages		Status
						D	С	0	
S9.2.1.2	Chemical waste producers should register with the EPD and chemical waste should be handled in accordance with the Code of Practice on the Packaging, Handling and Storage of Chemical Wastes as follows: - Suitable for the substance to be held, resistant to corrosion, maintained in good conditions and securely closed; - Having a capacity of <450L unless the specifications have been approved by the EPD; and - Displaying a label in English and Chinese according to the instructions prescribed in Schedule 2 of the Regulations Clearly labelled and used solely for the storage of chemical wastes; - Enclosed with at least 3 sides; - Impermeable floor and bund with capacity to accommodate 110% of the volume of the largest container or 20% by volume of the chemical waste stored in the area, whichever is greatest; - Adequate ventilation; - Sufficiently covered to prevent rainfall entering (water collected within the bund must be tested and disposed of as chemical waste, if necessary); and - Incompatible materials are adequately separated.	chemical waste within works sites and works areas	All areas / throughout construction period	Contractor	Code of Practice on the Packaging, Handling and Storage of Chemical Wastes		Y		N/A(1)
S9.2.1.2	Waste oils, chemicals or solvents should not be disposed of to drain.	To implement good site practice for handling, sorting reuse and recycling of wastes	All areas / throughout construction period	Contractor	EIAO TM		Y		۸

EM&A Ref.	Recommended Mitigation Measures	Objectives of the Recommended Measures & Main Concern to Address	Location/Timing	Implementation Agent	Relevant Standard or Requirement	Implem	nentatio	n Stages	Status
						D	С	0	
S9.2.1.2	Adequate numbers of portable toilets should be provided for on-site workers. Portable toilets should be maintained in reasonable states, which will not deter the workers from utilising them. Night soil should be regularly collected by licensed collectors.	To ensure proper disposal of sewage sludge	All areas / throughout construction period	Contractor	WDO, Land (Miscellaneous Provisions) Ordinance, DevB TC(W) No. 6/2010		Y		N/A(1)
S9.2.1.2	General refuse arising on-site should be stored in enclosed bins or compaction units separately from C&D and chemical wastes. Sufficient dustbins should be provided for storage of waste as required under the Public Cleansing and Prevention of Nuisances By- laws. In addition, general refuse should be cleared daily and disposed of to the nearest licensed landfill. Burning of refuse on construction sites is prohibited.	To separate the general refuse from other waste types and proper disposal of the refuse	All areas / throughout construction period	Contractor	WDO, Land (Miscellaneous Provisions) Ordinance		Y		۸
\$9.2.1.2	All waste containers should be in a secure area on hardstanding.	To implement good site practice for handling, sorting reuse and recycling of wastes	All areas / throughout construction period	Contractor	WDO, Land (Miscellaneous Provisions) Ordinance		Y		۸
S9.2.1.2	Aluminium cans should be collected and recovered from the waste stream by reputable collectors if they are segregated and easily accessible. Separately labelled bins for their deposition should be provided as far as practicable.	To implement on-site sorting facilitating reuse and recycling of materials as well as proper disposal of waste	All areas / throughout construction period	Contractor	WDO, Land (Miscellaneous Provisions) Ordinance		Y		N/A(1)
\$9.2.1.2	Office wastes can be reduced by recycling of paper if such volume is sufficiently large to warrant collection. Participation in a local collection scheme by the future contractor should be advocated. Waste separation facilities for paper, aluminium cans, plastic bottles, etc should be provided on-site.	To separate the general refuse from other waste types and proper disposal of the refuse	Site Offices / throughout construction period	Contractor	WDO, Land (Miscellaneous Provisions) Ordinance		Y		N/A(1)

EM&A Ref.	Recommended Mitigation Measures	Objectives of the Recommended Measures & Main Concern to Address	nded Main	Implementation Agent	Relevant Standard or Requirement			Status	
						D	С	0	
S9.2.1.2	Training should be provided to workers about the concepts of site cleanliness and appropriate waste management procedure, including waste reduction, reuse and recycling.	To implement good site practice for handling, sorting reuse and recycling of wastes	Contract Mobilisation	Contractor	WDO, Land (Miscellaneous Provisions) Ordinance		Y		N/A(1)
S9.2.1.2	During construction phase, regular site inspections and supervision of the waste management procedures shall be undertaken as part of the EM&A procedures.	To ensure proper control, all waste is removed from site areas as appropriate and illegal disposal of waste is not being undertaken	All areas / throughout construction period	Contractor	EIAO TM		Y		۸

Remarks: EM&	&A Programme under EP-451/2013
D	Design
C	Construction
Y	Yes
0	Operation
^	Compliance of mitigation measure;
N/A N/A(1)	Not applicable at this stage; Not observed;
*	Recommendation was made during site audit but improved/retified by the contractor;
#	Recommendation was made during site audit but not yet improved/retified by the contractor;
X	Non-compliance of mitigation measure;
•	Non-compliance but rectified by the contractor.

APPENDIX L SUMMARIES OF ENVIRONMENTAL COMPLAINT, WARNING, SUMMON AND NOTIFICATION OF SUCCESSFUL PROSECUTION

Contract No. ED/2018/04

Trunk Road T2 and Infrastructure Works for Development at the Former South Apron

Reporting Month: April 2020

Log Ref.	Location	Received Date	Details of Complaint/warning/summon and prosecution	Investigation/Mitigation Action	Status
N/A	N/A	N/A	N/A	N/A	N/A

Remarks: No environmental complaint/warning/summon and prosecution were received in the reporting period.

APPENDIX M SUMMARY OF EXCEEDANCE

Contract No. ED/2018/04

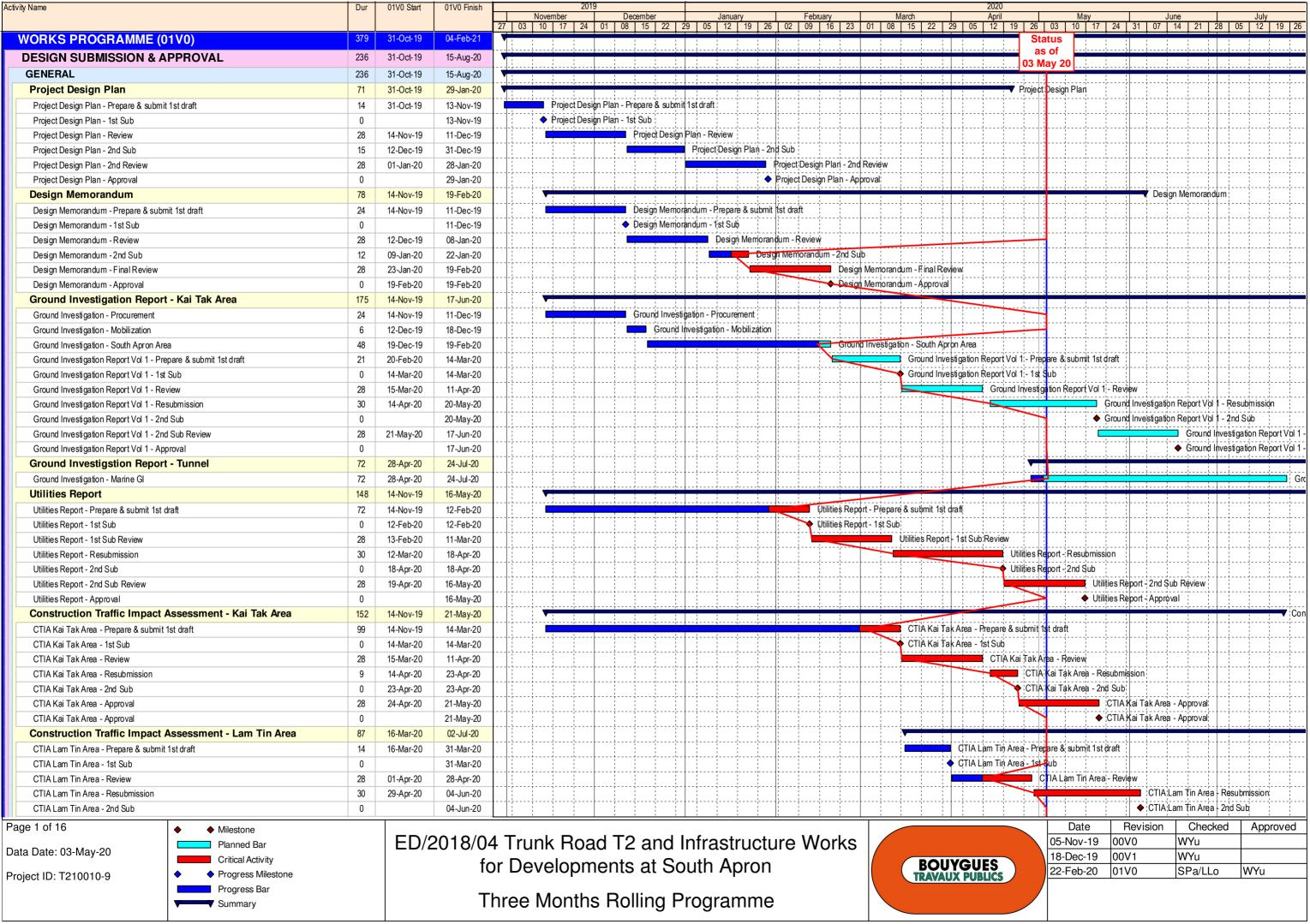
Trunk Road T2 and Infrastructure Works for Developments at the Former South Apron

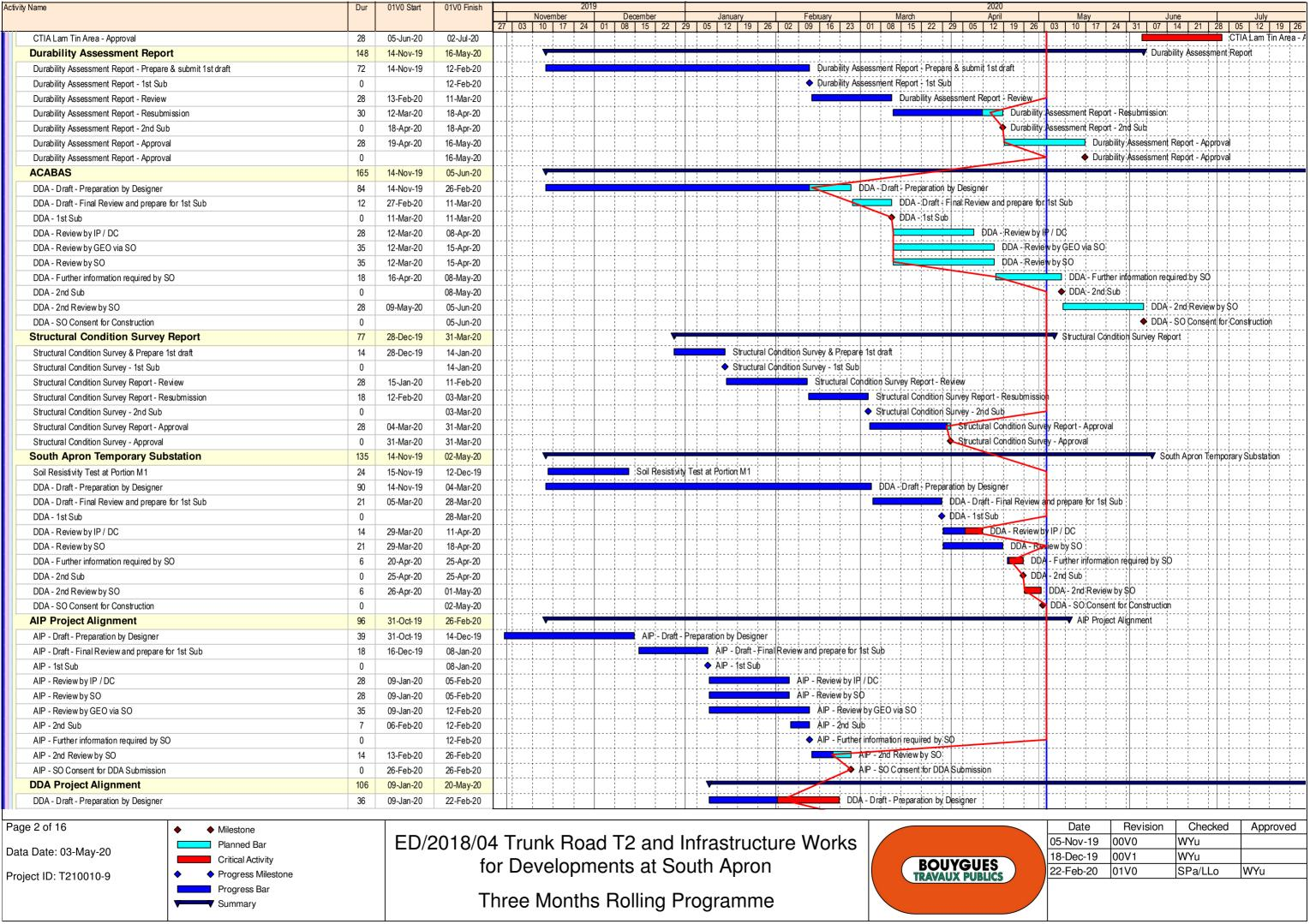
Appendix M – Summary of Exceedance

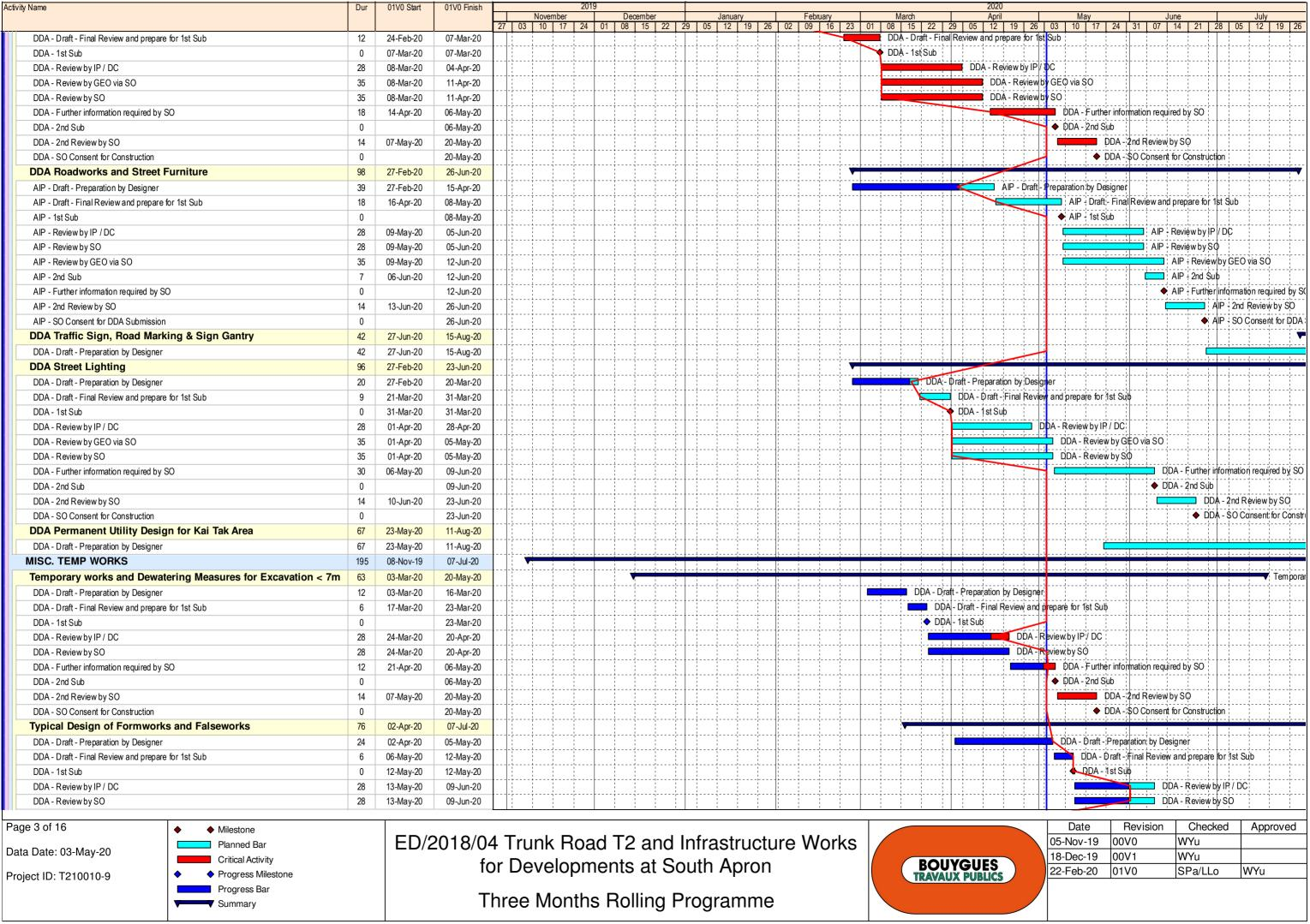
Reporting Month: April 2020

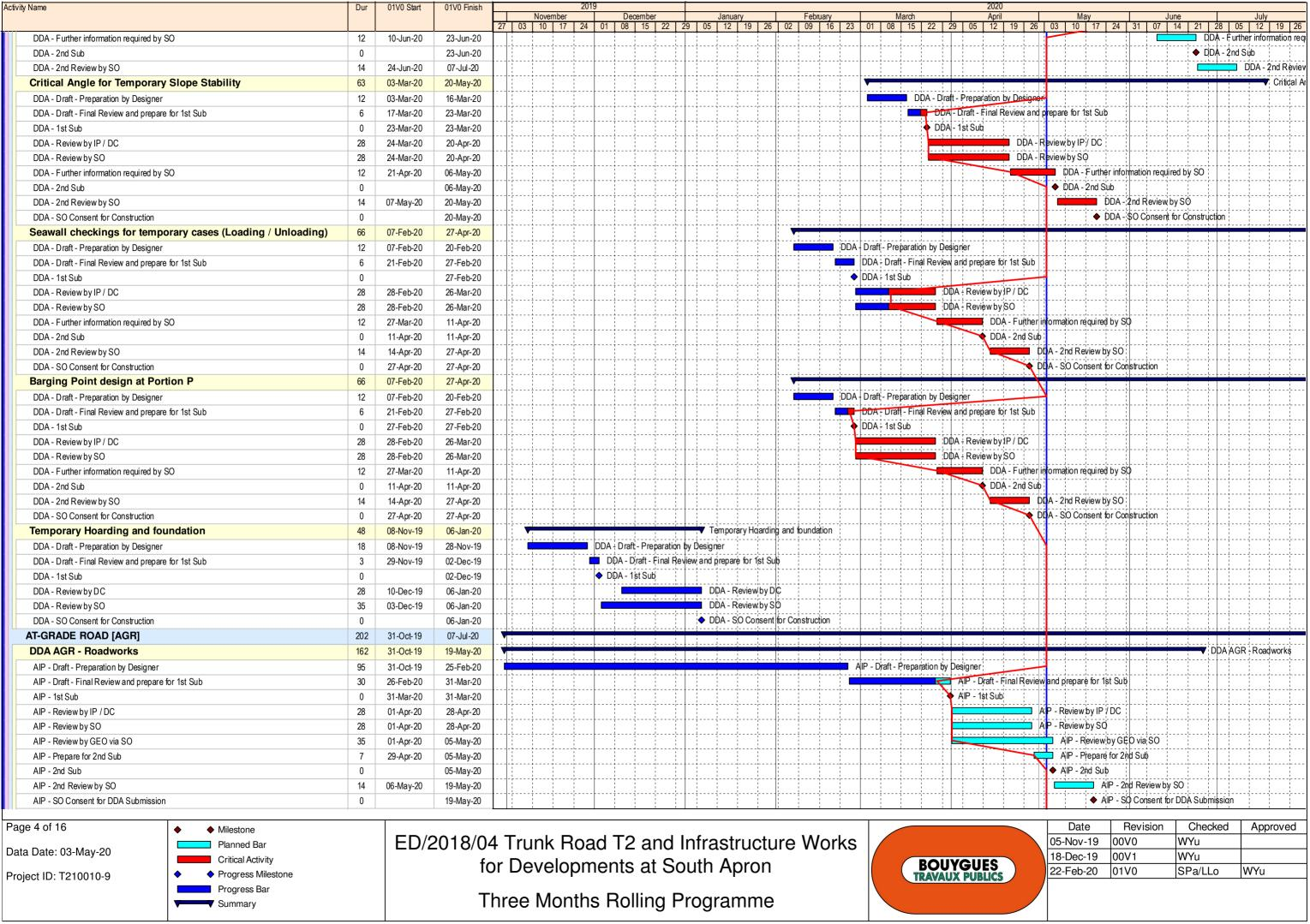
- (A) Exceedance Report for Air Quality (NIL in the reporting month)
- (B) Exceedance Report for Construction Noise (NIL in the reporting month)
- (C) Summary of Landscape and Visual Non-Conformity (NIL in the reporting month)

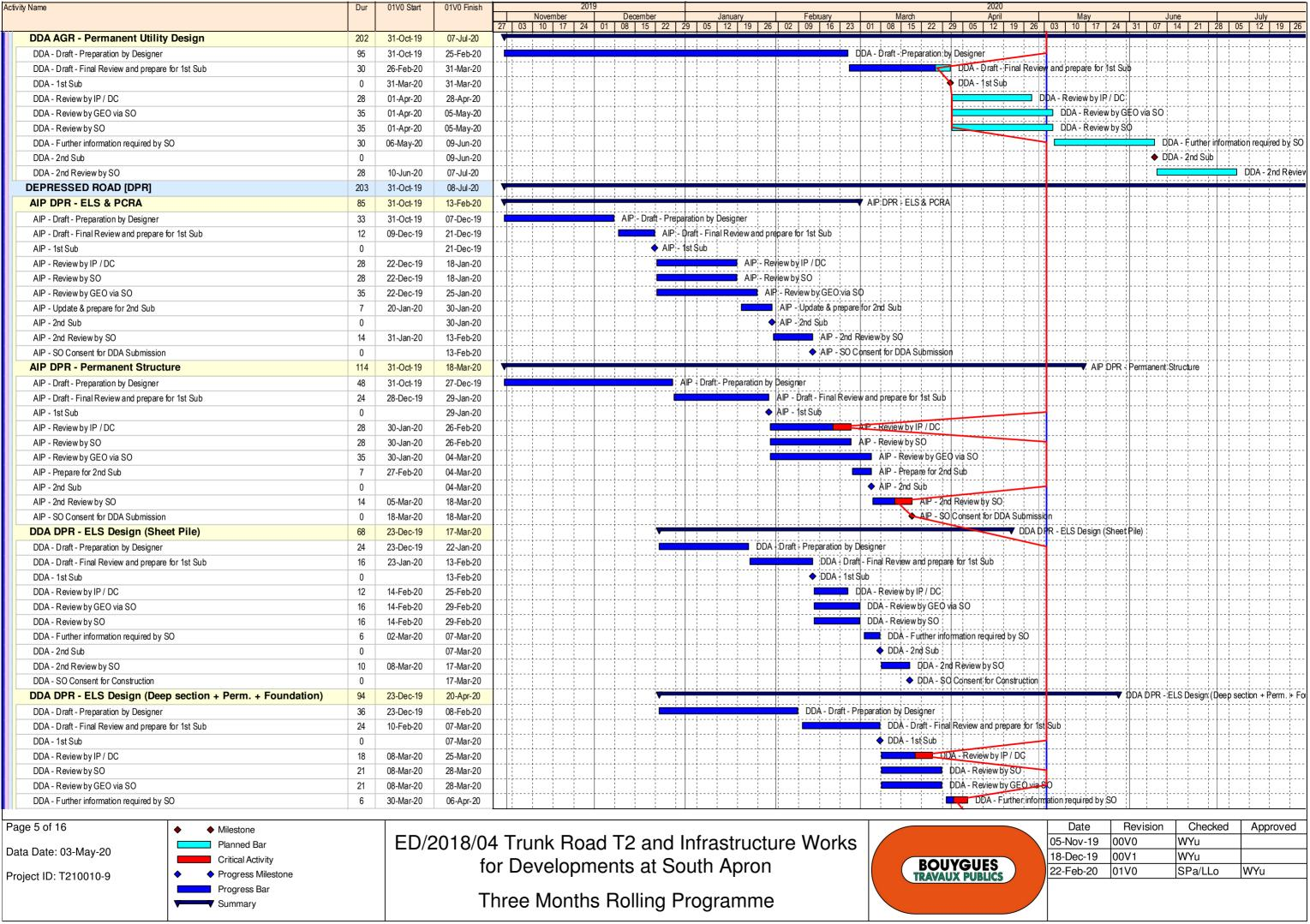
APPENDIX N TENTATIVE CONSTRUCTION PROGRAMME










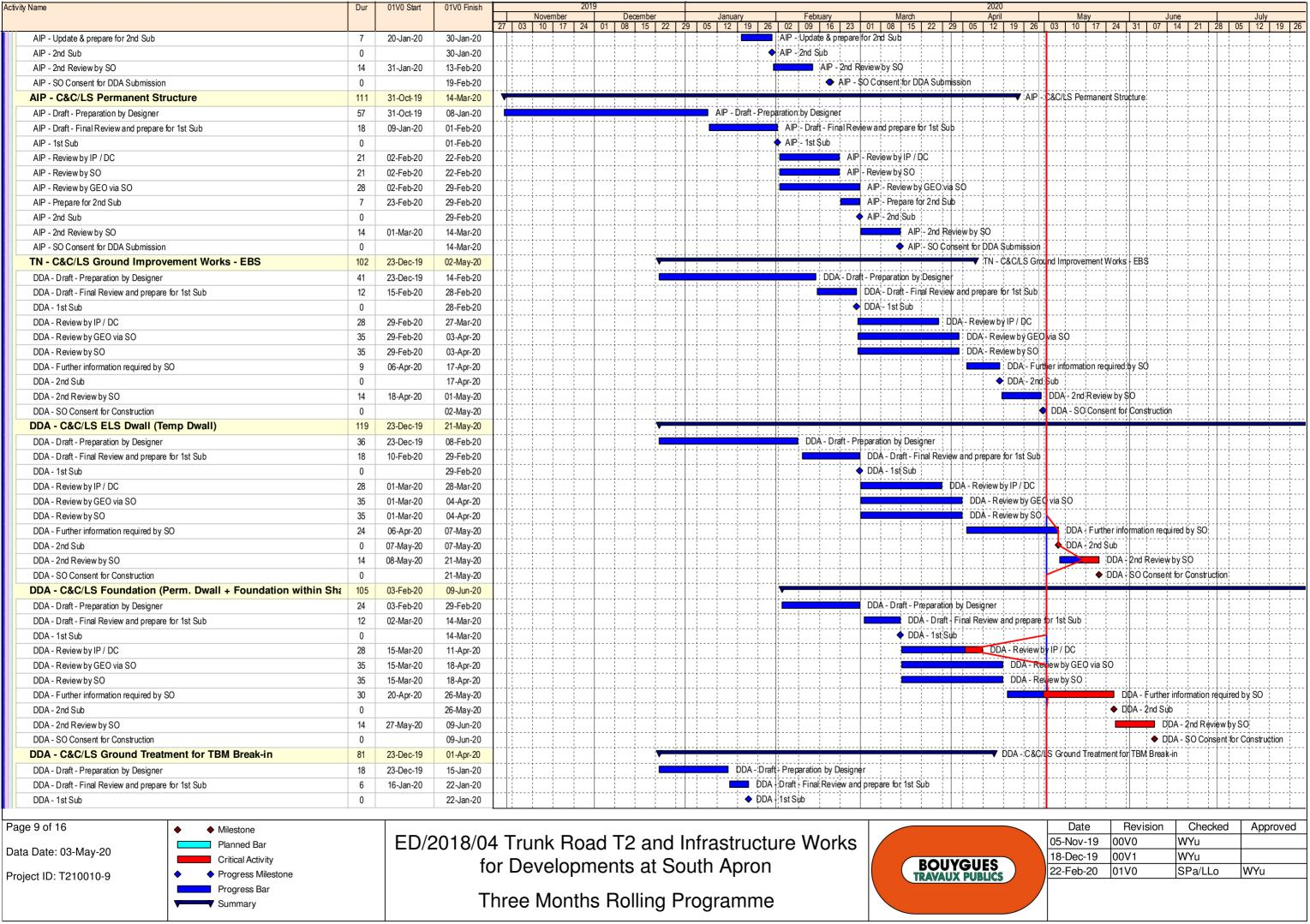








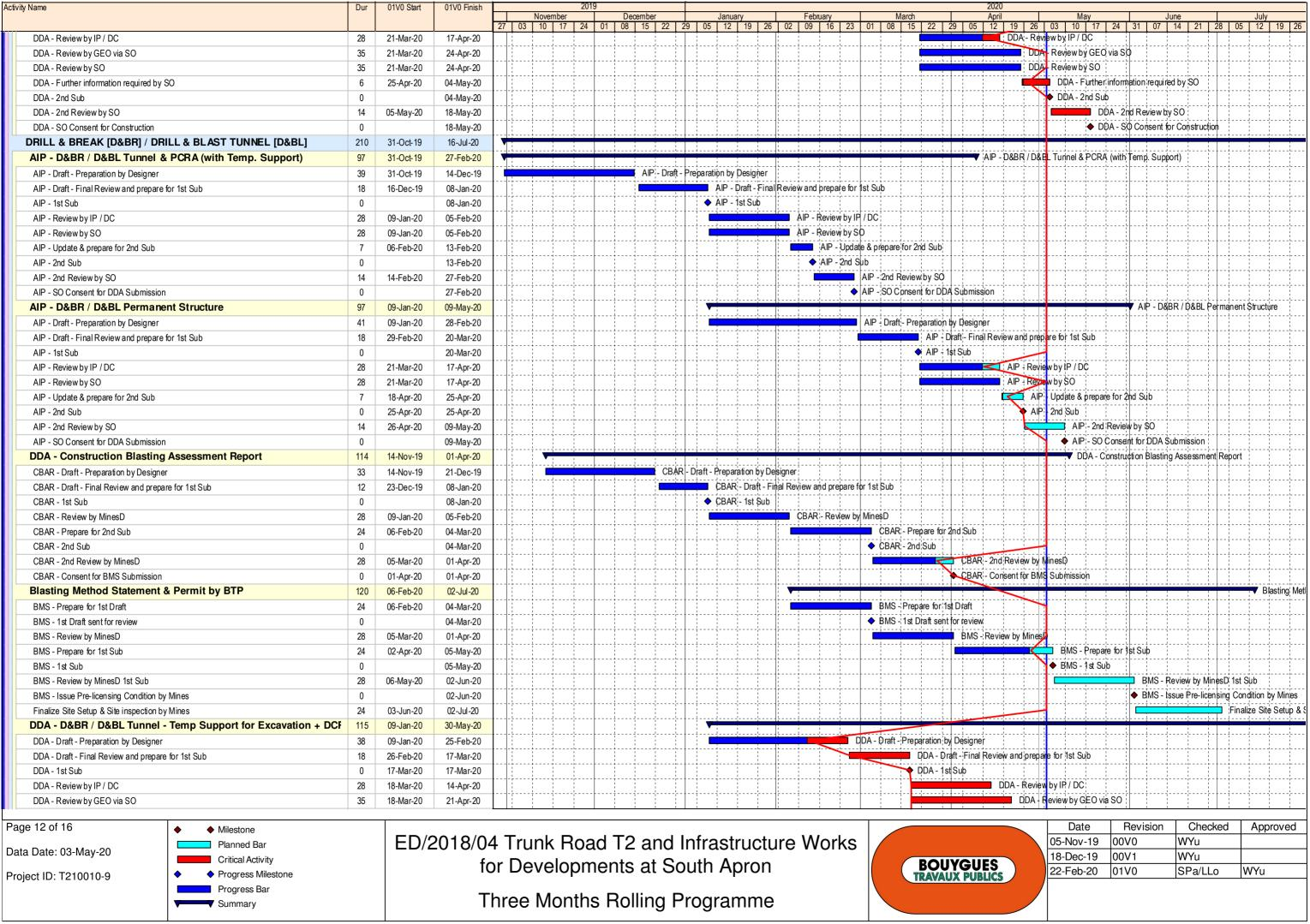





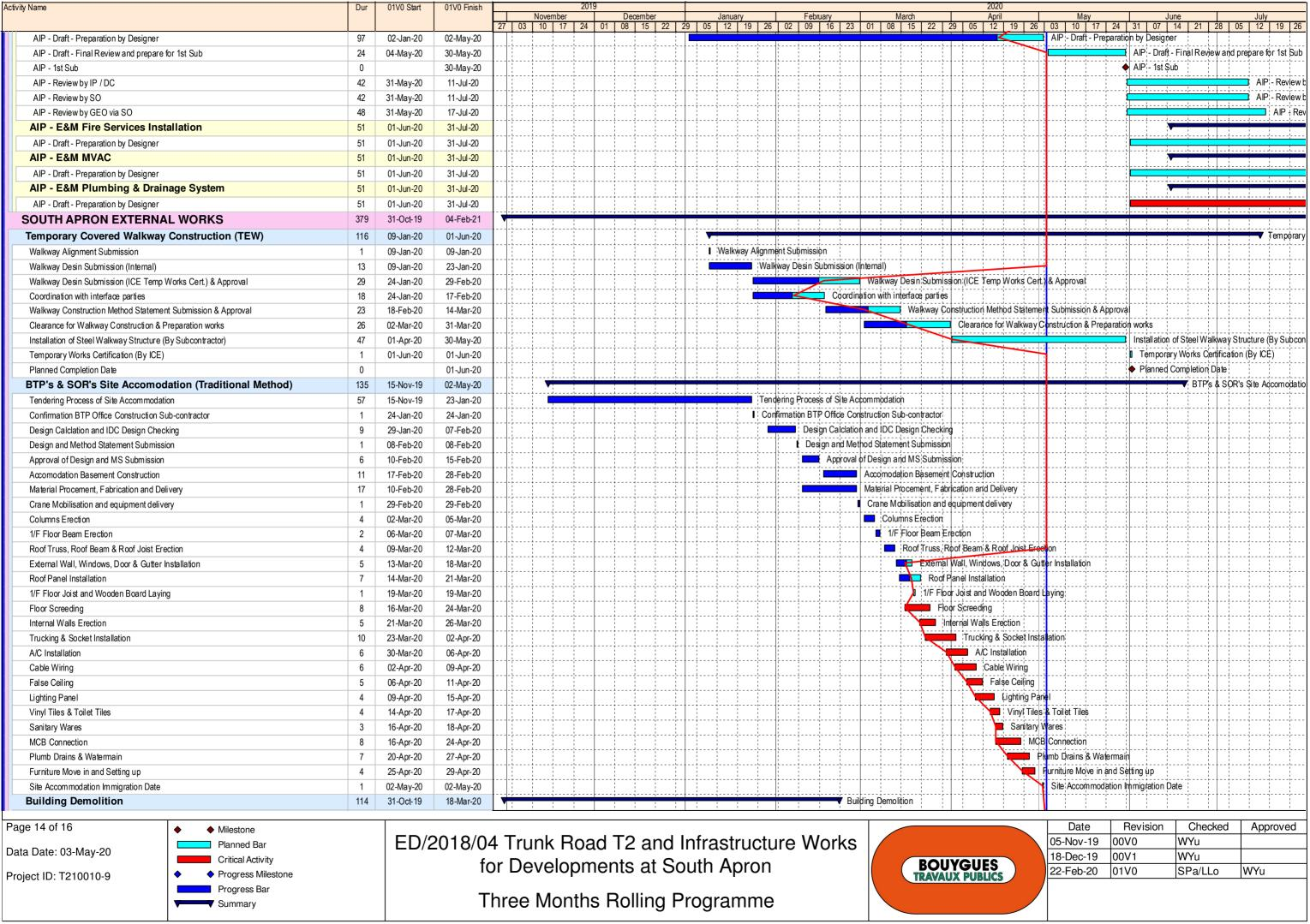


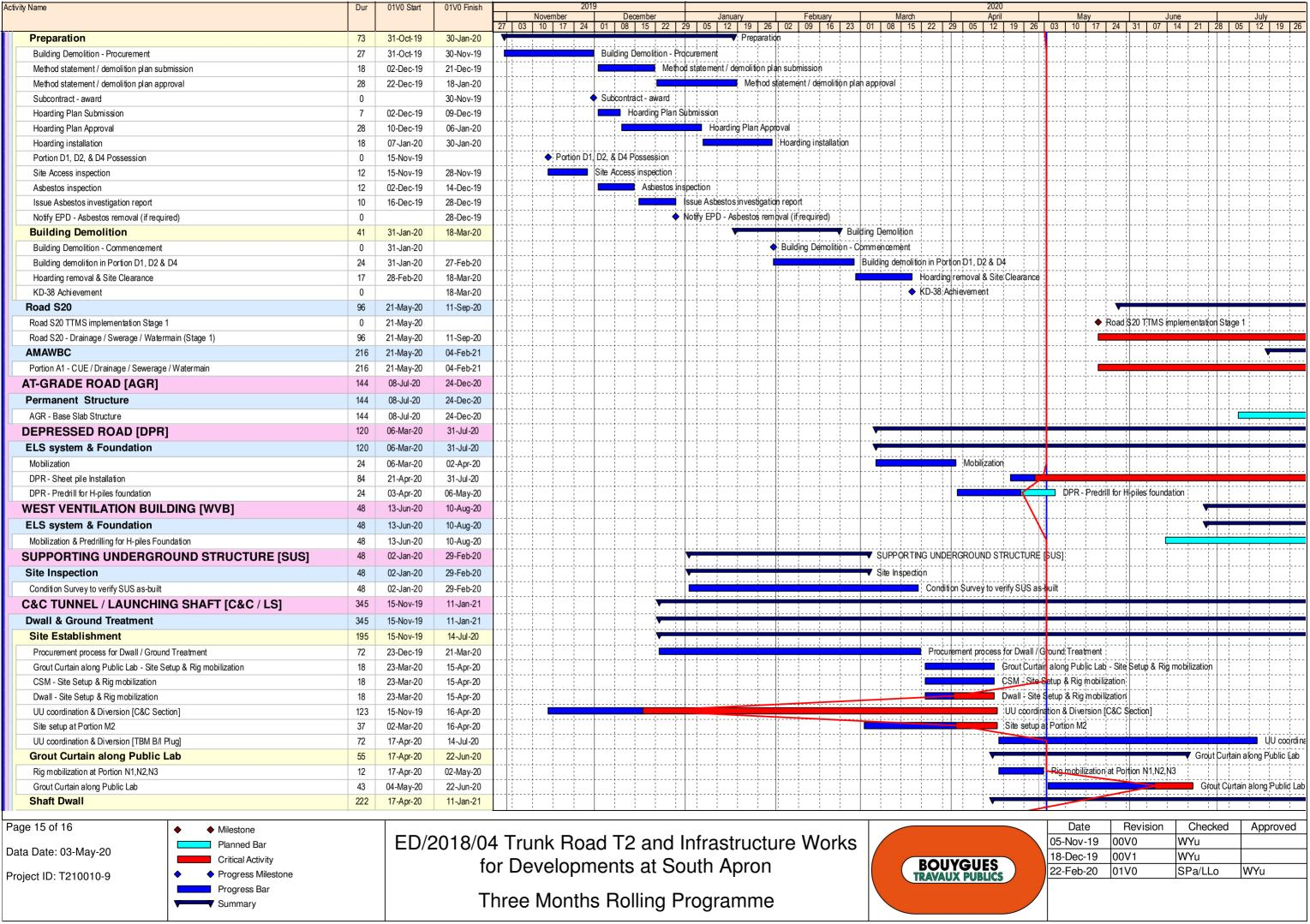


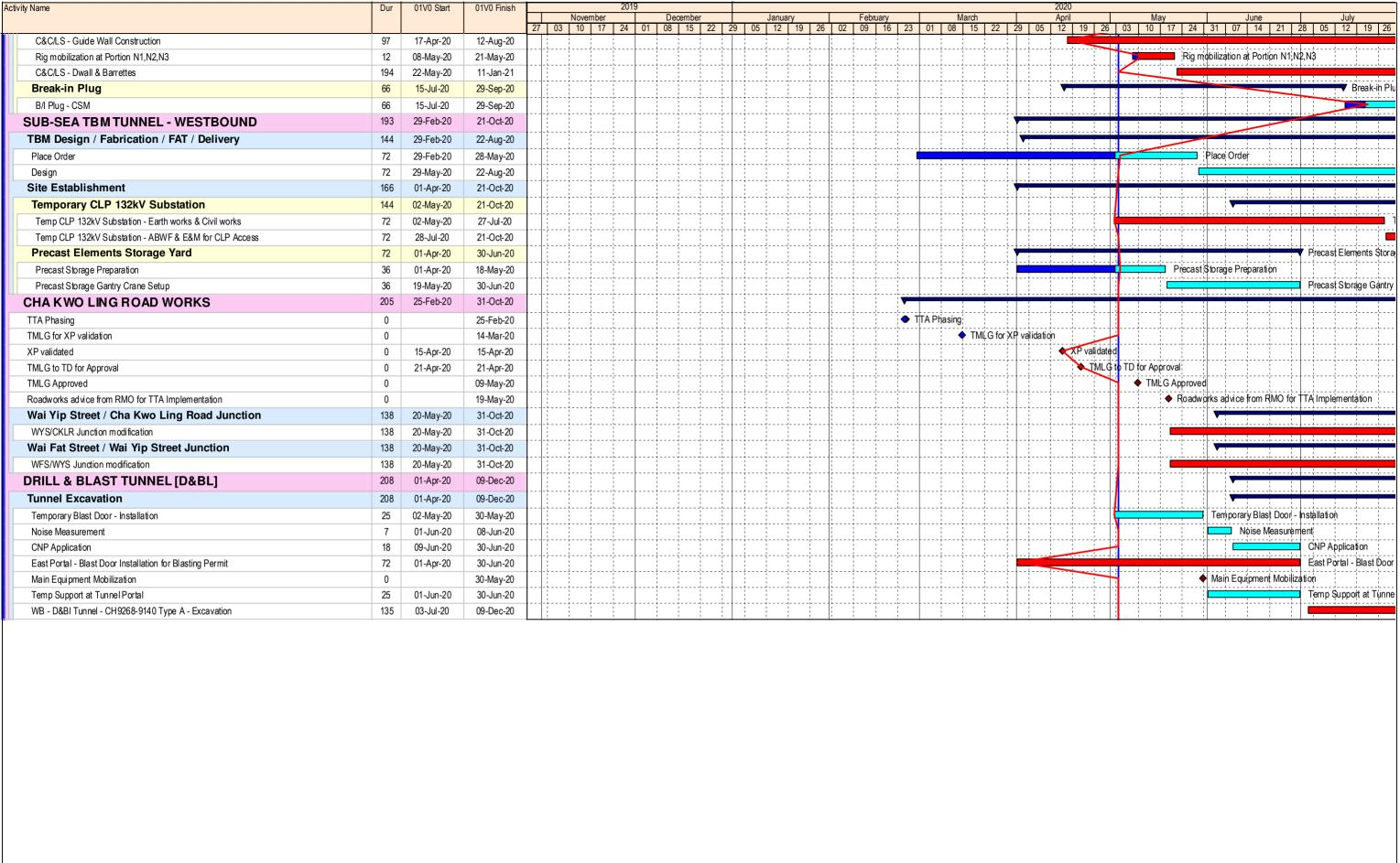












♦ Milestone
 Planned Bar
 Critical Activity
 ♦ Progress Milestone
 Progress Bar
 Summary

Page 16 of 16

Data Date: 03-May-20

Project ID: T210010-9

ED/2018/04 Trunk Road T2 and Infrastructure Works for Developments at South Apron
Three Months Rolling Programme



	Date	Revision	Checked	Approved
	05-Nov-19	00V0	WYu	
١	18-Dec-19	00V1	WYu	
	22-Feb-20	01V0	SPa/LLo	WYu
/				