
Civil Engineering and Development Department

Trunk Road T2 Monthly Environmental Monitoring and Audit Report (under EP-451/2013)

December 2023 (Version 1.0)



REMARKS:

The information supplied and contained within this report is, to the best of our knowledge, correct at the time of printing.

CINOTECH accepts no responsibility for changes made to this report by third parties

CINOTECH CONSULTANTS LTD

Room 1710, Technology Park, 18 On Lai Street, Shatin, NT, Hong Kong Tel: (852) 2151 2083 Fax: (852) 3107 1388

Email: info@cinotech.com.hk



Ref.: CEDKTDT2EM00_0_0542L.24

11 January 2024

By Post and Email

Hyder-Meinhardt Joint Venture 1605-12, 16/F., Two Harbour Square 180 Wai Yip Street, Kwun Tong Kowloon, Hong Kong

Attention: Mr. Edwin China

Dear Mr. China,

Re: Agreement No. EDO 01/2019 **Independent Environmental Checker for** Contract No. ED/2018/04 - Trunk Road T2 and Infrastructure Works for **Developments at the Former South Apron**

Monthly EM&A Report (December 2023) for EP-451/2013

Reference is made to the Environmental Team's submission of the Monthly EM&A Report for December 2023 (Version 1.0) certified by the ET Leader and provided to us via e-mail on 11 January 2024. We are pleased to inform you that we have no adverse comment on the captioned submission. We write to verify the captioned submission in accordance with Condition 3.4 of EP-451/2013.

Thank you for your attention. Please do not hesitate to contact the undersigned should you have any queries.

Yours sincerely, For and on behalf of Ramboll Hong Kong Limited

Y H Hui Independent Environmental Checker

C.C.

CEDD

Attn.: Mr. Tommy Wong

Fax: 2739 0076

BTP

Attn.: Mr. Ivan Chau

By email

Cinotech

Attn.: Mr. K. S. Lee

Fax: 3107 1388

Table of contents

		Page
EX	XECUTIVE SUMMARY	1
	IntroductionSummary of Main Works Undertaken and Key Measures Implemented	
	Summary of Exceedances, Investigation and Follow-up	
	Complaint Handling, Prosecution and Public Engagement	
	Reporting Changes	
	Future Key Issues	
	Review of Status and Location of Monitoring Stations	4
1	INTRODUCTION	5
	Background	5
	Purpose of the Report	6
	Project Organizations	
	Construction Activities undertaken during the Reporting Month	
	Status of Environmental Licensing and Permitting	
2	AIR QUALITY	10
	Monitoring Requirement	10
	Monitoring Locations	
	Monitoring Parameters and Frequency	
	Monitoring Equipment	
	Monitoring MethodologyResults and Observations	
	Comparison of EM&A Result with EIA Prediction	
3	NOISE	
	Monitoring Requirements	
	Monitoring Locations	
	Monitoring Parameters, Frequency and Duration	
	Monitoring Equipment	
	Monitoring Methodology and QA/QC Procedure	17
	Maintenance and Calibration	
	Results and Observations	
	Comparison of EM&A Result with EIA Prediction	
4	WATER QUALITY	
	Monitoring Requirement	
5	MARINE ECOLOGY	20
6	FISHERIES	20
7	LANDSCAPE AND VISUAL	21
8	CULTURAL HERITAGE	24
9	WASTE MANAGEMENT	24

10 EN	VIRONMENTAL AUDIT	25	
Site	e Audits	25	
	plementation Status of Environmental Mitigation Measures		
_	plementation Status of Event and Action Plans		
Sta	Status of Required Submission under Environmental Permit		
11 EN	VIRONMENTAL NON-CONFORMANCE	28	
	mmary of Complaint, Warning, Notification of any Summons and Successful Prosecution of Exceedance		
12 FU	TURE KEY ISSUES	28	
Mo	onitoring Schedule	29	
13 CO	NCLUSIONS AND RECOMMENDATIONS	30	
Coı	nclusions	30	
Rec	commendations	30	
LIST OI	F TABLES		
T 11 T			
Table I	Summary of Key Construction Work in the Reporting Month		
Table III	Summary of Key Mitigation Measures Implemented in the Reporting Month Summary of Complaint/Summons/Prosecution in the Reporting Month		
Table IV	• • •		
Table V	Summary Table for Review of Status and Location of Monitoring Stations		
Table 1.1			
Table 1.2			
Table 1.3			
Table 2.1	•		
Table 2.2			
Table 2.3	1 •		
Table 2.4			
Table 2.5		ed)	
Table 2.6	Comparison of 24-hr TSP Monitoring Data with Predictions in EIA Report		
Table 3.1	Noise Monitoring Stations		
Table 3.2	2 Frequency and Parameters of Noise Monitoring		
Table 3.3	Noise Monitoring Equipment		
Table 3.4	Major Noise Source during Noise Monitoring		
Table 3.5	Baseline Noise Level and Noise Limit Level for Monitoring Stations		
Table 3.6	Comparison of Noise Monitoring Data with Predictions in EIA Report		
Table 7.1	Construction Phase Landscape and Visual Mitigation Measures		
Table 7.2		es	
Table 10			
Table 10	•		
Table 12	.1 Summary Table for Site Activities and the Key Environmental Issues in the Reporting Period	next	

LIST OF FIGURES

Figure 1.1	Layout Plan of the Project Site
Figure 1.2	Project Organisation for Environmental Monitoring and Audit
Figure 2	Locations of Air Quality and Construction Noise Monitoring Stations

LIST OF APPENDICES

ication of
ica

EXECUTIVE SUMMARY

Introduction

1. This is the 46th Environmental Monitoring and Audit (EM&A) Report prepared by the Environmental Team (ET), Cinotech Consultants Ltd., for "Trunk Road T2". This report summarized the monitoring results and audits findings of the EM&A programme under the issued Environmental Permit (EP) No. EP-451/2013 and in accordance with the EM&A Manual (AEIAR-174/2013) during the reporting month of December 2023.

Summary of Main Works Undertaken and Key Measures Implemented

2. The main works of each works contracts undertaken during the reporting period are as follows:

Table I Summary of Key Construction Work in the Reporting Month

Contract No.	Project Title	Site Activities
ED/2018/04	Trunk Road T2 and Infrastructure Works for Developments at South Apron	 West Ventilation Building RC Structure, ABWF, E&M Launching Shaft / Cut & Cover RC Structure Westbound TBM Tunnelling Eastbound TBM Tunnelling EB Service Gallery Installation WB Service Gallery Installation CP Tympanum Construction CP TBM Excavation Cross Passage Finishing Sub-sea Corbel Construction Sub-sea Crown Fire Board Sub-sea Road Level Fire Board Sub-sea OHVD Soffit Fire Board Sub-sea Parapet Installation SUS Remaining Internal Wall Sub-sea OHVD Slab Installation SUS Fire Board installation Tunnel Segment delivery MiMEP Module Installation Sub-sea E&M Bracket instllation Eastbound cavern excavation
ED/2020/03	Trunk Road T2 - Traffic Control And Surveillance System (TCSS) and Associated Works ⁽¹⁾	N/A

Notes:

(1): No major construction work was undertaken during reporting month.

N/A: Not applicable

3. Implementation of the key mitigation measures during the reporting period are as follows:

Table II Summary of Key Mitigation Measures Implemented in the Reporting Month

Pable II Summary of Key Mitigation Measures Implemented in the Reporting Month				
Contract No. and Project Title	Key Mitigation Measures Implemented			
ED/2018/04 - Trunk Road T2 and Infrastructure Works for Developments at South Apron	 Air Quality Water spraying regularly on construction site area to avoid dust generation. Excavated dusty materials were covered by impervious sheets. Noise Air compressor was operated with door closed and have valid noise labels. Use of Quality Powered Mechanical Equipment (QPME) Erecting noise barriers on site to minimize noise impact generated 			
	from breaking activities. Water Quality • WetSep was constructed to treat the surface runoff prior to discharge. Landscape and Visual • Tree protection zone were fenced off to protect the existing tree.			
ED/2020/03 - Trunk Road T2 - Traffic Control And Surveillance System (TCSS) and Associated Works ⁽¹⁾	N/A			

Notes:

(1): No major construction work was undertaken during reporting month.

N/A: Not applicable

Summary of Exceedances, Investigation and Follow-up

4. Exceedance of Action/Limit levels during the reporting month (December 2023) and the investigation results and/or follow-up actions:

Air Quality Monitoring

- No Action Level exceedance for 24-hour TSP was recorded.
- No Limit Level exceedance for 24-hour TSP was recorded.

Construction Noise Monitoring

- No Limit Level exceedance for day time construction noise was recorded in this reporting month.
- No Action Level exceedance was recorded in this reporting month.

Landscape and Visual Monitoring and Audit

• No non-compliance of the landscape and visual impact was recorded in the reporting month. The implementation of landscape and visual and mitigation measures was checked by a Registered Landscape Architect (RLA) during the environmental site inspections.

Complaint Handling, Prosecution and Public Engagement

Table III Summary of Complaint/Summons/Prosecution in the Reporting Month

E-vo-4	Event Details		Follow-up/ Remedial Actions State	
Event	Number	Brief Description		Remarks
Complaints Received	0	-	-	-
Notification of Summons and Prosecutions Received	0	-	-	-
Public Engagement Activities	0	-	-	-

Reporting Changes

1) No reporting change in this reporting month.

Future Key Issues

2) The key works or activities will be anticipated in the next reporting period are as follows:

Table IV Summary Table for Site Activities in the next Reporting Period

Contract No. and Project Title	Site Activities (January 2024)	Key Environmental Issues
ED/2018/04 - Trunk Road T2 and Infrastructure Works for Developments at South Apron	 West Ventilation Building RC Structure, ABWF, E&M Launching Shaft / Cut & Cover RC Structure Westbound TBM Tunnelling Eastbound TBM Tunnelling EB Service Gallery Installation WB Service Gallery Installation CP Tympanum Construction CP TBM Excavation Cross Passage Finishing Sub-sea Corbel Construction 	(A) / (B) / (C) / (D)

	Working Elizabeth Report December 2020		
	11) Sub-sea Crown Fire Board		
	12) Sub-sea Road Level Fire Board		
	13) Sub-sea OHVD Soffit Fire Board		
	14) Sub-sea Parapet Installation		
	15) SUS Remaining Internal Wall		
	16) SUS Fire Board Road Level		
	17) Tunnel Segment delivery		
	18) Sub-sea OHVD Slab Installation		
	19) MiMEP Installation		
	20) Sub-sea E&M Bracket installation		
	21) Sub-sea E&M installation		
	22) Eastbound cavern excavation		
ED/2020/03 - Trunk			
Road T2 - Traffic			
Control And	N/A		
Surveillance System	IN/A		
(TCSS) and			
Associated Works ⁽¹⁾			

Notes:

(1): No major construction work was undertaken during reporting month.

N/A: Not applicable

- (A) Dust generation from haul road, stockpile of dusty materials, exposed site area, excavation works and rock breaking activities;
- (B) Noisy construction activity such as rock-breaking activities and piling works
- (C) Runoff from exposed slope or site area; and
- (D) Wastewater and runoff discharge from site.

Review of Status and Location of Monitoring Stations

According to the EM&A Manual (AEIAR-174/2013), the number and location of the monitoring stations and parameters should be reviewed in every six months, or on as -needed basis, in order to cater for any changes in the surrounding environmental and the nature of works in progress. The latest review was conducted in June 2023 and the review of status and location of monitoring stations are summarized as follow:

Table V Summary Table for Review of Status and Location of Monitoring Stations

Monitoring Station ID	Review Status	Follow-up Action/ Recommendation
KTD 2d	ET has reviewed the status and location	
KER1	of KER1, KTD 1, KTD2d, CKL1 and CKL2. To conclude, the environmental	
KTD 1	monitoring conducted at KER1, KTD 1, KTD2d, CKL 1 and CKL 2 are appropriate, and the monitoring results	N/A
CKL 1	reflect how the sensitive receiver(s) is/are impacted by the construction	
CKL 2	activities of the Project.	

N/A: Not Applicable

1 INTRODUCTION

Background

- 1.1 In 2009, Civil Engineering and Development Department (CEDD) commissioned a Kai Tak Development (KTD) Trunk Road T2 and Infrastructure at South Apron Investigation. The assignment covers the provision of the Trunk Road T2 and its connections with the Central Kowloon Route (CKR) at the north apron area and the Tseung Kwan O Lam Tin Tunnel (TKOLTT) to the south in the Cha Kwo Ling area.
- 1.2 The Trunk Road T2 Project is one of the designated Projects under Schedule 2 of the EIAO proposed in the KTD. CEDD submitted the Project Profile (No. PP-379/2009) on 24 March 2009 for application for an EIA study brief for the Trunk Road T2 Project under the EIAO. Accordingly, an EIA Study Brief (ESB-203/2009) for the Trunk Road T2 Project was issued on 30 April 2009. The Environmental Impact Assessment (EIA) Report for the Trunk Road T2 Project was approved under the Environmental Impact Assessment Ordinance (EIAO) on 19 September 2013. The corresponding Environmental Permit (EP) was issued on 19 September 2013 (EP no.: EP-451/2013).
- 1.3 The Contract No. ED/2018/04 is the main contract of Trunk Road T2 ("T2 Main Works") which comprises mainly the design and construction of a dual two-lane trunk road of approximately 3.4km long with about 3.1km of the trunk road in form of tunnel; ventilation and administration buildings, environmental protection and mitigation works and etc. Moreover, the Contract No. ED/2020/03 is the other contract under Truck Road T2 Project which comprises mainly design and construction of the TCSS for this Project. The EM&A programme at Kai Tak area under the Contract ED/2018/04 and ED/2020/03 are governed by the EP-451/2013 and EM&A Manual (AEIAR-174/2013). The work areas of the Trunk Road T2 Project are shown in **Figure 1** and the works to be executed under each Contract and corresponding EP are summarized as follows:

Environmental Permit	Works Description	
EP-451/2013 – Trunk Road T2	ED/2018/04	
	Construction of highway and sub-sea tunnel connecting between	
	Central Kowloon Route and Cha Kwo Ling Tunnel	
	Western & Eastern Ventilation Buildings	
	ED/2020/03	
	Design and construction of TCSS for Trunk Road T2	

Monitoring Works in Kai Tak under EP-451/2013

1.4 Under Contract No. KL/2014/03 – Kai Tak Development – Stage 3 Infrastructure Works for Development at the Southern Part of the Former Runway ("T2 Advance Works"), the baseline monitoring works in Kai Tak under the EM&A Manual (AEIAR-174/2013) were conducted by the Environmental Team (ET) for the Contract No. KL/2014/03 at the approved relocated monitoring locations (EPD reference: EP2/K19/A/21 pt.5), namely KTD1a, KTD2a & KER1a. During the impact monitoring period, monitoring locations KTD 2a and KER 1a were relocated to new locations, i.e. KTD 2b and KER 1b (EPD reference: () in EP2/K19/A/21 pt. 6 and () in EP2/K19/A/21 pt. 5) respectively. Location KTD2b was then further relocated to location KTD2c, the proposal of such relocation was submitted to EPD on 24 March 2020 and was approved by EPD on 6 April 2020 (EPD reference: () in EP2/K19/A/21 pt.7). The aforementioned relocation was effective from 9 April 2020. Since the major part of work under

Contract No. KL/2014/03 has been completed and monitoring works conducted by the ET of Contract No. KL/2014/03 was determined to be ceased, the impact monitoring within the Kai Tak area was then handed over to the ET of Contract No. ED/2018/04 on 1 August 2020. The monitoring location has been reviewed and updated to obtain the data with higher representative based on several conditions, such as distance between monitoring location and the sensitive receiver, non-project related interference, obstruction to the construction works on site and the power supply problem. The monitoring location KTD1a and KER1b has been updated to the monitoring location KTD1 and KER1 on 3 August 2020, where are the original location as proposed in the EM&A manual (AEIAR-174/2013). And the monitoring location KTD2c was remained unchanged after the aforementioned review. Location KTD2c was then further relocated to location KTD2d, the proposal of such relocation was submitted on 9 March 2021 and was approved by EPD on 3 27th 2021 (EPD reference: () in EP2/K19/A/21 pt.8). The aforementioned relocation was effective from 24 May 2021. The impact monitoring for the three stations KTD1, KTD2d and KER1 are currently conducted by the ET of T2 Main Works

Monitoring Works in Cha Kwo Ling under EP-451/2013

- 1.5 The environmental impact of the remaining works in Cha Kwo Ling, under EP-451/2013, shall be monitored at the two proposed stations, namely CKL1, CKL2, in accordance to the EM&A Manual (AEIAR-174/2013). The impact monitoring for the two proposed stations shall be conducted by the ET of T2 Main Works.
- 1.6 Cinotech Consultants Ltd. Was designated as the Environmental Team (ET) to undertake the EM&A works for "Trunk Road T2 and Infrastructure Works for Developments at the Former South Apron" (hereinafter called the "Project") and "Trunk Road T2 –Traffic Control & Surveillance System (TCSS) and Associated Works".

Purpose of the Report

1.7 This is the 46th Monthly EM&A Report which summarises the impact monitoring results and audit findings for the EM&A programme during the reporting period in December 2023.

Project Organizations

- 1.8 Different Parties with different levels of involvement in the Project organization include:
 - Permit Holder Civil Engineering and Development Department (CEDD)
 - Supervisor Representative Hyder-Meinhardt Joint Venture (HMJV)
 - Environmental Team (ET) Cinotech Consultants Limited (Cinotech)
 - Independent Environmental Checker (IEC) Ramboll Hong Kong Limited (Ramboll)
 - Contractor Bouygues Travaux Publics (BTP) (For ED/2018/04) & GTECH Services (Hong Kong) Limited (For ED/2020/03)

1.9 The key contacts of the Project are shown in **Table 1.1**.

Table 1.1 Key Project Contacts

Party	Role	Contact Person	Phone No.
CEDD	Permit Holder	Mr. Wong Chi Wai, Tommy	3842 7111
HMJV	Supervisor Representative	Ms. Hazel Tang	2149 8524
Cinatash	Environmental Trans	Mr. KS Lee (ETL)	2151 2091
Cinotech	Environmental Team	Mr. KS Lee (ETL) 2151 2091 Ms. Karina Chan 2157 3880	2157 3880
Ramboll	Independent Environmental Checker	Mr. YH Hui	3465 2850
BTP	Contractor (ED/2018/04)	Mr. Roy Leung	6628 2685
GTECH	Contractor (ED/2020/03)	Mr. Deacon Choi	6038 3568

1.10 The Organizational Structure for Environmental Management is shown in Figure 1.2.

Construction Activities undertaken during the Reporting Month

1.11 The major site activities undertaken in the reporting month included:

Table 1.2 Summary of Key Construction Work in the Reporting Month

Contract No.	Project Title	Site Activities
Contract No. ED/2018/04	Project Title Trunk Road T2 and Infrastructure Works for Developments at South Apron	 West Ventilation Building RC Structure, ABWF, E&M Launching Shaft / Cut & Cover RC Structure Westbound TBM Tunnelling Eastbound TBM Tunnelling EB Service Gallery Installation WB Service Gallery Installation CP Tympanum Construction CP TBM Excavation Cross Passage Finishing Sub-sea Corbel Construction Sub-sea Crown Fire Board Sub-sea Road Level Fire Board Sub-sea OHVD Soffit Fire Board Sub-sea Parapet Installation SUS Remaining Internal Wall Sub-sea OHVD Slab Installation SUS Fire Board installation
		SUS Fire Board installationTunnel Segment deliveryMiMEP Module Installation
		ED/2018/04 Trunk Road T2 and Infrastructure Works for Developments at South

		Sub-sea E&M Bracket instllationEastbound cavern excavation
ED/2020/03	Trunk Road T2 – Traffic Control And Surveillance System (TCSS) and Associated Works ⁽¹⁾	N/A

Notes:

(1): No major construction work was undertaken during reporting month.

N/A: Not applicable

- 1.12 The EM&A programme requires construction noise, air quality monitoring and environmental site audit, etc. The EM&A requirements for each parameter are described in the following sections, including:
 - All monitoring parameters;
 - Action and Limit levels for all environmental parameters;
 - Event Action Plans;
 - Environmental mitigation measures, as recommended in the Project EIA Report.
- 1.13 The advice on the implementation status of environmental protection and pollution control/mitigation measures is summarized in **Section 10** of this report.
- 1.14 This report presents the monitoring results, observations, locations, equipment, period, methodology and QA/QC procedures of the monitoring parameters of the required environmental monitoring works and audit works for the Project in December 2023.

Status of Environmental Licensing and Permitting

1.15 All permits/licenses obtained for the Project are summarized in **Table 1.3**.

Table 1.3 Summary of Environmental License and Permit

Contract Permit / License No.		Valid 1	Ctatura			
No.	o. Permit / License No.		To	Status		
Environment	al Permit (EP)					
N/A	EP-451/2013	19 Sep 2013	N/A	Valid		
Notification p	oursuant to Air Pollution (Construction	on Dust) Regula	tion			
ED/2018/04	Ref. No.: 451120	20 Nov 2019	N/A	Valid		
ED/2020/03	Ref. No.: 483143	15 Aug 2022	N/A	Valid		
Billing Accou	Billing Account for Construction Waste Disposal					
ED/2018/04	A/C No.: 7036016	09 Dec 2019	N/A	Valid		
ED/2020/03	A/C No.: 7043158	31 Jan 2022	N/A	Valid		
Billing Account for Vessel Disposal						
ED/2018/04	A/C No.:7037747 (Application No.: CEDD01209)	26 Oct 2023	25 Jan 2024	Valid		

Trunk Road T2 Monthly EM&A Report – December 2023

Contract	Permit / License No.	Valid	C4 - 4	
No.	Permit / License No.	From		Status
Construction	Noise Permit			
	CNP No. (For Depressed Road): GW-RE1259-23	26 Oct 2023	25 Jan 2024	Valid
	CNP No. (For Launching Shaft and Barging Point): GW- RE1237-23	29 Oct 2023	6 Dec 2023	Expired on 6 Dec 2023
ED/2018/04	CNP No. (For Kai Hing Road and Lam Chak Street): GW-RE1251-23	20 Oct 2023	30 Dec 2023	Expired on 30 Dec 2023
	CNP No. (For Launching Shaft and Barging Point): GW- RE1513-23	7 Dec 2023	6 Apr 2024	Valid
	CNP No. (For Portion Q): GW-RE1557-23	21 Dec 2023	20 Apr 2024	Valid
Wastewater I	Discharge License			
	WT00036183-2020 (For Depressed Road Area)	27 Jul 2020	31 Jul 2025	Valid
ED/2018/04	WT00039117-2021 (For Site Office and Support Area)	28 Sep 2021	30 Sep 2026	Valid
	WT00036228-2020 (For Launching Shaft)	10 Nov 2021	31 Jul 2025	Valid
Chemical Waste Producer License				
ED/2018/04 WPN: 5213-286-B2557-03		09 Mar 2020	N/A	Valid
Marine Dum	ping Permit			
ED/2018/04	EP/MD/24-039	1 Oct 2023	31 Dec 2023	Expired on 31 Dec 2023

2. AIR QUALITY

Monitoring Requirement

2.1 According to the EM&A Manual (AEIAR-174/2013), 24-hour Total Suspended Particulates (TSP) monitoring was conducted to monitor the air quality for this Project. For regular impact monitoring, a sampling frequency of at least once in every six days at all of the monitoring stations for 24-hour TSP monitoring. In case of complaints, 1-hour TSP monitoring should be conducted at least three times in every six days when the highest dust impacts are likely to occur. **Appendix A** shows the established Action/Limit Levels for the environmental monitoring works.

Monitoring Locations

- 2.2 Five designated monitoring stations were selected for air quality monitoring programme. **Table 2.1** describes the air quality monitoring locations, which are also depicted in **Figure 2**.
- 2.3 The monitoring location at Kai Tak area has been reviewed and updated to obtain the data with higher representative based on several conditions, such as distance between monitoring location and the sensitive receiver, non-project related interference, obstruction to the construction works on site and the power supply problem. The monitoring location KTD1a and KER1b has been updated to KTD1 and KER1 respectively, where are the original location as proposed in the EM&A manual (AEIAR-174/2013). And the monitoring location KTD2c was remained unchanged after the aforementioned review. Monitoring location KTD2c was then further relocated to KTD2d after the review of status and location of monitoring station conducted in between February and March 2021.

Table 2.1 Air Quality Monitoring Locations

Monitoring Stations	Location
KTD1	Centre of Excellence in Paediatrics (Children's Hospital)
KTD2d	Next to the SOR Office of Trunk Road T2 in Kai Tak Area
KER1	Future Residential Development at Kerry Godown
CKL1	Flat 121 Cha Kwo Ling Village
CKL2	Flat 103 Cha Kwo Ling Village

Monitoring Parameters and Frequency

2.4 **Table 2.2** summarizes the monitoring parameters, monitoring period and frequencies of impact air quality monitoring. The monitoring schedule is shown in **Appendix B**.

Table 2.2 Frequency and Parameters of Air Quality Monitoring

Monitoring Stations	Parameter	Period	Frequency
KTD1, KTD2d, KER1, CKL1 & CKL2	1-hour TSP	0700 – 1900	3 times per 6 days (as required in case of complaints)
KTD1, KTD2d, KER1, CKL1 & CKL2	24-hour TSP	24 hours	Once every 6 days

Monitoring Equipment

- 2.5 High Volume Samplers (HVS) in compliance with the specification stipulated in the EM&A Manual (AEIAR-174/2013), Section 2.2.1.4, were used to carry out 24-hour TSP monitoring. Direct reading dust meter were also used to measure 1-hour average TSP levels. The 1-hour sampling was determined by HVS to check the validity and accuracy of the results measured by direct reading method.
- 2.6 Wind data monitoring equipment was set at rooftop (about 41/F) of Yau Lai Estate Bik Lai House, Lam Tin for logging wind speed and wind direction such that the wind sensors were clear of obstructions or turbulence caused by building. The wind data monitoring equipment was recalibrated at least once every six months and the wind directions were divided into 16 sectors of 22.5 degrees each. Wind data is attached in **Appendix D**.
- 2.7 **Table 2.3** summarizes the equipment used for air quality monitoring. Copies of calibration certificates are attached in **Appendix C**.

Table 2.3 Air Quality Monitoring Equipment

Equipment	Model	Quantity
HVS Sampler	TISCH Model: TE-5170 (Serial no. 0723,	5
Calibrator	1956, 10595, 1316, 5280) TISCH Model: TE-5025A (Serial no. 3864)	1
Wind Anemometer	Davis Weather Monitor II, Model no. 7440 (Serial no. MC01010A44)	1

Monitoring Methodology

1-hour TSP Monitoring

Measuring Procedures

2.8 The measuring procedures of the 1-hour dust meter are in accordance with the Manufacturer's Instruction Manual as follows:

(Sibata Model No.: LD-3B/LD-5R)

- The 1-hour dust meter is placed at least 1.3 meters above ground.
- Set POWER to "ON" and make sure that the battery level was not flash or in low level.
- Allow the instrument to stand for about 3 minutes and then the cap of the air sampling inlet has been released.

- Push the knob at MEASURE position.
- Set time/mode setting to [BG] by pushing the time setting switch. Then, start the background measurement by pushing the start/stop switch once. It will take 6 sec. to complete the background measurement.
- Push the time setting switch to change the time setting display to [MANUAL] at the bottom left of the liquid crystal display. Finally, push the start/stop switch to stop the measuring after 1 hour sampling.
- Information such as sampling date, time, count value and site condition were recorded during the monitoring period.

Maintenance/Calibration

- 2.9 The following maintenance/calibration is required for the 1-hour dust meter:
 - Check and calibrate the meter by HVS to check the validity and accuracy of the results measured by direct reading method at 2-month intervals throughout all stages of the air quality monitoring.

24-hour TSP Monitoring

Instrumentation

- 2.10 High volume samplers (HVS) (TISCH Model: TE-5170) complete with appropriate sampling inlets was employed for 24-hour TSP monitoring. The sampler was composed of a motor, a filter holder, a flow controller and a sampling inlet and its performance specification complied with that required by USEPA Standard Title 40, Code of Federation Regulations Chapter 1 (Part 50). Moreover, the HVS also met all the requirements in Section 2.2 of the Annex II Specification.
- 2.11 The positioning of the HVS samplers are as follows:
 - A horizontal platform with appropriate support to secure the samplers against gusty wind shall be provided;
 - No two samplers shall be placed less than 2 meter apart;
 - The distance between the sampler and an obstacle, such as buildings, must be at least twice the height that the obstacle protrudes above the sampler;
 - A minimum of 2 metres of separation from walls, parapets and penthouses is required for rooftop samplers;
 - A minimum of 2 metres of separation from any supporting structure, measured horizontally is required;
 - No furnace or incinerator flue is nearby;
 - Airflow around the sampler is unrestricted;
 - The sampler is more than 20 metres from the dripline;
 - Any wire fence and gate, to protect the sampler, shall not cause any obstruction during monitoring;
 - Permission must be obtained to set up the samplers and to obtain access to the monitoring stations; and
 - A secured supply of electricity is needed to operate the samplers.

Operating/analytical procedures for the operation of HVS

- 2.12 Operating/analytical procedures for the air quality monitoring are highlighted as follows:
 - Prior to the commencement of the dust sampling, the flow rate of the high volume sampler was properly set (between 0.6 m³/min. and 1.7 m³/min.) in accordance with the EM&A manual (AEIAR-174/2013). The flow rate shall be indicated on the flow rate chart.
 - For TSP sampling, fiberglass filters with a collection efficiency of > 99% for particles of 0.3 µm diameter were used.
 - The power supply was checked to ensure the sampler worked properly. On sampling, the sampler was operated for 5 minutes to establish thermal equilibrium before placing any filter media at the designated air monitoring station.
 - The filter holding frame was then removed by loosening the four nuts and a weighted and conditioned filter was carefully centered with the stamped number upwards, on a supporting screen.
 - The filter was aligned on the screen so that the gasket formed an airtight seal on the outer edges of the filter. Then the filter holding frame was tightened to the filter holder with swing bolts. The applied pressure should be sufficient to avoid air leakage at the edges.
 - The shelter lid was closed and secured with the aluminum strip.
 - The timer was then programmed. Information was recorded on the record sheet, which included the starting time, the weather condition and the filter number (the initial weight of the filter paper can be found out by using the filter number).
 - After sampling, the filter was removed and sent to the HOKLAS laboratory (High Precision Chemical Testing Ltd.) for weighing. The elapsed time was also recorded.
 - Before weighing, all filters were equilibrated in a conditioning environment for 24 hours. The conditioning environment temperature should be between 25°C and 30°C and not vary by more than ±3°C; the relative humidity (RH) should be < 50% and not vary by more than ±5%. A convenient working RH is 40%.

Maintenance/Calibration

- 2.13 The following maintenance/calibration is required for the HVS:
 - The high volume motors and their accessories were properly maintained. Appropriate maintenance such as routine motor brushes replacement and electrical wiring checking were made to ensure that the equipment and necessary power supply are in good working condition.
 - High volume samplers were calibrated at bi-monthly intervals using TE-5025A Calibration Kit throughout all stages of the air quality monitoring.

Results and Observations

- 2.14 Impact air quality monitoring was conducted at five monitoring stations as scheduled. The monitoring schedule is shown in **Appendix B**.
- 2.15 No Action and Limit Level exceedance was recorded for 24-hour TSP monitoring in the reporting month. No exceedance of 24-hour TSP were considered as **project related** and no 24-hour TSP were considered as **non-project related**. Details of the exceedance are presented in **Appendix M**.
- 2.16 The air temperature, relative humidity, and the precipitation data were obtained from daily extracts of Hong Kong Observatory Climate Information Service. This weather information for the reporting month is summarized in **Appendix D**.
- 2.17 The monitoring data and graphical presentations of 24-hour TSP monitoring results are shown in **Appendix F**.
- 2.18 According to field observations observed in the reporting period, the major dust source identified at the designated air quality monitoring stations are as follows:

Table 2.4 Major Dust Source during Air Quality Monitoring

Monitoring Stations	Major Dust Source
KTD 1 - Centre of Excellence in Paediatrics (Children's Hospital)	 Project related construction activities (i.e., Loading and unloading of C&D wastes, drilling, crushing of material); Vehicle movement in the site;
KER 1 – Future Residential Development at Kerry Godown	 Construction activities at the nearby construction sites of New Acute Hospital; and, Road traffic along Shing Fung Road, Shing Cheong Road, Cheung Yip Street, Kai Hing Road and Kwun Tong Bypass.
KTD 2d – Next to the SOR Office of Trunk Road T2 in Kai Tak Area	 Project related construction activities (i.e., Loading and unloading of C&D material, crushing of material); Vehicle movement in the site; and, Non-project related construction activities (i.e excavating work, Loading and unloading of C&D wastes at the nearby construction site of Additional District Cooling System at Kai Tak Development, Paul Y. Engineering.)
CKL1 - Flat 121 Cha Kwo Ling Village	Road Traffic along Cha Kwo Ling Road
CKL2 - Flat 103 Cha Kwo Ling Village	Road Traffic along Cha Kwo Ling Road

Comparison of EM&A Result with EIA Prediction

2.19 The air monitoring data was compared with the predictions in Table 4.14 of EIA Report, AEIAR-174/2013 (as approved in 2013) as summarised in **Table 2.6** for 24-hour TSP.

Table 2.6 Comparison of 24-hr TSP Monitoring Data with Predictions in EIA Report

Monitoring Stations	ASR ID	Predicted Maximum 24-hr TSP Concentration in EIA Report (AEIAR- 174/2013), μg/m ³	Maximum 24-hr TSP Concentration in the Reporting Month (December 2023), μg/m ³
KTD 1 - Centre of Excellence in Paediatrics (Children's Hospital)	KTD3	126	51.2
KTD 2d – Next to the SOR Office of Trunk Road T2 in Kai Tak Area	N/A ⁽¹⁾	N/A ⁽¹⁾	129.9
KER 1 – Future Residential Development at Kerry Godown	KTD6	169	135.3
CKL1 - Flat 121 Cha Kwo Ling Village	N/A ⁽¹⁾	N/A ⁽¹⁾	117.0
CKL2 - Flat 103 Cha Kwo Ling Village	N/A ⁽¹⁾	N/A ⁽¹⁾	138.7

Remarks:

2.20 In the reporting month the 24-hour TSP concentration at KTD1 & KER1 were lower than the prediction in the EIA Report, AEIAR-174/2013 (as approved in 2013). No Action and no Limit level exceedance for 24-hour TSP was recorded in the reporting period.

⁽¹⁾ No 24-hr TSP concentration was predicted in EIA Report (AEIAR-174/2013)

3 NOISE

Monitoring Requirements

3.1 According to the EM&A Manual (AEIAR-174/2013), construction noise monitoring was conducted to monitor the construction noise arising from the construction activities. The regular monitoring frequency for each monitoring station shall be on a weekly basis and conduct one set of measurements between 0700 and 1900 hours on normal weekdays. **Appendix A** shows the established Action and Limit Levels for the environmental monitoring works.

Monitoring Locations

- 3.2 Noise monitoring was conducted at five designated monitoring stations, namely KTD1, KTD2d, KER1, CKL1 and CKL2 in the reporting period. **Table 3.1** and **Figure 2** show the locations of these stations.
- 3.3 The monitoring location at Kai Tak area has been reviewed and updated to obtain the data with higher representative based on several conditions, such as distance between monitoring location and the sensitive receiver, non-project related interference, obstruction to the construction works on site and the power supply problem. The monitoring location KTD1a and KER1b has been updated to KTD1 and KER1 respectively, where are the original location as proposed in the EM&A manual (AEIAR-174/2013). And the monitoring location KTD2c was remained unchanged after the aforementioned review. Monitoring location KTD2c was then further relocated to KTD2d after the review of status and location of monitoring station conducted in between February and March 2021.

Table 3.1 Noise Monitoring Stations

Monitoring Stations	Location
KTD1	Centre of Excellence in Paediatrics (Children's Hospital)
KTD2d	Next to the SOR Office of Trunk Road T2 in Kai Tak Area
KER1	Future Residential Development at Kerry Godown
CKL1	Flat 121 Cha Kwo Ling Village
CKL2	Flat 103 Cha Kwo Ling Village

Monitoring Parameters, Frequency and Duration

Table 3.2 summarizes the monitoring parameters, frequency and total duration of monitoring. The noise monitoring schedule is shown in **Appendix B**.

Monitoring Stations	Time Period	Duration	Frequency	Parameter	Measurement
KTD1					Façade Measurement
KTD2d				L ₁₀ (30 min.) dB(A)	Free Field Measurement
KER1	0700-1900 hrs on normal weekdays	30 minutes	Once per week	L ₉₀ (30 min.) dB(A)	Free Field Measurement
CKL1	weekdays			L _{eq} (30 min.)	Free Field Measurement
CKL2				dB(A)	Free Field Measurement

Table 3.2 Frequency and Parameters of Noise Monitoring

Monitoring Equipment

3.5 Integrating Sound Level Meter was used for impact noise monitoring. The meters were Type 1 sound level meter capable of giving a continuous readout of the noise level readings including equivalent continuous sound pressure level (L_{eq}) and percentile sound pressure level (L_x) that also complied with International Electrotechnical Commission Publications 651:1979 (Type 1) and 804:1985 (Type 1) specifications. **Table 3.3** summarizes the noise monitoring equipment being used within the reporting period. Copies of calibration certificates are attached in **Appendix G**.

Table 3.3 Noise Monitoring Equipment

Equipment	Model	Quantity
	BSWA 308 (Serial no.	
Integrating Sound Level Meter	580156,580238,570188)	4
	SVAN 979 (Serial no. 27189)	
	ST-120 (Serial no.	
Calibrator	181001637,181001636)	3
	SV 30A (Serial no. 10965)	

Monitoring Methodology and QA/QC Procedure

- 3.6 The monitoring procedures are as follows:
 - The monitoring station was normally be at a point 1m from the exterior of the sensitive receivers building façade and be at a position 1.2m above the ground.
 - For free field measurement, the meter was positioned away from any nearby reflective surfaces. All records for free field noise levels were adjusted with a correction of +3 dB(A).
 - The battery condition was checked to ensure the correct functioning of the meter.
 - Parameters such as frequency weighting, the time weighting and the measurement time were set as follows:
 - Frequency weighting: A
 - Time weighting: Fast
 - Time measurement: 30 minutes
 - Prior to and after each noise measurement, the meter was calibrated using a Calibrator for 94.0 dB at 1000 Hz. If the difference in the calibration level before and after measurement

- was more than 1.0 dB, the measurement would be considered invalid and repeat of noise measurement would be required after re-calibration or repair of the equipment.
- The wind speed was frequently checked with the portable wind meter.
- At the end of the monitoring period, the L_{eq}, L₉₀ and L₁₀ were recorded. In addition, site conditions and noise sources were recorded on a standard record sheet.
- Noise monitoring would be cancelled in the presence of fog, rain, and wind with a steady speed exceeding 5 m/s, or wind with gusts exceeding 10 m/s. Supplementary monitoring would be provided to ensure sufficient data would be obtained.

Maintenance and Calibration

- 3.7 The microphone head of the sound level meter and calibrator were cleaned with a soft cloth at quarterly intervals.
- 3.8 The sound level meter and calibrator were checked and calibrated at yearly intervals.
- 3.9 Immediately prior to and following each noise measurement the accuracy of the sound level meter was checked using an acoustic calibrator generating a known sound pressure level at a known frequency. Measurements were accepted as valid only if the calibration levels from before and after the noise measurement agree to within 1.0 dB.

Results and Observations

- 3.10 Impact noise monitoring was conducted at five monitoring stations as scheduled. The monitoring schedule is shown in **Appendix B**. No Action and Level exceedance was recorded for day time construction noise monitoring in the reporting month.
- 3.11 Noise monitoring results and graphical presentations are shown in **Appendix H**.
- 3.12 According to field observations observed in the reporting period, the major noise sources identified at the noise monitoring stations are shown in **Table 3.4**.

Table 3.4 Other Noise Source Identified during Noise Monitoring

Monitoring Stations	Major Noise Source	
KTD 1	 Project related construction activities (Loading and unloading of C&D waste, travel of vehicles, use of PME and other plants, and other construction activities); Vehicle movement in the site; Road traffic along Shing Cheong Road; and, Non-project related construction activities at the nearby construction site of New Acute Hospital. 	
KTD 2d	 Project related construction activities (Loading and unloading of C&D waste, travel of vehicles, use of PME and other plants, and other construction activities); Vehicle movement in the site; and, Non-project related construction activities. (i.e excavating work, Loading and unloading of C&D wastes at the nearby construction site of Additional District Cooling System at Kai Tak Development, Paul Y. Engineering.) 	

Monitoring Stations	Major Noise Source	
	Road traffic along Kai Hing Road.	
KER 1	 Project related construction activities (Travel of vehicles, use of 	
	PME and other plants, and other construction activities)	
CKL1	Road traffic along Cha Kwo Ling Road.	
CKL2	Road traffic along Cha Kwo Ling Road	

3.13 The baseline noise level and the Noise Limit Level at each designated noise monitoring station are presented in **Table 3.5**.

Table 3.5 Baseline Noise Level and Noise Limit Level for Monitoring Stations

Monitoring Stations	Baseline Noise Level, dB (A) (at 0700 – 1900 hrs on normal weekdays)	Noise Limit Level, dB (A) (at 0700 – 1900 hrs on normal weekdays)
KTD1	78	
KTD2d	64	
KER1	65	75
CKL1	72.4	
CKL2	71.4	

Comparison of EM&A Result with EIA Prediction

3.14 The noise monitoring data was compared with the predictions in Table 5.13 of EIA Report (AEIAR-174/2013) as summarised in **Table 3.6**.

Table 3.6 Maximum Predicted Mitigated Construction Noise Levels in EIA Report

Monitoring Stations	NSR ID	Maximum Predicted Mitigated Construction Noise Levels in EIA Report (AEIAR- 174/2013), dB(A)	Maximum Construction Noise Levels in the Reporting Month (December 2023), Leq (30min) dB(A)
KTD1 - Centre of Excellence in Paediatrics (Children's Hospital)	KTD1	74	71.1
KTD2d – Next to the SOR Office of Trunk Road T2 in Kai Tak Area	N/A ⁽¹⁾	N/A ⁽¹⁾	62.0
KER1 – Future Residential Development at Kerry Godown	KER1	75	67.0
CKL1 - Flat 121 Cha Kwo Ling Village	CKL4	71	73.0
CKL2 - Flat 103 Cha Kwo Ling Village	CKL5	69	75.0

Remarks:

(1): No Maximum Predicted Mitigated Construction Noise Levels was predicted in EIA Report (AEIAR-174/2013)

3.15 The results at CKL1 and CKL2 were higher than the maximum predicted mitigated construction noise level in the EIA Report, AEIAR-174/2013 (as approved in 2013), this may be due to fluctuations of traffic flow along the traffic flow along Cha Kwo Ling Road throughout the day. Besides, the result at KER1 and KTD1 were lower than the maximum predicted mitigated construction noise level in the EIA Report. No Action and Limit Level exceedance were recorded in the reporting period.

4 WATER QUALITY

Monitoring Requirement

- 4.1 According to Section 4.3.1.1 of EM&A Manual (AEIAR-174/2013), no water quality monitoring is required during the construction phase.
- 4.2 According to Section 4.3.1.5 of EM&A Manual (AEIAR-174/2013), compliance site audits are to be undertaken by the Engineer and ET and escorted by the Contractor to ensure that a valid discharge license has been issued by the EPD prior to the discharge of the effluent from the construction activities of the Project site. Monitoring of the quality of the treated effluent from the works areas should be carried out in accordance with the Water Pollution Control Ordinance (WPCO) license. The audit results reflect whether the effluent quality is in compliance with the discharge license requirements, the summaries of site audits are attached in **Appendix I**.
- 4.3 In the event of non-compliance the responsibilities of the relevant parties is detailed in the Event / Action plan attached in **Appendix J**.

5 MARINE ECOLOGY

- 5.1 According to Section 5.3.1.1 of EM&A Manual (AEIAR-174/2013), ET will be required to undertake audit of good site practice for habitat protection as detailed below. The summaries of site audits are attached in **Appendix I**.
 - Avoid damage and disturbance to the remaining and surrounding natural habitat;
 - Ensure placement of equipment is within designated areas within the existing disturbed land;
 - Ensure construction activities are restricted to within the proposed works boundary;
 - Ensure spoil heaps are be covered at all times;
 - Ensure that disturbed areas are reinstated immediately after completion of the works; and
 - Ensure enhancement planting works undertaken.

6 FISHERIES

6.1 According to Section 6.3.1.2 of EM&A Manual (AEIAR-174/2013), no specific fisheries monitoring and audit programme is required during the construction phase.

6.2 The implementation of the water quality mitigation measures stated in the Water Quality Impact Assessment (Refer to Section 6 of the EIA Report (AEIAR-174/2013)) will be audited as part of the EM&A procedures during the construction period and the details are presented in **Section 4.2** of this Report. The summaries of site audits are attached in **Appendix I**.

7 LANDSCAPE AND VISUAL

7.1 According to the EM&A Manual (AEIAR-174/2013), a series of mitigation measures were recommended to ameliorate the landscape and visual impacts of the Project. The mitigation measures for construction stage are summarized in **Table 7.1** below and provided in **Appendix K**:

 Table 7.1
 Construction Phase Landscape and Visual Mitigation Measures

ID No.	Landscape and Visual Mitigation Measure
CM1	All works shall be carefully designed to minimize impacts on existing landscape resources and visually sensitive receivers. Existing trees within works area shall be retained and protected.
CM2	Existing trees of good quality and condition that are unavoidably affected by the works should be transplanted.
CM3	Not used.
CM4	Not used.
CM5	Large temporary stockpiles of excavated material shall be covered with unobtrusive sheeting to prevent dust and dirt spreading to adjacent landscape areas and vegetation, and to create a neat and tidy visual appearance.
CM6	Construction plant and building material shall be orderly and carefully stored in order to create a neat and tidy visual appearance
CM7	Erection of decorative screen hoarding should be designed to be compatible with the existing urban context.
CM8	All lighting in construction site shall be carefully controlled to minimize light pollution and night-time glare to nearby residences and GIC user. The contractor shall consider other security measures, which shall minimize the visual impacts.

7.2 A specialist Landscape Sub-Contractor should be employed by the Contractor for the implementation of landscape construction works and subsequent maintenance operations during the establishment period. It is proposed that the planting works will be on-site and the planting should be completed during the construction contract. The monitoring of the planting establishment should be undertaken for a 12 month period which could extend throughout the Contractor's one-year maintenance period, which will be within the first operational year of the Project.

- 7.3 All measures undertaken by both the Contractor and the specialist Landscape Sub-Contractor during the construction phase and first year of the operational phase shall be audited by a Registered Landscape Architect (RLA), as a member of the Environmental Team (ET), on a regular basis to ensure compliance with the intended aims of the measures. To fulfil the aforementioned requirements, on-site landscape and visual mitigation measures were audited by RLA in the reporting month.
- 7.4 According to Section 7.3.1.2 of the EM&A Manual (AEIAR-174/2013), site audits shall be undertaken at least once every two weeks throughout the construction period to monitor and audit the timely implementation of landscape and visual mitigation measures within the site boundaries of this Project.
- 7.5 The broad scope of the audit is detailed below but should also be undertaken with reference to the more specific checklist provided in **Table 7.2**. The summaries of site audits are attached in **Appendix I**:
 - The extent of the agreed works areas should be regularly checked during the construction phase. Any trespass by the Contractor outside the limit of the works, including any damage to existing trees and soft landscape areas shall be prohibited;
 - the progress of the engineering works should be regularly reviewed on site to identify the earliest practical opportunities for the landscape works to be undertaken;
 - all existing trees and vegetation within the study area which are not directly affected by the works are retained and protected;
 - the methods of protecting existing vegetation proposed by the Contractor are acceptable and enforced;
 - preparation, lifting transport and re-planting operations for any transplanted trees;
 - all landscaping works are carried out in accordance with the specifications;
 - the planting of new trees, shrubs, groundcover, climbers, ferns, grasses and other plans, together with the replanting of any transplanted trees are carried out properly and within the right season; and
 - all necessary horticultural operations and replacement planting are undertaken throughout the Establishment Period to ensure the healthy establishment and growth of both transplanted trees and all newly established plants.

Table 7.2 Construction Phase Audit Checklist for Landscape and Visual Mitigation Measures

Area of Works	Items to be Monitored
Advance planting	Monitoring of implementation and maintenance of planting, and against possible incursion, physical damage, fire, pollution, surface

Area of Works	Items to be Monitored
	erosion, etc.
Protection of all trees and existing soft landscape areas to be retained	Identification and demarcation of trees / vegetation to be retained, erection of physical protection (e.g. fencing), monitoring against possible incursion, physical damage, fire, pollution, surface erosion, etc.
Clearance of existing vegetation	Identification and demarcation of trees / vegetation to be cleared, checking of extent of works to minimise damage, monitoring of adjacent areas against possible incursion, physical damage, fire, pollution, surface erosion, etc.
Pruning of trees	Identification and demarcation of trees / vegetation to be pruned, monitoring of extent of pruning to minimise damage, timing of operations, implementation of all stages of preparatory and pruning works, and maintenance of pruned vegetation, etc.
Plant supply	Monitoring of operations relating to the supply of specialist plant material (including the collecting, germination and growth of plants from seed) to ensure that plants will be available in time to be used within the construction works.
Soiling, planting, etc.	Monitoring of implementation and maintenance of soiling and planting works and against possible incursion, physical damage, fire, pollution, surface erosion, etc.
Site fencing and hoarding	Implementation and maintenance, to ensure compliance with agreed designs and check that it matches the surrounding environment and does not cause visual intrusion.
Architectural treatment of engineering works.	Implementation and maintenance of mitigation measures, to ensure compliance with agreed designs as applicable.
Establishment Works	Monitoring of implementation of maintenance operations during Establishment Period.

- 7.6 In the event of non-compliance the responsibilities of the relevant parties is detailed in the Event / Action plan attached in **Appendix J**.
- 7.7 In the reporting month, no non-compliance of the landscape and visual mitigation measures was recorded by RLA.

8 CULTURAL HERITAGE

- 8.1 According to Section 8.3.1.1 of EM&A Manual (AEIAR-174/2013), as a precautionary measure, it is recommended that if any antiquity or supposed antiquity is discovered during the course of the excavation works undertaken by the Contractor, the discovery shall be reported to the AMO immediately and all necessary measures taken to preserve it.
- 8.2 According to Section 8.3.1.2 of EM&A Manual (AEIAR-174/2013), no EM&A is required during the construction and operational phase.

9 WASTE MANAGEMENT

- 9.1 According to Section 9.3.1.1 of EM&A Manual (AEIAR-174/2013), the effective management of waste arisings during the construction phase will be monitored through the site audit programme. Regular audits and site inspections should be carried out by the Engineer, ET and Contractor to ensure that the recommended good site practices and other mitigation measures are implemented by the Contractor. The summaries of site audits are attached in **Appendix I**.
- 9.2 According to Sections 9.3.1.3 and 9.3.1.4 of EM&A Manual (AEIAR-174/2013), documents including licenses, permits, disposal and recycling records should be reviewed and audited during site audits for the compliance with the legislation and contract requirements to ensure proper records are being maintained and procedures undertaken in accordance with the Waste Management Plan.
- 9.3 With reference to the relevant handing records of this Project, the quantities of different types of waste generated in the reporting month are summarized and presented in the **Appendix O**.

10 ENVIRONMENTAL AUDIT

Site Audits

- 10.1 Site audits were carried out on a weekly basis to monitor the timely implementation of proper environmental management practices and mitigation measures in the Project site. The summaries of site audits are attached in **Appendix I**.
- 10.2 Site audits for the each contract were conducted as follows.
 - ED/2018/04 Site audit were conducted on 07, 14, 21 & 28 December 2023 in the reporting month. Site inspection of the IEC was conducted on 14 December 2023. No non-compliance was observed during the site audit.
 - ED/2020/03 Site audit was conducted on 15 December 2023 in the reporting month.

Implementation Status of Environmental Mitigation Measures

- 10.3 According to Environmental Permits, the approved EIA Reports (Register No.: AEIAR-174/2013 and AEIAR-173/2013), and the EM&A Manuals of the Project (AEIAR-174/2013 and AEIAR-173/2013), the mitigation measures detailed in the documents are recommended to be implemented during the construction phase. An Environmental Mitigation Implementation Schedule (EMIS) is provided in **Appendix K**.
- 10.4 The ET weekly site inspections were carried out during the reporting month and the observations and recommendations are summarized in **Table 10.1**. Refer to **Appendix I** for the site inspection summary reports in the reporting month.

Table 10.1 Observations and Recommendations of Site Audit

Parameters	Date	Observations and Recommendations	Follow-up
Air Quality	14 Dec 2023	The open cement bags should be removed or covered when not in used. (WVB).	The open cement bag had been removed.
Noise	N/A	There was no observation in the reporting period.	N/A
Water Quality	N/A	There was no observation in the reporting period.	N/A
Ecology	N/A	There was no observation in the reporting period.	N/A
Landscape and Visual	N/A	There was no observation in the reporting period.	N/A
Waste/ Chemical Management	30 Nov 2023	Drip tray should be provided for chemical containers to prevent leakage. (Near entrance of WVB	The chemical containers had been removed.

Parameters	Date	Observations and Recommendations	Follow-up
		Basement Level 1)	
	14 Dec 2023	Drip tray should be provided for chemical containers to prevent chemical leakage.	The chemical containers had been removed.
	21 Dec 2023	Drip tray should be provided for chemical containers to prevent leakage. (Near entrance of WVB Basement Level 1)	Contractor had removed the chemical containers.
Permits /Licences	N/A	There was no observation in the reporting period.	N/A

Implementation Status of Event and Action Plans

10.5 The Event and Action Plans for air quality, construction noise, and landscape and visual are presented in **Appendix J**.

Air Quality Monitoring

• No Action and no Limit Level exceedance for 24-hour TSP monitoring was recorded.

Construction Noise Monitoring

• No Action and Limit Level exceedance was recorded in the reporting month.

Landscape and Visual

• No landscape and visual non-conformity was recorded.

Status of Required Submission under Environmental Permit

10.6 According the Section 11.3.2.1 (c) of the EM&A Manual (AEIAR-174/2013), status of required submission under EP-451/2013 during the reporting period are summarized in **Table 10.2**.

 Table 10.2
 Status of Required Submission under Environmental Permit

EP Condition	Submission	Submission Date
EP-451/2013		
Condition 2.3	Management Organization of Main Construction Companies	20 January 2020
Condition 2.4	Design Drawing of the Project	20 January 2020

Trunk Road T2 **Monthly EM&A Report – December 2023**

EP Condition	Submission	Submission Date
Condition 2.5	Landscape Mitigation Plan (Rev. F)	25 November 2022
Condition 2.10 (a)	Supplementary Contamination Assessment Plan	18 December 2015
Condition 2.10 (b)	Supplementary Contamination Assessment Report	6 December 2016
Condition 3.3	Updated Baseline Monitoring Report	3 November 2020
Condition 3.4	Monthly EM&A Report (November 2023)	14 December 2023

11 ENVIRONMENTAL NON-CONFORMANCE

Summary of Complaint, Warning, Notification of any Summons and Successful Prosecution

11.1 The summaries of environmental complaint, warning, summon and notification of successful prosecution for the Project is presented in **Appendix L**.

Summary of Exceedance

- 11.2 The summary of exceedance record in the reporting month is shown in **Appendix M**.
- 11.3 No non-conformity was recorded for landscape and visual inspections conducted in the reporting month.

12 FUTURE KEY ISSUES

Tentative construction programmes for the next three months are provided in **Appendix N**.

12.1 Major site activities undertaken for the coming months and the key environmental issues are summarized as follows:

Table 12.1 Summary Table for Site Activities and the Key Environmental Issues in the next Reporting Period

Site Activities (Tanijary 2024)	Key Environmental Issues
7. CP Tympanum Construction 8. CP TBM Excavation 9. Cross Passage Finishing 10. Sub-sea Corbel Construction	 Wheel washing bay at site exits; Temporary noise barriers for PMEs; Sedimentation tank for settling muddy water; and Make sure open stockpiles are covered during rainstorm.

Contract No. and Project Title	Site Activities (January 2024)	Key Environmental Issues
	20. Sub-sea E&M Bracket installation 21. Sub-sea E&M installation	
	22. Eastbound cavern excavation	
ED/2020/03 - Trunk Road T2 - Traffic Control And Surveillance System (TCSS) and Associated Works ⁽¹⁾	N/A	

Notes:

(1): No major construction work was undertaken during reporting month.

N/A: Not applicable

Monitoring Schedule

12.2 The tentative environmental monitoring schedule for the next three months are shown in **Appendix B**.

13 CONCLUSIONS AND RECOMMENDATIONS

Conclusions

13.1 This is the 46th Monthly EM&A Report which presents the EM&A works undertaken during the reporting month in accordance with the EM&A Manual (AEIAR-174/2013) and the requirement under EP.

Air Quality Monitoring

13.2 No Action and no Limit Level exceedance was recorded for 24-hour TSP monitoring in the reporting month.

Construction Noise Monitoring

- 13.3 No Limit Level exceedance was recorded for day-time construction noise monitoring in the reporting month.
- 13.4 No Action Level exceedance was recorded in the reporting month.

Site Audit

- 13.5 4 (Four) ET joint weekly environmental site inspections were conducted for the Contact No. ED/2018/04 in the reporting month.
- 13.6 1 (One) ET joint environmental site inspections were conducted for the Contact No. ED/2020/03 in the reporting month.

Complaint, Notification of Summons and Successful Prosecution

13.7 No environmental complaint was received in the reporting month. No notifications of summons and successful prosecutions were received in the reporting month.

Recommendations

13.8 According to the environmental audit performed in the reporting month, the following recommendations was made:

ED/2018/04

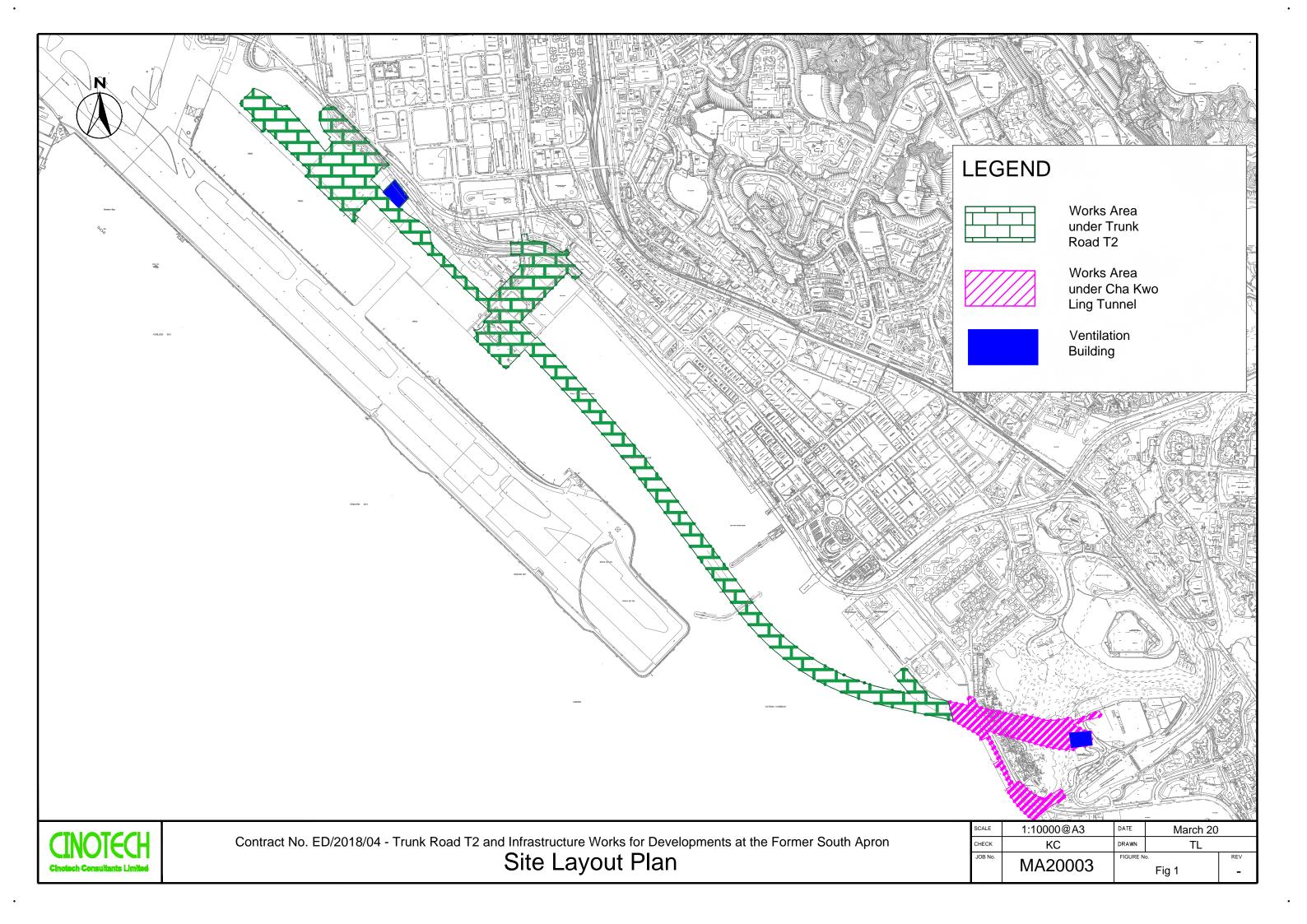
Air quality

• The cement bags should be covered when not in used.

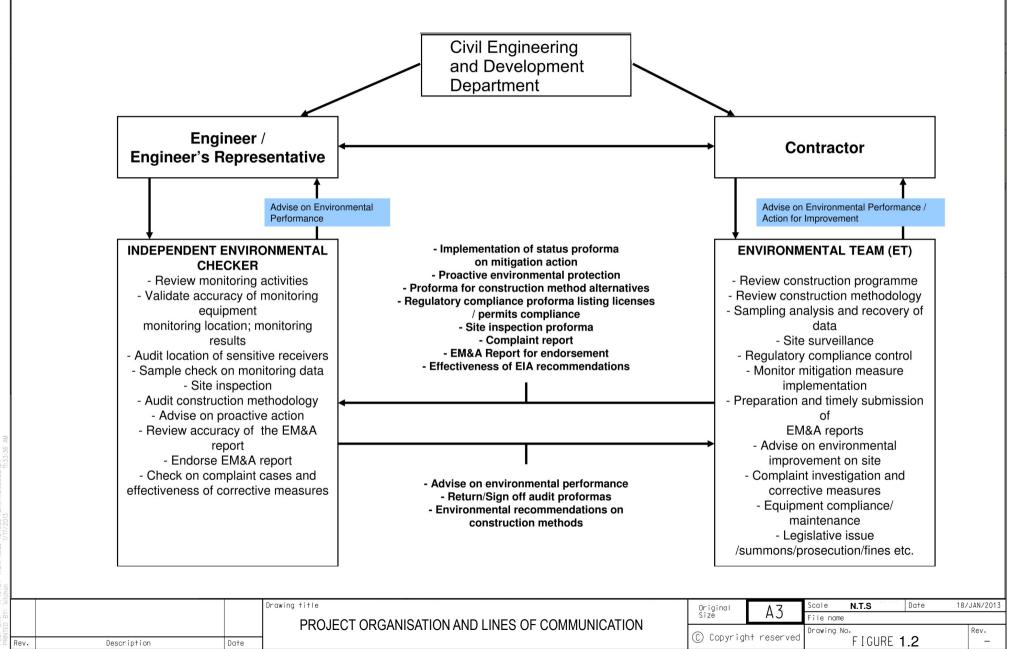
Waste / Chemical Management

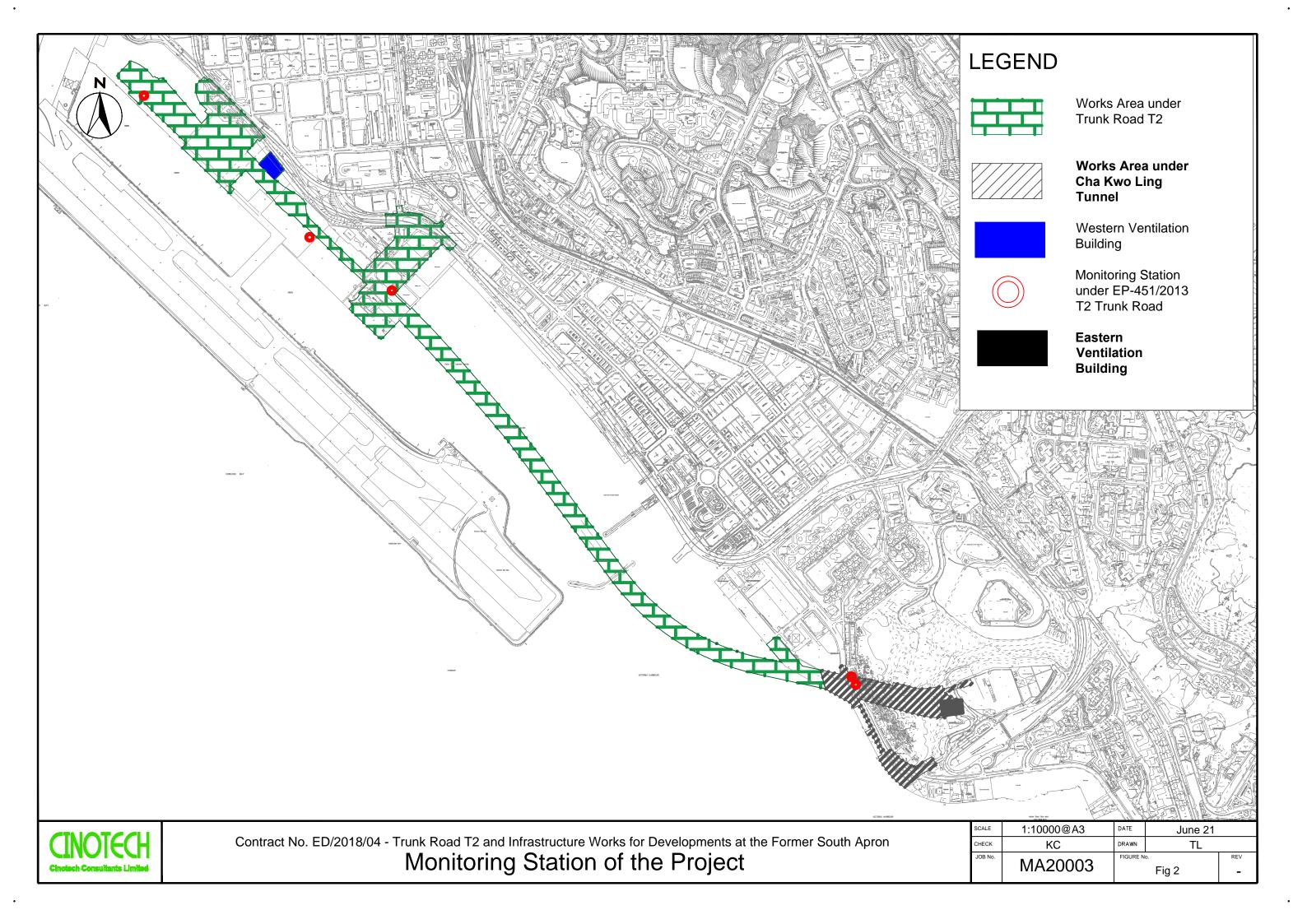
• The drip tray should be provided for the chemical container to avoid the chemical leakage.

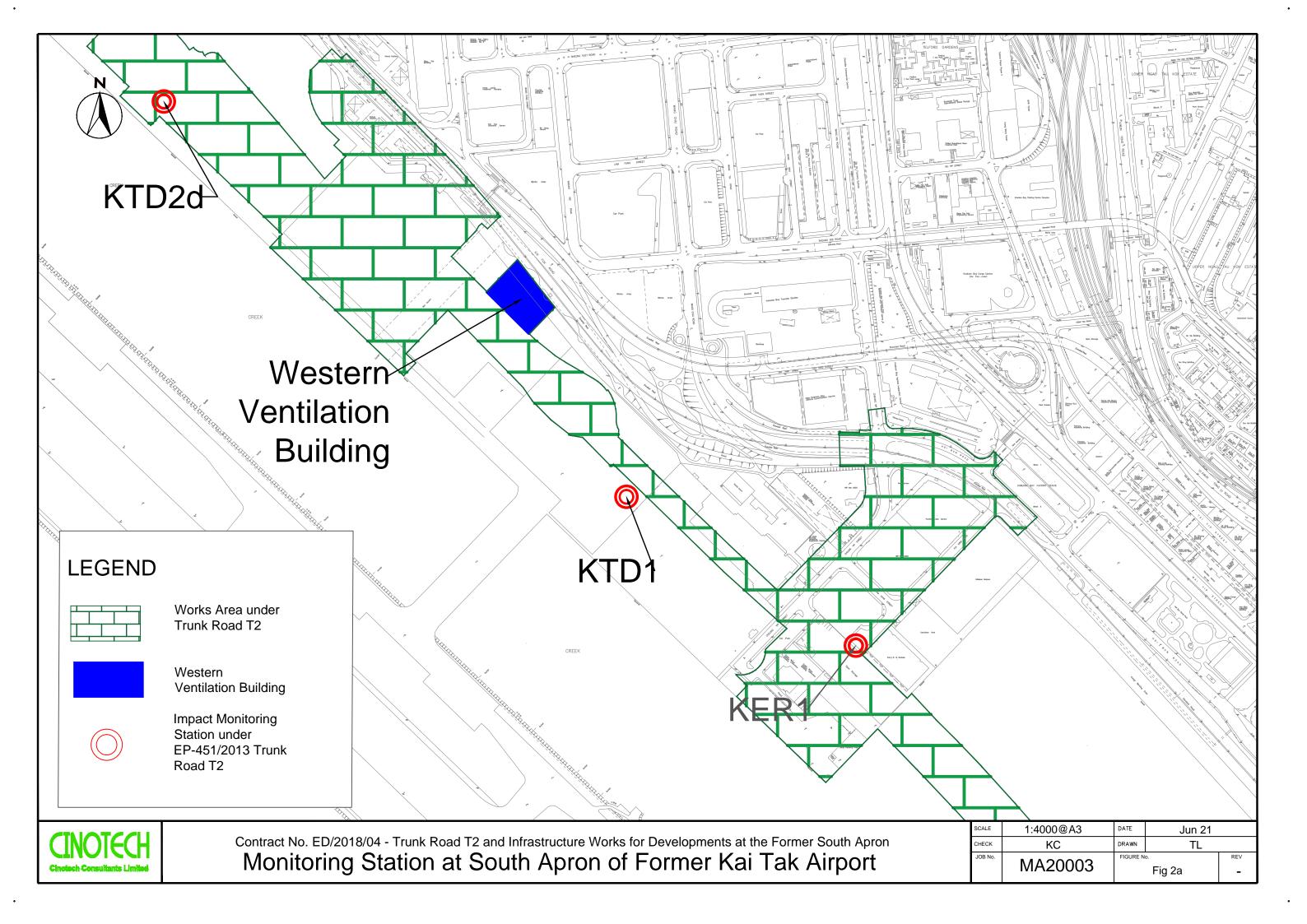
FIGURES

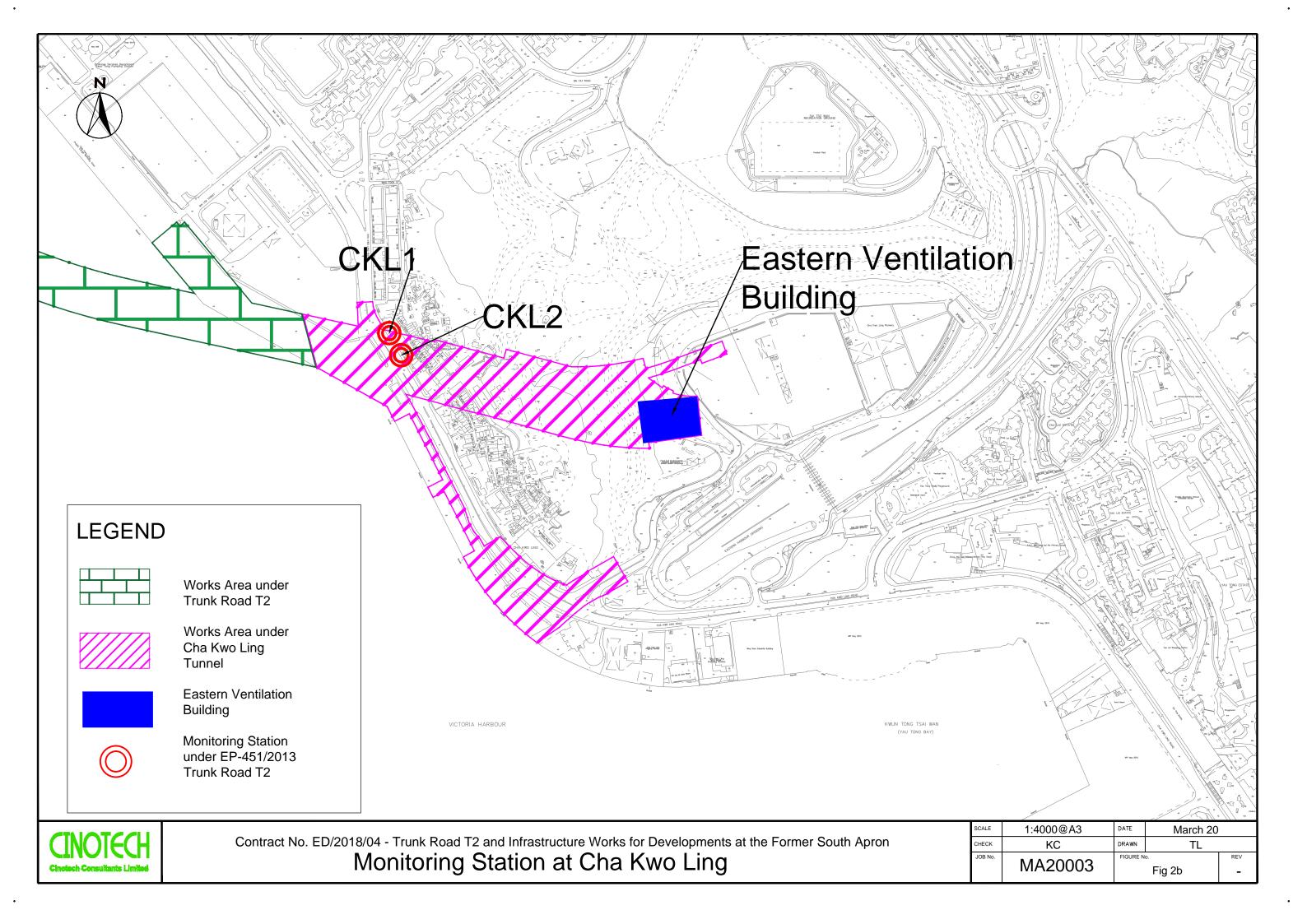












APPENDIX A ACTION AND LIMIT LEVELS

Appendix A - Action and Limit Levels

Table A-1 Action and Limit Levels for 1-hour TSP (in case of complaints)

Location Action Level, μg/m ³		Limit Level, μg/m ³
KTD1	285	
KTD2d	279	
KER1	295	500
CKL1	323	
CKL2	327	

Table A-2 Action and Limit Levels for 24-hour TSP

Location Action Level, μg/m ³		Limit Level, μg/m³
KTD1	177	
KTD2d	157	
KER1	172	260
CKL1	191	
CKL2	183	

Table A-3 Action and Limit Levels for Noise during Construction Period

Time Period	Action Level	Limit Level
0700-1900 hrs on normal weekdays	When one documented complaint is received	75 dB(A) ⁽¹⁾

Note:

⁽¹⁾ If works are to be carried out during restricted hours, the conditions stipulated in the Construction Noise Permit (CNP) issued by the Noise Control Authority have to be followed.

APPENDIX B ENVIRONMENTAL MONITORING SCHEDULES

Trunk Road T2 and Infrastructure Works for Developments at the Former South Apron Impact Air and Noise Monitoring Schedule (December 2023)

Sunday	Monday	Tuesday	Wednesday	Thursday	Friday	Saturday
_	·		•	•	1-Dec	2-Dec
3-Dec	4-Dec	5-Dec	6-Dec	7-Dec	8-Dec	9-Dec
		24-hr TSP	Noise			
10-Dec	11 D	12-Dec	13-Dec	14-Dec	15-Dec	16-Dec
10-рес	11-Dec	12-Dec	13-Dec	14-Dec	13-Dec	16-Dec
	24-hr TSP	Noise				24-hr TSP
17-Dec	18-Dec	19-Dec	20-Dec	21-Dec	22-Dec	23-Dec
	Noise				24-hr TSP	
	110100				24 III 151	
24-Dec	25-Dec	26-Dec	27-Dec	28-Dec	29-Dec	30-Dec
				24-hr TSP***	Noise	
				24-nr 15P***	Noise	
31-Dec						
		_	_		_	_
				I		

The schedule may be changed due to unforeseen circumstances (adverse weather, safety concerns, etc.)

Air Quality Monitoring Station

24-hr TSP

KTD1 - Centre of Excellence in Paediatrics (Children's Hospital)

KTD2d - Next to the SOR Office of Trunk Road T2 in Kai Tak Area

KER1 - Future Residential Development at Kerry Godown

CKL1 - Flat 121 Cha Kwo Ling Village

CKL2 - Flat 103 Cha Kwo Ling Village

Noise Monitoring Station

KTD1 - Centre of Excellence in Paediatrics (Children's Hospital)

KER1 - Future Residential Development at Kerry Godown

KTD2d - Next to the SOR Office of Trunk Road T2 in Kai Tak Area

CKL1 - Flat 121 Cha Kwo Ling Village

CKL2 - Flat 103 Cha Kwo Ling Village

The schedule may be changed due to unforeseen circumstances (adverse weather, safety concerns, etc.)

*Noise: Noise Monitoring works in both Kai Tak and Cha Kwo Ling (KTD1, KTD2d, KER1, CKL1 and CKL2)

^{*}Noise: Noise Monitoring works in both Kai Tak and Cha Kwo Ling (KTD1, KTD2d, KER1, CKL1 and CKL2)

^{**24-}hr TSP:24-hr TSP Monitoring works in both Kai Tak and Cha Kwo Ling (KTD1, KTD2d, KER1, CKL1 and CKL2)

^{*** 24-}hr TSP Monitoring at CKL1 was resceduled to 29 Dec 2023 due to the cut off unexpectedly by circuit breaker

Trunk Road T2 and Infrastructure Works for Developments at the Former South Apron Tentative Impact Air and Noise Monitoring Schedule (January 2024)

Sunday	Monday	Tuesday	Wednesday	Thursday	Friday	Saturday
	1-Jan	2-Jan	3-Jan	4-Jan	5-Jan	6-Jan
			24-hr TSP	Noise		
7-Jan	8-Jan	9-Jan	10-Jan	11-Jan	12-Jan	13-Jan
		24-hr TSP	Noise			
14-Jan	15-Jan	16-Jan	17-Jan	18-Jan	19-Jan	20-Jan
	24-hr TSP	Noise			24-hr TSP	
21-Jan	22-Jan	23-Jan	24-Jan	25-Jan	26-Jan	27-Jan
	Noise			24-hr TSP		
28-Jan	29-Jan	30-Jan	31-Jan			
			24-hr TSP			

The schedule may be changed due to unforeseen circumstances (adverse weather, safety concerns, etc.)

Air Quality Monitoring Station

24-hr TSP

KTD1 - Centre of Excellence in Paediatrics (Children's Hospital)

KTD2d - Next to the SOR Office of Trunk Road T2 in Kai Tak Area

KER1 - Future Residential Development at Kerry Godown

CKL1 - Flat 121 Cha Kwo Ling Village

CKL2 - Flat 103 Cha Kwo Ling Village

Noise Monitoring Station

KTD1 - Centre of Excellence in Paediatrics (Children's Hospital)

KER1 - Future Residential Development at Kerry Godown

KTD2d - Next to the SOR Office of Trunk Road T2 in Kai Tak Area

CKL1 - Flat 121 Cha Kwo Ling Village

CKL2 - Flat 103 Cha Kwo Ling Village

The schedule may be changed due to unforeseen circumstances (adverse weather, safety concerns, etc.)

*Noise: Noise Monitoring works in both Kai Tak and Cha Kwo Ling (KTD1, KTD2d, KER1, CKL1 and CKL2)

^{*}Noise: Noise Monitoring works in both Kai Tak and Cha Kwo Ling (KTD1, KTD2d, KER1, CKL1 and CKL2)

^{**24-}hr TSP:24-hr TSP Monitoring works in both Kai Tak and Cha Kwo Ling (KTD1, KTD2d, KER1, CKL1 and CKL2)

Trunk Road T2 and Infrastructure Works for Developments at the Former South Apron Tentative Impact Air and Noise Monitoring Schedule (February 2024)

Sunday	Monday	Tuesday	Wednesday	Thursday	Friday	Saturday
				1-Feb	2-Feb	3-Feb
				NT-1		
				Noise		
4-Feb	5-Feb	6-Feb	7-Feb	8-Feb	9-Feb	10-Feb
		24-hr TSP	Noise		24-hr TSP	
11-Feb	12-Feb	13-Feb	14-Feb	15-Feb	16-Feb	17-Feb
	12.110	50 500				
			24-hr TSP	Noise		
18-Feb	19-Feb	20-Feb	21-Feb	22-Feb	23-Feb	24-Feb
10-1-00	17-100	20-1 00	21-100	22-100	23-100	24-100
		24-hr TSP	Noise			
47 T 1	26.77.1	25.51	20.51			
25-Feb	26-Feb	27-Feb	28-Feb			
	24-hr TSP	Noise				
	2.111.101	1.0100				

The schedule may be changed due to unforeseen circumstances (adverse weather, safety concerns, etc.)

Air Quality Monitoring Station

24-hr TSP

KTD1 - Centre of Excellence in Paediatrics (Children's Hospital)

KTD2d - Next to the SOR Office of Trunk Road T2 in Kai Tak Area

KER1 - Future Residential Development at Kerry Godown

CKL1 - Flat 121 Cha Kwo Ling Village

CKL2 - Flat 103 Cha Kwo Ling Village

Noise Monitoring Station

KTD1 - Centre of Excellence in Paediatrics (Children's Hospital)

KER1 - Future Residential Development at Kerry Godown

KTD2d - Next to the SOR Office of Trunk Road T2 in Kai Tak Area

CKL1 - Flat 121 Cha Kwo Ling Village

CKL2 - Flat 103 Cha Kwo Ling Village

The schedule may be changed due to unforeseen circumstances (adverse weather, safety concerns, etc.)

*Noise: Noise Monitoring works in both Kai Tak and Cha Kwo Ling (KTD1, KTD2d, KER1, CKL1 and CKL2)

^{*}Noise: Noise Monitoring works in both Kai Tak and Cha Kwo Ling (KTD1, KTD2d, KER1, CKL1 and CKL2)

^{**24-}hr TSP:24-hr TSP Monitoring works in both Kai Tak and Cha Kwo Ling (KTD1, KTD2d, KER1, CKL1 and CKL2)

Trunk Road T2 and Infrastructure Works for Developments at the Former South Apron Tentative Impact Air and Noise Monitoring Schedule (March 2024)

Sunday	Monday	Tuesday	Wednesday	Thursday	Friday	Saturday
				1-Mar	2-Mar	3-Mar
						24-hr TSP
4-Mar	5-Mar	6-Mar	7-Mar	8-Mar	9-Mar	10-Mar
7 17441	3 Will	O IVILII	7 11141	0 17141) IVIUI	10 1414
	Noise				24-hr TSP	
11-Mar	12-Mar	13-Mar	14-Mar	15-Mar	16-Mar	17-Mar
				24-hr TSP	Noise	
18-Mar	19-Mar	20-Mar	21-Mar	22-Mar	23-Mar	24-Mar
			24-hr TSP	Noise		
25-Mar	26-Mar	27-Mar	28-Mar	29-Mar	30-Mar	31-Mar
		24-hr TSP	Noise			

The schedule may be changed due to unforeseen circumstances (adverse weather, safety concerns, etc.)

Air Quality Monitoring Station

24-hr TSP

KTD1 - Centre of Excellence in Paediatrics (Children's Hospital)

KTD2d - Next to the SOR Office of Trunk Road T2 in Kai Tak Area

KER1 - Future Residential Development at Kerry Godown

CKL1 - Flat 121 Cha Kwo Ling Village

CKL2 - Flat 103 Cha Kwo Ling Village

Noise Monitoring Station

KTD1 - Centre of Excellence in Paediatrics (Children's Hospital)

KER1 - Future Residential Development at Kerry Godown

KTD2d - Next to the SOR Office of Trunk Road T2 in Kai Tak Area

CKL1 - Flat 121 Cha Kwo Ling Village

CKL2 - Flat 103 Cha Kwo Ling Village

The schedule may be changed due to unforeseen circumstances (adverse weather, safety concerns, etc.)

*Noise: Noise Monitoring works in both Kai Tak and Cha Kwo Ling (KTD1, KTD2d, KER1, CKL1 and CKL2)

^{*}Noise: Noise Monitoring works in both Kai Tak and Cha Kwo Ling (KTD1, KTD2d, KER1, CKL1 and CKL2)

^{**24-}hr TSP:24-hr TSP Monitoring works in both Kai Tak and Cha Kwo Ling (KTD1, KTD2d, KER1, CKL1 and CKL2)

APPENDIX C COPIES OF CALIBRATION CERTIFICATES FOR AIR QUALITY MONITORING

High-Volume TSP Sampler 5-POINT CALIBRATION DATA SHEET



						File No. N	MA20003/18/023
Project No.	CKL 1 - Flat 12	1 Cha Kwo Ling	Village				
Date:	4-Nov-23		v-23 Next Due Date: 5-Jan-24		an-24	Operator: SK	
	A-0				5170		
Equipment 110	11-0	1-10	Wodel Ivo		73170	Deriai No.	0723
			Ambient	Condition			
Temperatu	re, Ta (K)	299.3	Pressure, Pa	ı (mmHg)		760.5	
	T		rifice Transfer St	1			
Serial		3864	Slope, mc	0.05928	Intercep		-0.03491
Last Calibra		16-Jan-23			$c = [\Delta H \times (Pa/76)]$ $(Pa/760) \times (298)$		
Next Calibra	ation Date:	16-Jan-24		$\mathbf{Qsta} = \{ \mathbf{L} \mathbf{\Delta} \mathbf{H} \mathbf{X} \}$	(Pa//00) X (298)	/1a)] -bc}/m	<u> </u>
		•	Calibration of	f TSP Sampler			
C-111		Or	fice			HVS	
Calibration Point	ΔH (orifice), in. of water		0) x (298/Ta)] ^{1/2}	Qstd (CFM) X - axis	ΔW (HVS), in. of water	· ·) x (298/Ta)] ^{1/2} Y- axis
1	13.4	,	3.65	62.23	9.4		3.06
2	10.1	,	3.17	54.10	7.5		2.73
3	8.4	2	2.89	49.39	5.3		2.30
4	6.2		2.49	42.52	3.4		1.84
5	3.3		1.81	31.18	1.8		1.34
By Linear Regr	ression of Y on Y	K					
Slope, $mw =$		_		Intercept, bw :	-0.518	36	
Correlation			9920	-			
*If Correlation C	Coefficient < 0.99	90, check and rec	alibrate.				
			Set Point (Calculation			
From the TSP Fi	eld Calibration (Curve, take Qstd	= 43 CFM				
From the Regres	sion Equation, th	ne "Y" value acco	ording to				
		v. ($\mathbf{Qstd} + \mathbf{bw} = [\mathbf{\Delta W}]$	v. (Do/760) v. (2	000/Ta)1 ^{1/2}		
		mw x C	$\mathbf{QSIG} + \mathbf{DW} = \mathbf{L}\mathbf{\Delta W}$	X (Pa//00) X (2	396/1a)]		
Therefore, Se	et Point; W = (m	w x Qstd + bw)	² x (760 / Pa) x (Ta / 298) =	3.90		
Remarks:							
Nemaiks.							
Conducted b	Wong Sh	ing Vroni	Ciamatana	, Xr	ο /	Dota	4-Nov-23
Conducted by:	wong Sh	mig K wai	Signature		<i>)</i> •	Date:	4-1NOV-23
Checked by:	Henry	Leung	Signature:	\-Pa.	a Chon	Date:	4-Nov-23
			2.5		<u> </u>		

High-Volume TSP Sampler 5-POINT CALIBRATION DATA SHEET



File No. MA20003/55/023 Project No. CKL 2 - Flat 103 Cha Kwo Ling Village 4-Nov-23 Next Due Date: 4-Jan-24 Operator: SK Date: Equipment No.: A-01-55 Model No.: TE 5170 Serial No. 1956 **Ambient Condition** Temperature, Ta (K) 299.3 Pressure, Pa (mmHg) 760.5 **Orifice Transfer Standard Information** 0.05928 Intercept, bc 3864 Slope, mc -0.03491 Serial No. $mc \times Ostd + bc = [\Delta H \times (Pa/760) \times (298/Ta)]^{1/2}$ Last Calibration Date: 16-Jan-23 Qstd = $\{ [\Delta H \times (Pa/760) \times (298/Ta)]^{1/2} -bc \} / mc$ 16-Jan-24 Next Calibration Date: **Calibration of TSP Sampler** Orfice Calibration $[\Delta W \times (Pa/760) \times (298/Ta)]^{1/2}$ ΔH (orifice), Ostd (CFM) ΔW (HVS), in. Point $[\Delta H \times (Pa/760) \times (298/Ta)]^{1/2}$ in. of water X - axis of water Y-axis 1 13.3 3.64 62.00 9.8 3.12 2.79 2 11.0 3.31 56.43 7.8 9.1 3.01 51.38 6.0 2.44 4 5.4 2.32 39.72 2.8 1.67 1.7 5 3.4 1.84 31.64 1.30 By Linear Regression of Y on X Slope , mw = 0.0614 Intercept, bw : -0.6964 Correlation coefficient* = 0.9981 *If Correlation Coefficient < 0.990, check and recalibrate. **Set Point Calculation** From the TSP Field Calibration Curve, take Qstd = 43 CFM From the Regression Equation, the "Y" value according to mw x Qstd + bw = $[\Delta W \times (Pa/760) \times (298/Ta)]^{1/2}$ Therefore, Set Point; $W = (mw \times Qstd + bw)^2 \times (760 / Pa) \times (Ta / 298) =$ 3.79 Remarks: Conducted by: Wong Shing Kwai Checked by: Henry Leung

High-Volume TSP Sampler

5-POINT CALIBRATION DATA SHEET



File No. MA20003/04/0021

Project No.	KER 1 - Future	Residential Deve	elopment at Kerry (Godown			
Date:	10-N	Iov-23	Next Due Date:	10-	Jan-24	Operator:	SK
Equipment No.:	A-0	01-04	Model No.:	TE	E 5170	Serial No.	10595
			Ambient C	andition			
Townsonstra	To (V)	200.0	Ambient C			760.1	
Temperatu	re, 1a (K)	299.9	Pressure, Pa	(mmHg)		762.1	
		Or	ifice Transfer Star	ndard Informa	ation		
Serial	l No.	3864	Slope, mc	0.05928	Intercept	t, bc	-0.03491
Last Calibra	ation Date:	16-Jan-23			$c = [\Delta H \times (Pa/760]]$		
Next Calibr	ation Date:	16-Jan-24	($Qstd = \{ [\Delta H \ x] \}$	(Pa/760) x (298/7	Γa)] ^{1/2} -bc} / m	c
			G 111 41 45	ran a			
	<u> </u>	^	Calibration of	TSP Sampler		IIVO	
Calibration	ΔH (orifice),		fice	Qstd (CFM)	ΔW (HVS), in.	HVS	60) x (298/Ta)] ^{1/2}
Point	in. of water	[ΔH x (Pa/76	50) x (298/Ta)] ^{1/2}	X - axis	of water		50) x (298/1a)] ? -axis
1	13.0		3.60	61.30	9.1		3.01
2	10.5		3.23	55.15	7.0		2.64
3	8.5		2.91	49.68	5.5		2.34
4	5.4		2.32	39.72	3.3		1.81
5	3.3		1.81	31.18	1.9		1.38
Slope , mw = Correlation	coefficient* =	0	.9996	Intercept, bw :	-0.323	31	
*If Correlation C	Coefficient < 0.99	90, check and rec	calibrate.				
			Set Point Ca	alculation			
		Curve, take Qstd ne "Y" value acco mw x Q		(Pa/760) x (29	98/Ta)] ^{1/2}		
Therefore, Se	et Point; W = (n	nw x Qstd + bw)	² x (760 / Pa) x (7	Γa / 298) =	4.01		
Remarks:							
Conducted by:	Wong Sl	ning Kwai	Signature:	K	X -	Date:	10-Nov-23
Checked by:	Henry	Leung	Signature:	\-la	2 X27	Date:	10-Nov-23

High-Volume TSP Sampler

5-POINT CALIBRATION DATA SHEET



File No. MA20003/44/0020

Project No.	KTD1 - Centre	of Excellence in	Paediatrics (Childre	en's Hospital)		_	
Date:	10-N	ov-23	Next Due Date:	10-	Jan-24	Operator:	SK
Equipment No.:	A-0	1-44		TE		Serial No.	1316
			Ambient C	ondition			
Temperatu	re, Ta (K)	299.9	Pressure, Pa			762.1	
•	•			, ,			
		Or	ifice Transfer Star	ndard Informa	ation		
Serial	l No.	3864	Slope, mc	0.05928	Intercept		-0.03491
Last Calibra	ation Date:	16-Jan-23			$c = [\Delta H \times (Pa/760)]$		
Next Calibra	ation Date:	16-Jan-24	($Qstd = \{ [\Delta H \ x] \}$	(Pa/760) x (298/	Γa)] ^{1/2} -bc} / m	c
	<u> </u>		Calibration of	ΓSP Sampler			
Calibration	ATT ('C')		fice	0.1/277.5		HVS	
Point	ΔH (orifice), in. of water	[ΔH x (Pa/76	50) x (298/Ta)] ^{1/2}	Qstd (CFM) X - axis	ΔW (HVS), in. of water		50) x (298/Ta)] ^{1/} 7 -axis
1	13.1		3.61	61.54	9.4		3.06
2	10.9		3.30	56.18	7.2		2.68
3	8.7		2.94	50.26	5.4		2.32
4	6.1		2.47	42.18	3.6		1.89
5	3.5		1.87	32.09	2.2		1.48
Slope , mw =	coefficient* =	_	.9942	Intercept, bw :	-0.297	72	
*If Correlation C	Coefficient < 0.99	90, check and rec	calibrate.				
			Set Point Ca	alculation			
	eld Calibration (_	= 43 CFM				
From the Regres	sion Equation, th	ie "Y" value acco	ording to				
		mw x Q	$\mathbf{Qstd} + \mathbf{bw} = [\mathbf{\Delta W} \ \mathbf{x}]$	(Pa/760) x (29	$[98/Ta]^{1/2}$		
Therefore, Se	et Point; W = (m	w x Qstd + bw)	² x (760 / Pa) x (7	Γa / 298) =	4.00		
Remarks:							
				h			
Conducted by:	Wong Sh	ning Kwai	Signature:		<u> </u>	Date:	10-Nov-23
Checked by:	Henry	Leung	Signature:	1-Pa	2 Xon	Date:	10-Nov-23

High-Volume TSP Sampler 5-POINT CALIBRATION DATA SHEET



File No. MA20003/41/0021 KTD 2D - Next to the SOR Office of Trunk Road T2 in Kai Tak Area Project No. 10-Nov-23 Next Due Date: 10-Jan-24 Operator: SK Date: Model No.: TE 5170 Serial No. 5280 Equipment No.: A-01-41 **Ambient Condition** 299.9 Temperature, Ta (K) Pressure, Pa (mmHg) 762.1 **Orifice Transfer Standard Information** 0.05928 Intercept, bc 3864 Slope, mc -0.03491 Serial No. $mc \times Ostd + bc = [\Delta H \times (Pa/760) \times (298/Ta)]^{1/2}$ Last Calibration Date: 16-Jan-23 Qstd = $\{ [\Delta H \times (Pa/760) \times (298/Ta)]^{1/2} -bc \} / mc$ 16-Jan-24 Next Calibration Date: **Calibration of TSP Sampler** Orfice Calibration $[\Delta W \times (Pa/760) \times (298/Ta)]^{1/2}$ ΔH (orifice), Ostd (CFM) ΔW (HVS), in. $[\Delta H \times (Pa/760) \times (298/Ta)]^{1/2}$ Point in. of water X - axis of water Y-axis 1 13.6 3.68 62.69 9.2 3.03 8.2 2 11.1 3.33 56.69 2.86 9.1 3.01 51.39 6.2 2.49 4 6.7 2.58 44.18 4.0 2.00 2.1 5 3.8 1.95 33.41 1.45 By Linear Regression of Y on X Slope , mw = 0.0567 Intercept, bw :____ -0.4523 Correlation coefficient* = 0.9944 *If Correlation Coefficient < 0.990, check and recalibrate. **Set Point Calculation** From the TSP Field Calibration Curve, take Qstd = 43 CFM From the Regression Equation, the "Y" value according to mw x Qstd + bw = $[\Delta W \times (Pa/760) \times (298/Ta)]^{1/2}$ Therefore, Set Point; $W = (mw \times Qstd + bw)^2 \times (760 / Pa) \times (Ta / 298) = 3.95$ Remarks:

Conducted by: Wong Shing Kwai

Checked by: Henry Leung





RECALIBRATION DUE DATE:

January 16, 2024

Certificate of Calibration

Calibration Certification Information

Cal. Date: January 16, 2023

Rootsmeter S/N: 438320

Ta: 293

°K

Operator: Jim Tisch
Calibration Model #:

TE-5025A Calibrator S/N: 3864

Pa: 749.0 mm Hg

Run	Vol. Init (m3)	Vol. Final (m3)	ΔVol. (m3)	ΔTime (min)	ΔP (mm Hg)	ΔH (in H2O)
1	1	2	1	1.4440	3.2	2.00
2	3	4	1	1.0220	6.4	4.00
3	5	6	1	0.9100	8.0	5.00
4	7	8	1	0.8710	8.8	5.50
5	9	10	1	0.7210	12.8	8.00

	Data Tabulation								
Vstd	Qstd	$\sqrt{\Delta H \left(\frac{Pa}{Pstd}\right) \left(\frac{Tstd}{Ta}\right)}$		Qa	√∆H(Ta/Pa)				
(m3)	(x-axis)	(y-axis)	Va	(x-axis)	(y-axis)				
0.9981	0.6912	1.4159	0.9957	0.6896	0.8845				
0.9938	0.9724	2.0024	0.9915	0.9701	1.2509				
0.9917	1.0898	2.2388	0.9893	1.0872	1.3985				
0.9906	1.1373	2.3480	0.9883	1.1346	1.4668				
0.9853	1.3665	2.8318	0.9829	1.3633	1.7690				
	m=	2.09452		m=	1.31155				
QSTD[b=	-0.03493	QA	b=	-0.02182				
	r=	0.99995	•	r=	0.99995				

Calculations				
$Vstd=\Delta Vol((Pa-\Delta P)/Pstd)(Tstd/Ta)$ $Va=\Delta Vol((Pa-\Delta P)/Pa)$				
Qstd= Vstd/ΔTime Qa= Va/ΔTime			Va/ΔTime	
For subsequent flow rate calculations:				
$Qstd= 1/m \left(\left(\sqrt{\Delta H \left(\frac{Pa}{Pstd} \right) \left(\frac{Tstd}{Ta} \right)} \right) - b \right) \qquad Qa= 1/m \left(\left(\sqrt{\Delta H \left(Ta/Pa \right)} \right) - b \right)$				

	Standard Conditions
Tstd:	298.15 °K
Pstd:	760 mm Hg
	Key
	or manometer reading (in H2O)
	ter manometer reading (mm Hg)
	solute temperature (°K)
Pa: actual ba	rometric pressure (mm Hg)
b: intercept	
m: slope	

RECALIBRATION

US EPA recommends annual recalibration per 1998 40 Code of Federal Regulations Part 50 to 51, Appendix B to Part 50, Reference Method for the Determination of Suspended Particulate Matter in the Atmosphere, 9.2.17, page 30



Certificate of Calibration - Wind Monitoring Station

Description: Yau Lai Estate, Bik Lai House

Manufacturer: <u>Davis Instruments</u>

Model No.: <u>Davis7440</u>

Serial No.: <u>MC01010A44</u>

Equipment No.: SA-03-04

Date of Calibration <u>18-Aug-2023</u>

Next Due Date <u>18-Feb-2024</u>

1. Performance check of Wind Speed

Wind Sp	peed, m/s	Difference D (m/s)
Wind Speed Reading (V1) Anemometer Value (V2)		D = V1 - V2
0.0	0.0	0.0
1.5	1.5	0.0
2.5	2.4	0.1
4.0	3.9	0.1

2. Performance check of Wind Direction

Wind Di	rection (°)	Difference D (°)
Wind Direction Reading (W1) Marine Compass Value (W2)		D = W1 - W2
0	0	0.0
90	90	0.0
180	180	0.0
270	270	0.0

Test Specification:

- 1. Performance Wind Speed Test The wind meter was on-site calibrated against the anemometer
- 2. Performance Wind Direction Test The wind meter was on-site calibrated against the marine compass at four direction

Calibrated by:

Wong Shing Kwai

Approved by:

Henry/Leung

APPENDIX D WEATHER INFORMATION

Appendix D - Weather Conditions During Impact Monitoring Period

Date	Mean Air Temperature (°C) ¹	Mean Relative Humidity $(\%)^2$	Precipitation (mm) ³
1-Dec-23	21.5	69	0.0
2-Dec-23	20.0	70	0.0
3-Dec-23	21.4	73	Trace
4-Dec-23	21.9	76	Trace
5-Dec-23	21.7	73	0.0
6-Dec-23	21.5	67	Trace
7-Dec-23	21.0	47	0.0
8-Dec-23	21.4	68	0.0
9-Dec-23	22.9	80	0.0
10-Dec-23	23.9	80	Trace
11-Dec-23	24.2	85	0.3
12-Dec-23	24.7	80	0.3
13-Dec-23	22.3	82	Trace
14-Dec-23	23.1	81	Trace
15-Dec-23	24.4	81	0.0
16-Dec-23	18.9	71	0.1
17-Dec-23	13.4	69	0.0
18-Dec-23	17.3	80	Trace
19-Dec-23	16.8	75	0.0
20-Dec-23	13.6	65	0.0
21-Dec-23	10.9	65	0.0
22-Dec-23	10.5	51	0.0
23-Dec-23	11.0	58	0.2
24-Dec-23	13.3	52	0.0
25-Dec-23	14.9	51	0.0
26-Dec-23	16.6	63	0.0
27-Dec-23	18.7	62	Trace
28-Dec-23	20.1	73	Trace
29-Dec-23	19.4	79	0.0
30-Dec-23	20.7	70	Trace
31-Dec-23	21.8	73	0.0

(Reporting Month:December 2023)

Remarks:

Source - Hong Kong Observatory

 $^{^{1\}text{--}3}Retrieved$ from Manned Weather Station (Hong Kong Observatory) (22°18'07" N, 114°10'27" E)

D				
December 2023				
Wind Speed and Directions				
Date	Time	Direction	Wind Speed m-s	
1 Dec 2023	12:00 AM	SSE	1.6	
1 Dec 2023	1:00 AM	SSW	1.3	
1 Dec 2023	2:00 AM	SSW	1.0	
1 Dec 2023	3:00 AM	SSW	1.3	
1 Dec 2023	4:00 AM	S	1.9	
1 Dec 2023	5:00 AM	SSW	2.3	
1 Dec 2023	6:00 AM	S	2.1	
1 Dec 2023	7:00 AM	SSW	3.2	
1 Dec 2023	8:00 AM	S	1.8	
1 Dec 2023	9:00 AM	SSW	2.8	
1 Dec 2023	10:00 AM	SSW	3.4	
1 Dec 2023	11:00 AM	S	3.3	
1 Dec 2023	12:00 PM	SSE	3.3	
1 Dec 2023	1:00 PM	S	3.4	
1 Dec 2023	2:00 PM	S	3.0	
1 Dec 2023	3:00 PM	S	2.6	
1 Dec 2023	4:00 PM	SSW	1.9	
1 Dec 2023	5:00 PM	S	1.9	
1 Dec 2023	6:00 PM	S	1.8	
1 Dec 2023	7:00 PM	S	1.4	
1 Dec 2023	8:00 PM	S	2.1	
1 Dec 2023	9:00 PM	SSW	1.9	
1 Dec 2023	10:00 PM	S	1.8	
1 Dec 2023	11:00 PM	SSW	2.2	
2 Dec 2023	12:00 AM	SSW	2.3	
2 Dec 2023	1:00 AM	S	1.8	
2 Dec 2023	2:00 AM	S	2.2	
2 Dec 2023	3:00 AM	S	1.8	
2 Dec 2023	4:00 AM	S	2.1	

D. 1 2022				
December 2023				
Wind Speed and Directions				
Date	Time	Direction	Wind Speed m-s	
2 Dec 2023	5:00 AM	SSW	1.7	
2 Dec 2023	6:00 AM	SSW	1.2	
2 Dec 2023	7:00 AM	SSW	1.8	
2 Dec 2023	8:00 AM	SSW	2.2	
2 Dec 2023	9:00 AM	S	1.9	
2 Dec 2023	10:00 AM	SSW	1.7	
2 Dec 2023	11:00 AM	SSE	1.4	
2 Dec 2023	12:00 PM	SSE	0.9	
2 Dec 2023	1:00 PM	S	1.0	
2 Dec 2023	2:00 PM	SW	0.7	
2 Dec 2023	3:00 PM	W	1.5	
2 Dec 2023	4:00 PM	SE	0.4	
2 Dec 2023	5:00 PM	ESE	0.5	
2 Dec 2023	6:00 PM	S	0.3	
2 Dec 2023	7:00 PM	S	0.3	
2 Dec 2023	8:00 PM	SSE	0.1	
2 Dec 2023	9:00 PM	S	0.3	
2 Dec 2023	10:00 PM	W	0.8	
2 Dec 2023	11:00 PM	W	0.8	
3 Dec 2023	12:00 AM	SSE	0.8	
3 Dec 2023	1:00 AM	SW	0.3	
3 Dec 2023	2:00 AM	SW	0.0	
3 Dec 2023	3:00 AM	SSE	0.2	
3 Dec 2023	4:00 AM	SE	0.1	
3 Dec 2023	5:00 AM	SSE	0.6	
3 Dec 2023	6:00 AM	S	0.9	
3 Dec 2023	7:00 AM	SSE	1.4	
3 Dec 2023	8:00 AM	SW	1.6	
3 Dec 2023	9:00 AM	S	1.9	

December 2023				
	Wind Speed and Directions			
Date	Time	Direction	Wind Speed m-s	
3 Dec 2023	10:00 AM	S	1.8	
3 Dec 2023	11:00 AM	S	2.2	
3 Dec 2023	12:00 PM	S	2.2	
3 Dec 2023	1:00 PM	SSW	1.5	
3 Dec 2023	2:00 PM	SSW	1.3	
3 Dec 2023	3:00 PM	SSW	1.0	
3 Dec 2023	4:00 PM	SE	0.5	
3 Dec 2023	5:00 PM	SW	0.8	
3 Dec 2023	6:00 PM	WNW	0.8	
3 Dec 2023	7:00 PM	WSW	0.7	
3 Dec 2023	8:00 PM	SSW	0.7	
3 Dec 2023	9:00 PM	S	0.5	
3 Dec 2023	10:00 PM	S	0.7	
3 Dec 2023	11:00 PM	SSE	0.6	
4 Dec 2023	12:00 AM	SSW	0.5	
4 Dec 2023	1:00 AM	S	0.9	
4 Dec 2023	2:00 AM	S	0.5	
4 Dec 2023	3:00 AM	S	0.5	
4 Dec 2023	4:00 AM	S	1.2	
4 Dec 2023	5:00 AM	SSW	1.2	
4 Dec 2023	6:00 AM	SSW	0.9	
4 Dec 2023	7:00 AM	S	1.4	
4 Dec 2023	8:00 AM	S	0.9	
4 Dec 2023	9:00 AM	S	0.9	
4 Dec 2023	10:00 AM	S	0.9	
4 Dec 2023	11:00 AM	WSW	1.1	
4 Dec 2023	12:00 PM	S	1.4	
4 Dec 2023	1:00 PM	S	1.2	
4 Dec 2023	2:00 PM	SE	0.9	

December 2023				
Wind Speed and Directions				
Date Time Direction Wind Speed m-s				
		SE	+	
4 Dec 2023	3:00 PM		0.7	
4 Dec 2023	4:00 PM	SE	0.6	
4 Dec 2023	5:00 PM	S	0.7	
4 Dec 2023	6:00 PM	SSE	0.6	
4 Dec 2023	7:00 PM	S	0.8	
4 Dec 2023	8:00 PM	SSW	1.2	
4 Dec 2023	9:00 PM	S	0.9	
4 Dec 2023	10:00 PM	S	0.6	
4 Dec 2023	11:00 PM	SSE	1.6	
5 Dec 2023	12:00 AM	S	1.5	
5 Dec 2023	1:00 AM	S	1.4	
5 Dec 2023	2:00 AM	S	1.5	
5 Dec 2023	3:00 AM	SSE	1.3	
5 Dec 2023	4:00 AM	S	1.8	
5 Dec 2023	5:00 AM	S	1.2	
5 Dec 2023	6:00 AM	S	1.3	
5 Dec 2023	7:00 AM	SSE	1.4	
5 Dec 2023	8:00 AM	S	1.3	
5 Dec 2023	9:00 AM	SSW	1.5	
5 Dec 2023	10:00 AM	SSE	1.3	
5 Dec 2023	11:00 AM	SSW	1.2	
5 Dec 2023	12:00 PM	SSE	1.9	
5 Dec 2023	1:00 PM	SSE	1.4	
5 Dec 2023	2:00 PM	SSE	1.0	
5 Dec 2023	3:00 PM	SSE	0.9	
5 Dec 2023	4:00 PM	SSE	0.7	
5 Dec 2023	5:00 PM	SE	0.5	
5 Dec 2023	6:00 PM	SSE	0.3	
5 Dec 2023	7:00 PM	SSW	0.3	

December 2023				
Wind Speed and Directions				
Date	Time	Direction	Wind Speed m-s	
5 Dec 2023	8:00 PM	S	0.0	
5 Dec 2023	9:00 PM	SSE	0.0	
5 Dec 2023	10:00 PM	S	0.0	
5 Dec 2023	11:00 PM	SE	0.3	
6 Dec 2023	12:00 AM	S	0.1	
6 Dec 2023	1:00 AM	SSE	0.3	
6 Dec 2023	2:00 AM	S	0.2	
6 Dec 2023	3:00 AM	S	0.2	
6 Dec 2023	4:00 AM	SSE	0.6	
6 Dec 2023	5:00 AM	SE	0.4	
6 Dec 2023	6:00 AM	SSE	0.5	
6 Dec 2023	7:00 AM	S	0.8	
6 Dec 2023	8:00 AM	S	0.9	
6 Dec 2023	9:00 AM	S	0.9	
6 Dec 2023	10:00 AM	S	1.6	
6 Dec 2023	11:00 AM	SSE	2.0	
6 Dec 2023	12:00 PM	S	2.3	
6 Dec 2023	1:00 PM	S	2.6	
6 Dec 2023	2:00 PM	SSE	2.3	
6 Dec 2023	3:00 PM	SSE	3.0	
6 Dec 2023	4:00 PM	S	2.6	
6 Dec 2023	5:00 PM	SSE	2.7	
6 Dec 2023	6:00 PM	SSE	2.5	
6 Dec 2023	7:00 PM	S	2.0	
6 Dec 2023	8:00 PM	SSW	1.8	
6 Dec 2023	9:00 PM	SSE	1.9	
6 Dec 2023	10:00 PM	S	2.0	
6 Dec 2023	11:00 PM	S	0.7	
7 Dec 2023	12:00 AM	S	0.6	

December 2023					
Wind Speed and Directions					
Date Time Direction Wind Speed m-s					
7 Dec 2023	1:00 AM	S	0.9		
7 Dec 2023	2:00 AM	SSE	0.9		
7 Dec 2023	3:00 AM	SSE	0.4		
7 Dec 2023	4:00 AM	SSE	0.3		
7 Dec 2023	5:00 AM	SSE	0.3		
	6:00 AM	SSE	1.3		
7 Dec 2023		S			
7 Dec 2023	7:00 AM		1.0		
7 Dec 2023	8:00 AM	SSW	1.1		
7 Dec 2023	9:00 AM	S	2.7		
7 Dec 2023	10:00 AM	S	2.1		
7 Dec 2023	11:00 AM	S	2.0		
7 Dec 2023	12:00 PM	S	1.8		
7 Dec 2023	1:00 PM	S	1.2		
7 Dec 2023	2:00 PM	SSW	1.2		
7 Dec 2023	3:00 PM	S	0.8		
7 Dec 2023	4:00 PM	SSE	0.8		
7 Dec 2023	5:00 PM	SE	0.6		
7 Dec 2023	6:00 PM	SSE	0.1		
7 Dec 2023	7:00 PM	SSE	0.0		
7 Dec 2023	8:00 PM	SSE	0.0		
7 Dec 2023	9:00 PM	SSE	0.3		
7 Dec 2023	10:00 PM	SSE	0.0		
7 Dec 2023	11:00 PM	S	0.0		
8 Dec 2023	12:00 AM	S	0.1		
8 Dec 2023	1:00 AM	SSE	0.0		
8 Dec 2023	2:00 AM	SSE	0.3		
8 Dec 2023	3:00 AM	S	0.5		
8 Dec 2023	4:00 AM	SSE	0.2		
8 Dec 2023	5:00 AM	SSE	0.1		

December 2023			
Wind Speed and Directions			
Date	Time	Direction	Wind Speed m-s
8 Dec 2023	6:00 AM	SSE	0.4
8 Dec 2023	7:00 AM	S	0.2
8 Dec 2023	8:00 AM	S	0.2
8 Dec 2023	9:00 AM	S	0.4
8 Dec 2023	10:00 AM	SE	0.8
8 Dec 2023	11:00 AM	SSW	0.9
8 Dec 2023	12:00 PM	SSE	1.0
8 Dec 2023	1:00 PM	SSE	1.2
8 Dec 2023	2:00 PM	S	1.0
8 Dec 2023	3:00 PM	ESE	1.1
8 Dec 2023	4:00 PM	SW	1.1
8 Dec 2023	5:00 PM	S	0.6
8 Dec 2023	6:00 PM	S	0.7
8 Dec 2023	7:00 PM	SE	0.4
8 Dec 2023	8:00 PM	SE	0.1
8 Dec 2023	9:00 PM	S	0.3
8 Dec 2023	10:00 PM	SSE	0.0
8 Dec 2023	11:00 PM	SW	0.8
9 Dec 2023	12:00 AM	SSE	0.5
9 Dec 2023	1:00 AM	S	0.5
9 Dec 2023	2:00 AM	SSE	0.6
9 Dec 2023	3:00 AM	S	0.2
9 Dec 2023	4:00 AM	S	0.4
9 Dec 2023	5:00 AM	S	0.1
9 Dec 2023	6:00 AM	SSE	0.2
9 Dec 2023	7:00 AM	SW	0.3
9 Dec 2023	8:00 AM	SE	0.1
9 Dec 2023	9:00 AM	ESE	0.5
9 Dec 2023	10:00 AM	SW	0.7

December 2023			
Wind Speed and Directions			
Date	Time	Direction	Wind Speed m-s
9 Dec 2023	11:00 AM	SE	1.0
9 Dec 2023	12:00 PM	SSW	1.2
9 Dec 2023	1:00 PM	SE	1.4
9 Dec 2023	2:00 PM	SSE	1.0
9 Dec 2023	3:00 PM	SSE	0.6
9 Dec 2023	4:00 PM	SW	1.1
9 Dec 2023	5:00 PM	SSW	0.5
9 Dec 2023	6:00 PM	SW	0.7
9 Dec 2023	7:00 PM	S	0.5
9 Dec 2023	8:00 PM	SSW	0.6
9 Dec 2023	9:00 PM	SW	0.8
9 Dec 2023	10:00 PM	W	1.0
9 Dec 2023	11:00 PM	S	0.3
10 Dec 2023	12:00 AM	ESE	0.4
10 Dec 2023	1:00 AM	SSE	0.4
10 Dec 2023	2:00 AM	SE	0.2
10 Dec 2023	3:00 AM	SSE	0.5
10 Dec 2023	4:00 AM	SSE	0.0
10 Dec 2023	5:00 AM	S	0.0
10 Dec 2023	6:00 AM	S	0.0
10 Dec 2023	7:00 AM	SSE	0.0
10 Dec 2023	8:00 AM	SE	0.0
10 Dec 2023	9:00 AM	SE	0.5
10 Dec 2023	10:00 AM	SE	0.9
10 Dec 2023	11:00 AM	SE	0.9
10 Dec 2023	12:00 PM	Е	1.0
10 Dec 2023	1:00 PM	SE	1.6
10 Dec 2023	2:00 PM	ESE	1.5
10 Dec 2023	3:00 PM	ESE	2.0

December 2023			
Wind Speed and Directions			
Date	Time	Direction	Wind Speed m-s
10 Dec 2023	4:00 PM	SE	1.0
10 Dec 2023	5:00 PM	SE	0.4
10 Dec 2023	6:00 PM	S	0.6
10 Dec 2023	7:00 PM	S	0.6
10 Dec 2023	8:00 PM	S	0.2
10 Dec 2023	9:00 PM	S	0.4
10 Dec 2023	10:00 PM	SE	0.3
10 Dec 2023	11:00 PM	SSE	0.3
11 Dec 2023	12:00 AM	WSW	0.7
11 Dec 2023	1:00 AM	SSW	0.5
11 Dec 2023	2:00 AM	S	0.3
11 Dec 2023	3:00 AM	ESE	0.4
11 Dec 2023	4:00 AM	SW	0.4
11 Dec 2023	5:00 AM	SSE	0.4
11 Dec 2023	6:00 AM	SE	0.2
11 Dec 2023	7:00 AM	SE	0.4
11 Dec 2023	8:00 AM	SSE	0.5
11 Dec 2023	9:00 AM	S	0.5
11 Dec 2023	10:00 AM	SSW	0.5
11 Dec 2023	11:00 AM	WSW	0.7
11 Dec 2023	12:00 PM	SSE	0.9
11 Dec 2023	1:00 PM	WSW	1.4
11 Dec 2023	2:00 PM	SSW	1.2
11 Dec 2023	3:00 PM	SSW	0.7
11 Dec 2023	4:00 PM	S	0.5
11 Dec 2023	5:00 PM	ESE	0.9
11 Dec 2023	6:00 PM	SE	0.5
11 Dec 2023	7:00 PM	SW	0.3
11 Dec 2023	8:00 PM	SSE	0.2

December 2023				
2.000				
Wind Speed and Directions				
Date	Time	Direction	Wind Speed m-s	
11 Dec 2023	9:00 PM	S	0.1	
11 Dec 2023	10:00 PM	S	0.5	
11 Dec 2023	11:00 PM	SSE	0.3	
12 Dec 2023	12:00 AM	S	0.0	
12 Dec 2023	1:00 AM	S	0.2	
12 Dec 2023	2:00 AM	SSE	0.4	
12 Dec 2023	3:00 AM	SSE	0.5	
12 Dec 2023	4:00 AM	SSE	0.3	
12 Dec 2023	5:00 AM	SSE	0.1	
12 Dec 2023	6:00 AM	S	0.0	
12 Dec 2023	7:00 AM	SSE	0.1	
12 Dec 2023	8:00 AM	SSW	1.1	
12 Dec 2023	9:00 AM	S	2.3	
12 Dec 2023	10:00 AM	SSW	2.8	
12 Dec 2023	11:00 AM	S	2.1	
12 Dec 2023	12:00 PM	S	2.0	
12 Dec 2023	1:00 PM	SSW	1.9	
12 Dec 2023	2:00 PM	SSW	1.3	
12 Dec 2023	3:00 PM	SE	0.9	
12 Dec 2023	4:00 PM	SW	0.9	
12 Dec 2023	5:00 PM	SW	1.2	
12 Dec 2023	6:00 PM	SW	1.2	
12 Dec 2023	7:00 PM	SSW	1.2	
12 Dec 2023	8:00 PM	S	1.3	
12 Dec 2023	9:00 PM	SSW	1.3	
12 Dec 2023	10:00 PM	WSW	1.3	
12 Dec 2023	11:00 PM	S	1.3	
13 Dec 2023	12:00 AM	S	0.6	
13 Dec 2023	1:00 AM	SSW	1.0	

December 2023			
Wind Speed and Directions			
Date	Time	Direction	Wind Speed m-s
13 Dec 2023	2:00 AM	S	1.2
13 Dec 2023	3:00 AM	SSW	1.0
13 Dec 2023	4:00 AM	SSW	1.1
13 Dec 2023	5:00 AM	SSW	1.0
13 Dec 2023	6:00 AM	SSW	1.3
13 Dec 2023	7:00 AM	SW	1.3
13 Dec 2023	8:00 AM	SW	1.6
13 Dec 2023	9:00 AM	WSW	1.3
13 Dec 2023	10:00 AM	SSW	1.1
13 Dec 2023	11:00 AM	SSW	1.7
13 Dec 2023	12:00 PM	SSW	1.3
13 Dec 2023	1:00 PM	SW	1.1
13 Dec 2023	2:00 PM	SSW	1.2
13 Dec 2023	3:00 PM	SSW	0.7
13 Dec 2023	4:00 PM	SW	0.8
13 Dec 2023	5:00 PM	W	0.7
13 Dec 2023	6:00 PM	SW	0.9
13 Dec 2023	7:00 PM	SSW	0.9
13 Dec 2023	8:00 PM	SSW	0.7
13 Dec 2023	9:00 PM	S	0.6
13 Dec 2023	10:00 PM	S	1.0
13 Dec 2023	11:00 PM	SSW	0.6
14 Dec 2023	12:00 AM	S	0.8
14 Dec 2023	1:00 AM	SSW	0.8
14 Dec 2023	2:00 AM	S	0.5
14 Dec 2023	3:00 AM	S	0.6
14 Dec 2023	4:00 AM	SSE	0.0
14 Dec 2023	5:00 AM	SSW	0.3
14 Dec 2023	6:00 AM	SSW	0.3

December 2023			
Wind Speed and Directions			
Date	Time	Direction	Wind Speed m-s
14 Dec 2023	7:00 AM	S	0.7
14 Dec 2023	8:00 AM	SSE	0.7
14 Dec 2023	9:00 AM	S	0.7
14 Dec 2023	10:00 AM	S	0.9
14 Dec 2023	11:00 AM	SSE	0.7
14 Dec 2023	12:00 PM	S	0.8
14 Dec 2023	1:00 PM	SSW	0.9
14 Dec 2023	2:00 PM	Е	1.1
14 Dec 2023	3:00 PM	ESE	0.9
14 Dec 2023	4:00 PM	W	1.0
14 Dec 2023	5:00 PM	SW	0.6
14 Dec 2023	6:00 PM	SW	0.8
14 Dec 2023	7:00 PM	SSE	0.4
14 Dec 2023	8:00 PM	SSW	0.8
14 Dec 2023	9:00 PM	SE	0.5
14 Dec 2023	10:00 PM	S	0.6
14 Dec 2023	11:00 PM	SSE	0.3
15 Dec 2023	12:00 AM	SE	0.2
15 Dec 2023	1:00 AM	SE	0.0
15 Dec 2023	2:00 AM	S	0.2
15 Dec 2023	3:00 AM	SSE	0.2
15 Dec 2023	4:00 AM	SSW	0.0
15 Dec 2023	5:00 AM	S	0.1
15 Dec 2023	6:00 AM	ESE	0.3
15 Dec 2023	7:00 AM	S	0.4
15 Dec 2023	8:00 AM	SSE	0.5
15 Dec 2023	9:00 AM	SE	0.5
15 Dec 2023	10:00 AM	SSW	0.9
15 Dec 2023	11:00 AM	SE	1.3

December 2023			
Wind Speed and Directions			
Date	Time	Direction	Wind Speed m-s
15 Dec 2023	12:00 PM	SE	1.3
15 Dec 2023	1:00 PM	SE	1.2
15 Dec 2023	2:00 PM	SE	0.9
15 Dec 2023	3:00 PM	S	1.3
15 Dec 2023	4:00 PM	S	1.0
15 Dec 2023	5:00 PM	SE	1.0
15 Dec 2023	6:00 PM	SE	0.5
15 Dec 2023	7:00 PM	SSE	0.5
15 Dec 2023	8:00 PM	S	0.6
15 Dec 2023	9:00 PM	SW	0.6
15 Dec 2023	10:00 PM	W	1.2
15 Dec 2023	11:00 PM	SSW	0.7
16 Dec 2023	12:00 AM	SSW	0.8
16 Dec 2023	1:00 AM	SSE	0.7
16 Dec 2023	2:00 AM	S	0.4
16 Dec 2023	3:00 AM	SSE	0.4
16 Dec 2023	4:00 AM	SSE	0.0
16 Dec 2023	5:00 AM	SSE	0.5
16 Dec 2023	6:00 AM	SSE	2.8
16 Dec 2023	7:00 AM	SSW	3.2
16 Dec 2023	8:00 AM	S	3.3
16 Dec 2023	9:00 AM	S	3.4
16 Dec 2023	10:00 AM	S	4.0
16 Dec 2023	11:00 AM	S	4.6
16 Dec 2023	12:00 PM	SSE	4.8
16 Dec 2023	1:00 PM	SSE	4.5
16 Dec 2023	2:00 PM	S	4.0
16 Dec 2023	3:00 PM	S	3.4
16 Dec 2023	4:00 PM	SSW	4.1

December 2023			
Wind Speed and Directions			
Date	Time	Direction	Wind Speed m-s
16 Dec 2023	5:00 PM	S	3.4
16 Dec 2023	6:00 PM	SSW	3.0
16 Dec 2023	7:00 PM	SSW	3.4
16 Dec 2023	8:00 PM	S	2.6
16 Dec 2023	9:00 PM	S	3.3
16 Dec 2023	10:00 PM	S	2.5
16 Dec 2023	11:00 PM	SSW	4.1
17 Dec 2023	12:00 AM	SSW	2.7
17 Dec 2023	1:00 AM	S	3.2
17 Dec 2023	2:00 AM	SSW	2.9
17 Dec 2023	3:00 AM	S	3.1
17 Dec 2023	4:00 AM	SSE	3.5
17 Dec 2023	5:00 AM	S	2.5
17 Dec 2023	6:00 AM	SSW	2.3
17 Dec 2023	7:00 AM	S	2.4
17 Dec 2023	8:00 AM	SSW	2.6
17 Dec 2023	9:00 AM	SSW	2.9
17 Dec 2023	10:00 AM	S	2.5
17 Dec 2023	11:00 AM	S	2.0
17 Dec 2023	12:00 PM	SSW	2.2
17 Dec 2023	1:00 PM	SSW	1.7
17 Dec 2023	2:00 PM	SSW	1.7
17 Dec 2023	3:00 PM	SSW	1.7
17 Dec 2023	4:00 PM	S	2.8
17 Dec 2023	5:00 PM	S	2.4
17 Dec 2023	6:00 PM	SSW	2.2
17 Dec 2023	7:00 PM	S	1.6
17 Dec 2023	8:00 PM	S	1.6
17 Dec 2023	9:00 PM	SSW	1.8

December 2023					
Wind Speed and Directions					
Date Time Direction Wind Speed m-s					
			_		
17 Dec 2023	10:00 PM	SSW	1.4		
17 Dec 2023	11:00 PM	SSW			
18 Dec 2023	12:00 AM	SSW	1.3		
18 Dec 2023	1:00 AM	S	1.4		
18 Dec 2023	2:00 AM	SSW	1.2		
18 Dec 2023	3:00 AM	SW	1.1		
18 Dec 2023	4:00 AM	SSW	1.5		
18 Dec 2023	5:00 AM	S	0.7		
18 Dec 2023	6:00 AM	SSW	0.4		
18 Dec 2023	7:00 AM	S	0.8		
18 Dec 2023	8:00 AM	SW	1.2		
18 Dec 2023	9:00 AM	S	1.2		
18 Dec 2023	10:00 AM	S	1.3		
18 Dec 2023	11:00 AM	SSW	1.0		
18 Dec 2023	12:00 PM	S	1.1		
18 Dec 2023	1:00 PM	S	1.3		
18 Dec 2023	2:00 PM	S	0.6		
18 Dec 2023	3:00 PM	SSE	1.1		
18 Dec 2023	4:00 PM	S	1.4		
18 Dec 2023	5:00 PM	S	1.2		
18 Dec 2023	6:00 PM	S	0.8		
18 Dec 2023	7:00 PM	S	0.8		
18 Dec 2023	8:00 PM	SSE	0.8		
18 Dec 2023	9:00 PM	S	1.0		
18 Dec 2023	10:00 PM	S	0.8		
18 Dec 2023	11:00 PM	S	1.0		
19 Dec 2023	12:00 AM	SSE	1.5		
19 Dec 2023	1:00 AM	SSE	2.2		
19 Dec 2023	2:00 AM	SSE	1.6		

December 2023					
	Wind Speed and Directions				
Date Time Direction Wind Speed m					
19 Dec 2023	3:00 AM	SSE	1.5		
19 Dec 2023	4:00 AM	SSE	2.0		
19 Dec 2023	5:00 AM	S	1.7		
19 Dec 2023	6:00 AM	S	1.9		
19 Dec 2023	7:00 AM	S	1.7		
19 Dec 2023	8:00 AM	SSE	2.3		
19 Dec 2023	9:00 AM	S	2.4		
19 Dec 2023	10:00 AM	SSE	2.7		
19 Dec 2023	11:00 AM	SSE	2.9		
19 Dec 2023	12:00 PM	SSE	2.6		
19 Dec 2023	1:00 PM	SSE	1.7		
19 Dec 2023	2:00 PM	S	2.6		
19 Dec 2023	3:00 PM	SSE	2.8		
19 Dec 2023	4:00 PM	SSE	2.7		
19 Dec 2023	5:00 PM	S	2.5		
19 Dec 2023	6:00 PM	SSE	2.6		
19 Dec 2023	7:00 PM	S	2.4		
19 Dec 2023	8:00 PM	S	3.0		
19 Dec 2023	9:00 PM	SSE	2.7		
19 Dec 2023	10:00 PM	SSE	2.8		
19 Dec 2023	11:00 PM	S	2.9		
20 Dec 2023	12:00 AM	S	2.6		
20 Dec 2023	1:00 AM	S	2.3		
20 Dec 2023	2:00 AM	SSW	1.9		
20 Dec 2023	3:00 AM	S	1.8		
20 Dec 2023	4:00 AM	SSW	2.5		
20 Dec 2023	5:00 AM	S	2.9		
20 Dec 2023	6:00 AM	S	2.1		
20 Dec 2023	7:00 AM	SSE	3.0		

December 2023				
	Wind Speed and Directions			
Date	Time	Direction	Wind Speed m-s	
20 Dec 2023	8:00 AM	S	3.3	
20 Dec 2023	9:00 AM	SSE	3.3	
20 Dec 2023	10:00 AM	SSE	3.2	
20 Dec 2023	11:00 AM	S	3.7	
20 Dec 2023	12:00 PM	S	4.0	
20 Dec 2023	1:00 PM	S	3.0	
20 Dec 2023	2:00 PM	S	3.2	
20 Dec 2023	3:00 PM	SSE	3.6	
20 Dec 2023	4:00 PM	SSE	3.5	
20 Dec 2023	5:00 PM	SSE	3.5	
20 Dec 2023	6:00 PM	SSE	3.5	
20 Dec 2023	7:00 PM	SSE	3.1	
20 Dec 2023	8:00 PM	SSW	2.1	
20 Dec 2023	9:00 PM	SSW	3.2	
20 Dec 2023	10:00 PM	SSW	2.6	
20 Dec 2023	11:00 PM	S	2.5	
21 Dec 2023	12:00 AM	S	2.9	
21 Dec 2023	1:00 AM	S	2.4	
21 Dec 2023	2:00 AM	SSE	2.7	
21 Dec 2023	3:00 AM	S	2.9	
21 Dec 2023	4:00 AM	S	3.6	
21 Dec 2023	5:00 AM	S	2.4	
21 Dec 2023	6:00 AM	S	2.5	
21 Dec 2023	7:00 AM	S	2.3	
21 Dec 2023	8:00 AM	S	2.4	
21 Dec 2023	9:00 AM	S	2.6	
21 Dec 2023	10:00 AM	S	2.7	
21 Dec 2023	11:00 AM	S	2.9	
21 Dec 2023	12:00 PM	S	2.5	

D 1 0000				
December 2023				
Wind Speed and Directions				
Date	Time	Direction	Wind Speed m-s	
21 Dec 2023	1:00 PM	S	3.5	
21 Dec 2023	2:00 PM	S	3.6	
21 Dec 2023	3:00 PM	S	3.9	
21 Dec 2023	4:00 PM	SSE	4.2	
21 Dec 2023	5:00 PM	SSE	3.8	
21 Dec 2023	6:00 PM	SSW	3.6	
21 Dec 2023	7:00 PM	S	3.4	
21 Dec 2023	8:00 PM	SSW	3.0	
21 Dec 2023	9:00 PM	SSW	3.5	
21 Dec 2023	10:00 PM	SSW	3.7	
21 Dec 2023	11:00 PM	S	3.5	
22 Dec 2023	12:00 AM	S	2.8	
22 Dec 2023	1:00 AM	S	3.2	
22 Dec 2023	2:00 AM	SSE	2.4	
22 Dec 2023	3:00 AM	S	3.5	
22 Dec 2023	4:00 AM	SSE	3.2	
22 Dec 2023	5:00 AM	SSW	2.6	
22 Dec 2023	6:00 AM	SSW	3.1	
22 Dec 2023	7:00 AM	S	2.6	
22 Dec 2023	8:00 AM	S	3.0	
22 Dec 2023	9:00 AM	S	2.9	
22 Dec 2023	10:00 AM	SSW	2.5	
22 Dec 2023	11:00 AM	S	2.4	
22 Dec 2023	12:00 PM	SSW	1.9	
22 Dec 2023	1:00 PM	SW	1.9	
22 Dec 2023	2:00 PM	S	1.7	
22 Dec 2023	3:00 PM	S	1.9	
22 Dec 2023	4:00 PM	S	2.0	
22 Dec 2023	5:00 PM	SSE	1.8	
T	•	•	•	

December 2023				
	Wind Speed and Directions			
Date	Time	Direction	Wind Speed m-s	
22 Dec 2023	6:00 PM	S	1.5	
22 Dec 2023	7:00 PM	SSW	1.3	
22 Dec 2023	8:00 PM	S	1.1	
22 Dec 2023	9:00 PM	S	1.2	
22 Dec 2023	10:00 PM	S	1.7	
22 Dec 2023	11:00 PM	S	2.6	
23 Dec 2023	12:00 AM	SSW	2.1	
23 Dec 2023	1:00 AM	S	2.3	
23 Dec 2023	2:00 AM	S	2.4	
23 Dec 2023	3:00 AM	SSE	3.2	
23 Dec 2023	4:00 AM	SSE	2.8	
23 Dec 2023	5:00 AM	SSE	3.3	
23 Dec 2023	6:00 AM	S	2.5	
23 Dec 2023	7:00 AM	S	2.5	
23 Dec 2023	8:00 AM	SSE	2.6	
23 Dec 2023	9:00 AM	S	2.3	
23 Dec 2023	10:00 AM	S	2.3	
23 Dec 2023	11:00 AM	S	2.1	
23 Dec 2023	12:00 PM	SSE	2.5	
23 Dec 2023	1:00 PM	SSE	2.9	
23 Dec 2023	2:00 PM	S	2.6	
23 Dec 2023	3:00 PM	SSE	2.3	
23 Dec 2023	4:00 PM	S	2.3	
23 Dec 2023	5:00 PM	SSW	2.1	
23 Dec 2023	6:00 PM	S	2.0	
23 Dec 2023	7:00 PM	S	2.1	
23 Dec 2023	8:00 PM	SSW	1.6	
23 Dec 2023	9:00 PM	SSW	2.0	
23 Dec 2023	10:00 PM	SSW	2.3	

December 2023					
	Wind Speed and Directions				
Date Time Direction Wind Speed m					
23 Dec 2023	11:00 PM	SSW	1.7		
24 Dec 2023	12:00 AM	SSW	1.7		
24 Dec 2023	1:00 AM	S	1.4		
24 Dec 2023	2:00 AM	S	1.6		
24 Dec 2023	3:00 AM	S	1.1		
24 Dec 2023	4:00 AM	SSW	1.4		
24 Dec 2023	5:00 AM	SW	1.1		
24 Dec 2023	6:00 AM	S	0.6		
24 Dec 2023	7:00 AM	S	0.8		
24 Dec 2023	8:00 AM	SSW	1.6		
24 Dec 2023	9:00 AM	S	2.2		
24 Dec 2023	10:00 AM	SSW	2.0		
24 Dec 2023	11:00 AM	SSE	3.5		
24 Dec 2023	12:00 PM	SSE	3.0		
24 Dec 2023	1:00 PM	S	3.0		
24 Dec 2023	2:00 PM	S	2.4		
24 Dec 2023	3:00 PM	S	2.7		
24 Dec 2023	4:00 PM	SSE	2.6		
24 Dec 2023	5:00 PM	S	1.7		
24 Dec 2023	6:00 PM	S	2.3		
24 Dec 2023	7:00 PM	SSW	1.4		
24 Dec 2023	8:00 PM	S	1.0		
24 Dec 2023	9:00 PM	S	0.5		
24 Dec 2023	10:00 PM	SSE	1.4		
24 Dec 2023	11:00 PM	S	0.8		
25 Dec 2023	12:00 AM	S	1.3		
25 Dec 2023	1:00 AM	SW	1.4		
25 Dec 2023	2:00 AM	S	1.4		
25 Dec 2023	3:00 AM	S	1.4		

December 2023						
	Wind Speed and Directions					
Date						
25 Dec 2023	4:00 AM	SSW	1.2			
25 Dec 2023	5:00 AM	S	1.5			
25 Dec 2023	6:00 AM	SSW	0.9			
25 Dec 2023	7:00 AM	S	1.4			
25 Dec 2023	8:00 AM	SSW	2.0			
25 Dec 2023	9:00 AM	S	2.4			
25 Dec 2023	10:00 AM	S	2.1			
25 Dec 2023	11:00 AM	S	1.8			
25 Dec 2023	12:00 PM	S	2.0			
25 Dec 2023	1:00 PM	S	1.8			
25 Dec 2023	2:00 PM	SSE	1.6			
25 Dec 2023	3:00 PM	S	1.5			
25 Dec 2023	4:00 PM	SSE	1.1			
25 Dec 2023	5:00 PM	ESE	0.1			
25 Dec 2023	6:00 PM	SE	0.0			
25 Dec 2023	7:00 PM	SSE	0.2			
25 Dec 2023	8:00 PM	S	0.0			
25 Dec 2023	9:00 PM	SSE	0.1			
25 Dec 2023	10:00 PM	SE	0.0			
25 Dec 2023	11:00 PM	S	0.0			
26 Dec 2023	12:00 AM	S	0.1			
26 Dec 2023	1:00 AM	SSE	0.1			
26 Dec 2023	2:00 AM	SSE	0.0			
26 Dec 2023	3:00 AM	SSE	0.4			
26 Dec 2023	4:00 AM	SE	0.0			
26 Dec 2023	5:00 AM	S	0.4			
26 Dec 2023	6:00 AM	SE	0.1			
26 Dec 2023	7:00 AM	S	0.1			
26 Dec 2023	8:00 AM	SSE	0.7			

December 2023					
	Wind Speed and Directions				
Date Time Direction Wind Speed m					
26 Dec 2023	9:00 AM	SSW	1.4		
26 Dec 2023	10:00 AM	SSW	1.9		
26 Dec 2023	11:00 AM	S	2.0		
26 Dec 2023	12:00 PM	SSE	2.0		
26 Dec 2023	1:00 PM	S	1.3		
26 Dec 2023	2:00 PM	S	1.1		
26 Dec 2023	3:00 PM	SSW	0.7		
26 Dec 2023	4:00 PM	SSW	0.6		
26 Dec 2023	5:00 PM	E	0.5		
26 Dec 2023	6:00 PM	S	0.2		
26 Dec 2023	7:00 PM	SSE	0.0		
26 Dec 2023	8:00 PM	SE	0.0		
26 Dec 2023	9:00 PM	SE	0.0		
26 Dec 2023	10:00 PM	S	0.0		
26 Dec 2023	11:00 PM	SSE	0.0		
27 Dec 2023	12:00 AM	SE	0.0		
27 Dec 2023	1:00 AM	SSE	0.1		
27 Dec 2023	2:00 AM	SSE	0.1		
27 Dec 2023	3:00 AM	SE	0.0		
27 Dec 2023	4:00 AM	SSE	0.0		
27 Dec 2023	5:00 AM	SE	0.0		
27 Dec 2023	6:00 AM	SSE	0.1		
27 Dec 2023	7:00 AM	SE	0.0		
27 Dec 2023	8:00 AM	SSE	0.2		
27 Dec 2023	9:00 AM	SSE	0.5		
27 Dec 2023	10:00 AM	S	1.3		
27 Dec 2023	11:00 AM	SSW	1.3		
27 Dec 2023	12:00 PM	S	1.5		
27 Dec 2023	1:00 PM	S	1.4		

December 2023					
	Wind Speed and Directions				
Date	Time	Direction	Wind Speed m-s		
27 Dec 2023	2:00 PM	S	0.6		
27 Dec 2023	3:00 PM	SE	0.9		
27 Dec 2023	4:00 PM	ESE	0.6		
27 Dec 2023	5:00 PM	S	0.7		
27 Dec 2023	6:00 PM	SSE	0.2		
27 Dec 2023	7:00 PM	SE	0.2		
27 Dec 2023	8:00 PM	SSW	0.4		
27 Dec 2023	9:00 PM	S	0.2		
27 Dec 2023	10:00 PM	SE	0.3		
27 Dec 2023	11:00 PM	SE	0.0		
28 Dec 2023	12:00 AM	SE	0.1		
28 Dec 2023	1:00 AM	SSE	0.4		
28 Dec 2023	2:00 AM	S	0.5		
28 Dec 2023	3:00 AM	S	0.2		
28 Dec 2023	4:00 AM	SE	0.3		
28 Dec 2023	5:00 AM	SSE	0.1		
28 Dec 2023	6:00 AM	SSW	0.2		
28 Dec 2023	7:00 AM	S	0.2		
28 Dec 2023	8:00 AM	SSW	0.5		
28 Dec 2023	9:00 AM	S	0.4		
28 Dec 2023	10:00 AM	S	1.3		
28 Dec 2023	11:00 AM	SSW	1.4		
28 Dec 2023	12:00 PM	SSE	1.3		
28 Dec 2023	1:00 PM	SSE	1.1		
28 Dec 2023	2:00 PM	SSE	1.0		

	December 2023			
Wind Speed and Directions				
Date	Time	Direction	Wind Speed m-s	
28 Dec 2023	3:00 PM	SSE	0.8	
28 Dec 2023	4:00 PM	Е	1.0	
28 Dec 2023	5:00 PM	Е	0.4	
28 Dec 2023	6:00 PM	SSW	0.3	
28 Dec 2023	7:00 PM	ESE	0.0	
28 Dec 2023	8:00 PM	SE	0.1	
28 Dec 2023	9:00 PM	SSE	0.1	
28 Dec 2023	10:00 PM	SSW	0.0	
28 Dec 2023	11:00 PM	ESE	0.1	
29 Dec 2023	12:00 AM	SSE	0.0	
29 Dec 2023	1:00 AM	S	0.4	
29 Dec 2023	2:00 AM	S	0.1	
29 Dec 2023	3:00 AM	S	0.0	
29 Dec 2023	4:00 AM	SSE	0.0	
29 Dec 2023	5:00 AM	SW	0.0	
29 Dec 2023	6:00 AM	S	0.1	
29 Dec 2023	7:00 AM	S	0.0	
29 Dec 2023	8:00 AM	S	0.2	
29 Dec 2023	9:00 AM	S	0.5	
29 Dec 2023	10:00 AM	S	0.9	
29 Dec 2023	11:00 AM	S	0.9	
29 Dec 2023	12:00 PM	SSE	1.1	
29 Dec 2023	1:00 PM	SSE	1.1	
29 Dec 2023	2:00 PM	SE	1.2	
29 Dec 2023	3:00 PM	S	0.9	
29 Dec 2023	4:00 PM	SE	0.8	
29 Dec 2023	5:00 PM	ESE	0.8	
29 Dec 2023	6:00 PM	SSE	0.5	

December 2023			
Wind Speed and Directions			
Date	Time	Direction	Wind Speed m-s
29 Dec 2023	7:00 PM	S	0.4
29 Dec 2023	8:00 PM	SE	0.2
29 Dec 2023	9:00 PM	S	0.3
29 Dec 2023	10:00 PM	SE	0.2
29 Dec 2023	11:00 PM	S	0.2
30 Dec 2023	12:00 AM	S	0.2
30 Dec 2023	1:00 AM	SSE	0.0
30 Dec 2023	2:00 AM	SSE	0.2
30 Dec 2023	3:00 AM	SSE	0.2
30 Dec 2023	4:00 AM	S	0.0
30 Dec 2023	5:00 AM	SSE	0.2
30 Dec 2023	6:00 AM	S	0.4
30 Dec 2023	7:00 AM	S	0.3
30 Dec 2023	8:00 AM	S	0.3
30 Dec 2023	9:00 AM	SSW	1.3
30 Dec 2023	10:00 AM	SSW	1.6
30 Dec 2023	11:00 AM	SSW	1.2
30 Dec 2023	12:00 PM	SSE	1.0
30 Dec 2023	1:00 PM	S	1.0
30 Dec 2023	2:00 PM	SE	0.9
30 Dec 2023	3:00 PM	SSE	1.0
30 Dec 2023	4:00 PM	ESE	1.0
30 Dec 2023	5:00 PM	SE	1.0
30 Dec 2023	6:00 PM	S	0.9
30 Dec 2023	7:00 PM	S	1.0
30 Dec 2023	8:00 PM	S	0.8
30 Dec 2023	9:00 PM	SE	0.1
30 Dec 2023	10:00 PM	S	0.0
30 Dec 2023	11:00 PM	SSE	0.0

December 2023				
	Wind Speed and Directions			
Date	Time	Direction	Wind Speed m-s	
31 Dec 2023	12:00 AM	S	0.0	
31 Dec 2023	1:00 AM	S	0.2	
31 Dec 2023	2:00 AM	S	0.0	
31 Dec 2023	3:00 AM	S	0.4	
31 Dec 2023	4:00 AM	S	0.2	
31 Dec 2023	5:00 AM	SSW	0.0	
31 Dec 2023	6:00 AM	SSE	0.0	
31 Dec 2023	7:00 AM	SSE	0.0	
31 Dec 2023	8:00 AM	S	0.1	
31 Dec 2023	9:00 AM	WSW	0.8	
31 Dec 2023	10:00 AM	SSE	1.5	
31 Dec 2023	11:00 AM	SSW	1.4	
31 Dec 2023	12:00 PM	S	1.0	
31 Dec 2023	1:00 PM	SSW	0.9	
31 Dec 2023	2:00 PM	S	1.0	
31 Dec 2023	3:00 PM	SE	0.9	
31 Dec 2023	4:00 PM	SSE	0.9	
31 Dec 2023	5:00 PM	ESE	0.4	
31 Dec 2023	6:00 PM	SSE	0.1	
31 Dec 2023	7:00 PM	SE	0.0	
31 Dec 2023	8:00 PM	SSE	0.2	
31 Dec 2023	9:00 PM	SE	0.1	
31 Dec 2023	10:00 PM	SSE	0.3	
31 Dec 2023	11:00 PM	S	0.7	

APPENDIX F 24-HOUR TSP MONITORING RESULTS AND GRAPHICAL PRESENTATIONS

Appendix F - 24-hour TSP Impact Monitoring Results

Location CKL1 - Flat 121 Cha Kwo Ling Village

Start Date	Weather	Air Temp.	Atmospheric	Filter W	eight (g)	Particulate	Elapse	e Time	Sampling	Flow Rate	e (m³/min.)	Av. Flow	Total vol.	Conc.	Action Level	Limit Level
Start Date	Condition	(K)	Pressure, Pa (mmHg)	Initial	Final	weight (g)	Initial	Final	Time (hrs.)	Initial	Final	(m ³ /min)	(m ³)	(µg/m ³)	(ua/m3)	(µg/m3)
5-Dec-23	Fine	294.6	763.5	3.6937	3.8917	0.1979	6957.9	6981.9	24.0	1.23	1.23	1.23	1766.1	112.1		
11-Dec-23	Fine	297.5	762.6	3.7316	3.9112	0.1796	6981.9	7005.9	24.0	1.22	1.22	1.22	1758.6	102.1		
16-Dec-23	Fine	289.2	768.0	3.3449	3.4962	0.1514	7005.9	7029.9	24.0	1.23	1.24	1.24	1783.6	84.9	191.0	260.0
22-Dec-23	Cloudy	283.8	773.5	3.3342	3.5367	0.2024	7029.9	7053.9	24.0	1.25	1.25	1.25	1802.1	112.3		
29-Dec-23	Sunny	293.1	765.8	3.3247	3.5323	0.2075	7056.7	7080.7	24.0	1.23	1.23	1.23	1772.0	117.1		
Note:	Bold Italic means A	ction Level exce	edance										Min	84.9		
	Bold Italic with underline means Limit Level exceedance Max 117.1															
	* 24-hr TSP Monitoring at CKL1 was resceduled to 29 Dec 2023 due to the cut off unexpectedly by circuit breaker Average 105.7															

Location CKL2 - Flat 103 Cha Kwo Ling Village

Start Date	Weather	Air Temp.	Atmospheric		eight (g)	Particulate	Elaps	e Time	Sampling	Flow Rate	e (m³/min.)	Av. Flow	Total vol.	Conc.	Action Level	Limit Level
Otan Date	Condition	(K)	Pressure, Pa (mmHg)	Initial	Final	weight (g)	Initial	Final	Time (hrs.)	Initial	Final	(m ³ /min)	(m ³)	(µg/m ³)	(ua/m3)	(µg/m3)
5-Dec-23	Cloudy	294.6	763.5	3.3188	3.5055	0.1867	19414.1	19438.1	24.0	1.22	1.23	1.23	1764.7	105.8		
11-Dec-23	Sunny	297.5	762.6	3.3444	3.5537	0.2093	19438.1	19462.1	24.0	1.22	1.22	1.22	1757.7	119.1		
16-Dec-23	Cloudy	289.2	768.0	3.3490	3.5230	0.1740	19462.1	19486.1	24.0	1.23	1.24	1.24	1780.9	97.7	183.0	260.0
22-Dec-23	Cloudy	283.8	773.5	3.3455	3.5286	0.1831	19486.1	19510.1	24.0	1.25	1.25	1.25	1798.1	101.8		
28-Dec-23	Cloudy	292.8	767.3	3.3372	3.5830	0.2458	19510.2	19534.2	24.0	1.23	1.23	1.23	1772.1	138.7		
Note:	Bold Italic means A	ction Level exce	edance										Min	97.7		
	Bold Italic with und	derline means l	Limit Level exceedance										Max	138.7		

Location KTD1 - Centre of Excellence in Paediatrics (Children's Hospital)

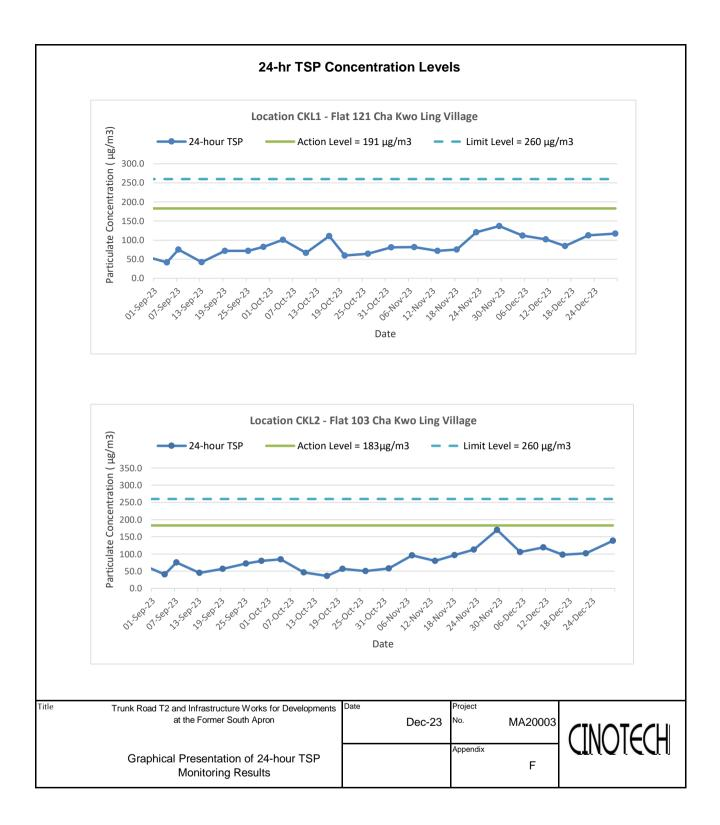
Start Date	Weather	Air Temp.	Atmospheric	Filter W	eight (g)	Particulate	Elapse	e Time	Sampling	Flow Rate	e (m³/min.)	Av. Flow	Total vol.	Conc.	Level	Limit Level
Otan Date	Condition	(K)	Pressure, Pa (mmHg)	Initial	Final	weight (g)	Initial	Final	Time (hrs.)	Initial	Final	(m ³ /min)	(m ³)	(µg/m ³)	(ug/m3)	(µg/m3)
5-Dec-23	Fine	294.6	763.5	3.3495	3.4040	0.0545	18302.2	18326.2	24.0	1.23	1.23	1.23	1768.7	30.8		
11-Dec-23	Sunny	297.5	762.6	3.3632	3.4175	0.0543	18326.2	18350.2	24.0	1.22	1.22	1.22	1761.1	30.8		
16-Dec-23	Fine	289.2	768.0	3.3580	3.4495	0.0915	18350.2	18374.2	24.0	1.24	1.25	1.24	1787.9	51.2	177.0	260.0
22-Dec-23	Cloudy	283.8	773.5	3.3264	3.3962	0.0698	18374.2	18398.2	24.0	1.26	1.26	1.26	1808.2	38.6		
28-Dec-23	Sunny	292.8	767.3	3.3383	3.3894	0.0511	18399.2	18423.2	24.0	1.23	1.23	1.23	1777.4	28.7		
Note:	Bold Italic means A												Min	28.7		
	Bold Italic with und	derline means l	Limit Level exceedance										Max	51.2		
													Average	36.0		

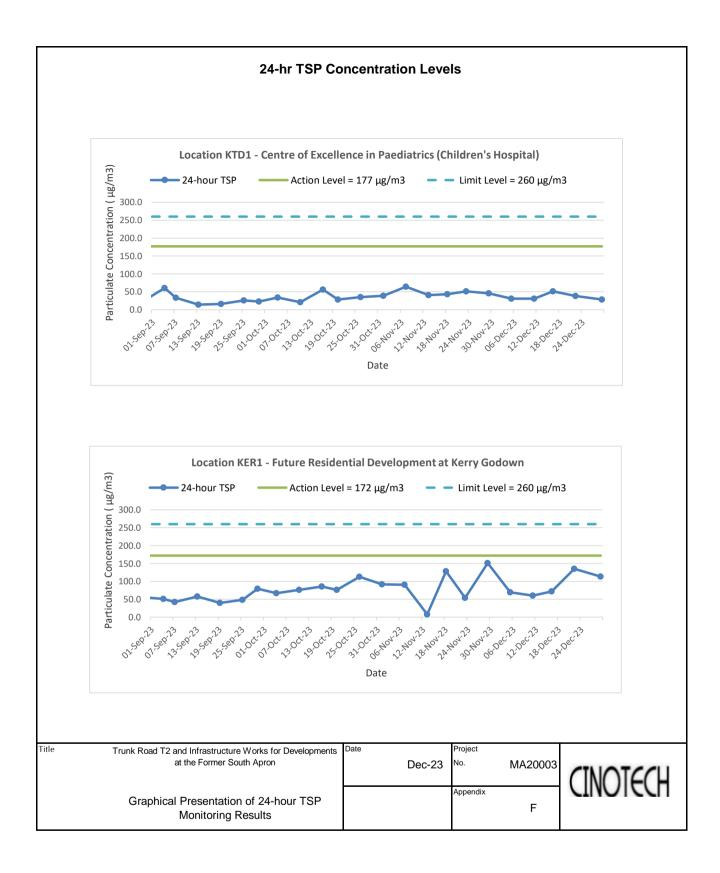
Location KER1 - Future Residential Development at Kerry Godown

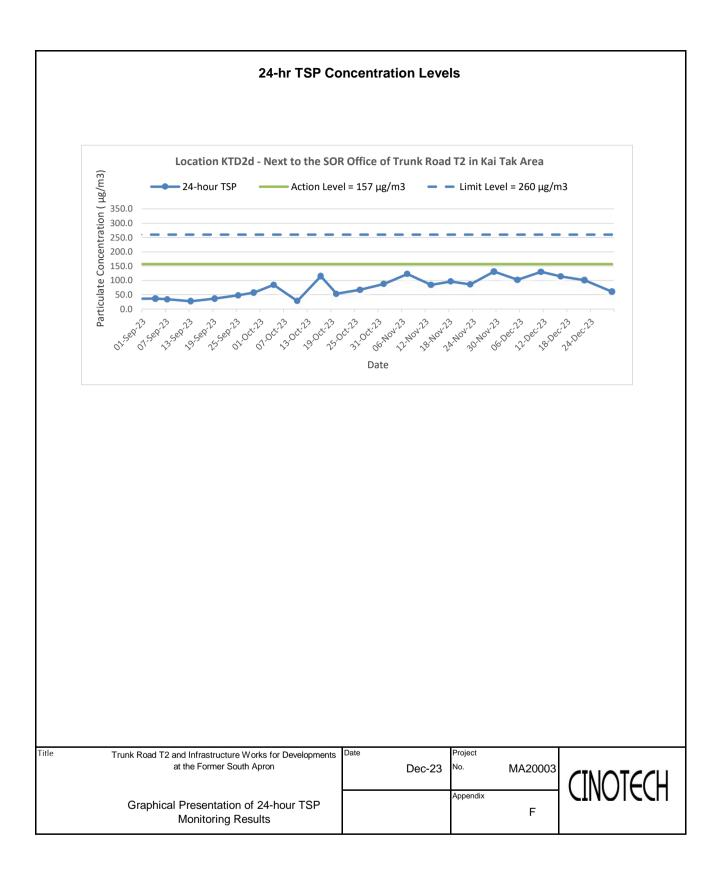
Start Date	Weather	Air Temp.	Atmospheric	Filter W	eight (g)	Particulate	Elapse	e Time	Sampling	Flow Rate	e (m³/min.)	Av. Flow	Total vol.	Conc.	Level	Level
Start Date	Condition	(K)	Pressure, Pa (mmHg)	Initial	Final	weight (g)	Initial	Final	Time (hrs.)	Initial	Final	(m ³ /min)	(m ³)	(µg/m ³)		(na/m3)
5-Dec-23	Fine	294.6	763.5	3.3479	3.4708	0.1229	16103.7	16127.7	24.0	1.23	1.23	1.23	1767.2	69.5		
11-Dec-23	Fine	297.5	762.6	3.3678	3.4737	0.1059	16127.7	16151.7	24.0	1.22	1.22	1.22	1759.7	60.2		
16-Dec-23	Fine	289.2	768.0	3.3433	3.4712	0.1279	16151.7	16175.7	24.0	1.23	1.25	1.24	1786.2	71.6	172.0	260.0
22-Dec-23	Cloudy	283.8	773.5	3.3465	3.5909	0.2444	16175.7	16199.7	24.0	1.25	1.25	1.25	1806.2	135.3		
28-Dec-23	Sunny	292.8	767.3	3.3019	3.5033	0.2014	16201.5	16225.5	24.0	1.23	1.23	1.23	1775.8	113.4		
Note:	Bold Italic means A												Min	60.2		
	Bold Italic with und	derline means l	imit Level exceedance										Max	135.3		
													Average	90.0		

Location KTD2d - Next to the SOR Office of Trunk Road T2 in Kai Tak Area

Start Date	Weather	Air Temp.	Atmospheric		eight (g)	Particulate	Elaps	e Time	Sampling	Flow Rate	(m³/min.)	Av. Flow	Total vol.	Conc.	Level	Level
Otan Date	Condition	(K)	Pressure, Pa (mmHg)	Initial	Final	weight (g)	Initial	Final	Time (hrs.)	Initial	Final	(m ³ /min)	(m ³)	(µg/m ³)		(na/m3)
5-Dec-23	Fine	294.6	763.5	3.6954	3.8752	0.1798	16756.9	16780.9	24.0	1.23	1.23	1.23	1765.0	101.9		
11-Dec-23	Fine	297.5	762.6	3.3523	3.5806	0.2282	16780.9	16804.9	24.0	1.22	1.22	1.22	1757.2	129.9		
16-Dec-23	Fine	289.2	768.0	3.3400	3.5432	0.2032	16804.9	16828.9	24.0	1.23	1.24	1.24	1782.9	114.0	157.0	260.0
22-Dec-23	Cloudy	283.8	773.5	3.3278	3.5097	0.1819	16828.9	16852.9	24.0	1.25	1.25	1.25	1801.9	101.0		
28-Dec-23	Sunny	292.8	767.3	3.3158	3.4236	0.1078	16853.7	16877.7	24.0	1.23	1.23	1.23	1773.2	60.8		
Note:	Bold Italic means A												Min	60.8		
	Bold Italic with und	derline means l	Limit Level exceedance										Max	129.9		
													Average	101.5		







APPENDIX G COPIES OF CALIBRATION CERTIFICATES FOR NOISE MONITORING

Rm 1904, Technology Park 18 On Lai Street, Shatin

NT, Hong Kong

Tel: +852 3841 4388 Website: https://www.hpct.com.hk



Report No. : 00372 Issue Date : 02 May 2023

Application No. : HP00246

Certificate of Calibration

Applicant : Cinotech Consultants Limited

RM 1710, Technology Park,

18 On Lai Street,

Shatin, N.T., Hong Kong

Sample Description : Submitted equipment stated to be Integrating Sound Level Meter.

Equipment No.: : N-12-03

Manufacturer: : BSWA Technology

Other information : Mo

Model No.	BSWA 308
Serial No.	570188
Microphone No.	570608

Date Received : 02 May 2023

Test Period : 02 May 2023 to 02 May 2023

Test Requested : Performance checking for Sound Level Meter

Test Method : The Sound Level Calibrator has been calibrated in accordance with the

documented procedures and using standard and instrument which are

recommended by the manufacturer, or equivalent.

Test conditions : Room Temperature: 22-25 degree Celsius

Relative Humidity: 35-70%

Test Result : Refer to the test result(s) on page 2.

Remark: 1. Information of the sample description provided by the Applicant.

2. The result(s) relate only to the items tested or calibrated.

For and on behalf of HIGH PRECISION CHEMICAL TESTING LIMITED

Rm 1904, Technology Park 18 On Lai Street, Shatin

NT, Hong Kong

Tel: +852 3841 4388 Website: https://www.hpct.com.hk



Report No. : 00372 | Issue Date : 02 May 2023

Application No. : HP00246

Certificate of Calibration

Measuring equipment

Description	Sound Calibrator
Manufacturer	Brüel & Kjær
Model No.	TYPE 4231
Serial No.	2326353
Equipment No.	N-02-01

Test Result

Reference value, dB	Indication value, dB	Deviation, dB	Allowed deviation, dB
94.0	94.1	+ 0.1	± 1.5
114.0	114.2	+ 0.2	± 1.5

Note

- : 1. "Instrument Readings" presents the figures shown on item under calibration / checking regardless of equipment precision or significant figures.
 - 2. The indication value was obtained from the average of ten replicated measurement.

Rm 1904, Technology Park 18 On Lai Street, Shatin

NT, Hong Kong

Tel: +852 3841 4388 Website: https://www.hpct.com.hk



Report No. : 00361 | Issue Date : 30 Mar 2023

Application No. : HP00236

Certificate of Calibration

Applicant : Cinotech Consultants Limited

RM 1710, Technology Park,

18 On Lai Street,

Shatin, N.T., Hong Kong

Sample Description : Submitted equipment stated to be Integrating Sound Level Meter.

Equipment No.: : N-12-04

Manufacturer: : BSWA Technology

Other information : N

Model No.	BSWA 308
Serial No.	580238
Microphone No.	570605

Date Received : 27 Mar 2023

Test Period : 28 Mar 2023 to 28 Mar 2023

Test Requested : Performance checking for Sound Level Meter

Test Method : The Sound Level Calibrator has been calibrated in accordance with the

documented procedures and using standard and instrument which are

recommended by the manufacturer, or equivalent.

Test conditions : Room Temperature: 22-25 degree Celsius

Relative Humidity: 35-70%

Test Result : Refer to the test result(s) on page 2.

Remark: 1. Information of the sample description provided by the Applicant.

2. The result(s) relate only to the items tested or calibrated.

For and on behalf of HIGH PRECISION CHEMICAL TESTING LIMITED

Rm 1904, Technology Park 18 On Lai Street, Shatin

NT, Hong Kong

Tel: +852 3841 4388 Website: https://www.hpct.com.hk



Report No. : 00361 Issue Date : 30 Mar 2023

Application No. : HP00236

Certificate of Calibration

Measuring equipment

Description	Sound Calibrator
Manufacturer	Brüel & Kjær
Model No.	TYPE 4231
Serial No.	2326353
Equipment No.	N-02-01

Test Result

Reference value, dB	Indication value, dB	Deviation, dB	Allowed deviation, dB
94.0	94.2	+ 0.2	± 1.5
114.0	114.3	+ 0.3	± 1.5

Note

- : 1. "Instrument Readings" presents the figures shown on item under calibration / checking regardless of equipment precision or significant figures.
 - 2. The indication value was obtained from the average of ten replicated measurement.

Rm 1904, Technology Park 18 On Lai Street, Shatin

NT, Hong Kong

Tel: +852 3841 4388 Website: https://www.hpct.com.hk



Application No. : HP00305

Certificate of Calibration

Applicant : Cinotech Consultants Limited

RM 1710, Technology Park,

18 On Lai Street,

Shatin, N.T., Hong Kong

Sample Description : Submitted equipment stated to be Integrating Sound Level Meter.

Equipment No.: : N-12-06

Manufacturer: : BSWA Technology

Other information :

Model No.	BSWA 308
Serial No.	580156
Microphone No.	580804

Date Received : 06 Sep 2023

Test Period : 07 Sep 2023 to 07 Sep 2023

Test Requested : Performance checking for Sound Level Meter

Test Method : The Sound Level Calibrator has been calibrated in accordance with the

documented procedures and using standard and instrument which are

recommended by the manufacturer, or equivalent.

Test conditions : Room Temperature: 22-25 degree Celsius

Relative Humidity: 35-70%

Test Result : Refer to the test result(s) on page 2.

Remark: 1. Information of the sample description provided by the Applicant.

2. The result(s) relate only to the items tested or calibrated.

For and on behalf of HIGH PRECISION CHEMICAL TESTING LIMITED

Rm 1904, Technology Park 18 On Lai Street, Shatin

NT, Hong Kong

Tel: +852 3841 4388 Website: https://www.hpct.com.hk



Application No. : HP00305

Certificate of Calibration

Measuring equipment

Description	Sound Calibrator	
Manufacturer	Brüel & Kjær	
Model No.	TYPE 4231	
Serial No.	2326353	
Equipment No.	N-02-01	

Test Result

Reference value, dB	Indication value, dB	Deviation, dB	Allowed deviation, dB
94.0	94.1	+ 0.1	± 1.5
114.0	114.1	+ 0.1	± 1.5

Note

- : 1. "Instrument Readings" presents the figures shown on item under calibration / checking regardless of equipment precision or significant figures.
 - 2. The indication value was obtained from the average of ten replicated measurement.

Rm 1904, Technology Park 18 On Lai Street, Shatin

NT, Hong Kong

Tel: +852 3841 4388 Website: https://www.hpct.com.hk



Report No. : 00370 Issue Date : 02 May 2023

Application No. : HP00242

Certificate of Calibration

Applicant : Cinotech Consultants Limited

RM 1710, Technology Park,

18 On Lai Street,

Shatin, N.T., Hong Kong

Sample Description : Submitted equipment stated to be Integrating Sound Level Meter.

Equipment No.: : SN-01-01

Manufacturer: : SVANTEK

Other information : | Model No. | SVAN 979

Serial No. 27189
Microphone No. 25202

Date Received : 02 May 2023

Test Period : 02 May 2023 to 02 May 2023

Test Requested : Performance checking for Sound Level Meter

Test Method : The Sound Level Calibrator has been calibrated in accordance with the

documented procedures and using standard and instrument which are

recommended by the manufacturer, or equivalent.

Test conditions : Room Temperature: 22-25 degree Celsius

Relative Humidity: 35-70%

Test Result : Refer to the test result(s) on page 2.

Remark: 1. Information of the sample description provided by the Applicant.

2. The result(s) relate only to the items tested or calibrated.

For and on behalf of HIGH PRECISION CHEMICAL TESTING LIMITED

Rm 1904, Technology Park 18 On Lai Street, Shatin

NT, Hong Kong

Tel: +852 3841 4388 Website: https://www.hpct.com.hk



Report No. : 00370 Issue Date : 02 May 2023

Application No. : HP00242

Certificate of Calibration

Measuring equipment

Description	Sound Calibrator
Manufacturer	Brüel & Kjær
Model No.	TYPE 4231
Serial No.	2326353
Equipment No.	N-02-01

Test Result

Reference value, dB	Indication value, dB	Deviation, dB	Allowed deviation, dB
94.0	93.9	- 0.1	± 1.5
114.0	114.0	± 0.0	± 1.5

Note

- : 1. "Instrument Readings" presents the figures shown on item under calibration / checking regardless of equipment precision or significant figures.
 - 2. The indication value was obtained from the average of ten replicated measurement.

Rm 1904, Technology Park 18 On Lai Street, Shatin

NT, Hong Kong

Tel: +852 3841 4388 Website: https://www.hpct.com.hk



Report No. : 00380 Issue Date : 10 May 2023

Application No. : HP00252

Certificate of Calibration

Applicant : Cinotech Consultants Limited

RM 1710, Technology Park,

18 On Lai Street,

Shatin, N.T., Hong Kong

Sample Description : Submitted equipment stated to be Sound Level Calibrator.

Equipment No.: : N-13-03

Manufacturer: : SOUNDTEK

Other information : Model No. ST-120

| Serial No. | 181001637

Date Received : 09 May 2023

Test Period : 09 May 2023 to 09 May 2023

Test Requested : Performance checking for Sound Level Calibrator

Test Method : The Sound Level Meter and Calibrator has been calibrated in accordance with

the documented procedures and using standard and instrument which are

recommended by the manufacturer, or equivalent.

Test conditions : Room Temperature: 22-25 degree Celsius

Relative Humidity: 35-70%

Test Result : Refer to the test result(s) on page 2.

Remark : 1. Information of the sample description provided by the Applicant.

2. The result(s) relate only to the items tested or calibrated.

For and on behalf of HIGH PRECISION CHEMICAL TESTING LIMITED

Rm 1904, Technology Park 18 On Lai Street, Shatin

NT, Hong Kong

Tel: +852 3841 4388 Website: https://www.hpct.com.hk



Report No. : 00380 Issue Date : 10 May 2023

Application No. : HP00252

Certificate of Calibration

Measuring equipment

Description	Sound Calibrator
Manufacturer	Brüel & Kjær
Model No.	TYPE 4231
Serial No.	2326353
Equipment No.	N-02-01

Description	Sound Meter	
Manufacturer	BSWA Technology	
Model No.	BSWA 308	
Serial No.	570183	
Microphone No.	570605	
Equipment No.	N-12-01	

Test Result

Reference value, dB	Indication value, dB	Deviation, dB	Allowed deviation, dB
94.0	94.1	+ 0.1	± 0.3
114.0	114.2	+ 0.2	± 0.5

Note

- : 1. "Instrument Readings" presents the figures shown on item under calibration / checking regardless of equipment precision or significant figures.
 - 2. The indication value was obtained from the average of ten replicated measurement.

Rm 1904, Technology Park 18 On Lai Street, Shatin

NT, Hong Kong

Tel: +852 3841 4388 Website: https://www.hpct.com.hk



Report No. : 00396 Issue Date : 02 Aug 2023

Application No. : HP00278

Certificate of Calibration

Applicant : Cinotech Consultants Limited

RM 1710, Technology Park,

18 On Lai Street,

Shatin, N.T., Hong Kong

Sample Description : Submitted equipment stated to be Sound Level Calibrator.

Equipment No.: : N-13-02

Manufacturer: : SOUNDTEK

Other information : | Model No. | ST-120

Serial No. 181001636

Date Received : 01 Aug 2023

Test Period : 01 Aug 2023 to 01 Aug 2023

Test Requested : Performance checking for Sound Level Calibrator

Test Method : The Sound Level Meter and Calibrator has been calibrated in accordance with

the documented procedures and using standard and instrument which are

recommended by the manufacturer, or equivalent.

Test conditions : Room Temperature: 22-25 degree Celsius

Relative Humidity: 35-70%

Test Result : Refer to the test result(s) on page 2.

Remark : 1. Information of the sample description provided by the Applicant.

2. The result(s) relate only to the items tested or calibrated.

For and on behalf of HIGH PRECISION CHEMICAL TESTING LIMITED

Lee Wai Kit Laboratory Manager

Page 1 of 2

Rm 1904, Technology Park 18 On Lai Street, Shatin

NT, Hong Kong

Tel: +852 3841 4388 Website: https://www.hpct.com.hk



Report No. : 00396 | Issue Date : 02 Aug 2023

Application No. : HP00278

Certificate of Calibration

Measuring equipment

Description	Sound Calibrator
Manufacturer	Brüel & Kjær
Model No.	TYPE 4231
Serial No.	2326353
Equipment No.	N-02-01

Description	Sound Meter
Manufacturer	SVANTEK
Model No.	SVAN 977
Serial No.	92677
Microphone No.	10352
Equipment No.	N-14-01

Test Result

Reference value, dB	Indication value, dB	Deviation, dB	Allowed deviation, dB
94.0	94.1	+ 0.1	± 0.3
114.0	114.3	+ 0.3	± 0.5

Note

- : 1. "Instrument Readings" presents the figures shown on item under calibration / checking regardless of equipment precision or significant figures.
 - 2. The indication value was obtained from the average of ten replicated measurement.

Rm 1904, Technology Park 18 On Lai Street, Shatin

NT, Hong Kong

Tel: +852 3841 4388 Website: https://www.hpct.com.hk



Report No. : 00373 Issue Date : 09 May 2023

Application No. : HP00247

Certificate of Calibration

Applicant : Cinotech Consultants Limited

RM 1710, Technology Park,

18 On Lai Street,

Shatin, N.T., Hong Kong

Sample Description : Submitted equipment stated to be Sound Level Calibrator.

Equipment No.: : N-09-02

Manufacturer: : SVANTEK

Other information : Model No. SV 30A

Serial No. 10965

Date Received : 05 May 2023

Test Period : 08 May 2023 to 08 May 2023

Test Requested : Performance checking for Sound Level Calibrator

Test Method : The Sound Level Meter and Calibrator has been calibrated in accordance with

the documented procedures and using standard and instrument which are

recommended by the manufacturer, or equivalent.

Test conditions : Room Temperature: 22-25 degree Celsius

Relative Humidity: 35-70%

Test Result : Refer to the test result(s) on page 2.

Remark : 1. Information of the sample description provided by the Applicant.

2. The result(s) relate only to the items tested or calibrated.

For and on behalf of HIGH PRECISION CHEMICAL TESTING LIMITED

Rm 1904, Technology Park 18 On Lai Street, Shatin

NT, Hong Kong

Tel: +852 3841 4388 Website: https://www.hpct.com.hk



Report No. : 00373 | Issue Date : 09 May 2023

Application No. : HP00247

Certificate of Calibration

Measuring equipment

Description	Sound Calibrator
Manufacturer	Brüel & Kjær
Model No.	TYPE 4231
Serial No.	2326353
Equipment No.	N-02-01

Description	Sound Meter
Manufacturer	BSWA Technology
Model No.	BSWA 308
Serial No.	570183
Microphone No.	590073
Equipment No.	N-12-01

Test Result

Reference value, dB	ence value, dB Indication value, dB		Allowed deviation, dB
94.0	94.2	+ 0.2	± 0.3
114.0	114.3	+ 0.3	± 0.5

Note

- : 1. "Instrument Readings" presents the figures shown on item under calibration / checking regardless of equipment precision or significant figures.
 - 2. The indication value was obtained from the average of ten replicated measurement.

APPENDIX H NOISE MONITORING RESULTS AND GRAPHICAL PRESENTATIONS

Appendix H - Noise Monitoring Results

(0700-1900 hrs on Normal Weekdays)

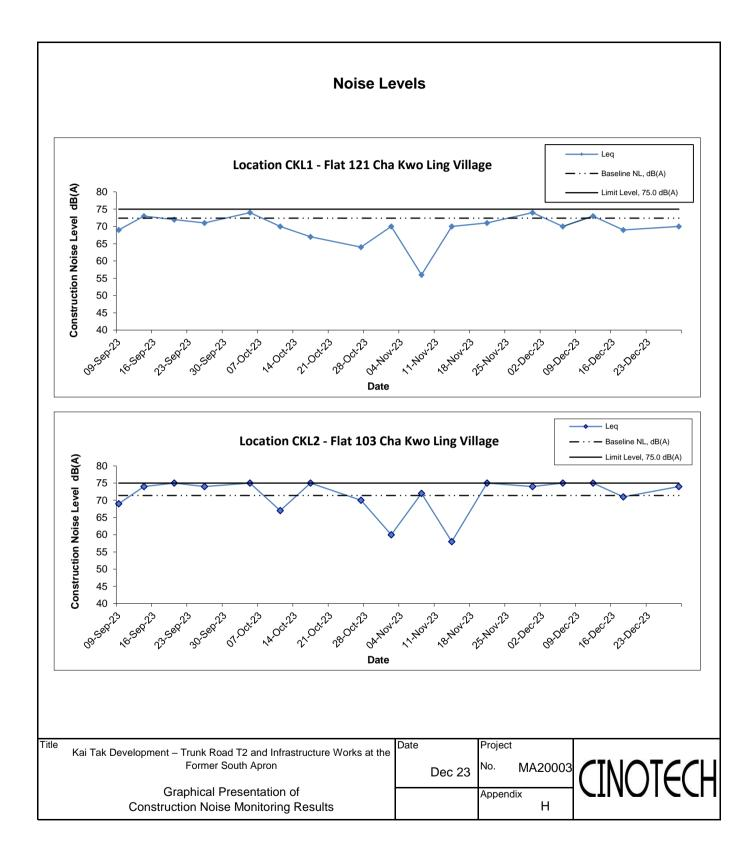
Location CKL1 - Flat 121 Cha Kwo Ling Village										
				Unit: dB						
Date	Date Time Weather	Weather	Measured Noise Level			Baseline Level	Construction Noise Level			
Date		VVCatrici								
			L _{eq}	L ₁₀	L ₉₀	L _{eq}	L _{eq}			
6-Dec-23	9:47	Drizzle	74.5	78.0	66.6	72.4	70			
12-Dec-23	9:58	Sunny	75.7	79.6	66.0	72.4	73			
18-Dec-23	17:00	Drizzle	69.0	71.6	65.0	72.4	69 Measured ≤ Baseline			
29-Dec-23	15:20	Sunny	74.2	77.4	62.0	72.4	70			

Location CKL2 - Flat 103 Cha Kwo Ling Village									
				Unit: dB					
Date Time	Weather	Measured Noise Level			Baseline Level	Construction Noise Level			
			L _{eq}	L ₁₀	L 90	L _{eq}	L _{eq}		
6-Dec-23	10:19	Drizzle	76.5	80.1	67.0	71.4	75		
12-Dec-23	10:36	Sunny	76.5	80.0	66.7	71.4	75		
18-Dec-23	16:33	Drizzle	70.6	74.3	67.8	71.4	70.6 Measured ≤ Baseline		
29-Dec-23	16:39	Fine	76.1	79.7	65.3	71.4	74		

Location KTD1 - Centre of Excellence in Paediatrics (Rooftop of Children's Hospital)								
			Unit: dB (A) (30-min)					
Date Time	Weather	Measured Noise Level			Baseline Level	Construction Noise Level		
			L _{eq}	L ₁₀	L 90	L _{eq}	L _{eq}	
6-Dec-23	9:00	Drizzle	69.2	69.9	67.1	78.0	69.2 Measured ≤ Baseline	
12-Dec-23	13:02	Sunny	69.1	70.6	67.1	78.0	69.1 Measured ≦ Baseline	
18-Dec-23	14:50	Drizzle	68.5	70.1	68.0	78.0	68.5 Measured ≦ Baseline	
29-Dec-23	11:12	Sunny	71.1	74.1	66.8	78.0	71.1 Measured ≦ Baseline	

Location KER1 - Future Residential Development at Kerry Godown									
			Unit: dB (A) (30-min)						
Date Time	Weather	Measured Noise Level			Baseline Level	Construction Noise Level			
			L _{eq}	L ₁₀	L 90	L _{eq}	L _{eq}		
6-Dec-23	13:55	Fine	65.9	68.5	61.8	65.0	59		
12-Dec-23	13:50	Fine	68.3	70.9	63.8	65.0	66		
18-Dec-23	15:42	Drizzle	69.3	70.0	66.0	65.0	67		
29-Dec-23	12:57	Sunny	69.4	72.7	62.9	65.0	67		

Location KTD2d - Next to the SOR Office of Trunk Road T2 in Kai Tak Area									
			Unit: dB (A) (30-min)						
Date Time	Weather	Measured Noise Level			Baseline Level	Construction Noise Level			
			L _{eq}	L ₁₀	L 90	L _{eq}	L _{eq}		
6-Dec-23	11:36	Fine	65.5	68.0	62.0	64.0	60		
12-Dec-23	11:34	Sunny	65.1	66.8	60.0	64.0	59		
18-Dec-23	13:48	Drizzle	62.4	64.9	61.3	64.0	62 Measured ≤ Baseline		
29-Dec-23	10:02	Sunny	65.1	68.6	59.2	64.0	59		



Noise Levels Location KTD1 - Centre of Excellence in Paediatrics Baseline NL. dB(A) (Children's Hospital) Limit Level, 75.0 dB(A) Construction Noise Level dB(A) 80 75 70 65 60 55 50 45 40 5.28x.55 VA-OCTUZO 01.00tr23 Date Location KTD2d - Next to the SOR Office of Trunk Road T2 in Kai Tak Area Limit Level, 75.0 dB(A) Construction Noise Level dB(A) 90 85 80 75 70 60 55 50 45 40 OB LOS COLO **Location KER1 - Future Residential Development at Kerry** Baseline NL. dB(A) Godown Limit Level, 75.0 dB(A) Construction Noise Level dB(A) 80 75 70 65 60 55 50 45 40 Date Project Kai Tak Development - Trunk Road T2 and Infrastructure Works at the Former South Apron MA20003 Dec 23 Graphical Presentation of Appendix Н Construction Noise Monitoring Results

APPENDIX I SITE AUDIT SUMMARY

Contract No. ED/2018/04

Environmental Team for Trunk Road T2 and Infrastructure Works at the Former South Apron

Checklist Reference Number	231207
Date	7 December 2023 (Thursday)
Time	09:20 – 12:00

Ref. No.	Non-Compliance	Related Item No.
-	None identified	-

Ref. No.	Remarks/Observations	Related Item No.
	B. Water Quality	
	No environmental deficiency was identified during site inspection.	
	C. Air Quality	
	No environmental deficiency was identified during site inspection.	
	D. Construction Noise Impact	
	• No environmental deficiency was identified during site inspection.	
	E. Waste/Chemical Management	
	No environmental deficiency was identified during site inspection.	
	F. Visual and Landscape	
	No environmental deficiency was identified during site inspection.	
	G. Permits/Licences	
	No environmental deficiency was identified during site inspection.	
	H. Marine Ecology	
	No environmental deficiency was identified during site inspection.	
	I. Others	
	• Follow up on the previous session (Ref No.:231130), all the items have been rectified.	

	Name	Signature	Date
Recorded by	Alex Ng	Mr	7 December 2023
Checked by	Karina Chan	Zalle	8 December 2023

Environmental Team for Trunk Road T2 and Infrastructure Works at the Former South Apron

Checklist Reference Number	231214
Date	14 December 2023 (Thursday)
Time	09:20 – 12:00

Ref. No.	Non-Compliance	Related Item No.
-	None identified	-

Ref. No.	Remarks/Observations	Related Item No.
	B. Water Quality	
	No environmental deficiency was identified during site inspection.	
	C. Air Quality	
231214-R2	• The open cement bags should be removed or covered when not in used. (WVB).	C9
	D. Construction Noise Impact	
	• No environmental deficiency was identified during site inspection.	
	E. Waste/Chemical Management	
231214-R1	Drip tray should be provided for chemical containers to prevent chemical leakage.	E9
	F. Visual and Landscape	
	• No environmental deficiency was identified during site inspection.	
	G. Permits/Licences	
	No environmental deficiency was identified during site inspection.	
İ	H. Marine Ecology	
	 No environmental deficiency was identified during site inspection. 	
	I. Others	
1	• Follow up on the previous session (Ref No.:231207), all the items have been rectified.	

	Name	Signature	Date
Recorded by	Alex Ng	Als	14 December 2023
Checked by	Karina Chan	Zall	15 December 2023

Environmental Team for Trunk Road T2 and Infrastructure Works at the Former South Apron

Checklist Reference Number	231221
Date	21 December 2023 (Thursday)
Time	09:20 – 12:00

Ref. No.	Non-Compliance	Related Item No.
-	None identified	-

Ref. No.	Remarks/Observations	Related Item No.
	B. Water Quality	
	No environmental deficiency was identified during site inspection.	
	C. Air Quality	
	No environmental deficiency was identified during site inspection.	
	D. Construction Noise Impact	
	No environmental deficiency was identified during site inspection.	
	E. Waste/Chemical Management	
231221-R1	• Drip tray should be provided for chemical containers to prevent leakage. (Near entrance of WVB Basement Level 1)	E9
	F. Visual and Landscape	
	No environmental deficiency was identified during site inspection.	
	G. Permits/Licences	
	No environmental deficiency was identified during site inspection.	
	H. Marine Ecology	
	No environmental deficiency was identified during site inspection.	
	I. Others	
	• Follow up on the previous session (Ref No.:231214), all the items have been rectified.	

	Name	Signature	Date
Recorded by	Eric Hung		21 December 2023
Checked by	Karina Chan	Zalle	22 December 2023

Contract No. ED/2018/04

Environmental Team for Trunk Road T2 and Infrastructure Works at the Former South Apron

Checklist Reference Number	231228
Date	28 December 2023 (Thursday)
Time	09:20 – 12:00

Ref. No.	Non-Compliance	Related Item No.
-	None identified	-

Ref. No.	Remarks/Observations	Related Item No.
	B. Water Quality	
	No environmental deficiency was identified during site inspection.	
	C. Air Quality	
	No environmental deficiency was identified during site inspection.	
	D. Construction Noise Impact	
	No environmental deficiency was identified during site inspection.	
	E. Waste/Chemical Management	
	No environmental deficiency was identified during site inspection.	
	F. Visual and Landscape	
	No environmental deficiency was identified during site inspection.	
	G. Permits/Licences	
	No environmental deficiency was identified during site inspection.	
	H. Marine Ecology	
	No environmental deficiency was identified during site inspection.	
	I. Others	
	• Follow up on the previous session (Ref No.:231221), all the items have been rectified.	

	Name	Signature	Date
Recorded by	Alex Ng	Mr	28 December 2023
Checked by	Karina Chan	Zalle	29 December 2023

Contract No. ED/2020/03

Environmental Team for Trunk Road T2 - Traffic Control and Surveillance System (TCSS) and **Associated Works**

Checklist Reference Number	231215
Date	15 December 2023 (Friday)
Time	09:30 – 12:00

Ref. No.	Non-Compliance	Related Item No.
-	None identified	_

Ref. No.	Remarks/Observations	Related Item No.
	B. Water Quality	
	No environmental deficiency was identified during site inspection.	
	C. Air Quality	
	No environmental deficiency was identified during site inspection.	
	D. Construction Noise Impact	
	No environmental deficiency was identified during site inspection.	
	E. Waste/Chemical Management	
	No environmental deficiency was identified during site inspection.	
	F. Visual and Landscape	
	No environmental deficiency was identified during site inspection.	
	G. Permits/Licences	
	No environmental deficiency was identified during site inspection	
	I. Others	
	• Follow up on the previous session (Ref No.:231117), no major environmental deficiency was	
	identified during site inspection.	

	Name	Signature	Date
Recorded by	Alex Ng	Als	15 December 2023
Checked by	Karina Chan	Zalle	16 December 2023

APPENDIX J EVENT AND ACTION PLANS

Table J-1 Event/Action Plan for Air Construction Dust Monitoring

Table J-1	Event/Action Figure 101 Air Construction Dust Wountering			
Event		Ac	tion	
Event	ET	IEC	ER	Contractor
Action Level				
1. Exceedance for	1. Identify source, investigate	Check monitoring data	1. Notify Contractor.	1. Rectify any unacceptable
one sample	the causes of complaint and	submitted by ET;		practice;
	propose remedial measures;	2. Check Contractor's working		2. Amend working methods
	2. Inform IEC and ER;	method.		agreed with the ER as
	3. Repeat measurement to			appropriate.
	confirm finding;			
	4. Increase monitoring			
	frequency.			
2. Exceedance by	1. Identify source;	Check monitoring data	1. Notify Contractor;	1. Submit proposals for
two or more	2. Inform IEC and ER;	submitted by ET;	2. Ensure remedial measures	remedial actions to IEC
consecutive	3. Advise the ER on the	2. Check Contractor's working	properly implemented.	within three working days of
samples	effectiveness of the proposed	method;		notification;
	remedial measures;	3. Discuss with ET, ER and		2. Implement the agreed
	4. Repeat measurements to	Contractor on possible		proposals;
	confirm findings;	remedial measures if		3. Amend proposal if
	5. Increase monitoring	required;		appropriate.
	frequency to daily;	4. Advise the ER on the		
	6. Discuss with IEC, ER and	effectiveness of the proposed		
	Contractor on remedial	remedial measures;		
	actions required;			

Ewant	Action			
Event	ET	IEC	ER	Contractor
	7. If exceedance continues, arrange meeting with IEC, Contractor and ER;8. If exceedance stops, cease			
	additional monitoring.			
Limit level				
Exceedance for one sample	 Identify source, investigate the causes of exceedance and propose remedial measures; Inform the IEC, ER, and Contractor; Repeat measurement to confirm finding; Increase monitoring frequency to daily; Assess effectiveness of Contractor's remedial actions and keep IEC and ER informed of the results. 	 Check monitoring data submitted by ET; Check Contractor's working method; Discuss with ET, ER and Contractor on possible remedial measures; Advise the ER and ET on the effectiveness of the proposed remedial measures; Supervise implementation of remedial measures. 	 Confirm receipt of notification of exceedance in writing; Notify Contractor; Ensure remedial measures properly implemented. 	 Take immediate action to avoid further exceedance; Submit proposals for remedial actions to the ER and copy to the ET and IEC within three working days of notification; Implement the agreed proposals; Amend proposal if appropriate.
Exceedance for two or more consecutive	 Notify IEC, ER and Contractor; Identify source; 	Discuss amongst ER, ET, and Contractor on the potential remedial actions;	Confirm receipt of notification of exceedance in writing;	 Take immediate action to avoid further exceedance; Submit proposals for remedial

Errord	Action			
Event	ET	IEC ER	Contractor	
samples	3. Repeat measurement to	2. Review Contractor's 2. Notify Contractor;	actions to ER and copy to the	
	confirm findings;	remedial actions whenever 3. In consolidation with the IEC	IEC and ET within three	
	4. Increase monitoring	necessary to assure their and ET, agree with the	working days of notification;	
	frequency to daily;	effectiveness and advise the Contractor on the remedial	3. Implement the agreed	
	5. Carry out analysis of	ER and ET accordingly; measures to be implemented;	proposals;	
	Contractor's working	3. Supervise the 4. Ensure remedial measures	4. Resubmit proposals if	
	procedures with the ER to	implementation of remedial properly implemented;	problem still not under	
	determine possible mitigation	measures. 5. If exceedance continues,	control;	
	to be implemented;	consider what portion of the	5. Stop the relevant portion of	
	6. Arrange meeting with IEC	work is responsible and	works as determined by the	
	and ER to discuss the	instruct the Contractor to	ER until the exceedance is	
	remedial actions to be taken;	stop that portion of work	abated.	
	7. Assess effectiveness of	until the exceedance is		
	Contractor's remedial actions	abated.		
	and keep IEC, EPD and ER			
	informed of the results;			
	8. If exceedance stops, cease			
	additional monitoring.			

Table J-2 Event/Action Plan for Construction Noise Monitoring

TO 4		Action	
Event	ET	IEC ER	Contractor
Action Level	1. Notify IEC, ER and	1. Review the monitoring data 1. Notify Contractor;	1. Submit noise mitigation
	Contractor;	submitted by the ET; 2. Require Contractor to propose	proposals to the ER and copy
	2. Carry out investigation;	2. Review the construction remedial measures for	to the IEC and ET;
	3. Report the results of	methods and proposed redial implementation if required.	2. Implement noise mitigation
	investigation to the IEC and	measures by the Contractor,	proposals.
	Contractor;	and advise the ET and ER if	
	4. Discuss jointly with the ER	the proposed remedial	
	and formulate remedial	measures would be	
	measures;	sufficient.	
	5. Increase monitoring		
	frequency to check		
	mitigation effectiveness.		
Limit Level	1. Notify IEC, ER and	1. Discuss amongst ER, ET, and 1. Confirm receipt of	1. Take immediate action to
	Contractor;	Contractor on the potential notification of failure in	avoid further exceedance;
	2. Identify source;	remedial actions; writing;	2. Submit proposals for
	3. Repeat measurements to	2. Review the Contractor's 2. Notify Contractor;	remedial actions to the ER
	confirm findings;	remedial actions whenever 3. Require Contractor to	and copy to the ET and IEC
	4. Carry out analysis of	necessary to assure their propose remedial measures	within 3 working days of
	Contractor's working	effectiveness and advise the for the analysed noise	notification;

E4		Act	tion	
Event	ET	IEC	ER	Contractor
	procedures to determine	ER accordingly;	problem;	3. Implement the agreed
	possible mitigation to be	3. Supervise the	4. Ensure remedial measures	proposals;
	implemented;	implementation of remedial	properly implemented;	4. Resubmit proposals if
	5. Record the causes and action	measures.	5. If exceedance continues,	problem still not under
	taken for the exceedances;		consider what portion of the	control;
	6. Increase the monitoring		work is responsible and	5. Stop the relevant portion of
	frequency;		instruct the Contractor to stop	works as determined by the
	7. Assess the effectiveness of		that portion of work until the	ER until the exceedance is
	the Contractor's remedial		exceedance is abated.	abated.
	action with the ER and keep			
	the IEC informed of the			
	results;			
	8. If exceedance stops, cease			
	additional monitoring.			

Table J-3 Event/Action Plan for Landscape and Visual

Event			Action	
	ET	IEC	ER	Contractor
Non-conformity	1. Identify Source;	1. Check report;	1. Notify Contractor;	1. Amend working methods;
on one occasion	2. Inform the IEC and the ER;	2. Check Contractor's working	2. Ensure remedial measures	2. Rectify damage and undertake
	3. Discuss remedial actions with	method;	are properly implemented.	any necessary replacement.
	IEC, ER and Contractor	3. Discuss with ET and the		
	4. Monitor remedial actions until	Contractor on possible		
	rectification has been	remedial measures;		
	completed.	4. Advise ER on effectiveness		
		of proposed remedial		
		measures;		
		5. Check implementation of		
		remedial measures		

Event		Action	
	ET	IEC	ER Contractor
Repeated	1. Identify source;	1. Check monitoring report; 1. Notify	Contractor; 1. Amend working methods;
Non-conformity	2. Inform the IEC and the ER;	2. Check Contractor's working 2. Ensure	remedial measures 2. Rectify damage and undertake
	3. Increase monitoring frequency;	method; are pro	perly implemented. any necessary replacement.
	4. Discuss remedial actions with	3. Discuss with ET and the	
	the IEC, the ER and the	Contractor on possible	
	Contractor;	remedial measures;	
	5. Monitor remedial actions until	4. Advise ER on effectiveness	
	rectification has been	of proposed remedial	
	completed;	measures;	
	6. If exceedance stops, cease	5. Check implementation of	
	additional monitoring.	remedial measures	

APPENDIX K ENVIRONMENTAL MITIGATION IMPLEMENTATION SCHEDULE (EMIS)

EM&A Ref.	Recommended Mitigation Measures	Objectives of the Recommended Measures & Main Concern to Address	Location/Timing	Implementation Agent	Relevant Standard or Requirement	Implen	nentatio	n Stages	Status
						D	С	0	
Air Quality Imp	act								
S2.3.1.1	The specific mitigation comprises the following: watering of the construction areas 12 times per day to reduce dust emissions by 91.7%, with reference to the "Control of Open Fugitive Dust Sources" (USEPA AP-42). The amount of water to be applied would be 0.91L/m² for the respective watering frequency;	To minimize dust emission during construction works	All relevant works sites, conveyor belts and stockpiles	Contractor and Sub- contractors	APCO / EIAO	Y	Y		۸
	Dust enclosures with watering would be provided along the loading ramps and conveyor belts for unloading the C&D materials to the barge for dust suppression; and								N/A(1)
	3-sided barriers around the stockpiling areas WA3 and WA4.								^
\$2.3.1.2	The dust control measures detailed below shall also be incorporated into the Contract Specification where practicable as an integral part of good construction practice: Use of regular watering to reduce dust emissions from exposed site surfaces and unpaved roads, particularly during dry weather;	To minimize dust emission during construction works	All relevant works sites	Contractor and Sub- contractors	APCO / EIAO	Y	Y		۸
	Use of frequent watering for particularly dusty construction areas and areas close to ASRs;								^
	Side enclosure and covering of any aggregate or dusty material storage piles to reduce emissions. Where this is not practicable owing to frequent usage, watering shall be applied to aggregate fines;								۸

EM&A Ref.	Recommended Mitigation Measures	Objectives of the Recommended Measures & Main Concern to Address	Location/Timing	Implementation Agent	Relevant Standard or Requirement	Implen	nentatio	n Stages	Status
						D	С	0	
	Open stockpiles shall be avoided or covered. Prevent placing dusty material storage piles near ASRs;								*
	Tarpaulin covering of all dusty vehicle loads transported to, from and between site locations;								^
	Establishment and use of vehicle wheel and body washing facilities at the exit points of the site;								۸
	Imposition of speed controls for vehicles on unpaved site roads, 8 km per hour is the recommended limit;								N/A(1)
	Routing of vehicles and position of construction plant should be at the maximum possible distance from ASRs;								^
	Every stock of more than 20 bags of cement or dry pulverised fuel ash (PFA) should be covered entirely by impervious sheeting or placed in an area sheltered on the top and the 3 sides;								۸
	Cement or dry PFA delivered in bulk should be stored in a closed silo fitted with an audible high level alarm which is interlocked with the material filling line and no overfilling is allowed; and							•	N/A(1)
	Loading, unloading, transfer, handling or storage of bulk cement or dry PFA should be carried out in a totally enclosed system or facility, and any vent or exhaust should be fitted with an effective fabric filter or equivalent air pollution control system.								N/A(1)

EM&A Ref.	Recommended Mitigation Measures	Objectives of the Recommended Measures & Main Concern to Address	ded Agent or Requirement				Status		
						D	С	0	
Noise Impact							1		
S3.4.1.1	The use of quieter plant, including Quality Powered Mechanical Equipment (QPME) is specified for the list of equipment: - Concrete lorry mixer - Dump Truck, 5.5 tonne < gross vehicle weight ≤ 38 tonne - Generator, Super Silenced, 70 dB(A) at 7m - Poker, vibratory, Hand-held (electric) - Water Pump, Submersible (Electric) - Mobile Crane - KOBELCO CKS900 - Excavator, wheeled/tracked - HYUNDAI R80CR-9	To minimise airborne noise impacts	All relevant works sites	Contractor and Sub- contractors	NCO / EIAO		Y		۸
\$3.4.1.1	Use of temporary or fixed noise barriers with a surface density of at least $10 {\rm kg/m^2}$ to screen noise from movable and stationary plant.	To minimise air- borne noise impacts	All relevant works sites	Contractor and Sub- contractors	NCO / EIAO		Y		٨
S3.4.1.1	Use of enclosures with covers at top and three sides and a surface density of at least 10kg/m^2 to screen noise from generally static noisy plant such as air compressors.	To minimise air- borne noise impacts	All relevant works sites	Contractor and Sub- contractors	NCO / EIAO		Y		N/A(1)
S3.4.1.1	Use of acoustic fabric for the silent piling system, drill rigs, rock drills etc.	To minimise air- borne noise impacts	All relevant works sites	Contractor and Sub-contractors	NCO / EIAO		Y		^
S3.4.1.1	Proper fitting of silencers and mufflers on the ventilation fans.	To minimise air- borne noise impacts	All relevant works sites	Contractor and Sub-contractors	NCO / EIAO		Y		N/A(1)
S3.4.1.1	Implementation of good site practice: Only well-maintained plant should be operated on-site and plants should be serviced regularly during the construction period;	To minimise airborne noise impacts	All relevant works sites	Contractor and Sub- contractors	NCO / EIAO		Y		۸
	Mobile plant, if any, should be sited as far from NSRs as possible; Plant known to emit noise strongly in one direction should, wherever possible, be properly orientated so that the noise is directed away from the nearby NSRs;	_							۸

EM&A Ref.	Recommended Mitigation Measures	Objectives of the Recommended Measures & Main Concern to Address	Location/Timing	Implementation Agent	Relevant Standard or Requirement	Implen	nentatio	n Stages	Status
						D	С	0	
	Use of site hoarding as a noise barrier to screen noise at low level NSRs;								۸
	Machines and plant that may be in intermittent use should be shut down between works periods or should be throttled down to a minimum; and								٨
	Any material stockpiles and other structures should be effectively utilised, wherever practicable, to screen the noise from on-site construction activities.								٨
	The advancing speed of the TBM should be restricted to 2m/hr in order to ensure compliance with the daytime ground-borne noise limits.								N/A
Water Quality									
S4.2.1.1	In accordance with the Practice Note for Professional Persons on Construction Site Drainage, Environmental Protection Department, 1994 (ProPECC PN 1/94), construction phase mitigation measures shall include the following: Surface run-off from the construction site, including all Works Areas, will be discharged into storm drains via adequately designed sand/silt removal facilities such as sand traps, silt traps and sedimentation basins. At the establishment of works sites and works areas including the barging point, perimeter cut-off drains to direct off-site water around the site should be constructed with internal drainage works and erosion and sedimentation control facilities implemented. Channels (both temporary and permanent drainage pipes and culverts), earth bunds or sand bag barriers should be provided to divert the storm water to the silt removal facilities. The design of the temporary on-site drainage system will be undertaken by the Contractor prior to the commencement of construction and the catch-pits and perimeter channels would be constructed in advance of site formation works and earthworks;	To control water quality impact from construction site runoff and general construction activities	All works sites	Contractor and Sub- contractors	Water Pollution Control Ordinance / ProPECC PN 1/94		Y		۸
	Dikes or embankments for flood protection should be implemented around the boundaries of earthwork areas and Works Areas. Temporary ditches should be provided to facilitate the runoff discharge into an appropriate watercourse, through a site/sediment trap;								۸

EM&A Ref.	Recommended Mitigation Measures	Objectives of the Recommended Measures & Main Concern to Address	Location/Timing	Implementation Agent	Relevant Standard or Requirement	Implen	nentatio	n Stages	Status
						D	С	0	
	The design of efficient silt removal facilities should be based on the guidelines in Appendix A1 of ProPECC PN 1/94, which states that the retention time for silt/sand traps should be 5 minutes under maximum flow conditions. The sizes may vary depending upon the flow rate, but for a flow rate of 0.1m^3 /s, a sedimentation basin of 30m^3 would be required and for a flow rate of 0.5m^3 /s the basin would be 150m^3 . All effluent discharged from the construction site should comply with the standards stipulated in the TM-DSS. The detailed design of the sand/silt traps shall be undertaken by the Contractor prior to the commencement of construction;								N/A(1)
	In accordance with ProPECC PN 1/94, the construction works should be programmed to minimise surface excavation works during rainy seasons (April to September), as far as practicable. All exposed earth areas should be completed and vegetated as soon as possible after the earthworks have been completed, or alternatively, within 14 days of the cessation of earthworks where practicable. If excavation of soil cannot be avoided during the rainy season, or at any time of year when rainstorms are likely, exposed slope surfaces should be covered by tarpaulin or other means;								^
	The overall slope of works sites should be kept to a minimum to reduce the erosive potential of surface water flows, and all trafficked areas and access roads should be protected by coarse stone ballast. An additional advantage accruing from the use of crushed stone is the positive traction gained during the prolonged periods of inclement weather and the reduction of surface sheet flows;								۸
	All drainage facilities and erosion and sediment control structures should be regularly inspected and maintained to ensure their proper and efficient operation at all times particularly following rainstorms. Deposited silts and grits should be removed regularly and disposed of by spreading evenly over stable, vegetated areas;								۸
	Measures should be taken to minimise the ingress of site drainage into excavations. If the excavation of trenches in wet season is inevitable, they should be dug and backfilled in short sections wherever practicable. The water pumped out from trenches or foundation excavations should be discharged into storm drains via silt removal facilities;								۸

EM&A Ref.	Recommended Mitigation Measures	Objectives of the Recommended Measures & Main Concern to Address	Location/Timing	Implementation Agent	Relevant Standard or Requirement	Implem	mentatio	n Stages	Status
						D	С	0	
	Open stockpiles of construction materials (for example, aggregates, sand and fill material) should be covered with tarpaulin or similar fabric during rainstorms. Measures should be taken to prevent the washing away of construction materials, soil, silt or debris into any drainage system;								*
	Manholes (including newly constructed ones) should always be adequately covered and temporarily sealed so as to prevent silt, construction materials or debris being washed into the drainage system and storm runoff being directed into foul sewers;								۸
	Precautions to be taken at any time of the year when rainstorms are likely, actions to be taken when a rainstorm is imminent or forecasted and during or after rainstorms, are summarised in Appendix A2 of ProPECC PN 1/94. Particular attention should be paid to the control of silty surface runoff during storm events;								N/A(1)
	All vehicles and plant should be cleaned before leaving a construction site to ensure no earth, mud, debris and the like is deposited by them on roads. An adequately designed and sited wheel washing facilities should be provided at the exit of every construction site where practicable. Wash- water should have sand and silt settled out and removed at least on a weekly basis to ensure the continued efficiency of the process. The section of access road leading to, and exiting from, the wheel-washing bay to public roads should be paved with sufficient backfall toward the wheel- washing bay to prevent vehicle tracking of soil and silty water to public roads and drains;								^
	Oil interceptors should be provided in the drainage system downstream of any oil/fuel pollution sources, specifically Works Areas WA1, WA2, WA4 and WA5 where plant maintenance is proposed. Oil interceptors should be emptied and cleaned regularly to prevent the release of oil and grease into the storm water drainage system after accidental spillage. A bypass should be provided for oil interceptors to prevent flushing during heavy rain;								N/A(1)
	The construction solid waste, debris and rubbish on-site should be collected, handled and disposed of properly to avoid causing any water quality impacts. The requirements for solid waste management are detailed in Section 11 Waste Management of this EIA report; and								۸
	All fuel tanks and storage areas should be provided with locks and sited on sealed areas, within bunds of a capacity equal to 110% of the storage capacity of the largest tank to prevent spilled fuel oils from reaching the nearby WSRs.								۸

EM&A Ref.	Recommended Mitigation Measures	Objectives of the Recommended Measures & Main Concern to Address	n	Implementation Agent	Relevant Standard or Requirement				s Status									
						D	С	0										
S4.2.1.1 and 4.3.1.5	There is a need to apply to the EPD for a discharge licence for discharge of effluent from the construction site under the WPCO. The discharge quality must meet the requirements specified in the discharge licence. All the runoff and wastewater generated from the works areas should be treated so that it satisfies all the standards listed in the TM-DSS. Minimum distances of 100m should be maintained between the discharge points of construction site effluent and the existing seawater intakes. The beneficial uses of the treated effluent for other onsite activities such as dust suppression, wheel washing and general cleaning etc, can minimise water consumption and reduce the effluent discharge volume. If monitoring of the treated effluent quality from the works areas is required during the construction phase of the Project, the monitoring should be carried out in accordance with the WPCO license	To control water quality impact from effluent discharge from construction site	All works sites	Contractor and Sub- contractors	Water Pollution Control Ordinance		Y		N/A(1)									
S4.2.1.1	Specific mitigation measures for the tunnelling works using TBM, soft ground and mechanical excavation techniques should include the following: The cut-and-cover tunnelling works should be conducted sequentially as far as practicable to limit the amount of construction wastewater generated from the exposed areas during the wet season (April to September);	To minimize construction water quality impact from tunnelling and excavation works	All tunnelling and excavation portion	Contractor and Sub- contractors	TMEIA TMwater ProPECC PN 1/94 WPCO		Y		N/A									
	Uncontaminated discharge should pass through settlement tanks prior to discharge;		ı															N/A
	If contaminated groundwater is found during the course of the works, no direct discharge of groundwater from contaminated areas should be adopted. Any contaminated groundwater should be properly treated in compliance with the requirements of the TM-DSS. If wastewater treatment is to be deployed for treating the contaminated groundwater, the wastewater treatment unit should deploy suitable treatment processes (e.g. oil interceptor/activated carbon) to reduce the pollution level to an acceptable standard and remove any prohibited substances (such as TPH) to an undetectable range;								N/A									
	If groundwater recharging wells are deployed, recharging wells should be installed as appropriate for recharging the contaminated groundwater back into the ground. The recharging wells should be selected at places where the groundwater quality will not be affected by the recharge operation as indicated in the Section 2.3 of TM-DSS;								N/A									

EM&A Ref.	Recommended Mitigation Measures	Objectives of the Recommended Measures & Main Concern to Address	Location/Timing	Implementation Agent	Relevant Standard or Requirement	Impler	nentatio	n Stages	Status
						D	С	0	
	The baseline groundwater quality shall be determined prior to the selection of the recharge wells, and submit a working plan (including the laboratory analytical results showing the quality of groundwater at the proposed recharge location(s) as well as the pollutant levels of groundwater to be recharged) to EPD for agreement. Pollution levels of groundwater to be recharged shall not be higher than pollutant levels of ambient groundwater at the recharge well. Prior to recharge, any prohibited substances such as TPH products should be removed as necessary by installing the petrol interceptor;								N/A
	The wastewater with high concentrations of SS should be treated such as by settlement in tanks with sufficient retention time before discharge. Oil interceptors would also be required to remove the oil, lubricants and grease from the wastewater.								N/A
S4.2.1.1	In order to prevent any accidental release of bentonite slurry from getting into the surrounding environment, the following specific control measures shall be followed to reduce the risk and impacts of accidental spillage: All bentonite slurry should be stored in a container that resistant to corrosion, maintained in good conditions and securely closed; The container should be labelled in English and Chinese and note that the container is for storage of bentonite slurry only; The storage container should be placed on an area of impermeable flooring and bunded with capacity to accommodate 110% of the volume of the container size or 20% by volume stored in the area and enclosed with at least 3 sides;	To control water quality impact from bentonite slurry	All relevant works sites	Contractor and Sub- contractors	WPCO		Y		^ N/A(1)
	The storage container should be sufficiently covered to prevent rainfall entering the container or bunded area (water collected within the bund must be tested and disposed of as chemical waste, if necessary); An emergency clean up kit shall be readily available where bentonite fluid will be								^ N/A(1)

EM&A Ref.		Objectives of the Recommended Measures & Main Concern to Address	Location/Timing	Implementation Agent	Relevant Standard or Requirement	Impler	nentatio	n Stages	Status
						D	С	0	
	The handling and disposal of bentonite slurries should be undertaken in accordance within ProPECC PN 1/94. Surplus bentonite slurries used in construction works shall be reconditioned and reused wherever practicable. Residual bentonite slurry shall be disposed of from the site as soon as possible as stipulated in Clause 8.56 of the General Specification for Civil Engineering Works. The Contractor should explore alternative disposal outlets for the residual bentonite slurry (dewatered bentonite slurry to be disposed to a public filling area and liquid bentonite slurry, if mixed with inert fill material, to be disposed to a public filling area) and disposal at landfill should be the last resort.								N/A(1)
S4.2.1.1	The proposed barging point at South Apron will not involve marine works like dredging or modifying the submerged portion of the existing seawall. As such, no direct adverse water quality impacts are anticipated during its construction or operation. However, mitigation measures as outlined above should be applied to minimise water quality impacts from site run-off and temporary open stockpiles of spoil at the proposed barging point, where appropriate. Other good site practices include: All vessels should be sized so that adequate clearance is maintained between vessels and the seabed in all tide conditions, to ensure that undue turbidity is not generated by turbulence from vessel movement or propeller wash;	To minimize construction water quality impact from barging point	Barging Point	Contractor and Sub- contractors	EIAO-TM WPCO		Y		N/A(1)
	All hopper barges should be fitted with tight fitting seals to their bottom openings to prevent leakage of material;								٨
	Construction activities should not cause foam, oil, grease, scum, litter or other objectionable matter to be present on the water within the site; and								N/A(1)
	Loading of barges and hoppers should be controlled to prevent splashing of material into the surrounding water. Barges or hoppers should not be filled to a level that will cause the overflow of materials or polluted water during loading or transportation.								N/A
S4.2.1.1	If chemical toilets and sewage holding tanks are required for handling sewage generated by the construction workforce, a licensed contractor should be employed to provide appropriate and adequate portable toilets and be responsible for appropriate disposal and maintenance.	To minimize construction water quality impact from sewage and effluent	All works sites	Contractor	WPCO		Y		۸

EM&A Ref.	Recommended Mitigation Measures	Recommended Mitigation Measures Objectives of the Recommended Measures & Main Concern to Address Location/Timing		Implementation Agent	Relevant Standard or Requirement	Implen	nentatio	n Stages	Status
						D	С	0	
S4.2.1.1	In order to protect against impacts to the surrounding marine waters of the KTTS and Victoria Harbour in the event of an accidental spillage of fuel or oil, the Contractor will be required to prepare a spill response plan to the satisfaction of AFCD, EPD, FSD, Police, TD and WSD to define procedures for the control, containment and clean-up of any spillage that could occur on the construction site.	To control water quality impact from accidental chemical spillage	All works sites	Contractor	EIAO-TM WPCO WDO		Y		N/A(1)
S4.2.1.1	The Contractor must, also, register as a chemical waste producer if chemical wastes would be produced from the construction activities. The Waste Disposal Ordinance (Cap 354) and its subsidiary regulations in particular the Waste Disposal (Chemical Waste) (General) Regulation should be observed and complied with for control of chemical wastes.	To control water quality impact from accidental chemical spillage	All works sites	Contractor	EIAO-TM WPCO WDO		Y		N/A(1)
S4.2.1.1	Any service shop and maintenance facilities should be located on hard standings within a bunded area, and sumps and oil interceptors should be provided. Maintenance of vehicles and equipment involving activities with potential for leakage and spillage should only be undertaken within the areas appropriately equipped to control these discharges.	To control water quality impact from accidental chemical spillage	All works sites	Contractor	EIAO-TM WPCO WDO		Y		N/A(1)
S4.2.1.1	Disposal of chemical wastes should be carried out in compliance with the Waste Disposal Ordinance. The Code of Practice on the Packaging, Labelling and Storage of Chemical Wastes published under the Waste Disposal Ordinance details the requirements to deal with chemical wastes. General requirements are given as follows:	To control water quality impact from accidental chemical spillage	All works sites	Contractor	EIAO-TM WPCO WDO		Y		*
	Suitable containers should be used to hold the chemical wastes to avoid leakage or spillage during storage, handling and transport;								
	Chemical waste containers should be suitably labelled, to notify and warn the personnel who are handling the wastes, to avoid accidents; and								N/A(1)
	Storage area should be selected at a safe location on site and adequate space should be allocated to the storage area.							=	٨

EM&A Ref.	Recommended Mitigation Measures	Objectives of the Recommended Measures & Main Concern to Address	Location/Timing	Implementation Agent Relevant Standard or Requirement		_	Implen	nentatio	n Stages Status	Status
						D	С	0		
S4.2.1.1	The road drainage in the tunnel should pass through oil interceptors to remove oil, and grease before being discharged into the public storm water drainage system;	To mitigate runoff from tunnel during the operational phase	Tunnel	CEDD	WPCO			Y	N/A	
	Silt traps and oil interceptors should be cleaned and maintained regularly; and								N/A	
	The oily contents of oil interceptors should be transferred to an appropriate disposal facility, or to be collected for reuse, if possible.								N/A	
Marine Ecology		1		1	1			1 1		
S5.3.1.1	Good construction practice measures have been recommended to be implemented as follows:	Minimize waste generation during construction	Contractor	Work Sites	Construction phase of Main Works Stage 1, Stage 2 and Stage 3		Y		N/A(1)	
	Avoid damage and disturbance to the remaining and surrounding natural habitat;									
	Placement of equipment in designated areas within the existing disturbed land;								N/A(1)	
	Spoil heaps should be covered at all times;								N/A(1)	
	Construction activities should be restricted to the designated works areas; and								N/A(1)	
	Disturbed areas to be reinstated immediately after completion of the works.	1							N/A(1)	
Fisheries		,		•	,					
S6.2.1.2	No fisheries specific mitigation measures.									

EM&A Ref.	Recommended Mitigation Measures	0 1		Relevant Standard or Requirement	Impler	nentatio	n Stages	Status	
						D	C	0	
Landscape and	Visual		l.	1					
S7.2.1.2	All works shall be carefully designed to minimize impacts on existing landscape resources and visually sensitive receivers. Existing trees within works area shall be retained and protected.	To minimise impact on existing trees	All relevant works sites	CEDD's Contractor	EIAO TM	Y	Y		۸
S7.2.1.2	Existing trees of good quality and condition that are unavoidably affected by the works should be transplanted.	To minimise impact on existing trees	All relevant works sites	CEDD's Contractor	EIAO TM	Y	Y		N/A
S7.2.1.2	Large temporary stockpiles of excavated material shall be covered with unobtrusive sheeting to prevent dust and dirt spreading to adjacent landscape areas and vegetation, and to create a neat and tidy visual appearance.	To prevent unnecessary dust and dirt contaminating the air and adjacent areas.	All relevant works sites	CEDD's Contractor	EIAO TM		Y		۸
S7.2.1.2	Construction plant and building material shall be orderly and carefully stored in order to create a neat and tidy visual appearance.	To mitigate potential visually obtrusive areas	All relevant works sites	CEDD's Contractor	EIAO TM		Y		۸
\$7.2.1.2	Erection of decorative screen hoarding should be designed to be compatible with the existing urban context.	To mitigate and screen any potential visually obtrusive areas and enhance urban environment	All relevant works sites	CEDD's Contractor	EIAO TM		Y		۸
S7.2.1.2	All lighting in construction site shall be carefully controlled to minimize light pollution and night-time glare to nearby residences and GIC user. The contractor shall consider other security measures, which shall minimize the visual impacts.	To mitigate light pollution and adverse visual impacts on surrounding environment	All relevant works sites	CEDD's Contractor	EIAO TM		Y		۸
\$7.2.1.2	Compensatory tree planting shall be incorporated along all roadside amenity areas affected by the construction works. The required numbers and locations of compensatory trees shall be determined and agreed with the Government during Tree Removal Application process under ETWB TCW No. 3/2006.	To reinstate and maximise compensatory tree numbers to equal or greater conditions	All relevant works sites	CEDD's Contractor	EIAO TM		Y		N/A(1)

EM&A Ref.	Recommended Mitigation Measures			Recommended Measures & Main	commended sures & Main	Implementation Agent	-		nentatio	n Stages	Status
						D	С	0			
\$7.2.1.2	Compensatory tree planting shall be incorporated by the Project. The required numbers of compensatory trees shall follow the requirements of ETWB TCW No. 3/2006. Loss of amenity area adjacent to the Kwun Tong By-pass and planting areas in KTD South Apron will be mitigated by the creation of the Kai Tak South Apron: Amenity Area, which will be equal to or larger than the current provision.	To reinstate and maximise compensatory tree	All relevant works sites	CEDD's Contractor	EIAO TM		Y		N/A(1)		
\$7.2.1.2	Trees and shrubs and climbers etc. shall be planted to soften and screen proposed roads, central strip and associated structure, and to enhance streetscape greening effect where appropriate.	To mitigate hard surfaces and hard standing landscape areas and to soften and enhance proposed design features	All relevant works sites	CEDD's Contractor	EIAO TM	Y		Y	N/A		
S7.2.1.2	All works area, excavated area and disturbed area for tunnel construction and temporary road diversion or any other proposed works shall be reinstated to former conditions or better, with reasonable landscape treatment and to the satisfaction of the relevant Government departments.	To reinstate and maximise hard and soft landscape areas to equal or greater conditions	All relevant works sites	CEDD's Contractor	EIAO TM	Y		Y	N/A		
\$7.2.1.2	Tunnel portals and all above ground structures shall be sensitively designed to ensure the element with colour, texture and tonal quality being compatible to the existing urban context. Trees and shrub planting to minimize the potential adverse landscape and visual impacts shall be included where space permits. Roof top greening and vertical greening shall also be provided.	To mitigate hard surfaces and hard standing landscape areas and to soften and enhance proposed design features	All relevant works sites	CEDD's Contractor	EIAO TM	Y		Y	N/A		
S7.2.1.2	All works shall be carefully designed to minimize impacts on existing landscape resources and visually sensitive receivers. Existing trees within works area shall be retained and protected.	To minimise impact on existing trees	All relevant works sites	CEDD's Contractor	EIAO TM	Y		Y	N/A		
S7.2.1.2	Existing trees of good quality and condition that are unavoidably affected by the works should be transplanted.	To minimise impact on existing trees	All relevant works sites	CEDD's Contractor	EIAO TM	Y		Y	N/A		
Cultural Heritag	ge						•				
\$8.2.1.1 and 8.2.1.2	No culture heritage specific mitigation measures										

EM&A Ref.	Recommended Mitigation Measures	Objectives of the Recommended Measures & Main Concern to Address	Location/Timing	Implementation Agent	Relevant Standard or Requirement	I Implementation Stages			Status
						D	С	0	
Waste Managem	ent Implication								
\$9.2.1.2	The requirements as stipulated in the ETWB TC(W) No.19/2005 Environmental Management on Construction Sites and the other relevant guidelines should be included in the Particular Specification for the future contractor as appropriate.	To keep trace of the generation, minimization, reuse and disposal of C&D materials	All areas / throughout construction period	Contractor	ETWB TC(W) No.19/2005		Y		N/A
S9.2.1.2	The future contractor should be requested to submit an outline Waste Management Plan (WMP) prior to the commencement of construction work, in accordance with the ETWB TC(W) No.19/2005 so as to provide an overall framework of waste management and reduction. The WMP should include: - Waste management policy; - Record of generated waste; - Waste reduction target; - Waste reduction programme; - Role and responsibility of waste management team; - Benefit of waste management; - Analysis of waste materials; - Reuse, recycling and disposal plans; - Transportation process of waste products; and - Monitoring and action plan.	To keep trace of the generation, minimization, reuse and disposal of C&D	All areas / throughout construction period	Contractor	ETWB TC(W) No.19/2005		Y		N/A(1)
S9.2.1.2	The waste management hierarchy should be strictly followed. This hierarchy should be adopted to evaluate the waste management options in order to maximise the extent of waste reduction and cost reduction. The records of quantities of waste generated, recycled and disposed (locations) should be properly documented.	To keep trace of the generation, minimization, reuse and disposal of C&D	All areas / throughout construction period	Contractor	ETWB TC(W) No.19/2005		Y		N/A(1)
S9.2.1.2	A trip-ticket system should be established in accordance with DevB TC(W) No. 6/2010 and Waste Disposal (Charges for Disposal of Construction Waste) Regulation to monitor the disposal of public fill and solid wastes at public filling facilities and landfills, and to control fly-tipping. A trip-ticket system would be included as one of the contractual requirements for the future contractor to strictly implement. The Engineer would also regularly audit the effectiveness of the system.	To monitor disposal of waste and control fly-tipping	All areas / throughout construction period	Contractor	DEVB TC(W) No. 6/2010		Y		N/A(1)

EM&A Ref.	Recommended Mitigation Measures	_ *	Implementation Agent	Relevant Standard or Requirement	I Implementation Stages			Status	
						D	С	0	
S9.2.1.2	A recording system for the amount of waste generated, recycled and disposed (locations) should be established. The future contractor should also provide proper training to workers regarding the appropriate concepts of site cleanliness and waste management procedures, e.g. waste reduction, reuse and recycling all the time.	To monitor disposal of waste and control fly-tipping	All areas / throughout construction period	Contractor	DEVB TC(W) No. 6/2010		Y		N/A(1)
S9.2.1.2	The CEDD should be timely notified of the estimated spoil volumes to be generated and the PFC should be notified and agreement sort on the disposal of surplus inert C&D materials e.g. good quality rock during detailed design of the Trunk Road T2 Project. Wherever practicable, C&D materials should be segregated from other wastes to avoid contamination and to ensure acceptability at public filling areas or reclamation sites.	To monitor disposal of waste and control fly-tipping	All areas / throughout construction period	Contractor	DEVB TC(W) No. 6/2010		Y		N/A(1)
S9.2.1.2	The extent of cutting operation should be optimised where possible. Earth retaining structures and bored pile walls should be proposed to minimise the extent of cutting.	To minimize, reuse and disposal of C&D materials	All areas / throughout construction period	Contractor	DevB TC(W) No.6/2010		Y		N/A(1)
S9.2.1.2	Inert C&D materials from road pavement would be reused for backfilling where possible	To minimize, reuse and disposal of C&D materials	All areas / throughout construction period	Contractor	DevB TC(W) No.6/2010		Y		N/A(1)
S9.2.1.2	TBM generated alluvium and other C&D materials should be treated at a slurry treatment plant prior to transferring to Public Fill Reception Facilities.	To minimize, reuse and disposal of C&D materials	TMB works area / during TBM works	Contractor	DevB TC(W) No.6/2010		Y		٨
S9.2.1.2	The site and surroundings should be kept tidy and litter free.	To implement good site practice for handling, sorting reuse and recycling of wastes	All areas / throughout construction period	Contractor	WDO, Land (Miscellaneous Provisions) Ordinance, DevB TC(W) No. 6/2010		Y		۸

EM&A Ref.	Recommended Mitigation Measures	Objectives of the Recommended Measures & Main Concern to Address	Location/Timing	Implementation Agent			nentation	n Stages	Status
						D	С	0	
S9.2.1.2	No waste is allowed to be burnt on site.	To implement good site practice for handling, sorting reuse and recycling of wastes	All areas / throughout construction period	Contractor	WDO, Land (Miscellaneous Provisions) Ordinance, DevB TC(W) No. 6/2010		Y		۸
S9.2.1.2	Make provisions in contract documents to allow and promote the use of recycled aggregates where appropriate.	To implement good site practice for handling, sorting reuse and recycling of wastes	Detailed Design	Design Consultant	WDO, Land (Miscellaneous Provisions) Ordinance, DevB TC(W) No. 6/2010	Y			N/A(1)
S9.2.1.2	Prohibit the future contractor to dispose of C&D materials at any sensitive locations e.g. natural habitat, etc. The future contractor should propose the final disposal sites in the WMP for approval before implementation.	To implement good site practice for handling, sorting reuse and recycling of wastes	All areas / throughout construction period	Contractor	WDO, Land (Miscellaneous Provisions) Ordinance, DevB TC(W) No. 6/2010		Y		N/A(1)
S9.2.1.2	Stockpiled C&D materials should be covered by tarpaulin and/or watered as appropriate to prevent windblown dust and surface run off.	To implement good site practice for handling, sorting reuse and recycling of wastes	All areas / throughout construction period	Contractor	WDO, Land (Miscellaneous Provisions) Ordinance, DevB TC(W) No. 6/2010		Y		۸
S9.2.1.2	Excavated C&D materials in trucks should be covered by tarpaulins to reduce the potential for spillage and dust generation.	To implement good site practice for handling, sorting reuse and recycling of wastes	All areas / throughout construction period	Contractor	WDO, Land (Miscellaneous Provisions) Ordinance, DevB TC(W) No. 6/2010		Y		۸
S9.2.1.2	Wheel washing facilities should be used by all trucks leaving the site to prevent transferring mud trails onto public roads.	To implement good site practice for handling, sorting reuse and recycling of wastes	All areas / throughout construction period	Contractor	WDO, Land (Miscellaneous Provisions) Ordinance, DevB TC(W) No. 6/2010		Y		۸
S9.2.1.2	Excavated marine deposit (sediment) should be disposed of in a gazetted marine disposal ground under the requirements of the DASO or treated for backfilling.	To ensure proper disposal of marine sediment	All areas / throughout construction period	Contractor	ETWB TC(W) No.34/2002		Y		N/A(1)

EM&A Ref.	Recommended Mitigation Measures	Objectives of the Recommended Measures & Main Concern to Address	Location/Timing	Implementation Agent	Relevant Standard or Requirement	Implementation Stages			Status
						D	C	0	
S9.2.1.2	- C	To minimize, reuse and disposal of C&D materials	All areas / throughout construction period	Contractor	WDO, Land (Miscellaneous Provisions) Ordinance, DevB TC(W) No. 6/2010		Y		N/A(1)
S9.2.1.2		To minimize, reuse and disposal of C&D materials	All areas / throughout construction period	Contractor	WDO, Land (Miscellaneous Provisions) Ordinance, DevB TC(W) No. 6/2010		Y		٨
\$9.2.1.2	All falsework should be steel instead of wood as far as practicable.	To minimize, reuse and disposal of C&D materials	All areas / throughout construction period	Contractor	DevB TC(W) No.6/2010		Y		N/A(1)

EM&A Ref.	Recommended Mitigation Measures	, , , , , , , , , , , , , , , , , , ,	-	-	-	-	-	-			Relevant Standard or Requirement	Impler	nentatio	n Stages	Status
						D	С	0							
\$9.2.1.2	Chemical waste producers should register with the EPD and chemical waste should be handled in accordance with the Code of Practice on the Packaging, Handling and Storage of Chemical Wastes as follows: - Suitable for the substance to be held, resistant to corrosion, maintained in good conditions and securely closed; - Having a capacity of <450L unless the specifications have been approved by the EPD; and - Displaying a label in English and Chinese according to the instructions prescribed in Schedule 2 of the Regulations Clearly labelled and used solely for the storage of chemical wastes; - Enclosed with at least 3 sides; - Impermeable floor and bund with capacity to accommodate 110% of the volume of the largest container or 20% by volume of the chemical waste stored in the area, whichever is greatest; - Adequate ventilation; - Sufficiently covered to prevent rainfall entering (water collected within the bund must be tested and disposed of as chemical waste, if necessary); and - Incompatible materials are adequately separated.	chemical waste within works sites and works areas	All areas / throughout construction period	Contractor	Code of Practice on the Packaging, Handling and Storage of Chemical Wastes		Y		*						
S9.2.1.2	Waste oils, chemicals or solvents should not be disposed of to drain.	To implement good site practice for handling, sorting reuse and recycling of wastes	All areas / throughout construction period	Contractor	EIAO TM		Y		۸						

EM&A Ref.	Recommended Mitigation Measures	Objectives of the Recommended Measures & Main Concern to Address	Location/Timing	Implementation Agent			nentatio	on Stages	Status
						D	С	0	
S9.2.1.2	Adequate numbers of portable toilets should be provided for on-site workers. Portable toilets should be maintained in reasonable states, which will not deter the workers from utilising them. Night soil should be regularly collected by licensed collectors.	To ensure proper disposal of sewage sludge	All areas / throughout construction period	Contractor	WDO, Land (Miscellaneous Provisions) Ordinance, DevB TC(W) No. 6/2010		Y		N/A(1)
S9.2.1.2	General refuse arising on-site should be stored in enclosed bins or compaction units separately from C&D and chemical wastes. Sufficient dustbins should be provided for storage of waste as required under the Public Cleansing and Prevention of Nuisances By- laws. In addition, general refuse should be cleared daily and disposed of to the nearest licensed landfill. Burning of refuse on construction sites is prohibited.	To separate the general refuse from other waste types and proper disposal of the refuse	All areas / throughout construction period	Contractor	WDO, Land (Miscellaneous Provisions) Ordinance		Y		۸
\$9.2.1.2	All waste containers should be in a secure area on hardstanding.	To implement good site practice for handling, sorting reuse and recycling of wastes	All areas / throughout construction period	Contractor	WDO, Land (Miscellaneous Provisions) Ordinance		Y		۸
S9.2.1.2	Aluminium cans should be collected and recovered from the waste stream by reputable collectors if they are segregated and easily accessible. Separately labelled bins for their deposition should be provided as far as practicable.	To implement on-site sorting facilitating reuse and recycling of materials as well as proper disposal of waste	All areas / throughout construction period	Contractor	WDO, Land (Miscellaneous Provisions) Ordinance		Y		N/A(1)
\$9.2.1.2	Office wastes can be reduced by recycling of paper if such volume is sufficiently large to warrant collection. Participation in a local collection scheme by the future contractor should be advocated. Waste separation facilities for paper, aluminium cans, plastic bottles, etc should be provided on-site.	To separate the general refuse from other waste types and proper disposal of the refuse	Site Offices / throughout construction period	Contractor	WDO, Land (Miscellaneous Provisions) Ordinance		Y		N/A(1)

EM&A Ref.	Recommended Mitigation Measures	Objectives of the Recommended Measures & Main Concern to Address	Location/Timing	Implementation Agent	Relevant Standard or Requirement	Implementation Stages		Standard irrement Implementation Stages		Status
						D	С	0		
S9.2.1.2	Training should be provided to workers about the concepts of site cleanliness and appropriate waste management procedure, including waste reduction, reuse and recycling.	To implement good site practice for handling, sorting reuse and recycling of wastes	Contract Mobilisation	Contractor	WDO, Land (Miscellaneous Provisions) Ordinance		Y		N/A(1)	
\$9.2.1.2	During construction phase, regular site inspections and supervision of the waste management procedures shall be undertaken as part of the EM&A procedures.	To ensure proper control, all waste is removed from site areas as appropriate and illegal disposal of waste is not being undertaken	All areas / throughout construction period	Contractor	EIAO TM		Y		۸	

Remarks: EM	&A Programme under EP-451/2013
D	Design
C	Construction
Y	Yes
O	Operation
^	Compliance of mitigation measure;
N/A	Not applicable at this stage;
N/A(1)	Not observed;
*	Recommendation was made during site audit but improved/retified by the contractor;
#	Recommendation was made during site audit but not yet improved/retified by the contractor;
X	Non-compliance of mitigation measure;
•	Non-compliance but rectified by the contractor.

APPENDIX L SUMMARIES OF ENVIRONMENTAL COMPLAINT, WARNING, SUMMON AND NOTIFICATION OF SUCCESSFUL PROSECUTION

Reporting Month: December 2023

Log Ref	Location	Received Date	Details of Complaint/war ning/summon and prosecution	Investigation/Mitigation Action	Status
-	-	-	-	-	-

Remarks:

No environmental complaint/warning/summon and prosecution were received in the reporting period.

Appendix L – Summary of environmental complaint, warning, summon and notification of successful prosecution

Table L2 Cumulative Log for Environmental Complaint, Warning, Summon and Notification of Successful Prosecution

Log Ref.	Location	Received Date	Details of Complaint/w arning/summ on and prosecution	Investigation/Mitigation Action	Nature	Status
#A01	The Launching Shaft	24 June 2020	A complaint regarding dust nuisance possible caused by the construction works at the Launching Shaft area was received.	 Training regarding the loading and unloading height control was provided to the labourers to ensure dusty materials are transported under a minimum practical height. Water sprays system was installed around the location of complaint to prevent dust generated from wind erosion on the stockpile. Contractor was reminded to further enhance the dust mitigation measures to minimize the dust nuisance. 	Air	Closed
#N01	The Launching Shaft	03 & 13 July 2020	The verbal complaint regarding the noise nuisance generated from D-wall cutter operation nearby the PWCL	 Noise barrier was erected between noise source and the PWCL building. Construction programme was reviewed as to minimize operation of PME nearby the PWCL building Contractor was recommended to implement the noise mitigation measures and other good site practices to minimize the noise nuisance. 	Noise	Closed

MA2003\App L L-1 Cinotech

Appendix L – Summary of environmental complaint, warning, summon and notification of successful prosecution

Log Ref.	Location	Received Date	Details of Complaint/w arning/summ on and prosecution	Complaint/w arning/summ on and prosecution Investigation/Mitigation Action prosecution			
			building was received by CEDD				
#N03	The Launching Shaft	03 December 2020	A verbal complaint regarding the noise nuisance, generated from the construction works nearby PWCL building, was received by CEDD.	- Contractor has taken the remedial action (i.e. Some of the breakers in which were operated nearby the concerned area were wrapped up with the acoustic insulation sheets) and noise mitigation measures (i.e. Noise barrier was installed adjoining the building to minimize the influence of construction noise, maintenance for all Powered Mechanical Equipment was conducted regularly, review on the construction programme to minimize the operations of PMEs near the PWCL) to minimize the noise impact generated from breaking activities.	Noise	Closed	
#N10	Launching Shaft and Barging Point	28 February 2023	A Complaint of Noise Nuisance caused by the nighttime construction	 The cause of the noise nuisance may cause by the operation of Derrick Barge and the Conveyors. No limit level exceedance was recorded for additional noise monitoring and the weekly construction noise monitoring. 	Noise	Closed	

MA2003\App L L-2 Cinotech

Appendix L – Summary of environmental complaint, warning, summon and notification of successful prosecution

Log Ref.	Location	Received Complaint arning/sum on an		Details of Complaint/w arning/summ on and prosecution Investigation/Mitigation Action prosecution					
			activities was received.	 In addition, the Contractor shall review the construction schedule, priorities the work sequence and maintain good site practices, such as erecting noise barrier as close as possible to the noise source, replace damaged semi- enclosure/noise barrier and provide regularly maintenance for PMEs. 					
		7 March 2023	Follow up complaint from the same complainant was received and he/she informed that the construction noise nuisance at 09:50pm.	 The cause of the noise nuisance may cause by the operation of Derrick Barge and the Conveyors. No limit level exceedance was recorded for additional noise monitoring and the weekly construction noise monitoring. In addition, the Contractor shall review the construction schedule, priorities the work sequence and maintain good site practices, such as erecting noise barrier as close as possible to the noise source, replace damaged semienclosure/noise barrier and provide regularly maintenance for PMEs. 	Noise	Closed			

MA2003\App L L-3 Cinotech

Appendix L – Summary of environmental complaint, warning, summon and notification of successful prosecution

Log Ref.	Location	Received Date	Details of Complaint/w arning/summ on and prosecution	Investigation/Mitigation Action	Nature	Status
#W01	Launching Shaft and Barging Point	13 March 2023	A complaint regarding to the silt/dirt being swept into the sea from the operation of barge under Trunk Road T2.	 There is no direct evidence that the Silt/ Dirt being swept into the sea from the barge of T2. The following recommendations are made to further enhance the mitigation measures: Provide regular training to site personnel on proper waste management and appropriate handling procedures. Provide sufficient waste disposal points and regular collection for disposal. Closely monitor the barge operation. The Contractor has implemented the above environmental mitigation measures (As mentioned in Section 2.6) on site to ensure that no silt and household waste being swept into any water body. 	Water	Closed
#N12	Launching Shaft Area, Barging Point, Cheung Yip Street	17 November 2023	A verbal complaint regarding the noise nuisance, generated from the	 The cleaning work using the water jetting unit may be the cause of noise nuisance. No limit level exceedance was recorded for additional noise monitoring and the weekly construction noise monitoring. In addition, the Contractor shall review the construction schedule, priorities the work 	Noise	Closed

MA2003\App L L-4 Cinotech

Appendix L – Summary of environmental complaint, warning, summon and notification of successful prosecution

Log Ref.	Location	Received Date	Details of Complaint/w arning/summ on and prosecution	Complaint/w arning/summ on and Investigation/Mitigation Action			
			construction works near Cheung Yip Street after 21:00.	sequence and maintain good site practices, such as erecting noise barrier as close as possible to the noise source, replace damaged semienclosure/noise barrier and provide regularly maintenance for PMEs.			
#W02	Launching Shaft Area	22 November 2023	A complaint regarding to the number of fish die-off at the Kwun Tong Typhoon Shelter.	 There is no direct evidence that the dead fish floating near the Kwun Tong Pier were caused by the construction activities. The following recommendations are made to contractor to further enhance the mitigation measures: 1) Conduct regular maintenance for wastewater treatment facilities to maintain the quality of effluent. 2) Conduct regular water quality monitoring 3) Carry out regular visual inspection to the Kai Tak Approach Channel (near the outfall of discharge point) to prevent illegal discharge of untreated water. 	Water	Closed	

MA2003\App L L-5 Cinotech

APPENDIX M SUMMARY OF EXCEEDANCE

Appendix M – Summary of Exceedance

Reporting Month: December 2023

(A) Exceedance Report for Air Quality

No Action Level and No Limit Level exceedance of 24hr TSP monitoring was recorded in this reporting month.

(B) Exceedance Report for Construction Noise

Action Level for Construction Noise

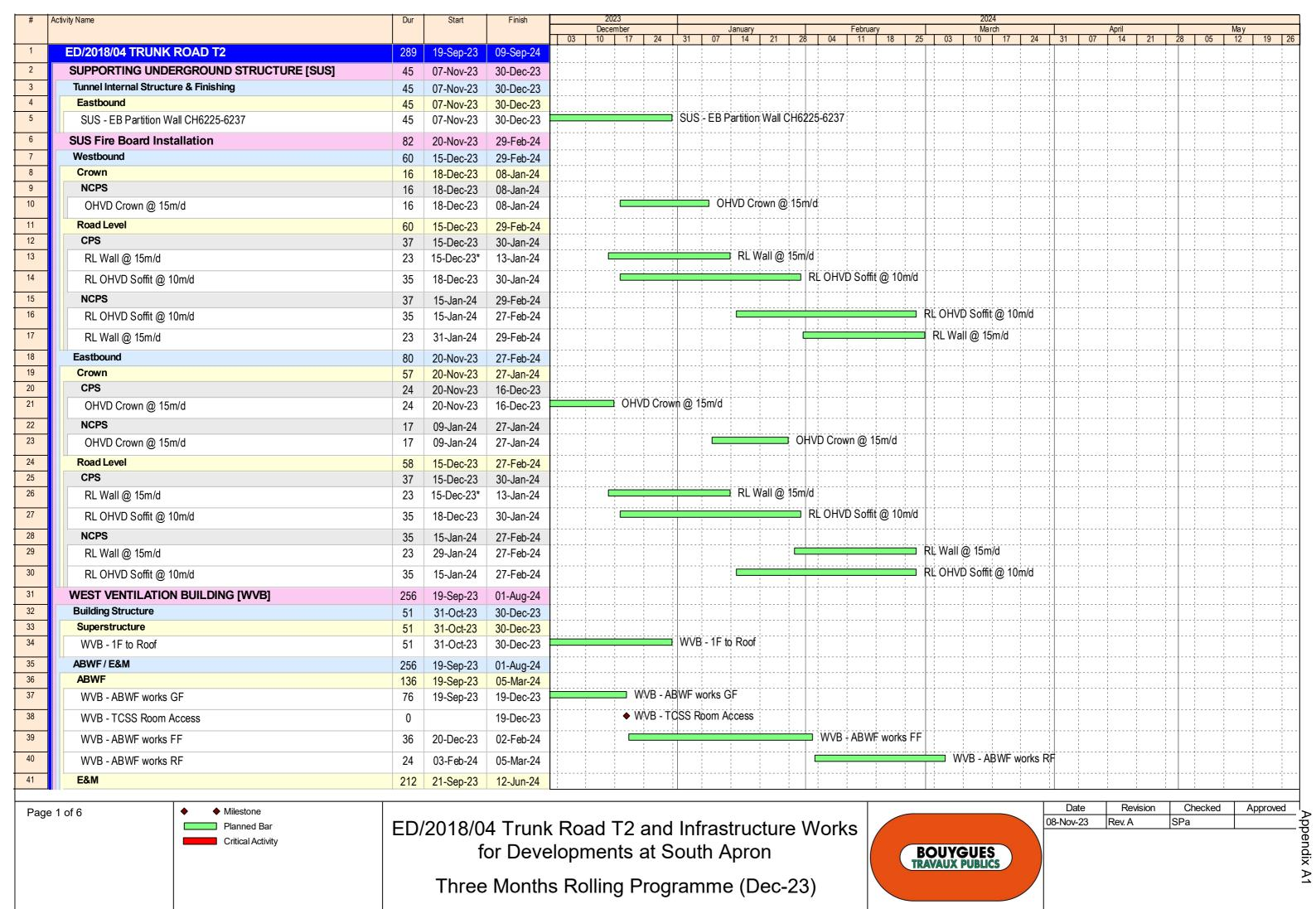
No Action Level exceedance was recorded due to the documented complaint received in this reporting month.


Limit Level for Construction Noise

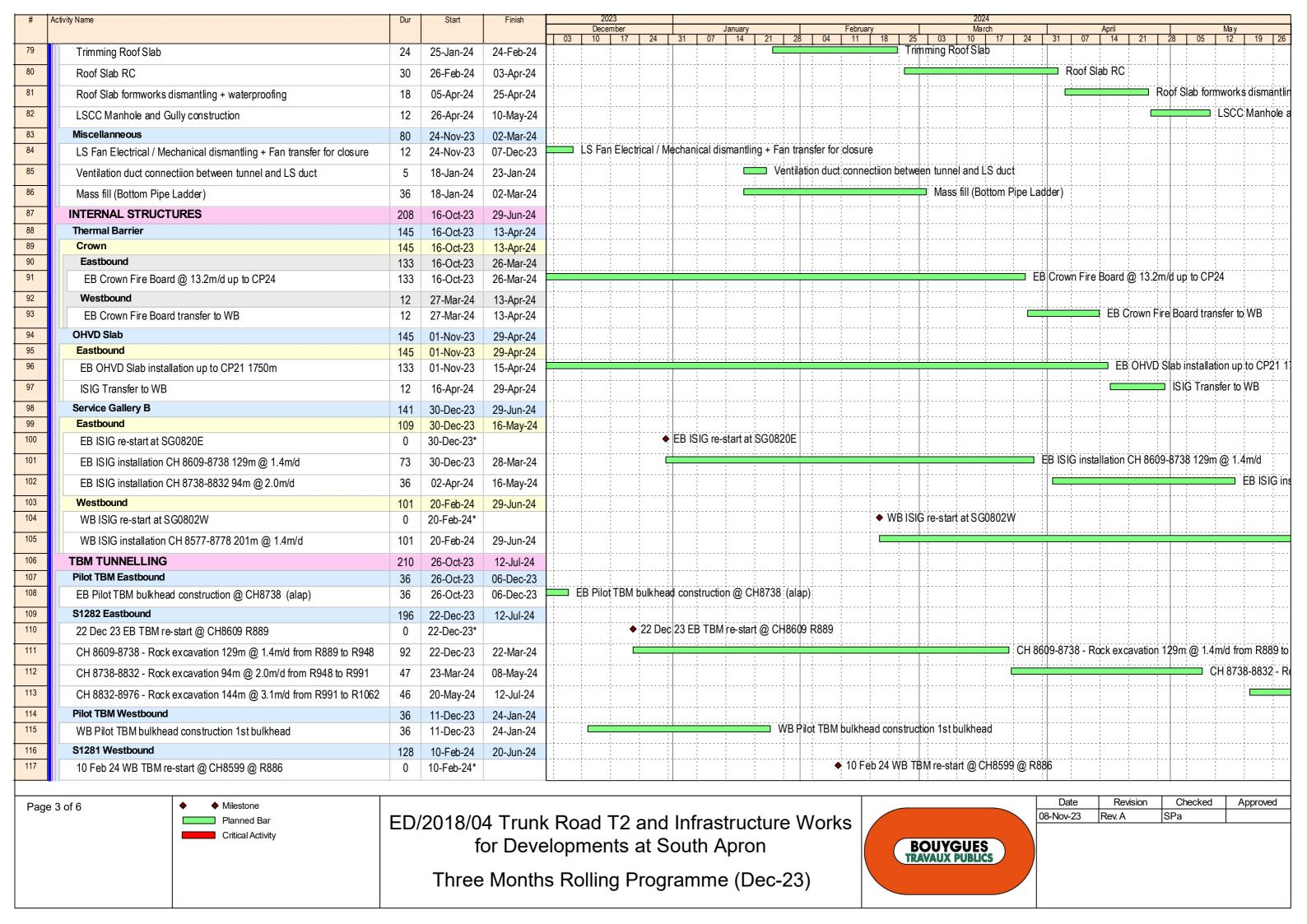
No exceedance for daytime construction noise monitoring was recorded in the reporting month.

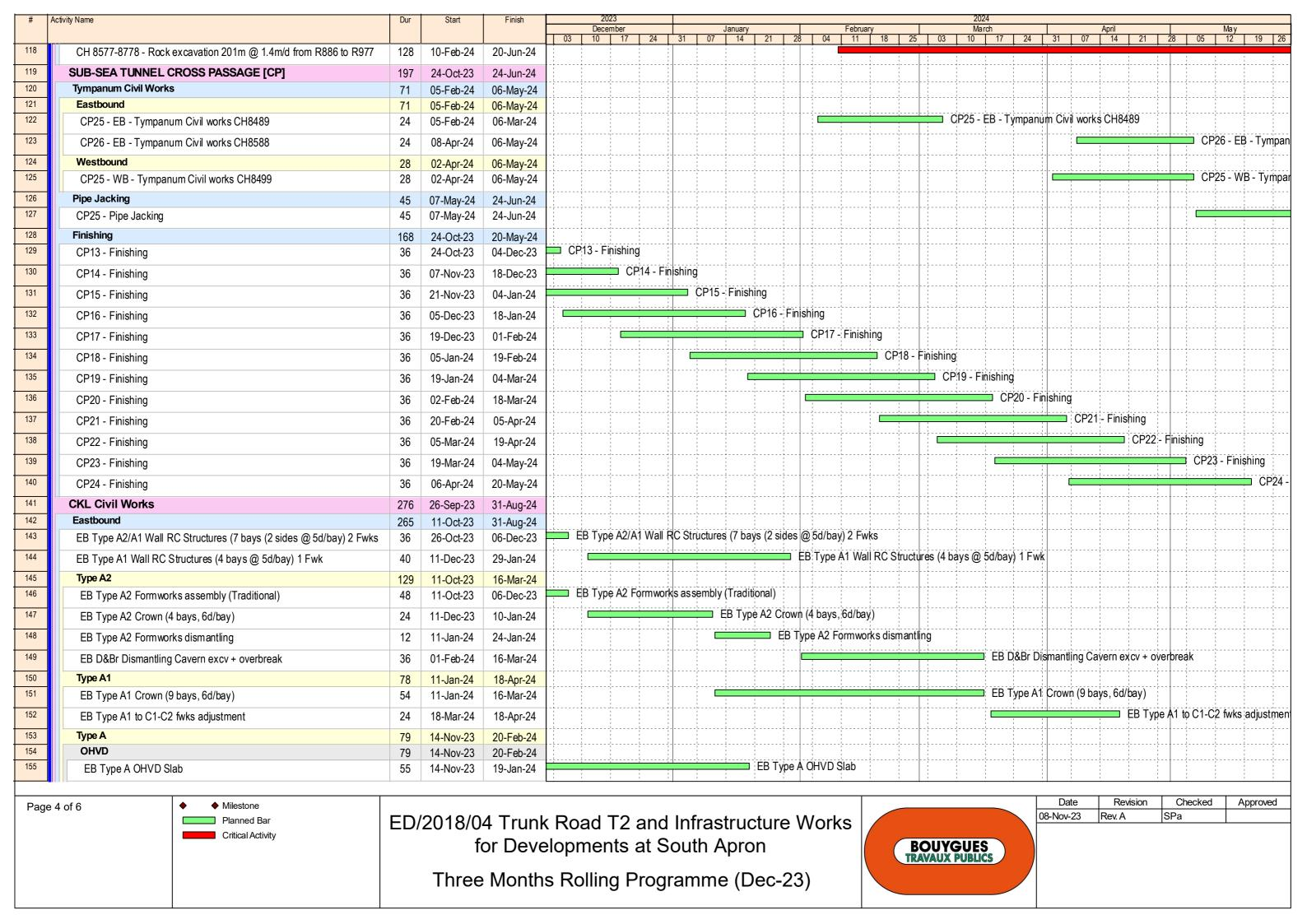
(C) Summary of Landscape and Visual Non-Conformity (NIL in the reporting month)

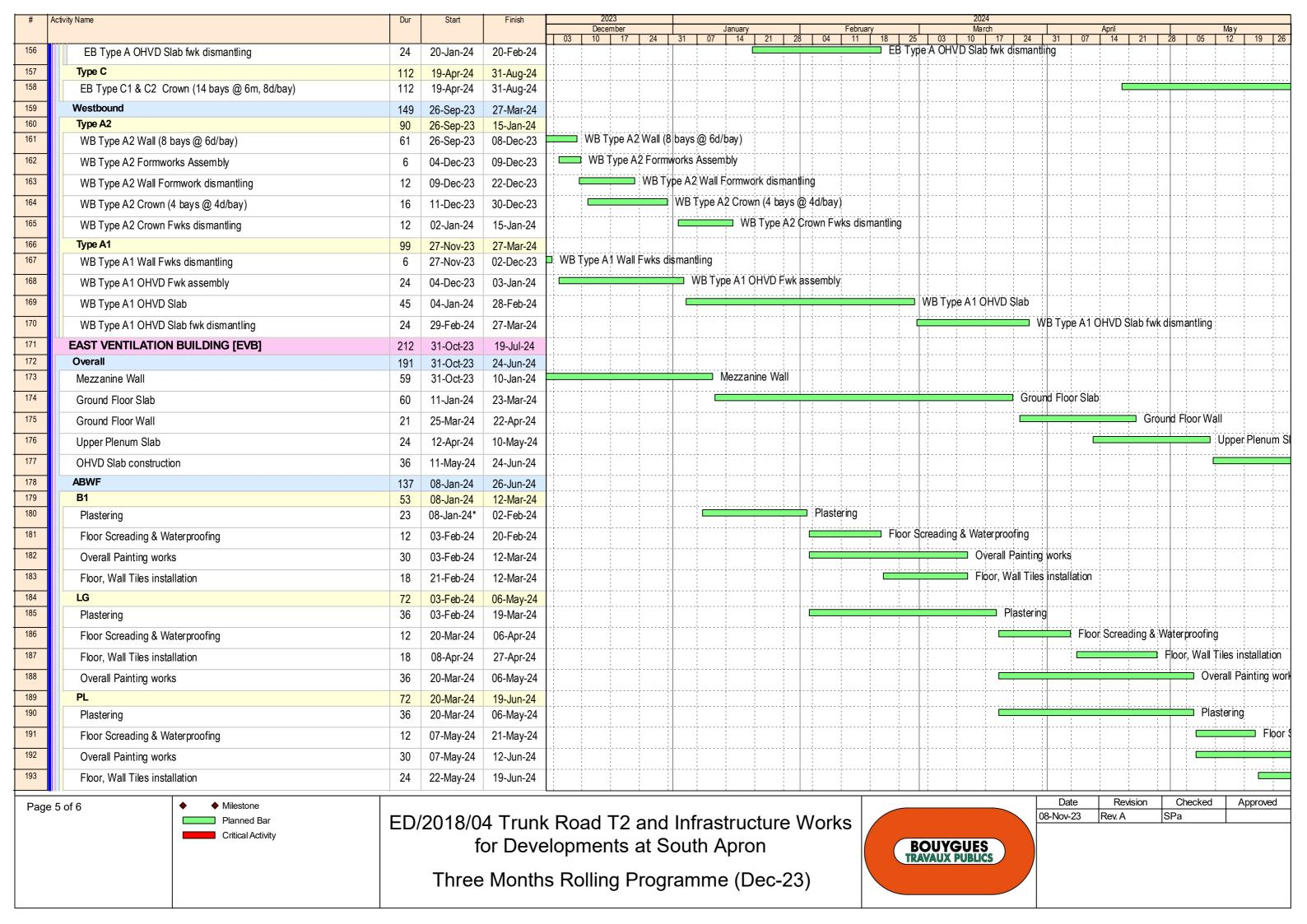
APPENDIX N TENTATIVE CONSTRUCTION PROGRAMME




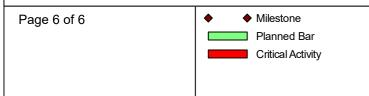












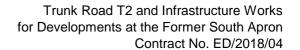
ED/2018/04 Trunk Road T2 and Infrastructure Works for Developments at South Apron

Three Months Rolling Programme (Dec-23)



Date	Revision	Checked	Approved
08-Nov-23	Rev. A	SPa	

APPENDIX O WASTE GENERATED IN THE REPORTING MONTH





Name of Department: CEDD

Monthly Summary Waste Flow Table for 2023 (KT)

	Ac	tual Quantiti	es of Inert Ca	&D Materials Gen	Actual Quantities of C&D Wastes Generated Monthly						
Month	a.Total Quantity Generated (a=c+d+e)	b. Hard Rock and Large Broken Concrete	c. Reused in the Contract	d. Reused in Other Projects	e. Disposed as Public Fill	f. Imported Fill	g. Metals	h. Paper / Cardboard Packaging		j. Chemical Waste	k. Others, e.g. general refuse
	(in '000m ³)	(in '000m ³)	(in '000m ³)	(in '000m³)	(in '000m ³)	(in '000m ³)	(in '000kg)	(in '000kg)	(in '000kg)	(in '000kg)	(in '000m ³)
January	46.616	0.290	0.000	45.647	0.968	0.000	194.840	0.460	0.000	0.000	0.047
February	48.830	0.232	0.000	48.279	0.550	0.000	293.570	0.640	0.000	0.000	0.063
March	66.163	0.251	0.000	64.838	1.325	0.000	11.440	0.240	0.000	0.000	0.093
April	54.693	0.000	0.000	54.368	0.325	0.000	109.660	0.000	0.000	0.000	0.052
May	11.520	0.005	0.000	10.490	1.030	0.000	102.560	0.640	0.000	0.000	0.115
June	7.026	0.000	0.000	6.514	0.512	0.000	63.040	0.000	0.000	0.000	0.106
Sub-total	234.846	0.778	0.000	230.136	4.710	0.000	775.110	1.980	0.000	0.000	0.476
July	4.802	0.024	0.000	4.680	0.122	0.000	12.630	0.000	0.000	0.000	0.073
August	0.304	0.000	0.000	0.304	0.000	0.000	129.630	0.000	0.000	0.000	0.097
September	1.233	0.062	0.000	1.233	0.000	0.000	49.390	0.140	0.000	0.000	0.079
October	0.304	0.000	0.000	0.304	0.000	0.000	137.470	0.560	0.000	0.000	0.086
November	1.830	1.830	0.000	1.830	0.000	0.000	124.230	0.000	0.000	0.000	0.125
December	0.000	0.000	0.000	0.000	0.000	0.000	118.030	0.000	0.000	0.000	0.086
Total	243.319	2.694	0.000	238.487	4.832	0.000	1346.490	2.680	0.000	0.000	1.023

Monthly Summary Waste Flow Table

Notes:

- (1)The performance targets are given in ER Appendix 8I Clause 14 and the EM&A Manual(s).
- (2)The waste flow table shall also include C&D materials to be imported for use at the Site.
- (3)Plastics refer to plastic bottles/containers, plastic sheets/foam from packaging material.
- (4)The Contractor shall also submit the latest forecast of the total amount of C&D materials expected to be generated from the Works, together with a breakdown of the nature where the total amount of C&D materials expected to be generated from the Works is equal to or exceeding 50,000 m3. (ER Part 8 Clause 8.8.5 (d) (ii) refers).