

Agreement No. CE 64/2020 (EP) Environmental Team for Tung Chung New Town Extension (West) – Design and Construction

Monthly Environmental Monitoring & Audit Report for November 2022

December 2022

Mott MacDonald 3/F Manulife Place 348 Kwun Tong Road Kwun Tong Kowloon Hong Kong

T +852 2828 5757 mottmac.hk

Civil Engineering and Development Department Sustainable Lantau Office 13/F, North Point Government Offices 333 Java Road North Point, Hong Kong

Agreement No. CE 64/2020 (EP) Environmental Team for Tung Chung New Town Extension (West) – Design and Construction

Monthly Environmental Monitoring & Audit Report for November 2022

December 2022





Environmental Permit No. EP-519/2016

Tung Chung New Town Extension (West)

Environmental Team Leader Certification

Reference Document/Plan

Document to be Certified: Monthly Environmental Monitoring and Audit Report

for November 2022

Date of Document: December 2022

Date received by ETL: 13 December 2022

Reference EP Condition

Environmental Permit Condition: 3.5 & 4.1 Email from EPD dated 29 September 2022

The Permit Holder shall submit 1 hard copy and 1 electronic copy of Monthly EM&A Reports for the construction stage of the Project to the Director, within 2 weeks after the end of the reporting month. The monthly EM&A Reports shall include an executive summary of all environmental audit results, together with actions taken in the event of non-compliance (exceedances) of the environmental quality performance limits (Action and Limit Levels), complaints received and emergency events relating to violation of environmental legislation (such as illegal dumping and landfilling). The submissions shall be certified by the ET Leader and verified by the IEC as having complied with the requirements as set out in the updated EM&A Manual before submission to the Director. Additional copies of the Monthly EM&A Reports shall be provided upon request by the Director.

ETL Certification

I hereby certify that the above reference document/plan complies with the above referenced condition of EP-519/2016.

Daniel Sum

Environmental Team Leader Date: 13 December 2022



Your Ref.

By Post

Our Ref. 198377-0613

Date 13 December 2022

Sustainable Lantau Office Civil Engineering and Development Department 13/F, North Point Government Offices 333 Java Road, North Point Hong Kong

Attention: Mr. Samson Kwong / Ms. Carol LAM

Dear Sir / Madam,

Agreement No. CE 59/2017 (EP)

Independent Environmental Checker for Tung Chung New Town Extension – Investigation Monthly Environmental Monitoring & Audit Report for November 2022 for TCW

We refer to the Monthly Environmental Monitoring & Audit Report for November 2022 for Tung Chung New Town Extension (West) (TCW) dated December 2022 and certified by the Environmental Team (ET) Leader of TCW on 13 December 2022. Please note the submission is hereby verified, in accordance with the requirement stipulated in Condition 3.5 of EP-519/2016.

Should you have any query, please feel free to contact the undersigned at 2608 7314 (chuawo@binnies.com) or our Edward Lau at 6848 5737 (iec.tcnte@gmail.com or lauky@binnies.com).

Yours faithfully, for and on behalf of BINNIES HONG KONG LIMITED

MANUEL CHUA

INDEPENDENT ENVIRONMENTAL CHECKER

cc: ET Leader / TCW – Mott (Attn: Mr. Daniel SUM) [by Email: daniel.sum@mottmac.com]
PM / TCW – Arup (Attn: Mr. Jackson WONG) [by Email: jackson.wong@tcw.c5c6.hk]



Binnies Hong Kong Limited 43/F, AIA Kowloon Tower, 100 How Ming Street, Kwun Tong, Kowloon, Hong Kong 賓尼斯工程顧問有限公司

+852 2601 3988

香港九龍觀塘巧明街 100 號友邦九龍大樓 43 樓









Contents

Exe	ecutive	summary	1
1	Intro	oduction	3
	1.1	Background	3
	1.2	Scope of this Report	3
	1.3	Organisation Structure	4
	1.4	Summary of Construction Works	4
	1.5	Summary of EM&A Requirements	7
	1.6	Status of Statutory Environmental Compliance with the Environmental Permit	8
	1.7	Status of Other Statutory Environmental Requirements	9
	1.8	Reporting of EM&A Results	9
2	Air C	Quality	10
	2.1	Monitoring Requirements	10
	2.2	Monitoring Locations	10
	2.3	Monitoring Parameters, Frequency, Duration and Monitoring Dates	10
	2.4	Action and Limit Levels	10
	2.5	Monitoring Equipment	10
	2.6	Monitoring Schedule for the Reporting Period	11
	2.7	Results and Observations	11
3	Nois	se	12
	3.1	Monitoring Requirements	12
	3.2	Monitoring Locations	12
	3.3	Monitoring Parameters, Frequency, Duration and Monitoring Dates	12
	3.4	Action and Limit Levels	13
	3.5	Monitoring Equipment	13
	3.6	Monitoring Schedule for the Reporting Period	13
	3.7	Results and Observations	13
4	Wat	er Quality	15
	4.1	Monitoring Requirements	15
	4.2	Monitoring Locations	15
	4.3	Monitoring Parameters, Frequency and Duration	15
	4.4	Action and Limit Levels	16
	4.5	Monitoring Equipment	16
	4.6	Monitoring Schedule for the Reporting Period	17
	4.7	Results and Observations	17

5	Ecol	ogy		19
	5.1	Monitori	ng Requirements	19
	5.2	Monitori	ng Locations	19
	5.3	Monitori	ng Frequency and Dates	19
	5.4	Monitori	ng Methodology	20
		5.4.1	Stream Fauna	20
		5.4.2	Water Quality	20
	5.5	Action a	nd Limit Levels	21
	5.6 Results and Observations			22
		5.6.1	Environment of Stream Courses	22
		5.6.2	Stream Fauna	22
		5.6.3	Water Quality	24
	5.7	Referen	ces	25
6	Was	te Mana	gement Status	26
	6.1	General		26
7	EM8	A Site Ir	nspection	28
	7.1	Monitori	ng Requirements	28
	7.2 Site Inspections and Key Observations			28
	7.3		ape and Visual Mitigation Measures	33
	7.4		ontamination Assessment	36
	7.5	Monitori	ng for Compensation Woodland	36
	7.6	Monitori Importai	ng for Preserved/Transplanted Plant Species of Conservation	37
		7.6.1	Preserved Plant Species of Conservation Importance	37
		7.6.2	Transplanted Plant Species of Conservation Importance	37
8	Impl	ementati	on Status of Environmental Mitigation Measures	38
9	Summary of Exceedances of the Environmental Quality Performance Limit		39	
10	Summary of Complaints, Notification of Summons and Successful Prosecutions		40	
11	Futu	re Key Is	ssues	42
	11.1	11.1 Construction Programme for the Coming Reporting Period		
	11.2		ng Schedule for the Coming Reporting Period	42
12	Con	clusions	and Recommendations	44

Figu	ures	45
Арр	pendices	46
A.	Project Organisation	47
B.	Construction Works Programme	48
C.	Environmental Mitigation Implementation Schedule	49
D.	Status of Submissions and Implementation Status of Mitigation Measures under EP	50
E.	Status of Statutory Environmental Requirements	51
F.	Air Quality	52
G.	Noise	53
H.	Water Quality	54
l.	Ecology	55
J.	Preserved/Transplanted Plant Species of Conservation Importance Monitoring	56
K.	Cumulative Statistics on Exceedances, Environmental Complaints, Notifications of Summons and Status of Prosecutions	57
L.	Monitoring Schedule for the Next Reporting Period	58
Tab	les	
Tabl	e 1.1: Commencement Dates of Construction Works for the Active Works Contracts	3
	e 1.2: Contact Information of Key Personnel	4
Tabl	e 1.3: Major Activities in the Reporting Period	5
	e 1.4: Summary of Status for the Environmental Aspects under the Updated EM&A	_
Man Tabl	ual e 2.1: Impact Air Quality Monitoring Stations	7 10
	e 2.2: Impact Air Quality Monitoring Parameters, Frequency, Duration and Monitoring	10
Date		10

Table 2.3: Action and Limit Levels for 1-hour TSP	10
Table 2.4: Impact Air Quality Monitoring Equipment	11
Table 2.5: Summary of 1-hour TSP Monitoring Results in the Reporting Period	11
Table 3.1: Impact Construction Noise Monitoring Stations	12
Table 3.2: Impact Construction Noise Monitoring Parameters, Frequency, Duration and	
Monitoring Dates	12
Table 3.3: Action and Limit Levels for Construction Noise	13
Table 3.4: Noise Monitoring Equipment	13
Table 3.5: Summary of Construction Noise Monitoring Results in the Reporting Period	13
Table 4.1: Impact Water Quality Monitoring Stations	15
Table 4.2: Water Quality Monitoring Parameters, Duration and Frequency	15
Table 4.3: Calculated Action and Limit Levels for Impact Water Quality Monitoring	16
Table 4.4: Water Quality Monitoring Equipment	17
Table 4.5: Details of Exceedances Recorded for Water Quality Monitoring	17
Table 5.1: Impact Ecological Monitoring Stations	19
Table 5.2: Impact Ecological Monitoring Schedule	19
Table 5.3: Ecologically related Water Quality Monitoring Parameters and Testing Methods	20
Table 5.4: Ecologically-related Water Quality Monitoring Equipment	21
Table 5.5: Action and Limit Levels for Impact Ecological Monitoring	21
Table 5.6: Action Level (AL) and Limit Level (LL) for Number of Aquatic Invertebrate	
Species at Each Monitoring Station during Wet (Apr - Oct) and Dry (Nov - Mar) Seasons	21
Table 5.7: Action Level (AL) and Limit Level (LL) for Number of Fish Species at Each	
Monitoring Station during Wet (Apr – Oct) and Dry (Nov – Mar) Seasons	22
Table 5.8: Environment of Stream Courses at each Monitoring Station	22
Table 5.9: Summary of Aquatic Invertebrate Species Recorded in the Reporting Period	23
Table 5.10: Summary of Fish Species Recorded in the Reporting Period	24
Table 6.1: Quantities of Different Waste Generated and Imported Fill Materials for TCW	27
Table 7.1: Key Observations Identified during Site Inspections in this Reporting Period	29
Table 7.2: Landscape and Visual – Construction Phase Audit Summary	33
Table 7.3: Examples of Landscape and Visual Mitigation Measures in the Reporting Period	34
Table 7.4: Monitoring Programme for Landscape and Visual	35
Table 7.5: Event and Action Plan for Landscape and Visual	36
Table 7.6: Photos of the Compensation Woodland Planting	37
Table 10.1: Summary of Environmental Complaints	41
Table 11.1: Major Activities for the next Reporting Period	43

Executive summary

Tung Chung New Town Extension (TCNTE) is one of the major initiatives under the Government's multi-pronged approach to increase land supply to meet Hong Kong's medium- to long-term needs for housing, economic and social developments. The Environmental Impact Assessment (EIA) Report for TCNTE (Register No. AEIAR-196/2016) was approved on 8 April 2016 and the Environmental Permit (EP) No. EP-519/2016, covering the construction and operation of TCNTE, was granted on 9 August 2016. The EIA Report and EP cover both Tung Chung East (TCE) and Tung Chung West (TCW, hereafter referred to as "the Project").

Civil Engineering and Development Department (CEDD) commissioned Mott MacDonald Hong Kong Limited (MMHK) to undertake the role of Environmental Team (ET) for carrying out the Environmental Monitoring & Audit (EM&A) works during the construction phase of the Project in accordance with the requirements specified in the EP, Updated EM&A Manual (the Manual), EIA Report of the Project – i.e., Tung Chung New Town Extension (TCNTE) development in Tung Chung West (TCW) and other relevant statutory requirements.

This EM&A Report summarises the monitoring results and audit findings of the EM&A programme undertaken for the TCW Project during the reporting period from 1 to 30 November 2022 in accordance with the Manual. A summary of the monitoring and audit activities conducted in the reporting period is listed as below.

Summary of Monitoring and Audit Activities in the Reporting Period

Parameter	Number of Sessions		
Air Quality Monitoring	5 sessions		
Noise Monitoring 4 sessions			
Water Quality Monitoring	13 sessions		
Ecological Monitoring	1 session		
Environmental Site Inspection	Contract No. NL/2020/05 ("Contract 5"): 5 sessions		
	Contract No. NL/2020/06 ("Contract 6"): 5 sessions		

Environmental auditing works, including weekly site inspections of construction works conducted by the ET, audit of implementation of Habitat Enhancement and Translocation Plan for Amphibian Species of Conservation Importance, Detailed Compensatory Woodland Planting Plan, Plan on Provision of Buffer Zones, Detailed Preservation and/or Translocation Plan for Plant Species of Conservation Importance and Waste Management Plan were conducted in the reporting period. Based on the audit results and the observation for the reporting period, environmental pollution control and mitigation measures for the Project were properly implemented.

Breaches of Action and Limit Levels for Air Quality

No exceedance of Action and Limit Levels was recorded for construction air quality monitoring in the reporting period.

Breaches of Action and Limit Levels for Noise

No exceedance of Limit Levels was recorded for construction noise monitoring in the reporting period. One (1) Action Level exceedance was triggered from the receipt of one (1) environmental complaint related to noise nuisance in the reporting period. Investigation was conducted for the exceedance in accordance with the Event and Action Plan.

Breaches of Action and Limit Levels for Water Quality

Turbidity and Suspended Solids (SS) exceedances were recorded during the reporting period. Relevant investigation and follow-up actions were conducted in accordance with the Event and Action Plan. The exceedances were considered not related to this Project after investigations.

Ecological Monitoring

No exceedance of Action and Limit Levels was recorded for impact ecological monitoring in the reporting period.

Environmental Complaints, Non-compliance & Summons

There was no notification of summons or prosecution recorded in the reporting period.

Four (4) environmental complaints related to Contract 6 were received in the reporting period. Investigations were conducted for the environmental complaints in accordance with the complaint handling process as stated in the Complaint Management Plan.

Reporting Change

There was no reporting change in the reporting period.

Summary of Upcoming Construction Activities

Contract No. NL/2020/05 ("Contract 5") - Ma Wan Chung

- Piling Work at Part D;
- Slope Excavation and Soil Nail Installation, Temporary Excavation and Lateral Support (ELS) Works, Drainage Work, Excavation for Drainage Work, Sheet-piling Work and Excavation for Retaining Wall Construction at Part E;
- Temporary ELS Works, Sheet-piling Work and Drainage Work at Part F;
- Site Investigation and Pre-drilling, Site Clearance and Forming Site Access at Part G;
- Piling Work, Excavation and Retaining Wall Construction at Part H;

Contract No. NL/2020/06 ("Contract 6") - Tung Chung Valley

- Remediation Works at the sites identified with contamination at Area 42 in accordance with the approved Remediation Action Plan (RAP);
- Site Clearance, Site Formation, Sorting of C&D materials and Backfilling, Drainage Works, Excavation and Delivery of General Soil Offsite and Breaking of Rock Materials at the non-contamination sites at Area 42;
- Piling and Site Clearance at Road L29;
- Drainage Works and Road Works at Road L30;
- Excavation and Drainage Works at Visitor Centre;
- Plate Load Test at Sewage Pumping Station-A;
- Site Clearance, Road Works, Drainage Works, Planter Maintenance and Grass Removal at Yu Tung Road;
- Site Clearance, Tree Removal and Proof Drilling Work at Chung Mun Road;
- Piling Works and Site Clearance at Shek Mun Kap Road;
- Site Clearance, Drilling Works, Drainage Works and Breaking of Rock for Fill Material at Area 46.

1 Introduction

1.1 Background

Tung Chung New Town Extension (TCNTE) is one of the major initiatives under the Government's multi-pronged approach to increase land supply to meet Hong Kong's medium- to long-term needs for housing, economic and social developments. The Environmental Impact Assessment (EIA) Report for TCNTE (Register No. AEIAR-196/2016) was approved on 8 April 2016 and the Environmental Permit (EP) No. EP-519/2016, covering the construction and operation of TCNTE, was granted on 9 August 2016. The EIA Report and EP cover both Tung Chung East (TCE) and Tung Chung West (TCW, hereafter referred to as "the Project").

Civil Engineering and Development Department (CEDD) commissioned Mott MacDonald Hong Kong Limited (MMHK) to undertake the role of Environmental Team (ET) for carrying out the Environmental Monitoring & Audit (EM&A) works during the construction phase of the Project in accordance with the requirements specified in the EP, Updated EM&A Manual (the Manual), EIA Report of the TCW Project and other relevant statutory requirements. The scope of the Project works in TCW includes the following elements:

- Site formation works;
- Construction or the River Park including a visitor centre;
- Construction of proposed open space;
- Construction of sustainable urban drainage system;
- Construction of roads, footpath and the associated junction / road improvement works;
- Construction of coastal pedestrian access;
- Engineering infrastructure works covering drainage, sewerage, waterworks and landscaping works; and
- Implementation of environmental mitigation measures and environmental monitoring and audit works.

The construction works for the Project were commenced on 3 November 2021 and are divided into various works contracts. The following active works contracts were commenced on the dates shown in **Table 1.1**.

Table 1.1: Commencement Dates of Construction Works for the Active Works Contracts

Contract No.	Contract Name	Commencement Date of Construction Works	
Contract No. NL/2020/05 ("Contract 5")	Tung Chung New Town Extension – Site Formation and Infrastructure Works at Ma Wan Chung	3 Nov 2021	
Contract No. NL/2020/06 ("Contract 6")	Tung Chung New Town Extension – Site Formation and Infrastructure Works at Tung Chung Valley, Phase 1	3 Nov 2021 (Note: Construction works at Tung Chung Valley commenced on 30 Nov 2021)	

The locations of Contracts 5 and 6 are shown in **Figures 1.1 and 1.2** respectively.

1.2 Scope of this Report

This is the Monthly EM&A Report for the TCW Project which summarises the key findings of the EM&A programme for the construction works during the reporting period from 1 to 30 November 2022.

1.3 Organisation Structure

The organisation structure of the Project is shown in **Appendix A**. The key personnel contact names and contact details of the active works contracts are summarised in **Table 1.2** below.

Table 1.2: Contact Information of Key Personnel

Party	Position	Name	Telephone
Contract No. NL/2020/05 ("Contract 5")			
Tung Chung New Town Extension – Site	Formation and Infrastructure W	orks at Ma Wan Chun	g
Project Proponent	Chief Engineer	Gavin Wong	2231 4439
(Civil Engineering and Development Department (CEDD))	Senior Engineer	Samson Kwong	2231 4468
Department (GLDD))	Engineer	Carol Lam	2231 4472
Engineer's Representative (ER)	Principal Resident Engineer	Jackson Wong	5699 5710
(Ove Arup and Partners Hong Kong	Senior Resident Engineer	Sam Chan	9671 5538
Limited)	Senior Inspector of Works	Tony Chiu	5699 5792
Contractor	Project Manager	Eric Yip	9196 6098
(Build King – Richwell Civil Joint Venture)	Construction Manager	Artie Wong	9633 0977
	Site Agent	Ricky Hon	9100 7509
	Environmental Officer	Calvin Chan	6117 2894
	24-hour Complaint Hotline	-	9326 1161
Contract No. NL/2020/06 ("Contract 6") Tung Chung New Town Extension – Site			• • • • • • • • • • • • • • • • • • • •
Project Proponent	Chief Engineer	Gavin Wong	2231 4439
(Civil Engineering and Development Department (CEDD))	Senior Engineer	CT Lam	2231 4469
	Engineer	Samuel Yiu	2231 4510
Engineer's Representative (ER)	Principal Resident Engineer	Jackson Wong	5699 5710
(Ove Arup and Partners Hong Kong Limited)	Senior Resident Engineer	Shirley Yeung	9671 5518
	Senior Inspector of Works	Jensen Lo	5699 5746
Contractor	Project Director	Andy Yeung	9650 0037
(China Railway Group Limited)	Project Manager	Paul Chan	6263 0621
	Construction Manager	Aaron Choi	5345 3438
	Deputy Project Manager / Superintendent	Robert Luo	9588 2485
		Robert Luo Dan Tang	9588 2485 6365 8035
	Superintendent		
	Superintendent Site Agent	Dan Tang	6365 8035
Environmental Team (ET)	Superintendent Site Agent Environmental Officer	Dan Tang	6365 8035 6266 0745
Environmental Team (ET) (Mott MacDonald Hong Kong Limited)	Superintendent Site Agent Environmental Officer 24-hour Complaint Hotline	Dan Tang Simon Mak -	6365 8035 6266 0745 9326 1161
,	Superintendent Site Agent Environmental Officer 24-hour Complaint Hotline ET Leader	Dan Tang Simon Mak - Daniel Sum	6365 8035 6266 0745 9326 1161 2585 8495

1.4 Summary of Construction Works

The programme of the construction is shown in **Appendix B**.

As informed by the Contractors of the active works contracts, details of the major works carried out in this reporting period are listed in **Table 1.3**.

The environmental mitigation implementation schedule is presented in **Appendix C**.

Table 1.3: Major Activities in the Reporting Period

Activities Key Issues Key Mitigation Measures Contract No. NL/2020/05 ("Contract 5") Tung Chung New Town Extension - Site Formation and Infrastructure Works at Ma Wan Chung **Dust Emission** Good site practices Pre-drill for Piling Work at Part D Handling and storage of C&D materials generated from Regular water spraying on stockpiles Piling Work at Part D construction activities Provide tarpaulin sheets coverage on stockpiles Soil Nail Work at Part E Noise from plant operation Sorting and reuse of C&D materials as far as practicable Slope Excavation at Part E Emission of dark smoke from PMEs Use of QPME and noise barrier/acoustic mat Temporary ELS Works (Sheet-piling and Excavation) at Part E Efficiency of wastewater and drainage management Regular maintenance of PMEs Drainage Work (Excavation, Pipe Installation and Concreting) at Tree Protection Implementation of wastewater and drainage management Part E Retain and protect all existing trees and vegetation within Sheet-piling Work at Part E the study area which are not directly affected by the works Tree Removal and Transplantation at Part F Sheet-pile Installation at Part F Site Clearance at Part G Forming Access Road at Part G Silt Curtain Installation at Part G Site Investigation at Part G Piling Work at Part H Excavation at Part H Retaining Wall Construction at Part H

Activities Key Issues Key Mitigation Measures Contract No. NL/2020/06 ("Contract 6") Tung Chung New Town Extension - Site Formation and Infrastructure Works at Tung Chung Valley, Phase 1 Site Clearance at Area 42, Road L29, Area 46, Yu Tung Road, Good site practices **Dust Emission** Chung Mun Road and Shek Mun Kap Road Handling and storage of C&D materials generated from Regular water spraying on stockpiles Sorting of C&D Materials and Backfilling at Area 42 construction activities Provide tarpaulin sheets coverage on stockpiles Site Formation at the non-contamination sites at Area 42 Noise from plant operation Sorting and reuse of C&D materials as far as practicable Remediation Works at the sites identified with contamination at Emission of dark smoke from PMEs Use of QPME and noise barrier/acoustic mat Area 42 in accordance with the approved RAP Efficiency of wastewater and drainage management Regular maintenance of PMEs Drainage Works at Area 42, Road L30 and Visitor Centre Tree Protection Implementation of wastewater and drainage management Excavation and Delivery of General Soil Offsite at Area 42 Retain and protect all existing trees and vegetation within Breaking of Rock Materials at Area 42 the study area which are not directly affected by the works Piling at Road L29 and Sewage Pumping Station-A **Excavation Works at Visitor Centre** Road Works at Yu Tung Road Planter Maintenance and Grass Removal at Yu Tung Road Tree Removal at Chung Mun Road and Area 46 Proof Drilling Work at Chung Mun Road

Ground Investigation Works at Shek Mun Kap Road

Breaking of Rock for Fill Material at Area 46

Drilling Works at Area 46

1.5 Summary of EM&A Requirements

The status of all environmental aspects is presented in **Table 1.4**. The EM&A requirements remained unchanged during the reporting period.

Table 1.4: Summary of Status for the Environmental Aspects under the Updated EM&A Manual

Parameter	Status		
Air Quality			
Baseline Monitoring	The results of baseline air quality monitoring for TCW were reported the Baseline Monitoring Report and submitted to EPD under Condition 3.4.		
Impact Monitoring	On-going for TCW. Monitoring conducted three times in every 6 days.		
Noise			
Baseline Monitoring (Construction Noise)	The results of baseline noise monitoring for TCW were reported in the Baseline Monitoring Report and submitted to EPD under EP Condition 3.4.		
Impact Monitoring (Construction Noise)	On-going for TCW. Monitoring conducted once per week.		
Impact Monitoring for Road Traffic Noise during Operational Phase	To be conducted during operational phase.		
Fixed Noise Commissioning Test	To be implemented by the Contractor before operation of Tung Chung New Town Extension (TCNTE) development.		
Water Quality			
Baseline Monitoring	The results of baseline water quality monitoring for TCW were reported in the Baseline Monitoring Report and submitted to EPD under EP Condition 3.4.		
Impact Monitoring	On-going for TCW. Monitoring conducted three times per week.		
Waste Management			
Waste Monitoring	On-going.		
Land Contamination			
Contamination Assessment Plan (CAP), Remediation Action Plan (RAP) and Remediation Report (RR)	Remediation works in Area 42 was being carried out in accordance with the Contamination Assessment Report and Remediation Action Plan as approved by EPD. Proposed site investigation of the remaining potentially contaminated areas identified in the approved EIA Report is to be conducted after land resumption.		
	Site investigation at the suspected land contamination sites in Chung Mun Road, Road L29 and Shek Mun Kap Road was completed in accordance with the Supplementary Contamination Assessment Plan as approved by EPD. Contamination Assessment Report was submitted to EPD on 29 November 2022.		
Ecology			
Monitoring for Compensation Woodland	Compensation Woodland Planting was completed in May 2022. With the approval from EPD on the monitoring proposal in October 2022, the monitoring for Compensation Woodland was commenced in November 2022.		
Monitoring for Emergent Plant inside the future River Park	To be conducted when the emergent plants are planted.		
Monitoring for Translocated Amphibians of Conservation Importance	Pre-construction survey was conducted during 20-22 October 2021. Capture and translocation exercise was conducted during 29-31 October 2021.		
Monitoring for Preserved/Transplanted Plant Species of Conservation Importance	Pre-construction Survey Report and the Preservation/Translocation Proposal were submitted to EPD. Preservation of Plant Species of Conservation Importance has been commenced and monitoring has been carried out in the reporting period. Translocation of Plant Species of Conservation Importance will be commenced in Mar 2023 tentatively.		

Parameter	Status		
Baseline Monitoring for Tung Chung Stream Ecologically Important Stream (EIS) and Wong Lung Hang EIS	The results of baseline ecological monitoring for TCW were reported in the Baseline Monitoring Report and submitted to EPD under EP Condition 3.4.		
	Monitoring for Wong Lung Hang was not required and the proposal by the ET Leader of TCE was accepted by EPD on 2 September 2021.		
Impact Monitoring for Tung Chung Stream	On-going for TCW. Monitoring conducted at monthly intervals.		
Landscape and Visual			
Baseline Monitoring	The results of baseline landscape and visual monitoring were reported in the Baseline Monitoring Report and submitted to EPD under EP Condition 3.4.		
Site Environmental Audit			
Regular Site Inspection	On-going.		
Plan on Provision of Buffer Zones implementation measures	Under implementation by the Contractor of Contract 6.		
Plan for Review of Use of New Low Noise Road Surfacing Material implementation measures	Not applicable during this reporting period.		
River Park Plan implementation measures	Not applicable during this reporting period.		
Preservation and/or Translocation Plan for Plant Species of Conservation Importance implementation measures	Under implementation by the Contractors of Contracts 5 and 6.		
Detailed Compensatory Woodland Planting Plan implementation measures	Under implementation by the Contractor of Contract 6.		
Habitat Enhancement and Translocation Plan for Amphibian Species of Conservation Importance implementation measures	Under implementation by the Contractor of Contract 6.		
Waste Management Plan implementation measures	Under implementation by the Contractors of Contracts 5 and 6.		
Complaint Hotline and Email Channel	Under implementation by the Contractors of Contracts 5 and 6.		
Environmental Log Book	On-going.		

Taking into account the construction works, impact monitoring of air quality, noise, water quality, ecology and waste management were carried out in the reporting period. The monitoring schedule of air quality, noise, water quality and ecological monitoring are provided in **Appendix F**, **Appendix G**, **Appendix H** and **Appendix I** respectively.

The EM&A programme also involved environmental site inspections and related auditing conducted by the ET for checking the implementation of the required environmental mitigation measures recommended in the approved EIA Report and relevant EP submissions, including Habitat Enhancement and Translocation Plan for Amphibian Species of Conservation Importance, Detailed Preservation and/or Translocation Plan for Plant Species of Conservation Importance, Detailed Compensatory Woodland Planting Plan, Plan on Provision of Buffer Zones and Waste Management Plan.

1.6 Status of Statutory Environmental Compliance with the Environmental Permit

The status of statutory environmental compliance with the EP conditions under the EIAO, submission status under the EP and implementation status of mitigation measures are presented in **Appendix D**.

1.7 Status of Other Statutory Environmental Requirements

The environmental licences and permits (including Environmental Permit, waste disposal billing account, registration as chemical waste producer and construction noise permit) which were valid in the reporting period are presented in **Appendix E**. No non-compliance with environmental statutory requirements was recorded.

1.8 Reporting of EM&A Results

The EM&A programme for the Project required environmental monitoring for air quality, noise and water quality as well as environmental site inspections for air quality, noise, water quality, waste management, ecology, and landscape and visual impacts. The EM&A requirements and related findings for each component are summarised in the following sections:

- Section 2 Air Quality;
- Section 3 Noise;
- Section 4 Water Quality;
- Section 5 Ecology;
- Section 6 Waste Management Status;
- Section 7 EM&A Site Inspection;
- Section 8 Implementation Status of Environmental Mitigation Measures;
- Section 9 Summary of Exceedances of the Environmental Quality Performance Limit;
- Section 10 Summary of Complaints, Notification of Summons and Successful Prosecutions;
- Section 1 Future Key Issues; and
- Section 12 Conclusions and Recommendations.

2 Air Quality

2.1 Monitoring Requirements

According to the requirements in the Updated EM&A Manual, regular impact air quality monitoring shall be carried out at the designated monitoring locations during the construction period of the Project to obtain 1-hour Total Suspended Particulate (TSP) concentrations. One-hour sampling should be done at least 3 times per 6 days while the highest dust impact is expected. Further details of the impact air quality monitoring are presented in the following sections.

2.2 Monitoring Locations

A total of two air quality monitoring stations were identified for impact monitoring in the TCNTE possible development area (PDA) at Tung Chung West and are covered by this Report.

Locations of the impact air quality monitoring stations covered in this Report are summarised in **Table 2.1** and shown in **Appendix F1**.

Table 2.1: Impact Air Quality Monitoring Stations

Monitoring Station	Location	
DM-5	Lung Tseung Tau	
DM-6	Mok Ka	

2.3 Monitoring Parameters, Frequency, Duration and Monitoring Dates

Table 2.2 summarises the parameters, frequency, duration and monitoring dates for impact air quality monitoring during the reporting period.

Table 2.2: Impact Air Quality Monitoring Parameters, Frequency, Duration and Monitoring Dates

Monitoring Station	Parameter	Frequency and Duration	Monitoring Dates
DM-5	1-hour Total Suspended	3 times per 6 days during the	2, 8, 14, 19 & 25 Nov
DM-6	Particulates (TSP)	construction period of the Project	2022

2.4 Action and Limit Levels

The Action and Limit Levels of the air quality monitoring are provided in **Table 2.3** below.

Table 2.3: Action and Limit Levels for 1-hour TSP

Monitoring Station	Action Level (µg/m³)	Limit Level (µg/m³)
DM-5	266	500
DM-6	260	500

2.5 Monitoring Equipment

Portable direct reading dust meter was used to carry out the 1-hour TSP impact monitoring for the Project. The proposed use of portable direct reading dust meters was submitted to IEC and agreed by IEC in accordance with Section 5.5 of the Updated EM&A Manual. With the use of direct reading dust meter, it can allow prompt and direct results for the EM&A reporting and the implementation of the Event and Action Plan. The portable direct reading dust meter would be

calibrated every year against High Volume Sampler (HVS) to check the validity and accuracy of the results measured by direct reading method.

Table 2.4 summarizes the equipment used in the impact air quality monitoring during the reporting period. Copies of the calibration certificates for the portable dust meters are presented in **Appendix F2** and show that the portable direct reading dust meter is capable of providing comparable results with that provided by HVS.

Table 2.4: Impact Air Quality Monitoring Equipment

Monitoring Station	Equipment	Model
DM-5	Portable direct reading dust meter	SIBATA LD-3B (Serial No. 336338 and
DM-6	_	436553)

2.6 Monitoring Schedule for the Reporting Period

The schedule for impact air quality monitoring during the reporting period is provided in **Appendix F3**

2.7 Results and Observations

The monitoring results for 1-hour TSP are summarised in **Table 2.5**. The monitoring data and the graphical presentation are provided in **Appendix F4**.

Table 2.5: Summary of 1-hour TSP Monitoring Results in the Reporting Period

Monitoring Station	Average (µg/m³)	Range (µg/m³)	Action Level (µg/m³)	Limit Level (µg/m³)
DM-5	56	30 – 88	266	500
DM-6	42	22 – 51	260	500

The dust sources in the reporting period included road traffic and nearby construction sites.

No exceedance of Action and Limit Levels was recorded for construction air quality monitoring in the reporting period. No action was thus required to be undertaken in accordance with the Event and Action Plan presented in **Appendix F5**.

3 Noise

3.1 Monitoring Requirements

According to the requirements in the Updated EM&A Manual, regular impact construction noise monitoring shall be carried out at the designated monitoring locations once per week during the construction period of the Project. Construction noise level shall be measured in terms of the A-weighted equivalent continuous sound pressure level (L_{eq}). L_{eq} (30min) shall be used as the monitoring parameter for the time period between 0700 and 1900 hours on normal weekdays. For all other time periods, L_{eq} (5min) shall be employed for comparison with the Noise Control Ordinance (NCO) criteria. As supplementary information for data auditing, statistical results such as L_{10} and L_{90} shall also be obtained for reference.

During the reporting period, regular impact construction noise monitoring at NMS-CA-6, NMS-CA-7, NMS-CA-8 and NMS-CA-9 in Tung Chung Valley commenced on 2 December 2021 (after the commencement of construction works in Tung Chung Valley), while regular impact construction noise monitoring at NMS-CA-5 in Ma Wan Chung continued.

Further details of the impact construction noise monitoring are presented in the following sections.

3.2 Monitoring Locations

A total of five construction noise monitoring stations were identified for impact monitoring in the TCNTE possible development area (PDA) at Tung Chung West and are covered by this Report.

Locations of the impact construction noise monitoring stations covered in this Report are summarised in **Table 3.1** and shown in **Appendix G1**.

Table 3.1: Impact Construction Noise Monitoring Stations

Monitoring Station	Location	Type of Measurement
NMS-CA-5	Village house in Ma Wan Chung (G/F)	Free field^
NMS-CA-6	Village house in Shek Mun Kap (G/F)	Free field^
NMS-CA-7	YMCA of Hong Kong Christian College (Roof Floor)	Façade
NMS-CA-8	Caritas Charles Vath College (Roof Floor)	Façade
NMS-CA-9*	Hong Chi Shiu Pong Morninghope School (Roof Floor)	Façade

Remark: * NMS-CA-9, which was described as "possible school development near Tung Chung Area 39" in the Updated EM&A Manual, was subsequently confirmed as "Hong Chi Shiu Pong Morninghope School" prior to commencement of baseline monitoring.

3.3 Monitoring Parameters, Frequency, Duration and Monitoring Dates

Table 3.2 summarises the parameters, frequency, duration and monitoring dates for impact construction noise quality monitoring during the reporting period.

Table 3.2: Impact Construction Noise Monitoring Parameters, Frequency, Duration and Monitoring Dates

Monitoring Station	Parameter	Frequency and Duration	Monitoring Dates
NMS-CA-5	30-min measurement		
NMS-CA-6	between 0700 & 1900 hrs on	Once every week for 30 mins during the construction period of	3, 8, 17 & 22 Nov
NMS-CA-7	normal weekdays (Monday	the Project	2022
NMS-CA-8	to Saturday)	•	

 $^{^{\}wedge}$ For Free Field measurement, +3dB(A) should be added to the measured results.

Monitoring Station	Parameter	Frequency and Duration	Monitoring Dates
NMS-CA-9	L_{eq} , L_{10} and L_{90} would be recorded		

3.4 Action and Limit Levels

The Action and Limit Levels for construction noise of the Project are provided in **Table 3.3** below.

Table 3.3: Action and Limit Levels for Construction Noise

Monitoring Station	Time Period	Action Level	Limit Level (dB(A), Leq(30min))
NMS-CA-5			75
NMS-CA-6		When one	75
NMS-CA-7*	0700-1900 hrs on normal weekdays#	documented complaint	70
NMS-CA-8*	nomai weekaaye	is received	70
NMS-CA-9*			(65 during school examination periods)

Note:
If works are to be carried out during restricted hours, the conditions stipulated in the construction noise permit issued by the Noise Control Authority have to be followed.

3.5 Monitoring Equipment

Integrating Sound Level Meters were used to conduct impact construction noise monitoring. They were the Type 1 sound level meter capable of giving a continuous readout of the noise level readings including equivalent continuous sound pressure level (L_{Aeq}) and percentile sound pressure level (L_{X}). They complied with International Electrotechnical Commission Publications 651:1979 (Type 1) and 804:1985 (Type 1). **Table 3.4** summarizes the equipment used in the impact construction noise monitoring. Copies of the calibration certificates for the sound level meters and acoustical calibrators are attached in **Appendix G2**.

Table 3.4: Noise Monitoring Equipment

Monitoring Station	Equipmen	t & Model
	Integrating Sound Level Meter	Acoustical Calibrator
NMS-CA-5		
NMS-CA-6		
NMS-CA-7	Rion NL-52 (serial no. 00542913)	Larson Davis CAL200 (serial no. 11334)
NMS-CA-8		
NMS-CA-9		

3.6 Monitoring Schedule for the Reporting Period

The schedule for impact construction noise monitoring during the reporting period is provided in **Appendix G3**.

3.7 Results and Observations

The monitoring results for construction noise are summarised in **Table 3.5**. The monitoring data and the graphical presentation are provided in **Appendix G4**.

Table 3.5: Summary of Construction Noise Monitoring Results in the Reporting Period

Monitoring Station	Average	Range	Limit Level
	(dB(A), L _{eq(30min)})	$(dB(A), L_{eq(30min)})$	(dB(A), L _{eq(30min)})
NMS-CA-5	62^	58 – 65^	- 75
NMS-CA-6	54^	49 – 55^	- 15

^{*} Denotes school / educational institution.

Monitoring Station	Average	Range	Limit Level
	(dB(A), L _{eq(30min)})	(dB(A), L _{eq(30min)})	(dB(A), L _{eq(30min)})
NMS-CA-7	67	66 – 67	70
NMS-CA-8	67	66 – 68	(65 [#] during school
NMS-CA-9	65	64 – 66	examination periods)

Note:

The noise sources during the construction noise monitoring in the reporting period included bird sound, nearby traffic, school activities and aircraft as well as nearby construction sites.

No Limit Level exceedance was recorded for construction noise monitoring in the reporting period. One (1) Action Level exceedance was triggered from the receipt of one (1) environmental complaint related to noise nuisance in the reporting period. Investigation was conducted for the complaint in accordance with the Event and Action Plan (**Appendix G5**) and the details were provided in **Section 10**.

^{^ +3}dB(A) Façade correction included for Free Field measurement.

^{*} No school examination was taken place at NMS-CA-7 and NMS-CA-9 during this reporting period.

⁽¹⁾ Reduced to 65 dB(A) during school examination periods at NMS-CA-8. School examination period took place from 24 Nov to 25 Nov.

4 Water Quality

4.1 Monitoring Requirements

According to the requirements in the Updated EM&A Manual, regular impact water quality monitoring shall be carried out 3 days per week at the designated monitoring locations during the construction period of the Project. The interval between two sets of monitoring shall not be less than 36 hours. Further details of the impact water quality monitoring are presented in the following sections.

4.2 Monitoring Locations

The locations of the monitoring stations under the Project are shown in **Table 4.1** and **Appendix H1**.

Table 4.1: Impact Water Quality Monitoring Stations

Monitoring Description		Location	
Station		Easting	Northing
TCW-WQM1	Downstream of Tung Chung Stream	810784	815710
Tung Chung Stre	am (West)		
TCW-WQM2	Middle of Tung Chung Stream (West)	810701	815015
TCW-WQM4	Upstream of Tung Chung Stream (West)	810641	814405
TCW-WQM6 ⁽¹⁾	Downstream of Tung Chung Stream (West)	810814	815385
Tung Chung Stre	am (East)		
TCW-WQM3A ⁽²⁾	Middle of Tung Chung Stream (East) [aka Upstream of River Park]	811083	814895
TCW-WQM5A ⁽³⁾	Upstream of Tung Chung Stream (East)	811194	814368
		811138	814498
TCW-WQM7 ⁽¹⁾	Downstream of Tung Chung Stream (East)	810862	815400
	[aka Downstream of River Park]		

Notes

4.3 Monitoring Parameters, Frequency and Duration

Table 4.2 summarises the parameters, frequency and duration for impact water quality monitoring during the reporting period.

Table 4.2: Water Quality Monitoring Parameters, Duration and Frequency

Monitoring Station	Parameters (Units)	Frequency, Duration and Replication	Monitoring Dates
TCW-WQM1, TCW-WQM2, TCW-WQM3A, TCW-WQM4,	 Dissolved Oxygen (DO) (mg/L and % saturation) Temperature (°C) Turbidity (NTU) Salinity (ppt) 	Impact monitoring: 3 days per week during the construction period of the Project.	2, 4, 7, 9, 11, 14, 16, 18, 21, 23, 25, 28 & 30 Nov 2022

⁽¹⁾ TCW-WQM6 and TCW-WQM7 are additional monitoring stations which can monitor the water quality impact associated with construction activities along the Tung Chung Stream (West) and Tung Chung Stream (East) respectively.

⁽²⁾ TCW-WQM3A is the proposed relocated TCW-WQM3, which will be upstream of the River Park where there are no direct works on Tung Chung Stream (East). The original TCW-WQM3 location lies within the construction works area for the future River Park, which will be directly modified and inaccessible during construction phase.

⁽³⁾ The monitoring location of TCW-WQM5A will be bounded by the coordinates shown, with the exact location depending on the nearest safe accessible and practical location to the original TCW-WQM5.

Monitoring Station	Parameters (Units)	Frequency, Duration and Replication	Monitoring Dates
TCW-WQM5A, TCW-WQM6, TCW-WQM7	 pH Suspended Solids (SS) (mg/L) Conductivity⁽¹⁾ (µS/cm) 	Not less than 36 hours' interval between two sets of monitoring. Two (2) replicate in-situ measurements and water samples.	

Remark:

- 1. Water depth measurement is not applicable due to very shallow depth of the monitoring locations. Note:
- (1) Conductivity is an additional reference monitoring parameter adopted during a review of the baseline monitoring programme in June 2021. It is not compulsory as prescribed in the Updated EM&A Manual.

In addition to the parameters presented in **Table 4.2**, other relevant data were also recorded, including monitoring location, time, approximate water depth (by visual observation), tidal condition (if applicable), weather conditions and any special phenomena or work underway at the Project site.

4.4 Action and Limit Levels

The calculated Action and Limit Levels of the impact water quality monitoring for the monitoring stations of Tung Chung Stream (West), Tung Chung Stream (East) and TCW-WQM1 are shown in **Table 4.3** below.

Table 4.3: Calculated Action and Limit Levels for Impact Water Quality Monitoring

Parameters	Action Level	Limit Level	
Tung Chung Stre	am (West)		
DO in mg/L	3.4 mg/L	3.3 mg/L	
SS in mg/L	7.0 mg/L or	16.9 mg/L or	
	120% of upstream control station at the same tide of the same day, whichever is higher	130% of upstream control station at the same tide of the same day, whichever is higher	
Turbidity in NTU	6.7 NTU or	22.0 NTU or	
	120% of upstream control station at the same tide of the same day, whichever is higher	130% of upstream control station at the same tide of the same day, whichever is higher	
Tung Chung Stre	am (East)		
DO in mg/L	4.2 mg/L	4.0 mg/L	
SS in mg/L	7.2 mg/L or	9.7 mg/L or	
	120% of upstream control station at the same tide of the same day, whichever is higher	130% of upstream control station at the same tide of the same day, whichever is higher	
Turbidity in NTU	9.8 NTU or	22.5 NTU or	
	120% of upstream control station at the same tide of the same day, whichever is higher	130% of upstream control station at the same tide of the same day, whichever is higher	
TCW-WQM1			
DO in mg/L	2.2 mg/L	1.8 mg/L	
SS in mg/L	7.3 mg/L	9.7 mg/L	
Turbidity in NTU	24.7 NTU	35.3 NTU	

Notes:

- (1) For DO, non-compliance occurs when monitoring results is lower than the limits.
- (2) For SS and Turbidity, non-compliance occurs when monitoring results is larger than the limits.
- (3) Action and Limit Levels do not apply to TCW-WQM4 and TCW-WQM5A which are upstream control stations.

4.5 Monitoring Equipment

Table 4.4 summarizes the equipment used in the impact water quality monitoring works. All the monitoring equipment complied with the requirements set out in the Updated EM&A Manual. Copies of the calibration certificates are attached in **Appendix H2**.

Table 4.4: Water Quality Monitoring Equipment

Equipment	Brand and Model
Multifunctional Meter (in-situ measurement of DO, pH,	Horiba U-53
temperature, salinity, turbidity and conductivity)	(serial no. LUAVCDWU)

4.6 Monitoring Schedule for the Reporting Period

The schedule for impact water quality monitoring during the reporting period is provided in **Appendix H3**.

4.7 Results and Observations

A total of 13 monitoring events for impact water quality monitoring were conducted at all designated monitoring stations during the reporting period. Impact water quality monitoring results and graphical presentations were provided in **Appendix H4**.

Action and Limit Level exceedances were recorded for water quality impact monitoring in the reporting period and the Event and Action Plan (**Appendix H5**) was undertaken. Investigations on the action and limit level exceedances were conducted and summarised in **Table 4.5** below.

Table 4.5: Details of Exceedances Recorded for Water Quality Monitoring

Date	Parameter	Station	Type	Justification
2 Nov 2022	Turbidity	TCW-WQM7	Action	(a) (b) (c) (d) (e)
7 Nov 2022	Suspended Solids	TCW-WQM1	Limit	(e) (f)
	Suspended Solids	TCW-WQM7	Action	(c) (e) (g) (h) (i)
	Turbidity		Action	(c) (e) (g) (h) (i)
11 Nov 2022	Suspended Solids	TCW-WQM1	Action	(a) (b) (e) (j)
28 Nov 2022	Suspended Solids	TCW-WQM1	Action	(a) (b) (e) (j)

Remarks: (a) No deficiency in the practices of the implementation of the environmental mitigation measure was observed.

- (b) No similar exceedance was recorded from the upstream of Tung Chung Stream.
- (c) The existing surface drain along the site boundary of Area 42 has been intercepted and the construction runoff as collected from Area 42 was diverted to the wastewater treatment facility for treatment before discharge in accordance with Discharge Licence requirements. No deficiency in the practices of the implementation of the environmental mitigation measures was observed.
- (d) The weather during the sampling day was rainy with Strong Wind Signal No. 3 issued and the river water flow was high in which the deposited sediment in the river bed could be re-suspended and washed downstream. This might attribute to the high turbidity at the monitoring station.
- (e) No similar exceedance was recorded from the subsequent monitoring event.
- (f) The cause of the elevated measurement result might due to the runoff from upstream locations since similar exceedance was recorded at upstream monitoring station.
- (g) Silty water was observed at the existing storm drain outlets located at downstream of monitoring station TCW-WQM3A in which result in elevated measurement in turbidity and SS at TCW-WQM7. Contractor replied that the silty water might due to the wash-out of the residual mud inside the u-channel/drain pipes from the hillside inlets along Tung Chung Road.
- (h) The two outlets located within Area 42 to the Tung Chung Stream had been temporarily plugged in the dry season.

- (i) Close monitoring of Tung Chung Stream to ensure that no muddy water as generated from the construction work of the Project was discharged into the Tung Chung Stream.
- (j) No specific observations were made during the course of monitoring which might result in the exceedance in the measurement result.

Based on the investigation findings, the exceedances were considered not related to the Project.

Nevertheless, the Contractors were reminded to implement all relevant mitigation measures for the works, including provide periodic maintenance of construction plant and equipment as well as maintain good site practice. The ET will keep on checking monitoring data, plant, equipment and Contractors' working methods.

5 Ecology

5.1 Monitoring Requirements

According to the requirements in the Updated EM&A Manual, regular impact ecological monitoring in terms of water quality, aquatic invertebrate and fish species shall be carried out on a monthly basis at the designated monitoring locations during the construction period of the Project. Further details of the impact ecological monitoring are presented in the following sections.

5.2 Monitoring Locations

A total of seven (7) monitoring stations at Tung Chung Stream covering both River Park and other Public Works (road crossings, polders, and stormwater attenuation and treatment ponds) were identified for the construction phase monitoring.

The locations of the monitoring stations are presented in **Table 5.1** and **Appendix I1**. Note that the exact monitoring locations were subject to fine adjustment based on site conditions (e.g. adverse weather conditions, blockage by plants, rocks or other obstacles).

Table 5.1: Impact Ecological Monitoring Stations

Monitoring	Description	Coordinates					
Station		Easting	Northing	Latitude (N)	Longitude (E)		
RP1	Conservation Zone (Natural Section)	811150	814469	22°16'07.95"N	113°55'59.41"E		
RP2	Upstream of River Park	811083	814895	22°16'21.77"N	113°55'57.05"E		
RP3	Revitalisation Zone (Channelised Section)	811036	815076	22°16'27.66"N	113°55'55.38"E		
RP4	Downstream of River Park	810846	815402	22°16'38.25"N	113°55'48.72"E		
PW1	Near Public Works	811099	814589	22°16'11.83"N	113°55'57.63"E		
PW2	Near Public Works	810933	815318	22°16'35.54"N	113°55'51.79"E		
PW3	Near Public Works	810789	815658	22°16'46.56"N	113°55'46.71"E		

5.3 Monitoring Frequency and Dates

As required under the Updated EM&A Manual, the impact ecological monitoring shall cover the full construction programme on a monthly basis. **Table 5.2** summarises the frequency and monitoring dates for the impact monitoring during the reporting period.

Table 5.2: Impact Ecological Monitoring Schedule

Nov 2022	15 Nov 2022
Month	Other Public Works Study Area (PW1, PW2 and PW3)
Reporting	River Park Study Area (RP1, RP2, RP3 and RP4) and

5.4 Monitoring Methodology

5.4.1 Stream Fauna

Several survey methods which covered different components of the stream fauna (which includes fish species and aquatic invertebrates) were used to monitor the study areas to yield a comprehensive result:

- 1. Direct Observation covered all along the accessible part of the watercourse to provide a species list of fish and aquatic invertebrate with corresponding relative abundance.
- 2. Baited Fish Cage At each sampling location, two replicates of baited fish cages were deployed for a duration of at least one hour. All collected fish and aquatic invertebrate species were recorded and their abundance were counted. This method may collect fishes which are wary of humans. Permit from the AFCD was obtained before the use of any equipment to collect stream fauna in any streams and watercourses.
- 3. Kick Sampling at least two replicates of kick sampling were performed at each monitoring station to obtain aquatic invertebrate (and fish) samples. Kick sampling is a relatively quick method to survey aquatic invertebrates in shallow fast-flowing streams. A ~30 cm x ~30 cm kick sampler with ~0.5 mm mesh size was placed on the stream bed and the area just upstream of the sampler were vigorously disturbed by kicking for one minute. The contents of the net were transferred to suitable containers with freshwater for identification and counting in situ. All identifiable samples were released back to the sampling locations.

5.4.2 Water Quality

Parameter

Ecologically related water quality monitoring, including *in situ* measurements and collection of water samples for laboratory analysis, was conducted at each monitoring location. Duplicate water samples were collected at surface water level at each monitoring location.

Water quality parameters including Dissolved Oxygen (in % saturation and mg/L), pH value, temperature, turbidity and salinity were measured in situ while the other parameters, including Suspended Solids (SS), Ammonia, Total Kjeldahl Nitrogen (TKN), Total Phosphorus (TP), Escherichia coli (E. coli), 5-day Biochemical Oxygen Demand (BOD5), Chemical Oxygen Demand (COD) and Oil & Grease, were measured at a HOKLAS accredited laboratory for water quality analysis. Other relevant data, including time, water depth, weather conditions and special phenomena or works underway in the vicinity were recorded.

The measured water quality parameters and laboratory testing method are shown in **Table 5.3**.

Table 5.3: Ecologically related Water Quality Monitoring Parameters and Testing Methods

In situ measurements	Instrument Range Capability (1)	Measurement Resolution	
рН	0 – 14 pH units	0.01 pH units	
Salinity	0 – 70 ppt	0.01 ppt	
Temperature	-5 – 70°C	0.1°C	
Turbidity	0 – 4000 NTU	0.1 NTU	
Dissolved Oxygen (DO)	0 – 50 mg/L	0.1 mg/L	
	0 – 500% saturation	0.1% saturation	
Laboratory testing and analyses	Method Reference	Level of Reporting	
Suspended Solids (SS)	APHA 2540 D	0.5 mg/L	
Ammonia as N	APHA 4500 NH₃ G	0.01 mg/L	

Parameter

Total Kjeldahl Nitrogen (TKN) as N	APHA 4500 P: J; APHA 4500 NO3: I	0.05 mg/L
Total Phosphorus as P	APHA 4500 P: J	0.01 mg/L
E. coli	TM09/EC/10/98 Issue 3, HKEPD	1 CFU/100mL
5-day Biochemical Oxygen Demand (BOD ₅)	APHA 5210 B	1 mg/L
Chemical Oxygen Demand (COD)	APHA 5220 B	2 mg/L
Oil & Grease	APHA 5520 B	2 mg/L

Note (1): Specifications based on YSI ProDSS Multiparameter Water Quality Meter

The equipment used for the *in situ* ecologically related water quality monitoring work is summarised in **Table 5.4**. Copies of the calibration certificates are attached in **Appendix 12**.

Table 5.4: Ecologically-related Water Quality Monitoring Equipment

Equipment	Brand and Model
Multifunctional Meter (in-situ measurement of DO, pH,	Horiba U-53
temperature, salinity and turbidity)	(serial no. X42XKBNO)

5.5 Action and Limit Levels

The Action and Limit Levels for the impact ecological monitoring are defined in **Table 5.5**.

Table 5.5: Action and Limit Levels for Impact Ecological Monitoring

Exceedance Level	Description
Action Level	Reduction in the monthly taxa diversity (i.e. number of species) of fish or aquatic invertebrate (macroinvertebrate only) of any monitoring station compared to the corresponding monitoring season and station of the baseline survey by 30% .
Limit Level	Reduction in the monthly taxa diversity (i.e. number of species) of fish or aquatic invertebrate (macroinvertebrate only) of any monitoring station compared to the corresponding monitoring station and season of the baseline survey by 50% .

For ease of reference, the Action and Limit Levels for aquatic invertebrate and fish (rounded to nearest 0.1) in Wet Season (April to October) and Dry Season (November to March) at each monitoring station are provided in **Table 5.6** and **Table 5.7** respectively.

Table 5.6: Action Level (AL) and Limit Level (LL) for Number of Aquatic Invertebrate Species at Each Monitoring Station during Wet (Apr - Oct) and Dry (Nov - Mar) Seasons

		River Park Study Area				Public	Works Stud	ly Area
		RP1	RP2	RP3	RP4	PW1	PW2	PW3
Wet	AL	2.1	1.2	1.3	2.0	0.9	2.8	1.6
season	LL	1.5	0.9	1.0	1.5	0.7	2.0	1.2
Dry	AL	1.5	1.3	0.7	2.5	1.4	2.6	0.5
season	LL	1.1	0.9	0.5	1.8	1.0	1.9	0.4

Table 5.7: Action Level (AL) and Limit Level (LL) for Number of Fish Species at Each Monitoring Station during Wet (Apr – Oct) and Dry (Nov – Mar) Seasons

		River Park Study Area				Public	Works Stud	ly Area
		RP1	RP2	RP3	RP4	PW1	PW2	PW3
Wet	AL	3.6	3.5	0.9	5.0	2.8	0.9	4.4
season	LL	2.6	2.5	0.7	3.6	2.0	0.7	3.2
Dry season	AL	4.1	3.5	0.1	4.3	4.7	0.5	4.2
	LL	2.9	2.5	0.1	3.1	3.4	0.4	3.0

5.6 Results and Observations

5.6.1 Environment of Stream Courses

The environment of stream courses at the monitoring stations for the River Park Study Area (RP1 to RP4) and other Public Works Study Area (PW1 to PW3) are presented in **Table 5.8.**

Table 5.8: Environment of Stream Courses at each Monitoring Station

Station Name	Location	Physical Environment
RP1	Conservation Zone (Natural Section)	Fast flowing natural stream. The substrate was dominant with boulders and rocks, and sands were sometimes observed. Woodland with dense vegetation was on the river banks.
RP2	Upstream of River Park	Moderate fast flowing natural stream. The substrate was in the form of boulders, rocks, sand and silt mixture. Short but dense herbaceous vegetation was on the right bank of the stream, while dense woodland was on the left bank.
RP3	Revitalisation Zone (Channelised Section)	Slow flowing artificial, concretised and channelised stream. Pavement was the dominant substrate with little sand and rock. Short but dense herbaceous vegetation was on the river banks. A culvert was on the right bank of the stream, and a footbridge was on the upstream of the location.
RP4	Downstream of River Park	The channelised section of Tung Chung Stream ended at the upstream of RP4. RP4 is a moderate fast flowing natural stream close to the estuary. The substrate was in the form of boulders, rocks, sand and silt mixture. Woody plants and herbaceous plants were along the river banks.
PW1	Near Public Works	Fast flowing natural stream. The substrate was dominant with boulders and rocks, and sand was sometimes observed. Woodland with dense vegetation was on the river banks.
PW2	Near Public Works	Slow flowing artificial, concretised and channelised stream. Pavement was the dominant substrate with little sand and rock. Short but dense herbaceous vegetation was on the left bank of the stream, woody plants and herbaceous plants were on right bank of the river.
PW3	Near Public Works	A natural estuary. The substrate was dominant with sand and mud. Dense mangroves were on the shores of the estuary.

5.6.2 Stream Fauna

A total of 14 aquatic invertebrate species and 19 fish species were recorded across all monitoring stations during the reporting period. The monitoring results for aquatic invertebrate and fish species are summarised in **Table 5.9** and **Table 5.10**. The monitoring data is provided in **Appendix I4** and **Appendix I5**. Representative photos of the species of conservation importance and other species recorded are presented in **Appendix I3**.

Table 5.9: Summary of Aquatic Invertebrate Species Recorded in the Reporting Period

Species Name	River Park Study Area				Public Works Study Area		
	RP1	RP2	RP3	RP4	PW1	PW2	PW3
Baetidae	~	~	✓		~	~	
Biomphalaria straminea						~	
Eriocheir japonica		✓					
Euphaea decorata	~				~		
Hydropsychidae	~				~		
Macrobrachium sp.	✓				~		
Physella acuta			✓				
Rhagovelia sp.	~	~	✓	~	~		
Rhyacophilidae		✓					
Tarebia granifera			✓	~			
Trithemis sp.			✓				
Unidentified crab larva				~		~	
Unidentified shrimp larva							~
Zygonyx iris (1)						~	
Total no. of species	5	4	5	3	5	4	1
Action Level (Dry Season)	1.5	1.3	0.7	2.5	1.4	2.6	0.5
Limit Level (Dry Season)	1.1	0.9	0.5	1.8	1.0	1.9	0.4
	Baetidae Biomphalaria straminea Eriocheir japonica Euphaea decorata Hydropsychidae Macrobrachium sp. Physella acuta Rhagovelia sp. Rhyacophilidae Tarebia granifera Trithemis sp. Unidentified crab larva Unidentified shrimp larva Zygonyx iris (1) Total no. of species Action Level (Dry Season)	Baetidae Biomphalaria straminea Eriocheir japonica Euphaea decorata Hydropsychidae Macrobrachium sp. Physella acuta Rhagovelia sp. Rhyacophilidae Tarebia granifera Trithemis sp. Unidentified crab larva Unidentified shrimp larva Zygonyx iris (1) Total no. of species 5 Action Level (Dry Season) 1.5	Baetidae Biomphalaria straminea Eriocheir japonica Euphaea decorata Hydropsychidae Macrobrachium sp. Physella acuta Rhagovelia sp. Rhyacophilidae Tarebia granifera Trithemis sp. Unidentified crab larva Unidentified shrimp larva Zygonyx iris (1) Total no. of species 5 4	Baetidae Biomphalaria straminea Eriocheir japonica Euphaea decorata Hydropsychidae Macrobrachium sp. Physella acuta Rhagovelia sp. Rhyacophilidae Tarebia granifera Trithemis sp. Unidentified crab larva Unidentified shrimp larva Zygonyx iris (1) Total no. of species A v v v v September 2 FRP2 RP3 RP3 RP2 RP3 RP4	RP1RP2RP3RP4Baetidae✓✓✓Biomphalaria straminea✓✓Eriocheir japonica✓✓Euphaea decorata✓✓Hydropsychidae✓✓Macrobrachium sp.✓✓Physella acuta✓✓Rhagovelia sp.✓✓Rhyacophilidae✓✓Tarebia granifera✓✓Trithemis sp.✓✓Unidentified crab larva✓✓Unidentified shrimp larvaZygonyx iris (1)Total no. of species5453Action Level (Dry Season)1.51.30.72.5	RP1 RP2 RP3 RP4 PW1 Baetidae	RP1 RP2 RP3 RP4 PW1 PW2 Baetidae ✓ ✓ ✓ ✓ ✓ Biomphalaria straminea ✓ ✓ ✓ ✓ ✓ Eriocheir japonica ✓ ✓ ✓ ✓ ✓ ✓ Euphaea decorata ✓

Note (1): Species of conservation importance (Fellowes et. al., 2002)

Table 5.10: Summary of Fish Species Recorded in the Reporting Period

Common Name	Species Name	River Park Study Area				Public Works Study Area		
		RP1	RP2	RP3	RP4	PW1	PW2	PW3
Beijiang Thick- lipped Barb	Acrossocheilus beijiangensis (1)	~	~			~		
Asiatic Glassfish	Ambassis sp.				~			
Redbelly Tilapia	Coptodon zillii							~
Common Silverbiddy	Gerres oyena				~			~
Fork Tongue Goby	Glossogobius giuris				~			~
Broken-band Hillstream Loach	Liniparhomaloptera disparis	✓				✓		
Pond Loach	Misgurnus anguillicaudatus			~				
Mullet	Mugilidae				~			~
Mozambique Tilapia	Oreochromis mossambicus							~
Rice Fish	Oryzias curvinotus (1)				~			
Predaceous Chub	Parazacco spilurus (2)	~	~			~		
Common Mudskipper	Periophthalmus modestus							~
Sucker-belly Loach	Pseudogastromyzon myersi	✓						
Javanese Fatnose Goby	Pseudogobius javanicus							~
-	Rhinogobius duospilus	~	✓			~		
Barcheek Goby	Rhinogobius giurinus				~			
Jarbua Terapon	Terapon jarbua							~
Swordtail	Xiphophorus hellerii	~	✓	✓	✓	~		
Variable Platyfish	Xiphophorus variatus	~	~			~	~	
	Total no. of species	7	5	2	7	6	1	8
	Action Level (Dry Season)	4.1	3.5	0.1	4.3	4.7	0.5	4.2
	Limit Level (Dry Season)	2.9	2.5	0.1	3.1	3.4	0.4	3.0

Note (1): Species of conservation importance (Fellowes et. al., 2002)

Note (2): Species of conservation importance (Zheng & Wang,1998)

No exceedance of Action and Limit Levels was recorded for the impact ecological monitoring in the reporting period, comparing against the baseline monitoring data. No action was thus required to be undertaken in accordance with the Event and Action Plan presented in **Appendix 16**.

5.6.3 Water Quality

As the EM&A programme of TCW already has its own river water quality monitoring (i.e. 3 times per week, refer to **Section 4** of this EM&A Report) and its associated Action and Limit Levels, this section of ecologically-related water quality monitoring results (i.e. at monthly basis) will be adopted for facilitating the investigation in case of any trigger of Action and Limit Levels of the ecological monitoring. The ecologically related water quality monitoring result during the reporting period is summarised in **Appendix 17**.

5.7 References

Fellowes, J., M. Lau, D. Dudgeon, G.T. Reels, G.W.J., Ades, G. Carey, B. Chan, K. Roger, K.S. Lee M. Leven, K. Wilson and Y.T. Yu. 2002. Wild animals to watch: terrestrial and freshwater fauna of conservation concern in Hong Kong. Memoirs of the Hong Kong Natural History Society. 25:123-159.

Zheng, G., and Wang, Q. 1998. China Red Data Book of Endangered Animals: Aves. Science Press, Beijing. China. 346pp.

6 Waste Management Status

6.1 General

The Contractors of Contracts 5 and 6 have each obtained a waste disposal billing account and registered as chemical waste producer. Sufficient numbers of receptacles were available for general refuse collection and sorting.

All dump trucks engaged on site were equipped with Real Time Tracking and Monitoring (RTTM) system during the reporting period. The Surveillance Team of the ET conducted regular site inspections on the dump trucks and their track records. No illegal dumping and landfilling of C&D materials was found during the reporting period.

Wastes generated during this reporting period include mainly non-inert construction wastes. Reference has been made to the waste flow tables prepared by the Contractors. The quantities of different types of wastes and imported fill materials are summarised in **Table 6.1**.

Table 6.1: Quantities of Different Waste Generated and Imported Fill Materials for TCW

Month / Year	Inert C&D Materials ^(a) (in '000m³)	Imported Fill Materials ^(d) (in '000m³)	Inert Construction Waste Re-used in the Contract (in '000m³)	Inert Construction Waste Re-used in other Projects ^(e) (in '000m ³)	Non-inert Construction Waste ^(b) (in '000m³)	Recyclable Materials ^(c) (in '000kg)	Chemical Waste ('000kg)
Sep 2022	22.30	1.49	0.83	13.62	0.51	9.939	0
Oct 2022	15.69	1.13	0.11	13.63	0.95	0.308	10
Nov 2022	10.44	0.22	0.09	7.14	0.63	0.284	0

(a) Inert construction and demolition wastes include hard rock and large broken concrete, and materials disposed as public fill.

- (b) Non-inert construction wastes include general refuse disposed at landfill.
 (c) Recyclable materials include metals, paper, cardboard, plastics and others.
 (d) Imported fill materials include public fill.
- (e) Inert Construction Waste reused in other construction contracts under TCNTE.

7 EM&A Site Inspection

7.1 Monitoring Requirements

Environmental site inspections were carried out on a weekly basis with the Contractors and ER to monitor the implementation of proper environmental pollution control and mitigation measures for air quality, noise, water quality, waste management, ecology and landscape and visual impacts under the Project.

7.2 Site Inspections and Key Observations

In the reporting period:

- Five (5) site inspections were carried out on 1, 11, 16, 22 and 29 November 2022 for Contract 5; and
- Five (5) site inspections were carried out on 3, 8, 17, 24 and 29 November 2022 for Contract 6.

Key observations during the site inspections are summarised in **Table 7.1**.

The Contractors were reminded to implement all relevant mitigation measures related to construction dust, construction noise, water quality, waste management, ecology and landscape and visual outlined in the EIA Report and the Updated EM&A Manual.

Table 7.1: Key Observations Identified during Site Inspections in this Reporting Period

Contract No.	Inspection Date(s)	Environmental Observation	Recommendation / Remark
Contract 5	1 Nov 2022	Area Part D in Ma Wan Chung and Part G Coastal Pedestrian Access No deficiency was observed	• Nil
	11 Nov 2022	Area Part D, Part E in Ma Wan Chung and Part G Coastal Pedestrian Access No deficiency was observed	• Nil
	16 Nov 2022	Area Part D in Ma Wan Chung No deficiency was observed	• Nil
	22 Nov 2022	Area Part D and Part E in Ma Wan Chung No deficiency was observed	• Nil
	29 Nov 2022	Area Part D and Part E in Ma Wan Chung and Part G Coastal Pedestrian Access No deficiency was observed	• Nil
Contract 6	3 Nov 2022	Area 46 in Tung Chung Valley	Area 46 in Tung Chung Valley
		 Water discharge from existing storm drain outlets into the construction site was observed 	 Implement proper measures to prevent runoff from discharging into Tung Chung Stream
		 A copy of valid Environmental Permit was not observed Area 42 in Tung Chung Valley 	 Display a copy of valid Environmental Permit for public information in accordance with permit requirement
		 Notable fugitive dust was observed during the handling of construction materials Wheel-washing facility was not provided 	Area 42 in Tung Chung Valley Ensure that the dust suppression measures for the construction activities are available and effective
		 Accumulation of sludge was observed at the surface channel Drip tray was not provided for the containment of chemicals Wastewater treatment facility was found not in operation Temporary Bridge A Wheel washing facility was not provided Road L29 Insufficient sandbags along the roadside near to Tung Chung Stream was observed Tung Chung Stream Accumulation of mud and soil were observed at the river bed and river bank of Tung Chung Stream 	 Provide and operate proper wheel-washing facility so that the dusty materials from its body and wheels of the site vehicles could be washed before departure from the construction site Carry out regular desludging of the sediment as accumulated in the surface channel to ensure that the channel can function properly Provide drip tray for the proper containment of chemicals Operate thew wastewater treatment facility to ensure the wastewater collected from the construction site should be properly treated in accordance with the Discharge Licence requirements before final discharge Temporary Bridge A Provide proper wheel washing facility to ensure that the soil as adhered on the body and wheels of the dump trucks are cleaned up before departure from the construction site
			 Road L29 Provide sufficient sandbags along the roadside near to Tung Chung Stream to prevent surface runoff falling into the stream from the road Tung Chung Stream Clear up the mud and soil from the Tung Chung Stream

Monthly Environmental Monitoring & Audit Report for November 2022 **Recommendation / Remark** Contract No. Inspection Date(s) **Environmental Observation** 8 Nov 2022 Area 46 in Tung Chung Valley Area 46 in Tung Chung Valley Water discharge from existing storm drain outlets into the construction site Implement proper measures to prevent runoff from discharging into was observed Tung Chung Stream A copy of valid Environmental Permit was not observed Display a copy of valid Environmental Permit for public information in accordance with permit requirement Area 42 in Tung Chung Valley Area 42 in Tung Chung Valley Notable fugitive dust was observed during the handling of construction materials • Ensure that the dust suppression measures for the construction activities are available and effective Wheel-washing facility was not provided Provide and operate proper wheel-washing facility so that the dusty Accumulation of sludge was observed at the surface channel materials from its body and wheels of the site vehicles could be Drip tray was not provided for the containment of chemicals washed before departure from the construction site Wastewater treatment facility was found not in operation Carry out regular desludging of the sediment as accumulated in the Temporary drainage pipe for diverting the surface runoff at the construction surface channel to ensure that the channel can function properly site to the communal drain was observed Provide drip tray for the proper containment of chemicals • Surface runoff from the uphill area of Tung Chung Road was drained into the Operate thew wastewater treatment facility to ensure the wastewater construction site collected from the construction site should be properly treated in Temporary Bridge A accordance with the Discharge Licence requirements before final Wheel washing facility was not provided discharge Remove the drainage pipe and direct the wastewater to the Road L29 wastewater treatment facilities before final discharge Insufficient sandbags along the roadside near to Tung Chung Stream was Direct the water to wastewater treatment facility for proper treatment observed before final discharge Tung Chung Stream Temporary Bridge A Accumulation of mud and soil were observed at the river bed and river bank Provide proper wheel washing facility to ensure that the soil as of Tung Chung Stream adhered on the body and wheels of the dump trucks are cleaned up Chung Mun Road before departure from the construction site Existing trees without proper protection was observed Road L29 Visitor Centre Provide sufficient sandbags along the roadside near to Tung Chung Idled water pipe was observed at the side near to Tung Chung Stream Stream to prevent surface runoff falling into the stream from the road Tung Chung Stream Clear up the mud and soil from the Tung Chung Stream Chung Mun Road Set up proper Tree Protection Zone (TPZ) to protect the existing trees to be retained or transplanted within the Project site.

Visitor Centre

Remove the idled water pipe from the area

Contract No.	Inspection Date(s)	Environmental Observation	Recommendation / Remark
	17 Nov 2022	Area 46 in Tung Chung Valley	Area 46 in Tung Chung Valley
		 Water discharge from existing storm drain outlets into the construction site was observed 	 Implement proper measures to prevent runoff from discharging into Tung Chung Stream
		 A copy of valid Environmental Permit was not observed Improper site hoarding was observed 	 Display a copy of valid Environmental Permit for public information in accordance with permit requirement
		Road L29	Establish proper hoarding along the site boundary in accordance with the requirements of APCO
		 Pile without covering during the soldier piling work was observed 	Road L29
			 Ensure that the pile should be fully covered with the plastic covering during the soldier piling work
	24 Nov 2022	Area 46 in Tung Chung Valley	Area 46 in Tung Chung Valley
		 Water discharge from existing storm drain outlets into the construction site was observed 	Implement proper measures to prevent runoff from discharging into Tung Chung Stream
		 A copy of valid Environmental Permit was not observed Improper site hoarding was observed 	 Display a copy of valid Environmental Permit for public information in accordance with permit requirement
		 Footprint of concrete lorry washing next to the preserved tree was observed and sandbags as placed at the footing of the TPZ of the preserved tree were 	 Establish proper hoarding along the site boundary in accordance with the requirements of APCO
		not observed Area 42 in Tung Chung Valley	 Arrange workshop training to remind the site staff of the preservation requirements of the trees which are to be retained at the site and deploy sandbags for the established TPZ
		 Cover for the treated materials stockpiled at the stockpiling area was not observed 	Area 42 in Tung Chung Valley
		Road L29 • Pile without covering during the soldier piling work was observed	 Cover the treated materials stockpiled at the stockpiling area with impermeable lining properly to prevent the ingress of rainwater and fugitive dust emission
		Temporary Bridge A	Road L29
		No deficiency was observed	 Ensure that the pile should be fully covered with the plastic covering during the soldier piling work
	29 Nov 2022	Area 46 in Tung Chung Valley	Area 46 in Tung Chung Valley
		 Water discharge from existing storm drain outlets into the construction site was observed 	 Implement proper measures to prevent runoff from discharging into Tung Chung Stream
		 A copy of valid Environmental Permit was not observed 	Display a copy of valid Environmental Permit for public information
		Improper site hoarding was observed	in accordance with permit requirement
		 Footprint of concrete lorry washing next to the preserved tree was observed and sandbags as placed at the footing of the TPZ of the preserved tree were 	 Establish proper hoarding along the site boundary in accordance with the requirements of APCO
		not observed Area 43 in Tung Chung Valley	 Arrange workshop training to remind the site staff of the preservation requirements of the trees which are to be retained at the site and
		Area 42 in Tung Chung Valley Cover for the treated materials stockpiled at the stockpiling area was not	deploy sandbags for the established TPZ
		observed	Area 42 in Tung Chung Valley
		Road L29	

Contract No.	Inspection Date(s)	Environmental Observation	Recommendation / Remark
		Pile without covering during the soldier piling work was observed	 Cover the treated materials stockpiled at the stockpiling area with impermeable lining properly to prevent the ingress of rainwater and fugitive dust emission
			Road L29
			 Ensure that the pile should be fully covered with the plastic covering during the soldier piling work

7.3 Landscape and Visual Mitigation Measures

Implementation of applicable landscape and visual mitigation measures (reference to the environmental protection measures MM1 to MM5, MM7 to MM8, MM18 to MM20 in **Appendix C**) was monitored in accordance with Manual. All measures undertaken by the Contractor during the construction phase and establishment work phase shall be audited by ET to ensure compliance with the intended aims of the measures.

The implementation status of the environmental protection measures is summarised below in **Table 7.2**. Examples of landscape and visual mitigation measures are shown in **Table 7.3**. The monitoring programme for detailed design, construction and establishment stages is presented in **Table 7.4**. Event and Action Plan for Landscape and Visual impacts is stated in **Table 7.5**.

Table 7.2: Landscape and Visual – Construction Phase Audit Summary

Landscape and Visual Mitigation Measures during Construction	Implementation Status	Relevant Contract(s) in the Reporting Period
MM1- Optimization of Construction Areas & Providing Temporary Landscape on Temporary Construction	The implementation of mitigation measures was checked by ET during weekly site inspection. Implementation of the measures by Contractors was observed.	All works contracts
MM2 - Minimize Topographical Changes		
MM3 - Preservation of Potentially Registerable OVTs, Rare and Protective Vegetation	Tree Protection Specifications were provided in the relevant Contract Specifications respectively for implementation by the Contractors under the Project.	All works contracts
	The Detailed Preservation and/or Translocation Plan for Plant Species of Conservation Importance was submitted under EP Condition 2.21 and accepted by EPD.	
	The Contractors' performance on the implementation of the tree maintenance and protection measures were observed and checked by the ET weekly during construction period.	
MM4 - Transplanting of Existing Trees	Tree Transplanting Specifications were provided in the relevant Contract Specifications respectively for implementation by the Contractors under the Project where trees would unavoidably be affected by the construction works.	All works contracts
	The Detailed Preservation and/or Translocation Plan for Plant Species of Conservation Importance was submitted under EP Condition 2.21 and accepted by EPD.	
	The Contractors were required to submit Method Statements for tree transplanting prior to the transplanting works. Tree inspections were conducted by ET to check the tree transplanting works implemented by the Contractors on site.	
	The Contractors' performance on the implementation of trees maintenance and protection measures on transplanted trees were observed and checked by the ET bi-monthly during the 24-month establishment period after the completion of each batch of transplanting works.	

Landscape and Visual Mitigation Measures during Construction	Implementation Status	Relevant Contract(s) in the Reporting Period
MM5 – Screen Hoarding	The implementation of mitigation measures was checked by ET during weekly site inspection. Implementation of the measures by Contractors was observed.	All works contracts
MM7 – Protection of Natural Rivers and Streams	The implementation of mitigation measures was checked by ET during weekly site inspection. Implementation of the measures by Contractors was observed.	Contract 6
MM8 - Preservation of Natural Coastline	The implementation of mitigation measures was checked by ET during weekly site inspection. Implementation of the measures by Contractors was observed.	Contract 5
MM18 - Landscaping on Slopes	Not applicable during the reporting period	Contract 5
MM19 - Landscape Treatment on Channelized Watercourses	Not applicable during the reporting period	Contract 6
MM20 - Lighting Control	The implementation of mitigation measures was checked by ET during weekly site inspection. Implementation of the measures by Contractors was observed.	All works contracts

Table 7.3: Examples of Landscape and Visual Mitigation Measures in the Reporting Period



Erection of site hoardings around works area in unobtrusive colours



General view of tree protection zone for retained tree



Transplanting of existing trees to temporary nursery site



Control of night-time lighting using light hooding

Table 7.4: Monitoring Programme for Landscape and Visual

Stage	Monitoring Task	Monitoring Report	Form of Approval	Frequency
Design	Monitoring of design works against the recommendations of the landscape and visual impact assessments within the EIA should be undertaken by the Engineer and Landscape Architect, to ensure that they fulfil the intentions of the mitigation measures. Any changes to the design, including design changes on site should also be checked	Report by CEDD / ER confirming that the design conforms to requirements of EP.	Approved by CEDD	At completion of design stage
Construction	Monitoring of the contractor's operations during the construction period.	Report on Contractor's compliance, by ET	Counter signature of report by IEC	Monthly
Establishment Works	Monitoring of the planting works during the 24-months Establishment Period after completion of the construction works.	Report on Contractor's compliance by ET	Counter signature of report by IEC	Bi-monthly

Table 7.5: Event and Action Plan for Landscape and Visual

Event Action		Act	tion	
Level	ET	IEC	ER	Contractor
Design Check	Check final design conforms to the requirements of EP and prepare report.	Check report. Recommend remedial design if necessary.	Undertake remedial design if necessary.	
Non-conformity on one occasion	Inform the IEC, ER and the Contractor Discuss remedial actions with IEC, ER and Contractor Monitor remedial actions until rectification has been completed.	Check report. Check Contractor's working method Discuss with ET, ER and Contractor on possible remedial measures. Advise ER on effective of proposed remedial measures. Check implementation of remedial measures.	Confirm receipt of notification of non-conformity in writing Review and agree on the remedial measures proposed by the Contractor Ensure remedial measures are properly implemented.	Identify source and investigate the non-conformity Amend working methods agreed with ER as appropriate Rectify damage and undertake any necessary replacement.
Repeated Non-conformity	Identify sources Inform the Contractor, IEC and ER Discuss inspection frequency Discuss remedial actions with IEC, ER and Contractor Monitor remedial actions until rectification has been completed If non-conformity stops, cease additional monitoring.	Check inspection report Check Contractor's working method Discuss with ET, ER and Contractor on possible remedial measures Advise ER on effectiveness of proposed remedial measures.	Notify the Contractor In consultation with the ET and IEC, agree with the Contractor on the remedial measures to be implemented Supervise implementation of remedial measures.	Identify source and investigate the non-conformity Amend working methods agreed with ER as appropriate Rectify damage and undertake any necessary replacement. Stop relevant portion of works as determined by ER until the non-conformity is abated.

7.4 Land Contamination Assessment

Remediation works in Area 42 was being carried out in accordance with the Contamination Assessment Report (CAR) and Remediation Action Plan (RAP) as approved by EPD. Site Investigation in Chung Mun Road, Road L29 and Shek Mun Kap Road was completed in accordance with the Supplementary CAP as approved by EPD. CAR was submitted to EPD on 29 November 2022. Proposed site investigation of the remaining potentially contaminated areas identified in the approved EIA Report will be confirmed and conducted after approval of the further submission of the Supplementary CAP as necessary.

7.5 Monitoring for Compensation Woodland

Compensation Woodland Planting was completed in May 2022. With the approval from EPD on the monitoring proposal in October 2022, the monitoring for Compensation Woodland was commenced in November 2022. Photos of the Compensation Woodland planting are shown in **Table 7.6**.

Table 7.6: Photos of the Compensation Woodland Planting





7.6 Monitoring for Preserved/Transplanted Plant Species of Conservation Importance

For the plant species of conservation importance within the works area of Contract 5, there were three (3) individuals of *Gmelina chinensis*, six (6) individuals of *Aquilaria sinensis* and five (5) individuals of *Canthium dicoccum* identified. One (1) individual of *Gmelina chinensis*, two (2) individuals of *Aquilaria sinensis* and two (2) individuals of *Canthium dicoccum* were recommended being preserved *in-situ*. The remaining individuals were recommended to be removed owing to poor form and structure condition.

As for the plant species of conservation importance within the works area of Contract 6, there were twelve (12) individuals of *Aquilaria sinensis* identified. Three (3) individuals of *Aquilaria sinensis* were recommended being preserved *in-situ* while two (2) individuals of *Aquilaria sinensis* were recommended being transplanted to the receptor site in accordance with the Preservation and/or Translocation Proposal for Plant Species of Conservation Importance submitted under section 3.1.1 of Detailed Preservation and/or Translocation Plan for Plant Species of Conservation Importance (Condition 2.21 of the EP No. EP-519/2016). The remaining individuals were recommended to be removed owing to poor form and structure condition.

7.6.1 Preserved Plant Species of Conservation Importance

Monthly monitoring of the in-situ preserved plant species of conservation importance by the Qualified Botanist (QB) appointed under Contract 5 and Contract 6 respectively were implemented in the reporting period. Termite track with live termites was recorded at one (1) individual of *Aquilaria sinensis* (Tree No. U043) under Contract 5. Insecticide was applied for the concerned plant as recommended by the QB appointed under Contract 5.

Tree protection zones for the *in-situ* preserved plant species of conservation importance were demarcated. No injuries and/or damages to the individuals of the *in-situ* preserved plant species of conservation importance were reported by the QB during the reporting period. Photographic record and tree schedule of the preserved plant species of conservation importance monitoring are provided in **Appendix J**.

The ET will continue to monitor the implementation of monitoring of *in-situ* preserved plant species of conservation importance.

7.6.2 Transplanted Plant Species of Conservation Importance

According to the Translocation Proposal for Plant Species of Conservation Importance for Contract 6 as submitted to EPD in October 2022, the translocation of the two (2) individuals of *Aquilaria sinensis* would be commenced in March 2023 tentatively.

8 Implementation Status of Environmental Mitigation Measures

A summary of the Environmental Mitigation Implementation Schedule is presented in **Appendix C**. The necessary mitigation measures were implemented properly for the Project.

9 Summary of Exceedances of the Environmental Quality Performance Limit

The monitoring results for air quality monitoring (1-hour TSP) complied with the Action/Limit levels in the reporting period.

No Limit Level exceedance was recorded for the construction noise monitoring in the reporting period. However, one (1) Action Level exceedance was triggered from one (1) environmental complaint related to noise nuisance received in the reporting period.

Four (4) Action Level exceedances and one (1) Limit Level exceedance were recorded for water quality impact monitoring in the reporting period. The investigations on the Action and Limit Level exceedances were conducted and the results were summarised in **Section 4.7**.

No Action/Limit Level exceedance was recorded for impact ecological monitoring in the reporting period.

Cumulative statistics on exceedance are summarised in Appendix K.

10 Summary of Complaints, Notification of Summons and Successful Prosecutions

There was no notification of summons or prosecution recorded in the reporting period.

Four (4) environmental complaints related to Contract 6 were received in the reporting period. Investigations were being conducted for the environmental complaint in accordance with the complaint handling process as stated in the Complaint Management Plan. Environmental complaint in the reporting period is summarised in **Table 10.1** below.

Table 10.1: Summary of Environmental Complaints

Complaint(s) Investigation/Follow up action(s)

Environmental complaint related to Contract 6 regarding the tree cutting works along Chung Mun Road

Tree felling works was in progress following the approved Tree Preservation and Removal Proposal (TPRP) and qualified person was appointed by Contractor to provide on-site supervision of the tree felling works. Tree Protection Zone was also provided for the trees which were to be retained at the construction site. To

also provided for the trees which were to be retained at the construction site. To enhance the protection to the existing trees within the construction site, Contractor has implemented the following mitigation measures:

- 1. Water barriers with guard board were used to enclose the working area and additional notices would be posted to alert the public not to enter the site area;
- 2. All subcontractors and foreman had been reminded the matters to be aware of when conducting tree felling works during Site Safety and Environmental Committee Meeting.
- 2 Environmental complaint related to Contract 6 regarding the suspected discharge of muddy water from construction sites into Tung Chung Stream

Site formation at Area 42 and construction of Road L29 and Road L30 were being carried out in the vicinity of the concerned area. No improper discharge from their temporary drainage system was observed. Inspection at the concerned area was also carried out in the following days and no muddy water was observed. Contractor had taken the following actions:

- 1. The two outlets located within Area 42 to the Tung Chung Stream had been temporarily plugged in the dry season;
- 2. Surface runoff as drained into the construction site was collected and treated within Area 42 in accordance with Discharge Licence requirements before final discharge;
- 3. Close monitoring of Tung Chung Stream to ensure that no muddy water as generated from the construction work of the Project was discharged into the Tung Chung Stream.
- 3 Environmental complaint related to Contract 6 regarding the construction noise nuisance as generated from the piling works in Shek Lau Po

Pre-boring and sheet-piling works, site establishment and pedestrian road maintenance were carried out at the concerned area. No measurement exceedance was recorded from the impact noise monitoring. To minimise the potential noise impact to the nearby residents, Contractor has implemented the following mitigation measures:

- 1. Silenced type pilers were deployed to reduce the noise impact during sheet piling work:
- Noise mitigation measures of the powered mechanical equipment as operated next to the sheet piling operation were enhanced if applicable so that the overall construction noise as generated from the construction site could be lowered if possible;
- Sheet piling work would be carried out in intermittent manner and scheduled as agreed with nearby noise sensitive receivers including schools and domestic premises to minimise the noise impact;
- 4. Noise measurement would be carried out by Contractor to assess the construction noise impacts and the effectiveness of the noise mitigation measures as implemented;
- 5. Proper planning and working method for the future sheet piling works would be adopted. The sheet piles would be installed one by one instead of erection of an entire row of sheet piles to reduce the potential construction noise as generated from the resonance effect between the sheet piles.
- 4 Environmental complaint related to Contract 6 regarding suspected discharge of polluting effluent to Tung Chung Stream near Mun Tung Estate

No improper discharge from the construction work of the Project was observed at the Tung Chung Stream. Contractor had implemented the following mitigation measures to prevent water pollution at Tung Chung Stream:

- 1. The two outlets located within Area 42 to the Tung Chung Stream had been temporarily plugged in the dry season;
- 2. Surface runoff as drained into the construction site was collected and treated within the site in accordance with Discharge Licence requirements before final discharge;
- 3. Sandbag barriers and water pumps had been provided on site to direct storm water to wastewater treatment facilities.

Statistics on complaints, notifications of summons, successful prosecutions are summarised in **Appendix K**.

11 Future Key Issues

11.1 Construction Programme for the Coming Reporting Period

Works to be undertaken in the next monitoring period of December 2022 are summarised in **Table 11.1** below, together with the key issues and the key mitigation measures.

The ET will keep track on the construction works to confirm compliance of environmental requirements and the proper implementation of all necessary mitigation measures. The ET will also recommend to the Contractors about the environmental toolbox topics on the abovementioned key issues for the next reporting period.

11.2 Monitoring Schedule for the Coming Reporting Period

The tentative schedules for environmental monitoring in December 2022 are provided in **Appendix L**.

Table 11.1: Major Activities for the next Reporting Period

Activities Key Issues Key Mitigation Measures

Contract No. NL/2020/05 ("Contract 5")

Tung Chung New Town Extension - Site Formation and Infrastructure Works at Ma Wan Chung

- Piling Work at Part D and Part H
- Slope Excavation and Soil Nail Installation at Part E
- Temporary ELS Works (Sheet-piling and excavation) at Part E and Part F
- Drainage Work (Excavation, Pipe Installation and Concreting) at Part E and Part F
- Sheet-piling Work at Part E
- Excavation for Drainage Work at Part E
- Excavation for Retaining Wall Construction at Part E
- Site Investigation and Pre-drilling at Part G
- Site Clearance at Part G
- Forming Site Access at Part G
- Excavation at Part H
- Retaining Wall Construction at Part H

- Dust Emission
- Handling and storage of C&D materials generated from construction activities
- Noise from plant operation
- Emission of dark smoke from PMEs
- Efficiency of wastewater and drainage management
- Tree Protection

- Good site practices
- Regular water spraying on stockpiles
- Provide tarpaulin sheets coverage on stockpiles
- Sorting and reuse of C&D materials as far as practicable
- Use of QPME and noise barrier/acoustic mat
- Regular maintenance of PMEs
- Implementation of wastewater and drainage management
- Retain and protect all existing trees and vegetation within the study area which are not directly affected by the works

Contract No. NL/2020/06 ("Contract 6")

Tung Chung New Town Extension - Site Formation and Infrastructure Works at Tung Chung Valley, Phase 1

- Site Clearance at Area 42, Road L29, Yu Tung Road, Chung Mun Road, Shek Mun Kap Road and Area 46
- Remediation Works at the sites identified with contamination at Area 42 in accordance with the approved RAP
- Site Formation at the non-contamination sites at Area 42
- Sorting of C&D materials and Backfilling at Area 42
- Drainage Works at Area 42, Road L30, Visitor Centre, Yu Tung Road and Area 46
- Excavation and Delivery of General Soil Offsite at Area 42
- Breaking of Rock Materials at Area 42
- Piling at Road L29 and Shek Mun Kap Road
- Road Works at Road L30 and Yu Tung Road
- Excavation Works at Visitor Centre
- Plate Load Test at Sewage Pumping Station-A
- Planter Maintenance and Grass Removal at Yu Tung Road
- Tree Removal at Chung Mun Road
- Proof Drilling Work at Chung Mun Road
- Drilling Works at Area 46
- Breaking of Rock for Fill Material at Area 46

- Dust Emission
- Handling and storage of C&D materials generated from construction activities
- Noise from plant operation
- · Emission of dark smoke from PMEs
- Efficiency of wastewater and drainage management
- Tree Protection

- Good site practices
- Regular water spraying on stockpiles
- Provide tarpaulin sheets coverage on stockpiles
- Sorting and reuse of C&D materials as far as practicable
- Use of QPME and noise barrier/acoustic mat
- Regular maintenance of PMEs
- Implementation of wastewater and drainage management
- Retain and protect all existing trees and vegetation within the study area which are not directly affected by the works

12 Conclusions and Recommendations

General

This EM&A Report presents the findings of the EM&A activities undertaken for the Project – i.e., Tung Chung New Town Extension (TCNTE) development in Tung Chung West (TCW) – during the period from 1 to 30 November 2022 in accordance with the Updated EM&A Manual and the requirements of the Environmental Permit (EP) (No. EP-519/2016).

Air Quality

No exceedance of Action/Limit Levels was recorded for the air quality monitoring (1-hour TSP) in the reporting period.

Noise

No exceedance of Limit Levels was recorded for the construction noise monitoring in the reporting period. However, one (1) Action Level exceedance was triggered from the receipt of one (1) environmental complaint related to noise nuisance in the reporting period.

Water Quality

No Project-related Action/Limit Level exceedance was recorded for water quality monitoring after investigation.

Ecology

No exceedance of Action/Limit Levels was recorded for impact ecological monitoring in the reporting period.

Environmental Site Inspections

Environmental site inspections were carried out during the reporting period. Recommendations on remedial actions were given to the Contractors for the deficiencies identified during the site inspections.

Environmental Complaint, Notification of Summons or Prosecution

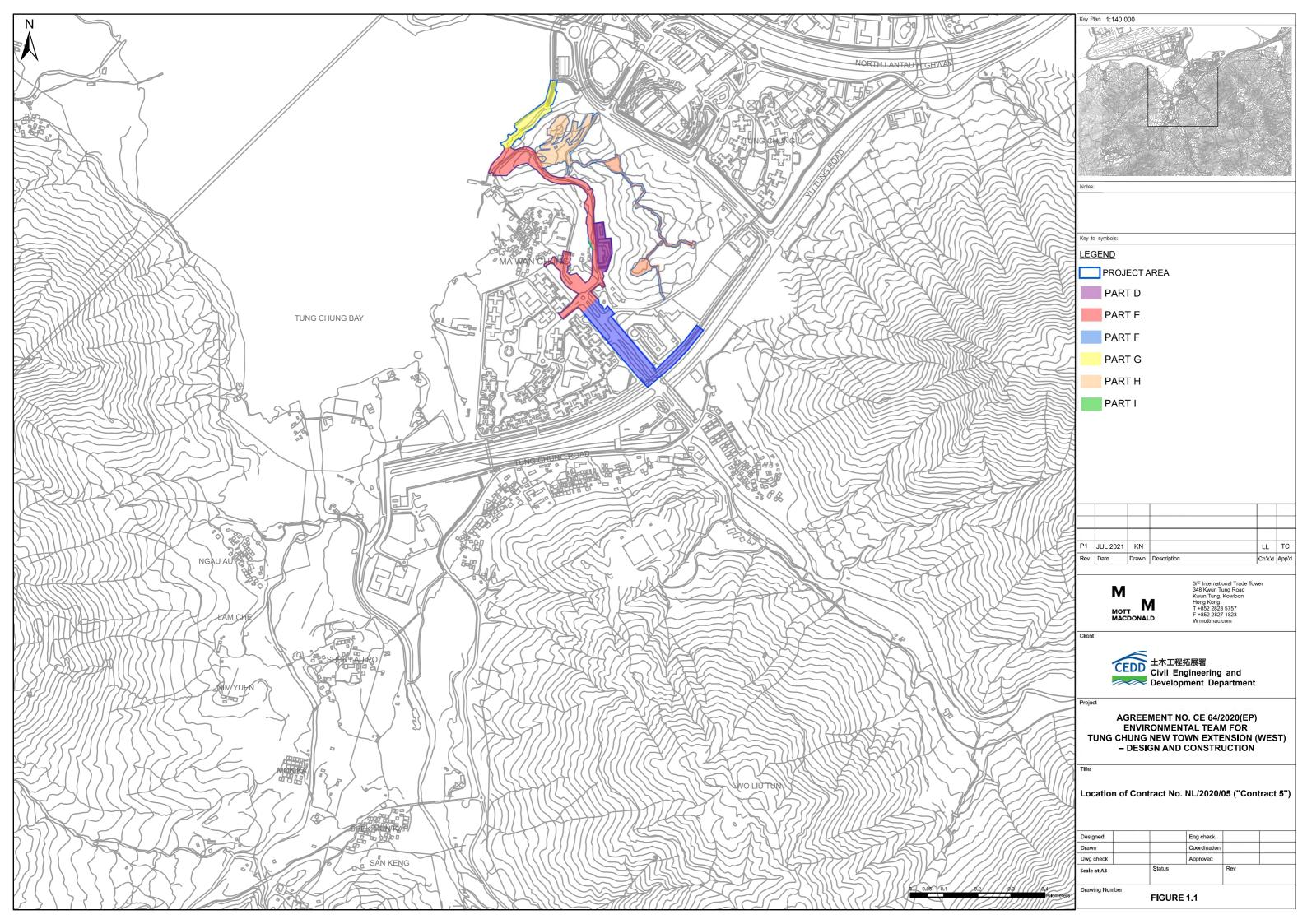
There was no notification of summons or prosecution recorded in the reporting period.

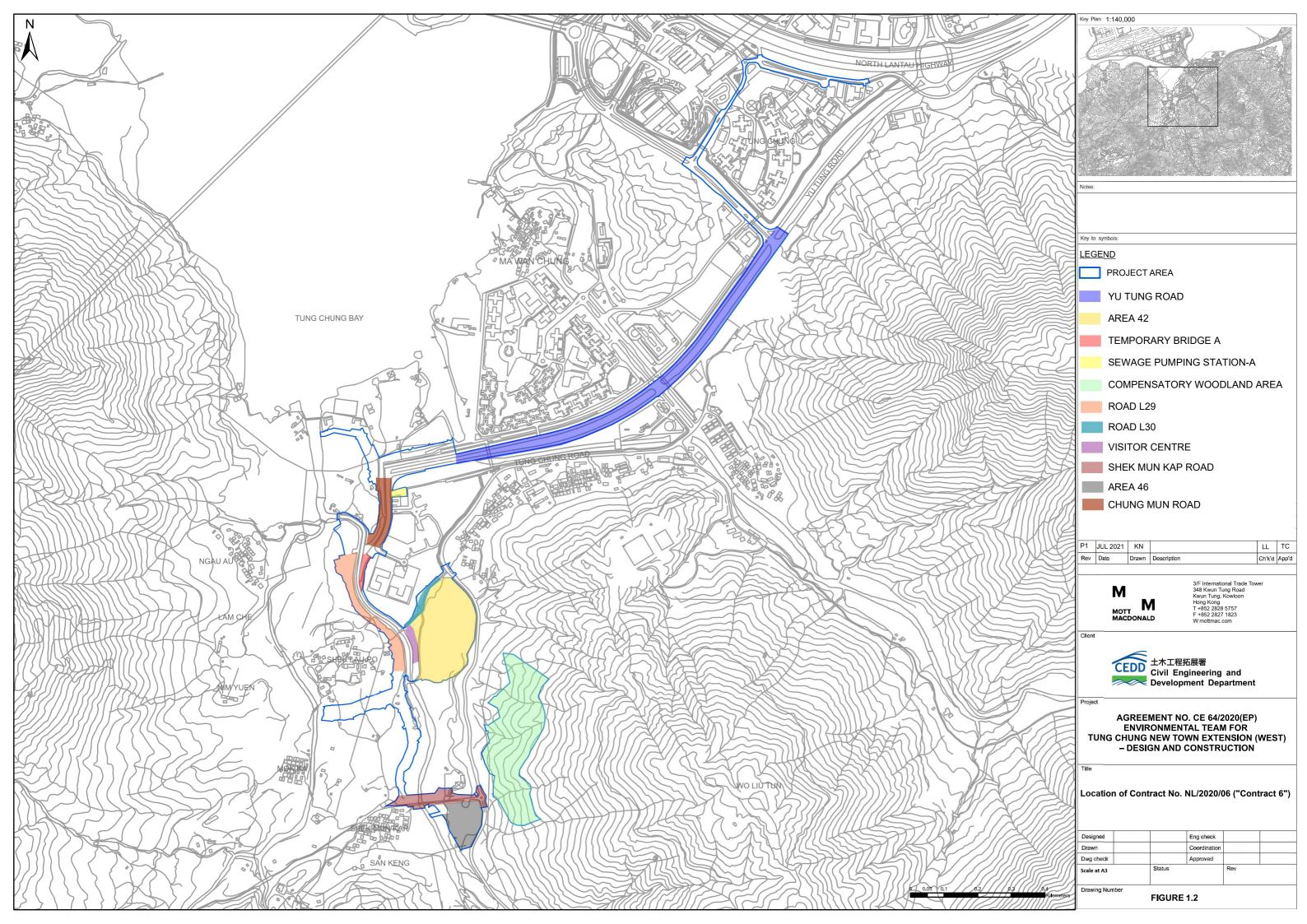
Four (4) environmental complaints related to Contract 6 were received in the reporting period. Investigations were conducted for the environmental complaints in accordance with the complaint handling process as stated in the Complaint Management Plan.

Recommendations

The ET will keep track of the construction works to confirm compliance of environmental requirements and the proper implementation of all necessary mitigation measures.

Figures

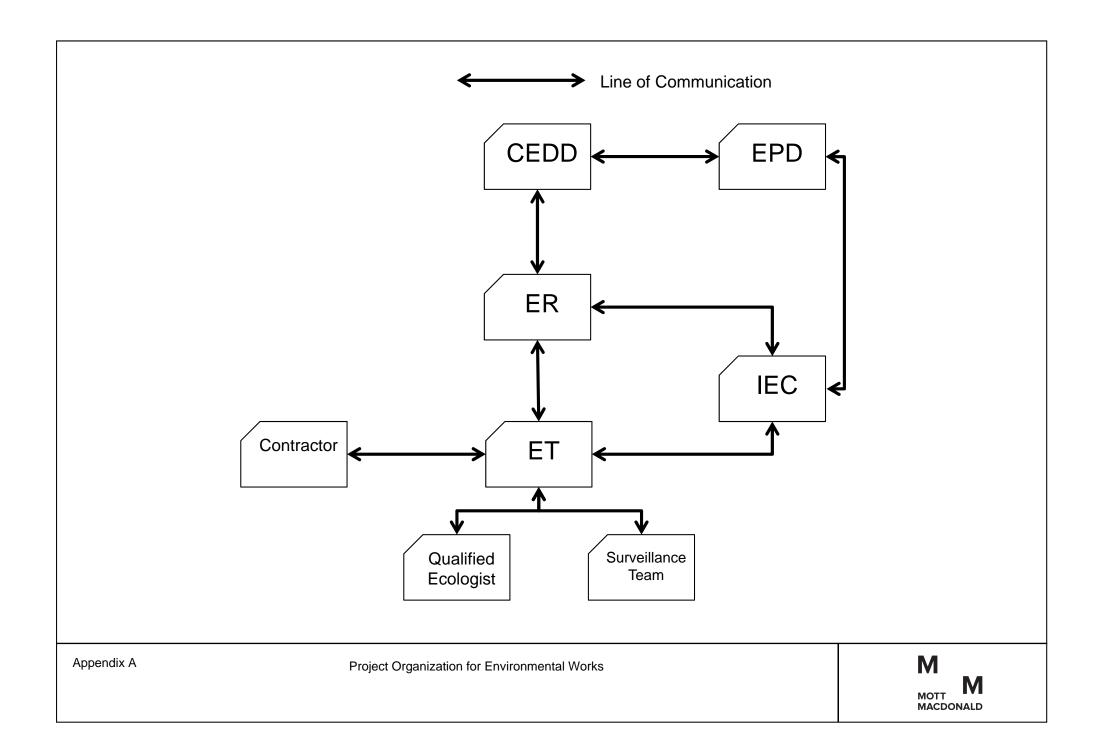





Appendices


A.	Project Organisation	47
B.	Construction Works Programme	48
C.	Environmental Mitigation Implementation Schedule	49
D.	Status of Submissions and Implementation Status of Mitigation Measures under EP	50
E.	Status of Statutory Environmental Requirements	51
F.	Air Quality	52
G.	Noise	53
H.	Water Quality	54
l.	Ecology	55
J.	Preserved/Transplanted Plant Species of Conservation Importance Monitoring	56
K.	Cumulative Statistics on Exceedances, Environmental Complaints, Notifications of Su Status of Prosecutions	mmons and 57
L.	Monitoring Schedule for the Next Reporting Period	58


A. Project Organisation



B. Construction Works Programme







Contract No. NL/2020/06

Contract Title: Tung Chung New Town Extension – Site Formation and Infrastructure Works at Tung Chung Valley, Phase1

Working Programme														_																									
	 		2021							2022				┷				2023								2024								2025				202	_
	Mar Apr	May Ju	un Jul A	Aug Se	p Oct No	ov De	c Jan Feb	Mar Apı	r May J	un Jul	Aug Sep	Oct N	lov Dec	c Jan F	eb Ma	ar Apr	May J	un Jul	Aug Se	ep Oct	Nov D	ec Jan	Feb Ma	ar Apr	May	Jun Jul	Aug Se	ep Oct	Nov D	ec Jan	Feb N	/lar Apr	May .	un Jul	Aug Sep	Oct N	ov Dec	Jan	Feb
Preparation works (GI inverstigation and other preparation									1 1					11			1 1		1 1																				
works)																																							
Advance Work - Species Translocation																																							
Preparation and Construction works at Area 42																																							
Preparation and Construction works at Area 46																																							
Preparation and Construction of River Park and Visitor										-		П		т			П		П																				T
Centre									1 1					11			1 1		1 1																				
										$\neg \neg$				\top																									
Preparation and Construction works at Tung Chung River									1 1					11			1 1		1 1																				
														\Box																									
Preparation and Construction of River Park Footbridge									1 1					11			1 1		1 1																				
Attenuation & Treatment Ponds														т			П		П																				T
										-		П		т			П		П																				T
Preparation and Construction works of Yu Tung Road, Shun									1 1					11			1 1		1 1																				
Tung Road, Tat Tung Road and Cheung Tung Road									1 1					11			1 1		1 1																				
Preparation and Construction works of Improvement										-		П		т			П		П																				T
works for Chun Mun Road									1 1					11			1 1		1 1																				
Preparation and Construction for New Road L29										\Box				т			П		П																				T
										-		П		т			П		П																				T
Preparation and Construction works for New Road L30									1 1					11			1 1		1 1																				
Road Improvement works for Shek Mun Kap Road										-		П		т			П		П																				T
Woodland Compensation Works														\Box																									
									T																														
Pumping Station A (SPS-A) and Pumping Station B (SPS-B)																																							
Landscape Softworks																																							
Establishment works for Landscape Softworks																																							

Landscape related works Construction works except Landscape

C. Environmental Mitigation Implementation Schedule

(Relevant pages for the Project works in Tung Chung West, originally extracted from the Updated EM&A Manual, dated May 2018)

Note: Chapters 1 to 2 of the EIA report present the background information of the Project, identified concurrent projects, objectives and scope for various environmental aspects, and description on alternative options and construction description. Chapters 3 to 12 of the EIA report present the EIA findings and mitigation measures are described below with cross-reference to the EIA report. Chapters 13 to 15 describe the environmental monitoring requirements, summary of environmental outcomes and conclusion.

EIA Ref.	EM&A Log Ref	Recommended Mitigation Measures	Objectives of the Recommended Measures & Main Concerns to address	Implementation Agent	Location / Timing	Implementation Stage	Requirements and / or standards to be achieved
Common	Mitigation	Measures (Applicable to ALL Project Components, including D	Ps and Non-DPs)				
Construct	tion Dust In	npact					
S3.4.6	D1	Water spraying every hour on exposed worksites and haul road.	Minimize dust impact at the nearby sensitive receivers	Contractor	All construction sites	Construction stage	APCO To control the dust impact to meet HKAQO and TM-EIAO criteria
S3.4.6	D2	The contractor shall follow the procedures and requirements given in the Air Pollution Control (Construction Dust) Regulation	Minimize dust impact at the nearby sensitive receivers	Contractor	All construction sites	Construction stage	APCO To control the dust impact to meet HKAQO and TM-EIAO criteria
S3.4.6	D3	The following dust suppression measures should be incorporated to control the dust nuisance throughout the construction phase: • Any excavated or stockpile of dusty material should be covered entirely by impervious sheeting or sprayed with water to maintain the entire surface wet and then removed or backfilled or reinstated where practicable within 24 hours of the excavation or unloading; • Any dusty materials remaining after a stockpile is removed should be wetted with water and cleared from the surface of roads;	Minimize dust impact at the nearby sensitive receivers	Contractor	All construction sites	Construction stage	APCO To control the dust impact to meet HKAQO and TM-EIAO criteria

EIA Ref.	EM&A Log Ref	Recommended Mitigation Measures	Objectives of the Recommended Measures & Main Concerns to address	Implementation Agent	Location / Timing	Implementation Stage	Requirements and / or standards to be achieved
		• A stockpile of dusty material should not be extended beyond the pedestrian barriers, fencing or traffic cones;					
		• The load of dusty materials on a vehicle leaving a construction site should be covered entirely by impervious sheeting to ensure that the dusty materials do not leak from the vehicle;					
		 Where practicable, vehicle washing facilities with high pressure water jet should be provided at every discernible or designated vehicle exit point. The area where vehicle washing takes place and the road section between the washing facilities and the exit point should be paved with concrete, bituminous materials or hardcores; 					
		 When there are open excavation and reinstatement works, hoarding of not less than 2.4m high should be provided as far as practicable along the site boundary with provision for public crossing. Good site practice shall also be adopted by the Contractor to ensure the conditions of the hoardings are properly maintained throughout the construction period; 					
		• The portion of any road leading only to construction site that is within 30m of a vehicle entrance or exit should be kept clear of dusty materials;					
		• Surfaces where any pneumatic or power-driven drilling, cutting, polishing or other mechanical breaking operation takes place should be sprayed with water or a dust suppression chemical continuously;					
		• Any area that involves demolition activities should be sprayed with water or a dust suppression chemical immediately prior to, during and immediately after the activities so as to maintain the entire surface wet;					
		• Where a scaffolding is erected around the perimeter of a building under construction, effective dust screens,					

EIA Ref.	EM&A Log Ref	Recommended Mitigation Measures	Objectives of the Recommended Measures & Main Concerns to address	Implementation Agent	Location / Timing	Implementation Stage	Requirements and / or standards to be achieved
		sheeting or netting should be provided to enclose the scaffolding from the ground floor level of the building, or a canopy should be provided from the first floor level up to the highest level of the scaffolding;					
		• Any skip hoist for material transport should be totally enclosed by impervious sheeting;					
		• Every stock of more than 20 bags of cement or dry pulverised fuel ash (PFA) should be covered entirely by impervious sheeting or placed in an area sheltered on the top and the 3 sides;					
		• Cement or dry PFA delivered in bulk should be stored in a closed silo fitted with an audible high level alarm which is interlocked with the material filling line and no overfilling is allowed;					
		• Loading, unloading, transfer, handling or storage of bulk cement or dry PFA should be carried out in a totally enclosed system or facility, and any vent or exhaust should be fitted with an effective fabric filter or equivalent air pollution control system; and					
		• Exposed earth should be properly treated by compaction, turfing, hydroseeding, vegetation planting or sealing with latex, vinyl, bitumen, shortcrete or other suitable surface stabiliser within six months after the last construction activity on the construction site or part of the construction site where the exposed earth lies.					
S3.4.6	D4	Implement regular dust monitoring under EM&A programme during the construction stage.	Monitoring of dust impact	Contractor	Selected dust monitoring stations	Construction stage	• TM-EIAO

EIA Ref.	EM&A Log Ref	Recommended Mitigation Measures	Objectives of the Recommended Measures & Main Concerns to address	Implementation Agent	Location / Timing	Implementation Stage	Requirements and / or standards to be achieved
Construc	ction Noise						
S4.3.4	N1	 Implement the following good site management practices: only well-maintained plant should be operated on-site and plant should be serviced regularly during the construction programme; machines and plant (such as trucks, cranes) that may be in intermittent use should be shut down between work periods or should be throttled down to a minimum; plant known to emit noise strongly in one direction, where possible, be orientated so that the noise is directed away from nearby NSRs; silencers or mufflers on construction equipment should be properly fitted and maintained during the construction works; mobile plant should be sited as far away from NSRs as possible and practicable; material stockpiles, site office and other structures should be effectively utilised, where practicable, to screen noise from on-site construction activities. 	Control construction airborne noise	Contractor	All construction sites where practicable	Construction stage	• Annex 5, TM-EIAO
S4.3.4	N2	Use of quiet plant which should be made reference to the Powered Mechanical Equipment (PME) listed in the Technical Memorandum or the Quality Powered Mechanical Equipment (QPME) / other commonly used PME listed in Environmental Protection Department (EPD) web pages as far as possible which includes the Sound Power Level (SWLs) for specific quiet PME.	Reduce the noise levels of plant items	Contractor	All construction sites where practicable	Construction stage	• Annex 5, TM-EIAO
S4.3.4	N3	Install movable temporary noise barriers (typical design is wooden framed barrier with a small-cantilevered upper portion of superficial density no less than 7kg/m² on a skid	Screen the noisy plant items to be used at all	Contractor	All construction sites where	Construction stage	• Annex 5, TM- EIAO

EIA Ref.	EM&A Log Ref	Recommended Mitigation Measures	Objectives of the Recommended Measures & Main Concerns to address	Implementation Agent	Location / Timing	Implementation Stage	Requirements and / or standards to be achieved
		footing with 25mm thick internal sound absorptive lining), and full enclosure, screen the noisy plants including air compressors, generators etc.	construction sites		practicable		
S4.3.4	N4	Implement a noise monitoring under EM&A programme.	Monitor the construction noise levels at the selected representative locations	Contractor	Selected noise monitoring stations	Construction stage	• TM-EIAO
Operation	onal Noise (I	Road Traffic Noise)					
S4.5.4	N5	Provide a series of noise mitigation measures including low noise surfacing material, noise barriers, facades with no openable window, school boundary walls and architectural fins before occupation of the protected NSRs. Locations of noise mitigation measures are stated as following: Year 2023: • Facade with no openable window at B1-1 and B1-2 for TCE; TCV-6 for TCW • 1.5m long architectural fin at B1-1 and B1-2 for TCE • Approx. 50m long, 4m high school boundary wall at possible school development near Tung Chung Area 39 • Approx. 120m long, 5m high vertical barrier with 3m	Reduce operation noise from road traffic	Relevant government departments / Private developers	Refer to Figure 6.1, Figure 6.1a- b, Figure 6.2, Figures 6.2a-b, Figure 6.3, Figures 6.3a-d, Figure 6.4, and Figures 6.4a-e	While for mitigation measures to protect planned NSRs, it should be constructed before population intake	
		cantilevered arm at 45° at the corner at junction between Chung Mun Road and Road L24 • Approx. 210m long LNRS along Chung Mun Road					
		Approx. 160m long LNRS along Road L24					
		Approx. 160m long LNRS along Road L30					
		Year 2025:					
		• Facade with no openable window at B1-1, B1-2, D1-1,					

EIA Ref.	EM&A Log Ref	Recommended Mitigation Measures	Objectives of the Recommended Measures & Main Concerns to address	Implementation Agent	Location / Timing	Implementation Stage	Requirements and / or standards to be achieved
		D1-2, D2-3 and D2-4 for TCE; TCV-6 for TCW					
		• 1.5m long architectural fin at B1-1, B1-2 and D2-4 for TCE; TCV-1 for TCW					
		• Approx. 60m long, 5m high school boundary wall along Road L3					
		• Approx. 70m long, 5m high school boundary wall with 3m cantilevered arm at 45° along Road L3					
		• Approx. 50m long, 4m high school boundary wall at possible school development near Tung Chung Area 39					
		• Approx. 120m long, 5m high vertical barrier with 3m cantilevered arm at 45° at the corner at junction between Chung Mun Road and Road L24					
		Approx. 210m long LNRS along Chung Mun Road					
		Approx. 160m long LNRS along Road L24					
		Approx. 160m long LNRS along Road L30					
		Year 2027:					
		• Facade with no openable window at A1-1, A1-2, A2-1, A2-2, A2-3, A2-4, B1-1, B1-2, D1-1, D1-2, D2-3 and D2-4 for TCE; TCV-6 for TCW					
		• 1.5m long architectural fin at A2-1, A2-4, B1-1, B1-2 and D2-4 for TCE;					
		• 1.8m long architectural fin at A1-1, A1-2, A2-1 and A2-4					
		• Approx. 60m long, 5m high school boundary wall along Road L3					
		• Approx. 70m long, 5m high school boundary wall with 3m cantilevered arm at 45° along Road L3					
		• Approx. 50m long, 4m high school boundary wall at					

EIA Ref.	EM&A Log Ref	Recommended Mitigation Measures	Objectives of the Recommended Measures & Main Concerns to address	Implementation Agent	Location / Timing	Implementation Stage	Requirements and / or standards to be achieved
		possible school development near Tung Chung Area 39					
		 Approx. 120m long, 5m high vertical barrier with 3m cantilevered arm at 45° at the corner at junction between Chung Mun Road and Road L24 					
		Approx. 210m long LNRS along Chung Mun Road					
		Approx. 160m long LNRS along Road L24					
		Approx. 160m long LNRS along Road L30					
		Year 2045:					
		• Facade with no openable window at A1-1, A1-2, A2-1, A2-2, A2-3, A2-4, B1-1, B1-2, C1-1, C2-1, C2-2, D1-1, D1-2, D2-3, D2-4, E1-4 and E1-5 for TCE; TCV-1 and TCV-6 for TCW					
		• 1.5m long architectural fin at A2-1, A2-4, B1-1, B1-2, C1-1 and D2-4 for TCE; TCV-1 for TCW					
		• 1.8m long architectural fin at A1-1, A1-2, A2-1, A2-4 and C1-1					
		• Approx. 100m long, 5m high absorptive vertical barrier along Road D3					
		• Approx. 50m long, 5m high absorptive vertical barrier with 3m cantilevered arm at 45° along Road L7					
		• Approx. 60m long, 5m high school boundary wall along Road L3					
		• Approx. 70m long, 5m high school boundary wall with 3m cantilevered arm at 45° along Road L3					
		• Approx. 80m long, 4m high school boundary wall along Road L2					
		• Approx. 40m long, 3m high school boundary wall along Road L2					

EIA Ref.	EM&A Log Ref	Recommended Mitigation Measures	Objectives of the Recommended Measures & Main Concerns to address	Implementation Agent	Location / Timing	Implementation Stage	Requirements and / or standards to be achieved
		 Approx. 50m long, 4m high school boundary wall at possible school development near Tung Chung Area 39 					
		• Approx. 120m long, 5m high vertical barrier with 3m cantilevered arm at 45° at the corner at junction between Chung Mun Road and Road L24					
		Approx. 210m long LNRS along Chung Mun Road					
		• Approx. 160m long LNRS along Road L24					
		• Approx. 160m long LNRS along Road L30					
Operation	nal Noise (1	Fixed Noise)					
S4.6.4	N6	For existing and planned NSRs which are located near to the proposed noise sources, the following tentative noise mitigation measures are considered:		government departments /	All plant rooms where practicable	Prior to operation of the Project	Ordinance and its TM, TM-
		• All the pumps should be enclosed inside building structures;		Future Operator			EIAO
		• Proper selection of quiet plant to reduce the tonality at NSRs;					
		• Installation of silencer / acoustic enclosure / acoustic louvers for the exhaust of ventilation system.					
		• For underground train stations, sound attenuators with sufficient attenuations can be installed to the ventilation shafts.					
		• Openings of ventilation system should be located away from NSRs.					
_	 nal Noise (1						

EIA Ref.	EM&A Log Ref	Recommended Mitigation Measures	Objectives of the Recommended Measures & Main Concerns to address	Implementation Agent	Location / Timing	Implementation Stage	Requirements and / or standards to be achieved
S4.8.4	N7	 Facade with no openable windows for residential block at B1-2 1.5m long architectural fin at B1-2 Before Phase 3 is occupied: It should be noted that Railway Stations at TCE and TCW and its associated railway system is a Designated Project under Item A.2 of Schedule 2 of TM-EIAO. Hence, the proposed mitigation measures are tentative for cumulative assessment purpose in this EIA and all the mitigation measures will be revised by the railway operator during their Schedule 2 EIA. Approx. 325m long, semi enclosure along the tracks of Tung Chung Line facing B0-2 and COM-1 Approx. 210m long, semi enclosure along the tracks of Tung Chung Line facing A1-2 and C1-1 Approx. 390m long, semi enclosure along the track of Tung Chung Line to Tung Chung direction facing C1-1 to C2-1 Approx. 630m long, semi enclosure along the track of Tung Chung Line to Hong Kong direction facing C1-1 and C2-1 		government	Refer to Figure 6.1, Figure 6.1a- b, Figure 6.2, Figures 6.2a-b, Figure 6.3, Figures 6.3a-d, Figure 6.4, and Figures 6.4a-e	population intake	• Noise Control Ordinance and its TM, TM-EIAO

EIA Ref.	EM&A Log Ref	Recommended Mitigation Measures	Objectives of the Recommended Measures & Main Concerns to address	Implementation Agent	Location / Timing	Implementation Stage	Requirements and / or standards to be achieved
Water Qu	uality (Const	ruction Phase)					
S5.4.3	W1	 General Construction Activities In accordance with the Practice Note for Professional Persons on Construction Site Drainage, Environmental Protection Department, 1994 (ProPECC PN1/94), best management practices should be implemented on site as far as practicable. The best practices are detailed below: At the start of site establishment, perimeter cut-off drains to direct off-site water around the site should be constructed with internal drainage works. Channels, earth bunds or sand bag barriers should be provided on site to direct stormwater to silt removal facilities.; Diversion of natural stormwater should be provided as far as possible. The design of temporary on-site drainage should prevent runoff going through site surface, construction machinery and equipment in order to avoid or minimize polluted runoff. Sedimentation tanks with sufficient capacity, constructed from pre-formed individual cells of approximately 6 to 8 m3 capacities, are recommended as a general mitigation measure which can be used for settling surface runoff prior to disposal. The system capacity shall be flexible and able to handle multiple inputs from a variety of sources and suited to applications where the influent is pumped; The dikes or embankments for flood protection should be implemented around the boundaries of earthwork areas. Temporary ditches should be provided to facilitate the runoff discharge into an appropriate watercourse, through a silt/sediment trap. The silt/sediment traps should be incorporated in the permanent drainage channels to enhance deposition rates; 	To minimize water quality impact from construction site runoff and general construction activities	Contractor	All construction sites where applicable	Construction stage	Water Pollution Control Ordinance ProPECC PN1/94 TM-EIAO TM-DSS
		• The design of efficient silt removal facilities should be					

EIA Ref.	EM&A Log Ref	Recommended Mitigation Measures	Objectives of the Recommended Measures & Main Concerns to address	Implementation Agent	Location / Timing	Implementation Stage	Requirements and / or standards to be achieved
		based on the guidelines in Appendix A1 of ProPECC PN 1/94. The detailed design of the sand/silt traps should be undertaken by the contractor prior to the commencement of construction;					
		Construction works should be programmed to minimize surface excavation works during the rainy seasons (April to September). All exposed earth areas should be completed and vegetated as soon as possible after earthworks have been completed. If excavation of soil cannot be avoided during the rainy season, or at any time of year when rainstorms are likely, exposed slope surfaces should be covered by tarpaulin or other means;					
		All drainage facilities and erosion and sediment control structures should be regularly inspected and maintained to ensure proper and efficient operation at all times and particularly following rainstorms. Deposited silt and grit should be removed regularly and disposed of by spreading evenly over stable, vegetated areas;					
		If the excavation of trenches in wet periods is necessary, it should be dug and backfilled in short sections wherever practicable. Water pumped out from trenches or foundation excavations should be discharged into storm drains via silt removal facilities;					
		All open stockpiles of construction materials (for example, aggregates, sand and fill material) should be covered with tarpaulin or similar fabric during rainstorms. Measures should be taken to prevent the washing away of construction materials, soil, silt or debris into any drainage system;					
		Manholes (including newly constructed ones) should always be adequately covered and temporarily sealed so as to prevent silt, construction materials or debris being washed into the drainage system and storm runoff being					

EIA Ref.	EM&A Log Ref	Recommended Mitigation Measures	Objectives of the Recommended Measures & Main Concerns to address	Implementation Agent	Location / Timing	Implementation Stage	Requirements and / or standards to be achieved
		directed into foul sewers;					
		Precautions to be taken at any time of year when rainstorms are likely, actions to be taken when a rainstorm is imminent or forecasted, and actions to be taken during or after rainstorms are summarized in Appendix A2 of ProPECC PN 1/94. Particular attention should be paid to the control of silty surface runoff during storm events;					
		• All vehicles and plant should be cleaned before leaving a construction site to ensure no earth, mud, debris and the like is deposited by them on roads. An adequately designed and sited wheel washing facilities should be provided at every construction site exit where practicable. Wash-water should have sand and silt settled out and removed at least on a weekly basis to ensure the continued efficiency of the process. The section of access road leading to, and exiting from, the wheel-wash bay to the public road should be paved with sufficient backfall toward the wheel-wash bay to prevent vehicle tracking of soil and silty water to public roads and drains;					
		Oil interceptors should be provided in the drainage system downstream of any oil/fuel pollution sources. The oil interceptors should be emptied and cleaned regularly to prevent the release of oil and grease into the storm water drainage system after accidental spillage. A bypass should be provided for the oil interceptors to prevent flushing during heavy rain;					
		Construction solid waste, debris and rubbish on site should be collected, handled and disposed of properly to avoid water quality impacts;					
		All fuel tanks and storage areas should be provided with locks and sited on sealed areas, within bunds of a capacity equal to 110% of the storage capacity of the largest tank to prevent spilled fuel oils from reaching water sensitive					

EIA Ref.	EM&A Log Ref	Recommended Mitigation Measures	Objectives of the Recommended Measures & Main Concerns to address	Implementation Agent	Location / Timing	Implementation Stage	Requirements and / or standards to be achieved
		 Regular environmental audit on the construction site should be carried out in order to prevent any malpractices. Notices should be posted at conspicuous locations to remind the workers not to discharge any sewage or wastewater into the water bodies, mangroves and open sea. 					
S5.4.3	W2	 Sewage from workforce Portable chemical toilets and sewage holding tanks are recommended for handling the construction sewage generated by the workforce. A licensed contractor should be employed to provide appropriate and adequate portable toilets and be responsible for appropriate disposal and maintenance; Notices should be posted at conspicuous locations to remind the workers not to discharge any sewage or wastewater into the nearby environment during the construction phase of the Project; Regular environmental audit on the construction site should be conducted in order to provide an effective control of any malpractices and achieve continual improvement of environmental performance on site. 	To minimize water quality from sewage effluent in construction phase	Contractor	All construction sites where practicable	Construction stage	Water Pollution Control Ordinance TM-DSS
S5.4.3	W3	Construction Works and Bridge Works near Tung Chung Stream • Use precast structures or other similar approaches	To prevent any construction works in river and avoid any direct water quality impact to Tung Chung Stream	Contractor	All construction sites where practicable	Construction stage	• ProPECC PN1/94
S5.4.3	W4	Construction Works of Sewage Pumping Stations A buffer zone of about 20m or about 30m will be zoned to	To avoid any direct water quality impact to Tung Chung Stream		All construction sites where	Construction stage	• ProPECC PN1/94

EIA Ref.	EM&A Log Ref	Recommended Mitigation Measures	Objectives of the Recommended Measures & Main Concerns to address	Implementation Agent	Location / Timing	Implementation Stage	Requirements and / or standards to be achieved
		prevent any construction works near river.			practicable		
S5.4.3	W5	 Construction Work of Fresh Water and Salt Water Reservoirs Good site management as stipulated in ProPECC PN1/94 will be fully implemented to avoid polluted liquid or solid wastes from falling into the river waters or drainage. 	To avoid water quality impact	Contractor	All construction sites where practicable	Construction stage	• ProPECC PN1/94
S5.4.3	W6	 Construction of Storm Water Management Facilities and Polder Scheme Good site management as stipulated in ProPECC PN1/94 will be fully implemented to avoid polluted liquid or solid wastes from falling into the river waters or drainage. 	To avoid any direct water quality impact to Tung Chung Stream		All construction sites where practicable	Construction stage	• ProPECC PN1/94
S5.4.3	W7	 Groundwater and Runoff for Tunnel Works Cut-and-Cover method for the underpass at Road D1 in Tung Chung East to minimise the intrusion of groundwater. Good site management as stipulated in ProPECC PN1/94 will be fully implemented to avoid polluted liquid or solid wastes from falling into the river waters or drainage. 	To avoid water quality impact	Contractor	All construction sites where practicable	Construction stage	• ProPECC PN1/94
S5.5.8	W8	 Good Management Practice in Construction Phase The following good site management practices shall be adopted for the filling works: Water quality monitoring shall be implemented to ensure effective control of water pollution and recommend additional mitigation measures required; The decent speed of grabs shall be controlled to minimize the seabed impact and to reduce the volume of overdredging; A perimeter silt curtain shall be installed during the entire 	To avoid water quality impact	Contractor	All construction sites where practicable	Construction stage	• ProPECC PN1/94

EIA Ref.	EM&A Log Ref	Recommended Mitigation Measures	Objectives of the Recommended Measures & Main Concerns to address	Implementation Agent	Location / Timing	Implementation Stage	Requirements and / or standards to be achieved
		reclamation periods;					
		Barges or hoppers shall not be filled to a level which will cause overflow of materials or pollution of water during loading or transportation;					
		• Excess materials shall be cleaned from the decks and exposed fittings of barges before the vessels are moved;					
		Plants should not be operated with leaking pipes and any pipe leakages shall be repaired quickly;					
		Adequate freeboard shall be maintained on barges to reduce the likelihood of decks being washed by wave action;					
		 All vessels should be sized so that adequate clearance is maintained between vessels and the seabed in all tide conditions, to ensure that undue turbidity is not generated by turbulence from vessel movement or propeller wash; and 					
		• The works shall not cause foam, oil, grease, litter or other objectionable matter to be present in the water within and adjacent to the works site.					
S5.5.8	W9	The recovered C&D materials for filling would be ensured no floating or non-inert material by visual inspection, quality assurance, etc.		Contractor	All construction sites where practicable	Construction stage	• Waste Disposal Ordinance

EIA Ref.	EM&A Log Ref	Recommended Mitigation Measures	Objectives of the Recommended Measures & Main Concerns to address	Implementation Agent	Location / Timing	Implementation Stage	Requirements and / or standards to be achieved
Water Qu	ality (Opera	tional Phase)					
S5.6.10	W10	The following mitigation measures will be implemented to TCV East, North and West SPS, upgraded CMRSPS, proposed TCE West SPS and TCE East SPS • 100% standby pump capacity with spare pump of 50% pump capacity • Dual-feed power supply • Wet well storage providing up to 6-hours ADWF capacity (equivalent to about 4 hours of response time during peak flow condition); and • Emergency communication mechanism amongst relevant government departments.	To prevent the impact due to the emergency discharge at TCW and TCE		Proposed Sewage Pumping Station at TCW and TCE	Operational Stage	• DSD's Sewerage Manual
S5.6.10	W11	 The following mitigation measures will be implemented to gravity sewers and rising mains Adopt high density polyethylene (HDPE) pipe for proposed gravity sewers and rising mains. Further protection on proposed rising mains with concrete surround will be provided to mitigate the risk of bursting. 	To minimize the risk of bursting and hence bursting discharge from gravity sewers and rising mains	DSD	Proposed rising mains within TCE and TCW	Operational Stage	-
S5.6.10	W12	Maintenance Dredging for the Proposed Marina Silt curtain should be deployed to reduce the sediment dispersion from the dredging inside the marina.	To reduce the sediment dispersion	Future operator	Proposed marina at TCE	Operational Stage	-

EIA Ref.	EM&A Log Ref	Recommended Mitigation Measures	Objectives of the Recommended Measures & Main Concerns to address	Implementation Agent	Location / Timing	Implementation Stage	Requirements and / or standards to be achieved
Sewage d	and Sewerag	e Treatment Implications					
S6.5.4	SS1	 Emergency Discharge of Proposed TCV West SPS, TCV East SPS, TCV North SPS and Upgraded CMRSPS The following mitigation measures will be implemented to TCV East, North and West SPS, and upgraded CMRSPS: 100% standby pumping capacity within each SPS, with spare pump up to 50% pumping capacity stockpiled in each SPS for any emergency use Twin rising mains Dual-feed power supply Emergency storage facilities up to 6-hours ADWF capacity; and Emergency communication mechanism amongst relevant government departments. 	To prevent the impact due to the emergency discharge at TCW	DSD	Proposed Sewage Pumping Station at TCW	Operational stage	N/A
S6.5.4	SS2	 Emergency Discharge of Proposed TCE West SPS and TCE East SPS In order to minimize the impact due to the emergency discharge, the following precautionary measures shall be included in the design of sewage pumping station: 100% standby pumping capacity within each SPS, with spare pump up to 50% pumping capacity stockpiled in each SPS for any emergency use Twin rising mains Dual-feed power supply Emergency storage facilities up to 6-hours ADWF capacity; and Emergency communication mechanism amongst relevant 	To minimize the impact due to the emergency discharge at TCE	DSD	Proposed Sewage Pumping Station at TCE	Operational stage	N/A

EIA Ref.	EM&A Log Ref	Recommended Mitigation Measures	Objectives of the Recommended Measures & Main Concerns to address	Implementation Agent	Location / Timing	Implementation Stage	Requirements and / or standards to be achieved
		government departments.					
S6.5.4	SS3	The following mitigation measures will be implemented to prevent pipe bursting on Rising Mains within TCE and TCW: • Strong pipe – use HDPE pipe with welded joints • Concrete encasement – concrete surround all rising mains	To minimize the risk of bursting and hence bursting discharge from gravity sewers and rising mains		Proposed rising mains within TCE and TCW		N/A

EIA Ref.	EM&A Log Ref	Recommended Mitigation Measures	Objectives of the Recommended Measures & Main Concerns to address	Implementation Agent	Location / Timing	Implementation Stage	Requirements and / or standards to be achieved
Waste M	anagement (Construction Waste)					
S7.4.1	WM1	Good Site Practices The following good site practices are recommended throughout the construction activities:	Minimize waste generation during construction	Contractor	All construction sites	Construction stage	Waste Disposal Ordinance
		 nomination of an approved personnel, such as a site manager, to be responsible for the implementation of good site practices, arrangements for collection and effective disposal to an appropriate facility, of all wastes generated at the site; 					
		training of site personnel in site cleanliness, appropriate waste management procedures and concepts of waste reduction, reuse and recycling;					
		• provision of sufficient waste disposal points and regular collection for disposal;					
		• imposition of penalty system on Contractors' improper behaviours when illegal dumping and landfilling outside their respective construction sites, i.e. on nearby farmlands and riverbanks, are reported;					
		appropriate measures to minimise windblown litter and dust during transportation of waste by either covering trucks or by transporting wastes in enclosed containers;					
		regular cleaning and maintenance programme for drainage systems, sumps and oil interceptors; and					
		• the contractor should prepare a Waste Management Plan (WMP) as part of the Environmental Management Plan (EMP) in accordance with the ETWB TC(W) No. 19/2005 for construction phase. The EMP should be submitted to the Engineer for approval. Mitigation measures proposed in the EIA Report and the EM&A Manual should be adopted.					

EIA Ref.	EM&A Log Ref	Recommended Mitigation Measures	Objectives of the Recommended Measures & Main Concerns to address	Implementation Agent	Location / Timing	Implementation Stage	Requirements and / or standards to be achieved
S7.4.1	WM2	 Waste Reduction Measures Waste reduction is best achieved at the planning and design phase, as well as by ensuring the implementation of good site practices. The following recommendations are proposed to achieve reduction: segregate and store different types of waste in different containers, skip or stockpiles to enhance reuse or recycling of materials and their proper disposal; proper storage and site practices to minimize the potential for damage and contamination of construction materials; plan and stock construction materials carefully to minimize amount of waste generated and avoid unnecessary generation of waste; sort out demolition debris and excavated materials from demolition works to recover reusable/recyclable portions (i.e. soil, broken concrete, metal etc.); provide training to workers on the importance of appropriate waste management procedures, including waste reduction, reuse and recycling. 	Reduce waste generation	Contractor	All construction sites	Construction stage	• Waste Disposal Ordinance
S7.4.1	WM3	 Storage of Waste The following recommendation should be implemented to minimize the impacts: waste such as soil should be handled and stored well to ensure secure containment; and Depends on actual site activities, certain locations within the site area would be used for storage of waste to enhance reuse. However, there would not be any designated location for storage of waste, and the storage locations would need to be adjusted to suite actual site conditions; 	Good site practice to minimize the waste generation and recycle the C&D materials as far as practicable so as to reduce the amount for final disposal		All construction sites	Construction stage	 Land (Miscellaneous Provisions) Ordinance Waste Disposal Ordinance ETWB TCW No. 19/2005

EIA Ref.	EM&A Log Ref	Recommended Mitigation Measures	Objectives of the Recommended Measures & Main Concerns to address	Implementation Agent	Location / Timing	Implementation Stage	Requirements and / or standards to be achieved
S7.4.1	WM4	Collection and Transportation of Waste The following recommendation should be implemented to minimize the impacts: • remove waste in timely manner; • employ the trucks with cover or enclosed containers for waste transportation; • obtain relevant waste disposal permits from the appropriate authorities; and • disposal of waste should be done at licensed waste disposal facilities.	Minimize waste impacts from storage	Contractor	All construction sites	Construction stage	Waste Disposal Ordinance
S7.4.1	WM5	 Excavated and C&D Materials Wherever practicable, C&D materials should be segregated from other wastes to avoid contamination and ensure acceptability at public fill reception facilities or reclamation sites. The following mitigation measures should be implemented in handling the excavated and C&D materials: maintain temporary stockpiles and reuse excavated fill material for backfilling; carry out on-site sorting; make provisions in the Contract documents to allow and promote the use of recycled aggregates where appropriate; and implement a trip-ticket system for each works contract to ensure that the disposal of C&D materials are properly documented and verified, so as to avoid the illegal dumping and landfilling of C&D materials on farmlands/ riverbanks at TCW; The recommended C&D materials handling should include: 	Minimize waste impacts from excavated and C&D materials	Contractor	All construction sites		 Land (Miscellaneous Provisions) Ordinance Waste Disposal Ordinance ETWB TCW No. 19/2005 Project Administrative Handbook for Civil Engineering Works, 2012 Edition

EIA Ref.	EM&A Log Ref	Recommended Mitigation Measures	Objectives of the Recommended Measures & Main Concerns to address	Implementation Agent	Location / Timing	Implementation Stage	Requirements and / or standards to be achieved
		On-site sorting of C&D materials					
		Reuse of C&D materials					
		Use of Standard Formwork and Planning of Construction Materials purchasing					
S7.4.1	WM6	Provision of Wheel Wash Facilities Wheel wash facilities have to be provided at the site entrance before the trucks leaving the works area. Dust disturbance due to the trucks transportation to the public road network could be minimized by such arrangement.	Minimize waste impacts from trucks transportation		All construction sites	Construction Stage	N/A
S7.4.1	WM7	Excavated Contaminated Soil As a precaution, it is recommended that standard good site practice should be implemented during the construction phase to minimize any potential exposure to contaminated soils or groundwater.	Remediate contaminated soil	Contractor	All construction sites where applicable	Construction stage	 Practice Guide for Investigation and Remediation of Contaminated Land
S7.4.1	WM8	 Excavated Marine Sediments Reference has been made to the sediment testing results. Possible mitigation measures to handle the contaminated/uncontaminated sediment are summarized as follows. All construction plant and equipment shall be designed and maintained to minimise the risk of silt, sediments, contaminants or other pollutants being released into the water column or deposited in the locations other than designated location. All vessels shall be sized such that adequate draft is maintained between vessels and the sea bed at all states of the tide to ensure that undue turbidity is not generated by turbulence from vessel movement or propeller wash. Adequate freeboard shall be maintained on barges to 	Handle excavated sediment	Contractor	All construction sites where applicable	Construction stage	• ETWB-TCW 34/2002

EIA Ref.	EM&A Log Ref	Recommended Mitigation Measures	Objectives of the Recommended Measures & Main Concerns to address	Implementation Agent	Location / Timing	Implementation Stage	Requirements and / or standards to be achieved
		ensure that decks are not washed by wave action.					
S7.4.1	WM9	 Dumping of excavated sediment Keep and produce logs and other records to demonstrate compliance and ensure journeys are consistent with designated locations Comply with the conditions in the dumping permit. All bottom dumping vessels (hopper barges) shall be fitted with tight fittings seals to their bottom openings to prevent leakage of material. The excavated sediment shall be placed into the disposal pit by bottom dumping. Contaminated marine mud shall be transported by split barge of not less than 750m³ capacity and capable of rapid opening and discharge at the disposal site. Discharge shall be undertaken rapidly and the hoppers shall be closed immediately. Sediment adhering to the sides of the hopper shall not be washed out of the hopper and the hopper shall remain closed until the barge returns to the disposal site. For Type 3 special disposal treatment, sealing of contaminant with geosynthetic containment before dropping into designated mud pit. A geosynthetic containment method is a method whereby the sediments are sealed in geosynthetic containers and, the containers would be dropped into the designated contaminated mud pit where they would be covered by further mud disposal and later by the mud pit capping at the disposal site, thereby fulfilling the requirements for fully confined mud disposal. 	Handle excavated sediment	Contractor	All construction sites where applicable		• ETWB-TCW 34/2002
S7.4.1	WM10	<u>Chemical Waste</u>	Control the chemical waste and ensure proper	Contractor	All construction	Construction stage	•

EIA Ref.	EM&A Log Ref	Recommended Mitigation Measures	Objectives of the Recommended Measures & Main Concerns to address	Implementation Agent	Location / Timing	Implementation Stage	Requirements and / or standards to be achieved		
		If chemical wastes are produced at the construction site, the Contractors should register with EPD as chemical waste producer. Chemical wastes should be stored in appropriate containers and collected by a licensed chemical waste collector. Chemical wastes (e.g. spent lubricant oil) should be	storage, handling and disposal.		sites		(Chemical Waste) General) Regulation		
		recycled at an appropriate facility as far as possible, while the chemical waste that cannot be recycled should be disposed of at either the Chemical Waste Treatment Centre, or another licensed facility, in accordance with the Waste Disposal (Chemical Waste) (General) Regulation.					Code of Practice on the Packaging, Labelling and Storage of Chemical Waste		
S7.4.1	WM11	General Refuse General refuse should be stored in enclosed bins separately from construction and chemical wastes. Recycling bins should also be placed to encourage recycling.	Minimize production of the general refuse and avoid odour, pest and litter impacts		All construction sites	Construction stage	Waste Disposal Ordinance		
		 Preferably enclosed and covered areas should be provided for general refuse collection and routine cleaning for these areas should also be implemented to keep areas clean. A reputable waste collector should be employed to remove general refuse on a daily basis. 							
S7.4.1	WM12	Floating Refuse accumulated along the seawall The floating refuse along seawall should be collected to avoid accumulation. In addition, proper seawall design should be employed, and regular checking and cleaning of floating refuse should be implemented.	Control floating refuse and ensure proper disposal	Contractor	Construction sites along seawall	Construction stage	Waste Disposal Ordinance		
Waste Ma	Waste Management (Operational Waste)								
S7.4.2	WM13	Illegal dumping and landfilling	Prevent waste from	Relevant	All	Operational stage			

EIA Ref.	EM&A Log Ref	Recommended Mitigation Measures	Objectives of the Recommended Measures & Main Concerns to address	Implementation Agent	Location / Timing	Implementation Stage	Requirements and / or standards to be achieved
		As a Development Permission Area (DPA) plan will be issued by the Town Planning Board as a temporary measure before the formal Outline Zoning Plan (OZP) for Tung Chung New Town Extension is adopted, statutory right to guide and control the development and use of land would be authorised. Should there be illegal dumping and landfilling observed/ reported on nearby farmlands and riverbanks, the government authority should take all necessary actions including but not limited to prosecution to remediate the circumstances.	illegal dumping and landfilling	government departments	construction sites		
S7.4.2	WM14	 Municipal Solid Waste A reputable waste collector should be employed to remove general refuse on a daily basis. A 4-bin recycling system for paper, metals, plastics and glass should be adopted together with a general refuse bin. They should be placed in prominent places to promote waste separation at source. All recyclable materials should be collected by recyclers. 	Remove general refuse generated from the proposed development	FEHD/ Relevant Operators	All construction sites	Operational stage	Waste Disposal Ordinance
S7.4.2	WM15	 Chemical Waste Localized chemical waste storage areas should be located close to the source of waste generation for temporary storage. Drum-type containers with proper labelling should be used to collect chemical wastes for storage at the designated areas. A licensed collector should be employed for the chemical waste collection and the chemical wastes should be disposed at an appropriate facility, such as 	Reduce chemical waste due to waste handling	Contractors/ Relevant Operators	All construction sites	Operational stage	
		 Chemical Waste Treatment Centre (CWTC) in Tsing Yi. Collection receipts issued by the licensed collector showing the quantities and types of chemical waste taken off-site and details of the treatment facility should be kept for record. 					

EIA Ref.	EM&A Log Ref	Recommended Mitigation Measures	Objectives of the Recommended Measures & Main Concerns to address	Implementation Agent	Location / Timing	Implementation Stage	Requirements and / or standards to be achieved
S7.4.2	WM16	Floating Refuse accumulated along seawall The floating refuse along seawall should be collected to avoid accumulation.	Control floating refuse and ensure proper disposal		Along seawall	Operational stage	• Waste Disposal Ordinance
S7.4.2	WM17	Floating Refuse inside Marina • Floating refuse at the marina will be collected and disposed by the licensed waste collector and as required.	Reduce floating refuse washing up onto marina by currents and wind	_	Marina	Operational stage	• Waste Disposal Ordinance

EIA Ref.	EM&A Log Ref	Recommended Mitigation Measures	Objectives of the Recommended Measures & Main Concerns to address	Implementation Agent	Location / Timing	Implementation Stage	Requirements and / or standards to be achieved
Land Con	tamination						
S8.4.1	LC1	Undertaking environmental Site Inspection (SI) for all potentially contaminated sites as listed in the Contamination Assessment Plan (CAP).	contamination potential before the		All potentially contaminate d sites as listed in the CAP	construction stage	 Annex 19 of the TM-EIAO, Guidelines for Assessment of Impact On Sites of Cultural Heritage and Other Impacts (Section 3: Potential Contaminated Land Issues); Guidance Manual for Use of Risk-Based Remediation Goals (RBRGs) for Contaminated Land Management; Guidance Notes for Contaminated Land Assessment and Remediation; and Practice Guide for Investigation and Remediation of Contaminated Land

EIA Ref.	EM&A Log Ref	Recommended Mitigation Measures	Objectives of the Recommended Measures & Main Concerns to address	Implementation Agent	Location / Timing	Implementation Stage	Requirements and / or standards to be achieved
							• Recommendation s in Health Risk Assessment
S8.4.2	LC2	Re-appraisal would be required for the surveyed sites, other remaining areas of the PDAs and the works areas for the associated infrastructures because the development of these sites/ areas would only commence a number of years later, which may allow changes in the land usage of these sites and may give rise to potential land contamination issues. The Project Proponent's appointed consultant would prepare a supplementary CAP presenting the findings of the reappraisal and strategy of the recommended SI, if required, and submit to EPD for review and approval.	To assess the latest site situation and identify any potential additional hot spots and contaminated sites.	Detailed Design	All the surveyed sites as listed in the CAP, other remaining areas of the PDAs and works areas for the associated infrastructur es	Prior to the construction stage	Ditto
S8.5	LC3	After approval of the supplementary CAP and upon completion of the SI works, the PP should prepare and submit a Contamination Assessment Report (CAR) for all potentially contaminated sites listed in the CAP to EPD for agreement.	Present the findings of SI and evaluate the level and extent of potential contamination	Detailed Design	All the surveyed sites as listed in the CAP, other remaining areas of the PDAs and works areas for the associated infrastructures	Prior to the construction stage	Ditto
S.8.5	LC4	Preparation and submission of Remediation Action Plan (RAP) to EPD for agreement if land contamination is confirmed.	Recommend appropriate mitigation measures for the contaminated soil and groundwater identified in the	Detailed Design Consultant /	All the surveyed sites as listed in the CAP, other remaining	Prior to the construction stage	Ditto

EIA Ref.	EM&A Log Ref	Recommended Mitigation Measures	Objectives of the Recommended Measures & Main Concerns to address	Implementation Agent	Location / Timing	Implementation Stage	Requirements and / or standards to be achieved
			assessment if remediation is required		areas of the PDAs and works areas for the associated infrastructu res		
S.8.5	LC5	Preparation and submission of Remediation Report (RR) to EPD for agreement.	Demonstrate that the decontamination work is adequate and is carried out in accordance with the endorsed CAR and RAP	Detailed Design Consultant / Private developer	All the surveyed sites as listed in the CAP, other remaining areas of the PDAs and works areas for the associated infrastructures	Prior to the construction stage	Ditto

EIA Ref.	EM&A Log Ref	Recommended Mitigation Measures	Objectives of the Recommended Measures & Main Concerns to address	Implementation Agent	Location / Timing	Implementation Stage	Requirements and / or standards to be achieved
Ecology	(Design Ph	ase)			•		
S9.8.1	EC1	Development under the Project have avoided all the recognised sites of conservation importance, including Country Parks,		PlanD	TCW	RODP	Not available
S9.8.1	EC2	About 30m buffer zone at the two main branches and the joined outlet section of Tung Chung Stream; and about 20m buffer for the major tributary at Ngau Au of Tung Chung Stream	To protect the Tung Chung Stream	PlanD	Tung Chung Stream	RODP	Not available
S9.8.2	EC3	Detailed designs should avoid the encroachment of important habitats (e.g. Fung Shui Wood) within the Project Site		PlanD	TCW	Design Phase	Not available
S9.8.2	EC4	Detailed designs of noise barriers to prevent bird collision	To prevent bird collision	HyD	Noise barriers	Design Phase	Guidelines on Design of Noise Barriers
S9.8.2	EC5	Measures and suitable designs of sewage pumping stations to prevent emergency discharge accidents in TCE and TCW 100% standby pumping capacity within each SPS, with spare pump up to 50% pumping capacity stockpiled in each SPS for any emergency use Twin rising mains Dual-feed power supply Emergency storage facilities up to 6-hours ADWF capacity; and Emergency communication mechanism amongst relevant government departments.	bodies from impacts due to emergency discharge in TCE and TCW	DSD	Proposed and Upgraded Sewage pumping stations at TCE and TCW	Design Phase	• DSD standards

EIA Ref.	EM&A Log Ref	Recommended Mitigation Measures	Objectives of the Recommended Measures & Main Concerns to address	Implementation	Location / Timing	Implementation Stage	Requirements and / or standards to be achieved
Ecology	(Constructio	on Phase)					
S9.8.2	EC6	Adoption of non-dredged reclamation method	To maintain the marine water quality	Contractor	Reclamation area of TCE and Road P1	Construction phase	• EIA • Contractual requirements
S9.8.3	EC7	Compensation woodland planting	To compensate loss of woodland, fung shui wood and orchard	Contractor	Uphill of Sheung Lei Pai FSW and Tung Chung Road		• EIA • Contractual requirements
S9.8.3	EC8	Planting of emergent plant	To provide habitats for this Jhora Scrub Hopper, and to compensate the loss of their habitats (wet abandoned agricultural land) in northern section of Fong Yuen		Inside the future River Park	Construction phase	EIA Contractual requirements
S9.8.3	EC9	Capture-and-translocation exercise	Minimize the potential impact to amphibian species of conservation importance including Romer's Tree Frog and Chinese Bullfrog due to site formation	For public works, provided by the government departments responsible for the construction of those public works or the site formation works. For TCV-1 and	the eastern branch of Tung Chung Stream, in particular 1)	Capture-and- translocation exercise before commencement of site formation	

EIA Ref.	EM&A Log Ref	Recommended Mitigation Measures	Objectives of the Recommended Measures & Main Concerns to address	Implementation Agent	Location / Timing	Implementation Stage	Requirements and / or standards to be achieved
				TCV-5, where the lands within mostly belong to private lots, the future project proponents of those private lots, via the established mechanism for land transaction application.	branch of Tung Chung Stream, 3) the road		
S9.8.3	EC10	Preservation and/or Transplantation of plant species of conservation importance and the following monitoring of preserved/transplanted plant individuals	Protection of plant species of conservation importance	For public works, provided by the government departments responsible for the construction of those public works or the site formation works.	Within construction sites All areas for public works Also be required in private lands	before commencement of site formation.	Contractual requirements

EIA Ref.	EM&A Log Ref	Recommended Mitigation Measures	Objectives of the Recommended Measures & Main Concerns to address	Implementation Agent	Location / Timing	Implementation Stage	Requirements and / or standards to be achieved
				For TCV-1, where the lands within mostly belong to private lots, the future project proponents of those private lots, via the established mechanism for land transaction application.	in TCV-1.		
S9.8.3	EC11	Defining and maintaining construction site boundaries (including erection of site hoarding, fences etc.)	Screen construction disturbance to the nearby habitats	Contractor	Along the boundary of construction sites and buffer zones of Tung Chung Streams, along the boundary of mature woodland and Fung Shui Wood, and along the boundary between TCV-6 and the middle section of Fong Yuen	commencement of site formation	• EIA • Contractual requirements
S9.8.3	EC12	Protection of Tung Chung Stream	Minimize the potential water pollution due to	Contractor	Within construction	Construction	• EIA

EIA Ref.	EM&A Log Ref	Recommended Mitigation Measures	Objectives of the Recommended Measures & Main Concerns to address	Implementation Agent	Location / Timing	Implementation Stage	Requirements and / or standards to be achieved
			construction of road crossings or other works near Tung Chung Stream		sites	phase	Contractual requirements
S9.8.3	EC13	Implementation of standard site practices	Minimize the potential impact due to dust, noise and runoff during construction phase	Contractor	Within construction sites	Construction phase	• EIA • Contractual requirements
S9.8.4	EC14	Adopting Eco-shoreline design	To mitigate the impact of the marine loss	CEDD	Along future seawall	Construction stage	• EIA • Contractual requirements
S9.8.4	EC15	Strict enforcement on no-dumping	Minimise the potential impact to marine habitats	Contractor	In reclamation area as well as all works area and travel route of works vessels	Before and during construction phase	EIA Contractual requirements
S9.8.4	EC16	Spill response plan	Minimise the potential impact to marine habitats	Contractor	In reclamation area as well as all works area and travel route of works vessels	Before and during construction phase	EIA Contractual requirements
S.9.8.4	EC17	Control and minimization of marine traffic by including using larger-sized barges, land transportation of materials, reuse of excavation and C&D materials and speed limits &	Reduce marine traffic	Contractor	In reclamation area as well	Construction phase	• EIA • Contractual

EIA Ref.	EM&A Log Ref	Recommended Mitigation Measures	Objectives of the Recommended Measures & Main Concerns to address	Implementation Agent	Location / Timing	Implementation Stage	Requirements and / or standards to be achieved
		regular routes of works vessels			as all works area and travel route of works vessels		requirements
S9.8.4	EC18	Dolphin exclusion zone and dolphin watching plan	Protection of CWD	Contractor	In reclamation area as well as all works area	Construction phase	EIA Contractual requirements
S9.8.4	EC19	Speed limits and regular routes of works vessels; Prepare and submit a "Works Vessel Travel Route Plan"	Protection of CWD	Contractor	In reclamation area as well as all works area	Construction phase	EIA Contractual requirements
S9.11.1	EC20	Monitoring of compensatory planting woodland	Monitor the survival of trees and establishment of the woodland	CEDD/ Contractor	Areas of compensator y woodland planting	Quarterly for 3 years after completion of planting works	• EIA • Contractual requirements
S9.11.1	EC21	Monitoring of translocated amphibians	Monitor the effectiveness of the translocation programme	Public works: Responsible government departments / Contractor Private lots: Private developers	Release sites for translocated amphibians	After translocation exercise. At least three surveys in each release site during the breeding season, preferably monthly between April and June,	 EIA Contractual requirements Explanatory statement of the OZP (for private lots)
S9.11.1	EC22	Monitoring of preserved / transplanted plant species	Monitor and evaluate	Public works:	Construction	After	• EIA

EIA Ref.	EM&A Log Ref	Recommended Mitigation Measures	Objectives of the Recommended Measures & Main Concerns to address	Implementation Agent	Location / Timing	Implementation Stage	Requirements and / or standards to be achieved
			the effectiveness of the preservation and transplantation programme.	Responsible government departments / Contractor Private lots: Private developers	sites for preserved plants; recipient sites for transplanted plants	transplantation or preservation. For transplanted individuals, for two years, monthly for the first year, and then quarterly for the second year. For the preserved individuals, monthly throughout the construction.	requirements
S9.11.1	EC23	Monitoring of Tung Chung Stream and Wong Lung Hang Stream EISs	Protect the EISs	Contractor	Tung Chung Stream and Wong Lung Hang Stream	phase and post-	• EIA • Contractual requirements
9.11.2	EC24	Monitoring of Tung Chung Bay and Tai Ho Wan	Protect Tung Chung Bay and Tai Ho Wan	Contractor	Tung Chung Bay and Tai Ho Wan	nhase and nost-	• EIA • Contractual requirements
Ecology (Operationa	l Phase)					
S9.11.1	EC25	Monitoring of emergent plant inside River Park	Monitor the survival of emergent plant	DSD/ Contractor	Three months after completion of planting in future River Park	Quarterly for 2 years after completion of planting works	EIAContractual requirements

EIA Ref.	EM&A Log Ref	Recommended Mitigation Measures		Implementation Agent		Implementation Stage	Requirements and / or standards to be achieved
9.11.2	EC26	Eco-shoreline monitoring	Monitor the colonisation and establishment of fauna and/or flora, water quality, and recruitments of fisheries species	CEDD/ Contractor	Eco- shoreline at TCE PDA reclamation	nhase twice in	EIAContractual requirements

EIA Ref.	EM&A Log Ref	Recommended Mitigation Measures	Objectives of the Recommended Measures & Main Concerns to address	Implementation Agent	Location	Implementation Stage	Requirements and / or standards to be achieved
Fisheries	1						
S10.8	F1	Good Site Practices	To protect the fisheries resources	Contractor	In reclamation area	Construction phase	EIAContractual requirements
S10.8	F2	No dumping	To protect the fisheries resources	Contractor	In reclamation area	Construction phase	EIAContractual requirements
S10.8	F3	Spill response plan	To protect the fisheries resources	Contractor	In reclamation area	Construction phase	EIAContractual requirements
S10.9	F4	Follow the mitigation measures proposed in the water quality assessment for the construction and operation phases of the project.	To protect the fisheries resources	Contractor	Waters in Northern Lantau	Construction phase and operation phase	• EIA • Contractual requirements
S10.9	F5	Follow the mitigation measure of eco-shoreline in ecology chapter for the construction and operation phases of the project.	To enhance the fisheries resources	Contractor	Eco- shorelines	Construction phase and operation phase	EIAContractual requirements

EIA Ref.	EM&A Log Ref	Recommended Mitigation Measures	Objectives of the Recommended Measures & Main Concerns to address	Implementati on Agent	Location	Implementation Stage	Requirements and / or standards to be achieved
Landscap	pe and Visua	el (Construction Phase)					
S11.7 MM1	LV1	Optimisation of Construction Areas & Providing Temporary Landscape on Temporary Construction – Construction areas' control shall be enforced, where possible, to ensure that the landscape and visual impacts arising from the construction activities are minimised. It includes reduction of the extent of working areas and temporary works areas, management on storing and using the construction equipment and materials, and consideration of detailed schedules to shorten the construction period. Temporary landscape treatments are considered to be adopted such as applying hydro-seeding on temporary stockpiles and reclamation areas to alleviate the potential impacts.	Minimise the landscape and visual impacts arising from the construction activities	Relevant Government Departments / Private Sector	Through-out Tung Chung West (TCW) area and Tung Chung East (TCE) area	Construction Phase	
S11.7 MM2	LV2	Minimize Topographical Change – The footprint of construction elements and temporary works areas should be optimised to reduce topographical/ landform changes, as well as reduce land take and interference with natural terrain. Where there is a need to significantly cut into the existing landform, retaining walls and cut slopes should be considered as appropriate. To minimize landform changes and land resumption, earthworks and engineered slopes should be designed to be a visually interesting, compatible with the surrounding landscape and to mimic the natural contouring and terrain as appropriate.	Reduce topographical changes and minimize land resumption	Relevant Government Departments / Private Sector	Through-out TCW area	Prior to Construction & Construction Phase	• GEO Publication No/1/2011, Technical Guidelines on Landscape Treatment for Slopes
S11.7 MM3	LV3	Preservation of Potentially Registerable OVTs, Rare and Protective Vegetation – Exiting trees to be retained within the Project Site should be carefully protected during construction. In particular Potentially Registerable OVTs are considered to be preserved according to ETWB	Protect and Preserve Trees	Relevant Government Departments / Private Sector	Onsite, particularly for TCW area	Prior to Construction & Construction Phase	• ETWB TC(W) No.29/2004 and DEVB TC(W)

EIA Ref.	EM&A Log Ref	Recommended Mitigation Measures	Objectives of the Recommended Measures & Main Concerns to address	Implementati on Agent	Location	Implementation Stage	Requirements and / or standards to be achieved
		Technical Circular (Works) No. 29/2004. Rare and Protective Vegetation shall be protected following Forestry Regulations (Cap.96) and Protection of Endangered Species of Animals and Plants Ordinance (Cap.586). Detailed Tree Protection Specification shall be provided in the Contract Specification according to DEVB TCW No. 10/2013 Tree Preservation. Following DEVB (GLTM) Guidelines for Tree Preservation during Development, the Contractor shall be required to submit, for approval, a detailed working method statement for the protection of trees prior to undertaking any works adjacent to all retained trees, including trees in contractor's works areas. A detailed tree survey will be carried out for the Tree Removal Application (TRA) process which will be carried out at the later detailed design stage of the Project. The detailed tree survey will propose which trees should be retained, transplanted or felled and will include details of tree protection measures for those trees to be retained.					No.10/2013. • Greening, Landscape and Tree Management Section (GLTM) of the Development Bureau, Guidelines on Tree Preservation during Development (April, 2015)
S11.7 MM4	LV4	Transplanting of Existing Trees – Trees unavoidably affected by the Project works should be transplanted where practical. Trees should be transplanted straight to their final receptor locations within the site and not held in a temporary nursery as far as possible. A detailed Tree Transplanting Specification shall be provided in the Contract Specification, where applicable. Sufficient time for necessary tree root and crown preparation periods shall be allowed in the project programme. A detailed transplanting proposal will be submitted to relevant government departments for approval in accordance with DEVB TCW 10/2013 and LAO PN 7/2007 and final locations of transplanted trees should be agreed prior to commencement of the work. For trees associated with highways e.g. roadside planting	Transplant Trees where suitable for transplantation	Relevant Government Departments / Private Sector	Onsite where possible, otherwise consider offsite locations	Prior to Construction & Construction Phase	 DEVB TC(W) No.10/2013 and LAO PN7/2007 HyD HQ/GN/13 Interim Guidelines for Tree Transplanting Works under Highways Department's Vegetation Maintenance

EIA Ref.	EM&A Log Ref	Recommended Mitigation Measures	Objectives of the Recommended Measures & Main Concerns to address	Implementati on Agent	Location	Implementation Stage	Requirements and / or standards to be achieved
		along highways, that are unavoidably affected and should be transplanted. HyD HQ/GN/13 'Interim Guidelines for Tree Transplanting Works under Highways Department's Vegetation Maintenance Ambit' should be referred to.					Ambit GLTM of the Development Bureau, Guidelines on Tree Preservation during Development (April, 2015)
S11.7 MM5	LV5	Screen hoarding – To reduce negative visual impact, construction site hoarding should be erected around the site to screen pedestrian level views into the construction area from visual sensitive receivers. Hoarding design should consider greening measures such as colour and form should be adopted to improve its visual appearance.	To screen undesirable views of the work site.	Relevant Government Departments / Private Sector	Through-out TCW and TCE areas	Construction Phase	
S11.7 MM6	LV6	Adopting Non-dredge Method for the Reclamation — In order to minimize the potential adverse impacts caused by the reclamation, a number of alternative construction methodologies has been critically examined. After considering all the options such as fully dredged, partially dredged and non-dredged methods for seawall construction and reclamation, non-dredged method for both the seawall construction and reclamation are recommended so as to minimize the generation of dredged sediment.	Minimize the potential adverse impacts caused by the reclamation	Relevant Government Departments / Private Sector	Through-out TCE area	Construction Phase	• Foreshore and Sea-bed (Reclamations) Ordinance (Cap.127)
S11.7 MM7	LV7	Protection of Natural Rivers and Streams – For all the natural rivers and streams inside the development area, in accordance with ETWB TCW 5/2005, consideration of protection measures should be made to minimize any impacts from the construction works, especially those	Protection of Natural Rivers and Streams Minimize the impacts from the construction works	Relevant Government Departments / Private Sector	Through-out TCW area	Prior to Construction & Construction Phase	 EPD ProPECC PN1/94 Construction Site Drainage. DSD Technical

EIA Ref.	EM&A Log Ref	Recommended Mitigation Measures	Objectives of the Recommended Measures & Main Concerns to address	Implementati on Agent	Location	Implementation Stage	Requirements and / or standards to be achieved
		development near Tung Chung Stream. According to the latest RODP, a 30m buffer zone will be zoned as "CA". Precast structures or other similar approaches will be used to prevent / minimise any construction works in river and thus to avoid any direct water quality impact. Good site management as stipulated in ProPECC PN1/94 will be fully implemented to avoid polluted liquid or solid wastes from falling into the river waters.					Circular No. 2/2004. • ETWB TC(W) No.5/2005 Protection of natural streams/rivers from adverse impacts arising from construction works
S11.7 MM8	LV8	Preservation of Natural Coastline – The natural coastline along the proposed "RO" of the RODP in TCW should be preserved. The remaining natural shorelines in Tung Chung Bay including sandy shores close to the Tung Chung old pier will be conserved as a Waterfront Park according to the latest RODP.	Preservation of Natural Coastline	Relevant Government Departments	Onsite where possible	Prior to Construction & Construction Phase	
S11.7 MM9	LV9	Providing Natural Rock Material/ Planting for Artificial Seawall – There would be inevitable permanent losses of marine waters (seabed and water column), and direct impacts on existing artificial seawalls due to the reclamation. To minimize the impacts, the design of the future seawall like 'eco-shoreline' could be improved to provide high ecological functions and mitigate the impact of the loss. An 'eco-shoreline' is any shoreline which provides beneficial functions to the local ecosystem through a range of active or passive solutions, whilst providing coastal protection. By means of using natural rock materials for artificial seawall and considering to introduce a native vegetation buffer directly behind the top of seawalls as appropriate to create habitat, shelter and a source of food	Mitigate the impacts on existing artificial seawalls	Relevant Government Departments	Onsite where possible	Prior to Construction & Construction Phase	

EIA Ref.	EM&A Log Ref	Recommended Mitigation Measures	Objectives of the Recommended Measures & Main Concerns to address	Implementati on Agent	Location	Implementation Stage	Requirements and / or standards to be achieved
		for benefiting both terrestrial and aquatic species along the foreshore, these measures can help to enhance the ecological functions and 'natural-look' of the shoreline, and the potential impacts will be mitigated.					
Landscap	e and Visua	el (Operational Phase)					
S11.7 MM10	LV10	Compensatory Planting – Compensatory planting for felled trees shall be provided to the satisfaction of relevant Government departments. Required numbers and locations of compensatory trees shall be determined and agreed separately with Government during the Tree Removal Application process under DEVB TCW No. 10/2013 and LAO PN 7/2007. The location of compensatory planting is proposed at the potential open areas such as open spaces, amenity areas, open areas of the streetscapes including roadside planting, as well as the open areas within development lots. The species to be planted should be all native species,	Compensate for trees and shrubs lost due to the Project	Relevant Government Departments / Private Sector	Onsite where possible, particular-ly for TCW area	Prior to Construction, Construction Phase & Maintenance in Operation Phase	 DEVB TC(W) No.10/2013 and LAO PN 7/2007. GLTM of the Development Bureau, Guidelines on Tree Preservation during Development (April, 2015)
		taken "Characteristics of Major Local Tree Species Propagated by AFCD" as a reference. A search of species to be planted will be conducted in a further detailed stage.					(April, 2013)
S11.7 MM11	LV11	Woodland Restoration – A search of area to mitigate the loss of woodland has been conducted. Priority has been given to the practicability of compensation of woodland within the boundary of RODP. Given the nature of the project is to provide development opportunities to satisfy the needs for the society in general and the aspirations of local communities, compensation of woodland is only possible for the areas beyond the RODP. It is considered that the areas adjoining the woodlands near the existing services reservoirs, and hillsides to the east of Tung Chung Road, would be suitable locations. The advantage of these locations is that there are existing woodlands immediately	Reprovide areas of woodland to compensate for those areas of quality woodland lost	CEDD/AFCD	In areas identified and as agreed with AFCD	Prior to Construction, Construction Phase & Maintenance in Operation Phase	 DEVB Technical Circular Works 10/2013- Tree Preservation GLTM of the Development Bureau, Guidelines on Tree Preservation

EIA Ref.	EM&A Log Ref	Recommended Mitigation Measures	Objectives of the Recommended Measures & Main Concerns to address	Implementati on Agent	Location	Implementation Stage	Requirements and / or standards to be achieved
		downhill to the location and the Sheung Ling Pei Fung Shui Wood is further downhill behind Sheung Ling Pei Village, planting new woodland areas adjoining existing woodlands would form an ecological linkage and increase the overall habitat size, and hence would help to enhance the ecological and landscape values in the long run.					during Development (April, 2015)
		It is noted that the compensation trees for landscape impacts will also be planted near the future service reservoirs. The tree species to be planted should be all native species for woodland compensation, and the two areas uphill to Sheung Ling Pei should also make reference to the existing tree species reported in Fung Shui Woods habitat.					
S11.7 MM12	LV12	Screen Planting – Tall screen/buffer trees and shrubs should be planted to screen proposed structures such as roads and buildings. This measure will form part of the compensatory planting and will improve compatibility with the surrounding environment and create a pleasant pedestrian environment.	To screen proposed structures Improve compatibility with the surrounding environment	Relevant Government Departments	Through-out the working sites of the TCW and TCE areas	Prior to Construction, Construction Phase & Maintenance in Operation Phase	• HyD HQ/GN/15— Guidelines for Greening Works along Highways.
S11.7 MM13	LV13	Roadside Planting – Roadside greening is proposed alongside all roads within the possible developments. It will enhance local identity, if theme planting is used, and reduce visual impact through screening. At-grade road planting should be considered along central dividers and on road islands e.g. in the middle of roundabouts.	Soften the hard, straight edges and provide greening along the roads; Improve the visual amenity	Relevant Government Departments	Along new roads, and On appropriate viaducts	Prior to Construction, Construction Phase & Maintenance in Operation Phase	 HyD HQ/GN/15- Guidelines for Greening Works along Highways. Development Bureau Technical Circular Works No.2/2012 - Allocation of Space for Quality

EIA Ref.	EM&A Log Ref	Recommended Mitigation Measures	Objectives of the Recommended Measures & Main Concerns to address	Implementati on Agent	Location	Implementation Stage	Requirements and / or standards to be achieved
							Greening on Roads

EIA Ref.	EM&A Log Ref	Recommended Mitigation Measures	Objectives of the Recommended Measures & Main Concerns to address	Implementati on Agent	Location	Implementation Stage	Requirements and / or standards to be achieved
S11.7 MM14	LV14	Aesthetic Design of Built Development – The planning of the revised RODP has considered reducing potential visual impacts, enhancing visual amenity and keeping visual corridors. The proposed development will ensure the building massing is compatible with its surroundings. To improve visual amenity, natural building materials could be used on building facades. For example, stone and timber should be considered for architectural features; light earthy tone colours such as shades of green, shades of grey, shades of brown and off-white should be considered for the façade treatment to reduce the visibility of the development components. The form, textures, finishes and colours of the proposed development components should aim to be compatible with the existing surroundings. It would only be implemented for public developments/projects.	Improve visual amenity of the new buildings, keep visual corridors and integrate as possible into the surrounding landscape	Relevant Government Departments	Through-out the TCW and TCE areas	Prior to Construction, Maintenance in Operation Phase	 Hong Kong Planning Standards and Guidelines (HKPSG) issued by the Planning Department (As at Aug 2011); PNAP APP-152, Sustainable Building Design Guidelines
S11.7 MM15	LV15	Maximise Greening on Structures – The Government has been actively promoting greening in buildings and structures such as bridges to improve the environment. This includes actively implementing rooftop greening or vertical greening, as where practicable to enhance the cityscape and mitigate the heat island effect in urban areas. For the new built forms in TCW and TCE, it is considered the implementation of the following greening measures could alleviate the landscape and visual impacts of new development and help the development blend in with its surrounding landscape: • Sky Garden: Refuge floors or voids in building mass formed by partial removal of floor plates on certain building storeys or provision of freed up areas on certain building storeys provide opportunities for sky	Maximise Greening coverage Enhance visual amenity, create visual corridors and integrate as possible into the surrounding landscape	Relevant Government Departments	On appropriate buildings and structures	Prior to Construction, Construction Phase & Maintenance in Operation Phase	Development Bureau Technical Circular (Works) No. 3/2012 Site Coverage of Greenery for Government Building Projects PNAP APP- 152, Sustainable Building
		gardens for the proposed built development. It can allow views through the development to the background formed by the natural hillsides and					Design Guidelines

EIA Ref.	EM&A Log Ref	Recommended Mitigation Measures	Objectives of the Recommended Measures & Main Concerns to address	Implementati on Agent	Location	Implementation Stage	Requirements and / or standards to be achieved
		enhance the visual amenity effectively. For public developments, relevant technical document Technical Circular (Works) No. 3/2012 Site Coverage of Greenery for Government Building Projects by Development Bureau in 2011 shall be referred to. For private developments, it is only applicable to sites with inadequate greening coverage and should be implemented in accordance with Sustainable Building Design Guidelines PNAP APP-152.					
		• Green Roof: The Architectural Services Department completed the Study on Green Roof Application in Hong Kong in 2007 which reviewed the latest concepts and design technology of green roof and recommended technical guidelines suitable for application in Hong Kong. The study will be taken into account to the new buildings to be built in TCW and TCE. Landscape and visual impact can be alleviated and the landscape and visual value can be enhanced. For private development, it is only applicable to sites with inadequate greening coverage and should be implemented in accordance with Sustainable Building Design Guidelines PNAP APP-152. Relevant technical document Technical Circular (Works) No. 3/2012 Site Coverage of Greenery for Government Building Projects by Development Bureau in 2011 shall be reference. For public developments, relevant technical document Technical Circular (Works) No. 3/2012 Site Coverage of Greenery for Government Building Projects by Development Bureau in 2011 shall be referred to. For private developments, it is only applicable to sites with inadequate greening coverage and should be implemented in accordance with Sustainable Building Design Guidelines PNAP APP-152.					
		Vertical Green: Planting of climbers to grow up					

EIA Ref.	EM&A Log Ref	Recommended Mitigation Measures	Objectives of the Recommended Measures & Main Concerns to address	Implementati on Agent	Location	Implementation Stage	Requirements and / or standards to be achieved
		vertical surfaces where appropriate (e.g. building edges), to soften hard structures and facilities. Relevant technical document Technical Circular (Works) No. 3/2012 Site Coverage of Greenery for Government Building Projects by Development Bureau in 2011 shall be observed. For public developments, relevant technical document Technical Circular (Works) No. 3/2012 Site Coverage of Greenery for Government Building Projects by Development Bureau in 2011 shall be reference. For private development, it is only applicable to sites with inadequate greening coverage and should be implemented in accordance with Sustainable Building Design Guidelines PNAP APP-152. • Greening on infrastructure: Planting could be provided on infrastructure such as bridges where appropriate to enhance greenery to soften its built edges. Screen planting could be provided near infrastructure to reduce any undesirable visual impacts.					
S11.7 MM16	LV16	Noise barrier design — The visual impact of noise mitigation measures will be mitigated by appropriate detailed design, including suitable combination of transparent and sound absorbent materials, appropriate colour selection of panels and supporting structures, or provision of at-grade planting of trees, shrubs and/or climbers camouflage to the barriers, as well as design of supporting structures to incorporate a high level of quality and aesthetics. A combination of transparent panels at top and solid panels at bottom would lighten the visual impact, and at the same time maintain the attractiveness by using colourful panels. The noise barriers would be implemented for District Distributor Roads and Local Distributor Roads at both TCE and TCW area.	Minimize the visual impact from the structures of noise barriers	HyD	Noise barriers within the TCW and TCE areas	Prior to Construction, Construction Phase & Maintenance in Operation Phase	 GLTM of the Development Bureau's Guidelines on Greening of Noise Barriers (April 2012). Guidelines on Design of Noise Barriers by HyD and EPD in 2003

EIA Ref.	EM&A Log Ref	Recommended Mitigation Measures	Objectives of the Recommended Measures & Main Concerns to address	Implementati on Agent	Location	Implementation Stage	Requirements and / or standards to be achieved
S11.7 MM17	LV17	Landscape Treatment for Polders & Attenuation Ponds – There would be polders and attenuation ponds in TCW. While they are primarily used for receiving and treating surface runoff and alleviating the flood risk during heavy rainfall, the design of those has provided an opportunity to have a synergy to enhance both the ecological and landscape values together. Depending on detailed design, part of these attenuation	Enhance the landscape and visual value	DSD	Polders & Attenuation Ponds where possible	Prior to Construction, Construction Phase & Maintenance in Operation Phase	
		ponds (mainly the biofiltration zone) could be refined in an appropriate manner, without compromising its primary functions of treating surface runoff and flood protection, to incorporate ecological and landscape design such as planting of aquatic plants and butterfly foodplant for providing the landscape and ecological enhancement.					
Landscape	e and Visua	l (Construction & Operational Phase)					
S11.7 MM18	LV18	Landscaping on Slopes – Hydro seeding of modified slopes should be done as soon as grading works are completed to prevent erosion and subsequent loss of landscape resources and character. Woodland tree seedlings and/ or shrubs should be planted where gradient and site conditions allow. In addition, landscape planting should be provided for the retaining structures associated with modified slopes where condition allow.	Enhance landscape value, plant diversity and their visual appearance	CEDD	Onsite, particularly in TCW area	Prior to Construction, Construction Phase & Maintenance in Operation Phase	• GEO Publication No.1/2011 Technical Guidelines on Landscape Treatment for Slopes by CEDD in 2011
S11.7 MM19	LV19	Landscape Treatment on Channelized Watercourses – For the channelized watercourses in Tung Chung Stream that will be dechannelized, the Drainage Services Department Practice Note No.1/2005 – Guidelines on Environmental Considerations for River Channel Design, should be considered and appropriate measures included ensuring the new watercourses match the existing as far as possible.	Avoid direct impacts on the watercourse Improve the visual amenity	CEDD	The channelized watercourses throughout the TCW area	Prior to Construction, Construction Phase & Maintenance in Operation Phase	• Drainage Services Department Practice Note No.1/2005 — Guidelines on Environmental

EIA Ref.	EM&A Log Ref	Recommended Mitigation Measures	Objectives of the Recommended Measures & Main Concerns to address	Implementati on Agent	Location	Implementation Stage	Requirements and / or standards to be achieved
		Measures can include enhancement planting to upgrade the channels as appropriate, including consideration of wetland planting along embankments where appropriate; as well as consideration of the best materials for the channel lining (e.g. gabion).					Considerations for River Channel Design
S11.7 MM20	LV20	Light Control – Construction day and night time lighting should be controlled to minimize glare impact to adjacent VSRs during the construction stage. Street and night time lighting shall also be controlled to minimize glare impact to adjacent VSRs during the operation phase.	Minimize negative glare impact to adjacent VSRs	Relevant Government Departments / Private Sector	Through-out the TCW and TCE areas	Construction Phase & Operation Phase	

EIA Ref.	EM&A Log Ref	Recommended Mitigation Measures	Objectives of the Recommended Measures & Main Concerns to address	Implementation Agent	Location / Timing	Implementation Stage	Requirements and / or standards to be achieved			
Cultural 1	Cultural Heritage Impact (Construction and Operational Phase)									
S.12.5	СН1	Terrestrial Archaeology • Implement rescue excavations/ survey-cum-rescue excavations/ further surveys after land resumption and prior to any construction works (see Figure 14.1 for the locations of rescue excavations/survey-cum-rescue excavations/further survey)	Rescue excavations to salvage archaeological data and cultural materials Survey-cum-rescue excavations to better locate and design the follow up rescue excavations Further surveys to obtain sufficient data for formulation of appropriate mitigation measures	Future Private Developer	After land resumption and prior to any construction works	resumption and prior to any construction works	Guidelines for Cultural Heritage Impact Assessment TM-EIAO Annex 10 and Annex 19 Antiquities and Monuments Ordinance			
S.12.5	CH2	Terrestrial Archaeology Implement watching brief during construction phase (see Figure 14.1 for the locations of watching brief)	To identify and record any archaeological material or features revealed during construction phase	Future Private	During construction phase	During construction phase				

EIA Ref.	EM&A Log Ref	Recommended Mitigation Measures	Objectives of the Recommended Measures & Main Concerns to address	Implementation Agent	Location / Timing	Implementation Stage	Requirements and / or standards to be achieved		
EM&A P	EM&A Project								
S13.2	EM1	An Independent Environmental Checker needs to be employed as per the EM&A Manual.	Control EM&A Performance	Project Proponent	All constructi on sites	Construction stage	EIAO Guidance Note No.4/2010TM-EIAO		
S13.2 – 13.4	EM2	 An Environmental Team needs to be employed as per the EM&A Manual. Prepare a systematic Environmental Management Plan to ensure effective implementation of the mitigation measures. An environmental impact monitoring needs to be implementing by the Environmental Team to ensure all the requirements given in the EM&A Manual are fully complied with. 	Perform environmental monitoring & auditing	Project Proponent	All constructi on sites	Construction stage	• EIAO Guidance Note No.4/2010 • TM-EIAO		

ET's note: Pages B-53 and B-54 are not relevant to the Project works in Tung Chung West and therefore not presented.

EIA EM&A Log Ref Recommended Mitigation Measures		mplementation Location Imple gent / Timing Stage	Requirements and / or standards to be achieved
--	--	---	--

Post-planting Monitoring and Maintenance (Details to be provided after the submission of Detailed Compensatory Woodland Planting Plan as required under EP Condition 2.22)

EIA Ref.	EM&A Log Ref	Recommended Mitigation Measures	Objectives of the Recommended Measures & Main Concerns to address	Implementation Agent	Location / Timing	Implementation Stage	Requirements and / or standards to be achieved
-------------	-----------------	---------------------------------	---	-------------------------	----------------------	-------------------------	---

Use of New Low Noise Road Surfacing Material(s) (Details to be provided after the submission of Plan for Review of Use of New Low Noise Road Surfacing Material(s) as required under EP Condition 2.23)

EIA Ref.	EM&A Log Ref	Recommended Mitigation Measures	Objectives of the Recommended Measures & Main Concerns to address	Implementation Agent	Location / Timing	Implementation Stage	Requirements and / or standards to be achieved			
	Follow-up actions to be taken by the Contractor and Dump Truck Drivers in case of Illegal Dumping and Landfilling of C&D Materials (Extracted from Waste Management Plan submitted under Condition 2.24 of the EP)									
S5.4	WM1	Investigation report will be prepared by the Contractor and submit to ER within 2 working days.	Control EM&A Performance	Contractor	All constructi on sites		• EP • Contractual requirements			
S5.4	WM2	The Contractor will discuss with ER for the follow up actions (e.g. warning letter, cease operation, etc.) if required.	Control EM&A Performance	Contractor	All constructi on sites		• EP • Contractual requirements			

D. Status of Submissions and Implementation Status of Mitigation Measures under EP

Appendix D: Status of Submissions and Implementation Status of Mitigation Measures under EP

EP Condition	Submission / Implementation Status	Status
2.1	Set up of Community and Professional Liaison Groups	Community and Professional Liaison Groups were set up
2.1	Complaint Management Plan (for Contracts 5 and 6)	Accepted by EPD
2.5	Employment of Qualified Ecologist(s)	Qualified Ecologists have been employed to carry out work relating to ecological aspects
2.6	Employment of Surveillance Team	Surveillance Team has been employed to conduct regular site inspection
2.11	Management Organisations (for Contracts 5 and 6)	Updated submission submitted to EPD on 25 Nov 2022
2.12	Construction Works Schedule and Location Plans (for Contracts 5 and 6)	Accepted by EPD
2.18	Plan on Provision of Buffer Zones	Accepted by EPD
2.19	River Park Plan	Accepted by EPD
2.20	Habitat Enhancement and Translocation Plan for Amphibian Species of Conservation Importance	Accepted by EPD
2.21	Detailed Preservation and/or Translocation Plan for Plant Species of Conservation Importance	Accepted by EPD
2.22	Detailed Compensatory Woodland Planting Plan	Accepted by EPD with conditions
2.23	Plan for Review of Use of New Low Noise Road Surfacing Material(s)	Accepted by EPD
2.24	Waste Management Plan (for Contracts 5 and 6)	Accepted by EPD
2.31	Implement Plan on Provision of Buffer Zones, River Park Plan, Habitat Enhancement and Translocation Plan for Amphibian Species of Conservation Importance, Detailed Preservation and/or Translocation Plan for Plant Species of Conservation Importance and Detailed Compensatory Woodland Planting Plan	Plan on Provision of Buffer Zones, Habitat Enhancement and Translocation Plan for Amphibian Species of Conservation Importance, Detailed Preservation and/or Translocation Plan for Plant Species of Conservation Importance and Detailed Compensatory Woodland Planting Plan are under implementation. Others are to be implemented.
2.32	Implement Plan for Review of Use of New Low Noise Road Surfacing Material(s)	To be implemented
2.32	Implement Waste Management Plan	Under implementation
2.33	Install noise barriers and low noise road surfacing at the extended Chung Mun Road and Road D3. All noise mitigation measures implemented shall be properly maintained during the operation of the above roads.	To be implemented
2.34	Implement a deodouriser with an odour removal efficiency of at least 95% shall be installed, operated and maintained within each sewage pumping station. The exhaust of the deodouriser shall be oriented away from sensitive receivers; and all odourous facilities of each sewage pumping station shall be enclosed and negative pressure shall be maintained within the facilities.	To be implemented
2.35	Enclose all the pumps inside a building structure	To be implemented

EP Condition	Submission / Implementation Status	Status
2.36	(i) a 100% standby pumping capacity shall be installed and maintained;	To be implemented
	(ii) a 50% spare pumping capacity shall be installed and maintained;	To be implemented
	(iii) dual-feed power supply shall be installed and maintained; and	To be implemented
	(iv) an emergency facility with a 6-hour storage capacity of average dry weather flow shall be installed and maintained.	To be implemented

E. Status of Statutory Environmental Requirements

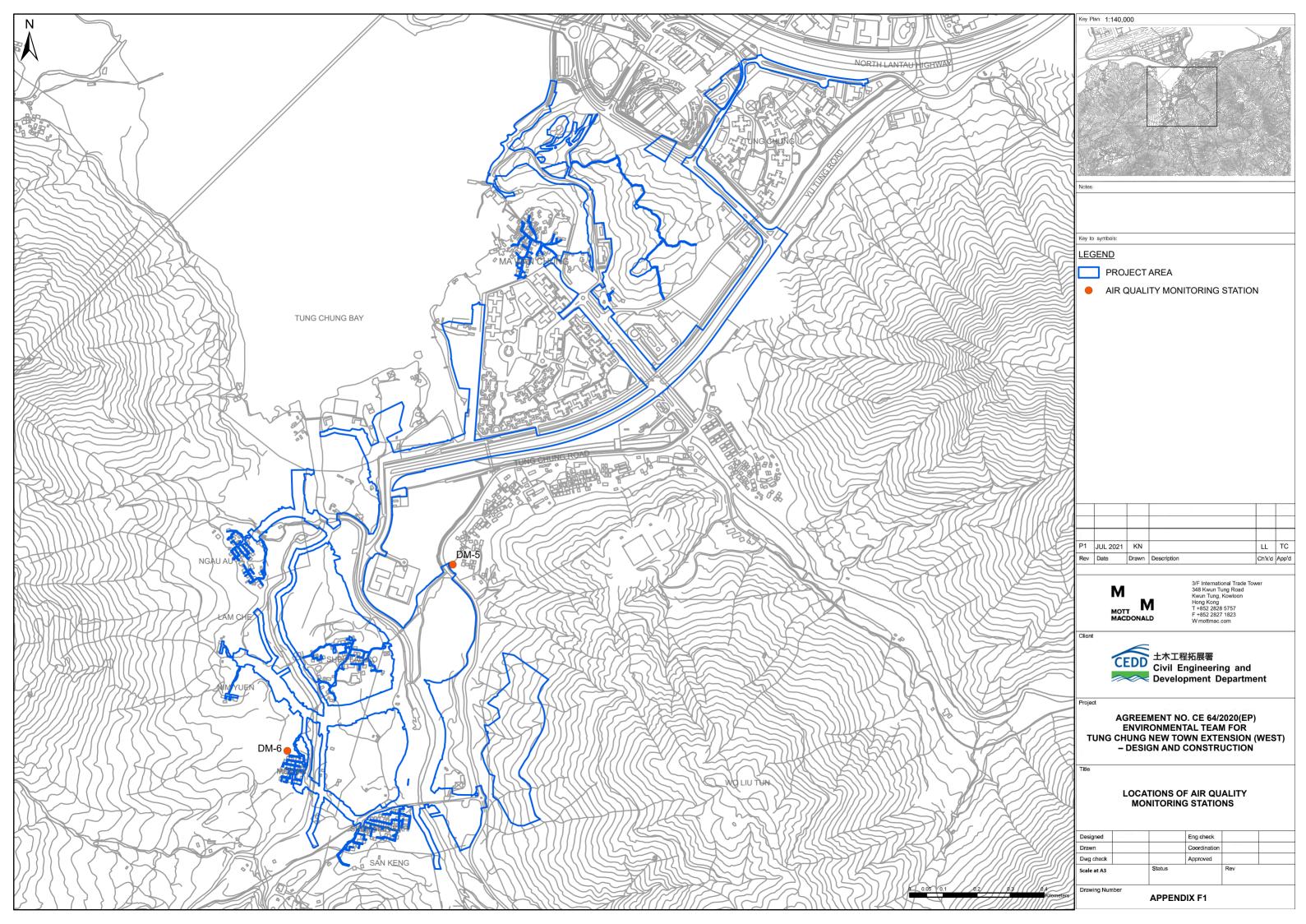
Appendix E: Status of Statutory Environmental Requirements

Contract No.	Description	Location	Ref. No.	Status
General	Environmental Permit	TCW Works Areas	EP-519/2016	Issued on 9 Aug 2016
NL/2020/05 ("Contract 5")	Billing Account for Disposal of Construction Waste	Contract 5 works areas	Account No. 7040874	Issued on 25 Jun 2021
	Registration as Chemical Waste Producer	Contract 5 works areas	WPN 5213-950-B2634-01	Issued on 13 Jul 2021
	Discharge Licence under Water Pollution Control Ordinance	Area Part E Ma Wan Chung Nullah	WT00040844-2022	Valid from 27 May 2022 to 31 May 2027
		Area Part H	WT00041263-2022	Valid from 22 Aug 2022 to 31 Aug 2027
		Area Part E (E1)	WT00041489-2022	Valid from 8 Sep 2022 to 30 Sep 2027
		Area Part D	WT00042332-2022	Valid from 10 Nov 2022 to 30 Nov 2027
	Construction Noise Permit	-	-	-
NL/2020/06 ("Contract 6")	Billing Account for Disposal of Construction Waste	Contract 6 works areas	Account No. 7040815	Issued on 17 Jun 2021
	Registration as Chemical Waste Producer	Contract 6 works areas	WPN 5213-950-C4603-01	Issued on 13 Jul 2021
	Discharge Licence under Water Pollution Control Ordinance	Sewage Pumping Station-A	WT00039653-2021	Valid from 17 Jan 2022 to 31 Jan 2027
		Area 42	WT00040646-2022	Valid from 29 Apr 2022 to 30 Apr 2027
		Portion of Tung Chung River, Road L29, Bridge A, River Park, Sewage Pumping Station (TCV East) and Bridge B	WT00040875-2022	Valid from 15 Jul 2022 to 31 Jul 2027
		Cheung Tung Road, Fu Tung Street, Yu Tung Road, Chung Mun Road, Bridge A and Temp Bridge A	WT00040895-2022	Valid from 17 Jun 2022 to 30 Jun 2027
		Visitor Centre	WT00042252-2022	Valid from 7 Nov 2022 to 30 Nov 2027
	Construction Noise Permit	Area 42	GW-RS0529-22	Valid from 1 Jul 2022 to 29 Dec 2022
		Sewage Pumping Station-A	GW-RS0748-22	Valid from 13 Sep 2022 to 12 Mar 2023

F. Air Quality

- F1. Locations of Air Quality Monitoring Stations
- F2. Air Quality Monitoring Equipment Calibration Certificates
- F3. Air Quality Monitoring Schedule
- F4. Air Quality Monitoring Results
- F5. Air Quality Monitoring Event and Action Plan

F1. Locations of Air Quality Monitoring Stations



F2. Air Quality Monitoring Equipment Calibration Certificates

ALS Technichem (HK) Pty Ltd



ANALYTICAL CHEMISTRY & TESTING SERVICES



SUB-CONTRACTING REPORT

CONTACT

: MR K.W. FAN

WORK ORDER

HK2240047

CLIENT

: ENVIROTECH SERVICES CO.

SUB-BATCH

: 1 DATE RECEIVED : 11-OCT-2022

ADDRESS

: RM 712, 7/F, MY LOFT 9 HOI WING ROAD,

TUEN MUN, N.T., HK

DATE OF ISSUE : 20-OCT-2022

PROJECT

NO. OF SAMPLES : 1

CLIENT ORDER

General Comments

 Sample(s) was/ were submitted by client. Sample(s) arrived laboratory in ambient condition. The result(s) related only to the item(s) tested.

- Sample information (Project name, Sample ID, Sampling date/time, etc.) is provided by client.
- Result(s) of sample(s) is/are reported on as received basis, unless otherwise specified.
- Calibration was subcontracted to and analysed by Action-United Environmental Services & Consulting.

Signatories

This document has been signed by those names that appear on this report and are the authorised signatories

Signatories

Position

Richard Fung

Managing Director

This is the Final Report and supersedes any preliminary report with this batch number.

All pages of this report have been checked and approved for release.

ALS Technichem (HK) Pty Ltd Part of the ALS Laboratory Group

11/F Chung Shun Knitting Centre 1 - 3 Wing Yip Street Kwai Chung N T Hong Kong Kwai Tsing Hong Kong

WORK ORDER

: HK2240047

SUB-BATCH

: 1

: ENVIROTECH SERVICES CO.

CLIENT PROJECT

.



ALS Lab	Client's Sample ID	Sample Type	Sample Date	External Lab Report No.	
HK2240047-001	S/N: 336338	Equipments	11-Oct-2022	S/N: 336338	

Equipment Verification Report (TSP)

Equipment Calibrated:

Type:

Laser Dust monitor

Manufacturer:

Sibata LD - 3B

Serial No.

336338

Equipment Ref:

NA

Job Order

HK2240047

Standard Equipment:

Standard Equipment:

Higher Volume Sampler (TSP)

Location & Location ID:

AUES office (calibration room)

Equipment Ref:

HVS 018

Last Calibration Date:

13 September 2022

Equipment Verification Results:

Verification Date:

14 October 2022

Hour	Time	Mean Temp °C	Mean Pressure (hPa)	Concentration in ug/m³ (Standard Equipment)	Total Count (Calibrated Equipment)	Count/Minute (Total Count/min)
2hr15mins	09:33 ~ 11:48	26.9	1012.1	44.6	2621	19.5
2hr01mins	11:51 ~ 13:52	26.9	1012.1	45.7	2722	22.6
2hr01 mins	13:55 ~ 15:56	26.9	1012.1	56.6	2922	24.1

60

50

30

20 10

Linear Regression of Y or X

Slope (K-factor):

2.2211 (µg/m³)/CPM

Correlation Coefficient (R)

0.9920

Date of Issue

17 October 2022

Remarks:

Strong Correlation (R>0.8) 1.

Factor 2.2211 (µg/m³)/CPM should be applied for TSP monitoring

*If R<0.5, repair or re-verification is required for the equipment

Operator : _____ Fai So

Signature:

Date : <u>17 October 2022</u>

- 2.2211x - 0.0341

QC Reviewer : Ben Tam

Signature:

Date : <u>17 October 2022</u>

TSP SAMPLER CALIBRATION CALCULATION SPREADSHEET

Location:

Gold King Industrial Building, Kwai Chung

Location ID:

Calibration Room

Date of Calibration: 13-Sep-22

Next Calibration Date: 13-Dec-22

CONDITIONS

Sea Lével Pressure (hPa)

1007.3 Temperature (°C) 31.7 Corrected Pressure (mm Hg) Temperature (K)

755.475

CALIBRATION ORIFICE

Make-> TISCH Model-> 5025A Calibration Date-> 27-Dec-21

Ostd Slope -> Qstd Intercept -> Expiry Date->

CALIBRATION

-1	100							
	Plate	H20 (L)	H2O (R)	H20	Qstd	I	IC	LINEAR
	<u>No.</u>	(in)	(in)	(in)	(m3/min)	(chart)	corrected	REGRESSION
	18	6	6	12.0	1.714	54	53.24	Slope = 30.1792
۱	13	4.9	4.9	9.8	1.549	48	47.33	Intercept = 1.5486
1	10	3.7	3.7	7.4	1.347	44	43.38	Corr. coeff. = 0.9961
ı	8	2.5	2.5	5.0	1.108	36	35.50	
	5	1.6	1.6	3.2	0.887	28	27.61	

Calculations:

Qstd = 1/m[Sqrt(H20(Pa/Pstd)(Tstd/Ta))-b]

IC = I[Sqrt(Pa/Pstd)(Tstd/Ta)]

Qstd = standard flow rate

IC = corrected chart respones

I = actual chart response

m = calibrator Qstd slope

b = calibrator Qstd intercept

Ta = actual temperature during calibration (deg K)

Pstd = actual pressure during calibration (mm Hg)

For subsequent calculation of sampler flow:

1/m((I)[Sqrt(298/Tav)(Pav/760)]-b)

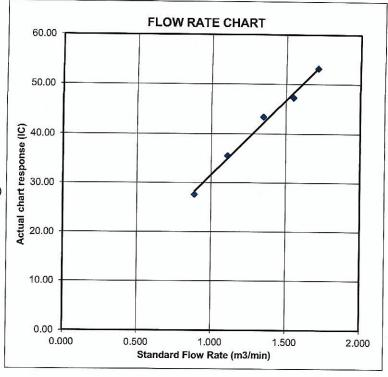
m = sampler slope

b = sampler intercept

I = chart response

Tav = daily average temperature

Pay = daily average pressure





RECALIBRATION DUE DATE:

December 27, 2022

Certificate of Calibration

Calibration Certification Information

Cal. Date: December 27, 2021

Rootsmeter S/N: 438320

Ta: 295

Pa: 740.4

°K

Operator: Jim Tisch Calibration Model #:

TE-5025A

Calibrator S/N: 1612

mm Hg

Run	Vol. Init (m3)	Vol. Final (m3)	ΔVol. (m3)	ΔTime (min)	ΔP (mm Hg)	ΔH (in H2O)
1	1	2	1	1.3890	3.2	2.00
2	3	4	1	0.9760	6.4	4.00
3	5	6	1	0.8740	7.9	5.00
4	7	8	1	0.8320	8.8	5.50
5	9	10	1	0.6870	12.7	8.00

	Data Tabulation								
Vstd	Qstd	$\sqrt{\Delta H \left(\frac{Pa}{Pstd}\right) \left(\frac{Tstd}{Ta}\right)}$		Qa	$\sqrt{\Delta H(Ta/Pa)}$				
(m3)	(x-axis)	(y-axis)	Va	(x-axis)	(y-axis)				
0.9799	0.7055	1.4029	0.9957	0.7168	0.8927				
0.9756	0.9996	1.9841	0.9914	1.0157	1.2624				
0.9736	1.1140	2.2183	0.9893	1.1320	1.4114				
0.9724	1.1688	2.3265	0.9881	1.1876	1.4803				
0.9673	1.4079	2.8059	0.9828	1.4306	1.7853				
	m=	1.99838		m=	1.25135				
QSTD	b=	-0.00903	QA	b=	-0.00574				
_	r=	0.99999		r=	0.99999				

	Calculatio	ns	
Vstd=	ΔVol((Pa-ΔP)/Pstd)(Tstd/Ta)	Va=	ΔVol((Pa-ΔP)/Pa)
Qstd=	Vstd/∆Time	Qa= Va/ΔTime	
	For subsequent flow ra	rte calculatio	ns:
Qstd=	$1/m\left(\left(\sqrt{\Delta H\left(\frac{Pa}{Pstd}\right)\left(\frac{Tstd}{Ta}\right)}\right)-b\right)$	Qa=	$1/m\left(\left(\sqrt{\Delta H(Ta/Pa)}\right)-b\right)$

	Standard Conditions
Tstd:	298.15 °K
Pstd:	760 mm Hg
•	Key
ΔH: calibrato	manometer reading (in H2O)
ΔP: rootsmet	er manometer reading (mm Hg)
Ta: actual abs	olute temperature (°K)
Pa: actual bar	ometric pressure (mm Hg)
b: intercept	
m: slope	

RECALIBRATION

US EPA recommends annual recalibration per 1998
40 Code of Federal Regulations Part 50 to 51,
Appendix B to Part 50, Reference Method for the
Determination of Suspended Particulate Matter in
the Atmosphere, 9.2.17, page 30

Tisch Environmental, Inc. 145 South Miami Avenue Village of Cleves, OH 45002 www.tisch-env.cc

TOLL FREE: (877)263-761

FAX: (513)467-90

ALS Technichem (HK) Pty Ltd

ALS Laboratory Group

ANALYTICAL CHEMISTRY & TESTING SERVICES



SUB-CONTRACTING REPORT

HK2241670 WORK ORDER CONTACT : MR K.W. FAN

CLIENT : ENVIROTECH SERVICES CO.

ADDRESS : RM 712, 7/F, MY LOFT 9 HOI WING ROAD, SUB-BATCH : 1

> DATE RECEIVED : 21-OCT-2022 TUEN MUN, N.T., HK

DATE OF ISSUE : 1-NOV-2022

PROJECT NO. OF SAMPLES: 1

CLIENT ORDER

General Comments

Sample(s) was/ were submitted by client. Sample(s) arrived laboratory in ambient condition. The result(s) related only to the item(s) tested.

- Sample information (Project name, Sample ID, Sampling date/time, etc.) is provided by client.
- Result(s) of sample(s) is/are reported on as received basis, unless otherwise specified.
- Calibration was subcontracted to and analysed by Action-United Environmental Services & Consulting.

Signatories

This document has been signed by those names that appear on this report and are the authorised signatories

Signatories Position

Richard Fung

Managing Director

This is the Final Report and supersedes any preliminary report with this batch number.

All pages of this report have been checked and approved for release.

ALS Technichem (HK) Pty Ltd

: HK2241670 WORK ORDER

SUB-BATCH

: 1 : ENVIROTECH SERVICES CO. CLIENT

PROJECT



ALS Lab	Client's Sample ID	Sample Type	Sample Date	External Lab Report No.
HK2241670-001	S/N: 436553	Equipments	21-Oct-2022	S/N: 436553

 $\mathsf{Page}: 2 \text{ of } 2$

Equipment Verification Report (TSP)

Equipment Calibrated:

Type: Laser Dust monitor

Manufacturer: Sibata LD – 3B

Serial No. 436553

Equipment Ref: NA

Job Order HK2241670

Standard Equipment:

Standard Equipment: Higher Volume Sampler (TSP)

Location & Location ID: AUES office (calibration room)

Equipment Ref: HVS 018

Last Calibration Date: 13 September 2022

Equipment Verification Results:

Verification Date: 25 October 2022

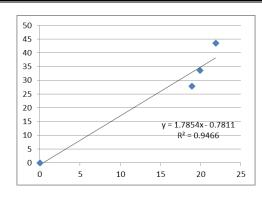
Hour	Time	Mean Temp °C	Mean Pressure (hPa)	Concentration in ug/m³ (Standard Equipment)	Total Count (Calibrated Equipment)	Count/Minute (Total Count/min)
2hr01mins	09:20 ~ 11:21	23.8	1018.2	33.7	2401	19.9
2hr02mins	11:23 ~ 13:25	23.8	1018.2	27.9	2303	18.9
2hr04mins	13:27 ~ 15:31	23.8	1018.2	43.6	2703	21.9

Linear Regression of Y or X

Slope (K-factor): <u>1.7854 (μg/m³)/CPM</u>

Correlation Coefficient (R) 0.9729

Date of Issue 26 October 2022



Remarks:

1. **Strong** Correlation (R>0.8)

2. Factor 1.7854 (µg/m³)/CPM should be applied for TSP monitoring

*If R<0.5, repair or re-verification is required for the equipment

Operator: _____ Fai So ___ Signature: ____ Date: ____ 26 October 2022

QC Reviewer : Ben Tam Signature : Date : 26 October 2022

TSP SAMPLER CALIBRATION CALCULATION SPREADSHEET

Location: Gold King Industrial Building, Kwai Chung Date of Calibration: 13-Sep-22

Location ID: Calibration Room Next Calibration Date: 13-Dec-22

CONDITIONS

Sea Level Pressure (hPa)
Temperature (°C)

1007.3 31.7

Corrected Pressure (mm Hg)
Temperature (K)

755.475 305

CALIBRATION ORIFICE

Make-> TISCH
Model-> 5025A
Calibration Date-> 27-Dec-21

Qstd Slope ->
Qstd Intercept ->
Expiry Date->

1.99838 -0.00903 27-Dec-22

CALIBRATION

Plate	H20 (L)	H2O (R)	H20	Qstd	Qstd I		LINEAR
No.	(in)	(in)	(in)	(m3/min)	(chart)	corrected	REGRESSION
18	6	6	12.0	1.714	54	53.24	Slope = 30.1792
13	4.9	4.9	9.8	1.549	48	47.33	Intercept = 1.5486
10	3.7	3.7	7.4	1.347	44	43.38	Corr. coeff. = 0.9961
8	2.5	2.5	5.0	1.108	36	35.50	
5	1.6	1.6	3.2	0.887	28	27.61	

Calculations:

Qstd = 1/m[Sqrt(H20(Pa/Pstd)(Tstd/Ta))-b]

IC = I[Sqrt(Pa/Pstd)(Tstd/Ta)]

Qstd = standard flow rate

IC = corrected chart response

I = actual chart response

m = calibrator Qstd slope

b = calibrator Qstd intercept

Ta = actual temperature during calibration (deg K)

Pstd = actual pressure during calibration (mm Hg)

For subsequent calculation of sampler flow:

1/m((I)[Sqrt(298/Tav)(Pav/760)]-b)

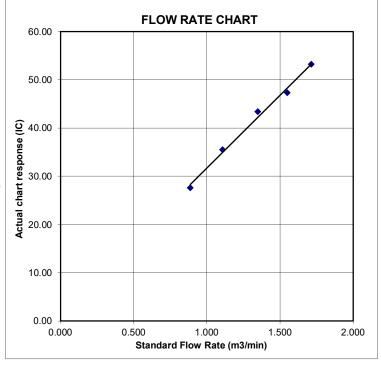
m = sampler slope

b = sampler intercept

I = chart response

Tav = daily average temperature

Pav = daily average pressure







RECALIBRATION DUE DATE:

December 27, 2022

Certificate of Calibration

Calibration Certification Information

Cal. Date: December 27, 2021

Rootsmeter S/N: 438320

Ta: 295

°K

Operator: Jim Tisch

Pa: 740.4

mm Hg

Calibration Model #:

TE-5025A

Calibrator S/N: 1612

Run	Vol. Init (m3)	Vol. Final (m3)	ΔVol. (m3)	ΔTime (min)	ΔP (mm Hg)	ΔH (in H2O)
1	1	2	1	1.3890	3.2	2.00
2	3	4	1	0.9760	6.4	4.00
3	5	6	1	0.8740	7.9	5.00
4	7	8	1	0.8320	8.8	5.50
5	9	10	1	0.6870	12.7	8.00

Data Tabulation								
Vstd	Qstd	$\sqrt{\Delta H \left(\frac{Pa}{Pstd}\right) \left(\frac{Tstd}{Ta}\right)}$		Qa	√∆H(Ta/Pa)			
(m3)	(x-axis)	(y-axis)	Va	(x-axis)	(y-axis)			
0.9799	0.7055	1.4029	0.9957	0.7168	0.8927			
0.9756	0.9996	1.9841	0.9914	1.0157	1.2624			
0.9736	1.1140	2.2183	0.9893	1.1320	1.4114			
0.9724	1.1688	2.3265	0.9881	1.1876	1.4803			
0.9673	1.4079	2.8059	0.9828	1.4306	1.7853			
	m=	1.99838		m=	1.25135			
QSTD	b=	-0.00903	QA	b=	-0.00574			
	r=	0.99999	,	r=	0.99999			

Calculations								
Vstd=	ΔVol((Pa-ΔP)/Pstd)(Tstd/Ta)	Va=	ΔVol((Pa-ΔP)/Pa)					
Qstd=	- Vstd/ΔTime							
	For subsequent flow rate calculations:							
Qstd=	$1/m\left(\left(\sqrt{\Delta H\left(\frac{Pa}{Pstd}\right)\left(\frac{Tstd}{Ta}\right)}\right)-b\right)$	Qa=	$1/m\left(\left(\sqrt{\Delta H(Ta/Pa)}\right)-b\right)$					

Standard Conditions							
Tstd:	298.15 °K						
Pstd:	760 mm Hg						
	Key						
ΔH: calibrator manometer reading (in H2O)							
ΔP: rootsmeter manometer reading (mm Hg)							
Ta: actual absolute temperature (°K)							
Pa: actual barometric pressure (mm Hg)							
b: intercept							
m: slope	m: slope						

RECALIBRATION

US EPA recommends annual recalibration per 1998 40 Code of Federal Regulations Part 50 to 51, Appendix B to Part 50, Reference Method for the Determination of Suspended Particulate Matter in the Atmosphere, 9.2.17, page 30

Tisch Environmental, Inc. 145 South Miami Avenue Village of Cleves, OH 45002

www.tisch-env.com

TOLL FREE: (877)263-7610

FAX: (513)467-9009

F3. Air Quality Monitoring Schedule

Nov 2022 - Impact Monitoring Schedule for Tung Chung West

Sunday	Monday	Tuesday	Wednesday	Thursday	Friday	Saturday
		1	2	3	4	5
			Air Quality Monitoring			
			All Quality Morntoning			
6	7	8	9	10	11	12
		Air Quality Monitoring				
10	14	15	11	17	10	10
13	14	15	16	17	18	19
	Air Quality Monitoring					Air Quality Monitoring
20	21	22	23	24	25	26
					Air Quality Monitoring	
					7 iii Quanty Mornioning	
27	28	29	30			
				Notes:		
					on: DM-5 - Lung Tseung Tau	
					DM-6 - Mok Ka	

F4. Air Quality Monitoring Results

1-hour TSP Results

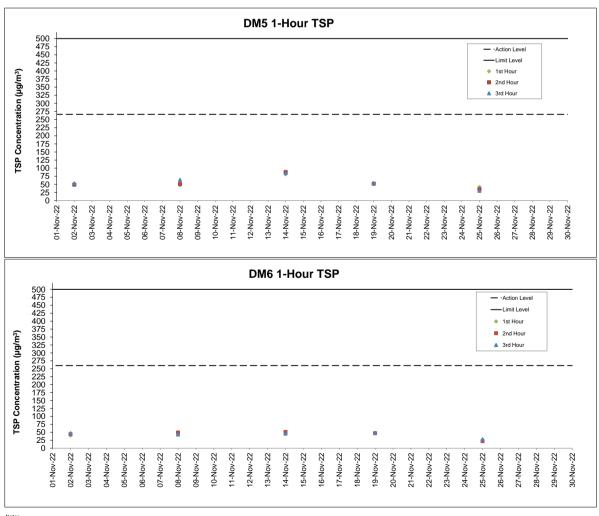
Station: DM5 - Lung Tseung Tau

Date	Strat Time	Finish Time	Weather	1-hr TSP (μg/m³)	Action Level (μg/m³)	Limit Level (μg/m³)
02-Nov-22	8:28	9:28	Cloudy	51.0	266	500
02-Nov-22	9:28	10:28	Cloudy	49.0	266	500
02-Nov-22	10:28	11:28	Cloudy	53.0	266	500
08-Nov-22	8:09	9:09	Cloudy	48.0	266	500
08-Nov-22	9:09	10:09	Cloudy	51.0	266	500
08-Nov-22	10:09	11:09	Cloudy	64.0	266	500
14-Nov-22	8:15	9:15	Sunny	81.0	266	500
14-Nov-22	9:15	10:15	Sunny	88.0	266	500
14-Nov-22	10:15	11:15	Sunny	85.0	266	500
19-Nov-22	8:17	9:17	Sunny	52.0	266	500
19-Nov-22	9:17	10:17	Sunny	52.0	266	500
19-Nov-22	10:17	11:17	Sunny	54.0	266	500
25-Nov-22	9:07	10:07	Fine	42.0	266	500
25-Nov-22	10:07	11:07	Fine	35.0	266	500
25-Nov-22	11:07	12:07	Fine	30.0	266	500

1-hour TSP Results

Station: DM6 - Mok Ka

J. 10.11. D. 11.0						
Date	Start Time	Finish Time	Weather	1-hr TSP (μg/m³)	Action Level (μg/m³)	Limit Level (μg/m³)
02-Nov-22	8:47	9:47	Cloudy	40.0	260	500
02-Nov-22	9:47	10:47	Cloudy	44.0	260	500
02-Nov-22	10:47	11:47	Cloudy	47.0	260	500
08-Nov-22	8:20	9:20	Cloudy	50.0	260	500
08-Nov-22	9:20	10:20	Cloudy	49.0	260	500
08-Nov-22	10:20	11:20	Cloudy	43.0	260	500
14-Nov-22	8:27	9:27	Sunny	45.0	260	500
14-Nov-22	9:27	10:27	Sunny	51.0	260	500
14-Nov-22	10:27	11:27	Sunny	46.0	260	500
19-Nov-22	8:32	9:32	Sunny	48.0	260	500
19-Nov-22	9:32	10:32	Sunny	47.0	260	500
19-Nov-22	10:32	11:32	Sunny	48.0	260	500
25-Nov-22	9:22	10:22	Fine	24.0	260	500
25-Nov-22	10:22	11:22	Fine	22.0	260	500
25-Nov-22	11:22	12:22	Fine	28.0	260	500



- I. Major site activities carried out during the reporting period are summarized in Section 1.4 of the monthly EM&A report.

 2. Weather conditions during monitoring are presented in the data tables above.

 3. QA/QC requirements as stipulated in the EM&A Manual were carried out during measurement.

F5. Air Quality Monitoring Event and Action Plan

Table F5.1: Event and Action Plan for Construction Air Quality (Action Level)

Event		Action			
	ET	IEC	ER	Contractor	
Action Level					
Exceedance for one sample	 Identify source, investigate the causes of exceedance and propose remedial measures; Inform IEC and ER; Repeat measurement to confirm finding; Increase monitoring frequency to daily. 	Check monitoring data submitted by ET; Check Contractor's working method.	Notify Contractor.	Rectify any unacceptable practice; Amend working methods if appropriate.	
Exceedance for two or more consecutive samples	1. Identify source; 2. Inform IEC and ER; 3. Advise the ER on the effectiveness of the proposed remedial measures; 4. Repeat measurements to confirm findings; 5. Increase monitoring frequency to daily; 6. Discuss with IEC and Contractor on remedial actions required; 7. If exceedance continues, arrange meeting with IEC and ER; 8. If exceedance stops, cease additional monitoring.	1. Check monitoring data submitted by ET; 2. Check Contractor's working method; 3. Discuss with ET and Contractor on possible remedial measures; 4. Advise the ET on the effectiveness of the proposed remedial measures; 5. Supervise Implementation of remedial measures.	Confirm receipt of notification of failure in writing; Notify Contractor; Ensure remedial measures properly implemented.	1. Submit proposals for remedial to ER within 3 working days of notification; 2. Implement the agreed proposals; 3. Amend proposal if appropriate.	

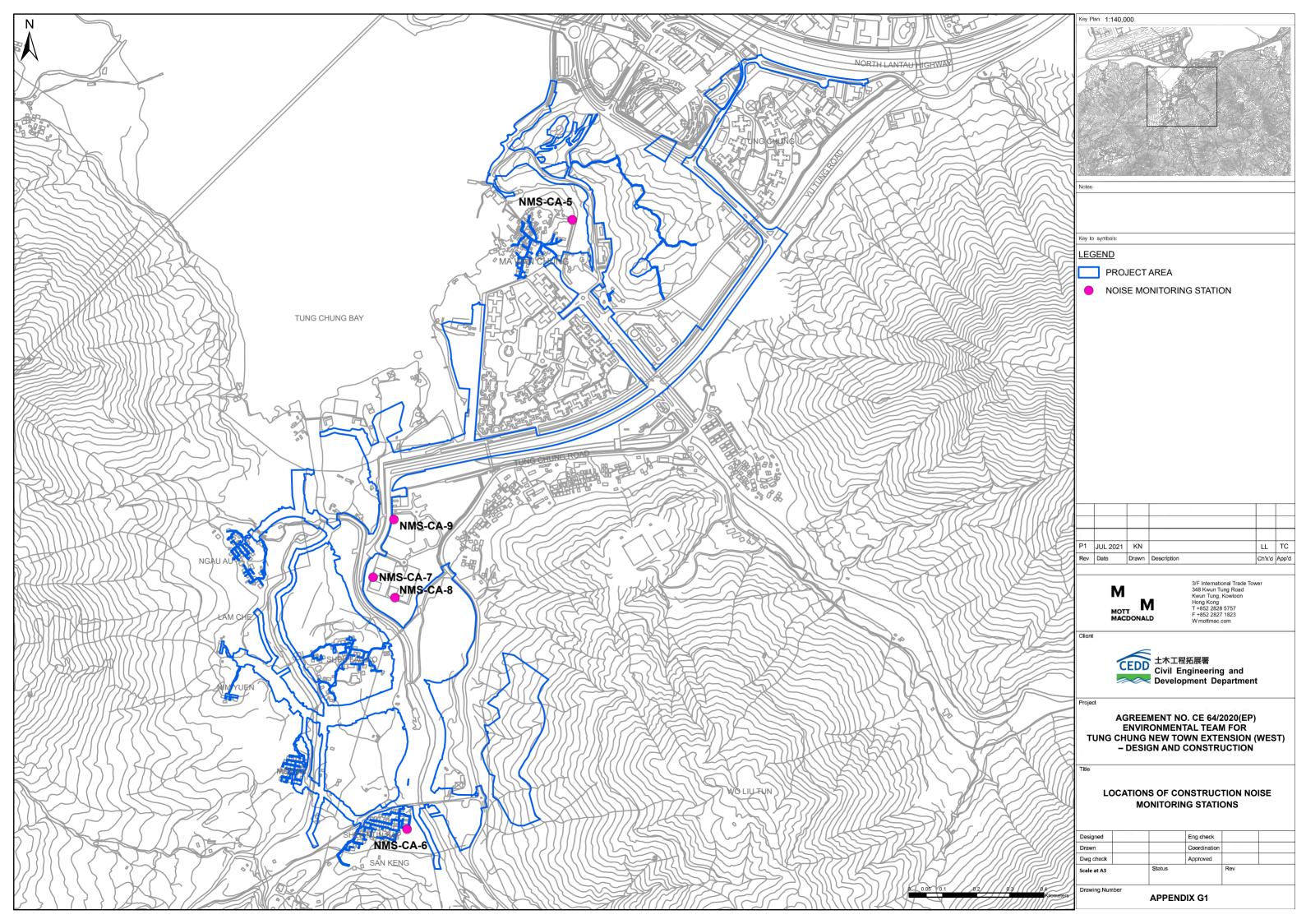
Table F5.2: Event and Action Plan for Construction Air Quality (Limit Level)

Event	Action						
	ET	IEC	ER	Contractor			
Limit Level							
Exceedance for one sample	Identify source, investigate the causes of exceedance and propose remedial measures; Inform ER, Contractor and EPD; Repeat measurement to confirm finding; Increase monitoring frequency to daily; Assess effectiveness of Contractor's remedial actions and keep IEC, EPD and ER informed of the results.	 Check monitoring data submitted by ET; Check Contractor's working method; Discuss with ET and Contractor on possible remedial measures; Advise the ER on the effectiveness of the proposed remedial measures; Supervise implementation of remedial measures. 	1.Confirm receipt of notification of failure in writing; 2.Notify Contractor; 3.Ensure remedial measures properly implemented	 Take immediate action to avoid further exceedance; Submit proposals for remedial actions to IEC within 3 working days of notification; Implement the agreed proposals; Amend proposal if appropriate. 			
Exceedance for two or more consecutive samples	 Notify IEC, ER, Contractor and EPD; Identify source; Repeat measurement to confirm findings; Increase monitoring frequency to daily; Carry out analysis of Contractor's working procedures to determine possible mitigation to be implemented; Arrange meeting with IEC and ER to discuss the remedial actions to be taken; Assess effectiveness of Contractor's remedial actions and keep IEC, EPD and ER informed of the results; If exceedance stops, cease additional monitoring. 	Discuss amongst ER, ET, and Contractor on the potential remedial actions; Review Contractor's remedial actions whenever necessary to assure their effectiveness and advise the ER accordingly; Supervise the implementation of remedial measures.	1. Confirm receipt of notification of failure in writing; 2. Notify Contractor; 3. In consultation with the IEC, agree with the Contractor on the remedial measures to be implemented; 4. Ensure remedial measures properly implemented; 5. If exceedance continues, consider what portion of the work is responsible and instruct the Contractor to stop that portion of work until the exceedance is abated.	1. Take immediate action to avoid further exceedance; 2. Submit proposals for remedial actions to IEC within 3 working days of notification; 3. Implement the agreed proposals; 4. Resubmit proposals if problem still not under control; 5. Stop the relevant portion of works as determined by the ER until the exceedance is abated.			

G. Noise

- **G1.** Locations of Construction Noise Monitoring Stations
- **G2.** Construction Noise Monitoring Equipment Calibration Certificates
- **G3.** Construction Noise Monitoring Schedule
- **G4.** Construction Noise Monitoring Results
- **G5.** Construction Noise Monitoring Event and Action Plan

G1. Locations of Construction Noise Monitoring Stations



G2. Construction Noise Monitoring Equipment Calibration Certificates



Sun Creation Engineering Limited

Calibration & Testing Laboratory

Certificate of Calibration 校正證書

Certificate No.: C220969

證書編號

ITEM TESTED / 送檢項目 (Job No. / 序引編號: IC22-0235)

Date of Receipt / 收件日期: 9 February 2022

Description / 儀器名稱

Precision Acoustic Calibrator

Manufacturer / 製造商

LARSON DAVIS

Model No. / 型號

CAL200

Serial No./編號

11334

: Supplied By / 委託者 Envirotech Services Co.

Room 113, 1/F, My Loft, 9 Hoi Wing Road, Tuen Mun,

New Territories, Hong Kong

TEST CONDITIONS / 測試條件

Temperature / 溫度 $(23 \pm 2)^{\circ}$ C Relative Humidity / 相對濕度 : $(50 \pm 25)\%$

Line Voltage / 電壓 :

TEST SPECIFICATIONS / 測試規範

Calibration check

DATE OF TEST / 測試日期

19 February 2022

TEST RESULTS / 測試結果

The results apply to the particular unit-under-test only.

The results do not exceed manufacturer's specification & user's specified acceptance criteria.

The results are detailed in the subsequent page(s).

The test equipment used for calibration are traceable to National Standards via:

- The Government of The Hong Kong Special Administrative Region Standard & Calibration Laboratory
- Agilent Technologies / Keysight Technologies
- Fluke Everett Service Center, USA

Tested By 測試

HT Wong Assistant Engineer

Certified By 核證

Lee Engineer Date of Issue

22 February 2022

簽發日期

The test equipment used for calibration is traceable to the National Standards as specified in this certificate. This certificate shall not be reproduced except in full, without the prior written approval of this laboratory

本證書所載校正用之測試器材均可溯源至國際標準。局部複印本證書需先獲本實驗所書面批准。

Sun Creation Engineering Limited - Calibration & Testing Laboratory c/o 4/F, 1 Hing On Lane, Tuen Mun, New Territories, Hong Kong 輝創工程有限公司 - 校正及檢測實驗所 c/o 香港新界屯門興安里一號四樓 Tel/電話: (852) 2927 2606 Fax/傳真: (852) 2744 8986 E-mail/電郵: callab(a suncreation.com



Sun Creation Engineering Limited

Calibration & Testing Laboratory

Certificate of Calibration 校正證書

Certificate No.: C220969

證書編號

1. The unit-under-test (UUT) was allowed to stabilize in the laboratory for over 12 hours before the commencement of the test.

2. The results presented are the mean of 3 measurements at each calibration point.

3. Test equipment:

Equipment ID CL130 CL281 TST150A <u>Description</u> Universal Counter

Multifunction Acoustic Calibrator Measuring Amplifier Certificate No. C213954

AV210017 C201309

4. Test procedure: MA100N.

5. Results:

5.1 Sound Level Accuracy

ild Dover recuired			
UUT	Measured Value	User's Spec.	Uncertainty of Measured Value
Nominal Value	(dB)	(dB)	(dB)
94 dB, 1 kHz	93.6	± 0.5	± 0.2
114 dB 1 kHz	113.7		

5.2 Frequency Accuracy

LILT Naminal Value	Measured Value	Mfr's	Uncertainty of Measured Value
UUT Nominal Value (kHz)	(kHz)	Spec.	(Hz)
1	1.000	1 kHz ± 1 %	±1

Remarks: - The user's specified acceptance criteria (user's spec.) is a customer pre-defined operating tolerance of the UUT, suitable for one's own intended use.

- The uncertainties are for a confidence probability of not less than 95 %.

Note:

Only the original copy or the laboratory's certified true copy is valid.

The values given in this Certificate only relate to the values measured at the time of the test and any uncertainties quoted will not include allowance for the equipment long term drift, variations with environment changes, vibration and shock during transportation, overloading, mis-handling, or the capability of any other laboratory to repeat the measurement. Sun Creation Engineering Limited shall not be liable for any loss or damage resulting from the use of the equipment.

Website/網址: www.suncreation.com

The test equipment used for calibration is traceable to the National Standards as specified in this certificate. This certificate shall not be reproduced except in full, without the prior written approval of this laboratory.

本證書所載校正用之測試器材均可溯源至國際標準。局部複印本證書需先獲本實驗所書面批准。

Sun Creation Engineering Limited Calibration & Testing Laboratory c/o 4/F, 1 Hing On Lane, Tuen Mun, New Territories, Hong Kong 輝創 工程有限公司 - 校正及檢測實驗所 c/o 香港新界屯門與安里 --號四樓 Tel/電話: (852) 2927 2606 Fax/傳真: (852) 2744 8986 E-mail/



Sun Creation Engineering Limited

Calibration & Testing Laboratory

Certificate of Calibration

校正證書

Certificate No.:

Date of Receipt / 收件日期: 3 May 2022

C222710

證書編號

ITEM TESTED / 送檢項目 (Job No. / 序引編號: IC22-0821)

Sound Level Meter

Description / 儀器名稱 Manufacturer / 製造商

: Rion

Model No. / 型號

NL-52

Serial No. / 編號 Supplied By / 委託者 00542913 Envirotech Services Co.

Envirolech Services Co.

Room 712, 7/F, My Loft, 9 Hoi Wing Road, Tuen Mun,

New Territories, Hong Kong

TEST CONDITIONS / 測試條件

Temperature / 溫度 : (23 ± 2)°C

Relative Humidity / 相對濕度 :

相對濕度 : (50 ± 25)%

TEST SPECIFICATIONS / 測試規範

Calibration check

Line Voltage / 電壓 :

DATE OF TEST / 測試日期

20 May 2022

TEST RESULTS / 測試結果

The results apply to the particular unit-under-test only.

The results do not exceed manufacturer's specification.

The results are detailed in the subsequent page(s).

The test equipment used for calibration are traceable to National Standards via:

- The Government of The Hong Kong Special Administrative Region Standard & Calibration Laboratory

- Agilent Technologies / Keysight Technologies

- Fluke Everett Service Center, USA

Tested By 測試

CK

Project Engineer

Certified By 核證

K C Lee Engineer Date of Issue

24 May 2022

簽發日期

The test equipment used for calibration is traceable to the National Standards as specified in this certificate. This certificate shall not be reproduced except in full, without the prior written approval of this laboratory.

本證書所載校正用之測試器材均可溯源至國際標準。局部複印本證書需先獲本實驗所書面批准。

Sun Creation Engineering Limited — Calibration & Testing Laboratory c/o 4/F, 1 Hing On Lane, Tuen Mun, New Territories, Hong Kong 輝創工程有限公司 — 校正及檢測實驗所 c/o 香港新界屯門與安里一號四樓



Sun Creation Engineering Limited

Calibration & Testing Laboratory

Certificate of Calibration 校正證書

Certificate No.: C222710

證書編號

The unit-under-test (UUT) was allowed to stabilize in the laboratory for over 12 hours, and switched on to 1. warm up for over 10 minutes before the commencement of the test.

2. Self-calibration was performed before the test.

3. The results presented are the mean of 3 measurements at each calibration point.

· 4. Test equipment:

Equipment ID

Description

Certificate No.

CL280 CL281 40 MHz Arbitrary Waveform Generator Multifunction Acoustic Calibrator

C220381

AV210017

5. Test procedure: MA101N.

6. Results:

6.1 Sound Pressure Level

6.1.1 Reference Sound Pressure Level

UUT Setting			Applied Value		UUT	IEC 61672	
Range	Function	Frequency	Time	Level	Freq.	Reading (dB)	Class 1 Spec. (dB)
(dB)		Weighting	Weighting	(dB)	(kHz)		
30 - 130	L_{A}	A	Fast	94.00	1	93.3	± 1.1

6.1.2 Linearity

UUT Setting			Applied Value		UUT	
Range (dB)	Function	Frequency Weighting	Time Weighting	Level (dB)	Freq. (kHz)	Reading (dB)
30 - 130	L _A	A	Fast	94.00	1	93.3 (Ref.)
				104.00		103.3
				114.00		113.3

IEC 61672 Class 1 Spec. : \pm 0.6 dB per 10 dB step and \pm 1.1 dB for overall different.

6.2 Time Weighting

UUT Setting			Applied Value		UUT	IEC 61672	
Range (dB)	Function	Frequency Weighting	Time Weighting	Level (dB)	Freq. (kHz)	Reading (dB)	Class 1 Spec. (dB)
30 - 130	L _A	A	Fast	94.00	1	93.3	Ref.
	**		Slow			93.3	± 0.3

The test equipment used for calibration is traceable to the National Standards as specified in this certificate. This certificate shall not be reproduced except in full, without the prior written approval of this laboratory.

本證書所載校正用之測試器材均可溯源至國際標準。局部複印本證書需先獲本實驗所書面批准。

Fax/傳真: (852) 2744 8986

Tel/電話: (852) 2927 2606



Sun Creation Engineering Limited

Calibration & Testing Laboratory

Certificate of Calibration

校正證書

Certificate No.: C222710

證書編號

6.3 Frequency Weighting

6.3.1 A-Weighting

	UUT Setting			Applied Value		UUT	IEC 61672
Range	Function	Frequency	Time	Level	Freq.	Reading	Class 1 Spec.
(dB)		Weighting	Weighting	(dB)		(dB)	(dB)
30 - 130	L_{A}	A	Fast	94.00	63 Hz	67.1	-26.2 ± 1.5
					125 Hz	77.1	-16.1 ± 1.5
			_		250 Hz	84.6	-8.6 ± 1.4
					500 Hz	90.1	-3.2 ± 1.4
					1 kHz	93.3	Ref.
					2 kHz	94.5	$+1.2 \pm 1.6$
	11				4 kHz	94.3	$+1.0 \pm 1.6$
					8 kHz	92.3	-1.1 (+2.1; -3.1)
			_		16 kHz	85.4	-6.6 (+3.5; -17.0)

6.3.2 C-Weighting

UUT Setting			Applied Value		UUT	IEC 61672	
Range	Function	Frequency	Time	Level	Freq.	Reading	Class 1 Spec.
(dB)		Weighting	Weighting	(dB)		(dB)	(dB)
30 - 130	L_{C}	С	Fast	94.00	63 Hz	92.5	-0.8 ± 1.5
					125 Hz	93.1	-0.2 ± 1.5
					250 Hz	93.3	0.0 ± 1.4
			7		500 Hz	93.3	0.0 ± 1.4
	i				1 kHz	93.3	Ref.
					2 kHz	93.1	-0.2 ± 1.6
					4 kHz	92.5	-0.8 ± 1.6
			11		8 kHz	90.4	-3.0 (+2.1; -3.1)
					16 kHz	83.4	-8.5 (+3.5; -17.0)

The test equipment used for calibration is traceable to the National Standards as specified in this certificate. This certificate shall not be reproduced except in full, without the prior written approval of this laboratory.

本證書所載校正用之測試器材均可溯源至國際標準。局部複印本證書需先獲本實驗所書面批准。

Fax/傳真: (852) 2744 8986

Tel/電話: (852) 2927 2606



Sun Creation Engineering Limited

Calibration & Testing Laboratory

Certificate of Calibration 校正證書

Certificate No.: C222710

證書編號

Remarks: - UUT Microphone Model No.: UC-59 & S/N: 06492

- Mfr's Spec. : IEC 61672 Class 1

- Uncertainties of Applied Value : 94 dB : 63 Hz - 125 Hz : \pm 0.35 dB

 $\begin{array}{lll} 250 \ Hz - 500 \ Hz & : \pm 0.30 \ dB \\ 1 \ kHz & : \pm 0.20 \ dB \\ 2 \ kHz - 4 \ kHz & : \pm 0.35 \ dB \\ 8 \ kHz & : \pm 0.45 \ dB \\ 16 \ kHz & : \pm 0.70 \ dB \\ \end{array}$

104 dB: 1 kHz : ± 0.10 dB (Ref. 94 dB) 114 dB: 1 kHz : ± 0.10 dB (Ref. 94 dB)

Website/網址: www.suncreation.com

- The uncertainties are for a confidence probability of not less than 95 %.

Note:

Only the original copy or the laboratory's certified true copy is valid.

The values given in this Certificate only relate to the values measured at the time of the test and any uncertainties quoted will not include allowance for the equipment long term drift, variations with environment changes, vibration and shock during transportation, overloading, mis-handling, or the capability of any other laboratory to repeat the measurement. Sun Creation Engineering Limited shall not be liable for any loss or damage resulting from the use of the equipment.

The test equipment used for calibration is traceable to the National Standards as specified in this certificate. This certificate shall not be reproduced except in full, without the prior written approval of this laboratory.

本證書所載校正用之測試器材均可溯源至國際標準。局部複印本證書需先獲本實驗所書面批准。

G3.	Construction	Noise	Monito	ring	Schedu	ıle
-----	--------------	-------	---------------	------	--------	-----

Nov 2022 - Impact Monitoring Schedule for Tung Chung West

		•				
Sunday	Monday	Tuesday	Wednesday	Thursday	Friday	Saturday
		1	2	3	4	5
				Noise Monitoring		
6	7	8	9	10	11	12
		Noise Monitoring				
13	14	15	16	17	18	19
10	17		10	17	10	17
				Noise Monitoring		
20	21	22	23	24	25	26
20	21	22	23	24	25	20
		Noise Monitoring				
		· ·				
07	28	29	30			
27	28	29	30			
				Notes:	NIMO OA E NOU	en in Man Man Ol
					NMS-CA-5 - Village hous	
				Noise Monitoring Stations:		ong Kong Christian College
					NMS-CA-8 - Caritas Cha	rles Vath College
						hiu Pong Morninghope School

G4.	Construction	Noise	Monitoring	Results
------------	--------------	-------	------------	---------

Noise Measurement Results

Station: NMS-CA-5 Village House in Ma Wan Chung

Data	Weather	Time	Measured	Measured	Measured	
Date	weather	Time	L _{eq(Smins)} dB(A)	L ₁₀ dB(A)	L ₉₀ dB(A)	L _{eq(30mins)} dB(A) [↑]
03-Nov-22	Cloudy	13:05	54.7	56.3	53.1	
03-Nov-22	Cloudy	13:10	58.0	60.0	55.0	
03-Nov-22	Cloudy	13:15	57.9	59.2	56.5	58
03-Nov-22	Cloudy	13:20	58.2	60.2	55.5	36
03-Nov-22	Cloudy	13:25	57.9	59.9	55.7	
03-Nov-22	Cloudy	13:30	58.0	60.0	55.3	
08-Nov-22	Cloudy	13:00	63.3	65.5	60.3	
08-Nov-22	Cloudy	13:05	63.7	66.3	60.0	
08-Nov-22	Cloudy	13:10	66.4	68.4	63.5	65
08-Nov-22	Cloudy	13:15	66.7	68.6	64.2	65
08-Nov-22	Cloudy	13:20	67.0	68.8	64.7	
08-Nov-22	Cloudy	13:25	63.0	65.8	57.6	
17-Nov-22	Sunny	13:01	65.4	67.8	61.0	
17-Nov-22	Sunny	13:06	64.2	66.1	58.0	
17-Nov-22	Sunny	13:11	60.0	61.8	57.5	63
17-Nov-22	Sunny	13:16	62.4	65.6	57.4	0.5
17-Nov-22	Sunny	13:21	58.7	60.1	56.7	
17-Nov-22	Sunny	13:26	60.8	62.4	57.2	
22-Nov-22	Cloudy	13:00	57.0	59.1	54.4	
22-Nov-22	Cloudy	13:05	56.8	58.4	54.7	
22-Nov-22	Cloudy	13:10	57.4	59.0	55.3	61
22-Nov-22	Cloudy	13:15	63.4	65.9	55.8	31
22-Nov-22	Cloudy	13:20	64.0	65.9	61.5	
22-Nov-22	Cloudy	13:25	58.5	60.2	56.2	

Remarks:
(^) +3dB (A) Façade correction included for free-field measurement.

Noise Measurement Results

Station: NMS-CA-6 Village House in Shek Mun Kap

Date	Weather	Time	Measured	Measured	Measured	I 10(4)A
Date	weather	Time	L _{eq(5mins)} dB(A)	L ₁₀ dB(A)	L ₉₀ dB(A)	L _{eq(30mins)} dB(A) [↑]
03-Nov-22	Cloudy	11:32	57.3	57.9	50.4	
03-Nov-22	Cloudy	11:37	51.6	52.1	49.8	
03-Nov-22	Cloudy	11:42	49.6	50.6	48.3	55
03-Nov-22	Cloudy	11:47	55.9	56.9	48.4	33
03-Nov-22	Cloudy	11:52	53.5	54.4	51.4	
03-Nov-22	Cloudy	11:57	55.4	56.9	51.1	
08-Nov-22	Cloudy	11:30	59.1	59.2	47.4	
08-Nov-22	Cloudy	11:35	52.3	52.9	46.6	
08-Nov-22	Cloudy	11:40	53.7	55.3	47.5	55
08-Nov-22	Cloudy	11:45	53.3	53.8	46.0	55
08-Nov-22	Cloudy	11:50	51.0	51.5	46.6	
08-Nov-22	Cloudy	11:55	56.2	58.7	46.6	
17-Nov-22	Sunny	11:13	51.4	53.6	49.1	
17-Nov-22	Sunny	11:18	48.9	51.2	46.6	
17-Nov-22	Sunny	11:23	47.7	49.3	45.9	49
17-Nov-22	Sunny	11:28	47.3	49.3	45.1	49
17-Nov-22	Sunny	11:33	49.2	51.4	45.4	
17-Nov-22	Sunny	11:38	47.6	49.6	44.4	
22-Nov-22	Cloudy	11:17	59.4	62.1	52.5	
22-Nov-22	Cloudy	11:22	55.5	57.9	49.4	
22-Nov-22	Cloudy	11:27	53.9	57.2	49.3	55
22-Nov-22	Cloudy	11:32	52.4	54.1	48.6	35
22-Nov-22	Cloudy	11:37	51.9	53.9	48.8	
22-Nov-22	Cloudy	11:42	51.9	53.6	48.5	

Remarks: (^) +3dB (A) Façade correction included for free-field measurement.

Noise Measurement Results

Station: NMS-CA-7 YMCA of Hong Kong Christian College

Date	Weather	Time	Measured	Measured	Measured	1
Date	weather	Time	$\mathbf{L}_{eq(Smins)} dB(A)$	L ₁₀ dB(A)	L ₉₀ dB(A)	L _{eq(30mins)} dB(A)
03-Nov-22	Cloudy	09:23	66.9	68.6	63.5	
03-Nov-22	Cloudy	09:28	64.3	66.3	62.5	
03-Nov-22	Cloudy	09:33	64.1	65.8	62.1	66
03-Nov-22	Cloudy	09:38	63.7	65.6	61.0	00
03-Nov-22	Cloudy	09:43	67.0	68.9	65.1	
03-Nov-22	Cloudy	09:48	67.3	69.0	65.2	
08-Nov-22	Cloudy	09:30	65.9	66.6	65.0	
08-Nov-22	Cloudy	09:35	66.6	67.3	65.8	
08-Nov-22	Cloudy	09:40	66.3	67.0	65.0	66
08-Nov-22	Cloudy	09:45	65.2	65.9	64.5	00
08-Nov-22	Cloudy	09:50	66.4	67.2	64.6	
08-Nov-22	Cloudy	09:55	67.3	68.0	66.6	
17-Nov-22	Sunny	09:16	66.4	67.6	64.0	
17-Nov-22	Sunny	09:21	66.3	68.5	63.0	
17-Nov-22	Sunny	09:26	68.2	69.9	66.4	67
17-Nov-22	Sunny	09:31	69.7	72.0	66.8	67
17-Nov-22	Sunny	09:36	65.5	68.5	61.8	
17-Nov-22	Sunny	09:41	66.2	68.1	63.7	
22-Nov-22	Cloudy	09:26	66.6	67.4	65.9	
22-Nov-22	Cloudy	09:31	66.8	67.5	66.0	
22-Nov-22	Cloudy	09:36	66.8	67.6	66.0	67
22-Nov-22	Cloudy	09:41	66.8	67.4	66.0	0/
22-Nov-22	Cloudy	09:46	66.8	67.5	66.0	
22-Nov-22	Cloudy	09:51	67.0	67.6	66.4	

Noise Measurement Results

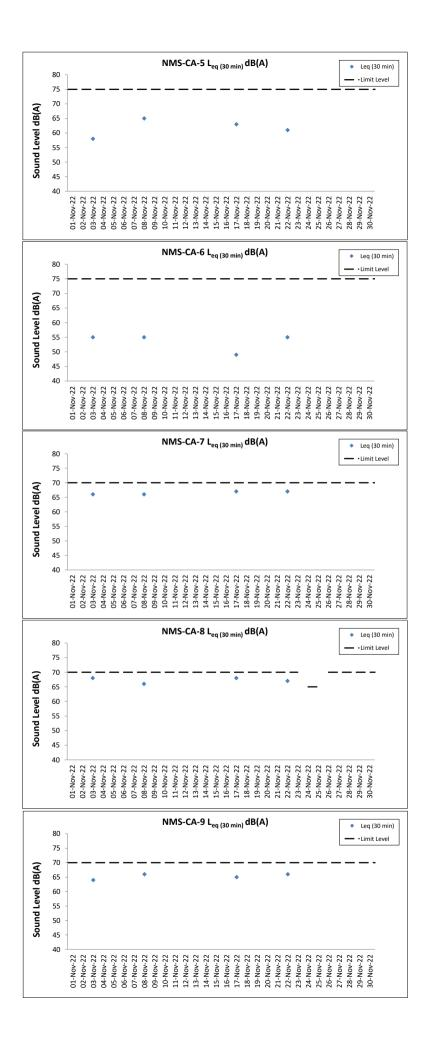
Station: NMS-CA-8 Caritas Charles Vath College

Date	Weather	Time	Measured	Measured	Measured	10(4)
Date	weather	Tille	L _{eq(Smins)} dB(A)	L ₁₀ dB(A)	L ₉₀ dB(A)	L _{eq(30mins)} dB(A)
03-Nov-22	Cloudy	10:23	69.0	71.7	67.0	
03-Nov-22	Cloudy	10:28	65.6	67.4	62.3	
03-Nov-22	Cloudy	10:33	58.4	59.0	56.5	68
03-Nov-22	Cloudy	10:38	69.5	74.2	59.2	08
03-Nov-22	Cloudy	10:43	67.9	68.9	66.5	
03-Nov-22	Cloudy	10:48	68.1	69.4	61.9	
08-Nov-22	Cloudy	10:21	65.1	66.4	63.2	
08-Nov-22	Cloudy	10:26	67.1	69.0	63.7	
08-Nov-22	Cloudy	10:31	65.1	66.4	63.5	66
08-Nov-22	Cloudy	10:36	65.3	67.6	60.4	00
08-Nov-22	Cloudy	10:41	65.9	67.4	63.2	
08-Nov-22	Cloudy	10:46	67.3	70.3	63.9	
17-Nov-22	Sunny	10:08	69.2	70.5	67.7	
17-Nov-22	Sunny	10:13	66.2	68.2	64.0	
17-Nov-22	Sunny	10:18	67.8	69.5	65.6	68
17-Nov-22	Sunny	10:23	68.3	70.4	65.4	00
17-Nov-22	Sunny	10:28	66.0	67.9	63.9	
17-Nov-22	Sunny	10:33	69.6	72.6	62.3	
22-Nov-22	Cloudy	10:21	67.3	68.8	65.4	
22-Nov-22	Cloudy	10:26	67.8	70.0	65.0	
22-Nov-22	Cloudy	10:31	67.2	69.2	64.8	67
22-Nov-22	Cloudy	10:36	65.7	67.2	63.5	07
22-Nov-22	Cloudy	10:41	67.4	68.9	64.4	
22-Nov-22	Cloudy	10:46	66.9	69.0	64.1	

Noise Measurement Results

Station: NMS-CA-9 Hong Chi Shiu Pong Morninghope School

Date	Weather	Time	Measured	Measured	Measured	10(4)
Date	weather	Time	$\mathbf{L}_{eq(Smins)} dB(A)$	L ₁₀ dB(A)	L ₉₀ dB(A)	$\mathbf{L}_{eq(30mins)}$ dB(A)
03-Nov-22	Cloudy	08:31	63.9	66.5	58.1	
03-Nov-22	Cloudy	08:36	64.6	68.1	58.8	
03-Nov-22	Cloudy	08:41	66.3	69.3	59.6	64
03-Nov-22	Cloudy	08:46	64.4	68.2	57.5	04
03-Nov-22	Cloudy	08:51	64.0	66.3	56.5	
03-Nov-22	Cloudy	08:56	61.5	65.1	56.3	
08-Nov-22	Cloudy	08:40	65.8	69.8	59.7	
08-Nov-22	Cloudy	08:45	65.5	67.8	61.6	
08-Nov-22	Cloudy	08:50	66.3	70.0	60.0	66
08-Nov-22	Cloudy	08:55	65.8	67.0	59.6	00
08-Nov-22	Cloudy	09:00	64.8	67.2	61.2	
08-Nov-22	Cloudy	09:05	66.3	69.1	61.6	
17-Nov-22	Sunny	08:26	65.2	70.0	58.5	
17-Nov-22	Sunny	08:31	66.3	70.2	59.2	
17-Nov-22	Sunny	08:36	66.0	68.7	62.5	65
17-Nov-22	Sunny	08:41	64.9	66.8	59.7	05
17-Nov-22	Sunny	08:46	64.1	67.5	58.2	
17-Nov-22	Sunny	08:51	61.0	64.1	56.6	
22-Nov-22	Cloudy	08:31	64.9	68.9	58.3	
22-Nov-22	Cloudy	08:36	65.3	68.3	60.3	
22-Nov-22	Cloudy	08:41	66.3	67.1	61.6	66
22-Nov-22	Cloudy	08:46	64.8	67.2	61.2	00
22-Nov-22	Cloudy	08:51	65.8	69.4	61.1	1
22-Nov-22	Cloudy	08:56	69.4	72.6	61.9	



G5. Construction Noise Monitoring Event and Action Plan

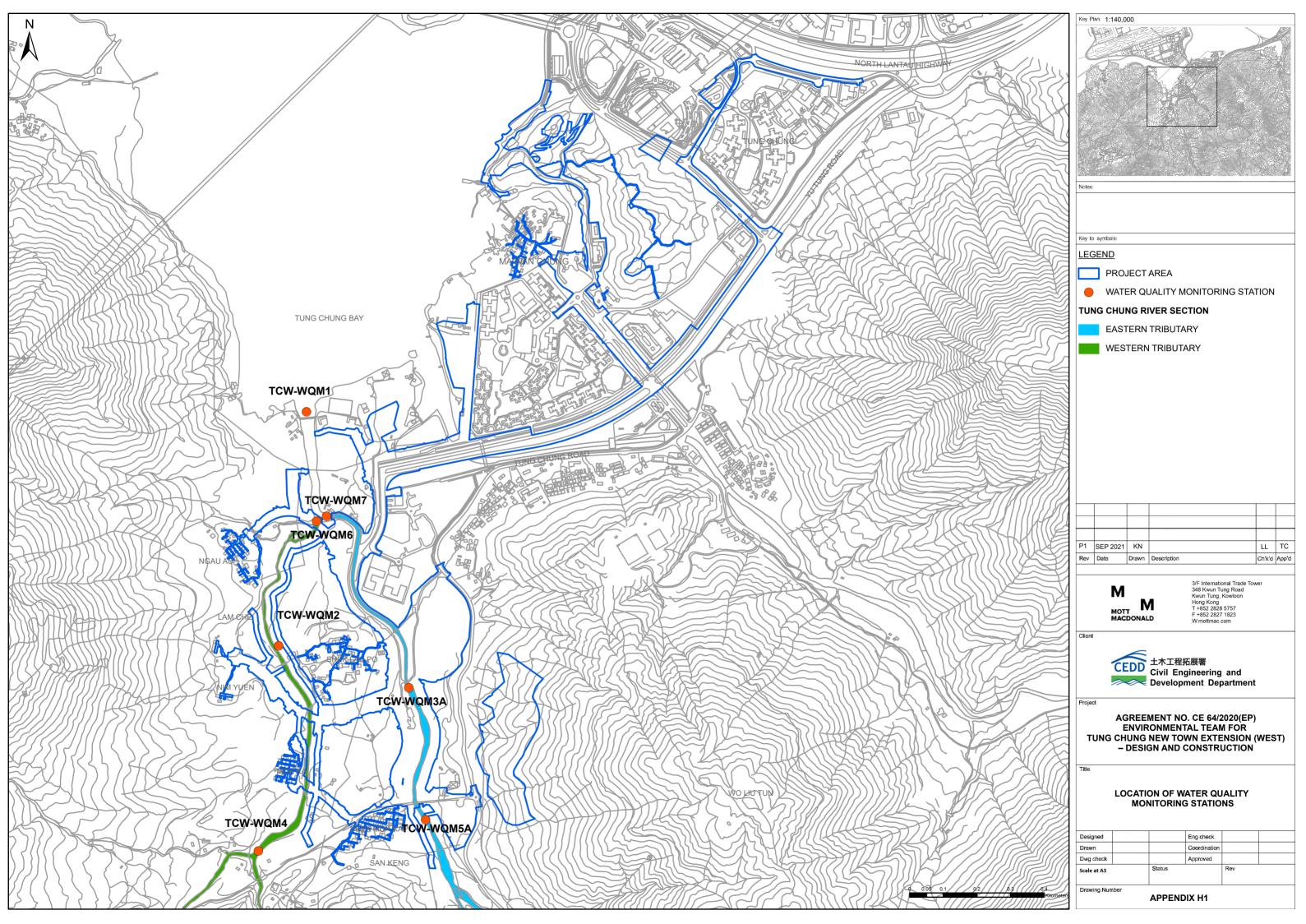
Table G5.1: Event and Action Plan for Construction Noise

Event	Action							
	ET		IEC	;	ER		Со	ontractor
Action Level Exceedance	1. 2. 3. 4.	Notify IEC, ER and Contractor; Carry out investigation; Report the results of investigation to the IEC, ER and Contractor; Discuss with the Contractor and formulate remedial measures; Increase monitoring frequency to check mitigation effectiveness.	 2. 3. 	Review the analysed results submitted by the ET; Review the proposed remedial measures by the Contractor and advise the ER accordingly; Supervise the implementation of remedial measures.	 2. 3. 4. 	Confirm receipt of notification of failure in writing; Notify Contractor; Require Contractor to propose remedial measures for the analysed noise problem; Ensure remedial measures are properly implemented	1.	Submit noise mitigation proposals to IEC and ER; Implement noise mitigation proposals.
Limit Level Exceedance	1. 2. 3. 4. 5.	Identify source; Inform IEC, ER, EPD and Contractor; Repeat measurements to confirm findings; Increase monitoring frequency; Carry out analysis of Contractor's working procedures to determine possible mitigation to be implemented; Inform IEC, ER and EPD the causes and actions taken for the exceedances; Assess effectiveness of Contractor's remedial actions and keep IEC, EPD and ER informed of the results; If exceedance stops, cease additional monitoring.	 2. 3. 	Discuss amongst ER, ET, and Contractor on the potential remedial actions; Review Contractors remedial actions whenever necessary to assure their effectiveness and advise the ER accordingly; Supervise the implementation of remedial measures.	1. 2. 3. 4. 5.	Confirm receipt of notification of failure in writing; Notify Contractor; Require Contractor to propose remedial measures for the analysed noise problem; Ensure remedial measures properly implemented; If exceedance continues, consider what portion of the work is responsible and instruct the Contractor to stop that portion of work until the exceedance is abated.	1. 2. 3. 4. 5.	Take immediate action to avoid further exceedance; Submit proposals for remedial actions to IEC within 3 working days of notification; Implement the agreed proposals; Resubmit proposals if problem still not under control; Stop the relevant portion of works as determined by the ER until the exceedance is abated.

H. Water Quality

- **H1. Locations of Water Quality Monitoring Stations**
- **H2. Water Quality Monitoring Equipment Calibration Certificates**
- **H3. Water Quality Monitoring Schedule**
- **H4. Water Quality Monitoring Results**
- **H5. Water Quality Monitoring Event and Action Plan**

H1. Locations of Water Quality Monitoring Stations



H2. Water Quality Monitoring Equipment Calibration Certificates





Fugro Development Centre 5 Lok Yi Street, Tai Lam Tuen Mun, NT Hong Kong

Report No.: 221149WA221718A



Page 1 of 3

Report on Calibration of HORIBA Multifunction Meter

Information Supplied by Client

Client

ENVIROTECH SERVICE COMPANY

Client's address

RM721, 7/F, MY LOFT, 9 HOI WING ROAD, TUEN MUN, N.T.,

HONG KONG

Calibration Item

Description

Multifunctional Meter

Manufacturer

HORIBA

Model

U-53

Serial No. Equipment No. LuAVCDWu FXMONLLF

Laboratory Information

Lab. sample ID

WA221718/1

Date sample received

23/08/2022

Date of calibration

06/09/2022

Next calibration date

05/12/2022

Test method used

In-house comparison method

Note: This report refers only to the sample(s) tested and the result(s) applied to the sample(s) as received.





Fugro Development Centre 5 Lok Yi Street, Tai Lam Tuen Mun, NT Hong Kong

Report No.: 221149WA221718A

Page 2 of 3

Results:

A. nH calibration

A. pri cambiation							
	pH value at 25°C						
Theoretical	Measured	Deviation (pH value)	Maximum acceptable Deviation (pH value)				
4.00	4.00	0.00					
6.86	6.80	-0.06	±0.20				
9.18	9.02	-0.16					

B. Salinity calibration

	Salinity, ppt							
Theoretical	Measured	Deviation (%)	Maximum acceptable Deviation (%)					
1	0.96	-0.04						
10	10.18	+1.8						
20	19.94	-0.03	±10.0					
30	29.88	-0.4						
40	39.56	-1.1						

C. Dissolved Oxygen calibration

	Dissolved oxygen content, mg/L						
Theoretical	Maximum acceptable Deviation (mg/L)						
7.98	7.85	-0.13					
5.47	5.44	-0.03	±0.20				
2.94	2.98	+0.04					

Remark: 1. This report is to supersede our former report #221149WA221718.

2. Amendment detail: Amend the pH calibration result.

Certified by :

Approved Signatory: CHAN Hoi Yan, Winnie Assistant Manager

Date

Note: This report refers only to the sample(s) tested and the result(s) applied to the sample(s) as received.





Fugro Development Centre 5 Lok Yi Street, Tai Lam Tuen Mun, NT Hong Kong

Report No.: 221149WA221718A

Page 3 of 3

Results:

D. Temperature calibration

D. Temperature cambrati	1011		
	Tempe	rature, °C	
Thermometer reading Measured		Deviation (°C)	Maximum acceptable Deviation (°C)
23.5	23.96	+0.46	±2.0

E. Turbidity calibration

	Turbidity, N.T.U.						
Theoretical	Theoretical Measured Deviation (%)						
4	4.24	+6					
8	8.48	+6	110.0				
40	40.3	+0.8	±10.0				
100	98.1	-1.9					

F. Conductivity calibration

	Conductivity, µS/cm							
Theoretical	Measured	Deviation (%)	Maximum acceptable Deviation (%)					
147	159	+8.2						
1408	1390	-1.3						
6668	6320	-5.2	±10.0					
12860	12800	-0.47						
24820	24100	-2.9						

Remark: 1. This report is to supersede our former report #221149WA221718.

2. Amendment detail: Amend the pH calibration result.

Assistant Manager

Date

** End of Report **

Note: This report refers only to the sample(s) tested and the result(s) applied to the sample(s) as received.

H3. Water Quality Monitoring Schedule

Nov 2022 - Impact Monitoring Schedule for Tung Chung West

Sunday	Monday	Tuesday	Wednesday	Thursday	Friday	Saturday
		1	2	3	4	5
			Water (07:00)		Water (09:30)	
			vvaler (07.00)		vvater (09.50)	
6	7	8	9	10	11	12
	Water (12:00)		Water (13:30)		Water (14:30)	
13	14	15	16	17	18	19
10	14	13		17	10	17
	Water (07:00)		Water (07:00)		Water (08:00)	
20	21	22	23	24	25	26
	Water (11:00)		Water (13:00)		Water (14:00)	
27	28	29	30			
	Water (16:30)		Water (07:00)			
	,		, ,			
Notes:			1			

Impact Water Quality Monitoring Stations:

TCW-WQM1 - Downstream of Tung Chung Stream

Tung Chung Stream (West)

TCW-WQM2 - Middle of Tung Chung Stream (West)

TCW-WQM4 - Upstream of Tung Chung Stream (West)

TCW-WQM6 - Downstream of Tung Chung Stream (West)

Tung Chung Stream (East)

TCW-WQM3A - Middle of Tung Chung Stream (East) [aka Upstream of River Park]

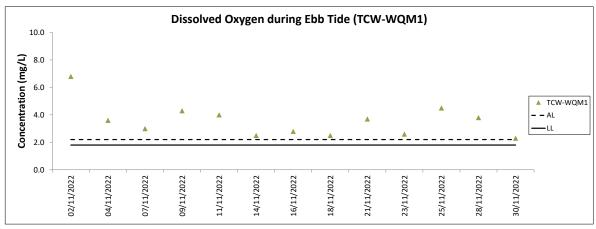
TCW-WQM5A - Upstream of Tung Chung Stream (East)

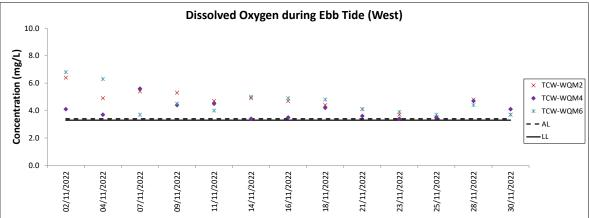
TCW-WQM7 - Downstream of Tung Chung Stream (East) [aka Downstream of River Park]

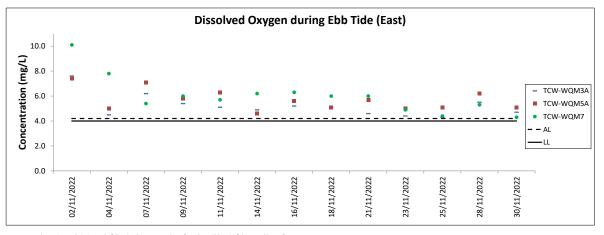
Remark:

Water quality monitoring is arranged at the ebb tide of each monitoring day. Tidal information refers to Chek Lap Kok East provided by the Hong Kong Observatory.

H4. Water Quality Monitoring Results





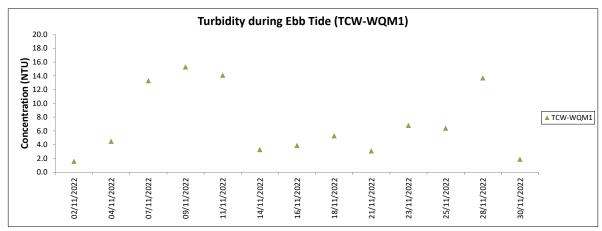


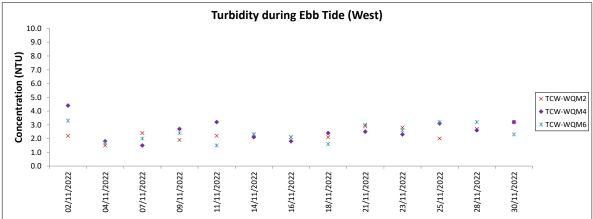
Note: The Action and Limit Level of dissolved oxygen can be referred to Table 4.3 of the monthly EM&A report.

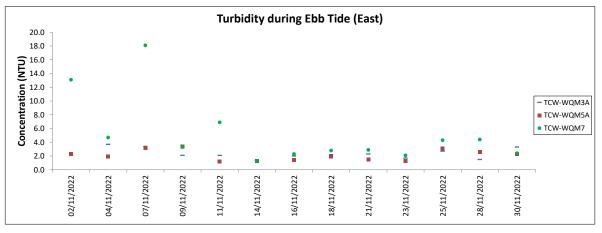
Major site activities carried out during the reporting period are summarized in Section 1.4 of the monthly EM&A report.

Weather conditions during monitoring are presented in the data tables above.

QA/ QC requirements as stipulated in the EM&A Manual were carried out during measurement.





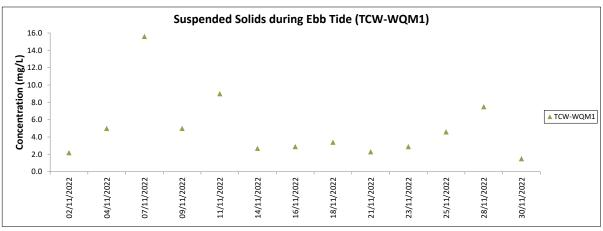


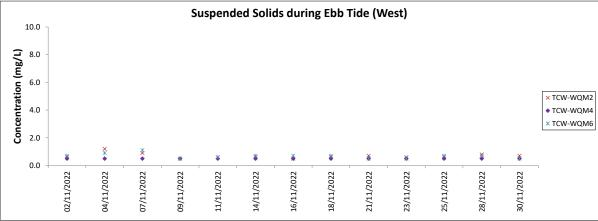
Note: The Action and Limit Level of turbidity can be referred to Table 4.3 of the monthly EM&A report.

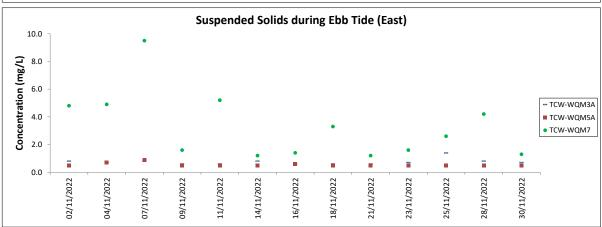
Major site activities carried out during the reporting period are summarized in Section 1.4 of the monthly EM&A report.

Weather conditions during monitoring are presented in the data tables above.

QA/ QC requirements as stipulated in the EM&A Manual were carried out during measurement.







Note: The Action and Limit Level of suspended solids can be referred to Table 4.3 of the monthly EM&A report.

Major site activities carried out during the reporting period are summarized in Section 1.4 of the monthly EM&A report.

Weather conditions during monitoring are presented in the data tables above.

QA/ QC requirements as stipulated in the EM&A Manual were carried out during measurement.

Tung Chung New Town Extension (West) Water Quality Monitoring

Water Quality Monitoring Results on 02 November 2022 during Ebb Tide

Monitoring Station	Weather	Tidal Condition	Compling	Replicate	Water Temperature (°C)		рН		Salinity (ppt)		Conductivity (µS/cm)		DO Saturation (%)		Dissolved Oxygen (mg/L)		Turbidity(NTU)		Suspended Solids (mg/L)	
	Condition				Value	Average	Value	Average	Value	Average	Value	Average	Value	Average	Value	Average	Value	Average	Value	Average
TCW-WQM1	Claudy	Rough	07.07	1st	22.5	22.5	7.3	7.4	22.10	- 22.50 -	35200	35750	91.3	89.0	6.9	6.8	1.6		2.3	2.2
	Cloudy		07:37	2nd		22.5			22.89		36300	35750	86.6	09.0	6.6	0.0	1.6	1.6	2.1	2.2
TCW-WQM2	Oleverte	NA	00.40	1st	21.6	04.0	6.6	0.0	0.02	0.00	54	5.4	71.9	70.0	6.3	0.4	2.0	0.0	0.6	
	Cloudy	NA	08:42	2nd	21.6	21.6	6.6	6.6	0.02	0.02	54	54	72.4	72.2	6.4	6.4	2.3	2.2	0.6	0.6
TOWNS	01 1		09:02	1st	21.5	21.5	6.7	- 6.7	0.04	0.04	78	00	86.2	00.4	7.6	7.0	2.1	0.4	0.7	
TCW-WQM3A	Cloudy	NA		2nd	21.5		6.7		0.04		81	80	86.5	86.4	7.6	7.6	2.0	2.1	0.8	0.8
TOW WOLL		NA	09:48	1st	21.9	04.0	6.3	- 6.3	0.02	0.02	45	45	46.8	40.4	4.1		4.4	4.4	0.5	0.5
TCW-WQM4	Rainy			2nd	21.9	21.9	6.3		0.02		45	45	45.9	46.4	4.0	4.1	4.4		0.5	
TOWNSA			22.22	1st	21.2	04.0	6.7	0.7	0.02	0.02	44		79.1	00.4	7.0	7.4	2.2		<0.5	<0.5
TCW-WQM5A	Rainy	NA	09:28	2nd	21.3	21.2	6.7	6.7	0.02		44	44	87.6	83.4	7.8	7.4	2.4	2.3	<0.5	
TOW WOM	Datas	NA	08:18	1st	22.1	00.4	6.2	6.2	2.18	- 2.28	4110		80.1	70.0	6.9	0.0	3.3	0.0	0.6	0.7
TCW-WQM6	Rainy			2nd	22.1	- 22.1	6.3		2.38		4470	4290	77.0	78.6	6.6	6.8	3.2	3.3	0.8	0.7
TOW WORK	Doiny	NIA	07.50		21.1	21.1 7.3	7.0	0.06	0.06	136	107	113.1	113.3	10.1	10.1	13.2	10.1	4.7	4.9	
TCW-WQM7	Rainy	NA	07:58		21.1		7.3	7.3	0.06	- 0.06	137	137	113.4	113.3	10.1	10.1	12.9	<u>13.1</u>	4.8	4.8

Calm: Small or no wave; Moderate: Between calm and rough; Rough: White capped or rougher

NA: This monitoring location is not subject to tidal effect.

Value exceeding Action Level is underlined; Value exceeding Limit Level is bolded and underlined

Tung Chung New Town Extension (West) Water Quality Monitoring

Water Quality Monitoring Results on 04 November 2022 during Ebb Tide

Monitoring Station	Weather Condition	Tidal Condition	Sampling Time	Replicate	Water Temperature (°C)		рН		Salinity (ppt)		Conductivity (µS/cm)		DO Saturation (%)		Dissolved Oxygen (mg/L)		Turbidity(NTU)		Suspended Solids (mg/L)	
					Value	Average	Value	Average	Value	Average	Value	Average	Value	Average	Value	Average	Value	Average	Value	Average
TCW-WQM1	Cloudy	Rough	10:02	1st	24.1	7.1	7.1	21.63	21.98	34500		48.7		3.6	0.0	4.5	1.5	5.1	5.0	
				2nd	24.1		7.2	7.1	22.33	21.98	35500	35000	49.0	48.9	3.6	3.6	4.5	4.5	4.9	5.0
TCW-WQM2	Claudy	NA	10:35	1st	23.0	00.0	6.9	6.9	0.02	0.02	46	46	56.1 56.8	50.5	4.8	4.9	1.5	1.5	1.2	1.2
	Cloudy			2nd	23.0	23.0	6.9		0.02	0.02	46	40		56.5	4.9	4.9	1.4	1.0	1.1	
TCW-WQM3A	Cloudy	NA	11:03	1st	23.2	2 23.2	6.9	6.9	0.04	0.04	80	81	51.6	52.4	4.4	4.5	3.7	3.7	0.6	0.7
TCVV-VVQIVI3A	Cloudy			2nd	23.2	23.2	6.9		0.04		81	01	53.2		4.5	4.5	3.7	5.7	0.7	0.7
TCW-WQM4	Cloudy	NA	11:37	1st	22.8	22.8	6.3	6.3	0.02	0.02	44	44	44.1	42.8	3.8	3.7	1.7	1.8	<0.5	<0.5
TCVV-VVQIVI4	Cloudy			2nd	22.9	22.0	6.3		0.02		44	44	41.4		3.6	3.7	1.8		<0.5	<0.5
TCW-WQM5A	Claudy	NA	12:00	1st	23.1	23.1	6.8	6.8	0.02	- 0.02	42	42	58.1	- 57.9	5.0	5.0	1.9	1.9	0.6	0.7
TCW-WQIVISA	Cloudy			2nd	23.1	23.1	6.8		0.02		42	42	57.6		4.9	5.0	1.9		0.7	0.7
TCW-WQM6	Claudy	NA	09:33	1st	23.2	23.2	6.3	6.3	0.03	- 0.03	64	0.4	73.7	73.1	6.3	6.3	1.7	1.7	0.8	0.9
T CVV-VV QIVIO	Cloudy			2nd	23.2	23.2	6.3		0.03		64	- 64	72.5	73.1	6.2	0.3			0.9	0.9
TCW-WQM7	Cloudy	NA	09:04	1st	24.5	24.5	7.0	7.0	0.09	0.00	195	193	94.7	93.0	7.9	7.8	4.6	4.7	4.7	4.9
TCVV-VVQIVI7	Cloudy			2nd	24.5	7.0	7.0	0.09	0.09	191	1 193	91.2	93.0	7.6	1.0	4.8	4.7	5.1	4.9	

Calm: Small or no wave; Moderate: Between calm and rough; Rough: White capped or rougher

NA: This monitoring location is not subject to tidal effect.

Value exceeding Action Level is underlined; Value exceeding Limit Level is bolded and underlined

Water Quality Monitoring Results on 07 November 2022 during Ebb Tide

Monitoring Station	Weather		Sampling	Replicate	Water Te	mperature C)		Н	Salinit	y (ppt)	Condo (µS	uctivity /cm)	DO Satur	ation (%)	Dissolved (mg		Turbidi	ty(NTU)		led Solids g/L)
	Condition		Time		Value	Average	Value	Average	Value	Average	Value	Average	Value	Average	Value	Average	Value	Average	Value	Average
TOW WOM	Claudy	Davish	11:59	1st	23.1	23.1	7.6	7.6	29.15	29.15	45100	45100	41.5	41.8	3.0	3.0	13.1	13.3	15.6	45.0
TCW-WQM1	Cloudy	Rough	11:59	2nd	23.1	23.1	7.6	7.0	29.15	29.15	45100	45100	42.0	41.8	3.0	3.0	13.5	13.3	15.5	<u>15.6</u>
TOW WOMO	Olevek	NIA	44.44	1st	22.2	00.0	6.6	0.0	0.02	0.00	45	45	60.6	04.0	5.3	5.4	2.4	0.4	0.9	0.0
TCW-WQM2	Cloudy	NA	11:14	2nd	22.2	22.2	6.6	6.6	0.02	0.02	45	45	62.6	61.6	5.5	5.4	2.4	2.4	0.9	0.9
TOWNS	01 1		10.10	1st	22.1	00.4	6.8	0.0	0.04	0.04	84	0.4	70.9	70.0	6.2	0.0	3.4	0.4	0.7	
TCW-WQM3A	Cloudy	NA	10:49	2nd	22.1	22.1	6.8	6.8	0.04	0.04	84	84	70.9	70.9	6.2	6.2	3.3	3.4	0.9	0.8
TOW WOLL	01 1		00.50	1st	22.6	00.5	6.3	0.0	0.02	0.00	49	40	63.1	04.5	5.5	5.0	1.4	4.5	<0.5	2.5
TCW-WQM4	Cloudy	NA	09:58	2nd	22.5	22.5	6.3	6.3	0.02	0.02	48	49	65.8	64.5	5.7	5.6	1.6	1.5	<0.5	<0.5
TOWNSA	01 1		10.00	1st	21.9	04.0	6.8	0.0	0.02	0.00	40		82.6	04.5	7.2		3.2	0.0	0.9	2.2
TCW-WQM5A	Cloudy	NA	10:20	2nd	21.9	21.9	6.8	6.8	0.02	0.02	41	41	80.3	81.5	7.0	7.1	3.1	3.2	0.8	0.9
TOW WOM	Olevek	NIA	40.00	1st	22.5	00.5	6.8	0.0	0.03	0.00	64	0.4	41.7	10.0	3.6	0.7	1.9	0.0	1.1	4.4
TCW-WQM6	Cloudy	NA	12:29	2nd	22.5	22.5	6.8	6.8	0.03	0.03	64	64	43.8	42.8	3.8	3.7	2.0	2.0	1.0	1.1
TOW WORK	Claudi	NIA	12.00	1st	23.8	22.0	9.2	0.0	0.05	0.05	112	440	64.2	64.2	5.4	F 4	18.0	40.4	9.7	0.5
TCW-WQM7	Cloudy	NA	13:00	2nd	23.8	23.8	9.2	9.2	0.05	0.05	112	112	64.3	64.3	5.4	5.4	18.2	- <u>18.1</u>	9.3	<u>9.5</u>

Calm: Small or no wave; Moderate: Between calm and rough; Rough: White capped or rougher

NA: This monitoring location is not subject to tidal effect.

Water Quality Monitoring Results on 09 November 2022 during Ebb Tide

Monitoring Station	Weather	Tidal Condition	Sampling	Replicate	Water Te	mperature C)		Н	Salinit	y (ppt)	Condo (µS	uctivity /cm)	DO Satur	ration (%)	Dissolved (mg	d Oxygen g/L)	Turbidi	ty(NTU)		ded Solids g/L)
January Graner	Condition	Tradi Corranion	Time	rtopiloato	Value	Average	Value	Average	Value	Average	Value	Average	Value	Average	Value	Average	Value	Average	Value	Average
TC/A/ /A/CDA4	Comment	Dough	12.14	1st	25.2	25.2	7.8	7.8	32.04	32.04	49100	49050	62.4	62.5	4.3	4.0	15.1	15.3	4.9	5.0
TCW-WQM1	Sunny	Rough	13:14	2nd	25.2	25.2	7.8	7.8	32.03	32.04	49000	49050	62.6	62.5	4.3	4.3	15.5	15.3	5.0	5.0
TOW WOMO	0	NIA	44.50	1st	23.8	00.0	6.7	0.7	0.02	0.00	40	40	63.0	00.0	5.3	5.0	1.8	4.0	0.5	0.5
TCW-WQM2	Sunny	NA	11:50	2nd	23.9	23.9	6.7	6.7	0.02	0.02	40	40	63.3	63.2	5.3	- 5.3	2.0	1.9	0.5	0.5
				1st	23.7		6.8		0.04		85		64.3		5.4		2.1		0.6	
TCW-WQM3A	Sunny	NA	11:22	2nd	23.7	23.7	6.8	6.8	0.04	0.04	85	85	63.1	63.7	5.3	5.4	2.1	2.1	0.5	0.6
				1st	22.6		6.3		0.02		47		50.4		4.4		2.8		<0.5	
TCW-WQM4	Sunny	NA	10:28	2nd	22.7	22.6	6.3	6.3	0.02	0.02	47	47	49.5	50.0	4.3	4.4	2.6	2.7	<0.5	<0.5
TOWNSA			10.51	1st	23.4	00.5	7.1	7.1	0.02	0.00	42	40	67.4	00.0	5.7	5.0	3.5	0.4	<0.5	0.5
TCW-WQM5A	Sunny	NA	10:51	2nd	23.5	23.5	7.1	7.1	0.02	0.02	42	42	68.9	68.2	5.9	5.8	3.2	3.4	<0.5	<0.5
TOW WOM	0	NIA	40:40	1st	23.7	00.7	6.3	0.0	0.03	0.00	61	04	52.7	50.5	4.5	4.5	2.2	0.4	<0.5	0.5
TCW-WQM6	Sunny	NA	12:40	2nd	23.7	23.7	6.3	6.3	0.03	0.03	61	- 61	52.3	52.5	4.4	4.5	2.5	2.4	<0.5	<0.5
TOW WORK	Communication	NIA	42-24	1st	28.8	20.0	7.7	7.7	0.07	0.07	153	454	77.9	77.0	6.0	0.0	3.4	2.2	1.4	1.0
TCW-WQM7	Sunny	NA	12:21	2nd	28.8	28.8	7.7	7.7	0.07	0.07	154	- 154	77.6	77.8	6.0	6.0	3.2	3.3	1.7	1.6

Calm: Small or no wave; Moderate: Between calm and rough; Rough: White capped or rougher

NA: This monitoring location is not subject to tidal effect.

Water Quality Monitoring Results on 11 November 2022 during Ebb Tide

Monitoring Station	Weather	Tidal Condition	Sampling	Replicate	Water Te	mperature C)		Н	Salinit	y (ppt)	Condo (µS	uctivity /cm)	DO Satur	ation (%)	Dissolved (mg	d Oxygen g/L)	Turbidi	ty(NTU)		ded Solids g/L)
	Condition		Time		Value	Average	Value	Average	Value	Average	Value	Average	Value	Average	Value	Average	Value	Average	Value	Average
TCW-WQM1	Sunny	Dough	14:09	1st	26.3	26.3	6.6	6.6	16.56	16.53	27000	26950	54.1	53.9	4.0	4.0	14.1	14.1	9.1	0.0
1CW-WQIVII	Suring	Rough	14.09	2nd	26.3	20.3	6.6	0.0	16.50	10.55	26900	20930	53.6	55.9	3.9	4.0	14.1	14.1	8.8	9.0
TCW-WQM2	Sunny	NA	12:45	1st	24.5	24.5	6.9	6.8	0.02	0.02	39	39	55.7	56.0	4.7	4.7	2.2	2.2	0.6	0.6
TCVV-VVQIVIZ	Suriny	INA	12.45	2nd	24.5	24.5	6.8	0.0	0.02	0.02	39	- 39	56.3	56.0	4.7	4.7	2.2	2.2	0.5	0.6
TOW WOMON	Common	NA	12:10	1st	24.0	24.0	6.8	6.8	0.04	0.04	90	90	62.0	60.8	5.2	F 4	1.9	2.1	0.5	0.6
TCW-WQM3A	Sunny	INA	12:19	2nd	24.0	24.0	6.8	0.8	0.04	0.04	90	90	59.5	60.8	5.0	5.1	2.2	2.1	0.6	0.6
TOW WOMA	Common	NA	11:31	1st	23.5	23.5	6.4	6.4	0.02	0.02	49	49	53.7	52.7	4.6	4.5	3.1	3.2	<0.5	<0.5
TCW-WQM4	Sunny	INA	11:31	2nd	23.5	23.5	6.3	0.4	0.02	0.02	49	49	51.7	52.7	4.4	4.5	3.2	3.2	<0.5	<0.5
TCW-WQM5A	Common	NA	11:52	1st	23.7	23.7	7.1	7.1	0.02	0.02	43	43	75.2	74.2	6.4	6.3	1.2	1.2	0.5	0.5
TCVV-VVQIVISA	Sunny	INA	11:52	2nd	23.7	23.7	7.1	7.1	0.02	0.02	43	43	73.2	74.2	6.2	0.3	1.2	1.2	0.5	0.5
TCW-WQM6	Common	NA	42.25	1st	24.3	24.3	6.4	6.3	0.03	0.03	59	59	47.7	47.4	4.0	4.0	1.5	1.5	0.6	0.6
TCVV-VVQIVIO	Sunny	INA	13:35	2nd	24.4	24.3	6.3	0.3	0.03	0.03	59	59	47.0	47.4	3.9	4.0	1.4	1.5	0.6	0.6
TOW WORK	Cuppi	NIA	12:16	1st	28.7	28.7	8.5	0.5	0.08	0.00	163	162	72.5	73.1	5.6	5.7	6.9	6.0	5.3	F 2
TCW-WQM7	Sunny	NA	13:16	2nd	28.7	20.1	8.5	8.5	0.08	0.08	162	163	73.7	73.1	5.7	5.7	6.8	6.9	5.0	5.2

Calm: Small or no wave; Moderate: Between calm and rough; Rough: White capped or rougher

NA: This monitoring location is not subject to tidal effect.

Water Quality Monitoring Results on 14 November 2022 during Ebb Tide

Monitoring Station	Weather	Tidal Condition	Sampling	Replicate	Water Te	mperature CC)	р	Н	Salinit	y (ppt)	Condu (µS	uctivity /cm)	DO Satu	ration (%)	Dissolved (mg	d Oxygen g/L)	Turbidit	y(NTU)		ded Solids ig/L)
3	Condition		Time	.,	Value	Average	Value	Average	Value	Average	Value	Average	Value	Average	Value	Average	Value	Average	Value	Average
TCW-WQM1	Cloudy	Dough	07:40	1st	25.3	25.3	7.1	7.1	27.23	27.31	42400	42500	35.5	35.4	2.5	2.5	3.2	3.3	2.5	2.7
TCVV-VVQIVIT	Cloudy	Rough	07.40	2nd	25.3	25.3	7.1	7.1	27.39	27.31	42600	42500	35.2	35.4	2.5	2.5	3.4	3.3	2.8	2.7
TOWNSMA	Oleverte	NIA	00.50	1st	23.2	00.0	6.7	0.7	0.02	0.00	41	44	57.6	57.5	4.9	4.0	2.2	0.0	0.6	
TCW-WQM2	Cloudy	NA	08:59	2nd	23.2	23.2	6.7	6.7	0.02	0.02	40	41	57.4	57.5	4.9	4.9	2.3	2.3	0.6	0.6
TOW WOMON	01 1		22.25	1st	23.5	00.5	6.8	0.0	0.04	0.04	92		57.4	50.0	4.9	4.0	1.4		0.8	
TCW-WQM3A	Cloudy	NA	09:25	2nd	23.6	23.5	6.8	6.8	0.04	0.04	93	93	56.2	56.8	4.8	4.9	1.3	1.4	0.7	0.8
TOWNORM	Oleverte	NIA	40.00	1st	23.0	00.0	6.2	0.0	0.02	0.00	45	45	39.9	00.0	3.4	0.4	1.9	0.4	0.5	0.5
TCW-WQM4	Cloudy	NA	10:08	2nd	23.1	23.0	6.1	6.2	0.02	0.02	45	45	39.9	39.9	3.4	3.4	2.2	2.1	0.5	0.5
TOWN INCOMES	Oleverte	NIA	40.00	1st	24.2	04.0	7.1	7.4	0.02	0.00	43	40	54.6	F4.7	4.6	4.0	1.3	4.0	0.5	0.5
TCW-WQM5A	Cloudy	NA	10:30	2nd	24.2	24.2	7.1	7.1	0.02	0.02	43	43	54.8	54.7	4.6	4.6	1.2	1.3	0.5	0.5
TOWNOMO	Oleverte	NIA	00.00	1st	23.3	00.0	6.6	0.0	0.03	0.00	60	00	56.8	57.0	4.9	5.0	2.2	2.3	0.6	0.7
TCW-WQM6	Cloudy	NA	08:28	2nd	23.3	23.3	6.6	6.6	0.03	0.03	60	60	58.7	57.8	5.0	5.0	2.3	2.3	0.7	0.7
TCW-WQM7	Cloudy	NIA	09:40	1st	23.5	23.5	7.5	7.5	0.06	0.06	130	128	72.9	72.6	6.2	6.2	1.3	1.2	1.2	1.0
1 CVV-VVQIVI7	Cloudy	NA	08:40	2nd	23.5	23.5	7.5	7.5	0.06	0.06	126	128	72.3	12.0	6.1	6.2	1.3	1.3	1.1	1.2

Calm: Small or no wave; Moderate: Between calm and rough; Rough: White capped or rougher

NA: This monitoring location is not subject to tidal effect.

Water Quality Monitoring Results on 16 November 2022 during Ebb Tide

Monitoring Station	Weather	Tidal Condition	Sampling	Replicate	Water Te	mperature C)		Н	Salinit	y (ppt)	Condi (µS	uctivity /cm)	DO Satur	ration (%)	Dissolved (mg	d Oxygen g/L)	Turbidi	ty(NTU)		ded Solids g/L)
January Graner	Condition	Tradi Condition	Time	ropiloato	Value	Average	Value	Average	Value	Average	Value	Average	Value	Average	Value	Average	Value	Average	Value	Average
TOWN MODAL	Common	Dough	07:29	1st	25.6	25.6	7.4	7.4	30.64	30.66	47100	47150	41.2	40.8	2.8	2.8	4.0	3.9	2.8	2.9
TCW-WQM1	Sunny	Rough	07:29	2nd	25.6	25.6	7.4	7.4	30.67	30.00	47200	4/150	40.3	40.8	2.8	2.8	3.8	3.9	3.0	2.9
TOW WOMO	0	NA	00:40	1st	23.3	00.0	6.7	0.7	0.02	0.00	43	44	54.8	55.0	4.7	4.7	2.0	0.4	0.5	0.5
TCW-WQM2	Sunny	NA	08:43	2nd	23.3	23.3	6.7	6.7	0.02	0.02	44	44	55.5	55.2	4.7	4.7	2.1	2.1	0.5	0.5
TOWNS	•		00.07	1st	23.6	00.0	6.9	0.0	0.04	0.04	92	0.4	60.9	04.0	5.2	5.0	1.9		0.6	
TCW-WQM3A	Sunny	NA	09:07	2nd	23.6	23.6	6.9	6.9	0.04	0.04	95	94	61.0	61.0	5.2	5.2	2.0	2.0	0.6	0.6
TOW WOLL	•		00.40	1st	24.1	24.2	6.2	0.4	0.02	0.00	46	40	42.1	44.0	3.5	0.5	1.9	4.0	<0.5	0.5
TCW-WQM4	Sunny	NA	09:46	2nd	23.9	24.0	6.1	6.1	0.02	0.02	46	46	41.6	41.9	3.5	3.5	1.6	1.8	<0.5	<0.5
TOWNSA	•		10.17	1st	24.1	24.4	7.1	7.1	0.02	0.00	43	40	66.6	00.0	5.6	5.0	1.3		0.5	0.0
TCW-WQM5A	Sunny	NA	10:17	2nd	24.1	24.1	7.1	7.1	0.02	0.02	43	43	67.1	66.9	5.6	5.6	1.4	1.4	0.6	0.6
TOW WOM	0	NA	00:40	1st	23.3	00.0	6.7	0.0	0.03	0.00	60	00	57.2	57.0	4.9	4.0	2.0	0.4	0.7	0.7
TCW-WQM6	Sunny	NA	08:13	2nd	23.3	23.3	6.6	6.6	0.03	0.03	60	60	58.0	57.6	4.9	4.9	2.1	2.1	0.7	0.7
TOM MON47	Communication	NIA	07.54	1st	23.5	22.5	7.8	7.0	0.06	0.00	137	407	74.4	74.0	6.3	0.0	2.3	2.2	1.5	4.4
TCW-WQM7	Sunny	NA	07:54	2nd	23.5	23.5	7.8	7.8	0.06	0.06	137	- 137	74.1	74.3	6.3	6.3	2.3	- 2.3	1.3	1.4

Calm: Small or no wave; Moderate: Between calm and rough; Rough: White capped or rougher

NA: This monitoring location is not subject to tidal effect.

Water Quality Monitoring Results on 18 November 2022 during Ebb Tide

Monitoring Station	Weather	Tidal Condition	Sampling	Replicate	Water Te	mperature C)	р	Н	Salinit	y (ppt)		uctivity /cm)	DO Satur	ration (%)	Dissolved (mg		Turbidi	ty(NTU)	•	led Solids g/L)
	Condition	Tradi Corranion	Time	rtopiloato	Value	Average	Value	Average	Value	Average	Value	Average	Value	Average	Value	Average	Value	Average	Value	Average
TCW-WQM1	Cunni	Dough	07:44	1st	26.2	26.3	7.5	7.5	28.20	28.23	43700	43750	36.2	35.7	2.5	2.5	5.2	5.3	3.2	3.4
TCVV-VVQIVIT	Sunny	Rough	07.44	2nd	26.3	20.3	7.5	7.5	28.25	20.23	43800	43750	35.1	35.7	2.4	2.5	5.4	5.5	3.6	3.4
TOW WOMO	Cumanu	NA	00.40	1st	23.2	23.2	6.7	6.7	0.02	0.02	46	40	52.0	54.0	4.4	4.4	2.1	2.4	0.5	0.6
TCW-WQM2	Sunny	INA INA	08:49	2nd	23.1	23.2	6.7	0.7	0.02	0.02	46	46	51.5	51.8	4.4	4.4	2.0	2.1	0.6	0.6
TOM/ MOMO A	0	NIA	00:47	1st	23.4	00.4	6.8	0.0	0.04	0.04	93	00	59.4	50.4	5.1	F.4	2.1	0.0	0.5	0.0
TCW-WQM3A	Sunny	NA	09:17	2nd	23.4	23.4	6.8	6.8	0.04	0.04	93	93	58.7	59.1	5.0	5.1	2.3	2.2	0.6	0.6
TOWN INCOMA	0	NIA	00:40	1st	24.0	00.0	6.2	0.0	0.02	0.00	45	45	48.3	40.0	4.1	4.0	2.4	0.4	<0.5	0.5
TCW-WQM4	Sunny	NA	09:48	2nd	23.9	23.9	6.1	6.2	0.02	0.02	45	45	50.3	49.3	4.3	4.2	2.4	2.4	<0.5	<0.5
TOW WOMEN	0	NIA	40.04	1st	23.9	00.0	7.1	7.4	0.02	0.00	43	40	60.9	00.0	5.1	F.4	1.8	4.0	<0.5	٥٥
TCW-WQM5A	Sunny	NA	10:21	2nd	23.9	23.9	7.1	7.1	0.02	0.02	43	43	60.7	60.8	5.1	5.1	1.9	1.9	<0.5	<0.5
TOWN INCOME	0	NIA	00:04	1st	23.0	23.0	6.7	6.7	0.03	0.03	62	62	56.0	55.0	4.8	4.0	1.7	4.0	0.6	0.7
TCW-WQM6	Sunny	NA	08:21	2nd	23.0	23.0	6.6	0.7	0.03	0.03	62	62	55.2	55.6	4.7	4.8	1.5	1.6	0.8	0.7
TCW-WQM7	Commen	NIA	00.05	1st	23.1	23.1	7.9	7.9	0.08	0.08	169	168	69.4	69.6	5.9	0.0	2.8	2.8	3.4	2.2
1 CVV-VVQIVI7	Sunny	NA	08:05	2nd	23.1	23.1	7.9	7.9	0.08	0.08	166	100	69.7	09.0	6.0	6.0	2.8	Ζ.δ	3.1	3.3

Calm: Small or no wave; Moderate: Between calm and rough; Rough: White capped or rougher

NA: This monitoring location is not subject to tidal effect.

Water Quality Monitoring Results on 21 November 2022 during Ebb Tide

Monitoring Station	Weather	Tidal Condition	Sampling	Replicate	Water Te	mperature CC)	р	Н	Salinit	ty (ppt)	Condi (µS	uctivity /cm)	DO Satur	ation (%)	Dissolved (mg	d Oxygen g/L)	Turbidit	y(NTU)		ded Solids g/L)
	Condition		Time		Value	Average	Value	Average	Value	Average	Value	Average	Value	Average	Value	Average	Value	Average	Value	Average
TCW-WQM1	Clavidy	Davish	11:09	1st	25.7	25.7	7.4	7.3	23.09	23.09	36500	36500	51.4	51.3	3.7	3.7	3.0	3.1	2.1	2.3
TCVV-VVQIVIT	Cloudy	Rough	11.09	2nd	25.7	25.7	7.3	7.3	23.08	23.09	36500	30300	51.1	51.5	3.7	3.7	3.2	3.1	2.4	2.3
TOWNSMA	Oleverte	NIA	00.40	1st	23.6	00.0	6.4	0.4	0.02	0.00	43	40	46.6	47.0	4.0	4.4	2.9	0.0	0.6	0.7
TCW-WQM2	Cloudy	NA	09:49	2nd	23.6	23.6	6.4	6.4	0.02	0.02	43	43	47.8	47.2	4.1	4.1	2.9	2.9	0.7	0.7
TOW WOMON	01 1		20.04	1st	23.4	00.4	6.5	0.5	0.04	0.04	93		53.5	50.7	4.6	4.0	2.2	0.0	0.6	0.0
TCW-WQM3A	Cloudy	NA	09:24	2nd	23.4	23.4	6.5	6.5	0.04	0.04	92	93	53.8	53.7	4.6	4.6	2.3	2.3	0.6	0.6
TOWNORM	Oleverte	NIA	00.04	1st	23.6	00.7	5.7	5.7	0.02	0.00	44	44	42.5	40.0	3.6	0.0	2.4	0.5	<0.5	0.5
TCW-WQM4	Cloudy	NA	08:34	2nd	23.7	23.7	5.7	5.7	0.02	0.02	44	44	42.0	42.3	3.6	3.6	2.5	2.5	<0.5	<0.5
TOWN INCOMES	Oleverte	NIA	00.55	1st	23.1	00.4	6.5	0.5	0.02	0.00	44	44	65.2	05.0	5.6	5.7	1.5	4.5	<0.5	0.5
TCW-WQM5A	Cloudy	NA	08:55	2nd	23.1	23.1	6.5	6.5	0.02	0.02	44	44	66.3	65.8	5.7	5.7	1.4	1.5	<0.5	<0.5
TOWNOMO	Oleverte	NIA	40.05	1st	23.8	00.0	6.1	0.4	0.03	0.00	58	50	48.7	40.4	4.1	4.4	2.8	0.0	<0.5	0.5
TCW-WQM6	Cloudy	NA	10:35	2nd	23.8	23.8	6.1	6.1	0.03	0.03	58	- 58	47.5	48.1	4.0	4.1	3.1	3.0	<0.5	<0.5
TCW-WQM7	Cloudy	NIA	10:16	1st	25.2	25.2	8.3	0.2	0.06	0.06	122	121	72.4	72.5	6.0	6.0	3.0	2.0	1.2	1.2
1 CVV-VVQIVI7	Cloudy	NA	10:16	2nd	25.2	25.2	8.3	8.3	0.06	0.06	120	121	72.6	12.5	6.0	6.0	2.8	2.9	1.1	1.2

Calm: Small or no wave; Moderate: Between calm and rough; Rough: White capped or rougher

NA: This monitoring location is not subject to tidal effect.

Water Quality Monitoring Results on 23 November 2022 during Ebb Tide

Monitoring Station	Weather	Tidal Condition	Sampling	Replicate	Water Te	mperature °C)	р	Н	Salinit	y (ppt)	Condu (µS	uctivity /cm)	DO Satur	ration (%)	Dissolved (mg		Turbidi	ty(NTU)		ded Solids g/L)
ereg Gtation	Condition		Time	. rop.iodio	Value	Average	Value	Average	Value	Average	Value	Average	Value	Average	Value	Average	Value	Average	Value	Average
TCW-WQM1	Clavely	Davish	42.00	1st	25.5	25.5	7.6	7.6	28.58	28.58	44300	44300	36.6	36.5	2.6	2.6	6.7	6.8	3.0	2.9
1CW-WQM1	Cloudy	Rough	13:06	2nd	25.5	25.5	7.6	7.0	28.58	28.58	44300	44300	36.3	30.5	2.5	2.0	6.9	0.8	2.7	2.9
TOW WOMO	Olevek	NIA	44.50	1st	24.4	04.4	6.5	0.5	0.02	0.00	47	40	44.1	40.0	3.7	0.7	2.7	0.0	0.5	0.0
TCW-WQM2	Cloudy	NA	11:53	2nd	24.4	24.4	6.5	6.5	0.02	0.02	45	46	43.7	43.9	3.7	3.7	2.8	2.8	0.6	0.6
TOWNOMOA	Olevek	NIA	44.05	1st	24.4	04.4	6.8	0.0	0.04	0.04	84	0.5	51.6	50.0	4.3	4.4	1.6	4.7	0.6	0.7
TCW-WQM3A	Cloudy	NA	11:25	2nd	24.4	24.4	6.8	6.8	0.04	0.04	85	85	54.1	52.9	4.5	4.4	1.7	1.7	0.7	0.7
TOW WOMA	Olevek	NIA	40.04	1st	24.2	04.4	6.3	6.3	0.02	0.00	47	47	41.0	40.0	3.4	0.4	2.1	0.0	<0.5	0.5
TCW-WQM4	Cloudy	NA	10:31	2nd	24.0	24.1	6.3	6.3	0.02	0.02	46	47	40.8	40.9	3.4	3.4	2.5	2.3	<0.5	<0.5
TOWNSA	Olevek	NIA	40.54	1st	24.2	04.0	7.0	7.0	0.02	0.00	45	45	58.7	50.0	4.9	5.0	1.4	4.0	<0.5	0.5
TCW-WQM5A	Cloudy	NA	10:54	2nd	24.2	24.2	7.0	7.0	0.02	0.02	45	45	59.3	59.0	5.0	5.0	1.2	1.3	<0.5	<0.5
TOW WOM	Olevek	NIA	40.00	1st	24.4	04.4	6.3	0.0	0.03	0.00	60	00	47.0	40.0	3.9	0.0	2.6	2.6	<0.5	0.5
TCW-WQM6	Cloudy	NA	12:36	2nd	24.4	24.4	6.3	6.3	0.03	0.03	60	60	46.2	46.6	3.9	3.9	2.5	2.0	<0.5	<0.5
TCW-WQM7	Clavely	NA	12:22	1st	25.6	25.0	7.3	7.3	0.07	0.07	154	154	59.2	59.3	4.8	4.0	2.2	2.1	1.6	4.0
1CVV-VVQIVI7	Cloudy	INA	12:22	2nd	25.6	25.6	7.3	1.3	0.07	0.07	153	154	59.4	59.3	4.9	4.9	2.0	2.1	1.5	1.6

Calm: Small or no wave; Moderate: Between calm and rough; Rough: White capped or rougher

NA: This monitoring location is not subject to tidal effect.

Water Quality Monitoring Results on 25 November 2022 during Ebb Tide

Monitoring Station	Weather	Tidal Condition	Sampling	Replicate	Water Te	mperature °C)	р	Н	Salinit	y (ppt)		uctivity /cm)	DO Satur	ration (%)	Dissolved (mg		Turbidi	ty(NTU)		ded Solids ig/L)
	Condition		Time		Value	Average	Value	Average	Value	Average	Value	Average	Value	Average	Value	Average	Value	Average	Value	Average
TCW-WQM1	Clavely	Davish	12.00	1st	25.6	25.6	6.9	6.9	13.60	13.61	22600	22600	58.3	59.2	4.4	4.5	6.3	6.4	4.7	4.6
1CW-WQM1	Cloudy	Rough	13:06	2nd	25.6	25.6	6.9	6.9	13.61	13.01	22600	22000	60.0	59.2	4.5	4.5	6.5	0.4	4.5	4.6
TOW WOMO	Oleverk	NIA	44.40	1st	24.1	04.4	6.7	0.7	0.02	0.00	44	44	41.3	44.7	3.5	0.5	1.9	0.0	0.6	0.0
TCW-WQM2	Cloudy	NA	11:18	2nd	24.1	24.1	6.7	6.7	0.02	0.02	44	44	42.1	41.7	3.5	3.5	2.0	2.0	0.6	0.6
TOWNOMOA	Oleverh	NIA	10.50	1st	23.9	00.0	6.9	0.0	0.03	0.00	74	74	50.7	50.5	4.3	4.0	2.7	0.7	1.3	
TCW-WQM3A	Cloudy	NA	10:56	2nd	23.9	23.9	7.0	6.9	0.03	0.03	74	74	50.3	50.5	4.2	4.3	2.6	2.7	1.4	1.4
TOW WOMA	Oleverh	NIA	40.00	1st	23.9	00.0	6.6	0.0	0.02	0.00	48	40	40.7	40.0	3.4	0.5	3.0	0.4	<0.5	0.5
TCW-WQM4	Cloudy	NA	10:06	2nd	23.6	23.8	6.6	6.6	0.02	0.02	47	48	41.0	40.9	3.5	3.5	3.1	3.1	<0.5	<0.5
TOWNSA	Oleverk	NIA	10.05	1st	23.9	00.0	7.3	7.0	0.02	0.00	44	44	60.7	00.0	5.1	5.4	3.1	0.4	<0.5	0.5
TCW-WQM5A	Cloudy	NA	10:25	2nd	23.9	23.9	7.3	7.3	0.02	0.02	44	44	59.6	60.2	5.0	5.1	3.0	3.1	<0.5	<0.5
TOW WOM	Oleverk	NIA	40.40	1st	24.1	04.4	6.4	0.4	0.03	0.00	64	0.4	44.0	44.0	3.7	0.7	3.3	3.2	0.7	0.7
TCW-WQM6	Cloudy	NA	12:18	2nd	24.1	24.1	6.4	6.4	0.03	0.03	64	64	43.9	44.0	3.7	3.7	3.0	3.2	0.6	0.7
TCW-WQM7	Clavely	NA	44.47	1st	27.2	27.2	7.4	7.4	0.15	0.16	327	328	56.4	55.5	4.5	4.4	4.1	4.3	2.5	2.6
1CVV-VVQIVI7	Cloudy	INA	11:47	2nd	27.2	21.2	7.4	7.4	0.16	0.16	328	328	54.6	55.5	4.3	4.4	4.5	4.3	2.7	2.0

Calm: Small or no wave; Moderate: Between calm and rough; Rough: White capped or rougher

NA: This monitoring location is not subject to tidal effect.

Water Quality Monitoring Results on 28 November 2022 during Ebb Tide

Monitoring Station	Weather	Tidal Condition	Sampling	Replicate	Water Te	mperature °C)	р		Salinit	y (ppt)	Cond (µS	uctivity /cm)	DO Satur	ration (%)	Dissolved (mg	l Oxygen I/L)	Turbidi	ty(NTU)		ed Solids g/L)
line intering etailer	Condition		Time	ropiloato	Value	Average	Value	Average	Value	Average	Value	Average	Value	Average	Value	Average	Value	Average	Value	Average
TCW-WQM1	Cuppy	Dough	16:00	1st	26.9	26.9	6.9	6.9	9.20	9.19	15800	15750	49.3	49.6	3.7	3.8	13.7	13.7	7.6	7.5
1Cvv-vvQivi1	Sunny	Rough	16.00	2nd	26.9	20.9	6.9	0.9	9.17	9.19	15700	15750	49.9	49.0	3.8	3.0	13.7	13.7	7.3	<u>7.5</u>
TCW-WQM2	Common	NA	14:31	1st	25.2	25.2	6.8	6.8	0.02	0.02	40	40	58.3	58.1	4.8	4.8	2.7	2.7	0.7	0.8
TCVV-VVQIVIZ	Sunny	INA	14.51	2nd	25.2	25.2	6.8	0.0	0.02	0.02	40	40	57.9	30.1	4.8	4.0	2.6	2.1	0.8	0.0
TOW WOMAN	Common	NIA	44.00	1st	25.2	25.2	6.9	6.9	0.04	0.04	93	93	65.0	65.7	5.4	5.5	1.6	1.5	0.8	0.8
TCW-WQM3A	Sunny	NA	14:08	2nd	25.2	25.2	6.9	6.9	0.04	0.04	93	93	66.3	65.7	5.5	5.5	1.4	1.5	0.8	0.8
TCVA VACANA	Common	NA	12.00	1st	24.1	24.0	5.9	5.9	0.02	0.02	53	- 52	54.3	54.8	4.6	4.7	2.7	2.6	<0.5	<0.5
TCW-WQM4	Sunny	INA	13:00	2nd	24.0	24.0	5.9	5.9	0.02	0.02	51	52	55.2	54.8	4.7	4.7	2.5	2.0	<0.5	<0.5
TOWN MONATA	Common	NIA	42.20	1st	25.1	25.4	7.0	7.0	0.02	0.02	44	44	71.4	74.0	5.9	6.0	2.6	2.6	<0.5	.0.5
TCW-WQM5A	Sunny	NA	13:36	2nd	25.1	25.1	7.1	7.0	0.02	0.02	44	44	78.2	74.8	6.5	6.2	2.5	2.0	<0.5	<0.5
TOW WOME	0	NIA	45.44	1st	25.1	05.4	6.5	0.5	0.03	0.00	63	00	53.6	50.0	4.4	4.4	3.2	0.0	0.6	0.7
TCW-WQM6	Sunny	NA	15:11	2nd	25.1	25.1	6.5	6.5	0.03	0.03	63	63	53.0	53.3	4.4	4.4	3.1	3.2	0.7	0.7
TO 14/ 14/ 04/ 7	Commit	NIA	44.54	1st	26.9	26.9	7.7	7.7	0.15	0.15	322	322	66.3	66.0	5.3	5.0	4.5	4.4	4.3	4.0
TCW-WQM7	Sunny	NA	14:54	2nd	26.9	20.9	7.7	1.1	0.15	0.15	321	322	65.7	66.0	5.2	5.3	4.2	4.4	4.0	4.2

Calm: Small or no wave; Moderate: Between calm and rough; Rough: White capped or rougher

NA: This monitoring location is not subject to tidal effect.

Water Quality Monitoring Results on 30 November 2022 during Ebb Tide

Monitoring Station	Weather	Tidal Condition	Sampling	Replicate	Water Te	mperature C)		Н	Salinit	y (ppt)	Condi (µS	uctivity /cm)	DO Satur	ration (%)	Dissolved (mg	l Oxygen I/L)	Turbidi	ty(NTU)		ded Solids g/L)
January Graner	Condition	Tradi Condition	Time	rtopiloato	Value	Average	Value	Average	Value	Average	Value	Average	Value	Average	Value	Average	Value	Average	Value	Average
TC/A/ /A/CDA4	Common	Dough	07:24	1st	25.6	25.7	7.5	7.5	28.12	28.16	43700	43750	32.4	32.3	2.3	2.3	1.8	1.9	1.6	1.5
TCW-WQM1	Sunny	Rough	07:31	2nd	25.7	25.7	7.5	7.5	28.20	28.16	43800	43750	32.2	32.3	2.2	2.3	1.9	1.9	1.4	1.5
TOW WOM	Oleverte	NA	00.50	1st	23.4	00.4	6.8	0.0	0.02	0.00	41	44	44.8	40.0	3.8	0.7	3.1	0.0	0.7	0.7
TCW-WQM2	Cloudy	NA	08:50	2nd	23.4	23.4	6.8	6.8	0.02	0.02	41	41	41.5	43.2	3.5	3.7	3.3	3.2	0.6	0.7
TOWNS	0		22.24	1st	23.7	00.7	6.9	0.0	0.04	0.04	93	0.5	58.8	50.0	4.6	4.7	3.3	0.0	0.7	0.7
TCW-WQM3A	Cloudy	NA	09:21	2nd	23.7	23.7	6.9	6.9	0.04	0.04	97	95	58.4	58.6	4.7	4.7	3.3	3.3	0.6	0.7
TOW WOLL	0		00.54	1st	23.5	00.0	6.4	0.4	0.02	0.00	47	4-7	47.1	40.4	4.1		3.2	0.0	<0.5	0.5
TCW-WQM4	Cloudy	NA	09:54	2nd	23.7	23.6	6.4	6.4	0.02	0.02	47	47	45.0	46.1	4.0	4.1	3.2	3.2	<0.5	<0.5
TOWNSA	0		40.00	1st	23.7	00.7	7.1	7.1	0.02	0.00	47	4-7	64.2	00.4	5.4	5.4	2.4	0.0	<0.5	0.5
TCW-WQM5A	Cloudy	NA	10:22	2nd	23.7	23.7	7.1	7.1	0.02	0.02	46	47	56.5	60.4	4.8	5.1	2.1	2.3	<0.5	<0.5
TOW WOM	0	NA	00.04	1st	23.4	00.4	6.1	0.4	0.03	0.00	65	05	43.6	40.5	3.7	0.7	2.3	0.0	<0.5	0.5
TCW-WQM6	Sunny	NA	08:21	2nd	23.4	23.4	6.2	6.1	0.03	0.03	64	65	43.3	43.5	3.7	3.7	2.3	2.3	<0.5	<0.5
TOW WORK	Commis	NIA	00.22	1st	23.7	22.7	7.0	7.0	0.10	0.40	205	205	50.7	50.7	4.3	4.2	2.4	2.4	1.3	4.0
TCW-WQM7	Sunny	NA	08:33	2nd	23.8	23.7	7.1	7.0	0.10	0.10	204	205	50.7	50.7	4.3	4.3	2.3	2.4	1.2	1.3

Calm: Small or no wave; Moderate: Between calm and rough; Rough: White capped or rougher

NA: This monitoring location is not subject to tidal effect.

H5. Water Quality Monitoring Event and Action Plan

Table H5.1: Event and Action Plan for Construction Water Quality

Event			Action	
	ET	IEC	ER	Contractor
Action Level Exceedance for one sampling day	Inform IEC, Contractor and ER; Check monitoring data, all plant, equipment and Contractor's working methods; and Discuss remedial measures with IEC and Contractor and ER.	Discuss with ET, ER and Contractor on the implemented mitigation measures; Review proposals on remedial measures submitted by Contractor and advise the ER accordingly; and Review and advise the ET and ER on the effectiveness of the implemented mitigation measures.	Discuss with IEC, ET and Contractor on the implemented mitigation measures; Make agreement on the remedial measures to be implemented; Supervise the implementation of agreed remedial measures.	1. Identify source(s) of impact; 2. Inform the ER and confirm notification of the non-compliance in writing; 3. Rectify unacceptable practice; 4. Check all plant and equipment; 5. Consider changes of working methods; 6. Discuss with ER, ET and IEC and purpose remedial measures to IEC and ER; and 7. Implement the agreed mitigation measures.
Action Level Exceedance for more than one consecutive sampling days	 Repeat in-situ measurement on next day of exceedance to confirm findings; Inform IEC, contractor and ER; Check monitoring data, all plant, equipment and Contractor's working methods; Discuss remedial measures with IEC, contractor and ER Ensure remedial measures are implemented. 	Discuss with ET, Contractor and ER on the implemented mitigation measures; Review the proposed remedial measures submitted by Contractor and advise the ER accordingly; and Review and advise the ET and ER on the effectiveness of the implemented mitigation measures.	Discuss with ET, IEC and Contractor on the proposed mitigation measures; Make agreement on the remedial measures to be implemented; and Discuss with ET, IEC and Contractor on the effectiveness of the implemented remedial measures.	 Identify source(s) of impact; Inform the ER and confirm notification of the non-compliance in writing; Rectify unacceptable practice; Check all plant and equipment and consider changes of working methods; Discuss with ET, IEC and ER and submit proposal of remedial measures to ER and IEC within 3 working days of notification; and Implement the agreed mitigation measures.

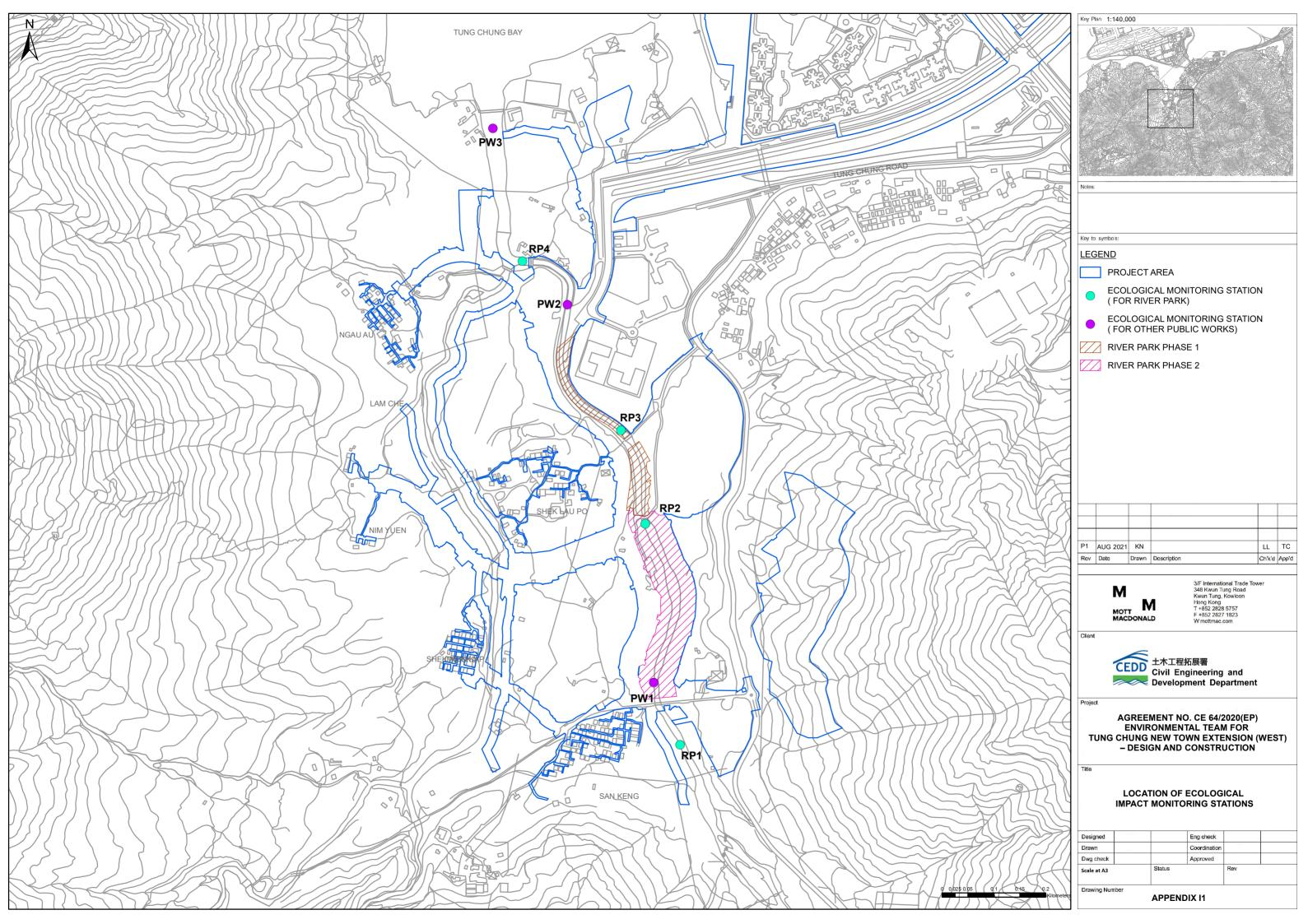
Event Action

	ET	IEC	ER	Contractor
Limit Level Exceedance for one sampling day	1. Repeat in-situ measurement on next day of exceedance to confirm findings; 2. Inform IEC, contractor and ER; 3. Rectify unacceptable practice; 4. Check monitoring data, all plant, equipment and Contractor's working methods; 5. Consider changes of working methods; 6. Discuss mitigation measures with IEC, ER and Contractor; and 7. Ensure the agreed remedial measures are implemented.	Discuss with ET, Contractor and ER on the implemented mitigation measures; Review the proposed remedial measures submitted by Contractor and advise the ER accordingly; and Review and advise the ET and ER on the effectiveness of the implemented mitigation measures.	Discuss with ET, IEC and Contractor on the implemented remedial measures; Request Contractor to critically review the working methods; Make agreement on the remedial measures to be implemented; and Discuss with ET, IEC and Contractor on the effectiveness of the implemented remedial measures.	 Identify source(s) of impact; Inform the ER and confirm notification of the non-compliance in writing; Rectify unacceptable practice; Check all plant and equipment and consider changes of working methods; Discuss with ET, IEC and ER and submit proposal of additional mitigation measures to ER and IEC within 3 working days of notification; and Implement the agreed remedial measures.
Limit Level Exceedance for more than one consecutive sampling days	1. Inform IEC, Contractor and ER; 2. Check monitoring data, all plant, equipment and Contractor's working methods; 3. Discuss mitigation measures with IEC, ER and Contractor; and 4. Ensure mitigation measures are implemented; and 5. Increase the monitoring frequency to daily until no exceedance of Limit Level for two consecutive days.	1. Discuss with ET, Contractor and ER on the implemented mitigation measures; 2. Review the proposed remedial measures submitted by Contractor and advise the ER accordingly; and 3. Review and advise the ET and ER on the effectiveness of the implemented mitigation measures.	 Discuss with ET, IEC and Contractor on the implemented remedial measures; Request Contractor to critically review the working methods; Make agreement on the remedial measures to be implemented; Discuss with ET and IEC on the effectiveness of the implemented mitigation measures; and Consider and instruct, if necessary, the Contractor to slow down or to stop all or part of the relevant site construction activities until no exceedance of Limit level. 	 Identify source(s) of impact; Inform the ER and confirm notification of the non-compliance in writing; Rectify unacceptable practice; Check all plant and equipment and consider changes of working methods; Discuss with ET, IEC and ER and submit proposal of additional mitigation measures to ER and IEC within 3 working days of notification; and Implement the agreed remedial measures. As directed by the ER, to slow down or stop all or part of the relevant site construction activities until no exceedance of Limit level.

I. Ecology

- **I1. Locations of Ecological Impact Monitoring Stations**
- 12. Ecologically-related Water Quality Monitoring Equipment Calibration Certificates
- **I3.** Representative Photos of Species Surveyed
- I4. Monthly Monitoring Data of Stream Fauna (Aquatic invertebrate) in the Reporting Period
- 15. Monthly Monitoring Data of Stream Fauna (Fish) in the Reporting Period
- I6. Event and Action Plan for Exceedance in Action and Limit Levels of Stream Fauna
- 17. Summary of Water Quality Data in the Reporting Period

I1. Location of Ecological Impact Monitoring Stations



I2. Ecologically-related Water Quality Monitoring Equipment Calibration Certificates



ALS Technichem (HK) Pty Ltd

11/F, Chung Shun Knitting Centre 1-3 Wing Yip Street, Kwai Chung N.T., Hong Kong T: +852 2610 1044 | F: +852 2610 2021

REPORT OF EQUIPMENT PERFORMANCE CHECK/CALIBRATION

CONTACT: THOMAS CHAN WORK ORDER: HK2237597

CLIENT: MOTT MACDONALD HONG KONG LIMITED

ADDRESS: 3/F, MANULIFE PLACE, SUB-BATCH: (

348 KWUN TONG ROAD, KWUN TONG, LABORATORY: HONG KONG

KOWLOON, HONG KONG

DATE RECEIVED: 22-Sep-2022

DATE OF ISSUE: 06-Oct-2022

SPECIFIC COMMENTS

Equipment information (Brand name, Model No., Serial No. and Equipment No.) is provided by client.

The performance of the equipment stated in this report is checked with independent reference material and results compared against a calibrated secondary source.

The "Tolerance Limit" quoted is the acceptance criteria applicable for similar equipment used by the laboratory or quoted from relevant international standards.

The "Next Calibration Date" is recommended according to best practice principle as practised by the laboratory or quoted from relevant international standards.

The validity of equipment/ meter performance only applies to the result(s) stated in the report.

Equipment Type: Multifunctional Meter Service Nature: Performance Check

Scope: Conductivity, Dissolved Oxygen, pH Value, Turbidity, Salinity and Temperature

Brand Name/ Model No.: [HORIBA]/ [U-53]

Serial No./ Equipment No.: [X42XKBNO/4BHN08KG]/ [N/A]

Date of Calibration: 03-October-2022

GENERAL COMMENTS

This report superseded any previous report(s) with same work order number.

Ms. Lin Wai Yu, Iris

Assistant Manager - Inorganics

This report may not be reproduced except with prior written approval from ALS Technichem (HK) Pty Ltd.

REPORT OF EQUIPMENT PERFORMANCE CHECK/CALIBRATION

WORK ORDER: HK2237597

SUB-BATCH: 0

DATE OF ISSUE: 06-Oct-2022

CLIENT: MOTT MACDONALD HONG KONG LIMITED

Equipment Type: Multifunctional Meter

Brand Name/ Model No.:

[HORIBA]/[U-53]

Serial No./ Equipment No.:

[X42XKBNO/4BHN08KG]/ [N/A]

Date of Calibration: 03-October-2022 Date of Next Calibration:

PARAMETERS:

Conductivity Method Ref: APHA (23rd edition), 2510B

Expected Reading (µS/cm)	Displayed Reading (μS/cm)	Tolerance (%)
6667	7170	+7.5
12890	14000	+8.6
58670	54300	-7.4
	Tolerance Limit (%)	±10.0

Dissolved Oxygen

Method Ref: APHA (23rd edition), 45000: G

Expected Reading (mg/L)	Displayed Reading (mg/L)	Tolerance (mg/L)
3.90	3.78	-0.12
6.19	6.18	-0.01
7.76	7.73	-0.03
	Tolerance Limit (mg/L)	±0.20

pH Value Method Ref: APHA (23rd edition), 4500H: B

Expected Reading (pH unit)	Displayed Reading (pH unit)	Tolerance (pH unit)
4.0	3.97	-0.03
7.0	6.97	-0.03
10.0	10.01	+0.01
	Tolerance Limit (pH unit)	±0.20

Remark: "Displayed Reading" presents the figures shown on item under calibration / checking regardless of equipment precision or significant figures.

Ms. Lin Wai Yu, Iris

03-January-2023

Assistant Manager - Inorganics

REPORT OF EQUIPMENT PERFORMANCE CHECK/CALIBRATION

WORK ORDER: HK2237597

SUB-BATCH: 0

DATE OF ISSUE: 06-Oct-2022

CLIENT: MOTT MACDONALD HONG KONG LIMITED

Equipment Type: Multifunctional Meter

Brand Name/ Model No.:

[HORIBA]/ [U-53]

Serial No./

[X42XKBNO/4BHN08KG]/ [N/A]

Equipment No.:

Date of Calibration: 03-October-2022 Date of Next Calibration: 03-January-2023

PARAMETERS:

Turbidity Method Ref: APHA (23rd edition), 2130B

Expected Reading (NTU)	Displayed Reading (NTU)	Tolerance (%)
0	0.41	
4	3.67	-8.3
40	41.9	+4.8
80	86.7	+8.4
400	391	-2.3
800	759	-5.1
	Tolerance Limit (%)	±10.0

Salinity Method Ref: APHA (23rd edition), 2520B

Expected Reading (ppt)	Displayed Reading (ppt)	Tolerance (%)
0	0.00	
10	9.35	-6.5
20	18.29	-8.6
30	27.46	-8.5
	Tolerance Limit (%)	±10.0

Remark: "Displayed Reading" presents the figures shown on item under calibration / checking regardless of equipment precision or significant figures.

Ms. Lin Wai Yu, Iris

Assistant Manager - Inorganics

REPORT OF EQUIPMENT PERFORMANCE CHECK/CALIBRATION

WORK ORDER: HK2237597

SUB-BATCH: 0

DATE OF ISSUE: 06-Oct-2022

CLIENT: MOTT MACDONALD HONG KONG LIMITED

Equipment Type: Multifunctional Meter

Brand Name/ Model No.:

[HORIBA]/[U-53]

Serial No./ Equipment No.:

[X42XKBNO/4BHN08KG]/ [N/A]

Date of Calibration: 03-October-2022 Date of Next Calibration: 03-January-2023

PARAMETERS:

Temperature Method Ref: Section 6 of International Accreditation New Zealand Technical

Guide No. 3 Second edition March 2008: Working Thermometer Calibration Procedure.

Expected Reading (°C)	Displayed Reading (°C)	Tolerance (°C)
13.5	14.63	+1.1
22.0	21.95	-0.1
40.0	40.12	+0.1
	Tolerance Limit (°C)	±2.0

Remark: "Displayed Reading" presents the figures shown on item under calibration / checking regardless of equipment precision or significant figures.

1013

Ms. Lin Wai Yu, Iris Assistant Manager - Inorganics

I 3.	Representative Photos of Species Surveyed



Ambassis sp.



Parazacco spilurus*



Zygonyx iris*



Euphaea decorata

I4. Monthly Monitoring Data of Stream Fauna (Aquatic invertebrate) in the Reporting Period

Relative abundance: +: Uncommon, ++: Common, +++: Abundant

Date	Date Sampling Point Method Scientific Name		Common Name	Chinese Name	Abundance	Relative Abundance	
Nov/22	RP1	Kick	Baetidae	Small Minnow Mayfly	四節蜉科	5	
Nov/22	RP1	Kick	Euphaea decorata	Black-banded Gossamerwing (Larva)	方帶溪蟌 (稚蟲)	1	
Nov/22	RP1	Kick	Hydropsychidae	Caddisfly	石蛾	4	
Nov/22	RP1	Observe	Rhagovelia sp.	Smaller Water Strider	水黽		++
Nov/22	RP1	Observe	Macrobrachium sp.	Freshwater Prawn	沼蝦屬		++
Nov/22	PW1	Kick	Baetidae	Small Minnow Mayfly	四節蜉科	3	
Nov/22	PW1	Kick	Euphaea decorata	Black-banded Gossamerwing (Larva)	方帶溪蟌 (稚蟲)	2	
Nov/22	PW1	Observe	Rhagovelia sp.	Smaller Water Strider	水黽		++
Nov/22	PW1	Kick	Hydropsychidae	Caddisfly	石蛾	2	
Nov/22	PW1	Kick	Macrobrachium sp.	Freshwater Prawn	沼蝦屬	1	
Nov/22	RP2	Kick	Baetidae	Small Minnow Mayfly	四節蜉科	15	
Nov/22	RP2	Kick	Rhyacophilidae	Caddisfly (Larva)	流石蛾	1	
Nov/22	RP2	Observe	Eriocheir japonica	Mitten Crab	日本絨螯蟹		+
Nov/22	RP2	Observe	Rhagovelia sp.	Smaller Water Strider	水黽		++
Nov/22	RP3	Kick	Trithemis sp.	Dropwings (Larva)	-	2	
Nov/22	RP3	Kick	Baetidae	Small Minnow Mayfly	四節蜉科	16	
Nov/22	RP3	Kick	Rhagovelia sp.	Smaller Water Strider	水黽	2	
Nov/22	RP3	Kick	Tarebia granifera	Freshwater Snail	斜粒粒蜷	1	
Nov/22	RP3	Kick	Physella acuta	European Physa	尖膀胱螺	10	
Nov/22	PW2	Kick	Baetidae	Small Minnow Mayfly	四節蜉科	10	
Nov/22	PW2	Kick	Unidentified crab larva	-	-	3	
Nov/22	PW2	Kick	Biomphalaria straminea	Freshwater Snail	藁桿雙臍螺	1	
Nov/22	PW2	Kick	Zygonyx iris*	Emerald Cascader (Larva)	彩虹蜻 (稚蟲)	1	
Nov/22	PW2	Observe	Zygonyx iris*	Emerald Cascader (Larva)	彩虹蜻 (稚蟲)		++
Nov/22	RP4	Kick	Unidentified crab larva	-	-	2	
Nov/22	RP4	Kick	Tarebia granifera	Freshwater Snail	斜粒粒蜷	1	
Nov/22	RP4	Observe	Rhagovelia sp.	Smaller Water Strider	水黽		+
Nov/22	PW3	Kick	Unidentified shrimp larva	-	-	3	

^{*} Zygonyx iris is considered as species of conservation importance (Fellowes, 2002)

I5. Monthly Monitoring Data of Stream Fauna (Fish) in the Reporting Period

Relative abundance: +: Uncommon, ++: Common, +++: Abundant

Date	Sampling Point	g Point Method Scientific Name Common Name		Common Name	Chinese Name	Abundance	Relative Abundance
Nov/22	RP1	Observe	Parazacco spilurus*	Predaceous Chub	異鱲		++
Nov/22	RP1	Observe	Acrossocheilus beijiangensis*	Beijiang Thick-lipped Barb	北江光唇魚		+
Nov/22	RP1	Observe	Rhinogobius duospilus	-	溪吻鰕虎魚		+
Nov/22	RP1	Observe	Liniparhomaloptera disparis	Broken-band Hillstream Loach	擬平鰍		++
Nov/22	RP1	Observe	Xiphophorus hellerii	Swordtail	劍尾魚		++
Nov/22	RP1	Observe	Xiphophorus variatus	Variable Platyfish	雜色劍尾魚		+
Nov/22	RP1	Observe	Pseudogastromyzon myersi	Sucker-belly Loach	麥氏擬腹吸鰍		+
Nov/22	PW1	Kick	Rhinogobius duospilus	-	溪吻鰕虎魚	1	
Nov/22	PW1	Observe	Rhinogobius duospilus	-	溪吻鰕虎魚		++
Nov/22	PW1	Observe	Xiphophorus hellerii	Swordtail	劍尾魚		+++
Nov/22	PW1	Cage	Xiphophorus hellerii	Swordtail	劍尾魚	12	
Nov/22	PW1	Observe	Xiphophorus variatus	Variable Platyfish	雜色劍尾魚		+++
Nov/22	PW1	Cage	Xiphophorus variatus	Variable Platyfish	雜色劍尾魚	3	
Nov/22	PW1	Observe	Acrossocheilus beijiangensis*	Beijiang Thick-lipped Barb	北江光唇魚		+++
Nov/22	PW1	Observe	Liniparhomaloptera disparis	Broken-band Hillstream Loach	擬平鰍		+++
Nov/22	PW1	Cage	Liniparhomaloptera disparis	Broken-band Hillstream Loach	擬平鰍	1	
Nov/22	PW1	Observe	Parazacco spilurus*	Predaceous Chub	異鱲		+++
Nov/22	RP2	Kick	Rhinogobius duospilus	-	溪吻鰕虎魚	2	
Nov/22	RP2	Observe	Parazacco spilurus*	Predaceous Chub	異鱲		+++
Nov/22	RP2	Cage	Parazacco spilurus*	Predaceous Chub	異鱲	2	
Nov/22	RP2	Observe	Acrossocheilus beijiangensis*	Beijiang Thick-lipped Barb	北江光唇魚		++
Nov/22	RP2	Observe	Xiphophorus hellerii	Swordtail	劍尾魚		++
Nov/22	RP2	Observe	Xiphophorus variatus	Variable Platyfish	雜色劍尾魚		++
Nov/22	RP3	Kick	Misgurnus anguillicaudatus	Pond Loach	泥鰍	1	
Nov/22	RP3	Kick	Xiphophorus hellerii	Swordtail	劍尾魚	1	
Nov/22	PW2	Kick	Xiphophorus variatus	Variable Platyfish	雜色劍尾魚	1	
Nov/22	RP4	Observe	Rhinogobius giurinus	Barcheek Goby	子陵吻鰕虎魚		++
Nov/22	RP4	Observe	Glossogobius giuris	Fork Tongue Goby	舌鰕虎魚		++
Nov/22	RP4	Observe	Xiphophorus hellerii	Swordtail	劍尾魚		++
Nov/22	RP4	Observe	Oryzias curvinotus*	Rice Fish	弓背青鱂		++
Nov/22	RP4	Observe	Ambassis sp.	Asiatic Glassfish	雙邊魚		++
Nov/22	RP4	Observe	Gerres oyena	Common Silverbiddy	奧奈銀鱸		+
Nov/22	RP4	Observe	Mugilidae	Mullet	鯔科		+++
Nov/22	PW3	Observe	Mugilidae	Mullet	鯔科		+++
Nov/22	PW3	Observe	Terapon jarbua	Jarbua Terapon	細鱗鯻		+++
Nov/22	PW3	Observe	Glossogobius giuris	Fork Tongue Goby	舌鰕虎魚		++
Nov/22	PW3	Observe	Gerres oyena	Common Silverbiddy	奧奈銀鱸		++
Nov/22	PW3	Observe	Pseudogobius javanicus	Javanese Fatnose Goby	爪哇擬鰕虎魚		+
Nov/22	PW3	Observe	Coptodon zillii	Redbelly Tilapia	齊氏非鯽		+
Nov/22	PW3	Observe	Oreochromis mossambicus	Mozambique Tilapia	莫桑比克非鯽		+
Nov/22	PW3	Observe	Periophthalmus modestus	Common Mudskipper	彈塗魚		+

^{*}Acrossocheilus beijiangensis and Oryzias curvinotus are considered as species of conservation importance (Fellowes, 2002); Parazacco spilurus is considered as species of conservation importance (Zheng & Wang, 1998)

I6. Event and Action Plan for Exceedance in Action and Limit Levels of Stream Fauna

Event	Action							
	ET	IEC	ER	Contractor				
Action Level Exceedance	 Check monitoring data and confirm findings; Investigate the cause of the reduction if it is related to construction works; Immediately inform IEC, Contractor and ER; Discuss mitigation measures with IEC, Contractor and ER; Ensure mitigation measures are implemented. 	 Check monitoring data, analysis and investigation by ET; Review the proposed mitigation measures submitted by Contractor and advise the ER accordingly; Review and advise the ET and ER on the effectiveness of the mitigation measures after implementation. 	 Check the monitoring results and findings from ET and IEC; Discuss with ET, IEC and Contractor on the proposed mitigation measures; Supervise the implementation of the mitigation measures; Discuss with ET, IEC and Contractor on the effectiveness of the implemented mitigation measures. 	 Identify source(s) of impact; Inform the ER and confirm notification of the non-compliance in writing; Discuss with ET, IEC and ER and submit proposal of mitigation measures to ER and IEC; Implement the agreed mitigation measures. Instigate remedial action to remove or reduce source of disturbance if the cause is identified as project related. 				
Limit Level Exceedance	 Check monitoring data and confirm findings; Investigate the cause of the reduction if it is related to construction works; Immediately inform IEC, Contractor and ER; Discuss additional mitigation measures with IEC, Contractor and ER; Ensure additional mitigation measures are implemented. 	 Check monitoring data, analysis and investigation by ET; Discuss with ET, Contractor and ER on the additional mitigation measures implemented; Review the proposed additional mitigation measures submitted by Contractor and advise the ER accordingly; Review and advise the ET and ER on the effectiveness of the additional mitigation measures implemented 	 Check the monitoring results and findings from ET and IEC; Discuss with ET, IEC and Contractor on the additional mitigation measures proposed; Supervise the implementation of the additional mitigation measures; Discuss with ET, IEC and Contractor on the effectiveness of the additional mitigation measures implemented. 	 Identify source(s) of impact; Inform the ER and confirm notification of the non-compliance in writing; Discuss with ET, IEC and ER and submit proposal of additional mitigation measures to ER and IEC; Implement the agreed additional mitigation measures. Instigate additional remedial action to remove or reduce source of disturbance if the cause is identified as project related. 				

I7. Summary of Water Quality Data in the Reporting Period

Tung Chung New Town Extension (West) Ecologically-related Water Quality Monitoring Results

Reporting Month: Nov-2022

ricporting infortan.	1404-2022														
Monitoring Station		R	P1	R	P2	R	P3	R	P4	PV	W1	P\	W2	P\	N3
Replicate	Unit	1	2	1	2	1	2	1	2	1	2	1	2	1	2
Sampling Time	-	13:40	13:40	10:45	10:45	11:20	11:20	09:58	09:58	14:15	14:15	11:50	11:50	09:15	09:15
Weather	-	Sunny													
Sampling Depth	m	0.2	0.2	0.2	0.2	0.1	0.1	0.3	0.3	0.2	0.2	0.1	0.1	0.4	0.4
Parameter															
рН		7.1	6.8	6.5	6.3	7.3	7.3	7.5	7.5	6.2	6.1	8.0	8.1	7.1	7.1
Salinity	ppt	0.02	0.02	0.04	0.04	0.04	0.04	0.08	0.08	0.03	0.03	0.05	0.05	23.86	23.77
Temperature	°C	24.4	24.5	23.9	23.9	25.4	25.4	25.9	25.9	24.4	24.4	27.2	27.2	25.3	25.2
Turbidity	NTU	2.2	2.3	1.6	1.7	1.9	2.0	5.6	5.9	1.7	1.8	3.1	3.0	5.9	6.0
DO	mg/L	7.9	8.3	8.4	8.3	8.2	8.1	7.6	7.7	7.1	6.8	8.2	8.1	7.2	7.2
DO Saturation	%	94.5	100.0	99.7	98.2	99.6	98.7	93.2	94.3	85.2	81.2	103.6	102.3	100.6	99.4
Suspended Solids	mg/L	0.6	0.7	0.7	0.8	<0.5	<0.5	4.2	2.1	0.9	0.9	3.2	2.3	9.9	8.0
Ammonia as N	mg/L	<0.01	<0.01	0.04	0.04	0.02	0.02	0.10	0.10	0.18	0.22	0.40	0.26	0.06	0.06
Total Kjeldahl Nitrogen as N	mg/L	0.06	<0.05	0.10	0.11	0.10	0.10	0.30	0.25	0.26	0.34	0.58	0.38	0.32	0.19
Total Phosphorus as P	mg/L	<0.01	<0.01	0.03	0.03	0.03	0.03	0.04	0.03	0.04	0.05	0.05	0.04	0.07	0.03
Escherichia coli	CFU/100mL	54	43	520	320	230	280	450	310	240	1300	390	320	740	140
Biochemical Oxygen Demand	mg/L	<1.0	<1.0	<1.0	<1.0	<1.0	<1.0	<1.0	<1.0	<1.0	<1.0	<1.0	<1.0	<1.0	<1.0
Chemical Oxygen Demand	mg/L	3	3	3	4	4	4	5	4	4	3	4	5	75	79
Oil & Grease	mg/L	<2	<2	<2	<2	<2	<2	<2	<2	<2	<2	<2	<2	<2	<2

J. Preserved/Transplanted Plant Species of Conservation Importance Monitoring

- J1. Plant Species of Conservation Importance Monitoring Under Contract 5
- J2. Plant Species of Conservation Importance Monitoring Under Contract 6

J1. Plant Species of Conservation Importance Monitoring Under Contract 5





U043





temporary protective fencing for U041, U042 & U043





Application of insecticide for U043

protective fence sealed by sand bag

CEDD Contract No. NL/2020/05 Tung Chung New Town Extension – Site Formation and Infrastructure Works at Ma Wan Chung

Tree Schedule for Survey of Plant Species of Conservation Importance

Tree No.	Species			Measurements			Amenity Value (High(H) /	Tree Condition (Good(G) / Average(A) / Poor(P))			Recommendation		
	Scientific Name	Chinese Name	Conservation Status	Height (m)	DBH (mm)	Crown Spread (m)	Medium (M) / Low(L)	Form	Health	Structure	(Retain / Transplant / Remove)	Findings	Remark
T8217	Canthium dicoccum	魚骨木	IUCN:VU	9	220	6	L	Р	A	P	Retain		No construction work nearby and fenced off by plastic barrier
T8231	Canthium dicoccum	魚骨木	IUCN:VU	7	190	6	L	Р	A	P	Retain	No Particular Observation	No construction work nearby and fenced off by plastic barrier
U041	Aquilaria sinensis	土沉香	RPPHK; Cap.586; IUCN:VU	10	318	4	М	A	P	A	Retain		Located closed to cut slope and fenced off by 2m high barrier
U042	Gmelina chinensis	石梓	RРРНК	6	150	2	М	Α	Р	A	Retain	No Particular Observation	Located closed to cut slope and fenced off by 2m high barrier
U043	Aquilaria sinensis	土沉香	RPPHK; Cap.586; IUCN:VU	9	310	4	М	Α	P	A	Retain	Termite track with live termites was found, application of insecticide is recommended and completed	Located closed to cut slope and fenced off by 2m high barrier

RPPHK - Species included in AFCD publication "Rare and Precious Plants of Hong Kong (2003)"
Cap.586 – Native plants listed in Protection of Endangered Species of Animals and Plants Ordinance, Cap. 586.

IUCN:VU – "Vulnerable" under IUCN Red List of Threatened Species

J2. Plant Species of Conservation Importance Monitoring Under Contract 6

Tung Chung New Town Extension – Site Formation and Infrastructure Works at Tung Chung Valley, Phase 1



Tung Chung New Town Extension – Site Formation and Infrastructure Works at Tung Chung Valley, Phase 1



CEDD Contract No. NL/2020/06

Tung Chung New Town Extension – Site Formation and Infrastructure Works at Tung Chung Valley, Phase 1



<u>Tree Schedule for Survey of Plant Species of Conservation Importance</u>

No.	Species			Measurements		Tree Condition (Good(G) / Average(A) / Poor(P))			Recommendation (Retain / Transplant /	Findings	Remark	
	Scientific Name	Chinese name	Conservation Status	DBH (mm)	Height (m)	Crown (m)	Form	Health	Structure	Remove)	3	
Site 1												
A8	Aquilaria sinensis	土沉香	RPPHK; Cap.586; IUCN:VU	110	5	4	Р	A	Р	Transplant	No Particular Observation	No construction work nearby and fenced off by plastic barrier
Site 3												
А9	Aquilaria sinensis	土沉香	RPPHK; Cap.586; IUCN:VU	190	7	3	Α	Α	А	Retain	No Particular Observation	In native woods, no construction works nearby
A10	Aquilaria sinensis	土沉香	RPPHK; Cap.586; IUCN:VU	280	12	6	Α	А	А	Retain	No Particular Observation	In native woods, no construction works nearby
A11	Aquilaria sinensis	土沉香	RPPHK; Cap.586; IUCN:VU	330	12	6	Α	А	A	Retain	No Particular Observation	In native woods, no construction works nearby
Site 4												
A12	Aquilaria sinensis	土沉香	RPPHK; Cap.586; IUCN:VU	100	5	3	Α	G	А	Transplant	No Particular Observation	No construction work nearby and fenced off by plastic barrier

*Note:

DBH refers to Trunk Diameter at Breast Height

The Tree preservation work commenced in Jul 2022

RPPHK - Species included in AFCD publication "Rare and Precious Plants of Hong Kong (2003)"

Cap.586 – Native plants listed in Protection of Endangered Species of Animals and Plants

Ordinance, Cap. 586.

IUCN:VU – "Vulnerable" under IUCN Red List of Threatened Species

K. Cumulative Statistics on Exceedances, Environmental Complaints, Notifications of Summons and Status of Prosecutions

Table K.1: Cumulative Statistics on Exceedances

Parameter	Exceedance Level	Total No. Recorded in this Reporting Period ¹	Total No. Recorded since Project Commencement
Air Quality (1-hour TSP)	Action	0	0
	Limit	0	0
Noise	Action	1	4
	Limit	0	0
Water Quality	Action	0	0
	Limit	0	0
Ecology	Action	0	0
	Limit	0	0

Remark: (1) Exceedances, which are not project related, are not shown in this table.

Table K.2: Cumulative Statistics on Complaints, Notifications of Summons and Successful Prosecutions

Contract No.	Reporting Period	Cumulative Statistics					
		Complaints	Notifications of Summons	Prosecutions			
Contract 5	This Reporting Period (1 – 30 Nov 2022)	0	0	0			
	Total No. Received since Project Commencement	4	0	0			
Contract 6	This Reporting Period (1 – 30 Nov 2022)	4	0	0			
	Total No. Received since Project Commencement	10	0	0			

L. Monitoring Schedule for the Next Reporting Period

Dec 2022 - Impact Monitoring Schedule for Tung Chung West

Sunday	Monday	Tuesday	Wednesday	Thursday	Friday	Saturday
				DM-5, DM-6 CA5, CA6, CA7, CA8, CA9	2 WQM (08:00)	3
4	5 WQM (11:00)	6	7 DM-5, DM-6 WQM (12:30)	8 CA5, CA6, CA7, CA8, CA9	9 WQM (13:30)	10
11	12 WQM (15:00)	DM-5, DM-6 CA5, CA6, CA7, CA8, CA9	14 WQM (07:30)	15 Ecological Monitoring	16 WQM (07:30)	17
18	DM-5, DM-6 WQM (09:30)	20 CA5, CA6, CA7, CA8, CA9	21 WQM (11:30)	22	23 WQM (13:00)	24 DM-5, DM-6
25	26	27	28 WQM (17:00)	29 CA5, CA6, CA7, CA8, CA9	DM-5, DM-6 WQM (07:30)	31
		Notes: Air Quality Monitoring Station: Noise Monitoring Station:	DM-6: Mok Ka CA5: Village House in CA6: Village House in CA7: YMCA of Hong I CA8: Caritas Charles	n Ma Wan Chung (G/F)		
		WQM - Water Quality Monitoring [1] Water quality monitoring [2] Tidal information refers [3] Indicated time is the state of the state o	ing events are scheduled for the			

