

Monthly EM&A Report (September 2023)

0185/21/ED/578 02

Sai O Trunk Sewer Sewage Pumping Station



Ref.: SHKSOSPSEM00_0_0096L.23

16 October 2023

By Fax (2827 0485)

Sun Hung Kai Properties Ltd. 42/F., Sun Hung Kai Centre 30 Harbour Road, Wan Chai, Hong Kong

Attention: Mr. Sunny Cheung

Dear Sir,

Re: Sai O Trunk Sewer Sewage Pumping Station

Environmental Permit No. EP-597/2021

Monthly EM&A Report (September 2023)

Reference is made to the Environmental Team's submission of the Monthly EM&A Report for September 2023 (ET's ref.:0185/21/ED/0578 02) certified by the ET Leader and provided to us via e-mail on 16 October 2023.

We are pleased to inform you that we have no further comments on the captioned submission. We write to verify the captioned submission in accordance with Condition 3.4 of EP-597/2021 and Section 12.4.1.1 of EM&A Manual for the captioned project.

Thank you very much for your attention and please feel free to contact the undersigned should you require further information.

Yours sincerely, For and on behalf of Ramboll Hong Kong Ltd.

9

Y H Hui Independent Environmental Checker

c.c.

AECOM Fugro Ms. Janice Tam / Mr. CK Man Mr. Calvin Leung (By Fax: 3894 5801) (By Fax: 2450 6138)

SGJV

Mr. Eddie Tse

(By Fax: 3894 5801)

Q:\Projects\SHKSOSPSEM00\02 Proj_Mgt\02 Corr\SHKSOSPSEM00_0_0096L.23.docx

Document Control

Document Information

Project Title	Sai O Trunk Sewer Sewage Pumping Station
Document Title	Monthly EM&A Report (September 2023)
Fugro Project No.	0185/21
Fugro Document No.	0185/21/ED/578 02
Issue Number	02

Client Information

Client	Light Time Investments Limited
Client Address	42/F, Sun Hung Kei Centre, 30 Harbour Road, Wan Chai, Hong Kong
Client Contact	Mr. Sunny Cheung

Environmental Team

Initials	Name	Role	Signature
MP	Calvin M.P. Leung	Environmental Team Leader	Cabin Lemy
СҮ	Cyrus C.Y. Lai	Senior Environmental Consultant	
CN	Calvin C.N. Poon	Environmental Consultant	J.



EXECUTIVE SUMMARY

- i. This Monthly Environmental Monitoring and Audit (EM&A) Report is prepared for Sai O Trunk Sewer Sewage Pumping Station. Light Time Investments Limited has appointed Fugro Technical Services Limited (FTS) to undertake the Environmental Team services for the project and implement the EM&A works.
- ii. This is the 20th Monthly EM&A Report for the Project which summaries findings of the EM&A programme during the reporting period from 1st September 2023 to 30th September 2023.

Breaches of Environmental Quality Performance Limits (Action & Limit levels)

- iii. One Action Level exceedance was recorded for air quality monitoring, and no Action and Limit Level exceedance was recorded for construction noise monitoring in the reporting month.
- iv. No corrective actions were required according to the Event-Action Plans.

Complaint Log

v. No complaints were received in the reporting period.

Notifications of any Summons and Successful Prosecutions

vi. No notifications of summons and prosecutions were received in the reporting period.

Reporting Change

vii. There were no reporting changes during the reporting month

Future Key Issues

viii. The main works will be anticipated in the next month are as follow:

ABWF Works

- Interior finish pump room
- Exterior and roof finish
- External works

E&M Works and OP

- CLP works transformer room
- E&M works pump room below and above ground



Contents

1.	INTRODUCTION	8
1.1	Background	8
1.2	Project Organization	9
1.3	Construction Programme and Activities	10
1.4	Works undertaken during the month	10
1.5	Status of Environmental Licences, Notification and Permits	11
2.	AIR QUALITY	12
2.1	Monitoring Requirement	12
2.2	Monitoring Equipment	12
2.3	Monitoring Parameters and Frequency	12
2.4	Monitoring Methodology	13
2.5	Maintenance and Calibration	14
2.6	Monitoring Locations	14
2.7	Monitoring Results	14
3.	NOISE	16
3.1	Monitoring Requirement	16
3.2	Monitoring Equipment	16
3.3	Monitoring Parameters and Frequency	16
3.4	Monitoring Methodology	17
3.5	Maintenance and Calibration	17
3.6	Monitoring Locations	18
3.7	Monitoring Results	18
3.8	Comparison of Noise Monitoring data with EIA Predictions	19
4.	SITE INSPECTION AND AUDIT	20
4.1	Site Inspection	20
4.2	Advice on the Solid and Liquid Waste Management Status	20
5.	NON-COMPLIANCE, COMPLAINTS, NOTIFICATIONS OF SUMMONS AND SUCCESSFUL PROSECUTIONS	21
5.1	Non-compliance (Exceedances of AL levels)	21
5.2	Complaints, Notification of Summons and Prosecution	21
6.	IMPLEMENTATION STATUS OF ENVIRONMENTAL MITIGATION MEASURE	22
6.1	Implementation Status	22
7.	FUTURE KEY ISSUES	23
7.1	Construction Programme for the Next Month	23
7.2	Key Issues for the Coming Month	23
7.3	Monitoring Schedules for the Next Month	23
0185/2	21/ED/578 02 02 Monthly EM&A Report (September 2023)	GRO

8.	CONCLUSION AND RECOMMENDATION	24
8.1	Conclusions	24
8.2	Comment and Recommendations	24



Tables

Table 1.1	Contact Information of Key Personnel
Table 1.2	Environmental Licenses, Notification and Permits Summary
Table 2.1	Air Quality Monitoring Equipment
Table 2.2	Monitoring Parameters and Frequencies of Noise Monitoring
Table 2.3	Air Quality Monitoring Locations
Table 2.4	Summary of Air Quality Monitoring Results
Table 3.1	Construction Noise Monitoring Equipment
Table 3.2	Monitoring Parameters and Frequencies of Noise Monitoring
Table 3.3	Construction Noise Monitoring Location
Table 3.4	Summary of Construction Noise Monitoring Results
Table 3.5	Comparison of Noise monitoring data with EIA predictions



Figures

Figure 1.1 Location of the proposed Sai O Trunk Sewer SPS

Figure 2.1 Air Quality Monitoring Location

Figure 3.1 Noise Monitoring Locations

Appendices

Appendix A
Appendix B
Appendix C
Appendix C
Appendix D
Appendix E
Appendix E
Appendix E
Appendix E
Appendix F
Appendix F
Appendix G
Action and Limit Level

Project Organization Chart
Construction Programme
Equipment Calibration Certificates
Environmental Monitoring Schedule
Air Quality & Construction Noise Monitoring Results
Appendix F
Action and Limit Level

Appendix G Action and Limit Level **Appendix H** Event and Action Plan

Appendix I Weather and Meteorological Conditions during Reporting Month

Appendix J Wind Data

Appendix K Summary of Site Environmental Audit in the Reporting Month

Appendix L Waste Flow Table

Appendix M Cumulative Statistics on Environmental Complaints, Notifications of Summons and Successful Prosecutions

Appendix N Implementation Status of Environment Mitigation Measures (Construction Phase)

Appendix O Outstanding Issues and Deficiencies



1. INTRODUCTION

1.1 Background

- 1.1.1 The proposed Sai O Trunk Sewer Sewage Pumping Station (Sai O Trunk Sewer SPS) is a part of Public Works Programme Item 4125DS Tolo Harbour Sewerage of Unsewered Areas, Stage II, is a core component of the proposed trunk sewerage system in Ma On Shan along Sai Sha Road. It is required to receive all sewage flows along Sai Sha Road from Kei Ling Ha Lo Wai to Cheung Muk Tau and the adjacent residential development, health care institution and education institutions, and then convey the sewage to Sha Tin Sewage Treatment Works.
- 1.1.2 Based on the latest design, the installed capacity per day of the proposed Sai O Trunk Sewer SPS is about 20,600m³ for coping with the sewerage needs of both existing and future developments. Location of the proposed Sai O Trunk Sewer SPS is shown in **Figure 1.1**.
- 1.1.3 The proposed Sai O Trunk Sewer SPS include the following main components:
 - Loading/unloading bay
 - Inlet chamber
 - Coarse screen channel
 - Distribution chamber
 - Wet wells
 - Valve chamber
 - Emergency storage tank
 - Deodorizing unit
 - Switch room
 - Transformer room
- 1.1.4 The Project is a designated project under Schedule 2 of the Environmental Impact Assessment Ordinance (EIAO) (Cap. 499) for which Environmental Impact Assessment (EIA) report and Environmental Monitoring and Audit (EM&A) Manual was approved by EPD (Register No.: AEIAR-230/2021) on 4 June 2021. The Environmental Permit (EP) (EP No. EP-597/2021) was issued by EPD on 28 September 2021.
- 1.1.5 Fugro Technical Services Limited (FTS) has been appointed as the Environmental Team (ET) by Light Time Investments Limited to undertake the Environmental Team services for the Project and implement the EM&A works under Sai O Trunk Sewer Sewage Pumping Station (hereinafter referred as "the Project").



1.1.6 This is the 20th Monthly EM&A report to document the findings of site inspection activities and EM&A programme for this project from 1st September 2023 to 30th September 2023 (reporting period) and is submitted to fulfil Condition 3.4 of the EP and Section 12.4 of the EM&A Manual. According to Condition 4 of the EP, electronic reporting is provided on the internet website to facilitate public inspection of the report.

1.2 Project Organization

1.2.1 The Project Organization structure is shown in **Appendix A**. The key personnel contact names and numbers are summarized in **Table 1.1**.

Table 1.1 – Contact Information of Key Personnel

Party	Position	Name	Telephone
Project Proponent (PP) (Light Time Investments Ltd.)	Senior Project Manager	Mr. Sunny Cheung	3894 5934
Engineer's Representative (ER) (AECOM Asia Co. Ltd.)	Senior Resident Engineer	Mr. C.K. Man	3894 5919
Independent Environmental Checker (IEC) (Ramboll Hong Kong Ltd.)	Independent Environmental Checker	Mr. Y.H. Hui	3465 2888
Contractor (Sanfield-Gammon Construction JV Company Ltd.)	Environmental Officer	Ms. Carrie Kwan	3894 5816
Environmental Team (ET) (Fugro Technical Services Ltd.)	Environmental Team Leader (ETL)	Mr. Calvin Leung	3565 4441



1.3 Construction Programme and Activities

1.3.1 The construction programme of this project is shown in **Appendix B**.

1.4 Works undertaken during the month

1.4.1 Major construction activities were undertaken in the reporting month were:

Pump Room - Structure - Wall and Column Above Ground

- Rebar
- Internal formwork and column formwork
- Concreting
- Remove formwork and trin CJ

<u>Pump Room – Structure – Roof Slab</u>

- Soffit and external formwork
- Rebar
- Concreting

ABWF Works

- Interior finish pump room
- Exterior finish
- Roof finish

E&M Works and OP

• CLP works – transformer room



1.5 Status of Environmental Licences, Notification and Permits

1.5.1 A summary of the relevant permits, licenses and/or notifications on environmental protection for this project is presented in **Table 1.2**.

Table 1.2 – Environmental Licenses, Notification and Permits Summary

Permit/ Notification/ License	Reference No	Valid From	Valid Till
Environmental Permit	EP-597/2021	28-Sep-2021	NA
Notification of Construction Works under APCO	494463	18-Apr-2018	31-Dec-2024
Billing Account under Construction Waste Disposal Charging Scheme	7031695	28-Aug-2018	NA
Effluent Discharge License under WPCO	WT00040139-2021	11-Mar-2022	31-Mar-2027
Chemical Waste Producer Registration	8334-741-S4115-01	14-Aug-2018	NA
Construction Noise Permit	GW-RN0867-23	14-Aug-2023	13-Dec-2023

Notes:

NA = Not Applicable



2. AIR QUALITY

2.1 Monitoring Requirement

2.1.1 In accordance with the EM&A Manual, 1-hour Total Suspended Particulates (TSP) levels should be measured at the designated air quality monitoring station to ensure that any deteriorating air quality could be readily detected and timely action shall be undertaken to rectify such situation. Impact 1-hour TSP monitoring was conducted for at least three times every 6 days when the highest dust impact occurs.

2.2 Monitoring Equipment

- 2.2.1 1-hour TSP air quality monitoring was performed using High Volume Sampler (HVS) deployed at the designated monitoring station. The HVS shall meet all the requirements of the EM&A Manual.
- 2.2.2 Wind data monitoring equipment is provided at the conspicuous locations for logging wind speed and wind direction near to the air quality monitoring location. The equipment installation location is agreed with the ER and the IEC.
- 2.2.3 The model of the air quality monitoring equipment used is summarized in **Table 2.1**.

Table 2.1 – Air Quality Monitoring Equipment

Item	Brand	Model	Equipment	Serial No.
		TE-5170 (TSP)	High Volume Sampler	HVS-05
		TE-300-310X	-Mass Flow Controller	3088
1	Tisch	TE-5005X	-Blower Motor Assembly	2083
		TE-5007X	-Mechanical Timer	5159
		TE-5009X	-Continuous Flow Recorder	5483
2	Global Water	GL500-7-2	Wind Station	WS-03
3	Tisch	TE-5025A	Calibration Kit	2456

2.3 Monitoring Parameters and Frequency

2.3.1 The parameters and frequencies of impact noise monitoring is summarized in **Table 2.2**.

Table 2.2 – Monitoring Parameters and Frequencies of Air Quality Monitoring

Parameter	Frequency
1-hour TSP	At least three times every 6 days when the highest dust impact occurs



2.4 Monitoring Methodology

HVS Installation

- 2.4.1 The following guidelines were adopted during the installation of HVS:
 - i. A horizontal platform with appropriate support to secure the samplers against gusty wind shall be provided;
 - ii. Two samplers shall be placed less than 2 meters apart;
 - iii. The distance between the sampler and an obstacle, such as buildings, must be at least twice the height that the obstacle protrudes above the sampler;
 - iv. A minimum of 2 metres of separation from walls, parapets and penthouses is required for rooftop samplers;
 - v. A minimum of 2 metres of separation from any supporting structure, measured horizontally is required;
 - vi. No furnace or incinerator flue is nearby;
 - vii. Airflow around the sampler is unrestricted;
 - viii. The sampler is more than 20 metres from the dripline;
 - ix. Any wire fence and gate, to protect the sampler, shall not cause any obstruction during monitoring;
 - x. Permission must be obtained to set up the samplers and to obtain access to the monitoring stations; and
 - xi. A secured supply of electricity is needed to operate the samplers.

Operating / Analytical Procedures

- 2.4.2 Prior to the commencement of the dust sampling, the flow rate of the HVS shall be properly set. The flow rate shall be indicated on the flow rate chart. The power supply should be checked to ensure the proper functioning of the sampler. The sampler is recommended to be operated for 5 minutes to establish thermal equilibrium before placing any filter media at the designated air monitoring station.
- 2.4.1 The filter holding frame should be removed by loosening the four nuts and placing carefully a weighted and conditioned filter at the centre with the stamped number upwards on a supporting screen.
- 2.4.2 The filter should be aligned on the screen so that the gasket formed an airtight seal on the outer edges of the filter. The filter holding frame should be tightened to the filter holder with swing bolts. The applied pressure should be sufficient to avoid air leakage at the edges.



- 2.4.3 A programmed timer should be used to control the duration of operation. Information should be recorded on the record sheet, which included the starting time, the weather condition and the filter number.
- 2.4.4 After sampling process is finished, the filter should be removed and sent to the laboratory for weighting. The elapsed time should also be recorded.
- 2.4.5 All filter papers should be equilibrated in a conditioning environment for 24 hours before weighting. The conditioning environment temperature should be between 25°C and 30°C and not vary by more than ± 3 °C; the relative humidity (RH) should be <50% and not vary by more than ± 5 %. A convenient working RH is 40%.

2.5 Maintenance and Calibration

- 2.5.1 The high-volume motors and their accessories should be properly maintained, including routine motor brushes replacement and electrical wiring checking, to ensure that the equipment and a continuous power supply were in good working condition.
- 2.5.2 Initial calibration of dust monitoring equipment shall be conducted upon installation and thereafter at bimonthly intervals. The transfer standard shall be traceable to the internationally recognized primary standard and be calibrated annually. The calibration certificate for the HVS is provided in **Appendix C**.

2.6 Monitoring Locations

- 2.6.1 In accordance with the EM&A Manual, air quality monitoring should be carried out at a designated monitoring location.
- 2.6.2 As limitation of stable electricity supply & safety concern could not be obtained from the designated dust monitoring location, an alternative monitoring location (CA_M1(a)) was proposed to measure 1-hour TSP levels in accordance with EP Condition 3.1 & Section 2.2.1.20 of the EM&A manual. The alternative monitoring location (CA_M1(a)) was approved by EPD on 15 December 2021.
- 2.6.3 The air quality monitoring location summarised in **Table 2.3** and shown in **Figure 2.1**.

Table 2.3 – Air Quality Monitoring Locations

Monitoring Location ID	Location
CA_M1(a)	Construction Site Boundary near Hong Kong Baptist Theological Seminary (HKBTS) Staff & Students Quarters

2.7 Monitoring Results

- 2.7.1 The schedule of air quality monitoring in reporting month is provided in **Appendix D**.
- 2.7.2 The monitoring data of 1-hr TSP are summarized in **Table 2.4**. The Detailed air quality monitoring results & graphs are presented in **Appendix E** & **Appendix F** respectively.



Table 2.4 – Summary of Air Quality Monitoring Results

Monitoring Station	Average (μg/m³)	Range (μg/ m³)	Action Level (μg/ m³)	Limit Level (μg/ m³)
1-hour TSP				
CA_M1(a)	170.3	94.3 – 462.0	339	500

- 2.7.3 No Limit level exceedance was recorded in the reporting month.
- 2.7.4 One Action level exceedance was recorded for 1-hr TSP at CA_M1(a) (on the 14th September 2023).
- 2.7.5 Based on the information from the Contractor, no dusty activities were held during the measurement due to adverse weather condition. ET also observed no construction activities were operated during the measurement. However, non-project related vehicles were observed along Nin Ming Road which may generate dust when passing through the air quality monitoring station. Thus, it is considered that this exceedance was not project related. No exceedance was recorded in consecutive monitoring conducted on 14th September 2023 in the same day. Contractor was reminded to take mitigation measures of air quality while construction work is in progress as recommended in approved EIA Report.
- 2.7.6 No effect that arose from the other special phenomena and work progress of the concerned site was noted during the current monitoring month.
- 2.7.7 The Action and Limit Levels for impact air quality monitoring have been set and are presented in **Appendix G**.
- 2.7.8 The Event and Action Plan for Air Quality is given in **Appendix H**.
- 2.7.9 The weather conditions during the monitoring are provided in **Appendix I**.
- 2.7.10 The wind data obtained from the on-site wind station during the reporting period is provided in **Appendix J**.



3. NOISE

3.1 Monitoring Requirement

3.1.1 In accordance with the EM&A Manual, Leq (30min) monitoring is conducted at least once a week when there are Project-related construction activities being undertaken within a radius of 300 m from the monitoring stations. The monitoring is conducted during the construction phase between 0700 and 1900 on normal weekdays at the designated monitoring locations.

3.2 Monitoring Equipment

- 3.2.1 As referred to the requirements of the Technical Memorandum (TM) issued under the NCO, the sound level meters in compliance with the International Electro technical Commission Publications 651: 1979 (Type 1) and 804: 1985 (Type 1) specifications should be used for carrying out the noise monitoring. Immediately prior to and following each noise measurement, the accuracy of the sound level meter should be checked using an acoustic calibrator generating a known sound pressure level at a known frequency. The measurements may be accepted as valid only if the difference between calibration levels obtained before and after the noise measurement is less than 1.0 dB (94 dB ± 0.1 dB).
- 3.2.2 The model of the noise monitoring equipment used is summarized in **Table 3.1**.

Table 3.1 – Construction Noise Monitoring Equipment

Item	Brand	Model	Equipment	Serial No.	
1	Casella	CEL-63X Series	Integrating Sound Level Meter	1488291	
2	Casella	CEL-63X Series		0873599	
3	Casella		Calibrator	4358250	
4	Casella	CEL-120/1		2092809	
5	Casella			2525896	
6	Smart Sensor	AR816	Anemometer	AM-001	

3.3 Monitoring Parameters and Frequency

3.3.1 The parameters and frequencies of impact noise monitoring is summarized in **Table 3.2**.

Table 3.2 – Monitoring Parameters and Frequencies of Noise Monitoring

Parameter	Frequency
LAeq (30 min) (L10 and L90 will be recorded for reference)	At each station at 0700-1900 hours on normal weekdays at a frequency of once a week when construction activities are underway



3.4 Monitoring Methodology

- 3.4.1 Noise measurement should be conducted as the following procedures:
 - The monitoring station will set at a point 1m from the exterior of the sensitive receivers building façade and set at a position 1.2m above the ground. (In case façade measurement is not feasible on-site, a free field correction of +3dB(A) will be applied.)
 - The battery condition was checked to ensure good functioning of the meter.
 - Parameters such as frequency weighting, the time weighting and the measurement time will set as follows:

frequency weighting: A

time weighting: Fast

measurement time: 30 minutes

- Prior to and after noise measurement, the meter shall be calibrated using the calibrator for 94.0 dB at 1000 Hz. If the difference in the calibration level before and after measurement is more than 1.0 dB, the measurement will be considered invalid and repeat of noise measurement is required after re-calibration or repair of the equipment.
- Noise measurement should be paused during periods of high intrusive noise if possible and observation shall be recorded when intrusive noise is not avoided.
- Noise measurements shall not be made in fog, rain, wind with a steady speed exceeding 5 m/s or wind with gusts exceeding 10 m/s. The wind speed shall be checked with a portable wind speed meter capable of measuring the wind speed in m/s. Calibration certificate of the anemometer is provided in **Appendix C**.

3.5 Maintenance and Calibration

- 3.5.1 Maintenance and calibration procedures should also be carried out, including:
 - The microphone head of the sound level meter and calibrator should be cleaned with a soft cloth at quarterly intervals.
 - The sound level meter and calibrator should be calibrated annually by a HOKLAS laboratory.
 - Relevant calibration certificates are provided in Appendix C.



3.6 Monitoring Locations

- 3.6.1 In accordance with the EM&A Manual, noise monitoring should be carried out at 2 designated monitoring locations.
- 3.6.2 The noise monitoring locations are summarised in **Table 3.3** and shown in **Figure 3.1**.

Table 3.3 – Construction Noise Monitoring Location

Monitoring Location ID	Location	Measurements
CN_M1	In front of the HKBTS Staff & Students Quarters	Free Field
CN_M2	In front of the HKBTS Administration and Education Block	Façade

Note: Correction of +3 dB(A) shall be made to the free field measurements.

3.7 Monitoring Results

- 3.7.1 The schedule of noise monitoring in reporting month is provided in **Appendix D**.
- 3.7.2 The noise monitoring data are summarized in **Table 3.4**. The Detailed noise monitoring results & graphs are presented in **Appendix E** & **Appendix F** respectively.

Table 3.4 – Summary of Construction Noise Monitoring Results

Frequency	- I Incation	Corrected L _{Aeq}		Action Level	Limit Level	
and Period		Range (dB(A))	Average (dB(A))			
0700-1900 hours in	CN_M1	59.2 – 62.2	61.0	When one documented	70dB(A) during normal teaching period and	
normal weekdays LAeq (30min)	CN_M2	53.7 – 59.7	57.8	complaint is received	examination periods 65 dB(A) during	

Remark:

- 1. CN_M1: Free-field measurement (+3 dB(A) correction has been applied).
- 3.7.3 No Action / Limit Level exceedance of location CN_M1 & CN_M2 was recorded for construction noise in the reporting month.
- 3.7.4 Construction Noise and Road traffic noise along Ning Ming Road was observed at CN_M1 & CN_M2 during the monitoring month. No effect that arose from the other special phenomena was noted during the current monitoring month.
- 3.7.5 The Action and Limit Levels for Construction Noise have been set and are presented in **Appendix G**.
- 3.7.6 The Event and Action Plan for Construction Noise is given in **Appendix H**.
- 3.7.7 No raining and wind with speed over 5 m/s was observed during noise monitoring according to the onsite observation. The weather conditions during the monitoring month are provided in **Appendix I**.



3.8 Comparison of Noise Monitoring data with EIA Predictions

3.8.1 The noise monitoring data was compared with the EIA predictions as summarized in **Table 3.5**.

Table 3.5 – Comparison of Noise monitoring data with EIA predictions

Monitoring Station	EIA ID	Maximum Predicted Mitigated Construction Noise Level L _{eq} (30min) dB(A)	Maximum Construction Noise Level in September 2023 L _{eq} (30min) dB(A)
CN_M1	N1b	72	62.2
CN_M2	N2	66	59.7

Notes:

Predicted Construction Noise Levels extracted from Table 4.8 of EIA Report, AEIAR-230/2021

3.8.2 The construction noise monitoring results at CN_M1 and CN_M2 were below the Maximum Predicted mitigated Construction Noise Level in the approved Environmental Impact Assessment (EIA) Report (Register No.: AEIAR-230/2021).



4. SITE INSPECTION AND AUDIT

4.1 Site Inspection

- 4.1.1 Site audits were carried out by ET on weekly basis to monitor the implementation of proper environmental management practices and mitigation measures in the Project site.
- 4.1.2 In the reporting month, 4 site inspections were carried out on 4, 11, 18 and 25 September 2023.
- 4.1.3 No outstanding issues were reported during the reporting month. The Site Environmental Audit are summarized in **Appendix K**.

4.2 Advice on the Solid and Liquid Waste Management Status

- 4.2.1 The Contractor registered as a chemical waste producer for the Contract. Sufficient numbers of receptacles were available for general refuse collection and sorting.
- 4.2.2 The monthly summary of waste flow table is detailed in **Appendix L**.
- 4.2.3 If off-site disposal is required, the excavated marine mud from the land-based works shall be disposed of at the designated disposal sites within Hong Kong as allocated by the Marine Fill Committee or other locations as agreed by the Director. The Contractor shall ensure no spilling and overflowing of materials during loading / unloading / transportation is allowed.
- 4.2.4 The Contractor was reminded that chemical waste should be properly treated and stored temporarily in designated chemical waste storage area on site in accordance with the Code of Practice on the Packing, Labelling and Storage of Chemical Waste.



5. NON-COMPLIANCE, COMPLAINTS, NOTIFICATIONS OF SUMMONS AND SUCCESSFUL PROSECUTIONS

- 5.1 Non-compliance (Exceedances of Action & Limit levels)
- 5.1.1 No Limit Level exceedance was recorded for 1-hr TSP level at CA_M1(a) in the reporting month.
- 5.1.2 One Action Level exceedance (on the 14th September 2023) was recorded for 1-hr TSP level at CA_M1(a) in the reporting month.
- 5.1.3 The investigation was conducted on 14th September 2023 according to the Event-Action Plans. The Action Level exceedance was considered as non-project related. No exceedance was recorded in the consecutive monitoring conducted on 14th September 2023.
- 5.1.4 No Action / Limit Level exceedance was recorded for construction noise at CN_M1 & CN_M2 in the reporting month.
- 5.2 Complaints, Notification of Summons and Prosecution
- 5.2.1 No environmental complaint, notification of summons and successful prosecution were received in the reporting month.
- 5.2.2 Cumulative complaint log, summaries of complaints, notification of summons and successful prosecutions are presented in **Appendix M**.
- 5.2.3 No corrective actions were required.



6. IMPLEMENTATION STATUS OF ENVIRONMENTAL MITIGATION MEASURE

6.1 Implementation Status

The Contractor had implemented environmental mitigation measures and requirements as stated in the EIA Report, the EP and EM&A Manual. **Appendix N** summarized the Implementation Status of Environment Mitigation Measures.



7. FUTURE KEY ISSUES

7.1 Construction Programme for the Next Month

ABWF Works

- Interior finish pump room
- Exterior and roof finish
- External works

E&M Works and OP

- CLP works transformer room
- E&M works pump room below and above ground

7.2 Key Issues for the Coming Month

7.2.1 Potential environmental impacts arising from the above construction activities are mainly associated with construction dust, construction noise, waste management, and landscape and visual impact issues.

7.3 Monitoring Schedules for the Next Month

7.3.1 The tentative schedule for environmental monitoring in the coming month is provided in **Appendix D**.



8. CONCLUSION AND RECOMMENDATION

8.1 Conclusions

- 8.1.1 1-hour TSP impact monitoring was carried out in the reporting month. No Limit Level exceedance was recorded in the reporting month. One Action Level exceedance was recorded for 1-hr TSP at CA M1(a) on 14th September 2023.
- 8.1.2 Based on the information from the Contractor, no dusty activities were held during the measurement due to adverse weather condition. ET also observed no construction activities were operated during the measurement. However, non-project related vehicles were observed along Nin Ming Road which may generate dust when passing through the air quality monitoring station. Thus, it is considered that this exceedance was not project related. No exceedance was recorded in consecutive monitoring conducted on 14th September 2023 in the same day. Contractor was reminded to take mitigation measures of air quality while construction work is in progress as recommended in approved EIA Report.
- 8.1.3 Construction noise monitoring was carried out in the reporting month. No Action / Limit Level exceedance at CN_M1 & CN_M2 was recorded during the period.
- 8.1.4 Four environmental site inspections were carried out in the reporting month. Recommendations on mitigation measures for Permit/ Licenses were given to the Contractor for remediating the deficiencies identified during the site inspections.
- 8.1.5 Two landscape and visual site audits were carried out in the reporting month. Recommendations on mitigation measures for Permit/ Licenses were given to the Contractor for remediating the deficiencies identified during the site inspections.
- 8.1.6 Referring to the Contractor's information, no environmental complaint, notification of summons and successful prosecution was received in the reporting month.

8.2 Comment and Recommendations

- 8.2.1 The recommended environmental mitigation measures, as proposed in the EIA report and EM&A Manual shall be effectively implemented to minimize the potential environmental impacts from the Project. The EM&A programme would effectively monitor the environmental impacts generated from the construction activities and ensure the proper implementation of mitigation measures.
- 8.2.2 According to the environmental site inspections performed in the reporting month, the following recommendations were provided:

Air Quality Impact

No specific observation was identified in the reporting month.

Construction Noise Impact

No specific observation was identified in the reporting month.

Water Quality Impact

• No specific observation was identified in the reporting month.



Chemical Waste and Waste Management

• No specific observation was identified in the reporting month.

Landscape and Visual Impact

• No specific observation was identified in the reporting month.

Permit/ Licenses

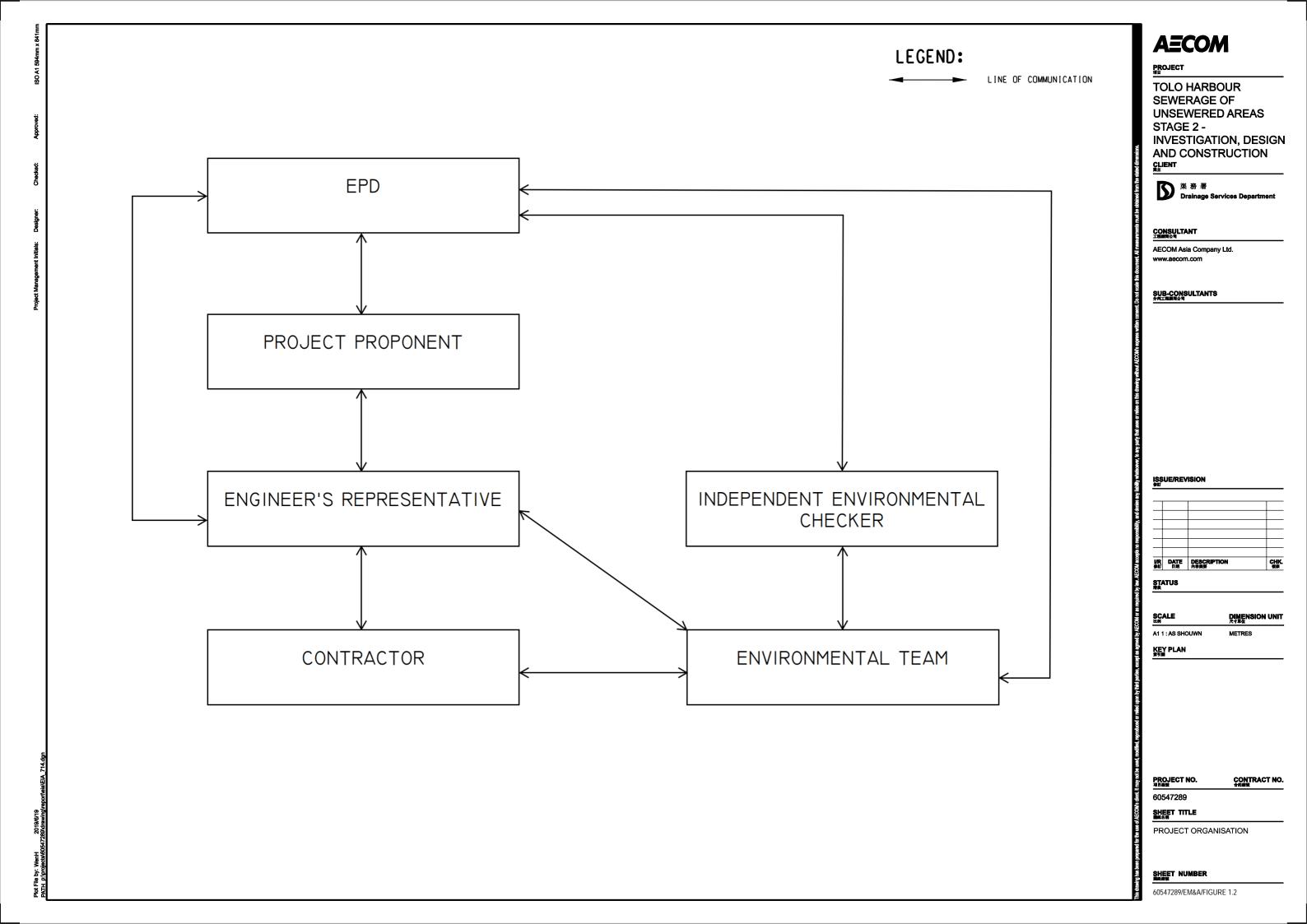
• No specific observation was identified in the reporting month.



Appendix A

Project Organization Chart

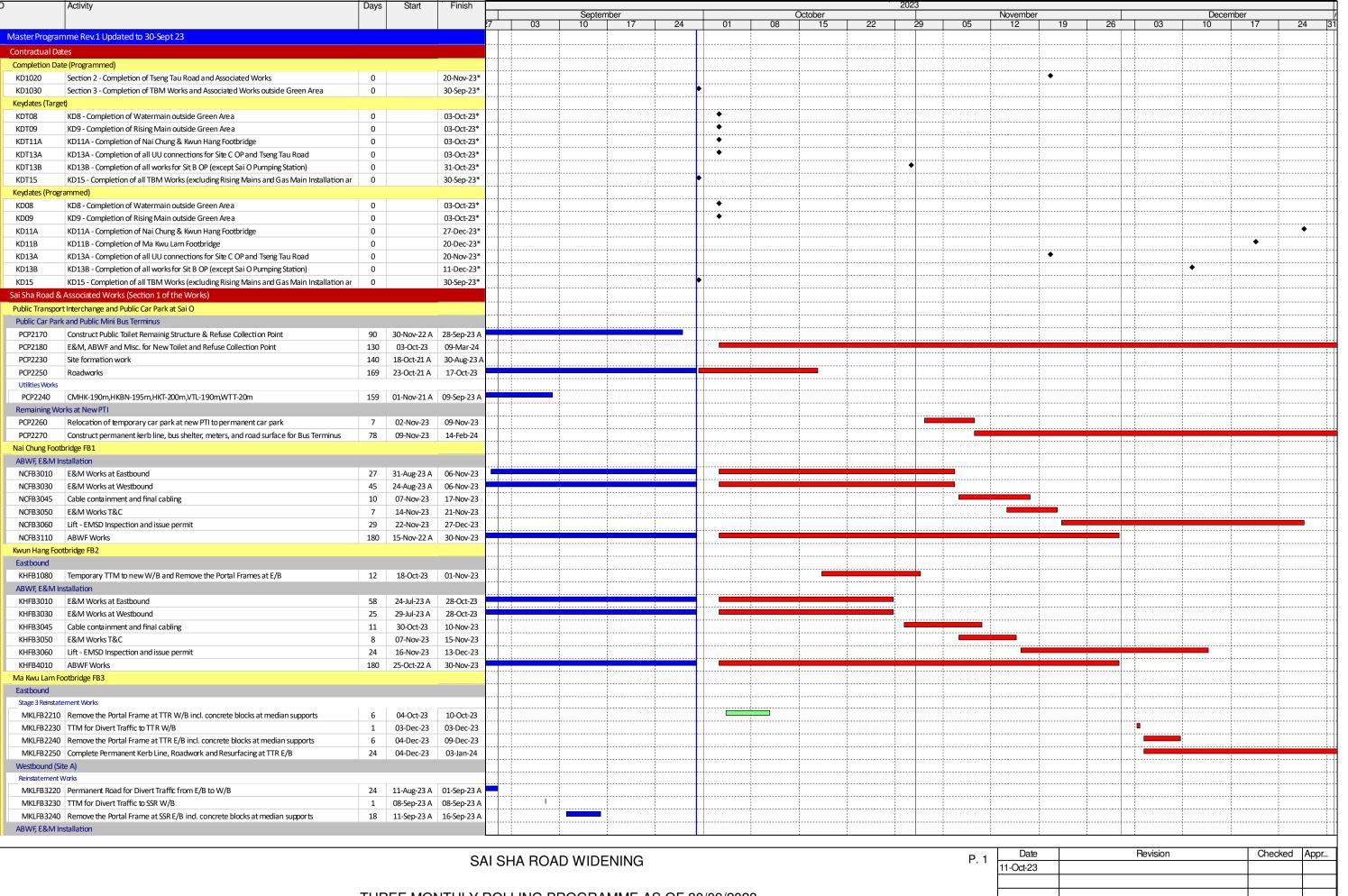




Appendix B

Construction Programme

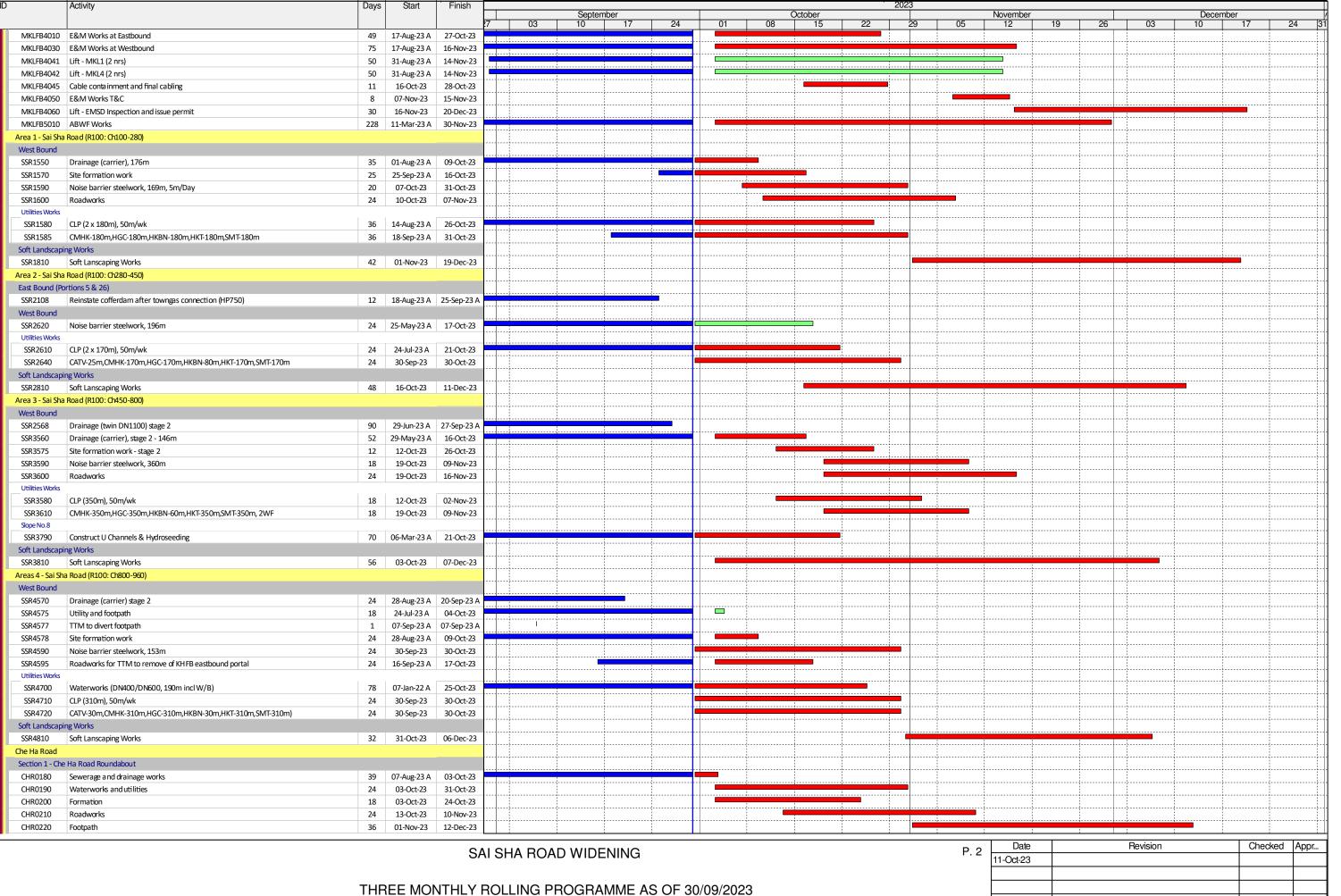




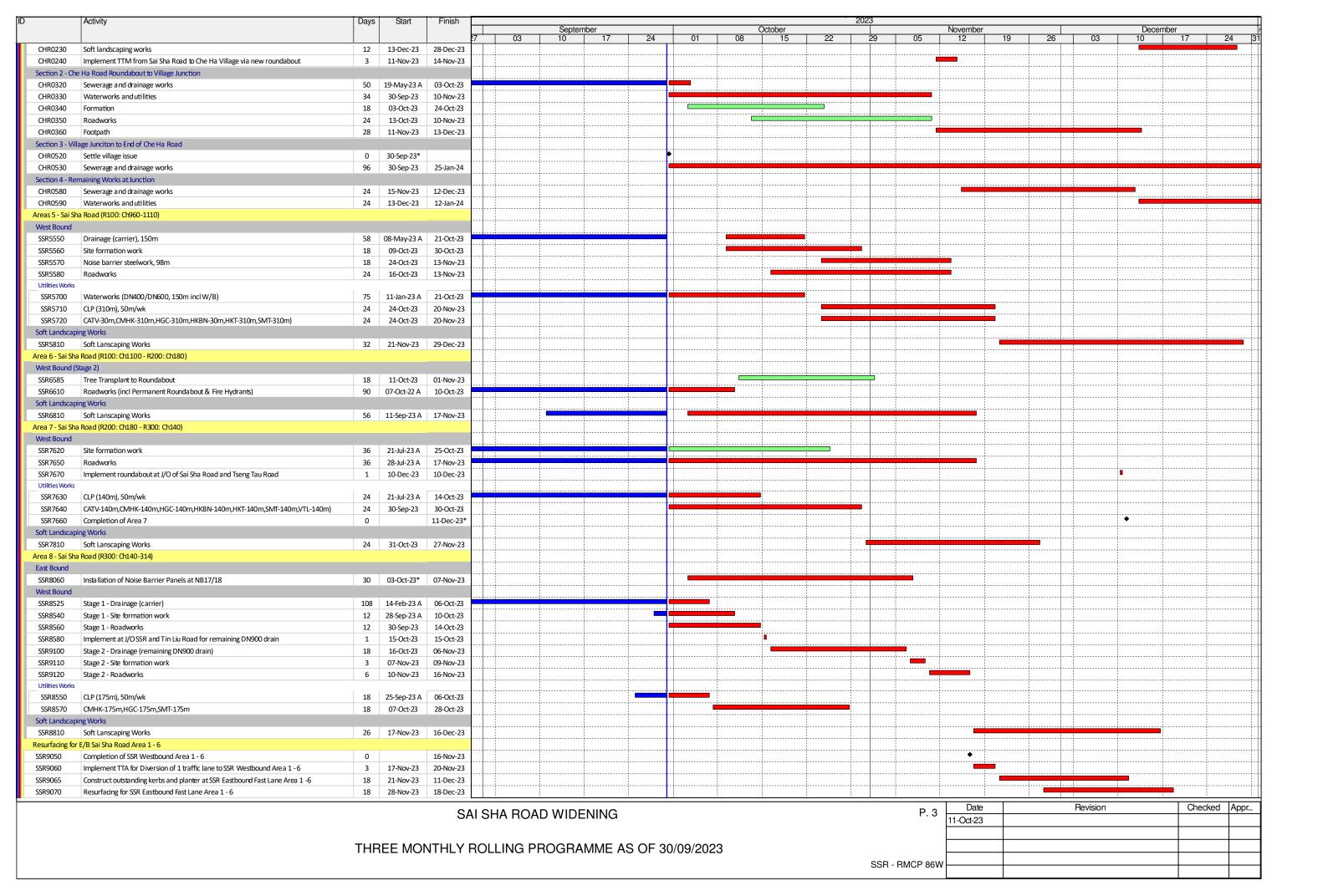
THREE MONTHLY ROLLING PROGRAMME AS OF 30/09/2023


) 1	Date	Revision	Checked	Appr
′. I	11-Oct-23			
86W				
0000				

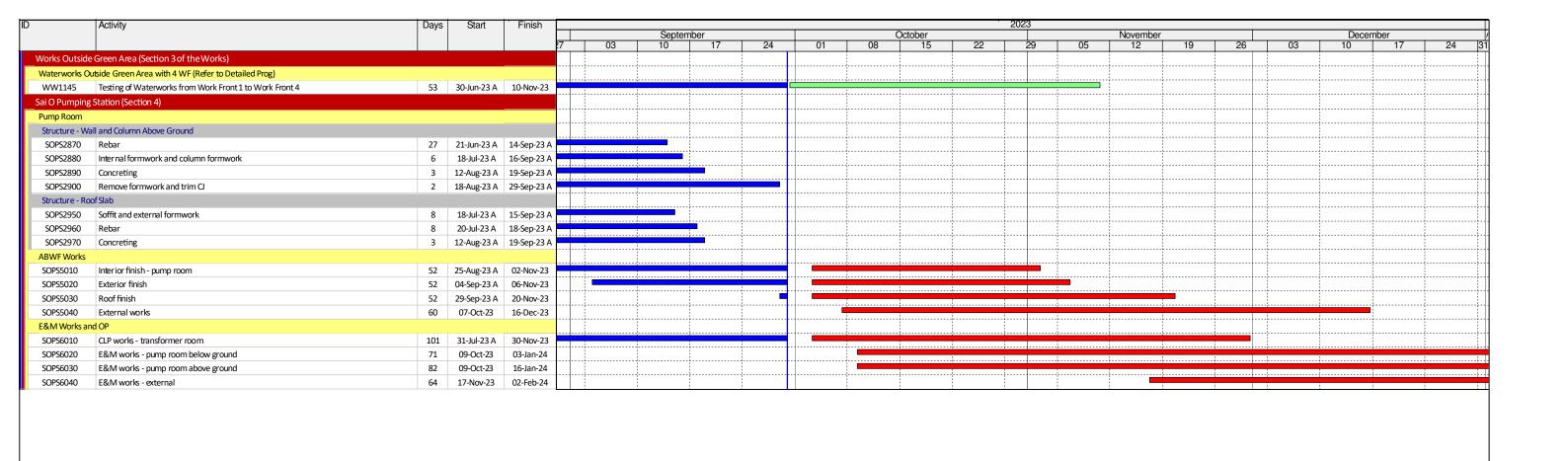
SSR - RMCP



P 2	P. 2 Date	Revision	Checked	Appr
1.2	11-Oct-23			
SSR - RMCP 86W				
SSIT-THVIOF OUW				







SAI SHA ROAD WIDENING

THREE MONTHLY ROLLING PROGRAMME AS OF 30/09/2023

D 5	Date	Revision	Checked	Appr
P. 5	11-Oct-23			
	11 00:20			
SSR - RMCP 86W				
SON - NIVIOR ODW				

Appendix C

Equipment Calibration Certificates



Air Quality Monitoring Equipment





19/F, Fugro House - KCC2, 1 Kwai On Rd, Kwai Chung, NT, Hong Kong

TSP SAMPLER CALIBRATION CALCULATION SPREADSHEET

Model: Tisch TE-5170 Date of Calibration: 28-Jul-23 Equipment No.: HVS-05 Next Calibration Date: 27-Sep-23 Location:

Technician: Ho Woo

CONDITIONS

Sea Level Pressure (hPa): 996.80 Corrected Pressure (mm Hg): 748

Temperature (°C): 28.9 Temperature (K): 302

CALIBRATION ORIFICE

Model: Tisch TE-5025A Serial No.: 2456 Calibration Date: 1-Jun-23

Qstd Slope: 2.08482 **Qstd Intercept:** -0.02977 Expiry Date: 1-Jun-24

CALIBRATIONS

Plate	H2O (L)	H2O (R)	H2O	Qstd	I	IC	I	INEAR	
No.	(in)	(in)	(in)	(m ³ /min)	(chart)	(corrected)	REG	RESSION	
18	5.80	-6.10	11.900	1.645	62.00	61.10	Slope =	32.4609	
13	4.60	-5.30	9.900	1.501	54.00	53.21	Intercept =	6.0582	
10	3.70	-4.60	8.300	1.376	51.00	50.26	Corr. coeff.=	0.9929	
7	2.60	-3.20	5.800	1.153	44.00	43.36			
5	1.50	-1.70	3.200	0.860	35.00	34.49			

Calculations:

Qstd = 1/m[Sqrt(H2O(Pa/Pstd)(Tstd/Ta))-b]

IC = I[Sqrt(Pa/Pstd)(Tstd/Ta)]

Qstd = standard flow rate

IC = corrected chart response

I = actual chart response

m = calibrator Qstd slope

b = calibrator Qstd intercept

Ta = actual temperature during calibration (deg K)

Pa = actual pressure during calibration (mm Hg)

Tstd = 298 deg K

Pstd = 760 mm Hg

For subsequent calculation of sampler flow:

1/m((I)[Sqrt(298/Tav)(Pav/760)]-b)

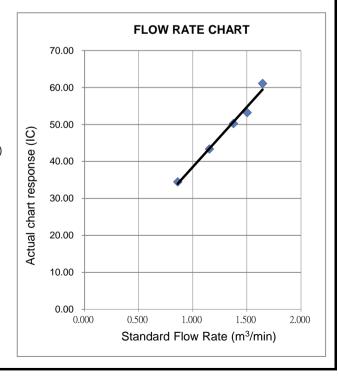
m = sampler slope

b = sampler intercept

I = chart response

Tav = daily average temperature

Pav = daily average pressure



Date: 28 Jul 2023_

Calibrated by : ______ Date : _28 <u>Jul 2023</u> Supervised by :



RECALIBRATION DUE DATE:

June 1, 2024

Certificate of Calibration

Calibration Certification Information

Cal. Date: June 1, 2023

Rootsmeter S/N: 438320

Ta: 295

°K

Operator: Jim Tisch

Pa: 751.8

mm Hg

Calibration Model #:

TE-5025A

Calibrator S/N: 2456

Run	Vol. Init (m3)	Vol. Final (m3)	ΔVol. (m3)	ΔTime (min)	ΔP (mm Hg)	ΔH (in H2O)
1	1	2	1	1.4360	3.2	2.00
2	3	4	1	1.0210	6.4	4.00
3	5	6	1	0.9080	8.0	5.00
4	7	8	1	0.8670	8.8	5.50
5	9	10	1	0.7170	12.8	8.00

Data Tabulation								
Vstd	Qstd	$\sqrt{\Delta H \left(\frac{Pa}{Pstd}\right) \left(\frac{Tstd}{Ta}\right)}$		Qa	$\sqrt{\Delta H (Ta/Pa)}$			
(m3)	(x-axis)	(y-axis)	Va	(x-axis)	(y-axis)			
0.9951	0.6929	1.4137	0.9957	0.6934	0.8859			
0.9908	0.9704	1.9993	0.9915	0.9711	1.2528			
0.9887	1.0889	2.2353	0.9894	1.0896	1.4007			
0.9876	1.1391	2.3444	0.9883	1.1399	1.4690			
0.9823	1.3700	2.8275	0.9830	1.3710	1.7717			
	m=	2.08482		m=	1.30548			
QSTD	b=	-0.02977	QA	b=	-0.01866			
	r=	0.99997	-	r=	0.99997			

	Calculation	S				
Vstd=	ΔVoI((Pa-ΔP)/Pstd)(Tstd/Ta)	Va=	ΔVol((Pa-ΔP)/Pa)			
Qstd=	Vstd/ΔTime	Qa= Va/ΔTime				
	For subsequent flow rate	e calculatio	ns:			
Qstd= $1/m\left(\left(\sqrt{\Delta H\left(\frac{Pa}{Pstd}\right)\left(\frac{Tstd}{Ta}\right)}\right)-b\right)$ Qa= $1/m\left(\left(\sqrt{\Delta H\left(Ta/Pa\right)}\right)-b\right)$						

Standard Conditions					
Tstd:	298.15 °K				
Pstd:	760 mm Hg				
	Key				
ΔH: calibrator manometer reading (in H2O)					
ΔP: rootsmeter manometer reading (mm Hg)					
Ta: actual absolute temperature (°K)					
Pa: actual barometric pressure (mm Hg)					
b: intercept					
m: slope					

RECALIBRATION

US EPA recommends annual recalibration per 1998 40 Code of Federal Regulations Part 50 to 51, Appendix B to Part 50, Reference Method for the Determination of Suspended Particulate Matter in the Atmosphere, 9.2.17, page 30

FAX: (513)467-9009



Room 723 & 725, 7/F, Block B. Profit Industrial Building, 1-15 Kwai Fung Crescent, Kwai Fong, Hona Kona.

CALIBRATION REPORT OF WIND METER

EP No.: EP-597/2021 Date of Calibration: 29-May-2023 Location: Sai O Trunk Sewer Sewage Pumping Station **Next Calibration Date:** 28-Nov-2023

Ho Woo Technician:

Global Water Brand:

Equipment ID: WS-03 Model: GL500-7-2

Anemometer

Brand: **Smart Sensor**

Equipment ID: Model: **AR816** WS-03

Procedures:

Wind Still Test: The wind speed sensor was held by hand until stabilized.

Wind Speed Test: By direct comparison the reading between the wind speed sensor and the

Anemometer.

Wind Direction Test: The wind meter was calibrated in-situ and compared with a marine compass from

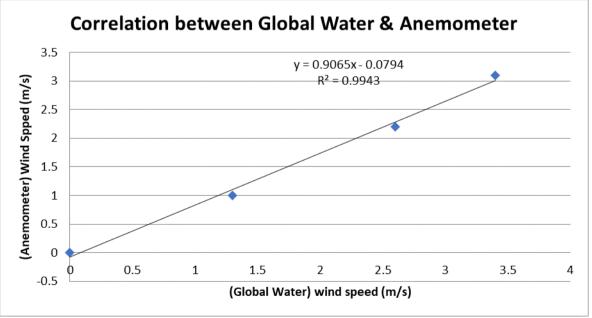
four directions.

Wind Still Test:

Wind Speed (m/s)
0.00

Wind Speed Test:

Global Water (m/s)	Anemometer (m/s)
1.0	1.3
2.2	2.6
3.1	3.4



Remarks:

- 1. Actual Wind Speed Value (m/s) = 0.9065 x (Reading of Global Water Instrument) + 0.0794
- 2. Correlation coefficient (R2) = 0.9943
- 3. Acceptable Range: R² >=0.99



Room 723 & 725, 7/F, Block B, Profit Industrial Building, 1-15 Kwai Fung Crescent, Kwai Fong, Hong Kong.

CALIBRATION REPORT OF WIND METER

Wind Direction Test:

	Marine Compass (o)
0	2
53	54
91	94
271	273

Report Date: 29/05/2023

Shum Tung

Project Consultant



Fugro Development Centre 5 Lok Yi Street, Tai Lam Tuen Mun, NT Hong Kong

Report No.: 212769CA233072

Page 1 of 1

CALIBRATION CERTIFICATE OF ANEMOMETER

Client Supplied Information

Client: Fugro Technical Services Ltd.

Calibration Services

Details of Unit Under Test, UUT

Description

Anemometer

Manufacturer:

Smart Sensor

Model No.

AR816

Serial No.

NA

Equipment ID.:

AM-001

Next Calibration Date:

23-Apr-2024

Laboratory Information

Details of Reference Equipment -

Description

Reference Anemometer

Equipment ID.:

R-101-4

Date of Calibration

24-Apr-2023

Ambient Temperature

22 °C

Calibration Location

Calibration Laboratory of FTS

Method Used: In-house method R-C-279

:

Calibration Results:

Reference Reading	UUT Reading	Error
(m/s)	(m/s)	(m/s)
2.00	2.0	0.0
4.00	4.0	0.0
6.00	6.0	0.0
8.00	8.2	0.2
10.02	10.3	0.3

Remark:

- 1. The equipment being used in this calibration is traceable to recognized National Standards.
- 2. The reported readings in this calibration are an average from 10 trials.

Checked by:

CA-R-297 (22/07/2009)

Leung Kwok Tai (Assistant Manager)

** End of Report **

Noise Monitoring Equipment





Fugro Development Centre 5 Lok Yi Street, Tai Lam Tuen Mun, NT Hong Kong

Report no.: 212769CA222278(1) Page 1 of 1

CALIBRATION CERTIFICATE OF SOUND LEVEL METER

Client Supplied Information

Client: Fugro Technical Services Ltd.

Project: Calibration Services

Details of Unit Under Test, UUT -

Description

. Sound Level Meter

Manufacturer

Casella

Model No. Serial No.

Meter Microphone Preamplifier CEL-63X CE-251 CEL-495 1488291 05683 002845

Equipment ID

N-61

Next Calibration Date

: 26-Sep-2023

Specification Limit

EN 61672-1: 2003 Class 1

Laboratory Information

Details of Reference Equipment -

Description

: B & K Acoustic Multifunction Calibrator 4226 (Traditional free field setting)

Equipment ID. :

R-108-1

Date of Receipt UUT: 23-Sep-2022

Date of Calibration : 27-Sep-2022

Calibration Location: Calibration Laboratory of FTS

Ambient Temperature :

20±2 °C

Method Used

: By direct comparison

Relative Humidity

<80% R.H.

Calibration Results:

Parameters		Mean Value (dB)	Specification Limit		Limit(dB)
	4000Hz	0.7	2.6	to	-0.6
	2000Hz	1.1	2.8	to	-0.4
A-weigthing	1000Hz	0.0	1.1	to	-1.1
frequency	500Hz	-3.4	-1.8	to	-4.6
response	250Hz	-8.7	-7.2	to	-10.0
	125Hz	-16.1	-14.6	to	-17.6
	63Hz	-26.1	-24.7	to	-27.7
Differential level linearity	94dB-104dB	0.0		± 0.6	3
	104dB-114dB	0.0		± 0.6	3

Remarks:

- 1. The equipment used in this calibration is traceable to recognized National Standards.
- 2. The mean value is the average of four measurements.
- 3. For calibration: Reference SPL are 94, 104 & 114dB, range setting is 20-140dB & time weighting is fast
- 4. The UUT does comply with EN 61672-1: 2003 Class 1 sound level meter for the above measurement.
- 5 The values given in this Calibration Certificate only relate to unit under test and the values measured at the time of the test. Any uncertainties will not include allowance for the equipment long term drift, variations with environment changes, vibration and shock during tranportation, overloading, mis-handling or the capability of any other laboratory to repeat the measurement.
- 6. The decision rule is based on binary statement for simple acceptance rule (w = 0).

Checked by: CA-R-297 (22/07/2009)

Date: 299-20 Certified by: KT. Loung Date: 29-9-2022

Leung Kwok Tai (Assistant/Manager)

** End of Report **



Fugro Development Centre 5 Lok Yi Street, Tai Lam Tuen Mun, NT Hong Kong

Report no.: 212769CA233215

Page 1 of 1

CALIBRATION CERTIFICATE OF SOUND LEVEL METER

Client Supplied Information

Client: Fugro Technical Services Ltd.

Project: Calibration Services

Details of Unit Under Test, UUT -

Description

Sound Level Meter

Manufacturer

Casella

Model No.

Serial No. Equipment ID

N/A

Next Calibration Date

22-Jun-2024

EN 61672-1: 2003 Class 1

Meter

CEL-63X

0873599

Laboratory Information

Details of Reference Equipment -

Description

Specification Limit

B & K Acoustic Multifunction Calibrator 4226 (Traditional free field setting)

Microphone

CE-251

02374

Equipment ID. Date of Receipt

R-108-1 14-Jun-2023

Date of Calibration : 23-Jun-2023

Calibration Location: Calibration Laboratory of FTS

Ambient Temperature :

20±2 °C

Preamplifier

CEL-495

003916

Method Used

By direct comparison

Relative Humidity

<80% R.H.

Calibration Results:

Parameters		Mean Value (dB)	Specific	cation	Limit(dB)
	4000Hz	1.6	2.6	to	-0.6
	2000Hz	1.4	2.8	to	-0.4
A-weigthing	1000Hz	0.0	1.1	to	-1.1
frequency	500Hz	-3.4	-1.8	to	-4.6
response	250Hz	-8.8	-7.2	to	-10.0
	125Hz	-16.2	-14.6	to	-17.6
	63Hz	-26.3	-24.7	to	-27.7
Differential level	94dB-104dB	0.1		± 0.6	3
linearity	104dB-114dB	0.0		± 0.6	3

Remarks:

- 1. The equipment used in this calibration is traceable to recognized National Standards.
- 2. For calibration: Reference SPL are 94, 104 & 114dB, range setting is 20-140dB & time weighting is fast
- 3. The mean value is the average of four measurements.
- 4. The equipment does comply with EN 61672-1: 2003 Class 1 sound level meter for the above measurement.
- 5. The values given in this Calibration Certificate only relate to the values at the time of the test and any uncertainties will not include allowance for the equipment long term drift, variations with environment changes, vibration and shock during tranportation, overloading, mis-handling or the capability of any other laboratory to repeat the measurement.

Checked by: CA-R-297 (22/07/2009)

Date: 36-6-2013 Certified by:

Leung Kwok Tai (Assistant Manager)

** End of Report **

The copyright of this report is owned by Fugro Technical Services Limited. This report shall not be reproduced except in full.

T +852 2450 8233 | F +852 2450 6138 | E matlab@fugro.com | W fugro.com

GFN01/0819



Fugro Development Centre 5 Lok Yi Street, Tai Lam Tuen Mun, NT Hong Kong

Report no.: 212769CA233154(1)

Page 1 of 1

CALIBRATION CERTIFICATE OF SOUND CALIBRATOR

Client Supplied Information

Client: Materialab Consultants Ltd.

Project: Calibration Services

Details of Unit Under Test, UUT -

Description

: Sound Calibrator

Manufacturer

Casella (Model CEL-120/1)

Serial No.

2092809

Equipment ID

N/A

Next Calibration Date : 29-May-2024

Specification Limit

EN 60942: 2003 Class 1

Laboratory Information

Details of Calibration Equipment

Description

Reference Sound level meter

Equipment ID. :

R-119-2

Date of Receipt UUT: 17-May-2023

Date of Calibration:

30-May-2023

Calibration Location:

Calibration Laboratory of FTS

Ambient Temperature: 20±2 °C

Method Used

By direct comparison

Relative Humidity

:<80% R.H.

Calibration Results:

Cambration (toodito).			
Parameters (Setting of UUT)	Mean Value (error of measurement)	Specification Limit(dB)	
94dB	-0.1 dB	.0.415	
114dB	-0.2 dB	±0.4dB	

Remarks:

- 1. The equipment used in this calibration is traceable to recognized National Standards.
- 2. The mean value is the average of four measurements.
- 3. The equipment under test does comply with the specification limit.
- 4. The values given in this Calibration Certificate only relate to the unit-under-test and the values measured at the time of the test. Any uncertainties quoted will not include allowances for the environmental changes, variation and shock during transportation, or the capability of any other laboratory to repeat the measurement.

CA-R-297 (22/07/2009)

Date: 6-6-2023 Certified by: 6 Towng Date: 8-6-2023

Leung Kwok Tai (Assistant/Manager)

** End of Report **



Certificate of Conformance and Calibration for

CEL-120 Acou	stic Calibrator
Applicable Standards :-IEC 60	942: 2003 & ANSI S1.40: 2006
CEL-120/1 Class 1	
CEL-120/2 Class 2	
Serial No: 252	5896
Firmware: 22.9°C Pro	SSURCE: 1617 mb %RH 56
Frequency = 1.00kHz ± 2Hz	Calibration Level
T.H.D. = < 1%	114-121 11
SPL @ 114.0dB Setting	114.01 dB
SPL @ 94.0dB Setting (CEL-120/1 only)	93.99 dB/N.A
Engineer Hord	Date:- 0 3 NOV 2022
aution to periodic calibration, traceable to	ng standards, used for conformance testing, are UK national standards, in accordance with the 001 Quality System.
a 1 1 in a superification	OF CONFORMITY ed above has been produced and rested to comply with the relevant European Community CE directives.
Regent House, Wolseley Roac Phone: +44 (0) 1234 844100 E-mail: info@c	asellasolutions.com
Web: www.ca	sellasolutions.com 198032A-



Fugro Development Centre 5 Lok Yi Street, Tai Lam Tuen Mun, NT Hong Kong

Report no.: 212769CA223056(2) CALIBRATION CERTIFICATE OF SOUND CALIBRATOR

Page 1 of 1

Client Supplied Information

Client: Fugro Technical Services Ltd.

Project : Calibration Services

Details of Unit Under Test, UUT -

Description

Sound Calibrator

Manufacturer

Casella (Model CEL-120/1)

Serial No.

4358250

Equipment ID

N/A

Next Calibration Date :

Specification Limit

EN 60942: 2003 Class 1

Laboratory Information

Details of Calibration Equipment

Description

Reference Sound level meter

Equipment ID. :

R-119-2

Date of Receipt UUT: 30-Dec-2022

Date of Calibration:

04-Jan-2023

Calibration Location: Calibration Laboratory of FTS

Ambient Temperature: 20±2 °C

Method Used

By direct comparison

Relative Humidity

<80% R.H.

Calibration Results:

Parameters (Setting of UUT)	Mean Value (error of measurement)	Specification Limit(dB)			
94dB	5.4 dB				
114dB	5.5 dB	±0.4dB			

Remarks:

- 1. The equipment used in this calibration is traceable to recognized National Standards.
- 2. The mean value is the average of four measurements.
- 3. The equipment under test $\underline{\text{does not}}$ comply with the specification limit.
- 4. The values given in this Calibration Certificate only relate to the unit-under-test and the values measured at the time of the test. Any uncertainties quoted will not include allowances for the environmental changes, variation and shock during transportation, or the capability of any other laboratory to repeat the measurement.

Checked by : ______ Date : _____ Certified by : _____ Cate : _____ Ca-1-2023

CA-R-297 (22/07/2009)

Leung Kwok Tai (Assistant Manager)

** End of Report **



Fugro Development Centre 5 Lok Yi Street, Tai Lam Tuen Mun, NT Hong Kong

Report No.: 212769CA233072

Page 1 of 1

CALIBRATION CERTIFICATE OF ANEMOMETER

Client Supplied Information

Client: Fugro Technical Services Ltd.

Calibration Services

Details of Unit Under Test, UUT

Description

Anemometer

Manufacturer:

Smart Sensor

Model No.

AR816

Serial No.

NA

Equipment ID.:

AM-001

Next Calibration Date:

23-Apr-2024

Laboratory Information

Details of Reference Equipment -

Description

Reference Anemometer

Equipment ID.:

R-101-4

Date of Calibration

24-Apr-2023

Ambient Temperature

22 °C

Calibration Location

Calibration Laboratory of FTS

Method Used: In-house method R-C-279

:

Calibration Results:

Reference Reading	UUT Reading	Error
(m/s)	(m/s)	(m/s)
2.00	2.0	0.0
4.00	4.0	0.0
6.00	6.0	0.0
8.00	8.2	0.2
10.02	10.3	0.3

Remark:

- 1. The equipment being used in this calibration is traceable to recognized National Standards.
- 2. The reported readings in this calibration are an average from 10 trials.

Checked by:

CA-R-297 (22/07/2009)

Leung Kwok Tai (Assistant Manager)

** End of Report **

Appendix D

Environmental Monitoring Schedule



Project: <u>EP-597/2021 Sai O Trunk Sewer Sewage Pumping Station</u> Impact Air Quality & Noise Monitoring Schedule (September 2023)

Sun	Mon	Tue	Wed	Thur	Fri	Sat
					1 September	2
3	Site InspectionAQMNM	5	6	7	8	9 • AQM
10	11 • Site Inspection	12	13	14 • AQM • NM	15	16
17	18 • Site Inspection	19	20 • AQM • NM	21	22	23
24	Site Inspection	26 • AQM • NM	27	28	29	30

Remarks

- 1. Actual monitoring may be subjected to change due to any safety concern or adverse weather condition;
- 2. Air Quality Monitoring(AQM): 3 x 1-hours TSP Monitoring in every 6 days;
 Monitoring Locations: CA_M1(a) Construction Site Boundary near Hong Kong Baptist Theological Seminary (HKBTS) Staff & Students Quarters
- 3. Noise Monitoring(NM): one set of Leq (30 min) between 0700 and 1900 hours on normal weekdays once a week; Monitoring Locations: CN_M1 In front of the HKBTS Staff & Students Quarters

 Monitoring Locations: CN_M2 In front of the HKBTS Administration and Education Block
- 4. Site Inspection: Once a week
- 5. The Air Quality Monitoring (AQM) on 8th September 2023 was rescheduled to 9th September 2023 due to Black Rainstorm.



Project: <u>EP-597/2021 Sai O Trunk Sewer Sewage Pumping Station</u> Impact Air Quality & Noise Monitoring Schedule (October 2023)

Sun	Mon	Tue	Wed	Thur	Fri	Sat
1 October	2	Site InspectionAQMNM	4	5	6	7
8	Site Inspection	10 • AQM • NM	11	12	13	14 • AQM
15	16	Site Inspection	18	19	20 • AQM • NM	21
22	23	Site Inspection	25	26 • AQM • NM	27	28
29	Site Inspection	31				

Remarks

- 1. Actual monitoring may be subjected to change due to any safety concern or adverse weather condition;
- 2. Air Quality Monitoring(AQM): 3 x 1-hours TSP Monitoring in every 6 days;

 Monitoring Locations: CA_M1(a) Construction Site Boundary near Hong Kong Baptist Theological Seminary (HKBTS) Staff & Students Quarters
- 3. Noise Monitoring(NM): one set of Leq (30 min) between 0700 and 1900 hours on normal weekdays once a week;
 Monitoring Locations: CN_M1 In front of the HKBTS Staff & Students Quarters
 Monitoring Locations: CN_M2 In front of the HKBTS Administration and Education Block
- 4. Site Inspection: Once a week
- 5. The Air Quality Monitoring (AQM) and Noise Monitoring (NM) on 9th October 2023 were rescheduled to 10th October 2023 due to hoisting of Typhoon No. 8 NorthEast Gale Or Storm Signal.



Appendix E

Air Quality & Construction Noise Monitoring Results



1-hr TSP Monitoring Results

Monitoring Location: CA_M1(a) Construction Site Boundary near Hong Kong Baptist Theological Seminary (HKBTS) Staff & Students Quarters

				Elapsed-Ti	me Meter	Sampling	Temperature	Atmospheric	Filte	er Paper \	Weight		Flow Rate	e	Total		Concer	itration					
Start Date	Start Time	Weather Condition	Filter Identification No.	Start	Stop	Time (min)	(K)	Pressure (mmHg)	Initial Weight	Final Weight	Particulate Weight	Intial	Final	Average	Volume (m³)	Value	Average	Action Level	Limit Level				
	9:11	Fine	M12444	6173.27	6174.25	59	302.9	751.6	2.7406	2.7492	0.009	1.21	1.21	1.21	71.22	120.8			1				
4-Sep-23	10:02	Fine	M12072	6174.25	6175.23	59	302.9	751.6	2.8503	2.8622	0.012	1.09	1.09	1.09	64.07	185.7	184.5	339	500				
	11:12	Fine	M12497	6175.23	6176.21	59	302.9	751.6	2.7450	2.7617	0.017	1.15	1.15	1.15	67.64	246.9							
	9:39	Sunny	M12128	6176.21	6177.20	59	299.2	756.2	2.6806	2.6980	0.017	1.35	1.32	1.33	79.09	220.0			1				
9-Sep-23	10:46	Sunny	M12078	6177.20	6178.17	58	299.2	756.2	2.8223	2.8287	0.006	1.04	1.07	1.06	61.43	104.2	139.5	339	500				
	13:01	Sunny	M12081	6178.17	6179.15	59	299.2	756.2	2.8310	2.8377	0.007	1.19	1.22	1.21	71.07	94.3			1				
	9:34	Fine	M12496	6179.15	6180.16	61	299.9	755.8	2.7417	2.7742	0.033	1.16	1.16	1.16	70.35	462.0	.9 232.9		1				
14-Sep-23	10:36	Fine	M12125	6180.16	6181.15	59	299.9	755.8	2.6501	2.6583	0.008	1.19	1.19	1.19	70.77	115.9		339	500				
	11:38	Fine	M12124	6181.15	6182.12	58	299.9	755.8	2.6648	2.6734	0.009	1.22	1.22	1.22	71.13	120.9							
	10:14	Fine	M12289	6182.09	6183.07	59	302.6	758.3	2.7589	2.7687	0.010	1.10	1.10	1.10	64.44	152.1			1				
20-Sep-23	11:19	Fine	M12290	6183.07	6184.05	59	302.6	758.3	2.7384	2.7493	0.011	1.16	1.19	1.17	68.93	158.1	154.2	339	500				
	12:19	Fine	M12291	6184.05	6185.06	61	302.6	758.3	2.7572	2.7669	0.010	1.03	1.07	1.05	63.64	152.4							
	9:24	Fine	M12297	6185.06	6186.06	60	303.0	758.1	2.7294	2.7384	0.009	1.16	1.16	1.16	69.36	129.8			1				
26-Sep-23	10:26	Fine	M12298	6186.06	6187.06	60	303.0	758.1	2.7245	2.7315	0.007	1.09	1.09	1.09	65.69	106.6	140.6	339	500				
	11:28	Fine	M12296	6187.06	6188.07	61	303.0	758.1	2.7366	2.7489	0.012	1.09	1.09	1.09	66.35	185.4	1	1	1				
															Min	94.3							
															Max	462.0	Ī						



170.3

Average



Fugro Development Centre 5 Lok Yi Street, Tai Lam Tuen Mun, NT Hong Kong

Report No. : 181172EN232351



Page 1 of 1

Test Report on Analysis of Filters

Information Supplied by Client

Client : Fugro Technical Services Ltd.

Client's address : 13/F, Fugro House – KCC2, No.1 Kwai On Road, Kwai Chung,

N.T., H.K.

Project : Provision of ET Services for Sai O Trunk Sewer Sewage Pumping

Station

Sample description : 3 samples of TSP filter paper

Sample identification : -

Sampling date : -

Test required : Provision of conditioned & tared filter paper and subsequent

reconditioning and reweighing of returned filter paper for TSP

monitoring

Laboratory Information

Filter paper I.D. : M12072, M12444, M12497

Date of receipt of sample: 04/09/2023

Date test completed : 05/09/2023

Test method used : USEPA Method 40 CFR Part 50 Appendix B.

Results:

Filter paper I.D.	Initial wt. of filter, g	Final wt. of filter, g
M12072	2.8503	2.8622
M12444	2.7406	2.7492
M12497	2.7450	2.7617

Supervised by: _____ C.H. Chiu

Certified by :

Approved Signatory: HO Kin Man, John
Assistant General Manager – Laboratories

6/9/202

Date
** End of Report **



Fugro Development Centre 5 Lok Yi Street, Tai Lam Tuen Mun, NT Hong Kong

Report No. :

181172EN232351(1)



Page 1 of 1

Test Report on Analysis of Filters

Information Supplied by Client

Client

Fugro Technical Services Ltd.

Client's address

13/F, Fugro House - KCC2, No.1 Kwai On Road, Kwai Chung,

N.T., H.K.

Project

Provision of ET Services for Sai O Trunk Sewer Sewage Pumping

Station

Sample description

3 samples of TSP filter paper

Sample identification

Sampling date

Test required

Provision of conditioned & tared filter paper and subsequent

reconditioning and reweighing of returned filter paper for TSP

monitoring

Laboratory Information

Filter paper I.D.

M12124, M12125, M12496

Date of receipt of sample:

15/09/2023

Date test completed

16/09/2023

Test method used

USEPA Method 40 CFR Part 50 Appendix B.

Results:

Filter paper I.D.	Initial wt. of filter, g	Final wt. of filter, g
M12124	2.6648	2.6734
M12125	2.6501	2.6583
M12496	2.7417	2.7742

Supervised by : C.H. Chiu Certified by Approved Signatory: HO Kin Man, John

Assistant General Manager - Laboratories

Date

** End of Report **



Fugro Development Centre 5 Lok Yi Street, Tai Lam Tuen Mun, NT Hong Kong

Report No. :

181172EN232351(2)



Page 1 of 1

Test Report on Analysis of Filters

Information Supplied by Client

Client

Fugro Technical Services Ltd.

Client's address

13/F, Fugro House - KCC2, No.1 Kwai On Road, Kwai Chung,

N.T., H.K.

Project

Provision of ET Services for Sai O Trunk Sewer Sewage Pumping

Station

Sample description

3 samples of TSP filter paper

Sample identification

-

Sampling date

.

Test required

Provision of conditioned & tared filter paper and subsequent

reconditioning and reweighing of returned filter paper for TSP

monitoring

Laboratory Information

Filter paper I.D.

M12078, M12081, M12128

Date of receipt of sample:

18/09/2023

Date test completed

20/09/2023

Test method used

USEPA Method 40 CFR Part 50 Appendix B.

Results:

Filter paper I.D.	Initial wt. of filter, g	Final wt. of filter, g
M12078	2.8223	2.8287
M12081	2.8310	2.8377
M12128	2.6806	2.6980

Supervised by : _____ C.H. Chiu

Approved Signatory : HO Kin Man, John

Assistant General Manager – Laboratories

Date
** End of Report **

219/2003



Fugro Development Centre 5 Lok Yi Street, Tai Lam Tuen Mun, NT Hong Kong

Report No. :

181172EN232351(3)



Page 1 of 1

Test Report on Analysis of Filters

Information Supplied by Client

Client

: Fugro Technical Services Ltd.

Client's address

13/F, Fugro House - KCC2, No.1 Kwai On Road, Kwai Chung,

N.T., H.K.

Project

Provision of ET Services for Sai O Trunk Sewer Sewage Pumping

Station

Sample description

3 samples of TSP filter paper

Sample identification

_

Sampling date

: -

Test required

Provision of conditioned & tared filter paper and subsequent

reconditioning and reweighing of returned filter paper for TSP

monitoring

Laboratory Information

Filter paper I.D.

M12289, M12290, M12291

Date of receipt of sample:

21/09/2023

Date test completed

23/09/2023

Test method used

USEPA Method 40 CFR Part 50 Appendix B.

Results:

Filter paper I.D.	Initial wt. of filter, g	Final wt. of filter, g		
M12289	2.7589	2.7687		
M12290	2.7384	2.7493		
M12291	2.7572	2.7669		

Supervised by : C.H. Chiu

Certified by

Approved Signatory: HO Kin Man, John Assistant General Manager – Laboratories

Date
** End of Report **

2579 [wz



Fugro Development Centre 5 Lok Yi Street, Tai Lam Tuen Mun, NT Hong Kong

Report No. : 181172EN232351(4)

Page 1 of 1

Test Report on Analysis of Filters

Information Supplied by Client

Client : Fugro Technical Services Ltd.

Client's address : 13/F, Fugro House – KCC2, No.1 Kwai On Road, Kwai Chung,

N.T., H.K.

Project : Provision of ET Services for Sai O Trunk Sewer Sewage Pumping

Station

Sample description : 3 samples of TSP filter paper

Sample identification : -

Sampling date : -

Test required : Provision of conditioned & tared filter paper and subsequent

reconditioning and reweighing of returned filter paper for TSP

monitoring

Laboratory Information

Filter paper I.D. : M12296, M12297, M12298

Date of receipt of sample: 26/09/2023

Date test completed : 27/09/2023

Test method used : USEPA Method 40 CFR Part 50 Appendix B.

Results:

Filter paper I.D.	r paper I.D. Initial wt. of filter, g		
M12296	2.7366	2.7489	
M12297	2.7294	2.7384	
M12298	2.7245	2.7315	

Supervised by : _____ C.H. Chiu Certified by : ____ Approved Signatory : HO Kin Man, John Assistant General Manager – Laboratories

Date
** End of Report **

Noise Monitoring Results

Monitoring Location : CN_M1 In front of the HKBTS Staff & Students Quarters

Date	Weather	Wind Speed	Start Time		Noise Monitorin	g (30min)(dB(A))				
Date	Date Weather (Start Tille	Corrected Leq	Leq	L90	L10			
4-Sep-23	Fine	0.4	9:17	59.4	56.4	53.0	59.5			
14-Sep-23	Fine	1.1	9:30	62.2	59.2	55.5	61.5			
20-Sep-23	Fine	0.4	8:47	62.2	59.2	56.5	62.5			
26-Sep-23	Fine	0.3	8:47	59.2	56.2	53.5	60.0			
			Average :	61.0						
			Baseline Level:	64.3						
			Action Level :	When one valid documented complaint is received						
			Limit Level :	: 70dB(A) for schools and 65dB(A) during school examination periods						

Monitoring Location : CN_M2 In front of the HKBTS Administration and Education Block

Date	Weather	Wind Speed (m/s)	Start Time	Noise Monitoring (30min)(dB(A))			
				Leq	L90	L10	
4-Sep-23	Fine	0.4	9:52	58.1	54.0	62.0	
14-Sep-23	Fine	0.9	10:08	59.7	56.0	62.5	
20-Sep-23	Fine	0.3	9:36	57.8	54.0	60.5	
26-Sep-23	Fine	0.4	9:23	53.7	51.0	56.0	
			Average :	57.8			
		Baseline Level:	62.5				
			Action Level :	When one valid documented complaint is received			
Limit Level: 70dB(A) for schools and 65dB(A) during school examination period				nation periods			

Remarks: 1. Noise results at CN_M1 were calculated by +3 dB (A) correction for free-field measurement.

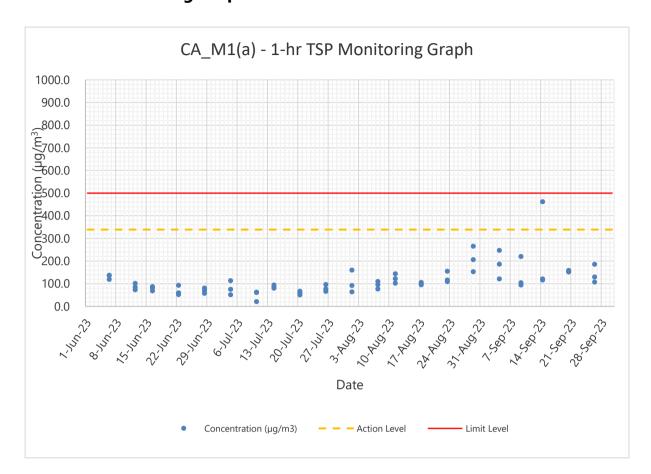


Appendix F

Air Quality & Construction Noise Monitoring Graphs

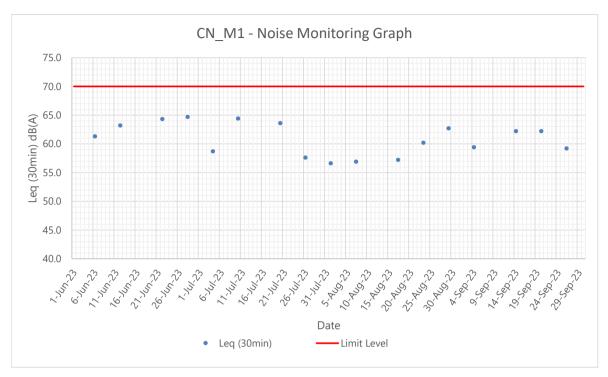


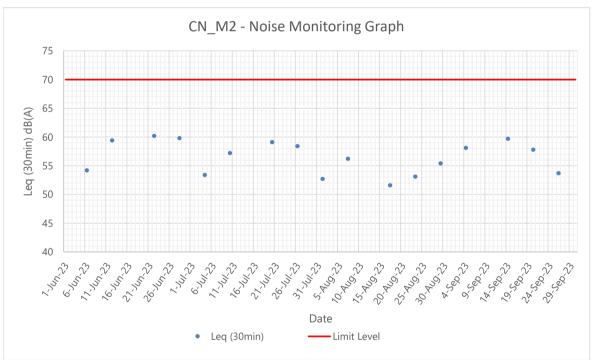
1-hr TSP Monitoring Graph





Noise Monitoring Graph







Appendix G

Action and Limit Level



Action and Limit Levels for Air Quality

Monitoring Parameter	Monitoring Station	Action Level	Limit Level
1-hour TSP	CA_M1(a)	339 μg/m³	500 μg/m³

Action and Limit Levels for Construction Noise

Monitoring Parameter	Monitoring Station	Action Level	Limit Level	
0700-1900 hours in normal weekdays	CN_M1	When one documented	70dB(A) during normal teaching period & 65 dB(A) during examination periods	
LA _{eq} (30min)	CN_M2	complaint is received		

Remark:

CN_M1: Free-field measurement (+3 dB(A) correction has been applied).

Appendix H

Event and Action Plan



Event and Action Plan for Air Quality (Construction Dust)

EVENIT.	ACTION						
EVENT	ET	IEC	ER	Contractor			
Action level being exceeded by one sampling	 Identify source, investigate the causes of complaint and propose remedial measures; Inform Contractor, IEC and ER; Repeat measurement to confirm finding; and Increase monitoring frequency to daily. 	1. Check monitoring data submitted by ET; 2. Check Contractor's working method; and 3. Review and advise the ET and ER on the effectiveness of the proposed remedial measures.	1. Notify Contractor.	I. Identify source(s), investigate the causes of exceedance and propose remedial measures; Implement remedial measures; and Amend working methods agreed with the ER as appropriate.			
Action level being exceeded by two or more consecutive sampling	 Identify source; Inform Contractor, IEC and ER; Advise the Contractor and ER on the effectiveness of the proposed remedial measures; Repeat measurements to confirm findings; Increase monitoring frequency to daily; Discuss with IEC and Contractor on remedial actions required; If exceedance continues, arrange meeting with Contractor, IEC and ER; and If exceedance stops, cease additional monitoring. 	1. Check monitoring data submitted by ET; 2. Check Contractor's working method; 3. Discuss with ET, ER and Contractor on possible remedial measures; 4. Advise the ET and ER on the effectiveness of the proposed remedial measures; and 5. Supervise Implementation of remedial measures.	Confirm receipt of notification of exceedance in writing; Notify Contractor; Ensure remedial measures properly implemented.	I. Identify source and investigate the causes of exceedance; Submit proposals for remedial measures to the ER with a copy to ET and IEC within three working days of notification; Implement the agreed proposals; and Amend proposal as appropriate.			
Limit level being exceeded by one sampling	 Identify source, investigate the causes of exceedance and propose remedial measures; Inform Contractor, IEC, ER, and EPD; Repeat measurement to confirm finding; Increase monitoring frequency to daily; and Assess effectiveness of Contractor's remedial actions and keep IEC, EPD and ER informed of the results. 	Check monitoring data submitted by ET; Check Contractor's working method; Discuss with ET and Contractor on possible remedial measures; Advise the ER on the effectiveness of the proposed remedial measures; and Supervise implementation of remedial measures.	Confirm receipt of notification of exceedance in writing; Notify Contractor; Ensure remedial measures properly implemented.	I. Identify source(s) and investigate the causes of exceedance; Take immediate action to avoid further exceedance; Submit proposals for remedial measures to ER with a copy to ET and IEC within three working days of notification; Implement the agreed proposals; and Amend proposal if appropriate.			
Limit level being exceeded by two or more consecutive sampling	 Notify IEC, ER, Contractor and EPD; Identify source; Repeat measurement to confirm findings; Increase monitoring frequency to daily; Carry out analysis of Contractor's working procedures to determine possible mitigation to be implemented; Arrange meeting with IEC and ER to discuss the remedial actions to be taken; Assess effectiveness of Contractor's remedial actions and keep IEC, EPD and ER informed of the results; and If exceedance stops, cease additional monitoring. 	1. Check monitoring data submitted by the ET; 2. Discuss amongst ER, ET, and Contractor on the potential remedial actions; 3. Review Contractor's remedial actions whenever necessary to assure their effectiveness and advise the ER accordingly; and 4. Supervise the implementation of remedial measures.	1. Confirm receipt of notification of exceedance in writing; 2. In consultation with the ET and IEC, agree with the Contractor on the remedial measures to be implemented; 3. Supervise the implementation of remedial measures; and 4. If exceedance continues, consider what portion of the work is responsible and instruct the Contractor to stop that portion of work until the exceedance is abated.	1. Identify source(s) and investigate the causes of exceedance; 2. Take immediate action to avoid further exceedance; 3. Submit proposals for remedial measures to the ER with a copy to the IEC and ET within three working days of notification; 4. Implement the agreed proposals; 5. Revise and resubmit proposals if problem still not under control; and 6. Stop the relevant portion of works as determined by the ER until the exceedance is abated.			



Event and Action Plan for Noise (Construction Noise)

EVENIT	ACTION						
EVENT	ET	IEC	ER	Contractor			
Action Level	 Notify IEC and Contractor; Carry out investigation; Report the results of investigation to the IEC, ER and Contractor; Discuss with the Contractor and formulate remedial measures; and Increase monitoring frequency to check mitigation effectiveness. 	 Review the analyzed results submitted by the ET; Review the proposed remedial measures by the Contractor and advise the ER accordingly; and Supervise the implementation of remedial measures. 	1. Confirm receipt of notification of failure in writing; 2. Notify Contractor; 3. Require Contractor to propose remedial measures for the analyzed noise problem; and 4. Ensure remedial measures are properly implemented.	Submit noise mitigation proposals to IEC; and Implement noise mitigation proposals.			
Limit Level	1. Identify source; 2. Inform IEC, ER, EPD and Contractor; 3. Repeat measurements to confirm findings; 4. Increase monitoring frequency; 5. Carry out analysis of Contractor's working procedures to determine possible mitigation to be implemented; 6. Inform IEC, ER and EPD the causes and actions taken for the exceedances; 7. Assess effectiveness of Contractor's remedial actions and keep IEC, EPD and ER informed of the results; and 8. If exceedance stops, cease additional monitoring.	1. Discuss amongst ER, ET, and Contractor on the potential remedial actions; 2. Review Contractors remedial actions whenever necessary to assure their effectiveness and advise the ER accordingly; and 3. Supervise the implementation of remedial measures.	1. Confirm receipt of notification of failure in writing; 2. Notify Contractor; 3. Require Contractor to propose remedial measures for the analyzed noise problem; 4. Ensure remedial measures properly implemented; and 5. If exceedance continues, consider what portion of the work is responsible and instruct the Contractor to stop that portion of work until the exceedance is abated.	1. Take immediate action to avoid further exceedance; 2. Submit proposals for remedial actions to IEC within 3 working days of notification; 3. Implement the agreed proposals; 4. Resubmit proposals if problem still not under control; and 5. Stop the relevant portion of works as determined by the ER until the exceedance is abated.			



Appendix I

Weather and Meteorological
Conditions during Reporting Month



Weather Condition (September 2023)

			Air Temperature	Mean		
Date	Mean Pressure (hPa)	Maximum (°C)	Mean (°C)	Minimum (°C)	Relative Humidity (%)	Total Rainfall (mm)
1 September 2023	996.3	28.7	26.9	25.0	81	98.9
2 September 2023	1000.1	27.2	26.2	25.2	92	80.4
3 September 2023	1001.9	33.7	29.4	27.0	76	0.1
4 September 2023	1002.1	32.6	29.9	27.3	73	Trace
5 September 2023	1003.6	31.0	29.1	27.7	73	0.4
6 September 2023	1005.4	32.1	29.4	27.8	72	0
7 September 2023	1006.3	29.7	27.7	25.5	89	215.7
8 September 2023	1007.9	26.3	25.7	25.0	94	425
9 September 2023	1008.2	26.6	26.2	25.5	92	9.8
10 September 2023	1008.3	26.5	25.8	24.8	93	67.4
11 September 2023	1007.3	28.2	26.5	25.6	93	20.5
12 September 2023	1006.5	29.4	27.0	26.0	89	0.9
13 September 2023	1006.6	30.4	27.9	26.8	88	2.5
14 September 2023	1007.7	28.2	26.9	25.6	92	103.5
15 September 2023	1009.5	30.6	27.3	25.2	89	28.5
16 September 2023	1011.1	28.8	27.1	25.4	89	4.3
17 September 2023	1010.9	31.7	28.5	26.8	85	0
18 September 2023	1011.4	32.7	29.2	27.4	80	0
19 September 2023	1011.9	33.5	29.5	27.3	79	0
20 September 2023	1011.0	32.9	29.6	27.5	76	0
21 September 2023	1010.5	33.6	30.0	27.6	77	0
22 September 2023	1010.4	34.4	30.2	28.4	75	Trace
23 September 2023	1010.5	33.7	30.1	28.3	74	0
24 September 2023	1009.9	33.1	29.9	28.5	75	0
25 September 2023	1010.1	33.1	29.8	27.9	76	1.5
26 September 2023	1010.7	33.4	30.0	28.3	75	0
27 September 2023	1010.5	33.9	30.3	28.6	72	Trace
28 September 2023	1011.6	33.6	30.3	28.7	71	0
29 September 2023	1012.0	33.7	29.8	26.7	78	7.7
30 September 2023	1010.4	33.6	30.0	28.2	75	0

Remark:

1. Trace means rainfall less than 0.05 mm.

Source: Hong Kong Observatory



Appendix J

Wind Data



Wind Data (September 2023)

Date & Time	Wind Speed (m/s)	Wind Direction	Date & Time	Wind Speed (m/s)	Wind Direction
01 Sep 2023 00:00	3.0	SES	02 Sep 2023 00:00	27.3	NEN
01 Sep 2023 01:00	4.5	SEE	02 Sep 2023 01:00	16.4	NEE
01 Sep 2023 02:00	2.6	SE	02 Sep 2023 02:00	16.7	NEN
01 Sep 2023 03:00	3.8	SW	02 Sep 2023 03:00	16.3	N
01 Sep 2023 04:00	6.4	SWW	02 Sep 2023 04:00	13.5	NEN
01 Sep 2023 05:00	3.2	SES	02 Sep 2023 05:00	6.5	NEN
01 Sep 2023 06:00	2.7	NWW	02 Sep 2023 06:00	16.1	NEN
01 Sep 2023 07:00	3.9	SWW	02 Sep 2023 07:00	11.0	NEE
01 Sep 2023 08:00	3.0	SEE	02 Sep 2023 08:00	11.5	N
01 Sep 2023 09:00	3.9	SW	02 Sep 2023 09:00	11.8	N
01 Sep 2023 10:00	4.2	W	02 Sep 2023 10:00	15.3	NE
01 Sep 2023 11:00	3.5	SES	02 Sep 2023 11:00	10.4	NE
01 Sep 2023 12:00	5.4	E	02 Sep 2023 12:00	10.9	Е
01 Sep 2023 13:00	3.8	NEE	02 Sep 2023 13:00	6.0	NE
01 Sep 2023 14:00	9.7	E	02 Sep 2023 14:00	6.4	NEN
01 Sep 2023 15:00	11.4	NE	02 Sep 2023 15:00	2.6	NEE
01 Sep 2023 16:00	20.5	N	02 Sep 2023 16:00	4.7	NE
01 Sep 2023 17:00	30.6	Е	02 Sep 2023 17:00	3.3	NE
01 Sep 2023 18:00	17.1	NE	02 Sep 2023 18:00	8.0	NEN
01 Sep 2023 19:00	14.0	NEN	02 Sep 2023 19:00	5.0	NEN
01 Sep 2023 20:00	21.0	NEN	02 Sep 2023 20:00	18.7	NEN
01 Sep 2023 21:00	16.6	NEE	02 Sep 2023 21:00	17.5	NEN
01 Sep 2023 22:00	29.3	NEE	02 Sep 2023 22:00	2.9	NEN
01 Sep 2023 23:00	33.3	NEN	02 Sep 2023 23:00	7.4	NEN

Wind Data (September 2023)

Date & Time	Wind Speed (m/s)	Wind Direction	Date & Time	Wind Speed (m/s)	Wind Direction
03 Sep 2023 00:00	5.1	NE	04 Sep 2023 00:00	3.9	NWW
03 Sep 2023 01:00	3.0	NE	04 Sep 2023 01:00	3.0	W
03 Sep 2023 02:00	10.7	NEN	04 Sep 2023 02:00	3.9	W
03 Sep 2023 03:00	11.3	NE	04 Sep 2023 03:00	3.1	W
03 Sep 2023 04:00	6.2	NE	04 Sep 2023 04:00	2.7	NWW
03 Sep 2023 05:00	5.3	NE	04 Sep 2023 05:00	2.6	NWW
03 Sep 2023 06:00	2.9	E	04 Sep 2023 06:00	2.6	W
03 Sep 2023 07:00	3.2	NE	04 Sep 2023 07:00	2.7	W
03 Sep 2023 08:00	5.2	NEN	04 Sep 2023 08:00	2.7	W
03 Sep 2023 09:00	2.8	NEE	04 Sep 2023 09:00	2.6	S
03 Sep 2023 10:00	4.3	NE	04 Sep 2023 10:00	2.6	NEE
03 Sep 2023 11:00	6.1	NE	04 Sep 2023 11:00	2.6	N
03 Sep 2023 12:00	7.3	NEN	04 Sep 2023 12:00	2.6	SW
03 Sep 2023 13:00	4.5	NEN	04 Sep 2023 13:00	3.3	SEE
03 Sep 2023 14:00	3.6	N	04 Sep 2023 14:00	2.6	Е
03 Sep 2023 15:00	5.6	N	04 Sep 2023 15:00	2.6	SEE
03 Sep 2023 16:00	4.4	N	04 Sep 2023 16:00	3.5	NWW
03 Sep 2023 17:00	4.9	N	04 Sep 2023 17:00	3.0	W
03 Sep 2023 18:00	2.6	NEN	04 Sep 2023 18:00	5.1	SW
03 Sep 2023 19:00	2.6	SWS	04 Sep 2023 19:00	2.6	NEE
03 Sep 2023 20:00	2.6	W	04 Sep 2023 20:00	2.6	SE
03 Sep 2023 21:00	2.6	W	04 Sep 2023 21:00	2.7	Е
03 Sep 2023 22:00	2.6	W	04 Sep 2023 22:00	2.7	NE
03 Sep 2023 23:00	2.7	NWW	04 Sep 2023 23:00	2.6	NEN

Date & Time	Wind Speed (m/s)	Wind Direction	Date & Time	Wind Speed (m/s)	Wind Direction
05 Sep 2023 00:00	2.6	SW	06 Sep 2023 00:00	2.6	N
05 Sep 2023 01:00	2.6	SW	06 Sep 2023 01:00	2.6	NEN
05 Sep 2023 02:00	2.6	W	06 Sep 2023 02:00	2.6	S
05 Sep 2023 03:00	2.6	NWW	06 Sep 2023 03:00	2.6	NE
05 Sep 2023 04:00	2.7	SW	06 Sep 2023 04:00	2.6	SES
05 Sep 2023 05:00	3.1	W	06 Sep 2023 05:00	3.2	SES
05 Sep 2023 06:00	4.6	W	06 Sep 2023 06:00	2.8	SW
05 Sep 2023 07:00	6.5	SWW	06 Sep 2023 07:00	2.7	NWW
05 Sep 2023 08:00	6.8	W	06 Sep 2023 08:00	3.2	W
05 Sep 2023 09:00	5.0	NWW	06 Sep 2023 09:00	3.0	W
05 Sep 2023 10:00	9.5	NW	06 Sep 2023 10:00	2.6	S
05 Sep 2023 11:00	6.3	SWW	06 Sep 2023 11:00	2.6	E
05 Sep 2023 12:00	6.1	NWW	06 Sep 2023 12:00	2.6	NEN
05 Sep 2023 13:00	3.5	W	06 Sep 2023 13:00	5.1	NEN
05 Sep 2023 14:00	4.7	SWW	06 Sep 2023 14:00	3.4	NEN
05 Sep 2023 15:00	2.7	SWW	06 Sep 2023 15:00	2.6	SEE
05 Sep 2023 16:00	2.6	SE	06 Sep 2023 16:00	2.6	E
05 Sep 2023 17:00	2.8	SW	06 Sep 2023 17:00	2.6	SWS
05 Sep 2023 18:00	2.6	SWW	06 Sep 2023 18:00	2.6	SEE
05 Sep 2023 19:00	2.6	W	06 Sep 2023 19:00	2.6	SWS
05 Sep 2023 20:00	2.6	W	06 Sep 2023 20:00	2.6	N
05 Sep 2023 21:00	2.6	W	06 Sep 2023 21:00	2.6	SE
05 Sep 2023 22:00	2.6	W	06 Sep 2023 22:00	2.6	NEE
05 Sep 2023 23:00	2.6	S	06 Sep 2023 23:00	2.6	NEE

Date & Time	Wind Speed (m/s)	Wind Direction	Date & Time	Wind Speed (m/s)	Wind Direction
07 Sep 2023 00:00	2.6	NEE	08 Sep 2023 00:00	8.0	NEN
07 Sep 2023 01:00	2.6	NEN	08 Sep 2023 01:00	5.7	N
07 Sep 2023 02:00	2.6	E	08 Sep 2023 02:00	4.9	NE
07 Sep 2023 03:00	2.6	NE	08 Sep 2023 03:00	6.3	N
07 Sep 2023 04:00	2.6	NEE	08 Sep 2023 04:00	2.7	NEN
07 Sep 2023 05:00	2.6	SEE	08 Sep 2023 05:00	3.0	NEN
07 Sep 2023 06:00	2.6	NE	08 Sep 2023 06:00	4.6	NE
07 Sep 2023 07:00	2.6	NEN	08 Sep 2023 07:00	2.7	Е
07 Sep 2023 08:00	2.6	NEN	08 Sep 2023 08:00	2.9	NEN
07 Sep 2023 09:00	2.6	NE	08 Sep 2023 09:00	3.1	NEN
07 Sep 2023 10:00	2.6	N	08 Sep 2023 10:00	2.6	NEN
07 Sep 2023 11:00	3.0	N	08 Sep 2023 11:00	2.6	NEN
07 Sep 2023 12:00	2.6	NE	08 Sep 2023 12:00	2.6	Е
07 Sep 2023 13:00	2.7	SE	08 Sep 2023 13:00	2.6	NEN
07 Sep 2023 14:00	2.6	S	08 Sep 2023 14:00	2.6	Е
07 Sep 2023 15:00	2.8	SES	08 Sep 2023 15:00	2.6	SES
07 Sep 2023 16:00	2.9	NEN	08 Sep 2023 16:00	2.6	SES
07 Sep 2023 17:00	2.7	N	08 Sep 2023 17:00	2.7	NE
07 Sep 2023 18:00	4.4	N	08 Sep 2023 18:00	2.7	N
07 Sep 2023 19:00	2.7	NEE	08 Sep 2023 19:00	2.7	N
07 Sep 2023 20:00	2.7	NE	08 Sep 2023 20:00	2.6	NEN
07 Sep 2023 21:00	7.1	NE	08 Sep 2023 21:00	3.4	NEN
07 Sep 2023 22:00	8.7	NE	08 Sep 2023 22:00	3.6	NEN
07 Sep 2023 23:00	4.6	N	08 Sep 2023 23:00	2.6	N

Date & Time	Wind Speed (m/s)	Wind Direction	Date & Time	Wind Speed (m/s)	Wind Direction
09 Sep 2023 00:00	2.9	NEN	10 Sep 2023 00:00	2.6	NEN
09 Sep 2023 01:00	2.6	N	10 Sep 2023 01:00	2.8	NEN
09 Sep 2023 02:00	2.8	NEN	10 Sep 2023 02:00	2.6	N
09 Sep 2023 03:00	2.9	N	10 Sep 2023 03:00	2.6	NEN
09 Sep 2023 04:00	3.4	NEN	10 Sep 2023 04:00	2.7	NEE
09 Sep 2023 05:00	2.6	N	10 Sep 2023 05:00	2.6	N
09 Sep 2023 06:00	2.6	N	10 Sep 2023 06:00	3.6	NEN
09 Sep 2023 07:00	2.6	NEN	10 Sep 2023 07:00	2.6	NE
09 Sep 2023 08:00	2.6	NE	10 Sep 2023 08:00	2.6	NE
09 Sep 2023 09:00	2.6	N	10 Sep 2023 09:00	3.0	NE
09 Sep 2023 10:00	2.6	NEN	10 Sep 2023 10:00	2.6	NEN
09 Sep 2023 11:00	2.6	NE	10 Sep 2023 11:00	2.7	NEN
09 Sep 2023 12:00	2.6	NEN	10 Sep 2023 12:00	2.7	NE
09 Sep 2023 13:00	2.7	SEE	10 Sep 2023 13:00	2.7	NEN
09 Sep 2023 14:00	2.7	NEN	10 Sep 2023 14:00	8.7	NEN
09 Sep 2023 15:00	2.6	NEN	10 Sep 2023 15:00	3.0	N
09 Sep 2023 16:00	2.7	N	10 Sep 2023 16:00	2.8	NEN
09 Sep 2023 17:00	2.7	NEN	10 Sep 2023 17:00	2.8	NE
09 Sep 2023 18:00	2.6	NEN	10 Sep 2023 18:00	2.6	NEN
09 Sep 2023 19:00	2.6	NEN	10 Sep 2023 19:00	2.6	NE
09 Sep 2023 20:00	2.7	NEN	10 Sep 2023 20:00	2.7	N
09 Sep 2023 21:00	2.6	NEN	10 Sep 2023 21:00	2.6	N
09 Sep 2023 22:00	2.6	E	10 Sep 2023 22:00	2.6	N
09 Sep 2023 23:00	2.6	N	10 Sep 2023 23:00	2.6	N

Date & Time	Wind Speed (m/s)	Wind Direction	Date & Time	Wind Speed (m/s)	Wind Direction
11 Sep 2023 00:00	2.6	N	12 Sep 2023 00:00	2.7	E
11 Sep 2023 01:00	2.6	NEN	12 Sep 2023 01:00	2.8	NEN
11 Sep 2023 02:00	2.6	NEN	12 Sep 2023 02:00	2.7	NEN
11 Sep 2023 03:00	2.6	NEN	12 Sep 2023 03:00	2.7	NEN
11 Sep 2023 04:00	2.6	NEN	12 Sep 2023 04:00	2.7	NE
11 Sep 2023 05:00	2.7	NEN	12 Sep 2023 05:00	2.7	NEE
11 Sep 2023 06:00	2.7	SWS	12 Sep 2023 06:00	2.7	NEE
11 Sep 2023 07:00	2.7	S	12 Sep 2023 07:00	2.6	NEN
11 Sep 2023 08:00	2.7	NEN	12 Sep 2023 08:00	2.6	NEN
11 Sep 2023 09:00	2.7	NEN	12 Sep 2023 09:00	2.6	NEE
11 Sep 2023 10:00	3.1	NE	12 Sep 2023 10:00	4.5	NEN
11 Sep 2023 11:00	2.7	NE	12 Sep 2023 11:00	5.9	N
11 Sep 2023 12:00	2.7	E	12 Sep 2023 12:00	3.0	NE
11 Sep 2023 13:00	2.7	E	12 Sep 2023 13:00	3.2	SWS
11 Sep 2023 14:00	2.7	NEE	12 Sep 2023 14:00	5.1	NE
11 Sep 2023 15:00	2.7	NEE	12 Sep 2023 15:00	3.0	N
11 Sep 2023 16:00	2.7	NEN	12 Sep 2023 16:00	2.7	N
11 Sep 2023 17:00	2.8	NEN	12 Sep 2023 17:00	2.6	NE
11 Sep 2023 18:00	2.7	NE	12 Sep 2023 18:00	2.6	NEN
11 Sep 2023 19:00	2.7	N	12 Sep 2023 19:00	2.7	NEN
11 Sep 2023 20:00	2.7	N	12 Sep 2023 20:00	2.7	N
11 Sep 2023 21:00	2.6	NEN	12 Sep 2023 21:00	2.6	NE
11 Sep 2023 22:00	2.7	NEN	12 Sep 2023 22:00	2.6	NE
11 Sep 2023 23:00	2.7	NEE	12 Sep 2023 23:00	2.6	NE

Date & Time	Wind Speed (m/s)	Wind Direction	Date & Time	Wind Speed (m/s)	Wind Direction
13 Sep 2023 00:00	2.6	NE	14 Sep 2023 00:00	2.7	NEN
13 Sep 2023 01:00	2.6	NE	14 Sep 2023 01:00	2.6	NE
13 Sep 2023 02:00	3.8	N	14 Sep 2023 02:00	2.6	NE
13 Sep 2023 03:00	2.6	SE	14 Sep 2023 03:00	2.7	NE
13 Sep 2023 04:00	2.6	NEN	14 Sep 2023 04:00	2.7	NEN
13 Sep 2023 05:00	2.6	N	14 Sep 2023 05:00	3.0	W
13 Sep 2023 06:00	2.7	N	14 Sep 2023 06:00	3.0	S
13 Sep 2023 07:00	2.9	N	14 Sep 2023 07:00	2.8	E
13 Sep 2023 08:00	2.7	NE	14 Sep 2023 08:00	2.8	SWW
13 Sep 2023 09:00	2.8	NE	14 Sep 2023 09:00	2.9	SWW
13 Sep 2023 10:00	2.7	NEN	14 Sep 2023 10:00	3.2	SES
13 Sep 2023 11:00	3.2	NEN	14 Sep 2023 11:00	3.5	NEE
13 Sep 2023 12:00	5.7	NEN	14 Sep 2023 12:00	4.0	S
13 Sep 2023 13:00	5.3	NEN	14 Sep 2023 13:00	5.5	SWW
13 Sep 2023 14:00	2.6	N	14 Sep 2023 14:00	2.8	NEE
13 Sep 2023 15:00	5.0	NE	14 Sep 2023 15:00	2.9	NEN
13 Sep 2023 16:00	3.2	N	14 Sep 2023 16:00	2.8	NE
13 Sep 2023 17:00	2.9	N	14 Sep 2023 17:00	2.8	N
13 Sep 2023 18:00	2.7	E	14 Sep 2023 18:00	2.8	NEE
13 Sep 2023 19:00	2.6	NEN	14 Sep 2023 19:00	3.9	S
13 Sep 2023 20:00	2.7	NEN	14 Sep 2023 20:00	7.7	NEN
13 Sep 2023 21:00	2.7	NE	14 Sep 2023 21:00	8.6	E
13 Sep 2023 22:00	2.8	NEN	14 Sep 2023 22:00	7.5	NE
13 Sep 2023 23:00	2.7	N	14 Sep 2023 23:00	8.0	SEE

Date & Time	Wind Speed (m/s)	Wind Direction	Date & Time	Wind Speed (m/s)	Wind Direction
15 Sep 2023 00:00	8.0	SEE	16 Sep 2023 00:00	8.7	NEE
15 Sep 2023 01:00	7.6	NE	16 Sep 2023 01:00	9.2	NEN
15 Sep 2023 02:00	7.1	E	16 Sep 2023 02:00	9.4	NEN
15 Sep 2023 03:00	7.2	NE	16 Sep 2023 03:00	10.2	NEN
15 Sep 2023 04:00	7.1	SEE	16 Sep 2023 04:00	10.0	SE
15 Sep 2023 05:00	7.1	E	16 Sep 2023 05:00	10.5	NEN
15 Sep 2023 06:00	7.4	NEE	16 Sep 2023 06:00	10.5	NEE
15 Sep 2023 07:00	5.9	NEN	16 Sep 2023 07:00	9.4	NE
15 Sep 2023 08:00	2.8	NEN	16 Sep 2023 08:00	8.5	NEE
15 Sep 2023 09:00	5.4	E	16 Sep 2023 09:00	3.4	SE
15 Sep 2023 10:00	4.8	NEN	16 Sep 2023 10:00	2.8	SE
15 Sep 2023 11:00	3.7	NEN	16 Sep 2023 11:00	4.4	SEE
15 Sep 2023 12:00	3.0	N	16 Sep 2023 12:00	4.0	NEN
15 Sep 2023 13:00	3.9	NEN	16 Sep 2023 13:00	3.8	NEN
15 Sep 2023 14:00	6.4	NEN	16 Sep 2023 14:00	3.1	NEN
15 Sep 2023 15:00	7.5	NEN	16 Sep 2023 15:00	3.8	NEN
15 Sep 2023 16:00	7.7	SW	16 Sep 2023 16:00	3.2	NEN
15 Sep 2023 17:00	7.5	SWW	16 Sep 2023 17:00	4.5	NE
15 Sep 2023 18:00	8.1	SEE	16 Sep 2023 18:00	3.8	N
15 Sep 2023 19:00	7.6	NE	16 Sep 2023 19:00	2.8	NEN
15 Sep 2023 20:00	7.5	NEE	16 Sep 2023 20:00	2.9	NEE
15 Sep 2023 21:00	9.8	NEE	16 Sep 2023 21:00	4.5	NEN
15 Sep 2023 22:00	9.4	S	16 Sep 2023 22:00	2.8	NE
15 Sep 2023 23:00	9.0	NEN	16 Sep 2023 23:00	2.9	NEN

Date & Time	Wind Speed (m/s)	Wind Direction	Date & Time	Wind Speed (m/s)	Wind Direction
17 Sep 2023 00:00	2.9	NEN	18 Sep 2023 00:00	3.0	NE
17 Sep 2023 01:00	3.0	NEN	18 Sep 2023 01:00	3.2	NE
17 Sep 2023 02:00	3.0	NEN	18 Sep 2023 02:00	3.1	NEN
17 Sep 2023 03:00	3.1	NEN	18 Sep 2023 03:00	3.1	NE
17 Sep 2023 04:00	3.3	NEN	18 Sep 2023 04:00	3.1	NE
17 Sep 2023 05:00	3.4	NEN	18 Sep 2023 05:00	3.1	NE
17 Sep 2023 06:00	3.1	NEN	18 Sep 2023 06:00	2.9	NEN
17 Sep 2023 07:00	2.8	NEN	18 Sep 2023 07:00	2.7	NEE
17 Sep 2023 08:00	2.7	NEE	18 Sep 2023 08:00	2.7	NE
17 Sep 2023 09:00	2.8	NWN	18 Sep 2023 09:00	2.7	NE
17 Sep 2023 10:00	3.0	N	18 Sep 2023 10:00	3.1	SE
17 Sep 2023 11:00	2.9	NEN	18 Sep 2023 11:00	4.3	N
17 Sep 2023 12:00	2.8	N	18 Sep 2023 12:00	6.0	N
17 Sep 2023 13:00	7.0	N	18 Sep 2023 13:00	11.0	NEN
17 Sep 2023 14:00	4.6	N	18 Sep 2023 14:00	5.0	NEN
17 Sep 2023 15:00	3.1	N	18 Sep 2023 15:00	11.5	N
17 Sep 2023 16:00	2.8	N	18 Sep 2023 16:00	8.1	N
17 Sep 2023 17:00	4.3	NEN	18 Sep 2023 17:00	8.8	N
17 Sep 2023 18:00	2.9	N	18 Sep 2023 18:00	5.4	N
17 Sep 2023 19:00	3.0	NEN	18 Sep 2023 19:00	4.9	N
17 Sep 2023 20:00	2.8	NE	18 Sep 2023 20:00	3.3	NEN
17 Sep 2023 21:00	2.9	NE	18 Sep 2023 21:00	2.8	NE
17 Sep 2023 22:00	2.9	NE	18 Sep 2023 22:00	2.8	NE
17 Sep 2023 23:00	3.0	NE	18 Sep 2023 23:00	2.8	NEN

Date & Time	Wind Speed (m/s)	Wind Direction	Date & Time	Wind Speed (m/s)	Wind Direction
19 Sep 2023 00:00	2.9	NEN	20 Sep 2023 00:00	2.9	NEN
19 Sep 2023 01:00	2.9	NE	20 Sep 2023 01:00	2.8	NEN
19 Sep 2023 02:00	3.0	NE	20 Sep 2023 02:00	2.8	NEN
19 Sep 2023 03:00	3.0	NE	20 Sep 2023 03:00	2.9	NE
19 Sep 2023 04:00	3.0	NEN	20 Sep 2023 04:00	3.0	NE
19 Sep 2023 05:00	3.0	SWS	20 Sep 2023 05:00	3.1	NE
19 Sep 2023 06:00	3.0	SWS	20 Sep 2023 06:00	2.9	NE
19 Sep 2023 07:00	2.8	SW	20 Sep 2023 07:00	2.7	NEN
19 Sep 2023 08:00	2.7	NE	20 Sep 2023 08:00	2.7	NEN
19 Sep 2023 09:00	2.7	NE	20 Sep 2023 09:00	3.0	NEN
19 Sep 2023 10:00	2.7	NEN	20 Sep 2023 10:00	2.8	SE
19 Sep 2023 11:00	4.2	SWS	20 Sep 2023 11:00	4.0	N
19 Sep 2023 12:00	4.5	NEE	20 Sep 2023 12:00	3.3	NEN
19 Sep 2023 13:00	3.7	NE	20 Sep 2023 13:00	2.9	N
19 Sep 2023 14:00	4.7	NEN	20 Sep 2023 14:00	4.0	NEN
19 Sep 2023 15:00	5.2	N	20 Sep 2023 15:00	5.0	N
19 Sep 2023 16:00	8.7	NEN	20 Sep 2023 16:00	12.8	N
19 Sep 2023 17:00	11.2	N	20 Sep 2023 17:00	6.8	N
19 Sep 2023 18:00	8.6	N	20 Sep 2023 18:00	2.7	NE
19 Sep 2023 19:00	5.4	N	20 Sep 2023 19:00	2.8	SEE
19 Sep 2023 20:00	3.5	NEN	20 Sep 2023 20:00	2.8	SE
19 Sep 2023 21:00	3.9	N	20 Sep 2023 21:00	2.7	SES
19 Sep 2023 22:00	2.9	N	20 Sep 2023 22:00	2.8	S
19 Sep 2023 23:00	2.9	NEN	20 Sep 2023 23:00	2.8	E

Date & Time	Wind Speed (m/s)	Wind Direction	Date & Time	Wind Speed (m/s)	Wind Direction
21 Sep 2023 00:00	2.8	E	22 Sep 2023 00:00	3.0	N
21 Sep 2023 01:00	2.8	NE	22 Sep 2023 01:00	2.8	N
21 Sep 2023 02:00	2.9	E	22 Sep 2023 02:00	2.8	NE
21 Sep 2023 03:00	2.9	NEN	22 Sep 2023 03:00	2.9	E
21 Sep 2023 04:00	2.9	NEE	22 Sep 2023 04:00	2.8	E
21 Sep 2023 05:00	2.9	SEE	22 Sep 2023 05:00	2.8	Е
21 Sep 2023 06:00	2.8	NEN	22 Sep 2023 06:00	2.8	Е
21 Sep 2023 07:00	3.1	SEE	22 Sep 2023 07:00	2.7	Е
21 Sep 2023 08:00	2.7	SWW	22 Sep 2023 08:00	2.7	Е
21 Sep 2023 09:00	2.7	S	22 Sep 2023 09:00	2.7	NE
21 Sep 2023 10:00	2.7	NEE	22 Sep 2023 10:00	2.7	SEE
21 Sep 2023 11:00	2.7	SES	22 Sep 2023 11:00	3.5	SEE
21 Sep 2023 12:00	2.9	SES	22 Sep 2023 12:00	3.6	N
21 Sep 2023 13:00	3.0	NE	22 Sep 2023 13:00	6.0	NEN
21 Sep 2023 14:00	4.9	NE	22 Sep 2023 14:00	5.1	NE
21 Sep 2023 15:00	6.7	N	22 Sep 2023 15:00	4.6	NEN
21 Sep 2023 16:00	6.2	N	22 Sep 2023 16:00	5.9	NEN
21 Sep 2023 17:00	2.7	SEE	22 Sep 2023 17:00	6.6	NEN
21 Sep 2023 18:00	2.8	NEN	22 Sep 2023 18:00	2.9	NEN
21 Sep 2023 19:00	2.8	SEE	22 Sep 2023 19:00	2.8	NEN
21 Sep 2023 20:00	2.7	N	22 Sep 2023 20:00	2.7	NEN
21 Sep 2023 21:00	2.8	N	22 Sep 2023 21:00	2.7	NE
21 Sep 2023 22:00	2.8	N	22 Sep 2023 22:00	2.7	NE
21 Sep 2023 23:00	2.8	N	22 Sep 2023 23:00	2.7	NEN

Date & Time	Wind Speed (m/s)	Wind Direction	Date & Time	Wind Speed (m/s)	Wind Direction
23 Sep 2023 00:00	2.7	N	24 Sep 2023 00:00	2.9	NE
23 Sep 2023 01:00	2.7	N	24 Sep 2023 01:00	2.7	N
23 Sep 2023 02:00	2.7	NEN	24 Sep 2023 02:00	2.6	N
23 Sep 2023 03:00	2.7	NEN	24 Sep 2023 03:00	2.8	NE
23 Sep 2023 04:00	2.7	NEN	24 Sep 2023 04:00	2.8	NE
23 Sep 2023 05:00	2.7	N	24 Sep 2023 05:00	3.7	NE
23 Sep 2023 06:00	2.7	NE	24 Sep 2023 06:00	2.7	NEN
23 Sep 2023 07:00	2.7	NE	24 Sep 2023 07:00	2.7	NEE
23 Sep 2023 08:00	2.7	E	24 Sep 2023 08:00	2.9	NEN
23 Sep 2023 09:00	2.7	N	24 Sep 2023 09:00	4.3	NEN
23 Sep 2023 10:00	3.6	N	24 Sep 2023 10:00	4.0	NEN
23 Sep 2023 11:00	2.6	SE	24 Sep 2023 11:00	9.8	N
23 Sep 2023 12:00	3.4	NE	24 Sep 2023 12:00	10.8	N
23 Sep 2023 13:00	5.9	N	24 Sep 2023 13:00	8.5	NEN
23 Sep 2023 14:00	3.5	NE	24 Sep 2023 14:00	16.9	N
23 Sep 2023 15:00	4.0	NEN	24 Sep 2023 15:00	6.5	N
23 Sep 2023 16:00	5.6	N	24 Sep 2023 16:00	4.9	NEN
23 Sep 2023 17:00	9.2	NEN	24 Sep 2023 17:00	5.1	N
23 Sep 2023 18:00	5.4	N	24 Sep 2023 18:00	4.5	NEN
23 Sep 2023 19:00	3.0	NEN	24 Sep 2023 19:00	2.9	NEN
23 Sep 2023 20:00	3.2	NEE	24 Sep 2023 20:00	3.0	NEN
23 Sep 2023 21:00	3.5	NEN	24 Sep 2023 21:00	3.4	NE
23 Sep 2023 22:00	3.6	N	24 Sep 2023 22:00	3.4	N
23 Sep 2023 23:00	5.8	N	24 Sep 2023 23:00	2.9	N

Date & Time	Wind Speed (m/s)	Wind Direction	Date & Time	Wind Speed (m/s)	Wind Direction
25 Sep 2023 00:00	2.7	NE	26 Sep 2023 00:00	3.3	NEN
25 Sep 2023 01:00	2.7	NEN	26 Sep 2023 01:00	3.7	NE
25 Sep 2023 02:00	2.8	NE	26 Sep 2023 02:00	2.7	NE
25 Sep 2023 03:00	2.6	NE	26 Sep 2023 03:00	2.6	NE
25 Sep 2023 04:00	2.7	NE	26 Sep 2023 04:00	4.8	N
25 Sep 2023 05:00	2.7	NEN	26 Sep 2023 05:00	3.5	NEN
25 Sep 2023 06:00	2.7	NEE	26 Sep 2023 06:00	3.2	NE
25 Sep 2023 07:00	2.7	NEN	26 Sep 2023 07:00	4.5	NEN
25 Sep 2023 08:00	4.5	E	26 Sep 2023 08:00	2.7	NE
25 Sep 2023 09:00	10.3	N	26 Sep 2023 09:00	3.0	E
25 Sep 2023 10:00	7.1	NEN	26 Sep 2023 10:00	3.7	NEE
25 Sep 2023 11:00	4.3	NE	26 Sep 2023 11:00	3.6	NE
25 Sep 2023 12:00	3.1	NEN	26 Sep 2023 12:00	3.7	NEN
25 Sep 2023 13:00	4.9	N	26 Sep 2023 13:00	3.2	NE
25 Sep 2023 14:00	5.1	N	26 Sep 2023 14:00	3.9	Е
25 Sep 2023 15:00	8.3	N	26 Sep 2023 15:00	4.0	NE
25 Sep 2023 16:00	4.4	N	26 Sep 2023 16:00	7.0	NEN
25 Sep 2023 17:00	2.9	NEN	26 Sep 2023 17:00	5.1	NEN
25 Sep 2023 18:00	2.7	NEN	26 Sep 2023 18:00	4.4	NEN
25 Sep 2023 19:00	3.5	N	26 Sep 2023 19:00	2.7	NE
25 Sep 2023 20:00	2.7	N	26 Sep 2023 20:00	2.7	NEN
25 Sep 2023 21:00	3.1	N	26 Sep 2023 21:00	2.7	NEN
25 Sep 2023 22:00	2.9	NEN	26 Sep 2023 22:00	2.7	NEE
25 Sep 2023 23:00	3.4	NEN	26 Sep 2023 23:00	3.0	NE

Date & Time	Wind Speed (m/s)	Wind Direction	Date & Time	Wind Speed (m/s)	Wind Direction
27 Sep 2023 00:00	5.0	N	28 Sep 2023 00:00	2.7	N
27 Sep 2023 01:00	2.8	NEN	28 Sep 2023 01:00	2.6	NEN
27 Sep 2023 02:00	2.6	NE	28 Sep 2023 02:00	2.7	NEN
27 Sep 2023 03:00	2.6	N	28 Sep 2023 03:00	2.8	NEN
27 Sep 2023 04:00	3.3	NEN	28 Sep 2023 04:00	4.6	NEE
27 Sep 2023 05:00	4.2	NE	28 Sep 2023 05:00	6.4	NEN
27 Sep 2023 06:00	2.6	NEN	28 Sep 2023 06:00	4.1	NEN
27 Sep 2023 07:00	3.2	NEN	28 Sep 2023 07:00	2.8	NEE
27 Sep 2023 08:00	2.6	E	28 Sep 2023 08:00	3.6	NEE
27 Sep 2023 09:00	2.8	NEE	28 Sep 2023 09:00	4.7	NEE
27 Sep 2023 10:00	2.7	NE	28 Sep 2023 10:00	5.2	NE
27 Sep 2023 11:00	2.7	NEE	28 Sep 2023 11:00	4.0	NE
27 Sep 2023 12:00	4.6	NE	28 Sep 2023 12:00	5.9	N
27 Sep 2023 13:00	5.9	N	28 Sep 2023 13:00	6.6	NEN
27 Sep 2023 14:00	4.8	N	28 Sep 2023 14:00	6.6	N
27 Sep 2023 15:00	3.9	N	28 Sep 2023 15:00	4.9	NE
27 Sep 2023 16:00	4.4	N	28 Sep 2023 16:00	4.5	NEN
27 Sep 2023 17:00	3.3	NEN	28 Sep 2023 17:00	3.6	N
27 Sep 2023 18:00	2.8	NE	28 Sep 2023 18:00	2.7	NEN
27 Sep 2023 19:00	2.7	NEN	28 Sep 2023 19:00	2.6	N
27 Sep 2023 20:00	2.7	NEE	28 Sep 2023 20:00	3.0	NEN
27 Sep 2023 21:00	2.7	NEE	28 Sep 2023 21:00	2.7	NEN
27 Sep 2023 22:00	2.7	NE	28 Sep 2023 22:00	2.7	NE
27 Sep 2023 23:00	2.7	NE	28 Sep 2023 23:00	3.0	N

Date & Time	Wind Speed (m/s)	Wind Direction	Date & Time	Wind Speed (m/s)	Wind Direction
29 Sep 2023 00:00	4.5	NE	30 Sep 2023 00:00	2.7	N
29 Sep 2023 01:00	6.0	NE	30 Sep 2023 01:00	2.7	NE
29 Sep 2023 02:00	4.1	NE	30 Sep 2023 02:00	2.7	NE
29 Sep 2023 03:00	2.8	NE	30 Sep 2023 03:00	2.7	NEE
29 Sep 2023 04:00	3.0	NEN	30 Sep 2023 04:00	2.7	NEE
29 Sep 2023 05:00	2.9	NEN	30 Sep 2023 05:00	2.7	NEN
29 Sep 2023 06:00	3.3	N	30 Sep 2023 06:00	2.6	Е
29 Sep 2023 07:00	2.7	N	30 Sep 2023 07:00	2.7	E
29 Sep 2023 08:00	2.7	N	30 Sep 2023 08:00	2.7	SEE
29 Sep 2023 09:00	2.9	E	30 Sep 2023 09:00	2.6	E
29 Sep 2023 10:00	2.8	NW	30 Sep 2023 10:00	2.7	SEE
29 Sep 2023 11:00	2.8	E	30 Sep 2023 11:00	4.2	E
29 Sep 2023 12:00	2.6	NE	30 Sep 2023 12:00	3.8	NEN
29 Sep 2023 13:00	3.5	NEN	30 Sep 2023 13:00	3.9	NEN
29 Sep 2023 14:00	7.4	NEN	30 Sep 2023 14:00	6.1	SE
29 Sep 2023 15:00	2.9	N	30 Sep 2023 15:00	2.8	NWW
29 Sep 2023 16:00	4.8	NEN	30 Sep 2023 16:00	2.7	SES
29 Sep 2023 17:00	4.9	NEN	30 Sep 2023 17:00	4.3	N
29 Sep 2023 18:00	3.0	NE	30 Sep 2023 18:00	4.6	N
29 Sep 2023 19:00	2.7	N	30 Sep 2023 19:00	3.8	NE
29 Sep 2023 20:00	2.7	NE	30 Sep 2023 20:00	2.9	NEN
29 Sep 2023 21:00	2.7	NE	30 Sep 2023 21:00	2.7	E
29 Sep 2023 22:00	2.7	NEE	30 Sep 2023 22:00	2.7	NEE
29 Sep 2023 23:00	2.7	N	30 Sep 2023 23:00	3.6	NE

Appendix K

Summary of ET's Site Environmental Audit in the Reporting Month



Summary of ET's Site Environmental Audit in the Reporting Month

Parameters	Date	Observations and Recommendations	Follow-up
Air Quality		NA	
Noise		NA	
Water Quality		NA	
Chemical and			
Waste		NA	
Management			
Landscape and		NA	
Visual Impact		NA	
Permit / Licenses		NA	
Others		NA	

Appendix L

Waste Flow Table



Waste Flow Table (September 2023)

	Actual Quantities of Inert C&D Materials Generated Monthly				Actual Quantities of C&D Wastes Generated		Actual Quantities of Recyclables Generation					
Monthly Ending	Total Quantity Generated	Hard Rock and Large Broken Concrete	Reused in the Contract	Reused in other Projects	Disposed as Public Fill	Imported Fill	Chemical Waste	General Refuse	Felled Trees	Metals	Paper / Cardboard Packaging	Plastics
	(in '000m3)	(in '000m3)	(in '000m3)	(in '000m3)	(in '000m3)	(in '000m3)	(in '000kg)	(in '000kg)	(in '000kg)	(in '000kg)	(in '000kg)	(in '000kg)
2023 Jan	0.238	0.000	0.000	0.000	0.238	0.000	0.000	3.070	0.000	0.000	0.000	0.000
2023 Feb	1.358	0.000	0.000	0.000	1.358	0.000	0.000	10.520	0.000	0.000	0.000	0.000
2023 Mar	1.565	0.000	0.000	0.000	1.565	0.000	0.000	16.230	0.000	0.000	0.000	0.000
2023 Apr	0.337	0.000	0.000	0.000	0.337	0.000	0.000	5.240	0.000	0.000	0.000	0.000
2023 May	0.014	0.000	0.000	0.000	0.014	0.000	0.000	6.420	0.000	0.000	0.000	0.000
2023 Jun	0.021	0.000	0.000	0.000	0.021	0.000	0.000	15.390	0.000	0.000	0.000	0.000
2023 Jul	0.011	0.000	0.000	0.000	0.011	0.000	0.000	6.600	0.000	0.000	0.000	0.000
2023 Aug	0.089	0.000	0.000	0.000	0.089	0.000	0.000	20.770	0.000	0.000	0.000	0.000
2023 Sep	0.120	0.000	0.000	0.000	0.120	0.000	0.000	7.600	0.000	0.000	0.000	0.000
2023 Oct												
2023 Nov												
2023 Dec												
Total	3.753	0.000	0.000	0.000	3.753	0.000	0.000	91.840	0.000	0.000	0.000	0.000

Note:



¹⁾ The waste flow table shall also include C&D materials that are specified in the Contract to be imported for use at the Site.

²⁾ Plastics refer to plastic bottles/containers, plastic sheets/foam from packaging materials.

Appendix M

Cumulative Statistics on Environmental
Complaints, Notifications of Summons and
Successful Prosecutions



Environmental Complaints Log

Reference No.	Date of Complaint Received	Received From	Received By	Nature of Complaint	Date of Investigation	Outcome	Date of Reply	

Cumulative Statistics on Complaints

Environmental Aspects	Cumulative No. Brought Forward	No. of Complaints This Month	Cumulative Project-to- Date
Air	0	0	0
Noise	0	0	0
Water	0	0	0
Waste	0	0	0
Total	0	0	0

Cumulative Statistics on Notification of Summons and Successful Prosecutions

Environmental Aspects	Cumulative No. Brought Forward	No. of Notification of Summons and Prosecutions This Month	Cumulative Project-to- Date
Air	0	0	0
Noise	0	0	0
Water	0	0	0
Waste	0	0	0
Total	0	0	0

Appendix N

Implementation Status of Environmental
Mitigation Measures (Construction Phase)



Implementation Status of Environmental Mitigation Measures (Construction Phase)

EIA Ref. (No.)	Environmental Protection Measures (Construction Phase) (1) A) Air Quality	Location & (Implementation Agent)	Implementation Status
3.7.1.1 (A1)	Sufficient dust suppression measures as stipulated under the <i>Air Pollution Control (Construction Dust) Regulation</i> (Cap. 311R), as well as good site practices and good housekeeping of the site should be properly implemented in order to minimise the construction dust generated. These measures include the followings:: a) Use of regular watering to reduce dust emissions from exposed site surfaces and unpaved roads, particularly during dry weather; b) Use of frequent watering for particularly dusty construction areas and areas close to ASRs; c) Use of frequent watering or water sprinklers for major haul roads, material stockpiling areas and other dusty activities within the construction site; d) Side enclosure and covering of any aggregate or dusty material storage piles to reduce emissions. Where this is not practicable owing to frequent usage, watering should be applied to aggregate fines; e) Provide hoarding of not less than 2.4 m high from ground level along the site boundary except for site entrance or exit; f) Open temporary stockpiles should be avoided or covered. Prevent placing dusty material storage piles near ASRs; g) Tarpaulin covering of all dusty vehicle loads transported to, from and between site locations; h) Establishment and use of vehicle wheel and body washing facilities at the exit points of the site; i) Imposition of speed controls for vehicles on unpaved site roads, 8 km/hr is the recommended limit; j) Routing of vehicles and position of construction plant should be at the maximum possible distance from ASRs; k) Avoid position of material stockpiling areas, major haul roads and dusty works within the construction site close to concerned ASRs; and l) Avoid unnecessary exposed earth.	All construction sites / construction phase / upon completion of all construction activities (Contractor)	Implemented
3.7.1.2 (A2)	Guidelines stipulated in EPD's Recommended Pollution Control Clauses for Construction Contracts should be incorporated in the contract documents to abate dust impacts. The clauses include: a) The contractor shall observe and comply with the Air Pollution Control Ordinance and its subsidiary regulations, particularly the Air Pollution Control (Construction Dust) Regulation. b) The contractor shall undertake at all times to prevent dust nuisance as a result of the construction activities. c) The contractor shall ensure that there will be adequate water supply / storage for dust suppression. d) The contractor shall devise, arrange methods of working and carrying out the works in such a manner so as to minimise dust impacts on the surrounding environment, and shall provide experienced personnel with suitable training to ensure that these methods are implemented. e) Before the commencement of any work, the contractor may require to submit the methods of working, plant, equipment and air pollution control system to be used on the site for the engineer inspection and approval.	All construction sites / construction phase / upon completion of all construction activities (Contractor)	Implemented Implemented Implemented Implemented Implemented
3.4.1.4 (A3)	Control on fuel combustion from the use of PMEs a) Legal control on the types of fuel allowed for use and their sulphur contents in commercial and industrial processes should be observed. b) Only approved or exempted non-road mobile machinery should be allowed to be used in construction sites. c) All construction plants are required to use ultra-low-sulphur diesel (ULSD) (defined as diesel fuel containing not more than 0.005% sulphur by weight).	All construction sites / construction phase / upon completion of all construction activities (Contractor)	Implemented Implemented Implemented

Note

(1) Detailed EIA report and EM&A Manual reference refer to the Appendix B of approved EM&A Manual. N/A: Not Available, N/O: Not Observed.



Implementation Status of Environmental Mitigation Measures (Construction Phase)

EIA Ref. (No.)	Environmental Protection Measures (Construction Phase) (1) B) Noise	Location & (Implementation Agent)	Implementation Status
4.8.1.2 (B1)	Good Site Practice The site practices listed below should be followed during construction works: a) Only well-maintained PME to be operated on site and should be serviced regularly during construction; b) Silencers or mufflers on construction equipment should be utilised (if appropriate) and should be properly maintained during the construction; c) Mobile plant, if any, should be sited as far away from NSRs as possible; d) Machines and plant (such as trucks) that may be in intermittent use should be shut down between work periods or should be throttled down to a minimum; e) Plant known to emit noise strongly in one direction should, wherever possible, be orientated to direct noise away from the nearby NSRs; and f) Material stockpiles and other structures should be effectively utilised, wherever practicable, in screening noise from on-site construction activities	All construction sites / construction phase / upon completion of all construction activities (Contractor)	Implemented N/A Implemented Implemented Implemented Implemented
4.8.1.3 – 4.8.1.4 & Table 7 (B2)	Use of Quiet PME The Contractors may adopt alternative quiet PME as long as it can be demonstrated that they would not result in construction noise impacts worse than those predicted in this EIA Report. Use of quiet plant should be made reference to the Powered Mechanical Equipment (PME) listed in the Technical Memorandum or the Quality Powered Mechanical Equipment (QPME) / other commonly used PME listed in Environmental Protection Department (EPD) web pages as far as possible which includes the Sound Power Level (SWLs) for specific quiet PME.	All construction sites / construction phase / upon completion of all construction activities (Contractor)	Implemented
4.8.1.5 (B3)	Use of Movable Noise Barriers/Acoustic Mats Movable noise barriers that can be placed close to the construction equipment and moved along with the PME are effective for screening noise from NSRs. A typical design which has been used locally is a wooden framed barrier with a cantilevered upper portion of superficial density no less than 10 kg/m² on a skid footing with internal sound absorptive lining. This measure is particularly effective for low level zone of NSRs. A longer cantilevered top cover would be required to achieve screening benefits at upper floors of NSRs. The Contractor shall be responsible for the design and actual position of the movable noise barriers with due consideration given to the position and size of the PME, and the requirement of intercepting the line-of-sight from the NSRs to the PME, as well as ensuring that the barriers should have no opening and gap. It is anticipated that properly designed noise barriers would achieve a 5 dB(A) reduction for mobile PME and a 10 dB(A) reduction for static PME. Acoustic mat with surface mass of not less than 7kg/m² would be used for plant items such as piling, oscillator and a 10 dB(A) noise reduction is anticipated.	All construction sites / construction phase / upon completion of all construction activities (Contractor)	Implemented
4.8.1.7 (B4)	Scheduling of Noisy Activities to outside Examination Period of HKBTS To minimise the construction noise impact on HKBTS, the use of piling (oscillator) in ELS and concurrent use of concrete lorry mixer with other PMEs in steel fixing and concreting of structure should be avoided during the examination period of HKBTS.	All construction sites / construction phase / upon completion of all	Implemented
	Contractor should keep close communication with the operator of HKBTS to obtain the updated schedule of examination at the time conducting of the relevant construction works.	construction activities (Contractor)	Implemented

Note:

(1) Detailed EIA report and EM&A Manual reference refer to the Appendix B of approved EM&A Manual.

N/A: Not Available, N/O: Not Observed.



Implementation Status of Environmental Mitigation Measures (Construction Phase)

EIA Ref.	Environmental Protection Measures (Construction Phase) (1)	Location & (Implementation	Implementation
(No.)	C) Water Quality	Agent)	Status
5.8.1.1 (C1)	Construction Site Runoff Proper site management measures should be implemented to control site runoff and drainage, and thereby prevent high sediment loadings from entering nearby watercourses. The contractor should follow the practices, and be responsible for the design, construction, operation and maintenance of all the mitigation measures as specified in ProPECC PN 1/94 "Construction Site Drainage". The design of the mitigation measures should be submitted by the contractor to the engineer for approval.		
	These mitigation measures should include the following practices:		
	a) At the start of site establishment, perimeter cut-off drains to direct off-site water around the site should be constructed with internal drainage works and erosion and sedimentation control facilities implemented. Channels (both temporary and permanent drainage pipes and culverts), earth bunds or sand bag barriers should be provided on site to direct storm water to silt removal facilities.		Implemented
	b) Sand/silt removal facilities such as sand/silt traps and sediment basins should be provided to remove sand/silt particles from runoff to meet the requirements of the TM standard under the WPCO. The design of efficient silt removal facilities should be based on the guidelines in Appendix A1 of ProPECC PN 1/94, which states that the retention time for silt/sand traps should be 5 minutes under maximum flow conditions.	All construction sites /	Implemented
	c) All drainage facilities and erosion and sediment control structures should always be regularly inspected and maintained to ensure proper and efficient operation and particularly during rainstorms. Deposited silt and grit should be regularly removed, at the onset of and after each rainstorm to ensure that these facilities are functioning properly at all times.	construction phase / upon completion of all construction activities	Implemented
	d) Measures should be taken to minimise the ingress of site drainage into excavations. Water pumped out from foundation excavations should be discharged into storm drains via silt removal facilities.	(Contractor)	Implemented
	e) If surface excavation works cannot be avoided during the wet season (April to October), temporarily exposed slope / soil surfaces should be covered by a tarpaulin or other means, as far as practicable, and temporary access roads should be protected by crushed stone or gravel, as excavation proceeds. Interception channels should be provided (e.g. along the crest / edge of the excavation) to prevent storm runoff from washing across exposed soil surfaces. Arrangements should always be in place to ensure that adequate surface protection measures can be safely carried out well before the arrival of a rainstorm. Other measures that need to be implemented before, during and after rainstorms are summarised in ProPECC PN 1/94.		Implemented
	f) All vehicles and plant should be cleaned before leaving a construction site. An adequately designed and sited wheel washing facility should be provided at every construction site exit where practicable. Wash-water should have sand and silt settled out and removed at least on a weekly basis. The section of access road leading to, and exiting from, the wheel-wash bay to the public road should be paved with sufficient backfall toward the wheel-wash bay to prevent vehicle tracking of soil and silty water to public roads and drains.		Implemented
	g) Open stockpiles of construction materials or construction wastes on-site should be covered with tarpaulin or similar fabric during rainstorms.		Implemented
5.8.1.2 – 5.8.1.3 (C2)	General Construction Activities a) Debris and refuse generated on-site should be collected, handled and disposed of properly to avoid entering any nearby water bodies and public drainage system.	A11	Implemented
	b) Stockpiles of cement and other construction materials should be kept covered when not being used.	All construction sites / construction phase /	Implemented
	c) Oils and fuels should only be used and stored in designated areas, which have pollution prevention facilities.	upon completion of all construction activities	Implemented
	d) All fuel tanks and storage areas should be provided with locks and be sited on sealed areas, within bunds of a capacity equal to 110% of the storage capacity of the largest tank. Rainwater in the bunds should be cleared after each rain event. Waste oils, fuels and solvents collected within the bund should be handled and treated as chemical waste.	(Contractor)	Implemented
5.8.1.4	Sewage Effluent	All construction sites /	
(C3)	Temporary sanitary facilities, such as portable chemical toilets, should be employed on-site where necessary to handle sewage from the workforce. A licensed contractor would be responsible for appropriate disposal of waste matter and maintenance of these facilities.	construction phase / upon completion of all construction activities (Contractor)	Implemented



EIA Ref. (No.)	Environmental Protection Measures (Construction Phase) (1) C) Water Quality	Location & (Implementation Agent)	Implementation Status
5.8.1.5	Construction Works in Close Proximity of Inland Waters	All construction sites /	
(C4)	The practices outlined in ETWB TC (Works) No. 5/2005 "Protection of natural streams/rivers from adverse impacts arising from construction works" should be adopted where applicable to minimise the water quality impacts upon any natural streams or surface water systems.	construction phase / upon completion of all construction activities (Contractor)	N/A

(1) Detailed EIA report and EM&A Manual reference refer to the Appendix B of approved EM&A Manual. N/A: Not Available, N/O: Not Observed.



Implementation Status of Environmental Mitigation Measures (Construction Phase)

EIA	Environmental Protection Measures (Construction Phase) (1)	Location &	Implementation
Ref. (No.)	D) Waste Management	(Implementation Agent)	Status
6.5.1.3	Good Site Practices		
(D1)	Recommendations for good site practices during the construction phase include:		
	a) Nomination of approved personnel, such as a site manager, to be responsible for implementation of good site practices, arrangements for waste collection and effective disposal to an appropriate facility;	A11	Implemented
	b) Training of site personnel in site cleanliness, concepts of waste reduction, reuse and recycling, proper waste management and chemical waste handling procedures;	All construction sites / construction phase /	Implemented
	c) Provision of sufficient waste reception / disposal points, and regular collection of waste;	upon completion of all construction activities	Implemented
	d) Adoption of appropriate measures to minimise windblown litter and dust during transportation of waste by either covering trucks or by transporting wastes in enclosed containers;	construction activities (Contractor)	Implemented
	e) Provision of regular cleaning and maintenance programme for drainage systems, sumps and oil interceptors;		Implemented
	f) Adoption of a recording system for the amount of wastes generated, recycled and disposed (including the disposal sites); and		Implemented
	g) Preparation of Waste Management Plan (WMP), as part of the Environmental Management Plan (EMP).		Implemented
6.5.1.4 (D2)	Waste Reduction Measures Recommendations to achieve waste reduction are discussed as follow:		·
	a) Segregate and store different types of construction related waste in different containers, skips or stockpiles to enhance reuse or recycling of materials and their proper disposal;	All construction sites /	Implemented
	b) Provide separate labelled bins to segregate recyclable waste such as aluminium cans from other general refuse generated by the work force, and to encourage collection by individual collectors;	construction phase / upon completion of all	Implemented
	c) Recycle any unused chemicals or those with remaining functional capacity;	construction activities (Contractor)	Implemented
	d) Maximise the use of reusable steel formwork to reduce the amount of C&D materials;		Implemented
	e) Adopt proper storage and site practices to minimise the potential for damage to, or contamination of construction materials;		Implemented
	f) Plan the delivery and stock of construction materials carefully to minimise the amount of waste generated; and		Implemented
	g) Minimise over ordering and wastage through careful planning during purchasing of construction materials.		Implemented
6.5.1.6– 6.5.1.7	Reducing and Reuse of C&D Materials		
(D3)	a) Careful design, planning together with good site management can reduce over-ordering and generation of C&D materials such as concrete, mortar and cement grouts. Formwork should be designed to minimise the use of standard wooden panels, so that high reuse levels can be achieved. Alternatives such as steel formwork or plastic facing should be considered to increase the potential for reuse.	All construction sites / construction phase / upon completion of all	Implemented
	b) To minimise off-site disposal of inert C&D material, the excavated inert materials with suitable characteristics / size should be reused on-site as fill material as far as practicable, such as for backfilling of the box culvert and drainage pipe works.	construction activities (Contractor)	Implemented
	c) Prior to disposal of non-inert C&D materials, wood, steel and other metals should also be separated for reuse and / or recycle where practicable so as to minimise the quantity of waste to be disposed of to landfill.		Implemented
6.5.1.8 (D4)	Storage of C&D Materials Suitable areas should be designated within the works site boundaries for temporary stockpiling of C&D material. Within stockpile areas, the following measures should be taken to control potential environmental impacts or nuisance:	S All construction sites / construction phase /	
	a) cover material during heavy rainfall;	upon completion of all construction activities	Implemented
	b) locate stockpiles to minimise potential visual impacts; and	(Contractor)	Implemented
	c) minimise land intake of stockpile areas as far as possible.		Implemented



EIA Ref. (No.)	Environmental Protection Measures (Construction Phase) (1) D) Waste Management	Location & (Implementation Agent)	Implementation Status
6.5.1.9	Disposal of C&D Materials	All construction sites /	
(D5)	a) In order to monitor the disposal of C&D materials at the designated public fill reception facility and landfill and to control fly-tipping, a trip-ticket system should be included.	construction phase / upon completion of all	Implemented
	b) When disposing inert C&D materials at a public filling reception facility, the material shall only consist of soil, rock, concrete, brick, cement plaster / mortar, inert building debris, aggregates and asphalt. The material shall be free from marine mud, household refuse, plastic, metals, industrial and chemical waste, animal and vegetable matter, and other material considered to be unsuitable by the Filling Supervisor.	construction activities (Contractor)	Implemented
6.5.1.10	Chemical Wastes		
&	a) If chemical waste is produced at the construction site / the SPS, the contractor would be required to register with the EPD as a Chemical Waste Producer.		Implemented
6.5.1.12	b) Good quality containers compatible with the chemical wastes should be used, and incompatible chemicals should be stored separately.	Construction and	Implemented
(D6)	c) Appropriate labels should be securely attached on each chemical waste container indicating the corresponding chemical characteristics of the chemical waste, such as explosives, flammable, oxidizing, irritant, toxic, harmful, corrosive, etc.	Operational Phase	Implemented
	d) The contractor shall use a licensed collector to transport and dispose of the chemical wastes at the CWTC or other licensed facility in accordance with the Waste Disposal (Chemical Waste) (General) Regulation.		Implemented
6.5.1.11	General Refuse		
& Table	a) General refuse should be stored in enclosed bins or compaction units separate from C&D materials and chemical wastes.		Implemented
6.2 (D7)	b) A reputable waste collector should be employed by the contractor to remove general refuse / screenings from the site on a regular basis to minimise odour, pest and litter impacts.	All construction sites /	Implemented
	 Clearly labelled recycling bins should be provided on site to encourage segregation and recycling of aluminium and plastic wastes, and wastepaper to reduce general refuse production. 	construction phase / upon completion of all	Implemented
	d) The contractor should carry out an education programme for workers in avoiding, reducing, reusing and recycling of materials generation. Posters and leaflets advising on the use of the bins should also be provided in the site as reminders. The recyclable waste materials should then be collected by reliable waste recycling agents on a regular basis.	construction activities (Contractor)	Implemented
	e) The collected general refuse will be disposed of at NENT landfill.		Implemented

Noto

(1) Detailed EIA report and EM&A Manual reference refer to the Appendix B of approved EM&A Manual. N/A: Not Available, N/O: Not Observed.



Implementation Status of Environmental Mitigation Measures (Construction Phase)

EIA	Environmental Protection Measures (Construction Phase) (1)	Location &	Implementation
Ref. (No.)	E) Landscape and Visual	(Implementation Agent)	Status
Table	CM1 – Preservation of Trees	All construction sites /	
10.9		construction phase /	
(E1)	Trees to be retained in accordance with DEVB TCW No. 4/2020 - Tree Preservation.	upon completion of all	N/A
		construction activities	
		(Contractor)	
Table	CM2 – Compensatory Tree Planting	All construction sites /	
10.9	Any trees to be felled under the Project shall be compensated in accordance with DEVB TCW No. 4/2020 - Tree Preservation.	construction phase /	
(E2)		upon completion of all	N/A
		construction activities	
		(Contractor)	
Table	CM3 – Control of Night-time Lighting Glare	All construction sites /	
10.9	Any lighting provision of the construction works at night shall be carefully controlled to prevent light overspill to the nearby VSRs and into the sky.	construction phase /	
(E3)		upon completion of all	Implemented
		construction activities	
		(Contractor)	
Table	CM4 – Erection of Decorative Screen Hoarding	All construction sites /	
10.9		construction phase /	
(E4)	Decorative Hoarding, which is compatible with the surrounding settings, shall be erected during construction to minimise the potential landscape and visual impacts	upon completion of all	Implemented
	due to the construction works and activities.	construction activities	
		(Contractor)	
Table	CM5 – Management of Construction Activities and Facilities	All construction sites /	
10.9		construction phase /	
(E5)	The facilities and activities at works sites and areas, which include site office, temporary storage areas, temporary works etc., shall be carefully managed and	upon completion of all	Implemented
	controlled on the height, deposition and arrangement to minimise any potential adverse landscape and visual impacts.	construction activities	
		(Contractor)	
Table	CM6 – Reinstatement of Temporarily Disturbed Landscape Areas	All construction sites /	
10.9 (E6)		construction phase /	
	All hard and soft landscape areas disturbed temporarily during construction due to temporary excavations, temporary works sites and works areas shall be reinstated to equal or better quality, to the satisfaction of the relevant Government Departments.	upon completion of all	
		construction activities	
		(Contractor)	

(1) Detailed EIA report and EM&A Manual reference refer to the Appendix B of approved EM&A Manual. N/A: Not Available, N/O: Not Observed



Appendix O

Summary of Outstanding Issues and Deficiencies in the Reporting Month



Summary of Outstanding Issues and Deficiencies in the Reporting Month

Environmental Aspects	Outstanding Issues	Deficiencies	
Air Quality	N/A	Any items of deficiencies can be	
Noise	N/A		
Water Quality	N/A		
Chemical and Waste Management	N/A	Any items of deficiencies can be referred to Appendix K .	
Landscape and Visual Impact	N/A	referred to repending to	
Permit / Licenses	N/A		
Others	N/A		

