

Water Supplies Department New Works Branch Consultants Management Division 6/F Sha Tin Government Offices 1 Sheung Wo Che Road Sha Tin

**New Territories** 

Attention: Mr W K Lau

Your reference:

Our reference: HKWSD202/50/107722

Date:

17 December 2021

**BY EMAIL & POST** 

(email: simon wk lau@wsd.gov.hk)

Dear Sirs

Agreement No. CE 5/2019 (EP) Independent Environmental Checker for First Stage of Tseung Kwan O Desalination Plant – Investigation Verification of Monthly EM&A Report No.21 (November 2021)

We refer to emails of 14 and 17 December 2021 attaching Monthly EM&A Report No.21 (November 2021) for the captioned project prepared by the ET.

We have no further comments and hereby verify the captioned report in accordance with Clause 3.5 of EP-503/2015/A Environmental Permit no. and Further Environmental Permit no. FEP-01/503/2015/A.

Should you have any queries regarding the above, please do not hesitate to contact the undersigned on 2618 2831.

Yours faithfully ANEWR CONSULTING LIMITED

Louis Kwan

Independent Environmental Checker

KSYL/lsmt

Email: info@anewr.com Web: www.anewr.com







Website: www.acuityhk.com



Unit E, 12/F, Ford Glory Plaza Nos. 37-39 Wing Hong Street, Cheung Sha Wan, Kowloon.



Tel.: (852) 2698 6833 Fax.: (852) 2698 9383



### Contract No. 13/WSD/17

## Design, Build and Operate First Stage of Tseung Kwan O Desalination Plant

# Monthly EM&A Report No.21 (Period from 1 November to 30 November 2021)

### Document No.

| ASCL      | / | 200168078    | / | MEMAR21        | / | A        |
|-----------|---|--------------|---|----------------|---|----------|
| Publisher |   | Project Code |   | Sequential No. |   | Revision |
|           |   |              |   |                |   | Index    |

|           | Prepared by:              | Reviewed and Certified by: |
|-----------|---------------------------|----------------------------|
| Name      | Charlene LAI              | Jacky LEUNG                |
| Position  | Environmental Team Member | Environmental Team Leader  |
| Signature |                           |                            |
| Date:     | 14/12/2021                | / 14/12/2021               |

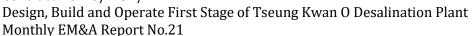
### Contract No. 13/WSD/17 Design, Build and Operate First Stage of Tseung Kwan O Desalination Plant Monthly EM&A Report No.21



### **REVISION HISTORY**

| REV. | DESCRIPTION OF MODIFICATION | DATE             |
|------|-----------------------------|------------------|
| A    | First Issue for Comments    | 14 December 2021 |

### Contract No. 13/WSD/17





### **CONTENTS**

| Exe  | ecutive Summ | nary   | 1        |
|--|--------------|--|----------|
| 1.   | Basic Projec | ct Information   | 5        |
| 2.   | Noise        |  | 10       |
| 3.   | Water Qual   | ity  | 15       |
| 4.   | Waste        |  | 30       |
| 5.   | Landfill Gas | Monitoring   | 29       |
| 6.   | Summary o    | f Monitoring Exceedance, Complaints, Notification of Summons and Prosecu | tions.34 |
| 7.   | EM&A Site I  | Inspection   | 36       |
| 8.   | Future Key   | Issues   | 38       |
| 9.   | Conclusions  | s and Recommendations  | 39       |
|  |              |  |          |
| Aj   | opendix A    | Master Programme   |          |
| Aj   | opendix B    | Overview of Desalination Plant in Tseung Kwan O                          |          |
| Aj   | opendix C    | Summary of Implementation Status of Environmental Mitigation             |          |
| Aj   | ppendix D    | Impact Monitoring Schedule of the Reporting Month                        |          |
| Appendix E Event/Action Plan for Noise Exceedance                    |              | Event/Action Plan for Noise Exceedance                                   |          |
| Appendix F Noise Monitoring Equipment Calibration Certificate (Blank |              | Noise Monitoring Equipment Calibration Certificate (Blank)               |          |
| Aı   | opendix G    | Event/Action Plan for Water Quality Exceedance                           |          |
|  |              |  |          |

Appendix I Site Inspection Proforma

Appendix J Complaint Log

Appendix K Impact Monitoring Schedule of Next Reporting Month

Appendix L Water Quality Monitoring Data

Appendix M HOKLAS Laboratory Certificate

Appendix N Water Quality Equipment Calibration Certificate

Appendix 0 Exceedance Report(s)



### **EXECUTIVE SUMMARY**

### **INTRODUCTION**

- A1. The Project, Design, Build and Operate First Stage of Tseung Kwan O Desalination Plant (TKODP), is a Designated Project under the Environmental Impact Assessment Ordinance (Cap. 499) (EIAO) and is currently governed by a Further Environmental Permit (EP No. FEP 01/503/2015/A) for the construction and operation of the Project.
- A2. In accordance with the Environmental Monitoring and Audit (EM&A) Manual for the Project, EM&A works for marine water quality, noise, waste management and ecology should be carried out by Environmental Team (ET), Acuity Sustainability Consulting Limited (ASCL), during the construction phase of the Project.
- A3. This is the 21<sup>th</sup> Monthly EM&A Report, prepared by ASCL, for the Project summarizing the monitoring results and audit findings of the EM&A programme at and around Tseung Kwan O Area 137 (TKO 137) during the reporting period from 1 November 2021 to 30 November 2021.
- A4. The EM&A programme for this contract has covered environmental monitoring on construction noise level at selected NSRs and Contractor's environmental performance auditing in the aspects of construction dust, construction noise, water quality, waste management, Landscape and Visual and Ecology.

### SUMMARY OF MAIN WORKS UNDERTAKEN & KEY MITIGATION MEASURES IMPLEMENTED

A5. Key activities carried out in this reporting period for the Project included the followings:

- Land Survey;
- Construction of ActiDAFF perimeter wall and water tank;
- Construction of Reverse Osmosis (RO) Building; water tank; Electrical Building roof;
- Construction of Product Water Storage Tank (PWST) perimeter wall and Electrical Building's roof slab;
- Construction of manholes no. 8 and no. 9 adjacent to PWST;
- Construction of Post Treatment Building 1/F;
- Construction of first floor columns and walls of Administration Building;
- Construction of reinforced concrete (R.C) footing of Inspection Corridor;
- Internal finishing work in Main Electrical and Central Chiller Plant Building;
- Outfall Shaft rockfill removal & dewatering;
- Outfall Shaft welding works
- Excavation & Lateral Support (ELS) erection and marine dredging commencement and disposal at Intake Shaft;
- Welding works and installation of waling steelworks inside the cofferdam at Intake Shaft;
- Pipe jacking at Combined Shaft for Intake & Outfall pipelines;



- Cable drawpit construction;
- Glass Reinforced Plastic (GRP) pipe lamination and laying;
- Construction of 1<sup>st</sup> floor structural wall of Chemical Building;
- Wan Po Road Sewage Works Temporary Traffic Arrangement (TTA), excavation and laying High-Density Polyethylene (HDPE) pipe;
- Construction of On-Site Chlorine Generation (OSCG) Building footing and roof floor;
- Excavation and lateral support (ELS) at Pump house
- Dismantling of tower crane TC02

A6. The major environmental impacts brought by the above construction works include:

- Construction dust and noise generation from marine construction works, excavation works, ELS
  installation works, breaking of concrete surface and construction works and pipe piling driving
  works
- Waste generation from the construction activities
- Impact on water quality from marine construction works and inland construction works
- A7. The key environmental mitigation measures implemented for the Project in this reporting period associated with the above construction works include:
  - Dust suppression by regular wetting and water spraying for construction works
  - Reduction of noise from equipment and machinery on-site and regular inspection to machinery and plants/vehicles on-site to ensure proper functioning
  - Sorting and storage of general refuse and construction waste
  - Deployment of temporary silt curtain in the area where marine construction works were conducted and deployment of water sedimentation tanks for treatment of wastewater at inland areas before discharge

### **SUMMARY OF EXCEEDANCE & INVESTIGATION & FOLLOW-UP**

- A8. No noise monitoring was conducted during the reporting period since there are no project-related construction activities undertaken within a radius of 300m from the monitoring locations. No project-related exceedance of the Action Level was recorded during the reporting period.
- A9. The EM&A works for water quality were conducted during the reporting period in accordance with the EM&A Manual.
- A10. Forty-five (45) of the general water quality monitoring results of suspended solids (SS) obtained had exceeded the Action Level. Thirty-one (31) of the general water quality monitoring results of SS obtained during the reporting period had exceeded the Limit Level.
  - A11. Details of the exceedance are presented in **Appendix 0**.



- A12.Investigation on the reason of exceedance has been carried out, where the exceedances of SS on 02/11, 04/11, 13/11, 16/11, 18/11, 23/11, 25/11, 27/11, and 30/11 were concluded to be unrelated to the project as detailed in the Incident Reports on Action Level or Limit Level Non-compliance along with supporting materials in **Appendix 0**.
- A13. It was concluded that all exceedances recorded in November were unrelated to the project.
- A14.In this reporting period, no landfill gas monitoring was recorded. As confirmed with the Main Contractor, the trench at Wan Po Road was all backfilled and was just waiting for asphalt paving. In any case no trench was deeper than 300mm, thus no LFG monitoring would be required for Wan Po Road.
- A15. Joint site inspections of the construction work by ET and IEC were carried out on 2, 9, 16, 26 and 30 November 2021 to audit the mitigation measures implementation status. Observations were recorded in the site inspection checklists and provided to the contractors together with the appropriate follow-up actions where necessary.

### **COMPLAINT HANDLING AND PROSECUTION**

A16. No project-related environmental complaint was received during the reporting period.

A17. Neither notifications of summons nor prosecution was received for the Project.

### **REPORTING CHANGE**

A18. There was no change to be reported that may affect the on-going EM&A programme.

### **SUMMARY OF UPCOMING KEY ISSUES AND KEY MITIGATION MEASURES**

A19.Key activities anticipated in the next reporting period for the Project will include the followings:

- Land Survey;
- Construction of ActiDAFF roof slab;
- Construction of Reverse Osmosis (RO) Building Water tank, Electrical Building's Roof and internal finishing;
- Construction of Product Water Storage Tank (PWST) perimeter wall and Electrical Building's roof slab:
- Construction of manholes no. 8 and no. 9 adjacent to PWST;
- Construction of Post Treatment Building 1/F;

# Contract No. 13/WSD/17 Design, Build and Operate First Stage of Tseung Kwan O Desalination Plant Monthly EM&A Report No.21



- Construction of first floor walls and columns of Administration Building;
- Construction of reinforced concrete (RC) support of Inspection Corridor;
- Internal finishing work in Main Electrical and Central Chiller Plant Building;
- Dewatering; Rock cutting and excavations at Outfall Shaft;
- Excavation & Lateral Support (ELS) erection and commencement of marine dredging and disposal at Intake Shaft;
- Pipe jacking works at Combined Shaft for Intake & Outfall pipelines;
- Cable drawpit construction;
- Glass Reinforced Plastic (GRP) pipe lamination and laying;
- Construction of 1<sup>st</sup> floor structural wall of Chemical Building;
- Wan Po Road Sewage Works Temporary Traffic Arrangement (TTA), excavation and laying of High-Density Polyethylene (HDPE pipes);
- Construction of On-Site Chlorine Generation (OSCG) Building footing and roof floor;
- Construction of base slab of Pump house;
- Dismantling of tower crane TC03;
- Construction of CO2 tank footing

A20. The major environmental impacts brought by the above construction works will include:

- Construction dust and noise generation from construction and ELS works, pipe piling driven works and marine dredging and construction works
- Waste generation from construction activities
- Impact on water quality from marine construction works and inland construction works

A21. The key environmental mitigation measures for the Project in the coming reporting period associated with the above construction works will include:

- Dust suppression by regular wetting and water spraying for construction works
- Reduction of noise from equipment and machinery on-site
- Sorting and storage of general refuse and construction waste
- Deployment of temporary silt curtain in the area where marine construction works were conducted and deployment of water sedimentation tanks for treatment of wastewater at inland areas before discharge



### 1. BASIC PROJECT INFORMATION

#### 1.1. BACKGROUND

The Acciona Agua, S.A. Trading, Jardine Engineering Corporation, Limited and China State Construction Engineering (Hong Kong) Limited As AJC Joint Venture (AJCJV) is contracted to carry out the Design, Build and Operate First Stage of Tseung Kwan O Desalination Plant (DPTKO) under Contract No. 13/WSD/17 (the Project).

Acuity Sustainability Consulting Limited (ASCL) is commissioned by AJCJV to undertake the Environmental Team (ET) services as required and/or implied, both explicitly and implicitly, in the Environmental Permit (EP), Environmental Impact Assessment Report (EIA Report) (Register No. AEIAR-192/2015) and Environmental Monitoring and Audit Manual (EM&A Manual) for the Project; and to carry out the Environmental Monitoring and Audit (EM&A) programme in fulfillment of the EIA Report's EM&A requirements and Contract No. 13/WSD/17 Specification requirements.

Pursuant to the Environmental Impact Assessment Ordinance (EIAO), the Director of Environmental Protection granted the Environmental Permit (No. EP-01/503/2015) and Variation of Environmental Permit (No. EP-01/503/2015/A) to Water Supplies Department (WSD); and granted the Further Environmental Permit (No. FEP-01/503/2015/A) to AJCJV for the Project.

### 1.2. THE REPORTING SCOPE

This is the 21<sup>st</sup> Monthly EM&A Report for the Project which summarizes the key findings of the EM&A programme during the reporting period from 1 November to 30 November 2021.

### 1.3. PROJECT ORGANIZATION

The Project Organization structure for Construction Phase is presented in **Figure 1.1**.

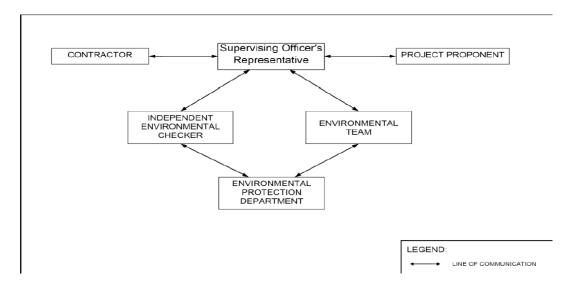


Figure 1.1 Project Organization Chart



Contact details of the key personnel are presented in Table 1.1 below:

**Table 1.1** Contact Details of Key Personnel

| Party  | Position                                      | Name             | Telephone no. |
|--|---|------------------|---------------|
| Project Proponent  | SE/CM2  | Benny Lam        | 2634-3573     |
| Supervising Officer  | Project Manager                               | Christina Ko     | 2608-7302     |
| (Binnies Hong Kong Limited)  | Chief Resident<br>Engineer                    | Roger Wu         | 6343-1002     |
| The Jardine Engineering Corporation,   | Project Manager                               | Stephen<br>Yeung | 2807-4665     |
| Limited, China State Construction Engineering (Hong Kong) Limited and Acciona Agua, S.A. Trading | Environmental<br>Monitoring<br>Manager        | Brian Kam        | 9456-9541     |
| Acuity Sustainability Consulting Limited   | Environmental<br>Team Leader                  | Jacky Leung      | 2698-6833     |
| ANewR Consulting Limited   | Independent<br>Environmental<br>Checker (IEC) | Louis Kwan       | 2618-2831     |

### 1.4. SUMMARY OF CONSTRUCTION WORKS

Details of the major construction activities undertaken in this reporting period are shown as below. The construction programme is presented in **Appendix A**.

# Contract No. 13/WSD/17 Design, Build and Operate First Stage of Tseung Kwan O Desalination Plant Monthly EM&A Report No.21



Key activities carried out in this reporting period for the Project included the followings:

- Land Survey;
- Construction of ActiDAFF perimeter wall and water tank;
- Construction of Reverse Osmosis (RO) Building; water tank; Electrical Building roof;
- Construction of Product Water Storage Tank (PWST) perimeter wall and Electrical Building's roof slab;
- Construction of manholes no. 8 and no. 9 adjacent to PWST;
- Construction of Post Treatment Building 1/F;
- Construction of first floor columns and walls of Administration Building;
- Construction of reinforced concrete (R.C) footing of Inspection Corridor;
- Internal finishing work in Main Electrical and Central Chiller Plant Building;
- Outfall Shaft rockfill removal & dewatering;
- Outfall Shaft welding works
- Excavation & Lateral Support (ELS) erection and marine dredging commencement and disposal at Intake Shaft;
- Welding works and installation of waling steelworks inside the cofferdam at Intake Shaft;
- Pipe jacking at Combined Shaft for Intake & Outfall pipelines;
- Cable drawpit construction;
- Glass Reinforced Plastic (GRP) pipe lamination and laying;
- Construction of 1<sup>st</sup> floor structural wall of Chemical Building;
- Wan Po Road Sewage Works Temporary Traffic Arrangement (TTA), excavation and laying High-Density Polyethylene (HDPE) pipe;
- Construction of On-Site Chlorine Generation (OSCG) Building footing and roof floor;
- Excavation and lateral support (ELS) at Pump house
- Dismantling of tower crane TC02

A summary of the valid permits, licences, and/or notifications on environmental protection for this Project is presented in **Table 1.2**.



Table 1.2 Summary of the Status of Valid Environmental Licence, Notification, Permit and Documentations

| Permit/ Licenses/<br>Notification  | Reference           | Validity Period            | Remarks |
|--|---------------------|----------------------------|---------|
| Environmental Permit   | FEP - 01/503/2015/A | Throughout the Contract    |         |
| Notification of<br>Construction Works<br>under the Air Pollution<br>Control (Construction<br>Dust) Regulation (Form<br>NA) | Ref. No.: 451539    | -                          |         |
| Wastewater Discharge<br>Licence (Land and<br>Marine works)   | WT00035775-2020     | 24/07/2020 -<br>31/07/2025 |         |
| Chemical Waste<br>Producer Registration  | 5213-839-A2987-01   | Throughout the Contract    |         |
| Construction Noise Permit (24 hrs) – CNP for general works, TBM at Combined Shaft and marine works                         | GW-RE1041-21        | 01/11/2021 -<br>30/04/2022 |         |
| Billing Account for<br>Disposal of Construction<br>Waste   | 7036276             | Throughout the<br>Contract |         |
| Dumping at Sea Ordinance (DASO) Permit to dump materials (Category M) at sea*  | EP/MD/22-059        | 20/10/2021 -<br>19/11/2021 |         |
| Dumping at Sea Ordinance (DASO) Permit to dump materials (Category L) at sea   | EP/MD/22-028        | 02/08/2021 -<br>01/02/2022 |         |

Remarks\*: Renewal of "Dumping at Sea Ordinance (DASO) Permit to dump materials (Category M) at sea" have been submitted to EPD and the approval was awaited during the reporting period.

The status for all environmental aspects is presented in **Table 1.3**.



Table 1.3 Summary of Status for Key Environmental Aspects under the EM&A Manual

| Parameters                               | Status  |
|--|---|
| Water Quality                            |   |
| Baseline Monitoring under EM&A           | The baseline water quality monitoring was conducted       |
| Manual                                   | between 12 May 2020 to 6 Jun 2020                         |
| Impact Monitoring                        | On-going  |
| Noise                                    |   |
| Baseline Monitoring                      | The baseline noise monitoring result has been reported in |
|  | Baseline Monitoring Report and submitted to EPD under     |
|  | EP Condition 3.4  |
| Impact Monitoring                        | On-going On-going   |
| Waste Management                         |   |
| Mitigation Measures in Waste             | On-going On-going   |
| Monitoring Plan                          |   |
| Landfill Gas                             |   |
| Regular Monitoring when Construction     | In this reporting period, no landfill gas monitoring was  |
| Works are within the 250m Consultation   | recorded. As confirmed with the Main Contractor, the      |
| Zone                                     | trench at Wan Po Road was all backfilled and was just     |
|  | waiting for asphalt paving. In any case no trench was     |
|  | deeper than 300mm, thus no LFG monitoring would be        |
|  | required for Wan Po Road.                                 |
| Environmental Audit                      |   |
| Site Inspection covering Measures of Air | On-going  |
| Quality, Noise Impact, Water Quality,    |   |
| Waste, Ecological Quality, Fisheries,    |   |
| Landscape and Visual                     |   |

Other than the EM&A work by ET, environmental briefings, trainings and regular environmental management meetings were conducted, in order to enhance environmental awareness and closely monitor the environmental performance of the contractors.

The EM&A programme has been implemented in accordance with the recommendations presented in the approved EIA Report and the EM&A Manual. A summary of implementation status of the environmental mitigation measures for the construction phase of the Project during the reporting period is provided in **Appendix C**.



### 2. Noise

### 2.1. MONITORING REQUIREMENTS

To ensure no adverse noise impact, noise monitoring is recommended to be carried out within 300m radius from the nearby noise sensitive receivers (NSRs), during construction phase. The NSRs selected as monitoring station are (i) NSR4 – Creative Secondary School, (ii) NSR24 – PLK Laws Foundation College, and (iii) NSR31 – School of Continuing and Professional Studies – CUHK respectively.

In accordance with the EM&A Manual, baseline noise level at the noise monitoring stations were established as presented in the Baseline Monitoring Report. Impact noise monitoring will be conducted once per week in the form of 30-minutes measurements Leq, L10 and L90 levels recorded at each monitoring station between 0700 and 1900 on normal weekdays.

Referring to EM&A manual Section 4.1.2, the impact noise monitoring should be carried out at all the designated monitoring stations when there are project-related construction activities undertaken within a radius of 300m from the monitoring stations.

No impact monitoring for noise impact was conducted in the reporting month due to the overly distant monitoring station from the works location, where they were farther than 1 km from the closest monitoring station NSR4 to the works location.

Impact noise monitoring will be conducted weekly in the reporting period between 0700-1900 on normal weekdays. Construction works would follow stipulations of the valid Construction Noise Permits if works had to be conducted during restricted hours or public holidays.

Construction noise level were measured in terms of the A-weighted equivalent continuous sound pressure level (LAeq). Leq  $_{30 min}$  was used as the monitoring parameter for the time period between 0700 and 1900 on normal weekdays. **Table 2.1** summarizes the monitoring parameters, frequency and duration of the impact noise monitoring.

Table 2.1 Noise Monitoring Parameters, Time, Frequency and Duration

| Time               | Duration                                     | Interval  | Parameters   |
|--------------------|--|---|--|
| Daytime: 0700-1900 | Day time: 0700-1900 (during normal weekdays) | $\begin{array}{c} \text{Continuously in} \\ L_{\text{eq 5min}}/L_{\text{eq 30min}} \left(\text{average} \right. \\ \text{of 6 consecutive } L_{\text{eq 5min}} \right) \end{array}$ | $\begin{array}{cccccccccccccccccccccccccccccccccccc$ |

### 2.2. MONITORING LOCATIONS

The monitoring locations should normally be made at a point 1m from the exterior of the NSRs building façade and be at a position 1.2m above the ground. A correction of +3dB(A) should be made to the free-field measurements.

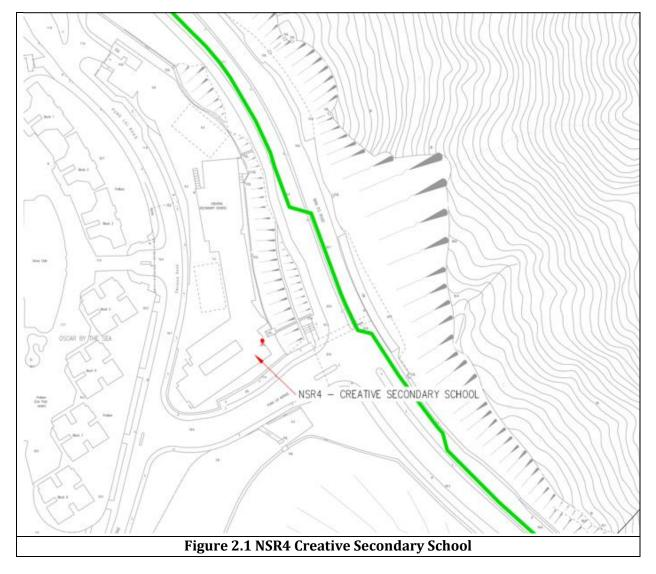


According to the environmental findings detailed in the EIA report and Baseline Monitoring Report, the designated locations for the construction noise monitoring are listed in **Table 2.2** below.

**Table 2.2 Noise Sensitive Receivers** 

| NSR ID | Noise Sensitive Receivers                               | Monitoring Location                | Position        |
|--------|---|------------------------------------|-----------------|
| NSR 4  | Creative Secondary School                               | Roof Floor                         | 1 m from facade |
| NSR 24 | PLK Laws Foundation College                             | Pedestrian Road on<br>Ground Floor | Free-field      |
| NSR 31 | School of Continuing and Professional<br>Studies - CUHK | Roof Floor                         | 1 m from facade |

Three noise monitoring locations for impact monitoring at the nearby sensitive receivers are shown in **Figure 2.1-2.3**.





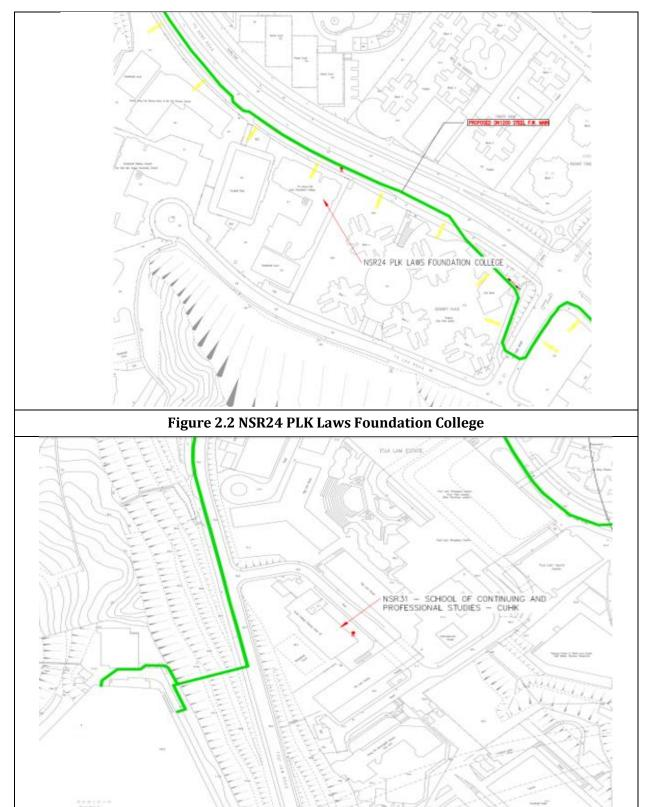


Figure 2.3 NSR31 School of Continuing and Professional Studies - CUHK



### 2.3. IMPACT MONITORING METHODOLOGY

Integrated sound level meter shall be used for the noise monitoring. The meter shall be in compliance with the International Electrotechnical Commission Publications 651: 1979 (Type 1) and 804: 1985 (Type 1) specifications. Immediately prior to and following each noise measurement the accuracy of the sound level meter shall be checked using an acoustic calibrator generating a known sound pressure level at a known frequency. Measurements may be accepted as valid only if the calibration levels before and after the noise measurements agree to within 1.0 dB(A). Calibration certificates of the instruments used to be shown at **Appendix F** are intentionally left blank since no impact monitoring equipment was used in the reporting month.

Noise measurements shall not be made in the presence of fog, rain, wind with a steady speed exceeding 5 m/s or wind with gusts exceeding 10 m/s. The wind speed shall be checked with a portable wind speed meter capable of measuring the wind speed in m/s.

**Table 2.3 Impact Noise Monitoring Equipment** 

| Equipment                    | Brand and Model         | Detection Limit |
|------------------------------|-------------------------|-----------------|
| Sound Level Meter            | Nti XL2                 | 30-130 dB(A)    |
| Sound Level Meter Calibrator | Rion NC-74              | Nil             |
| Pocket Wind Meter Anemometer | Kestrel 1000 Wind Meter | Nil             |

### 2.4. ACTION AND LIMIT LEVELS

The Action/Limit Levels are in line with the criteria of Practice Note for Professional Persons (ProPECC PN 2/93) "Noise from Construction Activities – Non-statutory Controls" and Technical Memorandum on Environmental Impact Assessment Process issued by HKSAR Environmental Protection Department ["EPD"] under the Environmental Impact Assessment Ordinance, Cap 499, S.16 are presented in **Table 2.4**.

Table 2.4 Action and Limit Levels for Noise per EM&A Manual

| Time Period                  |     | Action  | Limit (dB(A))     |
|------------------------------|-----|---|-------------------|
| 0700-1900 on not<br>weekdays | mal | When one documented complaint is received from any one of the noise sensitive receivers | • 65 dB(A) during |

Notes: Limits specified in the GW-TM and IND-TM for construction and operation noise, respectively.

If exceedances were found during noise monitoring, the actions in accordance with the Event and Action Plan shall be carried out according to **Appendix E**.



### 2.5. MONITORING RESULTS AND OBSERVATIONS

Referring to EM&A manual Section 4.1.2, the impact noise monitoring should be carried out when there are project-related construction activities undertaken within a radius of 300m from the monitoring stations. No monitoring station was located within a radius of 300m of the Project site as shown in **Figure 2.4**, no impact monitoring for noise impact was conducted in the reporting period.

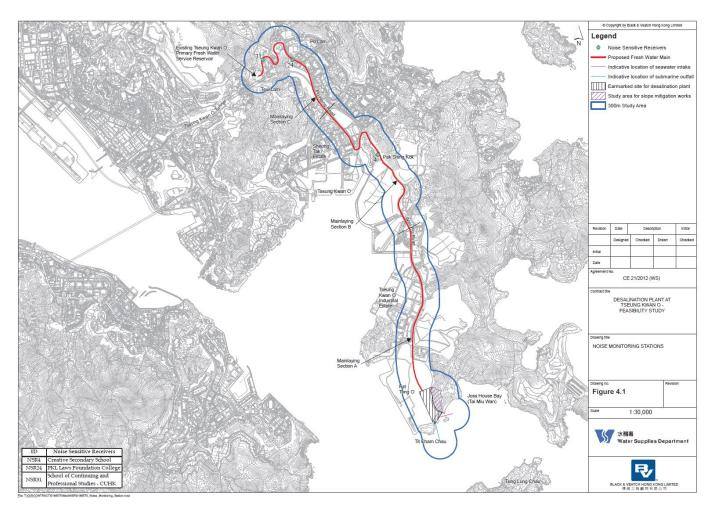


Figure 2.4 Site Layout Plan with Noise Sensitive Receivers and Desalination Plant

14

The copyright of this document is owned by Acuity Sustainability Consulting Limited. It may not be reproduced except with prior written approval from the Company.



### 3. WATER QUALITY

In accordance with the recommendations of the EIA, water quality EM&A is required during dredging for the submarine pipelines and, during operation phase. In addition, baseline water quality monitoring will be required prior to the commencement of marine construction activities. The following Section provides details of the water quality monitoring to be undertaken by the Environmental Team (ET) to verify the distance of sediment and brine plume dispersion and to identify whether the potential exists for any indirect impacts to occur to ecological sensitive receivers. The water quality monitoring programme will be carried out to allow any deteriorating water quality to be readily detected and timely action taken to rectify the situation. The status and locations of water quality sensitive receivers and the marine works location may change after issuing this Document. If required, the ET in consultation with IEC will propose updated monitoring locations and seek approval from EPD.

Water quality monitoring for the Project can be divided into the following stages:

- · Dredging activities during construction phase;
- · Discharge of effluent from main disinfection during construction phase;
- · Operation phase first year upon commissioning; and,
- · Continuous monitoring of effluent quality.

In addition, the marine works contractor is required to complete a silt curtain efficiency test for the combined use of floating silt curtain type and cage type silt curtain for dredging at seawater intake to confirm the silt curtain reduction efficiency assumptions of the assessment. The details of testing plan together with the silt curtain deployment plan shall be submitted by the ET to seek approval from the IEC and EPD.

With the onset of marine dredging activities in late April at Outfall Shaft Area, a silt curtain efficiency test has been conducted at the Outfall Shaft Area on 16th April 2021 at 6 monitoring intervals (08:00, 10:00, 12:00, 14:00, 16:00, 18:00). The baseline monitoring event has been conducted on 10th April 2021 at 5 monitoring locations. Testing protocols and methodologies had followed the guidelines as presented in the EM&A Manual *Annex C*. Detailed analysis of in-situ and laboratory data was presented in a separate report which has been submitted to EPD after approval by IEC on 31 May 2021. The overall Silt Removal Effectiveness at Outfall Shaft Area for the combined used of cage and floating type silt curtains was 95.28%.

### 3.1.1. WATER QUALITY PARAMETERS

The parameters that have been selected for measurement in situ and in the laboratory are those that were either determined in the EIA to be those with the most potential to be affected by the construction works or are a standard check on water quality conditions. Parameters to be measured in the baseline monitoring are listed in **Table 3.1**.



Table 3.1 Parameters measured in the baseline marine water quality monitoring

| Parameters                                   | Unit | Abbreviation          |  |  |
|--|------|-----------------------|--|--|
| In-situ measurements                         |      |                       |  |  |
| Dissolved oxygen                             | mg/L | DO                    |  |  |
| Temperature                                  | οС   | -                     |  |  |
| рН   | -    | -                     |  |  |
| Turbidity                                    | NTU  | -                     |  |  |
| Salinity                                     | 0/00 | -                     |  |  |
| Total Residual Chlorine NOTE1                | mg/L | TRC                   |  |  |
| Laboratory measurements                      |      |                       |  |  |
| Suspended Solids                             | mg/L | SS                    |  |  |
| Iron-Soluble NOTE2                           | mg/L | Fe                    |  |  |
| Anti-scalant as Reactive<br>Phosphorus NOTE2 | mg/L | PO <sub>4</sub> as P- |  |  |

NOTE 1: Monitoring of TRC will be conducted when cleaning and sterilization of the new freshwater main is carried out.

NOTE 2: The testing methods shall be submitted to EPD for approval prior to the commencement of monitoring programme

In addition to the water quality parameters, other relevant data will also be measured and recorded in Water Quality Monitoring Logs, including the location of the sampling stations, water depth, time, weather conditions, sea conditions, tidal stage, current direction and velocity, special phenomena and work activities undertaken around the monitoring and works area that may influence the monitoring results.

### 3.1.2. MONITORING EQUIPMENT

For water quality monitoring, the following equipment will be used:

**Dissolved Oxygen and Temperature Measuring Equipment** - The instrument will be a portable, weatherproof dissolved oxygen measuring instrument complete with cable, sensor, comprehensive operation manuals, and will be operable from a DC power source. It will be capable of measuring: dissolved oxygen levels in the range of 0 - 20 mg/L and 0 - 200% saturation; and a temperature of 0 - 45 degrees Celsius. It shall have a membrane electrode with automatic temperature compensation complete with a cable of not less than 35 m in length. Sufficient stocks of spare electrodes and cables

### Contract No. 13/WSD/17

### Design, Build and Operate First Stage of Tseung Kwan O Desalination Plant Monthly EM&A Report No.21



shall be available for replacement where necessary (e.g. YSI model 59 DO meter, YSI 5739 probe, YSI 5795A submersible stirrer with reel and cable or an approved similar instrument).

**Turbidity Measurement Equipment** - The instrument will be a portable, weatherproof turbidity-measuring unit complete with cable, sensor and comprehensive operation manuals. The equipment will be operated from a DC power source, it will have a photoelectric sensor capable of measuring turbidity between 0 - 1000 NTU and will be complete with a cable with at least 35 m in length (for example Hach 2100P or an approved similar instrument).

**Salinity Measurement Instrument** - A portable salinometer capable of measuring salinity in the range of 0 - 40 ppt will be provided for measuring salinity of the water at each monitoring location.

**Water Depth Gauge** – A portable, battery-operated echo sounder (for example Seafarer 700 or a similar approved instrument) will be used for the determination of water depth at each designated monitoring station. This unit will preferably be affixed to the bottom of the work boat if the same vessel is to be used throughout the monitoring programme. The echo sounder should be suitably calibrated. The ET shall seek approval for their proposed equipment with the client prior to deployment.

**Current Velocity and Direction** – No specific equipment is recommended for measuring the current velocity and direction. The environmental contractor shall seek approval of their proposed equipment with the client prior to deployment.

**Positioning Device** – A Global Positioning System (GPS) shall be used during monitoring to allow accurate recording of the position of the monitoring vessel before taking measurements. The Differential GPS, or equivalent instrument, should be suitably calibrated at appropriate checkpoint (e.g. Quarry Bay Survey Nail) to verify that the monitoring station is at the correct position before the water quality monitoring commence.

**Water Sampling Equipment** - A water sampler, consisting of a PVC or glass cylinder of not less than two litres, which can be effectively sealed with cups at both ends, will be used (e.g. Kahlsico Water Sampler 13SWB203 or an approved similar instrument). The water sampler will have a positive latching system to keep it open and prevent premature closure until released by a messenger when the sampler is at the selected water depth.

**Total Residual Chlorine for Discharge of Sterilization Water** - Total residual chlorine (TRC) shall be measured in-situ using a handheld colorimeter with its testing toolkits.

### 3.1.3. SAMPLING / TESTING PROTOCOLS

All in situ monitoring instruments will be checked, calibrated and certified by a laboratory accredited under HOKLAS or any other international accreditation scheme before use, and subsequently recalibrated at monthly intervals throughout the stages of the water quality monitoring. Responses of sensors and electrodes will be checked with certified standard solutions before each use.



On-site calibration of field equipment shall follow the "Guide to On-Site Test Methods for the Analysis of Waters", BS 1427: 2009. Sufficient stocks of spare parts shall be maintained for replacements when necessary. Backup monitoring equipment shall also be made available so that monitoring can proceed uninterrupted even when equipment is under maintenance, calibration etc.

#### 3.1.4. LABORATORY MEASUREMENT AND ANALYSIS

All laboratory work shall be carried out in a HOKLAS accredited laboratory. Sufficient volume of each water sample shall be collected at the monitoring stations for carrying out the laboratory analyses. Using chain of custody forms, collected water samples will be transferred to an HOKLAS accredited laboratory for immediate processing. The determination work shall start within the next working day after collection of the water samples. The laboratory measurements shall be provided to the client within 5 working days of the sampling event. Analytical methodology and sample preservation of other parameters will be based on the latest edition of Standard Methods for the Examination of Waste and Wastewater published by APHA, AWWA and WPCF and methods by USEPA, or suitable method in accordance with requirements of HOKLAS or another internationally accredited scheme. The submitted information should include pre-treatment procedures, instrument use, Quality Assurance/Quality Control (QA/QC) details (such as blank, spike recovery, number of duplicate samples per-batch etc), detection limits and accuracy. The QA/QC details shall be in accordance with requirements of HOKLAS or another internationally accredited scheme.

Parameters for laboratory measurements, their standard methods and their detection limits are presented in **Table 3.2**.

Table 3.2 Laboratory measurements, standard methods and corresponding detection limits of marine water quality monitoring

| Parameters                        | Standard<br>Methods                   | <b>Detection Limit</b> | Reporting Limit      | Precision  |
|-----------------------------------|---------------------------------------|------------------------|----------------------|------------|
| Dissolved oxygen (mg/L)           | Instrumental, CTD                     | 0.1                    | -                    | ±25%       |
| Temperature (°C)                  | emperature (°C) Instrumental, CTD 0.1 |                        | -                    | ±25%       |
| рН                                | Instrumental, CTD                     | 0.1                    | -                    | ±25%       |
| Turbidity (NTU)                   | Instrumental, CTD                     | 0.1                    | -                    | ±25%       |
| Salinity (0/00)                   | Instrumental, CTD                     | 0.1                    | -                    | ±25%       |
| Suspended Solids (mg/L)           | APHA 17 <sup>th</sup> Ed<br>2540D     | 1.0                    | 2.0                  | ±17%       |
| Total Residual<br>Chlorine (mg/L) | APHA 21st Ed 4500<br>- Cl G NOTE1     | 0.1NOTE1               | 0.2 <sup>NOTE1</sup> | ±10% NOTE1 |



| Parameters                                | Standard<br>Methods      | <b>Detection Limit</b> | Reporting Limit       | Precision |
|---|--------------------------|------------------------|-----------------------|-----------|
| Iron-soluble                              | USEPA 6010C NOTE 1       | 0.2 <sup>NOTE1</sup>   | 0.2 <sup>NOTE1</sup>  | ±25%NOTE1 |
| Anti-scalant as<br>Reactive<br>phosphorus | APHA 4500P: B&F<br>NOTE1 | 0.01 <sup>NOTE1</sup>  | 0.01 <sup>NOTE1</sup> | ±25%NOTE1 |

NOTE1: The testing methods, Quality Assurance/Quality Control (QA/QC) details, detection limits and accuracy shall be submitted to EPD for approval prior to the commencement of monitoring programme.

If exceedances were found during water monitoring, the actions in accordance with the Event and Action Plan shall be carried out according to **Appendix G**.

### 3.1.5. MONITORING LOCATION

The water quality monitoring locations for baseline are in accordance with the EM&A Manual and detailed in **Table 3.3** below. A schedule for water quality monitoring shall be prepared by the ET and approved by IEC and EPD prior to the commencement of the monitoring.

**Table 3.3 Location of Baseline Water Quality Monitoring Station** 

| Station | Easting | Northing | Description  |  |  |
|---------|---------|----------|--|--|--|
| CE      | 843550  | 815243   | Upstream control station at ebb tide                 |  |  |
| CF      | 846843  | 810193   | Upstream control station at flood tide               |  |  |
| WSR1    | 846864  | 812014   | Ecological sensitive receiver at Tung Lung Chau      |  |  |
| WSR2    | 847645  | 812993   | Fisheries sensitive receiver at Tung Lung Chau       |  |  |
| WSR3    | 848023  | 813262   | Ecological sensitive receiver at Tung Lung Chau      |  |  |
| WSR4    | 847886  | 814154   | Ecological sensitive receiver at Tai Miu Wan         |  |  |
| WSR16   | 845039  | 815287   | Ecological sensitive receiver at Fat Tong Chau       |  |  |
| WSR33   | 847159  | 814488   | Ecological sensitive receiver at Tai Miu Wan         |  |  |
| WSR36   | 846878  | 814081   | Ecological sensitive receiver at Kwun Tsai           |  |  |
| WSR37   | 846655  | 813810   | Ecological sensitive receiver at Tit Cham Chau       |  |  |
| NF1     | 846542  | 813614   | Edge of mixing zone, ~ 200m west of outfall diffuser |  |  |
| NF2     | 846942  | 813614   | Edge of mixing zone, ~ 200m east of outfall diffuser |  |  |

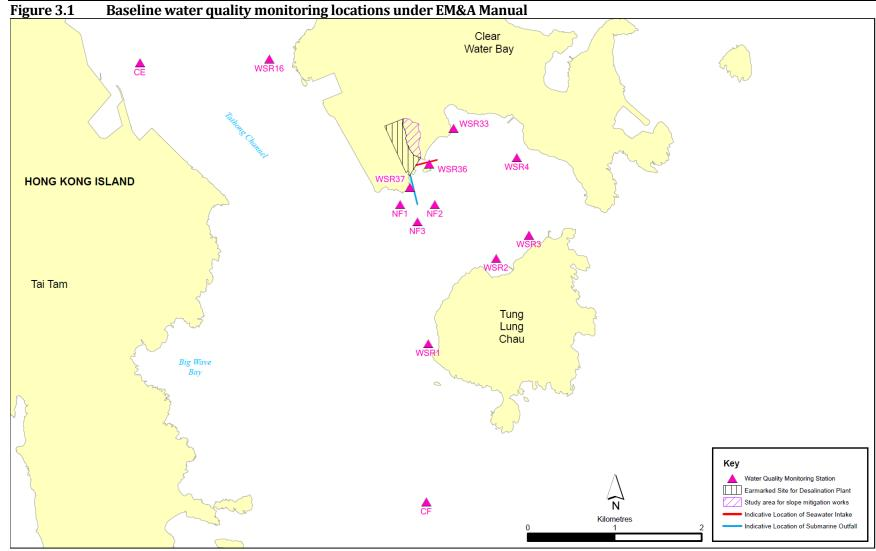
Contract No. 13/WSD/17
Design, Build and Operate First Stage of Tseung Kwan O Desalination Plant Monthly EM&A Report No.21



|  | NF3 | 846742 | 813414 | Edge of mixing zone, $\sim$ 200m south of outfall diffuser |
|--|-----|--------|--------|--|
|--|-----|--------|--------|--|

WSR1 to WSR37 were identified in accordance with Annex 14 of the EIAO-TM as well as Clause 3.4.4.2 of the Environmental Impact Assessment Study Brief for Desalination Plant at Tseung Kwan O (No. ESB-266/2013). WSR1 to WSR3 are sited near the Tung Lung Chau Fish Culture Zone; WSR16 and WSR36 are sited near the coral assemblages along the coastlines of Fat Tong Chau and Kwun Tsai respectively; WSR 4 and WSR33 are sited near the Coastal Protection Area and coral assemblages in waters of Tai Miu Wan; WSR37 is sited near the fisheries resource including spawning and nursery grounds at the coastal water of Tit Cham Chau.





### Contract No. 13/WSD/17

Design, Build and Operate First Stage of Tseung Kwan O Desalination Plant Monthly EM&A Report No.21



### 3.1.6. SAMPLING FREQUENCY

During periods when there are dredging works, impact monitoring should be undertaken at the monitoring stations as shown in **Figure 3.1** and **Table 3.3** three days per week during the construction phase after the commencement of marine construction works and dredging activities. Monitoring at each station would be undertaken at both mid-ebb and mid-flood tides on the same day. The tidal range selected for the baseline monitoring will be at least 0.5 m for both flood and ebb tides as far as practicable. The interval between two sets of monitoring would not be less than 36 hours. The monitoring frequency would be increased in the case of exceedances of Action/Limit Levels if considered necessary by ET. Monitoring frequency would be maintained as far as practicable.

The monitoring location/position, time, water depth, water temperature, salinity, weather conditions, sea conditions, tidal stage, special phenomena and work underway at the marine works site will be recorded.

### 3.1.7. SAMPLING DEPTHS & REPLICATION

For baseline monitoring, each station will be sampled and measurements/ water samples will be taken at three depths, 1 m below the sea surface, mid-depth and 1 m above the seabed. For stations that are less than 3 m in depth, only the mid depth sample shall be taken. For stations that are less than 6 m in depth, only the surface and seabed sample shall be taken. For in situ measurements, duplicate readings shall be made at each water depth at each station. Duplicate water samples shall be collected at each water depth at each station. All observations and results were recorded in the data record sheets in **Appendix L**.

### 3.1.8. ACTION AND LIMIT LEVELS

The Action and Limit Levels have been set based on the derivation criteria specified in the EM&A Manual, as shown in **Table 3.4** below. Based on the baseline water quality monitoring data and the derivation criteria specified in **Table 3.4**, the Action/Limit Levels have been derived and are presented in **Table 3.5**.

### 3.2. Monitoring Programme

The ET of the Project had conducted the baseline water monitoring between 12 May 2020 to 6 Jun 2020 at the thirteen designated monitoring stations and the six designated monitoring at waters near TKO in accordance with the EM&A Manual and Contract Specification respectively. The monitoring results was presented in Baseline Water Quality Monitoring Report separately.

The commencement of marine construction and dredging activities for the Project have been conducted in March and April 2021 respectively.



### Table 3.4 Criteria of Action and Limit Levels for Water Quality

| Parameters           | Action                                | Limit                                 |
|----------------------|---------------------------------------|---------------------------------------|
| Construction Phase   | <br>e Impact Monitoring               |                                       |
|                      |                                       |                                       |
| DO in mg/L           | Surface and Middle                    | Surface and Middle                    |
|                      | 5%-ile of baseline data for surface   | 4 mg L <sup>-1</sup>                  |
|                      | and middle layer                      |                                       |
|                      | Bottom                                | Bottom                                |
|                      | 5%-ile of baseline data for bottom    | 2 mg L-1                              |
|                      | layers                                |                                       |
|                      | Tung Lung Chau Fish Culture Zone      | Tung Lung Chau Fish Culture Zone      |
|                      | 5.1 mgL-1 or level at control station | 5.0 mgL-1 or level at control station |
|                      | (whichever the lower)                 | (whichever the lower)                 |
| SS in mg/L (Depth-   | ≥ 95 %-ile of baseline data or 20%    | ≥ 99 %-ile of baseline data or 30%    |
| averaged)            | exceedance of value at any impact     | exceedance of value at any impact     |
|                      | station compared with                 | station compared with                 |
|                      | corresponding data from control       | corresponding data from control       |
|                      | station                               | station                               |
| Turbidity in NTU     | ≥ 95 %-ile of baseline data or 20%    | ≥ 99 %-ile of baseline data or 30%    |
| (Depth-averaged)     | exceedance of value at any impact     | exceedance of value at any impact     |
| (Depth-averageu)     | station compared with                 | station compared with                 |
|                      | •                                     | _                                     |
|                      | corresponding data from control       | corresponding data from control       |
|                      | station                               | station                               |
| First-year Operation | on Phase Monitoring                   |                                       |
| DO in mg/L           | Surface and Middle                    | Surface and Middle                    |
|                      | 5%-ile of baseline data for surface   | 4 mg L-1                              |
|                      | and middle layer                      |                                       |
|                      | <u>Bottom</u>                         | <u>Bottom</u>                         |
|                      | 5%-ile of baseline data for bottom    | 2 mg L-1                              |
|                      | layers                                |                                       |
|                      | Tung Lung Chau Fish Culture Zone      | Tung Lung Chau Fish Culture Zone      |

### Contract No. 13/WSD/17 Design, Build and Operate First Stage of Tseung Kwan O Desalination Plant Monthly EM&A Report No.21



| Trong Enterritopol | T   | CS MACHINE  |
|--------------------|---|---|
|                    | 5.1 mgL <sup>-1</sup> or level at control station | 5.0 mgL <sup>-1</sup> or level at control station |
|                    | (whichever the lower)                             | (whichever the lower)                             |
|                    |   |   |
|                    |   |   |
| SS in mg/L (Depth- | ≥ 95 %-ile of baseline data or 20%                | ≥ 99 %-ile of baseline data or 30%                |
| averaged)          | exceedance of value at any impact                 | exceedance of value at any impact                 |
|                    | station compared with                             | station compared with                             |
|                    | corresponding data from control                   | corresponding data from control                   |
|                    | station   | station   |
|                    |   |   |
| Turbidity in NTU   | ≥ 95 %-ile of baseline data or 20%                | ≥ 99 %-ile of baseline data or 30%                |
| (Depth-averaged)   | exceedance of value at any impact                 | exceedance of value at any impact                 |
|                    | station compared with                             | station compared with                             |
|                    | corresponding data from control                   | corresponding data from control                   |
|                    | station   | station   |
|                    |   |   |
| Salinity in PSU    | 109% of baseline level or 9%                      | 110% of baseline level or 10%                     |
| (Depth-averaged)   | exceedance of value at any impact                 | exceedance of value at any impact                 |
|                    | station compared with                             | station compared with                             |
|                    | corresponding data from control                   | corresponding data from control                   |
|                    | station   | station   |
| Iron in mg/L       | 0.3 mgL <sup>-1</sup>                             | 0.3 mgL <sup>-1</sup>                             |
| (Depth-averaged)   |   |   |
|                    |   |   |



### Table 3.5 Derived Action and Limit Levels for Water Quality

| Parameters           | Action  | Limit   |
|----------------------|---|---|
| Construction Phas    | e Impact Monitoring                               |   |
|                      | 1 0   |   |
| DO in mg/L           | Surface and Middle                                | Surface and Middle                                |
|                      | $7.30~mg~L^{-1}$                                  | 4 mg L <sup>-1</sup>                              |
|                      | <u>Bottom</u>                                     | <u>Bottom</u>                                     |
|                      | $7.31~{ m mg}~{ m L}^{-1}$                        | 2 mg L <sup>-1</sup>                              |
|                      | Tung Lung Chau Fish Culture Zone                  | Tung Lung Chau Fish Culture Zone                  |
|                      | 5.1 mgL <sup>-1</sup> or level at control station | 5.0 mgL <sup>-1</sup> or level at control station |
|                      | (whichever the lower)                             | (whichever the lower)                             |
| SS in mg/L           | 5.00 mg L <sup>-1</sup> or 20% exceedance of      | 6.00 mg L <sup>-1</sup> or 30% exceedance of      |
| (Depth-averaged)     | value at any impact station                       | value at any impact station                       |
|                      | compared with corresponding data                  | compared with corresponding data                  |
|                      | from control station                              | from control station                              |
| Turbidity in NTU     | 2.41 NTU or 20% exceedance of                     | 2.84 NTU or 30% exceedance of                     |
| (Depth-averaged)     | value at any impact station                       | value at any impact station                       |
|                      | compared with corresponding data                  | compared with corresponding data                  |
|                      | from control station                              | from control station                              |
| First-year Operation | on Phase Monitoring <sup>iv</sup>                 |   |
| 70                   |   |   |
| DO in mg/L           | Surface and Middle                                | Surface and Middle                                |
|                      | $7.30~\mathrm{mg}~\mathrm{L}^{\text{-}1}$         | 4 mg L <sup>-1</sup>                              |
|                      | <u>Bottom</u>                                     | <u>Bottom</u>                                     |
|                      | 7.31 mg L <sup>-1</sup>                           | 2 mg L <sup>-1</sup>                              |
|                      | Tung Lung Chau Fish Culture Zone                  | Tung Lung Chau Fish Culture Zone                  |
|                      | 5.1 mgL <sup>-1</sup> or level at control station | 5.0 mgL <sup>-1</sup> or level at control station |
|                      | (whichever the lower)                             | (whichever the lower)                             |
| SS in mg/L           | 5.00 mg L <sup>-1</sup> or 20% exceedance of      | 6.00 mg L <sup>-1</sup> or 30% exceedance of      |
| (Depth-averaged)     | valueat any impact station                        | value at any impact station                       |
|                      | compared with corresponding data                  | compared with corresponding data                  |
|                      | from control station                              | from control station                              |
|                      |   |   |

### Contract No. 13/WSD/17

### Design, Build and Operate First Stage of Tseung Kwan O Desalination Plant Monthly EM&A Report No.21



| Turbidity in NTU | 2.41 NTU or 20% exceedance of    | 2.84 NTU or 30% exceedance of    |  |  |
|------------------|----------------------------------|----------------------------------|--|--|
| (Depth-averaged) | value at any impact station      | value at any impact station      |  |  |
|                  | compared with corresponding data | compared with corresponding data |  |  |
|                  | from control station             | from control station             |  |  |
|                  |                                  |                                  |  |  |
| Salinity in PSU  | 34.28 PSU or 9% exceedance of    | 34.60 PSU or 10% exceedance of   |  |  |
| (Depth-averaged) | value at any impact station      | value at any impact station      |  |  |
|                  | compared with corresponding data | compared with corresponding data |  |  |
|                  | from control station             | from control station             |  |  |
| Iron in mg/L     | 0.3 mgL <sup>-1</sup>            | 0.3 mgL <sup>-1</sup>            |  |  |
| (Depth-averaged) |                                  |                                  |  |  |
|                  |                                  |                                  |  |  |

#### Notes:

- i. "Depth-averaged" is calculated by taking the arithmetic means of reading of all three depths.
- ii. For DO, non-compliance of the water quality limits occurs when monitoring result is lower than the limits.
- iii. For Turbidity, SS, iron and Salinity, non-compliance of the water quality limits occurs when monitoring result is higher than the limits.
- iv. For the Action and Limit Levels adopted during First-year Operation Phase Monitoring, further review would be made according to the EM&A Manual during Operation Phase.

### 3.3. MONITORING RESULTS AND OBSERVATIONS

General water quality monitoring at the ten monitoring stations (CE, CF, WSR1, WSR2, WSR3, WSR4, WSR16, WSR33, WSR36 and WSR37) were conducted on 2, 4, 6, 9, 11, 13, 16, 18, 20, 23, 25, 27 and 30 November 2021.

During the impact monitoring period for November 2021, forty-five (45) of the general water quality monitoring results of suspended solids (SS) obtained had exceeded the Action Level. Thirty-one (31) of the general water quality monitoring results of SS obtained during the reporting period had exceeded the Limit Level.

Details of the exceedance are presented in **Appendix 0**.

Investigation on the reason of exceedance has been carried out, where the exceedances of SS on 02/11, 04/11, 13/11, 16/11, 18/11, 23/11, 25/11, 27/11, and 30/11 were concluded to be unrelated to the project as detailed in the Incident Reports on Action Level or Limit Level Non-compliance along with supporting materials in **Appendix 0**.

Monitoring results of 6 key parameters: Salinity, DO, turbidity, SS, pH and temperature in this reporting, are summarized in **Table 3.6** and **Table 3.7**, and detailed results are presented in **Appendix L**.



### Table 3.6 Summary of Impact Water Quality Monitoring Results (Mid-Flood)

|           |      | Parameters     |                     |              |      |           |               |               |  |  |  |
|-----------|------|----------------|---------------------|--------------|------|-----------|---------------|---------------|--|--|--|
| Locations |      | Salinity (ppt) | Dissolved Ox        | xygen (mg/L) | рН   | Turbidity | Suspended     | Temp.(°C)     |  |  |  |
|           |      |                | Surface &<br>Middle | Bottom       | ·    | (NTU)     | Solids (mg/L) | - S.m.p. ( 3) |  |  |  |
|           | Avg. | 31.31          | 8.66                | 8.62         | 8.25 | 3.5       | 6.70          | 27.1          |  |  |  |
| CE        | Min. | 30.11          | 8.25                | 8.25         | 8.09 | 2.6       | 2.50          | 26.0          |  |  |  |
|           | Max. | 32.56          | 9.04                | 8.98         | 8.47 | 5.0       | 26.00         | 28.3          |  |  |  |
|           | Avg. | 31.38          | 8.66                | 8.68         | 8.24 | 3.9       | 5.46          | 27.0          |  |  |  |
| CF        | Min. | 30.20          | 8.18                | 8.13         | 8.10 | 2.5       | 2.50          | 26.0          |  |  |  |
|           | Max. | 32.48          | 9.31                | 9.34         | 8.47 | 6.1       | 14.00         | 28.3          |  |  |  |
|           | Avg. | 31.36          | 8.80                | 8.79         | 8.32 | 2.6       | 5.63          | 27.0          |  |  |  |
| WSR1      | Min. | 29.85          | 7.97                | 7.93         | 8.13 | 1.6       | 2.50          | 25.8          |  |  |  |
|           | Max. | 33.02          | 9.44                | 9.44         | 8.47 | 3.4       | 13.00         | 28.7          |  |  |  |
|           | Avg. | 31.21          | 8.67                | 8.65         | 8.23 | 2.5       | 4.90          | 27.0          |  |  |  |
| WSR2      | Min. | 30.18          | 7.99                | 7.84         | 8.10 | 1.5       | 2.00          | 26.0          |  |  |  |
|           | Max. | 33.03          | 9.45                | 9.68         | 8.41 | 3.5       | 13.00         | 28.3          |  |  |  |
|           | Avg. | 31.11          | 8.76                | 8.77         | 8.26 | 2.6       | 5.03          | 27.0          |  |  |  |
| WSR3      | Min. | 30.04          | 7.87                | 7.97         | 8.06 | 1.6       | 2.00          | 26.2          |  |  |  |
|           | Max. | 32.68          | 9.38                | 9.55         | 8.49 | 3.8       | 13.00         | 28.3          |  |  |  |
|           | Avg. | 31.20          | 8.62                | 8.65         | 8.27 | 2.5       | 6.44          | 27.1          |  |  |  |
| WSR4      | Min. | 29.81          | 8.03                | 8.10         | 8.12 | 1.6       | 2.00          | 26.0          |  |  |  |
|           | Max. | 32.19          | 9.45                | 9.56         | 8.43 | 4.0       | 21.00         | 28.7          |  |  |  |
|           | Avg. | 31.06          | 8.72                | 8.72         | 8.21 | 2.6       | 5.85          | 27.1          |  |  |  |
| WSR16     | Min. | 29.76          | 8.22                | 8.20         | 8.02 | 1.5       | 2.00          | 25.8          |  |  |  |
|           | Max. | 32.02          | 9.23                | 9.25         | 8.46 | 3.7       | 15.00         | 28.8          |  |  |  |
|           | Avg. | 31.15          | 8.73                | 8.72         | 8.23 | 2.6       | 6.28          | 27.1          |  |  |  |
| WSR33     | Min. | 30.06          | 8.20                | 8.22         | 8.08 | 1.4       | 2.00          | 26.1          |  |  |  |
|           | Max. | 32.26          | 9.21                | 9.26         | 8.41 | 4.7       | 13.00         | 28.6          |  |  |  |
|           | Avg. | 31.34          | 8.90                | 8.84         | 8.27 | 2.5       | 7.02          | 27.1          |  |  |  |
| WSR36     | Min. | 30.41          | 8.13                | 8.08         | 8.11 | 1.5       | 2.50          | 25.9          |  |  |  |
|           | Max. | 32.94          | 9.40                | 9.40         | 8.44 | 3.4       | 26.00         | 28.5          |  |  |  |
|           | Avg. | 31.24          | 8.83                | 8.81         | 8.33 | 2.7       | 5.67          | 27.1          |  |  |  |
| WSR37     | Min. | 29.74          | 8.28                | 8.22         | 8.15 | 2.0       | 2.00          | 26.0          |  |  |  |
|           | Max. | 32.41          | 9.43                | 9.47         | 8.45 | 3.9       | 13.00         | 28.6          |  |  |  |

### Notes:

i. "Avg", "Min" and "Max" is the average, minimum and maximum respectively of the data from measurements conducted under mid-flood and mid-ebb tides at three water depths, except that of DO where the data for "Surface & Middle" and "Bottom" are calculated separately.

ii. Measurement data of Suspending Solids would be rounding to 2.5mg/L if the value was less than 2.5mg/L to facilitate data analysing.



### Table 3.7 Summary of Impact Water Quality Monitoring Results (Mid-Ebb)

|           |      | Parameters     |                  |              |      |           |               |           |  |  |  |
|-----------|------|----------------|------------------|--------------|------|-----------|---------------|-----------|--|--|--|
| Locations |      | Salinity (ppt) | Dissolved Ox     | xygen (mg/L) | рН   | Turbidity | Suspended     | Temp.(°C) |  |  |  |
|           |      | 2              | Surface & Bottom |              | F    | (NTU)     | Solids (mg/L) |           |  |  |  |
|           | Avg. | 31.28          | 8.59             | 8.61         | 8.29 | 3.9       | 5.17          | 27.0      |  |  |  |
| CE        | Min. | 29.96          | 7.76             | 7.94         | 8.06 | 2.8       | 2.00          | 26.0      |  |  |  |
|           | Max. | 32.82          | 9.39             | 9.30         | 8.50 | 5.6       | 11.00         | 28.5      |  |  |  |
|           | Avg. | 31.28          | 8.66             | 8.65         | 8.23 | 3.2       | 5.81          | 27.0      |  |  |  |
| CF        | Min. | 29.67          | 7.96             | 7.90         | 8.01 | 2.3       | 2.00          | 26.0      |  |  |  |
|           | Max. | 32.72          | 9.43             | 9.41         | 8.53 | 4.2       | 23.00         | 28.5      |  |  |  |
|           | Avg. | 31.06          | 8.45             | 8.42         | 8.27 | 2.6       | 5.40          | 26.9      |  |  |  |
| WSR1      | Min. | 29.73          | 7.96             | 7.73         | 8.04 | 1.4       | 2.00          | 26.0      |  |  |  |
|           | Max. | 32.24          | 9.18             | 9.19         | 8.46 | 3.7       | 15.00         | 28.3      |  |  |  |
|           | Avg. | 31.24          | 8.66             | 8.61         | 8.24 | 2.7       | 5.72          | 27.1      |  |  |  |
| WSR2      | Min. | 29.84          | 7.94             | 8.04         | 8.01 | 1.6       | 2.00          | 25.9      |  |  |  |
|           | Max. | 32.79          | 9.13             | 9.15         | 8.49 | 4.0       | 13.00         | 28.4      |  |  |  |
|           | Avg. | 31.25          | 8.61             | 8.61         | 8.20 | 2.8       | 5.34          | 27.0      |  |  |  |
| WSR3      | Min. | 30.18          | 7.88             | 7.75         | 8.06 | 1.4       | 2.00          | 26.0      |  |  |  |
|           | Max. | 32.38          | 9.28             | 9.40         | 8.48 | 4.0       | 14.00         | 28.2      |  |  |  |
|           | Avg. | 31.08          | 8.61             | 8.61         | 8.26 | 2.6       | 5.65          | 27.1      |  |  |  |
| WSR4      | Min. | 29.21          | 7.89             | 7.92         | 8.03 | 1.5       | 2.50          | 25.9      |  |  |  |
|           | Max. | 32.12          | 9.59             | 9.69         | 8.54 | 3.8       | 14.00         | 28.8      |  |  |  |
|           | Avg. | 31.15          | 8.57             | 8.55         | 8.29 | 2.8       | 5.86          | 27.0      |  |  |  |
| WSR16     | Min. | 29.84          | 7.93             | 7.84         | 8.02 | 1.4       | 2.50          | 25.9      |  |  |  |
|           | Max. | 32.48          | 9.87             | 9.80         | 8.48 | 4.8       | 14.00         | 28.4      |  |  |  |
|           | Avg. | 31.07          | 8.53             | 8.54         | 8.24 | 2.6       | 5.32          | 27.0      |  |  |  |
| WSR33     | Min. | 29.93          | 8.05             | 8.03         | 8.10 | 1.9       | 2.00          | 25.8      |  |  |  |
|           | Max. | 32.38          | 8.98             | 9.01         | 8.42 | 3.6       | 12.00         | 28.9      |  |  |  |
|           | Avg. | 31.32          | 8.59             | 8.58         | 8.28 | 2.5       | 6.64          | 27.1      |  |  |  |
| WSR36     | Min. | 30.05          | 8.00             | 8.03         | 8.00 | 1.4       | 2.50          | 26.1      |  |  |  |
|           | Max. | 32.50          | 9.19             | 9.13         | 8.48 | 4.1       | 18.00         | 28.7      |  |  |  |
|           | Avg. | 31.23          | 8.53             | 8.56         | 8.23 | 2.6       | 6.58          | 26.9      |  |  |  |
| WSR37     | Min. | 30.09          | 7.89             | 7.89         | 8.02 | 1.5       | 2.00          | 25.9      |  |  |  |
|           | Max. | 32.85          | 9.81             | 9.77         | 8.43 | 4.4       | 14.00         | 28.7      |  |  |  |

### Notes:

i. "Avg", "Min" and "Max" is the average, minimum and maximum respectively of the data from measurements conducted under mid-flood and mid-ebb tides at three water depths, except that of DO where the data for "Surface & Middle" and "Bottom" are calculated separately.

ii. Measurement data of Suspending Solids would be rounding to 2.5mg/L if the value was less than 2.5mg/L to facilitate data analysing.



### 4. WASTE

The waste generated from this Project includes inert construction and demolition (C&D) materials, and non-inert C&D materials. Non-inert C&D materials are made up of general refuse, vegetative wastes and recyclable wastes such as plastics and paper/cardboard packaging waste. Steel materials generated from the project are also grouped into non-inert C&D materials as the materials were not disposed of with other inert C&D materials. With reference to relevant handling records and trip tickets of this Project, the quantities of different types of waste generated in the reporting month are summarised in **Table 4.1**. Details of cumulative waste management data are presented as a waste flow table in **Appendix H**.

Table 4.1 Quantities of Waste Generated from the Project during November 2021

|                    | Actual Quantities of Inert C&D Materials Generated Monthly |  |                              |                                |                               |                  | Actual Quantities of C&D Wastes Generated Monthly |                             |                        |                   |                                      |
|--------------------|--|--|------------------------------|--------------------------------|-------------------------------|------------------|---|-----------------------------|------------------------|-------------------|--------------------------------------|
| Reporting<br>Month | Total<br>Quantity<br>Generated                             | Hard Rock<br>and Large<br>Broken<br>Concrete | Reused in<br>the<br>Contract | Reused in<br>other<br>Projects | Disposed<br>as Public<br>Fill | Imported<br>Fill | Metals  | Paper / cardboard packaging | Plastics<br>(see Note) | Chemical<br>Waste | Others,<br>e.g.<br>general<br>refuse |
|                    | (in ,000kg)  | (in ,000kg)                                  | (in ,000kg)                  | (in ,000kg)                    | (in ,000kg)                   | (in ,000kg)      | (in ,000kg)                                       | (in ,000kg)                 | (in ,000kg)            | (in ,000kg)       | (in ,000kg)                          |
| November 2021*     | 452.660  | 0.000  | 0.000                        | 0.000                          | 452.660                       | 0.000            | 0.000   | 0.000                       | 0.000                  | 0.000             | 154.170                              |

Notes:

<sup>(1)</sup> Plastics refer to plastic bottles / containers, plastic sheets / foam from packaging material

<sup>\*</sup> The data may be updated in the next reporting month after final confirmation by the end of the month.



### 5. LANDFILL GAS MONITORING

### **5.1. MONITORING REQUIREMENT**

In accordance with Section 11 of the EM&A Manual, monitoring of landfill gas is required for construction works within the 250m Consultation Zone. Part of the desalination plant and the indicative area of natural slope mitigation works fall within the SENT Landfill Extension Consultation Zone; and part of the 1,200 mm diameter fresh water mains along Wan Po Road falls within the SENT Landfill and SENT Landfill Extension Consultation Zones, TKO Stage II/III Restored Landfill and TKO Stage I Restored Landfill Consultation Zones.

### 5.2. MONITORING LOCATION

Monitoring of oxygen, methane, carbon dioxide and barometric pressure would be performed for excavations at 1m depth or more within the consultation Zone.

During construction of works within the consultation zones, excavations of 1m depth or more was monitored:

- At the ground surface before excavation commences;
- Immediately before any worker enters the excavation;
- At the beginning of each working day for the entire period the excavation remains open; and
- Periodically through the working day whilst workers are in the excavation.

For excavations between 300mm and 1m deep, measurements should be carried out:

- Directly after the excavation has been completed; and
- Periodically whilst the excavation remains open.

### 5.3. MONITORING PROGRAMME

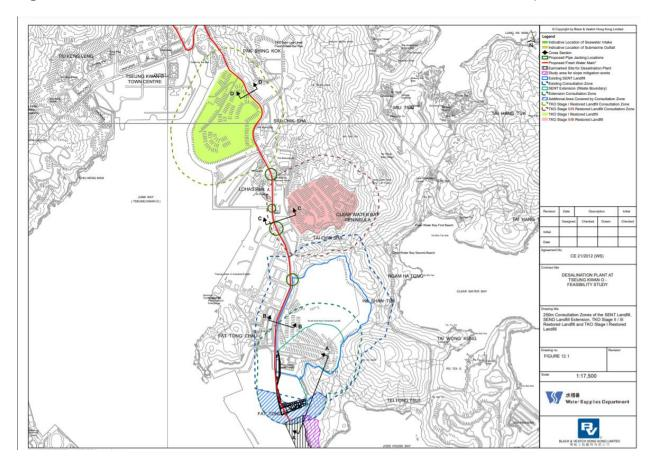
Since part of the desalination plant (Wan Po Road and MIC compound/Basketball Court) and the indicative area of natural slope mitigation works fall within the SENT Landfill Extension Consultation Zone in this contract (**Figure 5.1**), landfill gas monitoring would be required for Wan Po Road and MIC compound/Basketball Court (**Figure 5.2**) if excavations were conducted at more than 300mm deep. Although SENT Landfill Extension has commenced operation since November 2021, no excavation works were conducted at MIC compound/Basketball Court. Hence no landfill gas monitoring would be scheduled for MIC compound/Basketball Court at the current stage. As confirmed with the Main Contractor, the trench at Wan Po Road was all backfilled and was just waiting for asphalt paving. In any case no trench was deeper than 300mm, thus no LFG monitoring would be required for Wan Po Road.



### **5.4. MONITORING LOCATION**

The area required to be monitored for landfill gas in the reporting period is shown in **Figure 5.2**.

Figure 5.1 Overview of the SENT Extension Consultation Zone and the Project Site Area



### 5.5. MONITORING PARAMETERS

LFG monitoring was carried out to identify any migration between the landfill and the Project and to ensure the safety of the construction, operation and maintenance personnel working on-site, visitors and any other person within the Project area.

The following parameters were monitored:

- Methane.
- Oxygen.
- Carbon Dioxide.
- Barometric Pressure.



Action and Limit Level are provided in Table 5.1.

Table 5.1 Action and Limit Level for Landfill Gas Monitoring Equipment

| Parameters           | Action Level | Limit Level |  |  |
|----------------------|--------------|-------------|--|--|
| Oxygen (O2)          | <19% O2      | <19% O2     |  |  |
| Methane (CH4)        | >10% LEL     | >80% LEL    |  |  |
| Carbon Dioxide (CO2) | >0.5% CO2    | >1.5% CO2   |  |  |

### **5.6. MONITORING EQUIPMENT**

Landfill Gas monitoring was carried out using intrinsically-safe, portable multi-gas monitoring instruments. The gas monitoring equipment is:

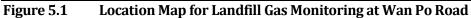
- Complying with the Landfill Gas Hazard Assessment Guidance Note as intrinsically safe;
- Capable of continuous barometric pressure and gas pressure measurements;
- Normally operated in diffusion mode unless required for spot sampling, when it should be capable of operating by means of an aspirator or pump;
- Having low battery, fault and over range indication incorporated;
- Capable of storing monitoring data, and shall be capable of being downloaded directly;
- Measure in the following ranges:

| methane             | 0-100% LOWER EXPLOSION LIMIT (LEL) AND 0-100% V/V; |
|---------------------|--|
| oxygen              | 0-25% v/v;   |
| carbon dioxide      | 0-5% v/v; and                                      |
| barometric pressure | mBar (absolute)                                    |

 alarm (both audibly and visually) in the event that the concentrations of the following are exceeded:

| methane             | >10% LEL;       |
|---------------------|-----------------|
| oxygen              | <19%            |
| carbon dioxide      | >0.5% by volume |
| barometric pressure | mBar (absolute) |







#### 5.7. MONITORING RESULTS AND OBSERVATIONS

In this reporting period, no landfill gas monitoring was recorded. As confirmed with the Main Contractor, the trench at Wan Po Road was all backfilled and was just waiting for asphalt paving. In any case no trench was deeper than 300mm, thus no LFG monitoring would be required for Wan Po Road.



# 6. SUMMARY OF MONITORING EXCEEDANCE, COMPLAINTS, NOTIFICATION OF SUMMONS AND PROSECUTIONS

The Environmental Complaint Handling Procedure is shown in below **Figure 6.1**:

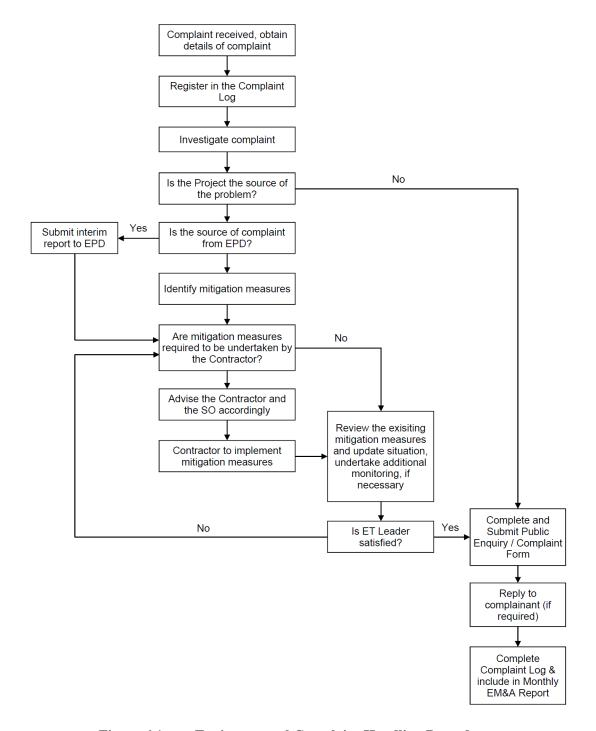


Figure 6.1 Environmental Complaint Handling Procedures

# Contract No. 13/WSD/17 Design, Build and Operate First Stage of Tseung Kwan O Desalination Plant Monthly EM&A Report No.21



No noise monitoring was conducted during the reporting period since there are no project-related construction activities undertaken within a radius of 300m from the monitoring locations.

General water quality monitoring at the ten monitoring stations (CE, CF, WSR1, WSR2, WSR3, WSR4, WSR16, WSR33, WSR36 and WSR37) were conducted on 2, 4, 6, 9, 11, 13, 16, 18, 20, 23, 25, 27 and 30 November 2021.

During the impact monitoring period for November 2021, forty-five (45) of the general water quality monitoring results of suspended solids (SS) obtained had exceeded the Action Level. Thirty-one (31) of the general water quality monitoring results of SS obtained during the reporting period had exceeded the Limit Level.

Details of the exceedance are presented in **Appendix 0**.

Investigation on the reason of exceedance has been carried out, where the exceedances of SS on 02/11, 04/11, 13/11, 16/11, 18/11, 23/11, 25/11, 27/11, and 30/11 were concluded to be unrelated to the project as detailed in the Incident Reports on Action Level or Limit Level Non-compliance along with supporting materials in **Appendix 0**.

In this reporting period, no landfill gas monitoring was recorded. As confirmed with the Main Contractor, the trench at Wan Po Road was all backfilled and was just waiting for asphalt paving. In any case no trench was deeper than 300mm, thus no LFG monitoring would be required for Wan Po Road.

No notification of summons and prosecution was received in the reporting period.

Statistics on complaints and regulatory compliance are summarized in **Appendix J.** 



#### 7. EM&A SITE INSPECTION

Site inspections were carried out on a weekly basis to monitor the implementation of proper environmental pollution control and mitigation measures under the Contract. In the reporting period, site inspections were carried out on 2, 9, 16, 26 and 30 November 2021 at the site portions listed in **Table 7.1** below.

Table 7.1 Summaries of Site Inspection Record

| Date             | Inspected Site Portion | Time          |
|------------------|------------------------|---------------|
| 02 November 2021 | TKO 137                | 14:30-17:00   |
| 09 November 2021 | TKO 137                | 14:35–15:43   |
| 16 November 2021 | TKO 137                | 14:40-17:10   |
| 26 November 2021 | TKO 137                | 09:15-12:15   |
| 30 November 2021 | TKO 137                | 14:30 – 17:30 |

Joint site inspection with IEC were carried out 2, 9, 16, 26 and 30 November 2021.

Environmental deficiencies were observed during weekly site inspection. Key observations during the site inspections and during the reporting period are summarized in **Table 7.2**.

Table 7.2 Site Observations

| Date             | Environmental Observations  | Follow-up Status                      |
|------------------|---|---------------------------------------|
| 02 November 2021 | <ol> <li>Observation(s) and Recommendation(s)</li> <li>No major observations were reported on the respective day.</li> <li>The Main Contractor was reminded to implement measures to avoid discharge of untreated water during dredging activities at Intake Shaft Area (reminder).</li> <li>The Main Contractor was reminded to rectify the disconnected silt curtain at Intake Shaft Area (reminder).</li> </ol>  | Nil.                                  |
| 09 November 2021 | <ol> <li>Observation(s) and Recommendation(s)</li> <li>A drum of chemical was observed not placed on a drip tray at Worker Resting Area near to PWST Area (observation).</li> <li>General wastes at the nullah should be cleaned regularly near to Combined Shaft Area (reminder).</li> <li>Stagnant water should be cleared to prevent safety and hygiene concerns at area near to R.O. building (reminder).</li> <li>The Main Contractor was reminded that chemical wastes should be disposed separately from general wastes near to 2<sup>nd</sup> sedimentation tank (reminder).</li> </ol> | Chemical was stored in suitable area. |

# Contract No. 13/WSD/17 Design, Build and Operate First Stage of Tseung Kwan O Desalination Plant Monthly EM&A Report No.21



| Date             | Environmental Observations  | Follow-up Status  |
|------------------|---|---|
| 16 November 2021 | <ul> <li>Observation(s) and Recommendation(s)</li> <li>No major observations were reported on the respective day.</li> <li>The Main Contractor was reminded to ensure the construction working activities were within the construction site boundary (reminder).</li> </ul>   | Nil.  |
| 26 November 2021 | <ul> <li>Observation(s) and Recommendation(s)</li> <li>1. Chemicals were observed not placed on a drip tray at Worker Area, Reverse Osmosis Area and Steel Bar Area (observation).</li> <li>2. The Main Contractor was reminded to consider machinery storage (Breaker Tip) in the site Area near to ActiDAFF Area (reminder).</li> <li>3. The Main Contractor was reminded to keep the housekeeping practices at the site Area (Nullah near to ActiDAFF Area) (reminder).</li> </ul> | 1. Chemicals were arranging to stored into a proper storage area asap. After that there are no chemical to be found on the workplace. |
| 30 November 2021 | <ul> <li>Observation(s) and Recommendation(s)</li> <li>1. No major observations were reported on the respective day.</li> <li>2. Housekeeping was reminded at the nullah near to Reverse Osmosis Area and outside ActiDAFF Building (reminder).</li> <li>3. Chemical was observed not placed on a drip tray near to Administration Building and ActiDAFF Area. (reminder)</li> </ul>  | 1. Nil.   |

According to the EIA Study Report, Environmental Permit, contract documents and EM&A Manual, the mitigation measures detailed in the documents should be implemented as much as practical during the reporting period. An updated Implementation Status of Environmental Mitigation Measures (EMIS) is provided in **Appendix C**.

Site inspection proforma of the reporting period is provided in **Appendix I.** 



#### 8. FUTURE KEY ISSUES

Works to be undertaken in the next reporting month are:

- Land Survey;
- Construction of ActiDAFF roof slab;
- Construction of Reverse Osmosis (RO) Building Water tank, Electrical Building's Roof and internal finishing;
- Construction of Product Water Storage Tank (PWST) perimeter wall and Electrical Building's roof slab;
- Construction of manholes no. 8 and no. 9 adjacent to PWST;
- Construction of Post Treatment Building 1/F;
- Construction of first floor walls and columns of Administration Building;
- Construction of reinforced concrete (RC) support of Inspection Corridor;
- Internal finishing work in Main Electrical and Central Chiller Plant Building;
- Dewatering; Rock cutting and excavations at Outfall Shaft;
- Excavation & Lateral Support (ELS) erection and commencement of marine dredging and disposal at Intake Shaft;
- Pipe jacking works at Combined Shaft for Intake & Outfall pipelines;
- Cable drawpit construction;
- Glass Reinforced Plastic (GRP) pipe lamination and laying;
- Construction of 1<sup>st</sup> floor structural wall of Chemical Building;
- Wan Po Road Sewage Works Temporary Traffic Arrangement (TTA), excavation and laying of High-Density Polyethylene (HDPE pipes);
- Construction of On-Site Chlorine Generation (OSCG) Building footing and roof floor;
- Construction of base slab of Pump house;
- Dismantling of tower crane TC03;
- Construction of CO2 tank footing

The major environmental impacts brought by the above construction works will include:

- Construction dust and noise generation from construction and ELS works, pipe piling driving works, breaking of concrete, excavation works and marine construction works
- Waste generation from construction activities
- Impact on water quality from marine construction works and inland construction works

The key environmental mitigation measures for the Project in the coming reporting period associated with the above construction works will include:

- Dust suppression by regular wetting and water spraying for construction works
- Reduction of noise from equipment and machinery on-site by regular checking of on-site plant/vehicle to ensure proper functioning
- Sorting and storage of general refuse and construction waste

# Contract No. 13/WSD/17 Design, Build and Operate First Stage of Tseung Kwan O Desalination Plant Monthly EM&A Report No.21



 Deployment of temporary silt curtain in the area where marine construction works were conducted and deployment of water sedimentation tanks for treatment of wastewater at inland areas before discharge

Referring to EM&A Manual Section 4.1.2, the impact noise monitoring should be carried out at all the designated monitoring stations when there are project-related construction activities undertaken within a radius of 300m from the monitoring stations.

The impact noise monitoring schedule for the next reporting month to be shown at **Appendix K** is not included since no impact noise monitoring will be conducted in the next reporting month.

#### 9. CONCLUSIONS AND RECOMMENDATIONS

This is the 21st Monthly EM&A Report for the Project which summarizes the key findings of the EM&A programme during the reporting period from 1 November to 30 November 2021, in accordance with the EM&A Manual and the requirement under FEP-01/503/2015/A.

No noise monitoring was conducted in the reporting period due to the over distant monitoring station from the works location, in which construction activities were not undertaken within a radius of 300m from the monitoring locations.

The EM&A works for water quality were conducted during the reporting period in accordance with the EM&A Manual.

During the impact monitoring period for November 2021, forty-five (45) of the general water quality monitoring results of suspended solids (SS) obtained had exceeded the Action Level. Thirty-one (31) of the general water quality monitoring results of SS obtained during the reporting period had exceeded the Limit Level.

Details of the exceedance are presented in **Appendix 0**.

Investigation on the reason of exceedance has been carried out, where the exceedances of SS on 02/11, 04/11, 13/11, 16/11, 18/11, 23/11, 25/11, 27/11, and 30/11 were concluded to be unrelated to the project as detailed in the Incident Reports on Action Level or Limit Level Non-compliance along with supporting materials in **Appendix 0**.

It was concluded that all exceedances recorded in November were unrelated to the project.

In this reporting period, no landfill gas monitoring was recorded. As confirmed with the Main Contractor, the trench at Wan Po Road was all backfilled and was just waiting for asphalt paving. In any case no trench was deeper than 300mm, thus no LFG monitoring would be required for Wan Po Road.

#### Contract No. 13/WSD/17

## Design, Build and Operate First Stage of Tseung Kwan O Desalination Plant Monthly EM&A Report No.21



Weekly environmental site inspection was conducted during the reporting period. No major deficiency was observed during site inspection. The environmental performance of the project was therefore considered satisfactory.

According to the environmental site inspections performed in the reporting month, the Contractor is reminded to pay attention on maintaining proper materials storage, site hygiene and temporary wastewater storage capacity.

No environmental complaint was received in the reporting period.


No notification of summons or prosecution was received since commencement of the Contract.


The ET will keep track on the construction works to confirm compliance of environmental requirements and the proper implementation of all necessary mitigation measures.

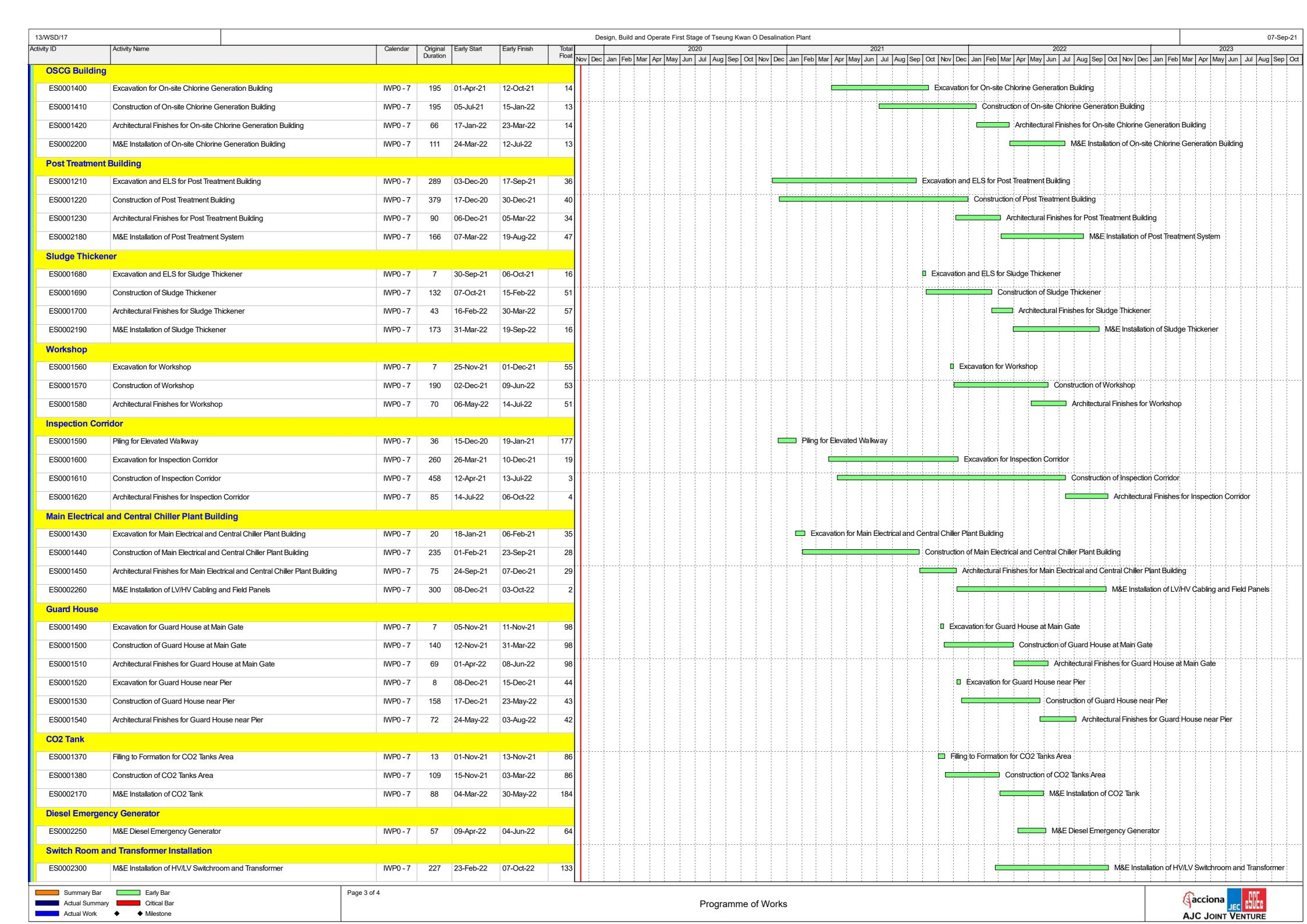


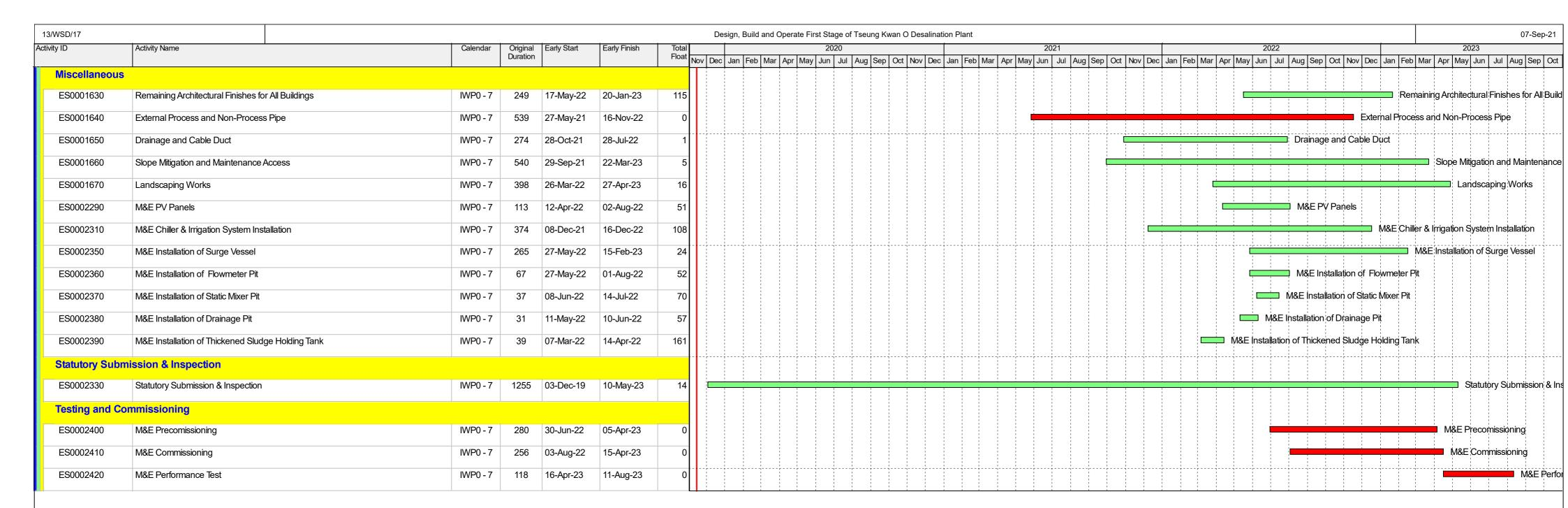
# Appendix A

Master Programme









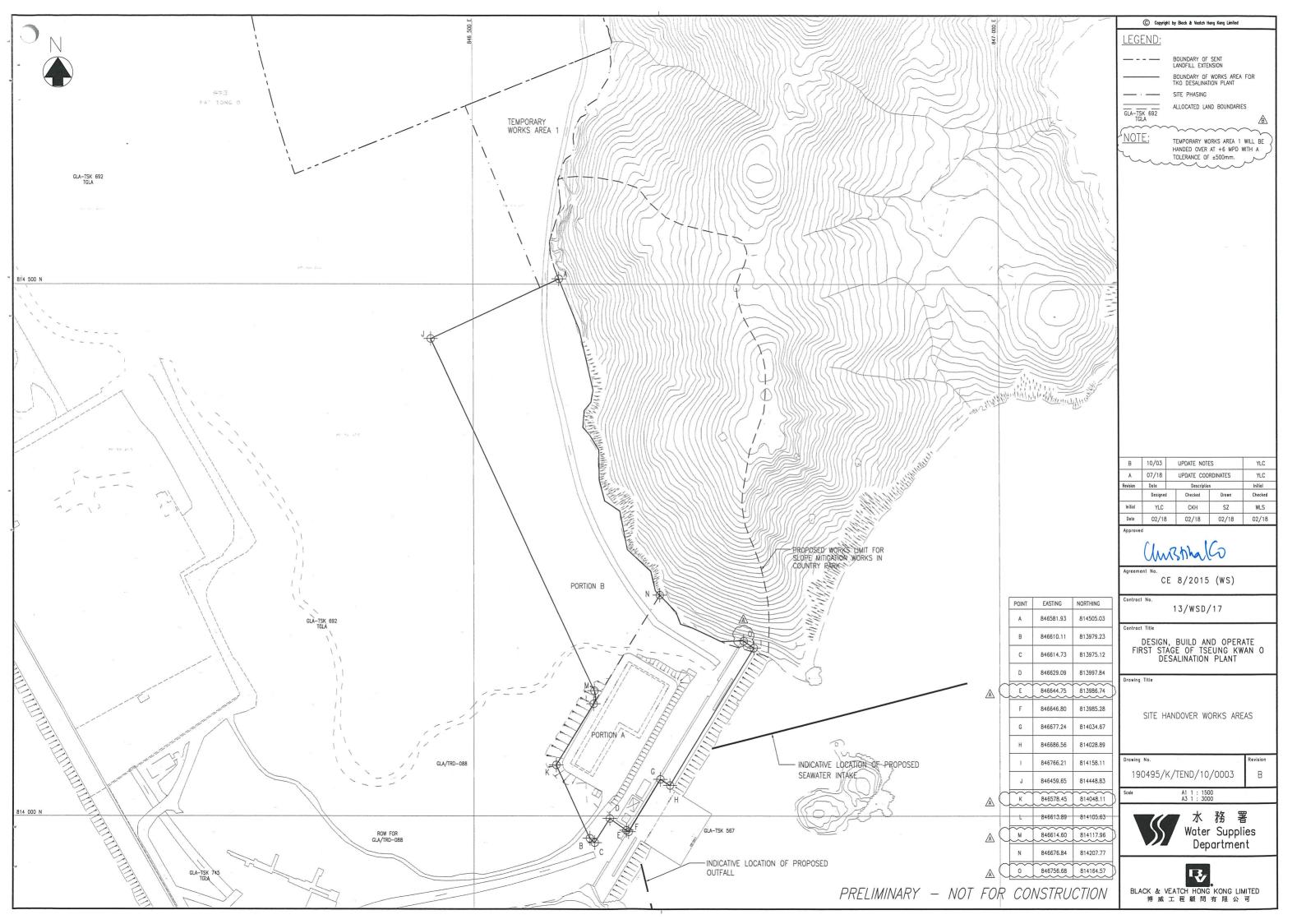


■ Actual Work ◆ Milestone



# Appendix B

# Overview of Desalination Plant in Tseung Kwan O



## BUILDINGS IN FIRST STAGE

| DUILDII | NGS IN FIRST STAGE  |                                |                    |
|---------|---|--------------------------------|--------------------|
| CODE    | NAME OF BUILDING  | TOTAL G.F.A. (m <sup>2</sup> ) | SITE COVERAGE (m²) |
| В       | COMBINE SHAFT   | 759.876                        | 759.876            |
| С       | ACTIDAFF  | 10027,547                      | 5455,346           |
| G       | REVERSE OSMOSIS BUILDING AND ELECTRICAL<br>BUILDING                 | 4511,455                       | 5367,935           |
| н       | CO2 TANKS AREA  | -                              | -                  |
| J       | PRODUCT WATER STORAGE TANK, PUMP STATION<br>AND ELECTRICAL BUILDING | 1974.610                       | 2933.980           |
| к       | SLUDGE TREATMENT BUILDING, TANK AND PUMP<br>ROOM                    | 2531,044                       | 1228,361           |
| М       | ADMINISTRATION BUILDING & ELECTRICAL BUILDING C                     | 2459,713                       | 1114,062           |
| N       | MAIN ELECTRICAL AND CENTRAL CHILLER PLANT<br>BUILDING               | -                              | 459,893            |
| R1      | ELECTROCHLORINATION BUILDING & ELECTRICAL BUILDING A                | 657.992                        | 825.776            |
| S       | 132 kV SUBSTATION   | -                              | 943.560            |
| Т       | IRRIGATION WATER TANK AND PUMP ROOM                                 | •                              | 156.148            |
| R2      | CHEMICAL BUILDING   | 813.056                        | 813.056            |
| ٧       | VISITOR GALLERY   | 1330.410                       | 1330.410           |
| X1      | GUARD HOUSE AND FS CONTROL ROOM                                     | 39.585                         | 39.585             |
| X2      | GUARD HOUSE   | 22.035                         | 22.035             |
| Υ       | R+D OUTDOOR   |                                | -                  |
| z       | WASTE WATER TREATMENT PLANT   | 48.000                         | 48.000             |
|         | TOTAL =   | 25175,323                      | 21498.023          |

#### LEGEND / ABBREVIATION

H/L WINDOW HIGH LEVEL WINDOW METAL LOUVRES CAT LADDER

ACCESSIBLE UNISEX TOILET

PROPOSED FINISH FLOOR LEVEL IN METER ABOVE P.D. STRUCTURAL FLOOR LEVEL IN METER ABOVE P.D. MECHANNICAL VENTILATION & ARTIFICIAL LIGHTING

4.5kg CO<sup>2</sup> FIRE EXTINGUISHER

HOSE REEL

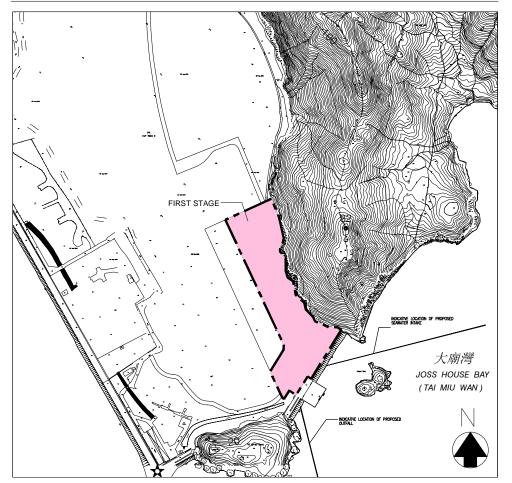
FIREMAN'S LIFT LIFT FOR THE BARRIER FREE ACCESS

PIPE DUCT

#### PLOT RATIO & SITE COVERAGE CALCULATION:

TOTAL G.F.A. TOTAL SITE COVERAGE

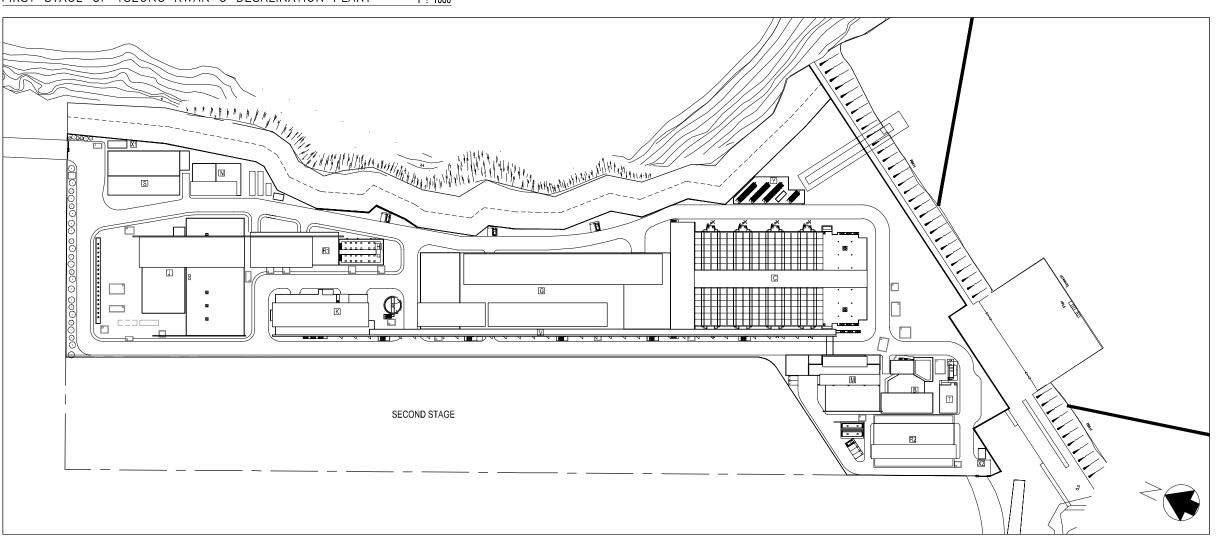
SITE COVERAGE



1 : 5000

SITE LOCATION PLAN

#### FIRST STAGE OF TSEUNG KWAN O DESALINATION PLANT





TKO/AJC/W/A000/AR/001

©COPYRIGHT RESERVED



## Appendix C

# Summary of Implementation Status of Environmental Mitigation



| TI A             | D  | Objectives of the   |                      | -          |          | tation |                       | Relevant Legislation & Guidelines            |
|------------------|--|---|----------------------|------------|----------|--------|-----------------------|--|
| EIA<br>Reference | Recommended Environmental Protection Measures/<br>Mitigation Measures  | recommended measures & main concerns to address               | Implementation Agent | Stage<br>D | С        | 0      | Implementation status | Guidennes                                    |
| Air Quality      |  |   |                      |            |          |        |                       |  |
| S4.8.1           | Impervious dust screen or sheeting will be provided to enclose scaffolding from the ground floor level of building for construction of superstructure of the new buildings.  | Land site/ During Construction                                | Contractor(s)        |            | <b>✓</b> |        | Implemented           | Air Pollution Control<br>(Construction Dust) |
| S4.8.1           | Impervious sheet will be provided for skip hoist for material transport.   | Land site/ During<br>Construction, particularly<br>dry season | Contractor(s)        |            | <b>√</b> |        | NA                    |  |
| S4.8.1           | The area where dusty work takes place should be sprayed with water or a dust suppression chemical immediately prior to, during and immediately after dusty activities as far as practicable.                                       | Land site/ During Construction                                | Contractor(s)        |            | <b>√</b> |        | Implemented           |  |
| S4.8.1           | All dusty materials should be sprayed with water or a dust suppression chemical immediately prior to any loading, unloading or transfer operation.   | Land site / During Construction                               | Contractor(s)        |            | <b>✓</b> |        | Implemented           |  |
| S4.8.1           | Dropping heights for excavated materials should be controlled to a practical height to minimize the fugitive dust arising from unloading.  | Land site/ During Construction                                | Contractor(s)        |            | <b>√</b> |        | Implemented           |  |
| S4.8.1           | During transportation by truck, materials should not be loaded to a level higher than the side and tail boards, and should be dampened or covered before transport.  | Land site/ During Construction                                | Contractor(s)        |            | <b>✓</b> |        | Implemented           |  |
| S4.8.1           | Wheel washing device should be provided at the exits of the work sites. Immediately before leaving a construction site, every vehicle shall be washed to remove any dusty material from its body and wheels as far as practicable. | Land site / During Construction                               | Contractor(s)        |            | <b>✓</b> |        | Implemented           |  |
| S4.8.1           | Road sections between vehicle-wash areas and vehicular entrance will be paved.   | Land site/ During Construction                                | Contractor(s)        |            | <b>✓</b> |        | Implemented           |  |



|           | Recommended Environmental Protection Measures/   | Objectives of the recommended measures &         | Implementation Agent | Imple<br>Stage |          | ation | Implementation | Relevant Legislation & Guidelines  |
|-----------|--|--|----------------------|----------------|----------|-------|----------------|--|
| Reference | Mitigation Measures  | main concerns to address                         | implementation Agent | D              | С        | 0     | status         |  |
| S4.8.1    | Hoarding of not less than 2.4m high from ground level will be provided along the length of the Project Site boundary.  | Land site/ During construction                   | Contractor(s)        | 1              | <b>✓</b> |       | N/A            |  |
| S4.8.1    | Haul roads will be kept clear of dusty materials and will be sprayed with water so as to maintain the entire road surface wet at all times.  | Land site/ During construction                   | Contractor(s)        |                | <b>✓</b> |       | Implemented    |  |
| S4.8.1    | Temporary stockpiles of dusty materials will be either covered entirely by impervious sheets or sprayed with water to maintain the entire surface wet all the time.  | Land site/ During construction                   | Contractor(s)        |                | ~        |       | Implemented    |  |
| S4.8.1    | Stockpiles of more than 20 bags of cement, dry pulverised fuel ash and dusty construction materials will be covered entirely by impervious sheeting sheltered on top and 3-sides.  | Land site/ During construction                   | Contractor(s)        |                | <b>✓</b> |       | N/A            |  |
| S4.8.1    | All exposed areas will be kept wet always to minimise dust emission.   | Land site/ During construction                   | Contractor(s)        |                | 1        |       | Implemented    |  |
| S4.8.1    | Ultra-low-sulphur diesel (ULSD) will be used for all construction plant on-site, as defined as diesel fuel containing not more than 0.005% sulphur by weight) as stipulated in Environment, Transport and Works Bureau Technical Circular (ETWB-TC(W)) No 19/2005 on Environmental Management on Construction Sites. | Land site/ During construction/ During Operation | Contractor(s)        |                | <b>✓</b> | *     | Implemented    | Environment, Transport<br>and Works Bureau<br>Technical Circular (ETWB<br>TC(W)) No 19/2005 on<br>Environmental<br>Management on<br>Construction Sites |
| S4.8.1    | The engine of the construction equipment during idling will be switched off.   | Land site/ During construction                   | Contractor(s)        |                | <b>✓</b> |       | Implemented    |  |



|           | Recommended Environmental Protection Measures/  | Objectives of the recommended measures & | Implementation Agent   | Implementation<br>Stage |          |   | Implementation | Relevant Legislation & Guidelines |
|-----------|---|--|--|-------------------------|----------|---|----------------|-----------------------------------|
| Reference | Mitigation Measures   | main concerns to address                 | implementation Agent   | D                       | С        | 0 | status         |                                   |
| S4.8.1    | Concrete batching plant will be required on site. control measures recommended in the Guidance Note on a Best Practicable Means for Cement Works (Concrete Batching Plant) (BPM 3/2 (93)) will be implemented. The control measures recommended in the Guidance Note on a Best Practicable Means for Cement Works (Concrete Batching Plant) (BPM 3/2 (93)) will be implemented. | Land site/ During construction           | Contractor(s)  |                         | <b>✓</b> |   | N/A            |                                   |
| S4.8.1    | Regular maintenance of construction equipment deployed on-site will be conducted to prevent black smoke emission.   | Land site/ During construction           | Contractor(s)  |                         | <b>√</b> |   | Implemented    |                                   |
| S4.10     | To ensure proper implementation of the recommended dust mitigation measures and good construction site practices during the construction phase, environmental site audits on weekly basis is recommended throughout the construction period.  | Land site/ During construction           | Contractor(s)/ Environmental Team (ET) & Independent Environmental Checker (IEC) |                         | <b>✓</b> |   | Implemented    |                                   |

Note: D – Design stage C – Construction O – Operation



| EIA     | Recommended Environmental Protection  | Objectives of the recommended measures & | Implementation | Impler<br>Stage | nenta    | tion | Implementation status | Relevant Legislation   |
|---------|---|--|----------------|-----------------|----------|------|-----------------------|--|
| Keteren | ce Measures / Mitigation Measures   | main concerns to address                 | Agent          | D               | С        | 0    |                       | & Guidelines   |
| Noise   |   |  |                |                 |          |      |                       |  |
| S5.7    | Only well-maintained plant will be operated on-site and plant will be serviced regularly during the construction phase.   | All area/ During construction            | Contractor(s)  |                 | ✓        |      | Implemented           | A Practical Guide for<br>the Reduction of<br>Noise from<br>Construction Works, |
| S5.7    | Silencers or mufflers on construction equipment will be utilised and will be properly maintained during the construction phase.   | Noise control/<br>During<br>construction | Contractor(s)  |                 | ✓        |      | N/A                   | A Practical Guide for<br>the Reduction of<br>Noise from<br>Construction Works, |
| S5.7    | Mobile plant, if any, will be sited as far away from NSRs as possible.  | Noise control/ During construction       | Contractor(s)  |                 | ✓        |      | N/A                   | A Practical Guide for<br>the Reduction of<br>Noise from<br>Construction Works, |
| S5.7    | Machines and plant (such as trucks) that may be in intermittent use will be shut down between work periods or will be throttled down to a minimum.  | Noise control/<br>During<br>construction | Contractor(s)  |                 | <b>√</b> |      | Implemented           | A Practical Guide for<br>the Reduction of<br>Noise from<br>Construction Works, |
| S5.7    | Plants known to emit noise strongly in one direction will, wherever possible, be orientated so that the noise is directed away from the nearby NSRs.  | Noise control/<br>During<br>construction | Contractor(s)  |                 | ✓        |      | N/A                   | A Practical Guide for<br>the Reduction of<br>Noise from<br>Construction Works, |
| S5.7    | Material stockpiles and other structures will be effectively utilised, wherever practicable, in screening noise from on-site construction activities.   | Noise control/<br>During<br>construction | Contractor(s)  |                 | ✓        |      | N/A                   | A Practical Guide for<br>the Reduction of<br>Noise from<br>Construction Works, |
| S5.7    | Use of Quite Powered Mechanical Equipment (QPME).   | Noise control/<br>During<br>construction | Contractor(s)  |                 | ✓        |      | Implemented           | A Practical Guide for<br>the Reduction of<br>Noise from<br>Construction Works, |
| S5.7    | Movable noise barriers of 3m in height with skid footing should be used and located within a few metres of stationary plant and mobile plant such that the line of sight to the NSR is blocked by the barriers. The length of the barrier should be at least five times greater than its height. The noise barrier material should have a superficial surface density of at least 7 kg m <sup>-2</sup> and have | Noise control/<br>During<br>construction | Contractor(s)  |                 | <b>✓</b> |      | N/A                   | A Practical Guide for<br>the Reduction of<br>Noise from<br>Construction Works, |



| EIA<br>Referen | Recommended Environmental Protection ce Measures/ Mitigation Measures  | Objectives of the recommended measures &              | Δσent         |          | menta    |   | status      | Relevant Legislation<br>& Guidelines   |
|----------------|--|---|---------------|----------|----------|---|-------------|--|
|                | . •  | main concerns to address                              |               | D        | С        | 0 |             |  |
| S5.7           | no o or gappeningss.  The noise insulating sheet should be deployed such that there would be no opening or gaps on the joints.   | Noise control/<br>During<br>construction              | Contractor(s) |          | <b>✓</b> |   | N/A         | A Practical Guide for<br>the Reduction of<br>Noise from<br>Construction Works, |
| S5.7           | Construction activities (e.g. excavation/shoring, reinstatement (asphalt), and pipe jacking) will be planned and carried out in sequence, such that items of PME proposed for these activities will not be operated simultaneously.  | Noise control/<br>During<br>construction              | Contractor(s) | <b>~</b> | <b>✓</b> |   | Implemented | A Practical Guide for<br>the Reduction of<br>Noise from<br>Construction Works  |
| S5.7           | PMEs will not be used at the works areas near educational institutions with residual impact (ie the "influence area" within a radius of 40m) during school hours in order to reduce impact to the educational institutions.  | Noise control /<br>During<br>construction             | Contractor(s) |          | <b>✓</b> |   | N/A         | A Practical Guide for<br>the Reduction of<br>Noise from<br>Construction Works  |
| S5.7           | Noise enclosures or acoustic sheds would be used to cover stationary PME such as generators.  Portable/Movable noise enclosure made of material with superficial surface density of at least 7 kg m <sup>-2</sup> may be used for screening the noise from operation of the saw/groover, concrete. | Noise control/ Pre- construction/ During construction | Contractor(s) | <b>√</b> | ~        |   | N/A         |  |
| S5.9           | Sawcutting pavement, breaking up of pavement, excavation /shoring, pipe laying, backfilling, reinstatement (concrete) and pipe jacking shall be scheduled outside the examination period.  | Noise control/ Pre- construction/ During construction | Contractor(s) | *        | •        |   | N/A         |  |



| EIA<br>Referen | Recommended Environmental Protection<br>ce Measures/ Mitigation Measures   | recommended measures &  | Implementation<br>Agent  | Imple<br>Stage |          | 1 | Implementation status | Relevant Legislation<br>& Guidelines |
|----------------|--|---|--|----------------|----------|---|-----------------------|--------------------------------------|
| Referen        | te Measures/ Mitigation Measures   | main concerns to address  | ngent  | D              | D C O    |   |                       | & duidelines                         |
| S5.9           | In view the duration of noise exceedance at Creative Secondary School, PLK Laws Foundation College, TKO Kei Tak Primary School and School of Continuing and Professional Studies-CUHK is limited to 8 weeks, the construction work in the influence areas near the four schools shall be scheduled during long school holidays (eg summer holiday, Easter holiday or Christmas holiday, etc) as far as practicable. Scheduling the construction work for the four schools. | Noise control/ Pre-<br>construction/ During<br>construction                                 | Contractor(s)  | \ \frac{1}{2}  |          |   | N/A                   |                                      |
| S5.10          | A noise monitoring programme shall be implemented for the construction phase.  | Designated monitoring<br>stations as defined in EM&A<br>Manual/During construction<br>phase | Environmental Team<br>(ET)   |                | 1        |   | N/A                   |                                      |
| S5.10          | The effectiveness of on-site control measures could also be evaluated through the regular site audits.   | All facilities/<br>During<br>construction   | Contractor(s)/ Environmental Team (ET) & Independent Environmental Checker (IEC) |                | <b>✓</b> |   | Implemented           | -                                    |

Note: D – Design stage C – Construction O – Operation



| EIA Reference | Recommended Environmental Protection<br>Measures/ Mitigation Measures  | measures & main concerns to             |               | Implementation<br>Stage |          |   | Implementation status            | Relevant Legislation &<br>Guidelines |
|---------------|--|---|---------------|-------------------------|----------|---|----------------------------------|--------------------------------------|
|               | Measures/ Mitigation Measures  | address                                 | Agent         | D                       | С        | 0 |                                  | duluelliles                          |
| Water Quality |  |   |               |                         |          |   |                                  |                                      |
| S6.9          | Dredged marine sediment will be disposed of in a gazetted marine disposal area in accordance with marine dumping permit conditions of the Dumping at Sea Ordinance (DASO).   | Marine Dredging/<br>During construction | Contractor(s) |                         | •        |   | Implemented                      | Dumping at Sea Ordinance<br>(DASO)   |
| S6.9          | Disposal vessels will be fitted with tight bottom seals in order to prevent leakage of material during transport.  | Marine Dredging/<br>During construction | Contractor(s) |                         | <b>√</b> |   | Implemented                      | -                                    |
| S6.9          | Barges will be filled to a level, which ensures that material does not spill over during transport to the disposal site and that adequate freeboard is maintained to ensure that the decks are not washed by wave action.  | Marine Dredging/<br>During construction | Contractor(s) |                         | <b>√</b> |   | Implemented                      | -                                    |
| S6.9          | After dredging, any excess materials will be cleaned from decks and exposed fittings before the vessel is moved from the dredging area.  | Marine Dredging/<br>During construction | Contractor(s) |                         | <b>√</b> |   | Implemented                      | -                                    |
| S6.9          | All vessels should be well maintained and inspected before use to limit any potential discharges to the marine environment.  | Marine Dredging/<br>During construction | Contractor(s) |                         | <b>✓</b> |   | Implemented                      | -                                    |
| S6.9          | All vessels must have a clean ballast system.  | Marine Dredging/<br>During construction | Contractor(s) |                         | ✓        |   | Implemented                      | -                                    |
| S6.9          | No discharge of sewage/grey wastewater should be allowed. Waste water from potentially contaminated area on working vessels should be minimized and collected. These kinds of wastewater should be brought back to port and discharged at appropriate collection and treatment system. | Marine Dredging/<br>During construction | Contractor(s) |                         | •        |   | Implemented.<br>Reminder issued. | -                                    |
| S6.9          | No soil waste is allowed to be disposed overboard.   | Marine Dredging/<br>During construction | Contractor(s) |                         | <b>√</b> |   | N/A                              | -                                    |



| EIA Reference | Recommended Environmental Protection<br>Measures/ Mitigation Measures   | Objectives of the recommended measures & main concerns to | Implementation<br>Agent | Stage    |          |   | Implementation status | Relevant Legislation & Guidelines |
|---------------|---|---|-------------------------|----------|----------|---|-----------------------|-----------------------------------|
| S6.9          | Silt removal facilities such as silt traps or sedimentation   | address  Land site & drainage/                            | Contractor(s)           | D        | C        | 0 | Implemented,          | ProPECC PN 1/94 TM                |
|               | facilities will be provided to remove silt particles from runoff to meet the requirements of the TM standard under the WPCO. The design of silt removal facilities will be based on the guidelines provided in ProPECC PN 1/94. All drainage facilities and erosion and sediment control structures will be inspected on a regular basis and maintained to confirm proper and efficient operation at all times and particularly during rainstorms. Deposited silt and grit will be removed regularly. | During construction                                       |                         |          |          |   | reminder issued.      | Standard under the WPCO           |
| S6.9          | Earthworks to form the final surfaces will be followed up with surface protection and drainage works to prevent erosion caused by rainstorms.   | Land site & drainage/<br>During construction              | Contractor(s)           |          | 1        |   | Implemented           | -                                 |
| S6.9          | Appropriate surface drainage will be designed and provided where necessary.   | Land site & drainage/<br>During construction              | Contractor(s)           |          | 1        |   | Implemented           | -                                 |
| S6.9          | The precautions to be taken at any time of year when rainstorms are likely together with the actions to be taken when a rainstorm is imminent or forecasted and actions to be taken during or after rainstorms are summarised in Appendix A2 of ProPECC PN 1/94.  | Land site & drainage/<br>During construction              | Contractor(s)           | <b>✓</b> | <b>√</b> |   | Implemented           | ProPECC PN 1/94                   |
| S6.9          | Oil interceptors will be provided in the drainage system where necessary and regularly emptied to prevent the release of oil and grease into the storm water drainage system after accidental spillages.  | Land site & drainage/<br>During construction              | Contractor(s)           |          | <b>√</b> |   | N/A                   | -                                 |



| EIA Reference  | Recommended Environmental Protection<br>Measures/ Mitigation Measures  | Objectives of the recommended measures & main concerns to | Implementation<br>Agent | Imple<br>Stage | mentati  | ion      | Implementation status | Relevant Legislation &<br>Guidelines   |
|----------------|--|---|-------------------------|----------------|----------|----------|-----------------------|--|
|                | measures/ midgadon measures  | address   | Agent                   | D              | С        | 0        |                       | Guidennes  |
| S6.9           | Temporary and permanent drainage pipes and culverts provided to facilitate runoff discharge, if any, will be adequately designed for the controlled release of storm flows.  | Land site & drainage/<br>During construction              | Contractor(s)           |                | <b>*</b> |          | Implemented           | -  |
| S6.9           | The temporary diverted drainage, if any, will be reinstated to the original condition when the construction work has finished or when the temporary diversion is no longer required.   | Land site & drainage/<br>During construction              | Contractor(s)           |                | <b>✓</b> |          | Implemented           | -  |
| S6.9           | Appropriate numbers of portable toilets shall be provided by a licensed contractor to serve the construction workers over the construction site to prevent direct disposal of sewage into the water environment.   | Land site & drainage/<br>During construction              | Contractor(s)           |                | <b>√</b> |          | Implemented           | -  |
| S6.9 and S6.12 | The sterilization water should be dechlorinated with total residual chlorine (TRC) level below 1 mg/L before discharge to public sewer. In situ testing of TRC should also be conducted for the discharge of chlorinated water for pipeline disinfection to ensure sufficient dechlorination before discharge to public sewer. | Sterilization of water mains prior to commissioning       | Contractor(s)           |                | 1        | <b>√</b> | N/A                   | Technical Memorandum for<br>Effluents Discharged into<br>Drainage and Sewerage<br>Systems Inland and Coastal<br>Waters |
| S6.9           | The cleaning and flushing water should also be treated and desilted to the relevant discharge requirement stipulated in TM-DSS before discharging.   | Sterilization of water mains prior to commissioning       | Contractor(s)           |                | <b>√</b> | <b>*</b> | N/A                   | Technical Memorandum for<br>Effluents Discharged into<br>Drainage and Sewerage<br>Systems Inland and Coastal<br>Waters |



| EIA Reference | Measures/ Mitigation Measures  | Objectives of the recommended measures & main concerns to         | Implementation<br>Agent   | Implen<br>Stage | nentati  | on       | status   | Relevant Legislation &<br>Guidelines |
|---------------|--|---|---|-----------------|----------|----------|--|--------------------------------------|
|               |  | address   | Agent   | D               | D C 0    |          |  | Guidennes                            |
| S6.9          | Site drainage should be well maintained and good construction practices should be observed to ensure that oil, fuels, solvents and other chemicals are managed, stored and handled properly and do not enter the nearby water streams.                         | Land site & drainage/ During<br>construction/ During<br>operation | Contractor(s)   |                 | ✓        | <b>✓</b> | Implemented,<br>reminder and<br>observation<br>issued. Rectified<br>after observation. | -                                    |
| S6.12         | Regular site inspections will be carried out in order to confirm that regulatory requirements are being met and that contractors are implementing the standard site practice and mitigation measures as proposed to reduce potential impacts to water quality. | During construction   | Contractor(s)/<br>Environmental<br>Team (ET) &<br>Independent<br>Environmental<br>Checker (IEC) |                 | <b>✓</b> |          | Implemented  | -                                    |

Note: D – Design stage C – Construction O – Operation



| EIA Reference | Recommended Environmental Protection Measures/   | Objectives of the recommended measures &           | Implementation | Implen<br>Stage | nentati  | on | Implementation<br>Status         | Relevant Legislation &  |
|---------------|--|--|----------------|-----------------|----------|----|----------------------------------|---|
|               | Mitigation Measures  | main concerns to address                           | Agent          | D               | С        | 0  |                                  | Guidelines  |
| Waste Manage  |  |  |                |                 |          |    |                                  |   |
| S8.5          | Nomination of approved personnel to be responsible for standard site practices, arrangements for collection and effective disposal to an appropriate facility of all wastes generated at the site.   | Contract mobilisation/<br>During construction      | Contractor(s)  |                 | <b>√</b> |    | Implemented                      | -   |
| S8.5          | Training of site personnel in proper waste management and chemical handling procedures.  Training will be provided to workers on the concepts of site cleanliness and appropriate waste management procedures, including waste reduction, reuse and recycling at the beginning of the construction works.  | Contract mobilisation/<br>During construction      | Contractor(s)  |                 | *        |    | Implemented                      | -   |
| S8.5          | Provision of sufficient waste disposal points and regular collection for disposal.   | All area/ During construction/<br>During operation | Contractor(s)  |                 | ✓        | ✓  | Implemented                      | DEVB TC(W) No. 8/2010,<br>Enhanced Specification for<br>Site Cleanliness and<br>Tidiness.   |
| S8.5          | Appropriate measures to reduce windblown litter and dust transportation of waste by either covering trucks or by transporting wastes in enclosed containers.   | All area/ During construction                      | Contractor(s)  |                 | ✓        |    | Implemented                      | DEVB TC(W) No. 8/2010,<br>Enhanced Specification<br>for Site Cleanliness and<br>Tidiness.   |
| S8.5          | A waste management plan (WMP) as stated in the "ETWB TC(W) No. 19/2005, Environmental Management on Construction Sites" for the amount of waste generated, recycled and disposed of (including the disposal sites) will be established and implemented during the construction phase as part of the Environmental Management Plan (EMP). The Contractor will be required to prepare the EMP and submits it to the Architect/ Engineer under the Contract for approval prior to implementation. | All area/ During construction                      | Contractor(s)  |                 | *        |    | Implemented                      | ETWB TC(W) No. 19/2005,<br>Environmental<br>Management on<br>Construction Sites   |
| S8.5          | Separation of chemical wastes for special handling and appropriate treatment at the Chemical Waste Treatment Centre at Tsing Yi.   | All area/ During construction                      | Contractor(s)  |                 | <b>✓</b> |    | Reminder issued.                 | Chapters 2 & 3 Code of<br>Practice on the Packaging,<br>Labelling & Storage of<br>Chemical Wastes published<br>under the Waste Disposal<br>Ordinance (Cap 354),<br>Section 35 |
| S8.5          | Regular cleaning and maintenance programme for drainage systems, sumps and oil interceptors.   | Land site/ During construction                     | Contractor(s)  |                 | ✓        |    | Implemented,<br>Reminder Issued. | Waste Disposal<br>Ordinance (Cap 354)   |



| EIA Reference | Recommended Environmental Protection Measures/  | Objectives of the recommended measures &            | Implementation | Implen<br>Stage | nentati  | on | Implementation<br>Status  | Relevant Legislation &   |
|---------------|---|---|----------------|-----------------|----------|----|---|--|
|               | Mitigation Measures   | main concerns to address                            | Agent          | D               | С        | 0  |   | Guidelines   |
| S8.5          | A recording system for the amount of wastes generated/recycled and disposal sites. The tripticket system will be included as one of the contractual requirements and implemented by the contractor(s).  | Land site/ During construction                      | Contractor(s)  |                 | <b>✓</b> |    | Implemented   | DEVB TC(W) No. 6/2010,<br>Trip Ticket System for<br>Disposal of Construction &<br>Demolition Materials |
| S8.5          | Segregation and storage of different types of waste in different containers, skips or stockpiles to enhance reuse or recycling of material and their proper disposal.   | Land site/ During construction/<br>During operation | Contractor(s)  |                 | <b>✓</b> |    | Implemented, reminder issued.   | WBTC 32/92, The Use of<br>Tropical Hard Wood on<br>Construction Site                                   |
| S8.5          | Encourage collection of aluminium cans and waste paper by individual collectors during construction with separate labelled bins provided to segregate these wastes from other general refuse by the workforce.  | Land site/ During construction                      | Contractor(s)  |                 | <b>✓</b> |    | Implemented   | ETWB TCW No. 33/2002,<br>Management of<br>Construction and<br>Demolition Material<br>Including Rock    |
| S8.5          | Any unused chemicals and those with remaining functional capacity will be recycled as far as possible.  | Land site/ During construction                      | Contractor(s)  |                 | ✓        |    | N/A   | -  |
| S8.5          | Use of reusable non-timber formwork to reduce the amount of C&D materials.  | All areas/ During construction                      | Contractor(s)  |                 | <b>✓</b> |    | Implemented   | WBTC 32/92, The Use of<br>Tropical Hard Wood on<br>Construction Site                                   |
| S8.5          | Prior to disposal of construction waste, wood, steel and other metals will be separated to the extent practical, for re-use and/or recycling to reduce the quantity of waste to be disposed of to landfill.   | All areas/ During construction                      | Contractor(s)  |                 | ✓        |    | Implemented   | DEVB TC(W) No. 6/2010,<br>Trip Ticket System for<br>Disposal of Construction &<br>Demolition Materials |
| S8.5          | Proper storage and site practices to reduce the potential for damage or contamination of construction materials.  | All areas/ During construction                      | Contractor(s)  |                 | <b>✓</b> |    | Implemented Observation and reminder issued. Rectified after observation. | -  |
| S8.5          | Plan and stock construction materials carefully to reduce amount of waste generated and avoid unnecessary generation of waste.  | All areas/ During construction                      | Contractor(s)  |                 | <b>✓</b> |    | Implemented   | -  |
| S8.5          | A Sediment Quality Report (SQR) for sampling and chemical testing of the sediment will be prepared and submitted to the EPD for approval. The approved detailed sampling and chemical testing will be carried out prior to the commencement of the dredging activities to confirm the sediment disposal method. | Marine works/ During<br>construction                | Contractor(s)  |                 | <b>✓</b> |    | N/A   | ETWB TC(W) No. 34/2002<br>and Dumping at Sea<br>Ordinance (DASO)                                       |



| EIA Reference | Recommended Environmental Protection Measures/  | Objectives of the recommended measures &      | Implementation   | Impler<br>Stage | nentati  |   | Implementation<br>Status | Relevant Legislation &   |
|---------------|---|---|--|-----------------|----------|---|--------------------------|--|
|               | Mitigation Measures   | main concerns to address                      | Agent  | D               | С        | 0 |                          | Guidelines   |
| S8.5          | The management of dredged/ excavated sediment management requirement from <i>ETWB TC(W) No.</i> 34/2002 will be incorporated in the Specification of the Contract Documents.  | Marine works/ During construction             | WSD/<br>Contractor(s)  |                 | <b>✓</b> |   | Implemented              | ETWB TC(W) No. 34/2002<br>and Dumping at Sea<br>Ordinance (DASO)                                       |
| S8.5          | The contractor will open a billing account with EPD in accordance with the Waste Disposal (Charges for Disposal of Construction Waste) Regulation for the payment of disposal charges.  | Contract mobilisation/ During construction    | Contractor(s)  |                 | <b>✓</b> |   | Implemented              | Cap 354N Waste Disposal (Charges for Disposal of Construction Waste) Regulation                        |
| S8.5          | A trip-ticket system will be established in accordance with DEVB TC(W) No. 6/2010 to monitor the reuse of surplus excavated materials off-site and disposal of construction waste and general refuse at transfer facilities/landfills, and to control fly-tipping.  | Contract mobilisation/<br>During construction | Contractor(s)  |                 | <b>✓</b> |   | Implemented              | DEVB TC(W) No. 6/2010,<br>Trip Ticket System for<br>Disposal of Construction<br>& Demolition Materials |
| S8.5          | The project proponent will also conduct regular inspection of the waste management measures implemented on site as described in the Waste Management Plan.  | All area/ During construction                 | Contractor(s)/ Environmental Team (ET) & Independent Environmental Checker (IEC) |                 | •        |   | Implemented              | ETWB TC(W) No. 19/2005,<br>Environmental<br>Management on<br>Construction Sites                        |
| S8.5          | A recording system (similar to summary table as shown in Annex 5 and Annex 6 of Appendix G of ETWB TC(W) No. 19/2005) for the amount of waste generated, recycled and disposed of (including the disposal sites) will be established during the construction phase. | All area/ During construction                 | Contractor(s)  |                 | <b>✓</b> |   | Implemented              | Annex 5 and Annex 6<br>of Appendix G of<br>ETWB TC(W) No.<br>19/2005                                   |
| S8.5          | Inert C&D materials (public fill) will be reused within the Project as far as practicable.  | All area/ During construction                 | Contractor(s)  |                 | 1        |   | Implemented              | -  |
| S8.5          | Public fill and construction waste shall be segregated and stored in different containers or skips to facilitate reuse or recycling of materials and their proper disposal.   | All area/ During construction                 | Contractor(s)  |                 | ✓        |   | Implemented              | -  |
| S8.5          | Specific areas of the work site will be designated for such segregation and storage if immediate use is not practicable.  | All area/ During construction                 | Contractor(s)  |                 | <b>√</b> |   | Implemented              | -  |
| S8.5          | To reduce the potential dust and water quality impacts of site formation works, C&D materials will be wetted as quickly as possible to the extent practice after filling.   | All area/ During construction                 | Contractor(s)  |                 | <b>√</b> |   | Implemented              | Air Pollution Control<br>(Construction Dust)<br>Regulation (Cap 311R);                                 |



| EIA Reference | Recommended Environmental Protection Measures/  | Objectives of the recommended measures &                      | Implementation        | Impler<br>Stage | nentat   | ion      | Implementation<br>Status | Relevant Legislation &  |
|---------------|---|---|-----------------------|-----------------|----------|----------|--------------------------|---|
|               | Mitigation Measures   | main concerns to address                                      | Agent                 | D               | С        | 0        |                          | Guidelines  |
|               |   |   |                       |                 |          |          |                          | WPCO (Cap 358)  |
| S8.5          | Open stockpiles of excavated/ fill materials or construction wastes on-site should be covered with tarpaulin or similar fabric.   | Land site/ During<br>Construction, particularly<br>dry season | Contractor(s)         |                 | <b>√</b> |          | Implemented              | Air Pollution Control<br>(Construction Dust)<br>Regulation (Cap 311R)   |
| \$8.5         | Chemical waste container shall be suitable for the substance they are holding, resistant to corrosion, maintained in a good condition, and securely closed.   | All area/ During construction/<br>During operation            | Contractor(s)/<br>WSD |                 | ✓        | <b>√</b> | Implemented              | Waste Disposal (Chemical<br>Waste) (General)<br>Regulation; Code of<br>Practice on the Packaging,<br>Handling and Storage of<br>Chemical Wastes |
| S8.5          | Chemical waste container shall have a capacity of less than 450 L unless the specifications have been approved by the EPD.  | All area/ During<br>construction/ During<br>operation         | Contractor(s)/<br>WSD |                 | ✓        | <b>√</b> | Implemented              | Waste Disposal (Chemical<br>Waste) (General)<br>Regulation; Code of<br>Practice on the Packaging,<br>Handling and Storage of<br>Chemical Wastes |
| S8.5          | A label in English and Chinese shall be displayed on the chemical container in accordance with instructions prescribed in Schedule 2 of the Regulations.  | All area/ During construction/<br>During operation            | Contractor(s)/<br>WSD |                 | ✓        | <b>√</b> | Implemented              | Waste Disposal (Chemical<br>Waste) (General)<br>Regulation; Code of<br>Practice on the Packaging,<br>Handling and Storage of<br>Chemical Wastes |
| S8.5          | Storage areas for chemical waste shall be enclosed on at least 3 sides.   | All area/ During construction/<br>During operation            | Contractor(s)/<br>WSD |                 | <b>√</b> | ✓        | Implemented              | Waste Disposal (Chemical<br>Waste) (General)<br>Regulation; Code of<br>Practice on the Packaging,<br>Handling and Storage of<br>Chemical Wastes |
| S8.5          | Storage areas for chemical waste shall have an impermeable floor and bunding, of capacity to accommodate 110% of the volume of the largest container or 20% by volume of the chemical waste stored in that area, whichever is the greatest. | All area/ During construction/<br>During operation            | Contractor(s)/<br>WSD |                 | <b>√</b> | <b>√</b> | Implemented              | Waste Disposal (Chemical<br>Waste) (General)<br>Regulation; Code of<br>Practice on the Packaging,<br>Handling and Storage of<br>Chemical Wastes |
| S8.5          | Storage areas for chemical waste shall have adequate ventilation.   | All area/ During construction/<br>During operation            | Contractor(s)/<br>WSD |                 | <b>✓</b> | <b>*</b> | Implemented              | Waste Disposal (Chemical<br>Waste) (General)<br>Regulation; Code of<br>Practice on the Packaging,<br>Handling and Storage of                    |



| EIA Reference | Recommended Environmental Protection Measures/  | Objectives of the recommended measures &           | Implementation        | Imple<br>Stage | mentat   | ion      | Implementation<br>Status      | Relevant Legislation &  |
|---------------|---|--|-----------------------|----------------|----------|----------|-------------------------------|---|
|               | Mitigation Measures   | main concerns to address                           | Agent                 | D              | С        | 0        |                               | Guidelines  |
|               |   |  |                       |                |          |          |                               | Chemical Wastes   |
| S8.5          | Storage areas for chemical waste shall be covered to prevent rainfall entering (water collected within the bund must be tested and disposed of as chemical waste, if necessary).  | All area/ During construction/<br>During operation | Contractor(s)/<br>WSD |                | •        | <b>√</b> | Implemented                   | Waste Disposal (Chemical<br>Waste) (General)<br>Regulation; Code of<br>Practice on the Packaging,<br>Handling and Storage of<br>Chemical Wastes |
| S8.5          | Storage areas for chemical waste shall be arranged so that incompatible materials are appropriately separated.  | All area/ During construction/<br>During operation | Contractor(s)/<br>WSD |                | <b>*</b> | <b>✓</b> | Implemented                   | Waste Disposal (Chemical<br>Waste) (General)<br>Regulation; Code of<br>Practice on the Packaging,<br>Handling and Storage of<br>Chemical Wastes |
| S8.5          | General refuse will be stored in enclosed bins or compaction units separately from construction and chemical wastes.  | All area/ During construction/<br>During operation | Contractor(s)/<br>WSD |                | <b>*</b> | <b>✓</b> | Implemented, reminder issued. | Waste Disposal (Chemical<br>Waste) (General)<br>Regulation; Code of<br>Practice on the Packaging,<br>Handling and Storage of<br>Chemical Wastes |
| S8.5          | Adequate number of waste containers will be provided to avoid over-spillage of waste.   | All area/ During construction/<br>During operation | Contractor(s)/<br>WSD |                | <b>√</b> | ✓        | Implemented                   | DEVB TC(W) No. 8/2010<br>Enhanced Specification for<br>Site Cleanliness and<br>Tidiness.  |
| S8.5          | A reputable waste collector will be employed by the Contractor to remove general refuse from the site, separately from construction and chemical wastes, on a daily basis to minimise odour, pest and litter impacts.   | All area/ During construction/<br>During operation | Contractor(s)/<br>WSD |                | <b>√</b> | 1        | Implemented                   | -   |
| S8.5          | Recycling bins will be provided at strategic locations within the Site to facilitate recovery of recyclable materials (including aluminium can, waste paper, glass bottles and plastic bottles) from the Site.  Materials recovered will be sold for recycling. | All area/ During construction/<br>During operation | Contractor(s)/<br>WSD |                | <b>√</b> | 1        | Implemented                   | -   |
| S8.5          | To avoid any odour and litter impact, accurate number of portable toilets will be provided for workers on-site.   | All area/ During construction                      | Contractor(s)         |                | <b>√</b> |          | Implemented                   | -   |
| S8.5          | The burning of refuse on construction sites is prohibited by law.   | All area/ During construction                      | Contractor(s)         |                | <b>√</b> |          | Implemented                   | Air Pollution Control<br>Ordinance (Cap 311)  |
| S8.7          | To facilitate monitoring and control over the contractors' performance on waste management, a   | All facilities/ During construction                | ET/ IEC               |                | <b>✓</b> |          | Implemented                   | -   |



| EIA Refer | nce | imended Environmental Protection Measures/   | recommended measures & | Implementation<br>Agent | Implen<br>Stage<br>D | tage S |  | Implementation<br>Status | Relevant Legislation &<br>Guidelines |
|-----------|-----|--|------------------------|-------------------------|----------------------|--------|--|--------------------------|--------------------------------------|
|           |     | e inspection and audit programme will be mented throughout the construction phase. |                        |                         |                      |        |  |                          |                                      |

Note: D – Design stage C – Construction O – Operation



|               | Recommended Environmental Protection Measures/   | Objectives of the recommended measures &  | Implementation | Impler<br>Stage | nentat   | ion | Implementation<br>Status | Relevant Legislation & |
|---------------|--|---|----------------|-----------------|----------|-----|--------------------------|------------------------|
|               | Mitigation Measures  | main concerns to address  | Agent          | D               | С        | 0   |                          | Guidelines             |
|               | Ecology  |   |                |                 |          |     |                          |                        |
| S9.7          | For slope mitigation works within the Clear Water Bay Country Park, to avoid tree felling and damages to trees, the exact locations of the flexible barrier foundation plates, soil nails and rock dowels can be adjusted during detailed design, and a setback distance from existing trees is recommended to be maintained as far as practical. A detailed specification describing the exact locations of the flexible barrier foundation plates, soil nails and rock dowels will be prepared to illustrate how the setback distance from existing trees would be implemented for tree avoidance. | Slope mitigation works<br>area/ During detailed<br>design/ During<br>construction | Contractor(s)  | <b>*</b>        | •        |     | Implemented              | -                      |
| S9.7          | Pruning of tree canopies along the alignment of the flexible barriers shall be limited to a minimum.   | Slope mitigation works area/ During construction                                  | Contractor(s)  |                 | <b>√</b> |     | Implemented              |                        |
| S9.7          | The alignment of flexible barriers shall be optimized to preserve all species of conservation interest and minimize the impact to the existing vegetation as far as practicable. All individuals of <i>Marsdenia lachnostoma</i> within the slope mitigation areas shall be retained <i>insitu</i> , by positioning the alignment of flexible barrier at a minimum 1.5m in a radius away from these individuals.   | Slope mitigation works<br>area/ During detailed<br>design/ During<br>construction | Contractor(s)  | <b>√</b>        | ✓        |     | Implemented              | -                      |
| S9.7 and 9.10 | At the detailed design stage prior to the commencement of the slope mitigation works, a vegetation survey shall be carried out at the slope mitigation areas within the Clear Water Bay Country Park to assess the condition and identify the location of each individual of <i>Marsdenia lachnostoma</i> and other flora species of conservation interest that may be directly affected by the construction works.  | Slope mitigation works<br>area/ During detailed<br>design/ During<br>construction | Contractor(s)  | *               | <b>✓</b> |     | Implemented              | -                      |
| S9.7          | Temporary fencing will be installed to fence off the concerned species either in groups of individually within the works area and in the close proximity to prevent from being damaged and disturbed during construction. A sign identifying the site shall be attached to the fence and flagging tape shall be attached to the individuals to visualize their locations.  | Slope mitigation works<br>area/ During construction                               | Contractor(s)  |                 | <b>✓</b> |     | Implemented              | -                      |



|                | Recommended Environmental Protection Measures/  | Objectives of the recommended measures &         | Implementation                               | Impler<br>Stage | nentati  | on |                               | Relevant Legislation & |
|----------------|---|--|--|-----------------|----------|----|-------------------------------|------------------------|
|                | Mitigation Measures   | main concerns to address                         | Agent  | D               | С        | 0  |                               | Guidelines             |
| S9.7 and S9.10 | A specification for fencing and demarcating individuals of <i>Marsdenai lachnostoma</i> (or other flora species of conservation interest, if found) adjacent to the proposed alignment of the flexible barriers will be prepared to protect the species.                              | Slope mitigation works area/ During construction | Contractor(s)                                |                 | ✓        |    | Implemented                   | -                      |
| S9.7           | Induction training shall also be provided to all site personnel in order to brief them on this flora of conservation interest including the locations and their importance.   | Slope mitigation works area/ During construction | Contractor(s)                                |                 | <b>✓</b> |    | Implemented                   | -                      |
| S9.7           | The resident site supervisory staff will closely monitor the conditions of concerned individuals during construction of flexible barriers in the close proximity.   | Slope mitigation works area/ During construction | Contractor(s)                                |                 | <b>√</b> |    | Implemented                   | -                      |
| S9.7           | Erect fences along the boundary of the works area before the commencement of works to prevent vehicle movements and encroachment of personnel onto adjacent areas.  | All area/ During construction                    | Contractor(s)                                |                 | <b>✓</b> |    | Implemented                   | -                      |
| S9.7           | Regularly check the work site boundaries to ensure that they are not breached and that damage does not occur to surrounding areas.  | All area/ During construction                    | Contractor(s)/<br>Environmental<br>Team (ET) |                 | <b>√</b> |    | Implemented, reminder issued. | -                      |
| S9.7           | Avoid any damage and disturbance, particularly those caused by filling and illegal dumping, to the surrounding habitats through proper management of waste disposal.  | All area/ During construction                    | Contractor(s)                                |                 | <b>✓</b> |    | Implemented                   | -                      |
| S9.7           | Reinstate temporarily affected areas, particularly the habitats of plantation and shrubland-grassland immediately after completion of construction works, through on-site tree/shrub planting. The tree/shrub species will be chosen with reference to those in the surrounding area. | All area/ During construction                    | Contractor(s)                                |                 | ✓        |    | N/A                           | -                      |
| S9.7           | Affected habitats within the Clear Water Bay Country Bay shall be reinstated by hydro-seeding and planting of climbers and native shrub seedlings where practical upon completion of the slope mitigation works.  | All area/ During construction                    | Contractor(s)                                |                 | ✓        |    | N/A                           | -                      |

Note: D – Design stage C – Construction O – Operation



| EIA               | Recommended Environmental Protection Measures/ Mitigation   | Objectives of the recommended   | Implementation        |          |          | ation    | Implementation<br>Status | Refevant  |
|-------------------|---|---|-----------------------|----------|----------|----------|--------------------------|---|
| Reference         | Measures  | measures & main concerns to address                                       | Agent                 | D        | С        | 0        |                          | Legislation &<br>Guidelines                       |
|                   | Landscape & Visual  |   |                       |          |          |          |                          |   |
| S11.10 &<br>11.11 | The construction area and area allowed for temporary structures, such as the contractor's office, will be minimized to a practical minimum. (MM1)   | All area/ Detailed design/ During construction/ During operation          | WSD/<br>Contractor(s) | <b>✓</b> | <b>✓</b> | <b>√</b> | Implemented              | -   |
| S11.10 &<br>11.11 | At the detailed design stage, the design team will seek to minimize the landscape footprint of the Project and above ground facilities, while satisfying all other requirements. (MM2)  | All area/ Detailed design/ During construction/ During operation          | WSD/<br>Contractor(s) | <b>*</b> | <b>✓</b> | <b>✓</b> | Implemented              | -   |
| S11.10 &<br>11.11 | Design principles will be adopted to take into account the surrounding area, particularly Clear Water Bay Country Park behind and the nearby waterfront, with due consideration given to:  - green roofs where practical (ie without equipment on the roof);  - roadside planting;  - aesthetic treatment of all structures;  - vertical greening;  screen planting along application site; and  - landscape enhancement with amenity planting where practical including planting along the edge (site boundary) fence with native shrubs where feasible,  - to reduce their visual impact and blend them into the surrounding landscape. (MM3) | All area/ Detailed design/ During construction/ During operation          | WSD/<br>Contractor(s) | •        | •        | •        | Implemented              | -   |
| S11.10 &<br>11.11 | All trees within the Project Site or the potential slope mitigation works area will be carefully protected during construction according to DEVB TCW No. 10/2013 – Tree Preservation (MM4)  | All area/ Detailed<br>design/ During<br>construction/ During<br>operation | WSD/<br>Contractor(s) | <b>✓</b> | <b>√</b> | <b>√</b> | Implemented              | ETWB TCW No.<br>3/2006 -<br>Tree<br>Preservation. |
| S11.10 &<br>11.11 | No tree within the Country Park will be felled. Trees within the Site unavoidably affected by the works will be transplanted where necessary and practical. For trees that need to be felled, compensatory planting will be provided to the satisfaction of relevant Government departments.  A compensatory tree planting proposal including locations of tree compensation will be submitted to seek relevant government department's approval, in accordance with DEVB TC(W) No. 10/2013. (MM5)  | All area/ Detailed<br>design/ During<br>construction/ During<br>operation | WSD/<br>Contractor(s) | •        | •        | <b>√</b> | Implemented              | DEVB TC(W)<br>No. 10/2013                         |
| S11.10 &          | Any slope mitigation works necessary to address natural terrain   | All area/ Detailed  | WSD/                  | ✓        | ✓        | ✓        | N/A                      |   |



| EIA               | Recommended Environmental Protection Measures/ Mitigation   | Objectives of the recommended   | Implementation        | _        |          | ation | Implementation<br>Status | Reievant                    |
|-------------------|---|---|-----------------------|----------|----------|-------|--------------------------|-----------------------------|
| Reference         | , ,   |   | Agent                 | D        | С        | 0     |                          | Legislation &<br>Guidelines |
| 11.11             | hazards, will be minimized to minimize any potential environmental impact to the Country Park e.g. soil nailing and rock stabilization will aim to avoid existing trees e.g. should any restoration of vegetation be necessary, the best planting matrix with native species will be established, with the aim of resembling the existing vegetation. (MM6) | design/ During<br>construction/ During<br>operation                       | Contractor(s)         |          |          |       |                          |                             |
| S11.10 &<br>11.11 | Dredging works for the installation of intake structures and outfall diffusers should be minimized to avoid or reduce any potential environmental impacts to as low as reasonably practicable (ALARP). The intake and outfall structures (e.g. intake openings and diffuser heads) will be prefabricated and transferred to site for installation. (MM7)    | All area/ Detailed<br>design/ During<br>construction/ During<br>operation | WSD/<br>Contractor(s) | <b>✓</b> | <b>✓</b> | ✓     | Implemented              |                             |
| S11.10 &<br>11.11 | All night-time lighting will be reduced to a practical minimum both in terms of number of level and will be hooded and directional. (MM8) units and lux level and will be hooded and directional. (MM8)   | All area/ Detailed<br>design/ During<br>construction/ During<br>operation | WSD/<br>Contractor(s) | <b>✓</b> | <b>✓</b> | ✓     | Implemented              | -                           |

Note: D – Design stage C – Construction O – Operation



| EIA Reference | Recommended Environmental Protection  | Objectives of the recommended measures &                                  | Implementation | Imple<br>Stage | menta    | ation    | Implementation<br>Status | Relevant Legislation & |
|---------------|---|---|----------------|----------------|----------|----------|--------------------------|------------------------|
| LIA Reference | Measures/ Mitigation Measures   | main concerns to address  | Agent          | D              | С        | 0        |                          | Guidelines             |
|               | Landfill Gas Hazard   |   |                |                |          |          |                          |                        |
| S12.7         | During all works, safety procedures should<br>be implemented to minimise the risks of<br>fires and explosions, asphyxiation of workers<br>and toxicity effects resulting from contact<br>with contaminated soil and groundwater.  | All area/ Detailed<br>design/ During<br>construction/ During<br>operation | Contractor(s)  | <b>✓</b>       | <b>✓</b> | <b>√</b> | Implemented              | -                      |
| S12.7         | During trenching and excavation as well as creation of confined spaces at near to or below ground level, precautions should be clearly laid down and rigidly Gas detection equipment and appropriate breathing apparatus should be available and used when entering confined spaces or trenches deeper than 1 metre.  | All area/ Detailed<br>design/ During<br>construction/ During<br>operation | Contractor(s)  | •              | •        |          | N/A                      |                        |
| S12.7         | The Contractor should make the workers are aware of potential hazards of working in confined spaces (any chamber, manhole or culvert which is large enough to permit access to personnel). Such work in confined spaces is controlled by the Factories and Industrial Undertakings (Confined Spaces) Regulations of the Factories and Industrial Undertakings Ordinance.  Following the Safety Guide to Working in Confined Spaces ensures compliance with the above regulations. | All area/ Detailed design/ During construction/ During operation          | Contractor(s)  | •              | •        | <b>✓</b> | Implemented              |                        |
| S12.7         | Safety officers, specifically trained with regard to landfill gas and leachate related hazards and the appropriate actions to take in adverse circumstances, should be present on the site throughout the works, in particular, when works are undertaken below grade.  | All area/ Detailed<br>design/ During<br>construction/ During<br>operation | Contractor(s)  | <b>√</b>       | •        | <b>√</b> | Implemented              |                        |
| S12.7         | All personnel who work on site and all visitors to the site should be made aware of the possibility of ignition of gas in the vicinity of the works, the possible presence of contaminated water and the need to avoid  | All area/ Detailed<br>design/ During<br>construction/ During<br>operation | Contractor(s)  | ✓              | <b>√</b> | <b>√</b> | Implemented              |                        |



| EIA Reference | Recommended Environmental Protection<br>Measures/ Mitigation Measures   | recommended measures &  | Implementation |          | ementa   | ntion    |             | Relevant Legislation &<br>Guidelines |
|---------------|---|---|----------------|----------|----------|----------|-------------|--------------------------------------|
|               | physical contact with it.   | main concerns to address  |                |          |          |          |             |                                      |
| S12.7         | Monitoring for landfill gas should be undertaken in all excavations, manholes, chambers (particularly during pipe jacking) and any confined spaces through the use of an intrinsically safe portable instrument, appropriately calibrated and capable of measuring the concentrations of methane. carbon dioxide and oxygen.  | All area/ Detailed<br>design/ During<br>construction/ During<br>operation | Contractor(s)  | 1        | 1        | <b>✓</b> | N/A         |                                      |
| S12.7         | Monitoring frequency and areas to be monitored should be specified prior to commencement of groundwork, either by the Safety Officer, or by an appropriately qualified person. All measurements should be recorded and documented.  | All area/ Detailed<br>design/ During<br>construction/ During<br>operation | Contractor(s)  | 1        | 1        | •        | N/A         |                                      |
| S12.7         | Proceed drilling with adequate care and precautions against the potential hazards which may be encountered.   | All area/ Detailed design/ During construction/ During operation          | Contractor(s)  | ✓        | ✓        | ✓        | N/A         |                                      |
| S12.7         | Prior to the commencement of the site works, the drilling contractor should devise a 'method-of- working' statement covering all normal and emergency procedures (including but not limited to number of operatives, experience and special skills of operatives, normal method of operations, emergency procedures, supervisors responsibilities, storage and use of safety equipment, safety procedures and signs, barriers and guarding). The site supervisor and all operatives must be familiar with this statement. | All area/ During construction/ During operation                           | Contractor(s)  | <b>✓</b> | <b>✓</b> | <b>✓</b> | Implemented |                                      |



|               | Recommended Environmental Protection  | Objectives of the   | Implementation | Imple<br>Stage | ementa   | ition    | Implementation<br>Status | Relevant Legislation & |
|---------------|---|---|----------------|----------------|----------|----------|--------------------------|------------------------|
| EIA Reference | Measures/ Mitigation Measures   | Objectives of the recommended measures & main concerns to address         | Agent          | D              | С        | 0        |                          | Guidelines             |
| S12.7         | Where below ground service entries are necessary to the Incoming Switchgear Room, 132 kV Substation and Chlorine Store (I) and (II), the entry point should be sealed to prevent gas entry. In addition, any below grade cable trenches entering the Incoming Switchgear Room and 132 kV Substation can become the pathway for landfill gas and hence grilled metal covers should be used.  | All area/ Detailed<br>design/ During<br>construction/ During<br>operation | Contractor(s)  | ✓              | <b>✓</b> | <b>✓</b> | N/A                      |                        |
| S12.7         | It is recommended regular landfill gas monitoring should be carried out at the Incoming Switchgear Room, 132 kV Substation and Chlorine Store (I) and (II). The monitoring frequency will be monthly for the first year of operation. If the monitoring results show no sign of landfill gas migration, reduce the monitoring frequency to once every six months.   | All area/ Detailed<br>design/ During<br>construction/ During<br>operation | Contractor(s)  | <b>✓</b>       | •        | <b>✓</b> | N/A                      |                        |
| S12.7         | The manholes and utility pits within the Project Site and along the fresh water mains. Each manhole/ utility pit should be monitored with two measurements (at mid depth and base). Each measurement should be monitored for a minimum of 10 minutes. A steady reading and peak reading should be recorded at each manhole/ utility pit and for each measurement. The need for venting the manhole/ utility pit and further monitoring will be reviewed after the initial monitoring. | All area/ Detailed<br>design/ During<br>construction/ During<br>operation | Contractor(s)  | <b>✓</b>       | <b>√</b> | <b>✓</b> | N/A                      |                        |
| S12.7         | All construction, operation and maintenance personnel working on-site as well as visitors should be made aware of the hazards of landfill gas and its possible presence on-site. This should be achieved through a combination of posting warning signs in prominent places and also by access to detailed information on landfill gas hazards and the designs and procedural means by which these hazards are  | All area/ Detailed design/ During construction/ During operation          | Contractor(s)  | <b>✓</b>       | •        | <b>✓</b> | Implemented              |                        |



| EIA Reference | Recommended Environmental Protection<br>Measures/ Mitigation Measures | recommended measures & | Imnlementation | Imple<br>Stage<br>D | <br>tion<br>O | Relevant Legislation &<br>Guidelines |
|---------------|---|------------------------|----------------|---------------------|---------------|--------------------------------------|
|               | being minimized on-site.  |                        |                |                     |               |                                      |

Note: D – Design stage C – Construction O – Operation



## Appendix D

Impact Monitoring Schedule of the Reporting Month

### Contract No. 13/WSD/17 Design, Build and Operate First Stage of Tseung Kwan O Desalination Plant EM&A Water Quality Monitoring Schedule

|     | Nov |  |  |   |  |  |  |  |  |  |  |
|-----|-----|--|--|---|--|--|--|--|--|--|--|
| Sun | Mon | Tue Wed  | Thu Fri  | Sat   |  |  |  |  |  |  |  |
|     | 1   | 2 3  | 4 5  | 6   |  |  |  |  |  |  |  |
|     |     | Impact   | Impact   | Impact  |  |  |  |  |  |  |  |
|     |     | Water Quality monitoring for CE, CF, WSR1, WSR2,     | Water Quality monitoring for CE, CF, WSR1, WSR2, WSR3, | Water Quality monitoring for CE, CF, WSR1, WSR2,        |  |  |  |  |  |  |  |
|     |     | WSR3, WSR4, WSR16, WSR33, WSR36, WSR37               | WSR4, WSR16, WSR33, WSR36, WSR37                       | WSR3, WSR4, WSR16, WSR33, WSR36, WSR37                  |  |  |  |  |  |  |  |
|     |     | <u>Tidal Period:</u>                                 | <u>Tidal Period:</u>                                   | Tidal Period:   |  |  |  |  |  |  |  |
|     |     | Ebb Tide: 06:52 - 13:21                              | Ebb Tide: 09:02 - 14:23                                | Ebb Tide: 11:00 - 15:25                                 |  |  |  |  |  |  |  |
|     |     | Flood Tide: 13:21 - 20:01                            | Flood Tide: 14:23- 21:00                               | Flood Tide: 04:00 - 11:00                               |  |  |  |  |  |  |  |
|     |     | Monitoring Time:                                     | Monitoring Time:                                       | Monitoring Time:  |  |  |  |  |  |  |  |
|     |     | Mid-ebb: 08:21 - 11:51                               | Mid-ebb: 09:57 - 13:27                                 | Mid-ebb: 11:27 - 14:57                                  |  |  |  |  |  |  |  |
|     |     | Mid-flood: 14:56 - 18:26                             | Mid-flood: 15:56 - 19:00&                              | Mid-flood: 08:00 - 10:39 *\$#                           |  |  |  |  |  |  |  |
|     |     |  |  |   |  |  |  |  |  |  |  |
| 7   | 8   | 9 10   | 11 12  | 13  |  |  |  |  |  |  |  |
|     |     | Impact   | Impact   | Impact  |  |  |  |  |  |  |  |
|     |     | Water Quality monitoring for CE, CF, WSR1, WSR2,     | Water Quality monitoring for CE, CF, WSR1, WSR2, WSR3, | Water Quality monitoring for CE, CF, WSR1, WSR2,        |  |  |  |  |  |  |  |
|     |     | WSR3, WSR4, WSR16, WSR33, WSR36, WSR37               | WSR4, WSR16, WSR33, WSR36, WSR37                       | WSR3, WSR4, WSR16, WSR33, WSR36, WSR37                  |  |  |  |  |  |  |  |
|     |     | <u>Tidal Period:</u>                                 | Tidal Period:  | <u>Tidal Period:</u>                                    |  |  |  |  |  |  |  |
|     |     | Ebb Tide: 14:00 - 17:00                              | Ebb Tide: 02:00 - 09:10                                | Ebb Tide: 04:00 - 11:21                                 |  |  |  |  |  |  |  |
|     |     | Flood Tide: 07:00 - 14:00                            | Flood Tide: 09:10 - 16:00                              | Flood Tide: 11:21- 19:06                                |  |  |  |  |  |  |  |
|     |     | Monitoring Time:                                     | Monitoring Time:                                       | Monitoring Time:  |  |  |  |  |  |  |  |
|     |     | Mid-ebb: 13:45 - 17:15                               | Mid-ebb: 08:00 - 08:48*#\$                             | Mid-ebb: 08:00 - 10:58*#                                |  |  |  |  |  |  |  |
|     |     | Mid-flood: 08:45 - 12:15                             | Mid-flood: 10:50 - 14:20                               | Mid-flood: 13:28 - 16:58                                |  |  |  |  |  |  |  |
|     |     |  |  |   |  |  |  |  |  |  |  |
| 14  | 15  | 16 17  | 18 19  | 20  |  |  |  |  |  |  |  |
|     |     | Impact   | Impact   | Impact  |  |  |  |  |  |  |  |
|     |     | Water Quality monitoring for CE, CF, WSR1, WSR2,     | Water Quality monitoring for CE, CF, WSR1, WSR2, WSR3, | Water Quality monitoring for CE, CF, WSR1, WSR2,        |  |  |  |  |  |  |  |
|     |     | WSR3, WSR4, WSR16, WSR33, WSR36, WSR37               | WSR4, WSR16, WSR33, WSR36, WSR37                       | WSR3, WSR4, WSR16, WSR33, WSR36, WSR37                  |  |  |  |  |  |  |  |
|     |     | <u>Tidal Period:</u>                                 | <u>Tidal Period:</u>                                   | <u>Tidal Period:</u>                                    |  |  |  |  |  |  |  |
|     |     | Ebb Tide: 07:25 - 13:11                              | Ebb Tide: 09:00 - 14:03                                | Ebb Tide: 10:36 - 15:00                                 |  |  |  |  |  |  |  |
|     |     | Flood Tide: 13:11 - 20:10                            | Flood Tide: 14:03 - 21:00                              | Flood Tide: 04:00 - 10:36                               |  |  |  |  |  |  |  |
|     |     | Monitoring Time:                                     | Monitoring Time:                                       | Monitoring Time:  |  |  |  |  |  |  |  |
|     |     | Mid-ebb: 08:33 - 12:03                               | Mid-ebb: 09:46 - 13:16                                 | Mid-ebb: 11:03 - 14:33                                  |  |  |  |  |  |  |  |
|     |     | Mid-flood: 14:55 - 18:25                             | Mid-flood: 15:46 - 19:00&                              | Mid-flood: 08:00 - 10:16*#                              |  |  |  |  |  |  |  |
|     |     |  |  |   |  |  |  |  |  |  |  |
| 21  | 22  | 23 24  | 25 26  | 27  |  |  |  |  |  |  |  |
|     |     | Impact   | Impact   | Impact  |  |  |  |  |  |  |  |
|     |     | Water Quality monitoring for CE, CF, WSR1, WSR2,     | Water Quality monitoring for CE, CF, WSR1, WSR2, WSR3, | Water Quality monitoring for CE, CF, WSR1, WSR2,        |  |  |  |  |  |  |  |
|     |     | WSR3, WSR4, WSR16, WSR33, WSR36, WSR37 Tidal Period: | WSR4, WSR16, WSR33, WSR36, WSR37 Tidal Period:         | WSR3, WSR4, WSR16, WSR33, WSR36, WSR37<br>Tidal Period: |  |  |  |  |  |  |  |
|     |     | Ebb Tide: 12:47 - 16:00                              | Ebb Tide: 14:00 - 17:00                                | Ebb Tide: 16:00 -20:00                                  |  |  |  |  |  |  |  |
|     |     | Flood Tide: 05:49 - 12:47                            | Flood Tide: 08:00 - 14:00                              | Flood Tide: 09:23 - 16:00                               |  |  |  |  |  |  |  |
|     |     | Monitoring Time:                                     | Monitoring Time:                                       | Monitoring Time:  |  |  |  |  |  |  |  |
|     |     | Mid-ebb: 12:38 - 16:08                               | Mid-ebb: 13:45 - 17:15                                 | Mid-ebb: 16:12 - 19:00&                                 |  |  |  |  |  |  |  |
|     |     | Mid-flood:08:00 - 11:03*                             | Mid-flood: 09:15 - 12:45                               | Mid-flood: 10:56 - 14:26                                |  |  |  |  |  |  |  |
|     |     | Wild 1100d.08.00 - 11.03                             | Wild 1100d. 05:15 - 12:45                              | Wild 1100d. 10.30 - 14.20                               |  |  |  |  |  |  |  |
| 28  | 29  | 30   |  |   |  |  |  |  |  |  |  |
|     |     | Impact   |  |   |  |  |  |  |  |  |  |
|     |     | Water Quality monitoring for CE, CF, WSR1, WSR2,     |  |   |  |  |  |  |  |  |  |
|     |     | WSR3, WSR4, WSR16, WSR33, WSR36, WSR37               |  |   |  |  |  |  |  |  |  |
|     |     | Tidal Period:  |  |   |  |  |  |  |  |  |  |
|     |     | Ebb Tide: 05:21 - 11:43                              |  |   |  |  |  |  |  |  |  |
|     |     | Flood Tide: 11:43 - 19:00                            |  |   |  |  |  |  |  |  |  |
|     |     | Monitoring Time:                                     |  |   |  |  |  |  |  |  |  |
|     |     | Mid-ebb: 08:00 - 11:23*                              |  |   |  |  |  |  |  |  |  |
|     |     | Mid-flood: 13:36 - 17:06                             |  |   |  |  |  |  |  |  |  |
|     |     |  |  |   |  |  |  |  |  |  |  |
|     |     |  |  |   |  |  |  |  |  |  |  |
|     |     |  |  |   |  |  |  |  |  |  |  |

Remarks: Monitoring Parameters: Dissolved oxygen, Temperature, pH, Turbidity, Salinity, Suspended Solids

- Note:

  \* Due to safety concern of vessel transportation earlier than 0700, Water Quality Monitoring would start at 0800.

  \$ Since predicted tide is shorter than 3.5 hours, method of 90% tidal period as monitoring time is adopted.

  & Due to safety concern for sampling event in night-time, method of 90% tidal period as monitoring time is approached and end at 1900.

  # Prioritized routing: Mid-Ebb: CE→WSR16→WSR37→WSR36→WSR33→Remaining stations and Mid-Flood: CF→WSR1→WSR2→WSR3→WSR4→Remaining stations



## Appendix E

Event/Action Plan for Noise Exceedance



### **Event and Action Plan for Construction Noise Monitoring**

| Event        | Action   |   |   |  |
|--------------|--|---|---|--|
|              | ET   | IEC   | ER  | Contractor   |
| Action Level | <ol> <li>Carry out investigation to identify the source and cause of the complaint/ exceedance(s)</li> <li>Notify IEC, ER, and Contractor and report the results of investigation to the Contractor, ER and the IEC</li> <li>Discuss with the Contractor and IEC for remedial measures require</li> <li>If the complaint is related to the Project, conduct additional monitoring for checking mitigation effectiveness and report the findings and results to the IEC, ER and the Contractor</li> </ol>   | advise the ER accordingly 3. Supervise the implementation of remedial measures d  | <ol> <li>Confirm receipt of Notification of<br/>Exceedance in writing</li> <li>Require Contractor to propose<br/>remedial measures for the analyse<br/>noise problem</li> <li>Ensure remedial measures are<br/>properly implemented</li> </ol>      | <ol> <li>Submit noise mitigation proposals, if required, to the IEC and ER</li> <li>Implement noise mitigation proposals.</li> </ol>   |
| mit Level    | 1. Notify IEC, ER, EPD and Contracto 2. Identify the source(s) of impact by reviewing all the relevant monitoring data and the corresponding construction activities. Exceedance should also be confirmed by immediate verification in the field far as practical.  3. Repeat measurement to confirm findings 4. Increase monitoring frequency 5. Carry out analysis of Contractor's working procedures to determine possible mitigation to be implement inform IEC, ER and EPD the cause actions taken for the exceedances 7. Assess effectiveness of Contractor's remedial actions and keep IEC, EP, ER informed of the results 8. If exceedance stops, cease additional monitoring. | Contractor on the potential remedial actions  2. Review Contractor's remedial actions to assure their effectiveness and advise the ER &ET accordingly  3. Supervise the implementation of the remedial measures  ted. & | exceedance in writing 2. Notify Contractor 3. Require Contractor to propose remedial measures for the analyzed noise problem 4. Ensure remedial measures are properly implemented 5. If exceedance continuous, consider what portion of the work is | 1. Take immediate action to avoid further exceedance 2. Identify practicable measures to minimize the noise impact. Submit proposals for remedial actions to ER within three working days of notification 3. Implement the agreed proposals 4. Resubmit proposal if problem still not under control 5. Stop the relevant portion of works as determined by the ER until the exceedance is abated |



## Appendix F

Noise Monitoring Equipment Calibration Certificate (BLANK)



# (BLANK)



## Appendix G

Event/Action Plan for Water Quality Exceedance



| Event   |  | Act  | tion  |  |
|---|--|--|---|--|
|   | ET   | IEC  | SO  | Contractor   |
| Action level being exceeded by one sampling day                                       | Repeat in-situ measurement to confirm findings; Identify source(s) of impact; Inform IEC and Contractor; Check monitoring data, all plant, equipment and Contractor's working methods; Discuss mitigation measures with IEC and Contractor; Repeat measurement on next day of exceedance. (The above actions should be taken within 1 working day after the exceedance is identified)  | Discuss with ET and Contractor on the mitigation measures; Review proposals on mitigation measures submitted by Contractor and advise the SO accordingly; Assess the effectiveness of the implemented mitigation measures. (The above actions should be taken within 1 working day after the exceedance is identified)                                 | Discuss with IEC on the proposed mitigation measures; Make agreement on the mitigation measures to be implemented. (The above actions should be taken within 1 working day after the exceedance is identified)  | Inform the SO and confirm notification of the non-compliance in writing; Rectify unacceptable practice; Check all plant and equipment; Consider changes of working methods; Discuss with ET and IEC and propose mitigation measures to IEC and SO within 3 working days; Implement the agreed mitigation measures. (The above actions should be taken within 1 working day after the exceedance is identified)                                 |
| Action level<br>being exceeded<br>by more than<br>one<br>consecutive<br>sampling days | Identify source(s) of impact; Inform IEC and Contractor; Check monitoring data, all plant, equipment and Contractor's working methods; Discuss mitigation measures with IEC and Contractor; Ensure mitigation measures are implemented; Prepare to increase the monitoring frequency to daily; Repeat measurement on next working day of exceedance. (The above actions should be taken within 1 working day after Action Level being exceeded by two consecutive sampling days) | Discuss with ET and Contractor on the mitigation measures; Review proposals on mitigation measures submitted by Contractor and advise the SO accordingly; Assess the effectiveness of the implemented mitigation measures. (The above actions should be taken within 1 working day after Action Level being exceeded by two consecutive sampling days) | Discuss with IEC on the proposed mitigation measures; Make agreement on the mitigation measures to be implemented. Assess the effectiveness of the implemented mitigation measures. (The above actions should be taken within 1 working day after Action Level being exceeded by two consecutive sampling days) | Inform the SO and confirm notification of the non-compliance in writing; Rectify unacceptable practice; Check all plant and equipment; Consider changes of working methods; Discuss with ET and IEC and propose mitigation measures to IEC and SO within 3 working days; Implement the agreed mitigation measures. (The above actions should be taken within 1 working day after Action Level being exceeded by two consecutive sampling days) |



| Event   |  | Act  | tion   |  |
|---|--|--|--|--|
|   | ET   | IEC  | SO   | Contractor   |
| Limit level<br>being exceeded<br>by one<br>sampling day | Inform the SO and confirm notification of the non-compliance in writing; Rectify unacceptable practice; Check all plant and equipment; Consider changes of working methods; Discuss with Contractor, IEC and SO and propose mitigation measures to IEC and SO within 3 working days; Implement the agreed mitigation measures. (The above actions should be taken within 1 working day after the exceedance is identified) | Discuss with ET and Contractor on the mitigation measures; Review proposals on mitigation measures submitted by Contractor and advise the SO accordingly; Assess the effectiveness of the implemented mitigation measures. (The above actions should be taken within 1 working day after the exceedance is identified) | Discuss with IEC, ET and Contractor on the proposed mitigation measures; Request Contractor to critically review the working methods; Make agreement on the mitigation measures to be implemented. Assess the effectiveness of the implemented measures. (The above actions should be taken within 1 working day after the exceedance is identified) | Inform the SO and confirm notification of the non-compliance in writing; Rectify unacceptable practice; Check all plant and equipment; Consider changes of working methods; Discuss with ET, IEC and SO and propose mitigation measures to IEC and SO within 3 working days; Implement the agreed mitigation measures. (The above actions should be taken within 1 working day after the exceedance is identified) |



| Event  |   | Act   | tion  |  |
|--|---|---|---|--|
|  | ET  | IEC   | SO  | Contractor   |
| Limit level<br>being exceeded<br>by more than<br>one<br>consecutive<br>sampling days | Identify source(s) of impact; Inform IEC, Contractor and EPD; Check monitoring data, all plant, equipment and Contractor's working methods. Discuss mitigation measures with IEC, SO and Contractor. Ensure mitigation measures are implemented; Increase the monitoring frequency to daily until no exceedance of Limit level for two consecutive days. (The above actions should be taken within 1 working day after Limit Level being exceeded by two consecutive sampling days) | Discuss with ET and Contractor on the mitigation measures; Review proposals on mitigation measures submitted by Contractor and advise the SO accordingly; Assess the effectiveness of the implemented mitigation measures. (The above actions should be taken within 1 working day after Limit Level being exceeded by two consecutive sampling days) | Discuss with IEC, ET and Contractor on the proposed mitigation measures; Request Contractor to critically review the working methods; Make agreement on the mitigation measures to be implemented.  Assess the effectiveness of the implemented measures. Consider and instruct, if necessary, the Contractor to slow down or to stop all or part of the marine work until no exceedance of Limit level. (The above actions should be taken within 1 working day after Limit Level being exceeded by two consecutive sampling days) | Inform the SO and confirm notification of the non-compliance in writing; Rectify unacceptable practice; Check all plant and equipment; Consider changes of working methods; Discuss with ET, IEC and SO and propose mitigation measures to IEC and SO within 3 working days; Implement the agreed mitigation measures; As directed by the SOR, to slow down or to stop all or part of the marine work or construction activities. (The above actions should be taken within 1 working day after Limit Level being exceeded by two consecutive sampling days) |



# Appendix H

Waste Flow Table

Contract No. 13/WSD/17

Design, Build and Operate First Stage of Tseung Kwan O Desalination Plant

BEAM Plus Monthly Report

### Appendix H - MA11 Construction Waste Reduction

### Monthly Summary Waste Flow Table

|          |                          | Total Quantity |                       | Actual Qua                          | ntities of Inert C&D        | Materials Genera          | ted Monthly                 |                            |   |  |             |                               |             |                |                                |
|----------|--------------------------|----------------|-----------------------|-------------------------------------|-----------------------------|---------------------------|-----------------------------|----------------------------|---|--|-------------|-------------------------------|-------------|----------------|--------------------------------|
|          | Total Quantity Generated |                | Excavated<br>Material | Non-excavated Material              |                             |                           |                             |                            | Actual Quantities of C&D Wastes Generated Monthly |  |             |                               |             |                |                                |
| Month    | Excavated<br>Material)   | E              |                       | (Excluded<br>Excavated<br>Material) | Total Quantity<br>Generated | Reused in the<br>Contract | Reused in other<br>Projects | Disposed as<br>Public Fill | Disposed in sorting facility                      | Broken Concrete<br>of construction<br>waste collected by | Metals      | Paper/ cardboard<br>packaging | Plastics    | Chemical Waste | Others, e.g.<br>general refuse |
|          | (al)                     | (a2)           | <b>(</b> b)           | (c)                                 | (d)                         | (e)                       | (f)                         | recycling company<br>(g)   | (h)   | (1)  | <b>(i)</b>  | (k)                           | (1)         |                |                                |
|          | (in '000kg)              | (in '000kg)    | (in '000kg)           | (in '000kg)                         | (in '000kg)                 | (in '000kg)               | (in '000kg)                 | (in '000kg)                | (in '000 kg)                                      | (in '000kg)  | (in '000kg) | (in '000kg)                   | (in '000kg) |                |                                |
| Jan-2020 | -                        | -              | -                     | -                                   | -                           | -                         | -                           | -                          | -   | -  | -           | -                             | -           |                |                                |
| Feb-2020 | -                        | -              | -                     | -                                   | -                           | -                         | -                           | -                          | -   | -  | -           | -                             | -           |                |                                |
| Mar-2020 | 0.420                    | 0.420          | 0.000                 | 0.000                               | 0.000                       | 0.000                     | 0.000                       | 0.000                      | 0.000   | 0.000  | 0.000       | 0.000                         | 0.420       |                |                                |
| Apr-2020 | 2.400                    | 2.400          | 0.000                 | 0.000                               | 0.000                       | 0.000                     | 0.000                       | 0.000                      | 0.000   | 0.000  | 0.000       | 0.000                         | 2.400       |                |                                |
| May-2020 | 18.470                   | 18.470         | 0.000                 | 0.000                               | 0.000                       | 0.000                     | 0.000                       | 0.000                      | 5.900   | 0.000  | 0.000       | 0.000                         | 12.570      |                |                                |
| Jun-2020 | 1116.110                 | 1116.110       | 0.000                 | 0.000                               | 0.000                       | 0.000                     | 1081.950                    | 0.000                      | 0.000   | 0.000  | 0.000       | 0.000                         | 34.160      |                |                                |
| Jul-2020 | 758.120                  | 758.120        | 0.000                 | 0.000                               | 0.000                       | 0.000                     | 724.360                     | 0.000                      | 0.000   | 0.000  | 0.000       | 0.000                         | 33.760      |                |                                |
| Aug-2020 | 203.150                  | 203.150        | 0.000                 | 0.000                               | 0.000                       | 0.000                     | 161.080                     | 0.000                      | 0.000   | 0.000  | 0.000       | 0.000                         | 42.070      |                |                                |
| Sep-2020 | 105.926                  | 105.926        | 0.000                 | 0.000                               | 0.000                       | 0.000                     | 0.000                       | 0.000                      | 22.766  | 0.000  | 0.010       | 0.000                         | 83.150      |                |                                |
| Oct-2020 | 46.320                   | 46.320         | 0.000                 | 0.000                               | 0.000                       | 0.000                     | 0.000                       | 0.000                      | 7.050   | 0.040  | 0.020       | 0.000                         | 39.210      |                |                                |
| Nov-2020 | 71.815                   | 71.815         | 0.000                 | 0.000                               | 0.000                       | 0.000                     | 0.000                       | 0.000                      | 5.351   | 0.030  | 0.014       | 0.000                         | 66.420      |                |                                |
| Dec-2020 | 12934.194                | 12934.194      | 0.000                 | 0.000                               | 12860.314                   | 0.000                     | 0.000                       | 0.000                      | 9.912   | 0.030  | 0.018       | 0.000                         | 63.920      |                |                                |
| Total    | 15256.925                | 15256.925      | 0.000                 | 0.000                               | 12860.314                   | 0.000                     | 1967.390                    | 0.000                      | 50.979  | 0.100  | 0.062       | 0.000                         | 378.080     |                |                                |

 Total C&D waste generated
 15256.925 Tomes
 (ie: al = b+c+d+e+f+g+h+i+j+k+l)

 Total C&D waste generated (excluded excavated materials)
 15256.925 Tome
 (ie: a2 = c+d+e+f+g+h+i+j+k+l)

 Total Recycled C&D Waste
 12911.455 Tome
 (ie: a3 = c+d+g+h+i+j)

 % of recycled C&D Waste for BEAM Plus MA 11
 84.63% (ie: a3/a2 x 100%)

Notes:

- (1) metal, paper & plastic were collected by recycler
- (2) The performance target of waste recycling are specified in the Contract.
- (3) The waste flow table shall also include C&D materials that are specified in the Contract to be imported for use at the Site.
- (4) Plastics refer to plastic bottles/ containers, plastic/ foam from packaging material.
- (5) Broken concrete for recycling into aggregates
- (6) Excavated materials/waste will NOT be considered as part of construction waste. It should be excluded in the calculation
- (7) Disposal of inert waste to public fill or sorting facilities will NOT be considered as recycled waste.



Contract No. 13/WSD/17
Environmental Management Plan for Design, Build and Operate First Stage of Tseung Kwan O Desalination Plant

Appendix H – MA11 Construction Waste Reduction

Name of Department: WSD Contract No.: 13/WSD/17

### Monthly Summary Waste Flow Table for 2021 (year)

|           |                             | Actual Quan                               | itities of Inert C&l      | D Materials Genera          | ted Monthly                |               |              | Actual Quantities             | of C&D Wastes C          | enerated Monthly |                                |
|-----------|-----------------------------|---|---------------------------|-----------------------------|----------------------------|---------------|--------------|-------------------------------|--------------------------|------------------|--------------------------------|
| Month     | Total Quantity<br>Generated | Hard Rock and<br>Large Broken<br>Concrete | Reused in the<br>Contract | Reused in other<br>Projects | Disposed as<br>Public Fill | Imported Fill | Metals       | Paper/ cardboard<br>packaging | Plastics<br>(see Note 3) | Chemical Waste   | Others, e.g.<br>general refuse |
|           | (in '000kg)                 | (in '000kg)                               | (in '000kg)               | (in '000kg)                 | (in '000kg)                | (in '000kg)   | (in '000 kg) | (in '000kg)                   | (in '000kg)              | (in '000kg)      | (in '000kg)                    |
| Jan       | 11823.060                   | 0.000                                     | 0.000                     | 11816.130                   | 6.930                      | 0.000         | 0.000        | 0.000                         | 0.000                    | 0.000            | 73.960                         |
| Feb       | 434.090                     | 0.000                                     | 0.000                     | 434.090                     | 0.000                      | 0.000         | 14.767       | 0.123                         | 0.008                    | 0.000            | 45.080                         |
| Mar       | 91.710                      | 0.000                                     | 0.000                     | 0.000                       | 91.710                     | 0.000         | 0.002        | 0.155                         | 0.010                    | 0.000            | 122.940                        |
| Apr       | 0.000                       | 0.000                                     | 0.000                     | 0.000                       | 0.000                      | 0.000         | 28.931       | 0.057                         | 0.002                    | 0.000            | 89.450                         |
| May       | 1557.500                    | 0.000                                     | 0.000                     | 0.000                       | 1557.500                   | 0.000         | 0.005        | 0.108                         | 0.009                    | 0.000            | 70.750                         |
| Jun       | 4278.380                    | 0.000                                     | 0.000                     | 0.000                       | 4278.380                   | 0.000         | 0.001        | 0.088                         | 0.005                    | 0.000            | 91.540                         |
| Sub-total | 18184.740                   | 0.000                                     | 0.000                     | 12250.220                   | 5934.520                   | 0.000         | 43.706       | 0.530                         | 0.034                    | 0.000            | 493.720                        |
| Jul       | 365.150                     | 0.000                                     | 0.000                     | 0.000                       | 365.150                    | 0.000         | 0.003        | 0.120                         | 0.005                    | 0.000            | 65.770                         |
| Aug       | 42.340                      | 0.000                                     | 0.000                     | 0.000                       | 42.340                     | 0.000         | 0.000        | 0.001                         | 0.006                    | 0.000            | 74.070                         |
| Sep       | 66.690                      | 0.000                                     | 0.000                     | 0.000                       | 66.690                     | 0.000         | 0.004        | 0.002                         | 0.003                    | 0.000            | 75.880                         |
| Oct       | 578.870                     | 0.000                                     | 0.000                     | 0.000                       | 578.870                    | 0.000         | 0.006        | 0.510                         | 0.018                    | p.000            | 88.390                         |
| * Nov     | 452.660                     | 0.000                                     | 0.000                     | 0.000                       | 452.660                    | 0.000         | 0.000        | 0.000                         | 0.000                    | 0.000            | 154.170                        |
| Dec       |                             |   |                           |                             |                            |               |              |                               |                          |                  |                                |
| Total     | 19690.450                   | 0.000                                     | 0.000                     | 12250.220                   | 7440.230                   | 0.000         | 43.718       | 1.163                         | 0.066                    | 0.000            | 952.000                        |

Notes:

- (1) The performance targets are given in Section 1.69 of Specification B
- (2) The waste flow table shall also include C&D materials that are specified in the Contract to be imported for use at the Site.
- (3) Plastics refer to plastic bottles/containers, plastic sheets/ foam from packaging material

<sup>\*</sup> The data will be reviewed in the next reporting month.



# Appendix I

# Site Inspection Proforma



Contract no. 13/WSD/17 Design, Build and Operate First Stage of Tseung Kwan O Desalination Plant

### WEEKLY ENVIRONMENTAL INSPECTION CHECKLIST

| Inspec | tion Date: | 02/11/2021   | Inspected by:       | ET:              | sharlene Lail Le       |       | mord to   | k WSI | N/A             |
|--------|------------|--|---------------------|------------------|------------------------|-------|-----------|-------|-----------------|
|        | tion Time: | 0 14   |                     |                  | rian kam/Title<br>Tsaw |       | s knyan   |       |                 |
| Weath  | ner        | -  |                     |                  | 0                      |       |           |       |                 |
| Condi  | tion       | Sunny Fine   | Overcast            | Drizzle          | Rain                   | Storm | На        | izy   |                 |
| Temp   | erature    | <b>29</b> C  | Humidity            | High             | Moderate               | Low   |           |       |                 |
| Wind   |            | Calm   | Breeze              | Strong           |                        |       |           |       |                 |
| Item   | EIA ref.   |  |                     |                  |                        | N/A   | Yes       | No    | Photo/Remarks   |
| No.    |            |  |                     |                  |                        |       |           |       |                 |
| 0.00   |            | General  |                     |                  |                        |       |           |       |                 |
| 0.01   |            | Is the current Environmental Permit  |                     |                  | vehicle site           |       | $\Box$    |       |                 |
|        |            | entrances/exits for public's information                                   |                     |                  |                        |       |           |       |                 |
| 0.02   |            | Is ET Leader's log-book kept readil  | y available for in  | spections?       |                        |       |           |       |                 |
| 1.00   |            | Construction Dust  |                     |                  |                        |       |           |       | to set to       |
|        | S4.8.1     | Are dusty materials, such as excaval                                       | ted materials, but  | lding debris a   | nd construction        |       |           |       | land parties an |
|        |            | materials, and exposed earth surface                                       |                     |                  |                        |       |           |       | report of day   |
| 1.02   | S4.8.1     | Are screenings, enclosures, water sp                                       | oraying or vacuui   | n cleaning dev   | vices provided to      |       |           |       | rejular Nator   |
|        |            | dusty construction works for dust su                                       | appression?         |                  |                        |       |           |       | straying was    |
|        |            |  |                     |                  |                        |       |           |       | Concluded to    |
| 1.03   | S4.8.1     | Are fumes or smoke emitting plants   | or construction :   | ctivities shield | ded by a screen?       | -     |           |       |                 |
|        |            |  |                     |                  |                        |       |           |       | land boution on |
|        |            |  |                     |                  |                        |       |           |       |                 |
| 1.01   |            |  |                     |                  |                        |       |           |       | reporting day   |
| 1.04   | S4.8.1     | Are wheel-washing facilities with hi                                       | igh-pressure wat    | er jets provide  | d at all site exits?   |       |           |       |                 |
| 1.05   | S4.8.1     | Is wheel-washing provided to all vel                                       | hicles leaving the  | site?            |                        |       |           |       |                 |
|        |            |  |                     |                  |                        |       |           |       |                 |
| 1.06   | S4.8.1     | Are road section near the site exit fr                                     | ee from dusty ma    | nterial?         |                        |       |           |       |                 |
| 1.07   | 2121       |  |                     |                  |                        |       |           |       |                 |
| 1.07   | S4.8.1     | Are all main haul roads inside the si<br>emission during vehicle movement? |                     | ed with water    | to minimize dust       |       |           |       | pared           |
| 1.08   | S4.8.1     | Are water spraying provided immed  | liately prior to an | y loading or tr  | ansfer of dusty        |       |           |       |                 |
|        |            | materials?   |                     |                  | •                      |       | $\square$ |       |                 |
| 1.09   | S4.8.1     | Are covers provided to all dump true                                       | cks carrying dust   | y materials wł   | nen entering and       |       |           |       | Nodump thicks   |
|        |            | leaving the site?  |                     |                  |                        |       |           |       | olxerred.       |
| 1.10   | S4.8.1     | Are the working areas for uprooting  | of trees, shrubs,   | or vegetation    | or the removal of      |       |           |       |                 |
|        |            | boulders, poles, pillars sprayed with                                      | water to mainta     | n the entire su  | rface wet?             |       |           |       |                 |
| 1.11   | S4.8.1     | Is exposed earth properly treated wi                                       | thin six months a   | fter the last co | nstruction activit     | у 🖂   |           |       |                 |
|        |            | on site?   |                     |                  |                        |       | $\Box$    | Ш     |                 |
| 1.12   | S4.8.1     | Does the operation of plants on site                                       | free form dark si   | noke emission    | ?                      |       |           |       | A S Adm Tales   |
|        |            |  |                     |                  |                        |       |           |       | / NRMIM PALLI   |
|        |            |  |                     |                  |                        |       |           |       |                 |



| [tem | EIA ref. |  | N/A | Yes    | No | Photo/Remarks    |
|------|----------|--|-----|--------|----|------------------|
| No.  |          |  |     |        |    |                  |
| 1.13 | S4.8.1   | Are vehicles travelling at speed not exceeding 15km/hr within the site?                |     |        |    |                  |
| 1.14 | S4.8.1   | Are stock of more than 20 bags of cement or day PFA covered or sheltered on top        |     |        |    |                  |
|      |          | and 3 sides?   |     |        |    |                  |
| 1.15 | S4.8.1   | Are de-bagging, batching and mixing processes of bagged cement carried out in          |     |        |    |                  |
|      |          | sheltered areas?   |     |        |    |                  |
| 1.16 | S4.8.1   | Are hoarding of at least 2.4m high provided along the site boundary adjoining areas    |     |        | П  |                  |
|      |          | accessible by the public?  |     |        |    |                  |
| 1.17 | S4.8.1   | Is open burning prohibited?  |     | $\Box$ |    |                  |
| 2.00 |          | Construction Noise (Airborne)  |     |        |    |                  |
| 2.01 |          | Are quiet plants adopted on site?  |     |        |    | / QIMEKLU        |
| 2.02 | S5.7     | Are the PMEs operating on site well-maintained to minimize the generation of           |     |        |    | regular          |
|      |          | excessive niose?   |     |        |    | inspection-      |
| 2.03 | S5.7     | Are plants throttled down or turned off when not in use?                               |     |        |    |                  |
|      |          |  |     |        |    |                  |
| 2.04 | S5.7     | Are the plants known to emit noise strongly in one direction oriented to face away     |     |        |    | 2 No newly       |
|      |          | from NSRs?   |     |        |    | Mak              |
| 2.05 | S5.7     | Are moveable barriers provided to screen NSRs from plant or noisy operations?          |     |        |    | J                |
| 2.06 | S5.7     | Are silencers, mufflers and enclosures provided to plants?                             |     |        |    |                  |
| 2.07 | S5.7     | Are the hoods, cover panels and inspection hatches of PMEs closed during operation?    |     |        |    |                  |
| 2.08 | S5.7     | Are purposely-built site hoarding construction with appropriate materials provided     |     |        |    |                  |
|      |          | along the site boundary?   |     |        |    |                  |
| 2.09 | S5.7     | Are noisy operation properly scheduled to minimize exposure and cumulative impacts     |     |        |    |                  |
|      |          | to nearby sensitive receivers?   |     |        |    |                  |
| 2.10 | S5.7     | Are valid noise emission label(s) affixed to all hand-held breakers operating on site? |     |        |    |                  |
| 2.11 | S5.7     | Are valid noise emission label(s) affixed to all air compressors operating on site?    |     |        |    |                  |
| 2.12 | S5.7     | Are all construction noise permit(s) applied for percussive piling work?               |     |        |    |                  |
| 2.13 | S5.7     | Are construction noise permit(s) applied for general construction works during         |     |        |    |                  |
|      |          | restricted hours?  |     | لسشسا  |    |                  |
| 2.14 | S5.7     | Are valid construction noise permit(s) displayed at all vehicular exits?               |     |        |    |                  |
| 3.00 |          | Water Quality  |     |        |    |                  |
| 3.01 | \$6.9    | Is effluent discharge license obtained for wastewater discharge from site?             |     |        |    |                  |
| 3.02 | S6.9     | Is effluent discharged according to the effluent discharge license?                    |     |        |    | y land metion on |
| 3.03 | S6.9     | Is wastewater discharge from site properly treated prior to discharge?                 |     |        |    | no mater discre  |
|      |          |  | -   |        |    | from works.      |



|      | -        |  |     | 1000      |    |  |
|------|----------|--|-----|-----------|----|--|
| Item | EIA ref. |  | N/A | Yes       | No | Photo/Remarks  |
| No.  |          |  |     |           |    |  |
| 3.04 | S6.9     | Are perimeter channels provided to intercept storm runoff from outside the site?         |     |           |    |  |
| 3.05 | S6.9     | Are sand/silt removal facilities such as sand/silt traps and sediment basins provided to |     |           |    |  |
|      |          | remove sand/silt particles from runoff?  |     |           |    |  |
| 3.06 | S6.9     | Is surface runoff diverted to sedimentation facilities?                                  |     | $\square$ |    |  |
| 3.07 | S6.9     | Is the drainage system properly maintained?  |     |           |    |  |
| 3.08 | S6.9     | Are construction works carefully programmed to minimize soil excavation works            |     |           |    |  |
|      |          | during rainy seasons?  |     |           |    | (m   |
| 3.09 | S6.9     | Are exposed soil surface protected by paving as soon as possible to reduce the           |     |           |    |  |
|      |          | potential of soil erosion?   |     |           |    |  |
| 3.10 | S6.9     | Are temporary access roads protected by crushed gravel?                                  |     |           |    |  |
|      |          |  |     |           |    |  |
| 3.11 | S6.9     | Are exposed slope surface properly protected?  |     |           |    | "Manual.<br>Sueling was  |
| 3.12 | \$6.9    | Is trench excavation avoided in the wet season as far as practicable, or if necessary,   |     |           |    | conduttra  |
|      |          | backfilled in short sections after excavation?   |     |           |    |  |
| 3.13 | \$6.9    | Are open stockpiles of construction materials on site covered by tarpaulin or similar    |     |           |    | No vart to   |
|      |          | fabric during construction?  |     |           |    | (avelpotion on   |
| 3 14 | S6.9     | Is runoff from wheel-washing facilities avoided?   |     |           |    | reporting day  |
|      |          | is fulfort from wheel-washing facilities avoided:  |     |           | Ш  |  |
| 3.15 | S6.9     | Is oil leakage or spillage prevented?  |     |           |    | Market Control of the |
| 3.16 | S6.9     | Are there any measures to prevent the release of oil and grease into the storm           |     |           |    |  |
|      |          | drainage system?   |     |           |    |  |
| 3.17 | S6.9     | Are the oil interceptors/ grease traps properly maintained?                              |     |           |    |  |
| 3.18 | S6.9     | Are debris and rubbish generated on site collected, handled and disposed of properly     |     |           |    |  |
|      |          | to avoid them entering the streams?  |     |           |    |  |
| 3.19 | S6.9     | Are all fuel tanks and storage areas provided with locks and be sited on sealed areas,   |     |           |    |  |
|      |          | within bunds of capacity equal to 110% of the storage capacity of the largest tank?      |     |           |    |  |
| 3.20 | S6.9     | Are tanks, containers, storage area bunded and the locations locked as far as possible   |     |           |    |  |
|      |          | from the sensitive watercourse and stormwater drains?                                    |     |           |    |  |
| 3.21 | S6.9     | Are sufficient chemical toilets provided on site to handle sewage from construction      |     |           |    |  |
|      |          | work force?  |     |           |    |  |
| 3.22 | S6.9     | Are sewage disposal and toilet maintenance of the portable chemical toilets provided     |     |           |    |  |
|      |          | by the licensed contractors?   |     |           |    |  |
| 3.23 | S6.9     | Is concrete washing water properly collected and treated prior to discharge?             |     |           |    | No usit to land  |
| 3.24 | S6.9     | Is suitable type of silt curtains deployed during dredging to reduce the elevation of    |     |           |    | vepsty day renn  |
|      |          | suspended solids to nearby sensitive receivers?  |     |           |    | arelism was  |
| 3.25 | S6.9     | Is closed grab dredger used to reduce the potential leakage of sediments?                |     |           |    | Conducted.   |
| i    |          |  |     |           |    | ١,   |



| Item EIA ref. |  | N/A | Yes    | No | Photo/Remarks  |
|---------------|--|-----|--------|----|--|
| No.           |  |     |        |    |  |
| 3.26 S6.9     | Is closed grab dredger of 3 to $6 \text{ m}^3$ used for dredging at seawater intake?   |     | $\Box$ |    | t/   |
| 3.27 S6.9     | Is specific work staff assigned the responsibility for monitoring the number of grab dredged per hour? Is number of cycle limited to 20-21 grab per hour for 3m <sup>3</sup> closed grab, 10-11 grab per hour for 6m <sup>3</sup> closed grab?   |     |        |    | only than wal well of some or mounts                 |
| 3.28 S6.9     | Is the grab operated in slow and controlled manner such that the impact to seabed by the grab when being lowered could be minimized? Is the operator ensured the grab be properly closed before lifting the grab?  |     | Ż      |    | peration was adopted                                 |
| 3.29 S6.9     | Is the maximum allowed dredging rate at the seawater intake limited to 750 m <sup>3</sup> /day while the maximum allowed dredging rate at the submarine outfall is 3,500 m <sup>3</sup> /day?  |     |        |    | 17   |
| 3.30 S6.9     | Is dredged marine sediment disposed of in a gazetted marine disposal area in accordance with marine dumping permit conditions of the Dumping at Sea Ordinance (DASO)?  |     |        |    | No marine<br>dumping over<br>evided on reporting day |
| 3.31 \$6.9    | Are disposal vessels fitted with tight bottom seals in order to prevent leakage of material during transport?  |     |        |    | 4  |
| 3.32 S6.9     | Are barges filled to a level which ensures that material does not spill over during transport to the disposal site and that adequate freeboard is maintained to ensure that the decks are not washed by wave action?   |     |        |    | 7  |
| 3.33 S6.9     | Are excess materials cleaned from decks and exposed fittings before the vessel is moved from the dredging area after dredging?   |     |        |    | J  |
| 3.34 S6.9     | Are the contractor(s) confirmed that the works cause no visible foam, oil, grease, litter or other objectionable matter to be present in the water within and adjacent to the dredging site?   |     |        |    |  |
| 3.35 S6.9     | When the dredged material has been unloaded at the disposal areas, is any material accumulated on the deck or other exposed parts of the vessel removed and placed in the hold or a hopper?  |     |        |    | У  |
| 3.36 S6.9     | Is dredger maintained adequate clearance between vessels and the seabed at all states of the tide and reduce operations speed to ensure that excessive turbidity is not generated by turbulence from vessel movement or propeller wash?  |     |        |    | ,  |
| 3.37 S6.9     | Is the contractor shall regularly inspect the silt curtains and check that they are moored and marked to avoid danger to marine traffic? Is regular inspection on the integrity of the silt curtain carried out by the contractor and any damage to the silt curtain shall be repaired by the contractor promptly? |     |        |    | remiduly   |
| 3.38 S6.9     | Are all vessels have a clean ballast system?   |     | Q      |    |  |
| 3.39 S6.9     | Are all vessels well maintained and inspected before use to limit any potential discharges to the marine environment?  |     |        |    |  |
| 3.40 S6.9     | Is any discharge of sewage/grey wastewater? Is wastewater from potentially contaminated area on working vessels should be minimized and collected?   |     |        |    | reminder (1)   |
| 3.41 \$6.9    | Is any soil waste disposed overboard?  |     |        |    |  |



## **Acuity Sustainability Consulting Limited**

Unit C, 11/F., Ford Glory Plaza, No. 37-39 Wing Hong Street, Cheung Sha Wan, Kowloon T: 2333-6823 | F: 2333-1316 | E: genera@acuityhk.com | www.acuityhk.com

| Item<br>No. | EIA ref. |  | N/A   | Yes | No | Photo/Remarks |
|-------------|----------|--|-------|-----|----|---------------|
| 4.00        |          | Waste Management   |       |     |    |               |
| 4.01        | S8.5     | Is a trip-ticket system implemented to monitor the disposal of C&D and solid wastes at public filling facilities and landfills?  |       |     |    |               |
| 4.02        | S8.5     | Is a recording system implemented to record the amount of wastes generated, recycled and disposed of?  |       |     |    |               |
| 4.03        | S8.5     | IS the Contractor registered as a chemical waste producer?   |       |     |    |               |
| 4.04        | S8.5     | Are chemical waste separated from other waste and collected by a licensed chemical waste collector?  |       |     |    |               |
| 4.05        | S8.5     | Are trip tickets for chemical waste disposal available for inspection?   |       |     |    |               |
| 4.06        | S8.5     | Is chemical waste reused and recycled on site as far as practicable?   |       |     |    |               |
| 4.07        | S8.5     | Are all containers for chemical waste properly labelled?   | year! |     |    |               |
| 4.08        | S8.5     | Is chemical waste storage area used solely for storage of chemical waste and properly labelled?  |       |     |    |               |
| 4.09        | S8.5     | Are incompatible chemical wastes stored in different areas?  |       |     |    |               |
| 4.10        | S8.5     | Is the chemical waste storage area enclosed on at least 3 sides and adequately ventilated?   |       |     |    |               |
| 4.11        | S8.5     | Is an impermeable floor and bunding, of capacity to accommodate 110% of the volume of the largest container or of 20% by volume of the chemical waste stored in that area, whichever is the greatest, provide? |       |     |    |               |
| 4.12        | S8.5     | Are a routine cleaning and maintenance programme implemented for drainage systems, sump pits, and oil interceptors?  |       |     |    |               |
| 4.13        | S8.5     | Are sufficient general refuse disposal/collection points provided on site?   |       |     |    |               |
| 4.14        | S8.5     | Is general refuse disposed of properly and regularly?  |       |     |    |               |
| 4.15        | S8.5     | Are appropriate measures adopted to minimize windblown litter and dust during transportation of waste?   |       |     |    |               |
| 4.16        | S8.5     | Are individual collectors for aluminum cans, plastic bottles and packaging material and office paper provided to encourage waste segregation?  |       | Z   |    |               |
| 4.17        | S8.5     | Are C&D wastes sorted on site?   |       |     |    |               |
| 4.18        | S8.5     | Are C&D waste disposed of properly?  |       |     |    |               |
| 4.19        | S8.5     | Are unused C&D materials or chemicals recycled or reused to reduce the quantity of waste?  |       |     |    |               |
| 4.20        | S8.5     | Are public fill and C&D waste reuse on site as far as practicable to avoid disposal off-site?  |       | Z   |    |               |
|             |          |  |       |     |    |               |



| Section   Sect        | Item | EIA ref.  |  | N/A   | Yes       | No                                      | Photo/Remarks          |       |
|---|------|-----------|--|-------|-----------|---|------------------------|-------|
| contamination?  | No.  |           |  |       |           |   |                        |       |
| contamination?  |      | 1         |  |       |           |   |                        |       |
| 4.22 S8.5 as a dumping license obtained to deliver public fill to public filling areas?    Jundscape and Visual   | 4.21 | S8.5      | Are the construction materials stored properly to minimize the potential for damage or   |       |           |   |                        |       |
| Solution   Landscape and Visual   Still   No re is site hoarding provided?  |      |           | contamination?   | ГШ    |           |   |                        |       |
| \$11.10   Are to skitch boarding provided?  \$11.11   State   Are vegetation disturbance minimized or soil protected to reduce potential soil crossion?  \$11.11   State   Are vegetation disturbance minimized or soil protected to reduce potential soil crossion?  \$11.11   State   Are vegetation disturbance minimized or soil protected to reduce potential soil crossion?  \$11.11   State   State  | 4.22 | S8.5      | Is a dumping license obtained to deliver public fill to public filling areas?  |       |           |   |                        |       |
| \$11.10   Are to skitch boarding provided?  \$11.11   State   Are vegetation disturbance minimized or soil protected to reduce potential soil crossion?  \$11.11   State   Are vegetation disturbance minimized or soil protected to reduce potential soil crossion?  \$11.11   State   Are vegetation disturbance minimized or soil protected to reduce potential soil crossion?  \$11.11   State   State  |      |           |  |       | $\square$ |   |                        |       |
| \$11.10   Are to skitch boarding provided?  \$11.11   State   Are vegetation disturbance minimized or soil protected to reduce potential soil crossion?  \$11.11   State   Are vegetation disturbance minimized or soil protected to reduce potential soil crossion?  \$11.11   State   Are vegetation disturbance minimized or soil protected to reduce potential soil crossion?  \$11.11   State   State  | 5.00 |           | Landscape and Visual   |       |           |   |                        |       |
| \$ 11.11  502 \$11.10 & Are vegetation disturbance minimized or soil protected to reduce potential soil erosion?  11.11  503 \$11.10 & Si construction light oriented away from the sensitive receivers?  11.11  504 \$11.10 is grass hydrosecding provided to slopes as soon as the completion of works?  \$11.11 & Insert the street of |      |           |  |       |           |   |                        |       |
| 502 S11.10 & Sare vegetation disturbance minimized or soil protected to reduce potential soil crossion?    1.11   503 S11.10 & Sa construction light oriented away from the sensitive receivers?   1.11   504 S11.10 & Sa construction light oriented away from the sensitive receivers?   1.11   505 S11.10 & Sare damages to trees outside site boundary due construction works avoided?   1.11   505 S11.10 & Sare damages to trees outside site boundary due construction works avoided?   1.11   506 S11.10 & Sare cavation works carried out manually instead of machinery operation within 2.5m  |      |           |  |       |           |   |                        |       |
| 1.1.1  5.03 S11.10 & s construction light oriented away from the sensitive receivers?  1.1.1  5.04 S11.10 & s construction light oriented away from the sensitive receivers?  1.1.1  5.05 S11.10 & are start set in the sensitive receivers?  2.1.1.1  5.05 S11.10 & are damages to trees outside site boundary due construction works avoided?  1.1.1  5.06 S11.10 & are servation works carried out manually instead of machinery operation within 2.5m  1.1.1 vicinity of any preserved trees?  5.07 S11.10 & are surgery works carried out for damaged trees?  1.1.11  6.00 Ecology  1.1.11  6.01 Ecology  1.1.11  6.02 S2.7 Are sitt trap installed and well-maintained?  1.1.11  6.03 S3.7 Are sitckpiles properly covered to avoid generating silty runoff?  1.1.1 In a particular of the setting of the setting trees in recommended to be maintained as a serious distance from existing trees in recommended to be maintained as far as practical?  6.05 S2.7 Are pruning of tree canopies along the alignment of the flexible barriers optimized to preserve all species of conservation interest and minimize the impact to the existing vegetation as far as practicable? Are the alignment of flexible barriers optimized to preserve all species of conservation interest and minimize the impact to the existing vegetation as far as practicable? Are the alignment of flexible barriers positioned at minimum 1.5 m in a radius away from these individuals?  | 5.02 |           | Are vaggetation disturbance minimized or gail protected to reduce notential sail erosion?  | 7     |           |   |                        |       |
| 5.03 S11.10 & So construction light oriented away from the sensitive receivers?  11.11  5.04 S11.10 Is grass hydroseeding provided to slopes as soon as the completion of works?  5.11.10 & Sare damages to trees outside site boundary due construction works avoided?  11.11 vicinity of any preserved trees?  5.07 S11.10 & Sare cavavation works carried out manually instead of machinery operation within 2.5m  11.11 vicinity of any preserved trees?  5.07 S11.10 & Are surgery works carried out for damaged trees?  11.11 vicinity of any preserved trees?  5.08 S11.10 & Are surgery works carried out for damaged trees?  11.11 Sobs S11.10 & Are surgery works carried out for damaged trees?  11.11 Sobs S11.10 & Are surgery works carried out for damaged trees?  11.11 Note of the part of the solid outset of solid outset outset of solid outset out      | 3.02 | 200 00000 | 210 vegetation distributed in minimized of son protected to reduce potential son crosson:  |       |           |   |                        |       |
| 1.11  | F 02 |           |  |       |           |   |                        |       |
| 5.04 \$11.10  \$ 11.11  | 5.03 |           | is construction light oriented away from the sensitive receivers?  |       |           |   |                        |       |
| \$11.11  5.05 \$11.10 & Are damages to trees outside site boundary due construction works avoided?  11.11 vicinity of any preserved trees?  5.07 \$11.10 & Are surgery works carried out manually instead of machinery operation within 2.5m  |      |           |  | 4     |           |   |                        |       |
| 5.05 \$11.10 & Are damages to trees outside site boundary due construction works avoided?  11.11  | 5.04 |           | Is grass hydroseeding provided to slopes as soon as the completion of works?   |       |           |   | 1                      |       |
| 11.11 5.06 S11.10 & Is excavation works carried out manually instead of machinery operation within 2.5m institute of any preserved trees?  11.11 vicinity of any preserved trees?  11.10 & Are the retained and transplanted tree(s) properly protected and in good conditions?  11.11   Solid      |      | & 11.11   |  |       |           |   |                        |       |
| 5.06 \$11.10 & se excavation works carried out manually instead of machinery operation within 2.5m vicinity of any preserved trees?  5.07 \$11.10 & Are the retained and transplanted tree(s) properly protected and in good conditions?  11.11  6.08 \$11.00 & Are surgery works carried out for damaged trees?  11.11  6.00   Ecology  6.01 \$9.7   Are stockpiles properly treated to prevent any silly runoff?  6.02 \$9.7   Are stockpiles properly covered to avoid generating silty runoff?  6.03 \$9.7   Are stockpiles properly covered to avoid generating silty runoff?  6.04 \$9.7   Are construction works restricted to works area which are clearly defined?  6.05 \$9.7   For slope mitigation works within the Clear Water Bay Country Park, are tree felling and damages to trees, the exact locations of the flexible barrier foundation plates, soil nails and vock dowels adjusted during detailed design, and a setback distance from existing trees is recommended to be maintained as far as practical?  6.06 \$9.7   Are pruning of tree canopies along the alignment of the flexible barrier limited to a minimum?  6.07 \$9.7   Are the alignment of flexible barriers optimized to preserve all species of conservation interest and minimize the impact to the existing vegetation as far as practicable? Are the alignment of flexible barriers positioned at minimum 1.5 m in a radius away from these individuals?  6.08 \$9.7   At the detailed design stage prior to the commencement of the slope mitigation works, is   | 5.05 | S11.10 &  | Are damages to trees outside site boundary due construction works avoided?   |       |           |   |                        |       |
| 1.11   vicinity of any preserved trees?   |      | 11.11     |  |       |           |   |                        |       |
| Solid   Soli        | 5.06 | S11.10 &  | Is excavation works carried out manually instead of machinery operation within 2.5m  |       |           |   | workit to land         |       |
| 5.07 S11.10 & Are the retained and transplanted tree(s) properly protected and in good conditions?  11.11  5.08 S11.10 & Are surgery works carried out for damaged trees?  11.11  6.00 Ecology  Is site runoff properly treated to prevent any silly runoff?  12. Sill trap installed and well-maintained?  13. Are silt trap installed and well-maintained?  14. Sill trap installed and well-maintained?  15. Are stockpiles properly covered to avoid generating silty runoff?  16. Sill trap installed and well-maintained?  17. Are stockpiles properly covered to avoid generating silty runoff?  18. Sill trap installed and well-maintained?  18. Sill trap installed and well-mai      |      | 11.11     | vicinity of any preserved trees?   |       |           |   | nc contrad             |       |
| Solid   Soli        | 5.07 | S11.10 &  | Are the retained and transplanted tree(s) properly protected and in good conditions?   |       |           |   | 140                    |       |
| 6.00   S9.7   Secology      |      | 11.11     |  |       |           |   |                        |       |
| Ecology  6.01 S9.7 Is site runoff properly treated to prevent any silly runoff?  6.02 S9.7 Are silt trap installed and well-maintained?  6.03 S9.7 Are stockpiles properly covered to avoid generating silty runoff?  6.04 S9.7 Are construction works restricted to works area which are clearly defined?  6.05 S9.7 For slope mitigation works within the Clear Water Bay Country Park, are tree felling and damages to trees, the exact locations of the flexible barrier foundation plates, soil nails and rock dowels adjusted during detailed design, and a setback distance from existing trees is recommended to be maintained as far as practical?  6.06 S9.7 Are the alignment of flexible barriers optimized to preserve all species of conservation interest and minimize the impact to the existing vegetation as far as practicable? Are the alignment of flexible barriers positioned at minimum 1.5 m in a radius away from these individuals?  6.08 S9.7 At the detailed design stage prior to the commencement of the slope mitigation works, is  | 5.08 | S11.10 &  | Are surgery works carried out for damaged trees?   |       |           |   |                        |       |
| 6.02 S9.7 Are stilt trap installed and well-maintained?  Are stockpiles properly covered to avoid generating silty runoff?  6.03 S9.7 Are construction works restricted to works area which are clearly defined?  6.04 S9.7 Are construction works restricted to works area which are clearly defined?  6.05 S9.7 For slope mitigation works within the Clear Water Bay Country Park, are tree felling and damages to trees, the exact locations of the flexible barrier foundation plates, soil nails and rock dowels adjusted during detailed design, and a setback distance from existing trees is recommended to be maintained as far as practical?  6.06 S9.7 Are pruning of tree canopies along the alignment of the flexible barriers limited to a minimum?  6.07 S9.7 Are the alignment of flexible barriers optimized to preserve all species of conservation interest and minimize the impact to the existing vegetation as far as practicable? Are the alignment of flexible barriers positioned at minimum 1.5 m in a radius away from these individuals?  6.08 S9.7 At the detailed design stage prior to the commencement of the slope mitigation works, is   |      | 11.11     |  |       |           |   |                        |       |
| 6.02 S9.7 Are stilt trap installed and well-maintained?  Are stockpiles properly covered to avoid generating silty runoff?  6.03 S9.7 Are construction works restricted to works area which are clearly defined?  6.04 S9.7 Are construction works restricted to works area which are clearly defined?  6.05 S9.7 For slope mitigation works within the Clear Water Bay Country Park, are tree felling and damages to trees, the exact locations of the flexible barrier foundation plates, soil nails and rock dowels adjusted during detailed design, and a setback distance from existing trees is recommended to be maintained as far as practical?  6.06 S9.7 Are pruning of tree canopies along the alignment of the flexible barriers limited to a minimum?  6.07 S9.7 Are the alignment of flexible barriers optimized to preserve all species of conservation interest and minimize the impact to the existing vegetation as far as practicable? Are the alignment of flexible barriers positioned at minimum 1.5 m in a radius away from these individuals?  6.08 S9.7 At the detailed design stage prior to the commencement of the slope mitigation works, is   | 6.00 |           | Ecology  |       |           |   | an visit to land       |       |
| 6.02 S9.7 Are stilt trap installed and well-maintained?  Are stockpiles properly covered to avoid generating silty runoff?  6.03 S9.7 Are construction works restricted to works area which are clearly defined?  6.04 S9.7 Are construction works restricted to works area which are clearly defined?  6.05 S9.7 For slope mitigation works within the Clear Water Bay Country Park, are tree felling and damages to trees, the exact locations of the flexible barrier foundation plates, soil nails and rock dowels adjusted during detailed design, and a setback distance from existing trees is recommended to be maintained as far as practical?  6.06 S9.7 Are pruning of tree canopies along the alignment of the flexible barriers limited to a minimum?  6.07 S9.7 Are the alignment of flexible barriers optimized to preserve all species of conservation interest and minimize the impact to the existing vegetation as far as practicable? Are the alignment of flexible barriers positioned at minimum 1.5 m in a radius away from these individuals?  6.08 S9.7 At the detailed design stage prior to the commencement of the slope mitigation works, is   | 6.01 | S9.7      | Is site runoff properly treated to prevent any silly runoff?   |       |           |   | portion on report      | in du |
| Are sitt trap installed and well-maintained?  Are stockpiles properly covered to avoid generating silty runoff?  Are construction works restricted to works area which are clearly defined?  6.04 S9.7 Are construction works within the Clear Water Bay Country Park, are tree felling and damages to trees, the exact locations of the flexible barrier foundation plates, soil nails and rock dowels adjusted during detailed design, and a setback distance from existing trees is recommended to be maintained as far as practical?  6.06 S9.7 Are pruning of tree canopies along the alignment of the flexible barriers limited to a minimum?  6.07 S9.7 Are the alignment of flexible barriers optimized to preserve all species of conservation interest and minimize the impact to the existing vegetation as far as practicable? Are the alignment of flexible barriers positioned at minimum 1.5 m in a radius away from these individuals?  6.08 S9.7 At the detailed design stage prior to the commencement of the slope mitigation works, is  |      |           | 70   |       |           |   | No dis charge of worth | r     |
| 6.03 S9.7 Are stockpiles properly covered to avoid generating silty runoff?  6.04 S9.7 Are construction works restricted to works area which are clearly defined?  6.05 S9.7 For slope mitigation works within the Clear Water Bay Country Park, are tree felling and damages to trees, the exact locations of the flexible barrier foundation plates, soil nails and rock dowels adjusted during detailed design, and a setback distance from existing trees is recommended to be maintained as far as practical?  6.06 S9.7 Are pruning of tree canopies along the alignment of the flexible barriers limited to a minimum?  6.07 S9.7 Are the alignment of flexible barriers optimized to preserve all species of conservation interest and minimize the impact to the existing vegetation as far as practicable? Are the alignment of flexible barriers positioned at minimum 1.5 m in a radius away from these individuals?  6.08 S9.7 At the detailed design stage prior to the commencement of the slope mitigation works, is  | 6.02 | \$9.7     | Are silt tran installed and well-maintained?   | 7     |           | =                                       | I manne shaff          | •     |
| Are stockpiles properly covered to avoid generating silty runoff?    Solution      | 0.02 | D7.,      | and the man  |       |           |   | reminder (2)           |       |
| 6.04 S9.7 Are construction works within the Clear Water Bay Country Park, are tree felling and damages to trees, the exact locations of the flexible barrier foundation plates, soil nails and rock dowels adjusted during detailed design, and a setback distance from existing trees is recommended to be maintained as far as practical?  6.06 S9.7 Are pruning of tree canopies along the alignment of the flexible barriers limited to a minimum?  6.07 S9.7 Are the alignment of flexible barriers optimized to preserve all species of conservation interest and minimize the impact to the existing vegetation as far as practicable? Are the alignment of flexible barriers positioned at minimum 1.5 m in a radius away from these individuals?  6.08 S9.7 At the detailed design stage prior to the commencement of the slope mitigation works, is   | 6.03 | 80.7      | Are stockniles properly covered to avoid generating sitty supoff?  |       |           |   | (.Lb                   |       |
| 6.04 S9.7 Are construction works within the Clear Water Bay Country Park, are tree felling and damages to trees, the exact locations of the flexible barrier foundation plates, soil nails and rock dowels adjusted during detailed design, and a setback distance from existing trees is recommended to be maintained as far as practical?  6.06 S9.7 Are pruning of tree canopies along the alignment of the flexible barriers limited to a minimum?  6.07 S9.7 Are the alignment of flexible barriers optimized to preserve all species of conservation interest and minimize the impact to the existing vegetation as far as practicable? Are the alignment of flexible barriers positioned at minimum 1.5 m in a radius away from these individuals?  6.08 S9.7 At the detailed design stage prior to the commencement of the slope mitigation works, is   | 0.03 | 39.1      | Prie stockplies property covered to avoid generating stity funori:   |       |           |   |                        |       |
| 6.05 S9.7 For slope mitigation works within the Clear Water Bay Country Park, are tree felling and damages to trees, the exact locations of the flexible barrier foundation plates, soil nails and rock dowels adjusted during detailed design, and a setback distance from existing trees is recommended to be maintained as far as practical?  6.06 S9.7 Are pruning of tree canopies along the alignment of the flexible barriers limited to a minimum?  6.07 S9.7 Are the alignment of flexible barriers optimized to preserve all species of conservation interest and minimize the impact to the existing vegetation as far as practicable? Are the alignment of flexible barriers positioned at minimum 1.5 m in a radius away from these individuals?  6.08 S9.7 At the detailed design stage prior to the commencement of the slope mitigation works, is   | 0.04 | 00.7      |  | 7     |           |   | reporting day          |       |
| damages to trees, the exact locations of the flexible barrier foundation plates, soil nails and rock dowels adjusted during detailed design, and a setback distance from existing trees is recommended to be maintained as far as practical?  6.06 S9.7 Are pruning of tree canopies along the alignment of the flexible barriers limited to a minimum?  6.07 S9.7 Are the alignment of flexible barriers optimized to preserve all species of conservation interest and minimize the impact to the existing vegetation as far as practicable? Are the alignment of flexible barriers positioned at minimum 1.5 m in a radius away from these individuals?  6.08 S9.7 At the detailed design stage prior to the commencement of the slope mitigation works, is  | 6.04 | 89.7      | Are construction works restricted to works area which are clearly defined?   |       |           |   |                        |       |
| damages to trees, the exact locations of the flexible barrier foundation plates, soil nails and rock dowels adjusted during detailed design, and a setback distance from existing trees is recommended to be maintained as far as practical?  6.06 S9.7 Are pruning of tree canopies along the alignment of the flexible barriers limited to a minimum?  6.07 S9.7 Are the alignment of flexible barriers optimized to preserve all species of conservation interest and minimize the impact to the existing vegetation as far as practicable? Are the alignment of flexible barriers positioned at minimum 1.5 m in a radius away from these individuals?  6.08 S9.7 At the detailed design stage prior to the commencement of the slope mitigation works, is  |      |           |  |       |           |   |                        |       |
| rock dowels adjusted during detailed design, and a setback distance from existing trees is recommended to be maintained as far as practical?  6.06 S9.7 Are pruning of tree canopies along the alignment of the flexible barriers limited to a minimum?  6.07 S9.7 Are the alignment of flexible barriers optimized to preserve all species of conservation interest and minimize the impact to the existing vegetation as far as practicable? Are the alignment of flexible barriers positioned at minimum 1.5 m in a radius away from these individuals?  6.08 S9.7 At the detailed design stage prior to the commencement of the slope mitigation works, is  | 6.05 | S9.7      |  | 100   |           |   | 12.                    |       |
| recommended to be maintained as far as practical?  6.06 S9.7 Are pruning of tree canopies along the alignment of the flexible barriers limited to a minimum?  6.07 S9.7 Are the alignment of flexible barriers optimized to preserve all species of conservation interest and minimize the impact to the existing vegetation as far as practicable? Are the alignment of flexible barriers positioned at minimum 1.5 m in a radius away from these individuals?  6.08 S9.7 At the detailed design stage prior to the commencement of the slope mitigation works, is   |      |           | 2 2 49 1 29 20 20 20 20 20 20 20 20 20 20 20 20 20   |       | 4         |   |                        |       |
| 6.06 S9.7 Are pruning of tree canopies along the alignment of the flexible barriers limited to a minimum?  6.07 S9.7 Are the alignment of flexible barriers optimized to preserve all species of conservation interest and minimize the impact to the existing vegetation as far as practicable? Are the alignment of flexible barriers positioned at minimum 1.5 m in a radius away from these individuals?  6.08 S9.7 At the detailed design stage prior to the commencement of the slope mitigation works, is  |      |           |  |       |           |   |                        |       |
| 6.07 S9.7 Are the alignment of flexible barriers optimized to preserve all species of conservation interest and minimize the impact to the existing vegetation as far as practicable? Are the alignment of flexible barriers positioned at minimum 1.5 m in a radius away from these individuals?  6.08 S9.7 At the detailed design stage prior to the commencement of the slope mitigation works, is   | 0.00 |           |  |       |           |   |                        |       |
| 6.07 S9.7 Are the alignment of flexible barriers optimized to preserve all species of conservation interest and minimize the impact to the existing vegetation as far as practicable? Are the alignment of flexible barriers positioned at minimum 1.5 m in a radius away from these individuals?  6.08 S9.7 At the detailed design stage prior to the commencement of the slope mitigation works, is   | 6.06 |           |  |       |           |   |                        |       |
| interest and minimize the impact to the existing vegetation as far as practicable? Are the alignment of flexible barriers positioned at minimum 1.5 m in a radius away from these individuals?  6.08 S9.7 At the detailed design stage prior to the commencement of the slope mitigation works, is  |      |           |  |       | <u> </u>  |   |                        |       |
| alignment of flexible barriers positioned at minimum 1.5 m in a radius away from these individuals?  6.08 S9.7 At the detailed design stage prior to the commencement of the slope mitigation works, is   | 6.07 |           |  | 1 1 1 |           |   |                        |       |
| individuals?  6.08 S9.7 At the detailed design stage prior to the commencement of the slope mitigation works, is  |      | 1         | 200 VI 000000 VI 00000 VI 0000 |       |           |   | - 12                   |       |
| 6.08 S9.7 At the detailed design stage prior to the commencement of the slope mitigation works, is  |      |           | 19   |       |           |   | 36                     |       |
|   |      |           |  |       |           | *************************************** | -                      |       |
| vegetation survey carried out at the slope mitigation areas within the Clear Water Bay  | 6.08 | S9.7      |  |       |           |   |                        |       |
|   |      |           | regetation survey carried out at the slope mitigation areas within the Clear Water Bay   |       |           |   |                        |       |



| Item | EIA ref. |   | N/A | Yes                      | No      | Photo/Remarks |
|------|----------|---|-----|--------------------------|---------|---------------|
| No.  |          |   |     | 114                      |         | 2             |
|      |          | Country Park to assess the condition and identify the location of each individual of  |     |                          |         |               |
|      |          | Marsdenia lachnostoma and other flora species of conservation interest that may be directly   |     |                          |         |               |
|      |          | affected by the construction works?   |     |                          |         |               |
| 6.09 | S9.7     | Is temporary fencing installed to fence off the concerned species either in groups of   |     |                          |         |               |
|      |          | individually within the works area and in the close proximity to prevent from being   |     | $\square$                |         |               |
|      |          | damaged and disturbed during construction? Is a sign identifying the site attached to the   |     |                          |         |               |
|      |          | fence and flagging tape shall be attached to the individuals to visualize their locations?  |     |                          |         |               |
| 6.10 | S9.7     | Is a specification for fencing and demarcating individuals of Marsdenai lachnostoma (or   |     |                          |         |               |
|      |          | other flora species of conservation interest, if found) adjacent to the proposed alignment of   |     | $\Box$                   |         |               |
| 6 11 | 00.7     | the flexible barriers prepared to protect the species?  |     |                          |         |               |
| 6.11 | 39.7     | Is any induction training provided to all site personnel in order to brief them on this flora of conservation interest including the locations and their importance?                |     |                          | П       |               |
| 0.40 | 00.7     |   |     | 4                        |         |               |
| 6.12 | 59.7     | Is the resident site supervisory staff closely monitor the conditions of concerned  |     |                          |         |               |
| 0.10 | CIO M    | individuals during construction of flexible barriers in the close proximity?  |     |                          |         |               |
| 6.13 | S9.7     | Are fences erected along the boundary of the works area before the commencement of  |     |                          |         |               |
|      |          | works to prevent vehicle movements and encroachment of personnel onto adjacent areas?   |     |                          |         |               |
| 6.14 | S9.7     | Is regular check of the work site boundaries performed to ensure that they are not breached   |     |                          |         |               |
|      |          | and that damage does not occur to surrounding areas?  |     | $\overline{\mathcal{L}}$ |         |               |
| 6.15 | S9.7     | Is any damage and disturbance avoided, particularly those caused by filling and illegal   |     |                          |         |               |
|      |          | dumping, to the surrounding habitats through proper management of waste disposal?   |     | 4                        |         |               |
| 6.16 | S9.7     | Are temporarily affected areas reinstated, particularly the habitats of plantation and  |     |                          |         |               |
|      |          | shrubland-grassland immediately after completion of construction works, through on-site   |     |                          |         |               |
| 6.15 | 00.7     | tree/shrub planting?  |     |                          |         |               |
| 0.13 | 59.7     | Are affected habitats within the Clear Water Bay Country Bay reinstated by hydro-seeding and planting of climbers and native shrub seedlings where practical upon completion of the |     |                          |         |               |
|      |          | slope mitigation works?   | 4   |                          |         |               |
| 7.00 |          | Landfill Gas Hazard   |     |                          | - White |               |
|      | S12.7    | Are the safety procedures implemented to minimise the risks of fires and explosions,  |     |                          |         |               |
| 7.01 | 512.7    | asphyxiation of works and toxicity effects during all works?  |     |                          |         |               |
| 7.02 | S12.7    | Are the gas detection equipment and precautions being used during trenching and   |     |                          |         |               |
| 1.02 | 512.7    | excavation as well as creation of confined spaces?  |     |                          |         |               |
|      |          | excavation as well as creation of confined spaces?  |     |                          |         |               |
| T.02 | 0125     |   |     |                          |         |               |
| 7.03 | S12.7    | Are the training with regard to the awareness of potential hazards of working in  |     |                          |         |               |
|      |          | confined spaces provided from the Contractor to the workers?  |     | $\Box$                   |         |               |
|      | 01.5     |   |     | -                        |         |               |
| 7.04 | S12.7    | Are the safety officers trained with regard to landfill gas and leachate related hazards  |     |                          |         |               |
|      |          | and presented on the site throughout the works undertaken below grade?  |     |                          |         |               |
|      |          |   |     | /                        |         |               |
| 7.05 | S12.7    | Are the all personnel working on site and all visitor made aware of the possibility of  |     |                          |         |               |
|      |          | ignition of gas, the possible presence of contaminated water and the need to avoid  |     |                          |         |               |
|      |          | physical contact?   | ,   |                          |         |               |
|      |          |   |     |                          |         |               |
|      |          | ,   |     |                          |         |               |
|      |          |   |     |                          |         |               |



Contract no. 13/WSD/17 Design, Build and Operate First Stage of Tseung Kwan O Desalination Plant

| Item<br>No.         | EIA ref. |   | N/A | Yes | No | Photo/Remarks |
|---------------------|----------|---|-----|-----|----|---------------|
| 7.06                | S12.7    | Is the monitoring of landfill gas being undertaken in all excavations, manholes, chambers and any confined spaces?  |     |     |    |               |
| 7.07                | S12.7    | Are the monitoring frequency and areas being specified by the safety officers or appropriately qualified person? Are the all measurements being recorded and documented?                          |     |     |    |               |
| 7.08                | S12.7    | Is the drilling proceeded with adequate care and precautions against the potential hazards?   |     |     |    | -             |
| 7.09                | S12.7    | Is the method statement covering all normal and emergency procedures provided by the drilling contractor prior to the commencement of the site works?   |     |     |    |               |
| 7.10                | S12.7    | Are the below ground services entries being sealed to prevent gas entry? Are the grilled metal covers being used for below grade cable trenches?  |     |     |    |               |
| 7.11                | S12.7    | Is each manhole or utility pit monitored with two measurements (at mid-depth and base) for minimum of 10 minutes? Is the steady reading and peak reading recorded at each manhole or utility pit? |     |     |    |               |
| 7.12                | S12.7    | Are the warning signs of the hazards of landfill gas and its possible presence on site posted in prominent places?  |     |     |    |               |
| <b>8.00</b><br>8.01 |          | Overall Is the EM&A properly implemented in general?  |     |     |    |               |

02/11

## Contract no. 13/WSD/17 Design, Build and Operate First Stage of Tseung Kwan O Desalination Plant

| Remark / Follow up of Observation(s) and Non-compliance(s) of Last Weekly Site Inspection:  |
|---|
| Reninder  |
| / ) The Man Contractor was reminded to implement nearons to avoid to  |
| () The Man Contractor was reminded to implement necessaries to avoid fortet discharge of untreated notion to during alreadying activities at Intale shaft thea. |
|   |
|   |
|   |
|   |
| 2.) the Main Confinitive was reminded to really the disconnected sitt   |
|   |
| Curtain at Inlaia sheft thea.   |
|   |
|   |
|   |
|   |
|   |
|   |
|   |
|   |
|   |
|   |
|   |
|   |
|   |
| Signatures:   |
| ET Contractor's Supervising Officer's IEC's WSD's   |
| Representative Representative Representative Representative   |
| AT THE WIA  |
| (Name: Name: Thy Tsay) (Name: Day) (Name: Wys) (Name: N/A)  |
| 1 23/11/20 (MICHO) WINGAM   |
| charlene lai  |

02/11



### **Acuity Sustainability Consulting Limited**

Unit C, 11/F., Ford Glory Plaza, No. 37-39 Wing Hong Street, Cheung Sha Wan, Kowloon T: 2333-6823 | F: 2333-1316 | E: genera@acuityhk.com | www.acuityhk.com

### Contract no. 13/WSD/17 Design, Build and Operate First Stage of Tseung Kwan O Desalination Plant

WEEKLY ENVIRONMENTAL INSPECTION CHECKLIST ET: Charlene lei Jacky
Contractor: Brian Kam/Titany 09/11/12024 so: Raymond lake WSD: MA Inspected by: IEC: Louis Kryam Inspection Time: 14-35 - 15:243 Weather Drizzle Condition Temperature Wind EIA ref. Item N/A Photo/Remarks No. 0.00 General 0.01 Is the current Environmental Permit displayed conspicuously at all vehicle site entrances/exits for public's information at any time? 0.02 Is ET Leader's log-book kept readily available for inspections? Construction Dust 1.00 veguer water 1.01 S4.8.1 Are dusty materials, such as excavated materials, building debris and construction materials, and exposed earth surface properly covered to prevent dust emission? regular Mayor 1.02 S4.8.1 Are screenings, enclosures, water spraying or vacuum cleaning devices provided to dusty construction works for dust suppression? 1.03 S4.8.1 Are fumes or smoke emitting plants or construction activities shielded by a screen? no fund sma centrate observ 1.04 S4.8.1 Are wheel-washing facilities with high-pressure water jets provided at all site exits? 1.05 S4.8.1 Is wheel-washing provided to all vehicles leaving the site? 1.06 S4.8.1 Are road section near the site exit free from dusty material? 1.07 S4.8.1 Are all main haul roads inside the site paved or sprayed with water to minimize dust emission during vehicle movement? 1.08 S4.8.1 Are water spraying provided immediately prior to any loading or transfer of dusty 1.09 S4.8.1 Are covers provided to all dump trucks carrying dusty materials when entering and 1.10 S4.8.1 Are the working areas for uprooting of trees, shrubs, or vegetation or the removal of boulders, poles, pillars sprayed with water to maintain the entire surface wet? 1.11 S4.8.1 Is exposed earth properly treated within six months after the last construction activity 1.12 S4.8.1 Does the operation of plants on site free form dark smoke emission? NKMM LOLG



|                  | COILLI   | act 110. 13/ 1105/11. Daties,   | N/A | Yes | No | Photo/Remarks  |
|------------------|----------|---|-----|-----|----|--|
| em E             | EIA ref. |   | IVA | 103 |    |  |
|                  | 54.8.1   | Are vehicles travelling at speed not exceeding 15km/hr within the site?   |     |     |    |  |
| .14              | S4.8.1   | Are stock of more than 20 bags of cement or day PFA covered or sheltered on top and 3 sides?                      |     |     |    |  |
| .15              | S4.8.1   | Are de-bagging, batching and mixing processes of bagged cement carried out in sheltered areas?                    |     |     |    |  |
| .16              | S4.8.1   | Are hoarding of at least 2.4m high provided along the site boundary adjoining areas accessible by the public?     |     | /   |    |  |
| 1.17             | S4.8.1   | Is open burning prohibited?   |     |     |    |  |
| <b>2.00</b> 2.01 | S5.7     | Construction Noise (Airborne)  Are quiet plants adopted on site?  |     |     |    | Casise lakel   |
| 2.02             | S5.7     | Are the PMEs operating on site well-maintained to minimize the generation of excessive niose?                     |     |     |    | regular<br>inspection  |
| 2.03             | S5.7     | Are plants throttled down or turned off when not in use?  |     |     |    |  |
| 2.04             | S5.7     | Are the plants known to emit noise strongly in one direction oriented to face away from NSRs?                     |     |     |    | 4 No nearly  |
| 2.05             | S5.7     | Are moveable barriers provided to screen NSRs from plant or noisy operations?                                     |     |     |    |  |
| 2.06             | S5.7     | Are silencers, mufflers and enclosures provided to plants?  |     |     |    |  |
| 2.07             | S5.7     | Are the hoods, cover panels and inspection hatches of PMEs closed during operation?                               |     |     |    | Reduction of the Control of the Cont |
| 2.08             | S5.7     | Are purposely-built site hoarding construction with appropriate materials provided along the site boundary?       |     |     |    |  |
| 2.09             | S5.7     | Are noisy operation properly scheduled to minimize exposure and cumulative impacts to nearby sensitive receivers? |     |     |    |  |
| 2.10             | S5.7     | Are valid noise emission label(s) affixed to all hand-held breakers operating on site?                            |     |     |    |  |
| 2.11             | S5.7     | Are valid noise emission label(s) affixed to all air compressors operating on site?                               |     |     |    |  |
| 2.12             | \$5.7    | Are all construction noise permit(s) applied for percussive piling work?  |     |     |    |  |
| 2.13             | S5.7     | Are construction noise permit(s) applied for general construction works during restricted hours?                  |     | Z   |    |  |
| 2.14             | S5.7     | Are valid construction noise permit(s) displayed at all vehicular exits?  |     |     |    |  |
| 3.00<br>3.01     |          | Water Quality  Is effluent discharge license obtained for wastewater discharge from site?                         |     |     |    | Name of the last o |
| 3.02             | \$6.9    | Is effluent discharged according to the effluent discharge license?   |     |     |    |  |
| 3.03             | 3 S6.9   | Is wastewater discharge from site properly treated prior to discharge?  |     | /   |    |  |
|                  |          |   |     | -   |    |  |



| Item | EIA ref. |   | N/A       | Yes      | No         | Photo/Remarks  |
|------|----------|---|-----------|----------|------------|--|
| No.  |          |   |           |          |            |  |
| 3.04 | S6.9     | Are perimeter channels provided to intercept storm runoff from outside the site?  |           | 1        |            |  |
| 3.05 | S6.9     | Are sand/silt removal facilities such as sand/silt traps and sediment basins provided to  |           | T        |            |  |
|      |          | remove sand/silt particles from runoff?   |           |          |            |  |
| 3.06 | S6.9     | Is surface runoff diverted to sedimentation facilities?   |           |          |            |  |
| 3.07 | S6.9     | Is the drainage system properly maintained?   |           |          |            | remindly (1)   |
| 3.08 | S6.9     | Are construction works carefully programmed to minimize soil excavation works   |           |          |            |  |
|      |          | during rainy seasons?   |           |          |            |  |
| 3.09 | S6.9     | Are exposed soil surface protected by paving as soon as possible to reduce the  | - Total   |          |            |  |
|      |          | potential of soil erosion?  |           |          |            | Mary and the second   |
| 3.10 | S6.9     | Are temporary access roads protected by crushed gravel?   |           |          |            |  |
| 3.11 | S6.9     | Are exposed slope surface properly protected?   |           |          |            | Isnamual sceeding  |
| 3.12 | S6.9     | Is trench excavation avoided in the wet season as far as practicable, or if necessary, backfilled in short sections after excavation? |           |          |            |  |
| 3.13 | \$6.9    | Are open stockpiles of construction materials on site covered by tarpaulin or similar   | lamanal . |          |            |  |
|      |          | fabric during construction?   |           |          |            |  |
| 3.14 | S6.9     | Is runoff from wheel-washing facilities avoided?  | Immand.   | <u> </u> | - Powerson |  |
|      |          |   |           | /        |            | Market   |
| 3.15 | S6.9     | Is oil leakage or spillage prevented?   |           |          |            | absin  |
| 3.16 | S6.9     | Are there any measures to prevent the release of oil and grease into the storm  |           |          | П          |  |
|      |          | drainage system?  |           |          |            | 02540  |
| 3.17 | S6.9     | Are the oil interceptors/ grease traps properly maintained?   | 7         |          |            |  |
| 3.18 | S6.9     | Are debris and rubbish generated on site collected, handled and disposed of properly to avoid them entering the streams?              |           |          |            | populater (1)  |
| 3.19 | S6.9     | Are all fuel tanks and storage areas provided with locks and be sited on sealed areas,  |           |          |            |  |
|      |          | within bunds of capacity equal to 110% of the storage capacity of the largest tank?   |           |          |            | SAGRAM CONTRACTOR AND ANALYSIS OF THE SAGRAM CONTRACTOR AND ANALYSIS O |
| 3.20 | S6.9     | Are tanks, containers, storage area bunded and the locations locked as far as possible  |           |          |            |  |
|      |          | from the sensitive watercourse and stormwater drains?   |           |          |            |  |
| 3.21 | S6.9     | Are sufficient chemical toilets provided on site to handle sewage from construction   |           |          |            |  |
|      |          | work force?   |           |          |            |  |
| 3.22 | S6.9     | Are sewage disposal and toilet maintenance of the portable chemical toilets provided  | П         |          |            |  |
|      |          | by the licensed contractors?  |           |          |            |  |
| 3.23 | S6.9     | Is concrete washing water properly collected and treated prior to discharge?  |           |          |            |  |
| 3.24 | S6.9     | Is suitable type of silt curtains deployed during dredging to reduce the elevation of   | 7         |          | I          | po dredpy  |
|      |          | suspended solids to nearby sensitive receivers?   | 4         | 4        |            | sparred during   |
| 3.25 | S6.9     | Is closed grab dredger used to reduce the potential leakage of sediments?   |           |          |            | respective day   |



| item<br>No. | EIA ref. |  | N/A | Yes | No | Photo/Remarks                                     |
|-------------|----------|--|-----|-----|----|---|
| 3.26        | S6.9     | Is closed grab dredger of 3 to 6 m <sup>3</sup> used for dredging at seawater intake?  |     |     |    | 2)  |
| 3.27        | S6.9     | Is specific work staff assigned the responsibility for monitoring the number of grab dredged per hour? Is number of cycle limited to 20-21 grab per hour for 3m³ closed grab, 10-11 grab per hour for 6m³ closed grab?   |     |     |    | e/  |
| 3.28        | \$6.9    | Is the grab operated in slow and controlled manner such that the impact to seabed by the grab when being lowered could be minimized? Is the operator ensured the grab be properly closed before lifting the grab?  |     |     |    | v   |
| 3.29        | S6.9     | Is the maximum allowed dredging rate at the seawater intake limited to 750 m <sup>3</sup> /day while the maximum allowed dredging rate at the submarine outfall is 3,500 m <sup>3</sup> /day?  |     |     |    | **  |
| 3.30        | S6.9     | Is dredged marine sediment disposed of in a gazetted marine disposal area in accordance with marine dumping permit conditions of the Dumping at Sea Ordinance (DASO)?  |     |     |    | No Marine<br>coumping conducte<br>on reported day |
| 3.31        | S6.9     | Are disposal vessels fitted with tight bottom seals in order to prevent leakage of material during transport?  | Z   |     |    | -)  |
| 3.32        | \$6.9    | Are barges filled to a level which ensures that material does not spill over during transport to the disposal site and that adequate freeboard is maintained to ensure that the decks are not washed by wave action?   |     |     |    | V   |
| 3.33        | S6.9     | Are excess materials cleaned from decks and exposed fittings before the vessel is moved from the dredging area after dredging?   | Z   |     |    | Ŋ   |
| 3.34        | \$6.9    | Are the contractor(s) confirmed that the works cause no visible foam, oil, grease, litter or other objectionable matter to be present in the water within and adjacent to the dredging site?   |     |     |    |   |
| 3.35        | S6.9     | When the dredged material has been unloaded at the disposal areas, is any material accumulated on the deck or other exposed parts of the vessel removed and placed in the hold or a hopper?  |     |     |    | 6/  |
| 3.36        | S6.9     | Is dredger maintained adequate clearance between vessels and the seabed at all states of the tide and reduce operations speed to ensure that excessive turbidity is not generated by turbulence from vessel movement or propeller wash?  |     | Z   |    |   |
| 3.37        | S6.9     | Is the contractor shall regularly inspect the silt curtains and check that they are moored and marked to avoid danger to marine traffic? Is regular inspection on the integrity of the silt curtain carried out by the contractor and any damage to the silt curtain shall be repaired by the contractor promptly? |     |     |    |   |
| 3.38        | S6.9     | Are all vessels have a clean ballast system?   |     | 7   |    |   |
| 3.39        | S6.9     | Are all vessels well maintained and inspected before use to limit any potential discharges to the marine environment?  |     |     |    |   |
| 3.40        | S6.9     | Is any discharge of sewage/grey wastewater? Is wastewater from potentially contaminated area on working vessels should be minimized and collected?   |     |     |    |   |
| 3.41        | S6.9     | Is any soil waste disposed overboard?  |     |     |    |   |



| Item | EIA ref. |   | N/A                     | Yes        | No                        | Photo/Remarks  |
|------|----------|---|-------------------------|------------|---------------------------|--|
| No.  |          |   |                         |            |                           |  |
| 4.00 |          | Waste Management  |                         |            |                           |  |
| 4.01 | S8.5     | Is a trip-ticket system implemented to monitor the disposal of C&D and solid wastes at        |                         |            |                           |  |
|      |          | public filling facilities and landfills?  |                         |            |                           |  |
| 4.02 | S8.5     | Is a recording system implemented to record the amount of wastes generated, recycled and      |                         |            |                           |  |
|      |          | disposed of?  |                         |            |                           |  |
| 4.03 | S8.5     | IS the Contractor registered as a chemical waste producer?                                    |                         |            |                           |  |
|      |          |   |                         |            |                           |  |
| 4.04 | S8.5     | Are chemical waste separated from other waste and collected by a licensed chemical waste      |                         |            | П                         | (3)  |
|      |          | collector?  |                         | البا       |                           | reminder (3)   |
| 4.05 | S8.5     | Are trip tickets for chemical waste disposal available for inspection?                        |                         |            |                           |  |
|      |          |   |                         |            |                           | Machine windows and ordered a superior of the state of th |
| 4.06 | S8.5     | Is chemical waste reused and recycled on site as far as practicable?                          |                         |            |                           |  |
|      |          |   |                         |            |                           |  |
| 4.07 | S8.5     | Are all containers for chemical waste properly labelled?                                      |                         |            |                           |  |
|      |          |   | L                       |            |                           |  |
| 4.08 | S8.5     | Is chemical waste storage area used solely for storage of chemical waste and properly         |                         |            |                           |  |
|      |          | labelled?   | - London I              |            |                           |  |
| 4.09 | S8.5     | Are incompatible chemical wastes stored in different areas?                                   |                         |            |                           |  |
|      |          |   | <i>y</i>                |            |                           |  |
| 4.10 | S8.5     | Is the chemical waste storage area enclosed on at least 3 sides and adequately ventilated?    |                         |            |                           |  |
| 4.11 | 00.5     | Is an impermeable floor and bunding, of capacity to accommodate 110% of the volume of         |                         | December / | Bearmoned                 |  |
| 4.11 | 56.5     | the largest container or of 20% by volume of the chemical waste stored in that area,          |                         |            |                           |  |
|      |          | whichever is the greatest, provide?   | Garmaniya a kalendara G |            | Epidoric Symmetry Control |  |
| 4.12 | S8.5     | Are a routine cleaning and maintenance programme implemented for drainage systems,            |                         |            |                           |  |
|      |          | sump pits, and oil interceptors?  |                         |            |                           | reminder (1)   |
| 4.13 | S8.5     | Are sufficient general refuse disposal/collection points provided on site?                    |                         |            |                           |  |
|      |          |   |                         |            |                           | Reservation contract in the reservation of the second contract of th |
| 4.14 | S8.5     | Is general refuse disposed of properly and regularly?   |                         |            | П                         |  |
|      |          |   |                         |            |                           |  |
| 4.15 | S8.5     | Are appropriate measures adopted to minimize windblown litter and dust during                 |                         |            |                           |  |
|      |          | transportation of waste?  |                         |            |                           |  |
| 4.16 | S8.5     | Are individual collectors for aluminum cans, plastic bottles and packaging material and       |                         |            |                           |  |
|      |          | office paper provided to encourage waste segregation?   | L                       | K          |                           |  |
| 4.17 | S8.5     | Are C&D wastes sorted on site?  |                         |            |                           |  |
|      |          |   | L                       | Vl         |                           |  |
| 4.18 | S8.5     | Are C&D waste disposed of properly?   |                         |            |                           |  |
| 4.15 | G0.5     |   | Lanconson               | <u></u>    |                           |  |
| 4.19 | S8.5     | Are unused C&D materials or chemicals recycled or reused to reduce the quantity of waste?     |                         |            |                           |  |
| 1.00 | 50.5     |   | <u> </u>                |            |                           |  |
| 4.20 | S8.5     | Are public fill and C&D waste reuse on site as far as practicable to avoid disposal off-site? |                         |            |                           |  |
|      |          |   | Leanneage               |            | Investment .              |  |



| Item<br>No. | EIA ref.           |   | N/A | Yes | No | Photo/Remarks   |
|-------------|--------------------|---|-----|-----|----|---|
|             |                    |   |     |     |    |   |
| 4.21        | S8.5               | Are the construction materials stored properly to minimize the potential for damage or contamination?   |     |     |    | 065(1)  |
| 4.22        | S8.5               | Is a dumping license obtained to deliver public fill to public filling areas?   |     | Z   |    | And and a second and |
| 5.00        |                    | Landscape and Visual  |     |     |    |   |
| 5.01        | \$11.10<br>& 11.11 | Are Is site hoarding provided?  |     |     |    |   |
| 5.02        |                    | Are vegetation disturbance minimized or soil protected to reduce potential soil erosion?  |     |     |    |   |
| 5.03        | S11.10 &           | Is construction light oriented away from the sensitive receivers?   |     |     |    |   |
| 5.04        | S11.10<br>& 11.11  | Is grass hydroseeding provided to slopes as soon as the completion of works?  |     |     |    |   |
| 5.05        | S11.10 &           | Are damages to trees outside site boundary due construction works avoided?  |     |     |    |   |
| 5.06        | S11.10 &           | Is excavation works carried out manually instead of machinery operation within 2.5m vicinity of any preserved trees?  |     |     |    |   |
| 5.07        | S11.10 &           | Are the retained and transplanted tree(s) properly protected and in good conditions?  |     |     |    |   |
| 5.08        | S11.10 &           | Are surgery works carried out for damaged trees?  |     |     |    |   |
| 6.00        |                    | Ecology   |     |     |    |   |
| 6.01        | S9.7               | Is site runoff properly treated to prevent any silly runoff?  |     |     |    |   |
| 6.02        | S9.7               | Are silt trap installed and well-maintained?  |     |     |    |   |
| 6.03        | S9.7               | Are stockpiles properly covered to avoid generating silty runoff?   |     | 9   |    |   |
| 6.04        | S9.7               | Are construction works restricted to works area which are clearly defined?  |     |     |    |   |
| 6.05        | S9.7               | For slope mitigation works within the Clear Water Bay Country Park, are tree felling and damages to trees, the exact locations of the flexible barrier foundation plates, soil nails and rock dowels adjusted during detailed design, and a setback distance from existing trees is recommended to be maintained as far as practical? |     | 7   |    |   |
| 6.06        | S9.7               | Are pruning of tree canopies along the alignment of the flexible barriers limited to a minimum?   |     |     |    |   |
| 6.07        | S9.7               | Are the alignment of flexible barriers optimized to preserve all species of conservation interest and minimize the impact to the existing vegetation as far as practicable? Are the alignment of flexible barriers positioned at minimum 1.5 m in a radius away from these individuals?   |     | 7   |    |   |
| 6.08        | S9.7               | At the detailed design stage prior to the commencement of the slope mitigation works, is vegetation survey carried out at the slope mitigation areas within the Clear Water Bay   |     |     |    |   |



| tem          | EIA ref. | ract no. 13/WSD/17 Design, Build and Operate First Stage of Tso  | N/A | Yes                                  | No   | Photo/Remarks  |
|--------------|----------|--|-----|--------------------------------------|--|--|
| lo.          |          | Country Park to assess the condition and identify the location of each individual of Marsdenia lachnostoma and other flora species of conservation interest that may be directly affected by the construction works?   |     | 80000 8000 miletini 2000 2000 2000 2 | agence of company was also also considered and cons |  |
| 5.09         | S9.7     | Is temporary fencing installed to fence off the concerned species either in groups of individually within the works area and in the close proximity to prevent from being damaged and disturbed during construction? Is a sign identifying the site attached to the fence and flagging tape shall be attached to the individuals to visualize their locations? |     |                                      |  |  |
| 3.10         | S9.7     | Is a specification for fencing and demarcating individuals of Marsdenai lachnostoma (or other flora species of conservation interest, if found) adjacent to the proposed alignment of the flexible barriers prepared to protect the species?   |     |                                      |  |  |
| 3.11         | S9.7     | Is any induction training provided to all site personnel in order to brief them on this flora of conservation interest including the locations and their importance?   |     | 7                                    |  |  |
| 3.12         | S9.7     | Is the resident site supervisory staff closely monitor the conditions of concerned individuals during construction of flexible barriers in the close proximity?  |     |                                      |  |  |
| 6.13         | S9.7     | Are fences erected along the boundary of the works area before the commencement of works to prevent vehicle movements and encroachment of personnel onto adjacent areas?   |     | 2                                    |  |  |
| 6.14         | S9.7     | Is regular check of the work site boundaries performed to ensure that they are not breached and that damage does not occur to surrounding areas?   |     | Z                                    |  |  |
| 6.15         | S9.7     | Is any damage and disturbance avoided, particularly those caused by filling and illegal dumping, to the surrounding habitats through proper management of waste disposal?  |     |                                      |  |  |
| 6.16         | S9.7     | Are temporarily affected areas reinstated, particularly the habitats of plantation and shrubland-grassland immediately after completion of construction works, through on-site tree/shrub planting?  |     |                                      |  |  |
| 6.15         | S9.7     | Are affected habitats within the Clear Water Bay Country Bay reinstated by hydro-seeding and planting of climbers and native shrub seedlings where practical upon completion of the slope mitigation works?  |     |                                      |  |  |
| 7.00<br>7.01 | S12.7    | Are the safety procedures implemented to minimise the risks of fires and explosions, asphyxiation of works and toxicity effects during all works?  |     | Z                                    |  | AND THE PROPERTY OF THE PROPER |
| 7.02         | S12.7    | Are the gas detection equipment and precautions being used during trenching and excavation as well as creation of confined spaces?   |     |                                      | The state of the s |  |
| 7.03         | S12.7    | Are the training with regard to the awareness of potential hazards of working in confined spaces provided from the Contractor to the workers?  |     | 9                                    |  |  |
| 7.04         | S12.7    | Are the safety officers trained with regard to landfill gas and leachate related hazards and presented on the site throughout the works undertaken below grade?  |     |                                      |  |  |
| 7.05         | S12.7    | Are the all personnel working on site and all visitor made aware of the possibility of ignition of gas, the possible presence of contaminated water and the need to avoid physical contact?  |     | Z                                    |  |  |
|              |          |  |     |                                      |  |  |



Contract no. 13/WSD/17 Design, Build and Operate First Stage of Tseung Kwan O Desalination Plant

| Item<br>No. | EIA ref. |   | N/A | Yes | No | Photo/Remarks |
|-------------|----------|---|-----|-----|----|---------------|
| 7.06        |          | Is the monitoring of landfill gas being undertaken in all excavations, manholes, chambers and any confined spaces?  |     |     |    |               |
| 7.07        |          | Are the monitoring frequency and areas being specified by the safety officers or appropriately qualified person? Are the all measurements being recorded and documented?                          |     |     |    |               |
| 7.08        |          | Is the drilling proceeded with adequate care and precautions against the potential hazards?   |     | 1   |    |               |
| 7.09        |          | Is the method statement covering all normal and emergency procedures provided by the drilling contractor prior to the commencement of the site works?   |     | Z   |    |               |
| 7.10        | S12.7    | Are the below ground services entries being sealed to prevent gas entry? Are the grilled metal covers being used for below grade cable trenches?  | Z   |     |    |               |
| 7.11        | S12.7    | Is each manhole or utility pit monitored with two measurements (at mid-depth and base) for minimum of 10 minutes? Is the steady reading and peak reading recorded at each manhole or utility pit? |     | P   |    |               |
| 7.12        | S12.7    | Are the warning signs of the hazards of landfill gas and its possible presence on site posted in prominent places?  |     |     |    |               |
| 8.00        |          | Overall   | -   |     |    | ř.            |
| 8.01        |          | Is the EM&A properly implemented in general?  |     |     |    |               |

09111



## **Acuity Sustainability Consulting Limited**

Unit C, 11/F., Ford Glory Plaza, No. 37-39 Wing Hong Street, Cheung Sha Wan, Kowloon T: 2333-6823 | F: 2333-1316 | E: genera@acuityhk.com | www.acuityhk.com

### Contract no. 13/WSD/17 Design, Build and Operate First Stage of Tseung Kwan O Desalination Plant

| Remark / Follow up of Observation(s) and Non-  | compliance(s) of Last Weekly Site I                          | nspection:                             |  |   |
|--|--|--|--|---|
|  | of placed on a drir trans                                    |  | Jananeer PWS                             | F |
| Reminder(s)  (1) General wastes at the mulleh  (2) Stagnest mater should be near to Action (stagnest was reminded)  (3) The Main Contractor was reminded from General nearles. (here | inded that Chemical Waster                                   | should be dispose                      |  |   |
| Signatures:  |  |  |  | - |
| ET Contractor's Representative Representative  | Supervising Officer's Representative  (Name: Representative) | IEC's Representative (Name: Louis land | WSD's Representative  ///A  (Name: N/A-) |   |
| phospene len   | lon  |  |  |   |

09111



### Contract no. 13/WSD/17 Design, Build and Operate First Stage of Tseung Kwan O Desalination Plant

### WEEKLY ENVIRONMENTAL INSPECTION CHECKLIST

| Inspect     | ion Date: _ | Inspected by: ET: Charlens Um I Contractor: By 4m Um Um I                                | semso be   | rele lat    | WSD          | · N/A                      |
|-------------|-------------|--|--|-------------|--------------|----------------------------|
| Inspect     | ion Time:_  | 14-40-17-10 Contractor 15/14/1/10/10/10/10/10/10/10/10/10/10/10/10/1                     | IT IEC: N  | 1413 12 000 |              | <del>.</del>               |
| Weath       | er          | <i>y</i> .   |  |             |              |                            |
| Condi       | tion        | Sunny Fine Overcast Drizzle Rain   | Storm  | Hazy        | ,            |                            |
| Temp        | erature     | C Humidity High Moderate   | Low  |             |              |                            |
| Wind        |             | Calm Light Breeze Strong   |  |             |              |                            |
|             |             |  |  |             |              |                            |
| Item<br>No. | EIA ref.    |  | N/A  | Yes         | No           | Photo/Remarks              |
| 0.00        |             | General  |  |             |              |                            |
| 0.00        |             | Is the current Environmental Permit displayed conspicuously at all vehicle site          |  |             |              |                            |
| 0.01        |             | entrances/exits for public's information at any time?                                    |  |             |              |                            |
| 0.02        |             | Is ET Leader's log-book kept readily available for inspections?                          |  |             |              |                            |
| 0.02        |             | is E1 Leader 5 log-book kept readily available for inspections.                          |  |             | Lancascan    |                            |
| 1.00        |             | Construction Dust  | ,  | · A-t-      |              | popular islater            |
| 1.01        | S4.8.1      | Are dusty materials, such as excavated materials, building debris and construction       |  | PA          |              | Legaler water spraying was |
|             |             | materials, and exposed earth surface properly covered to prevent dust emission?          | 4  | Ph          |              | Constructed.               |
| 1.02        | S4.8.1      | Are screenings, enclosures, water spraying or vacuum cleaning devices provided to        |  |             |              | Regular matar              |
|             |             | dusty construction works for dust suppression?   |  |             |              | Think was                  |
|             |             |  |  |             |              | conducted                  |
| 1.03        | S4.8.1      | Are fumes or smoke emitting plants or construction activities shielded by a screen?      |  |             |              | No fine   some             |
|             |             |  |  |             |              | emitty plant               |
|             |             |  |  |             |              | showed atoli               |
| 1.04        | S4.8.1      | Are wheel-washing facilities with high-pressure water jets provided at all site exits?   |  |             |              | 2000                       |
|             | 1012        |  |  |             |              |                            |
| 1.05        | S4.8.1      | Is wheel-washing provided to all vehicles leaving the site?                              |  |             | П            |                            |
|             |             |  |  |             |              |                            |
| 1.06        | S4.8.1      | Are road section near the site exit free from dusty material?                            |  |             | П            |                            |
|             |             |  |  |             |              |                            |
| 1.07        | S4.8.1      | Are all main haul roads inside the site paved or sprayed with water to minimize dust     |  |             |              | pared to pared             |
|             |             | emission during vehicle movement?  | hamman de la constant | Incoment I  | Lenewayenedd | - 00000                    |
| 1.08        | S4.8.1      | Are water spraying provided immediately prior to any loading or transfer of dusty        |  |             |              |                            |
|             |             | materials?   |  |             |              |                            |
| 1.09        | S4.8.1      | Are covers provided to all dump trucks carrying dusty materials when entering and        |  |             |              | so dump timbo              |
|             |             | leaving the site?  |  |             |              | 8 Drolles                  |
| 1.10        | S4.8.1      | Are the working areas for uprooting of trees, shrubs, or vegetation or the removal of    |  |             |              |                            |
|             |             | boulders, poles, pillars sprayed with water to maintain the entire surface wet?          | - L  |             |              |                            |
| 1.11        | S4.8.1      | Is exposed earth properly treated within six months after the last construction activity |  |             |              |                            |
|             |             | on site?   |  |             |              |                            |
| 1.12        | S4.8.1      | Does the operation of plants on site free form dark smoke emission?                      |  |             |              | NRMM laker                 |
|             |             |  |  | 1           | L            |                            |
|             |             |  |  |             |              |                            |



| 001101   | act no. 15/WSD/17 Design, build and operation   | N/A  | Yes   | No  | Photo/Remarks  |
|----------|---|--|---|---|--|
| EIA ref. |   | 1111   |   |   |  |
| S4.8.1   | Are vehicles travelling at speed not exceeding 15km/hr within the site?   |  |   |   |  |
| S4.8.1   | Are stock of more than 20 bags of cement or day PFA covered or sheltered on top and 3 sides?                      | Ø  |   |   |  |
| S4.8.1   | sheltered areas?  |  |   |   |  |
| S4.8.1   | Are hoarding of at least 2.4m high provided along the site boundary adjoining areas accessible by the public?     |  |   |   |  |
| S4.8.1   | Is open burning prohibited?   |  |   |   |  |
|          | Construction Noise (Airborne)   | The state of the s | granular and a second   |   |  |
| S5.7     | Are quiet plants adopted on site?   |  |   |   | DIME Label   |
| S5.7     | Are the PMEs operating on site well-maintained to minimize the generation of excessive niose?                     |  |   |   | Regular  |
| S5.7     | Are plants throttled down or turned off when not in use?  |  |   |   |  |
| S5.7     | Are the plants known to emit noise strongly in one direction oriented to face away from NSRs?                     |  |   |   | Good nearly war  |
| S5.7     | Are moveable barriers provided to screen NSRs from plant or noisy operations?                                     |  |   |   | )  |
| 85.7     | Are silencers, mufflers and enclosures provided to plants?  |  |   |   |  |
| S5.7     |   |  |   |   |  |
| S5.7     | along the site boundary?  |  |   |   |  |
| S5.7     | Are noisy operation properly scheduled to minimize exposure and cumulative impacts to nearby sensitive receivers? |  | Į.  |   | Name and the second   |
| S5.7     |   |  |   |   |  |
| S5.7     |   |  |   |   |  |
|          |   |  |   |   |  |
| S5.7     | restricted hours?   |  |   |   |  |
| S5.7     |   |  |   |   |  |
| S6.9     | Water Quality  Is effluent discharge license obtained for wastewater discharge from site?                         |  |   |   |  |
| 2 \$6.9  | Is effluent discharged according to the effluent discharge license?   |  |   |   |  |
| 3 S6.9   | Is wastewater discharge from site properly treated prior to discharge?  |  |   |   | NATIONAL PROPERTY AND ADMINISTRATION OF THE PROPERT |
|          | \$4.8.1 \$4.8.1 \$4.8.1 \$4.8.1 \$4.8.1 \$5.7 \$5.7 \$5.7 \$5.7 \$5.7 \$5.7 \$5.7 \$5.7                           | S4.8.1 Are stock of more than 20 bags of cement or day PFA covered or sheltered on top and 3 sides?  S4.8.1 Are stock of more than 20 bags of cement or day PFA covered or sheltered on top and 3 sides?  S4.8.1 Are de-bagging, batching and mixing processes of bagged cement carried out in sheltered areas?  S4.8.1 Are hoarding of at least 2.4m high provided along the site boundary adjoining areas accessible by the public?  S4.8.1 Is open burning prohibited?  Construction Noise (Airborne)  Are quiet plants adopted on site?  S5.7 Are the PMEs operating on site well-maintained to minimize the generation of excessive niose?  S5.7 Are the plants throttled down or turned off when not in use?  S5.7 Are moveable barriers provided to screen NSRs from plant or noisy operations?  S5.7 Are moveable barriers provided to screen NSRs from plant or noisy operations?  S5.7 Are the hoods, cover panels and inspection hatches of PMEs closed during operation?  S5.7 Are purposely-built site hoarding construction with appropriate materials provided along the site boundary?  S5.7 Are purposely-built site hoarding construction with appropriate materials provided along the site boundary?  S5.7 Are valid noise emission label(s) affixed to all hand-held breakers operating on site?  S5.7 Are valid noise emission label(s) affixed to all air compressors operating on site?  S5.7 Are valid construction noise permit(s) applied for general construction works during cestricted hours?  S5.7 Are valid construction noise permit(s) applied for general construction works during cestricted hours?  S5.7 Are valid construction noise permit(s) displayed at all vehicular exits?  Water Quality  S6.9 Is effluent discharged according to the effluent discharge from site?  | S4.8.1 Are vehicles travelling at speed not exceeding 15km/hr within the site?  84.8.1 Are stock of more than 20 bags of cement or day PFA covered or sheltered on top and 3 sides?  84.8.1 Are de-bagging, batching and mixing processes of bagged cement carried out in sheltered areas?  84.8.1 Are hoarding of at least 2.4m high provided along the site boundary adjoining areas accessible by the public?  84.8.1 Is open burning prohibited?  Construction Noise (Airborne)  85.7 Are quiet plants adopted on site?  85.7 Are plants throttled down or turned off when not in use?  85.7 Are plants throttled down or turned off when not in use?  85.7 Are plants throttled down or turned off when not in use?  85.7 Are moveable barriers provided to screen NSRs from plant or noisy operations?  85.7 Are moveable barriers provided to screen NSRs from plant or noisy operations?  85.7 Are purposely-built site hoarding construction with appropriate materials provided along the site boundary?  85.7 Are purposely-built site hoarding construction with appropriate materials provided along the site boundary?  85.7 Are noisy operation properly scheduled to minimize exposure and cumulative impacts to nearby sensitive receivers?  85.7 Are valid noise emission label(s) affixed to all hand-held breakers operating on site?  85.7 Are valid noise emission label(s) affixed to all air compressors operating on site?  85.7 Are construction noise permit(s) applied for general construction works during extricted hours?  85.7 Are valid construction noise permit(s) applied for general construction works during extricted hours?  85.7 Are valid construction noise permit(s) displayed at all vehicular exist?  Water Quality  85.9 Is effluent discharge license obtained for wastewater discharge from site?  85.9 Is effluent discharge license obtained for the effluent discharge license? | S4.8.1 Are whicles travelling at speed not exceeding 15km/hr within the site?  S4.8.1 Are stock of more than 20 bags of cement or day PFA covered or sheltered on top and 3 sides?  S4.8.1 Are de-bagging, batching and mixing processes of bagged cement carried out in sheltered areas?  S4.8.1 Are hoarding of at least 2.4m high provided along the site boundary adjoining areas accessible by the public?  S4.8.1 is open burning prohibited?  S4.8.1 as open burning prohibited?  S5.7 Are the PMEs operating on site well-maintained to minimize the generation of excessive niose?  S5.7 Are the PMEs operating on site well-maintained to minimize the generation of excessive niose?  S5.7 Are the plants known to emit noise strongly in one direction oriented to face away from NSRs?  S5.7 Are movemble barriers provided to screen NSRs from plant or noisy operations?  S5.7 Are mismoers, mufflers and enclosures provided to plants?  S5.7 Are mismoers, mufflers and enclosures provided to plants?  S5.7 Are the hoods, cover panels and inspection hatches of PMEs closed during operation?  S5.7 Are purposely-built site hearding construction with appropriate materials provided along the site boundary?  S5.7 Are noisy operation properly scheduled to minimize exposure and cumulative impacts to nearby sensitive receivers?  S5.7 Are valid noise emission label(s) affixed to all air compressors operating on site?  S5.7 Are valid noise emission label(s) affixed to all air compressors operating on site?  S5.7 Are all construction noise permit(s) applied for percussive piling work?  S5.7 Are all construction noise permit(s) applied for general construction works during restricted hours?  S5.7 Are all construction noise permit(s) applied for general construction works during restricted hours?  S5.7 Are all construction noise permit(s) displayed at all vehicular exits?  Water Quality  S6.9 Is effluent discharge license obtained for wastewater discharge from site? | S4.8.1 Are whiteless travelling at speed not exceeding 15km/hr within the site?  S4.8.1 Are stock of more than 20 bags of cement or day PFA covered or sheltered on top and 3 sides?  S4.8.1 Are de-bagging, batching and mixing processes of bagged cement carried out in sheltered aroas?  S4.8.1 Are honding of at least 2.4m high provided along the site boundary adjointing areas accessible by the public?  S4.8.1 Is open burning prohibited?  S4.8.1 Is open burning prohibited?  S5.7 Are quiet plants adopted on site?  S5.7 Are publish plants adopted on site?  S5.7 Are plants throttled down or turned off when not in use?  S5.7 Are plants throttled down or turned off when not in use?  S5.7 Are be plants known to emit noise strongly in one direction oriented to face away from NSRs?  S5.7 Are movemble barriers provided to screen NSRs from plant or noisy operations?  S5.7 Are movemble barriers provided to screen NSRs from plant or noisy operation?  S5.7 Are purposely-built site hoarding construction with appropriate materials provided along the site boundary?  S5.7 Are purposely-built site hoarding construction with appropriate materials provided along the site boundary?  S5.7 Are noisy operation properly scheduled to minimize exposure and cumulative impacts to nearby sensitive receivers?  S5.7 Are valid noise emission label(s) affixed to all air compressors operating on site?  S5.7 Are valid noise emission label(s) affixed to all air compressors operating on site?  S5.7 Are valid noise emission label(s) affixed to all air compressors operating on site?  S5.7 Are all construction noise permit(s) applied for general construction works during catricted hours?  S5.7 Are valid construction noise permit(s) displayed at all vehicular exits?  Water Quality  S6.9 Is effluent discharged according to the effluent discharge from site?  |



| Item | EIA ref. |  | N/A  | Yes          | No | Photo/Remarks  |
|------|----------|--|--|--------------|----|--|
| No.  |          |  |  |              |    |  |
| 3.04 | S6.9     | Are perimeter channels provided to intercept storm runoff from outside the site?   |  | /            |    |  |
| 3.05 | S6.9     | Are sand/silt removal facilities such as sand/silt traps and sediment basins provided to   |  |              |    |  |
|      |          | remove sand/silt particles from runoff?  |  |              |    |  |
| 3.06 | S6.9     | Is surface runoff diverted to sedimentation facilities?  |  | Z            |    |  |
| 3.07 | S6.9     | Is the drainage system properly maintained?  |  | Ø            |    |  |
| 3.08 | S6.9     | Are construction works carefully programmed to minimize soil excavation works during rainy seasons?  |  |              |    |  |
| 3.09 | S6.9     | Are exposed soil surface protected by paving as soon as possible to reduce the   |  |              |    |  |
|      |          | potential of soil erosion?   |  |              |    |  |
| 3.10 | S6.9     | Are temporary access roads protected by crushed gravel?  |  |              |    |  |
| 3.11 | S6.9     | Are exposed slope surface properly protected?  | Jan J  | 7            |    | "manuel seeding  |
| 3.12 | S6.9     | Is trench excavation avoided in the wet season as far as practicable, or if necessary, backfilled in short sections after excavation?                                      | Processing and the second  | M            |    | O CONTRACTOR OF THE PARTY OF TH |
| 0.40 | 06.0     |  |  |              |    |  |
| 3.13 | 86.9     | Are open stockpiles of construction materials on site covered by tarpaulin or similar fabric during construction?  |  |              |    |  |
| 3.14 | 86.0     | Is runoff from wheel-washing facilities avoided?   | Innoversed .   | belevenessed |    |  |
|      |          |  |  | Z            |    |  |
| 3.15 | S6.9     | Is oil leakage or spillage prevented?  |  |              |    | /dn/tray.  |
| 3.16 |          | Are there any measures to prevent the release of oil and grease into the storm drainage system?  |  |              |    | dire tray  |
| 3.17 | S6.9     | Are the oil interceptors/ grease traps properly maintained?  | 1  |              |    |  |
| 3.18 |          | Are debris and rubbish generated on site collected, handled and disposed of properly to avoid them entering the streams?   |  | /            |    |  |
| 3.19 |          | Are all fuel tanks and storage areas provided with locks and be sited on sealed areas, within bunds of capacity equal to 110% of the storage capacity of the largest tank? |  |              |    |  |
| 3.20 |          | Are tanks, containers, storage area bunded and the locations locked as far as possible   |  |              |    |  |
|      |          | from the sensitive watercourse and stormwater drains?  |  | /            |    |  |
| 3.21 | S6.9     | Are sufficient chemical toilets provided on site to handle sewage from construction  |  |              |    |  |
|      |          | work force?  |  |              |    |  |
| 3.22 | S6.9     | Are sewage disposal and toilet maintenance of the portable chemical toilets provided   | Million Street Control of Control |              |    |  |
|      |          | by the licensed contractors?   |  |              |    |  |
| 3.23 |          | Is concrete washing water properly collected and treated prior to discharge?   |  |              |    |  |
| 3.24 |          | Is suitable type of silt curtains deployed during dredging to reduce the elevation of suspended solids to nearby sensitive receivers?                                      |  |              |    |  |
| 3.25 | S6.9     | Is closed grab dredger used to reduce the potential leakage of sediments?  |  |              |    |  |



## **Acuity Sustainability Consulting Limited**

Unit C, 11/F., Ford Glory Plaza, No. 37-39 Wing Hong Street, Cheung Sha Wan, Kowloon T: 2333-6823 | F: 2333-1316 | E: genera@acuityhk.com | www.acuityhk.com

Contract no. 13/WSD/17 Design, Build and Operate First Stage of Tseung Kwan O Desalination Plant Photo/Remarks Item No. Is closed grab dredger of 3 to 6 m<sup>3</sup> used for dredging at seawater intake? 86.9 326 No visit to Is specific work staff assigned the responsibility for monitoring the number of grab 3.27 \$6.9 manine area dredged per hour? Is number of cycle limited to 20-21 grab per hour for 3m3 closed on respective day grab, 10-11 grab per hour for 6m3 closed grab? Is the grab operated in slow and controlled manner such that the impact to seabed by 3.28 S6.9 the grab when being lowered could be minimized? Is the operator ensured the grab be 4 properly closed before lifting the grab? Is the maximum allowed dredging rate at the seawater intake limited to 750 m<sup>3</sup>/day 3.29 S6.9 while the maximum allowed dredging rate at the submarine outfall is 3,500 m<sup>3</sup>/day? Is dredged marine sediment disposed of in a gazetted marine disposal area in no marin 3.30 S6.9 accordance with marine dumping permit conditions of the Dumping at Sea Ordinance observed on repo (DASO)? Are disposal vessels fitted with tight bottom seals in order to prevent leakage of 3.31 \$6.9 material during transport? Are barges filled to a level which ensures that material does not spill over during 3.32 S6.9 transport to the disposal site and that adequate freeboard is maintained to ensure that the decks are not washed by wave action? Are excess materials cleaned from decks and exposed fittings before the vessel is 3.33 S6.9 moved from the dredging area after dredging? Are the contractor(s) confirmed that the works cause no visible foam, oil, grease, 3.34 S6.9 litter or other objectionable matter to be present in the water within and adjacent to the dredging site? When the dredged material has been unloaded at the disposal areas, is any material 3.35 S6.9 accumulated on the deck or other exposed parts of the vessel removed and placed in the hold or a hopper? Is dredger maintained adequate clearance between vessels and the seabed at all states 3.36 S6.9 of the tide and reduce operations speed to ensure that excessive turbidity is not generated by turbulence from vessel movement or propeller wash? Is the contractor shall regularly inspect the silt curtains and check that they are 3.37 S6.9 moored and marked to avoid danger to marine traffic? Is regular inspection on the integrity of the silt curtain carried out by the contractor and any damage to the silt curtain shall be repaired by the contractor promptly? Are all vessels have a clean ballast system? 3.38 S6.9 Are all vessels well maintained and inspected before use to limit any potential 3.39 S6.9 discharges to the marine environment? Is any discharge of sewage/grey wastewater? Is wastewater from potentially 3.40 S6.9 contaminated area on working vessels should be minimized and collected? 3.41 S6.9 Is any soil waste disposed overboard?



| Item   | EIA ref. |   | N/A  | Yes                            | No                | Photo/Remarks  |
|--|----------|---|--|--------------------------------|-------------------|--|
| No.  |          |   |  |                                |                   |  |
| 4.00   | 00.5     | Waste Management  |  |                                |                   |  |
| 4.01   | S8.5     | Is a trip-ticket system implemented to monitor the disposal of C&D and solid wastes at public filling facilities and landfills? |  |                                |                   |  |
|  |          | public filling facilities and fandrins?   |  |                                |                   | -  |
| 4.02   | S8.5     | Is a recording system implemented to record the amount of wastes generated, recycled and  |  |                                |                   |  |
|  |          | disposed of?  |  |                                |                   |  |
| 4.03   | S8.5     | IS the Contractor registered as a chemical waste producer?  |  |                                |                   |  |
| Parameter of Param |          |   |  |                                |                   |  |
| 4.04   | S8.5     | Are chemical waste separated from other waste and collected by a licensed chemical waste  |  |                                |                   |  |
|  |          | collector?  |  |                                |                   |  |
| 4.05   | S8.5     | Are trip tickets for chemical waste disposal available for inspection?  |  | П                              |                   | akka sa sa kata na mana na mana na kata na mana na man |
|  |          |   |  |                                |                   |  |
| 4.06   | S8.5     | Is chemical waste reused and recycled on site as far as practicable?  |  |                                | $\overline{\Box}$ |  |
|  |          |   |  |                                |                   |  |
| 4.07   | S8.5     | Are all containers for chemical waste properly labelled?  |  |                                |                   |  |
|  |          |   |  |                                |                   |  |
| 4.08   | S8.5     | Is chemical waste storage area used solely for storage of chemical waste and properly   |  | 7                              |                   |  |
|  |          | labelled?   |  |                                |                   |  |
| 4.09   | S8.5     | Are incompatible chemical wastes stored in different areas?   |  |                                |                   |  |
|  |          |   | -  |                                |                   |  |
| 4.10   | S8.5     | Is the chemical waste storage area enclosed on at least 3 sides and adequately ventilated?                                      |  |                                |                   |  |
|  |          |   |  |                                |                   |  |
| 4.11   | S8.5     | Is an impermeable floor and bunding, of capacity to accommodate 110% of the volume of   |  |                                |                   |  |
|  |          | the largest container or of 20% by volume of the chemical waste stored in that area, whichever is the greatest, provide?        |  |                                |                   |  |
| 4.12   | S8 5     | Are a routine cleaning and maintenance programme implemented for drainage systems,  |  |                                |                   |  |
| 7.12   | 50.5     | sump pits, and oil interceptors?  |  |                                |                   |  |
| 4.13   | S8 5     | Are sufficient general refuse disposal/collection points provided on site?  |  | Beliannennend<br>mannennendenn | Resources and     |  |
| ,,,,,  |          | points provided on site.  |  |                                |                   |  |
| 4.14   | S8.5     | Is general refuse disposed of properly and regularly?   | International Contraction of the |                                |                   |  |
|  |          |   |  |                                |                   |  |
| 4.15   | S8.5     | Are appropriate measures adopted to minimize windblown litter and dust during   |  |                                |                   |  |
|  |          | transportation of waste?  |  | 1                              |                   |  |
| 4.16   | S8.5     | Are individual collectors for aluminum cans, plastic bottles and packaging material and   |  |                                | -                 |  |
|  |          | office paper provided to encourage waste segregation?   |  |                                |                   |  |
| 4.17   | S8.5     | Are C&D wastes sorted on site?  |  |                                |                   |  |
|  |          |   |  |                                |                   |  |
| 4.18   | S8.5     | Are C&D waste disposed of properly?   |  |                                | Г                 |  |
|  |          |   |  |                                |                   |  |
| 4.19   | S8.5     | Are unused C&D materials or chemicals recycled or reused to reduce the quantity of  |  |                                | П                 |  |
|  |          | waste?  |  |                                |                   |  |
| 4.20   | S8.5     | Are public fill and C&D waste reuse on site as far as practicable to avoid disposal off-site?                                   |  |                                | $\Box$            | 10h2 -   |
|  |          |   |  |                                |                   | rebar  |
|  |          |   |  |                                |                   |  |



|       | Contra   | ict no. 13/WSD/17 Design, Build and Operate First Stage of 1se  | N/A | Yes           | No | Photo/Remarks   |
|-------|----------|---|-----|---------------|----|---|
| m E   | A ref.   |   |     |               |    |   |
| ).    |          |   |     |               |    |   |
|       |          | Are the construction materials stored properly to minimize the potential for damage or  |     | П             |    |   |
| .21 S | 1        | l l   |     |               |    |   |
|       |          | contamination?  |     |               |    |   |
| .22 S | 8.5      | s a dumping license obtained to deliver public fill to public filling areas?  |     |               |    |   |
|       |          |   |     |               |    |   |
| .00   |          | Landscape and Visual  |     |               |    |   |
|       |          | Are Is site hoarding provided?  |     |               |    |   |
| 1     | ž 11.11  |   |     |               |    |   |
| 5.02  | 211 10 & | Are vegetation disturbance minimized or soil protected to reduce potential soil erosion?  |     |               |    |   |
| 1     | 1.11     | 110,000   |     |               |    |   |
|       |          | Is construction light oriented away from the sensitive receivers?   |     | П             |    |   |
| - 1   |          | is constitution right offences array  |     |               |    |   |
|       | 11.11    | Is grass hydroseeding provided to slopes as soon as the completion of works?  |     |               |    |   |
|       | S11.10   | lls grass hydroseeding provided to stopes as soon as the volume to stopes as  |     |               |    |   |
|       | & 11.11  | 1 1 1 1 2 apparation works avoided?   |     |               |    |   |
| 5.05  | S11.10 & | Are damages to trees outside site boundary due construction works avoided?  |     |               |    | Name of the Party |
|       | 11.11    |   |     |               |    |   |
| 5.06  | S11.10 & | Is excavation works carried out manually instead of machinery operation within 2.5m   |     |               |    |   |
|       | 11.11    | vicinity of any preserved trees?  |     |               |    |   |
| 5.07  | S11.10 & | Are the retained and transplanted tree(s) properly protected and in good conditions?  |     |               |    |   |
|       | 11.11    |   |     |               |    |   |
| 5.08  | S11.10 d | Are surgery works carried out for damaged trees?  |     |               |    |   |
|       | 11.11    |   |     |               | L  |   |
| 6.00  |          | Ecology   |     |               |    |   |
| 6.01  | 89.7     | Is site runoff properly treated to prevent any silly runoff?  |     |               |    |   |
| 0.01  |          |   |     |               |    |   |
| 0.00  | 00.7     | Are silt trap installed and well-maintained?  |     |               |    |   |
| 6.02  | 89.7     | Are sit trap histance and won manager   |     | /             |    |   |
|       | 00.5     | Are stockpiles properly covered to avoid generating silty runoff?   |     |               |    |   |
| 6.03  | S9.7     | Are stockpiles properly covered to avoid generating sity funds:   |     |               |    |   |
|       |          | 1:1 - Jealy defined?  |     |               | r1 |   |
| 6.04  | S9.7     | Are construction works restricted to works area which are clearly defined?  |     |               |    |   |
|       |          | D. 1. (C.II)  |     |               |    |   |
| 6.05  | S9.7     | For slope mitigation works within the Clear Water Bay Country Park, are tree felling and  |     |               |    |   |
|       |          | damages to trees, the exact locations of the flexible barrier foundation plates, soil nails and   |     | language.     | -  |   |
|       |          | rock dowels adjusted during detailed design, and a setback distance from existing trees is  |     |               |    |   |
|       |          | recommended to be maintained as far as practical?   |     | generalistica |    |   |
| 6.06  | S9.7     | Are pruning of tree canopies along the alignment of the flexible barriers limited to  | d   |               |    |   |
|       |          | minimum?  |     |               | L  |   |
| 6.07  | S9.7     | Are the alignment of flexible barriers optimized to preserve all species of conservation  | n   |               |    |   |
|       |          | interest and minimize the impact to the existing vegetation as far as practicable? Are th   | e   |               |    |   |
|       |          | alignment of flexible barriers positioned at minimum 1.5 m in a radius away from thes   | е   |               |    |   |
|       |          |   | 1   |               |    |   |
|       |          | individuals?  |     |               |    |   |
| 6.08  | S S 9.7  | individuals?  At the detailed design stage prior to the commencement of the slope mitigation works, vegetation survey carried out at the slope mitigation areas within the Clear Water Ba | is  |               |    |   |



| Item   | EIA ref. | , Tay a congress and and operate mist stage of  | iseuilg KW   | vall O De  | esannati                             | on Plant   |
|--|----------|---|--|--|--------------------------------------|--|
| No.  |          |   | N/A  | Yes  | No                                   | Photo/Remarks  |
|  |          | Country Park to assess the condition and identify the location of each individual o   | f  |  |                                      |  |
|  |          | Marsdenia lachnostoma and other flora species of conservation interest that may be directly   |  |  |                                      |  |
| Personal Security Sec |          | affected by the construction works?   | y  |  |                                      |  |
| 6.09   | 9 S9.7   | Is temporary fencing installed to fence off the concerned species either in groups o  | f  |  |                                      |  |
| and the same of th |          | individually within the works area and in the close proximity to prevent from being   |  |  |                                      |  |
|  |          | damaged and disturbed during construction? Is a sign identifying the site attached to the   |  | <u></u>  |                                      | Miles and the control of the control |
|  |          | fence and flagging tape shall be attached to the individuals to visualize their locations?  |  |  |                                      |  |
| 6.10   | \$9.7    | Is a specification for fencing and demarcating individuals of Marsdenai lachnostoma (o  |  |  |                                      |  |
|  |          | other flora species of conservation interest, if found) adjacent to the proposed alignment of   |  |  |                                      |  |
|  |          | the flexible barriers prepared to protect the species?  | 1 —  |  |                                      |  |
| 6.11   | S9.7     | Is any induction training provided to all site personnel in order to brief them on this flora of  |  |  |                                      |  |
|  |          | conservation interest including the locations and their importance?   |  |  |                                      |  |
| 6.12   | S9.7     |   |  |  | L                                    |  |
|  |          | Is the resident site supervisory staff closely monitor the conditions of concerned individuals during construction of flexible barriers in the close proximity? |  |  |                                      |  |
| 613  | S9.7     |   |  |  |                                      |  |
| 0.15   | 39.7     | Are fences erected along the boundary of the works area before the commencement of  |  |  |                                      |  |
| 0.11   | 00.5     | works to prevent vehicle movements and encroachment of personnel onto adjacent areas?   |  |  |                                      |  |
| 6.14   | S9.7     | Is regular check of the work site boundaries performed to ensure that they are not breached   |  |  |                                      |  |
|  | _        | and that damage does not occur to surrounding areas?  |  |  |                                      |  |
| 6.15   | S9.7     | Is any damage and disturbance avoided, particularly those caused by filling and illegal   |  |  |                                      |  |
|  |          | dumping, to the surrounding habitats through proper management of waste disposal?   |  |  |                                      |  |
| 6.16   | S9.7     | Are temporarily affected areas reinstated, particularly the habitats of plantation and  | [resolution of the control of the co |  | Transmin .                           |  |
|  |          | shrubland-grassland immediately after completion of construction works, through on-site   |  |  |                                      |  |
|  |          | tree/shrub planting?  |  | herotomased.   | horozona.d                           |  |
| 6.15   | S9.7     | Are affected habitats within the Clear Water Bay Country Bay reinstated by hydro-seeding  |  | principle of the last of the l |                                      |  |
|  |          | and planting of climbers and native shrub seedlings where practical upon completion of the  |  | Special series   |                                      |  |
|  |          | slope mitigation works?   | 7  | Banarrananad   | becommand                            |  |
| 7.00   |          | Landfill Gas Hazard   |  |  |                                      |  |
| 7.01   | S12.7    | Are the safety procedures implemented to minimise the risks of fires and explosions,  |  |  |                                      |  |
|  |          | asphyxiation of works and toxicity effects during all works?  |  |  |                                      |  |
| 7.02   |          | Are the gas detection equipment and precautions being used during trenching and   |  |  |                                      |  |
|  |          | excavation as well as creation of confined spaces?  |  |  |                                      | 4  |
|  | 77       | standards with as distance of contined spaces;  |  |  |                                      |  |
| 7.03   | 010.7    | A 41 4 1 1 1 1 1 1 1 1 1 1 1 1 1 1 1 1 1  |  |  |                                      |  |
| 7.03   | 1 1      | Are the training with regard to the awareness of potential hazards of working in  |  |  |                                      |  |
|  |          | confined spaces provided from the Contractor to the workers?  |  |  |                                      |  |
|  |          |   | h  | 4  |                                      |  |
| 7.04   | S12.7    | Are the safety officers trained with regard to landfill gas and leachate related hazards  |  |  | 8470 francosk se og Austronom systep |  |
|  | · ·      | and presented on the site throughout the works undertaken below grade?  |  |  |                                      |  |
|  |          |   |  |  |                                      |  |
| .05  | S12.7    | Are the all personnel working on site and all visitor made aware of the possibility of  |  | Marketon and the second second second  |                                      |  |
|  |          | gnition of gas, the possible presence of contaminated water and the need to avoid   |  |  |                                      |  |
|  | 1        | ohysical contact?   |  |  |                                      |  |
|  |          |   |  |  |                                      |  |
|  |          |   |  |  |                                      |  |
|  |          |   |  |  |                                      |  |
|  |          |   |  |  |                                      |  |



# **Acuity Sustainability Consulting Limited**

Unit C, 11/F., Ford Glory Plaza, No. 37-39 Wing Hong Street, Cheung Sha Wan, Kowloon T: 2333-6823 | F: 2333-1316 | E: genera@acuityhk.com | www.acuityhk.com

Contract no. 13/WSD/17 Design, Build and Operate First Stage of Tseung Kwan O Desalination Plant

|              | COLL     | act no. 13/WSD/17 Design, Build and Operate   | N/A | Yes | No | Photo/Remarks |
|--------------|----------|---|-----|-----|----|---------------|
| ,m           | EIA ref. |   |     |     |    |               |
| 06           | S12.7    | Is the monitoring of landfill gas being undertaken in all excavations, manholes, chambers and any confined spaces?  |     |     |    |               |
| .07          | S12.7    | Are the monitoring frequency and areas being specified by the safety officers or appropriately qualified person? Are the all measurements being recorded and documented?                          |     |     |    |               |
| .08          | S12.7    | Is the drilling proceeded with adequate care and precautions against the potential hazards?   |     |     |    |               |
| .09          | S12.7    | Is the method statement covering all normal and emergency procedures provided by the drilling contractor prior to the commencement of the site works?   |     |     |    |               |
| 7.10         | S12.7    | Are the below ground services entries being sealed to prevent gas entry? Are the grilled metal covers being used for below grade cable trenches?  |     |     |    |               |
| 7.11         | S12.7    | Is each manhole or utility pit monitored with two measurements (at mid-depth and base) for minimum of 10 minutes? Is the steady reading and peak reading recorded at each manhole or utility pit? | 7   |     |    |               |
| 7.12         | S12.7    | Are the warning signs of the hazards of landfill gas and its possible presence on site posted in prominent places?  |     |     |    |               |
| <b>8.0</b> 0 |          | Overall  Is the EM&A properly implemented in general?   |     |     |    |               |

16/11



## Contract no. 13/WSD/17 Design, Build and Operate First Stage of Tseung Kwan O Desalination Plant

| Remark / Follow up of Observation(s) and Non-compliance(s) of Last Weekly Site Inspection:  |                |               |
|---|----------------|---------------|
| a herry ation ali)  |                |               |
| no magor observations were reported on the respective day.  |                |               |
|   |                |               |
|   |                |               |
|   |                |               |
| Reminder (5) (1) The Main Confinetor ovas verninated to ensure the moderny activities the site boundary   | were within    |               |
| (n) The Main Continutor May remindred to continue to a  |                |               |
| the site boundary   |                |               |
|   |                |               |
|   |                |               |
|   |                |               |
|   |                |               |
|   |                |               |
|   |                |               |
|   |                |               |
|   |                |               |
| Signatures:   |                | ROQUEQUININGS |
| ET Contractor's Supervising Officer's IEC's   | WSD's          |               |
| Representative Representative Representative  | Representative |               |
| TOUR TOUR TOUR OF THE PARTY OF | MA<br>Olama MA | `             |
| (Name: Make Ho, (Name: Tilling Tsavo) (Name: Lovis )  | (Name: NM)     | )             |
| Charles la  |                |               |

16111



## **Acuity Sustainability Consulting Limited**

Unit C, 11/F., Ford Glory Plaza, No. 37-39 Wing Hong Street, Cheung Sha Wan, Kowloon T: 2333-6823 | F: 2333-1316 | E: genera@acuityhk.com | www.acuityhk.com

## Contract no. 13/WSD/17 Design, Build and Operate First Stage of Tseung Kwan O Desalination Plant

### WEEKLY ENVIRONMENTAL INSPECTION CHECKLIST

| Inspect | ion Date: _ | 26/11/2011 Inspected by: ET: Charles fee fee fee fee fee   | or Kay | umand kal    | wsi | Ep chi feling            |
|---------|-------------|--|--------|--------------|-----|--------------------------|
| Inspect | ion Time:_  | 09:15-12:15 Contractor. Know Kan   | IEC:   | (17 transfer | _   |                          |
| Weath   | er          | /  |        |              |     |                          |
| Condi   | ion         | Sunny Fine Overcast Drizzle Rain   | Storm  | Haz          | /   |                          |
| Tempe   | erature     | Humidity High Moderate   | Low    |              |     |                          |
| Wind    |             | Calm Light Breeze Strong   |        |              |     |                          |
|         |             |  |        |              |     |                          |
| Item    | EIA ref.    |  | N/A    | Yes          | No  | Photo/Remarks            |
| No.     |             |  |        |              |     |                          |
| 0.00    |             | General  |        |              |     |                          |
| 0.01    |             | Is the current Environmental Permit displayed conspicuously at all vehicle site  |        |              |     |                          |
|         |             | entrances/exits for public's information at any time?  |        | ,            |     |                          |
| 0.02    |             | Is ET Leader's log-book kept readily available for inspections?  |        |              |     |                          |
| 1.00    |             | Construction Dust  |        |              |     | Regular vieller          |
| 1.01    | S4.8.1      | Are dusty materials, such as excavated materials, building debris and construction   |        |              |     | STRAIN MAS               |
|         |             | materials, and exposed earth surface properly covered to prevent dust emission?  |        |              |     | anital was little and    |
| 1.02    | S4.8.1      | Are screenings, enclosures, water spraying or vacuum cleaning devices provided to  |        |              |     |                          |
|         |             | dusty construction works for dust suppression?   |        |              |     |                          |
|         |             |  |        |              |     |                          |
| 1.03    | S4.8.1      | Are fumes or smoke emitting plants or construction activities shielded by a screen?  |        |              |     | No June somber           |
| 1.00    | 54.0.1      | and families of smoke containing plants of constraints are all the same of the |        |              |     | purties runt/            |
|         |             |  |        |              |     | contintamental for       |
| 1.04    | S4.8.1      | Are wheel-washing facilities with high-pressure water jets provided at all site exits?   |        |              |     | wereobserred.            |
| 1.04    | 54.6.1      | Are wheel-washing facilities with high-pressure water jets provided at an site exits.  |        |              | Ш   |                          |
| 1.05    | S4.8.1      | Is wheel-washing provided to all vehicles leaving the site?  |        |              |     |                          |
|         |             |  |        | 4            | Ш   |                          |
| 1.06    | S4.8.1      | Are road section near the site exit free from dusty material?  |        |              |     |                          |
| 1.07    | 04.0.1      | the state of the s |        | <u> </u>     |     |                          |
| 1.07    | S4.8.1      | Are all main haul roads inside the site paved or sprayed with water to minimize dust   |        |              |     | iraved                   |
| 1.00    | 0101        | emission during vehicle movement?  |        |              |     | no-localins/Harter       |
| 1.08    | S4.8.1      | Are water spraying provided immediately prior to any loading or transfer of dusty  |        |              |     | p dually marrials shared |
| 1.00    | 04.0.1      | materials?   |        |              |     |                          |
| 1.09    | S4.8.1      | Are covers provided to all dump trucks carrying dusty materials when entering and  |        |              |     |                          |
| 1.10    | 04.0.1      | leaving the site?  Are the working areas for uprooting of trees, shrubs, or vegetation or the removal of   |        |              |     |                          |
| 1.10    | S4.8.1      | boulders, poles, pillars sprayed with water to maintain the entire surface wet?  |        |              |     |                          |
| 4.44    | 04.0.1      |  |        |              |     |                          |
| 1.11    | S4.8.1      | Is exposed earth properly treated within six months after the last construction activity   |        |              |     |                          |
| 4.40    | 0401        | on site?   |        |              |     |                          |
| 1.12    | S4.8.1      | Does the operation of plants on site free form dark smoke emission?  |        |              |     | / MEMM laber             |
|         |             |  |        |              |     |                          |
|         |             |  |        |              |     |                          |



| Item | EIA ref. |   | N/A | Yes | No           | Photo/Remarks |
|------|----------|---|-----|-----|--------------|---------------|
| No.  |          |   |     |     |              |               |
| 1.13 | S4.8.1   | Are vehicles travelling at speed not exceeding 15km/hr within the site?   |     |     |              |               |
|      | S4.8.1   | Are stock of more than 20 bags of cement or day PFA covered or sheltered on top and 3 sides?                      |     |     |              |               |
| 1.15 | S4.8.1   | Are de-bagging, batching and mixing processes of bagged cement carried out in sheltered areas?                    |     |     |              |               |
| 1.16 | S4.8.1   | Are hoarding of at least 2.4m high provided along the site boundary adjoining areas accessible by the public?     |     |     |              |               |
| 1.17 | S4.8.1   | Is open burning prohibited?   |     |     |              |               |
| 2.00 |          | Construction Noise (Airborne)   |     |     |              |               |
| 2.01 | S5.7     | Are quiet plants adopted on site?   |     |     |              | (Noise laber  |
| 2.02 | S5.7     | Are the PMEs operating on site well-maintained to minimize the generation of excessive niose?                     |     |     |              | inspection.   |
| 2.03 | S5.7     | Are plants throttled down or turned off when not in use?  |     |     |              |               |
| 2.04 | S5.7     | Are the plants known to emit noise strongly in one direction oriented to face away from NSRs?                     |     |     |              | mo nearly     |
| 2.05 | S5.7     | Are moveable barriers provided to screen NSRs from plant or noisy operations?                                     |     |     |              | ) MSE.        |
| 2.06 | S5.7     | Are silencers, mufflers and enclosures provided to plants?  |     |     |              |               |
| 2.07 | S5.7     | Are the hoods, cover panels and inspection hatches of PMEs closed during operation?                               |     |     |              |               |
| 2.08 | S5.7     | Are purposely-built site hoarding construction with appropriate materials provided along the site boundary?       |     |     |              |               |
| 2.09 | S5.7     | Are noisy operation properly scheduled to minimize exposure and cumulative impacts to nearby sensitive receivers? |     |     |              |               |
| 2.10 | S5.7     | Are valid noise emission label(s) affixed to all hand-held breakers operating on site?                            |     |     |              |               |
| 2.11 | S5.7     | Are valid noise emission label(s) affixed to all air compressors operating on site?                               |     |     |              |               |
| 2.12 | S5.7     | Are all construction noise permit(s) applied for percussive piling work?  |     |     |              |               |
| 2.13 | S5.7     | Are construction noise permit(s) applied for general construction works during restricted hours?                  |     |     |              |               |
|      | S5.7     | Are valid construction noise permit(s) displayed at all vehicular exits?  |     |     |              |               |
| 3.00 |          | Water Quality   |     |     | Total Marian |               |
|      | S6.9     | Is effluent discharge license obtained for wastewater discharge from site?  |     |     |              |               |
| 3.02 | S6.9     | Is effluent discharged according to the effluent discharge license?   |     |     |              |               |
| 3.03 | S6.9     | Is wastewater discharge from site properly treated prior to discharge?  |     |     |              |               |



| Item | EIA ref. |   | N/A | Yes | No            | Photo/Remarks   |
|------|----------|---|-----|-----|---------------|-----------------|
| No.  |          | 2   |     |     |               |                 |
| 3.04 | S6.9     | Are perimeter channels provided to intercept storm runoff from outside the site?                    |     |     |               |                 |
| 3.05 | S6.9     | Are sand/silt removal facilities such as sand/silt traps and sediment basins provided to            |     |     |               |                 |
|      |          | remove sand/silt particles from runoff?   | Ш   |     |               |                 |
| 3.06 | S6.9     | Is surface runoff diverted to sedimentation facilities?   |     |     |               |                 |
| 3.07 | S6.9     | Is the drainage system properly maintained?   |     |     |               | reminder 127    |
| 3.08 | S6.9     | Are construction works carefully programmed to minimize soil excavation works during rainy seasons? |     |     |               |                 |
| 3.09 | S6.9     | Are exposed soil surface protected by paving as soon as possible to reduce the                      |     |     | $\overline{}$ |                 |
|      |          | potential of soil erosion?  |     |     |               |                 |
| 3.10 | S6.9     | Are temporary access roads protected by crushed gravel?   |     |     |               |                 |
| 3.11 | S6.9     | Are exposed slope surface properly protected?   |     | Ø   |               | Seeding.        |
| 3.12 | S6.9     | Is trench excavation avoided in the wet season as far as practicable, or if necessary,              |     |     |               |                 |
|      |          | backfilled in short sections after excavation?  |     |     |               |                 |
| 3.13 | S6.9     | Are open stockpiles of construction materials on site covered by tarpaulin or similar               |     |     |               |                 |
|      |          | fabric during construction?   |     | لكر |               |                 |
| 3.14 | S6.9     | Is runoff from wheel-washing facilities avoided?  |     |     |               |                 |
| 3.15 | S6.9     | Is oil leakage or spillage prevented?   |     |     |               | 9/05 (1)        |
| 3.16 | S6.9     | Are there any measures to prevent the release of oil and grease into the storm                      |     |     | П             | abs U7          |
|      |          | drainage system?  |     |     |               |                 |
| 3.17 | S6.9     | Are the oil interceptors/ grease traps properly maintained?   |     |     |               |                 |
| 3.18 | S6.9     | Are debris and rubbish generated on site collected, handled and disposed of properly                |     |     | П             | reminder (1)    |
|      |          | to avoid them entering the streams?   | Ш   |     | Ш             | 40000000        |
| 3.19 | S6.9     | Are all fuel tanks and storage areas provided with locks and be sited on sealed areas,              |     |     | П             |                 |
|      |          | within bunds of capacity equal to 110% of the storage capacity of the largest tank?                 |     |     |               |                 |
| 3.20 | S6.9     | Are tanks, containers, storage area bunded and the locations locked as far as possible              |     |     |               |                 |
| 3.21 | 0.0      | from the sensitive watercourse and stormwater drains?   |     |     |               |                 |
| 3.21 | S6.9     | Are sufficient chemical toilets provided on site to handle sewage from construction work force?     |     |     |               |                 |
| 3.22 | 56.9     | Are sewage disposal and toilet maintenance of the portable chemical toilets provided                |     |     | _             |                 |
| 0.22 | 50.5     | by the licensed contractors?  |     |     |               |                 |
| 3.23 | S6.9     | Is concrete washing water properly collected and treated prior to discharge?                        |     |     |               | no anothing of  |
| 3.24 | S6.9     | Is suitable type of silt curtains deployed during dredging to reduce the elevation of               |     |     |               | · · · · / 6-1   |
|      |          | suspended solids to nearby sensitive receivers?   |     |     |               |                 |
| 3.25 | S6.9     | Is closed grab dredger used to reduce the potential leakage of sediments?                           |     |     |               | manulging       |
| ı    | I        |   |     |     |               | abserted of any |



| Item<br>No. | EIA ref. |  | N/A | Yes | No | Photo/Remarks |
|-------------|----------|--|-----|-----|----|---------------|
| 3.26        | S6.9     | Is closed grab dredger of 3 to 6 m <sup>3</sup> used for dredging at seawater intake?  |     | П   | П  |               |
| 3.27        | S6.9     | Is specific work staff assigned the responsibility for monitoring the number of grab dredged per hour? Is number of cycle limited to 20-21 grab per hour for 3m³ closed grab, 10-11 grab per hour for 6m³ closed grab?   |     |     |    | y             |
| 3.28        | S6.9     | Is the grab operated in slow and controlled manner such that the impact to seabed by the grab when being lowered could be minimized? Is the operator ensured the grab be properly closed before lifting the grab?  |     |     |    | 7             |
| 3.29        |          | Is the maximum allowed dredging rate at the seawater intake limited to 750 m <sup>3</sup> /day while the maximum allowed dredging rate at the submarine outfall is 3,500 m <sup>3</sup> /day?  |     |     |    | Ч             |
| 3.30        |          | Is dredged marine sediment disposed of in a gazetted marine disposal area in accordance with marine dumping permit conditions of the Dumping at Sea Ordinance (DASO)?  |     |     |    | no mergical   |
| 3.31        |          | Are disposal vessels fitted with tight bottom seals in order to prevent leakage of material during transport?  |     |     |    | 7             |
| 3.32        |          | Are barges filled to a level which ensures that material does not spill over during transport to the disposal site and that adequate freeboard is maintained to ensure that the decks are not washed by wave action?   |     |     |    | 7             |
| 3.33        |          | Are excess materials cleaned from decks and exposed fittings before the vessel is moved from the dredging area after dredging?   | Ø   |     |    | 7             |
| 3.34        |          | Are the contractor(s) confirmed that the works cause no visible foam, oil, grease, litter or other objectionable matter to be present in the water within and adjacent to the dredging site?   |     |     |    |               |
| 3.35        |          | When the dredged material has been unloaded at the disposal areas, is any material accumulated on the deck or other exposed parts of the vessel removed and placed in the hold or a hopper?  |     |     |    | v             |
| 3.36        |          | Is dredger maintained adequate clearance between vessels and the seabed at all states of the tide and reduce operations speed to ensure that excessive turbidity is not generated by turbulence from vessel movement or propeller wash?  |     |     |    |               |
| 3.37        |          | Is the contractor shall regularly inspect the silt curtains and check that they are moored and marked to avoid danger to marine traffic? Is regular inspection on the integrity of the silt curtain carried out by the contractor and any damage to the silt curtain shall be repaired by the contractor promptly? |     |     |    |               |
| 3.38        | S6.9     | Are all vessels have a clean ballast system?   |     |     |    |               |
| 3.39        |          | Are all vessels well maintained and inspected before use to limit any potential discharges to the marine environment?  |     |     |    |               |
| 3.40        |          | Is any discharge of sewage/grey wastewater? Is wastewater from potentially contaminated area on working vessels should be minimized and collected?   |     |     |    |               |
| 3.41        | 56.9     | Is any soil waste disposed overboard?  |     |     |    |               |



| Item | EIA ref. |   | N/A | Yes       | No                | Photo/Remarks |
|------|----------|---|-----|-----------|-------------------|---------------|
| No.  |          |   |     |           |                   |               |
| 4.00 |          | Waste Management  |     |           |                   |               |
| 4.01 | S8.5     | Is a trip-ticket system implemented to monitor the disposal of C&D and solid wastes at        |     |           |                   |               |
|      |          | public filling facilities and landfills?  |     |           |                   |               |
|      |          |   |     |           |                   |               |
| 4.02 | S8.5     | Is a recording system implemented to record the amount of wastes generated, recycled and      |     |           | П                 |               |
|      |          | disposed of?  |     |           | Ш                 |               |
| 4.03 | S8.5     | IS the Contractor registered as a chemical waste producer?                                    |     |           | П                 |               |
|      |          |   |     |           |                   |               |
| 4.04 | S8.5     | Are chemical waste separated from other waste and collected by a licensed chemical waste      |     |           | $\overline{\Box}$ |               |
|      |          | collector?  |     |           |                   |               |
| 4.05 | S8.5     | Are trip tickets for chemical waste disposal available for inspection?                        |     |           | $\overline{}$     |               |
|      |          |   |     |           |                   |               |
| 4.06 | S8 5     | Is chemical waste reused and recycled on site as far as practicable?                          |     |           | _                 |               |
| 1.00 | 50.5     |   |     |           |                   |               |
| 4.07 | 00.5     | Are all containers for showing Lyagto properly labelled?                                      |     |           |                   | ,             |
| 4.07 | 36.3     | Are all containers for chemical waste properly labelled?                                      |     |           |                   |               |
|      |          |   |     |           |                   |               |
| 4.08 | S8.5     | Is chemical waste storage area used solely for storage of chemical waste and properly         |     |           |                   |               |
|      |          | labelled?   |     | 4         |                   |               |
| 4.09 | S8.5     | Are incompatible chemical wastes stored in different areas?                                   |     |           | $\Box$            |               |
|      |          |   |     |           |                   |               |
| 4.10 | S8.5     | Is the chemical waste storage area enclosed on at least 3 sides and adequately ventilated?    |     |           | П                 |               |
|      |          |   |     |           |                   |               |
| 4.11 | S8.5     | Is an impermeable floor and bunding, of capacity to accommodate 110% of the volume of         |     |           | $\Box$            |               |
|      |          | the largest container or of 20% by volume of the chemical waste stored in that area,          |     |           |                   |               |
| 1.   |          | whichever is the greatest, provide?   |     |           |                   |               |
| 4.12 | S8.5     | Are a routine cleaning and maintenance programme implemented for drainage systems,            |     |           |                   |               |
|      |          | sump pits, and oil interceptors?  |     | $\square$ |                   | parriader (n  |
| 4.13 | S8.5     | Are sufficient general refuse disposal/collection points provided on site?                    |     |           |                   |               |
|      |          |   |     |           |                   |               |
| 4.14 | S8.5     | Is general refuse disposed of properly and regularly?   |     |           |                   |               |
|      |          |   |     |           |                   |               |
| 4.15 | S8 5     | Are appropriate measures adopted to minimize windblown litter and dust during                 |     |           |                   |               |
| 4.10 | 56.5     | transportation of waste?  |     |           |                   |               |
| 1.16 | 005      | Are individual collectors for aluminum cans, plastic bottles and packaging material and       |     |           |                   |               |
| 4.16 | 30.3     | office paper provided to encourage waste segregation?   |     |           |                   |               |
|      |          |   |     | <u> </u>  |                   |               |
| 4.17 | S8.5     | Are C&D wastes sorted on site?  |     |           |                   |               |
|      |          |   |     | 4         |                   |               |
| 4.18 | S8.5     | Are C&D waste disposed of properly?   |     | M         |                   |               |
|      |          |   |     |           |                   |               |
| 4.19 | S8.5     | Are unused C&D materials or chemicals recycled or reused to reduce the quantity of            |     |           |                   |               |
|      |          | waste?  |     |           | Ш                 |               |
| 4.20 | S8.5     | Are public fill and C&D waste reuse on site as far as practicable to avoid disposal off-site? |     |           |                   |               |
|      |          |   |     |           |                   |               |
|      |          |   |     |           |                   |               |



| tem  | EIA ref. | dec 110. 20/1100/ 12. 2001gill, 2 million  | N/A  | Yes           | No       | Photo/Remarks  |
|------|----------|--|--|---------------|----------|----------------|
| No.  | 3        |  |  |               |          |                |
|      | 1        |  | entre de la constante de la co |               |          |                |
| 4.21 | S8.5     | Are the construction materials stored properly to minimize the potential for damage or   |  |               |          |                |
| 7.21 | 50.5     | contamination?   |  |               |          | obsert sominal |
| 1.00 | 00.5     | Is a dumping license obtained to deliver public fill to public filling areas?  |  |               |          |                |
| 4.22 | S8.5     | is a dumping needse obtained to deriver public fill to public filling areas:   |  |               |          |                |
|      |          |  |  |               |          |                |
| 5.00 |          | Landscape and Visual   |  |               |          |                |
| 5.01 | S11.10   | Are Is site hoarding provided?   |  |               |          |                |
|      | & 11.11  |  |  |               |          |                |
| 5.02 | S11.10 & | Are vegetation disturbance minimized or soil protected to reduce potential soil erosion?   |  |               |          |                |
|      | 11.11    |  |  |               |          |                |
| 5.03 |          | Is construction light oriented away from the sensitive receivers?  |  |               |          |                |
| 5.03 | 11.11    | is constitution right offenced away from the sometime receives.  |  |               |          |                |
|      |          | the second secon | 6  |               |          |                |
| 5.04 |          | Is grass hydroseeding provided to slopes as soon as the completion of works?   |  |               |          |                |
|      | & 11.11  |  |  |               | <u> </u> |                |
| 5.05 | S11.10 & | Are damages to trees outside site boundary due construction works avoided?   |  |               |          |                |
|      | 11.11    |  |  | 4             |          |                |
| 5.06 | S11.10 & | Is excavation works carried out manually instead of machinery operation within 2.5m  |  |               |          |                |
|      | 11.11    | vicinity of any preserved trees?   |  |               |          |                |
| 5.07 | S11.10 & | Are the retained and transplanted tree(s) properly protected and in good conditions?   |  |               |          |                |
|      | 11.11    |  |  |               | Ш        |                |
| 5.08 | S11.10 & | Are surgery works carried out for damaged trees?   |  | ГП            |          |                |
|      | 11.11    |  |  |               |          |                |
| 6.00 |          | Ecology  |  |               |          |                |
| 6.01 | S9.7     | Is site runoff properly treated to prevent any silly runoff?   |  |               |          |                |
| 0.0. |          |  |  |               |          |                |
| 6.02 | CO 7     | Are silt trap installed and well-maintained?   |  |               |          |                |
| 0.02 | S9.7     | Are she map histaned and wen-maintained:   |  |               |          |                |
|      |          | CD CD  |  |               |          |                |
| 6.03 | S9.7     | Are stockpiles properly covered to avoid generating silty runoff?  |  |               |          |                |
|      |          |  | - AC   | <del></del>   |          |                |
| 6.04 | S9.7     | Are construction works restricted to works area which are clearly defined?   |  |               |          |                |
|      |          |  |  |               |          |                |
| 6.05 | S9.7     | For slope mitigation works within the Clear Water Bay Country Park, are tree felling and   |  |               |          |                |
|      |          | damages to trees, the exact locations of the flexible barrier foundation plates, soil nails and  |  | $\mathcal{L}$ |          |                |
|      |          | rock dowels adjusted during detailed design, and a setback distance from existing trees is   |  |               |          |                |
|      |          | recommended to be maintained as far as practical?  |  |               |          |                |
| 6.06 | S9.7     | Are pruning of tree canopies along the alignment of the flexible barriers limited to a   |  |               |          |                |
|      |          | minimum?   |  |               |          |                |
| 6.07 | S9.7     | Are the alignment of flexible barriers optimized to preserve all species of conservation   |  |               |          |                |
|      |          | interest and minimize the impact to the existing vegetation as far as practicable? Are the   |  |               |          |                |
|      |          | alignment of flexible barriers positioned at minimum 1.5 m in a radius away from these   |  |               |          |                |
|      |          | individuals?   |  |               |          |                |
| 6.08 | S9.7     | At the detailed design stage prior to the commencement of the slope mitigation works, is   |  |               |          |                |
|      |          | vegetation survey carried out at the slope mitigation areas within the Clear Water Bay   |  |               |          | *              |
| 1    |          |  |  |               |          |                |



| Item | EIA ref. |  | N/A | Yes           | No | Photo/Remarks |
|------|----------|--|-----|---------------|----|---------------|
| No.  |          |  |     |               |    |               |
|      |          | Country Park to assess the condition and identify the location of each individual of             |     |               |    |               |
|      |          | Marsdenia lachnostoma and other flora species of conservation interest that may be directly      |     |               |    |               |
|      |          | affected by the construction works?  |     |               |    |               |
| 6.09 | S9.7     | Is temporary fencing installed to fence off the concerned species either in groups of            |     |               |    |               |
|      |          | individually within the works area and in the close proximity to prevent from being              |     |               |    |               |
|      |          | damaged and disturbed during construction? Is a sign identifying the site attached to the        |     |               |    |               |
|      |          | fence and flagging tape shall be attached to the individuals to visualize their locations?       |     |               |    |               |
| 6.10 | S9.7     | Is a specification for fencing and demarcating individuals of Marsdenai lachnostoma (or          |     |               |    |               |
|      |          | other flora species of conservation interest, if found) adjacent to the proposed alignment of    |     |               |    |               |
|      |          | the flexible barriers prepared to protect the species?   |     |               |    |               |
| 6.11 | S9.7     | Is any induction training provided to all site personnel in order to brief them on this flora of |     |               |    |               |
|      |          | conservation interest including the locations and their importance?                              | Ш   |               |    |               |
| 6.12 | S9.7     | Is the resident site supervisory staff closely monitor the conditions of concerned               |     |               |    |               |
|      |          | individuals during construction of flexible barriers in the close proximity?                     |     |               |    |               |
| 6.13 | S9.7     | Are fences erected along the boundary of the works area before the commencement of               |     | [/            |    |               |
|      |          | works to prevent vehicle movements and encroachment of personnel onto adjacent areas?            |     |               |    |               |
| 6.14 | S9.7     | Is regular check of the work site boundaries performed to ensure that they are not breached      |     |               |    |               |
|      |          | and that damage does not occur to surrounding areas?   |     |               |    |               |
| 6.15 | S9.7     | Is any damage and disturbance avoided, particularly those caused by filling and illegal          |     |               |    |               |
|      |          | dumping, to the surrounding habitats through proper management of waste disposal?                |     |               |    |               |
| 6.16 | S9 7     | Are temporarily affected areas reinstated, particularly the habitats of plantation and           |     |               |    |               |
|      |          | shrubland-grassland immediately after completion of construction works, through on-site          |     |               |    |               |
|      |          | tree/shrub planting?   | *   |               |    |               |
| 6.15 | S9.7     | Are affected habitats within the Clear Water Bay Country Bay reinstated by hydro-seeding         |     |               |    |               |
|      |          | and planting of climbers and native shrub seedlings where practical upon completion of the       |     |               |    |               |
|      |          | slope mitigation works?  |     |               |    |               |
| 7.00 |          | Landfill Gas Hazard  |     |               |    |               |
| 7.01 | S12.7    | Are the safety procedures implemented to minimise the risks of fires and explosions,             |     |               |    |               |
|      |          | asphyxiation of works and toxicity effects during all works?                                     |     | Æ             |    |               |
| 7.02 | S12.7    | Are the gas detection equipment and precautions being used during trenching and                  |     |               |    |               |
|      |          | excavation as well as creation of confined spaces?   |     |               |    |               |
|      |          |  |     |               |    |               |
| 7.03 | S12.7    | Are the training with regard to the awareness of potential hazards of working in                 |     | ,             |    |               |
| 7.05 | 512.7    | confined spaces provided from the Contractor to the workers?                                     |     | $\Box$        |    |               |
|      |          |  |     |               |    |               |
| 7.04 | S12.7    | Are the safety officers trained with regard to landfill gas and leachate related hazards         |     |               |    |               |
| 7.04 | 312.7    | and presented on the site throughout the works undertaken below grade?                           |     | $\Box$        |    |               |
|      |          | and presented on the site unrughout the works undertaken below grade:                            |     |               |    |               |
| 7.07 | 010.5    | A de H   |     |               |    |               |
| 7.05 | S12.7    | Are the all personnel working on site and all visitor made aware of the possibility of           |     | $\overline{}$ |    |               |
|      |          | ignition of gas, the possible presence of contaminated water and the need to avoid               |     |               |    | · ·           |
|      |          | physical contact?  |     |               |    |               |
|      |          |  |     |               |    |               |
|      |          |  |     |               |    |               |
|      |          |  |     |               |    |               |



| Item<br>No.         | EIA ref. |   | N/A | Yes | No | Photo/Remarks |
|---------------------|----------|---|-----|-----|----|---------------|
| 7.06                | S12.7    | Is the monitoring of landfill gas being undertaken in all excavations, manholes, chambers and any confined spaces?  |     |     |    |               |
| 7.07                | S12.7    | Are the monitoring frequency and areas being specified by the safety officers or appropriately qualified person? Are the all measurements being recorded and documented?                          |     |     |    |               |
| 7.08                | S12.7    | Is the drilling proceeded with adequate care and precautions against the potential hazards?   |     |     |    |               |
| 7.09                | S12.7    | Is the method statement covering all normal and emergency procedures provided by the drilling contractor prior to the commencement of the site works?   |     | Z   |    |               |
| 7.10                | S12.7    | Are the below ground services entries being sealed to prevent gas entry? Are the grilled metal covers being used for below grade cable trenches?  |     |     |    |               |
| 7.11                | S12.7    | Is each manhole or utility pit monitored with two measurements (at mid-depth and base) for minimum of 10 minutes? Is the steady reading and peak reading recorded at each manhole or utility pit? |     |     |    |               |
| 7.12                | S12.7    | Are the warning signs of the hazards of landfill gas and its possible presence on site posted in prominent places?  |     |     |    | -             |
| <b>8.00</b><br>8.01 |          | Overall  Is the EM&A properly implemented in general?   |     |     |    |               |



## Contract no. 13/WSD/17 Design, Build and Operate First Stage of Tseung Kwan O Desalination Plant

| Remark / Follow up of Observation(s) and Non-                              | compliance(s) of Last Weekly Site Inspection:           |
|--|---|
| observation (s)  (1) characted input observed the Area and Strei Bar Area. | not placed on advip tray at Attitute the Reverse damps. |
|  |   |
| paninolers   | (Breaker Tip)   |
| (1) The Men Contractor was non<br>(near to Actionage Area)                 | moded to consider indichinary storage in the site area  |
|  |   |
|  |   |
| Signatures:  |   |
| ET Contractor's  | Supervising Officer's IEC's WSD's                       |
| Representative Representative  | Representative Representative Representative            |
| frent to start of I  |   |
| (Name: F. C. Times) (Name: Bunk  | (Name: Raymon) (Name: logs) (Name: ly Gy Chulo          |
| Chemeren   | July Kwam   |

26111



## Contract no. 13/WSD/17 Design, Build and Operate First Stage of Tseung Kwan O Desalination Plant

### WEEKLY ENVIRONMENTAL INSPECTION CHECKLIST

|              |          | Inspected by: ET: Charlet Contractor: Dillary Trans   | SO: DE  | 3 karan  | WS           | D:  |
|--------------|----------|---|---|--|--------------|---|
|              |          | 14-30 - 17-31 Contractor: Many 13-14  |   | 1 (5000 01   |              |   |
| Weat<br>Cond |          | Sunny Fine Overcast Drizzle Rain  | Storm   | Н  | azy          |   |
| Temp         | erature  | 2.B C Humidity High Moderate  | Low   |  |              |   |
| Wind         |          | Calm Light Breeze Strong  | THE WAS ARREST AND A STREET AND A |  |              |   |
| Item         | EIA ref. |   | N//   |  |              |   |
| No.          |          |   | N/A   | Yes  | No           | Photo/Remarks                                       |
| 0.00         |          | General   |   |  |              |   |
| 0.01         |          | Is the current Environmental Permit displayed conspicuously at all vehicle site entrances/exits for public's information at any time?                                 |   |  |              |   |
| 0.02         |          | Is ET Leader's log-book kept readily available for inspections?   |   |  | lamental<br> |   |
|              |          |   |   |  |              |   |
| 1.00         |          | Construction Dust   | 1   | - 2  |              | pepular inavier                                     |
| 1.01         | S4.8.1   | Are dusty materials, such as excavated materials, building debris and construction materials, and exposed earth surface properly covered to prevent dust emission?    |   |  |              | Diotuated   |
| 1.02         | S4.8.1   | Are screenings, enclosures, water spraying or vacuum cleaning devices provided to   |   |  |              |   |
|              |          | dusty construction works for dust suppression?  |   |  |              | U   |
| 1.03         | S4.8.1   | Are fumes or smoke emitting plants or construction activities shielded by a screen?   |   |  |              | Notional Ernota<br>Recently plant /<br>Constitution |
| 1.04         | S4.8.1   | Are wheel-washing facilities with high-pressure water jets provided at all site exits?  |   |  |              | andre Okol  |
| 1.05         | S4.8.1   | Is wheel-washing provided to all vehicles leaving the site?   |   |  |              |   |
| 1.06         | S4.8.1   | Are road section near the site exit free from dusty material?   |   |  |              |   |
| 1.07         | S4.8.1   | Are all main haul roads inside the site paved or sprayed with water to minimize dust  |   |  |              | paved +sprage                                       |
|              |          | emission during vehicle movement?   |   |  |              | with worth  |
| 1.08         | S4.8.1   | Are water spraying provided immediately prior to any loading or transfer of dusty materials?  |   |  |              |   |
| 1.09         | S4.8.1   | Are covers provided to all dump trucks carrying dusty materials when entering and   |   |  | П            |   |
|              |          | leaving the site?   |   |  |              |   |
| 1.10         | S4.8.1   | Are the working areas for uprooting of trees, shrubs, or vegetation or the removal of boulders, poles, pillars sprayed with water to maintain the entire surface wet? |   |  |              |   |
| 1.11         | S4.8.1   | Is exposed earth properly treated within six months after the last construction activity on site?   |   |  |              |   |
| 1.12         | S4.8.1   | Does the operation of plants on site free form dark smoke emission?   |   |  |              | NRIMIN labor  |
|              |          |   |   | November (1980) (1980) (1980) (1980) (1980) (1980) (1980) (1980) (1980) (1980) (1980) (1980) (1980) (1980) (19 |              |   |



## **Acuity Sustainability Consulting Limited**

Unit C, 11/F., Ford Glory Plaza, No. 37-39 Wing Hong Street, Cheung Sha Wan, Kowloon T: 2333-6823 | F: 2333-1316 | E: genera@acuityhk.com | www.acuityhk.com

Contract no. 13/WSD/17 Design, Build and Operate First Stage of Tseung Kwan O Desalination Plant Photo/Remarks Item No. Are vehicles travelling at speed not exceeding 15km/hr within the site? S4.8.1 1.13 Are stock of more than 20 bags of cement or day PFA covered or sheltered on top 1.14 S4.8.1 and 3 sides? Are de-bagging, batching and mixing processes of bagged cement carried out in 1.15 S4.8.1 Are hoarding of at least 2.4m high provided along the site boundary adjoining areas 1.16 S4.8.1 accessible by the public? Is open burning prohibited? 1.17 S4.8.1 Construction Noise (Airborne) 2.00 S5.7 Are quiet plants adopted on site? 2.01 Are the PMEs operating on site well-maintained to minimize the generation of 2.02 S5.7 excessive niose? mainlinance Are plants throttled down or turned off when not in use? S5.7 2.03 Are the plants known to emit noise strongly in one direction oriented to face away 2.04 S5.7 from NSRs? Are moveable barriers provided to screen NSRs from plant or noisy operations? S5.7 2.05 Are silencers, mufflers and enclosures provided to plants? 2.06 85.7 Are the hoods, cover panels and inspection hatches of PMEs closed during operation? 2.07 S5.7 Are purposely-built site hoarding construction with appropriate materials provided 2.08 S5.7 along the site boundary? Are noisy operation properly scheduled to minimize exposure and cumulative impacts 2.09 S5.7 to nearby sensitive receivers? Are valid noise emission label(s) affixed to all hand-held breakers operating on site? 2.10 S5.7 Are valid noise emission label(s) affixed to all air compressors operating on site? 2.11 S5.7 Are all construction noise permit(s) applied for percussive piling work? S5.7 2.12 Are construction noise permit(s) applied for general construction works during 2.13 S5.7 restricted hours? Are valid construction noise permit(s) displayed at all vehicular exits? 2.14 S5.7 **Water Quality** 3.00 Is effluent discharge license obtained for wastewater discharge from site? 3.01 \$6.9 Is effluent discharged according to the effluent discharge license? 3.02 S6.9 Is wastewater discharge from site properly treated prior to discharge? 3.03 S6.9



| Item | EIA ref. |  | N/A | Yes | No | Photo/Remarks       |
|------|----------|--|-----|-----|----|---------------------|
| No.  |          |  |     |     |    |                     |
| 3.04 | S6.9     | Are perimeter channels provided to intercept storm runoff from outside the site?   |     |     |    |                     |
| 3.05 | S6.9     | Are sand/silt removal facilities such as sand/silt traps and sediment basins provided to   |     |     |    |                     |
|      |          | remove sand/silt particles from runoff?  |     |     |    |                     |
| 3.06 | S6.9     | Is surface runoff diverted to sedimentation facilities?  |     |     |    |                     |
| 3.07 | S6.9     | Is the drainage system properly maintained?  |     | Z   |    | (sama indept)       |
| 3.08 | S6.9     | Are construction works carefully programmed to minimize soil excavation works during rainy seasons?  |     |     |    |                     |
| 3.09 | S6.9     | Are exposed soil surface protected by paving as soon as possible to reduce the potential of soil erosion?  |     |     |    |                     |
| 3.10 | S6.9     | Are temporary access roads protected by crushed gravel?  |     |     |    |                     |
| 3.11 | S6.9     | Are exposed slope surface properly protected?  |     |     |    | incomes suchary     |
| 3.12 | S6.9     | Is trench excavation avoided in the wet season as far as practicable, or if necessary, backfilled in short sections after excavation?                                      |     |     |    |                     |
| 3.13 | \$6.9    | Are open stockpiles of construction materials on site covered by tarpaulin or similar fabric during construction?  |     |     |    |                     |
| 3.14 | S6.9     | Is runoff from wheel-washing facilities avoided?   |     |     |    |                     |
| 3.15 | S6.9     | Is oil leakage or spillage prevented?  |     |     |    | pennial to          |
| 3.16 | S6.9     | Are there any measures to prevent the release of oil and grease into the storm drainage system?  |     |     |    | ronneux (x)         |
| 3.17 | S6.9     | Are the oil interceptors/ grease traps properly maintained?  |     |     |    |                     |
| 3.18 | S6.9     | Are debris and rubbish generated on site collected, handled and disposed of properly to avoid them entering the streams?   |     |     |    | Mennihele-(1)       |
| 3.19 | 1        | Are all fuel tanks and storage areas provided with locks and be sited on sealed areas, within bunds of capacity equal to 110% of the storage capacity of the largest tank? |     | Q   |    |                     |
| 3.20 |          | Are tanks, containers, storage area bunded and the locations locked as far as possible from the sensitive watercourse and stormwater drains?                               |     |     |    |                     |
| 3.21 |          | Are sufficient chemical toilets provided on site to handle sewage from construction work force?  |     |     |    |                     |
| 3.22 |          | Are sewage disposal and toilet maintenance of the portable chemical toilets provided by the licensed contractors?  |     |     |    |                     |
| 3.23 | S6.9     | Is concrete washing water properly collected and treated prior to discharge?   |     |     |    |                     |
| 3.24 |          | Is suitable type of silt curtains deployed during dredging to reduce the elevation of suspended solids to nearby sensitive receivers?                                      |     | Ż   |    |                     |
| 3.25 | S6.9     | Is closed grab dredger used to reduce the potential leakage of sediments?  |     |     |    | No childery obsence |



| Co      | ntra  | act no. 13/WSD/17 Design, Build and Operate First Stage of 155   | N/A | Yes | No | Photo/Remarks                 |
|---------|-------|--|-----|-----|----|-------------------------------|
| n EIA r | ef.   |  |     |     |    |                               |
|         |       |  | -   |     |    |                               |
| 26 S6.9 | ,     | Is closed grab dredger of 3 to 6 m <sup>3</sup> used for dredging at seawater intake?  |     |     |    | ¥                             |
| 27 S6.9 | )     | Is specific work staff assigned the responsibility for monitoring the number of grab dredged per hour? Is number of cycle limited to 20-21 grab per hour for 3m³ closed  | Z   |     |    | 4                             |
|         |       | 10.11 grab per hour for 6m <sup>3</sup> closed grab?   |     |     |    |                               |
| 28 S6.9 | 9     | Is the grab operated in slow and controlled manner such that the impact to seabed by the grab when being lowered could be minimized? Is the operator ensured the grab be   |     |     |    | A                             |
|         |       | properly closed before lifting the grab?   |     |     |    |                               |
| .29 S6. | 9     | Is the maximum allowed dredging rate at the seawater intake limited to 750 m <sup>3</sup> /day while the maximum allowed dredging rate at the submarine outfall is 3,500 m <sup>3</sup> /day?  |     |     |    | Ų                             |
| .30 S6. | .9    | To dradged marine sediment disposed of in a gazetted marine disposal area in   |     |     |    | no Marine<br>dumping Absenced |
|         |       | accordance with marine dumping permit conditions of the Dumping at Sea Ordinance (DASO)?   |     |     |    |                               |
| 3.31 S6 | .9    | Are disposal vessels fitted with tight bottom seals in order to prevent leakage of   |     |     |    | ч                             |
| 3.32 S6 | 5.9   | material during transport?  Are barges filled to a level which ensures that material does not spill over during  |     |     |    | ij                            |
|         |       | transport to the disposal site and that adequate freeboard is maintained to ensure that the decks are not washed by wave action?   | ,   |     |    |                               |
| 3.33 S6 | 5.9   | Are excess materials cleaned from decks and exposed fittings before the vessel is moved from the dredging area after dredging?   |     |     |    | ч                             |
|         |       | Are the contractor(s) confirmed that the works cause no visible foam, oil, grease,   |     |     |    |                               |
| 3.34 S  | 5.9   | litter or other objectionable matter to be present in the water within and adjacent  |     |     |    |                               |
|         |       | to the dredging site?  |     |     |    | 1/                            |
| 3.35 S  | 6.9   | When the dredged material has been unloaded at the disposal areas, is any material accumulated on the deck or other exposed parts of the vessel removed and placed in  |     |     |    | ,,                            |
|         |       | the hold or a hopper?  |     |     |    |                               |
| 3.36 S  | 6.9   | Is dredger maintained adequate clearance between vessels and the seabed at all states of the tide and reduce operations speed to ensure that excessive turbidity is not  |     |     |    | 5                             |
|         |       | generated by turbulence from vessel movement or propeller wash?  |     |     |    |                               |
| 3.37 S  | \$6.9 | Is the contractor shall regularly inspect the silt curtains and check that they are moored and marked to avoid danger to marine traffic? Is regular inspection on the  |     |     |    |                               |
|         |       | integrity of the silt curtain carried out by the contractor and any damage to the silt   |     |     |    |                               |
|         |       | curtain shall be repaired by the contractor promptly?  |     |     |    |                               |
| 3.38    | \$6.9 | Are all vessels have a clean ballast system?   |     |     |    |                               |
|         |       | the second of th |     | 1 / |    | 1                             |
| 3.39    | S6.9  | Are all vessels well maintained and inspected before use to limit any potential discharges to the marine environment?  |     |     |    |                               |
| 3.40    | S6.9  | Is any discharge of sewage/grey wastewater? Is wastewater from potentially contaminated area on working vessels should be minimized and collected?   |     |     |    | ]                             |
| 2       | 94.3  |  |     |     |    | 1                             |
| 3.41    | S6.9  | Is any soil waste disposed overboard?  |     |     |    |                               |
|         |       |  |     |     |    | ,                             |



| T4                             | EIA ref. | ,   | ocarib itti  | an o be  | Joinfoli                 | Officialit   |
|--------------------------------|----------|---|--|--|--------------------------|--|
| Item<br>No.                    | BIATCI.  |   | N/A  | Yes  | No                       | Photo/Remarks  |
| 4.00                           |          | Waste Management  |  |  |                          |  |
| 4.01                           | S8.5     | Is a trip-ticket system implemented to monitor the disposal of C&D and solid wastes at  |  |  |                          |  |
|                                |          | public filling facilities and landfills?  |  |  |                          |  |
|                                |          | paone thing facilities and fandings:  |  |  |                          | Wilder Control of Cont |
| 4.02                           | S8.5     | Is a recording system implemented to record the amount of wastes generated, recycled and  |  |  |                          |  |
|                                |          | disposed of?  |  | T  |                          |  |
| -                              |          |   |  | 4  |                          |  |
| 4.03                           | S8.5     | IS the Contractor registered as a chemical waste producer?  |  |  |                          |  |
|                                |          |   |  |  |                          |  |
| 4.04                           | S8.5     | Are chemical waste separated from other waste and collected by a licensed chemical waste  |  |  |                          |  |
|                                |          | collector?  |  |  |                          |  |
|                                |          |   |  |  |                          |  |
| 4.05                           | S8.5     | Are trip tickets for chemical waste disposal available for inspection?  |  |  |                          |  |
|                                |          |   |  |  |                          |  |
| 4.06                           | S8.5     | Is chemical waste reused and recycled on site as far as practicable?  |  |  |                          |  |
|                                |          | y and and parents and |  |  |                          |  |
| 4.07                           | 00.5     |   |  |  |                          |  |
| 4.07                           | S8.5     | Are all containers for chemical waste properly labelled?  |  |  |                          |  |
| accurate property and a second |          |   |  |  |                          |  |
| 4.08                           | S8.5     | Is chemical waste storage area used solely for storage of chemical waste and properly   | Printerson and Printe | - Continues of the Cont |                          |  |
| NAME OF TAXABLE PARTY.         |          | labelled?   |  |  |                          |  |
| -                              |          |   |  |  | L                        |  |
| 4.09                           | S8.5     | Are incompatible chemical wastes stored in different areas?   |  |  |                          |  |
|                                |          |   |  |  |                          |  |
| 4.10                           | S8.5     | Is the chemical waste storage area enclosed on at least 3 sides and adequately ventilated?  | Victoria de la companya del companya de la companya del companya de la companya d |  |                          |  |
|                                |          | o sale adolpately voluntees.  |  |  |                          |  |
| 111                            | 00.5     |   | L  |  |                          |  |
| 4.11                           | S8.5     | Is an impermeable floor and bunding, of capacity to accommodate 110% of the volume of   |  |  |                          |  |
|                                |          | the largest container or of 20% by volume of the chemical waste stored in that area,  |  |  |                          |  |
|                                |          | whichever is the greatest, provide?   |  |  |                          |  |
| 4.12                           | S8.5     | Are a routine cleaning and maintenance programme implemented for drainage systems,  | January 1  | Income of the same | -                        |  |
|                                |          | sump pits, and oil interceptors?  |  |  |                          | peninder (1)   |
| 4.13                           | 00.5     |   |  |  | -                        |  |
| 4.13                           | 38.3     | Are sufficient general refuse disposal/collection points provided on site?  |  |  |                          |  |
|                                |          |   |  |  |                          |  |
| 4.14                           | S8.5     | Is general refuse disposed of properly and regularly?   | Limited  |  | lamental .               |  |
|                                |          |   |  |  |                          |  |
| 4.15                           | QQ 5     | Are appropriate measures adopted to minimize windblown litter and dust during   |  | becoming and   | Decreases and the second |  |
| 4.15                           | 56.5     |   |  |  |                          | Can A day  |
|                                |          | transportation of waste?  |  |  |                          | <u>Maninder Liz</u>  |
| 4.16                           | S8.5     | Are individual collectors for aluminum cans, plastic bottles and packaging material and   |  |  |                          |  |
|                                |          | office paper provided to encourage waste segregation?   |  |  |                          |  |
| 4.17                           | S8 5     | Are C&D wastes sorted on site?  |  |  |                          |  |
| 7.17                           | 56.5     | And Cold wastes sorted on site:   |  |  |                          |  |
|                                |          |   |  |  |                          |  |
| 4.18                           | S8.5     | Are C&D waste disposed of properly?   | Parameter 1  | T.   |                          |  |
|                                |          |   |  |  |                          |  |
| 4.19                           | S8 5     | Are unused C&D materials or chemicals recycled or reused to reduce the quantity of  |  |  |                          |  |
|                                |          |   |  |  |                          |  |
|                                | -        | waste?  |  |  |                          |  |
| 4.20                           | \$8.5    | Are public fill and C&D waste reuse on site as far as practicable to avoid disposal off-site?   |  |  |                          |  |
|                                |          |   |  |  |                          |  |
|                                |          |   |  |  |                          |  |



## **Acuity Sustainability Consulting Limited**

Unit C, 11/F., Ford Glory Plaza, No. 37-39 Wing Hong Street, Cheung Sha Wan, Kowloon T: 2333-6823 | F: 2333-1316 | E: genera@acuityhk.com | www.acuityhk.com

Contract no. 13/WSD/17 Design, Build and Operate First Stage of Tseung Kwan O Desalination Plant Photo/Remarks Item No. Are the construction materials stored properly to minimize the potential for damage or remodel (2) 4.21 S8.5 Is a dumping license obtained to deliver public fill to public filling areas? 4.22 S8.5 Landscape and Visual 5.00 Are Is site hoarding provided? 5.01 S11.10 & 11.11 5.02 S11.10 & Are vegetation disturbance minimized or soil protected to reduce potential soil erosion? 11.11 5.03 S11.10 & is construction light oriented away from the sensitive receivers? 11.11 Is grass hydroseeding provided to slopes as soon as the completion of works? S11.10 5.04 & 11.11 5.05 S11.10 & Are damages to trees outside site boundary due construction works avoided? 11.11 5.06 S11.10 & s excavation works carried out manually instead of machinery operation within 2.5m vicinity of any preserved trees? 11.11 5.07 S11.10 & Are the retained and transplanted tree(s) properly protected and in good conditions? 11.11 5.08 S11.10 & Are surgery works carried out for damaged trees? 11.11 6.00 Ecology Is site runoff properly treated to prevent any silly runoff? 6.01 \$9.7 Are silt trap installed and well-maintained? 6.02 S9.7 Are stockpiles properly covered to avoid generating silty runoff? 6.03 S9.7 Are construction works restricted to works area which are clearly defined? 6.04 S9.7 For slope mitigation works within the Clear Water Bay Country Park, are tree felling and 6.05 S9.7 damages to trees, the exact locations of the flexible barrier foundation plates, soil nails and rock dowels adjusted during detailed design, and a setback distance from existing trees is recommended to be maintained as far as practical? Are pruning of tree canopies along the alignment of the flexible barriers limited to a 6.06 S9.7 Are the alignment of flexible barriers optimized to preserve all species of conservation 6.07 S9.7 interest and minimize the impact to the existing vegetation as far as practicable? Are the alignment of flexible barriers positioned at mininmum 1.5 m in a radius away from these individuals? At the detailed design stage prior to the commencement of the slope mitigation works, is 6.08 S9.7 vegetation survey carried out at the slope mitigation areas within the Clear Water Bay



| Item                    | EIA ref. |  | N/A  | Yes                       | No | Photo/Remarks  |
|-------------------------|----------|--|--|---------------------------|----|----------------|
| No.                     |          | >  |  |                           |    |                |
|                         |          | Country Park to assess the condition and identify the location of each individual of   |  |                           |    |                |
| P00000                  |          | Marsdenia lachnostoma and other flora species of conservation interest that may be directly  | 7  |                           |    |                |
|                         |          | affected by the construction works?  | - Paragraphic Communication of the Communication of |                           |    |                |
| 6.09                    | S9.7     | Is temporary fencing installed to fence off the concerned species either in groups of  | 1 1 1  |                           |    |                |
| and control of the last |          | individually within the works area and in the close proximity to prevent from being  |  |                           |    |                |
|                         |          | damaged and disturbed during construction? Is a sign identifying the site attached to the  |  |                           |    |                |
| 0.40                    | 00.5     | fence and flagging tape shall be attached to the individuals to visualize their locations?   |  |                           |    |                |
| 6.10                    | S9.7     | Is a specification for fencing and demarcating individuals of Marsdenai lachnostoma (or  | 1 1 1  |                           |    |                |
|                         |          | other flora species of conservation interest, if found) adjacent to the proposed alignment of  |  |                           |    |                |
| 611                     | S9.7     | the flexible barriers prepared to protect the species?   |  |                           |    |                |
| 0.11                    | 39.7     | Is any induction training provided to all site personnel in order to brief them on this flora of conservation interest including the locations and their importance? |  |                           |    |                |
| 6.12                    | S9.7     |  |  |                           |    |                |
| 0.12                    | 39.7     | Is the resident site supervisory staff closely monitor the conditions of concerned   |  |                           |    |                |
| 6 12                    | 90.7     | individuals during construction of flexible barriers in the close proximity?   |  | K                         |    |                |
| 0.13                    | S9.7     | Are fences erected along the boundary of the works area before the commencement of   |  |                           |    |                |
| 0.44                    | 00.5     | works to prevent vehicle movements and encroachment of personnel onto adjacent areas?  |  | Y                         |    |                |
| 6.14                    | 89.7     | Is regular check of the work site boundaries performed to ensure that they are not breached  |  |                           |    |                |
|                         |          | and that damage does not occur to surrounding areas?   |  |                           |    |                |
| 6.15                    | S9.7     | Is any damage and disturbance avoided, particularly those caused by filling and illegal  |  |                           |    |                |
|                         |          | dumping, to the surrounding habitats through proper management of waste disposal?  |  | 4                         |    |                |
| 6.16                    | S9.7     | Are temporarily affected areas reinstated, particularly the habitats of plantation and   |  |                           | П  |                |
|                         |          | shrubland-grassland immediately after completion of construction works, through on-site  |  |                           |    |                |
| 6.15                    | 00.7     | tree/shrub planting?   | , , , , , , , , , , , , , , , , , , ,  |                           |    |                |
| 0.15                    | 89.7     | Are affected habitats within the Clear Water Bay Country Bay reinstated by hydro-seeding   |  |                           |    |                |
|                         |          | and planting of climbers and native shrub seedlings where practical upon completion of the slope mitigation works?   |  |                           |    |                |
| 7.00                    |          | Landfill Gas Hazard  |  | ************************* |    |                |
|                         | S12.7    | Are the safety procedures implemented to minimise the risks of fires and explosions,   |  |                           |    |                |
| 7.01                    | 012.7    | asphyxiation of works and toxicity effects during all works?   |  |                           | -  |                |
| 7.02                    | 0107     |  |  |                           |    |                |
| 7.02                    | S12.7    | Are the gas detection equipment and precautions being used during trenching and  | ļ  |                           |    |                |
|                         |          | excavation as well as creation of confined spaces?   |  |                           |    |                |
|                         |          |  | TO NOT THE RESIDENCE OF |                           |    |                |
| 7.03                    | S12.7    | Are the training with regard to the awareness of potential hazards of working in   |  |                           |    |                |
|                         |          | confined spaces provided from the Contractor to the workers?   |  |                           |    |                |
|                         |          |  | 1  |                           | 1  |                |
| 7.04                    |          | Are the safety officers trained with regard to landfill gas and leachate related hazards   |  | /                         |    |                |
|                         |          | and presented on the site throughout the works undertaken below grade?   |  | 7                         |    |                |
|                         |          |  |  | nontransactual            |    |                |
| 7.05                    | S12.7    | Are the all personnel working on site and all visitor made aware of the possibility of   |  |                           |    |                |
|                         |          | ignition of gas, the possible presence of contaminated water and the need to avoid   |  | 1                         |    |                |
|                         |          | physical contact?  |  | 1                         |    |                |
|                         |          |  |  |                           |    |                |
|                         |          |  |  |                           |    |                |
|                         |          |  |  |                           |    | and the second |



Contract no. 13/WSD/17 Design, Build and Operate First Stage of Tseung Kwan O Desalination Plant

|              | Conti    | act no. 13/WSD/17 Design, Build and Operate First Stage of 1st  | N/A | Yes | No | Photo/Remarks |
|--------------|----------|---|-----|-----|----|---------------|
| tem<br>No.   | EIA ref. |   |     |     |    |               |
| -            | S12.7    | Is the monitoring of landfill gas being undertaken in all excavations, manholes, chambers and any confined spaces?  |     |     |    |               |
| 7.07         | S12.7    | Are the monitoring frequency and areas being specified by the safety officers or appropriately qualified person? Are the all measurements being recorded and documented?                          |     |     |    |               |
| 7.08         | S12.7    | Is the drilling proceeded with adequate care and precautions against the potential hazards?   |     |     |    |               |
| 7.09         | S12.7    | Is the method statement covering all normal and emergency procedures provided by the drilling contractor prior to the commencement of the site works?   |     |     |    |               |
| 7.10         | S12.7    | Are the below ground services entries being sealed to prevent gas entry? Are the grilled metal covers being used for below grade cable trenches?  |     |     |    |               |
| 7.11         | S12.7    | Is each manhole or utility pit monitored with two measurements (at mid-depth and base) for minimum of 10 minutes? Is the steady reading and peak reading recorded at each manhole or utility pit? |     | Ź   |    |               |
| 7.12         | S12.7    | Are the warning signs of the hazards of landfill gas and its possible presence on site posted in prominent places?  |     |     |    |               |
| <b>8.0</b> 0 |          | Overall  Is the EM&A properly implemented in general?   |     |     |    |               |

30/11



30/11

Acuity Sustainability Consulting Limited
Unit C, 11/F., Ford Glory Plaza, No. 37-39 Wing Hong Street, Cheung Sha Wan, Kowloon
T: 2333-6823 | F: 2333-1316 | E: genera@acuityhk.com | www.acuityhk.com

## Contract no. 13/WSD/17 Design, Build and Operate First Stage of Tseung Kwan O Desalination Plant

| Remark / Follow up of Observa | tion(s) and Non-compli | ance(s) of Last Weekly Site                      | Inspection:      |                    |
|-------------------------------|------------------------|--|------------------|--------------------|
| Observations,                 |                        | and (e) or East Wooling Olice                    | mopouton.        |                    |
|                               |                        |  |                  |                    |
| Ci) No Myar observat          | tions were reporte     | ed on the respective                             | day.             |                    |
|                               |                        |  |                  |                    |
|                               |                        |  |                  |                    |
|                               |                        |  |                  |                    |
|                               |                        |  |                  |                    |
|                               |                        |  |                  |                    |
|                               |                        |  |                  |                    |
| (1) Howelery was r            | emiraled at Are        | e muliah wear to Re                              | wayse armois Are | e fattions outside |
| All Building                  |                        | 7 (*)<br>- * * * * * * * * * * * * * * * * * * * |                  |                    |
| 0 /                           |                        |  |                  |                    |
| ch chamical was               | observed not           | filled on a day                                  | tran nearto Ac   | dadinistration     |
| basis and                     | A - 1 - 10 Kee Aloa    |  | J                |                    |
| building and                  | HOUNTHY MICE           |  |                  |                    |
|                               |                        |  |                  |                    |
|                               |                        |  |                  |                    |
|                               |                        |  |                  |                    |
|                               |                        |  |                  |                    |
|                               |                        |  |                  |                    |
|                               |                        |  |                  |                    |
| Signatures:                   |                        |  |                  |                    |
| ET C                          | contractor's           | Supervising Officer's                            | IEC's            | WSD's              |
| Representative R              | epresentative          | Representative                                   | Representative   | Representative     |
|                               |                        | $\bigcirc$ $\bigcirc$                            | Sul              | NA                 |
| (Name: shortene lini)         | Name:                  | (Name: Titlam Tsang)                             | (Name: Loris)    | (Name: NA          |
| Jarbyleuns                    | Kgz Jama               | (1,043)  | Kwan             |                    |
|                               | Thou                   |  | 1-01001          |                    |
| - ///                         |                        |  |                  |                    |

Page 9 of 9



# Appendix J

# **Complaint Log**



### **Statistical Summary of Environmental Complaints**

| Reporting Period | Environmental Complaint Statistics |            |                  |  |  |  |  |  |  |
|------------------|------------------------------------|------------|------------------|--|--|--|--|--|--|
|                  | Frequency                          | Cumulative | Complaint Nature |  |  |  |  |  |  |
| 01 Nov 2021 -    |                                    |            |                  |  |  |  |  |  |  |
| 30 Nov 2021      | 0                                  | 0          | N/A              |  |  |  |  |  |  |

### **Statistical Summary of Environmental Summons**

| Reporting Period | Environmental Summons Statistics |            |         |  |  |  |  |  |  |
|------------------|----------------------------------|------------|---------|--|--|--|--|--|--|
|                  | Frequency                        | Cumulative | Details |  |  |  |  |  |  |
| 01 Nov 2021 -    |                                  |            |         |  |  |  |  |  |  |
| 30 Nov 2021      | 0                                | 0          | N/A     |  |  |  |  |  |  |

### **Statistical Summary of Environmental Prosecution**

| Reporting Period | Environmental Prosecution Statistics |            |         |  |  |  |  |  |  |
|------------------|--------------------------------------|------------|---------|--|--|--|--|--|--|
|                  | Frequency                            | Cumulative | Details |  |  |  |  |  |  |
| 01 Nov 2021 -    |                                      |            |         |  |  |  |  |  |  |
| 30 Nov 2021      | 0                                    | 0          | N/A     |  |  |  |  |  |  |



# Appendix K

Impact Monitoring Schedule of Next Reporting Month

### Contract No. 13/WSD/17 Design, Build and Operate First Stage of Tseung Kwan O Desalination Plant EM&A Water Quality Monitoring Schedule

|     |     |  | Dec  |  |
|-----|-----|--|--|--|
| Sun | Mon | Tue Wed  | Thu  | Fri Sat  |
|     |     | 1  | 2  | 3 4  |
|     |     |  | Impact   | Impact   |
|     |     |  | Water Quality monitoring for CE, CF, WSR1, WSR2, | , WSR3, Water Quality monitoring for CE, CF, WSR1, WSR2, |
|     |     |  | WSR4, WSR16, WSR33, WSR36, WSR37                 | WSR3, WSR16, WSR33, WSR36, WSR37                         |
|     |     |  | <u>Tidal Period:</u>                             | Tidal Period:  |
|     |     |  | Ebb Tide: 07:58 - 13:00                          | Ebb Tide: 10:05-14:09                                    |
|     |     |  | Flood Tide: 13:00 - 20:00                        | Flood Tide: 14:09-20:49                                  |
|     |     |  | Monitoring Time:                                 | Monitoring Time:   |
|     |     |  | Mid-ebb: 08:44 - 12:14                           | Mid-ebb: 10:22-13:52                                     |
|     |     |  | Mid-flood: 14:45 - 18:15                         | Mid-flood: 15:44 - 19:00&\$#                             |
|     |     |  |  |  |
| 5   | 6   | 7 8  | 9  | 10 11  |
|     |     | Impact   | Impact   | Impact   |
|     |     | Water Quality monitoring for CE, CF, WSR1, WSR2,   | Water Quality monitoring for CE, CF, WSR1, WSR2, |  |
|     |     | WSR3, WSR4, WSR16, WSR33, WSR36, WSR37   | WSR4, WSR16, WSR33, WSR36, WSR37                 | WSR3, WSR4, WSR16, WSR36, WSR37                          |
|     |     | Tidal Period:  | Tidal Period:                                    | Tidal Period:  |
|     |     | Ebb Tide: 13:00-16:00  | Ebb Tide: 14:00-17:00                            | Ebb Tide: 17:00-20:00                                    |
|     |     | Flood Tide: 06:00-13:00  | Flood Tide: 07:32-14:00                          | Flood Tide: 09:19-17:00                                  |
|     |     | Monitoring Time:   | Monitoring Time:                                 | Monitoring Time:   |
|     |     | Mid-ebb: 12:45-16:15   | Mid-ebb: 13:45-17:15                             | Mid-ebb: 16:45-19:00&\$                                  |
|     |     | Mid-flood: 08:00-11:15*  | Mid-flood: 09:01-12:31                           | Mid-flood: 11:24-14:54                                   |
|     |     |  |  |  |
| 12  | 13  | 14 15  | 16   | 17 18  |
|     |     | Impact   | Impact   | Impact   |
|     |     | Water Quality monitoring for CE, CF, WSR1, WSR2,   | Water Quality monitoring for CE, CF, WSR1, WSR2, |  |
|     |     | WSR3, WSR4, WSR16, WSR33, WSR36, WSR37   | WSR4, WSR16, WSR33, WSR36, WSR37                 | WSR3, WSR4, WSR16, WSR33, WSR36, WSR37                   |
|     |     | Tidal Period:  | Tidal Period:                                    | Tidal Period:  |
|     |     | Ebb Tide: 06:04-11:34  | Ebb Tide: 08:23-12:33                            | Ebb Tide: 10:00-13:11                                    |
|     |     | Flood Tide: 11:34-19:03  | Flood Tide: 12:33-19:53                          | Flood Tide: 13:11-20:35                                  |
|     |     | Monitoring Time:   | Monitoring Time:                                 | Monitoring Time:   |
|     |     | Mid-ebb: 08:00-11:17*  | Mid-ebb: 08:43-12:13                             | Mid-ebb: 09:50-13:20                                     |
|     |     | Mid-flood: 13:33-17:03   | Mid-flood: 14:28-17:58                           | Mid-flood: 15:08-18:38                                   |
|     |     | Mile 1100at 25105 27105  | 11110 110001 2 1120 27130                        | 111111 110011 25100 20100                                |
| 19  | 20  | 21 22  | 23   | 24 25  |
|     |     | Impact   | Impact   | Impact   |
|     |     | Water Quality monitoring for CE, CF, WSR1, WSR2,   | Water Quality monitoring for CE, CF, WSR1, WSR2, |  |
|     |     | WSR3, WSR4, WSR16, WSR33, WSR36, WSR37   | WSR4, WSR16, WSR33, WSR36, WSR37                 | WSR3, WSR4, WSR16, WSR36, WSR36, WSR37                   |
|     |     | Tidal Period:  | Tidal Period:                                    | Tidal Period:  |
|     |     | Ebb Tide: 11:56-14:23  | Ebb Tide: 13:00-16:00                            | Ebb Tide: 15:00-18:00                                    |
|     |     | Flood Tide: 05:03-11:56  | Flood Tide: 06:18-13:00                          | Flood Tide: 07:40-15:00                                  |
|     |     | Monitoring Time:   | Monitoring Time:                                 | Monitoring Time:   |
|     |     | Mid-ebb: 11:24-14:54   | Mid-ebb: 12:45-16:15                             | Mid-ebb: 14:45-18:15                                     |
|     |     | Mid-flood:08:00-10:14*\$#  | Mid-flood: 08:00-11:24*                          | Mid-flood: 09:35-13:05                                   |
|     |     |  | ma 100di 50100 1212 i                            |  |
| 26  | 27  | 28 29  | 30   | 31   |
|     |     | Impact   | Impact   |  |
|     |     | Water Quality monitoring for CE, CF, WSR1, WSR2,   | Water Quality monitoring for CE, CF, WSR1, WSR2, | , WSR3,  |
|     |     | WSR3, WSR4, WSR16, WSR33, WSR36, WSR37   | WSR4, WSR16, WSR33, WSR36, WSR37                 |  |
|     |     | Tidal Period:  | Tidal Period:                                    |  |
|     |     | Ebb Tide: 17:19-22:36  | Ebb Tide: 07:00-11:21                            |  |
|     |     | Flood Tide: 10:00-17:19  | Flood Tide: 11:21-18:26                          |  |
|     |     | Monitoring Time:   | Monitoring Time:                                 |  |
|     |     | Mid-ebb: 17:34-19:00&#\$</td><td>Mid-ebb: 08:00-10:55*\$</td><td></td></tr><tr><td></td><td></td><td>Mid-flood:11:54-15:24</td><td>Mid-flood:13:08-16:38</td><td></td></tr><tr><td></td><td></td><td></td><td>17110 11000.13.00 10.30</td><td></td></tr><tr><td></td><td></td><td></td><td>the state of the s</td><td></td></tr></tbody></table> |  |  |

Remarks: Monitoring Parameters: Dissolved oxygen, Temperature, pH, Turbidity, Salinity, Suspended Solids

- Note:

  \* Due to safety concern of vessel transportation earlier than 0700, Water Quality Monitoring would start at 0800.

  \$ Since predicted tide is shorter than 3.5 hours, method of 90% tidal period as monitoring time is adopted.

  & Due to safety concern for sampling event in night-time, method of 90% tidal period as monitoring time is approached and end at 1900.

  # Prioritized routing: Mid-Elbb: CE→WSR16→WSR37→WSR36→WSR33→Remaining stations and Mid-Flood: CF→WSR1→WSR2→WSR3→WSR4→Remaining stations



# Appendix L

Water Quality Monitoring Data

| Location | Date<br>(YYYYMMDD) | Weather | Sea<br>Condition | Tidal     | Water<br>Level | Depth (m) | Time (hh:mm) | DO (mg/L) | рН   | Sal (ppt) | Temp (°C) | Turbidty<br>(NTU)<br>note 1 | SS (mg/L)<br>(Note 2) |
|----------|--------------------|---------|------------------|-----------|----------------|-----------|--------------|-----------|------|-----------|-----------|-----------------------------|-----------------------|
| CE       | 20211102           | Cloudy  | Moderate         | Mid-Flood | Surface        | 1.00      | 5:28:00 PM   | 8.81      | 8.16 | 31.02     | 27.56     | 3.12                        | 2.50                  |
| CE       | 20211102           | Cloudy  | Moderate         | Mid-Flood | Surface        | 1.00      | 5:28:00 PM   | 8.72      | 8.09 | 30.94     | 27.58     | 3.27                        | 3.00                  |
| CE       | 20211102           | Cloudy  | Moderate         | Mid-Flood | Middle         | 11.05     | 5:27:00 PM   | 8.72      | 8.18 | 30.97     | 27.61     | 3.39                        | 2.50                  |
| CE       | 20211102           | Cloudy  | Moderate         | Mid-Flood | Middle         | 11.05     | 5:27:00 PM   | 8.77      | 8.19 | 31.01     | 27.59     | 3.12                        | 3.00                  |
| CE       | 20211102           | Cloudy  | Moderate         | Mid-Flood | Bottom         | 21.10     | 5:26:00 PM   | 8.81      | 8.16 | 30.99     | 27.62     | 3.30                        | 3.00                  |
| CE       | 20211102           | Cloudy  | Moderate         | Mid-Flood | Bottom         | 21.10     | 5:26:00 PM   | 8.72      | 8.15 | 31.00     | 27.60     | 2.95                        | 4.00                  |
| CE       | 20211104           | Cloudy  | Moderate         | Mid-Flood | Surface        | 1.00      | 6:27:00 PM   | 8.72      | 8.42 | 32.25     | 27.97     | 4.36                        | 7.00                  |
| CE       | 20211104           | Cloudy  | Moderate         | Mid-Flood | Surface        | 1.00      | 6:27:00 PM   | 8.51      | 8.42 | 32.16     | 28.08     | 3.93                        | 8.00                  |
| CE       | 20211104           | Cloudy  | Moderate         | Mid-Flood | Middle         | 11.00     | 6:26:00 PM   | 8.52      | 8.43 | 32.24     | 28.01     | 4.45                        | 10.00                 |
| CE       | 20211104           | Cloudy  | Moderate         | Mid-Flood | Middle         | 11.00     | 6:26:00 PM   | 8.52      | 8.45 | 32.24     | 27.95     | 4.02                        | 10.00                 |
| CE       | 20211104           | Cloudy  | Moderate         | Mid-Flood | Bottom         | 21.00     | 6:25:00 PM   | 8.58      | 8.45 | 32.21     | 27.95     | 4.27                        | 5.00                  |
| CE       | 20211104           | Cloudy  | Moderate         | Mid-Flood | Bottom         | 21.00     | 6:25:00 PM   | 8.54      | 8.44 | 32.13     | 28.05     | 4.01                        | 7.00                  |
| CE       | 20211106           | Sunny   | Moderate         | Mid-Flood | Surface        | 1.00      | 10:31:00 AM  | 8.35      | 8.18 | 30.14     | 28.30     | 3.63                        | 11.00                 |
| CE       | 20211106           | Sunny   | Moderate         | Mid-Flood | Surface        | 1.00      | 10:31:00 AM  | 8.40      | 8.18 | 30.32     | 28.19     | 3.77                        | 9.00                  |
| CE       | 20211106           | Sunny   | Moderate         | Mid-Flood | Middle         | 10.60     | 10:30:00 AM  | 8.54      | 8.14 | 30.11     | 28.16     | 4.18                        | 9.00                  |
| CE       | 20211106           | Sunny   | Moderate         | Mid-Flood | Middle         | 10.60     | 10:30:00 AM  | 8.40      | 8.16 | 30.33     | 28.21     | 4.09                        | 10.00                 |
| CE       | 20211106           | Sunny   | Moderate         | Mid-Flood | Bottom         | 20.20     | 10:29:00 AM  | 8.57      | 8.19 | 30.23     | 28.31     | 3.49                        | 11.00                 |
| CE       | 20211106           | Sunny   | Moderate         | Mid-Flood | Bottom         | 20.20     | 10:29:00 AM  | 8.43      | 8.15 | 30.25     | 28.23     | 3.94                        | 9.00                  |
| CE       | 20211109           | Cloudy  | Moderate         | Mid-Flood | Surface        | 1.00      | 11:12:00 AM  | 8.71      | 8.14 | 31.90     | 28.03     | 3.87                        | 5.00                  |
| CE       | 20211109           | Cloudy  | Moderate         | Mid-Flood | Surface        | 1.00      | 11:12:00 AM  | 8.73      | 8.09 | 31.80     | 27.93     | 4.33                        | 7.00                  |
| CE       | 20211109           | Cloudy  | Moderate         | Mid-Flood | Middle         | 10.90     | 11:11:00 AM  | 8.78      | 8.14 | 31.80     | 28.01     | 3.78                        | 8.00                  |
| CE       | 20211109           | Cloudy  | Moderate         | Mid-Flood | Middle         | 10.90     | 11:11:00 AM  | 8.59      | 8.10 | 31.90     | 28.05     | 4.12                        | 8.00                  |
| CE       | 20211109           | Cloudy  | Moderate         | Mid-Flood | Bottom         | 20.80     | 11:10:00 AM  | 8.79      | 8.10 | 31.89     | 28.03     | 5.04                        | 9.00                  |
| CE       | 20211109           | Cloudy  | Moderate         | Mid-Flood | Bottom         | 20.80     | 11:10:00 AM  | 8.68      | 8.12 | 31.86     | 27.97     | 4.81                        | 9.00                  |
| CE       | 20211111           | Cloudy  | Moderate         | Mid-Flood | Surface        | 1.00      | 1:30:00 PM   | 8.90      | 8.13 | 31.48     | 27.78     | 3.10                        | 5.00                  |
| CE       | 20211111           | Cloudy  | Moderate         | Mid-Flood | Surface        | 1.00      | 1:30:00 PM   | 8.89      | 8.12 | 31.59     | 27.70     | 3.35                        | 5.00                  |

| Location | Date<br>(YYYYMMDD) | Weather | Sea<br>Condition | Tidal     | Water<br>Level | Depth (m) | Time (hh:mm) | DO (mg/L) | рН   | Sal (ppt) | Temp (°C) | Turbidty<br>(NTU)<br>note 1 | SS (mg/L)<br>(Note 2) |
|----------|--------------------|---------|------------------|-----------|----------------|-----------|--------------|-----------|------|-----------|-----------|-----------------------------|-----------------------|
| CE       | 20211111           | Cloudy  | Moderate         | Mid-Flood | Middle         | 10.10     | 1:29:00 PM   | 8.79      | 8.15 | 31.57     | 27.80     | 3.35                        | 12.00                 |
| CE       | 20211111           | Cloudy  | Moderate         | Mid-Flood | Middle         | 10.10     | 1:29:00 PM   | 8.90      | 8.13 | 31.55     | 27.83     | 3.55                        | 12.00                 |
| CE       | 20211111           | Cloudy  | Moderate         | Mid-Flood | Bottom         | 19.20     | 1:28:00 PM   | 8.76      | 8.16 | 31.35     | 27.78     | 3.94                        | 6.00                  |
| CE       | 20211111           | Cloudy  | Moderate         | Mid-Flood | Bottom         | 19.20     | 1:28:00 PM   | 8.67      | 8.16 | 31.48     | 27.75     | 3.33                        | 6.00                  |
| CE       | 20211113           | Sunny   | Moderate         | Mid-Flood | Surface        | 1.00      | 3:51:00 PM   | 8.61      | 8.17 | 31.09     | 26.74     | 3.46                        | 5.00                  |
| CE       | 20211113           | Sunny   | Moderate         | Mid-Flood | Surface        | 1.00      | 3:51:00 PM   | 8.58      | 8.23 | 31.06     | 26.77     | 3.22                        | 7.00                  |
| CE       | 20211113           | Sunny   | Moderate         | Mid-Flood | Middle         | 10.80     | 3:50:00 PM   | 8.50      | 8.18 | 31.03     | 26.84     | 3.30                        | 10.00                 |
| CE       | 20211113           | Sunny   | Moderate         | Mid-Flood | Middle         | 10.80     | 3:50:00 PM   | 8.50      | 8.11 | 31.19     | 26.89     | 3.12                        | 11.00                 |
| CE       | 20211113           | Sunny   | Moderate         | Mid-Flood | Bottom         | 20.60     | 3:49:00 PM   | 8.49      | 8.12 | 31.11     | 26.77     | 3.67                        | 8.00                  |
| CE       | 20211113           | Sunny   | Moderate         | Mid-Flood | Bottom         | 20.60     | 3:49:00 PM   | 8.63      | 8.11 | 31.08     | 26.67     | 3.50                        | 9.00                  |
| CE       | 20211116           | Sunny   | Moderate         | Mid-Flood | Surface        | 1.00      | 5:22:00 PM   | 8.31      | 8.22 | 30.99     | 27.02     | 3.23                        | 2.50                  |
| CE       | 20211116           | Sunny   | Moderate         | Mid-Flood | Surface        | 1.00      | 5:22:00 PM   | 8.39      | 8.17 | 30.98     | 26.88     | 3.54                        | 2.50                  |
| CE       | 20211116           | Sunny   | Moderate         | Mid-Flood | Middle         | 11.00     | 5:21:00 PM   | 8.31      | 8.20 | 30.90     | 26.99     | 3.26                        | 2.50                  |
| CE       | 20211116           | Sunny   | Moderate         | Mid-Flood | Middle         | 11.00     | 5:21:00 PM   | 8.42      | 8.18 | 31.03     | 26.93     | 3.44                        | 2.50                  |
| CE       | 20211116           | Sunny   | Moderate         | Mid-Flood | Bottom         | 21.00     | 5:20:00 PM   | 8.34      | 8.17 | 30.98     | 27.03     | 3.88                        | 2.50                  |
| CE       | 20211116           | Sunny   | Moderate         | Mid-Flood | Bottom         | 21.00     | 5:20:00 PM   | 8.30      | 8.18 | 30.90     | 27.01     | 3.28                        | 3.00                  |
| CE       | 20211118           | Cloudy  | Moderate         | Mid-Flood | Surface        | 1.00      | 3:48:00 PM   | 8.35      | 8.32 | 31.75     | 26.15     | 3.36                        | 3.00                  |
| CE       | 20211118           | Cloudy  | Moderate         | Mid-Flood | Surface        | 1.00      | 3:48:00 PM   | 8.44      | 8.28 | 31.81     | 26.21     | 3.77                        | 2.50                  |
| CE       | 20211118           | Cloudy  | Moderate         | Mid-Flood | Middle         | 12.00     | 3:47:00 PM   | 8.30      | 8.36 | 31.72     | 26.19     | 3.42                        | 2.50                  |
| CE       | 20211118           | Cloudy  | Moderate         | Mid-Flood | Middle         | 12.00     | 3:47:00 PM   | 8.35      | 8.35 | 31.71     | 26.26     | 3.34                        | 2.50                  |
| CE       | 20211118           | Cloudy  | Moderate         | Mid-Flood | Bottom         | 23.00     | 3:46:00 PM   | 8.37      | 8.29 | 31.63     | 26.16     | 3.61                        | 5.00                  |
| CE       | 20211118           | Cloudy  | Moderate         | Mid-Flood | Bottom         | 23.00     | 3:46:00 PM   | 8.25      | 8.31 | 31.84     | 26.23     | 3.57                        | 5.00                  |
| CE       | 20211120           | Sunny   | Moderate         | Mid-Flood | Surface        | 1.00      | 10:14:00 AM  | 8.78      | 8.45 | 30.50     | 25.98     | 3.00                        | 4.00                  |
| CE       | 20211120           | Sunny   | Moderate         | Mid-Flood | Surface        | 1.00      | 10:14:00 AM  | 8.83      | 8.47 | 30.41     | 26.00     | 2.60                        | 4.00                  |
| CE       | 20211120           | Sunny   | Moderate         | Mid-Flood | Middle         | 12.25     | 10:13:00 AM  | 8.65      | 8.44 | 30.61     | 26.02     | 3.15                        | 3.00                  |
| CE       | 20211120           | Sunny   | Moderate         | Mid-Flood | Middle         | 12.25     | 10:13:00 AM  | 8.80      | 8.47 | 30.56     | 26.13     | 2.99                        | 3.00                  |
| CE       | 20211120           | Sunny   | Moderate         | Mid-Flood | Bottom         | 23.50     | 10:12:00 AM  | 8.72      | 8.37 | 30.67     | 26.15     | 3.57                        | 3.00                  |

| Location | Date<br>(YYYYMMDD) | Weather | Sea<br>Condition | Tidal     | Water<br>Level | Depth (m) | Time (hh:mm) | DO (mg/L) | рН   | Sal (ppt) |       | Turbidty<br>(NTU)<br>note 1 | SS (mg/L)<br>(Note 2) |
|----------|--------------------|---------|------------------|-----------|----------------|-----------|--------------|-----------|------|-----------|-------|-----------------------------|-----------------------|
| CE       | 20211120           | Sunny   | Moderate         | Mid-Flood | Bottom         | 23.50     | 10:12:00 AM  | 8.77      | 8.40 | 30.67     | 26.06 | 3.51                        | 3.00                  |
| CE       | 20211123           | Cloudy  | Moderate         | Mid-Flood | Surface        | 1.00      | 10:34:00 AM  | 8.50      | 8.33 | 32.56     | 26.55 | 3.20                        | 14.00                 |
| CE       | 20211123           | Cloudy  | Moderate         | Mid-Flood | Surface        | 1.00      | 10:34:00 AM  | 8.77      | 8.36 | 32.39     | 26.56 | 3.11                        | 14.00                 |
| CE       | 20211123           | Cloudy  | Moderate         | Mid-Flood | Middle         | 11.60     | 10:33:00 AM  | 8.56      | 8.33 | 32.49     | 26.57 | 3.27                        | 15.00                 |
| CE       | 20211123           | Cloudy  | Moderate         | Mid-Flood | Middle         | 11.60     | 10:33:00 AM  | 8.57      | 8.30 | 32.44     | 26.51 | 3.19                        | 15.00                 |
| CE       | 20211123           | Cloudy  | Moderate         | Mid-Flood | Bottom         | 22.20     | 10:32:00 AM  | 8.47      | 8.36 | 32.32     | 26.61 | 3.10                        | 14.00                 |
| CE       | 20211123           | Cloudy  | Moderate         | Mid-Flood | Bottom         | 22.20     | 10:32:00 AM  | 8.57      | 8.36 | 32.38     | 26.56 | 3.16                        | 14.00                 |
| CE       | 20211125           | Sunny   | Moderate         | Mid-Flood | Surface        | 1.00      | 11:48:00 AM  | 8.97      | 8.17 | 31.35     | 26.49 | 2.96                        | 2.50                  |
| CE       | 20211125           | Sunny   | Moderate         | Mid-Flood | Surface        | 1.00      | 11:48:00 AM  | 8.90      | 8.19 | 31.35     | 26.43 | 3.02                        | 2.50                  |
| CE       | 20211125           | Sunny   | Moderate         | Mid-Flood | Middle         | 11.15     | 11:47:00 AM  | 9.03      | 8.19 | 31.15     | 26.51 | 2.66                        | 3.00                  |
| CE       | 20211125           | Sunny   | Moderate         | Mid-Flood | Middle         | 11.15     | 11:47:00 AM  | 9.02      | 8.17 | 31.02     | 26.41 | 2.68                        | 2.50                  |
| CE       | 20211125           | Sunny   | Moderate         | Mid-Flood | Bottom         | 21.30     | 11:46:00 AM  | 8.89      | 8.18 | 31.13     | 26.29 | 2.99                        | 2.50                  |
| CE       | 20211125           | Sunny   | Moderate         | Mid-Flood | Bottom         | 21.30     | 11:46:00 AM  | 8.98      | 8.21 | 31.19     | 26.37 | 3.03                        | 2.50                  |
| CE       | 20211127           | Sunny   | Moderate         | Mid-Flood | Surface        | 1.00      | 1:22:00 PM   | 8.87      | 8.38 | 30.71     | 27.23 | 3.20                        | 7.00                  |
| CE       | 20211127           | Sunny   | Moderate         | Mid-Flood | Surface        | 1.00      | 1:22:00 PM   | 9.04      | 8.43 | 30.62     | 27.21 | 3.08                        | 7.00                  |
| CE       | 20211127           | Sunny   | Moderate         | Mid-Flood | Middle         | 10.70     | 1:21:00 PM   | 8.99      | 8.41 | 30.68     | 27.15 | 3.15                        | 4.00                  |
| CE       | 20211127           | Sunny   | Moderate         | Mid-Flood | Middle         | 10.70     | 1:21:00 PM   | 9.14      | 8.45 | 30.84     | 27.21 | 3.17                        | 3.00                  |
| CE       | 20211127           | Sunny   | Moderate         | Mid-Flood | Bottom         | 20.40     | 1:20:00 PM   | 8.75      | 8.38 | 30.82     | 27.23 | 3.31                        | 3.00                  |
| CE       | 20211127           | Sunny   | Moderate         | Mid-Flood | Bottom         | 20.40     | 1:20:00 PM   | 8.80      | 8.37 | 30.78     | 27.00 | 3.31                        | 3.00                  |
| CE       | 20211130           | Sunny   | Moderate         | Mid-Flood | Surface        | 1.00      | 4:03:00 PM   | 8.60      | 8.26 | 31.59     | 26.10 | 2.99                        | 3.00                  |
| CE       | 20211130           | Sunny   | Moderate         | Mid-Flood | Surface        | 1.00      | 4:03:00 PM   | 8.60      | 8.26 | 31.51     | 26.11 | 2.97                        | 3.00                  |
| CE       | 20211130           | Sunny   | Moderate         | Mid-Flood | Middle         | 10.85     | 4:02:00 PM   | 8.59      | 8.25 | 31.49     | 26.18 | 3.58                        | 24.00                 |
| CE       | 20211130           | Sunny   | Moderate         | Mid-Flood | Middle         | 10.85     | 4:02:00 PM   | 8.65      | 8.21 | 31.47     | 26.17 | 3.18                        | 26.00                 |
| CE       | 20211130           | Sunny   | Moderate         | Mid-Flood | Bottom         | 20.70     | 4:01:00 PM   | 8.65      | 8.24 | 31.47     | 26.18 | 3.68                        | 8.00                  |
| CE       | 20211130           | Sunny   | Moderate         | Mid-Flood | Bottom         | 20.70     | 4:01:00 PM   | 8.61      | 8.23 | 31.53     | 26.06 | 3.19                        | 8.00                  |
| CF       | 20211102           | Cloudy  | Moderate         | Mid-Flood | Surface        | 1.00      | 2:58:00 PM   | 9.08      | 8.41 | 31.63     | 27.24 | 3.98                        | 3.00                  |
| CF       | 20211102           | Cloudy  | Moderate         | Mid-Flood | Surface        | 1.00      | 2:58:00 PM   | 8.97      | 8.42 | 31.60     | 27.23 | 3.94                        | 3.00                  |

| Location | Date<br>(YYYYMMDD) | Weather | Sea<br>Condition | Tidal     | Water<br>Level | Depth (m) | Time (hh:mm) | DO (mg/L) | рН   | Sal (ppt) | Temp (°C) | Turbidty<br>(NTU)<br>note 1 | SS (mg/L)<br>(Note 2) |
|----------|--------------------|---------|------------------|-----------|----------------|-----------|--------------|-----------|------|-----------|-----------|-----------------------------|-----------------------|
| CF       | 20211102           | Cloudy  | Moderate         | Mid-Flood | Middle         | 10.20     | 2:57:00 PM   | 9.05      | 8.47 | 31.64     | 27.28     | 3.33                        | 2.50                  |
| CF       | 20211102           | Cloudy  | Moderate         | Mid-Flood | Middle         | 10.20     | 2:57:00 PM   | 9.00      | 8.37 | 31.72     | 27.21     | 3.61                        | 3.00                  |
| CF       | 20211102           | Cloudy  | Moderate         | Mid-Flood | Bottom         | 19.40     | 2:56:00 PM   | 9.09      | 8.36 | 31.58     | 27.28     | 3.80                        | 2.50                  |
| CF       | 20211102           | Cloudy  | Moderate         | Mid-Flood | Bottom         | 19.40     | 2:56:00 PM   | 9.01      | 8.40 | 31.58     | 27.37     | 3.87                        | 4.00                  |
| CF       | 20211104           | Cloudy  | Moderate         | Mid-Flood | Surface        | 1.00      | 3:58:00 PM   | 8.42      | 8.22 | 32.41     | 28.27     | 4.33                        | 10.00                 |
| CF       | 20211104           | Cloudy  | Moderate         | Mid-Flood | Surface        | 1.00      | 3:58:00 PM   | 8.57      | 8.24 | 32.36     | 28.28     | 4.55                        | 10.00                 |
| CF       | 20211104           | Cloudy  | Moderate         | Mid-Flood | Middle         | 10.75     | 3:57:00 PM   | 8.43      | 8.25 | 32.36     | 28.17     | 4.66                        | 11.00                 |
| CF       | 20211104           | Cloudy  | Moderate         | Mid-Flood | Middle         | 10.75     | 3:57:00 PM   | 8.53      | 8.19 | 32.42     | 28.22     | 4.21                        | 11.00                 |
| CF       | 20211104           | Cloudy  | Moderate         | Mid-Flood | Bottom         | 20.50     | 3:56:00 PM   | 8.57      | 8.23 | 32.28     | 28.23     | 5.26                        | 9.00                  |
| CF       | 20211104           | Cloudy  | Moderate         | Mid-Flood | Bottom         | 20.50     | 3:56:00 PM   | 8.54      | 8.20 | 32.33     | 28.21     | 5.00                        | 9.00                  |
| CF       | 20211106           | Sunny   | Moderate         | Mid-Flood | Surface        | 1.00      | 8:02:00 AM   | 8.91      | 8.22 | 30.79     | 28.05     | 3.38                        | 10.00                 |
| CF       | 20211106           | Sunny   | Moderate         | Mid-Flood | Surface        | 1.00      | 8:02:00 AM   | 8.93      | 8.19 | 30.71     | 28.18     | 3.65                        | 9.00                  |
| CF       | 20211106           | Sunny   | Moderate         | Mid-Flood | Middle         | 10.05     | 8:01:00 AM   | 9.01      | 8.22 | 30.72     | 28.04     | 2.95                        | 12.00                 |
| CF       | 20211106           | Sunny   | Moderate         | Mid-Flood | Middle         | 10.05     | 8:01:00 AM   | 8.97      | 8.21 | 30.62     | 28.22     | 3.24                        | 12.00                 |
| CF       | 20211106           | Sunny   | Moderate         | Mid-Flood | Bottom         | 19.10     | 8:00:00 AM   | 8.94      | 8.25 | 30.84     | 28.14     | 2.73                        | 10.00                 |
| CF       | 20211106           | Sunny   | Moderate         | Mid-Flood | Bottom         | 19.10     | 8:00:00 AM   | 9.02      | 8.20 | 30.91     | 28.07     | 2.52                        | 11.00                 |
| CF       | 20211109           | Cloudy  | Moderate         | Mid-Flood | Surface        | 1.00      | 8:47:00 AM   | 8.18      | 8.26 | 31.89     | 27.47     | 5.94                        | 8.00                  |
| CF       | 20211109           | Cloudy  | Moderate         | Mid-Flood | Surface        | 1.00      | 8:47:00 AM   | 8.33      | 8.26 | 31.89     | 27.46     | 6.11                        | 8.00                  |
| CF       | 20211109           | Cloudy  | Moderate         | Mid-Flood | Middle         | 10.00     | 8:46:00 AM   | 8.29      | 8.31 | 31.89     | 27.34     | 5.45                        | 5.00                  |
| CF       | 20211109           | Cloudy  | Moderate         | Mid-Flood | Middle         | 10.00     | 8:46:00 AM   | 8.31      | 8.28 | 31.87     | 27.31     | 5.15                        | 8.00                  |
| CF       | 20211109           | Cloudy  | Moderate         | Mid-Flood | Bottom         | 19.00     | 8:45:00 AM   | 8.26      | 8.26 | 31.76     | 27.35     | 5.08                        | 8.00                  |
| CF       | 20211109           | Cloudy  | Moderate         | Mid-Flood | Bottom         | 19.00     | 8:45:00 AM   | 8.13      | 8.30 | 31.74     | 27.36     | 5.38                        | 11.00                 |
| CF       | 20211111           | Cloudy  | Moderate         | Mid-Flood | Surface        | 1.00      | 10:52:00 AM  | 8.39      | 8.15 | 32.01     | 27.52     | 3.75                        | 6.00                  |
| CF       | 20211111           | Cloudy  | Moderate         | Mid-Flood | Surface        | 1.00      | 10:52:00 AM  | 8.56      | 8.15 | 31.99     | 27.48     | 3.86                        | 6.00                  |
| CF       | 20211111           | Cloudy  | Moderate         | Mid-Flood | Middle         | 9.60      | 10:51:00 AM  | 8.56      | 8.17 | 31.97     | 27.55     | 4.07                        | 8.00                  |
| CF       | 20211111           | Cloudy  | Moderate         | Mid-Flood | Middle         | 9.60      | 10:51:00 AM  | 8.51      | 8.11 | 31.98     | 27.58     | 3.91                        | 7.00                  |
| CF       | 20211111           | Cloudy  | Moderate         | Mid-Flood | Bottom         | 18.20     | 10:50:00 AM  | 8.50      | 8.12 | 32.06     | 27.53     | 3.91                        | 5.00                  |

| Location | Date<br>(YYYYMMDD) | Weather | Sea<br>Condition | Tidal     | Water<br>Level | Depth (m) | Time (hh:mm) | DO (mg/L) | рН   | Sal (ppt) | Temp (°C) | Turbidty<br>(NTU)<br>note 1 | SS (mg/L)<br>(Note 2) |
|----------|--------------------|---------|------------------|-----------|----------------|-----------|--------------|-----------|------|-----------|-----------|-----------------------------|-----------------------|
| CF       | 20211111           | Cloudy  | Moderate         | Mid-Flood | Bottom         | 18.20     | 10:50:00 AM  | 8.45      | 8.10 | 31.92     | 27.65     | 3.84                        | 4.00                  |
| CF       | 20211113           | Sunny   | Moderate         | Mid-Flood | Surface        | 1.00      | 1:30:00 PM   | 8.66      | 8.18 | 31.02     | 26.61     | 3.18                        | 3.00                  |
| CF       | 20211113           | Sunny   | Moderate         | Mid-Flood | Surface        | 1.00      | 1:30:00 PM   | 8.51      | 8.14 | 31.14     | 26.78     | 3.54                        | 5.00                  |
| CF       | 20211113           | Sunny   | Moderate         | Mid-Flood | Middle         | 9.90      | 1:29:00 PM   | 8.55      | 8.14 | 31.14     | 26.72     | 3.36                        | 7.00                  |
| CF       | 20211113           | Sunny   | Moderate         | Mid-Flood | Middle         | 9.90      | 1:29:00 PM   | 8.63      | 8.15 | 31.23     | 26.73     | 3.42                        | 7.00                  |
| CF       | 20211113           | Sunny   | Moderate         | Mid-Flood | Bottom         | 18.80     | 1:28:00 PM   | 8.70      | 8.17 | 30.98     | 26.65     | 4.06                        | 7.00                  |
| CF       | 20211113           | Sunny   | Moderate         | Mid-Flood | Bottom         | 18.80     | 1:28:00 PM   | 8.50      | 8.25 | 31.07     | 26.59     | 3.74                        | 7.00                  |
| CF       | 20211116           | Sunny   | Moderate         | Mid-Flood | Surface        | 1.00      | 2:57:00 PM   | 8.30      | 8.18 | 30.24     | 27.10     | 4.03                        | 2.50                  |
| CF       | 20211116           | Sunny   | Moderate         | Mid-Flood | Surface        | 1.00      | 2:57:00 PM   | 8.24      | 8.11 | 30.30     | 27.14     | 4.12                        | 2.50                  |
| CF       | 20211116           | Sunny   | Moderate         | Mid-Flood | Middle         | 10.25     | 2:56:00 PM   | 8.34      | 8.21 | 30.25     | 27.08     | 3.91                        | 2.50                  |
| CF       | 20211116           | Sunny   | Moderate         | Mid-Flood | Middle         | 10.25     | 2:56:00 PM   | 8.21      | 8.18 | 30.36     | 27.14     | 3.65                        | 2.50                  |
| CF       | 20211116           | Sunny   | Moderate         | Mid-Flood | Bottom         | 19.50     | 2:55:00 PM   | 8.24      | 8.17 | 30.34     | 27.10     | 3.99                        | 2.50                  |
| CF       | 20211116           | Sunny   | Moderate         | Mid-Flood | Bottom         | 19.50     | 2:55:00 PM   | 8.36      | 8.18 | 30.29     | 27.02     | 3.66                        | 2.50                  |
| CF       | 20211118           | Cloudy  | Moderate         | Mid-Flood | Surface        | 1.00      | 6:18:00 PM   | 8.87      | 8.23 | 31.48     | 26.06     | 4.19                        | 2.50                  |
| CF       | 20211118           | Cloudy  | Moderate         | Mid-Flood | Surface        | 1.00      | 6:18:00 PM   | 9.09      | 8.21 | 31.67     | 26.05     | 4.29                        | 2.50                  |
| CF       | 20211118           | Cloudy  | Moderate         | Mid-Flood | Middle         | 10.35     | 6:17:00 PM   | 9.16      | 8.22 | 31.63     | 26.07     | 4.37                        | 2.50                  |
| CF       | 20211118           | Cloudy  | Moderate         | Mid-Flood | Middle         | 10.35     | 6:17:00 PM   | 9.13      | 8.21 | 31.63     | 26.05     | 4.24                        | 2.50                  |
| CF       | 20211118           | Cloudy  | Moderate         | Mid-Flood | Bottom         | 19.70     | 6:16:00 PM   | 9.15      | 8.18 | 31.55     | 26.09     | 4.60                        | 2.50                  |
| CF       | 20211118           | Cloudy  | Moderate         | Mid-Flood | Bottom         | 19.70     | 6:16:00 PM   | 8.84      | 8.22 | 31.56     | 26.00     | 4.00                        | 3.00                  |
| CF       | 20211120           | Sunny   | Moderate         | Mid-Flood | Surface        | 1.00      | 8:02:00 AM   | 9.07      | 8.42 | 30.40     | 26.50     | 3.17                        | 6.00                  |
| CF       | 20211120           | Sunny   | Moderate         | Mid-Flood | Surface        | 1.00      | 8:02:00 AM   | 8.83      | 8.38 | 30.47     | 26.55     | 3.44                        | 5.00                  |
| CF       | 20211120           | Sunny   | Moderate         | Mid-Flood | Middle         | 9.90      | 8:01:00 AM   | 9.09      | 8.37 | 30.26     | 26.41     | 3.03                        | 4.00                  |
| CF       | 20211120           | Sunny   | Moderate         | Mid-Flood | Middle         | 9.90      | 8:01:00 AM   | 8.97      | 8.43 | 30.48     | 26.51     | 3.37                        | 4.00                  |
| CF       | 20211120           | Sunny   | Moderate         | Mid-Flood | Bottom         | 18.80     | 8:00:00 AM   | 8.89      | 8.42 | 30.38     | 26.52     | 3.86                        | 4.00                  |
| CF       | 20211120           | Sunny   | Moderate         | Mid-Flood | Bottom         | 18.80     | 8:00:00 AM   | 8.96      | 8.44 | 30.20     | 26.49     | 3.74                        | 4.00                  |
| CF       | 20211123           | Cloudy  | Moderate         | Mid-Flood | Surface        | 1.00      | 8:17:00 AM   | 9.16      | 8.27 | 32.48     | 26.41     | 3.17                        | 14.00                 |
| CF       | 20211123           | Cloudy  | Moderate         | Mid-Flood | Surface        | 1.00      | 8:17:00 AM   | 9.31      | 8.29 | 32.35     | 26.40     | 3.42                        | 14.00                 |

| Location | Date<br>(YYYYMMDD) | Weather | Sea<br>Condition | Tidal     | Water<br>Level | Depth (m) | Time (hh:mm) | DO (mg/L) | рН   | Sal (ppt) |       | Turbidty<br>(NTU)<br>note 1 | SS (mg/L)<br>(Note 2) |
|----------|--------------------|---------|------------------|-----------|----------------|-----------|--------------|-----------|------|-----------|-------|-----------------------------|-----------------------|
| CF       | 20211123           | Cloudy  | Moderate         | Mid-Flood | Middle         | 9.75      | 8:16:00 AM   | 9.34      | 8.21 | 32.39     | 26.46 | 3.60                        | 2.50                  |
| CF       | 20211123           | Cloudy  | Moderate         | Mid-Flood | Middle         | 9.75      | 8:16:00 AM   | 9.21      | 8.24 | 32.29     | 26.34 | 3.77                        | 3.00                  |
| CF       | 20211123           | Cloudy  | Moderate         | Mid-Flood | Bottom         | 18.50     | 8:15:00 AM   | 9.21      | 8.28 | 32.31     | 26.36 | 3.77                        | 2.50                  |
| CF       | 20211123           | Cloudy  | Moderate         | Mid-Flood | Bottom         | 18.50     | 8:15:00 AM   | 9.34      | 8.29 | 32.41     | 26.44 | 3.80                        | 2.50                  |
| CF       | 20211125           | Sunny   | Moderate         | Mid-Flood | Surface        | 1.00      | 9:22:00 AM   | 8.60      | 8.19 | 30.84     | 26.42 | 3.32                        | 2.50                  |
| CF       | 20211125           | Sunny   | Moderate         | Mid-Flood | Surface        | 1.00      | 9:22:00 AM   | 8.69      | 8.18 | 31.17     | 26.58 | 3.77                        | 3.00                  |
| CF       | 20211125           | Sunny   | Moderate         | Mid-Flood | Middle         | 10.85     | 9:21:00 AM   | 8.53      | 8.16 | 30.84     | 26.34 | 3.28                        | 4.00                  |
| CF       | 20211125           | Sunny   | Moderate         | Mid-Flood | Middle         | 10.85     | 9:21:00 AM   | 8.59      | 8.17 | 31.08     | 26.37 | 3.04                        | 2.50                  |
| CF       | 20211125           | Sunny   | Moderate         | Mid-Flood | Bottom         | 20.70     | 9:20:00 AM   | 8.65      | 8.21 | 30.96     | 26.42 | 3.60                        | 2.50                  |
| CF       | 20211125           | Sunny   | Moderate         | Mid-Flood | Bottom         | 20.70     | 9:20:00 AM   | 8.72      | 8.22 | 31.17     | 26.33 | 3.21                        | 3.00                  |
| CF       | 20211127           | Sunny   | Moderate         | Mid-Flood | Surface        | 1.00      | 10:58:00 AM  | 8.19      | 8.17 | 31.20     | 26.92 | 3.66                        | 3.00                  |
| CF       | 20211127           | Sunny   | Moderate         | Mid-Flood | Surface        | 1.00      | 10:58:00 AM  | 8.28      | 8.17 | 31.22     | 26.81 | 3.34                        | 4.00                  |
| CF       | 20211127           | Sunny   | Moderate         | Mid-Flood | Middle         | 10.45     | 10:57:00 AM  | 8.44      | 8.20 | 31.02     | 26.82 | 3.30                        | 9.00                  |
| CF       | 20211127           | Sunny   | Moderate         | Mid-Flood | Middle         | 10.45     | 10:57:00 AM  | 8.22      | 8.20 | 31.16     | 26.93 | 3.69                        | 9.00                  |
| CF       | 20211127           | Sunny   | Moderate         | Mid-Flood | Bottom         | 19.90     | 10:56:00 AM  | 8.23      | 8.22 | 31.19     | 26.98 | 3.63                        | 2.50                  |
| CF       | 20211127           | Sunny   | Moderate         | Mid-Flood | Bottom         | 19.90     | 10:56:00 AM  | 8.25      | 8.26 | 31.03     | 26.88 | 3.59                        | 3.00                  |
| CF       | 20211130           | Sunny   | Moderate         | Mid-Flood | Surface        | 1.00      | 1:38:00 PM   | 8.45      | 8.33 | 31.55     | 26.26 | 3.39                        | 3.00                  |
| CF       | 20211130           | Sunny   | Moderate         | Mid-Flood | Surface        | 1.00      | 1:38:00 PM   | 8.54      | 8.27 | 31.44     | 26.16 | 3.58                        | 3.00                  |
| CF       | 20211130           | Sunny   | Moderate         | Mid-Flood | Middle         | 10.15     | 1:37:00 PM   | 8.45      | 8.27 | 31.45     | 26.14 | 4.03                        | 2.50                  |
| CF       | 20211130           | Sunny   | Moderate         | Mid-Flood | Middle         | 10.15     | 1:37:00 PM   | 8.47      | 8.31 | 31.39     | 26.19 | 3.76                        | 3.00                  |
| CF       | 20211130           | Sunny   | Moderate         | Mid-Flood | Bottom         | 19.30     | 1:36:00 PM   | 8.56      | 8.29 | 31.54     | 26.17 | 3.41                        | 4.00                  |
| CF       | 20211130           | Sunny   | Moderate         | Mid-Flood | Bottom         | 19.30     | 1:36:00 PM   | 8.48      | 8.29 | 31.50     | 26.24 | 3.56                        | 4.00                  |
| WSR01    | 20211102           | Cloudy  | Moderate         | Mid-Flood | Surface        | 1.00      | 3:21:00 PM   | 8.75      | 8.23 | 31.88     | 28.00 | 2.33                        | 3.00                  |
| WSR01    | 20211102           | Cloudy  | Moderate         | Mid-Flood | Surface        | 1.00      | 3:21:00 PM   | 8.76      | 8.21 | 31.89     | 27.94 | 2.64                        | 3.00                  |
| WSR01    | 20211102           | Cloudy  | Moderate         | Mid-Flood | Middle         | 4.45      | 3:20:00 PM   | 8.75      | 8.26 | 32.05     | 28.02 | 2.38                        | 2.50                  |
| WSR01    | 20211102           | Cloudy  | Moderate         | Mid-Flood | Middle         | 4.45      | 3:20:00 PM   | 8.76      | 8.28 | 31.97     | 28.04 | 1.99                        | 4.00                  |
| WSR01    | 20211102           | Cloudy  | Moderate         | Mid-Flood | Bottom         | 7.90      | 3:19:00 PM   | 8.74      | 8.23 | 31.94     | 27.99 | 2.07                        | 4.00                  |

| Location | Date<br>(YYYYMMDD) | Weather | Sea<br>Condition | Tidal     | Water<br>Level | Depth (m) | Time (hh:mm) | DO (mg/L) | рН   | Sal (ppt) | Temp (°C) | Turbidty<br>(NTU)<br>note 1 | SS (mg/L)<br>(Note 2) |
|----------|--------------------|---------|------------------|-----------|----------------|-----------|--------------|-----------|------|-----------|-----------|-----------------------------|-----------------------|
| WSR01    | 20211102           | Cloudy  | Moderate         | Mid-Flood | Bottom         | 7.90      | 3:19:00 PM   | 8.75      | 8.29 | 31.93     | 27.89     | 2.19                        | 3.00                  |
| WSR01    | 20211104           | Cloudy  | Moderate         | Mid-Flood | Surface        | 1.00      | 4:20:00 PM   | 8.40      | 8.37 | 32.95     | 28.32     | 3.08                        | 9.00                  |
| WSR01    | 20211104           | Cloudy  | Moderate         | Mid-Flood | Surface        | 1.00      | 4:20:00 PM   | 8.47      | 8.42 | 33.00     | 28.26     | 3.23                        | 10.00                 |
| WSR01    | 20211104           | Cloudy  | Moderate         | Mid-Flood | Middle         | 4.35      | 4:19:00 PM   | 8.48      | 8.39 | 32.90     | 28.25     | 2.83                        | 11.00                 |
| WSR01    | 20211104           | Cloudy  | Moderate         | Mid-Flood | Middle         | 4.35      | 4:19:00 PM   | 8.41      | 8.46 | 33.02     | 28.37     | 2.58                        | 11.00                 |
| WSR01    | 20211104           | Cloudy  | Moderate         | Mid-Flood | Bottom         | 7.70      | 4:18:00 PM   | 8.55      | 8.43 | 32.91     | 28.36     | 2.85                        | 13.00                 |
| WSR01    | 20211104           | Cloudy  | Moderate         | Mid-Flood | Bottom         | 7.70      | 4:18:00 PM   | 8.48      | 8.36 | 32.92     | 28.24     | 2.86                        | 11.00                 |
| WSR01    | 20211106           | Sunny   | Moderate         | Mid-Flood | Surface        | 1.00      | 8:25:00 AM   | 9.25      | 8.33 | 29.90     | 28.68     | 2.56                        | 10.00                 |
| WSR01    | 20211106           | Sunny   | Moderate         | Mid-Flood | Surface        | 1.00      | 8:25:00 AM   | 9.44      | 8.33 | 29.86     | 28.49     | 2.24                        | 11.00                 |
| WSR01    | 20211106           | Sunny   | Moderate         | Mid-Flood | Middle         | 4.50      | 8:24:00 AM   | 9.28      | 8.35 | 29.85     | 28.73     | 1.63                        | 8.00                  |
| WSR01    | 20211106           | Sunny   | Moderate         | Mid-Flood | Middle         | 4.50      | 8:24:00 AM   | 9.29      | 8.31 | 29.99     | 28.64     | 1.82                        | 10.00                 |
| WSR01    | 20211106           | Sunny   | Moderate         | Mid-Flood | Bottom         | 8.00      | 8:23:00 AM   | 9.44      | 8.32 | 29.85     | 28.70     | 1.99                        | 10.00                 |
| WSR01    | 20211106           | Sunny   | Moderate         | Mid-Flood | Bottom         | 8.00      | 8:23:00 AM   | 9.33      | 8.36 | 29.99     | 28.72     | 1.77                        | 11.00                 |
| WSR01    | 20211109           | Cloudy  | Moderate         | Mid-Flood | Surface        | 1.00      | 9:11:00 AM   | 9.16      | 8.17 | 31.30     | 27.64     | 2.45                        | 8.00                  |
| WSR01    | 20211109           | Cloudy  | Moderate         | Mid-Flood | Surface        | 1.00      | 9:11:00 AM   | 9.03      | 8.19 | 31.22     | 27.57     | 2.51                        | 8.00                  |
| WSR01    | 20211109           | Cloudy  | Moderate         | Mid-Flood | Middle         | 4.70      | 9:10:00 AM   | 9.04      | 8.13 | 31.28     | 27.66     | 2.35                        | 9.00                  |
| WSR01    | 20211109           | Cloudy  | Moderate         | Mid-Flood | Middle         | 4.70      | 9:10:00 AM   | 9.05      | 8.18 | 31.19     | 27.59     | 2.45                        | 9.00                  |
| WSR01    | 20211109           | Cloudy  | Moderate         | Mid-Flood | Bottom         | 8.40      | 9:09:00 AM   | 9.17      | 8.21 | 31.26     | 27.56     | 2.90                        | 8.00                  |
| WSR01    | 20211109           | Cloudy  | Moderate         | Mid-Flood | Bottom         | 8.40      | 9:09:00 AM   | 9.25      | 8.17 | 31.31     | 27.53     | 2.47                        | 9.00                  |
| WSR01    | 20211111           | Cloudy  | Moderate         | Mid-Flood | Surface        | 1.00      | 11:15:00 AM  | 8.27      | 8.23 | 31.41     | 27.41     | 3.27                        | 8.00                  |
| WSR01    | 20211111           | Cloudy  | Moderate         | Mid-Flood | Surface        | 1.00      | 11:15:00 AM  | 8.23      | 8.25 | 31.36     | 27.27     | 3.44                        | 7.00                  |
| WSR01    | 20211111           | Cloudy  | Moderate         | Mid-Flood | Middle         | 4.65      | 11:14:00 AM  | 8.00      | 8.21 | 31.50     | 27.28     | 2.78                        | 9.00                  |
| WSR01    | 20211111           | Cloudy  | Moderate         | Mid-Flood | Middle         | 4.65      | 11:14:00 AM  | 7.99      | 8.25 | 31.43     | 27.34     | 2.83                        | 7.00                  |
| WSR01    | 20211111           | Cloudy  | Moderate         | Mid-Flood | Bottom         | 8.30      | 11:13:00 AM  | 8.18      | 8.22 | 31.43     | 27.34     | 3.02                        | 5.00                  |
| WSR01    | 20211111           | Cloudy  | Moderate         | Mid-Flood | Bottom         | 8.30      | 11:13:00 AM  | 8.12      | 8.24 | 31.34     | 27.33     | 2.87                        | 7.00                  |
| WSR01    | 20211113           | Sunny   | Moderate         | Mid-Flood | Surface        | 1.00      | 1:52:00 PM   | 8.60      | 8.43 | 30.89     | 26.66     | 2.58                        | 4.00                  |
| WSR01    | 20211113           | Sunny   | Moderate         | Mid-Flood | Surface        | 1.00      | 1:52:00 PM   | 8.46      | 8.36 | 30.91     | 26.73     | 2.77                        | 7.00                  |

| Location | Date<br>(YYYYMMDD) | Weather | Sea<br>Condition | Tidal     | Water<br>Level | Depth (m) | Time (hh:mm) | DO (mg/L) | рН   | Sal (ppt) | Temp (°C) | Turbidty<br>(NTU)<br>note 1 | SS (mg/L)<br>(Note 2) |
|----------|--------------------|---------|------------------|-----------|----------------|-----------|--------------|-----------|------|-----------|-----------|-----------------------------|-----------------------|
| WSR01    | 20211113           | Sunny   | Moderate         | Mid-Flood | Middle         | 4.55      | 1:51:00 PM   | 8.65      | 8.42 | 30.87     | 26.79     | 2.94                        | 7.00                  |
| WSR01    | 20211113           | Sunny   | Moderate         | Mid-Flood | Middle         | 4.55      | 1:51:00 PM   | 8.48      | 8.44 | 30.83     | 26.90     | 2.54                        | 9.00                  |
| WSR01    | 20211113           | Sunny   | Moderate         | Mid-Flood | Bottom         | 8.10      | 1:50:00 PM   | 8.61      | 8.31 | 30.78     | 26.86     | 2.96                        | 7.00                  |
| WSR01    | 20211113           | Sunny   | Moderate         | Mid-Flood | Bottom         | 8.10      | 1:50:00 PM   | 8.43      | 8.41 | 30.84     | 26.79     | 2.48                        | 5.00                  |
| WSR01    | 20211116           | Sunny   | Moderate         | Mid-Flood | Surface        | 1.00      | 3:21:00 PM   | 8.57      | 8.41 | 30.77     | 27.05     | 2.88                        | 2.50                  |
| WSR01    | 20211116           | Sunny   | Moderate         | Mid-Flood | Surface        | 1.00      | 3:21:00 PM   | 8.52      | 8.42 | 30.70     | 27.03     | 3.15                        | 4.00                  |
| WSR01    | 20211116           | Sunny   | Moderate         | Mid-Flood | Middle         | 4.45      | 3:20:00 PM   | 8.61      | 8.41 | 30.73     | 27.04     | 2.33                        | 3.00                  |
| WSR01    | 20211116           | Sunny   | Moderate         | Mid-Flood | Middle         | 4.45      | 3:20:00 PM   | 8.49      | 8.39 | 30.77     | 27.05     | 2.34                        | 4.00                  |
| WSR01    | 20211116           | Sunny   | Moderate         | Mid-Flood | Bottom         | 7.90      | 3:19:00 PM   | 8.57      | 8.45 | 30.75     | 26.93     | 2.60                        | 2.50                  |
| WSR01    | 20211116           | Sunny   | Moderate         | Mid-Flood | Bottom         | 7.90      | 3:19:00 PM   | 8.63      | 8.47 | 30.73     | 27.00     | 2.81                        | 2.50                  |
| WSR01    | 20211118           | Cloudy  | Moderate         | Mid-Flood | Surface        | 1.00      | 4:10:00 PM   | 9.14      | 8.32 | 31.51     | 26.67     | 2.26                        | 2.50                  |
| WSR01    | 20211118           | Cloudy  | Moderate         | Mid-Flood | Surface        | 1.00      | 4:10:00 PM   | 9.18      | 8.28 | 31.61     | 26.69     | 2.49                        | 2.50                  |
| WSR01    | 20211118           | Cloudy  | Moderate         | Mid-Flood | Middle         | 4.15      | 4:09:00 PM   | 9.03      | 8.27 | 31.50     | 26.68     | 2.11                        | 4.00                  |
| WSR01    | 20211118           | Cloudy  | Moderate         | Mid-Flood | Middle         | 4.15      | 4:09:00 PM   | 9.03      | 8.28 | 31.56     | 26.73     | 1.91                        | 2.50                  |
| WSR01    | 20211118           | Cloudy  | Moderate         | Mid-Flood | Bottom         | 7.30      | 4:08:00 PM   | 9.13      | 8.26 | 31.49     | 26.62     | 1.69                        | 4.00                  |
| WSR01    | 20211118           | Cloudy  | Moderate         | Mid-Flood | Bottom         | 7.30      | 4:08:00 PM   | 9.02      | 8.24 | 31.59     | 26.66     | 1.67                        | 2.50                  |
| WSR01    | 20211120           | Sunny   | Moderate         | Mid-Flood | Surface        | 1.00      | 8:22:00 AM   | 9.24      | 8.44 | 30.97     | 25.88     | 2.93                        | 4.00                  |
| WSR01    | 20211120           | Sunny   | Moderate         | Mid-Flood | Surface        | 1.00      | 8:22:00 AM   | 9.12      | 8.42 | 31.12     | 25.89     | 3.21                        | 3.00                  |
| WSR01    | 20211120           | Sunny   | Moderate         | Mid-Flood | Middle         | 4.75      | 8:21:00 AM   | 9.24      | 8.47 | 31.18     | 25.91     | 2.53                        | 3.00                  |
| WSR01    | 20211120           | Sunny   | Moderate         | Mid-Flood | Middle         | 4.75      | 8:21:00 AM   | 9.20      | 8.44 | 31.21     | 25.96     | 2.79                        | 3.00                  |
| WSR01    | 20211120           | Sunny   | Moderate         | Mid-Flood | Bottom         | 8.50      | 8:20:00 AM   | 9.08      | 8.47 | 31.19     | 25.90     | 2.41                        | 3.00                  |
| WSR01    | 20211120           | Sunny   | Moderate         | Mid-Flood | Bottom         | 8.50      | 8:20:00 AM   | 9.10      | 8.47 | 31.13     | 25.82     | 2.03                        | 3.00                  |
| WSR01    | 20211123           | Cloudy  | Moderate         | Mid-Flood | Surface        | 1.00      | 8:38:00 AM   | 9.37      | 8.29 | 32.05     | 25.86     | 2.58                        | 3.00                  |
| WSR01    | 20211123           | Cloudy  | Moderate         | Mid-Flood | Surface        | 1.00      | 8:38:00 AM   | 9.38      | 8.32 | 32.08     | 25.98     | 2.69                        | 4.00                  |
| WSR01    | 20211123           | Cloudy  | Moderate         | Mid-Flood | Middle         | 4.35      | 8:37:00 AM   | 9.42      | 8.32 | 32.31     | 25.86     | 2.74                        | 2.50                  |
| WSR01    | 20211123           | Cloudy  | Moderate         | Mid-Flood | Middle         | 4.35      | 8:37:00 AM   | 9.19      | 8.28 | 32.19     | 25.88     | 2.74                        | 2.50                  |
| WSR01    | 20211123           | Cloudy  | Moderate         | Mid-Flood | Bottom         | 7.70      | 8:36:00 AM   | 9.38      | 8.32 | 32.11     | 25.90     | 2.74                        | 3.00                  |

| Location | Date<br>(YYYYMMDD) | Weather | Sea<br>Condition | Tidal     | Water<br>Level | Depth (m) | Time (hh:mm) | DO (mg/L) | рН   | Sal (ppt) | Temp (°C) | Turbidty<br>(NTU)<br>note 1 | SS (mg/L)<br>(Note 2) |
|----------|--------------------|---------|------------------|-----------|----------------|-----------|--------------|-----------|------|-----------|-----------|-----------------------------|-----------------------|
| WSR01    | 20211123           | Cloudy  | Moderate         | Mid-Flood | Bottom         | 7.70      | 8:36:00 AM   | 9.17      | 8.30 | 32.19     | 25.93     | 2.57                        | 6.00                  |
| WSR01    | 20211125           | Sunny   | Moderate         | Mid-Flood | Surface        | 1.00      | 9:43:00 AM   | 9.03      | 8.38 | 31.92     | 26.41     | 2.33                        | 2.50                  |
| WSR01    | 20211125           | Sunny   | Moderate         | Mid-Flood | Surface        | 1.00      | 9:43:00 AM   | 9.11      | 8.37 | 31.89     | 26.57     | 2.33                        | 3.00                  |
| WSR01    | 20211125           | Sunny   | Moderate         | Mid-Flood | Middle         | 4.30      | 9:42:00 AM   | 9.23      | 8.36 | 31.81     | 26.53     | 2.72                        | 2.50                  |
| WSR01    | 20211125           | Sunny   | Moderate         | Mid-Flood | Middle         | 4.30      | 9:42:00 AM   | 9.18      | 8.34 | 31.85     | 26.47     | 2.51                        | 2.50                  |
| WSR01    | 20211125           | Sunny   | Moderate         | Mid-Flood | Bottom         | 7.60      | 9:41:00 AM   | 8.96      | 8.38 | 32.05     | 26.41     | 1.95                        | 3.00                  |
| WSR01    | 20211125           | Sunny   | Moderate         | Mid-Flood | Bottom         | 7.60      | 9:41:00 AM   | 8.97      | 8.36 | 31.94     | 26.54     | 2.12                        | 2.50                  |
| WSR01    | 20211127           | Sunny   | Moderate         | Mid-Flood | Surface        | 1.00      | 11:20:00 AM  | 8.03      | 8.40 | 30.67     | 26.87     | 3.39                        | 7.00                  |
| WSR01    | 20211127           | Sunny   | Moderate         | Mid-Flood | Surface        | 1.00      | 11:20:00 AM  | 7.97      | 8.37 | 30.63     | 26.80     | 3.34                        | 7.00                  |
| WSR01    | 20211127           | Sunny   | Moderate         | Mid-Flood | Middle         | 4.70      | 11:19:00 AM  | 8.06      | 8.40 | 30.69     | 26.63     | 2.88                        | 2.50                  |
| WSR01    | 20211127           | Sunny   | Moderate         | Mid-Flood | Middle         | 4.70      | 11:19:00 AM  | 8.19      | 8.38 | 30.79     | 26.84     | 2.68                        | 2.50                  |
| WSR01    | 20211127           | Sunny   | Moderate         | Mid-Flood | Bottom         | 8.40      | 11:18:00 AM  | 8.24      | 8.39 | 30.60     | 26.83     | 3.43                        | 7.00                  |
| WSR01    | 20211127           | Sunny   | Moderate         | Mid-Flood | Bottom         | 8.40      | 11:18:00 AM  | 7.93      | 8.37 | 30.73     | 26.80     | 3.09                        | 7.00                  |
| WSR01    | 20211130           | Sunny   | Moderate         | Mid-Flood | Surface        | 1.00      | 2:00:00 PM   | 8.71      | 8.20 | 31.18     | 26.14     | 3.19                        | 7.00                  |
| WSR01    | 20211130           | Sunny   | Moderate         | Mid-Flood | Surface        | 1.00      | 2:00:00 PM   | 8.70      | 8.19 | 31.10     | 26.15     | 2.82                        | 7.00                  |
| WSR01    | 20211130           | Sunny   | Moderate         | Mid-Flood | Middle         | 4.50      | 1:59:00 PM   | 8.64      | 8.14 | 31.17     | 26.27     | 2.85                        | 4.00                  |
| WSR01    | 20211130           | Sunny   | Moderate         | Mid-Flood | Middle         | 4.50      | 1:59:00 PM   | 8.69      | 8.19 | 31.04     | 26.16     | 2.75                        | 6.00                  |
| WSR01    | 20211130           | Sunny   | Moderate         | Mid-Flood | Bottom         | 8.00      | 1:58:00 PM   | 8.60      | 8.13 | 31.11     | 26.16     | 2.49                        | 6.00                  |
| WSR01    | 20211130           | Sunny   | Moderate         | Mid-Flood | Bottom         | 8.00      | 1:58:00 PM   | 8.70      | 8.13 | 31.16     | 26.17     | 2.92                        | 6.00                  |
| WSR02    | 20211102           | Cloudy  | Moderate         | Mid-Flood | Surface        | 1.00      | 3:38:00 PM   | 8.95      | 8.20 | 31.51     | 27.40     | 3.03                        | 3.00                  |
| WSR02    | 20211102           | Cloudy  | Moderate         | Mid-Flood | Surface        | 1.00      | 3:38:00 PM   | 8.96      | 8.21 | 31.54     | 27.41     | 2.86                        | 3.00                  |
| WSR02    | 20211102           | Cloudy  | Moderate         | Mid-Flood | Middle         | 4.70      | 3:37:00 PM   | 8.93      | 8.17 | 31.57     | 27.24     | 2.86                        | 3.00                  |
| WSR02    | 20211102           | Cloudy  | Moderate         | Mid-Flood | Middle         | 4.70      | 3:37:00 PM   | 8.87      | 8.15 | 31.62     | 27.34     | 2.45                        | 3.00                  |
| WSR02    | 20211102           | Cloudy  | Moderate         | Mid-Flood | Bottom         | 8.40      | 3:36:00 PM   | 8.87      | 8.20 | 31.52     | 27.37     | 2.15                        | 3.00                  |
| WSR02    | 20211102           | Cloudy  | Moderate         | Mid-Flood | Bottom         | 8.40      | 3:36:00 PM   | 8.93      | 8.18 | 31.56     | 27.23     | 2.14                        | 3.00                  |
| WSR02    | 20211104           | Cloudy  | Moderate         | Mid-Flood | Surface        | 1.00      | 4:37:00 PM   | 8.47      | 8.19 | 33.01     | 28.12     | 2.76                        | 8.00                  |
| WSR02    | 20211104           | Cloudy  | Moderate         | Mid-Flood | Surface        | 1.00      | 4:37:00 PM   | 8.62      | 8.24 | 33.01     | 28.22     | 2.54                        | 8.00                  |

| Location | Date<br>(YYYYMMDD) | Weather | Sea<br>Condition | Tidal     | Water<br>Level | Depth (m) | Time (hh:mm) | DO (mg/L) | рН   | Sal (ppt) | Temp (°C) | Turbidty<br>(NTU)<br>note 1 | SS (mg/L)<br>(Note 2) |
|----------|--------------------|---------|------------------|-----------|----------------|-----------|--------------|-----------|------|-----------|-----------|-----------------------------|-----------------------|
| WSR02    | 20211104           | Cloudy  | Moderate         | Mid-Flood | Middle         | 4.85      | 4:36:00 PM   | 8.57      | 8.23 | 32.99     | 28.24     | 2.47                        | 2.50                  |
| WSR02    | 20211104           | Cloudy  | Moderate         | Mid-Flood | Middle         | 4.85      | 4:36:00 PM   | 8.62      | 8.21 | 33.03     | 28.16     | 2.28                        | 2.50                  |
| WSR02    | 20211104           | Cloudy  | Moderate         | Mid-Flood | Bottom         | 8.70      | 4:35:00 PM   | 8.52      | 8.19 | 33.02     | 28.12     | 2.11                        | 4.00                  |
| WSR02    | 20211104           | Cloudy  | Moderate         | Mid-Flood | Bottom         | 8.70      | 4:35:00 PM   | 8.60      | 8.22 | 32.97     | 28.15     | 2.12                        | 3.00                  |
| WSR02    | 20211106           | Sunny   | Moderate         | Mid-Flood | Surface        | 1.00      | 8:42:00 AM   | 9.20      | 8.11 | 30.27     | 28.26     | 2.22                        | 13.00                 |
| WSR02    | 20211106           | Sunny   | Moderate         | Mid-Flood | Surface        | 1.00      | 8:42:00 AM   | 9.14      | 8.16 | 30.46     | 28.11     | 2.48                        | 10.00                 |
| WSR02    | 20211106           | Sunny   | Moderate         | Mid-Flood | Middle         | 4.85      | 8:41:00 AM   | 9.12      | 8.15 | 30.25     | 28.06     | 2.72                        | 8.00                  |
| WSR02    | 20211106           | Sunny   | Moderate         | Mid-Flood | Middle         | 4.85      | 8:41:00 AM   | 9.25      | 8.16 | 30.21     | 28.08     | 2.36                        | 6.00                  |
| WSR02    | 20211106           | Sunny   | Moderate         | Mid-Flood | Bottom         | 8.70      | 8:40:00 AM   | 9.23      | 8.11 | 30.26     | 28.06     | 2.17                        | 10.00                 |
| WSR02    | 20211106           | Sunny   | Moderate         | Mid-Flood | Bottom         | 8.70      | 8:40:00 AM   | 9.13      | 8.10 | 30.20     | 28.06     | 1.95                        | 10.00                 |
| WSR02    | 20211109           | Cloudy  | Moderate         | Mid-Flood | Surface        | 1.00      | 9:28:00 AM   | 8.89      | 8.36 | 31.57     | 27.47     | 2.28                        | 10.00                 |
| WSR02    | 20211109           | Cloudy  | Moderate         | Mid-Flood | Surface        | 1.00      | 9:28:00 AM   | 8.95      | 8.35 | 31.59     | 27.33     | 2.29                        | 10.00                 |
| WSR02    | 20211109           | Cloudy  | Moderate         | Mid-Flood | Middle         | 4.75      | 9:27:00 AM   | 8.86      | 8.28 | 31.50     | 27.45     | 2.81                        | 8.00                  |
| WSR02    | 20211109           | Cloudy  | Moderate         | Mid-Flood | Middle         | 4.75      | 9:27:00 AM   | 8.90      | 8.35 | 31.64     | 27.40     | 2.42                        | 8.00                  |
| WSR02    | 20211109           | Cloudy  | Moderate         | Mid-Flood | Bottom         | 8.50      | 9:26:00 AM   | 8.89      | 8.31 | 31.59     | 27.42     | 2.07                        | 9.00                  |
| WSR02    | 20211109           | Cloudy  | Moderate         | Mid-Flood | Bottom         | 8.50      | 9:26:00 AM   | 8.81      | 8.34 | 31.60     | 27.45     | 1.99                        | 8.00                  |
| WSR02    | 20211111           | Cloudy  | Moderate         | Mid-Flood | Surface        | 1.00      | 11:35:00 AM  | 7.99      | 8.22 | 31.76     | 27.39     | 2.98                        | 3.00                  |
| WSR02    | 20211111           | Cloudy  | Moderate         | Mid-Flood | Surface        | 1.00      | 11:35:00 AM  | 8.00      | 8.28 | 31.82     | 27.39     | 3.29                        | 6.00                  |
| WSR02    | 20211111           | Cloudy  | Moderate         | Mid-Flood | Middle         | 4.95      | 11:34:00 AM  | 8.13      | 8.25 | 31.68     | 27.45     | 2.81                        | . 2.50                |
| WSR02    | 20211111           | Cloudy  | Moderate         | Mid-Flood | Middle         | 4.95      | 11:34:00 AM  | 8.11      | 8.20 | 31.65     | 27.47     | 3.11                        | 3.00                  |
| WSR02    | 20211111           | Cloudy  | Moderate         | Mid-Flood | Bottom         | 8.90      | 11:33:00 AM  | 8.10      | 8.26 | 31.80     | 27.47     | 2.79                        | 2.50                  |
| WSR02    | 20211111           | Cloudy  | Moderate         | Mid-Flood | Bottom         | 8.90      | 11:33:00 AM  | 7.84      | 8.21 | 31.66     | 27.42     | 2.39                        | 2.50                  |
| WSR02    | 20211113           | Sunny   | Moderate         | Mid-Flood | Surface        | 1.00      | 2:09:00 PM   | 8.28      | 8.12 | 31.20     | 26.85     | 2.77                        | 8.00                  |
| WSR02    | 20211113           | Sunny   | Moderate         | Mid-Flood | Surface        | 1.00      | 2:09:00 PM   | 8.36      | 8.19 | 31.35     | 26.88     | 2.86                        | 7.00                  |
| WSR02    | 20211113           | Sunny   | Moderate         | Mid-Flood | Middle         | 4.95      | 2:08:00 PM   | 8.10      | 8.23 | 31.15     | 26.88     | 2.40                        | 2.50                  |
| WSR02    | 20211113           | Sunny   | Moderate         | Mid-Flood | Middle         | 4.95      | 2:08:00 PM   | 8.19      | 8.19 | 31.29     | 27.01     | 2.26                        | 3.00                  |
| WSR02    | 20211113           | Sunny   | Moderate         | Mid-Flood | Bottom         | 8.90      | 2:07:00 PM   | 8.29      | 8.23 | 31.23     | 26.87     | 1.99                        | 12.00                 |

| Location | Date<br>(YYYYMMDD) | Weather | Sea<br>Condition | Tidal     | Water<br>Level | Depth (m) | Time (hh:mm) | DO (mg/L) | рН   | Sal (ppt) | Temp (°C) | Turbidty<br>(NTU)<br>note 1 | SS (mg/L)<br>(Note 2) |
|----------|--------------------|---------|------------------|-----------|----------------|-----------|--------------|-----------|------|-----------|-----------|-----------------------------|-----------------------|
| WSR02    | 20211113           | Sunny   | Moderate         | Mid-Flood | Bottom         | 8.90      | 2:07:00 PM   | 8.13      | 8.11 | 31.27     | 26.96     | 2.38                        | 11.00                 |
| WSR02    | 20211116           | Sunny   | Moderate         | Mid-Flood | Surface        | 1.00      | 3:38:00 PM   | 8.17      | 8.41 | 30.28     | 27.24     | 2.38                        | 2.50                  |
| WSR02    | 20211116           | Sunny   | Moderate         | Mid-Flood | Surface        | 1.00      | 3:38:00 PM   | 8.31      | 8.39 | 30.18     | 27.31     | 2.83                        | 2.50                  |
| WSR02    | 20211116           | Sunny   | Moderate         | Mid-Flood | Middle         | 4.70      | 3:37:00 PM   | 8.26      | 8.40 | 30.23     | 27.28     | 2.69                        | 2.50                  |
| WSR02    | 20211116           | Sunny   | Moderate         | Mid-Flood | Middle         | 4.70      | 3:37:00 PM   | 8.29      | 8.33 | 30.34     | 27.31     | 2.40                        | 2.50                  |
| WSR02    | 20211116           | Sunny   | Moderate         | Mid-Flood | Bottom         | 8.40      | 3:36:00 PM   | 8.21      | 8.39 | 30.22     | 27.33     | 2.16                        | 2.50                  |
| WSR02    | 20211116           | Sunny   | Moderate         | Mid-Flood | Bottom         | 8.40      | 3:36:00 PM   | 8.30      | 8.41 | 30.28     | 27.24     | 1.89                        | 2.50                  |
| WSR02    | 20211118           | Cloudy  | Moderate         | Mid-Flood | Surface        | 1.00      | 4:28:00 PM   | 8.36      | 8.14 | 31.93     | 26.44     | 3.05                        | 2.50                  |
| WSR02    | 20211118           | Cloudy  | Moderate         | Mid-Flood | Surface        | 1.00      | 4:28:00 PM   | 8.30      | 8.13 | 31.80     | 26.51     | 2.85                        | 3.00                  |
| WSR02    | 20211118           | Cloudy  | Moderate         | Mid-Flood | Middle         | 4.70      | 4:27:00 PM   | 8.44      | 8.14 | 31.73     | 26.43     | 2.90                        | 11.00                 |
| WSR02    | 20211118           | Cloudy  | Moderate         | Mid-Flood | Middle         | 4.70      | 4:27:00 PM   | 8.36      | 8.16 | 31.72     | 26.52     | 2.79                        | 12.00                 |
| WSR02    | 20211118           | Cloudy  | Moderate         | Mid-Flood | Bottom         | 8.40      | 4:26:00 PM   | 8.20      | 8.12 | 31.85     | 26.53     | 2.65                        | 10.00                 |
| WSR02    | 20211118           | Cloudy  | Moderate         | Mid-Flood | Bottom         | 8.40      | 4:26:00 PM   | 8.33      | 8.11 | 31.86     | 26.47     | 2.58                        | 10.00                 |
| WSR02    | 20211120           | Sunny   | Moderate         | Mid-Flood | Surface        | 1.00      | 8:38:00 AM   | 8.59      | 8.14 | 30.42     | 26.05     | 3.46                        | 3.00                  |
| WSR02    | 20211120           | Sunny   | Moderate         | Mid-Flood | Surface        | 1.00      | 8:38:00 AM   | 8.53      | 8.24 | 30.31     | 26.14     | 3.38                        | 3.00                  |
| WSR02    | 20211120           | Sunny   | Moderate         | Mid-Flood | Middle         | 4.85      | 8:37:00 AM   | 8.50      | 8.19 | 30.23     | 26.10     | 2.86                        | 3.00                  |
| WSR02    | 20211120           | Sunny   | Moderate         | Mid-Flood | Middle         | 4.85      | 8:37:00 AM   | 8.59      | 8.20 | 30.45     | 26.04     | 2.59                        | 2.00                  |
| WSR02    | 20211120           | Sunny   | Moderate         | Mid-Flood | Bottom         | 8.70      | 8:36:00 AM   | 8.56      | 8.22 | 30.27     | 26.08     | 2.92                        | 2.00                  |
| WSR02    | 20211120           | Sunny   | Moderate         | Mid-Flood | Bottom         | 8.70      | 8:36:00 AM   | 8.57      | 8.24 | 30.37     | 26.05     | 2.90                        | 2.00                  |
| WSR02    | 20211123           | Cloudy  | Moderate         | Mid-Flood | Surface        | 1.00      | 8:53:00 AM   | 9.36      | 8.18 | 31.44     | 26.02     | 2.56                        | 9.00                  |
| WSR02    | 20211123           | Cloudy  | Moderate         | Mid-Flood | Surface        | 1.00      | 8:53:00 AM   | 9.45      | 8.18 | 31.66     | 26.05     | 2.44                        | 9.00                  |
| WSR02    | 20211123           | Cloudy  | Moderate         | Mid-Flood | Middle         | 4.50      | 8:52:00 AM   | 9.46      | 8.15 | 31.39     | 26.02     | 2.44                        | 2.50                  |
| WSR02    | 20211123           | Cloudy  | Moderate         | Mid-Flood | Middle         | 4.50      | 8:52:00 AM   | 9.51      | 8.18 | 31.65     | 26.04     | 2.46                        | 2.50                  |
| WSR02    | 20211123           | Cloudy  | Moderate         | Mid-Flood | Bottom         | 8.00      | 8:51:00 AM   | 9.39      | 8.16 | 31.47     | 26.04     | 2.50                        | 4.00                  |
| WSR02    | 20211123           | Cloudy  | Moderate         | Mid-Flood | Bottom         | 8.00      | 8:51:00 AM   | 9.68      | 8.22 | 31.61     | 25.96     | 2.66                        | 2.50                  |
| WSR02    | 20211125           | Sunny   | Moderate         | Mid-Flood | Surface        | 1.00      | 10:02:00 AM  | 8.49      | 8.24 | 30.91     | 26.52     | 2.55                        | 2.50                  |
| WSR02    | 20211125           | Sunny   | Moderate         | Mid-Flood | Surface        | 1.00      | 10:02:00 AM  | 8.51      | 8.24 | 31.01     | 26.42     | 2.17                        | 2.50                  |

| Location | Date<br>(YYYYMMDD) | Weather | Sea<br>Condition | Tidal     | Water<br>Level | Depth (m) | Time (hh:mm) | DO (mg/L) | рН   | Sal (ppt) |       | Turbidty<br>(NTU)<br>note 1 | SS (mg/L)<br>(Note 2) |
|----------|--------------------|---------|------------------|-----------|----------------|-----------|--------------|-----------|------|-----------|-------|-----------------------------|-----------------------|
| WSR02    | 20211125           | Sunny   | Moderate         | Mid-Flood | Middle         | 4.65      | 10:01:00 AM  | 8.62      | 8.19 | 30.88     | 26.59 | 2.32                        | 2.50                  |
| WSR02    | 20211125           | Sunny   | Moderate         | Mid-Flood | Middle         | 4.65      | 10:01:00 AM  | 8.60      | 8.24 | 31.20     | 26.59 | 1.97                        | 3.00                  |
| WSR02    | 20211125           | Sunny   | Moderate         | Mid-Flood | Bottom         | 8.30      | 10:00:00 AM  | 8.56      | 8.19 | 30.88     | 26.47 | 1.99                        | 2.50                  |
| WSR02    | 20211125           | Sunny   | Moderate         | Mid-Flood | Bottom         | 8.30      | 10:00:00 AM  | 8.44      | 8.20 | 30.87     | 26.45 | 2.22                        | 3.00                  |
| WSR02    | 20211127           | Sunny   | Moderate         | Mid-Flood | Surface        | 1.00      | 11:37:00 AM  | 8.54      | 8.19 | 30.64     | 26.97 | 2.90                        | 3.00                  |
| WSR02    | 20211127           | Sunny   | Moderate         | Mid-Flood | Surface        | 1.00      | 11:37:00 AM  | 8.58      | 8.21 | 30.77     | 26.84 | 3.44                        | 2.50                  |
| WSR02    | 20211127           | Sunny   | Moderate         | Mid-Flood | Middle         | 4.80      | 11:36:00 AM  | 8.49      | 8.24 | 30.66     | 27.04 | 3.15                        | 2.50                  |
| WSR02    | 20211127           | Sunny   | Moderate         | Mid-Flood | Middle         | 4.80      | 11:36:00 AM  | 8.21      | 8.20 | 30.62     | 26.88 | 2.87                        | 2.50                  |
| WSR02    | 20211127           | Sunny   | Moderate         | Mid-Flood | Bottom         | 8.60      | 11:35:00 AM  | 8.54      | 8.27 | 30.71     | 26.89 | 3.01                        | 2.50                  |
| WSR02    | 20211127           | Sunny   | Moderate         | Mid-Flood | Bottom         | 8.60      | 11:35:00 AM  | 8.30      | 8.20 | 30.51     | 26.93 | 2.76                        | 2.50                  |
| WSR02    | 20211130           | Sunny   | Moderate         | Mid-Flood | Surface        | 1.00      | 2:17:00 PM   | 9.15      | 8.36 | 30.74     | 26.11 | 2.22                        | 4.00                  |
| WSR02    | 20211130           | Sunny   | Moderate         | Mid-Flood | Surface        | 1.00      | 2:17:00 PM   | 9.17      | 8.37 | 30.77     | 26.24 | 2.24                        | 3.00                  |
| WSR02    | 20211130           | Sunny   | Moderate         | Mid-Flood | Middle         | 4.75      | 2:16:00 PM   | 9.25      | 8.32 | 30.73     | 26.20 | 2.35                        | 5.00                  |
| WSR02    | 20211130           | Sunny   | Moderate         | Mid-Flood | Middle         | 4.75      | 2:16:00 PM   | 9.24      | 8.35 | 30.82     | 26.22 | 2.02                        | 4.00                  |
| WSR02    | 20211130           | Sunny   | Moderate         | Mid-Flood | Bottom         | 8.50      | 2:15:00 PM   | 9.20      | 8.35 | 30.73     | 26.12 | 1.48                        | 3.00                  |
| WSR02    | 20211130           | Sunny   | Moderate         | Mid-Flood | Bottom         | 8.50      | 2:15:00 PM   | 9.19      | 8.36 | 30.84     | 26.13 | 1.63                        | 5.00                  |
| WSR03    | 20211102           | Cloudy  | Moderate         | Mid-Flood | Surface        | 1.00      | 3:51:00 PM   | 8.81      | 8.22 | 30.98     | 27.27 | 2.55                        | 4.00                  |
| WSR03    | 20211102           | Cloudy  | Moderate         | Mid-Flood | Surface        | 1.00      | 3:51:00 PM   | 8.76      | 8.25 | 31.00     | 27.34 | 2.49                        | 4.00                  |
| WSR03    | 20211102           | Cloudy  | Moderate         | Mid-Flood | Middle         | 4.05      | 3:50:00 PM   | 8.82      | 8.27 | 30.87     | 27.25 | 2.40                        | 4.00                  |
| WSR03    | 20211102           | Cloudy  | Moderate         | Mid-Flood | Middle         | 4.05      | 3:50:00 PM   | 8.76      | 8.20 | 30.91     | 27.24 | 2.12                        | 2.50                  |
| WSR03    | 20211102           | Cloudy  | Moderate         | Mid-Flood | Bottom         | 7.10      | 3:49:00 PM   | 8.83      | 8.26 | 30.81     | 27.29 | 1.93                        | 2.50                  |
| WSR03    | 20211102           | Cloudy  | Moderate         | Mid-Flood | Bottom         | 7.10      | 3:49:00 PM   | 8.78      | 8.23 | 30.98     | 27.34 | 2.25                        | 2.50                  |
| WSR03    | 20211104           | Cloudy  | Moderate         | Mid-Flood | Surface        | 1.00      | 4:50:00 PM   | 8.27      | 8.13 | 32.58     | 28.23 | 2.36                        | 5.00                  |
| WSR03    | 20211104           | Cloudy  | Moderate         | Mid-Flood | Surface        | 1.00      | 4:50:00 PM   | 8.23      | 8.14 | 32.63     | 28.12 | 2.51                        | 3.00                  |
| WSR03    | 20211104           | Cloudy  | Moderate         | Mid-Flood | Middle         | 3.70      | 4:49:00 PM   | 8.28      | 8.11 | 32.61     | 28.24 | 2.17                        | 2.50                  |
| WSR03    | 20211104           | Cloudy  | Moderate         | Mid-Flood | Middle         | 3.70      | 4:49:00 PM   | 8.22      | 8.11 | 32.55     | 28.25 | 2.31                        | 3.00                  |
| WSR03    | 20211104           | Cloudy  | Moderate         | Mid-Flood | Bottom         | 6.40      | 4:48:00 PM   | 8.23      | 8.18 | 32.56     | 28.14 | 2.41                        | 3.00                  |

| Location | Date<br>(YYYYMMDD) | Weather | Sea<br>Condition | Tidal     | Water<br>Level | Depth (m) | Time (hh:mm) | DO (mg/L) | рН   | Sal (ppt) | Temp (°C) | Turbidty<br>(NTU)<br>note 1 | SS (mg/L)<br>(Note 2) |
|----------|--------------------|---------|------------------|-----------|----------------|-----------|--------------|-----------|------|-----------|-----------|-----------------------------|-----------------------|
| WSR03    | 20211104           | Cloudy  | Moderate         | Mid-Flood | Bottom         | 6.40      | 4:48:00 PM   | 8.26      | 8.12 | 32.68     | 28.22     | 2.01                        | 2.50                  |
| WSR03    | 20211106           | Sunny   | Moderate         | Mid-Flood | Surface        | 1.00      | 8:53:00 AM   | 8.50      | 8.26 | 30.57     | 28.11     | 3.12                        | 10.00                 |
| WSR03    | 20211106           | Sunny   | Moderate         | Mid-Flood | Surface        | 1.00      | 8:53:00 AM   | 8.42      | 8.22 | 30.49     | 28.02     | 2.89                        | 9.00                  |
| WSR03    | 20211106           | Sunny   | Moderate         | Mid-Flood | Middle         | 4.20      | 8:52:00 AM   | 8.45      | 8.28 | 30.53     | 27.94     | 2.08                        | 10.00                 |
| WSR03    | 20211106           | Sunny   | Moderate         | Mid-Flood | Middle         | 4.20      | 8:52:00 AM   | 8.49      | 8.28 | 30.41     | 28.03     | 2.47                        | 11.00                 |
| WSR03    | 20211106           | Sunny   | Moderate         | Mid-Flood | Bottom         | 7.40      | 8:51:00 AM   | 8.45      | 8.23 | 30.53     | 28.10     | 2.14                        | 11.00                 |
| WSR03    | 20211106           | Sunny   | Moderate         | Mid-Flood | Bottom         | 7.40      | 8:51:00 AM   | 8.50      | 8.23 | 30.72     | 27.95     | 1.83                        | 11.00                 |
| WSR03    | 20211109           | Cloudy  | Moderate         | Mid-Flood | Surface        | 1.00      | 9:40:00 AM   | 8.58      | 8.09 | 31.29     | 27.47     | 3.25                        | 8.00                  |
| WSR03    | 20211109           | Cloudy  | Moderate         | Mid-Flood | Surface        | 1.00      | 9:40:00 AM   | 8.68      | 8.15 | 31.43     | 27.63     | 2.98                        | 5.00                  |
| WSR03    | 20211109           | Cloudy  | Moderate         | Mid-Flood | Middle         | 4.00      | 9:39:00 AM   | 8.54      | 8.16 | 31.44     | 27.59     | 2.56                        | 6.00                  |
| WSR03    | 20211109           | Cloudy  | Moderate         | Mid-Flood | Middle         | 4.00      | 9:39:00 AM   | 8.49      | 8.12 | 31.44     | 27.60     | 2.60                        | 9.00                  |
| WSR03    | 20211109           | Cloudy  | Moderate         | Mid-Flood | Bottom         | 7.00      | 9:38:00 AM   | 8.60      | 8.17 | 31.34     | 27.47     | 2.82                        | 8.00                  |
| WSR03    | 20211109           | Cloudy  | Moderate         | Mid-Flood | Bottom         | 7.00      | 9:38:00 AM   | 8.58      | 8.08 | 31.42     | 27.62     | 2.47                        | 8.00                  |
| WSR03    | 20211111           | Cloudy  | Moderate         | Mid-Flood | Surface        | 1.00      | 11:47:00 AM  | 7.87      | 8.07 | 31.96     | 27.74     | 3.58                        | 2.50                  |
| WSR03    | 20211111           | Cloudy  | Moderate         | Mid-Flood | Surface        | 1.00      | 11:47:00 AM  | 8.04      | 8.07 | 32.01     | 27.73     | 3.03                        | 3.00                  |
| WSR03    | 20211111           | Cloudy  | Moderate         | Mid-Flood | Middle         | 3.75      | 11:46:00 AM  | 8.05      | 8.07 | 31.82     | 27.81     | 3.33                        | 2.50                  |
| WSR03    | 20211111           | Cloudy  | Moderate         | Mid-Flood | Middle         | 3.75      | 11:46:00 AM  | 7.78      | 8.10 | 31.91     | 27.67     | 3.35                        | 2.50                  |
| WSR03    | 20211111           | Cloudy  | Moderate         | Mid-Flood | Bottom         | 6.50      | 11:45:00 AM  | 7.97      | 8.06 | 31.91     | 27.78     | 3.11                        | 6.00                  |
| WSR03    | 20211111           | Cloudy  | Moderate         | Mid-Flood | Bottom         | 6.50      | 11:45:00 AM  | 8.01      | 8.07 | 31.86     | 27.67     | 2.65                        | 6.00                  |
| WSR03    | 20211113           | Sunny   | Moderate         | Mid-Flood | Surface        | 1.00      | 2:20:00 PM   | 8.28      | 8.25 | 31.17     | 26.92     | 2.47                        | 6.00                  |
| WSR03    | 20211113           | Sunny   | Moderate         | Mid-Flood | Surface        | 1.00      | 2:20:00 PM   | 8.35      | 8.31 | 31.07     | 26.80     | 2.83                        | 4.00                  |
| WSR03    | 20211113           | Sunny   | Moderate         | Mid-Flood | Middle         | 3.85      | 2:19:00 PM   | 8.26      | 8.36 | 30.93     | 26.99     | 2.41                        | 7.00                  |
| WSR03    | 20211113           | Sunny   | Moderate         | Mid-Flood | Middle         | 3.85      | 2:19:00 PM   | 8.24      | 8.33 | 30.98     | 26.88     | 2.46                        | 5.00                  |
| WSR03    | 20211113           | Sunny   | Moderate         | Mid-Flood | Bottom         | 6.70      | 2:18:00 PM   | 8.32      | 8.26 | 31.07     | 26.92     | 2.08                        | 7.00                  |
| WSR03    | 20211113           | Sunny   | Moderate         | Mid-Flood | Bottom         | 6.70      | 2:18:00 PM   | 8.35      | 8.31 | 31.14     | 26.84     | 1.93                        | 6.00                  |
| WSR03    | 20211116           | Sunny   | Moderate         | Mid-Flood | Surface        | 1.00      | 3:50:00 PM   | 8.82      | 8.20 | 30.24     | 26.96     | 2.83                        | 2.50                  |
| WSR03    | 20211116           | Sunny   | Moderate         | Mid-Flood | Surface        | 1.00      | 3:50:00 PM   | 8.76      | 8.22 | 30.15     | 27.02     | 2.89                        | 2.50                  |

| Location | Date<br>(YYYYMMDD) | Weather | Sea<br>Condition | Tidal     | Water<br>Level | Depth (m) | Time (hh:mm) | DO (mg/L) | рН   | Sal (ppt) |       | Turbidty<br>(NTU)<br>note 1 | SS (mg/L)<br>(Note 2) |
|----------|--------------------|---------|------------------|-----------|----------------|-----------|--------------|-----------|------|-----------|-------|-----------------------------|-----------------------|
| WSR03    | 20211116           | Sunny   | Moderate         | Mid-Flood | Middle         | 4.20      | 3:49:00 PM   | 8.75      | 8.20 | 30.19     | 26.97 | 2.88                        | 2.50                  |
| WSR03    | 20211116           | Sunny   | Moderate         | Mid-Flood | Middle         | 4.20      | 3:49:00 PM   | 8.82      | 8.18 | 30.15     | 26.94 | 2.95                        | 4.00                  |
| WSR03    | 20211116           | Sunny   | Moderate         | Mid-Flood | Bottom         | 7.40      | 3:48:00 PM   | 8.84      | 8.16 | 30.16     | 26.86 | 2.75                        | 2.50                  |
| WSR03    | 20211116           | Sunny   | Moderate         | Mid-Flood | Bottom         | 7.40      | 3:48:00 PM   | 8.83      | 8.13 | 30.21     | 26.90 | 2.34                        | 2.50                  |
| WSR03    | 20211118           | Cloudy  | Moderate         | Mid-Flood | Surface        | 1.00      | 4:41:00 PM   | 8.65      | 8.26 | 31.12     | 26.68 | 1.95                        | 11.00                 |
| WSR03    | 20211118           | Cloudy  | Moderate         | Mid-Flood | Surface        | 1.00      | 4:41:00 PM   | 8.66      | 8.28 | 31.30     | 26.68 | 1.98                        | 13.00                 |
| WSR03    | 20211118           | Cloudy  | Moderate         | Mid-Flood | Middle         | 4.20      | 4:40:00 PM   | 8.75      | 8.32 | 31.10     | 26.57 | 1.89                        | 11.00                 |
| WSR03    | 20211118           | Cloudy  | Moderate         | Mid-Flood | Middle         | 4.20      | 4:40:00 PM   | 8.94      | 8.27 | 31.14     | 26.58 | 1.82                        | 11.00                 |
| WSR03    | 20211118           | Cloudy  | Moderate         | Mid-Flood | Bottom         | 7.40      | 4:39:00 PM   | 8.89      | 8.30 | 31.18     | 26.55 | 2.27                        | 9.00                  |
| WSR03    | 20211118           | Cloudy  | Moderate         | Mid-Flood | Bottom         | 7.40      | 4:39:00 PM   | 8.77      | 8.26 | 31.24     | 26.69 | 2.21                        | 9.00                  |
| WSR03    | 20211120           | Sunny   | Moderate         | Mid-Flood | Surface        | 1.00      | 8:50:00 AM   | 9.34      | 8.41 | 30.42     | 26.28 | 3.36                        | 3.00                  |
| WSR03    | 20211120           | Sunny   | Moderate         | Mid-Flood | Surface        | 1.00      | 8:50:00 AM   | 9.30      | 8.48 | 30.43     | 26.25 | 3.78                        | 3.00                  |
| WSR03    | 20211120           | Sunny   | Moderate         | Mid-Flood | Middle         | 4.05      | 8:49:00 AM   | 9.16      | 8.40 | 30.21     | 26.25 | 3.38                        | 2.00                  |
| WSR03    | 20211120           | Sunny   | Moderate         | Mid-Flood | Middle         | 4.05      | 8:49:00 AM   | 9.08      | 8.44 | 30.42     | 26.35 | 3.43                        | 2.00                  |
| WSR03    | 20211120           | Sunny   | Moderate         | Mid-Flood | Bottom         | 7.10      | 8:48:00 AM   | 9.15      | 8.49 | 30.30     | 26.27 | 3.15                        | 2.00                  |
| WSR03    | 20211120           | Sunny   | Moderate         | Mid-Flood | Bottom         | 7.10      | 8:48:00 AM   | 9.14      | 8.48 | 30.40     | 26.40 | 2.76                        | 2.00                  |
| WSR03    | 20211123           | Cloudy  | Moderate         | Mid-Flood | Surface        | 1.00      | 9:04:00 AM   | 9.38      | 8.19 | 32.10     | 26.36 | 2.95                        | 4.00                  |
| WSR03    | 20211123           | Cloudy  | Moderate         | Mid-Flood | Surface        | 1.00      | 9:04:00 AM   | 9.35      | 8.15 | 32.08     | 26.32 | 3.12                        | 2.50                  |
| WSR03    | 20211123           | Cloudy  | Moderate         | Mid-Flood | Middle         | 3.90      | 9:03:00 AM   | 9.55      | 8.16 | 32.20     | 26.33 | 2.93                        | 2.50                  |
| WSR03    | 20211123           | Cloudy  | Moderate         | Mid-Flood | Middle         | 3.90      | 9:03:00 AM   | 9.56      | 8.16 | 32.01     | 26.34 | 2.95                        | 3.00                  |
| WSR03    | 20211123           | Cloudy  | Moderate         | Mid-Flood | Bottom         | 6.80      | 9:02:00 AM   | 9.45      | 8.18 | 32.14     | 26.38 | 2.91                        | 2.50                  |
| WSR03    | 20211123           | Cloudy  | Moderate         | Mid-Flood | Bottom         | 6.80      | 9:02:00 AM   | 9.55      | 8.21 | 32.09     | 26.42 | 2.84                        | 2.50                  |
| WSR03    | 20211125           | Sunny   | Moderate         | Mid-Flood | Surface        | 1.00      | 10:15:00 AM  | 9.20      | 8.36 | 31.22     | 26.63 | 2.62                        | 4.00                  |
| WSR03    | 20211125           | Sunny   | Moderate         | Mid-Flood | Surface        | 1.00      | 10:15:00 AM  | 9.12      | 8.37 | 31.02     | 26.51 | 2.86                        | 2.50                  |
| WSR03    | 20211125           | Sunny   | Moderate         | Mid-Flood | Middle         | 4.05      | 10:14:00 AM  | 9.08      | 8.38 | 31.25     | 26.59 | 2.88                        | 7.00                  |
| WSR03    | 20211125           | Sunny   | Moderate         | Mid-Flood | Middle         | 4.05      | 10:14:00 AM  | 9.32      | 8.42 | 31.02     | 26.49 | 2.90                        | 9.00                  |
| WSR03    | 20211125           | Sunny   | Moderate         | Mid-Flood | Bottom         | 7.10      | 10:13:00 AM  | 9.12      | 8.42 | 31.12     | 26.49 | 2.68                        | 7.00                  |

| Location | Date<br>(YYYYMMDD) | Weather | Sea<br>Condition | Tidal     | Water<br>Level | Depth (m) | Time (hh:mm) | DO (mg/L) | рН   | Sal (ppt) | Temp (°C) |      | SS (mg/L)<br>(Note 2) |
|----------|--------------------|---------|------------------|-----------|----------------|-----------|--------------|-----------|------|-----------|-----------|------|-----------------------|
| WSR03    | 20211125           | Sunny   | Moderate         | Mid-Flood | Bottom         | 7.10      | 10:13:00 AM  | 9.22      | 8.39 | 31.13     | 26.51     | 2.81 | 7.00                  |
| WSR03    | 20211127           | Sunny   | Moderate         | Mid-Flood | Surface        | 1.00      | 11:48:00 AM  | 9.04      | 8.43 | 30.04     | 26.64     | 2.45 | 2.50                  |
| WSR03    | 20211127           | Sunny   | Moderate         | Mid-Flood | Surface        | 1.00      | 11:48:00 AM  | 8.88      | 8.41 | 30.20     | 26.72     | 2.86 | 2.50                  |
| WSR03    | 20211127           | Sunny   | Moderate         | Mid-Flood | Middle         | 3.70      | 11:47:00 AM  | 8.79      | 8.45 | 30.06     | 26.86     | 2.32 | 4.00                  |
| WSR03    | 20211127           | Sunny   | Moderate         | Mid-Flood | Middle         | 3.70      | 11:47:00 AM  | 8.88      | 8.41 | 30.15     | 26.85     | 2.35 | 6.00                  |
| WSR03    | 20211127           | Sunny   | Moderate         | Mid-Flood | Bottom         | 6.40      | 11:46:00 AM  | 8.98      | 8.42 | 30.06     | 26.80     | 1.83 | 3.00                  |
| WSR03    | 20211127           | Sunny   | Moderate         | Mid-Flood | Bottom         | 6.40      | 11:46:00 AM  | 8.89      | 8.39 | 30.21     | 26.83     | 1.86 | 2.50                  |
| WSR03    | 20211130           | Sunny   | Moderate         | Mid-Flood | Surface        | 1.00      | 2:29:00 PM   | 9.18      | 8.32 | 30.85     | 26.18     | 2.17 | 4.00                  |
| WSR03    | 20211130           | Sunny   | Moderate         | Mid-Flood | Surface        | 1.00      | 2:29:00 PM   | 9.25      | 8.35 | 30.97     | 26.19     | 1.86 | 4.00                  |
| WSR03    | 20211130           | Sunny   | Moderate         | Mid-Flood | Middle         | 3.75      | 2:28:00 PM   | 9.14      | 8.30 | 30.95     | 26.22     | 2.12 | 4.00                  |
| WSR03    | 20211130           | Sunny   | Moderate         | Mid-Flood | Middle         | 3.75      | 2:28:00 PM   | 9.15      | 8.29 | 30.87     | 26.23     | 2.11 | 4.00                  |
| WSR03    | 20211130           | Sunny   | Moderate         | Mid-Flood | Bottom         | 6.50      | 2:27:00 PM   | 9.14      | 8.28 | 30.87     | 26.20     | 1.59 | 3.00                  |
| WSR03    | 20211130           | Sunny   | Moderate         | Mid-Flood | Bottom         | 6.50      | 2:27:00 PM   | 9.18      | 8.31 | 30.84     | 26.15     | 1.75 | 3.00                  |
| WSR04    | 20211102           | Cloudy  | Moderate         | Mid-Flood | Surface        | 1.00      | 4:04:00 PM   | 8.64      | 8.20 | 31.30     | 28.04     | 2.04 | 21.00                 |
| WSR04    | 20211102           | Cloudy  | Moderate         | Mid-Flood | Surface        | 1.00      | 4:04:00 PM   | 8.65      | 8.17 | 31.38     | 28.04     | 1.96 | 21.00                 |
| WSR04    | 20211102           | Cloudy  | Moderate         | Mid-Flood | Middle         | 3.40      | 4:03:00 PM   | 8.67      | 8.12 | 31.24     | 28.02     | 2.16 | 4.00                  |
| WSR04    | 20211102           | Cloudy  | Moderate         | Mid-Flood | Middle         | 3.40      | 4:03:00 PM   | 8.66      | 8.16 | 31.32     | 27.95     | 2.57 | 5.00                  |
| WSR04    | 20211102           | Cloudy  | Moderate         | Mid-Flood | Bottom         | 5.80      | 4:02:00 PM   | 8.69      | 8.14 | 31.43     | 27.91     | 2.04 | 10.00                 |
| WSR04    | 20211102           | Cloudy  | Moderate         | Mid-Flood | Bottom         | 5.80      | 4:02:00 PM   | 8.62      | 8.16 | 31.24     | 27.92     | 2.22 | 7.00                  |
| WSR04    | 20211104           | Cloudy  | Moderate         | Mid-Flood | Surface        | 1.00      | 5:02:00 PM   | 8.15      | 8.26 | 32.19     | 28.11     | 2.77 | 3.00                  |
| WSR04    | 20211104           | Cloudy  | Moderate         | Mid-Flood | Surface        | 1.00      | 5:02:00 PM   | 8.16      | 8.29 | 32.17     | 28.25     | 3.17 | 3.00                  |
| WSR04    | 20211104           | Cloudy  | Moderate         | Mid-Flood | Middle         | 3.65      | 5:01:00 PM   | 8.09      | 8.27 | 32.11     | 28.19     | 2.23 | 2.50                  |
| WSR04    | 20211104           | Cloudy  | Moderate         | Mid-Flood | Middle         | 3.65      | 5:01:00 PM   | 8.15      | 8.26 | 32.13     | 28.18     | 2.36 | 3.00                  |
| WSR04    | 20211104           | Cloudy  | Moderate         | Mid-Flood | Bottom         | 6.30      | 5:00:00 PM   | 8.12      | 8.33 | 32.11     | 28.16     | 2.77 | 11.00                 |
| WSR04    | 20211104           | Cloudy  | Moderate         | Mid-Flood | Bottom         | 6.30      | 5:00:00 PM   | 8.17      | 8.30 | 32.15     | 28.13     | 2.43 | 11.00                 |
| WSR04    | 20211106           | Sunny   | Moderate         | Mid-Flood | Surface        | 1.00      | 9:04:00 AM   | 9.45      | 8.28 | 29.91     | 28.66     | 1.82 | 10.00                 |
| WSR04    | 20211106           | Sunny   | Moderate         | Mid-Flood | Surface        | 1.00      | 9:04:00 AM   | 9.38      | 8.32 | 29.99     | 28.56     | 2.18 | 10.00                 |

| Location | Date<br>(YYYYMMDD) | Weather | Sea<br>Condition | Tidal     | Water<br>Level | Depth (m) | Time (hh:mm) | DO (mg/L) | рН   | Sal (ppt) | Temp (°C) | Turbidty<br>(NTU)<br>note 1 | SS (mg/L)<br>(Note 2) |
|----------|--------------------|---------|------------------|-----------|----------------|-----------|--------------|-----------|------|-----------|-----------|-----------------------------|-----------------------|
| WSR04    | 20211106           | Sunny   | Moderate         | Mid-Flood | Middle         | 3.70      | 9:03:00 AM   | 9.36      | 8.27 | 29.93     | 28.42     | 1.87                        | 11.00                 |
| WSR04    | 20211106           | Sunny   | Moderate         | Mid-Flood | Middle         | 3.70      | 9:03:00 AM   | 9.49      | 8.32 | 29.81     | 28.60     | 1.91                        | 11.00                 |
| WSR04    | 20211106           | Sunny   | Moderate         | Mid-Flood | Bottom         | 6.40      | 9:02:00 AM   | 9.56      | 8.34 | 29.85     | 28.62     | 1.85                        | 12.00                 |
| WSR04    | 20211106           | Sunny   | Moderate         | Mid-Flood | Bottom         | 6.40      | 9:02:00 AM   | 9.39      | 8.30 | 30.08     | 28.65     | 1.55                        | 12.00                 |
| WSR04    | 20211109           | Cloudy  | Moderate         | Mid-Flood | Surface        | 1.00      | 9:52:00 AM   | 9.04      | 8.30 | 31.34     | 27.74     | 3.58                        | 8.00                  |
| WSR04    | 20211109           | Cloudy  | Moderate         | Mid-Flood | Surface        | 1.00      | 9:52:00 AM   | 8.92      | 8.25 | 31.34     | 27.76     | 3.19                        | 9.00                  |
| WSR04    | 20211109           | Cloudy  | Moderate         | Mid-Flood | Middle         | 3.50      | 9:51:00 AM   | 9.04      | 8.30 | 31.43     | 27.69     | 3.31                        | 8.00                  |
| WSR04    | 20211109           | Cloudy  | Moderate         | Mid-Flood | Middle         | 3.50      | 9:51:00 AM   | 8.87      | 8.31 | 31.44     | 27.77     | 2.83                        | 8.00                  |
| WSR04    | 20211109           | Cloudy  | Moderate         | Mid-Flood | Bottom         | 6.00      | 9:50:00 AM   | 9.04      | 8.34 | 31.33     | 27.74     | 2.95                        | 7.00                  |
| WSR04    | 20211109           | Cloudy  | Moderate         | Mid-Flood | Bottom         | 6.00      | 9:50:00 AM   | 9.01      | 8.32 | 31.38     | 27.71     | 2.58                        | 8.00                  |
| WSR04    | 20211111           | Cloudy  | Moderate         | Mid-Flood | Surface        | 1.00      | 12:00:00 PM  | 8.43      | 8.33 | 31.50     | 27.42     | 4.04                        | 2.50                  |
| WSR04    | 20211111           | Cloudy  | Moderate         | Mid-Flood | Surface        | 1.00      | 12:00:00 PM  | 8.36      | 8.32 | 31.34     | 27.45     | 3.56                        | 2.50                  |
| WSR04    | 20211111           | Cloudy  | Moderate         | Mid-Flood | Middle         | 3.80      | 11:59:00 AM  | 8.43      | 8.32 | 31.38     | 27.42     | 3.48                        | 5.00                  |
| WSR04    | 20211111           | Cloudy  | Moderate         | Mid-Flood | Middle         | 3.80      | 11:59:00 AM  | 8.27      | 8.37 | 31.29     | 27.46     | 3.41                        | 5.00                  |
| WSR04    | 20211111           | Cloudy  | Moderate         | Mid-Flood | Bottom         | 6.60      | 11:58:00 AM  | 8.31      | 8.33 | 31.29     | 27.42     | 3.42                        | 6.00                  |
| WSR04    | 20211111           | Cloudy  | Moderate         | Mid-Flood | Bottom         | 6.60      | 11:58:00 AM  | 8.46      | 8.33 | 31.38     | 27.59     | 2.99                        | 6.00                  |
| WSR04    | 20211113           | Sunny   | Moderate         | Mid-Flood | Surface        | 1.00      | 2:31:00 PM   | 8.25      | 8.25 | 31.25     | 26.93     | 2.69                        | 8.00                  |
| WSR04    | 20211113           | Sunny   | Moderate         | Mid-Flood | Surface        | 1.00      | 2:31:00 PM   | 8.15      | 8.23 | 31.12     | 26.94     | 3.07                        | 8.00                  |
| WSR04    | 20211113           | Sunny   | Moderate         | Mid-Flood | Middle         | 3.85      | 2:30:00 PM   | 8.24      | 8.17 | 31.14     | 27.08     | 2.29                        | 11.00                 |
| WSR04    | 20211113           | Sunny   | Moderate         | Mid-Flood | Middle         | 3.85      | 2:30:00 PM   | 8.09      | 8.13 | 31.19     | 26.97     | 2.60                        | 11.00                 |
| WSR04    | 20211113           | Sunny   | Moderate         | Mid-Flood | Bottom         | 6.70      | 2:29:00 PM   | 8.17      | 8.20 | 31.13     | 27.08     | 2.50                        | 10.00                 |
| WSR04    | 20211113           | Sunny   | Moderate         | Mid-Flood | Bottom         | 6.70      | 2:29:00 PM   | 8.24      | 8.16 | 31.24     | 26.98     | 2.45                        | 12.00                 |
| WSR04    | 20211116           | Sunny   | Moderate         | Mid-Flood | Surface        | 1.00      | 4:02:00 PM   | 8.72      | 8.19 | 30.16     | 27.18     | 2.50                        | 6.00                  |
| WSR04    | 20211116           | Sunny   | Moderate         | Mid-Flood | Surface        | 1.00      | 4:02:00 PM   | 8.82      | 8.28 | 30.27     | 27.12     | 2.48                        | 6.00                  |
| WSR04    | 20211116           | Sunny   | Moderate         | Mid-Flood | Middle         | 3.60      | 4:01:00 PM   | 8.83      | 8.19 | 30.09     | 27.12     | 2.68                        | 2.50                  |
| WSR04    | 20211116           | Sunny   | Moderate         | Mid-Flood | Middle         | 3.60      | 4:01:00 PM   | 8.83      | 8.24 | 30.09     | 27.09     | 2.98                        | 3.00                  |
| WSR04    | 20211116           | Sunny   | Moderate         | Mid-Flood | Bottom         | 6.20      | 4:00:00 PM   | 8.75      | 8.27 | 30.09     | 27.13     | 2.38                        | 6.00                  |

| Location | Date<br>(YYYYMMDD) | Weather | Sea<br>Condition | Tidal     | Water<br>Level | Depth (m) | Time (hh:mm) | DO (mg/L) | рН   | Sal (ppt) | Temp (°C) | Turbidty<br>(NTU)<br>note 1 | SS (mg/L)<br>(Note 2) |
|----------|--------------------|---------|------------------|-----------|----------------|-----------|--------------|-----------|------|-----------|-----------|-----------------------------|-----------------------|
| WSR04    | 20211116           | Sunny   | Moderate         | Mid-Flood | Bottom         | 6.20      | 4:00:00 PM   | 8.79      | 8.25 | 30.23     | 27.19     | 2.55                        | 6.00                  |
| WSR04    | 20211118           | Cloudy  | Moderate         | Mid-Flood | Surface        | 1.00      | 4:53:00 PM   | 8.48      | 8.37 | 31.86     | 26.34     | 3.01                        | 8.00                  |
| WSR04    | 20211118           | Cloudy  | Moderate         | Mid-Flood | Surface        | 1.00      | 4:53:00 PM   | 8.43      | 8.33 | 31.94     | 26.42     | 2.99                        | 5.00                  |
| WSR04    | 20211118           | Cloudy  | Moderate         | Mid-Flood | Middle         | 3.75      | 4:52:00 PM   | 8.25      | 8.39 | 31.88     | 26.42     | 2.94                        | 13.00                 |
| WSR04    | 20211118           | Cloudy  | Moderate         | Mid-Flood | Middle         | 3.75      | 4:52:00 PM   | 8.28      | 8.33 | 31.77     | 26.39     | 3.17                        | 10.00                 |
| WSR04    | 20211118           | Cloudy  | Moderate         | Mid-Flood | Bottom         | 6.50      | 4:51:00 PM   | 8.41      | 8.33 | 31.85     | 26.44     | 2.80                        | 10.00                 |
| WSR04    | 20211118           | Cloudy  | Moderate         | Mid-Flood | Bottom         | 6.50      | 4:51:00 PM   | 8.37      | 8.33 | 31.95     | 26.36     | 2.49                        | 14.00                 |
| WSR04    | 20211120           | Sunny   | Moderate         | Mid-Flood | Surface        | 1.00      | 9:02:00 AM   | 8.51      | 8.33 | 30.89     | 26.01     | 2.41                        | 4.00                  |
| WSR04    | 20211120           | Sunny   | Moderate         | Mid-Flood | Surface        | 1.00      | 9:02:00 AM   | 8.63      | 8.26 | 30.83     | 26.14     | 2.57                        | 4.00                  |
| WSR04    | 20211120           | Sunny   | Moderate         | Mid-Flood | Middle         | 3.50      | 9:01:00 AM   | 8.61      | 8.36 | 30.84     | 26.02     | 2.02                        | 4.00                  |
| WSR04    | 20211120           | Sunny   | Moderate         | Mid-Flood | Middle         | 3.50      | 9:01:00 AM   | 8.64      | 8.37 | 30.74     | 26.11     | 2.39                        | 4.00                  |
| WSR04    | 20211120           | Sunny   | Moderate         | Mid-Flood | Bottom         | 6.00      | 9:00:00 AM   | 8.50      | 8.27 | 30.69     | 26.04     | 1.83                        | 2.00                  |
| WSR04    | 20211120           | Sunny   | Moderate         | Mid-Flood | Bottom         | 6.00      | 9:00:00 AM   | 8.74      | 8.30 | 30.89     | 26.07     | 2.12                        | 2.00                  |
| WSR04    | 20211123           | Cloudy  | Moderate         | Mid-Flood | Surface        | 1.00      | 9:15:00 AM   | 8.85      | 8.27 | 31.57     | 26.19     | 2.58                        | 4.00                  |
| WSR04    | 20211123           | Cloudy  | Moderate         | Mid-Flood | Surface        | 1.00      | 9:15:00 AM   | 8.66      | 8.23 | 31.67     | 26.28     | 2.60                        | 2.50                  |
| WSR04    | 20211123           | Cloudy  | Moderate         | Mid-Flood | Middle         | 3.55      | 9:14:00 AM   | 8.72      | 8.26 | 31.64     | 26.26     | 2.71                        | 2.50                  |
| WSR04    | 20211123           | Cloudy  | Moderate         | Mid-Flood | Middle         | 3.55      | 9:14:00 AM   | 8.63      | 8.21 | 31.53     | 26.24     | 2.65                        | 3.00                  |
| WSR04    | 20211123           | Cloudy  | Moderate         | Mid-Flood | Bottom         | 6.10      | 9:13:00 AM   | 8.78      | 8.22 | 31.44     | 26.30     | 2.61                        | 5.00                  |
| WSR04    | 20211123           | Cloudy  | Moderate         | Mid-Flood | Bottom         | 6.10      | 9:13:00 AM   | 8.90      | 8.20 | 31.48     | 26.28     | 2.71                        | 4.00                  |
| WSR04    | 20211125           | Sunny   | Moderate         | Mid-Flood | Surface        | 1.00      | 10:27:00 AM  | 8.97      | 8.25 | 31.57     | 26.60     | 2.28                        | 5.00                  |
| WSR04    | 20211125           | Sunny   | Moderate         | Mid-Flood | Surface        | 1.00      | 10:27:00 AM  | 9.01      | 8.22 | 31.72     | 26.46     | 2.36                        | 7.00                  |
| WSR04    | 20211125           | Sunny   | Moderate         | Mid-Flood | Middle         | 3.35      | 10:26:00 AM  | 9.17      | 8.24 | 31.64     | 26.69     | 1.87                        | 3.00                  |
| WSR04    | 20211125           | Sunny   | Moderate         | Mid-Flood | Middle         | 3.35      | 10:26:00 AM  | 8.91      | 8.22 | 31.56     | 26.53     | 2.22                        | 4.00                  |
| WSR04    | 20211125           | Sunny   | Moderate         | Mid-Flood | Bottom         | 5.70      | 10:25:00 AM  | 9.14      | 8.26 | 31.55     | 26.66     | 2.10                        | 2.50                  |
| WSR04    | 20211125           | Sunny   | Moderate         | Mid-Flood | Bottom         | 5.70      | 10:25:00 AM  | 9.15      | 8.26 | 31.58     | 26.67     | 2.03                        | 2.50                  |
| WSR04    | 20211127           | Sunny   | Moderate         | Mid-Flood | Surface        | 1.00      | 12:00:00 PM  | 8.19      | 8.36 | 30.87     | 26.88     | 2.74                        | 3.00                  |
| WSR04    | 20211127           | Sunny   | Moderate         | Mid-Flood | Surface        | 1.00      | 12:00:00 PM  | 8.03      | 8.41 | 30.95     | 26.89     | 3.05                        | 2.50                  |

| Location | Date<br>(YYYYMMDD) | Weather | Sea<br>Condition | Tidal     | Water<br>Level | Depth (m) | Time (hh:mm) | DO (mg/L) | рН   | Sal (ppt) |       | Turbidty<br>(NTU)<br>note 1 | SS (mg/L)<br>(Note 2) |
|----------|--------------------|---------|------------------|-----------|----------------|-----------|--------------|-----------|------|-----------|-------|-----------------------------|-----------------------|
| WSR04    | 20211127           | Sunny   | Moderate         | Mid-Flood | Middle         | 3.70      | 11:59:00 AM  | 8.23      | 8.43 | 30.81     | 27.07 | 2.71                        | 3.00                  |
| WSR04    | 20211127           | Sunny   | Moderate         | Mid-Flood | Middle         | 3.70      | 11:59:00 AM  | 8.08      | 8.40 | 30.97     | 26.94 | 2.32                        | 2.50                  |
| WSR04    | 20211127           | Sunny   | Moderate         | Mid-Flood | Bottom         | 6.40      | 11:58:00 AM  | 8.10      | 8.38 | 30.95     | 27.02 | 2.74                        | 2.50                  |
| WSR04    | 20211127           | Sunny   | Moderate         | Mid-Flood | Bottom         | 6.40      | 11:58:00 AM  | 8.19      | 8.37 | 30.97     | 26.93 | 2.42                        | 3.00                  |
| WSR04    | 20211130           | Sunny   | Moderate         | Mid-Flood | Surface        | 1.00      | 2:41:00 PM   | 8.57      | 8.21 | 31.40     | 26.37 | 2.36                        | 4.00                  |
| WSR04    | 20211130           | Sunny   | Moderate         | Mid-Flood | Surface        | 1.00      | 2:41:00 PM   | 8.56      | 8.18 | 31.27     | 26.38 | 2.11                        | 4.00                  |
| WSR04    | 20211130           | Sunny   | Moderate         | Mid-Flood | Middle         | 3.90      | 2:40:00 PM   | 8.61      | 8.14 | 31.28     | 26.42 | 1.89                        | 5.00                  |
| WSR04    | 20211130           | Sunny   | Moderate         | Mid-Flood | Middle         | 3.90      | 2:40:00 PM   | 8.56      | 8.14 | 31.42     | 26.28 | 2.09                        | 5.00                  |
| WSR04    | 20211130           | Sunny   | Moderate         | Mid-Flood | Bottom         | 6.80      | 2:39:00 PM   | 8.67      | 8.15 | 31.41     | 26.39 | 1.87                        | 5.00                  |
| WSR04    | 20211130           | Sunny   | Moderate         | Mid-Flood | Bottom         | 6.80      | 2:39:00 PM   | 8.55      | 8.20 | 31.32     | 26.34 | 2.07                        | 6.00                  |
| WSR16    | 20211102           | Cloudy  | Moderate         | Mid-Flood | Surface        | 1.00      | 5:05:00 PM   | 8.31      | 8.42 | 31.12     | 27.41 | 2.43                        | 3.00                  |
| WSR16    | 20211102           | Cloudy  | Moderate         | Mid-Flood | Surface        | 1.00      | 5:05:00 PM   | 8.27      | 8.40 | 30.97     | 27.59 | 2.15                        | 3.00                  |
| WSR16    | 20211102           | Cloudy  | Moderate         | Mid-Flood | Middle         | 7.80      | 5:04:00 PM   | 8.27      | 8.37 | 30.93     | 27.53 | 2.45                        | 3.00                  |
| WSR16    | 20211102           | Cloudy  | Moderate         | Mid-Flood | Middle         | 7.80      | 5:04:00 PM   | 8.27      | 8.46 | 30.97     | 27.41 | 2.23                        | 4.00                  |
| WSR16    | 20211102           | Cloudy  | Moderate         | Mid-Flood | Bottom         | 14.60     | 5:03:00 PM   | 8.23      | 8.41 | 31.09     | 27.48 | 2.44                        | 3.00                  |
| WSR16    | 20211102           | Cloudy  | Moderate         | Mid-Flood | Bottom         | 14.60     | 5:03:00 PM   | 8.28      | 8.37 | 30.93     | 27.53 | 2.40                        | 2.50                  |
| WSR16    | 20211104           | Cloudy  | Moderate         | Mid-Flood | Surface        | 1.00      | 6:04:00 PM   | 8.90      | 8.20 | 32.02     | 28.22 | 3.22                        | 4.00                  |
| WSR16    | 20211104           | Cloudy  | Moderate         | Mid-Flood | Surface        | 1.00      | 6:04:00 PM   | 8.96      | 8.12 | 32.02     | 28.25 | 2.83                        | 4.00                  |
| WSR16    | 20211104           | Cloudy  | Moderate         | Mid-Flood | Middle         | 7.65      | 6:03:00 PM   | 8.89      | 8.10 | 32.00     | 28.25 | 3.11                        | 3.00                  |
| WSR16    | 20211104           | Cloudy  | Moderate         | Mid-Flood | Middle         | 7.65      | 6:03:00 PM   | 8.93      | 8.11 | 31.94     | 28.28 | 2.81                        | 2.50                  |
| WSR16    | 20211104           | Cloudy  | Moderate         | Mid-Flood | Bottom         | 14.30     | 6:02:00 PM   | 8.95      | 8.12 | 31.87     | 28.29 | 2.53                        | 7.00                  |
| WSR16    | 20211104           | Cloudy  | Moderate         | Mid-Flood | Bottom         | 14.30     | 6:02:00 PM   | 8.96      | 8.16 | 31.92     | 28.35 | 2.99                        | 7.00                  |
| WSR16    | 20211106           | Sunny   | Moderate         | Mid-Flood | Surface        | 1.00      | 10:09:00 AM  | 9.13      | 8.12 | 29.76     | 28.64 | 2.23                        | 13.00                 |
| WSR16    | 20211106           | Sunny   | Moderate         | Mid-Flood | Surface        | 1.00      | 10:09:00 AM  | 9.09      | 8.07 | 29.91     | 28.63 | 2.37                        | 10.00                 |
| WSR16    | 20211106           | Sunny   | Moderate         | Mid-Flood | Middle         | 7.95      | 10:08:00 AM  | 9.11      | 8.11 | 29.88     | 28.79 | 2.36                        | 11.00                 |
| WSR16    | 20211106           | Sunny   | Moderate         | Mid-Flood | Middle         | 7.95      | 10:08:00 AM  | 9.05      | 8.07 | 29.97     | 28.73 | 2.55                        | 12.00                 |
| WSR16    | 20211106           | Sunny   | Moderate         | Mid-Flood | Bottom         | 14.90     | 10:07:00 AM  | 9.14      | 8.06 | 29.79     | 28.70 | 2.14                        | 9.00                  |

| Location | Date<br>(YYYYMMDD) | Weather | Sea<br>Condition | Tidal     | Water<br>Level | Depth (m) | Time (hh:mm) | DO (mg/L) | рН   | Sal (ppt) | Temp (°C) | Turbidty<br>(NTU)<br>note 1 | SS (mg/L)<br>(Note 2) |
|----------|--------------------|---------|------------------|-----------|----------------|-----------|--------------|-----------|------|-----------|-----------|-----------------------------|-----------------------|
| WSR16    | 20211106           | Sunny   | Moderate         | Mid-Flood | Bottom         | 14.90     | 10:07:00 AM  | 9.08      | 8.07 | 29.86     | 28.63     | 2.21                        | 10.00                 |
| WSR16    | 20211109           | Cloudy  | Moderate         | Mid-Flood | Surface        | 1.00      | 10:50:00 AM  | 8.78      | 8.29 | 31.23     | 27.74     | 2.66                        | 8.00                  |
| WSR16    | 20211109           | Cloudy  | Moderate         | Mid-Flood | Surface        | 1.00      | 10:50:00 AM  | 8.90      | 8.27 | 31.27     | 27.66     | 2.64                        | 8.00                  |
| WSR16    | 20211109           | Cloudy  | Moderate         | Mid-Flood | Middle         | 7.55      | 10:49:00 AM  | 8.88      | 8.28 | 31.27     | 27.74     | 2.05                        | 8.00                  |
| WSR16    | 20211109           | Cloudy  | Moderate         | Mid-Flood | Middle         | 7.55      | 10:49:00 AM  | 8.74      | 8.29 | 31.32     | 27.82     | 2.33                        | 6.00                  |
| WSR16    | 20211109           | Cloudy  | Moderate         | Mid-Flood | Bottom         | 14.10     | 10:48:00 AM  | 8.68      | 8.35 | 31.29     | 27.75     | 1.64                        | 4.00                  |
| WSR16    | 20211109           | Cloudy  | Moderate         | Mid-Flood | Bottom         | 14.10     | 10:48:00 AM  | 8.80      | 8.34 | 31.34     | 27.78     | 1.49                        | 6.00                  |
| WSR16    | 20211111           | Cloudy  | Moderate         | Mid-Flood | Surface        | 1.00      | 1:06:00 PM   | 8.79      | 8.05 | 31.22     | 27.83     | 3.70                        | 2.50                  |
| WSR16    | 20211111           | Cloudy  | Moderate         | Mid-Flood | Surface        | 1.00      | 1:06:00 PM   | 8.49      | 8.04 | 31.29     | 27.81     | 3.71                        | 2.50                  |
| WSR16    | 20211111           | Cloudy  | Moderate         | Mid-Flood | Middle         | 8.55      | 1:05:00 PM   | 8.79      | 8.03 | 31.22     | 27.75     | 2.89                        | 3.00                  |
| WSR16    | 20211111           | Cloudy  | Moderate         | Mid-Flood | Middle         | 8.55      | 1:05:00 PM   | 8.50      | 8.02 | 31.16     | 27.81     | 2.77                        | 5.00                  |
| WSR16    | 20211111           | Cloudy  | Moderate         | Mid-Flood | Bottom         | 16.10     | 1:04:00 PM   | 8.58      | 8.10 | 31.26     | 27.83     | 2.44                        | 7.00                  |
| WSR16    | 20211111           | Cloudy  | Moderate         | Mid-Flood | Bottom         | 16.10     | 1:04:00 PM   | 8.49      | 8.04 | 31.21     | 27.82     | 2.79                        | 5.00                  |
| WSR16    | 20211113           | Sunny   | Moderate         | Mid-Flood | Surface        | 1.00      | 3:28:00 PM   | 8.60      | 8.19 | 30.50     | 26.67     | 2.94                        | 4.00                  |
| WSR16    | 20211113           | Sunny   | Moderate         | Mid-Flood | Surface        | 1.00      | 3:28:00 PM   | 8.39      | 8.27 | 30.54     | 26.90     | 2.86                        | 6.00                  |
| WSR16    | 20211113           | Sunny   | Moderate         | Mid-Flood | Middle         | 8.40      | 3:27:00 PM   | 8.55      | 8.20 | 30.53     | 26.78     | 3.21                        | 7.00                  |
| WSR16    | 20211113           | Sunny   | Moderate         | Mid-Flood | Middle         | 8.40      | 3:27:00 PM   | 8.43      | 8.28 | 30.68     | 26.74     | 3.09                        | 9.00                  |
| WSR16    | 20211113           | Sunny   | Moderate         | Mid-Flood | Bottom         | 15.80     | 3:26:00 PM   | 8.60      | 8.24 | 30.65     | 26.83     | 2.49                        | 8.00                  |
| WSR16    | 20211113           | Sunny   | Moderate         | Mid-Flood | Bottom         | 15.80     | 3:26:00 PM   | 8.58      | 8.27 | 30.67     | 26.84     | 2.80                        | 9.00                  |
| WSR16    | 20211116           | Sunny   | Moderate         | Mid-Flood | Surface        | 1.00      | 5:01:00 PM   | 9.23      | 8.11 | 30.32     | 27.35     | 2.55                        | 12.00                 |
| WSR16    | 20211116           | Sunny   | Moderate         | Mid-Flood | Surface        | 1.00      | 5:01:00 PM   | 9.20      | 8.18 | 30.43     | 27.42     | 2.95                        | 14.00                 |
| WSR16    | 20211116           | Sunny   | Moderate         | Mid-Flood | Middle         | 7.85      | 5:00:00 PM   | 9.14      | 8.19 | 30.46     | 27.46     | 2.14                        | 12.00                 |
| WSR16    | 20211116           | Sunny   | Moderate         | Mid-Flood | Middle         | 7.85      | 5:00:00 PM   | 9.25      | 8.19 | 30.29     | 27.40     | 2.47                        | 11.00                 |
| WSR16    | 20211116           | Sunny   | Moderate         | Mid-Flood | Bottom         | 14.70     | 4:59:00 PM   | 9.25      | 8.14 | 30.36     | 27.44     | 2.37                        | 4.00                  |
| WSR16    | 20211116           | Sunny   | Moderate         | Mid-Flood | Bottom         | 14.70     | 4:59:00 PM   | 9.22      | 8.11 | 30.47     | 27.32     | 2.60                        | 3.00                  |
| WSR16    | 20211118           | Cloudy  | Moderate         | Mid-Flood | Surface        | 1.00      | 5:56:00 PM   | 8.33      | 8.27 | 31.95     | 26.23     | 2.99                        | 13.00                 |
| WSR16    | 20211118           | Cloudy  | Moderate         | Mid-Flood | Surface        | 1.00      | 5:56:00 PM   | 8.22      | 8.29 | 31.91     | 26.34     | 3.26                        | 15.00                 |

| Location | Date<br>(YYYYMMDD) | Weather | Sea<br>Condition | Tidal     | Water<br>Level | Depth (m) | Time (hh:mm) | DO (mg/L) | рН   | Sal (ppt) | Temp (°C) | Turbidty<br>(NTU)<br>note 1 | SS (mg/L)<br>(Note 2) |
|----------|--------------------|---------|------------------|-----------|----------------|-----------|--------------|-----------|------|-----------|-----------|-----------------------------|-----------------------|
| WSR16    | 20211118           | Cloudy  | Moderate         | Mid-Flood | Middle         | 8.60      | 5:55:00 PM   | 8.23      | 8.21 | 31.89     | 26.27     | 2.77                        | 11.00                 |
| WSR16    | 20211118           | Cloudy  | Moderate         | Mid-Flood | Middle         | 8.60      | 5:55:00 PM   | 8.25      | 8.27 | 31.94     | 26.37     | 3.12                        | 14.00                 |
| WSR16    | 20211118           | Cloudy  | Moderate         | Mid-Flood | Bottom         | 16.20     | 5:54:00 PM   | 8.20      | 8.29 | 31.98     | 26.37     | 2.45                        | 12.00                 |
| WSR16    | 20211118           | Cloudy  | Moderate         | Mid-Flood | Bottom         | 16.20     | 5:54:00 PM   | 8.34      | 8.23 | 31.79     | 26.30     | 2.74                        | 11.00                 |
| WSR16    | 20211120           | Sunny   | Moderate         | Mid-Flood | Surface        | 1.00      | 9:56:00 AM   | 8.46      | 8.32 | 31.07     | 26.02     | 3.13                        | 3.00                  |
| WSR16    | 20211120           | Sunny   | Moderate         | Mid-Flood | Surface        | 1.00      | 9:56:00 AM   | 8.41      | 8.27 | 31.11     | 26.14     | 2.88                        | 3.00                  |
| WSR16    | 20211120           | Sunny   | Moderate         | Mid-Flood | Middle         | 7.70      | 9:55:00 AM   | 8.35      | 8.25 | 30.86     | 26.08     | 2.41                        | 2.00                  |
| WSR16    | 20211120           | Sunny   | Moderate         | Mid-Flood | Middle         | 7.70      | 9:55:00 AM   | 8.46      | 8.26 | 31.05     | 26.12     | 2.16                        | 2.00                  |
| WSR16    | 20211120           | Sunny   | Moderate         | Mid-Flood | Bottom         | 14.40     | 9:54:00 AM   | 8.50      | 8.29 | 30.90     | 26.02     | 2.46                        | 2.00                  |
| WSR16    | 20211120           | Sunny   | Moderate         | Mid-Flood | Bottom         | 14.40     | 9:54:00 AM   | 8.44      | 8.32 | 30.97     | 26.07     | 2.25                        | 2.00                  |
| WSR16    | 20211123           | Cloudy  | Moderate         | Mid-Flood | Surface        | 1.00      | 10:13:00 AM  | 8.98      | 8.16 | 31.62     | 25.95     | 2.61                        | 6.00                  |
| WSR16    | 20211123           | Cloudy  | Moderate         | Mid-Flood | Surface        | 1.00      | 10:13:00 AM  | 8.70      | 8.15 | 31.69     | 25.94     | 2.55                        | 3.00                  |
| WSR16    | 20211123           | Cloudy  | Moderate         | Mid-Flood | Middle         | 8.55      | 10:12:00 AM  | 8.70      | 8.20 | 31.59     | 25.84     | 2.45                        | 6.00                  |
| WSR16    | 20211123           | Cloudy  | Moderate         | Mid-Flood | Middle         | 8.55      | 10:12:00 AM  | 8.93      | 8.18 | 31.70     | 25.90     | 2.39                        | 5.00                  |
| WSR16    | 20211123           | Cloudy  | Moderate         | Mid-Flood | Bottom         | 16.10     | 10:11:00 AM  | 8.71      | 8.19 | 31.63     | 25.96     | 2.46                        | 3.00                  |
| WSR16    | 20211123           | Cloudy  | Moderate         | Mid-Flood | Bottom         | 16.10     | 10:11:00 AM  | 8.70      | 8.18 | 31.58     | 25.84     | 2.41                        | 4.00                  |
| WSR16    | 20211125           | Sunny   | Moderate         | Mid-Flood | Surface        | 1.00      | 11:26:00 AM  | 8.42      | 8.28 | 30.84     | 26.56     | 3.08                        | 7.00                  |
| WSR16    | 20211125           | Sunny   | Moderate         | Mid-Flood | Surface        | 1.00      | 11:26:00 AM  | 8.29      | 8.29 | 30.93     | 26.43     | 3.05                        | 7.00                  |
| WSR16    | 20211125           | Sunny   | Moderate         | Mid-Flood | Middle         | 7.75      | 11:25:00 AM  | 8.32      | 8.26 | 31.03     | 26.43     | 2.68                        | 2.50                  |
| WSR16    | 20211125           | Sunny   | Moderate         | Mid-Flood | Middle         | 7.75      | 11:25:00 AM  | 8.37      | 8.26 | 31.13     | 26.35     | 2.78                        | 2.50                  |
| WSR16    | 20211125           | Sunny   | Moderate         | Mid-Flood | Bottom         | 14.50     | 11:24:00 AM  | 8.44      | 8.32 | 30.86     | 26.39     | 2.40                        | 2.50                  |
| WSR16    | 20211125           | Sunny   | Moderate         | Mid-Flood | Bottom         | 14.50     | 11:24:00 AM  | 8.49      | 8.27 | 30.93     | 26.43     | 2.83                        | 2.50                  |
| WSR16    | 20211127           | Sunny   | Moderate         | Mid-Flood | Surface        | 1.00      | 1:00:00 PM   | 8.72      | 8.14 | 30.37     | 27.10     | 2.01                        | 4.00                  |
| WSR16    | 20211127           | Sunny   | Moderate         | Mid-Flood | Surface        | 1.00      | 1:00:00 PM   | 8.99      | 8.18 | 30.41     | 26.97     | 2.20                        | 3.00                  |
| WSR16    | 20211127           | Sunny   | Moderate         | Mid-Flood | Middle         | 8.65      | 12:59:00 PM  | 8.97      | 8.12 | 30.39     | 27.09     | 1.78                        | 3.00                  |
| WSR16    | 20211127           | Sunny   | Moderate         | Mid-Flood | Middle         | 8.65      | 12:59:00 PM  | 9.00      | 8.17 | 30.35     | 27.15     | 1.98                        | 3.00                  |
| WSR16    | 20211127           | Sunny   | Moderate         | Mid-Flood | Bottom         | 16.30     | 12:58:00 PM  | 8.90      | 8.12 | 30.47     | 27.04     | 2.30                        | 2.50                  |

| Location | Date<br>(YYYYMMDD) | Weather | Sea<br>Condition | Tidal     | Water<br>Level | Depth (m) | Time (hh:mm) | DO (mg/L) | рН   | Sal (ppt) |       | Turbidty<br>(NTU)<br>note 1 | SS (mg/L)<br>(Note 2) |
|----------|--------------------|---------|------------------|-----------|----------------|-----------|--------------|-----------|------|-----------|-------|-----------------------------|-----------------------|
| WSR16    | 20211127           | Sunny   | Moderate         | Mid-Flood | Bottom         | 16.30     | 12:58:00 PM  | 8.94      | 8.21 | 30.49     | 27.13 | 2.28                        | 2.50                  |
| WSR16    | 20211130           | Sunny   | Moderate         | Mid-Flood | Surface        | 1.00      | 3:41:00 PM   | 9.03      | 8.23 | 31.47     | 26.43 | 2.60                        | 4.00                  |
| WSR16    | 20211130           | Sunny   | Moderate         | Mid-Flood | Surface        | 1.00      | 3:41:00 PM   | 9.03      | 8.28 | 31.56     | 26.35 | 2.98                        | 4.00                  |
| WSR16    | 20211130           | Sunny   | Moderate         | Mid-Flood | Middle         | 8.65      | 3:40:00 PM   | 9.05      | 8.27 | 31.54     | 26.38 | 2.56                        | 3.00                  |
| WSR16    | 20211130           | Sunny   | Moderate         | Mid-Flood | Middle         | 8.65      | 3:40:00 PM   | 9.13      | 8.24 | 31.54     | 26.44 | 2.38                        | 4.00                  |
| WSR16    | 20211130           | Sunny   | Moderate         | Mid-Flood | Bottom         | 16.30     | 3:39:00 PM   | 9.13      | 8.28 | 31.44     | 26.38 | 1.96                        | 3.00                  |
| WSR16    | 20211130           | Sunny   | Moderate         | Mid-Flood | Bottom         | 16.30     | 3:39:00 PM   | 9.10      | 8.28 | 31.47     | 26.34 | 2.10                        | 4.00                  |
| WSR33    | 20211102           | Cloudy  | Moderate         | Mid-Flood | Surface        | 1.00      | 4:19:00 PM   | 8.74      | 8.14 | 31.40     | 27.64 | 2.41                        | 2.50                  |
| WSR33    | 20211102           | Cloudy  | Moderate         | Mid-Flood | Surface        | 1.00      | 4:19:00 PM   | 8.77      | 8.08 | 31.33     | 27.71 | 2.32                        | 4.00                  |
| WSR33    | 20211102           | Cloudy  | Moderate         | Mid-Flood | Middle         | 3.60      | 4:18:00 PM   | 8.77      | 8.13 | 31.43     | 27.73 | 2.67                        | 3.00                  |
| WSR33    | 20211102           | Cloudy  | Moderate         | Mid-Flood | Middle         | 3.60      | 4:18:00 PM   | 8.70      | 8.12 | 31.43     | 27.71 | 2.45                        | 5.00                  |
| WSR33    | 20211102           | Cloudy  | Moderate         | Mid-Flood | Bottom         | 6.20      | 4:17:00 PM   | 8.71      | 8.13 | 31.41     | 27.66 | 2.06                        | 4.00                  |
| WSR33    | 20211102           | Cloudy  | Moderate         | Mid-Flood | Bottom         | 6.20      | 4:17:00 PM   | 8.67      | 8.14 | 31.45     | 27.79 | 1.90                        | 5.00                  |
| WSR33    | 20211104           | Cloudy  | Moderate         | Mid-Flood | Surface        | 1.00      | 5:17:00 PM   | 9.17      | 8.34 | 31.88     | 28.22 | 2.53                        | 7.00                  |
| WSR33    | 20211104           | Cloudy  | Moderate         | Mid-Flood | Surface        | 1.00      | 5:17:00 PM   | 9.20      | 8.28 | 32.01     | 28.28 | 2.38                        | 11.00                 |
| WSR33    | 20211104           | Cloudy  | Moderate         | Mid-Flood | Middle         | 3.70      | 5:16:00 PM   | 9.24      | 8.36 | 31.95     | 28.29 | 2.25                        | 10.00                 |
| WSR33    | 20211104           | Cloudy  | Moderate         | Mid-Flood | Middle         | 3.70      | 5:16:00 PM   | 9.21      | 8.30 | 31.94     | 28.32 | 2.44                        | 10.00                 |
| WSR33    | 20211104           | Cloudy  | Moderate         | Mid-Flood | Bottom         | 6.40      | 5:15:00 PM   | 9.20      | 8.36 | 31.88     | 28.19 | 1.97                        | 11.00                 |
| WSR33    | 20211104           | Cloudy  | Moderate         | Mid-Flood | Bottom         | 6.40      | 5:15:00 PM   | 9.24      | 8.34 | 32.02     | 28.26 | 1.91                        | 10.00                 |
| WSR33    | 20211106           | Sunny   | Moderate         | Mid-Flood | Surface        | 1.00      | 9:19:00 AM   | 8.96      | 8.30 | 30.37     | 28.63 | 2.38                        | 10.00                 |
| WSR33    | 20211106           | Sunny   | Moderate         | Mid-Flood | Surface        | 1.00      | 9:19:00 AM   | 9.11      | 8.28 | 30.16     | 28.47 | 2.14                        | 8.00                  |
| WSR33    | 20211106           | Sunny   | Moderate         | Mid-Flood | Middle         | 3.60      | 9:18:00 AM   | 9.00      | 8.25 | 30.22     | 28.49 | 2.08                        | 8.00                  |
| WSR33    | 20211106           | Sunny   | Moderate         | Mid-Flood | Middle         | 3.60      | 9:18:00 AM   | 8.96      | 8.25 | 30.34     | 28.50 | 2.36                        | 10.00                 |
| WSR33    | 20211106           | Sunny   | Moderate         | Mid-Flood | Bottom         | 6.20      | 9:17:00 AM   | 9.01      | 8.29 | 30.18     | 28.45 | 1.90                        | 12.00                 |
| WSR33    | 20211106           | Sunny   | Moderate         | Mid-Flood | Bottom         | 6.20      | 9:17:00 AM   | 9.14      | 8.24 | 30.36     | 28.59 | 2.06                        | 11.00                 |
| WSR33    | 20211109           | Cloudy  | Moderate         | Mid-Flood | Surface        | 1.00      | 10:04:00 AM  | 8.35      | 8.32 | 31.34     | 27.67 | 4.69                        | 7.00                  |
| WSR33    | 20211109           | Cloudy  | Moderate         | Mid-Flood | Surface        | 1.00      | 10:04:00 AM  | 8.39      | 8.37 | 31.37     | 27.67 | 4.58                        | 8.00                  |

| Location | Date<br>(YYYYMMDD) | Weather | Sea<br>Condition | Tidal     | Water<br>Level | Depth (m) | Time (hh:mm) | DO (mg/L) | рН   | Sal (ppt) | Temp (°C) | Turbidty<br>(NTU)<br>note 1 | SS (mg/L)<br>(Note 2) |
|----------|--------------------|---------|------------------|-----------|----------------|-----------|--------------|-----------|------|-----------|-----------|-----------------------------|-----------------------|
| WSR33    | 20211109           | Cloudy  | Moderate         | Mid-Flood | Middle         | 3.60      | 10:03:00 AM  | 8.29      | 8.32 | 31.34     | 27.71     | 3.88                        | 7.00                  |
| WSR33    | 20211109           | Cloudy  | Moderate         | Mid-Flood | Middle         | 3.60      | 10:03:00 AM  | 8.29      | 8.35 | 31.33     | 27.73     | 4.18                        | 10.00                 |
| WSR33    | 20211109           | Cloudy  | Moderate         | Mid-Flood | Bottom         | 6.20      | 10:02:00 AM  | 8.36      | 8.33 | 31.29     | 27.82     | 3.34                        | 9.00                  |
| WSR33    | 20211109           | Cloudy  | Moderate         | Mid-Flood | Bottom         | 6.20      | 10:02:00 AM  | 8.49      | 8.32 | 31.25     | 27.67     | 3.60                        | 10.00                 |
| WSR33    | 20211111           | Cloudy  | Moderate         | Mid-Flood | Surface        | 1.00      | 12:15:00 PM  | 8.75      | 8.08 | 31.98     | 27.47     | 3.74                        | 7.00                  |
| WSR33    | 20211111           | Cloudy  | Moderate         | Mid-Flood | Surface        | 1.00      | 12:15:00 PM  | 8.85      | 8.08 | 31.93     | 27.57     | 3.57                        | 7.00                  |
| WSR33    | 20211111           | Cloudy  | Moderate         | Mid-Flood | Middle         | 3.70      | 12:14:00 PM  | 8.83      | 8.16 | 32.12     | 27.60     | 3.48                        | 7.00                  |
| WSR33    | 20211111           | Cloudy  | Moderate         | Mid-Flood | Middle         | 3.70      | 12:14:00 PM  | 8.61      | 8.15 | 32.07     | 27.58     | 3.09                        | 7.00                  |
| WSR33    | 20211111           | Cloudy  | Moderate         | Mid-Flood | Bottom         | 6.40      | 12:13:00 PM  | 8.67      | 8.16 | 32.15     | 27.57     | 2.87                        | 4.00                  |
| WSR33    | 20211111           | Cloudy  | Moderate         | Mid-Flood | Bottom         | 6.40      | 12:13:00 PM  | 8.82      | 8.08 | 32.10     | 27.61     | 2.47                        | 6.00                  |
| WSR33    | 20211113           | Sunny   | Moderate         | Mid-Flood | Surface        | 1.00      | 2:43:00 PM   | 8.85      | 8.32 | 31.02     | 26.64     | 1.68                        | 8.00                  |
| WSR33    | 20211113           | Sunny   | Moderate         | Mid-Flood | Surface        | 1.00      | 2:43:00 PM   | 8.83      | 8.32 | 30.90     | 26.77     | 1.41                        | 8.00                  |
| WSR33    | 20211113           | Sunny   | Moderate         | Mid-Flood | Middle         | 3.85      | 2:42:00 PM   | 8.80      | 8.40 | 30.90     | 26.77     | 1.90                        | 9.00                  |
| WSR33    | 20211113           | Sunny   | Moderate         | Mid-Flood | Middle         | 3.85      | 2:42:00 PM   | 8.82      | 8.32 | 31.03     | 26.82     | 1.68                        | 9.00                  |
| WSR33    | 20211113           | Sunny   | Moderate         | Mid-Flood | Bottom         | 6.70      | 2:41:00 PM   | 8.77      | 8.33 | 30.90     | 26.64     | 1.88                        | 10.00                 |
| WSR33    | 20211113           | Sunny   | Moderate         | Mid-Flood | Bottom         | 6.70      | 2:41:00 PM   | 8.90      | 8.41 | 30.94     | 26.71     | 1.73                        | 10.00                 |
| WSR33    | 20211116           | Sunny   | Moderate         | Mid-Flood | Surface        | 1.00      | 4:14:00 PM   | 8.77      | 8.11 | 30.06     | 27.15     | 2.96                        | 4.00                  |
| WSR33    | 20211116           | Sunny   | Moderate         | Mid-Flood | Surface        | 1.00      | 4:14:00 PM   | 8.69      | 8.19 | 30.10     | 27.15     | 2.62                        | 3.00                  |
| WSR33    | 20211116           | Sunny   | Moderate         | Mid-Flood | Middle         | 3.65      | 4:13:00 PM   | 8.65      | 8.11 | 30.11     | 27.14     | 2.31                        | 4.00                  |
| WSR33    | 20211116           | Sunny   | Moderate         | Mid-Flood | Middle         | 3.65      | 4:13:00 PM   | 8.71      | 8.17 | 30.24     | 27.28     | 2.57                        | 3.00                  |
| WSR33    | 20211116           | Sunny   | Moderate         | Mid-Flood | Bottom         | 6.30      | 4:12:00 PM   | 8.68      | 8.13 | 30.17     | 27.14     | 2.55                        | 4.00                  |
| WSR33    | 20211116           | Sunny   | Moderate         | Mid-Flood | Bottom         | 6.30      | 4:12:00 PM   | 8.72      | 8.16 | 30.25     | 27.15     | 2.89                        | 5.00                  |
| WSR33    | 20211118           | Cloudy  | Moderate         | Mid-Flood | Surface        | 1.00      | 5:07:00 PM   | 9.10      | 8.15 | 30.98     | 26.59     | 2.10                        | 10.00                 |
| WSR33    | 20211118           | Cloudy  | Moderate         | Mid-Flood | Surface        | 1.00      | 5:07:00 PM   | 9.21      | 8.15 | 30.86     | 26.53     | 2.24                        | 10.00                 |
| WSR33    | 20211118           | Cloudy  | Moderate         | Mid-Flood | Middle         | 3.65      | 5:06:00 PM   | 9.24      | 8.13 | 30.95     | 26.48     | 1.89                        | 10.00                 |
| WSR33    | 20211118           | Cloudy  | Moderate         | Mid-Flood | Middle         | 3.65      | 5:06:00 PM   | 9.35      | 8.15 | 31.07     | 26.53     | 2.07                        | 9.00                  |
| WSR33    | 20211118           | Cloudy  | Moderate         | Mid-Flood | Bottom         | 6.30      | 5:05:00 PM   | 9.14      | 8.15 | 30.96     | 26.55     | 2.07                        | 6.00                  |

| Location | Date<br>(YYYYMMDD) | Weather | Sea<br>Condition | Tidal     | Water<br>Level | Depth (m) | Time (hh:mm) | DO (mg/L) | рН   | Sal (ppt) | Temp (°C) | Turbidty<br>(NTU)<br>note 1 | SS (mg/L)<br>(Note 2) |
|----------|--------------------|---------|------------------|-----------|----------------|-----------|--------------|-----------|------|-----------|-----------|-----------------------------|-----------------------|
| WSR33    | 20211118           | Cloudy  | Moderate         | Mid-Flood | Bottom         | 6.30      | 5:05:00 PM   | 9.26      | 8.15 | 30.97     | 26.50     | 1.90                        | 6.00                  |
| WSR33    | 20211120           | Sunny   | Moderate         | Mid-Flood | Surface        | 1.00      | 9:14:00 AM   | 8.52      | 8.28 | 30.85     | 26.18     | 2.89                        | 2.00                  |
| WSR33    | 20211120           | Sunny   | Moderate         | Mid-Flood | Surface        | 1.00      | 9:14:00 AM   | 8.59      | 8.21 | 31.05     | 26.18     | 3.16                        | 2.00                  |
| WSR33    | 20211120           | Sunny   | Moderate         | Mid-Flood | Middle         | 3.75      | 9:13:00 AM   | 8.71      | 8.21 | 30.97     | 26.19     | 3.17                        | 2.00                  |
| WSR33    | 20211120           | Sunny   | Moderate         | Mid-Flood | Middle         | 3.75      | 9:13:00 AM   | 8.60      | 8.17 | 31.08     | 26.21     | 2.97                        | 2.00                  |
| WSR33    | 20211120           | Sunny   | Moderate         | Mid-Flood | Bottom         | 6.50      | 9:12:00 AM   | 8.58      | 8.20 | 31.03     | 26.18     | 2.83                        | 3.00                  |
| WSR33    | 20211120           | Sunny   | Moderate         | Mid-Flood | Bottom         | 6.50      | 9:12:00 AM   | 8.72      | 8.20 | 30.83     | 26.15     | 2.91                        | 3.00                  |
| WSR33    | 20211123           | Cloudy  | Moderate         | Mid-Flood | Surface        | 1.00      | 9:28:00 AM   | 8.82      | 8.23 | 32.08     | 26.10     | 2.86                        | 4.00                  |
| WSR33    | 20211123           | Cloudy  | Moderate         | Mid-Flood | Surface        | 1.00      | 9:28:00 AM   | 8.76      | 8.21 | 32.26     | 26.18     | 2.84                        | 4.00                  |
| WSR33    | 20211123           | Cloudy  | Moderate         | Mid-Flood | Middle         | 3.55      | 9:27:00 AM   | 8.76      | 8.25 | 32.12     | 26.06     | 2.87                        | 4.00                  |
| WSR33    | 20211123           | Cloudy  | Moderate         | Mid-Flood | Middle         | 3.55      | 9:27:00 AM   | 8.96      | 8.22 | 32.11     | 26.14     | 3.02                        | 4.00                  |
| WSR33    | 20211123           | Cloudy  | Moderate         | Mid-Flood | Bottom         | 6.10      | 9:26:00 AM   | 8.75      | 8.27 | 32.13     | 26.14     | 2.92                        | 4.00                  |
| WSR33    | 20211123           | Cloudy  | Moderate         | Mid-Flood | Bottom         | 6.10      | 9:26:00 AM   | 8.79      | 8.25 | 32.15     | 26.13     | 2.76                        | 4.00                  |
| WSR33    | 20211125           | Sunny   | Moderate         | Mid-Flood | Surface        | 1.00      | 10:40:00 AM  | 8.44      | 8.20 | 31.17     | 26.41     | 2.17                        | 13.00                 |
| WSR33    | 20211125           | Sunny   | Moderate         | Mid-Flood | Surface        | 1.00      | 10:40:00 AM  | 8.38      | 8.21 | 30.85     | 26.58     | 2.42                        | 13.00                 |
| WSR33    | 20211125           | Sunny   | Moderate         | Mid-Flood | Middle         | 3.75      | 10:39:00 AM  | 8.29      | 8.18 | 30.94     | 26.47     | 2.17                        | 2.50                  |
| WSR33    | 20211125           | Sunny   | Moderate         | Mid-Flood | Middle         | 3.75      | 10:39:00 AM  | 8.40      | 8.17 | 31.07     | 26.49     | 2.53                        | 2.50                  |
| WSR33    | 20211125           | Sunny   | Moderate         | Mid-Flood | Bottom         | 6.50      | 10:38:00 AM  | 8.36      | 8.17 | 31.03     | 26.65     | 1.77                        | 3.00                  |
| WSR33    | 20211125           | Sunny   | Moderate         | Mid-Flood | Bottom         | 6.50      | 10:38:00 AM  | 8.39      | 8.21 | 30.87     | 26.49     | 1.86                        | 2.50                  |
| WSR33    | 20211127           | Sunny   | Moderate         | Mid-Flood | Surface        | 1.00      | 12:13:00 PM  | 8.63      | 8.21 | 31.02     | 26.80     | 2.53                        | 9.00                  |
| WSR33    | 20211127           | Sunny   | Moderate         | Mid-Flood | Surface        | 1.00      | 12:13:00 PM  | 8.61      | 8.22 | 30.84     | 26.78     | 2.70                        | 9.00                  |
| WSR33    | 20211127           | Sunny   | Moderate         | Mid-Flood | Middle         | 3.50      | 12:12:00 PM  | 8.62      | 8.18 | 30.86     | 26.82     | 2.52                        | 3.00                  |
| WSR33    | 20211127           | Sunny   | Moderate         | Mid-Flood | Middle         | 3.50      | 12:12:00 PM  | 8.42      | 8.19 | 30.88     | 26.86     | 2.25                        | 2.50                  |
| WSR33    | 20211127           | Sunny   | Moderate         | Mid-Flood | Bottom         | 6.00      | 12:11:00 PM  | 8.35      | 8.20 | 30.92     | 26.95     | 2.42                        | 2.50                  |
| WSR33    | 20211127           | Sunny   | Moderate         | Mid-Flood | Bottom         | 6.00      | 12:11:00 PM  | 8.45      | 8.23 | 30.84     | 26.87     | 2.33                        | 3.00                  |
| WSR33    | 20211130           | Sunny   | Moderate         | Mid-Flood | Surface        | 1.00      | 2:54:00 PM   | 8.20      | 8.30 | 30.82     | 26.39     | 2.90                        | 5.00                  |
| WSR33    | 20211130           | Sunny   | Moderate         | Mid-Flood | Surface        | 1.00      | 2:54:00 PM   | 8.26      | 8.32 | 30.86     | 26.45     | 3.16                        | 5.00                  |

| Location | Date<br>(YYYYMMDD) | Weather | Sea<br>Condition | Tidal     | Water<br>Level | Depth (m) | Time (hh:mm) | DO (mg/L) | рН   | Sal (ppt) | Temp (°C) | Turbidty<br>(NTU)<br>note 1 | SS (mg/L)<br>(Note 2) |
|----------|--------------------|---------|------------------|-----------|----------------|-----------|--------------|-----------|------|-----------|-----------|-----------------------------|-----------------------|
| WSR33    | 20211130           | Sunny   | Moderate         | Mid-Flood | Middle         | 3.80      | 2:53:00 PM   | 8.20      | 8.38 | 30.88     | 26.47     | 2.10                        | 4.00                  |
| WSR33    | 20211130           | Sunny   | Moderate         | Mid-Flood | Middle         | 3.80      | 2:53:00 PM   | 8.15      | 8.30 | 30.94     | 26.39     | 2.47                        | 4.00                  |
| WSR33    | 20211130           | Sunny   | Moderate         | Mid-Flood | Bottom         | 6.60      | 2:52:00 PM   | 8.22      | 8.35 | 30.86     | 26.38     | 2.24                        | 5.00                  |
| WSR33    | 20211130           | Sunny   | Moderate         | Mid-Flood | Bottom         | 6.60      | 2:52:00 PM   | 8.26      | 8.36 | 30.83     | 26.34     | 1.91                        | 5.00                  |
| WSR36    | 20211102           | Cloudy  | Moderate         | Mid-Flood | Surface        | 1.00      | 4:31:00 PM   | 9.21      | 8.27 | 31.71     | 27.55     | 2.26                        | 17.00                 |
| WSR36    | 20211102           | Cloudy  | Moderate         | Mid-Flood | Surface        | 1.00      | 4:31:00 PM   | 9.19      | 8.25 | 31.67     | 27.60     | 2.16                        | 17.00                 |
| WSR36    | 20211102           | Cloudy  | Moderate         | Mid-Flood | Middle         | 3.15      | 4:31:00 PM   | 9.14      | 8.19 | 31.60     | 27.49     | 2.34                        | 26.00                 |
| WSR36    | 20211102           | Cloudy  | Moderate         | Mid-Flood | Middle         | 3.15      | 4:31:00 PM   | 9.16      | 8.19 | 31.72     | 27.63     | 2.16                        | 26.00                 |
| WSR36    | 20211102           | Cloudy  | Moderate         | Mid-Flood | Bottom         | 5.30      | 4:30:00 PM   | 9.12      | 8.19 | 31.70     | 27.54     | 1.65                        | 3.00                  |
| WSR36    | 20211102           | Cloudy  | Moderate         | Mid-Flood | Bottom         | 5.30      | 4:30:00 PM   | 9.13      | 8.22 | 31.64     | 27.50     | 1.62                        | 3.00                  |
| WSR36    | 20211104           | Cloudy  | Moderate         | Mid-Flood | Surface        | 1.00      | 5:29:00 PM   | 8.74      | 8.17 | 32.90     | 28.10     | 2.48                        | 8.00                  |
| WSR36    | 20211104           | Cloudy  | Moderate         | Mid-Flood | Surface        | 1.00      | 5:29:00 PM   | 8.81      | 8.25 | 32.88     | 28.14     | 2.12                        | 8.00                  |
| WSR36    | 20211104           | Cloudy  | Moderate         | Mid-Flood | Middle         | 3.50      | 5:29:00 PM   | 8.80      | 8.27 | 32.94     | 28.09     | 2.20                        | 10.00                 |
| WSR36    | 20211104           | Cloudy  | Moderate         | Mid-Flood | Middle         | 3.50      | 5:29:00 PM   | 8.65      | 8.17 | 32.86     | 28.18     | 2.04                        | 10.00                 |
| WSR36    | 20211104           | Cloudy  | Moderate         | Mid-Flood | Bottom         | 6.00      | 5:28:00 PM   | 8.66      | 8.24 | 32.83     | 28.22     | 1.89                        | 10.00                 |
| WSR36    | 20211104           | Cloudy  | Moderate         | Mid-Flood | Bottom         | 6.00      | 5:28:00 PM   | 8.73      | 8.27 | 32.88     | 28.14     | 2.11                        | 11.00                 |
| WSR36    | 20211106           | Sunny   | Moderate         | Mid-Flood | Surface        | 1.00      | 9:31:00 AM   | 9.19      | 8.25 | 30.47     | 28.46     | 2.24                        | 10.00                 |
| WSR36    | 20211106           | Sunny   | Moderate         | Mid-Flood | Surface        | 1.00      | 9:31:00 AM   | 9.29      | 8.29 | 30.53     | 28.36     | 2.61                        | 9.00                  |
| WSR36    | 20211106           | Sunny   | Moderate         | Mid-Flood | Middle         | 3.40      | 9:31:00 AM   | 9.16      | 8.32 | 30.62     | 28.26     | 1.76                        | 6.00                  |
| WSR36    | 20211106           | Sunny   | Moderate         | Mid-Flood | Middle         | 3.40      | 9:31:00 AM   | 9.34      | 8.33 | 30.47     | 28.29     | 2.09                        | 10.00                 |
| WSR36    | 20211106           | Sunny   | Moderate         | Mid-Flood | Bottom         | 5.80      | 9:30:00 AM   | 9.34      | 8.26 | 30.66     | 28.40     | 2.15                        | 11.00                 |
| WSR36    | 20211106           | Sunny   | Moderate         | Mid-Flood | Bottom         | 5.80      | 9:30:00 AM   | 9.26      | 8.26 | 30.61     | 28.30     | 2.38                        | 9.00                  |
| WSR36    | 20211109           | Cloudy  | Moderate         | Mid-Flood | Surface        | 1.00      | 10:14:00 AM  | 8.54      | 8.30 | 31.10     | 27.63     | 2.73                        | 8.00                  |
| WSR36    | 20211109           | Cloudy  | Moderate         | Mid-Flood | Surface        | 1.00      | 10:14:00 AM  | 8.54      | 8.24 | 31.21     | 27.64     | 3.16                        | 9.00                  |
| WSR36    | 20211109           | Cloudy  | Moderate         | Mid-Flood | Middle         | 3.45      | 10:14:00 AM  | 8.63      | 8.29 | 31.11     | 27.59     | 2.88                        | 7.00                  |
| WSR36    | 20211109           | Cloudy  | Moderate         | Mid-Flood | Middle         | 3.45      | 10:14:00 AM  | 8.44      | 8.29 | 31.20     | 27.63     | 2.71                        | 7.00                  |
| WSR36    | 20211109           | Cloudy  | Moderate         | Mid-Flood | Bottom         | 5.90      | 10:13:00 AM  | 8.48      | 8.30 | 31.19     | 27.67     | 2.88                        | 8.00                  |

| Location | Date<br>(YYYYMMDD) | Weather | Sea<br>Condition | Tidal     | Water<br>Level | Depth (m) | Time (hh:mm) | DO (mg/L) | pН   | Sal (ppt) |       | Turbidty<br>(NTU)<br>note 1 | SS (mg/L)<br>(Note 2) |
|----------|--------------------|---------|------------------|-----------|----------------|-----------|--------------|-----------|------|-----------|-------|-----------------------------|-----------------------|
| WSR36    | 20211109           | Cloudy  | Moderate         | Mid-Flood | Bottom         | 5.90      | 10:13:00 AM  | 8.46      | 8.25 | 31.21     | 27.69 | 2.48                        | 9.00                  |
| WSR36    | 20211111           | Cloudy  | Moderate         | Mid-Flood | Surface        | 1.00      | 12:29:00 PM  | 8.13      | 8.17 | 32.01     | 27.79 | 3.20                        | 5.00                  |
| WSR36    | 20211111           | Cloudy  | Moderate         | Mid-Flood | Surface        | 1.00      | 12:29:00 PM  | 8.36      | 8.11 | 31.90     | 27.69 | 2.96                        | 6.00                  |
| WSR36    | 20211111           | Cloudy  | Moderate         | Mid-Flood | Middle         | 3.65      | 12:29:00 PM  | 8.28      | 8.14 | 32.00     | 27.80 | 2.57                        | 4.00                  |
| WSR36    | 20211111           | Cloudy  | Moderate         | Mid-Flood | Middle         | 3.65      | 12:29:00 PM  | 8.22      | 8.16 | 31.95     | 27.80 | 2.50                        | 5.00                  |
| WSR36    | 20211111           | Cloudy  | Moderate         | Mid-Flood | Bottom         | 6.30      | 12:28:00 PM  | 8.34      | 8.16 | 31.91     | 27.81 | 2.49                        | 6.00                  |
| WSR36    | 20211111           | Cloudy  | Moderate         | Mid-Flood | Bottom         | 6.30      | 12:28:00 PM  | 8.08      | 8.17 | 32.04     | 27.79 | 2.37                        | 6.00                  |
| WSR36    | 20211113           | Sunny   | Moderate         | Mid-Flood | Surface        | 1.00      | 2:54:00 PM   | 8.75      | 8.35 | 30.82     | 26.79 | 2.87                        | 3.00                  |
| WSR36    | 20211113           | Sunny   | Moderate         | Mid-Flood | Surface        | 1.00      | 2:54:00 PM   | 8.71      | 8.28 | 30.72     | 26.81 | 2.66                        | 6.00                  |
| WSR36    | 20211113           | Sunny   | Moderate         | Mid-Flood | Middle         | 3.85      | 2:54:00 PM   | 8.69      | 8.23 | 30.60     | 26.68 | 2.28                        | 8.00                  |
| WSR36    | 20211113           | Sunny   | Moderate         | Mid-Flood | Middle         | 3.85      | 2:54:00 PM   | 8.64      | 8.23 | 30.68     | 26.90 | 2.61                        | 6.00                  |
| WSR36    | 20211113           | Sunny   | Moderate         | Mid-Flood | Bottom         | 6.70      | 2:53:00 PM   | 8.55      | 8.25 | 30.75     | 26.67 | 2.59                        | 10.00                 |
| WSR36    | 20211113           | Sunny   | Moderate         | Mid-Flood | Bottom         | 6.70      | 2:53:00 PM   | 8.64      | 8.33 | 30.61     | 26.87 | 2.64                        | 9.00                  |
| WSR36    | 20211116           | Sunny   | Moderate         | Mid-Flood | Surface        | 1.00      | 4:26:00 PM   | 8.76      | 8.22 | 30.89     | 27.23 | 3.19                        | 5.00                  |
| WSR36    | 20211116           | Sunny   | Moderate         | Mid-Flood | Surface        | 1.00      | 4:26:00 PM   | 8.78      | 8.21 | 30.91     | 27.25 | 3.40                        | 3.00                  |
| WSR36    | 20211116           | Sunny   | Moderate         | Mid-Flood | Middle         | 3.60      | 4:26:00 PM   | 8.77      | 8.27 | 30.77     | 27.23 | 3.06                        | 4.00                  |
| WSR36    | 20211116           | Sunny   | Moderate         | Mid-Flood | Middle         | 3.60      | 4:26:00 PM   | 8.88      | 8.24 | 30.87     | 27.22 | 3.05                        | 4.00                  |
| WSR36    | 20211116           | Sunny   | Moderate         | Mid-Flood | Bottom         | 6.20      | 4:25:00 PM   | 8.79      | 8.25 | 30.93     | 27.23 | 3.29                        | 3.00                  |
| WSR36    | 20211116           | Sunny   | Moderate         | Mid-Flood | Bottom         | 6.20      | 4:25:00 PM   | 8.86      | 8.26 | 30.77     | 27.25 | 3.12                        | 3.00                  |
| WSR36    | 20211118           | Cloudy  | Moderate         | Mid-Flood | Surface        | 1.00      | 5:20:00 PM   | 9.22      | 8.24 | 30.81     | 26.15 | 2.09                        | 12.00                 |
| WSR36    | 20211118           | Cloudy  | Moderate         | Mid-Flood | Surface        | 1.00      | 5:20:00 PM   | 9.37      | 8.29 | 30.88     | 26.11 | 2.20                        | 12.00                 |
| WSR36    | 20211118           | Cloudy  | Moderate         | Mid-Flood | Middle         | 3.25      | 5:20:00 PM   | 9.19      | 8.25 | 30.91     | 26.12 | 1.51                        | 11.00                 |
| WSR36    | 20211118           | Cloudy  | Moderate         | Mid-Flood | Middle         | 3.25      | 5:20:00 PM   | 9.17      | 8.24 | 30.90     | 26.06 | 1.75                        | 10.00                 |
| WSR36    | 20211118           | Cloudy  | Moderate         | Mid-Flood | Bottom         | 5.50      | 5:19:00 PM   | 9.23      | 8.26 | 30.97     | 26.05 | 1.85                        | 10.00                 |
| WSR36    | 20211118           | Cloudy  | Moderate         | Mid-Flood | Bottom         | 5.50      | 5:19:00 PM   | 9.16      | 8.28 | 30.75     | 26.07 | 1.60                        | 10.00                 |
| WSR36    | 20211120           | Sunny   | Moderate         | Mid-Flood | Surface        | 1.00      | 9:25:00 AM   | 9.28      | 8.28 | 30.41     | 25.98 | 2.73                        | 4.00                  |
| WSR36    | 20211120           | Sunny   | Moderate         | Mid-Flood | Surface        | 1.00      | 9:25:00 AM   | 9.29      | 8.26 | 30.60     | 25.91 | 2.75                        | 5.00                  |

| Location | Date<br>(YYYYMMDD) | Weather | Sea<br>Condition | Tidal     | Water<br>Level | Depth (m) | Time (hh:mm) | DO (mg/L) | рН   | Sal (ppt) | Temp (°C) | Turbidty<br>(NTU)<br>note 1 | SS (mg/L)<br>(Note 2) |
|----------|--------------------|---------|------------------|-----------|----------------|-----------|--------------|-----------|------|-----------|-----------|-----------------------------|-----------------------|
| WSR36    | 20211120           | Sunny   | Moderate         | Mid-Flood | Middle         | 3.25      | 9:25:00 AM   | 9.25      | 8.33 | 30.55     | 26.04     | 2.66                        | 3.00                  |
| WSR36    | 20211120           | Sunny   | Moderate         | Mid-Flood | Middle         | 3.25      | 9:25:00 AM   | 9.20      | 8.30 | 30.66     | 25.93     | 2.54                        | 3.00                  |
| WSR36    | 20211120           | Sunny   | Moderate         | Mid-Flood | Bottom         | 5.50      | 9:24:00 AM   | 9.05      | 8.30 | 30.48     | 26.00     | 2.25                        | 3.00                  |
| WSR36    | 20211120           | Sunny   | Moderate         | Mid-Flood | Bottom         | 5.50      | 9:24:00 AM   | 9.02      | 8.29 | 30.62     | 25.95     | 2.05                        | 3.00                  |
| WSR36    | 20211123           | Cloudy  | Moderate         | Mid-Flood | Surface        | 1.00      | 9:40:00 AM   | 8.59      | 8.34 | 31.62     | 26.58     | 2.31                        | 7.00                  |
| WSR36    | 20211123           | Cloudy  | Moderate         | Mid-Flood | Surface        | 1.00      | 9:40:00 AM   | 8.67      | 8.32 | 31.58     | 26.54     | 2.34                        | 8.00                  |
| WSR36    | 20211123           | Cloudy  | Moderate         | Mid-Flood | Middle         | 3.55      | 9:40:00 AM   | 8.57      | 8.32 | 31.53     | 26.50     | 2.42                        | 6.00                  |
| WSR36    | 20211123           | Cloudy  | Moderate         | Mid-Flood | Middle         | 3.55      | 9:40:00 AM   | 8.75      | 8.35 | 31.78     | 26.55     | 2.44                        | 7.00                  |
| WSR36    | 20211123           | Cloudy  | Moderate         | Mid-Flood | Bottom         | 6.10      | 9:39:00 AM   | 8.81      | 8.34 | 31.67     | 26.54     | 2.29                        | 6.00                  |
| WSR36    | 20211123           | Cloudy  | Moderate         | Mid-Flood | Bottom         | 6.10      | 9:39:00 AM   | 8.57      | 8.32 | 31.69     | 26.56     | 2.46                        | 4.00                  |
| WSR36    | 20211125           | Sunny   | Moderate         | Mid-Flood | Surface        | 1.00      | 10:51:00 AM  | 9.15      | 8.21 | 32.01     | 26.39     | 2.45                        | 2.50                  |
| WSR36    | 20211125           | Sunny   | Moderate         | Mid-Flood | Surface        | 1.00      | 10:51:00 AM  | 9.40      | 8.22 | 31.92     | 26.39     | 2.93                        | 4.00                  |
| WSR36    | 20211125           | Sunny   | Moderate         | Mid-Flood | Middle         | 3.55      | 10:51:00 AM  | 9.38      | 8.22 | 31.91     | 26.37     | 2.33                        | 2.50                  |
| WSR36    | 20211125           | Sunny   | Moderate         | Mid-Flood | Middle         | 3.55      | 10:51:00 AM  | 9.41      | 8.18 | 32.23     | 26.48     | 2.58                        | 3.00                  |
| WSR36    | 20211125           | Sunny   | Moderate         | Mid-Flood | Bottom         | 6.10      | 10:50:00 AM  | 9.20      | 8.22 | 32.01     | 26.42     | 2.35                        | 2.50                  |
| WSR36    | 20211125           | Sunny   | Moderate         | Mid-Flood | Bottom         | 6.10      | 10:50:00 AM  | 9.40      | 8.20 | 32.00     | 26.37     | 2.78                        | 4.00                  |
| WSR36    | 20211127           | Sunny   | Moderate         | Mid-Flood | Surface        | 1.00      | 12:25:00 PM  | 9.04      | 8.38 | 31.13     | 26.97     | 2.64                        | 2.50                  |
| WSR36    | 20211127           | Sunny   | Moderate         | Mid-Flood | Surface        | 1.00      | 12:25:00 PM  | 8.99      | 8.34 | 31.02     | 26.87     | 2.71                        | 4.00                  |
| WSR36    | 20211127           | Sunny   | Moderate         | Mid-Flood | Middle         | 3.80      | 12:25:00 PM  | 8.68      | 8.41 | 31.06     | 27.03     | 3.17                        | 3.00                  |
| WSR36    | 20211127           | Sunny   | Moderate         | Mid-Flood | Middle         | 3.80      | 12:25:00 PM  | 8.83      | 8.39 | 31.09     | 27.03     | 2.74                        | 2.50                  |
| WSR36    | 20211127           | Sunny   | Moderate         | Mid-Flood | Bottom         | 6.60      | 12:24:00 PM  | 8.74      | 8.39 | 30.99     | 26.89     | 2.64                        | 7.00                  |
| WSR36    | 20211127           | Sunny   | Moderate         | Mid-Flood | Bottom         | 6.60      | 12:24:00 PM  | 8.92      | 8.40 | 31.13     | 26.78     | 3.08                        | 7.00                  |
| WSR36    | 20211130           | Sunny   | Moderate         | Mid-Flood | Surface        | 1.00      | 3:07:00 PM   | 8.67      | 8.38 | 31.54     | 26.38     | 2.72                        | 4.00                  |
| WSR36    | 20211130           | Sunny   | Moderate         | Mid-Flood | Surface        | 1.00      | 3:07:00 PM   | 8.68      | 8.40 | 31.49     | 26.39     | 2.52                        | 4.00                  |
| WSR36    | 20211130           | Sunny   | Moderate         | Mid-Flood | Middle         | 3.80      | 3:07:00 PM   | 8.67      | 8.44 | 31.47     | 26.32     | 2.73                        | 5.00                  |
| WSR36    | 20211130           | Sunny   | Moderate         | Mid-Flood | Middle         | 3.80      | 3:07:00 PM   | 8.65      | 8.41 | 31.54     | 26.40     | 2.33                        | 9.00                  |
| WSR36    | 20211130           | Sunny   | Moderate         | Mid-Flood | Bottom         | 6.60      | 3:06:00 PM   | 8.64      | 8.43 | 31.48     | 26.38     | 2.63                        | 4.00                  |

| Location | Date<br>(YYYYMMDD) | Weather | Sea<br>Condition | Tidal     | Water<br>Level | Depth (m) | Time (hh:mm) | DO (mg/L) | рН   | Sal (ppt) |       | Turbidty<br>(NTU)<br>note 1 | SS (mg/L)<br>(Note 2) |
|----------|--------------------|---------|------------------|-----------|----------------|-----------|--------------|-----------|------|-----------|-------|-----------------------------|-----------------------|
| WSR36    | 20211130           | Sunny   | Moderate         | Mid-Flood | Bottom         | 6.60      | 3:06:00 PM   | 8.64      | 8.39 | 31.48     | 26.33 | 2.48                        | 5.00                  |
| WSR37    | 20211102           | Cloudy  | Moderate         | Mid-Flood | Surface        | 1.00      | 4:44:00 PM   | 8.30      | 8.31 | 31.24     | 27.72 | 2.77                        | 4.00                  |
| WSR37    | 20211102           | Cloudy  | Moderate         | Mid-Flood | Surface        | 1.00      | 4:44:00 PM   | 8.28      | 8.34 | 31.27     | 27.74 | 2.58                        | 4.00                  |
| WSR37    | 20211102           | Cloudy  | Moderate         | Mid-Flood | Middle         | 4.45      | 4:43:00 PM   | 8.29      | 8.31 | 31.20     | 27.72 | 2.16                        | 6.00                  |
| WSR37    | 20211102           | Cloudy  | Moderate         | Mid-Flood | Middle         | 4.45      | 4:43:00 PM   | 8.31      | 8.34 | 31.28     | 27.82 | 2.09                        | 6.00                  |
| WSR37    | 20211102           | Cloudy  | Moderate         | Mid-Flood | Bottom         | 7.90      | 4:42:00 PM   | 8.24      | 8.34 | 31.17     | 27.68 | 2.46                        | 3.00                  |
| WSR37    | 20211102           | Cloudy  | Moderate         | Mid-Flood | Bottom         | 7.90      | 4:42:00 PM   | 8.29      | 8.39 | 31.20     | 27.85 | 2.25                        | 3.00                  |
| WSR37    | 20211104           | Cloudy  | Moderate         | Mid-Flood | Surface        | 1.00      | 5:43:00 PM   | 8.64      | 8.28 | 32.06     | 28.36 | 2.36                        | 9.00                  |
| WSR37    | 20211104           | Cloudy  | Moderate         | Mid-Flood | Surface        | 1.00      | 5:43:00 PM   | 8.83      | 8.32 | 32.07     | 28.28 | 2.10                        | 9.00                  |
| WSR37    | 20211104           | Cloudy  | Moderate         | Mid-Flood | Middle         | 4.20      | 5:42:00 PM   | 8.72      | 8.31 | 32.09     | 28.36 | 2.64                        | 5.00                  |
| WSR37    | 20211104           | Cloudy  | Moderate         | Mid-Flood | Middle         | 4.20      | 5:42:00 PM   | 8.83      | 8.30 | 32.04     | 28.29 | 2.38                        | 6.00                  |
| WSR37    | 20211104           | Cloudy  | Moderate         | Mid-Flood | Bottom         | 7.40      | 5:41:00 PM   | 8.62      | 8.26 | 32.03     | 28.22 | 2.25                        | 8.00                  |
| WSR37    | 20211104           | Cloudy  | Moderate         | Mid-Flood | Bottom         | 7.40      | 5:41:00 PM   | 8.83      | 8.29 | 32.16     | 28.32 | 1.95                        | 8.00                  |
| WSR37    | 20211106           | Sunny   | Moderate         | Mid-Flood | Surface        | 1.00      | 9:47:00 AM   | 9.31      | 8.33 | 30.00     | 28.48 | 2.60                        | 7.00                  |
| WSR37    | 20211106           | Sunny   | Moderate         | Mid-Flood | Surface        | 1.00      | 9:47:00 AM   | 9.43      | 8.42 | 29.74     | 28.53 | 2.36                        | 9.00                  |
| WSR37    | 20211106           | Sunny   | Moderate         | Mid-Flood | Middle         | 4.00      | 9:46:00 AM   | 9.29      | 8.33 | 30.01     | 28.59 | 2.18                        | 9.00                  |
| WSR37    | 20211106           | Sunny   | Moderate         | Mid-Flood | Middle         | 4.00      | 9:46:00 AM   | 9.32      | 8.38 | 29.97     | 28.60 | 2.12                        | 9.00                  |
| WSR37    | 20211106           | Sunny   | Moderate         | Mid-Flood | Bottom         | 7.00      | 9:45:00 AM   | 9.33      | 8.35 | 30.00     | 28.46 | 1.99                        | 6.00                  |
| WSR37    | 20211106           | Sunny   | Moderate         | Mid-Flood | Bottom         | 7.00      | 9:45:00 AM   | 9.47      | 8.41 | 29.80     | 28.61 | 2.31                        | 6.00                  |
| WSR37    | 20211109           | Cloudy  | Moderate         | Mid-Flood | Surface        | 1.00      | 10:29:00 AM  | 9.17      | 8.29 | 31.05     | 27.68 | 3.20                        | 13.00                 |
| WSR37    | 20211109           | Cloudy  | Moderate         | Mid-Flood | Surface        | 1.00      | 10:29:00 AM  | 9.25      | 8.36 | 31.15     | 27.68 | 3.03                        | 13.00                 |
| WSR37    | 20211109           | Cloudy  | Moderate         | Mid-Flood | Middle         | 4.10      | 10:28:00 AM  | 9.10      | 8.34 | 31.10     | 27.82 | 3.34                        | 9.00                  |
| WSR37    | 20211109           | Cloudy  | Moderate         | Mid-Flood | Middle         | 4.10      | 10:28:00 AM  | 9.06      | 8.35 | 31.17     | 27.71 | 3.35                        | 10.00                 |
| WSR37    | 20211109           | Cloudy  | Moderate         | Mid-Flood | Bottom         | 7.20      | 10:27:00 AM  | 9.21      | 8.36 | 31.08     | 27.75 | 3.18                        | 6.00                  |
| WSR37    | 20211109           | Cloudy  | Moderate         | Mid-Flood | Bottom         | 7.20      | 10:27:00 AM  | 9.26      | 8.27 | 31.11     | 27.81 | 3.06                        | 6.00                  |
| WSR37    | 20211111           | Cloudy  | Moderate         | Mid-Flood | Surface        | 1.00      | 12:43:00 PM  | 8.35      | 8.30 | 32.17     | 27.72 | 3.59                        | 5.00                  |
| WSR37    | 20211111           | Cloudy  | Moderate         | Mid-Flood | Surface        | 1.00      | 12:43:00 PM  | 8.35      | 8.36 | 32.10     | 27.69 | 3.89                        | 5.00                  |

| Location | Date<br>(YYYYMMDD) | Weather | Sea<br>Condition | Tidal     | Water<br>Level | Depth (m) | Time (hh:mm) | DO (mg/L) | рН   | Sal (ppt) | Temp (°C) | Turbidty<br>(NTU)<br>note 1 | SS (mg/L)<br>(Note 2) |
|----------|--------------------|---------|------------------|-----------|----------------|-----------|--------------|-----------|------|-----------|-----------|-----------------------------|-----------------------|
| WSR37    | 20211111           | Cloudy  | Moderate         | Mid-Flood | Middle         | 4.45      | 12:42:00 PM  | 8.21      | 8.33 | 32.01     | 27.74     | 3.33                        | 6.00                  |
| WSR37    | 20211111           | Cloudy  | Moderate         | Mid-Flood | Middle         | 4.45      | 12:42:00 PM  | 8.35      | 8.35 | 32.00     | 27.77     | 3.28                        | 9.00                  |
| WSR37    | 20211111           | Cloudy  | Moderate         | Mid-Flood | Bottom         | 7.90      | 12:41:00 PM  | 8.35      | 8.32 | 32.00     | 27.84     | 3.13                        | 9.00                  |
| WSR37    | 20211111           | Cloudy  | Moderate         | Mid-Flood | Bottom         | 7.90      | 12:41:00 PM  | 8.22      | 8.35 | 32.00     | 27.78     | 2.88                        | 7.00                  |
| WSR37    | 20211113           | Sunny   | Moderate         | Mid-Flood | Surface        | 1.00      | 3:06:00 PM   | 8.60      | 8.39 | 31.43     | 26.77     | 2.44                        | 4.00                  |
| WSR37    | 20211113           | Sunny   | Moderate         | Mid-Flood | Surface        | 1.00      | 3:06:00 PM   | 8.66      | 8.38 | 31.32     | 26.98     | 2.27                        | 7.00                  |
| WSR37    | 20211113           | Sunny   | Moderate         | Mid-Flood | Middle         | 4.00      | 3:05:00 PM   | 8.70      | 8.29 | 31.18     | 26.92     | 2.74                        | 8.00                  |
| WSR37    | 20211113           | Sunny   | Moderate         | Mid-Flood | Middle         | 4.00      | 3:05:00 PM   | 8.64      | 8.34 | 31.17     | 27.00     | 2.40                        | 11.00                 |
| WSR37    | 20211113           | Sunny   | Moderate         | Mid-Flood | Bottom         | 7.00      | 3:04:00 PM   | 8.59      | 8.33 | 31.18     | 26.85     | 2.51                        | 8.00                  |
| WSR37    | 20211113           | Sunny   | Moderate         | Mid-Flood | Bottom         | 7.00      | 3:04:00 PM   | 8.59      | 8.40 | 31.37     | 26.78     | 2.55                        | 8.00                  |
| WSR37    | 20211116           | Sunny   | Moderate         | Mid-Flood | Surface        | 1.00      | 4:40:00 PM   | 9.09      | 8.23 | 30.82     | 26.70     | 2.79                        | 4.00                  |
| WSR37    | 20211116           | Sunny   | Moderate         | Mid-Flood | Surface        | 1.00      | 4:40:00 PM   | 9.13      | 8.29 | 30.87     | 26.77     | 2.86                        | 5.00                  |
| WSR37    | 20211116           | Sunny   | Moderate         | Mid-Flood | Middle         | 3.85      | 4:39:00 PM   | 9.13      | 8.29 | 30.94     | 26.81     | 2.70                        | 5.00                  |
| WSR37    | 20211116           | Sunny   | Moderate         | Mid-Flood | Middle         | 3.85      | 4:39:00 PM   | 9.18      | 8.26 | 30.98     | 26.77     | 2.49                        | 4.00                  |
| WSR37    | 20211116           | Sunny   | Moderate         | Mid-Flood | Bottom         | 6.70      | 4:38:00 PM   | 9.20      | 8.28 | 30.79     | 26.72     | 2.47                        | 2.50                  |
| WSR37    | 20211116           | Sunny   | Moderate         | Mid-Flood | Bottom         | 6.70      | 4:38:00 PM   | 9.08      | 8.30 | 30.97     | 26.82     | 2.52                        | 4.00                  |
| WSR37    | 20211118           | Cloudy  | Moderate         | Mid-Flood | Surface        | 1.00      | 5:34:00 PM   | 8.77      | 8.33 | 31.21     | 26.23     | 2.41                        | 6.00                  |
| WSR37    | 20211118           | Cloudy  | Moderate         | Mid-Flood | Surface        | 1.00      | 5:34:00 PM   | 9.06      | 8.31 | 31.41     | 26.28     | 2.87                        | 6.00                  |
| WSR37    | 20211118           | Cloudy  | Moderate         | Mid-Flood | Middle         | 4.35      | 5:33:00 PM   | 8.76      | 8.37 | 31.29     | 26.28     | 2.63                        | 4.00                  |
| WSR37    | 20211118           | Cloudy  | Moderate         | Mid-Flood | Middle         | 4.35      | 5:33:00 PM   | 8.76      | 8.34 | 31.21     | 26.18     | 2.33                        | 4.00                  |
| WSR37    | 20211118           | Cloudy  | Moderate         | Mid-Flood | Bottom         | 7.70      | 5:32:00 PM   | 9.01      | 8.34 | 31.33     | 26.18     | 2.49                        | 5.00                  |
| WSR37    | 20211118           | Cloudy  | Moderate         | Mid-Flood | Bottom         | 7.70      | 5:32:00 PM   | 8.88      | 8.37 | 31.29     | 26.25     | 2.23                        | 5.00                  |
| WSR37    | 20211120           | Sunny   | Moderate         | Mid-Flood | Surface        | 1.00      | 9:38:00 AM   | 8.33      | 8.34 | 30.28     | 26.12     | 3.45                        | 2.00                  |
| WSR37    | 20211120           | Sunny   | Moderate         | Mid-Flood | Surface        | 1.00      | 9:38:00 AM   | 8.56      | 8.31 | 30.46     | 26.07     | 3.58                        | 2.00                  |
| WSR37    | 20211120           | Sunny   | Moderate         | Mid-Flood | Middle         | 3.90      | 9:37:00 AM   | 8.35      | 8.42 | 30.42     | 26.13     | 2.58                        | 2.00                  |
| WSR37    | 20211120           | Sunny   | Moderate         | Mid-Flood | Middle         | 3.90      | 9:37:00 AM   | 8.36      | 8.36 | 30.24     | 26.04     | 2.57                        | 2.00                  |
| WSR37    | 20211120           | Sunny   | Moderate         | Mid-Flood | Bottom         | 6.80      | 9:36:00 AM   | 8.36      | 8.42 | 30.27     | 26.18     | 2.63                        | 3.00                  |

| Location | Date<br>(YYYYMMDD) | Weather | Sea<br>Condition | Tidal     | Water<br>Level | Depth (m) | Time (hh:mm) | DO (mg/L) | рН   | Sal (ppt) | Temp (°C) | Turbidty<br>(NTU)<br>note 1 | SS (mg/L)<br>(Note 2) |
|----------|--------------------|---------|------------------|-----------|----------------|-----------|--------------|-----------|------|-----------|-----------|-----------------------------|-----------------------|
| WSR37    | 20211120           | Sunny   | Moderate         | Mid-Flood | Bottom         | 6.80      | 9:36:00 AM   | 8.53      | 8.35 | 30.38     | 26.13     | 2.97                        | 3.00                  |
| WSR37    | 20211123           | Cloudy  | Moderate         | Mid-Flood | Surface        | 1.00      | 9:53:00 AM   | 8.69      | 8.29 | 32.17     | 26.06     | 2.97                        | 4.00                  |
| WSR37    | 20211123           | Cloudy  | Moderate         | Mid-Flood | Surface        | 1.00      | 9:53:00 AM   | 9.03      | 8.24 | 32.41     | 26.09     | 3.06                        | 6.00                  |
| WSR37    | 20211123           | Cloudy  | Moderate         | Mid-Flood | Middle         | 4.05      | 9:52:00 AM   | 9.01      | 8.25 | 32.29     | 26.10     | 3.06                        | 5.00                  |
| WSR37    | 20211123           | Cloudy  | Moderate         | Mid-Flood | Middle         | 4.05      | 9:52:00 AM   | 8.87      | 8.28 | 32.36     | 26.11     | 3.22                        | 5.00                  |
| WSR37    | 20211123           | Cloudy  | Moderate         | Mid-Flood | Bottom         | 7.10      | 9:51:00 AM   | 8.76      | 8.27 | 32.18     | 26.05     | 3.04                        | 3.00                  |
| WSR37    | 20211123           | Cloudy  | Moderate         | Mid-Flood | Bottom         | 7.10      | 9:51:00 AM   | 8.74      | 8.30 | 32.36     | 26.13     | 3.03                        | 5.00                  |
| WSR37    | 20211125           | Sunny   | Moderate         | Mid-Flood | Surface        | 1.00      | 11:05:00 AM  | 9.01      | 8.15 | 32.17     | 26.35     | 2.31                        | 8.00                  |
| WSR37    | 20211125           | Sunny   | Moderate         | Mid-Flood | Surface        | 1.00      | 11:05:00 AM  | 8.95      | 8.16 | 32.18     | 26.48     | 2.75                        | 8.00                  |
| WSR37    | 20211125           | Sunny   | Moderate         | Mid-Flood | Middle         | 4.25      | 11:04:00 AM  | 8.95      | 8.18 | 32.02     | 26.32     | 2.71                        | 2.50                  |
| WSR37    | 20211125           | Sunny   | Moderate         | Mid-Flood | Middle         | 4.25      | 11:04:00 AM  | 9.12      | 8.16 | 31.97     | 26.33     | 2.67                        | 2.50                  |
| WSR37    | 20211125           | Sunny   | Moderate         | Mid-Flood | Bottom         | 7.50      | 11:03:00 AM  | 9.04      | 8.15 | 31.86     | 26.36     | 2.19                        | 4.00                  |
| WSR37    | 20211125           | Sunny   | Moderate         | Mid-Flood | Bottom         | 7.50      | 11:03:00 AM  | 9.06      | 8.18 | 31.88     | 26.39     | 1.97                        | 2.50                  |
| WSR37    | 20211127           | Sunny   | Moderate         | Mid-Flood | Surface        | 1.00      | 12:39:00 PM  | 8.83      | 8.37 | 31.01     | 27.15     | 3.41                        | 2.50                  |
| WSR37    | 20211127           | Sunny   | Moderate         | Mid-Flood | Surface        | 1.00      | 12:39:00 PM  | 8.79      | 8.43 | 30.94     | 27.16     | 2.86                        | 2.50                  |
| WSR37    | 20211127           | Sunny   | Moderate         | Mid-Flood | Middle         | 4.40      | 12:38:00 PM  | 8.77      | 8.43 | 31.07     | 27.05     | 3.08                        | 2.50                  |
| WSR37    | 20211127           | Sunny   | Moderate         | Mid-Flood | Middle         | 4.40      | 12:38:00 PM  | 8.84      | 8.40 | 31.03     | 27.17     | 2.82                        | 2.50                  |
| WSR37    | 20211127           | Sunny   | Moderate         | Mid-Flood | Bottom         | 7.80      | 12:37:00 PM  | 8.48      | 8.40 | 30.95     | 26.96     | 3.02                        | 7.00                  |
| WSR37    | 20211127           | Sunny   | Moderate         | Mid-Flood | Bottom         | 7.80      | 12:37:00 PM  | 8.67      | 8.43 | 31.11     | 27.15     | 2.57                        | 7.00                  |
| WSR37    | 20211130           | Sunny   | Moderate         | Mid-Flood | Surface        | 1.00      | 3:21:00 PM   | 9.19      | 8.44 | 30.52     | 26.33     | 3.10                        | 6.00                  |
| WSR37    | 20211130           | Sunny   | Moderate         | Mid-Flood | Surface        | 1.00      | 3:21:00 PM   | 9.09      | 8.41 | 30.67     | 26.38     | 3.64                        | 6.00                  |
| WSR37    | 20211130           | Sunny   | Moderate         | Mid-Flood | Middle         | 3.90      | 3:20:00 PM   | 9.14      | 8.45 | 30.57     | 26.38     | 3.08                        | 4.00                  |
| WSR37    | 20211130           | Sunny   | Moderate         | Mid-Flood | Middle         | 3.90      | 3:20:00 PM   | 9.21      | 8.41 | 30.67     | 26.41     | 3.06                        | 7.00                  |
| WSR37    | 20211130           | Sunny   | Moderate         | Mid-Flood | Bottom         | 6.80      | 3:19:00 PM   | 9.10      | 8.41 | 30.55     | 26.33     | 2.91                        | 4.00                  |
| WSR37    | 20211130           | Sunny   | Moderate         | Mid-Flood | Bottom         | 6.80      | 3:19:00 PM   | 9.14      | 8.43 | 30.60     | 26.36     | 3.20                        | 6.00                  |

Note 1: Measurements of turbidity would be rounding to 0.1 NTU for proven accuracy as per the equipment specs during utilization of data.

| Location | Date<br>(YYYYMMDD) | Weather | Sea<br>Condition | Tidal | Water<br>Level | Depth (m) | Time (hh:mm) | DO (mg/L) | рН | Sal (ppt) | Turbidty<br>(NTU)<br>note 1 | SS (mg/L)<br>(Note 2) |
|----------|--------------------|---------|------------------|-------|----------------|-----------|--------------|-----------|----|-----------|-----------------------------|-----------------------|
|          |                    |         |                  |       |                |           |              |           |    |           | note 1                      | ,                     |

Note 2: Measurement data of Suspending Solids would be rounding to 2.5mg/L if the value was less than 2.5mg/L to facilitate data analysing

| Location | Date<br>(YYYYMMDD) | ther Sea<br>Condition | Tidal   | Water<br>Level | Depth (m) | Time (hh:mm) | DO (mg/L) | рН   | Sal (ppt) | Temp (°C) | Turbidty<br>(NTU)<br>note 1 | SS (mg/L)<br>(Note 2) |
|----------|--------------------|-----------------------|---------|----------------|-----------|--------------|-----------|------|-----------|-----------|-----------------------------|-----------------------|
| CE       | 20211102 Cloud     | ly Moderate           | Mid-Ebb | Surface        | 1.00      | 8:23:00 AM   | 8.02      | 8.13 | 30.89     | 27.31     | 3.72                        | 8.00                  |
| CE       | 20211102 Cloud     | ly Moderate           | Mid-Ebb | Surface        | 1.00      | 8:23:00 AM   | 8.07      | 8.14 | 30.74     | 27.29     | 3.92                        | 6.00                  |
| CE       | 20211102 Cloud     | ly Moderate           | Mid-Ebb | Middle         | 11.85     | 8:22:00 AM   | 8.09      | 8.10 | 30.78     | 27.26     | 3.71                        | 11.00                 |
| CE       | 20211102 Cloud     | ly Moderate           | Mid-Ebb | Middle         | 11.85     | 8:22:00 AM   | 8.12      | 8.10 | 30.87     | 27.36     | 3.37                        | 11.00                 |
| CE       | 20211102 Cloud     | ly Moderate           | Mid-Ebb | Bottom         | 22.70     | 8:21:00 AM   | 8.12      | 8.08 | 31.00     | 27.28     | 4.47                        | 9.00                  |
| CE       | 20211102 Cloud     | ly Moderate           | Mid-Ebb | Bottom         | 22.70     | 8:21:00 AM   | 7.96      | 8.12 | 30.83     | 27.30     | 3.95                        | 9.00                  |
| CE       | 20211104 Cloud     | ly Moderate           | Mid-Ebb | Surface        | 1.00      | 10:02:00 AM  | 8.41      | 8.41 | 32.82     | 27.94     | 4.27                        | 2.50                  |
| CE       | 20211104 Cloud     | ly Moderate           | Mid-Ebb | Surface        | 1.00      | 10:02:00 AM  | 8.44      | 8.36 | 32.82     | 28.08     | 4.31                        | 3.00                  |
| CE       | 20211104 Cloud     | ly Moderate           | Mid-Ebb | Middle         | 10.50     | 10:01:00 AM  | 8.40      | 8.36 | 32.56     | 27.99     | 4.70                        | 3.00                  |
| CE       | 20211104 Cloud     | ly Moderate           | Mid-Ebb | Middle         | 10.50     | 10:01:00 AM  | 8.42      | 8.43 | 32.66     | 27.95     | 4.76                        | 4.00                  |
| CE       | 20211104 Cloud     | ly Moderate           | Mid-Ebb | Bottom         | 20.00     | 10:00:00 AM  | 8.39      | 8.33 | 32.56     | 28.03     | 4.18                        | 3.00                  |
| CE       | 20211104 Cloud     | ly Moderate           | Mid-Ebb | Bottom         | 20.00     | 10:00:00 AM  | 8.43      | 8.37 | 32.65     | 28.10     | 4.34                        | 3.00                  |
| CE       | 20211106 Sunny     | y Moderate            | Mid-Ebb | Surface        | 1.00      | 11:29:00 AM  | 8.88      | 8.27 | 30.61     | 28.44     | 3.61                        | 9.00                  |
| CE       | 20211106 Sunny     | y Moderate            | Mid-Ebb | Surface        | 1.00      | 11:29:00 AM  | 8.93      | 8.34 | 30.64     | 28.38     | 4.01                        | 9.00                  |
| CE       | 20211106 Sunny     | y Moderate            | Mid-Ebb | Middle         | 10.55     | 11:28:00 AM  | 8.91      | 8.28 | 30.64     | 28.33     | 3.66                        | 7.00                  |
| CE       | 20211106 Sunny     | y Moderate            | Mid-Ebb | Middle         | 10.55     | 11:28:00 AM  | 8.97      | 8.28 | 30.43     | 28.51     | 3.48                        | 7.00                  |
| CE       | 20211106 Sunny     | y Moderate            | Mid-Ebb | Bottom         | 20.10     | 11:27:00 AM  | 9.02      | 8.34 | 30.65     | 28.49     | 4.41                        | 10.00                 |
| CE       | 20211106 Sunny     | y Moderate            | Mid-Ebb | Bottom         | 20.10     | 11:27:00 AM  | 8.90      | 8.31 | 30.37     | 28.40     | 3.96                        | 9.00                  |
| CE       | 20211109 Cloud     | ly Moderate           | Mid-Ebb | Surface        | 1.00      | 1:47:00 PM   | 9.23      | 8.20 | 32.28     | 27.49     | 5.28                        | 9.00                  |
| CE       | 20211109 Cloud     | ly Moderate           | Mid-Ebb | Surface        | 1.00      | 1:47:00 PM   | 9.15      | 8.28 | 32.39     | 27.44     | 5.55                        | 6.00                  |
| CE       | 20211109 Cloud     | ly Moderate           | Mid-Ebb | Middle         | 10.75     | 1:46:00 PM   | 9.25      | 8.25 | 32.35     | 27.46     | 4.99                        | 8.00                  |
| CE       | 20211109 Cloud     | ly Moderate           | Mid-Ebb | Middle         | 10.75     | 1:46:00 PM   | 9.20      | 8.24 | 32.30     | 27.39     | 4.95                        | 9.00                  |
| CE       | 20211109 Cloud     | ly Moderate           | Mid-Ebb | Bottom         | 20.50     | 1:45:00 PM   | 9.30      | 8.25 | 32.28     | 27.46     | 4.88                        | 8.00                  |
| CE       | 20211109 Cloud     | ly Moderate           | Mid-Ebb | Bottom         | 20.50     | 1:45:00 PM   | 9.15      | 8.29 | 32.38     | 27.53     | 5.13                        | 9.00                  |
| CE       | 20211111 Cloud     | ly Moderate           | Mid-Ebb | Surface        | 1.00      | 8:02:00 AM   | 7.76      | 8.20 | 31.34     | 27.12     | 3.82                        | 3.00                  |
| CE       | 20211111 Cloud     | ly Moderate           | Mid-Ebb | Surface        | 1.00      | 8:02:00 AM   | 8.06      | 8.23 | 31.30     | 27.02     | 4.27                        | 6.00                  |
| CE       | 20211111 Cloud     | ly Moderate           | Mid-Ebb | Middle         | 10.30     | 8:01:00 AM   | 7.92      | 8.19 | 31.09     | 27.14     | 3.81                        | 7.00                  |

| Location | Date<br>(YYYYMMDD) | Weather | Sea<br>Condition | Tidal   | Water<br>Level | Depth (m) | Time (hh:mm) | DO (mg/L) | рН   | Sal (ppt) | Temp (°C) | Turbidty<br>(NTU)<br>note 1 | SS (mg/L)<br>(Note 2) |
|----------|--------------------|---------|------------------|---------|----------------|-----------|--------------|-----------|------|-----------|-----------|-----------------------------|-----------------------|
| CE       | 20211111 Cl        | loudy   | Moderate         | Mid-Ebb | Middle         | 10.30     | 8:01:00 AM   | 7.95      | 8.20 | 31.18     | 27.08     | 4.01                        | 7.00                  |
| CE       | 20211111 Cl        | loudy   | Moderate         | Mid-Ebb | Bottom         | 19.60     | 8:00:00 AM   | 8.00      | 8.22 | 31.21     | 26.85     | 4.66                        | 10.00                 |
| CE       | 20211111 Cl        | loudy   | Moderate         | Mid-Ebb | Bottom         | 19.60     | 8:00:00 AM   | 7.94      | 8.22 | 31.30     | 27.03     | 4.19                        | 10.00                 |
| CE       | 20211113 Su        | unny    | Moderate         | Mid-Ebb | Surface        | 1.00      | 8:02:00 AM   | 8.48      | 8.08 | 30.62     | 26.50     | 3.81                        | 10.00                 |
| CE       | 20211113 Su        | unny    | Moderate         | Mid-Ebb | Surface        | 1.00      | 8:02:00 AM   | 8.40      | 8.14 | 30.61     | 26.44     | 3.88                        | 10.00                 |
| CE       | 20211113 Su        | unny    | Moderate         | Mid-Ebb | Middle         | 10.50     | 8:01:00 AM   | 8.21      | 8.06 | 30.61     | 26.39     | 3.38                        | 4.00                  |
| CE       | 20211113 Su        | unny    | Moderate         | Mid-Ebb | Middle         | 10.50     | 8:01:00 AM   | 8.44      | 8.11 | 30.81     | 26.55     | 4.03                        | 5.00                  |
| CE       | 20211113 Su        | unny    | Moderate         | Mid-Ebb | Bottom         | 20.00     | 8:00:00 AM   | 8.46      | 8.08 | 30.86     | 26.54     | 4.04                        | 6.00                  |
| CE       | 20211113 Su        | unny    | Moderate         | Mid-Ebb | Bottom         | 20.00     | 8:00:00 AM   | 8.29      | 8.12 | 30.62     | 26.49     | 3.61                        | 6.00                  |
| CE       | 20211116 St        | unny    | Moderate         | Mid-Ebb | Surface        | 1.00      | 8:35:00 AM   | 8.68      | 8.28 | 30.30     | 27.00     | 3.99                        | 2.50                  |
| CE       | 20211116 St        | unny    | Moderate         | Mid-Ebb | Surface        | 1.00      | 8:35:00 AM   | 8.57      | 8.25 | 30.29     | 27.06     | 3.91                        | 2.50                  |
| CE       | 20211116 St        | unny    | Moderate         | Mid-Ebb | Middle         | 10.70     | 8:34:00 AM   | 8.68      | 8.28 | 30.45     | 27.15     | 3.89                        | 2.50                  |
| CE       | 20211116 St        | unny    | Moderate         | Mid-Ebb | Middle         | 10.70     | 8:34:00 AM   | 8.62      | 8.30 | 30.47     | 27.15     | 3.58                        | 2.50                  |
| CE       | 20211116 St        | unny    | Moderate         | Mid-Ebb | Bottom         | 20.40     | 8:33:00 AM   | 8.60      | 8.27 | 30.29     | 27.11     | 4.10                        | 2.50                  |
| CE       | 20211116 St        | unny    | Moderate         | Mid-Ebb | Bottom         | 20.40     | 8:33:00 AM   | 8.56      | 8.25 | 30.34     | 27.24     | 4.23                        | 2.50                  |
| CE       | 20211118 Cl        | loudy   | Moderate         | Mid-Ebb | Surface        | 1.00      | 9:48:00 AM   | 8.41      | 8.47 | 31.47     | 26.71     | 4.55                        | 3.00                  |
| CE       | 20211118 Cl        | loudy   | Moderate         | Mid-Ebb | Surface        | 1.00      | 9:48:00 AM   | 8.21      | 8.42 | 31.34     | 26.60     | 4.55                        | 2.50                  |
| CE       | 20211118 Cl        | loudy   | Moderate         | Mid-Ebb | Middle         | 11.10     | 9:47:00 AM   | 8.34      | 8.50 | 31.34     | 26.54     | 4.64                        | 6.00                  |
| CE       | 20211118 Cl        | loudy   | Moderate         | Mid-Ebb | Middle         | 11.10     | 9:47:00 AM   | 8.42      | 8.36 | 31.33     | 26.72     | 4.38                        | 6.00                  |
| CE       | 20211118 Cl        | loudy   | Moderate         | Mid-Ebb | Bottom         | 21.20     | 9:46:00 AM   | 8.20      | 8.43 | 31.50     | 26.68     | 4.12                        | 4.00                  |
| CE       | 20211118 Cl        | loudy   | Moderate         | Mid-Ebb | Bottom         | 21.20     | 9:46:00 AM   | 8.40      | 8.41 | 31.56     | 26.64     | 4.26                        | 4.00                  |
| CE       | 20211120 St        | unny    | Moderate         | Mid-Ebb | Surface        | 1.00      | 11:15:00 AM  | 8.21      | 8.36 | 31.46     | 26.30     | 3.02                        | 2.00                  |
| CE       | 20211120 St        | unny    | Moderate         | Mid-Ebb | Surface        | 1.00      | 11:15:00 AM  | 8.28      | 8.39 | 31.42     | 26.22     | 2.88                        | 3.00                  |
| CE       | 20211120 St        | unny    | Moderate         | Mid-Ebb | Middle         | 11.80     | 11:14:00 AM  | 8.23      | 8.38 | 31.31     | 26.23     | 2.98                        | 3.00                  |
| CE       | 20211120 St        | unny    | Moderate         | Mid-Ebb | Middle         | 11.80     | 11:14:00 AM  | 8.30      | 8.37 | 31.50     | 26.10     | 3.16                        | 3.00                  |
| CE       | 20211120 St        | unny    | Moderate         | Mid-Ebb | Bottom         | 22.60     | 11:13:00 AM  | 8.27      | 8.40 | 31.51     | 26.22     | 2.80                        | 3.00                  |
| CE       | 20211120 St        | unny    | Moderate         | Mid-Ebb | Bottom         | 22.60     | 11:13:00 AM  | 8.30      | 8.37 | 31.37     | 26.29     | 3.10                        | 3.00                  |

| Location | Date<br>(YYYYMMDD) | Weather | Sea<br>Condition | Tidal   | Water<br>Level | Depth (m) | Time (hh:mm) | DO (mg/L) | pН   | Sal (ppt) | Temp (°C) | Turbidty<br>(NTU)<br>note 1 | SS (mg/L)<br>(Note 2) |
|----------|--------------------|---------|------------------|---------|----------------|-----------|--------------|-----------|------|-----------|-----------|-----------------------------|-----------------------|
| CE       | 20211123           | Cloudy  | Moderate         | Mid-Ebb | Surface        | 1.00      | 12:40:00 PM  | 9.06      | 8.43 | 31.36     | 26.47     | 3.80                        | 3.00                  |
| CE       | 20211123           | Cloudy  | Moderate         | Mid-Ebb | Surface        | 1.00      | 12:40:00 PM  | 8.96      | 8.42 | 31.56     | 26.50     | 3.92                        | 3.00                  |
| CE       | 20211123           | Cloudy  | Moderate         | Mid-Ebb | Middle         | 11.65     | 12:39:00 PM  | 9.15      | 8.40 | 31.43     | 26.53     | 3.51                        | 4.00                  |
| CE       | 20211123           | Cloudy  | Moderate         | Mid-Ebb | Middle         | 11.65     | 12:39:00 PM  | 8.94      | 8.43 | 31.46     | 26.57     | 3.49                        | 3.00                  |
| CE       | 20211123           | Cloudy  | Moderate         | Mid-Ebb | Bottom         | 22.30     | 12:38:00 PM  | 9.00      | 8.41 | 31.48     | 26.65     | 3.33                        | 2.50                  |
| CE       | 20211123           | Cloudy  | Moderate         | Mid-Ebb | Bottom         | 22.30     | 12:38:00 PM  | 9.12      | 8.41 | 31.52     | 26.52     | 3.65                        | 5.00                  |
| CE       | 20211125           | Sunny   | Moderate         | Mid-Ebb | Surface        | 1.00      | 1:47:00 PM   | 9.39      | 8.31 | 31.97     | 26.80     | 3.78                        | 4.00                  |
| CE       | 20211125           | Sunny   | Moderate         | Mid-Ebb | Surface        | 1.00      | 1:47:00 PM   | 9.22      | 8.31 | 31.94     | 26.81     | 3.81                        | 3.00                  |
| CE       | 20211125           | Sunny   | Moderate         | Mid-Ebb | Middle         | 11.25     | 1:46:00 PM   | 9.37      | 8.28 | 31.97     | 26.82     | 3.60                        | 2.50                  |
| CE       | 20211125           | Sunny   | Moderate         | Mid-Ebb | Middle         | 11.25     | 1:46:00 PM   | 9.25      | 8.32 | 31.94     | 26.84     | 3.62                        | 2.50                  |
| CE       | 20211125           | Sunny   | Moderate         | Mid-Ebb | Bottom         | 21.50     | 1:45:00 PM   | 9.20      | 8.30 | 31.99     | 26.86     | 3.93                        | 2.50                  |
| CE       | 20211125           | Sunny   | Moderate         | Mid-Ebb | Bottom         | 21.50     | 1:45:00 PM   | 9.28      | 8.30 | 32.00     | 26.98     | 3.59                        | 2.50                  |
| CE       | 20211127           | Sunny   | Moderate         | Mid-Ebb | Surface        | 1.00      | 4:14:00 PM   | 8.53      | 8.24 | 30.04     | 26.39     | 3.47                        | 6.00                  |
| CE       | 20211127           | Sunny   | Moderate         | Mid-Ebb | Surface        | 1.00      | 4:14:00 PM   | 8.53      | 8.26 | 30.12     | 26.46     | 3.34                        | 6.00                  |
| CE       | 20211127           | Sunny   | Moderate         | Mid-Ebb | Middle         | 11.30     | 4:13:00 PM   | 8.61      | 8.28 | 29.96     | 26.45     | 3.03                        | 2.50                  |
| CE       | 20211127           | Sunny   | Moderate         | Mid-Ebb | Middle         | 11.30     | 4:13:00 PM   | 8.70      | 8.23 | 30.23     | 26.42     | 3.55                        | 4.00                  |
| CE       | 20211127           | Sunny   | Moderate         | Mid-Ebb | Bottom         | 21.60     | 4:12:00 PM   | 8.91      | 8.30 | 30.09     | 26.36     | 3.22                        | 6.00                  |
| CE       | 20211127           | Sunny   | Moderate         | Mid-Ebb | Bottom         | 21.60     | 4:12:00 PM   | 8.66      | 8.30 | 30.23     | 26.54     | 2.83                        | 6.00                  |
| CE       | 20211130           | Sunny   | Moderate         | Mid-Ebb | Surface        | 1.00      | 8:02:00 AM   | 8.70      | 8.40 | 31.60     | 26.10     | 4.60                        | 4.00                  |
| CE       | 20211130           | Sunny   | Moderate         | Mid-Ebb | Surface        | 1.00      | 8:02:00 AM   | 8.70      | 8.40 | 31.50     | 26.00     | 4.60                        | 4.00                  |
| CE       | 20211130           | Sunny   | Moderate         | Mid-Ebb | Middle         | 10.00     | 8:01:00 AM   | 8.80      | 8.40 | 31.60     | 26.00     | 4.10                        | 2.50                  |
| CE       | 20211130           | Sunny   | Moderate         | Mid-Ebb | Middle         | 10.00     | 8:01:00 AM   | 8.70      | 8.40 | 31.60     | 26.00     | 4.60                        | 3.00                  |
| CE       | 20211130           | Sunny   | Moderate         | Mid-Ebb | Bottom         | 19.00     | 8:00:00 AM   | 8.70      | 8.40 | 31.50     | 26.00     | 3.20                        | 4.00                  |
| CE       | 20211130           | Sunny   | Moderate         | Mid-Ebb | Bottom         | 19.00     | 8:00:00 AM   | 8.60      | 8.40 | 31.60     | 26.00     | 3.30                        | 4.00                  |
| CF       | 20211102           | Cloudy  | Moderate         | Mid-Ebb | Surface        | 1.00      | 10:54:00 AM  | 8.72      | 8.12 | 31.58     | 27.77     | 2.80                        | 11.00                 |
| CF       | 20211102           | Cloudy  | Moderate         | Mid-Ebb | Surface        | 1.00      | 10:54:00 AM  | 8.69      | 8.06 | 31.58     | 27.79     | 2.98                        | 11.00                 |
| CF       | 20211102           | Cloudy  | Moderate         | Mid-Ebb | Middle         | 10.50     | 10:53:00 AM  | 8.57      | 8.07 | 31.88     | 27.68     | 3.03                        | 8.00                  |

| Location | Date<br>(YYYYMMDD) | Weather | Sea<br>Condition | Tidal   | Water<br>Level | Depth (m) | Time (hh:mm) | DO (mg/L) | рН   | Sal (ppt) | Temp (°C) | Turbidty<br>(NTU)<br>note 1 | SS (mg/L)<br>(Note 2) |
|----------|--------------------|---------|------------------|---------|----------------|-----------|--------------|-----------|------|-----------|-----------|-----------------------------|-----------------------|
| CF       | 20211102           | Cloudy  | Moderate         | Mid-Ebb | Middle         | 10.50     | 10:53:00 AM  | 8.65      | 8.09 | 31.54     | 27.78     | 2.82                        | 5.00                  |
| CF       | 20211102           | Cloudy  | Moderate         | Mid-Ebb | Bottom         | 20.00     | 10:52:00 AM  | 8.59      | 8.07 | 31.85     | 27.67     | 3.51                        | 5.00                  |
| CF       | 20211102           | Cloudy  | Moderate         | Mid-Ebb | Bottom         | 20.00     | 10:52:00 AM  | 8.59      | 8.12 | 31.59     | 27.78     | 3.65                        | 5.00                  |
| CF       | 20211104           | Cloudy  | Moderate         | Mid-Ebb | Surface        | 1.00      | 12:33:00 PM  | 8.59      | 8.22 | 32.56     | 28.37     | 3.09                        | 4.00                  |
| CF       | 20211104           | Cloudy  | Moderate         | Mid-Ebb | Surface        | 1.00      | 12:33:00 PM  | 8.60      | 8.17 | 32.58     | 28.35     | 2.97                        | 4.00                  |
| CF       | 20211104           | Cloudy  | Moderate         | Mid-Ebb | Middle         | 10.20     | 12:32:00 PM  | 8.48      | 8.18 | 32.62     | 28.41     | 3.66                        | 4.00                  |
| CF       | 20211104           | Cloudy  | Moderate         | Mid-Ebb | Middle         | 10.20     | 12:32:00 PM  | 8.49      | 8.23 | 32.72     | 28.43     | 3.33                        | 2.50                  |
| CF       | 20211104           | Cloudy  | Moderate         | Mid-Ebb | Bottom         | 19.40     | 12:31:00 PM  | 8.54      | 8.26 | 32.58     | 28.50     | 3.35                        | 23.00                 |
| CF       | 20211104           | Cloudy  | Moderate         | Mid-Ebb | Bottom         | 19.40     | 12:31:00 PM  | 8.51      | 8.29 | 32.71     | 28.37     | 3.35                        | 23.00                 |
| CF       | 20211106           | Sunny   | Moderate         | Mid-Ebb | Surface        | 1.00      | 1:57:00 PM   | 8.75      | 8.03 | 29.68     | 27.98     | 3.30                        | 2.50                  |
| CF       | 20211106           | Sunny   | Moderate         | Mid-Ebb | Surface        | 1.00      | 1:57:00 PM   | 8.74      | 8.01 | 29.77     | 28.16     | 3.20                        | 2.50                  |
| CF       | 20211106           | Sunny   | Moderate         | Mid-Ebb | Middle         | 10.70     | 1:56:00 PM   | 8.63      | 8.02 | 29.67     | 28.16     | 3.28                        | 9.00                  |
| CF       | 20211106           | Sunny   | Moderate         | Mid-Ebb | Middle         | 10.70     | 1:56:00 PM   | 8.65      | 8.08 | 29.87     | 28.11     | 3.63                        | 9.00                  |
| CF       | 20211106           | Sunny   | Moderate         | Mid-Ebb | Bottom         | 20.40     | 1:55:00 PM   | 8.75      | 8.05 | 29.78     | 28.24     | 3.64                        | 9.00                  |
| CF       | 20211106           | Sunny   | Moderate         | Mid-Ebb | Bottom         | 20.40     | 1:55:00 PM   | 8.77      | 8.05 | 29.96     | 28.04     | 3.41                        | 7.00                  |
| CF       | 20211109           | Cloudy  | Moderate         | Mid-Ebb | Surface        | 1.00      | 4:07:00 PM   | 9.27      | 8.10 | 32.27     | 27.59     | 3.55                        | 9.00                  |
| CF       | 20211109           | Cloudy  | Moderate         | Mid-Ebb | Surface        | 1.00      | 4:07:00 PM   | 9.43      | 8.11 | 32.35     | 27.71     | 4.02                        | 12.00                 |
| CF       | 20211109           | Cloudy  | Moderate         | Mid-Ebb | Middle         | 10.30     | 4:06:00 PM   | 9.43      | 8.11 | 32.24     | 27.73     | 3.97                        | 7.00                  |
| CF       | 20211109           | Cloudy  | Moderate         | Mid-Ebb | Middle         | 10.30     | 4:06:00 PM   | 9.32      | 8.08 | 32.24     | 27.61     | 4.19                        | 7.00                  |
| CF       | 20211109           | Cloudy  | Moderate         | Mid-Ebb | Bottom         | 19.60     | 4:05:00 PM   | 9.28      | 8.13 | 32.22     | 27.65     | 3.57                        | 11.00                 |
| CF       | 20211109           | Cloudy  | Moderate         | Mid-Ebb | Bottom         | 19.60     | 4:05:00 PM   | 9.41      | 8.07 | 32.27     | 27.75     | 3.48                        | 9.00                  |
| CF       | 20211111           | Cloudy  | Moderate         | Mid-Ebb | Surface        | 1.00      | 10:03:00 AM  | 8.72      | 8.32 | 32.15     | 27.47     | 3.43                        | 4.00                  |
| CF       | 20211111           | Cloudy  | Moderate         | Mid-Ebb | Surface        | 1.00      | 10:03:00 AM  | 8.67      | 8.32 | 32.07     | 27.38     | 3.99                        | 4.00                  |
| CF       | 20211111           | Cloudy  | Moderate         | Mid-Ebb | Middle         | 10.00     | 10:02:00 AM  | 8.80      | 8.35 | 32.19     | 27.31     | 3.25                        | 9.00                  |
| CF       | 20211111           | Cloudy  | Moderate         | Mid-Ebb | Middle         | 10.00     | 10:02:00 AM  | 8.80      | 8.31 | 31.99     | 27.46     | 3.83                        | 6.00                  |
| CF       | 20211111           | Cloudy  | Moderate         | Mid-Ebb | Bottom         | 19.00     | 10:01:00 AM  | 8.77      | 8.35 | 32.17     | 27.29     | 3.31                        | 7.00                  |
| CF       | 20211111           | Cloudy  | Moderate         | Mid-Ebb | Bottom         | 19.00     | 10:01:00 AM  | 8.64      | 8.34 | 32.10     | 27.50     | 3.24                        | 8.00                  |

| Location | Date<br>(YYYYMMDD) We | ather Sea<br>Conditio | Tidal<br>on | Water<br>Level | Depth (m) | Time (hh:mm) | DO (mg/L) | рН   | Sal (ppt) | Temp (°C) | Turbidty<br>(NTU)<br>note 1 | SS (mg/L)<br>(Note 2) |
|----------|-----------------------|-----------------------|-------------|----------------|-----------|--------------|-----------|------|-----------|-----------|-----------------------------|-----------------------|
| CF       | 20211113 Suni         | ny Moderat            | e Mid-Ebb   | Surface        | 1.00      | 10:34:00 AM  | 8.08      | 8.19 | 30.12     | 26.15     | 2.56                        | 10.00                 |
| CF       | 20211113 Suni         | ny Moderat            | e Mid-Ebb   | Surface        | 1.00      | 10:34:00 AM  | 7.96      | 8.17 | 30.25     | 26.23     | 2.88                        | 9.00                  |
| CF       | 20211113 Suni         | ny Moderat            | e Mid-Ebb   | Middle         | 10.35     | 10:33:00 AM  | 7.89      | 8.17 | 30.21     | 26.34     | 2.51                        | 6.00                  |
| CF       | 20211113 Suni         | ny Moderat            | e Mid-Ebb   | Middle         | 10.35     | 10:33:00 AM  | 7.89      | 8.19 | 30.15     | 26.20     | 2.69                        | 6.00                  |
| CF       | 20211113 Suni         | ny Moderat            | e Mid-Ebb   | Bottom         | 19.70     | 10:32:00 AM  | 7.90      | 8.29 | 30.20     | 26.16     | 2.85                        | 11.00                 |
| CF       | 20211113 Suni         | ny Moderat            | e Mid-Ebb   | Bottom         | 19.70     | 10:32:00 AM  | 8.03      | 8.21 | 30.23     | 26.15     | 3.17                        | 12.00                 |
| CF       | 20211116 Suni         | ny Moderat            | e Mid-Ebb   | Surface        | 1.00      | 11:01:00 AM  | 8.29      | 8.30 | 30.10     | 26.60     | 3.43                        | 2.50                  |
| CF       | 20211116 Suni         | ny Moderat            | e Mid-Ebb   | Surface        | 1.00      | 11:01:00 AM  | 8.32      | 8.32 | 30.13     | 26.68     | 3.17                        | 2.50                  |
| CF       | 20211116 Suni         | ny Moderat            | e Mid-Ebb   | Middle         | 10.25     | 11:00:00 AM  | 8.29      | 8.36 | 30.05     | 26.55     | 3.05                        | 4.00                  |
| CF       | 20211116 Suni         | ny Moderat            | e Mid-Ebb   | Middle         | 10.25     | 11:00:00 AM  | 8.12      | 8.29 | 30.05     | 26.48     | 3.20                        | 4.00                  |
| CF       | 20211116 Suni         | ny Moderat            | e Mid-Ebb   | Bottom         | 19.50     | 10:59:00 AM  | 8.32      | 8.36 | 30.00     | 26.61     | 3.47                        | 2.50                  |
| CF       | 20211116 Suni         | ny Moderat            | e Mid-Ebb   | Bottom         | 19.50     | 10:59:00 AM  | 8.30      | 8.32 | 30.13     | 26.65     | 3.62                        | 2.50                  |
| CF       | 20211118 Clou         | ıdy Moderat           | e Mid-Ebb   | Surface        | 1.00      | 12:17:00 PM  | 9.10      | 8.53 | 31.42     | 26.29     | 3.18                        | 8.00                  |
| CF       | 20211118 Clou         | ıdy Moderat           | e Mid-Ebb   | Surface        | 1.00      | 12:17:00 PM  | 8.98      | 8.39 | 31.28     | 26.24     | 3.37                        | 9.00                  |
| CF       | 20211118 Clou         | ıdy Moderat           | e Mid-Ebb   | Middle         | 9.80      | 12:16:00 PM  | 9.07      | 8.47 | 31.23     | 26.26     | 3.77                        | 2.50                  |
| CF       | 20211118 Clou         | ıdy Moderat           | e Mid-Ebb   | Middle         | 9.80      | 12:16:00 PM  | 9.04      | 8.44 | 31.35     | 26.30     | 3.17                        | 3.00                  |
| CF       | 20211118 Clou         | ıdy Moderat           | e Mid-Ebb   | Bottom         | 18.60     | 12:15:00 PM  | 8.99      | 8.45 | 31.36     | 26.33     | 3.80                        | 6.00                  |
| CF       | 20211118 Clou         | ıdy Moderat           | e Mid-Ebb   | Bottom         | 18.60     | 12:15:00 PM  | 9.13      | 8.51 | 31.43     | 26.21     | 3.21                        | 6.00                  |
| CF       | 20211120 Suni         | ny Moderat            | e Mid-Ebb   | Surface        | 1.00      | 1:44:00 PM   | 8.90      | 8.27 | 31.76     | 26.29     | 2.55                        | 2.00                  |
| CF       | 20211120 Suni         | ny Moderat            | e Mid-Ebb   | Surface        | 1.00      | 1:44:00 PM   | 8.94      | 8.25 | 31.71     | 26.39     | 2.25                        | 2.00                  |
| CF       | 20211120 Suni         | ny Moderat            | e Mid-Ebb   | Middle         | 9.95      | 1:43:00 PM   | 8.88      | 8.25 | 31.71     | 26.38     | 2.55                        | 2.00                  |
| CF       | 20211120 Suni         | ny Moderat            | e Mid-Ebb   | Middle         | 9.95      | 1:43:00 PM   | 8.90      | 8.29 | 31.83     | 26.38     | 2.58                        | 2.00                  |
| CF       | 20211120 Suni         | ny Moderat            | e Mid-Ebb   | Bottom         | 18.90     | 1:42:00 PM   | 8.85      | 8.31 | 31.64     | 26.42     | 2.67                        | 3.00                  |
| CF       | 20211120 Suni         | ny Moderat            | e Mid-Ebb   | Bottom         | 18.90     | 1:42:00 PM   | 8.83      | 8.30 | 31.73     | 26.39     | 2.65                        | 2.00                  |
| CF       | 20211123 Clou         | ıdy Moderat           | e Mid-Ebb   | Surface        | 1.00      | 3:11:00 PM   | 8.21      | 8.24 | 31.94     | 26.88     | 2.55                        | 3.00                  |
| CF       | 20211123 Clou         | ıdy Moderat           | e Mid-Ebb   | Surface        | 1.00      | 3:11:00 PM   | 8.08      | 8.22 | 31.95     | 26.84     | 2.95                        | 3.00                  |
| CF       | 20211123 Clou         | ıdy Moderat           | e Mid-Ebb   | Middle         | 10.65     | 3:10:00 PM   | 7.99      | 8.26 | 31.76     | 26.93     | 2.88                        | 2.50                  |

| Location | Date<br>(YYYYMMDD) | eather | Sea<br>Condition | Tidal   | Water<br>Level | Depth (m) | Time (hh:mm) | DO (mg/L) | рН   | Sal (ppt) | Temp (°C) | Turbidty<br>(NTU)<br>note 1 | SS (mg/L)<br>(Note 2) |
|----------|--------------------|--------|------------------|---------|----------------|-----------|--------------|-----------|------|-----------|-----------|-----------------------------|-----------------------|
| CF       | 20211123 Clo       | oudy   | Moderate         | Mid-Ebb | Middle         | 10.65     | 3:10:00 PM   | 8.22      | 8.28 | 31.87     | 26.89     | 2.60                        | 3.00                  |
| CF       | 20211123 Clo       | oudy   | Moderate         | Mid-Ebb | Bottom         | 20.30     | 3:09:00 PM   | 8.24      | 8.21 | 31.97     | 26.75     | 2.55                        | 6.00                  |
| CF       | 20211123 Clo       | oudy   | Moderate         | Mid-Ebb | Bottom         | 20.30     | 3:09:00 PM   | 8.14      | 8.25 | 31.93     | 26.88     | 2.63                        | 3.00                  |
| CF       | 20211125 Sur       | nny    | Moderate         | Mid-Ebb | Surface        | 1.00      | 4:09:00 PM   | 8.76      | 8.18 | 31.87     | 26.68     | 3.35                        | 2.50                  |
| CF       | 20211125 Sur       | nny    | Moderate         | Mid-Ebb | Surface        | 1.00      | 4:09:00 PM   | 8.87      | 8.18 | 31.66     | 26.65     | 3.14                        | 2.50                  |
| CF       | 20211125 Sur       | nny    | Moderate         | Mid-Ebb | Middle         | 10.40     | 4:08:00 PM   | 8.78      | 8.20 | 31.68     | 26.75     | 3.11                        | 2.50                  |
| CF       | 20211125 Sur       | nny    | Moderate         | Mid-Ebb | Middle         | 10.40     | 4:08:00 PM   | 8.89      | 8.19 | 31.69     | 26.73     | 3.15                        | 2.50                  |
| CF       | 20211125 Sur       | nny    | Moderate         | Mid-Ebb | Bottom         | 19.80     | 4:07:00 PM   | 8.81      | 8.15 | 31.77     | 26.69     | 2.84                        | 3.00                  |
| CF       | 20211125 Sur       | nny    | Moderate         | Mid-Ebb | Bottom         | 19.80     | 4:07:00 PM   | 8.81      | 8.16 | 31.68     | 26.64     | 2.99                        | 3.00                  |
| CF       | 20211127 Sur       | nny    | Moderate         | Mid-Ebb | Surface        | 1.00      | 6:42:00 PM   | 8.35      | 8.34 | 30.10     | 26.38     | 2.73                        | 2.50                  |
| CF       | 20211127 Sur       | nny    | Moderate         | Mid-Ebb | Surface        | 1.00      | 6:42:00 PM   | 8.13      | 8.28 | 29.96     | 26.39     | 2.45                        | 3.00                  |
| CF       | 20211127 Sur       | nny    | Moderate         | Mid-Ebb | Middle         | 10.45     | 6:41:00 PM   | 8.40      | 8.31 | 29.76     | 26.44     | 2.46                        | 3.00                  |
| CF       | 20211127 Sur       | nny    | Moderate         | Mid-Ebb | Middle         | 10.45     | 6:41:00 PM   | 8.58      | 8.29 | 30.02     | 26.40     | 2.56                        | 3.00                  |
| CF       | 20211127 Sur       | nny    | Moderate         | Mid-Ebb | Bottom         | 19.90     | 6:40:00 PM   | 8.39      | 8.33 | 29.79     | 26.29     | 2.84                        | 5.00                  |
| CF       | 20211127 Sur       | nny    | Moderate         | Mid-Ebb | Bottom         | 19.90     | 6:40:00 PM   | 8.33      | 8.31 | 29.91     | 26.40     | 2.69                        | 5.00                  |
| CF       | 20211130 Sur       | nny    | Moderate         | Mid-Ebb | Surface        | 1.00      | 10:22:00 AM  | 9.10      | 8.20 | 31.30     | 26.10     | 2.90                        | 8.00                  |
| CF       | 20211130 Sur       | nny    | Moderate         | Mid-Ebb | Surface        | 1.00      | 10:22:00 AM  | 9.00      | 8.10 | 31.20     | 26.10     | 3.30                        | 8.00                  |
| CF       | 20211130 Sur       | nny    | Moderate         | Mid-Ebb | Middle         | 10.60     | 10:21:00 AM  | 8.90      | 8.20 | 31.30     | 26.10     | 3.30                        | 7.00                  |
| CF       | 20211130 Sur       | nny    | Moderate         | Mid-Ebb | Middle         | 10.60     | 10:21:00 AM  | 8.90      | 8.10 | 31.20     | 26.10     | 3.90                        | 7.00                  |
| CF       | 20211130 Sur       | nny    | Moderate         | Mid-Ebb | Bottom         | 20.20     | 10:20:00 AM  | 9.00      | 8.20 | 31.20     | 26.00     | 3.30                        | 4.00                  |
| CF       | 20211130 Sur       | nny    | Moderate         | Mid-Ebb | Bottom         | 20.20     | 10:20:00 AM  | 9.00      | 8.20 | 31.30     | 26.10     | 3.90                        | 4.00                  |
| WSR01    | 20211102 Clo       | oudy   | Moderate         | Mid-Ebb | Surface        | 1.00      | 10:32:00 AM  | 7.97      | 8.25 | 31.42     | 27.55     | 1.72                        | 10.00                 |
| WSR01    | 20211102 Clo       | oudy   | Moderate         | Mid-Ebb | Surface        | 1.00      | 10:32:00 AM  | 8.00      | 8.28 | 31.34     | 27.43     | 1.96                        | 10.00                 |
| WSR01    | 20211102 Clo       | oudy   | Moderate         | Mid-Ebb | Middle         | 4.35      | 10:31:00 AM  | 7.96      | 8.26 | 31.40     | 27.49     | 1.92                        | 2.50                  |
| WSR01    | 20211102 Clo       | oudy   | Moderate         | Mid-Ebb | Middle         | 4.35      | 10:31:00 AM  | 8.01      | 8.26 | 31.43     | 27.54     | 1.89                        | 2.50                  |
| WSR01    | 20211102 Clo       | oudy   | Moderate         | Mid-Ebb | Bottom         | 7.70      | 10:30:00 AM  | 8.07      | 8.22 | 31.34     | 27.43     | 1.63                        | 6.00                  |
| WSR01    | 20211102 Clo       | oudy   | Moderate         | Mid-Ebb | Bottom         | 7.70      | 10:30:00 AM  | 7.92      | 8.24 | 31.33     | 27.44     | 1.44                        | 5.00                  |

| Location | Date<br>(YYYYMMDD) | Weather | Sea<br>Condition | Tidal   | Water<br>Level | Depth (m) | Time (hh:mm) | DO (mg/L) | pН   | Sal (ppt) | Temp (°C) | Turbidty<br>(NTU)<br>note 1 | SS (mg/L)<br>(Note 2) |
|----------|--------------------|---------|------------------|---------|----------------|-----------|--------------|-----------|------|-----------|-----------|-----------------------------|-----------------------|
| WSR01    | 20211104           | Cloudy  | Moderate         | Mid-Ebb | Surface        | 1.00      | 12:11:00 PM  | 7.96      | 8.25 | 32.08     | 28.30     | 3.26                        | 4.00                  |
| WSR01    | 20211104           | Cloudy  | Moderate         | Mid-Ebb | Surface        | 1.00      | 12:11:00 PM  | 8.11      | 8.19 | 31.88     | 28.31     | 2.99                        | 3.00                  |
| WSR01    | 20211104           | Cloudy  | Moderate         | Mid-Ebb | Middle         | 4.75      | 12:10:00 PM  | 8.06      | 8.24 | 31.98     | 28.30     | 3.11                        | 3.00                  |
| WSR01    | 20211104           | Cloudy  | Moderate         | Mid-Ebb | Middle         | 4.75      | 12:10:00 PM  | 7.99      | 8.22 | 31.92     | 28.23     | 2.91                        | 3.00                  |
| WSR01    | 20211104           | Cloudy  | Moderate         | Mid-Ebb | Bottom         | 8.50      | 12:09:00 PM  | 8.16      | 8.31 | 31.94     | 28.34     | 3.42                        | 4.00                  |
| WSR01    | 20211104           | Cloudy  | Moderate         | Mid-Ebb | Bottom         | 8.50      | 12:09:00 PM  | 8.15      | 8.25 | 31.83     | 28.24     | 2.94                        | 4.00                  |
| WSR01    | 20211106           | Sunny   | Moderate         | Mid-Ebb | Surface        | 1.00      | 1:35:00 PM   | 8.67      | 8.13 | 30.62     | 27.99     | 3.22                        | 8.00                  |
| WSR01    | 20211106           | Sunny   | Moderate         | Mid-Ebb | Surface        | 1.00      | 1:35:00 PM   | 8.70      | 8.11 | 30.60     | 28.02     | 2.91                        | 9.00                  |
| WSR01    | 20211106           | Sunny   | Moderate         | Mid-Ebb | Middle         | 4.40      | 1:34:00 PM   | 8.62      | 8.13 | 30.40     | 28.01     | 2.96                        | 8.00                  |
| WSR01    | 20211106           | Sunny   | Moderate         | Mid-Ebb | Middle         | 4.40      | 1:34:00 PM   | 8.54      | 8.12 | 30.62     | 27.94     | 3.28                        | 8.00                  |
| WSR01    | 20211106           | Sunny   | Moderate         | Mid-Ebb | Bottom         | 7.80      | 1:33:00 PM   | 8.61      | 8.11 | 30.67     | 28.02     | 2.80                        | 7.00                  |
| WSR01    | 20211106           | Sunny   | Moderate         | Mid-Ebb | Bottom         | 7.80      | 1:33:00 PM   | 8.53      | 8.11 | 30.34     | 28.22     | 2.61                        | 9.00                  |
| WSR01    | 20211109           | Cloudy  | Moderate         | Mid-Ebb | Surface        | 1.00      | 3:45:00 PM   | 9.18      | 8.30 | 31.74     | 27.64     | 2.57                        | 8.00                  |
| WSR01    | 20211109           | Cloudy  | Moderate         | Mid-Ebb | Surface        | 1.00      | 3:45:00 PM   | 9.18      | 8.33 | 31.63     | 27.75     | 3.02                        | 8.00                  |
| WSR01    | 20211109           | Cloudy  | Moderate         | Mid-Ebb | Middle         | 4.25      | 3:44:00 PM   | 9.08      | 8.34 | 31.75     | 27.66     | 2.69                        | 9.00                  |
| WSR01    | 20211109           | Cloudy  | Moderate         | Mid-Ebb | Middle         | 4.25      | 3:44:00 PM   | 9.02      | 8.35 | 31.71     | 27.74     | 3.15                        | 9.00                  |
| WSR01    | 20211109           | Cloudy  | Moderate         | Mid-Ebb | Bottom         | 7.50      | 3:43:00 PM   | 9.19      | 8.35 | 31.81     | 27.71     | 2.48                        | 7.00                  |
| WSR01    | 20211109           | Cloudy  | Moderate         | Mid-Ebb | Bottom         | 7.50      | 3:43:00 PM   | 8.99      | 8.37 | 31.61     | 27.73     | 2.70                        | 10.00                 |
| WSR01    | 20211111           | Cloudy  | Moderate         | Mid-Ebb | Surface        | 1.00      | 9:42:00 AM   | 8.49      | 8.08 | 32.23     | 27.47     | 3.11                        | 5.00                  |
| WSR01    | 20211111           | Cloudy  | Moderate         | Mid-Ebb | Surface        | 1.00      | 9:42:00 AM   | 8.56      | 8.06 | 32.24     | 27.49     | 2.75                        | 5.00                  |
| WSR01    | 20211111           | Cloudy  | Moderate         | Mid-Ebb | Middle         | 4.55      | 9:41:00 AM   | 8.30      | 8.04 | 32.13     | 27.39     | 2.45                        | 5.00                  |
| WSR01    | 20211111           | Cloudy  | Moderate         | Mid-Ebb | Middle         | 4.55      | 9:41:00 AM   | 8.50      | 8.05 | 32.04     | 27.44     | 2.84                        | 5.00                  |
| WSR01    | 20211111           | Cloudy  | Moderate         | Mid-Ebb | Bottom         | 8.10      | 9:40:00 AM   | 8.37      | 8.04 | 32.02     | 27.51     | 2.57                        | 7.00                  |
| WSR01    | 20211111           | Cloudy  | Moderate         | Mid-Ebb | Bottom         | 8.10      | 9:40:00 AM   | 8.48      | 8.04 | 32.00     | 27.47     | 2.18                        | 7.00                  |
| WSR01    | 20211113           | Sunny   | Moderate         | Mid-Ebb | Surface        | 1.00      | 10:11:00 AM  | 7.99      | 8.43 | 29.95     | 26.14     | 2.39                        | 8.00                  |
| WSR01    | 20211113           | Sunny   | Moderate         | Mid-Ebb | Surface        | 1.00      | 10:11:00 AM  | 8.00      | 8.32 | 29.96     | 26.13     | 2.05                        | 4.00                  |
| WSR01    | 20211113           | Sunny   | Moderate         | Mid-Ebb | Middle         | 4.35      | 10:10:00 AM  | 7.99      | 8.31 | 29.98     | 26.16     | 2.23                        | 8.00                  |

| Location | Date (YYYYMMDD) Weathe | Sea<br>Condition | Tidal   | Water<br>Level | Depth (m) | Time (hh:mm) | DO (mg/L) | рН   | Sal (ppt) | Temp (°C) | Turbidty<br>(NTU)<br>note 1 | SS (mg/L)<br>(Note 2) |
|----------|------------------------|------------------|---------|----------------|-----------|--------------|-----------|------|-----------|-----------|-----------------------------|-----------------------|
| WSR01    | 20211113 Sunny         | Moderate         | Mid-Ebb | Middle         | 4.35      | 10:10:00 AM  | 7.95      | 8.36 | 30.13     | 26.27     | 2.23                        | 8.00                  |
| WSR01    | 20211113 Sunny         | Moderate         | Mid-Ebb | Bottom         | 7.70      | 10:09:00 AM  | 8.05      | 8.35 | 30.19     | 26.22     | 2.44                        | 9.00                  |
| WSR01    | 20211113 Sunny         | Moderate         | Mid-Ebb | Bottom         | 7.70      | 10:09:00 AM  | 8.18      | 8.46 | 30.14     | 26.14     | 2.17                        | 10.00                 |
| WSR01    | 20211116 Sunny         | Moderate         | Mid-Ebb | Surface        | 1.00      | 10:38:00 AM  | 8.33      | 8.36 | 30.68     | 26.70     | 3.32                        | 2.50                  |
| WSR01    | 20211116 Sunny         | Moderate         | Mid-Ebb | Surface        | 1.00      | 10:38:00 AM  | 8.30      | 8.29 | 30.44     | 26.57     | 3.66                        | 2.90                  |
| WSR01    | 20211116 Sunny         | Moderate         | Mid-Ebb | Middle         | 4.50      | 10:37:00 AM  | 8.23      | 8.34 | 30.45     | 26.72     | 3.36                        | 2.50                  |
| WSR01    | 20211116 Sunny         | Moderate         | Mid-Ebb | Middle         | 4.50      | 10:37:00 AM  | 8.31      | 8.33 | 30.63     | 26.73     | 3.50                        | 2.50                  |
| WSR01    | 20211116 Sunny         | Moderate         | Mid-Ebb | Bottom         | 8.00      | 10:36:00 AM  | 8.22      | 8.36 | 30.42     | 26.55     | 3.22                        | 2.50                  |
| WSR01    | 20211116 Sunny         | Moderate         | Mid-Ebb | Bottom         | 8.00      | 10:36:00 AM  | 8.37      | 8.33 | 30.68     | 26.60     | 2.76                        | 2.50                  |
| WSR01    | 20211118 Cloudy        | Moderate         | Mid-Ebb | Surface        | 1.00      | 11:54:00 AM  | 8.22      | 8.45 | 30.62     | 26.14     | 2.83                        | 3.00                  |
| WSR01    | 20211118 Cloudy        | Moderate         | Mid-Ebb | Surface        | 1.00      | 11:54:00 AM  | 8.22      | 8.44 | 30.66     | 26.16     | 2.91                        | 2.50                  |
| WSR01    | 20211118 Cloudy        | Moderate         | Mid-Ebb | Middle         | 4.75      | 11:53:00 AM  | 7.99      | 8.31 | 30.71     | 26.18     | 2.38                        | 6.00                  |
| WSR01    | 20211118 Cloudy        | Moderate         | Mid-Ebb | Middle         | 4.75      | 11:53:00 AM  | 8.16      | 8.31 | 30.65     | 26.15     | 2.44                        | 6.00                  |
| WSR01    | 20211118 Cloudy        | Moderate         | Mid-Ebb | Bottom         | 8.50      | 11:52:00 AM  | 8.19      | 8.42 | 30.71     | 26.09     | 2.15                        | 2.50                  |
| WSR01    | 20211118 Cloudy        | Moderate         | Mid-Ebb | Bottom         | 8.50      | 11:52:00 AM  | 8.10      | 8.43 | 30.81     | 26.01     | 2.06                        | 2.50                  |
| WSR01    | 20211120 Sunny         | Moderate         | Mid-Ebb | Surface        | 1.00      | 1:22:00 PM   | 8.86      | 8.33 | 31.34     | 26.55     | 2.58                        | 4.00                  |
| WSR01    | 20211120 Sunny         | Moderate         | Mid-Ebb | Surface        | 1.00      | 1:22:00 PM   | 8.96      | 8.29 | 31.29     | 26.41     | 2.17                        | 4.00                  |
| WSR01    | 20211120 Sunny         | Moderate         | Mid-Ebb | Middle         | 4.15      | 1:21:00 PM   | 8.86      | 8.31 | 31.14     | 26.52     | 2.00                        | 3.00                  |
| WSR01    | 20211120 Sunny         | Moderate         | Mid-Ebb | Middle         | 4.15      | 1:21:00 PM   | 8.93      | 8.28 | 31.23     | 26.46     | 2.38                        | 3.00                  |
| WSR01    | 20211120 Sunny         | Moderate         | Mid-Ebb | Bottom         | 7.30      | 1:20:00 PM   | 8.94      | 8.30 | 31.14     | 26.34     | 2.73                        | 2.00                  |
| WSR01    | 20211120 Sunny         | Moderate         | Mid-Ebb | Bottom         | 7.30      | 1:20:00 PM   | 8.89      | 8.32 | 31.32     | 26.37     | 2.78                        | 2.00                  |
| WSR01    | 20211123 Cloudy        | Moderate         | Mid-Ebb | Surface        | 1.00      | 2:47:00 PM   | 9.13      | 8.39 | 31.35     | 26.15     | 2.49                        | 2.50                  |
| WSR01    | 20211123 Cloudy        | Moderate         | Mid-Ebb | Surface        | 1.00      | 2:47:00 PM   | 8.86      | 8.35 | 31.22     | 26.10     | 2.50                        | 4.00                  |
| WSR01    | 20211123 Cloudy        | Moderate         | Mid-Ebb | Middle         | 4.45      | 2:46:00 PM   | 9.15      | 8.40 | 31.10     | 26.17     | 2.73                        | 8.00                  |
| WSR01    | 20211123 Cloudy        | Moderate         | Mid-Ebb | Middle         | 4.45      | 2:46:00 PM   | 9.16      | 8.36 | 31.25     | 26.13     | 2.53                        | 8.00                  |
| WSR01    | 20211123 Cloudy        | Moderate         | Mid-Ebb | Bottom         | 7.90      | 2:45:00 PM   | 8.92      | 8.33 | 31.15     | 26.11     | 2.53                        | 10.00                 |
| WSR01    | 20211123 Cloudy        | Moderate         | Mid-Ebb | Bottom         | 7.90      | 2:45:00 PM   | 8.85      | 8.39 | 31.35     | 26.21     | 2.47                        | 10.00                 |

| Location | Date<br>(YYYYMMDD) | Weather | Sea<br>Condition | Tidal   | Water<br>Level | Depth (m) | Time (hh:mm) | DO (mg/L) | pН   | Sal (ppt) | Temp (°C) | Turbidty<br>(NTU)<br>note 1 | SS (mg/L)<br>(Note 2) |
|----------|--------------------|---------|------------------|---------|----------------|-----------|--------------|-----------|------|-----------|-----------|-----------------------------|-----------------------|
| WSR01    | 20211125 S         | Sunny   | Moderate         | Mid-Ebb | Surface        | 1.00      | 3:47:00 PM   | 8.91      | 8.25 | 31.37     | 26.70     | 2.30                        | 2.50                  |
| WSR01    | 20211125 S         | Sunny   | Moderate         | Mid-Ebb | Surface        | 1.00      | 3:47:00 PM   | 8.77      | 8.22 | 31.67     | 26.80     | 2.44                        | 3.00                  |
| WSR01    | 20211125 S         | Sunny   | Moderate         | Mid-Ebb | Middle         | 4.50      | 3:46:00 PM   | 8.79      | 8.26 | 31.43     | 26.90     | 2.23                        | 11.00                 |
| WSR01    | 20211125 S         | Sunny   | Moderate         | Mid-Ebb | Middle         | 4.50      | 3:46:00 PM   | 8.98      | 8.23 | 31.67     | 26.72     | 2.50                        | 15.00                 |
| WSR01    | 20211125 S         | Sunny   | Moderate         | Mid-Ebb | Bottom         | 8.00      | 3:45:00 PM   | 8.87      | 8.25 | 31.53     | 26.82     | 2.42                        | 4.00                  |
| WSR01    | 20211125 S         | Sunny   | Moderate         | Mid-Ebb | Bottom         | 8.00      | 3:45:00 PM   | 8.82      | 8.22 | 31.49     | 26.87     | 2.19                        | 3.00                  |
| WSR01    | 20211127 S         | Sunny   | Moderate         | Mid-Ebb | Surface        | 1.00      | 6:20:00 PM   | 8.15      | 8.26 | 30.06     | 26.47     | 2.56                        | 4.00                  |
| WSR01    | 20211127 S         | Sunny   | Moderate         | Mid-Ebb | Surface        | 1.00      | 6:20:00 PM   | 8.21      | 8.24 | 29.73     | 26.42     | 2.69                        | 4.00                  |
| WSR01    | 20211127 S         | Sunny   | Moderate         | Mid-Ebb | Middle         | 4.35      | 6:19:00 PM   | 7.94      | 8.26 | 29.73     | 26.50     | 2.79                        | 2.50                  |
| WSR01    | 20211127 S         | Sunny   | Moderate         | Mid-Ebb | Middle         | 4.35      | 6:19:00 PM   | 8.09      | 8.25 | 29.74     | 26.40     | 2.48                        | 2.50                  |
| WSR01    | 20211127 S         | Sunny   | Moderate         | Mid-Ebb | Bottom         | 7.70      | 6:18:00 PM   | 7.73      | 8.30 | 29.96     | 26.44     | 2.45                        | 6.00                  |
| WSR01    | 20211127 S         | Sunny   | Moderate         | Mid-Ebb | Bottom         | 7.70      | 6:18:00 PM   | 8.23      | 8.25 | 29.90     | 26.38     | 2.58                        | 6.00                  |
| WSR01    | 20211130 S         | Sunny   | Moderate         | Mid-Ebb | Surface        | 1.00      | 10:00:00 AM  | 8.00      | 8.30 | 31.00     | 26.00     | 3.40                        | 4.00                  |
| WSR01    | 20211130 S         | Sunny   | Moderate         | Mid-Ebb | Surface        | 1.00      | 10:00:00 AM  | 8.00      | 8.30 | 31.00     | 26.10     | 3.00                        | 4.00                  |
| WSR01    | 20211130 S         | Sunny   | Moderate         | Mid-Ebb | Middle         | 4.70      | 9:59:00 AM   | 8.10      | 8.20 | 31.00     | 26.20     | 2.90                        | 3.00                  |
| WSR01    | 20211130 S         | Sunny   | Moderate         | Mid-Ebb | Middle         | 4.70      | 9:59:00 AM   | 8.00      | 8.20 | 31.00     | 26.00     | 2.70                        | 4.00                  |
| WSR01    | 20211130 S         | Sunny   | Moderate         | Mid-Ebb | Bottom         | 8.40      | 9:58:00 AM   | 8.00      | 8.20 | 31.00     | 26.10     | 3.10                        | 2.50                  |
| WSR01    | 20211130 S         | Sunny   | Moderate         | Mid-Ebb | Bottom         | 8.40      | 9:58:00 AM   | 8.10      | 8.30 | 31.00     | 26.10     | 2.70                        | 4.00                  |
| WSR02    | 20211102 C         | Cloudy  | Moderate         | Mid-Ebb | Surface        | 1.00      | 10:15:00 AM  | 9.07      | 8.35 | 31.39     | 27.23     | 2.50                        | 9.00                  |
| WSR02    | 20211102 C         | Cloudy  | Moderate         | Mid-Ebb | Surface        | 1.00      | 10:15:00 AM  | 9.11      | 8.30 | 31.59     | 27.31     | 2.83                        | 9.00                  |
| WSR02    | 20211102 C         | Cloudy  | Moderate         | Mid-Ebb | Middle         | 4.75      | 10:14:00 AM  | 8.91      | 8.30 | 31.51     | 27.31     | 2.48                        | 6.00                  |
| WSR02    | 20211102 C         | Cloudy  | Moderate         | Mid-Ebb | Middle         | 4.75      | 10:14:00 AM  | 9.03      | 8.28 | 31.53     | 27.35     | 2.60                        | 5.00                  |
| WSR02    | 20211102 C         | Cloudy  | Moderate         | Mid-Ebb | Bottom         | 8.50      | 10:13:00 AM  | 8.87      | 8.31 | 31.43     | 27.27     | 1.74                        | 10.00                 |
| WSR02    | 20211102 C         | Cloudy  | Moderate         | Mid-Ebb | Bottom         | 8.50      | 10:13:00 AM  | 8.97      | 8.37 | 31.67     | 27.30     | 1.72                        | 10.00                 |
| WSR02    | 20211104 C         | Cloudy  | Moderate         | Mid-Ebb | Surface        | 1.00      | 11:53:00 AM  | 8.43      | 8.01 | 32.77     | 28.23     | 2.67                        | 3.00                  |
| WSR02    | 20211104 C         | Cloudy  | Moderate         | Mid-Ebb | Surface        | 1.00      | 11:53:00 AM  | 8.38      | 8.04 | 32.78     | 28.26     | 2.83                        | 2.50                  |
| WSR02    | 20211104 C         | Cloudy  | Moderate         | Mid-Ebb | Middle         | 4.60      | 11:52:00 AM  | 8.29      | 8.09 | 32.61     | 28.24     | 2.68                        | 13.00                 |

| Location | Date<br>(YYYYMMDD) | Weather | Sea<br>Condition | Tidal   | Water<br>Level | Depth (m) | Time (hh:mm) | DO (mg/L) | pН   | Sal (ppt) | Temp (°C) | Turbidty<br>(NTU)<br>note 1 | SS (mg/L)<br>(Note 2) |
|----------|--------------------|---------|------------------|---------|----------------|-----------|--------------|-----------|------|-----------|-----------|-----------------------------|-----------------------|
| WSR02    | 20211104 Cl        | oudy    | Moderate         | Mid-Ebb | Middle         | 4.60      | 11:52:00 AM  | 8.39      | 8.10 | 32.79     | 28.20     | 2.35                        | 12.00                 |
| WSR02    | 20211104 Cl        | oudy    | Moderate         | Mid-Ebb | Bottom         | 8.20      | 11:51:00 AM  | 8.45      | 8.03 | 32.60     | 28.24     | 2.65                        | 9.00                  |
| WSR02    | 20211104 Cl        | oudy    | Moderate         | Mid-Ebb | Bottom         | 8.20      | 11:51:00 AM  | 8.41      | 8.04 | 32.57     | 28.31     | 2.41                        | 11.00                 |
| WSR02    | 20211106 Su        | ınny    | Moderate         | Mid-Ebb | Surface        | 1.00      | 1:18:00 PM   | 9.04      | 8.13 | 30.34     | 28.34     | 2.45                        | 7.00                  |
| WSR02    | 20211106 Su        | ınny    | Moderate         | Mid-Ebb | Surface        | 1.00      | 1:18:00 PM   | 9.05      | 8.13 | 30.44     | 28.34     | 2.76                        | 8.00                  |
| WSR02    | 20211106 Su        | ınny    | Moderate         | Mid-Ebb | Middle         | 4.70      | 1:17:00 PM   | 8.87      | 8.12 | 30.40     | 28.30     | 2.64                        | 3.00                  |
| WSR02    | 20211106 Su        | ınny    | Moderate         | Mid-Ebb | Middle         | 4.70      | 1:17:00 PM   | 8.92      | 8.14 | 30.46     | 28.35     | 2.94                        | 2.50                  |
| WSR02    | 20211106 Su        | ınny    | Moderate         | Mid-Ebb | Bottom         | 8.40      | 1:16:00 PM   | 8.96      | 8.12 | 30.51     | 28.37     | 2.24                        | 6.00                  |
| WSR02    | 20211106 Su        | ınny    | Moderate         | Mid-Ebb | Bottom         | 8.40      | 1:16:00 PM   | 9.05      | 8.17 | 30.27     | 28.40     | 2.39                        | 6.00                  |
| WSR02    | 20211109 Cl        | oudy    | Moderate         | Mid-Ebb | Surface        | 1.00      | 3:30:00 PM   | 8.79      | 8.11 | 31.54     | 27.92     | 3.28                        | 12.00                 |
| WSR02    | 20211109 Cl        | oudy    | Moderate         | Mid-Ebb | Surface        | 1.00      | 3:30:00 PM   | 8.90      | 8.03 | 31.54     | 28.08     | 3.52                        | 12.00                 |
| WSR02    | 20211109 Cl        | oudy    | Moderate         | Mid-Ebb | Middle         | 4.65      | 3:29:00 PM   | 8.94      | 8.02 | 31.58     | 28.02     | 3.05                        | 3.00                  |
| WSR02    | 20211109 Cl        | oudy    | Moderate         | Mid-Ebb | Middle         | 4.65      | 3:29:00 PM   | 8.98      | 8.09 | 31.70     | 27.91     | 3.09                        | 3.00                  |
| WSR02    | 20211109 Cl        | oudy    | Moderate         | Mid-Ebb | Bottom         | 8.30      | 3:28:00 PM   | 8.78      | 8.05 | 31.65     | 27.91     | 2.95                        | 4.00                  |
| WSR02    | 20211109 Cl        | oudy    | Moderate         | Mid-Ebb | Bottom         | 8.30      | 3:28:00 PM   | 8.90      | 8.03 | 31.49     | 28.05     | 2.77                        | 4.00                  |
| WSR02    | 20211111 Cl        | oudy    | Moderate         | Mid-Ebb | Surface        | 1.00      | 9:26:00 AM   | 8.05      | 8.09 | 31.76     | 27.46     | 3.69                        | 4.00                  |
| WSR02    | 20211111 Cl        | oudy    | Moderate         | Mid-Ebb | Surface        | 1.00      | 9:26:00 AM   | 8.32      | 8.02 | 31.83     | 27.63     | 3.96                        | 4.00                  |
| WSR02    | 20211111 Cl        | oudy    | Moderate         | Mid-Ebb | Middle         | 4.70      | 9:25:00 AM   | 8.06      | 8.04 | 31.68     | 27.52     | 3.30                        | 2.50                  |
| WSR02    | 20211111 Cl        | oudy    | Moderate         | Mid-Ebb | Middle         | 4.70      | 9:25:00 AM   | 8.01      | 8.03 | 31.76     | 27.61     | 3.50                        | 2.50                  |
| WSR02    | 20211111 Cl        | oudy    | Moderate         | Mid-Ebb | Bottom         | 8.40      | 9:24:00 AM   | 8.17      | 8.06 | 31.57     | 27.46     | 2.82                        | 7.00                  |
| WSR02    | 20211111 Cl        | oudy    | Moderate         | Mid-Ebb | Bottom         | 8.40      | 9:24:00 AM   | 8.04      | 8.09 | 31.66     | 27.56     | 3.01                        | 7.00                  |
| WSR02    | <b>20211113</b> Su | ınny    | Moderate         | Mid-Ebb | Surface        | 1.00      | 9:53:00 AM   | 8.98      | 8.25 | 30.83     | 26.46     | 2.49                        | 13.00                 |
| WSR02    | <b>20211113</b> Su | ınny    | Moderate         | Mid-Ebb | Surface        | 1.00      | 9:53:00 AM   | 8.96      | 8.22 | 30.76     | 26.40     | 2.38                        | 13.00                 |
| WSR02    | <b>20211113</b> Su | ınny    | Moderate         | Mid-Ebb | Middle         | 4.80      | 9:52:00 AM   | 8.96      | 8.18 | 30.82     | 26.49     | 2.21                        | 8.00                  |
| WSR02    | 20211113 Su        | ınny    | Moderate         | Mid-Ebb | Middle         | 4.80      | 9:52:00 AM   | 8.76      | 8.13 | 30.95     | 26.51     | 2.34                        | 8.00                  |
| WSR02    | 20211113 Su        | ınny    | Moderate         | Mid-Ebb | Bottom         | 8.60      | 9:51:00 AM   | 8.85      | 8.15 | 30.73     | 26.45     | 1.86                        | 12.00                 |
| WSR02    | 20211113 Su        | unny    | Moderate         | Mid-Ebb | Bottom         | 8.60      | 9:51:00 AM   | 8.95      | 8.18 | 30.96     | 26.58     | 1.99                        | 11.00                 |

| Location | Date<br>(YYYYMMDD) Weathe | Sea<br>r Condition | Tidal   | Water<br>Level | Depth (m) | Time (hh:mm) | DO (mg/L) | рН   | Sal (ppt) | Temp (°C) | Turbidty<br>(NTU)<br>note 1 | SS (mg/L)<br>(Note 2) |
|----------|---------------------------|--------------------|---------|----------------|-----------|--------------|-----------|------|-----------|-----------|-----------------------------|-----------------------|
| WSR02    | 20211116 Sunny            | Moderate           | Mid-Ebb | Surface        | 1.00      | 10:21:00 AM  | 9.13      | 8.38 | 30.81     | 27.17     | 3.33                        | 7.00                  |
| WSR02    | 20211116 Sunny            | Moderate           | Mid-Ebb | Surface        | 1.00      | 10:21:00 AM  | 9.10      | 8.31 | 30.74     | 27.11     | 3.28                        | 7.00                  |
| WSR02    | 20211116 Sunny            | Moderate           | Mid-Ebb | Middle         | 4.95      | 10:20:00 AM  | 9.10      | 8.35 | 30.91     | 27.35     | 3.10                        | 2.50                  |
| WSR02    | 20211116 Sunny            | Moderate           | Mid-Ebb | Middle         | 4.95      | 10:20:00 AM  | 9.11      | 8.32 | 30.86     | 27.32     | 3.55                        | 2.50                  |
| WSR02    | 20211116 Sunny            | Moderate           | Mid-Ebb | Bottom         | 8.90      | 10:19:00 AM  | 9.15      | 8.30 | 30.77     | 27.13     | 2.55                        | 2.50                  |
| WSR02    | 20211116 Sunny            | Moderate           | Mid-Ebb | Bottom         | 8.90      | 10:19:00 AM  | 9.08      | 8.35 | 30.94     | 27.24     | 2.96                        | 2.50                  |
| WSR02    | 20211118 Cloudy           | Moderate           | Mid-Ebb | Surface        | 1.00      | 11:37:00 AM  | 8.43      | 8.29 | 30.82     | 26.78     | 3.18                        | 8.00                  |
| WSR02    | 20211118 Cloudy           | Moderate           | Mid-Ebb | Surface        | 1.00      | 11:37:00 AM  | 8.47      | 8.30 | 30.91     | 26.76     | 3.05                        | 9.00                  |
| WSR02    | 20211118 Cloudy           | Moderate           | Mid-Ebb | Middle         | 4.70      | 11:36:00 AM  | 8.29      | 8.32 | 30.76     | 26.64     | 2.42                        | 4.00                  |
| WSR02    | 20211118 Cloudy           | Moderate           | Mid-Ebb | Middle         | 4.70      | 11:36:00 AM  | 8.40      | 8.39 | 30.76     | 26.67     | 2.60                        | 4.00                  |
| WSR02    | 20211118 Cloudy           | Moderate           | Mid-Ebb | Bottom         | 8.40      | 11:35:00 AM  | 8.43      | 8.38 | 30.94     | 26.73     | 2.75                        | 6.00                  |
| WSR02    | 20211118 Cloudy           | Moderate           | Mid-Ebb | Bottom         | 8.40      | 11:35:00 AM  | 8.40      | 8.44 | 30.90     | 26.66     | 2.37                        | 6.00                  |
| WSR02    | 20211120 Sunny            | Moderate           | Mid-Ebb | Surface        | 1.00      | 1:05:00 PM   | 8.70      | 8.34 | 31.81     | 26.41     | 1.66                        | 4.00                  |
| WSR02    | 20211120 Sunny            | Moderate           | Mid-Ebb | Surface        | 1.00      | 1:05:00 PM   | 8.65      | 8.40 | 31.93     | 26.34     | 1.88                        | 4.00                  |
| WSR02    | 20211120 Sunny            | Moderate           | Mid-Ebb | Middle         | 4.85      | 1:04:00 PM   | 8.73      | 8.40 | 31.87     | 26.32     | 1.83                        | 3.00                  |
| WSR02    | 20211120 Sunny            | Moderate           | Mid-Ebb | Middle         | 4.85      | 1:04:00 PM   | 8.72      | 8.36 | 31.90     | 26.23     | 2.12                        | 3.00                  |
| WSR02    | 20211120 Sunny            | Moderate           | Mid-Ebb | Bottom         | 8.70      | 1:03:00 PM   | 8.65      | 8.35 | 32.03     | 26.33     | 1.64                        | 2.00                  |
| WSR02    | 20211120 Sunny            | Moderate           | Mid-Ebb | Bottom         | 8.70      | 1:03:00 PM   | 8.68      | 8.36 | 32.01     | 26.25     | 1.78                        | 2.00                  |
| WSR02    | 20211123 Cloudy           | Moderate           | Mid-Ebb | Surface        | 1.00      | 2:30:00 PM   | 8.19      | 8.41 | 31.75     | 26.74     | 2.81                        | 5.00                  |
| WSR02    | 20211123 Cloudy           | Moderate           | Mid-Ebb | Surface        | 1.00      | 2:30:00 PM   | 7.94      | 8.46 | 31.95     | 26.91     | 3.08                        | 5.00                  |
| WSR02    | 20211123 Cloudy           | Moderate           | Mid-Ebb | Middle         | 4.80      | 2:29:00 PM   | 8.12      | 8.43 | 31.76     | 26.69     | 2.79                        | 2.50                  |
| WSR02    | 20211123 Cloudy           | Moderate           | Mid-Ebb | Middle         | 4.80      | 2:29:00 PM   | 8.00      | 8.45 | 31.84     | 26.86     | 2.89                        | 2.50                  |
| WSR02    | 20211123 Cloudy           | Moderate           | Mid-Ebb | Bottom         | 8.60      | 2:28:00 PM   | 8.10      | 8.41 | 31.92     | 26.75     | 2.78                        | 5.00                  |
| WSR02    | 20211123 Cloudy           | Moderate           | Mid-Ebb | Bottom         | 8.60      | 2:28:00 PM   | 8.20      | 8.41 | 31.77     | 26.70     | 2.77                        | 5.00                  |
| WSR02    | 20211125 Sunny            | Moderate           | Mid-Ebb | Surface        | 1.00      | 3:30:00 PM   | 8.96      | 8.48 | 31.09     | 26.69     | 2.52                        | 8.00                  |
| WSR02    | 20211125 Sunny            | Moderate           | Mid-Ebb | Surface        | 1.00      | 3:30:00 PM   | 8.83      | 8.46 | 31.19     | 26.66     | 2.87                        | 8.00                  |
| WSR02    | 20211125 Sunny            | Moderate           | Mid-Ebb | Middle         | 4.85      | 3:29:00 PM   | 8.80      | 8.49 | 31.05     | 26.66     | 2.53                        | 2.50                  |

| Location | Date (YYYYMMDD) Weathe | Sea<br>Condition | Tidal   | Water<br>Level | Depth (m) | Time (hh:mm) | DO (mg/L) | рН   | Sal (ppt) | Temp (°C) | Turbidty<br>(NTU)<br>note 1 | SS (mg/L)<br>(Note 2) |
|----------|------------------------|------------------|---------|----------------|-----------|--------------|-----------|------|-----------|-----------|-----------------------------|-----------------------|
| WSR02    | 20211125 Sunny         | Moderate         | Mid-Ebb | Middle         | 4.85      | 3:29:00 PM   | 9.00      | 8.44 | 31.10     | 26.85     | 2.75                        | 2.50                  |
| WSR02    | 20211125 Sunny         | Moderate         | Mid-Ebb | Bottom         | 8.70      | 3:28:00 PM   | 8.79      | 8.49 | 31.06     | 26.82     | 2.86                        | 3.00                  |
| WSR02    | 20211125 Sunny         | Moderate         | Mid-Ebb | Bottom         | 8.70      | 3:28:00 PM   | 8.80      | 8.49 | 31.25     | 26.77     | 2.58                        | 4.00                  |
| WSR02    | 20211127 Sunny         | Moderate         | Mid-Ebb | Surface        | 1.00      | 6:02:00 PM   | 8.37      | 8.19 | 29.84     | 26.19     | 3.04                        | 6.00                  |
| WSR02    | 20211127 Sunny         | Moderate         | Mid-Ebb | Surface        | 1.00      | 6:02:00 PM   | 8.49      | 8.19 | 29.91     | 26.37     | 2.61                        | 6.00                  |
| WSR02    | 20211127 Sunny         | Moderate         | Mid-Ebb | Middle         | 4.65      | 6:01:00 PM   | 8.33      | 8.16 | 30.07     | 26.24     | 2.49                        | 2.50                  |
| WSR02    | 20211127 Sunny         | Moderate         | Mid-Ebb | Middle         | 4.65      | 6:01:00 PM   | 8.64      | 8.18 | 30.17     | 26.28     | 2.50                        | 2.50                  |
| WSR02    | 20211127 Sunny         | Moderate         | Mid-Ebb | Bottom         | 8.30      | 6:00:00 PM   | 8.13      | 8.23 | 30.15     | 26.35     | 1.89                        | 6.00                  |
| WSR02    | 20211127 Sunny         | Moderate         | Mid-Ebb | Bottom         | 8.30      | 6:00:00 PM   | 8.28      | 8.21 | 29.86     | 26.24     | 2.19                        | 6.00                  |
| WSR02    | 20211130 Sunny         | Moderate         | Mid-Ebb | Surface        | 1.00      | 9:44:00 AM   | 8.50      | 8.20 | 30.90     | 26.00     | 3.10                        | 5.00                  |
| WSR02    | 20211130 Sunny         | Moderate         | Mid-Ebb | Surface        | 1.00      | 9:44:00 AM   | 8.30      | 8.20 | 30.80     | 26.10     | 3.10                        | 3.00                  |
| WSR02    | 20211130 Sunny         | Moderate         | Mid-Ebb | Middle         | 4.70      | 9:43:00 AM   | 8.40      | 8.20 | 30.80     | 25.90     | 2.80                        | 3.00                  |
| WSR02    | 20211130 Sunny         | Moderate         | Mid-Ebb | Middle         | 4.70      | 9:43:00 AM   | 8.40      | 8.20 | 30.80     | 25.90     | 3.10                        | 3.00                  |
| WSR02    | 20211130 Sunny         | Moderate         | Mid-Ebb | Bottom         | 8.30      | 9:42:00 AM   | 8.30      | 8.30 | 30.90     | 25.90     | 2.80                        | 5.00                  |
| WSR02    | 20211130 Sunny         | Moderate         | Mid-Ebb | Bottom         | 8.30      | 9:42:00 AM   | 8.40      | 8.20 | 30.80     | 25.90     | 2.50                        | 4.00                  |
| WSR03    | 20211102 Cloudy        | Moderate         | Mid-Ebb | Surface        | 1.00      | 9:59:00 AM   | 8.30      | 8.20 | 31.28     | 28.15     | 3.43                        | 13.00                 |
| WSR03    | 20211102 Cloudy        | Moderate         | Mid-Ebb | Surface        | 1.00      | 9:59:00 AM   | 8.19      | 8.21 | 31.46     | 28.10     | 3.54                        | 14.00                 |
| WSR03    | 20211102 Cloudy        | Moderate         | Mid-Ebb | Middle         | 3.70      | 9:58:00 AM   | 8.23      | 8.19 | 31.18     | 28.04     | 3.33                        | 11.00                 |
| WSR03    | 20211102 Cloudy        | Moderate         | Mid-Ebb | Middle         | 3.70      | 9:58:00 AM   | 8.11      | 8.18 | 31.42     | 28.17     | 3.36                        | 11.00                 |
| WSR03    | 20211102 Cloudy        | Moderate         | Mid-Ebb | Bottom         | 6.40      | 9:57:00 AM   | 8.35      | 8.16 | 31.25     | 28.11     | 2.82                        | 6.00                  |
| WSR03    | 20211102 Cloudy        | Moderate         | Mid-Ebb | Bottom         | 6.40      | 9:57:00 AM   | 8.05      | 8.17 | 31.24     | 28.09     | 3.24                        | 8.00                  |
| WSR03    | 20211104 Cloudy        | Moderate         | Mid-Ebb | Surface        | 1.00      | 11:38:00 AM  | 8.33      | 8.20 | 32.30     | 28.15     | 3.14                        | 6.00                  |
| WSR03    | 20211104 Cloudy        | Moderate         | Mid-Ebb | Surface        | 1.00      | 11:38:00 AM  | 8.40      | 8.13 | 32.13     | 28.12     | 3.28                        | 7.00                  |
| WSR03    | 20211104 Cloudy        | Moderate         | Mid-Ebb | Middle         | 3.90      | 11:37:00 AM  | 8.34      | 8.13 | 32.13     | 28.23     | 3.62                        | 6.00                  |
| WSR03    | 20211104 Cloudy        | Moderate         | Mid-Ebb | Middle         | 3.90      | 11:37:00 AM  | 8.34      | 8.17 | 32.18     | 28.13     | 3.73                        | 6.00                  |
| WSR03    | 20211104 Cloudy        | Moderate         | Mid-Ebb | Bottom         | 6.80      | 11:36:00 AM  | 8.25      | 8.15 | 32.18     | 28.10     | 3.79                        | 10.00                 |
| WSR03    | 20211104 Cloudy        | Moderate         | Mid-Ebb | Bottom         | 6.80      | 11:36:00 AM  | 8.36      | 8.22 | 32.38     | 28.10     | 3.76                        | 12.00                 |

| Location | Date Weatho     | Sea<br>Condition | Tidal   | Water<br>Level | Depth (m) | Time (hh:mm) | DO (mg/L) | рН   | Sal (ppt) | Temp (°C) | Turbidty<br>(NTU)<br>note 1 | SS (mg/L)<br>(Note 2) |
|----------|-----------------|------------------|---------|----------------|-----------|--------------|-----------|------|-----------|-----------|-----------------------------|-----------------------|
| WSR03    | 20211106 Sunny  | Moderate         | Mid-Ebb | Surface        | 1.00      | 1:04:00 PM   | 9.06      | 8.16 | 30.32     | 28.06     | 3.00                        | 6.00                  |
| WSR03    | 20211106 Sunny  | Moderate         | Mid-Ebb | Surface        | 1.00      | 1:04:00 PM   | 9.05      | 8.11 | 30.32     | 28.04     | 2.72                        | 6.00                  |
| WSR03    | 20211106 Sunny  | Moderate         | Mid-Ebb | Middle         | 3.90      | 1:03:00 PM   | 8.89      | 8.16 | 30.27     | 28.22     | 2.95                        | 6.00                  |
| WSR03    | 20211106 Sunny  | Moderate         | Mid-Ebb | Middle         | 3.90      | 1:03:00 PM   | 8.91      | 8.16 | 30.18     | 28.09     | 2.64                        | 6.00                  |
| WSR03    | 20211106 Sunny  | Moderate         | Mid-Ebb | Bottom         | 6.80      | 1:02:00 PM   | 9.01      | 8.13 | 30.31     | 28.19     | 2.78                        | 7.00                  |
| WSR03    | 20211106 Sunny  | Moderate         | Mid-Ebb | Bottom         | 6.80      | 1:02:00 PM   | 8.94      | 8.11 | 30.28     | 28.18     | 2.61                        | 7.00                  |
| WSR03    | 20211109 Cloudy | Moderate         | Mid-Ebb | Surface        | 1.00      | 3:17:00 PM   | 9.25      | 8.10 | 31.69     | 27.64     | 3.24                        | 3.00                  |
| WSR03    | 20211109 Cloudy | Moderate         | Mid-Ebb | Surface        | 1.00      | 3:17:00 PM   | 9.28      | 8.06 | 31.68     | 27.74     | 3.51                        | 4.00                  |
| WSR03    | 20211109 Cloudy | Moderate         | Mid-Ebb | Middle         | 4.10      | 3:16:00 PM   | 9.27      | 8.11 | 31.82     | 27.65     | 3.99                        | 3.00                  |
| WSR03    | 20211109 Cloudy | Moderate         | Mid-Ebb | Middle         | 4.10      | 3:16:00 PM   | 9.34      | 8.09 | 31.77     | 27.63     | 3.42                        | 2.50                  |
| WSR03    | 20211109 Cloudy | Moderate         | Mid-Ebb | Bottom         | 7.20      | 3:15:00 PM   | 9.40      | 8.10 | 31.66     | 27.78     | 3.52                        | 4.00                  |
| WSR03    | 20211109 Cloudy | Moderate         | Mid-Ebb | Bottom         | 7.20      | 3:15:00 PM   | 9.39      | 8.06 | 31.76     | 27.73     | 3.71                        | 5.00                  |
| WSR03    | 20211111 Cloudy | Moderate         | Mid-Ebb | Surface        | 1.00      | 9:13:00 AM   | 8.63      | 8.12 | 31.95     | 27.42     | 3.53                        | 2.50                  |
| WSR03    | 20211111 Cloudy | Moderate         | Mid-Ebb | Surface        | 1.00      | 9:13:00 AM   | 8.27      | 8.07 | 31.92     | 27.28     | 3.20                        | 2.50                  |
| WSR03    | 20211111 Cloudy | Moderate         | Mid-Ebb | Middle         | 3.75      | 9:12:00 AM   | 8.52      | 8.06 | 31.79     | 27.27     | 3.53                        | 4.00                  |
| WSR03    | 20211111 Cloudy | Moderate         | Mid-Ebb | Middle         | 3.75      | 9:12:00 AM   | 8.33      | 8.08 | 31.74     | 27.37     | 3.53                        | 4.00                  |
| WSR03    | 20211111 Cloudy | Moderate         | Mid-Ebb | Bottom         | 6.50      | 9:11:00 AM   | 8.55      | 8.11 | 32.03     | 27.47     | 2.45                        | 4.00                  |
| WSR03    | 20211111 Cloudy | Moderate         | Mid-Ebb | Bottom         | 6.50      | 9:11:00 AM   | 8.55      | 8.07 | 31.97     | 27.39     | 2.70                        | 4.00                  |
| WSR03    | 20211113 Sunny  | Moderate         | Mid-Ebb | Surface        | 1.00      | 9:38:00 AM   | 7.88      | 8.15 | 30.36     | 26.31     | 3.16                        | 8.00                  |
| WSR03    | 20211113 Sunny  | Moderate         | Mid-Ebb | Surface        | 1.00      | 9:38:00 AM   | 8.03      | 8.19 | 30.20     | 26.40     | 2.88                        | 11.00                 |
| WSR03    | 20211113 Sunny  | Moderate         | Mid-Ebb | Middle         | 3.85      | 9:37:00 AM   | 7.71      | 8.11 | 30.31     | 26.48     | 2.84                        | 8.00                  |
| WSR03    | 20211113 Sunny  | Moderate         | Mid-Ebb | Middle         | 3.85      | 9:37:00 AM   | 7.98      | 8.11 | 30.24     | 26.41     | 3.05                        | 8.00                  |
| WSR03    | 20211113 Sunny  | Moderate         | Mid-Ebb | Bottom         | 6.70      | 9:36:00 AM   | 7.97      | 8.09 | 30.43     | 26.38     | 2.60                        | 12.00                 |
| WSR03    | 20211113 Sunny  | Moderate         | Mid-Ebb | Bottom         | 6.70      | 9:36:00 AM   | 7.75      | 8.21 | 30.26     | 26.51     | 2.69                        | 12.00                 |
| WSR03    | 20211116 Sunny  | Moderate         | Mid-Ebb | Surface        | 1.00      | 10:08:00 AM  | 8.97      | 8.27 | 30.39     | 26.87     | 2.84                        | 2.50                  |
| WSR03    | 20211116 Sunny  | Moderate         | Mid-Ebb | Surface        | 1.00      | 10:08:00 AM  | 8.88      | 8.28 | 30.60     | 26.79     | 3.24                        | 2.50                  |
| WSR03    | 20211116 Sunny  | Moderate         | Mid-Ebb | Middle         | 4.10      | 10:07:00 AM  | 8.85      | 8.26 | 30.58     | 26.84     | 2.57                        | 2.50                  |

| Location | Date (YYYYMMDD) Weatl | sea<br>Condition | Tidal   | Water<br>Level | Depth (m) | Time (hh:mm) | DO (mg/L) | рН   | Sal (ppt) | Temp (°C) | Turbidty<br>(NTU)<br>note 1 | SS (mg/L)<br>(Note 2) |
|----------|-----------------------|------------------|---------|----------------|-----------|--------------|-----------|------|-----------|-----------|-----------------------------|-----------------------|
| WSR03    | 20211116 Sunny        | Moderate         | Mid-Ebb | Middle         | 4.10      | 10:07:00 AM  | 8.89      | 8.32 | 30.50     | 26.87     | 2.42                        | 2.50                  |
| WSR03    | 20211116 Sunny        | Moderate         | Mid-Ebb | Bottom         | 7.20      | 10:06:00 AM  | 8.82      | 8.25 | 30.54     | 26.62     | 2.27                        | 2.50                  |
| WSR03    | 20211116 Sunny        | Moderate         | Mid-Ebb | Bottom         | 7.20      | 10:06:00 AM  | 8.92      | 8.31 | 30.62     | 26.80     | 2.50                        | 2.50                  |
| WSR03    | 20211118 Cloudy       | Moderate         | Mid-Ebb | Surface        | 1.00      | 11:23:00 AM  | 8.60      | 8.33 | 31.06     | 25.98     | 2.66                        | 2.50                  |
| WSR03    | 20211118 Cloudy       | Moderate         | Mid-Ebb | Surface        | 1.00      | 11:23:00 AM  | 8.48      | 8.48 | 30.80     | 26.14     | 2.95                        | 2.50                  |
| WSR03    | 20211118 Cloudy       | Moderate         | Mid-Ebb | Middle         | 3.70      | 11:22:00 AM  | 8.70      | 8.42 | 30.84     | 25.97     | 2.48                        | 2.50                  |
| WSR03    | 20211118 Cloudy       | Moderate         | Mid-Ebb | Middle         | 3.70      | 11:22:00 AM  | 8.51      | 8.37 | 30.90     | 26.00     | 2.72                        | 3.00                  |
| WSR03    | 20211118 Cloudy       | Moderate         | Mid-Ebb | Bottom         | 6.40      | 11:21:00 AM  | 8.67      | 8.36 | 30.88     | 26.03     | 2.44                        | 6.00                  |
| WSR03    | 20211118 Cloudy       | Moderate         | Mid-Ebb | Bottom         | 6.40      | 11:21:00 AM  | 8.63      | 8.48 | 30.96     | 26.07     | 2.63                        | 6.00                  |
| WSR03    | 20211120 Sunny        | Moderate         | Mid-Ebb | Surface        | 1.00      | 12:50:00 PM  | 8.77      | 8.30 | 31.96     | 26.46     | 2.66                        | 2.00                  |
| WSR03    | 20211120 Sunny        | Moderate         | Mid-Ebb | Surface        | 1.00      | 12:50:00 PM  | 8.68      | 8.33 | 31.88     | 26.25     | 2.44                        | 3.00                  |
| WSR03    | 20211120 Sunny        | Moderate         | Mid-Ebb | Middle         | 4.00      | 12:49:00 PM  | 8.68      | 8.31 | 31.99     | 26.31     | 2.13                        | 4.00                  |
| WSR03    | 20211120 Sunny        | Moderate         | Mid-Ebb | Middle         | 4.00      | 12:49:00 PM  | 8.76      | 8.35 | 31.93     | 26.38     | 2.31                        | 4.00                  |
| WSR03    | 20211120 Sunny        | Moderate         | Mid-Ebb | Bottom         | 7.00      | 12:48:00 PM  | 8.68      | 8.31 | 31.97     | 26.28     | 2.91                        | 4.00                  |
| WSR03    | 20211120 Sunny        | Moderate         | Mid-Ebb | Bottom         | 7.00      | 12:48:00 PM  | 8.67      | 8.36 | 31.93     | 26.37     | 2.85                        | 4.00                  |
| WSR03    | 20211123 Cloudy       | Moderate         | Mid-Ebb | Surface        | 1.00      | 2:16:00 PM   | 8.32      | 8.31 | 31.74     | 26.23     | 2.43                        | 5.00                  |
| WSR03    | 20211123 Cloudy       | Moderate         | Mid-Ebb | Surface        | 1.00      | 2:16:00 PM   | 8.25      | 8.34 | 31.64     | 26.31     | 2.19                        | 5.00                  |
| WSR03    | 20211123 Cloudy       | Moderate         | Mid-Ebb | Middle         | 3.85      | 2:15:00 PM   | 8.38      | 8.26 | 31.85     | 26.25     | 2.49                        | 5.00                  |
| WSR03    | 20211123 Cloudy       | Moderate         | Mid-Ebb | Middle         | 3.85      | 2:15:00 PM   | 8.54      | 8.30 | 31.64     | 26.42     | 2.34                        | 6.00                  |
| WSR03    | 20211123 Cloudy       | Moderate         | Mid-Ebb | Bottom         | 6.70      | 2:14:00 PM   | 8.39      | 8.28 | 31.68     | 26.30     | 2.19                        | 5.00                  |
| WSR03    | 20211123 Cloudy       | Moderate         | Mid-Ebb | Bottom         | 6.70      | 2:14:00 PM   | 8.40      | 8.28 | 31.76     | 26.39     | 2.50                        | 5.00                  |
| WSR03    | 20211125 Sunny        | Moderate         | Mid-Ebb | Surface        | 1.00      | 3:17:00 PM   | 9.22      | 8.24 | 31.77     | 26.96     | 2.99                        | 2.50                  |
| WSR03    | 20211125 Sunny        | Moderate         | Mid-Ebb | Surface        | 1.00      | 3:17:00 PM   | 9.12      | 8.21 | 31.88     | 26.96     | 3.04                        | 3.00                  |
| WSR03    | 20211125 Sunny        | Moderate         | Mid-Ebb | Middle         | 3.90      | 3:16:00 PM   | 9.16      | 8.23 | 31.84     | 26.92     | 2.93                        | 2.50                  |
| WSR03    | 20211125 Sunny        | Moderate         | Mid-Ebb | Middle         | 3.90      | 3:16:00 PM   | 9.21      | 8.21 | 32.00     | 26.90     | 3.10                        | 3.00                  |
| WSR03    | 20211125 Sunny        | Moderate         | Mid-Ebb | Bottom         | 6.80      | 3:15:00 PM   | 9.19      | 8.17 | 32.04     | 26.85     | 3.00                        | 2.50                  |
| WSR03    | 20211125 Sunny        | Moderate         | Mid-Ebb | Bottom         | 6.80      | 3:15:00 PM   | 9.07      | 8.20 | 32.06     | 26.91     | 3.11                        | 3.00                  |

| Location | Date (YYYYMMDD) Wea | ther Sea<br>Condition | Tidal   | Water<br>Level | Depth (m) | Time (hh:mm) | DO (mg/L) | рН   | Sal (ppt) | Temp (°C) | Turbidty<br>(NTU)<br>note 1 | SS (mg/L)<br>(Note 2) |
|----------|---------------------|-----------------------|---------|----------------|-----------|--------------|-----------|------|-----------|-----------|-----------------------------|-----------------------|
| WSR03    | 20211127 Sunn       | y Moderate            | Mid-Ebb | Surface        | 1.00      | 5:48:00 PM   | 8.91      | 8.14 | 30.49     | 26.48     | 2.09                        | 5.00                  |
| WSR03    | 20211127 Sunn       | y Moderate            | Mid-Ebb | Surface        | 1.00      | 5:48:00 PM   | 8.51      | 8.20 | 30.35     | 26.59     | 2.44                        | 5.00                  |
| WSR03    | 20211127 Sunn       | y Moderate            | Mid-Ebb | Middle         | 3.95      | 5:47:00 PM   | 8.53      | 8.14 | 30.40     | 26.61     | 2.07                        | 2.50                  |
| WSR03    | 20211127 Sunn       | y Moderate            | Mid-Ebb | Middle         | 3.95      | 5:47:00 PM   | 8.89      | 8.16 | 30.40     | 26.49     | 1.80                        | 2.50                  |
| WSR03    | 20211127 Sunn       | y Moderate            | Mid-Ebb | Bottom         | 6.90      | 5:46:00 PM   | 8.57      | 8.20 | 30.63     | 26.58     | 1.40                        | 9.00                  |
| WSR03    | 20211127 Sunn       | y Moderate            | Mid-Ebb | Bottom         | 6.90      | 5:46:00 PM   | 8.92      | 8.16 | 30.33     | 26.50     | 1.39                        | 10.00                 |
| WSR03    | 20211130 Sunn       | y Moderate            | Mid-Ebb | Surface        | 1.00      | 9:31:00 AM   | 8.20      | 8.20 | 31.10     | 26.20     | 2.50                        | 5.00                  |
| WSR03    | 20211130 Sunn       | y Moderate            | Mid-Ebb | Surface        | 1.00      | 9:31:00 AM   | 8.30      | 8.20 | 31.00     | 26.00     | 2.90                        | 6.00                  |
| WSR03    | 20211130 Sunn       | y Moderate            | Mid-Ebb | Middle         | 4.10      | 9:30:00 AM   | 8.10      | 8.10 | 31.10     | 26.00     | 2.70                        | 3.00                  |
| WSR03    | 20211130 Sunn       | y Moderate            | Mid-Ebb | Middle         | 4.10      | 9:30:00 AM   | 8.30      | 8.20 | 31.00     | 26.00     | 2.90                        | 4.00                  |
| WSR03    | 20211130 Sunn       | y Moderate            | Mid-Ebb | Bottom         | 7.10      | 9:29:00 AM   | 8.20      | 8.20 | 31.10     | 26.10     | 2.50                        | 4.00                  |
| WSR03    | 20211130 Sunn       | y Moderate            | Mid-Ebb | Bottom         | 7.10      | 9:29:00 AM   | 8.10      | 8.10 | 31.10     | 26.00     | 2.10                        | 5.00                  |
| WSR04    | 20211102 Cloud      | dy Moderate           | Mid-Ebb | Surface        | 1.00      | 9:47:00 AM   | 8.21      | 8.38 | 31.44     | 28.06     | 1.66                        | 2.50                  |
| WSR04    | 20211102 Cloud      | dy Moderate           | Mid-Ebb | Surface        | 1.00      | 9:47:00 AM   | 8.36      | 8.42 | 31.64     | 27.98     | 1.96                        | 2.50                  |
| WSR04    | 20211102 Cloud      | dy Moderate           | Mid-Ebb | Middle         | 3.70      | 9:46:00 AM   | 8.26      | 8.43 | 31.63     | 28.09     | 1.57                        | 10.00                 |
| WSR04    | 20211102 Cloud      | dy Moderate           | Mid-Ebb | Middle         | 3.70      | 9:46:00 AM   | 8.23      | 8.34 | 31.50     | 28.06     | 1.48                        | 10.00                 |
| WSR04    | 20211102 Cloud      | dy Moderate           | Mid-Ebb | Bottom         | 6.40      | 9:45:00 AM   | 8.34      | 8.39 | 31.42     | 27.97     | 1.99                        | 14.00                 |
| WSR04    | 20211102 Cloud      | dy Moderate           | Mid-Ebb | Bottom         | 6.40      | 9:45:00 AM   | 8.12      | 8.40 | 31.62     | 28.10     | 1.84                        | 14.00                 |
| WSR04    | 20211104 Cloud      | dy Moderate           | Mid-Ebb | Surface        | 1.00      | 11:27:00 AM  | 8.76      | 8.31 | 32.10     | 28.33     | 2.82                        | 11.00                 |
| WSR04    | 20211104 Cloud      | dy Moderate           | Mid-Ebb | Surface        | 1.00      | 11:27:00 AM  | 8.78      | 8.40 | 31.86     | 28.26     | 3.14                        | 11.00                 |
| WSR04    | 20211104 Cloud      | dy Moderate           | Mid-Ebb | Middle         | 3.55      | 11:26:00 AM  | 8.81      | 8.39 | 32.09     | 28.25     | 3.52                        | 11.00                 |
| WSR04    | 20211104 Cloud      | dy Moderate           | Mid-Ebb | Middle         | 3.55      | 11:26:00 AM  | 8.92      | 8.33 | 31.89     | 28.27     | 3.55                        | 11.00                 |
| WSR04    | 20211104 Cloud      | dy Moderate           | Mid-Ebb | Bottom         | 6.10      | 11:25:00 AM  | 8.79      | 8.31 | 32.04     | 28.30     | 2.75                        | 13.00                 |
| WSR04    | 20211104 Cloud      | dy Moderate           | Mid-Ebb | Bottom         | 6.10      | 11:25:00 AM  | 8.76      | 8.40 | 31.97     | 28.24     | 3.10                        | 7.00                  |
| WSR04    | 20211106 Sunn       | y Moderate            | Mid-Ebb | Surface        | 1.00      | 12:52:00 PM  | 8.89      | 8.16 | 29.21     | 28.63     | 2.51                        | 7.00                  |
| WSR04    | 20211106 Sunn       | y Moderate            | Mid-Ebb | Surface        | 1.00      | 12:52:00 PM  | 9.01      | 8.10 | 29.39     | 28.77     | 2.88                        | 7.00                  |
| WSR04    | 20211106 Sunn       | y Moderate            | Mid-Ebb | Middle         | 3.35      | 12:51:00 PM  | 8.94      | 8.16 | 29.32     | 28.52     | 2.45                        | 3.00                  |

| Location | Date<br>(YYYYMMDD) | eather | Sea<br>Condition | Tidal   | Water<br>Level | Depth (m) | Time (hh:mm) | DO (mg/L) | pН   | Sal (ppt) | Temp (°C) | Turbidty<br>(NTU)<br>note 1 | SS (mg/L)<br>(Note 2) |
|----------|--------------------|--------|------------------|---------|----------------|-----------|--------------|-----------|------|-----------|-----------|-----------------------------|-----------------------|
| WSR04    | 20211106 Sun       | nny    | Moderate         | Mid-Ebb | Middle         | 3.35      | 12:51:00 PM  | 8.97      | 8.13 | 29.51     | 28.60     | 2.29                        | 2.50                  |
| WSR04    | 20211106 Sun       | nny    | Moderate         | Mid-Ebb | Bottom         | 5.70      | 12:50:00 PM  | 8.89      | 8.11 | 29.22     | 28.71     | 1.72                        | 4.00                  |
| WSR04    | 20211106 Sun       | nny    | Moderate         | Mid-Ebb | Bottom         | 5.70      | 12:50:00 PM  | 8.85      | 8.15 | 29.29     | 28.52     | 1.80                        | 2.50                  |
| WSR04    | 20211109 Clo       | udy    | Moderate         | Mid-Ebb | Surface        | 1.00      | 3:07:00 PM   | 9.55      | 8.03 | 31.37     | 28.18     | 2.73                        | 4.00                  |
| WSR04    | 20211109 Clo       | udy    | Moderate         | Mid-Ebb | Surface        | 1.00      | 3:07:00 PM   | 9.59      | 8.11 | 31.31     | 28.19     | 2.75                        | 4.00                  |
| WSR04    | 20211109 Clo       | udy    | Moderate         | Mid-Ebb | Middle         | 3.70      | 3:06:00 PM   | 9.59      | 8.07 | 31.36     | 28.23     | 2.41                        | 3.00                  |
| WSR04    | 20211109 Clo       | udy    | Moderate         | Mid-Ebb | Middle         | 3.70      | 3:06:00 PM   | 9.59      | 8.11 | 31.35     | 28.11     | 2.61                        | 4.00                  |
| WSR04    | 20211109 Clo       | udy    | Moderate         | Mid-Ebb | Bottom         | 6.40      | 3:05:00 PM   | 9.69      | 8.12 | 31.22     | 28.25     | 2.28                        | 3.00                  |
| WSR04    | 20211109 Clo       | udy    | Moderate         | Mid-Ebb | Bottom         | 6.40      | 3:05:00 PM   | 9.63      | 8.04 | 31.26     | 28.23     | 2.58                        | 3.00                  |
| WSR04    | 20211111 Clo       | udy    | Moderate         | Mid-Ebb | Surface        | 1.00      | 9:00:00 AM   | 8.03      | 8.26 | 31.95     | 27.51     | 3.78                        | 6.00                  |
| WSR04    | 20211111 Clo       | udy    | Moderate         | Mid-Ebb | Surface        | 1.00      | 9:00:00 AM   | 8.07      | 8.28 | 32.12     | 27.44     | 3.37                        | 6.00                  |
| WSR04    | 20211111 Clo       | udy    | Moderate         | Mid-Ebb | Middle         | 3.70      | 8:59:00 AM   | 7.99      | 8.26 | 32.06     | 27.50     | 3.55                        | 8.00                  |
| WSR04    | 20211111 Clo       | udy    | Moderate         | Mid-Ebb | Middle         | 3.70      | 8:59:00 AM   | 8.28      | 8.25 | 31.97     | 27.40     | 3.20                        | 8.00                  |
| WSR04    | 20211111 Clo       | udy    | Moderate         | Mid-Ebb | Bottom         | 6.40      | 8:58:00 AM   | 8.31      | 8.24 | 31.89     | 27.54     | 2.85                        | 6.00                  |
| WSR04    | 20211111 Clo       | udy    | Moderate         | Mid-Ebb | Bottom         | 6.40      | 8:58:00 AM   | 8.17      | 8.24 | 31.92     | 27.40     | 3.25                        | 6.00                  |
| WSR04    | 20211113 Sun       | nny    | Moderate         | Mid-Ebb | Surface        | 1.00      | 9:26:00 AM   | 7.89      | 8.26 | 30.39     | 26.29     | 2.70                        | 14.00                 |
| WSR04    | 20211113 Sun       | nny    | Moderate         | Mid-Ebb | Surface        | 1.00      | 9:26:00 AM   | 7.99      | 8.16 | 30.41     | 26.43     | 2.79                        | 14.00                 |
| WSR04    | 20211113 Sun       | nny    | Moderate         | Mid-Ebb | Middle         | 3.40      | 9:25:00 AM   | 7.85      | 8.26 | 30.51     | 26.40     | 2.61                        | 12.00                 |
| WSR04    | 20211113 Sun       | nny    | Moderate         | Mid-Ebb | Middle         | 3.40      | 9:25:00 AM   | 8.03      | 8.29 | 30.44     | 26.33     | 2.30                        | 12.00                 |
| WSR04    | 20211113 Sun       | nny    | Moderate         | Mid-Ebb | Bottom         | 5.80      | 9:24:00 AM   | 8.08      | 8.22 | 30.32     | 26.34     | 2.16                        | 11.00                 |
| WSR04    | 20211113 Sun       | nny    | Moderate         | Mid-Ebb | Bottom         | 5.80      | 9:24:00 AM   | 7.92      | 8.29 | 30.38     | 26.29     | 2.31                        | 9.00                  |
| WSR04    | 20211116 Sun       | nny    | Moderate         | Mid-Ebb | Surface        | 1.00      | 9:57:00 AM   | 8.15      | 8.34 | 30.41     | 26.91     | 3.22                        | 7.00                  |
| WSR04    | 20211116 Sun       | nny    | Moderate         | Mid-Ebb | Surface        | 1.00      | 9:57:00 AM   | 8.20      | 8.32 | 30.40     | 26.86     | 3.67                        | 7.00                  |
| WSR04    | 20211116 Sun       | nny    | Moderate         | Mid-Ebb | Middle         | 3.50      | 9:56:00 AM   | 8.20      | 8.40 | 30.39     | 26.80     | 2.84                        | 2.50                  |
| WSR04    | 20211116 Sun       | nny    | Moderate         | Mid-Ebb | Middle         | 3.50      | 9:56:00 AM   | 8.19      | 8.32 | 30.39     | 26.87     | 3.15                        | 2.50                  |
| WSR04    | 20211116 Sun       | nny    | Moderate         | Mid-Ebb | Bottom         | 6.00      | 9:55:00 AM   | 8.21      | 8.35 | 30.46     | 26.97     | 2.91                        | 2.50                  |
| WSR04    | 20211116 Sun       | nny    | Moderate         | Mid-Ebb | Bottom         | 6.00      | 9:55:00 AM   | 8.28      | 8.35 | 30.42     | 26.92     | 2.83                        | 2.50                  |

| Location | Date<br>(YYYYMMDD) | Weather | Sea<br>Condition | Tidal   | Water<br>Level | Depth (m) | Time (hh:mm) | DO (mg/L) | рН   | Sal (ppt) | Temp (°C) | Turbidty<br>(NTU)<br>note 1 | SS (mg/L)<br>(Note 2) |
|----------|--------------------|---------|------------------|---------|----------------|-----------|--------------|-----------|------|-----------|-----------|-----------------------------|-----------------------|
| WSR04    | 20211118           | Cloudy  | Moderate         | Mid-Ebb | Surface        | 1.00      | 11:11:00 AM  | 8.84      | 8.46 | 30.91     | 25.95     | 2.66                        | 4.00                  |
| WSR04    | 20211118           | Cloudy  | Moderate         | Mid-Ebb | Surface        | 1.00      | 11:11:00 AM  | 8.83      | 8.51 | 30.87     | 26.00     | 2.57                        | 2.50                  |
| WSR04    | 20211118           | Cloudy  | Moderate         | Mid-Ebb | Middle         | 3.55      | 11:10:00 AM  | 8.87      | 8.47 | 30.78     | 26.02     | 2.59                        | 2.50                  |
| WSR04    | 20211118           | Cloudy  | Moderate         | Mid-Ebb | Middle         | 3.55      | 11:10:00 AM  | 8.69      | 8.49 | 30.76     | 25.97     | 2.18                        | 2.50                  |
| WSR04    | 20211118           | Cloudy  | Moderate         | Mid-Ebb | Bottom         | 6.10      | 11:09:00 AM  | 8.88      | 8.42 | 30.80     | 25.96     | 1.99                        | 3.00                  |
| WSR04    | 20211118           | Cloudy  | Moderate         | Mid-Ebb | Bottom         | 6.10      | 11:09:00 AM  | 8.77      | 8.54 | 30.84     | 25.94     | 2.36                        | 2.50                  |
| WSR04    | 20211120           | Sunny   | Moderate         | Mid-Ebb | Surface        | 1.00      | 12:38:00 PM  | 8.73      | 8.19 | 31.76     | 26.79     | 2.68                        | 5.00                  |
| WSR04    | 20211120           | Sunny   | Moderate         | Mid-Ebb | Surface        | 1.00      | 12:38:00 PM  | 8.74      | 8.20 | 31.83     | 26.63     | 2.68                        | 5.00                  |
| WSR04    | 20211120           | Sunny   | Moderate         | Mid-Ebb | Middle         | 3.65      | 12:37:00 PM  | 8.68      | 8.20 | 31.96     | 26.80     | 1.82                        | 3.00                  |
| WSR04    | 20211120           | Sunny   | Moderate         | Mid-Ebb | Middle         | 3.65      | 12:37:00 PM  | 8.64      | 8.23 | 31.74     | 26.60     | 2.05                        | 3.00                  |
| WSR04    | 20211120           | Sunny   | Moderate         | Mid-Ebb | Bottom         | 6.30      | 12:36:00 PM  | 8.62      | 8.19 | 31.76     | 26.68     | 2.26                        | 3.00                  |
| WSR04    | 20211120           | Sunny   | Moderate         | Mid-Ebb | Bottom         | 6.30      | 12:36:00 PM  | 8.74      | 8.20 | 31.75     | 26.85     | 2.09                        | 3.00                  |
| WSR04    | 20211123           | Cloudy  | Moderate         | Mid-Ebb | Surface        | 1.00      | 2:04:00 PM   | 8.20      | 8.14 | 31.29     | 26.51     | 2.85                        | 3.00                  |
| WSR04    | 20211123           | Cloudy  | Moderate         | Mid-Ebb | Surface        | 1.00      | 2:04:00 PM   | 8.43      | 8.19 | 31.14     | 26.45     | 2.59                        | 2.50                  |
| WSR04    | 20211123           | Cloudy  | Moderate         | Mid-Ebb | Middle         | 3.70      | 2:03:00 PM   | 8.22      | 8.18 | 31.27     | 26.52     | 2.75                        | 2.50                  |
| WSR04    | 20211123           | Cloudy  | Moderate         | Mid-Ebb | Middle         | 3.70      | 2:03:00 PM   | 8.22      | 8.14 | 31.24     | 26.46     | 2.55                        | 3.00                  |
| WSR04    | 20211123           | Cloudy  | Moderate         | Mid-Ebb | Bottom         | 6.40      | 2:02:00 PM   | 8.43      | 8.19 | 31.21     | 26.63     | 2.74                        | 4.00                  |
| WSR04    | 20211123           | Cloudy  | Moderate         | Mid-Ebb | Bottom         | 6.40      | 2:02:00 PM   | 8.24      | 8.19 | 31.21     | 26.55     | 2.80                        | 3.00                  |
| WSR04    | 20211125           | Sunny   | Moderate         | Mid-Ebb | Surface        | 1.00      | 3:05:00 PM   | 8.56      | 8.28 | 31.12     | 26.59     | 2.34                        | 2.50                  |
| WSR04    | 20211125           | Sunny   | Moderate         | Mid-Ebb | Surface        | 1.00      | 3:05:00 PM   | 8.70      | 8.23 | 31.09     | 26.60     | 2.48                        | 2.50                  |
| WSR04    | 20211125           | Sunny   | Moderate         | Mid-Ebb | Middle         | 3.70      | 3:04:00 PM   | 8.53      | 8.25 | 31.18     | 26.62     | 2.19                        | 5.00                  |
| WSR04    | 20211125           | Sunny   | Moderate         | Mid-Ebb | Middle         | 3.70      | 3:04:00 PM   | 8.58      | 8.23 | 31.16     | 26.57     | 2.25                        | 3.00                  |
| WSR04    | 20211125           | Sunny   | Moderate         | Mid-Ebb | Bottom         | 6.40      | 3:03:00 PM   | 8.57      | 8.27 | 31.22     | 26.58     | 2.16                        | 3.00                  |
| WSR04    | 20211125           | Sunny   | Moderate         | Mid-Ebb | Bottom         | 6.40      | 3:03:00 PM   | 8.55      | 8.29 | 31.06     | 26.68     | 2.43                        | 2.50                  |
| WSR04    | 20211127           | Sunny   | Moderate         | Mid-Ebb | Surface        | 1.00      | 5:37:00 PM   | 9.00      | 8.12 | 30.68     | 26.60     | 2.57                        | 5.00                  |
| WSR04    | 20211127           | Sunny   | Moderate         | Mid-Ebb | Surface        | 1.00      | 5:37:00 PM   | 8.73      | 8.15 | 30.94     | 26.58     | 2.89                        | 5.00                  |
| WSR04    | 20211127           | Sunny   | Moderate         | Mid-Ebb | Middle         | 3.80      | 5:36:00 PM   | 8.64      | 8.18 | 30.97     | 26.66     | 2.39                        | 6.00                  |

| Location | Date (YYYYMMDD) Wea | nther Sea<br>Condition | Tidal   | Water<br>Level | Depth (m) | Time (hh:mm) | DO (mg/L) | рН   | Sal (ppt) | Temp (°C) | Turbidty<br>(NTU)<br>note 1 | SS (mg/L)<br>(Note 2) |
|----------|---------------------|------------------------|---------|----------------|-----------|--------------|-----------|------|-----------|-----------|-----------------------------|-----------------------|
| WSR04    | 20211127 Sunn       | y Moderate             | Mid-Ebb | Middle         | 3.80      | 5:36:00 PM   | 9.01      | 8.12 | 30.86     | 26.60     | 2.49                        | 6.00                  |
| WSR04    | 20211127 Sunn       | y Moderate             | Mid-Ebb | Bottom         | 6.60      | 5:35:00 PM   | 8.60      | 8.13 | 30.70     | 26.65     | 2.45                        | 6.00                  |
| WSR04    | 20211127 Sunn       | y Moderate             | Mid-Ebb | Bottom         | 6.60      | 5:35:00 PM   | 8.78      | 8.16 | 30.78     | 26.66     | 2.48                        | 6.00                  |
| WSR04    | 20211130 Sunn       | y Moderate             | Mid-Ebb | Surface        | 1.00      | 9:20:00 AM   | 8.80      | 8.20 | 31.40     | 25.90     | 3.30                        | 8.00                  |
| WSR04    | 20211130 Sunn       | y Moderate             | Mid-Ebb | Surface        | 1.00      | 9:20:00 AM   | 8.70      | 8.30 | 31.30     | 25.90     | 2.90                        | 6.00                  |
| WSR04    | 20211130 Sunn       | y Moderate             | Mid-Ebb | Middle         | 3.60      | 9:19:00 AM   | 8.90      | 8.30 | 31.30     | 25.90     | 3.30                        | 5.00                  |
| WSR04    | 20211130 Sunn       | y Moderate             | Mid-Ebb | Middle         | 3.60      | 9:19:00 AM   | 8.70      | 8.30 | 31.40     | 26.00     | 3.10                        | 4.00                  |
| WSR04    | 20211130 Sunn       | y Moderate             | Mid-Ebb | Bottom         | 6.20      | 9:18:00 AM   | 8.80      | 8.20 | 31.30     | 25.90     | 3.20                        | 4.00                  |
| WSR04    | 20211130 Sunn       | y Moderate             | Mid-Ebb | Bottom         | 6.20      | 9:18:00 AM   | 8.80      | 8.30 | 31.20     | 25.90     | 2.80                        | 4.00                  |
| WSR16    | 20211102 Cloud      | dy Moderate            | Mid-Ebb | Surface        | 1.00      | 8:44:00 AM   | 7.95      | 8.29 | 30.98     | 27.93     | 2.28                        | 8.00                  |
| WSR16    | 20211102 Cloud      | dy Moderate            | Mid-Ebb | Surface        | 1.00      | 8:44:00 AM   | 7.98      | 8.38 | 31.20     | 27.98     | 2.52                        | 8.00                  |
| WSR16    | 20211102 Cloud      | dy Moderate            | Mid-Ebb | Middle         | 8.20      | 8:43:00 AM   | 7.99      | 8.36 | 31.18     | 27.86     | 2.27                        | 6.00                  |
| WSR16    | 20211102 Cloud      | dy Moderate            | Mid-Ebb | Middle         | 8.20      | 8:43:00 AM   | 7.81      | 8.30 | 31.19     | 27.96     | 2.18                        | 5.00                  |
| WSR16    | 20211102 Cloud      | dy Moderate            | Mid-Ebb | Bottom         | 15.40     | 8:42:00 AM   | 7.91      | 8.37 | 31.27     | 27.86     | 1.72                        | 3.00                  |
| WSR16    | 20211102 Cloud      | dy Moderate            | Mid-Ebb | Bottom         | 15.40     | 8:42:00 AM   | 8.04      | 8.32 | 30.98     | 27.96     | 1.70                        | 3.00                  |
| WSR16    | 20211104 Cloud      | dy Moderate            | Mid-Ebb | Surface        | 1.00      | 10:24:00 AM  | 8.43      | 8.28 | 32.37     | 28.22     | 3.42                        | 7.00                  |
| WSR16    | 20211104 Cloud      | dy Moderate            | Mid-Ebb | Surface        | 1.00      | 10:24:00 AM  | 8.42      | 8.23 | 32.48     | 28.21     | 3.62                        | 13.00                 |
| WSR16    | 20211104 Cloud      | dy Moderate            | Mid-Ebb | Middle         | 7.95      | 10:23:00 AM  | 8.59      | 8.24 | 32.26     | 28.25     | 2.98                        | 14.00                 |
| WSR16    | 20211104 Cloud      | dy Moderate            | Mid-Ebb | Middle         | 7.95      | 10:23:00 AM  | 8.44      | 8.28 | 32.36     | 28.13     | 3.41                        | 13.00                 |
| WSR16    | 20211104 Cloud      | dy Moderate            | Mid-Ebb | Bottom         | 14.90     | 10:22:00 AM  | 8.60      | 8.30 | 32.41     | 28.21     | 3.36                        | 8.00                  |
| WSR16    | 20211104 Cloud      | dy Moderate            | Mid-Ebb | Bottom         | 14.90     | 10:22:00 AM  | 8.45      | 8.26 | 32.44     | 28.27     | 3.36                        | 8.00                  |
| WSR16    | 20211106 Sunn       | y Moderate             | Mid-Ebb | Surface        | 1.00      | 11:51:00 AM  | 8.72      | 8.15 | 29.88     | 28.41     | 2.30                        | 3.00                  |
| WSR16    | 20211106 Sunn       | y Moderate             | Mid-Ebb | Surface        | 1.00      | 11:51:00 AM  | 8.65      | 8.16 | 30.00     | 28.15     | 2.45                        | 2.50                  |
| WSR16    | 20211106 Sunn       | y Moderate             | Mid-Ebb | Middle         | 7.95      | 11:50:00 AM  | 8.80      | 8.16 | 29.99     | 28.22     | 2.56                        | 8.00                  |
| WSR16    | 20211106 Sunn       | y Moderate             | Mid-Ebb | Middle         | 7.95      | 11:50:00 AM  | 8.79      | 8.15 | 29.99     | 28.21     | 2.56                        | 8.00                  |
| WSR16    | 20211106 Sunn       | y Moderate             | Mid-Ebb | Bottom         | 14.90     | 11:49:00 AM  | 8.71      | 8.14 | 30.04     | 28.21     | 1.87                        | 9.00                  |
| WSR16    | 20211106 Sunn       | y Moderate             | Mid-Ebb | Bottom         | 14.90     | 11:49:00 AM  | 8.76      | 8.14 | 29.84     | 28.26     | 1.99                        | 6.00                  |

| Location | Date<br>(YYYYMMDD) | Weather | Sea<br>Condition | Tidal   | Water<br>Level | Depth (m) | Time (hh:mm) | DO (mg/L) | рН   | Sal (ppt) | Temp (°C) | Turbidty<br>(NTU)<br>note 1 | SS (mg/L)<br>(Note 2) |
|----------|--------------------|---------|------------------|---------|----------------|-----------|--------------|-----------|------|-----------|-----------|-----------------------------|-----------------------|
| WSR16    | 20211109 Cl        | loudy   | Moderate         | Mid-Ebb | Surface        | 1.00      | 2:09:00 PM   | 9.86      | 8.02 | 31.95     | 27.99     | 4.28                        | 4.00                  |
| WSR16    | 20211109 Cl        | loudy   | Moderate         | Mid-Ebb | Surface        | 1.00      | 2:09:00 PM   | 9.87      | 8.02 | 31.82     | 27.99     | 4.77                        | 4.00                  |
| WSR16    | 20211109 Cl        | loudy   | Moderate         | Mid-Ebb | Middle         | 8.10      | 2:08:00 PM   | 9.80      | 8.10 | 31.88     | 28.04     | 4.27                        | 3.00                  |
| WSR16    | 20211109 Cl        | loudy   | Moderate         | Mid-Ebb | Middle         | 8.10      | 2:08:00 PM   | 9.75      | 8.06 | 31.84     | 28.00     | 4.33                        | 4.00                  |
| WSR16    | 20211109 Cl        | loudy   | Moderate         | Mid-Ebb | Bottom         | 15.20     | 2:07:00 PM   | 9.70      | 8.03 | 31.93     | 28.08     | 3.83                        | 7.00                  |
| WSR16    | 20211109 Cl        | loudy   | Moderate         | Mid-Ebb | Bottom         | 15.20     | 2:07:00 PM   | 9.80      | 8.05 | 31.80     | 27.99     | 4.13                        | 7.00                  |
| WSR16    | 20211111 Cl        | loudy   | Moderate         | Mid-Ebb | Surface        | 1.00      | 8:14:00 AM   | 8.07      | 8.07 | 31.27     | 26.98     | 3.53                        | 8.00                  |
| WSR16    | 20211111 Cl        | loudy   | Moderate         | Mid-Ebb | Surface        | 1.00      | 8:14:00 AM   | 7.93      | 8.08 | 31.13     | 26.95     | 3.42                        | 6.00                  |
| WSR16    | 20211111 Cl        | loudy   | Moderate         | Mid-Ebb | Middle         | 8.45      | 8:13:00 AM   | 8.10      | 8.09 | 31.27     | 26.95     | 3.30                        | 6.00                  |
| WSR16    | 20211111 Cl        | loudy   | Moderate         | Mid-Ebb | Middle         | 8.45      | 8:13:00 AM   | 8.15      | 8.08 | 31.32     | 27.05     | 2.85                        | 6.00                  |
| WSR16    | 20211111 Cl        | loudy   | Moderate         | Mid-Ebb | Bottom         | 15.90     | 8:12:00 AM   | 7.92      | 8.06 | 31.37     | 27.11     | 2.53                        | 4.00                  |
| WSR16    | 20211111 Cl        | loudy   | Moderate         | Mid-Ebb | Bottom         | 15.90     | 8:12:00 AM   | 7.84      | 8.08 | 31.36     | 27.05     | 2.35                        | 6.00                  |
| WSR16    | 20211113 Su        | unny    | Moderate         | Mid-Ebb | Surface        | 1.00      | 8:23:00 AM   | 8.64      | 8.20 | 30.85     | 26.44     | 2.77                        | 12.00                 |
| WSR16    | 20211113 Su        | unny    | Moderate         | Mid-Ebb | Surface        | 1.00      | 8:23:00 AM   | 8.39      | 8.27 | 30.84     | 26.39     | 2.45                        | 13.00                 |
| WSR16    | 20211113 Su        | unny    | Moderate         | Mid-Ebb | Middle         | 8.10      | 8:22:00 AM   | 8.68      | 8.33 | 30.90     | 26.37     | 2.25                        | 13.00                 |
| WSR16    | 20211113 Su        | unny    | Moderate         | Mid-Ebb | Middle         | 8.10      | 8:22:00 AM   | 8.55      | 8.34 | 30.76     | 26.55     | 2.54                        | 12.00                 |
| WSR16    | 20211113 Su        | unny    | Moderate         | Mid-Ebb | Bottom         | 15.20     | 8:21:00 AM   | 8.48      | 8.34 | 30.95     | 26.41     | 2.17                        | 9.00                  |
| WSR16    | 20211113 Su        | unny    | Moderate         | Mid-Ebb | Bottom         | 15.20     | 8:21:00 AM   | 8.47      | 8.26 | 30.80     | 26.37     | 2.49                        | 11.00                 |
| WSR16    | 20211116 Su        | unny    | Moderate         | Mid-Ebb | Surface        | 1.00      | 8:57:00 AM   | 8.20      | 8.41 | 31.02     | 26.60     | 3.08                        | 2.50                  |
| WSR16    | 20211116 Su        | unny    | Moderate         | Mid-Ebb | Surface        | 1.00      | 8:57:00 AM   | 8.24      | 8.38 | 30.98     | 26.61     | 3.67                        | 2.50                  |
| WSR16    | 20211116 Su        | unny    | Moderate         | Mid-Ebb | Middle         | 8.05      | 8:56:00 AM   | 8.27      | 8.35 | 30.97     | 26.59     | 2.99                        | 2.50                  |
| WSR16    | 20211116 Su        | unny    | Moderate         | Mid-Ebb | Middle         | 8.05      | 8:56:00 AM   | 8.22      | 8.41 | 31.06     | 26.69     | 3.35                        | 2.50                  |
| WSR16    | 20211116 Su        | unny    | Moderate         | Mid-Ebb | Bottom         | 15.10     | 8:55:00 AM   | 8.29      | 8.34 | 30.80     | 26.59     | 2.87                        | 3.00                  |
| WSR16    | 20211116 Sເ        | unny    | Moderate         | Mid-Ebb | Bottom         | 15.10     | 8:55:00 AM   | 8.21      | 8.41 | 31.06     | 26.68     | 3.12                        | 3.00                  |
| WSR16    | 20211118 Cl        | loudy   | Moderate         | Mid-Ebb | Surface        | 1.00      | 10:10:00 AM  | 8.05      | 8.38 | 30.54     | 26.29     | 3.33                        | 2.50                  |
| WSR16    | 20211118 Cl        | loudy   | Moderate         | Mid-Ebb | Surface        | 1.00      | 10:10:00 AM  | 8.10      | 8.43 | 30.62     | 26.43     | 3.37                        | 2.50                  |
| WSR16    | 20211118 Cl        | loudy   | Moderate         | Mid-Ebb | Middle         | 8.15      | 10:09:00 AM  | 8.22      | 8.43 | 30.58     | 26.30     | 2.90                        | 3.00                  |

| Location | Date<br>(YYYYMMDD) | ther Sea<br>Condition | Tidal   | Water<br>Level | Depth (m) | Time (hh:mm) | DO (mg/L) | рН   | Sal (ppt) | Temp (°C) | Turbidty<br>(NTU)<br>note 1 | SS (mg/L)<br>(Note 2) |
|----------|--------------------|-----------------------|---------|----------------|-----------|--------------|-----------|------|-----------|-----------|-----------------------------|-----------------------|
| WSR16    | 20211118 Cloud     | dy Moderate           | Mid-Ebb | Middle         | 8.15      | 10:09:00 AM  | 8.15      | 8.28 | 30.77     | 26.42     | 2.66                        | 3.00                  |
| WSR16    | 20211118 Cloud     | dy Moderate           | Mid-Ebb | Bottom         | 15.30     | 10:08:00 AM  | 8.10      | 8.44 | 30.65     | 26.34     | 2.60                        | 8.00                  |
| WSR16    | 20211118 Cloud     | dy Moderate           | Mid-Ebb | Bottom         | 15.30     | 10:08:00 AM  | 8.05      | 8.33 | 30.71     | 26.35     | 2.33                        | 8.00                  |
| WSR16    | 20211120 Sunn      | y Moderate            | Mid-Ebb | Surface        | 1.00      | 11:37:00 AM  | 8.77      | 8.22 | 32.01     | 26.96     | 1.39                        | 3.00                  |
| WSR16    | 20211120 Sunn      | y Moderate            | Mid-Ebb | Surface        | 1.00      | 11:37:00 AM  | 8.80      | 8.24 | 32.07     | 26.80     | 1.44                        | 3.00                  |
| WSR16    | 20211120 Sunn      | y Moderate            | Mid-Ebb | Middle         | 7.80      | 11:36:00 AM  | 8.88      | 8.23 | 31.91     | 26.75     | 1.62                        | 4.00                  |
| WSR16    | 20211120 Sunn      | y Moderate            | Mid-Ebb | Middle         | 7.80      | 11:36:00 AM  | 8.86      | 8.21 | 32.00     | 26.84     | 1.52                        | 4.00                  |
| WSR16    | 20211120 Sunn      | y Moderate            | Mid-Ebb | Bottom         | 14.60     | 11:35:00 AM  | 8.76      | 8.23 | 31.97     | 26.85     | 1.86                        | 4.00                  |
| WSR16    | 20211120 Sunn      | y Moderate            | Mid-Ebb | Bottom         | 14.60     | 11:35:00 AM  | 8.82      | 8.20 | 32.08     | 26.89     | 1.66                        | 4.00                  |
| WSR16    | 20211123 Cloud     | dy Moderate           | Mid-Ebb | Surface        | 1.00      | 1:02:00 PM   | 9.19      | 8.41 | 31.19     | 26.13     | 2.90                        | 4.00                  |
| WSR16    | 20211123 Cloud     | dy Moderate           | Mid-Ebb | Surface        | 1.00      | 1:02:00 PM   | 9.05      | 8.47 | 31.18     | 26.08     | 2.90                        | 3.00                  |
| WSR16    | 20211123 Cloud     | dy Moderate           | Mid-Ebb | Middle         | 7.85      | 1:01:00 PM   | 9.13      | 8.46 | 31.24     | 26.05     | 2.93                        | 3.00                  |
| WSR16    | 20211123 Cloud     | dy Moderate           | Mid-Ebb | Middle         | 7.85      | 1:01:00 PM   | 9.14      | 8.46 | 31.30     | 26.11     | 2.76                        | 4.00                  |
| WSR16    | 20211123 Cloud     | dy Moderate           | Mid-Ebb | Bottom         | 14.70     | 1:00:00 PM   | 9.04      | 8.46 | 31.35     | 26.15     | 2.80                        | 2.50                  |
| WSR16    | 20211123 Cloud     | dy Moderate           | Mid-Ebb | Bottom         | 14.70     | 1:00:00 PM   | 9.14      | 8.47 | 31.34     | 26.06     | 3.00                        | 2.50                  |
| WSR16    | 20211125 Sunn      | y Moderate            | Mid-Ebb | Surface        | 1.00      | 2:08:00 PM   | 8.78      | 8.45 | 31.39     | 26.52     | 3.20                        | 3.00                  |
| WSR16    | 20211125 Sunn      | y Moderate            | Mid-Ebb | Surface        | 1.00      | 2:08:00 PM   | 8.77      | 8.41 | 31.23     | 26.64     | 2.99                        | 4.00                  |
| WSR16    | 20211125 Sunn      | y Moderate            | Mid-Ebb | Middle         | 7.80      | 2:07:00 PM   | 8.64      | 8.48 | 31.34     | 26.63     | 3.00                        | 9.00                  |
| WSR16    | 20211125 Sunn      | y Moderate            | Mid-Ebb | Middle         | 7.80      | 2:07:00 PM   | 8.78      | 8.42 | 31.42     | 26.57     | 3.07                        | 9.00                  |
| WSR16    | 20211125 Sunn      | y Moderate            | Mid-Ebb | Bottom         | 14.60     | 2:06:00 PM   | 8.70      | 8.46 | 31.44     | 26.56     | 3.03                        | 3.00                  |
| WSR16    | 20211125 Sunn      | y Moderate            | Mid-Ebb | Bottom         | 14.60     | 2:06:00 PM   | 8.72      | 8.43 | 31.42     | 26.69     | 3.13                        | 2.50                  |
| WSR16    | 20211127 Sunn      | y Moderate            | Mid-Ebb | Surface        | 1.00      | 4:36:00 PM   | 8.28      | 8.33 | 30.18     | 26.75     | 2.61                        | 9.00                  |
| WSR16    | 20211127 Sunn      | y Moderate            | Mid-Ebb | Surface        | 1.00      | 4:36:00 PM   | 8.73      | 8.30 | 29.88     | 26.63     | 2.33                        | 9.00                  |
| WSR16    | 20211127 Sunn      | y Moderate            | Mid-Ebb | Middle         | 8.20      | 4:35:00 PM   | 8.62      | 8.36 | 30.01     | 26.63     | 2.21                        | 9.00                  |
| WSR16    | 20211127 Sunn      | y Moderate            | Mid-Ebb | Middle         | 8.20      | 4:35:00 PM   | 8.37      | 8.36 | 30.14     | 26.75     | 2.22                        | 10.00                 |
| WSR16    | 20211127 Sunn      | y Moderate            | Mid-Ebb | Bottom         | 15.40     | 4:34:00 PM   | 8.32      | 8.32 | 29.88     | 26.63     | 2.09                        | 2.50                  |
| WSR16    | 20211127 Sunn      | y Moderate            | Mid-Ebb | Bottom         | 15.40     | 4:34:00 PM   | 8.35      | 8.30 | 30.01     | 26.73     | 2.14                        | 2.50                  |

| Location | Date<br>(YYYYMMDD) Weathe | Sea<br>r Condition | Tidal   | Water<br>Level | Depth (m) | Time (hh:mm) | DO (mg/L) | рН   | Sal (ppt) | Temp (°C) | Turbidty<br>(NTU)<br>note 1 | SS (mg/L)<br>(Note 2) |
|----------|---------------------------|--------------------|---------|----------------|-----------|--------------|-----------|------|-----------|-----------|-----------------------------|-----------------------|
| WSR16    | 20211130 Sunny            | Moderate           | Mid-Ebb | Surface        | 1.00      | 8:24:00 AM   | 8.50      | 8.40 | 31.20     | 25.90     | 2.90                        | 4.00                  |
| WSR16    | 20211130 Sunny            | Moderate           | Mid-Ebb | Surface        | 1.00      | 8:24:00 AM   | 8.50      | 8.40 | 31.20     | 26.00     | 2.90                        | 4.00                  |
| WSR16    | 20211130 Sunny            | Moderate           | Mid-Ebb | Middle         | 7.90      | 8:23:00 AM   | 8.50      | 8.40 | 31.10     | 25.90     | 2.40                        | 3.00                  |
| WSR16    | 20211130 Sunny            | Moderate           | Mid-Ebb | Middle         | 7.90      | 8:23:00 AM   | 8.50      | 8.40 | 31.10     | 25.90     | 2.40                        | 4.00                  |
| WSR16    | 20211130 Sunny            | Moderate           | Mid-Ebb | Bottom         | 14.80     | 8:22:00 AM   | 8.50      | 8.40 | 31.20     | 26.00     | 2.40                        | 9.00                  |
| WSR16    | 20211130 Sunny            | Moderate           | Mid-Ebb | Bottom         | 14.80     | 8:22:00 AM   | 8.50      | 8.40 | 31.10     | 25.90     | 2.70                        | 9.00                  |
| WSR33    | 20211102 Cloudy           | Moderate           | Mid-Ebb | Surface        | 1.00      | 9:32:00 AM   | 8.49      | 8.41 | 31.76     | 27.87     | 2.39                        | 3.00                  |
| WSR33    | 20211102 Cloudy           | Moderate           | Mid-Ebb | Surface        | 1.00      | 9:32:00 AM   | 8.44      | 8.38 | 31.72     | 27.91     | 2.17                        | 3.00                  |
| WSR33    | 20211102 Cloudy           | Moderate           | Mid-Ebb | Middle         | 3.60      | 9:31:00 AM   | 8.29      | 8.42 | 31.61     | 27.99     | 2.24                        | 2.50                  |
| WSR33    | 20211102 Cloudy           | Moderate           | Mid-Ebb | Middle         | 3.60      | 9:31:00 AM   | 8.36      | 8.42 | 31.45     | 27.92     | 1.93                        | 3.00                  |
| WSR33    | 20211102 Cloudy           | Moderate           | Mid-Ebb | Bottom         | 6.20      | 9:30:00 AM   | 8.29      | 8.34 | 31.70     | 27.84     | 2.04                        | 8.00                  |
| WSR33    | 20211102 Cloudy           | Moderate           | Mid-Ebb | Bottom         | 6.20      | 9:30:00 AM   | 8.28      | 8.35 | 31.74     | 27.84     | 2.44                        | 5.00                  |
| WSR33    | 20211104 Cloudy           | Moderate           | Mid-Ebb | Surface        | 1.00      | 11:13:00 AM  | 8.18      | 8.35 | 31.72     | 28.31     | 2.96                        | 8.00                  |
| WSR33    | 20211104 Cloudy           | Moderate           | Mid-Ebb | Surface        | 1.00      | 11:13:00 AM  | 8.19      | 8.21 | 31.62     | 28.31     | 2.80                        | 8.00                  |
| WSR33    | 20211104 Cloudy           | Moderate           | Mid-Ebb | Middle         | 3.65      | 11:12:00 AM  | 8.14      | 8.26 | 31.87     | 28.37     | 2.58                        | 9.00                  |
| WSR33    | 20211104 Cloudy           | Moderate           | Mid-Ebb | Middle         | 3.65      | 11:12:00 AM  | 8.16      | 8.32 | 31.86     | 28.40     | 2.90                        | 9.00                  |
| WSR33    | 20211104 Cloudy           | Moderate           | Mid-Ebb | Bottom         | 6.30      | 11:11:00 AM  | 8.16      | 8.32 | 31.77     | 28.43     | 2.67                        | 12.00                 |
| WSR33    | 20211104 Cloudy           | Moderate           | Mid-Ebb | Bottom         | 6.30      | 11:11:00 AM  | 8.22      | 8.25 | 31.64     | 28.40     | 3.04                        | 12.00                 |
| WSR33    | 20211106 Sunny            | Moderate           | Mid-Ebb | Surface        | 1.00      | 12:38:00 PM  | 8.86      | 8.14 | 30.46     | 28.68     | 2.47                        | 8.00                  |
| WSR33    | 20211106 Sunny            | Moderate           | Mid-Ebb | Surface        | 1.00      | 12:38:00 PM  | 8.85      | 8.16 | 30.48     | 28.88     | 2.49                        | 8.00                  |
| WSR33    | 20211106 Sunny            | Moderate           | Mid-Ebb | Middle         | 3.80      | 12:37:00 PM  | 8.82      | 8.18 | 30.53     | 28.70     | 2.02                        | 8.00                  |
| WSR33    | 20211106 Sunny            | Moderate           | Mid-Ebb | Middle         | 3.80      | 12:37:00 PM  | 8.86      | 8.15 | 30.32     | 28.83     | 2.04                        | 7.00                  |
| WSR33    | 20211106 Sunny            | Moderate           | Mid-Ebb | Bottom         | 6.60      | 12:36:00 PM  | 8.88      | 8.17 | 30.41     | 28.87     | 1.99                        | 8.00                  |
| WSR33    | 20211106 Sunny            | Moderate           | Mid-Ebb | Bottom         | 6.60      | 12:36:00 PM  | 8.97      | 8.13 | 30.47     | 28.70     | 2.09                        | 8.00                  |
| WSR33    | 20211109 Cloudy           | Moderate           | Mid-Ebb | Surface        | 1.00      | 2:54:00 PM   | 8.98      | 8.23 | 32.20     | 27.93     | 2.45                        | 6.00                  |
| WSR33    | 20211109 Cloudy           | Moderate           | Mid-Ebb | Surface        | 1.00      | 2:54:00 PM   | 8.93      | 8.27 | 32.22     | 27.87     | 2.73                        | 6.00                  |
| WSR33    | 20211109 Cloudy           | Moderate           | Mid-Ebb | Middle         | 3.50      | 2:53:00 PM   | 9.05      | 8.25 | 32.26     | 28.03     | 2.32                        | 8.00                  |

| Location | Date<br>(YYYYMMDD) | Weather | Sea<br>Condition | Tidal   | Water<br>Level | Depth (m) | Time (hh:mm) | DO (mg/L) | рН   | Sal (ppt) | Temp (°C) | Turbidty<br>(NTU)<br>note 1 | SS (mg/L)<br>(Note 2) |
|----------|--------------------|---------|------------------|---------|----------------|-----------|--------------|-----------|------|-----------|-----------|-----------------------------|-----------------------|
| WSR33    | 20211109 Cl        | loudy   | Moderate         | Mid-Ebb | Middle         | 3.50      | 2:53:00 PM   | 9.09      | 8.17 | 32.27     | 27.91     | 2.78                        | 5.00                  |
| WSR33    | 20211109 Cl        | loudy   | Moderate         | Mid-Ebb | Bottom         | 6.00      | 2:52:00 PM   | 8.98      | 8.25 | 32.38     | 27.96     | 2.15                        | 5.00                  |
| WSR33    | 20211109 Cl        | loudy   | Moderate         | Mid-Ebb | Bottom         | 6.00      | 2:52:00 PM   | 9.01      | 8.27 | 32.35     | 27.95     | 2.46                        | 8.00                  |
| WSR33    | 20211111 Cl        | loudy   | Moderate         | Mid-Ebb | Surface        | 1.00      | 8:47:00 AM   | 8.62      | 8.24 | 31.14     | 27.37     | 3.56                        | 9.00                  |
| WSR33    | 20211111 Cl        | loudy   | Moderate         | Mid-Ebb | Surface        | 1.00      | 8:47:00 AM   | 8.76      | 8.28 | 31.43     | 27.27     | 3.54                        | 10.00                 |
| WSR33    | 20211111 Cl        | loudy   | Moderate         | Mid-Ebb | Middle         | 3.60      | 8:46:00 AM   | 8.62      | 8.29 | 31.21     | 27.30     | 2.93                        | 10.00                 |
| WSR33    | 20211111 Cl        | loudy   | Moderate         | Mid-Ebb | Middle         | 3.60      | 8:46:00 AM   | 8.85      | 8.24 | 31.16     | 27.36     | 3.37                        | 9.00                  |
| WSR33    | 20211111 Cl        | loudy   | Moderate         | Mid-Ebb | Bottom         | 6.20      | 8:45:00 AM   | 8.96      | 8.26 | 31.37     | 27.43     | 2.77                        | 4.00                  |
| WSR33    | 20211111 Cl        | loudy   | Moderate         | Mid-Ebb | Bottom         | 6.20      | 8:45:00 AM   | 8.75      | 8.24 | 31.22     | 27.45     | 3.19                        | 5.00                  |
| WSR33    | 20211113 Su        | unny    | Moderate         | Mid-Ebb | Surface        | 1.00      | 9:11:00 AM   | 8.64      | 8.22 | 30.26     | 26.31     | 2.10                        | 8.00                  |
| WSR33    | 20211113 Su        | unny    | Moderate         | Mid-Ebb | Surface        | 1.00      | 9:11:00 AM   | 8.93      | 8.16 | 30.13     | 26.19     | 2.15                        | 10.00                 |
| WSR33    | 20211113 Su        | unny    | Moderate         | Mid-Ebb | Middle         | 3.50      | 9:10:00 AM   | 8.92      | 8.27 | 30.25     | 26.19     | 2.48                        | 7.00                  |
| WSR33    | 20211113 Su        | unny    | Moderate         | Mid-Ebb | Middle         | 3.50      | 9:10:00 AM   | 8.65      | 8.28 | 30.32     | 26.27     | 2.24                        | 5.00                  |
| WSR33    | 20211113 Su        | unny    | Moderate         | Mid-Ebb | Bottom         | 6.00      | 9:09:00 AM   | 8.91      | 8.16 | 30.18     | 26.34     | 2.14                        | 8.00                  |
| WSR33    | 20211113 Su        | unny    | Moderate         | Mid-Ebb | Bottom         | 6.00      | 9:09:00 AM   | 8.96      | 8.27 | 30.11     | 26.31     | 2.21                        | 6.00                  |
| WSR33    | 20211116 St        | unny    | Moderate         | Mid-Ebb | Surface        | 1.00      | 9:44:00 AM   | 8.22      | 8.28 | 29.93     | 26.66     | 2.76                        | 3.00                  |
| WSR33    | 20211116 St        | unny    | Moderate         | Mid-Ebb | Surface        | 1.00      | 9:44:00 AM   | 8.30      | 8.26 | 30.11     | 26.52     | 3.03                        | 3.00                  |
| WSR33    | 20211116 Su        | unny    | Moderate         | Mid-Ebb | Middle         | 3.85      | 9:43:00 AM   | 8.15      | 8.25 | 29.97     | 26.54     | 2.77                        | 4.00                  |
| WSR33    | 20211116 St        | unny    | Moderate         | Mid-Ebb | Middle         | 3.85      | 9:43:00 AM   | 8.25      | 8.27 | 30.12     | 26.75     | 2.67                        | 3.00                  |
| WSR33    | 20211116 St        | unny    | Moderate         | Mid-Ebb | Bottom         | 6.70      | 9:42:00 AM   | 8.37      | 8.25 | 29.97     | 26.66     | 2.18                        | 4.00                  |
| WSR33    | 20211116 Su        | unny    | Moderate         | Mid-Ebb | Bottom         | 6.70      | 9:42:00 AM   | 8.18      | 8.27 | 30.10     | 26.51     | 2.58                        | 3.00                  |
| WSR33    | 20211118 CI        | loudy   | Moderate         | Mid-Ebb | Surface        | 1.00      | 10:57:00 AM  | 8.64      | 8.36 | 30.77     | 26.60     | 3.43                        | 3.00                  |
| WSR33    | 20211118 CI        | loudy   | Moderate         | Mid-Ebb | Surface        | 1.00      | 10:57:00 AM  | 8.59      | 8.36 | 30.69     | 26.60     | 3.40                        | 2.50                  |
| WSR33    | 20211118 CI        | loudy   | Moderate         | Mid-Ebb | Middle         | 3.75      | 10:56:00 AM  | 8.66      | 8.24 | 30.68     | 26.62     | 3.34                        | 3.00                  |
| WSR33    | 20211118 Cl        | loudy   | Moderate         | Mid-Ebb | Middle         | 3.75      | 10:56:00 AM  | 8.76      | 8.28 | 30.64     | 26.56     | 3.19                        | 2.50                  |
| WSR33    | 20211118 Cl        | loudy   | Moderate         | Mid-Ebb | Bottom         | 6.50      | 10:55:00 AM  | 8.66      | 8.23 | 30.73     | 26.59     | 2.68                        | 11.00                 |
| WSR33    | 20211118 CI        | loudy   | Moderate         | Mid-Ebb | Bottom         | 6.50      | 10:55:00 AM  | 8.66      | 8.33 | 30.65     | 26.55     | 3.15                        | 11.00                 |

| Location | Date<br>(YYYYMMDD) | Veather | Sea<br>Condition | Tidal   | Water<br>Level | Depth (m) | Time (hh:mm) | DO (mg/L) | рН   | Sal (ppt) | Temp (°C) | Turbidty<br>(NTU)<br>note 1 | SS (mg/L)<br>(Note 2) |
|----------|--------------------|---------|------------------|---------|----------------|-----------|--------------|-----------|------|-----------|-----------|-----------------------------|-----------------------|
| WSR33    | 20211120 Su        | inny    | Moderate         | Mid-Ebb | Surface        | 1.00      | 12:23:00 PM  | 8.70      | 8.22 | 31.54     | 26.46     | 2.28                        | 3.00                  |
| WSR33    | 20211120 Su        | inny    | Moderate         | Mid-Ebb | Surface        | 1.00      | 12:23:00 PM  | 8.73      | 8.26 | 31.35     | 26.36     | 2.62                        | 3.00                  |
| WSR33    | 20211120 Su        | inny    | Moderate         | Mid-Ebb | Middle         | 3.85      | 12:22:00 PM  | 8.70      | 8.26 | 31.48     | 26.43     | 2.84                        | 2.00                  |
| WSR33    | 20211120 Su        | ınny    | Moderate         | Mid-Ebb | Middle         | 3.85      | 12:22:00 PM  | 8.82      | 8.26 | 31.33     | 26.42     | 2.95                        | 2.00                  |
| WSR33    | 20211120 Su        | ınny    | Moderate         | Mid-Ebb | Bottom         | 6.70      | 12:21:00 PM  | 8.79      | 8.26 | 31.53     | 26.44     | 2.79                        | 2.00                  |
| WSR33    | 20211120 Su        | ınny    | Moderate         | Mid-Ebb | Bottom         | 6.70      | 12:21:00 PM  | 8.78      | 8.23 | 31.35     | 26.38     | 2.92                        | 2.00                  |
| WSR33    | 20211123 Clo       | oudy    | Moderate         | Mid-Ebb | Surface        | 1.00      | 1:51:00 PM   | 8.05      | 8.16 | 31.68     | 26.04     | 2.70                        | 2.50                  |
| WSR33    | 20211123 Clo       | oudy    | Moderate         | Mid-Ebb | Surface        | 1.00      | 1:51:00 PM   | 8.19      | 8.14 | 31.69     | 26.01     | 2.45                        | 2.50                  |
| WSR33    | 20211123 Cld       | oudy    | Moderate         | Mid-Ebb | Middle         | 3.65      | 1:50:00 PM   | 8.06      | 8.11 | 31.48     | 26.05     | 2.54                        | 4.00                  |
| WSR33    | 20211123 Cld       | oudy    | Moderate         | Mid-Ebb | Middle         | 3.65      | 1:50:00 PM   | 8.25      | 8.18 | 31.52     | 26.16     | 2.76                        | 4.00                  |
| WSR33    | 20211123 Cld       | oudy    | Moderate         | Mid-Ebb | Bottom         | 6.30      | 1:49:00 PM   | 8.15      | 8.15 | 31.57     | 26.17     | 2.49                        | 3.00                  |
| WSR33    | 20211123 Cld       | oudy    | Moderate         | Mid-Ebb | Bottom         | 6.30      | 1:49:00 PM   | 8.04      | 8.14 | 31.60     | 26.04     | 2.41                        | 4.00                  |
| WSR33    | 20211125 Su        | inny    | Moderate         | Mid-Ebb | Surface        | 1.00      | 2:52:00 PM   | 8.51      | 8.32 | 31.89     | 26.80     | 2.48                        | 2.50                  |
| WSR33    | 20211125 Su        | inny    | Moderate         | Mid-Ebb | Surface        | 1.00      | 2:52:00 PM   | 8.64      | 8.29 | 31.91     | 26.98     | 2.40                        | 4.00                  |
| WSR33    | 20211125 Su        | inny    | Moderate         | Mid-Ebb | Middle         | 3.80      | 2:51:00 PM   | 8.56      | 8.28 | 32.03     | 26.90     | 2.25                        | 2.50                  |
| WSR33    | 20211125 Su        | inny    | Moderate         | Mid-Ebb | Middle         | 3.80      | 2:51:00 PM   | 8.50      | 8.25 | 31.98     | 26.79     | 2.27                        | 3.00                  |
| WSR33    | 20211125 Su        | inny    | Moderate         | Mid-Ebb | Bottom         | 6.60      | 2:50:00 PM   | 8.60      | 8.26 | 31.77     | 26.88     | 2.32                        | 2.50                  |
| WSR33    | 20211125 Su        | inny    | Moderate         | Mid-Ebb | Bottom         | 6.60      | 2:50:00 PM   | 8.50      | 8.29 | 31.77     | 26.85     | 2.38                        | 4.00                  |
| WSR33    | 20211127 Su        | inny    | Moderate         | Mid-Ebb | Surface        | 1.00      | 5:23:00 PM   | 8.15      | 8.20 | 30.18     | 26.48     | 2.79                        | 3.00                  |
| WSR33    | 20211127 Su        | inny    | Moderate         | Mid-Ebb | Surface        | 1.00      | 5:23:00 PM   | 8.11      | 8.16 | 30.22     | 26.36     | 2.63                        | 2.50                  |
| WSR33    | 20211127 Su        | inny    | Moderate         | Mid-Ebb | Middle         | 3.85      | 5:22:00 PM   | 8.27      | 8.14 | 30.12     | 26.43     | 2.62                        | 3.00                  |
| WSR33    | 20211127 Su        | inny    | Moderate         | Mid-Ebb | Middle         | 3.85      | 5:22:00 PM   | 8.32      | 8.22 | 29.96     | 26.38     | 2.42                        | 3.00                  |
| WSR33    | 20211127 Su        | inny    | Moderate         | Mid-Ebb | Bottom         | 6.70      | 5:21:00 PM   | 8.03      | 8.15 | 30.15     | 26.37     | 1.98                        | 4.00                  |
| WSR33    | 20211127 Su        | inny    | Moderate         | Mid-Ebb | Bottom         | 6.70      | 5:21:00 PM   | 8.13      | 8.22 | 30.17     | 26.37     | 2.14                        | 2.50                  |
| WSR33    | 20211130 Su        | inny    | Moderate         | Mid-Ebb | Surface        | 1.00      | 9:07:00 AM   | 8.50      | 8.10 | 30.50     | 25.80     | 3.10                        | 4.00                  |
| WSR33    | 20211130 Su        | inny    | Moderate         | Mid-Ebb | Surface        | 1.00      | 9:07:00 AM   | 8.50      | 8.20 | 30.60     | 25.80     | 2.60                        | 5.00                  |
| WSR33    | 20211130 Su        | inny    | Moderate         | Mid-Ebb | Middle         | 3.80      | 9:06:00 AM   | 8.50      | 8.10 | 30.60     | 25.90     | 3.20                        | 6.00                  |

| Location | Date<br>(YYYYMMDD) We | ather Sea<br>Condi |       | Tidal   | Water<br>Level | Depth (m) | Time (hh:mm) | DO (mg/L) | рН   | Sal (ppt) | Temp (°C) | Turbidty<br>(NTU)<br>note 1 | SS (mg/L)<br>(Note 2) |
|----------|-----------------------|--------------------|-------|---------|----------------|-----------|--------------|-----------|------|-----------|-----------|-----------------------------|-----------------------|
| WSR33    | 20211130 Sunr         | ny Moder           | ate M | lid-Ebb | Middle         | 3.80      | 9:06:00 AM   | 8.50      | 8.10 | 30.60     | 25.80     | 2.80                        | 4.00                  |
| WSR33    | 20211130 Sunr         | ny Moder           | ate M | lid-Ebb | Bottom         | 6.60      | 9:05:00 AM   | 8.50      | 8.10 | 30.50     | 25.80     | 2.30                        | 7.00                  |
| WSR33    | 20211130 Sunr         | ny Moder           | ate M | lid-Ebb | Bottom         | 6.60      | 9:05:00 AM   | 8.40      | 8.10 | 30.50     | 25.90     | 2.10                        | 7.00                  |
| WSR36    | 20211102 Clou         | dy Moder           | ate M | lid-Ebb | Surface        | 1.00      | 9:18:00 AM   | 8.27      | 8.26 | 31.76     | 28.18     | 2.05                        | 4.00                  |
| WSR36    | 20211102 Clou         | dy Moder           | ate M | lid-Ebb | Surface        | 1.00      | 9:18:00 AM   | 8.09      | 8.22 | 31.89     | 28.11     | 2.17                        | 4.00                  |
| WSR36    | 20211102 Clou         | dy Moder           | ate M | lid-Ebb | Middle         | 3.10      | 9:18:00 AM   | 8.30      | 8.22 | 31.86     | 28.04     | 2.27                        | 18.00                 |
| WSR36    | 20211102 Clou         | dy Moder           | ate M | lid-Ebb | Middle         | 3.10      | 9:18:00 AM   | 8.32      | 8.31 | 31.94     | 28.08     | 2.40                        | 18.00                 |
| WSR36    | 20211102 Clou         | dy Moder           | ate M | lid-Ebb | Bottom         | 5.20      | 9:17:00 AM   | 8.03      | 8.29 | 31.68     | 28.18     | 2.13                        | 11.00                 |
| WSR36    | 20211102 Clou         | dy Moder           | ate M | lid-Ebb | Bottom         | 5.20      | 9:17:00 AM   | 8.29      | 8.27 | 31.68     | 28.11     | 2.19                        | 8.00                  |
| WSR36    | 20211104 Clou         | dy Moder           | ate M | lid-Ebb | Surface        | 1.00      | 10:59:00 AM  | 8.00      | 8.25 | 32.24     | 28.15     | 3.61                        | 13.00                 |
| WSR36    | 20211104 Clou         | dy Moder           | ate M | lid-Ebb | Surface        | 1.00      | 10:59:00 AM  | 8.05      | 8.25 | 32.49     | 28.17     | 3.08                        | 12.00                 |
| WSR36    | 20211104 Clou         | dy Moder           | ate M | lid-Ebb | Middle         | 3.20      | 10:59:00 AM  | 8.20      | 8.29 | 32.41     | 28.22     | 3.45                        | 10.00                 |
| WSR36    | 20211104 Clou         | dy Moder           | ate M | lid-Ebb | Middle         | 3.20      | 10:59:00 AM  | 8.12      | 8.32 | 32.50     | 28.23     | 3.68                        | 10.00                 |
| WSR36    | 20211104 Clou         | dy Moder           | ate M | lid-Ebb | Bottom         | 5.40      | 10:58:00 AM  | 8.10      | 8.26 | 32.32     | 28.15     | 3.68                        | 12.00                 |
| WSR36    | 20211104 Clou         | dy Moder           | ate M | lid-Ebb | Bottom         | 5.40      | 10:58:00 AM  | 8.18      | 8.27 | 32.27     | 28.19     | 3.71                        | 13.00                 |
| WSR36    | 20211106 Sunr         | ny Moder           | ate M | lid-Ebb | Surface        | 1.00      | 12:24:00 PM  | 8.09      | 8.10 | 30.33     | 28.50     | 2.79                        | 8.00                  |
| WSR36    | 20211106 Sunr         | ny Moder           | ate M | lid-Ebb | Surface        | 1.00      | 12:24:00 PM  | 8.19      | 8.09 | 30.47     | 28.65     | 2.50                        | 8.00                  |
| WSR36    | 20211106 Sunr         | ny Moder           | ate M | lid-Ebb | Middle         | 3.70      | 12:24:00 PM  | 8.21      | 8.07 | 30.53     | 28.48     | 2.07                        | 8.00                  |
| WSR36    | 20211106 Sunr         | ny Moder           | ate M | lid-Ebb | Middle         | 3.70      | 12:24:00 PM  | 8.11      | 8.11 | 30.31     | 28.68     | 1.90                        | 9.00                  |
| WSR36    | 20211106 Sunr         | ny Moder           | ate M | lid-Ebb | Bottom         | 6.40      | 12:23:00 PM  | 8.09      | 8.07 | 30.40     | 28.49     | 2.19                        | 7.00                  |
| WSR36    | 20211106 Sunr         | ny Moder           | ate M | lid-Ebb | Bottom         | 6.40      | 12:23:00 PM  | 8.21      | 8.05 | 30.50     | 28.42     | 2.01                        | 8.00                  |
| WSR36    | 20211109 Clou         | dy Moder           | ate M | lid-Ebb | Surface        | 1.00      | 2:42:00 PM   | 8.94      | 8.16 | 31.14     | 27.73     | 3.40                        | 9.00                  |
| WSR36    | 20211109 Clou         | dy Moder           | ate M | lid-Ebb | Surface        | 1.00      | 2:42:00 PM   | 9.03      | 8.19 | 31.08     | 27.67     | 3.09                        | 9.00                  |
| WSR36    | 20211109 Clou         | dy Moder           | ate M | lid-Ebb | Middle         | 3.20      | 2:42:00 PM   | 8.91      | 8.17 | 31.10     | 27.64     | 3.50                        | 8.00                  |
| WSR36    | 20211109 Clou         | dy Moder           | ite M | lid-Ebb | Middle         | 3.20      | 2:42:00 PM   | 9.04      | 8.20 | 31.19     | 27.62     | 3.26                        | 11.00                 |
| WSR36    | 20211109 Clou         | dy Moder           | ite M | lid-Ebb | Bottom         | 5.40      | 2:41:00 PM   | 8.93      | 8.22 | 31.15     | 27.75     | 2.61                        | 10.00                 |
| WSR36    | 20211109 Clou         | dy Moder           | ate M | lid-Ebb | Bottom         | 5.40      | 2:41:00 PM   | 9.10      | 8.13 | 31.17     | 27.70     | 2.76                        | 9.00                  |

| Location | Date (YYYYMMDD) Weath | er Sea<br>Condition | Tidal   | Water<br>Level | Depth (m) | Time (hh:mm) | DO (mg/L) | рН   | Sal (ppt) | Temp (°C) | Turbidty<br>(NTU)<br>note 1 | SS (mg/L)<br>(Note 2) |
|----------|-----------------------|---------------------|---------|----------------|-----------|--------------|-----------|------|-----------|-----------|-----------------------------|-----------------------|
| WSR36    | 20211111 Cloudy       | Moderate            | Mid-Ebb | Surface        | 1.00      | 8:36:00 AM   | 8.94      | 8.01 | 31.40     | 26.89     | 4.09                        | 5.00                  |
| WSR36    | 20211111 Cloudy       | Moderate            | Mid-Ebb | Surface        | 1.00      | 8:36:00 AM   | 9.05      | 8.00 | 31.41     | 26.75     | 3.88                        | 4.00                  |
| WSR36    | 20211111 Cloudy       | Moderate            | Mid-Ebb | Middle         | 3.05      | 8:36:00 AM   | 8.66      | 8.01 | 31.52     | 26.74     | 3.16                        | 10.00                 |
| WSR36    | 20211111 Cloudy       | Moderate            | Mid-Ebb | Middle         | 3.05      | 8:36:00 AM   | 8.75      | 8.05 | 31.36     | 26.85     | 3.22                        | 8.00                  |
| WSR36    | 20211111 Cloudy       | Moderate            | Mid-Ebb | Bottom         | 5.10      | 8:35:00 AM   | 8.84      | 8.01 | 31.44     | 26.90     | 3.48                        | 7.00                  |
| WSR36    | 20211111 Cloudy       | Moderate            | Mid-Ebb | Bottom         | 5.10      | 8:35:00 AM   | 8.81      | 8.06 | 31.50     | 26.77     | 2.93                        | 9.00                  |
| WSR36    | 20211113 Sunny        | Moderate            | Mid-Ebb | Surface        | 1.00      | 8:56:00 AM   | 8.71      | 8.31 | 30.10     | 26.38     | 2.73                        | 8.00                  |
| WSR36    | 20211113 Sunny        | Moderate            | Mid-Ebb | Surface        | 1.00      | 8:56:00 AM   | 8.65      | 8.24 | 30.10     | 26.40     | 2.82                        | 7.00                  |
| WSR36    | 20211113 Sunny        | Moderate            | Mid-Ebb | Middle         | 3.65      | 8:56:00 AM   | 8.77      | 8.28 | 30.11     | 26.40     | 2.42                        | 8.00                  |
| WSR36    | 20211113 Sunny        | Moderate            | Mid-Ebb | Middle         | 3.65      | 8:56:00 AM   | 8.62      | 8.20 | 30.20     | 26.39     | 2.19                        | 8.00                  |
| WSR36    | 20211113 Sunny        | Moderate            | Mid-Ebb | Bottom         | 6.30      | 8:55:00 AM   | 8.76      | 8.19 | 30.14     | 26.35     | 1.81                        | 11.00                 |
| WSR36    | 20211113 Sunny        | Moderate            | Mid-Ebb | Bottom         | 6.30      | 8:55:00 AM   | 8.67      | 8.32 | 30.05     | 26.36     | 1.89                        | 13.00                 |
| WSR36    | 20211116 Sunny        | Moderate            | Mid-Ebb | Surface        | 1.00      | 9:31:00 AM   | 8.37      | 8.41 | 30.24     | 26.98     | 2.66                        | 4.00                  |
| WSR36    | 20211116 Sunny        | Moderate            | Mid-Ebb | Surface        | 1.00      | 9:31:00 AM   | 8.30      | 8.37 | 30.24     | 26.92     | 3.01                        | 4.00                  |
| WSR36    | 20211116 Sunny        | Moderate            | Mid-Ebb | Middle         | 3.05      | 9:31:00 AM   | 8.38      | 8.35 | 30.21     | 26.79     | 2.44                        | 4.00                  |
| WSR36    | 20211116 Sunny        | Moderate            | Mid-Ebb | Middle         | 3.05      | 9:31:00 AM   | 8.45      | 8.38 | 30.11     | 26.96     | 2.24                        | 5.00                  |
| WSR36    | 20211116 Sunny        | Moderate            | Mid-Ebb | Bottom         | 5.10      | 9:30:00 AM   | 8.31      | 8.36 | 30.10     | 27.00     | 2.01                        | 3.00                  |
| WSR36    | 20211116 Sunny        | Moderate            | Mid-Ebb | Bottom         | 5.10      | 9:30:00 AM   | 8.41      | 8.38 | 30.28     | 26.93     | 1.98                        | 3.00                  |
| WSR36    | 20211118 Cloudy       | Moderate            | Mid-Ebb | Surface        | 1.00      | 10:42:00 AM  | 9.13      | 8.31 | 31.25     | 26.33     | 1.91                        | 4.00                  |
| WSR36    | 20211118 Cloudy       | Moderate            | Mid-Ebb | Surface        | 1.00      | 10:42:00 AM  | 9.19      | 8.26 | 31.46     | 26.35     | 2.19                        | 3.00                  |
| WSR36    | 20211118 Cloudy       | Moderate            | Mid-Ebb | Middle         | 3.70      | 10:42:00 AM  | 9.18      | 8.27 | 31.27     | 26.28     | 2.28                        | 5.00                  |
| WSR36    | 20211118 Cloudy       | Moderate            | Mid-Ebb | Middle         | 3.70      | 10:42:00 AM  | 9.04      | 8.38 | 31.35     | 26.30     | 1.97                        | 5.00                  |
| WSR36    | 20211118 Cloudy       | Moderate            | Mid-Ebb | Bottom         | 6.40      | 10:41:00 AM  | 9.13      | 8.27 | 31.28     | 26.36     | 2.05                        | 4.00                  |
| WSR36    | 20211118 Cloudy       | Moderate            | Mid-Ebb | Bottom         | 6.40      | 10:41:00 AM  | 9.09      | 8.29 | 31.31     | 26.35     | 1.76                        | 4.00                  |
| WSR36    | 20211120 Sunny        | Moderate            | Mid-Ebb | Surface        | 1.00      | 12:09:00 PM  | 8.08      | 8.44 | 31.75     | 26.93     | 2.10                        | 3.00                  |
| WSR36    | 20211120 Sunny        | Moderate            | Mid-Ebb | Surface        | 1.00      | 12:09:00 PM  | 8.07      | 8.43 | 31.96     | 26.87     | 2.19                        | 3.00                  |
| WSR36    | 20211120 Sunny        | Moderate            | Mid-Ebb | Middle         | 3.70      | 12:09:00 PM  | 8.12      | 8.43 | 31.80     | 26.95     | 1.59                        | 4.00                  |

| Location | Date<br>(YYYYMMDD) | athar    | ea<br>lition | Tidal   | Water<br>Level | Depth (m) | Time (hh:mm) | DO (mg/L) | рН   | Sal (ppt) | Temp (°C) | Turbidty<br>(NTU)<br>note 1 | SS (mg/L)<br>(Note 2) |
|----------|--------------------|----------|--------------|---------|----------------|-----------|--------------|-----------|------|-----------|-----------|-----------------------------|-----------------------|
| WSR36    | 20211120 Sun       | ny Mode  | rate         | Mid-Ebb | Middle         | 3.70      | 12:09:00 PM  | 8.08      | 8.44 | 31.75     | 26.80     | 1.82                        | 4.00                  |
| WSR36    | 20211120 Sun       | ny Mode  | rate         | Mid-Ebb | Bottom         | 6.40      | 12:08:00 PM  | 8.10      | 8.45 | 31.89     | 26.90     | 1.46                        | 5.00                  |
| WSR36    | 20211120 Sun       | ny Mode  | rate         | Mid-Ebb | Bottom         | 6.40      | 12:08:00 PM  | 8.04      | 8.48 | 31.95     | 26.79     | 1.40                        | 5.00                  |
| WSR36    | 20211123 Cloι      | udy Mode | rate         | Mid-Ebb | Surface        | 1.00      | 1:36:00 PM   | 8.44      | 8.44 | 31.89     | 26.57     | 2.68                        | 3.00                  |
| WSR36    | 20211123 Cloι      | udy Mode | rate         | Mid-Ebb | Surface        | 1.00      | 1:36:00 PM   | 8.65      | 8.44 | 31.92     | 26.55     | 2.37                        | 4.00                  |
| WSR36    | 20211123 Cloι      | udy Mode | rate         | Mid-Ebb | Middle         | 3.70      | 1:36:00 PM   | 8.62      | 8.45 | 31.92     | 26.44     | 2.38                        | 2.50                  |
| WSR36    | 20211123 Cloι      | udy Mode | rate         | Mid-Ebb | Middle         | 3.70      | 1:36:00 PM   | 8.62      | 8.43 | 31.88     | 26.37     | 2.68                        | 2.50                  |
| WSR36    | 20211123 Cloι      | udy Mode | rate         | Mid-Ebb | Bottom         | 6.40      | 1:35:00 PM   | 8.61      | 8.39 | 31.80     | 26.53     | 2.70                        | 2.50                  |
| WSR36    | 20211123 Cloι      | udy Mode | rate         | Mid-Ebb | Bottom         | 6.40      | 1:35:00 PM   | 8.71      | 8.40 | 31.81     | 26.49     | 2.67                        | 3.00                  |
| WSR36    | 20211125 Sun       | ny Mode  | rate         | Mid-Ebb | Surface        | 1.00      | 2:39:00 PM   | 9.06      | 8.47 | 32.20     | 26.74     | 2.04                        | 2.50                  |
| WSR36    | 20211125 Sun       | ny Mode  | rate         | Mid-Ebb | Surface        | 1.00      | 2:39:00 PM   | 8.91      | 8.43 | 32.27     | 26.82     | 2.30                        | 2.50                  |
| WSR36    | 20211125 Sun       | ny Mode  | rate         | Mid-Ebb | Middle         | 3.10      | 2:39:00 PM   | 9.01      | 8.44 | 32.31     | 26.76     | 2.37                        | 4.00                  |
| WSR36    | 20211125 Sun       | ny Mode  | rate         | Mid-Ebb | Middle         | 3.10      | 2:39:00 PM   | 8.85      | 8.45 | 32.09     | 26.74     | 2.34                        | 5.00                  |
| WSR36    | 20211125 Sun       | ny Mode  | rate         | Mid-Ebb | Bottom         | 5.20      | 2:38:00 PM   | 8.95      | 8.42 | 32.20     | 26.72     | 2.26                        | 6.00                  |
| WSR36    | 20211125 Sun       | ny Mode  | rate         | Mid-Ebb | Bottom         | 5.20      | 2:38:00 PM   | 8.88      | 8.45 | 32.36     | 26.73     | 2.18                        | 6.00                  |
| WSR36    | 20211127 Sun       | ny Mode  | rate         | Mid-Ebb | Surface        | 1.00      | 5:11:00 PM   | 8.55      | 8.35 | 31.08     | 26.64     | 2.69                        | 3.00                  |
| WSR36    | 20211127 Sun       | ny Mode  | rate         | Mid-Ebb | Surface        | 1.00      | 5:11:00 PM   | 8.83      | 8.39 | 30.86     | 26.50     | 2.95                        | 2.50                  |
| WSR36    | 20211127 Sun       | ny Mode  | rate         | Mid-Ebb | Middle         | 3.75      | 5:11:00 PM   | 8.58      | 8.34 | 31.09     | 26.61     | 3.00                        | 3.00                  |
| WSR36    | 20211127 Sun       | ny Mode  | rate         | Mid-Ebb | Middle         | 3.75      | 5:11:00 PM   | 8.45      | 8.39 | 30.86     | 26.49     | 2.57                        | 2.50                  |
| WSR36    | 20211127 Sun       | ny Mode  | rate         | Mid-Ebb | Bottom         | 6.50      | 5:10:00 PM   | 8.58      | 8.36 | 31.05     | 26.56     | 2.64                        | 3.00                  |
| WSR36    | 20211127 Sun       | ny Mode  | rate         | Mid-Ebb | Bottom         | 6.50      | 5:10:00 PM   | 8.71      | 8.38 | 31.20     | 26.50     | 2.36                        | 2.50                  |
| WSR36    | 20211130 Sun       | ny Mode  | rate         | Mid-Ebb | Surface        | 1.00      | 8:54:00 AM   | 8.90      | 8.20 | 31.30     | 26.10     | 2.40                        | 7.00                  |
| WSR36    | 20211130 Sun       | ny Mode  | rate         | Mid-Ebb | Surface        | 1.00      | 8:54:00 AM   | 8.90      | 8.20 | 31.30     | 26.10     | 2.80                        | 7.00                  |
| WSR36    | 20211130 Sun       | ny Mode  | rate         | Mid-Ebb | Middle         | 3.10      | 8:54:00 AM   | 9.00      | 8.20 | 31.40     | 26.10     | 2.40                        | 12.00                 |
| WSR36    | 20211130 Sun       | ny Mode  | rate         | Mid-Ebb | Middle         | 3.10      | 8:54:00 AM   | 8.90      | 8.20 | 31.30     | 26.10     | 2.80                        | 12.00                 |
| WSR36    | 20211130 Sun       | ny Mode  | rate         | Mid-Ebb | Bottom         | 5.10      | 8:53:00 AM   | 8.80      | 8.20 | 31.30     | 26.20     | 1.90                        | 5.00                  |
| WSR36    | 20211130 Sun       | ny Mode  | rate         | Mid-Ebb | Bottom         | 5.10      | 8:53:00 AM   | 8.80      | 8.20 | 31.40     | 26.20     | 2.00                        | 8.00                  |

| Location | Date<br>(YYYYMMDD) | eather | Sea<br>Condition | Tidal   | Water<br>Level | Depth (m) | Time (hh:mm) | DO (mg/L) | рН   | Sal (ppt) | Temp (°C) | Turbidty<br>(NTU)<br>note 1 | SS (mg/L)<br>(Note 2) |
|----------|--------------------|--------|------------------|---------|----------------|-----------|--------------|-----------|------|-----------|-----------|-----------------------------|-----------------------|
| WSR37    | 20211102 Clo       | udy    | Moderate         | Mid-Ebb | Surface        | 1.00      | 9:05:00 AM   | 8.00      | 8.17 | 31.01     | 27.43     | 3.31                        | 11.00                 |
| WSR37    | 20211102 Clo       | udy    | Moderate         | Mid-Ebb | Surface        | 1.00      | 9:05:00 AM   | 7.89      | 8.20 | 30.89     | 27.39     | 3.60                        | 10.00                 |
| WSR37    | 20211102 Clo       | udy    | Moderate         | Mid-Ebb | Middle         | 3.85      | 9:04:00 AM   | 8.08      | 8.20 | 30.93     | 27.41     | 2.97                        | 11.00                 |
| WSR37    | 20211102 Clo       | udy    | Moderate         | Mid-Ebb | Middle         | 3.85      | 9:04:00 AM   | 7.88      | 8.25 | 31.11     | 27.52     | 3.55                        | 10.00                 |
| WSR37    | 20211102 Clo       | udy    | Moderate         | Mid-Ebb | Bottom         | 6.70      | 9:03:00 AM   | 8.07      | 8.21 | 31.20     | 27.52     | 3.49                        | 8.00                  |
| WSR37    | 20211102 Clo       | udy    | Moderate         | Mid-Ebb | Bottom         | 6.70      | 9:03:00 AM   | 7.90      | 8.16 | 31.09     | 27.42     | 3.09                        | 8.00                  |
| WSR37    | 20211104 Clo       | udy    | Moderate         | Mid-Ebb | Surface        | 1.00      | 10:46:00 AM  | 8.56      | 8.15 | 32.84     | 28.08     | 2.98                        | 14.00                 |
| WSR37    | 20211104 Clo       | udy    | Moderate         | Mid-Ebb | Surface        | 1.00      | 10:46:00 AM  | 8.47      | 8.15 | 32.78     | 28.09     | 2.66                        | 12.00                 |
| WSR37    | 20211104 Clo       | udy    | Moderate         | Mid-Ebb | Middle         | 4.00      | 10:45:00 AM  | 8.47      | 8.05 | 32.85     | 28.02     | 2.67                        | 13.00                 |
| WSR37    | 20211104 Clo       | udy    | Moderate         | Mid-Ebb | Middle         | 4.00      | 10:45:00 AM  | 8.56      | 8.04 | 32.85     | 28.15     | 3.01                        | 13.00                 |
| WSR37    | 20211104 Clo       | udy    | Moderate         | Mid-Ebb | Bottom         | 7.00      | 10:44:00 AM  | 8.40      | 8.07 | 32.76     | 28.15     | 2.87                        | 10.00                 |
| WSR37    | 20211104 Clo       | udy    | Moderate         | Mid-Ebb | Bottom         | 7.00      | 10:44:00 AM  | 8.40      | 8.02 | 32.67     | 28.15     | 2.97                        | 10.00                 |
| WSR37    | 20211106 Sur       | าทy    | Moderate         | Mid-Ebb | Surface        | 1.00      | 12:11:00 PM  | 8.82      | 8.23 | 30.22     | 28.59     | 2.16                        | 6.00                  |
| WSR37    | 20211106 Sur       | าทy    | Moderate         | Mid-Ebb | Surface        | 1.00      | 12:11:00 PM  | 8.79      | 8.16 | 30.27     | 28.63     | 2.35                        | 4.00                  |
| WSR37    | 20211106 Sur       | าทy    | Moderate         | Mid-Ebb | Middle         | 4.45      | 12:10:00 PM  | 8.79      | 8.18 | 30.16     | 28.54     | 2.48                        | 4.00                  |
| WSR37    | 20211106 Sur       | าทy    | Moderate         | Mid-Ebb | Middle         | 4.45      | 12:10:00 PM  | 8.88      | 8.17 | 30.09     | 28.56     | 2.64                        | 4.00                  |
| WSR37    | 20211106 Sur       | าทy    | Moderate         | Mid-Ebb | Bottom         | 7.90      | 12:09:00 PM  | 8.83      | 8.19 | 30.27     | 28.73     | 1.62                        | 9.00                  |
| WSR37    | 20211106 Sur       | าทy    | Moderate         | Mid-Ebb | Bottom         | 7.90      | 12:09:00 PM  | 8.79      | 8.17 | 30.29     | 28.57     | 1.57                        | 10.00                 |
| WSR37    | 20211109 Clo       | udy    | Moderate         | Mid-Ebb | Surface        | 1.00      | 2:30:00 PM   | 9.75      | 8.11 | 31.60     | 27.46     | 4.01                        | 10.00                 |
| WSR37    | 20211109 Clo       | udy    | Moderate         | Mid-Ebb | Surface        | 1.00      | 2:30:00 PM   | 9.81      | 8.15 | 31.43     | 27.55     | 4.39                        | 8.00                  |
| WSR37    | 20211109 Clo       | udy    | Moderate         | Mid-Ebb | Middle         | 4.05      | 2:29:00 PM   | 9.73      | 8.16 | 31.50     | 27.46     | 3.62                        | 10.00                 |
| WSR37    | 20211109 Clo       | udy    | Moderate         | Mid-Ebb | Middle         | 4.05      | 2:29:00 PM   | 9.68      | 8.12 | 31.43     | 27.46     | 3.75                        | 9.00                  |
| WSR37    | 20211109 Clo       | udy    | Moderate         | Mid-Ebb | Bottom         | 7.10      | 2:28:00 PM   | 9.73      | 8.16 | 31.58     | 27.50     | 3.41                        | 12.00                 |
| WSR37    | 20211109 Clo       | udy    | Moderate         | Mid-Ebb | Bottom         | 7.10      | 2:28:00 PM   | 9.77      | 8.11 | 31.46     | 27.53     | 3.58                        | 10.00                 |
| WSR37    | 20211111 Clo       | udy    | Moderate         | Mid-Ebb | Surface        | 1.00      | 8:28:00 AM   | 8.63      | 8.08 | 32.05     | 26.76     | 3.30                        | 7.00                  |
| WSR37    | 20211111 Clo       | udy    | Moderate         | Mid-Ebb | Surface        | 1.00      | 8:28:00 AM   | 8.58      | 8.11 | 31.92     | 26.75     | 3.37                        | 5.00                  |
| WSR37    | 20211111 Clo       | udy    | Moderate         | Mid-Ebb | Middle         | 4.00      | 8:27:00 AM   | 8.28      | 8.11 | 32.17     | 26.81     | 3.04                        | 7.00                  |

| Location | Date<br>(YYYYMMDD) | Weather | Sea<br>Condition | Tidal   | Water<br>Level | Depth (m) | Time (hh:mm) | DO (mg/L) | рН   | Sal (ppt) | Temp (°C) | Turbidty<br>(NTU)<br>note 1 | SS (mg/L)<br>(Note 2) |
|----------|--------------------|---------|------------------|---------|----------------|-----------|--------------|-----------|------|-----------|-----------|-----------------------------|-----------------------|
| WSR37    | 20211111 Cl        | loudy   | Moderate         | Mid-Ebb | Middle         | 4.00      | 8:27:00 AM   | 8.41      | 8.10 | 31.94     | 26.83     | 3.37                        | 6.00                  |
| WSR37    | 20211111 Cl        | loudy   | Moderate         | Mid-Ebb | Bottom         | 7.00      | 8:26:00 AM   | 8.50      | 8.08 | 31.96     | 26.77     | 2.97                        | 8.00                  |
| WSR37    | 20211111 Cl        | loudy   | Moderate         | Mid-Ebb | Bottom         | 7.00      | 8:26:00 AM   | 8.48      | 8.06 | 32.14     | 26.87     | 2.51                        | 9.00                  |
| WSR37    | 20211113 Su        | unny    | Moderate         | Mid-Ebb | Surface        | 1.00      | 8:43:00 AM   | 8.57      | 8.38 | 30.87     | 26.43     | 2.43                        | 14.00                 |
| WSR37    | 20211113 Su        | unny    | Moderate         | Mid-Ebb | Surface        | 1.00      | 8:43:00 AM   | 8.38      | 8.43 | 30.76     | 26.54     | 2.08                        | 14.00                 |
| WSR37    | 20211113 Su        | unny    | Moderate         | Mid-Ebb | Middle         | 4.10      | 8:42:00 AM   | 8.52      | 8.42 | 30.81     | 26.42     | 1.91                        | 8.00                  |
| WSR37    | 20211113 Su        | unny    | Moderate         | Mid-Ebb | Middle         | 4.10      | 8:42:00 AM   | 8.35      | 8.37 | 30.71     | 26.40     | 2.04                        | 8.00                  |
| WSR37    | 20211113 Su        | unny    | Moderate         | Mid-Ebb | Bottom         | 7.20      | 8:41:00 AM   | 8.59      | 8.28 | 30.80     | 26.46     | 1.89                        | 4.00                  |
| WSR37    | 20211113 Su        | unny    | Moderate         | Mid-Ebb | Bottom         | 7.20      | 8:41:00 AM   | 8.47      | 8.37 | 30.74     | 26.41     | 2.24                        | 5.00                  |
| WSR37    | 20211116 St        | unny    | Moderate         | Mid-Ebb | Surface        | 1.00      | 9:18:00 AM   | 8.10      | 8.26 | 30.43     | 26.85     | 2.71                        | 2.50                  |
| WSR37    | 20211116 St        | unny    | Moderate         | Mid-Ebb | Surface        | 1.00      | 9:18:00 AM   | 8.22      | 8.30 | 30.32     | 26.79     | 2.28                        | 2.50                  |
| WSR37    | 20211116 St        | unny    | Moderate         | Mid-Ebb | Middle         | 4.35      | 9:17:00 AM   | 8.20      | 8.26 | 30.38     | 26.68     | 2.45                        | 2.50                  |
| WSR37    | 20211116 St        | unny    | Moderate         | Mid-Ebb | Middle         | 4.35      | 9:17:00 AM   | 8.23      | 8.31 | 30.28     | 26.75     | 2.59                        | 3.00                  |
| WSR37    | 20211116 St        | unny    | Moderate         | Mid-Ebb | Bottom         | 7.70      | 9:16:00 AM   | 8.15      | 8.27 | 30.38     | 26.63     | 1.54                        | 2.50                  |
| WSR37    | 20211116 St        | unny    | Moderate         | Mid-Ebb | Bottom         | 7.70      | 9:16:00 AM   | 8.02      | 8.30 | 30.54     | 26.81     | 1.54                        | 3.00                  |
| WSR37    | 20211118 Cl        | loudy   | Moderate         | Mid-Ebb | Surface        | 1.00      | 10:30:00 AM  | 8.75      | 8.41 | 30.64     | 26.19     | 2.79                        | 3.00                  |
| WSR37    | 20211118 Cl        | loudy   | Moderate         | Mid-Ebb | Surface        | 1.00      | 10:30:00 AM  | 8.57      | 8.43 | 30.65     | 26.10     | 2.93                        | 4.00                  |
| WSR37    | 20211118 Cl        | loudy   | Moderate         | Mid-Ebb | Middle         | 3.90      | 10:29:00 AM  | 8.76      | 8.35 | 30.59     | 26.06     | 2.36                        | 2.50                  |
| WSR37    | 20211118 Cl        | loudy   | Moderate         | Mid-Ebb | Middle         | 3.90      | 10:29:00 AM  | 8.60      | 8.36 | 30.64     | 26.22     | 2.36                        | 3.00                  |
| WSR37    | 20211118 Cl        | loudy   | Moderate         | Mid-Ebb | Bottom         | 6.80      | 10:28:00 AM  | 8.63      | 8.39 | 30.57     | 26.22     | 2.28                        | 11.00                 |
| WSR37    | 20211118 Cl        | loudy   | Moderate         | Mid-Ebb | Bottom         | 6.80      | 10:28:00 AM  | 8.70      | 8.43 | 30.54     | 26.22     | 2.25                        | 11.00                 |
| WSR37    | 20211120 St        | unny    | Moderate         | Mid-Ebb | Surface        | 1.00      | 11:57:00 AM  | 7.99      | 8.14 | 31.66     | 26.48     | 2.15                        | 4.00                  |
| WSR37    | 20211120 St        | unny    | Moderate         | Mid-Ebb | Surface        | 1.00      | 11:57:00 AM  | 7.94      | 8.16 | 31.73     | 26.56     | 2.17                        | 4.00                  |
| WSR37    | 20211120 St        | unny    | Moderate         | Mid-Ebb | Middle         | 4.05      | 11:56:00 AM  | 7.87      | 8.15 | 31.62     | 26.63     | 1.88                        | 4.00                  |
| WSR37    | 20211120 St        | unny    | Moderate         | Mid-Ebb | Middle         | 4.05      | 11:56:00 AM  | 7.99      | 8.20 | 31.59     | 26.60     | 1.90                        | 4.00                  |

| Location | Date<br>(YYYYMMDD) | Veather | Sea<br>Condition | Tidal   | Water<br>Level | Depth (m) | Time (hh:mm) | DO (mg/L) | рН   | Sal (ppt) | Temp (°C) | Turbidty<br>(NTU)<br>note 1 | SS (mg/L)<br>(Note 2) |
|----------|--------------------|---------|------------------|---------|----------------|-----------|--------------|-----------|------|-----------|-----------|-----------------------------|-----------------------|
| WSR37    | 20211120 Su        | ınny    | Moderate         | Mid-Ebb | Bottom         | 7.10      | 11:55:00 AM  | 7.89      | 8.15 | 31.65     | 26.53     | 2.25                        | 2.00                  |
| WSR37    | 20211120 Su        | ınny    | Moderate         | Mid-Ebb | Bottom         | 7.10      | 11:55:00 AM  | 7.95      | 8.20 | 31.55     | 26.49     | 2.31                        | 2.00                  |
| WSR37    | 20211123 Cld       | oudy    | Moderate         | Mid-Ebb | Surface        | 1.00      | 1:23:00 PM   | 8.16      | 8.33 | 31.56     | 26.14     | 2.85                        | 11.00                 |
| WSR37    | 20211123 Clo       | oudy    | Moderate         | Mid-Ebb | Surface        | 1.00      | 1:23:00 PM   | 8.15      | 8.25 | 31.52     | 26.18     | 2.43                        | 11.00                 |
| WSR37    | 20211123 Clo       | oudy    | Moderate         | Mid-Ebb | Middle         | 3.95      | 1:22:00 PM   | 8.38      | 8.29 | 31.37     | 26.13     | 2.44                        | 6.00                  |
| WSR37    | 20211123 Clo       | oudy    | Moderate         | Mid-Ebb | Middle         | 3.95      | 1:22:00 PM   | 8.44      | 8.28 | 31.54     | 26.24     | 2.81                        | 6.00                  |
| WSR37    | 20211123 Clo       | oudy    | Moderate         | Mid-Ebb | Bottom         | 6.90      | 1:21:00 PM   | 8.43      | 8.31 | 31.61     | 26.13     | 2.51                        | 5.00                  |
| WSR37    | 20211123 Clo       | oudy    | Moderate         | Mid-Ebb | Bottom         | 6.90      | 1:21:00 PM   | 8.18      | 8.25 | 31.45     | 26.21     | 2.87                        | 3.00                  |
| WSR37    | 20211125 Su        | ınny    | Moderate         | Mid-Ebb | Surface        | 1.00      | 2:26:00 PM   | 8.86      | 8.34 | 31.46     | 26.71     | 2.10                        | 4.00                  |
| WSR37    | 20211125 Su        | inny    | Moderate         | Mid-Ebb | Surface        | 1.00      | 2:26:00 PM   | 8.73      | 8.38 | 31.28     | 26.70     | 1.95                        | 3.00                  |
| WSR37    | 20211125 Su        | inny    | Moderate         | Mid-Ebb | Middle         | 3.80      | 2:25:00 PM   | 8.76      | 8.33 | 31.52     | 26.60     | 2.11                        | 7.00                  |
| WSR37    | 20211125 Su        | ınny    | Moderate         | Mid-Ebb | Middle         | 3.80      | 2:25:00 PM   | 8.73      | 8.36 | 31.51     | 26.62     | 2.10                        | 7.00                  |
| WSR37    | 20211125 Su        | ınny    | Moderate         | Mid-Ebb | Bottom         | 6.60      | 2:24:00 PM   | 8.88      | 8.35 | 31.51     | 26.62     | 1.88                        | 5.00                  |
| WSR37    | 20211125 Su        | inny    | Moderate         | Mid-Ebb | Bottom         | 6.60      | 2:24:00 PM   | 8.80      | 8.36 | 31.25     | 26.62     | 2.23                        | 3.00                  |
| WSR37    | 20211127 Su        | inny    | Moderate         | Mid-Ebb | Surface        | 1.00      | 4:59:00 PM   | 8.51      | 8.22 | 30.75     | 26.32     | 2.69                        | 3.00                  |
| WSR37    | 20211127 Su        | ınny    | Moderate         | Mid-Ebb | Surface        | 1.00      | 4:59:00 PM   | 8.17      | 8.22 | 30.78     | 26.46     | 2.59                        | 3.00                  |
| WSR37    | 20211127 Su        | inny    | Moderate         | Mid-Ebb | Middle         | 4.05      | 4:58:00 PM   | 8.16      | 8.26 | 30.81     | 26.29     | 2.74                        | 3.00                  |
| WSR37    | 20211127 Su        | inny    | Moderate         | Mid-Ebb | Middle         | 4.05      | 4:58:00 PM   | 8.35      | 8.28 | 30.92     | 26.31     | 2.41                        | 4.00                  |
| WSR37    | 20211127 Su        | inny    | Moderate         | Mid-Ebb | Bottom         | 7.10      | 4:57:00 PM   | 8.53      | 8.24 | 30.91     | 26.37     | 1.94                        | 3.00                  |
| WSR37    | 20211127 Su        | inny    | Moderate         | Mid-Ebb | Bottom         | 7.10      | 4:57:00 PM   | 8.57      | 8.22 | 30.95     | 26.46     | 2.19                        | 4.00                  |
| WSR37    | 20211130 Su        | inny    | Moderate         | Mid-Ebb | Surface        | 1.00      | 8:43:00 AM   | 8.70      | 8.30 | 31.20     | 26.10     | 2.60                        | 7.00                  |
| WSR37    | 20211130 Su        | inny    | Moderate         | Mid-Ebb | Surface        | 1.00      | 8:43:00 AM   | 8.70      | 8.20 | 31.10     | 26.00     | 2.50                        | 5.00                  |
| WSR37    | 20211130 Su        | inny    | Moderate         | Mid-Ebb | Middle         | 4.00      | 8:42:00 AM   | 8.80      | 8.20 | 31.10     | 26.10     | 2.70                        | 4.00                  |
| WSR37    | 20211130 Su        | inny    | Moderate         | Mid-Ebb | Middle         | 4.00      | 8:42:00 AM   | 8.70      | 8.20 | 31.20     | 26.00     | 3.10                        | 5.00                  |
| WSR37    | 20211130 Su        | inny    | Moderate         | Mid-Ebb | Bottom         | 7.00      | 8:41:00 AM   | 8.90      | 8.20 | 31.20     | 26.00     | 2.30                        | 5.00                  |
| WSR37    | 20211130 Su        | inny    | Moderate         | Mid-Ebb | Bottom         | 7.00      | 8:41:00 AM   | 8.90      | 8.20 | 31.20     | 25.90     | 2.50                        | 5.00                  |

| Location | Date<br>(YYYYMMDD) | Weather | Sea<br>Condition | Tidal | Water<br>Level | Depth (m) | Time (hh:mm) I | 00 (mg/L) | рН | Sal (ppt) | Temp (°C) | Turbidty<br>(NTU)<br>note 1 | SS (mg/L)<br>(Note 2) |
|----------|--------------------|---------|------------------|-------|----------------|-----------|----------------|-----------|----|-----------|-----------|-----------------------------|-----------------------|
|----------|--------------------|---------|------------------|-------|----------------|-----------|----------------|-----------|----|-----------|-----------|-----------------------------|-----------------------|

#### Remark:

Note 1: Measurements of turbidity would be rounding to 0.1 NTU for proven accuracy as per the equipment specs during utilization of data.

Note 2: Measurement data of Suspending Solids would be rounding to 2.5mg/L if the value was less than 2.5mg/L to facilitate data analysing



# Appendix M

# **HOKLAS Laboratory Certificate**





Hong Kong Accreditation Service 香港認可處

#### Certificate of Accreditation

認可證書

This is to certify that 特此證明

#### **ACUMEN LABORATORY AND TESTING LIMITED**

浩科檢測中心有限公司

Lot 12, Tam Kon Shan Road, North Tsing Yi, New Territories, Hong Kong

香港新界青衣北担杆山路12路段

has been accepted by the HKAS Executive, on the recommendation of the Accreditation Advisory Board, as a 在認可諮詢委員會的建議下櫃香港認可處執行機關接受為

**HOKLAS Accredited Laboratory** 「香港實驗所認可計劃」認可實驗所

This laboratory meets the requirements of ISO/IEC 17025:2005 and it has been accredited for performing specific tests or calibrations as listed in the scope of accreditation within the test category of

#### **Environmental Testing**

此實驗所符合ISO/IEC 17025:2005所訂的要求 並獲認可進行載於認可範圍內下透測試類別中的指定測試或校正工作

#### 環境測試

This accreditation to ISO/IEC 17025:2005 demonstrates technical competence for a defined scope and the operation of a laboratory quality management system (see joint IAF-IAC-ISO Communique). 此樣 ISO/IEC 17025:2005 的簡可資格證明此實驗所證明表實驗所證明表情的所紹的技術能力並 實稿一套實驗所養重領理體系(是國際認可論確。國際實驗所證明表情相關因數學化相關的關係公廳)。

The common seal of the Hong Kong Accreditation Service is affixed hereto by the authority of the HKAS Executive 現經香港認可處執行機關授權在此蓋上香港認可處的印意

WONG Wang-wan, Executive Administrator 執行幹事 黃宏華 Issue Date: 16 July 2014

簽發日期:二零一四年七月十六日

Registration Number: HOKLAS 241 註冊號碼:

Date of First Registration: 16 July 2014 首次註冊日期: 二零一四年七月十六日

L 001195

This certificate is issued subject to the terms and conditions laid down by HKAS 本證書般報音樂說可盡訂立的傳起及標件發出



# Appendix N

Water Quality Equipment Calibration Certificate

| Equipment              | Model       | Serial Number | <b>Calibration Date</b> | Calibration Expiry Date* |
|------------------------|-------------|---------------|-------------------------|--------------------------|
| Multi-Functional Meter | Horiba U-53 | S2A98W8H      | 26/10/2021              | 26/11/2021               |
| Multi-Functional Meter | Horiba U-53 | PPHNOMXY      | 24/11/2021              | 24/12/2021               |

Remarks\*: All *in situ* monitoring instruments will be checked, calibrated and certified by laboratory accredited under HOKLAS or any other international accreditation scheme before use, and subsequently re-calibrated at monthly intervals throughout the stages of water quality monitoring, as per requirements in the EM&A Manual Clause 5.1.3.



### 專業化驗有限公司 QUALITY PRO TEST-CONSULT LIMITED

Unit 10, 14/F, Wah Wai Centre, 38-40 Au Pui Wan St., Fotan, Hong Kong Email: info@qualityprotest.com; Website: www.qualityprotest.com Tel: (852) 3956 8717; Fax: (852) 3956 3928

## REPORT OF EQUIPMENT PERFORMANCE CHECK/ CALIBRATION

Report No.

BA100064

Date of Issue

02 November 2021

Page No.

1 of 2

#### PART A - CUSTOMER INFORMATION

Acuity Sustainability Consulting Limited Unit C, 11/F, Ford Glory Plaza 37-39 Wing Hong Street Cheung Sha Wan, Kowloon, Hong Kong

Attn: Mr. Nelson TSUI

#### PART B - DESCRIPTION

Name of Equipment

HORIBA U-53 Multi Parameters

Manufacturer

HORIBA

Serial Number

S2A98W8H

Date of Received

Oct 26, 2021

Date of Calibration

Oct 26, 2021

Date of Next Calibration(a)

Jan 25, 2022

#### PART C – REFERENCE METHODS/ DOCUMENTS FOR THE CALIBRATION

**Parameter** 

Reference Method

pH at 25°C

APHA 21e 4500-H+ B

Dissolved Oxygen

APHA 21e 4500-O G

Salinity Turbidity APHA 21e 2520 B APHA 21e 2130 B

Temperature

Section 6 of international Accreditation New Zealand Technical

Guide no. 3 Second edition March 2008: Working Thermometer Calibration Procedure.

#### PART D - CALIBRATION RESULTS(b,c)

#### (1) pH at 25°C

| Target (pH unit) | Displayed Reading(d) (pH Unit) | Tolerance <sup>(e)</sup> (pH Unit) | Results      |
|------------------|--------------------------------|------------------------------------|--------------|
| 4.00             | 4.03                           | 0.03                               | Satisfactory |
| 7.42             | 7.46                           | 0.04                               | Satisfactory |
| 10.01            | 10.19                          | 0.18                               | Satisfactory |

Tolerance of pH should be less than  $\pm 0.20$  (pH unit)

#### (2) Temperature

| Reading of Ref. thermometer (°C) | Displayed Reading (°C) | Tolerance (°C) | Results      |
|----------------------------------|------------------------|----------------|--------------|
| 16                               | 16.24                  | 0.24           | Satisfactory |
| 25                               | 25.10                  | 0.10           | Satisfactory |
| 33                               | 32.95                  | -0.05          | Satisfactory |

Tolerance limit of temperature should be less than ±2.0 (°C)

#### ~ CONTINUED ON NEXT PAGE ~

#### Remark(s): -

- (a) The "Date of Next Calibration" is recommended according to best practice principals as practiced by QPT or quoted form relevant international standards.
- (b) The results relate only to the calibrated equipment as received
- (c) The performance of the equipment stated in this report is checked with independent reference material and results compared against a calibrated secondary source.
- (d) "Displayed Reading" denotes the figure shown on item under calibration/checking regardless of equipment precision or significant figures.
- (e) The "Tolerance Limit" mentioned is the acceptance criteria applicable for similar equipment used by Quality Pro Test-Consult Ltd. or quoted form relevant international standards.

Senior Chemist



### 專業化驗有限公司 QUALITY PRO TEST-CONSULT LIMITED

Unit 10, 14/F, Wah Wai Centre, 38-40 Au Pui Wan St., Fotan, Hong Kong Email: info@qualityprotest.com; Website: www.qualityprotest.com Tel: (852) 3956 8717; Fax: (852) 3956 3928

## REPORT OF EQUIPMENT PERFORMANCE CHECK/ CALIBRATION

Report No.

: BA100064

Date of Issue

02 November 2021

Page No.

2 of 2

#### PART D - CALIBRATION RESULTS (Cont'd)

#### (3) Dissolved Oxygen

| Expected Reading (mg/L) | Displayed Reading (mg/L) | Tolerance (mg/L) | Results      |
|-------------------------|--------------------------|------------------|--------------|
| 2.96                    | 3.30                     | 0.34             | Satisfactory |
| 3.41                    | 3.76                     | 0.35             | Satisfactory |
| 4.87                    | 5.12                     | 0.25             | Satisfactory |
| 7.92                    | 8.00                     | 0.08             | Satisfactory |

Tolerance limit of dissolved oxygen should be less than  $\pm 0.50$  (mg/L)

#### (4) Salinity

| Expected Reading (g/L) | Displayed Reading (g/L) | Tolerance (%) | Results      |
|------------------------|-------------------------|---------------|--------------|
| 10                     | 10.47                   | 4.70          | Satisfactory |
| 20                     | 21.32                   | 6.60          | Satisfactory |
| 30                     | 32.20                   | 7.33          | Satisfactory |

Tolerance limit of salinity should be less than  $\pm 10.0$  (%)

#### (5) Turbidity

| Expected Reading (NTU) | Displayed Reading <sup>(f)</sup> (NTU) | Tolerance <sup>(g)</sup> (%) | Results      |
|------------------------|--|------------------------------|--------------|
| 0                      | 0.30                                   |                              | Satisfactory |
| 10                     | 10.8                                   | 8.0                          | Satisfactory |
| 20                     | 21.8                                   | 9.0                          | Satisfactory |
| 100                    | 109                                    | 9.0                          | Satisfactory |
| 800                    | 790                                    | -1.3                         | Satisfactory |

Tolerance limit of turbidity should be less than  $\pm 10.0$  (%)

~ END OF REPORT ~

Remark(s): -

<sup>&</sup>quot;Displayed Reading" presents the figures shown on item under calibration/ checking regardless of equipment precision or significant figures.

The "Tolerance Limit" mentioned is the acceptance criteria applicable for similar equipment used by Quality Pro Test-Consult Ltd. or quoted form relevant international standards.



### 專業化驗有限公司

#### **QUALITY PRO TEST-CONSULT LIMITED**

Unit 10, 14/F, Wah Wai Centre, 38-40 Au Pui Wan St., Fotan, Hong Kong Email: info@qualityprotest.com; Website: www.qualityprotest.com Tel: (852) 3956 8717; Fax: (852) 3956 3928

# REPORT OF EQUIPMENT PERFORMANCE CHECK/ CALIBRATION

Report No.

R-BA110031

Date of Issue

25 November 2021

Page No.

1 of 2

#### PART A - CUSTOMER INFORMATION

Acuity Sustainability Consulting Limited Unit E, 12/F, Ford Glory Plaza 37-39 Wing Hong Street Cheung Sha Wan, Kowloon, Hong Kong

Attn: Mr. Nelson TSUI

#### PART B - DESCRIPTION

Name of Equipment

Multi Water Quality Checker U-53

Manufacturer

Horiba

Serial Number

PPHNOMXY

Date of Received

24 November 2021

Date of Calibration

24 November 2021

Date of Next Calibration(a)

23 January 2022

#### PART C - REFERENCE METHODS/ DOCUMENTS FOR THE CALIBRATION

<u>Parameter</u>

Reference Method

pH at 25°C

APHA 21e 4500-H<sup>+</sup> B APHA 21e 4500-O G

Dissolved Oxygen

APHA 21e 2520 B

Salinity Turbidity

APHA 21e 2130 B

Temperature

Section 6 of international Accreditation New Zealand Technical

Guide no. 3 Second edition March 2008: Working Thermometer Calibration Procedure.

#### PART D - CALIBRATION RESULTS(b,c)

#### (1) pH at 25°C

| Target (pH unit) | Displayed Reading(d) (pH Unit) | Tolerance <sup>(e)</sup> (pH Unit) | Results      |
|------------------|--------------------------------|------------------------------------|--------------|
| 4.00             | 4.08                           | 0.06                               | Satisfactory |
| 7.42             | 7.52                           | 0.10                               | Satisfactory |
| 10.01            | 10.02                          | 0.01                               | Satisfactory |

Tolerance of pH should be less than ±0.20 (pH unit)

#### (2) Temperature

| Reading of Ref. thermometer (°C) | Displayed Reading (°C) | Tolerance (°C) | Results      |
|----------------------------------|------------------------|----------------|--------------|
| 15.0                             | 15.21                  | 0.3            | Satisfactory |
| 20.5                             | 20.50                  | 0.0            | Satisfactory |
| 32.0                             | 31.80                  | -0.2           | Satisfactory |

Tolerance limit of temperature should be less than ±2.0 (°C)

~ CONTINUED ON NEXT PAGE ~

#### Remark(s): -

(a) The "Date of Next Calibration" is recommended according to best practice principals as practiced by QPT or quoted form relevant international standards.

(b) The results relate only to the calibrated equipment as received

(c) The performance of the equipment stated in this report is checked with independent reference material and results compared against a calibrated secondary source.

"Displayed Reading" denotes the figure shown on item under calibration/checking regardless of equipment precision or significant figures.

(e) The "Tolerance Limit" mentioned is the acceptance criteria applicable for similar equipment used by Quality Pro Test-Consult Ltd. or quoted form relevant international standards.

LEE Chun-ning Senior Chemist



### 專業化驗有限公司 **OUALITY PRO TEST-CONSULT LIMITED**

Unit 10, 14/F, Wah Wai Centre, 38-40 Au Pui Wan St., Fotan, Hong Kong Email: info@qualityprotest.com; Website: www.qualityprotest.com Tel: (852) 3956 8717; Fax: (852) 3956 3928

# REPORT OF EQUIPMENT PERFORMANCE CHECK/ CALIBRATION

Report No.

R-BA110031

Date of Issue

25 November 2021

Page No.

: 2 of 2

#### PART D - CALIBRATION RESULTS (Cont'd)

#### (3) Dissolved Oxygen

| Expected Reading (mg/L) | Displayed Reading (mg/L) | Tolerance (mg/L) | Results      |
|-------------------------|--------------------------|------------------|--------------|
| 9.62                    | 9.27                     | -0.35            | Satisfactory |
| 5.89                    | 5.60                     | -0.11            | Satisfactory |
| 3.27                    | 3.59                     | 0.32             | Satisfactory |
| 0.53                    | 0.96                     | 0.46             | Satisfactory |

Tolerance limit of dissolved oxygen should be less than ±0.50 (mg/L)

#### (4) Salinity

| Expected Reading (g/L) | Displayed Reading (g/L) | Tolerance (%) | Results      |
|------------------------|-------------------------|---------------|--------------|
| 10                     | 10.05                   | 0.50          | Satisfactory |
| 20                     | 20.61                   | 3.05          | Satisfactory |
| 30                     | 31.66                   | 5.53          | Satisfactory |

Tolerance limit of salinity should be less than  $\pm 10.0$  (%)

#### (5) Turbidity

| Expected Reading (NTU) | Displayed Reading <sup>(f)</sup> (NTU) | Tolerance <sup>(g)</sup> (%) | Results      |
|------------------------|--|------------------------------|--------------|
| 0                      | 0.23                                   |                              | Satisfactory |
| 10                     | 11.0                                   | 10.0                         | Satisfactory |
| 20                     | 20.4                                   | 2.0                          | Satisfactory |
| 100                    | 102                                    | 2.0                          | Satisfactory |
| 800                    | 808                                    | 1.0                          | Satisfactory |

Tolerance limit of turbidity should be less than  $\pm 10.0$  (%)

~ END OF REPORT ~

<sup>&</sup>quot;Displayed Reading" presents the figures shown on item under calibration/ checking regardless of equipment precision or significant figures.
The "Tolerance Limit" mentioned is the acceptance criteria applicable for similar equipment used by Quality Pro Test-Consult Ltd. or quoted form relevant international standards.



# Appendix O

Exceedance Report(s)

## **Incident Report on Action Level or Limit Level Non-Compliance**

| Project                       | Design, Build and Operate First Stage of Tseung Kwan O Desalination Plant   |   |  |  |
|-------------------------------|---|---|--|--|
| Date                          | 02 November 2021 (Lab result received on 08 November 2021)  |   |  |  |
| Time                          | 14:56 - 18:26 (Mid-Flood) and 08:21 - 11:51 (Mid-Ebb)   |   |  |  |
| Mid-flood                     |   |   |  |  |
| Monitoring Location           | WSR4, WSR36   |   |  |  |
|                               | HONG KONG ISLAND  Tai Tam  Big Were Big Were  | WSR37 | Key  Water Quality Munitioning Station  Exemutated State for Decambration Plant  Water Station Research of Searcher Hale  Water Annual Station Searcher Hale |  |
|                               |   | 0<br>0  | Kilometres Indicative Location of Seawater Intake Indicative Location of Submarine Outfal  |  |
| Parameter                     | Suspended Solid (SS)  | 1   |  |  |
| Action & Limit Levels         | Action Level  | Limit Level   |  |  |
|                               | > 5.0 mg/L  | > 6.0 mg/L  |  |  |
| Measurement Level             | Impact Station(s) of  | Control Stations  | Impact Station(s) without  |  |
|                               | Exceedance  |   | Exceedance   |  |
|                               | 11.3 mg/L (WSR4)  | 3.0 mg/L (CF)   | 3.3 mg/L (WSR1)  |  |
|                               | 15.3 mg/L (WSR36)   | 3.0 mg/L (CE)   | 3.0 mg/L (WSR2)  |  |
|                               |   |   | 3.3 mg/L (WSR3)  |  |
|                               |   |   | 3.1 mg/L (WSR16)   |  |
|                               |   |   | 3.9 mg/L (WSR33)   |  |
|                               |   |   | 4.3 mg/L (WSR37)   |  |
| Possible reason for Action or |   | onstruction activities, namely  | ,  |  |
| Limit Level Non-compliance    | welding work on caisson, re   | emoving rockfill and finally s  | started dewatering (0800 -   |  |
|                               | 1800 hrs); 2) 2nd derrick barge assisted material loading and provided wastewater treatment (0800 - 1800 hrs)   |   |  |  |
|                               | Intake Shaft Area: marine construction activities, namely 1) derrick barge assisted setting up double silt curtain and tarpaulin sheeting (all required env mitigation provisions) and trial sediment dredging (0800 - 2100 hrs)  Marine construction activities with contact with water: derrick barge assisted setting up double silt curtain and tarpaulin sheeting (all required env mitigation provisions) and trial sediment dredging (0800 - 2100 hrs) |   |  |  |
|                               |   |   |  |  |
|                               | Marine vessels on 02 Novem  | her 2021:   |  |  |
|                               | <ul> <li>Marine vessels on 02 November 2021:</li> <li>Derrick barge x 1 (Intake Shaft)</li> <li>Derrick barge x 2, tug boat x 1 (Outfall Shaft)</li> </ul>  |   |  |  |
|                               |   |   |  |  |
|                               |   |   |  |  |

Dominating sea current direction was found to be from Southeast to Northwest at waters to the west side of Tit Cham Chau; and from Northeast to Southwest at waters to the east side of Tit Cham Chau.

Station WSR4 was located distant from the construction site and the possibility of being affected by marine construction activities was considered limited. SS exceedance was however observed at WSR4 (11.3 mg/L) and was similar to the level at WSR36. As been advised by the Main Contractor, the trial dredging rate has not exceeded the maximum allowed dredging rate (750 m3 per day and 62 m3 per hour) stipulated in the Environmental Permit (EP). The total volume of marine sediment dredged on 02 November 2021 (8 hours) was 92 m3. Hence only 11.5 m3 of marine sediment was dredged per hour, which was one fifth lower than the maximum dredging rate of the EP. A 4m3 closed grab was used (i.e. around 3 grabs per hour). Prior to the trial marine dredging, layers of tarpaulin sheeting were added to the transferring path of the dredged materials from the Intake Shaft to the derrick barge to avoid accidental spillage of these materials. The derrick barge was also stationed as close as the Intake Shaft to reduce the transport distance of the dredging materials to the derrick barge for temporary storage. Sufficient time was provided to ensure seawater was released back to the shaft before the dredged materials were transferred to the derrick barge. A new additional layer of silt curtain (total 3 layers) was slowly lowered to the seabed of which chain weightings were added to bottom skirt of the silt curtain. No SS exceedance was observed at WSR37 (4.3 mg/L), which located downstream to WSR36 (15.3 mg/L). In view of the controlled dredging manner and the mitigation set-ups carried out by the Main Contractor, it would be expected limited SS would be generated. The observed SS exceedance may be resulted from other natural factors.

According to the field observation by sampling team during sampling event, no silt plume was observed in the Project site on 02 November 2021.

Conditions of the protective silt curtain at the inland water outfall was satisfactory on 02 November 2021

Remarks

Current direction during mid-flood sampling on 02 November 2021:

Current direction during mid-flood sampling on 02 November 2021:

Clean Value of the Court of the C















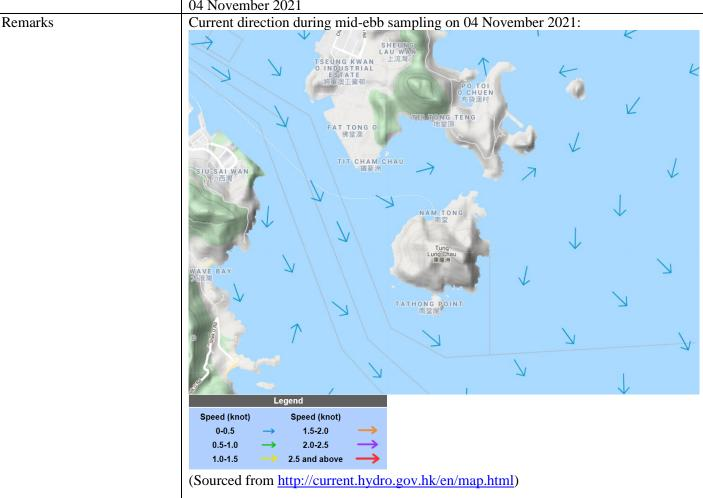
| Project   | Design, Build and Operate First Stage of Tseung Kwan O Desalination Plant  |   |   |  |
|---|--|---|---|--|
| Date  | 04 November 2021 (Lab result received on 09 November 2021)   |   |   |  |
| Time  | 15:56 - 19:00 (Mid-Flood) ar   | nd 09:57 - 13:27 (Mid-Ebb)                          | ·   |  |
|   | Mid-ebb  |   |   |  |
| Monitoring Location   | WSR2, WSR3, WSR4, WSR16, WSR33, WSR36, WSR37   |   |   |  |
|   | HONG KONG ISLAND  Rig Weve May   | Clear Water Bay  WSR33  WSR35  WSR4  Tung Lung Chau | Key  Water Quality Meritaring Station  Learning Station Plant  Zullary and Station en |  |
| Parameter   | Suspended Solid (SS)   | OO  | N   |  |
| Action & Limit Levels                                       | Action Level   | Limit Level   |   |  |
|   | > 5.0 mg/L   | > 6.0 mg/L  |   |  |
| Measurement Level   | Impact Station(s) of<br>Exceedance<br>8.4 mg/L (WSR2)<br>7.8 mg/L (WSR3)<br>10.7 mg/L (WSR4)<br>10.5 mg/L (WSR16)<br>9.7 mg/L (WSR33)<br>11.7 mg/L (WSR36)<br>12.0 mg/L (WSR37)  | Control Stations  10.1 mg/L (CF) 3.1 mg/L (CE)      | Impact Station(s) without Exceedance 3.5 mg/L (WSR1)  |  |
| Possible reason for Action or<br>Limit Level Non-compliance | Outfall Shaft Area: marine construction activities, namely 1) 1st derrick barge worked to remove rockfill from inside caisson, supported dewatering and welding works (0800 – 2200 hrs); 2nd derrick barge served as wastewater treatment vessel and assisted material loading works (0800 – 1800 hrs)  Intake Shaft Area: marine construction activities, namely 1) 1st derrick barge standby for future sediment dredging inside the intake cofferdam (0800 – 2000 hrs); 2) Hopper barge being towed to moor adjacent to the derrick barge (1600 – 2200 hrs)  Marine construction activities with contact with water: N/A  Marine vessels on 04 November 2021:  Derrick barge x 1, Hopper barge x 1, anchor boat x 1 (Intake Shaft)  Derrick barge x 2 (Outfall Shaft) |   |   |  |


Dominating sea current direction was found to be from Northwest to Southeast at waters to the west side of Tit Cham Chau; and from West to East at waters to the east side of Tit Cham Chau.

Stations WSR2, WSR3, WSR4 and WSR16 were located distant from the construction site and the possibility of being affected by marine construction activities was limited. SS exceedance however was noted at WSR2 (8.4 mg/L), WSR3 (7.8 mg/L), WSR4 (10.7 mg/L) and WSR16 (10.5 mg/L). As been advised by the Main Contractor, there was no discharge of wastewater resulted from the dewatering procedure of the steel caisson at Outfall Shaft Area on 30 November 2021. Wastewater was temporary stored on the 2nd derrick barge. No marine construction activities with contact with water was conducted at Outfall Shaft Area on 30 November 2021. SS exceedance was however observed at WSR37 (12.0 mg/L). According to the daily dredging rate log at Intake Shaft Area provided by the Main Contractor, no marine dredging was conducted at WSR36. SS exceedance was however recorded at WSR36 (11.7 mg/L). The SS level of a downstream station during mid-ebb tide, WSR33 (9.7 mg/L) was lower than that stations that were at proximity to marine construction works (WSR36, WSR37). A high SS background was observed at CF (10.1 mg/L) on 30 November 2021, which suggests that the SS exceedances observed on 04 November 2021 could be caused by natural factors.

According to the field observation by sampling team during sampling event, no silt plume was observed in the Project site on 04 November 2021.


Conditions of the protective silt curtain at the inland water outfall was satisfactory on 04 November 2021















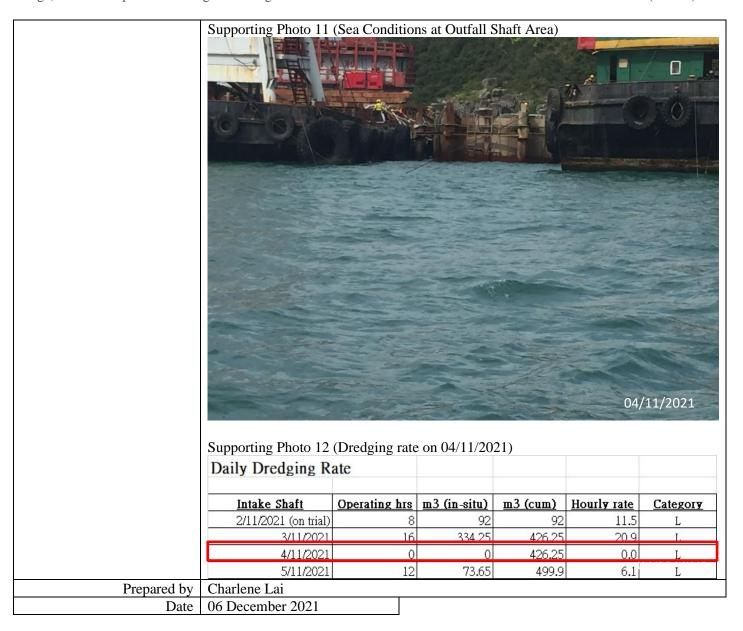
Page 5 of 8



Page 6 of 8







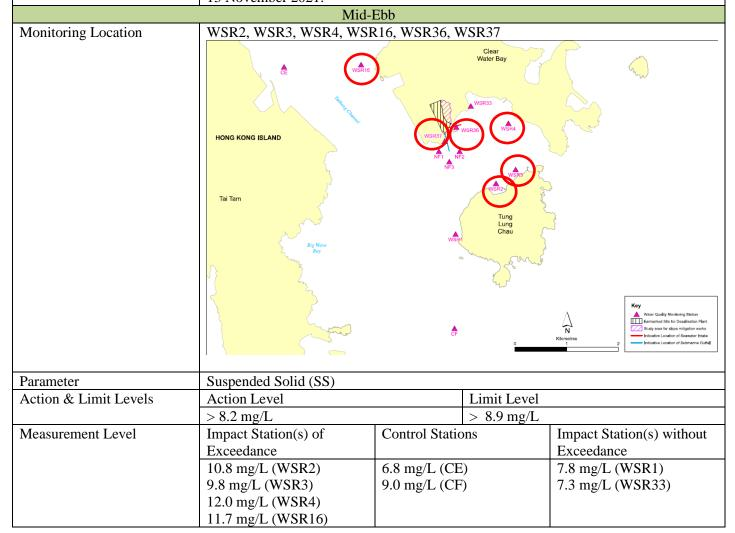
| Project                       | Design, Build and Operate First Stage of Tseung Kwan O Desalination Plant  |   |  |  |
|-------------------------------|--|---|--|--|
| Date                          | 13 November 2021 (Lab result received on 19 November 2021)   |   |  |  |
| Time                          | 13:28 - 16:58 (Mid-Flood) ar   | 13:28 - 16:58 (Mid-Flood) and 08:00 - 10:58 (Mid-Ebb)       |  |  |
|                               | Mid-Fl   |   |  |  |
| Monitoring Location           | WSR2, WSR4, WSR33, WSR37   |   |  |  |
|                               | HONG KONG ISLAND  Tai Tam  **Big Wive Bay**  | Clear Water Bay  WSR37  WSR37  WSR37  Tung Lung Chau  WSR37 | Key  Water Guiley Monitoring Station  Earmarked this for Dosabhatton Pilet  In the American for ships miligation works  In the American for ships military and the America |  |
|                               |  | 0   | Kilometres Indicative Location of Seawater Intake Indicative Location of Submarine Outtel  |  |
| Parameter                     | Suspended Solid (SS)   |   |  |  |
| Action & Limit Levels         | Action Level   | Limit Level   |  |  |
|                               | > 7.2 mg/L   | > 7.8 mg/L  |  |  |
| Measurement Level             | Impact Station(s) of   | Control Stations  | Impact Station(s) without  |  |
|                               | Exceedance   |   | Exceedance   |  |
|                               | 7.3 mg/L (WSR 2)   | 6.0 mg/L (CF)   | 6.5 mg/L (WSR1)  |  |
|                               | 10.0 mg/L (WSR 4)  | 8.3 mg/L (CE)   | 5.8 mg/L (WSR 3)   |  |
|                               | 9.0 mg/L (WSR33)   |   | 7.2 mg/L (WSR 16)  |  |
|                               | 7.7 mg/L (WSR 37)  |   | 7.0 mg/L (WSR 36)  |  |
| D '11 C A ('                  | O (C 11 C1 C) A  | 1                     | 1  |  |
| Possible reason for Action or |  |   | ely 1) 1st derrick barge towed   |  |
| Limit Level Non-compliance    |  | •   | transport (0800 - 1800 hrs);   |  |
|                               |  | s wastewater treatment vesse                                | el and assisted material loading   |  |
|                               | works (0800 - 1800 hrs).   |   |  |  |
|                               | Intake Shaft Area: marine construction activities, namely 1) Derrick barge supported diver's welding work inside the intake cofferdam. Double silt curtain in place around intake shaft cofferdam (0800 - 1800 hrs). |   |  |  |
|                               | Marine construction activities with contact with water: 1) Derrick barge supported diver's welding work inside the intake cofferdam. Double silt curtain in place around intake shaft cofferdam (0800 – 1800 hrs)    |   |  |  |
|                               | Marina vassals on 12 Navambar 2021.  |   |  |  |
|                               | Marine vessels on 13 November 2021:  |   |  |  |
|                               | Derrick barge x 1 (Intake Shaft)      Derrick barge x 2 true baset x 1 (Outfall Shaft)   |   |  |  |
|                               | Derrick barge x 2, tug boat x 1 (Outfall Shaft)  |   |  |  |
|                               |  |   |  |  |

Dominating sea current direction was found to be from Southeast to Northwest at waters to the west side of Tit Cham Chau; and from Northeast to Southwest at waters to the east side of Tit Cham Chau.

Stations WSR2 and WSR4 were located distant from the construction site and the possibility of being affected by marine construction activities was considered limited. SS exceedance was however observed at WSR2 (7.3 mg/L) and WSR4 (10.0 mg/L). As been advised by the Main Contractor, there was no discharge of wastewater resulted from the dewatering procedure of the steel caisson at Outfall Shaft Area on 13 November 2021. Wastewater was temporary stored on the 2nd derrick barge. No marine construction activities with contact with water was noted at Outfall Shaft Area with reference to the construction work schedule provided by the Main Contractor. SS exceedance was however observed at WSR37 (7.7 mg/L). WSR4 was located upstream during mid-flood tide but SS exceedance was observed (10.0 mg/L) and was higher than downstream stations such as WSR33 (9.0 mg/L). No SS exceedances were observed at WSR36 (7.0 mg/L), where marine construction activities with contact with water were conducted. In view of the inverse relation between distance to marine works and SS level, the SS exceedance is concluded not project relevant.

According to the field observation by sampling team during sampling event, no silt plume was observed in the Project site on 13 November 2021.

Conditions of the protective silt curtain at the inland water outfall was satisfactory on 13 November 2021.



| 9.2 mg/L (WSR36) |  |
|------------------|--|
| 8.8 mg/L (WSR37) |  |
|                  |  |

# Possible reason for Action or Limit Level Non-compliance

Outfall Shaft Area: marine construction activities, namely 1) 1st derrick barge towed between Intake shaft, CEDD pier and Outfall for material transport (0800 – 1800 hrs); 2) 2nd derrick barge served as wastewater treatment vessel and assisted material loading works (0800 – 1800 hrs).

Intake Shaft Area: marine construction activities, namely 1) Derrick barge supported diver's welding work inside the intake cofferdam. Double silt curtain in place around intake shaft cofferdam (0800 - 1800 hrs).

Marine construction activities with contact with water: 1) Derrick barge supported diver's welding work inside the intake cofferdam. Double silt curtain in place around intake shaft cofferdam (0800 - 1800 hrs)

Marine vessels on 13 November 2021:

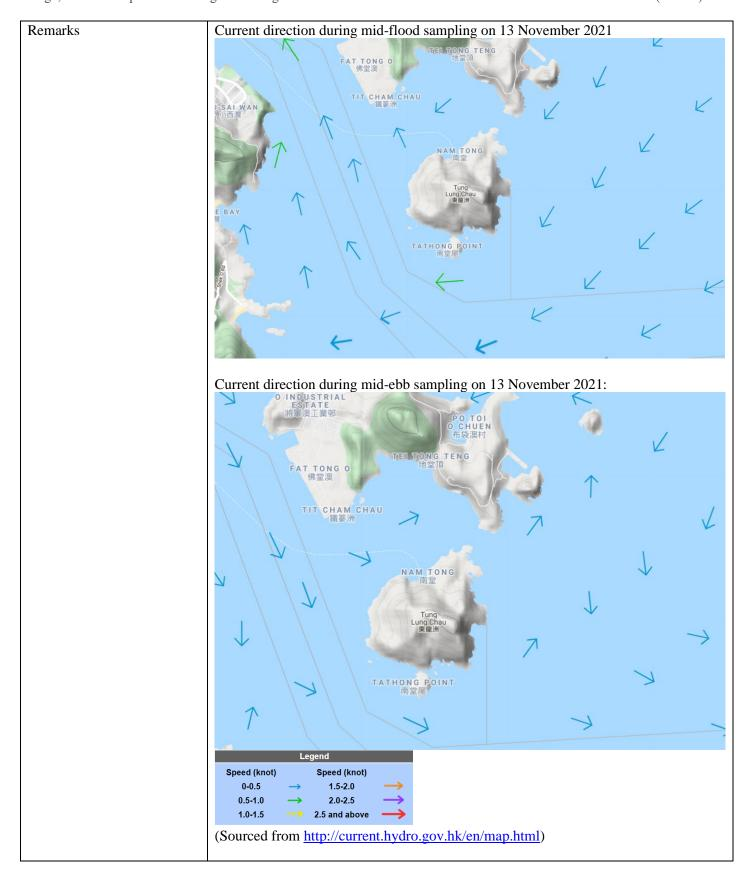
- Derrick barge x 1 (Intake Shaft)
- Derrick barge x 2, tug boat x 1 (Outfall Shaft)

Dominating sea current direction was found to be from Northwest to Southeast at waters to the west side of Tit Cham Chau; and from West to East at waters to the east side of Tit Cham Chau.

Stations WSR2, WSR3, WSR4 and WSR16 were located distant from the construction site and the possibility of being affected by marine construction activities was considered limited. SS exceedance was however noted at WSR2 (10.8 mg/L), WSR3 (9.8 mg/L), WSR4 (12.0 mg/L) and WSR16 (11.7 mg/L). As been advised by the Main Contractor, there was no discharge of wastewater resulted from the dewatering procedure of the steel caisson at Outfall Shaft Area on 13 November 2021. Wastewater was temporary stored on the 2nd derrick barge. No marine construction activities with contact with water was noted at Outfall Shaft Area with reference to the construction work schedule provided by the Main Contractor. SS exceedance was however observed at WSR37 (8.8 mg/L). Although marine construction activities with contact with water was noted at WSR36, it would be expected that divers' works would generate limited SS of which their activities were restricted inside the cofferdam enclosure. Two layers of intact silt curtains were also in place to restrict the discharge of wastewater from the cofferdam. The SS level at WSR36 (9.2 mg/L) was lower than stations that located further away from the construction site (WSR2, WSR3, WSR4 and WSR16). In view of the inverse relation between distance to marine works and SS level, the SS exceedance is concluded not project relevant.

According to the field observation by sampling team during sampling event, no silt plume was observed in the Project site on 13 November 2021.

Conditions of the protective silt curtain at the inland water outfall was satisfactory on 13 November 2021.









Page 6 of 10
















| Project   | Design, Build and Operate First Stage of Tseung Kwan O Desalination Plant   |   |  |  |
|---|---|---|--|--|
| Date  | 16 November 2021 (Lab result received on 23 November 2021)  |   |  |  |
| Time  | 14:55 - 18:25 (Mid-Flood) and 08:33 - 12:03 (Mid-Ebb)   |   |  |  |
|   | Mid-flood   |   |  |  |
| Monitoring Location   | WSR16  HONG KONG ISLAND  Tai Tam  | Clear Water Bay WSR33 WSR35 WSR36 WSR36 WSR36 WSR36 WSR36 WSR37 Tung Lung Chau WSR7 | Key  West Quality Monitoring Station   |  |
| Parameter   | Suspended Solid (SS)  |   |  |  |
| Action & Limit Levels                                       | Action Level  | Limit Level   |  |  |
| Action & Limit Levels                                       | > 5.0 mg/L  | > 6.0 mg/L  |  |  |
| Measurement Level   | Impact Station(s) of Exceedance   | Control Stations  | Impact Station(s) without Exceedance   |  |
|   | 9.3 mg/L (WSR16)  | 2.5 mg/L (CF)<br>2.6 mg/L (CE)  | 3.1 mg/L (WSR1)<br>2.5 mg/L (WSR2)<br>2.8 mg/L (WSR3)<br>4.9 mg/L (WSR4)<br>3.8 mg/L (WSR33)<br>3.7 mg/L (WSR36)<br>4.1 mg/L (WSR37) |  |
| Possible reason for Action or<br>Limit Level Non-compliance | Outfall Shaft Area: marine construction activities, namely 1) 1st derrick barge supported dewatering, welding works, fragmented rock clearance & lifting works inside the caisson (0800 – 2000 hrs); 2) 2nd derrick barge served as wastewater treatment vessel and assisted material loading works (0800 – 1800 hrs)  Intake Shaft Area: marine construction activities, namely 1) Derrick barge supported diver's welding work inside the intake cofferdam. Double silt curtain in place around intake shaft cofferdam. (0800 – 2000 hrs)  Marine construction activities with contact with water: 1) Derrick barge supported diver's welding work inside the intake cofferdam. Double silt curtain in place around intake shaft cofferdam. (0800 – 2000 hrs) |   |  |  |
|   | <ul> <li>Marine vessels on 16 November 2021:</li> <li>Derrick barge x 1 (Intake Shaft)</li> <li>Derrick barge x 2 (Outfall Shaft)</li> </ul>  |   |  |  |
| Page 1 of 5   |   |   |  |  |

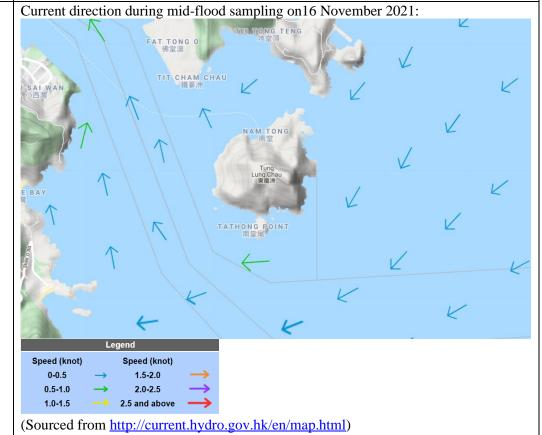
Dominating sea current direction was found to be from Southeast to Northwest at waters to the west side of Tit Cham Chau; and from Northeast to Southwest at waters to the east side of Tit Cham Chau.


Station WSR16 was located distant from the construction site and the possibility of being affected by marine construction activities was considered limited. SS exceedance was however noted at WSR16 (9.3 mg/L). No SS exceedances were noted at WSR36 (3.7 mg/L) and WSR37 (4.1 mg/L), where marine construction activities were conducted. In view of the inverse relation between distance to marine works and SS level, the SS exceedance is concluded not project relevant.

According to the field observation by sampling team during sampling event, no silt plume was observed in the Project site on 16 November 2021.

Conditions of the protective silt curtain at the inland water outfall was satisfactory on 16 November 2021

Remarks














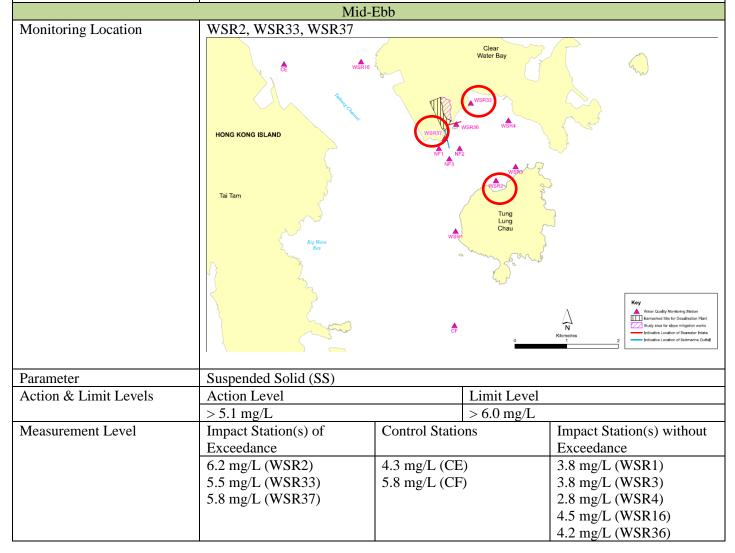
| Project   | Design, Build and Operate First Stage of Tseung Kwan O Desalination Plant   |   |                    |  |
|---|---|---|--------------------|--|
| Date  | 18 November 2021 (Lab result received on 24 November 2021)  |   |                    |  |
| Time  | 15:46 - 19:00 (Mid-Flood) and 09:46 - 13:16 (Mid-Ebb)   |   |                    |  |
|   | Mid-Fl  | lood  |                    |  |
| Monitoring Location   | WSR2, WSR3, WSR4, WSR16, WSR33, WSR36   |   |                    |  |
|   | HONG KONG ISLAND  Tai Tam   | WSR37 WSR3 WSR3 WSR3 CF   | Clear<br>Water Bay | Key Water Quality Monitoring Station Water Quality Monitoring Stat |
| Doromatar   | Sugnanded Solid (SS)  |   |                    |  |
| Parameter   | Suspended Solid (SS)  | т   | imit I aval        |  |
| Action & Limit Levels                                       | Action Level  |   | Limit Level        |  |
| Measurement Level   | > 5.0 mg/L Impact Station(s) of Exceedance 8.1 mg/L (WSR 2) 10.7 mg/L (WSR 3) 10.0 mg/L (WSR 4) 12.7 mg/L (WSR16) 8.5 mg/L (WSR 33) 10.8 mg/L (WSR 36)  | > 6.0 mg/L     Control Stations     2.6 mg/L (CF)     3.4 mg/L (CE) |                    | Impact Station(s) without<br>Exceedance<br>3.0 mg/L (WSR1)<br>5.0 mg/L (WSR 37)  |
| Possible reason for Action or<br>Limit Level Non-compliance | Outfall Shaft Area: marine construction activities, namely 1) 1st derrick barge supported dewatering, welding works, fragmented rock clearance & lifting works inside the caisson (0800 - 2000 hrs); 2) 2nd derrick barge served as wastewater treatment vessel and assisted material loading works (0800 - 1800 hrs)  Intake Shaft Area: marine construction activities, namely 1) Derrick barge supported diver's welding work inside the intake cofferdam. Double silt curtain in place around intake shaft cofferdam (0800 - 2100 hrs)  Marine construction activities with contact with water: 1) Derrick barge supported diver's welding work inside the intake cofferdam. Double silt curtain in place around intake shaft cofferdam (0800 - 2100 hrs)  Marine vessels on 18 November 2021:  • Derrick barge x 1 (Intake Shaft)  • Derrick barge x 2 (Outfall Shaft) |   |                    |  |

Dominating sea current direction was found to be from Southeast to Northwest at waters to the west side of Tit Cham Chau; and from Northeast to Southwest at waters to the east side of Tit Cham Chau.

Stations WSR2, WSR3, WSR4 and WSR16 were located distant from the construction site and the possibility of being affected by marine construction activities was considered limited. SS exceedance was however observed at WSR2 (8.1 mg/L), WSR3 (10.7 mg/L), WSR4 (10.0 mg/L) and WSR16 (12.7 mg/L). Although marine construction activities with contact with water was noted at WSR36, it would be expected that divers' works would generate limited SS of which their activities were restricted inside the cofferdam enclosure. Two layers of intact silt curtains were also in place to restrict the discharge of wastewater from the cofferdam. The SS level at WSR36 (10.8 mg/L) was however lower than WSR16 (12.7 mg/L), which located further from the construction site. The SS level at WSR33 (8.5 mg/L) was lower than WSR3, WSR4 and WSR16, which located distant from the construction site. In view of the inverse relation between distance to marine works and SS level, the SS exceedance is concluded not project relevant.

According to the field observation by sampling team during sampling event, no silt plume was observed in the Project site on 18 November 2021.

Conditions of the protective silt curtain at the inland water outfall was satisfactory on 18 November 2021.



Possible reason for Action or Limit Level Non-compliance

Outfall Shaft Area: marine construction activities, namely 1) 1st derrick barge supported dewatering, welding works, fragmented rock clearance & lifting works inside the caisson (0800 – 2000 hrs); 2) 2nd derrick barge served as wastewater treatment vessel and assisted material loading works (0800 – 1800 hrs)

Intake Shaft Area: marine construction activities, namely 1) Derrick barge supported diver's welding work inside the intake cofferdam. Double silt curtain in place around intake shaft cofferdam (0800 - 2100 hrs)

Marine construction activities with contact with water: 1) Derrick barge supported diver's welding work inside the intake cofferdam. Double silt curtain in place around intake shaft cofferdam (0800 - 2100 hrs)

Marine vessels on 18 November 2021:

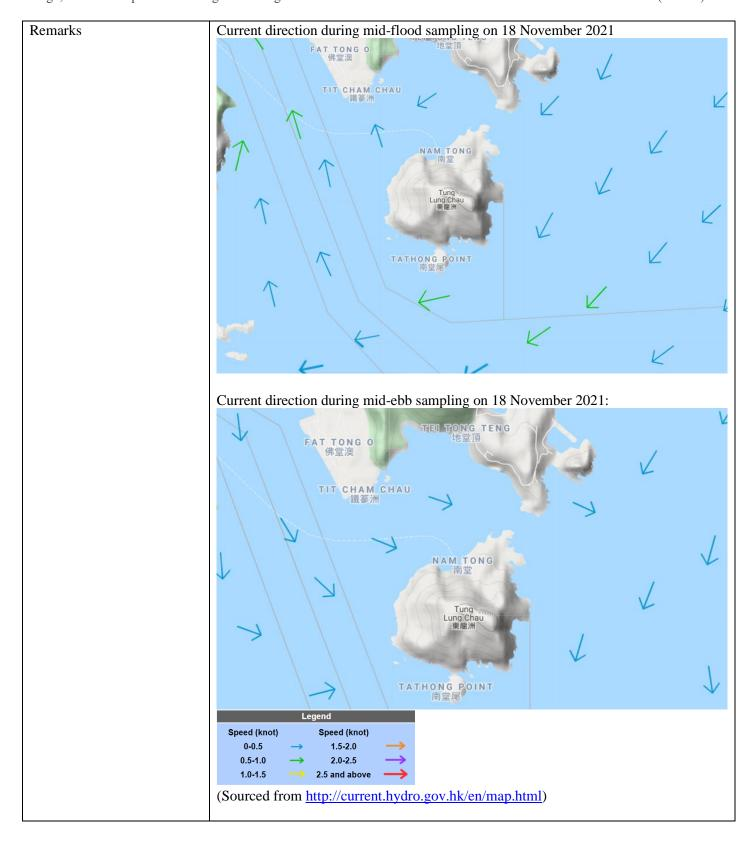
- Derrick barge x 1 (Intake Shaft)
- Derrick barge x 2 (Outfall Shaft)


Dominating sea current direction was found to be from Northwest to Southeast at waters to the west side of Tit Cham Chau; and from West to East at waters to the east side of Tit Cham Chau.


Stations WSR2 was located distant from the construction site and the possibility of being affected by marine construction activities was considered limited. SS exceedance was however noted at WSR2 (6.2 mg/L). As been advised by the Main Contractor, there was no discharge of wastewater resulted from the dewatering procedure of the steel caisson at Outfall Shaft Area on 18 November 2021. Wastewater was temporary stored on the 2nd derrick barge. No marine construction activities with contact with water was noted at Outfall Shaft Area with reference to the construction work schedule provided by the Main Contractor. SS exceedance was however observed at WSR37 (5.8 mg/L). The SS levels at WSR37 and WSR33 (5.5 mg/L) were lower than WSR2, which located distant from the construction site. In view of the inverse relation between distance to marine works and SS level, the SS exceedance is concluded not project relevant.

According to the field observation by sampling team during sampling event, no silt plume was observed in the Project site on 18 November 2021.


Conditions of the protective silt curtain at the inland water outfall was satisfactory on 18 November 2021.


























| Project   | Design, Build and Operate First Stage of Tseung Kwan O Desalination Plant   |  |  |  |
|---|---|--|--|--|
| Date  | 23 November 2021 (Lab result received on 29 November 2021)  |  |  |  |
| Time  | 08:00 - 11:03 (Mid-Flood) and 12:38 - 16:08 (Mid-Ebb)   |  |  |  |
|   | Mid-ebb   |  |  |  |
| Monitoring Location   | HONG KONG ISLAND  Tai Tam   | Clear Water Bay  WSR33  WSR35  WSR36  WSR4  Tung Lung Chau | Key  Woor Quality Monitoring Station  Remarked the for Destination Piles  Secure to drips migration works                |  |
|   |   | 0  | Kilometres   Indicative Location of Seawater Intake   Indicative Location of Submarine Outfel                            |  |
| Parameter   | Suspended Solid (SS)  |  | <del>-</del>   |  |
| Action & Limit Levels                                       | Action Level  | Limit Level  |  |  |
|   | > 5.0 mg/L  | > 6.0  mg/L  |  |  |
| Measurement Level   | Impact Station(s) of Exceedance 7.1 mg/L (WSR1) 5.2 mg/L (WSR3) 7.0 mg/L (WSR37)  | Control Stations  3.4 mg/L (CF) 3.4 mg/L (CE)              | Impact Station(s) without Exceedance  4.2 mg/L (WSR2) 3.0 mg/L (WSR4) 3.2 mg/L (WSR16) 3.3 mg/L (WSR33) 2.9 mg/L (WSR36) |  |
| Possible reason for Action or<br>Limit Level Non-compliance | Outfall Shaft Area: marine construction activities, namely 1) 1st derrick barge supported works inside the caisson to fix water leaking spots while helped dewatering where necessary (0800 - 2200 hrs); 2) 2nd derrick barge served as wastewater treatment vessel and assisted material loading works (0800 - 1800 hrs)  Intake Shaft Area: marine construction activities, namely 1) Derrick barge assisted lifting of waling steelworks and supported diver's work to assemble the waling system by bolts & nuts. All works within the intake cofferdam while double silt curtain in place around intake shaft cofferdam (0800 - 1800 hrs)  Marine construction activities with contact with water: 1) Derrick barge assisted lifting of waling steelworks and supported diver's work to assemble the waling system by bolts & nuts. All works within the intake cofferdam while double silt curtain in place around intake shaft cofferdam (0800 - 1800 hrs)  Marine vessels on 23 November 2021:  • Derrick barge x 1 (Intake Shaft)  • Derrick barge x 2 (Outfall Shaft) |  |  |  |

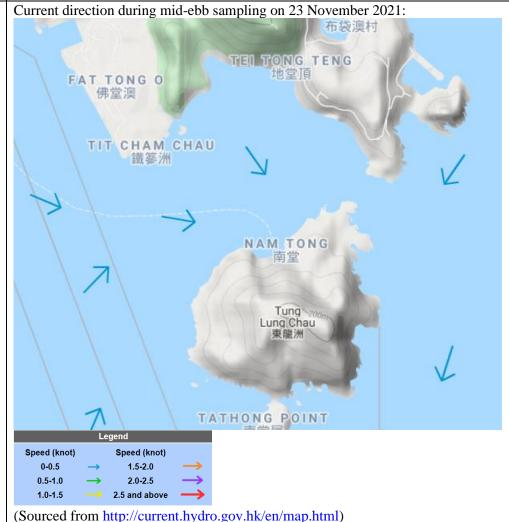
Dominating sea current direction was found to be from Northwest to Southeast at waters to the west side of Tit Cham Chau; and from West to East at waters to the east side of Tit Cham Chau.

Stations WSR1 and WSR3 were located distant from the construction site and the possibility of being affected by marine construction activities was limited. SS exceedances were however observed at WSR1 (7.1 mg/L) and WSR3 (5.2 mg/L). As been advised by the Main Contractor, there was no discharge of wastewater resulted from the dewatering procedure of the steel caisson at Outfall Shaft Area on 23 November 2021. Wastewater was temporary stored on the 2<sup>nd</sup> derrick barge. Any water leaked into the caisson would be pumped to the derrick barge for temporary storage. The SS level at WSR37 (7.0 mg/L) was similar with that of WSR1, which located further from the construction site. In view of the inverse relation between distance to marine works and SS level, the SS exceedance is concluded not project relevant.

According to the field observation by sampling team during sampling event, no silt plume was observed in the Project site on 23 November 2021.

Conditions of the protective silt curtain at the inland water outfall was satisfactory on 23 November 2021

Remarks



Page 2 of 6








Page 4 of 6





## **Incident Report on Action Level or Limit Level Non-Compliance**

| Project   | Design, Build and Operate Fi   | irst Stage of Tse   | eung Kwan O l                         | Desalination Plant   |  |  |  |  |
|---|--|---|---------------------------------------|--|--|--|--|--|
| Date  | 25 November 2021 (Lab result received on 01 December 2021)   |   |                                       |  |  |  |  |  |
| Time  | 09:15 - 12:45 (Mid-Flood) and 13:45 - 17:15 (Mid-Ebb)  |   |                                       |  |  |  |  |  |
| Mid-Flood   |  |   |                                       |  |  |  |  |  |
| Monitoring Location   | Mid-Flood  WSR3, WSR33  Clear Water Bay  HONG KONG ISLAND  Tai Tam  Tung Lung Chau  Kig Ware   |   |                                       |  |  |  |  |  |
| Parameter   | Suspended Solid (SS)   | <b>♣</b>  | · · · · · · · · · · · · · · · · · · · | Key  Wester Quality Monitoring Station  Wester Quality Monitoring Station  Elementated Site for Desalisation Plant  Station area for allow mitigation varies  Inclinative Location of Seament Instate  Inclinative Location of Seaments Cutted |  |  |  |  |
| Action & Limit Levels                                       | Action Level Limit Level   |   |                                       |  |  |  |  |  |
| Measurement Level   | > 5.0 mg/L Impact Station(s) of Exceedance 6.1 mg/L (WSR 3) 6.1 mg/L (WSR 33)  | > 6.0 mg/L     Control Stations     2.9 mg/L (CF)     2.6 mg/L (CE) |                                       | Impact Station(s) without<br>Exceedance<br>2.7 mg/L (WSR1)<br>2.7 mg/L (WSR 2)<br>4.0 mg/L (WSR 4)<br>4.0 mg/L (WSR16)<br>3.1 mg/L (WSR 36)<br>4.6 mg/L (WSR 37)   |  |  |  |  |
| Possible reason for Action or<br>Limit Level Non-compliance | Outfall Shaft Area: marine construction activities, namely 1) 1st derrick barge supported works inside the caisson to fix water leaking spots while helped dewatering where necessary (0800 - 2200 hrs); 2) 2nd derrick barge served as wastewater treatment vessel and assisted material loading works (0800 - 1800 hrs).  Intake Shaft Area: marine construction activities, namely 1) Derrick barge assisted installation of waling steelworks and supported diver's work to assemble the waling system by bolts & nuts. All works within the intake cofferdam while double silt curtain in place around intake shaft cofferdam (0800 - 1800 hrs)  Marine construction activities with contact with water: 1) Derrick barge assisted installation of waling steelworks and supported diver's work to assemble the waling system by bolts & nuts. All works within the intake cofferdam while double silt curtain in place around intake shaft cofferdam (0800 - 1800 hrs)  Marine vessels on 25 November 2021:  Derrick barge x 1 (Intake Shaft)  Derrick barge x 2 (Outfall Shaft) |   |                                       |  |  |  |  |  |

Dominating sea current direction was found to be from Southeast to Northwest at waters to the west side of Tit Cham Chau; and from Northeast to Southwest at waters to the east side of Tit Cham Chau.

Station WSR3 was located distant from the construction site and the possibility of being affected by marine construction activities was considered limited. SS exceedance was however observed at WSR3 (6.1 mg/L). The SS level of WSR36 (3.1 mg/L) was lower than that of WSR33 (6.1 mg/L), which WSR36 located downstream during mid-flood tide and marine construction activities with contact with water was conducted. The SS level of WSR33 was also at the same level with WSR3, which located distant from marine construction activities. In view of the inverse relation between distance to marine works and SS level, the SS exceedance is concluded not project relevant.

According to the field observation by sampling team during sampling event, no silt plume was observed in the Project site on 25 November 2021.

Conditions of the protective silt curtain at the inland water outfall was satisfactory on 25 November 2021.

## Mid-Ebb Monitoring Location WSR1, WSR16 HONG KONG ISLAND Suspended Solid (SS) Parameter Action & Limit Levels Action Level Limit Level > 5.0 mg/L> 6.0 mg/LMeasurement Level Impact Station(s) of **Control Stations** Impact Station(s) without Exceedance Exceedance 4.7 mg/L (WSR2) 6.4 mg/L (WSR1) 2.8 mg/L (CE) 5.1 mg/L (WSR16) 2.7 mg/L (CF) 2.8 mg/L (WSR3) 3.1 mg/L (WSR4) 3.1 mg/L (WSR33) 4.3 mg/L (WSR36) 4.8 mg/L (WSR37) Possible reason for Action or Outfall Shaft Area: marine construction activities, namely 1) 1st derrick barge supported Limit Level Non-compliance works inside the caisson to fix water leaking spots while helped dewatering where necessary (0800 - 2200 hrs); 2) 2nd derrick barge served as wastewater treatment vessel and assisted material loading works (0800 - 1800 hrs).

Intake Shaft Area: marine construction activities, namely 1) Derrick barge assisted installation of waling steelworks and supported diver's work to assemble the waling system by bolts & nuts. All works within the intake cofferdam while double silt curtain in place around intake shaft cofferdam (0800 - 1800 hrs)

Marine construction activities with contact with water: 1) Derrick barge assisted installation of waling steelworks and supported diver's work to assemble the waling system by bolts & nuts. All works within the intake cofferdam while double silt curtain in place around intake shaft cofferdam (0800 - 1800 hrs)

Marine vessels on 25 November 2021:

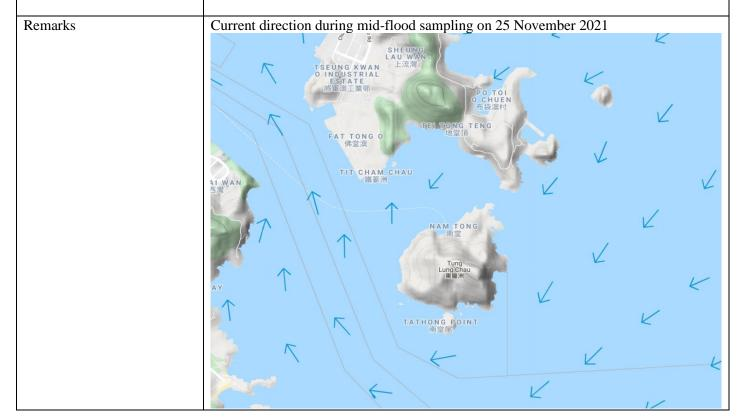
- Derrick barge x 1 (Intake Shaft)
- Derrick barge x 2 (Outfall Shaft)

Dominating sea current direction was found to be from Northwest to Southeast at waters to the west side of Tit Cham Chau; and from West to East at waters to the east side of Tit Cham Chau.

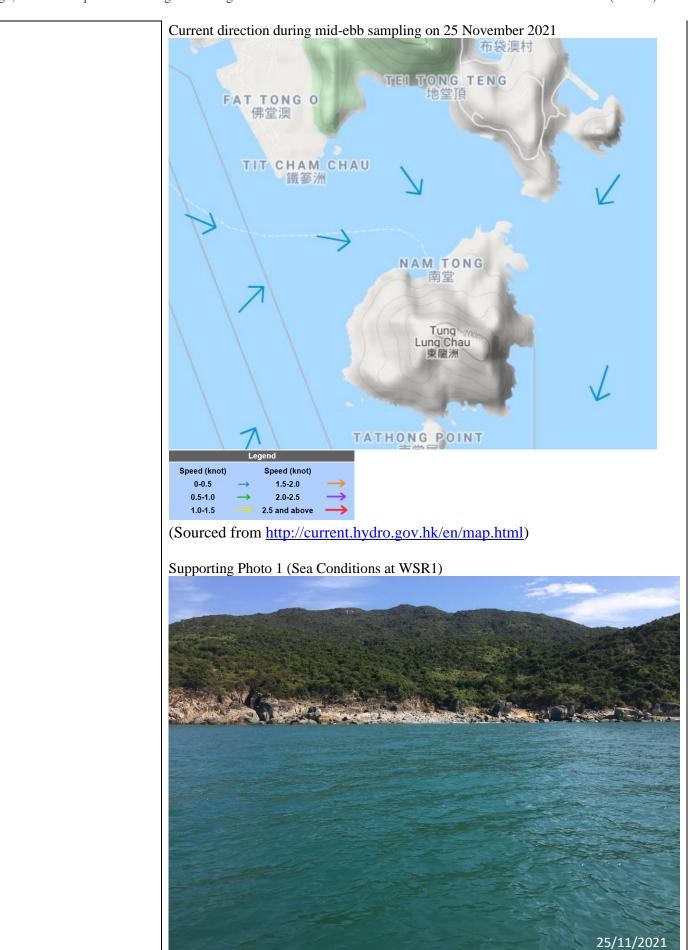
Stations WSR1 and WSR16 was located distant from the construction site and the possibility of being affected by marine construction activities was considered limited. SS exceedance was however noted at WSR1 (6.4 mg/L) and WSR16 (5.1 mg/L). No SS exceedances were observed at WSR36 (4.3 mg/L) and WSR37 (4.8 mg/L), where marine construction activities were conducted. In view of the inverse relation between distance to marine works and SS level, the SS exceedance is concluded not project relevant.

According to the field observation by sampling team during sampling event, no silt plume was observed in the Project site on 25 November 2021.

Conditions of the protective silt curtain at the inland water outfall was satisfactory on 25 November 2021.




Page 3 of 8



Page 4 of 8















## **Incident Report on Action Level or Limit Level Non-Compliance**

| Project   | Design, Build and Operate First Stage of Tseung Kwan O Desalination Plant   |   |   |   |  |  |  |
|---|---|---|---|---|--|--|--|
| Date  | 27 November 2021 (Lab result received on 03 December 2021)  |   |   |   |  |  |  |
| Time  | 10:56 - 14:26 (Mid-Flood) and 16:12 - 19:00 (Mid-Ebb)   |   |   |   |  |  |  |
| Mid-ebb   |   |   |   |   |  |  |  |
| Monitoring Location   | HONG KONG ISLAND  Tai Tam   | WSRJ NF3  | Clear Water Bay WSR3 SR36 WSR4 Tung Lung Chau |   | Key  Wisser Quality Monitoring Station   |  |  |
|   |   | CF  | 0   | N<br>Kilometres   | Earmarked Site for Desalination Plant Study area for alope miligation works Indicative Location of Sewarder Intake Indicative Location of Submanine Cuttal |  |  |
| Parameter   | Suspended Solid (SS)  | Т   | * * * * *                                     |   |  |  |  |
| Action & Limit Levels                                       | Action Level  | -   | Limit Level                                   |   |  |  |  |
| Measurement Level   | > 6.1 mg/L Impact Station(s) of Exceedance 7.0 mg/L (WSR16)   | > 6.6 mg/L   Control Stations   3.6 mg/L (CF)   5.1 mg/L (CE) |   | Impact Station(s) without<br>Exceedance<br>4.2 mg/L (WSR1)<br>4.8 mg/L (WSR2)<br>5.7 mg/L (WSR3)<br>5.7 mg/L (WSR4)<br>3.0 mg/L (WSR33)<br>2.8 mg/L (WSR36)<br>3.3 mg/L (WSR37) |  |  |  |
| Possible reason for Action or<br>Limit Level Non-compliance | Outfall Shaft Area: marine construction activities, namely 1) 1st derrick barge supported works inside the caisson to fix water leaking spots while helped dewatering (0800 – 2200 hrs); 2) 2nd derrick barge served as wastewater treatment vessel and assisted material loading works (0800 – 1800 hrs)  Intake Shaft Area: marine construction activities, namely 1) Derrick barge supported diver's welding work for waling installation inside the intake cofferdam. All works within the intake cofferdam while double silt curtain in place around intake shaft cofferdam (0800 – 1800 hrs)  Marine construction activities with contact with water: 1) Derrick barge supported diver's welding work for waling installation inside the intake cofferdam. All works within the intake cofferdam while double silt curtain in place around intake shaft cofferdam (0800 – 1800 hrs) |   |   |   |  |  |  |

Marine vessels on 27 November 2021:

- Derrick barge x 1 (Intake Shaft)
- Derrick barge x 2 (Outfall Shaft)

Dominating sea current direction was found to be from Northwest to Southeast at waters to the west side of Tit Cham Chau; and from West to East at waters to the east side of Tit Cham Chau.

Station WSR16 was located distant from the construction site and the possibility of being affected by marine construction activities was limited. SS exceedance was however observed at WSR16 (7.0 mg/L). No SS exceedance was observed at WS36 (2.8 mg/L) and WSR37 (3.3 mg/L), where marine construction activities were conducted. In view of the inverse relation between distance to marine works and SS level, the SS exceedance is concluded not project relevant.

According to the field observation by sampling team during sampling event, no silt plume was observed in the Project site on 27 November 2021.

Conditions of the protective silt curtain at the inland water outfall was satisfactory on


27 November 2021 Remarks Current direction during mid-ebb sampling on 27 November 2021: CHUEN 布袋澳村 TENO FAT TONG O 佛堂澳 TIT CHAM CHAU 鐵塞洲 NAM TONG TATHONG POINT 南堂尾 Speed (knot) Speed (knot) 0-0.5 1.5-2.0 0.5-1.0 2.0-2.5 1.0-1.5 2.5 and above (Sourced from <a href="http://current.hydro.gov.hk/en/map.html">http://current.hydro.gov.hk/en/map.html</a>)









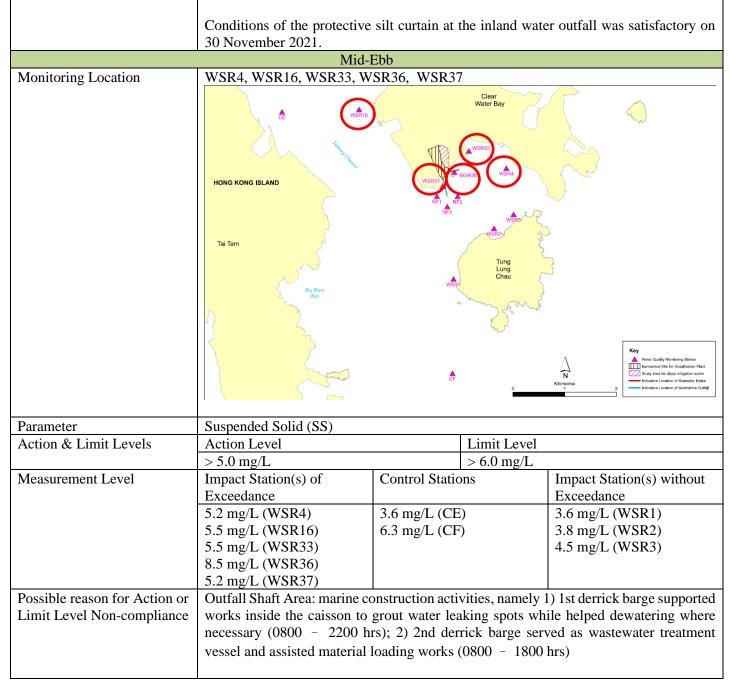


## **Incident Report on Action Level or Limit Level Non-Compliance**

| Project   | Design, Build and Operate First Stage of Tseung Kwan O Desalination Plant   |  |  |  |  |  |  |  |
|---|---|--|--|--|--|--|--|--|
| Date  | 30 November 2021 (Lab result received on 06 December 2021)  |  |  |  |  |  |  |  |
| Time  | 13:36 - 17:06 (Mid-Flood) and 08:00 - 11:23 (Mid-Ebb)   |  |  |  |  |  |  |  |
| Mid-Flood   |   |  |  |  |  |  |  |  |
| Monitoring Location   | Mid-Flood  WSR1, WSR36, WSR37  HONG KONG ISLAND  Right Wind Right |  |  |  |  |  |  |  |
| Parameter   | Suspended Solid (SS)  | <b>₽</b>                                       | Key  Wester Quality Monitoring Station  Emmarked State for Disablation Plant   |  |  |  |  |  |
| Action & Limit Levels                                       | Action Level  | Limit Level                                    |  |  |  |  |  |  |
|   | > 5.0 mg/L  | > 6.0 mg/L                                     |  |  |  |  |  |  |
| Measurement Level   | Impact Station(s) of Exceedance 6.0 mg/L (WSR1) 5.2 mg/L (WSR 36) 5.5 mg/L (WSR 37)   | Control Stations  3.3 mg/L (CF) 12.0 mg/L (CE) | Impact Station(s) without<br>Exceedance<br>4.0 mg/L (WSR 2)<br>3.7 mg/L (WSR 3)<br>4.8 mg/L (WSR 4)<br>3.7 mg/L (WSR16)<br>4.7 mg/L (WSR 33) |  |  |  |  |  |
| Possible reason for Action or<br>Limit Level Non-compliance | Outfall Shaft Area: marine construction activities, namely 1) 1st derrick barge supported works inside the caisson to grout water leaking spots while helped dewatering where necessary (0800 - 2200 hrs); 2) 2nd derrick barge served as wastewater treatment vessel and assisted material loading works (0800 - 1800 hrs)  Intake Shaft Area: marine construction activities, namely 1) Derrick barge assisted housekeeping and inspection of installed waling steelworks by underwater drone. No physical work in contact with water. (0800 - 1800 hrs)  Marine construction activities with contact with water: 1) N/A  Marine vessels on 30 November 2021:  • Derrick barge x 1 (Intake Shaft)  • Derrick barge x 2 (Outfall Shaft)  Dominating sea current direction was found to be from Southeast to Northwest at waters to the west side of Tit Cham Chau; and from Northeast to Southwest at waters to the east side of Tit Cham Chau.  |  |  |  |  |  |  |  |

Stations WSR1 was located distant from the construction site and the possibility of being affected by marine construction activities was considered limited. SS exceedance was however observed at WSR1 (6.0 mg/L). No marine construction activities with contact with water was conducted at WSR36 and WSR37 on 30 November 2021. However, SS exceedances were observed at WSR36 (5.2 mg/L) and WSR37 (5.5 mg/L). As been advised by the Main Contractor, there was no discharge of wastewater resulted from the dewatering procedure of the steel caisson at Outfall Shaft Area on 30 November 2021. Wastewater was temporary stored on the 2nd derrick barge. A high SS background was also observed on 30 November 2021 at CE (12.0 mg/L). In view of the inverse relation between distance to marine works and SS level, the SS exceedance is concluded not project relevant.

According to the field observation by sampling team during sampling event, no silt plume was observed in the Project site on 30 November 2021.



Intake Shaft Area: marine construction activities, namely 1) Derrick barge assisted housekeeping and inspection of installed waling steelworks by underwater drone. No physical work in contact with water. (0800 - 1800 hrs)

Marine construction activities with contact with water: 1) N/A

Marine vessels on 30 November 2021:

- Derrick barge x 1 (Intake Shaft)
- Derrick barge x 2 (Outfall Shaft)

Dominating sea current direction was found to be from Northwest to Southeast at waters to the west side of Tit Cham Chau; and from West to East at waters to the east side of Tit Cham Chau.

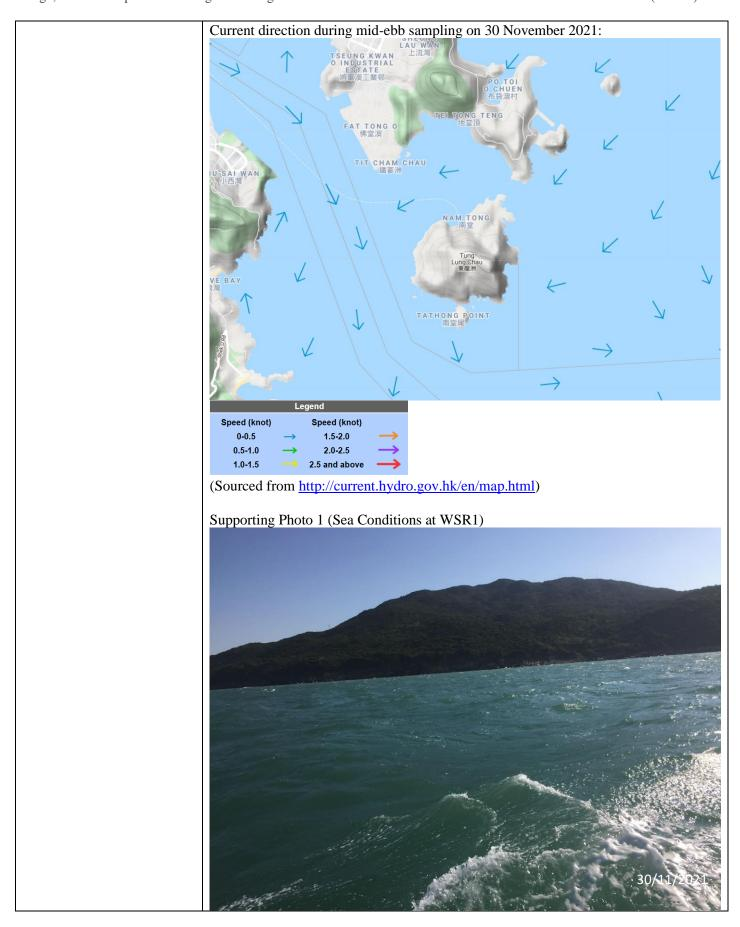
Stations WSR4 and WSR16 were located distant from the construction site and the possibility of being affected by marine construction activities was considered limited. SS exceedance was however noted at WSR4 (5.2 mg/L) and WSR16 (5.5 mg/L). No marine construction activities with contact with water was conducted at WSR36 and WSR37 on 30 November 2021. However, SS exceedances were observed at WSR36 (8.5 mg/L) and WSR37 (5.2 mg/L). As been advised by the Main Contractor, there was no discharge of wastewater resulted from the dewatering procedure of the steel caisson at Outfall Shaft Area on 30 November 2021. Wastewater was temporary stored on the 2nd derrick barge. The SS levels at WSR33 (5.5 mg/L) was at the same as WSR16, which located distant from the construction site. In view of the inverse relation between distance to marine works and SS level, the SS exceedance is concluded not project relevant.

According to the field observation by sampling team during sampling event, no silt plume was observed in the Project site on 30 November 2021.

Conditions of the protective silt curtain at the inland water outfall was satisfactory on 30 November 2021.


Remarks

Current direction during mid-flood sampling on 30 November 2021
TSEUNG KWAN
ONDUSTRIAL
ESTATE
WELLESTATE
WELL











Page 6 of 9



