



Environmental Monitoring and Audit for Contaminated Mud Pits to the South of The Brothers and at East Sha Chau (2012-2017) – Investigation Agreement No. CE 23/2012(EP)

28th Monthly Progress Report for Contaminated Mud Pits to the South of The Brothers and at East Sha Chau – December 2014

Revision 0

14 January 2015

Environmental Resources Management 16/F Berkshire House 25 Westlands Road Quarry Bay, Hong Kong Telephone (852) 2271 3000 Facsimile (852) 2723 5660 www.erm.com



Environmental Monitoring and Audit for Contaminated Mud Pits to the South of The Brothers and at East Sha Chau (2012-2017) – Investigation

28th Monthly Progress Report for Contaminated Mud Pits to the South of The Brothers and at East Sha Chau – December 2014

Revision 0

Document Code: 0175086 Monthly Dec_v0.doc

Environmental Resources Management

16/F

Berkshire House 25 Westlands Road Quarry Bay Hong Kong Telephone: (852) 2271 3000 Facsimile: (852) 2723 5660 E-mail: post.hk@erm.com http://www.erm.com

Client:		Project N	D:		
Civil En	gineering and Development Department (CEDD)	017508	6		
Summary		Date:			
		14 Janu	ary 2015	5	
		Approved	by:		
	ument presents the 28 th monthly progress report for nated Mud Pits at the South of The Brothers and at East	6		\sum	
	u.	Craig A. Partner	Reid		
v0	28 th Monthly Progress Report for ESC CMPs and SB CMPs	СҮ	JNG	CAR	14/1/15
Revision	Description	Ву	Checked	Approved	Date
'ERM Hong- Contract wit taking accou	has been prepared by Environmental Resources Management the trading name of Kong, Limited', with all reasonable skill, care and diligence within the terms of the h the client, incorporating our General Terms and Conditions of Business and unt of the resources devoted to it by agreement with the client.	Distributio	ernal		18001:2007 No. OHS 515956
We disclaim scope of the	any responsibility to the client and others in respect of any matters outside the above.	🛛 Put	olic		BSI
third parties	s confidential to the client and we accept no responsibility of whatsoever nature to to whom this report, or any part thereof, is made known. Any such party relies on their own risk.	🗌 Соі	nfidential	ISO 9 Certificate	001 : 2008 2 No. FS 32515







Dredging, Management and Capping of Contaminated Sediment Disposal Facility to the South of The Brothers

Environmental Certification Sheet EP-427/2011/A

Reference Document/Plan

Document/Plan-to be Certified / Verified:	28 th Monthly Progress Report for Contaminated Mud Pits to the South of The Brothers and at East Sha Chau – December 2014
Date of Report:	14 January 2015
Date prepared by ET:	14 January 2015
Date received by IA:	14 January 2015

Reference EP Condition

Environmental Permit Condition:

Condition No.: 4.4

4 hard copies and 1 electronic copy of monthly EM&A Report shall be submitted to the Director within 2 weeks after the end of the reporting month. The EM&A Reports shall include a summary of all non-compliance (exceedances) of the environmental quality performance limits (Action and Limit Levels). The submissions shall be certified by the ET Leader and verified by the Independent Auditor. Additional copies of the submission shall be provided to the Director upon request by the Director.

ET Certification

I hereby certify that the above referenced document/plan complies with the above referenced condition of EP-427/2011/A

Craig A. Reid, Environmental Team Leader: hil?

Date:

14/1/2015

IA Verification

I hereby verify that the above referenced document/plan complies with the above referenced condition of EP-427/2011/A

Dr Wang Wen Xiong, Independent Auditor:

Date:

14/1/2015

CONTENTS

1.1	BACKGROUND	1
1.2	Reporting Period	2
1.3	DETAILS OF SAMPLING AND LABORATORY TESTING ACTIVITIES	2
1.4	DETAILS OF OUTSTANDING SAMPLING AND/OR ANALYSIS	3
1.5	BRIEF DISCUSSION OF THE MONITORING RESULTS FOR SB CMPS	4
1.6	ACTIVITIES SCHEDULED FOR THE NEXT MONTH	7
1.7	STUDY PROGRAMME	7

ANNEXES

Annex A	Sampling Schedule
Annex B	Graphical Presentations
Annex C	Water Quality Monitoring Results
Annex D	Study Programme

<u>Agreement No. CE 23/2012 (EP)</u> <u>Environmental Monitoring and Audit</u> <u>for Contaminated Mud Pits to the South of The Brothers and at East Sha</u> <u>Chau (2012-2017) - Investigation</u>

28TH MONTHLY PROGRESS REPORT FOR DECEMBER 2014

1.1 BACKGROUND

- 1.1.1 Since early 1990s, contaminated sediment ⁽¹⁾ arising from various construction works (e.g. dredging and reclamation projects) in Hong Kong has been disposed of at a series of seabed pits at East of Sha Chau (ESC). In late 2008, a review indicated that the existing and planned facilities at ESC would not be able to meet the disposal demand after 2012. In order to meet this demand, the Hong Kong Special Administrative Region Government (HKSARG) decided to implement a new contained aquatic disposal (CAD) ⁽²⁾ facility at the South of The Brothers (SB CMPs) which had been under consideration for a number of years.
- 1.1.2The environmental acceptability of the construction and operation of the
Project had been confirmed by findings of the associated Environmental
Impact Assessment (EIA) study completed in 2005 under Agreement No.

 <br
- 1.1.3 In accordance with the EIA recommendation, prior to commencement of construction works for the SB CMPs, the Civil Engineering and Development Department (CEDD) undertook a detailed review and update of the EIA findings for the SB site ⁽⁴⁾. Findings of the EIA review undertaken in 2009/2010 confirmed that the construction and operation of the SB site had been predicted to be environmentally acceptable.

According to the Management Framework of Dredged/ Excavated Sediment of ETWB TC(W) No. 34/2002, contaminated sediment in general shall mean those sediment requiring Type 2 – Confined Marine Disposal as determined according to this TC(W).

⁽²⁾ CAD options may involve use of excavated borrow pits, or may involve purpose-built excavated pits. CAD sites are those which involve filling a seabed pit with contaminated mud and capping it with uncontaminated material such that the original seabed level is restored and the contaminated material is isolated from the surrounding marine environment.7

⁽³⁾ Detailed Site Selection Study for a Proposed Contaminated Mud Disposal Facility within the Airport East/ East of Sha Chau Area (Agreement No. CE 12/2002(EP))

⁽⁴⁾ Under the CEDD study Contaminated Sediment Disposal Facility to the South of The Brothers (Agreement No. FM 2/2009)

- 1.1.4 *Environmental Permits (EPs) (EP-312/2008/A* and *EP-427/2011A*) were issued by the Environmental Protection Department (EPD) to the CEDD, the Permit Holder, on 28 November 2008 for ESC CMP V and on 23 December 2011 for SB CMPs, respectively. Under the requirements of the *EPs*, an Environmental Monitoring and Audit (EM&A) programme as set out in the EM&A Manuals ^{(1) (2)} is required to be implemented for the CMPs.
- 1.1.5The present EM&A programme under Agreement No. CE 23/2012 (EP) covers
the dredging, disposal and capping operations of the SB CMPs as well as ESC
CMPs. Detailed works schedule for both CMPs is shown in Figure 1.1. In
December 2014, the following works were being undertaken at the CMPs:
 - Capping was being undertaken at ESC CMPs ;
 - Disposal of contaminated mud at SB CMP 2; and
 - Capping operations at SB CMP 1.

Figure 1.1 Works Schedule for ESC CMPs and SB CMPs

Pit	0		20	12		2013																_	_	20	14											2	01	5									:	20'	6					2	201	7
РП	Operation	s	0	N	D	J	F	М	A	М	J	J	Α	s	C	D N	1	р.	J	F	М	Α	М	Э	J	Α	s	0	Ν	D	J	F	М	Α	M	IJ	J	1	A S	5	1	ς,	J	F	М	A	N	J	J	A :	s	D N	N D) J	J	F
	Dredging																																																							
ESC CMP	Backfilling																																																							
	Capping																																																							
	Dredging																																																							
SB CMP 1	Backfilling																																																							
	Capping																																																							
	Dredging																																																							
SB CMP 2	Backfilling														Γ																	Γ		Γ				Τ																Γ		
	Capping																																																							

1.2 **REPORTING PERIOD**

- 1.2.1 This 28th Monthly Progress Report covers the EM&A activities for the reporting month of December 2014.
- 1.3 DETAILS OF SAMPLING AND LABORATORY TESTING ACTIVITIES
- 1.3.1 The following monitoring activities have been undertaken for ESC CMPs in December 2014.
 - Water Quality Monitoring during Capping Operations of ESC CMPs was undertaken on 9 December 2014; and
 - *Benthic Recolonisation Studies of ESC CMPs* was undertaken on 16 December 2014.
 - (1) ERM (2012) Environmental Monitoring and Audit (EM&A) Manual. Final First Review. Environmental Monitoring and Audit for Contaminated Mud Pits to the South of the Brothers and at East Sha Chau (2012-2017) – Investigation. Agreement No. CE 23/2012(EP). Submitted to EPD in November 2012.
 - (2) ERM (2010) Environmental Monitoring and Audit (EM&A) Manual. Final Second Review. Environmental Monitoring and Audit for Contaminated Mud Pit at Sha Chau (2009-2013) – Investigation. Agreement No. CE 4/2009(EP). Submitted to EPD in November 2010.

- 1.3.2 The following monitoring activities have been undertaken for SB CMPs in December 2014:
 - *Pit Specific Sediment Chemistry of CMP 2* was undertaken on 11 December 2014;
 - *Cumulative Impact Sediment Chemistry of CMP 2* was undertaken on 3 December 2014;
 - *Water Column Profiling of CMP 2* was undertaken on 4 December 2014; and
 - Water Quality Monitoring during Capping Operations of CMP 1 was undertaken on 9 December 2014.

1.4 DETAILS OF OUTSTANDING SAMPLING AND/OR ANALYSIS

- 1.4.1 No outstanding sampling remained for December 2014. The following laboratory analyses were still in progress during the preparation of this monthly report and hence are not presented in this monthly report:
 - Laboratory analyses of sediment samples collected for *Benthic Recolonisation Studies* of *ESC CMPs* in December 2014;
 - Laboratory analyses of sediment samples collected for *Pit Specific Sediment Chemistry* in December; and
 - Laboratory analyses of suspended solids in samples collected for *Water Quality Monitoring during Capping of CMP 1.*

1.4.2 A summary of field activities conducted are presented in *Annex A*.

1.5 BRIEF DISCUSSION OF THE MONITORING RESULTS FOR ESC CMPs

1.5.1 A brief discussion of the monitoring results of the *Water Quality Monitoring during Capping* of *ESC CMPs* conducted on 9 December 2014 is presented below.

1.5.2 Water Quality Monitoring during Capping – December 2014

1.5.3 The monitoring results obtained during December 2014 sampling in the dry season have been assessed for compliance with the Water Quality Objectives (WQOs) through a review of the Environmental Protection Department (EPD) routine water quality monitoring data for the dry season period (November to March) of 2003-2013 from stations in the North Western Water Control Zone (WCZ), where ESC CMPs are located. For Salinity, the average value obtained from the Reference stations was used for the basis as the WQO. A total of sixteen (16) monitoring stations were sampled in December 2014 as shown in *Figure 1.2.* Graphical presentation of the monitoring results is provided in *Annex B*.

In-situ Measurements

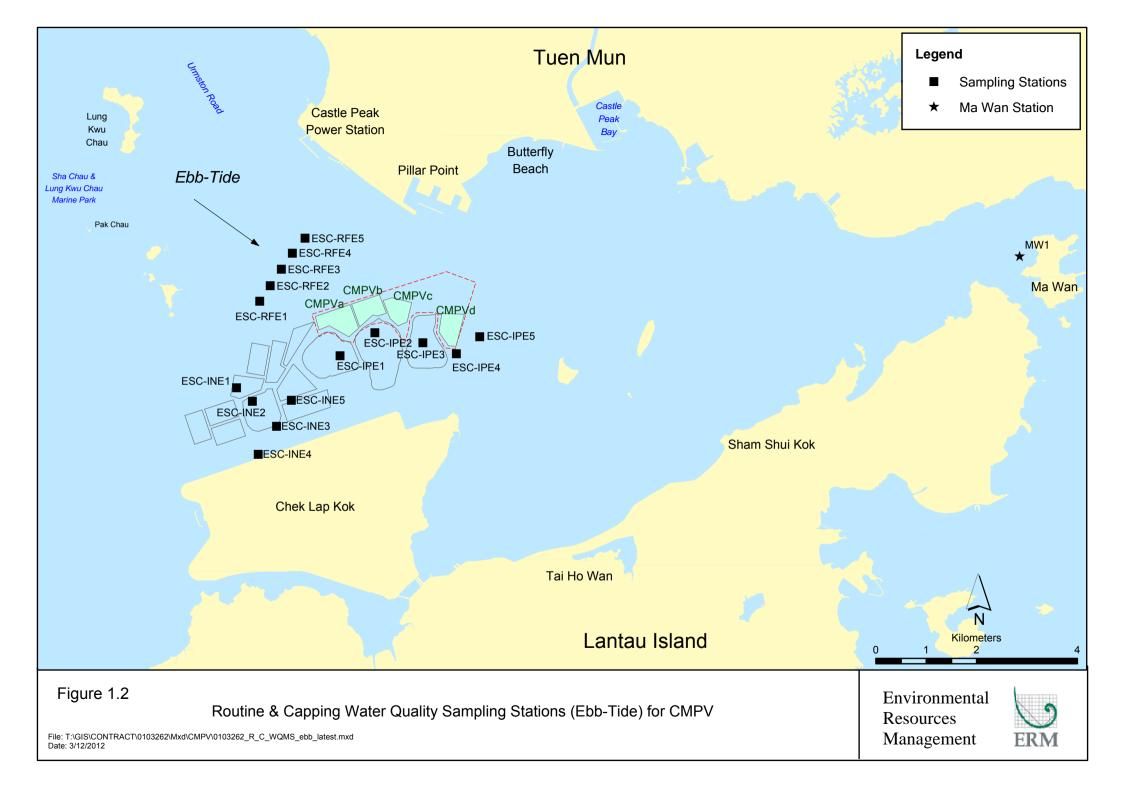
1.5.4Graphical presentation of the monitoring results is shown in *Figures 1-6* of
Annex B. Levels of Dissolved Oxygen (DO), pH and Salinity at all stations in
December 2014 complied with the WQO.

Laboratory Measurements for Suspended Solids (SS)

1.5.5 Concentrations of SS complied with the WQO at all stations in December 2014 (*Figure 7* of *Annex B*). There did not appear to be any spatial trend of increasing SS levels towards the capping operations. Further statistical analysis will be undertaken in the quarterly report to investigate whether the capping operations at ESC CMPs is causing any unacceptable deterioration in water quality of the area.

1.6 BRIEF DISCUSSION OF THE MONITORING RESULTS FOR SB CMPS

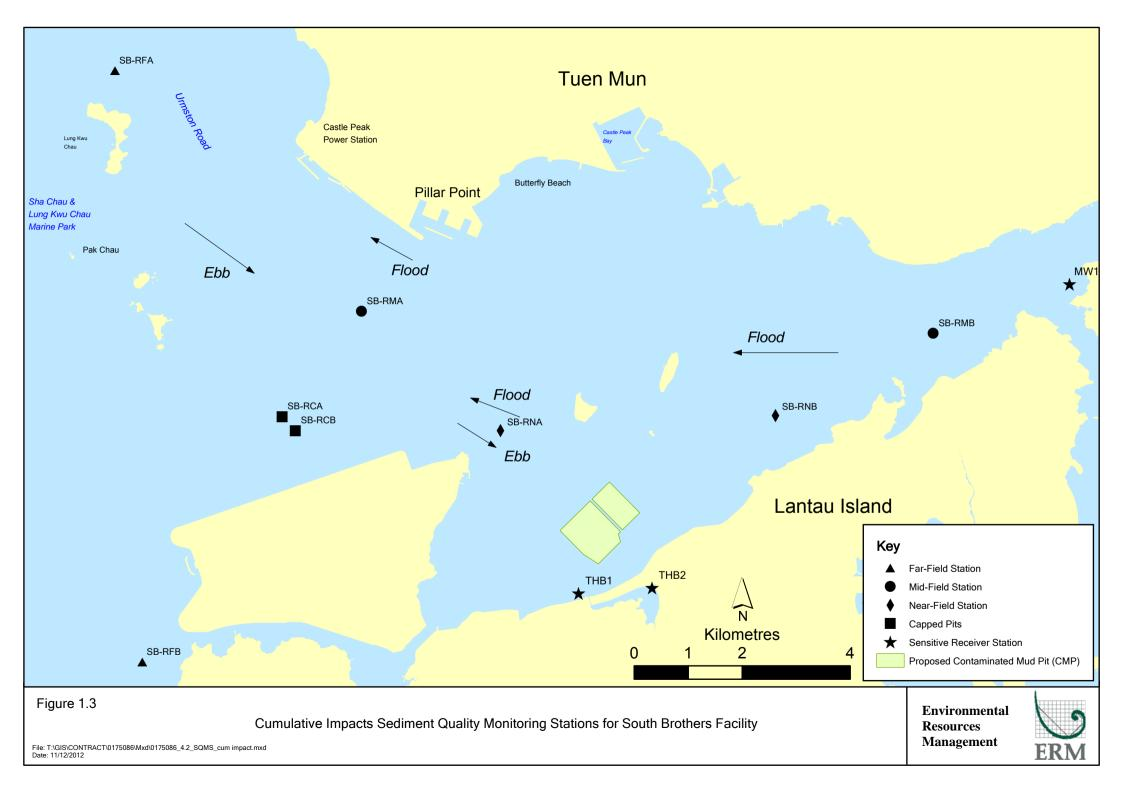
- 1.6.1A brief discussion of the monitoring results of the following activities for SB
CMPs is presented in this 28th Monthly Progress Report:
 - *Cumulative Impact Sediment Chemistry of CMP 2* conducted on 3 December 2014;
 - Water Column Profiling of CMP 2 conducted on 4 December 2014 ; and
 - *Water Quality Monitoring during Capping Operations of CMP 1* conducted on 9 December 2014.



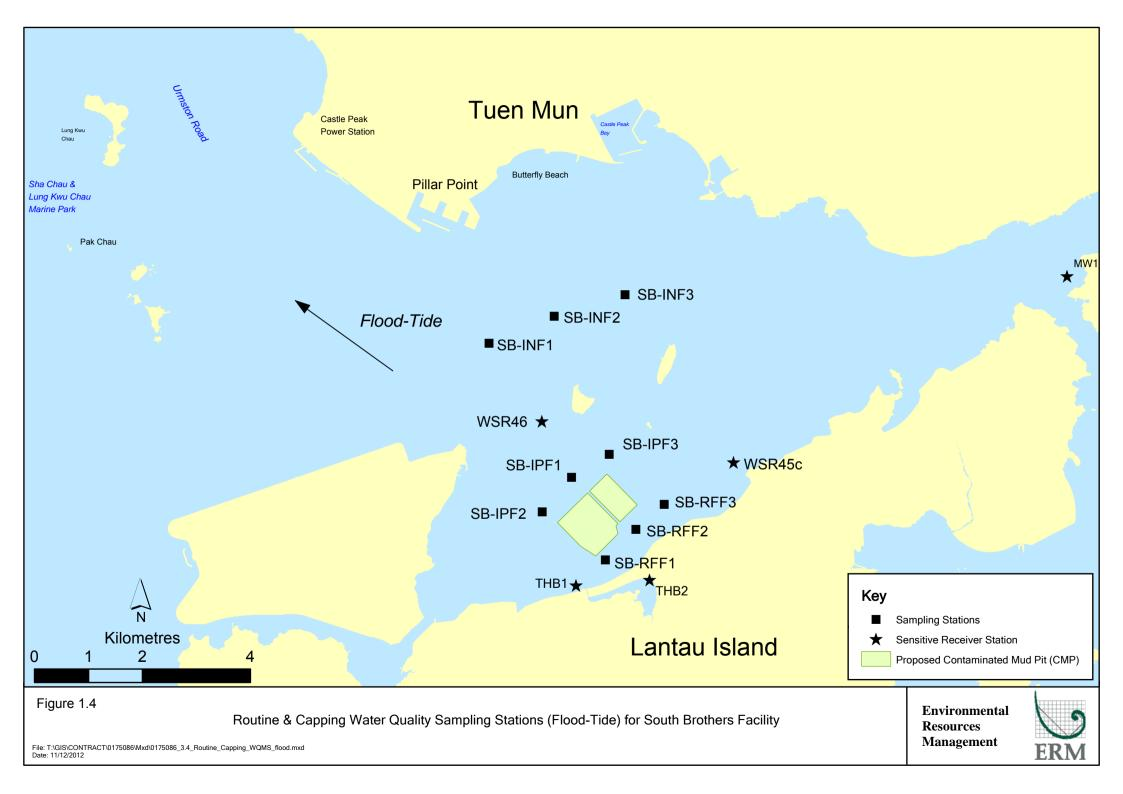
- 1.6.2 *Cumulative Impact Sediment Chemistry of CMP 2 December 2014*
- 1.6.3 Monitoring locations for *Cumulative Impact Sediment Chemistry for CMP 2* are shown in *Figure 1.3.* A total of eleven (11) monitoring stations were sampled in December 2014.
- 1.6.4 Analyses of results for the *Cumulative Impact Sediment Chemistry Monitoring* indicated that the concentrations of all metals, except Arsenic at Capped Pit SB-RCA Station, were below the Lower Chemical Exceedance Level (LCEL) in December 2014 (*Figure 8* and 9 of *Annex B*).
- 1.6.5 Whilst the average concentration of Arsenic in the Earth's crust is generally ~ 2mg/kg, significantly higher Arsenic concentrations (median = 14 mg/kg) have been recorded in Hong Kong's onshore sediments ⁽¹⁾. It is presumed that the natural concentrations of Arsenic are similar in onshore and offshore sediments ⁽²⁾, and relatively high Arsenic levels may thus occur throughout Hong Kong. Therefore, the LCEL exceedance of Arsenic at the Capped Pit SB-RCA Station is unlikely to be caused by the disposal operations at CMP 1 but rather as a result of naturally occurring deposits.
- 1.6.6 For organic contaminants, concentration of Total Organic Carbon (TOC) at Tai Ho Bay Station 2 (THB2) was recorded to be higher than other stations (*Figure* 10 of Annex B). Concentrations of Tributyltin (TBT) were recorded to be higher at Near-field station SB-RNB station (*Figure 11* of Annex B). Total Dichloro-diphenly-trichloroethane (DDT) and 4,4'-Dichloro-diphenlydichloroenthylene (4,4'-DDE) were recorded below the limit of detection at all stations with no apparent spatial trend . Concentrations of Total Polychlorinated Biphenyls (PCBs) as well as Low and High Molecular Weight Polycyclic Aromatic Hydrocarbons (Low and High MW PAHs) were recorded below the limit of reporting at all the stations.
- 1.6.7 Overall, there is no evidence indicating any unacceptable environmental impacts to sediment quality as a result of the contaminated mud disposal operations at CMP 2 during this monthly period.

⁽¹⁾ Sewell RJ (1999) Geochemical Atlas of Hong Kong. Geotechnical Engineering Office, Government of the Hong Kong Special Administrative Region

⁽²⁾ Whiteside PGD (2000) Natural geochemistry and contamination of marine sediments in Hong Kong. In: The Urban Geology of Hong Kong (ed Page A & Reels SJ). Geological Society of Hong Kong Bulletin No. 6, p109-121



1.6.8	Water Column Profiling of CMP 2 – December 2014
1.6.9	<i>Water Column Profiling</i> was undertaken at a total of two sampling stations (Upstream and Downstream stations) on 4 December 2014. The water quality monitoring results have been assessed for compliance with the WQO. The monitoring results were also compared with the Action and Limit Levels set in <i>Baseline Monitoring Report</i> (see <i>Table C2</i> of <i>Annex C</i> for details).
	In-situ Measurements
1.6.10	Analyses of results for December 2014 indicated that levels of Salinity, turbidity, DO and pH complied with the WQOs at both Downstream and Upstream stations (<i>Table C1</i> of <i>Annex C</i>).
	Laboratory Measurements for SS
1.6.11	Analyses of results for December 2014 indicated that the SS levels at both Upstream and Downstream stations complied with the WQO. SS levels at all stations complied with the Action and Limit Levels (<i>Table C1</i> of <i>Annex C</i>).
1.6.12	Overall, the monitoring results indicated that the mud disposal operation at CMP 2 did not appear to cause any deterioration in water quality during this reporting period.
1.6.13	Water Quality Monitoring during Capping Operations of CMP 1– December 2014
1.6.14	The monitoring results obtained during December 2014 sampling in the dry season have been assessed for compliance with the WQOs through a review of the EPD routine water quality monitoring data for the dry season period (November to March) of 2003-2013 from stations in the North Western WCZ, where SB CMP 1 is located. For Salinity, the average value obtained from the Reference stations was used for the basis as the WQO. A total of fourteen (14) monitoring stations were sampled in December 2014 as shown in <i>Figure 1.4</i> . Graphical presentation of the monitoring results is provided in <i>Annex B</i> .
	In-situ Measurements
1.6.15	Graphical presentation of the monitoring results in shown in <i>Figure 12-17</i> of <i>Annex B</i> . Levels of Dissolved Oxygen (DO), pH and Salinity at all stations in December 2014 complied with the WQO.



1.7 ACTIVITIES SCHEDULED FOR THE NEXT MONTH

- 1.7.1 The following monitoring activities will be conducted in the next monthly period of January 2015 for SB CMPs:
 - Pit Specific Sediment Chemistry of CMP 2;
 - Demersal Trawling for CMP2;
 - Routine Water Quality Monitoring for CMP2;
 - Water Column Profiling of CMP 2; and
 - Water Quality Monitoring during Capping Operations of CMP 1.
- 1.7.2 No monitoring activities will be conducted in the next monthly period of January 2015 for ESC CMPs.
- 1.7.3 The sampling schedule is presented in *Annex A*.
- 1.8 STUDY PROGRAMME
- 1.8.1 A summary of the Study programme is presented in *Annex D*.

Annex A

Sampling Schedule

Annex A1 - Environmental Monitoring and Audit Sampling Schedule for East of Sha Chau (September 2012 - February 2017)

	0	Sampling	2012			<u> </u>	2013							2014							2015								2016				201																																																																				
Pit Specific Sediment Chemistry	Code			DI	FN	I A M			S O	N D	IF	M A	М		A	S O	N D	T	F M	A M		JA S	0	N	D	IF	MA			A S	6 0	N D																																																																					
Active-Pit				Ť							9			<i>y y</i>								-				y			, ,				† †																																																																				
	ESC-NPDA	* :	* * *	* *	* *	* *	*	* *																		* *	* *	* :	* *	* *	+ +	* *	*																																																																				
	ESC-NPDB	* :	* * *	* *	* *	* *	*	* *				1 1														* *	* *	* :	* *	* *	+ *	* *	*																																																																				
Pit-Edge												1 1																																																																																									
	ESC-NEDA	* :	* * *	* *	* *	* *	*	* *																		* *	* *	* :	* *	* *	+ +	* *	*																																																																				
	ESC-NEDB	* :	* * *	* *	* *	* *	*	* *																		* *	* *	* :	* *	* *	+ *	* *	*																																																																				
Near-Pit																																																																																																					
	ESC-NNDA	* :	* * *	* *	* *	* *	*	* *																		* *	* *	* :	* *	* *	+ *	* *	*																																																																				
	ESC-NNDB	* :	* * *	* *	* *	* *	*	* *																		* *	* *	* :	* *	* *	+ *	* *	*																																																																				
Cumulative Impact Sediment Chen	nistry	S () N I	D J	F N	I A M	í J	JA	S O	N D	J F	M A	Μ	JJ	Α	S O	N D	J	F M	A M	J	J A S	0	Ν	D	J F	M A	M]	JJ	A S	6 0	N D	J																																																																				
Near-field Stations																																																																																																					
	ESC-RNA		3	*	*		*	*																		*			*	*		*																																																																					
	ESC-RNB		3	*	*		*	*																		*		3	*	*		*																																																																					
Mid-field Stations																																																																																																					
	ESC-RMA		3	*	*		*	*																		*		-	*	*		*																																																																					
	ESC-RMB		>	*	*		*	*																		*			*	*		*																																																																					
Capped Pit Stations																																																																																																					
	ESC-RCA		>	*	*		*	*																		*		:	*	*		*																																																																					
	ESC-RCB		,	4	*		*	*																		*		-	*	*		*																																																																					
Far-Field Stations			$\perp T$			$\perp \Box$	\perp																										ļlī																																																																				
	ESC-RFA			*	*		*	*																		*			*	*		*																																																																					
	ESC-RFB		3	*	*	\perp	*	*																		*		-	*	*		*																																																																					
Ma Wan Station																																																																																																					
	MW1		7	*	*		*	*																		*		-	*	*		*																																																																					
Sediment Toxicity Tests		S C	O N I	D J	F N	I A M	i J	JA	S O	N D	J F	M A	Μ	JJ	Α	S O	N D	J	F M	A M	J	J A S	0	Ν	D	J F	M A	M]	JJ	A S	5 0	N D	J																																																																				
Near-Field Stations																																																																																																					
	ESC-TDA				*			*																		*				*																																																																							
	ESC-TDB				*			*																		*				*																																																																							
Reference Stations																																																																																																					
	ESC-TRA				*			*																		*				*																																																																							
1	ESC-TRB				*			*																		*				*																																																																							
Ma Wan Station																																																																																																					
L	MW1				*			*																		*				*																																																																							
								TA		ND	T T		1	T T			ND	T			T			NT	D	T		M	T T			ND																																																																					
Tissue/ Whole Body Sampling		5 (O N I	<u>, </u>	FN	1 A M		JA	5 0	N D	JF	M A	Μ	JJ	A	S O	N D	J	F M	A M	J.	J A S	0	N	D	JF	M A	M])]	A S	5 0	N D	J																																																																				
Impact Stations	ECC IN LA					\rightarrow																																																																																															
1	ESC-INA				~	1 1					1															*				~			+																																																																				
1	ECC IN ID			_	*	+	++	*																		*				*																																																																							
Deference.	ESC-INB			╞	*	++	+++	*																		*				*																																																																							
Reference				+	*																					*				*																																																																							
Reference	ESC-TNA				*			*																		*				*																																																																							
Reference					*			*																		*				*																																																																							
Reference	ESC-TNA ESC-TNB				*			*																		*				*																																																																							
Reference	ESC-TNA ESC-TNB ESC-TSA				* * * * *			*																		*				* * * * * *																																																																							
Reference	ESC-TNA ESC-TNB				* * * * * *			*																		* * * *				*																																																																							
	ESC-TNA ESC-TNB ESC-TSA				* * * * *			* * * *											E M					N		* * * * * * *				*		N D																																																																					
Demersal Trawling	ESC-TNA ESC-TNB ESC-TSA				* * * * *			* * * *	<u> </u>	N D	JF	M A	M	JJ	A	5 0	N D		F M	AM	1	J A S	0	N	D	* * * * * * *	M A	M	1 1	*	6 0	N D																																																																					
Demersal Trawling	ESC-TNA ESC-TNB ESC-TSA ESC-TSB	<u> </u>			* * * * * * * * * * *			* * * * J A	<u>S</u> 0	N D	JF	M A	M	J J	A	S 0	N D		F M	A M	J	J A S	0	N	D	* * * * * * *	M A	M		* * * * * * * * * * * * * * * * * * *	5 0	N D																																																																					
Demersal Trawling	ESC-TNA ESC-TNB ESC-TSA ESC-TSB ESC-INA	<u> </u>		*	* * * * * * * * * * * * *			* * * * J A	<u>S</u> 0	N D	J F	M A	M	J J	A	5 O	N D		F M	A M	J .	J A S	0	N	D	* * * * * * *	M A	M		*	6 0	N D	<u> </u>																																																																				
Demersal Trawling Impact Stations	ESC-TNA ESC-TNB ESC-TSA ESC-TSB	5 (* * * * * * * * * * * * *			* * * * * J A *	S 0	N D	JF	M A	M	J J	A	S O	N D		F M	A M	J	J A S	0	N	D	* * * * * * * * * * * * * * * * * * *	M A	M	*	* * * * * * * * * * * * * * * * * * *	5 0	N D																																																																					
Demersal Trawling Impact Stations	ESC-TNA ESC-TNB ESC-TSA ESC-TSB ESC-INA ESC-INB	S (*	* * * * * * * * * * * * * * * * * * *			* * * * * J A *	S 0	N D	J F	M A	M	J J	A	S O	N D		F M	A M	J	J A S	0	N	D	J F * *	M A	M	*	* * * * * * * * * * * * * * * * * * *	6 0	N D	J *																																																																				
Demersal Trawling Impact Stations	ESC-TNA ESC-TNB ESC-TSA ESC-TSB ESC-INA ESC-INA ESC-INA	S (*	* * * * * * * * * * * * * * * * * * *			J A * * * * *	S 0	N D	J F	M A	M	J J	A	S O	N D		F M	A M	J	J A S	0	N	D	J F * * * * * *	M A	M	*	* * * * * * * * * * * * * * * * * * *	5 0	N D	J * *																																																																				
Demersal Trawling Impact Stations	ESC-TNA ESC-TNB ESC-TSA ESC-TSB ESC-INA ESC-INB	S (*	* * * * * * * * * * * * * * * * * * *			J A * * * * * * * * * * *	S 0	N D	J F	M A	M	J J	A	S O	N D	J	F M	A M	J	J A S	0 0	N N	D	J F * * * * * * *	M A	M	*	* * * * * * * * * * * * * * * * * * *	5 0	N D	J *																																																																				
Reference Demersal Trawling Impact Stations Reference Stations	ESC-TNA ESC-TSA ESC-TSB ESC-INA ESC-INB ESC-TNA ESC-TNB	<u>S</u>		*	* * * * * * * * * * * * * * * * * * *			J A * * * * * * * * * * *	S 0	N D	J F	M A	M	J J		S O	N D	J 	F M	A M	J	J A S	0	N N	D	J F * * * * * * * * * * * * * * *	M A	M	*	* * * * * * * * * * * * * * * * * * *	5 0 	N D																																																																					
Demersal Trawling Impact Stations	ESC-TNA ESC-TSA ESC-TSB ESC-INA ESC-INA ESC-INB ESC-TNA ESC-TNB ESC-TNA	<u>S</u>		* * * *	* * * * * * * * * * * * * * * * * * *			J A * * * * * * * * * * * * * * * *	S 0	N D	J F	M A	M	J J		S O	N D	J	F M	A M	J		0	N N	D	J F * * * * * * * * * * * * * * *	M A	M	*	* * * * * * * * * * * * * * * * * * *	5 0 	N D																																																																					
Demersal Trawling Impact Stations	ESC-TNA ESC-TSA ESC-TSB ESC-INA ESC-INB ESC-TNA ESC-TNB	5 (*	* * * * * * * * * * * * * * * * * * *				S 0	N D	J F 	M A M A 	M	J J		S 0	N D	J 	F M	A M	J	J A S	0	N	D	J F * * * * * * * * * * * * * * * * * * *	M A	M	*	* * * * * * * * * * * * * * * * * * *	5 0 	N D																																																																					
Demersal Trawling Impact Stations Reference Stations	ESC-TNA ESC-TSA ESC-TSB ESC-INA ESC-INA ESC-INB ESC-TNA ESC-TNB ESC-TNA			* * * * * * * * * * *	* * * * * * * * * * * * * * * * * * *																					* * <tr td=""> <!--</td--><td></td><td></td><td>* * * * *</td><td>* * * * * * * * * * * * * * * * * * *</td><td></td><td></td><td></td></tr> <tr><td>Demersal Trawling Impact Stations Reference Stations Water Column Profiling</td><td>ESC-TNA ESC-TSA ESC-TSB ESC-TSB ESC-INA ESC-INB ESC-TNA ESC-TNA ESC-TSA ESC-TSA</td><td>S (</td><td></td><td>* * * * * * * *</td><td>* * * * * * * * * * * * * * * * * * * * * * * * * * * * * * * * * * * * * * * *</td><td>1 A M</td><td></td><td></td><td></td><td>N D</td><td></td><td>M A M A M A M A</td><td></td><td></td><td>A A A A A</td><td></td><td>N D</td><td></td><td></td><td></td><td></td><td></td><td>0</td><td></td><td></td><td>* * *</td><td>M A</td><td>M</td><td>1 1 * * * * * * *</td><td>* * * * * * * * * * * * * * * * * * *</td><td>6 0</td><td>N D</td><td></td></tr> <tr><td>Demersal Trawling Impact Stations Reference Stations</td><td>ESC-TNA ESC-TSA ESC-TSB ESC-INA ESC-INA ESC-INB ESC-TNA ESC-TNB ESC-TNA</td><td>S (</td><td>D N I</td><td>* * * * * * *</td><td>* *</td><td></td><td></td><td>J A * * * * J A * * * * * * * * * * * * * * *</td><td></td><td></td><td></td><td></td><td></td><td></td><td></td><td></td><td></td><td></td><td></td><td></td><td></td><td></td><td></td><td></td><td></td><td>* * <tr td=""> <!--</td--><td></td><td>M</td><td>* * * * *</td><td>* * * * * * * * * * * * * * * * * * *</td><td>6 0</td><td>N D</td><td></td></tr></td></tr>			* * * * *	* * * * * * * * * * * * * * * * * * *				Demersal Trawling Impact Stations Reference Stations Water Column Profiling	ESC-TNA ESC-TSA ESC-TSB ESC-TSB ESC-INA ESC-INB ESC-TNA ESC-TNA ESC-TSA ESC-TSA	S (* * * * * * * *	* * * * * * * * * * * * * * * * * * * * * * * * * * * * * * * * * * * * * * * *	1 A M				N D		M A M A M A M A			A A A A A		N D						0			* * *	M A	M	1 1 * * * * * * *	* * * * * * * * * * * * * * * * * * *	6 0	N D		Demersal Trawling Impact Stations Reference Stations	ESC-TNA ESC-TSA ESC-TSB ESC-INA ESC-INA ESC-INB ESC-TNA ESC-TNB ESC-TNA	S (D N I	* * * * * * *	* *			J A * * * * J A * * * * * * * * * * * * * * *																		* * <tr td=""> <!--</td--><td></td><td>M</td><td>* * * * *</td><td>* * * * * * * * * * * * * * * * * * *</td><td>6 0</td><td>N D</td><td></td></tr>		M	* * * * *	* * * * * * * * * * * * * * * * * * *	6 0	N D	
		* * * * *	* * * * * * * * * * * * * * * * * * *																																																																																																		
Demersal Trawling Impact Stations Reference Stations Water Column Profiling	ESC-TNA ESC-TSA ESC-TSB ESC-TSB ESC-INA ESC-INB ESC-TNA ESC-TNA ESC-TSA ESC-TSA	S (* * * * * * * *	* * * * * * * * * * * * * * * * * * * * * * * * * * * * * * * * * * * * * * * *	1 A M				N D		M A M A M A M A			A A A A A		N D						0			* * *	M A	M	1 1 * * * * * * *	* * * * * * * * * * * * * * * * * * *	6 0	N D																																																																					
Demersal Trawling Impact Stations Reference Stations	ESC-TNA ESC-TSA ESC-TSB ESC-INA ESC-INA ESC-INB ESC-TNA ESC-TNB ESC-TNA	S (D N I	* * * * * * *	* *			J A * * * * J A * * * * * * * * * * * * * * *																		* * <tr td=""> <!--</td--><td></td><td>M</td><td>* * * * *</td><td>* * * * * * * * * * * * * * * * * * *</td><td>6 0</td><td>N D</td><td></td></tr>		M	* * * * *	* * * * * * * * * * * * * * * * * * *	6 0	N D																																																																					
	M	* * * * *	* * * * * * * * * * * * * * * * * * *	6 0	N D																																																																																																

Annex A1 - Environmental Monitoring and Audit Sampling Schedule for East of Sha Chau (September 2012 - February 2017)

Annex A1 - Environmental Monitor	oring ana Auait S		012	for Ea	st of Sha C	nau (Septe	2013 20		oruary 2	:017)					2014						2	2015							_	2016		_		2017
Benthic Recolonisation Studies				DI	FM	A M	1 I	_	S O	N D	I	F	M A	Μ	I I	A	S O	N D	IF	MA	MI	J A	S	0 N	D	I F	Μ	Δ	М	1 I	A S		N D	
	M	3 0	1 1	J	1 11	A WI	JJ	л	3 0		J	I I	мл	191	JJ	л	3 0	N D	J	NI A	.vi j	јл	3	U N	D .) r	IVI	л	IVI	<u>, ,</u>	A 3		N D	
Capped Contaminated Mud Pits IV			+ $+$	*	+ $+$	+ $+$ $+$		*		*	+					*		*		+ $+$ $+$		*			*		_		-+	-+-	╂──┼──	+	<u> </u>	╉─┼─
	ESC-CPA		-	*				*		*						*															++-	+	<u> </u>	++
	ESC-CPB		,	*						*						*		*				*			*						+			++
	ESC-CPC		3	*				*		*						*		*				*			*									
Reference Stations																																		
	ESC-RBA		3	*				*		*						*		*				*			*									
	ESC-RBB		3	*				*		*						*		*				*			*									
	ESC-RBC		3	*				*		*						*		*				*			*					-				
			1	-						1 1										1 1						_	_							<u></u>
Impact Monitoring for Dredging		S O	ΝΙ	DI	F M	A M	II	Α	S O	N D	I	FN	M A	Μ	ΙΙ	Α	S O	N D	IF	M A	MI	JA	S	O N	D	IF	M	Α	Μ	II	A S	0	N D	IF
Upstream/Reference Stations				Ť			, ,								, ,		-		,		,	,	-			_				<u>, ,</u>				Ē
opstream, reference stations	US1	* *	* >	* *	* *	* *																							-+		+-+-	+	<u> </u>	
	US1 US2	* *																									_				+-+-			++
D (1) O (1	052							_																			_	-			+-+-	+	<u> </u>	+
Downstream/Impact Stations																													\rightarrow		+-+-	+-+	<u> </u>	++
	DS1	* *		* *		* *																												
	DS2			* *		* *																										\downarrow	'	
	DS3	* *	* >	* *		* *																												
	DS4	* *	* ;	* *	* *	* *																												
	DS5	* *	* 3	* *	* *	* *	1																											
Ma Wan Station																													\neg					
	MW1	* *	* >	* *	* *	* *																								_				
																																<u> </u>		
Capping		S O	NI	DI	F M	AM	I I	А	S O	N D	I	FN	M A	Μ	II	А	S O	N D	IF	MA	MI	IA	S	0 N	D	IF	M	Α	Μ	III	A S	0	N D	I F
Ebb Tide				,	1.11	111	, ,				,				, ,				, .		- ,	,			-	, 1	111			<u> </u>		t the second sec		
Impact Station				-																									-+		+	+	<u> </u>	
impact Station				_								*			*			*										-			+-+-	+	<u> </u>	╉─┼──
	ESC-IPE1			_						*	_					*															+	+	'	++
	ESC-IPE2									*		*			*	*		*																
	ESC-IPE3									*		*			*	*		*																
	ESC-IPE4									*		*			*	*		*																
	ESC-IPE5									*		*			*	*		*																
Intermediate Station																																		
	ESC-INE1									*		*			*	*		*												_				
	ESC-INE2									*		*			*	*		*												—		+		
	ESC-INE3			_						*		*			*	*		*											-+	_	+	+	<u> </u>	+
				_								*			*	*		*									_		<u> </u>		+-+-	+-+	<u> </u>	╉─┼──
	ESC-INE4			_				_																			_				+-+-	+	<u> </u>	+
	ESC-INE5									*		*			*	*		*																
Reference Station																																		
	ESC-RFE1									*		*			*	*		*																
	ESC-RFE2									*		*			*	*		*																
	ESC-RFE3									*		*			*	*		*																
	ESC-RFE4						1			*		*			*	*	1	*											$\neg \uparrow$					
	ESC-RFE5									*		*			*	*		*									+		-+			+		
Ma Wan Station	200 10 20		+ $+$		+ $+$	+ + +				+ $+$	+												\vdash				+	+	+	+-	+	++	<u> </u>	
wa wan Station	MW1				+ $+$					*	+	*		-+	*	*		*					$ \rightarrow $			_	+		+	_	+	++	<u> </u>	
Flood Tide	TATAAT	╉╌┴──	1	_	1																									<u> </u>		┶┷┷┶		┢━┷━
Impact Station																																	ł	
impact station	ESC-IPF1			_		<u> </u>				*	+ - 1	*			*	*		*					T	<u> </u>				1 1	<u> </u>	<u> </u>	<u> </u>		<u> </u>	┣───
			+ $-$	_	+ $+$	+ $+$ $+$		+		*		*			*			*		+ + +		+ $+$ $+$						+	\rightarrow		+-+-	+-+	<u> </u>	╉──┼──
	ESC-IPF2					+		+								*													\rightarrow		++-	++	<u> </u>	╋┻
	ESC-IPF3		+ $+$		+ $-$	\downarrow \downarrow \downarrow				*		*			*	*		*						$ \rightarrow $			_		\perp	\rightarrow	+-+-	+	'	┢┝┝
Intermediate Station																																\downarrow	'	
	ESC-INF1									*		*			*	*		*																
	ESC-INF2		1 T					I T		*		*		T	*	*		*					T							1		I T		
	ESC-INF3						1			*		*			*	*		*																
Reference Station			1		1		1										İ				İ								-+					
	ESC-RFF1									*		*			*	*		*											-+	_		++		
			+ $+$							*		*			*	*		*								_			-+		+-+-	++	<u> </u>	
	ECC DEED						1	1	1		1						1	1 1 "		1 1 1		1 1	1			1				1	1 1	1 I	1 '	1
	ESC-RFF2			-								4			*	~											-		-+		+	+		
	ESC-RFF2 ESC-RFF3									*		*			*	*		*												\pm				
Ma Wan Station										*		*			*	*		*														\square		

Annex A1 - Environmental Monitoring and Audit Sampling Schedule for East of Sha Chau (September 2012 - February 2017)

Image: StateImage: State <th>Timex III Environmental Mont</th> <th>0</th> <th></th> <th>2012</th> <th>,</th> <th></th> <th>-</th> <th></th> <th></th> <th>2013</th> <th></th> <th>Ū</th> <th></th> <th></th> <th></th> <th></th> <th></th> <th></th> <th>2014</th> <th>1</th> <th></th> <th></th> <th></th> <th></th> <th></th> <th></th> <th></th> <th>2015</th> <th></th> <th></th> <th></th> <th></th> <th></th> <th></th> <th></th> <th></th> <th></th> <th>2016</th> <th></th> <th></th> <th></th> <th></th> <th>20</th> <th>17</th>	Timex III Environmental Mont	0		2012	,		-			2013		Ū							2014	1								2015										2016					20	17
Import Support Impor	Routine Water Quality Monitoria	ng	S	O N	D	J	F M	A	Μ	JJ	A S	0	N D	J	F	Μ	Α	Μ	J	J A	S	0	N D	J	F M	Α	M J	J	Α	S	O N	D	J	F	Μ	A	M J	J	Α	S	O N	D	J	F
Bit-Matrix Bit-Matrix <td>Ebb Tide</td> <td></td> <td>—</td> <td></td> <td></td> <td></td> <td></td> <td>\square</td> <td></td>	Ebb Tide																																					—					\square	
No. 1 1 <td>Impact Station</td> <td></td>	Impact Station																																											
FX-10 1 <td>•</td> <td>ESC-IPE1</td> <td></td> <td>* *</td> <td></td> <td>*</td> <td>*</td> <td>*</td> <td>*</td> <td>*</td> <td>*</td> <td></td> <td>*</td> <td>*</td> <td></td> <td>*</td> <td>*</td> <td>*</td> <td>*</td> <td></td> <td>* *</td> <td></td> <td>*</td> <td>*</td>	•	ESC-IPE1		* *		*	*	*	*	*	*																						*	*		*	*	*	*		* *		*	*
Image: Support Image		ESC-IPE2		* *		*	*	*	*	*	*																						*	*		*	*	*	*		* *		*	*
B3:045 I <td></td> <td>ESC-IPE3</td> <td></td> <td>* *</td> <td></td> <td>*</td> <td>*</td> <td>*</td> <td>*</td> <td>*</td> <td>*</td> <td></td> <td>*</td> <td>*</td> <td></td> <td>*</td> <td>*</td> <td>*</td> <td>*</td> <td></td> <td>* *</td> <td></td> <td>*</td> <td>*</td>		ESC-IPE3		* *		*	*	*	*	*	*																						*	*		*	*	*	*		* *		*	*
Image: And the state Image: And the state <th< td=""><td></td><td>ESC-IPE4</td><td></td><td>* *</td><td></td><td>*</td><td>*</td><td>*</td><td>*</td><td>*</td><td>*</td><td></td><td></td><td></td><td></td><td></td><td></td><td></td><td></td><td></td><td></td><td></td><td></td><td></td><td></td><td></td><td></td><td></td><td></td><td></td><td></td><td></td><td>*</td><td>*</td><td></td><td>*</td><td>*</td><td>*</td><td>*</td><td></td><td>* *</td><td></td><td>*</td><td>*</td></th<>		ESC-IPE4		* *		*	*	*	*	*	*																						*	*		*	*	*	*		* *		*	*
Red I		ESC-IPE5		* *		*	*	*	*	*	*																						*	*		*	*	*	*		* *		*	*
BC:NE V V V V V V V V <	Intermediate Station																																											
10.104 1 0 <td></td> <td>ESC-INE1</td> <td></td> <td>* *</td> <td></td> <td>*</td> <td>*</td> <td>*</td> <td>*</td> <td>*</td> <td>*</td> <td></td> <td>*</td> <td>*</td> <td></td> <td>*</td> <td>*</td> <td>*</td> <td>*</td> <td></td> <td>* *</td> <td></td> <td>*</td> <td>*</td>		ESC-INE1		* *		*	*	*	*	*	*																						*	*		*	*	*	*		* *		*	*
BC-N3 BC-N3 <td< td=""><td></td><td>ESC-INE2</td><td></td><td>* *</td><td></td><td>*</td><td>*</td><td>*</td><td>*</td><td>*</td><td>*</td><td></td><td></td><td></td><td></td><td></td><td></td><td></td><td></td><td></td><td></td><td></td><td></td><td></td><td></td><td></td><td></td><td></td><td></td><td></td><td></td><td></td><td>*</td><td>*</td><td></td><td>*</td><td>*</td><td>*</td><td>*</td><td></td><td>* *</td><td></td><td>*</td><td>*</td></td<>		ESC-INE2		* *		*	*	*	*	*	*																						*	*		*	*	*	*		* *		*	*
BC: A		ESC-INE3		* *		*	*	*	*	*	*																						*	*		*	*	*	*		* *		*	*
Normal Antice Normal Antice<		ESC-INE4		* *		*	*	*	*	*	*																						*	*		*	*	*	*		* *		*	*
Image: Serie		ESC-INE5		* *		*	*	*	*	*	*																						*	*		*	*	*	*		* *		*	*
BSR-RP B V <td>Reference Station</td> <td></td>	Reference Station																																											
BC: No. BC: No.		ESC-RFE1		* *		*	*	*	*	*	*																						*	*		*	*	*	*		* *		*	*
Image: Serie serie		ESC-RFE2		* *		*	*	*	*	*	*																						*	*		*	*	*	*		* *		*	*
BCKP BCKP		ESC-RFE3		* *		*	*	*	*	*	*																						*	*		*	*	*	*		* *		*	*
Markan Station Markan Statio		ESC-RFE4		* *		*	*	*	*	*	*																						*	*		*	*	*	*		* *		*	*
MW1 W1 V		ESC-RFE5		* *		*	*	*	*	*	*																						*	*		*	*	*	*		* *		*	*
Instrum Instrum <t< td=""><td>Ma Wan Station</td><td></td><td></td><td></td><td></td><td></td><td></td><td></td><td></td><td></td><td></td><td></td><td></td><td></td><td></td><td></td><td></td><td></td><td></td><td></td><td></td><td></td><td></td><td></td><td></td><td></td><td></td><td></td><td></td><td></td><td></td><td></td><td></td><td></td><td></td><td></td><td></td><td></td><td></td><td></td><td></td><td></td><td></td><td></td></t<>	Ma Wan Station																																											
Impact Station Impac		MW1		* *		*	*	*	*	*	*																						*	*		*	*	*	*		* *		*	*
BSC-PF1 BSC-PF2	Flood Tide																						•																				<u> </u>	
Intermediate of the structure Intermediate of the structure	Impact Station																																											
Intermediate Station Image: Substrate Station Image: Subs	_	ESC-IPF1		* *		*	*	*	*	*	*																						*	*		*	*	*	*		* *		*	*
Intermediate Station Intermedi		ESC-IPF2		* *		*	*	*	*	*	*																						*	*		*	*	*	*		* *		*	*
FSC-INF FSC-INF <t< td=""><td></td><td>ESC-IPF3</td><td></td><td>* *</td><td></td><td>*</td><td>*</td><td>*</td><td>*</td><td>*</td><td>*</td><td></td><td></td><td></td><td></td><td></td><td></td><td></td><td></td><td></td><td></td><td></td><td></td><td></td><td></td><td></td><td></td><td></td><td></td><td></td><td></td><td></td><td>*</td><td>*</td><td></td><td>*</td><td>*</td><td>*</td><td>*</td><td></td><td>* *</td><td></td><td>*</td><td>*</td></t<>		ESC-IPF3		* *		*	*	*	*	*	*																						*	*		*	*	*	*		* *		*	*
Incompositive Incompos	Intermediate Station																																											
Indication Indicat		ESC-INF1		* *		*	*	*	*	*	*																						*	*		*	*	*	*		* *		*	*
All or all or		ESC-INF2		* *		*	*	*	*	*	*																						*	*		*	*	*	*		* *		*	*
FSC-RF1 I </td <td></td> <td>ESC-INF3</td> <td></td> <td>* *</td> <td></td> <td>*</td> <td>*</td> <td>*</td> <td>*</td> <td>*</td> <td>*</td> <td></td> <td>*</td> <td>*</td> <td></td> <td>*</td> <td>*</td> <td>*</td> <td>*</td> <td></td> <td>* *</td> <td></td> <td>*</td> <td>*</td>		ESC-INF3		* *		*	*	*	*	*	*																						*	*		*	*	*	*		* *		*	*
ESC-RFP2 Image: Normal system Image: Norm	Reference Station																																											
Image: Second problem Image: Second problem <th< td=""><td></td><td>ESC-RFF1</td><td></td><td>* *</td><td></td><td>*</td><td>*</td><td>*</td><td>*</td><td>*</td><td>*</td><td></td><td></td><td></td><td></td><td></td><td></td><td></td><td></td><td></td><td></td><td></td><td></td><td></td><td></td><td></td><td></td><td></td><td></td><td></td><td></td><td></td><td>*</td><td>*</td><td></td><td>*</td><td>*</td><td>*</td><td>*</td><td></td><td>* *</td><td></td><td>*</td><td>*</td></th<>		ESC-RFF1		* *		*	*	*	*	*	*																						*	*		*	*	*	*		* *		*	*
Ma Wan Station Ma Wan Statio		ESC-RFF2		* *		*	*	*	*	*	*																						*	*		*	*	*	*		* *		*	*
		ESC-RFF3		* *		*	*	*	*	*	*																						*	*		*	*	*	*		* *		*	*
MW1 * * * * * * * * * * * * * * * * * * *	Ma Wan Station																																											
		MW1		* *		*	*	*	*	*	*			1																			*	*		*	*	*	*		* *		*	*

Annex A2 - Environmental Monitoring and Audit Sampling Schedule for South of The Brothers (July 2012 - February 2017)

				201	10				2013								2014						201	5							20)16				2017
Baseline Monitoring Prior to Dredging	Code	Frequency	IA				M	M		A	S O	ΝΓ) I	F M	[A		2014 J A S	0 N	D	I	FM	A	201 // I			0	N	D	IFM	AM			A	3 0	ΝΓ	
Far Field Stations	, Coue	Trequency	J A	1 0		, <u>,</u> , ,	191 2	1 11))	-	5 0	NL	,) 	1 14.	1 11	1 V1)	J A J			, ,	I IVI	A	<u>, j</u>	J 1	1 0		1		J I 141	71 191	1))	Α		N D	J .
	SB-WFA	3 days per week for 4 weeks	* *	e .						_										_	_													+'		
	SB-WFB	3 days per week for 4 weeks	* *	k																														<u> </u>		
Mid Field Stations	00 1110	5 days per week for 4 weeks		+																														<u> </u>		
which refer Stations	SB-WMA	3 days per week for 4 weeks	* *	*									-					_						_		-								'		
	SB-WMA	3 days per week for 4 weeks	* *	*									-					_						_		-								'		
Near Field Stations	3D-10101D	5 days per week for 4 weeks		+						_			-								_													<u> </u>		
ivear ricid Stations		3 days per week for 4 weeks	* *	*						_			-								_													<u> </u>		
	SB-WNAA	, I	* *	_						_															_	_								<u> </u>		+
	SB-WNAB		* *							_											_							_						<u> </u>		
	SB-WNBA		* *	_				_		_					_				-		_		_		_	_								<u> </u>		
	SB-WNBB	3 days per week for 4 weeks		\rightarrow						_											_				_			_						<u> </u>		
Reference Stations	ND (1			*						_											_				_			_						<u> </u>		
	NM1	3 days per week for 4 weeks	* *												_																			<u> </u>		
	NM2	3 days per week for 4 weeks	* *							_											_										_			<u> </u>		
	NM3	3 days per week for 4 weeks	* *	·									_																					<u> </u>		
	NM5	3 days per week for 4 weeks	* *	-									_																					<u> </u>		
	NM6	3 days per week for 4 weeks	* *	*			\vdash	+		_	\square						+ $+$ $+$ $+$					\square										$ \downarrow \downarrow$		<u> </u>	\vdash	
Sensitive Receiver Stations				\square			\square	+			\square		+						+			\square				_						$ \downarrow \downarrow$		<u> </u>	\vdash	
	MW1	3 days per week for 4 weeks	* *																															\perp		
	THB1	3 days per week for 4 weeks	* *																															\perp		
	THB2	3 days per week for 4 weeks	* *	*																														\perp		
	WSR45C	3 days per week for 4 weeks	* *																																	
	WSR46	3 days per week for 4 weeks	* *	*																																
Impact Monitoring for Dredging			J A	A S	O N I	D J F	M A	A M	JJ	Α	S O	N D) J	F M	I A	M J	JAS	O N	D	J	F M	A	A J	J	A S	0	Ν	D	J F M	A M	1 J	J	Α	3 0	N D	J
Upstream Stations																																				
	US1	3 days per week			*	* * *	* *	* *	* *	*	* *	* *	*	* *	*	* *	* * * *	* *																		
	US2	3 days per week			*	* * *	* *	* *	* *	*	* *	* *	*	* *	*	* *	* * * *	* *																		
Downstream Stations																																				
	DS1	3 days per week			*	* * *	* *	* *	* *	*	* *	* *	*	* *	*	* *	* * * *	* *																		
	DS2	3 days per week			*	* * *	* *	* *	* *	*	* *	* *	*	* *	*	* *	* * * *	* *																		
	DS3	3 days per week			*	* * *	* *	* *	* *	*	* *	* *	*	* *	*	* *	* * * *	* *																		
	DS4	3 days per week			*	* * *	* *	* *	* *	*	* *	* *	*	* *	*	* *	: * * *	* *																		
	DS5	3 days per week			*	* * *	* *	* *	* *	*	* *	* *	*	* *	*	* *	* * *	* *																'		
Sensitive Receiver Stations																																		'		
	MW1	3 days per week			*	* * *	* *	* *	* *	*	* *	* *	*	* *	*	* *		* *																'		
	THB1	3 days per week			*	* * *	* *	* *	* *	*	* *	* *	*	* *	*	* *	* * * *	* *																'		
	THB2	3 days per week			*	* * *	* *	* *	* *	*	* *	* *	*	* *	*	* *	* * * *	* *																<u> </u>		
	WSR45C	3 days per week			*	* * *	* *	* *	* *	*	* *	* *	*	* *	*	* *	* * * *	* *																'		
	WSR46	3 days per week			*	* * *	* *	* *	* *	*	* *	* *	*	* *	*	* *	* * * *	* *																'		
																			-									_	* *							
Pit Specific Sediment Chemistry			J A	I S	O N I	D J F	M A	A M	JJ	A	S O	N D) J	F M	Í A	M J	JAS	O N	D	J	F M	A N	ИJ	J	A S	0	N	D	JFM	A M	1 J	J	A	5 0	N D	J
SB CMP 1 Active				\square			\square	+			\vdash		+						+		_	\square		-+		_						\square		<u> </u>	\vdash	
Near-Pit	(D)) =																		+		1											$ \downarrow \downarrow$		<u> </u>	\vdash	
	SB-NNAA																																	<u> </u>		
	CD ND CO	Monthly		\square				\square									2 12 12 12									_				1		i I.			1	1 1
D' E 1	SB-NNAB	Monthly Monthly															2 12 12 12 2 12 12 12																			
Pit-Edge		Monthly								12	12 12	12 12	2 12	12 12	2 12	12 1	2 12 12 12	12 12										╡								
Pit-Edge	SB-NEAA	Monthly								12 12	12 12 12 12	12 12 12 12	2 12 2 12	12 12 12 12	2 12 2 12	12 1 12 1	2 12 12 12 2 12 12 12	12 12 12 12																		
		Monthly								12	12 12 12 12	12 12 12 12	2 12 2 12	12 12 12 12	2 12 2 12	12 1 12 1	2 12 12 12	12 12 12 12																		
Pit-Edge Active-Pit	SB-NEAA SB-NEAB	Monthly Monthly Monthly								12 12 12 12	12 12 12 12 12 12 12 12	12 12 12 12 12 12	2 12 2 12 2 12	12 12 12 12 12 12	2 12 2 12 2 12 2 12	12 1 12 1 12 1	2 12 12 12 2 12 12 12 2 12 12 12	12 12 12 12 12 12																		
	SB-NEAA SB-NEAB SB-NPAA	Monthly Monthly Monthly Monthly								12 12 12 12 12	12 12 12 12 12 12 12 12 12 12	12 12 12 12 12 12 12 12 12 12	2 12 2 12 2 12 2 12 2 12 2 12 2 12	12 12 12 12 12 12 12 12 12 12	2 12 2 12 2 12 2 12 2 12 2 12 2 12	12 1 12 1 12 1 12 1 12 1	2 12 12 12 2 12 12 12 2 12 12 12 2 12 12 12 2 12 12 12 2 12 12 12	12 12 12 12 12 12 12 12 12 12																		
Active-Pit	SB-NEAA SB-NEAB	Monthly Monthly Monthly Monthly								12 12 12 12	12 12 12 12 12 12 12 12 12 12	12 12 12 12 12 12 12 12 12 12	2 12 2 12 2 12 2 12 2 12 2 12 2 12	12 12 12 12 12 12 12 12 12 12	2 12 2 12 2 12 2 12 2 12 2 12 2 12	12 1 12 1 12 1 12 1 12 1	2 12 12 12 2 12 12 12 2 12 12 12	12 12 12 12 12 12 12 12 12 12																		
Active-Pit SB CMP 2 Active	SB-NEAA SB-NEAB SB-NPAA	Monthly Monthly Monthly Monthly								12 12 12 12 12	12 12 12 12 12 12 12 12 12 12	12 12 12 12 12 12 12 12 12 12	2 12 2 12 2 12 2 12 2 12 2 12 2 12	12 12 12 12 12 12 12 12 12 12	2 12 2 12 2 12 2 12 2 12 2 12 2 12	12 1 12 1 12 1 12 1 12 1	2 12 12 12 2 12 12 12 2 12 12 12 2 12 12 12 2 12 12 12 2 12 12 12	12 12 12 12 12 12 12 12 12 12																		
Active-Pit	SB-NEAA SB-NEAB SB-NPAA SB-NPAB	Monthly Monthly Monthly Monthly Monthly								12 12 12 12 12	12 12 12 12 12 12 12 12 12 12	12 12 12 12 12 12 12 12 12 12	2 12 2 12 2 12 2 12 2 12 2 12 2 12	12 12 12 12 12 12 12 12 12 12	2 12 2 12 2 12 2 12 2 12 2 12 2 12	12 1 12 1 12 1 12 1 12 1	2 12 12 12 2 12 12 12 2 12 12 12 2 12 12 12 2 12 12 12 2 12 12 12	12 12 12 12 12 12 12 12 12 12																		
Active-Pit SB CMP 2 Active	SB-NEAA SB-NEAB SB-NPAA SB-NPAB SB-NNBA	Monthly Monthly Monthly Monthly Monthly								12 12 12 12 12	12 12 12 12 12 12 12 12 12 12	12 12 12 12 12 12 12 12 12 12	2 12 2 12 2 12 2 12 2 12 2 12 2 12	12 12 12 12 12 12 12 12 12 12	2 12 2 12 2 12 2 12 2 12 2 12 2 12	12 1 12 1 12 1 12 1 12 1	2 12 12 12 2 12 12 12 2 12 12 12 2 12 12 12 2 12 12 12 2 12 12 12	12 12 12 12 12 12 12 12 12 12					2 12													
Active-Pit SB CMP 2 Active Near-Pit	SB-NEAA SB-NEAB SB-NPAA SB-NPAB	Monthly Monthly Monthly Monthly Monthly								12 12 12 12 12	12 12 12 12 12 12 12 12 12 12	12 12 12 12 12 12 12 12 12 12	2 12 2 12 2 12 2 12 2 12 2 12 2 12	12 12 12 12 12 12 12 12 12 12	2 12 2 12 2 12 2 12 2 12 2 12 2 12	12 1 12 1 12 1 12 1 12 1	2 12 12 12 2 12 12 12 2 12 12 12 2 12 12 12 2 12 12 12 2 12 12 12	12 12 12 12 12 12 12 12 12 12					2 12 2 12													
Active-Pit SB CMP 2 Active	SB-NEAA SB-NPAA SB-NPAB SB-NNBA SB-NNBB	Monthly Monthly Monthly Monthly Monthly Monthly								12 12 12 12 12	12 12 12 12 12 12 12 12 12 12	12 12 12 12 12 12 12 12 12 12	2 12 2 12 2 12 2 12 2 12 2 12 2 12	12 12 12 12 12 12 12 12 12 12	2 12 2 12 2 12 2 12 2 12 2 12 2 12	12 1 12 1 12 1 12 1 12 1	2 12 12 12 2 12 12 12 2 12 12 12 2 12 12 12 2 12 12 12 2 12 12 12	12 12 12 12 12 12 12 12 12 12		12 1	2 12	12 1	2 12	12 1	2 12	2 12	12	12								
Active-Pit SB CMP 2 Active Near-Pit	SB-NEAA SB-NPAA SB-NPAB SB-NNBA SB-NNBB SB-NEBA	Monthly Monthly Monthly Monthly Monthly Monthly Monthly								12 12 12 12 12	12 12 12 12 12 12 12 12 12 12	12 12 12 12 12 12 12 12 12 12	2 12 2 12 2 12 2 12 2 12 2 12 2 12	12 12 12 12 12 12 12 12 12 12	2 12 2 12 2 12 2 12 2 12 2 12 2 12	12 1 12 1 12 1 12 1 12 1	2 12 12 12 2 12 12 12 2 12 12 12 2 12 12 12 2 12 12 12 2 12 12 12	12 12 12 12 12 12 12 12 12 12	12 12 12	12 1 12 1	2 12 2 12	12 1 12 1	2 12 2 12	12 1 12 1	2 12 2 12	2 12 2 12	12 1 12 1	12 12								
Active-Pit SB CMP 2 Active Near-Pit Pit-Edge	SB-NEAA SB-NPAA SB-NPAB SB-NNBA SB-NNBB	Monthly Monthly Monthly Monthly Monthly Monthly Monthly								12 12 12 12 12	12 12 12 12 12 12 12 12 12 12	12 12 12 12 12 12 12 12 12 12	2 12 2 12 2 12 2 12 2 12 2 12 2 12	12 12 12 12 12 12 12 12 12 12	2 12 2 12 2 12 2 12 2 12 2 12 2 12	12 1 12 1 12 1 12 1 12 1	2 12 12 12 2 12 12 12 2 12 12 12 2 12 12 12 2 12 12 12 2 12 12 12	12 12 12 12 12 12 12 12 12 12	12 12 12	12 1 12 1	2 12 2 12	12 1 12 1	2 12	12 1 12 1	2 12 2 12	2 12 2 12	12 1 12 1	12 12								
Active-Pit SB CMP 2 Active Near-Pit	SB-NEAA SB-NPAA SB-NPAB SB-NNBA SB-NNBB SB-NEBA SB-NEBB	Monthly Monthly Monthly Monthly Monthly Monthly Monthly Monthly								12 12 12 12 12	12 12 12 12 12 12 12 12 12 12	12 12 12 12 12 12 12 12 12 12	2 12 2 12 2 12 2 12 2 12 2 12 2 12	12 12 12 12 12 12 12 12 12 12	2 12 2 12 2 12 2 12 2 12 2 12 2 12	12 1 12 1 12 1 12 1 12 1	2 12 12 12 2 12 12 12 2 12 12 12 2 12 12 12 2 12 12 12 2 12 12 12	12 12 12 12 12 12 12 12 12 12	12 12 12 12 12 12 12	12 1 12 1 12 1	2 12 2 12 2 12 2 12	12 1 12 1 12 1	2 12 2 12 2 12 2 12	12 1 12 1 12 1	2 12 2 12 2 12	2 12 2 12 2 12 2 12	12 1 12 1 12 1	12 12 12								
Active-Pit SB CMP 2 Active Near-Pit Pit-Edge	SB-NEAA SB-NPAA SB-NPAB SB-NNBA SB-NNBB SB-NEBA	Monthly Monthly Monthly Monthly Monthly Monthly Monthly Monthly Monthly								12 12 12 12 12	12 12 12 12 12 12 12 12 12 12	12 12 12 12 12 12 12 12 12 12	2 12 2 12 2 12 2 12 2 12 2 12 2 12	12 12 12 12 12 12 12 12 12 12	2 12 2 12 2 12 2 12 2 12 2 12 2 12	12 1 12 1 12 1 12 1 12 1	2 12 12 12 2 12 12 12 2 12 12 12 2 12 12 12 2 12 12 12 2 12 12 12	12 12 12 12 12 12 12 12 12 12	12 12 12 12 12 12 12	12 1 12 1 12 1 12 1 12 1	2 12 2 12 2 12 2 12 2 12 2 12	12 1 12 1 12 1 12 1 12 1 12 1	2 12 2 12	12 1 12 1 12 1 12 1 12 1	2 12 2 12 2 12 2 12 2 12 2 12	2 12 2 12 2 12 2 12 2 12 2 12	12 1 12 1 12 1 12 1 12 1	12 12 12 12								

Annex A2 - Environmental Monitoring and Audit Sampling Schedule for South of The Brothers (July 2012 - February 2017)

					2010				•	10					2014							2 04 5							20					2015
Cumulative Impact Sediment Chemis	trv		I	А	2012 S O N D	T	F M	Α	201 M I		0	ND	I	F M A	2014 M J J	AS	5 0	N D	IF	MA	М	2015	AS	0	N D	I	F	MA	201 A M J		S () N	D	2017 I F
Near-field Stations					0 0 11 2	,			.,, ,)		., 2	,		, j j				, .			, ,				,	<u> </u>			,		5 11		<u> </u>
	SB-RNA	4 times per year								12		12		12	12	12		12	12			12	12		12									
	SB-RNB	4 times per year		$\left \right $				_		12	+	12	: :	12	12	12		12	12			12	12		12		⊢		+++			_	+	
Mid-field Stations	SB-RMA	4 times per year						_		12		12		12	12	12		12	12			12	12		12		<u> </u>		+			_		
	SB-RMB	4 times per year								12		12		12	12	12		12	12			12	12		12		-+							_
Far-Field Stations		* *																																
	SB-RFA	4 times per year								12		12		12	12	12		12	12		_	12	12		12		\vdash	\rightarrow	+ $+$ $+$			_		
Capped Pit Stations	SB-RFB	4 times per year								12		12		12	12	12		12	12			12	12		12		⊢	_	+++			_		
Capped in Stations	SB-RCA	4 times per year	-							12		12		12	12	12		12	12			12	12		12		\square	-						
	SB-RCB	4 times per year								12		12		12	12	12		12	12			12	12		12									
Sensitive Receiver Stations								_							10	10		10	10				10				\vdash		+++					
	MW1 THB1	4 times per year 4 times per year								12 12		12		12 12	12	12 12		12	12 12		_	12 12	12 12		12		⊢	_	+++			_		
	THB1	4 times per year		1 1						12		12		12	12	12		12	12		_	12	12		12		r_+	_	+					
		* *																H	1				1 1 1											
Sediment Toxicity Tests			J	Α	S O N D	J	F M	A	M J	J A S	0	N D	J	F M A	M J J	A S	5 0	N D	J F	M A	Μ	JJ	A S	0	N D	J	F	M A	M J	J A	S C	N C	D	J F
SB CMP 1 Active Reference				+		+		+			+					+ $+$	+				+		+ $+$ $+$	-+			┌─┼	+	+++				┼╂	+
increase in the second se	SB-TRA	2 times per year		┼┼				+		5	+			5		5					+		+ $+$ $+$				+	+	+ $+$ $+$				┼╂	+
	SB-TRB	2 times per year								5				5		5																		
Near-Field	on			\square					$ \square$				$+ \top$								\square		$+ \square$				\vdash	$-\Box$	$+\Box$				⊢Т	\perp
	SB-TAA SB-TAB	2 times per year 2 times per year						_		5				5		5 5											⊢ +		+			_		
Sensitive Receiver Stations	50-170	2 unies per year		╉╌┨		+		+	$\left \right $	5	+		++			5	+				+		+ $+$ $+$	-+			-+	+	+	 			┼╶╂	+
	MW1	2 times per year								5				5		5																		
	THB1	2 times per year								5				5		5											\square							
SB CMP 2 Active	THB2	2 times per year	_					_		5				5		5											┝━╋	_	┿┿┿			_		—
SB CMP 2 Active Reference				+				-					+									_					r_+	—	+ $+$ $+$			-		
	SB-TRA	2 times per year																	5				5				-+							_
	SB-TRB	2 times per year																	5				5											
Near-Field			_					_								+ $+$											$ \square$		+					
	SB-TBA SB-TBB	2 times per year 2 times per year						_										_	5				5				<u> </u>		+			_		
Sensitive Receiver Stations	00 100	2 unics per year																	0				0				-+							_
	MW1	2 times per year																	5				5											
	THB1	2 times per year																	5				5				\vdash	\rightarrow	+ $+$ $+$			_		
	THB2	2 times per year																	5				5											<u> </u>
Tissue/ Whole Body Sampling			J	Α	S O N D	J	F M	A	M J	J A S	0	N D	J	F M A	M J J	A S	5 0	N D	J F	M A	Μ	JJ	A S	0	N D	J	F 1	M A	M J	J A	S C	D N	D	JF
Near-Pit Stations													\square														\vdash							\mp
	SB-INA SB-INB	2 times per year 2 times per year		+					$\left \right $		+		+	*		*	+		*		+		*				<u> </u>	+	+++				┼┼	+
Reference North	5D-11ND	z unico per year		┼┼				+			+					+ $+$					+		+ $+$ $+$				+	+	+ $+$ $+$				┼╂	+
	TNA	2 times per year												*		*			*				*											
	TNB	2 times per year												*		*			*				*				\square							
Reference South	TSA	2 times not year		+				-			+		+	*		*			*				*				⊢┼		+++			_	+	
	TSB	2 times per year 2 times per year	-					-						*		*			*			_	*				-+	—	+					
	-	1 /						-					• · ·								<u> </u>					-								
Demersal Trawling			J	Α	S O N D	J	F M	A	M J	J A S	0	N D	J	F M A	M J J	A S	5 0	N D	J F	M A	Μ	JJ	A S	0	N D	J	F	M A	M J	J A	S C	O N	D	J F
Impact	CR_INTA 1	-5 4 times per year		+					$\left \right $	5	+		5	5	5	5	+		5 5		+		5				<u> </u>	+	+++				┼┼	+
		5 4 times per year		┼┼				+	$\left \right $	5	+		5			5	+		5 5		+		5	-+			+	+	+ $+$ $+$				┼╶╂	+
Reference North																																		
	TNA 1-5			$\downarrow \downarrow$		-				5	+			5		5	\square		5 5		$\downarrow \downarrow$		5				\vdash	\perp	$++\overline{+}$				ĻŢ	\perp
	TNB 1-5	4 times per year		1					1 1 1	5	1 1		5	5	5	5			5 5		1	5	5			1	1 I			. '				\perp
Reference South						1												1			1 1			1			-+							1
Reference South	TSA 1-5	4 times per year	_							5			5	5	5	5			5 5			5	5					_	+				$\left \right $	+

Annex A2 - Environmental Monitoring and Audit Sampling Schedule for South of The Brothers (July 2012 - February 2017)

				2012			20	013						2014						201	5							201	6		2017
Routine Water Quality Monitoring			I A	S O	N D	J F M A	A M J	I A	A S () N I		F M	1 A M	II	A S	O N	DI	F	MAN	I I	I A	S	O N	D	I F	Μ	A M	I	J A S O	N D	JF
Ebb Tide											-										-							-	-		
Impact Stations Downcurrent																															
I	SB-IPE1	8 times per year						8	3 8	8 8	8	8	8 8	8	8	8 8	8	8	8	8	8 8		8 8								
	SB-IPE2	8 times per year						8	3 8	8 8		8	8 8	8	8	8 8	8	8	8	8	8 8		8 8								
	SB-IPE3	8 times per year						8	3 8	8 8	8	8	8 8	8	8	8 8	8	8	8	8	8 8		8 8								
	SB-IPE4	8 times per year						8	3 8	3 8	8	8	8 8	8	8	8 8	8	8	8	8	8 8		8 8								
	SB-IPE5	8 times per year						8	3 8	8 8	8	8	8 8	8	8	8 8	8	8	8	8	8 8		8 8								
Intermediate Stations Downcurrent																															
	SB-INE1	8 times per year						8	3 8	8 8	8	8	8 8	8	8	8 8	8	8	8	8	8 8		8 8								
	SB-INE2	8 times per year						8	3 8	8 8	8	8	8 8	8	8	8 8	8	8	8	8	8 8		8 8								
	SB-INE3	8 times per year						8	3 8	8 8	8	8	8 8	8	8	8 8	8	8	8	8	8 8		8 8								
	SB-INE4	8 times per year						8	3 8	8 8	8	8	8 8	8	8	8 8	8	8	8	8	8 8		8 8								
	SB-INE5	8 times per year						8	3 8	8 8	8	8	8 8	8	8	8 8	8	8	8	8	8 8		8 8								
Reference Stations Upcurrent																															
	SB-RFE1	8 times per year						8	3 8	8 8	~	8	8 8	8	8	8 8	8	8	8	8	8 8		8 8								
	SB-RFE2	8 times per year						8	3 8	8 8	8	8	8 8	8	8	8 8	8	8	8	8	8 8		8 8								
	SB-RFE3	8 times per year						8		8 8	8		8 8	8	-	8 8		8	8	-	8 8		8 8								
	SB-RFE4	8 times per year						8	3 8	8 8	8	8	8 8	8	8	8 8	8	8	8 8	8	8 8		8 8								
	SB-RFE5	8 times per year						8	3 8	8 8	8	8	8 8	8	8	8 8	8	8	8 8	8	8 8		8 8								
Sensitive Receiver Stations																															
	MW1	8 times per year						8	3 8	8 8	8	8	8 8	8	8	8 8	8	8	8 8	8	8 8		8 8								
	THB1	8 times per year						8	3 8	8 8	8	8	8 8	8	8	8 8	8	8	8 8	8	8 8		8 8								
	THB2	8 times per year						8	3 8	8 8	0	8	8 8	8	8	8 8	8	8	8	8	8 8		8 8								
	WSR45C	8 times per year						8	3 8	8 8	~	8	8 8	8	8	8 8		8	8 8	8	8 8		8 8								
	WSR46	8 times per year						8	3 8	8 8	8	8	8 8	8	8	8 8	8	8	8 8	8	8 8		8 8								
Flood Tide																															
Impact Stations Downcurrent																															
	SB-IPF1	8 times per year						8	3 8	8 8	-	8	8 8	8	8	8 8		8	8 8	8	8 8		8 8								
	SB-IPF2	8 times per year						8		8 8	8	8	8 8	8	-	8 8		8	8 8	~	8 8		8 8								
	SB-IPF3	8 times per year						8	3 8	8 8	8	8	8 8	8	8	8 8	8	8	8 8	8	8 8		8 8								
Intermediate Stations Downcurrent																															
	SB-INF1	8 times per year						8		8 8		8	8 8	8		8 8		8	8 8		8 8		8 8								
	SB-INF2	8 times per year					+	8		3 8	8		8 8	8		8 8		8	8	-	8 8		8 8							+	
	SB-INF3	8 times per year					+	8	3 8	3 8	8	8	8 8	8	8	8 8	8	8	8	8	8 8		8 8							+	
Reference Stations Upcurrent	00.005											_		\square		_		+		\rightarrow	_									+	
	SB-RFF1	8 times per year		\rightarrow			+ $+$	8		3 8	8		8 8	8		8 8	-	8	8 8	~	8 8		8 8	\square		\square		++		+ $+$ $-$	
	SB-RFF2	8 times per year						8			8		8 8	8		8 8		8	8 8	~	8 8		8 8					+		+ $+$	
	SB-RFF3	8 times per year		\rightarrow			+ $+$	8	3 8	3 8	8	8	8 8	8	8	8 8	8	8	8 8	8	8 8		8 8	\square		\square		++		+ $+$ $-$	
Sensitive Receiver Stations												_									- ·	+		\vdash	_	\vdash					
	MW1	8 times per year					+	8			8		8 8	8	8	8 8		8	8	~	8 8	+	8 8	\vdash	_	\vdash		+			
	THB1	8 times per year						8			Ŭ	8	8 8	8	8	8 8	-	8	8	-	8 8		8 8					+		+ $+$	
	THB2	8 times per year					+	8		3 8	8		8 8	8		8 8		8	8	-	8 8	_	8 8	\vdash	_	\vdash		+		+	
	WSR45C	8 times per year					+	8		3 8	8	-	8 8	8	8	8 8	-	8	8 8	5	8 8	+	8 8	\vdash	_	\vdash		+		+	
	WSR46	8 times per year						8	8 8	5 8	8	8	8 8	8	8	8 8	8	8	8	8	8 8		8 8								
Water Column Profiling			JA	S O	N D	IFMA	A M I	JA) N I		F M	1 A M	II	AS	O N	DI	F	MAN	I I	I A	S	O N	D	IF	М	A M	T	I A S O	N D	IF
Plume Stations	WCP1	Monthly	,			, 1)		1 4 4			4 4		, ,	4 4	4 4	,	4	4 4 4	-	4 4	4		4	, -				, 0 0		
i func Sations	WCP1 WCP2	Monthly						4		1 1 /		4 4	4 1	4 4	4 4	4 4	4 4	4	4 4	4 4	4 4	4		4		\vdash					
	11012	Monuny							· + ,	· + 4	1 ¹	-r -1	4	- 4		4 4	- 4	Ŧ	- <u>+</u> ,	1 4	4	÷	- -	т							

Annex A2 - Environmental Monitoring and Audit Sampling Schedule for South of The Brothers (July 2012 - February 2017)

				2012				2013			_			2	014				_	_	2015		_			2	2016	_			2017
Capping Water Quality Monitoring			IA			D J F M A			Α	S O N D	JF	M	AN			s o	N	DI	F	М		Α	s c) N I		F M A M J		A	6 0	N D	
Ebb Tide								, ,			,			,				Ť							ŕ		f 1				<u> </u>
Impact Stations Downcurrent												-						-									+				
inipactorations bowneartent	SB-IPE1	4 times per year																3	3		3	3		3	3	3 3	+	3		3	
	SB-IPE2	4 times per year																3	3		3	3		3	3	3 3	+	3		3	
	SB-IPE3	4 times per year																3	3		3	3		3	3	3 3	_	3		3	
	SB-IPE4	4 times per year																3	3		3	3		3	3	3 3	+	3		3	
	SB-IPE5	4 times per year																3	3		3	3		3	\$	3 3	+	3		3	
Intermediate Stations Downcurrent		r unico per yeur																							-	<u> </u>	+	0		Ű	
	SB-INE1	4 times per year			+ +													3	3		3	3		3	3	3 3	+	3		3	
	SB-INE2	4 times per year			+ +													3	3		3	3		3		3 3	+	3		3	
	SB-INE3	4 times per year			+ +													3	3		3	3		3	_	3 3		3		3	
	SB-INE4	4 times per year																3	3		3	3		3		3 3	_	3		3	-+
	SB-INE5	4 times per year																3	3		3	3			_	3 3	+	3		3	-+
Reference Stations Upcurrent	00 11120	4 unics per year																5	5			5			,	5 5	+	5		5	-+
Reference Sutions Openfein	SB-RFE1	4 times per year																3	3		3	3			2	3 3	+	3		3	-+
	SB-RFE2	4 times per year 4 times per year		+ +	+ +		+ +		+	┝─┼─┼─┦					+ $+$ $+$		+ $+$	3	3		3	3			, l	3 2	$+ \rightarrow$	3		3	
	SB-RFE2 SB-RFE3	4 times per year 4 times per year		+ +	+ +		+	_				_	+ $+$		+ $+$ $+$		+ +	3	3		3	3		0	·	3 3	+	3		3	
	SB-RFE4											_		_				3	3		3	3		0	, I	3 3	+	3		3	<u> </u>
	SB-RFE4 SB-RFE5	4 times per year 4 times per year		+ +	+ +		+	_				_	+ $+$		+ $+$ $+$		+ +	3	2		3	3			,	3 3	+	3		2	
Constitute Descioner Chattiener	5D-KFE5	4 times per year										_						3	3		3	3		3	,	3 3	+	3		3	<u> </u>
Sensitive Receiver Stations	N 47471	4 1		+	+		+ +	_	$\left \right $			_		_			+ +	2	2	$\left \right $	2	-				2 2	+ -	3			<u> </u>
	MW1	4 times per year										_		_				3	3		3	3		3	, ,	3 3	+	3	_	3	<u> </u>
	THB1	4 times per year			+ +										+ $+$ $+$			3	3		3			-	_			-	_	3	<u> </u>
	THB2	4 times per year																3	3		3	3		3		3 3	+	3		3	
	WSR45C	4 times per year												_				3	3		3	3		3	_	3 3		3	_	3	<u> </u>
	WSR46	4 times per year																3	3		3	3		3	5	3 3	┿┷┥	3		3	
Flood Tide					\rightarrow																						\downarrow		_		
Impact Stations Downcurrent																															
	SB-IPF1	4 times per year			_										+ $+$ $+$			3	3		3	3		3	3	3 3	\downarrow	3	_	3	
	SB-IPF2	4 times per year																3	3		3	3		3	3	3 3		3		3	
	SB-IPF3	4 times per year																3	3		3	3		3	3	3 3		3		3	
Intermediate Stations Downcurrent																															
	SB-INF1	4 times per year																3	3		3	3		3		3 3		3		3	
	SB-INF2	4 times per year																3	3		3	3		3	3	3 3		3		3	
	SB-INF3	4 times per year																3	3		3	3		3	3	3 3		3		3	
Reference Stations Upcurrent																															
	SB-RFF1	4 times per year																3	3		3	3		3	3	3 3		3		3	
	SB-RFF2	4 times per year																3	3		3	3		3	3	3 3		3		3	
	SB-RFF3	4 times per year																3	3		3	3		3	3	3 3		3		3	
Sensitive Receiver Stations																															
	MW1	4 times per year																3	3		3	3		3	3	3 3		3		3	
	THB1	4 times per year																3	3		3	3		3	3	3 3		3		3	
	THB2	4 times per year																3	3		3	3		3	3	3 3		3		3	
	WSR45C	4 times per year																3	3		3	3		3	;	3 3		3		3	
	WSR46	4 times per year																3	3		3	3		3	3	3 3		3		3	
Benthic Recolonisation Studies			J A	S () N	D J F M A	Μ	JJ	Α	S O N D	JF	M	A N	ΛJ	J A	S O	N	D J	F	Μ	A M J J	Α	S C) N I) J	F M A M J	J	A S	6 0	N D	JJ
Capped Contaminated Mud Pits																															
**	SB-CPA	2 times per year							1													12		1	2			12		12	
	SB-CPB	2 times per year		1									1 1			1						12		1				12		12	
		· · · · · · · · ·			+ +																	12		1			_	12		12	
Reference Stations																											+				
	RBA	2 times per year		+ $+$	+ +		+					-			+ $+$ $+$		+ +					12		1	2		+ +	12		12	
	RBB	2 times per year		+ $+$	+ +		+					-			+ $+$ $+$		+ +					12		1	_		_	12		12	
		= unico per yeur		1 1			1 1	1																							

Naming of stations are tentative only and will be subjected to changes Annex B

Graphical Presentations

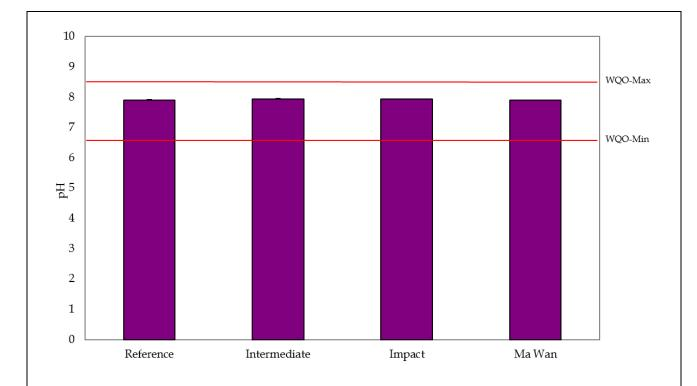
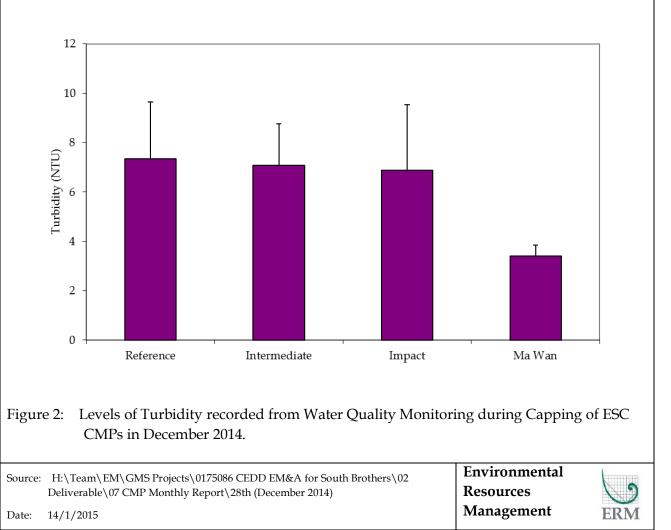
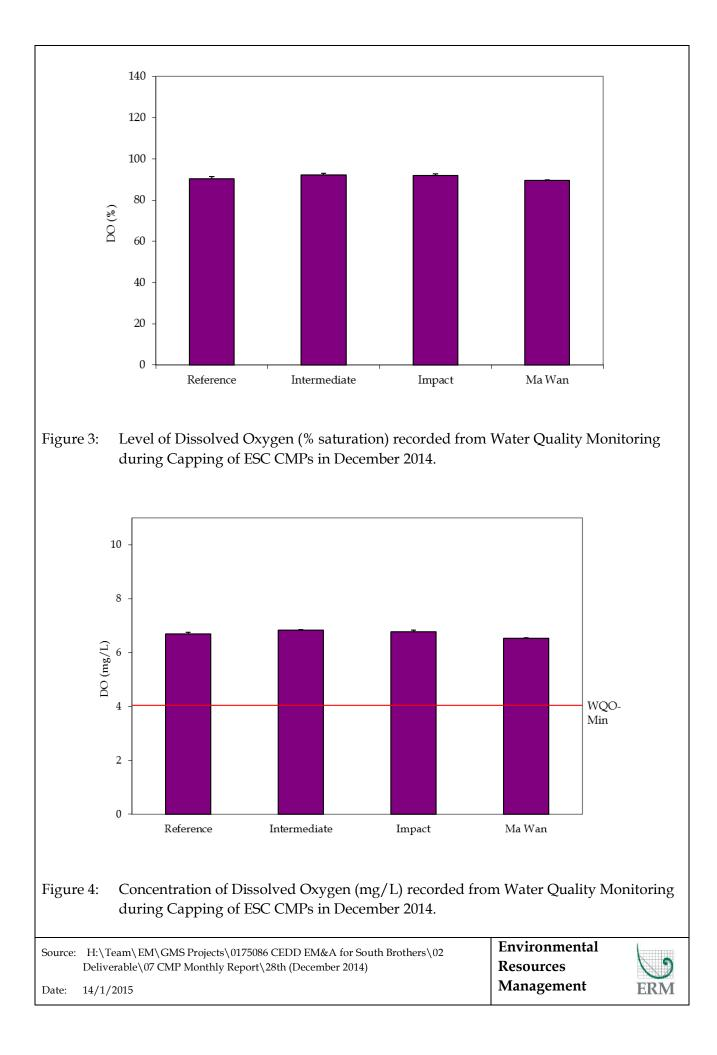
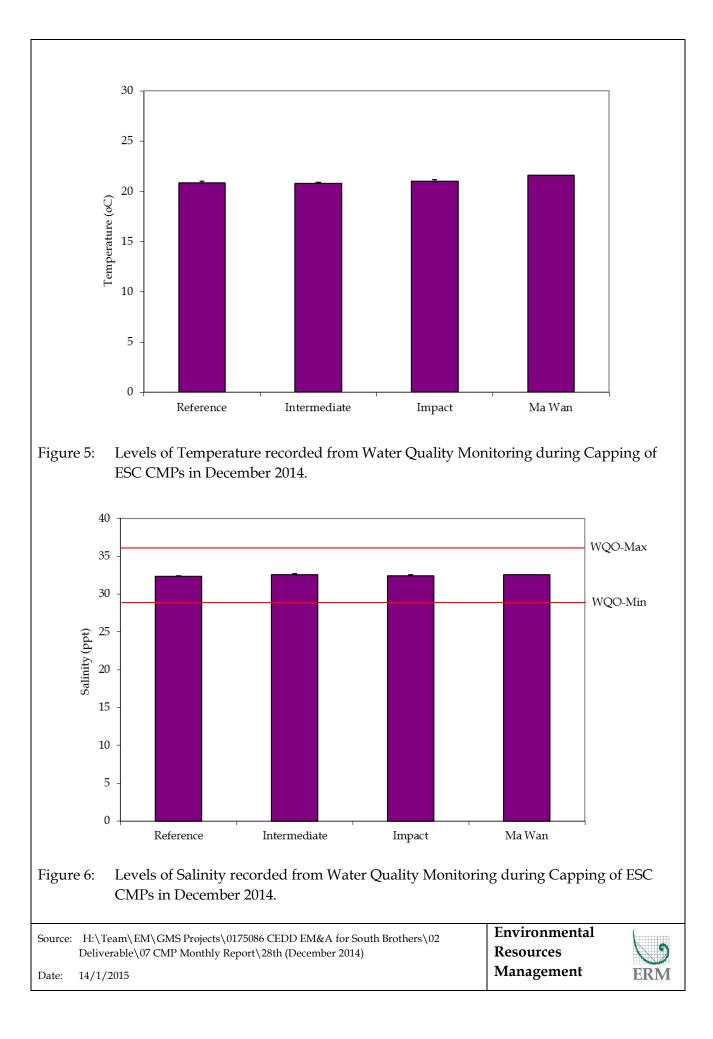
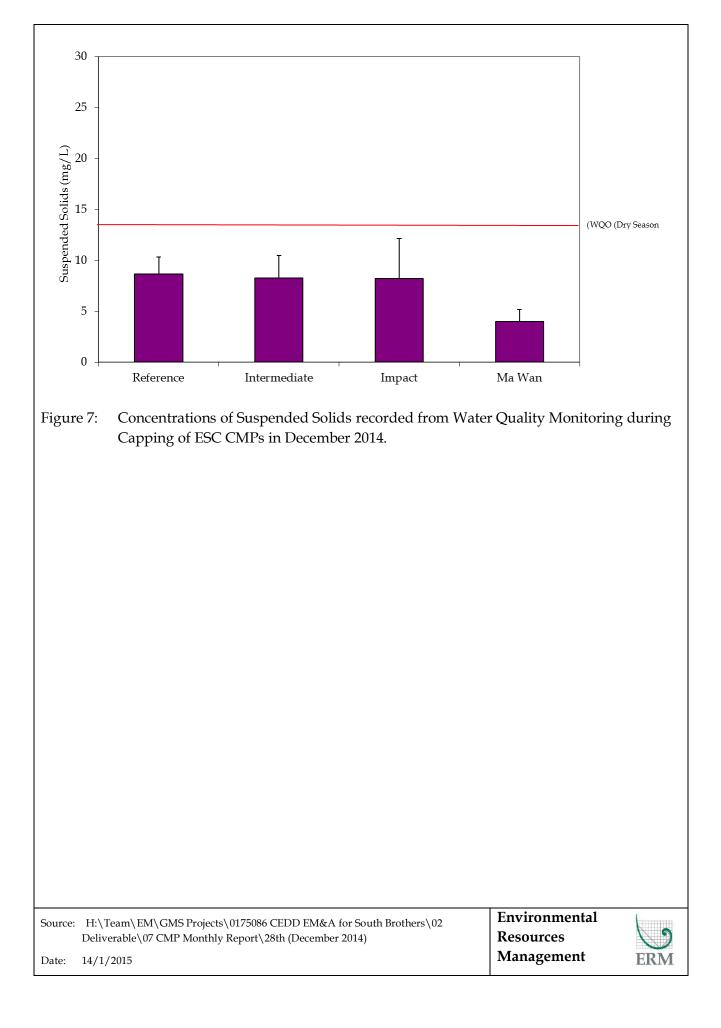


Figure 1: Levels of pH recorded from Water Quality Monitoring during Capping of ESC CMPs in December 2014.









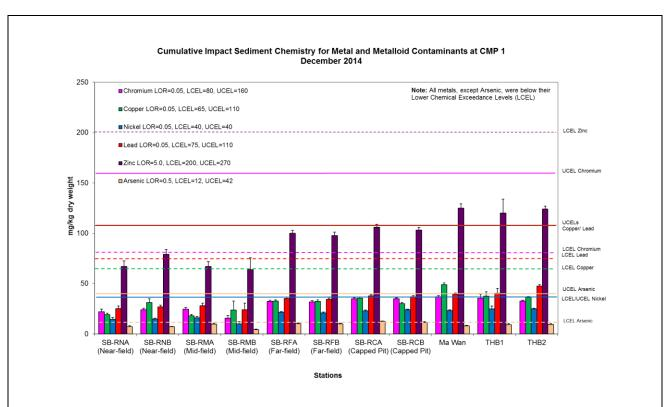
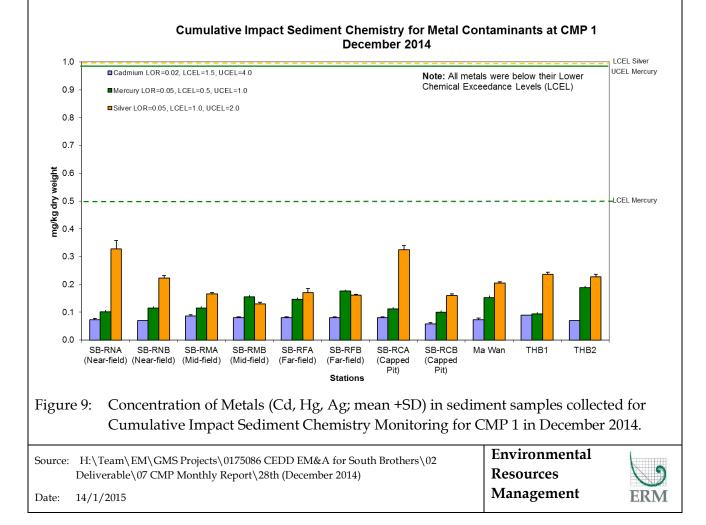
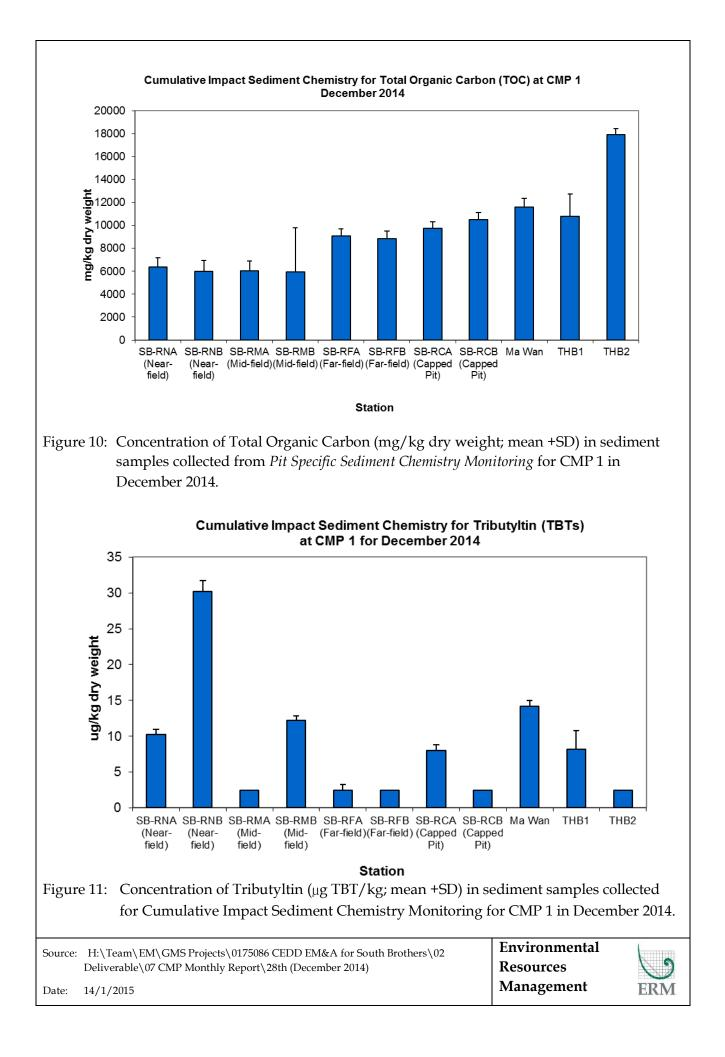


Figure 8: Concentration of Metals and Metalloid (Cr, Cu, Ni, Pb, Zn, As; mean +SD) in sediment samples collected for Cumulative Impact Sediment Chemistry Monitoring for CMP 1 in December 2014.





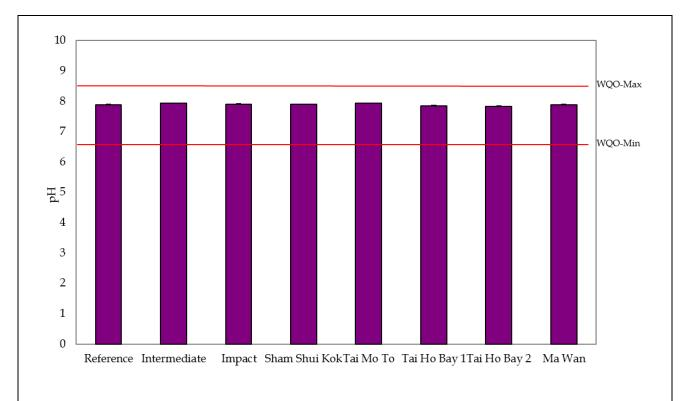


Figure 12: Levels of pH recorded from Water Quality Monitoring during Capping of SB CMP 1 in December 2014.

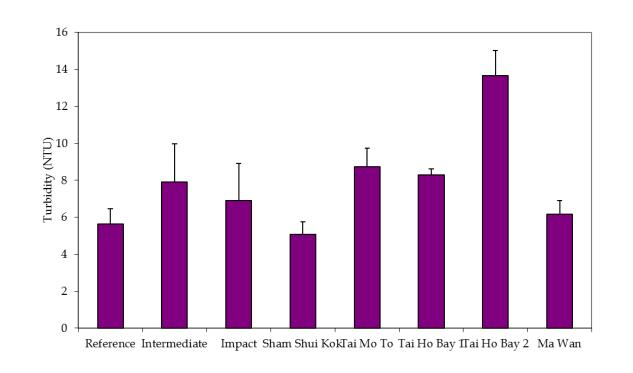
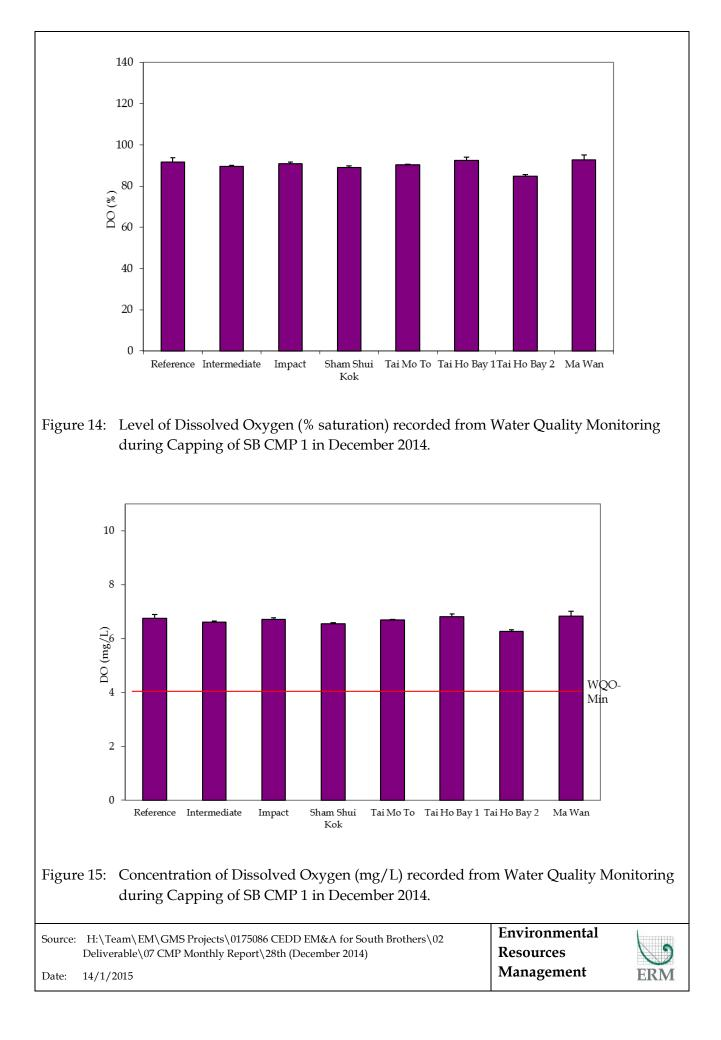
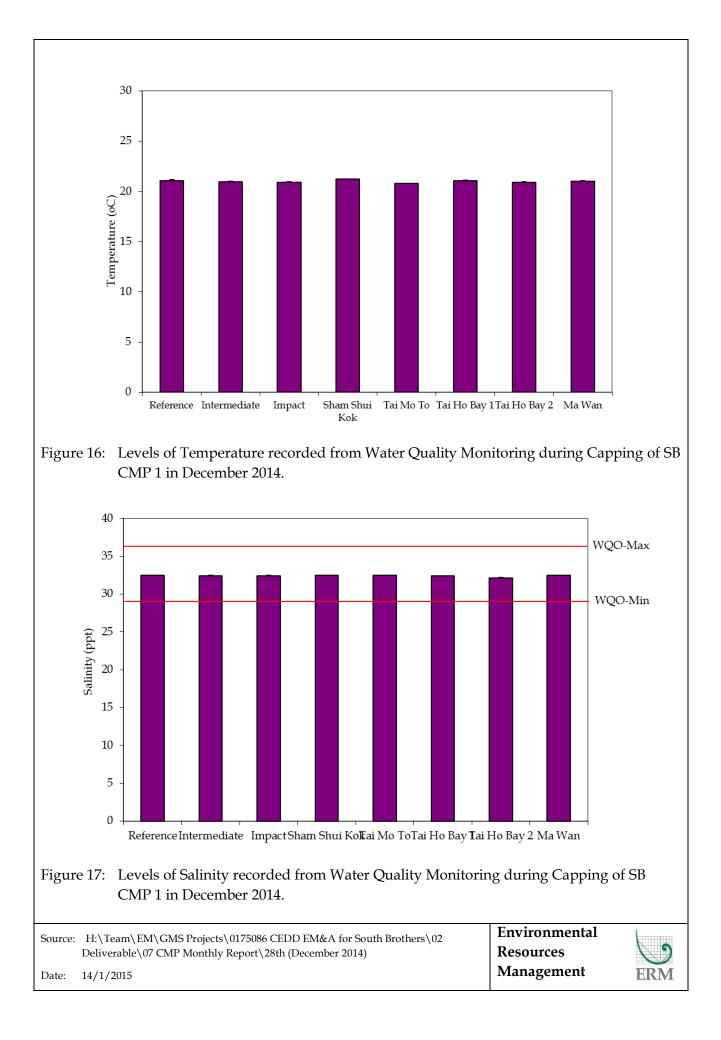


Figure 13: Levels of Turbidity recorded from Water Quality Monitoring during Capping of SB CMP 1 in December 2014.

Source:	: H:\Team\EM\GMS Projects\0175086 CEDD EM&A for South Brothers\02 Deliverable\07 CMP Monthly Report\28th (December 2014)	Environmental Resources	6
Date:	14/1/2015	Management	ERM





Annex C

Water Quality Monitoring Results

Table C1Water Column Profiling Results for CMP 1 on 4 December 2014

Stations	Temp	Salinity	Turbidity		solved ygen	pН	Suspended Solids
	(°C)	(ppt)	(NTU)	(%)	(mg L-1)	(mg L-1)	(mg L-1)
WCP 1 (Downstream)	22.53	31.76	11.65	94.57	6.81	7.99	9.90
WCP 2 (Upstream)	22.41	31.72	9.82	94.46	6.82	7.98	10.63
WQO (dry season)	N/A	28.57- 34.89#	N/A	N/A	>4	6.5-8.5	13.7

Note: *Not exceeding 10% of natural ambient level which is the result obtained from the Reference Station.

Parameter	Action Level	Limit Level
Dissolved Oxygen (DO) ⁽¹⁾	Surface and Mid-depth ⁽²⁾ The average of the impact, WSR 45C and WSR 46 station readings are < 5%- ile of baseline data for surface and middle layer = 4.32 mg L -1	Surface and Mid-depth ⁽²⁾ The average of the impact, WSR 45C and WSR 46 station readings are < 4 mg L-1 and
	and Significantly less than the reference stations mean DO (at the same tide of the same day)	Significantly less than the reference stations mean DO (at the same tide of the same day)
	Bottom The average of the impact, WSR 45C and WSR 46 station readings are < 5%- ile of baseline data for bottom layers = 3.12 mg L ⁻¹	Bottom The average of the impact station, WSR 45C and WSR 46 readings are < 2 mg L ⁻¹
	and Significantly less than the reference stations mean DO (at the same tide of the same day)	and Significantly less than the reference stations mean DO (at the same tide of the same day)
Depth-averaged Suspended Solids (SS) ^{(3) (4)}	The average of the impact, WSR 45C and WSR 46 station readings are > 95%-ile of baseline data for depth average = 21.60 mg L -1	The average of the impact, WSR 45C and WSR 46 station readings are > 99%-ile of baseline data for depth average = 40.10 mg L -1
	and 120% of control station's SS at the same	and 130% of control station's SS at the same
	tide of the same day	tide of the same day
Depth-averaged Turbidity (Tby) ^{(3) (4)}	The average of the impact, WSR 45C and WSR 46 station readings are > 95%-ile of baseline data = 25.04 NTU	The average of the impact, WSR 45C and WSR 46 station readings are > 99%-ile of baseline data = 32.68 NTU
	and	and
	120% of control station's Tby at the same tide of the same day	130% of control station's Tby at the same tide of the same day

Table C2Action and Limit Levels of Water Quality for Dredging, Backfilling and
Capping Activities

(1) For DO, non-compliance of the water quality limits occurs when monitoring result is lower than the limits.

(2) The Action and Limit Levels for DO for Surface & Middle layers were calculated from the combined pool of baseline surface layer data and baseline middle layer data.

(3) "Depth-averaged" is calculated by taking the arithmetic means of reading of all three depths.

(4) For turbidity and SS, non-compliance of the water quality limits occurs when monitoring result is higher than the limits.

Annex D

Study Programme

Task Name	20)12 JAS(20 ⁻	13				= \\/		20	14						2015	5	-
Project Commencement		J A S (9 , 9 ,						JA	13 0				AIV		JA	310					100		2
												+											
For South Brothers CMPs and East of Sha Chau CMPs																							
Submission of Draft Inception Report & Draft Programme			9/18																				
Submission of Final Inception Report & Final Programme			10/2	2																			-
Submission of Draft EM&A Manual (First Review)			9/18 10/2																			+++	
Submission of Final EM&A Manual (First Review)			10/2																				
Submission of Draft EM&A Manual (Second Review)			4 1	0/30																			
Submission of Final EM&A Manual (Second Review)				11/																			
Submission of Subsequent EM&A Manual Updates								(>			۲)			\odot)
Submission of Draft Operations Manual					12/31																		
Submission of Final Operations Manual					1/14	4																	
Submission of Operations Manual Updates					۲			(٥			0)			\odot			()
Monitoring Contracts				┝				-				-				-						+++	Ē
Regular Site Inspections of CMP Contractors																		-		1 1			
Participate in Liaison Group Meetings/ Consultations as required by CEDD																							đ
Submission of Report on Dredging & Capping Operations									۲			۲)			٢				0
Submission of Monthly Progress Report		\diamond	> <> <		$\diamond \diamond$	$\diamond \diamond \langle$	$> \diamond <$	$\rangle \diamond$	$\diamond \diamond$	\diamond		\diamond	$\diamond \diamond$	\diamond	$\diamond \diamond \langle$	$\rangle \diamond$	$\diamond \diamond$		$\diamond \diamond$	$\diamond \diamond$	$\diamond \diamond \diamond$	\diamond	0
Submission of Quarterly EM&A Report				\diamond		\diamond	\diamond		\diamond		\diamond	\diamond		\diamond		\diamond		\diamond	\langle	>	\diamond		<
Submission of Annual Review Report									(>						0							
Submission of Annual Risk Assessment Report										>						0							-
Submission of Draft Final Report																							-
Submission of the Final Report												-											
Submission of Draft Executive Summary Report																							
Submission of Final Executive Summary Report																							
For East Tung Lung Chau Disposal Facility																							
Submission of Monitoring Results & Monthly EM&A Progress Report		\diamond	> <> <		$\diamond \diamond$	$\diamond \diamond \langle$	$> \diamond <$	$\rangle \diamond$	$\diamond \diamond$	$\diamond \diamond$		\diamond	$\diamond \diamond$	\diamond	$\diamond \diamond \langle$	\rangle	$\diamond \diamond$		$\diamond \diamond$	$\diamond \diamond$	$\diamond \diamond \diamond$	\diamond	0
Submission of Initial Review Report (assume disposal commences in November 2012)					♦ 2	2/15																	
Submission of Quarterly EM&A Report				\diamond		\diamond	\diamond		\diamond		\diamond	\diamond		\diamond		\diamond	•	\diamond	\langle	>	\diamond		<
Submission of Annual Report)						0							
Alternative / Modified Capping Design																							
Submission of Investigation Report					2	/5																	
Submission of Quarterly Report											\diamond	\diamond		\diamond		\diamond		\diamond	\langle	>	\diamond		<
Submission of Annual Report												۲							0				
Submission of Draft Final Report																							
Submission of the Final Report																							
Baseline Pelagic and Demersal Fisheries Survey																							
Baseline Shrimp Trawl & Hang Trawl Surveys, twice before SB CMPs dredging																							
Submission of Baseline Pelagic and Demersal Fisheries Survey Report			•	11/2	20																		

Study Programme	Task	Milestone	♦	Summary	~	Rolled Up Task	۲

