MONTHLY EM&A REPORT

The Jockey Club CPS Limited

Central Police Station Conservation and Revitalisation Project: Fourth Monthly EM&A Report (1 February to 29 February 2012)

Issue Date: March 2012

Environmental Resources Management

21/F Lincoln House 979 King's Road Taikoo Place Island East, Hong Kong Telephone: (852) 2271 3000 Facsimile: (852) 2723 5660 E-mail: post.hk@erm.com http://www.erm.com

MONTHLY EM&A REPORT

The Jockey Club CPS Limited

Central Police Station Conservation and Revitalisation Project: Fourth Monthly EM&A Report (From 1 February to 29 February 2012)

Issue Date: March 2012

Reference 0095646

For and on behalf of				
ERM-Hong Kong, Limited				
Ŭ				
y: Frank Wan				
Warding.				
7				
Partner				
Certified by:(Environmental Team Leader – Winnie Ko)				
nmentar ream Leader – Winnie Ko)				
14 March 2012				

This report has been prepared by ERM-Hong Kong, Limited with all reasonable skill, care and diligence within the terms of the Contract with the client, incorporating our General Terms and Conditions of Business and taking account of the resources devoted to it by agreement with the client.

This report is confidential to the client and we accept no responsibility of whatsoever nature to third parties to whom this report, or any part thereof, is made known. Any such party relies on the report at their own risk.

EXECUTIVE SUMMARY

The construction works of **Central Police Station Conservation and Revitalisation Project** commenced on 24 October 2011. This is the fourth monthly Environmental Monitoring and Audit (EM&A) report presenting the EM&A works carried out during the period from 1 February to 29 February 2012 in accordance with the EM&A Manual.

Summary of Construction Works undertaken during Reporting Period

The major construction works undertaken during the reporting period include:

- Demolition works (Phase 2) Wall and minor structures;
- Modification of site gantry and forming of car ramp;
- Asbestos removal (Phase 2);
- Sundry enabling/opening up works; and
- Trial pit excavation works.

Environmental Monitoring and Audit Progress

A summary of the monitoring activities in this reporting period is listed below:

•	Construction noise monitoring during normal weekdays at each	
	monitoring station	5 times
•	Joint environmental site inspection	1 time
•	Joint heritage site inspection	1 time
•	Landscape & visual monitoring	1 time
•	Tree inspection	1 time
•	Vibration monitoring at each monitoring station	7 times

Noise

5 sets of 30-minute construction noise measurements were carried out at each of the monitoring stations (NM2 and NM6) during normal weekdays of the reporting period. No exceedance of Action and Limit Levels of construction noise was recorded during the reporting period.

Cultural Heritage

Seven vibration measurement events were carried out at each vibration monitoring station for Stage 1 demolition work and an Initial Reading Phase (ie baseline) monitoring was conducted for Stage 2 demolition work during the reporting period. No exceedance of the Alert, Alarm and Action Levels was recorded during the reporting period.

Heritage site audit was conducted on 21 February 2012. The Contractor has generally implemented the mitigation measures as recommended. Two observations were identified for the Contractor to follow-up.

Landscape & Visual

Landscape and visual monitoring has commenced since October 2011 on a monthly basis. Tree inspection has been conducted on 24 February 2012 by the arborist during the reporting period. A few observations were identified and mitigation measure was recommended for the Contractor to implement.

Waste Management

Wastes generated from this Project include inert construction and demolition (C&D) materials and non-inert C&D materials. A total of 222.08 tonnes of inert C&D material and 17.13 tonnes of non-inert C&D materials were generated during the reporting period. The non-inert C&D materials and general refuse generated from the Project were disposed of at the SENT Landfill. 8,910 kg of steel materials, 223 kg of paper/cardboard packaging and no plastics were generated and were sent to recyclers for recycling. 1,400 kg of chemical waste (asbestos) was generated during the reporting period.

Environmental Site Inspection

A joint environmental site inspection was carried out by the representatives of the Contractor, the IEC and the ET on 21 February 2012. No major issues with environmental implications were observed.

Environmental Exceedance/Non-conformance/Compliant/Summons and Prosecution

No exceedance of the Action and Limit Levels of construction noise was recorded at designated monitoring stations during the reporting period.

No exceedance of the Alert, Alarm and Action Levels of vibration was recorded during the reporting period.

No non-compliance event was recorded during the reporting period.

No environmental complaint and summons/prosecutions was received in this reporting period.

Future Key Issues

Works to be undertaken in the next month include:

- Trial pit excavation;
- Sundry enabling/ open up works;
- Demolition works (Phase 2);
- Piling works; and
- Preservation by record & Archaeological watching brief.



CONTENTS

1	INRODUCTION	1
1.1	PURPOSE OF THE REPORT	1
1.2	STRUCTURE OF THE REPORT	1
2	PROJECT INFORMATION	3
2.1	BACKGROUND	3
2.2	SITE DESCRIPTION	3
2.3	CONSTRUCTION ACTIVITIES	3
2.4	PROJECT ORGANISATION	4
2.5	STATUS OF ENVIRONMENTAL APPROVAL DOCUMENTS	4
3	ENVIRONMENTAL MONITORING REQUIREMENTS	6
3.1	NOISE MONITORING	6
3.1.1	Monitoring Location	6
3.1.2	Monitoring Parameters, Frequency and Programme	6
3.1.3	Monitoring Equipment and Methodology	6
3.1.4	Event / Action Plan	7
3.1.5	Mitigation Measures	7
3.2	CULTURAL HERITAGE	7
3.2.1	Vibration Monitoring	7
3.2.2	Mitigation Measures	8
3.3	LANDSCAPE AND VISUAL MONITORING	8
3.3.1	Mitigation Measures	8
3.4	ENVIRONMENTAL REQUIREMENTS IN CONTRACT DOCUMENTS	8
4	IMPLEMENTATION STATUS ON ENVIRONMENTAL PROTECTION	
	REQUIREMENTS	9
5	MONITORING RESULTS	10
5.1	NOISE	10
5.2	CULTURAL HERITAGE	10
5.3	LANDSCAPE AND VISUAL	11
5.4	WASTE MANAGEMENT	11
6	ENVIRONMENTAL SITE INSPECTION	12
7	ENVIRONMENTAL NON-CONFORMANCE	13
7.1	SUMMARY OF MONITORING EXCEEDANCE	13
7.2	SUMMARY OF ENVIRONMENTAL NON-COMPLIANCE	13
7.3	SUMMARY OF ENVIRONMENTAL COMPLAINT	13
7.4	SUMMARY OF ENVIRONMENTAL SUMMONS AND SUCCESSFUL PROSECUTION	13
8	FUTURE KEY ISSUES	14

8.3	CONSTRUC	TION PROGRAMME FOR THE NEXT MONTH	14
9	CONCLUS	SIONS	15
	LIST OF TA	ABLES	
	Table 2.1	Summary of Construction Activities Undertaken fron February to 29 February 2012	ı 1
	Table 2.2	Summary of Environmental Licensing, Notification a Status	nd Permit
	Table 3.1	Construction Phase Noise Monitoring Station	
	Table 3.2	Noise Monitoring Equipment	
	Table 3.3	Action and Limit Levels for Construction Noise Mon	itoring
	Table 3.4	Alert, Alarm and Action (AAA) Levels for Vibration M	Ionitoring
	Table 3.5	Event and Action Plan for Vibration Monitoring	
	Table 4.1	Status of Required Submissions	
	Table 5.1	Findings of Monthly Tree Inspection in the Reporting	Period
	Table 5.2	Quantities of Waste Generated from the Project	0
	Table 8.1	Construction Works to be Undertaken in the Coming Month	One
	LIST OF A	NNEXES	
	Annex A	Locations of Works Areas and the Surroundings	
	Annex A1	Project Location	
	Annex A2	Declared Monuments within the Project Site	
	Annex A3	Site Layout Plan marked with Works	
	Annex B	Project Organization Chart and Contact Detail	
	Annex C	Locations of Noise Monitoring Stations and Noise Se Receivers	nsitive
	Annex D	Monitoring Schedule of the Reporting Period and the Month	Next
	Annex E	Calibration Reports for Calibrators and Sound Level	Meters
	Annex F	Event /Action Plans for Noise	
	Annex G	Summary of Implementation Status	
	Annex H	Noise Monitoring Results	
	Annex I	Construction Programme for the Project	
	Annex J	Tree Inspection Reports	
	Annex K	Environmental Complaint, Environmental Summon a Prosecution Log	ınd
	Annex L	Records of Vibration Monitoring	

KEY ISSUES FOR THE COMING MONTH

MONITORING SCHEDULE FOR THE NEXT MONTH

14

14

8.1

8.2

1 INRODUCTION

ERM-Hong Kong, Limited (ERM) was appointed by the Jockey Club CPS Limited (the CPS Ltd) as the Environmental Team (ET) to undertake the Environmental Monitoring and Audit (EM&A) programme for the **Central Police Station Conservation and Revitalisation Project** (the Project).

1.1 Purpose of the Report

This is the fourth EM&A report which summarises the impact monitoring results and audit findings for the EM&A programme during the reporting period from 1 February to 29 February 2012.

1.2 STRUCTURE OF THE REPORT

The structure of the report is as follows:

Section 1: Introduction

details the scope and structure of the report.

Section 2: **Project Information**

summarises background and scope of the Project, site description, project organization and contact details, construction programme, the construction works undertaken and the status of Environmental Permit(s)/License(s) during the reporting period.

Section 3: Environmental Monitoring Requirement

summarises the monitoring parameters, monitoring programmes, monitoring methodologies, monitoring frequency, monitoring locations, Action and Limit Levels, Event/Action Plans, environmental mitigation measures as recommended in the EIA report and relevant environmental requirements.

Section 4: **Implementation Status on Environmental Protection Requirements**

summarises the implementation of environmental protection measures during the reporting period.

Section 5: **Monitoring Results**

summarises the monitoring results obtained in the reporting period.

Section 6: **Environmental Site Inspection**

summarises the audit findings of the weekly site inspections undertaken within the reporting period.

Section 7: Environmental Non-conformance

summarises any monitoring exceedance, environmental complaints and environmental summons within the reporting period.

Section 8: Future Key Issues

summarises the impact forecast and monitoring schedule for the next reporting month.

Section 9: Conclusions

2 PROJECT INFORMATION

2.1 BACKGROUND

The Chief Executive (CE)'s 2007-2008 Policy Address highlighted revitalisation as the guiding principle of heritage conservation and the Project was among one of the specific proposals put forward by the CE in the same Policy Address. At the meeting of the Executive Council (ExCo) on 15 July 2008, the ExCo advised and the CE ordered that Government should enter into a partnership with the Hong Kong Jockey Club (HKJC) in the form of an agreement (or agreements) to take forward the conservation and revitalisation of the CPS project based on various guiding parameters. The Project is now being undertaken in partnership with the Development Bureau of the HKSAR Government. The HKJC has taken on board the decision at the ExCo meeting and further investigated the design and implementation of the Project. The Project is now implemented by the CPS Limited.

2.2 SITE DESCRIPTION

The location of the Project Site is shown in *Annex A1*. The Site is bounded by Hollywood Road to the north, Arbuthnot Road to the east, Chancery Lane to the south and Old Bailey Street to the west.

The Site comprises three Declared Monuments designated under the *Antiquities and Monuments Ordinance* in 1995. They are:

- Central Police Station;
- Former Central Magistracy; and
- Victoria Prison Compound.

They are collectively named the Central Police Station (CPS). *Annex A2* shows the location of the Declared Monuments within CPS and the buildings within the CPS.

2.3 CONSTRUCTION ACTIVITIES

A summary of the major construction activities undertaken in this reporting period is shown in *Table 2.1* and illustrated in *Annex A3*.

Table 2.1 Summary of Construction Activities Undertaken from 1 February to 29 February 2012

Construction Activities Undertaken

- Demolition works (Phase 2) Wall and minor structures
- Modification of site gantry and forming of car ramp
- Asbestos removal (Phase 2)
- Sundry enabling/ opening up works
- Trial pit excavation works

2.4 PROJECT ORGANISATION

The Project organization chart and contact details are shown in *Annex B*.

2.5 STATUS OF ENVIRONMENTAL APPROVAL DOCUMENTS

A summary of the relevant permits, licences, and/or notifications on environmental protection for this Project since the granting of the EP in April 2011 is presented in *Table 2.2*.

Table 2.2 Summary of Environmental Licensing, Notification and Permit Status

Permit/ Licences/ Notification	Reference	Validity Period	Remarks
Environmental Permit (EP)	EP-408/2011	Throughout the Contract	Permit granted on 18 April 2011
Notification of Construction Works as required under <i>Air</i> Pollution Control (Construction Dust) Regulation	Ref. No. 332920	Throughout the Contract	-
Registration of Waste Producer under Waste Disposal Ordinance	Waste Producer No.: 5213-122-G2347-25	Throughout the Contract	-
Effluent Discharge License under Water Pollution Control Ordinance	License No. WT00010633-2011	21 Oct 2011 – 31 Oct 2016	-
Notification of Commencement of Asbestos Abatement Work under Air Pollution Control Ordinance	-	Throughout the Contract	EPD's letter (EPD's ref.: (5) in EPAC/A/4/000/23 3 II) dated 2 December 2011 satisfied that the content of the asbestos abatement plan (Report No.: 0210/11/ED/0078A) is in accordance with the APCO
Approval of Asbestos	-	Earliest	EPD's letter (EPD's

Permit/ Licences/ Notification	Reference	Validity Period	Remarks
Abatement Work (Phase 2)		commencement date on 26 January 2012.	ref:() in EPAC/A/4/000/23 3) dated 18 January 2012.
Amended Environmental Permit (EP)	EP-408/2011/A	Throughout the Contract	Permit granted on 10 January 2012

3.1 Noise Monitoring

3.1.1 Monitoring Location

The construction noise monitoring locations are listed in *Table 3.1* and are shown in *Annex C*.

Table 3.1 Construction Phase Noise Monitoring Station

Monitoring Location	Proposed Construction Noise Monitoring Station			
	ID in EM&A Manual	ID	Type of Measurement	Remark
Rooftop of Ho Fook Building	N2	NM2	Façade	-
Rooftop of Chancery Mansion		NM6	Façade	Accesses to the original proposed monitoring location in the EM&A Manual, Chancery House (N5), were rejected; alternative location of Chancery Mansion (N6), were therefore proposed and approved by the Authorised Person (AP), the Independent Environmental Checker (IEC) and EPD.

The noise sensitive receivers are also shown in *Annex C*.

3.1.2 Monitoring Parameters, Frequency and Programme

Weekly construction noise monitoring was conducted in accordance with the requirements stipulated in the EM&A Manual. The monitoring programme for this reporting period is shown in *Annex D*.

The construction noise levels were measured in terms of A-weighted equivalent continuous sound pressure level (L_{eq}) in decibels dB(A). $L_{eq\,(30\text{min})}$ were used as the monitoring parameter for the time period in between 0700 – 1900 hours on normal weekdays. Supplementary information for data auditing, two statistical sound levels L_{10} and L_{90} ; the levels exceeded for 10 and 90 percent of the time respectively, were also recorded during the monitoring for reference. The measured noise levels were logged in every 5 minutes throughout the impact monitoring period.

3.1.3 Monitoring Equipment and Methodology

Construction noise measurements were conducted in accordance with the calibration and measurement procedures as stated in *Annex – General Calibration and Measurement Procedures* of *Technical Memorandum on Noise from Construction Work other than Percussive Piling (GW-TM)* issued under the *Noise Control Ordinance (NCO)* (Cap 400).

The sound level meters and calibrator used for the noise measurement, as listed in *Table 3.2*, complies with IEC 651: 1979 and 804:1985 (Type 1) specification. The calibration certificates of the sound level meters are included in *Annex E*.

Table 3.2 Noise Monitoring Equipment

Monitoring Stations	Monitoring Equipment (Sound Level Meter and Calibrator)	
NM2, NM6	<u>Calibrator</u> Rion NC-73 (S/N 10997142)	
	Sound Level Meter Rion-NL52 (S/N 00710259)	

Immediately prior to and following the noise measurements, the accuracy of the measurement equipment was checked using an acoustic calibrator generating a known sound pressure level at a known frequency.

Measurements were accepted as the calibration level from before and after the noise measurement agree to within 1.0 dB.

3.1.4 Event / Action Plan

Table 3.3 Action and Limit Levels for Construction Noise Monitoring

Noise Monitoring Location	Noise Criteria, L _{eq(30mins), dB(A)}	Remark
NM2, NM6	75	Applicable during 0700 – 1900 hours, Monday to Saturday.

The Event / Action Plan (EAP) for noise monitoring is presented in *Annex F*.

3.1.5 Mitigation Measures

The mitigation measures in accordance with the EP, EIA and EM&A Manual and their implementation status are presented in *Annex G*.

3.2 CULTURAL HERITAGE

3.2.1 Vibration Monitoring

In accordance with the EM&A Manual, vibration monitoring is required and the vibration control limits and vibration monitoring proposal are defined by a specialist for AMO's approval.

There are five phases/stages of vibration monitoring to be carried out for demolition works, namely Initial Reading Phase, Monitoring Stage 1, Monitoring Stage 2, Monitoring Stage 3 and Monitoring Stage 4. The monitoring location is shown in *Annex L*.

A set of initial readings was recorded at least three days prior to commencement of each stage of demolition works. Vibration monitoring was conducted on the days with demolition works. The vibration measurement was conducted for duration of 5 minutes at each location with demolition works.

The Alert, Alarm and Action (AAA) Levels are to be implemented during the vibration monitoring and shown in *Table 3.4*.

Table 3.4 Alert, Alarm and Action (AAA) Levels for Vibration Monitoring

Instrument Type	Item Monitored	Alert Level	Alarm Level	Action Level
Vibration	Horizontal	2.0 mm/s	2.5 mm/s	3.0 mm/s
Monitoring	Movement			

The Event / Action Plan (EAP) for vibration monitoring is shown in *Table 3.5*.

Table 3.5 Event and Action Plan for Vibration Monitoring

Events	Action
Exceedance of Alert Level	Notify Management Contractor
Exceedance of Alarm Level	Notify Authorised Person/Resident Engineer
Exceedance of Action Level	Cease Works and submit mitigation

3.2.2 Mitigation Measures

Cultural heritage mitigation measures in accordance with the EP, EIA and EM&A Manual were implemented by the Contractor and the implementation status is given in *Annex G*.

3.3 LANDSCAPE AND VISUAL MONITORING

In accordance with the EM&A Manual, inspections of affected trees were conducted by an experienced and appropriately trained arborist. All irregularities that deviate from the recommended tree protection measures or could impose deleterious impacts on the protected trees were reported. Besides, implementation of mitigation measures for landscape and visual resources recommended in the EIA Report were also monitored during the site inspection.

3.3.1 Mitigation Measures

Landscape and visual mitigation measures in accordance with the EP, EIA and EM&A Manual were implemented by the Contractor and the implementation status is given in *Annex G*.

3.4 ENVIRONMENTAL REQUIREMENTS IN CONTRACT DOCUMENTS

The environmental requirements as specified in the contract documents were reviewed and were covered in the EIA's requirements.

4 IMPLEMENTATION STATUS ON ENVIRONMENTAL PROTECTION REQUIREMENTS

The Contractor has generally implemented environmental mitigation measures and requirements as stated in the EIA Report, the EP and EM&A Manual and the contract documents. The implementation status during the reporting period is summarized in *Annex G*.

Status of required submissions under the EP during the reporting period is presented in *Table 4.1*.

Table 4.1 Status of Required Submissions

Submission		Submission Date
EP Condition		
Condition 3.3	Baseline Monitoring Report (Revised)	1 February 2012
Condition 3.4	Third Monthly EM&A Report	14 February 2012
Appendix Part A Condition 2(k)	Baseline Vibration Impact Monitoring Report for Demolition Works	13 February 2012
Appendix, Part A, Condition 2(l)	Audit Proposal on Heritage Aspect (Revised)	24 February 2012
EM&A Manual		
Section 8.2	Waste Management Plan (Revised)	24 February 2012

5 MONITORING RESULTS

5.1 Noise

A total of 5 sets of 30-minute construction noise measurements were carried out at the monitoring stations (NM2 and NM6) during normal weekdays of the reporting period. The monitoring results together with graphical presentations are presented in *Annex H*. The local impacts observed near the monitoring stations of NM2 and NM6 were summarized below:

- NM2: construction noise from activities in the Project Site including the use of compressor and breaker and traffic noise from Old Bailey Street.
- NM6: construction noise from activities in the Project Site including the use of compressor and breaker and traffic noise from Chancery Lane.

No exceedance of Action and Limit Levels of construction noise was recorded during the reporting period.

5.2 CULTURAL HERITAGE

Seven vibration monitoring were conducted on 9, 10, 13, 14, 15, 17 and 18 February 2012 for Stage 1 monitoring for the demolition works of the fence wall along Old Bailey Street, the revetment wall and at Block E. An Initial Reading Phase (ie baseline) monitoring was conducted on 24 February 2012 for Stage 2 demolition works.

The records of vibration monitoring are shown in *Annex L*. All monitoring results were below the Alert/Alarm/Action Levels.

Monthly heritage site audit was conducted on 21 February 2012 by the Heritage Checker and the audit findings are summarised below:

- Character Defining Elements (CDE) items were not labelled. The Contractor was reminded to label all the CDE items prominently to ensure that the workforce is aware of them; and
- Metal bars which were identified as CDE adjacent to the Magistracy were removed. The Contractor was reminded that any modification or removal work is inhibited for all identified CDE.

The follow-up actions recommended in the January audit have been implemented.

5.3 LANDSCAPE AND VISUAL

The tree inspection was conducted by the arborist on 24 February 2012 and major findings and recommendations in the reporting period are summarized as *Table 5.1*. The tree inspection report is contained in *Annex J*.

Table 5.1 Findings of Monthly Tree Inspection in the Reporting Period

Tree No.	Botanical Name	Overall Health Condition	Arborist's Observation / Recommendations		
24 February 2012					
Tree -5	Mangifera indica	Good			
Tree -6	Aleurites moluccana	Fair			
Tree-7	Aleurites moluccana	Fair			
Tree-8	Plumeria rubra	Fair			
Tree-9	Araucaria cunninghamia	Fair			
Tree-11	Dracaena marginata	Fair	To remove a few rubbish from the planter.		

The follow-up actions recommended in the January inspection have been implemented.

5.4 WASTE MANAGEMENT

Wastes generated from this Project include inert construction and demolition (C&D) materials and non-inert C&D materials. Non-inert C&D materials were made up of wastes such as general refuse. With reference to relevant handling records and trip tickets of this Project, the quantities of different types of waste generated in the reporting period are summarised in *Table 5.2*. The non-inert C&D materials and general refuse generated from the Project were disposed of at the SENT Landfill. 8,910 kg of metals, 223 kg paper/cardboard packaging and no plastics were generated. 1,400 kg of chemical waste (asbestos) was generated during the reporting period.

Table 5.2 Quantities of Waste Generated from the Project

Month /	Quantity					
Year	C&D	C&D	Chemical	Recycled materials		
	Materials	Materials	Waste (c)	Paper /	Plastics	Metals
	(inert) (a)	(non-inert) (b)		cardboard		
January -	222.08	17.13 tonnes	1,400 kg	223 kg	0 kg	8,910 kg
February	tonnes					
2012						

Notes:

- (a) Inert C&D materials include bricks, concrete, building debris, rubble and excavated soil. Inert C&D materials will be collected by private licensed collector.
- (b) Non-inert C&D materials include wastes such as general refuse which were disposed of at SENT Landfill. A total of 8,910 kg of metals and 223 kg of paper/cardboard packaging was sent to recyclers for recycling during the reporting period. No plastics were sent to recyclers.
- (c) Asbestos removed from asbestos abatement work in February 2012

6 ENVIRONMENTAL SITE INSPECTION

Joint environmental site inspection was conducted in the reporting period on 21 February 2012. The joint environmental site inspection was carried out by the representatives of the Contractor, IEC and the ET. There was no non-compliance recorded during the site inspections.

No major issues with environmental implications were observed during the site inspection.

7 ENVIRONMENTAL NON-CONFORMANCE

7.1 SUMMARY OF MONITORING EXCEEDANCE

No exceedance of the Action and Limit Levels of construction noise and Alert, Alarm and Action Levels of vibration were recorded during the reporting period.

7.2 SUMMARY OF ENVIRONMENTAL NON-COMPLIANCE

No non-compliance event was recorded during the reporting period.

7.3 SUMMARY OF ENVIRONMENTAL COMPLAINT

No complaint was received during the reporting period.

7.4 SUMMARY OF ENVIRONMENTAL SUMMONS AND SUCCESSFUL PROSECUTION

No summons was received during the reporting period.

8 FUTURE KEY ISSUES

8.1 KEY ISSUES FOR THE COMING MONTH

Works to be undertaken for the coming monitoring period are summarized in *Table 8.1*.

Table 8.1 Construction Works to be Undertaken in the Coming One Month

Work to be taken

- Trial pit excavation
- Sundry enabling/ open up works
- Demolition works (Phase 2)
- Piling works
- Preservation by record & archaeological watching brief

Potential environmental impacts arising from the above construction activities are mainly associated with dust, construction noise, site runoff and waste management.

8.2 MONITORING SCHEDULE FOR THE NEXT MONTH

The tentative schedule of noise monitoring for the next reporting period is presented in *Annex D*.

8.3 CONSTRUCTION PROGRAMME FOR THE NEXT MONTH

The most updated construction programme for the Project is presented in *Annex I*.

9 CONCLUSIONS

The *Environmental Monitoring and Audit (EM&A) Report* presents the EM&A works undertaken during the period from 1 February to 29 February 2012 in accordance with EM&A Manual and the requirement under EP-408/2011/A.

No exceedance of the Action and Limit Levels of construction noise was recorded at designated monitoring stations during the reporting period.

No exceedance of the Alert, Alarm and Action Levels of vibration was recorded during the reporting period.

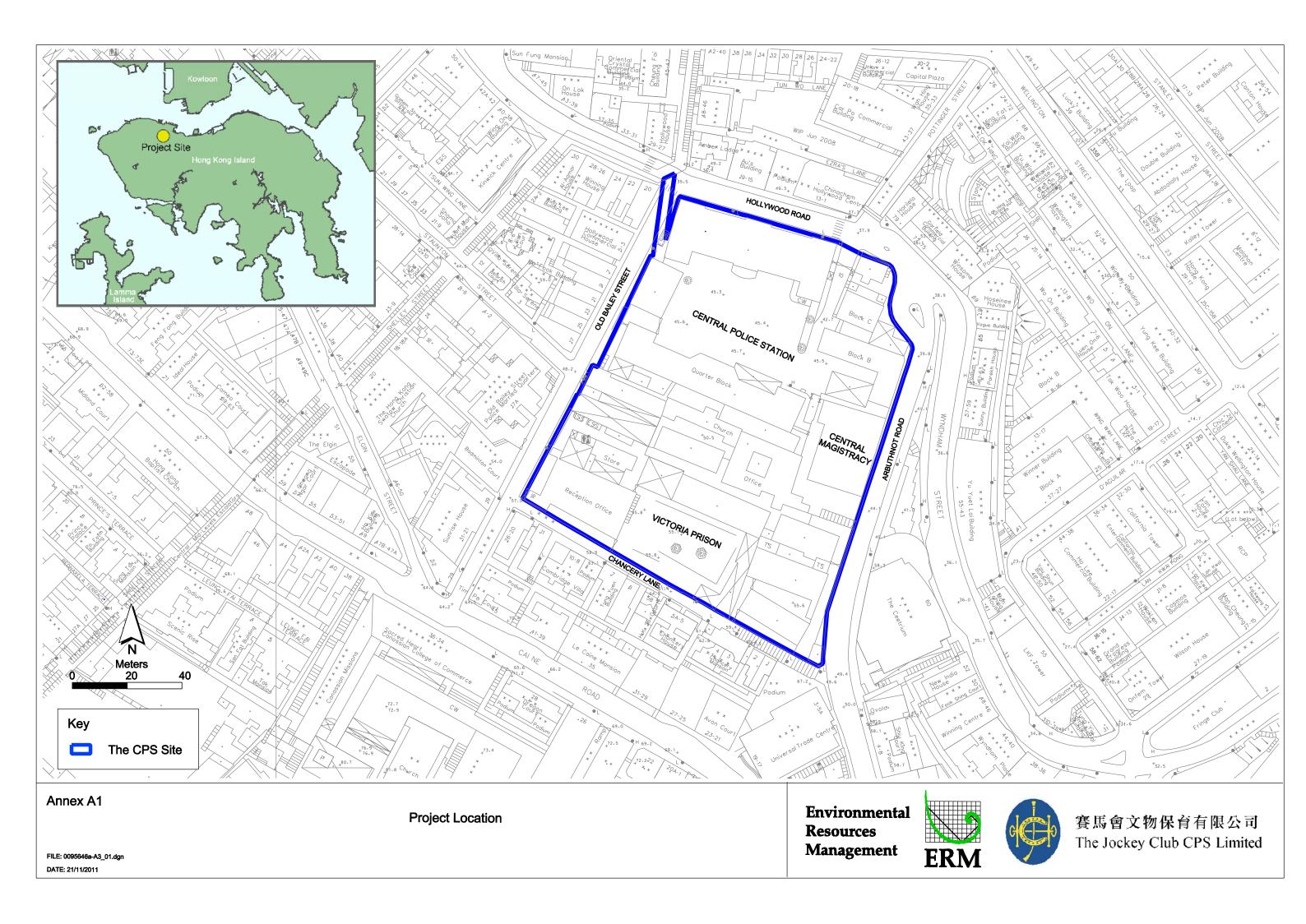
No non-compliance event was recorded during the reporting period.

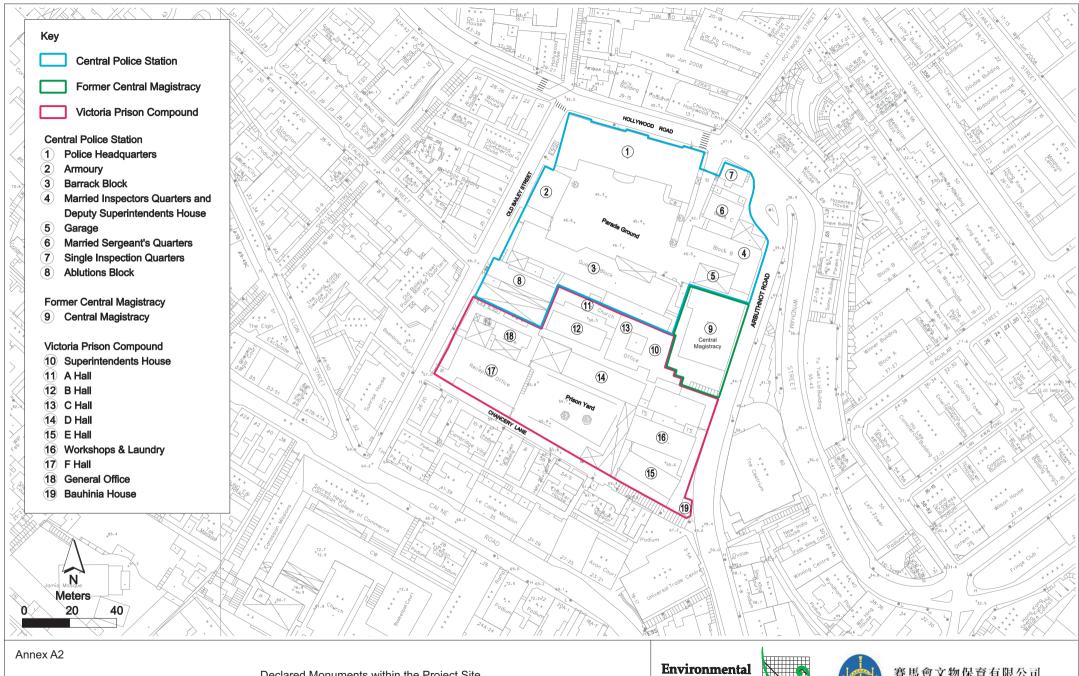
There was no complaint and summons/prosecution received during the reporting period.

The ET will keep track on the EM&A programme to ensure compliance of environmental requirements and the proper implementation of all necessary mitigation measures.

Annex A

Locations of Works Areas and the Surroundings





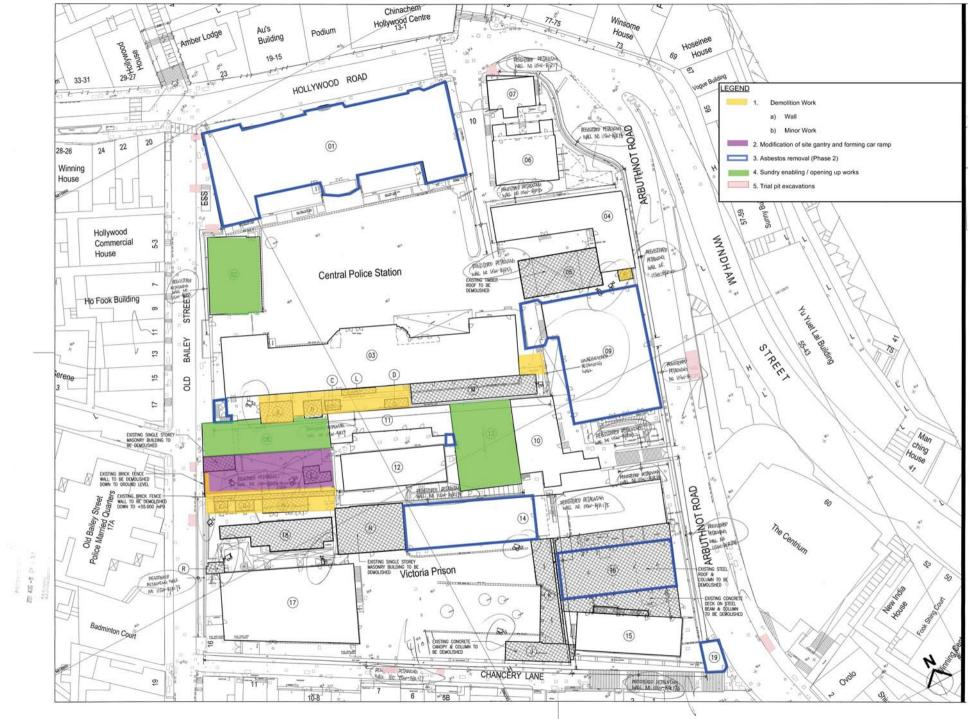
FILE: 0095646b1-A3.dgn DATE: 07/12/2011

Declared Monuments within the Project Site

Resources Management



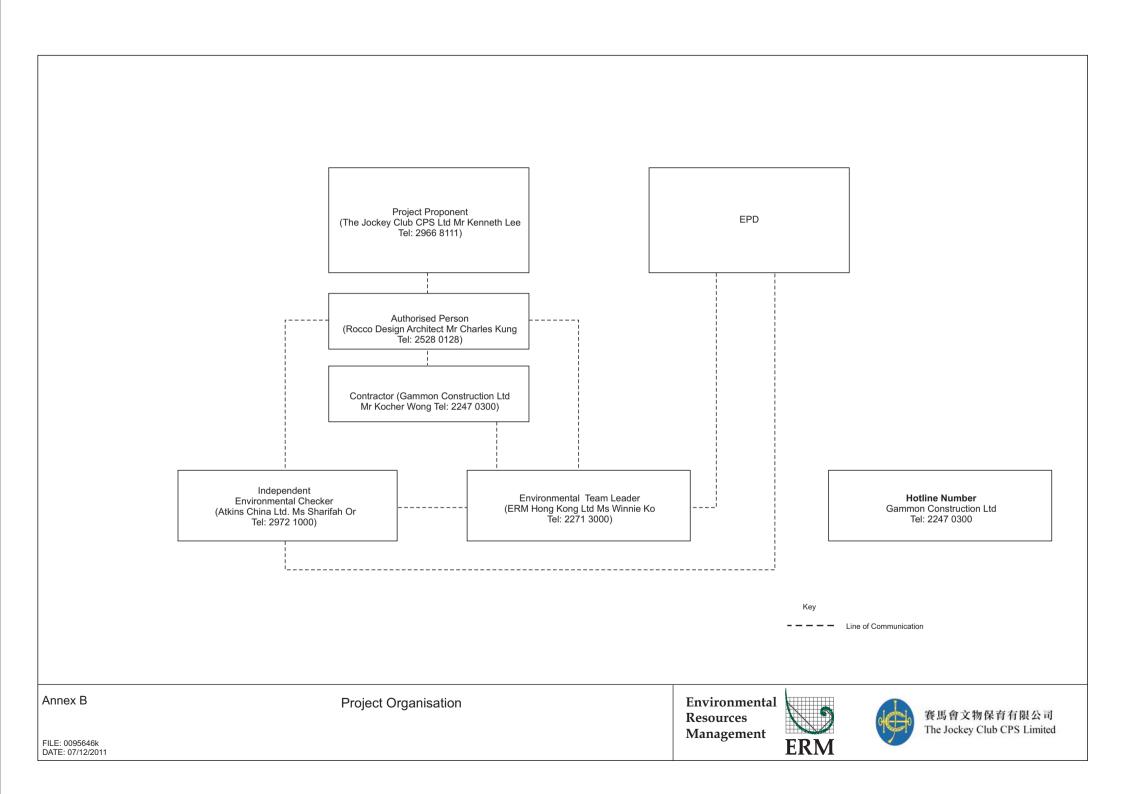




Annex A3 Site Layout Plan marked with Works

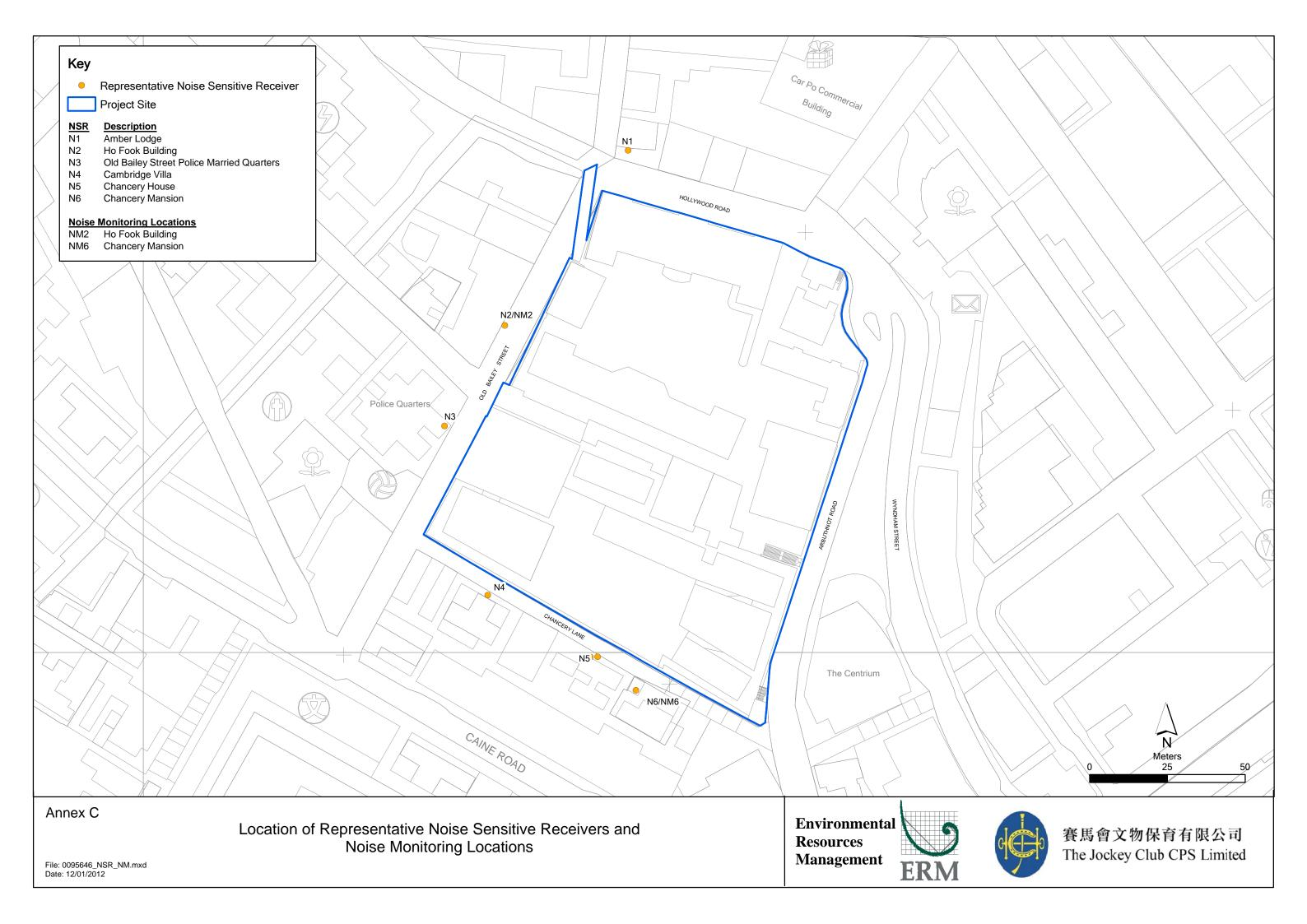
Annex B

Project Organization Chart and Contact Detail



Annex C

Locations of Noise Monitoring Stations and Noise Sensitive Receivers



Annex D

Monitoring Schedule of the Reporting Period and Next Month

Central Police Station Compound Coservation and Revitalisation (Ho Fook Building - NM2 & Chancery Mansion - NM6) Monitoring Schedule for Reporting Month - February 2012

Sunday	Monday	Tuesday	Wednesday	Thursday	Friday	Saturday
			01-Feb	02-Feb	03-Feb	04-Feb
					Noise Monitoring at NM2 & NM6	
05-Feb	06-Feb	07-Feb	08-Feb	09-Feb	10-Feb	11-Feb
				Noise Monitoring at NM2 & NM6		
12-Feb	13-Feb	14-Feb	15-Feb	16-Feb	17-Feb	18-Feb
			Noise Monitoring at NM2 & NM6			
19-Feb	20-Feb	21-Feb	22-Feb	23-Feb	24-Feb	25-Feb
		Noise Monitoring at NM2 & NM6				
26-Feb	27-Feb	28-Feb	29-Feb			
	Noise Monitoring at NM2 & NM6					

Central Police Station Compound Coservation and Revitalisation (Ho Fook Building - NM2 & Chancery Mansion - NM6) Monitoring Schedule for Next Reporting Month - March 2012

Sunday	Monday	Tuesday	Wednesday	Thursday	Friday	Saturday
				01-Mar	02-Mar	03-Mar
						Noise Monitoring at NM2 & NM6
04-Mar	05-Mar	06-Mar	07-Mar	08-Mar	09-Mar	10-Mar
					Noise Monitoring at NM2 & NM6	
11-Mar	12-Mar	13-Mar	14-Mar	15-Mar	16-Mar	17-Mar
				Noise Monitoring at NM2 & NM6		
18-Mar	19-Mar	20-Mar	21-Mar	22-Mar	23-Mar	24-Mar
			Noise Monitoring at NM2 & NM6			
25-Mar	26-Mar	27-Mar	28-Mar	29-Mar	30-Mar	31-Mar
		Noise Monitoring at NM2 & NM6				

Annex E

Calibration Reports for Calibrators and Sound Level Meters

Certificate No.: C113870

Certificate of Calibration

This is to certify that the equipment

Description: Sound Level Calibrator

Manufacturer: Rion

Model No.: NC-73

Serial No.: 10997142

has been calibrated for the specific items and ranges. The results are shown in the Calibration Report No. C113870.

The equipment is supplied by

Co. Name: Envirotech Services Co.

Address: Shop 6, G/F., Casio Mansion, 209 Shaukeiwan Road, Hong Kong

Date of Issue: 11 July 2011

Sun Creation Engineering Limited Calibration and Testing Laboratory

Report No.: C113870

Calibration Report

ITEM TESTED

DESCRIPTION

Sound Level Calibrator

MANUFACTURER: Rion

MODEL NO.

: NC-73

SERIAL NO.

: 10997142

TEST CONDITIONS

AMBIENT TEMPERATURE : $(23 \pm 2)^{\circ}$ C

RELATIVE HUMIDITY: $(55 \pm 20)\%$

LINE VOLTAGE

TEST SPECIFICATIONS

Calibration

DATE OF TEST: 11 July 2011

JOB NO. : IC11-1713

TEST RESULTS

The results apply to the particular unit-under-test only.

All results are within manufacturer's specification.

The results are detailed in the subsequent page(s).

The test equipment used for calibration are traceable to National Standards via:

- The Government of The Hong Kong Special Administrative Region Standard & Calibration Laboratory
- The Bruel & Kjaer Calibration Laboratory, Denmark
- Rohde & Schwarz Laboratory, Germany
- Fluke Everett Service Center, USA
- Agilent Technologies, USA

Tested by:

Date: 11 July 2011

The test equipment used for calibration are traceable to the National Standards as specified in this report. This report shall not be reproduced except in full and with prior written approval from this laboratory.



輝創工程有限公司

Sun Creation Engineering Limited Calibration and Testing Laboratory

Report No.: C113870

Calibration Report

- 1. The unit-under-test (UUT) was allowed to stabilize in the laboratory for over 24 hours before the commencement of the test.
- 2. The results presented are the mean of 3 measurements at each calibration point.
- 3. Test equipment:

Equipment ID TST150A CL130 CL281

Description
Measuring Amplifier
Universal Counter
Multifunction Acoustic Calibrator

Certificate No. C101008 C113350 C1006860

4. Test procedure: MA100N.

- 5. Results:
- 5.1 Sound Level Accuracy

5.1.1 Before Adjustment

Delore Hajasantent			
UUT	Measured Value	Mfr's Spec.	Uncertainty of Measured Value
Nominal Value	(dB)	(dB)	(dB)
94 dB, 1 kHz	94.3	± 0.5	± 0.2

5.1.2 After Adjustment

Titter Trajastillerit			
UUT	Measured Value	Mfr's Spec.	Uncertainty of Measured Value
Nominal Value	(dB)	(dB)	(dB)
94 dB, 1 kHz	94.0	± 0.5	± 0.2

5.2 Frequency Accuracy

5.2.1 Before Adjustment

UUT Nominal Value	Measured Value	Mfr's	Uncertainty of Measured Value
(kHz)	(kHz)	Spec.	(Hz)
1	0.991	1 kHz ± 2 %	± 1

5.2.2 After Adjustment

Atter Aujustinent			
UUT Nominal Value	Measured Value	Mfr's	Uncertainty of Measured Value
(kHz)	(kHz)	Spec.	(Hz)
1	0.991	1 kHz ± 2 %	± 1

The test equipment used for calibration are traceable to the National Standards as specified in this report. This report shall not be reproduced except in full and with prior written approval from this laboratory.



輝創工程有限公司

Sun Creation Engineering Limited Calibration and Testing Laboratory

Report No.: C113870

Calibration Report

Remark: - The uncertainties are for a confidence probability of not less than 95 %.

Note:

The values given in this Calibration Report only relate to the values measured at the time of the test and any uncertainties quoted will not include allowance for the equipment long term drift, variations with environment changes, vibration and shock during transportation, overloading, mis-handling, or the capability of any other laboratory to repeat the measurement. Sun Creation Engineering Limited shall not be liable for any loss or damage resulting from the use of the equipment.

The test equipment used for calibration are traceable to the National Standards as specified in this report. This report shall not be reproduced except in full and with prior written approval from this laboratory.



3-20-41 Higashimotomachi Kokubunji Tokyo 185-8533 Phone:042(359)7888, Facsimile:042(359)7442

Certificate of Calibration

Name : Precision sound level meter

Model : NL-52 S/No. : 00710259

(NX-42EX installed)

Microphone: UC-59 S/No.: 02695

Preamplifier: NH-25 S/No.: 10253

Date of Calibration: September, 20, 2011

We hereby certify that the above product was tested and calibrated according to the prescribed Rion procedures, and that it fulfills specification requirements.

The measuring equipment and reference devices used for testing and calibrating this unit are managed under the Rion traceability system and are traceable according to official Japanese standards and official standards of countries belonging to the International Committee of Weights and Measures.



Annex F

Event / Action Plans for Noise

Annex F Event and Action Plan for Noise

Event			Ac	tion			
	Environmental Team (ET)		dependent Environmental tecker (IEC)	A	uthorised Person (AP)	C	ontractor
Action Level	 Notify IEC and Contractor; Carry out investigation; Report the results of investigation to the IEC, AP and Contractor; Discuss with the Contractor and formulate remedial measures; Increase monitoring frequency to check mitigation effectiveness. 	3.	Review the analysed results submitted by the ET; Review the proposed remedial measures by the Contractor and advise the AP accordingly; Supervise the implementation of remedial measures.	 2. 3. 4. 	Confirm receipt of notification of failure in writing; Notify Contractor; Require Contractor to proposed remedial measures for the analysed noise problem; Ensure remedial measures are properly implemented.	1.	Submit noise mitigation proposals to IEC; Implement noise mitigation proposals.
Limit Level	 Identify source; Inform IEC and AP; Repeat measurements to confirm findings; Increase monitoring frequency; Carry out analysis of Contractor's working procedures to determine possible mitigation to be implemented; Inform IEC, AP and EPD the causes and actions taken for the exceedances; Assess effectiveness of Contractor's remedial actions and keep IEC, EPD and AP informed of the results; If exceedance stops, cease additional monitoring. 	2.	Discuss amongst AP, ET, and Contractor on the potential remedial actions; Review Contractors remedial actions whenever necessary to assure their effectiveness and advise the AP accordingly; Supervise the implementation of remedial measures.	 1. 2. 3. 4. 5. 	Confirm receipt of notification of failure in writing; Notify Contractor; Require Contractor to propose remedial measures for the analysed noise problem; Ensure remedial measures properly implemented; If exceedance continues, consider what portion of the work is responsible and instruct the Contractor to stop that portion of work until the exceedance is abated.	 1. 2. 3. 4. 5. 	Take immediate action to avoid further exceedance; Submit proposals for remedial actions to IEC within 3 working days of notification; Implement the agreed proposals; Resubmit proposals if problem still not under control; Stop the relevant portion of works as determined by the AP until the exceedance is abated.

Annex G

Summary of Implementation Status

Annex G Implementation Schedule for Environmental Protection Measures

EIA Ref.	EM&A Ref.	Recommended Mitigation Measures	Location	When to Implement the Measure	Status					
Cultura	tural Heritage									
S3.9.1	S3.2.6	Subject to the outcome of the archaeological investigation, if archaeological deposits are identified to be impacted by the proposed development, appropriate mitigation measures will be recommended and agreed with AMO.	To be advised	During detailed design and construction	√ 					
S3.9.2	S3.3.1	Vibration Monitoring A baseline condition survey and baseline vibration impact will be conducted by a specialist for the approval of AMO and Buildings Department prior to commencement of the construction works to define the vibration control limits and recommend a vibration monitoring proposal for the concerned historic buildings and structures in and outside CPS for AMO's prior approval before commencement of the construction works.	Historic buildings and structures in CPS, the granite walls at Old Bailey Street and the proposed Grade 3 historic building (No. 20 Hollywood Road)	During detailed design and construction	√					
S3.9.2	S3.3.3	Compliance of the Approved Measures and Auditing Staff training by an experience building conservation expert or relevant competent person(s) in the environmental team of the project should be provided to the on-site staffs, contractors, sub-contractors and workers of the project before commencement of works to ensure their full understanding of the approved protection schedule, restoration proposal and work methodologies related to cultural heritage, and their respective responsibilities in the implementation of the environmental protection measures. Regular site audit for cultural heritage should be carried out in the construction phase by an experience building conservation expert in the environmental team ("the Heritage Checker") to investigate the site practice of the contractors and workers and their compliance of the approved work methodologies with respect of conservation works, mitigations for cultural heritage and any related works. A detailed proposal of the regular audit such as methodology (e.g. performance	Whole site	Prior to and during construction						

EIA Ref.	EM&A Ref.	Recommended Mitigation Measures	Location	When to Implement the Measure	Status
		and monitoring indicators, control tools, frequency of the audit, etc.) and the conservation professionals to be engaged should be agreed with AMO prior to work commencement.			
		The Heritage Checker shall also attend the regular site meetings with AMO and report the compliance and effectiveness of the mitigation measures for cultural heritage.			
S3.9.3	S3.3.4	An archival recording should be conducted to provide a detailed reference for the update of the Conservation Management Plan and inventory of historical features of the monuments, the preparation of asbuilt drawings showing the condition of the historic buildings and structures after the completion of the construction works. These archival records will be a reference source for future maintenance of the character defining elements, conservation of the monuments, interpretation and conservation education of the Site. The archival recording shall include but not limit to the video and photographic recording on the detailed process of the repair trials for different kinds of historical features, conservation works of character defining elements and historic fabrics of the monuments, and a written records of any new changes to the detailed design made in the construction phase illustrate with photos and drawings. A full set of the archives records (including both hard and soft copies) should be submitted to the AMO for approval after the work completion for record purpose. Any new findings related to the conservation of built heritage in the Site identified during the detailed design stage and construction phases shall be properly recorded in details for notification to the AMO and update of the Conservation Management Plan.	Whole Site	During detailed design, construction and prior to operation	N/A – Archival recording will be conducted at later stage.
S3.7.3	-	General Construction Methods Prior to the commencement of the modification/refurbishment works at an existing building or structure (e.g. masonry walls near the Old Bailey Wing), a site survey will be carried out by the design team, and all building dimensions and levels of the building/structure shown will be checked and confirmed by the contractor. Non-percussive piling	Whole site	During construction	√

EIA Ref.	EM&A Ref.	Recommended Mitigation Measures	Location	When to Implement the Measure	Status
S3.7.1 & 3.7.2	-	methods will be adopted for the construction of the foundation for the new buildings. Protective and precaution measures to the existing buildings and structure adjacent to the work area (including the proposed Grade 3 historic building (No. 20 Hollywood road) and the granite boundary walls between the Ablutions Block of the police station (building no. 08) and the General Office of the prison area (building no. 18) which is adjacent to the new construction of the Old Bailey Wing and for an old granite walls at Old Bailey Street within 15m from the new construction) shall be provided to avoid damage to the existing features and to safeguard the structural integrity during the course of construction. Small scale handheld pneumatic tools with minimal vibration impact to the existing buildings/ structures are selected so as to have a better logistic and handling at the existing buildings and structures, which usually have only narrow working areas. In cases of the local demolition of structural elements, demountable platforms will be erected to temporarily support the affected area and divert the loading from above to avoid instability and create excessive cracking and settlement of the building/structure. Implementation and update of the Conservation Management Plan (CMP). Any new findings related to the conservation of the built heritage in the site identified during the detailed design and construction stage shall be properly recorded in details for the notification to the AMO and update in the CMP. After the construction, a cartographic and photographic recording on the restored historic buildings, historic features and the site shall be conducted and the following records shall be included into the CMP as appendices for updating and record purpose: • one set of measured drawings and photographic records showing the as-built condition of historic buildings and structures; and • an updated inventory list of the historic features together with the cross referenced location plans and photo records. One set of	Whole site	During detailed design, construction, post-construction and operation	√ - CMP was implemented during the the reporting month. There were no updates for the CMP.

EIA Ref.	EM&A Ref.	Recommended Mitigation Measures	Location	When to Implement the Measure	Status
Landsca	ipe & Visi	ıal		•	
S4.7.27	-	<u>In-situ Tree Protection - Cordon Zone (CZ)</u>	Whole site	During construction	√
		Cordon off each tree along its drip line (below the crown) with a chain-link fencing of 2.5 m height with padlocked gate, allowing limited access to area only to authorized persons. The base of the perimeter fence will be sealed up to 30 cm height to ensure that no construction drainage water will enter. If grouting is to be conducted less than 5 m from the edge of the CZ, a waterproof membrane will be installed below the ground to a depth of 1.5 m on the outer edge of the CZ to prevent the subsurface lateral movement of contaminated construction wastewater from intruding the soil inside the CZ.			
S4.7.2	-	In-situ Tree Protection - Advanced & Phased Root Pruning	Whole site	During construction	√ ·
		All edges of the CZ that will be affected by excavation will undergo root pruning by a trained arborist or horticulturist, in advance of the earth work. The entire affected length of the CZ, plus 3 m additional length at both ends, shall be designated as the root pruning segment (RPS). The require trench will be opened manually in the RPS, be 1.5 m deep and 1 m wide, and closed on the same day after pruning with a good soil mix. All roots with a diameter >20 mm encountered in the course of trench opening shall be cut flushed with the inner wall of the trench. If the RPS exceeds one-quarter of the CZ circumference, the root pruning should be conducted in two stages. Each phase will tackle half of the RPS length. After the first phase, the tree will be allowed to recuperate for not less than four months before the second phase root pruning is conducted. The RPS shall be protected by sheet piles along the outer edge. The rig that installs the piles and the associated operations shall not intrude into the CZ or injure the protected tree.			
S4.7.2	-	In-situ Tree Protection - Foliage cleansing system A sprinkler cleansing system will be installed either in the crown of the tree or at a suitable location on an adjacent building to provide the	Whole site	During construction	$\sqrt{-}$ the sprinkler cleaning system was installed during the reporting month.

EIA Ref.	EM&A Ref.	Recommended Mitigation Measures	Location	When to Implement the Measure	Status
		means to wash the foliage of the accumulated dust when necessary, particularly in the dry season.			
S4.7.2	S4	In-situ Tree Protection - Monthly inspection Monthly inspection of affected trees by an experienced and appropriately trained arborist or horticulturist using Form 1 – Tree Group Inspection Form and Form 2 – Tree Risk Assessment Form developed by Development Bureau (http://www.trees.gov.hk/en/doc/TRAGuideline_July2010version_combine.pdf) or a form designed by a tree expert and approved by Tree Management Office. All irregularities that deviate from the recommended tree protection measures, or could impose deleterious impacts on the protected trees, must be reported to the authorized person or the tree expert within two days.	Whole site	During construction	√
S4.7.2	-	Light Control Control of night-time lighting shall be implemented to minimise impact to adjacent VSRs.	Whole site	During construction and operation	N/A – Not observed.
S4.7.2	S4	Compensatory Tree Planting A new planting site has been identified for compensatory tree planting in the Parade Ground. The planting is to compensate for felling of T10. The existing tree site will be enlarged to become a wide tree strip to accommodate at least six trees. The entire strip of land that accommodates T1 to T4 should be revamped to improve the soil condition for future tree growth. The new tree strip should be 4 m wide and covered by porous unit pavers to permit the entry of rain and irrigation water and air exchange between the soil and the atmosphere. The unit pavers should be supported by small columns to create a vault-like structure so as to avoid compaction of the underlying soil due to pedestrian trampling. The unit pavers will be movable to provide access to the soil underneath so that fertilizers and conditioners could be added on a	At identified compensatory tree planting location at the Parade Ground	During detailed design and construction	N/A – Compensatory Tree Planting will be conducted at later stage.

EIA Ref.	EM&A Ref.	Recommended Mitigation Measures	Location	When to Implement the Measure	Status
		regular basis. The air conditioner unit currently located near the proposed planting site should also be removed. This new tree planting site should also be provided with proper irrigation. Pursuant to the "Environment, Transport and Works Bureau Technical Circular (Works) No. 3/2006 Tree Preservation", the compensation ratio should preferably be 1:1 according to trunk girth. T10 has a DBH of 20 cm (<i>Table 4.3</i>), and it is proposed that six trees of heavy standard size be planted, each with a DBH of around 10 cm and root balls of not less than 0.75 m diameter and 0.75 m depth,. Since the aggregate DBH of the new trees would be 60 cm, the rate of compensation is equivalent to three times the DBH of T10, far beyond the requirements The six replacement trees should be planted in the new tree strip in two staggered rows, maximising distance between each tree to avoid mutual interference in the future. It is recommended that the species selected should have a small final dimension of less than 10 m height given the proximity to built structures such as the retaining wall and buildings. Two each of the outstanding and related flowering tree species connected to local natural history are suggested:: - Bauhinia 'Blakeana' a native evergreen species with deep mauve flowers and an exceptionally long flowering period from late autumn to early spring. - Bauhinia purpure, a native evergreen with lighter purple flowers from late autumn to early winter.			
		flowers in spring to early summer often when the tree has little or no leaves.			
S4.7.2	S4	Within the limitations of the conservation of the CPS character, greening of vertical structures should be provided where possible. As such it is recommended that the inner southern wall of the Site be planted as a green wall. The plantings should be inserted in between	Inner Southern Wall	During detailed design and construction	N/A – No vertical greening was conducted during the reporting month.

EIA Ref.	EM&A Ref.	Recommended Mitigation Measures	Location	When to Implement the Measure	Status
		each of the large protruding piers and an offset be made from both the top and bottom edge so that old and new are equally visible. An independent frame should be strategically positioned in order to ensure minimal disturbance to the original wall, and provide the main structural support and planting surface for the green wall. The frame on to which the new green will be planted should contain its own irrigation system so that moisture for the plants will remain mainly on the planting surface and not the exiting wall behind. The planting chosen should be appropriate to the Hong Kong climate, requiring relatively little maintenance to sustain the quality of both plants and wall.			
S4.7.2	-	New Custom Paving New, Porous, Patterned, High Quality, Concrete Custom Pavers should replace most of the existing paving in the open spaces.	Whole site	During detailed design and construction	N/A – No custom paving was conducted during the reporting month.
S4.7.2	S4	In-situ Tree Protection - Quarterly inspection Quarterly Inspection of affected and newly planted trees by an experienced and appropriately trained arborist or horticulturist using Form 1 – Tree Group Inspection Form and Form 2 – Tree Risk Assessment Form developed by Development Bureau (http://www.trees.gov.hk/en/doc/TRAGuideline_July2010version_combine.pdf) or a form designed by a tree expert and approved by Tree Management Office for a period of 12 months after construction.	Whole site	During post construction and operation	N/A – The quarterly inspection will be conducted at later stage.
Noise	•			•	
S5.9	-	 The following site practices should be followed during the construction of the Project: Only well-maintained plant will be operated on-site and plant will be serviced regularly during the construction phase; Silencers or mufflers on construction equipment will be utilised and will be properly maintained during the construction phase; Mobile plant, if any, will be sited as far away from NSRs as 	Whole Site	During construction	N/A – Not observed.

EIA Ref.	EM&A Ref.	Recommended Mitigation Measures	Location	When to Implement the Measure	Status
		 possible; Machines and plant (such as trucks) that may be in intermittent use will be shut down between work periods or will be throttled down to a minimum; Plant known to emit noise strongly in one direction will, wherever possible, be orientated so that the noise is directed away from the nearby NSRs; and Material stockpiles and other structures will be effectively utilised, wherever practicable, in screening noise from on-site construction activities. 			
S5.9	-	Noise insulating sheet would be adopted for certain PME (eg drill rig, excavator for demolition of existing structures, etc). The noise insulating sheet should be deployed such that there would be no opening or gaps on the joints.	Whole Site	During construction	N/A – Not observed.
S5.9	-	Use temporary noise barriers to mitigate the noise impact arising from the construction works, particularly for low-rise NSRs. Movable noise barriers of 3 m in height with skid footing should be used and located within a few metres of stationary plant and mobile plant such that the line of sight to the NSR is blocked by the barriers. The length of the barrier should be at least five times greater than its height. The noise barrier material should have a superficial surface density of at least 7 kg m ⁻² and have no openings or gaps.	Whole Site	During construction	N/A – Not observed.
S5.9	-	Use quiet PME as far as practicable to mitigate the construction noise impact.	Whole Site	During construction	\checkmark
S5.9	-	Scheduling of construction activities with identified grouping of PMEs.	Whole Site	During construction	√ ·
S5.11	S5	Weekly noise monitoring will be undertaken at the representative NSRs N2 Ho Fook Building and N5 Chancery House. Monthly site audits will be conducted to ensure that the recommended mitigation measures are properly implemented during the construction stage.	Whole Site	During construction	√
Air Qu	ality				
S6.8.1	-	Dust control measures stipulated in the <i>Air Pollution Control</i> (<i>Construction Dust</i>) <i>Regulation</i> will be implemented during the	Whole Site	During construction	\checkmark

EIA Ref.	EM&A Ref.	Recommended Mitigation Measures	Location	When to Implement the Measure	Status
		construction phase to control the potential fugitive dust emissions.			
S6.8.1	-	In particular: Temporary stockpiles of dusty materials will be either covered entirely by impervious sheets; placed in an area sheltered on the top and three sides; or sprayed with water to maintain the entire surface wet at all the time.	Whole Site	During construction	√
S6.8.1	-	Impervious sheet will be provided for skip hoist for material transport.	Whole Site	During construction	
S6.8.1	-	Vehicle washing facilities will be provided at the designated vehicle exit points.	Whole Site	During construction	√
S6.8.1	-	Every vehicle will be washed to remove any dusty materials from its chassis and wheels immediately before leaving the worksite.	Whole Site	During construction	√
S6.8.1	-	Road sections between vehicle-wash areas and vehicular entrances will be paved.	Whole Site	During construction	V
S6.8.1	-	The load carried by the trucks will be covered entirely to ensure no dust emission from the vehicles.	Whole Site	During construction	V
S6.8.1	-	Hoarding of not less than 2.4m high from ground level will be provided along the Project Site boundary adjoining a road where the new buildings (Old Bailey Wing and Arbuthnot Wing) will be constructed.	Whole Site	During construction	V
S6.8.1	-	Stockpiles of more than 20 bags of cement, dry pulverised fuel ash and dusty construction materials will be covered entirely by impervious sheeting sheltered on top and 3-sides.	Whole Site	During construction	N/A – Not observed.
S6.8.1	-	An effective dust screen will be provided to enclose scaffolding, if required, from the ground floor level of building for construction of superstructure of the new buildings.	Whole Site	During construction	V

EIA Ref.	EM&A Ref.	Recommended Mitigation Measures	Location	When to Implement the Measure	Status
S6.8.1	-	Impervious dust screen or sheeting will be implemented for demolition of structures and renovation of outer surfaces of structures that abuts or fronts open area accessible to the public to no less than 1m higher than the highest level of the structure being demolished.	Whole Site	During construction	√
S6.8.1	-	The area at which demolition work takes place will be sprayed with water or dust suppression chemical immediately prior to, during and immediately after the demolition activity.	Area for Demolition Work	During construction	$\sqrt{}$
S6.8.1	-	ULSD will be used for all construction plant on-site.	Whole Site	During construction	N/A – Not observed.
S6.8.1	-	The engine of the construction equipment or trucks during idling will be switched off.	Whole Site	During construction	√
S6.8.1	-	Site practices such as regular maintenance and checking of construction equipment deployed on-site will be conducted to avoid any black smoke emissions and to minimise gaseous emissions.	Whole Site	During construction	N/A – Not observed.
S6.10	S3.2	Monthly environmental site audits to ensure that appropriate dust control measures are properly implemented and good construction site practices are adopted throughout the construction period.	Whole Site	During construction	V
Water (Quality				
S7.6	-	Channels, earth bunds or sand bag barriers will be provided on site to direct stormwater to silt removal facilities. The design of silt removal facilities will make reference to the guidelines in <i>Appendix A1</i> of <i>ProPECC PN 1/94</i> . All drainage facilities and erosion and sediment control structures will be inspected on a regular basis and maintained to confirm proper and efficient operation at all times and particularly during rainstorms. Deposited silt and grit will be removed regularly.	Whole Site	During construction	<>
S7.6	-	All drainage facilities and erosion and sediment control structures will be regularly inspected and maintained to ensure proper and efficient operation at all times and particularly following rainstorms. Deposited silt and grit will be removed regularly and disposed of.	Whole Site	During construction	N/A – Not observed.

EIA Ref.	EM&A Ref.	Recommended Mitigation Measures	Location	When to Implement the Measure	Status
S7.6	-	Measures will be taken to reduce the ingress of stormwater into excavation areas. If the excavation of the concrete foundation is to be carried out in wet season, they will be dug and backfilled in short sections wherever practicable. Water pumped out from trenches or foundation excavations will be discharged into stormwater drains via silt removal facilities.	Whole Site	During construction	N/A – Not observed.
S7.6	-	Open stockpiles of excavated and demolition materials will be covered with tarpaulin or similar fabric during rainstorms. Measures will be taken to prevent the washing away of residues, chemicals or debris into any drainage system.	Whole Site	During construction	N/A – Not observed.
S7.6	-	Manholes (including newly constructed ones) will always be adequately covered and temporarily sealed so as to prevent silt, construction materials or debris being washed into the drainage system.	Whole Site	During construction	N/A – Not observed.
S7.6	-	Precautions will be taken when a rainstorm is imminent or forecasted, and actions to be taken during or after rainstorms are summarised in Appendix A2 of <i>ProPECC PN 1/94</i> . Particular attention will be paid to the control of silty surface runoff during storm events.	Whole Site	During construction	N/A – Not observed.
S7.6	-	All temporary and permanent drainage pipes and culverts provided to facilitate runoff discharge will be adequately designed for the controlled release of stormwater flows. All sediment traps will be regularly cleaned and maintained. The temporary diverted drainage will be reinstated to the original condition when the construction work has finished or the temporary diversion is no longer required.	Whole Site	During construction	N/A – Not observed.
S7.6	-	Vehicle and plant servicing areas, vehicle washing bays and lubrication bays will, as far as possible, be located within roofed areas. The drainage in these covered areas will be connected to foul sewers via a petrol interceptor.	Whole Site	During construction	N/A – Not observed.
S7.6	-	Oil leakage or spillage will be contained and cleaned up immediately. Waste oil will be collected and stored for recycling or disposal.	Whole Site	During construction	N/A – Not observed.
S7.6	-	Waste streams classifiable as chemical wastes will be properly stored, collected and treated.	Whole Site	During construction	√ ·
S7.6	-	All fuel tanks and chemical storage areas will be provided with locks and be sited on paved areas.	Whole Site	During construction	√ ·

EIA Ref.	EM&A Ref.	Recommended Mitigation Measures	Location	When to Implement the Measure	Status
S7.6	-	The storage areas will be surrounded by bunds with a capacity equal to 110% of the storage capacity of the largest tank to prevent spilled oil, fuel and chemicals from reaching the receiving waters.	Whole Site	During construction	√ ·
S7.6	-	The Contractors will prepare guidelines and procedures for immediate clean-up actions following any spillages of oil, fuel or chemicals.	Whole Site	During construction	\checkmark
S7.6	-	Surface runoff from bunded areas will pass through oil/grease traps prior to discharge to the stormwater system	Whole Site	During construction	N/A – Not observed.
S7.6	-	The stomwater discharge from the site will be monitored as part of the routine monitoring under the WPCO licence, if applicable.	Whole Site	During construction	N/A – Not observed.
S7.6	-	The existing toilet facilities of the CPS will be available to the construction workforce. The sewage will be discharged to the public sewer.	Whole Site	During construction	√
S7.8	S5.2	Monthly site audits of the works areas will be carried out during the construction phase to monitor the environmental performance of the Project and to enable prompt actions to rectify any malpractice which may give rise to water pollution problem.	Whole Site	During construction	√ ·
Waste I	Manageme	nt		•	
S8.5	\$6.3.1 & Table 6.1	General The Contractor shall apply for and obtain all the necessary waste disposal permits or licences are obtained prior to the commencement of the construction works.	Whole Site	During construction	√
S8.5	-	Management of Waste Disposal The construction contractor will open a billing account with the EPD. Every construction waste or public fill load to be transferred to the Government waste disposal facilities such as public fill reception facilities, sorting facilities, landfills will require a valid "chit" which contains the information of the account holder to facilitate waste transaction recording and billing to the waste producer.	Whole Site	During construction	√

EIA Ref.	EM&A Ref.	Recommended Mitigation Measures	Location	When to Implement the Measure	Status
S8.5	S6.2	A trip-ticket system will also be established to monitor the disposal of construction waste at landfill and to control fly-tipping. The trip-ticket system will be included as one of the contractual requirements and implemented by the contractor.	Whole Site	During construction	√
S8.5	S6 & Table 6.1	A recording system for the amount of wastes generated/recycled and disposed of will be established during the construction phase.	Whole Site	During construction	√
S8.5	S6.3	Reduction of Construction Waste Generation C&D material will be segregated on-site into public fill and construction waste and stored in different containers or skips to facilitate reuse of the public fill and proper disposal of the construction waste. Specific areas of the work site will be designated for such segregation and storage if immediate use is not practicable.	Whole Site	During construction	√
S8.5	S6	Chemical Waste The contractor will register as a chemical waste producer with the EPD.	Whole Site	During construction and operation	V
S8.5	S6	 Containers used for storage of chemical waste shall: Be suitable for the substance they are holding, resistant to corrosion, maintained in a good condition, and securely closed; Have a capacity of less than 450 L unless the specifications have been approved by the EPD; and Display a label in English and Chinese in accordance with instructions prescribed in <i>Schedule 2</i> of the <i>Regulations</i>. 	Whole Site	During construction and operation	√
S8.5	S6	 Storage areas for chemical waste shall: Be clearly labelled and used solely for the storage of chemical waste; Be enclosed on at least 3 sides; Have an impermeable floor and bunding, of capacity to accommodate 110% of the volume of the largest container or 20% by volume of the chemical waste stored in that area, whichever is the greatest; Have adequate ventilation; Be covered to prevent rainfall entering (water collected within the 	Whole Site	During construction and operation	√

EIA Ref.	EM&A Ref.	Recommended Mitigation Measures	Location	When to Implement the Measure	Status
		 bund must be tested and disposed of as chemical waste, if necessary); and Be arranged so that incompatible materials are appropriately separated. 			
S8.5	S6	A licensed contractor shall be employed to collect chemical waste for delivery to a licensed treatment facility.	Chemical Waste Treatment Centre at Tsing Yi	During construction and operation	N/A – Not observed.
S8.5	S6 & Table 6.1	General Refuse General refuse will be stored in enclosed bins separately from construction and chemical wastes. The general refuse will be delivered to the transfer station, separately from construction and chemical wastes, on a daily basis to reduce odour, pest and litter impacts.	Whole site	During construction	√
S8.5	S6	Recycling bins will be provided at strategic locations to facilitate recovery of aluminium can and waste paper from the Site. Materials recovered will be sold for recycling.	Whole site	During construction and operation	√
S8.5	S6	At the commencement of the construction works, training will be provided to workers on the concepts of site cleanliness and on appropriate waste management procedures, including waste reduction, reuse and recycling.	Whole site	Commence-ment of construction	√
S8.7	S6.1 & 6.3	Monthly audits of the waste management practices will be carried out during the construction phases to determine if wastes are being managed in accordance with the recommended good site practices. The audits will examine all aspects of waste management including waste generation, storage, recycling, transport and disposal.	Whole site	During construction	√

Remark:

- $\sqrt{}$ Compliance of Mitigation Measures
- <> Compliance of Mitigation but need improvement
- x Non-compliance of Mitigation Measures
- ▲ Non-compliance of Mitigation Measures but rectified by Gammon Construction Ltd
- Δ Deficiency of Mitigation Measures but rectified by Gammon Construction Ltd
- N/A Not Applicable in Reporting Period

Annex H

Noise Monitoring Results

Annex H Noise Monitoring Results

Daytime Noise Monitoring Results

NM6 Chancery Mansion

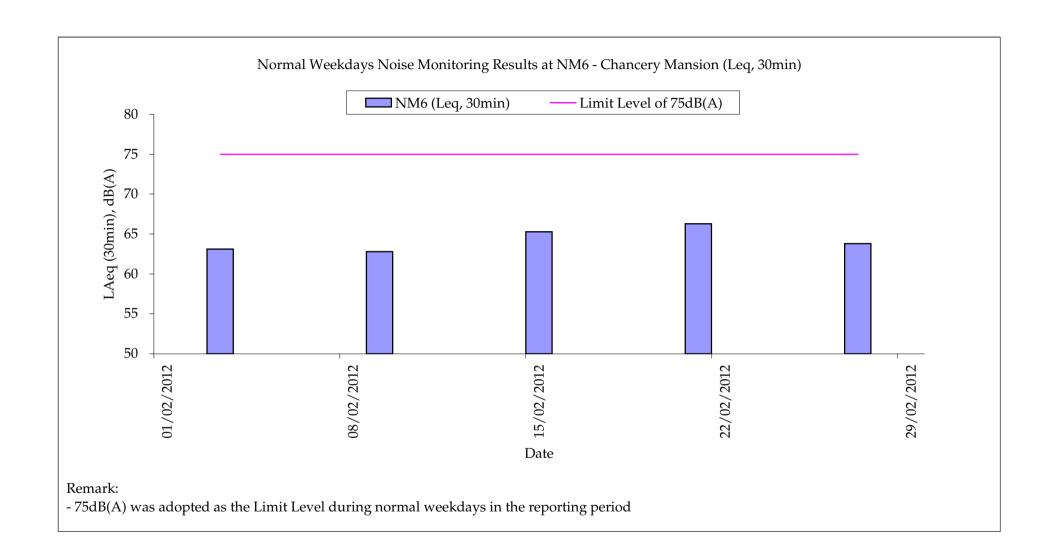
Date	Start Time	End Time	Noise level (dB(A)), 30 min		Other Noise Source(s)	Remarks	Wind Speed (m/s)	Noise Meter Model / ID	Calibrator Model / ID	Compliance			
				Leq	L10	L90	Observed	Observed		, ,			(Y/N)
03-Feb-12	8:28	8:58	Fine	63.1	65.0	60.2	-	Traffic Noise	-	0.8	RION - NL52 (S/N 00710259)	RION - NC73 (S/N 10997142)	Y
09-Feb-12	14:03	14:33	Cloudy	62.8	64.8	60.8	-	Traffic Noise	-	1.0	RION - NL52 (S/N 00710259)	RION - NC73 (S/N 10997142)	Y
15-Feb-12	9:30	10:00	Fine	65.3	67.1	62.2	Compressor breaker (within the project site)	-	-	0.2	RION - NL52 (S/N 00710259)	RION - NC73 (S/N 10997142)	Y
21-Feb-12	13:10	13:40	Cloudy	66.3	62.6	64.7	Compressor breaker (within the project site)	Traffic Noise	-	0.5	RION - NL52 (S/N 00710259)	RION - NC73 (S/N 10997142)	Y
27-Feb-12	10:35	11:05	Cloudy	63.8	65.6	61.0	Compressor breaker (within the project site)	Traffic Noise	-	0.8	RION - NL52 (S/N 00710259)	RION - NC73 (S/N 10997142)	Y

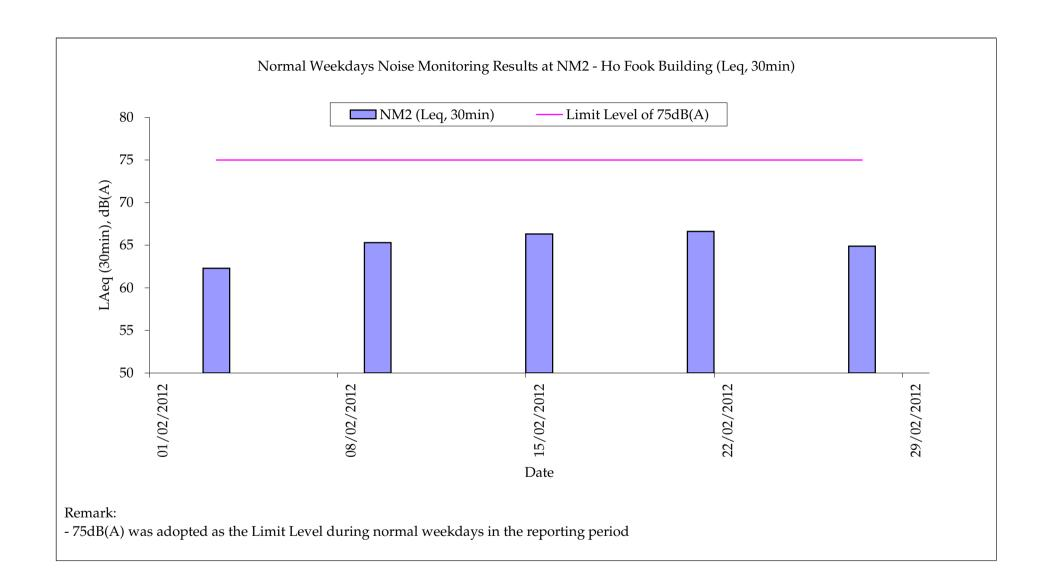
Max. 66.3

NM2 Ho Fook Building

				Noise	level (dB(A)), 30 min	Major Construction	Other Noise		Wind Speed	Noise Meter	Calibrator	
Date	Start Time	End Time	Weather	Leq	L10	L90	Noise Source(s) Observed	Source(s) Observed	Remarks	(m/s)	Model / ID	Model / ID	Compliance (Y/N)
03-Feb-12	9:10	9:40	Fine	62.3	65.0	59.6	-	Traffic Noise	-	0.5	RION- NL52 (S/N 00710259)	RION - NC73 (S/N 10997142)	Y
09-Feb-12	14:40	15:10	Cloudy	65.3	66.7	62.9	-	Traffic Noise	-	0.5	RION- NL52 (S/N 00710259)	RION - NC73 (S/N 10997142)	Y
15-Feb-12	10:36	11:06	Fine	66.3	68.8	63.0	Compressor breaker (within the project site)	-	-	0.2	RION- NL52 (S/N 00710259)	RION - NC73 (S/N 10997142)	Y
21-Feb-12	13:48	14:18	Cloudy	66.6	68.6	63.4	Compressor breaker (within the project site)	-	-	0.4	RION- NL52 (S/N 00710259)	RION - NC73 (S/N 10997142)	Y
27-Feb-12	9:53	10:23	Cloudy	64.9	66.4	63.3	Compressor breaker (within the project site)	-	-	0.7	RION- NL52 (S/N 00710259)	RION - NC73 (S/N 10997142)	Y

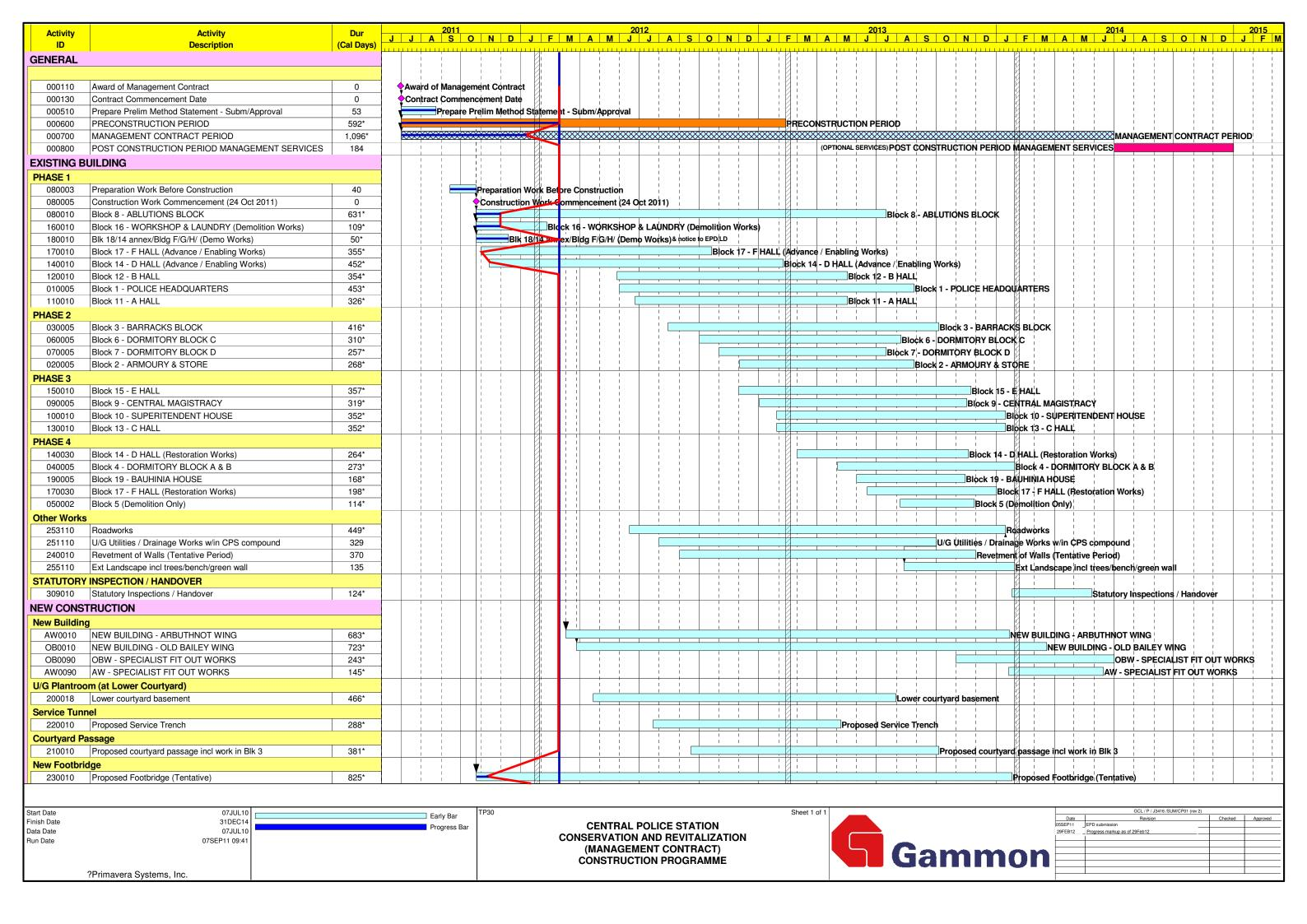
Min. 62.3 Max 66.6





Annex I

Construction Programme for the Project



Annex J

Tree Inspection Reports

R00714

₩ 欣 榮 (香港) 環 境 管 理 有 限 公 司

RECEIVED

Yan Wing (Hong Kong) Environment Management Limited

- 2 MAR 2012

香港 新界 元朗 新田 米埔村 青山道 14A 號 DD 105

No. 14A, DD105, Castle Peak Road, Mai Po Tsuen, San Tin, Yuen Long, N.T., Hong Kong

通信地址 (Mail Address):上水郵局信箱 八八九 號 (Sheung Shui Post Office Box 889)

Tel: 9776 1987 / 2486 2317 Fax: 2482 4667 E-mail: yanwinghk@hotmail.com

1st March 2012

Our Ref.: YW/TP/GAMMON/2012/2/1

Gammon Construction Limited 28/F Devon House TaiKoo Place 979 King's Road Hong Kong

Attn: Mr. Cliff C.H. LEUNG

Tel. 2516 8823 Fax.2516 6260

Dear Sir,

Summary of Monthly Inspection Report for the Six Existing Trees at Central Police Station Compound for February. 2012 (Contract Ref. : J3416/400.4/D00025)

Tree	Botanical	Date of	Overall Health Condition	
No.	Name	Inspection	Good/Fair/Poor	Remarks
Tree-5	Mangifera indica 芒果	24 th Feb. 2012	Good	N.F.A.
Tree-6	Aleurites moluccana 石栗	24 th Feb. 2012	Fair	N.F.A.
Tree-7	Aleurites moluccana 石栗	24 th Feb. 2012	Fair	N.F.A.
Tree-8	Plumeria rubra 紅雞蛋花	24 th Feb. 2012	Fair	N.F.A.
Tree-9	Araucaria cunninghamia 花旗杉	24 th Feb. 2012	Fair	N.F.A.
Tree-11	Dracaena marginata 馬尾鐵	24 th Feb. 2012	Fair	To remove the rubbish from the planter.

FORM 1: TREE GROUP INSPECTION FORM

表格 1: 樹群檢查表格

General Information 基本資料

Company 公司:	Ga	mmon	Constructio	n Ltd	Nar	me of Tree Inspec	ction	officer 巡查	人昌姓名:	LAU Man Chung
File Ref. 檔案編號		and when the first term in the second	MMON/2012			me of Endorseme			人員姓名:	WONG Pak Hay
Date of Inspection			February 24,		711					
Project/Contract No			i J34	16/400.4/D00025	5	₩.				
Location Informa	Control of the Contro	-		*				4NZ 0 E		
		Police St	ation Compo		12-15-11	Nearby Utility Po	st No		設施編號:	
Location Types 地點類別 Address:	ių:		Roadside				L			區會堂 / 中心
(multiple answers allowe	ed)		1	ace 空地 n Centre 展覽中心			г		anter 路旁花圃 pavilion 避雨写	
可選多於一項				it 觀景台				Sitting out area		· / 保守·
				nature trail 行山徑	(/ 白	妹领	-] Ditting out are	w PINENE	
				lease specify)其他 (
C IT I I		44 1 14		euse specify/共旭((alfaXe*	91J				Elmort A Maki milita
General Tree Info Main tree species in the			对不資料 x. number	Range of tree		Overall health	Ove	* Delete as a	*****	特把不合適的刪除 ks (Any special tree
or minority tree species		2020	s in the	height (m)		condition		ctural		g. dying/dead,
significant size	- 10 (0.000)	1	nt species or	該樹種高度範圍	童	整體健康狀況	1000000	dition	pest/disease	problem and structural
在群組內的主要樹種			of tree			(good, fair,	505000000	豊結構狀況		soil condition
胸徑或高度或樹冠範 的樹種	望擎大	group 該結網	重在群組內			poor 好,良,差)		od, fair, r好,良,	其他評語	河如:凋謝/枯樹/病蟲害
(Note 2)			}比/數目*			以及定	差)	/ XJ 1/2		題;及泥土狀况)
	+ m			1614		GOOD	CO	on		
Mangifera indica		17%,	1 No.	16M			1	OD	880 D	
4	栗	32%	2 Nos.	10-13M		FAIR	FA	R		
	進蛋花	17%	1 No.	7M		FAIR	FA	IR		
Araucaria cunninghamia 7	·佐旗杉	17%	1 No.	13M		FAIR	FA	IR		
Dracaena marginata 馬	尾鐵	17%	1 No.	8M		FAIR	FAI	IR .		
Target 目標	, , ,									
TARGET (people of	r property	potentia	llv affected by	tree/branch failu	ıre) F	目標 (因樹木倒場)	或枝板	条斷裂而受影	響的人或財產	5)
Does target exist?				□ No 否		- 1,2. 1, - 1,2 7 , 2 3 3	2 13 17			×
Can target be moved		1			Ę.				1000	
Can the use of site b					es 是	L No 否				
Frequency of use of					/-					
Occasional use					Fre	equent use 經常使	用	Constan	t use 恆常使	用
Identification of T	rees for	Reme	dial Action	or Detailed	Tree	Risk Assessme	ent			
識別下述樹木,以便的	和風險約	爰減措施	或進行詳細核	對木風險評估						
Trees falling under	the follo	wing c	riteria					Number of trees	Remedial ac	tion or detailed tree risk assessment
樹木屬於以下任何一	項或多於	一項類別	到					樹木數量	緩減措施或	
(1) Trees (on compl	aint list	with etructu	ral or health pro	ohlan	ne		NII		
			東問題的樹木		ooicii	113		1111		
(2) Mature	e trees be	elongin	g to species	with brittle we	ood s	structure and hav	ing	NII		
	(0.50)			onditions with t						
Tables		17/12	C DOCUMENTATION OF THE PROPERTY OF THE	場風險的樹木(Note	1)				- W
3237			s or health p					NII		
			的樹木 (Note		. C- '1-			NII		
生長於	非常擠壓	環境而存		conditions with 樹木 (Note 1)	1 12111	ure potentiai		NII		
	ttached Information 附夾資料									
Site plan 場項	□ Site plan 場地平面圖 X Photo record 相片紀錄 □ Others 其他 (please specify 請說明): Monthly Inspection Reports									
						\cap	\ \ \ \	X		navit.
Signature of Tree Inspe	ection Off	icer:				1. K	N	10		SHY RONNEY?
Signature of Endorsem	ent Office	er:	51		1	M				(A) (於類(香港) (全) (表) (表) (表) (表) (表) (表) (表) (表) (表) (表
Name of Contractor			Yan W	ing (HK) Env	iron	ment Managem	ent I	.td.		有限公司
Date:					-3-20					W WW
	on (such as n	runing) und	lertaken cannot mit			or branch failure, detailed	l tree ris	k assessment (usins	Form 2) should h	e carried out.

備註 1: 若風險緩減措施(如枝幹修剪)仍未能解決倒塌或枝條斷裂的潛在風險,應爲該樹進行詳細的樹木風險評估(表格 2)。

Note 2: Please read in conjunction with TMO's Guidelines on Tree Risk Assessment and Management Arrangement (Para. 4.3. refers.)

備註 2: 請參閱樹木管理辨事處的樹木風險評估安排及管理指引(第 4.3 節)

Inspection Report for the 6 Existing Trees at Central Police Station Compound (Contract Ref.: J3416/400.4/D00025)

I. TREE NUMBER: Tree-5 Mangifera indica 芒果

II. BASIC INFORMATION:

Height (m)	16m	Crown spread (m)	18m	
DBH (mm)	1000mm	Overall Health Condition	Good	
		Good/Fair/Poor		
Date of Inspection	24 th February 2012	Last Inspection Date	30 th January 2012	

III. COMMENTS:

- 1. Overall health condition of the tree is good.
- 2. Planter keeps clean and tidy.
- 3. Irrigation system has been installed at the planter.
- 4. The scaffold has been removed away from the site.
- 5. The sign of "Tree Protection Zone " has been re-displayed at site prior to inspection.
- 6. The tree is well-maintained at the time of inspection.

IV. RECOMMENDATIONS:

1. No further action is required.

V. PHOTO RECORD:



Fig 2. Overall view of Tree-5. Health condition of the tree is good.



Fig. 3 The planter is clean and tidy. Irrigation system is newly installed for the tree.





Fig. 4 Two pipes lead water upwards to the tree top for irrigating.



Fig. 5 The sign of "Tree Protection Zone " has disappeared at site during inspection on 30.1.2012.





Fig. 6 The sign has been re-displayed prior to inspection on 24.2.2012.



Fig. 7 Staff locks up the door before leaving the site.



Signature of Inspection Officer : (Mr. LAU Man-chung, ISA CA-HK0050A)

Signature of Endorsement Officer : (Mr. WONG Pak-hay, Contract Manager)

Name of Contractor:

Dated this:

Yan Wing (HK) Environment Management Ltd.

1st March 2012

Inspection Report for the 6 Existing Trees at Central Police Station Compound

(Contract Ref.: J3416/400.4/D00025)

I. TREEE NUMBER: Tree-6 Aleurites moluccana 石栗

II. BASIC INFORMATION:

Height (m)	10m	Crown spread (m)	10m
DBH (mm)	510mm	Overall Health Condition	Fair
		Good/Fair/Poor	
Date of Inspection	24 th February 2012	Last Inspection Date	30 th January 2012

III. COMMENTS:

- 1. Overall health condition of the tree is fair.
- 2. The planter is clean and tidy. Irrigation system has been installed at the planter.
- 3. Appropriate notices display in front of the protection zone.
- 4. The nearby area appears clean and tidy.
- 5. The tree is well-maintained at the time of inspection.


IV. RECOMMENDATIONS:

1. No further action is required.

V. PHOTO RECORD:







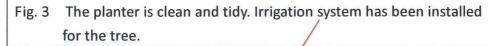






Fig. 4 A pipe leads water upward to the tree top for irrigating.



Fig. 5 The nearby area appears clean and tidy.



Signature of Inspection Officer: (Mr. LAU Man-chung, ISA CA-HK0050A)
Signature of Endorsement Officer: (Mr. WONG Pak-hay, Contract Manager)

Name of Contractor:

Dated this:

Yan Wing (HK) Environment Management Ltd.

1st March 2012



Inspection Report for the 6 Existing Trees at Central Police Station Compound

(Contract Ref.: J3416/400.4/D00025)

I. TREEE NUMBER: Tree-7 Aleurites moluccana 石栗

II. BASIC INFORMATION:

Height (m)	13m	Crown spread (m)	12m
DBH (mm)) 650mm Overall Health Condition		Fair
		Good/Fair/Poor	
Date of Inspection 24 th February 20		Last Inspection Date	30 th January 2012

III. COMMENTS:

- 1. Overall health condition of the tree is fair.
- 2. The scaffold has been removed from the site prior to inspection.
- 3. The dead branch has been removed from the tree prior to inspection.
- 4. Irrigation system is newly installed at the planter.
- 5. The site keeps clean and tidy.
- 6. The tree is well maintained at the time of inspection.

RECOMMENDATIONS:

1. No further action is required.

IV. PHOTO RECORD:





Fig 2. The planter appears clean and tidy. Irrigation system has been installed for the tree.



Fig. 3 A dead branch was found hanging on the tree on 30.1.2012.






Fig. 4 Dead branch has been removed prior to inspection on 24.2.2012.




Fig. 5 $\,$ A scaffold was found too close to the tree on 30.1.2012..





Fig. 6 The scaffold has been removed from the site prior to inspection on 24.2.2012.



Fig. 7 Overall view of Tree-7






Fig. 8 The nearby area is clean and tidy. Good management on the site.



Signature of Inspection Officer : (Mr. LAU Man-chung, ISA CA-HK0050A)

Signature of Endorsement Officer : (Mr. WONG Pak-hay, Contract Manager)

Name of Contractor:

Dated this:

Yan Wing (HK) Environment Management Ltd.

1st March 2012



Inspection Report for the 6 Existing Trees at Central Police Station Compound

(Contract Ref.: J3416/400.4/D00025)

I. TREEE NUMBER: Tree-8 Plumeria rubra 紅雞蛋花

II. BASIC INFORMATION:

Height (m)	7m	Crown spread (m)	9m
DBH (mm)	430mm	Overall Health Condition	Fair
		Good/Fair/Poor	
Date of Inspection	24 th February 2012	Last Inspection Date	30 th January 2012

III. COMMENTS:

- 1. Overall health condition of the tree is fair.
- 2. The planter is clean and tidy.
- 3. Litter bins are properly placed in front of the protection zone.
- 4. Access outside the protection zone appears clean and tidy.
- 5. The tree is well-maintained at the time of inspection.

IV. RECOMMENDATIONS:

1. No further action is required.

2. PHOTO RECORD:





Fig 2. The planter is clean and tidy at the time of inspection.



Fig. 3 Overall view of the tree.





Fig. 4 Litter bins are properly placed in front of the protection zone.



Fig. 5 Access outside the protection zone appears clean and tidy.



Signature of Inspection Officer: (Mr. LAU Man-chung, ISA CA-HK0050A)

Signature of Endorsement Officer : (Mr. WONG Pak-hay, Contract Manager)

Name of Contractor:

Dated this:

Yan Wing (HK) Environment Management Ltd.

1st March 2012



Inspection Report for the 6 Existing Trees at Central Police Station Compound

(Contract Ref. : J3416/400.4/D00025)

I. TREEE NUMBER: Tree - 9 Araucaria cunninghamia 花旗杉

II. BASIC INFORMATION:

Height (m)	13m	Crown spread (m)	5m
DBH (mm)	230mm	Overall Health Condition	Fair
		Good/Fair/Poor	
Date of Inspection	24 th February 2012	Last Inspection Date	30 th January 2012

III. COMMENTS:

- 1. Overall health condition of the tree is fair.
- 2. The planter is clean and tidy.
- 3. Irrigation system is newly installed for the tree prior to inspection.
- 4. The tree is well-maintained at the time of inspection.

IV. RECOMMENDATIONS:

1. No further action is required.

V. PHOTO RECORD:

Fig 1. Tree number

24.02.2012



Fig 2. The planter is clean and tidy. Irrigation system is newly installed for the tree.



Fig. 3 Overall view of the tree. A pipe leads water to the tree top for irrigating.





Fig. 4 The site keeps clean and tidy at the time of inspection.



Fig. 6 Before leaving the site, the door is properly locked and restricts admittance to the protection zone.



Signature of Inspection Officer: (Mr. LAU Man-chung, ISA CA-HK0050A) Signature of Endorsement Officer: (Mr. WONG Pak-hay, Contract Manager)

Name of Contractor:

Dated this:

Yan Wing (HK) Environment Management Ltd.

1st March 2012



Inspection Report for the 6 Existing Trees at Central Police Station Compound

(Contract Ref. : J3416/400.4/D00025)

I. TREEE NUMBER: Tree -11 Dracaena marginata 馬尾鐵

II. BASIC INFORMATION:

Height (m)	8m	Crown spread (m)	2m
DBH (mm)	170mm	Overall Health Condition	Fair
	×	Good/Fair/Poor	
Date of Inspection	24 th February 2012	Last Inspection Date	30 th January 2012

III. COMMENTS:

- 1. Overall health condition of the tree is fair.
- 2. A few rubbish still remains at the planter.
- 3. Appropriate notice displays in front of the planter.
- 4. The door has been properly locked and restricts admittance to the protection zone.

RECOMMENDATIONS:

1. To remove the rubbish away from the planter.

IV. PHOTO RECORD:

Fig 1. Tree number



Fig 2. Overall view of the tree. Health condition of the tree is fair.



Fig. 3 During the last inspection on 30.1.2012, A few rubbish was found at the planter.





Fig. 4 Rubbish still remains at the planter during inspection on 24.2.2012.



Fig. 5 Appropriate notice displays in front of the planter.





Fig. 6 The door has been properly closed and restricts admittance to the Protection zone.



Fig. 7 The door of the protection zone has been properly locked before leaving the site.



Signature of Inspection Officer: (Mr. LAU Man-chung, ISA CA-HK0050A) Signature of Endorsement Officer: (Mr.WONG Pak-hay, Contract Manager)

Name of Contractor:

Dated this:

Yan Wing (HK) Environment Management Ltd.

1st March 2012

Annex K

Environmental Complaint, Environmental Summon and Prosecution Log

Annex K Cumulative Complaint and Summons/Prosecutions Log

Reporting Month	Number of Complaints in Reporting Month	Number of Summons/Prosecutions in Reporting Month
November 2011	0	0
December 2011	0	0
January 2012	0	0
February 2012	0	0
Overall Total	0	0

Annex L

Records of Vibration Monitoring

Demolition Works
Central Police Station Compound at No. 10, Hollywood Road
Record of Vibration Monitoring

Record of

Vibration Monitoring for

Demolition Works at

Central Police Station Compound at

No. 10, Hollywood Road

Report No. 3

(1 February 2012 ~ 18 February 2012)







Demolition Works Central Police Station Compound at No. 10, Hollywood Road Record of Vibration Monitoring

Stage: Initial Stage (Baseline)

Date	Time	Location of Check Points	Result (Max. Point) (mm/s)	Monitoring Duration (Mins)	Location of Demolition Work
23 Dec 2011	11:05	VM1	0.51	5	=
23 Dec 2011	14:18	VM4	0.25	5	
23 Dec 2011	14:27	VM5	0.63	5	
23 Dec 2011	13:30	VM6	0.13	5	No demolition
23 Dec 2011	14:40	VM7	0.13	5	activity
23 Dec 2011	14:06	VM8	0.13	5	
23 Dec 2011	13:21	VM9	0.13	5	
23 Dec 2011	13:41	VM10	0.13	5	



Demolition Works Central Police Station Compound at No. 10, Hollywood Road Record of Vibration Monitoring

Stage: Stage 1

Date	Time	Location of Check Points	Result (Max. Point) (mm/s)	Monitoring Duration (Mins)	Location of Demolition Work	
1 Feb 2012		VM1				
1 Feb 2012		VM4				
1 Feb 2012		VM5				
1 Feb 2012	No Demolition	VM6				
1 Feb 2012	Works	VM7	j	No Demolition	Works	
1 Feb 2012		VM8	- - -			
1 Feb 2012	7	VM9				
1 Feb 2012		VM10				

Date	Time	Location of Check Points	Result (Max. Point) (mm/s)	Monitoring Duration (Mins)	Location of Demolition Work	
2 Feb 2012		VM1				
2 Feb 2012		VM4				
2 Feb 2012		VM5		No Demolition Works		
2 Feb 2012	No	VM6				
2 Feb 2012	Demolition	VM7]			
2 Feb 2012	Works	VM8				
2 Feb 2012		VM9				
2 Feb 2012		VM10				

Date	Time	Location of Check Points	Result (Max. Point) (mm/s)	Monitoring Duration (Mins)	Location of Demolition Work	
3 Feb 2012		VM1				
3 Feb 2012		VM4				
3 Feb 2012		VM5				
3 Feb 2012	No	VM6				
3 Feb 2012	Demolition	VM7		No Demolition	Works	
3 Feb 2012	Works	VM8				
3 Feb 2012		VM9				
3 Feb 2012		VM10				



Date	Time	Location of Check Points	Result (Max. Point) (mm/s)	Monitoring Duration (Mins)	Location of Demolition Work	
4 Feb 2012		VM1				
4 Feb 2012	1	VM4				
4 Feb 2012		VM5				
4 Feb 2012	No	VM6				
4 Feb 2012	Demolition	VM7	No Demolition Works			
4 Feb 2012	Works	VM8				
4 Feb 2012	1	VM9				
4 Feb 2012	1	VM10				

Date	Time	Location of Check Points	Result (Max. Point) (mm/s)	Monitoring Duration (Mins)	Location of Demolition Work	
6 Feb 2012		VM1				
6 Feb 2012	A1 44	VM4				
6 Feb 2012		VM5				
6 Feb 2012	No	VM6				
6 Feb 2012	Demolition	VM7	j	No Demolition '	Works	
6 Feb 2012	Works	VM8				
6 Feb 2012		VM9				
6 Feb 2012		VM10				

Date	Time	Location of Check Points	Result (Max. Point) (mm/s)	Monitoring Duration (Mins)	Location of Demolition Work	
7 Feb 2012		VM1				
7 Feb 2012		VM4				
7 Feb 2012		VM5				
7 Feb 2012	No	VM6				
7 Feb 2012	Demolition	VM7	1	No Demolition Works		
7 Feb 2012	Works	VM8				
7 Feb 2012	1	VM9				
7 Feb 2012		VM10				

Date	Time	Location of Check Points	Result (Max. Point) (mm/s)	Monitoring Duration (Mins)	Location of Demolition Work	
8 Feb 2012		VM1				
8 Feb 2012		VM4				
8 Feb 2012		VM5				
8 Feb 2012	No	VM6				
8 Feb 2012	Demolition	VM7	7	No Demolition	Works	
8 Feb 2012	Works	VM8				
8 Feb 2012		VM9				
8 Feb 2012		VM10				

Date	Time	Location of Check Points	Result (Max. Point) (mm/s)	Monitoring Duration (Mins)	Location of Demolition Work
9 Feb 2012	14:19	VM1	0.63	5	
9 Feb 2012	14:28	VM4	1.27	5	
9 Feb 2012	14:39	VM5	0.51	5	
9 Feb 2012	13:44	VM6	1.02	5	Fence wall
9 Feb 2012	14:47	VM7	0.25	5	along Old
9 Feb 2012	14:08	VM8	1.27	5	Bailey Street
9 Feb 2012	13:36	VM9	0.89	5	
9 Feb 2012	13:52	VM10	0.38	5	

Date	Time	Location of Check Points	Result (Max. Point) (mm/s)	Monitoring Duration (Mins)	Location of Demolition Work
10 Feb 2012	11:20	VM1	0.51	5	
10 Feb 2012	11:29	VM4	0.38	5	
10 Feb 2012	11:37	VM5	0.25	5	
10 Feb 2012	10:41	VM6	0.25	5	Fence wall
10 Feb 2012	11:46	VM7	0.25	5	along Old
10 Feb 2012	11:11	VM8	0.51	5	Bailey Street
10 Feb 2012	10:49	VM9	0.37	5	
10 Feb 2012	10:57	VM10	1.27	5	



Date	Time	Location of Check Points	Result (Max. Point) (mm/s)	Monitoring Duration (Mins)	Location of Demolition Work	
11 Feb 2012		VM1				
11 Feb 2012		VM4				
11 Feb 2012		VM5				
11 Feb 2012	No	VM6				
11 Feb 2012	Demolition	VM7	ļ	No Demolition	Works	
11 Feb 2012	Works	VM8				
11 Feb 2012		VM9				
11 Feb 2012		VM10				

2	Time	Location of Check Points	Result (Max. Point) (mm/s)	Monitoring Duration (Mins)	Location of Demolition Work
H I I	10:38	VM1	0.38	5	
	10:48	VM4	0.63	5	
	11:02	VM5	0.51	5	
	10:07	VM6	1.78	5	Fence wall
	11:02	VM7	0.25	5	along Old
	10:28	VM8	0.76	5	Bailey Street
	9:57	VM9	1.52	5	
	10:17	VM10	0.63	5	

Date	Time	Location of Check Points	Result (Max. Point) (mm/s)	Monitoring Duration (Mins)	Location of Demolition Work
14 Feb 2012	10:58	VM1	0.51	5	
14 Feb 2012	11:08	VM4	0.78	5	
14 Feb 2012	11:19	VM5	0.57	5	
14 Feb 2012	10:29	VM6	0.13	5	Fence wall
14 Feb 2012	11:27	VM7	0.63	5	along Old
14 Feb 2012	10:49	VM8	0.51	5	Bailey Street
14 Feb 2012	10:40	VM9	0.25	5	
14 Feb 2012	10:23	VM10	0.25	5	





Date	Time	Location of Check Points	Result (Max. Point) (mm/s)	Monitoring Duration (Mins)	Location of Demolition Work
15 Feb 2012	10:49	VM1	0.38	5	
15 Feb 2012	10:59	VM4	1.27	5	
15 Feb 2012	11:26	VM5	0.25	5	
15 Feb 2012	10:26	VM6	1.65	5	Block E
15 Feb 2012	11:14	VM7	0.25	5	
15 Feb 2012	10:35	VM8	1.14	5	
15 Feb 2012	10:17	VM9	0.38	5	
15 Feb 2012	10:10	VM10	1.14	5	

Date	Time	Location of Check Points	Result (Max. Point) (mm/s)	Monitoring Duration (Mins)	Location of Demolition Work	
16 Feb 2012		VM1				
16 Feb 2012		VM4				
16 Feb 2012		VM5				
16 Feb 2012	No	VM6				
16 Feb 2012	Demolition	VM7	i	No Demolition Works		
16 Feb 2012	Works	VM8				
16 Feb 2012	7	VM9				
16 Feb 2012		VM10	1			

Date	Time	Location of Check Points	Result (Max. Point) (mm/s)	Monitoring Duration (Mins)	Location of Demolition Work
17 Feb 2012	11:16	VM1	0.51	5	
17 Feb 2012	11:25	VM4	0.76	5	
17 Feb 2012	11:33	VM5	0.13	5	
17 Feb 2012	10:48	VM6	1.27	5	Revetment
17 Feb 2012	11:41	VM7	0.89	5	Wall
17 Feb 2012	11:05	VM8	0.25	5	
17 Feb 2012	10:40	VM9	0.76	5	
17 Feb 2012	10:56	VM10	0.25	5	



Date	Time	Location of Check Points	Result (Max. Point) (mm/s)	Monitoring Duration (Mins)	Location of Demolition Work
18 Feb 2012	10:58	VM1	0.51	5	
18 Feb 2012	11:08	VM4	0.98	5	
18 Feb 2012	11:19	VM5	0.51	5	
18 Feb 2012	10:29	VM6	0.13	5	Revetment
18 Feb 2012	11:27	VM7	0.63	5	Wall
18 Feb 2012	10:49	VM8	0.51	5	
18 Feb 2012	10:40	VM9	0.25	5	
18 Feb 2012	10:23	VM10	0.25	5	



Demolition Works Central Police Station Compound at No. 10, Hollywood Road Record of Vibration Monitoring

Record of

Vibration Monitoring for

Demolition Works at

Central Police Station Compound at

No. 10, Hollywood Road





Demolition Works Central Police Station Compound at No. 10, Hollywood Road Record of Vibration Monitoring

Stage: Initial Stage (Baseline) for stage 2

Date	Time	Location of Check Points	Result (Max. Point) (mm/s)	Monitoring Duration (Mins)	Location of Demolition Work
24 February 2012	17:41	VM1	0.25	5	
24 February 2012	17:17	VM3	0.25	5	
24 February 2012	17:50	VM5	0.25	5	
24 February 2012	17:53	VM6	0.32	5	
24 February 2012	17:57	VM8	0.35	5	
24 February 2012	18:02	VM9	0.35	5	
24 February 2012	15:01	VM11	0.13	5	No demolition
24 February 2012	15:57	VM12	0.13	5	activitiy
24 February 2012	15:37	VM13	1.14	5	
24 February 2012	15:20	VM14	0.13	5	
24 February 2012	15:48	VM15	0.13	5	
24 February 2012	16:18	VM16	0.89	5	
24 February 2012	16:02	VM17	0.13	5	
24 February 2012	16:51	VM18	0.13	5	
24 February 2012	16:39	VM19	0.13	5	

