

Contified Dr

(Environmental Consultant) (Environmental Team Leader)

JOB NO.: TCS00670/13

AGREEMENT NO. CE 45/2008 (CE)
LIANTANG/HEUNG YUEN WAI
BOUNDARY CONTROL POINT AND ASSOCIATED
WORKS

4<sup>th</sup> QUARTERLY ENVIRONMENTAL MONITORING & AUDIT SUMMARY REPORT – (May to July 2014)

PREPARED FOR

Deference No.

CIVIL ENGINEERING AND DEVELOPMENT DEPARTMENT (CEDD)

## **Quality Index**

Data

Date	Reference No.	1 repared by	Certified By
23 October 2014	TCS00670/13/600/R0243v2	Aula	Brown
		Nicola Hon	T.W. Tam

Dropored Dr

Version	Date	Description	
1	7 October 2014	First Submission	
2	23 October 2014	Amended against the IEC's comments on 17 October 2014	

This report has been prepared by Action-United Environmental Services & Consulting with all reasonable skill, care and diligence within the terms of the Agreement with the client, incorporating our General Terms and Conditions of Business and taking account of the resources devoted to it by agreement with the client. We disclaim any responsibility to the client and others in respect of any matters outside the scope of the above. This report is confidential to the client and we accept no responsibility of whatsoever nature to third parties to whom this report, or any part thereof, is made known. Any such party relies upon the report at their own risk.



Unit A-C, 27/F Ford Glory Plaza 37-39 Wing Hong Street Cheung Sha Wan, Kowloon, Hong Kong **T** +852 3995 8100 **F** +852 3995 8101 **E** hongkong@smec.com **www.smec.com** 

23 October 2014

Our ref: 7076192/L17067/RY/AB/AW/FL/rw

Your ref:

AECOM 8/F, Grand Central Plaza, Tower 2 138 Shatin Rural Committee Road Shatin, N.T.

By Email & Post

**Attention: Mr Simon LEUNG** 

**Dear Sirs** 

Agreement No. CE 45/2008 (CE)
Liantang/Heung Yuen Wai Boundary Control Point and Associated Works
Independent Environmental Checker – Investigation
Quarterly EM&A Summary Report (No. 4) – May to July 2014

With reference to the Quarterly EM&A Report No. 4 for May to July 2014 (Version 2) certified by the ET Leader we received on 23 October 2014, please be noted that we have no adverse comments on the captioned submission. We herewith verify the captioned submission in accordance with Section 13.4 of the EM&A Manual.

Thank you for your attention and please do not hesitate to contact the undersigned on tel. 3995 8120 or by email to antony.wong@smec.com; or our Mr Francis LEE on tel. 3995 8144 or by email to francis.lee@smec.com.

Yours faithfully For and on behalf of SMEC Asia Limited

**Antony WONG** 

Independent Environmental Checker

cc CEDD/BCP

Mr Pui Sang LI / Mr Eric CHAN /

by fax: 3547 1659

AECOM

Mr William CHEUNG / Mr CM OR Mr Pat LAM / Mr Perry YAM

by email

**AUES** 

Mr TW TAM

by email







#### **EXECUTIVE SUMMARY**

ES.01. This is the 4<sup>th</sup> Quarterly EM&A Summary Report for the "*Liantang/Heung Yuen Wai Boundary Control Point and Associated Works*" under Environmental Permit No. EP-404/2011/A (hereinafter "the EP"), covering the period from 1 May to 31 July 2014 (hereinafter "Reporting Period").

#### ENVIRONMENTAL MONITORING AND AUDIT ACTIVITIES

ES.02. Environmental monitoring activities under the EM&A programme in the Reporting Period are summarized in the following table.

		Reporting Period	
Environmental Aspect	Environmental Monitoring Parameters / Inspection	Number of Monitoring Locations to undertake	Total Occasions
Air Quality	1-hour TSP	6	282
Air Quality	24-hour TSP	6	88
Construction Noise	L <sub>eq(30min)</sub> Daytime	8	124
Wotor Quality	Water compling	3 (Contract 3)	39*
Water Quality	Water sampling	2 (Contract 5)	39*
Inima Cita Imamantian /	IEC ET the Contractor and DE is int site	Contract 2	10
Audit	IEC, ET, the Contractor and RE joint site	Contract 3	13
Audit	Environmental Inspection and Auditing	Contract 5	13

<sup>(\*)</sup> number of sampling day

#### **BREACHES OF ACTION/LIMIT LEVELS**

ES.03. In the Reporting Period, no exceedance of air quality and construction noise was registered. However, twenty-two (22) Action / Limit Level exceedances were recorded for water quality monitoring. The summary of breach of environmental performance is shown below.

Ei	Manitarina	A adiam	Limit Level	Event & Action		
Environmental Aspect	Monitoring Parameters	Action Level		NOE Issued	Investigation	Corrective Actions
A in Ovolity	1-hour TSP	0	0	0		-
Air Quality	24-hour TSP	0	0	0	-	-
Construction Noise	L <sub>eq(30min)</sub> Daytime	0	0	0	-	-
	DO	0	0	0	-	-
Water Quality	Turbidity	1	9	10	Not project related	NA
	SS	2	10	12	Not project related	NA

#### **ENVIRONMENTAL COMPLAINT**

ES.04. In this Reporting Period, environmental complaints lodged for the Project are lists below:

Contract	Date of receive	Aspect	
16 May 2014 Direct discharge o		Direct discharge of muddy water	
2	27 June 2014	Muddy water discharge to Ng Tung River.	
	17 July 2014.	Dust generation from site haul road (TA01) at North Portal Site	
3	27 June 2014	Water spray applied onto the road but excessive cleansing water was found accumulated on the public road which made the public road looks dirty when vehicles passed by	
5	Nil	•	



ES.05. Remedial measures have been taken to resolve the complaints and investigation reports for the complaint have been submitted to relevant parties.

#### NOTIFICATION OF SUMMONS AND SUCCESSFUL PROSECUTIONS

ES.06. No environmental summons or successful prosecutions were recorded in the Reporting Period.

#### REPORTING CHANGES

ES.07. The construction work for Contract 2 under the Project was commenced on 19 May 2014 and monitoring work at relevant monitoring locations including 2 air quality and 3 noise have been activated on 20 May 2014. Moreover, proposal for the change of air quality monitoring location from AM7a to AM7b was submitted to EPD on 4 June 2014 after verified by the IEC and it has approved by the EPD (EPD's ref.: (7) in EP 2/N7/A/52 Pt.12 dated 9 Jun 2014).

#### **FUTURE KEY ISSUES**

- ES.08. During wet season, muddy water or other water pollutants from site surface runoff into Kong Yiu Channel and Ma Wat Channel will be key environment issue. Water quality mitigation measures to prevent surface runoff into nearby water bodies should be fully implemented.
- ES.09. Special attention should also be paid on the potential construction dust impact since most of the construction sites are adjacent to villages. The Contractor should fully implement the construction dust mitigation measures properly.
- ES.10. Construction noise should be a key environmental impact during the works. The noise mitigation measures such as use of quiet plants or temporary noise barrier installation at the construction noise predominate area should be implemented as accordance with the EM&A requirement.
- ES.11. To control the site performance on waste management, the Contractor shall ensure that all solid and liquid waste management works are fully in compliance with the relevant license/permit requirements, such as the effluent discharge license and the chemical waste producer registration. The Contractor is also reminded to implement the recommended environmental mitigation measures according to the Environmental Monitoring and Audit Manual.



# TABLE OF CONTENTS

1	INTRO	DDUCTION	1
	1.1	PROJECT BACKGROUND	1
	1.2	REPORT STRUCTURE	1
2	PROJ	ECT ORGANIZATION AND CONSTRUCTION PROGRESS	2
	2.1	CONSTRUCTION CONTRACT PACKAGING	2
	2.2	PROJECT ORGANIZATION	3
	2.3	CONCURRENT PROJECTS	5
	2.4	CONSTRUCTION PROGRESS	5
	2.5	SUMMARY OF ENVIRONMENTAL SUBMISSIONS	7
3	PROJ	ECT ORGANIZATION AND CONSTRUCTION PROGRESS	9
	3.1	GENERAL	9
	3.2	MONITORING PARAMETERS	9
	3.3	MONITORING LOCATIONS	9
	3.4	MONITORING FREQUENCY AND PERIOD	11
	3.5	MONITORING EQUIPMENT	12
	3.6	MONITORING METHODOLOGY	14
	3.7	EQUIPMENT CALIBRATION	16
	3.8	DERIVATION OF ACTION/LIMIT (A/L) LEVELS	16
	3.9	DATA MANAGEMENT AND DATA QA/QC CONTROL	17
4	_	UALITY MONITORING	18
	4.1	GENERAL	18
	4.2	SUMMARY OF MONITORING RESULTS	18
5	CONS	TRUCTION NOISE MONITORING	20
	5.1	GENERAL	20
	5.2	SUMMARY OF MONITORING RESULTS	20
6	WATE	R QUALITY MONITORING	22
	6.1	GENERAL	22
	6.2	SUMMARY OF MONITORING RESULTS	22
7	WAST	E MANAGEMENT	24
	7.1	GENERAL WASTE MANAGEMENT	24
	7.2	RECORDS OF WASTE QUANTITIES	24
8	SITE I	INSPECTIONS	25
	8.1	REQUIREMENTS	25
9	NON-	COMPLIANCE, COMPLAINTS, NOTIFICATIONS OF SUMMONS AND	
		ESSFUL PROSECUTIONS	27
	9.1	NON-COMPLIANCE (EXCEEDANCES)	27
	9.2	ENVIRONMENTAL COMPLAINT, SUMMONS AND PROSECUTION	27
10	IMPL1	EMENTATION STATUS OF MITIGATION MEASURES	29
	10.1	GENERAL REQUIREMENTS	29
11	CONC	CLUSIONS AND RECOMMENDATIONS	30
	11.1	Conclusions	30
	11.1	RECOMMENDATIONS	30



## **LIST OF TABLES**

TABLE 2-1	STATUS OF ENVIRONMENTAL LICENSES AND PERMITS OF THE CONTRACTS
TABLE 3-1	SUMMARY OF EM&A REQUIREMENTS
TABLE 3-2	IMPACT MONITORING STATIONS - AIR QUALITY
TABLE 3-3	IMPACT MONITORING STATIONS - CONSTRUCTION NOISE
TABLE 3-4	IMPACT MONITORING STATIONS - WATER QUALITY
Table 3-5	AIR QUALITY MONITORING EQUIPMENT
Table 3-6	CONSTRUCTION NOISE MONITORING EQUIPMENT
Table 3-7	WATER QUALITY MONITORING EQUIPMENT
Table 3-8	ACTION AND LIMIT LEVELS FOR AIR QUALITY MONITORING
Table 3-9	ACTION AND LIMIT LEVELS FOR CONSTRUCTION NOISE
TABLE 3-10	ACTION AND LIMIT LEVELS FOR WATER QUALITY
TABLE 4-1	SUMMARY OF AIR QUALITY MONITORING RESULTS
TABLE 4-2	SUMMARIES OF BREACHES OF AIR QUALITY A/L LEVELS
TABLE 5-1	SUMMARY OF CONSTRUCTION NOISE MONITORING RESULTS
TABLE 5-2	SUMMARIES OF BREACHES OF CONSTRUCTION NOISE A/L LEVELS
Table 6-1	SUMMARY OF THE WATER QUALITY MONITORING RESULTS – CONTRACT 5
Table 6-2	SUMMARY OF THE WATER QUALITY MONITORING RESULTS – CONTRACT 3
Table 6-3	SUMMARIES OF BREACHES OF THE EXISTING WATER QUALITY A/L LEVELS – CONTRACT 5
TABLE 6-4	Summaries of Breaches of the Existing Water Quality A/L Levels – Contract 3 $$
Table 7-1	SUMMARY OF QUANTITIES OF INERT C&D MATERIALS
Table 7-2	SUMMARY OF QUANTITIES OF C&D WASTES
Table 8-1	SUMMARY OF REMINDERS/OBSERVATIONS OF SITE INSPECTION – CONTRACT 2
Table 8-2	SUMMARY OF REMINDERS/OBSERVATIONS OF SITE INSPECTION – CONTRACT 3
Table 8-3	SUMMARY OF REMINDERS/OBSERVATIONS OF SITE INSPECTION – CONTRACT 5
TABLE 9-1	DETAILS OF COMPLAINT LODGED FOR THE PROJECT IN THE REPORTING PERIOD
Table 9-2	STATISTICAL SUMMARY OF ENVIRONMENTAL COMPLAINTS
Table 9-3	STATISTICAL SUMMARY OF ENVIRONMENTAL SUMMONS
TABLE 9-4	STATISTICAL SUMMARY OF ENVIRONMENTAL PROSECUTION
TABLE 10-1	ENVIRONMENTAL MITIGATION MEASURES

# **LIST OF ANNEXES**

APPENDIX A	LAYOUT PLAN OF THE PROJECT
APPENDIX B	ENVIRONMENTAL MANAGEMENT ORGANIZATION CHART
APPENDIX C	MASTER CONSTRUCTION PROGRAMME FOR THE CONTRACTS,
APPENDIX D	DESIGNATED MONITORING LOCATIONS AS RECOMMENDED IN THE APPROVED EM&A MANUAL
APPENDIX E	MONITORING LOCATIONS FOR IMPACT MONITORING
APPENDIX F	EVENT AND ACTION PLAN
APPENDIX G	GRAPHICAL PLOTS FOR MONITORING RESULT
APPENDIX H	WEATHER INFORMATION
APPENDIX I	WASTE FLOW TABLE
APPENDIX J	IMPLEMENTATION SCHEDULE FOR ENVIRONMENTAL MITIGATION MEASURES



#### 1 INTRODUCTION

#### 1.1 PROJECT BACKGROUND

- 1.1.1. Civil Engineering and Development Department is the Project Proponent and the Permit Holder of Agreement No. CE 45/2008 (CE) Liantang / Heung Yuen Wai Boundary Control Point and Associated Works, which is a Designated Project to be implemented under Environmental Permit number EP-404/2011/A issued on 28 October 2013.
- 1.1.2. The Project consists of two main components: Construction of a Boundary Control Point (hereinafter referred as "BCP"); and Construction of a connecting road alignment. Layout plan of the Project is shown in *Appendix A*.
- 1.1.3. The proposed BCP is located at the boundary with Shenzhen near the existing Chuk Yuen Village, comprising a main passenger building with passenger and cargo processing facilities and the associated customs, transport and ancillary facilities. The connecting road alignment consists of six main sections:
  - 1) Lin Ma Hang to Frontier Closed Area (FCA) Boundary this section comprises at-grade and viaducts and includes the improvement works at Lin Ma Hang Road;
  - 2) Ping Yeung to Wo Keng Shan this section stretches from the Frontier Closed Area Boundary to the tunnel portal at Cheung Shan and comprises at-grade and viaducts including an interchange at Ping Yeung;
  - 3) North Tunnel this section comprises the tunnel segment at Cheung Shan and includes a ventilation building at the portals on either end of the tunnel;
  - 4) Sha Tau Kok Road this section stretches from the tunnel portal at Wo Keng Shan to the tunnel portal south of Loi Tung and comprises at-grade and viaducts including an interchange at Sha Tau Kok and an administration building;
  - 5) South Tunnel this section comprises a tunnel segment that stretches from Loi Tung to Fanling and includes a ventilation building at the portals on either end of the tunnel as well as a ventilation building in the middle of the tunnel near Lau Shui Heung;
  - 6) Fanling this section comprises the at-grade, viaducts and interchange connection to the existing Fanling Highway.
- 1.1.4. Action-United Environmental Services & Consulting has been commissioned as an Independent ET to implement the relevant EM&A program in accordance with the approved EM&A Manual, as well as the associated duties.
- 1.1.5. This is the 4<sup>th</sup> Quarterly EM&A Summary Report for the "*Liantang/Heung Yuen Wai Boundary Control Point and Associated Works*" under Environmental Permit No. EP-404/2011/A, covering the period from 1 May to 31 July 2014.

#### 1.2 REPORT STRUCTURE

- 1.2.1 The Monthly Environmental Monitoring and Audit (EM&A) Report is structured into the following sections:-
  - **Section 1** Introduction
  - **Section 2** Project Organization and Construction progress
  - **Section 3** Summary of Impact monitoring Requirements
  - **Section 4** Air Quality Monitoring
  - **Section 5** Construction Noise Monitoring
  - **Section 6** Water Quality Monitoring
  - **Section 7** Waste Management
  - Section 8 Non-compliance, Complaints, Notifications of Summons and Successful Prosecutions
  - **Section 9** Implementation Status of Mitigation Measures
  - **Section 10** Conclusions and Recommendations



#### 2 PROJECT ORGANIZATION AND CONSTRUCTION PROGRESS

#### 2.1 CONSTRUCTION CONTRACT PACKAGING

- 2.1.1 To facilitate the project management and implementation, the Project would be divided by the following contracts:
  - Contract 2 (CV/2012/08)
  - Contract 3 (CV/2012/09)
  - Contract 4 (TCSS)
  - Contract 5 (CV/2013/03)
  - Contract 6 (CV/2013/08)
- 2.1.2 The details of each contracts is summarized below and the delineation of each contracts is shown in *Appendix A*.

## Contract 2 (CV/2012/08)

- 2.1.3 Contract 2 has awarded in December 2013 and construction work was commenced on 19 May 2014. Major Scope of Work of the Contract 2 is listed below:
  - construction of an approximately 5.2km long dual two-lane connecting road (with about 0.4km of at-grade road and 4.8km of tunnel) connecting the Fanling Interchange with the proposed Sha Tau Kok Interchange;
  - construction of a ventilation adit tunnel and the mid-ventilation building;
  - construction of the north and south portal buildings of the Lung Shan Tunnel and their associated slope works;
  - provision and installation of ventilation system, E&M works and building services works for Lung Shan tunnel and Cheung Shan tunnel and their portal buildings;
  - construction of Tunnel Administration Building adjacent to Wo Keng Shan Road and the associated E&M and building services works; and
  - construction of associated footpath, slopes, retaining structures, drainage, sewerage, waterworks, landscaping works and other ancillary works.

## Contract 3 (CV/2012/09)

- 2.1.4 Contract 3 was awarded in July 2013 and construction work was commenced on 5 November 2013. Major Scope of Work of the Contract 3 is listed below:
  - construction of four link roads connecting the existing Fanling Highway and the south portal of the Lung Shan Tunnel;
  - realignment of the existing Tai Wo Service Road West and Tai Wo Service Road East;
  - widening of the existing Fanling Highway (HyD's entrustment works);
  - demolishing existing Kiu Tau vehicular bridge and Kiu Tau footbridge and reconstruction of the existing Kiu Tau Footbridge (HyD's entrustment works); and
  - construction of associated footpath, slopes, retaining structures, drainage, sewerage, waterworks, landscaping works and other ancillary works.

#### Contract 4 (Contract number to be assigned)

2.1.5 Contract 4 has not yet awarded. The work of the Contract 4 includes provision and installation of Traffic Control and Surveillance System and the associated electrical and mechanical works for the Project.

#### Contract 5 (CV/2013/03)

- 2.1.6 Contract 5 has awarded in April 2013 and construction work was commenced in August 2013. Major Scope of Work of the Contract 5 is listed below:
  - site formation of about 23 hectares of land for the development of the BCP;



- construction of an approximately 1.6 km long perimeter road at the BCP including a 175m long depressed road;
- associated diversion/modification works at existing local roads and junctions including Lin Ma Hang Road;
- construction of pedestrian subway linking the BCP to Lin Ma Hang Road;
- provision of resite area with supporting infrastructure for reprovisioning of the affected village houses; and
- construction of associated footpath, slopes, retaining structures, drainage, sewerage, waterworks, landscaping works and other ancillary works.

#### Contract 6 (CV/2013/08)

- 2.1.7 Contract 6 has not yet awarded. Major Scope of Work of the Contract 6 will be included below:
  - construction of an approximately 4.6km long dual two-lane connecting road (with about 0.6km of at-grade road, 3.3km of viaduct and 0.7km of tunnel) connecting the BCP with the proposed Sha Tau Kok Road Interchange and the associated ventilation buildings;
  - associated diversion/modification works at access roads to the resite of Chuk Yuen Village;
  - provision of sewage collection, treatment and disposal facilities for the BCP and the resite of Chuk Yuen Village;
  - construction of a pedestrian subway linking the BCP to Lin Ma Hang Road;
  - provisioning of the affected facilities including Wo Keng Shan Road garden; and
  - construction of associated footpath, slopes, retaining structures, drainage, sewerage, waterworks, landscaping works and other ancillary works.

#### 2.2 **PROJECT ORGANIZATION**

2.2.1 The project organization is shown in *Appendix B*. The responsibilities of respective parties are:

#### Civil Engineering and Development Department (CEDD)

2.2.2 CEDD is the Project Proponent and the Permit Holder of the EP of the development of the Project and will assume overall responsibility for the project. An Independent Environmental Checker (IEC) shall be employed by CEDD to audit the results of the EM&A works carried out by the ET.

# Environmental Protection Department (EPD)

2.2.3 EPD is the statutory enforcement body for environmental protection matters in Hong Kong.

## Engineer or Engineers Representative (ER)

- 2.2.4 The ER is responsible for overseeing the construction works and for ensuring that the works are undertaken by the Contractor in accordance with the specification and contract requirements. The duties and responsibilities of the ER with respect to EM&A are:
  - Monitor the Contractors' compliance with contract specifications, including the implementation and operation of the environmental mitigation measures and their effectiveness
  - Monitor Contractors's, ET's and IEC's compliance with the requirements in the Environmental Permit (EP) and EM&A Manual
  - Facilitate ET's implementation of the EM&A programme
  - Participate in joint site inspection by the ET and IEC
  - Oversee the implementation of the agreed Event / Action Plan in the event of any exceedance
  - Adhere to the procedures for carrying out complaint investigation
  - Liaison with DSD, Engineer/Engineer's Representative, ET, IEC and the Contractor of the "Construction of the DSD's Regulaiton of Shenzhen River Stage 4 (RSR 4)" Project discussing regarding the cumulative impact issues.



#### The Contractor(s)

- 2.2.5 There will be one contractor for each individual works contract. The Contractor(s) should report to the ER. The duties and responsibilities of the Contractor are:
  - Comply with the relevant contract conditions and specifications on environmental protection
  - Employ an Environmental Team (ET) to undertake monitoring, laboratory analysis and reporting of EM &A Facilitate ET's monitoring and site inspection activities
  - Participate in the site inspections by the ET and IEC, and undertake any corrective actions
  - Provide information / advice to the ET regarding works programme and activities which may contribute to the generation of adverse environmental impacts
  - Submit proposals on mitigation measures in case of exceedances of Action and Limit levels in accordance with the Event / Action Plans
  - Implement measures to reduce impact where Action and Limit levels are exceeded
  - Adhere to the procedures for carrying out complaint investigation

#### Environmental Team (ET)

- 2.2.6 One ET will be employed for this Project. The ET shall not be in any way an associated body of the Contractor(s), and shall be employed by the Project Proponent/Contractor to conduct the EM&A programme. The ET should be managed by the ET Leader. The ET Leader shall be a person who has at least 7 years' experience in EM&A and has relevant professional qualifications. Suitably qualified staff should be included in the ET, and resources for the implementation of the EM&A programme should be allocated in time under the Contract(s), to enable fulfillment of the Project's EM&A requirements as specified in the EM&A Manual during construction of the Project. The ET shall report to the Project Proponent and the duties shall include:
  - Monitor and audit various environmental parameters as required in this EM&A Manual
  - Analyse the environmental monitoring and audit data, review the success of EM&A
    programme and the adequacy of mitigation measures implemented, confirm the validity of
    the EIA predictions and identify any adverse environmental impacts arising
  - Carry out regular site inspection to investigate and audit the Contractors' site practice, equipment/plant and work methodologies with respect to pollution control and environmental mitigation, and effect proactive action to pre-empt problems
  - Monitor compliance with conditions in the EP, environmental protection, pollution prevention and control regulations and contract specifications
  - Audit environmental conditions on site
  - Report on the environmental monitoring and audit results to EPD, the ER, the IEC and Contractor(s) or their delegated representatives
  - Recommend suitable mitigation measures to the Contractor in the case of exceedance of Action and Limit levels in accordance with the Event and Action Plans
  - Liaise with the IEC on all environmental performance matters and timely submit all relevant EM&A proforma for approval by IEC
  - Advise the Contractor(s) on environmental improvement, awareness, enhancement measures etc., on site
  - Adhere to the procedures for carrying out complaint investigation
  - Liaison with the client departments, Engineer/Engineer's Representative, ET, IEC and the Contractor(s) of the concurrent projects as listed under Section 2.3 below regarding the cumulative impact issues.

## Independent Environmental Checker (IEC)

2.2.7 One IEC will be employed for this Project. The Independent Environmental Checker (IEC) should not be in any way an associated body of the Contractor(s) or the ET for the Project. The IEC should be employed by the Permit Holder (i.e., CEDD) prior to the commencement of the construction of the Project. The IEC should have at least 10 years' experience in EM&A and have relevant professional qualifications. The duty of IEC should be:



- Provide proactive advice to the ER and the Project Proponent on EM&A matters related to the project, independent from the management of construction works, but empowered to audit the environmental performance of construction
- Review and audit all aspects of the EM&A programme implemented by the ET
- Review and verify the monitoring data and all submissions in connection with the EP and EM&A Manual submitted by the ET
- Arrange and conduct regular, at least monthly site inspections of the works during construction phase, and ad hoc inspections if significant environmental problems are identified
- Check compliance with the agreed Event / Action Plan in the event of any exceedance
- Check compliance with the procedures for carrying out complaint investigation
- Check the effectiveness of corrective measures
- Feedback audit results to ET by signing off relevant EM&A proforma
- Check that the mitigation measures are effectively implemented
- Report the works conducted, the findings, recommendation and improvement of the site inspections, after reviewing ET's and Contractor's works, and advices to the ER and Project Proponent on a monthly basis
- Liaison with the client departments, Engineer/Engineer's Representative, ET, IEC and the Contractor(s) of the concurrent projects as listed under Section 2.3 below regarding the cumulative impact issues.

#### 2.3 CONCURRENT PROJECTS

- 2.3.1 The concurrent construction works that may be carried out include, but not limited to, the following:
  - (a) Regulation of Shenzhen River Stage;
  - (b) Building works and road works by contractors of ArchSD;
  - (c) Widening of Fanling Highway Tai Hang to Wo Hop Shek Interchange Contract No. HY/2012/06;
  - (d) Construction of cross-boundary vehicular and pedestrian bridges (total 5 numbers) across the Shenzhen River; and
  - (e) Construction of BCP facilities in Shenzhen.

#### 2.4 CONSTRUCTION PROGRESS

2.4.1 In the Reporting Period, the major construction activity conducted under the Project is located in Contract 2, Contract 3 and Contract 5. They are summarized in below. Moreover, the master construction program of the Contract 2, Contract 3 and Contract 5 is enclosed in *Appendix C*.

#### Contract 2 (CV/2012/08)

- 2.4.2 Construction work of Contract 2 was commenced on 19 May 2014, the following activities were conducted in the Reporting Period.
  - Project wide including:
    - minor structures demolition
    - asbestos inspection; and
    - decontamination of structures with asbestos
  - North Portal including:
    - excavation works
    - temporary access road
    - site formation works
    - slope stabilization
    - tree transplantation and felling work
    - erection of hoarding; and
    - site investigation
  - Mid Vent Portal including:



- soil nails installation
- excavation works
- erection of Workshop
- slope stabilization
- archaeological survey
- land contamination survey
- site formation work
- tunnel excavation; and
- top heading canopies

#### • South Portal including:

- instrumentation and monitoring works for temporary steel bridge construction
- foundation works of bridge construction
- mini piling works
- trial pit for water mains inspection
- site investigation works; and
- tree transplanting and felling work

#### Others

- erection of Project Office at SA01
- site office and workshop containers installation at CR6A
- hoarding and fencing erection
- road Improvement at Lau Shui Heung Road
- removal of boulders

## Contract 3 (CV/2012/09)

- 2.4.3 Contract commenced in November 2013, the following activities were conducted in the Reporting Period.
  - Cable detection and trial trenches
  - Tree Felling Works
  - Pre-drilling works and piling works
  - Bored pile and bored pile wall construction
  - Construction of haul road and temporary soil platform for geotechnical works
  - Slope upgrading works
  - Noise barrier installation
  - Waterworks
  - Mini pile construction
  - Extension of box culvert ID04, ID05 & BC01
  - Diversion of DN1400
  - Filling Works to existing stream
  - Lay Dia.1050 storm drains
  - Pile Cap
  - Piling works for Bridge E
  - Receiving & Jacking Pit
  - Retaining Structure
  - Road works at Fanling Highway
  - Sewer works
  - Soil nail construction

#### Contract 4 (Contract number to be assigned)

2.4.4 The contract has not yet awarded.

#### Contract 5 (CV/2013/03)

- 2.4.5 Contract awarded in April 2013 and commenced in August 2013, the following activities were conducted in the Reporting Period.
  - Construction of Western pedestrian subway and staircase at Lin Ma Hang
  - Construction of Eastern pedestrian subway and pump room at Lin Ma Hang



- Western lift shaft's construction
- Pile cap construction works at Bridge J
- Construction of retaining wall No.1
- Drainage works at existing / proposed Lin Ma Hang Road
- Water works at existing / proposed Lin Ma Hang Road
- Transplantation, Pruning/felling of existing tree
- Formation Works at BCP Area
- Preparation works and Pipe Jacking for CLP cable ducting of 3 nos. of steel sleeve pipe across Kong Yuen River
- Preparation works for Depressed Road at BCP3
- Drainage works at BCP area
- Pruning/ felling/ transplanting of existing tree
- Environmental impact monitoring

## Contract 6 (CV/2013/08)

2.4.6 The contract has not yet awarded.

#### 2.5 SUMMARY OF ENVIRONMENTAL SUBMISSIONS

- 2.5.1 In according to the EP, the required documents have submitted to EPD for retention which listed in below:
  - Project Layout Plans of Contracts 2, 3 and 5
  - Landscape Plan
  - Topsoil Management Plan
  - Environmental Monitoring and Audit Programme
  - Baseline Monitoring Report (TCS00690/13/600/R0030v3) for the Project
  - Waste Management Plan of the Contracts 3 and 5
  - Contamination Assessment Plan (CAP) for Po Kat Tsai, Loi Tung and the workshops in Fanling
  - Vegetation Survey Report
- 2.5.2 Summary of the relevant permits, licenses, and/or notifications on environmental protection for the Project of each contracts are presented in *Table 2-1*.

Table 2-1 Status of Environmental Licenses and Permits of the Contracts

Item	Description	License/Permit Status				
	Contract 2					
1	Air pollution Control (Construction Dust) Regulation	Ref No.: 368864	31 Dec 2013			
2	Chemical Waste Producer Registration	North Portal Waste Producers Number: No. 5213-652-D2523-01	Valid from 25 Mar 2014			
		Mid-Vent Portal Waste Producers Number: No. 5213-634-D2524-01	Valid from 25 Mar 2014			
		South Portal Waste Producers Number: No. 5213-634-D2526-01	Valid from 9 Apr 2014			
3	Water Pollution Control Ordinance - Discharge License	No.WT00018374-2014	Valid from 3 Mar 2014 to 28 Feb 2019			
		No.: W5/1I389	Valid from 28 Mar 2014 to 31 Mar 2019			
		No.: W5/1I390	Valid from 24 Mar 2014 to 31 Mar 2019 Surrendered, effective			



Item	Description	Description License/Permit Status	
			19 June 2014
		No.: W5/1I391	Valid from 28 Mar 2014 to 31 Mar 2019
		No.: W5/1I392	Valid from 28 Mar 2014 to 31 Mar 2019
4	Waste Disposal Regulation - Billing Account for Disposal of Construction Waste	Account No. 7019105	Valid from 8 Jan 2014
5	Construction Noise Permit	GW-RN0268-14	Valid 24 Apr 2014 - 22 Oct 2014
		GW-RN0303-14	Valid 21 May 2014 - 6 Nov 2014
		GW-RN0432-14	Valid 11 Jul 2014 - 6 Jan 2015
		GW-RN0430-14	Valid 8 Jul 2014 - 29 Dec 2014
		Contract 3	
1	Air pollution Control (Construction Dust) Regulation	Ref. No: 362101	Notification received by EPD on 17 Jul 2013
2	Chemical Waste Producer Registration	Waste Producers Number: No.:5113-634-C3817-01	Valid form 7 Oct 2013 till the end of Contract
3	Water Pollution Control Ordinance - Discharge License	No.:WT00016832 – 2013	Valid from 28 Aug 13 to 31 Aug 2018
4	Waste Disposal Regulation - Billing Account for Disposal of Construction Waste	Account No. 7017914	Valid form 2 Aug 13 till the end of Contract
5	Construction Noise Permit	GW-RN0397-14	Valid on 29 Jun 2014 till 28 Dec 2014
		GW-RN0445-14	Valid on 28 Jul 2014 till 25 Jan 2015
		Contract 5	
1	Air pollution Control (Construction Dust) Regulation	Ref. No: 359338	Notified EPD on 13 May 2013
2	Chemical Waste Producer Registration	Waste Producers Number No.: 5213-642-S3735-01	Valid form 8 Jun 2013 till the end of Contract
3	Water Pollution Control Ordinance - Discharge License	No.: W5/1G44/1	Valid from 8 Jun 13 to 30 Jun 2018
4	Waste Disposal Regulation - Billing Account for Disposal of Construction Waste	Account No. 7017351	Valid form 29 Apr 13 till the end of Contract
5	Construction Noise Permit	NA	NA



#### 3 PROJECT ORGANIZATION AND CONSTRUCTION PROGRESS

#### 3.1 GENERAL

- 3.1.1 The Environmental Monitoring and Audit requirements are set out in the Approved EM&A manual. Environmental issues such as air quality, construction noise and water quality were identified as the key issues during the construction phase of the Project.
- 3.1.2 A summary of construction phase EM&A requirements are presented in the sub-sections below.

#### 3.2 MONITORING PARAMETERS

- 3.2.1 The EM&A program of construction phase monitoring shall cover the following environmental issues:
  - Air quality;
  - Construction noise; and
  - Water quality
- 3.2.2 A summary of the monitoring parameters is presented in *Table 3-1*.

Table 3-1 Summary of EM&A Requirements

<b>Environmental Issue</b>	ue Parameters	
Ain Ovality	1-hour TSP by Real-Time Portable Dust Meter; and	
Air Quality	• 24-hour TSP by High Volume Air Sampler.	
	L <sub>eq(30min)</sub> in normal working days (Monday to Saturday)	
	07:00-19:00 except public holiday; and	
Noise	• 3 sets of consecutive $L_{eq(5min)}$ on restricted hours i.e. 19:00 to 07:00	
110130	next day, and whole day of public holiday or Sunday	
	Supplementary information for data auditing, statistical results such	
	as $L_{10}$ and $L_{90}$ shall also be obtained for reference.	
	In-situ Measurements	
	<ul> <li>Dissolved Oxygen Concentration (mg/L);</li> </ul>	
	Dissolved Oxygen Saturation (% );	
	Turbidity (NTU);	
Water Quality	pH unit;	
	Water depth (m); and	
	• Temperature (°C).	
	Laboratory Analysis	
	Suspended Solids (mg/L)	

#### 3.3 MONITORING LOCATIONS

3.3.1 The designated monitoring locations as recommended in the *EM&A Manual* are shown in *Appendix D*. As the access to some of the designated monitoring locations was questionable due to safety reason or denied by the landlords, alternative locations therefore have had proposed. The proposed alternative monitoring locations has updated in the revised EM&A Programme which verified by IEC and certified by ET Leader prior submitted to EPD on 10 July 2013. *Table 3-2*, *Table 3-3* and *Table 3-4* are respectively listed the air quality, construction noise and water quality monitoring locations for the Project and a map showing these monitoring stations is presented in *Appendix E*.

Table 3-2 Impact Monitoring Stations - Air Quality

Station ID	Description	Works Area	Related to the Work Contract
AM1	Tsung Yuen Ha Village House No. 63	BCP	Contract 5
AM1a*	Garden Farm, Tsung Yuen Ha Village	BCP	Contract 5
AM2	Village House near Lin Ma Hang Road	LMH to Frontier	Contract 5,
		Closed Area	Contract 6



Station ID	Description	Works Area	Related to the Work Contract
AM3	Ta Kwu Ling Fire Service Station of Ta	LMH to Frontier	Contract 5,
	Kwu Ling Village.	Closed Area	Contract 6
AM4a	A village house located at about 160m	LMH to Frontier	Contract 6
	east side of the original point AM4	Closed Area	
AM5	Ping Yeung Village House	Ping Yeung to Wo	Contract 6
		Keng Shan	
AM6	Wo Keng Shan Village House	Ping Yeung to Wo	Contract 6
		Keng Shan	
AM7a	Another village (nameless) aligns to Sha	Sha Tau Kok Road	Contract 2
	Tau Kok Road – Wo Hang Section		
	proximity to Tai Tong Wu Village. The		
	location is about 140m away from the		
	original point AM7		
AM8	Po Kat Tsai Village No. 4	Po Kat Tsai	Contract 2
AM9b	Nam Wa Po Village House No. 80	Fanling	Contract 3

<sup>\*</sup> Proposal for the change of air quality monitoring location from AM1to AM1a was submitted to EPD on 24 March2014 after verified by the IEC.

 Table 3-3
 Impact Monitoring Stations - Construction Noise

Station ID	Description	Works Area	Related to the Work Contract
NM1	Tsung Yuen Ha Village House No. 63	BCP	Contract 5
NM2	Village House near Lin Ma Hang Road	Lin Ma Hang to Frontier Closed Area	Contract 5, Contract 6
NM3	Ping Yeung Village House (facade facing northeast)	Ping Yeung to Wo Keng Shan	Contract 6
NM4	Wo Keng Shan Village House	Ping Yeung to Wo Keng Shan	Contract 6
NM5	Village House, Loi Tung	Sha Tau Kok Road	Contract 2, Contract 6
NM6	Tai Tong Wu Village House 2	Sha Tau Kok Rpad	Contract 2, Contract 6
NM7	Po Kat Tsai Village	Po Kat Tsai	Contract 2
NM8	Village House, Tong Hang	Fanling	Contract 2 Contract 3
NM9	Village House, Kiu Tau Village	Fanling	Contract 3
NM10	Nam Wa Po Village House No. 78	Fanling	Contract 3

Table 3-4 Impact Monitoring Stations - Water Quality

Station ID	Description Design Alternative Coord		e Location	Nature of the location	Related to the Work
		Easting	Northing		Contract
WM1	Downstream of Kong Yiu Channel	833679	845421	Alternative location located at upstream 51m of the designated location	Contract 5
WM1-Control	Upstream of Kong Yiu Channel	834185	845917	NA	Contract 5
WM2A	Downstream of River Ganges	834204	844471	Alternative location located at	Contract 6



Station ID	Description	Designated / Alternative Location Coordinates		Nature of the location	Related to the Work	
		Easting	Northing	-	Contract	
		J		downstream 81m of the designated location		
WM2A-Control	Upstream of River Ganges	835270	844243	Alternative location located at upstream 78m of the designated location	Contract 6	
WM2B	Downstream of River Ganges	835433	843397	NA	Contract 6	
WM2B-Control	Upstream of River Ganges	835835	843351	Alternative location located at downstream 31m of the designated location	Contract 6	
WM3	Downstream of River Indus	836324	842407	NA	Contract 6	
WM3-Control	Upstream of River Indus	836763	842400	Alternative location located at downstream 26m of the designated location	Contract 6	
WM4	Downstream of Ma Wat Channel	833850	838338	Alternative location located at upstream 11m of the designated location	Contract 3	
WM4–Control A	Kau Lung Hang Stream	834028	837695	Alternative location located at downstream 28m of the designated location	Contract 3	
WM4–Control B	Upstream of Ma Wat Channel	833760	837395	Alternative location located at upstream 15m of the designated location	Contract 3	

#### 3.4 MONITORING FREQUENCY AND PERIOD

3.4.1 The requirements of impact monitoring are stipulated in *Sections 2.1.6*, *3.1.5* and *4.1.6* of the approved *EM&A Manual* and presented as follows.

## Air Quality Monitoring

- 3.4.2 Frequency of impact air quality monitoring is as follows:
  - 1-hour TSP 3 times every six days during course of works
  - 24-hour TSP Once every 6 days during course of works.

#### **Noise Monitoring**

3.4.3 One set of  $L_{eq(30min)}$  as 6 consecutive  $L_{eq(5min)}$  between 0700-1900 hours on normal weekdays and once every week during course of works. If construction work necessary to carry out at other time periods, i.e. restricted time period (19:00 to 07:00 the next morning and whole day on public holidays) (hereinafter referred as "the restricted hours"), 3 consecutive  $L_{eq(5min)}$  measurement will depended CNP requirements to undertake. Supplementary information for data auditing, statistical results such as  $L_{10}$  and  $L_{90}$  shall also be obtained for reference.



## Water Quality Monitoring

3.4.4 The water quality monitoring frequency shall be 3 days per week during course of works. The interval between two sets of monitoring shall not be less than 36 hours.

#### 3.5 MONITORING EQUIPMENT

#### Air Quality Monitoring

- 3.5.1 The 24-hour and 1-hour TSP levels shall be measured by following the standard high volume sampling method as set out in the Title 40 of the Code of Federal Regulations, Chapter 1 (*Part 50*), *Appendix B*. If the ET proposes to use a direct reading dust meter to measure 1-hour TSP levels, it shall submit sufficient information to the IEC to approve.
- 3.5.2 The filter paper of 24-hour TSP measurement shall be determined by HOKLAS accredited laboratory.
- 3.5.3 All equipment to be used for air quality monitoring is listed in *Table 3-5*.

Table 3-5 Air Quality Monitoring Equipment

Equipment	Model	
	24-Hr TSP	
High Volume Air Sampler	TISCH High Volume Air Sampler, HVS Model TE-5170	
Calibration Kit	TISCH Model TE-5025A	
	1-Hour TSP	
Portable Dust Meter	Sibata LD-3B Laser Dust monitor Particle Mass Profiler & Counter	

#### Wind Data Monitoring Equipment

- 3.5.4 According to the approved EM&A Manual, wind data monitoring equipment shall also be provided and set up for logging wind speed and wind direction near the dust monitoring locations. The equipment installation location shall be proposed by the ET and agreed with the IEC. For installation and operation of wind data monitoring equipment, the following points shall be observed:
  - 1) The wind sensors should be installed 10 m above ground so that they are clear of obstructions or turbulence caused by buildings.
  - 2) The wind data should be captured by a data logger. The data shall be downloaded for analysis at least once a month.
  - 3) The wind data monitoring equipment should be re-calibrated at least once every six months.
  - 4) Wind direction should be divided into 16 sectors of 22.5 degrees each.
- 3.5.5 ET has liaised with the landlords of the successful granted HVS installation premises. However, the owners rejected to provide premises for wind data monitoring equipment installation.
- 3.5.6 Under this situation, the ET proposed alternative methods to obtain representative wind data. Meteorological information as extracted from "the Hong Kong Observatory Ta Kwu Ling Station" is alternative method to obtain representative wind data. For Ta Kwu Ling Station, it is located nearby the Project site. Moreover, this station is located at 15m above mean sea level while its anemometer is located at 13m above the existing ground which in compliance with the general setting up requirement. Furthermore, this station also can be to provide the humidity, rainfall, and air pressure and temperature etc. meteorological information. In Hong Kong of a lot development projects, weather information extracted from Hong Kong Observatory is common alternative method if weather station installation not allowed.

#### Noise Monitoring

3.5.7 Sound level meter in compliance with the International Electrotechnical Commission Publications



651: 1979 (Type 1) and 804: 1985 (Type 1) specifications shall be used for carrying out the noise monitoring. The sound level meter shall be checked using an acoustic calibrator. The wind speed shall be checked with a portable wind speed meter capable of measuring the wind speed in m s-1.

3.5.8 Noise monitoring equipment to be used for monitoring is listed in *Table 3-6*.

Table 3-6 Construction Noise Monitoring Equipment

Equipment	Model		
Integrating Sound Level Meter	B&K Type 2238 or Rion NL-14 or Rion NL-31or Rion NL-52		
Calibrator	B&K Type 4231		
Portable Wind Speed Indicator	Testo Anemometer		

3.5.9 Sound level meters listed above comply with the *International Electrotechnical Commission Publications 651: 1979 (Type 1)* and *804: 1985 (Type 1)* specifications, as recommended in TM issued under the NCO. The acoustic calibrator and sound level meter to be used in the impact monitoring will be calibrated yearly.

#### Water Quality Monitoring

- 3.5.10 DO and water temperature should be measured in-situ by a DO/temperature meter. The instrument should be portable and weatherproof using a DC power source. It should have a membrane electrode with automatic temperature compensation complete with a cable. The equipment should be capable of measuring:
  - DO level in the range of 0-20 mg/l and 0-200% saturation; and
  - temperature of between 0 and 45 degree Celsius.
- 3.5.11 A portable pH meter capable of measuring a range between 0.0 and 14.0 should be provided to measure pH under the specified conditions accordingly to the APHA Standard Methods.
- 3.5.12 The instrument should be portable and weatherproof using a DC power source. It should have a photoelectric sensor capable of measuring turbidity between 0-1000 NTU.
- 3.5.13 A portable, battery-operated echo sounder or tape measure will be used for the determination of water depth at each designated monitoring station as appropriate.
- 3.5.14 A water sampler e.g. Kahlsico Water Sampler, which is a transparent PVC cylinder with capacity not less than 2 litres, will be used for water sampling if water depth over than 0.5m. For sampling from very shallow water depths e.g. <0.5 m, water sample collection will be directly from water surface below 100mm use sampling plastic bottle to avoid inclusion of bottom sediment or humus. Moreover, Teflon/stainless steel bailer or self-made sampling buckets maybe used for water sampling. The equipment used for sampling will be depended the sampling location and depth situations.
- 3.5.15 Water samples for laboratory measurement of SS will be collected in high density polythene bottles, packed in ice (cooled to 4 °C without being frozen), and delivered to the laboratory in the same day as the samples were collected.
- 3.5.16 Analysis of suspended solids should be carried out in a HOKLAS or other accredited laboratory. Water samples of about 1L should be collected at the monitoring stations for carrying out the laboratory suspended solids determination. The SS determination work should start within 24 hours after collection of the water samples. The SS analyses should follow the *APHA Standard Methods* 2540D with Limit of Reporting of 2 mg/L.
- 3.5.17 Water quality monitoring equipment used in the impact monitoring is listed in *Table 3-7*. Suspended solids (SS) analysis is carried out by a local HOKLAS-accredited laboratory, namely *ALS Technichem (HK) Pty Ltd*.



Table 3-7 Water Quality Monitoring Equipment

Equipment	Model			
Water Depth Detector	Eagle Sonar or tape measures			
Water Sampler	A 2-litre transparent PVC cylinder with latex cups at both ends or teflon/stainless steel bailer or self-made sampling bucket			
Thermometer & DO meter	YSI PRO20 Handheld Dissolved Oxygen Instrument			
pH meter	The EcoSense <sup>®</sup> pH10A pen-style instrument or AZ8685 pH pen-style meter			
Turbidimeter	Hach 2100Q			
Sample Container	High density polythene bottles (provided by laboratory)			
Storage Container	'Willow' 33-liter plastic cool box with Ice pad			

#### 3.6 MONITORING METHODOLOGY

#### 1-hour TSP Monitoring

- 3.6.1 The 1-hour TSP monitor was a brand named "Sibata LD-3B Laser Dust monitor Particle Mass Profiler & Counter" which is a portable, battery-operated laser photometer. The 1-hour TSP meter provides a real time 1-hour TSP measurement based on 90° light scattering. The 1-hour TSP monitor consists of the following:
  - (a.) A pump to draw sample aerosol through the optic chamber where TSP is measured;
  - (b.) A sheath air system to isolate the aerosol in the chamber to keep the optics clean for maximum reliability; and
  - (c.) A built-in data logger compatible with Windows based program to facilitate data collection, analysis and reporting.
- 3.6.2 The 1-hour TSP meter is used within the valid period as follow manufacturer's Operation and Service Manual.

## **24-hour TSP Monitoring**

- 3.6.3 The equipment used for 24-hour TSP measurement is Thermo Andersen Model GS2310 TSP high volume air sampling system, which complied with *EPA Code of Federal Regulation*, *Appendix B to Part 50*. The High Volume Air Sampler (HVS) consists of the following:
  - (a.) An anodized aluminum shelter;
  - (b.) A 8"x10" stainless steel filter holder;
  - (c.) A blower motor assembly;
  - (d.) A continuous flow/pressure recorder;
  - (e.) A motor speed-voltage control/elapsed time indicator;
  - (f.) A 7-day mechanical timer, and
  - (g.) A power supply of 220v/50 Hz
- 3.6.4 The HVS is operated and calibrated on a regular basis in accordance with the manufacturer's instruction using Tisch Calibration Kit Model TE-5025A. Calibration would carry out in two month interval.
- 3.6.5 24-hour TSP is collected by the ET on filters of HVS and quantified by a local HOKLAS accredited laboratory, ALS Technichem (HK) Pty Ltd (ALS), upon receipt of the samples. The ET keep all the sampled 24-hour TSP filters in normal air conditioned room conditions, i.e. 70% RH (Relative Humidity) and 25°C, for six months prior to disposal.

#### Noise Monitoring

3.6.6 Noise measurements were taken in terms of the A-weighted equivalent sound pressure level ( $L_{eq}$ ) measured in decibels dB(A). Supplementary statistical results ( $L_{10}$  and  $L_{90}$ ) were also obtained for reference.



- 3.6.7 During the monitoring, all noise measurements were performed with the meter set to FAST response and on the A-weighted equivalent continuous sound pressure level ( $L_{eq}$ ).  $Leq_{(30min)}$  in six consecutive  $Leq_{(5min)}$  measurements were used as the monitoring parameter for the time period between 0700-1900 hours on weekdays; and also  $Leq_{(15min)}$  in three consecutive  $Leq_{(5min)}$  measurements is used as monitoring parameter for other time periods (e.g. during restricted hours), if necessary.
- 3.6.8 Prior of noise measurement, the accuracy of the sound level meter is checked using an acoustic calibrator generating a known sound pressure level at a known frequency. The checking was performed before and after the noise measurement.

#### Water Quality

3.6.9 Water quality monitoring is conducted at the designated locations. The sampling produce with the in-situ monitoring are presented as below:

#### Sampling Procedure

- 3.6.10 A Digital Global Positioning System (GPS) is used to identify the designated monitoring stations prior to water sampling. A portable, battery-operated echo sounder is used for the determination of water depth at each station. At each station, water sample would be collected from 0.1m below water surface or the water surface to prevent the river bed sediment for stirring.
- 3.6.11 The sample container will be rinsed with a portion of the water sample. The water sample then will be transferred to the high-density polythene bottles as provided by the laboratory, labeled with a unique sample number and sealed with a screw cap.
- 3.6.12 Before sampling, general information such as the date and time of sampling, weather condition as well as the personnel responsible for the monitoring would be recorded on the field data sheet.
- 3.6.13 A 'Willow' 33-liter plastic cool box packed with ice will be used to preserve the water samples prior to arrival at the laboratory for chemical determination. The water temperature of the cool box is maintained at a temperature as close to 4°C as possible without being frozen. Samples collected are delivered to the laboratory upon collection.

#### In-situ Measurement

- 3.6.14 YSI PRO20 Handheld Dissolved Oxygen Instrument is used for water in-situ measures, which automates the measurements and data logging of temperature, dissolved oxygen and dissolved oxygen saturation. Before each round of monitoring, the dissolved oxygen probe would be calibrated by the wet bulb method.
- 3.6.15 A portable EcoSense  $^{\circ}$  pH10A pen-style meter or AZ8685 pH pen-style meter is used for in-situ pH measurement. The pH meter is capable of measuring pH in the range of 0-14 and readable to 0.1.
- 3.6.16 A portable Hach 2100Q Turbidimeter is used for in-situ turbidity measurement. The turbidity meter is capable of measuring turbidity in the range of 0 1000 NTU. StablCal<sup>®</sup> Standards of known NTU are used for calibration of the instrument before and after measurement.
- 3.6.17 All in-situ measurement equipment are calibrated by HOKLAS accredited laboratory of three month interval.

#### Laboratory Analysis

3.6.18 All water samples are analyzed with Suspended Solids (SS) as specified in the *EM&A Manual* by a local HOKLAS-accredited testing laboratory (ALS Technichem (HK) Pty Ltd HOKLAS registration no. 66). SS analysis is determined by the laboratory upon receipt of the water



samples using *APHA Standard Methods 2540D* (namely ALS Method EA-025 as accredited HOKLAS Scheme) started within 48 hours of water sample receipt.

#### 3.7 EQUIPMENT CALIBRATION

- 3.7.1 Calibration of the HVS is performed upon installation and thereafter at bimonthly intervals in accordance with the manufacturer's instruction using the certified standard calibrator (TISCH Model TE-5025A). Moreover, the Calibration Kit would be calibrated annually. The calibration data are properly documented and the records are maintained by ET for future reference.
- 3.7.2 The 1-hour TSP meter was calibrated by the supplier prior to purchase. Zero response of the equipment would be checked before and after each monitoring event. Annually calibration with the High Volume Sampler (HVS) in same condition would be undertaken by the Laboratory.
- 3.7.3 The sound level meter and calibrator are calibrated and certified by a laboratory accredited under HOKLAS or any other international accreditation scheme at yearly basis.
- 3.7.4 All water quality monitoring equipment is calibrated by HOKLAS accredited laboratory of three month intervals.
- 3.7.5 The calibration certificates of all monitoring equipment used for the impact monitoring program in the Reporting Period and the HOKLAS accredited certificate of laboratory are presented in the relevant monthly EM&A reports.

## 3.8 DERIVATION OF ACTION/LIMIT (A/L) LEVELS

3.8.1 The baseline results form the basis for determining the environmental acceptance criteria for the impact monitoring. According to the approved Environmental Monitoring and Audit Manual, the air quality, construction noise and water quality criteria were set up, namely Action and Limit levels are listed in *Tables 3-8*, *3-9* and *3-10*.

Table 3-8 Action and Limit Levels for Air Quality Monitoring

Monitoring Station	Action 1	Level (µg/m³)	Limit Level (μg/m³)	
Momitoring Station	1-hour TSP	24-hour TSP	1-hour TSP	24-hour TSP
AM1/ AM1a	265	143		
AM2	268	149		260
AM3	269	145		
AM4a	267	148		
AM5	268	143	500	
AM6	269	148		
AM7a	275	156		
AM8	269	144		
AM9a	271	151		

Table 3-9 Action and Limit Levels for Construction Noise

Monitoring Location	Action Level	Limit Level in dB(A)		
Withintoning Location	Time Period: 0700-1900 hours on normal weekdays			
NM1, NM2, NM3, NM4, NM5, NM6, NM7, NM8, NM9, NM10	When one or more documented complaints are received	75 dB(A) <sup>Note 1 &amp; Note 2</sup>		

Note 1: Acceptable Noise Levels for school should be reduced to 70 dB(A) and 65 dB(A) during examination period

Note 2: If works are to be carried out during restricted hours, the conditions stipulated in the construction noise permit issued by the NCA have to be followed.



Table 3-10 Action and Limit Levels for Water Quality

Parameter	Performance	Monitoring Location						
Parameter	criteria	WM1	WM2A	WM2B	WM3	WM4		
DO ( /I)	Action Level	(*)4.23	(**)4.00	(*)4.74	(**)4.00	(*)4.14		
DO (mg/L)	Limit Level	<sup>(#)</sup> 4.19	(**)4.00	<sup>(#)</sup> 4.60	(**)4.00	(#)4.08		
	Action Level	51.3	24.9	11.4	13.4	35.2		
Turbidity	Action Level	AND	120% of ups	tream control s	tation of the s	35.2 same day 38.4		
(NTU)	Limit Level	67.6	33.8	12.3	14.0	38.4		
	Lillit Level	AND	130% of upstream control station of the same day					
	Action Level	54.5	14.6	11.8	12.6	39.4		
GC (/T )	Action Level	AND	120% of upstream control station of the same da					
SS (mg/L)	Limit Laval	64.9	17.3 12.4 12.9 45.5					
	Limit Level	AND	130% of ups	tream control s	tation of the	same day		

#### Remarks:

3.8.2 Should non-compliance of the environmental quality criteria occurs, remedial actions will be triggered according to the Event and Action Plan which presented in *Appendix F*.

## 3.9 DATA MANAGEMENT AND DATA QA/QC CONTROL

- 3.9.1 All monitoring data will be handled by the ET's in-house data recording and management system. The monitoring data recorded in the equipment will be downloaded directly from the equipment at the end of each monitoring day. The downloaded monitoring data will input into a computerized database properly maintained by the ET. The laboratory results will be input directly into the computerized database and checked by personnel other than those who input the data.
- 3.9.2 For monitoring parameters that require laboratory analysis, the local laboratory shall follow the QA/QC requirements as set out under the HOKLAS scheme for the relevant laboratory tests.

<sup>(\*)</sup> The Proposed Action Level of Dissolved Oxygen is adopted to be used 5%-ile of baseline data

<sup>(\*\*)</sup> The Proposed Action & Limit Level of Dissolved Oxygen is used 4mg/L

The Proposed Limit Level of Dissolved Oxygen is adopted to be used 1%-ile of baseline data



## 4 AIR QUALITY MONITORING

#### 4.1 GENERAL

- 4.1.1 In the Reporting Period, Contract 2 was commenced on 19 May 2014 and the active Contract under the Project included Contracts 2, 3 and 5. Therefore, 6 related air quality monitoring locations were performed as listed below:
  - AM1a Garden Farm, Tsung Yuen Ha Village;
  - AM2 Village House near Lin Ma Hang Road;
  - AM3 Ta Kwu Ling Fire Service Station of Ta Kwu Ling Village;
  - AM7b Loi Tung Village;
  - AM8 Po Kat Tsai Village;
  - AM9b Nam Wa Po Village House No. 80

#### 4.2 SUMMARY OF MONITORING RESULTS

4.2.1 Summary of air quality monitoring results during the Reporting Period are tabulated in *Table 4-1*. The relevant graphical plots throughout the Reporting Period are presented in *Appendix G*.

**Table 4-1** Summary of Air Quality Monitoring Results

Monitoring	1-h	our TSP (μg/	$\mathbf{m}^3$ )	24-hour TSP (μg/m³)		
Location	Max	Min	Mean	Max	Min	Mean
AM1a	130	19	57	110	21	54
Record Date	25-Jul-14	14-Jul-14 25-Jul-14	Total 51 events	22-Jul-14	30-Jun-14	Total 15 events
AM2	134	17	55	116	15	69
Record Date	8-Jul-14	14-Jul-14	Total 51 events	28-Jul-14	9-May-14	Total 16 events
AM3	113	19	53	139	15	54
Record Date	14-Jun-14	2-May-14	Total 51 events	31-May-14	9-May-14	Total 16 events
AM7b	176	12	57	134	23	83
Record Date	23-Jul-14	30-Jun-14	Total 39 events	22-Jul-14	30-Jun-14	Total 12 events
AM8	128	15	38	98	23	45
Record Date	23-Jul-14	30-Jun-14	Total 39 events	21-May-14	27-May-14	Total 12 events
AM9b	152	14	47	91	19	38
Record Date	6-Jun-14	31-May-14 25-Jul-14	Total 51 events	22-Jul-14	9-May-14	Total 16 events

- 4.2.2 In the Reporting Period, power failure incident of HVS of 24-hour TSP monitoring only happened at AM1a on 18 June 2014. The power supply was immediately rectified by the Contractor before the next monitoring event.
- 4.2.3 Breaches of air quality A/L levels and statistical analysis of compliance for the air quality monitoring results are summarized in *Table 4-2*.

Table 4-2 Summaries of Breaches of Air Quality A/L Levels

Location	Exceedance	1-hour TSP	24- hour TSP	Total
AM1	Action Level	0	0	0
AIVII	Limit Level	0	0	0
AM2	Action Level	0	0	0
AIVIZ	Limit Level	0	0	0
AM3	Action Level	0	0	0
AIVIS	Limit Level	0	0	0

(May to July 2014)



Location	Exceedance	1-hour TSP	24- hour TSP	Total
AM7b	Action Level	0	0	0
AWI/U	Limit Level	0	0	0
АМО	Action Level	0	0	0
AM8	Limit Level	0	0	0
A MOb	Action Level	0	0	0
AM9b	Limit Level	0	0	0

4.2.4 In this Reporting Period, all 1-hour TSP and 24-hour TSP monitoring results were below the Action Level. No Notification of Exceedances (NOE) of air quality criteria or corrective action was therefore required. The summary of weather conditions during the Reporting Period is presented in *Appendix H*.



#### 5 CONSTRUCTION NOISE MONITORING

#### 5.1 GENERAL

- 5.1.1 In the Reporting Period, Contract 2 was commenced on 19 May 2014 and the active Contract under the Project included Contracts 2, 3 and 5. Therefore, 8 related noise monitoring locations were performed as listed below:
  - NM1 Tsung Yuen Ha Village House No. 63
  - NM2 Village House near Lin Ma Hang Road
  - NM5 Village House, Loi Tung
  - NM6 Tai Tong Wu Village House 2
  - NM7 Po Kat Tsai Village
  - NM8 Village House, Tong Hang
  - NM9 Village House, Kiu Tau Village; and
  - NM10 Nam Wa Po Village House No. 80

## 5.2 SUMMARY OF MONITORING RESULTS

- 5.2.1 The sound level meter was set in 1m from the exterior of the building façade including noise monitoring locations NM1, NM2, NM5, NM6, NM7, NM8 and NM9. No façade correction (+3 dB(A) is added according to acoustical principles and EPD guidelines. However, free-field status is performed at NM10 and façade correction (+3 dB(A) has added according to the requirement.
- 5.2.2 Summary of noise monitoring results during the Reporting Period are tabulated in *Table 5-1*. The relevant graphical plots throughout the Reporting Period are presented in *Appendix G*.

Table 5-1 Summary of Construction Noise Monitoring Results

Monitoring	Leq, 30min	Leq, 30min (dB((A))				
Location	Max	Min				
NM1	57	49				
Record Date	22-May-14, 03-Jun-14 and 08-Jul-14	19-Jul-14 and 25-Jul-14				
NM2	64	56				
Record Date	5-May-14	10-May-14				
NM5	72	56				
Record Date	20-May-14	6-Jun-14 and 12-Jun-14				
NM6	65	53				
Record Date	5-Jul-14	31-Jul-14				
NM7	72	59				
Record Date	5-Jul-14	24-Jun-14 and 31-Jul-14				
NM8	63	53				
Record Date	8-May-14 and 30-Jun-14	29-Jul-14				
NM9	70	55				
Record Date	24-Jun-14	26-May-14				
NM10 <sup>(*)</sup>	72	58				
Record Date	31-May-14	8-May-14				

<sup>(\*)</sup> façade correction (+3 dB(A) is added according to acoustical principles and EPD guidelines

5.2.3 Breaches of construction noise A/L levels and statistical analysis of compliance for construction noise monitoring results are summarized in *Table 5-2*.



Table 5-2 Summaries of Breaches of Construction Noise A/L Levels

Station	Limit Level	Action Level	Received Date
NM1	0		
NM2	0		
NM5	0		
NM6	0	Noise complaint	NA
NM7	0	Noise complaint	IVA
NM8	0		
NM9	0		
NM10	0		

- 5.2.4 In this Reporting Period, the noise level measured at the eight (8) designated monitoring locations were below 75dB(A). Furthermore, there was no noise complaint (which is an Action Level exceedance) received by the RE, Contractors or CED.
- 5.2.5 The summary of weather conditions during the Reporting Period is presented in *Appendix H*.



#### 6 WATER QUALITY MONITORING

#### 6.1 GENERAL

- 6.1.1 Although Contract 2 was commenced on 19 May 2014, no designated water quality monitoring location is relevant this contract. In the Reporting Period, water quality monitoring was performed at 5 designated locations which related the Contract 3 and Contract 5 as below:
  - WM1 Contract 5 working site downstream at Kong Yiu Channel;
  - WM1-Control Contract 5 working site upstream at Kong Yiu Channel;
  - WM4 Contract 3 working site Downstream of Ma Wat Channel;
  - WM4-Control A Contract 3 working site Kau Lung Hang Stream; and
  - WM4-Control B Contract 3 working site Upstream of Ma Wat Channel

#### 6.2 SUMMARY OF MONITORING RESULTS

6.2.1 Summary of monitoring results during the Reporting Period are tabulated in *Tables 6-1 and 6-2*. The relevant graphical plots throughout the Reporting Period are presented in *Appendix G*.

Table 6-1 Summary of the Water Quality Monitoring Results – Contract 5

	DO (mg/L)		Turbidity (NTU)		SS (mg/L)	
Statistics	WM1	WM1- Control	WM1	WM1- Control	WM1	WM1- Control
Min	5.31	5.17	17.7	7.6	11.5	2
Max	8.26	8.56	<1000	<1000	984	712
Average	6.96	6.92	84.0	40.7	99.2	58.0

Table 6-2 Summary of the Water Quality Monitoring Results – Contract 3

	DO (mg/L)		Turbidity (NTU)			SS (mg/L)			
Statistics	WM4	WM4 - CA	WM4 - CB	WM4	WM4 - CA	WM4 - CB	WM4	WM4 - CA	WM4 - CB
Min	5.66	6.25	3.11	6.1	3.4	6.4	3.5	<2	5
Max	9.38	8.52	8.21	153	59.9	262	115.5	57.5	215
Average	7.34	7.33	6.10	29.8	10.8	26.5	21.8	7.5	20.8

Noted:

WM4-CA = WM4-Control A; WM4-CB = WM4-Control B

6.2.2 Breaches of water quality A/L levels and statistical analysis of compliance for the water quality monitoring results are summarized in *Tables 6-3*.

Table 6-3 Summaries of Breaches of the Existing Water Quality A/L Levels

Reporting No. of sampling	No. of sampling	Location	DO (mg/L)		Turbidity (NTU)		SS (mg/L)	
Period	day		Action	Limit	Action	Limit	Action	Limit
Mov. 14	12	WM1	0	0	0	5	0	5
May-14	May-14 13	WM4	0	0	0	0	0	0
Jun-14	13	WM1	0	0	1	2	0	3
Jun-14	13	WM4	0	0	0	1	0	0
Jul-14	13	WM1	0	0	0	1	1	1
Jui-14	Jul-14 15	WM4	0	0	0	0	1	1
Total	39	WM1	0	0	1	8	1	9
	39	WM4	0	0	0	1	1	1

6.2.3 In view of the monitoring results of Dissolved Oxygen (DO), all the measured results in the



Reporting Period were higher than Action Level exceedance and no exceedances were therefore triggered. However, a total of twenty-two (22) exceedance, namely 10 exceedances in Turbidity and 12 exceedances in SS were recorded at WM1 and WM4.

- 6.2.4 In May 2014, no exceedances were recorded at WM4. However, a total of ten (10) Limit Level exceedances, namely 5 in turbidity and 5 in SS, were recorded at WM1 on 10, 12, 14, 16 and 22 May 2014. According to investigation result, it was concluded that the exceedances were not due to the works under the project.
- 6.2.5 In June 2014, one (1) Limit Level exceedance in turbidity was recorded at WM4 on 18 June 2014. Furthermore, a total of 6 Action/ Limit Level exceedances, namely 3 Action/ Limit Level in turbidity and 3 Limit Levels in SS were recorded at WM1 on 16, 18 and 30 June 2014. According to investigation result, it was concluded that the exceedances were not due to the works under the project.
- 6.2.6 In July 2014, a total of 3 Action/ Limit Level exceedances, namely 1 Limit Level in turbidity and 2 Action/ Limit Level in SS exceedance were recorded on 10, 12 and 25 July 2014. For WM4, 1 Action and 1 Limit Level in SS were recorded on 10 and 12 July 2014. According to investigation result, it was concluded that the exceedances were not due to the works under the project.
- 6.2.7 To According EM&A Manual stipulation, NOEs were issued to relevant parties upon confirmation of the results. The detailed investigation findings have been presented in the relevant monthly EM&A reports.
- 6.2.8 The summary of weather conditions during the Reporting Period is presented in *Appendix H*.



#### 7 WASTE MANAGEMENT

#### 7.1 GENERAL WASTE MANAGEMENT

7.1.1 Waste management was carried out by an on-site Environmental Officer or an Environmental Supervisor from time to time.

## 7.2 RECORDS OF WASTE QUANTITIES

- 7.2.1 All types of waste arising from the construction work are classified into the following:
  - Construction & Demolition (C&D) Material;
  - Chemical Waste;
  - General Refuse; and
- 7.2.2 Whenever possible, materials were reused on-site as far as practicable. The quantities of waste for disposal in the Reporting Period are summarized in *Tables 7-1* and *7-2* and the Waste Flow Table is presented in *Appendix I*.

Table 7-1 Summary of Quantities of Inert C&D Materials

Type of Waste	Contract		Qua	ntity		Disposal
Type of waste	No	May 14	Jun 14	Jul 14	Total	Location
C&D Metaviels (Incut)	2	0	0	0		-
C&D Materials (Inert) (in '000m <sup>3</sup> )	3	2.740	2.215	3.596	8.551	-
(III OOOIII )	5	0	0	0		=
Paysad in this Project (Inert)	2	0.0643	0.0348	0.0069		
Reused in this Project (Inert) (in '000m <sup>3</sup> )	3	0.192	0.675	0.502	1.475	-
(III OOOIII )	5	0	0	0		=
Payed in other Projects (Inert)	2	14.4032	22.1289	37.1170		C5
Reused in other Projects (Inert) (in '000m <sup>3</sup> )	3	0	0	0	73.6491	=
(III OOOIII )	5	0	0	0		=
Disposal of Public Fill (Inaut)	2	0.1094	3.9183	12.3368		Tuen Mun 38
Disposal as Public Fill (Inert) (in '000m <sup>3</sup> )	3	2.548	1.540	3.094	23.5465	Tuen Mun 38
(III OOOIII )	5	0	0	0		-

Table 7-2 Summary of Quantities of C&D Wastes

Two of Wests	Contract		Qua	ntity		Disposal
Type of Waste	No	May 14	Jun 14	Jul 14	Total	Location
	2	0	0	0		Dy ligancad
Recycled Metal (in '000m <sup>3</sup> )	3	0	0	0	2.01	By licensed collector
	5	0	0	2.01		conector
Dagvalad Dapar / Cardboard	2	0	0	0		
Recycled Paper / Cardboard Packing (in '000m <sup>3</sup> )	3	0	0	0	0	-
1 acking (in 666iii )	5	0	0	0		-
	2	0	0	0		
Recycled Plastic (in '000m <sup>3</sup> )	3	0	0	0.005	0.005	-
	5	0	0	0		-
	2	0	0	0		Dy licensed
Chemical Wastes (in '000m <sup>3</sup> )	3	0.02	0.001	0	0.021	By licensed collector
	5	0	0	0		concetor
	2	0.0887	1.1851	0.0558		
General Refuses (in '000m <sup>3</sup> )	3	0.195	0.180	0.165	2.2096	NENT
	5	0.23	0	0.11		

7.2.3 To control the site performance on waste management, the Contractor shall ensure that all solid and liquid waste management works are fully in compliance with the relevant license/permit requirements, such as the effluent discharge license and the chemical waste producer registration. The Contractor is also reminded to implement the recommended environmental mitigation measures according to the Environmental Monitoring and Audit Manual.



#### 8 SITE INSPECTIONS

## 8.1 REQUIREMENTS

8.1.1 According to the approved EM&A Manual, the environmental site inspection shall be formulation by ET Leader. Weekly environmental site inspections should carry out to confirm the environmental performance.

#### Contract 2

8.1.2 During the Reporting Period, *10* events of the joint site inspections were undertaken at Contract 2 to evaluate the site environmental performance. The summaries of the findings during site inspection are presented in *Table 8-1* and the details of site inspection can be found in relevant EM&A monthly report.

Table 8-1 Summary of Reminders/Observations of Site Inspection – Contract 2

Reporting Period	Date of site inspection	Nos. of findings / reminders	Follow-Up Status
May 2014	23 and 30 May 2014	7	Completed
June 2014	6, 13, 20 and 25 June 2014	13	Completed
July 2014	4, 11, 18, and 25 July 2014	6	Completed

8.1.3 In the Reporting Period, no non-compliance was recorded; however, **26** observations/ reminders were recorded during the site inspections. Minor deficiencies found in the weekly site inspection were in general rectified within the specified deadlines. The environmental performance of the Project was therefore considered satisfactory.

#### Contract 3

8.1.4 During the Reporting Period, *13* events of the joint site inspections were undertaken at Contract 3 to evaluate the site environmental performance. The summaries of the findings during site inspection are presented in *Table 8-2* and the details of site inspection can be found in relevant EM&A monthly report.

Table 8-2 Summary of Reminders/Observations of Site Inspection – Contract 3

Reporting Period	Date of site inspection	Nos. of findings / reminders	Follow-Up Status
May 2014	9, 14, 19 and 26 May 2014	8	Completed
June 2014	3, 9, 18, 23 and 30 June 2014	11	Completed
July 2014	7, 16, 21 and 28 July 2014	9	Completed

8.1.5 In the Reporting Period, no non-compliance was recorded; however, 28 observations/ reminders were recorded during the site inspections. Minor deficiencies found in the weekly site inspection were in general rectified within the specified deadlines. The environmental performance of the Project was therefore considered satisfactory.

## Contract 5

8.1.6 During the Reporting Period, *13* events of the joint site inspections were undertaken at Contract 5 to evaluate the site environmental performance. The summaries of the findings during site inspection are presented in *Table 8-3* and the details of site inspection can be found in relevant EM&A monthly report.



Table 8-3 Summary of Reminders/Observations of Site Inspection – Contract 5

Reporting Period	Date of site inspection	Nos. of findings / reminders	Follow-Up Status
May 2014	8, 15, 22 and 29 May 2014	10	Completed
June 2014	5, 12, 19 and 26 June 2014	10	Completed
July 2014	3, 9, 17, 24 and 31 July 2014	7	Completed

8.1.7 In the Reporting Period, no non-compliance was recorded; however, 27 observations/ reminders were recorded during the site inspections. Minor deficiencies found in the weekly site inspection were in general rectified within the specified deadlines. The environmental performance of the Project was therefore considered satisfactory.

#### **Other Contracts**

8.1.8 Since the construction works at the Contract 4 and Contract 6 are not yet commenced, no site inspection is performed for these Contracts.



#### NON-COMPLIANCE, COMPLAINTS, NOTIFICATIONS OF SUMMONS AND 9 SUCCESSFUL PROSECUTIONS

#### 9.1 **NON-COMPLIANCE**

9.1.1 No environmental non-compliance was recorded in the Reporting Period.

#### 9.2 **ENVIRONMENTAL COMPLAINT, SUMMONS AND PROSECUTION**

9.2.1 No environmental summons and prosecution was received in the Reporting Period. environmental complaint was received by Contract 5 in the Reporting Period. However, three (3) environmental complaints were received for Contract 2 which related to muddy water discharge and construction dust emission. Moreover, one complaint was received for Contract 3 regarding muddy water discharge. The details of environmental complaints lodged for the Project lists below and also can be found in relevant EM&A monthly report.

**Table 9-1** Details of complaint lodged for the Project in the Reporting Period

Contract	Date of receive	Aspect
	16 May 2014	Regarding direct discharge of muddy water
2	27 June 2014	Regarding muddy water discharge to Ng Tung River.
	17 July 2014.	Regarding dust generation from site haul road (TA01) at North Portal Site
3	27 June 2014	Water spray applied onto the road but excessive cleansing water was found accumulated on the public road which made the public road looks dirty when vehicles passed by

- 9.2.2 Mitigation measures including air quality and water quality has been enhanced by the Contractors to resolve complaint issues. All relevant investigation reports have been submitted to relevant parties.
- 9.2.3 The statistical summary table of environmental complaint, summons and prosecution are presented in Tables 9-2, 9-3 and 9-4.

**Table 9-2 Statistical Summary of Environmental Complaints** 

Contract No	D	Environmental Complaint Statistics				
	Reporting Period	Enggrange	Compalations	Complaint Nature		
		Frequency	Cumulative	Water	Air	Noise
	May 2014	1	3	1	0	0
2	June 2014	1		1	0	0
	July 2014	1		0	1	0
	May 2014	0	2	0	0	0
3	June 2014	1		1	0	0
	July 2014	0		0	0	0
5	May 2014	0	1	0	0	0
	June 2014	0		0	0	0
	July 2014	0		0	0	0

**Table 9-3 Statistical Summary of Environmental Summons** 

Contract	Danautina	Environmental Summons Statistics				
Contract No	Reporting Period	Emagner Cumulati	Cumulativa	Complaint Nature		
		Frequency	Cumulative	Water	Air	Noise 0 0
	May 2014	0		0	0	0
2	June 2014	0	0	0	0	0
	July 2014	0		0	0	0
3	May 2014	0	0	0	0	0



Camtua at	Reporting Period	Environmental Summons Statistics					
Contract		E C	Clatina	Cor	nplaint Natu	plaint Nature	
No		Frequency	Cumulative	Water	Air	Noise	
	June 2014	0		0	0	0	
	July 2014	0		0	0	0	
	May 2014	0		0	0	0	
5	June 2014	0	0	0	0	0	
	July 2014	0		0	0	0	

 Table 9-4
 Statistical Summary of Environmental Prosecution

C44	D	Environmental Prosecution Statistics				
Contract No	Reporting Period	Frequency Cumulative	Complaint Nature			
		Frequency	Cumulative	Water	Air	Noise
	May 2014	0		0	0	0
2	June 2014	0	0	0	0	0
	July 2014	0		0	0	0
3	May 2014	0	0	0	0	0
	June 2014	0		0	0	0
	July 2014	0		0	0	0
5	May 2014	0	0	0	0	0
	June 2014	0		0	0	0
	July 2014	0		0	0	0

9.2.4 Since the construction works at the Contract 4 and Contract 6 are not yet commenced, no environmental complaint, summons and prosecution are received in the Reporting Period accordingly.



#### 10 IMPLEMENTATION STATUS OF MITIGATION MEASURES

## 10.1 GENERAL REQUIREMENTS

- 10.1.1 The environmental mitigation measures that recommended in the Implementation Schedule for Environmental Mitigation Measures (ISEMM) in the approved EM&A Manual covered the issues of dust, noise, water and waste and they are summarized presented in *Appendix J*.
- 10.1.2 All contracts under the Project shall be implementing the required environmental mitigation measures according to the approved EM&A Manual as subject to the site condition. Environmental mitigation measures generally implemented by Contract 5 in this Reporting Period are summarized in *Table 10-1*.

**Table 10-1 Environmental Mitigation Measures** 

Issues	Environmental Mitigation Measures				
Water Quality	• Wastewater to be treated by filtration system; such as, silt curtain or				
	sedimentation tank before discharge.				
Air Quality	Maintain damp / wet surface on access road				
	Keep slow speed in the sites				
	<ul> <li>All vehicles must use wheel washing facility before off site</li> </ul>				
	<ul> <li>Sprayed water during breaking works</li> </ul>				
Noise	• Restrain operation time of plants from 07:00 to 19:00 on any working day				
	except for Public Holiday and Sunday.				
	Keep good maintenance of plants				
	Place noisy plants away from residence or school				
	Provide noise barriers or hoarding to enclose the noisy plants or works				
	Shut down the plants when not in used.				
Waste and	On-site sorting prior to disposal				
Chemical	Follow requirements and procedures of the "Trip-ticket System"				
Management	Predict required quantity of concrete accurately				
	• Collect the unused fresh concrete at designated locations in the sites for				
	subsequent disposal				
General	The site was generally kept tidy and clean.				



#### 11 CONCLUSIONS AND RECOMMENDATIONS

#### 11.1 CONCLUSIONS

- 11.1.1 This is the 4<sup>th</sup> Quarterly EM&A Summary Report presenting the monitoring results and inspection findings for the Reporting Period from 1 May to 31 July 2014. In this Reporting Period, construction works of Contract 2 is commenced on 19 May 2014.
- 11.1.2 No 1-hour TSP and 24-hour TSP monitoring results that triggered the Action or Limit Level was recorded in this Reporting Period.
- 11.1.3 No noise complaint (which is an Action Level exceedance) was received and no construction noise measurement results that exceeded the Limit Level were recorded in this Reporting Period.
- 11.1.4 For water quality monitoring, no Action/Limit Levels exceedance was triggered according to the set out water quality criteria in Dissolved Oxygen. However, a total of one (1) Action Level exceedance and eighteen (18) Limit Level exceedances of the parameters of turbidity and SS were recorded from water samples collected at WM1 during the Reporting Period, specifically on 10, 12, 14, 16 and 22 May, 16, 18 and 30 June, and 10, 12 and 25 July 2014. A total of one (1) Action Level and two (2) Limit Level exceedances of the parameters of turbidity and SS were recorded from water samples collected at WM4 during the Reporting Period, specifically on 18 June 2014, and 10 and 12 July 2014. NOEs were issued to relevant parties upon confirmation of the results. The investigation for the causes of exceedances was completed and it concluded that the exceedances were not related to works under the Project.
- 11.1.5 During the Reporting Period, 10 events of joint site inspections conducted for Contract 2, and 13 events of joint site inspections for Contract 3 and Contract 5 were undertaken to evaluate the site environmental performance. No adverse environmental impacts were observed during the weekly site inspection and environmental audit of the Reporting Period, indicating the implemented mitigation measures for air quality, construction noise and water quality were effective. Minor deficiencies found in the weekly site inspection were in general rectified within the specified deadlines. The environmental performance of the Project was therefore considered satisfactory.
- 11.1.6 In the Reporting Period, no notification of summons or successful prosecution under the Project was received. Furthermore, no environmental complaint was received as for Contract 5. However, three (3) and one (1) complaints respectively for Contract 2 and Contract 3 were received in this Reporting Period. The Contractors have been undertaken correct action and mitigation measures to resolve the complaints. Investigation reports have been submitted to relevant parties. The details of environmental complaints lodged in this Reporting Period can be found in relevant EM&A monthly report.

#### 11.2 RECOMMENDATIONS

- 11.2.1 During wet season, muddy water or other water pollutants from site surface runoff into Kong Yiu Channel and Ma Wat Channel will be key environment issue. Water quality mitigation measures to prevent surface runoff into nearby water bodies should be fully implemented.
- 11.2.2 Special attention should also be paid on the potential construction dust impact since most of the construction sites are adjacent to villages. The Contractor should fully implement the construction dust mitigation measures properly.
- 11.2.3 Construction noise should be a key environmental impact during the works. The noise mitigation measures such as use of quiet plants or temporary noise barrier installation at the construction noise predominate area should be implemented as accordance with the EM&A requirement.
- 11.2.4 To control the site performance on waste management, the Contractor shall ensure that all solid and liquid waste management works are fully in compliance with the relevant license/permit requirements, such as the effluent discharge license and the chemical waste producer registration.

#### Agreement No. CE 45/2008 (CE) Liantang/Heung Yuen Wai Boundary Control Point and Associated Works 4<sup>th</sup> Quarterly Environmental Monitoring and Audit Summary Report – (May to July 2014)



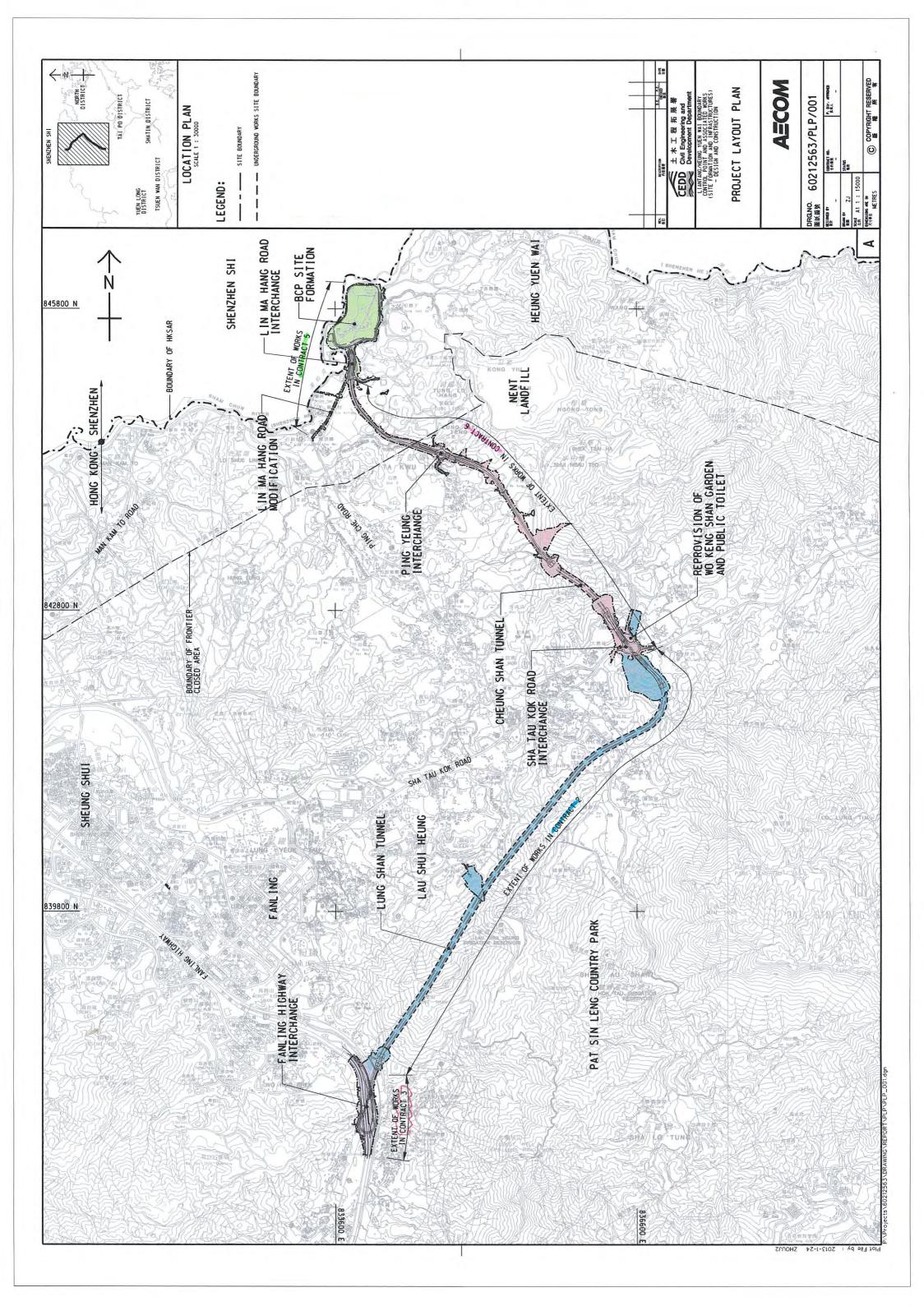
The Contractor is also reminded to implement the recommended environmental mitigation measures according to the Environmental Monitoring and Audit Manual.

11.2.5 Furthermore, mosquito control should be kept to prevent mosquito breeding on site.



# Appendix A

Layout plan of the Project





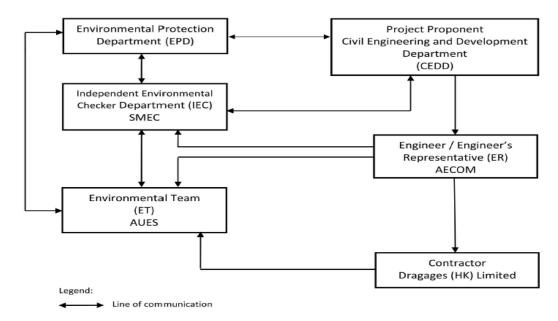
# Appendix B

**Environmental Management Organization Chart** 

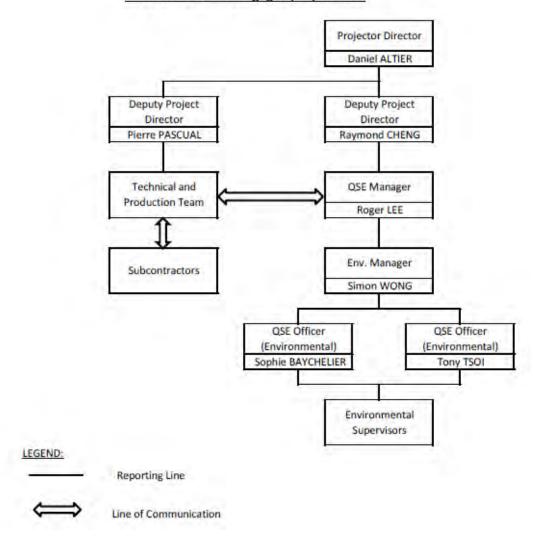


#### Environmental Management Organization for Contract 2 - (CV/2012/08)

#### **Project Organization Structure**



#### Structure Within Dragages (HK) Limited





## Contact Details of Key Personnel for Contract 2 - CV/2012/08

Organization	Project Role	Name of Key Staff	Tel No	Fax No.
AECOM	Engineer's Representative	Gregory Lo	2659 8810	2685 1155
SMEC	Independent Environmental Checker	Antony Wong	3995 8120	3995 8101
DHK	Project Director	Daniel Altier	2171 3004	2171 3299
DHK	Deputy Project Manager	Raymond Cheng / Pierre Pascual	2171 3004	2171 3299
DHK	QSE Manager	Roger Lee	6293 8726	2171 3299
DHK	Environmental Manager (Environmental Officer)	Simon Wong	9281 4346	2171 3299
DHK	QSE Officer (Environmental)	Sophie Baycheuer	6321 5001	2171 3299
DHK	QSE Officer (Environmental)	Tony Tsoi	6028 5623	2171 3299
AUES	Environmental Team Leader	T. W. Tam	2959 6059	2959 6079
AUES	Environmental Consultant	Nicola Hon	2959 6059	2959 6079
AUES	Environmental Consultant	Ben Tam	2959 6059	2959 6079

#### Legend:

CEDD (Employer) – Civil Engineering and Development Department

AECOM (Engineer) – AECOM Asia Co. Ltd.

DHK(Main Contractor) -Dragages Hong Kong Ltd.

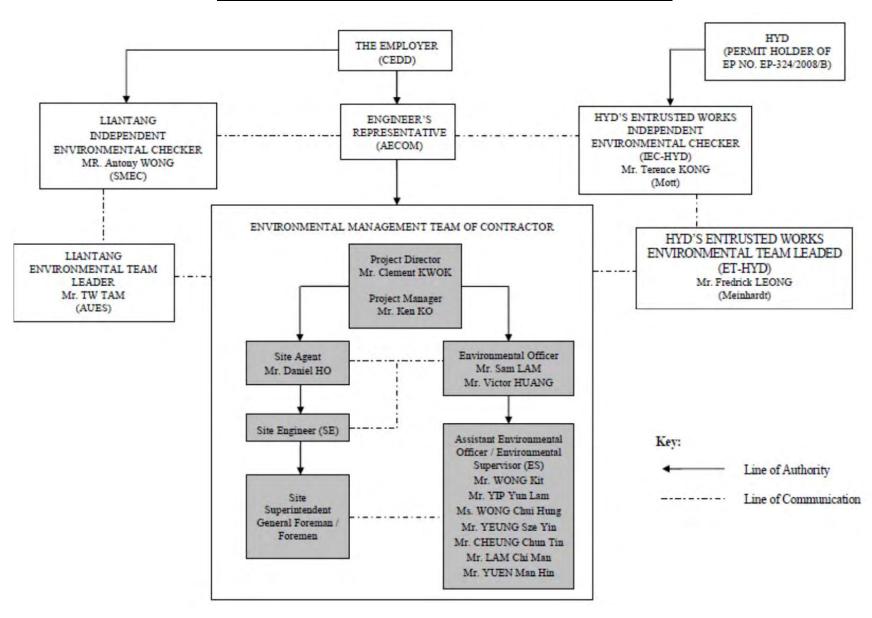
SMEC (IEC) – SMEC Asia Limited

AUES (ET) – Action-United Environmental Services & Consulting

(May to July 2014)



## **Environmental Management Organization for Contract 3 - (CV/2012/09)**





# Contact Details of Key Personnel for Contract 3 - CV/2012/09

Organization	Project Role	Name of Key Staff	Tel No	Fax No.
AECOM	Engineer's Representative	Alan Lee	2472 0212	2472 0132
SMEC	Independent Environmental Checker	Antony Wong	3995 8120	3995 8101
Chun Wo	Project Director	Clement Kwok	3758 8735	2638 7077
Chun Wo	Project Manager	Ken Ko	2638 6136	2638 7077
Chun Wo	Site Agent	Daniel Ho	2638 6144	2638 7077
Chun Wo	Environmental Officer	Sam Lam/ Victor Huang	2638 6115	2638 7077
Chun Wo	Environmental Supervisor	Wong Kit	2638 6125	2638 7077
AUES	Environmental Team Leader	T. W. Tam	2959 6059	2959 6079
AUES	Environmental Consultant	Nicola Hon	2959 6059	2959 6079
AUES	Environmental Consultant	Ben Tam	2959 6059	2959 6079

## Legend:

CEDD (Employer) - Civil Engineering and Development Department

AECOM (Engineer) – AECOM Asia Co. Ltd.

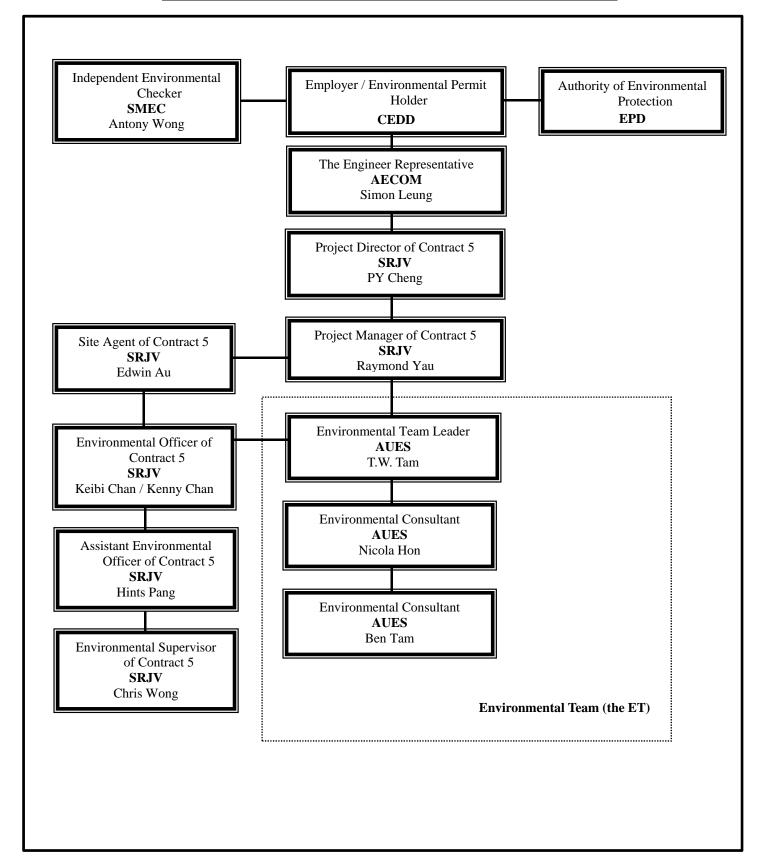
Chun Wo (Main Contractor) - Chun Wo Construction Ltd.

SMEC (IEC) – SMEC Asia Limited

AUES (ET) – Action-United Environmental Services & Consulting



### **Environmental Management Organization for Contract 5 - (CV/2013/03)**





# **Contact Details of Key Personnel for Contract 5 - CV/2013/03**

Organization	Project Role	Name of Key Staff	Tel No.	Fax No.
AECOM	Engineer's Representative	Simon Leung	2674 2273	3922 9797
SMEC	Independent Environmental Checker	Antony Wong	3995 8120	3995 8101
SRJV	Project Director	PY Cheng	9023 4821	2403 1162
SRJV	Contract Manager	Raymond Yu	9041 1620	2403 1162
SRJV	Project Manager	Aaron Mak	9464 7095	2403 1162
SRJV	Site Agent	Edwin Au	9208 7329	2403 1162
SRJV	Environmental Officer	Chan Ng jhon-keibi / Kenny Chan	6090 0183	2403 1162
SRJV	Environmental Supervisor	Chris Wong	6387 4683	2403 1162
AUES	Environmental Team Leader	T. W. Tam	2959 6059	2959 6079
AUES	Environmental Consultant	Nicola Hon	2959 6059	2959 6079
AUES	Environmental Consultant	Ben Tam	2959 6059	2959 6079

### Legend:

CEDD (Employer) - Civil Engineering and Development Department

AECOM (Engineer) – AECOM Asia Co. Ltd.

SRJV (Main Contractor) – Sang Hing Civil – Richwell Machinery JV

SMEC (IEC) – SMEC Asia Limited

AUES (ET) – Action-United Environmental Services & Consulting



# **Appendix C**

**Master Construction Programme** 



**Contract 2** 

Contract Date	hievement of Stages/ Completion of Sections	Start 13-Dec-13 13-Dec-13	Finish  18-May-15	Jun         Jul         Aug           6         7         8
T/ HYW Initial   1 Contract Dates for Ach	ates hievement of Stages/ Completion of Sections			
T/ HYW Initial   1 Contract Dates for Ach	ates hievement of Stages/ Completion of Sections	13-Dec-13		
Contract Date	ates hievement of Stages/ Completion of Sections		18-May-15	
Dates for Ach	hievement of Stages/ Completion of Sections	18-May-14	20-Nov-14	
CD1010 KI CD1020 KI CD1040 KI  2 General  Submission L A24640c Re				
CD1020 KI CD1040 KI  2 General  Submission L A24640c Re		18-May-14		
CD1040 KE  2 General  Submission L  A24640c Re	KD9A - Stage IA (Completion of Further Archaeological Survey Works at AS7-1, AS7-2, AS7-3 & AS8)		18-May-14	Stage IA (Completion of Further Archaeological Survey Works at AS7-1, AS7-2, AS7-3 & AS8)
2 General Submission L A24640c Re	KD1 - Sect.I (Road Improvement at LSH Rd.)		15-Sep-14	
Submission L A24640c Re	KD11 - Stage III (Completion of Strengthening works inside Nam Chung Water Tunnel)		20-Nov-14	
A24640c Re		13-Dec-13	13-Nov-14	
	under PS	13-Dec-13	09-Apr-14	
A24640d Er	Re-submission for (Group A)	21-Mar-14	30-Mar-14	
	Engineer Review & Comments for Re-submission (Group A)	31-Mar-14	09-Apr-14	
A24760 Lis	List of Calibrated Equipment	13-Dec-13	26-Dec-13	
A24790b Er	Engineer Review & Comments (Nth.Vent)	18-Feb-14	03-Mar-14	
A24820b Er	Engineer Review & Comments (Mid Vent)	18-Feb-14	03-Mar-14	
A24840d Mc	Mobilization for Survey	28-Jan-14	06-Feb-14	
A24840f Er	Engineer Agree Master Controls	14-Feb-14	06-Mar-14	
A24840g Ca	Carryout Initial Survey	07-Mar-14	18-Mar-14	
A24840h Su	Submit Initial Survey Record (within 3 Mths fr.LOA)		18-Mar-14	
A24850 Co	Contract of Technician Apprentice & Engineering Graduates	13-Dec-13	14-Mar-14	
A24870 Sit	Site Samples for weather Protection System	20-Dec-13	18-Feb-14	
Programme		19-Jan-14	09-May-14	
	orks Programme	19-Jan-14	09-May-14	
	Detailed Initial Works Programme	19-Jan-14	19-Mar-14	
	Engineer's Approval of Initial Works Programme	20-Mar-14	18-Apr-14	
	Engineer's Comment for Detailed Initial Works Programme	19-Apr-14	09-May-14	
Ground Inves		13-Mar-14	13-Nov-14	Works Programme
	sugation	13-Mar-14	13-Nov-14	
GI Works				
	GI Field Work For 80No. BHs	13-Mar-14	13-Nov-14	
Tree Submiss	sion	13-Dec-13	11-Jan-14	
Submission		13-Dec-13	11-Jan-14	
A24380 De	Demonstrate Transplanted Trees Protection	13-Dec-13	11-Jan-14	
A24540 Tre	Tree Survey & Record	20-Dec-13	02-Jan-14	
Archeologica	al Survey Submission	21-Jan-14	20-Mar-14	
	cal Survey & Submission	21-Jan-14	20-Mar-14	
	Response by AMO/ER	21-Jan-14	20-Mar-14	
		12-Feb-14	05-Jul-14	
Condition Su	•			
	Carryout Condition Survey & Submit Survey Recoard		05-Jul-14	Carryout Condition Survey & Submit Survey Recoard
	nagement Plan	13-Dec-13	10-Feb-14	
A24350 Int	nterface Management Plan	13-Dec-13	10-Feb-14	
<b>Project Desig</b>	gn Plan	16-Dec-13	15-Jan-14	
SC01790 Pr	Project Design Plan	16-Dec-13	15-Jan-14	
Security Syst	stem Stem	20-Dec-13	02-Jan-14	
	Propose Security System	20-Dec-13	02-Jan-14	
	Il Interpretative Report 1st Revision	11-Mar-14	12-Jun-14	
		11-Mar-14	12-Jun-14	
DDA Submis				
	Ps'/ ER's Advance Comments/ ICE Comments	11-Mar-14	12-Apr-14	
	Comments Received	14 000 11	12-Apr-14	
	Designer to Reply RtC + Update Submission	14-Apr-14 14-May-14	13-May-14	Jpdate Submission b ERI ICE/ IPs
	Submit Updated DDA to ER/ ICE/IPs		27-May-14	
	CE Approval & issue Check Cert  Submit ICE Check Cert to ER	14-May-14 28-May-14	04-Jun-14	ICE Approval & ssue Check Cert
	Ps Review	28-May-14 14-May-14	10-Jun-14	Submit ICE Check Cert to ER
	Ps No Objection Received	way-14	10-Jun-14	IPs Review  ♦ IPs No Objection Received
	ER Review	16-May-14	12-Jun-14	
	ER Approval with Condition Received		12-Jun-14	ER Review  The proval with Condition Received
		20-Dec-13	18-May-15	▼ Empprodumitoriosomo
3 South Porta			1	
	ortal Site Possession	20-Apr-14	20-Apr-14	
A2470 LS	LS2 (near South Vent. Demolition & Noise Barrier)	20-Apr-14		
3.1 South Po	ortal Subcontract & Procurement	21-Jan-14	20-Jun-14	
	al: Temporary Bridge	18-Mar-14	20-Jun-14	
	Award Subcontract for Temp.Bridge Piling works	08-Apr-14	24-Apr-14	

Critical Activity

◆ ◆ Milestone

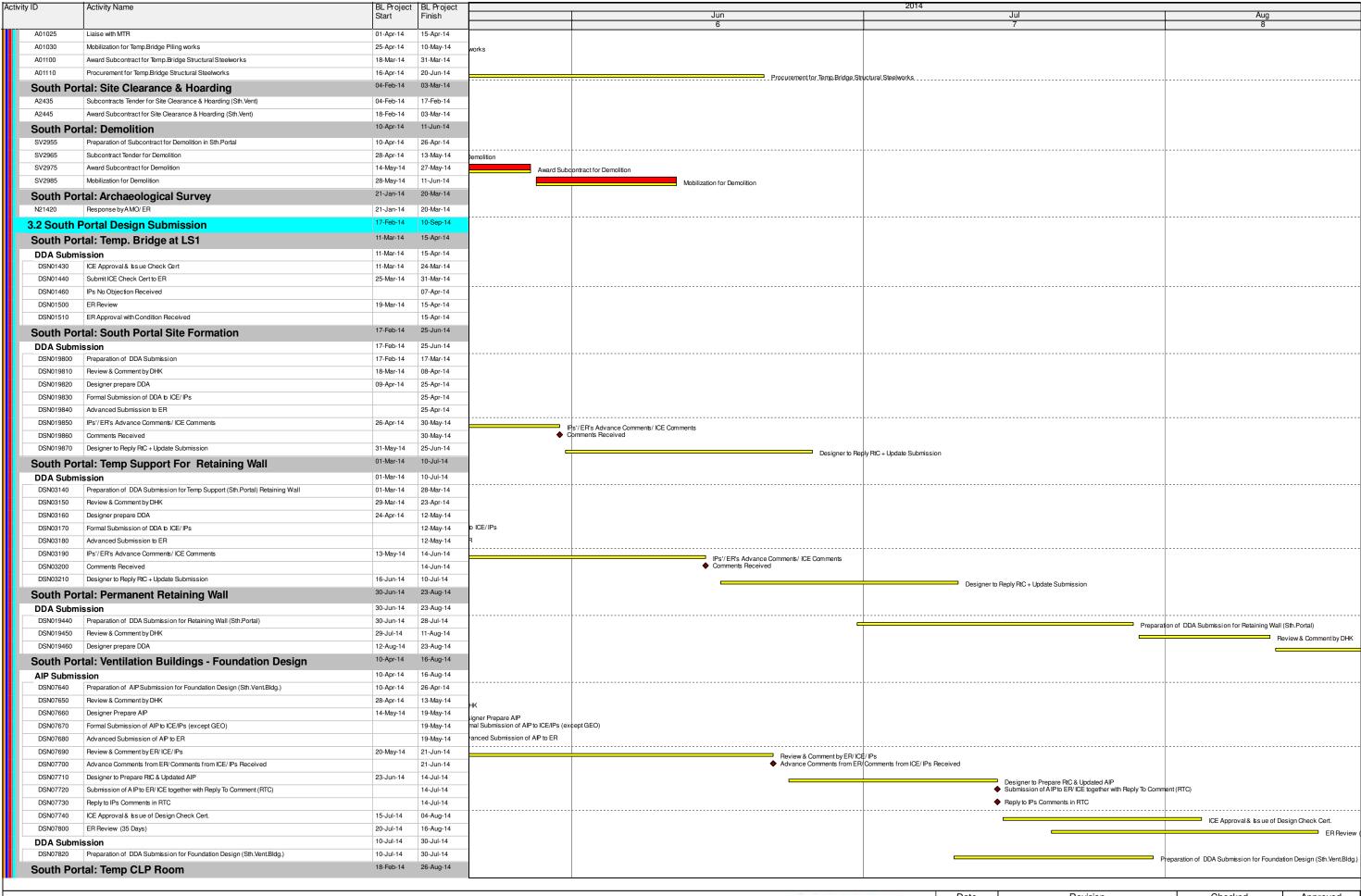
3-Months Rolling Programme - MPR5







Date	Revision	Checked	Approved
28-Feb-14	Initial Works Programme Rev B _ BL		
20-May-14	Monthly Report No.5		



Critical Activity

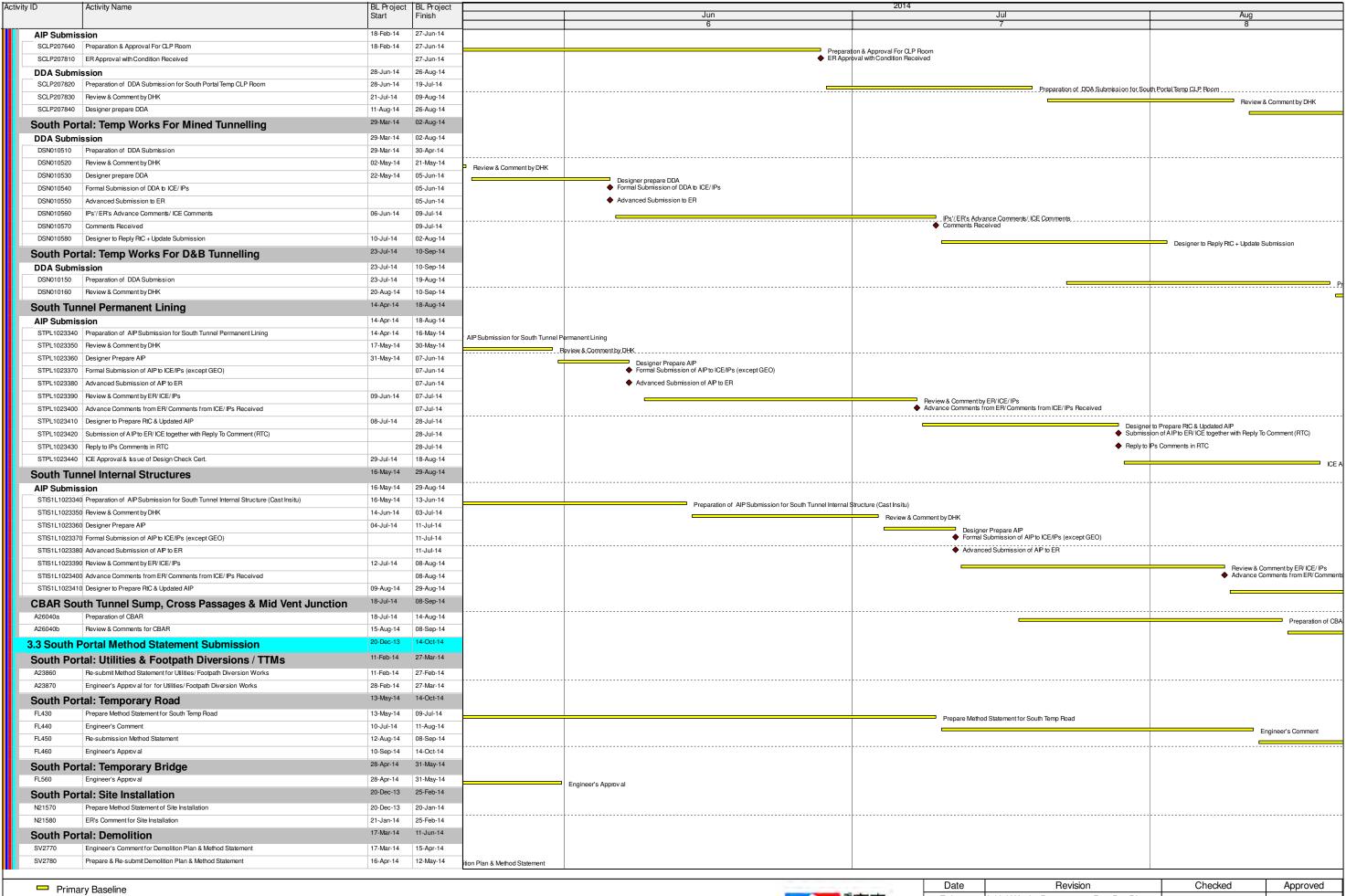
**3-Months Rolling Programme - MPR5** ◆ ◆ Milestone







Date	Revision	Checked	Approved
28-Feb-14	Initial Works Programme Rev B _ BL		
20-May-14	Monthly Report No.5		



Critical Activity

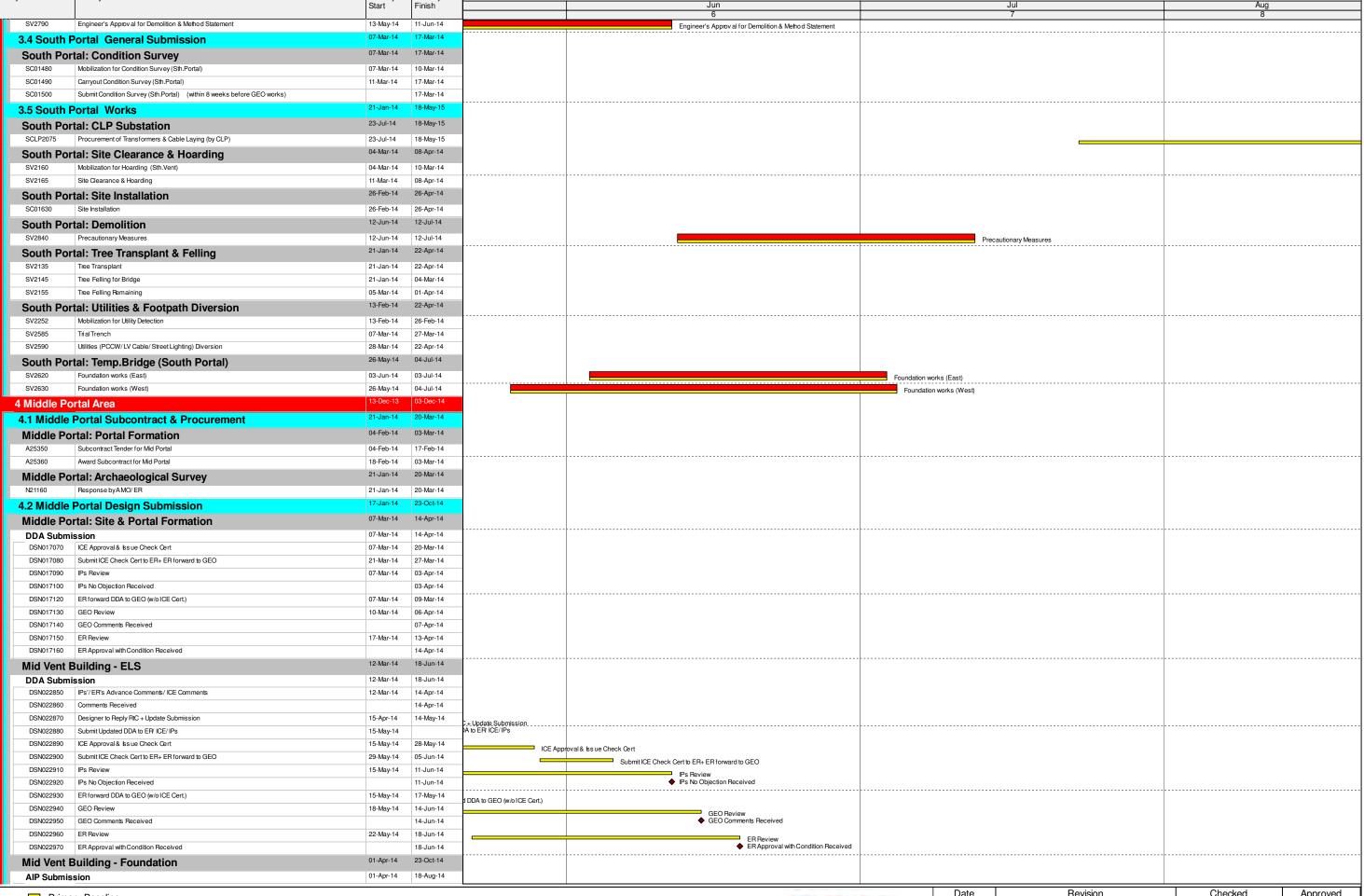
◆ ◆ Milestone





	Date	Revision	Checked	Approved
2	28-Feb-14	Initial Works Programme Rev B _ BL		
2	20-May-14	Monthly Report No.5		

**3-Months Rolling Programme - MPR5** 



Critical Activity

Activity ID

Activity Name

**3-Months Rolling Programme - MPR5** ◆ ◆ Milestone






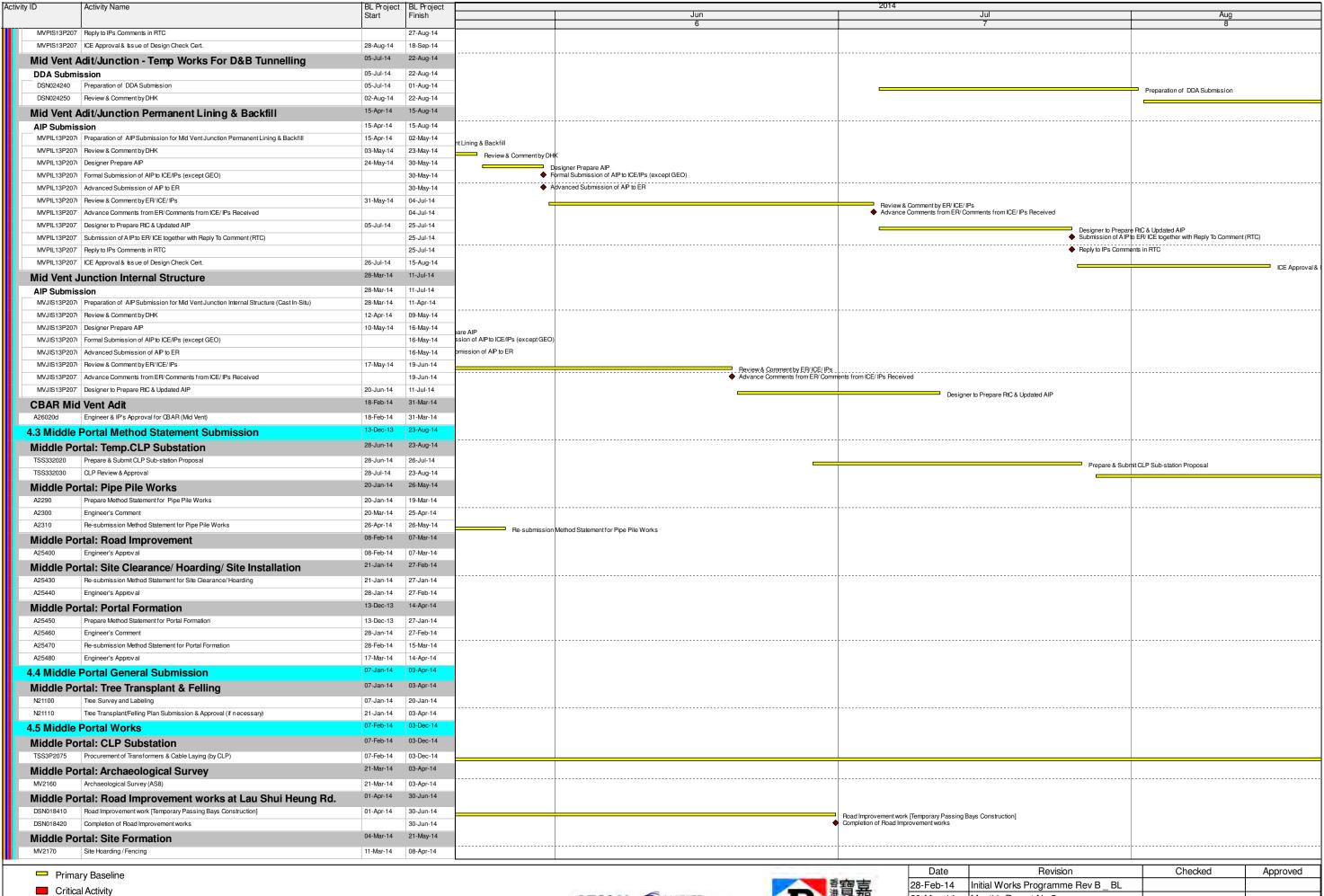


Date	Revision	Checked	Approved
28-Feb-14	Initial Works Programme Rev B _ BL		
20-May-14	Monthly Report No.5		

BL Project BL Project



5 of 11 26-May-14 / 14:55 DHK\_aLTHK\_3MRP\_Client\_orig



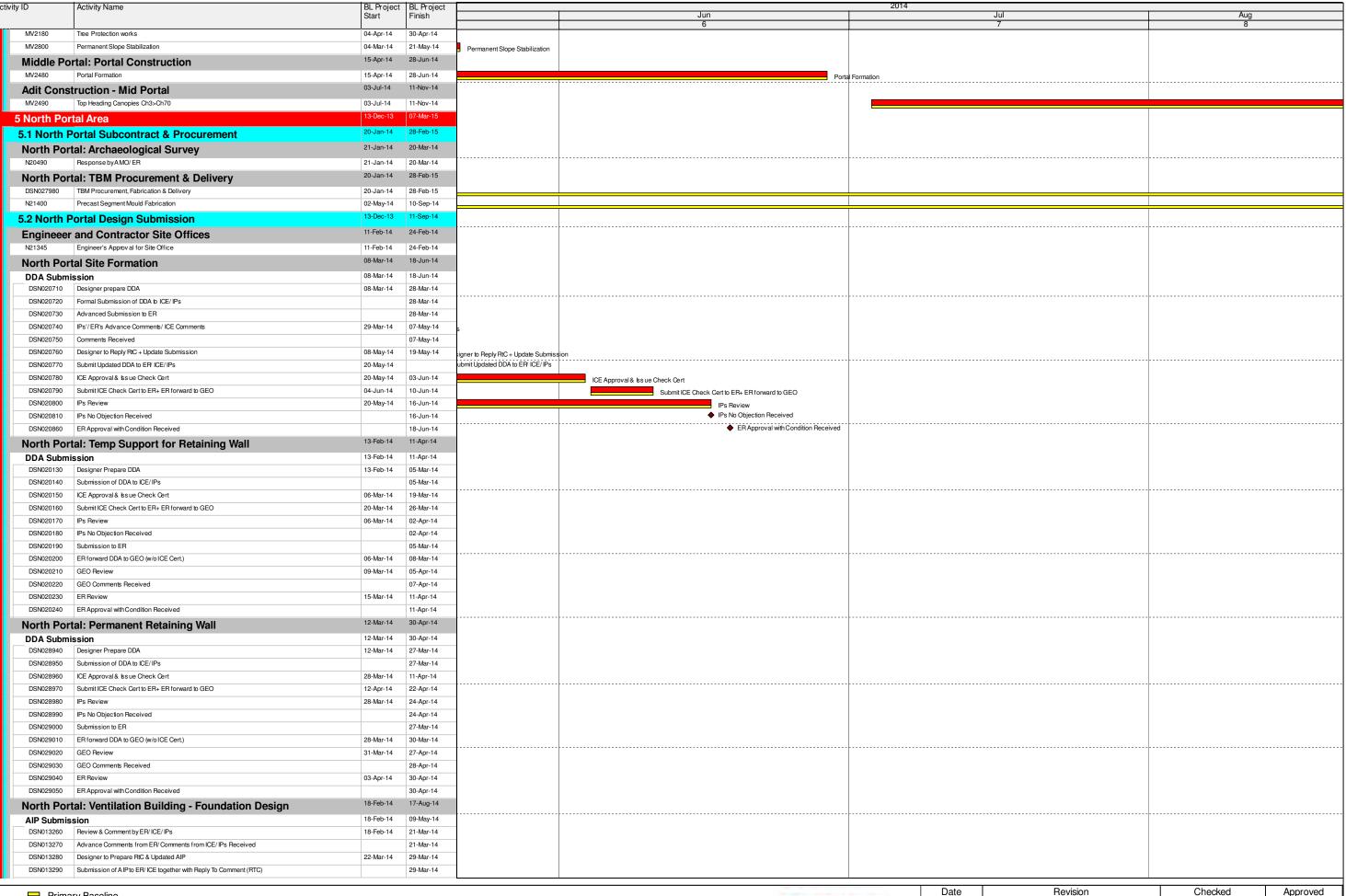
**3-Months Rolling Programme - MPR5** 6 of 11 26-May-14 / 14:55 DHK\_aLTHK\_3MRP\_Client\_orig

◆ ◆ Milestone





Date	Revision	Спескеа	Approved
28-Feb-14	Initial Works Programme Rev B _ BL		
20-May-14	Monthly Report No.5		



Critical Activity

◆ ◆ Milestone

Activity ID

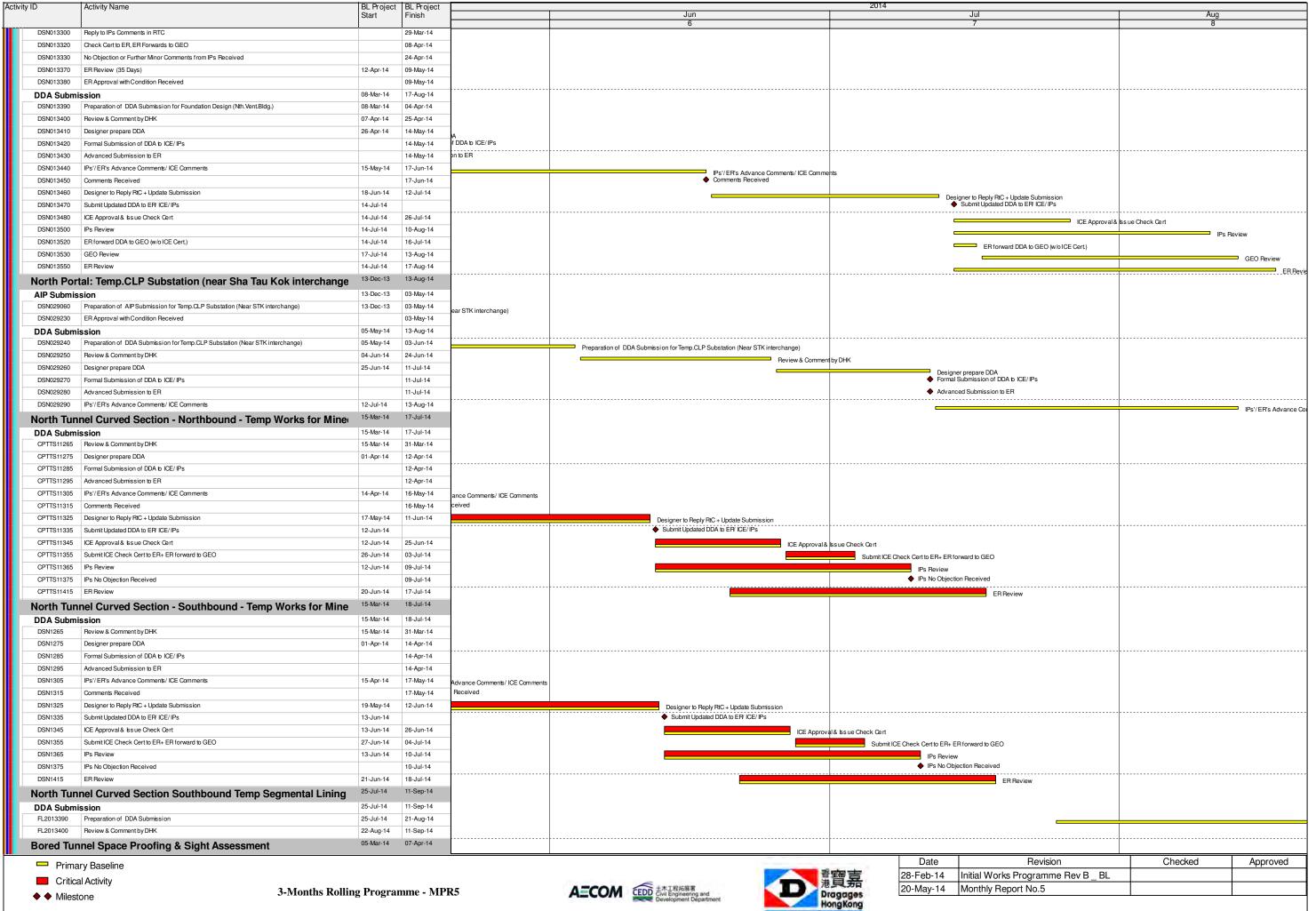
Activity Name

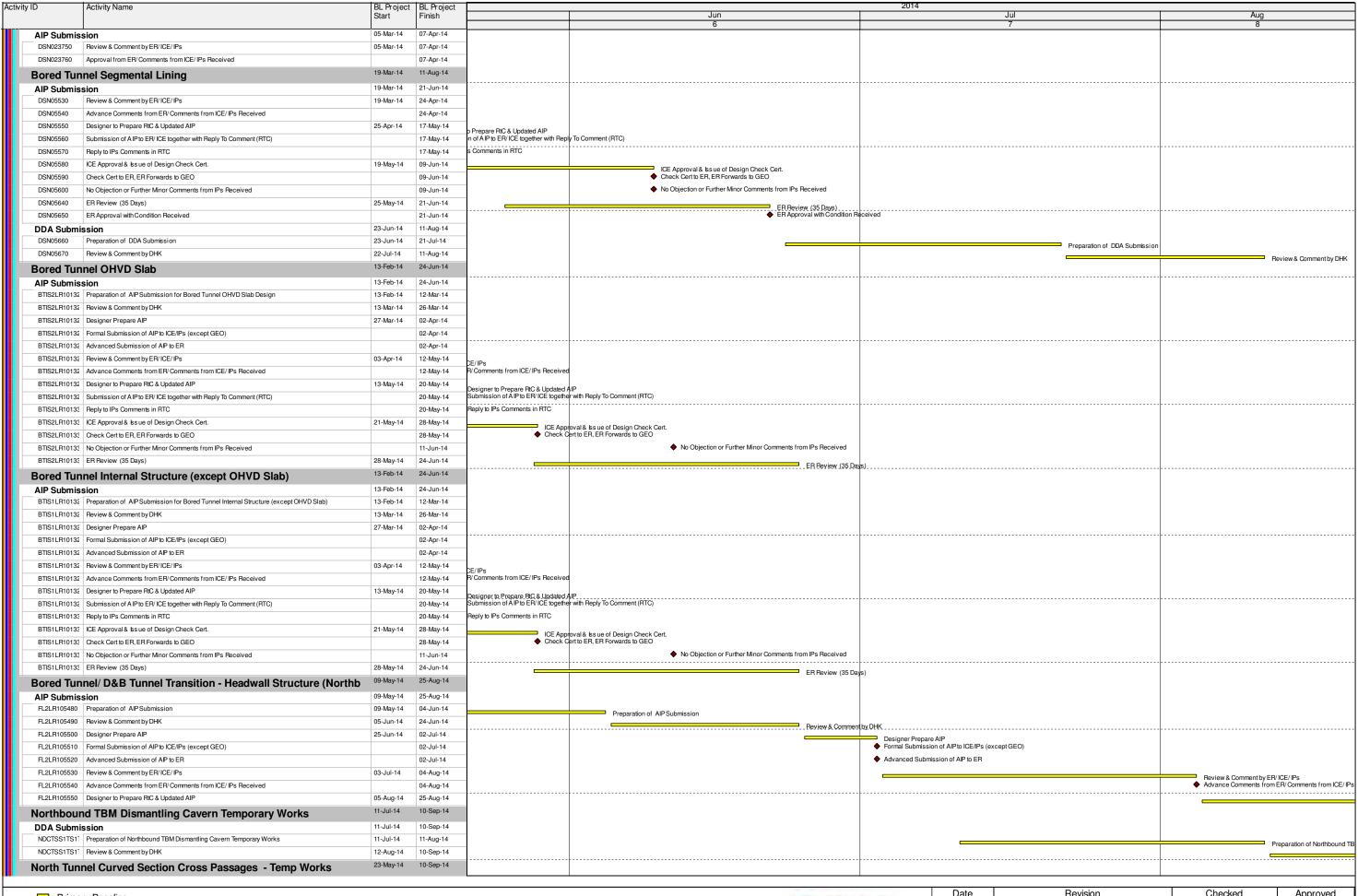




	Date	Revision	Checked	Approved
2	28-Feb-14	Initial Works Programme Rev B _ BL		
2	20-May-14	Monthly Report No.5		

**3-Months Rolling Programme - MPR5** 





Critical Activity

**3-Months Rolling Programme - MPR5** ◆ ◆ Milestone

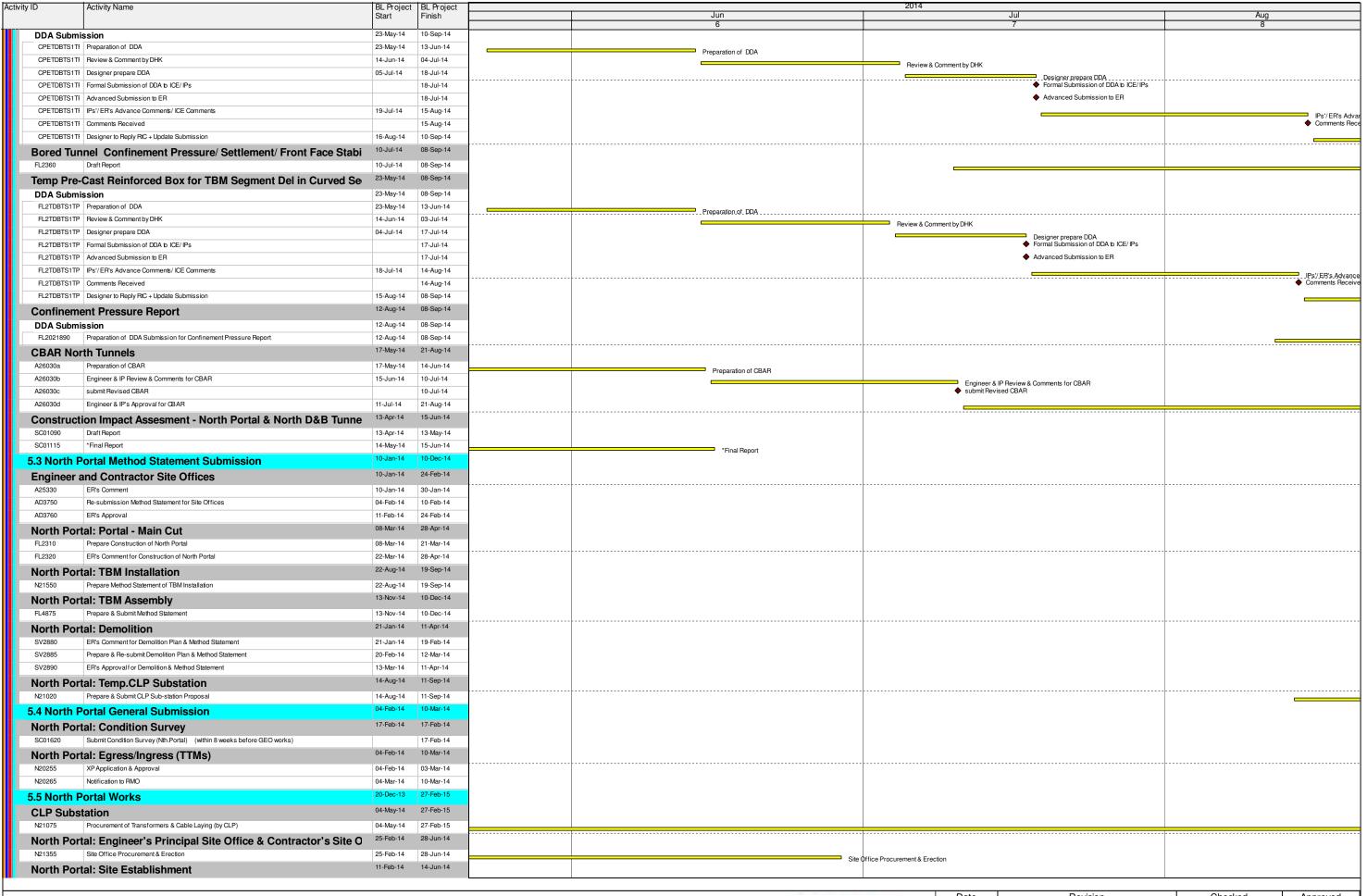






Date	Revision	Checked	Approved
28-Feb-14	Initial Works Programme Rev B _ BL		
20-May-14	Monthly Report No.5		
	•		

BL Project




Critical Activity

◆ ◆ Milestone





Date	Revision	Checked	Approved
28-Feb-14	Initial Works Programme Rev B _ BL		
20-May-14	Monthly Report No.5		
	•		



Critical Activity ◆ ◆ Milestone




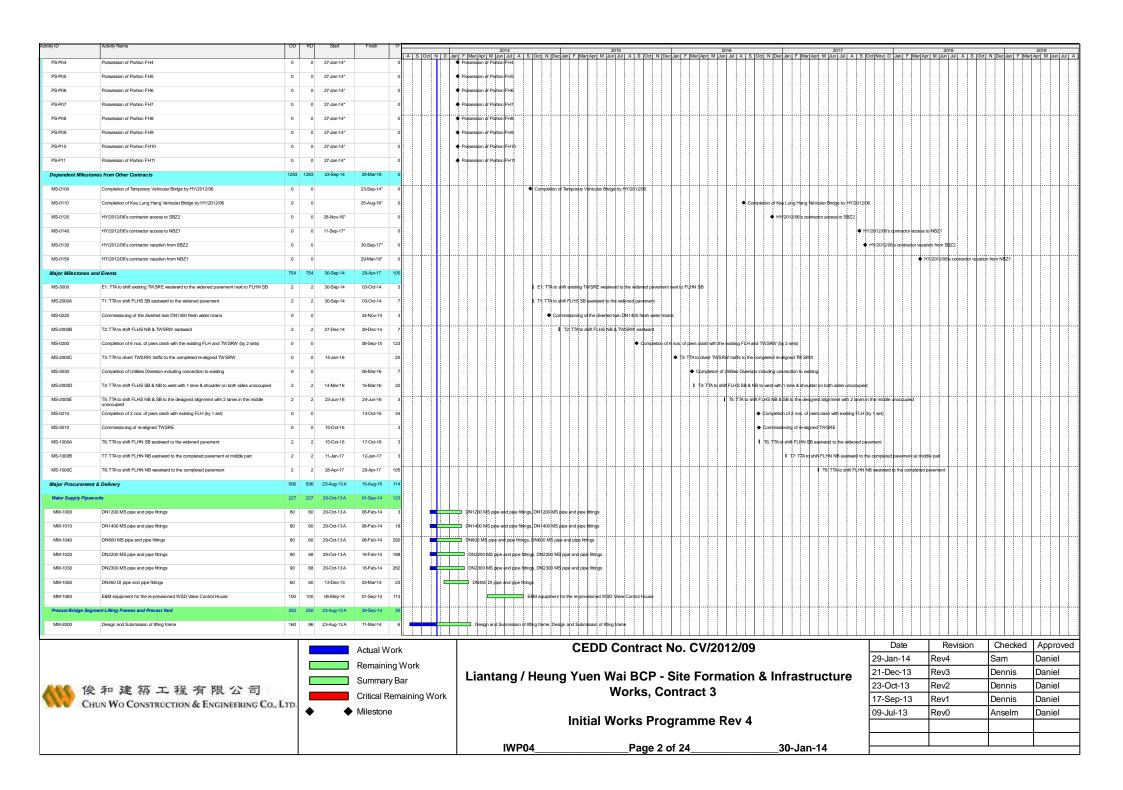



Date	Revision	Checked	Approved
28-Feb-14	Initial Works Programme Rev B _ BL		
20-May-14	Monthly Report No.5		




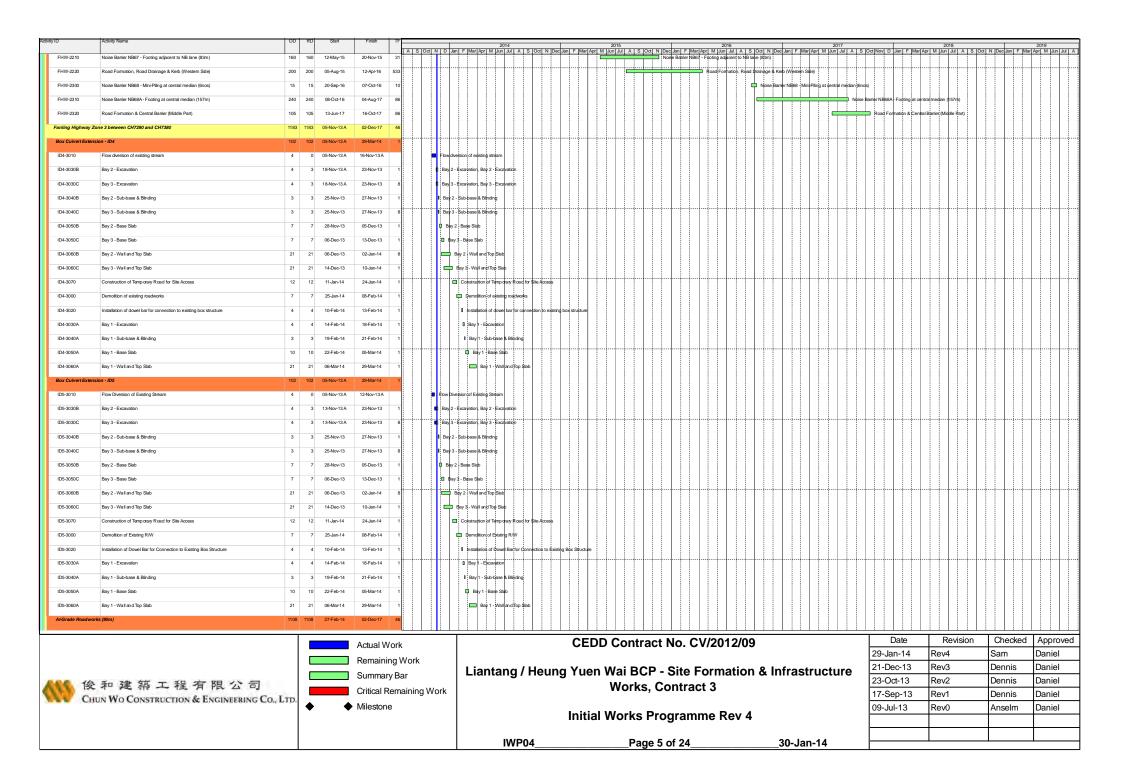
**Contract 3** 

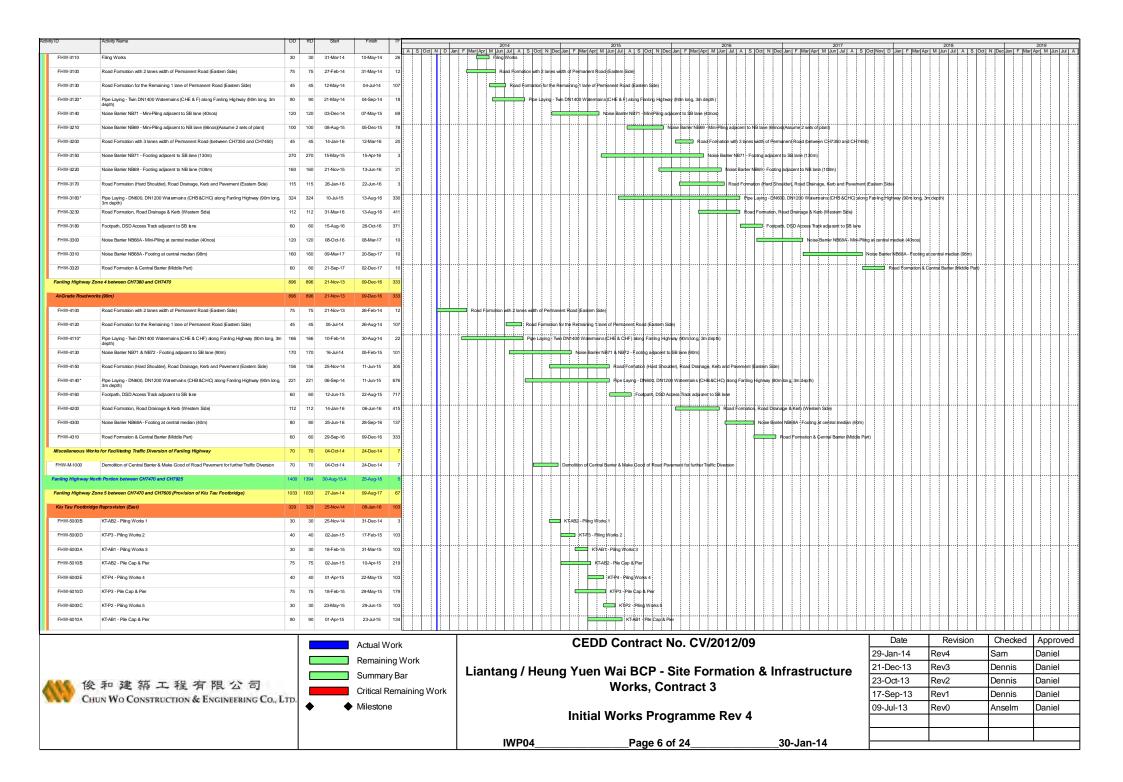


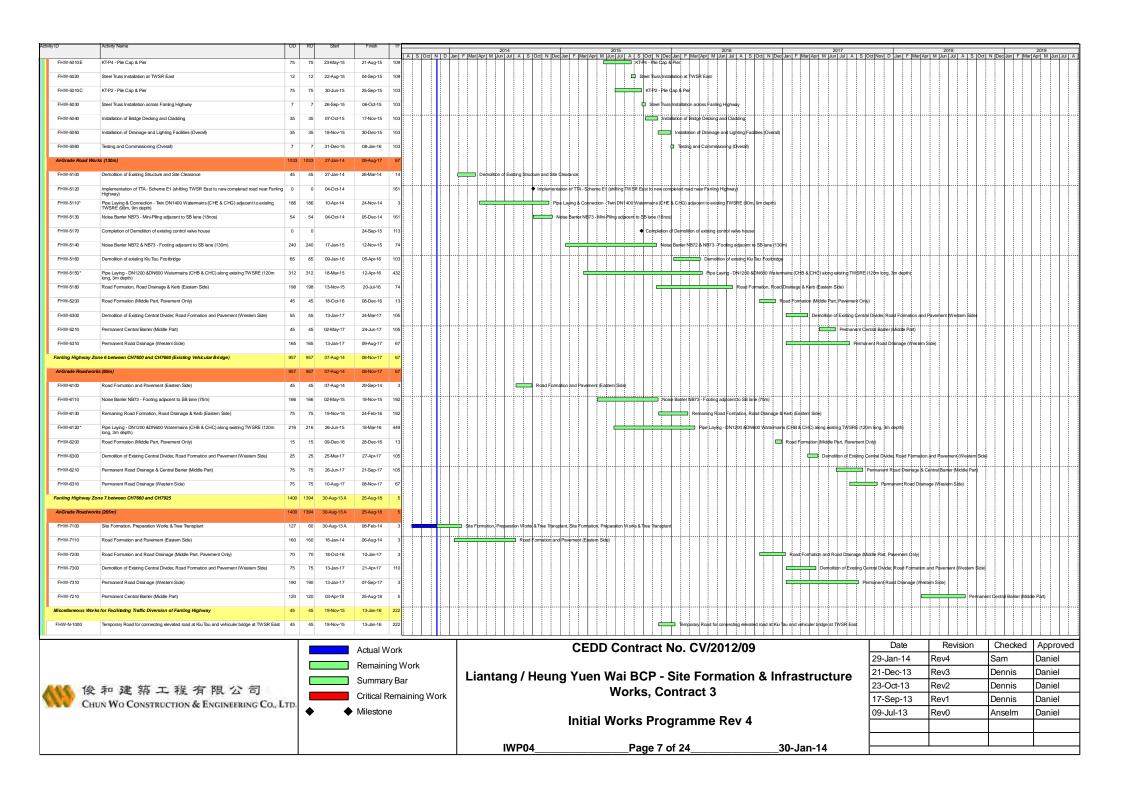





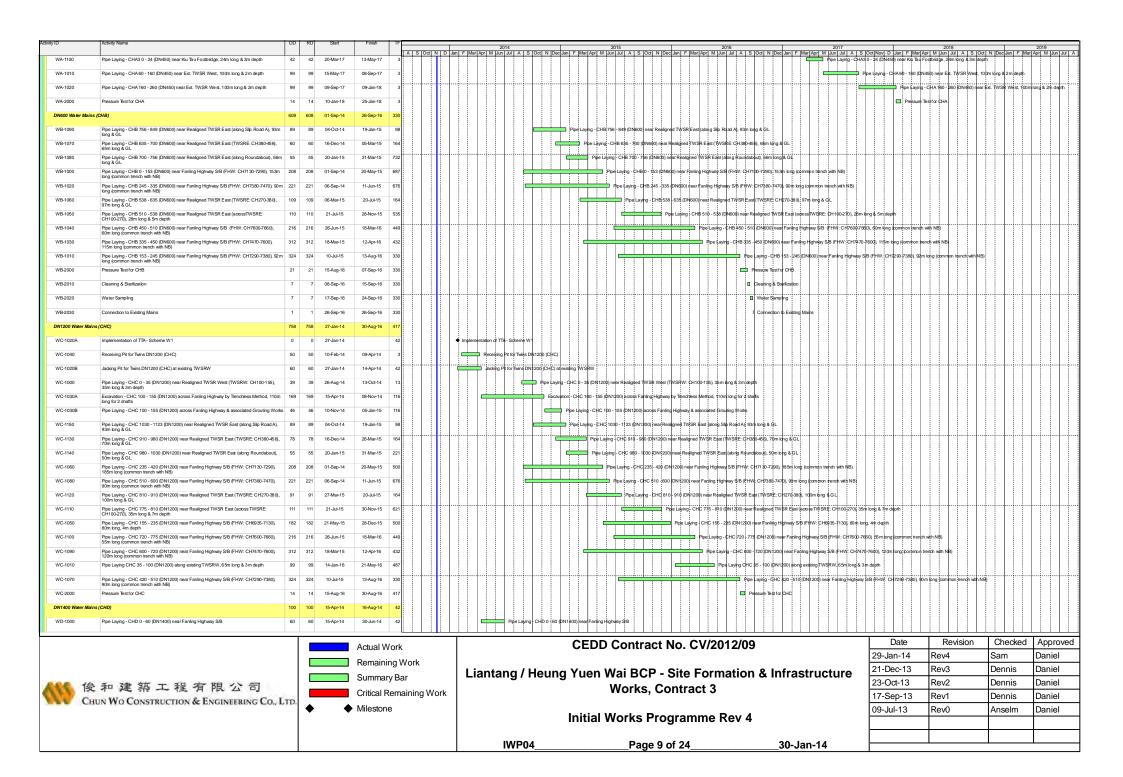


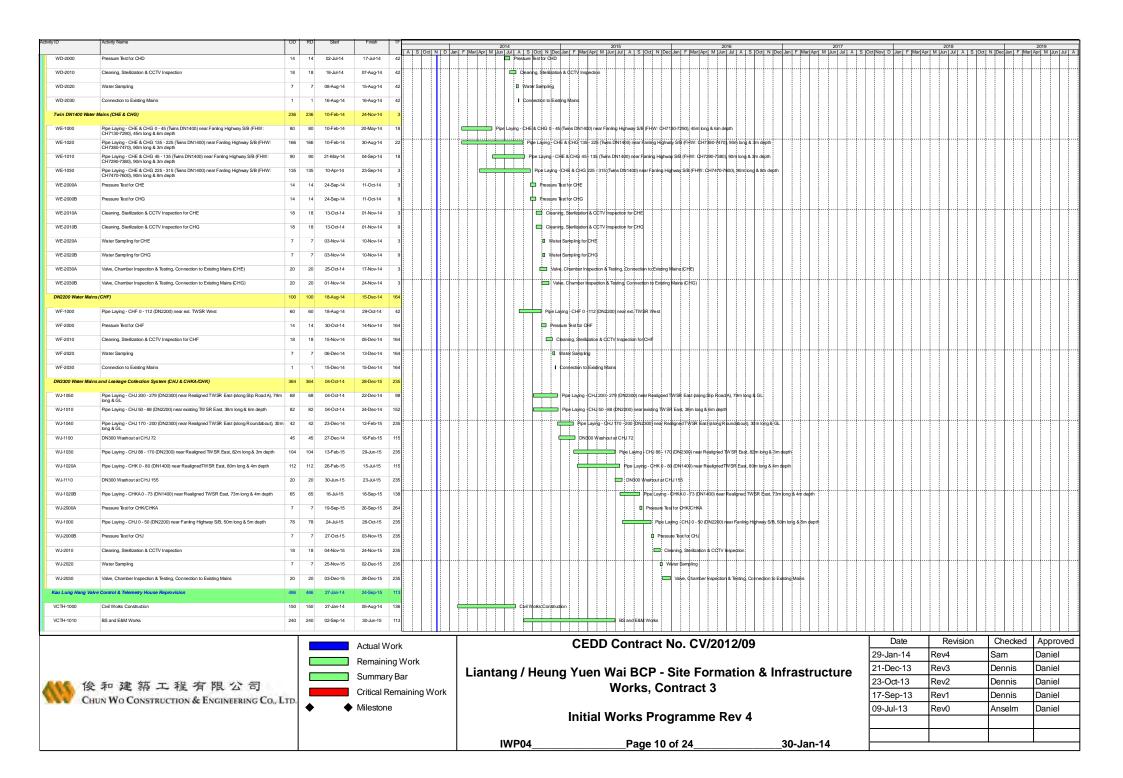














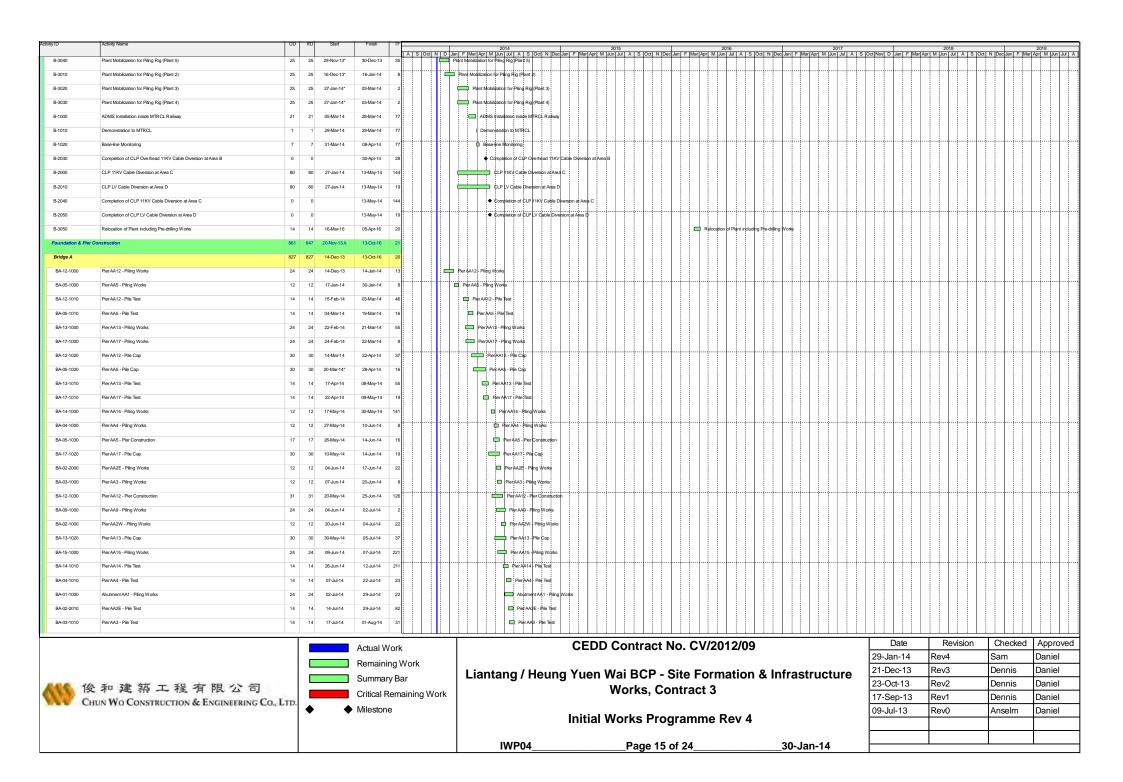


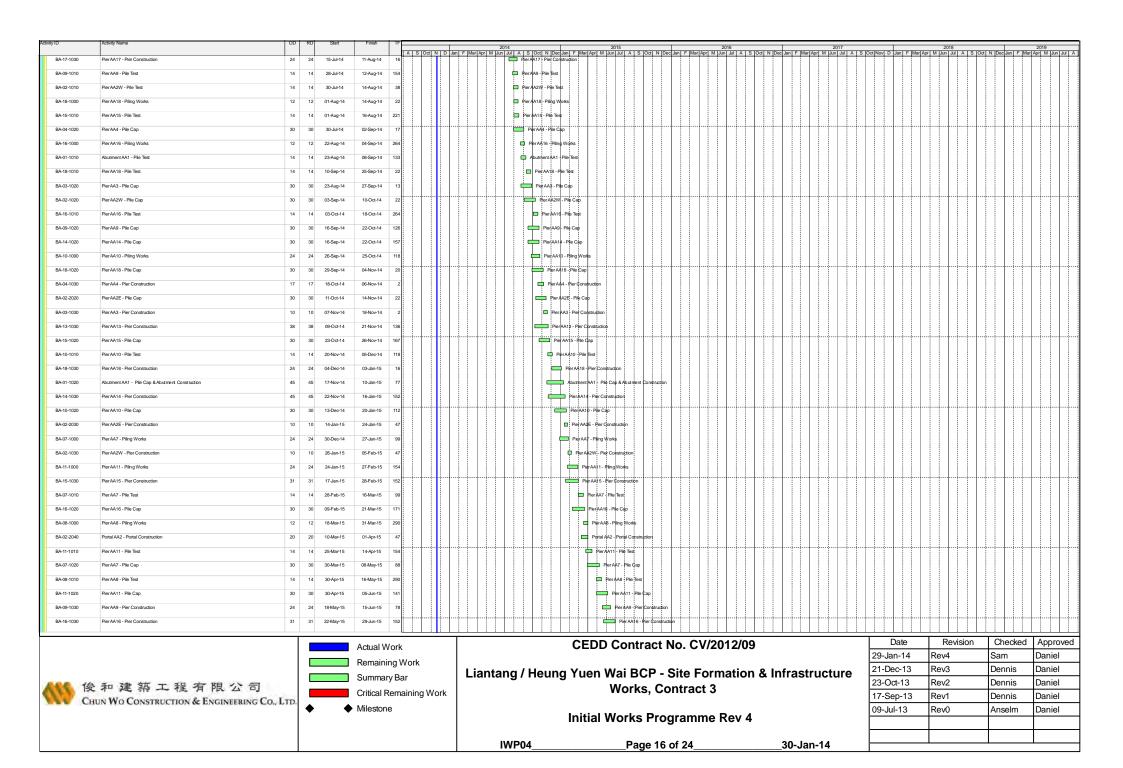


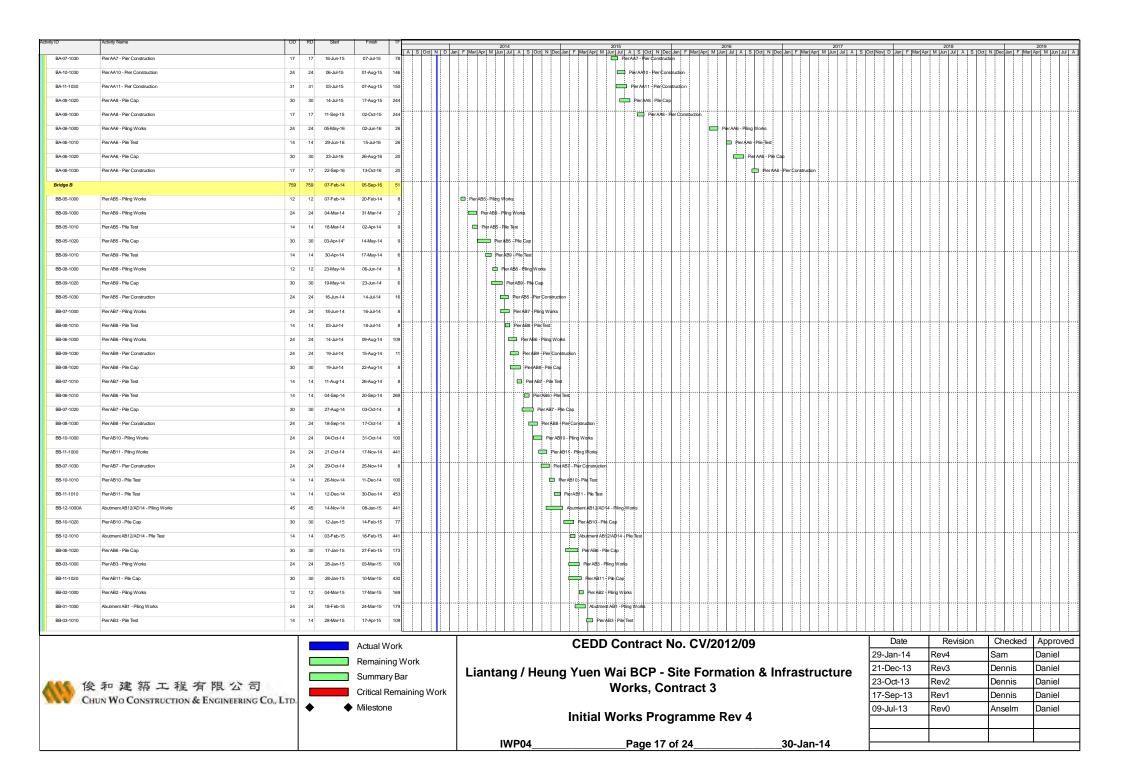


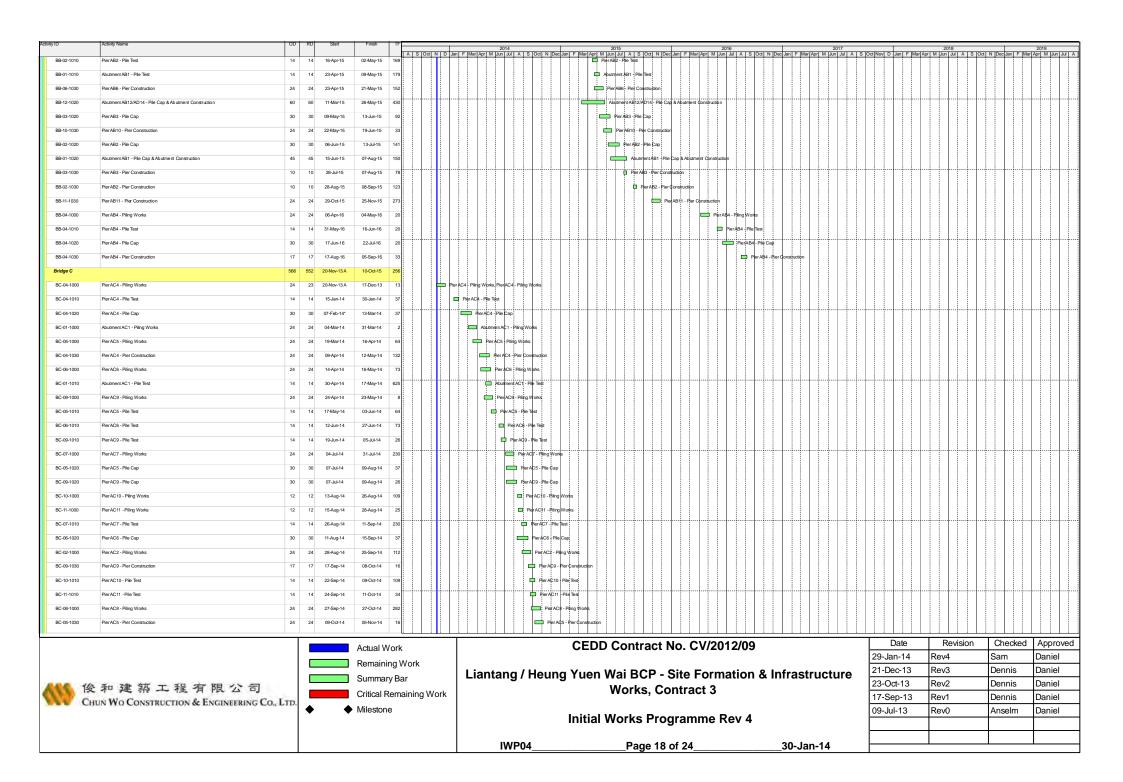


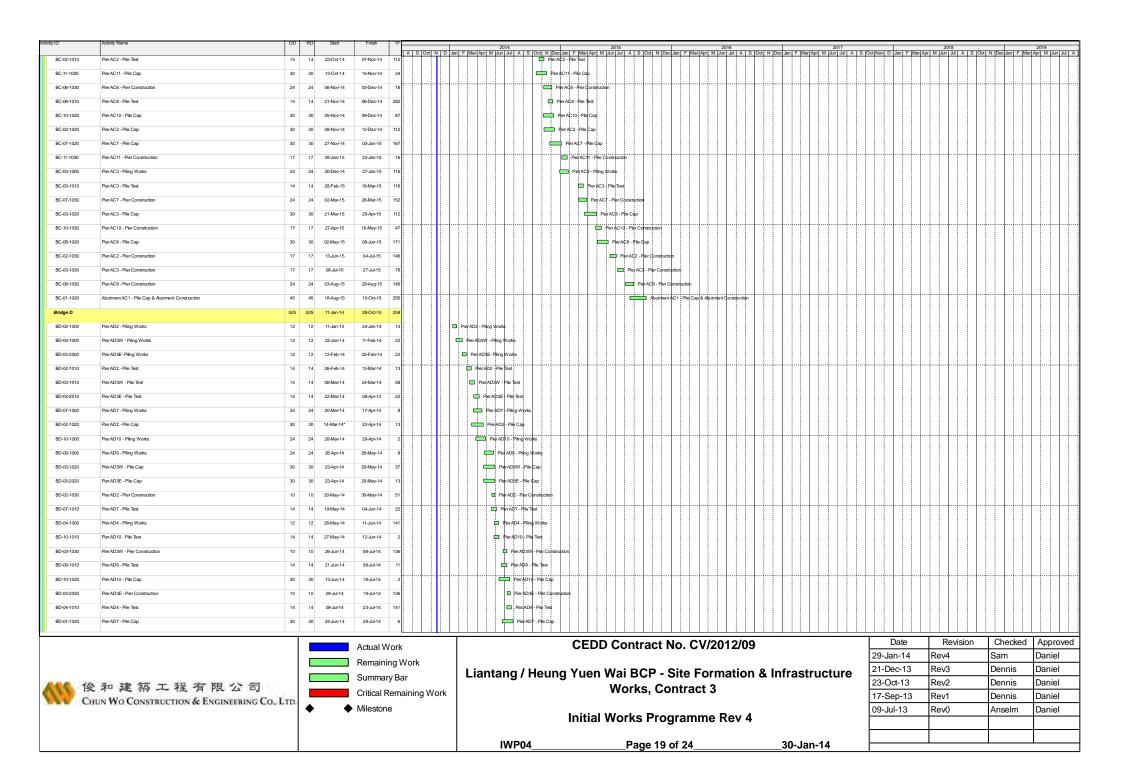


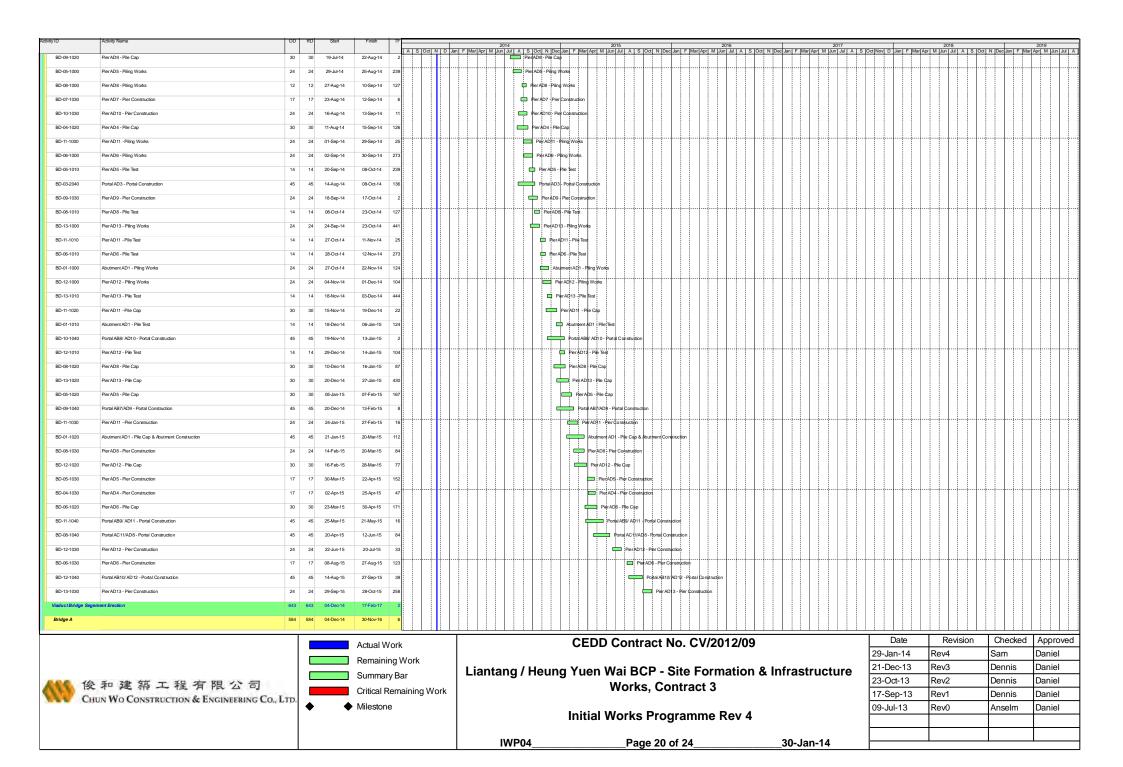


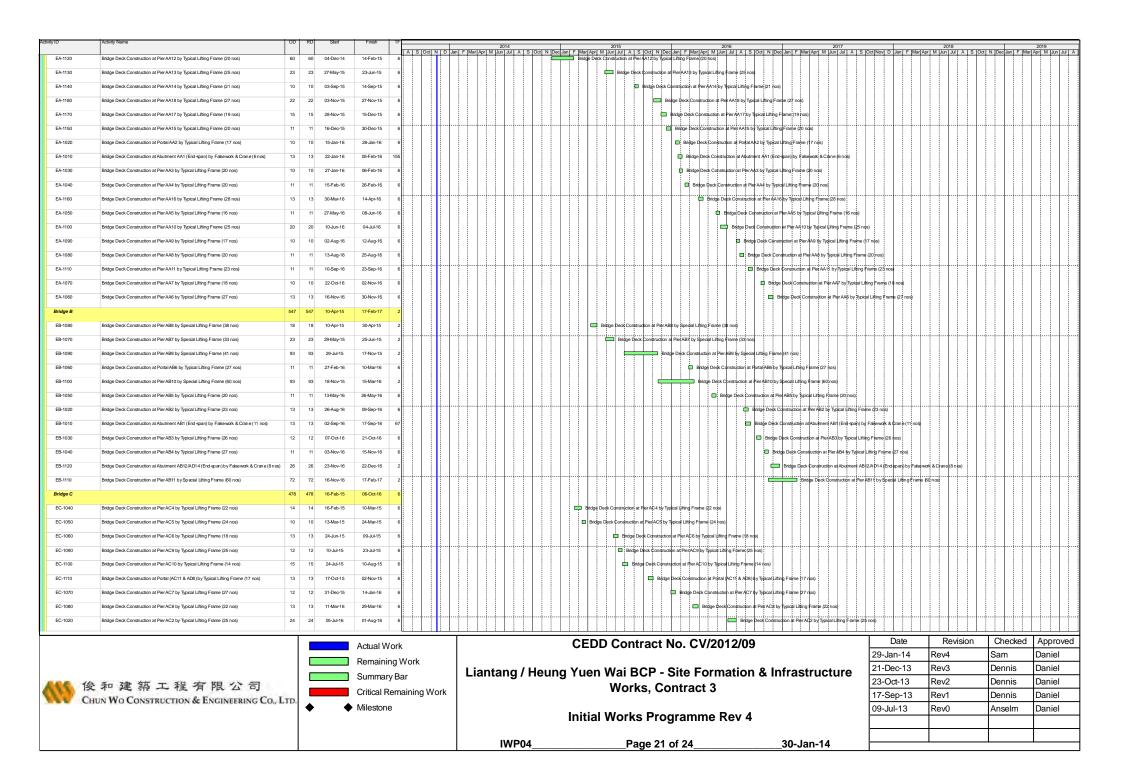





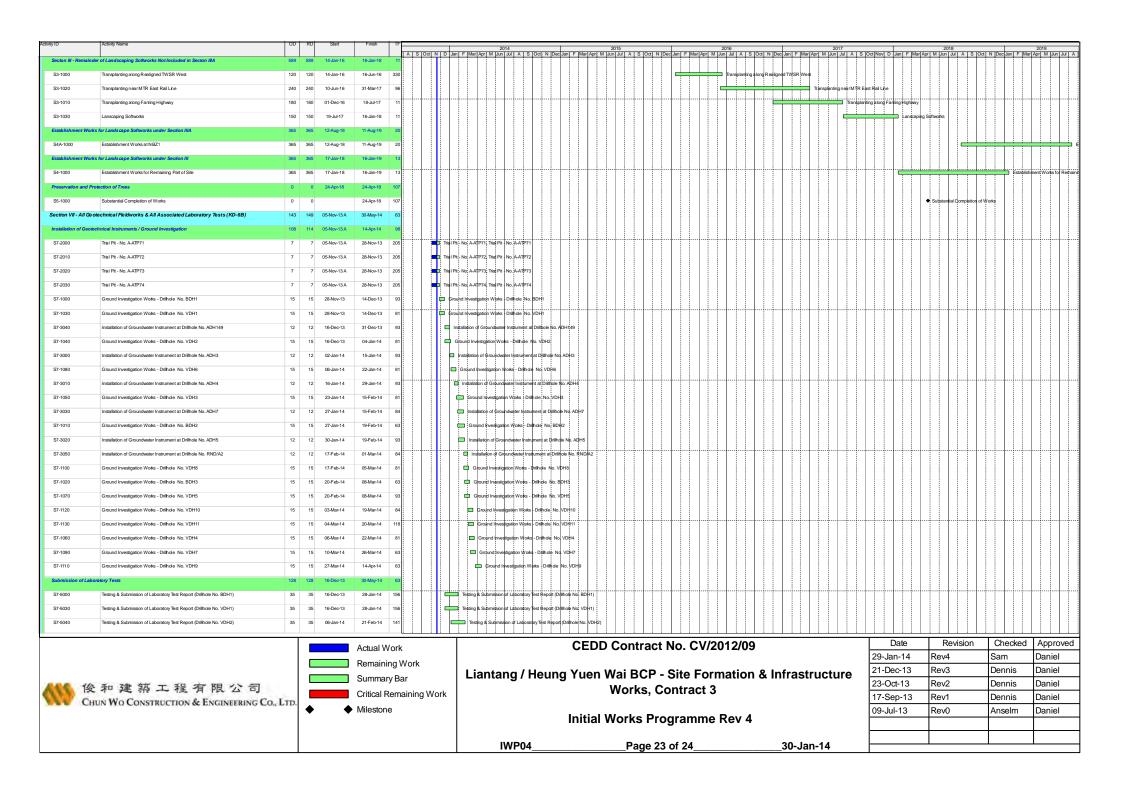




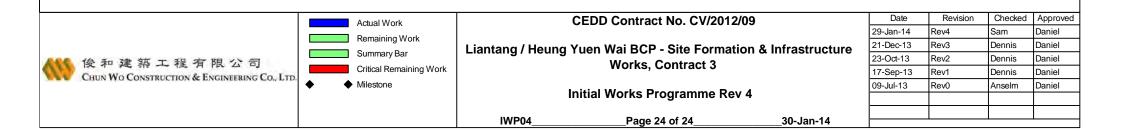








ctivity ID	Activity Name	1 0	RE	Start	Finish	_ ~ ⊢		$\overline{}$	$\overline{}$		2044			2045						2046						2047					2044					2040	$\overline{}$
									4		2014			2015						2016						2017					2018	В				2019	
						1 /	S   Oct   N	1 D	Jan F	Mar /	Apr M Jun Jul A S Oct N Dec	cJan F	Mar Apr	A Jun Jul	AS	0ct 1	I Dec Ja	n F Mar	Apr M	Jun Ju	I A S	Oct N	Dec Jan	F Mar	Apr M .	un Jul A	S Oc	t Nov D	Jan F I	Mar Apr	M Jun J	lul A	S Oct 1	N Dec Ja	n F Ma	r Apr M .	Jun Jul
S7-5080	Testing & Submission of Laboratory Test Report (Drillhole No. VDH6)	35	35	5 23-Jan-14	11-Mar-14	126				1e	isting & Submission of Laboratory Test Rep	port (Drille	le No. VDI	16)																							
S7-5050	Testing & Submission of Laboratory Test Report (Drillhole No. VDH3)	35	35	5 17-Feb-14	28-Mar-14	111				÷.	Testing & Submission of Laboratory Test F	Report (Dr	hole No. \	DH3)																							
S7-5010	Testing & Submission of Laboratory Test Report (Drillhole No. BDH2)	35	35	5 20-Feb-14	01-Apr-14	108					Testing & Submission of Laboratory Test	Report (D	ilhole No. I	3DH2)													П										
S7-5100	Testing & Submission of Laboratory Test Report (Drillhole No. VDH8)	35	35	5 06-Mar-14	16-Apr-14	96					Testing & Submission of Laboratory Te	st Report	Drillhole No	. VDH8)																							
S7-5020	Testing & Submission of Laboratory Test Report (Drillhole No. BDH3)	35	35	5 10-Mar-14	23-Apr-14	93					Testing & Submission of Laboratory To	lest Report	(Drillhole: N	o. BDH3)																							
S7-5070	Testing & Submission of Laboratory Test Report (Drillhole No. VDH5)	35	35	5 10-Mar-14	23-Apr-14	93					Testing & Submission of Laboratory To	lest Repor	(Drillhole: N	o. VDH5)																							
S7-5120	Testing & Submission of Laboratory Test Report (Drillhole No. VDH10)	35	35	5 20-Mar-14	05-May-14	84				-	Testing & Submission of Laboratory	y Test Rep	rt (Drillhole	No. VDH10																							
S7-5060	Testing & Submission of Laboratory Test Report (Drillhole No. VDH4)	35	35	5 24-Mar-14	09-May-14	81				-	Testing & Submission of Labolaton	ry Test Rep	ort (Drillhéis	No. VDH4)	1																						
S7-5090	Testing & Submission of Laboratory Test Report (Drillhole No. VDH7)	35	35	5 27-Mar-14	13-May-14	78				•	Testing & Submission of Laborator	ny Test Re	ort (Drillio)	No. VDH7																							
S7-5110	Testing & Submission of Laboratory Test Report (Drillhole No. VDH9)	35	35	5 15-Apr-14	30-May-14	63					Testing & Submission of Labora	atory Test 6	eport (Diill	ole No. VDI	19)																						





**Contract 5** 

)	WBS	Task Name	Duration	Start	Finish	%		2013						2014		
						Complete F	1st Half ebMarAprMay	Jun Ju		2nd Half Sep Oct \	lovDec Ja		t Half ar Apr May Ju	2nd Hali n Jul Aug Sep Oct		1st Half FebMarAprN
	1	Key Dates	1110 days	28/3/2013	10/4/2016	0%		,,,,,,,,,,,,,,,,,,,,,,,,,,,,,,,,,,,,,,,			_ 50 50	25 p. 10			255 0411	
	1.1	Contract Award & Commencement	15 days	28/3/2013	11/4/2013	100%										
	1.1.1	Letter of Acceptance	0 days	28/3/2013	28/3/2013	100%	<b>◆</b> _28/3									
	1.1.2	Commencement of Works	0 days	11/4/2013	11/4/2013	100%	11/4									
	1.2	Site Possession Date	330 days	11/4/2013	7/3/2014	0%										
	1.2.1	Portion BCP 1 (partial only)(30/4, 19/7/2013)	0 days	11/5/2013	11/5/2013	100%		11/5								
	1.2.2	Portion BCP 2 (partial only)(16/4,30/5,17/7,19/7,24/7,2/9/2013)	0 days	10/6/2013	10/6/2013	100%		10/	6							
	1.2.3	Portion BCP 3 (30/7, 2/9/2013, 22/10/2013)	0 days	8/9/2013	8/9/2013	100%			<b>—</b>	<b>♦</b> _8/9						
	1.2.4	Portion BCP 4	0 days	7/3/2014	7/3/2014	0%			$-\Gamma$	1		<b>&gt;</b>	7/3			
	1.2.5	Portion BCP 5 (19/7/2013)	0 days	8/9/2013	8/9/2013	100%			<b>→</b>	<b>♦</b> 8/9						
	1.2.6	Portion BCP 6 (18/9/2013)	0 days	8/9/2013	8/9/2013	100%			<b>_</b>	<b>♦</b> 8/9						
	1.2.7	Portion BCP 7 (3/10/2013)	0 days	8/9/2013	8/9/2013	100%				<b>♦</b> 8/9						
	1.2.8	Portion CR 2 (29/11/2013)	0 days	7/12/2013	7/12/2013	100%					7/1	$_2 \mid \mid$				
	1.2.9	Portion CR 40	0 days	7/3/2014	7/3/2014	0%					, , , ,	<b>2</b>	7/3			
	1.2.10	Portion CR 41	0 days	7/3/2014	7/3/2014	0%										
	1.2.11	Portion CR 42	0 days	7/3/2014	7/3/2014	0%							7/3			
_	1.2.11	Portion CR 44 (28/2/2014)	0 days	5/2/2014	5/2/2014	100%						<b>&gt;&gt;</b> 5/2	,,,,			
	1.2.12	Area LMH 0 (11/4/2013)	0 days	11/4/2013	11/4/2013	100%	111/					, 4 314				
	1.2.13	Area LMH 1 (19/7/2013)	0 days	8/9/2013	8/9/2013	100%				<b>♦</b> 8/9						
_	1.2.14	Area LMH 2 (partial)(30/4/2013, 30/5/2013)	-	11/5/2013	11/5/2013	100%		11/5		¥   0/3						
	_	•	0 days			0%		11/3		Ш		_	7/2			
	1.2.16	Area LMH 3 (18/9/2013)	0 days	7/3/2014	7/3/2014					0.10			113			
_	1.2.17	Area LMH 4 (18/9/2013)	0 days	8/9/2013	8/9/2013	100%				<b>♦</b> 8/9 <b>•••</b> 8/	10					
	1.2.18	Area LMH 5 (24/9/2013)	0 days	8/10/2013	8/10/2013	100%		11/6		8/	10					
	1.2.19	Area RS 1 (30/4/2013)	0 days	11/5/2013	11/5/2013	100%										
	1.2.20	Area RS 2 (Omitted)	0 days	11/5/2013	11/5/2013	0%										
	1.2.21	Area RS 3 (30/4/2013)	0 days	11/5/2013	11/5/2013	100%										
	1.2.22	Area RS 4 (8/5/2013)	0 days	11/5/2013	11/5/2013	100%		11/5								
	1.3	Section Completion Date	976 days	8/8/2013	10/4/2016	0%										
	1.3.1	KD-1 Section I of the Works - G.I. field works	0 days	4/2/2014	4/2/2014	100%						<b>→</b> 4/2				
	1.3.2	KD-2 Section II of the Works - All laboratory tests for Section I	0 days	6/3/2014	6/3/2014	100%						<b>*</b>	6/3			
	1.3.3	KD-3 Section III of the Works - Site formation works for portion RS1, RS2 & RS3	0 days	8/8/2013	8/8/2013	100%			8.	/8						
	1.3.4	KD-4 Section IV of the Works - Village house within portion RS4	0 days	5/1/2014	5/1/2014	100%					<b>*</b>	5/1				
	1.3.5	KD-5 Section V of the Works - All works within portion RS4 exclude Section IV	0 days	5/1/2014	5/1/2014	100%					<b>*</b>	5/1				
	1.3.6	KD-7 Section VII of the Works - All works within Area CRD	0 days	15/5/2014	15/5/2014	0%				+			→ 15	5/5		
	1.3.7	KD-8 Section VIII of the Works - All works within Area BCPA	0 days	12/10/2014	12/10/2014	0%		$\vdash \vdash$		+		-++		<b>*</b>	12/10	
_	1.3.8	KD-8 Section IX of the Works - All works within Area BCPB	0 days	11/4/2015	11/4/2015	0%		$\vdash \vdash$		+						<b>&gt;&gt;&gt;</b> 1
	1.3.9	KD-10 Section X of the Works - All works within Area BCPC	0 days	4/6/2014	4/6/2014	0%				+		-+	<b>**</b>	4/6		
	1.3.10	KD-11 Section XI of the Works - All works within Area BCPD	0 days	11/4/2015	11/4/2015	0%				+		-++	+			<b>&gt;&gt;&gt;</b> 1
	1.3.11	KD-12 Section XII of the Works - All works within Area LMH	0 days	1/12/2014	1/12/2014	0%				+		-++			<b>→</b> 1/12	
	1.3.12	KD-13 Section XIII of the Works - Works not covered in any other Sections	0 days	11/4/2015	11/4/2015	0%										<b>&gt;&gt;&gt;</b> 1
	1.3.13	KD-14 Section XIV of the Works - Trees preservation and protection	0 days	11/4/2015	11/4/2015	0%										<b>&gt;&gt;&gt;</b> 1
	1.3.14	KD-15 Section XV of the Works - Landscape soft works	0 days	11/4/2015	11/4/2015	0%				+		-++				<b>&gt;&gt;</b> 1
	1.3.15	KD-16 Section XVI of the Works - Establishment works for landscape soft works	0 days	10/4/2016	10/4/2016	0%										, · -
-	1.4	Stage Completion Date	60 days	8/8/2013	7/10/2013	100%										
	1.4.1	KD-17 Stage I of the Works - Temporary vehicular bridge J and temporary Lin Ma Hang Road	0 days	7/10/2013	7/10/2013	100%				7/	10					
_	1.4.2	KD-18 Stage II of the Works - Temporary ArchSD Depot	0 days	8/8/2013	8/8/2013	100%			<b>▶</b> 8.	/8						
	2	Preliminaries and Statuary / Contractual Submissions	424 days	11/4/2013	9/6/2014	92%			, . 0					ı		
	2.1	Site Establishment	399 days	11/4/2013	15/5/2014	89%										
	2.1.1	Take over of the Engineer Accommodation	0 days	11/4/2013	11/4/2013	100%	<b>♦</b> 11/4			T						
_	2.1.3	Initial Survey (to be extended until handover of BCP4, CR40-42)	399 days	12/4/2013	15/5/2014	86%										
		Setup and Management of TMLG	60 days	12/4/2013	10/6/2013	100%										
	2.1.5															

3 Month Rolling Programme (20 March to 19 June 2014)

Contract No. CV/2013/03 - Liantang/Heung Yuen Wai Boundary Control Point - Site Formation and Infrastructure Works - Contract 5

D	WBS	Task Name	Duration	Start	Finish	%	2013		2014		
						Complete	e 1st Half 2nd Hal FebMar AprMay Jun Jul Aug Sep Oc		Half	2nd Half	1st Half
3	2.2	Applications to Government Department	89 days	12/4/2013	9/7/2013	100%	reomarjaprimayjum jun augjsepjoc		r Apriviay Jun  Ju.	Aug sep Oct nove	Dec Jan Feomarapr
	2.2.1	Application of excavation permit	89 days	12/4/2013	9/7/2013	100%					
	2.2.2	Application of Waste water discharge license	44 days	12/4/2013	25/5/2013	100%	1    <del>     </del>				
	2.2.3	Application of chemical waste producer permit	44 days	12/4/2013	25/5/2013	100%	1    +++				
7	2.2.4	Application of trip ticket system	44 days	12/4/2013	25/5/2013	100%	1    <del>     </del>				
8	2.3	Temporary Traffic Arrangement (TTA) Scheme for temp. LMH Rd	131 days	12/4/2013	20/8/2013	100%					
9	2.3.1	Submission / approval of traffic consultant	6 days	12/4/2013	17/4/2013	100%					
0	2.3.2	Preparation of TTA scheme	45 days	18/4/2013	1/6/2013	100%					
	2.3.3	Comment & approval of TTA scheme by TD & RMO	66 days	2/6/2013	6/8/2013	100%					
	2.3.4	Obtain roadwork advice from RMO	14 days	7/8/2013	20/8/2013	100%	」             <b>⟩→</b>				
	2.4	Liaison with Utility Undertakers	363 days	12/4/2013	9/4/2014	95%					
	2.4.1	Obtain most update utility drawings from various utility undertakers	29 days	12/4/2013	10/5/2013	100%					
	2.4.2	Liaise with various utility undertakers (to be extended)	363 days	12/4/2013	9/4/2014	94%					
	2.5	Environmental Baseline & Impact Monitoring	132 days	11/4/2013	21/8/2013	100%					
	2.5.1	Obtain Environmental Permit (EP) EP-404/2011	0 days	11/4/2013	11/4/2013	100%	11/4				
	2.5.2	Appointment of ET Approval of ET from EPD	0 days 6 days	11/4/2013 13/4/2013	11/4/2013 18/4/2013	100% 100%					
	2.5.4	Preparation of method statement for baseline monitoring by ET	20 days	19/4/2013	8/5/2013	100%					
	2.5.5	Submission of relevant management plans & reports by Others	35 days	12/4/2013	16/5/2013	100%					
	2.5.6	Certify the method statement, management plans & reports by ET	15 days	17/5/2013	31/5/2013	100%					
	2.5.7	Verify the EM&A manual, management plans & reports by IEC	20 days	22/5/2013	10/6/2013	100%					
	2.5.8	Management plans & reports submitted to EPD three month before commencement of Construction works	97 days	17/5/2013	21/8/2013	100%					
5	2.5.9	Carry out the baseline monitoring and preparation of report	35 days	11/6/2013	15/7/2013	100%					
	2.5.10	Baseline monitoring report submitted to EPD one month before commencement of Construction works	36 days	16/7/2013	20/8/2013	100%					
7	2.6	General Site Clearance (to be extended until handover of BCP4, CR40-42)	424 days	12/4/2013	9/6/2014	81%					
	3	Stage of the Works	180 days	11/4/2013	7/10/2013	100%					
9	3.1	Stage I of the Works - Temporary vehicular bridge B and temporary Lin Ma Hang Road	179 days	12/4/2013	7/10/2013	100%					
0	3.1.1	Submissions	69 days	12/4/2013	19/6/2013	100%					
1	3.1.2	Approval of Submissions	69 days	14/6/2013	21/8/2013	100%					
	3.1.3	Construction of temporary vehicular bridge "B"	47 days	22/8/2013	7/10/2013	100%					
	3.1.3.1	Preparation of UBs	9 days	22/8/2013	30/8/2013	100%	」  Ⅱ Ⅲ Ⅱ Ⅱ Ⅲ <del>Ⅱ</del> ■ Ⅱ  Ⅱ				
	3.1.3.2	Construct concrete footings	24 days	24/8/2013	16/9/2013	100%					
	3.1.3.3	construct main beam for bridge	17 days	17/9/2013	3/10/2013	100%					
	3.1.3.4	backfill with general fill adjacent to pile caps to form access roads	4 days	4/10/2013	7/10/2013	100%	┤				
	3.1.4	Construction of temporary Lin Ma Hang Road	47 days	22/8/2013	7/10/2013	100%					
	3.1.4.1 3.1.4.2	Section 1 : chainage 100 - 730	47 days	22/8/2013	7/10/2013	100% 100%					
		Section 2 : Chuk Yuen Tsuen (South) Sewage Pumping Station to Existing Lin Ma Hang Road Bridge	47 days	22/8/2013	7/10/2013						
	3.2	Stage II of the Works - Temporary ArchSD Depot (LMH2)	78 days	11/4/2013	27/6/2013	100%					
	3.2.1	Liaison with ArchSD	49 days	11/4/2013 30/5/2013	29/5/2013 27/6/2013	100% 100%					
	3.2.2	Construction of Temporary ArchSD Depot Handover of Temporary ArchSD Depot	29 days 0 days	27/6/2013	27/6/2013	100%	27/6				
4	1	Section of the Works	1095 days	12/4/2013	10/4/2016	27%	27/0				
	4.1	Section of the Works - Ground Investigation field works (Drg. 7101A-7111A)	251 days	30/5/2013	4/2/2014	100%		· ·			
6	4.1.1	Submit method statement and specialist	48 days	30/5/2013	16/7/2013	100%	<sup>↑</sup>             <del>    </del>				
	4.1.2	Approve method statement and specialist from ER	45 days	17/7/2013	30/8/2013	100%	<sup>1</sup>                <del> </del>				
	4.1.3	56nrs. Inspection pits (IP) & 56nrs. Boreholes (BO)	154 days	22/8/2013	22/1/2014	100%	1               <del>             </del>				
	4.1.4	G.I works including installation of Settlement Plate (SP84 nrs.), Extensometer (EX16 nrs.), Ground Settlement Marker (GSM18nrs.)	167 days	22/8/2013	4/2/2014	100%					
00	4.2	Section II of the Works - All laboratory tests for Section I	188 days	31/8/2013	6/3/2014	100%	1                   <del>        </del>	U			
	4.2.1	Propose laboratory	45 days	31/8/2013	14/10/2013	100%	<sup>1</sup>	, II I			
	4.2.2	Approve laboratory from ER	42 days	15/10/2013	25/11/2013	100%	]                      <b>  </b>	<u> </u>			
	4.2.3	Laboratory preparation and Carry out laboratory tests	93 days	26/11/2013	26/2/2014	100%	7				

D	WBS	Task Name	Duration	Start	Finish	%		2013					014			
						Complete	e 1st Half Feb Mar Apr May		2nd Half		1st F		2nd F			Half
)4	4.2.4	Preparation of lab report	90 days	7/12/2013	6/3/2014	100%	FebilMar ApriMay	un Jui Aug	Sep Oct	Nov Dec Jai	n Febiviari	Apriviay Jun	Jul Aug Sep (	Octinovide	c Jan Febiviai	Apri
)5	4.3	Section III of the Works - Site formation works for Portions RS1, RS2 & RS3	89 days	12/5/2013	8/8/2013	100%		U								
					0.0.2020											
<b>)6</b>	4.3.1	General Site Clearance for RS1,RS2, and RS3	14 days	12/5/2013	25/5/2013	100%										
)7	4.3.2	Submission & approval of method statement	28 days	12/5/2013	8/6/2013	100%		·								
08	4.3.3	RS1 - Site formation (1500m3) for re-site and dwarf wall construction (length approx. 84m)	76 days	25/5/2013	8/8/2013	100%										
9	4.3.4	RS2 - Omitted under VO No.1	0 days	12/5/2013	12/5/2013	100%		2/5 □								
10	4.3.5	RS3 - Site formation for re-site and dwarf wall construction (approx. 840m3, wall length app. 135m)	74 days	27/5/2013	8/8/2013	100%										
11	4.4	Section IV of the Works - Village house within portion RS4 - 8.25m(L) x 7.88m(W) x 10.3m (H)	354 days	12/4/2013	31/3/2014	98%				1		J				
12	4.4.1	Actual Site Instruction from the Engineer (Issued EOT 1)	116 days	12/4/2013	5/8/2013	100%										
13	4.4.2	Submissions / Approval of material	44 days	6/8/2013	18/9/2013	100%										
14	4.4.3	Foundation (House 1 to 4)	61 days	25/8/2013	24/10/2013	100%		<del>                                    </del>								
15	4.4.4	G/F - Ground beam, slab, wall (House 1 to 4)	51 days	13/9/2013	2/11/2013	100%										
16	4.4.5	1/F - Beam, wall, slab (House 1 to 4)	48 days	24/10/2013	10/12/2013	100%	_									
17	4.4.6	2/F - Beam, wall, slab (House 1 to 4)	53 days	24/11/2013	15/1/2014	100%			4	<b>&gt;</b>						
18	4.4.7	R/F - Beam, slab (House 1 to 4)	23 days	31/12/2013	22/1/2014	100%										
19	4.4.8	SH and Parapet (House 1 to 4)	24 days	9/1/2014	1/2/2014	100%	_			₩=	■					
20	4.4.9	Building Services (House 1 to 4)	75 days	16/1/2014	31/3/2014	85%										
21	4.5	Section V of the Works-All works within portion RS4 exclude Section IV	269 days	12/4/2013	5/1/2014	14%	•			· ·						
22	4.5.1	Submissions and method statement	37 days	12/4/2013	18/5/2013	100%	<b> </b>									
23	4.5.2	Approvals from ER	30 days	26/4/2013	25/5/2013	100%										
24	4.5.3	Construction of footbridge and staircase with mini-piles 8 nos. x Ø273 and staircase (Wait for confirmation of construction)	235 days	16/5/2013	5/1/2014	0%										
25	4.5.3.1	Mini-piles	61 days	16/5/2013	15/7/2013	0%										
26	4.5.3.2	Pile Caps	52 days	19/6/2013	9/8/2013	0%		<b>+</b>								
27	4.5.3.3	Abutments	45 days	13/7/2013	26/8/2013	0%										
28	4.5.3.4	Wing walls	45 days	30/7/2013	12/9/2013	0%										
29	4.5.3.5	Mass concrete	41 days	16/8/2013	25/9/2013	0%										
30	4.5.3.6	Remove sheetpiles from abutments	11 days	26/9/2013	6/10/2013	0%										
31	4.5.3.7	Beams	45 days	7/10/2013	20/11/2013	0%										
32	4.5.3.8	Deck	34 days	21/11/2013	24/12/2013	0%										
33	4.5.3.9	Compact fill behind abutments	14 days	7/10/2013	20/10/2013	0%										
34	4.5.3.10	New footpath	21 days	21/10/2013	10/11/2013	0%				ЬШ						
35	4.5.3.11	New staircase	36 days	11/11/2013	16/12/2013	0%										
36	4.5.3.12	Miscellaneous (pedestrian parapet, granite tile etc.)	20 days	17/12/2013	5/1/2014	0%										
37	4.6	Section VII of the Works - All works within Area CRD	249 days	9/9/2013	15/5/2014	20%						<b>U</b>				
38	4.6.1	Submission of pipe jacking	30 days	9/9/2013	8/10/2013	100%										
39	4.6.2	Approval of submissions of pipe jacking	31 days	23/9/2013	23/10/2013	100%										
40 53	4.6.3 <b>4.6.4</b>	Remaining works at other portions within CRD (Not in this Area CRD)  4 nos. of Ø1650 pipe jacking LV006 works including jacking / receiving pit	120 days <b>184 days</b>	16/1/2014 <b>24/10/2013</b>	15/5/2014 <b>25/4/2014</b>	0% <b>20%</b>										
		at BCP3 (approx. 60m in BQ, 25m in Drg. 8401A)	40.7			0001										
5 <u>4</u>	4.6.4.1	Pits construction	49 days	24/10/2013	11/12/2013	83%										
55 5	4.6.4.1.1	utility detection of the area	2 days	24/10/2013	25/10/2013	100%										
<u>56</u>	4.6.4.1.2	inspection pits for jacking pit and receiving pit	5 days	26/10/2013	30/10/2013	100%										
<u>57</u>	4.6.4.1.3	temporary work & excavation for jacking pit	21 days	31/10/2013	20/11/2013	100%	-									
<u>58</u>	4.6.4.1.4	temporary work & excavation for receiving pit	21 days	21/11/2013	11/12/2013	60%			$-     _{\iota}$							
59	4.6.4.2	Jack Sleeve Pipes	128 days	21/11/2013	28/3/2014	0%	-					<b>)</b>				
60	4.6.4.2.1	For jacking the 1st pipe	32 days	21/11/2013	22/12/2013	0%					.					
61	4.6.4.2.2	For jacking the 2nd pipe	32 days	23/12/2013	23/1/2014	0%				7						
52	4.6.4.2.3	For jacking the 3rd pipe	34 days	24/1/2014	26/2/2014	0%				9						
63	4.6.4.2.4	For jacking the 4th pipe	30 days	27/2/2014	28/3/2014	0%										
64	4.6.4.3	HDPE pipes	28 days	29/3/2014	25/4/2014	0%										
65	4.6.4.3.1	Lay HDPE pipes	11 days	29/3/2014	8/4/2014	0%						₽				
66	4.6.4.3.2	Grout HDPE pipes	9 days	9/4/2014	17/4/2014	0%					1 19					

D	WBS	Task Name	Duration	Start	Finish	%		2013		2014
						Complete		2nd H		1st Half 2nd Half 1st H Jan Feb Mar Apr May Jun Jul Aug Sep Oct Nov Dec Jan Feb Mar A
7	4.6.4.3.3	Remove temporary works and backfilling	8 days	18/4/2014	25/4/2014	0%			JCL NOVIDEC	Jan redivial Apriviay Jun Jun Augsep Oct Nov Dec Jan redivial A
	4.6.5	132kV Overhead Terminal Pole Relocation (CLP confirmed to terminate	90 days	15/2/2014	15/5/2014	20%				
		on late April 2014)	y o unij s	10/2/2011	10/0/2011	_ 0 , 0				
	4.6.5.1	fill area for terminal pole installation by CLP 132kV	20 days	15/2/2014	6/3/2014	100%				
	4.6.5.2	install terminal pole inside & outside site boundary by CLP 132kV	20 days	7/3/2014	26/3/2014	0%				
	4.6.5.3	ducts laying under DSD Contract by CLP 132kV	38 days	19/3/2014	25/4/2014	0%				
	4.6.5.4	remove exisitng cable by CLP 132kV	15 days	26/4/2014	10/5/2014	0%				
	4.6.5.5	filling for relevant areas	8 days	8/5/2014	15/5/2014	0%	_			
	4.7	Section VIII of the Works - All works within Area BCPA	489 days	11/6/2013	12/10/2014	36%				<b>U</b>
	4.7.1	Submission for Site Formation Works & import fill	72 days	11/6/2013	21/8/2013	100%	_			
	4.7.2	Approval of submission for Site Formation Works	50 days	22/8/2013	10/10/2013	100%				
_	4.7.3	Approval for sources of import fill	69 days	28/9/2013	5/12/2013	95%				
	4.7.4	Site formation of land (import fill 121433m3)	263 days	11/10/2013	30/6/2014	57%	-			
	4.7.4.1	site formation (A10.13, A15.20, A22, A24, A25) (deleved by VO.022)	82 days	11/10/2013	31/12/2013	90%	-			
	4.7.4.2 4.7.4.3	site formation (A10-13, A15-20, A23, A24-A25) (delayed by VO 022)	90 days	1/1/2014	31/3/2014	85% 0%	-			
	4.7.4.3	site formation (A14, A22, A26) (delayed by Delay possession of BCP4)	91 days	1/4/2014	30/6/2014	U70				
_	4.7.5	Slope drainage works (Drg. 7156B-7159B) (waiting for clarifing details)	284 days	2/1/2014	12/10/2014	0%				
	4.7.5.1	submission of design of sedimentation tank/pond	38 days	2/1/2014	8/2/2014	0%				
	4.7.5.2	approval of design of sedimentation tank/pond	36 days	9/2/2014	16/3/2014	0%				
	4.7.5.3	discharge to existing Box Culvert No. 4 & sedimentation tank	16 days	17/3/2014	1/4/2014	0%				
	4.7.5.4	DN1050 from CP to sedimentation tank	73 days	2/4/2014	13/6/2014	0%				
	4.7.5.5	shortcreted TC (from A3,A2,A1,A5)	31 days	31/5/2014	30/6/2014	0%				
	4.7.5.6	shortcreted TC (from A10-13)	30 days	1/7/2014	30/7/2014	0%				
	4.7.5.7	shortcreted TC (from A10,A15,A19)	25 days	31/7/2014	24/8/2014	0%				
	4.7.5.8	shortcreted TC (from A20-24A26,A14)	49 days	25/8/2014	12/10/2014	0%				
	4.7.6	Chain link fence (1120m)	195 days	1/4/2014	12/10/2014	0%				
	4.7.6.1	chain link fence (A1-5,A10,A15,A19)	102 days	1/4/2014	11/7/2014	0%				
	4.7.6.2	chain link fence (A4,A9,A14,A26,A24)	58 days	12/7/2014	7/9/2014	0%				
	4.7.6.3	chain link fence (A21-24)	35 days	8/9/2014	12/10/2014	0%				
	4.8	Section IX of the Works - All works within Area BCPB (Delayed by Delay Possession of BCP4)	492 days	6/12/2013	11/4/2015	11%				
	4.8.1	Submission for demolition of existing building structures	37 days	20/12/2013	25/1/2014	100%				
	4.8.2	Approval of submission for demolish existing building structures	41 days	26/1/2014	7/3/2014	50%				
	4.8.3	Demolition of existing building structures UPON instruction (Drg. 6152A, 6153A)	118 days	8/3/2014	3/7/2014	0%				
	4.8.4	Site formation works (import fill 370523m3)	492 days	6/12/2013	11/4/2015	7%	_			
	4.8.4.1	site formation works (B20)	28 days	6/12/2013	2/1/2014	0%	_			b
	4.8.4.2	site formation works (B1,3,6,9,21,22)	89 days	3/1/2014	1/4/2014	40%			9	
_	4.8.4.3	site formation works (B2,5)	92 days	2/4/2014	2/7/2014	0%	_			
	4.8.4.4	site formation works (B7,11,12)	93 days	3/7/2014	3/10/2014	0%	_			
	4.8.4.5	site formation works (4,8,10,13,14,16,17)	91 days	4/10/2014	2/1/2015	0%				
	4.8.4.6	site formation works (B15,18,19)	99 days	3/1/2015	11/4/2015	0%				
	4.8.5	Temp. boundary fence, chain link fence (Drg.1002C, 1032B, 1033B)	320 days	27/5/2014	11/4/2015	0%	-			
	4.8.5.1	chain link fence (780m)	99 days	3/1/2015	11/4/2015	0%				
_	4.8.5.2	fabricate temporary boundary fence & post	37 days	27/5/2014	2/7/2014	0%	-			
	4.8.5.3	fix temporary boundary fence (105m)	35 days	3/7/2014	6/8/2014	0%	-			
	4.9	Section X of the Works - All works within Area BCPC	269 days	9/9/2013	4/6/2014	17%	-			
	4.9.1 4.9.2	Submission for retaining wall no. 2 Approval of Submission for retaining wall no. 2	12 days 25 days	9/9/2013 21/9/2013	20/9/2013 15/10/2013	100% 100%	-			
	4.9.3	Construction of retaining wall RW2-CH840-1025 (Waiting for Modification of RW2)	25 days 150 days	16/10/2013	14/3/2014	0%				
	4.9.3.1	Phase 1A - Bay 2137-2110 (28 bays)	150 days	16/10/2013	14/3/2014	0%				
	4.9.3.1.1	excavation / sheetpile	35 days	16/10/2013	19/11/2013	0%				
	4.9.3.1.2	grade 200 rock fill	28 days	25/10/2013	21/11/2013	0%				
	4.9.3.1.3	blinding layer	25 days	30/10/2013	23/11/2013	0%				
	4.9.3.1.4	bases	83 days	4/11/2013	25/1/2014	0%				

ID	WDC	Task Name	Dunction	Ctant	Finial.	0/		1012		2014	
ID	WBS	1 ask mame	Duration	Start	Finish	% Complete	e 1st Half	2013 2nd Ha	lf 1st Half	2014 2nd Half	1st Ha
							Feb Mar Apr May Ju	n Jul Aug Sep Oc	et Nov Dec Jan Feb Mar Apr M	ay Jun Jul Aug Sep Oct No	vDec Jan FebMarAp
219	4.9.3.1.5	walls	120 days	15/11/2013	14/3/2014	0%					
220	4.9.4	Site Formation works (C1-C8) (also delay by possession of DC/2011/06 edge	92 days	2/1/2014	3/4/2014	60%					
		areas)									
221	4.9.5	Drainage Works & Irrigation System (Drg.1305C, 1975B)	62 days	4/4/2014	4/6/2014	0%					
222	4.9.5.1	drainage for CP26 (SMH9962-CP26)	20 days	4/4/2014	23/4/2014	0%					
223	4.9.5.2	drainage for CP24 (SMH9924 to CP24)	16 days	8/4/2014	23/4/2014	0%					
224	4.9.5.3	drainage for CP23 (SMH9923 to CP23)	13 days	24/4/2014	6/5/2014	0%					
225		irrigation system in Area BCPC	58 days	8/4/2014	4/6/2014	0%					
226	4.10	Section XI of the Works - All works within Area BCPD (Delayed by Claim No.007-Delay due to Non-Possession of Parts of Portion BCP3 due to Resistant by Local Resident) & (Program may not be revised)	598 days	22/8/2013	11/4/2015	2%					• • • • • • • • • • • • • • • • • • •
227	4.10.1	Submissions	23 days	22/8/2013	13/9/2013	100%					
228	4.10.2	Approval of Submissions	37 days	14/9/2013	20/10/2013	100%			h		
229		Construction of retaining wall RW2 - CH0 to 840 (Waiting for	281 days	21/10/2013	28/7/2014	0%	1   4				
		Modification of RW2)									
230		Phase 1 - Bay 2001-2036 (36 bays)	281 days	21/10/2013	28/7/2014	0%					
231	4.10.3.1.1	excavation / sheetpile	41 days	21/10/2013	30/11/2013	0%					
232		grade 200 rock fill	35 days	30/10/2013	3/12/2013	0%			<b> </b>		
233		blinding layer	32 days	4/11/2013	5/12/2013	0%					
234	4.10.3.1.4	Bay 2001 to Bay 2036	263 days	8/11/2013	28/7/2014	0%					
235		Phase 2 - Bay 2037-2072 (36 bays)	281 days	21/10/2013	28/7/2014	0%					
236	4.10.3.2.1	excavation / sheetpile	41 days	21/10/2013	30/11/2013	0%					
237	4.10.3.2.2	grade 200 rock fill	35 days	30/10/2013	3/12/2013	0%					
238	4.10.3.2.3	blinding layer	32 days	4/11/2013	5/12/2013	0%					
239	4.10.3.2.4	Bay 2037 to Bay 2072	263 days	8/11/2013	28/7/2014	0%					
240	4.10.3.3	Phase 3 - Bay 2073-2109 (37 bays)	281 days	21/10/2013	28/7/2014	0%					
241	4.10.3.3.1	excavation / sheetpile	43 days	21/10/2013	2/12/2013	0%					
242	4.10.3.3.2	grade 200 rock fill	35 days	30/10/2013	3/12/2013	0%					
243	4.10.3.3.3	blinding layer	32 days	4/11/2013	5/12/2013	0%		7			
244	4.10.3.3.4	Bay 2109 to Bay 2109	263 days	8/11/2013	28/7/2014	0%					
245		Boundary fence (Drg.1002C, 1003A)	267 days	12/4/2014	3/1/2015	0%					
246		fabricate boundary fence including Section XII	108 days	12/4/2014	28/7/2014	0%					
247	4.10.4.2	fix boundary fence (after RW2)	156 days	29/7/2014	31/12/2014	0%					
248		fix boundary fence (after Bridge J & subway)	67 days	12/7/2014	16/9/2014	0%					
249		fix boundary fence (after RW1 & 1A)	109 days	17/9/2014	3/1/2015	0%					
250	4.10.5	Modified CEDD hoarding Type III (Drg. 1032B)	176 days	18/10/2014	11/4/2015	0%					
251	4.10.5.1	hoarding ( after RW2)	101 days	1/1/2015	11/4/2015	0%					
252	4.10.5.2	hoarding (after Bridge J & subway)	75 days	18/10/2014	31/12/2014	0%					
253	4.10.5.3	hoarding (after RW1 & 1A)	98 days	4/1/2015	11/4/2015	0%					
254	4.10.6	Site Formation works (import fill 104958m3) including slope drainage works (Drg. 7155B-7159B)	423 days	7/1/2014	5/3/2015	8%					
255 256		D1-D2	84 days	7/1/2014	31/3/2014	35%					
256 257	4.10.6.2	D3, D10,D11, D17, D12- D14	95 days	27/5/2014	29/8/2014	0%	_				
257	4.10.6.3	D4, D15, D16	94 days	30/8/2014	1/12/2014	0%	_				
258 250	4.10.6.4	D5-D9 Sayoraga Drainaga & Water Works (Drg. 1222P 1205C 1200A)	94 days	2/12/2014	5/3/2015	0%	-				
259 260	4.10.7 4.10.7.1	Sewerage, Drainage & Water Works (Drg. 1323B,1305C,1309A) Sequence 1a - Sewer for FMH511 to Box Culvert No. 3 (DN300)	368 days	21/10/2013 21/10/2013	23/10/2014 10/1/2014	0% 0%	-				
	4.10.7.1	Sequence 1b - Sewer for FMH511 to Box Curvert No. 3 (DN300)  Sequence 1b - Sewer for FMH515 to temp cap after FMH520 (DN300)	82 days	11/1/2014	5/2/2014	0%					
$\frac{261}{262}$	4.10.7.2	Sequence 1c - Sewer for FMH313 to temp cap after FMH320 (DN300)  Sequence 1c - Sewer for temp. cap to connect from BCP (DN300)	26 days	6/2/2014	2/3/2014	0%					
$\frac{262}{263}$	4.10.7.3	Sequence 1d - Rising main CHC799.644-650m (2xDN100DI)	25 days 36 days	3/3/2014	7/4/2014	0%	-				
263 264	4.10.7.4	Sequence 1d - Rising main CHC/99.644-630m (2xDN100D1)  Sequence 1e - Pipe laying for SMH9930, 9929 to 9922 (DN300-525)	91 days	7/5/2014	5/8/2014	0%					
264 265	4.10.7.5	Sequence 1a - Pripe laying for SMH9930, 9929 to 9922 (DN300-323)  Sequence 1aa - Drainage for SMH9937 to 9961 (DN300,450,900)	-	11/1/2014	7/4/2014	0%					
265 266		Sequence 1-1 Pipe laying for CP25 to SMH9702, 9702A, 9651 to Pump	87 days	21/10/2013	24/2/2014	0%					
<b>400</b>	4.10././	Room	127 days	21/10/2013	44/4/2014	U 70					
267	4.10.7.8	Sequence 1-2 Rising main CHA 0-157.882 (DN400)	137 days	15/11/2013	31/3/2014	0%					
$\frac{267}{268}$	4.10.7.8	Sequence 2-1a Watermain CHL229-283(DN250)	25 days	8/4/2014	2/5/2014	0%		$\parallel \parallel \parallel \parallel \parallel$			
<b>268 269</b>	_	• • • • • • • • • • • • • • • • • • • •	-		8/6/2014	0%	-				
ムリブ	4.10.7.10	Sequence 2-1b Watermain CHL150-229(DN250)	37 days	3/5/2014	0/0/2014	U / 0			11 1 7		

)	WBS	Task Name	Duration	Start	Finish	% Complete	2013 2014 2014 1st Half 2nd Half 1st Half 2nd Half 1st Half
_	4 10 7 11	C	50.1	0/6/2014	5/9/2014		FebMar AprMay Jun Jul Aug Sep Oct Nov Dec Jan FebMar AprMay Jun Jul Aug Sep Oct Nov Dec Jan FebMar Apr
	4.10.7.11	Sequence 2-2 Pipe laying for SMH9937 to 9930 (DN525,750,900)	58 days	9/6/2014	5/8/2014	0% 0%	
	4.10.7.12	Sequence 2-3 Drainage for SMH9941, 9952 to 9942 (DN300, 525)	28 days	6/8/2014	2/9/2014		
	4.10.7.13	Sequence 2-3 Pipe laying for SMH9931 to 9942 (DN450)	20 days	3/9/2014	22/9/2014	0%	
	4.10.7.14	Sequence 2-4 Watermain CHL283-335.749(DN250)	31 days	23/9/2014	23/10/2014	0%	
	4.10.8	Irrigation system (sequence 3)(see Appendix C) adjacent to underpass & depressed road	44 days	29/8/2014	11/10/2014	0%	
5	4.10.9	Irrigation system (sequence 4) (see Appendix C) next to BCPC	44 days	29/8/2014	11/10/2014	0%	
	4.10.10	Utilities works (Drg. 1405A) (see Appendix A)	369 days	18/12/2013	21/12/2014	0%	
'	4.10.10.1	Sequence 1 - allow ducts for 11kV & LV across the underpass	13 days	18/12/2013	30/12/2013	0%	
3	4.10.10.2	Sequence 5a - 132kV	12 days	12/10/2014	23/10/2014	0%	
	4.10.10.3	Sequence 5b - 11kV	24 days	24/10/2014	16/11/2014	0%	
	4.10.10.4	Sequence 5c - LV	23 days	17/11/2014	9/12/2014	0%	
	4.10.10.5	Sequence 5d - PCCW	12 days	10/12/2014	21/12/2014	0%	
	4.10.11	Road works and Road lighting works (Drg.1205A,1505C,1605B)	111 days	22/12/2014	11/4/2015	0%	
-	4.10.12	Construction of depressed road & underpass-9.3m wide x168m long	241 days	31/12/2013	28/8/2014	0%	
-	4.10.12.1	Bay 16015-16012	54 days	31/12/2013	22/2/2014	0%	
_	4.10.12.2	Bay 16011-16008	50 days	23/2/2014	13/4/2014	0%	
_	4.10.12.3	Bay 16007-16004	52 days	14/4/2014	4/6/2014	0%	
$\overline{}$	4.10.12.4	Bay 16003-16001	50 days	5/6/2014	24/7/2014	0%	
_	4.10.12.5	miscellaneous works	85 days	5/6/2014	28/8/2014	0%	
-	4.11	Section XII of the Works - All works within Area LMH	467 days	22/8/2013	1/12/2014	32%	
_	4.11.1	Submissions for method statement of subway & staircase	70 days	22/8/2013	30/10/2013	100%	
$\overline{}$	4.11.2	·	-	30/8/2013	5/11/2013	100%	
$\overline{}$		Approval of Submissions for method statement of subway & staircase	68 days				
-	4.11.3	Construction of retaining wall RW1 - CH0 to 561.053m	213 days	26/9/2013	26/4/2014	87%	
_	4.11.3.1	Bay 1075 to Bay 1068 (8 bays) -H1	77 days	26/9/2013	11/12/2013	100%	
_	4.11.3.2	Bay 1067 to Bay 1060 (8 bays) -H2	77 days	8/10/2013	23/12/2013	100%	
-	4.11.3.3	Bay 1059 to Bay 1052 (8 bays) - H3	93 days	15/11/2013	15/2/2014	100%	
$\overline{}$	4.11.3.4	Bay 1051 to Bay 1044 (8 bays) -H4	80 days	29/11/2013	16/2/2014	100%	
_	4.11.3.5	Bay 1043 to Bay 1036 (8 bays) - H5	79 days	13/12/2013	1/3/2014	100%	
_	4.11.3.6	Bay 1035 to Bay 1028 (8 bays) -H5,H6	83 days	17/1/2014	9/4/2014	100%	
	4.11.3.7	Bay 1027 to Bay 1020 (8 bays) -H6	79 days	16/12/2013	4/3/2014	85%	
_	4.11.3.8	Bay 1019 to Bay 1012 (8 bays) -H7	105 days	28/12/2013	11/4/2014	100%	
_	4.11.3.9	Bay 1011 to Bay 1004 (8 bays) H7,H8	87 days	30/12/2013	26/3/2014	30%	
$\overline{}$	4.11.3.10	Bay 1003 to Bay 1001 (3 bays) - H8	31 days	27/3/2014	26/4/2014	0%	
	4.11.4	Construction of retaining wall RW1A-CH561.053 to 612.457m (length approx 51.4m)	368 days	11/9/2013	13/9/2014	48%	
_	4.11.4.1	Bay 1076 to Bay 1078 (base & wall)	49 days	11/9/2013	29/10/2013	100%	
	4.11.4.2	Bay 1079 to Bay 1082 (after divert existing Rd i.e. after Staircase & Lift Shaft)	60 days	16/7/2014	13/9/2014	5%	
	4.11.5	Filling & Slope drainage behind RW1A (involve TTA)	79 days	14/9/2014	1/12/2014	0%	
$\overline{}$	4.11.6	Site formation works (import fill 15300m3) including slope drainage works (Drg. 7154B, 7159B) (see Appendix B)	294 days	24/12/2013	13/10/2014	24%	
$\dashv$	4.11.6.1	site formation (H1-H8) & slope drainage works	157 days	24/12/2013	29/5/2014	29%	
-	4.11.6.1.1	fill H1	36 days	24/4/2014	29/5/2014	0%	
-	4.11.6.1.2	fill H2	20 days	24/12/2013	12/1/2014	95%	-
_	4.11.6.1.3	fill H3	17 days	17/2/2014	5/3/2014	95%	
-	4.11.6.1.4	fill H4	17 days	17/2/2014	5/3/2014	75%	
$\overline{}$	4.11.6.1.5	fill H5	18 days	10/4/2014	27/4/2014	0%	
-	4.11.6.1.6	fill H6	19 days	16/4/2014	4/5/2014	0%	
$\overline{}$	4.11.6.1.7	fill H7	18 days	12/4/2014	29/4/2014	0%	
$\overline{}$	4.11.6.1.8	fill H8	19 days	27/3/2014	14/4/2014	0%	
_	4.11.6.2	Remove existing Lin Ma Hang Road	13 days	1/10/2014	13/10/2014	0%	
-	4.11.6.3	Fill H9 & B15 for slope	21 days	23/9/2014	13/10/2014	0%	
$\overline{}$	4.11.0.3	Boundary fence & chain link fence on top of slope	49 days	14/10/2014	1/12/2014	0%	
	4.11.8	Drainage works at Lin Ma Hang Road (Drg. 1304B, 1306A, 1307A, 1309A) (see Appendix B)	244 days	6/11/2013	7/7/2014	2%	
	1	LWYALISPE ADDEDOX IST					

D WBS	Task Name	Duration	Start	Finish	% Complete	te         2013         2014           1st Half         2nd Half         1st Half         2nd Half         1st Half
					_	FebMar AprMay Jun Jul Aug Sep Oct Nov Dec Jan FebMar AprMay Jun Jul Aug Sep Oct Nov Dec Jan FebMar Apr
4.11.8.1.1	Temporary Traffic Arrangement (TTA) Schemes	92 days	6/11/2013	5/2/2014	0%	
<b>3</b> 4.11.8.1.1.1	Preparation of TTA scheme	35 days	6/11/2013	10/12/2013	0%	
4 4.11.8.1.1.2	Comment & approval of TTA scheme by TD & RMO	37 days	11/12/2013	16/1/2014	0%	
<b>5</b> 4.11.8.1.1.3	Obtain roadwork advice from RMO	20 days	17/1/2014	5/2/2014	0%	
<b>6</b> 4.11.8.1.2	Pipe laying	152 days	6/2/2014	7/7/2014	0%	
7 4.11.8.2	SMH6895-6808, 6804-6808	49 days	10/5/2014	27/6/2014	0%	
<b>8</b> 4.11.8.3	H2 - SMH9054-45,44, 9043	52 days	13/1/2014	5/3/2014	15%	
<b>9</b> 4.11.8.4	H3 - SMH9043-37, 9036 (DN900)	41 days	6/3/2014	15/4/2014	15%	
4.11.8.5	H4 - SMH9036-30,9029 (DN900)	32 days	15/3/2014	15/4/2014	0%	
<b>1</b> 4.11.8.6	H5 - SMH9029-22,9021 (DN750,900)	43 days	28/4/2014	9/6/2014	0%	
<b>2</b> 4.11.8.7	H6 - SMH9021-14,9013 (DN750)	36 days	5/5/2014	9/6/2014	0%	
<b>3</b> 4.11.8.8	H7 - SMH9013-06,9005 (DN600,750)	35 days	30/4/2014	3/6/2014	0%	
4.11.8.9	H8 - SMH9005-03,9002 (DN450)	23 days	8/5/2014	30/5/2014	0%	
5 4.11.8.10	H8 - SMH9002-9001 (DN300)	9 days	31/5/2014	8/6/2014	0%	
4.11.9	Water works at Lin Ma Hang Road (Drg.1914B-1917B)	128 days	11/3/2014	16/7/2014	0%	
7 4.11.10	Irrigation System at Lin Ma Hang Road (Drg.1974B, 1976A, 1977A)	42 days	4/6/2014	15/7/2014	0%	
8 4.11.10.1	from Phase H2-H8	37 days	4/6/2014	10/7/2014	0%	
4.11.10.2	for Phase H1	8 days	8/7/2014	15/7/2014	0%	
<b>0</b> 4.11.10.3	after Phase H8	13 days	28/6/2014	10/7/2014	0%	
4.11.11	Utility Works	168 days	16/4/2014	30/9/2014	0%	
4.11.11.1	CLP - LV (west side of new Lin Ma Hang Road)	103 days	16/4/2014	27/7/2014	0%	
4.11.11.1.1	from chainage 840 to chainage 1125	15 days	16/4/2014	30/4/2014	0%	
4.11.11.1.2	from chainage 630 to chainage 840	22 days	10/6/2014	1/7/2014	0%	
<b>5</b> 4.11.11.1.3	from chainage 475 to chainage 630	11 days	17/7/2014	27/7/2014	0%	
4.11.11.1.4	from chainage 1125 to chainage 1270	10 days	8/7/2014	17/7/2014	0%	
7 4.11.11.2	CLP - LV (east side of new Lin Ma Hang Road)	36 days	6/7/2014	10/8/2014	0%	
4.11.11.2.1	from chainage 840 to chainage 1125	15 days	6/7/2014	20/7/2014	0%	
9 4.11.11.2.2	from chainage 630 to chainage 840	21 days	21/7/2014	10/8/2014	0%	
4.11.11.2.3	from chainage 475 to chainage 630	10 days	8/7/2014	17/7/2014	0%	
4.11.11.2.4	from chainage 1125 to chainage 1270	10 days	17/7/2014	26/7/2014	0%	
4.11.11.3	CLP - 11kV (west side of new Lin Ma Hang Road)	97 days	2/5/2014	6/8/2014	0%	
<b>3</b> 4.11.11.3.1	from chainage 840 to chainage 1125	15 days	2/5/2014	16/5/2014	0%	
4.11.11.3.2	from chainage 630 to chainage 840	21 days	2/7/2014	22/7/2014	0%	
4.11.11.3.3	from chainage 475 to chainage 630	10 days	28/7/2014	6/8/2014	0%	
4.11.11.3.4	from chainage 1125 to chainage 1270	11 days	18/7/2014	28/7/2014	0%	
	CLP - 11kV (east side of new Lin Ma Hang Road)	46 days	18/7/2014	1/9/2014	0%	
4.11.11.4 4.11.11.4.1	from chainage 840 to chainage 1125	15 days	22/7/2014	5/8/2014	0%	
4.11.11.4.2	from chainage 630 to chainage 840	21 days	12/8/2014	1/9/2014	0%	
4.11.11.4.3	from chainage 475 to chainage 630	11 days	18/7/2014	28/7/2014	0%	
4.11.11.4.4	from chainage 473 to chainage 030	11 days	27/7/2014	6/8/2014	0%	
4.11.11.4.4 4.11.11.5	PCCW (west side of new Lin Ma Hang Road)	114 days	2/5/2014	23/8/2014	0%	
4.11.11.5.1	from chainage 840 to chainage 1125	25 days	5/6/2014	29/6/2014	0%	
4.11.11.5.1	from chainage 630 to chainage 840	34 days	2/5/2014	4/6/2014	0%	
4.11.11.5.2 4.11.11.5.3	from chainage 630 to chainage 630	17 days	7/8/2014	23/8/2014	0%	
6 4.11.11.5.4	from chainage 473 to chainage 630		29/7/2014	13/8/2014	0%	
4.11.11.5.4		16 days	5/6/2014	3/9/2014	0%	
	HGC (west side of new Lin Ma Hang Road)	91 days			0%	
4.11.11.6.1 4.11.11.6.2	from chainage 840 to chainage 1125	16 days	30/6/2014	15/7/2014	0%	
	from chainage 630 to chainage 840	21 days	5/6/2014	25/6/2014		
4.11.11.6.3	from chainage 475 to chainage 630	11 days	24/8/2014	3/9/2014	0%	
4.11.11.6.4	from chainage 1125 to chainage 1270	10 days	20/8/2014	29/8/2014	0%	
4.11.11.7	NWT (west side of new Lin Ma Hang Road)	84 days	26/6/2014	17/9/2014	0%	
4.11.11.7.1	from chainage 840 to chainage 1125	15 days	16/7/2014	30/7/2014	0%	
4.11.11.7.2	from chainage 630 to chainage 840	22 days	26/6/2014	17/7/2014	0%	
4.11.11.7.3	from chainage 475 to chainage 630	12 days	4/9/2014	15/9/2014	0%	
4.11.11.7.4	from chainage 1125 to chainage 1270	12 days	6/9/2014	17/9/2014	0%	

	TTIDC	m v v		~		0.4	
D	WBS	Task Name	Duration	Start	Finish	% Complete	2013 2014
						Complete	e 1st Half 2nd Half 1st Half 2nd Half 1st Half 2nd Half 1st Half Feb Mar Apr May Jun Jul  Aug Sep Oct Nov Dec  Jan Feb Mar Apr May Jun Jul  Aug Sep Oct Nov Dec  Jan Feb Mar Apr May Jun  Jul  Aug Sep Oct Nov Dec  Jan Feb Mar Apr May May Apr May Apr May Apr May Apr May Apr May Apr May May May May M
77	4.11.11.8	Street lighting work	29 days	2/9/2014	30/9/2014	0%	
	4.11.11.8.1	west side of new Lin Ma Hang Road	15 days	16/9/2014	30/9/2014	0%	
	4.11.11.8.2	east side of new Lin Ma Hang Road	29 days	2/9/2014	30/9/2014	0%	
	4.11.11.8.2			21/7/2014	30/9/2014	0%	
80	4.11.12	Roadwork of carriageway (new Lin Ma Hang Road for BCPA)	72 days	21///2014	30/9/2014	0%	
81	4.11.13	Construction of footpath (for BCPA)	72 days	21/7/2014	30/9/2014	0%	
	4.11.14	Construction of pedestrian subway & pump room	202 days	6/11/2013	26/5/2014	40%	
	4.11.14.1	prepare formation of sheetpiling/excavation	9 days	6/11/2013	14/11/2013	90%	
	4.11.14.2	excavation &/or sheetpiling	33 days	15/11/2013	17/12/2013	85%	
	4.11.14.3	rubble mound	16 days	2/12/2013	17/12/2013	85%	
	4.11.14.4	cast blinding layer	17 days	11/12/2013	27/12/2013	50%	
	4.11.14.5	pump house	30 days	16/12/2013	14/1/2014	85%	
	4.11.14.6	subway 8th bay	27 days	15/1/2014	10/2/2014	30%	
	4.11.14.7	subway 7th bay	27 days 23 days	11/2/2014	5/3/2014	30%	
	4.11.14.7	subway 6th bay		25/2/2014	13/3/2014	0%	
		· ·	17 days			0%	
	4.11.14.9	miscellaneous works	74 days	14/3/2014	26/5/2014		
	4.11.15	Construction of staircase with lift shaft with 6 nos. of mini pile	225 days	14/10/2013	26/5/2014	40%	
	4.11.15.1	mini-piles	54 days	14/10/2013	6/12/2013	100%	
	4.11.15.2	lift shaft	41 days	7/12/2013	16/1/2014	85%	
	4.11.15.3	Bay 9	33 days	17/1/2014	18/2/2014	30%	
	4.11.15.4	Staircase	64 days	19/2/2014	23/4/2014	10%	
	4.11.15.5	miscellaneous works	73 days	15/3/2014	26/5/2014	0%	
	4.11.16	1 no. DN1650 pipe jacking LV009 including jacking & receiving pits	147 days	6/11/2013	1/4/2014	8%	
99	4.11.16.1	Pits construction	36 days	6/11/2013	11/12/2013	32%	
00	4.11.16.1.1	utility detection of the area	3 days	6/11/2013	8/11/2013	100%	
01	4.11.16.1.2	inspection pits for jacking pit and receiving pit	5 days	9/11/2013	13/11/2013	100%	
02	4.11.16.1.3	temporary work & excavation for receiving pit	14 days	28/11/2013	11/12/2013	0%	
03	4.11.16.1.4	temporary work & excavation for jacking pit	14 days	14/11/2013	27/11/2013	25%	
	4.11.16.2	Jack sleeve Pipes	89 days	12/12/2013	10/3/2014	0%	
	4.11.16.2.1	establishment of jacking equipment	15 days	12/12/2013	26/12/2013	0%	
	4.11.16.2.2	jack pipe and excavate	74 days	27/12/2013	10/3/2014	0%	
	4.11.16.3	HDPE pipes	22 days	11/3/2014	1/4/2014	0%	
	4.11.16.3.1	Lay HDPE pipes	7 days	11/3/2014	17/3/2014	0%	
	4.11.16.3.2	Grout HDPE pipes	7 days	18/3/2014	24/3/2014	0%	
	4.11.16.3.3	Remove temporary works and backfilling	8 days	25/3/2014	1/4/2014	0%	
	4.11.17	Construction of retaining wall RW9 - CH0 to 75m (length 75m)	-	2/4/2014	20/7/2014	0%	
	4.11.17	drive sheetpile & excavation	110 days	2/4/2014	15/4/2014	0%	
	4.11.17.1	grade 200 rock fill	14 days			0%	
			14 days	6/4/2014	19/4/2014		
	4.11.17.3	cast blinding layer	14 days	14/4/2014	27/4/2014	0%	
	4.11.17.4	Bay 9001-9010	94 days	18/4/2014	20/7/2014	0%	
	4.11.18	Construction of Bridge J with 6 x Ø1500 bored piles	217 days	7/12/2013	11/7/2014	34%	
	4.11.18.1	bored piles	73 days	7/12/2013	17/2/2014	100%	
	4.11.18.2	pile caps	15 days	18/2/2014	4/3/2014	10%	
	4.11.18.3	abutment walls	24 days	3/3/2014	26/3/2014	0%	
	4.11.18.4	falsework for deck	15 days	25/3/2014	8/4/2014	0%	
	4.11.18.5	deck	55 days	9/4/2014	2/6/2014	0%	
	4.11.18.6	parapet	39 days	3/6/2014	11/7/2014	0%	
23	4.11.19	Construction of retaining wall RW5 - CH0 to 60m (length 60m)	44 days	27/3/2014	9/5/2014	0%	
24	4.11.19.1	drive sheetpile & excavation	11 days	27/3/2014	6/4/2014	0%	
	4.11.19.2	grade 200 rock fill	4 days	7/4/2014	10/4/2014	0%	
	4.11.19.3	cast blinding layer	5 days	11/4/2014	15/4/2014	0%	
	4.11.19.4	Bay 5001-5008	24 days	16/4/2014	9/5/2014	0%	
	4.12	Section XIII of the Works - Works not covered in any other Sections	598 days	22/8/2013	11/4/2015	20%	
	4.12.1	Submissions	70 days	22/8/2013	30/10/2013	100%	
	4.12.2	Approval of Submissions	68 days	16/9/2013	22/11/2013	100%	
	4.12.2	••				100%	
131	4.12.3	Temporary Traffic Arrangement (TTA) Scheme for Works at existing LMH Rd	92 days	23/8/2013	22/11/2013	100%	

WBS	Γask Name	Duration	Start	Finish	%         2013         2014           Complete         1st Half         2nd Half         1st Half	2nd Half 1st H
					Feb Mar Apr May Jun  Jul  Aug Sep Oct Nov Dec Jan Feb Mar Apr May Jun  Jul  A	ug Sep Oct Nov Dec Jan Feb Mar A
<b>2</b> 4.12.3.1	Preparation of TTA scheme	21 days	23/8/2013	12/9/2013	100%	
3 4.12.3.2	Comment & approval of TTA scheme by TD & RMO	55 days	13/9/2013	6/11/2013	100%	
4 4.12.3.3	Obtain roadwork advice from RMO	16 days	7/11/2013	22/11/2013	100%	
5 4.12.4	Northbound of Re-aligned Lin Ma Hang Road (west side)	382 days	23/11/2013	9/12/2014	15%	
6 4.12.4.1	Works from chainage 190 to chainage 310	229 days	23/11/2013	9/7/2014	46%	
7 4.12.4.1.1	Drainage & slope drain	76 days	23/11/2013	6/2/2014	100%	
8 4.12.4.1.2	Waterwork	38 days	7/2/2014	16/3/2014	75%	
4.12.4.1.3	Irrigation System	18 days	17/3/2014	3/4/2014	0%	
4.12.4.1.4	Roadwork	40 days	4/4/2014	13/5/2014	0%	
4.12.4.1.5	Utilities works	38 days	14/5/2014	20/6/2014	0%	
4.12.4.1.5.1	11kV	9 days	14/5/2014	22/5/2014	0%	
3 4.12.4.1.5.2	LV	9 days	23/5/2014	31/5/2014	0% 0% 0%	
4 4.12.4.1.5.3	NWT	10 days	1/6/2014	10/6/2014	0%	
5 4.12.4.1.5.4	Highway lighting	10 days	11/6/2014	20/6/2014		
6 4.12.4.1.6	Footpath	19 days	21/6/2014	9/7/2014	0%	_
7 4.12.4.2	Works from chainage 380 to chainage 580	263 days	23/11/2013	12/8/2014	18%	
8 4.12.4.2.1	Drainage	76 days	23/11/2013	6/2/2014	50%	
9 4.12.4.2.2	Waterwork	35 days	7/2/2014	13/3/2014	30%	
4.12.4.2.3	Irrigation System	18 days	14/3/2014	31/3/2014	0%	
4.12.4.2.4	Roadwork	43 days	1/4/2014	13/5/2014	0%	
4.12.4.2.5	Utilities works	57 days	14/5/2014	9/7/2014	0%	
<b>33</b> 4.12.4.2.5.1	11kV	15 days	14/5/2014	28/5/2014	0%	
<b>54</b> 4.12.4.2.5.2	LV	16 days	29/5/2014	13/6/2014	0%	
<b>4.</b> 12.4.2.5.3	NWT	15 days	14/6/2014	28/6/2014	0%	
<b>56</b> 4.12.4.2.5.4	Highway lighting	11 days	29/6/2014	9/7/2014	0%	
4.12.4.2.6	Footpath	34 days	10/7/2014	12/8/2014	0%	$\supseteq$
58 4.12.4.3	Works from chainage 310 to chainage 380	99 days	14/5/2014	20/8/2014	0%	
4.12.4.3.1	Drainage	30 days	14/5/2014	12/6/2014	0%	
4.12.4.3.2	Waterwork	12 days	13/6/2014	24/6/2014	0%	
<b>51</b> 4.12.4.3.3	Irrigation System	9 days	25/6/2014	3/7/2014	0%	
<b>52</b> 4.12.4.3.4	Roadwork	18 days	4/7/2014	21/7/2014	070	_
4.12.4.3.5	Utilities works	22 days	22/7/2014	12/8/2014	0%	
4 4.12.4.3.5.1	11kV	5 days	22/7/2014	26/7/2014	0%	
<b>65</b> 4.12.4.3.5.2	LV	6 days	27/7/2014	1/8/2014	0%	)
66 4.12.4.3.5.3	NWT	6 days	2/8/2014	7/8/2014	0%	<u> </u>
7 4.12.4.3.5.4	Highway lighting	5 days	8/8/2014	12/8/2014	0%	
8 4.12.4.3.6	Footpath	8 days	13/8/2014	20/8/2014	0%	<u> </u>
69 4.12.4.4	Works from chainage 580 to chainage 780	210 days	14/5/2014	9/12/2014	0%	
0 4.12.4.4.1	Drainage	72 days	14/5/2014	24/7/2014	0%	_
4.12.4.4.2	Waterwork	35 days	25/7/2014	28/8/2014	0%	
<b>2</b> 4.12.4.4.3	Irrigation System	19 days	29/8/2014	16/9/2014	0%	
3 4.12.4.4.4	Sewerage	13 days	17/9/2014	29/9/2014	0%	
4 4.12.4.4.5	Roadwork	44 days	30/9/2014	12/11/2014	0%	
4.12.4.4.6	Utilities works	56 days	30/9/2014	24/11/2014	0%	
6 4.12.4.4.6.1	11kV	17 days	30/9/2014	16/10/2014	0%	
7 4.12.4.4.6.2	LV	15 days	17/10/2014	31/10/2014	0%	
8 4.12.4.4.6.3	NWT	15 days	1/11/2014	15/11/2014	0%	
9 4.12.4.4.6.4	Highway lighting	9 days	16/11/2014	24/11/2014	0%	
0 4.12.4.4.7	Footpath	15 days	25/11/2014	9/12/2014	0%	
1 4.12.4.5	Works from chainage 80 to chainage 190	170 days	14/5/2014	30/10/2014	0%	
<b>2</b> 4.12.4.5.1	Drainage	58 days	14/5/2014	10/7/2014	0%	
<b>3</b> 4.12.4.5.2	Waterwork	35 days	11/7/2014	14/8/2014	0%	5
4 4.12.4.5.3	Irrigation System	16 days	15/8/2014	30/8/2014	0%	
5 4.12.4.5.4	Roadwork	37 days	31/8/2014	6/10/2014	0%	
<b>6</b> 4.12.4.5.5	Utilities works	37 days	31/8/2014	6/10/2014	0%	
4.12.4.5.5.1	11 <b>k</b> V	10 days	31/8/2014	9/9/2014	0%	
88 4.12.4.5.5.2	LV	10 days	10/9/2014	19/9/2014	0%	

ID	WBS	Task Name	Duration	Start	Finish	%	2013	2014	1
						Complete	1st Half 2nd Half	1st Half	2nd Half 1st Half
400	4 10 4 5 5 2	NIW/T	10.1	20/0/2014	20/0/2014		FebMarAprMayJun Jul AugSepOctNov	Dec Jan Feb Mar Apr May Jun Ju	al Aug Sep Oct Nov Dec Jan Feb Mar Apr N
489	4.12.4.5.5.3	NWT	10 days	20/9/2014	29/9/2014	0% 0%			
490	4.12.4.5.5.4	Highway lighting	7 days	30/9/2014	6/10/2014	0%			
491	4.12.4.5.6	Footpath	24 days	7/10/2014	30/10/2014	0%			
492 493	4.12.5 4.12.5.1	Southbound of Re-aligned Lin Ma Hang Road (east side)	163 days	31/10/2014 31/10/2014	11/4/2015	0%			
493	4.12.5.1.1	Works from chainage 60 to chainage 200  Drainage	111 days 16 days	31/10/2014	<b>18/2/2015</b> 15/11/2014	0%			
494	4.12.5.1.1		7 days	16/11/2014	22/11/2014	0%			
495	4.12.5.1.2	Irrigation System Roadwork	24 days	23/11/2014	16/12/2014	0%			
490	4.12.5.1.4	Utilities works	43 days	17/12/2014	28/1/2015	0%			
497	4.12.5.1.4	11kV	13 days	17/12/2014	29/12/2014	0%			
499	4.12.5.1.4.1	LV	13 days	30/12/2014	9/1/2015	0%			
500	4.12.5.1.4.2	HGC		10/1/2015	19/1/2015	0%			
			10 days			0%			
501 502	4.12.5.1.4.4 4.12.5.1.5	Highway lighting Footpath	9 days	20/1/2015 29/1/2015	28/1/2015 18/2/2015	0%			
502	4.12.5.1.5 4.12.5.2	Works from chainage 400 to chainage 600	21 days	13/11/2014	25/3/2015 25/3/2015	0%			
503	4.12.5.2 4.12.5.2.1	Waterwork	133 days	13/11/2014	16/11/2014	0%			
504	4.12.5.2.1		4 days	17/11/2014	21/11/2014	0%			
		Irrigation System Roadwork	5 days	22/11/2014		0%			
506	4.12.5.2.3 4.12.5.2.4	Utilities works	26 days	18/12/2014	17/12/2014 18/2/2015	0%			
507 508	4.12.5.2.4	Utilities works 11kV	63 days	18/12/2014	3/1/2015	0%			
		LV	17 days			0%			
509	4.12.5.2.4.2	HGC	16 days	4/1/2015	19/1/2015	0%			
510	4.12.5.2.4.3		15 days	20/1/2015	3/2/2015	0%			
511	4.12.5.2.4.4	Highway lighting	15 days	4/2/2015	18/2/2015	0%			
512	4.12.5.2.5	Footpath Works from sheir ogs 200 to sheir ogs 400	35 days	19/2/2015	25/3/2015	0%			
513	<b>4.12.5.3</b> 4.12.5.3.1	Works from chainage 200 to chainage 400	115 days	<b>18/12/2014</b> 18/12/2014	11/4/2015 22/12/2014	0%			
514	4.12.5.3.1	Slope drain	5 days		27/12/2014	0%			
515	4.12.5.3.2	Irrigation System	5 days	23/12/2014	31/12/2014	0%			
516	4.12.5.3.4	Waterwork Roadwork	4 days	28/12/2014 1/1/2015		0%			
517			25 days		25/1/2015	0%			
518	4.12.5.3.5	Utilities works	62 days	26/1/2015	28/3/2015				
519	4.12.5.3.5.1	11kV LV	15 days	26/1/2015	9/2/2015	0% 0%			
	4.12.5.3.5.2	HGC	17 days	10/2/2015	26/2/2015	0%			
521	4.12.5.3.5.3 4.12.5.3.5.4		15 days	27/2/2015 14/3/2015	13/3/2015	0%			
522	4.12.5.3.6	Highway lighting Footpath	15 days 17 days	26/3/2015	28/3/2015 11/4/2015	0%			
523 524	4.12.5.4	Works from chainage 600 to chainage 780		18/12/2014	11/4/2015	0%			
524	4.12.5.4.1		115 days 20 days	18/12/2014	6/1/2015	0%			
525 526	4.12.5.4.1	Sewerage Irrigation System		7/1/2015	15/1/2015	0%			
		· ·	9 days			0%			
527 529	4.12.5.4.3 4.12.5.4.4	Roadwork Utilities works	21 days	16/1/2015 6/2/2015	5/2/2015 1/4/2015	0%			
528 529	4.12.5.4.4		55 days	6/2/2015	18/2/2015	0%			
530	4.12.5.4.4.1	11kV LV	13 days	19/2/2015	6/3/2015	0%			
531	4.12.5.4.4.2	HGC	16 days	7/3/2015	19/3/2015	0%			
532	4.12.5.4.4.3		13 days	20/3/2015	1/4/2015	0%			
533	_	Highway lighting	13 days	25/3/2015		0%			
	4.12.5.4.5	Footpath  Archaeological survey (Sections T1 to T3)(Drg. 6403A)	18 days		11/4/2015	66%			
534 535	4.12.6	Archaeological survey (Sections T1 to T3)(Drg. 6403A)	167 days	24/10/2013	8/4/2014		24/	10	
536	4.12.6.1	AMO Permit issue  Notice commencement of excavation to AMO	0 days	24/10/2013	24/10/2013	100%		10	
	4.12.6.2 4.12.6.3		16 days	24/10/2013	8/11/2013	100%		)	
537 539	4.12.6.3	Phase 1 - ch 380 to ch 580 (Section T1)	14 days	9/11/2013 16/1/2014	22/11/2013	100%			
538 530	4.12.6.4	Phase 3 - ch 580 to ch 780 (Section T2 (AWB))  Phase 4 - ch 730 to ch 780 (Section T3) (Delvad passassion of CB 40, 42)	31 days		15/2/2014	0%			
539		Phase 4 - ch 730 to ch 780 (Section T3) (Delyed possession of CR40-42)	32 days	8/3/2014	8/4/2014				
540	4.12.7	Construction of retaining wall RW8 - CH0 to 22 (3 bays)	70 days	13/8/2014	21/10/2014	0%			
541 542	4.12.7.1	Bay 8001 to Bay 8003 (3 bays)	70 days	13/8/2014	21/10/2014	0%			
542	4.12.8 4.12.9	Site Formation works for ArchSD Depot (Drg. 1001B)  Existing road to be improved & run in to the site to be constructed at PS1	35 days	22/10/2014	25/11/2014	0%			
543	4.12.9	Existing road to be improved & run-in to the site to be constructed at RS1 (Drg.1203A, 1001B)	108 days	4/8/2014	19/11/2014	0%			

3 Month Rolling Programme (20 March to 19 June 2014)

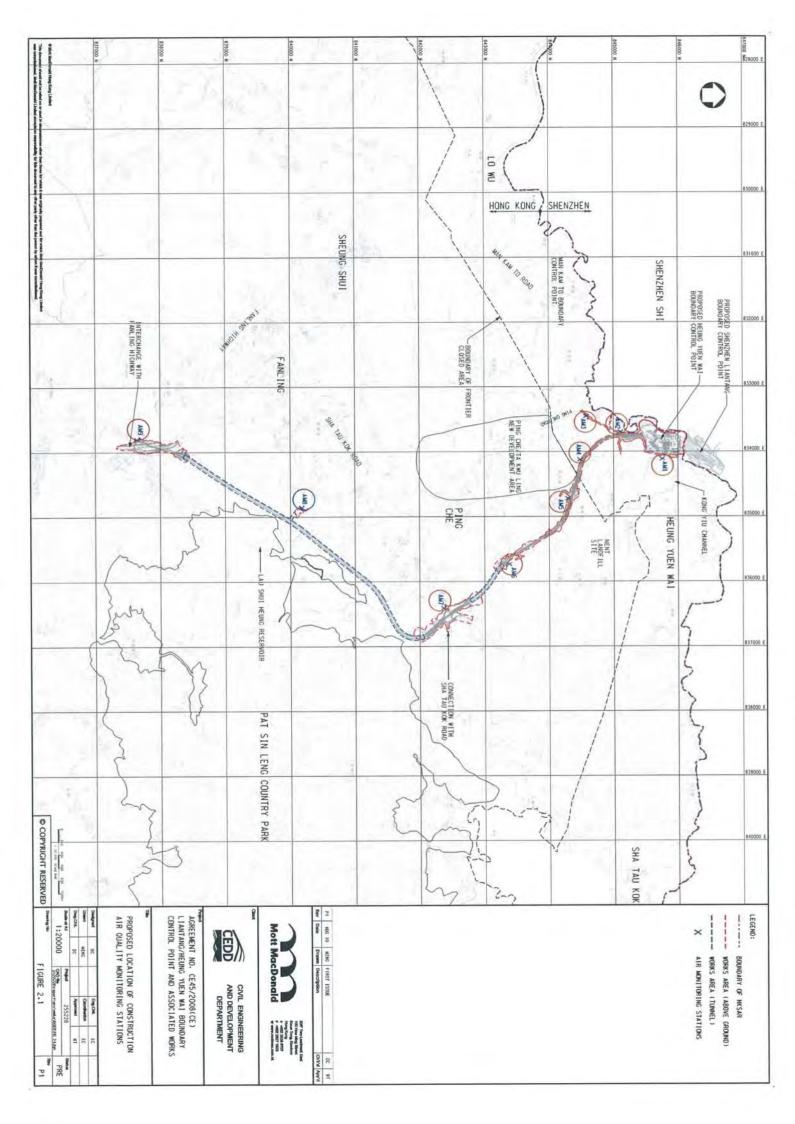
Contract No. CV/2013/03 - Liantang/Heung Yuen Wai Boundary Control Point - Site Formation and Infrastructure Works - Contract 5

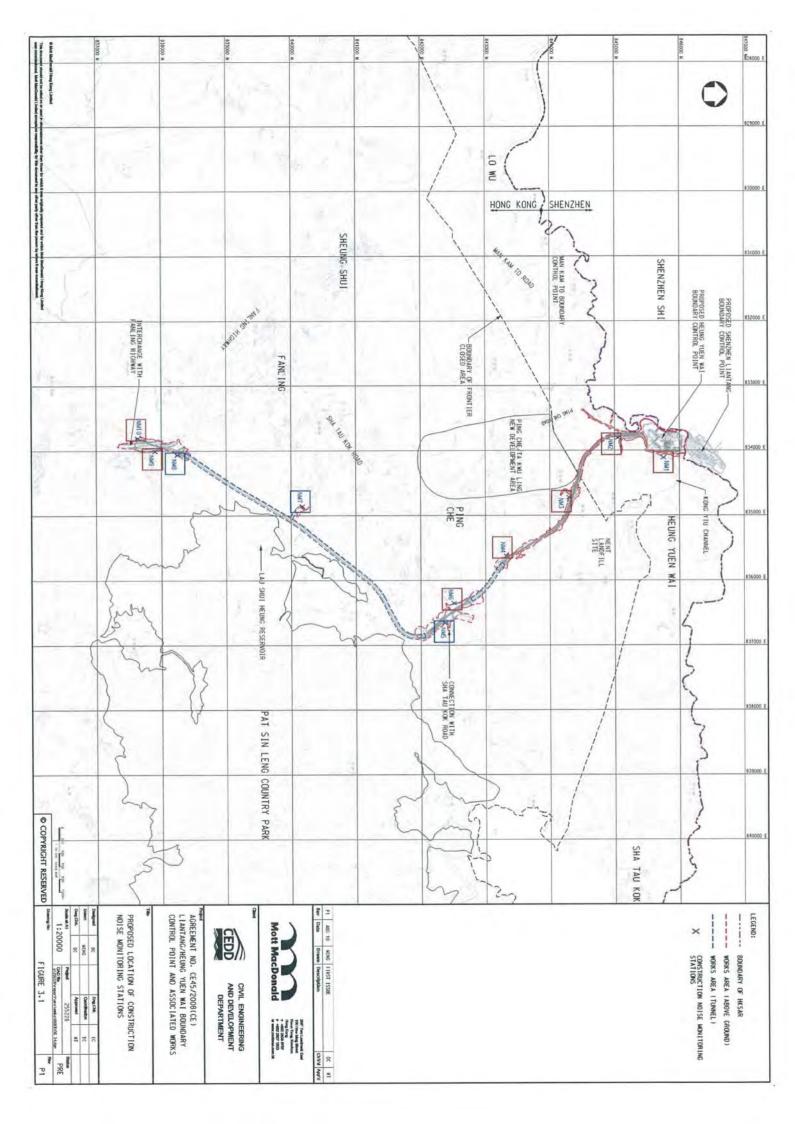
ID	WBS	Task Name	Duration	Start	Finish	%	2013	20	014	
						Complete	1st Half 2nd Half Feb Mar Apr May Jun Jul Aug Sep Oct Nov I	1st Half ec Jan Feb Mar Apr May Jun	2nd Half Jul Aug Sep Oct Nov Dec Jan	1st I  Feb Mar
544	4.12.10	Access road to be re-constructed / upgraded at RS3 (Drg/1203)	111 days	20/11/2014	10/3/2015	0%			-	
545	4.13	Section XIV of the Works - Trees preservation and protection	730 days	12/4/2013	11/4/2015	44%	•			
546	4.13.1	Submissions	69 days	12/4/2013	19/6/2013	100%				
547	4.13.2	Approval of Submissions	70 days	20/6/2013	28/8/2013	100%				
548	4.13.3	Tree felling/removal works and tree transplanting works	499 days	6/9/2013	17/1/2015	39%				
549	4.13.4	Preservation and Protection of Existing Trees in all Portion of the Site	591 days	29/8/2013	11/4/2015	35%				
550	4.14	Section XV of the Works - Landscape soft works (including transplant trees to permanent locations)	332 days	15/5/2014	11/4/2015	0%				
551	4.14.1	tree & shrub planting at re-aligned Lin Ma Hang Road (west) for Section XIII of the Works	58 days	10/12/2014	5/2/2015	0%			•	
552	4.14.2	tree & shrub planting at re-aligned Lin Ma Hang Road (east) for Section XIII of the Works	65 days	6/2/2015	11/4/2015	0%			9	
553	4.14.3	shrub planting at BCPC for Section X of the Works	21 days	15/5/2014	4/6/2014	0%		<b>\</b>		
554	4.14.4	tree & shrub planting at BCPD Section XI of the Works	55 days	16/2/2015	11/4/2015	0%				<b>4</b>
555	4.15	Section XVI of the Works - Establishment works for landscape soft works	365 days	12/4/2015	10/4/2016	0%				9

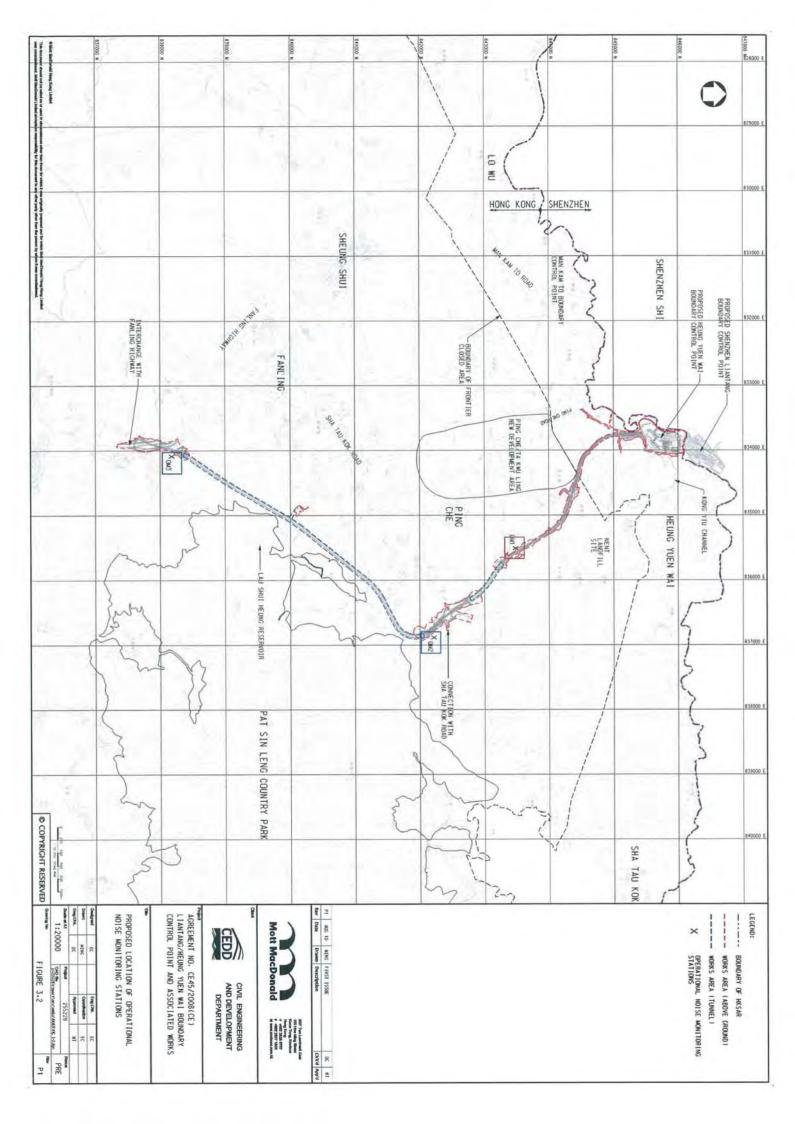


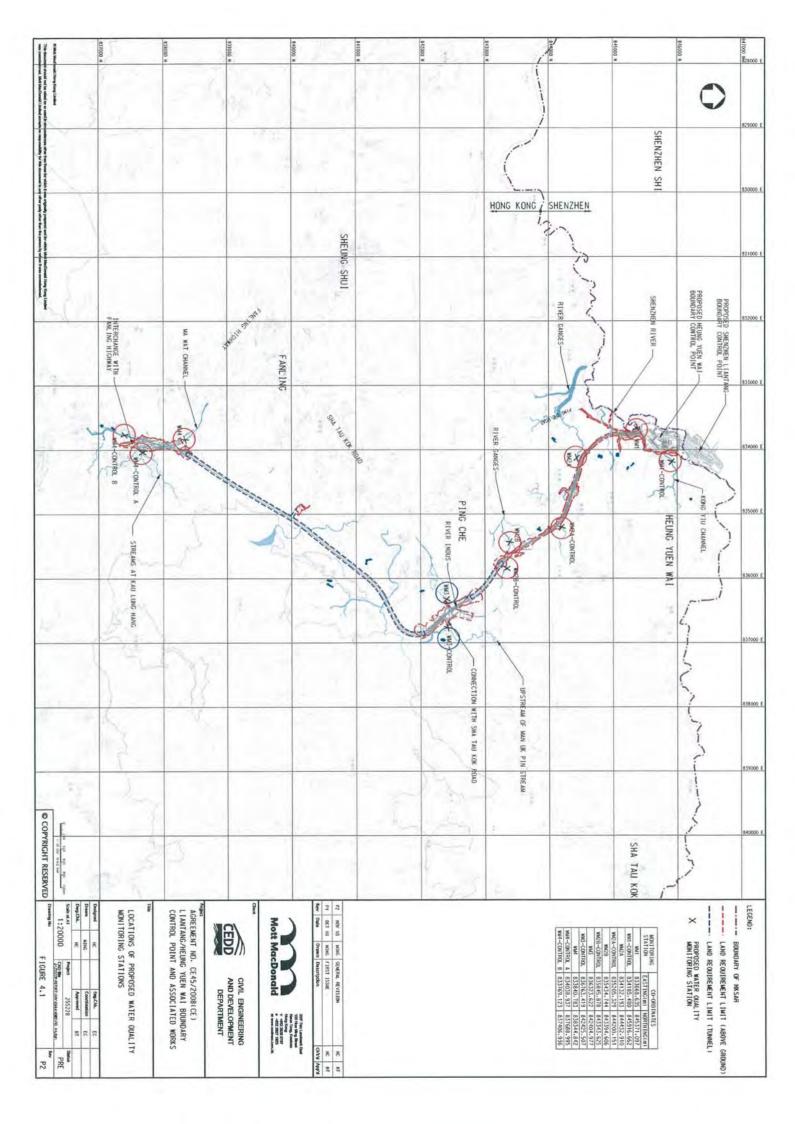
## **Appendix D**

Designated Monitoring Locations as Recommended in the Approved EM&A Manual





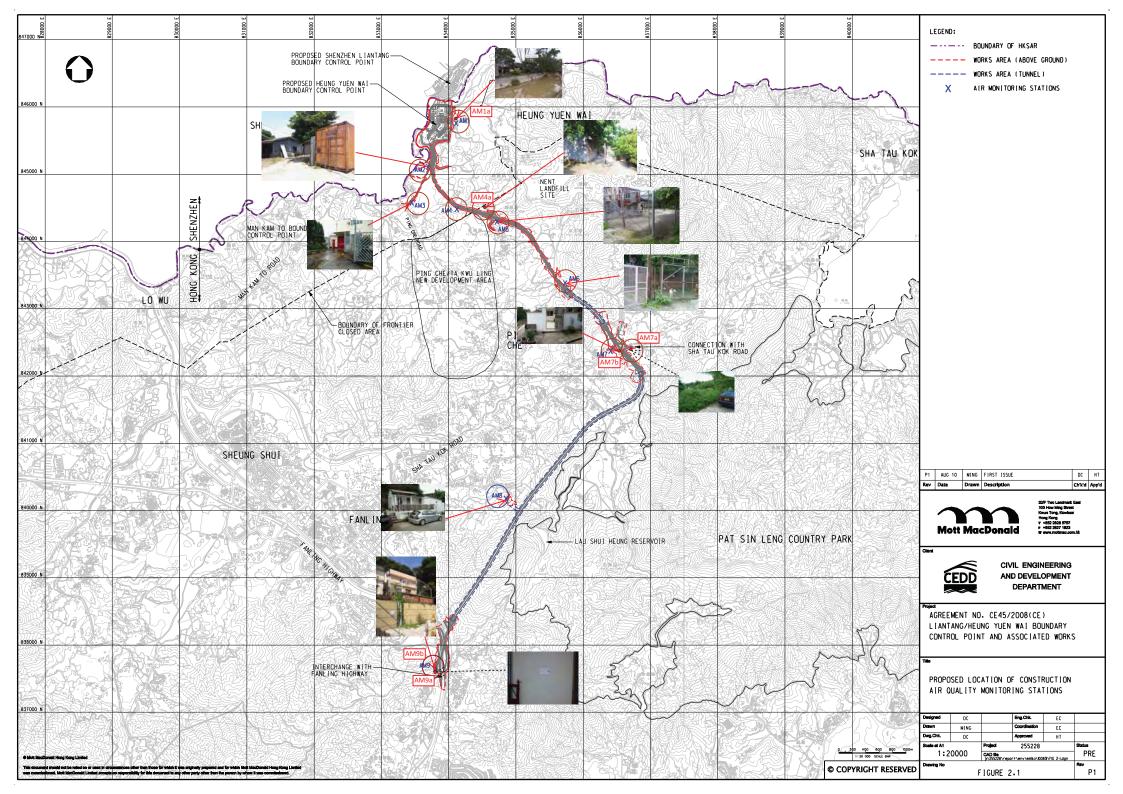


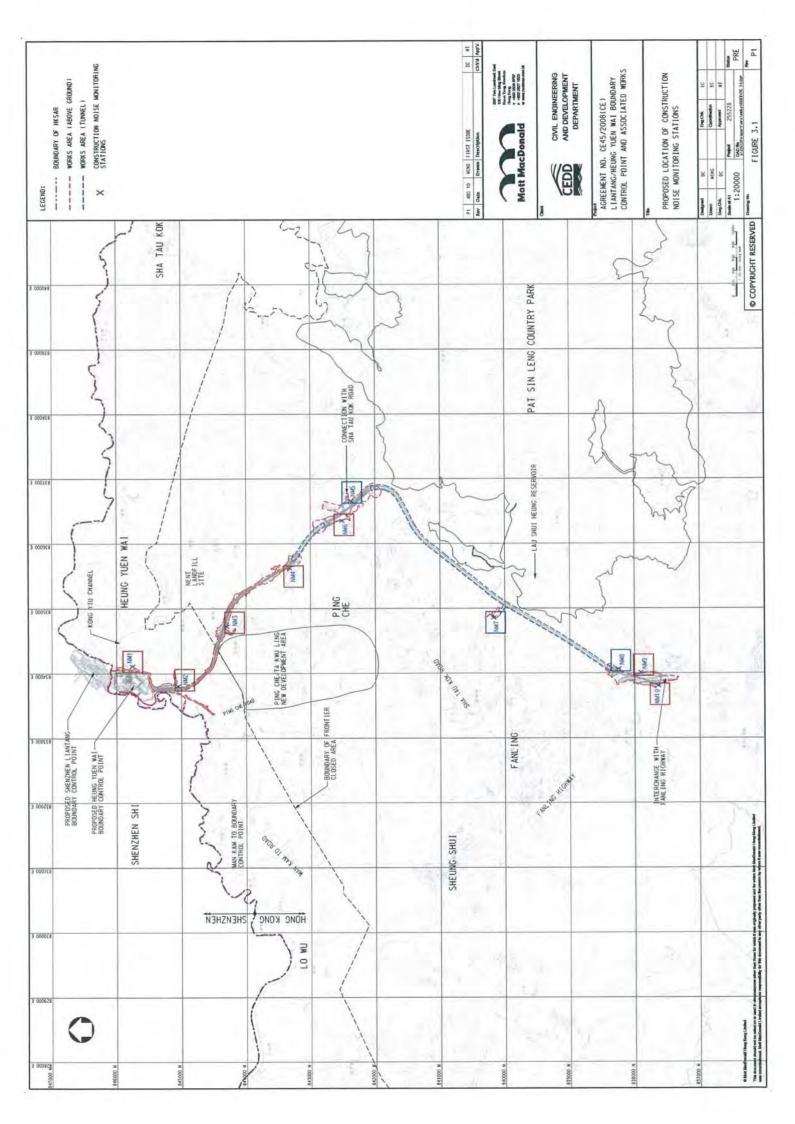


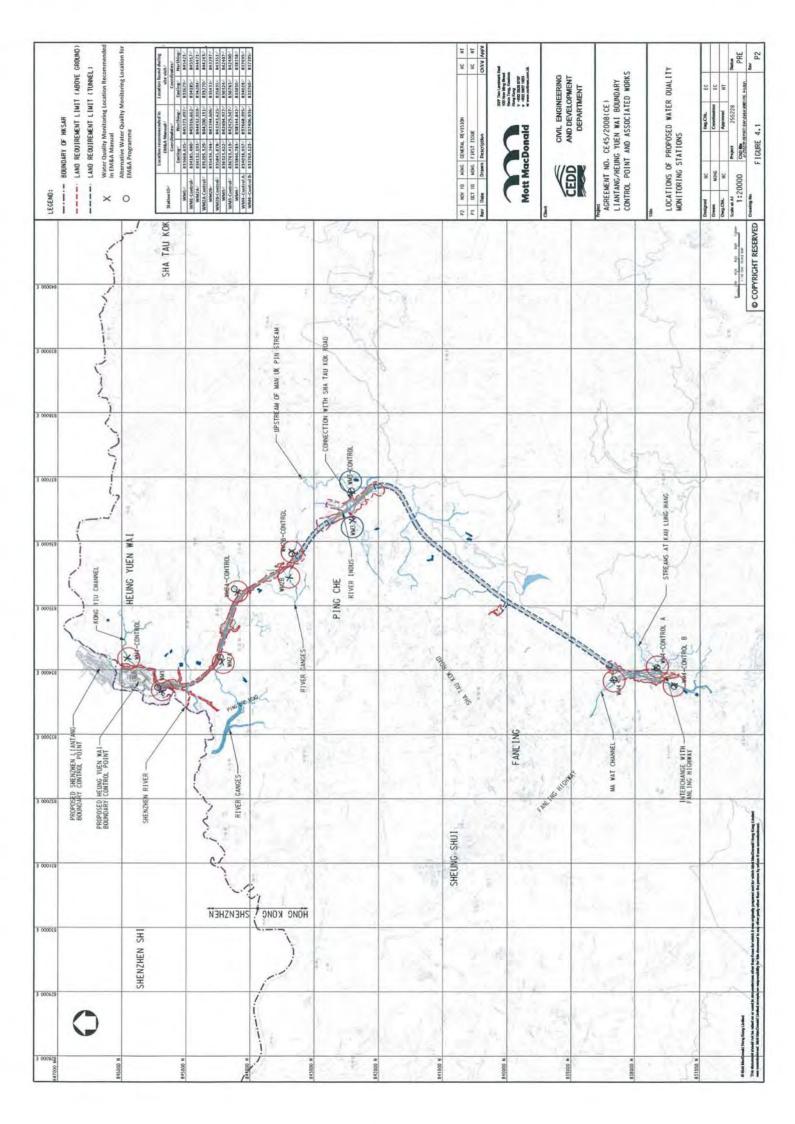


## **Appendix E**

**Monitoring Locations for Impact Monitoring** 







## **Photographic Records for Water Quality Monitoring Location**




**Alternative Location of WM1** 



**Co-ordinates of Alternative Location of WM1** 



**Alternative Location of WM1 - Control** 



Co-ordinates of Alternative Location of WM1 - Control



**Alternative Location of WM2A** 



**Co-ordinates of Alternative Location of WM2A** 



**Alternative Location of WM2-Control A** 



Co-ordinates of Alternative Location of WM2 – Control







# Appendix F

**Event and Action Plan** 



### **Event and Action Plan for Air Quality**

Event	ET	IE	C	Action R Contracto
Action Level				
Exceedance for one sample	I. Identify source, investigate the causes of exceedance and propose remedial measures;     Inform IEC and ER;     Repeat measurement to confirm finding;     Increase monitoring frequency to daily.	Check monitoring data submitted by ET;     Check Contractor's working method.	Notify Contractor	1. Rectify any unacceptable practice;     2. Amend working methods if appropriate.
2. Exceedance	1. Identify source;	1. Check monitoring data	<ol> <li>Confirm receipt or</li> </ol>	<ol> <li>Submit proposals</li> </ol>
for two or more consecutive samples	2. Inform IEC and ER; 3. Advise the ER on the effectiveness of the proposed remedial measures; 4. Repeat measurements to confirm findings; 5. Increase monitoring frequency to daily; 6. Discuss with IEC and Contractor on remedial actions required; 7. If exceedance continues, arrange meeting with IEC and ER; 8. If exceedance stops, cease additional monitoring.	submitted by ET;  2. Check Contractor's working method;  3. Discuss with ET and Contractor on possible remedial measures;  4. Advise the ET on the effectiveness of the proposed remedial measures;  5. Monitor the implementation of remedial measures.	notification of failure in writing; 2. Notify Contractor 3. Ensure remedial measures properly implemented.	within 3 working
Limit Level				
Exceedance	1. Identify source,	1. Check monitoring data	1. Confirm receipt of	of 1. Take immediate
for one sample	investigate the causes of exceedance and propose remedial measures; 2. Inform ER, Contractor and EPD; 3. Repeat measurement to confirm finding; 4. Increase monitoring frequency to daily; 5. Assess effectiveness of Contractor's remedial actions and keep IEC, EPD and ER informed of the results.	submitted by ET; 2. Check Contractor's working method; 3. Discuss with ET and Contractor on possible remedial measures; 4. Advise the ER on the effectiveness of the proposed remedial measures; 5. Monitor theimplementation of remedial measures.	notification of failure in writing; 2. Notify Contractor 3. Ensure remedial measures properly implemented.	further exceedance;
<ol><li>Exceedance</li></ol>	<ol> <li>Notify IEC, ER, Contractor</li> </ol>	<ol> <li>Check monitoring data</li> </ol>		
for two or more consecutive samples	and EPD; 2. Identify source; 3. Repeat measurement to confirm findings; 4. Increase monitoring frequency to daily; 5. Carry out analysis of Contractor's working procedures to determine possible mitigation to be implemented; 6. Arrange meeting with IEC	submitted by ET; 2. Check Contractor's working method; 3. Discuss amongst ER, ET, and Contractor on the potential remedial actions; 4. Review Contractor's remedial actions whenever necessary to assure their effectiveness and advise	notification of failure in writing;  2. Notify Contractor  3. In consolidation with the IEC, agree with the Contractor on the remedial measures to be implemented;  4. Ensure remedial measures properly implemented;	further exceedance;  7; 2. Submit proposals for remedial actions to IEC within 3 working days of notification;  3. Implement the agreed proposals;
ren 7. / Co act and the 8. I	nedial actions to be taken; 5. Massess effectiveness of imp	Monitor the plementation of remedial asures.	5. If exceedance continues, consider what portion of the work is responsible and instruct the Contractor to stop that portion of work until the exceedance is abated.	under control; 5. Stop the relevant portion of works as determined by the ER until the exceedance is abated.



### **Event and Action Plan for Construction Noise**

Event	ET	IEC	ER	Action Contractor
Action Level	Notify ER, IEC and Contractor;     Carry out investigation;     Report the results of investigation to the IEC, ER and Contractor;     Discuss with the IEC and Contractor on remedial measures required;     Increase monitoring frequency to check mitigation effectiveness.	Review the investigation results submitted by the ET;     Review the proposed remedial measures by the Contractor and advise the ER accordingly;     Advise the ER on the effectiveness of the proposed remedial measures.	Confirm receipt of notification of failure in writing;     Notify Contractor;     In consolidation with the IEC, agree with the Contractor on the remedial measures to be implemented;     Supervise the implementation of remedial measures.	Submit noise mitigation proposals to IEC and ER;     Implement noise mitigation proposals.
Limit Level	1. Inform IEC, ER, Contractor and EPD; 2. Repeat measurements to confirm findings; 3. Increase monitoring frequency; 4. Identify source and investigate the cause of exceedance; 5. Carry out analysis of Contractor's working procedures; 6. Discuss with the IEC, Contractor and ER on remedial measures required; 7. Assess effectiveness of Contractor's remedial actions and keep IEC, EPD and ER informed of the results; 8. If exceedance stops, cease additional monitoring.	Discuss amongst ER, ET, and Contractor on the potential remedial actions;     Review Contractor's remedial actions whenever necessary to assure their effectiveness and advise the ER accordingly.	1. Confirm receipt of notification of failure in writing: 2. Notify Contractor; 3. In consolidation with the IEC, agree with the Contractor on the remedial measures to be implemented; 4. Supervise the implementation of remedial measures; 5. If exceedance continues, consider stopping the Contractor to continue working on that portion of work which causes the exceedance until the exceedance is abated.	1. Take immediate action to avoid further exceedance: 2. Submit proposals for remedial actions to IEC and ER within 3 working days of notification; 3. Implement the agreed proposals; 4. Submit further proposal if problem still not under control; 5. Stop the relevant portion of works as instructed by the ER until the exceedance is abated.



### **Event and Action Plan for Water Quality**

EVENT	ET	IEC	ER	ACTION
Action level being exceeded by one sampling day	1. Repeat in-situ measurement to confirm findings; 2. Identify reasons for non-compliance and sources of impact; 3. Inform IEC and Contractor; 4. Check monitoring data, all plant, equipment and Contractor's working methods; 5. Discuss mitigation measures with IEC and Contractor; 6. Repeat measurement on next day of exceedance.	Discuss with ET and Contractor on the mitigation measures;     Review proposals on mitigation measures submitted by Contractor and advise the ER accordingly;     Assess the effectiveness of the implemented mitigation measures	Discuss with IEC on the proposed mitigation measures;     Make agreement on the mitigation measures to be implemented;     Assess the effectiveness of the implemented mitigation measures	Inform the ER and confirm notification of the non-compliance in writing;     Rectify unacceptable practice;     Check all plant and equipment;     Consider changes of working methods;     Discuss with ET and IEC and propose mitigation measures to IEC and ER;     Implement the agreed mitigation measures.
Action Level being exceeded by more than two consecutive sampling days	1. Repeat in-situ measurement to confirm findings; 2. Identify reasons for non-compliance and sources of impact; 3. Inform IEC and Contractor; 4. Check monitoring data, all plant, equipment and Contractor's working measures with IEC and Contractor; 5. Discuss mitigation measures with IEC and Contractor; 6. Ensure mitigation measures are implemented; 7. Prepare to increase the monitoring frequency to daily; 8. Repeat measurement on next day of	Discuss with ET and Contractor on the mitigation measures;     Review proposals on mitigation measures submitted by Contractor and advise the ER accordingly;     Assess the effectiveness of the implemented mitigation measures	Discuss with IEC on the proposed mitigation measures;     Make agreement on the mitigation measures to be implemented;     Assess the effectiveness of the implemented mitigation measures	1. Inform the ER and confirm notification of the non-compliance in writing; 2. Rectify unacceptable practice; 3. Check all plant and equipment; 4. Consider changes of working methods; 5. Discuss with ET and IEC and propose mitigation measures to IEC and ER within 3 working nacce. 6. Implement the agreed mitigation measures.
Limit Level being exceeded by one sampling day	exceedance.  1. Repeat in-situ measurement to confirm findings;  2. Identify reasons for non-compliance and sources of impact;  3. Inform IEC, Contractor and EPD;  4. Check monitoring data, all plant, equipment and Contractor's working methods;  5. Discuss mitigation measures with IEC, ER and Contractor;  6. Ensure mitigation measures are implemented;  7. Increase the monitoring frequency to daily until no exceedance of Limit	Discuss with ET and Contractor on the mitigation measures;     Review proposals on mitigation measures submitted by Contractor and advise the ER accordingly;     Assess the effectiveness of the implemented mitigation measures	Discuss with IEC, ET and Contractor on the proposed mitigation measures;     Request Contractor to critically review the working methods;     Make agreement on the mitigation measures to be implemented;     Assess the effectiveness of the implemented mitigation measures	Inform the ER and confirm notification of the non-compliance in writing;     Rectify unacceptable practice;     Check all plant and equipment;     Consider changes of working methods;     Discuss with ET, IEC and ER and propose mitigation measures to IEC and ER within 3 working days;     Implement the agreed mitigation measures.
Limit level being exceeded by more than one consecutive sampling days	Level.  1. Repeat in-situ measurement to confirm findings; 2. Identify reasons for non-compliance and sources of impact; 3. Inform IEC, Contractor and EPD; 4. Check monitoring data, all plant, equipment and Contractor's working methods; 5. Discuss mitigation measures with IEC, ER and Contractor; 6. Ensure mitigation measures are implemented; 7. Increase the monitoring frequency to daily until no exceedance of Limit Level for two consecutive days.	Discuss with ET and Contractor on the mitigation measures;     Review proposals on mitigation measures submitted by Contractor and advise the ER accordingly;     Assess the effectiveness of the implemented mitigation measures.	1. Discuss with IEC, ET and Contractor on the proposed mitigation measures; 2. Request Contractor to critically review the working methods; 3. Make agreement on the mitigation measures to be implemented; 4. Assess the effectiveness of the implemented mitigation measures; 5. Consider and instruct, if necessary, the Contractor to slow down or to stop all or part of the construction activities until no exceedance of Limit Level.	1. Inform the ER and confirm notification of the non-compliance in writing; 2. Rectify unacceptable practice; 3. Check all plant and equipment; 4. Consider changes of working methods; 5. Discuss with ET, IEC and ER and propose mitigation measures to IEC and ER within 3 working days; 6. Implement the agreed mitigation measures; 7. As directed by the ER, to slow down or to stop all or part of the construction activities.

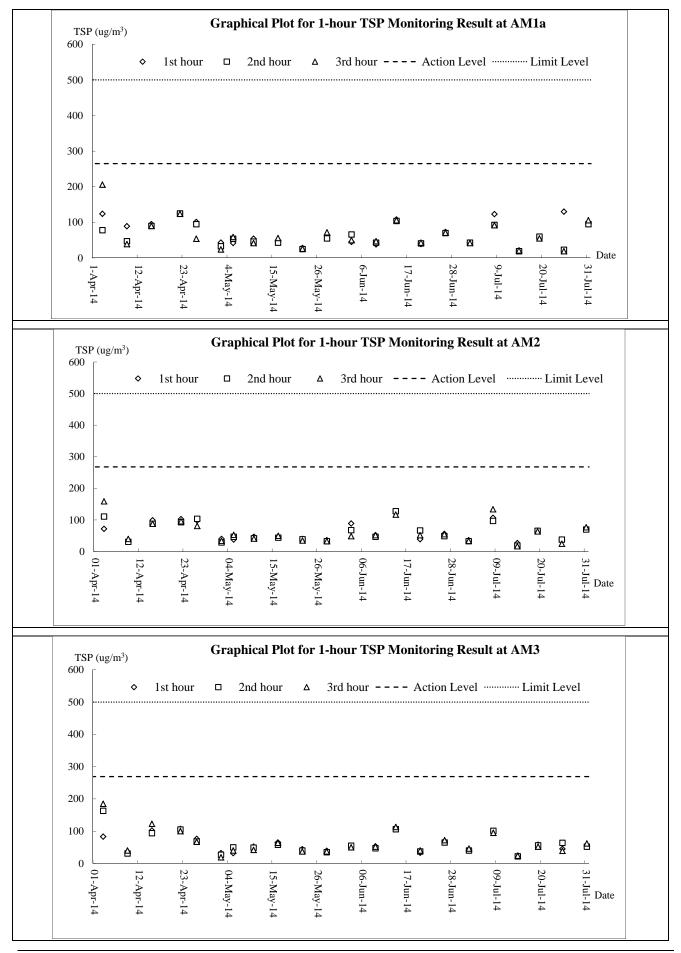


# Appendix G

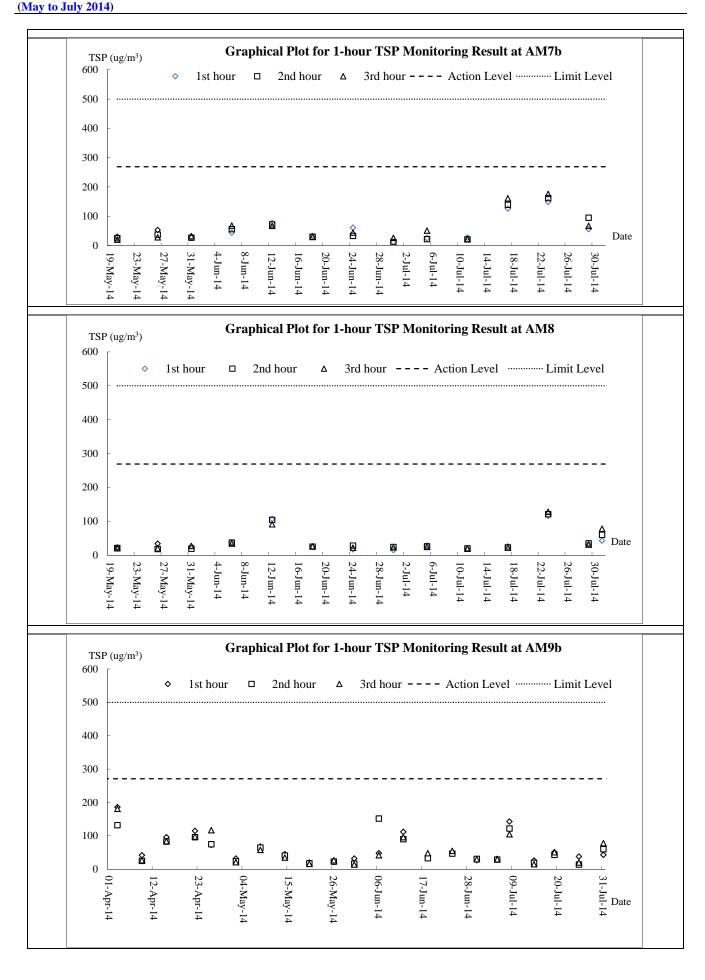
**Graphical Plots for Monitoring Result** 



### Air Quality – 1-hour TSP

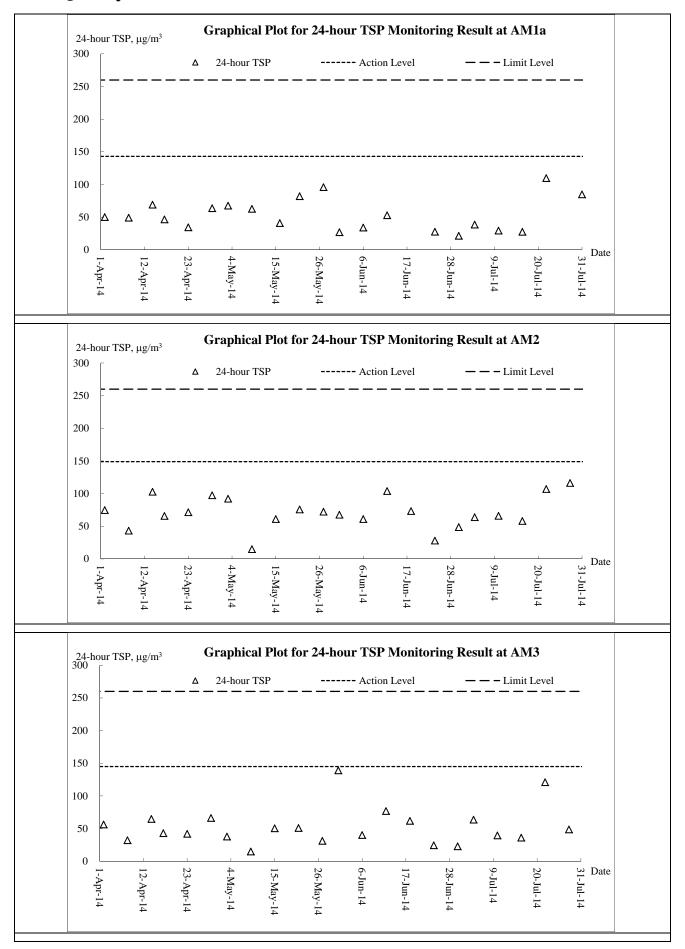




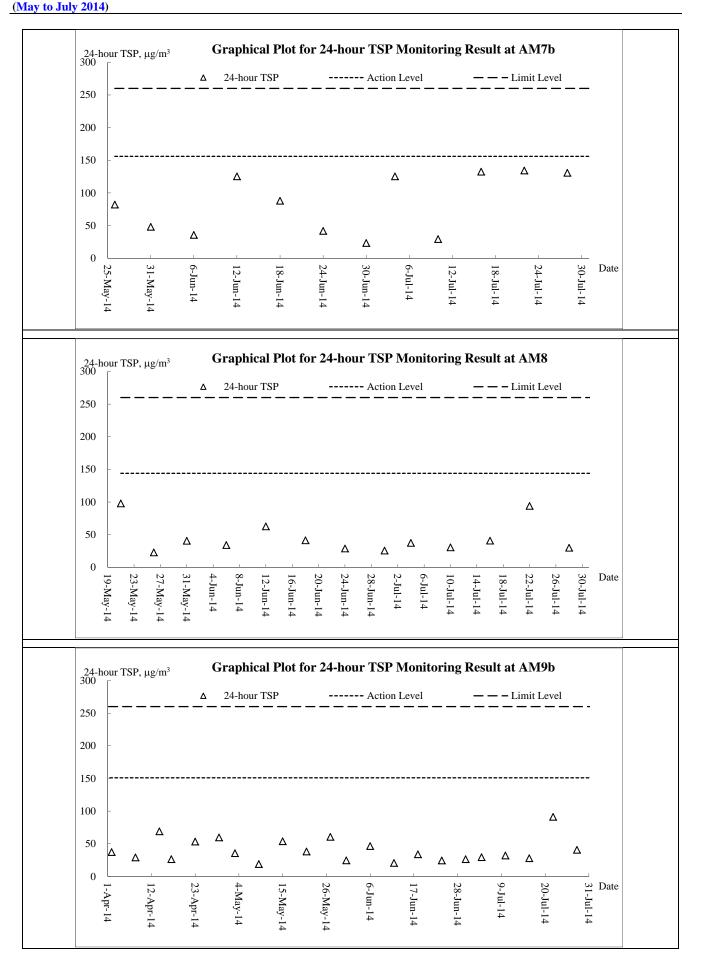




## Air Quality – 24-hour TSP

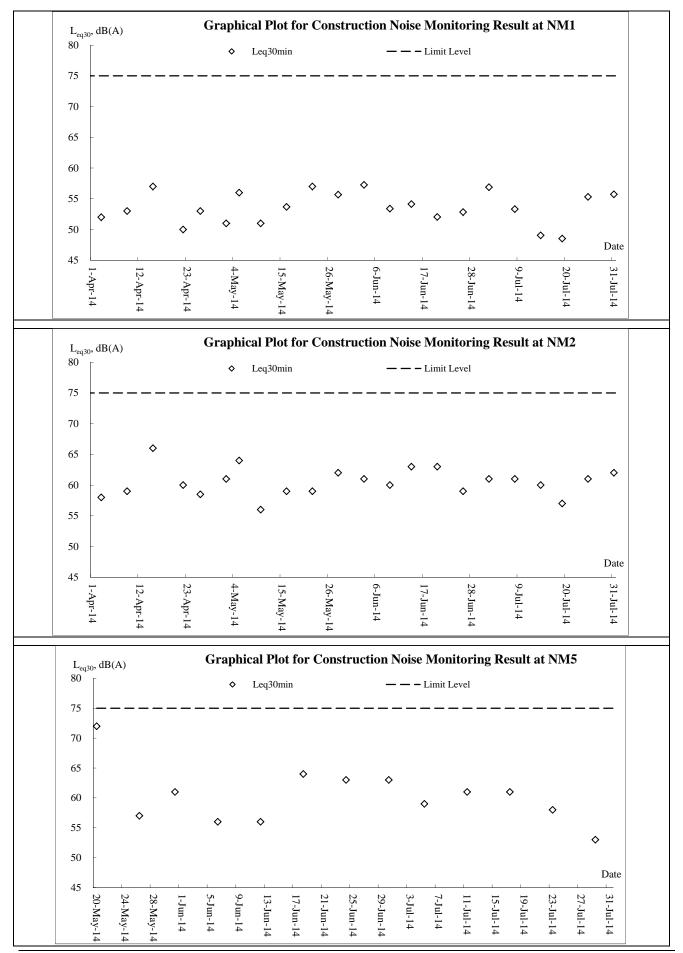




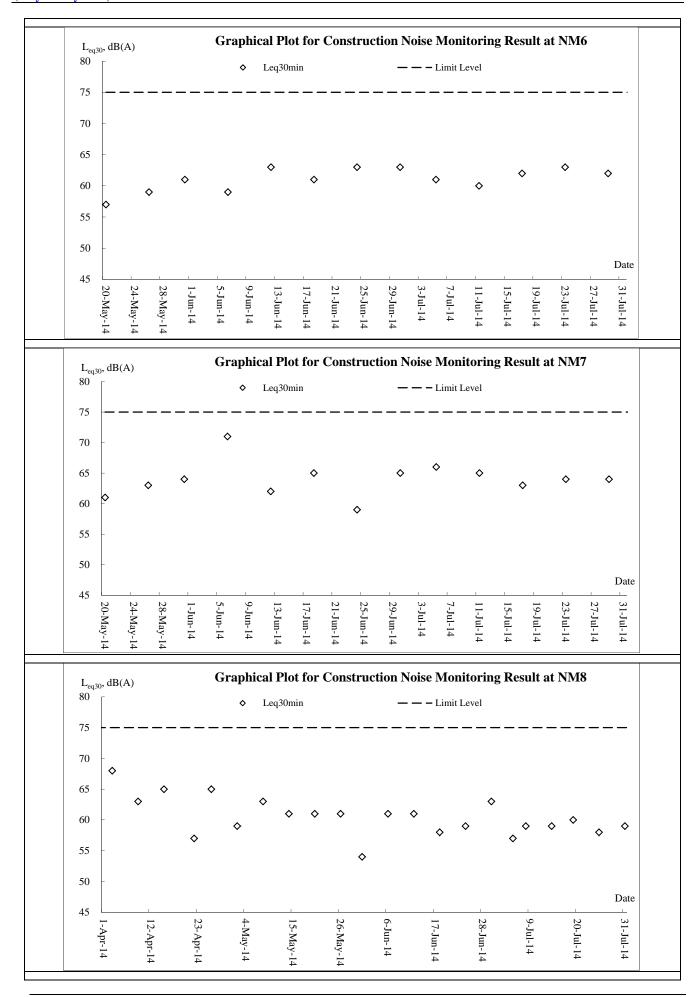




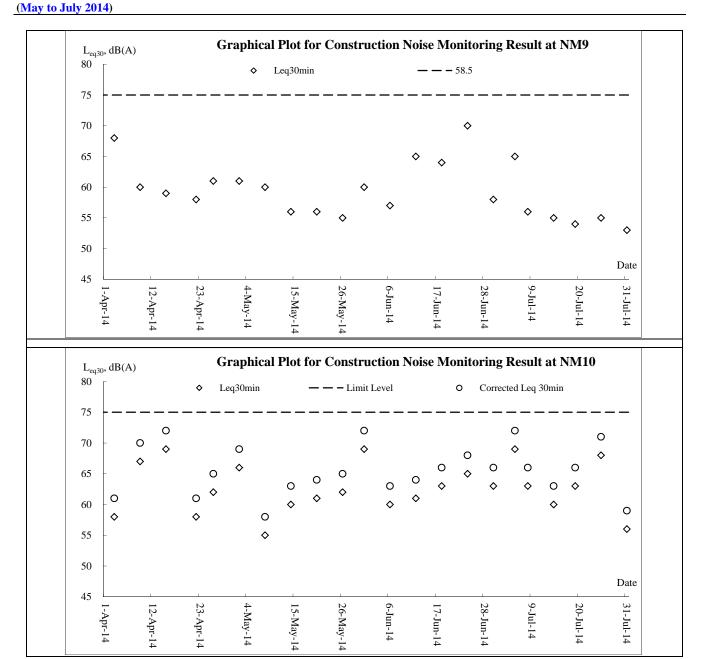
### **Noise**





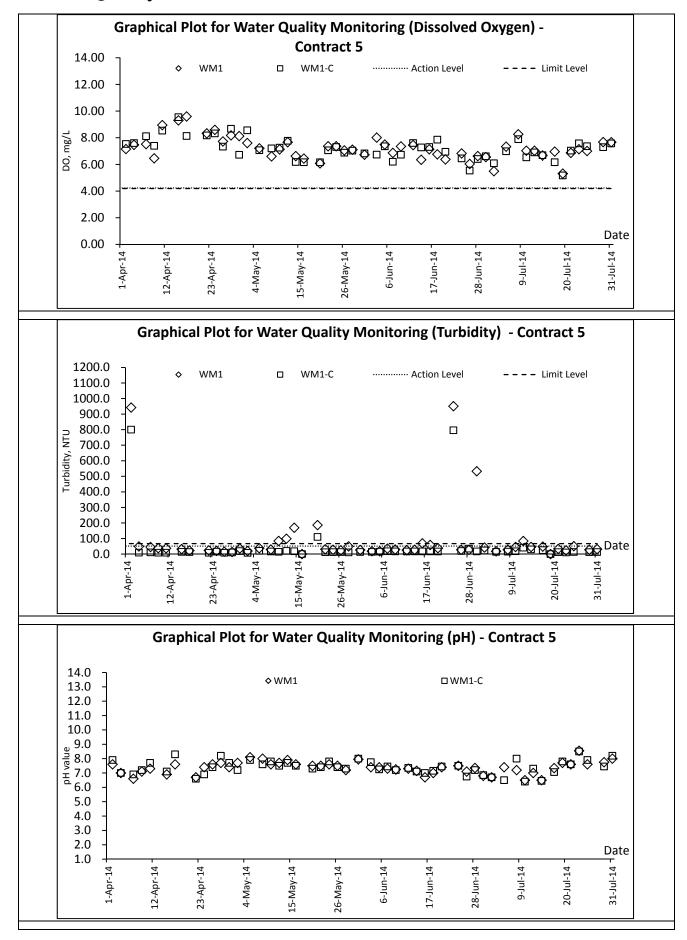




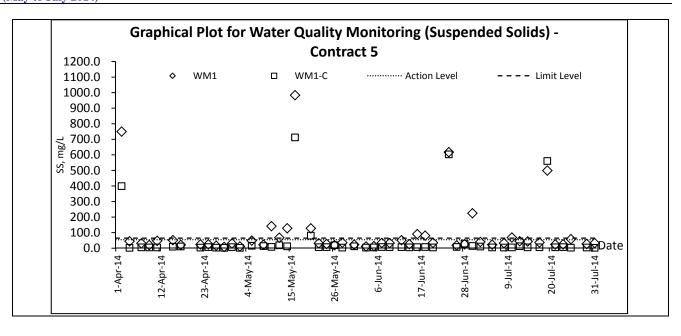




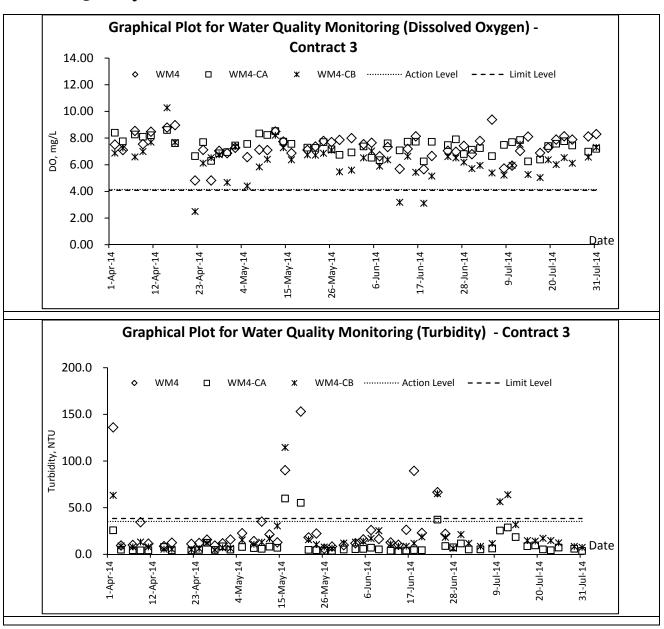
## Water Quality - Contract 5



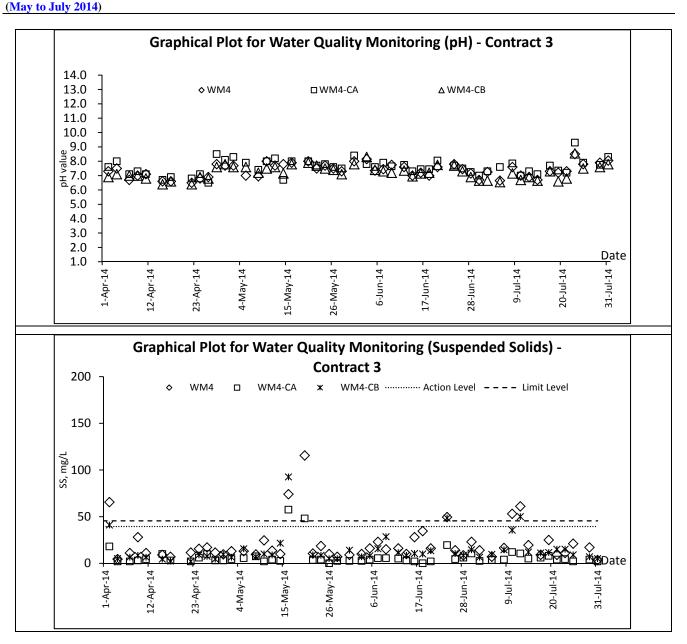




# Water Quality - Contract 3









# **Appendix H**

Weather information



### **Weather Condition Extracted from HKO**

### The weather of May 2014

May 2014 was characterized by gloomy and rainy conditions during the first part of the month and persistent hot weather in the latter part. The total rainfall of 687.3 millimetres was more than double the normal amount for May and the seventh highest May rainfall on record. The accumulated rainfall since 1 January of 1066.8 millimetres was about 67 percent above the normal figure of 640.7 millimetres for the same period. With about three quarters of the sunshine occurring in the second half of the month, the total duration of bright sunshine of the month was 107.8 hours, about 23 percent below the normal figure of 140.4 hours. Sunny and hot weather in the last week of the month also brought the average temperature for the month up to 26.4 degrees, half a degree above the normal figure of 25.9 degrees.

The weather in the early part of the month was dominated by late-season northeast monsoon. With a cloud band covering Guangdong and the northern part of the South China Sea, it was cloudy with a few showers in Hong Kong on 1 May. The clouds thinned out gradually and there were sunny periods in the next two days. A trough of low pressure over southern China edged towards the coast on 4 May, moving across the coastal areas of Guangdong the next morning and bringing thunderstorms and heavy showers to the territory. More than 30 millimetres of rainfall were recorded on 5 May over widespread areas in Hong Kong, and rainfall over Sha Tin, Tai Po, Tsuen Wan and Yuen Long even exceeded 50 millimetres. Rain patches continued to affect Hong Kong in the next couple of days. With replenishment of cooler air brought by the northeast monsoon, temperatures at the Hong Kong Observatory fell to a minimum of 18.8 degrees on the morning of 6 May, the lowest of the month.

### The weather of June 2014

With the monthly mean temperature reaching 29.0 degrees, June 2014 was the hottest June in Hong Kong since records began in 1884. The monthly mean minimum temperature of 27.0 degrees and maximum temperature of 31.5 degrees were respectively one of the second and the third highest for June. Such high temperatures were attained despite the facts that sunshine duration and rainfall for the month were not far from normal. The total rainfall of the month was 436.6 millimetres, about 4 percent below the normal figures of 456.1 millimetres. The accumulated rainfall since 1 January of 1503.4 millimetres was about 37 percent above the normal figure of 1096.9 millimetres for the same period.

Under the dominance of an anticyclone aloft, the weather in Hong Kong was mainly fine and very hot for the first two days of the month. Affected by a trough of low pressure, it turned cloudy with some showers and isolated thunderstorms on 3 June. With the trough of low pressure pushed back towards the mainland areas of Guangdong, fine and hot weather returned on 4 June apart from a few morning showers. However, the lingering presence of the trough continued to bring a mixture of sunshine and thundery showers to the territory in the next four days.

### The weather of July 2014

Under the dominance of a subtropical ridge over southern China for most part of the month, and with episodes of continental air flow brought by passages of tropical cyclones over the East China Sea, July 2014 emerged as the hottest July in Hong Kong with a record-breaking monthly mean temperature of 29.8 degrees. The monthly mean minimum temperature of 27.6 degrees equalled the July record, while the monthly mean maximum temperature of 32.6 degrees also ranked as one of the second highest for July. The month was relatively sunny and drier than usual with a monthly rainfall amount of 260.5 millimetres, about 31 percent below the July normal of 376.5 millimetres. The accumulated rainfall since 1 January was 1763.9 millimetres, about 20 percent above the normal of 1473.3 millimetres for the same period.

The weather started off with mainly cloudy weather and isolated thundery showers in Hong Kong. As a moderate southwest monsoon prevailed over the south China coast, the weather was a mixture of sunshine and showers up to 16 July. On days with more sunshine, daytime conditions became very hot with temperatures exceeding 33 degrees.

Remark: The meteorological data during the Reporting Period is presented in the relevant monthly EM&A report.



# Appendix I

**Waste Flow Table** 



Contract No. CV/2012/08
Liantang/ Heung Yuen Wai Boundary Control
Point Site Formation and Infrastructure
Works -Contract 2

Name of Department : CEDD Contract No./ Work Order No. : CV/2012/08

# Appendix J - Monthly Summary Waste Flow Table for 2014

(All quantities shall be rounded off to 3 decimal places)

	Actua	l Quantities of I	nert C&D Mater	ials Generated /	Imported (in '0	00 m3)	Actual	Quantities of Ot	her C&D Materi	als / Wastes Ge	nerated
Month	Total Quantities Generated	Broken Concrete (including rock for recycling into aggregates)	Reused in the Contract	Reused in Other Projects	Disposed as Public Fill	Imported C&D Material	Metal	Paper/ Cardboard Packaging	Plastic (bottles/containers, plastic sheets/ foams from package material)	Chemical Waste	Others (e.g. General Refuse etc.)
	[a+b+c+d)	(a)	(b)	(c)	(d)		(in '000kg)	(in '000kg)	(in '000kg)	(in '000kg)	(in '000m3)
January	0.0045	0.0000	0.0045	0.0000	0.0000	0.0000	0.0000	0.0000	0.0000	0.0000	0.1773
February	0.9869	0.0000	0.9869	0.0000	0.0000	0.0000	0.0000	0.0000	0.0000	0.0000	0.1102
March	0.1366	0.0000	0.1366	0.0000	0.0000	0.2282	0.0000	0.0000	0.0000	3.2400	0.1825
April	0.2063	0.0000	0.1217	0.0269	0.0577	0.5536	0.0000	0.0000	0.0000	4.2800	0.2069
May	14.5769	0.0000	0.0643	14.4032	0.1094	2.0126	0.0000	0.0000	0.0000	0.0000	0.0887
June	26.0821	0.0000	0.0348	22.1289	3.9183	0.6915	0.0000	0.0000	0.0000	0.0000	1.1851
Half-year total	41.9932	0.0000	1.3487	36.5590	4.0855	3.4859	0.0000	0.0000	0.0000	7.5200	1.9508
July	49.4606	0.0000	0.0069	37.1170	12.3368	0.4385	0.0000	0.0000	0.0000	0.0000	0.0558
August	0.0000										
September	0.0000	_									
October	0.0000										
November	0.0000										
December	0.0000										
Yearly Total	91.4538	0.0000	1.3556	73.6760	16.4222	3.9244	0.0000	0.0000	0.0000	7.5200	2.0066

#### Remark:

metric ton/m3

2) Density of General Refuse to 1.6 metric ton/m3

Name of Department: CEDD <u>Contract No.: CV/2012/09</u>

### Monthly Summary Waste Flow Table for 2014 (year)

	Actu	al Quantities	of Inert C&D	Materials Ge	nerated Mon	thly	Actua	l Quantities o	of C&D Wastes	Generated M	lonthly
		<b>Hard Rock</b>									
Month	Total	and Large	Reused in	Reused in				Paper/			Others, e.g.
Month	Quantity	Broken	the	other	Disposed as	Imported		cardboard	Plastics (see	Chemical	general
	Generated	Concrete	Contract	Projects	Public Fill	Fill	Metals	packaging	Note 3)	Waste	refuse
	(in '000m <sup>3</sup> )										
Jan	0.409	0.084	0	0	0.409	0.200	0	0	0.010	0	0.110
Feb	1.697	0.356	0.380	0	1.473	0	0.002	0	0	0.019	0.040
Mar	3.954	0.506	1.092	0	2.862	0	0	0	0	0	0.265
Apr	1.600	0.054	0.672	0	0.928	0.200	0	0	0	0.020	0.135
May	2.740	0.450	0.192	0	2.548	0.500	0	0	0	0.020	0.195
Jun	2.215	0.258	0.675	0	1.540	1.075	0	0	0	0.001	0.180
Sub-total	12.615	1.708	3.011	0.000	9.760	1.975	0.002	0.000	0.010	0.060	0.925
Jul	3.596	0.233	0.502	0	3.094	0.747	0	0	0.005	0	0.165
Aug											
Sep											
Oct											
Nov						_					
Dec											
Total	16.211	1.941	3.513	0.000	12.854	2.722	0.002	0.000	0.015	0.060	1.090

Note:

- 1. Assume the density of soil fill is 2 ton/m<sup>3</sup>.
- 2. Assume the density of rock and broken concrete is 2.5 ton/m<sup>3</sup>.
- 3. Assume each truck of C&D wastes is 5m<sup>3</sup>.
- 4. The inert C&D materials except slurry and bentonite are disposed at Tuen Mun 38.
- 5. The slurry and bentonite are disposed at Tseung Kwun O 137.
- 6. The non-inert C&D wastes are disposed at NENT.
- 7. Assume the density of metal is  $7,850 \text{ kg/m}^3$ .

Name of Department: CEDD

# Monthly Summary Waste Flow Table for 2014

	A	ctual Quantities	of Inert C&D M	laterials Gener	ated Monthly	у	Actual Q	uantities of C	C&D Wastes	Generated	•
Month	Total Quantity Generated	Hard Rock and Large Broken Concrete	Reused in the Contract	Reused in other Projects	Disposed as Public Fill	Imported Fill	Metals	Paper/ cardboard packaging	Plastics	Chemical Waste	Others, e.g. general refuse
	(in '000m <sup>3</sup> )	(in '000m <sup>3</sup> )	(in '000m <sup>3</sup> )	(in '000m <sup>3</sup> )	(in '000m <sup>3</sup> )	(in '000m <sup>3</sup> )	(in '000kg)	(in '000kg)	(in '000kg)	(in '000kg)	(in '000m <sup>3</sup> )
JAN	0	0	0	0	0	16.571	0	0	0	0	0.85
FEB	0	0	0	0	0	18.672	0	0	0	0	0.005
MAR	0	0	0	0	0	2.968	0	0	0	6	0.01
APRIL	0	0	0	0	0	1.664	0.87	0.051	0	0	0.245
MAY	0	0	0	0	0	18.352	0	0	0	0	0.23
JUN	0	0	0	0	0	33.381	0	0.14	0	0	0
Sub Total	0	0	0	0	0	91.608	0.87	0.191	0	6	1.34
JUL	0	0	0	0	0	16.04	2.01	0	0	0	0.11
AUG											
SEP											
ОСТ											
NOV											
DEC											
Total	0	0	0	0	0	107.65	2.88	0.191	0	6	1.45

Notes:

Name of Department: CEDD

	Forecast of Total Quantities of C&D Materials to be Generated from the Contract (see Note 4)									
Total Quantity Generated	Hard Rocks and Large Broken Concrete	Reused in the Contract	Reused in Other Projects	Disposed as Public Fill	Imported Fill	Metal	Paper / cardboard packaging	Plastics (see Note 3)	Chemical Waste	Others, e.g. general refuse
(in '000m <sup>3</sup> )	(in '000m <sup>3</sup> )	(in '000m <sup>3</sup> )	(in '000m <sup>3</sup> )	(in '000m <sup>3</sup> )	(in '000m <sup>3</sup> )	(in '000kg)	(in '000kg)	(in '000kg)	(in '000kg)	(in '000m <sup>3</sup> )
0	0	0	0	0	350	30	4	2	1	4

### Notes:

- (1) The performance targets are given in PS clause 6(14) above.
- (2) The waste flow table shall also include C&D materials that are specified in the Contractor to be imported for use at the Site.
- (3) Plastic refer to plastic bottles/containers, plastic sheets/foam from packaging material.
- (4) The Contractor shall also submit the latest forecast of the total amount of C&D materials expected to be generated from the Works, together with a breakdown of the nature
- Hard Rocks and Large Broken Concrete = Cannot be defined at this stage
- Imported Fill = Estimated by the Contractor = 1 loading = 8m 3
- Metal = Estimated by the Contractor
- Paper/cardboard packaging = Estimated by the Contractor
- Plastics = Estimated by the Contractor
- Chemical Waste = Estimated by the Contractor (Spent lubricating oil, assume density 0.9kg/L)
- Other, e.g. general refuse = Estimated by the Contractor



# Appendix J

# Implementation Schedule for Environmental Mitigation Measures



EIA Ref.	EM&A Ref.	Recommended Mitigation Measures	Objectives of the Recommended Measure	Who to implement the	Location of the measure	When to implement the	What requirements or standards for the measure to
	nei.		& Main Concerns to address	measure?	ilicasuic	measure?	achieve?
Air Quali	ty Impact (	Construction)					
3.6.1.1	2.1	<ul> <li>General Dust Control Measures</li> <li>The following dust suppression measures should be implemented:</li> <li>Frequent water spraying for active construction areas (4 times per day for active areas in Po Kak Tsai and 8 times per day for all other active areas), including areas with heavy construction and slope cutting activities</li> <li>80% of stockpile areas should be covered by impervious sheets</li> <li>Speed of trucks within the site should be controlled to about 10 km/hr</li> <li>All haul roads within the site should be paved to avoid dust</li> </ul>	To minimize adverse dust emission generated from various construction activities of the works sites	Contractor	Construction Works Sites	During Construction	EIA Recommendation and Air Pollution Control (Construction Dust) Regulation
		emission due to vehicular movement					
3.6.1.2	2.1	Best Practice for Dust Control  The relevant best practices for dust control as stipulated in the Air Pollution Control (Construction Dust) Regulation should be adopted to further reduce the construction dust impacts of the Project. These best practices include:  Good site management	To minimize adverse dust emission generated from various construction activities of the works sites	Contractor	Construction Works Sites	During Construction	EIA Recommendation and Air Pollution Control (Construction Dust) Regulation
		<ul> <li>The Contractor should maintain high standard of housekeeping to prevent emission of fugitive dust.</li> <li>Loading, unloading, handling and storage of raw materials, wastes or by-products should be carried out in a manner so as to minimize the release of visible dust emission.</li> </ul>					
		Any piles of materials accumulated on or around the work areas should be cleaned up regularly.					
		Cleaning, repair and maintenance of all plant facilities within the work areas should be carried out in a manner minimizing generation of fugitive dust emissions.					
		The material should be handled properly to prevent fugitive dust emission before cleaning. Disturbed Parts of the Roads					
		■ Each and every main temporary access should be paved with					



Objectives of the What requirements Who to Recommended When to **Recommended Mitigation Measures** EM&A implement Location of the or standards for the EIA Ref. Measure implement the Ref. the measure measure to measure? & Main Concerns measure? achieve? to address

concrete, bituminous hardcore materials or metal plates and kept clear of dusty materials; or

 Unpaved parts of the road should be sprayed with water or a dust suppression chemical so as to keep the entire road surface wet.

#### Exposed Earth

Exposed earth should be properly treated by compaction, hydroseeding, vegetation planting or seating with latex, vinyl, bitumen within six months after the last construction activity on the site or part of the site where the exposed earth lies.

#### Loading, Unloading or Transfer of Dusty Materials

 All dusty materials should be sprayed with water immediately prior to any loading or transfer operation so as to keep the dusty material wet.

#### Debris Handlina

- Any debris should be covered entirely by impervious sheeting or stored in a debris collection area sheltered on the top and the three sides.
- Before debris is dumped into a chute, water should be sprayed so that it remains wet when it is dumped.

#### Transport of Dusty Materials

 Vehicle used for transporting dusty materials/spoils should be covered with tarpaulin or similar material. The cover should extend over the edges of the sides and tailboards.

#### Wheel washing

Vehicle wheel washing facilities should be provided at each construction site exit. Immediately before leaving the construction site, every vehicle should be washed to remove any dusty materials from its body and wheels.

#### Use of vehicles

- Immediately before leaving the construction site, every vehicle should be washed to remove any dusty materials from its body and wheels.
- Where a vehicle leaving the construction site is carrying a load of dusty materials, the load should be covered entirely by clean impervious sheeting to ensure that the dusty materials do not leak from the vehicle.



EIA Ref.	EM&A Ref.	Recommended Mitigation Measures	Objectives of the Recommended Measure & Main Concerns to address	Who to implement the measure?	Location of the measure	When to implement the measure?	What requirements or standards for the measure to achieve?
		Site hoarding  Where a site boundary adjoins a road, street, service lane or other area accessible to the public, hoarding of not less than 2.4m high from ground level should be provided along the entire length of that portion of the site boundary except for a site entrance or exit.  Blasting  The areas within 30m from the blasting area should be wetted with water prior to blasting.					
Air Qualit	ty Impact (	Operation)					
3.5.2.2	2.2	<ul> <li>The following odour containment and control measures will be provided for the proposed sewage treatment work at the BCP site:</li> <li>The treatment work will be totally enclosed. Negative pressure ventilation will be provided within the enclosure to avoid any fugitive odorous emission from the treatment work.</li> <li>Further odour containment will be achieved by covering or confining the sewage channels, sewage tanks, and equipment with potential odour emission.</li> <li>Proper mixing will be provided at the equalization and sludge holding tanks to prevent sewage septicity.</li> <li>Chemical or biological deodorisation facilities with a minimum odour removal efficiency of 90% will be provided to treat potential odorous emissions from the treatment plant including sewage channels / tanks, filter press and screening facilities so as to minimize any potential odour impact to the nearby ASRs.</li> </ul>	To minimize potential odour impact from operation of the proposed sewage treatment work at BCP	DSD	BCP	Operation Phase	EIA recommendation
Noise Im	pact (Cons	truction)					
4.4.1.4	3.1	Adoption of Quieter PME Use of the recommended quieter PME such as those given in the BS5228: Part 1:2009 and presented in <b>Table 4.14</b> , which can be found in Hong Kong.	To minimize the construction air-borne noise impact	Contractors	Construction Work Sites	During Construction	EIA recommendation, EIAO and Noise Control Ordinance (NCO)



EIA Ref.	EM&A Ref.	Recommended Mitigation Measures	Objectives of the Recommended Measure & Main Concerns to address	Who to implement the measure?	Location of the measure	When to implement the measure?	What requirements or standards for the measure to achieve?
4.4.1.4	3.1	Use of Movable Noise Barrier  The use of movable barrier for certain PME can further alleviate the construction noise impacts. In general, a 5 dB(A) reduction for movable PME and 10 dB(A) for stationary PME can be achieved depending on the actual design of the movable noise barrier. The Contractor shall be responsible for design of the movable noise barrier with due consideration given to the size of the PME and the requirement for intercepting the line of sight between the NSRs and PME. Barrier material with surface mass in excess of 7 kg/m² is recommended to achieve the predicted screening effect.	To minimize the construction airborne noise impact	Contractors	Construction Work Sites	During Construction	EIA recommendation, EIAO and NCO
4.4.1.4	3.1	Use of Noise Enclosure/ Acoustic Shed  The use of noise enclosure or acoustic shed is to cover stationary PME such as air compressor and concrete pump. With the adoption of the noise enclosure, the PME could be completely screened, and noise reduction of 15 dB(A) can be achieved according to the GW-TM.	To minimize the construction airborne noise impact	Contractors	Construction Work Sites	During Construction	EIA recommendation, EIAO and NCO
4.4.1.4	3.1	Use of Noise Insulating Fabric  Noise insulating fabric can be adopted for certain PME (e.g. drill rig, pilling auger etc). The insulating fabric should be lapped such that there are no openings or gaps on the joints. Technical data from manufacturers state that by using the Fabric, a noise reduction of over 10 dB(A) can be achieved on noise level.	To minimize the construction airborne noise impact	Contractors	Construction Work Sites	During Construction	EIA recommendation, EIAO and NCO



EIA Ref.	EM&A Ref.	Recommended Mitigation Measures	Objectives of the Recommended Measure & Main Concerns to address	Who to implement the measure?	Location of the measure	When to implement the measure?	What requirements or standards for the measure to achieve?
4.4.1.4	3.1	<ul> <li>Good Site Practice</li> <li>The good site practices listed below should be followed during each phase of construction:</li> <li>Only well-maintained plant should be operated on-site and plant should be serviced regularly during the construction programme;</li> <li>Silencers or mufflers on construction equipment should be utilized and should be properly maintained during the construction programme;</li> <li>Mobile plant, if any, should be sited as far from NSRs as possible;</li> <li>Machines and plant (such as trucks) that may be in intermittent use should be shut down between work periods or should be throttled down to a minimum;</li> <li>Plant known to emit noise strongly in one direction should, wherever possible, be orientated so that the noise is directed away from the nearby NSRs; and</li> <li>Material stockpiles and other structures should be effectively utilized, wherever practicable, in screening noise from on-site</li> </ul>	To minimize the construction airborne noise impact	Contractors	Construction Work Sites	During Construction	EIA recommendation, EIAO and NCO
Noise Im	pact (Oper	construction activities.  Tation)  Road Traffic Noise					
Table 4.42 and Figure 4.20.1 to 4.20.4	3.2	Erection of noise barrier/ enclosure along the viaduct section.	To minimize the road traffic noise along the connecting road of BCP	Contractor	Loi Tung and Fanling Highway Interchange	Before Operation	EIAO and NCO
		Fixed Plant Noise					
Table 4.46	3.2	Specification of the maximum allowable sound power levels of the proposed fixed plants during daytime and night-time.	To minimize the fixed plant noise impact	Managing Authority of the buildings / Contractor	BCP, Administration Building and all ventilation buildings	Before Operation	EIA recommendation, EIAO and NCO



EIA Ref.	EM&A Ref.	Recommended Mitigation Measures	Objectives of the Recommended Measure	Who to implement the	Location of the measure	When to implement the	What requirements or standards for the measure to
	nei.		& Main Concerns to address	measure?	measure	measure?	achieve?
4.5.2.4	3.2	<ul> <li>The following noise reduction measures shall be considered as far as practicable during operation:</li> <li>Choose quieter plant such as those which have been effectively silenced;</li> <li>Include noise levels specification when ordering new plant (including chillier and E/M equipment);</li> <li>Locate fixed plant/louver away from any NSRs as far as practicable;</li> <li>Locate fixed plant in walled plant rooms or in specially designed enclosures;</li> <li>Locate noisy machines in a basement or a completely separate building;</li> <li>Install direct noise mitigation measures including silencers, acoustic louvers and acoustic enclosure where necessary; and</li> <li>Develop and implement a regularly scheduled plant maintenance</li> </ul>	To minimize the fixed plant noise impact	Managing Authority of the buildings / Contractor	BCP, Administration Building and all ventilation buildings	Before Operation	EIAO and NCO
Water Ou	uolity Impo	programme so that equipment is properly operated and serviced in order to maintain a controlled level of noise.					
		ct (Construction)					5
5.6.1.1		Construction site runoff and drainage  The site practices outlined in ProPECC Note PN 1/94 should be followed as far as practicable in order to minimise surface runoff and the chance of erosion. The following measures are recommended to protect water quality and when properly implemented should be sufficient to adequately control site discharges so as to avoid water quality impacts:	drainage; prevent high sediment loading from	Contractor	Construction Works Sites	Construction Phase	Practice Note for Professional Persons on Construction Site Drainage (ProPECC Note PN 1/94)
		At the start of site establishment, perimeter cut-off drains to direct off-site water around the site should be constructed with internal drainage works and erosion and sedimentation control facilities implemented. Channels (both temporary and permanent drainage pipes and culverts), earth bunds or sand bag barriers should be provided on site to direct stormwater to silt removal facilities. The design of the temporary on-site drainage system should be undertaken by the Contractor prior to the commencement of construction.					
		The dikes or embankments for flood protection should be implemented around the boundaries of earthwork areas.					



EIA Ref. EM&A Ref.

**Recommended Mitigation Measures** 

Objectives of the Recommended Measure & Main Concerns to address

Who to implement the measure?

Location of the measure

When to implement the measure?

What requirements or standards for the measure to achieve?

Temporary ditches should be provided to facilitate the runoff discharge into stormwater drainage system through a sediment/silt trap. The sediment/silt traps should be incorporated in the permanent drainage channels to enhance deposition rates, if practical.

- Sand/silt removal facilities such as sand/silt traps and sediment basins should be provided to remove sand/silt particles from runoff to meet the requirements of the TM standards under the WPCO. The design of efficient silt removal facilities should be based on the guidelines in Appendix A1 of ProPECC Note PN 1/94. Sizes may vary depending upon the flow rate. The detailed design of the sand/silt traps should be undertaken by the Contractor prior to the commencement of construction.
- All drainage facilities and erosion and sediment control structures should be regularly inspected and maintained to ensure proper and efficient operation at all times and particularly during rainstorms. Deposited silt and grit should be regularly removed, at the onset of and after each rainstorm to ensure that these facilities are functioning properly at all times.
- Measures should be taken to minimize the ingress of site drainage into excavations. If excavation of trenches in wet periods is necessary, they should be dug and backfilled in short sections wherever practicable. Water pumped out from foundation excavations should be discharged into storm drains via silt removal facilities.
- If surface excavation works cannot be avoided during the wet season (April to September), temporarily exposed slope/soil surfaces should be covered by tarpaulin or other means, as far as practicable, and temporary access roads should be protected by crushed stone or gravel, as excavation proceeds. Interception channels should be provided (e.g. along the crest/edge of the excavation) to prevent storm runoff from washing across exposed soil surfaces. Arrangements should always be in place to ensure that adequate surface protection measures can be safely carried out well before the arrival of a rainstorm. Other measures that need to be implemented before, during and after rainstorms are summarized in ProPECC Note PN 1/94.
- The overall slope of the site should be kept to a minimum to reduce



EIA Ref.	EM&A	Recommended Mitigation Measures	Objectives of the Recommended Measure	Who to implement	Location of the	When to implement the	What requirements or standards for the
	Ref.		& Main Concerns to address	the measure?	measure	measure?	measure to achieve?
		the erosive potential of surface water flows.	·				
		All vehicles and plant should be cleaned before leaving a construction site to ensure no earth, mud, debris and the like is deposited by them on roads. An adequately designed and sited wheel washing facility should be provided at construction site exit where practicable. Wash-water should have sand and silt settled out and removed regularly to ensure the continued efficiency of the process. The section of access road leading to, and exiting from, the wheel-wash bay to the public road should be paved with sufficient backfall toward the wheel-wash bay to prevent vehicle tracking of soil and silty water to public roads and drains.					
		Open stockpiles of construction materials or construction wastes on-site should be covered with tarpaulin or similar fabric during rainstorms. Measures should be taken to prevent the washing away of construction materials, soil, silt or debris into any drainage system.					
		Manholes (including newly constructed ones) should be adequately covered and temporarily sealed so as to prevent silt, construction materials or debris being washed into the drainage system and stormwater runoff being directed into foul sewers.					
		Precautions should be taken at any time of the year when rainstorms are likely. Actions should be taken when a rainstorm is imminent or forecasted and actions to be taken during or after rainstorms are summarized in Appendix A2 of ProPECC Note PN 1/94. Particular attention should be paid to the control of silty surface runoff during storm events, especially for areas located near steep slopes.					
		■ Bentonite slurries used in piling or slurry walling should be reconditioned and reused wherever practicable. Temporary enclosed storage locations should be provided on-site for any unused bentonite that needs to be transported away after all the related construction activities are completed. The requirements in ProPECC Note PN 1/94 should be adhered to in the handling and disposal of bentonite slurries.					
5.6.1.1	4.1	Good site practices for works within water gathering grounds	To minimize water	Contractor	Construction	Construction	ProPECC Note PN
		The following conditions should be complied, if there is any works to be carried out within the water gathering grounds:	quality impacts to the water gathering grounds		Works Sites within the water gathering	Phase	1/94



EIA Ref.	EM&A Ref.	Recommended Mitigation Measures	Objectives of the Recommended Measure & Main Concerns to address	Who to implement the measure?	Location of the measure	When to implement the measure?	What requirements or standards for the measure to achieve?
					arounds		

- Adequate measures should be implemented to ensure no pollution or siltation occurs to the catchwaters and catchments.
- No earth, building materials, oil or fuel, soil, toxic materials or any materials that may possibly cause contamination to water gathering grounds are allowed to be stockpiled on site.
- All surplus spoil should be removed from water gathering grounds as soon as possible.
- Temporary drains with silt traps should be constructed at the site boundary before the commencement of any earthworks.
- Regular cleaning of silt traps should be carried out to ensure proper operation at all time.
- All excavated or filled surfaces which have the risk of erosion should always be protected form erosion.
- Facilities for washing the wheels of vehicles before leaving the site should be provided.
- Any construction plant which causes pollution to catchwaters or catchments due to the leakage of oil or fuel should be removed off site immediately.
- No maintenance activities which may generate chemical wastes should be undertaken in the water gathering grounds. Vehicle maintenance should be confined to designated paved areas only and any spillages should be cleared up immediately using absorbents and waste oils should be collected in designated tanks prior to disposal off site. All storm water run-off from these areas should be discharged via oil/petrol separators and sand/silt removal traps.
- Any soil contaminated with fuel leaked from plant should be removed off site and the voids arising from removal of contaminated soil should be replaced by suitable material approved by the Director of Water Supplies.
- Provision of temporary toilet facilities and use of chemicals or insecticide of any kind are subject to the approval of the Director of Water Supplies.
- Drainage plans should be submitted for approval by the Director of

grounds



EIA Ref.	EM&A Ref.	Recommended Mitigation Measures	Objectives of the Recommended Measure	Who to implement the	Location of the measure	When to implement the measure?	What requirements or standards for the measure to
			& Main Concerns to address	measure?		measure?	achieve?
		Water Supplies.					
		An unimpeded access through the waterworks access road should always be maintained.					
		<ul> <li>Earthworks near catchwaters or streamcourses should only be carried out in dry season between October and March,</li> </ul>					
		Advance notice must be given before the commencement of works on site quoting WSD's approval letter reference.					
5.6.1.2	4.1	Good site practices of general construction activities	To minimize water	Contractor	All construction	Construction	EIA Recommendation
		Construction solid waste, debris and refuse generated on-site should be collected, handled and disposed of properly to avoid entering any nearby stormwater drain. Stockpiles of cement and other construction materials should be kept covered when not being used.			works sites	phase	
		Oils and fuels should only be stored in designated areas which have pollution prevention facilities. To prevent spillage of fuels and solvents to any nearby stormwater drain, all fuel tanks and storage areas should be provided with locks and be sited on sealed areas, within bunds of a capacity equal to 110% of the storage capacity of the largest tank. The bund should be drained of rainwater after a rain event.					
5.6.1.3	4.1	Sewage effluent from construction workforce	To minimize water	Contractor	All construction	Construction	EIA Recommendation
		Temporary sanitary facilities, such as portable chemical toilets, should be employed on-site where necessary to handle sewage from the workforce. A licensed contractor should be employed to provide appropriate and adequate portable toilets and be responsible for appropriate disposal and maintenance.	quality impacts		works sites with on-site sanitary facilities	phase	and Water Pollution Control Ordinance (WPCO)
5.6.1.4	4.1	Hydrogeological Impact	To minimize water	Contractor	Construction	Construction	EIA Recommendation and WPCO
		Grout injection works would be conducted before blasting, for sealing a limited area around the tunnel with a grout of a suitable strength for controlling the potential groundwater inflows. The pre-injection grouting method would be supplemented by post-injection grouting where necessary to further enhance the groundwater inflow control. On-site treatment for the groundwater ingress pumped out would be required to remove any contamination by grouting materials before discharge off-site.	quality impacts		works sites of the drill and blast tunnel	phase	
Water Qu	ality Impad	ct (Operation)					
		No mitigation measure is required.					



EIA Ref.	EM&A Ref.	Recommended Mitigation Measures	Objectives of the Recommended Measure	Who to implement the	Location of the measure	When to implement the	What requirements or standards for the measure to
			& Main Concerns to address	measure?	measure	measure?	achieve?
Sewage a	and Sewera	age Treatment Impact (Construction)					
6.7	5	The sewage generated by the on-site workforce should be collected in chemical toilets and disposed of off-site by a licensed waste collector.	To minimize water quality impacts	Contractor	All construction works sites with on-site sanitary facilities	Construction phase	EIA recommendation and WPCO
Sewage a	and Sewera	age Treatment Impact (Operation)					
6.6.3	5	Sewage generated by the BCP and Chuk Yuen Village Resite will be collected and treated by the proposed on-site sewage treatment facility using Membrane Bioreactor treatment with a portion of the treated wastewater reused for irrigation and flushing within the BCP.	To minimize water quality impacts	DSD	BCP	Operation phase	EIA recommendation and WPCO
6.5.3	5	Sewage generated from the Administration Building will be discharged to the existing local sewerage system.	To minimize water quality impacts	DSD	Administration Building	Operation phase	EIA recommendation and WPCO
Waste Ma	anagement	Implication (Construction)					
7.6.1.1	6	Good Site Practices  Adverse impacts related to waste management such as potential hazard, air, odour, noise, wastewater discharge and public transport as mentioned in section 3.4.7.2 (ii)(c) of the Study Brief are not expected to arise, provided that good site practices are strictly followed. Recommendations for good site practices during the construction activities include:	To minimize adverse environmental impact	Contractor	Construction works sites (general)	Construction Phase	EIA recommendation; Waste Disposal Ordinance; Waste Disposal (Chemical Wastes) (General) Regulation; and ETWB TC(W) No.
		Nomination of an approved person, such as a site manager, to be responsible for good site practices, arrangements for collection and effective disposal to an appropriate facility, of all wastes generated at the site					19/2005, Environmental Management on Construction Site
		<ul> <li>Training of site personnel in proper waste management and chemical handling procedures</li> </ul>					
		<ul> <li>Provision of sufficient waste disposal points and regular collection of waste</li> </ul>					
		Dust suppression measures as required under the Air Pollution Control (Construction Dust) Regulation should be followed as far as practicable. Appropriate measures to minimise windblown litter and dust/odour during transportation of waste by covering trucks or in enclosed containers					
		<ul> <li>General refuse shall be removed away immediately for disposal. As</li> </ul>					



EIA Ref.	EM&A Ref.	Recommended Mitigation Measures	Objectives of the Recommended Measure & Main Concerns to address	Who to implement the measure?	Location of the measure	When to implement the measure?	What requirements or standards for the measure to achieve?
		such odour is not anticipated to be an issue to distant sensitive receivers					
		Provision of wheel washing facilities before the trucks leaving the works area so as to minimise dust introduction from public road					
		<ul> <li>Covers and water spraying system should be provided for the stockpiled C&amp;D material to prevent dust impact or being washed away</li> </ul>					
		<ul> <li>Designate different locations for storage of C&amp;D material to enhance reuse</li> </ul>					
		■ Well planned programme for transportation of C&D material to lessen the off-site traffic impact. Well planned delivery programme for offsite disposal and imported filling material such that adverse noise impact from transporting of C&D material is not anticipated					
		■ Site practices outlined in ProPECC PN 1/94 "Construction Site Drainage" should be adopted as far as practicable, such as cleaning and maintenance of drainage systems regularly					
		<ul> <li>Provision of cover for the stockpile material, sand bag or earth bund as barrier to prevent material from washing away and entering the drains</li> </ul>					
7.6.1.2	6	Waste Reduction Measures	To reduce the	Contractor	Construction	Construction	EIA recommendation
		Good management and control can prevent the generation of a significant amount of waste. Waste reduction is best achieved at the planning and design stage, as well as by ensuring the implementation of good site practices. Recommendations to achieve waste reduction include:	quantity of wastes		works sites (General)	Phase	and Waste Disposal Ordinance
		<ul> <li>Segregation and storage of different types of waste in different containers, skips or stockpiles to enhance reuse or recycling of materials and their proper disposal</li> </ul>					
		Encourage collection of aluminium cans by providing separate labelled bins to enable this waste to be segregated from other general refuse generated by the work force					
		<ul> <li>Proper storage and site practices to minimise the potential for damage or contamination of construction materials</li> </ul>					
		Plan and stock construction materials carefully to minimise amount					



EIA Ref.	EM&A Ref.	Recommended Mitigation Measures	Objectives of the Recommended Measure	Who to implement the	Location of the measure	When to implement the	What requirements or standards for the measure to
	nei.		& Main Concerns to address	measure?	illeasure	measure?	achieve?
		of waste generated and avoid unnecessary generation of waste					
		In addition to the above measures, specific mitigation measures are recommended below for the identified waste arising to minimise environmental impacts during handling, transportation and disposal of these wastes.					
7.6.1.3	6	C&D Materials	To minimize	Contractor	Construction	Construction	EIA recommendation;
		In order to minimise impacts resulting from collection and transportation of C&D material for off-site disposal, the excavated materials should be reused on-site as backfilling material as far as practicable. The surplus rock and other inert C&D material would be disposed of at the Government's Public Fill Reception Facilities (PFRFs) at Tuen Mun Area 38 for beneficial use by other projects in the HKSAR as the last resort. C&D waste generated from general site clearance and tree felling works would require disposal to the designated landfill site. Other mitigation requirements are listed below:	impacts resulting from C&D material		Works Sites (General)	Phase	Waste Disposal Ordinance; and ETWB TCW No. 31/2004
		<ul> <li>A Waste Management Plan should be prepared and implemented in accordance with ETWB TC(W) No. 19/2005 Environmental Management on Construction Site; and</li> </ul>					
		■ In order to monitor the disposal of C&D material and solid wastes at public filling facilities and landfills, and to control fly-tipping, a trip-ticket system (e.g. ETWB TCW No. 31/2004) should be included.					
7.6.1.4	6	General refuse  General refuse should be stored in enclosed bins or compaction units separated from other C&D material. A reputable waste collector is to be employed by the Contractor to remove general refuse from the site separately. Preferably an enclosed and covered area should be provided to reduce the occurrence of 'wind blown' litter.	To minimize impacts resulting from collection and transportation of general refuse for off-site disposal	Contractor	Construction works sites (General)	Construction phase	Waste Disposal Ordinance and Public Health and Municipal Services Ordinance - Public Cleansing and Prevention of Nuisances Regulation
7.6.1.5	6	Chemical waste  If chemical wastes are produced at the construction site, the Contractor will be required to register with the EPD as a chemical waste producer and to follow the guidelines stated in the Code of Practice on the Packaging, Labelling and Storage of Chemical Wastes. Good quality containers compatible with the chemical wastes should be used, and incompatible chemicals should be stored separately. Appropriate labels should be securely attached on each chemical waste container indicating the corresponding chemical characteristics of the chemical	To minimize impacts resulting from collection and transportation of chemical waste for off-site disposal	Contractor	Construction works sites (General)	Construction phase	Waste Disposal (Chemical Waste) (General) Regulation and Code of Practice on the Packaging, Labelling and Storage of Chemical Wastes