

JOB NO.: TCS00670/13

AGREEMENT NO. CE 45/2008 (CE) LIANTANG/HEUNG YUEN WAI BOUNDARY CONTROL POINT AND ASSOCIATED WORKS

MONTHLY ENVIRONMENTAL MONITORING AND AUDIT REPORT (No.13) – AUGUST 2014

PREPARED FOR
CIVIL ENGINEERING AND DEVELOPMENT DEPARTMENT
(CEDD)

Date Reference No. Prepared By Certified By

12 September 2014 TCS00670/13/600/R0238v2

Nicola Hon (Environmental Consultant) Tam Tak Wing (Environmental Team Leader)

Version	Date	Remarks
1	10 September 2014	First Submission
2	12 September 2014	Amended according to IEC's comments on 12 September 2014



Unit A-C, 27/F Ford Glory Plaza
37-39 Wing Hong Street
Cheung Sha Wan, Kowloon, Hong Kong **T** +852 3995 8100 **F** +852 3995 8101 **E** hongkong@smec.com

www.smec.com

12 September 2014

Our ref:

7076192/L16818/RY/AB/AW/rw

AECOM 8/F, Grand Central Plaza, Tower 2 138 Shatin Rural Committee Road Shatin, N.T.

By Email & Post

Attention: Mr Simon LEUNG

Dear Sirs

Agreement No. CE 45/2008 (CE)
Liantang/Heung Yuen Wai Boundary Control Point and Associated Works
Independent Environmental Checker – Investigation
Monthly EM&A Report (No. 13) – August 2014

With reference to the Monthly EM&A Report No. 13 for August 2014 (Version 2) certified by the ET Leader provided to us on 12 September 2014, please be noted that we have no adverse comments on the captioned submission. We herewith verify the captioned submission in accordance with Condition 5.4 of the Environmental Permit No. EP-404/2011/A.

Thank you for your attention and please do not hesitate to contact the undersigned on tel. 3995 8120 or by email to antony.wong@smec.com; or our Ms Winnie MA on tel. 3995 8138 or by email to winnie.ma@smec.com.

Yours faithfully For and on behalf of SMEC Asia Limited

Antony WONG

Independent Environmental Checker

CEDD/BCP Mr Pui Sang LI / Mr Eric CHAN / by fax: 2714 0103 CC Mr William CHEUNG / Mr CM OR by email **AECOM** Mr Pat LAM / Mr Perry YAM **SRJV** Mr Edwin AU by email Mr Daniel HO by email CW Mr Raymond CHENG by email DHK **AUES** Mr TW TAM by email







EXECUTIVE SUMMARY

ES01 This is the 13th monthly EM&A report presenting the monitoring results and inspection findings for the reporting period from 1 to 31 August 2014 (hereinafter 'the Reporting Period').

ENVIRONMENTAL MONITORING AND AUDIT ACTIVITIES

- ES02 To facilitate the project management and implementation, Liantang/Heung Yuen Wai Boundary Control Point and Associated Works of the Project is divided five CEDD contracts including Contract 2 (CV/2012/08), Contract 3 (CV/2012/09), Contract 4 (TCSS), Contract 5 (CV/2013/03) and Contract 6 (CV/2013/08).
- ES03 Currently, the construction works has been undertaken for Contract 2, Contract 3 and Contract 5. Environmental monitoring activities under the EM&A programme in the Reporting Period are summarized in the following table.

		Reporting Period		
Environmental Aspect	Environmental Monitoring Parameters / Inspection	Number of Monitoring Locations to undertake	Total Occasions	
Air Quality	1-hour TSP	6	90	
All Quality	24-hour TSP	6	30	
Construction Noise	L _{eq(30min)} Daytime	8	40	
Water Quality	Water sampling	5	13(*)	
		Contract 2	5	
Joint Site Inspection / Audit	IEC, ET, the Contractor and RE joint site Environmental Inspection and Auditing	Contract 3	4	
	·	Contract 5	4	

^(*) Monitoring day

BREACH OF ACTION AND LIMIT (A/L) LEVELS

ES04 In the Reporting Period, no exceedance in air quality monitoring was registered. However, one (1) Limit Level exceedance and twelve (12) Action/ Limit Level exceedances for noise and water quality monitoring were recorded respectively. The summary of breach of environmental performance is shown below.

Ei	N/I : 4 :	A -4	T ::4	Event & Action		
		Action Limit Level Level		NOE Issued	Investigation Result	Corrective Actions
Ain Ovolity	1-hour TSP	0	0	0	-	-
Air Quality	24-hour TSP	0	0	0	-	-
Construction Noise	$\begin{array}{c} L_{eq(30min)} \\ Daytime \end{array}$	0	1	1		Enhance noise mitigation measures
	DO	0	0	0	-	-
	Turbidity	1	5	6	Exceedances recorded at WM1 were not project	NA
Water Quality	SS	1	5	6	related. • Exceedances recorded at WM4 were under investigation.	1 11 2



ENVIRONMENTAL COMPLAINT

ES05 In this Reporting Period, no environmental complaint in relation to the EM&A Programme was recorded.

NOTIFICATION OF SUMMONS AND SUCCESSFUL PROSECUTIONS

ES06 No environmental summons or successful prosecutions were recorded in the Reporting Period.

REPORTING CHANGE

ES07 No reporting changes were made in the Reporting Period.

SITE INSPECTION

- ES08 In this Reporting Period, joint site inspection to evaluate the site environmental performance at *Contract 2* has been carried out by the RE, IEC, ET and the Contractor on 1, 8, 15, 22 and 29 August 2014. No non-compliance was noted.
- ES09 In the Reporting Period, joint site inspection to evaluate the site environmental performance at *Contract 3* has been carried out by the RE, IEC, ET and the Contractor on **4, 13, 18 and 25 August 2014.** No non-compliance was noted.
- ES10 In the Reporting Period, joint site inspection to evaluate the site environmental performance at *Contract 5* has been carried out by the RE, IEC, ET and the Contractor on **7**, **14**, **21** and **28** August **2014**. No non-compliance was noted.

FUTURE KEY ISSUES

- ES11 During rainy season, muddy water or other water pollutants from sites surface flow to local stream such as Kong Yiu Channel and Ma Wat Channel or public area will be key environment issue to pay attention. Water quality mitigation measures to prevent surface runoff into nearby water bodies or public areas should be fully implemented.
- ES12 Construction noise would be a key environmental issue during construction work of the Project. Noise mitigation measures such as using quiet plants should be implemented in accordance with the EM&A requirement.
- ES13 Special attention should also be paid on the potential construction dust impact since most of the construction sites are adjacent to villages. The Contractor should fully implement the construction dust mitigation measures properly.



Table of Contents

1	INTRODUCTI	ION	1
	1.1 Pro	JECT BACKGROUND	1
	1.2 REP	ORT STRUCTURE	1
2	PROJECT OR	GANIZATION AND CONSTRUCTION PROGRESS	3
	2.1 CON	STRUCTION CONTRACT PACKAGING	3
		JECT ORGANIZATION	4
	2.3 CON	CURRENT PROJECTS	6
		STRUCTION PROGRESS	6
	2.5 SUM	IMARY OF ENVIRONMENTAL SUBMISSIONS	7
3	SUMMARY O	F IMPACT MONITORING REQUIREMENTS	10
		ERAL	10
		NITORING PARAMETERS	10
		NITORING LOCATIONS	10
		NITORING FREQUENCY AND PERIOD	12
		NITORING EQUIPMENT	13
		NITORING METHODOLOGY	15
		IPMENT CALIBRATION	16
		IVATION OF ACTION/LIMIT (A/L) LEVELS	17
	3.9 DAT	A MANAGEMENT AND DATA QA/QC CONTROL	18
4	AIR QUALITY	MONITORING	19
	4.1 GEN	ERAL	19
	4.2 AIR	QUALITY MONITORING RESULTS IN REPORTING MONTH	19
5	CONSTRUCT	ION NOISE MONITORING	21
	5.1 GEN	ERAL	21
	5.2 Nois	SE MONITORING RESULTS IN REPORTING MONTH	21
6	WATER QUAI	LITY MONITORING	23
	6.1 GEN	ERAL	23
	6.2 RES	ULTS OF WATER QUALITY MONITORING	23
7	WASTE MANA	AGEMENT	26
	7.1 GEN	ERAL WASTE MANAGEMENT	26
	7.2 REC	ORDS OF WASTE QUANTITIES	26
8	SITE INSPEC	ΓΙΟΝ	27
		UIREMENTS	27
		DINGS / DEFICIENCIES DURING THE REPORTING MONTH	27
9	ENVIRONME	NTAL COMPLAINT AND NON-COMPLIANCE	30
		IRONMENTAL COMPLAINT, SUMMONS AND PROSECUTION	30
10	IMPLEMENT	ATION STATUS OF MITIGATION MEASURES	32
_ ,		ERAL REQUIREMENTS	32
		TATIVE CONSTRUCTION ACTIVITIES IN THE COMING MONTH	32
		Issues for the Coming Month	33
11	CONCLUSION	NS AND RECOMMENDATIONS	35
		CLUSIONS	35
		OMMENDATIONS	35
	LDC		55



LIST OF TABLES

TABLE 3-1	SUMMARY OF EM&A REQUIREMENTS
TABLE 3-2	IMPACT MONITORING STATIONS - AIR QUALITY
TABLE 3-3	IMPACT MONITORING STATIONS - CONSTRUCTION NOISE
TABLE 3-4	IMPACT MONITORING STATIONS - WATER QUALITY
TABLE 3-5	AIR QUALITY MONITORING EQUIPMENT
TABLE 3-6	CONSTRUCTION NOISE MONITORING EQUIPMENT
TABLE 3-7	WATER QUALITY MONITORING EQUIPMENT
TABLE 3-8	ACTION AND LIMIT LEVELS FOR AIR QUALITY MONITORING
TABLE 3-9	ACTION AND LIMIT LEVELS FOR CONSTRUCTION NOISE
TABLE 3-10	ACTION AND LIMIT LEVELS FOR WATER QUALITY
TABLE 4-1	SUMMARY OF 24-HOUR AND 1-HOUR TSP MONITORING RESULTS – AM1A
TABLE 4-2	SUMMARY OF 24-HOUR AND 1-HOUR TSP MONITORING RESULTS – AM2
TABLE 4-3	SUMMARY OF 24-HOUR AND 1-HOUR TSP MONITORING RESULTS – AM3
TABLE 4-4	SUMMARY OF 24-HOUR AND 1-HOUR TSP MONITORING RESULTS – AM7A
TABLE 4-5	SUMMARY OF 24-HOUR AND 1-HOUR TSP MONITORING RESULTS – AM8
TABLE 4-6	SUMMARY OF 24-HOUR AND 1-HOUR TSP MONITORING RESULTS – AM9B
TABLE 5-1	SUMMARY OF CONSTRUCTION NOISE MONITORING RESULTS
TABLE 6-1	SUMMARY OF WATER QUALITY MONITORING RESULTS FOR CONTRACT 3
TABLE 6-2	SUMMARY OF WATER QUALITY MONITORING RESULTS FOR CONTRACT 5
TABLE 6-3	BREACHES OF WATER QUALITY MONITORING CRITERIA IN REPORTING PERIOD
TABLE 7-1	SUMMARY OF QUANTITIES OF INERT C&D MATERIALS
TABLE 7-2	SUMMARY OF QUANTITIES OF C&D WASTES
TABLE 8-1	SITE OBSERVATIONS FOR CONTRACT 2
TABLE 8-2	SITE OBSERVATIONS FOR CONTRACT 3
TABLE 8-3	SITE OBSERVATIONS FOR CONTRACT 5
TABLE 9-1	STATISTICAL SUMMARY OF ENVIRONMENTAL COMPLAINTS
TABLE 9-2	STATISTICAL SUMMARY OF ENVIRONMENTAL SUMMONS
TABLE 9-3	STATISTICAL SUMMARY OF ENVIRONMENTAL PROSECUTION
TABLE 10-1	Environmental Mitigation Measures

LIST OF APPENDICES

APPENDIX A	LAYOUT PLAN OF THE PROJECT
APPENDIX B	ORGANIZATION CHART
APPENDIX C	MASTER CONSTRUCTION PROGRAMME
APPENDIX D	DESIGNATED MONITORING LOCATIONS AS RECOMMENDED IN THE APPROVED EM&A MANUAL
APPENDIX E	MONITORING LOCATIONS FOR IMPACT MONITORING
APPENDIX F	CALIBRATION CERTIFICATE OF MONITORING EQUIPMENT AND HOKLAS-ACCREDITATION CERTIFICATE OF THE TESTING LABORATORY
APPENDIX G	EVENT AND ACTION PLAN
APPENDIX H	IMPACT MONITORING SCHEDULE
APPENDIX I	DATABASE OF MONITORING RESULT
APPENDIX J	GRAPHICAL PLOTS FOR MONITORING RESULT
APPENDIX K	METEOROLOGICAL DATA
APPENDIX L	WASTE FLOW TABLE
APPENDIX M	IMPLEMENTATION SCHEDULE FOR ENVIRONMENTAL MITIGATION MEASURES



1 INTRODUCTION

1.1 PROJECT BACKGROUND

- 1.1.1 Civil Engineering and Development Department is the Project Proponent and the Permit Holder of Agreement No. CE 45/2008 (CE) Liantang / Heung Yuen Wai Boundary Control Point and Associated Works, which is a Designated Project to be implemented under Environmental Permit number EP-404/2011/A issued on 28 October 2013.
- 1.1.2 The Project consists of two main components: Construction of a Boundary Control Point (hereinafter referred as "BCP"); and Construction of a connecting road alignment. Layout plan of the Project is shown in *Appendix A*.
- 1.1.3 The proposed BCP is located at the boundary with Shenzhen near the existing Chuk Yuen Village, comprising a main passenger building with passenger and cargo processing facilities and the associated customs, transport and ancillary facilities. The connecting road alignment consists of six main sections:
 - 1) Lin Ma Hang to Frontier Closed Area (FCA) Boundary this section comprises at-grade and viaducts and includes the improvement works at Lin Ma Hang Road;
 - 2) Ping Yeung to Wo Keng Shan this section stretches from the Frontier Closed Area Boundary to the tunnel portal at Cheung Shan and comprises at-grade and viaducts including an interchange at Ping Yeung;
 - 3) North Tunnel this section comprises the tunnel segment at Cheung Shan and includes a ventilation building at the portals on either end of the tunnel;
 - 4) Sha Tau Kok Road this section stretches from the tunnel portal at Wo Keng Shan to the tunnel portal south of Loi Tung and comprises at-grade and viaducts including an interchange at Sha Tau Kok and an administration building;
 - 5) South Tunnel this section comprises a tunnel segment that stretches from Loi Tung to Fanling and includes a ventilation building at the portals on either end of the tunnel as well as a ventilation building in the middle of the tunnel near Lau Shui Heung;
 - 6) Fanling this section comprises the at-grade, viaducts and interchange connection to the existing Fanling Highway.
- 1.1.4 Action-United Environmental Services & Consulting has been commissioned as an Independent ET to implement the relevant EM&A program in accordance with the approved EM&A Manual, as well as the associated duties. As part of the EM&A program, the baseline monitoring has carried out between 13 June 2013 and 12 July 2013 for all parameters including air quality, noise and water quality before construction work commencement. The Baseline Monitoring Report summarized the key findings and the rationale behind determining a set of Action and Limit Levels (A/L Levels) from the baseline data. Also, the Project baseline monitoring report which verified by the IEC has been submitted to EPD on 16 July 2013 for endorsement. The major construction works of the Project was commenced on 16 August 2013 in accordance with the EP Section 5.3 stipulation.
- 1.1.5 This is 13th monthly EM&A report presenting the monitoring results and inspection findings for reporting period from 1 to 31 August 2014.

1.2 REPORT STRUCTURE

- 1.2.1 The Monthly Environmental Monitoring and Audit (EM&A) Report is structured into the following sections:-
 - **Section 1** Introduction
 - **Section 2** Project Organization and Construction Progress
 - **Section 3** Summary of Impact Monitoring Requirements
 - **Section 4** Air Quality Monitoring
 - **Section 5** Construction Noise Monitoring
 - **Section 6** Water Quality Monitoring
 - **Section 7** Waste Management



Section 8 Site Inspections

Section 9 Environmental Complaints and Non-ComplianceSection 10 Implementation Status of Mitigation Measures

Section 11 Conclusions and Recommendations



2 PROJECT ORGANIZATION AND CONSTRUCTION PROGRESS

2.1 CONSTRUCTION CONTRACT PACKAGING

- 2.1.1 To facilitate the project management and implementation, the Project would be divided by the following contracts:
 - Contract 2 (CV/2012/08)
 - Contract 3 (CV/2012/09)
 - Contract 4 (TCSS)
 - Contract 5 (CV/2013/03)
 - Contract 6 (CV/2013/08)
- 2.1.2 The details of each contracts is summarized below and the delineation of each contracts is shown in Appendix A.

Contract 2 (CV/2012/08)

- 2.1.3 Contract 2 has awarded in December 2013 and construction work was commenced on 19 May 2014. Major Scope of Work of the Contract 2 is listed below:
 - construction of an approximately 5.2km long dual two-lane connecting road (with about 0.4km of at-grade road and 4.8km of tunnel) connecting the Fanling Interchange with the proposed Sha Tau Kok Interchange;
 - construction of a ventilation adit tunnel and the mid-ventilation building;
 - construction of the north and south portal buildings of the Lung Shan Tunnel and their associated slope works;
 - provision and installation of ventilation system, E&M works and building services works for Lung Shan tunnel and Cheung Shan tunnel and their portal buildings;
 - construction of Tunnel Administration Building adjacent to Wo Keng Shan Road and the associated E&M and building services works; and
 - construction of associated footpath, slopes, retaining structures, drainage, sewerage, waterworks, landscaping works and other ancillary works.

Contract 3 (CV/2012/09)

- 2.1.4 Contract 3 was awarded in July 2013 and construction work was commenced on 5 November 2013. Major Scope of Work of the Contract 3 is listed below:
 - construction of four link roads connecting the existing Fanling Highway and the south portal of the Lung Shan Tunnel;
 - realignment of the existing Tai Wo Service Road West and Tai Wo Service Road East;
 - widening of the existing Fanling Highway (HyD's entrustment works);
 - demolishing existing Kiu Tau vehicular bridge and Kiu Tau footbridge and reconstruction of the existing Kiu Tau Footbridge (HyD's entrustment works); and
 - construction of associated footpath, slopes, retaining structures, drainage, sewerage, waterworks, landscaping works and other ancillary works.

Contract 4 (Contract number to be assigned)

2.1.5 Contract 4 has not yet been awarded. The work of the Contract 4 includes provision and installation of Traffic Control and Surveillance System and the associated electrical and mechanical works for the Project.

Contract 5 (CV/2013/03)

- 2.1.6 Contract 5 has awarded in April 2013 and construction work was commenced in August 2013. Major Scope of Work of the Contract 5 is listed below:
 - site formation of about 23 hectares of land for the development of the BCP;
 - construction of an approximately 1.6 km long perimeter road at the BCP including a 175m long depressed road;



- associated diversion/modification works at existing local roads and junctions including Lin Ma Hang Road;
- construction of pedestrian subway linking the BCP to Lin Ma Hang Road;
- provision of resite area with supporting infrastructure for reprovisioning of the affected village houses; and
- construction of associated footpath, slopes, retaining structures, drainage, sewerage, waterworks, landscaping works and other ancillary works.

Contract 6 (CV/2013/08)

- 2.1.7 Contract 6 is still yet awarded. Major Scope of Work of the Contract 6 would be included below:
 - construction of an approximately 4.6km long dual two-lane connecting road (with about 0.6km of at-grade road, 3.3km of viaduct and 0.7km of tunnel) connecting the BCP with the proposed Sha Tau Kok Road Interchange and the associated ventilation buildings;
 - associated diversion/modification works at access roads to the resite of Chuk Yuen Village;
 - provision of sewage collection, treatment and disposal facilities for the BCP and the resite of Chuk Yuen Village;
 - construction of a pedestrian subway linking the BCP to Lin Ma Hang Road;
 - provisioning of the affected facilities including Wo Keng Shan Road garden; and
 - construction of associated footpath, slopes, retaining structures, drainage, sewerage, waterworks, landscaping works and other ancillary works.

2.2 PROJECT ORGANIZATION

2.2.1 The project organization is shown in *Appendix B*. The responsibilities of respective parties are:

Civil Engineering and Development Department (CEDD)

2.2.2 CEDD is the Project Proponent and the Permit Holder of the EP of the development of the Project and will assume overall responsibility for the project. An Independent Environmental Checker (IEC) shall be employed by CEDD to audit the results of the EM&A works carried out by the ET.

Environmental Protection Department (EPD)

2.2.3 EPD is the statutory enforcement body for environmental protection matters in Hong Kong.

Engineer or Engineers Representative (ER)

- 2.2.4 The ER is responsible for overseeing the construction works and for ensuring that the works are undertaken by the Contractor in accordance with the specification and contract requirements. The duties and responsibilities of the ER with respect to EM&A are:
 - Monitor the Contractors' compliance with contract specifications, including the implementation and operation of the environmental mitigation measures and their effectiveness
 - Monitor Contractors's, ET's and IEC's compliance with the requirements in the Environmental Permit (EP) and EM&A Manual
 - Facilitate ET's implementation of the EM&A programme
 - Participate in joint site inspection by the ET and IEC
 - Oversee the implementation of the agreed Event / Action Plan in the event of any exceedance
 - Adhere to the procedures for carrying out complaint investigation
 - Liaison with DSD, Engineer/Engineer's Representative, ET, IEC and the Contractor of the "Construction of the DSD's Regulaiton of Shenzhen River Stage 4 (RSR 4)" Project discussing regarding the cumulative impact issues.



The Contractor(s)

- 2.2.5 There will be one contractor for each individual works contract. The Contractor(s) should report to the ER. The duties and responsibilities of the Contractor are:
 - Comply with the relevant contract conditions and specifications on environmental protection
 - Employ an Environmental Team (ET) to undertake monitoring, laboratory analysis and reporting of EM &A Facilitate ET's monitoring and site inspection activities
 - Participate in the site inspections by the ET and IEC, and undertake any corrective actions
 - Provide information / advice to the ET regarding works programme and activities which may contribute to the generation of adverse environmental impacts
 - Submit proposals on mitigation measures in case of exceedances of Action and Limit levels in accordance with the Event / Action Plans
 - Implement measures to reduce impact where Action and Limit levels are exceeded
 - Adhere to the procedures for carrying out complaint investigation

Environmental Team (ET)

- 2.2.6 One ET will be employed for this Project. The ET shall not be in any way an associated body of the Contractor(s), and shall be employed by the Project Proponent/Contractor to conduct the EM&A programme. The ET should be managed by the ET Leader. The ET Leader shall be a person who has at least 7 years' experience in EM&A and has relevant professional qualifications. Suitably qualified staff should be included in the ET, and resources for the implementation of the EM&A programme should be allocated in time under the Contract(s), to enable fulfillment of the Project's EM&A requirements as specified in the EM&A Manual during construction of the Project. The ET shall report to the Project Proponent and the duties shall include:
 - Monitor and audit various environmental parameters as required in this EM&A Manual
 - Analyse the environmental monitoring and audit data, review the success of EM&A programme and the adequacy of mitigation measures implemented, confirm the validity of the EIA predictions and identify any adverse environmental impacts arising
 - Carry out regular site inspection to investigate and audit the Contractors' site practice, equipment/plant and work methodologies with respect to pollution control and environmental mitigation, and effect proactive action to pre-empt problems
 - Monitor compliance with conditions in the EP, environmental protection, pollution prevention and control regulations and contract specifications
 - Audit environmental conditions on site
 - Report on the environmental monitoring and audit results to EPD, the ER, the IEC and Contractor(s) or their delegated representatives
 - Recommend suitable mitigation measures to the Contractor in the case of exceedance of Action and Limit levels in accordance with the Event and Action Plans
 - Liaise with the IEC on all environmental performance matters and timely submit all relevant EM&A proforma for approval by IEC
 - Advise the Contractor(s) on environmental improvement, awareness, enhancement measures etc., on site
 - Adhere to the procedures for carrying out complaint investigation
 - Liaison with the client departments, Engineer/Engineer's Representative, ET, IEC and the Contractor(s) of the concurrent projects as listed under Section 2.3 below regarding the cumulative impact issues.

Independent Environmental Checker (IEC)

- 2.2.7 One IEC will be employed for this Project. The Independent Environmental Checker (IEC) should not be in any way an associated body of the Contractor(s) or the ET for the Project. The IEC should be employed by the Permit Holder (i.e., CEDD) prior to the commencement of the construction of the Project. The IEC should have at least 10 years' experience in EM&A and have relevant professional qualifications. The duty of IEC should be:
 - Provide proactive advice to the ER and the Project Proponent on EM&A matters related to



the project, independent from the management of construction works, but empowered to audit the environmental performance of construction

- Review and audit all aspects of the EM&A programme implemented by the ET
- Review and verify the monitoring data and all submissions in connection with the EP and EM&A Manual submitted by the ET
- Arrange and conduct regular, at least monthly site inspections of the works during construction phase, and ad hoc inspections if significant environmental problems are identified
- Check compliance with the agreed Event / Action Plan in the event of any exceedance
- Check compliance with the procedures for carrying out complaint investigation
- Check the effectiveness of corrective measures
- Feedback audit results to ET by signing off relevant EM&A proforma
- Check that the mitigation measures are effectively implemented
- Report the works conducted, the findings, recommendation and improvement of the site inspections, after reviewing ET's and Contractor's works, and advices to the ER and Project Proponent on a monthly basis
- Liaison with the client departments, Engineer/Engineer's Representative, ET, IEC and the Contractor(s) of the concurrent projects as listed under Section 2.3 below regarding the cumulative impact issues.

2.3 CONCURRENT PROJECTS

- 2.3.1 The concurrent construction works that may be carried out include, but not limited to, the following:
 - (a) Regulation of Shenzhen River Stage IV (Environmental Permit EP-430/2011);
 - (b) Building works and road works by contractors of Architectural Services Department (ArchSD) (Environmental Permit EP-404/2011/A);
 - (c) Widening of Fanling Highway Tai Hang to Wo Hop Shek Interchange Contract No. HY/2012/06;
 - (d) Construction of cross-boundary vehicular and pedestrian bridges (total 5 numbers) across the Shenzhen River; and
 - (e) Construction of BCP facilities in Shenzhen.

2.4 CONSTRUCTION PROGRESS

2.4.1 In the Reporting Period, the major construction activity conducted under the Project is located in Contracts 2, 3 and 5 and they are summarized in below. Moreover, the master construction program of the Contracts 2, 3 and 5 is enclosed in *Appendix C*.

Contract 2 (CV/2012/08)

The contract commenced in May 2014. In this Reporting Period, construction activities conducted are listed below:

- Project wide Site installation
- Project wide –Minor Structures Demolition and removal of boulders
- North Portal –Site formation and slope stabilization work
- North Portal –Site investigation, site installation for tunnel excavation.
- North Portal –Tree transplantation and Remaining tree felling work
- Mid Vent Portal Slope stabilization
- Mid Vent Portal Tunnel excavation
- Mid Vent Portal Erection of noise barrier on existing hoarding
- Mid Vent Portal Site formation work
- South Portal Temporary bridge foundation works
- South Portal –Tree transplantation and remaining tree felling work
- South Portal Site investigation works



Contract 3 (CV/2012/09)

The Contract commenced in November 2013. In this Reporting Period, construction activities conducted are listed below:

- Cable detection and trial trenches
- Tree Felling Works
- Pre-drilling works
- Bored pile and bored pile wall construction
- Slope upgrading works
- Noise barrier installation
- Water pipe installation
- Mini pile construction
- Local diversion of DN1400
- Lay Dia.1050 storm drains
- Pile Cap
- Piling works for Bridge E
- Receiving & Jacking Pit
- Retaining Structure
- Road works at Fanling Highway
- Sewer works at TWSRW
- Soil nail construction
- RC structure of new valve control & Telemetry House
- Demolition of Huts

Contract 4 (Contract number to be assigned)

The contract has not yet been awarded.

Contract 5 (CV/2013/03)

The Contract awarded in April 2013 and commenced on August 2013. In this Reporting Period, construction activities conducted are listed below:

- Preparation works for Depressed Road at BCP3
- Construction of Eastern pedestrian subway and pump room at Lin Ma Hang (LMH)
- Construction of Western pedestrian subway and staircase at Lin Ma Hang
- Abutment construction works at Bridge J
- Construction of retaining wall No.1 & 2a
- Pipe Jacking for CLP cable across Kong Yuen River (pit no. 2)
- Preparation works for CLP cable ducting of 3 nos. of steel sleeve pipe across Kong Yuen River
- Drainage works at existing / proposed Lin Ma Hang Road
- Drainage works at BCP area
- Water works at existing / proposed Lin Ma Hang Road
- Formation Works at BCP Area
- Pruning/ felling/ transplanting of existing tree
- Environmental impact monitoring
- Preparation works for soil cement slope along BCP Area.
- Installation of Underground utilities (CLP cables) at proposed LMH road.
- Diversion of Underground utilities (CLP cables) at existing LMH road.

Contract 6 (CV/2013/08)

• The contract has not yet been awarded

2.5 SUMMARY OF ENVIRONMENTAL SUBMISSIONS

- 2.5.1 In according to the EP, the required documents have submitted to EPD for retention which listed in below:
 - Project Layout Plans of Contracts 2, 3 and 5
 - Landscape Plan
 - Topsoil Management Plan



- Environmental Monitoring and Audit Programme
- Baseline Monitoring Report (*TCS00690/13/600/R0030v3*) for the Project
- Waste Management Plan of the Contracts 3 and 5
- Contamination Assessment Plan (CAP) for Po Kat Tsai, Loi Tung and the workshops in Fanling
- Vegetation Survey Report
- 2.5.2 Summary of the relevant permits, licenses, and/or notifications on environmental protection for the Project of each contracts are presented in *Table 2-1*.

Table 2-1 Status of Environmental Licenses and Permits of the Contracts

Item	Description	License/Peri	mit Status	
	Contract 2			
1	Air pollution Control (Construction Dust) Regulation	Ref No.: 368864	31 Dec 2013	
2	Chemical Waste Producer Registration	North Portal Waste Producers Number: No. 5213-652-D2523-01	Valid from 25 Mar 2014	
		<i>Mid-Vent Portal</i> Waste Producers Number: No. 5213-634-D2524-01	Valid from 25 Mar 2014	
		South Portal Waste Producers Number: No. 5213-634-D2526-01	Valid from 9 Apr 2014	
3	Water Pollution Control Ordinance - Discharge License	No.WT00018374-2014	Valid from 3 Mar 2014 to 28 Feb 2019	
		No.: W5/1I389	Valid from 28 Mar 2014 to 31 Mar 2019	
		No.: W5/1I390	Valid from 24 Mar 2014 to 31 Mar 2019 Surrendered, effective 19 June 2014	
		No.: W5/1I391	Valid from 28 Mar 2014 to 31 Mar 2019	
		No.: W5/1I392	Valid from 28 Mar 2014 to 31 Mar 2019	
4	Waste Disposal Regulation - Billing Account for Disposal of Construction Waste	Account No. 7019105	Valid from 8 Jan 2014	
5	Construction Noise Permit	GW-RN0268-14	Valid 24 Apr 2014 - 22 Oct 2014	
		GW-RN0303-14	Valid 21 May 2014 - 6 Nov 2014	
		GW-RN0432-14	Valid 11 Jul 2014 - 6 Jan 2015	
		GW-RN0430-14	Valid 8 Jul 2014 - 29 Dec 2014	
		GW-RN0488-14	Valid 19 Aug 2014 - 7 Feb 2015	
		GW-RN0539-14	Valid 29 Aug 2014 -	



Item	Description	License/Permit Status		
			30 Sep 2014	
		Contract 3		
1	Air pollution Control (Construction Dust) Regulation	Ref. No: 362101	Notification received by EPD on 17 Jul 2013	
2	Chemical Waste Producer Registration	Waste Producers Number: No.:5113-634-C3817-01	Valid form 7 Oct 2013 till the end of Contract	
3	Water Pollution Control Ordinance - Discharge License	No.:WT00016832 – 2013	Valid from 28 Aug 13 to 31 Aug 2018	
4	Waste Disposal Regulation - Billing Account for Disposal of Construction Waste	Account No. 7017914	Valid form 2 Aug 13 till the end of Contract	
5	Construction Noise Permit	GW-RN0397-14	Valid on 29 Jun 2014 till 28 Dec 2014	
		GW-RN0445-14	Valid on 28 Jul 2014 till 25 Jan 2015	
		GW-RN0485-14	Valid on 5 Aug 2014 till 5 Feb 2015	
		GW-RN0511 14	Valid on 25 Aug 2014 till 28 Sep 2014	
		GW-RN0513-14	Valid on 22 Aug 2014 till 28 Sep 2014	
		Contract 5		
1	Air pollution Control (Construction Dust) Regulation	Ref. No: 359338	Notified EPD on 13 May 2013	
2	Chemical Waste Producer Registration	Waste Producers Number No.: 5213-642-S3735-01	Valid form 8 Jun 2013 till the end of Contract	
3	Water Pollution Control Ordinance - Discharge License	No.: W5/1G44/1	Valid from 8 Jun 13 to 30 Jun 2018	
4	Waste Disposal Regulation - Billing Account for Disposal of Construction Waste	Account No. 7017351	Valid form 29 Apr 13 till the end of Contract	
5	Construction Noise Permit	NA	NA	



3 SUMMARY OF IMPACT MONITORING REQUIREMENTS

3.1 GENERAL

- 3.1.1 The Environmental Monitoring and Audit requirements are set out in the Approved EM&A manual. Environmental issues such as air quality, construction noise and water quality were identified as the key issues during the construction phase of the Project.
- 3.1.2 A summary of construction phase EM&A requirements are presented in the sub-sections below.

3.2 MONITORING PARAMETERS

- 3.2.1 The EM&A program of construction phase monitoring shall cover the following environmental issues:
 - Air quality;
 - Construction noise; and
 - Water quality
- 3.2.2 A summary of the monitoring parameters is presented in *Table 3-1*.

Table 3-1 Summary of EM&A Requirements

Environmental Issue	Parameters
Air Quality	1-hour TSP by Real-Time Portable Dust Meter; and
Air Quality	• 24-hour TSP by High Volume Air Sampler.
	• L _{eq(30min)} in normal working days (Monday to Saturday) 07:00-19:00
	except public holiday; and
Noise	• 3 sets of consecutive L _{eq(5min)} on restricted hours i.e. 19:00 to 07:00
Noise	next day, and whole day of public holiday or Sunday
	Supplementary information for data auditing, statistical results such
	as L_{10} and L_{90} shall also be obtained for reference.
	In-situ Measurements
	 Dissolved Oxygen Concentration (mg/L);
	• Dissolved Oxygen Saturation (%);
	• Turbidity (NTU);
Water Quality	pH unit;
,	Water depth (m); and
	• Temperature (°C).
	Laboratory Analysis
	Suspended Solids (mg/L)

3.3 MONITORING LOCATIONS

3.3.1 The designated monitoring locations as recommended in the *EM&A Manual* are shown in *Appendix D*. As the access to some of the designated monitoring locations was questionable due to safety reason or denied by the landlords, alternative locations therefore have had proposed. The proposed alternative monitoring locations has updated in the revised EM&A Programme which verified by IEC and certified by ET Leader prior submitted to EPD on 10 July 2013. *Table 3-2*, *Table 3-3* and *Table 3-4* are respectively listed the air quality, construction noise and water quality monitoring locations for the Project and a map showing these monitoring stations is presented in *Appendix E*.

Table 3-2 Impact Monitoring Stations - Air Quality

Station ID	Description	Works Area	Related to the Work Contract
AM1a*	Garden Farm, Tsung Yuen Ha Village	BCP	Contract 5
AM2	Village House near Lin Ma Hang Road	LMH to Frontier	Contract 5,
		Closed Area	Contract 6
AM3	Ta Kwu Ling Fire Service Station of Ta	LMH to Frontier	Contract 5,
	Kwu Ling Village.	Closed Area	Contract 6



Station ID	Description	Works Area	Related to the Work Contract
AM4a	A village house located at about 160m east	LMH to Frontier	Contract 6
	side of the original point AM4	Closed Area	
AM5	Ping Yeung Village House	Ping Yeung to	Contract 6
		Wo Keng Shan	
AM6	Wo Keng Shan Village House	Ping Yeung to	Contract 6
		Wo Keng Shan	
AM7b [@]	Loi Tung Village House	Sha Tau Kok	Contract 2
		Road	
AM8	Po Kat Tsai Village No. 4	Po Kat Tsai	Contract 2
AM9b#	Nam Wa Po Village House No. 80	Fanling	Contract 3

[#] Proposal for the change of air quality monitoring location from AM9a to AM9b was submitted to EPD on 4 Nov 2013 after verified by the IEC and it was approved by EPD (EPD's ref.: (15) in EP 2/N7/A/52 Pt.10 dated 8 Nov 2013).

Table 3-3 Impact Monitoring Stations - Construction Noise

Station ID	Description	Works Area	Related to the Work Contract
NM1	Tsung Yuen Ha Village House No. 63	BCP	Contract 5
NM2	Village House near Lin Ma Hang Road	Lin Ma Hang to Frontier Closed Area	Contract 5, Contract 6
NM3	Ping Yeung Village House (facade facing northeast)	Ping Yeung to Wo Keng Shan	Contract 6
NM4	Wo Keng Shan Village House	Ping Yeung to Wo Keng Shan	Contract 6
NM5	Village House, Loi Tung	Sha Tau Kok Road	Contract 2, Contract 6
NM6	Tai Tong Wu Village House 2	Sha Tau Kok Rpad	Contract 2, Contract 6
NM7	Po Kat Tsai Village	Po Kat Tsai	Contract 2
NM8	Village House, Tong Hang	Fanling	Contract 2 Contract 3
NM9	Village House, Kiu Tau Village	Fanling	Contract 3
NM10	Nam Wa Po Village House No. 80	Fanling	Contract 3

Table 3-4 Impact Monitoring Stations - Water Quality

Station ID	Description	Coordinates of Designated / Alternative Location		Designated /		Nature of the location	Related to the Work Contract
WM1	Downstream of Kong Yiu Channel	833 679	845 421	Alternative location located at upstream 51m of the designated location	Contract 5		
WM1-Control	Upstream of Kong Yiu Channel	834 185	845 917	NA	Contract 5		
WM2A	Downstream of River Ganges	834 204	844 471	Alternative location located at downstream 81m of the designated location	Contract 6		

^{*} Proposal for the change of air quality monitoring location from AM1to AM1a was submitted to EPD on 24 March 2014 after verified by the IEC. It was approved by EPD (EPD's ref.: (6) in EP 2/N7/A/52 Pt.12 dated 9 Jun 2014).

[@] Proposal for the change of air quality monitoring location from AM7a to AM7b was submitted to EPD on 4 June 2014 after verified by the IEC. It was approved by EPD (EPD's ref.: (7) in EP 2/N7/A/52 Pt.12 dated 9 Jun 2014).



Station ID	Description	Coordinates of Designated / Alternative Location		Nature of the location	Related to the Work Contract
WM2A-Control	Upstream of River Ganges	835 270 844 243		Alternative location located at upstream 78m of the designated location	Contract 6
WM2B	Downstream of River Ganges	835 433	843 397	NA	Contract 6
WM2B-Control	Upstream of River Ganges	ostream of 835 835 843 351 loca		Alternative location located at downstream 31m of the designated location	Contract 6
WM3	VM3 Downstream of River Indus		842 407	842 407 NA	
WM3-Control	Upstream of River Indus	836 763	842 400	Alternative location located at downstream 26m of the designated location	Contract 6
WM4	WM4 Downstream of Ma Wat Channel		838 338	Alternative location located at upstream 11m of the designated location	Contract 3
WM4–Control A	Control A Kau Lung Hang Stream 834 028 837 695		Alternative location located at downstream 28m of the designated location	Contract 3	
WM4–Control B	Upstream of Ma Wat Channel	833760	837395	Alternative location located at upstream 15m of the designated location	Contract 3

3.4 MONITORING FREQUENCY AND PERIOD

The requirements of impact monitoring are stipulated in *Sections 2.1.6*, *3.1.5* and *4.1.6* of the approved *EM&A Manual* and presented as follows.

Air Quality Monitoring

- 3.4.1 Frequency of impact air quality monitoring is as follows:
 - 1-hour TSP 3 times every six days during course of works
 - 24-hour TSP Once every 6 days during course of works.

Noise Monitoring

3.4.2 One set of $L_{eq(30min)}$ as 6 consecutive $L_{eq(5min)}$ between 0700-1900 hours on normal weekdays and once every week during course of works. If construction work necessary to carry out at other time periods, i.e. restricted time period (19:00 to 07:00 the next morning and whole day on public holidays) (hereinafter referred as "the restricted hours"), 3 consecutive $L_{eq(5min)}$ measurement will depended CNP requirements to undertake. Supplementary information for data auditing, statistical results such as L_{10} and L_{90} shall also be obtained for reference.

Water Quality Monitoring

3.4.3 The water quality monitoring frequency shall be 3 days per week during course of works. The interval between two sets of monitoring shall not be less than 36 hours.



3.5 MONITORING EQUIPMENT

Air Quality Monitoring

- 3.5.1 The 24-hour and 1-hour TSP levels shall be measured by following the standard high volume sampling method as set out in the *Title 40 of the Code of Federal Regulations, Chapter 1 (Part 50), Appendix B.* If the ET proposes to use a direct reading dust meter to measure 1-hour TSP levels, it shall submit sufficient information to the IEC to approve.
- 3.5.2 The filter paper of 24-hour TSP measurement shall be determined by HOKLAS accredited laboratory.
- 3.5.3 All equipment to be used for air quality monitoring is listed in *Table 3-5*.

Table 3-5 Air Quality Monitoring Equipment

Equipment	Model					
24-Hr TSP						
High Volume Air Sampler	TISCH High Volume Air Sampler, HVS Model TE-5170					
Calibration Kit	TISCH Model TE-5025A					
	1-Hour TSP					
Portable Dust Meter	Sibata LD-3B Laser Dust monitor Particle Mass Profiler &					
1 Ortable Dust Wieter	Counter					

Wind Data Monitoring Equipment

- 3.5.4 According to the approved EM&A Manual, wind data monitoring equipment shall also be provided and set up for logging wind speed and wind direction near the dust monitoring locations. The equipment installation location shall be proposed by the ET and agreed with the IEC. For installation and operation of wind data monitoring equipment, the following points shall be observed:
 - 1) The wind sensors should be installed 10 m above ground so that they are clear of obstructions or turbulence caused by buildings.
 - 2) The wind data should be captured by a data logger. The data shall be downloaded for analysis at least once a month.
 - 3) The wind data monitoring equipment should be re-calibrated at least once every six months.
 - 4) Wind direction should be divided into 16 sectors of 22.5 degrees each.
- 3.5.5 ET has liaised with the landlords of the successful granted HVS installation premises. However, the owners rejected to provide premises for wind data monitoring equipment installation.
- 3.5.6 Under this situation, the ET proposed alternative methods to obtain representative wind data. Meteorological information as extracted from "the Hong Kong Observatory Ta Kwu Ling Station" is alternative method to obtain representative wind data. For Ta Kwu Ling Station, it is located nearby the Project site. Moreover, this station is located at 15m above mean sea level while its anemometer is located at 13m above the existing ground which in compliance with the general setting up requirement. Furthermore, this station also can be to provide the humidity, rainfall, and air pressure and temperature etc. meteorological information. In Hong Kong of a lot development projects, weather information extracted from Hong Kong Observatory is common alternative method if weather station installation not allowed.

Noise Monitoring

- 3.5.7 Sound level meter in compliance with the International Electrotechnical Commission Publications 651: 1979 (Type 1) and 804: 1985 (Type 1) specifications shall be used for carrying out the noise monitoring. The sound level meter shall be checked using an acoustic calibrator. The wind speed shall be checked with a portable wind speed meter capable of measuring the wind speed in m s-1.
- 3.5.8 Noise monitoring equipment to be used for monitoring is listed in *Table 3-6*.



Table 3-6 Construction Noise Monitoring Equipment

Equipment	Model
Integrating Sound Level Meter	B&K Type 2238 or Rion NL-31 or Rion NL-52
Calibrator	B&K Type 4231
Portable Wind Speed Indicator	Testo Anemometer

3.5.9 Sound level meters listed above comply with the *International Electrotechnical Commission Publications 651: 1979 (Type 1)* and *804: 1985 (Type 1)* specifications, as recommended in TM issued under the NCO. The acoustic calibrator and sound level meter to be used in the impact monitoring will be calibrated yearly.

Water Quality Monitoring

- 3.5.10 DO and water temperature should be measured in-situ by a DO/temperature meter. The instrument should be portable and weatherproof using a DC power source. It should have a membrane electrode with automatic temperature compensation complete with a cable. The equipment should be capable of measuring:
 - a DO level in the range of 0-20 mg/l and 0-200% saturation; and
 - a temperature of between 0 and 45 degree Celsius.
- 3.5.11 A portable pH meter capable of measuring a range between 0.0 and 14.0 should be provided to measure pH under the specified conditions accordingly to the APHA Standard Methods.
- 3.5.12 The instrument should be portable and weatherproof using a DC power source. It should have a photoelectric sensor capable of measuring turbidity between 0-1000 NTU.
- 3.5.13 A portable, battery-operated echo sounder or tape measure will be used for the determination of water depth at each designated monitoring station as appropriate.
- 3.5.14 A water sampler e.g. Kahlsico Water Sampler, which is a transparent PVC cylinder with capacity not less than 2 litres, will be used for water sampling if water depth over than 0.5m. For sampling from very shallow water depths e.g. <0.5 m, water sample collection will be directly from water surface below 100mm use sampling plastic bottle to avoid inclusion of bottom sediment or humus. Moreover, Teflon/stainless steel bailer or self-made sampling buckets maybe used for water sampling. The equipment used for sampling will be depended the sampling location and depth situations.
- 3.5.15 Water samples for laboratory measurement of SS will be collected in high density polythene bottles, packed in ice (cooled to 4 °C without being frozen), and delivered to the laboratory in the same day as the samples were collected.
- 3.5.16 Analysis of suspended solids should be carried out in a HOKLAS or other accredited laboratory. Water samples of about 1L should be collected at the monitoring stations for carrying out the laboratory suspended solids determination. The SS determination work should start within 24 hours after collection of the water samples. The SS analyses should follow the *APHA Standard Methods 2540D* with Limit of Reporting of 2 mg/L.
- 3.5.17 Water quality monitoring equipment used in the impact monitoring is listed in *Table 3-7*. Suspended solids (SS) analysis is carried out by a local HOKLAS-accredited laboratory, namely *ALS Technichem (HK) Pty Ltd*.

Table 3-7 Water Quality Monitoring Equipment

Equipment	Model		
Water Depth Detector	Eagle Sonar or tape measures		
Water Sampler	A 2-litre transparent PVC cylinder with latex cups at both ends or teflon/stainless steel bailer or self-made sampling bucket		



Equipment	Model			
Thermometer & DO meter	YSI PRO20 Handheld Dissolved Oxygen Instrument			
pH meter	AZ8685 pH pen-style meter			
Turbidimeter	Hach 2100Q			
Sample Container	High density polythene bottles (provided by laboratory)			
Storage Container	'Willow' 33-liter plastic cool box with Ice pad			

3.6 MONITORING METHODOLOGY

1-hour TSP Monitoring

- 3.6.1 The 1-hour TSP monitor was a brand named "Sibata LD-3B Laser Dust monitor Particle Mass Profiler & Counter" which is a portable, battery-operated laser photometer. The 1-hour TSP meter provides a real time 1-hour TSP measurement based on 90° light scattering. The 1-hour TSP monitor consists of the following:
 - (a.) A pump to draw sample aerosol through the optic chamber where TSP is measured;
 - (b.) A sheath air system to isolate the aerosol in the chamber to keep the optics clean for maximum reliability; and
 - (c.) A built-in data logger compatible with Windows based program to facilitate data collection, analysis and reporting.
- 3.6.2 The 1-hour TSP meter is used within the valid period as follow manufacturer's Operation and Service Manual.

24-hour TSP Monitoring

- 3.6.3 The equipment used for 24-hour TSP measurement is Thermo Andersen Model GS2310 TSP high volume air sampling system, which complied with *EPA Code of Federal Regulation*, *Appendix B to Part 50*. The High Volume Air Sampler (HVS) consists of the following:
 - (a.) An anodized aluminum shelter;
 - (b.) A 8"x10" stainless steel filter holder;
 - (c.) A blower motor assembly;
 - (d.) A continuous flow/pressure recorder;
 - (e.) A motor speed-voltage control/elapsed time indicator;
 - (f.) A 7-day mechanical timer, and
 - (g.) A power supply of 220v/50 Hz
- 3.6.4 The HVS is operated and calibrated on a regular basis in accordance with the manufacturer's instruction using Tisch Calibration Kit Model TE-5025A. Calibration would carry out in two month interval.
- 3.6.5 24-hour TSP is collected by the ET on filters of HVS and quantified by a local HOKLAS accredited laboratory, ALS Technichem (HK) Pty Ltd (ALS), upon receipt of the samples. The ET keep all the sampled 24-hour TSP filters in normal air conditioned room conditions, i.e. 70% RH (Relative Humidity) and 25°C, for six months prior to disposal.

Noise Monitoring

- Noise measurements were taken in terms of the A-weighted equivalent sound pressure level (L_{eq}) measured in decibels dB(A). Supplementary statistical results (L_{10} and L_{90}) were also obtained for reference.
- 3.6.7 During the monitoring, all noise measurements would be performed with the meter set to FAST response and on the A-weighted equivalent continuous sound pressure level (L_{eq}). Leq $_{(30min)}$ in six consecutive Leq $_{(5min)}$ measurements will use as the monitoring parameter for the time period between 0700-1900 hours on weekdays; and also Leq $_{(15min)}$ in three consecutive Leq $_{(5min)}$ measurements would be used as monitoring parameter for other time periods (e.g. during restricted hours), if necessary.



3.6.8 Prior of noise measurement, the accuracy of the sound level meter is checked using an acoustic calibrator generating a known sound pressure level at a known frequency. The checking is performed before and after the noise measurement.

Water Quality

3.6.9 Water quality monitoring is conducted at the designated locations. The sampling produce with the in-situ monitoring are presented as below:

Sampling Procedure

- 3.6.10 A Digital Global Positioning System (GPS) is used to identify the designated monitoring stations prior to water sampling. A portable, battery-operated echo sounder is used for the determination of water depth at each station. At each station, water sample would be collected from 0.1m below water surface or the water surface to prevent the river bed sediment for stirring.
- 3.6.11 The sample container will be rinsed with a portion of the water sample. The water sample then will be transferred to the high-density polythene bottles as provided by the laboratory, labeled with a unique sample number and sealed with a screw cap.
- 3.6.12 Before sampling, general information such as the date and time of sampling, weather condition as well as the personnel responsible for the monitoring would be recorded on the field data sheet.
- 3.6.13 A 'Willow' 33-liter plastic cool box packed with ice will be used to preserve the water samples prior to arrival at the laboratory for chemical determination. The water temperature of the cool box is maintained at a temperature as close to 4°C as possible without being frozen. Samples collected are delivered to the laboratory upon collection.

In-situ Measurement

- 3.6.14 YSI PRO20 Handheld Dissolved Oxygen Instrument is used for water in-situ measures, which automates the measurements and data logging of temperature, dissolved oxygen and dissolved oxygen saturation.
- 3.6.15 A portable AZ Model 8685 pH pen-style meter is used for in-situ pH measurement. The pH meter is capable of measuring pH in the range of 0 14 and readable to 0.1.
- 3.6.16 A portable Hach 2100Q Turbidimeter is used for in-situ turbidity measurement. The turbidity meter is capable of measuring turbidity in the range of 0 1000 NTU.
- 3.6.17 All in-situ measurement equipment are calibrated by HOKLAS accredited laboratory of three month interval.

Laboratory Analysis

3.6.18 All water samples analyzed Suspended Solids (SS) will be carried out by a local HOKLAS-accredited testing laboratory (ALS Technichem (HK) Pty Ltd HOKLAS registration no. 66). SS determination using *APHA Standard Methods 2540D* as specified in the *EM&A Manual* will start within 48 hours of water sample receipt.

3.7 EQUIPMENT CALIBRATION

- 3.7.1 Calibration of the HVS is performed upon installation and thereafter at bimonthly intervals in accordance with the manufacturer's instruction using the certified standard calibrator (TISCH Model TE-5025A). Moreover, the Calibration Kit would be calibrated annually. The calibration data are properly documented and the records are maintained by ET for future reference.
- 3.7.2 The 1-hour TSP meter was calibrated by the supplier prior to purchase. Zero response of the equipment would be checked before and after each monitoring event. Annually calibration with the High Volume Sampler (HVS) in same condition would be undertaken by the Laboratory.



- 3.7.3 The sound level meter and calibrator are calibrated and certified by a laboratory accredited under HOKLAS or any other international accreditation scheme at yearly basis.
- 3.7.4 All water quality monitoring equipment would be calibrated by HOKLAS accredited laboratory of three month intervals.
- 3.7.5 The calibration certificates of all monitoring equipment used for the impact monitoring program in the Reporting Period and the HOKLAS accredited certificate of laboratory are attached in *Appendix F*.

3.8 DERIVATION OF ACTION/LIMIT (A/L) LEVELS

3.8.1 The baseline results form the basis for determining the environmental acceptance criteria for the impact monitoring. According to the approved Environmental Monitoring and Audit Manual, the air quality, construction noise and water quality criteria were set up, namely Action and Limit levels are listed in *Tables 3-8, 3-9* and *3-10*.

Table 3-8 Action and Limit Levels for Air Quality Monitoring

Manitaring Station	Action 1	Level (µg/m³)	Limit Level (µg/m³)		
Monitoring Station	1-hour TSP 24-hour TSP		1-hour TSP	24-hour TSP	
AM1a	265	143			
AM2	268	149			
AM3	269	145		260	
AM4a	267	148	500		
AM5	268	143			
AM6	269	148			
AM7b	275	156			
AM8	269	144			
AM9b	271	151			

Table 3-9 Action and Limit Levels for Construction Noise

Monitoring Location	Action Level	Limit Level in dB(A)			
Momitoring Location	Time Period: 0700-1900 hours on normal weekdays				
NM1, NM2, NM3, NM4, NM5, NM6, NM7, NM8, NM9, NM10	When one or more documented complaints are received	75 dB(A) ^{Note 1 & Note 2}			

Note 1: Acceptable Noise Levels for school should be reduced to 70 dB(A) and 65 dB(A) during examination period

Note 2: If works are to be carried out during restricted hours, the conditions stipulated in the construction noise permit issued by the NCA have to be followed.

Table 3-10 Action and Limit Levels for Water Quality

Parameter	Performance	Monitoring Location						
rarameter	criteria	WM1	WM2A	WM2B	WM3	WM4		
DO	Action Level	(*)4.23	(**)4.00	^(*) 4.74	(**)4.00	(*)4.14		
(mg/L)	Limit Level	^(#) 4.19	(**)4.00	^(#) 4.60	(**)4.00	^(#) 4.08		
	Action Level	51.3	24.9	11.4	13.4	35.2		
Turbidity P	Action Level	AND	120% of upstream control station of the same day					
(NTU)	Limit Level	67.6	33.8	12.3	14.0	38.4		
	Lillill Level	AND	130% of upstream control station of the same day					
	Action Level	54.5	14.6	11.8	12.6	39.4		
SS (mg/I)	Action Level	AND	120% of upstream control station of the same day					
SS (mg/L)	I imit I amal	64.9	17.3	12.4	12.9	45.5		
	Limit Level	AND	130% of ups	tream control s	tation of the s	ame day		



Remarks:

- (*) The Proposed <u>Action Level</u> of Dissolved Oxygen is adopted to be used 5%-ile of baseline data
- (**) The Proposed Action & Limit Level of Dissolved Oxygen is used 4mg/L
- (#) The Proposed <u>Limit Level</u> of Dissolved Oxygen is adopted to be used 1%-ile of baseline data
- 3.8.2 Should non-compliance of the environmental quality criteria occurs, remedial actions will be triggered according to the Event and Action Plan which presented in *Appendix G*.
- 3.9 DATA MANAGEMENT AND DATA QA/QC CONTROL
- 3.9.1 All monitoring data will be handled by the ET's in-house data recording and management system. The monitoring data recorded in the equipment will be downloaded directly from the equipment at the end of each monitoring day. The downloaded monitoring data will input into a computerized database maintained by the ET. The laboratory results will be input directly into the computerized database and checked by personnel other than those who input the data.
- 3.9.2 For monitoring parameters that require laboratory analysis, the local laboratory shall follow the QA/QC requirements as set out under the HOKLAS scheme for the relevant laboratory tests.



4 AIR QUALITY MONITORING

4.1 GENERAL

- 4.1.1 In the Reporting Period, construction works under the project have been commenced in Contracts 2, 3 and 5 and air quality monitoring was performed at 6 relevant designated locations as below:
 - AM1a Garden Farm, Tsung Yuen Ha Village;
 - AM2 Village House near Lin Ma Hang Road;
 - AM3 Ta Kwu Ling Fire Service Station of Ta Kwu Ling Village;
 - AM7b Loi Tung Village;
 - AM8 Po Kat Tsai Village;
 - AM9b Nam Wa Po Village House No. 80
- 4.1.2 The air quality monitoring schedule is presented in *Appendix H* and the monitoring results are summarized in the following sub-sections.

4.2 AIR QUALITY MONITORING RESULTS IN REPORTING MONTH

4.2.1 In the Reporting Period, a total of **90** events of 1-hour TSP and **30** events of 24-hours TSP monitoring were carried out and the monitoring results are summarized in **Tables 4-1 to 4-6**. The detailed 24-hour TSP monitoring data are presented in **Appendix I** and the relevant graphical plots are shown in **Appendix J**.

Table 4-1 Summary of 24-hour and 1-hour TSP Monitoring Results – AM1a

	24-hour	1-hour TSP (μg/m³)				
Date	TSP $(\mu g/m^3)$	Date	Start Time	1 st reading	2 nd reading	3 rd reading
2-Aug-14	49	6-Aug-14	10:50	33	26	32
12-Aug-14 *	35	12-Aug-14	10:44	45	34	41
14-Aug-14	39	18-Aug-14	10:40	37	37	44
20-Aug-14	22	23-Aug-14	10:52	39	33	49
26-Aug-14	17	29-Aug-14	10:45	23	19	16
Average	32	Average			34	
(Range)	(17-49)	(Rang	ge)	(16-49)		

^{*24-}hr TSP monitoring was rescheduled from 8 Aug to 12 Aug due to power failure of HVS.

Table 4-2 Summary of 24-hour and 1-hour TSP Monitoring Results – AM2

	<u> </u>							
	24-hour		1-hour TSP (µg/m³)					
Date	$TSP (\mu g/m^3)$	Date	Start Time	1 st reading	2 nd reading	3 rd reading		
2-Aug-14	63	6-Aug-14	10:47	46	35	36		
8-Aug-14	56	12-Aug-14	10:38	58	39	48		
14-Aug-14	52	18-Aug-14	10:30	42	28	30		
20-Aug-14	14	23-Aug-14	10:43	34	34	50		
26-Aug-14	113	29-Aug-14	10:39	35	25	23		
Average	60	Average		38				
(Range)	(14-113)	(Rang	(Range)		(23-58)			

Table 4-3 Summary of 24-hour and 1-hour TSP Monitoring Results – AM3

	24-hour	1-hour TSP (μg/m³)					
Date	TSP $(\mu g/m^3)$	Date	Start Time	1 st reading	2 nd reading	3 rd reading	
2-Aug-14	81	6-Aug-14	10:40	32	31	36	
8-Aug-14	59	12-Aug-14	10:30	76	55	52	
14-Aug-14	58	18-Aug-14	10:20	47	36	39	
20-Aug-14	25	23-Aug-14	10:41	25	27	107	



	24-hour		1	1-hour TSP (μg/m³)				
Date	$TSP (\mu g/m^3)$	Date	Start Time	1 st reading	2 nd reading	3 rd reading		
26-Aug-14	50	29-Aug-14	10:33	34	34	30		
Average (Range)	55 (25-81)	Average (Range)		44 (225-107)				

Table 4-4 Summary of 24-hour and 1-hour TSP Monitoring Results – AM7b

	24-hour		1-hour TSP (µg/m³)					
Date	TSP $(\mu g/m^3)$	Date	Start Time	1 st reading	2 nd reading	3 rd reading		
2-Aug-14	93	4-Aug-14	12:40	51	40	94		
8-Aug-14	39	9-Aug-14	10:48	66	63	67		
14-Aug-14	33	15-Aug-14	10:15	37	40	39		
20-Aug-14	20	21-Aug-14	10:44	15	13	13		
26-Aug-14	32	27-Aug-14	11:00	36	30	21		
Average (Range)	43 (20-93)	Average (Range)		42 (13 – 94)				

Table 4-5 Summary of 24-hour and 1-hour TSP Monitoring Results – AM8

	24-hour	1-hour TSP (μg/m³)					
Date	TSP $(\mu g/m^3)$	Date	Start Time	1 st reading	2 nd reading	3 rd reading	
2-Aug-14	50	4-Aug-14	12:55	35	27	44	
8-Aug-14	35	9-Aug-14	11:13	24	18	27	
14-Aug-14	28	15-Aug-14	10:25	28	20	18	
20-Aug-14	25	21-Aug-14	10:31	16	16	21	
26-Aug-14	22	27-Aug-14	10:29	30	26	21	
Average	32	Average		25			
(Range)	(22-50)	(Rang	e)	(16-44)			

Table 4-6 Summary of 24-hour and 1-hour TSP Monitoring Results – AM9b

	24-hour		1-	hour TSP (µg	/m ³)		
Date	TSP (μg/m³)	Date	Start Time	1 st reading	2 nd reading	3 rd reading	
2-Aug-14	45	6-Aug-14	10:10	57	69	48	
8-Aug-14	34	12-Aug-14	10:15	38	29	32	
14-Aug-14	26	18-Aug-14	10:16	32	30	23	
20-Aug-14	26	23-Aug-14	10:46	33	36	25	
26-Aug-14	18	29-Aug-14	10:18	24	20	28	
Average	30	Average		35			
(Range)	(18-45)	(Range	e)	(20-69)			

- 4.2.2 During the Reporting Period, one (1) event of power failure of the HVS for 24-hour TSP monitoring was occurred at AM1a on 8 August 2014. The provision of power supply was rectified by the Contractor on 12 August and make up of sample was carried out on the same day.
- 4.2.3 As shown in *Tables 4-1* to *4-6*, the 24-hour and 1-hour TSP monitoring results were below the Action/ Limit Level. No Notification of Exceedances (NOE) of air quality criteria or corrective action was therefore required.
- 4.2.4 The meteorological data during the impact monitoring days are summarized in *Appendix K*.



5 CONSTRUCTION NOISE MONITORING

5.1 GENERAL

- 5.1.1 In the Reporting Period, construction works under the project have been commenced in Contracts 2, 3 and 5 and noise monitoring was performed at 8 relevant designated locations as below:
 - NM1 Tsung Yuen Ha Village House No. 63;
 - NM2 Village House near Lin Ma Hang Road;
 - NM5 Village House, Loi Tung
 - NM6 Tai Tong Wu Village House 2
 - NM7 Po Kat Tsai Village
 - NM8 Village House, Tong Hang;
 - NM9 Village House, Kiu Tau Village; and
 - NM10 Nam Wa Po Village House No. 80
- 5.1.2 The noise monitoring schedule is presented in Appendix H and the monitoring results are summarized in the following sub-sections.

5.2 NOISE MONITORING RESULTS IN REPORTING MONTH

5.2.1 In the Reporting Period, a total of **40** event noise measurements were carried out at the designated locations. The sound level meter was set in 1m from the exterior of the building façade including noise monitoring locations NM1, NM2, NM5, NM6, NM7, NM8 and NM9. Therefore, no façade correction (+3 dB(A)) is added according to acoustical principles and EPD guidelines. However, free-field status was performed at NM10. So, façade correction (+3 dB(A)) has added according to the requirement in this month. The noise monitoring results at the designated locations are summarized in *Table 5-1*. The detailed noise monitoring data are presented in *Appendix I* and the relevant graphical plots are shown in *Appendix J*.

Table 5-1 Summary of Construction Noise Monitoring Results

	Construction Noise Level (L _{eq30min}), dB(A)								
Date	NM1	NM2	NM8	NM9	(*)NM10	Date	NM5	NM6	NM7
6-Aug-14	58	62	59	54	67	4-Aug-14	54	61	68
12-Aug-14	53	61	58	54	70	9-Aug-14	57	61	<u>83</u>
18-Aug-14	54	62	59	56	66	15-Aug-14	55	62	66
23-Aug-14	56	60	58	57	70	21-Aug-14	59	61	66
29-Aug-14	57	60	70	56	67	27-Aug-14	55	62	65
Limit Level	75 dB(A)								

Remarks

- 5.2.2 As shown in *Table 5-1*, except for NM7, the noise level measured at all designated monitoring locations were below 75dB(A). In addition, there was no noise complaints (Action Level exceedance) received by the RE, Contractor or CEDD in the Reporting Period.
- 5.2.3 Regarding to the exceedance recorded at NM7, Notification on Exceedances (NOEs) was issued to relevant parties including Contractor of C2, RE, IEC and EPD upon confirmation the results. The investigation for the cause of exceedance was completed and the investigation results are presented in below sections.

Investigation for Noise Exceedances at NM7

As observed by the ET's monitoring staff, concreting for transformer room was undertaken at Mid Vent during the course of noise measurement and truck entering and leaving the site was also recorded. As advised by DHK, the engaged Power Mechanical Equipment (PME) included concrete truck, concrete pump truck and poker.

^(*) façade correction (+3 dB(A) is added according to acoustical principles and EPD guidelines Bold and underlined indicated Limit Level exceedance



- 5.2.5 In view of the vicinity, external factor which contributed to the noise level was noted and they are included:-
 - Shun Yuen construction workshop (circular saw cutting, hammering);
 - Chun Wo construction workshop (heavy lifting);
 - Steel fabrication workshop (grinding and hammering);
 - WSD watermains road work (breaking work);
 - Non DHK's heavy vehicles entering and leaving the above work areas.
- 5.2.6 The external noise source was already existed during baseline period, except for WSD's activity. It is considered the exceedance was caused by cumulated noise of the Contract, nearby workshops and nearby construction activities. Additional noise monitoring was conducted on 12 Aug and normal site works such as cutting and formwork were in progress. The monitoring result is 63db(A) which revealed the noise level was returned to normal which below the noise criteria.
- 5.2.7 DHK explained that it is not practicable to install temporary noise barrier as the work is carried out near the site entrance. Erection of noise barrier at there would obstruct the access road. Concreting for transformer room is a one day event and it had completed on 9 Aug 2014. DHK was recommended to adopt good site practice to minimize the construction noise impact where similar work would be conducted in near future:
 - a) DHK will erect 3.6m height of noise barrier on the west side of the site (Mid Vent) to minimize potential noise impact to the public which is in progress.
 - b) Do not operate machines continuously, i.e) to take intermittent break.
 - c) To avoid operating plants concurrently, such as limit heavy vehicles entering and leaving the site while carrying out concreting near the entrance.
 - d) To turn off any idle equipment on site.



6 WATER QUALITY MONITORING

6.1 GENERAL

- 6.1.1 In the Reporting Period, construction works under the project has been commenced in Contracts 3 and 5 and water quality monitoring was performed at 5 relevant designated locations as below:
 - WM1 Contract 5 working site downstream at Kong Yiu Channel;
 - WM1 Control Contract 5 working site upstream at Kong Yiu Channel;
 - WM4 Contract 3 working site Downstream of Ma Wat Channel
 - WM4 Control A Contract 3 working site Kau Lung Hang Stream
 - WM4 Control B Contract 3 working site Upstream of Ma Wat Channel
- 6.1.2 The water quality monitoring schedule is presented in *Appendix H*. The monitoring results are summarized in the following sub-sections.

6.2 RESULTS OF WATER QUALITY MONITORING

In the Reporting Period, a total of **13** sampling days were performed for water quality monitoring at Contracts 3 and 5. The key monitoring parameters including Dissolved Oxygen, Turbidity and Suspended Solids are summarized in *Tables 6-1 and 6-2*. Breaches of water quality monitoring criteria are shown in *Table 6-3*. Detailed monitoring database including in-situ measurements and laboratory analysis data are shown in *Appendix I* and the relevant graphical plot are shown in *Appendix J*.

Table 6-1 Summary of Water Quality Monitoring Results for Contract 3

Date	Dissolved Oxygen (mg/L)		Turbidity (NTU)			Suspended Solids (mg/L)			
	WM4	WM4-CA	WM4-CB	WM4	WM4-CA	WM4-CB	WM4	WM4-CA	WM4-CB
2-Aug-14	7.91	6.83	7.49	14.7	4.4	9.1	8.5	6.5	7.0
4-Aug-14	7.57	7.72	7.27	34.6	15.2	7.7	23.0	8.0	6.0
6-Aug-14	7.36	7.67	6.32	31.9	34.2	12.3	39.0	18.5	5.0
9-Aug-14	6.02	6.46	4.57	19.8	6.1	9.4	22.5	4.0	11.0
12-Aug-14	6.31	7.18	3.93	54.1	5.5	11.7	44.0	2.5	11.0
14-Aug-14	6.77	6.79	5.14	19.9	7.7	15.0	15.0	4.5	13.5
16-Aug-14	7.19	6.74	5.20	17.5	4.7	11.4	16.0	3.0	11.5
18-Aug-14	7.22	6.61	5.09	27.3	14.9	12.4	18.0	11.0	10.0
21-Aug-14	7.34	6.85	5.04	15.1	33.7	8.3	11.5	43.5	8.5
23-Aug-14	6.33	5.50	4.14	10.5	23.5	11.9	8.0	55.5	12.5
25-Aug-14	6.77	6.72	4.10	9.9	56.2	17.5	8.5	19.5	15.5
27-Aug-14	8.13	7.12	5.28	8.6	7.3	6.1	4.5	8.0	3.0
29-Aug-14	8.21	7.32	5.62	10.4	5.5	11.0	7.0	7.0	6.5

Remark:

- i. bold and underlined indicated Limit Level exceedance.
- ii. bold and italic indicated Action Level exceedance

Table 6-2 Summary of Water Quality Monitoring Results for Contract 5

Date		ed Oxygen ng/L)		bidity (TU)	Suspended Solids (mg/L)	
Date	WM1	WM1- Control	WM1	WM1- Control	WM1	WM1- Control
2-Aug-14	8.18	7.94	41.3	10.5	27.0	2.0
4-Aug-14	6.82	2.96	27.1	over ranged	17.5	302.5
6-Aug-14	7.18	5.79	34.5	55.0	7.5	21.5
9-Aug-14	7.29	6.37	27.0	13.1	26.5	4.5
12-Aug-14	7.80	5.08	24.4	16.7	25.0	7.5
14-Aug-14	6.70	6.52	105.0	15.3	51.0	6.0
16-Aug-14	6.44	6.81	46.6	14.8	81.5	8.0
18-Aug-14	7.67	5.55	69.0	15.9	69.0	9.0
21-Aug-14	5.88	6.99	87.8	25.0	73.0	13.0
23-Aug-14	6.77	7.64	<u>76.9</u>	15.8	<u>76.0</u>	11.0



Date	Dissolved Oxygen (mg/L)		Turb (N)	•	Suspended Solids (mg/L)		
Date	WM1	WM1- Control	WM1	WM1- Control	WM1	WM1- Control	
25-Aug-14	6.56	6.92	55.4	7.5	70.5	2.5	
27-Aug-14	7.52	8.27	41.8	11.6	51.5	5.0	
29-Aug-14	7.49	9.82	26.1	9.0	15.0	2.0	

Remark:

- i. bold and underlined indicated Limit Level exceedance.
- ii. bold and italic indicated Action Level exceedance

Table 6-3 Breaches of Water Quality Monitoring Criteria in Reporting Period

	Dissolved	l Oxygen	Turbidity		Suspended Solids		Total	
Location	(mg	g/L)	(NTU)		(mg/L)		Exceedance	
	Action	Limit	Action	Limit	Action	Limit	Action	Limit
WM1	0	0	1	4	0	5	1	9
WM4	0	0	0	1	1	0	1	1
No of	0	0	1	5	1	5	2	10
Exceedance	U	U	1	3	<u>I</u>	3		10

- 6.2.2 In view of the monitoring results of Dissolved Oxygen (DO) at WM1 and WM4, all the measured results were higher than Action Level.
- 6.2.3 For turbidity and SS, a total of 12 Action/ Limit Level exceedances were recorded at WM1 and WM4. The Notification on Exceedances (NOEs) were issued to all relevant parties upon confirmation the results. The investigation results are briefly summarized in below.

Investigation for Exceedance at WM1 on 25 July 2014 (follow up for last Reporting Period)

- 6.2.4 According to the site information by the Contractor, construction of retaining wall and formation of Boundary Control Point (BCP) area was conducted. All the construction activities were land based and did not disturb the water environment.
- 6.2.5 During the course of water sampling, no water discharge from the site was found at WM1 and Kong Yiu Channel. According to the records by the Hong Kong Observatory, 4.5 mm and 3.0 mm of rainfall were recorded on 24 & 25 July 2014 at Ta Kwu Ling Automatic Weather Station respectively. Water sampling was carried out after rain and the suspended solids level was likely due to riverbed disturbed by the rain.
- 6.2.6 There were no exceedances recorded in subsequent monitoring results under non-rainy weather. In view of the above circumstance, the water quality in the channel was likely to be deteriorated after rain. It is concluded that the exceedance was unlikely due to works under the Project.

Investigation for Exceedances at WM1 on 14 August 2014

- 6.2.7 According to the site daily by the Contractor, construction of retaining wall and formation of Boundary Control Point (BCP) area was conducted. All the construction activities were land based and did not disturb the water environment.
- 6.2.8 During the course of water sampling, turbid water was observed at WM1 and Kong Yiu Channel after rain. Water sampling was carried out after rain and the turbidity level was likely due to riverbed disturbed by the rain.
- 6.2.9 Moreover, large quantity of fish, which flushed from upstream after heavy rainfall a day before, was observed at WM1. The fish stirred up the sediment from river bed which also increased the turbidity and suspended solid levels of the stream course.
- 6.2.10 In view of the above circumstance, the water quality in the channel was likely to be deteriorated



after rain and fish movement. It is concluded that the exceedance was not due to works under the Project.

Investigation for Exceedances at WM1 on 16, 18, 21, 23 and 25August 2014

- 6.2.11 According to the site information by the Contractor, construction of retaining wall and formation of Boundary Control Point (BCP) area was conducted. All the construction activities were land based and did not disturb the water environment.
- 6.2.12 During the course of water sampling, no run-off water from the site was observed at WM1 and Kong Yiu Channel. According to our monitoring team, large quantity of fish was observed at WM1 on 16, 18, 21, 23 and 25 August 2014. The fish stirred up the sediment from river bed which influenced the suspended solids (SS) level of the stream course
- 6.2.13 In view of the above circumstance, the water quality in the channel was likely to be deteriorated due to fish movement. It is concluded that the exceedances on 16, 18, 21, 23 and 25 August 2014 were not due to works under the Project

Investigation for Exceedances at WM4 on 12 August 2014

- 6.2.14 As observed by the ET's monitoring staff, no construction works under Contract 3 was conducted at the section of Tai Wo Road Service Road East near WM4.
- 6.2.15 During the course of water sampling, turbid water was observed at WM4. In view of the surrounding, muddy water was found discharging from an outfall near construction site of Contract 2, which located around 50m upstream of WM4.
- 6.2.16 In view of the above, it was consider that the exceedances were not related the construction work under Contract 3.
- 6.2.17 Cause of exceedance related to Contract 2 is under investigation and it will be updated in next Reporting Period.



7 WASTE MANAGEMENT

7.1 GENERAL WASTE MANAGEMENT

7.1.1 Waste management was carried out by an on-site Environmental Officer or an Environmental Supervisor from time to time.

7.2 RECORDS OF WASTE QUANTITIES

- 7.2.1 All types of waste arising from the construction work are classified into the following:
 - Construction & Demolition (C&D) Material;
 - Chemical Waste:
 - General Refuse; and
 - · Excavated Soil.
- 7.2.2 The quantities of waste for disposal in this Reporting Period are summarized in *Tables 7-1* and 7-2 and the Monthly Summary Waste Flow Table is shown in *Appendix L*. Whenever possible, materials were reused on-site as far as practicable.

Table 7-1 Summary of Quantities of Inert C&D Materials for the Project

Type of Weste	Cont	Contract 2		Contract 3		ract 5	Total
Type of Waste	Quantity	Disposal Location	Quantity	Disposal Location	Quantity	Disposal Location	Quantity
C&D Materials (Inert) (in '000m ³)	0		5.504		0		5.504
Reused in this Project (Inert) (in '000 m ³)	0.7325		0.732		0		1.4645
Reused in other Projects (Inert) (in '000 m ³)	51.3053	C5	0		0		51.3053
Disposal as Public Fill (Inert) (in '000 m ³)	4.4013	Tuen Mun 38	4.772	Tuen Mun 38	0		9.1733

Table 7-2 Summary of Quantities of C&D Wastes for the Project

Thurs of Works	Contract 2		Contract 3		Cont	ract 5	Total
Type of Waste	Quantity	Disposal Location	Quantity	Disposal Location	Quantity	Disposal Location	Quantity
Recycled Metal (in '000m ³)	0	-	0	-	0	-	0
Recycled Paper / Cardboard Packing (in '000m ³)	0	-	0	-	0	-	0
Recycled Plastic (in '000m ³)	0	-	0.005	Licensed collector	0		0.005
Chemical Wastes (in '000m ³)	0	-	0.009	Licensed collector	0		0.009
General Refuses (in '000m ³)	0.0774	NENT	0.220	NENT	0.03	NENT	0.3274



8 SITE INSPECTION

8.1 REQUIREMENTS

8.1.1 According to the approved EM&A Manual, the environmental site inspection shall be formulation by ET Leader. Weekly environmental site inspections should carry out to confirm the environmental performance.

8.2 FINDINGS / DEFICIENCIES DURING THE REPORTING MONTH

The Contract 2

- 8.2.1 In the Reporting Period, joint site inspection for Contract 2 to evaluate the site environmental performance has been carried out by the RE, IEC, ET and the Contractor on 1, 8, 15, 22 and 29 August 2014. No non-compliance was noted.
- 8.2.2 The findings / deficiencies of *Contract 2* that observed during the weekly site inspection are listed in *Table 8-1*.

Table 8-1 Site Observations for Contract 2

Date	Findings / Deficiencies	Follow-Up Status
29 August 2014 (last Reporting Period)	• Tree inside the site area without label was observed at North Portal. The Contractor was reminded to provide proper label to identify the tree condition inside the site area.	Tree tag has been provided for the surveyed trees.
1 August 2014	• It was reminded to the Contractor that de-silting facilities should be well maintained which ensure the discharge water from site complies with the discharge license requirement. (North Portal)	Noted by the Contractor.
8 August 2014	Free standing chemical containers without drip tray were observed, the contractor was reminded to provide drip tray for all chemical container in the site area to prevent leakage. (Mid-Vent)	The chemical containers were removed.
15 August 2014	The contractor was reminded to keep maintain the by-pass stream in the site area to prevent any muddy surface runoff discharged into the existing stream.	Sand bag and tarpaulin sheets was erected to prevent muddy surface runoff discharged into the bypass stream
22 August 2014	The contractor was reminded that air compressor using on site should provide valid noise emission label. (South Portal)	The air compressor was removed from site.
	Lifting ring for the concrete block should be filled with sand to prevent stagnant water accumulation. (South Portal)	The lifting ring on the concrete block has been filled with sand.



Date	Findings / Deficiencies	Follow-Up Status		
29 August 2014	• Tree protection zone was not installed properly. The contractor was reminded that all retaining tree should set up in the protection zone. Moreover, if the protection zone will be affected by muddy surface run-off, sand bags should be provided to divert the muddy surface run-off. (North Portal and South Portal)	Tree protection zone have been set up in both North and South Portal.		

The Contract 3

- 8.2.3 In the Reporting Period, joint site inspection for Contract 3 to evaluate the site environmental performance has been carried out by the RE, IEC, ET and the Contractor on 4, 13, 18 and 25 August 2014. No non-compliance was noted.
- 8.2.4 The findings / deficiencies of *Contract 3* that observed during the weekly site inspection are listed in *Table 8-2*.

Table 8-2 Site Observations for Contract 3

Date	Findings / Deficiencies	Follow-Up Status		
4 August 2014	No adverse environmental issue was observed.	N.A.		
13 August 2014	A drip tray without plug was observed under a generator, the Contractor should provide plugs for all drip trays to prevent leakage of oil and land contamination.	A plug was provided for the trip tray.		
18 August 2014	Dusty haul road was observed, the Contractor should improve dust mitigation measures such as water spraying and control vehicle speed limit. (SA12)	Control vehicle speed limit has been set up for the haul road.		
	• Oil stain was observed, the Contractor should clean the oil stain with proper cleaning agent to prevent further contamination. (SA4).	Oil stain has been removed		
25 August 2014	Chemical drum without drip tray was observed, the Contractor should place the chemical drum in proper storage area after used with drip tray underneath.	The chemical drum has been removed.		

The Contract 5

- 8.2.5 In the Reporting Period, joint site inspection for Contract 5 to evaluate the site environmental performance has been carried out by the RE, IEC, ET and the Contractor on 7, 14, 21 and 28 August 2014. No non-compliance was noted.
- 8.2.6 The findings / deficiencies of *Contract 5* that observed during the weekly site inspection are listed in *Table 8-3*.



Table 8-3 Site Observations for Contract 5

Findings / Deficiencies	Follow-Up Status			
• The Contractor should remove and clean up the silt at wheel washing bay in frequent basis to maintain the efficiency. (Location: BCP1)	Worker was provided for the silt cleaning at the wheel washing bay.			
 Worker was provided for the silt cleaning at the wheel washing bay. The Contractor was reminded to maintain cleanliness on the pedestrian road at LMH Road. 	 Tool box talk was provided to the labour to improve wheel washing performance and effectiveness. The pedestrian road at LMH road was cleaned and no sand/soil was observed on the road. 			
No adverse environmental issue was observed.	N.A.			
 Free standing chemical containers were observed in the LMH site office, the Contractor should provide drip tray to prevent leakage. The Contractor was reminded to pay attention on the dust control and muddy water at the 	To be followed in next Repeorting Period.			
	 The Contractor should remove and clean up the silt at wheel washing bay in frequent basis to maintain the efficiency. (Location: BCP1) Worker was provided for the silt cleaning at the wheel washing bay. The Contractor was reminded to maintain cleanliness on the pedestrian road at LMH Road. No adverse environmental issue was observed. Free standing chemical containers were observed in the LMH site office, the Contractor should provide drip tray to prevent leakage. The Contractor was reminded to pay attention on the dust control 			

8.2.7 Overall, general housekeeping such as daily site tidiness and cleaniness should be maintained for all Contracts in accordance with the PS requirements. Moreover, cleaning the wheel washing bay in regular basis is reminded. For chemical waste management, the Contractor was reminded to set up proper storage area for all chemical waste before dispose of site.

Other Contracts

8.2.8 Since the construction works at the Contract 4 and Contract 6 have not yet been commenced, no site inspection is performed for these Contracts.



9 ENVIRONMENTAL COMPLAINT AND NON-COMPLIANCE

9.1 ENVIRONMENTAL COMPLAINT, SUMMONS AND PROSECUTION

9.1.1 In the Reporting Period, no environmental complaint, summons and prosecution under the EM&A Programme was lodged for Contracts 2, 3 and 5.

Investigation of Environmental Complaint for last Reporting Period

- 9.1.2 A complaint was received from Ms. Wong, a villager near North Portal main gate of Contract 2, regarding dust generation from site haul road (TA01) at North Portal Site on 17 July 2014. According to the site information provided by DHK, transportation of spoils by the concerned haul road was recorded in July 2014. During weekly site inspection conducted by ET in June and July 2014, it was observed that the concerned haul road was unpaved and fugitive dust generated by vehicle movement was likely to occur without sufficient dust mitigation measures. DHK has been repeatedly reminded to enhance the dust control measures at the haul road.
- 9.1.3 It is considered that the complaint was related to the transportation work under the project. DHK has taken dust mitigation measures such as watering by water truck applied on the haul road as recommended in the Implementation Schedule (IS) of the EM&A Manual. It is doubted the mitigation measures is sufficient when heavy vehicle such as truck pass by. DHK was strongly requested to improve the dust control measures apply on the haul road in order to minimise the dust impact to villager nearby.
- 9.1.4 DHK was advised to enhance the dust mitigation measures as following:-
 - To increase the frequency of watering by water truck on haul road
 - To install the sprinkler system at sensitive area along the haul road
 - To set up speed limit control for vehicle using the haul road
- 9.1.5 ET has followed up the implementation of the mitigation measures carried out by DHK:-
 - DHK explained that it is not practicable to increase the frequency of watering by water truck on haul road to more than 8 times per day as excessive water would be cumulated which damage the road base.
 - During site inspection on 1 August 2014, sprinkler system has been installed at sensitive locations along the haul road.
 - Speed limit of the construction site is set to be 5 km/hr.
- 9.1.6 No further complaint was received in this Reporting Period and the ET will regular check if the implemented dust mitigation measures are effective.
- 9.1.7 The statistical summary table of environmental complaint is presented in *Tables 9-1*, *9-2* and *9-3*.

Table 9-1 Statistical Summary of Environmental Complaints

Donauting Daviad	Contract No	Environmental Complaint Statistics		
Reporting Period		Frequency	Cumulative	Complaint Nature
19 May 2014 – 31 July 2014	Contract 2	0	3	(2) Water Quality
06 Nov 2013 – 31 July 2014	Contract 3	0	2	(1) Construction Dust (1) Water Quality
16 Aug 2013 – 31 July 2014	Contract 5	0	1	(1) Construction Dust
	Contract 2	0	3	(2) Water Quality (1) Construction Dust
1 – 31 August 2014	Contract 3	0	2	(1) Construction Dust (1) Water quality
	Contract 5	0	1	(1) Construction Dust



 Table 9-2
 Statistical Summary of Environmental Summons

Donouting Dowlad	Contract No	Envir	onmental Summ	ons Statistics
Reporting Period	Contract No	Frequency	Cumulative	Complaint Nature
19 May 2014 – 31 July 2014	Contract 2	0	0	NA
06 Nov 2013 – 31 July 2014	Contract 3	0	0	NA
16 Aug 2013 – 31 July 2014	Contract 5	0	0	NA
	Contract 2	0	0	NA
1 – 31 August 2014	Contract 3	0	0	NA
	Contract 5	0	0	NA

Table 9-3 Statistical Summary of Environmental Prosecution

Domontino Dovind	Contro at Na	Enviro	nmental Prosecu	tion Statistics
Reporting Period	Contract No	Frequency	Cumulative	Complaint Nature
19 May 2014 – 31 July 2014	Contract 2	0	0	NA
06 Nov 2013 – 31 July 2014	Contract 3	0	0	NA
16 Aug 2013 – 31 July 2014	Contract 5	0	0	NA
	Contract 2	0	0	NA
1 – 31 August 2014	Contract 3	0	0	NA
	Contract 5	0	0	NA

The Other Contracts

9.1.8 Since the construction works at the Contract 4 and Contract 6 have not yet commenced, no environmental complaint, summons and prosecution under the EM&A Programme are registered in the Reporting Period.



10 IMPLEMENTATION STATUS OF MITIGATION MEASURES

10.1 GENERAL REQUIREMENTS

- 10.1.1 The environmental mitigation measures that recommended in the Implementation Schedule for Environmental Mitigation Measures (ISEMM) in the approved EM&A Manual covered the issues of dust, noise, water and waste and they are summarized presented in *Appendix M*.
- All contracts under the Project shall be implementing the required environmental mitigation measures according to the approved EM&A Manual as subject to the site condition. Environmental mitigation measures generally implemented by Contracts 3 and 5 in this Reporting Period are summarized in *Table 10-1*.

Table 10-1 Environmental Mitigation Measures

Issues	Environmental Mitigation Measures
Water	• Wastewater to be treated by the filtration systems i.e. sedimentation tank or
Quality	AquaSed before to discharge.
Air Quality	Maintain damp / wet surface on access road
	Keep slow speed in the sites
	All vehicles must use wheel washing facility before off site
	Sprayed water during breaking works
	• A cleaning truck was regularly performed on the public road to prevent
	fugitive dust emission
Noise	• Restrain operation time of plants from 07:00 to 19:00 on any working day
	except for Public Holiday and Sunday.
	Keep good maintenance of plants
	Place noisy plants away from residence or school
	 Provide noise barriers or hoarding to enclose the noisy plants or works
	Shut down the plants when not in used.
Waste and	On-site sorting prior to disposal
Chemical	 Follow requirements and procedures of the "Trip-ticket System"
Management	Predict required quantity of concrete accurately
	• Collect the unused fresh concrete at designated locations in the sites for
	subsequent disposal
General	The site was generally kept tidy and clean.

10.2 TENTATIVE CONSTRUCTION ACTIVITIES IN THE COMING MONTH

10.2.1 Construction activities as undertaken in the coming month for the Project lists below:

Contract 2

- Project wide Asbestos removal, minor structure demolition and removal of boulders
- Project wide GI Field Works
- Mid Vent Portal Adit Construction
- Mid Vent Portal Tunnel excavation
- Mid Vent Portal Top heading canopies
- North Portal Site formation and slope stabilization works
- North Portal Tree transplantation and remaining tree felling work
- North Portal Tunnel excavation and top heading canopies
- South Portal Temporary bridge foundation works (ramp, columns and main deck installation)
- South Portal Tree transplantation and remaining tree felling works
- South Portal Drainage works

- ADMS installation
- Trim pile head & extension of piles for bored pile wall
- Cable detection and trial trenches



- Pre-drilling works and piling works for viaduct
- Catch fence installation
- Mini pile construction
- Tree felling works
- Pile cap works
- Slope upgrading works
- Noise barrier works
- Laying of concrete pipe works
- Water pipe installation
- Pier Construction
- Piling works for Bridge E
- Site formation
- Receiving & Jacking Pit
- Retaining Structure
- Road works at Fanling highway
- Sewer works at TWSRW
- Socket H-pile installation
- Soil nail construction
- Diversion of DN600 & DN1400
- Trenchless excavation
- RC structure of new valve control & Telemetry House
- Traffic diversion for Fanling Highway
- Demolition of central barrier at Fanling Highway
- Diversion of existing cycle track

- Construction of retaining wall No.1
- Construction of retaining wall No. 2a & 2b
- Piling works at footbridge
- Construction of Western pedestrian subway at Lin Ma Hang
- Pipe jacking across Kong Yuen River
- Transplantation, Pruning/felling of existing tree
- Drainage works at proposed and exiting LMH Road
- Formation Works at BCP Area
- Construction of Depressed Road at BCP3
- Filing Works for ArcHD permanent office
- Construction of substructure of Bridge J
- Water works at proposed and existing LMH Road
- Pipe Jacking for CLP cable across Kong Yuen River(pit no.2)
- Construction of Eastern pedestrian subway and pump room at Lin Ma Hang
- Construction of soil cement slope along BCP area
- Construction of superstructure of Bridge J
- Drainage works at BCP area
- Construction of soil cement slope along BCP Area
- Road works(kerb laying) for proposed LMH road
- Installation of Underground utilities (CLP cables) at proposed LMH road
- Diversion of Underground utilities (CLP cables) at existing LMH road.

10.3 KEY ISSUES FOR THE COMING MONTH

- 10.3.1 Key issues to be considered in the coming month for Contracts 2, 3 and 5 include:
 - Implementation of control measures for rainstorm;
 - Regular clearance of stagnant water during wet season;



- Implementation of dust suppression measures at all times;
- Potential wastewater quality impact due to surface runoff;
- Potential fugitive dust quality impact due from the dry/loose/exposure soil surface/dusty material;
- Disposal of empty engine oil containers within site area;
- Ensure dust suppression measures are implemented properly;
- Sediment catch-pits and silt removal facilities should be regularly maintained;
- Management of chemical wastes;
- Discharge of site effluent to the nearby wetland, stockpiling or disposal of materials, and any dredging or construction area at this area are prohibited;
- Follow-up of improvement on general waste management issues; and
- Implementation of construction noise preventative control measures
- 10.3.2 For other Contracts, no environmental issue is considered as these contracts have yet to commence.



11 CONCLUSIONS AND RECOMMENDATIONS

11.1 CONCLUSIONS

- 11.1.1 This is 13th monthly EM&A report presenting the monitoring results and inspection findings for the Reporting Period from 1 to 31 August 2014.
- 11.1.2 No 24-hour or 1-hour TSP monitoring results that triggered the Action or Limit Levels were recorded. No NOEs or the associated corrective actions were therefore issued.
- 11.1.3 No noise complaint (which is an Action Level exceedance) was received. However, one (1) noise exceedance was recorded at NM7 on 9 August. Investigation for the cause of exceedance has completed and it was concluded that the exceedance was due to cumulative noise by the works under Contract 2 as well as the external noise from other workshop and construction works nearby. The Contractor was advised to adopt good site practice to minimize the construction noise impact where similar work would be conducted in near future.
- 11.1.4 For water quality monitoring, a total twelve (12) Acton/ Limit Level exceedances in parameters of turbidity and SS were recorded. The Notification on Exceedances (NOEs) was issued to all relevant parties. Investigation findings concluded that the exceedances detected at WM1 were all not due to the Project works. For the exceedance recorded at WM4, investigation result revealed that the exceedance was not related to the works under Contract 3.
- 11.1.5 No notification of summons or successful prosecution under the EM&A Programme of the Project was received in the reporting period for Contract 2, 3 and 5.
- 11.1.6 No environmental complaint under the EM&A Programme of the Project was received in the reporting period for Contract 2, 3 and 5.
- During the Reporting Period, five (5), four (4) and five (5) events of joint site inspection by the RE, IEC, ET and Main-contractor were carried out for Contracts 2, 3 and 5 respectively in accordance with the EM&A Manual stipulation. No non-compliance observed during the site inspection. The environmental performance of the Project of Contracts 2, 3 and 5 was therefore considered as satisfactory.

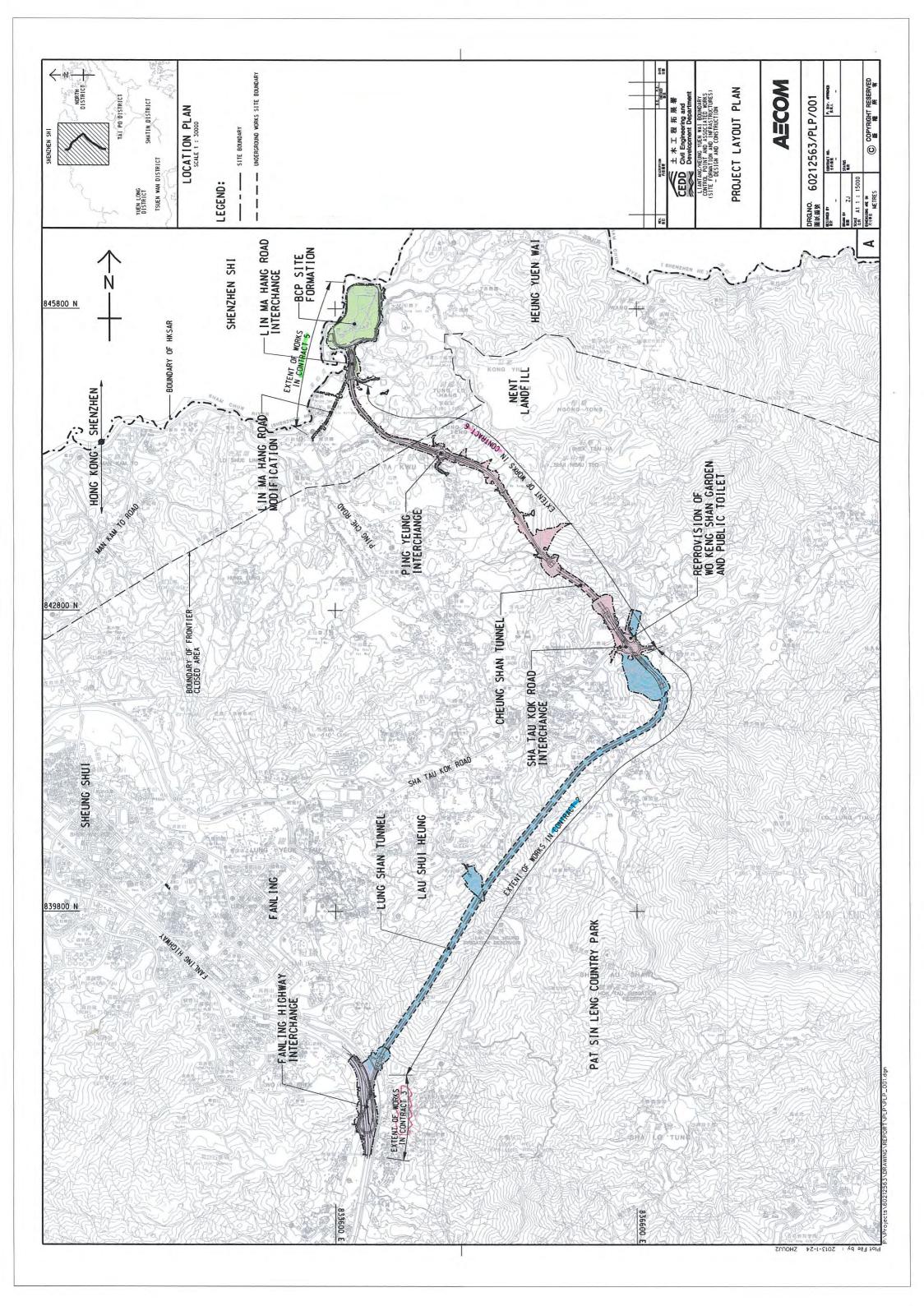
11.2 RECOMMENDATIONS

- During wet season, muddy water or other water pollutants from site surface runoff into Kong Yiu Channel and Ma Wat Channel will be key environment issue. Water quality mitigation measures to prevent surface runoff into nearby water bodies should be fully implemented.
- 11.2.2 Special attention should also be paid on the potential construction dust impact since most of the construction sites are adjacent to villages. The Contractor should fully implement the construction dust mitigation measures properly.
- 11.2.3 Construction noise should be a key environmental impact during the works. The noise mitigation measures such as use of quiet plants or temporary noise barrier installation at the construction noise predominate area should be implemented as accordance with the EM&A requirement.
- Furthermore, daily cleaning and weekly tidiness shall be properly performed and maintained. In addition, mosquito control should be kept to prevent mosquito breeding on site.



Appendix A

Layout plan of the Project



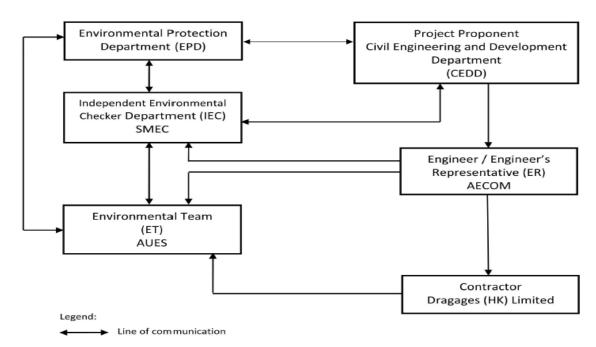


Appendix B

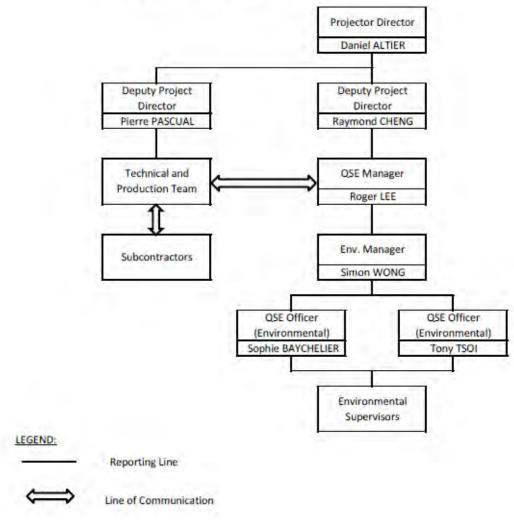
Organization Chart



Project Organization Structure



Structure Within Dragages (HK) Limited



Environmental Management Organization for Contract 2 - (CV/2012/08)



Contact Details of Key Personnel for Contract 2 - CV/2012/08

Organization	Project Role	Name of Key Staff	Tel No	Fax No.
AECOM	Engineer's Representative	Gregory Lo	2171 3300	2171 3498
SMEC	Independent Environmental Checker	Antony Wong	3995 8120	3995 8101
DHK	Project Director	Daniel Altier	2171 3004	2171 3299
DHK	Deputy Project Manager	Raymond Cheng / Pierre Pascual	2171 3004	2171 3299
DHK	QSE Manager	Roger Lee	6293 8726	2171 3299
DHK	Environmental Manager (Environmental Officer)	Simon Wong	9281 4346	2171 3299
DHK	QSE Officer (Environmental)	Sophie Baycheuer	6321 5001	2171 3299
DHK	QSE Officer (Environmental)	Tony Tsoi	6028 5623	2171 3299
AUES	Environmental Team Leader	T. W. Tam	2959 6059	2959 6079
AUES	Environmental Consultant	Nicola Hon	2959 6059	2959 6079
AUES	Environmental Consultant	Ben Tam	2959 6059	2959 6079

Legend:

CEDD (Employer) - Civil Engineering and Development Department

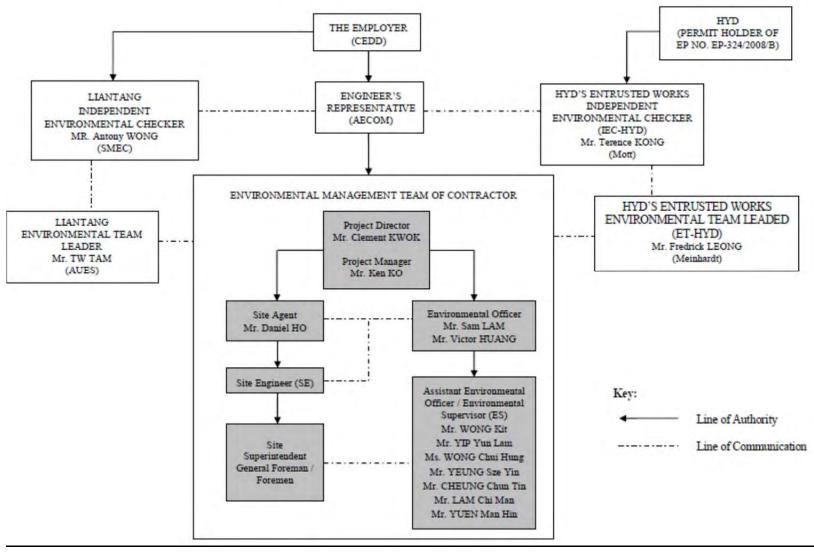
AECOM (Engineer) – AECOM Asia Co. Ltd.

DHK(Main Contractor) – Dragages Hong Kong Ltd.

SMEC (IEC) – SMEC Asia Limited

AUES (ET) – Action-United Environmental Services & Consulting





Environmental Management Organization for Contract 3 - CV/2012/09



Contact Details of Key Personnel for Contract 3 - CV/2012/09

Organization	Project Role	Name of Key Staff	Tel No	Fax No.
AECOM	Engineer's Representative	Alan Lee	2171 3300	2171 3498
SMEC	Independent Environmental Checker	Antony Wong	3995 8120	3995 8101
Chun Wo	Project Director	Clement Kwok	3758 8735	2638 7077
Chun Wo	Project Manager	Ken Ko	2638 6136	2638 7077
Chun Wo	Site Agent	Daniel Ho	2638 6144	2638 7077
Chun Wo	Environmental Officer	Sam Lam/ Victor Huang	2638 6115	2638 7077
Chun Wo	Environmental Supervisor	Wong Kit	2638 6125	2638 7077
AUES	Environmental Team Leader	T. W. Tam	2959 6059	2959 6079
AUES	Environmental Consultant	Nicola Hon	2959 6059	2959 6079
AUES	Environmental Consultant	Ben Tam	2959 6059	2959 6079

Legend:

CEDD (Employer) - Civil Engineering and Development Department

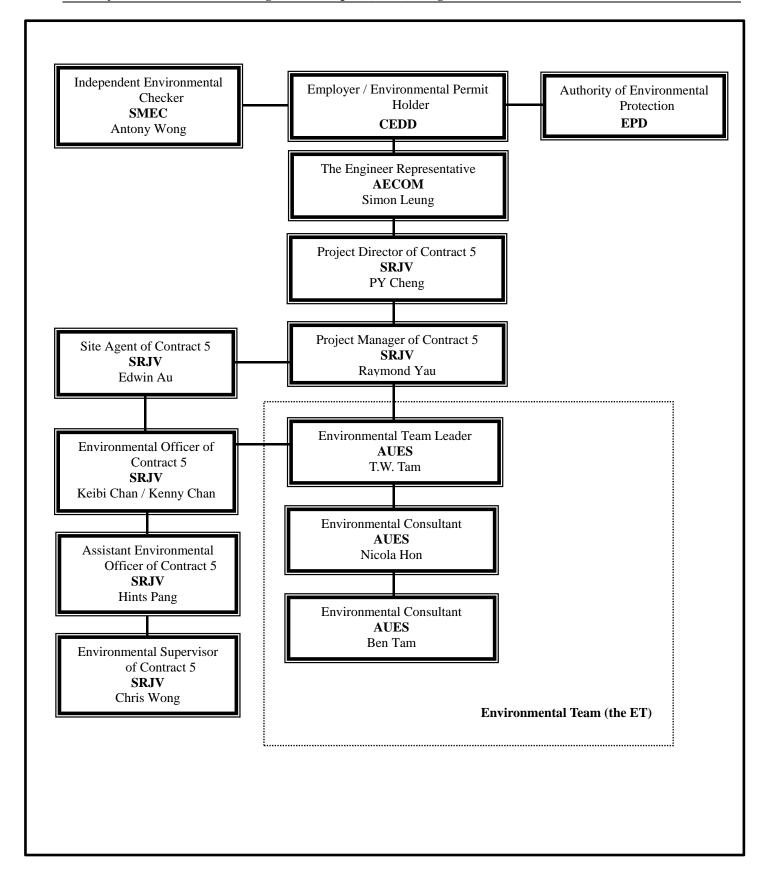
AECOM (Engineer) – AECOM Asia Co. Ltd.

Chun Wo (Main Contractor) – Chun Wo Construction Ltd.

SMEC (IEC) – SMEC Asia Limited

AUES (ET) – Action-United Environmental Services & Consulting





Environmental Management Organization – CV/2013/03



Contact Details of Key Personnel for Contract 5 - CV/2013/03

Organization	Project Role	Name of Key Staff	Tel No.	Fax No.
AECOM	Engineer's Representative	Simon Leung	2674 2273	2674 7732
SMEC	Independent Environmental Checker	Antony Wong	3995 8120	3995 8101
SRJV	Project Director	PY Cheng	9023 4821	2403 1162
SRJV	Contract Manager	Raymond Yu	9041 1620	2403 1162
SRJV	Project Manager	Aaron Mak	9464 7095	2403 1162
SRJV	Site Agent	Edwin Au	9208 7329	2403 1162
SRJV	Environmental Officer	Chan Ng jhon-keibi / Kenny Chan	6090 0183	2403 1162
SRJV	Environmental Supervisor	Chris Wong	6387 4683	2403 1162
AUES	Environmental Team Leader	T. W. Tam	2959 6059	2959 6079
AUES	Environmental Consultant	Nicola Hon	2959 6059	2959 6079
AUES	Environmental Consultant	Ben Tam	2959 6059	2959 6079

Legend:

CEDD (Employer) - Civil Engineering and Development Department

AECOM (Engineer) – AECOM Asia Co. Ltd.

SRJV (Main Contractor) - Sang Hing Civil - Richwell Machinery JV

SMEC (IEC) – SMEC Asia Limited

AUES (ET) – Action-United Environmental Services & Consulting



Appendix C

Master Construction Programme



	Anticipa ID	Antivity Momo					Morking	Droioot Chart DI	Designat		1 100		
Comparison Com	1						Duration	nii.			#102	3	Nov
	Total						983 2	0-Dec-13 30-		fin .	risc	100	AON
	lotal												
	HKLTH Works	Programm	e update	20-Aug-20	14		982		-rvar-17				
	2 General						554 0		-Dec-15				
	Programme						141 3		-Oct-14				
	Works Prog	ramme							-Oct-14				
	A24050	Works Programm	ne				8 09	г	11-lul-14				
Control Cont	A24065	Engineer's Comm	ment for Works P.	rogramme			30		-Aug-14				
Comparison Com	A24066	Further Informatic	on for Works Pro	gramme (if necessa	(/us		212		-Sep-14				
	A24067	Engineer'sAppro	oval of Works Pro	gramme			30		-Oct-14				
Chicago Chic	Ground Inve	stigation					230 1		-Dec-14				
Project Proj	GI Works						230 1		-Dec-14				
	DSN018605	GI: Field Works [ir	including pre-drill	ling works]			200	г	-Nov-14				
Project Vince Processor	DSN018606	GI: Tests & Repor.	rts (Contract Bore	tholes)			30 1		-Dec-14				
1	Project Wide	Procureme	ent				103 2		-Aug-14				
Ministry Support Sup	A01001a34	Explosives, Acces	ssories, and Serv	ioes				Г	-Aug-14				
	A01001a36	Supply of Concrei)te						-Jul-14				
Continue Proposed 20 oct Continue Pro	A01001a37	Supply of Steel R.	Reinforcement						-Jul-14				
DIA Submission Part Part Part Part Part Part Part Part Part Part Part	Geotechnica	Interpretat	tive Repo	rt 1st Revis	sion				-Jun-14				
	DDASubmis	sion					46 1		-Jun-14				
Conception Con	GIR2021960	Preparation of DL	DA with ICE Certi	ification for resubmis	ssion to ERACE/IP			г	-May-14				
Control Cont	GIR2022060	ER/IP's Approval						Т	Jun-14				
Poight National Part	Geotechnica	Interpretat	tive Repo	rt 2nd Revi	ision		65 2		-Dec-14				
	DDASubmis	sion							-Dec-14				
Project Wide EAM Pack Pa	GIR21021890	Preparation of DC	DA for formal sub	mission to ER/ICE/I.	¶ e				-Dec-14				
Page	Project Wide	F&M					554 0		-Dec-15				
	E M Doolon	Morko for	Oilli Doo	Softoful ani			312 0		.Feb-15				
Division	PD AF 1050	Ectablish E&M Pro	rocurement Matri	× & Pre-Ouglification	D Dronoge		195 0		4 t c				
Due 10 Count Secretar Secretar Secretar Secretar Secretary Character Cha	PDAE 1020	Beview Civil Progr	rramme & Develo	or F&M Programme	2000			T	Ano-14				
P.D.E. COOK Control Cook Contr	PD.AE.1060	Overall Technical	I Review of E&M :	System				T	-Dec-14				
1 0 0 0 0 0 0 0 0 0	PD.AE.1070	Review Civil Desig	ign Submission o	in Tunnel Space Pro	oofing & Vent Buik	dings	260 0	T	-Dec-14				
Public 100 Cut Public 200 Cut Publ	PD.AE.1080	Civil Provisions C.	Checkfor Utility Co.	able Trough in Tunn.	nels				-Aug-14	1			
P.D.E. 1190 E.B.M.Sanck and command or found and colore Broadeness St. Sanck and Colore Broadeness S	PD.AE.1090	Civil Provisions C	Checkfor E&MIng	stallations in Tunnek	ş			T	-Sep-14				
Public 130 Substitute Public 130 Substitute Public Substitute Substitu	PD.AE.1110	Spatial Studyand	d Installation Coc	ordination for Tunnel	Cable Brackets		- 6 85	T	-Sep-14				
Pobliticia Editoria Signation and production production between the fund fundation space and production production and production production and product	PDAE 1130	E&M Spatial Stud	The and Structural	n Tunnel and Goss	s Passage	inae			-Vep-14				
PDAET193 Data Hollacion and Development & Turnel Verilation 3 parameters and Approach by the Engineers and Ap	PD.AE.1140	E&M Spatial Stud	dy and Structural	Provisions Check fo	or Administration B	aupin		Ť	-Feb-15	J			
P.D.E.LIU Disp) Vicilization Diseajor Machine Lighting System 2.000 Vicilization Display (1.000 Vicilization	PD.AE.1150	Design Verification	n and De velopm	ent for Tunnel Verifi	ilation System	0	170 0	Т	-Nov-14				
EAM Design & Engineering Works E-Author	PD.AE.1160	Design Verificatio.	n and De velopm.	ent for Tunnel Light.	ring System		128 0		-Oct-14				
Engineering Design Submission and Approvale by the Engineer PD-DLSS Approvale by the Engineer PD-DLS	E&M Design	& Enginee	ring Wor	ks			340 1		-Jun-15				
P.D. S. D. S. Jahr B. S. Salam S. Land Agroval by the Engineer and Eng	Engineering D	esign Submis	sion				340 1	Г	-Jun-15				
PDCALOS CANCE System Statemistor and Approval by the Engineer PDCACOS CANCE System Statemistor and Approval by the Engineer	PD.FS.DS	Fire Service Syste	tem Submission a	and Approval by the	Engineer				-Apr-15				
PDECDS Tunnet Werligton's Sprend Submission and Approach by the Engineer PDECDS Tunnet Werligton's Sprend Submission and Approach by the Engineer PDECDS	PD:CM:DS	CMCC System Su	ubmission and A	pproval by the Engir	neer		230 2		-Apr-15				
Public Disability Publ	PD.EC.DS	Tunnel Ventilation	an System Submit	ssion and Approval	by the Engineer		340 1		-Jun-15		T.		,,,,,,,,,,,,,,,,,,,,,,,,,,,,,,,,,,,,,,,
Public P	PD.EC.DS.a	Environmental Q	Sontrol System Su	ibmission and Appro	oval by the Engine	ier –	230 23		-Apr-15				
PDPDS Purple Ab Description & Company System Submission and Approval by the Engineer PDPDS Purple Ab Description & Company System Submission and Approval by the Engineer PDPO.1130 Turnel Verhitation System Submission and Approval by the Engineer PDPO.1130 Turnel Verhitation System Submission and Approval by the Engineer PDPO.1130 Turnel Verhitation System Submission and Approval by the Engineer PDPO.1130 Turnel Verhitation System Submission and Approval by the Engineer PDPO.1130 Turnel Verhitation System Submission and Approval by the Engineer PDPO.1130 Turnel Verhitation System Submission and Approval by the Engineer PDPO.1130 Turnel Verhitation System Submission and Approval by the Engineer PDPO.1130 Turnel Verhitation System Submission and Approval by the Engineer PDPO.1130 Turnel Verhitation System Submission and Approval by the Engineer PDPO.1130 Turnel Verhitation System Submission and Approval By the Engineer PDPO.1130 Turnel Verhitation System Submission and Approval By the Engineer PDPO.1130 Turnel Verhitation System Submission and Approval By the Engineer PDPO.1130 Turnel Verhitation System Submission and Approval By the Engineer PDPO.1130 Turnel Verhitation System Submission and Approval By the Engineer PDPO.1130 Turnel Verhitation System Submission and Approval By the Engineer PDPO.1130 Turnel Verhitation System Submission and Approval By the Engineer PDPO.1130 Turnel Verhitation System System Submission System Syste	PDECDS	Electrical System	n Submission and	Approval by the Engine	ngineer		230 230 2	T	-Apr-15	-			
Equipment Selection & Submission Bestration & Submission Bestration & Submission and Agroval by the Engineer	PD.PD.DS	Plumbing & Drain	nade System Sub	mission and Approx	val by the Engine		230 2	Ť	Apr-15		-1-		
PDPO1080 Electrical Sources System Submission and Agroval by the Engineer PDPO1180 Turnel Veritation System Submission and Agroval by the Engineer	Fauipment	Selection &	Submiss	ion			392 0		-Dec-15				
PDPO1150 Turnel Venitation System Submission and Approval by the Engineer Pubpo1150	PD.PQ.1080	Electrical Services	s System Submis	sion and Approval t	by the Engineer		338 2	Г	-Dec-15				
MAIN CONTRACTOR ALL RALE SALE PROJECT CONTRACTOR PROJECT PRO	PD.PQ.1150	Tunnel Ventilation	in System Submis	sion and Approval i	by the Engineer		228 0		-Aug-15				
A三COM Contract No. CV/2012/08 LIH/DHK/PGR/PW/PLP/0001 Point Doc. STATUS (EDI) CIVIL Engineering and Monthly Report No.8 20/8/2014 RAN RES/S1O DAL HORKKON DATE OFFICE CONTRACTOR'S DESIGNER OFFICE O					~	MAIN CONTRACTOR	CLIENT		THE ENGINEER	PROJECT		DOCUMENT NO.	
Monthly Report No.8 20/8/2014 RAN RBS/SIO DAL Hongkong DESCRIPTION DATE PREPARED CHECKED APPROVED APPROVED CONTRACTOR STATEMENT OF TITLE APPROVED CONTRACTOR STATEMENT OF THE ST						事 事 事 事	(840	-	Liantang/He	Contract No. CV/2012/08 eung Yuen Wai Boundary Control Po	DOC.	W/PLP/00014/A ON DATE REVISION
DESCRIPTION DATE PREPARED CHECKED APPROVED APPRO		10.8 20/8/2014		RBS/SJO	DAL	HongKong	CED	aring and	3	-	on and initiastructure works contract	PAPER SIZE SCA	
		DATE				A member of the Bourgues Construction group	manufacture neverobilien	I Deparim			nths Rolling Programme		1 of 9

Activity ID	Activity Name				
			Aug	des	Oct
PD.PQ.1480	ELV System Submission and Approval by the Engineer	294 01-Aug-14 29-Ji	29-Jul-15		
PD.PQ.1910	P&D System Submission and Approval by the Engineer		30-May-15		
PD.PQ.2010	FS System Submission and Approval by the Engineer		09-Oct-15		
3 South Portal Area	Area	387 20-Dec-13 25-M	25-Mar-15		
.0 South Por	3.0 South Portal Site Possession Contract Dates	123 20-Apr-14 20-A	20-Apr-14		
A2450	LS12 (near South Portal)	0 20-Apr-14			
A2470	LS2 (near South Vent. De molition & Noise Barrier)	0 20-Apr-14	1 1 1 1 1 1 1 1 1 1 1 1 1 1 1 1 1 1 1 1		
.1 South Por	3.1 South Portal Subcontract & Procurement	64 31-Jul-14 06-N	06-Nov-14		
SPS&P0030	Subcontact: Earthworks	60 31-Jul-14 11-O	11-0ct-14		
SPS&P0040	Subcontact: Soil Nailing Works	31-Jul-14	11-0ct-14		
SPS&P0050	Subcontract: Tunnel Spoil Disposal	26-Aug-14	06-Nov-14		
2 South Por	3 9 South Portal Design Submission		14-Dec-14		
South Bortol	Court Data Prides at 101	28 19-Mar-14 15-A	15-Apr-14		
South Fortal	. Ieilip. biluge at LOI				
DDA Submission	On The second	19-Mar-14	15-Apr-14		
00000000	EHAIP'S Approval	19-Mar-14	15-Apr-14		
south Portal	South Portal: South Portal Site Formation		18-NOV-14		
DDA Submission	uc	17-Feb-14	18-Nov-14		
DSN019800	Preparation for formal submission to ERVICEAP	17-Feb-14	15-Aug-14		3
DSN019850	PS/ERS Review Deconvention to consultation to EDI/OEIID with INC Positioning	28 16-Aug-14 18-S	18-Sep-14		
Deno19970	Epilips Announal	20 Oct 14	100-101-101-101-101-101-101-101-101-101		
South Portol	Court Dortol: Toma Connect Ex Dataining Mall	01-Mar-14	11-Nov-14		
Poduli r oli tal	cerip outpour of recentling wan	N. FT LE-SAM- FO NO.	11. Nove 14		
DSN03140 P	on Prenaration for formal submission to ERIOFAIP		08-Aug-14		
DSN03190	Ps/ERS Review	09-Aug-14	11-Sep-14		
DSN03210	Preparation for resubmission to EB/ICE/IP with ICE Certification	12-Sep-14	14-Oct-14		
DSN03310	ERIP's Approval	Т	11-Nov-14		
South Portal	South Portal: Permanent Retaining Wall	125 30-Jun-14 26-N	26-Nov-14		
DDA Submission	uc	125 30-Jun-14 26-N	26-Nov-14		
DSN019440	Preparation for formal submission to ERICE/IP	30-Jun-14	23-Aug-14		
DSN019490	IPs/ER's Review	25-Aug-14	26-Sep-14		
DSN019510	Preparation for resubmission to ER/ICE/IP with ICE Certification	27-Sep-14	29-Oct-14		
USN019610	Eroll's Approval	П	26-NOV-14		
south Portal	South Portal: Ventilation Buildings - Foundation Design		27-Nov-14		
AIP Submission		10-Apr-14	25-Oct-14		
DSN07620	Preparation for formal submission to ERI/CE/IP	10-Apr-14	29-Jul-14		
069ZQNQQ	PS/ERS Review		30-Aug-14		
DSN07/10	Preparation of resudmission of Emiliary with ILE Certification EDAD's American	01-Sep-14	Z/-Sep-14		
acionimul. O CO	L'il ortipiovai		22-00-14		
DSN07820	JN Pranaration for formal culturission to ERIOFAIP		25-Ori-14		
DSN07870	Ps/ER's Review	27-Oct-14	27-Nov-14		
South Dortal	South Portal: Town Works For Mined Tunnelling	29-Mar-14	26-Nov-14		
Dodui I oi tai			28-Nov-14		
DSN010510	In Preparation for formal submission to ER/ICE/IP		22-Aug-14		
DSN010560	Ps/ERs Review	23-Aug-14	25-Sep-14		
DSN010580	Preparation for resubmission to ERACE/IP with ICE Certification	26-Sep-14	29-Oct-14		
DSN010680	ENIP'S Approval	30-Oct-14	26-Nov-14		
South Portal	South Portal: Temp Works For D&B Tunnelling	78 23-Jul-14 22-N	22-Nov-14		
DDASirbmission		78 23-Jul-14 22-N	22-Nov-14		
DSN010150	Preparation for formal submission to EPVCE/IP	23-Jul-14	21-0d:14		
	MAIN CONTRACTOR CLIENT		THE ENGINEER	PROJECT	DOCUMENT NO.
	立の世界	W. The state of th	AECOM	London Main Was Boundary Control Boint	LIH/DHK/PGK/PW/PLP/000
	2	コンエ不工程拓展者	discount of the other or	City Compation and Infractionality Works Contract 2	DOC. STATUS CREA
Application of the	Septiment of the septim	CEUD Civil Engineering and	CONTRACTORS	Site rotification and infrastructure works confidence	20/8/2014
Monthly Report No.8 20/8/2014	KAN RBS/SJO DAL	Development Department		III.E	PAPER SIZE SCALE PAGE
		,		The state of the s	

coving ID Activity Name	Description of the property of	107	
	1000000	Aug Sep	Oct Nov
DSND10200 Ps/ ER's Review			
South Tunnel Permanent Lining	174 14-Apr-14 13-Nov-14		
AIP Submission	174 14-Apr-14 13-Nov-14		
STPL1023340 Preparation for formal submission to EPI/CE/IP	108 14-Apr-14 25-Aug-14		
STPL 1023390 IPs/ ER's Review	24 26-Aug-14 23-Sep-14		
	24-Sep-14		
STPL1023510 ERIP's Approval	17-0ct-14		
South Tunnel Internal Structures	16-May-14		
ion	16-May-14		
	16-May-14		
	16-Aug-14		
	15-Sep-14		
STIS1L1023510 ERUIP's Approval			
CBAR South Tunnels	112 15-Jul-14 25-Nov-14		
A26040a Preparation and Submission of CBAR - 1st Submission	54 15-Jul-14 16-Sep-14		
	17-Sep-14		
A26040c Preparation and Submission of CBAR - 2nd Submission			
CIA- South Portal & South D&B Tunnels inc Mid Vent Junction & CP	31 14-Nov-14 14-Dec-14		
SC01140 Draft Report	31 14-Nov-14 14-Dec-14		
3.3 South Portal Method Statement Submission	272 28-Apr-14 25-Mar-15		
South Portal: Temporary Bridge	28 28-Apr-14 31-May-14		
FL560 Engineer's Aporoval	28 28-Apr-14 31-Mav-14		
h Portal	16-Aug-14		
El 202081 Prenare Melhod Statement			
	10-Sep-14		
	15-Oct-14		
	29-Oct-14		
South Portal: Earthworks & Bulk Excavation Works	84 16-Aug-14 29-Nov-14		
FL2022089 Prepare Method Statement	20 16-Aug-14 08-Sep-14		
FL2022090 Engineer's Comment	28 10-Sep-14 14-Oct-14		
FL2022091 Re-submission Method Statement	12 15-0ct-14 28-0ct-14		
FL2022092 Engineer'sApproval	29-Oct-14		
South Portal: Site Drainage Management	84 16-Aug-14 29-Nov-14		
	16-Aug-14		
FL2022086 Engineer's Comment	28 10-Sep-14 14-Oct-14		
FL202208 Engined's Approval	T		
Innnel	13-Oct-14		
FL2022101 Preparation and Submission of Blasting Method Statement	135 13-0ct-14 25-Mar-15		
ortal.	27-Oct-14		
A2330 Prepare Method Statement			
iith Port	09-Jul-14		
South Portal: Temp CI P Substation	84 09-Jul-14 17-Oct-14		
TSS2050 Prepare & Submit CLP Sub-station Proposal + CLP sApproval	09~Jul-14		
th Port	20-Dec-13		
ortal:	10-02-14		
SOLFCOOU SUPERIOR CONSTRUCTION + CLF Installation	100 18-03-14 28-F60-15		
Portal:			
SV2840 Precautionary Measures SV2860 Demoish Existing Building (LS2 - GLL T14097)	24 12-Jun-14 12-Jun-14 36 14-Jul-14 27-Aug-14		
	_		
	CLIENT	THE ENGINEER PROJECT Contract No. CV/2003/00	DOCUMENT NO.
が開発を表現しています。	二十二年拓展署		ă
	D Civil Engineering and	CONTRACTOR'S DESIGNER Site Formation and Infrastructure Works Contract 2	s Contract 2 FOR INFO. 20/8/2014 A PAPER SIZE SCALE PAGE
	avaionment Janathment		

242000	Delibiisti Existing building (LSZ - GEL 114037)	a zea) fillinina f	3FF 11+037)			F1-802-13				
				2	MAIN CONTRACTOR	CLIENT	THE ENGINEER	PROJECT	DOCUMENT NO.	
					香館井	Y	MODEV	Contract No. CV/2012/08	LTH/DHK	LTH/DHK/PGR/PW/PLP/0001
					港貝新	1 十木工程が展験		Liantang/Heung Yuen Wai Boundary Control Point DOC. STATUS CREATION DATE	DOC STATUS	CREATION DATE
					Dragages	CEDD Civil Engineering and	CONTRACTOR'S DESIGNER	Site Formation and Infrastructure Works Contract 2 FOR INFO.	FOR INFO.	20/8/2014
y Report No.	.8 20/8/2014	RAN	RBS/SJO	DAL	HongKong	Douglamont Dougland	VIZINI VIZINI	TITLE	PAPER SIZE	SCALE
DESCRIPTION	DATE	DATE PREPARED	CHECKED	APPROVED	A mentes of the Bourgues Construction group	Development Department	CHUIN	3-Months Rolling Programme	A3	N/A

SV2870 South Portal	Demoish Existing Building (LS1 - GLL 16729)	Duration Finish Finish Finish 13-Oct-14 13-Oct-14 330 21-Jan-14 Od-Nov-14 Od-Nov-1	Aug	Oct
Sv2870 South Porta	Demoish Existing Building (LS1 - GLL T5729)			
South Porta				
	South Portal: Tree Transplant & Felling			-
SV2135	Tree Transplant	72 21-Jan-14 22-Apr-14		
SV2145	Tree Felling for Bridge	21-Jan-14		
SV2155	Tree Felling Pernaining	08-Oct-14		
South Porta	South Portal: Utilities & Footpath Diversion	42 28-Mar-14 24-May-14		
SV2590	Street Lighting Diversion	42 28-Mar-14 24-May-14		
SV2595	Footpath Diversion (DSD Service Road)	28-Mar-14		
South Porta	South Portal: 132kV Diversion (South Portal)	1 20-Dec-13 20-Dec-13		
SC01300	CLP 132kV Diversion (by Others) - CLP Pylon at Portal	1 20-Dec-13 20-Dec-13		
Courth Dorto	Courth Dortal: Tomn Bridge (Courth Dortal)			
SV2620	Foundation works (East)	03-Jun-14		
SV2625	Ramp + Columns (East)	04-Jul-14		
SV2630	Foundation works (West)	26-May-14		
SV2640	Ramp + Columns (West)	38 05-Jul-14 22-Aug-14		
SV2650	Main Deck Installation	40 08-Aug-14 26-Sep-14		
SV2660	Surfacing works + Finishing works	24 15-Sep-14 14-Oct-14		
SV2670	KD9 - Stage 1 (Completion of Temp. Bridge Construction)			•
South Porta	South Portal: Slopeworks	73 15-Oct-14 10-Jan-15		
SV2680	Temp.Access Road (~+26.0 >> +57.0)	18 15-Oct-14 04-Nov-14		
SV2690	Permanent Cut Slope (+68.0 to apprx +45.0mPD)	05-Nov-14		
4 Middle Portal Area	al Area	388 23-Dec-13 03-Mar-15		
4.2 Middle Pc	4.2 Middle Portal Design Submission	320 23-Dec-13 12-Dec-14		
Middle Ports	Middle Portal: Site & Portal Formation	90 23-Dec-13 14-Apr-14		
DDA Submission		90 23-Dec-13 14-Apr-14		
DSN29050	Preparation for formal submission to ERVICE/IP			
DSN29051	Ps/ ER's Review / Approval	18-Mar-14		
Mid Vent Building - ELS	Ildina - ELS	50 15-Apr-14 18-Jun-14		
DDA Submission		50 15-Apr-14 18-Jun-14		
DSN29056	Preparation for resubmission to ERI/CE/IP with ICE Certification	27 15-Apr-14 21-May-14		
DSN29057	ER/IP's Approval	22-May-14		
Mid Vent Bu	Mid Vent Building - Foundation	242 31-Mar-14 11-Dec-14		
AIP Submission	u,	174 31-Mar-14 18-Aug-14		
DSN29058	Preparation for formal submission to ERVCE/IP	42 31-Mar-14 24-May-14		
DSN29059	IPs/ER's Review	24 26-May-14 23-Jun-14		
DSN29060	Preparation for resubmission to ERICE/IP with ICE Certification			
DSN29061	ERIP's Approval	П		
DDA Submission	uo	03-Jul-14		
DSN29062	Preparation for formal submission to EH/CEAP	108 03-Jul-14 08-Nov-14		
Concensor	ILO/ELO HANGA	10-N0V-14		
Middle Port	Middle Portal: Temp Support for Mined and D&B Tunnelling			
DDA Submission	ion Inclined to the second of	08-Apr-14		
DSN2906/	IFS/EHS NEWIEW Deconcation for your imministers to EDI/DEID with ICE Postitionion	28 US-Apr-14 15-May-14		
DSN29069	EBIP's Approval	04-Jul-14		
Mid Vent Adi	Mid Vant Adit Darmanant Lining	23-May-14		
AID Submission		47 23-May-14 18-101-14		
DSN29072	Preparation for resubmission to ER/ICE/IP with ICE Certification			
DSN29073	ER/IP's Approval			
DDA Submission	uo	22-Aug-14		
DSN29074	Preparation for formal submission to ER/ICE/IP	57 22-Aug-14 30-Oct-14		
	U	v	THE ENGINEER P	DOCUMENT NO LTH/DHK
	第 Manager Manag	ン土木工程拓展署	. 18	DOC. STATUS CRE
Monthly Report No.8 20/8/2014	RAN RBS/SJO DAL HongKong	Civil Engineering and	CONTRACTOR'S DESIGNER	ď
REV DESCRIPTION	PREPARED CHECKED APPROVED A member of the Bourgues Construction group	Development Department	3-Months Rolling Programme	A3 N/A

t Adit	28 31-06-14 02-08-14 89 05-04-14 03-06-14	Aug Sap Oct Nov
DSNE8075 IPs/: ERs Review //id Vent Adit Internal Structure AIP Submission DSNE9079 Pey-aration for resubmission to ERICE/P with ICE Cartification		
Iid Vent Adit Internal Structure IP Submission DSNe2079 Progration br resubmission b ERICE/P with ICE Certification		
IP Submission DSN29079 Peyl ER's Review DSN29080 Preparation for resubmission to ERICE/P with IOE Centification		
DSI/E9079 [Ps/: FRs heview DSI/E9080 Preparation for results in DE FRI/CE/P with IOE Certification	89 05-Jul-14 03-Oct-14	
	28 05-Jul-14 06-Aug-14	
	26 07-Aug-14 05-Sep-14	
DSN29081 EENIP's Approval	06-Sep-14	
Mid Vent Adit/Junction - Temp Works For D&B Tunnelling	49 25-Sep-14 22-Nov-14	
DDA Submission	49 25-Sep-14 22-Nov-14	
DSN29086 Preparation for formal submission to ERICE/IP	25-Sep-14	
Mid Vent Adit/Junction Permanent Lining & Backfill	127 05-Jun-14 04-Nov-14	
AIP Submission	127 05-Jun-14 04-Nov-14	
DSN29090 Preparation for formal submission to ERVCEAP	49 05-Jun-14 01-Aug-14	
DSN29091 IPs/IEPs Review	28 02-Aug-14 03-Sep-14	
DSN29092 Preparation for resubmission to ERICE/IP with ICE Certification	26 04-Sep-14 07-Oct-14	
DSN29093 ERIP's Approval	28 08-Oct-14 04-Nov-14	
Mid Vent Junction Internal Structure	127 19-Jun-14 18-Nov-14	
AIP Submission	127 19-Jun-14 18-Nov-14	
DSN29098 Preparation for formal submission to ERIOEAP	49 19-Jun-14 15-Aug-14	
DSN29099 Ps/EP's Review	28 16-Aug-14 18-Sep-14	
	26 19-Sep-14 21-Oct-14	
DSN29101 ERIP's Approval	22-Oct-14	
CBAR Mid Vent Adit	95 27-May-14 27-Aug-14	
A26020c Preparation and Submission of CBAR - 2nd Submission	54 27-May-14 30-Jul-14	
A26020d ER/IP's Peview&Approval of CBAR	31-Jul-14	
CBAR Cavern	141 27 Jun-14 12-Dec-14	
	П	
	26-Aug-14	
A26020d1 ERIIP's Review&Approval of CBAR	28 15-Nov-14 12-Dec-14	
4.3 Middle Portal Method Statement Submission	17-Feb-14	
Middle Ventilation Adit Blasting Method Statement	104 12Jun-14 10-Oct-14	
FL2022105 Preparation and Submission of Blasting Method Statement		
FL2022106 Engineer's/P's Review & Approval	45 16-Aug-14 10-Oct-14	
Cavern Blasting Method Statement	115 14-Oct-14 03-Mar-15	
FL2022107 Preparation and Submission of Blasting Method Statement	90 14-Oct-14 29-Jan-15	
FL2022108 Engineer's/P's Review & Approval		
Middle Portal: Pipe Pile Works	218 12-Mar-14 16-Aug-14	
A2290 Prepare Method Statement for Pipe Pile Works	48 12-Mar-14 13-May-14	
	24 17-Jun-14 15-Jul-14	
A2320 Engineer'sApproval		
Middle Portal: Site and Portal Formation	38 28-Feb-14 14-Apr-14	
	28-Feb-14	
A25480 Engineer'sApproval	17-Mar-14	
Middle Portal: Water Management Plan	38 28-Feb-14 14-Apr-14	
	28-Feb-14	
A25500 Engineer's Approval	17-Mar-14	
e Portal:	05-Mar-14	
A25508 Engineer's Comment & Ap proval		
Middle Portal: Tunnel Mechanical Excavation	98 17-Feb-14 18-Jun-14	

PROJECT	Contract No. CV/2012/08 Liantang/Heung Yuen Wai Boundary Control Poin	Site Formation and Infrastructure Works Contract 2	TITLE	3-Months Rolling Programme
THE ENGINEER	AECOM	CONTRACTOR'S DESIGNER	VIVIV	CHININ
	5.在	- noineering	Supplied of	dan manido
IN CONTRACTOR CLIENT	書館 書質語 大大T	Dragages (EDD Civil of	HongKong	enities of the Bourgues Construction group
MAIN CONTRACTOR CLIENT	「「「「「「」」 「 」 「 」 「 」 「 」 「 」 「 」 「 」 「	Dragages (ED)	Hongkong	APPROVED A member of the Bourgaues Construction group
MAIN CONTRACTOR. CLIENT	春寶嘉 港貿嘉	Dragages (ED) Civil B	RBS/SJO DAL HongKong	CHECKED APPROVED American of the Bourgaines Construction group
MAIN CONTRACTOR. CLIENT	を記録する。	Dragages	RAN RBS/SJO	REPARED CHECKED AF
	· · · · · · · · · · · · · · · · · · ·	Dragages	RAN RBS/SJO	DATE PREPARED CHECKED APPROVED
	· · · · · · · · · · · · · · · · · · ·	Dragages	RAN RBS/SJO	REPARED CHECKED AF

PROJECT	DOCUMENT NO.	Ö.	
Contract No. CV/2012/08	гтн/рн	LTH/DHK/PGR/PW/PLP/00014/A	014/A
Liantang/Heung Yuen Wai Boundary Control Point DOC. STATUS CREATION DATE REVISION	DOC. STATUS	CREATION DATE	REVISION
Site Formation and Infrastructure Works Contract 2	FOR INFO.	20/8/2014	A
TITLE	PAPER SIZE	SCALE	PAGE
3-Months Rolling Programme	A3	A/A	5 of 9

1													
D (s)		Activity inditie				Duration Finish	Finish			2014	i		
	A25501	Prenare Method Statement	ŧ			36 17-Feh-14	29-Mar-14		Aug	disc	Je O		NOV
	A25502	Engineer's Comment					02-May-14						
1	A25503	Be-submission Method Statement	tatement			_	20-May-14						
	A25504	Engineer's Approval					18-Jun-14						
4	4 Middle Po	4 4 Middle Portal General Submission	hmission			84 18-Jun-14	25-Sep-14						
		Toma Cl	the state of			84 18-Jun-14	25-Sep-14						
֓֟֟֓֓֓֓֓֓֓֓֓֓֓֓֓֓֓֓֓֓֓֓֓֓֓֓֓֓֓֓֓֓֓֓֓֓	Middle Portal	Tremmer Portal: Temp. CLF Substation	: Iemp.crr Substation	1.0			1 10						
-	I SSSSZGZU Prepare & Submi	Prepare a Submicura	uo-station Proposal + OLP	sApproval		333 04-Mar-14	20-3ep-14		-				
4	o Mildale Po	I Lai WOLKS											
	Middle Porta	Middle Portal: CLP Substation	on				06-Feb-15						
•	TSS3P2060	Sub-station Construction + CLP Installation	+ CLP Installation			110 26-Sep-14	06-Feb-15						
_	Middle Porta	Middle Portal: Site Establishment	nment			60 04-Mar-14	21-May-14						
	MV2800	Permanent Slope Stabilization	zation			60 04-Mar-14	21-May-14						
_	liddle Porta	Middle Portal: Portal Formation	tion			228 15-Apr-14	14-Nov-14						
Ĺ	MV2480	Excavation up to Portal Formation (+15.5.0mPD)	ormation (+15.5.0mPD)			54 15-Apr-14	28-Jun-14						
	MV2481	Excavation for Site Install.	ation and up to Temporary	Excavation for Site Installation and up to Temporary Working Platform for Pipe Pile Works (+25.0mPD)		54 15-Apr-14	28-Jun-14						
Ĺ	MV2482	Temporary Ramp Formation	ion			2 30-Jun-14	02-Jul-14						
	MV2806	Pipe Piling Works					15-Sep-14						
	MV2817	Excavation for Site Install	Excavation for Site Installation (Tunneling Works) upto (+22.0mPD)	pto (+22.0mPD)			14-Nov-14						
4	dit Constru	Adit Construction - Mid Portal	tal			176 03-Jul-14	29-Jan-15						
	MV2490dwp1	Top Heading Canopies &	Top Heading Canopies & Bench Excavation Ch0>Ch24	Jh24		85 03-Jul-14	13-Oct-14				I		
	MV2490dwp2a	Top Heading Canopies &	Top Heading Canopies & Bench Excavation Ch24>Ch70	-Ch70		91 14-Oct-14	29-Jan-15					-	
2	5 North Portal Area	Area				983 20-Dec-13	30-Mar-17						
5	1 North Por	5.1 North Portal Subcontract & Procurement	t & Procurement	nt		960 20-Jan-14	30-Mar-17						
Ż	NPS&P0050	Subcontract: Tunnel Spoil Disposal	il Disposal			60 21-May-14	31-Jul-14						
Ż	NPS&P0060	Subcontract: Ventilation I	Subcontract: Ventilation Building Bored Piling Works	\$\$		60 24-May-14	04-Aug-14						
2	lorth Portal	North Portal: TBM Procurement & Delivery	nent & Delivery	>		960 20-Jan-14	30-Mar-17						
Ĺ	DSN027980	TBM Procurement, Fabrication & Delivery	ation & Delivery			405 20-Jan-14	28-Feb-15			-			
	N21400	Precast Segment Mould Fabrication	=abrication			116 02-May-14	29-Sep-14	1					
	N21410a	Precast Segment Fabrica	Precast Segment Fabrication (1.6m Ring) - Temporary Segments	ary Segments		190 30-Sep-14	23-May-15						
_	N21410b	Precast Segment Fabrication (22m Ring)	tion (22m Ring)			715 01-Nov-14	30-Mar-17						
5	2 North Por	5.2 North Portal Design Submission	mission			299 20-Dec-13	19-Dec-14						
_	TBM Design					246 21-Jan-14	17-Aug-14						
Ĺ	A24660a	TBM Detailed Design (Group C)	roup C)			175 21-Jan-14	14-Jul-14		1	111111111111111111111111111111111111111		; ; ; ; ; ; ; ; ; ;	
_	A24660b	Engineer Review & Comments (Group C)	ments (Group C)				28-Jul-14						
`	A24660c	Re-submission for (Group C)	2 C)				07-Aug-14						
`	A24660d	Engineer Review & Com	Engineer Review & Comments for Re-submission (Group C)	Group C)		10 08-Aug-14	17-Aug-14						
ш	ingineeer ar	Engineeer and Contractor Site Offices	site Offices			12 18-Feb-14	03-Mar-14						
	N21345	Engineer's Approval for Site Office	Site Office			12 18-Feb-14	03-Mar-14						
_	lorth Portal	North Portal Site Formation				35 08-May-14	18-Jun-14						
	DDA Submission	on				35 08-May-14	18-Jun-14						
	FL2022115	Preparation for resubmis	Preparation for resubmission to ER/ICE/IP with ICE Certification	Certification			21-May-14						
ď	FL2022116	EHAP's Approval				28 22-May-14	18-Jun-14						
	Jorth Portal	North Portal: Iemp Support for Retaining Wall	t tor Ketaining	Wall	I	83 12.3uir.14	+1-100-02						
L	DDA Submission	On Preparation for resubmis	n Prenaration for resultmission to ERACE/IP with ICE Cartification	On diffication		83 12-Jun-14	25-lin-14						
1	FL2022124	ER/IP's Approval		Collinication			23-Jul-14						
	lorth Portal:	North Portal: Permanent Retaining Wall	taining Wall				06-Aug-14	1					
L	DDASubmission	LC	0		l	229 20-Dec-13	06-Aug-14						
L	FL2022125	Preparation for formal submission to ER/ICE/IP	bmission to ER/ICE/IP			118 20-Dec-13	20-May-14						
	FL2022126	IPs'/ER's Review					23-Jun-14						
1				MAIN CONTRACTOR	CLIENT			THE ENGINEER	PROJECT		DOCUMENT NO.		
-		*		雪雪吉	1		Ī	AECOM		Contract No. CV/2012/08		LTH/DHK/PGR/PW/PLP/00014/A	14/A
				海 A A Bradones	「大工」	土木工程拓展署		CONTRACTOR'S DESIGNER	1	Liantang/Heung Yuen Wai Boundary Control Point Site Formation and Infrastructure Works Contract 2	DOC. STATUS	CREATION DATE	REVISION
A Mc	Monthly Report No.8 20/8/2014	100	RAN RBS/SJO	DAL	-	Civil Engineering and	Du	ATKING	1-		PAPER SIZE	SCALE	PAGE
REV	DESCRIPTION	DATE PREP	PREPARED CHECKED	APPROVED Amenica of the Bourgues Construction group		ילווופווו הפלים	HILLIAN		3-Mon	3-Months Rolling Programme	A3	N/A	6 of 9
Ш		11											

	A materials and A materials an	0 0 0 0 0 0		
		Duration British Finish	Ann	2014
		24-hin-14	Aug	150
		40-101-14		
Note Part	North Portal: Ventilation Building - Foundation Design			
	All Submission	Г		
	AIP OUDTHISSION FL2022132 ERIP'S Approval			
	DDASubmission			
		08-Mar-14		
		24-May-14		
		27-Jun-14		
State Stat	FL2022136 ER/IP's Approval			
State Stat	North Tunnel Curved Section - N/B & S/B- Temp Support in Soft Ground			
	DDASubmission			
	FL2022138 IPs/; ERs Review	26-Apr-14	1 1 1 1 1 1 1 1 1 1 1 1 1 1 1 1 1 1 1 1	
		31-May-14		
	FL2022140 ERIP's Approval			
	North Tunnel Curved Section - N/B & S/B- Temp Support in Rock			
	DDASubmission			
1 1 1 1 1 1 1 1 1 1	P.2022141 Preparation for formal submission to ERICE/IP	19-May-14		
1 1 1 1 1 1 1 1 1 1		19-Sep-14		
	FL2022144 ERIP's Approval			
1 1 1 1 1 1 1 1 1 1	North Tunnel Curved Section Southbound Temp Segmental Lining			
	DDASubmission			
2 0.044		13-Jun-14		
20 1 1 20 20 20 20 20		09-Jul-14		
		11-Aug-14		
	FL2022100 EPJP's Approval	25-Aug-14		
	Bored Tunnel Space Proofing & Sight Assessment	24-Feb-14		
	AIP Submission	24-Feb-14		
		24-Feb-14		
	FEMIL'S Approval	11-Mar-14		
	Bored Tunnel Segmental Lining	00 Apr 14		
	AIP SUDMISSION = 200001EE Demonstrice for some beninging to EDINE ID with INF Partitioning	ti lidwood		
1 1 1 1 1 1 1 1 1 1		Sorapi it		
2 10 Code 1 10 Code	TLCVZE 30 Ervir S Apploval	23-Ividy-14		
1	B 2022157 Prenaration for formal submission to FRICE/P	23-lim-14		
2 1 1 1 1 1 1 1 1 1		04-Sep-14		
28 0440-14 01-Do-14 01-Do		10-Oct-14		
1		T		
12 12 12 12 12 12 12 12	Bored Tunnel OHVD Slab			
12 10 Ma. 11 12 10 Ma. 11 12 12 10 Ma. 11 12 12 12 12 12 12 12	AID Submission			
12 Sept-14 12 Sept-14 13 Sept-14 14 Sept-14 15	FL2022161 Preparation for formal submission to ER/ICEAP			
Structure (except OHVD Slab)	FL2022162 PS/ER'S Review	09-Aug-14		
Structure (except OHVD Slab)		12-Sep-14		
15 5 Marci A 200 15 Marci A 200 20	Bored Tunnel Internal Structure (except OHVD Slab)			
15 15 March 16 15 March 17 18 March 18 Marc	AIP Submission			
Sign Sept 4 S		15-Mar-14		
Registrated Propagation british Propagation british Propagation british Propagation british Propagation british Propagation P		06-Aug-14		
THE ENGINEER PROJECT		08-Sep-14		
THE ENGINEER PROJECT CONTRACTOR PROJECT CONT		05-Oct-14		-
EDITION TO THE RESENTE OF THE RESENTED BY THE	+	(PROJECT	DOCU
RAN RBS/SIO DAL Hongwood Are Incompared to American Area and the Books and American Area and American	P	10		DOC. S
name resolved to be serviced to be s	Dragages Hondkond			FOR INFO. 20/8/2014
	A member of the Bourgues	Development Department		AND SIZE SOUTH

Activity to			4102		
	Duration Finish		ı		
	٦	Aug	des	Oct	Nov
Bored Tunnel/ D&B Tunnel Transition - Headwall Structure (N/B & S/B)	02-Jul-14				
nission	02-Jul-14				
FL2022177 Preparation for formal submission to ER/IOEAP	45 02-Jul-14 22-Aug-14				
	23-Aug-14				
	26-Sep-14				
FL2022180 ERMP's Approval	25-Oct-14				
Bored Tunnel Cross Passages Permanent Lining (Soft Ground)	70 27-Sep-14 19-Dec-14				
AIP Submission	70 27-Sep-14 19-Dec-14				
FL2022205 Preparation for formal submission to ERI/CEAP	42 27-Sep-14 17-Nov-14				
FL2022206 Ps/ER's Review	28 18-Nov-14 19-Dec-14	111111111111111111111111111111111111111			
Bored Tunnel Cross Passages Permanent Lining (Rock)	70 27-Sep-14 19-Dec-14				
AIP Submission	70 27-Sep-14 19-Dec-14				
FL2022213 Preparation for formal submission to ERIOE/IP	42 27-Sep-14 17-Nov-14				
Confinement Pressure Report	42 14-Oct-14 01-Dec-14				
DDASubmission	42 14-Oct-14 01-Dec-14				
FL2022233 Preparation for formal submission to ERIOE/IP	42 14-0ct-14 01-Dec-14				
CBAR North Tunnel (D&B Section)	123 17-May-14 18-Nov-14				
A26030a Preparation and Submission of CBAR-1st Submission	81 17-May-14 21-Aug-14				
A26030a2 ERIP's Review	28 22-Aug-14 24-Sep-14				
A28030a3 Preparation and Submission of CBAR -2nd Submission	21 25-Sep-14 21-Oct-14				
A28030b ER/IP's Review&Approval of CBAR	28 22-Oct-14 18-Nov-14	1			
Construction Impact Assesment - North Portal & North D&B Tunnels	70 07-Jun-14 15-Aug-14				
SC01115 Final Report	70 07-Jun-14 15-Aug-14				
Construction Impact Assesment - Bored Tunnel	31 21-Oct-14 20-Nov-14				
FL21140 Draft Report	31 21-Oct-14 20-Nov-14		1 1 1 1 1 1 1 1 1 1 1 1 1 1 1 1 1 1 1 1		
5.3 North Portal Method Statement Submission	217 22-Mar-14 24-Jan-15				
North Portal: MS for Portal - Main Cut	28 22-Mar-14 28-Apr-14				
FL2320 Engineer's Peview/ Approval	22-Mar-14		1		
North Portal: MS for Site Installation for TBM	52 22-Aug-14 24-Oct-14				
	22-Aug-14				
N21560 Engineer's Review / Appro val	20-Sep-14				
North Tunnel (D&B Section) Blasting Method Statement	95 03-Oct-14 24-Jan-15				
	03-Oct-14				
FL2022110 Engineer's/IP's Review & Approval	13-Nov-14				
North Portal: MS for TBM On-Site Assembly	27-Oct-14				
FL4875 Prepare & Submit Method Statement	27-Oct-14				
North Portal: MS for Temp.CLP Substation	28 04-Aug-14 06-Oct-14				
	04-Aug-14				
N21030 CLP Review & Approval	28 01-Sep-14 06-Oct-14				
5.5 North Portal Works	491 04-Feb-14 25-Jul-15				
Engineer's Principal Site Office & Contractor's Site Office	100 05-Mar-14 08-Jul-14				
N21355 Sie Office Procurement & Erection	100 05-Mar-14 08-Jul-14				
CLP Substation	234 04-May-14 14-Feb-15				
N21059 Prepare & Submit CLP Sub-station Proposal + CLP's Approval	150 04-May-14 30-Sep-14	0 0 0 0 0 0 0 0 0 0 0 0 0 0 0 0 0 0 0	1		
N21 060 Sub-station Construction	07-Oct-14				
Portal:	04-Feb-14				
	04-Feb-14				
N20560a1 Haul Road Widening	39 24-Apr-14 14-Jun-14			-	

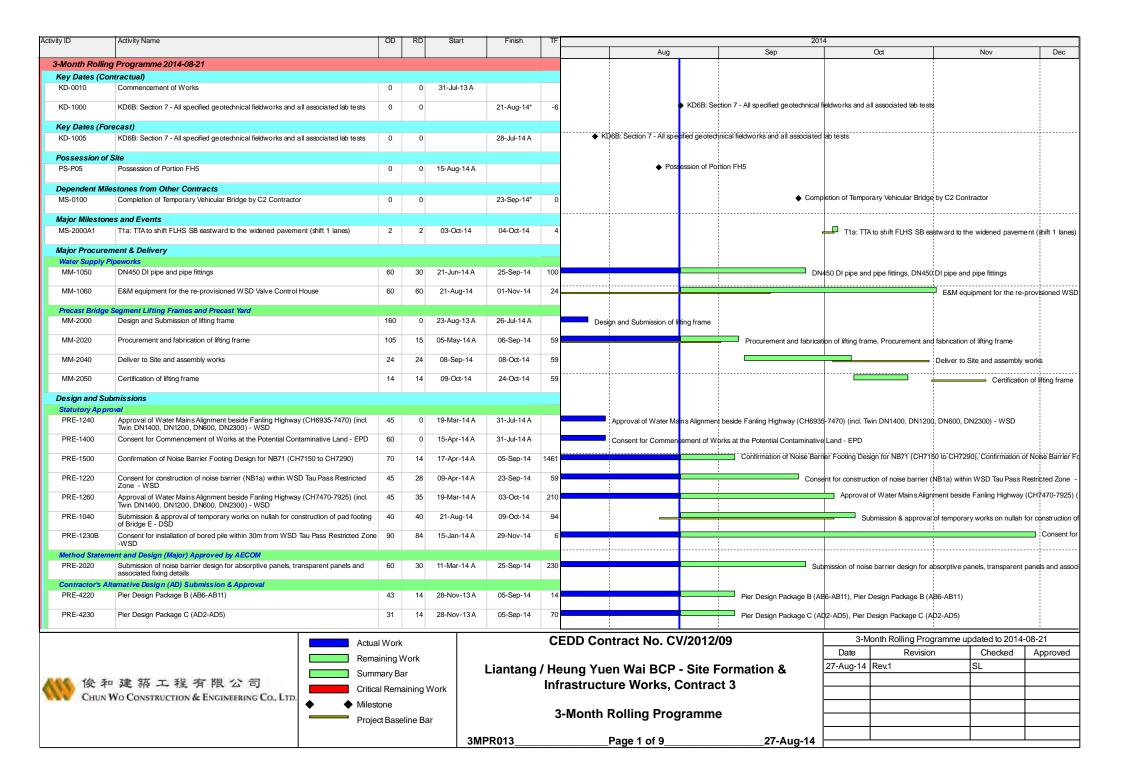
- 9	14/	REV		PAG	00
Č.	LTH/DHK/PGR/PW/PLP/00014/A	CREATION DATE	20/8/2014	SCALE	N/A
DOCUMENT NO.	гтн/рн	DOC. STATUS	FOR INFO.	PAPER SIZE	A3
PROJECT	Contract No. CV/2012/08	Liantang/Heung Yuen Wai Boundary Control Point DOC. STATUS CREATION DATE REV	Site Formation and Infrastructure Works Contract 2 FOR INFO.	TITLE	3-Months Rolling Programme
THE ENGINEER	MODEV		CONTRACTOR'S DESIGNER	VIZITY VIZITY	CHUIN
		28	700 00	2000	neball
CLIENT	(十十十十十十十十十十十十十十十十十十十十十十十十十十十十十十十十十十十十十	CEDD Civil Engineering and	Douglamont Doort	Development Depart
	を開発している。	港具部(十十十世紀開業)	Dragages (FD) Civil Engineering and	HongKong Charles and Charles	A member of the Boungues Construction group
	型型 型型	海貝部 十大工程が展覧	Dragages (ED) Civil Engineering and	DAL HongKong	APPROVED A member
		海回部 / +木T超ば電影	Dragages (FD) Civil Engineering and	RBS/SJO DAL HongKong	APPROVED A member
	・・・・・・・・・・・・・・・・・・・・・・・・・・・・・・・・・・・・	港貝部・大工程が展覧	Dragages (FDI) Civil Engineering and		APPROVED A member
	「を を を を を を を を を を を を を を を を を を を	港員新	Dragages (FD) Civil Engineering and	RAN RBS/SJO	А тетра
	ソ 早 選 早 単 早 車 早 車 車 車 車 車 車 車 車 車 車 車 車 車 車 車	港具部 十大T投拓展製	Dragages (ED) Civil Engineering and	RBS/SJO	APPROVED A member

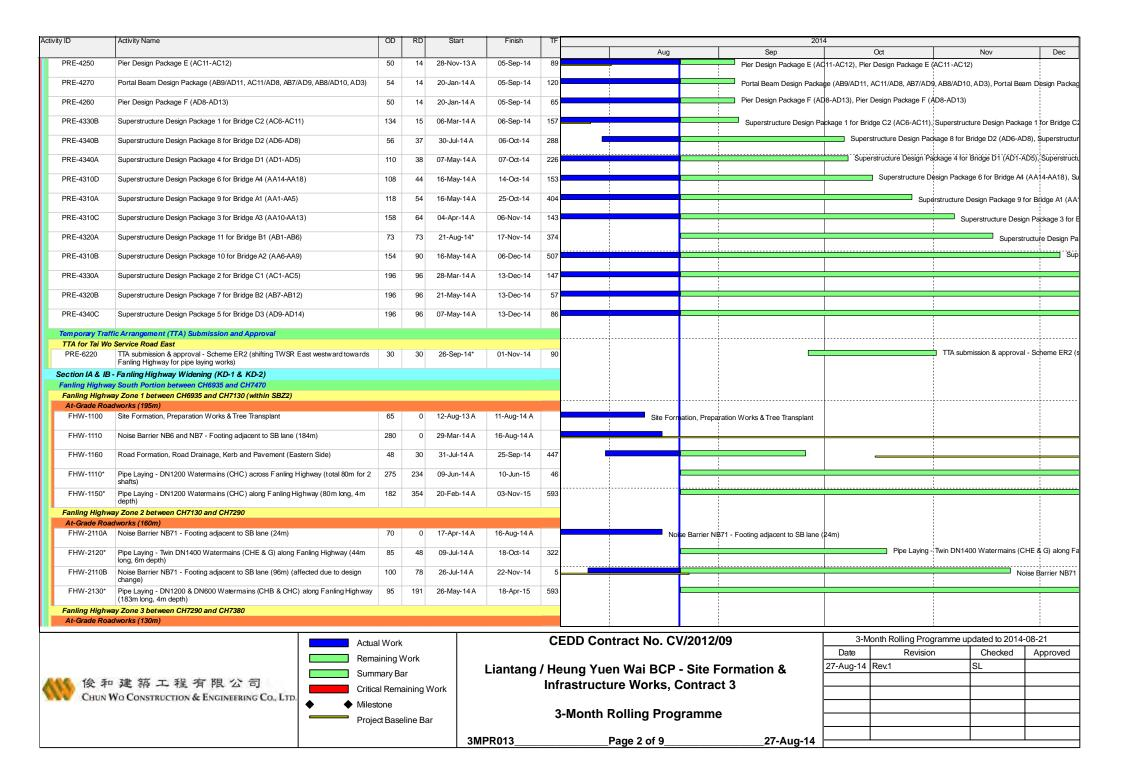
PROJECT	DOCUMENT NO.	0	
Contract No. CV/2012/08	на/нтл	LTH/DHK/PGR/PW/PLP/00014/A	14/A
Liantang/Heung Yuen Wai Boundary Control Point DOC. STATUS	DOC. STATUS	CREATION DATE	REVISION
Site Formation and Infrastructure Works Contract 2 FOR INFO.	FOR INFO.	20/8/2014	A
TITLE	PAPER SIZE	SCALE	PAGE
3-Months Rolling Programme	A3	N/A	8 of 9

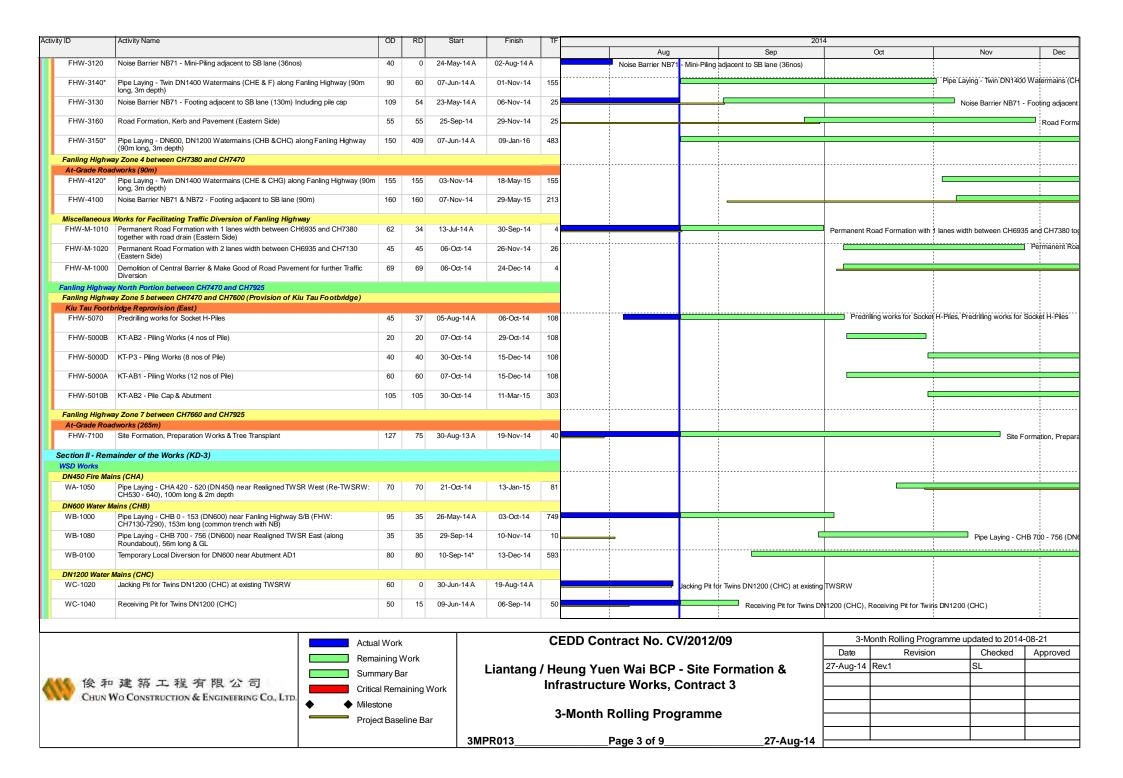
Activity ID	Activity Name	Working BL Project Start BL Project	oject		2014		
			Aug	6	des	Oct	Nov
North Port	North Portal: Site Formation	401 11-Mar-14 25-J	25-Jul-15				
N20495	Permanent Slope Formation for TBM Site Installation	150 29-Apr-14 07-h	07-Nov-14		+ : : : : : : : : : : : : : : : : : : :		
N20505	Permanent Slope Formation (Remaining)	200 08-Nov-14 25-	25-Jul-15				
N20515	SB:Stage 1 Open Cut to +30mPD	22 19-Jun-14 17-	17-Jul-14				
N20525	SB:Stage 2 Out Slope wTemp.Soil Nails from +30mPD to +20mPD	30 18-Jul-14 25-4	25-Aug-14				
N20535	SB:\\entBldg.Bored Pilin g at +20mPD	46 04-Sep-14 30-0	30-Oct-14		1		
N20545	SB: Stage 3 Out Slope from +20mPD to +12.50mPD wi3 rowsSoil Nail	24 31-Oct-14 27-h	27-Nov-14		+		
N20615	NB:Stage 1 Out Stope to +38mPD	40 18-Jul-14 06-8	06-Sep-14				
N20625	NB: Pre-bored H Piles [Retaining Wall]	36 08-Sep-14 22-C	22-Oct-14		111111111111111111111111111111111111111	1 1 1 1 1 1 1 1 1 1 1 1 1 1 1 1 1 1 1 1	
N20635	NB.: Stage 2 Excavation from +38mP D to +18mP D w*10 rows Soil Nail	74 23-Oct-14 20-J	20-Jan-15				
N20685	Site Clearance for CFSA	72 11-Mar-14 14-	14-Jun-14				
N20695	Site Clearance for CP6A	96 16-Jun-14 16-C	16-Oct-14	-			
North Port	North Portal: Site Installation for TBM	60 08-Nov-14 20-	20-Jan-15				
SC01310	Sie Installation and Logistics for TBM Works	60 08-Nov-14 20-	20-Jan-15				
Southbour	Southbound Tunnel (Mined Excavation) inc Enlargement	84 26-Aug-14 05-E	05-Dec-14				
DB6370a	Top Heading Excavation (Canopies) (Ch6,450>Ch6,415) (35m) [P21:4850 to 4815]	80 26-Aug-14 28-h	28-Nov-14				
DB6370b	Blast door installation + Noise Measurement and 24Hr permit approval	30 06-Nov-14 05-E	05-Dec-14		+		
6 Adminst	5.6 Adminstration Building	158 07-Apr-14 15-4	15-Aug-14				
5.62 Admin	5.62 Adminstration Building: Design Submission	158 07-Apr-14 15-4	15-Aug-14				
Admin. Build	Admin. Building - Foundation Design	158 07-Apr-14 15-4	15-Aug-14				
AIP Submission	sion		15-Aug-14				
DSN015010	Preparation for formal submission to ERVCE/IP	35 07-Apr-14 22-h	22-May-14		4		
DSN015060	Ps/ERs Review	24 23-May-14 20-	20-Jun-14				
DSN015080	Preparation for resubmission to ERICE/IP with ICE Certification	19 21 Jun-14 14~	14-Jul-14				
DSN015180	ERIP's Approval	28 15-Jul-14 15-4	15-Aug-14				
5.65 Admin	5.65 Adminstration Building: Works	72 10-Apr-14 17-	17-Jul-14				
Adminstration	Adminstration Building: Site Formation	72 10-Apr-14 17~	17-Jul-14				
AD2010	Tree Protection & Felling	72 10-Apr-14 17~	17-Jul-14				

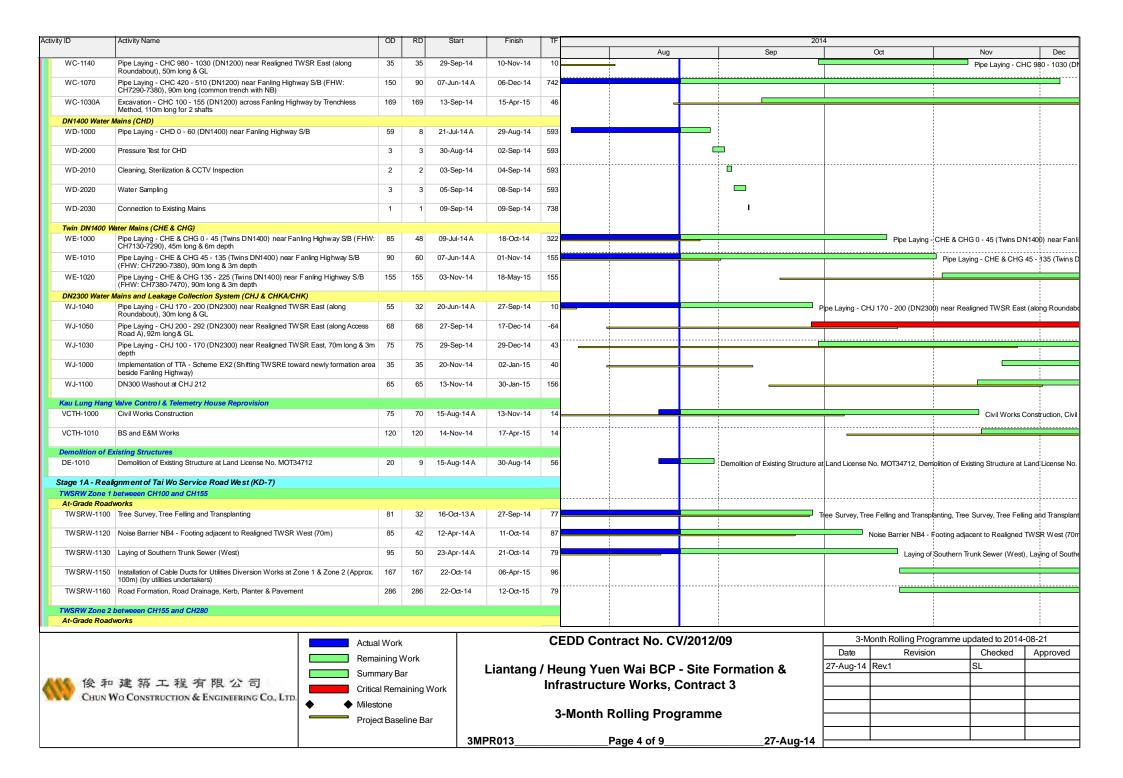
CUMENT NO.	LTH/DHK/PGR/PW/PLP/00014/A	C. STATUS CREATION DATE REVISION	OR INFO. 20/8/2014 A.	PAPER SIZE SCALE PAGE	A3 N/A 9 of 9
PROJECT	Contract No. CV/2012/08	Liantang/Heung Yuen Wai Boundary Control Point DOC. STAT	Site Formation and Infrastructure Works Contract 2 FOR INFO.		3-Months Rolling Programme
THE ENGINEER	MODIA		CONTRACTOR'S DESIGNER	ATKING TIME	CHURC
CLIENT	Y	1 +木工程が展覧	CEDI Civil Fromporing and	Douglang and	Development Department
AIN CONTRACTOR	香館丰	港貝部	Dragages	HongKong	wanted the Bourgues Construction group
W				DAL	APPROVED
					-
				RBS/SJO	CHECKED
				RAN RBS/SJO	PREPARED
				R)
				R	PREPARED

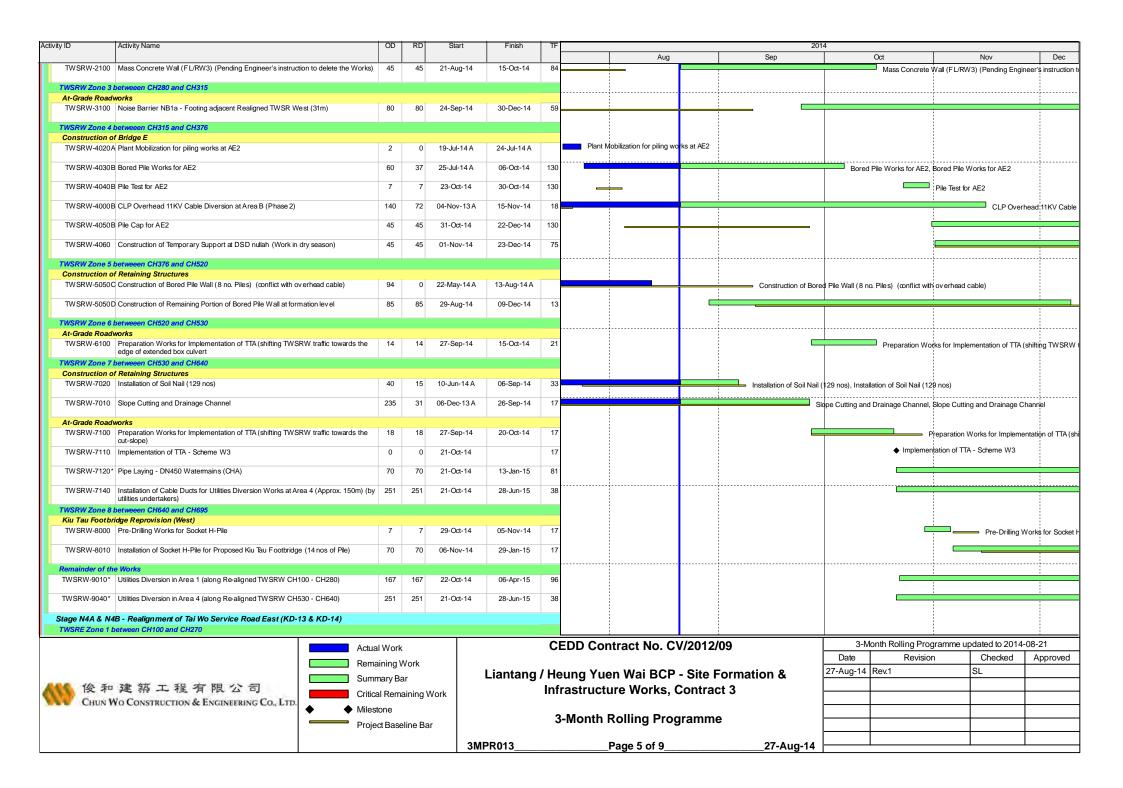


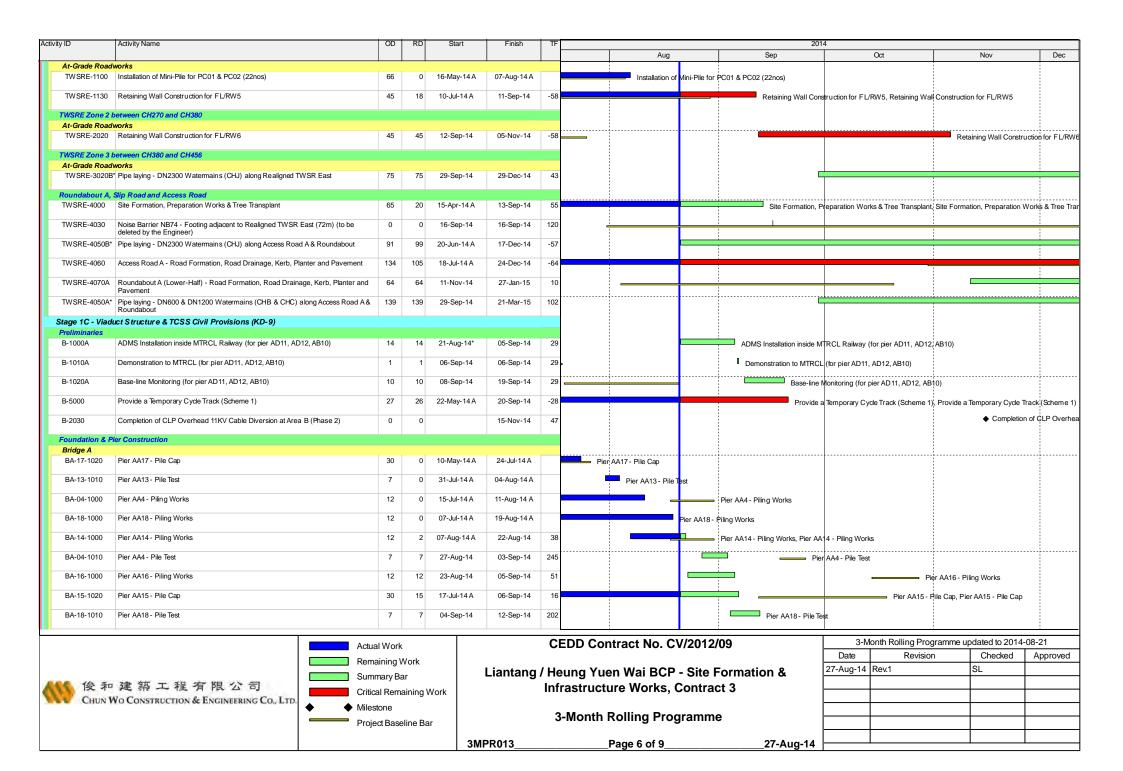


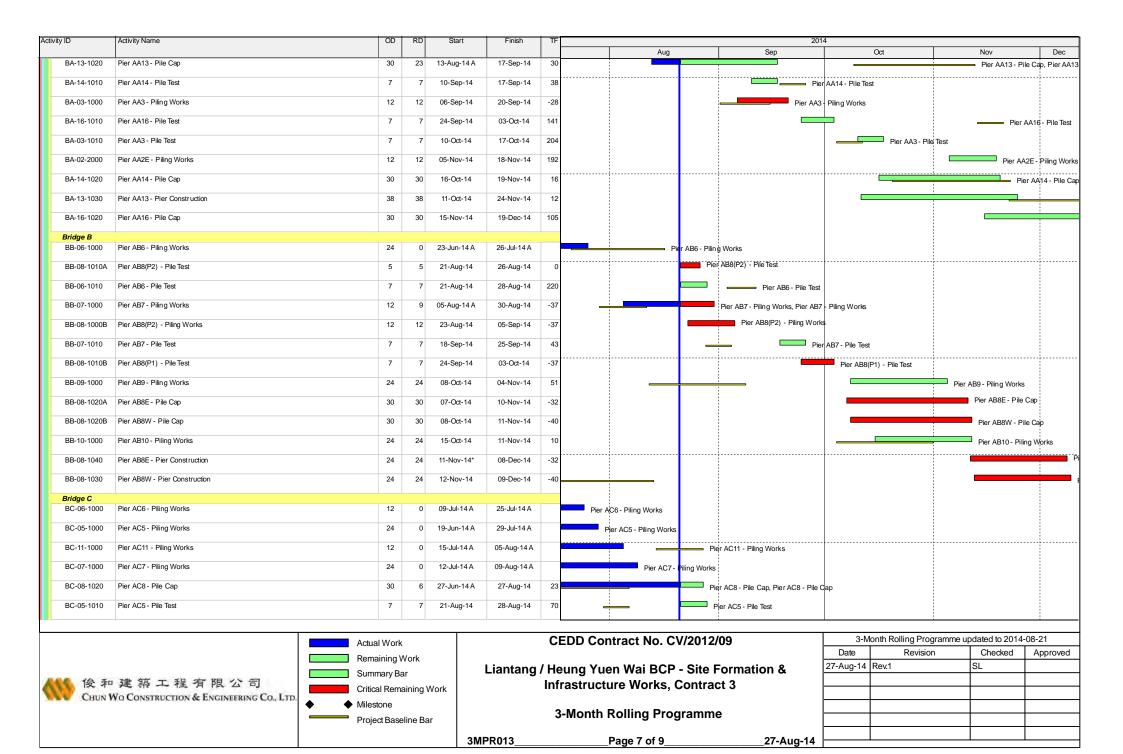


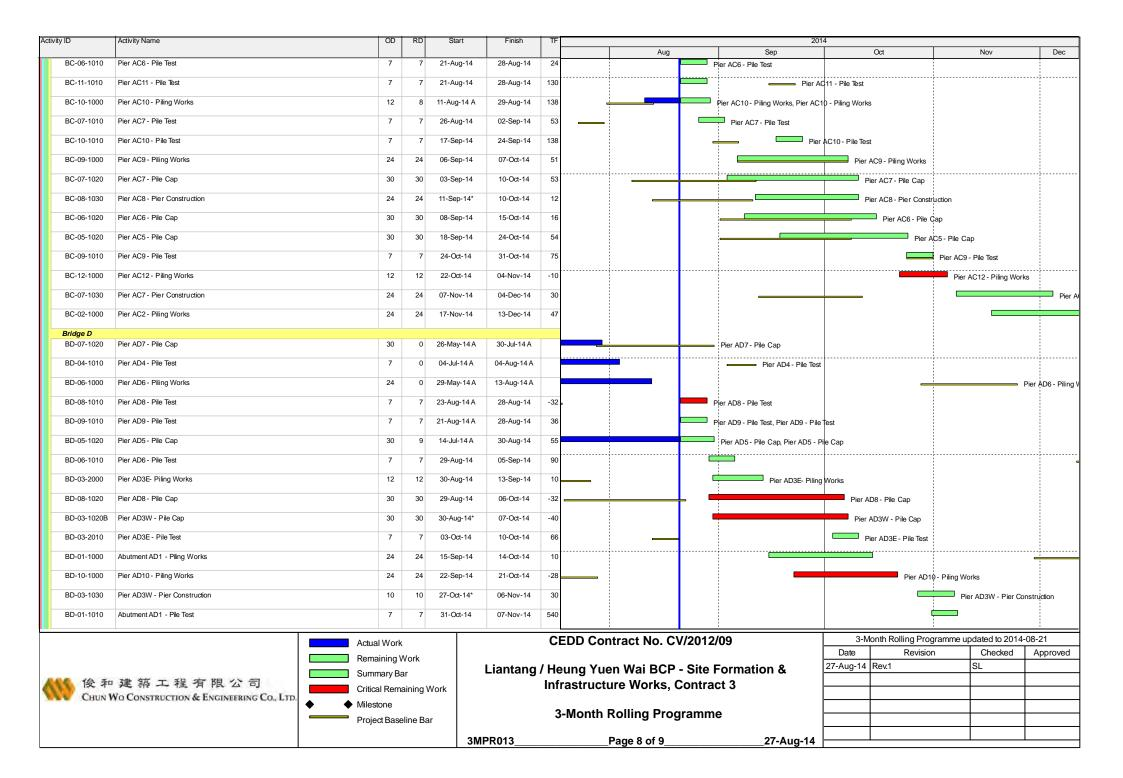












tivity ID	Activity Name	OD	RD	Start	Finish	TF			2014		
							Aug	Sep	Oct	Nov	Dec
BD-04-1020	Pier AD4 - Pile Cap	30	30	11-Oct-14	14-Nov-14	85					
BD-10-1010	Pier AD10 - Pile Test	7	7	07-Nov-14	14-Nov-14	-28		1		Pier AD10	- Pile Test
BD-03-1020A	Pier AD3E - Pile Cap	30	30	25-Oct-14	28-Nov-14	54					Pier AD3E -
BD-11-1000	Pier AD11 - Piling Works	24	24	12-Nov-14	09-Dec-14	10					
BD-09-1020	Pier AD9 - Pile Cap	30	30	11-Nov-14	15-Dec-14	-24					
BD-10-1020	Pier AD10 - Pile Cap	30	30	15-Nov-14	19-Dec-14	-28					
BD-06-1020	Pier AD6 - Pile Cap	30	30	20-Nov-14	24-Dec-14	29					
Pier Head Cons	struction										
Bridge C											
PC-1080	Pier Head Construction at Pier AC8	35	35	28-Oct-14	06-Dec-14	22				<u> </u>	Pie
Section VI - Wo	rks in Portion FH9 (KD-6A)										
Preliminary Pre	paration Works										
S6-1000	Completion of Temporary Vehicular Bridge by C2 Contractor	0	0		23-Sep-14	3		♦ Ci	ompletion of Temporary Vehicular Brid	ge by C2 Contractor	
S6-1010	Tree Felling and Tree Transplant	50	50	24-Sep-14	22-Nov-14	3		_			
Section VII - Al	Geotechnical Fieldworks & All Associated Laboratory Tests (KD-6B)										
Submission of	Laboratory Tests										
S7-5000	Testing & Submission of Laboratory Test Report (Drillhole No. BDH1)	35	0	28-Dec-13 A	28-Jul-14 A		Testing & Submission of	Laboratory Test Report (Drillhole No. BDH1)			
S7-5010	Testing & Submission of Laboratory Test Report (Drillhole No. BDH2)	35	0	25-Feb-14 A	28-Jul-14 A		Testing & Submission of	Laboratory Test Report (Drillhole No. BDH2)			
S7-5020	Testing & Submission of Laboratory Test Report (Drillhole No. BDH3)	35	0	28-Feb-14 A	28-Jul-14 A		Testing & Submission of	Laboratory Test Report (Drillhole No. BDH3)			
S7-5030	Testing & Submission of Laboratory Test Report (Drillhole No. VDH1)	35	0	31-May-14 A	28-Jul-14 A		Testing & Submission of	Laboratory Test Report (Drillhole No. VDH1)			
S7-5040	Testing & Submission of Laboratory Test Report (Drillhole No. VDH2)	35	0	11-Mar-14 A	28-Jul-14 A		Testing & Submission of	Laboratory Test Report (Drillhole No. VDH2)			
S7-5050	Testing & Submission of Laboratory Test Report (Drillhole No. VDH3)	35	0	04-Jun-14 A	28-Jul-14 A		Testing & Submission of	Laboratory Test Report (Drillhole No. VDH3)			
S7-5060	Testing & Submission of Laboratory Test Report (Drillhole No. VDH4)	35	0	06-Jun-14 A	28-Jul-14 A		Testing & Submission of	Laboratory Test Report (Drillhole No. VDH4)			
S7-5070	Testing & Submission of Laboratory Test Report (Drillhole No. VDH5)	35	0	08-May-14 A	28-Jul-14 A		Testing & Submission of	Laboratory Test Report (Drillhole No. VDH5)			
S7-5080	Testing & Submission of Laboratory Test Report (Drillhole No. VDH6)	35	0	11-Jan-14 A	28-Jul-14 A		Testing & Submission of	Laboratory Test Report (Drillhole No. VDH6)			
S7-5090	Testing & Submission of Laboratory Test Report (Drillhole No. VDH7)	35	0	06-Dec-13 A	28-Jul-14 A		Testing & Submission of	Laboratory Test Report (Drillhole No. VDH7)			
S7-5100	Testing & Submission of Laboratory Test Report (Drillhole No. VDH8)	35	0	14-Mar-14 A	28-Jul-14 A		Testing & Submission of	Laboratory Test Report (Drillhole No. VDH8)			
S7-5110	Testing & Submission of Laboratory Test Report (Drillhole No. VDH9)	35	0	07-Mar-14 A	28-Jul-14 A		Testing & Submission of	Laboratory Test Report (Drillhole No. VDH9)			
S7-5120	Testing & Submission of Laboratory Test Report (Drillhole No. VDH10)	35		21-Feb-14 A	28-Jul-14 A					!	





3MPR013_

Liantang / Heung Yuen Wai BCP - Site Formation & Infrastructure Works, Contract 3 3-Month Rolling Programme

Page 9 of 9

_27-Aug-14 🗕

CEDD Contract No. CV/2012/09

3-M	onth Rolling Programme up	dated to 2014-	-08-21
Date	Revision	Checked	Approved
7-Aug-14	Rev.1	SL	



)	WBS	Task Name	Duration	Start	Finish	%	014		
						Complete	Jul Aug	2nd Half Sep Oct	Nov De
	1	Key Dates	1110 days	28/3/2013	10/4/2016	0%	Jul Hug	Sep Set	1107
	1.1	Contract Award & Commencement	15 days	28/3/2013	11/4/2013	100%			
	1.1.1	Letter of Acceptance	0 days	28/3/2013	28/3/2013	100%			
	1.1.2	Commencement of Works	0 days	11/4/2013	11/4/2013	100%			
	1.2	Site Possession Date	330 days	11/4/2013	7/3/2014	100%			
	1.2.1	Portion BCP 1	0 days	11/5/2013	11/5/2013	100%			
	1.2.2	Portion BCP 2	0 days	10/6/2013	10/6/2013	100%			
	1.2.3	Portion BCP 3 (villagers illegal occcupation)	0 days	8/9/2013	8/9/2013	100%			
	1.2.4	Portion BCP 4 (delaying site possession)	0 days	7/3/2014	7/3/2014	100%			
	1.2.5	Portion BCP 5	0 days	8/9/2013	8/9/2013	100%			
	1.2.6	Portion BCP 6	0 days	8/9/2013	8/9/2013	100%			
	1.2.7	Portion BCP 7	0 days	8/9/2013	8/9/2013	100%			
	1.2.8	Portion CR 2	0 days	7/12/2013	7/12/2013	100%			
	1.2.9	Portion CR 40 (delaying site possession)	0 days	7/3/2014	7/3/2014	100%	_		
	1.2.10	Portion CR 41 (delaying site possession)	0 days	7/3/2014	7/3/2014	100%	_		
	1.2.11	Portion CR 42 (delaying site possession)	0 days	7/3/2014	7/3/2014	100%	_		
	1.2.12	Portion CR 44 (delaying site possession)	0 days	5/2/2014	5/2/2014	100%	_		
	1.2.13	Area LMH 0	0 days	11/4/2013	11/4/2013	100%	_		
	1.2.14	Area LMH 1	0 days	8/9/2013	8/9/2013	100%			
	1.2.15	Area LMH 2	0 days	11/5/2013	11/5/2013	100%			
	1.2.16	Area LMH 3	0 days	7/3/2014	7/3/2014	100%			
	1.2.17	Area LMH 4	0 days	8/9/2013	8/9/2013	100% 100%			
	1.2.18	Area LMH 5 Area RS 1	0 days	8/10/2013	8/10/2013	100%			
	1.2.19 1.2.20	Area RS 1 Area RS 2 (Omitted)	0 days	11/5/2013 11/5/2013	11/5/2013 11/5/2013	100%			
	1.2.20	Area RS 3	0 days	11/5/2013	11/5/2013	100%			
	1.2.22	Area RS 4	0 days 0 days	11/5/2013	11/5/2013	100%			
	1.3	Section Completion Date	976 days	8/8/2013	10/4/2016	0%			
	1.3.1	KD-1 Section I of the Works - G.I. field works	0 days	4/2/2014	4/2/2014	100%			
) 	1.3.2	KD-2 Section II of the Works - All laboratory tests for Section I	0 days	6/3/2014	6/3/2014	100%			
	1.3.3	KD-3 Section III of the Works - Site formation works for portion RS1, RS2 & RS3		8/8/2013	8/8/2013	100%			
	1.3.4	KD-4 Section IV of the Works - Village house within portion RS4	0 days	5/1/2014	5/1/2014	100%			
	1.3.5	KD-5 Section V of the Works - All works within portion RS4 exclude Section IV	0 days	5/1/2014	5/1/2014	100%			
	1.3.6	KD-7 Section VII of the Works - All works within Area CRD	0 days	15/5/2014	15/5/2014	100%			
	1.3.7	KD-8 Section VIII of the Works - All works within Area BCPA	0 days	12/10/2014	12/10/2014	0%		12/10	
	1.3.8	KD-8 Section IX of the Works - All works within Area BCPB	0 days	11/4/2015	11/4/2015	0%			
	1.3.9	KD-10 Section X of the Works - All works within Area BCPC	0 days	4/6/2014	4/6/2014	100%			
	1.3.10	KD-11 Section XI of the Works - All works within Area BCPD	0 days	11/4/2015	11/4/2015	0%			
	1.3.11	KD-12 Section XII of the Works - All works within Area LMH	0 days	1/12/2014	1/12/2014	0%			1/12
	1.3.12	KD-13 Section XIII of the Works - Works not covered in any other Sections	0 days	11/4/2015	11/4/2015	0%			
	1.3.13	KD-14 Section XIV of the Works - Trees preservation and protection	0 days	11/4/2015	11/4/2015	0%			
	1.3.14	KD-15 Section XV of the Works - Landscape soft works	0 days	11/4/2015	11/4/2015	0%			
	1.3.15	KD-16 Section XVI of the Works - Establishment works for landscape soft works	0 days	10/4/2016	10/4/2016	0%			
	1.4	Stage Completion Date Proliminaries and Statuary / Contractual Submissions	60 days	8/8/2013	7/10/2013	100%	_		
	3	Preliminaries and Statuary / Contractual Submissions Stage of the Works	424 days 180 days	11/4/2013 11/4/2013	9/6/2014 7/10/2013	100% 100%	-		
	3.1	Stage of the Works Stage I of the Works - Temporary vehicular bridge B and temporary Lin Ma Hang Road	179 days	12/4/2013	7/10/2013	100%			
	3.2	Stage II of the Works - Temporary ArchSD Depot (LMH2)	78 days	11/4/2013	27/6/2013	100%	-		
	4	Section of the Works	1095 days	12/4/2013	10/4/2016	45%			
	4.1	Section I of the Works - Ground Investigation field works (Drg. 7101A-7111A)	251 days	30/5/2013	4/2/2014	100%			
-	4.2	Section II of the Works - All laboratory tests for Section I	188 days	31/8/2013	6/3/2014	100%	-		

chain link fence (780m)

Temp. boundary fence, chain link fence (Drg.1002C, 1032B, 1033B)

209

4.8.5

210 4.8.5.1

11/4/2015

11/4/2015

0%

0%

27/5/2014

3/1/2015

320 days

99 days

D	WDC	Took Nome	Dr 42 -	C4 a4	T7227	0/	h1.4	
)	WBS	Task Name	Duration	Start	Finish	% Complete	014	2nd Half
1	4052		27.1.	27/5/2014	2/7/2014	00/	Jul Aug	Sep Oct Nov
	4.8.5.2 4.8.5.3	fabricate temporary boundary fence & post fix temporary boundary fence (105m)	37 days 35 days	27/5/2014 3/7/2014	2/7/2014 6/8/2014	0%		
2 3	4.8.3.3	Section X of the Works - All works within Area BCPC	269 days	9/9/2013	4/6/2014	100%		
<u>.</u> 9	4.10	Section XI of the Works - All works within Area BCPC Section XI of the Works - All works within Area BCPD	598 days	22/8/2013	11/4/2015	13%		
0	4.10.1	Submissions	23 days	22/8/2013	13/9/2013	100%		
1	4.10.2	Approval of Submissions	37 days	14/9/2013	20/10/2013	100%		
2	4.10.3	Construction of retaining wall RW2 - CH0 to 840 (length 840m)	281 days	21/10/2013	28/7/2014	30%	•	
8	4.10.4	Boundary fence (Drg.1002C, 1003A)	267 days	12/4/2014	3/1/2015	0%		
3	4.10.5	Modified CEDD hoarding Type III (Drg. 1032B)	176 days	18/10/2014	11/4/2015	0%		•
7	4.10.6	Site Formation works (import fill 104958m3) including slope drainage works	423 days	7/1/2014	5/3/2015	18%		
		(Drg. 7155B-7159B)						
58	4.10.6.1	D1-D2	84 days	7/1/2014	31/3/2014	60%		
9	4.10.6.2	D3, D10,D11, D17, D12- D14	95 days	27/5/2014	29/8/2014	15%		
0	4.10.6.3	D4, D15, D16	94 days	30/8/2014	1/12/2014	0%	<u></u>	
1	4.10.6.4	D5-D9	94 days	2/12/2014	5/3/2015	0%		
2	4.10.7	Sewerage, Drainage & Water Works (Drg. 1323B,1305C,1309A)	368 days	21/10/2013	23/10/2014	0%		•
77	4.10.8	Irrigation system (sequence 3)(see Appendix C) adjacent to underpass &	44 days	29/8/2014	11/10/2014	0%)	
		depressed road						
78	4.10.9	Irrigation system (sequence 4) (see Appendix C) next to BCPC	44 days	29/8/2014	11/10/2014	0%)	
79	4.10.10	Utilities works (Drg. 1405A) (see Appendix A)	369 days	18/12/2013	21/12/2014	0%		
30	4.10.10.1	Sequence 1 - allow ducts for 11kV & LV across the underpass	13 days	18/12/2013	30/12/2013	0%		
31	4.10.10.2	Sequence 5a - 132kV	12 days	12/10/2014	23/10/2014	0%		
32	4.10.10.3	Sequence 5b - 11kV	24 days	24/10/2014	16/11/2014	0%		
33	4.10.10.4	Sequence 5c - LV	23 days	17/11/2014	9/12/2014	0%		
34	4.10.10.5	Sequence 5d - PCCW	12 days	10/12/2014	21/12/2014	0%		9
85	4.10.11	Road works and Road lighting works (Drg.1205A,1505C,1605B)	111 days	22/12/2014	11/4/2015	0%		
86	4.10.12	Construction of depressed road & underpass-9.3m wide x168m long	241 days	31/12/2013	28/8/2014	0%		
	4.11	Section XII of the Works - All works within Area LMH	467 days	22/8/2013	1/12/2014	56%		Ÿ
	4.11.1	Submissions for method statement of subway & staircase	70 days	22/8/2013	30/10/2013	100%		
94 95	4.11.2	Approval of Submissions for method statement of subway & staircase Construction of retaining wall RW1 - CH0 to 561.053m	68 days	30/8/2013	5/11/2013 26/4/2014	93%		
	4.11.3 4.11.3.1	Bay 1075 to Bay 1068 (8 bays) -H1	213 days 77 days	26/9/2013 26/9/2013	11/12/2013	100%		
	4.11.3.1	Bay 1073 to Bay 1008 (8 bays) -H1 Bay 1067 to Bay 1060 (8 bays) -H2	77 days	8/10/2013	23/12/2013	100%		
	4.11.3.2	Bay 1057 to Bay 1000 (8 bays) -H2 Bay 1059 to Bay 1052 (8 bays) - H3	93 days	15/11/2013	15/2/2014	100%		
	4.11.3.4	Bay 1051 to Bay 1044 (8 bays) - H5	80 days	29/11/2013	16/2/2014	100%		
	4.11.3.5	Bay 1043 to Bay 1044 (8 bays) - H5	79 days	13/12/2013	1/3/2014	100%		
	4.11.3.6	Bay 1035 to Bay 1036 (8 bays) -H5,H6	83 days	17/1/2014	9/4/2014	100%		
2	4.11.3.7	Bay 1027 to Bay 1020 (8 bays) -H6	79 days	16/12/2013	4/3/2014	100%		
	4.11.3.8	Bay 1019 to Bay 1012 (8 bays) -H7	105 days	28/12/2013	11/4/2014	100%		
	4.11.3.9	Bay 1011 to Bay 1004 (8 bays) H7,H8	87 days	30/12/2013	26/3/2014	75%		
	4.11.3.10	Bay 1003 to Bay 1001 (3 bays) - H8	31 days	27/3/2014	26/4/2014	0%	-	
	4.11.4	Construction of retaining wall RW1A-CH561.053 to 612.457m (length	368 days	11/9/2013	13/9/2014	100%		•
		approx 51.4m)						
07	4.11.4.1	Bay 1076 to Bay 1078 (base & wall)	49 days	11/9/2013	29/10/2013	100%		
08	4.11.4.2	Bay 1079 to Bay 1082 (after divert existing Rd i.e. after Staircase & Lift Shaft)	60 days	16/7/2014	13/9/2014	100%		
9	4.11.5	Filling & Slope drainage behind RW1A (involve TTA)	79 days	14/9/2014	1/12/2014	0%		
	4.11.6	Site formation works (import fill 15300m3) including slope drainage works (Drg. 7154B, 7159B) (see Appendix B)	294 days	24/12/2013	13/10/2014	44%		•
1	4.11.6.1	site formation (H1-H8) & slope drainage works	157 days	24/12/2013	29/5/2014	53%		
	4.11.6.1.1	fill H1	36 days	24/4/2014	29/5/2014	0%		
	4.11.6.1.2	fill H2	20 days	24/12/2013	12/1/2014	100%		
	4.11.6.1.3	fill H3	17 days	17/2/2014	5/3/2014	100%		
5	4.11.6.1.4	fill H4	17 days	17/2/2014	5/3/2014	100%		
6	4.11.6.1.5	fill H5	18 days	10/4/2014	27/4/2014	85%		
	4.11.6.1.6	fill H6	19 days	16/4/2014	4/5/2014	85%		
		(111 XXE)	10 1	10/4/0014	20/4/2014	1.00/		I and the second
	4.11.6.1.7 4.11.6.1.8	fill H7 fill H8	18 days	12/4/2014 27/3/2014	29/4/2014 14/4/2014	10% 0%		

ID V	WBS	Task Name	Dungtion	Stout	Finish	0/	h14								
ш	W BS	Task Name	Duration	Start	rinisn	% Complete	014			2nd	l Half				
						Complete	Jul	l A	ug	Sep	Oct		Nov	Dec	:c
320 4	1.11.6.2	Remove existing Lin Ma Hang Road	13 days	1/10/2014	13/10/2014	0%	1 1						1.0.		
	1.11.6.3	Fill H9 & B15 for slope	21 days	23/9/2014	13/10/2014	0%				9					
	1.11.7	Boundary fence & chain link fence on top of slope	49 days	14/10/2014	1/12/2014	0%					9			1	
	1.11.8	Drainage works at Lin Ma Hang Road (Drg. 1304B, 1306A, 1307A,	244 days	6/11/2013	7/7/2014	32%									
		1309A) (see Appendix B)													
324 4	1.11.8.1	H1-SM16-9062, 9201 & 9105A-9062, 9054-9062, 9101-9105	244 days	6/11/2013	7/7/2014	1%									
	1.11.8.2	SMH6895-6808, 6804-6808	49 days	10/5/2014	27/6/2014	0%									
331 4	1.11.8.3	H2 - SMH9054-45,44, 9043	52 days	13/1/2014	5/3/2014	100%	1								
	1.11.8.4	H3 - SMH9043-37, 9036 (DN900)	41 days	6/3/2014	15/4/2014	100%	1								
333 4	1.11.8.5	H4 - SMH9036-30,9029 (DN900)	32 days	15/3/2014	15/4/2014	100%	1								
334 4	1.11.8.6	H5 - SMH9029-22,9021 (DN750,900)	43 days	28/4/2014	9/6/2014	100%	1								
335 4	1.11.8.7	H6 - SMH9021-14,9013 (DN750)	36 days	5/5/2014	9/6/2014	0%	1								
336 4	1.11.8.8	H7 - SMH9013-06,9005 (DN600,750)	35 days	30/4/2014	3/6/2014	0%	1								
337 4	1.11.8.9	H8 - SMH9005-03,9002 (DN450)	23 days	8/5/2014	30/5/2014	0%									
220 4	1 1 1 0 10	119 CM110002 0001 (DN200)	O davia	21/5/2014	9/6/2014	1000/									
	l.11.8.10 l.11.9	H8 - SMH9002-9001 (DN300) Water works at Lin Ma Hang Road (Drg.1914B-1917B)	9 days	31/5/2014 11/3/2014	8/6/2014 16/7/2014	100% 65%									
	1.11.9 1.11.10		128 days	4/6/2014	15/7/2014	03%)							
	1.11.10 1.11.10.1	Irrigation System at Lin Ma Hang Road (Drg.1974B, 1976A, 1977A) from Phase H2-H8	42 days 37 days	4/6/2014	15/7/2014	0%									
	1.11.10.1	for Phase H1				0%									
		after Phase H8	8 days	8/7/2014	15/7/2014	0%									
	1.11.10.3		13 days	28/6/2014 16/4/2014	10/7/2014	19%					_				
	l.11.11 l.11.11.1	Utility Works CLP - LV (west side of new Lin Ma Hang Road)	168 days	16/4/2014	30/9/2014 27/7/2014	13%		_							
	i.11.11.1 i.11.11.1.1	from chainage 840 to chainage 1125	103 days	16/4/2014	30/4/2014	50%									
	1.11.11.1.1 1.11.11.1.2	from chainage 630 to chainage 840	15 days	10/6/2014	1/7/2014	0%									
	l.11.11.1.2	from chainage 630 to chainage 640	22 days	17/7/2014	27/7/2014	0%									
			11 days		17/7/2014	0%									
	1.11.11.1.4	from chainage 1125 to chainage 1270	10 days	8/7/2014											
	l.11.11.2 l.11.11.2.1	CLP - LV (east side of new Lin Ma Hang Road) from chainage 840 to chainage 1125	36 days	6/7/2014 6/7/2014	10/8/2014	13% 50%									
			15 days		20/7/2014 10/8/2014	0%									
	1.11.11.2.2	from chainage 630 to chainage 840	21 days	21/7/2014	17/7/2014	0%									
	1.11.11.2.3 1.11.11.2.4	from chainage 475 to chainage 630 from chainage 1125 to chainage 1270	10 days	8/7/2014 17/7/2014	26/7/2014	0%									
	l.11.11.2.4	CLP - 11kV (west side of new Lin Ma Hang Road)	10 days 97 days	2/5/2014	6/8/2014	13%									
	l.11.11.3	from chainage 840 to chainage 1125	15 days	2/5/2014	16/5/2014	50%									
	1.11.11.3.1	from chainage 630 to chainage 840	21 days	2/7/2014	22/7/2014	0%									
	1.11.11.3.2	from chainage 475 to chainage 630		28/7/2014	6/8/2014	0%									
	1.11.11.3.4	from chainage 473 to chainage 030	10 days 11 days	18/7/2014	28/7/2014	0%									
	1.11.11.3.4 1.11.11.4	CLP - 11kV (east side of new Lin Ma Hang Road)	46 days	18/7/2014	1/9/2014	13%	- 11								
	1.11.11. 4 1.11.11.4.1	from chainage 840 to chainage 1125	15 days	22/7/2014	5/8/2014	50%									
	1.11.11.4.1	from chainage 630 to chainage 840	21 days	12/8/2014	1/9/2014	0%	- [
	1.11.11.4.2	from chainage 630 to chainage 630	11 days	18/7/2014	28/7/2014	0%									
	1.11.11.4.3	from chainage 473 to chainage 030	11 days	27/7/2014	6/8/2014	0%	- 1								
	l.11.11.5	PCCW (west side of new Lin Ma Hang Road)	114 days	2/5/2014	23/8/2014	0%									
	1.11.11.5 1.11.11.5.1	from chainage 840 to chainage 1125	25 days	5/6/2014	29/6/2014	0%									
	1.11.11.5.1	from chainage 630 to chainage 840	34 days	2/5/2014	4/6/2014	0%	+								
	1.11.11.5.2	from chainage 630 to chainage 640	17 days	7/8/2014	23/8/2014	0%									
	1.11.11.5.4	from chainage 473 to chainage 630 from chainage 1125 to chainage 1270		29/7/2014	13/8/2014	0%									
			16 days					7	}						
	l.11.11.6 l.11.11.6.1	HGC (west side of new Lin Ma Hang Road) from chainage 840 to chainage 1125	91 days	5/6/2014 30/6/2014	3/9/2014 15/7/2014	0% 0%									
	1.11.11.6.1 1.11.11.6.2		16 days			0%									
		from chainage 630 to chainage 840	21 days	5/6/2014	25/6/2014		-								
	1.11.11.6.3	from chainage 475 to chainage 630	11 days	24/8/2014	3/9/2014	0%	-								
	1.11.11.6.4	from chainage 1125 to chainage 1270	10 days	20/8/2014	29/8/2014	0%									
	1.11.11.7	NWT (west side of new Lin Ma Hang Road)	84 days	26/6/2014	17/9/2014	100%									
	1.11.11.8	Street lighting work	29 days	2/9/2014	30/9/2014	0%									
	1.11.11.8.1	west side of new Lin Ma Hang Road	15 days	16/9/2014	30/9/2014	0%				7					
	1.11.11.8.2	east side of new Lin Ma Hang Road	29 days	2/9/2014	30/9/2014	0%	┦ ┃,			7					
	1.11.12	Roadwork of carriageway (new Lin Ma Hang Road for BCPA)	72 days	21/7/2014	30/9/2014	0%				· ·					
384 4	1.11.13	Construction of footpath (for BCPA)	72 days	21/7/2014	30/9/2014	0%				•					

ID	WBS	Task Name	Duration	Start	Finish	% Complete	014			2nd Half		
							Jul	Aug	Sep	Oct	No	VC
85	4.11.14	Construction of pedestrian subway & pump room	202 days	6/11/2013	26/5/2014	88%						
86	4.11.14.1	prepare formation of sheetpiling/excavation	9 days	6/11/2013	14/11/2013	100%						
87	4.11.14.2	excavation &/or sheetpiling	33 days	15/11/2013	17/12/2013	100%						
388	4.11.14.3	rubble mound	16 days	2/12/2013	17/12/2013	100%						
389	4.11.14.4	cast blinding layer	17 days	11/12/2013	27/12/2013	100%						
390	4.11.14.5	pump house	30 days	16/12/2013	14/1/2014	100%						
391	4.11.14.6	subway 8th bay	27 days	15/1/2014	10/2/2014	100%						
392	4.11.14.7	subway 7th bay	23 days	11/2/2014	5/3/2014	98%						
93	4.11.14.8	subway 6th bay	17 days	25/2/2014	13/3/2014	100%						
394	4.11.14.9	miscellaneous works	74 days	14/3/2014	26/5/2014	60%						
395	4.11.15	Construction of staircase with lift shaft with 6 nos. of mini pile	225 days	14/10/2013	26/5/2014	99%						
396	4.11.15.1	mini-piles	54 days	14/10/2013	6/12/2013	100%						
397	4.11.15.2	lift shaft	41 days	7/12/2013	16/1/2014	100%						
98	4.11.15.3	Bay 9	33 days	17/1/2014	18/2/2014	100%						
99	4.11.15.4	Staircase	64 days	19/2/2014	23/4/2014	100%						
100	4.11.15.5	miscellaneous works	73 days	15/3/2014	26/5/2014	95%						
101	4.11.16	1 no. DN1650 pipe jacking LV009 including jacking & receiving pits	147 days	6/11/2013	1/4/2014	85%						
01	4.11.16.1	Pits construction	36 days	6/11/2013	11/12/2013	100%						
02	4.11.16.1.1	utility detection of the area	3 days	6/11/2013	8/11/2013	100%						
103 104	4.11.16.1.1	inspection pits for jacking pit and receiving pit	5 days	9/11/2013	13/11/2013	100%						
	4.11.16.1.2	temporary work & excavation for receiving pit		28/11/2013	11/12/2013	100%						
			14 days									
	4.11.16.1.4	temporary work & excavation for jacking pit	14 days	14/11/2013	27/11/2013	100%						
107	4.11.16.2	Jack sleeve Pipes	89 days	12/12/2013	10/3/2014	100%						
108	4.11.16.2.1	establishment of jacking equipment	15 days	12/12/2013	26/12/2013	100%						
109	4.11.16.2.2	jack pipe and excavate	74 days	27/12/2013	10/3/2014	100%						
110	4.11.16.3	HDPE pipes	22 days	11/3/2014	1/4/2014	0%						
111	4.11.16.3.1	Lay HDPE pipes	7 days	11/3/2014	17/3/2014	0%						
112	4.11.16.3.2	Grout HDPE pipes	7 days	18/3/2014	24/3/2014	0%						
113	4.11.16.3.3	Remove temporary works and backfilling	8 days	25/3/2014	1/4/2014	0%						
114	4.11.17	Construction of retaining wall RW9 - CH0 to 75m (length 75m)	110 days	2/4/2014	20/7/2014	0%						
115	4.11.17.1	drive sheetpile & excavation	14 days	2/4/2014	15/4/2014	0%						
116	4.11.17.2	grade 200 rock fill	14 days	6/4/2014	19/4/2014	0%						
117	4.11.17.3	cast blinding layer	14 days	14/4/2014	27/4/2014	0%						
118	4.11.17.4	Bay 9001-9010	94 days	18/4/2014	20/7/2014	0%						
119	4.11.18	Construction of Bridge J with 6 x Ø 1500 bored piles	217 days	7/12/2013	11/7/2014	45%						
120	4.11.18.1	bored piles	73 days	7/12/2013	17/2/2014	100%						
21	4.11.18.2	pile caps	15 days	18/2/2014	4/3/2014	100%						
122	4.11.18.3	abutment walls	24 days	3/3/2014	26/3/2014	45%						
123	4.11.18.4	falsework for deck	15 days	25/3/2014	8/4/2014	0%						
124	4.11.18.5	deck	55 days	9/4/2014	2/6/2014	0%						
125	4.11.18.6	parapet	39 days	3/6/2014	11/7/2014	0%						
126	4.11.19	Construction of retaining wall RW5 - CH0 to 60m (length 60m)	44 days	27/3/2014	9/5/2014	0%						
127	4.11.19.1	drive sheetpile & excavation	11 days	27/3/2014	6/4/2014	0%						
128	4.11.19.1	grade 200 rock fill	4 days	7/4/2014	10/4/2014	0%						
	4.11.19.2		-	11/4/2014	15/4/2014	0%						
	_	cast blinding layer	5 days			0%						
	4.11.19.4	Bay 5001-5008 Section VIII of the Works, Works not servered in any other Sections	24 days	16/4/2014	9/5/2014							
	4.12	Section XIII of the Works - Works not covered in any other Sections	598 days	22/8/2013	11/4/2015	28%						
32	4.12.1	Submissions	70 days	22/8/2013	30/10/2013	100%						
33	4.12.2	Approval of Submissions	68 days	16/9/2013	22/11/2013	100%						
	4.12.3	Temporary Traffic Arrangement (TTA) Scheme for Works at existing LMH Rd	92 days	23/8/2013	22/11/2013	100%						
	4.12.3.1	Preparation of TTA scheme	21 days	23/8/2013	12/9/2013	100%						
36	4.12.3.2	Comment & approval of TTA scheme by TD & RMO	55 days	13/9/2013	6/11/2013	100%						
37	4.12.3.3	Obtain roadwork advice from RMO	16 days	7/11/2013	22/11/2013	100%						
38	4.12.4	Northbound of Re-aligned Lin Ma Hang Road (west side)	382 days	23/11/2013	9/12/2014	26%						-
139	4.12.4.1	Works from chainage 190 to chainage 310	229 days	23/11/2013	9/7/2014	53%						_
	4.12.4.1.1	Drainage & slope drain	76 days	23/11/2013	6/2/2014	100%						
	4.12.4.1.2	Waterwork	38 days	7/2/2014	16/3/2014	95%	_					

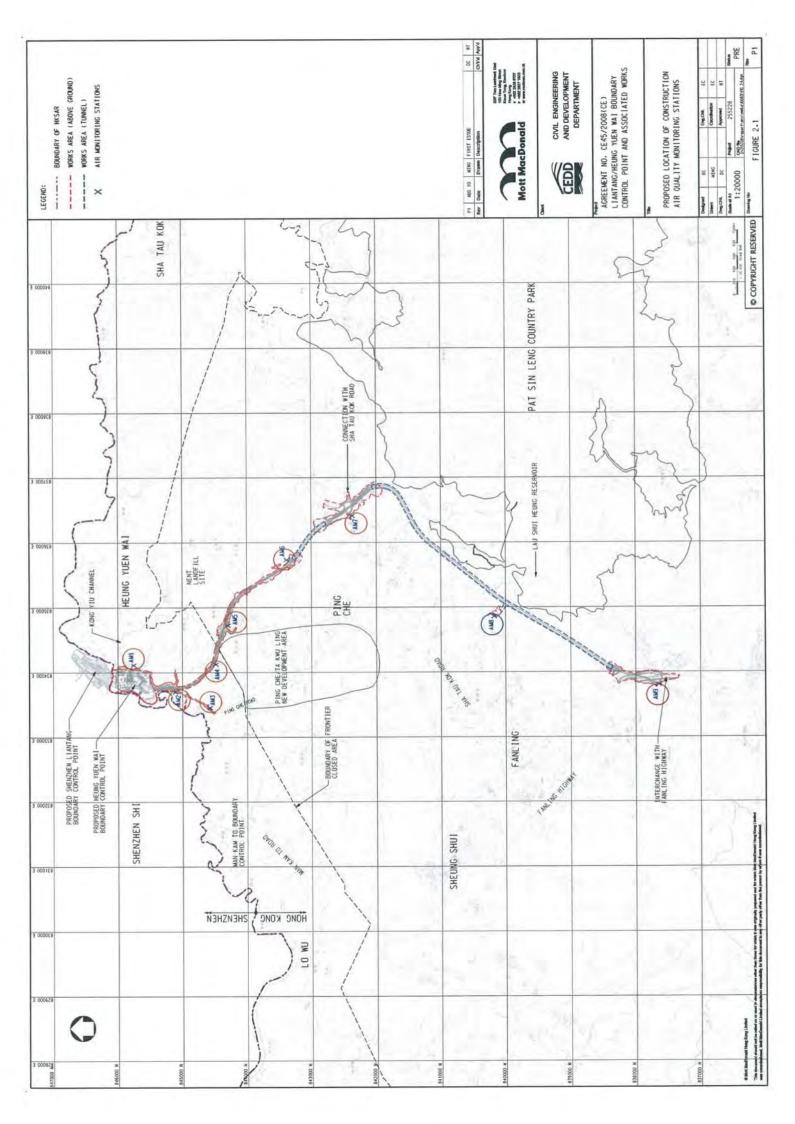
TD	WDC	T. al. N	D4	C44	F::-l-	0/	h
ID	WBS	Task Name	Duration	Start	Finish	% Complete	014 2nd Half
						Complete	Jul Aug Sep Oct Nov Dec
442	4.12.4.1.3	Irrigation System	18 days	17/3/2014	3/4/2014	0%	This step set 100
443	4.12.4.1.4	Roadwork	40 days	4/4/2014	13/5/2014	0%	
444	4.12.4.1.5	Utilities works	38 days	14/5/2014	20/6/2014	26%	
445	4.12.4.1.5.1	11kV	9 days	14/5/2014	22/5/2014	0%	
446	4.12.4.1.5.2	LV	9 days	23/5/2014	31/5/2014	0%	
447	4.12.4.1.5.3	NWT	10 days	1/6/2014	10/6/2014	100%	
448	4.12.4.1.5.4	Highway lighting	10 days	11/6/2014	20/6/2014	0%	
449	4.12.4.1.6	Footpath	19 days	21/6/2014	9/7/2014	0%	
450	4.12.4.2	Works from chainage 380 to chainage 580	263 days	23/11/2013	12/8/2014	46%	
451	4.12.4.2.1	Drainage	76 days	23/11/2013	6/2/2014	95%	
452	4.12.4.2.2	Waterwork	35 days	7/2/2014	13/3/2014	95%	
453	4.12.4.2.3	Irrigation System	18 days	14/3/2014	31/3/2014	0%	
454	4.12.4.2.4	Roadwork	43 days	1/4/2014	13/5/2014	0%	
455	4.12.4.2.5	Utilities works	57 days	14/5/2014	9/7/2014	29%	
456	4.12.4.2.5.1	11kV	15 days	14/5/2014	28/5/2014	5%	
457	4.12.4.2.5.2	LV	16 days	29/5/2014	13/6/2014	5%	
458	4.12.4.2.5.3	NWT	15 days	14/6/2014	28/6/2014	100%	
459	4.12.4.2.5.4	Highway lighting	11 days	29/6/2014	9/7/2014	0%	
460	4.12.4.2.6	Footpath	34 days	10/7/2014	12/8/2014	0%	
461	4.12.4.3	Works from chainage 310 to chainage 380	99 days	14/5/2014	20/8/2014	6%	
462	4.12.4.3.1	Drainage	30 days	14/5/2014	12/6/2014	0%	
	4.12.4.3.2	Waterwork	12 days	13/6/2014	24/6/2014	0%	
	4.12.4.3.3	Irrigation System	9 days	25/6/2014	3/7/2014	0%	
465	4.12.4.3.4	Roadwork	18 days	4/7/2014	21/7/2014	0%	
466	4.12.4.3.5	Utilities works	22 days	22/7/2014	12/8/2014	27%	
467	4.12.4.3.5.1	11kV	5 days	22/7/2014	26/7/2014	0%	
	4.12.4.3.5.2	LV	6 days	27/7/2014	1/8/2014	0%	
	4.12.4.3.5.3	NWT	6 days	2/8/2014	7/8/2014	100%	
	4.12.4.3.5.4	Highway lighting	5 days	8/8/2014	12/8/2014	0%	
	4.12.4.3.6	Footpath	8 days	13/8/2014	20/8/2014	0%	
	4.12.4.4	Works from chainage 580 to chainage 780	210 days	14/5/2014	9/12/2014	6%	
473	4.12.4.4.1	Drainage	72 days	14/5/2014	24/7/2014	0%	
	4.12.4.4.2	Waterwork	35 days	25/7/2014	28/8/2014	0%	
	4.12.4.4.3	Irrigation System	19 days	29/8/2014	16/9/2014	0%	
	4.12.4.4.4	Sewerage	13 days	17/9/2014	29/9/2014	0%	
477	4.12.4.4.5	Roadwork	44 days	30/9/2014	12/11/2014	0%	
478	4.12.4.4.6	Utilities works	56 days	30/9/2014	24/11/2014	27%	
479 480	4.12.4.4.6.1 4.12.4.4.6.2	11kV LV	17 days 15 days	30/9/2014 17/10/2014	16/10/2014 31/10/2014	0% 0%	
481	4.12.4.4.6.3	NWT	15 days	1/11/2014	15/11/2014	100%	
482	4.12.4.4.6.4	Highway lighting	9 days	16/11/2014	24/11/2014	0%	
483	4.12.4.4.7	Footpath	15 days	25/11/2014	9/12/2014	0%	
484	4.12.4.5	Works from chainage 80 to chainage 190	170 days	14/5/2014	30/10/2014	5%	
485	4.12.4.5.1	Drainage Drainage	58 days	14/5/2014	10/7/2014	0%	
486	4.12.4.5.1	Waterwork	35 days	11/7/2014	14/8/2014	0%	
487	4.12.4.5.3	Irrigation System	16 days	15/8/2014	30/8/2014	0%	
488	4.12.4.5.4	Roadwork	37 days	31/8/2014	6/10/2014	0%	
489	4.12.4.5.5	Utilities works	37 days	31/8/2014	6/10/2014	27%	
490	4.12.4.5.5.1	11kV	10 days	31/8/2014	9/9/2014	0%	
	4.12.4.5.5.2	LV	10 days	10/9/2014	19/9/2014	0%	
	4.12.4.5.5.3	NWT	10 days	20/9/2014	29/9/2014	100%	
	4.12.4.5.5.4	Highway lighting	7 days	30/9/2014	6/10/2014	0%	
	4.12.4.5.6	Footpath	24 days	7/10/2014	30/10/2014	0%	
	4.12.4.3.0	Southbound of Re-aligned Lin Ma Hang Road (east side)	163 days	31/10/2014	11/4/2015	0%	
	4.12.5.1	Works from chainage 60 to chainage 200	111 days	31/10/2014	18/2/2015	0%	
	4.12.5.2	Works from chainage 400 to chainage 600	133 days	13/11/2014	25/3/2015	0%	
	4.12.5.3	Works from chainage 400 to chainage 400 Works from chainage 200 to chainage 400	115 days	18/12/2014	11/4/2015	0%	
	4.12.5.4	Works from chainage 600 to chainage 780	115 days	18/12/2014	11/4/2015	0%	
	1		anjo			- · •	

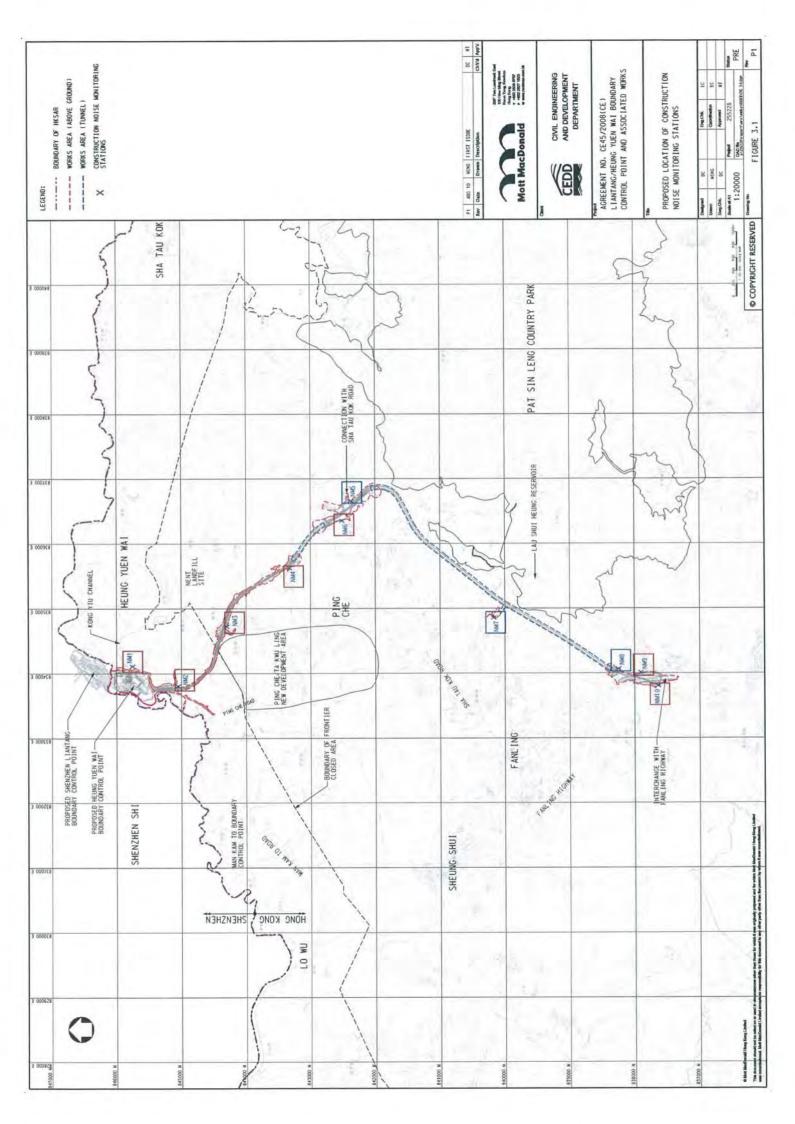
ID	WBS	Task Name	Duration	Start	Finish	%	014					
						Complete			2nd H	Ialf		
							Jul	Aug	Sep	Oct	Nov	Dec
537	4.12.6	Archaeological survey (Sections T1 to T3)(Drg. 6403A)	167 days	24/10/2013	8/4/2014	100%						
543	4.12.7	Construction of retaining wall RW8 - CH0 to 22 (3 bays)	70 days	13/8/2014	21/10/2014	0%						
545	4.12.8	Site Formation works for ArchSD Depot (Drg. 1001B)	35 days	22/10/2014	25/11/2014	0%						
546	4.12.9	Existing road to be improved & run-in to the site to be constructed at RS1 (Drg.1203A, 1001B)	108 days	4/8/2014	19/11/2014	16%						
547	4.12.10	Access road to be re-constructed / upgraded at RS3 (Drg/1203)	111 days	20/11/2014	10/3/2015	0%						
548	4.13	Section XIV of the Works - Trees preservation and protection	730 days	12/4/2013	11/4/2015	73%						
549	4.13.1	Submissions	69 days	12/4/2013	19/6/2013	100%						
550	4.13.2	Approval of Submissions	70 days	20/6/2013	28/8/2013	100%						
551	4.13.3	Tree felling/removal works and tree transplanting works	499 days	6/9/2013	17/1/2015	75%						
552	4.13.4	Preservation and Protection of Existing Trees in all Portion of the Site	591 days	29/8/2013	11/4/2015	65%						
553	4.14	Section XV of the Works - Landscape soft works (including transplant trees to permanent locations)	332 days	15/5/2014	11/4/2015	0%						
554	4.14.1	tree & shrub planting at re-aligned Lin Ma Hang Road (west) for Section XIII of the Works	58 days	10/12/2014	5/2/2015	0%)
555	4.14.2	tree & shrub planting at re-aligned Lin Ma Hang Road (east) for Section XIII of the Works	65 days	6/2/2015	11/4/2015	0%						
556	4.14.3	shrub planting at BCPC for Section X of the Works	21 days	15/5/2014	4/6/2014	0%						
557	4.14.4	tree & shrub planting at BCPD Section XI of the Works	55 days	16/2/2015	11/4/2015	0%						
558	4.15	Section XVI of the Works - Establishment works for landscape soft works	365 days	12/4/2015	10/4/2016	0%						

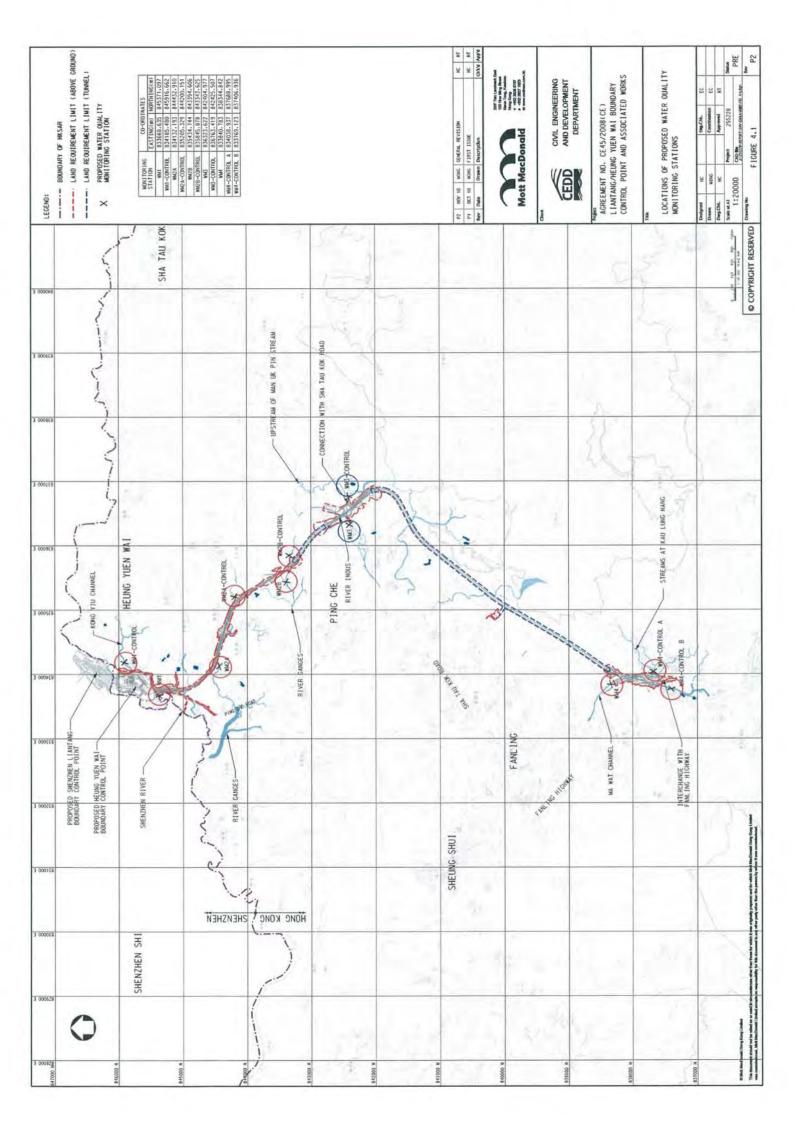


Appendix D

Designated Monitoring Locations as Recommended in the Approved EM&A Manual



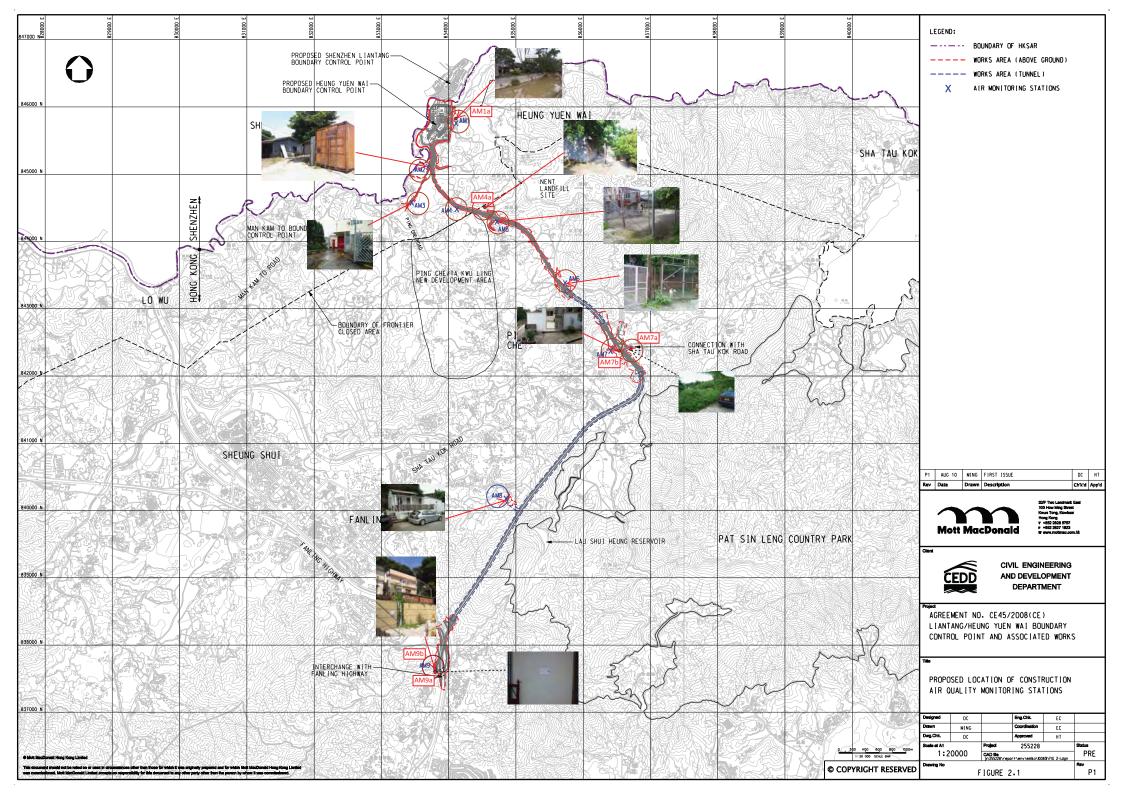





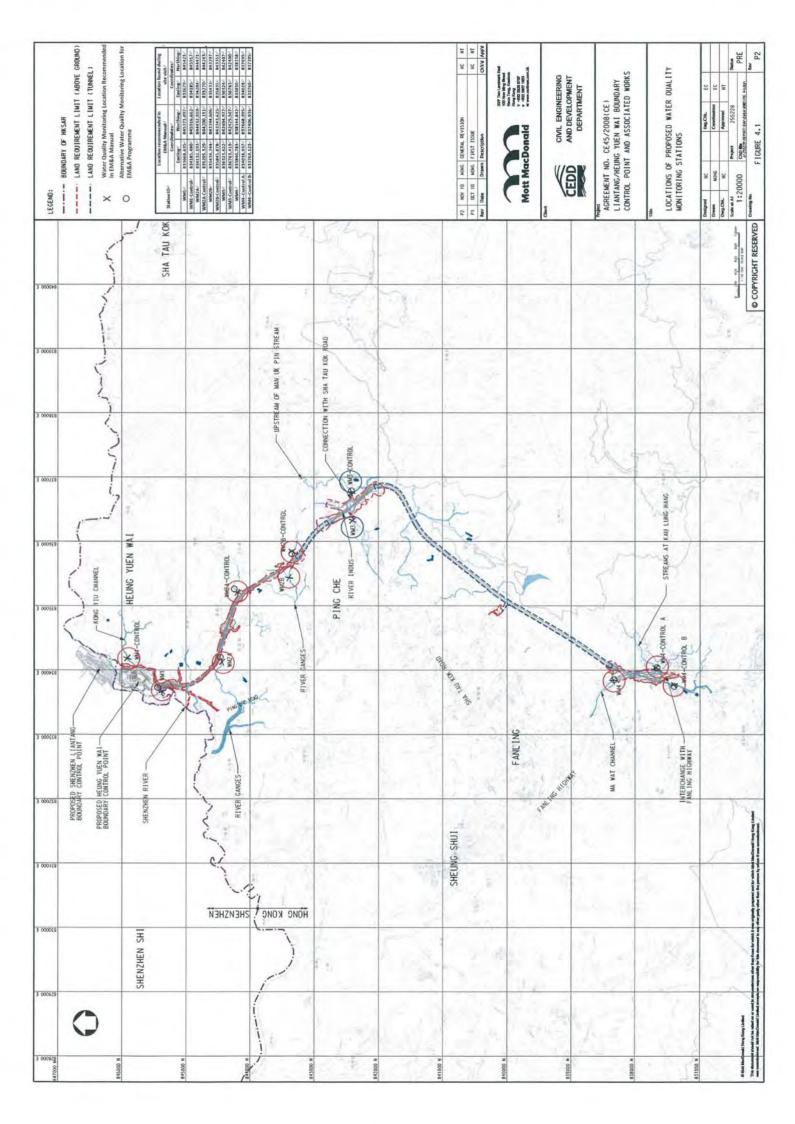


Appendix E

Monitoring Locations for Impact Monitoring







Photographic Records for Water Quality Monitoring Location



Alternative Location of WM1



Co-ordinates of Alternative Location of WM1



Alternative Location of WM1 - Control



Co-ordinates of Alternative Location of WM1 - Control



Alternative Location of WM2A



Co-ordinates of Alternative Location of WM2A



Alternative Location of WM2-Control A



Co-ordinates of Alternative Location of WM2 – Control







Appendix F

Calibration Certificate of Monitoring Equipment and HOKLAS-accreditation Certificate of the Testing Laboratory

Location: Garden Farm, Tsung Yuen Ha Village

Location ID: AM1a

Date of Calibration: 23/6/2014

Next Calibration Date: 23/8/2014

Technician: Keung Chi Young

CONDITIONS

Sea Level Pressure (hPa)
Temperature (°C)

1004.1 27.8 Corrected Pressure (mm Hg)
Temperature (K)

753.075 301

CALIBRATION ORIFICE

Make-> TISCH
Model-> 5025A
Serial # -> 1612

Qstd Slope -> Qstd Intercept ->

2.00757 -0.01628

CALIBRATION

Plate	H20 (L)	H2O (R)	H20	Qstd	I	IC	LINEAR
No.	(in)	(in)	(in)	(m3/min)	(chart)	corrected	REGRESSION
18	5	5	10.0	1.569	48	47.56	Slope = 33.2665
13	4.1	4.1	8.2	1.421	42	41.61	Intercept = -5.2086
10	3.1	3.1	6.2	1.237	36	35.67	Corr. coeff. = 0.9992
7	2	2	4.0	0.995	28	27.74	
5	1.2	1.2	2.4	0.773	21	20.81	

Calculations:

Qstd = 1/m[Sqrt(H20(Pa/Pstd)(Tstd/Ta))-b]

IC = I[Sqrt(Pa/Pstd)(Tstd/Ta)]

Qstd = standard flow rate

IC = corrected chart respones

I = actual chart response

m = calibrator Qstd slope

b = calibrator Qstd intercept

Ta = actual temperature during calibration (deg K)
Pstd = actual pressure during calibration (mm Hg)

For subsequent calculation of sampler flow:

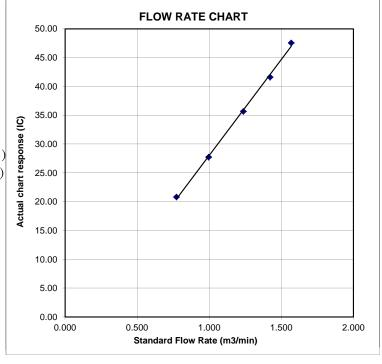
1/m((I)[Sqrt(298/Tav)(Pav/760)]-b)

m = sampler slope

b = sampler intercept

I = chart response

Tav = daily average temperature



Location: Village House near Lin Ma Hang Road Date of Calibration: 20/6/2014
Location ID: AM2 Next Calibration Date: 20/8/2014

Technician: Keung Chi Young

CONDITIONS

Sea Level Pressure (hPa) Temperature (°C) 1002.7 29.2

Corrected Pressure (mm Hg)
Temperature (K)

302

CALIBRATION ORIFICE

Make-> TISCH
Model-> 5025A
Serial # -> 1612

Qstd Slope -> Qstd Intercept ->

2.00757 -0.01628

CALIBRATION

Plate	H20 (L)	H2O (R)	H20	Qstd	I	IC	LINEAR
No.	(in)	(in)	(in)	(m3/min)	(chart)	corrected	REGRESSION
18	6.2	6.2	12.4	1.741	54	53.34	Slope = 33.4669
13	5	5	10.0	1.564	49	48.40	Intercept = -4.4451
10	3.9	3.9	7.8	1.382	42	41.49	Corr. coeff. = 0.9983
7	2.5	2.5	5.0	1.108	34	33.59	
5	1.5	1.5	3.0	0.860	24	23.71	

Calculations:

Qstd = 1/m[Sqrt(H20(Pa/Pstd)(Tstd/Ta))-b]

IC = I[Sqrt(Pa/Pstd)(Tstd/Ta)]

Ostd = standard flow rate

IC = corrected chart respones

I = actual chart response

m = calibrator Qstd slope

b = calibrator Qstd intercept

Ta = actual temperature during calibration (deg K

Pstd = actual pressure during calibration (mm Hg

For subsequent calculation of sampler flow:

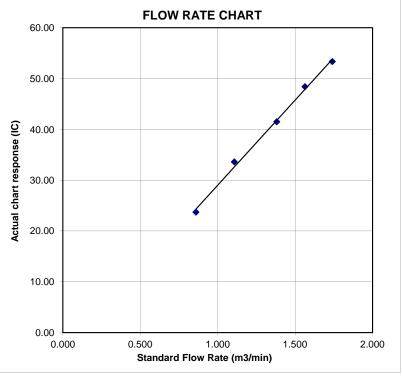
1/m((I)[Sqrt(298/Tav)(Pav/760)]-b)

m = sampler slope

b = sampler intercept

I = chart response

Tay = daily average temperature



Location: Ta Kwu Ling Fire Service Station

Date of Calibration: 20/6/2014

Location ID: AM3

Next Calibration Date: 20/8/2014

Technician: Keung Chi Young

CONDITIONS

Sea Level Pressure (hPa)
Temperature (°C)

1002.7

Corrected Pressure (mm Hg)
Temperature (K)

752.025 302

CALIBRATION ORIFICE

Make-> TISCH
Model-> 5025A
Serial # -> 1612

Qstd Slope -> Qstd Intercept ->

2.00757 -0.01628

CALIBRATION

Plate	H20 (L)	H2O (R)	H20	Qstd	I	IC	LINEAR
No.	(in)	(in)	(in)	(m3/min)	(chart)	corrected	REGRESSION
18	5.8	5.8	11.6	1.684	54	53.34	Slope = 32.3526
13	4.6	4.6	9.2	1.501	49	48.40	Intercept = -0.7315
10	3.7	3.7	7.4	1.347	43	42.48	Corr. coeff. = 0.9987
7	2.2	2.2	4.4	1.040	34	33.59	
5	1.4	1.4	2.8	0.831	26	25.68	

Calculations:

Qstd = 1/m[Sqrt(H20(Pa/Pstd)(Tstd/Ta))-b]

IC = I[Sqrt(Pa/Pstd)(Tstd/Ta)]

Qstd = standard flow rate

IC = corrected chart respones

I = actual chart response

m = calibrator Qstd slope

b = calibrator Qstd intercept

Ta = actual temperature during calibration (deg I

Pstd = actual pressure during calibration (mm H₂

For subsequent calculation of sampler flow:

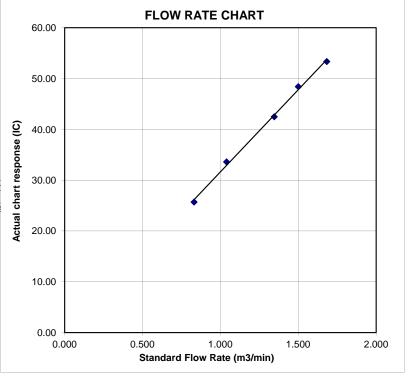
1/m((I)[Sqrt(298/Tav)(Pav/760)]-b)

m = sampler slope

b = sampler intercept

I = chart response

Tav = daily average temperature



Location: Village House of Loi Tung Village

Date of Calibration: 23/7/2014

Location ID: AM7b

Next Calibration Date: 23/9/2014

Technician: C Y Keung

CONDITIONS

Sea Level Pressure (hPa) Temperature (°C) 999.7 30.6

Corrected Pressure (mm Hg)
Temperature (K)

749.775 304

CALIBRATION ORIFICE

Make-> TISCH
Model-> 5025A
Serial # -> 1612

Qstd Slope -> Qstd Intercept ->

2.00757 -0.01628

CALIBRATION

Plate	H20 (L)	H2O (R)	H20	Qstd	I	IC	LINEAR
No.	(in)	(in)	(in)	(m3/min)	(chart)	corrected	REGRESSION
18	6.1	6.1	12.2	1.720	54	53.14	Slope = 33.3908
13	4.9	4.9	9.8	1.543	48	47.23	Intercept = -4.0664
10	3.8	3.8	7.6	1.359	42	41.33	Corr. coeff. = 0.9974
7	2.4	2.4	4.8	1.082	34	33.46	
5	1.4	1.4	2.8	0.828	23	22.63	

Calculations:

Qstd = 1/m[Sqrt(H20(Pa/Pstd)(Tstd/Ta))-b]

IC = I[Sqrt(Pa/Pstd)(Tstd/Ta)]

Qstd = standard flow rate

IC = corrected chart respones

I = actual chart response

m = calibrator Qstd slope

b = calibrator Qstd intercept

Ta = actual temperature during calibration (deg K)

Pstd = actual pressure during calibration (mm Hg

For subsequent calculation of sampler flow:

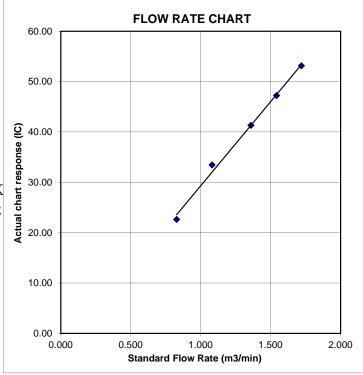
1/m((I)[Sqrt(298/Tav)(Pav/760)]-b)

m = sampler slope

b = sampler intercept

I = chart response

Tav = daily average temperature



Location: Po Kat Tsai Village No. 4

Date of Calibration: 23/7/2014

Location ID: AM8

Next Calibration Date: 23/9/2014

Technician: C Y Keung

CONDITIONS

Sea Level Pressure (hPa) Temperature (°C) 999.7 30.6

Corrected Pressure (mm Hg)
Temperature (K)

749.775 304

CALIBRATION ORIFICE

Make-> TISCH
Model-> 5025A
Serial # -> 1612

Qstd Slope -> Qstd Intercept ->

2.00757 -0.01628

CALIBRATION

Plate	H20 (L)	H2O (R)	H20	Qstd	I	IC	LINEAR
No.	(in)	(in)	(in)	(m3/min)	(chart)	corrected	REGRESSION
18	6	6	12.0	1.706	62	61.01	Slope = 32.3537
13	4.7	4.7	9.4	1.511	54	53.14	Intercept = 5.0594
10	3.8	3.8	7.6	1.359	50	49.20	Corr. coeff. = 0.9981
7	2.4	2.4	4.8	1.082	40	39.36	
5	1.3	1.3	2.6	0.798	32	31.49	

Calculations:

Qstd = 1/m[Sqrt(H20(Pa/Pstd)(Tstd/Ta))-b]

IC = I[Sqrt(Pa/Pstd)(Tstd/Ta)]

Qstd = standard flow rate

IC = corrected chart responses

I = actual chart response

m = calibrator Qstd slope

b = calibrator Qstd intercept

Ta = actual temperature during calibration (deg K

Pstd = actual pressure during calibration (mm Hg

For subsequent calculation of sampler flow:

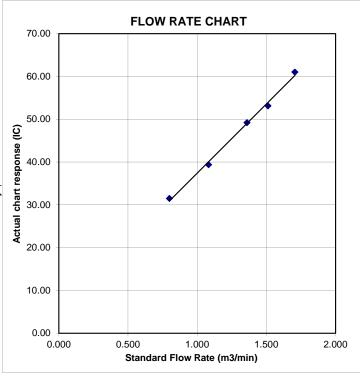
1/m((I)[Sqrt(298/Tav)(Pav/760)]-b)

m = sampler slope

b = sampler intercept

I = chart response

Tav = daily average temperature



Location: Nam Wa Po Village House No. 80

Date of Calibration: 23/6/2014

Location ID: AM9b

Next Calibration Date: 23/8/2014

Technician: Keung Chi Young

CONDITIONS

Sea Level Pressure (hPa) Temperature (°C) 1004.1 27.8

Corrected Pressure (mm Hg)
Temperature (K)

753.075 301

CALIBRATION ORIFICE

Make-> TISCH
Model-> 5025A
Serial # -> 1612

Qstd Slope -> Qstd Intercept -> 2.00757 -0.01628

CALIBRATION

Plate	H20 (L)	H2O (R)	H20	Qstd	I	IC	LINEAR
No.	(in)	(in)	(in)	(m3/min)	(chart)	corrected	REGRESSION
18	4.7	4.7	9.4	1.521	50	49.54	Slope = 30.6859
13	3.9	3.9	7.8	1.386	44	43.59	Intercept = 1.5416
10	3.5	3.5	7.0	1.314	41	40.62	Corr. coeff. = 0.9941
7	2.1	2.1	4.2	1.020	33	32.70	
5	1.3	1.3	2.6	0.804	27	26.75	

Calculations:

Qstd = 1/m[Sqrt(H20(Pa/Pstd)(Tstd/Ta))-b]

IC = I[Sqrt(Pa/Pstd)(Tstd/Ta)]

Qstd = standard flow rate

IC = corrected chart respones

I = actual chart response

m = calibrator Qstd slope

b = calibrator Qstd intercept

Ta = actual temperature during calibration (deg k

Pstd = actual pressure during calibration (mm Hg

For subsequent calculation of sampler flow:

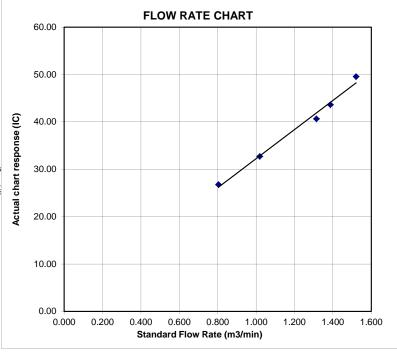
1/m((I)[Sqrt(298/Tav)(Pav/760)]-b)

m = sampler slope

b = sampler intercept

I = chart response

Tav = daily average temperature



Location : Garden Farm, Tsung Yuen Ha Village

Location ID : AM1a

Date of Calibration: 21/8/2014

Next Calibration Date: 21/10/2014

Technician: Keung Chi Young

CONDITIONS

Sea Level Pressure (hPa)
Temperature (°C)

1010.7 26.9 Corrected Pressure (mm Hg)
Temperature (K)

758.025 300

CALIBRATION ORIFICE

Make-> TISCH
Model-> 5025A
Serial # -> 1612

Qstd Slope -> Qstd Intercept ->

2.00757 -0.01628

CALIBRATION

_								
	Plate	H20 (L)	H2O (R)	H20	Qstd	Ι	IC	LINEAR
	No.	(in)	(in)	(in)	(m3/min)	(chart)	corrected	REGRESSION
	18	5.3	5.3	10.6	1.623	47	46.79	Slope = 33.6876
	13	4.3	4.3	8.6	1.462	42	41.81	Intercept = -7.4866
	10	3.3	3.3	6.6	1.282	36	35.84	Corr. coeff. = 0.9978
	7	2.2	2.2	4.4	1.048	29	28.87	
	5	1.4	1.4	2.8	0.838	20	19.91	

Calculations:

Qstd = 1/m[Sqrt(H20(Pa/Pstd)(Tstd/Ta))-b]

IC = I[Sqrt(Pa/Pstd)(Tstd/Ta)]

Qstd = standard flow rate

IC = corrected chart respones

I = actual chart response

m = calibrator Qstd slope

b = calibrator Qstd intercept

Ta = actual temperature during calibration (deg K)
Pstd = actual pressure during calibration (mm Hg)

For subsequent calculation of sampler flow:

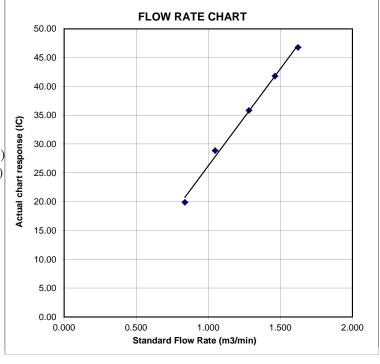
1/m((I)[Sqrt(298/Tav)(Pav/760)]-b)

m = sampler slope

b = sampler intercept

I = chart response

Tav = daily average temperature



Location : Village House near Lin Ma Hang RoadDate of Calibration:21/8/2014Location ID : AM2Next Calibration Date:21/10/2014

Technician: Keung Chi Young

CONDITIONS

Sea Level Pressure (hPa) Temperature (°C) 1010.7 26.9

Corrected Pressure (mm Hg)
Temperature (K)

758.025 300

CALIBRATION ORIFICE

Make-> TISCH
Model-> 5025A
Serial # -> 1612

Qstd Slope -> Qstd Intercept ->

2.00757 -0.01628

CALIBRATION

Plate	H20 (L)	H2O (R)	H20	Qstd	I	IC	LINEAR
No.	(in)	(in)	(in)	(m3/min)	(chart)	corrected	REGRESSION
18	6.2	6.2	12.4	1.754	56	55.75	Slope = 25.9448
13	4.8	4.8	9.6	1.545	51	50.77	Intercept = 10.7235
10	3.5	3.5	7.0	1.320	46	45.79	Corr. coeff. = 0.9981
7	2.3	2.3	4.6	1.072	39	38.83	
5	1.4	1.4	2.8	0.838	32	31.86	

Calculations:

Qstd = 1/m[Sqrt(H20(Pa/Pstd)(Tstd/Ta))-b]

IC = I[Sqrt(Pa/Pstd)(Tstd/Ta)]

Ostd = standard flow rate

IC = corrected chart respones

I = actual chart response

m = calibrator Qstd slope

b = calibrator Qstd intercept

Ta = actual temperature during calibration (deg K

Pstd = actual pressure during calibration (mm Hg

For subsequent calculation of sampler flow:

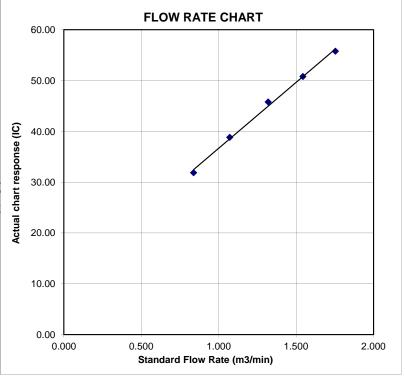
1/m((I)[Sqrt(298/Tav)(Pav/760)]-b)

m = sampler slope

b = sampler intercept

I = chart response

Tay = daily average temperature



Location: Ta Kwu Ling Fire Service Station

Date of Calibration: 21/8/2014

Location ID: AM3

Next Calibration Date: 21/10/2014

Technician: Keung Chi Young

CONDITIONS

Sea Level Pressure (hPa)
Temperature (°C)

1010.7 26.9

Corrected Pressure (mm Hg)
Temperature (K)

758.025 300

CALIBRATION ORIFICE

Make-> TISCH
Model-> 5025A
Serial # -> 1612

Qstd Slope -> Qstd Intercept ->

2.00757 -0.01628

CALIBRATION

L								
	Plate	H20 (L)	H2O (R)	H20	Qstd	I	IC	LINEAR
	No.	(in)	(in)	(in)	(m3/min)	(chart)	corrected	REGRESSION
	18	5.9	5.9	11.8	1.712	55	54.75	Slope = 31.6885
	13	4.8	4.8	9.6	1.545	51	50.77	Intercept = 1.4008
	10	3.3	3.3	6.6	1.282	44	43.80	Corr. coeff. = 0.9942
	7	2.4	2.4	4.8	1.095	35	34.84	
	5	1.4	1.4	2.8	0.838	28	27.87	

Calculations:

Qstd = 1/m[Sqrt(H20(Pa/Pstd)(Tstd/Ta))-b]

IC = I[Sqrt(Pa/Pstd)(Tstd/Ta)]

Qstd = standard flow rate

IC = corrected chart respones

I = actual chart response

m = calibrator Qstd slope

b = calibrator Qstd intercept

Ta = actual temperature during calibration (deg l

Pstd = actual pressure during calibration (mm H₂

For subsequent calculation of sampler flow:

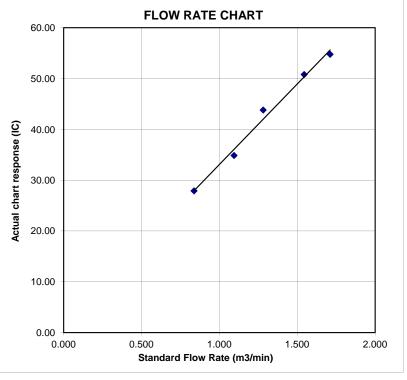
1/m((I)[Sqrt(298/Tav)(Pav/760)]-b)

m = sampler slope

b = sampler intercept

I = chart response

Tav = daily average temperature



Location: Village House of Loi Tung Village

Date of Calibration: 23/8/2014

Location ID: AM7b

Next Calibration Date: 23/10/2014

Technician: C Y Keung

CONDITIONS

Sea Level Pressure (hPa) Temperature (°C)

1009.8
29.1

Corrected Pressure (mm Hg)
Temperature (K)

757.35 302

CALIBRATION ORIFICE

Make->	TISCH
Model->	5025A
Serial # ->	1612

Qstd Slope -> Qstd Intercept ->

2.00757 -0.01628

CALIBRATION

Plate	H20 (L)	H2O (R)	H20	Qstd	I	IC	LINEAR
No.	(in)	(in)	(in)	(m3/min)	(chart)	corrected	REGRESSION
18	6.2	6.1	12.3	1.740	64	63.45	Slope = 34.7864
13	4.9	4.9	9.8	1.554	57	56.51	Intercept = 2.7832
10	3.8	3.8	7.6	1.370	51	50.56	Corr. coeff. = 0.9998
7	2.5	2.5	5.0	1.112	42	41.64	
5	1.5	1.5	3.0	0.863	33	32.72	

Calculations:

Qstd = 1/m[Sqrt(H20(Pa/Pstd)(Tstd/Ta))-b]

IC = I[Sqrt(Pa/Pstd)(Tstd/Ta)]

Qstd = standard flow rate

IC = corrected chart respones

I = actual chart response

m = calibrator Qstd slope

b = calibrator Qstd intercept

Ta = actual temperature during calibration (deg K

Pstd = actual pressure during calibration (mm Hg

For subsequent calculation of sampler flow:

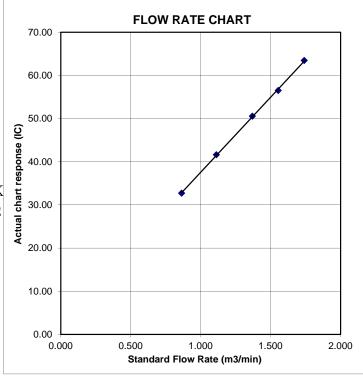
1/m((I)[Sqrt(298/Tav)(Pav/760)]-b)

m = sampler slope

b = sampler intercept

I = chart response

Tay = daily average temperature



Location: Po Kat Tsai Village No. 4

Date of Calibration: 23/8/2014

Location ID: AM8

Next Calibration Date: 23/10/2014

Next Calibration Date: 23/10/2014 Technician: C Y Keung

CONDITIONS

Sea Level Pressure (hPa) Temperature (°C) 1009.8 29.1

Corrected Pressure (mm Hg) Temperature (K)

757.35

CALIBRATION ORIFICE

Make-> TISCH
Model-> 5025A
Serial # -> 1612

Qstd Slope -> Qstd Intercept ->

2.00757 -0.01628

CALIBRATION

Plate	H20 (L)	H2O (R)	H20	Qstd	I	IC	LINEAR
No.	(in)	(in)	(in)	(m3/min)	(chart)	corrected	REGRESSION
18	5.7	5.7	11.4	1.676	58	57.50	Slope = 30.8717
13	4.4	4.4	8.8	1.473	52	51.56	Intercept = 5.9092
10	3.5	3.5	7.0	1.315	47	46.60	Corr. coeff. = 0.9999
7	2.3	2.3	4.6	1.067	39	38.67	
5	1.4	1.4	2.8	0.834	32	31.73	

Calculations:

Qstd = 1/m[Sqrt(H20(Pa/Pstd)(Tstd/Ta))-b]

IC = I[Sqrt(Pa/Pstd)(Tstd/Ta)]

Qstd = standard flow rate

IC = corrected chart respones

I = actual chart response

m = calibrator Qstd slope

b = calibrator Qstd intercept

Ta = actual temperature during calibration (deg K

Pstd = actual pressure during calibration (mm Hg

For subsequent calculation of sampler flow:

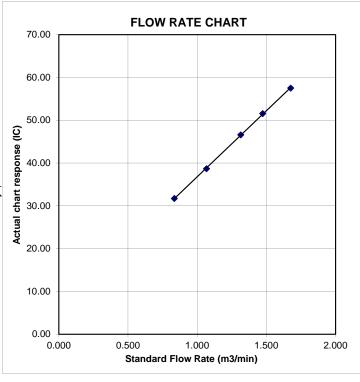
1/m((I)[Sqrt(298/Tav)(Pav/760)]-b)

m = sampler slope

b = sampler intercept

I = chart response

Tav = daily average temperature



Location: Nam Wa Po Village House No. 80

Date of Calibration: 21/8/2014

Location ID: AM9b

Next Calibration Date: 21/10/2014

Technician: Keung Chi Young

CONDITIONS

Sea Level Pressure (hPa) Temperature (°C) 1010.7 26.9

Corrected Pressure (mm Hg)
Temperature (K)

758.025 300

CALIBRATION ORIFICE

Make-> TISCH
Model-> 5025A
Serial # -> 1612

Qstd Slope -> Qstd Intercept -> 2.00757 -0.01628

CALIBRATION

Plate	H20 (L)	H2O (R)	H20	Qstd	I	IC	LINEAR
No.	(in)	(in)	(in)	(m3/min)	(chart)	corrected	REGRESSION
18	5.1	5.1	10.2	1.592	50	49.78	Slope = 37.3205
13	4	4	8.0	1.411	43	42.81	Intercept = -9.3966
10	3.1	3.1	6.2	1.243	38	37.83	Corr. coeff. = 0.9966
7	2	2	4.0	1.000	29	28.87	
5	1.6	1.6	3.2	0.895	23	22.90	

Calculations:

Qstd = 1/m[Sqrt(H20(Pa/Pstd)(Tstd/Ta))-b]

IC = I[Sqrt(Pa/Pstd)(Tstd/Ta)]

Qstd = standard flow rate

IC = corrected chart respones

I = actual chart response

m = calibrator Qstd slope

b = calibrator Qstd intercept

Ta = actual temperature during calibration (deg R)

Pstd = actual pressure during calibration (mm Hg

For subsequent calculation of sampler flow:

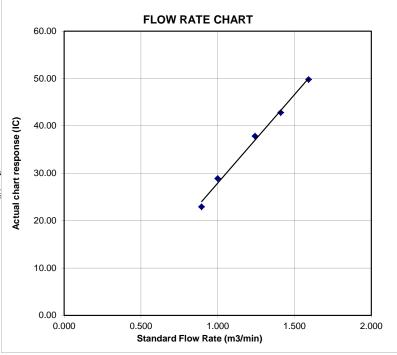
1/m((I)[Sqrt(298/Tav)(Pav/760)]-b)

m = sampler slope

b = sampler intercept

I = chart response

Tav = daily average temperature





TISCH ENVIRONMENTAL, INC. 145 SOUTH MIAMI AVE VILLAGE OF CLEVES, OH 45002 513.467.9000 877.263.7610 TOLL FREE 513.467.9009 FAX

ORIFICE TRANSFER STANDARD CERTIFICATION WORKSHEET TE-5025A

-=====	Tisch	Orifice I.I		1612 ========	- Pa (mm) 	742.9!
PLATE OR Run #	VOLUME START (m3)	VOLUME STOP (m3)	DIFF VOLUME (m3)	DIFF TIME (min)	METER DIFF Hg (mm)	ORFICE DIFF H2O (in.)
1	NA	NA	1.00	1.3940	3.2	
2	NA NA	NA	1.00	0.9790	6.4	2.0
3	NA	NA	1.00	0.8800	7.8	5.0
4	NA	NA	1.00	0.8350	8.8	5.5
5	NA	NA	1.00	0.6910	12.7	8.0

DATA TABULATION

Vstd	(x axis) Qstd	(y axis)	Va	(x axis) Qa	(y axis)
0.9866 0.9823 0.9804 0.9791 0.9739	0.7077 1.0034 1.1140 1.1726 1.4094	1.4077 1.9908 2.2258 2.3345 2.8155	0.9957 0.9914 0.9894 0.9881 0.9829	0.7142 1.0127 1.1243 1.1834 1.4224	0.8896 1.2581 1.4066 1.4753 1.7793
Qstd slo intercep coeffici y axis =	t (b) = ent (r) =	2.00757 -0.01628 0.99989 Pa/760)(298/Ta)]	Qa slop intercep coefficient	t (b) =	1.25710 -0.01029 0.99989

CALCULATIONS

Vstd = Diff. Vol[(Pa-Diff. Hg)/760](298/Ta)
Qstd = Vstd/Time

Va = Diff Vol [(Pa-Diff Hg)/Pa] Qa = Va/Time

For subsequent flow rate calculations:

Qstd = $1/m\{ [SQRT (H2O (Pa/760) (298/Ta))] - b\}$ Qa = $1/m\{ [SQRT H2O (Ta/Pa)] - b\}$



SIBATA SCIENTIFIC TECHNOLOGY LTD.

1-1-62, Nakane, Soka, Saitama, 340-0005 Japan

TEL: 048-933-1582 FAX: 048-933-1591

CALIBRATION CERTIFICATE

Date: February 26, 2014

Equipment Name : Laser Dust Monitor, Model LD-3B

Code No. : 080000-42

Quantity : 1 unit Serial No. : 3Y6502

Sensitivity : 0.001 mg/m3

Sensitivity Adjustment : 563 CPM

Scale Setting : February 25, 2014

We hereby certify that the avobe mentioned instrment has been calibrated satisfactory.

Sincerely

SIBATA SCIENTIFIC TECHNOLOGY LTD.

Susumu Egashira

Overseas Sales Division



SIBATA SCIENTIFIC TECHNOLOGY LTD.

1-1-62, Nakane, Soka, Saitama, 340-0005 Japan

TEL: 048-933-1582 FAX: 048-933-1591

CALIBRATION CERTIFICATE

Date: December 18, 2013

Equipment Name

: Laser Dust Monitor, Model LD-3B

Code No.

: 080000-42

Quantity

: 1 unit

Serial No.

: 3Y6505

Sensitivity

: 0.001 mg/m3

Sensitivity Adjustment

: 591 CPM

Calibration Date

: November 12, 2013

We hereby certify that the avobe mentioned instrment has been calibrated satisfactory.

Sincerely

STRATA SCIENTIFIC TECHNOL

Kentaro Togo

Section Manager

Overseas Sales Division

ALS Technichem (HK) Pty Ltd



ANALYTICAL CHEMISTRY & TESTING SERVICES



SUB-CONTRACTING REPORT

CONTACT : MR T W TAM WORK ORDER : HK1415131

CLIENT : ACTION UNITED ENVIRO SERVICES
ADDRESS : RM A 20/F., GOLD KING IND BLDG, SUB-BATCH : 1

RM A 20/F., GOLD KING IND BLDG,

NO. 35-41 TAI LIN PAI ROAD,

KWAI CHUNG,

SUB-BATCH

DATE RECEIVED

16-JAN-2014

DATE OF ISSUE

16-MAY-2014

N.T. HONG KONG

PROJECT : ---- NO. OF SAMPLES

CLIENT ORDER : ___

General Comments

Sample(s) were received in an ambient condition.

- Sample(s) analysed and reported on an as received basis.
- Calibration was analysed by Action United Enviro Services.

Signatories

This document has been electronically signed by those names that appear on this report and are the authorised signatories. Electronic signing has been carried out in compliance with procedures specified in the Electronic Transactions Ordinance of Hong Kong, Chapter 553, Section 6.

Signatories Position

Richard Fung General Manager

WORK ORDER : HK1415131

SUB-BATCH :

CLIENT : ACTION UNITED ENVIRO SERVICES

PROJECT : ___



ALS Lab ID C	lient's Sample ID	Sample Type	Sample Date	External Lab Report No.	
HK1415131-001 S/N	I: 2X6145	AIR	16-JAN-2014	S/N: 2X6145	

Equipment Calibration Record

Equipment Calibrated:

Type: Laser Dust monitor

Manufacturer: Sibata LD-3B

Serial No. 2X6145

Equipment Ref: EQ105

Job Order

Standard Equipment:

Standard Equipment: Higher Volume Sampler

Location & Location ID: AUES office (calibration room)

Equipment Ref: HVS 018

Last Calibration Date: 6 January 2014

Equipment Calibration Results:

Calibration Date: 16 & 17 January 2014

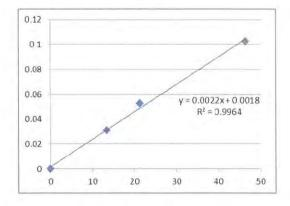
Hour	Time	Mean Temp °C	Mean Pressure (hPa)	Concentration in mg/m ³ (Standard Equipment)	Total Count (Calibrated Equipment)	Count/Minute (Total Count/60min)
4hr23min	10:20 ~ 14:43	19.5	1024.3	0.031	3528	13.4
2hr55min	14:55 ~ 17:50	19.5	1024.3	0.052	3722	21.2
5hr19min	12:45 ~ 18:04	20.1	1023.3	0.102	14812	46.4

Sensitivity Adjustment Scale Setting (Before Calibration) 590 (CPM) Sensitivity Adjustment Scale Setting (After Calibration) 597 (CPM)

22 Jan 2014

Linear Regression of Y or X

Slope (K-factor): 0.0022 Correlation Coefficient 0.9964 Validity of Calibration Record



Operator: Tung Chi Sun Signature: 22 January 2014

Date: 22 January 2014 QC Reviewer: Ben Tam Signature:

TSP SAMPLER CALIBRATION CALCULATION SPREADSHEET

Location: Gold King Industrial Building, Kwai Chung Date of Calibration: 6-Jan-14
Location ID: Calibration Room Next Calibration Date: 6-Apr-14

CONDITIONS

Sea Level Pressure (hPa)1018Corrected Pressure (mm Hg)763.5Temperature (°C)18.5Temperature (K)292

CALIBRATION ORIFICE

Make-> TISCH
Model-> 5025A
Calibration Date-> 9-Apr-13
Qstd Slope -> 2.11662
-0.01714
Expiry Date-> 9-Apr-14

CALIBRATION

Plate	H20 (L)	H2O (R)	H20	Qstd	I	IC	LINEAR
No.	(in)	(in)	(in)	(m3/min)	(chart)	corrected	REGRESSION
18	5.8	5.8	11.6	1.639	56	56.75	Slope = 23.4751
13	4.6	4.6	9.2	1.460	50	50.67	Intercept = 17.5690
10	2.8	2.8	5.6	1.141	44	44.59	Corr. coeff. = 0.9966
8	1.6	1.6	3.2	0.865	38	38.51	
5	0.9	0.9	1.8	0.650	32	32.43	

Calculations:

Qstd = 1/m[Sqrt(H20(Pa/Pstd)(Tstd/Ta))-b]

IC = I[Sqrt(Pa/Pstd)(Tstd/Ta)]

Ostd = standard flow rate

IC = corrected chart respones

I = actual chart response

m = calibrator Qstd slope

b = calibrator Qstd intercept

Ta = actual temperature during calibration (deg K

Pstd = actual pressure during calibration (mm Hg

For subsequent calculation of sampler flow:

1/m((I)[Sqrt(298/Tav)(Pav/760)]-b)

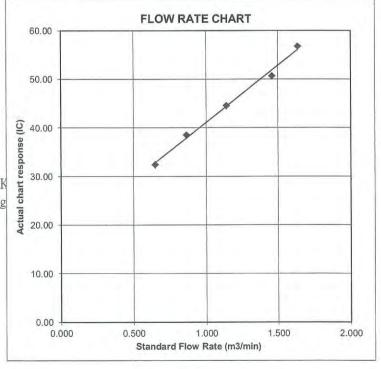
m = sampler slope

b = sampler intercept

I = chart response

Tav = daily average temperature

Pav = daily average pressure



ALS Technichem (HK) Pty Ltd



ANALYTICAL CHEMISTRY & TESTING SERVICES



SUB-C	ONT	RACT	ING	RFP	ORT

CONTACT : MR T W TAM WORK ORDER : HK1415129

CLIENT : ACTION UNITED ENVIRO SERVICES

ADDRESS : RM A 20/F., GOLD KING IND BLDG,
NO. 35-41 TAI LIN PAI ROAD : 16-JAN-2014

NO. 35-41 TAI LIN PAI ROAD, KWAI CHUNG.

DATE RÉCÉIVED : 16-JAN-2014 DATE OF ISSUE : 16-MAY-2014

N.T. HONG KONG

PROJECT : ---- NO. OF SAMPLES : 1 CLIENT ORDER : ----

General Comments

Sample(s) were received in an ambient condition.

- Sample(s) analysed and reported on an as received basis.
- Calibration was analysed by Action United Enviro Services.

Signatories

This document has been electronically signed by those names that appear on this report and are the authorised signatories. Electronic signing has been carried out in compliance with procedures specified in the Electronic Transactions Ordinance of Hong Kong, Chapter 553, Section 6.

Signatories Position

Richard Fung General Manager

WORK ORDER

: HK1415129

SUB-BATCH

PROJECT

: 1

CLIENT

: ACTION UNITED ENVIRO SERVICES



ient's Sample ID	Sample Type	Sample Date	External Lab Report No.	
: 2X6146	AIR	16-JAN-2014	S/N: 2X6146	
	ALCOHOL RESIDENCE	over 10	Over 10	200446 External Lab Report No.

Equipment Calibration Record

Equipment Calibrated:

Type: Laser Dust monitor

Manufacturer: Sibata LD-3B

Serial No. 2X6146

Equipment Ref: EQ106

Job Order

Standard Equipment:

Standard Equipment: Higher Volume Sampler

Location & Location ID: AUES office (calibration room)

Equipment Ref: HVS 018

Last Calibration Date: 6 January 2014

Equipment Calibration Results:

Calibration Date: 16 & 17 January 2014

Hour	Time	Mean Temp °C	Mean Pressure (hPa)	Concentration in mg/m³ (Standard Equipment)	Total Count (Calibrated Equipment)	Count/Minute (Total Count/60min)
4hr23min	10:20 ~ 14:43	19.5	1024.3	0.031	3410	12.9
2hr55min	14:55 ~ 17:50	19.5	1024.3	0.052	3701	21.1
5hr19min	12:45 ~ 18:04	20.1	1023.3	0.102	14533	45.5

Sensitivity Adjustment Scale Setting (Before Calibration) 589 (CPM)

Sensitivity Adjustment Scale Setting (After Calibration) 593 (CPM)

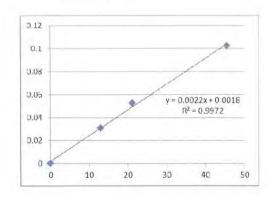
22 Jan 2014

Linear Regression of Y or X

Validity of Calibration Record

Slope (K-factor): 0.0022

Correlation Coefficient 0.9972



Operator: Tung Chi Sun Signature: Date: 22 January 2014

QC Reviewer : Ben Tam Signature : Date : 22 January 2014

TSP SAMPLER CALIBRATION CALCULATION SPREADSHEET

Location: Gold King Industrial Building, Kwai Chung Date of Calibration: 6-Jan-14
Location ID: Calibration Room Next Calibration Date: 6-Apr-14

CONDITIONS

Sea Level Pressure (hPa) Temperature (°C) 1018 18.5 Corrected Pressure (mm Hg)
Temperature (K)

763.5 292

CALIBRATION ORIFICE

Make-> TISCH
Model-> 5025A
Calibration Date-> 9-Apr-13

Qstd Slope -> Qstd Intercept -> Expiry Date-> 2.11662 -0.01714 9-Apr-14

CALIBRATION

Plate	H20 (L)	H2O (R)	H20	Qstd	I	IC	LINEAR
No.	(in)	(in)	(in)	(m3/min)	(chart)	corrected	REGRESSION
18	5.8	5.8	11.6	1.639	56	56.75	Slope = 23.4751
13	4.6	4.6	9.2	1.460	50	50.67	Intercept = 17.5690
10	2.8	2.8	5.6	1.141	44	44.59	Corr. coeff. = 0.9966
8	1.6	1.6	3.2	0.865	38	38.51	
5	0.9	0.9	1.8	0.650	32	32.43	

Calculations:

Qstd = 1/m[Sqrt(H20(Pa/Pstd)(Tstd/Ta))-b]

IC = I[Sqrt(Pa/Pstd)(Tstd/Ta)]

Ostd = standard flow rate

IC = corrected chart respones

I = actual chart response

m = calibrator Ostd slope

b = calibrator Qstd intercept

Ta = actual temperature during calibration (deg K

Pstd = actual pressure during calibration (mm Hg

For subsequent calculation of sampler flow:

1/m((I)[Sqrt(298/Tav)(Pav/760)]-b)

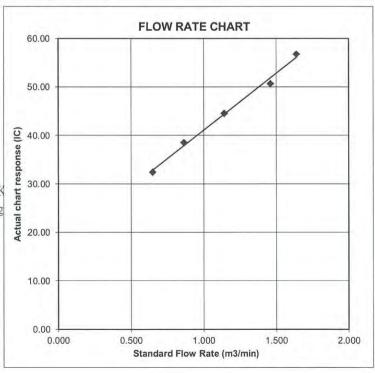
m = sampler slope


b = sampler intercept

I = chart response

Tav = daily average temperature

Pav = daily average pressure





Sun Creation Engineering Limited

Calibration and Testing Laboratory

Certificate of Calibration

Certificate No.: C142545

證書編號

校正證書

ITEM TESTED / 送檢項目 (Job No. / 序引編號: IC14-0853)

Date of Receipt / 收件日期: 14 April 2014

Description / 儀器名稱 :

Acoustical Calibrator (EQ081)

Manufacturer / 製造商

Brüel & Kjær

Model No./型號

4231

Serial No./編號

2326408

Supplied By / 委託者

Action-United Environmental Services and Consulting

Unit A, 20/F., Gold King Industrial Building, 35-41 Tai Lin Pai Road, Kwai Chung, N.T.

TEST CONDITIONS / 測試條件

Temperature / 溫度 : (23 ± 2)°C

Relative Humidity / 相對濕度 : (55 ± 20)%

Line Voltage / 電壓 : ---

TEST SPECIFICATIONS / 測試規範

Calibration check

DATE OF TEST / 測試日期 : 26 April 2014

TEST RESULTS / 測試結果

The results apply to the particular unit-under-test only.

All results are within manufacturer's specification.

The results are detailed in the subsequent page(s).

The test equipment used for calibration are traceable to National Standards via:

- The Government of The Hong Kong Special Administrative Region Standard & Calibration Laboratory
- Rohde & Schwarz Laboratory, Germany
- Fluke Everett Service Center, USA
- Agilent Technologies, USA

Tested By

測試

K C Lee Project Engineer

Certified By

核證


K M Wu

Date of Issue 簽發日期 29 April 2014

Engineer

The test equipment used for calibration are traceable to the Nation Standards as specified in this certificate. This certificate shall not be reproduced except in full, without the prim written approval of this laboratory.

本證書所載校正用之側試器材均可溯源至國際標準。局部複印本證書需先獲本實驗所書面批准。



Sun Creation Engineering Limited

Calibration and Testing Laboratory

Certificate of Calibration 校正證書

Certificate No.: C142545

證書編號

ATT-HIZE

The unit-under-test (UUT) was allowed to stabilize in the laboratory for over 12 hours before the commencement
of the test.

2. The results presented are the mean of 3 measurements at each calibration point.

3. Test equipment:

Equipment ID CL130 CL281 TST150A DescriptionCertificate No.Universal CounterC133632Multifunction Acoustic CalibratorDC130171Measuring AmplifierC141558

Test procedure: MA100N.

5. Results:

4.

5.1 Sound Level Accuracy

UUT Nominal Value	Measured Value (dB)	Mfr's Spec.	Uncertainty of Measured Value (dB)
94 dB, 1 kHz	94.0	± 0.2	± 0.2
114 dB, 1 kHz	114.0		

5.2 Frequency Accuracy

UUT Nominal Value	Measured Value	Mfr's	Uncertainty of Measured Value (Hz)
(kHz)	(kHz)	Spec.	
1	1.000 0	1 kHz ± 0.1 %	± 0.1

Remark: The uncertainties are for a confidence probability of not less than 95 %.

Note

The values given in this Certificate only relate to the values measured at the time of the test and any uncertainties quoted will not include allowance for the equipment long term drift, variations with environment changes, vibration and shock during transportation, overloading, mis-handling, or the capability of any other laboratory to repeat the measurement. Sun Creation Engineering Limited shall not be liable for any loss or damage resulting from the use of the equipment.

The test equipment used for calibration are traceable to the Nation Standards as specified in this certificate. This certificate shall not be reproduced except in full, without the prior written approval of this laboratory.

本證書所載校正用之測試器材均可測源至國際標準。局部複印本證書需先獲本實驗所書面批准。



Certificate of Calibration 校正證書

Certificate No.: C142221

證書編號


Remark: The uncertainties are for a confidence probability of not less than 95 %.

Note:

The values given in this Certificate only relate to the values measured at the time of the test and any uncertainties quoted will not include allowance for the equipment long term drift, variations with environment changes, vibration and shock during transportation, overloading, mis-handling, or the capability of any other laboratory to repeat the measurement. Sun Creation Engineering Limited shall not be liable for any loss or damage resulting from the use of the equipment.

The test equipment used for calibration are traceable to the Nation Standards as specified in this certificate. This certificate shall not be reproduced except in full, without the prior written approval of this laborator

本證書所載校正用之測試器材均可溯源至國際標準。局部複印本證書需先獲本實驗所書面批准。



Sun Creation Engineering Limited

Calibration and Testing Laboratory

Certificate of Calibration

校正證書

Certificate No.: C142223

證書編號

ITEM TESTED / 送檢項目 (Job No. / 序引編號: IC14-0853)

Date of Receipt / 收件日期: 28 March 2014

Description / 儀器名稱 :

Sound Level Meter (EQ011)

Manufacturer/製造商 Model No. / 型號

Rion NL-52

Serial No. / 編號

01121362

Supplied By / 委託者

Action-United Environmental Services and Consulting

Unit A, 20/F., Gold King Industrial Building, 35-41 Tai Lin Pai Road, Kwai Chung, N.T.

TEST CONDITIONS / 測試條件

Temperature / 溫度 : (23 ± 2)°C

Relative Humidity / 相對濕度 : (55 ± 20)%

Line Voltage / 電壓 :

TEST SPECIFICATIONS / 測試規範

Calibration check

DATE OF TEST / 測試日期 : 8 April 2014

TEST RESULTS / 測試結果

The results apply to the particular unit-under-test only.

All results are within manufacturer's specification.

The results are detailed in the subsequent page(s).

The test equipment used for calibration are traceable to National Standards via:

- The Government of The Hong Kong Special Administrative Region Standard & Calibration Laboratory
- Rohde & Schwarz Laboratory, Germany
- Fluke Everett Service Center, USA

- Agilent Technologies, USA

Tested By 測試

K C/Lee Project Engineer

Certified By

核證

K M Wu

Date of Issue 簽發日期

10 April 2014

Engineer

The test equipment used for calibration are traceable to the Nation Standards as specified in this certificate. This certificate shall not be reproduced except in full, without the prior written approval of this laboratory

本證書所載校正用之測試器材均可溯源至國際標準。局部複印本證書需先獲本實驗所非而批准。



Sun Creation Engineering Limited

Calibration and Testing Laboratory

Certificate of Calibration 校正證書

Certificate No.: C142223

證書編號

The unit-under-test (UUT) was allowed to stabilize in the laboratory for over 12 hours, and switched on to 1. warm up for over 10 minutes before the commencement of the test.

Self-calibration was performed before the test. 2.

The results presented are the mean of 3 measurements at each calibration point. 3.

4. Test equipment:

CL281

Equipment ID CL280

40 MHz Arbitrary Waveform Generator

Multifunction Acoustic Calibrator

Certificate No.

C140016 DC130171

Test procedure: MA101N. 5.

Results: 6.

6.1 Sound Pressure Level

6.1.1 Reference Sound Pressure Level

	UUT	Setting		Applie	d Value	UUT	IEC 61672
Range (dB)	Function	Frequency Weighting	Time Weighting	Level (dB)	Freq. (kHz)	Reading (dB)	Class 1 Spec. (dB)
30 - 130	L _A	A	Fast	94.00	1	93.9	± 1.1

6.1.2 Linearity

	UU'	T Setting		Applie	UUT	
Range (dB)	Function	Frequency Weighting	Time Weighting	Level (dB)	Freq. (kHz)	Reading (dB)
30 - 130	L _A	A	Fast	94.00	1	93.9 (Ref.)
11.1.3000				104.00		103.9
				114.00		113.9

IEC 61672 Class 1 Spec. : \pm 0.6 dB per 10 dB step and \pm 1.1 dB for overall different.

6.2 Time Weighting

Tel/3E.J.F: 2927 2606

	UUT	Setting		Applie	d Value	UUT	IEC 61672
Range (dB)	Function	Frequency Weighting	Time Weighting	Level (dB)	Freq. (kHz)	Reading (dB)	Class 1 Spec. (dB)
30 - 130	L _A	A	Fast	94.00	1	93.9	Ref.
			Slow			93.9	± 0.3

Fax/例其: 2744 8986

The test equipment used for calibration are traceable to the Nation Standards as specified in this certificate. This certificate shall not be reproduced except in full, without the prior written approval of this laboratory

本設計所載校正用之測試器材均可測源至國際標準。局部複印本遊書需先後本實驗所書而批准。



Sun Creation Engineering Limited

Calibration and Testing Laboratory

Certificate of Calibration

校正證書

Certificate No.: C142223

證書編號

Frequency Weighting 6.3

A-Weighting 6.3.1

	UUT	Setting		Appl	ied Value	UUT	IEC 61672
Range (dB)	Function	Frequency Weighting	Time Weighting	Level (dB)	Freq.	Reading (dB)	Class 1 Spec. (dB)
30 - 130	L _A	A	Fast	94.00	63 Hz	67.7	-26.2 ± 1.5
7 - 150 A		1,100	1	125 Hz	77.7	-16.1 ± 1.5	
					250 Hz	85.2	-8.6 ± 1.4
					500 Hz	90.6	-3.2 ± 1.4
					1 kHz	93.9	Ref.
				1	2 kHz	95.1	$+1.2 \pm 1.6$
				1	4 kHz	94.9	$+1.0 \pm 1.6$
		111			8 kHz	92.8	-1.1 (+2.1; -3.1
		-			12.5 kHz	89.4	-4.3 (+3.0 ; -6.0

C-Weighting 6.3.2

- treighting		Setting		Appl	ied Value	UUT	IEC 61672
Range (dB)	Function	Frequency Weighting	Time Weighting	Level (dB)	Freq.	Reading (dB)	Class 1 Spec. (dB)
30 - 130	LA	C	Fast	94.00	63 Hz	93.0	-0.8 ± 1.5
	- 11				125 Hz	93.7	-0.2 ± 1.5
					250 Hz	93.9	0.0 ± 1.4
					500 Hz	93.9	0.0 ± 1.4
				1 kHz	1 kHz	93.9	Ref.
					2 kHz	93.7	-0.2 ± 1.6
					4 kHz	93.1	-0.8 ± 1.6
					8 kHz	90.9	-3.0 (+2.1; -3.1
					12.5 kHz	87.5	-6.2 (+3.0; -6.0

Remarks: - UUT Microphone Model No.: UC-59 & S/N: 04596

- Mfr's Spec. : IEC 61672 Class 1

- Uncertainties of Applied Value: 94 dB : 63 Hz - 125 Hz $\pm 0.35 \, dB$

: ± 0.30 dB 250 Hz - 500 Hz : ± 0.20 dB 1 kHz 2 kHz - 4 kHz : ± 0.35 dB 8 kHz : ± 0.45 dB 12.5 kHz $: \pm 0.70 \text{ dB}$

: ± 0.10 dB (Ref. 94 dB) 104 dB: 1 kHz 114 dB: 1 kHz $\pm 0.10 \text{ dB (Ref. 94 dB)}$

- The uncertainties are for a confidence probability of not less than 95 %.

Tel/和語: 2927 2606 Fax/傳算: 2744 8986

The values given in this Certificate only relate to the values measured at the time of the test and any uncertainties quoted will not include allowance for the equipment long term drift, variations with environment changes, vibration and shock during transportation, overloading, mis-handling, or the capability of any other laboratory to repeat the measurement. Sun Creation Engineering Limited shall not be liable for any loss or damage resulting from the use of the equipment.

Website WHE: www.suncreation.com

本證計所載校正用之測試器材均可測源至國際標準。局部複印本證書需先獲本實驗所書而批准。

The test equipment used for calibration are traceable to the Nation Standards as specified in this certificate. This certificate shall not be reproduced except in full, without the prior written approval of this laboratory



Sun Creation Engineering Limited

Calibration and Testing Laboratory

Certificate of Calibration 校正證書

Certificate No.: C142224

證書編號

ITEM TESTED / 送檢項目 (Job No. / 序引編號: IC14-0853)

Date of Receipt / 收件日期: 28 March 2014

Description / 儀器名稱

Sound Level Meter (EQ013)

Manufacturer / 製造商 Model No. / 型號

Rion NL-52

Serial No./編號

00921191

Supplied By / 委託者

Action-United Environmental Services and Consulting

Unit A, 20/F., Gold King Industrial Building, 35-41 Tai Lin Pai Road, Kwai Chung, N.T.

TEST CONDITIONS / 測試條件

Temperature / 温度 : (23 ± 2)°C

Relative Humidity / 相對濕度 : (55 ± 20)%

Line Voltage / 電壓 :

TEST SPECIFICATIONS / 測試規範

Calibration check

DATE OF TEST / 測試日期 8 April 2014

TEST RESULTS / 測試結果

The results apply to the particular unit-under-test only.

All results are within manufacturer's specification.

The results are detailed in the subsequent page(s).

The test equipment used for calibration are traceable to National Standards via:

- The Government of The Hong Kong Special Administrative Region Standard & Calibration Laboratory
- Rohde & Schwarz Laboratory, Germany
- Fluke Everett Service Center, USA

- Agilent Technologies, USA

Tested By 測試

K C Lee Project Engineer

Certified By 核證

Date of Issue 簽發日期

:

10 April 2014

Engineer

The test equipment used for calibration are traceable to the Nation Standards as specified in this certificate. This certificate shall not be reproduced except in full, without the prior written approval of this laborator

本證書所載校正用之測試器材均可測源至國際標準,局部複印本證書需先獲本實驗所書而批准。



Sun Creation Engineering Limited

Calibration and Testing Laboratory

Certificate of Calibration 校正證書

Certificate No.: C142224

證書編號

父止證書

- 1. The unit-under-test (UUT) was allowed to stabilize in the laboratory for over 12 hours, and switched on to warm up for over 10 minutes before the commencement of the test.
- Self-calibration was performed before the test.
- 3. The results presented are the mean of 3 measurements at each calibration point.
- Test equipment :

Equipment ID

Description

Certificate No.

CL280 CL281 40 MHz Arbitrary Waveform Generator Multifunction Acoustic Calibrator C140016 DC130171

- 5. Test procedure: MA101N.
- 6. Results:
- 6.1 Sound Pressure Level

6.1.1 Reference Sound Pressure Level

UUT Setting				Applie	d Value	UUT	IEC 61672
Range (dB)	Function	Frequency Weighting	Time Weighting	Level (dB)	Freq. (kHz)	Reading (dB)	Class 1 Spec. (dB)
30 - 130	LA	A	Fast	94.00	1	93.7	± 1.1

6.1.2 Linearity

UUT Setting			Setting		d Value	UUT
Range (dB)	Function	Frequency Weighting	Time Weighting	Level (dB)	Freq. (kHz)	Reading (dB)
30 - 130	L_A	A	Fast	94.00	1	93.7 (Ref.)
				104.00		103.7
				114.00		113.7

IEC 61672 Class 1 Spec. : ± 0.6 dB per 10 dB step and ± 1.1 dB for overall different.

6.2 Time Weighting

	UUT Setting Applied Value				Applied Value		IEC 61672
Range (dB)	Function	Frequency Weighting	Time Weighting	Level (dB)	Freq. (kHz)	UUT Reading (dB)	Class 1 Spec. (dB)
30 - 130	LA	A	Fast	94.00	- 1-	93.7	Ref.
	- "		Slow			93.7	± 0.3

The test equipment used for calibration are traceable to the Nation Standards as specified in this certificate. This certificate shall not be reproduced except in full, without the prior written approval of this laboratory.

本證書所載校正用之測試器材均可測源至國際標準。局部複印本記畫畫先獲本實驗所書面推准。

E-mail/III W: callab@suncreation.com

Page 2 of 3



Sun Creation Engineering Limited

Calibration and Testing Laboratory

Certificate of Calibration 校正證書

Certificate No.: C142224

證書編號

6.3 Frequency Weighting

6.3.1 A-Weighting

	UUT	Setting		Appl	ied Value	UUT	IEC 61672
Range (dB)	Function	Frequency Weighting	Time Weighting	Level (dB)	Freq.	Reading (dB)	Class 1 Spec. (dB)
30 - 130	LA	A	Fast	94.00	63 Hz	67.4	-26.2 ± 1.5
	27:				125 Hz	77.5	-16.1 ± 1.5
					250 Hz	85.0	-8.6 ± 1.4
					500 Hz	90.4	-3.2 ± 1.4
					1 kHz	93.7	Ref.
					2 kHz	94.9	$+1.2 \pm 1.6$
					4 kHz	94.7	$+1.0 \pm 1.6$
					8 kHz	92.6	-1.1 (+2.1; -3.
				7	12.5 kHz	89.3	-4.3 (+3.0 ; -6.0

6.3.2 C-Weighting

	UUT	Setting		Appl	ied Value	UUT	IEC 61672
Range (dB)	Function	Frequency Weighting	Time Weighting	Level (dB)	Freq.	Reading (dB)	Class 1 Spec. (dB)
30 - 130	LA	C	Fast	94.00	63 Hz	92.8	-0.8 ± 1.5
					125 Hz	93.5	-0.2 ± 1.5
					250 Hz	93.7	0.0 ± 1.4
					500 Hz	93.7	0.0 ± 1.4
					1 kHz	93.7	Ref.
					2 kHz	93.5	-0.2 ± 1.6
					4 kHz	92.9	-0.8 ± 1.6
					8 kHz	90.7	-3.0 (+2.1; -3.1
					12.5 kHz	87.3	-6.2 (+3.0; -6.0

Remarks: - UUT Microphone Model No.: UC-59 & S/N: 04223

- Mfr's Spec. : IEC 61672 Class 1

- Uncertainties of Applied Value: 94 dB: 63 Hz - 125 Hz: ± 0.35 dB

104 dB : 1 kHz : ± 0.10 dB (Ref. 94 dB) 114 dB : 1 kHz : ± 0.10 dB (Ref. 94 dB)

- The uncertainties are for a confidence probability of not less than 95 %.

Note:

The values given in this Certificate only relate to the values measured at the time of the test and any uncertainties quoted will not include allowance for the equipment long term drift, variations with environment changes, vibration and shock during transportation, overloading, mis-handling, or the capability of any other laboratory to repeat the measurement. Sun Creation Engineering Limited shall not be liable for any loss or damage resulting from the use of the equipment.

The test equipment used for calibration are traceable to the Nation Standards as specified in this certificate. This certificate shall not be reproduced except in full, without the prior written approval of this laboratory.

本證書所載校正用之測試器材均可測源至國際標準。局部複印本證書需先獲本實驗所書面批准。

Sun Creation Engineering Limited - Calibration & Testing Laboratory

c/o 4/F, Tsing Shan Wan Exchange Building, 1 Hing On Lane, Tuen Mun, New Territories, Hong Kong

師側工程有限公司 - 校正及檢測實驗所

20 香港新界屯門興安里一號青山灣機樓四樓

Tel/電話: 2927 2606 Fax/傳真: 2744 8986 E-mail/電郵: callab@sunereation.com Website: 同址: www.sunereation.com

TEST REPORT for PRECISION SOUND LEVEL METER

(NX-42EX installed)

Model:	NL-52
Serial No. :	00142580

Microphone No.:	06011
Preamplifier No.:	32608
Condition: Temperature	25 ℃
Humidity	30 %RH
Date :	March, 12, 2014
Signature:	W. Narryomer

Pass

1. Frequency weightings (Fig. 1)

Frequency weighting A

Frequency weighting C

Frequency weighting Z

2. Level linearity error (dB)

Reference signal level (Ref.): 94.0 dB (at 1 kHz, 8 kHz), 74.0 dB (at 31.5 Hz)

Frequency weighting: A

Indicated	Difference with Reference signal level (dB)									
Frequency	25.0	74.0	94.0	98.0	114.0	136.0	138.0			
31.5 Hz	-0.2	Ref.		-0.1						
1 kHz	0.0	J.L.	Ref.		0.0	TELL	0.0			
8 kHz	0.0	1121	Ref.	H-14-1	591	0.0				
Tolerance limit	±0.3	1- 1-	16.3	±0.3	±0.2	±0.3	±0.3			

3. Toneburst response (Time weighted sound level)

Input signal level: 127 dB

Toneburst: Frequency: 4 kHz, duration: 0.25 ms

Frequency weighting: A, Time-weighting: F

	(dB	3)	
Design goal	Indicated value	Difference	Tolerance limit
100.0	99.7	-0.3	±1.0

4. Time weighting I (impulse)

Input signal level: 120 dB

Toneburst: Frequency: 4 kHz, duration: 5 ms, period: 500 ms

Frequency weighting: A

(dB)									
Design goal	Indicated value	Difference	Tolerance limit						
111.2	110.3	-0.9	±2.0						

^{*}When the optional Extended Function Program NX-42EX is installed, time weighting I(impulse) can be selected in only sub-channel.



5. Peak sound level (dB)

Frequency weighting: C

			(dB)							
Frequency (Hz)	Number of cycles in	and the second second	Design goal	Indicated value	Difference	Tolerance				
	test signal	test signal level		Lcpeak		limit				
31.5	1 cycle	137.0	136.5	137.3	0.8	±2.0				
500	Positive half cycle	137.0	139.4	139.2	-0.2	±1.0				
300	Negative half cycle	137.0	139.4	139.2	-0.2	±1.0				

6. Response to repeated to toneburst

Input signal level: 130.0 dB + 8 dB

Frequency weighting: A, Time-weighting: S

Toneburst: Frequency: 2 kHz, duration: 5 ms, period: 25 ms

(dB)									
Peak-to-rms ratio	Design goal	Indicated value	Difference	Tolerance limit					
3.16	131.0	131.0	0.0	±0.5					

7. Inherent noise level (dB)

(dB)								
Frequency weighting	Indicated value	Tolerance limit						
Α	10.5	17 or less						
С	15.0	25 or less						
Z	20.6	30 or less						

8. Instrumental error

 $84.0 \text{ dB} \pm 0.7 \text{ dB}$

0.0 dB

Applicable standards

JIS C 1509-1: 2005 Class 1 IEC 61672-1: 2002 Class 1 ANSI S1.4-1983 Type 1 ANSI S1.43-1997 Type 1

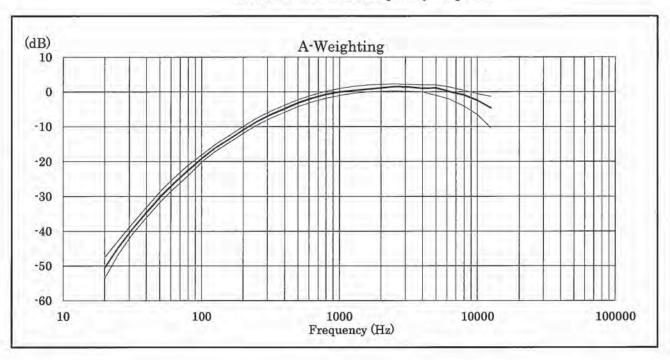
CE marking (EMC Directive 2004/108/EC, Low Voltage Directive 2006/95/EC)

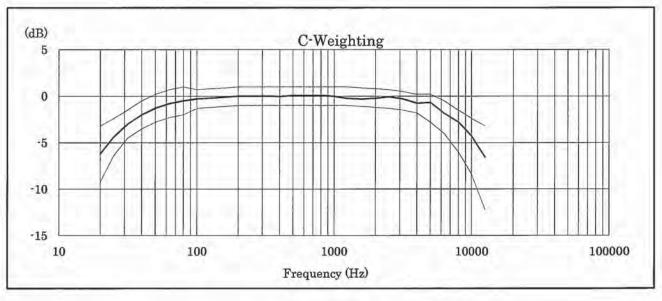
WEEE Directive (2002/96/EC)

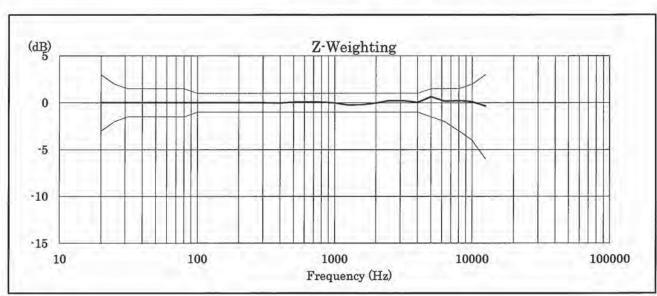
Chinese RoHS



Relative free field frequency response









Sun Creation Engineering Limited

Calibration and Testing Laboratory

Certificate of Calibration 校正證書

Certificate No.: C142547

證書編號

义止战目

ITEM TESTED / 送檢項目 (Job No. / 序引編號: IC14-0853)

Date of Receipt / 收件日期: 14 April 2014

Description / 儀器名稱 :

: Sound Level Meter (EQ067)

Manufacturer / 製造商 Model No. / 型號 Rion NL-31

Serial No. / 編號

00410221

Supplied By / 委託者

Action-United Environmental Services and Consulting

Unit A, 20/F., Gold King Industrial Building, 35-41 Tai Lin Pai Road, Kwai Chung, N.T.

TEST CONDITIONS / 測試條件

Temperature / 溫度 : (23 ±

Relative Humidity / 相對濕度 : (55 ± 20)%

Line Voltage / 電壓 : ---

TEST SPECIFICATIONS / 測試規範

Calibration check

DATE OF TEST / 測試日期

26 April 2014

TEST RESULTS / 測試結果

The results apply to the particular unit-under-test only.

All results are within manufacturer's specification.

The results are detailed in the subsequent page(s).

The test equipment used for calibration are traceable to National Standards via:

- The Government of The Hong Kong Special Administrative Region Standard & Calibration Laboratory
- Rohde & Schwarz Laboratory, Germany
- Fluke Everett Service Center, USA
- Agilent Technologies, USA

Tested By 測試

K C Lee

Project Engineer

Certified By 核證

K M Wu Engineer Date of Issue 簽發日期 29 April 2014

The test equipment used for calibration are traceable to the Nation Standards as specified in this certificate. This certificate shall not be reproduced except in full, without the prior written approval of this laboratory.

本證書所載校正用之測試器材均可溯源至國際標準,局部複印本證書需先獲本實驗所用面批准。



Sun Creation Engineering Limited

Calibration and Testing Laboratory

Certificate of Calibration

Certificate No.: C142547

證書編號

- 1. The unit-under-test (UUT) was allowed to stabilize in the laboratory for over 12 hours, and switched on to warm up for over 10 minutes before the commencement of the test.
- 2. Self-calibration was performed before the test.
- 3. The results presented are the mean of 3 measurements at each calibration point.
- 4. Test equipment:

Equipment ID

Certificate No.

CL280 CL281

40 MHz Arbitrary Waveform Generator Multifunction Acoustic Calibrator

C140016 DC130171

- 5. Test procedure: MA101N.
- 6. Results:
- Sound Pressure Level

6.1.1 Reference Sound Pressure Level

	UU	JT Setting		Applied	d Value	UUT	IEC 61672 Class 1	
Range (dB)	Mode	Frequency Weighting	Time Weighting	Level (dB)	Freq. (kHz)	Reading (dB)	Spec. (dB)	
30 - 120	LA	A	Fast	94.00	1	93.8	± 1.1	

6.1.2 Linearity

	U	UT Setting		Applied Value		UUT
Range (dB)	Mode	Frequency Weighting	Time Weighting	Level (dB)	Freq. (kHz)	Reading (dB)
30 - 120	LA	A	Fast	94.00	1	93.8 (Ref.)
		1.0		104.00		103.8
				114.00		113.9

IEC 61672 Class 1 Spec. : ± 0.6 dB per 10 dB step and ± 1.1 dB for overall different.

Time Weighting 6.2

	UU	JT Setting		Applied	l Value	UUT	IEC 61672 Class 1 Spec. (dB)
Range (dB)	Mode	Frequency Weighting	Time Weighting	Level (dB)	Freq. (kHz)	Reading (dB)	
30 - 120	LA	A	Fast	94.00	1	93.8	Ref.
			Slow		2 1	93.8	± 0.3

The test equipment used for calibration are traceable to the Nation Standards as specified in this certificate. This certificate shall not be reproduced except in full, without the prior written approval of this laboratory.

本證書所載校正用之測試器材均可測源至國際標準。局部複印本證書需先獲本實驗所書而批准。

Sun Creation Engineering Limited - Calibration & Testing Laboratory

g/o 4/F, Tsing Shan Wan Exchange Building, 1 Hing On Lane, Tuen Mun, New Territories, Hong Kong

邶削工程有限公司 - 校正及檢測實驗所

c/o 香港新界屯門與安里一號背山灣機製四樓 Tel 電話: 2927 2606 Fax/例道: 2744 8986

L-mail/記載: callaba suncreation.com

Website Edd: www.suncreation.com



Sun Creation Engineering Limited

Calibration and Testing Laboratory

Certificate of Calibration 校正證書

Certificate No.: C142547

證書編號

6.3 Frequency Weighting

6.3.1 A-Weighting

	UU	T Setting		App	ied Value	UUT	IEC 61672 Class 1	
Range (dB)	Mode	Frequency Weighting	Time Weighting	Level (dB)	Freq.	Reading (dB)	Spec. (dB)	
30 - 120	LA	A	Fast	94.00	63 Hz	67.6	-26.2 ± 1.5	
						125 Hz	77.6	-16.1 ± 1.5
					250 Hz	85.1	-8.6 ± 1.4	
					500 Hz	90.5	-3.2 ± 1.4	
					1 kHz	93.8	Ref.	
					2 kHz	95.1	$+1.2 \pm 1.6$	
	h				4 kHz	94.9	$+1.0 \pm 1.6$	
					8 kHz	92.8	-1.1 (+2.1; -3.1)	
					12.5 kHz	89.9	-4.3 (+3.0; -6.0)	

6.3.2 C-Weighting

	UU	T Setting	- 1	App	lied Value	UUT	IEC 61672 Class 1			
Range (dB)	Mode	Frequency Weighting	Time Weighting	Level (dB)	Freq.	Reading (dB)	Spec. (dB)			
30 - 120	L _C	C	Fast	Fast 94.00	63 Hz	92.9	-0.8 ± 1.5			
	1					Section 1			125 Hz	93.6
				250 Hz	93.8	0.0 ± 1.4				
					500 Hz	93.8	0.0 ± 1.4			
					1 kHz	93.8	Ref.			
								2 kHz	93.7	-0.2 ± 1.6
					4 kHz	93.2	-0.8 ± 1.6			
					8 kHz	90.9	-3.0 (+2.1; -3.1)			
					12.5 kHz	88.0	-6.2 (+3.0; -6.0)			

The test equipment used for calibration are traceable to the Nation Standards as specified in this certificate. This certificate shall not be reproduced except in full, without the prior written approval of this laboratory

本證書所載校正用之測試器材均可溯源至國際標準。局部複印本證書需先獲本實驗所書面批准。



Sun Creation Engineering Limited

Calibration and Testing Laboratory

Certificate of Calibration 校正證書

Certificate No.: C142547

證書編號

Remarks: - UUT Microphone Model No.: UC-53A & S/N: 319734

- Mfr's Spec. : IEC 61672 Class 1

- Uncertainties of Applied Value : 94 dB : 63 Hz - 125 Hz : \pm 0.35 dB

250 Hz - 500 Hz : $\pm 0.30 \text{ dB}$ 1 kHz : $\pm 0.20 \text{ dB}$ 2 kHz - 4 kHz : $\pm 0.35 \text{ dB}$ 8 kHz : $\pm 0.45 \text{ dB}$

12.5 kHz : $\pm 0.70 \text{ dB}$ 104 dB : 1 kHz : $\pm 0.10 \text{ dB}$ (Ref. 94 dB) 114 dB : 1 kHz : $\pm 0.10 \text{ dB}$ (Ref. 94 dB)

- The uncertainties are for a confidence probability of not less than 95 %.

Note:

The values given in this Certificate only relate to the values measured at the time of the test and any uncertainties quoted will not include allowance for the equipment long term drift, variations with environment changes, vibration and shock during transportation, overloading, mis-handling, or the capability of any other laboratory to repeat the measurement. Sun Creation Engineering Limited shall not be liable for any loss or damage resulting from the use of the equipment.

The test equipment used for calibration are traceable to the Nation Standards as specified in this certificate. This certificate shall not be reproduced except in full, without the prior written approval of this laboratory.

本證書所載校正用之測試器材均可溯源至國際標準。局部複印本證書需先獲本實驗所書面批准。



Sun Creation Engineering Limited

Calibration and Testing Laboratory

Certificate of Calibration 校正證書

Certificate No. : C142873

證書編號

ITEM TESTED / 送檢項目 (Job No. / 序引編號: IC14-0853)

Date of Receipt / 收件日期: 8 May 2014

Description / 儀器名稱

Integrating Sound Level Meter (EQ065)

Manufacturer/製造商

Brüel & Kjær

Model No. / 型號

2238

Serial No. / 編號

2337676

Supplied By / 委託者

Action-United Environmental Services and Consulting

Unit A, 20/F., Gold King Industrial Building, 35-41 Tai Lin Pai Road, Kwai Chung, N.T.

TEST CONDITIONS / 測試條件

Temperature / 温度

 $(55 \pm 20)\%$ Relative Humidity / 相對濕度 :

Line Voltage / 電壓

TEST SPECIFICATIONS / 測試規範

Calibration check

DATE OF TEST / 測試日期

13 May 2014

TEST RESULTS / 測試結果

The results apply to the particular unit-under-test only.

All results are within manufacturer's specification.

The results are detailed in the subsequent page(s).

The test equipment used for calibration are traceable to National Standards via:

- The Government of The Hong Kong Special Administrative Region Standard & Calibration Laboratory
- Rohde & Schwarz Laboratory, Germany
- Fluke Everett Service Center, USA
- Agilent Technologies, USA

Tested By 測試

K C/Lee Project Engineer

Certified By

written approval of this laboratory

核證

K M Wu

Engineer

Date of Issue 簽發日期

15 May 2014

The test equipment used for calibration are traceable to the Nation Standards as specified in this certificate. This certificate shall not be reproduced except in full, without the prior

本。应告所被校正用之测試器材均可测源至圆際標準。 局部被印本證書需先獲本實驗所徘面批准 +



Sun Creation Engineering Limited

Calibration and Testing Laboratory

Certificate of Calibration 校正證書

Certificate No.: C142873

證書編號

The unit-under-test (UUT) was allowed to stabilize in the laboratory for over 12 hours, and switched on to 1. warm up for over 10 minutes before the commencement of the test.

Self-calibration using laboratory acoustic calibrator was performed before the test from 6.1.1.2 to 6.4. 2.

The results presented are the mean of 3 measurements at each calibration point. 3.

4. Test equipment:

Equipment ID

Description

Certificate No.

CL280 CL281 40 MHz Arbitrary Waveform Generator Multifunction Acoustic Calibrator

C140016

DC130171

Test procedure: MA101N. 5.

Results: 6.

6.1 Sound Pressure Level

6.1.1 Reference Sound Pressure Level

6.1.1.1 Before Self-calibration

	UUT	Setting	Applied	UUT			
Range (dB)	Parameter	Frequency Weighting	Time Weighting	Level (dB)	Freq. (kHz)	Reading (dB)	
50 - 130	LAFP	A	F	94.00	1	94.2	

6.1.1.2 After Self-calibration

	UUT	Setting		Applied Value		UUT	IEC 60651
Range (dB)	Parameter	Frequency Weighting	Time Weighting	Level (dB)	Freq. (kHz)	Reading (dB)	Type 1 Spec. (dB)
50 - 130	LAFP	A	F	94.00	1	94.0	± 0.7

6.1.2

	UU	Γ Setting	Applied	UUT		
Range (dB)	Parameter	Frequency Weighting	Time Weighting	Level (dB)	Freq. (kHz)	Reading (dB)
50 - 130	L _{AFP}	A	F	94.00	1	94.0 (Ref.)
	7.5.7	1		104.00		104.0
				114.00		114.0

IEC 60651 Type 1 Spec. : \pm 0.4 dB per 10 dB step and \pm 0.7 dB for overall different.

The test equipment used for calibration are traceable to the Nation Standards as specified in this certificate. This certificate shall not be reproduced except in full, without the prior written approval of this laboratory

本意识所最校正用之测试器材均可测源至国際標準。局部複印本證書需先獲本實驗所書面批准。

Sun Creation Engineering Limited - Calibration & Testing Laboratory cio 4/F, Tsing Shan Wan Exchange Building, 1 Hing On Lane, Tuen Mun, New Territories, Hong Kong

顺彻工程有限公司。校正及檢測實驗所 e/a 香港新界屯門圓安里一號青山灣機構四樓

Tel 705 2027 2606 Fax/保頂: 2744 8986



Sun Creation Engineering Limited

Calibration and Testing Laboratory

Certificate of Calibration 校正證書

Certificate No.: C142873

證書編號

6.2 Time Weighting

6.2.1 Continuous Signal

	UUT Setting			Applie	d Value	UUT	IEC 60651
Range (dB)	Parameter	Frequency Weighting	Time Weighting	Level (dB)	Freq. (kHz)	Reading (dB)	Type 1 Spec. (dB)
50 - 130	LAFP	A	F	94.00	1	94.0	Ref.
	L _{ASP}		S			94.0	± 0.1
	LAIP		D			94.1	± 0.1

6.2.2 Tone Burst Signal (2 kHz)

	UUT Setting			App	Applied Value		IEC 60651
Range (dB)	Parameter	Frequency Weighting	Time Weighting	Level (dB)	Burst Duration	Reading (dB)	Type 1 Spec. (dB)
30 - 110	LAFP	A	F	106.0	Continuous	106.0	Ref.
	L _{AFMax}			1.5	200 ms	105.0	-1.0 ± 1.0
	L _{ASP}		S		Continuous	106.0	Ref.
	L _{ASMax}				500 ms	102.0	-4.1 ± 1.0

6.3 Frequency Weighting

6.3.1 A-Weighting

	UUT	Setting		Applied Value		UUT	IEC 60651	
Range (dB)	Parameter	Frequency Weighting	Time Weighting	Level (dB)	Freq.	Reading (dB)	Type 1 Spec. (dB)	
50 - 130	LAFP	A	F	94.00	31.5 Hz	54.8	-39.4 ± 1.5	
					63 Hz	67.9	-26.2 ± 1.5	
					125 Hz	77.8	-16.1 ± 1.0	
					250 Hz	85.3	-8.6 ± 1.0	
					500 Hz	90.7	-3.2 ± 1.0	
					1 kHz	94.0	Ref.	
					2 kHz	95.2	$+1.2 \pm 1.0$	
						4 kHz	95.0	$+1.0 \pm 1.0$
					8 kHz	92.9	-1.1 (+1.5; -3.0	
					12.5 kHz	89.8	-4.3 (+3.0 ; -6.0	

本證書所被校正用之測試器材均可測源至國際標準。 局部複印本證書需先獲本實驗所書而批准。

The test equipment used for calibration are traceable to the Nation Standards as specified in this certificate. This certificate shall not be reproduced except in full, without the prior written approval of this laboratory.



Sun Creation Engineering Limited

Calibration and Testing Laboratory

Certificate of Calibration

Certificate No.: C142873

證書編號

6.3.2 C-Weighting

UUT Setting				Applied Value		UUT	IEC 60651	
Range (dB)	Parameter	Frequency Weighting	Time Weighting	Level (dB)	Freq.	Reading (dB)	Type 1 Spec. (dB)	
50 - 130	L_{CFP}	L _{CFP} C F	F	F 94.00	31.5 Hz	91.1	-3.0 ± 1.5	
	2010				63 Hz	93.2	-0.8 ± 1.5	
					125 Hz	93.8	-0.2 ± 1.0	
					250 Hz	93.9	0.0 ± 1.0	
					500 Hz	94.0	0.0 ± 1.0	
					1 kHz	94.0	Ref.	
					2 kHz	93.8	-0.2 ± 1.0	
						4 kHz	93.2	-0.8 ± 1.0
					8 kHz	91.0	-3.0 (+1.5; -3.0)	
				12.5 kHz	87.9	-6.2 (+3.0; -6.0)		

Time Averaging 6.4

UUT Setting			Applied Value				UUT	IEC 60804		
Range (dB)	Parameter	Frequency Weighting	Integrating Time	Frequency (kHz)	Burst Duration (ms)	Burst Duty Factor	Burst Level (dB)	Equivalent Level (dB)	Reading (dB)	Type 1 Spec. (dB)
30 - 110 L _{Acq}	LAco	L _{Acq} A 10 sec. 4 1 60 sec. 5 min.	10 sec.	4 1	1	1/10	110.0	100	99.9	± 0.5
	33.00%				1/102	90	89.7	± 0.5		
					1/103	1/103	80	79.7	± 1,0	
				1/104		70	69.7	± 1.0		

Remarks: - UUT Microphone Model No.: 4188 & S/N: 2812708

- Mfr's Spec. : IEC 60651 Type 1 & IEC 60804 Type 1

94 dB : 31.5 Hz - 125 Hz : \pm 0.35 dB - Uncertainties of Applied Value:

250 Hz - 500 Hz : ± 0.30 dB $:\pm 0.20 \text{ dB}$ 1 kHz 2 kHz - 4 kHz : ± 0.35 dB 8 kHz $: \pm 0.45 \, dB$

: ± 0.70 dB 12.5 kHz 104 dB: 1 kHz $: \pm 0.10 \text{ dB (Ref. 94 dB)}$

: ± 0.10 dB (Ref. 94 dB) : ± 0.2 dB (Ref. 110 dB 114 dB: 1 kHz Burst equivalent level continuous sound level)

- The uncertainties are for a confidence probability of not less than 95 %.

Note:

The values given in this Certificate only relate to the values measured at the time of the test and any uncertainties quoted will not include allowance for the equipment long term drift, variations with environment changes, vibration and shock during transportation, overloading, mis-handling, or the capability of any other laboratory to repeat the measurement. Sun Creation Engineering Limited shall not be liable for any loss or damage resulting from the use of the equipment.

本證書所成花正用之測試器材均可溯源至國際標準。局部複印本證書語先獲本實驗所書面批准。

Sun Creation Engineering Limited - Calibration & Testing Laboratory

c ii 4 F, Tsing Shan Wan Exchange Building, 1 Hing On Lane, Tuen Mun. New Territories, Hong Kong

原创工程有阻公司 - 校正及檢測實驗所

oo 香港新界范門與安里一號青山灣機樓四樓

Tel 78 A. 2027 2606 Fax (W.T. 2744 8986

The test engagment used for calibration are traceable to the Nation Standards as specified in this certificate. This certificate shall not be reproduced except in full, without the prior written approval of this laboratory



ALS Technichem (HK) Ptv Ltd 11/F, Chung Shun Knitting Centre 1-3 Wing Yip Street Kwai Chung, N.T., Hong Kong

T: +852 2610 1044 F: +852 2610 2021 www.alsglobal.com

REPORT OF EQUIPMENT PERFORMANCE CHECK/CALIBRATION

CONTACT:

MR BEN TAM

CLIENT: ADDRESS: **ACTION UNITED ENVIRO SERVICES** RM A 20/F., GOLDEN KING IND BLDG,

NO. 35-41 TAI LIN PAI ROAD,

KWAI CHUNG, N.T., HONG KONG WORK ORDER:

HK1421663

LABORATORY: DATE RECEIVED: HONG KONG

08/07/2014

DATE OF ISSUE:

16/07/2014

COMMENTS

The performance of the equipment stated in this report is checked with independent reference material and results compared against a calibrated secondary source.

The "Tolerance Limit" quoted is the acceptance criteria applicable for similar equipment used by the ALS Hong Kong laboratory or quoted from relevant international standards.

The "Next Calibration Date" is recommended according to best practice principals as practised by the ALS Hong Kong laboratory or quoted from relevant international standards.

Scope of Test:

Dissolved Oxygen and Temperature

Description:

Dissolved Oxygen Meter

Brand Name:

YSI

Model No.: Serial No.:

Pro 20 12C100570

Equipment No.:

Date of Calibration: 08 July, 2014

NOTES

This is the Final Report and supersedes any preliminary report with this batch number. Results apply to sample(s) as submitted. All pages of this report have been checked and approved for release.

Mr Fung Lim Chee, Richard

General Manager

REPORT OF EQUIPMENT PERFORMANCE CHECK/CALIBRATION

Work Order: Date of Issue: HK1421663

Client:

16/07/2014 ACTION UNITED ENVIRO SERVICES

Description:

Dissolved Oxygen Meter

Brand Name:

YSI

Model No.: Serial No.: Pro 20 12C100570

Equipment No.:

--

Date of Calibration: 08 July, 2014

Date of next Calibration:

08 October, 2014

Parameters:

Dissolved Oxygen Method Ref: APHA (21st edition), 45000: G

Expected Reading (mg/L)	Displayed Reading (mg/L)	Tolerance (mg/L)
3.77	3.81	+0.04
5.16	5.16	0.00
7.98	7.88	-0.10
	Tolerance Limit (mg/L)	±0.20

Temperature

Method Ref: Section 6 of International Accreditation New Zealand Technical

Guide No. 3 Second edition March 2008: Working Thermometer Calibration Procedure.

Reading of Ref. thermometer (°C)	Displayed Reading (°C)	Tolerance (°C)
15.5	15.2	-0.3
28.5	28.8	+0.3
36.5	36.2	-0.3
	Tolerance Limit (°C)	±2.0

Remark: "Displayed Reading" presents the figures shown on item under calibration / checking regardless of equipment precision or significant figures.

Mr Fung Lim Chee, Richard General Manager



ALS Technichem (HK) Pty Ltd 11/F, Chung Shun Knitting Centre 1-3 Wing Yip Street

Kwai Chung, N.T., Hong Kong

T: +852 2610 1044 F: +852 2610 2021 www.alsglobal.com

REPORT OF EQUIPMENT PERFORMANCE CHECK/CALIBRATION

CONTACT: MR BEN TAM

CLIENT: ACTION UNITED ENVIRO SERVICES
ADDRESS: RM A 20/F., GOLDEN KING IND BLDG,

NO. 35-41 TAI LIN PAI ROAD,

KWAI CHUNG, N.T., HONG KONG

PROJECT: --

WORK ORDER: HK1421664
LABORATORY: HONG KONG
DATE RECEIVED: 08/07/2014
DATE OF ISSUE: 16/07/2014

COMMENTS

The performance of the equipment stated in this report is checked with independent reference material and results compared against a calibrated secondary source.

The "Tolerance Limit" quoted is the acceptance criteria applicable for similar equipment used by the ALS Hong Kong laboratory or quoted from relevant international standards.

The "Next Calibration Date" is recommended according to best practice principals as practised by the ALS Hong Kong laboratory or quoted from relevant international standards.

Scope of Test:

Turbidity
Turbidimeter

Equipment Type: Brand Name:

HACH

Model No.:

21000

Serial No.:

12060C018266

Equipment No.:

100

Date of Calibration: 08 July, 2014

NOTES

This is the Final Report and supersedes any preliminary report with this batch number. Results apply to sample(s) as submitted. All pages of this report have been checked and approved for release.

> Mr. Fung Lim Chee, Richard General Manager -

REPORT OF EQUIPMENT PERFORMANCE CHECK/CALIBRATION

Work Order:

HK1421664

Date of Issue:

16/07/2014

Client:

ACTION UNITED ENVIRO SERVICES



Equipment Type:

Turbidimeter

Brand Name:

HACH 2100Q

Model No.: Serial No.:

12060C018266

Equipment No.:

-

Date of Calibration:

08 July, 2014

Date of next Calibration:

08 October, 2014

Parameters:

Turbidity

Method Ref: APHA 21st Ed. 2130B

Expected Reading (NTU)	Displayed Reading (NTU)	Tolerance (%)
0	0.08	
4	4.30	+7.5
40	37.6	-6.0
80	78.4	-2.0
400	402	+0.5
800	848	+6.0
	Tolerance Limit (±%)	10.0

Remark: "Displayed Reading" presents the figures shown on item under calibration / checking regardless of equipment precision or significant figures.

Mr. Fung Lim Chee, Richard General Manager -Greater China & Hong Kong



ALS Technichem (HK) Pty Ltd 11/F, Chung Shun Knitting Centre 1-3 Wing Yip Street Kwai Chung, N.T., Hong Kong

T: +852 2610 1044 F: +852 2610 2021 www.alsglobal.com

REPORT OF EQUIPMENT PERFORMANCE CHECK/CALIBRATION

CONTACT: MR BEN TAM

CLIENT: ACTION UNITED ENVIRO SERVICES ADDRESS: RM A 20/F., GOLDEN KING IND BLDG,

NO. 35-41 TAI LIN PAI ROAD,

KWAI CHUNG,

PROJECT: N.T., HONG KONG

WORK ORDER: HK1421347 LABORATORY: HONG KONG DATE RECEIVED: 07/07/2014

DATE OF ISSUE: 21/07/2014

COMMENTS

The performance of the equipment stated in this report is checked with independent reference material and results compared against a calibrated secondary source.

The "Tolerance Limit" quoted is the acceptance criteria applicable for similar equipment used by the ALS Hong Kong laboratory or quoted from relevant international standards.

The "Next Calibration Date" is recommended according to best practice principals as practised by the ALS Hong Kong laboratory or quoted from relevant international standards.

Scope of Test:

рН

Description:

pH meter

Brand Name:

--

Model No.:

8685

Serial No.:

1067687

Equipment No.:

Date of Calibration: 08 July, 2014

NOTES

This is the Final Report and supersedes any preliminary report with this batch number. Results apply to sample(s) as submitted. All pages of this report have been checked and approved for release.

Mr Fung Lim Chee, Richard

General Manager -

REPORT OF EQUIPMENT PERFORMANCE CHECK/CALIBRATION

Work Order: Date of Issue: HK1421347

21/07/2014

Client:

ACTION UNITED ENVIRO SERVICES



Description:

pH meter

Brand Name:

Model No .:

8685

Serial No.:

1067687

Equipment No.:

Date of Calibration: 08 July, 2014

Date of next Calibration:

08 October, 2014

Parameters:

pH Value

Method Ref: APHA (21st edition), 4500H:R

Expected Reading (pH Unit)	Displayed Reading (pH Unit)	Tolerance (pH unit)
4.0	3.8	-0.20
7.0	7.1	+0.10
10.0	9.9	-0.10
	Tolerance Limit (pH Unit)	±0.20

Remark: "Displayed Reading" presents the figures shown on item under calibration / checking regardless

of equipment precision or significant figures.

Mr Fung Lim Chee, Richard General Manager



Hong Kong Accreditation Service 香港認可處

Certificate of Accreditation

認可證書

This is to certify that 特此證明

ALS TECHNICHEM (HK) PTY LIMITED

11/F., Chung Shun Knitting Centre, 1-3 Wing Yip Street, Kwai Chung, New Territories, Hong Kong 香港新界葵涌永業街1-3號忠信針織中心11樓

has been accepted by the HKAS Executive, on the recommendation of the Accreditation Advisory Board, as a 為香港認可處執行機關根據認可諮詢委員會建議而接受的

HOKLAS Accredited Laboratory

「香港實驗所認可計劃」認可實驗所

This laboratory meets the requirements of ISO / IEC 17025: 2005 - General requirements for the competence 此實驗所符合ISO / IEC 17025: 2005 -《測試及校正實驗所能力的通用規定》所訂的要求, of testing and calibration laboratories and it has been accredited for performing specific tests or calibrations as 獲認可進行載於香港實驗所認可計劃《認可實驗所名冊》內下述測試類別中的指定 listed in the HOKLAS Directory of Accredited Laboratories within the test category of 測試或校正工作

Environmental Testing

環境測試

This laboratory is accredited in accordance with the recognised International Standard ISO / IEC 17025: 2005. 本實驗所乃根據公認的國際標準 ISO / IEC 17025 : 2005 獲得認可。 This accreditation demonstrates technical competence for a defined scope and the operation of a laboratory 這項認可資格演示在指定範疇所需的技術能力及實驗所質量管理體系的運作 quality management system (see joint IAF-ILAC-ISO Communiqué). (見國際認可論壇‧國際實驗所認可合作組織及國際標準化組織的聯合公報)。

The common seal of the Hong Kong Accreditation Service is affixed hereto by the authority of the HKAS Executive 香港認可處根據認可處執行機關的權限在此蓋上通用印章

CHAN Sing Sing, Terence, Executive Administrator

執行幹事 陳成城 Issue Date: 5 May 2009

簽發日期:二零零九年五月五日

Registration Number : HOKLAS 066

註冊號碼:



Date of First Registration: 15 September 1995 首次註冊日期:一九九五年九月十五日



Appendix G

Event and Action Plan



Event and Action Plan for Air Quality

Event	ET	IEC	ER ER	Action Contractor
Action Lovel				0011,120,0
Action Level 1. Exceedance for one sample	Identify source, investigate the causes of exceedance and propose remedial measures; Inform IEC and ER; Repeat measurement to confirm finding; Increase monitoring frequency to daily.	Check monitoring data submitted by ET; Check Contractor's working method.	Notify Contractor.	Rectify any unacceptable practice; Amend working methods if appropriate.
Exceedance for two or more consecutive samples	1. Identify source; 2. Inform IEC and ER; 3. Advise the ER on the effectiveness of the proposed remedial measures; 4. Repeat measurements to confirm findings; 5. Increase monitoring frequency to daily; 6. Discuss with IEC and Contractor on remedial actions required; 7. If exceedance continues, arrange meeting with IEC and ER; 8. If exceedance stops, cease additional monitoring.	1. Check monitoring data submitted by ET; 2. Check Contractor's working method; 3. Discuss with ET and Contractor on possible remedial measures; 4. Advise the ET on the effectiveness of the proposed remedial measures; 5. Monitor the implementation of remedial measures.	Confirm receipt of notification of failure in writing; Notify Contractor; Ensure remedial measures properly implemented.	Submit proposals for remedial to ER within 3 working days of notification; Implement the agreed proposals; Amend proposal is appropriate.
Limit Level				
Exceedance for one sample	1. Identify source, investigate the causes of exceedance and propose remedial measures; 2. Inform ER, Contractor and EPD; 3. Repeat measurement to confirm finding; 4. Increase monitoring frequency to daily; 5. Assess effectiveness of Contractor's remedial actions and keep IEC, EPD and ER informed of the results.	Check monitoring data submitted by ET; Check Contractor's working method; S. Discuss with ET and Contractor on possible remedial measures; Advise the ER on the effectiveness of the proposed remedial measures; Monitor theimplementation of remedial measures.	Confirm receipt of notification of failure in writing; Notify Contractor; Ensure remedial measures properly implemented.	1. Take immediate action to avoid further exceedance; 2. Submit proposals for remedial actions to IEC within 3 working days of notification; 3. Implement the agreed proposals; 4. Amend proposal is appropriate.
Exceedance for two or more consecutive samples	1. Notify IEC, ER, Contractor	submitted by ET; 2. Check Contractor's working method; 3. Discuss amongst ER, ET, and Contractor on the potential remedial actions; 4. Review Contractor's remedial actions whenever necessary to assure their	1. Confirm receipt of notification of failure in writing; 2. Notify Contractor; 3. In consolidation with the IEC, agree with the Contractor on the remedial measures to be implemented; 4. Ensure remedial measures properly implemented;	1. Take immediate action to avoid further exceedance; 2. Submit proposals for remedial actions to IEC within 3 working days of notification; 3. Implement the agreed proposals; 4. Resubmit proposals if problem still not
	and ER to discuss the remedial actions to be taken; 7. Assess effectiveness of Contractor's remedial actions and keep IEC, EPD and ER informed of the results; 8. If exceedance stops, cease additional monitoring.	the ER accordingly; 5. Monitor the implementation of remedial measures.	5. If exceedance continues, consider what portion of the work is responsible and instruct the Contractor to stop that portion of work until the exceedance is abated.	under control; 5. Stop the relevant portion of works as determined by the ER until the exceedance is abated.



Event and Action Plan for Construction Noise

Event	ET	IEC	ER	Action Contractor
Action Level	1. Notify ER, IEC and Contractor; 2. Carry out investigation; 3. Report the results of investigation to the IEC, ER and Contractor; 4. Discuss with the IEC and Contractor on remedial measures required; 5. Increase monitoring frequency to check mitigation effectiveness.	1. Review the investigation results submitted by the ET; 2. Review the proposed remedial measures by the Contractor and advise the ER accordingly; 3. Advise the ER on the effectiveness of the proposed remedial measures.	Confirm receipt of notification of failure in writing; Notify Contractor; In consolidation with the IEC, agree with the Contractor on the remedial measures to be implemented; Supervise the implementation of remedial measures.	Submit noise mitigation proposals to IEC and ER; Implement noise mitigation proposals.
Limit Level	1. Inform IEC, ER, Contractor and EPD; 2. Repeat measurements to confirm findings; 3. Increase monitoring frequency; 4. Identify source and investigate the cause of exceedance; 5. Carry out analysis of Contractor's working procedures; 6. Discuss with the IEC, Contractor and ER on remedial measures required; 7. Assess effectiveness of Contractor's remedial actions and keep IEC, EPD and ER informed of the results; 8. If exceedance stops, cease additional monitoring.	Discuss amongst ER, ET, and Contractor on the potential remedial actions; Review Contractor's remedial actions whenever necessary to assure their effectiveness and advise the ER accordingly.	1. Confirm receipt of notification of failure in writino: 2. Notify Contractor; 3. In consolidation with the IEC, agree with the Contractor on the remedial measures to be implemented; 4. Supervise the implementation of remedial measures; 5. If exceedance continues, consider stopping the Contractor to continue working on that portion of work which causes the exceedance until the exceedance is abated.	1. Take immediate action to avoid further exceedance: 2. Submit proposals for remedial actions to IEC and ER within 3 working days of notification; 3. Implement the agreed proposals; 4. Submit further proposal if problem still not under control; 5. Stop the relevant portion of works as instructed by the ER until the exceedance is abated.



Event and Action Plan for Water Quality

EVENT	ET	IEC	ER	CONTRACTOR
Action level being exceeded by one sampling day	1. Repeat in-situ measurement to confirm findings; 2. Identify reasons for non-compliance and sources of impact; 3. Inform IEC and Contractor; 4. Check monitoring data, all plant, equipment and Contractor's working methods; 5. Discuss mitigation measures with IEC and Contractor; 6. Repeat measurement on next day of exceedance.	Discuss with ET and Contractor on the mitigation measures; Review proposals on mitigation measures submitted by Contractor and advise the ER accordingly; Assess the effectiveness of the implemented mitigation measures	Discuss with IEC on the proposed mitigation measures; Make agreement on the mitigation measures to be implemented; Assess the effectiveness of the implemented mitigation measures	Inform the ER and confirm notification of the non-compliance in writing; Rectify unacceptable practice; Check all plant and equipment; Consider changes of working methods; Discuss with ET and IEC and propose mitigation measures to IEC and ER; Implement the agreed mitigation measures.
Action Level being exceeded by more than two consecutive sampling days	1. Repeat in-situ measurement to confirm findings; 2. Identify reasons for non-compliance and sources of impact; 3. Inform IEC and Contractor; 4. Check monitoring data, all plant, equipment and Contractor's working matherie; 5. Discuss mitigation measures with IEC and Contractor; 6. Ensure mitigation measures are implemented; 7. Prepare to increase the monitoring frequency to daily; 8. Repeat measurement on next day of	Discuss with ET and Contractor on the mitigation measures; Review proposals on mitigation measures submitted by Contractor and advise the ER accordingly; Assess the effectiveness of the implemented mitigation measures	Discuss with IEC on the proposed mitigation measures; Make agreement on the mitigation measures to be implemented; Assess the effectiveness of the implemented mitigation measures	1. Inform the ER and confirm notification of the non-compliance in writing; 2. Rectify unacceptable practice; 3. Check all plant and equipment; 4. Consider changes of working methods; 5. Discuss with ET and IEC and propose mitigation measures to IEC and ER within 2 working relays; 6. Implement the agreed mitigation measures.
Limit Level being exceeded by one sampling day	exceedance. 1. Repeat in-situ measurement to confirm findings; 2. Identify reasons for non-compliance and sources of impact; 3. Inform IEC, Contractor and EPD; 4. Check monitoring data, all plant, equipment and Contractor's working methods; 5. Discuss mitigation measures with IEC, ER and Contractor; 6. Ensure mitigation measures are implemented; 7. Increase the monitoring frequency to daily until no exceedance of Limit	Discuss with ET and Contractor on the mitigation measures; Review proposals on mitigation measures submitted by Contractor and advise the ER accordingly; Assess the effectiveness of the implemented mitigation measures	Discuss with IEC, ET and Contractor on the proposed mitigation measures; Request Contractor to critically review the working methods; Make agreement on the mitigation measures to be implemented; Assess the effectiveness of the implemented mitigation measures	1. Inform the ER and confirm notification of the non-compliance in writing; 2. Rectify unacceptable practice; 3. Check all plant and equipment; 4. Consider changes of working methods; 5. Discuss with ET, IEC and ER and propose mitigation measures to IEC and ER within 3 working days; 6. Implement the agreed mitigation measures.
Limit level being exceeded by more than one consecutive sampling days	Level. 1. Repeat in-situ measurement to confirm findings; 2. Identify reasons for non-compliance and sources of impact; 3. Inform IEC, Contractor and EPD; 4. Check monitoring data, all plant, equipment and Contractor's working methods; 5. Discuss mitigation measures with IEC, ER and Contractor; 6. Ensure mitigation measures are implemented; 7. Increase the monitoring frequency to daily until no exceedance of Limit Level for two consecutive days.	Discuss with ET and Contractor on the mitigation measures; Review proposals on mitigation measures submitted by Contractor and advise the ER accordingly; Assess the effectiveness of the implemented mitigation measures.	1. Discuss with IEC, ET and Contractor on the proposed mitigation measures; 2. Request Contractor to critically review the working methods; 3. Make agreement on the mitigation measures to be implemented; 4. Assess the effectiveness of the implemented mitigation measures; 5. Consider and instruct, if necessary, the Contractor to slow down or to stop all or part of the construction activities until no exceedance of Limit Level.	1. Inform the ER and confirm notification of the non-compliance in writing; 2. Rectify unacceptable practice; 3. Check all plant and equipment; 4. Consider changes of working methods; 5. Discuss with ET, IEC and ER and propose mitigation measures to IEC and ER within 3 working days; 6. Implement the agreed mitigation measures; 7. As directed by the ER, to slow down or to stop all or part of the construction activities.



Appendix H

Impact Monitoring Schedule



Impact Monitoring Schedule for the Reporting Period – August 2014

П	No.4 o	Dust M	onitoring	Naisa Manitanina	Water Orality
	Pate	1-hour TSP	24-hour TSP	Noise Monitoring	Water Quality
Fri	1-Aug-14				
Sat	2-Aug-14		C2&C3 & C5		C3 & C5
Sun	3-Aug-14				
Mon	4-Aug-14	C2		C2	C3 & C5
Tue	5-Aug-14				
Wed	6-Aug-14	C3&C5		C3&C5	C3 & C5
Thu	7-Aug-14				
Fri	8-Aug-14		C2&C3 & C5		
Sat	9-Aug-14	C2		C2	C3 & C5
Sun	10-Aug-14				
Mon	11-Aug-14				
Tue	12-Aug-14	C3&C5		C3&C5	C3 & C5
Wed	13-Aug-14				
Thu	14-Aug-14		C2& C3 & C5		C3 & C5
Fri	15-Aug-14	C2		C2	
Sat	16-Aug-14				C3 & C5
Sun	17-Aug-14				
Mon	18-Aug-14	C3&C5		C3&C5	C3 & C5
Tue	19-Aug-14				
Wed	20-Aug-14		C2& C3 & C5		
Thu	21-Aug-14	C2		C2	C3 & C5
Fri	22-Aug-14				
Sat	23-Aug-14	C3&C5		C3&C5	C3 & C5
Sun	24-Aug-14				
Mon	25-Aug-14				C3 & C5
Tue	26-Aug-14		C2& C3 & C5		
Wed	27-Aug-14	C2		C2	C3 & C5
Thu	28-Aug-14				
Fri	29-Aug-14	C3&C5		C3&C5	C3 & C5
Sat	30-Aug-14				
Sun	31-Aug-14				
# 2.4.1 TCD		1 1 1	1.6 0.4 . 12	Aug due to novem far	of Carrier

24-hour TSP monitoring for AM1a was rescheduled from 8 Aug to 12 Aug due to power failure of HVS.

Monitoring Day
Sunday or Public Holiday

Monitoring Location								
Contract 2 (C2)	Air Quality	AM7b & AM8						
Contract 2 (C2)	Construction Noise	NM5, NM6, NM7, NM8						
	Air Quality	AM1a, AM2 & AM3						
Contract 5 (C5)	Construction Noise	NM1, NM2						
	Water Quality	WM1 & WM1-Control						
	Air Quality	AM9b						
Contract 3 (C3)	Construction Noise	NM8, NM9 & NM10						
	Water Quality	WM4, WM4-Control A & WM4-Control B						



Impact Monitoring Schedule for next Reporting Period – September 2014

	Date	Dust M	onitoring	Naisa Manitanina	Water Orality
L	vate	1-hour TSP	24-hour TSP	Noise Monitoring	Water Quality
Mon	1-Sep-14		C2&C3 & C5		
Tue	2-Sep-14	C2		C2	C3 & C5
Wed	3-Sep-14				
Thu	4-Sep-14	C3&C5		C3&C5	C3 & C5
Fri	5-Sep-14				
Sat	6-Sep-14		C2&C3 & C5		C3 & C5
Sun	7-Sep-14				
Mon	8-Sep-14	C2		C2	C3 & C5
Tue	9-Sep-14				
Wed	10-Sep-14	C3&C5		C3&C5	C3 & C5
Thu	11-Sep-14				
Fri	12-Sep-14		C2&C3 & C5		
Sat	13-Sep-14	C2		C2	C3 & C5
Sun	14-Sep-14				
Mon	15-Sep-14				
Tue	16-Sep-14	C3&C5		C3&C5	C3 & C5
Wed	17-Sep-14				
Thu	18-Sep-14		C2&C3 & C5		C3 & C5
Fri	19-Sep-14	C2		C2	
Sat	20-Sep-14				C3 & C5
Sun	21-Sep-14				
Mon	22-Sep-14	C3&C5		C3&C5	C3 & C5
Tue	23-Sep-14				
Wed	24-Sep-14		C2&C3 & C5		
Thu	25-Sep-14	C2		C2	C3 & C5
Fri	26-Sep-14				
Sat	27-Sep-14	C3&C5		C3&C5	C3 & C5
Sun	28-Sep-14				
Mon	29-Sep-14				
Tue	30-Sep-14	C2	C2&C3 & C5	C2	C3 & C5

Monitoring Day
Sunday or Public Holiday

Monitoring Location

Contract 2 (C2)	Air Quality	AM7b & AM8						
Contract 2 (C2)	Construction Noise	NM5, NM6, NM7, NM8						
	Air Quality	AM1a, AM2 & AM3						
Contract 5 (C5)	Construction Noise	NM1, NM2						
	Water Quality	WM1 & WM1-Control						
	-							

	Air Quality	AM9b								
Contract 3 (C3)	Construction Noise	NM8, NM9 & NM10								
	Water Quality	WM4, WM4-Control A & WM4-Control B								



Appendix I

Database of Monitoring Result



24-hour TSP Monitoring Data

DATE	SAMPLE	ELA	APSED TII	ME		CHAR' EADIN		AVG TEMP	AVG AIR PRESS	STANDARD FLOW RATE	AIR VOLUME	FILTER V		DUST WEIGHT COLLECTED	24-HR TSP
	NUMBER	INITIAL	FINAL	(min)	MIN	MAX	AVG	(℃)	(hPa)	(m³/min)	(std m ³)	INITIAL	FINAL	(g)	$(\mu g/m^3)$
AM1a - Ga	arden Farn	n, Tsung	Yuen Ha	Village											
2-Aug-14	207675	8788.55	8812.55	1440.00		43	42.5	28.8	1004.8	1.42	2046	2.7101	2.8099	0.0998	49
12-Aug-14#	27052	8812.55	8836.57	1441.20	36	39	37.5	28.5	1005.1 1.27 1834 2.7597 2.8240 0		0.0643	35			
14-Aug-14	207698	8836.57	8860.57			44	42.0	28.4	1005.4	1.41	2026	2.7340	2.8135	0.0795	39
20-Aug-14	27053	8860.57	8884.46			44	43.0	24.7	1010.4	1.45	2075	2.8462	2.8925	0.0463	22
26-Aug-14	27074	8884.46	8908.46	1440.00	42	44	43.0	30.1	1010.6	1.49	2140	2.8003	2.8370	0.0367	17
AM2 - Village House near Lin Ma Hang Road															
2-Aug-14	207676	4252.59	4276.11			33	31.5	28.8	1004.8	1.06	1502	2.7153	2.8098	0.0945	63
8-Aug-14	27053	4276.11	4299.76			34	33.5	28.8	1004.4	1.12	1594	2.7552	2.8437	0.0885	56
14-Aug-14	27087	4299.76	4323.40	1418.40		32	31.0	28.4	1005.4	1.05	1490	2.7008	2.7784	0.0776	52
20-Aug-14	27054	4323.40	4347.55	1449.00	37	40	38.5	24.7	1010.4	1.28	1858	2.8252	2.8519	0.0267	14
26-Aug-14	27075	4347.55	4371.41	1431.60	39	40	39.5	30.1	1010.6	1.09	1567	2.8288	3.0061	0.1773	113
AM3 - Ta Kwu Ling Fire Service Station of Ta Kwu Ling Village															
2-Aug-14	207677	5257.86	5281.87	1440.60		40	39.5	28.8	1004.8	1.23	1773	2.7052	2.8492	0.1440	81
8-Aug-14	207693	5281.87	5305.87	1440.00		40	39.0	28.8	1004.4	1.22	1750	2.7173	2.8209	0.1036	59
14-Aug-14	27088	5305.87	5329.87	1440.00	38	38	38.0	28.4	1005.4	1.19	1708	2.7197	2.8180	0.0983	58
20-Aug-14	27055	5329.87	5353.88	1440.60	52	53	52.5	24.7	1010.4	1.64	2368	2.8188	2.8787	0.0599	25
26-Aug-14	27076	5353.88	5377.88	1440.00	38	40	39.0	30.1	1010.6	1.17	1691	2.8442	2.9294	0.0852	50
AM7b - Lo															
2-Aug-14			12852.35			39	38.5	28.8	1004.8	1.26	1818	2.6958	2.8657	0.1699	93
8-Aug-14	207681				39	40	39.5	28.8	1004.4	1.29	1861	2.7228	2.7951	0.0723	39
14-Aug-14	27089		12900.36		30	37	33.5	28.4	1005.4	1.12	1607	2.7002	2.7528	0.0526	33
20-Aug-14			12924.45			40	36.0	28.6	1005.1	1.19	1719	2.8214	2.8557	0.0343	20
26-Aug-14			12948.45	1440.00	30	34	32.0	30.1	1010.6	0.83	1196	2.8149	2.8536	0.0387	32
AM8 - Po l	Kat Tsai V	illage No	. 4				_			_					
2-Aug-14	207679	6698.96	6722.97	1440.60	38	39	38.5	28.8	1004.8	1.02	1471	2.7214	2.7944	0.0730	50
8-Aug-14	207694	6722.97	6746.97	1440.00	38	38	38.0	28.8	1004.4	1.01	1448	2.7158	2.7670	0.0512	35
14-Aug-14	27092	6746.97	6770.97	1440.00	36	38	37.0	28.4	1005.4	0.98	1406	2.6808	2.7207	0.0399	28
20-Aug-14	27057	6770.97	6794.98	1440.60	38	39	38.5	24.7	1010.4	1.03	1487	2.8082	2.8459	0.0377	25
26-Aug-14	27078	6794.98	6818.98	1440.00	28	30	29.0	30.1	1010.6	0.74	1064	2.8013	2.8245	0.0232	22
AM9b - Na	am Wa Po														
2-Aug-14	207680	14256.23	14280.23	1440.00	20	20	20.0	28.8	1004.8	0.59	856	2.7264	2.7652	0.0388	45
8-Aug-14	207695	14280.23	14304.23	1440.00	29	30	29.5	28.8	1004.4	0.90	1297	2.7064	2.7499	0.0435	34
14-Aug-14	27090	14306.11	14330.18	1444.20	26	28	27.0	28.4	1005.4	0.82	1186	2.7095	2.7405	0.0310	26

Agreement No. CE 45/2008 (CE)
Liantang/Heung Yuen Wai Boundary Control Point and Associated Works
Monthly Environmental Monitoring & Audit Report (No.13) – August 2014



DATE SAMPLE NUMBER	CAMPLE	EI A	APSED TII	ME	CHART			AVG	AVG AIR	STANDARD	AIR	FILTER V	VEIGHT	DUST WEIGHT	24 HD TCD
	ELA	AFSED III	VIE	R	EADIN	lG	TEMP	PRESS	FLOW RATE	VOLUME	(g)		COLLECTED	24-HR TSP	
	NUMBER	INITIAL	FINAL	(min)	MIN	MAX	AVG	(℃)	(hPa)	(m ³ /min)	(std m ³)	INITIAL	FINAL	(g)	(μg/m³)
20-Aug-14	27058	14330.18	14354.19	1440.60	34	36	35.0	24.7	1010.4	1.09	1569	2.8415	2.8825	0.0410	26
26-Aug-14	27079	14354.19	14378.19	1440.00	43	45	44.0	30.1	1010.6	1.42	2044	2.8220	2.8587	0.0367	18

Remark: #24-hr TSP monitoring was rescheduled from 8 Aug to 12 Aug due to power failure of HVS.



Construction Noise Monitoring Results, dB(A)

	Start	1 st			2 nd			3 nd			4 th			5 th			6 th				façade
Date		Leq _{5min}	L10	L90	Leq _{5min}	L10	L90	Leq _{5min}	L10	L90	Leq _{5min}	L10	L90	Leq _{5min}	L10	L90	Leq _{5min}	L10	L90	Leq30	correction
NM1 - Tsu	ng Yue	en Ha V	Village 1	House I	No. 63																
6-Aug-14	11:05	57.4	59.3	53.1	54.3	56.3	51.4	55.1	57.5	51.0	60.0	61.1	51.3	60.2	62.1	50.8	57.8	60.8	50.6	58	NA
12-Aug-14	10:44	54.4	55.9	50.4	52.4	54.7	49.1	51.7	53.4	48.2	52.6	54.7	49.2	53.1	57.2	49.4	54.9	57.1	50.6	53	NA
18-Aug-14	11:09	53.7	56.2	50.2	55.8	58.0	49.7	54.1	56.6	48.6	51.5	53.2	47.8	53.1	54.9	46.9	55.4	52.8	45.0	54	NA
23-Aug-14			61.9	54.4	56.1	57.8	50.2	55.8	57.4	47.7	53.1	54.7	50.2	52.6	53.8	50.0	52.6	54.8	47.6	56	NA
29-Aug-14	10:43	53.7	56.1	47.5	56.8	60.8	49.6	57.3	60.3	49.8	56.7	59.3	51.1	56.7	58.8	52.7	58.4	62.5	51.9	57	NA
NM2 - Village House near Lin Ma Hang Road																					
	17:02	60.2	62.4	52.7	59.5	62.6	52.3	62.5	66.7	45.7	62.1	68.7	46.6	64.1	68.0	44.6	61.2	63.9	44.6	62	NA
12-Aug-14		62.2	66.9	46.5	62.0	66.2	51.0	60.3	64.4	44.3	59.4	63.9	43.9	60.5	65.4	42.6	56.9	56.0	43.1	61	NA
18-Aug-14		61.9	65.6	53.0	61.8	66.7	52.7	59.7	63.5	49.6	60.1	64.4	50.2	58.9	63.0	49.8	65.7	67.1	50.6	62	NA
23-Aug-14		65.1	71.7	45.8	56.9	61.1	46.1	53.4	54.0	45.4	55.2	59.4	45.4	59.2	56.9	44.9	57.7	56.1	44.5	60	NA
29-Aug-14		61.1	65.1	43.1	58.4	61.5	42.0	58.5	62.8	41.7	60.1	59.2	40.5	58.1	60.1	40.8	61.4	65.6	41.5	60	NA
NM5- Ping	, ,					0															
4-Aug-14	10:20	53.1	56.5	48.3	54.0	56.9	48.5	52.5	56.1	47.4	55.2	58.7	48.8	54.9	58.5	49.2	53.3	56.1	49.2	54	NA
	10:58	57.1	59.3	51.8	57.0	60.1	51.2	55.7	59.0	48.6	55.7	58.8	50.4	57.4	60.8	51.3	57.7	60.2	50.8	57	NA
15-Aug-14		57.7	59.0	56.3	55.4	57.2	50.7	54.7	57.8	48.6	54.1	57.1	49.8	51.8	55.5	47.5	54.3	56.6	49.0	55	NA
21-Aug-14	10:53	61.8	66.0	47.7	53.4	57.4	44.4	60.8	64.0	46.7	56.2	59.5	46.6	57.1	60.5	48.1	57.1	61.0	48.4	59	NA
27-Aug-14	11:04	53.8	56.7	47.6	54.2	57.3	49.9	55.7	59.3	48.9	56.1	58.5	49.5	54.2	57.2	49.1	55.1	58.9	49.3	55	NA
NM6 – Tai	Tong V	Wu Vill	age Ho	use 2																	
4-Aug-14	9:42	61.3	65.2	52.2	60.1	64.3	51.2	61.7	65.3	53.3	61.4	65.3	53.7	62.1	65.7	52.8	60.4	64.7	48.6	61	NA
9-Aug-14	11:37	60.8	65.1	50.9	61.1	64.5	52.5	60.3	64.1	53.1	60.7	64.4	48.3	61.7	65.8	52.4	62.1	64.8	53.0	61	NA
15-Aug-14	10:02	62.5	66.6	52.6	61.7	65.1	53.8	63.1	66.5	56.4	63.3	66.6	53.6	62.7	66.6	50.7	61.2	65.1	50.0	62	NA
21-Aug-14	10:07	60.9	64.3	50.7	61.1	64.7	55.0	61.0	65.0	51.3	60.3	64.2	51.6	62.9	66.8	51.1	61.3	65.2	52.8	61	NA
27-Aug-14	10:14	61.4	64.9	50.7	62.7	66.6	51.7	60.4	64.4	51.3	61.8	65.5	53.8	62.6	66.7	50.5	61.1	65.3	50.7	62	NA
NM7 – Po 1	Kat Ts	ai Villa	ge																		
4-Aug-14	17:00	67.5	68.9	55.4	73.1	69.2	56.0	66.7	67.0	55.8	59.5	62.6	54.8	65.9	66.0	55.6	62.3	66.1	56.8	68	NA
9-Aug-14	11:09	81.6	83.0	78.9	79.4	81.7	76.0	78.8	80.4	74.6	84.3	85.0	74.8	79.9	82.9	76.9	87.1	90.1	80.0	83	NA
15-Aug-14	10:24	62.5	65.1	54.3	63.9	65.9	53.9	66.0	69.4	55.7	69.1	73.1	58.3	66.5	68.5	56.6	61.8	64.5	56.6	66	NA
21-Aug-14	10:31	66.1	69.8	56.4	63.2	64.8	55.2	67.1	66.4	53.7	60.7	62.9	53.4	61.6	65.9	53.8	71.1	72.1	54.5	66	NA
29-Aug-14	16:39	65.7	67.3	54.0	59.9	64.5	54.5	57.9	61.1	52.0	57.3	60.9	50.1	69.0	72.4	52.3	68.2	72.1	57.3	65	NA
NM8 - Villa	age Ho	use, To	ong Ha	ng																	
6-Aug-14			64.2	52.6	60.3	62.6	50.8	59.4	61.7	50.5	59.3	63.5	51.3	58.2	62.0	50.1	58.1	62.1	50.3	59	NA

Agreement No. CE 45/2008 (CE)
Liantang/Heung Yuen Wai Boundary Control Point and Associated Works
Monthly Environmental Monitoring & Audit Report (No.13) –August 2014



Date	Start Time	1 st Leq _{5min}	L10	L90	$\begin{array}{c} 2^{nd} \\ Leq_{5min} \end{array}$	L10	L90	3 nd Leq _{5min}	L10	L90	4 th Leq _{5min}	L10	L90	5 th Leq _{5min}	L10	L90	6 th Leq _{5min}	L10	L90	Leq30	façade correction
12-Aug-14	13:19	60.5	64.4	52.5	57.9	62.4	50.2	58.7	61.5	49.3	57.5	62.4	48.6	56.2	60.2	49.2	57.3	61.2	50.4	58	NA
18-Aug-14	13:06	60.8	62.9	52.4	59.9	64.5	50.5	58.0	63.0	51.8	59.1	62.4	51.9	58.4	64.5	52.0	59.3	63.3	50.4	59	NA
23-Aug-14	14:37	57.8	61.7	50.6	57.3	62.9	49.1	60.2	66.1	51.3	57.9	63.1	50.2	58.4	62.8	51.0	58.2	63.1	51.0	58	NA
29-Aug-14	10:47	69.4	72.0	53.6	69.6	73.3	55.2	70.6	73.4	54.4	71.6	74.6	55.4	68.7	72.9	54.9	69.8	73.7	54.5	70	NA
NM9 - Villa	age Ho	ouse, Ki	u Tau `	Village																	
6-Aug-14	15:09	54.7	56.9	50.9	55.5	57.6	49.7	54.3	56.1	48.2	53.2	55.3	50.3	52.6	56.9	48.4	53.5	56.1	47.3	54	NA
12-Aug-14	13:51	55.4	57.3	50.2	54.3	58.3	49.4	54.6	56.1	50.9	53.8	58.4	49.3	52.7	56.2	49.7	52.0	56.9	48.2	54	NA
18-Aug-14	10:56	55.7	58.1	52.0	56.3	58.9	52.2	56.0	59.6	52.5	57.2	59.2	53.9	55.3	58.3	52.0	56.5	59.4	52.1	56	NA
23-Aug-14	13:58	59.6	61.5	57.6	57.0	61.6	48.2	52.8	56.0	46.7	56.9	56.1	46.2	58.4	55.8	47.0	57.2	56.1	47.0	57	NA
29-Aug-14	13:42	56.1	56.2	52.1	55.5	57.5	53.1	56.8	57.4	53.5	56.8	58.8	54.8	57.7	57.0	53.9	55.5	59.2	52.0	56	NA
NM10 - Na	m Wa	Po Vill	age Ho	use No.	. 80																
6-Aug-14	10:12	64.6	65.2	63.4	64.2	64.1	62.4	63.3	65.0	63.5	64.3	64.3	62.6	62.2	63.4	61.2	63.9	64.2	62.1	64	67
12-Aug-14	10:07	58.4	60.1	55.9	66.8	72.0	57.6	69.4	71.0	66.8	68.8	70.0	67.4	67.2	68.8	61.4	67.4	68.7	62.2	67	70
18-Aug-14	10:15	64.2	65.0	62.8	62.5	65.2	63.5	63.4	64.1	63.3	63.5	65.2	62.4	63.7	64.8	62.2	63.0	65.9	63.1	63	66
23-Aug-14	13:13	62.9	67.6	55.2	67.0	69.1	60.8	68.6	70.4	60.3	68.4	72.5	58.2	67.6	70.9	60.1	66.2	69.9	60.4	67	70
29-Aug-14	10:01	63.6	64.1	62.1	64.5	64.5	63.2	64.7	65.6	62.3	62.5	65.2	61.5	63.4	64.4	62.4	64.8	63.2	625.0	64	67



Water Quality Monitoring Data for Contract 5

Date	2-Aug-14													
Location	Time	Depth (m)	Temp	(oC)	DO (r	ng/L)	DO	(%)	Turbidit	y (NTU)	р	Н	SS(n	ng/L)
\A/N/1 C	14.25	0.53	32.9	22.0	7.93	7.0	109.3	100 F	10.6	10.5	8.1	0.1	2	2.0
WM1-C	14:35	0.53	32.9	32.9	7.95	7.9	109.7	109.5	10.4	10.5	8	8.1	2	2.0
WM1	14:07	0.71	33.1	33.2	8.35	8.2	114.8	112.5	41.0	41.3	8.1	8.1	27	27.0
VVIVII	14:07	0.71	33.2	33.2	8.01	0.2	110.2	112.5	41.5	41.3	8.1	O. I	27	27.0

Date	4-Aug-14	-		-	-	-	-		-	•			-	-
Location	Time	Depth (m)	Temp	(oC)	DO (r	ng/L)	DO	(%)	Turbidit	y (NTU)	р	Н	SS(m	ng/L)
\A/N/1 C	10.17	0.57	30	20.0	2.94	2.0	38.8	20.0	overrange	01102200000	8	0.0	301	202.5
WM1-C	18:17	0.57	30	30.0	2.98	3.0	39.2	39.0	overrange	overrange	8	8.0	304	302.5
WM1	17:52	0.76	29.6	29.6	6.8	4.0	89.6	89.7	27.6	27.1	8.6	0.4	17	17.5
VVIVII	17:52	0.76	29.6	29.0	6.83	6.8	89.8	89.7	26.6	27.1	8.6	8.6	18	17.5

Date	6-Aug-14				-	-	-		-	-		•	-	-
Location	Time	Depth (m)	Temp	(oC)	DO (r	ng/L)	DO	(%)	Turbidit	y (NTU)	р	Н	SS(m	ng/L)
\A/N/11_C	11.07	0.77	29.7	20.7	5.81	го	75.7	74.0	55.2	FF 0	8.3	0.2	21	21.5
WM1-C	11:07	0.66	29.6	29.7	5.77	5.8	74.1	74.9	54.7	55.0	8.3	8.3	22	21.5
\A/N/I-1	11.50	0.44	28.5	20.4	7.16	7.2	91.9	02.2	34.2	24 5	8.5	0.5	7	7 5
WM1	11:50	0.66	28.2	28.4	7.2	1.2	92.4	92.2	34.7	34.5	8.5	8.5	8	7.5

Date	9-Aug-14	-			_	-	-		<u>-</u>	-	•	•	<u>-</u>	-
Location	Time	Depth (m)	Temp	(oC)	DO (r	ng/L)	DO	(%)	Turbidit	y (NTU)	р	Н	SS(m	ng/L)
\A/\A1_C	12.21	0.42	32.1	22.1	6.43		84.8	04.2	13.6	12.1	8.8	0.0	5	4 5
WM1-C	12:31	0.42	32	32.1	6.31	6.4	83.6	84.2	12.6	13.1	8.8	8.8	4	4.5
WM1	12:48	0.54	33.5	33.5	7.3	7.3	101.3	101.1	26.8	27.0	8.1	8.2	27	26.5
VVIVII	12.40	0.54	33.4	33.3	7.28	7.3	100.9	101.1	27.1	27.0	8.2	0.2	26	20.3

Date	12-Aug-14													
Location	Time	Depth (m)	Temp	(oC)	DO (r	ng/L)	DO	(%)	Turbidit	y (NTU)	р	Н	SS(n	ng/L)
WM1-C	10:44	0.56	30.4	30.4	5.1	5.1	67.8	67.6	16.9	16.7	8.6	8.6	7	7.5



			30.3		5.06		67.3		16.5		8.6		8	
\A/N 4.1	11.20	0.72	31.3	21 /	7.82	7.0	105.6	10F 2	24.7	24.4	8.4	0 5	25	25.0
WM1	11:30	0.73	31.9	31.0	7.77	7.8	104.7	105.2	24.1	24.4	8.5	8.5	25	25.0

Date	14-Aug-14													
Location	Time	Depth (m)	Temp	(oC)	DO (r	ng/L)	DO	(%)	Turbidit	y (NTU)	р	Н	SS(m	ng/L)
WM1-C	11:50	0.51	29.7	29.7	6.44	<i>4</i> E	6.4	4 F	15.1	15.3	8.6	8.6	6	4.0
VVIVIT-C	11:50	0.51	29.6	29.1	6.59	6.5	6.6	6.5	15.4	15.3	8.6	8.0	6	6.0
WM1	12.17	0.53	30	30.0	6.69	4 7	6.7	4 7	103.0	10E 0	7.9	0.0	52	51.0
VVIVII	12:17	0.53	29.9	30.0	6.7	6.7	6.7	6.7	107.0	105.0	8	8.0	50	51.0

Date	16-Aug-14	-			-	-	-		-			•		-
Location	Time	Depth (m)	Temp	(oC)	DO (r	ng/L)	DO	(%)	Turbidit	y (NTU)	р	Н	SS(m	ng/L)
WM1-C	11:25	0.57	30.6	30.6	6.88	4.0	91.6	90.8	14.8	14.0	8.9	0.0	8	8.0
VVIVI I -C	11:25	0.57	30.6	30.0	6.73	6.8	90.0	90.8	14.7	14.8	8.9	8.9	8	8.0
WM1	11:45	0.66	31.4	31.5	6.48	4.1	87.4	87.0	45.8	46.6	8.2	8.3	81	81.5
VVIVII	11:45	0.00	31.5	31.5	6.4	6.4	86.6	67.0	47.4	40.0	8.3	0.3	82	01.3

Date	18-Aug-14	-			-	-	-		-	-			-	-
Location	Time	Depth (m)	Temp	(oC)	DO (n	ng/L)	DO	(%)	Turbidit	y (NTU)	р	Н	SS(n	ng/L)
WM1-C	11:25	0.57	30.1	30.1	5.56	F 4	73.3	72.2	16.1	15.0	8.6	0.4	9	0.0
VVIVI I -C	11:25	0.57	30	30.1	5.54	5.6	73.2	73.3	15.6	15.9	8.6	8.6	9	9.0
WM1	12:13	0.62	33.4	33.4	7.72	7.7	108.3	107.4	69.4	69.0	8.2	8.2	69	69.0
VVIVII	12:13	0.02	33.4	33.4	7.61	1.1	106.5	107.4	68.5	09.0	8.2	0.2	69	09.0

Date	21-Aug-14	•			_		<u>-</u>		•	-			<u>-</u>	-
Location	Time	Depth (m)	Temp	(oC)	DO (n	ng/L)	DO	(%)	Turbidit	y (NTU)	р	Н	SS(n	ng/L)
\A/\A1_C	11.20	0.33	29	20.0	7.01	7.0	91.2	00.7	24.9	25.0	7.8	7.0	13	12.0
WM1-C	11:20	0.32	29	29.0	6.96	7.0	90.2	90.7	25.1	25.0	7.8	7.8	13	13.0
WM1	12:01	0.64	29.3	29.3	5.9	5.9	80.6	80.2	88.4	87.8	8	8.1	73	73.0
VVIVII	12.01	0.04	29.3	29.3	5.86	3.9	79.7	00.2	87.1	07.0	8.1	0.1	73	73.0



Date	23-Aug-14													
Location	Time	Depth (m)	Temp	(oC)	DO (r	ng/L)	DO	(%)	Turbidit	y (NTU)	р	Н	SS(m	ng/L)
\A/\A11_C	11.00	0.50	30.1	20.0	7.69	7./	99.2	00.7	15.6	15.0	9.1	0.1	11	11.0
WM1-C	11:00	0.50	29.8	30.0	7.59	7.6	98.0	98.6	16.0	15.8	9.1	9.1	11	11.0
WM1	11.25	0.42	29.5	20 E	6.72	4.0	89.5	90.2	76.5	74.0	8.3	0.4	76	74.0
VVIVII	11:35	0.63	29.5	29.5	6.82	6.8	90.8	90.2	77.3	76.9	8.4	8.4	76	76.0

Date	25-Aug-14													
Location	Time	Depth (m)	Temp	(oC)	DO (r	ng/L)	DO	(%)	Turbidit	y (NTU)	р	Н	SS(n	ng/L)
\A/N/11 C	14.10	0.42	31.6	21.7	6.95	/ 0	94.5	02.7	7.2	7.5	8	0.1	2	2.5
WM1-C	14:10	0.43	31.7	31.7	6.88	6.9	92.8	93.7	7.8	7.5	8.1	8.1	3	2.5
WM1	14:40	0.58	31.9	32.0	6.58	4.4	89.6	89.4	55.7	55.4	8.2	0.2	71	70.5
VVIVII	14:40	0.58	32	32.0	6.53	6.6	89.2	07.4	55.1	55.4	8.2	8.2	70	70.5

Date	27-Aug-14				-	-	-		-	-			-	-
Location	Time	Depth (m)	Temp	(oC)	DO (r	ng/L)	DO	(%)	Turbidit	y (NTU)	р	Н	SS(n	ng/L)
\\\\\\\\\\\\\\\\\\\\\\\\\\\\\\\\\\\\\\	12.45	0.42	30.6	20.4	8.33	0.2	109.3	100 F	11.6	11 /	8.6	0.4	5	ΕΛ
WM1-C	12:45	0.43	30.6	30.6	8.21	8.3	107.6	108.5	11.5	11.6	8.6	8.6	5	5.0
WM1	12.11	0.40	31.5	31.5	7.57	7 5	101.4	100.7	42.9	<i>1</i> 1 0	8.6	0.4	50	51.5
VVIVII	12:11	0.69	31.5	31.5	7.47	7.5	100.0	100.7	40.7	41.8	8.6	8.6	53	51.5

Date	29-Aug-14													
Location	Time	Depth (m)	Temp	(oC)	DO (n	ng/L)	DO	(%)	Turbidit	y (NTU)	р	Н	SS(m	ng/L)
WM1-C	11:39	0.51	30.3	30.3	9.61	9.8	127.6	129.5	9.0	9.0	8.6	8.6	<2	2.0
VVIVI I -C	11.39	0.51	30.3	30.3	10.03	9.0	131.3	129.3	9.0	9.0	8.6	0.0	<2	2.0
\A/\ /1	11.02	0.72	31.3	21.2	7.51	7 -	105.3	105.0	26.5	2/ 1	8.6	0.7	14	15.0
WM1	11:03	0.73	31.2	31.3	7.47	7.5	104.6	105.0	25.7	26.1	8.5	8.6	16	15.0



Water Quality Monitoring Data for Contract 3

Date	2-Aug-14	-		-	-		-		-	-		-		-
Location	Time	Depth (m)	Temp	(oC)	DO (r	ng/L)	DO	(%)	Turbidit	y (NTU)	р	Н	SS(m	ng/L)
\A/N/4 CA	14.27	0.00	31.6	21.4	6.81	4.0	92.1	02.2	4.3	4.4	8.5	0.5	7	, F
WM4-CA	16:37	0.08	31.5	31.6	6.84	6.8	92.4	92.3	4.5	4.4	8.5	8.5	6	6.5
MM4 CD	12:22	0.20	32.5	22.5	7.57	7 5	103.6	100 E	9.0	0.1	7.9	7.0	6	7.0
WM4-CB	12:22	0.29	32.5	32.5	7.41	7.5	101.3	102.5	9.3	9.1	7.8	7.9	8	7.0
10/04/4	17.01	0.44	33	22.0	7.98	7.0	110.1	100 /	14.3	117	7.8	7.0	9	0 [
WM4	16:21	0.44	33	33.0	7.83	7.9	109.0	109.6	15.0	14.7	7.9	7.9	8	8.5

Date	4-Aug-14													
Location	Time	Depth (m)	Temp	(oC)	DO (n	ng/L)	DO	(%)	Turbidit	y (NTU)	p	Н	SS(n	ng/L)
\A/\A/A C A	12.05	0.12	29.9	20.0	7.78	77	102.7	101.0	15.5	15.0	8.7	0.0	8	0.0
WM4-CA	13:05	0.12	29.9	29.9	7.65	7.7	101.0	101.9	14.8	15.2	8.8	8.8	8	8.0
WM4-CB	13:20	0.14	31	31.0	7.3	7.3	98.5	98.0	7.7	7.7	8.2	8.2	6	6.0
WWW4-CD	13.20	0.14	31	31.0	7.24	7.3	97.4	90.0	7.7	7.7	8.2	0.2	6	0.0
10/0/4	12.25	0.53	31.1	21.1	7.53	7 /	100.7	101.0	34.9	247	8.7	0.7	24	22.0
WM4	12:35	0.52	31.1	31.1	7.61	7.6	101.7	101.2	34.3	34.6	8.6	8.7	22	23.0

Date	6-Aug-14	·												
Location	Time	Depth (m)	Temp	(oC)	DO (n	ng/L)	DO	(%)	Turbidit	y (NTU)	р	Н	SS(m	ng/L)
WM4-CA	14.00	0.00	28.2	20.2	7.67	7 7	98.4	00.4	34.4	24.2	8.6	0.4	18	10 F
VVIVI4-CA	14:08	0.08	28.2	28.2	7.67	7.7	98.3	98.4	33.9	34.2	8.6	8.6	19	18.5
WM4-CB	14:28	0.10	30.3	20.2	6.23	4.2	82.8	02.0	12.9	10.0	8	8.0	5	5.0
VVIVI4-CB	14:28	0.19	30.2	30.3	6.4	6.3	84.9	83.9	11.6	12.3	8	8.0	5	5.0
10/04/4	12.20	0.20	28.8	20.0	7.48	7.4	96.9	05.0	32.2	21.0	8.3	0.0	39	20.0
WM4	13:30	0.39	28.8	28.8	7.23	7.4	93.7	95.3	31.6	31.9	8.3	8.3	39	39.0

Date	9-Aug-14													
Location	Time	Depth (m)	Temp	(oC)	DO (n	ng/L)	DO	(%)	Turbidit	y (NTU)	р	Н	SS(m	ng/L)
\A/\A4_CA	1/.25	0.00	29.9	20.0	6.34	/ -	84.5	OF 1	6.2	/ 1	9	0.0	4	4.0
WM4-CA	16:35	0.08	30	30.0	6.58	6.5	85.7	85.1	6.1	6.1	8.9	9.0	4	4.0



WM4 CD	14.50	0.10	30.5	30.6	4.59	1 4	61.4	41 1	9.5	9.4	8.9	8.6	11	11.0
WM4-CB	16:50	0.19	30.7	30.0	4.54	4.6	60.8	61.1	9.4	9.4	8.3	8.0	11	11.0
10/04/4	1/.1/	0.20	31.8	21.0	5.99	/ 0	80.6	00.0	19.5	10.0	8.8	0.0	22	22.5
WM4	16:16	0.29	31.9	31.9	6.04	6.0	81.0	80.8	20.1	19.8	8.9	8.9	23	22.5

Date	12-Aug-14				-		-		-	-		-		
Location	Time	Depth (m)	Temp	(oC)	DO (n	ng/L)	DO	(%)	Turbidit	y (NTU)	р	Н	SS(m	ıg/L)
WM4-CA	15:07	0.15	30.1	29.9	7.19	7.2	94.2	93.9	5.5	5.5	8.7	8.7	2	2.5
WW4-CA	15:07	0.15	29.6	29.9	7.16	1.2	93.6	93.9	5.4	5.5	8.7	8.7	3	2.5
WM4-CB	15:33	0.20	30	20.0	4	2.0	52.8	E1 0	11.9	11 7	8.1	0.1	11	11.0
VVIVI4-CB	15:33	0.20	29.9	30.0	3.85	3.9	50.9	51.9	11.4	11.7	8.1	8.1	11	11.0
10/044	1.4.4.4	0.25	30.8	20.0	6.3	()	84.3	04.4	54.8	E 4 4	8.6	0.7	45	44.0
WM4	14:44	0.35	30.7	30.8	6.32	6.3	84.5	84.4	53.4	54.1	8.6	8.6	43	44.0

Date	14-Aug-14	-			-	•	-		-	•		-		
Location	Time	Depth (m)	Temp	(oC)	DO (n	ng/L)	DO	(%)	Turbidit	y (NTU)	р	Н	SS(m	ng/L)
WM4-CA	15:01	0.14	28.5	20 E	6.77	4.0	88.6	00 E	7.7	7.7	8.5	0.5	4	4.5
WW4-CA	15:01	0.16	28.4	28.5	6.81	6.8	88.3	88.5	7.7	1.1	8.5	8.5	5	4.5
\\/\\\\\\\\\\\\\\\\\\\\\\\\\\\\\\\\\\\	15.22	0.22	29.5	20 E	5.15	E 1	67.4	47.2	15.2	15.0	8	0.1	14	10 E
WM4-CB	15:32	0.22	29.5	29.5	5.13	5.1	67.2	67.3	14.7	15.0	8.1	8.1	13	13.5
10/04/4	14.00	0.27	29.8	20.0	6.85	/ 0	90.3	00.1	19.7	10.0	8.3	0.0	15	15.0
WM4	14:33	0.26	29.7	29.8	6.68	6.8	87.9	89.1	20.0	19.9	8.3	8.3	15	15.0

Date	16-Aug-14				-		-		-	-		-		-
Location	Time	Depth (m)	Temp	(oC)	DO (n	ng/L)	DO	(%)	Turbidit	y (NTU)	р	Н	SS(m	ng/L)
\A/\A/A CA	15:09	0.00	31.9	21.0	6.68	6.7	90.8	01 F	4.8	4.7	8.7	0.7	3	2.0
WM4-CA	15:09	0.08	31.9	31.9	6.8	0.7	92.1	91.5	4.5	4.7	8.7	8.7	3	3.0
WMAA CD	15.05	0.20	32.4	22.4	5.19	г о	71.6	71 [11.6	11 /	8.1	0.1	11	11 [
WM4-CB	15:25	0.20	32.4	32.4	5.2	5.2	71.4	71.5	11.2	11.4	8.1	8.1	12	11.5
10/0/4	14.45	0.21	34.3	24.0	7.19	7.0	101.0	101.0	17.7	17.5	8.5	0.5	16	1/ 0
WM4	14:45	0.31	33.7	34.0	7.19	7.2	100.9	101.0	17.3	17.5	8.5	8.5	16	16.0

Date	18-Aug-14											-		
------	-----------	--	--	--	--	--	--	--	--	--	--	---	--	--



Location	Time	Depth (m)	Temp	(oC)	DO (n	ng/L)	DO	(%)	Turbidit	y (NTU)	р	Н	SS(m	ng/L)
WM4-CA	15:17	0.08	32	32.1	6.66	4 4	91.3	90.5	15.2	140	8.6	8.7	11	11.0
VVIVI4-CA	15:17	0.08	32.1	32.1	6.55	6.6	89.7	90.5	14.6	14.9	8.7	8.7	11	11.0
WM4-CB	15.27	0.20	32.6	22.7	5.12	Г 1	70.8	70.2	12.6	10.4	7.8	7.0	9	10.0
VVIVI4-CB	15:37	0.20	32.6	32.6	5.05	5.1	69.8	70.3	12.1	12.4	7.8	7.8	11	10.0
10/0/4	14.47	0.05	34	24.0	7.2	7.0	102.3	100 /	27.6	27.0	8.4	٥ ـ	18	10.0
WM4	14:47	0.25	33.9	34.0	7.23	1.2	102.8	102.6	27.0	27.3	8.5	8.5	18	18.0

Date	21-Aug-14													
Location	Time	Depth (m)	Temp	(oC)	DO (n	ng/L)	DO	(%)	Turbidit	y (NTU)	р	Н	SS(m	ng/L)
\A/N/4 CA	15.04	0.12	31.5	21 E	6.89	4.0	91.4	00.0	33.9	22.7	8.5	0.5	45	42 E
WM4-CA	15:24	0.12	31.5	31.5	6.81	6.9	90.4	90.9	33.5	33.7	8.5	8.5	42	43.5
WM4-CB	15:47	0.21	31.4	31.4	5.02	5.0	67.2	67.5	8.3	8.3	8	8.0	9	8.5
VVIVI4-CB	15:47	0.21	31.4	31.4	5.06	5.0	67.8	07.5	8.4	8.3	8	8.0	8	8.5
10/044	15.0/	0.20	32.9	22.0	7.32	7.0	100.6	100.0	15.2	1 - 1	8.4	0.4	11	11 [
WM4	15:06	0.28	32.9	32.9	7.36	7.3	101.0	100.8	14.9	15.1	8.4	8.4	12	11.5

Date	23-Aug-14				-		-		-	-		-		-
Location	Time	Depth (m)	Temp	(oC)	DO (n	ng/L)	DO	(%)	Turbidit	y (NTU)	р	Н	SS(m	ng/L)
\A/N/4 CA	16:28	0.04	30	20.0	5.48	5.5	72.6	72.2	24.4	23.5	8.8	0.0	56	EE E
WM4-CA	10:28	0.04	30	30.0	5.51	5.5	73.9	73.3	22.6	23.5	8.9	8.9	55	55.5
MM4 CD	14.44	0.21	30.1	20.1	4.18	11	54.8	E 1 1	11.8	11.0	8.1	0.0	12	10 E
WM4-CB	16:46	0.21	30.1	30.1	4.09	4.1	53.9	54.4	11.9	11.9	8.2	8.2	13	12.5
10/0/4	1/ 10	0.27	31.1	21.1	6.29		84.5	05.0	10.8	10.5	8.4	0.4	8	0.0
WM4	16:13	0.26	31.1	31.1	6.36	6.3	85.9	85.2	10.1	10.5	8.4	8.4	8	8.0

Date	25-Aug-14													
Location	Time	Depth (m)	Temp	(oC)	DO (n	ng/L)	DO	(%)	Turbidit	y (NTU)	р	Н	SS(m	ng/L)
WM4-CA	15:55	0.12	31.9	31.9	6.79	6.7	92.7	91.8	10.4	56.2	8.4	8.5	20	19.5
WW4-CA	10.00	0.12	31.8	31.9	6.65	0.7	90.8	91.0	102.0	30.2	8.5	0.5	19	19.3
WM4-CB	16:23	0.20	33.1	33.1	4.17	4.1	56.5	55.1	17.7	17.5	8	8.0	15	15.5
VVIVI4-CD	10.23	0.20	33.1	JJ. I	4.03	4.1	53.7	55.1	17.3	17.5	8	0.0	16	15.5
WM4	15:25	0.30	34.3	34.3	6.75	6.8	96.1	96.2	9.9	9.9	8.2	8.2	9	8.5



34.2 6.78 96.3 10.0 8.2 8

Date	27-Aug-14													
Location	Time	Depth (m)	Temp	(oC)	DO (n	ng/L)	DO	(%)	Turbidit	y (NTU)	р	H	SS(m	ng/L)
WM4-CA	14:48	0.12	30.7	30.7	7.16	7.1	94.9	94.2	7.4	7.3	8.7	8.7	8	8.0
VVIVI4-CA	14:48	0.12	30.7	30.7	7.07	7.1	93.5	94.2	7.2	7.5	8.7	8.7	8	8.0
WM4-CB	15:17	0.19	31.3	31.3	5.31	5.3	71.2	70.7	6.2	4 1	8.2	8.2	3	3.0
WWW4-CD	13.17	0.19	31.3	31.3	5.24	5.5	70.1	70.7	6.0	6.1	8.2	0.2	3	3.0
10/04/4	14.20	0.24	31.6	21 /	8.22	0.1	111.5	110.0	8.8	0 /	8.5	0.7	4	4 -
WM4	14:28	0.24	31.6	31.6	8.04	8.1	109.0	110.3	8.5	8.6	8.6	8.6	5	4.5

Date	29-Aug-14	-					-		-	-		-		
Location	Time	Depth (m)	Temp	(oC)	DO (n	ng/L)	DO	(%)	Turbidit	y (NTU)	р	Н	SS(m	ng/L)
WM4-CA	14.14	0.00	34.2	24.2	7.29	7.3	100.3	100.6	5.5	5.5	8.8	8.8	7	7.0
WW4-CA	14:16	0.00	34.2	34.2	7.34	7.3	100.8	100.6	5.4	5.5	8.8	8.8	7	7.0
WM4-CB	14:37	0.20	34.9	24.0	5.6	5.6	80.5	80.7	11.1	11 0	8.1	0.1	6	6.5
VVIVI4-CB	14:37	0.20	34.8	34.9	5.64	3.0	80.8	80.7	10.9	11.0	8.1	8.1	7	0.5
10/04/4	12.57	0.25	34.9	24.0	8.24	0.0	117.3	11/7	10.7	10.4	8.6	0 /	7	7.0
WM4	13:56	0.25	34.9	34.9	8.18	8.2	116.1	116.7	10.1	10.4	8.6	8.6	7	7.0

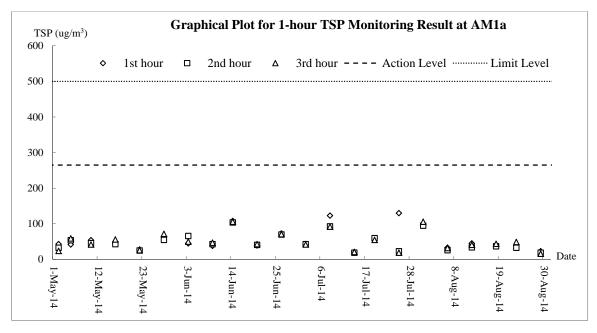


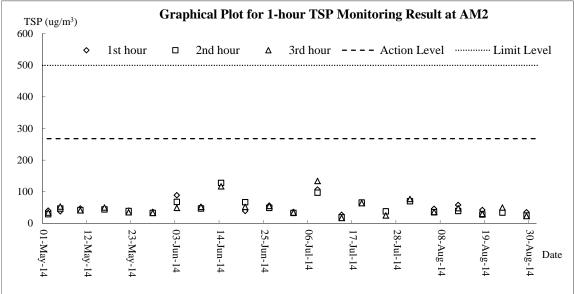
Appendix J

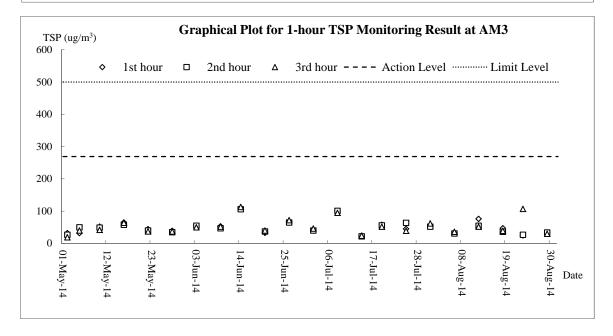
Graphical Plots for Monitoring Result



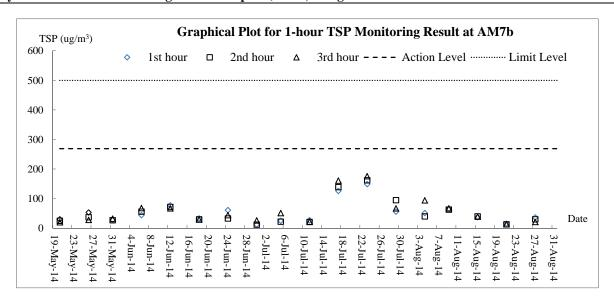
Air Quality – 1-hour TSP

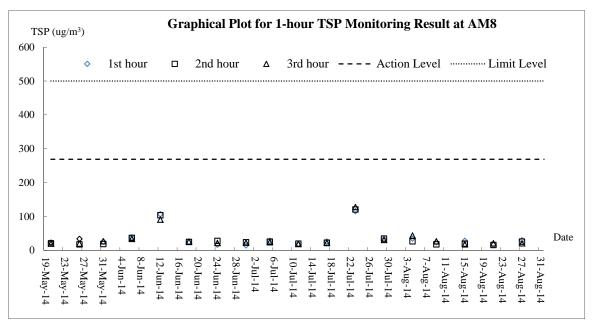


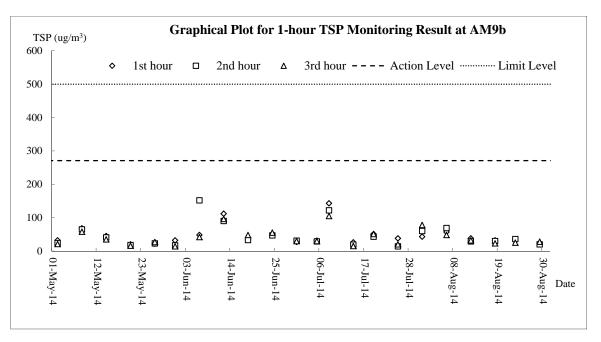









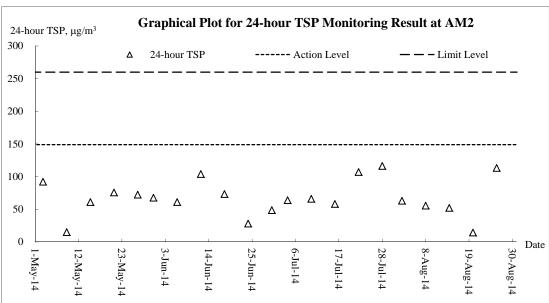







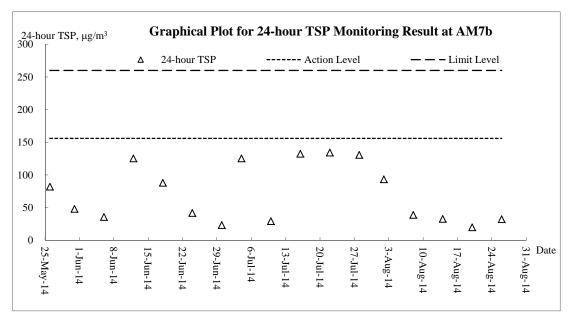
Air Quality – 24-hour TSP




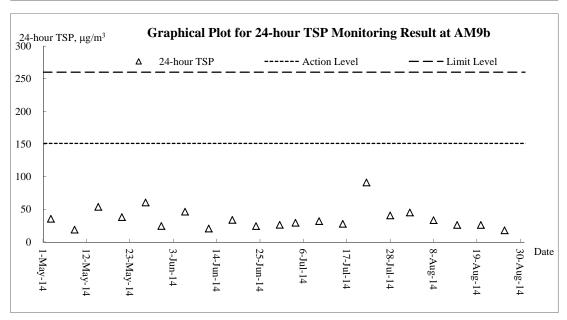






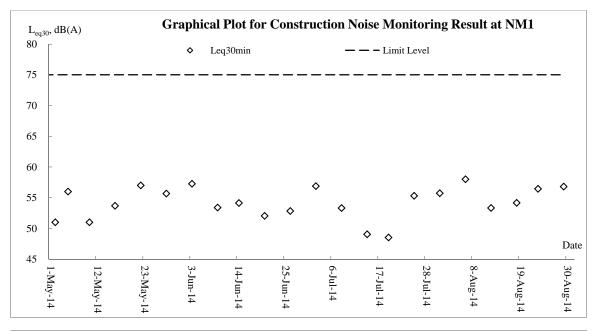


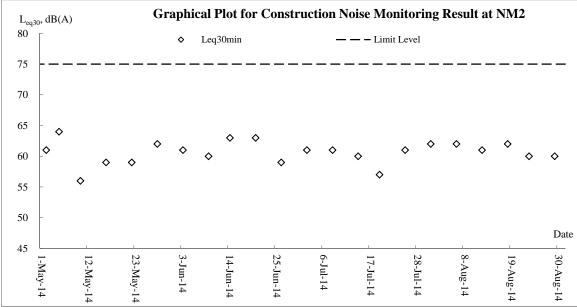


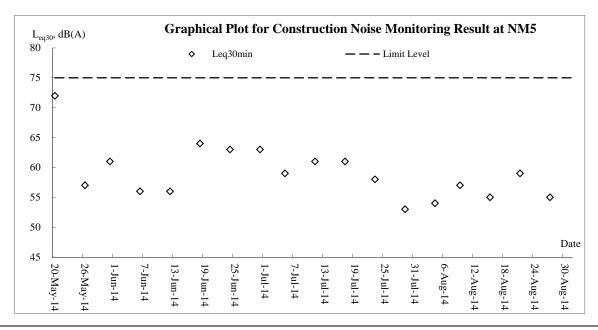




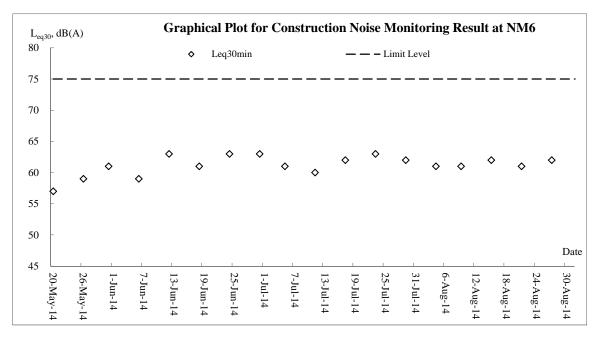
Noise

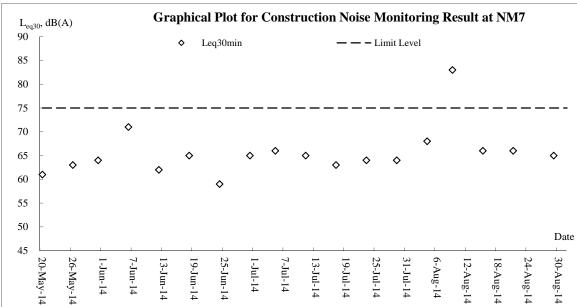


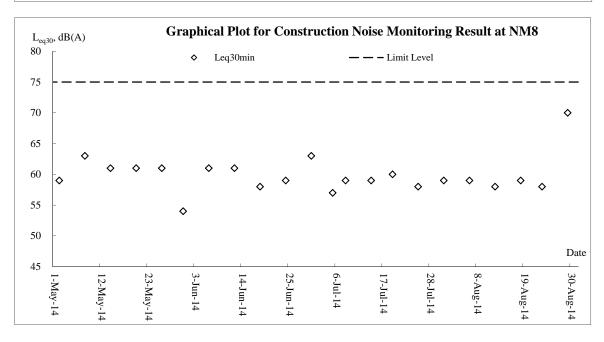




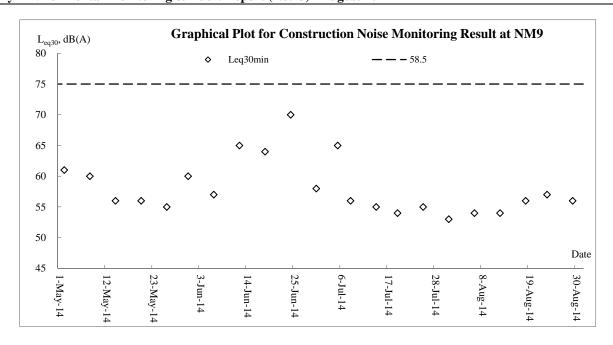


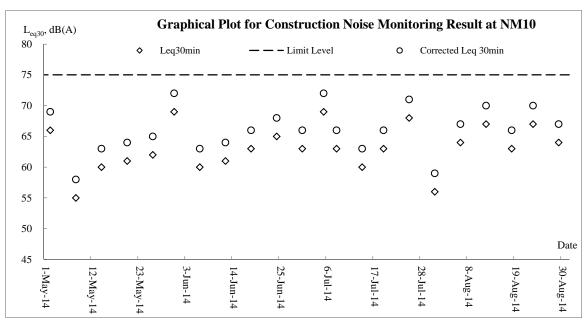






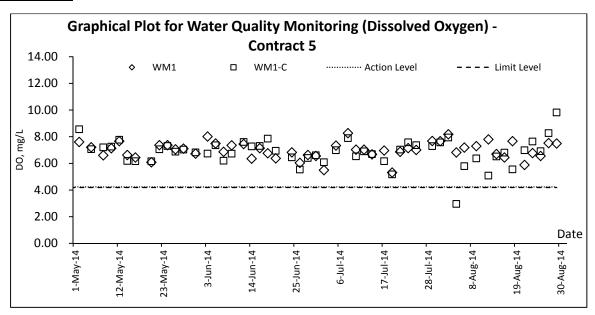


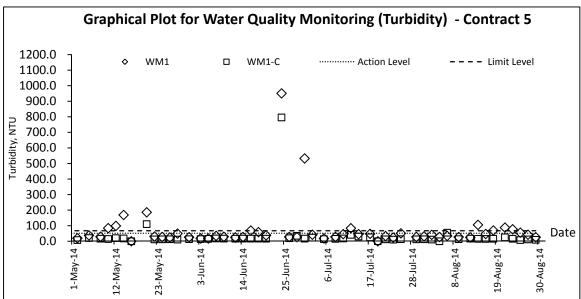


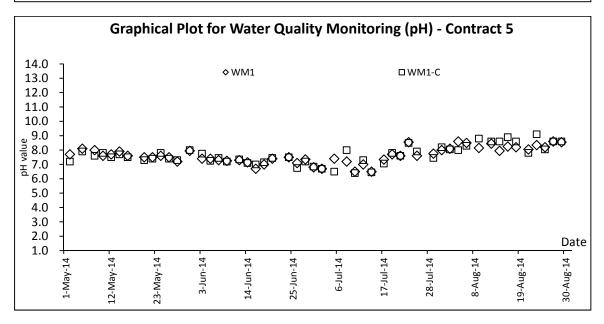




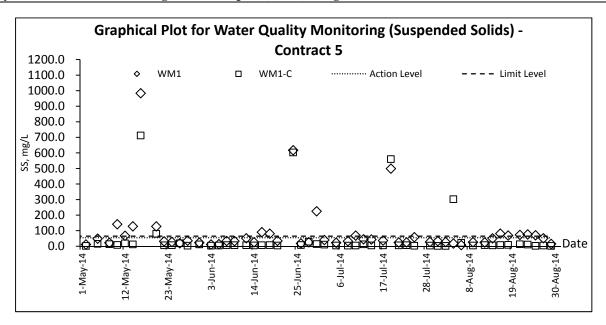
Water Quality

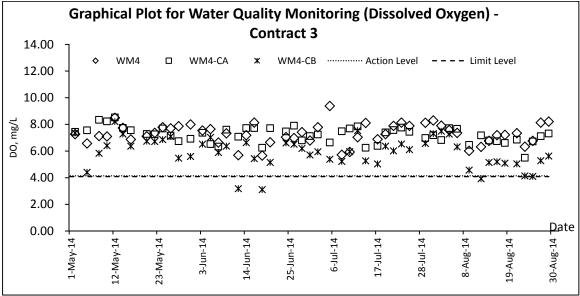


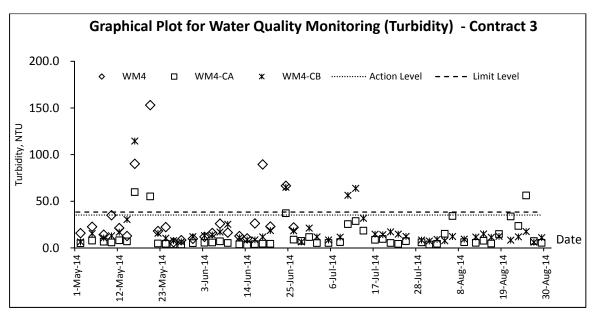




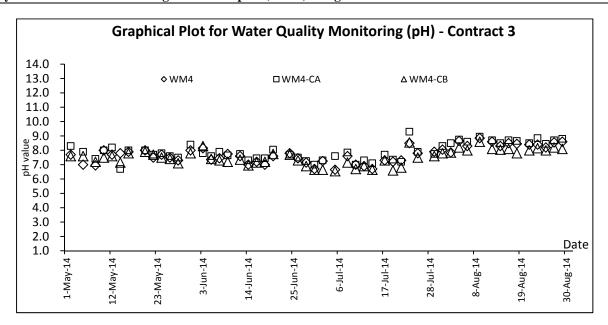


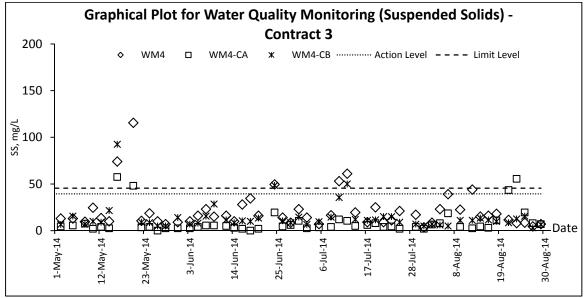














Appendix K

Meteorological Data



					Ta Kwu	Ling Station	
Date		Weather	Total Rainfall (mm)	Mean Air Temp. (°C)	Wind Speed (km/h)	Mean Relative Humidity (%)	Wind Direction
1-Aug-14	Fri	Mainly fine and very hot apart from isolated showers and thunderstorms. Moderate west to southwesterly winds.	5.9	30.5	14	69.2	SW
2-Aug-14	Sat	Hot with sunny intervals and a few showers. Light to moderate southerly winds.	10.7	29.4	6	75.7	W/SW
3-Aug-14	Sun	Hot with sunny intervals and a few showers. Light to moderate southerly winds.	39.3	29.1	6.9	79.7	S/SW
4-Aug-14	Mon	Sunny periods and a few showers. There will be isolated thunderstorms at first. Moderate southwesterly winds.	12	29.8	8.3	76.5	S/SW
5-Aug-14	Tue	Hot with sunny intervals and a few showers. Light to moderate southerly winds.	21.1	29.2	6	79.7	S/SE
6-Aug-14	Wed	Mainly cloudy with showers and a few thunderstorms. Light to moderate southerly winds.	36.5	28.8	8.2	83.2	Е
7-Aug-14	Thu	Cloudy with showers and a few thunderstorms. Moderate southwesterly winds.	14.5	29.2	5.5	80.7	W/SW
8-Aug-14	Fri	Hot with sunny periods. There will be isolated showers. Moderate southwesterly winds.	0	30	6.1	75.7	S/SW
9-Aug-14	Sat	Mainly cloudy with a few showers. Sunny intervals during the day.Moderate southwesterly winds.	0	30.4	9.7	75.5	W/SW
10-Aug-14	Sun	Mainly cloudy with a few showers. Hot with sunny intervals. Moderate to fresh southwesterly winds.	5.1	30.2	7	74	W/SW
11-Aug-14	Mon	Sunny intervals and a few showers. It will be hot. Moderate southwesterly winds, fresh occasionally.	Trace	30	9.7	76.5	S/SW
12-Aug-14	Tue	Cloudy to overcast with showers and squally thunderstorms. Moderate southwesterly winds.	102.9	29.7	8	77.5	W/SW
13-Aug-14	Wed	Cloudy to overcast with showers and squally thunderstorms. Moderate southwesterly winds.	166.1	25.5	9	83.2	E/SE
14-Aug-14	Thu	Mainly fine and hot. Moderate southwesterly winds.	0.5	28.7	8.2	81.2	S/SW
15-Aug-14	Fri	Mainly fine and hot. Moderate southwesterly winds.	0	29.1	5.6	77.2	W/SW
16-Aug-14	Sat	Mainly fine and hot. Moderate southwesterly winds.	0	29.5	6.5	76.2	W/SW
17-Aug-14	Sun	Mainly fine and hot. Moderate southwesterly winds.	0	29	6.5	74.7	W/SW
18-Aug-14	Mon	Mainly fine and hot. Moderate southwesterly winds.	0	29.6	5.3	70.5	W/SW
19-Aug-14	Tue	Mainly cloudy with showers and a few squally thunderstorms. Moderate southwesterly wind.	42.1	28.9	24.5	77.5	S/SW
20-Aug-14	Wed	Mainly cloudy with showers and a few thunderstorms. Light to moderate southerly winds.	88.8	25.4	9.5	90.5	E/SE
21-Aug-14	Thu	Hot with sunny periods. A few showers at first. Light to moderate southerly winds.	0.1	27.6	6.4	82.2	E/SE
22-Aug-14	Fri	Hot with sunny periods. A few showers at first. Light to moderate southerly winds.	0	28	6.9	81.5	E/SE
23-Aug-14	Sat	Mainly fine. Very hot. Light to moderate southeasterly winds.	Trace	27.6	5.3	84.2	E/SE
24-Aug-14	Sun	Mainly fine. Very hot in the afternoon. Light to moderate southeasterly winds.	0	28.7	6.5	75.5	E/NE
25-Aug-14	Mon	Mainly fine. Very hot in the afternoon. Light to moderate southeasterly winds.	0	28.9	6.5	75.7	E/NE
26-Aug-14	Tue	Mainly fine and very hot apart from isolated showers. Moderate easterly winds.	0	29.4	6.5	76.5	E/NE
27-Aug-14	Wed	Mainly cloudy with a few showers. Moderate to fresh easterly winds.	0.7	29.4	11	76.7	E/NE
28-Aug-14	Thu	Mainly fine and very hot, apart from isolated showers at first. Moderate east to southeasterly winds.	0.3	29.3	13.1	78	Е
29-Aug-14	Fri	Mainly fine and very hot, apart from isolated showers at first. Moderate east to southeasterly winds.	U	29.5	6.9	73.2	E/NE
30-Aug-14	Sat	Mainly fine and very hot, apart from isolated showers at first. Moderate east to southeasterly winds.	U	29.5	7.5	70.7	Е
31-Aug-14	Sun	Mainly fine and very hot, apart from isolated showers at first. Moderate east to southeasterly winds.	1.6	29.3	8.2	80	E



Appendix L

Waste Flow Table



Name of Department :	CEDD	Contract No./ Work Order No.:	CV/2012/08

Appendix J - Monthly Summary Waste Flow Table for 2014

(All quantities shall be rounded off to 3 decimal places)

	shall be founded of		ties of Inert C&D Materi	als Generated / Importe	ed (in '000 m3)			Actual Quantities of	f Other C&D Materials	/ Wastes Generated	
Month	Total Quantities Generated	Broken Concrete (including rock for recycling into aggregates)	Reused in the Contract	Reused in Other Projects	Disposed as Public Fill	Imported C&D Material	Metal	Paper/ Cardboard Packaging	Plastic (bottles/containers, plastic sheets/ foams from package material)	Chemical Waste	Others (e.g. General Refuse etc.)
	[a+b+c+d)	(a)	(b)	(c)	(d)		(in '000kg)	(in '000kg)	(in '000kg)	(in '000kg)	(in '000m3)
January	0.0045	0.0000	0.0045	0.0000	0.0000	0.0000	0.0000	0.0000	0.0000	0.0000	0.1773
February	0.9869	0.0000	0.9869	0.0000	0.0000	0.0000	0.0000	0.0000	0.0000	0.0000	0.1102
March	0.1366	0.0000	0.1366	0.0000	0.0000	0.2282	0.0000	0.0000	0.0000	3.2400	0.1825
April	0.2063	0.0000	0.1217	0.0269	0.0577	0.5536	0.0000	0.0000	0.0000	4.2800	0.2069
May	14.5769	0.0000	0.0643	14.4032	0.1094	2.0126	0.0000	0.0000	0.0000	0.0000	0.0887
June	26.0821	0.0000	0.0348	22.1289	3.9183	0.6915	0.0000	0.0000	0.0000	0.0000	1.1851
Half-year total	41.9932	0.0000	1.3487	36.5590	4.0855	3.4859	0.0000	0.0000	0.0000	7.5200	1.9508
July	49.4606	0.0000	0.0069	37.1170	12.3368	0.4385	0.0000	0.0000	0.0000	0.0000	0.0558
August	56.4391	0.0000	0.7325	51.3053	4.4013	0.8477	0.0000	0.0000	0.0000	0.0000	0.0774
September	0.0000										
October	0.0000					`					
November	0.0000			<u> </u>		·					
December	0.0000			<u> </u>		·					
Yearly Total	147.8930	0.0000	2.0881	124.9813	20.8235	4.7722	0.0000	0.0000	0.0000	7.5200	2.0840

Remark:

Density of C&D material to be
 Density of General Refuse to be
 1.6 metric ton/m3
metric ton/m3

Name of Department: CEDD Contract No.: CV/2012/09

Monthly Summary Waste Flow Table for 2014 (year)

	Actua	Quantities	of Inert C&D	Materials G	enerated Mo	onthly	Actual	Quantities o	f C&D Wastes	Generated	Monthly
Month	Total	Hard Rock and Large	Reused in	Reused in	Disposed			Paper/			Others, e.g.
Wionth	Quantity	Broken	the	other	as Public	Imported		cardboard	Plastics (see	Chemical	general
	Generated	Concrete	Contract	Projects	Fill	Fill	Metals	packaging	Note 3)	Waste	refuse
	(in '000m³)	(in '000m ³)	(in '000m ³)	(in '000m³)	(in '000m³)	(in '000m ³)	(in '000m³)	(in '000m ³)	(in '000m³)	(in '000m ³)	(in '000m³)
Jan	0.409	0.084	0	0	0.409	0.200	0	0	0.010	0	0.110
Feb	1.697	0.356	0.380	0	1.473	0	0.002	0	0	0.019	0.040
Mar	3.954	0.506	1.092	0	2.862	0	0	0	0	0	0.265
Apr	1.600	0.054	0.672	0	0.928	0.200	0	0	0	0.020	0.135
May	2.740	0.450	0.192	0	2.548	0.500	0	0	0	0.020	0.195
Jun	2.215	0.258	0.675	0	1.540	1.075	0	0	0	0.001	0.180
Sub-total	12.615	1.708	3.011	0.000	9.760	1.975	0.002	0.000	0.010	0.060	0.925
Jul	3.596	0.233	0.502	0	3.094	0.747	0	0	0.005	0	0.165
Aug	5.504	0.649	0.732	0	4.772	1.200	0	0	0.005	0.009	0.220
Sep											
Oct											
Nov											
Dec											
Total	21.715	2.590	4.245	0.000	17.626	3.922	0.002	0.000	0.020	0.069	1.310

Note:

- 1. Assume the density of soil fill is 2 ton/m³.
- 2. Assume the density of rock and broken concrete is 2.5 ton/m³.
- 3. Assume each truck of C&D wastes is 5m³.
- 4. The inert C&D materials except slurry and bentonite are disposed at Tuen Mun 38.
- 5. The slurry and bentonite are disposed at Tseung Kwun O 137.
- 6. The non-inert C&D wastes are disposed at NENT.
- 7. Assume the density of metal is 7,850 kg/m³.

Name of Department: CEDD

Monthly Summary Waste Flow Table for 2014

	A	ctual Quantities	of Inert C&D M	laterials Gener	ated Monthly	у	Actual Q	uantities of C	C&D Wastes	Generated	Monthly
Month	Total Quantity Generated	Hard Rock and Large Broken Concrete	Reused in the Contract	Reused in other Projects	Disposed as Public Fill	Imported Fill	Metals	Paper/ cardboard packaging	Plastics	Chemical Waste	Others, e.g. general refuse
	(in '000m ³)	(in '000m ³)	(in '000m ³)	(in '000m ³)	(in '000m ³)	(in '000m ³)	(in '000kg)	(in '000kg)	(in '000kg)	(in '000kg)	(in '000m ³)
JAN	0	0	0	0	0	16.571	0	0	0	0	0.85
FEB	0	0	0	0	0	18.672	0	0	0	0	0.005
MAR	0	0	0	0	0	2.968	0	0	0	6	0.01
APRIL	0	0	0	0	0	1.664	0.87	0.051	0	0	0.245
MAY	0	0	0	0	0	18.352	0	0	0	0	0.23
JUN	0	0	0	0	0	33.381	0	0.14	0	0	0
Sub Total	0	0	0	0	0	91.608	0.87	0.191	0	6	1.34
JUL	0	0	0	0	0	16.04	2.01	0.241	0	0	0.11
AUG	0	0	0	0	0	1.536	0	0	0	0	0.03
SEP											
ОСТ											
NOV											
DEC											
Total	0	0	0	0	0	109.18	2.88	0.432	0	6	1.48

Notes:

Name of Department: CEDD

Forecast of Total Quantities of C&D Materials to be Generated from the Contract (see Note 4)										
Total Quantity Generated	Hard Rocks and Large Broken Concrete	Reused in the Contract	Reused in Other Projects	Disposed as Public Fill	Imported Fill	Metal	Paper / cardboard packaging	Plastics (see Note 3)	Chemical Waste	Others, e.g. general refuse
(in '000m ³)	(in '000m ³)	(in '000m ³)	(in '000m ³)	(in '000m ³)	(in '000m ³)	(in '000kg)	(in '000kg)	(in '000kg)	(in '000kg)	(in '000m ³)
0	0	0	0	0	350	30	4	2	1	4

Notes:

- (1) The performance targets are given in PS clause 6(14) above.
- (2) The waste flow table shall also include C&D materials that are specified in the Contractor to be imported for use at the Site.
- (3) Plastic refer to plastic bottles/containers, plastic sheets/foam from packaging material.
- (4) The Contractor shall also submit the latest forecast of the total amount of C&D materials expected to be generated from the Works, together with a breakdown of the nature
- Hard Rocks and Large Broken Concrete = Cannot be defined at this stage
- Imported Fill = Estimated by the Contractor = 1 loading = 8m 3
- Metal = Estimated by the Contractor
- Paper/cardboard packaging = Estimated by the Contractor
- Plastics = Estimated by the Contractor
- Chemical Waste = Estimated by the Contractor (Spent lubricating oil, assume density 0.9kg/L)
- Other, e.g. general refuse = Estimated by the Contractor



Appendix M

Implementation Schedule for Environmental Mitigation Measures



EIA Ref.	EM&A Ref.	Recommended Mitigation Measures	Objectives of the Recommended Measure	Who to implement the	Location of the measure	implement the	What requirements or standards for the measure to
			& Main Concerns to address	measure?	illeasure	measure?	achieve?
Air Quali	ty Impact (Construction)					
3.6.1.1	2.1	 General Dust Control Measures The following dust suppression measures should be implemented: Frequent water spraying for active construction areas (4 times per day for active areas in Po Kak Tsai and 8 times per day for all other active areas), including areas with heavy construction and slope cutting activities 80% of stockpile areas should be covered by impervious sheets Speed of trucks within the site should be controlled to about 10 km/hr All haul roads within the site should be paved to avoid dust 	To minimize adverse dust emission generated from various construction activities of the works sites	Contractor	Construction Works Sites	During Construction	EIA Recommendation and Air Pollution Control (Construction Dust) Regulation
		emission due to vehicular movement					
3.6.1.2	2.1	Best Practice for Dust Control The relevant best practices for dust control as stipulated in the Air Pollution Control (Construction Dust) Regulation should be adopted to further reduce the construction dust impacts of the Project. These best practices include: Good site management	To minimize adverse dust emission generated from various construction activities of the works sites	Contractor	Construction Works Sites	During Construction	EIA Recommendation and Air Pollution Control (Construction Dust) Regulation
		 The Contractor should maintain high standard of housekeeping to prevent emission of fugitive dust. Loading, unloading, handling and storage of raw materials, wastes or by-products should be carried out in a manner so as to minimize the release of visible dust emission. 					
		Any piles of materials accumulated on or around the work areas should be cleaned up regularly.					
		Cleaning, repair and maintenance of all plant facilities within the work areas should be carried out in a manner minimizing generation of fugitive dust emissions.					
		The material should be handled properly to prevent fugitive dust emission before cleaning. Disturbed Parts of the Roads					
		■ Each and every main temporary access should be paved with					



Objectives of the What requirements Who to Recommended When to **Recommended Mitigation Measures** EM&A implement Location of the or standards for the EIA Ref. Measure implement the Ref. the measure measure to measure? & Main Concerns measure? achieve? to address

concrete, bituminous hardcore materials or metal plates and kept clear of dusty materials; or

 Unpaved parts of the road should be sprayed with water or a dust suppression chemical so as to keep the entire road surface wet.

Exposed Earth

Exposed earth should be properly treated by compaction, hydroseeding, vegetation planting or seating with latex, vinyl, bitumen within six months after the last construction activity on the site or part of the site where the exposed earth lies.

Loading, Unloading or Transfer of Dusty Materials

 All dusty materials should be sprayed with water immediately prior to any loading or transfer operation so as to keep the dusty material wet.

Debris Handlina

- Any debris should be covered entirely by impervious sheeting or stored in a debris collection area sheltered on the top and the three sides.
- Before debris is dumped into a chute, water should be sprayed so that it remains wet when it is dumped.

Transport of Dusty Materials

 Vehicle used for transporting dusty materials/spoils should be covered with tarpaulin or similar material. The cover should extend over the edges of the sides and tailboards.

Wheel washing

Vehicle wheel washing facilities should be provided at each construction site exit. Immediately before leaving the construction site, every vehicle should be washed to remove any dusty materials from its body and wheels.

Use of vehicles

- Immediately before leaving the construction site, every vehicle should be washed to remove any dusty materials from its body and wheels.
- Where a vehicle leaving the construction site is carrying a load of dusty materials, the load should be covered entirely by clean impervious sheeting to ensure that the dusty materials do not leak from the vehicle.



EIA Ref.	EM&A Ref.	Recommended Mitigation Measures	Objectives of the Recommended Measure & Main Concerns to address	Who to implement the measure?	Location of the measure	When to implement the measure?	What requirements or standards for the measure to achieve?
		Site hoarding Where a site boundary adjoins a road, street, service lane or other area accessible to the public, hoarding of not less than 2.4m high from ground level should be provided along the entire length of that portion of the site boundary except for a site entrance or exit. Blasting The areas within 30m from the blasting area should be wetted with water prior to blasting.					
Air Qualit	ty Impact (Operation)					
3.5.2.2	2.2	 The following odour containment and control measures will be provided for the proposed sewage treatment work at the BCP site: The treatment work will be totally enclosed. Negative pressure ventilation will be provided within the enclosure to avoid any fugitive odorous emission from the treatment work. Further odour containment will be achieved by covering or confining the sewage channels, sewage tanks, and equipment with potential odour emission. Proper mixing will be provided at the equalization and sludge holding tanks to prevent sewage septicity. Chemical or biological deodorisation facilities with a minimum odour removal efficiency of 90% will be provided to treat potential odorous emissions from the treatment plant including sewage channels / tanks, filter press and screening facilities so as to minimize any potential odour impact to the nearby ASRs. 	To minimize potential odour impact from operation of the proposed sewage treatment work at BCP	DSD	BCP	Operation Phase	EIA recommendation
Noise Imp	pact (Cons	truction)					
4.4.1.4	3.1	Adoption of Quieter PME Use of the recommended quieter PME such as those given in the BS5228: Part 1:2009 and presented in Table 4.14 , which can be found in Hong Kong.	To minimize the construction air-borne noise impact	Contractors	Construction Work Sites	During Construction	EIA recommendation, EIAO and Noise Control Ordinance (NCO)



EIA Ref.	EM&A Ref.	Recommended Mitigation Measures	Objectives of the Recommended Measure & Main Concerns to address	Who to implement the measure?	Location of the measure	When to implement the measure?	What requirements or standards for the measure to achieve?
4.4.1.4	3.1	Use of Movable Noise Barrier The use of movable barrier for certain PME can further alleviate the construction noise impacts. In general, a 5 dB(A) reduction for movable PME and 10 dB(A) for stationary PME can be achieved depending on the actual design of the movable noise barrier. The Contractor shall be responsible for design of the movable noise barrier with due consideration given to the size of the PME and the requirement for intercepting the line of sight between the NSRs and PME. Barrier material with surface mass in excess of 7 kg/m² is recommended to achieve the predicted screening effect.	To minimize the construction airborne noise impact	Contractors	Construction Work Sites	During Construction	EIA recommendation, EIAO and NCO
4.4.1.4	3.1	Use of Noise Enclosure/ Acoustic Shed The use of noise enclosure or acoustic shed is to cover stationary PME such as air compressor and concrete pump. With the adoption of the noise enclosure, the PME could be completely screened, and noise reduction of 15 dB(A) can be achieved according to the GW-TM.	To minimize the construction airborne noise impact	Contractors	Construction Work Sites	During Construction	EIA recommendation, EIAO and NCO
4.4.1.4	3.1	Use of Noise Insulating Fabric Noise insulating fabric can be adopted for certain PME (e.g. drill rig, pilling auger etc). The insulating fabric should be lapped such that there are no openings or gaps on the joints. Technical data from manufacturers state that by using the Fabric, a noise reduction of over 10 dB(A) can be achieved on noise level.	To minimize the construction airborne noise impact	Contractors	Construction Work Sites	During Construction	EIA recommendation, EIAO and NCO



EIA Ref.	EM&A Ref.	Recommended Mitigation Measures	Objectives of the Recommended Measure & Main Concerns to address	Who to implement the measure?	Location of the measure	When to implement the measure?	What requirements or standards for the measure to achieve?
4.4.1.4	3.1	 Good Site Practice The good site practices listed below should be followed during each phase of construction: Only well-maintained plant should be operated on-site and plant should be serviced regularly during the construction programme; Silencers or mufflers on construction equipment should be utilized and should be properly maintained during the construction programme; Mobile plant, if any, should be sited as far from NSRs as possible; Machines and plant (such as trucks) that may be in intermittent use should be shut down between work periods or should be throttled down to a minimum; Plant known to emit noise strongly in one direction should, wherever possible, be orientated so that the noise is directed away from the nearby NSRs; and Material stockpiles and other structures should be effectively utilized, wherever practicable, in screening noise from on-site construction activities. 	To minimize the construction airborne noise impact	Contractors	Construction Work Sites	During Construction	EIA recommendation, EIAO and NCO
Noise Im	pact (Oper	Road Traffic Noise					
Table 4.42 and Figure 4.20.1 to 4.20.4	3.2	Erection of noise barrier/ enclosure along the viaduct section.	To minimize the road traffic noise along the connecting road of BCP	Contractor	Loi Tung and Fanling Highway Interchange	Before Operation	EIAO and NCO
		Fixed Plant Noise					
Table 4.46	3.2	Specification of the maximum allowable sound power levels of the proposed fixed plants during daytime and night-time.	To minimize the fixed plant noise impact	Managing Authority of the buildings / Contractor	BCP, Administration Building and all ventilation buildings	Before Operation	EIA recommendation, EIAO and NCO



EIA Ref.	EM&A Ref.	Recommended Mitigation Measures	Objectives of the Recommended Measure & Main Concerns to address	Who to implement the measure?	Location of the measure	When to implement the measure?	What requirements or standards for the measure to achieve?
4.5.2.4	3.2	 The following noise reduction measures shall be considered as far as practicable during operation: Choose quieter plant such as those which have been effectively silenced; Include noise levels specification when ordering new plant (including chillier and E/M equipment); Locate fixed plant/louver away from any NSRs as far as practicable; Locate fixed plant in walled plant rooms or in specially designed enclosures; Locate noisy machines in a basement or a completely separate building; Install direct noise mitigation measures including silencers, acoustic louvers and acoustic enclosure where necessary; and Develop and implement a regularly scheduled plant maintenance programme so that equipment is properly operated and serviced in order to maintain a controlled level of noise. 	To minimize the fixed plant noise impact	Managing Authority of the buildings / Contractor	BCP, Administration Building and all ventilation buildings	Before Operation	EIAO and NCO
Water Qu	ality Impac	et (Construction)					
5.6.1.1	4.1	Construction site runoff and drainage The site practices outlined in ProPECC Note PN 1/94 should be followed as far as practicable in order to minimise surface runoff and the chance of erosion. The following measures are recommended to protect water quality and when properly implemented should be sufficient to adequately control site discharges so as to avoid water quality impacts:	To control site runoff and drainage; prevent high sediment loading from reaching the nearby watercourses	Contractor	Construction Works Sites	Construction Phase	Practice Note for Professional Persons on Construction Site Drainage (ProPECC Note PN 1/94)
		At the start of site establishment, perimeter cut-off drains to direct off-site water around the site should be constructed with internal drainage works and erosion and sedimentation control facilities implemented. Channels (both temporary and permanent drainage pipes and culverts), earth bunds or sand bag barriers should be provided on site to direct stormwater to silt removal facilities. The design of the temporary on-site drainage system should be undertaken by the Contractor prior to the commencement of construction.					
		The dikes or embankments for flood protection should be implemented around the boundaries of earthwork areas.					



EIA Ref. EM&A Ref.

Recommended Mitigation Measures

Objectives of the Recommended Measure & Main Concerns to address

Who to implement the measure?

Location of the measure

When to implement the measure?

What requirements or standards for the measure to achieve?

Temporary ditches should be provided to facilitate the runoff discharge into stormwater drainage system through a sediment/silt trap. The sediment/silt traps should be incorporated in the permanent drainage channels to enhance deposition rates, if practical.

- Sand/silt removal facilities such as sand/silt traps and sediment basins should be provided to remove sand/silt particles from runoff to meet the requirements of the TM standards under the WPCO. The design of efficient silt removal facilities should be based on the guidelines in Appendix A1 of ProPECC Note PN 1/94. Sizes may vary depending upon the flow rate. The detailed design of the sand/silt traps should be undertaken by the Contractor prior to the commencement of construction.
- All drainage facilities and erosion and sediment control structures should be regularly inspected and maintained to ensure proper and efficient operation at all times and particularly during rainstorms. Deposited silt and grit should be regularly removed, at the onset of and after each rainstorm to ensure that these facilities are functioning properly at all times.
- Measures should be taken to minimize the ingress of site drainage into excavations. If excavation of trenches in wet periods is necessary, they should be dug and backfilled in short sections wherever practicable. Water pumped out from foundation excavations should be discharged into storm drains via silt removal facilities.
- If surface excavation works cannot be avoided during the wet season (April to September), temporarily exposed slope/soil surfaces should be covered by tarpaulin or other means, as far as practicable, and temporary access roads should be protected by crushed stone or gravel, as excavation proceeds. Interception channels should be provided (e.g. along the crest/edge of the excavation) to prevent storm runoff from washing across exposed soil surfaces. Arrangements should always be in place to ensure that adequate surface protection measures can be safely carried out well before the arrival of a rainstorm. Other measures that need to be implemented before, during and after rainstorms are summarized in ProPECC Note PN 1/94.
- The overall slope of the site should be kept to a minimum to reduce



EIA Ref.	EM&A	Recommended Mitigation Measures	Objectives of the Recommended Measure	Who to implement	Location of the measure	When to implement the	What requirements or standards for the
	Ref.		& Main Concerns to address	the measure?		measure?	measure to achieve?
		the erosive potential of surface water flows.	·				
		All vehicles and plant should be cleaned before leaving a construction site to ensure no earth, mud, debris and the like is deposited by them on roads. An adequately designed and sited wheel washing facility should be provided at construction site exit where practicable. Wash-water should have sand and silt settled out and removed regularly to ensure the continued efficiency of the process. The section of access road leading to, and exiting from, the wheel-wash bay to the public road should be paved with sufficient backfall toward the wheel-wash bay to prevent vehicle tracking of soil and silty water to public roads and drains.					
		Open stockpiles of construction materials or construction wastes on-site should be covered with tarpaulin or similar fabric during rainstorms. Measures should be taken to prevent the washing away of construction materials, soil, silt or debris into any drainage system.					
		Manholes (including newly constructed ones) should be adequately covered and temporarily sealed so as to prevent silt, construction materials or debris being washed into the drainage system and stormwater runoff being directed into foul sewers.					
		Precautions should be taken at any time of the year when rainstorms are likely. Actions should be taken when a rainstorm is imminent or forecasted and actions to be taken during or after rainstorms are summarized in Appendix A2 of ProPECC Note PN 1/94. Particular attention should be paid to the control of silty surface runoff during storm events, especially for areas located near steep slopes.					
		■ Bentonite slurries used in piling or slurry walling should be reconditioned and reused wherever practicable. Temporary enclosed storage locations should be provided on-site for any unused bentonite that needs to be transported away after all the related construction activities are completed. The requirements in ProPECC Note PN 1/94 should be adhered to in the handling and disposal of bentonite slurries.					
5.6.1.1	4.1	Good site practices for works within water gathering grounds	To minimize water	Contractor	Construction	Construction	ProPECC Note PN
		The following conditions should be complied, if there is any works to be carried out within the water gathering grounds:	quality impacts to the water gathering grounds		Works Sites within the water gathering	Phase	1/94



EIA Ref.	EM&A Ref.	Recommended Mitigation Measures	Objectives of the Recommended Measure & Main Concerns to address	Who to implement the measure?	Location of the measure	When to implement the measure?	What requirements or standards for the measure to achieve?
					arounds		

- Adequate measures should be implemented to ensure no pollution or siltation occurs to the catchwaters and catchments.
- No earth, building materials, oil or fuel, soil, toxic materials or any materials that may possibly cause contamination to water gathering grounds are allowed to be stockpiled on site.
- All surplus spoil should be removed from water gathering grounds as soon as possible.
- Temporary drains with silt traps should be constructed at the site boundary before the commencement of any earthworks.
- Regular cleaning of silt traps should be carried out to ensure proper operation at all time.
- All excavated or filled surfaces which have the risk of erosion should always be protected form erosion.
- Facilities for washing the wheels of vehicles before leaving the site should be provided.
- Any construction plant which causes pollution to catchwaters or catchments due to the leakage of oil or fuel should be removed off site immediately.
- No maintenance activities which may generate chemical wastes should be undertaken in the water gathering grounds. Vehicle maintenance should be confined to designated paved areas only and any spillages should be cleared up immediately using absorbents and waste oils should be collected in designated tanks prior to disposal off site. All storm water run-off from these areas should be discharged via oil/petrol separators and sand/silt removal traps.
- Any soil contaminated with fuel leaked from plant should be removed off site and the voids arising from removal of contaminated soil should be replaced by suitable material approved by the Director of Water Supplies.
- Provision of temporary toilet facilities and use of chemicals or insecticide of any kind are subject to the approval of the Director of Water Supplies.
- Drainage plans should be submitted for approval by the Director of

grounds



EIA Ref.	EM&A Ref.	Recommended Mitigation Measures	Objectives of the Recommended Measure	Who to implement the	Location of the measure	When to implement the measure?	What requirements or standards for the measure to
			& Main Concerns to address	measure?		measure?	achieve?
		Water Supplies.					
		An unimpeded access through the waterworks access road should always be maintained.					
		 Earthworks near catchwaters or streamcourses should only be carried out in dry season between October and March, 					
		Advance notice must be given before the commencement of works on site quoting WSD's approval letter reference.					
5.6.1.2	4.1	Good site practices of general construction activities	To minimize water	Contractor	All construction	Construction	EIA Recommendation
		Construction solid waste, debris and refuse generated on-site should be collected, handled and disposed of properly to avoid entering any nearby stormwater drain. Stockpiles of cement and other construction materials should be kept covered when not being used.			works sites	phase	
		Oils and fuels should only be stored in designated areas which have pollution prevention facilities. To prevent spillage of fuels and solvents to any nearby stormwater drain, all fuel tanks and storage areas should be provided with locks and be sited on sealed areas, within bunds of a capacity equal to 110% of the storage capacity of the largest tank. The bund should be drained of rainwater after a rain event.					
5.6.1.3	4.1	Sewage effluent from construction workforce	To minimize water	Contractor	All construction	Construction	EIA Recommendation
		Temporary sanitary facilities, such as portable chemical toilets, should be employed on-site where necessary to handle sewage from the workforce. A licensed contractor should be employed to provide appropriate and adequate portable toilets and be responsible for appropriate disposal and maintenance.	quality impacts		works sites with on-site sanitary facilities	phase	and Water Pollution Control Ordinance (WPCO)
5.6.1.4	4.1	Hydrogeological Impact	To minimize water	Contractor	Construction	Construction	EIA Recommendation
		Grout injection works would be conducted before blasting, for sealing a limited area around the tunnel with a grout of a suitable strength for controlling the potential groundwater inflows. The pre-injection grouting method would be supplemented by post-injection grouting where necessary to further enhance the groundwater inflow control. On-site treatment for the groundwater ingress pumped out would be required to remove any contamination by grouting materials before discharge off-site.	quality impacts		works sites of the drill and blast tunnel	phase	and WPCO
Water Qu	ality Impad	ct (Operation)					
		No mitigation measure is required.					



EIA Ref.	EM&A Ref.		Objectives of the Recommended Measure	Who to implement the	Location of the measure	implement the	What requirements or standards for the measure to
	no.		& Main Concerns to address	measure?	measure	measure?	achieve?
Sewage a	and Sewera	age Treatment Impact (Construction)					
6.7	5	The sewage generated by the on-site workforce should be collected in chemical toilets and disposed of off-site by a licensed waste collector.	To minimize water quality impacts	Contractor	All construction works sites with on-site sanitary facilities	Construction phase	EIA recommendation and WPCO
Sewage a	and Sewera	age Treatment Impact (Operation)					
6.6.3	5	Sewage generated by the BCP and Chuk Yuen Village Resite will be collected and treated by the proposed on-site sewage treatment facility using Membrane Bioreactor treatment with a portion of the treated wastewater reused for irrigation and flushing within the BCP.	To minimize water quality impacts	DSD	BCP	Operation phase	EIA recommendation and WPCO
6.5.3	5	Sewage generated from the Administration Building will be discharged to the existing local sewerage system.	To minimize water quality impacts	DSD	Administration Building	Operation phase	EIA recommendation and WPCO
Waste Ma	anagement	Implication (Construction)					
7.6.1.1	6	Good Site Practices Adverse impacts related to waste management such as potential hazard, air, odour, noise, wastewater discharge and public transport as mentioned in section 3.4.7.2 (ii)(c) of the Study Brief are not expected to arise, provided that good site practices are strictly followed. Recommendations for good site practices during the construction activities include:	To minimize adverse environmental impact	Contractor	Construction works sites (general)	Construction Phase	EIA recommendation; Waste Disposal Ordinance; Waste Disposal (Chemical Wastes) (General) Regulation; and ETWB TC(W) No.
		Nomination of an approved person, such as a site manager, to be responsible for good site practices, arrangements for collection and effective disposal to an appropriate facility, of all wastes generated at the site					19/2005, Environmental Management on Construction Site
		 Training of site personnel in proper waste management and chemical handling procedures 					
		 Provision of sufficient waste disposal points and regular collection of waste 					
		Dust suppression measures as required under the Air Pollution Control (Construction Dust) Regulation should be followed as far as practicable. Appropriate measures to minimise windblown litter and dust/odour during transportation of waste by covering trucks or in enclosed containers					
		 General refuse shall be removed away immediately for disposal. As 					



Environme	ental Mon	itoring and Audit Manual							
EIA Ref.	EM&A Ref.	Recommended Mitigation Measures	Objectives of the Recommended Measure & Main Concerns to address	Who to implement the measure?	Location of the measure	When to implement the measure?	What requirements or standards for the measure to achieve?		
		such odour is not anticipated to be an issue to distant sensitive receivers	'						
		Provision of wheel washing facilities before the trucks leaving the works area so as to minimise dust introduction from public road							
		 Covers and water spraying system should be provided for the stockpiled C&D material to prevent dust impact or being washed away 							
		 Designate different locations for storage of C&D material to enhance reuse 							
		Well planned programme for transportation of C&D material to lessen the off-site traffic impact. Well planned delivery programme for offsite disposal and imported filling material such that adverse noise impact from transporting of C&D material is not anticipated							
		Site practices outlined in ProPECC PN 1/94 "Construction Site Drainage" should be adopted as far as practicable, such as cleaning and maintenance of drainage systems regularly							
		 Provision of cover for the stockpile material, sand bag or earth bund as barrier to prevent material from washing away and entering the drains 							
7.6.1.2	6	Waste Reduction Measures	To reduce the	Contractor	Construction	Construction	EIA recommendation		
	(5 (Good management and control can prevent the generation of a significant amount of waste. Waste reduction is best achieved at the planning and design stage, as well as by ensuring the implementation of good site practices. Recommendations to achieve waste reduction include:	quantity of wastes		works sites (General)	Phase	and Waste Disposal Ordinance		
		 Segregation and storage of different types of waste in different containers, skips or stockpiles to enhance reuse or recycling of materials and their proper disposal 							
		 Encourage collection of aluminium cans by providing separate labelled bins to enable this waste to be segregated from other general refuse generated by the work force 							
		 Proper storage and site practices to minimise the potential for damage or contamination of construction materials 							
		Plan and stock construction materials carefully to minimise amount							



EIA Ref.	EM&A Ref.	Recommended Mitigation Measures	Objectives of the Recommended Measure	Who to implement the	Location of the measure	implement the	What requirements or standards for the measure to
	nei.		& Main Concerns to address	measure?	illeasure	measure?	achieve?
		of waste generated and avoid unnecessary generation of waste					
		In addition to the above measures, specific mitigation measures are recommended below for the identified waste arising to minimise environmental impacts during handling, transportation and disposal of these wastes.					
7.6.1.3	6	C&D Materials	To minimize	Contractor	Construction	Construction	EIA recommendation;
		In order to minimise impacts resulting from collection and transportation of C&D material for off-site disposal, the excavated materials should be reused on-site as backfilling material as far as practicable. The surplus rock and other inert C&D material would be disposed of at the Government's Public Fill Reception Facilities (PFRFs) at Tuen Mun Area 38 for beneficial use by other projects in the HKSAR as the last resort. C&D waste generated from general site clearance and tree felling works would require disposal to the designated landfill site. Other mitigation requirements are listed below:	impacts resulting from C&D material		Works Sites (General)	Phase	Waste Disposal Ordinance; and ETWB TCW No. 31/2004
		 A Waste Management Plan should be prepared and implemented in accordance with ETWB TC(W) No. 19/2005 Environmental Management on Construction Site; and 					
		In order to monitor the disposal of C&D material and solid wastes at public filling facilities and landfills, and to control fly-tipping, a trip-ticket system (e.g. ETWB TCW No. 31/2004) should be included.					
7.6.1.4	6	General refuse General refuse should be stored in enclosed bins or compaction units separated from other C&D material. A reputable waste collector is to be employed by the Contractor to remove general refuse from the site separately. Preferably an enclosed and covered area should be provided to reduce the occurrence of 'wind blown' litter.	To minimize impacts resulting from collection and transportation of general refuse for off-site disposal	Contractor	Construction works sites (General)	Construction phase	Waste Disposal Ordinance and Public Health and Municipal Services Ordinance - Public Cleansing and Prevention of Nuisances Regulation
7.6.1.5	6	Chemical waste If chemical wastes are produced at the construction site, the Contractor will be required to register with the EPD as a chemical waste producer and to follow the guidelines stated in the Code of Practice on the Packaging, Labelling and Storage of Chemical Wastes. Good quality containers compatible with the chemical wastes should be used, and incompatible chemicals should be stored separately. Appropriate labels should be securely attached on each chemical waste container indicating the corresponding chemical characteristics of the chemical	To minimize impacts resulting from collection and transportation of chemical waste for off-site disposal	Contractor	Construction works sites (General)	Construction phase	Waste Disposal (Chemical Waste) (General) Regulation and Code of Practice on the Packaging, Labelling and Storage of Chemical Wastes