

Entrusted Portion of Widening of Tolo Highway / **Fanling Highway between Island House Interchange and Fanling Stage 2**

Monthly EM&A Report

February 2015

Meinhardt Infrastructure and Environment Limited

Entrusted Portion of Widening of Tolo Highway / Fanling Highway between Island House Interchange and Fanling Stage 2

Monthly EM&A Report

(February 2015)

Certified by:	Fredrick Leong
Docition	
Position:	Environmental Team Leader
Date:	10 March 2015



Our ref

AFK/TK/in/T329380/22.05/L-0063

2828 5919 т

E

terence.kong@mottmac.com.hk

Your ref

Hyder-Arup-Black & Veatch Joint Venture c/o Hyder Consulting Limited 47/F Hopewell Centre 183 Queen's Road East Wanchai, Hong Kong

Dear Sir,

10 March 2015 By Fax (2805 5028) & Post

Attn: Mr. James Penny

Environmental Monitoring and Audit (EM&A) for Widening of Tolo Highway/Fanling Highway between Island House Interchange and Fanling

Stage 2 (between Tai Hang to Wo Hop Shek Interchange) - Entrusted Works Environmental Permit No. EP-324/2008/B

Condition 3.3 - Submission of Monthly EM&A Report - February 2015 for the portion of Stage 2 works entrusted to Civil Engineering and Development Department (CEDD) under Contract No. CV/2012/09

We refer to the revised Monthly EM&A Report - February 2015 received on 9 and 10 March 2015 submitted by the Environmental Team via email. Pursuant to Environmental Permit Condition 3.3, I hereby verify the Monthly EM&A Report - February 2015 (Rev. 0) for the portion of works under Stage 2 of the captioned Project which is entrusted to CEDD under Contract No. CV/2012/09.

Yours faithfully

for MOTT MACDONALD HONG KONG LIMITED

Terence Kong

Independent Environmental Checker

HyD - Mr. Chung Lok Chin (Fax: 2714 5198) / Ms. Jackei Yin (Fax: 2761 4864) C.C.

CEDD/BCP - Mr. Desmond Lam (Fax: 3547 1659)

AECOM - Mr. Alan Lee (Fax: 3922 9797)

Meinhardt Infrastructure and Environment Limited - Mr. Fredrick Leong (Fax: 2540 1580)



Date	Revision	Prepared By	Checked By	Approved By
10 March 2015	0	Ivan TING Cin¢y KWOK	Fredrick LEONG	Helen COCHRANE
		Losly	\ \ \ \ \ \ \ \ \ \ \ \ \ \ \ \ \ \ \	DP Jul
			1	
			1	



Contents

			Page
EXE	CUTIVE	SUMMARY	i
1	INTRO	DUCTION	1
	1.2	Purpose of the Report	1
	1.3	Report Structure	1
2	PROJ	ECT INFORMATION	2
	2.1	Background	2
	2.2	Site Description	2
	2.3	Construction Programme and Activities	3
	2.4	Project Organisation	4
3	STAT	JS OF ENVIRONMENTAL LICENSES, NOTIFICATION AND PERMITS	5
4	AIR Q	UALITY MONITORING	6
	4.1	Monitoring Requirement	6
	4.2	Monitoring Equipment	6
	4.3	Monitoring Location	6
	4.4	Monitoring Parameters, Frequency and Duration	6
	4.5	Monitoring Methodology	7
	4.6	Monitoring Schedule for the Reporting month	7
	4.7	Monitoring Results	7
5	NOISE	MONITORING	9
	5.1	Monitoring Requirements	9
	5.2	Monitoring Equipment	9
	5.3	Monitoring Locations	9
	5.4	Monitoring Parameters, Frequency and Duration	9
	5.5	Monitoring Methodology	10
	5.6	Monitoring Schedule for the Reporting Month	10
	5.7	Monitoring Results	10
6	WATE	R MONITORING	12
7	WAST	E MANAGEMENT	13
8	ENVIR	ONMENTAL SITE INSPECTION AND AUDIT	14
	8.1	Site Inspection	14
9	IMPLE	MENTATION STATUS OF ENVIRONMENTAL MITIGATION MEASURES	16
10	SUMN	ARY OF EP SUBMISSION IN THE REPORTING MONTH	17
11	ENVIR	ONMENTAL NON-CONFORMANCE	18
	11 1	Summary of Monitoring Exceedances	18



	11.2	Summary of Environmental Non-Compliance	18
	11.3	Summary of Environmental Complaints	.18
	11.4	Summary of Environmental Summon and Successful Prosecutions	.18
12	FUTUI	RE KEY ISSUES	19
	12.1	Construction Programme for the Next Month	_
	12.2	Key Issues for the Coming Month	
	12.3	Monitoring Schedule for the Next Month	
13		LUSIONS AND RECOMMENDATIONS	21
	13.1	Conclusions	.21
	13.2	Recommendations	.21
l ist	of Tabl	AS	
	e 2.1	Contact Information of Key Personnel	
	e 3.1	Status of Environmental Licenses, Notifications and Permits	
	e 4.1 e 4.2	Air Quality Monitoring Equipment Location of Air Quality Monitoring	
	e 4.2 e 4.3	Air Quality Monitoring Parameters, Frequency and Duration	
	e 4.4	Summary of 1-hr TSP Monitoring Results	
	e 4.5	Summary of 24-hr TSP Monitoring Results	
	e 5.1	Noise Monitoring Equipment	
	e 5.2	Location of Noise Monitoring	
	e 5.3 e 5.4	Noise Monitoring Parameters, Frequency and Duration Summary of Noise Monitoring Results	
	e 8.1	Observations and Recommendations of Site Audit	
	e 9.1	Status of Required Submission under Environmental Permit	
List	of Figu	res	
Figu	re 1	Demarcation of Entrusted Portion of Widening of Tolo Highway / Fanling Highway	У
Figu	ro 2	between Island House Interchange and Fanling – Stage 2 Air and Noise Monitoring Locations	
ı ıgu	16 2	All and Noise Monitoring Locations	
		endices	
		Construction Programme Project Organization Structure	
		Calibration Certificates of Monitoring Equipment	
		EM&A Monitoring Schedules	
		Meteorological Data Extracted from Hong Kong Observatory	
		Air Quality Monitoring Results and their Graphical Presentation	
		Summary of Event and Action Plan Noise Monitoring Results and their Graphical Presentation	
		Not used	
		Not used	
Appe	endix K	Waste Flow Table	
		Implementation Schedule of Environmental Mitigation Measures (EMIS)	
		Not Used Statistics on Complaints, Natifications of Summons and Successful Propositions	
Appe	FIIUIX IV	Statistics on Complaints, Notifications of Summons and Successful Prosecutions	•



EXECUTIVE SUMMARY

The Entrusted Portion of Widening of Tolo Highway / Fanling Highway between Island House Interchange and Fanling Stage 2 (hereafter called "the Project") covers part of the construction of the widening of Tolo Highway / Fanling Highway between Island House Interchange and Fanling which aimed to widen Tolo Highway and Fanling Highway to dual 4-lane carriageway in order to alleviate the current traffic congestion problems and to cope with the increasing transport demands to and from the urban areas and also cross boundary traffic. The Project covers construction activities at Yuen Leng along the existing Fanling Highway.

The impact EM&A for the Project includes air quality, noise and water quality monitoring. The EM&A programme commenced on 5 November 2013.

This report documents the findings of EM&A works conducted in February 2015. As informed by the Contractor, the major activities in the reporting month were:

- Abutment construction for Bridge E;
- Box Culvert inlet structure;
- Cable detection and trial trenches;
- Erection of Temporary support at DSD nullah for Bridge E;
- Filling Works at Tong Hang East;
- Lagging wall and capping beam for bored pile wall;
- Storm drains laying;
- Diversion of DN600;
- Pier Construction;
- Pile Cap works;
- Piling Works;
- Road works at Fanling Highway;
- Sewer works at TWSRW;
- Socket H-pile load test;
- Utilities duct laying;
- Viaduct segment erection;
- Water pipes laying; and
- Tree felling works.



Breach of Action and Limit Levels for Air Quality

No exceedance of Action and Limit Level was recorded for 24-hour TSP monitoring at the monitoring location AM1(SR77) in the reporting month.

No exceedance of Action and Limit Level was recorded for 1-hour TSP monitoring at the monitoring location AM1(SR77) in the reporting month.

Breach of Action and Limit Levels for Noise

No noise complaint was received in the reporting month, so no Action Level exceedance was recorded. Also, no Limit Level exceedance of noise monitoring was recorded in the reporting month.

Breach of Action and Limit Levels for Water Quality

The box culvert works have been partially completed by the end of March 2014 except the last construction activity, installation of a base slab at Box Culvert ID4. Due to the loading requirement of a fresh water main under the box culvert, installation of the base slab at Box Culvert ID4 has to be scheduled to be carried out in November 2015 after the utilities diversions complete. The construction works are temporarily suspended until the utilities diversion works complete. The 4-week post construction water quality monitoring will be commenced after the installation of the base slab finishes, hence the completion of the box culvert works.

Impact monitoring for water quality was not necessary in the reporting month due to temporary suspension of the construction works and is anticipated to be resumed in November 2015 during the course of remaining box culvert works.

Complaint, Notification of Summons and Successful Prosecution

No complaint, notification of summons and successful prosecution was received in the reporting month.

- ii -

Future Key Issues

The major construction works in the coming reporting month are anticipated to include:

- Abutment construction for Bridge E;
- Box Culvert inlet structure:
- Cable detection and trial trenches;
- Erection of Temporary support at DSD nullah for Bridge E;
- Filling Works at Tong Hang East;
- Lagging wall and capping beam for bored pile wall;
- Storm drains laying;
- Diversion of DN600;
- Pier Construction;



- Pile Cap works;
- · Piling Works;
- Road works at Fanling Highway;
- Sewer works at TWSRW;
- Socket H-pile load test;
- Utilities duct laying;
- Viaduct segment erection;
- Water pipes laying;
- Tree felling works;
- Realignment work; and
- Noise barrier works.

Potential environmental impacts arising from the above construction activities are anticipated to be mainly associated with construction dust, noise, water quality and waste management.



1 INTRODUCTION

1.1.1 Chun Wo Construction & Engineering Co Ltd (Chun Wo) was commissioned by the Civil Engineering and Development Department (CEDD) as the Civil Contractor for the Entrusted Portion of Widening of Tolo Highway / Fanling Highway between Island House Interchange and Fanling Stage 2. Meinhardt Infrastructure & Environment Ltd (MIEL) has been appointed by Chun Wo as the Environmental Team (ET) to fulfill the corresponding EM&A requirements pursuant to Environmental Permit No. EP-324/2008/B in accordance with the Updated EM&A Manual (dated October 2013) for Widening of Tolo Highway/Fanling Highway between Island House Interchange and Fanling Stage 2. The EM&A programme commenced in 5 November 2013.

1.2 Purpose of the Report

1.2.1 This is the monthly EM&A Report which summaries the impact monitoring results and audit findings for the Project during the reporting month of February 2015.

1.3 Report Structure

- 1.3.1 This monthly EM&A Report comprises the following sections:
 - Section 1: Introduction
 - Section 2: Project Information
 - Section 3: Status of Environmental Licenses, Notifications and Permits
 - Section 4: Air Quality Monitoring
 - Section 5: Noise Monitoring
 - Section 6: Water Monitoring
 - Section 7: Waste Management
 - Section 8: Environmental Site Inspection and Audit
 - Section 9: Implementation Status of Environmental Mitigation Measures

- 1 -

- Section 10: Environmental Non-conformance
- Section 11: Future Key Issues
- Section 12: Conclusions and Recommendations



2 PROJECT INFORMATION

2.1 Background

- 2.1.1 Tolo Highway and Fanling Highway are expressways in the North East New Territories connecting Sha Tin, Tai Po and Fanling. These highways form a vital part of the strategic Route 1, which links Hong Kong Island to Shenzhen. At present, this section of Route 1 is a dual 3-lane carriageway. However, at several major interchanges along this section of Route 1, the highway is only dual-2 lane. Severe congestion is a frequent occurrence during peak periods, particularly in the Kowloon bound direction.
- 2.1.2 The objective of the Widening of Tolo Highway / Fanling Highway between Island House Interchange and Fanling is to widen Tolo Highway and Fanling Highway to dual 4-lane carriageway in order to alleviate the current traffic congestion problems and to cope with the increasing transport demands to and from the urban areas and also cross boundary traffic.
- 2.1.3 The construction works for the Widening of Tolo Highway / Fanling Highway between Island House Interchange and Fanling are to be delivered in 2 stages:
 - Stage 1 Construction works between Island House Interchange and Tai Hang;
 and
 - Stage 2 Construction works between Tai Hang and Wo Hop Shek Interchange.
- 2.1.4 The construction works of Stage 1 under the EP commenced in November 2009 and was planned to be completed in December 2013 tentatively. The works of Stage 2 was planned to commence in November 2013 and complete by end of 2016. Hyder-Arup-Black and Veatch Joint Venture (HABVJV) was appointed by the Highways Department (HyD) as the consultants for the design and construction assignment for the Project. Mott MacDonald Hong Kong Ltd is the Independent Environmental Checker (IEC) of both Stage 1 and Stage 2 works.
- 2.1.5 A portion of Stage 2 works of Widening of Tolo Highway / Fanling Highway between Island House Interchange and Fanling (hereafter called "the Project") is entrusted to the contractor of Contract No. CV/2012/09 Liantang / Heung Yuen Wai Boundary Control Point Site Formation and Infrastructure Works Contract 3, i.e. Chun Wo. AECOM Asia Co Ltd was appointed by the CEDD as the consultant for the design and construction assignment for the Liantang development.
- 2.1.6 The Project is a Designated Project under the Environmental Impact Assessment Ordinance (EIAO) (Cap. 499). An Environmental Impact Assessment (EIA) Report together with an Environmental Monitoring and Audit (EM&A) Manual were approved on 14 July 2000 (Register Number: EIA-043/2000). The Project is governed by an Environmental Permit (EP) (EP-324/2008) which was granted on 23 December 2008. A variation of EP (VEP) was applied and the VEP (EP-324/2008/A) was subsequently granted on 31 January 2012. An additional VEP has been applied on 24 February 2014 and the VEP (EP-324/2008/B) was subsequently granted on 17 March 2014.

2.2 Site Description

2.2.1 The major construction activities under the Entrusted Portion of Widening of Tolo Highway / Fanling Highway between Island House Interchange and Fanling Stage 2 include:

- 2 -

March 2015



- At-Grade Road Works Temporary and permanent road formation, pipe laying, road drainage, footpath and noise barrier construction;
- Demolition of existing Kiu Tau Footbridge and Footbridge Reprovision; and
- Box Culvert Extension Flow diversion of existing stream, excavation, sub-base and blinding, base, wall and top slab construction.
- 2.2.2 **Figure 1** shows the works areas for the Entrusted Portion of Widening of Tolo Highway / Fanling Highway between Island House Interchange and Fanling Stage 2.

2.3 Construction Programme and Activities

- 2.3.1 The major construction activities undertaken in the reporting month are summarized below:
 - Abutment construction for Bridge E;
 - Box Culvert inlet structure:
 - Cable detection and trial trenches;
 - Erection of Temporary support at DSD nullah for Bridge E;
 - Filling Works at Tong Hang East;
 - Lagging wall and capping beam for bored pile wall;
 - Storm drains laying;
 - Diversion of DN600:
 - Pier Construction;
 - Pile Cap works;
 - Piling Works;
 - Road works at Fanling Highway;
 - Sewer works at TWSRW;
 - Socket H-pile load test;
 - Utilities duct laying;
 - Viaduct segment erection;
 - Water pipes laying; and
 - Tree felling works.
- 2.3.2 The construction programme is presented in **Appendix A**.



2.4 Project Organisation

2.4.1 The project organization structure is shown in **Appendix B**. The key personnel contact names and numbers for the Project are summarised in **Table 2.1**.

Table 2.1 Contact Information of Key Personnel

Party	Role	Position	Name	Telephone	Fax
AECOM	Engineer's	Senior Resident Engineer	Mr. Alan Lee	2171 3303	2171 3498
AEGOIVI	Representative	Resident Engineer (Environmental)	Mr. Perry Yam	2171 3350	21/1 3490
Mott MacDonald	Independent Environmental Checker (IEC)	IEC	Mr. Terence Kong	2828 5919	2827 1823
		Site Agent	Mr. Daniel Ho	2638 6144	
Chun Wo	Contractor	Senior Environmental Officer	Mr. Sam Lam	2638 6168	2638 7077
		Environmental Officer	Mr. Victor Huang	2638 6181	
Meinhardt	Environmental Team (ET)	ET Leader	Mr. Fredrick Leong	2859 1739	2540 1580

- 4 -



3 STATUS OF ENVIRONMENTAL LICENSES, NOTIFICATION AND PERMITS

3.1.1 The relevant environmental licenses, permits and/or notifications on environmental protection for this Project and valid in the reporting month are summarized in **Table 3.1**.

Table 3.1 Status of Environmental Licenses, Notifications and Permits

Permit / License No.	Valid	Period	Ctatus	Domovko		
/ Notification / Reference No.	From	То	Status	Remarks		
Environmental Permit	Environmental Permit					
EP-324/2008/B	17 Mar 2014		Granted on 17/03/2014			
Construction Noise P	ermit	T	ı	1 _		
GW-RN0485-14	7 Aug 2014	5 Feb 2015	Valid	For operating water pump in jacking pit at Nam Wah Po		
GW-RN0684-14	16 Nov 2014	26 Apr 2015	Valid	For removal of the broken central dividers in the daytime on Sundays and Public Holidays		
GW-RN0810-14	4 Jan 2015	15 Feb 2015	Valid	For road diversion of Fanling Highway Southbound		
GW-RN0022-15	25 Jan 2015	22 Feb 2015	Valid	For tree felling / transplanting works at Fanling Highway Northbound		
GW-RN0045-15	31 Jan 2015	28 Feb 2015	Valid	For MTR Catch Fence near AD12 & AB11		
GW-RN0095-15	24 Feb 2015	18 Jul 2015	Valid	For road diversion and maintenance of Fanling Highway		
Wastewater Discharge	e License	T				
WT00016832-2013	28 Aug 2013	31 Aug 2018	Valid			
Chemical Waste Prod	Chemical Waste Producer Registration					
5113-634-C3817-01	7 Oct 2013		Valid			
Billing Account for Co	onstruction Wa	ste Disposal				
7017914	2 Aug 2013		Account Active			
Notification Under Air	Pollution Con	trol (Constructi	on Dust) Regulati	ion		
	31 Jul 2013	30 Jul 2019	Notified			

- 5 -



4 AIR QUALITY MONITORING

4.1 Monitoring Requirement

4.1.1 In accordance with the Updated EM&A Manual, 1-hr and 24-hr total suspended particulate (TSP) levels at the designated air quality monitoring station are required. Impact 24-hour TSP monitoring should be carried out for at least once every 6 days. For the 1-hr TSP impact monitoring, the sampling frequency of at least three times in every 6 days should be undertaken when the highest dust impact occurs.

4.2 Monitoring Equipment

4.2.1 The 1hr- TSP and 24-hr TSP air quality monitoring were performed using a High Volume Sampler (HVS), of which its location and operation satisfy, as far as practicable, all the requirements as specified in the Updated EM&A Manual. The brand and model of the equipment are given in **Table 4.1**.

Table 4.1 Air Quality Monitoring Equipment

Equipment	Brand and Model	Quantity	Serial Number
High Volume	Tisch Total Suspended Particulate		
Sampler	Mass Flow Controlled High Volume	4	2250
(1-hr TSP and	Air Sampler (Model No. TE-5170	ı	2359
24-hr TSP)	MFC)		

- 4.2.2 The HVS and its accessories were maintained in good working condition, such as replacing motor brushes routinely and checking electrical wiring to ensure a continuous power supply.
- 4.2.3 Calibration of the HVS (five point calibration) using Calibration Kit was carried out every two months. The HVS calibration orifice will be calibrated annually. Calibration certificate of the TE-5025A Calibration Kit and the HVS are provided in **Appendix C**.

4.3 Monitoring Location

4.3.1 Air quality monitoring was conducted at the location specified in the Updated EM&A Manual. **Table 4.2** describes the details of the air quality monitoring station with its location as shown in **Figure 2**.

Table 4.2 Location of Air Quality Monitoring

Air Monitoring Station ID	Monitoring Location	Description
AM1(SR77) *	Yuen Leng 2 *	Residential, Ground floor

Remark:

4.4 Monitoring Parameters, Frequency and Duration

Table 4.3 summarizes the monitoring parameters, frequency and duration of impact TSP monitoring.

- 6 -

Location and Station / ASR ID as identified in Updated EM&A Manual / EIA Report for Widening of Tolo Highway/Fanling Highway between Island House Interchange and Fanling



Table 4.3 Air Quality Monitoring Parameters, Frequency and Duration

Parameter	Frequency and Duration
1-hour TSP	At least three times in every 6 days should be undertaken when the highest dust impact occur
24-hour TSP	Once every 6 days

4.5 Monitoring Methodology

1-hr and 24-hr TSP Monitoring

- 4.5.1 With the consideration of criteria stated in the Updated EM&A Manual, the HVS was installed in the vicinity of the air sensitive receivers.
- 4.5.2 The relevant data including temperature, pressure, weather conditions, elapsed-time meter reading for the start and stop of the sampler, identification and weight of the filter paper, and any special phenomena observed were recorded. The weather information was referenced from Hong Kong Observatory (http://www.weather.gov.hk/wxinfo/pastwx/extractc.htm).
- 4.5.3 A HOKLAS accredited laboratory with constant temperature and humidity control, and equipped with necessary measuring and conditioning instruments, to handle the 24-hr TSP samples, was employed for sample analysis.
- 4.5.4 Filter papers of size 8"x10" were labelled before sampling. They were inspected to be clean with no pin holes and conditioned in a humidity controlled chamber for over 24-hr and were pre-weighed before use for the sampling.
- 4.5.5 The 24-hr TSP levels were measured by following the standard high volume sampling method for TSP as set out in the Title 40 of the United States Code of Federal Regulations, Chapter 1 (Part 50), Appendix B. TSP was sampled by drawing air through a conditioned, pre-weighted filter paper inside the HVS at a controlled air flow rate. After 24-hr sampling, the filter papers loaded with dust were kept in a clean and tightly sealed plastic bag, and then returned to the laboratory for reconditioning in the humidity controlled chamber followed by accurate weighing by an electronic balance with a readout down to 0.1 mg.
- 4.5.6 All the collected samples were kept in a good condition for 6 months before disposal.
- 4.5.7 For 1-hr TSP monitoring, monitoring methodology is the same as 24-hr TSP monitoring which has been presented in **Section 4.5.1** to **Section 4.5.6**, but with sampling period changed to 1 hour.

4.6 Monitoring Schedule for the Reporting month

4.6.1 The schedule for environmental monitoring for the reporting month is provided in **Appendix D**. Meteorological data extracted from Hong Kong Observatory for the reporting month is provided in **Appendix E**.

4.7 Monitoring Results

4.7.1 The monitoring results for 1-hr and 24-hr TSP are summarised in **Table 4.4** and **Table 4.5** respectively. Detailed air quality monitoring results and the graphical presentation

- 7 -



of air quality monitoring data for the current and past three reporting months are presented in **Appendix F**.

Table 4.4 Summary of 1-hr TSP Monitoring Results

ASR ID	Average (μg/m³)	Range (μg/m³)	Action Level (μg/m³)	Limit Level (μg/m³)
AM1(SR77) *	116.1	92.3 – 135.0	292.7	500

Remark:

Table 4.5 Summary of 24-hr TSP Monitoring Results

ASR ID	Average (μg/m³)	Range (μg/m³)	Action Level (μg/m³)	Limit Level (μg/m³)
AM1(SR77) *	109.4	88.1 – 128.4	170.3	260

Remark:

- 4.7.2 No exceedance of Action and Limit Level was recorded for 24-hour TSP monitoring at the monitoring location AM1(SR77) in the reporting month.
- 4.7.3 No exceedance of Action and Limit Level was recorded for 1-hour TSP monitoring at the monitoring location AM1(SR77) in the reporting month.
- 4.7.4 The Event and Action Plan for the occurrence of non-compliance of the air quality criteria is annexed in **Appendix G**.
- 4.7.5 Meteorological data extracted from Hong Kong Observatory for the reporting month is provided in **Appendix E**.

- 8 -

^{*} Station / ASR ID as identified in Updated EM&A Manual / EIA Report for Widening of Tolo Highway/Fanling Highway between Island House Interchange and Fanling

^{*} Station / ASR ID as identified in Updated EM&A Manual / EIA Report for Widening of Tolo Highway/Fanling Highway between Island House Interchange and Fanling



5 NOISE MONITORING

5.1 Monitoring Requirements

5.1.1 In accordance with the Updated EM&A Manual, the impact noise monitoring frequency shall depend on the scale of the construction activities. An initial guide on the regular monitoring frequency should be at least once per week when noise generating activities are underway.

5.2 Monitoring Equipment

5.2.1 Noise monitoring was performed using a sound level meter at the monitoring station. The sound level meter deployed complies with the International Electrotechnical Commission Publications 651:1979 (Type 1) and 804:1985 (Type 1) specifications. An acoustic calibrator was deployed to check the sound level meter at a known sound pressure level. The brand and model of the equipment is given in **Table 5.1**.

Table 5.1 Noise Monitoring Equipment

Equipment	Brand and Model	Quantity	Serial Number
Sound Level Calibrator	B&K (Model No. 4231)	1	2685684
Sound Level Meter	Rion (Model No. NL-52)	1	00220553

5.2.2 The sound level calibrator and sound level meter were verified by a certified laboratory every year. Calibration certificates of the sound level meter and acoustic calibrator are provided in **Appendix C**.

5.3 Monitoring Locations

5.3.1 Impact noise monitoring was conducted at the location specified in the Updated EM&A Manual. **Table 5.2** describes the details of the noise monitoring station with its location as shown in **Figure 2**.

Table 5.2 Location of Noise Monitoring

NSR ID	Monitoring Location	Description
M1(SR77) *	Yuen Leng 2 *	Residential, Ground floor

Remark:

5.4 Monitoring Parameters, Frequency and Duration

Table 5.3 summarizes the monitoring parameters, frequency and duration of impact noise monitoring.

- 9 -

Location and Station / NSR ID as identified in Updated EM&A Manual / EIA Report for Widening of Tolo Highway/Fanling Highway between Island House Interchange and Fanling



Table 5.3 Noise Monitoring Parameters, Frequency and Duration

Parameter and Duration	Frequency
30-mins measurement at between 0700 and 1900 on normal weekdays. Leq, L10 and L90 would be recorded.	At least once per week

5.5 Monitoring Methodology

- 5.5.1 The monitoring procedures are summarised as follows:
 - The sound level meter was set on a tripod at a height of 1.2 m above the ground for free-field measurements at monitoring station SR77;
 - The battery condition was checked to ensure good functioning of the meter;
 - Parameters such as frequency weighting, the time weighting and the measurement time were set as follows:
 - Frequency weighting: A
 - Time weighting: Fast
 - Parameters: Leq, L10 and L90
 - Time measurement: Leq(30-minutes) during non-restricted hours i.e. 07:00 19:00 hrs on normal weekdays
 - Prior to and after each noise measurement, the meter was calibrated using the
 acoustic calibrator for 94dB(A) at 1000 Hz. If the difference in the calibration level
 before and after measurement was more than 1dB(A), the measurement would be
 considered invalid and repeat of noise measurement would be required after recalibration or repair of the equipment.
 - At the end of the monitoring period, the Leq, L10 and L90 were recorded. In addition, site conditions and noise sources were recorded on a standard record sheet.
 - A façade correction of +3dB (A) shall be made to the noise parameter obtained by free field measurement.

5.6 Monitoring Schedule for the Reporting Month

5.6.1 The schedule for environmental monitoring for the reporting month is provided in **Appendix D**. Meteorological data extracted from Hong Kong Observatory for the reporting month is provided in **Appendix E**.

5.7 Monitoring Results

5.7.1 The monitoring results for noise are summarized in **Table 5.4** and the monitoring results and the graphical presentation of noise level for the current and past three reporting months are presented in **Appendix H**.

- 10 -



Table 5.4 Summary of Noise Monitoring Results

Noise Monitoring Station ID	Average, dB(A), Leq (30min) ⁽²⁾	Range, dB(A), Leq (30min) ⁽²⁾	Action Level	Limit Level, dB(A)
M1(SR77) (1)	72.3	70.5 – 74.6	When one documented valid complaint is received	75

Remark:

- (1) Station / NSR ID as identified in Updated EM&A Manual / EIA Report for Widening of Tolo Highway/Fanling Highway between Island House Interchange and Fanling
- (2) +3dB(A) façade correction included
- 5.7.2 Major noise sources during the noise monitoring included construction activities of the Project and that along Tai Wo Service Road East, and nearby traffic noise.
- 5.7.3 No noise complaint was received in the reporting month, so no Action Level exceedance was recorded. Also, no Limit Level exceedance of noise monitoring was recorded in the reporting month.
- 5.7.4 The Event and Action Plan for the occurrence of non-compliance of the noise criteria is annexed in **Appendix G**.



6 WATER MONITORING

- 6.1.1 The box culvert works have been partially completed by the end of March 2014 except the last construction activity, installation of a base slab at Box Culvert ID4. Due to the loading requirement of a fresh water main under the box culvert, installation of the base slab at Box Culvert ID4 has to be scheduled to be carried out in November 2015 after the utilities diversions complete. The construction works are temporarily suspended until the utilities diversion works complete. The 4-week post construction water quality monitoring will be commenced after the installation of the base slab finishes, hence the completion of the box culvert works.
- 6.1.2 Impact monitoring for water quality was not necessary in the reporting month due to temporary suspension of the construction works and is anticipated to be resumed in November 2015 during the course of remaining box culvert works.

- 12 -



7 WASTE MANAGEMENT

- 7.1.1 The Contractor has registered as a chemical waste producer of the Project. The C&D materials and waste sorting were carried out on-site. Receptacles were provided for general refuse collection.
- 7.1.2 As advised by the Contractor, a total of 2,478 m³ of excavated material has been generated. 911m³ of inert C&D materials was disposed of at public fill to Tuen Mun Area 38. 1518m³ of inert C&D materials was reused on site. 70m³ of general refuse was disposed of at North East New Territories (NENT) Landfill. 9m³ of plastics paper/cardboard packaging was collected, and no metals were collected by recycling contractor in the reporting month. 9m³ of chemical waste was collected by licensed contractor in the reporting period. Details of the waste management data are presented in **Appendix K**.

- 13 -



8 ENVIRONMENTAL SITE INSPECTION AND AUDIT

8.1 Site Inspection

- 8.1.1 Site inspections were carried out on a weekly basis to monitor the implementation of proper environmental pollution control and mitigation measures for the Project. A summary of the site inspection is provided in **Appendix L**.
- 8.1.2 In the reporting month, 4 site inspections were carried out on 2, 11, 16, and 25 February 2015. The one held on 16 February 2015 was a joint inspection with the IEC, ER, ET and Contractor. No site inspection was conducted by the EPD during the reporting month. No non-compliance was recorded during the site inspection. A summary of the reminders and observations recorded during the site inspections are presented in **Table 8.1**.

Table 8.1 Observations and Recommendations of Site Audit

Parameters	Date	Observations and Recommendations	Follow-up
Water Quality	N/A	N/A	N/A
Air Quality	2 Feb 2015	Reminder: Contractor is reminded to review the wheel washing facilities at site entrance SA15 at Tong Hang Tung and provide proper mitigation measures to avoid site runoff entering the drainage system.	SA15 was provided with sufficient backfill and cut off drain as observed during the ET weekly site inspection on 16 Feb 2015.
	11 Feb 2015	Reminder: Contractor is reminded to provide proper cover for the stockpiles on site.	The stockpiles were covered properly with tarpaulin sheetings as observed during the ET weekly site inspection on 16 Feb 2015.
	25 Feb 2015	Reminder: The Contractor was reminded to properly cover the exposed slope with impervious sheeting at SA13.	The exposed slope has been covered properly with impervious sheeting at SA13 as observed during 2 Mar 2015 site inspection.
Noise	N/A	N/A	N/A
Waste / Chemical Managem ent	11 Feb 2015	Reminder: Contractor is reminded to provide a drip tray to all oily drums on site.	According to the Contractor, the mentioned container was used for storing construction tools only and, therefore, drip trays would be considered not necessary. The container was provided with labelling as observed during the ET weekly site inspection on 16 Feb 2015.
	16 Feb 2015	Observation: Construction materials were observed to be stored with C&D waste at SA12. The Contractor was advised to provide proper storage for them and carry out on site sorting as far as practicable.	According to the Contractor, on site sorting for C&D material has been implemented with the provision of area for segregation as observed during 2 Mar 2015 site inspection.



Parameters	Date	Observations and Recommendations	Follow-up
	16 Feb 2015	Observation: Chemical wastes were observed to be stored improperly at SA13. The Contractor was advised to provide proper storage for the chemical wastes in accordance to COP.	Chemical waste containers have been put in secondary containment as observed during 25 Feb 2015 site inspection.
	25 Feb 2015	Reminder: The Contractor was reminded to ensure correct labelling of the chemical waste at SA13 and remove the improper labelling on the chemical container.	The old label has been removed from the empty container as observed during 2 Mar 2015 site inspection.
Landscape & Visual	N/A	N/A	N/A
Permits / Licenses	N/A	N/A	N/A

- 15 -



9 IMPLEMENTATION STATUS OF ENVIRONMENTAL MITIGATION MEASURES

9.1.1 The Contractor has implemented the relevant environmental mitigation measures as specified in the EIA Reports, EPs and updated EM&A Manual. The implementation status of environmental mitigation measures during the reporting period is summarized in **Appendix L**.

- 16 -



10 SUMMARY OF EP SUBMISSION IN THE REPORTING MONTH

10.1.1 The status of the required submission under the EP during the reporting period is summarized in **Table 10.1**.

Table 10.1 Status of Required Submission under Environmental Permit

EP Condition	Submission	Submission Date
Condition 3.3	Monthly EM&A Report for January 2015	10 February 2015

10.1.2 The Quarterly EM&A Report (November 2014 to January 2015) was prepared and submitted on 10 February 2015 in accordance to Section 8.3.4 of the EM&A Manual.

- 17 -



11 ENVIRONMENTAL NON-CONFORMANCE

11.1 Summary of Monitoring Exceedances

- 11.1.1 No exceedance of Action and Limit Level was recorded for 24-hour TSP monitoring at the monitoring location AM1(SR77) in the reporting month.
- 11.1.2 No exceedance of Action and Limit Level was recorded for 1-hour TSP monitoring at the monitoring location AM1(SR77) in the reporting month.
- 11.1.3 No noise complaint was received in the reporting month, so no Action Level exceedance was recorded. Also, no Limit Level exceedance of noise monitoring was recorded in the reporting month.

11.2 Summary of Environmental Non-Compliance

11.2.1 No environmental non-compliance was recorded in the reporting month. The cumulative statistics are provided in **Appendix N**.

11.3 Summary of Environmental Complaints

11.3.1 No environmental complaints were received in the reporting month. The cumulative statistics are provided in **Appendix N**.

11.4 Summary of Environmental Summon and Successful Prosecutions

11.4.1 No environmental related prosecution or notification of summons was received in the reporting month. The cumulative statistics are provided in **Appendix N**.

- 18 -



12 FUTURE KEY ISSUES

12.1 Construction Programme for the Next Month

- 12.1.1 The major construction works in the coming reporting month are anticipated to include:
 - Abutment construction for Bridge E;
 - Box Culvert inlet structure;
 - Cable detection and trial trenches:
 - Erection of Temporary support at DSD nullah for Bridge E;
 - Filling Works at Tong Hang East;
 - Lagging wall and capping beam for bored pile wall;
 - Storm drains laying;
 - Diversion of DN600;
 - Pier Construction:
 - · Pile Cap works;
 - Piling Works;
 - Road works at Fanling Highway;
 - Sewer works at TWSRW;
 - Socket H-pile load test;
 - Utilities duct laying;
 - Viaduct segment erection;
 - Water pipes laying;
 - Tree felling works;
 - · Realignment work; and
 - Noise barrier works.

12.2 Key Issues for the Coming Month

- 12.2.1 Key issues to be considered in the coming month are anticipated to include:
 - Site discharges should be properly collected and treated prior to discharge;
 - Properly maintain all drainage facilities and wheel washing facilities on site;



- Expose slopes and dusty stockpile should be covered up properly if no work will be conducted;
- Operation of construction plant should be sequenced where practicable;
- Good housekeeping should be maintained and general refuse should be removed regularly;
- Chemical waste should be stored, handled and disposed of properly.

12.3 Monitoring Schedule for the Next Month

12.3.1 The tentative schedule for environmental monitoring for the coming month is provided in **Appendix D**.

- 20 -



13 CONCLUSIONS AND RECOMMENDATIONS

13.1 Conclusions

- 13.1.1 The construction phase EM&A programme of the Project commenced on 5 November 2013.
- 13.1.2 The 1-hr TSP, 24-hr TSP and noise monitoring were carried out in the reporting period.
- 13.1.3 No exceedance of Action and Limit Level was recorded for 24-hour TSP monitoring at the monitoring location AM1(SR77) in the reporting month.
- 13.1.4 No exceedance of Action and Limit Level was recorded for 1-hour TSP monitoring at the monitoring location AM1(SR77) in the reporting month.
- 13.1.5 No noise complaint was received in the reporting month, so no Action Level exceedance was recorded. Also, no Limit Level exceedance of noise monitoring was recorded in the reporting month.
- 13.1.6 Four (4) environmental site inspections were carried out in the reporting month. Recommendations on remedial actions were given to the Contractors for the deficiencies identified during the site audit.
 - Temporary Suspension of Box Culvert Works and Water Quality Monitoring
- 13.1.7 The box culvert works have been partially completed by the end of March 2014 except the last construction activity, installation of a base slab at Box Culvert ID4. Due to the loading requirement of a fresh water main under the box culvert, installation of the base slab at Box Culvert ID4 has to be scheduled to be carried out in November 2015 after the utilities diversions complete. The construction works are temporarily suspended until the utilities diversion works complete. The 4-week post construction water quality monitoring will be commenced after the installation of the base slab finishes, hence the completion of the box culvert works.
- 13.1.8 Impact monitoring for water quality was not necessary in the reporting month due to temporarily suspension of the construction works and is anticipated to be resumed in November 2015 during the course of remaining box culvert works.

13.2 Recommendations

13.2.1 According to the environmental site inspections performed in the reporting month, the following recommendations were provided:

Air Quality

- Water spraying or covering of tarpaulin should be properly implemented whenever necessary for the unpaved roads, access roads and construction areas.
- All vehicles should be washed to remove any dusty materials before leaving the construction site.
- Wheel washing facilities should be properly maintained to ensure proper functioning.



• Plant and equipment should be properly maintained to avoid emitting black smoke.

Chemical and Waste Management

- Provide proper chemical and chemical waste management.
- Good housekeeping should be maintained and general refuse should be removed regularly.

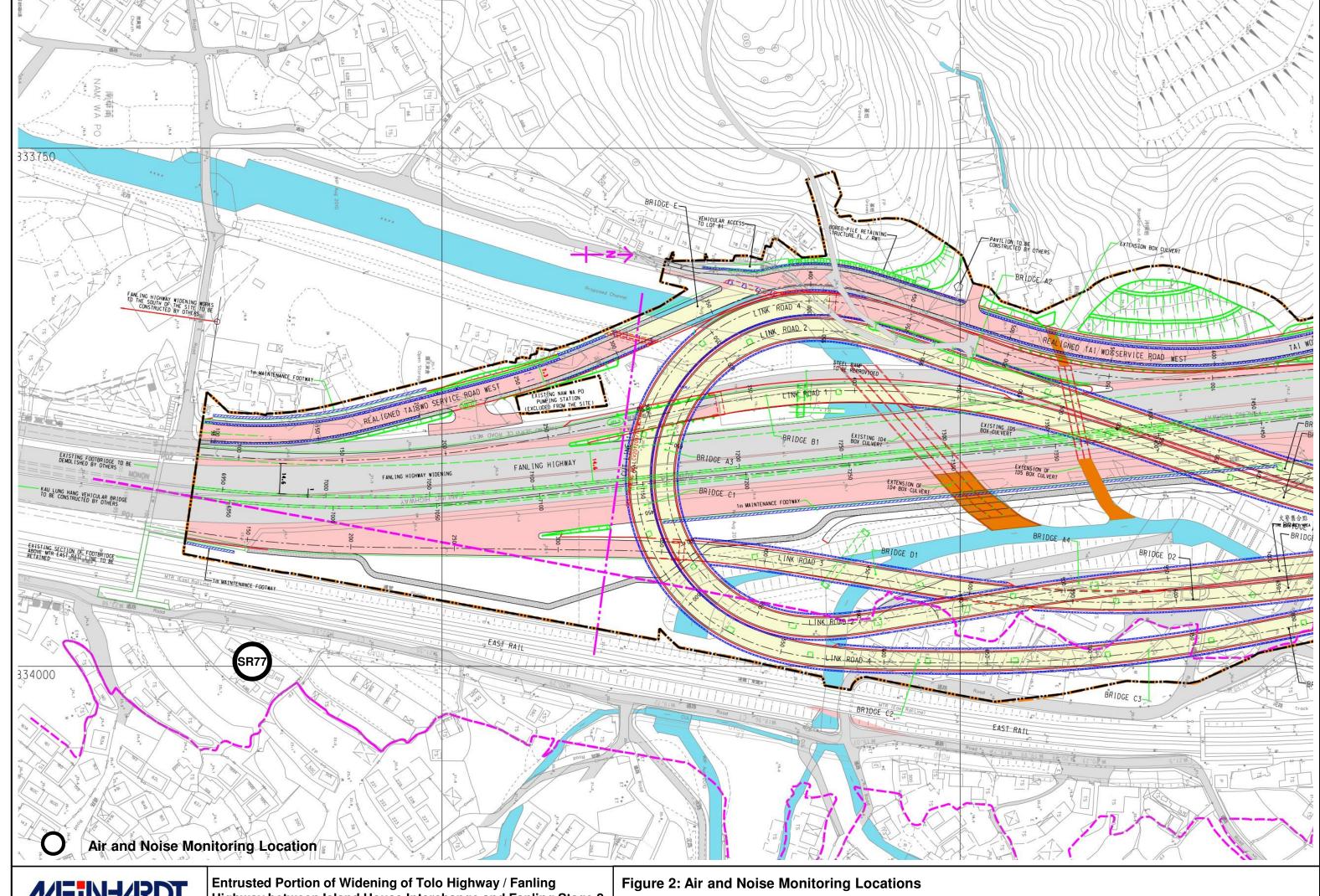
- 22 -



Figure

Contract No. CV/2012/09 **俊和建築工程有限公司** Liantang / Heung Yuen Wai Boundary Control Point Site Formation and Infrastructure Works - Contract 3 CHUN WO CONSTRUCTION & ENGINEERING CO., LTD. SETTING OUT POINTS 833867.6259 837368.5638 833945.6833 837375.1412 C 833721.8117 838310.5250 D 833782.3083 838375.1303 ENGLINE OF GRACES IS E TO ME COMO TRUCTED BY OTHERS Works Area for Entrusted Portion CV201209-T-CWC-SK-001g_AD_edit.dgn 22/1/2014 17:10:34






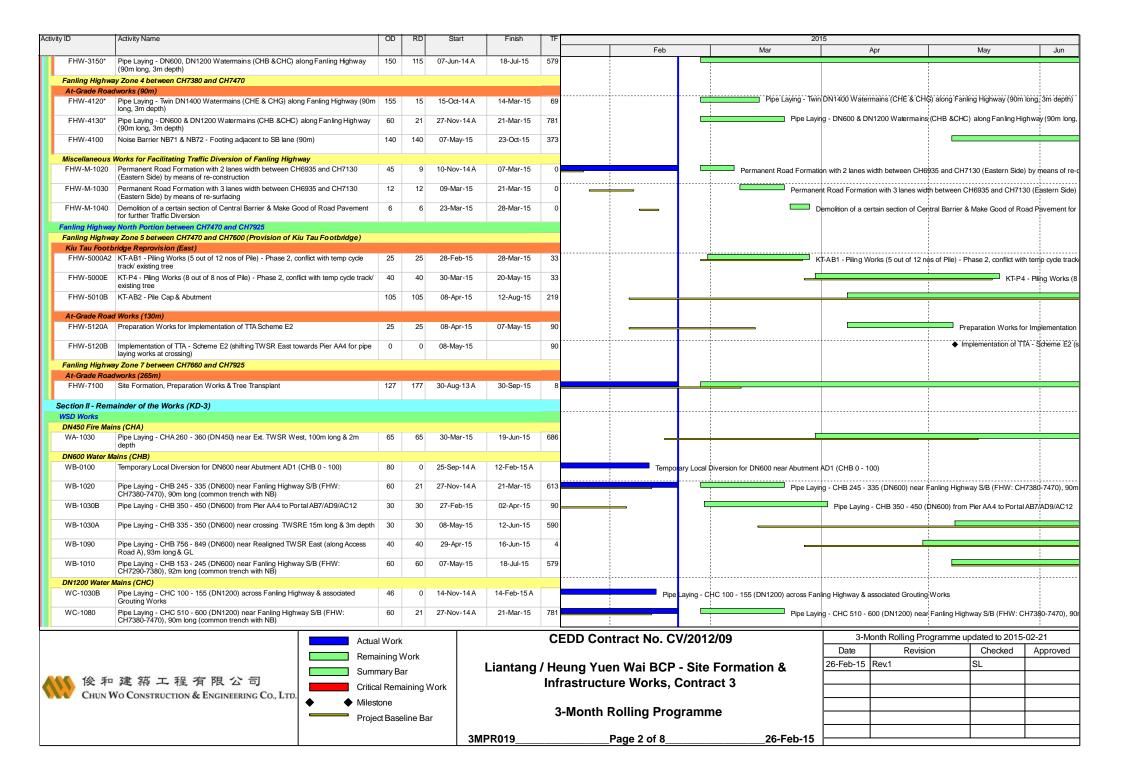
MEIN-ARDT


Highway between Island House Interchange and Fanling Stage 2

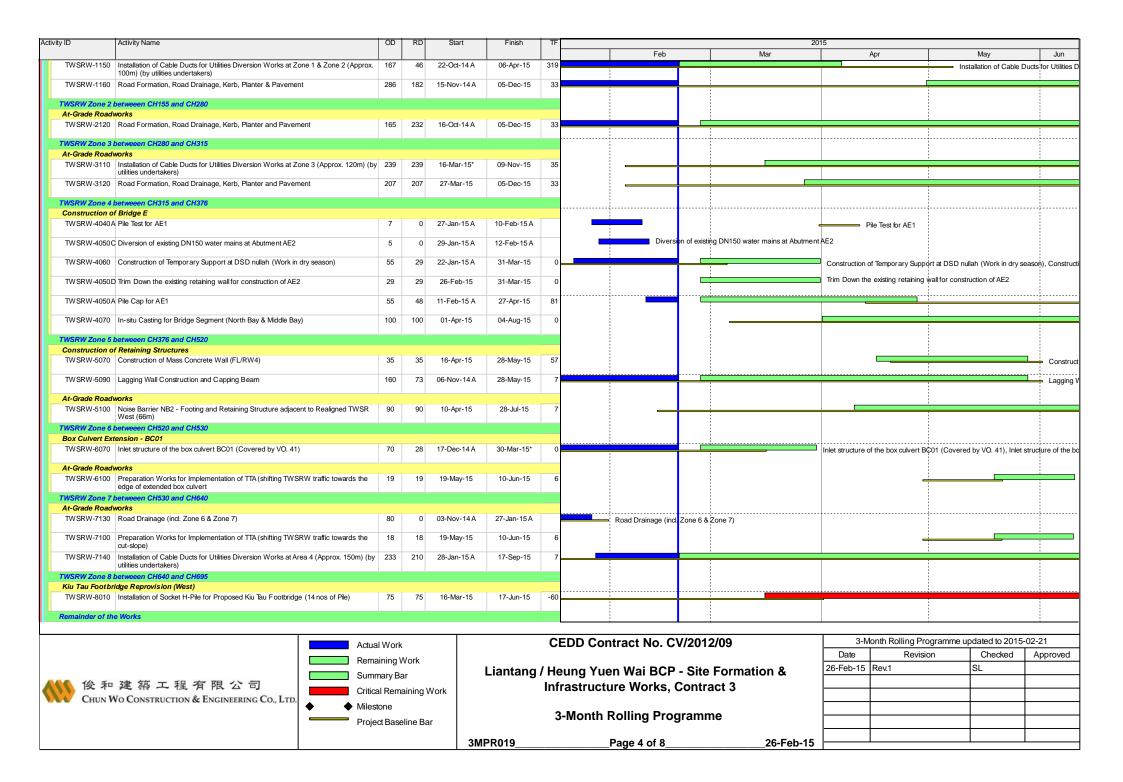


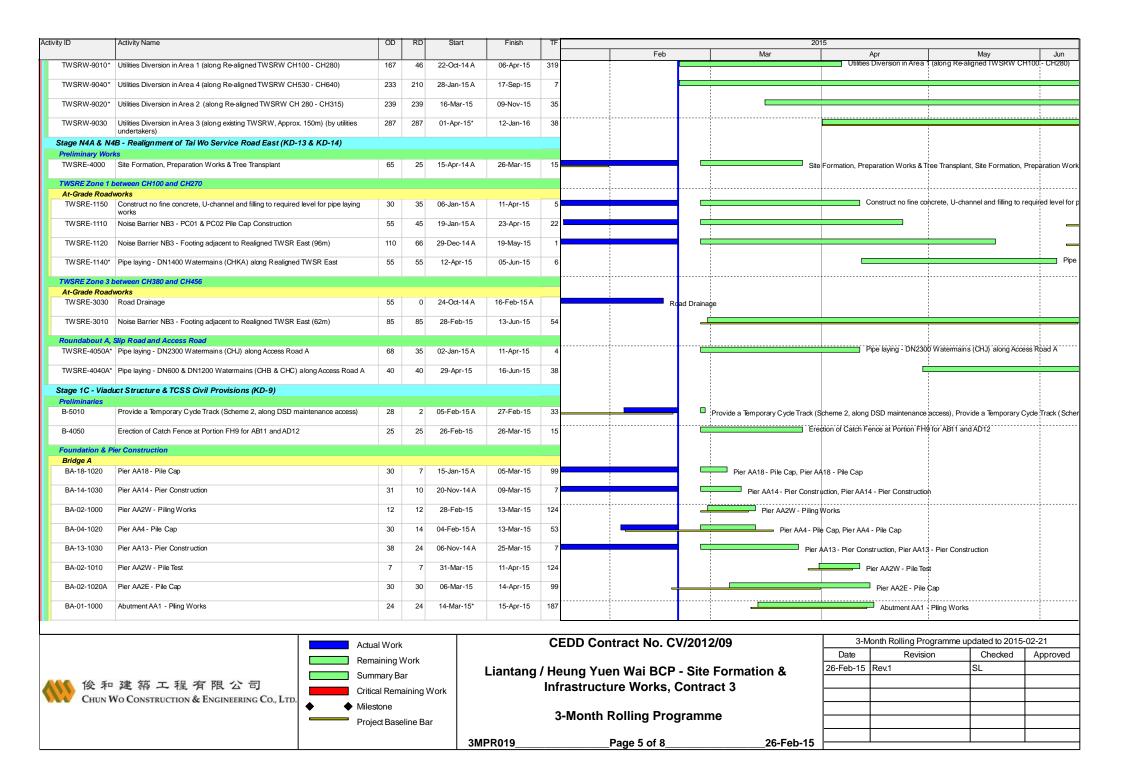
Appendix A Construction Programme



















3MPR019

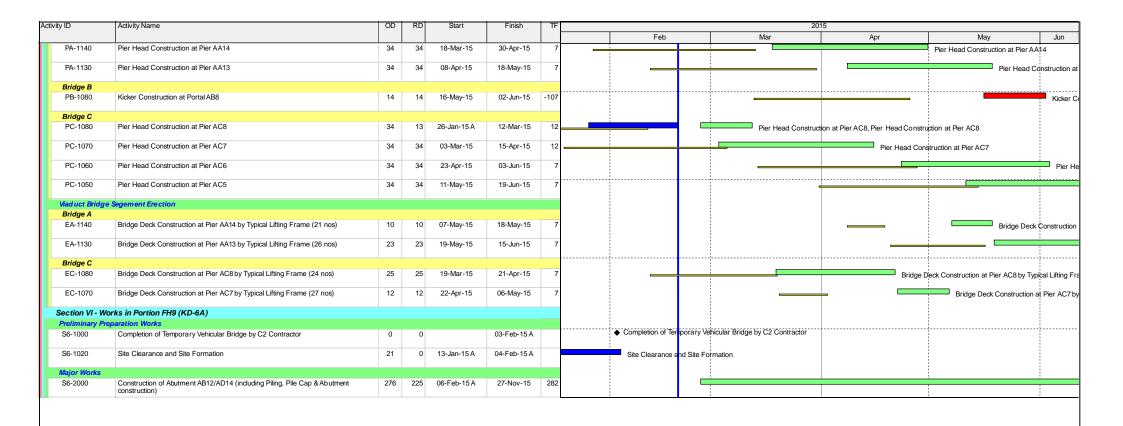
Liantang / Heung Yuen Wai BCP - Site Formation & Infrastructure Works, Contract 3 3-Month Rolling Programme

Page 6 of 8_

26-Feb-15

Date	Revision	Checked	Approved
6-Feb-15	Rev.1	SL	









Liantang / Heung Yuen Wai BCP - Site Formation & Infrastructure Works, Contract 3

3-Month Rolling Programme

CEDD Contract No. CV/2012/09

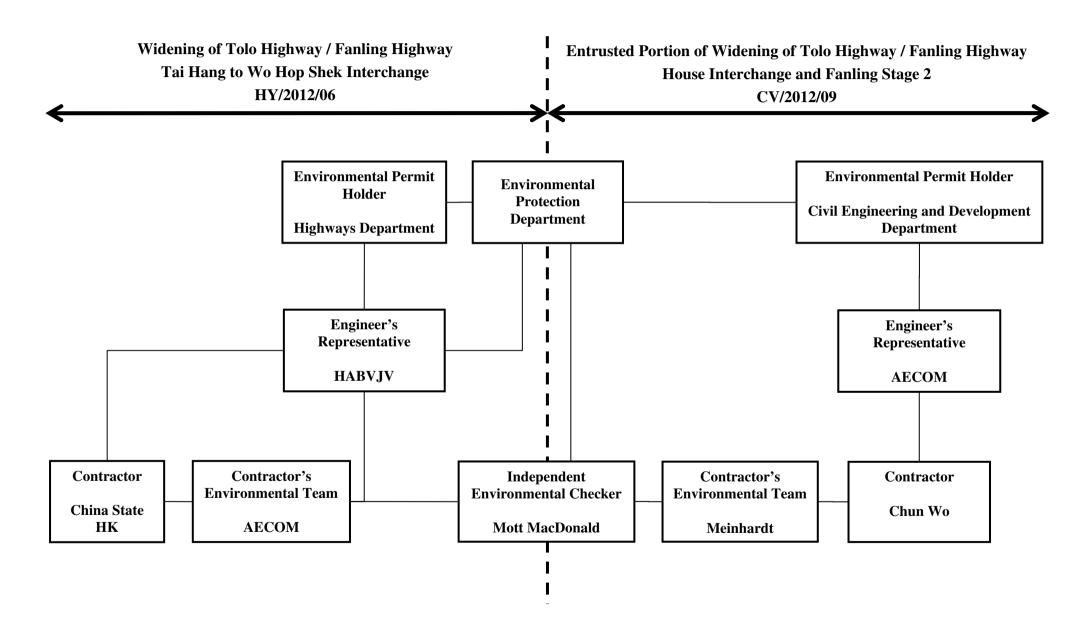
	3-Month Rolling Programme	
3MPR019	Page 8 of 8	26-Feb-15

3-Month Rolling Programme updated to 2015-02-21				
Revision	Checked	Approved		
Rev.1	SL			
		Revision Checked		



Appendix B Project Organization Structure







Appendix C Calibration Certificates of Monitoring Equipment



TISCH ENVIRONMENTAL, INC. 145 SOUTH MIAMI AVE VILLAGE OF CLEVES, OH 45002 513.467.9000 877.263.7610 TOLL FREE 513.467.9009 FAX

ORIFICE TRANSFER STANDARD CERTIFICATION WORKSHEET TE-5025A

Date - Ap		Rootsmeter Orifice I.I		438320 1612	Ta (K) - Pa (mm) -	294 - 742.95
PLATE OR Run #	VOLUME START (m3)	VOLUME STOP (m3)	DIFF VOLUME (m3)	DIFF TIME (min)	METER DIFF Hg (mm)	ORFICE DIFF H2O (in.)
1 2 3 4 5	NA NA NA NA NA	NA NA NA NA NA	1.00 1.00 1.00 1.00	1.3940 0.9790 0.8800 0.8350 0.6910	3.2 6.4 7.8 8.8 12.7	2.00 4.00 5.00 5.50 8.00

DATA TABULATION

				Va	(x axis) Qa	(y axis)
0.9866 0.9823 0.9804 0.9791 0.9739	0.7077 1.0034 1.1140 1.1726 1.4094	1.4077 1.9908 2.2258 2.3345 2.8155		0.9957 0.9914 0.9894 0.9881 0.9829	0.7142 1.0127 1.1243 1.1834 1.4224	0.8896 1.2581 1.4066 1.4753 1.7793
Qstd slope intercept coefficier	(b) = nt (r) =	2.00757 -0.01628 0.99989 	1 0 11	Qa slope intercept coefficie	= (b) $=$	1.25710 -0.01029 0.99989

CALCULATIONS

Vstd = Diff. Vol[(Pa-Diff. Hg)/760](298/Ta)
Qstd = Vstd/Time

Va = Diff Vol [(Pa-Diff Hg)/Pa] Qa = Va/Time

For subsequent flow rate calculations:

Qstd = $1/m\{ [SQRT (H2O (Pa/760) (298/Ta))] - b\}$ Qa = $1/m\{ [SQRT H2O (Ta/Pa)] - b\}$

TSP Sampler Calibration

SITE

Location: Lian Tang 3
Sampler: TE-5170 MFC (Serial # : 2359) Date: January 5, 2015 Tech: Sam Wong

CONDITIONS Barometric Pressure (in Hg): 39.95 Corrected Pressure (mm Hg): 1015 Temperature (deg F): Temperature (deg K): 292 Average Press. (in Hg): 39.95 Corrected Average (mm Hg): 1015 Average Temp. (deg F): Average Temp. (deg K):

CALIBRATION ORIFICE

Make: Tisch Qstd Slope: 2.00757 Model: TE-5025A Qstd Intercept: -0.01628 April 7, 2014 Serial#: 1612 Date Certified:

CALIBRATIONS						
Plate or Test #	H2O (in)	Qstd (m3/min)	I (chart)	IC (corrected)	LINEAR REGRESSION	
1	12.00	2.023	58.0	67.72	Slope =	34.1786
2	10.00	1.847	54.0	63.05	Intercept =	-0.9409
3	8.20	1.673	48.0	56.04	Corr. coeff.=	0.9992
4	5.20	1.334	38.0	44.37		
5	3.20	1.048	30.0	35.03	# of Observations:	5

Calculations

Qstd = 1/m[Sqrt(H2O(Pa/Pstd)(Tstd/Ta))-b]

IC = I[Sqrt(Pa/Pstd)(Tstd/Ta)]

Qstd = standard flow rate

IC = corrected chart response

I = actual chart response m = calibrator Qstd slope

b = calibrator Qstd intercept

Ta = actual temperature during calibration (deg K)

Pa = actual pressure during calibration (mm Hg)

Tstd = 298 deg K

Pstd = 760 mm Hg For subsequent calculation of sampler flow:

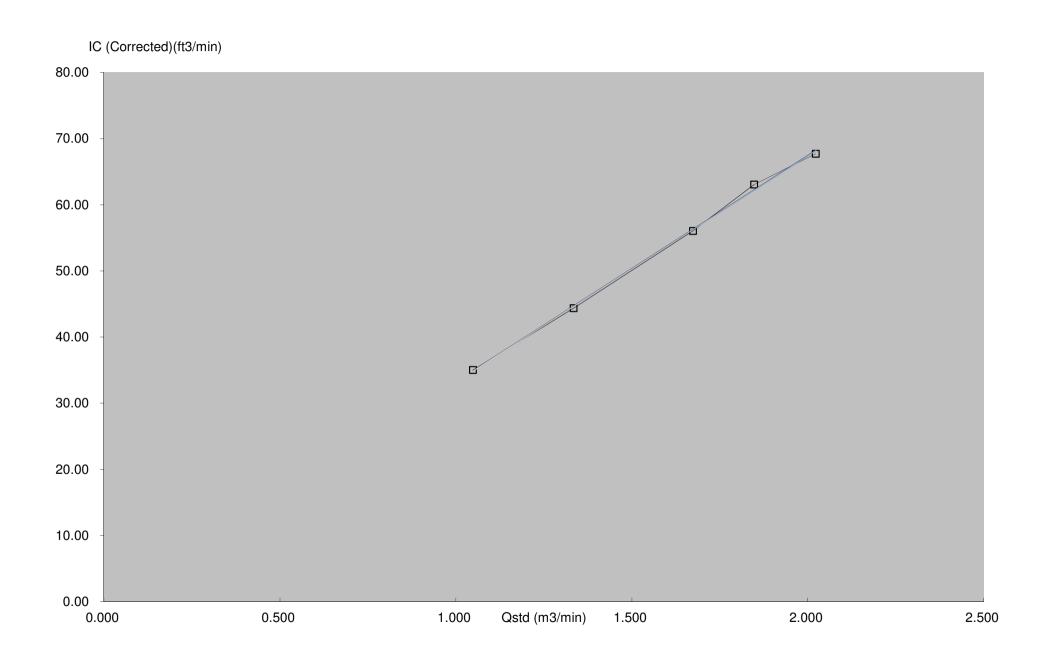
1/m((I)[Sqrt(298/Tav)(Pav/760)]-b)

m

= sampler slope = sampler intercept b

= chart response

Tav = daily average temperature Pav = daily average pressure





Certificate No. 407497

2 Pages 1 of Page

Customer: Enovative Environmental Service Limited

Address: Flat 6, 3/F, Block E, Wah Lok Industrial Centre, 31-35 Shan Mei Street, Shatin, N.T., Hong Kong.

Order No.: Q43167

Date of receipt

Item Tested

Description : Sound Level Calibrator

Manufacturer: B&K

Model : Type 4231 Serial No.

: 2685684

Test Conditions

Date of Test: 18-Oct-14

 $(23 \pm 3)^{\circ}C$

Supply Voltage : --

Relative Humidity: (50 ± 25) %

Test Specifications

Ambient Temperature :

Calibration check.

Ref. Document/Procedure: F21, Z02, IEC 942.

Test Results

All results were within the IEC 942 Class1 specification.

The results are shown in the attached page(s).

Main Test equipment used:

-HKSAR

The values given in this Calibration Certificate only relate to the values measured at the time of the test and any uncertainties quoted will not include allowance for the equipment long term drift, variations with environmental changes, vibration and shock during transportation, overloading, mis-handling, or the capability of any other laboratory to repeat the measurement. Hong Kong Calibration Ltd. shall not be liable for any loss or damage resulting from the use of the equipment.

The test equipment used for calibration are traceable to International System of Units (SI). The test results apply to the above Unit-Under-Test only

Calibrated by :

Approved by:

18-Oct-14

Date:

Steve Kwan

This Certificate is issued by

Hong Kong Calibration Ltd.

Unit 8B, 24/F., Well Fung Industrial Centre, No. 58-76, Ta Chuen Ping Street, Kwai Chung, NT, Hong Kong

Tel: 2425 8801 Fax: 2425 8646

The copyright of this certificate is owned by Hong Kong Calibration Ltd.. It may not be reproduced except in full



Certificate No. 407497

Page 2 of 2 Pages

Results:

1. Level Accuracy

UUT Nominal Value (dB)	Measured Value (dB)	IEC 942 Class 1 Spec.
94	94.1	± 0.3 dB
114	114.1	

Uncertainty: ± 0.1 dB

2. Frequency

UUT Nominal Value	Measured Value	IEC 942 Class 1 Spec.
1 kHz	1.000 kHz	± 2 %

Uncertainty: $\pm 3.6 \times 10^{-6}$

3. Level Stability: 0.0 dB

IEC 942 Class 1 Spec. : ± 0.1 dB

Uncertainty: ± 0.01 dB

4. Total Harmonic Distortion : < 0.6 %

IEC 942 Class 1 Spec. : < 3 % Uncertainty : ± 2.3 % of reading

Remark: 1. UUT: Unit-Under-Test

2. The uncertainty claimed is for a confidence probability of not less than 95%.

3. Atmospheric Pressure: 1005 hPa.

----- END -----



Certificate No. 406516

Page 1 of 4 Pages

Customer: Enovative Environmental Service Limited

Address: Flat 6, 3/F, Block E, Wah Lok Industrial Centre, 31-35 Shan Mei Street, Shatin, N.T., Hong Kong.

Order No.: Q42822

Date of receipt : 1-Sep-14

Item Tested

Description : Sound Level Meter (N12-RION-004)

Manufacturer: Rion

Model : NL-52

Serial No.

: 00220553

Test Conditions

Date of Test: 24-Sep-14

Supply Voltage : -

Ambient Temperature: (23

 $(23 \pm 3)^{\circ}C$

Relative Humidity: (50 ± 25) %

Test Specifications

Calibration check.

Ref. Document/Procedure: Z01, IEC 61672.

Test Results

All results were within the IEC 61672 Type1 specification.

The results are shown in the attached page(s).

Main Test equipment used:

Equipment No. Description

Cert. No.

Traceable to

S017

Multi-Function Generator

C127181

SCL-HKSAR

S205

Ref. Sound Level Calibrator

PHCO40002

SCL-HKSAR

The values given in this Calibration Certificate only relate to the values measured at the time of the test and any uncertainties quoted will not include allowance for the equipment long term drift, variations with environmental changes, vibration and shock during transportation, overloading, mis-handling, or the capability of any other laboratory to repeat the measurement. Hong Kong Calibration Ltd. shall not be liable for any loss or damage resulting from the use of the equipment.

The test equipment used for calibration are traceable to International System of Units (SI). The test results apply to the above Unit-Under-Test only

Calibrated by :

Dorothy Cheuk

Approved by:

Steve Kwan

This Certificate is issued by:

Hong Kong Calibration Ltd.

25-Sep-14

Unit 8B, 24/F., Well Fung Industrial Centre, No. 58-76, Ta Chuen Ping Street, Kwai Chung, NT, Hong Kong. Tel: 2425 8801 Fax: 2425 8646

Certificate No. 406516

Page 2 of 4 Pages

Results:

1. Self-generated noise: 16.0 dBA (Mfr's Spec ≤ 17 dBA)

2. Acoustical signal test

	UUT S				
Range (dB)	Frequency Weighting	Time Weighting	Octave Filter	Applied Value (dB)	UUT Reading (dB)
30-130	A	F	OFF	94.2	94.2
		S	OFF		94.2
	С	F	OFF		94.2
	Z	F	OFF		94.2
	A	F	OFF	114.2	114.2
		S	OFF		114.2
	С	F	OFF		114.2
	Z	F	OFF		114.2

IEC 61672 Type 1 Spec. : ± 1.1 dB

Uncertainty: ± 0.1 dB

3 Electrical signal tests of frequency weightings (A weighting)

Frequency	Attenuation (dB)	IEC 61672 Type 1 Spec.
31.5 Hz	-39.7	- 39.4 dB, ± 2 dB
63 Hz	-26.3	- 26.2 dB, ± 1.5 dB
125 Hz	-16.2	- 16.1 dB, ± 1.5 dB
250 Hz	-8.7	- 8.6 dB, ± 1 dB
500 Hz	-3.2	- 3.2 dB, ± 1.4 dB
1 kHz	0.0 (Ref)	0 dB, ± 1.1 dB
2 kHz	+1.2	+ 1.2 dB, ± 1.6 dB
4 kHz	+1.0	+ 1.0 dB, ± 1.6 dB
8 kHz	-1.0	- 1.1 dB, + 2.1 dB ~ -3.1 dB
16 kHz	-8.0	- 6.6 dB , + $3.5 \text{ dB} \sim -17.0 \text{ dB}$

Uncertainty: ± 0.1 dB



Certificate No. 406516

Page 3 of 4 Pages

4. Frequency & Time weightings at 1 kHz

4.1 Frequency Weighting (Fast)

UUT	Applied	UUT	Difference	IEC 61672
Setting	Value (dB)	Reading (dB)	(dB)	Type 1 Spec.
A	94.2	94.2 (Ref.)	(45)	± 0.4 dB
C	94.2	94.2	0.0	± 0.4 dB
Z	94.2	94.2	0.0	

4.2 Time Weighting (A-weighted)

UUT	Applied	UUT	Difference	IEC 61672
Setting	Value (dB)	Reading (dB)	(dB)	Type 1 Spec.
Fast	94.2	94.2 (Ref.)		± 0.3 dB
Slow	94.2	94.2	0.0	
Time-averaging	94.2	94.2	0.0	

Uncertainty: ± 0.1 dB

5. Level linearity on the reference level range

	Applied			
UUT Range	Value (dB)	UUT Reading (dB)	Difference (dB)	IEC 61672 Type 1 Spec.
30-130 dB	129.0	129.0	0.0	± 1.1 dB
(Ref Level)	124.0	124.0	0.0	
	119.0	119.0	0.0	
	114.0	114.0 (Ref)		
	109.0	109.0	0.0	
	104.0	104.0	0.0	
	99.0	99.0	0.0	
	94.0	94.0	0.0	
	89.0	89.0	0.0	
	84.0	84.0	0.0	
	79.0	79.0	0.0	
	74.0	74.0	0.0	
	69.0	69.0	0.0	
	64.0	64.0	0.0	
	59.0	59.0	0.0	
	54.0	54.0	0.0	
	49.0	49.1	+0.1	
	44.0	44.1	+0.1	

Uncertainty: ± 0.1 dB



Certificate No. 406516

Page 4 of 4 Pages

6. Toneburst response (4kHz)

UUT	Tone Burst	UUT	Difference	IEC 61672
Setting	Duration(ms)	Reading(dB)	(dB)	Type 1 Spec.
Fast	Steady	127.0(Ref)		
	200	126.0	-1.0	-1.0 ± 0.8 dB
	2	109.0	-18.0	-18.0, +1.3 dB ~ -1.8 dB
	0.25	99.9	-27.1	-27.0, +1.3 dB ~ -3.3 dB
Slow	Steady	127.0(Ref)		
	200	119.6	-7.4	-7.4 ± 0.8 dB
	2	100.0	-27.0	-27.0, +1.3 dB ~ -3.3 dB
Time	Steady	127.0(Ref)		
averaging	200	120.4	-6.6	-7.0±0.8dB
	2	100.3	-26.7	-27.0, +1.3 dB ~ -1.8 dB
	0.25	91.0	-36.0	-36.0, +1.3 dB ~ -3.3 dB

Uncertainty: ± 0.1 dB

7. Overload indication (30-130 dB range, A-weighted, Time-average, 4kHz)

UUT Reading	at overload (dB)		
+ ve one half cycle	- ve one half cycle	Difference (dB)	IEC 61672 Type 1 Spec.
136.1	137.2	1.1	< 1.8 dB

The overload indicator latched on until reset

Uncertainty: ± 0.1 dB

Remarks: 1. UUT: Unit-Under-Test

- 2. The uncertainty claimed is for a confidence probability of not less than 95%.
- 3. Atmospheric Pressure: 1001 hPa.
- 4. Preamplifier model: NH-25, S/N: 10553
- 5. Firmware Version: 1.2
- 6. Power Supply Check: OK
- 7. The UUT was adjusted with the laboratory's sound calibrator at the reference sound pressure level before the calibration.

TO TTO	
 HND	



Appendix D EM&A Monitoring Schedules

Entrusted Portion of Widening of Tolo Highway / Fanling Highway between Island House Interchange and Fanling Stage 2 Impact Monitoring & Site Auditing Schedule for March 2015

			March 2015			
Sun	Mon	Tue	Wed	Thu	Fri	Sat
1	2 ET Site Walk(09:30am – 11:00am) 24-hour TSP + 3 x 1-hour TSP, Noise (SR77)	3	4	5	6	7 24-hour TSP + 3 x 1-hour TSP
8	9 ET Site Walk(09:30am – 11:00am)	10	11	12	13 24-hour TSP + 3 x 1-hour TSP, Noise (SR77)	14
15	16	17	18 ET Site Walk(09:30 – 11:00) with Liantang Project-wide ET and IEC + SSEMC	19 24-hour TSP + 3 x 1-hour TSP, Noise (SR77)	20	21
22	23 ET Site Walk(09:30am – 11:00am)	24	25 24-hour TSP + 3 x 1-hour TSP, Noise (SR77)	26	27	28
29	30 ET Site Walk(09:30 – 11:00) with Fanling Stage 2 IEC & Liantang Project- wide ET and IEC	31 24-hour TSP + 3 x 1-hour TSP, Noise (SR77)				

Entrusted Portion of Widening of Tolo Highway / Fanling Highway between Island House Interchange and Fanling Stage 2 Impact Monitoring & Site Auditing Schedule for February 2015

	February 2015										
Sun	Mon	Tue	Wed	Thu	Fri	Sat					
1	2 ET Site Walk(09:30am – 11:00am)	3 24-hour TSP + 3 x 1-hour TSP, Noise (SR77)	4	5	6	7					
8	9 24-hour TSP + 3 x 1-hour TSP, Noise (SR77)	10	11 ET Site Walk(09:30 – 11:00) with Liantang Project-wide ET and IEC + SSEMC	12	13	14 24-hour TSP + 3 x 1-hour TSP					
15	16 ET Site Walk(09:30 – 11:00) with Fanling Stage 2 IEC & Liantang Project- wide ET and IEC	17 24-hour TSP + 3 x 1-hour TSP, Noise (SR77)	18 Site Holiday	19 Lunar New Year's Day	20 The second day of Lunar New Year	21 The third day of Lunar New Year					
22	23 Site Holiday	24 24-hour TSP + 3 x 1-hour TSP, Noise (SR77)	25 ET Site Walk(09:30am – 11:00am)	26	27	28					



Appendix E Meteorological Data Extracted from Hong Kong Observatory

Extract of Meteorological Observations for Sheung Shui Automatic Weather Station, February 2015 (Table 1)

	Mean		Air Temperatur	e	Mean	Re	lative Humid	ity
Date	Pressure at M.S.L. (hPa)	Max. (deg C)	Mean (deg C)	Min. (deg C)	Dew Point Temperature (deg C)	Max. (%)	Mean (%)	Min. (%)
Feb 1	1026.6	18.5	14.5	12.3	9.7	93	73	56
Feb 2	1025.5	24.2	16.6	12.7	11.6	92	74	47
Feb 3	1024.5	24.1	17.8	14.9	13.6	89	77	53
Feb 4	1023.7	20.2	16.2	12.7	11.2	93	73	55
Feb 5	1025.8	17.3	12.9	11.4	4.2	66	56	45
Feb 6	1024.8	16.3	12.9	10.1	6.3	77	64	54
Feb 7	1021.8	20.9	16.2	13.7	10.3	81	68	50
Feb 8	1023.8	20.2	15.5	12.6	2.3	67	43	26
Feb 9	1025.2	20.2	14.9	11.6	8.2	83	65	34
Feb 10	1022.1	19.7	14.3	9.8	8.6	92	70	47
Feb 11	1018.9	19.4	15.4	11.1	9.7	88	70	50
Feb 12	1018.4	25.1	16.1	10.2	7.6	92	62	20
Feb 13	1018.3	25.5	16.8	10.0	5.1	87	51	22
Feb 14	1016.7	23.3	19.3	15.1	8.9	73	52	35
Feb 15	1016.3	20.3	19.0	17.6	17.0	98	88	70
Feb 16	1016.6	23.2	19.3	16.2	17.4	99	89	72
Feb 17	1016.6	25.1	18.8	15.5	16.1	99	85	56
Feb 18	1018.8	21.0	18.7	17.1	13.1	91	70	60
Feb 19	1019.8	19.4	17.8	16.9	12.1	82	69	59
Feb 20	1018.0	23.0	18.6	16.2	15.1	88	80	65
Feb 21	1015.2	24.4	20.5	18.2	18.2	94	87	72
Feb 22	1015.7	24.4	20.8	18.8	19.1	98	90	75
Feb 23	1015.1	21.5	19.3	18.4	17.9	99	92	79
Feb 24	1014.3	24.0	20.2	19.0	18.3	95	89	74
Feb 25	1013.7	22.3	20.6	19.6	19.0	97	91	82
Feb 26	1013.8	26.7	22.5	19.6	19.6	97 84		65
Feb 27	1015.5	22.0	19.3	18.3	17.6	96 90		86
Feb 28	1016.9	21.3	19.2	18.2	16.5	94 84		73
Mean	1019.4	21.9	17.6	14.9	12.6	89 75		57
Maximum	1026.6	26.7	22.5	19.6	19.6	99	92	86
Minimum	1013.7	16.3	12.9	9.8	2.3	66	43	20

Extract of Meteorological Observations for Sheung Shui Automatic Weather Station, February 2015 (Table 2)

Date	Total Rainfall (mm)	Prevailing Wind Direction (degrees)	Mean Wind Speed (km/h)
Feb 1	0.0	***	****
Feb 2	0.0	***	****
Feb 3	0.0	***	****
Feb 4	0.0	***	****
Feb 5	0.0	***	****
Feb 6	0.0	***	****
Feb 7	0.0	***	****
Feb 8	0.0	***	****
Feb 9	0.0	***	****
Feb 10	0.0	***	****
Feb 11	0.0	***	****
Feb 12	0.0	***	****
Feb 13	0.0	***	****
Feb 14	0.0	***	****
Feb 15	0.5	***	****
Feb 16	0.0	***	****
Feb 17	0.0	***	****
Feb 18	0.0	***	****
Feb 19	0.0	***	****
Feb 20	0.0	***	****
Feb 21	0.0	***	****
Feb 22	7.0	***	****
Feb 23	3.5	***	****
Feb 24	0.0	***	****
Feb 25	0.0	***	****
Feb 26	0.0	***	****
Feb 27	0.0	***	****
Feb 28	0.0	***	****
Mean		***	****
Total	11.0		
Maximum	7.0		****
Minimum	0.0		****

^{***} unavailable

Rainfall measured in increment of 0.5 mm. Amount of < 0.5 mm cannot be detected

[#] missing (less than 24 hourly observations a day)



Appendix F Air Quality Monitoring Results and their Graphical Presentation

Appendix F

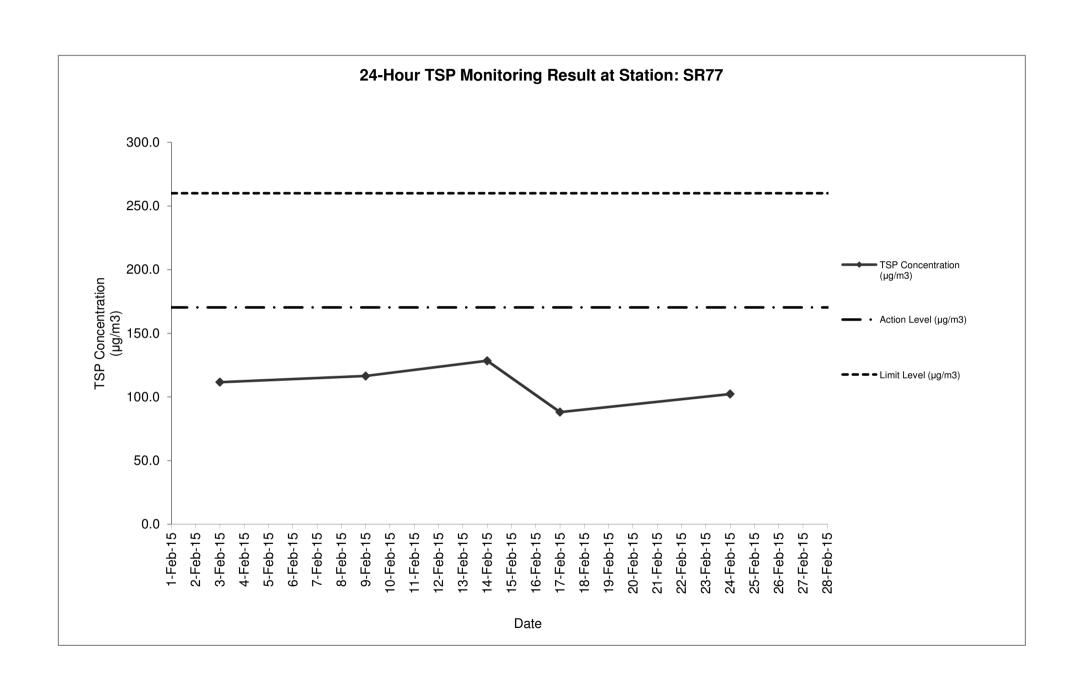
Air Quality Monitoring Results and their Graphical Presentation

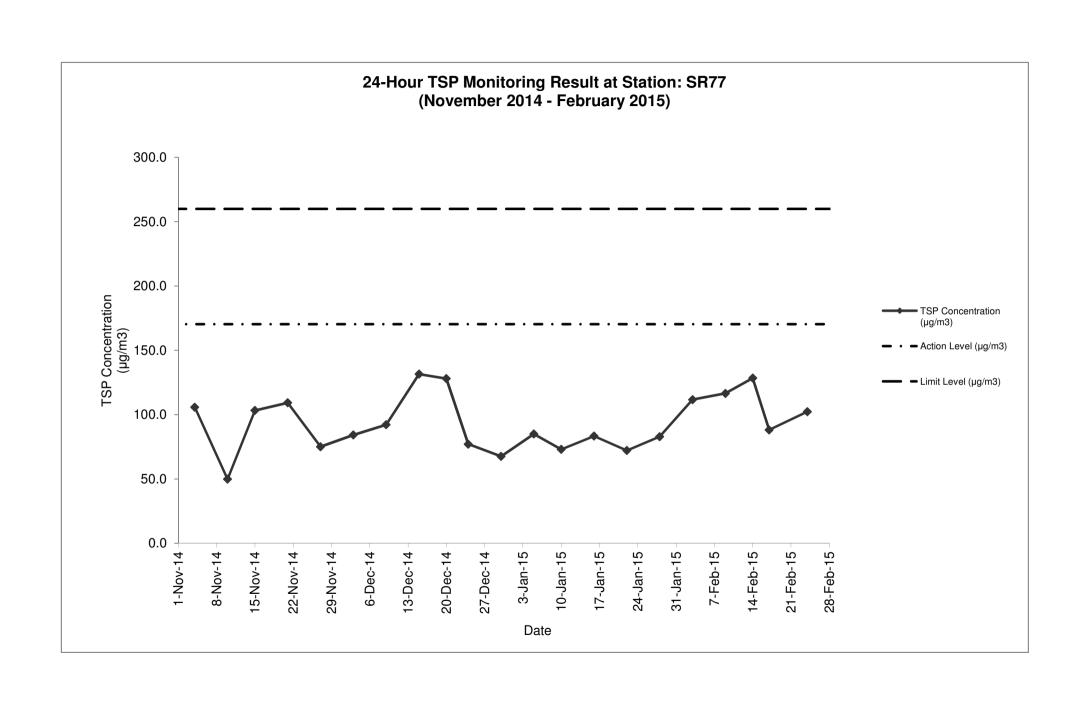
24-Hour TSP Monitoring Result at Station: SR77

Sampling Date	Weather Condition	Paper No.	W	/t. of pape	r (g)	E	lapse Tim	ne	Flo	w Rate (C	FM)	Flow	/ Rate (m³	³ /min)	Total Concentration	Volume	Volume	TSP Concentratio	Action Level (µ	Limit Level (µ	Wind speed	Wind direction
Date	Condition		Initial Wt.	Final Wt.	Wt. of Dust	Initial	Final	Sampling Hour	Initial	Final	Avg Flow Rate	Initial	Final	Avg Flow Rate	(m³)	 (μg/m³)	g/m3)	g/m3)	m/s	direction		
3-Feb-15	Fine	B31	2.7855	3.0177	0.2322	0.00	24.00	24.00	51	51	51.0	1.44	1.44	1.44	2079.59	111.7	170.3	260.0	<5	N		
9-Feb-15	Fine	B32	2.7691	3.0114	0.2423	0.00	24.00	24.00	51	51	51.0	1.44	1.44	1.44	2079.59	116.5	170.3	260.0	<5	N		
14-Feb-15	Fine	B18	2.8089	3.0760	0.2671	0.00	24.00	24.00	51	51	51.0	1.44	1.44	1.44	2079.59	128.4	170.3	260.0	<5	N		
17-Feb-15	Cloudy	B19	2.8076	2.9909	0.1833	0.00	24.00	24.00	51	51	51.0	1.44	1.44	1.44	2079.59	88.1	170.3	260.0	<5	N		
24-Feb-15	Cloudy	B35	2.8219	3.0347	0.2128	0.00	24.00	24.00	51	51	51.0	1.44	1.44	1.44	2079.59	102.3	170.3	260.0	<5	N		
				•											Average	109.4		•				

Min 88.1 Max 128.4

Note: No major dust source observed during the monitoring period





Appendix F Air Quality Monitoring Results and their Graphical Presentation

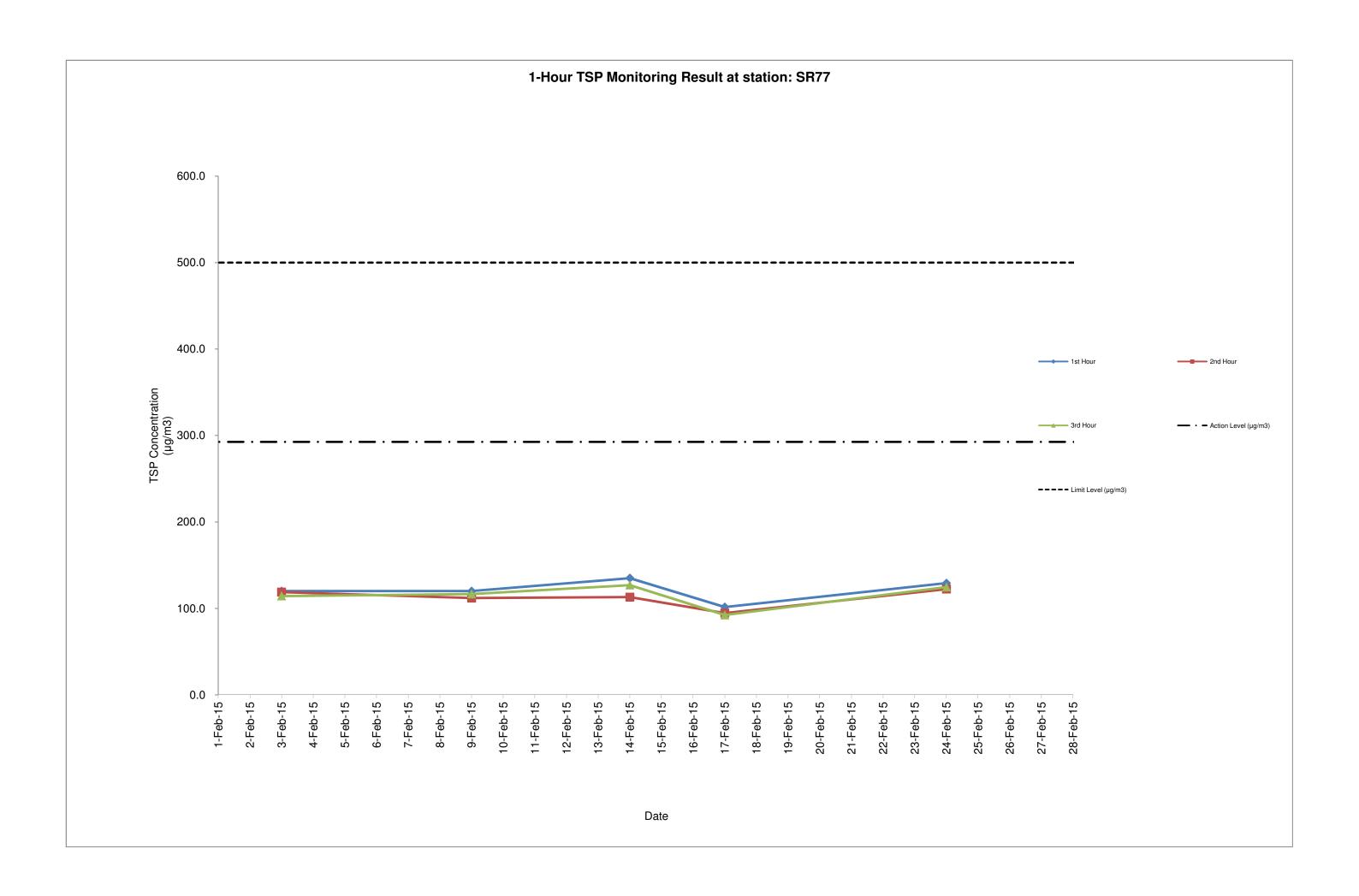
Detailed Calculation of 1-Hour TSP Monitoring Result at Station: SR77

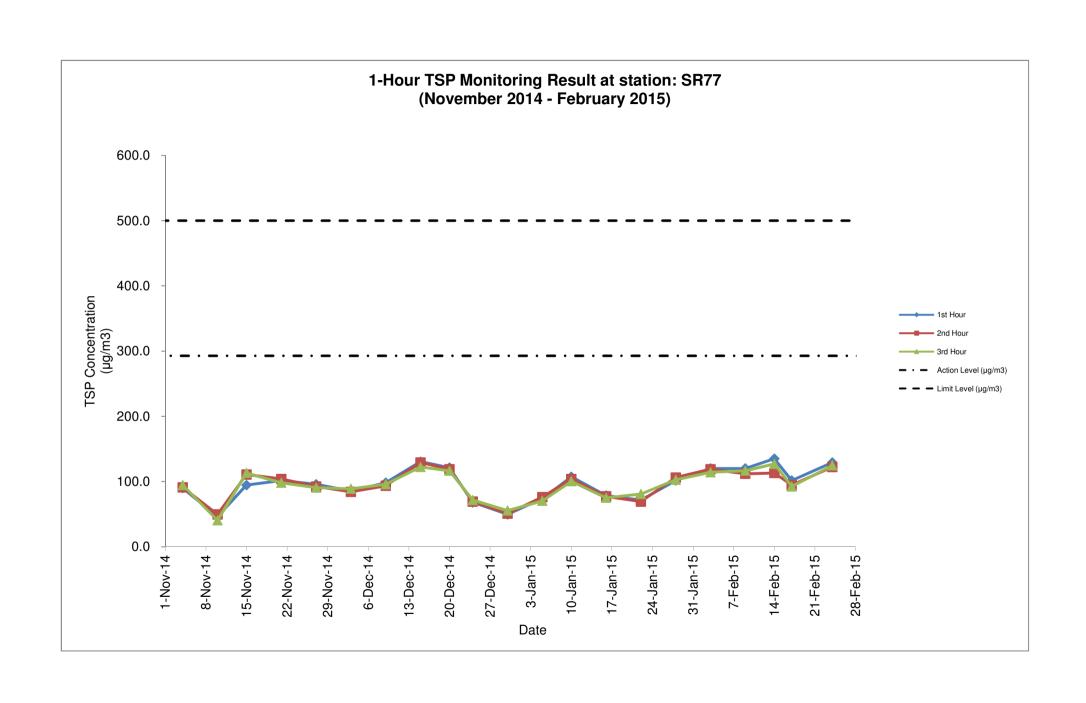
Initial Wt. Final Wt. Final Wt. Wt. of Dust Initial Final Hour Hour	Sampling Date	Weather Condition	Paper No.	W	/t. of pape	r (g)	E	lapse Tin	ne	Flo	w Rate (C	FM)	Flov	w Rate (m³	/min)	Total Volume	TSP Concentratio	Action Level (µ	Limit Level (µ	Wind speed	Wind direction
B33B 2.7786 2.7889 0.0103 0.00 1.00 1.00 51 51 51.0 1.44 1.44 1.44 86.65 118.9 292.7 500.0 <	Date	Condition		Initial Wt.	Final Wt.	Wt. of Dust	Initial	Final		Initial	Final	_	Initial	Final	_	(m³)	(μg/m ³)	g/m3)	g/m3)	m/s	unection
B33C 2.7813 2.7912 0.0099 0.00 1.00 1.00 51 51 51.0 1.44 1.44 1.44 86.65 114.3 292.7 500.0 <	3-Feb-15	Fine	B33A	2.7954	2.8058	0.0104	0.00	1.00	1.00	51	51	51.0	1.44	1.44	1.44	86.65	120.0	292.7	500.0	<5	N
9-Feb-15 Fine B34A 2.8041 2.8145 0.0104 0.00 1.00 1.00 51 51 51.0 1.44 1.44 86.65 120.0 292.7 500.0 <			B33B	2.7786	2.7889	0.0103	0.00	1.00	1.00	51	51	51.0	1.44	1.44	1.44	86.65	118.9	292.7	500.0	<5	N
B34B 2.7864 2.7961 0.0097 0.00 1.00 1.00 51 51 51.0 1.44 1.44 86.65 111.9 292.7 500.0 <			B33C	2.7813	2.7912	0.0099	0.00	1.00	1.00	51	51	51.0	1.44	1.44	1.44	86.65	114.3	292.7	500.0	<5	N
B34C 2.7750 2.7851 0.0101 0.00 1.00 1.00 51 51 51.0 1.44 1.44 1.44 86.65 116.6 292.7 500.0 <	9-Feb-15	Fine	B34A	2.8041	2.8145	0.0104	0.00	1.00	1.00	51	51	51.0	1.44	1.44	1.44	86.65	120.0	292.7	500.0	<5	N
14-Feb-15 Fine B30A 2.8092 2.8209 0.0117 0.00 1.00 51 51 51.0 1.44 1.44 1.44 86.65 135.0 292.7 500.0 < B30B 2.8013 2.8111 0.0098 0.00 1.00 51 51 51.0 1.44 1.44 1.44 86.65 113.1 292.7 500.0 B30C 2.7981 2.8091 0.0110 0.00 1.00 51 51 51.0 1.44 1.44 1.44 86.65 126.9 292.7 500.0 17-Feb-15 Cloudy B17A 2.7853 2.7941 0.0082 0.00 1.00 51 51 51.0 1.44 1.44 1.44 86.65 126.9 292.7 500.0 - B17B 2.8050 2.8132 0.0082 0.00 1.00 51 51 51.0 1.44 1.44 1.44 86.65 94.6 292.7			B34B	2.7864	2.7961	0.0097	0.00	1.00	1.00	51	51	51.0	1.44	1.44	1.44	86.65	111.9	292.7	500.0	<5	N
B30B 2.8013 2.8111 0.0098 0.00 1.00 1.00 51 51 51.0 1.44 1.44 86.65 113.1 292.7 500.0 <			B34C	2.7750	2.7851	0.0101	0.00	1.00	1.00	51	51	51.0	1.44	1.44	1.44	86.65	116.6	292.7	500.0	<5	N
B30C 2.7981 2.8091 0.0110 0.00 1.00 1.00 51 51 51.0 1.44 1.44 1.44 86.65 126.9 292.7 500.0 <	14-Feb-15	Fine	B30A	2.8092	2.8209	0.0117	0.00	1.00	1.00	51	51	51.0	1.44	1.44	1.44	86.65	135.0	292.7	500.0	<5	N
17-Feb-15 Cloudy B17A 2.7853 2.7941 0.0088 0.00 1.00 51 51 51.0 1.44 1.44 1.44 86.65 101.6 292.7 500.0 < B17B 2.8050 2.8132 0.0082 0.00 1.00 51 51 51.0 1.44 1.44 86.65 94.6 292.7 500.0 B17C 2.7861 2.7941 0.0080 0.00 1.00 51 51 51.0 1.44 1.44 1.44 86.65 92.3 292.7 500.0			B30B	2.8013	2.8111	0.0098	0.00	1.00	1.00	51	51	51.0	1.44	1.44	1.44	86.65	113.1	292.7	500.0	<5	N
B17B 2.8050 2.8132 0.0082 0.00 1.00 1.00 51 51 51.0 1.44 1.44 86.65 94.6 292.7 500.0 < B17C 2.7861 2.7941 0.0080 0.00 1.00 1.00 51 51 51.0 1.44 1.44 1.44 86.65 92.3 292.7 500.0 <			B30C	2.7981	2.8091	0.0110	0.00	1.00	1.00	51	51	51.0	1.44	1.44	1.44	86.65	126.9	292.7	500.0	<5	N
B17C 2.7861 2.7941 0.0080 0.00 1.00 1.00 51 51 51.0 1.44 1.44 86.65 92.3 292.7 500.0 <	17-Feb-15	Cloudy	B17A	2.7853	2.7941	0.0088	0.00	1.00	1.00	51	51	51.0	1.44	1.44	1.44	86.65	101.6	292.7	500.0	<5	N
			B17B	2.8050	2.8132	0.0082	0.00	1.00	1.00	51	51	51.0	1.44	1.44	1.44	86.65	94.6	292.7	500.0	<5	N
24-Feb-15 Cloudy R36A 2.8135 2.8247 0.0112 0.00 1.00 1.00 51 51 510 1.44 1.44 1.44 86.65 1.29.3 2.92.7 500.0 c			B17C	2.7861	2.7941	0.0080	0.00	1.00	1.00	51	51	51.0	1.44	1.44	1.44	86.65	92.3	292.7	500.0	<5	N
E11 00 10 010 00 E0011 E.0100 E.0E11 0.011 0.00 1.00 01 01 01.0 1.11 1.11 00.00 1E0.0 E0E.1 000.0 0	24-Feb-15	Cloudy	B36A	2.8135	2.8247	0.0112	0.00	1.00	1.00	51	51	51.0	1.44	1.44	1.44	86.65	129.3	292.7	500.0	<5	N
B36B 2.8005 2.8111 0.0106 0.00 1.00 1.00 51 51 51.0 1.44 1.44 86.65 122.3 292.7 500.0 <			B36B	2.8005	2.8111	0.0106	0.00	1.00	1.00	51	51	51.0	1.44	1.44	1.44	86.65	122.3	292.7	500.0	<5	N
B36C 2.7962 2.8070 0.0108 0.00 1.00 1.00 51 51 51.0 1.44 1.44 1.44 86.65 124.6 292.7 500.0 <			B36C	2.7962	2.8070	0.0108	0.00	1.00	1.00	51	51	51.0	1.44	1.44	1.44	86.65	124.6	292.7	500.0	<5	N

Average 116.1 Min 92.3 Max 135.0

Note: No major dust source observed during the monitoring period

Data in **Bold** denotes exceedanece of respective Action Level
Data in **Bold Underline** denotes exceedance of respective Limit Level







Appendix G Summary of Event and Action Plan



Event and Action Plan for Air Quality

Event	Action			
	ET Leader	IEC	ER	Contractor
Action level being	 Identify source; 	1. Check monitoring data submitted	Notify Contractor.	1. Rectify any unacceptable
exceeded by one sampling day	2. Inform IEC and ER;	by ET;		practice;
Sampling day	3. Repeat measurement to confirm finding;	Check Contractor's working method.		Amend working methods if appropriate.
	4. Increase monitoring frequency to daily.			
Action level being	 Identify source; 	Check monitoring data submitted	1. Confirm receipt of notification of	
exceeded by two or more consecutive	2. Inform IEC and ER;	by ET;	failure in writing;	actions to IEC within 3 working
sampling days	3. Repeat measurements to confirm	2. Check Contractor's working	Notify Contractor;	days of notification;
	findings;	method;	3. Ensure remedial measures	Implement the agreed proposals;
	4. Increase monitoring frequency to daily;	Discuss with ET and Contractor on possible remedial measures;	properly implemented.	Amend proposal if appropriate.
	5. Discuss with IEC and Contractor on remedial actions required;	Advise the ER on the effectiveness of the proposed remedial measures;		
	6. If exceedance continues, arrange meeting with IEC and ER;	Supervise Implementation of remedial measures.		
	If exceedance stops, cease additional monitoring.			



Event	Action				
	ET Leader	IEC	ER	Contractor	
Limit level being exceeded by one sampling day	 Identify source; Inform IEC, ER, Contractor and 	Check monitoring data submitted by ET;	Confirm receipt of notification of exceedance in writing;	Take immediate action to avoid further exceedance;	
	 EPD; Repeat measurement to confirm finding; Increase monitoring frequency to daily; Assess effectiveness of Contractor's remedial actions and keep IEC, EPD and ER informed of the results. 	 Check Contractor's working method; Discuss with ET and Contractor on possible remedial measures; Advise ER on the effectiveness of the proposed remedial measures; Supervise implementation of remedial measures. 	Notify Contractor; Ensure remedial measures properly implemented.	 Submit proposals for remedial actions to IEC within 3 working days of notification; Implement the agreed proposals; Amend proposal if appropriate. 	
Limit level being exceeded by two or more consecutive sampling days	 Notify IEC, ER, Contractor, and EPD; Identify source; Repeat measurement to confirm findings; Increase frequency to daily; Analyse Contractor's working procedures to determine possible mitigation to be; Arrange meeting with IEC and ER to discuss the remedial actions to be taken; Assess effectiveness of Contractor's remedial actions and keep IEC, EPD and ER informed of the results; If exceedance stops, cease additional monitoring. 	Contractor on the potential remedial actions; 2. Review Contractor's remedial actions whenever necessary to assure their effectiveness and advise ER accordingly; 3. Supervise the implementation of remedial measures. 4. Ensure remedial measures is responsible Contractor to swork until the abated.	 In consultation with the IEC, agree with the Contractor on the remedial measures to be implemented; Ensure remedial measures properly implemented; If exceedance continues, consider what portion of the work is responsible and instruct the Contractor to stop that portion of work until the exceedance is 	 Take immediate action to avoid further exceedance; Submit proposals for remedial actions to IEC within 3 working days of notification; Implement the agreed proposals; Resubmit proposals if problem still not under control; Stop the relevant portion of works as determined by ER until the exceedance is abated. 	



Event and Action Plan for Noise Quality

Event	Action				
	ET Leader	IEC	ER Contractor		
Action Level	 Notify IEC and the Contractor. Carry out investigation. 	Review with analysed results submitted by ET.	Confirm receipt of notification of failure in writing. Submit noise mitigation proposa to IEC.		
	Report the results of investigation to IEC and the Contractor.	Review the proposed remedial measures by the Contractor and advise ER accordingly.	 Notify the Contractor. Require the Contractor to Implement noise mitigation proposals. 		
	4. Discuss with the Contractor and formulate remedial measures.	Supervise the implement of remedial measures.	·		
	Increase monitoring frequency to check mitigation effectiveness.	remediai measures.	Ensure remedial measures are properly implemented.		
Limit Level	Notify IEC, ER, EPD and the Contractor.	and the Contractor on the	Confirm receipt of notification of failure in writing. Take immediate action to avoing further exceedance.		
	2. Identify the source.	potential remedial actions.	2. Notify the Contractor. 2. Submit proposals for remedi-		
	Repeat measurement to confirm findings.	actions whenever necessary to	Require the Contractor to propose remedial measures for actions to IEC within 3 workin days of notification.		
	4. Increase monitoring frequency.	assure their effectiveness and advise ER accordingly.	the analysed noise problem. 3. Implement the agreed proposals		
	Carry out analysis of Contractor's working procedures to determine	3. Supervise the implementation of	Ensure remedial measures are properly implemented. Still not under control.		
	possible mitigation to be implemented.	remediai measures.	5. If exceedance continues, consider what activity of the as determined by the ER until the		
	Inform IEC, ER, and EPD the causes & actions taken for the exceedances.		work is responsible and instruct the Contractor to stop that activity of work until the exceedance is abated.		
	 Assess effectiveness of the Contractor's remedial actions and keep IEC, EPD and ER informed of the results. 		abated.		
	8. If exceedance stops, cease additional monitoring.				



Event and Action Plan for Water Quality

Event and Action Plan					
Event	Action				
	ET Leader	IEC	ER	Contractor	
Action level being exceeded by one sampling day	Repeat in-situ measurement on next day of exceedance to confirm findings;	Check monitoring data submitted by ET & Contractor's working methods;	Confirm receipt of notification of failure in writing; Notify, Contractor	Inform the ER & confirm notification of the non-compliance in writing;	
	2. Identify source(s) of impact;			2. Rectify unacceptable practice;	
	3. Inform IEC, Contractor & ER;			3. Amend working methods if	
	Check monitoring data, all plant, equipment & contractor's working methods;			appropriate.	
Action level being exceeded by two or more consecutive	Repeat measurement on next day of exceedance to confirm findings;	Checking monitoring data submitted by ET & Contractor's working method;	Discuss with IEC on the proposed mitigation measures; Ensure mitigation measures	Inform the Engineer & confirm notification of the non-compliance in writing;	
sampling days	2. Identify source(s) of impact;	2. Discuss with ET & Contractor on	properly implemented;	2. Rectify unacceptable practice;	
	3. Inform IEC, Contractor, ER & EPD;	possible remedial actions; 3. Review the proposed mitigation	Assess the effectiveness of the implemented mitigation	Check all plant & equipment & consider changes of working	
	4. Check monitoring data, all plant,	measures submitted by Contractor & advise the ER	measures.	methods;	
	equipment & Contractor's working methods;	accordingly;		Submit proposal of mitigation measures to ER within 3 working	
	5. Discuss mitigation measures with IEC, ER & Contractor;	Supervise the implementation of mitigation measures.		days of notification & discuss with ET, IEC & ER;	
	Ensure mitigation measures are implemented;			Implement the agreed mitigation measures.	
	7. Increase monitoring to daily until no exceedance of Action level.				



Event	Action			
	ET Leader	IEC	ER	Contractor
Limit level being exceeded by one sampling day	 Repeat measurement on next day of exceedance to confirm findings; Identify source(s) of impact; Inform IEC, contractor, ER & EPD; Check monitoring data, all plant, equipment & contractor's working methods; Discuss mitigation measures with IEC, Contractor & ER. 	 Checking monitoring data submitted by ET & Contractor's working method; Discuss with ET & Contractor on the possible mitigation measures; Review the proposed mitigation measures submitted by Contractor & advise the ER accordingly. 	Confirm receipt of notification of failure in writing; Discuss with IEC, ET & Contractor on the proposed mitigation measures; Request Contractor to review the working methods.	 Inform the ER & confirm notification of the non-compliance in writing; Rectify unacceptable practice; Check all plant & equipment & consider changes of working methods; Submit proposal of mitigation measures to ER within 3 working days of notification & discuss with ET, IEC & ER.
Limit level being exceeded by two or more consecutive sampling days	 Repeat measurement on the next day of exceedance to confirm findings; Identify source(s) of impact; Inform IEC, Contractor, ER & EPD; Check monitoring data, all plant, equipment & Contractor's working methods; Discuss mitigation measures within IEC, Contractor & ER; Ensure mitigation measures are implemented; Increase the monitoring frequency to daily until no exceedance of Limit level for two consecutive days. 	 Checking monitoring data submitted by ET & Contractor's working method; Discuss with ET & Contractor on potential remedial actions; Review Contractor's mitigation measures whenever necessary to assure their effectiveness & advise the ER accordingly; Supervise the implementation of mitigation measures. 	review the working methods;	 Take immediate action to avoid further exceedance; Submit proposal of mitigation measures to ER within 3 working days of notification & discuss with ET, IEC & ER; Implement the agreed mitigation measures; Resubmit proposals of mitigation measures if problem still not under control; As directed by the Engineer, to slow down or to stop all or part of the construction activities until no exceedance of Limit level.



Appendix H Noise Monitoring Results and their Graphical Presentation

Appendix H Noise Monitoring Results and their Graphical Presentation

Noise Monitoring Result at SR77

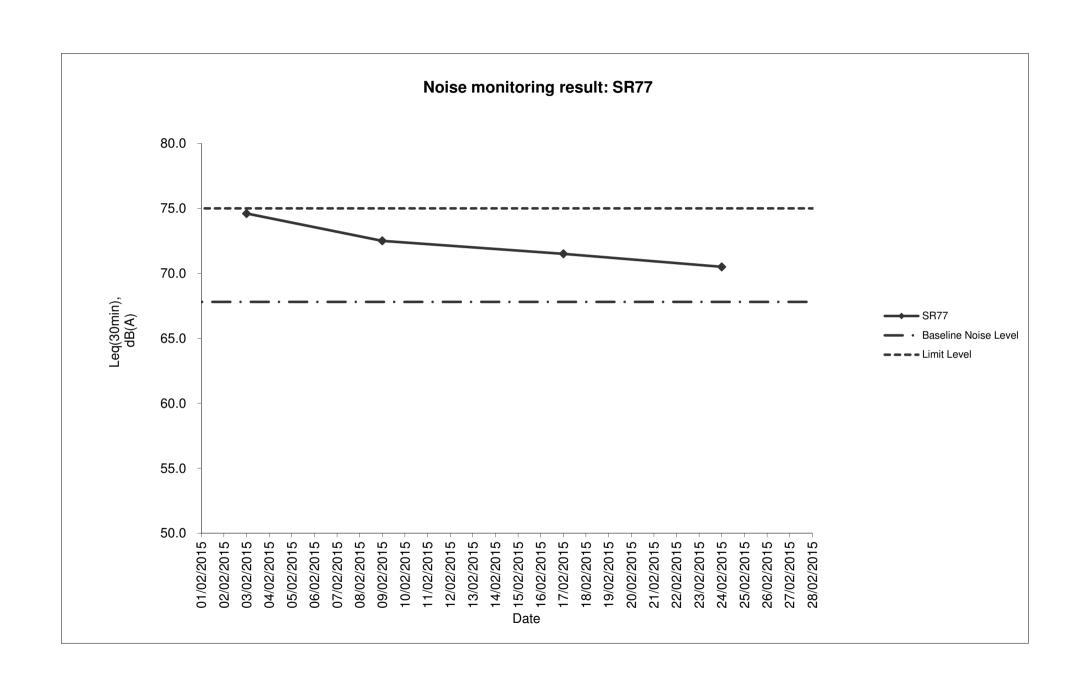
Date	Weather	Start	End	Measure	Measured Noise Level (dB(A))*		Baseline Corrected	Baseline Noise Level	Limit Level	Exceedance
	Condition	Time	Time	L10(30min)	L90(30min)	Leq(30min)	Level, dB(A)**	(dB(A)), Leq(30min)	dB(A)	(Y / N)
2015/02/03	Fine	14:00	14:30	76.9	69.1	74.6	-	67.8	75.0	N
2015/02/09	Fine	14:30	15:00	76.0	68.5	72.5	-	67.8	75.0	N
2015/02/17	Fine	14:00	14:30	76.0	59.5	71.5	-	67.8	75.0	N
2015/02/24	Cloudy	15:30	16:00	75.5	61.5	70.5	-	67.8	75.0	N

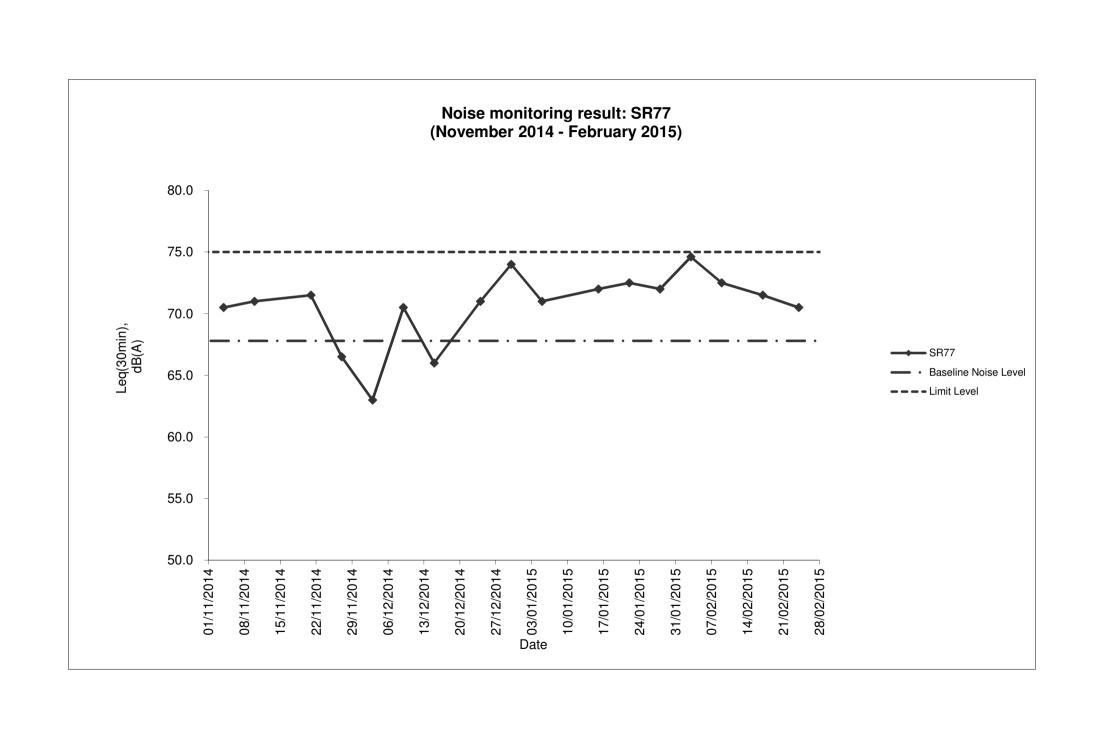
Average	72.3
Minimum	70.5
Maximum	74.6

Remarks

^{* +3}dB(A) Façade effect correction included

^{**} Baseline corrected level is only calculated when measured noise level (Leq) > limit level.







Appendix K Waste Flow Table

Monthly Summary Waste Flow Table

	Actual Quantities of Inert C&D Materials Generated Monthly						Actual	Quantities of	C&D Wastes	Generated M	onthly	
		Hard Rock							Paper/			
	Total	and Large		Soil Reused	Soil Reused				cardboard			General
	Quantity	Broken		in the	in other	Soil Disposed			packaging		Chemical	Refuse
Month	Generated	Concrete	Soil	Contract	Projects	as Public Fill	Imported Fill	Metals	(Note 3)	Plastics	Waste	(Note 2)
Unit	(in '000m3)	(in '000m3)	(in '000m3)	(in '000m3)	(in '000m3)	(in '000m3)	(in '000m3)	(in '000m3)	(in '000m3)	(in '000m3)	(in '000m3)	(in '000m3)
Jan-15		0.105	3.864	0.648	1	3.216	0.118	-	-	-	0.040	0.080
Feb-15	2.478	0.049	2.429	1.518	-	0.911	0.100	-	-	0.009	0.009	0.070
Mar-15			ı									
Apr-15			ı									
May-15	-		ı									
Jun-15	-		-									
Sub-Total	6.447	0.154	6.293	2.166	-	4.127	0.218	-	-	0.009	0.049	0.150
Jul-15			-									
Aug-15			-									
Sep-15	-		-									
Oct-15	-		-									
Nov-15	-		-									
Dec-15	-		-									
Total	6.447	0.154	6.293	2.166	•	4.127	0.218	-	-	0.009	0.049	0.150

Note:

- 1. Assume the density of soil fill is 2 ton/m3.
- 2. Assume the density of rock and broken concrete is 2.5 ton/m3.
- 3. Assume each truck of C&D wastes is 5m3.
- 4. The inert C&D materials except slurry and bentonite are disposed at Tuen Mun 38.
- 5. The slurry and bentonite are disposed at Tseung Kwun O 137.
- 6. The non-inert C&D wastes are disposed at NENT.
- 7. Assume the density of metal is 7,850 kg/m3.



Appendix L Implementation Schedule of Environmental Mitigation Measures (EMIS)



Impact	Environmental Protection Measures	Timing	Responsibility	Implementation Status #
Air Quality				
Air Quality during Construction	• Restricting heights from which materials are dropped, as far as practicable to minimize the fugitive dust arising from unloading/loading.	During Construction	Contractor	✓
	• All stockpiles of excavated materials or spoil of more than 50m³ shall be enclosed, covered or dampened during dry or windy conditions.			Rem
	Effective water sprays shall be used to control potential dust emission sources such as unpaved haul roads and active construction areas.			✓
	All spraying of materials and surfaces shall avoid excessive water usage.			✓
	 Vehicles that have the potential to create dust while transporting materials shall be covered, with the cover properly secured and extended over the edges of the side and tail boards. 			✓
	Materials shall be dampened, if necessary, before transportation.			✓
	Travelling speeds shall be controlled to reduce traffic induced dust dispersion and re-suspension within the site from the operating haul trucks.			✓
	Vehicle washing facilities shall be provided to minimise the quantity of material deposited on public roads.			Rem
Air Quality during Operation	Not required	N/A	N/A	N/A
Noise				l .
Noise during Construction	Use of silenced plant or plant equipped with mufflers or dampers in substitute of ordinary plant.	During Construction	Contractor	✓
	Reduce the number of equipment and their percentage on-time.			✓
Noise during Operation	Not required	N/A	N/A	N/A
Water Quality		Į.	Į.	
Water Quality during	Road Widening Works, Earthworks and Culvert Extension Works			
Construction	 Wastewater generated from any concrete batching washdown of equipment or similar activities should be discharged into foul sewers, after the removal of settable solids, and pH adjustment as necessary. All sewage discharges from the study area should meet the TM standards and approval from EPD through the licensing process is required. 	During Construction	Contractor	√



Impact	Environmental Protection Measures	Timing	Responsibility	Implementation Status #
	Sand traps, oil interceptors and other pollution prevention installations should be provided, properly cleaned and maintained.			√
	 Runoff from exposed working areas, unfinished slopes and from unlined temporary channels should be directed to stilling basins and/or silt traps before discharging to the drainage outfalls. 			✓
	 Regular inspections of stilling basins and/or silt traps is required to ensure that sediment is not conveyed into the existing drainage system. 			✓
	Open stockpiles should be covered with a tarpaulin cover.			✓
	• During the wet season, any exposed top soils should be covered with a tarpaulin, shotcreted or hydroseeded.			✓
	Sand and silt from wash-water from vehicle washing should be settled out before discharging into storm drains.			✓
	Fuels should be stored in bunded areas such that spillage can be easily collected.			✓
Water Quality during Operation	Not required	N/A	N/A	N/A
Waste Management				
Waste Management during Construction	General Waste			
Construction	Transport of wastes off site as soon as possible.	During Construction	Contractor	✓
	Maintenance of accurate waste records.			✓
	Minimisation of waste generation for disposal (via reduction/recycling/re-use).			✓
	No on-site burning will be permitted.			✓
	Use of re-useable metal hoardings/signboards.			✓
	Vegetation from site clearance			
	Segregation of materials to facilitate disposal.	During Construction	Contractor	✓
	Mulching to reduce bulk and where possible review opportunities for the possible beneficial use within landscaping areas.			✓



Impact	Environmental Protection Measures	Timing	Responsibility	Implementation Status #
	<u>Demolition Wastes</u>			
	Segregation of materials to facilitate disposal.	During Construction	Contractor	✓
	Appropriate stockpile management.			✓
	Excavated Materials			
	Segregation of materials to facilitate disposal / reuse.	During Construction	Contractor	✓
	Appropriate stockpile management.			✓
	Re-use of excavated material on or off site (where possible).			✓
	• Special handling and disposal procedures in the event that contaminated materials are excavated.			N/A
	Construction Wastes			
	• Segregation of materials to facilitate recycling/reuse (within designated area in appropriate containers/stockpiles).	During Construction	Contractor	Obs
	Appropriate stockpile management.			✓
	Planning to reduce over ordering and waste generation.			✓
	 Recycling and re-use of materials where possible (e.g. metal, wood from formwork) 			✓
	• For material which cannot be re-used/recycled, collection should be carried out by an approved waste contractor for landfill disposal.			✓
	Bentonite Slurries			
	Bentonite slurries should be reused as far as possible.	During Construction	Contractor	N/A
	Disposal in accordance with Practice Note For Professional Persons ProPECC PN 1/94.			N/A
	Chemical Wastes			
	Storage within locked, covered and bunded area.	During Construction	Contractor	Obs
	• The storage area shall not be located adjacent to sensitive receivers e.g. drains.			✓
	Minimise waste production and recycle oils/solvents where possible.			✓



Impact	Environmental Protection Measures	Timing	Responsibility	Implementation Status #
	A spill response procedure shall be in place and absorption material available for minor spillages.			✓
	Use appropriate and labelled containers.			Rem
	Educate site workers on site cleanliness/waste management procedures.			Rem
	• If chemical wastes are to be generated, the contractor must register with EPD as a chemical waste producer.			✓
	The chemical wastes shall be collected by a licensed chemical waste collector.			✓
	Municipal Wastes			
	Waste shall be stored within a temporary refuse collection facility, in appropriate containers prior to collection and disposal.	During Construction	Contractor	✓
	Regular, daily collections are required by an approved waste collector.			✓
Waste Management during Operation	Not required.	N/A	N/A	N/A
Ecology			l	
Ecology during Construction	Accurate Delineation of Works Area			
	Boundaries of proposed works areas shall be clearly identified and separated from external areas by a physical barrier to prevent encroachment of adjacent habitats.	During Construction	Contractor	✓
	• Individual trees which fall within the works areas but which work plans show do not require removal are to be retained and fenced off to maximise protection.			✓
	<u>Dust generation</u>			
	There are a number of measures which shall be taken as specified in the Air Pollution Control (Construction Dust) Regulation on 'Dust Control Requirements, including the following key measures to be applied during construction:			
	vehicle washing facilities to be provided at every discernible or designated vehicle exit point;	During Construction	Contractor	✓

Notes (#):

✓ - Compliance; Rem - Reminder; Obs - Observation; N/C - Non Compliance; N/A - Not Applicable;



Impact	Environmental Protection Measures	Timing	Responsibility	Implementation Status #
	• all temporary site access roads shall be sprayed with water to suppress dust as necessary;			✓
	all dusty materials should be sprayed with water immediately prior to any handling; and			✓
	• all debris should be covered entirely by impervious sheeting or stored in a sheltered debris collection area.			✓
	Surface Run-off			
	In general, mitigation measures shall be in accordance with ProPECC PN1/94 on 'Construction Site Drainage'. Key measures include:			
	Bund and cover stockpiles to avoid run-off;	During Construction	Contractor	✓
	Channel any run-off through a system of oil, grease and sediment / silt traps and reuse water on site where ever practical;			✓
	All vehicle maintenance to be undertaken within a bunded area; and			N/A
	Maximise vegetation retention on-site to maximise absorption (minimise transport).			✓
Ecology during Operation	To conduct compensatory ecological planting as specified in the latest landscape plans approved by EPD (Clause 2.6 of the Environmental Permit refers).	During Construction and operation	Contractor (during construction) / LCSD* (during operation) (Note: * The division of vegetation planting and maintenance responsibilities shall follow the guidelines stipulated in ETWB TCW No. 2/2004.)	N/A
Landscape and Visual Landscape and Visual during	Preservation of Existing Vegetation			Ī
Construction	Trees identified for retention within the project limit would be protected during the works	During Construction	Contractor	✓
	The tree transplanting and planting works shall be implemented by approved Landscape Contractors			✓



Impact	Environmental Protection Measures	Timing	Responsibility	Implementation Status #
	Temporary Works Areas			
	Where feasible the works areas would be screened using hoarding and existing vegetation would be retained where possible to reduce the landscape and visual impacts arising from the construction activity. The landscape of these works areas would be restored following the completion of the construction phase.	During Construction	Contractor	✓
	<u>Hoarding</u>			
	A hoarding would be erected where practicable in the most visually sensitive locations to screen the temporary construction works from the local VSRs.	During Construction	Contractor	✓
	<u>Top Soils</u>			
	The works will result in disturbance to extensive areas of topsoil. Topsoil worthy of retention should be stockpiled for use following completion of the civil engineering works. It should either be temporarily vegetated with hydroseeded grass or turned over on a regular basis.	During Construction	Contractor	N/A
	Protection of Important Landscape Features			
	Important features such as temples, Island House and kilns within the study area, although remote from the proposed works retained and adequately protected.	During Construction	Contractor	N/A
Landscape and Visual during Operation	Not required.	N/A	N/A	N/A



Appendix N Cumulative Statistics on Complaints, Notifications of Summons and Successful Prosecutions



Cumulative Complaint Log

Complaint Log No.	Date of Complaint	Received From and Received By	Location of Complainant	Nature of Complaint	Outcome	Status
C131126	26, November, 2013	Mr. Tony Hung from WWF	Mat Wat River (works sites for box culvert extension)	Suspected unauthorised discharge of water from a construction site to Ma Wat River, Tai Wo Service Road East, Tai Po	It was found that the water leaving the end of the steel pipes was the diverted water from the upstream of the existing box culverts, instead of being discharged from the construction works sites. An EM&A Programme is being undertaken to monitoring the environmental performance of the construction works, and the Contractor has also implemented appropriate mitigation measures to avoid silt-laden runoff discharging from the works sites into the river. The complaint is considered an invalid complaint under this Project.	Completed



Complaint Log No.	Date of Complaint	Received From and Received By	Location of Complainant	Nature of Complaint	Outcome	Status
C141120	20 November, 2014	EPD	Ng Tung River and Ma Wat River nearby the site of the Liantang/ Heung Yuen Wai BCP Project (Contract Number CV/2012/09)	At Bridge NF426 in Fanling, the whole Ng Tung River showed milky and suspected illegal discharge by nearby factory has undertaken. (粉嶺近天橋編號 NF426 梧桐河整條河河水呈奶白色懷疑附近有工廠非法排放污水)	Water Supplies Department (WSD) conducted a washout procedure on 20 November 2014 at about 9:30am to flush the newly installed water pipe of diameter of 1400mm which has recently finished disinfection. It is understood that the procedure has lasted for about 1 hour and large amount of freshwater has been discharged into the Ma Wat River through a washout port. Although water was observed seeping from the gantry switch and flew into the works sites, the area is a sump pit and the water was unlikely to run off and entered the river directly. As such, it is anticipated that only freshwater has been discharged into Ma Wat River through the washout port. Both site inspections conducted by the ET before the complaint (19 November 2014), and after the complaint (24 November 2014) did not identify any deficiencies on environmental mitigation measures. Also, there were no rains during the period and the risk of construction site run-off is considered minimal.	Completed



Complaint Log No.	Date of Complaint	Received From and Received By	Location of Complainant	Nature of Complaint	Outcome	Status
					The water from the Ma Wat Channel adjoins the Ng Tung River before passing through the complaint location, so other pollution sources may also occur at upstream of Ng Tung River	
					The complaint is considered unlikely due to the construction works of this project.	



Meinhardt Infrastructure and Environment Ltd

邁進基建環保工程顧問有限公司

4/F Wah Ming Centre 421 Queen's Road West Hong Kong 香港皇后大道西421號華明中心4樓

Tel 電話: +852 2858 0738 Fax 傳真: +852 2540 1580

mail@meinhardt.com.hk www.meinhardt-china.com www.meinhardtgroup.com