

AUES JOB NO.: TCS00715/14

TUEN MUN - CHEK LAP KOK LINK
CONTRACT NO. HY/2013/12 –
NORTHERN CONNECTION TOLL PLAZA AND
ASSOCIATED WORKS

 12^{TH} Monthly Environmental Monitoring and Audit (EM&A) Report – October 2015

PREPARED FOR CRBC AND KADEN JOINT VENTURE

Date Reference No. Prepared By Certified By

12 November 2015 TCS00715/14/600/R00144v2

Nicola Hon T.W. Tam (Environmental Consultant) (Environmental Team Leader)



Ref.: HYDHZMBEEM00_0_3574L.15

13 November 2015

By Fax (2293 6300) and By Post

AECOM
Supervising Officer Representative's Office
No. 8 Mong Fat Street, Tuen Mun,
New Territories, Hong Kong

Attention: Mr. Roger Man

Dear Roger,

Re: Agreement No. CE 48/2011 (EP)
Environmental Project Office for the
HZMB Hong Kong Link Road, HZMB Hong Kong Boundary Crossing
Facilities, and Tuen Mun-Chek Lap Kok Link – Investigation

Contract No. HY/2013/12 TM-CLKL Northern Connection Toll Plaza and Associated Works

The 12th Monthly EM&A Report (October 2015) (EP-354/2009/D)

Reference is made to the Monthly Environmental Monitoring and Audit (EM&A) Report October 2015) (AUES reference: TCS00715/14/600/R00144v2 dated 12 November 2015) certified by the ET Leader and provided to us via e-mail on 12 Nov. 2015.

We are pleased to inform you that we have no adverse comments on the captioned monthly EM&A report. We write to verify the captioned submission in accordance with Condition 4.4 of EP-354/2009/D.

Thank you for your attention. Please do not hesitate to contact the undersigned or the ENPO Leader Mr. Y. H. Hui should you have any queries.

Yours sincerely,

Taffandloog

F. C. Tsang

Independent Environmental Checker

Tuen Mun - Chek Lap Kok Link

c.c. HyD – Mr. Stephen Chan (By Fax: 3188 6614)

HyD - Mr. Matthew Fung (By Fax: 3188 6614)

AECOM – Mr. Conrad Ng (By Fax: 3922 9797) AUES – Mr. T. W. Tam (By Fax: 2959 6079)

CRBC - Kaden JV - Ms. Winnie Chu (By Fax: 2253 8399)

Internal: DY, YH, LP, CL, ENPO Site

Q:\Projects\HYDHZMBEEM00\02_Proj_Mgt\02_Corr\HYDHZMBEEM00_0_3574L.15.docx

Ramboll Environ Hong Kong Limited 英環香港有限公司 Room 2403, 24/F., Jubilee Centre, 18 Fenwick Street, Wanchai, Hong Kong Tel: 852.3465 2888 Fax: 852.3465 2899 www.Ramboll-Environ.com



EXECUTIVE SUMMARY

ES01 This is the 12th Monthly EM&A Report presenting the monitoring results and inspection findings for the period from 1 to 31 October 2015 (hereinafter 'the Reporting Period').

SUMMARY OF EM&A ACTIVITIES FOR THE REPORTING PERIOD

ES02 The EM&A activities conducted in the Reporting Period are summary in below:-

- 24-hours TSP of Air Quality Monitoring **50 events**
- 1-hour TSP of Air Quality Monitoring **150** events
- Cultural heritage Inspection 4 events
- Landfill Gas Monitoring 25 days
- Landscape & Visual Monitoring 5 events
- Environmental Site Inspection 4 events

BREACH OF ACTION AND LIMIT (A/L) LEVELS

ES03 In the Reporting Period, no exceedances of 1-hour and 24-hour TSP were recorded according to the measurement results by the ET of Contract HY/2012/08. The summary of breach of air quality performance is shown below.

E-	aviuonmontol	Monitoring Action		I imit	Event & Action			
E	ovironmental Aspect	Parameters Parameters	Action Level	Limit Level	NOE Issued	Investigation	Corrective Actions	
Air Quality	1-hour TSP	0	0	0	0	0		
	24-hour TSP	0	0	0	0	0		

- ES04 No noise complaints were received in the Reporting Period.
- ES05 Landfill gas monitoring was conducted at the construction of Retaining Wall B and Retaining Wall F by the Safety Officer. The monitoring results shown no exceedances were triggered.
- ES06 Site inspection for landscape and visual was conducted on weekly basis by the Landscape Architect to ensure the compliance with the intended aims of the mitigation measures. Most of the landscape works such as planting was not yet commenced.

SITE INSPECTION

- ES07 In the Reporting Period, joint site inspection by the RE, ET and the Contractor was carried out on 6th, 14th, 20th and 27th October 2015 and the IEC has attended the joint site inspection on 27th October 2015. No non-compliance was recorded during the site inspection but 5 observations and 2 reminders were recorded.
- ES08 Inspection for Pitcher Plants of ecology and grave of culture heritage were also carried out during the weekly site inspection.

ENVIRONMENTAL COMPLAINT

- ES09 In the Reporting Period, no environmental complaint was received.
- ES10 The statistical summary of environmental complaints is summarized in the following table.

Donauting Davied	Environmental Complaint Statistics				
Reporting Period	Frequency	Cumulative			
Since project commencement	0	3			
October 2015	0	3			

NOTIFICATION OF SUMMONS AND SUCCESSFUL PROSECUTIONS

ES11 No environmental summons or successful prosecutions were recorded in the Reporting Period.

Contract No. HY/2013/12

Tuen Mun - Chek Lap Kok Link - Northern Connection Toll Plaza and Associated Works 12th Monthly Environmental Monitoring and Audit (EM&A) Report - October 2015



REPORTING CHANGE

ES12 No reporting changes were made in the Reporting Period.

FUTURE KEY ISSUES

- ES13 Druing dry season, air quality mitigation measures such as watering of site area for 12 times per day and covering of exposed slopes should be fully implemented to reduce construction dust impact as recommended in the EMIS.
- ES14 Moreover, muddy water or other water pollutants from site surface runoff into the public areas will be key environment issue. Special attention should be paid on the water quality mitigation measures to prevent surface runoff flow to public area.
- ES15 It was reminded that good housekeeping practice should be maintained. Mosquito control measures should be properly implemented to prevent mosquito breeding on site especially after rain.



TABLE OF CONTENTS

1	INTRODUCT	TION				1
		NTRACT BACKGROUND PORT STRUCTURE				1 1
2	2.1 Con 2.2 Con	ORGANIZATION ENTAL SUBMISSIONS NTRACT ORGANIZATION NSTRUCTION PROGRESS MMARY OF ENVIRONMENT	AND TAL SUBM	CONSTRUCTION	PROGRESS	AND 2 2 2 2 2
3	3.1 GEN 3.2 AIR 3.3 MO 3.4 MO 3.5 MO 3.6 DEN 3.7 OTH	OF IMPACT MONITOR NERAL QUALITY MONITORING NITORING LOCATION NITORING FREQUENCY NITORING EQUIPMENT RIVATION OF ACTION/LIMI HER ENVIRONMENTAL ASI NITORING SCHEDULE	т (А/L) І		THE CONTRAC	CT 3 3 3 3 4 5 6
4	4.1 GEN 4.2 AIR 4.3 AC	Y MONITORING NERAL QUALITY MONITORING F TION AND LIMIT (A/L) LE QUALITY EXCEEDANCE I	VELS EXC	CEEDANCE		7 7 7 7 7
5	5.1 GE	IONITORING NERAL CHER PLANTS INSPECTION	Į.			8 8 8
6		HERITAGE NERAL AVE INSPECTION				9 9 9
7	7.1 GE	AND VISUAL NERAL NDSCAPE AND VISUAL INS	PECTION			10 10 10
8	8.1 GE	AS HAZARD MONITO NERAL NDFILL GAS MONITORING				11 11 11
9		AGEMENT NERAL WASTE MANAGEM CORDS OF WASTE QUANTI				13 13 13
10	INSPECTION 10.1 SIT	AND AUDIT E INSPECTION				14 14
11		ENTAL COMPLAINT A VIRONMENTAL COMPLAIN				16 16
12	12.1 GEN 12.2 TEN	TATION STATUS OF MINERAL REQUIREMENTS ON TATIVE CONSTRUCTION A YENVIRONMENTAL ISSUE	ACTIVITIE	S IN THE COMING MONTH	Į.	17 17 17 18
13	13.1 Con	NS AND RECOMMENT NCLUSIONS COMMENDATIONS	DATION	S		19 19 19



LIST OF TABLES

TABLE 2-1	STATUS OF ENVIRONMENTAL LICENSES AND PERMITS OF THE CONTRACT
TABLE 3-1	AIR QUALITY MONITORING STATIONS UNDER THE CONTRACT
TABLE 3-2	ENHANCED TSP MONITORING PLAN – CONSTRUCTION PHASE
TABLE 3-3	ACTION AND LIMIT LEVELS FOR IMPACT AIR QUALITY MONITORING
TABLE 4-1	SUMMARY OF AIR QUALITY MONITORING EXCEEDANCE
TABLE 8-1	SUMMARY OF LANDFILL GAS MEASUREMENT RESULTS
TABLE 9-1	SUMMARY OF QUANTITIES OF INERT C&D MATERIALS
TABLE 9-2	SUMMARY OF QUANTITIES OF C&D WASTES
TABLE 10-1	SITE OBSERVATIONS FOR THE CONTRACT
TABLE 10-2	OUTSTANDING ITEMS IN SITE INSPECTION OF PREVIOUS REPORTING PERIOD
TABLE 11-1	STATISTICAL SUMMARY OF ENVIRONMENTAL EXCEEDANCE
TABLE 11-2	STATISTICAL SUMMARY OF ENVIRONMENTAL COMPLAINTS
TABLE 11-3	STATISTICAL SUMMARY OF ENVIRONMENTAL SUMMONS
TABLE 11-4	STATISTICAL SUMMARY OF ENVIRONMENTAL PROSECUTION
TABLE 12-1	ENVIRONMENTAL MITIGATION MEASURES

LIST OF APPENDICES

APPENDIX A	PROJECT LAYOUT PLAN
APPENDIX B	LAYOUT PLAN OF THE CONTRACT
APPENDIX C	ORGANIZATION OF THE CONTRACT
APPENDIX D	TWO MONTHS ROLLING PROGRAMME
APPENDIX E	MONITORING LOCATIONS FOR THE CONTRACT
APPENDIX F	EVENT AND ACTION PLAN
APPENDIX G	MONITORING SCHEDULE
APPENDIX H	CALIBRATION CERTIFICATES OF MONITORING EQUIPMENT
APPENDIX I	LANDFILL GAS MONITORING RESULTS AND GRAPHICAL PLOTS
APPENDIX J	INVESTIGATION REPORT FOR EXCEEDANCE
APPENDIX K	CHECKLIST FOR LANDSCAPE AND VISUAL MONITORING
APPENDIX L	MONTHLY SUMMARY WASTE FLOW TABLE
APPENDIX M	ENVIRONMENTAL MITIGATION AND ENHANCEMENT MEASURES IMPLEMENTATION SCHEDULE (EMIS)
APPENDIX N	CUMULATIVE STATISTICS ON EXCEEDANCE AND COMPLAINT
APPENDIX O	INVESTIGATION REPORT FOR THE COMPLAINT
APPENDIX P	INSPECTION CHECKLIST FOR VULNERABLE TO CONTAMINATED WATER DISCHARGE



1 INTRODUCTION

1.1 CONTRACT BACKGROUND

- 1.1.1 CRBC-Kaden Joint Venture (hereafter "CRBC-Kaden JV") is commissioned by the Highways Department (HyD) as the Main Contractor of the Contract No. HY/2013/12 Northern Connection Toll Plaza and Tunnel Section ((hereafter "the Contract") and this Contract is part of the Tuen Mun Chek Lap Kok Link (TM-CLK Link Project). TM-CLK Link Project is a Designated Project under Environmental Permit number EP-354/2009/D issued on 13 March 2015. The layout Plan of the Project and the Contract are showed in *Appendix A* and *B* respectively.
- 1.1.2 The construction works of the Contract mainly include:
 - a. construction of an approximately 5.4 hectares toll plaza and an associated footbridge;
 - b. construction of associated carriageways including approximately 0.74 kilometre land viaducts, and an approximately 230 metres vehicular underpass to connect the toll plaza and the roundabout at Lung Mun Road/Lung Fu Road;
 - c. site formation for the construction of the toll plaza, including associated slope works and natural terrain hazard mitigation measures;
 - d. modification and realignment of the existing Lung Mun Road and Lung Fu Road; and
 - e. associated waterworks, drainage, sewerage and landscaping works, etc..
- 1.1.3 This is 12th monthly EM&A report presenting the monitoring results and inspection findings for period from 1 to 31 October 2015.

1.2 REPORT STRUCTURE

- 1.2.1 The Monthly Environmental Monitoring and Audit (EM&A) Report is structured into the following sections:-
 - Section 1 Introduction
 - Section 2 Contract Organization and Construction Progress and Environmental Submissions
 - Section 3 Summary of Impact Monitoring Requirements under the Contract
 - Section 4 Air Quality Monitoring
 - **Section 5** Ecology Monitoring
 - Section 6 Cultural Heritage
 - Section 7 Landscape and Visual
 - Section 8 Landfill gas hazard Monitoring
 - Section 9 Waste Management
 - Section 10 Inspections and Audit
 - Section 11 Environmental Complaints and Non-Compliance
 - **Section 12** Implementation Status of Mitigation Measures
 - Section 13 Conclusions and Recommendations



2 CONTRACT ORGANIZATION AND CONSTRUCTION PROGRESS AND ENVIRONMENTAL SUBMISSIONS

2.1 CONTRACT ORGANIZATION

2.1.1 The Contract organization and contact details of key personnel are shown in *Appendix C*.

2.2 CONSTRUCTION PROGRESS

- 2.2.1 In the Reporting Period, the major construction activity conducted under the Contract is summarized in below. The two-months rolling programme of the Contract is enclosed in *Appendix D*.
 - Dismantling of HY/2012/04 Project Office at WA6
 - Instrumentation and Monitoring
 - Site Formation Retaining Structure for Slope TP_F, TP_G, TP_A and Associated Works, TP_B and Associated Works, TP_C and Associated Works, TP_D and Associated Works, TP_E and Associated Works and Upgrading Works
 - Toll Plaza Decking TD1, TD2
 - Toll Plaza Footbridge-Section 1
 - Retaining Structure RW_B-Section 1, RW_A
 - Bridge G1, G2,Bridge H1
 - Sewer Culvert 1 (TBM) Stage 4, Culvert 2 & Culvert 3 and Existing Box Culvert
 - Natural Terrain Hazard Mitigation Measures
 - Vehicular Underpass TN-01
 - Road and Drainage Works for Lung Fu Road Roundabout

2.3 SUMMARY OF ENVIRONMENTAL SUBMISSIONS

- 2.3.1 The environmental submissions under the EP requirement had been submitted to the EPD and they are listed in below:
 - Monitoring Plan on Construction Dust (submission refer to Contract HY/2012/08)
 - Landscape and Visual Plan (not yet endorsed by EPD)
 - Waste Management Plan (endorsed by EPD on 16 March 2015)
 - Baseline Monitoring Report (not yet endorsed by EPD)
- 2.3.2 Summary of environmental permits, licenses and notifications for the Contract is presented in *Table 2-1*.

Table 2-1 Status of Environmental Licenses and Permits of the Contract

No.	Type of Permit/ License	Submission Date	Reference/ License No.	Date of Issue	Date of Expiry
1	Air pollution Control (Construction Dust) Regulation	06-08-2014	377719	06-08-2014	N/A
2	Chemical Waste Producer Registration - Waste Producers Number	06-08-2014	5117422C389301	03-09-2014	N/A
3	Water Pollution Control Ordinance - Discharge License	13-08-2014	WT00020065-2014	29-09-2014	30-09-2019
4	Waste Disposal Regulation - Billing Account for Disposal of Construction Waste	21-07-2014	7020460	01-08-2014	N/A
5	CNP for Multiple Task	24-04-2015	GW-RW0225-15	13-05-2015	04-11-2015
6	CNP for MH5	05-05-2015	GW-RW0226-15	18-05-2015	17-11-2015
7	Extend of Permission to Transplant Pitcher Plant	12-06-2015	(30) in AF CON 11/13 pt.4	23-06-2015	22/12/2015
8	Variation of Effluent Discharge License	19-08-2015	Pending for approval		



3 SUMMARY OF IMPACT MONITORING REQUIREMENTS UNDER THE CONTRACT

3.1 GENERAL

- 3.1.1 The major construction activities under the Contract are land-based and no marine work will be involved. In accordance with the Project EM&A Manual requirements, the environmental aspects under the Contract shall be included air quality, ecological, cultural heritage, landscape and visual, landfill gas and site inspection during construction period. In addition, audit of the contractor's implementation of the construction noise and land-based water quality pollution control measures are also required for the Contract.
- 3.1.2 A summary of construction phase EM&A requirements are presented in the sub-sections below.

3.2 AIR QUALITY MONITORING

- 3.2.1 The construction phase air quality monitoring shall cover the following parameters:
 - 1-hour TSP; and
 - 24-hour TSP

3.3 MONITORING LOCATION

3.3.1 The air quality monitoring stations for impact monitoring are listed in *Table 3-1* and illustrated in *Appendix E*.

Table 3-1 Air Quality Monitoring Stations under the Contract

ID	Location	Air monitoring station Description
ASR1	Tuen Mun Fireboat Station	EM&A Manual
ASR5	Pillar Point Fire Station	EM&A Manual
AQMS1	Previous River Trade Golf	Enhanced TSP Level under EP condition 2.4
ASR6	Butterfly Beach Laundry	Enhanced TSP Level under EP condition 2.4
ASR10	Butterfly Beach Park	Enhanced TSP Level under EP condition 2.4

3.4 MONITORING FREQUENCY

- 3.4.1 As per Condition 2.4 of the EP of TM-CLKL, an enhanced monitoring plan on TSP level at Tuen Mun ("the Enhanced TSP Monitoring Plan") is required to be submitted to the DEP for approval at least 1 month before the commencement of construction of the Project. Details of the Enhanced TSP Monitoring Plan under Contract No. HY/2012/08 could be found from the project website. The air quality monitoring work under this Contract will follow the monitoring requirement of enhanced TSP monitoring under the project.
- 3.4.2 The air quality monitoring requirements for the Contract is summarized in *Table 3-2*.

Table 3-2 Enhanced TSP Monitoring Plan – Construction Phase

Condition	Monitoring Parameter	Monitoring Location	Frequency	Monitoring Requirement
General	1-hour TSP 24-hour TSP	ASR1, ASR5, AQMS1, ASR6, ASR10 ASR5, AQMS1, ASR6, ASR10	3 times per day every six days Daily every six days	Throughout the Northern Connection, toll plaza and tunnel buildings construction works
Special	1-hour TSP	ASR1, ASR5, AQMS1, ASR6, ASR10	3 times per day every three days	Northern Connection During excavation works for launching shaft,
	24-hour TSP	ASR1, ASR5, AQMS1, ASR6, ASR10	Daily every three days	excavation work for Cut and Cover Tunnel and Cut and Cover Tunnel Construction



Condition	Monitoring Parameter	Monitoring Location	Frequency	Monitoring Requirement
				Toll Plaza During excavation, slope works, construction of road and superstructures and wind erosion from open
				sites and stockpiling areas Tunnel Buildings
				During excavation, foundation works, construction of superstructures and wind erosion from open sites and stockpiling areas

3.5 MONITORING EQUIPMENT

- 3.5.1 The 24-hour and 1-hour TSP levels shall be measured by following the standard high volume sampling method as set out in the *Title 40 of the Code of Federal Regulations, Chapter 1 (Part 50), Appendix B*.
- 3.5.2 A high volume sampler in compliance with the following specifications shall be used for carrying out the 1-hr and 24-hr TSP monitoring:
 - (i) 0.6-1.7 m3/min (20-60 SCFM) adjustable flow range;
 - (ii) equipped with a timing/control device with +/- 5 minutes accuracy for 24 hours operation;
 - (iii) installed with elapsed-time meter with +/- 2 minutes accuracy for 24 hours operation;
 - (iv) capable of providing a minimum exposed area of 406 cm2 (63 in²);
 - (v) flow control accuracy: +/- 2.5% deviation over 24-hr sampling period;
 - (vi) equipped with a shelter to protect the filter and sampler;
 - (vii) incorporated with an electronic mass flow rate controller or other equivalent devices;
 - (viii) equipped with a flow recorder for continuous monitoring;
 - (ix) provided with a peaked roof inlet;
 - (x) equipped with a manometer;
 - (xi) able to hold and seal the filter paper to the sampler housing in a horizontal position;
 - (xii) easy to change the filter; and
 - (xiii) capable of operating continuously for 24-hr period.
- 3.5.3 Calibration of dust monitoring equipment shall be conducted by the ET upon installation and in bi-monthly intervals during construction phase. The transfer standard shall be traceable to the internationally recognized primary standard and be calibrated annually. The calibration data shall be properly documented for future reference by concerned parties, such as the IEC. All the data shall be converted into standard temperature and pressure condition.
- 3.5.4 The filter paper of 24-hour TSP measurement shall be determined by HOKLAS accredited laboratory.
- 3.5.5 If the ET Leader proposes to use a direct reading dust meter to measure 1-hr TSP levels on an ad hoc basis, he shall submit sufficient information to the IEC to prove that the instrument is capable of achieving a comparable result as that the High Volume Sampler (HVS) and may be used for the 1-hr sampling. The instrument should also be calibrated regularly and the 1-hr sampling shall be checked periodically by the HVS to check the validity and accuracy of the results measured by the direct reading method.
- 3.5.6 According to the Project EM&A Manual, wind data monitoring equipment shall also be provided and set up for logging wind speed and wind direction near the dust monitoring



locations. The equipment installation location shall be proposed by the ET Leader and agreed with the IEC. For installation and operation of wind data monitoring equipment, the following points shall be observed:

- the wind sensors should be installed on masts at an elevated level 10 m above ground so that they are clear of obstructions or turbulence caused by the buildings;
- (ii) the wind data should be captured by a data logger to be down-loaded for processing at least once a month;
- (iii) the wind data monitoring equipment should be re-calibrated at least once every six months; and
- (iv) wind direction should be divided into 16 sectors of 22.5 degrees each.

3.6 DERIVATION OF ACTION/LIMIT (A/L) LEVELS

3.6.1 The baseline monitoring results formed the basis for determining the air quality criteria for the impact monitoring. The ET shall compare the impact monitoring results with air quality criteria set up for 24-hour TSP and 1-hour TSP. Based on results of the approved Baseline Monitoring Report of HyD Contract HY/2012/08, the Action and Limit Levels for impact dust monitoring are shown in *Tables 3-3*.

Table 3-3 Action and Limit Levels for Impact Air Quality Monitoring

Air Quality	24-hour T	SP (μg/m³)	1-hour TSP (μg/m³)				
Monitoring Stations	Action Level	Limit Level	Action Level	Limit Level			
ASR1	213	260	331	500			
ASR5	238	260	340	500			
AQMS1	213	260	335	500			
ASR6	238	260	338	500			
ASR10	214	260	337	500			

3.6.2 Should non-compliance of the environmental quality criteria occurs, remedial actions will be triggered according to the Event and Action Plan which presented in *Appendix F*.

3.7 OTHER ENVIRONMENTAL ASPECTS

Noise

- 3.7.1 The TM-CLKL EIA study stated that no existing noise sensitive receiver (NSR) was identified within the Study Area at Tuen Mun. Therefore, no noise monitoring is required for the construction phase of the Contract.
- 3.7.2 Regular site inspections and audits will be carried out during the construction phase in order to confirm the construction works under the Contract comply with the regulatory noise requirements.

Water Quality

3.7.3 No marine works will be undertaken under the Contract. Therefore, no water quality monitoring is required for the construction phase of the Contract.

Ecology

- 3.7.4 No marine works will be undertaken under the Contract and generated marine ecological impact, no dolphin monitoring is required for the construction phase of the Contract.
- 3.7.5 During construction phase, the ET will perform Pitcher Plants inspection at least once every week to report the growth condition and protection measures.

Landscape and Visual

3.7.6 Measures to mitigate landscape and visual impact during construction should be checked and monitored by a Registered Landscape Architect to ensure compliance with the intended aims



of the mitigation measures in accordance with the EM&A Manual.

Cultural Heritage

3.7.7 Grave G1 as a heritage resource is situated near the proposed toll plaza in Tuen Mun. Site inspections should be undertaken at least once per week throughout the construction period to ensure compliance with the intended aims of recommended mitigation measures.

Landfill Gas

3.7.8 During EIA study, landfill gas hazards are likely to be generated from the Pillar Point Valley (PPV) Landfill. Landfill gas monitoring is recommended during construction of the Contract to ensure the works area is free of landfill gas before the worker entered the concerned area.

3.8 MONITORING SCHEDULE

3.8.1 The monitoring schedule for L&V and landfill gas for the present and next reporting period are presented in *Appendix G*.



4 AIR QUALITY MONITORING

4.1 GENERAL

4.1.1 The air quality impact monitoring and enhanced Total Suspended Particulates (TSP) level monitoring at five proposed locations are currently carried out by the ET of Contract HY/2012/08. Sharing of impact air quality monitoring data between HY/2012/08 and HY/2013/12 is agreed by all relevant parties. The Contract is not required to conduct its own dust monitoring exercise until the Contract HY/2012/08 ends.

4.2 AIR QUALITY MONITORING RESULTS IN REPORTING PERIOD

4.2.1 In the Reporting Period, 1-hour and 24-hour TSP monitoring at the five proposed locations are continued to perform by the ET of Contract HY/2012/08. Therefore, no air quality monitoring was conducted by the ET of Contract HY/2013/12. Details information of air quality monitoring results could be referred to the Monthly EM&A Reports of the Contract HY/2012/08 (October 2015).

4.3 ACTION AND LIMIT (A/L) LEVELS EXCEEDANCE

4.3.1 According to the air quality monitoring result provided by Contract HY/2012/08, no exceedances in 1-hour and 24-hour TSP were recorded in the Reporting Period. No Notification on Exceedances (NOEs) was issued by the ET of Contract HY/2012/08. The summary of air quality exceedance in the Reporting Period is shown in *Table 4-1*.

 Table 4-1
 Summary of Air Quality Monitoring Exceedance

Date of Exceedance	Monitoring Station	Air Quality Parameter	Result	Exceed	
NA	NA	NA			

4.4 AIR QUALITY EXCEEDANCE INVESTIGATION

4.4.1 No investigation for exceedance is required for the Reporting Period.



5 ECOLOGY MONITORING

5.1 GENERAL

5.1.1 According to the EM&A Manual requirements, regularly inspection for Pitcher Plants shall be conducted at least once every week to report the protection measure of the Pitcher Plants during construction period.

5.2 PITCHER PLANTS INSPECTION

- 5.2.1 In the Reporting Period, inspections for implementation status of mitigation measures for the Pitcher Plants were carried out by the ET on 6th, 14th, 20th and 27th October 2015. Trial transplantation of pitcher plant from the nursery site to final receptor site was carried out on 15 April 2015 and a total of 5% of pitcher plant was transplanted. Transplantation of remaining 95% was carried out in 9th and 10th September 2015.
- Solution Random checking was performed for the protected areas Zones 8, 9 and 10 during the weekly site inspections. The Pitcher Plants at the protected areas was protected properly and the growth also was in fair to poor condition. Moreover, no construction activities were carried out nearby the protected areas of Pitcher Plants. The condition of chain link fence is good and no repair or maintenance is required.



6 CULTURAL HERITAGE

6.1 GENERAL

- 6.1.1 According to the EM&A Manual requirements, regular inspection for heritage resource, Grave G1, shall be audited by the ET at least once every week to ensure recommended mitigation measures implemented during construction period. The aim of the survey is to prevent any possible damage to the grave and to ensure the proposed mitigation measures are implemented. The broad scope of the audit will involve supervision of the following:
 - Non-contact effects of the engineering works, such as vibration from pneumatic drills which could cause damage, such as foundation or wall cracks and loosening of tiles or fixtures; and
 - Contact between the historic structures and equipment and materials associated with the engineering works.
- 6.1.2 Specifically, the monitoring programme will entail the following tasks:
 - The extent of the agreed works areas should be regularly checked during the construction phase to ensure the buffer is being maintained; and
 - Ensure no stockpiling or equipment storage is affecting the structure.
- 6.1.3 In the event of non-compliance the responsibilities of the relevant parties is detailed in the Event/ Action Plan in *Appendix F*.

6.2 GRAVE INSPECTION

- 6.2.1 In the Reporting Period, Grave G1 of inspection was undertaken on 6th, 14th, 20th and 27th

 October 2015. Each inspection observed that buffer zone has maintained between the working area and the Grave. The nearby areas were cleanness and no construction materials or equipment was stored to nearby it.
- 6.2.2 Accordingly, the Contractor has had fully implemented cultural heritage mitigation measures in accordance with the EM&A Manual requirements.



7 LANDSCPAE AND VISUAL

7.1 GENERAL

7.1.1 According to EM&A Manual requirements, monitoring of Contractor's operations during construction period to report on Contractor's compliance should be carried out on weekly basis. Measure to mitigate landscape and visual impact during construction should be checked and monitored by a Registered Landscape Architect to ensure compliance with the intended aims of the mitigation measures. Moreover, the progress of the engineering works shall be regularly reviewed on site to identify the earliest practical opportunities for the landscape works to be undertaken.

7.2 LANDSCAPE AND VISUAL INSPECTION

- 7.2.1 In the Reporting Period, site inspection for landscape and visual mitigation measures was undertaken on 2nd, 9th, 16th, 23rd and 30th October 2015 by the Registered Landscape Architect.
- 7.2.2 Most of the landscape works such as planting was not yet commenced. The detailed inspection checklists were provided in *Appendix K*.



8 LANDFILL GAS HAZARD MONITORING

8.1 GENERAL

- 8.1.1 During EIA study, landfill gas hazards are likely to be generated from the Pillar Point Valley (PPV) Landfill. Hence, regular landfill gas monitoring is recommended during construction of the proposed toll plaza.
- 8.1.2 During construction, a Safety Officer should be appointed to carry out the monitoring works. The monitoring frequency and areas to be monitored should be set down prior to commencement of ground-works either by the Safety Officer or an approved and appropriated qualified person. The routine monitoring should be carried out in all excavations, manholes, chambers, relocation of monitoring wells and any other confined spaces that may have been created. All measurements in excavations should be made with the extended monitoring tube located not more than 10 mm from the exposed ground surface. Monitoring should be performed properly to make sure that the area is free of landfill gas before any man enters in the area.
- 8.1.3 For excavations deeper than 1m, measurements should be carried out:
 - at the ground surface before excavation commences;
 - immediately before any worker enters the excavation;
 - at the beginning of each working day for the entire period the excavation remains open;
 - periodically through the working day whilst workers are in the excavation.
- 8.1.4 For excavations between 300mm and 1m deep, measurements should be carried out:
 - directly after the excavation has been completed; and
 - periodically whilst the excavation remains open
- 8.1.5 For excavations less than 300mm deep, monitoring may be omitted, at the discretion of the Safety Officer (SO) or other appropriately qualified person.
- 8.1.6 To ensure the accuracy of the monitoring data, zeroing of the gas analyser shall be undertaken at the start of each day's monitoring. As advised by the SO, the gas analyser would be optimally calibrated by the self-test function to provide the most accurate result. The gas analyser is calibrated and certified by a laboratory accredited under HOKLAS or any other international accreditation scheme at yearly basis.

8.2 LANDFILL GAS MONITORING RESULT

- 8.2.1 In the Reporting Period, landfill gas monitoring was conducted at the construction of Retaining Walls B and F. Location of both Retaining Walls is illustrated in *Appendix E*. A BIOGAS 5000 gas analysis was used for the landfill gas monitoring and the valid calibration certificate is presented in *Appendix H*.
- 8.2.2 There were a total of **25** days monitoring were carried by the Safety Officer or an approved and qualified persons. The results of landfill gas measurement are summarized in **Table 8-1**. Moreover, database of monitoring result and graphical plot are attached in **Appendix 1**.

Table 8-1 Summary of Landfill Gas Measurement Results

Landfill Gas	Action Limit		Detectable at Retaining Wall B		Detectable at Retaining Wall F	
Parameter	Level	Level	Min	Max	Min	Max
Methane	>10% LEL (>0.5% v/v)	>20% LEL (>1% v/v)	0%	0.2%	0%	0.2%
Oxygen	<19%	<18%	21.0%	21.1%	21.0%	21.1%
Carbon Dioxide	>0.5%	>1.5%	0%	0.2%	0%	0.2%



8.2.3 The measurement results shown that slightly methane concentration was detected and oxygen concentration measured was over 21.0 % and Carbon Dioxide was between 0 and 0.2 %. No exceedance was triggered and therefore no corrective action was required accordingly.



9 WASTE MANAGEMENT

9.1 GENERAL WASTE MANAGEMENT

- 9.1.1 Waste management was carried out by an on-site Environmental Officer or an Environmental Supervisor from time to time. The effective management of waste arising during the construction phase will be monitored through the site audit programme. The aims of the waste audit are:
 - to ensure the waste arising from the works are handled, stored, collected, transferred and disposed of in an environmentally acceptable manner; and
 - to encourage the reuse and recycling of material.
- 9.1.2 In addition to the site inspections, the ET shall review the documentation procedures prepared by the Waste Coordinator once a week to ensure proper records are being maintained and procedures undertaken in accordance with the Waste Management Plan.

9.2 RECORDS OF WASTE QUANTITIES

- 9.2.1 All types of waste arising from the construction work are classified into the following:
 - Construction & Demolition (C&D) Material;
 - Chemical Waste;
 - General Refuse; and
 - · Excavated Soil.
- 9.2.2 The quantities of wastes generated under the Contract in this Reporting Period are summarized in *Tables 9-1* and *9-2* and the Monthly Summary Waste Flow Table is shown in *Appendix L*. Whenever possible, materials were reused on-site as far as practicable.

Table 9-1 Summary of Quantities of Inert C&D Materials

Type of Waste	Quantity	Disposal Location
Reused in this Contract (Inert) (`000m³)	12.486	-
Reused in other Projects (Inert) (`000m ³)	9.752	
Disposal as Public Fill (Inert) (`000m ³)	3.333	Tuen Mum Area 38

Table 9-2 Summary of Quantities of C&D Wastes

Type of Waste	Quantity	Disposal Location
Recycled Metal (`000kg)	0	-
Recycled Paper / Cardboard Packing (`000kg)	0	-
Recycled Plastic (`000kg)	0	-
Chemical Wastes (`000kg)	0	-
General Refuses (`000m³)	0.038	WENT



10 INSPECTION AND AUDIT

10.1 SITE INSPECTION

10.1.1 According to the approved EM&A Manual, the environmental site inspection shall be formulated by ET Leader on weekly basis to confirm the environmental performance of the construction site.

Findings / Deficiencies During Reporting Period

- In the Reporting Period, joint site inspections to evaluate site environmental performance were carried out by the RE, ET and the Contractor on 6th, 14th, 20th and 27th October 2015.

 No non-compliance was noted but 5 observations and 2 reminders were recorded during site inspection. Moreover, ENPO/IEC has attended joint site inspection on 27th October 2015.
- 10.1.3 The findings / deficiencies observed during the weekly site inspection in the Reporting Period are listed in *Table 10-1*.

Table 10-1 Site Observations for the Contract

Date	Findings / Deficiencies	Follow-Up Status
6 October 2015	Bypass stream water contaminated by exposed surface was observed. Tarpaulin sheets should be provided to prevent the storm water contact with the exposed soil. (East Portal)	Tarpaulin was provided to prevent storm water contaminated by explosed surface.
	• Stagnant water cumulated inside the drip tray was observed after the rainstorm. The contractor should clean the water to maintain the drip tray is functional. (Near Retaining Wall B)	Stagnant water cumulated inside the drip tray was cleared
	Turbid water discharged from Stream A & B was observed. All discharge from site should comply with the discharge license requirement. (Stream A and Stream B)	 Sand bags were provided to prevent muddy water discharged into the outlet before de-silting. (Stream A) Bypass pipe and tarpaulin sheet was installed and no turbid water discharge was observed. (Stream B)
14 October 2015	 Stagnant water cumulated inside the drip tray near contractor's office was observed. As a reminder, water spraying should be applied for the haul road during the dry season and under the contract requirement water spraying should at least 12 times per day. 	 Stagnant water cumulated inside the drip tray was removed. Not required for reminder.
20 October 2015	 Stagnant water cumulated on site was observed near Retaining Wall B, the contractor should remove the stagnant water to prevent mosquito breeding. The Contractor was reminded that proper label should be provided for the chemical 	 Stagnant water cumulated near retaining wall B was removed. Not required for reminder.
27 October 2015	 containers storage on site. No envirenmental issue was observed during the site inspection 	• NA



10.1.4 No outstanding deficiency was remained to be rectified in previous Reporting Period.

Table 10-2 Outstanding Items in Site Inspection of previous Reporting Period

Date	Findings / Deficiencies	Follow-Up Status

- 10.1.5 During wet season, muddy water or other water pollutants from site surface runoff into the public areas will be key environment issue. Water quality mitigation measures to prevent surface runoff into the public areas should be paid on special attention.
- 10.1.6 Furthermore, air quality mitigation measures such as watering of site area for 12 times per day and covering of exposed slopes should be implemented to reduce construction dust impact as recommended in the EMIS.
- 10.1.7 Moreover, good practice for daily housekeeping is reminded. In addition, clean-up of the waste skips and wastewater treatment system should be increased to ensure these facilities functional and effective.
- 10.1.8 Stagnant water should be removed as soon as possible after rain to prevent mosquito breeding on site.

Inspection Checklist for Vulnerable to Contaminated Water Discharge

- 10.1.9 Following to the complain about discharge of milky water to Bufferfuly Beach on 2 September 2015. The Contractor proposed to carry out daily inspection of wastewater treatment facilities, concerned discharge points, drainage inlets and outlets during typhoon or wet season.
- 10.1.10 In addition, specific inspections would also be conducted before and after adverse weather to ensure necessary remedial works would be carried out timely. Should incidental contaminated water discharge be found at the inlet of the associated drainage system, a specific inspection of the relevant drainage pipes would be conducted for traces of deposit, and follow up actions would be taken when necessary.
- 10.1.11 The daily inspection for vulnerable to contaminated water discharge was conducted by the Contractor from 1 to 31 October 2015. As requested by the EPD, the associated inspection checklist should be presented in the Monthly EM&A Report and it is shown in *Appendix P*.



11 ENVIRONMENTAL COMPLAINT AND NON-COMPLIANCE

11.1 ENVIRONMENTAL COMPLAINT, SUMMONS AND PROSECUTION

- 11.1.1 In the Reporting Period, no environmental complaint, summons and prosecution under the EM&A Programme was lodged. Moreover, no exceedance of the environmental performance (Action / Limit Levels) was recorded for monitoring programme.
- 11.1.2 The statistical summary table of environmental exceedance, complaint, summons and prosecution are presented in *Tables 11-1, 11-2, 11-3 and 11-4*.

Table 11-1 Statistical Summary of Environmental Exceedance

Donouting	Environmental	nvironmental Environmental		Event Exceedance			
Reporting Period	Aspect / Parameter	Environmental Performance	Reporting Month	Previous Months	Cumulative		
October 2015	Air Quality -	Action Level	0	4	4		
	1-hr TSP	Limit Level	0	0	0		
	Air Quality -	Action Level	0	0	0		
	24-hr TSP	Limit Level	0	0	0		

Table 11-2 Statistical Summary of Environmental Complaints

Reporting Period	Environmental Complaint Statistics						
	Evenue	Cumulativa	Complaint Nature				
	Frequency C	Cumulative	Air	Noise	Water		
October 2015	0	3	NA	NA	3		

Table 11-3 Statistical Summary of Environmental Summons

Reporting Period	Environmental Summons Statistics					
	E	Commissions	Complaint Nature			
	Frequency	Cumulative	Air	Noise	Water	
October 2015	0	0	NA	NA	NA	

Table 11-4 Statistical Summary of Environmental Prosecution

Reporting Period	Environmental Prosecution Statistics					
	Емодионом	Cumulativa	Complaint Nature			
	Frequency	Cumulative	Air	Noise	Water	
October 2015	0	0	NA	NA	NA	

11.1.3 In the Reporting Period, no warning letter related to environmental issue was received from the EPD or CEDD.



12 IMPLEMENTATION STATUS OF MITIGATION MEASURES

12.1 GENERAL REQUIREMENTS

- 12.1.1 The environmental mitigation measures that recommended in the Environmental Mitigation and Enhancement Measures Implementation Schedule (EMIS) for in the Project EM&A Manual covered the issues of air quality, cultural heritage, ecology, landfill gas hazard, landscape & visual, noise, water and waste. The updated EMIS for the Contract is shown in *Appendix M*.
- 12.1.2 The Contractor shall implement the required environmental mitigation measures according to the EM&A Manual as subject to the site condition. The environmental mitigation measures implemented by the Contract in this Reporting Period are summarized in *Table 12-1* and *Appendix M*.

Table 12-1 Environmental Mitigation Measures

Issues	Environmental Mitigation Measures
Air Quality	 Maintain damp / wet surface on access road Keep slow speed in the sites All vehicles must use wheel washing facility before off site Sprayed water during rock breaking works During transportation by truck, materials loaded lower than the side and tail boards, and covered before transport Compacted all soil stockpiles
Cultural Heritage	 Part of the exposed slopes covered geotextile net Set a buffer zone between the working area and the Grave All construction materials and equipment store far from the Grave Inspection the Grave to ensure provision mitigation measures effective
Ecology	 Wire fencing provided for temporary protect Pitcher Plants Undertake weekly inspection of Pitcher Plants
Landfill Gas Hazard	Landfill Gas measurement undertake during trench excavation
Water Quality	 Temporary drainage system provide for surface runoff prevent discharge to public area Wastewater to be treated by sedimentation tank before discharge.
Noise	 Restrain operation time of plants from 07:00 to 19:00 on any working day except for Public Holiday and Sunday. Keep good maintenance of plants The noisy plants or works provide mobile noise barriers Shut down the plants when not in used
Waste and Chemical Management	 On-site sorting prior to disposal Follow requirements and procedures of the "Trip-ticket System" Predict required quantity of concrete accurately Collect the unused fresh concrete at designated locations in the sites for subsequent disposal
General	The site was generally kept tidy and clean.

12.2 TENTATIVE CONSTRUCTION ACTIVITIES IN THE COMING MONTH

- 12.2.1 Construction activities as undertaken in the coming month for the Contract lists below:
 - Instrumentation and Monitoring
 - Site Formation Retaining Structure for Slope TP_F, TP_G, TP_A and Associated Works, TP_B and Associated Works, TP_C and Associated Works, TP_D and Associated Works, TP_E and Associated Works and Upgrading Works
 - Toll Plaza Decking TD1, TD2
 - Toll Plaza Footbridge-Section 1
 - Retaining Structure RW B-Section 1
 - Bridge G1, G2, Bridge H1 Section 2
 - Toll Collector Subway & Associated Works Section 1



- Sewer Culvert 1 (TBM) Stage 4, Culvert 2 & Culvert 3
- Natural Terrain Hazard Mitigation Measures
- Vehicular Underpass TN-01
- Road and Drainage Works for Lung Fu Road Roundabout
- Alternative Design

12.3 KEY ENVIRONMENTAL ISSUES FOR THE COMING MONTH

- 12.3.1 Key environmental issues to be considered in the coming month include:
 - Implementation of dust suppression measures at all times;
 - Potential wastewater quality impact due to surface runoff;
 - Potential fugitive dust quality impact due from the dry/loose/exposure soil surface/dusty material;
 - Ensure dust suppression measures are implemented properly;
 - Sediment catch-pits and silt removal facilities should be regularly maintained;
 - Management of chemical wastes;
 - Site effluent discharge to the nearby nullah is prohibited;
 - Follow-up of improvement on general waste management issues; and
 - Implementation of construction noise preventative control measures



13 CONCLUSIONS AND RECOMMENDATIONS

13.1 CONCLUSIONS

- 13.1.1 This is 12th monthly EM&A report presenting the monitoring results and inspection findings for the period of 1 to 31 October 2015.
- 13.1.2 No air quality monitoring including 1-hour and 24-hour TSP exceedance was recorded in the Reporting Period.
- 13.1.3 In the Reporting Period, no noise complaint was received by RE, the Contractor, ENPO or HyD. No Action Level exceedances were therefore triggered and no NOE or the associated corrective actions were required.
- 13.1.4 Site inspection for landscape and visual was conducted on weekly basis by the Landscape Architect to ensure the compliance of the intended aims of the mitigation measures. Most of the landscape works such as planting was not yet commenced.
- 13.1.5 Weekly site inspection and random checking respectively were performed for the transplanted Pitcher Plants in the protected Zones 8 to 10. No construction activities were conducted nearby the nursery zone and the protected areas of Pitcher Plants. The growths of the transplanted pitcher plant and the Pitcher Plants as retained at the protected areas were in fair to poor condition. No repair or maintenance is required the scaffold structure or chain link fence.
- 13.1.6 Landfill gas monitoring was conducted at the construction of Retaining Walls B and F by the Safety Officer. The monitoring results shown no exceedances were triggered.
- 13.1.7 In the Reporting Period, no environmental complaint was received.
- 13.1.8 No notifications of summons, or successful prosecution were received by the Contractor during the Reporting Period.
- Joint site inspection by the RE, ET and Contractor was carried out on 6th, 14th, 20th and 27th

 October 2015 in which ENPO/IEC joined the inspection on 27th October 2015. No non-compliance was recorded during the site inspection but 5 observations and 2 reminders were recorded.
- 13.1.10 For cultural heritage, the buffer zone between the working area and the Grave was observed and no construction material or equipment was stored nearby.

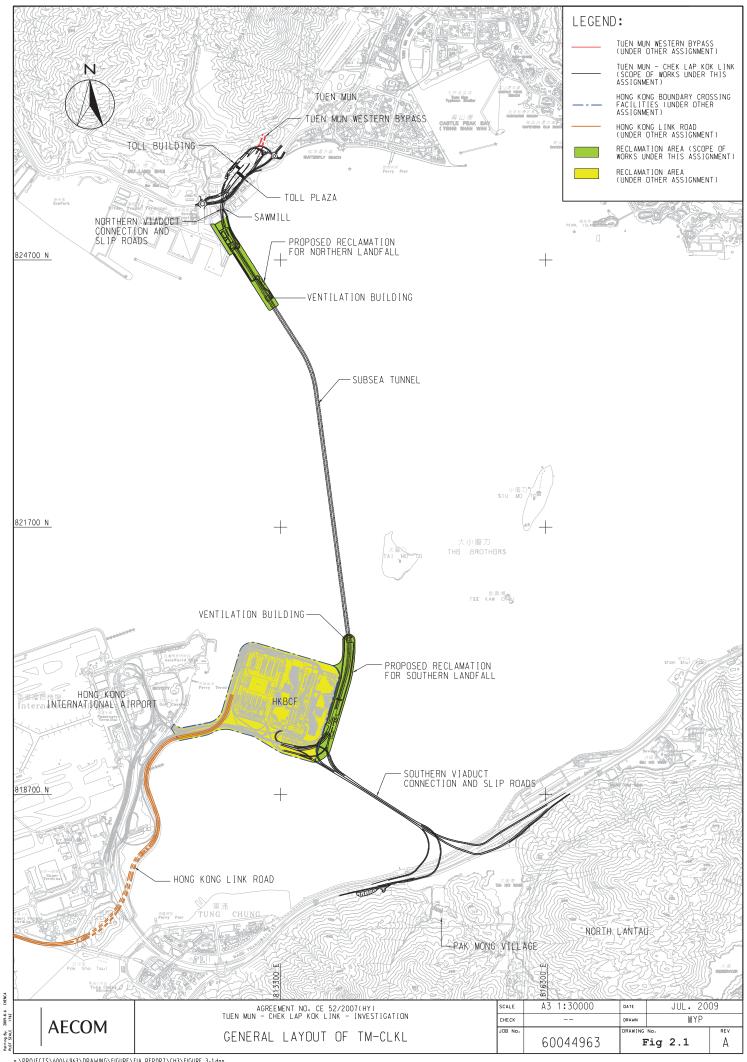
13.2 RECOMMENDATIONS

- During dry season, air quality mitigation measures such as watering of site area for 12 times per day and covering of exposed slopes should be fully implemented to reduce construction dust impact as recommended in the EMIS.
- Moreover, muddy water or other water pollutants from site surface runoff into the public areas will be key environment issue. Special attention should be paid on the water quality mitigation measures to prevent surface runoff flow to public area.
- 13.2.3 Moreover, good practice for daily housekeeping is reminded. In addition, clean-up of the waste skips and wastewater treatment system should be increased to ensure these facilities functional and effective.
- 13.2.4 Stagnant water should be removed as soon as possible after rain to prevent mosquito breeding on site especially after rain.



Appendix A

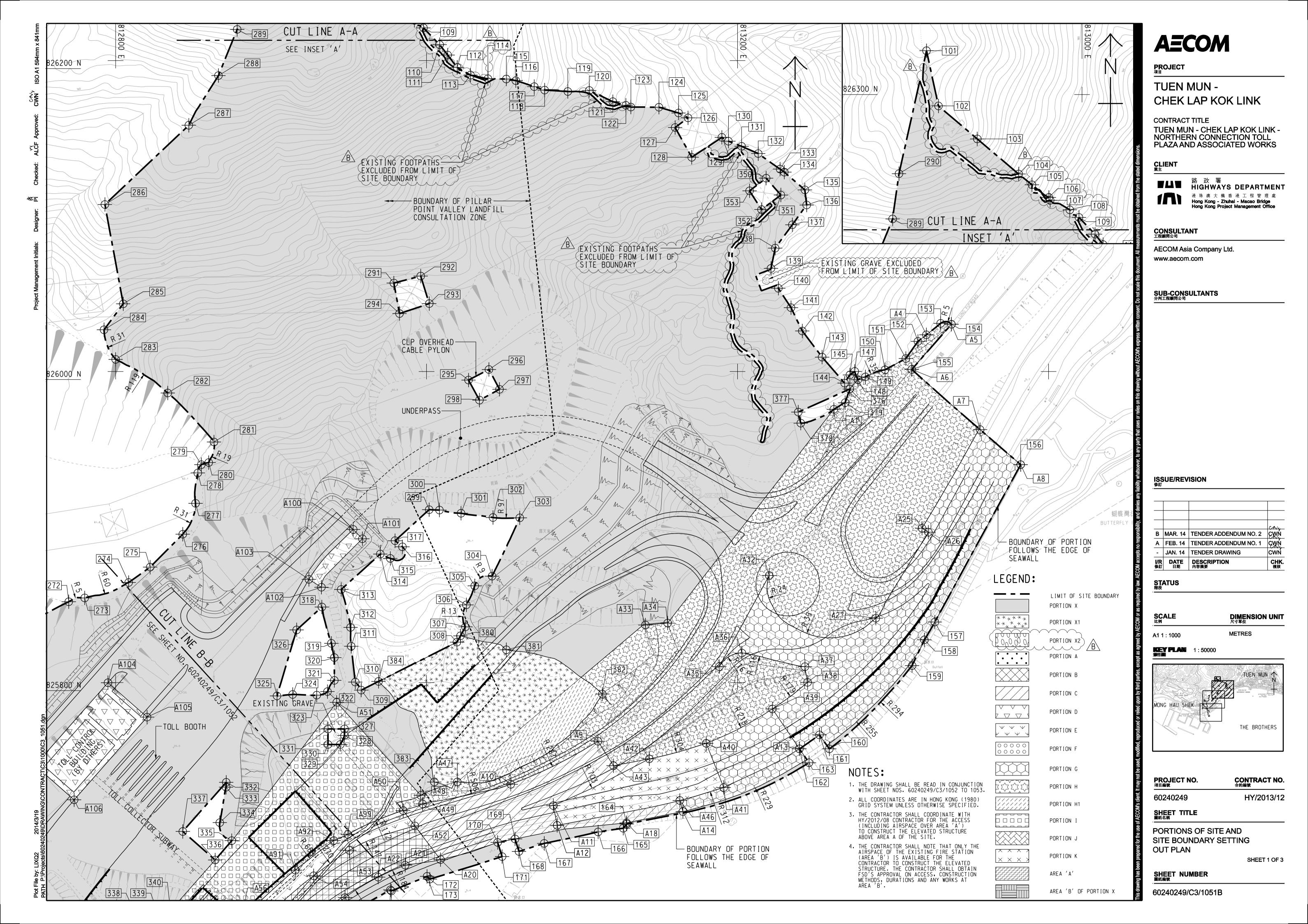
Project Layout Plan





Appendix B

Layout Plan of the Contract



AECOM

PROJECT 項目

TUEN MUN -CHEK LAP KOK LINK

CONTRACT TITLE

TUEN MUN - CHEK LAP KOK LINK -NORTHERN CONNECTION TOLL PLAZA AND ASSOCIATED WORKS

CLIENT _{業主}

■▲■ 路 政 署
HIGHWAYS DEPARTMENT 港珠澳大橋香港工程管理處 Hong Kong - Zhuhai - Macao Bridge Hong Kong Project Management Office

CONSULTANT 工程顧問公司

AECOM Asia Company Ltd. www.aecom.com

SUB-CONSULTANTS 分判工程順問公司

ISSUE/REVISION 條訂

B MAR. 14 TENDER ADDENDUM NO. 2 FEB. 14 TENDER ADDENDUM NO. 1 JAN. 14 | TENDER DRAWING

STATUS 階段

DIMENSION UNIT 尺寸單位

METRES

1:50000

THE BROTHERS

PROJECT NO. 項目編號

OUT PLAN

CONTRACT NO. 合約編號 HY/2013/12

60240249

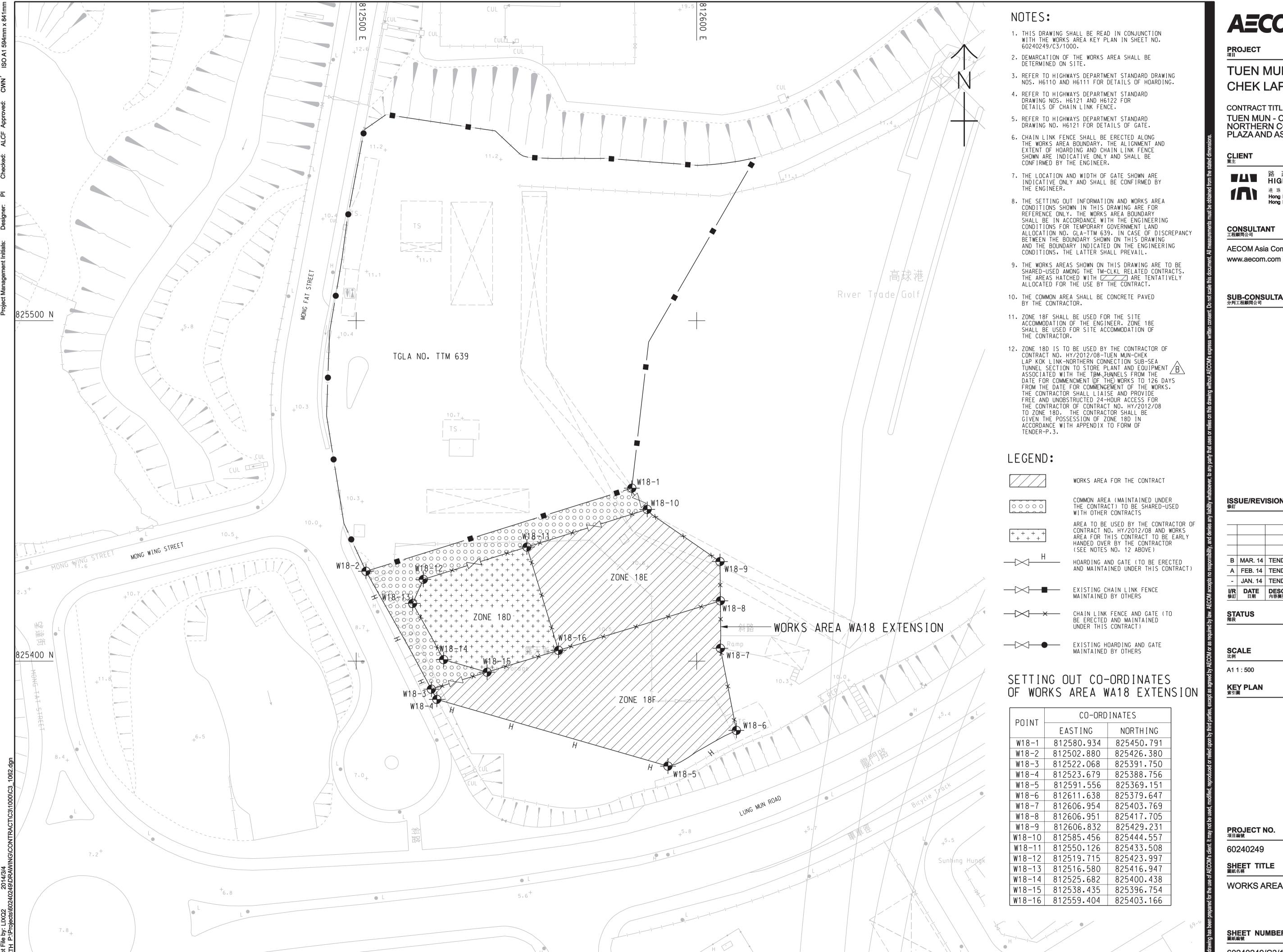
SHEET TITLE 圖紙名稱

PORTIONS OF SITE AND

SITE BOUNDARY SETTING SHEET 2 OF 3

SHEET NUMBER 圖紙編號

60240249/C3/1052B



AECOM

TUEN MUN -CHEK LAP KOK LINK

CONTRACT TITLE

TUEN MUN - CHEK LAP KOK LINK -NORTHERN CONNECTION TOLL PLAZA AND ASSOCIATED WORKS

HIGHWAYS DEPARTMENT 港珠澳大橋香港工程管理處 Hong Kong - Zhuhai - Macao Bridge Hong Kong Project Management Office

AECOM Asia Company Ltd.

SUB-CONSULTANTS 分判工程顧問公司

ISSUE/REVISION

B MAR. 14 TENDER ADDENDUM NO. 2 A FEB. 14 TENDER ADDENDUM NO. 1 JAN. 14 TENDER DRAWING CHK. 複核

DIMENSION UNIT 尺寸單位

METRES

CONTRACT NO. 合約編號

HY/2013/12

SHEET TITLE 圖紙名稱

WORKS AREA AND HOARDING PLAN

SHEET 2 OF 2

SHEET NUMBER 圖紙編號

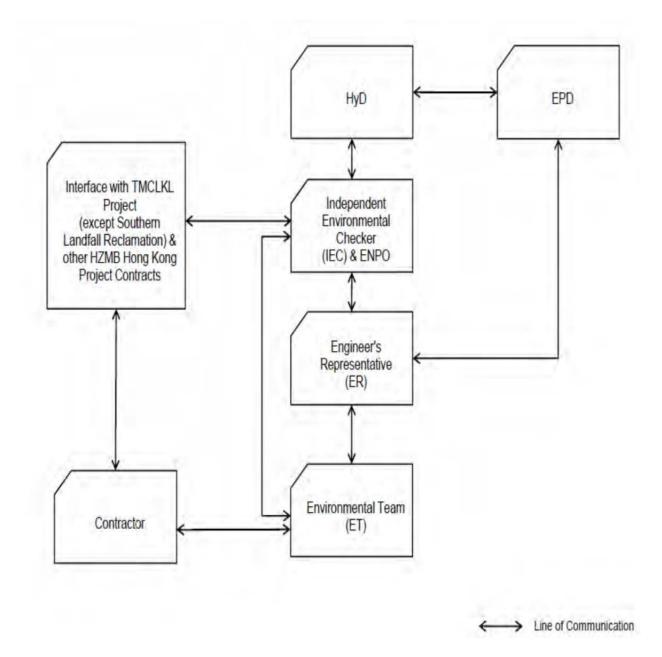
60240249/C3/1062B



Appendix C

Organization of the Contract





Project Organization chart

Organization chart of the Contractor



Contact Details of Key Personnel for the Contract HY/2013/12

Organization	Project Role	Name of Key Staff	Tel No	Fax No.
HyD	Employer	Mr. Stephen W.C. Chan	2762 3669	3188 6614
AECOM	Principal Resident Engineer	Mr. S.W. Fok	2218 7209	2218 7399
AECOM	Chief Resident Engineer	Mr. Roger Man	2218 7288	2218 7399
AECOM	Resident Engineer (S&E)	Mr. Kelvin Yeung	22187289	2218 7399
Ramboll Environ	Environmental Project Office (ENPO)	Mr. YH Hui	3547 2133	3465 2899
RAMBOLL - ENVIRON	Independent Environmental Checker (IEC)	Dr. FC Tsang	3547 2134	3465 2899
CKJV	Project Manager	Mr. Simon Tong	2253 8300	2253 8399
CKJV	Site Agent	Mr. John Wong	2253 8300	2253 8399
CKJV	Environmental Officer	Mr. Thomas Chan	2273 3185	2375 3655
CKJV	Environmental Officer	Mr. HY Tang	2253 8300	2253 8399
CKJV	Environmental Supervisor	Miss Melody Tong	2253 8300	2253 8399
AUES	Environmental Team Leader	Mr. T. W. Tam	2959 6059	2959 6079
AUES	Environmental Consultant	Miss Nicola Hon	2959 6059	2959 6079
AUES	Environmental Consultant	Mr. Ben Tam	2959 6059	2959 6079
HKL	Registered Landscape Architect	Kenneth Ng	2866 3903	

Legend:

HyD (Employer) –Highways Department

AECOM (Engineer) – AECOM Asia Co. Ltd.

CKJV (Main Contractor) – CRBC-Kaden Joint Venture

Ramboll Environ (ENPO and IEC) – Ramboll Environ Hong Kong Limited

AUES (ET) – Action-United Environmental Services & Consulting

HKL(RLA) – Hong Kong Landscape



Appendix D

Two-Months Rolling Programme

Data Date : 21-Sep-15 HY/2013/12 TM-CLKL Northern Connection Toll Plaza and Associated Works Page: 1				ed Works 中国路標 CRBC - KADEN Joint Venture				
Activity ID	Activity Name	Original Start Duration	Finish	Total Float			2015	
HY/2013/12 DWP	Rev.3	920 18-Feb-14 A	03-Nov-17	396	Aug Sep		Oct Nov	Dec
Dismantling of HY	Y/2012/04 Project Office at WA6	83 21-Sep-15	12-Dec-15	360		•		
DM10010	Appointment of specialist subcontractor for demolition	23 21-Sep-15	19-Oct-15	291			Appointment of specialist subcontractor for demolition	
DM10020	Prepare and submit method statement	18 20-Oct-15	10-Nov-15	291			Prepare and submit method statemen	nt
DM10030	Approval of method statement	24 11-Nov-15	08-Dec-15	291				
DM10040	Advance necessary precantionary and protective measure	22 18-Nov-15	12-Dec-15	277				
Instrumentation a	and Monitoring	254 04-Nov-14 A	03-Nov-17	110				
Ultility Settlemen	nt Marker	90 22-Nov-14 A	25-Sep-15	200		· ·	lity Settlement Marker	
IM60020	Installation of USM-Remain USM	90 22-Nov-14 A	25-Sep-15	200		Install	allation of USM-Remain USM	
Piezometer/Stand		7 04-Nov-14 A	03-Nov-17	110				
IM50025	GI for PADH13-15 and installation piezometer	7 04-Nov-14 A	03-Nov-17	110				
Toll Plaza Decking	g TD1-Section 1	382 12-Feb-15 A	03-Mar-16	329				
Stage 1		382 12-Feb-15 A	03-Mar-16	329				
Design Submission		98 01-May-15 A	10-Dec-15	334				
TD120140	Prepare & submit draft DDA drawing w/ICE cert(decking)	24 01-May-15 A	22-May-15 A					
TD120150	Engineer's comments	23 23-May-15 A	04-Jun-15 A		bmit DDA Drawings w/ICE cert(precast beam)			
TD120120 TD120210	Prepare & submit DDA Drawings w/ICE cert(precast beam) TWD Formwork design for precast beam	23 23-Jul-15 A 24 01-Sep-15 A	27-Jul-15 A		TWD -Formwork de	ign for precase ha	hearn	
TD120210 TD120200	TWD -Formwork design for precast beam TWD -False work design for portal beam	24 01-Sep-15 A 24 07-Sep-15 A	07-Sep-15 A 14-Sep-15 A		TWD -FOIIIWOIK de	1 -		
TD120200	TWD -Formwork design for portal beam	24 07-Sep-15 A 24 07-Sep-15 A	21-Sep-15 A	138		-	nwork design for portal beam	
TD120130	Acceptance of the DDA Drawing	23 07-Sep-15 A	06-Oct-15	310		TWD Tomin	Acceptance of the DDA Drawing	
TD120160	Prepare & submit DDA drawing w/ICE cert(decking)	23 05-Jun-15 A	08-Oct-15	364			Prepare & submit DDA drawing w/ICE;cert(decking)	
TD120170	Acceptance of the DDA Drawing	23 08-Oct-15	05-Nov-15	364			Acceptance of the DDA Drawing	
TD120220	TWD -Formwork design for in-situ deck	24 13-Nov-15	10-Dec-15	286				
	nt Submission and Approval	48 22-May-15 A	02-Jul-15 A	200				
TD121330	MSS for precast beam installation	24 22-May-15 A	27-May-15 A					
TD121340	Engineer's comments and approval	24 01-Jun-15 A	02-Jul-15 A					
Field Works		382 12-Feb-15 A	03-Mar-16	232				
Foundation & St	ubstructure at Northern Side of Lung Mun Road	138 12-Feb-15 A	23-Dec-15	61				
Bored Pile		51 12-Feb-15 A	06-Oct-15	10			▼ Bored Pile	
TD120510	Bored Piles F2-K2(5 Nos)	51 12-Feb-15 A	06-Oct-15	10			Bored Piles F2-K2(5 Nos)	
Pile cap and Pie	er	91 21-Apr-15 A	23-Dec-15	61				
TD120530	Pile cap and Pier F2-K2	91 21-Apr-15 A	23-Dec-15	61				
Foundation& Su	ubstructure at Southern Side of Lung Mun Road	54 21-May-15 A	21-Sep-15 A			Foundation& S	& Substructure at Southern Side of Lung Mun Road	
Pile cap &Pier		54 21-May-15 A	21-Sep-15 A			Pile cap &Pier		
TD120630	Pile cap &Pier E1-C1	54 21-May-15 A	21-Sep-15 A			Pile cap &Pier	ier E1-C1	
Foundation & St	ubstructure at Central Divider of Lung Mun Road	196 07-Mar-15 A	21-Jan-16	49				
GI		10 07-Mar-15 A	14-Aug-15 A		▼ GI			
TD121060	Trial pit and monitoring point installation	10 07-Mar-15 A	14-Aug-15 A		Trial pit and monitoring point installation			
Bored Pile		61 24-Aug-15 A	21-Jan-16	10	Y			
TD121300	Bored Piles A1-E2(5 Nos)	61 24-Aug-15 A	08-Dec-15	10				
TD121310	Bored Piles F1-K1(5 Nos)	61 12-Sep-15 A	21-Jan-16	10				
Pile cap and Pie		70 15-Oct-15	15-Jan-16	39				
TD120540 TD120550	Pile cap A1-E2 Pier A1-E2	55 15-Oct-15 55 04-Nov-15	28-Dec-15 15-Jan-16	39 39	-			
Portal Construct		128 21-Aug-15 A	25-Aug-15 A	39	▼ Portal Construction			
Portal Beam B		128 21-Aug-15 A	25-Aug-15 A		Portal Beam B			
TD120360	TTA application-Stage 3(Night time-portal and decking)	72 21-Aug-15 A	25-Aug-15 A		TTA application-Stage 3(Night time-portal a	nd decking)		
TD121170	TTA for portal construction	5 21-Aug-15 A	25-Aug-15 A		TTA for portal construction	Ü,		
Deck Constructi		90 13-Nov-15	03-Mar-16	175			-	
Precast beam fa		90 13-Nov-15	03-Mar-16	175			▼	
TD120700	Setting up precast yard	90 13-Nov-15	03-Mar-16	175				
Toll Plaza Decking		241 08-May-15 A	02-Dec-15	172				▼ Toll Plaz
Field Works		241 08-May-15 A	02-Dec-15	172			- -	▼ Field Wo
G.I and Piling Wo	orks	241 08-May-15 A	01-Dec-15	172			-	G.I and Pi
DWP-Bored Pile		241 08-May-15 A	01-Dec-15	172			<u> </u>	DWP-Bor
TD220530	Working platform for pile cap L4	5 07-Aug-15 A	08-Aug-15 A		■ Working platform for pile cap L4			
TD220520	Bored piles for P21-P27	70 04-Jul-15 A	21-Aug-15 A		Bored piles for P21-P27			
TD220480	Working platform for pile cap L1-L3	13 08-May-15 A	21-Aug-15 A		Working platform for pile cap L1-L3			
		1 1		1		'	· · · · · · · · · · · · · · · · · · ·	
Remainir	ng Level of Effort Critical Remaining Work		CRB	8C - F	Nauch J v	Date	Revision Checked Appro	oved
Actual W					24-Se	p-15		
Remainir			Two-Month	h Rol	lling Programme			
INCINIALIII	ng vronc 🔻 🔻 Guillinary		_ ,, o 1,1011th					

nta Date : 21-Sep-15 age: 2		HY/2013/1	2 TM-CLK	IL No	rthern Connection Toll Plaza and Associated Works	中國路標 CRBC KADEN Joint Venture
ty ID	Activity Name	Original Start Duration	Finish	Total Float	2015	
TD220540	Bored piles for P12-13	20 25-Jul-15 A	21-Aug-15 A		Aug Sep Bored piles for PI2-13	Oct Nov Dec
TD220470	Bored piles for P1-P5	51 30-May-15 A	26-Sep-15	3	Bored piles for P1-P5	
TD220490	Bored piles for P6-P11	60 12-Jun-15 A	26-Oct-15	92		Bored piles for P6-P11
TD220510	Bored piles for P14-P20	70 31-Jul-15 A	01-Dec-15	172		Bored pil
Base Slab& Pile Cap	p Construction	81 21-Jul-15 A	02-Dec-15	3		▼ Base Sla
Abutment K-Base S		81 21-Jul-15 A	02-Dec-15	3		▼ Abutme
TD220550	Preparation works for drainage channel diversion	30 21-Jul-15 A	03-Aug-15 A		reparation works for drainage channel diversion	
TD220555	Drainage channel diversion	21 07-Nov-15	02-Dec-15	3		Drainag
Toll Plaza Footbridge	e-Section 1	361 02-Jan-15 A	09-Jan-16	530		
Stage 1		361 02-Jan-15 A	09-Jan-16	530		
TFB1060	Submissions and Approval MSS for Pile cap and pier construction	113 13-Feb-15 A 30 13-Feb-15 A	09-Jan-16 02-Jul-15 A	192		
TFB1050	MSS for steel truss installation including shop drawings submission	90 21-Sep-15	09-Jan-16	192		
Field Works	Nob to see this metaling stop drawings stories	278 02-Jan-15 A	15-Dec-15	428		
G.I and Foundation	n Works	278 02-Jan-15 A	26-Oct-15	428		G.I and Foundation Works
TFB1190	Predrilling works at Pier P1,P5,P7 and West staircase	24 02-Jan-15 A	25-Feb-15 A			
	er P1,P5,P7 and West staircase	72 05-May-15 A	26-Oct-15	428		▼ Foundation for Pier P1,P5,P7 and West staircase
TFB1220	Foundation for Pier P1,P5,P7 and West staircase	72 05-May-15 A	26-Oct-15	428		Foundation for Pier P1,P5,P7 and West staircase
Pile Cap Construction	ion	58 28-Mar-15 A	05-Aug-15 A		▼ Pile Cap Construction	
TFB1240	Construct pile cap for Pier P2	20 28-Mar-15 A	08-Jun-15 A			
TFB1230	Construct Pile cap for Pier P3	20 27-Jul-15 A	05-Aug-15 A		Construct Pile cap for Pier P3	
Pier Construction		67 21-Sep-15	15-Dec-15	428		
TFB1290	Construct pier P3	42 21-Sep-15	14-Nov-15	453		Construct pier P3
TFB1250	Construct pier P1(include bearing installation)	42 26-Oct-15	15-Dec-15	428		
Retaining Structure		512 01-Dec-14 A	19-Sep-16	448		
	etaining Structure RW_B	512 01-Dec-14A	19-Sep-16	448		
Stage 1	Submission and Approval	512 01-Dec-14 A 34 07-Jan-15 A	19-Sep-16 31-Jan-15 A	448		
RWB10410	Method Statement Submission and Approval for Retaining Wall Construction	17 07-Jan-15 A	13-Jan-15 A			
RWB10410	Engineer's comments and approval	17 14-Jan-15 A	31-Jan-15 A			
Retaining Structure		512 01-Dec-14 A	19-Sep-16	448		
Excavation		185 01-Dec-14 A	14-Mar-16	316		
RWB10510	Excavation of RW_B up to approx +6.0 mPD-(Bay14-15)	40 01-Dec-14 A	13-Apr-15 A			
RWB10530	Predrilling works remaining works	68 01-Jan-15 A	02-Jul-15 A			
RWB10560	Drainage diversion	21 14-Sep-15 A	18-Sep-15 A		Drainage diversion	
RWB10600	Excavation works(Bay8-10)	30 23-Jun-15 A	14-Mar-16	316		
	ab, Wall, Colume, Top Slab)	450 10-Feb-15 A	01-Aug-16	327		
Bay 1-7		295 10-Feb-15 A	10-Mar-16	380		
RWB10030	Half span base slab-Bay 2 to Bay 7	90 10-Feb-15 A	12-Jun-15 A		◆ Completion of Footbridge Pile cap at Pier 3	
RWB10010 RWB10040	Completion of Footbridge Pile cap at Pier 3	0 05-Aug-15 A		,		
	THE PARTY TO THE P	-	25.5. 15	120	Half argan wall and column	to Pay 2 to Pay 7
	Half span wall and colume-Bay2 to Bay 7	90 01-Apr-15 A	25-Sep-15	129	Half span wall and colur	
RWB10050	Half span top slab-Bay 2 to Bay 7	90 01-Apr-15 A 90 21-Jun-15 A	02-Nov-15	129	Half span wall and colur	Half span top slab-Bay 2 to Bay 7
RWB10050 RWB10059	Half span top slab-Bay 2 to Bay 7 Finish Bridge H1f abutment	90 01-Apr-15 A 90 21-Jun-15 A 0	02-Nov-15 21-Nov-15	129 415	Half spán wall and colur	Half span top slab-Bay 2 to Bay 7
RWB10050 RWB10059 RWB10100	Half span top slab-Bay 2 to Bay 7 Finish Bridge H1f abutment Half span wall and colume-Bay2 to Bay 7	90 01-Apr-15 A 90 21-Jun-15 A 0 90 22-Jun-15 A	02-Nov-15 21-Nov-15 30-Dec-15	129 415 295	Half spán wall and colur	Half span top slab-Bay 2 to Bay 7
RWB10050 RWB10059	Half span top slab-Bay 2 to Bay 7 Finish Bridge H1f abutment	90 01-Apr-15 A 90 21-Jun-15 A 0	02-Nov-15 21-Nov-15	129 415	Half spen wall and colur	Half span top slab-Bay 2 to Bay 7
RWB10050 RWB10059 RWB10100 RWB10104	Half span top slab-Bay 2 to Bay 7 Finish Bridge H1f abutment Half span wall and colume-Bay2 to Bay 7	90 01-Apr-15 A 90 21-Jun-15 A 0 90 22-Jun-15 A 90 22-Jun-15 A	02-Nov-15 21-Nov-15 30-Dec-15 10-Mar-16	129 415 295 295	Foundation works Bay 12-13 Half span wall and colur	Half span top slab-Bay 2 to Bay 7
RWB10050 RWB10059 RWB10100 RWB10104 Bay12-13	Half span top slab-Bay 2 to Bay 7 Finish Bridge H1f abutment Half span wall and colume-Bay2 to Bay 7 Half span top slab-Bay 2 to Bay 7	90 01-Apr-15 A 90 21-Jun-15 A 0 90 22-Jun-15 A 90 22-Jun-15 A 90 21-Jun-15 A 177 12-May-15 A	02-Nov-15 21-Nov-15 30-Dec-15 10-Mar-16 14-Jan-16	129 415 295 295		Half span top slab-Bay 2 to Bay 7
RWB10050 RWB10059 RWB10100 RWB10104 Bay12-13 RWB10160	Half span top slab-Bay 2 to Bay 7 Finish Bridge H1f abutment Half span wall and colume-Bay2 to Bay 7 Half span top slab-Bay 2 to Bay 7 Foundation works Bay 12-13	90 01-Apr-15 A 90 21-Jun-15 A 0 90 22-Jun-15 A 90 22-Jun-15 A 90 21-Jun-15 A 177 12-May-15 A 32 12-May-15 A	02-Nov-15 21-Nov-15 30-Dec-15 10-Mar-16 14-Jan-16 04-Aug-15 A	129 415 295 295 129		Half span top slab-Bay 2 to Bay 7
RWB10050 RWB10059 RWB10100 RWB10104 Bay12-13 RWB10160 RWB10170	Half span top slab-Bay 2 to Bay 7 Finish Bridge H1f abutment Half span wall and colume-Bay2 to Bay 7 Half span top slab-Bay 2 to Bay 7 Foundation works Bay 12-13	90 01-Apr-15 A 90 21-Jun-15 A 0 90 22-Jun-15 A 90 22-Jun-15 A 90 21-Jun-15 A 177 12-May-15 A 32 12-May-15 A 60 02-Nov-15	02-Nov-15 21-Nov-15 30-Dec-15 10-Mar-16 14-Jan-16 04-Aug-15 A 14-Jan-16	129 415 295 295 129		Half span top slab-Bay 2 to Bay 7 ◆ Finish Bridge H1f abutmen
RWB10050 RWB10059 RWB10100 RWB10104 Bay12-13 RWB10160 RWB10170 Bay14-Bay15	Half span top slab-Bay 2 to Bay 7 Finish Bridge H1f abutment Half span wall and colume-Bay2 to Bay 7 Half span top slab-Bay 2 to Bay 7 Foundation works Bay 12-13 Bay12-13	90 01-Apr-15 A 90 21-Jun-15 A 0 90 22-Jun-15 A 90 22-Jun-15 A 90 21-Jun-15 A 177 12-May-15 A 32 12-May-15 A 60 02-Nov-15 0 07-Nov-15	02-Nov-15 21-Nov-15 30-Dec-15 10-Mar-16 14-Jan-16 04-Aug-15 A 14-Jan-16	129 415 295 295 129 129 129		Half span top slab-Bay 2 to Bay 7 ◆ Finish Bridge H1f abutmen ▼ Bay14-Bay15
RWB10050 RWB101059 RWB10100 RWB10104 Bay12-13 RWB10160 RWB10170 Bay14-Bay15 RWB10180 Bay 8-10 RWB10120	Half span top slab-Bay 2 to Bay 7 Finish Bridge H1f abutment Half span wall and colume-Bay2 to Bay 7 Half span top slab-Bay 2 to Bay 7 Foundation works Bay 12-13 Bay12-13	90 01-Apr-15 A 90 21-Jun-15 A 0 90 22-Jun-15 A 90 21-Jun-15 A 90 21-Jun-15 A 177 12-May-15 A 32 12-May-15 A 60 02-Nov-15 0 07-Nov-15 0 07-Nov-15 46 07-Aug-15 A	02-Nov-15 21-Nov-15 30-Dec-15 10-Mar-16 14-Jan-16 04-Aug-15 A 14-Jan-16 07-Nov-15	129 415 295 295 129 129 398 398 254 254		Half span top slab-Bay 2 to Bay 7 ◆ Finish Bridge H1f abutmen ▼ Bay14-Bay15
RWB10050 RWB101059 RWB10100 RWB10104 Bay12-13 RWB10160 RWB10170 Bay14-Bay15 RWB10180 Bay 8-10 RWB10120 RWB10130	Half span top slab-Bay 2 to Bay 7 Finish Bridge H1f abutment Half span wall and colume-Bay2 to Bay 7 Half span top slab-Bay 2 to Bay 7 Foundation works Bay 12-13 Bay12-13 Commencement of TD2 Abutment(pile cap)	90 01-Apr-15 A 90 21-Jun-15 A 0 90 22-Jun-15 A 90 21-Jun-15 A 177 12-May-15 A 32 12-May-15 A 60 02-Nov-15 0 07-Nov-15 0 07-Nov-15 46 07-Aug-15 A 40 07-Aug-15 A 40 15-Sep-15 A	02-Nov-15 21-Nov-15 30-Dec-15 10-Mar-16 14-Jan-16 04-Aug-15 A 14-Jan-16 07-Nov-15 01-Aug-16 26-Jul-16 01-Aug-16	129 415 295 295 129 129 129 398 398 254 254 254		Half span top slab-Bay 2 to Bay 7 ◆ Finish Bridge H1f abutmen ▼ Bay14-Bay15
RWB10050 RWB101059 RWB10100 RWB10104 Bay12-13 RWB10160 RWB10170 Bay14-Bay15 RWB10180 Bay 8-10 RWB10120 RWB10130 Backfilling	Half span top slab-Bay 2 to Bay 7 Finish Bridge H1f abutment Half span wall and colume-Bay2 to Bay 7 Half span top slab-Bay 2 to Bay 7 Foundation works Bay 12-13 Bay12-13 Commencement of TD2 Abutment(pile cap) Bay 9 Bay 10	90 01-Apr-15 A 90 21-Jun-15 A 0 90 22-Jun-15 A 90 21-Jun-15 A 177 12-May-15 A 32 12-May-15 A 60 02-Nov-15 0 07-Nov-15 0 07-Nov-15 46 07-Aug-15 A 40 07-Aug-15 A 40 15-Sep-15 A 40 15-Jun-15 A	02-Nov-15 21-Nov-15 30-Dec-15 10-Mar-16 14-Jan-16 04-Aug-15 A 14-Jan-16 07-Nov-15 01-Aug-16 26-Jul-16 01-Aug-16 19-Sep-16	129 415 295 295 129 129 398 398 254 254 254 348		Half span top slab-Bay 2 to Bay 7 ◆ Finish Bridge H1f abutment ▼ Bay14-Bay15
RWB10050 RWB101059 RWB10100 RWB10104 Bay12-13 RWB10160 RWB10170 Bay14-Bay15 RWB10180 Bay 8-10 RWB10120 RWB10130 Backfilling RWB10230	Half span top slab-Bay 2 to Bay 7 Finish Bridge H1f abutment Half span wall and colume-Bay2 to Bay 7 Half span top slab-Bay 2 to Bay 7 Foundation works Bay 12-13 Bay12-13 Commencement of TD2 Abutment(pile cap)	90 01-Apr-15 A 90 21-Jun-15 A 0 90 22-Jun-15 A 90 21-Jun-15 A 90 21-Jun-15 A 177 12-May-15 A 32 12-May-15 A 60 02-Nov-15 0 07-Nov-15 0 07-Nov-15 46 07-Aug-15 A 40 07-Aug-15 A 40 15-Jun-15 A 40 15-Jun-15 A	02-Nov-15 21-Nov-15 30-Dec-15 10-Mar-16 14-Jan-16 04-Aug-15 A 14-Jan-16 07-Nov-15 01-Aug-16 26-Jul-16 01-Aug-16 19-Sep-16	129 415 295 295 129 129 129 398 398 254 254 254 348 348		Half span top slab-Bay 2 to Bay 7 ◆ Finish Bridge H1f abutmen ▼ Bay14-Bay15
RWB10050 RWB101059 RWB10100 RWB10104 Bay12-13 RWB10160 RWB10170 Bay14-Bay15 RWB10180 Bay 8-10 RWB10120 RWB10130 Backfilling RWB10230 Bridge G2	Half span top slab-Bay 2 to Bay 7 Finish Bridge H1f abutment Half span wall and colume-Bay2 to Bay 7 Half span top slab-Bay 2 to Bay 7 Foundation works Bay 12-13 Bay12-13 Commencement of TD2 Abutment(pile cap) Bay 9 Bay 10	90 01-Apr-15 A 90 21-Jun-15 A 0 90 22-Jun-15 A 90 21-Jun-15 A 177 12-May-15 A 32 12-May-15 A 60 02-Nov-15 0 07-Nov-15 0 07-Nov-15 46 07-Aug-15 A 40 07-Aug-15 A 40 15-Jun-15 A 40 15-Jun-15 A 40 15-Jun-15 A	02-Nov-15 21-Nov-15 30-Dec-15 10-Mar-16 14-Jan-16 04-Aug-15 A 14-Jan-16 07-Nov-15 01-Aug-16 26-Jul-16 01-Aug-16 19-Sep-16 19-Sep-16 26-Feb-16	129 415 295 295 129 129 129 398 398 254 254 254 348 348 124		Half span top slab-Bay 2 to Bay 7 ◆ Finish Bridge H1f abutmen ▼ Bay14-Bay15
RWB10050 RWB101059 RWB10100 RWB10100 RWB10104 Bay12-13 RWB10160 RWB10170 Bay14-Bay15 RWB10180 Bay 8-10 RWB10120 RWB10130 Backfilling RWB10230 Bridge G2 Stage 2	Half span top slab-Bay 2 to Bay 7 Finish Bridge H1f abutment Half span wall and colume-Bay2 to Bay 7 Half span top slab-Bay 2 to Bay 7 Foundation works Bay 12-13 Bay12-13 Commencement of TD2 Abutment(pile cap) Bay 9 Bay 10 Backfilling	90 01-Apr-15 A 90 21-Jun-15 A 0 90 22-Jun-15 A 90 21-Jun-15 A 177 12-May-15 A 32 12-May-15 A 60 02-Nov-15 0 07-Nov-15 0 07-Nov-15 46 07-Aug-15 A 40 07-Aug-15 A 40 15-Jun-15 A 40 15-Jun-15 A 40 15-Jun-15 A 201 28-Nov-14 A	02-Nov-15 21-Nov-15 30-Dec-15 10-Mar-16 14-Jan-16 04-Aug-15 A 14-Jan-16 07-Nov-15 01-Aug-16 26-Jul-16 01-Aug-16 19-Sep-16 19-Sep-16 26-Feb-16 26-Feb-16	129 415 295 295 129 129 129 398 398 254 254 254 348 348 124 124		Half span top slab-Bay 2 to Bay 7 ◆ Finish Bridge H1f abutmen ▼ Bay14-Bay15 ◆ Commencement of TD2 Abutment(pile cap)
RWB10050 RWB10100 RWB10100 RWB10104 Bay12-13 RWB10160 RWB10170 Bay14-Bay15 RWB10180 Bay 8-10 RWB10120 RWB10130 Backfilling RWB10230 Bridge G2 Stage 2 Temporary Works De	Half span top slab-Bay 2 to Bay 7 Finish Bridge H1f abutment Half span wall and colume-Bay2 to Bay 7 Half span top slab-Bay 2 to Bay 7 Foundation works Bay 12-13 Bay12-13 Commencement of TD2 Abutment(pile cap) Bay 9 Bay 10 Backfilling	90 01-Apr-15 A 90 21-Jun-15 A 0 90 22-Jun-15 A 90 21-Jun-15 A 177 12-May-15 A 32 12-May-15 A 60 02-Nov-15 0 07-Nov-15 0 07-Nov-15 46 07-Aug-15 A 40 07-Aug-15 A 40 15-Jun-15 A 40 15-Jun-15 A 40 15-Jun-15 A 201 28-Nov-14 A 201 28-Nov-14 A	02-Nov-15 21-Nov-15 30-Dec-15 10-Mar-16 14-Jan-16 04-Aug-15 A 14-Jan-16 07-Nov-15 01-Aug-16 26-Jul-16 01-Aug-16 19-Sep-16 19-Sep-16 26-Feb-16 26-Feb-16 18-Nov-15	129 415 295 295 129 129 129 398 398 254 254 254 348 348 124		Half span top slab-Bay 2 to Bay 7 ◆ Finish Bridge H1f abutmer ▼ Bay14-Bay15 ◆ Commencement of TD2 Abutment(pile cap)
RWB10050 RWB10100 RWB10100 RWB10104 Bay12-13 RWB10160 RWB10170 Bay14-Bay15 RWB10180 Bay 8-10 RWB10120 RWB10130 Backfilling RWB10230 Bridge G2 Stage 2	Half span top slab-Bay 2 to Bay 7 Finish Bridge H1f abutment Half span wall and colume-Bay2 to Bay 7 Half span top slab-Bay 2 to Bay 7 Foundation works Bay 12-13 Bay12-13 Commencement of TD2 Abutment(pile cap) Bay 9 Bay 10 Backfilling	90 01-Apr-15 A 90 21-Jun-15 A 0 90 22-Jun-15 A 90 21-Jun-15 A 177 12-May-15 A 32 12-May-15 A 60 02-Nov-15 0 07-Nov-15 0 07-Nov-15 46 07-Aug-15 A 40 07-Aug-15 A 40 15-Jun-15 A 40 15-Jun-15 A 40 15-Jun-15 A 201 28-Nov-14 A	02-Nov-15 21-Nov-15 30-Dec-15 10-Mar-16 14-Jan-16 04-Aug-15 A 14-Jan-16 07-Nov-15 01-Aug-16 26-Jul-16 01-Aug-16 19-Sep-16 19-Sep-16 26-Feb-16 26-Feb-16	129 415 295 295 129 129 129 398 398 254 254 254 348 348 124 124		Half span top slab-Bay 2 to Bay 7 ◆ Finish Bridge H1f abutmen ▼ Bay14-Bay15
RWB10050 RWB101059 RWB10100 RWB10100 RWB10104 Bay12-13 RWB10160 RWB10170 Bay14-Bay15 RWB10180 Bay 8-10 RWB10120 RWB10130 Backfilling RWB10230 Bridge G2 Stage 2 Temporary Works De BG23550	Half span top slab-Bay 2 to Bay 7 Finish Bridge H1f abutment Half span wall and colume-Bay2 to Bay 7 Half span top slab-Bay 2 to Bay 7 Foundation works Bay 12-13 Bay12-13 Commencement of TD2 Abutment(pile cap) Bay 9 Bay 10 Backfilling Backfilling DDA for substructure(draft)	90 01-Apr-15 A 90 21-Jun-15 A 0 90 22-Jun-15 A 90 21-Jun-15 A 177 12-May-15 A 32 12-May-15 A 60 02-Nov-15 0 07-Nov-15 0 07-Nov-15 46 07-Aug-15 A 40 07-Aug-15 A 40 15-Jun-15 A 40 15-Jun-15 A 40 15-Jun-15 A 201 28-Nov-14 A 201 28-Nov-14 A	02-Nov-15 21-Nov-15 30-Dec-15 10-Mar-16 14-Jan-16 04-Aug-15 A 14-Jan-16 07-Nov-15 01-Aug-16 26-Jul-16 01-Aug-16 19-Sep-16 19-Sep-16 26-Feb-16 26-Feb-16 18-Nov-15 09-Dec-14 A	129 415 295 295 129 129 129 398 398 254 254 254 348 348 124 178	Foundation works Bay 12-13 Foundation works Bay 12-13	Half span top slab-Bay 2 to Bay 7 ◆ Finish Bridge H1f abutmer ▼ Bay14-Bay15 ◆ Commencement of TD2 Abutment(pile cap)
RWB10050 RWB10100 RWB10100 RWB10104 Bay12-13 RWB10160 RWB10170 Bay14-Bay15 RWB10180 Bay 8-10 RWB10120 RWB10130 Backfilling RWB10230 Bridge G2 Stage 2 Temporary Works De	Half span top slab-Bay 2 to Bay 7 Finish Bridge H1f abutment Half span wall and colume-Bay2 to Bay 7 Half span top slab-Bay 2 to Bay 7 Foundation works Bay 12-13 Bay12-13 Commencement of TD2 Abutment(pile cap) Bay 9 Bay 10 Backfilling Backfilling DDA for substructure(draft) Level of Effort Critical Remaining Work	90 01-Apr-15 A 90 21-Jun-15 A 0 90 22-Jun-15 A 90 21-Jun-15 A 177 12-May-15 A 32 12-May-15 A 60 02-Nov-15 0 07-Nov-15 0 07-Nov-15 46 07-Aug-15 A 40 07-Aug-15 A 40 15-Jun-15 A 40 15-Jun-15 A 40 15-Jun-15 A 201 28-Nov-14 A 201 28-Nov-14 A	02-Nov-15 21-Nov-15 30-Dec-15 10-Mar-16 14-Jan-16 04-Aug-15 A 14-Jan-16 07-Nov-15 01-Aug-16 26-Jul-16 01-Aug-16 19-Sep-16 19-Sep-16 26-Feb-16 26-Feb-16 18-Nov-15 09-Dec-14 A	129 415 295 295 129 129 129 398 398 254 254 254 348 348 124 178	Foundation works Bay 12-13 Foundation works Bay 12-13 Table Date	Half span top slab-Bay 2 to Bay 7 ◆ Finish Bridge H1f abutmen ▼ Bay14-Bay15 ◆ Commencement of TD2 Abutment(pile cap)
RWB10050 RWB10100 RWB10100 RWB10104 Bay12-13 RWB10160 RWB10170 Bay14-Bay15 RWB10180 Bay 8-10 RWB10120 RWB10130 Backfilling RWB10230 Bridge G2 Stage 2 Temporary Works De	Half span top slab-Bay 2 to Bay 7 Finish Bridge H1f abutment Half span wall and colume-Bay2 to Bay 7 Half span top slab-Bay 2 to Bay 7 Foundation works Bay 12-13 Bay12-13 Commencement of TD2 Abutment(pile cap) Bay 9 Bay 10 Backfilling Backfilling Critical Remaining Work K Milestone	90 01-Apr-15 A 90 21-Jun-15 A 0 90 22-Jun-15 A 90 22-Jun-15 A 90 21-Jun-15 A 177 12-May-15 A 32 12-May-15 A 60 02-Nov-15 0 07-Nov-15 0 07-Nov-15 46 07-Aug-15 A 40 07-Aug-15 A 40 15-Sep-15 A 40 15-Jun-15 A	02-Nov-15 21-Nov-15 30-Dec-15 10-Mar-16 14-Jan-16 04-Aug-15 A 14-Jan-16 07-Nov-15 01-Aug-16 26-Jul-16 01-Aug-16 19-Sep-16 19-Sep-16 26-Feb-16 26-Feb-16 18-Nov-15 09-Dec-14 A	129 415 295 295 129 129 398 398 254 254 254 348 348 124 178	Foundation works Bay 12-13 Foundation works Bay 12-13	Half span top slab-Bay 2 to Bay 7 ◆ Finish Bridge H1f abutmer ▼ Bay14-Bay15 ◆ Commencement of TD2 Abutment(pile cap)

Date : 21-Sep-15		HY/2013/1	2 TM-CLKL	Northern Connection Toll Plaza and	Associated Works	中國路	た Kade	n 基
e: 3						CRBC - KADI		
	Activity Name	Original Duration	Finish Total	al Float	2015			
BG23560	Engineer's comments	17 09-Dec-14 A	02-Jan-15 A	Aug	Sep	Oct	Nov	Dec
BG23570	DDA for substructure submission	17 02-Jan-15 A	16-Apr-15 A					
BG23580	Engineer's approval	17 18-Feb-15 A	21-May-15 A					
BG23620	Engineer's approval	17 21-Sep-15		209		■ Engineer's approval		
BG23190	TWD -Falsework design for portal construction	24 21-Sep-15		130		TWD -Falsework design for porta		
BG23200	TWD -Falsework design for in-situ deck construction	24 22-Oct-15	18-Nov-15	130			TWD -I	Falsework design for
_	Submissions and Approval	48 19-Nov-15		130			·····	
BG23240	MSS for deck construction	48 19-Nov-15		130				
Field Works		152 05-Jan-15 A		94				
Foundation Works		78 05-Jan-15 A		121				Founda
BG23290	Piling for G2c	20 05-Jan-15 A	13-Jan-15 A					
BG23410	Pad footing G2e	60 04-Apr-15 A	18-Apr-15 A	Pad footing construction at G2d-2				
BG23360	Pad footing construction at G2d-2	20 25-Jul-15 A	06-Aug-15 A					
BG23380	Pad footing G2c-2	20 18-Aug-15 A	22-Aug-15 A	Pad footing G2c-2		Excavation for G2b		
BG23310	Excavation for G2b	15 21-Sep-15		105 27		Pad footing construction at G2d-1		
BG23350	Pad footing construction at G2d-1 Excavation for G2a	20 21-Sep-15				Excavation for G2a		
BG23320		20 16-Sep-15 A		170			■ Pile cap G2c-1	
BG23370	Pile cap G2c-1	25 09-Oct-15 24 03-Nov-15		89			= 1 ne cap G2e-1	Pad fo
BG23390 Pier & Abutment Co	Pad footing G2b							r ad 10
BG23430	Construct Pier at G2d-2	70 26-May-15 A		94	Construct Pier at G2d-2			
BG23480	Construct Pier at G2d-2 Construct abutment G2e	32 18-Aug-15 A	11-Sep-15 A	121	construct Fier at G2u-2			
BG23450	Construct Pier at G2c-2	70 26-May-15 A 32 07-Sep-15 A		27				
	Construct Fiel at G2C-2	178 09-Feb-15 A						
idge G1				367				
Stage 2 Design Submission	and Approval	178 09-Feb-15 A		367				
BG112300		75 21-Sep-15		361		Engineer's approval		
BG112300 BG112160	Engineer's approval TWD -Formwork design for pier	21 21-Sep-15 48 26-Oct-15		415 289		Englicer's approval		
	Submissions and Approval	78 09-Feb-15 A		364				
BG112330	MSS-substructure construction	24 09-Feb-15 A	13-Feb-15 A	304				
BG112340	MSS-deck construction	24 09-reo-15 A 24 19-Nov-15		364				
Off-site Works	WISS-deck construction	90 19-Nov-15		284				
BG112000	Form tranveller fabrication	90 19-Nov-15		284				
		48 21-Sep-15		321			▼ Br	ridge H1-Section 1
idge H1-Section 1		48 21-Sep-15		321				age 1
Stage 1 Field Works		48 21-Sep-15		321				eld Works
Abutment H1f		48 21-Sep-15		321				butment H1f
BH11110	Construct abutment H1f	48 21-Sep-15		321				onstruct abutment H
idge H1-Section 2		316 09-Dec-14 A		399				
Stage 2		316 09-Dec-14 A		399				
Design Submission	and Approval	87 09-Dec-14A		234			→ Design	Submission and Ap
BH12800	Engineer's comments	17 09-Dec-14A	02-Jan-15 A					1
BH12830	DDA for superstructure(draft)	17 09-Mar-15 A	16-Mar-15 A					
BH12810	DDA for substructure submission	17 02-Jan-15 A	16-Apr-15 A					
BH12820	Engineer's approval	17 18-Feb-15 A	30-May-15 A					
BH12860	Engineer's approval	17 21-Sep-15		265		■ Engineer's approval		
BH12680	TWD -Formwork design for pier	24 21-Sep-15		197		TWD -Formwork design for pier		
BH12690	TWD -Pierhead construction	24 21-Sep-15 24 21-Sep-15		197		TWD -Pierhead construction		
BH12700	TWD -Form traveller design	48 21-Sep-15		110			TWD -I	Form traveller desig
	Submissions and Approval	78 09-Feb-15 A		184				
BH12370	MSS-substructure construction	24 09-Feb-15 A	13-Feb-15 A					
BH12380	MSS-deck construction	24 19-Nov-15		184				
Off-site Works		90 19-Nov-15		110				
BH12720	Form tranveller fabrication	90 19-Nov-15		110				
Field Works		177 11-Apr-15 A		377				
Foundation Works	& Pier construction	177 11-Apr-15 A		377				
Foundation Works		177 11-Apr-15 A		146				
BH12580	Bored piles and Foundation for H1d	66 11-Apr-15 A		146		Bored r	iles and Foundation for H	Ild
BH12590	Foundation for H1e	35 04-Nov-15		146		Julia		
21112070		33 O T -1107-13	10 200 10			i		l l
			CDDC	Voden IV	Date	Revision	Checked	Approved
_	Level of Effort Critical Remaining Work		CKBC	- Kaden JV	24-Sep-15	1.07101011	SHOOKOU	, , , , , , , , , , , ,
Actual Worl	k • Milestone				27-00P-10		1	
				Rolling Programme				

Page: 4		HY/2013/	12 TM-CLKL N	orthern Connection Toll Plaza an	d Associa	ted Wor	ks		ア国路稿 CRBC KADEN Joint Ver	
tivity ID	Activity Name	Original Start Duration	Finish Total Flo	Aug	Sep		2015 Oct		Nov	Dec
Pier construction		32 04-Nov-15	11-Dec-15 380						▼	
BH12540	Construct Pier H1d	32 04-Nov-15	11-Dec-15 380							
Culvert 1(TBM)-Stag	e 4	254 20-Jan-15 A	15-Dec-15 36							
Field Works		254 20-Jan-15 A	15-Dec-15 36							
TBM Driving		129 13-Feb-15 A	04-Aug-15 A	TBM Driving						
CUL13090	TBM preparation	36 13-Feb-15 A	12-May-15 A	TDM Living						
CUL13120	TBM driving	66 15-May-15 A	04-Aug-15 A	TBM driving	Receiving P	X.				
Receiving Pit	ELG.	72 04-Feb-15 A	14-Sep-15 A		• Receiving r	п				
CUL13140 CUL13150	ELS Prepare for TBM Exit and remove TBM	72 04-Feb-15 A 10 11-Sep-15 A	23-Mar-15 A 14-Sep-15 A		Prepare for	TRM Exit and re	move TRM			
MH5 & MH2	riepaie to Thiri Exit and temove Thiri	71 21-Sep-15 A	10-Dec-15 7		Trepare for	TBW EXIT and TO	move IBM			
CUL13260	Construct MH5	36 21-Sep-15	07-Nov-15 0						Construct MH5	
CUL13265	Construct MH2	64 21-Sep-15 A	10-Dec-15 7		ī					
Bay15 to Bay16		58 17-Aug-15 A	15-Dec-15 0							
CUL13290	Sheetpile installation	18 17-Aug-15 A	20-Aug-15 A	Sheetpile installation						
CUL13300	Excavation	25 18-Aug-15 A	26-Nov-15 0							Excavation
CUL13310	Construction from Bay 15 and 16	28 18-Aug-15 A	15-Dec-15 0							
MH7		105 20-Jan-15 A	30-Nov-15 21							MH7
CUL13330	Trial trench	9 20-Jan-15 A	21-Jan-15 A							
CUL13350	Excavation and removal of existing box culvert	21 13-Jun-15 A	14-Aug-15 A	Excavation and removal of existing box culvert						
CUL13360	Manhole construction	21 19-Oct-15*	13-Nov-15 0						Manhole const	
CUL13370	Backfilling and removal of sheetpile	14 14-Nov-15	30-Nov-15 21							Backfilling a
FC1		204 19-Mar-15 A	08-Dec-15 0							
CUL13380	Completion of TBM	0 05-Aug-15 A		◆ Completion of TBM						
CUL13400	Sheetpile installation	26 26-Apr-15 A	21-Aug-15 A	Sheetpile installation					Uakina aasada	
CUL13410	Excavation and demolishing works	51 19-Mar-15 A	20-Oct-15 0					xcavation and demo	nsming works	
CUL13420	PC1 construction	40 20-Oct-15 136 23-Mar-15 A	08-Dec-15 0 24-Nov-15 39							FC2
FC2 CUL13460	Excavation and removal of box culvert	21 23-Mar-15 A	24-Nov-15 39 26-Sep-15 39			Excay	ation and removal of box culvert			102
CUL13470	Construction of chamber FC2	30 26-Sep-15	07-Nov-15 39						Construction of chamber	FC2
CUL13480	Backfilling and removal section of sheetpile	14 07-Nov-15	24-Nov-15 39	_						Backfilling and removal
	veen FC1 and FC2(1800 Pipe)	21 07-Nov-15	02-Dec-15 39	_					₹	▼ BY-Pass S
CUL13490	Sheetpile installation for FC2 to FC1	21 07-Nov-15	02-Dec-15 39							Sheetpile
Culvert 2 & Culvert 3	B and Existing Box Culvert	83 29-Sep-15	09-Jan-16 370			·				
Culvert 2		72 13-Oct-15	09-Jan-16 158				¥			
CCE20100	TTA application	72 13-Oct-15	09-Jan-16 158							
Culvert 3		72 29-Sep-15	24-Dec-15 381			-				
CCE20020	TTA Application	72 29-Sep-15	24-Dec-15 381							
Site Formation - Reta	ainging Structure RW_A	118 21-Sep-15	16-Jan-16 274							
Stage 3		118 21-Sep-15	16-Jan-16 274		ľ					
	esign Submission and Approval	96 21-Sep-15	16-Jan-16 220						т.	
RWA20010	Haul road design submission and approval	48 21-Sep-15	18-Nov-15 220		L.				Haul i	road design submission and
RWA20020	ELS design submission and approval	48 19-Nov-15	16-Jan-16 220							
RWA20030	Formwork design submission and approval	48 19-Nov-15	16-Jan-16 220							
RWA20040	ubmission and Approval Method Statement Submission and Approval for ELS	96 21-Sep-15 48 21-Sep-15	16-Jan-16 220 18-Nov-15 220		ŗ				Metho	od Statement Submission and
RWA20040 RWA20050	Method Statement Submission and Approval for Retaining Wall Construction	48 19-Nov-15	16-Jan-16 220							and the second time
Retaining Wall A	The state of the s	72 21-Sep-15	19-Dec-15 192		,					
RWA20090	Prunning for tree transplanting Portion I	72 21-Sep-15	19-Dec-15 192							
	aining Structure for Slope TP_F	312 31-Oct-14 A	06-Apr-16 321							
Stage 3	•	312 31-Oct-14 A	06-Apr-16 321							
Retaining Structure t	for Slope TP_F	312 31-Oct-14 A	06-Apr-16 321							
RWF31306	Excavation for Bay 20	20 08-Jan-15 A	10-Jan-15 A							
RWF313061	Construct Retaining Wall -Base slab (Bay 20)	7 08-Jan-15 A	16-Jan-15 A							
RWF31302	Construct Retaining Wall-Wall construction Bay 9-16	90 31-Oct-14 A	17-Mar-15 A							
RWF31326	Construct Retaining Wall-Base slab(Bay 1 to Bay 2)	18 26-Aug-15 A	12-Sep-15 A			-	slab(Bay 1 to Bay 2)			
RWF31330	Construct Retaining Wall-Wall construction(Bay 4 to Bay 6)	30 15-May-15 A	12-Sep-15 A			_	construction(Bay 4 to Bay 6)			
RWF31332	Commencement of staircase foundation	0 21-Sep-15	421	i	<u></u>	Commencement	of staircase foundation			
RWF31308	Backfilling	50 10-Feb-15 A	02-Oct-15 316				Backfilling			
			~~ = ÷:			ato I	Day 1sts	<u> </u>	Ob 1 1	Ληημο::
Remaining I	Level of Effort Critical Remaining Work		CRBC -	Kaden JV		ate 15	Revision	0[1	Checked	Approved
Actual Work	k ♦ Milestone				24-Sep-	-15				
Remaining \	Work Summary		Two-Month Ro	olling Programme						
	·									

Data Date : 21-Sep-15	5	HY/2013/1	2 TM-CL	KL No	rthern Connection Toll Plaza and	l Associated Wo	rks 📗 🚄	中國路稿 Kaden 基
Page: 5								CRBC - KADEN Joint Venture
tivity ID	Activity Name	Original Start Duration	Finish	Total Float			2015	(42)
RWF31440	Excavation bay 21-28	25 12-May-15 A	11-Mar-16	248	Aug	Sep	Oct	Nov Dec
RWF31450	Construct Retaining Wall-Base slab(Bay 21 to Bay 28)	36 18-May-15 A	06-Apr-16	248				
Site Formation - Re	etaining Structure for Slope TP_G	56 05-Oct-15	09-Dec-15	297			▼	
Stage 3		56 05-Oct-15	09-Dec-15	297			▼	
Temporary Works D	Design Submission and Approval	28 05-Oct-15	06-Nov-15	297			V	▼ Temporary Works Design Submission and Approva
RWG10000	ELS design submission and approval	28 05-Oct-15	06-Nov-15	297				ELS design submission and approval
	Submission and Approval	28 07-Nov-15	09-Dec-15	297				<u> </u>
RWG10010	Method Statement Submission and Approval for ELS	28 07-Nov-15	09-Dec-15	297				▼ Site I
	ope TP_A & Associated Works	135 02-Dec-14 A 135 02-Dec-14 A	02-Dec-15 02-Dec-15	88				▼ Stage
Stage 3 Slope Feature - Slo	one TP A	135 02-Dec-14A	02-Dec-15	88				▼ Slope
TPA41170	Laying Erosion Control Mat for slope A2	3 02-Dec-14A	31-Dec-14 A					· ·
TPA41190	Excavation of Rock (8850m3) for slope A3	70 02-Dec-14 A	08-Apr-15 A					
TPA41350	Forming East Portal Formation and temporary ground drainage works	50 10-Mar-15 A	21-Sep-15	88		Forming East	Portal Formation and temporary ground drain	inage works
TPA41700	Construct Cascade A	60 21-Sep-15 A	02-Dec-15	88				Cons
Site Formation - Slo	ope TP_B & Associated Works	200 14-Nov-14 A	30-Jan-16	427				
Stage 3		186 14-Nov-14 A	10-Oct-15	427			Stage 3	
Slope Feature - Slo	· , -	186 14-Nov-14 A	10-Oct-15	427			Slope Feature - Slope Ti	P_B
TPB41000	Excavation of Soil (11,200m3) for slope B3	40 14-Nov-14 A	30-Dec-14 A					
TPB41100	Excavation of Rock (17,900m3) for slope B3	90 02-Jan-15 A	22-Jun-15 A					
TPB41210	U-channel and Berm for slope B3	21 02-Mar-15 A	21-Sep-15	427			d Berm for slope B3	
TPB41220	Laying Erosion Control Mat for slope B3	3 20-Apr-15 A	21-Sep-15	427		Laying Erosi	on Control Mat for slope B3	and townson are around during a greater
TPB43600	Forming road formation and temporary ground drainage works	14 21-Sep-15	10-Oct-15	427 427			Forming road formation	and temporary ground drainage works
TPB41710	D-3(Stage 3) for Slope B Remaining civil works	90 10-Oct-15 90 10-Oct-15	30-Jan-16 30-Jan-16	427			<u> </u>	
	ope TP_C & Associated Works	82 18-Dec-14 A	24-Nov-15	482				▼ Site Formation - Sl
Stage 3	ope IF_C & Associated Works	48 18-Dec-14 A	18-Jun-15 A	402				
Slope Feature - Slo	ope TP C	48 18-Dec-14 A	18-Jun-15 A					
TPC50600	Raking Drain Construction for slope C1	8 18-Dec-14A	12-Jan-15 A					
TPC50700	U-channel and Berm for slope C1	25 18-Dec-14 A	18-Jun-15 A					
Achievement of KD	D-3(Stage 3) for Slope C	50 21-Sep-15	24-Nov-15	482		•		▼ Achievement of KD
TPC51310	Remaining civil works	50 21-Sep-15	24-Nov-15	482				Remaining civil wo
Site Formation - Slo	ope TP_D & Associated Works	199 01-Feb-15 A	24-Feb-16	409				
Stage 3		104 01-Feb-15 A	04-Nov-15	43				▼ Stage 3
Slope Feature - Slo		104 01-Feb-15 A	04-Nov-15	43				▼ Slope Feature - Slope TP_D
TPD51550	Excavation of Rock (3,080m3) for slope D5	16 22-Apr-15 A	10-Aug-15 A		Excavation of Rock (3,080m3) for slope D5			
TPD51450	U-channel and Berm for slope D3a, D3b and D4	15 01-Feb-15 A	22-Sep-15	43			and Berm for slope D3a, D3b and D4	
TPD51600	U-channel and Berm for slope D5	15 02-May-15 A	26-Sep-15	43		U-d	hannel and Berm for slope D5	ck (5,450m3) for slope D6a and D6b
TPD51700 TPD52800	Excavation of Rock (5,450m3) for slope D6a and D6b Forming West Portal Formation and temporary ground drainage works	28 03-Jun-15 A 10 14-Oct-15	14-Oct-15 28-Oct-15	43			Excavation of Ro	Forming West Portal Formation and temporary ground dramage wor
TPD51750	U-channel and Berm for slope D6a and D6b	21 06-Jul-15 A	04-Nov-15	43				U-channel and Berm for slope D6a and D6b
	D-7(Section 4) for Slope D	90 04-Nov-15	24-Feb-16	233				•
TPD51253	Remaining works in Portion D	90 04-Nov-15	24-Feb-16	233				
Achievement of KD	D-3(Stage 3) for Slope D	90 28-Oct-15	18-Feb-16	415				·
TPD52350	Remaining civil works	90 28-Oct-15	18-Feb-16	415				
Site Formation - Slo	ope TP_E & Associated Works	500 06-Nov-14 A	03-Nov-16	183				
Stage 3		500 06-Nov-14 A	03-Nov-16	183				
Slope Feature - Slo	ope TP_E at Toll Control Building Area	379 06-Nov-14 A	30-Jan-16	153				
TPE61120	Soil Nail RowB Level + 59.20 (Install and grouting)	25 02-Feb-15 A	05-Feb-15 A					
TPE61130	Soil Nail RowC Level + 57.20 (Install and grouting)	29 12-Feb-15 A	14-Feb-15 A					
TPE61380	U-channel (230m) and Berm for slope E1b and E1c	50 22-Jun-15 A	17-Jul-15 A		r slope E1b and E1c	-	vestion of Dook for all and E01	
TPE61170	Excavation of Rock for slope E2b - stage 2	75 31-Dec-14 A	26-Sep-15	153			vation of Rock for slope E2b - stage 2 vation of Rock (30,200m3) for slope E2b	
TPE61150	Excavation of Rock (30,200m3) for slope E2b	150 06-Nov-14 A 15 13-Nov-14 A	26-Sep-15	153 153		Exca	Mapping & Dowelling	
TPE61180 TPE61210	Mapping & Dowelling Excavation of Rock for slope E3b - stage 1	15 13-Nov-14 A 75 07-Jan-15 A	10-Oct-15 30-Oct-15	153			mapping & Dowelling	Excavation of Rock for slope E3b - stage 1
TPE61220	Excavation of Rock for slope E3b - stage 1 Excavation of Rock for slope E3b - stage 2	75 28-Feb-15 A	26-Nov-15	153				Excavation of R
TPE61230	Excavation of Rock for slope E3b - stage 2	75 26-Mar-15 A	23-Dec-15	153				
TPE61200	Excavation of Rock (60,000m3) for slope E3b	304 07-Jan-15 A	30-Jan-16	153				
TPE61240	Excavation of Rock for slope E3b - stage 4	75 25-May-15 A	30-Jan-16	153				
	<u> </u>						<u> </u>	i i
Remaining	g Level of Effort Critical Remaining Work		CR	BC - K	Kaden JV	Date	Revision	Checked Approved
Actual Wor			CN	- I	THE T	24-Sep-15		
Actual Wo			Т М	41 15 1				
Remaining	g Work Summary		XX/A_ \/ A	ìth V^'	ling Programme			l l

PE62210 Excavation of Ro PE62220 Excavation of Ro PE62200 Excavation of Ro PE62200 Excavation of Ro PE62200 Excavation of Ro PE62400 Excavation of Ro PE62400 Excavation of Ro Ormation - Slope Upgrading Re 3 (Other Slope Features) Pe Feature - 5SE-D/C121 FW10260 Complete slope Pe Feature - 5SE-D/C122 FW10300 Complete slope Pe Feature - 5SE-D/C149 FW10400 Drainge, U-chan Pe Feature - 5SE-D/C115 FW10440 Rock Mapping a Al Terrain Hazard Mitigation of Mitigation real Performance of KD-3 (Stage 3) H10050 Achievement of Revement of KD-8 (Section 5) H10060 Achievement of Revement of KD-8 (Section 5) H10060 Achievement of Revement of KD-8 (Section 5) H10060 Site Inspection Restring Permit Application Revement of KD-8 (Section 5) H10093000 Site Inspection Bulled Submission Restring Permit Application Restring Protection Works Revement of KD-8 (Section 5) Revement of KD-8 (Section 5) H10060 Report Application Restring Permit Application Restring Protection Works Revement Submission Restring Protection Revement Submission Restring Protect	Inn) and Berm for slope E2c Rock for slope E3c - stage 1 Rock (or slope E3c - stage 2 Rock (24,180m3) for slope E3c Rock (11,900m3) for slope E3a g Works e D6a and D6b ennel (190m) and Handrailing and Stabilization Measures		ep-15 ep-15 apr-15 A ul-15 A apr-15 A eb-14 A eb-15 A	Pringh	183 183 183 183 183 183 183 183 183 183	Aug	Sep	▼ Achievement o ◆ Achievement o ▼ Achievement o	CRBC 2015 Oct V Slope Feature - 5SE-D/C121 ◆ Complete slope D6a and D6i V Slope Feature - 5SE-D/C122 ◆ Complete slope D6a and D6i I Hazard Mitigation Measures Of KD-3(Stage 3) Of KD-3 for Natural Terrian Hazard Of KD-8(Section 5)	C - KADEN	Waden N Joint Ventur Nov U-channel (200m) and l	re
PE62190 U-channel (200n) PE62210 Excavation of Re PE62220 Excavation of Re PE62200 Excavation of Re PE62200 Excavation of Re PE62200 Excavation of Re PE62200 Excavation of Re PE62400 Excavation of	Inn) and Berm for slope E2c Rock for slope E3c - stage 1 Rock for slope E3c - stage 2 Rock (24,180m3) for slope E3c Rock (11,900m3) for slope E3a g Works e D6a and D6b e D6a and D6b and Stabilization Measures Measures Measures Messures f KD-3 for Natural Terrian Hazard other with the stage of t	406 22-Ap 40 21-Se 75 23-Ap 75 02-Jul 225 23-Ap 90 22-Ap 446 18-Fe 446 18-Fe 0 14-Oc 0 0 14-Oc 0 0 35 16-Mi 35 16-Mi 45 18-Fe 45 18-Fe 62 29-De 36 29-De 36 29-De 36 29-De 0 21-Se 0 0 21-Se 0 221 16-Ap 221 16-Ap 221 06-Jul 62 21-Se 39 21-Se	ep-15 ep-15 apr-15 A ul-15 A apr-15 A eb-14 A eb-15 A	12-Nov-15 30-Nov-15 29-Feb-16 07-Jun-16 03-Nov-16 08-Sep-16 08-Sep-16 14-Oct-15 14-Oct-15 14-Oct-15 129-Jul-16 08-Sep-16 08-Sep-16 21-Sep-15 31-Mar-15 A 31-Mar-15 A 31-Mar-15 A 21-Sep-15 21-Sep-15 21-Sep-15 08-Mar-16 08-Mar-16 08-Mar-16 08-Mar-16 04-Dec-15	183 183 183 183 183 183 183 419 419 315 315 675 675 297 297 299 1170 1170 308 308 308		Sep	▼ Achievement o ◆ Achievement o ▼ Achievement o	▼ Slope Feature - 5SE-D/C121 ◆ Complete slope D6a and D6l ▼ Slope Feature - 5SE-D/C122 ◆ Complete slope D6a and D6l n Hazard Mitigation Measures St KD-3(Stage 3) St KD-3 for Natural Terrian Hazard St KD-8(Section 5)	b 2		Berm for slope
PE62190 U-channel (200n) PE62210 Excavation of Re PE62220 Excavation of Re PE62200 Excavation of Re PE62200 Excavation of Re PE62200 Excavation of Re PE62200 Excavation of Re PE62400 Excavation of	Inn) and Berm for slope E2c Rock for slope E3c - stage 1 Rock for slope E3c - stage 2 Rock (24,180m3) for slope E3c Rock (11,900m3) for slope E3a g Works e D6a and D6b e D6a and D6b and Stabilization Measures Measures Measures Messures f KD-3 for Natural Terrian Hazard other with the stage of t	40 21-Se; 75 23-AF 75 02-Jul 225 23-AF 90 22-AF 446 18-Fe 446 18-Fe 0 14-Oc 0 0 21-Se; 0 0 21-Se; 0 0 221 16-AF 221 16-AF 221 06-Jul 62 21-Se; 39 21-Se;	ep-15 ep-15 apr-15 A ul-15 A apr-15 A eb-14 A eb-15 A	12-Nov-15 30-Nov-15 29-Feb-16 07-Jun-16 03-Nov-16 08-Sep-16 08-Sep-16 14-Oct-15 14-Oct-15 14-Oct-15 129-Jul-16 08-Sep-16 08-Sep-16 21-Sep-15 31-Mar-15 A 31-Mar-15 A 31-Mar-15 A 21-Sep-15 21-Sep-15 21-Sep-15 08-Mar-16 08-Mar-16 08-Mar-16 08-Mar-16 04-Dec-15	183 183 183 183 183 183 183 419 419 315 315 675 675 297 297 299 1170 1170 308 308 308			▼ Achievement o ◆ Achievement o ▼ Achievement o	◆ Complete slope D6a and D6l ▼ Slope Feature - 5SE-D/C122 ◆ Complete slope D6a and D6l The slope D6a and D6l Hazard Mitigation Measures Str. KD-3(Stage 3) Str. KD-3 for Natural Terrian Hazard Str. KD-8(Section 5)	b 2	U-channel (200m) and	
PE62210 Excavation of Ro PE62220 Excavation of Ro PE62200 Excavation of Ro PE62200 Excavation of Ro PE62200 Excavation of Ro PE62400 Excavation of Ro PE62400 Excavation of Ro Ormation - Slope Upgrading Re 3 (Other Slope Features) Pe Feature - 5SE-D/C121 FW10260 Complete slope Pe Feature - 5SE-D/C122 FW10300 Complete slope Pe Feature - 5SE-D/C149 FW10400 Drainge, U-chan Pe Feature - 5SE-D/C115 FW10440 Rock Mapping a Al Terrain Hazard Mitigation of Mitigation real Performance of KD-3 (Stage 3) H10050 Achievement of Revement of KD-8 (Section 5) H10060 Achievement of Revement of KD-8 (Section 5) H10060 Achievement of Revement of KD-8 (Section 5) H10060 Site Inspection Restring Permit Application Revement of KD-8 (Section 5) H10093000 Site Inspection Bulled Submission Restring Permit Application Restring Protection Works Revement of KD-8 (Section 5) Revement of KD-8 (Section 5) H10060 Report Application Restring Permit Application Restring Protection Works Revement Submission Restring Protection Revement Submission Restring Protect	Rock for slope E3c - stage 1 Rock for slope E3c - stage 2 Rock (24,180m3) for slope E3c Rock (11,900m3) for slope E3a g Works e D6a and D6b e D6a and D6b and Stabilization Measures Measures Measures Messures f KD-3 for Natural Terrian Hazard of KD-8 for Natural Terrian Hazard	75 23-AF 75 02-Jul 225 23-AF 90 22-AF 446 18-Fe 446 18-Fe 0 14-Oc 0 0 14-Oc 0 35 16-M; 35 16-M; 35 18-Fe 45 18-Fe 45 29-De 36 36 29-De 37 21-Se 0 21-Se 0 21-Se 0 37 21-Se 0 38 39 21-Se	ppr-15 A ul-15 A ul-15 A ppr-15 A ul-15 A ppr-15 A eb-14 A eb-15 A	30-Nov-15 29-Feb-16 07-Jun-16 03-Nov-16 08-Sep-16 08-Sep-16 14-Oct-15 14-Oct-15 14-Oct-15 129-Jul-16 08-Sep-16 08-Sep-16 21-Sep-15 31-Mar-15 A 31-Mar-15 A 31-Mar-15 A 21-Sep-15 21-Sep-15 21-Sep-15 08-Mar-16 08-Mar-16 08-Mar-16 08-Mar-16 04-Dec-15	183 183 183 183 183 183 183 419 419 315 315 675 675 297 299 299 1170 1170 308 308 308			▼ Achievement o ◆ Achievement o ▼ Achievement o	◆ Complete slope D6a and D6l ▼ Slope Feature - 5SE-D/C122 ◆ Complete slope D6a and D6l The slope D6a and D6l Hazard Mitigation Measures Str. KD-3(Stage 3) Str. KD-3 for Natural Terrian Hazard Str. KD-8(Section 5)	b 2	O-Clialine (20011) alla	
PE62220 Excavation of Ro PE62200 Excavation of Ro PE62200 Excavation of Ro PE62400 Excavation of Ro PE62400 Excavation of Ro Ormation - Slope Upgrading PE 3 (Other Slope Features) PE Feature - 5SE-D/C121 FW10260 Complete slope PE Feature - 5SE-D/C122 FW10300 Complete slope PE Feature - 5SE-D/C149 FW10400 Drainge, U-chan PEF Feature - 5SE-D/C115 FW10440 Rock Mapping a PET FEATURE SET PO (C115 FW10440 Rock Mapping a PET FEATURE SET PO (C115 FW10440 Rock Mapping a PET FEATURE SET PO (C115 FW10440 Rock Mapping a PET FEATURE SET PO (C115 FW10440 Rock Mapping a PET FEATURE SET PO (C115 FW10440 Rock Mapping a PET FEATURE SET PO (C115 FW10440 Rock Mapping a PET FEATURE SET PO (C115 FW10440 Rock Mapping a PET FEATURE SET PO (C115 FW10440 Rock Mapping a PET FEATURE SET PO (C115 FW10400 Rock Mapping a PET FEATURE SET PO (C115 FW10440 Rock Mapping a PET FEATURE SET PO (C115 FW10400 Rock Mapping a PET FEATURE SIDE SIDE SIDE SIDE SIDE SIDE SIDE SID	Rock for slope E3c - stage 2 Rock (24,180m3) for slope E3c Rock (11,900m3) for slope E3a g Works e D6a and D6b e D6a and D6b annel (190m) and Handrailing and Stabilization Measures Measures Measures of KD-3 for Natural Terrian Hazard of KD-8 for Natural Terrian Hazard	75 02-Jul 225 23-AF 90 22-AF 446 18-Fe 446 18-Fe 0 14-Oc 0 0 14-Oc 0 35 16-Mi 35 16-Mi 35 18-Fe 45 18-Fe 62 29-De 36 29-De 36 29-De 36 29-De 0 21-Se 0 21-Se 0 21-Se 221 16-AF 221 06-Jul 62 21-Se 39 21-Se	al-15 A apr-15 A apr-15 A apr-15 A apr-15 A apr-15 A apr-15 A ar-15 A	29-Feb-16 07-Jun-16 03-Nov-16 08-Sep-16 08-Sep-16 14-Oct-15 14-Oct-15 14-Oct-15 29-Jul-16 08-Sep-16 21-Sep-16 21-Sep-15 31-Mar-15 A 31-Mar-15 A 31-Mar-15 A 21-Sep-15 21-Sep-15 21-Sep-15 08-Mar-16 08-Mar-16 08-Mar-16 08-Mar-16 04-Dec-15	183 183 183 183 419 419 315 315 675 675 297 299 299 1170 1170 893 893 1170 1170 308 308 308			▼ Achievement o ◆ Achievement o ▼ Achievement o	◆ Complete slope D6a and D6l ▼ Slope Feature - 5SE-D/C122 ◆ Complete slope D6a and D6l The slope D6a and D6l Hazard Mitigation Measures Str. KD-3(Stage 3) Str. KD-3 for Natural Terrian Hazard Str. KD-8(Section 5)	b 2		
PE62200 Excavation of Ro PE62400 Excavation of Ro PE62400 Excavation of Ro Ormation - Slope Upgrading PE 3 (Other Slope Features) PE Feature - 5SE-D/C121 PW10260 Complete slope PE Feature - 5SE-D/C122 PW10300 Complete slope PE Feature - 5SE-D/C149 PW10400 Drainge, U-chan PEFEATURE - 5SE-D/C115 PW10440 Rock Mapping a PETERIAL HAZARD Mitigation of Miti	Rock (24,180m3) for slope E3c Rock (11,900m3) for slope E3a g Works e D6a and D6b e D6a and D6b annel (190m) and Handrailing and Stabilization Measures Measures Measures f KD-3 for Natural Terrian Hazard of KD-8 for Natural Terrian Hazard	225 23-AF 90 22-AF 446 18-Fe 446 18-Fe 0 14-Oc 0 0 14-Oc 0 35 16-Mi 35 16-Mi 35 18-Fe 45 18-Fe 62 29-De 36 29-De 36 29-De 36 29-De 0 21-Se 0 0 21-Se 0 221 16-AF 221 06-Jul 62 21-Se 39 21-Se	pr-15 A	07-Jun-16 03-Nov-16 08-Sep-16 08-Sep-16 14-Oct-15 14-Oct-15 14-Oct-15 129-Jul-16 08-Sep-16 08-Sep-16 21-Sep-15 31-Mar-15 A 31-Mar-15 A 31-Mar-15 A 21-Sep-15 21-Sep-15 21-Sep-15 08-Mar-16 08-Mar-16 08-Mar-16 04-Dec-15	183 183 419 419 315 315 675 675 675 297 299 299 1170 893 893 893 1170 1170 308 308 308			▼ Achievement o ◆ Achievement o ▼ Achievement o	◆ Complete slope D6a and D6l ▼ Slope Feature - 5SE-D/C122 ◆ Complete slope D6a and D6l The slope D6a and D6l Hazard Mitigation Measures Str. KD-3(Stage 3) Str. KD-3 for Natural Terrian Hazard Str. KD-8(Section 5)	b 2		
ormation - Slope Upgrading e 3 (Other Slope Features) pe 6 3 (Other Slope Features) pe 7 4 4 5 5 5 5 7 7 7 8 8 8 8 9 9 9 9 9 9 9 9 9 9 9 9 9	e D6a and D6b e D6a and D6b annel (190m) and Handrailing and Stabilization Measures Measures Measures Measures f KD-3 for Natural Terrian Hazard of KD-8 for Natural Terrian Hazard	90 22-Ap 446 18-Fe 446 18-Fe 0 14-Oc 0 0 14-Oc 0 35 16-M: 35 16-M: 45 18-Fe 62 29-De 36 29-De 36 29-De 0 21-Se 0 221 16-Ap 221 16-Ap 221 06-Jul 62 21-Se 39 21-Se	ppr-15 A eb-14 A eb-14 A eb-14 A eb-14 A eb-15 far-15 A far-15 A eb-14 A eb-14 A eb-14 A eb-14 A eb-14 A eb-15 ep-15 ep-15 ppr-15 A ep-15 A ep-15 A ep-15 A ep-15 A ep-15 A	08-Sep-16 08-Sep-16 14-Oct-15 14-Oct-15 14-Oct-15 14-Oct-15 129-Jul-16 08-Sep-16 08-Sep-16 21-Sep-15 31-Mar-15 A 31-Mar-15 A 31-Mar-15 A 21-Sep-15 21-Sep-15 21-Sep-15 08-Mar-16 08-Mar-16 08-Mar-16 04-Dec-15	419 419 315 315 675 675 297 299 299 1170 893 893 893 1170 1170 308 308 308			▼ Achievement o ◆ Achievement o ▼ Achievement o	◆ Complete slope D6a and D6l ▼ Slope Feature - 5SE-D/C122 ◆ Complete slope D6a and D6l The slope D6a and D6l Hazard Mitigation Measures Str. KD-3(Stage 3) Str. KD-3 for Natural Terrian Hazard Str. KD-8(Section 5)	b 2		
re 3 (Other Slope Features) pe Feature - 5SE-D/C121 FW10260 Complete slope in perfect in	e D6a and D6b e D6a and D6b annel (190m) and Handrailing and Stabilization Measures Measures Measures f KD-3 for Natural Terrian Hazard of KD-8 for Natural Terrian Hazard	446 18-Fe 0 14-Oc 0 0 14-Oc 0 14-Oc 0 14-Oc 0 14-Oc 0 18-Fe 18-Fe 45 18-Fe 45 18-Fe 62 29-De 36 29-De 36 29-De 0 21-Se 0 21-Se 0 221 16-Ap 221 16-Ap 221 06-Jul 62 21-Se 39 21-Se	eb-14 A let-15 let-15 let-15 let-15 A lar-15 A lar-15 A let-14 A let-14 A let-14 A let-14 A let-14 A let-14 A let-15 A	08-Sep-16 14-Oct-15 14-Oct-15 14-Oct-15 14-Oct-15 14-Oct-15 29-Jul-16 08-Sep-16 08-Sep-16 21-Sep-15 31-Mar-15 A 31-Mar-15 A 31-Mar-15 A 21-Sep-15 21-Sep-15 21-Sep-15 08-Mar-16 08-Mar-16 08-Mar-16 04-Dec-15	419 315 315 675 675 297 299 299 1170 893 893 893 1170 1170 308 308			▼ Achievement o ◆ Achievement o ▼ Achievement o	◆ Complete slope D6a and D6l ▼ Slope Feature - 5SE-D/C122 ◆ Complete slope D6a and D6l The slope D6a and D6l Hazard Mitigation Measures Str. KD-3(Stage 3) Str. KD-3 for Natural Terrian Hazard Str. KD-8(Section 5)	b 2		
pe Feature - SSE-D/C121 FW10260 Complete slope: pe Feature - SSE-D/C122 FW10300 Complete slope: pe Feature - SSE-D/C122 FW10300 Drainge, U-chan pe Feature - SSE-D/C149 FW10400 Drainge, U-chan pe Feature - SSE-D/C115 FW10440 Rock Mapping a al Terrain Hazard Mitigation I ural Terrian Hazard Mitigation I ulders within Blasting Zone TH10110 Mitigation meas evement of KD-3(Stage 3) H10050 Achievement of evement of KD-8(Section 5) H10060 Achievement of ular Underpass TN-01 re 3 sting Related Submission lasting Permit Application UDP30090 Site Inspection UDP30090 Installation of B uDP300100 Issue of Pre-Lice lasting Protection Works UDP30030 Installation of B emporary Works Design Submissio UDP30660 Temporary work lethod Statment Submission and A uDD930650 Method statement derpass Excavation from West Po reparation Works UDP30160 Mobilization UDP30170 Site Set Up rill and Break CH310-CH320 (Sectio UDP30180 Natural Terrain I	e D6a and D6b annel (190m) and Handrailing and Stabilization Measures Measures asures for 9 boulders within blasting zone of KD-3 for Natural Terrian Hazard of KD-8 for Natural Terrian Hazard	0 14-Oc 0 0 14-Oc 0 14-Oc 0 14-Oc 0 14-Oc 0 15-Oc 0 15-Oc 16-Mi 15 18-Fe 16 29-De 16 29-De 16 29-De 17 29-De 18 29-De 19 21-Se 0 21-Se 0 221 16-Ap 221 16-Ap 221 06-Jul 18 21-Se 19 39 21-Se 19 39 21-Se	det-15 far-15 A far-15 A far-15 A eb-14 A eb-14 A ec-14 A ec-14 A ec-14 A ec-15 ep-15 ep-15 apr-15 A ep-15 A ep-15 A ep-15 A	14-Oct-15 14-Oct-15 14-Oct-15 14-Oct-15 14-Oct-15 14-Oct-15 129-Jul-16 08-Sep-16 08-Sep-16 21-Sep-15 31-Mar-15 A 31-Mar-15 A 21-Sep-15 21-Sep-15 21-Sep-15 21-Sep-15 08-Mar-16 08-Mar-16 04-Dec-15	315 315 675 675 297 299 299 1170 893 893 1170 1170 308 308			▼ Achievement o ◆ Achievement o ▼ Achievement o	◆ Complete slope D6a and D6l ▼ Slope Feature - 5SE-D/C122 ◆ Complete slope D6a and D6l The slope D6a and D6l Hazard Mitigation Measures Str. KD-3(Stage 3) Str. KD-3 for Natural Terrian Hazard Str. KD-8(Section 5)	b 2		
FW10260 Complete slope: ppe Feature - 5SE-D/C122 FW10300 Complete slope: ppe Feature - 5SE-D/C122 FW10400 Drainge, U-chan ppe Feature - 5SE-D/C115 FW10440 Rock Mapping a al Terrain Hazard Mitigation I trail Terrian I	e D6a and D6b annel (190m) and Handrailing and Stabilization Measures Measures asures for 9 boulders within blasting zone of KD-3 for Natural Terrian Hazard of KD-8 for Natural Terrian Hazard	0 14-Oc 0 14-Oc 0 0 14-Oc 0 0 14-Oc 0 0 15-Oc 16-Mi 18-Fe 18-Fe	far-15 A far-15 A far-15 A far-15 A eb-14 A eb-14 A ec-14 A ec-14 A ec-14 A ec-14 A ec-15 ec-15 ec-15	14-Oct-15 14-Oct-15 14-Oct-15 14-Oct-15 129-Jul-16 29-Jul-16 08-Sep-16 08-Sep-16 21-Sep-15 31-Mar-15 A 31-Mar-15 A 21-Sep-15 21-Sep-15 21-Sep-15 21-Sep-15 08-Mar-16 08-Mar-16 04-Dec-15	315 675 675 297 297 299 1170 893 893 1170 1170 308 308			▼ Achievement o ◆ Achievement o ▼ Achievement o	◆ Complete slope D6a and D6l ▼ Slope Feature - 5SE-D/C122 ◆ Complete slope D6a and D6l The slope D6a and D6l Hazard Mitigation Measures Str. KD-3(Stage 3) Str. KD-3 for Natural Terrian Hazard Str. KD-8(Section 5)	b 2		
pe Feature - 5SE-D/C122 FW10300 Complete slope in perfect per Feature - 5SE-D/C149 FW10400 Drainge, U-chan per Feature - 5SE-D/C115 FW10440 Rock Mapping a last Terrain Hazard Mitigation in per Feature - 5SE-D/C115 FW10440 Rock Mapping a last Terrain Hazard Mitigation in perfect per feature - 5SE-D/C115 FW10440 Rock Mapping a last Terrain Hazard Mitigation in per feature - 5SE-D/C115 FW10440 Mitigation in per feature in per	e D6a and D6b annel (190m) and Handrailing and Stabilization Measures Measures asures for 9 boulders within blasting zone of KD-3 for Natural Terrian Hazard of KD-8 for Natural Terrian Hazard	0 14-Oc 0 35 16-M; 35 16-M; 45 18-Fe 45 18-Fe 62 29-De 36 29-De 36 29-De 0 21-Se 0 221 16-Ap 221 16-Ap 221 06-Jul 62 21-Se 39 21-Se	far-15 A far-15 A far-15 A eeb-14 A dec-14 A dec-14 A dec-14 A dec-14 A dec-15 ep-15 ep-15 ep-15 apr-15 A dep-15 A dep-15 A dep-15	14-Oct-15 14-Oct-15 129-Jul-16 29-Jul-16 08-Sep-16 08-Sep-16 21-Sep-15 31-Mar-15 A 31-Mar-15 A 21-Sep-15 21-Sep-15 21-Sep-15 21-Sep-15 08-Mar-16 08-Mar-16 04-Dec-15	675 675 297 297 299 299 1170 893 893 1170 1170 308 308			▼ Achievement o ◆ Achievement o ▼ Achievement o	▼ Slope Feature - 5SE-D/C122 ◆ Complete slope D6a and D6l The Hazard Mitigation Measures Fig. KD-3(Stage 3) Fig. KD-3 for Natural Terrian Hazard Fig. KD-8 (Section 5)	2		
FW10300 Complete slope: ppe Feature - 5SE-D/C149 FW10400 Drainge, U-chan ppe Feature - 5SE-D/C115 FW10440 Rock Mapping a al Terrain Hazard Mitigation I ral Terrain Hazard Mitigation I ral Terrian I ral Terrian Hazard Mitigation I ral Terrian I ral Ter	and Stabilization Measures Measures Measures Measures Measures Assures for 9 boulders within blasting zone of KD-3 for Natural Terrian Hazard of KD-8 for Natural Terrian Hazard	0 35 16-Mi 35 16-Mi 35 16-Mi 35 18-Fe 45 18-Fe 62 29-De 36 29-De 36 29-De 0 21-Se 0 0 21-Se 0 221 16-Ap 221 16-Ap 221 62 21-Se 39 21-Se	far-15 A far-15 A far-15 A eeb-14 A dec-14 A dec-14 A dec-14 A dec-14 A dec-15 ep-15 ep-15 ep-15 apr-15 A dep-15 A dep-15 A dep-15	14-Oct-15 29-Jul-16 29-Jul-16 08-Sep-16 08-Sep-16 21-Sep-15 31-Mar-15 A 31-Mar-15 A 21-Sep-15 21-Sep-15 21-Sep-15 21-Sep-15 08-Mar-16 08-Mar-16 04-Dec-15	675 297 297 299 1170 893 893 1170 1170 308 308			▼ Achievement o ◆ Achievement o ▼ Achievement o	◆ Complete slope D6a and D6l The Hazard Mitigation Measures Fig. KD-3(Stage 3) Fig. KD-3 for Natural Terrian Hazard Fig. KD-8 (Section 5)			
pe Feature - 5SE-D/C149 FW10400 Drainge, U-chan ppe Feature - 5SE-D/C115 FW10440 Rock Mapping a al Terrain Hazard Mitigation I ral Terrian I ral T	and Stabilization Measures Measures Measures Measures Measures Assures for 9 boulders within blasting zone of KD-3 for Natural Terrian Hazard of KD-8 for Natural Terrian Hazard	35 16-Mi 35 16-Mi 35 16-Mi 45 18-Fe 45 18-Fe 62 29-De 36 29-De 36 29-De 0 21-Se 0 21 16-Ap 221 16-Ap 221 06-Jul 62 21-Se 39 21-Se	far-15 A eb-14 A eb-14 A ec-14 A ec-14 A ec-14 A ec-14 A ec-14 A ec-15 ep-15 ep-15 ep-15 apr-15 A ep-15 A ep-15 A ep-15 A ep-15 A ep-15	29-Jul-16 29-Jul-16 08-Sep-16 08-Sep-16 21-Sep-15 31-Mar-15 A 31-Mar-15 A 21-Sep-15 21-Sep-15 21-Sep-15 21-Sep-15 08-Mar-16 08-Mar-16 04-Dec-15	297 297 299 299 1170 893 893 1170 1170 308 308			▼ Achievement o ◆ Achievement o ▼ Achievement o	n: Hazard Mitigation Measures of KD-3(Stage 3) of KD-3 for Natural Terrian Hazard of KD-8 (Section 5)			
FW10400 Drainge, U-chan pe Feature - 5SE-D/C115 FW10440 Rock Mapping a al Terrain Hazard Mitigation I ral Terrian Hazard Mitigation I ral Terrain Hazard Mitigation I ral Terrian Hazard Mitigation meas revement of KD-3(Stage 3) H10050 Achievement of revement of KD-8(Section 5) H10060 Site Inspection reparation Works UDP30090 Fabrication of B remporary Works Design Submission UDP30660 Temporary work rethod Statement Submission and Ac UDP30650 Method statement reparation Works UDP30160 Mobilization UDP30170 Site Set Up rill and Break CH310-CH320 (Sectio UDP30180 Natural Terrain I	and Stabilization Measures Measures Measures asures for 9 boulders within blasting zone of KD-3 for Natural Terrian Hazard of KD-8 for Natural Terrian Hazard	35 16-Mi 45 18-Fe 45 18-Fe 62 29-De 36 29-De 36 29-De 36 29-De 0 21-Se 0 21-Se 0 221 16-Ap 221 16-Ap 221 06-Jul 62 21-Se 39 21-Se	far-15 A eb-14 A eb-14 A ec-14 A ec-14 A ec-14 A ec-14 A ec-14 A ec-15 ep-15 ep-15 ep-15 apr-15 A ep-15 A ep-15 A ep-15 A ep-15 A ep-15	29-Jul-16 08-Sep-16 08-Sep-16 21-Sep-15 31-Mar-15 A 31-Mar-15 A 21-Sep-15 21-Sep-15 21-Sep-15 21-Sep-15 08-Mar-16 08-Mar-16 04-Dec-15	297 299 299 1170 893 893 1170 1170 308 308			▼ Achievement o ◆ Achievement o ▼ Achievement o	of KD-3(Stage 3) of KD-3 for Natural Terrian Hazard of KD-8(Section 5)			
pe Feature - 5SE-D/C115 FW10440 Rock Mapping a al Terrain Hazard Mitigation I ral Terrian Hazard Mitigation meas reverse within Blasting Zone TH10110 Mitigation meas reverse of KD-3(Stage 3) H10050 Achievement of reverse of KD-8(Section 5) H10060 Achievement of reparation Works UDP30090 Site Inspection UDP30100 Issue of Pre-Lice reparation Works UDP30030 Installation of B remporary Works Design Submission UDP30660 Temporary work rethod Statement Submission and Active Received Statement reparation Works UDP30160 Method statement reparation Works UDP30170 Site Set Up rill and Break CH310-CH320 (Sectio UDP30180 Natural Terrain I	and Stabilization Measures Measures Measures asures for 9 boulders within blasting zone of KD-3 for Natural Terrian Hazard of KD-8 for Natural Terrian Hazard	45 18-Fe 45 18-Fe 62 29-De 36 29-De 36 29-De 36 29-De 0 21-Se 0 21-Se 0 21-Se 16-Ap 221 16-Ap 221 06-Jul 62 21-Se 39 21-Se	eb-14 A eb-14 A ec-14 A ec-14 A ec-14 A ec-14 A ec-15 ep-15 ep-15 ep-15 A ep-15 A ep-15 A ep-15 A ep-15 A ep-15 A	08-Sep-16 08-Sep-16 21-Sep-15 31-Mar-15 A 31-Mar-15 A 21-Sep-15 21-Sep-15 21-Sep-15 21-Sep-15 08-Mar-16 08-Mar-16 04-Dec-15	299 299 1170 1170 893 893 1170 1170 308 308			▼ Achievement o ◆ Achievement o ▼ Achievement o	of KD-3(Stage 3) of KD-3 for Natural Terrian Hazard of KD-8(Section 5)			
Rock Mapping a al Terrain Hazard Mitigation I ulders within Blasting Zone TH10110 Mitigation meas evement of KD-3(Stage 3) H10050 Achievement of evement of KD-8(Section 5) H10060 Achievement of ular Underpass TN-01 e 3 sting Related Submission lasting Permit Application UDP30090 Site Inspection E UDP30100 Issue of Pre-Lice lasting Protection Works UDP30020 Fabrication of B uDP30030 Installation of B emporary Works Design Submission UDP30660 Temporary work lethod Statment Submission and A UDP30650 Method statement derpass Excavation from West Poreparation Works UDP30160 Mobilization UDP30170 Site Set Up rill and Break CH310-CH320 (Sectio UDP30180 Natural Terrain I	Measures Measures Measures Measures for 9 boulders within blasting zone of KD-3 for Natural Terrian Hazard of KD-8 for Natural Terrian Hazard	45 18-Fe 62 29-De 36 29-De 36 29-De 36 29-De 0 21-Se 0 21-Se 0 21-Se 16-Ap 221 16-Ap 221 06-Jul 62 21-Se 39 21-Se	eb-14 A bec-14 A bec-14 A bec-14 A bec-14 A bec-15 ep-15 apr-15 A apr-15 A al-15 A ep-15	08-Sep-16 21-Sep-15 31-Mar-15 A 31-Mar-15 A 31-Mar-15 A 21-Sep-15 21-Sep-15 21-Sep-15 08-Mar-16 08-Mar-16 04-Dec-15	299 1170 893 893 1170 1170 308 308			▼ Achievement o ◆ Achievement o ▼ Achievement o	of KD-3(Stage 3) of KD-3 for Natural Terrian Hazard of KD-8(Section 5)			
al Terrain Hazard Mitigation I ral Terrian I ral Terrian I rain I rai	Measures Measures Measures Measures for 9 boulders within blasting zone of KD-3 for Natural Terrian Hazard of KD-8 for Natural Terrian Hazard	62 29-De 36 29-De 36 29-De 36 29-De 0 21-Se 0 21-Se 0 21-Se 221 16-Ap 221 16-Ap 221 06-Jul 62 21-Se 39 21-Se	pec-14 A pec-14 A pec-14 A pec-14 A pec-15 per-15 per-15 A per-15 A per-15 A per-15 A per-15 A per-15 A	21-Sep-15 31-Mar-15 A 31-Mar-15 A 31-Mar-15 A 21-Sep-15 21-Sep-15 21-Sep-15 08-Mar-16 08-Mar-16 04-Dec-15	893 893 1170 1170 308 308 308			▼ Achievement o ◆ Achievement o ▼ Achievement o	of KD-3(Stage 3) of KD-3 for Natural Terrian Hazard of KD-8(Section 5)			
ral Terrian Hazard Mitigation Indicates within Blasting Zone TH10110 Mitigation meas evement of KD-3(Stage 3) H10050 Achievement of evement of KD-8(Section 5) H10060 Achievement of ular Underpass TN-01 e 3 sting Related Submission lasting Permit Application UDP30090 Site Inspection Budge of Pre-Lice lasting Protection Works UDP30100 Issue of Pre-Lice lasting Protection Works UDP30020 Fabrication of Budge	Measures asures for 9 boulders within blasting zone of KD-3 for Natural Terrian Hazard of KD-8 for Natural Terrian Hazard	36 29-De 36 29-De 36 29-De 0 21-Se 0 21-Se 0 21-Se 221 16-Ap 221 16-Ap 221 06-Jul 62 21-Se 39 21-Se	ec-14 A ec-14 A ec-14 A ec-15 ep-15 ep-15 apr-15 A ep-15 A ep-15 A ep-15 A	31-Mar-15 A 31-Mar-15 A 31-Mar-15 A 31-Mar-15 A 21-Sep-15 21-Sep-15 21-Sep-15 08-Mar-16 08-Mar-16 04-Dec-15	893 893 1170 1170 308 308 308			Achievement of Achievement of	of KD-3 for Natural Terrian Hazard of KD-8(Section 5)			
ulders within Blasting Zone TH10110 Mitigation meas evement of KD-3(Stage 3) H10050 Achievement of evement of KD-8(Section 5) H10060 Achievement of ular Underpass TN-01 e 3 sting Related Submission lasting Permit Application UDP30090 Site Inspection b UDP30100 Issue of Pre-Lice lasting Protection Works UDP30020 Fabrication of B emporary Works Design Submission UDP30030 Installation of B emporary Works Design Submission UDP30660 Temporary work lethod Statment Submission and A UDP30650 Method statement derpass Excavation from West Poterparation Works UDP30160 Mobilization UDP30170 Site Set Up rill and Break CH310-CH320 (Sectio UDP30180 Natural Terrain I	asures for 9 boulders within blasting zone of KD-3 for Natural Terrian Hazard of KD-8 for Natural Terrian Hazard	36 29-De 36 29-De 0 21-Se 0 21-Se 0 21-Se 21 16-Ap 221 16-Ap 221 06-Jul 62 21-Se 39 21-Se	ec-14 A ec-14 A ec-15 ep-15 ep-15 apr-15 A apr-15 A ep-15	31-Mar-15 A 31-Mar-15 A 21-Sep-15 21-Sep-15 21-Sep-15 08-Mar-16 08-Mar-16 04-Dec-15	893 1170 1170 308 308 308			Achievement of Achievement of	of KD-3 for Natural Terrian Hazard of KD-8(Section 5)			
TH10110 Mitigation meas evement of KD-3(Stage 3) H10050 Achievement of evement of KD-8(Section 5) H10060 Achievement of ular Underpass TN-01 e 3 sting Related Submission lasting Permit Application UDP30090 Site Inspection b UDP30100 Issue of Pre-Lice lasting Protection Works UDP30020 Fabrication of B emporary Works Design Submission UDP30030 Installation of B emporary Works Design Submission UDP30660 Temporary work lethod Statment Submission and A UDP30650 Method statement derpass Excavation from West Poreparation Works UDP30160 Mobilization UDP30170 Site Set Up rill and Break CH310-CH320 (Sectio UDP30180 Natural Terrain I	of KD-3 for Natural Terrian Hazard of KD-8 for Natural Terrian Hazard of the boundary of the	36 29-De 0 21-Se 0 0 21-Se 0 0 21-Se 10 221 16-Ap 221 06-Jul 62 21-Se 39 21-Se	ec-14 A ep-15 ep-15 ep-15 A ep-15 A ep-15 A ep-15 A ep-15 A	31-Mar-15 A 21-Sep-15 21-Sep-15 21-Sep-15 21-Sep-15 08-Mar-16 08-Mar-16 04-Dec-15	893 1170 1170 308 308 308			Achievement o	of KD-3 for Natural Terrian Hazard of KD-8(Section 5)			
H10050 Achievement of evement of KD-8(Section 5) H10060 Achievement of ular Underpass TN-01 e 3 sting Related Submission lasting Permit Application UDP30090 Site Inspection b UDP30100 Issue of Pre-Lice lasting Protection Works UDP30020 Fabrication of B UDP30030 Installation of B emporary Works Design Submission UDP30660 Temporary work lethod Statment Submission and A UDP30650 Method statement derpass Excavation from West Poreparation Works UDP30160 Mobilization UDP30170 Site Set Up rill and Break CH310-CH320 (Sectio UDP30180 Natural Terrain I	f KD-8 for Natural Terrian Hazard	0 21-Se 0 221 16-Ap 221 16-Ap 221 06-Jul 62 21-Se	ep-15 .pr-15 A .pr-15 A ul-15 A	21-Sep-15 21-Sep-15 21-Sep-15 08-Mar-16 08-Mar-16 04-Dec-15	893 1170 1170 308 308 308			Achievement o	of KD-3 for Natural Terrian Hazard of KD-8(Section 5)			
H10060 Achievement of WD-8(Section 5) H10060 Achievement of ular Underpass TN-01 e 3 sting Related Submission lasting Permit Application UDP30090 Site Inspection b UDP30100 Issue of Pre-Lice lasting Protection Works UDP30020 Fabrication of B uDP30030 Installation of B emporary Works Design Submission UDP30660 Temporary work lethod Statment Submission and A UDP30650 Method statement derpass Excavation from West Poreparation Works UDP30160 Mobilization UDP30170 Site Set Up rill and Break CH310-CH320 (Sectio UDP30180 Natural Terrain I	f KD-8 for Natural Terrian Hazard	0 21-Se 0 221 16-Ap 221 16-Ap 221 06-Jul 62 21-Se 39 21-Se	pr-15 A pr-15 A ul-15 A ep-15	21-Sep-15 21-Sep-15 08-Mar-16 08-Mar-16 08-Mar-16 04-Dec-15	1170 1170 308 308 308			▼ Achievement o	of KD-8(Section 5)			
H10060 Achievement of ular Underpass TN-01 e 3 sting Related Submission lasting Permit Application UDP30090 Site Inspection be underpass TN-01 Issue of Pre-Lice Institution UDP30100 Issue of Pre-Lice Institution UDP30020 Fabrication of Bing UDP30030 Installation of Bing Installation Insta	by Mines Department	0 221 16-A _F 221 16-A _F 221 06-Jul 62 21-Se 39 21-Se	pr-15 A pr-15 A ul-15 A ep-15	21-Sep-15 08-Mar-16 08-Mar-16 08-Mar-16 04-Dec-15	1170 308 308 308							
ular Underpass TN-01 e 3 sting Related Submission lasting Permit Application UDP30090 Site Inspection B UDP30100 Issue of Pre-Lice lasting Protection Works UDP30020 Fabrication of B UDP30030 Installation of B emporary Works Design Submission UDP30660 Temporary work lethod Statment Submission and A UDP30650 Method statement derpass Excavation from West Poreparation Works UDP30160 Mobilization UDP30170 Site Set Up rill and Break CH310-CH320 (Section UDP30180 Natural Terrain I	by Mines Department	221 16-Ar 221 16-Ar 221 06-Jul 62 21-Se 39 21-Se	pr-15 A ul-15 A ep-15	08-Mar-16 08-Mar-16 08-Mar-16 04-Dec-15	308 308 308			 Achievement o 				
sting Related Submission lasting Permit Application UDP30090 Site Inspection but UDP30100 Issue of Pre-Lice lasting Protection Works UDP30020 Fabrication of Bit UDP30030 Installation of Bit UDP30030 Temporary Works Design Submission UDP3060 Temporary work ethod Statment Submission and Auture Auture Modernass Excavation from West Poterparation Works UDP30160 Mobilization UDP30170 Site Set Up rill and Break CH310-CH320 (Section UDP30180 Natural Terrain Interest Interes		221 16-Ap 221 06-Jul 62 21-Se 39 21-Se	pr-15 A ul-15 A ep-15	08-Mar-16 08-Mar-16 04-Dec-15	308 308				of KD-8 for Natural Terrian Hazard	1		
sting Related Submission asting Permit Application UDP30090 Site Inspection b UDP30100 Issue of Pre-Lice asting Protection Works UDP30020 Fabrication of B UDP30030 Installation of B mporary Works Design Submissio UDP30660 Temporary work ethod Statment Submission and A UDP30650 Method statemer erpass Excavation from West Poeparation Works UDP30160 Mobilization UDP30170 Site Set Up ill and Break CH310-CH320 (Sectio UDP30180 Natural Terrain 1		221 06-Jul 62 21-Se 39 21-Se	ul-15 A ep-15	08-Mar-16 04-Dec-15	308							
asting Permit Application UDP30090 Site Inspection b UDP30100 Issue of Pre-Lice asting Protection Works UDP30020 Fabrication of B UDP30030 Installation of B UDP30030 Temporary work UDP30660 Temporary work othod Statment Submission and A UDP30650 Method statement erpass Excavation from West Poeparation Works UDP30160 Mobilization UDP30170 Site Set Up ill and Break CH310-CH320 (Section UDP30180 Natural Terrain 1		62 21-Se 39 21-Se	ep-15	04-Dec-15								
UDP30090 Site Inspection by UDP30100 Issue of Pre-Lick asting Protection Works UDP30020 Fabrication of By UDP30030 Installation of By UDP30030 Temporary Works Design Submission UDP30660 Temporary work at hot Statement Submission and Ay UDP30650 Method Statement Submission and Ay UDP30650 Method Statement Submission and Ay UDP30160 Mobilization UDP30170 Site Set Up ill and Break CH310-CH320 (Section UDP30180 Natural Terrain Inspection Works)		39 21-Se			108							
UDP30100 Issue of Pre-Lice lasting Protection Works UDP30020 Fabrication of B UDP30030 Installation of B emporary Works Design Submissio UDP30660 Temporary work lethod Statment Submission and A UDP30650 Method statement derpass Excavation from West Poterpass Excavation from West Poterpastion Works UDP30160 Mobilization UDP30170 Site Set Up rill and Break CH310-CH320 (Section UDP30180 Natural Terrain I			ep-15		100					Site	te Inspection by Mines Dep	nartment
lasting Protection Works UDP30020 Fabrication of B. UDP30030 Installation of B. emporary Works Design Submissio UDP30660 Temporary work lethod Statment Submission and A. UDP30650 Method statement derpass Excavation from West Poreparation Works UDP30160 Mobilization UDP30170 Site Set Up rill and Break CH310-CH320 (Sectio UDP30180 Natural Terrain I	censing conditions	22 09-110	lov 15	09-Nov-15 04-Dec-15	108 108					Site	e hispection by withes Dep	Jai tilicit
UDP30020 Fabrication of B UDP30030 Installation of B emporary Works Design Submissio UDP30660 Temporary work ethod Statment Submission and A UDP30650 Method statemen derpass Excavation from West Potreparation Works UDP30160 Mobilization UDP30170 Site Set Up rill and Break CH310-CH320 (Sectio UDP30180 Natural Terrain I		174 06-Jul		08-Mar-16	43							
UDP30030 Installation of B emporary Works Design Submission UDP30660 Temporary work lethod Statement Submission and A UDP30650 Method statement derpass Excavation from West Potreparation Works UDP30160 Mobilization UDP30170 Site Set Up rill and Break CH310-CH320 (Section UDP30180 Natural Terrain Installation of Bernard Works UDP30180 Natural Terrain Installation of Bernard Works	Blasting Frames and Door	32 06-Jul		01-Aug-15 A		ication of Blasting Frames and Door						
UDP30660 Temporary work lethod Statment Submission and A UDP30650 Method statement derpass Excavation from West Poreparation Works UDP30160 Mobilization UDP30170 Site Set Up rill and Break CH310-CH320 (Section UDP30180 Natural Terrain I		20 25-Jul		08-Mar-16	43							
tethod Statment Submission and A UDP30650 Method statement derpass Excavation from West Poreparation Works UDP30160 Mobilization UDP30170 Site Set Up rill and Break CH310-CH320 (Section UDP30180 Natural Terrain I	ion and Approval	72 21-Se		16-Dec-15	314			-				-
UDP30650 Method statement derpass Excavation from West Posteroparation Works UDP30160 Mobilization UDP30170 Site Set Up rill and Break CH310-CH320 (Section UDP30180 Natural Terrain Inc.)	rks design for working platform, rebar platform, and lining form	72 21-Se	ер-15	16-Dec-15	314							
derpass Excavation from West Poreparation Works UDP30160 Mobilization UDP30170 Site Set Up rill and Break CH310-CH320 (Section UDP30180 Natural Terrain	Approval	72 21-Se	ep-15	16-Dec-15	314							
reparation Works UDP30160 Mobilization UDP30170 Site Set Up rill and Break CH310-CH320 (Section UDP30180 Natural Terrain Natural Terrain	ent for Lining Construction	72 21-Se	ep-15	16-Dec-15	314							_
UDP30160 Mobilization UDP30170 Site Set Up rill and Break CH310-CH320 (Sectio UDP30180 Natural Terrain 1	Portal	95 21-Se	ep-15	20-Jan-16	43			•			1	
UDP30170 Site Set Up rill and Break CH310-CH320 (Sectio UDP30180 Natural Terrain I		30 14-Oc		21-Nov-15	43				-		▼ Preparat	ation Works
rill and Break CH310-CH320 (Section UDP30180 Natural Terrain I		12 14-Oc		30-Oct-15	43					Mobilization	St. 5	. ***
UDP30180 Natural Terrain	The Allerda	30 14-Oc		21-Nov-15	43						Site Set	Ор
	on or type A Lining) n Harazd Mitigation Measures	95 21-Se	ер-15	20-Jan-16 21-Sep-15	90			Natural Terrair	n Harazd Mitigation Measures			
ODI 30170 Histaii Canopy 5	Supporting System and Tunnel Face Support	48 21-No	lov-15	21-Sep-13 20-Jan-16	43			- reaction ferrial	The table 1911 (gallon 1904) and 5			
derpass Excavation from East Po		151 16-Ap		08-Dec-15 A	3							
rill and Break - CH534.9-CH508 (Sec		151 16-Ap		08-Dec-15 A						<u> </u>		
	22 Probing and Horizontal Pre-Spilt Drill		pr-15 A	01-Jun-15 A								
UDP30360 CH534.9-CH522	22 Drill and Break Cycle (3 days/m)-Top heading	38 23-Ap	pr-15 A	02-Jun-15 A								
UDP30380 CH522-CH508 I	Probing and Horizontal Pre-Spilt Drill	42 03-Jui	un-15 A	07-Aug-15 A		CH522-CH508 Probing and Horizontal Pre-Spilt Drill						
UDP30340 Install Canopy S	Supporting System and Tunnel Face Support	40 16-Ap	pr-15 A	07-Aug-15 A		Install Canopy Supporting System and Tunnel Face Su						
	22 Drill and Break Cycle (3 days/m) -Lower bench	38 08-Au	ug-15 A	31-Aug-15 A		+	H522 Drill and Break C					
	Drill and Break Cycle (3 days/m) w/e Temporary Expansion RockBolt Support	15 22-Jul		01-Sep-15 A		CH508-Cl	H503 Drill and Break C	Cycle (3 days/m) v	we Temporary Expansion RockBolt Support			
	3 Drill and Break Cycle (3 days/m) w/e Arch Rib Support	42 21-Jui		08-Dec-15 A								
nd Drainage Work at for Lu	ung Fu Road Roundabout	103 21-No		14-Dec-15	137							
on 3	D D/A TTA stage 1	103 21-No		14-Dec-15	137							
d and drainage works under LFR UU protection to	to widened LMR	70 21-No		23-Jan-15 A 11-Dec-14 A								
*	to widehed Livin		lov-14 A lec-14 A	23-Jan-15 A								
F10400 Watermains		20 12-De		23-Jan-15 A 23-Jan-15 A								
···	werage works	20 12 10							I .	1		
 Remaining Level of Effor 				CBI	BC - K	Caden JV		Date	Revision		Checked	Approv
Actual Work	werage works					and of	24-Sep	p-15				
Remaining Work	werage works											

Data Date : 21-Sep-15 中國路稿 CRBC Kaden 利 HY/2013/12 TM-CLKL Northern Connection Toll Plaza and Associated Works Page: 7 **CRBC** - KADEN Joint Venture 20 12-Dec-14 A 23-Jan-15 A Irrigation / UU / PL 15 12-Dec-14 A LF10500 23-Jan-15 A Road and drainage works under LFR R/A TTA stage 2a Slope cut/filled at LMR for the further roundabout 137 LF20050 Slope cut/filled at LMR for the further roundabout 30 21-Sep-15 30-Oct-15 137 Traffic on LMR diverted to LFR junction LF20100 Traffic on LMR diverted to LFR junction 7 02-Nov-15 09-Nov-15 LF20350 Drainage & Sewerage works 30 10-Nov-15 14-Dec-15 137

Remaining Level of Effort

Actual Work

Remaining Work

Milestone

Summary

CRBC - Kaden JV

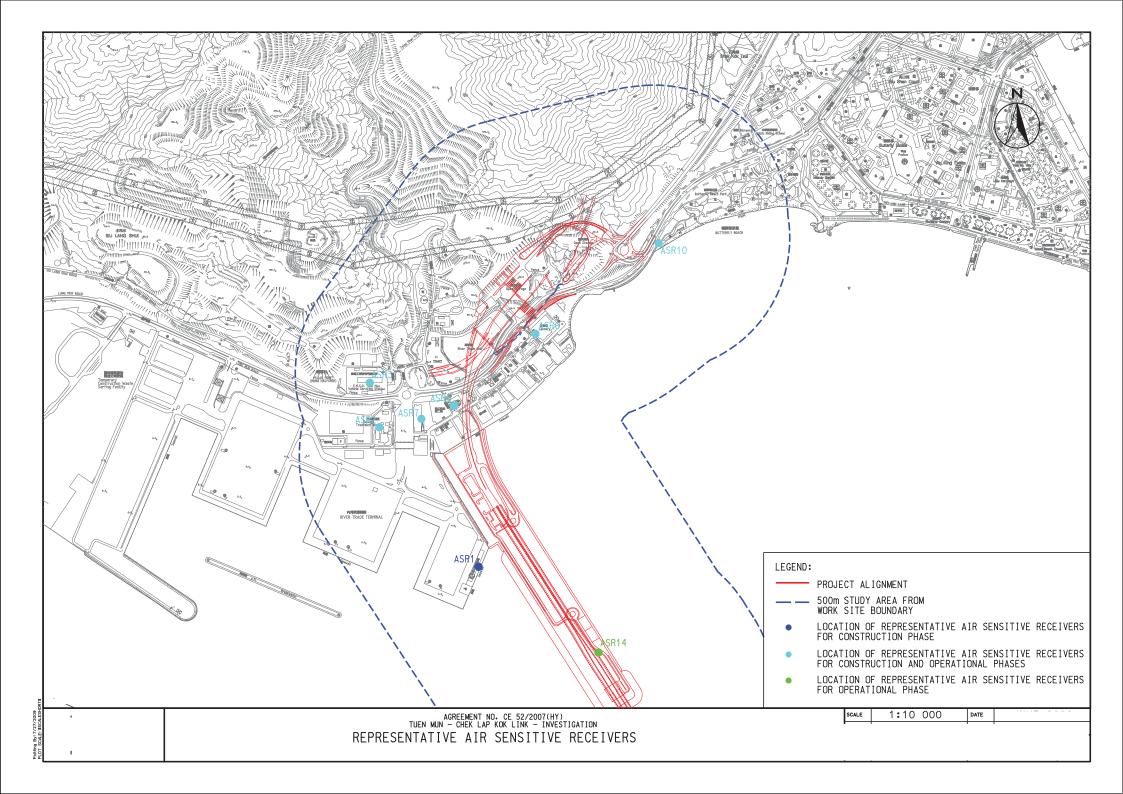
Two-Month Rolling Programme

Date Revision Checked Approved
24-Sep-15

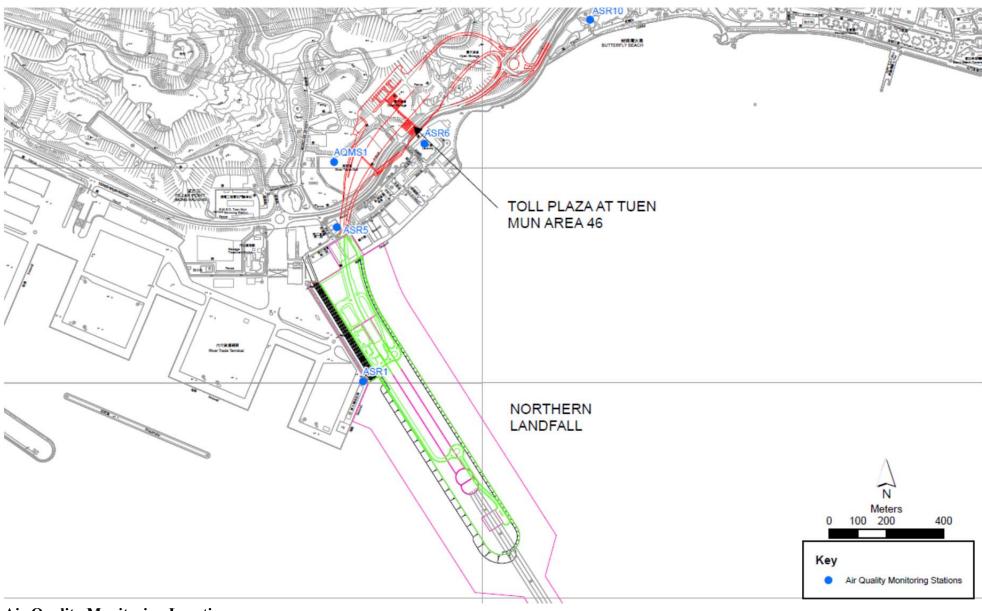


Appendix E

Monitoring Locations / Sensitive Receivers for the Contract

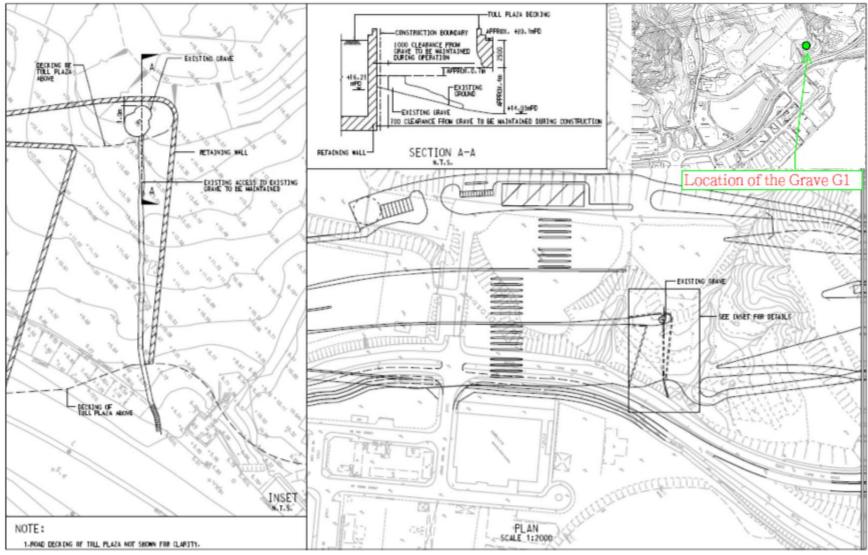




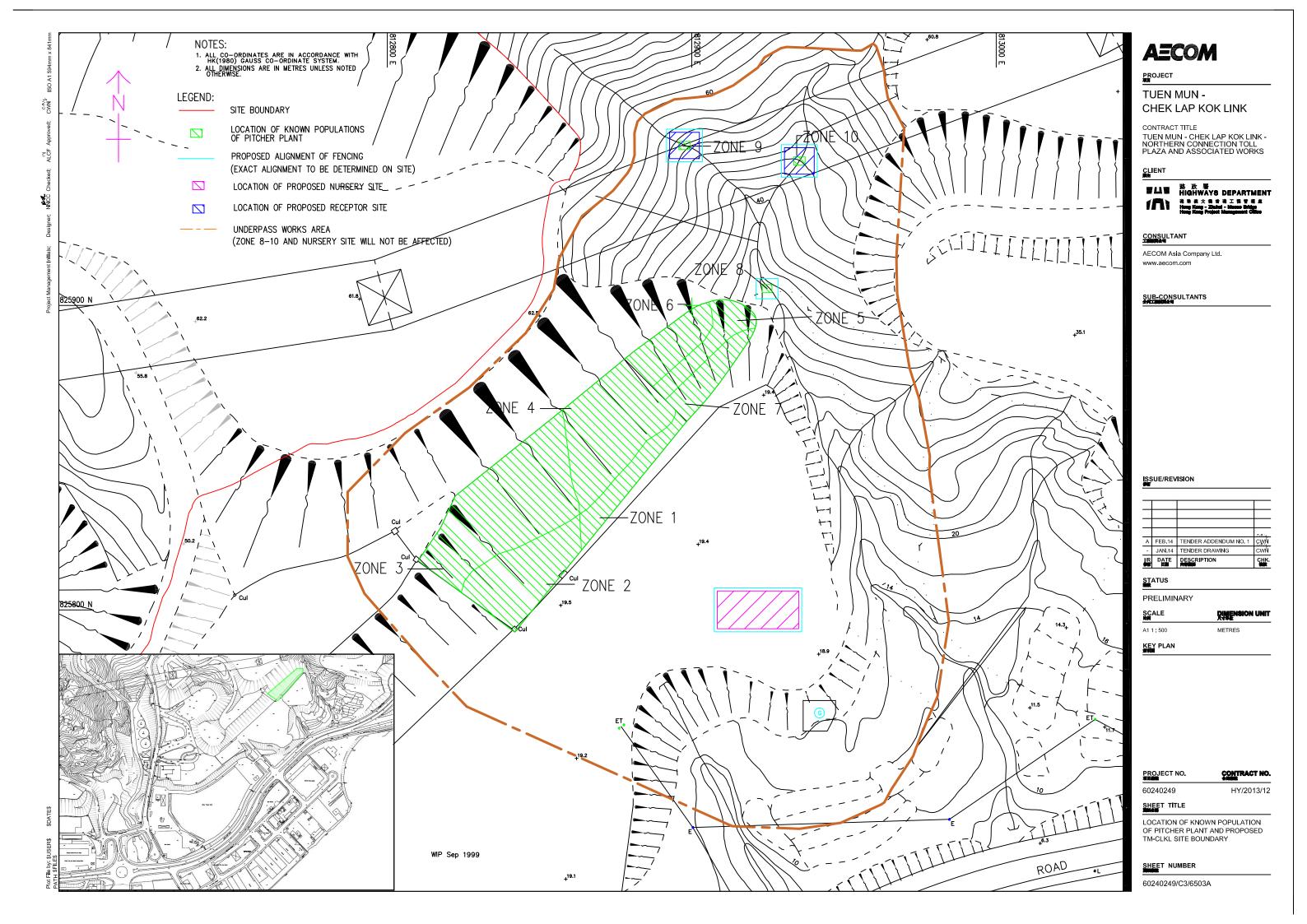


Air Quality Monitoring Location



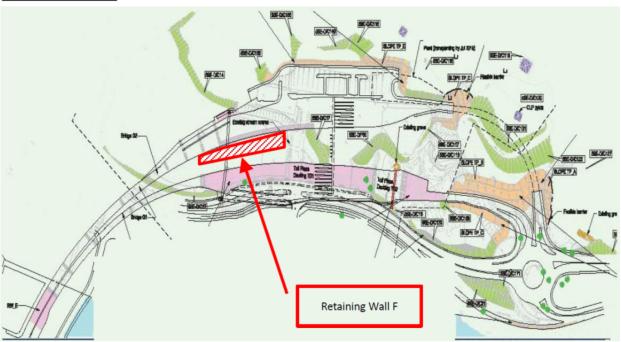


Location of the Grave G1





Retaining Wall F

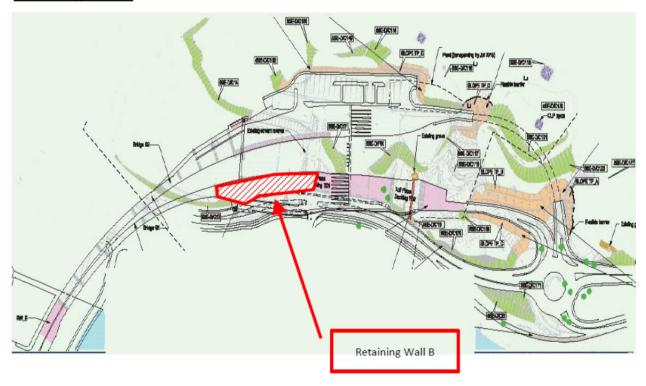




Location of the Retaining Wall F



Retaining Wall B



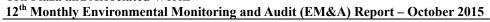


Location of the Retaining Wall B



Appendix F

Event and Action Plan





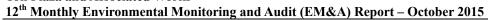
Event and Action Plan for Air Quality

EVENT		ACTION		
Action Level	ET ⁽¹⁾	IEC ⁽¹⁾	SOR ⁽¹⁾	Contractor(s)
Exceedance recorded	1 Identify the source. 2 Repeat measurements to confirm findings. If two consecutive measurements exceed Action Level, the exceedance is then confirmed. 3 Inform the IEC and the SOR 4 Investigate the cause of exceedance and check Contractor's working procedures to determine possible mitigation to be implemented. 5 If the exceedance is confirmed to be Project related after investigation, increase monitoring frequency to daily. 6 Discuss with the IEC and the Contractor on remedial actions required. 7 If exceedance continues, arrange meeting with the IEC and the SOR. 8 If exceedance stops, cease	1 Check monitoring data submitted by the ET. 2 Check the Contractor's working method. 3 If the exceedance is confirmed to be Project related after investigation discuss with the ET and the Contractor on possible remedial measures. 4 Advise the SOR on the effectiveness of the proposed remedial measures. 5 Supervisor implementation of remedial measures.	of notification of failure in writing. Notify the Contractor. Ensure remedial measures properly implemented.	1 Rectify any unacceptable practice. 2 Amend working methods if appropriate 3 If the exceedance is confirmed to be Project related, submit proposals for remedial actions to IEC within 3 working days of notification 4 Implement the agreed proposals 5 Amend proposal if appropriate.
Limit Level Exceedance recorded	1. Identify the source. 2. Repeat measurement to confirm finding. If two consecutive measurements exceed Limit Level, the exceedance is then confirmed. 3. Inform the IEC, the SOR, the DEP and the Contractor. 4. Investigate the cause of exceedance and check Contractor's working procedures to determine possible mitigation to be implemented. 5. If the exceedance is confirmed to be Project related after investigation, increase monitoring frequency to daily. 6. Carry out analysis of the Contractor's working procedures to determine possible mitigation to be implemented. 7. Arrange meeting with the IEC and the SOR to discuss the remedial actions to be taken. 8. Assess effectiveness of the Contractor's remedial actions and keep the IEC, the DEP and the SOR informed of the results. 9. If exceedance stops, cease	1 Check monitoring data submitted by the ET. 2 Check Contractor's working method. 3 If the exceedance is confirmed to be Project related after investigation, discuss with the ET and the Contractor or possible remedial measures. 4 Advise the SOR or the effectiveness of the proposed remedial measures. 5 Supervisor implementation of remedial measures.	notification of failure in writing. 2. Notify the Contractor. 3. If the exceedance is confirmed to be Project related after investigation, in consultation with the IEC, agree with the Contractor on the remedial measures to be implemented. 4. Ensure remedial measures are properly implemented.	action to avoid further exceedance. 2 If the exceedance is confirmed to be Project related after investigation, submit proposals for remedial actions to IEC within 3 working days of notification. 3 Implement the agreed proposals. 4 Amend proposal if appropriate. 5 Stop the relevant activity of works as determined by the SOR until the exceedance is abated.



Event and Action Plan for Landscape and Visual Impact

EVENT		ACTI	ON	
ACTION LEVEL	ET	IEC	ER	Contractor
Design Check	Check final design conforms to the requirements of EP and prepare report.	Check report. Recommend remedial design if necessary	Undertake remedial design if necessary	
Non- conformity on one occasion	Identify Source Inform IEC and ER Discuss remedial actions with IEC, ER and Contractor Monitor remedial actions until rectification has been completed	 Check report Check Contractor's working method Discuss with ET and Contractor on possible remedial measures Advise ER on effectiveness of proposed remedial measures. Check implementation of remedial measures 	Notify Contractor Ensure remedial measures are properly implemented	Amend working methods Rectify damage and undertake any necessary replacement
Repeated Non-conformity	Identify Source Inform IEC and ER Increase monitoring frequency Discuss remedial actions with IEC, ER and Contractor Monitor remedial actions until rectification has been completed If nonconformity stops, cease additional monitoring	 Check monitoring report Check Contractor's working method Discuss with ET and Contractor on possible remedial measures Advise ER on effectiveness of proposed remedial measures Supervise implementation of remedial measures 	Notify Contractor Ensure remedial measures are properly implemented	Amend working methods Rectify damage and undertake any necessary replacement



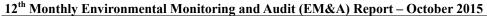


Event / Action Plan for Cultural Heritage

Action Level	ET	IC (E)	ER	Contractor
Non- conformity on one occasion	1. Identify Source 2. Inform the IEC and the ER 3. Discuss remedial actions with the IEC, the ER and the Contractor 4. Monitor remedial actions until rectification has been completed	1. Check report 2. Check the Contractor's working method 3. Discuss with the ET and the Contractor on possible remedial measures 4. Advise the ER on effectiveness of proposed remedial measures. 5. Check implementation of remedial measures.	Notify Contractor Ensure remedial measures are properly implemented	Amend working methods Rectify damage and undertake any necessary replacement
Repeated Non-conformity	1. Identify Source 2. Inform the IC(E) and the ER 3. Increase monitoring frequency 4. Discuss remedial actions with the IC(E), the ER and the Contractor 5. Monitor remedial actions until 6. rectification has been completed 7. If exceedance stops, cease additional monitoring	1. Check monitoring report 2. Check the Contractor's working method 3. Discuss with the ES and the Contractor on possible remedial measures 4. Advise the ER on effectiveness of proposed remedial measures 5. Supervise implementation of remedial measures.	Notify the Contractor Ensure remedial measures are properly implemented	Amend working methods Rectify damage and undertake any necessary replacement

Note:

ET – Environmental Specialist, IEC – Independent Environmental Checker, ER – Engineer's Representative





Event / Action Plan for General Ecology

Action Level	ET	IEC	ER	Contractor
Non-conformity on one occasion	Identify Source Inform the IEC and the ER Discuss remedial actions with the IEC, the ER and the Contractor Monitor remedial actions until rectification has been completed	Check report Check the Contractor's working method Discuss with the ET and the Contractor on possible remedial measures Advise the ER on effectiveness of proposed remedial measures. Check implementation of remedial measures.	Notify Contractor Ensure remedial measures are properly implemented Consider and instruct, if necessary, the Contractor to slow down or to stop all or part of the works in the case of a serious nonconformity until situation rectified.	 Amend working methods Rectify damage and undertake any necessary replacement
Repeated Non conformity	Identify Source Inform the IC(E) and the ER Increase monitoring frequency Discuss remedial actions with the IC(E), the ER and the Contractor Monitor remedial actions until rectification has been completed If exceedance stops, cease additional monitoring	Check monitoring report Check the Contractor's working method Discuss with the ES and the Contractor on possible remedial measures Advise the ER on effectiveness of proposed remedial measures Supervise implementation of remedial measures	Notify the Contractor Ensure remedial measures are properly implemented Consider and instruct, if necessary, the Contractor to slow down or to stop all or part of the works in the case of a serious nonconformity until situation rectified.	 Amend working methods Rectify damage and undertake any necessary replacement

Note:

ET – Environmental Specialist, IC(E) – Independent Checker (Environmental), ER – Engineer's Representative



Actions in the Event of Landfill Gas being Detected in Excavation / Confined Area

Parameter	Measurement	Action
Oxygen	< 19%	- Ventilate to restore oxygen to > 19%
	< 18%	 Stop work Evacuate personnel / prohibit entry Increase ventilation to restore to > 19%
Methane	> 10% LEL (> 0.5% v/v)	 Prohibit hot work Ventilate to restore methane to < 10% LEL
	> 20% LEL (>1% v/v)	 Stop work Evacuate personnel / prohibit entry Increase ventilation to restore to < 10%
Carbon Dioxide	> 0.5% > 1.5%	- Ventilate to restore oxygen to < 0.5%
	> 1.5%	 Stop work Evacuate personnel / prohibit entry Increase ventilation to restore to < 0.5%



Appendix G

Monitoring Schedule



Impact Monitoring Schedule for October 2015

	DATE	Landfill Gas Monitoring	Landscape and Visual Monitoring
THU	1-OCT-15		
Fri	2-OCT-15	✓	✓
SAT	3-OCT-15	✓	
SUN	4-OCT-15		
Mon	5-OCT-15	✓	
TUE	6-OCT-15	✓	
WED	7-Oct-15	✓	
THU	8-OCT-15	✓	
Fri	9-OCT-15	✓	✓
SAT	10-OCT-15	✓	
SUN	11-OCT-15		
Mon	12-OCT-15	✓	
TUE	13-OCT-15	✓	
WED	14-OCT-15	✓	
THU	15-OCT-15	✓	
Fri	16-OCT-15	✓	✓
SAT	17-OCT-15	✓	
SUN	18-OCT-15		
Mon	19-OCT-15	✓	
TUE	20-OCT-15	✓	
WED	21-OCT-15		
THU	22-OCT-15	√	
Fri	23-OCT-15	✓	✓
SAT	24-OCT-15	✓	
SUN	25-OCT-15		
Mon	26-Ост-15	√	
TUE	27-Ост-15	✓	
WED	28-OCT-15	✓	
THU	29-ОСТ-15	✓	
Fri	30-Ост-15	✓	✓
SAT	31-OCT-15	✓	

✓	Monitoring Day
	Sunday or Public Holiday



Impact Monitoring Schedule for November 2015

	DATE	Landfill Gas Monitoring	Landscape and Visual Monitoring
Sun	1-Nov-15		
Mon	2-Nov-15	✓	
Tue	3-Nov-15	✓	
Wed	4-Nov-15	✓	
Thu	5-Nov-15	√	
Fri	6-Nov-15	✓	√
Sat	7-Nov-15	✓	
Sun	8-Nov-15		
Mon	9-Nov-15	✓	
Tue	10-Nov-15	✓	
Wed	11-Nov-15	✓	
Thu	12-Nov-15	✓	
Fri	13-Nov-15	√	√
Sat	14-Nov-15	✓	
Sun	15-Nov-15		
Mon	16-Nov-15	✓	
Tue	17-Nov-15	√	
Wed	18-Nov-15	✓	
Thu	19-Nov-15	✓	
Fri	20-Nov-15	✓	✓
Sat	21-Nov-15	✓	
Sun	22-Nov-15		
Mon	23-Nov-15	✓	
Tue	24-Nov-15	✓	
Wed	25-Nov-15	√	
Thu	26-Nov-15	√	
Fri	27-Nov-15	√	√
Sat	28-Nov-15	✓	
Sun	29-Nov-15		
Mon	30-Nov-15	✓	

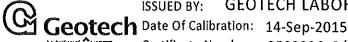
√	Monitoring Day
	Sunday or Public Holiday



Appendix H

Calibration Certificates of Monitoring Equipment

CERTIFICATION OF CALIBRATION



ISSUED BY:

GEOTECH LABORATORY

Certificate Number: G503226_2/15055



No. 4533

Page 1 of 2 Pages

Approved by Signatory

Dawn Hemings Laboratory Inspection

GEOTECHNICAL INSTRUMENTS (UK) LTD

Sovereign House, Queensway, Leamington Spa, Warwickshire, CV31 3JR United Kingdom

Tel: +44 (0) 1926 338111 Fax: +44 (0) 1926 338110

E-mail: service@geotech.co.uk

www.geotechuk.com

Customer:

Fugro Geotechnical Services Ltd

Units 6, 8-11

10/F Worldwide Industrial Centre

43-47 Shan Mei Street

Fo Tan Sha Tin, N.T. HONG KONG

Description:

BIOGAS 5000

Model:

BIOGAS 5000

Serial Number:

G503226

UKAS Accredited results:

Methane (CH4)									
Certified Gas (%) Instrument Reading (%) Uncertainty (%									
5.0	4.9	0.41							
15.0	14.9	0.64							
50.1	49.5	0.94							

Carbon Dioxide (CO2)							
Certified Gas (%)	Instrument Reading (%)	Uncertainty (%)					
5.0	4.9	0.43					
15.0	14.9	0.70					
49.9	50.6	1.1					

Oxygen (O2)									
Certified Gas (%)	Instrument Reading (%)	Uncertainty (%)							
21.0	21.0	0.31							

All concentrations are molar.

CH4, CO2 readings recorded at:

31.5 °C ± 1.5 °C

O2 reading recorded at:

22.7 °C ± 1.5 °C

Barometric Pressure:

0987 mbar ± 3 mbar

Method of Test: The analyser is calibrated in a temperature controlled chamber using reference gases.

The reported expanded uncertainty is based on a standard uncertainty multiplied by a coverage factor of k=2, providing a level of confidence of approximately 95%. The uncertainty evaluation has been carried out in accordance with UKAS requirements.

This certificate is issued in accordance with the laboratory accreditation requirements of the United Kingdom Accreditation Service. It provides traceability of measurement to the SI system of units and/or to units of measurement realised at the National Physical Laboratory or other recognised national metrology institutes. This certificate may not be reproduced other than in full, except with the prior written approval of the issuing laboratory.

CERTIFICATION OF CALIBRATION

UKAS ACCREDITED CALIBRATION LABORATORY NO. 4533

Certificate Number G503226_2/15055

Page 2 of 2 Pages

Calibrations marked 'Non-UKAS Accredited results' on this certificate have been included for completeness.

Non-UKAS Accredited results:

Barometer (mbar)							
Reference	Instrument Reading						
987	988						

End of Certificate



Appendix I

Landfill Gas Monitoring Results and Graphical Plots

$Land fill\ Gas\ Monitoring\ Results\ \ (Retaining\ Wall\ F)$

Manitanina					Me	Methane (%) Oxygen (%)		Carbo	on Dioxide (%	Carbon Dioxide (%)						
Monitoring Location	Date	Time	Weather	Temperature (°C)	Measurement	Action	Limit	Measurement	Action	Limit	Measurement	Action	Limit			
Location					Result	Level	Level	Result	Level	Level	Result	Level	Level			
	2/10/2015	8:00	Cloudy	27	0.1	10	20	21.1	19	18	0.1	0.5	1.5			
	2/10/2015	14:00	Cloudy	32	0.1	10	20	21	19	18	0	0.5	1.5			
	3/10/2015	8:00	Rain	25	0.1	10	20	21.1	19	18	0.1	0.5	1.5			
	3/10/2015	14:00	Kum	30	0	10	20	21.1	19	18	0	0.5	1.5			
	5/10/2015	8:00	Hazy	26	0	10	20	21.1	19	18	0.2	0.5	1.5			
	5/10/2015	14:00	наху	29	0.2	10	20	21.1	19	18	0	0.5	1.5			
	6/10/2015	8:00	Rain	25	0.1	10	20	21.1	19	18	0.1	0.5	1.5			
	6/10/2015	14:00	Kain	28	0	10	20	21.1	19	18	0.1	0.5	1.5			
	7/10/2015	8:00	Sunny	25	0	10	20	21.1	19	18	0.2	0.5	1.5			
	7/10/2015	14:00	,	28	0	10	20	21.1	19	18	0	0.5	1.5			
	8/10/2015	8:00	Sunny	26	0	10	20	21.1	19	18	0.2	0.5	1.5			
	8/10/2015	14:00	,	30	0.1	10	20	21.1	19	18	0	0.5	1.5			
	9/10/2015	8:00	Fine	25	0.1	10	20	21.1	19	18	0.1	0.5	1.5			
	9/10/2015	14:00		30	0	10	20	21.1	19	18	0	0.5	1.5			
	10/10/2015	8:00	Sunny	21	0.2	10	20	21.1	19	18	0.1	0.5	1.5			
	10/10/2015	14:00	,	27	0	10	20	21.1	19	18	0.1	0.5	1.5			
	12/10/2015	8:00	Fine	21	0.1	10	20	21.1	19	18	0	0.5	1.5			
	12/10/2015	14:00		25	0.1	10	20	21.1	19	18	0	0.5	1.5			
	13/10/2015	8:00	Fine	23	0	10	20	21.1	19	18	0.1	0.5	1.5			
	13/10/2015	14:00)	28	0.1	10	20	21.1	19	18	0.2	0.5	1.5			
	14/10/2015	8:00	Hine	23	0.1	10	20	21.1	19	18	0	0.5	1.5			
	14/10/2015	14:00)	28	0.1	10	20	21.1	19	18	0.1	0.5	1.5			
D	15/10/2015	8:00	Sunny	23	0	10	20	21.1	19	18	0.1	0.5	1.5			
	15/10/2015	14:00) "	29	0.1	10	20	21.1	19	18	0.1	0.5	1.5			
F	16/10/2015	8:00	Sunny	23 29	0.1	10	20 20	21.1	19	18	0.2	0.5	1.5 1.5			
-	16/10/2015 17/10/2015	14:00		29	0.1	10 10	20	21.1	19 19	18 18	0	0.5 0.5	1.5			
-	17/10/2015	8:00 14:00	Sunny	31	0.1	10	20	21.1	19	18	0.1	0.5	1.5			
-	19/10/2015	8:00		23	0	10	20	21.1 21.1	19	18	0.2	0.5	1.5			
-	19/10/2015	14:00	Sunny	28	0	10	20	21.1	19	18	0.2	0.5	1.5			
	20/10/2015	8:00		24	0	10	20	21.1	19	18	0.1	0.5	1.5			
	20/10/2015	14:00	Sunny	29	0.1	10	20	21.1	19	18	0.1		1.5			
	22/10/2015	8:00		25	0.1	10	20	21.1	19	18	0	0.5	1.5			
	22/10/2015	14:00	Sunny	31	0.1	10	20	21.1	19	18	0.1	0.5	1.5			
	23/10/2015	8:00		25	0.1	10	20	21.1	19	18	0.1	0.5	1.5			
	23/10/2015	14:00	Sunny	31	0.1	10	20	21.1	19	18	0.1	0.5	1.5			
	24/10/2015	8:00		25	0.1	10	20	21.1	19	18	0		1.5			
	24/10/2015	14:00	Fine	30	0.1	10	20	21.1	19	18	0.2	0.5	1.5			
	26/10/2015	8:00		24	0.1	10	20	21.1	19	18	0.1	0.5	1.5			
	26/10/2015	14:00	Sunny	27	0.1	10	20	21.1	19	18	0.1		1.5			
	27/10/2015	8:00		23	0.1	10	20	21.1	19	18	0.1	0.5	1.5			
	27/10/2015	14:00	Sunny	28	0.1	10	20	21.1	19	18	0.1	0.5	1.5			
	28/10/2015	8:00		24	0.1	10	20	21.1	19	18	0,2	0.5	1.5			
	28/10/2015	14:00	Sunny	29	0.1	10	20	21.1	19	18	0.2	0.5	1.5			
	29/10/2015	8:00		25	0	10	20	21.1	19	18	0		1.5			
	29/10/2015	14:00	Sunny	28	0.1	10	20	21.1	19	18	0.1	0.5	1.5			
l t	30/10/2015	8:00	E.	24	0	10	20	21.1	19	18	0.1	0.5	1.5			
	30/10/2015	14:00	Fine	27	0.1	10	20	21.1	19	18	0.1	0.5	1.5			
' <u> </u>	31/10/2015	8:00		23	0.1	10	20	21.1	19	18	0.1	0.5	1.5			
ŀ	31/10/2015	14:00	Fine	26	0.1	10	20	21.1	19	18	0		1.5			

Remark:

Parameter	Criteria	Measurement				
Owweam	Action Level	< 19%				
Oxygen	Limit Level	< 18%				
Methane	Action Level	> 10% LEL (> 0.5% v/v)				
Methane	Limit Level	> 20% LEL (>1% v/v)				
Carbon	Action Level	> 0.5%				
Dioxide	Limit Level	> 1.5%				

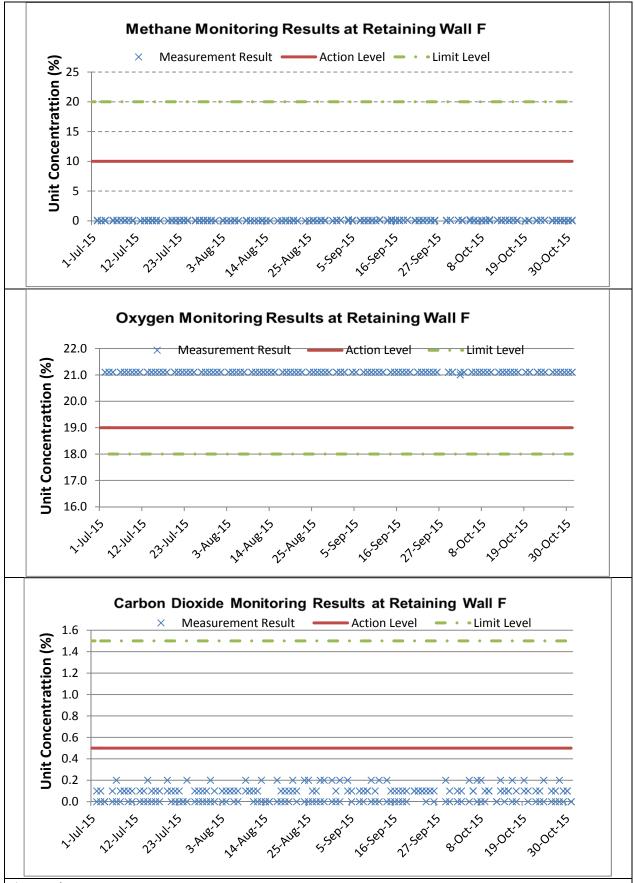
Landfill Gas Monitoring Results (Retaining Wall B)

Landfill Gas Monitoring Results (Retaining Wall B) Methane (%) Oxygen (%) Carbon Dioxide (%)												(4)	
Monitoring						Measurement	Action	Limit	Measurement Action Limit				
Location	Date	Time	vv catilei	remperature (C)	Result	Level	Level	Result	Level	Level	Result	Level	Level
	2/10/2015	8:20		27	Court	10	20	21.1	19	18	0,2	0.5	1.5
i I	2/10/2015	14:20	Cloudy	32	0.1	10	20	21.1	19	18	0.1	0.5	1.5
1 1	3/10/2015	8:20		25	0.1	10		21.1	19	18	0.1	0.5	1.5
1 1	3/10/2015	14:20	Rain	30	0.1	10		21.1	19	18	0.2	0.5	1.5
	5/10/2015	8:20	TT	26	0	10	20	21.1	19	18	0	0.5	1.5
	5/10/2015	14:20	Hazy	29	0.1	10	20	21.1	19	18	0.2	0.5	1.5
1 1	6/10/2015	8:20	Doin	25	0.1	10	20	21.1	19	18	0.1	0.5	1.5
1 1	6/10/2015	14:20	Rain	28	0.1	10	20	21.1	19	18	0	0.5	1.5
1 1	7/10/2015	8:20	C	25	0.1	10	20	21.1	19	18	0.2	0.5	1.5
1 [7/10/2015	14:20	Sunny	28	0	10	20	21.1	19	18	0.1	0.5	1.5
1 [8/10/2015	8:20	C	26	0.1	10	20	21.1	19	18	0.2	0.5	1.5
1 [8/10/2015	14:20	Sunny	30	0	10	20	21.1	19	18	0.1	0.5	1.5
1 [9/10/2015	8:20	Eine	25	0.1	10	20	21.1	19	18	0.1	0.5	1.5
1 [9/10/2015	14:20	Fine	30	0.1	10	20	21.1	19	18	0	0.5	1.5
1 [10/10/2015	8:20	Cunny	21	0.1	10	20	21.1	19	18	0.1	0.5	1.5
1 [10/10/2015	14:20	Sunny	27	0	10	20	21.1	19	18	0	0.5	1.5
1 [12/10/2015	8:20	Fine	21	0.1	10	20	21.1	19	18	0.2	0.5	1.5
1 [12/10/2015	14:20	rille	25	0.1	10	20	21.1	19	18	0	0.5	1.5
1 [13/10/2015	8:20	Fine	23	0	10	20	21.1	19	18	0.2	0.5	1.5
1 [13/10/2015	14:20) Fine	28	0	10		21.1	19	18	0	0.5	1.5
i L	14/10/2015	8:20	Fine	23	0	10		21.1	19	18	0.1	0.5	1.5
i L	14/10/2015	14:20) Fine	28	0.1	10	20	21.1	19	18	0.1	0.5	1.5
i L	15/10/2015	8:20	Sunny	23	0.1	10	20	21.1	19	18	0	0.5	1.5
	15/10/2015	14:20	Sumiy	29	0	10	20	21.1	19	18	0.2	0.5	1.5
В	16/10/2015	8:20	Sunny	23	0.1	10		21.1	19	18	0.1	0.5	1.5
1 .	16/10/2015	14:20	Dunny	29	0	10		21.1	19	18	0	0.5	1.5
1 1	17/10/2015	8:20	Sunny	23	0	10	20	21.1	19	18	0.1	0.5	1.5
1 1	17/10/2015	14:20		31	0.2	10	20	21.1	19	18	0.1	0.5	1.5
1 .	19/10/2015	8:20	Sunny	23	0	10		21.1	19	18	0.1	0.5	1.5
1 .	19/10/2015	14:20	,	28	0	10		21.1	19	18	0	0.5	1.5
1 -	20/10/2015	8:20	Sunny	24	0.1	10	20	21.1	19	18	0.1	0.5	1.5
	20/10/2015	14:20	,	29	0	10		21.1	19	18	0.1	0.5	1.5
	22/10/2015	8:20	Sunny	25	0	10	20	21.1	19	18	0.1	0.5	1.5
	22/10/2015	14:20		31	0.1	10		21	19	18	0.1	0.5	1.5
	23/10/2015	8:20	Sunny	25	0	10	20	21.1	19	18	0.1	0.5	1.5
	23/10/2015	14:20	-	31	0.1	10	20	21.1	19	18	0.2	0.5	1.5
	24/10/2015 24/10/2015	8:20 14:20	Fine	25 30	0	10 10		21.1	19	18 18	0.10	0.5	1.5
	26/10/2015	8:20		24	0	10	20	21.1	19 19	18	0	0.5	1.5
	26/10/2015	14:20	Sunny	27	U		20	21.1		18	0.1	0.5	1.5
	27/10/2015	8:20		23	0.2	10 10	20	21.1	19 19	18	0.1	0.5	1.5
	27/10/2015	14:20	Sunny	28	0.1	10		21.1	19	18	0.1	0.5	1.5
	28/10/2015	8:20		28	0.1	10		21.1	19	18	0.1	0.5	1.5
	28/10/2015	14:20	Sunny	29	0.1	10	20	21.1	19	18	0.1	0.5	1.5
	29/10/2015	8:20	 	25	0.1	10	20	21.1	19	18	0.1	0.5	1.5
1 H	29/10/2015	14:20	Sunny	28	0	10		21.1	19	18	0.1	0.5	1.5
1 +	30/10/2015	8:20		24	0.1	10		21.1	19	18	0.1		1.5
F	30/10/2015	14:20	Fine	27	0.1	10	20	21.1	19	18	0	0.5	1.5
' 	31/10/2015	8:20		23	0	10	20	21.1	19	18	0		1.5
	31/10/2015	14:20	Fine	26	0	10			19	18			1.5

Remark:

Parameter	Criteria	Measurement				
Ovugan	Action Level	< 19%				
Oxygen	Limit Level	< 18%				
Methane	Action Level	> 10% LEL (> 0.5% v/v)				
Methane	Limit Level	> 20% LEL (>1% v/v)				
Carbon	Action Level	> 0.5%				
Dioxide	Limit Level	> 1.5%				

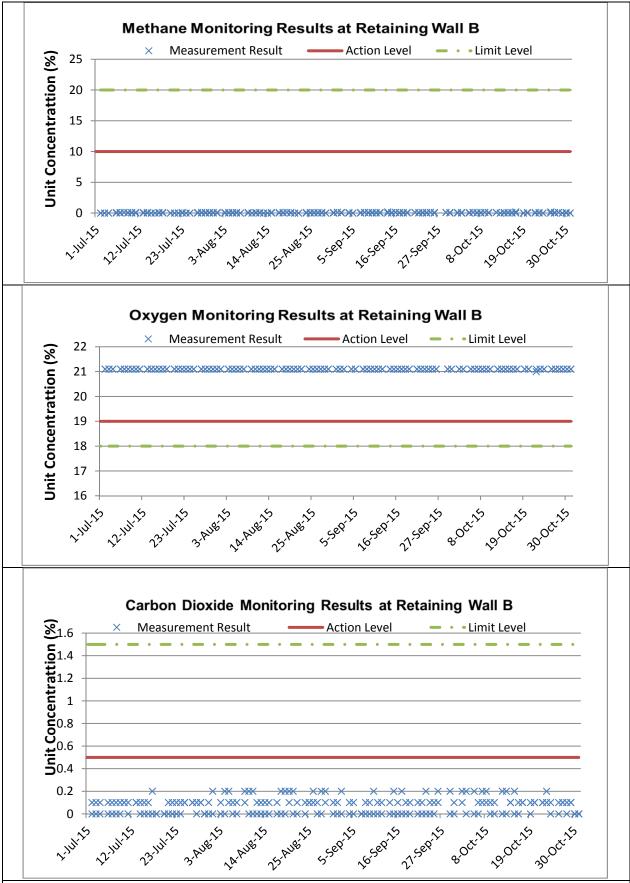




Annotation:

During 1 July to 31 October 2015, major construction activity was construction of retaining wall F and the specified works included excavation, rock breaking, blinding, formworking, steel-fixing and concreting. The weather condition varied from sunny to rainy. The monitoring data was provided by the Contractor followed to their QA/QC control.





Annotation:

During 1 July to 31 October 2015, major construction activity was construction of retaining wall B and the specified works included excavation, rock breaking, blinding, formworking, steel-fixing and concreting. The weather condition varied from sunny to rainy. The monitoring data was provided by the Contractor followed to their QA/QC control.



Appendix J

Investigation Report for Exceedance



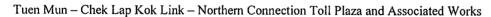
(Not Used)



Appendix K

Checklist for Landscape and Visual Monitoring

Contract No. HY/2013/12



Landscape and Visual Checklist



Monitoring Date: 02nd October 2015

Item	Environmental Protection Measures	Location/ Timing	Implementation		St	atus	Remarks	
			Agent	A	UA	IR	NA	
1	Existing trees on boundary of the Project Area shall be carefully protected during construction. Detailed Tree Protection Specification shall be provided in the Contract Specification. Under this specification, the Contractor shall be required to submit, for approval, a detailed working method statement for the protection of trees prior to undertaking any works adjacent to all retained trees, including trees in contractor's works areas. (Tree protection measures will be detailed at Tree Removal Application stage)	All areas / During construction	Design Consultant/ Contractor	1				
2	Trees unavoidably affected by the works shall be transplanted where practical. Trees will be transplanted straight to their final receptor site and not held in a temporary nursery. A detailed Tree Transplanting Specification shall be provided in the Contract Specification. Sufficient time for necessary tree root and crown preparation periods shall be allowed in the project programme	All areas / During construction	Design Consultant/ Contractor				1	Tree Transplanting Specification has been specified in P.S., no transplantation works has been carried out at this stage.
3	Hillside and roadside screen planting to proposed roads, associated structures and slope works	All areas / During construction	Design Consultant/ Contractor				1	Construction of roads not commenced yet
4	Hydroseeding or sheeting of soil stockpiles with visually unobtrusive material (in earth tone)	All areas / During construction	Design Consultant/ Contractor	1				
5	Screening of construction works by hoardings around works area in visually unobtrusive colours, to screen works	All areas / During construction	Design Consultant/ Contractor				1	For some area, erection of hoarding was not feasible due to

							the limitation of traffic sight line; water barrier with panel was used to screen works.
6	Control night-time lighting and glare by hooding all lights	All areas / During construction	Design Consultant/ Contractor	1			Only temporary traffic management lighting was applied.
7	Ensure no run-off into water body adjacent to the Project Area	All areas / During construction	Design Consultant/ Contractor	1			
8	Avoidance of excessive height and bulk of buildings and structures	All areas / During construction	Design Consultant/ Contractor			V	No high-rise building would be constructed.
9	Recycle/Reuse all felled trees and vegetation, e.g. mulching	All areas / During construction	Design Consultant/ Contractor	1			Recycle of trees carried out licensed recycler was conducted.
10	Compensatory tree planting shall be provided to the satisfaction of relevant Government departments. Required numbers and locations of compensatory trees shall be determined and agreed separately with Government during the Tree Felling Application process under ETWBTC 3/2006	All areas / During construction	Design Consultant/ Contractor			1	Compensatory planting will be carry out in later stage of the project.

Legend: A=Acceptable, UA= Unacceptable, IR=Improvement Required, N/A=Not Applicable

Note: All item reference to Technical Memorandum on Environmental Impact Assessment, TM-CLKL EIA Section 10.9 & Project EM&A Manual Section 7.6

Checked and Monitored by: Chung Koon Wah Albert (RLA) No. R-150 (Date) 9/11/2015

Checked by: (ET) 10/(1/15 (Date)

Checked by: Taffallow (IEC) 12/11/2015 (Date)



Item 1. Existing trees on boundary of the Project Area have been protected carefully during construction.



Item 4. Hydro-seeding or sheeting provided at stockpile.



Item 5. Hoarding with panel around works area & Item 6. Temporary traffic management lighting.



Item 7. Ensure no run-off into water body.



Item 9. Recycle of felled trees as flowerpot.

Contract No. HY/2013/12

Tuen Mun – Chek Lap Kok Link – Northern Connection Toll Plaza and Associated Works

Landscape and Visual Checklist



Monitoring Date: 09th October 2015

Item	Environmental Protection Measures	Location/ Timing	Implementation		St	atus		Remarks
			Agent	A	UA	IR	NA	
1	Existing trees on boundary of the Project Area shall be carefully protected during construction. Detailed Tree Protection Specification shall be provided in the Contract Specification. Under this specification, the Contractor shall be required to submit, for approval, a detailed working method statement for the protection of trees prior to undertaking any works adjacent to all retained trees, including trees in contractor's works areas. (Tree protection measures will be detailed at Tree Removal Application stage)	All areas / During construction	Design Consultant/ Contractor	1				
2	Trees unavoidably affected by the works shall be transplanted where practical. Trees will be transplanted straight to their final receptor site and not held in a temporary nursery. A detailed Tree Transplanting Specification shall be provided in the Contract Specification. Sufficient time for necessary tree root and crown preparation periods shall be allowed in the project programme	All areas / During construction	Design Consultant/ Contractor				√	Tree Transplanting Specification has been specified in P.S., no transplantation works has been carried out at this stage.
3	Hillside and roadside screen planting to proposed roads, associated structures and slope works	All areas / During construction	Design Consultant/ Contractor				1	Construction of roads not commenced yet
4	Hydroseeding or sheeting of soil stockpiles with visually unobtrusive material (in earth tone)	All areas / During construction	Design Consultant/ Contractor			1		Sheeting of soil stockpiles shall be in earth tone
5	Screening of construction works by hoardings around works area in visually unobtrusive colours, to screen works	All areas / During construction	Design Consultant/ Contractor				1	For some area, erection of hoarding was not feasible due to

						the limitation of traffic sight line; water barrier with panel was used to screen works.
6	Control night-time lighting and glare by hooding all lights	All areas / During construction	Design Consultant/ Contractor	1		Only temporary traffic management lighting was applied.
7	Ensure no run-off into water body adjacent to the Project Area	All areas / During construction	Design Consultant/ Contractor	1		
8	Avoidance of excessive height and bulk of buildings and structures	All areas / During construction	Design Consultant/ Contractor		1	No high-rise building would be constructed.
9	Recycle/Reuse all felled trees and vegetation, e.g. mulching	All areas / During construction	Design Consultant/ Contractor	1		Recycle of trees carried out licensed recycler was conducted.
10	Compensatory tree planting shall be provided to the satisfaction of relevant Government departments. Required numbers and locations of compensatory trees shall be determined and agreed separately with Government during the Tree Felling Application process under ETWBTC 3/2006	All areas / During construction	Design Consultant/ Contractor		1	Compensatory planting will be carry out in later stage of the project.

Legend: A=Acceptable, UA= Unacceptable, IR=Improvement Required, N/A=Not Applicable

Note: All item reference to Technical Memorandum on Environmental Impact Assessment, TM-CLKL EIA Section 10.9 & Project EM&A Manual Section 7.6

Checked and Monitored by: Chung Koon Wah Albert (RLA) No. R-150 (Date) 9/11/2015

Checked by: (ET)

ET) 10/11/15 (Date

Checked by:

Han the (IEC) 12/11/20/5 (Date)



Item 1. Existing trees on boundary of the Project Area have been protected carefully during construction.



Item 4. Hydro-seeding or sheeting provided at stockpile.



Item 5. Hoarding with panel around works area & Item 6. Temporary traffic management lighting.

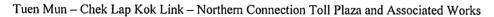


Item 7. Ensure no run-off into water body.



Item 9. Recycle of felled trees as flowerpot with plant and display in school.

Contract No. HY/2013/12





Landscape and Visual Checklist

Monitoring Date: 16th October 2015

Item	Environmental Protection Measures	Location/ Timing	Implementation		St	atus		Remarks
			Agent	A	UA	IR	NA	
1	Existing trees on boundary of the Project Area shall be carefully protected during construction. Detailed Tree Protection Specification shall be provided in the Contract Specification. Under this specification, the Contractor shall be required to submit, for approval, a detailed working method statement for the protection of trees prior to undertaking any works adjacent to all retained trees, including trees in contractor's works areas. (Tree protection measures will be detailed at Tree Removal Application stage)		Design Consultant/ Contractor	1				
2	Trees unavoidably affected by the works shall be transplanted where practical. Trees will be transplanted straight to their final receptor site and not held in a temporary nursery. A detailed Tree Transplanting Specification shall be provided in the Contract Specification. Sufficient time for necessary tree root and crown preparation periods shall be allowed in the project programme	All areas / During construction	Design Consultant/ Contractor				√	Tree Transplanting Specification has been specified in P.S., no transplantation works has been carried out at this stage.
3	Hillside and roadside screen planting to proposed roads, associated structures and slope works	All areas / During construction	Design Consultant/ Contractor				1	Construction of roads not commenced yet
4	Hydroseeding or sheeting of soil stockpiles with visually unobtrusive material (in earth tone)	All areas / During construction	Design Consultant/ Contractor	1				
5	Screening of construction works by hoardings around works area in visually unobtrusive colours, to screen works	All areas / During construction	Design Consultant/ Contractor				V	For some area, erection of hoarding was not feasible due to

						the limitation of traffic sight line; water barrier with panel was used to screen works.
6	Control night-time lighting and glare by hooding all lights	All areas / During construction	Design Consultant/ Contractor	√		Only temporary traffic management lighting was applied.
7	Ensure no run-off into water body adjacent to the Project Area	All areas / During construction	Design Consultant/ Contractor	V		•
8	Avoidance of excessive height and bulk of buildings and structures	All areas / During construction	Design Consultant/ Contractor		1	No high-rise building would be constructed.
9	Recycle/Reuse all felled trees and vegetation, e.g. mulching	All areas / During construction	Design Consultant/ Contractor	1		Recycle of trees carried out licensed recycler was conducted.
10	Compensatory tree planting shall be provided to the satisfaction of relevant Government departments. Required numbers and locations of compensatory trees shall be determined and agreed separately with Government during the Tree Felling Application process under ETWBTC 3/2006	All areas / During construction	Design Consultant/ Contractor		1	Compensatory planting will be carry out in later stage of the project.

Legend: A=Acceptable, UA= Unacceptable, IR=Improvement Required, N/A=Not Applicable

Note: All item reference to Technical Memorandum on Environmental Impact Assessment, TM-CLKL EIA Section 10.9 & Project EM&A Manual Section 7.6

Checked and Monitored by: Chung Koon Wah Albert (RLA) No. R-150 (Date) 9/11/2015

Checked by: (ET) 10/11/20/5 (Date)
Checked by: Tay Tay Roary (IEC) 12/11/20/5 (Date)



Item 1. Existing trees on boundary of the Project Area have been protected carefully during construction.




Item 4. Hydro-seeding or sheeting provided at stockpile.



Item 5. Hoarding with panel around works area & Item 6. Temporary traffic management lighting.



Item 7. Ensure no run-off into water body.



Item 9. Recycle of felled trees as flowerpot with plant and display in school.

Contract No. HY/2013/12





Landscape and Visual Checklist

Monitoring Date: 23rd October 2015

Item	Environmental Protection Measures	Location/ Timing	Implementation	Status				Remarks
			Agent	A	UA	IR	NA	
1	Existing trees on boundary of the Project Area shall be carefully protected during construction. Detailed Tree Protection Specification shall be provided in the Contract Specification. Under this specification, the Contractor shall be required to submit, for approval, a detailed working method statement for the protection of trees prior to undertaking any works adjacent to all retained trees, including trees in contractor's works areas. (Tree protection measures will be detailed at Tree Removal Application stage)	All areas / During construction	Design Consultant/ Contractor	1				
2	Trees unavoidably affected by the works shall be transplanted where practical. Trees will be transplanted straight to their final receptor site and not held in a temporary nursery. A detailed Tree Transplanting Specification shall be provided in the Contract Specification. Sufficient time for necessary tree root and crown preparation periods shall be allowed in the project programme	All areas / During construction	Design Consultant/ Contractor			-	1	Tree Transplanting Specification has been specified in P.S., no transplantation works has been carried out at this stage.
3	Hillside and roadside screen planting to proposed roads, associated structures and slope works	All areas / During construction	Design Consultant/ Contractor				1	Construction of roads not commenced yet
4	Hydroseeding or sheeting of soil stockpiles with visually unobtrusive material (in earth tone)	All areas / During construction	Design Consultant/ Contractor	1				
5	Screening of construction works by hoardings around works area in visually unobtrusive colours, to screen works	All areas / During construction	Design Consultant/ Contractor				1	For some area, erection of hoarding was not feasible due to

						•	the limitation of traffic sight line; water barrier with panel was used to screen works.
6	Control night-time lighting and glare by hooding all lights	All areas / During construction	Design Consultant/ Contractor	1			Only temporary traffic management lighting was applied.
7	Ensure no run-off into water body adjacent to the Project Area	All areas / During construction	Design Consultant/ Contractor	1			
8	Avoidance of excessive height and bulk of buildings and structures	All areas / During construction	Design Consultant/ Contractor			V	No high-rise building would be constructed.
9	Recycle/Reuse all felled trees and vegetation, e.g. mulching	All areas / During construction	Design Consultant/ Contractor	1			Recycle of trees carried out licensed recycler was conducted.
10	Compensatory tree planting shall be provided to the satisfaction of relevant Government departments. Required numbers and locations of compensatory trees shall be determined and agreed separately with Government during the Tree Felling Application process under ETWBTC 3/2006	During construction	Design Consultant/ Contractor			1	Compensatory planting will be carry out in later stage of the project.

Legend: A=Acceptable, UA= Unacceptable, IR=Improvement Required, N/A=Not Applicable

Note: All item reference to Technical Memorandum on Environmental Impact Assessment, TM-CLKL EIA Section 10.9 & Project EM&A Manual Section 7.6

Checked and Monitored by: Chung Koon Wah Albert (RLA) No. R-150 (Date) 9/11/2015

Checked by: (ET) 19(1/15 (Date)
Checked by: Apple (IEC) 12/11/20/5 (Date)



Item 1. Existing trees on boundary of the Project Area have been protected carefully during construction.



Item 4. Hydro-seeding or sheeting provided at stockpile.



Item 5. Hoarding with panel around works area & Item 6. Temporary traffic management lighting.



Item 7. Ensure no run-off into water body.



Item 9. Recycle of felled trees as decoration.

Contract No. HY/2013/12



Landscape and Visual Checklist

中国路稿 Kaden 基 利

Monitoring Date: 30th October 2015

Item	Environmental Protection Measures	Location/ Timing	Implementation		St	atus		Remarks
			Agent	A	UA	IR	NA	
1	Existing trees on boundary of the Project Area shall be carefully protected during construction. Detailed Tree Protection Specification shall be provided in the Contract Specification. Under this specification, the Contractor shall be required to submit, for approval, a detailed working method statement for the protection of trees prior to undertaking any works adjacent to all retained trees, including trees in contractor's works areas. (Tree protection measures will be detailed at Tree Removal Application stage)	All areas / During construction	Design Consultant/ Contractor	1				
2	Trees unavoidably affected by the works shall be transplanted where practical. Trees will be transplanted straight to their final receptor site and not held in a temporary nursery. A detailed Tree Transplanting Specification shall be provided in the Contract Specification. Sufficient time for necessary tree root and crown preparation periods shall be allowed in the project programme	All areas / During construction	Design Consultant/ Contractor				√	Tree Transplanting Specification has been specified in P.S., no transplantation works has been carried out at this stage.
3	Hillside and roadside screen planting to proposed roads, associated structures and slope works	All areas / During construction	Design Consultant/ Contractor				V	Construction of roads not commenced yet
4	Hydroseeding or sheeting of soil stockpiles with visually unobtrusive material (in earth tone)	All areas / During construction	Design Consultant/ Contractor	1				
5	Screening of construction works by hoardings around works area in visually unobtrusive colours, to screen works	All areas / During construction	Design Consultant/ Contractor				1	For some area, erection of hoarding was not feasible due to

							the limitation of traffic sight line; water barrier with panel was used to screen works.
6	Control night-time lighting and glare by hooding all lights	All areas / During construction	Design Consultant/ Contractor	1			Only temporary traffic management lighting was applied.
7	Ensure no run-off into water body adjacent to the Project Area	All areas / During construction	Design Consultant/ Contractor	1			
8	Avoidance of excessive height and bulk of buildings and structures	All areas / During construction	Design Consultant/ Contractor			1	No high-rise building would be constructed.
9	Recycle/Reuse all felled trees and vegetation, e.g. mulching	All areas / During construction	Design Consultant/ Contractor	1			Recycle of trees carried out licensed recycler was conducted.
10	Compensatory tree planting shall be provided to the satisfaction of relevant Government departments. Required numbers and locations of compensatory trees shall be determined and agreed separately with Government during the Tree Felling Application process under ETWBTC 3/2006	All areas / During construction	Design Consultant/ Contractor			V	Compensatory planting will be carry out in later stage of the project.

Legend: A=Acceptable, UA= Unacceptable, IR=Improvement Required, N/A=Not Applicable

Note: All item reference to Technical Memorandum on Environmental Impact Assessment, TM-CLKL EIA Section 10.9 & Project EM&A Manual Section 7.6

Checked and Monitored by: Chung Koon Wah Albert (RLA) No. R-150 (Date) 9/11/2015

Checked by: (ET) ()/((/> (Date))
Checked by: Fan Rosp (IEC) /2/11/2015 (Date)



Item 1. Existing trees on boundary of the Project Area have been protected carefully during construction.



Item 4. Hydro-seeding or sheeting provided at stockpile.



Item 5. Hoarding with panel around works area & Item 6. Temporary traffic management lighting.



Item 7. Ensure no run-off into water body.



Item 9. Recycle of felled trees as facilities to reuse.



Appendix L

Monthly Summary Waste Flow Table

Monthly Waste Flow Table

Monthly Summary Waste Flow Table for 2015 (year)

		Annual Quanti	ties of Inert C8	D Materials Ge	nerated Month	<u>ly</u>	Ann	ual Quantities	of C&D Wastes	Generated Mor	<u>nthly</u>			
Month	Total Quantity Generated	Broken Concrete	Reused in the Contract	Reused in other Projects	Disposed as Public Fill	Imported Fill	Metals	Paper / cardboard packaging	Plastics (see note 2)	Chemical Waste	Others (general refuse)			
	(in '000m ³)	(in '000m ³)	(in '000m ³)	(in '000m ³)	(in '000m ³)	(in '000m ³)	(in '000kg)	(in '000kg)	(in '000kg)	(in '000kg)	(in '000m ³)			
Jan	40.959	0.000	11.915	23.31	5.664	0	0.000	0.000	0.000	0.000	0.07			
Feb	50.363	0.000	24.411	25.313	0.629	0	0.000	0.000	0.000	0.000	0.01			
Mar	42.223	0.000	13.473	26.648	2.042	0	0.000	0.050	0.000	0.000	0.01			
Apr	29.037	0.000	8.06	11.209	9.765	0	0.000	0.000	0.000	0.000	0.003			
May	30.547	0.000	4.626	18.857	7.024	0	0.000	0.000	0.000	0.000	0.04			
June	31.313	0.000	17.48	9.577	4.234	0	0.000	0.000	0.000	0.000	0.022			
Sub-total	224.442	0.000	79.965	114.914	29.358	0.000	0.000	0.050	0.000	0.000	0.155			
July	34.021	0.000	19.216	9.037	5.668	0	0.000	0.000	0.000	0.000	0.1			
Aug	27.515	0.000	21.142	0	6.293	0	0.000	0.000	0.000	0.000	0.08			
Sept	21.196	0.000	12.275	2.185	6.723	0	0.000	0.000	0.000	0.000	0.013			
Oct	25.609	0.000	12.486	9.752	3.333	0	0.000	0.000	0.000	0.000	0.038			
Nov	-	-	-	-		-	-	-	-	-	-			
Dec	-	-	-	-		-	-	-	-	-	-			
Total	332.783	0.000	145.084	135.888	51.375	0.000	0.000	0.050	0.000	0.000	0.386			

Notes:

- 1 The waste flow table shall also include C&D materials that are specified in the contract to be imported for use at the Site.
- 2 Plastics refer to plastic bottles/containers, plastic sheets/foam from packaging materials.
- 3 Broken concrete for recycling into aggregates.



Appendix M

Environmental Mitigation and Enhancement Measures Implementation Schedule (EMIS)

Air Quali	ity								
EIA	EM&A Manual	Environmental Protection Measures	Location/ Timing	Implementation	Relevant Standard or	Imp	olement Stages		Status *
reference	reference		Zoowoon, Timing	Agent	Requirement	D	C	O	2000
4.8.1	3.8	An effective watering programme of twice daily watering with complete coverage, is estimated to reduce by 50%. This is recommended for all areas in order to reduce dust levels to a minimum;	All areas / throughout construction period	Contractor	TMEIA Avoid smoke impacts and disturbance		Y		/
4.8.1	3.8	Watering of the construction sites in Lantau for 8 times/day and in Tuen Mun for 12 times/day to reduce dust emissions by 87.5% and 91.7% respectively and shall be undertaken.	All areas / throughout construction period	Contractor	TMEIA Avoid dust generation		Y		√
4.8.1	3.8	The Contractor shall, to the satisfaction of the Engineer, install effective dust suppression measures and take such other measures as may be necessary to ensure that at the Site boundary and any nearby sensitive receiver, dust levels are kept to acceptable levels.	All areas / throughout construction period	Contractor	TMEIA Avoid dust generation		Y		√
4.8.1	3.8	The Contractor shall not burn debris or other materials on the works areas.	All areas / throughout construction period	Contractor	TMEIA Avoid dust generation		Y		√
4.8.1	3.8	In hot, dry or windy weather, the watering programme shall maintain all exposed road surfaces and dust sources wet.	All unpaved haul roads / throughout construction period in hot, dry or windy weather	Contractor	TMEIA Avoid smoke impacts and disturbance		Y		<>
4.8.1	3.8	Where breaking of oversize rock/concrete is required, watering shall be implemented to control dust. Water spray shall be used during the handling of fill material at the site and at active cuts, excavation and fill sites where dust is likely to be created.	All areas / throughout construction period	Contractor	TMEIA Avoid dust generation		Y		<>
4.8.1	3.8	Open dropping heights for excavated materials shall be controlled to a maximum height of 2m to minimise the fugitive dust arising from unloading.	All areas / throughout construction period	Contractor	TMEIA Avoid dust generation		Y		√

CONTRACT NO. HY/2013/12

reference	Manual reference	Environmental Protection Measures	Aront Location/ Tilling									Standard or Requirement	D	C	О	Status
EIA	EM&A		7 11 (77)	Implementation	Relevant		lement Stages		G							
Ecology																
11.8	Section 9	EM&A in the form of audit of the mitigation measures	All areas / throughout construction period	Highways Department	EIAO-TM		Y		√							
EIA reference	Manual reference	Environmental Protection Measures	Location/ Timing	Implementation Agent	Standard or Requirement	D	Stages C	0								
Cultural l	Heritage EM&A			Investor and Adding	Relevant	Imp	lement		Status							
	-		period													
		dust monitoring and site audit	/ throughout construction		Manual											
4.11	Section 3	EM&A in the form of 1 hour and 24 hour dust monitoring and site audit	All representative existing ASRs	Contractor	EM&A		Y		√							
4.8.1	3.8	All stockpiles of aggregate or spoil shall be enclosed or covered and water applied in dry or windy condition.	All areas / throughout construction period	Contractor	TMEIA Avoid dust generation		Y		√							
4.8.1	3.8	Areas of exposed soil shall be minimized to areas in which works have been completed shall be restored as soon as is practicable.	All exposed surfaces / throughout construction period	Contractor	TMEIA Avoid dust generation		Y		√							
4.8.1	3.8	No earth, mud, debris, dust and the like shall be deposited on public roads. Wheel washing facility shall be usable prior to any earthworks excavation activity on the site.	construction period	Contractor	TMEIA Avoid dust generation		Y		√							
4.8.1	3.8	Materials having the potential to create dust shall not be loaded to a level higher than the side and tail boards, and shall be covered by a clean tarpaulin. The tarpaulin shall be properly secured and shall extend at least 300mm over the edges of the side and tail boards.	All areas / throughout construction period	Contractor	TMEIA Avoid dust generation		Y		V							
4.8.1	3.8	During transportation by truck, materials shall not be loaded to a level higher than the side and tail boards, and shall be dampened or covered before transport.	All areas / throughout construction period	Contractor	TMEIA Avoid dust generation		Y		✓							

CONTRACT NO. HY/2013/12

7.13#	6.3, 6.5#	Fencing or other physical barriers for protection of Pitcher Plant around Zones 8, 9 and 10 and the temporary nursery site	Tuen Mun Area 46 shrubland/ Detailed/ Prior to construction	Design Consultant/ Contractor	TMEIA	Y	Y		√
7.13	6.5	Audit Pitcher Plant protection measures	Tuen Mun Area 46	Contractor	TMEIA		Y		√
7.13	6.5	The loss of habitat shall be supplemented by enhancement planting in accordance with the landscape mitigation schedule.		Contractor	TMEIA		Y		√
7.13	6.5	Spoil heaps shall be covered at all times.	All areas / Throughout construction period	Contractor	TMEIA		Y		√
7.13	6.5	Avoid damage and disturbance to the remaining and surrounding natural habitat	All areas / Throughout construction period	Contractor	TMEIA		Y		√
7.13	6.5	Placement of equipment in designated areas within the existing disturbed land	All areas / Throughout construction period	Contractor	TMEIA		Y		√
7.13	6.5	Disturbed areas to be reinstated immediately after completion of the works.	All areas / Throughout construction period	Contractor	TMEIA		Y		√
7.13	6.5	Construction activities should be restricted to the proposed works boundary	All areas / Throughout construction	Contractor	TMEIA		Y		√
Landfill (Gas Hazard	l Assessment							
EIA	EM&A Manual	Environmental Protection Measures	Location/ Timing	Implementation	Relevant Standard or		lement Stages		Status
reference	reference	Environmental Protection Measures	Docution/ Timing	Agent	Requirement	D	С	О	Status
14.12.2	14.2	Appointment of Safety Officer Appoint a properly trained safety officer and provide with appropriate equipment to measure and monitor LFG hazard. The monitoring frequency and areas to be monitored should be set down prior to commencement of ground-works either by the Safety Officer or an approved and appropriately qualified person.	Construction Stage	Contractor	EPD/TR8/97 - Landfill Gas Hazard Assessment Guidance Note		Y		√
14.12.2	-	Safety Measures - Excavation	Construction Stage	Contractor	EPD/TR8/97 -		Y		✓

14.12.2	-	Staff should receive appropriate training on working in areas susceptible to landfill gas, fire and explosion hazards. Excavation procedures and code of practice should be implemented. Safety Measures – Welding, Flame- Cutting and Hot works Hot works should be confined to open areas away from any trench or excavation. Should hot works must be carried out in trenches or confined space, "permit to work" procedures should be followed.	Construction Stage	Contractor	Landfill Gas Hazard Assessment Guidance Note EPD/TR8/97 - Landfill Gas Hazard Assessment Guidance Note	Y	✓
14.12.2	-	Safety Measures – Enclosed Spaces Site offices or buildings located within PPV Landfill Consultation Zone which have the capacity to accumulate landfill gas, then they should either be located in an area which has been proven to be free of landfill gas; or be raised clear of the ground by a minimum of 500mm.	Site office, building, tunnel, subway, confined area / Construction Stage	Contractor	EPD/TR8/97 - Landfill Gas Hazard Assessment Guidance Note	Y	✓
14.12.2	-	<u>Safety Measures – Electrical Equipment</u> Any electrical equipment, such as motors and extension cords, should be intrinsically safe.	Construction Stage	Contractor	EPD/TR8/97 - Landfill Gas Hazard Assessment Guidance Note	Y	✓
14.12.2	-	Safety Measures – Piping During piping assembly or conduiting construction, all valves/seals should be closed immediately after installation. As construction progresses, all valves/seals should be closed as installed to prevent the migration of gases through the pipeline/conduit. All piping/conduiting should be capped at the end of each working day.	Services & utilities / Construction Stage	Contractor	EPD/TR8/97 - Landfill Gas Hazard Assessment Guidance Note	Y	✓
14.12.2	-	Safety Measures – Fire Safety Adequate fire safety equipments should be provided on site. Workers and visitors should be notified of the potential fire hazards. Safety notices should be	Construction Stage	Contractor	EPD/TR8/97 - Landfill Gas Hazard Assessment	Y	√

		posted around the site warning the anger and			Guidance				
		potential hazards.			Note				
14.12.1	-	Safety Measures – Confined Spaces Precautionary measures should include ensuring that staff members are aware of the potential hazards of working in confined spaces, and that appropriate monitoring procedures are in place to prevent hazards in confined spaces.	Confined space / Construction Stage	Contractor	EPD/TR8/97 - Landfill Gas Hazard Assessment Guidance Note		Y		✓
14.12.1	oe and Visu	Monitoring Periodically during ground-works within the Consultation Zone, the works area should be monitored for methane, carbon dioxide and oxygen using appropriately calibrated portable gas detection equipment. Depending on the results of the measurements, actions required will vary. As a minimum these should encompass those actions specified in Table 14.8 of the EIA Report or Table 14.1 of the EM&A Manual.	Construction Stage	Contractor	EPD/TR8/97 - Landfill Gas Hazard Assessment Guidance Note		Y		V
EIA	EM&A Manual	Environmental Protection Measures	Location/ Timing	Implementation	Relevant Standard or	Impl	lementa Stages		Status
reference	reference	Environmental Flotection Weastres	Location/ Timing	Agent	Requirement	D	C	О	Status
10.9	7.6	Existing trees on boundary of the Project Area shall be carefully protected during construction.	All areas/detailed design/during	Design Consultant/	TMEIA	Y	Y		√
		Detailed Tree Protection Specification shall be provided in the Contract Specification. Under this specification, the Contractor shall be required to submit, for approval, a detailed working method statement for the protection of trees prior to undertaking any works adjacent to all retained trees, including trees in contractor's works areas. (Tree protection measures will be detailed at Tree Removal Application stage) (CM1)	construction	Contractor					

10.0		transplanted straight to their final receptor site and not held in a temporary nursery. A detailed Tree Transplanting Specification shall be provided in the Contract Specification. Sufficient time for necessary tree root and crown preparation periods shall be allowed in the project programme (CM2)	construction	Contractor	TMELA	Y	Y		NA
10.9	7.6	Hillside and roadside screen planting to proposed roads, associated structures and slope works (CM3)	All areas/detailed design/during Construction/ post construction	Design Consultant/ Contractor	TMEIA	1	1		NA
10.9	7.6	Hydroseeding or sheeting of soil stockpiles with visually unobtrusive material (in earth tone) (CM4)	All areas/detailed design/during Construction/ post construction	Design Consultant/ Contractor	TMEIA	Y	Y		✓
10.9	7.6	Screening of construction works by hoardings around works area in visually unobtrusive colours, to screen works (CM5)	All areas/detailed design/during Construction	Design Consultant/ Contractor	TMEIA	Y	Y		<>
10.9	7.6	Control night-time lighting and glare by hooding all lights (CM6)	All areas/detailed design/during Construction	Design Consultant/ Contractor	TMEIA	Y	Y		√
10.9	7.6	Ensure no run-off into water body adjacent to the Project Area (CM7)	All areas/detailed design/during Construction	Design Consultant/ Contractor	TMEIA	Y	Y		√
10.9	7.6	Avoidance of excessive height and bulk of buildings and structures (CM8)	All areas/detailed design/ during Construction	Design Consultant/ Contractor	TMEIA	Y	Y		√
10.9	7.6	Recycle/Reuse all felled trees and vegetation, e.g. mulching (CM9)	All areas/detailed design/during Construction	Design Consultant/ Contractor	TMEIA	Y	Y		√
10.9	7.6	Compensatory tree planting shall be provided to the satisfaction of relevant Government departments. Required numbers and locations of compensatory trees shall be determined and agreed separately with Government during the Tree Felling Application process under ETWBTC 3/2006 (CM10)	All areas/detailed design/during Construction	Design Consultant/ Contractor	TMEIA	Y	Y		NA
10.9	7.6	Re-vegetation of affected woodland/shrubland with	All areas/detailed design/	Design	TMEIA	Y	Y	Y	N/A

		native species (OM1)	during Construction/ post construction	Consultant/ Contractor					
10.9	7.6	Tall buffer screen tree / shrub / climber planting where appropriate should be incorporated to soften hard engineering structures and facilities (OM2)	All areas/detailed design/during Construction/ post construction	Design Consultant/ Contractor	TMEIA	Y	Y	Y	N/A
10.9	7.6	Streetscape elements (e.g. paving, signage, street furniture, lighting etc.) shall be sensitively designed in a manner that responds to the local context, and minimises potential negative landscape and visual impacts. Lighting units should be directional and minimize unnecessary light spill (OM3)	All areas/detailed design/during Construction/ post construction	Design Consultant/ Contractor	TMEIA	Y	Y	Y	N/A
10.9	7.6	Structure, ornamental tree / shrub / climber planting should be provided along roadside amenity strips, central dividers and newly formed slopes to enhance the townscape quality and further greenery enhancement (OM4)	All areas/detailed design/ during Construction/ post construction	Design Consultant/ Contractor	TMEIA	Y	Y	Y	N/A
10.9	7.6	Aesthetically pleasing design (visually unobtrusive and non-reflective) as regard to the form, material and finishes shall be incorporated to all buildings, engineering structures and associated infrastructure facilities (OM5)	All areas/detailed design/during Construction/ post construction	Design Consultant/ Contractor	TMEIA	Y	Y	Y	N/A
10.9	7.6	Avoidance of excessive height and bulk of buildings and structures (OM6)	All areas/detailed design/during Construction/ post construction	Design Consultant/ Contractor	TMEIA	Y	Y	Y	√
Waste									
EIA reference	EM&A Manual	Environmental Protection Measures	Location/ Timing	Implementation Agent	Relevant Standard or		lementa Stages		Status
	reference				Requirement	D	C	0	,
12.6		The Contractor shall identify a coordinator for the management of waste.	Contract mobilisation	Contractor	TMEIA		Y		√
12.6		The Contractor shall prepare and implement a Waste Management Plan which specifies procedures such	Contract mobilisation	Contractor	TMEIA, Works Branch		Y		√

		as a ticketing system, to facilitate tracking of loads and to ensure that illegal disposal of wastes does not occur, and protocols for the maintenance of records of the quantities of wastes generated, recycled and disposed. A recording system for the amount of waste generated, recycled and disposed (locations) should be established.			Technical Circular No. 5/99 for the Trip-ticket System for Disposal of Construction and Demolition Material		
12.6		The Contractor shall apply for and obtain the appropriate licenses for the disposal of public fill, chemical waste and effluent discharges.	Contract mobilisation	Contractor	TMEIA, Land (Miscellaneou s Provisions) Ordinance (Cap 28); Waste Disposal Ordinance (Cap 354); Dumping at Sea Ordinance (Cap 466); Water Pollution Control Ordinance.	Y	
12.6	8.1	Training shall be provided to workers about the concepts of site cleanliness and appropriate waste management procedures including waste reduction, reuse and recycling	Contract mobilisation	Contractor	TMEIA	Y	√
12.6	8.1	The extent of cutting operation should be optimised where possible. Earth retaining structures and bored pile walls should be proposed to minimize the extent of cutting.	All areas / throughout construction period	Contractor	TMEIA	Y	√

12.6	8.1	Inert C&D materials from the toll plaza cut slopes shall be reused for construction of the raised platform for the toll plaza where possible.	Tol Plaza / toll plaza construction period	Contractor	TMEIA	Y	✓
12.6	8.1	The site and surroundings shall be kept tidy and litter free.	All areas / throughout construction period	Contractor	TMEIA	Y	✓
12.6	8.1	No waste shall be burnt on site.	All areas / throughout construction period	Contractor	TMEIA	Y	√
12.6	8.1	The Contractor shall be prohibited from disposing of C&D materials at any sensitive locations. The Contractor should propose the final disposal sites in the EMP and WMP for approval before implementation.	All areas / throughout construction period	Contractor	TMEIA	Y	√
12.6	8.1	Stockpiled material shall be covered by tarpaulin and /or watered as appropriate to prevent windblown dust/ surface run off.	All areas / throughout construction period	Contractor	TMEIA	Y	
12.6	8.1	Excavated material in trucks shall be covered by tarpaulins to reduce the potential for spillage and dust generation.	All areas / throughout construction period	Contractor	TMEIA	Y	✓
12.6	8.1	Wheel washing facilities shall be used by all trucks leaving the site to prevent transfer of mud onto public roads.	All areas / throughout construction period	Contractor	TMEIA	Y	√
12.6	8.1	Standard formwork or pre-fabrication should be used as far as practicable so as to minimise the C&D materials arising. The use of more durable formwork/plastic facing for construction works should be considered. The use of wooden hoardings should be avoided and metal hoarding should be used to facilitate recycling. Purchasing of construction materials should avoid over-ordering and wastage.	All areas / throughout construction period	Contractor	TMEIA	Y	✓
12.6	8.1	The Contractor should recycle as many C&D materials (this is a waste section) as possible on-site. The public fill and C&D waste should be segregated and stored in separate containers or skips to facilitate the reuse or recycling of materials and proper	All areas / throughout construction period	Contractor	TMEIA	Y	V

CONTRACT NO. HY/2013/12

12.6 8.1 Chemical waste producers should register with the EPD. Chemical waste should be handled in accordance with the Code of Practice on the Packaging, Handling and Storage of Chemical Wastes as follows: • suitable for the substance to be held, resistant to corrosion, maintained in good conditions and securely closed; • Having a capacity of <450L unless the specifications have been approved by the EPD; and • Displaying a label in English and Chinese according to the instructions prescribed in Schedule 2 of the Regulations. • Clearly labelled and used solely for the storage of chemical wastes; • Enclosed with at least 3 sides; • Impermeable floor and bund with capacity to accommodate 110% of the volume of the largest container or 20% by volume of the chemical waste stored in the area, whichever is greatest; • Adequate ventilation; • Sufficiently covered to prevent rainfall entering (water collected within the bund must be tested and disposed of as chemical waste, if necessary); and • Incompatible materials are adequately separated.	12.6	8.1	disposal. Where practicable, the concrete and masonry should be crushed and used as fill materials. Steel reinforcement bar should be collected for use by scrap steel mills. Different areas of the sites should be considered for segregation and storage activities. All falsework will be steel instead of wood.	All areas / throughout construction period	Contractor	TMEIA	Y	\Diamond
	12.6	8.1	 EPD. Chemical waste should be handled in accordance with the Code of Practice on the Packaging, Handling and Storage of Chemical Wastes as follows: suitable for the substance to be held, resistant to corrosion, maintained in good conditions and securely closed; Having a capacity of <450L unless the specifications have been approved by the EPD; and Displaying a label in English and Chinese according to the instructions prescribed in Schedule 2 of the Regulations. Clearly labelled and used solely for the storage of chemical wastes; Enclosed with at least 3 sides; Impermeable floor and bund with capacity to accommodate 110% of the volume of the largest container or 20% by volume of the chemical waste stored in the area, whichever is greatest; Adequate ventilation; Sufficiently covered to prevent rainfall entering (water collected within the bund must be tested and disposed of as chemical waste, if necessary); and 	All areas / throughout	Contractor	TMEIA	Y	
	12.6	Q 1		All areas / throughout	Contractor	TMELA	Y	√

reference	Manual reference		Location/ Timing	Agent	Standard or Requirement	D	C	О	Status
Water Qu EIA	EM&A			Implementation	Relevant		lementa Stages		a
12.6	Section 8	EM&A of waste handling, storage, transportation, disposal procedures and documentation through the site audit programme shall be undertaken.	All areas / throughout construction period	Contractor	EM&A Manual		1		·
12.6	8.1	Office wastes can be reduced by recycling of paper if such volume is sufficiently large to warrant collection. Participation in a local collection scheme by the Contractor should be advocated. Waste separation facilities for paper, aluminum cans, plastic bottles, etc should be provided on-site.	Site Offices/ throughout construction period	Contractor	TMEIA EM&A		Y		
12.6	8.1	Training shall be provided to workers about the concepts of site cleanliness and appropriate waste management procedure, including waste reduction, reuse and recycling.	All areas / throughout construction period	Contractor	TMEIA		Y		√
12.6	8.1	All waste containers shall be in a secure area on hardstanding;	All areas / throughout construction period	Contractor	TMEIA		Y		√
12.6 12.6	8.1 8.1	Adequate numbers of portable toilets should be provided for on-site workers. Portable toilets should be maintained in reasonable states, which will not deter the workers from utilising them. Night soil should be regularly collected by licensed collectors. General refuse arising on-site should be stored in enclosed bins or compaction units separately from C&D and chemical wastes. Sufficient dustbins shall be provided for storage of waste as required under the Public Cleansing and Prevention of Nuisances By-laws. In addition, general refuse shall be cleared daily and shall be disposed of to the nearest licensed landfill or refuse transfer station. Burning of refuse on construction sites is prohibited.	All areas / throughout construction period All areas / throughout construction period All areas / throughout construction period	Contractor Contractor Contractor	TMEIA TMEIA TMEIA		Y		✓ ✓
		disposed of to drain,	construction period	_			37		

CONTRACT NO. HY/2013/12 TUEN MUN – CHECK LAP KOK LINK – NORTHERN CONNECTION TOLL PLAZA AND ASSOCIATED WORKS ENVIORNMENTAL MITIGATION AND ENHANCEMENT MEASURE IMPLEMENTATION SCHEDULE

Land Wo	orks						
6.10	-	Wastewater from temporary site facilities should be controlled to prevent direct discharge to surface or marine waters.	All areas/ throughout construction period	Contractor	TM-EIAO	Y	<>
6.10	-	Sewage effluent and discharges from onsite kitchen facilities shall be directed to Government sewer in accordance with the Requirements of the WPCO or collected for disposal offsite. The use of soakaways shall be avoided.	All areas/throughout construction period	Contractor	TM-EIAO	Y	~
6.10	-	Storm drainage shall be directed to storm drains via adequately designed sand/silt removal facilities such as sand traps, silt traps and sediment basins. Channels, earth bunds or sand bag barriers should be provided on site to properly direct stormwater to such silt removal facilities. Catchpits and perimeter channels should be constructed in advance of site formation works and earthworks.	All areas/ throughout construction period	Contractor	TM-EIAO	Y	V
6.10	-	Silt removal facilities, channels and manholes shall be maintained and any deposited silt and grit shall be removed regularly, including specifically at the onset of and after each rainstorm.	All areas/ throughout construction period	Contractor	TM-EIAO	Y	√
6.10	-	Temporary access roads should be surfaced with crushed stone or gravel.	All areas/ throughout construction period	Contractor	TM-EIAO	Y	\Diamond
6.10	-	Rainwater pumped out from trenches or foundation excavations should be discharged into storm drains via silt removal facilities.	All areas/ throughout construction period	Contractor	TM-EIAO	Y	<>
6.10	-	Measures should be taken to prevent the washout of construction materials, soil, silt or debris into any drainage system.	All areas/ throughout construction period	Contractor	TM-EIAO	Y	√
6.10	-	Open stockpiles of construction materials (e.g. aggregates and sand) on site should be covered with tarpaulin or similar fabric during rainstorms.	All areas/ throughout construction period	Contractor	TM-EIAO	Y	<>
6.10	5.8	Manholes (including any newly constructed ones) should always be adequately covered and temporarily sealed so as to prevent silt, construction	All areas/ throughout construction period	Contractor	TM-EIAO	Y	<>

CONTRACT NO. HY/2013/12 TUEN MUN – CHECK LAP KOK LINK – NORTHERN CONNECTION TOLL PLAZA AND ASSOCIATED WORKS ENVIORNMENTAL MITIGATION AND ENHANCEMENT MEASURE IMPLEMENTATION SCHEDULE

6.10	-	materials or debris from getting into the drainage system, and to prevent storm run-off from getting into foul sewers. Discharges of surface run-off into foul sewers must always be prevented in order not to unduly overload the foul sewerage system.	All areas/ throughout construction period	Contractor	TM-EIAO	Y	√
6.10	-	All vehicles and plant should be cleaned before they leave the construction site to ensure that no earth, mud or debris is deposited by them on roads. A wheel washing bay should be provided at every site exit.	All areas/throughout construction period	Contractor	TM-EIAO	Y	√
6.10	-	Section of construction road between the wheel washing bay and the public road should be surfaced with crushed stone or coarse gravel.	All areas/ throughout construction period	Contractor	TM-EIAO	Y	✓
6.10	-	Wastewater generated from concreting, plastering, internal decoration, cleaning work and other similar activities, shall be screened to remove large objects.	All areas/ throughout construction period	Contractor	TM-EIAO	Y	✓
6.10	-	Vehicle and plant servicing areas, vehicle wash bays and lubrication facilities shall be located under roofed areas. The drainage in these covered areas shall be connected to foul sewers via a petrol interceptor in accordance with the requirements of the WPCO or collected for off site disposal.	All areas/ throughout construction period	Contractor	TM-EIAO	Y	√
6.10	-	The Contractor shall prepare an oil / chemical cleanup plan and ensure that leakages or spillages are contained and cleaned up immediately.	All areas/ throughout construction period	Contractor	TM-EIAO	Y	√
6.10	-	Waste oil should be collected and stored for recycling or disposal, in accordance with the Waste Disposal Ordinance.	All areas/ throughout construction period	Contractor	TM-EIAO Waste Disposal Ordinance	Y	✓
6.10	-	All fuel tanks and chemical storage areas should be provided with locks and be sited on sealed areas. The storage areas should be surrounded by bunds with a capacity equal to 110% of the storage capacity of the largest tank.	All areas/ throughout construction period	Contractor	TM-EIAO	Y	\Leftrightarrow

CONTRACT NO. HY/2013/12

TUEN MUN – CHECK LAP KOK LINK – NORTHERN CONNECTION TOLL PLAZA AND ASSOCIATED WORKS ENVIORNMENTAL MITIGATION AND ENHANCEMENT MEASURE IMPLEMENTATION SCHEDULE

6.10	Section 5	All construction works shall be subject to	All areas/ throughout	Contractor	EM&A	Y	I	√	
		routine audit to ensure implementation of all EIA	construction period		Manual				
		recommendations and good working practice.	construction period				1	ĺ	

Remarks:

✓ Compliance of Mitigation Measures

<> Compliance of Mitigation Measures but need improvement.

× Non-compliance of Mitigation Measures

▲ Non-compliance of Mitigation Measures but rectified by Contractor

△ Deficiency of Mitigation Measures but rectified by Contractor

N/A Not Applicable in Reporting Period

Amended against condition 3.13 of EP-354/2009/C

Legend: D=Design, C=Construction, O=Operation

Note: Funding Agent for all mitigation measures will be the Highways Department of the Hong Kong SAR Government



Appendix N

Cumulative Statistics on Exceedance and Complaint



Table N-1 Statistical Summary of Environmental Exceedance

Donouting	Environmental	Environmental	Event Exceedance		
Reporting Period	Aspect / Parameter	Performance	Reporting Period	Cumulative since project commencement	
	Air Quality –	Action Level	0	4	
October	1-hour TSP	Limit Level	0	0	
2015	Air Quality –	Action Level	0	0	
	24-hour TSP	Limit Level	0	0	

Table N-2 Statistical Summary of Environmental Complaints

	Environmental Complaint Statistics						
Reporting Period	E	C	Complaint Nature				
	Frequency Cumulative		Air	Noise	Water		
October 2015	0	3	NA	NA	3		
Cumulative since project commencement	0	3	NA	NA	3		

Table N-3 Statistical Summary of Environmental Summons

	Environmental Summons Statistics						
Reporting Period	Емодионом	Cumulativa	Complaint Nature				
	rrequency	Cumulative	Air	Noise	Water		
October 2015	0	0	NA	NA	NA		
Cumulative since	0	0	NA	NA	NA		
project commencement	U	U	1171	1171	1171		

Table N-4 Statistical Summary of Environmental Prosecution

	Environmental Prosecution Statistics						
Reporting Period	E	C	Complaint Nature				
	Frequency	Cumulative	Air	Noise	Water		
October 2015	0	0	NA	NA	NA		
Cumulative since project commencement	0	0	NA	NA	NA		



Appendix O

Investigation Report for the Complaint



(Not Used)



Appendix P

Inspection Checklist for Vulnerable to Contaminated Water Discharge



Tuen Mun - Chek Lap Kok Link Northern Connection Toll Plaza and Associated Works

Inspection Checklist for vulnerable to contaminated water discharge

Inspection Date:	2015-10-02	Location:	East Portal, Stream A &B, Outfall 1 & 3	
Name of Inspector:	HY Tang, Melody Tong	Position of Inspector:	EO, ES	

Please put a tick $\sqrt{}$ on the appropriate box.

					11 1
	Item Description	Y	P	N	Remarks
1	Exposed slope protected?	√			
2	Adequacy of wastewater treatment facilities provided?	V			
3	Sandbags provided at each step and top of side walls?	V			
4	Is silt screen maintained in good condition?	V			
5	Remove debris, grit and silt inside the drainage system?	√			
6	Contaminated water discharge at discharge point / drainage inlet avoided?	V			
7	General housekeeping / site tidiness in good condition?	V			

Inspected by	:	(CKJV) HY Tang	Inspection Date:	2015-10-02
			•	

Inspection Date: <u>02-September-2015</u>





Stream A: In normal condition, and outfall pit should be cleaned.

Stream B: in normal condition.





Stream B: Pit 2 in normal condition

Stream B: Cascade step channel condition





Stream B: Cascade condition

MH5: Cascade condition



East Portal: Cascade condition



East Portal: Cascade condition



Outfall 1: No muddy water leaking out



Outfall 1: No muddy water leaking out



Tuen Mun - Chek Lap Kok Link Northern Connection Toll Plaza and Associated Works

Inspection Checklist for vulnerable to contaminated water discharge

Inspection Date:	2015-10-03	Location:	East Portal, Stream A &B, Outfall 1 & 3	
Name of Inspector:	HY Tang, Melody Tong	Position of Inspector:	EO, ES	

Please put a tick $\sqrt{}$ on the appropriate box.

		1	Put		v on the appropriate box.
	Item Description	Y	P	N	Remarks
1	Exposed slope protected?	V			
2	Adequacy of wastewater treatment facilities provided?	V			
3	Sandbags provided at each step and top of side walls?	V			
4	Is silt screen maintained in good condition?	V			
5	Remove debris, grit and silt inside the drainage system?	V			
6	Contaminated water discharge at discharge point / drainage inlet avoided?	V			
7	General housekeeping / site tidiness in good condition?	V			

Inspected by : (CKJV) HY Tang Inspection Date: 2015-10-03	Inspected by	:	(CKJV) HY Tang	Inspection Date:	2015-10-03
---	--------------	---	----------------	------------------	------------

Inspection Date: <u>03-September-2015</u>



Stream A: In normal condition, and outfall pit should be cleaned.

Stream B: in normal condition.






Stream B: Pit 2 in normal condition

Stream B: Cascade step channel condition





Stream B: Cascade condition

MH5: Cascade condition



East Portal: Cascade condition



East Portal: Cascade condition



Outfall 1: No muddy water leaking out



Outfall 1: No muddy water leaking out



Tuen Mun - Chek Lap Kok Link Northern Connection Toll Plaza and Associated Works

Inspection Checklist for vulnerable to contaminated water discharge

Inspection Date:	2015-10-05	Location:	East Portal, Stream A &B, Outfall 1 & 3	
Name of Inspector:	HY Tang, Melody Tong	Position of Inspector:	EO, ES	

Please put a tick $\sqrt{}$ on the appropriate box.

Item Description			P	N	Remarks
1	Exposed slope protected?	√			
2	Adequacy of wastewater treatment facilities provided?	√			
3	Sandbags provided at each step and top of side walls?	1			
4	Is silt screen maintained in good condition?	√			
5	Remove debris, grit and silt inside the drainage system?		1		Outfall pit was cleaned.
6	Contaminated water discharge at discharge point / drainage inlet avoided?	1			
7	General housekeeping / site tidiness in good condition?	1			-

Inspected by	%€. 2 9 00	(CKJV) HY Tang	n.	Inspection Date:	2015-10-05	

Inspection Date: <u>05-October-2015</u>



Stream A: Outfall pit should was cleaned.

Stream B: Pit 1 in normal condition.



Stream B: Pit 2 in normal condition



Stream B: Cascade condition

Stream B: Cascade step channel condition



MH5: Cascade condition



East Portal: Cascade condition



East Portal: Cascade condition



Outfall 1: No muddy water leaking out



Outfall 1: No muddy water leaking out

Tuen Mun - Chek Lap Kok Link Northern Connection Toll Plaza and Associated Works

Inspection Checklist for vulnerable to contaminated water discharge

*		-	
nen	ection	Date	
THOD	CCHOIL	Date.	

2015-10-06

Location:

East Portal, Stream A &B,

Outfall 1 & 3

Name of Inspector:

HY Tang, Melody Tong

Position of Inspector:

EO, ES

Please put a tick $\sqrt{}$ on the appropriate box.

Item Description			P	N	Remarks
1	Exposed slope protected?	Y √			THE THE TAX TO THE TAX
2	Adequacy of wastewater treatment facilities provided?	V			
3	Sandbags provided at each step and top of side walls?	1			
4	Is silt screen maintained in good condition?	1			
5	Remove debris, grit and silt inside the drainage system?		1		Remove the silt inside drainage system.
6	Contaminated water discharge at discharge point / drainage inlet avoided?		1		Tarpaulin sheets were provided to avoid water disturbing.
7	General housekeeping / site tidiness in good condition?	1			

Inspected by

(CKJV) HY Tang

No.

Inspection Date:

2015-10-06

Inspection Date: 06-October-2015



Stream B: Pit 1 in normal condition.

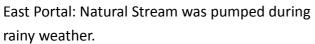




and stopped immediately.

Stream B: Turbidity water discharged was observed and stopped immediately.

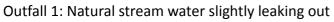






East Portal: Cascade condition







Outfall 1: Natural stream water slightly leaking out



MH5: Cascade condition



Tuen Mun - Chek Lap Kok Link Northern Connection Toll Plaza and Associated Works

Inspection Checklist for vulnerable to contaminated water discharge

Inspection Date:	2015-10-07	Location:	East Portal, Stream A &B, Outfall 1 & 3	
Name of Inspector:	HY Tang, Melody Tong	Position of Inspector:	EO, ES	

Please put a tick $\sqrt{}$ on the appropriate box.

					*** 1
Item Description			P	N	Remarks
1	Exposed slope protected?	1			
2	Adequacy of wastewater treatment facilities provided?	1			
3	Sandbags provided at each step and top of side walls?	1			
4	Is silt screen maintained in good condition?	1			
5	Remove debris, grit and silt inside the drainage system?		√		Drainage system was cleaned after rainy period.
6	Contaminated water discharge at discharge point / drainage inlet avoided?		1		Stopped immediately.
7	General housekeeping / site tidiness in good condition?	1			

Ins	pected	by
1113	pecied	Uy

(CKJV) HY Tang



Inspection Date:

2015-10-07

Inspection Date: <u>07-October-2015</u>



Stream A: Muddy water was pumped to Wetsep and discharging after treatment.

Stream B: Pit 1 in normal condition.





Stream B: Tarpaulin sheet was provided.

Stream B: Cascade condition





MH5: Cascade condition

East Portal: Tarpaulin sheet was provided.





East Portal: Cascade condition





Outfall 1: Outfall condition is OK.

Outfall 1: Clean water is discharging.



Contract No. HY/2013/12 Tuen Mun - Chek Lap Kok Link Northern Connection Toll Plaza and Associated Works

Inspection Checklist for vulnerable to contaminated water discharge

Inspection Date: 2015-10-08		Locatio	on:		East Portal, Stream A &B, Outfall 1 & 3	
Name	of Inspector:	Melody Tong	Position	n of Ins	spector:	ES
			Pleas	se put	a tick	√ on the appropriate box.
	Item	Description	Y	P	N	Remarks
1	Exposed slo	pe protected?	1			
2	Adequacy of wastewater treatment facilities provided?					
3	Sandbags provided at each step and top of side walls?					и -
4	Is silt screen maintained in good condition?		1			
5	Remove debris, grit and silt inside the drainage system?					
6	Contaminated water discharge at discharge point / drainage inlet avoided?					
7	General hou in good cond	sekeeping / site tidiness dition?	√			
Inspec	ted by :	(CKJV) Melody Tong	reliety) Ins	pection	Date:	2015-10-08

Inspection Date: 08-October-2015



Stream A: Outfall pit in normal condition.



Stream B: Tarpaulin was used to avoid treated water disturbing.



Stream B: Pit 2 in normal condition



Stream B: Cascade step channel condition



Stream B: Cascade is in normal condition.



MH5: Cascade condition



East Portal: Cascade condition



East Portal: Cascade condition



Outfall 1: No water is discharging.



Outfall 1: No water is discharging.



Tuen Mun - Chek Lap Kok Link Northern Connection Toll Plaza and Associated Works

Inspection Checklist for vulnerable to contaminated water discharge

Inspection Date: 2015-10-09		Location:			East Portal, Stream A &B, Outfall 1 & 3
of Inspector:	Melody Tong	Positio	n of Ins	spector:	ES
		Pleas	se put	a tick √	on the appropriate box.
Item !	Description	Y	P	N	Remarks
1 Exposed slope protected?					
Adequacy of wastewater treatment facilities provided?					
Sandbags provided at each step and top of side walls?		1			-
Is silt screen maintained in good condition?		1			
Remove debris, grit and silt inside the drainage system?			√		Cascade was cleaned and sand bags were provided.
Contaminated water discharge at discharge point / drainage inlet avoided?		√			
General housekeeping / site tidiness in good condition?					e
	Item Exposed slop Adequacy of facilities pro Sandbags pre top of side w Is silt screen condition? Remove deb the drainage Contaminate discharge po avoided? General hous	Item Description Exposed slope protected? Adequacy of wastewater treatment facilities provided? Sandbags provided at each step and top of side walls? Is silt screen maintained in good condition? Remove debris, grit and silt inside the drainage system? Contaminated water discharge at discharge point / drainage inlet avoided? General housekeeping / site tidiness	Item Description V	The Description Item Description Exposed slope protected? Adequacy of wastewater treatment facilities provided? Sandbags provided at each step and top of side walls? Is silt screen maintained in good condition? Remove debris, grit and silt inside the drainage system? Contaminated water discharge at discharge point / drainage inlet avoided? General housekeeping / site tidiness	Please put a tick Item Description Exposed slope protected? Adequacy of wastewater treatment facilities provided? Sandbags provided at each step and top of side walls? Is silt screen maintained in good condition? Remove debris, grit and silt inside the drainage system? Contaminated water discharge at discharge point / drainage inlet avoided? General housekeeping / site tidiness

(CKJV) Melody Tong Mylod \Inspection Date:

2015-10-09

Legends: Y = Yes, P = Partial, N = No

Inspected by

Inspection Date: 09-October-2015





Stream A: Outfall pit was in normal condition.

Stream A: Cleaned the pit regularly.






Stream B: Pit 1 was in normal condition.

Stream B: Treated water was directly discharged to downstream bypass the Pit 2.





Stream B: Cascade was in normal condition.

MH5: Cascade condition



East Portal: Cascade condition



East Portal: Cascade condition



Outfall 1: No water is discharging.



Outfall 1: No water is discharging.




Contract No. HY/2013/12 Tuen Mun - Chek Lap Kok Link Northern Connection Toll Plaza and Associated Works

Inspection Checklist for vulnerable to contaminated water discharge

Inspection Date: 2015-10-10		Locatio	n:		East Portal, Stream A &B, Outfall 1 & 3	
Name	of Inspector:	Melody Tong	Position	of Ins	spector:	ES
			Pleas	e put	a tick √	on the appropriate box.
	Item	Description	Y	P	N	Remarks
1	Exposed slo	pe protected?	1			
2	Adequacy of wastewater treatment facilities provided?					
3	Sandbags provided at each step and top of side walls?					
4	Is silt screen maintained in good condition?		V			
5	Remove debris, grit and silt inside the drainage system?		V			
6	Contaminated water discharge at discharge point / drainage inlet avoided?					
7	General hou in good cond	sekeeping / site tidiness dition?	1			
Inspect			ا اکھرسار Insj	pection	n Date:	2015-10-10

Legends: Y = Yes, P = Partial, N = No

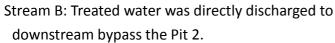
Inspection Date: 10-October-2015



Stream A: Outfall pit was in normal condition.

Stream B: Pit 1 was in normal condition.

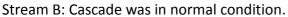






Stream B: Cascade step channel condition







MH5: Cascade condition

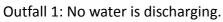




East Portal: Cascade condition

East Portal: Cascade condition







Outfall 1: No water is discharging.



2015-10-12

Inspection Date:

Contract No. HY/2013/12

Tuen Mun - Chek Lap Kok Link Northern Connection Toll Plaza and Associated Works

East Portal, Stream A &B,

2015-10-12

Inspection Checklist for vulnerable to contaminated water discharge


Location:


	4 12 51 A 12 5					Outfall 1	
Name of Inspector: Melody Tong		Position	n of Ins	pector:	ES		
6			Pleas	se put	a tick	on the appropriate box.	
Item Description		Y	P	N	Remarks		
1	Exposed slope protected?		√				
2	Adequacy of wastewater treatment facilities provided?		1				
3	Sandbags provided at each step and top of side walls?		1				
4	Is silt screen maintained in good condition?		1				
5	Remove debris, grit and silt inside the drainage system?		1				
6	Contaminated water discharge at discharge point / drainage inlet avoided?		1				
, ,	General housekeeping / site tidiness in good condition?		V				

Legends: Y = Yes, P = Partial, N = No

Inspected by

Inspection Date: 12-October-2015





East Portal: Cascade condition



East Portal: Cascade condition



Outfall 1: No water is discharging.



Outfall 1: No water is discharging.



Tuen Mun - Chek Lap Kok Link Northern Connection Toll Plaza and Associated Works

Inspection Checklist for vulnerable to contaminated water discharge

Inspection Date:		2015-10-13	Locatio	on:		East Portal, Stream A &B, Outfall 1
Name of Inspector: Melody Tong		Position of Inspector: ES				
			Pleas	se put	a tick √	on the appropriate box.
Item Description			Y	P	N	Remarks
1	Exposed slope protected?		1			
2	Adequacy of wastewater treatment facilities provided?		1			
3	Sandbags provided at each step and top of side walls?		1			×
4	Is silt screen maintained in good condition?		1			
5	Remove debris, grit and silt inside the drainage system?					
6	Contaminated water discharge at discharge point / drainage inlet avoided?		1			
7	General housekeeping / site tidiness in good condition?					
Inspec	ted by :	(CKJV) Melody Tong	wood Ins	spection	n Date:	2015-10-13

Inspection Date: 13-October-2015



Stream A Outfall: Pumped muddy water to Wetsep and discharging after treatment.




Stream B Pit 1: in normal condition.



Stream B Pit 2: Treated water was directly discharged to downstream bypass.




Stream B Outfall: Cascade step channel condition



Stream B Outfall: Cascade was in normal condition.



MH5 Cascade: No water is discharging.





Contract No. HY/2013/12

Tuen Mun - Chek Lap Kok Link Northern Connection Toll Plaza and Associated Works

Inspection Checklist for vulnerable to contaminated water discharge

Inspec	Inspection Date: 2015-10-14		Location:			East Portal, Stream A &B, Outfall 1
Name	Name of Inspector: Melody Tong		Position of Inspector: ES			ES
			Pleas	se put	a tick	√ on the appropriate box.
	Item	Description	Y	P	N	Remarks
1	Exposed slo	pe protected?	1			
2	Adequacy of facilities pro	f wastewater treatment ovided?	1			
3	Sandbags provided at each step and top of side walls?					
4	Is silt screen condition?	maintained in good	1			
5	Remove deb	V				
6	Contaminated water discharge at discharge point / drainage inlet avoided?					
7	General housin good cond	sekeeping / site tidiness lition?	√			
			-			


(CKJV) Melody Tong Mispection Date:

2015-10-14

Legends: Y = Yes, P = Partial, N = No

Inspected by

Inspection Date: <u>14-October-2015</u>






East Portal Cascade: No water is discharged.



East Portal Cascade condition



Outfall 1: No water is discharging.



Outfall 1: No water is discharging.



Inspection Date:

Contract No. HY/2013/12

Tuen Mun - Chek Lap Kok Link Northern Connection Toll Plaza and Associated Works

Inspection Checklist for vulnerable to contaminated water discharge


Inspection Date: 2015-10-15		Location	on:		East Portal, Stream A &B, Outfall 1		
Name	Name of Inspector: Melody Tong		Position of Inspector: ES				
			Pleas	se put	a tick y	on the appropriate box.	
	Item	Description	Y	P	N	Remarks	
1	Exposed slo	pe protected?	1				
2	Adequacy of wastewater treatment facilities provided?						
3	Sandbags provided at each step and top of side walls?						
4	Is silt screen condition?	maintained in good	1				
5	Remove deb	V					
6	Contaminated water discharge at discharge point / drainage inlet avoided?						
7	General housekeeping / site tidiness in good condition?						

(CKJV) Melody Tong Musel Inspection Date:

2015-10-15

Inspected by


Inspection Date: 15-October-2015



Stream A Outfall: in normal condition.

Stream B Pit 1: in normal condition.






Stream B Pit 2: Treated water was directly discharged to downstream bypass.

Stream B Outfall: Cascade step channel condition





Stream B Outfall: Cascade was in normal condition.


MH5 Cascade: No water is discharging.




East Portal Cascade: No water is discharged.



East Portal Cascade condition



Outfall 1: No water is discharging.



Outfall 1: No water is discharging.



Contract No. HY/2013/12

Tuen Mun - Chek Lap Kok Link Northern Connection Toll Plaza and Associated Works

Inspection Checklist for vulnerable to contaminated water discharge

Inspection Date: 2015-10-16		Location	on:		East Portal, Stream A &B, Outfall 1	
Name	Name of Inspector: Melody Tong		Position of Inspector: ES			ES
W			Pleas	se put	a tick √	on the appropriate box.
	Item	Description	Y	P	N	Remarks
1	Exposed slo	1				
2	Adequacy of wastewater treatment facilities provided?					
3	Sandbags provided at each step and top of side walls?					
4	Is silt screer condition?	1				
5	Remove delthe drainage	1				
6	Contaminate discharge po avoided?	√				
7	General housekeeping / site tidiness in good condition?					

Inspection Date:


2015-10-16

(CKJV) Melody Tong

Legends: Y = Yes, P = Partial, N = No

Inspected by


Inspection Date: 16-October-2015



Stream A Outfall: in normal condition.

Stream B Pit 1: in normal condition.





Stream B Pit 2: Treated water was directly discharged to downstream bypass.


Stream B Outfall: Cascade step channel condition





Stream B Outfall: Cascade was in normal condition.

MH5 Cascade: No water is discharging.






Contract No. HY/2013/12

Tuen Mun - Chek Lap Kok Link Northern Connection Toll Plaza and Associated Works

Inspection Checklist for vulnerable to contaminated water discharge

Inspec	Inspection Date: 2015-10-17		Location:			East Portal, Stream A &B, Outfall 1	
Name	of Inspector:	HY Tang	Position of Inspector: EO				
			Pleas	se put	a tick	√ on the appropriate box.	
	Item	Description	Y	P	N	Remarks	
1	Exposed slo	pe protected?	1				
2	Adequacy of facilities pro	1					
3	Sandbags pr top of side w	1					
4	Is silt screen maintained in good condition?						
5	Remove deb the drainage	ris, grit and silt inside system?	1				
6	Contaminate discharge po avoided?	√					
7	General housin good cond	sekeeping / site tidiness lition?	√				
Inspect	ted by :	(CKJV) HY Tang	Ins	pection	Date:	2015-10-17	


Inspection Date: 17-October-2015



Stream A Outfall: in normal condition.

Stream B Pit 1: in normal condition.





Stream B Pit 2: Treated water was directly discharged to downstream bypass.


Stream B Outfall: Cascade step channel condition





Stream B Outfall: Cascade was in normal condition.

MH5 Cascade: No water is discharging.



East Portal Cascade: No water is discharged.



East Portal Cascade condition



Outfall 1: No water is discharging.



Outfall 1: No water is discharging.



Inspection Date:

Contract No. HY/2013/12

Tuen Mun - Chek Lap Kok Link Northern Connection Toll Plaza and Associated Works

East Portal, Stream A &B,

Outfall 1

Inspection Checklist for vulnerable to contaminated water discharge

Location:

Name	of Inspector: Melody Tong	Positio	n of Ins	spector:	ES		
		Pleas	se put	a tick	on the appropriate box.		
	Item Description	Y	P	N	Remarks		
1	Exposed slope protected?	1					
2	Adequacy of wastewater treatment facilities provided?	V					
3	Sandbags provided at each step and top of side walls?	V					
4	Is silt screen maintained in good condition?	V					
5	Remove debris, grit and silt inside the drainage system?	V					
	Contaminated water discharge at						

Inspected by	:	(CKJV) HY Tang	<u> 62.</u>	Inspection Date:	2015-10-19
--------------	---	----------------	-------------	------------------	------------

Legends: Y = Yes, P = Partial, N = No

in good condition?

6


7

avoided?

discharge point / drainage inlet

General housekeeping / site tidiness

Inspection Date: 19-October-2015



Stream A Outfall: in normal condition.

Stream B Pit 1: in normal condition.





Stream B Pit 2: Treated water was directly discharged to downstream bypass.

Stream B Outfall: Cascade step channel condition





Stream B Outfall: Cascade was in normal condition.

MH5 Cascade: No water is discharging.





East Portal Cascade: No water is discharged.

East Portal Cascade condition





Outfall 1: No water is discharging.

Outfall 1: No water is discharging.



Contract No. HY/2013/12

Tuen Mun - Chek Lap Kok Link Northern Connection Toll Plaza and Associated Works

Inspection Checklist for vulnerable to contaminated water discharge

Inspec	Inspection Date: 2015-10-20		Location	on:		East Portal, Stream A &B, Outfall 1		
Name	Name of Inspector: Melody Tong		Positio	n of Ins	pector:	ES		
			Pleas	se put	a tick √	on the appropriate box.		
	Item	Description	Y	P	N	Remarks		
1	Exposed slo	V						
2	Adequacy of facilities pro	V						
3	Sandbags provided at each step and top of side walls?							
4	Is silt screen maintained in good condition?							
5	Remove debris, grit and silt inside the drainage system?							
6	Contaminated water discharge at discharge point / drainage inlet avoided?		V					
7	General housekeeping / site tidiness							

Checked by	:	(CKJV) HY Tang	Inspection Date:	2015-10-20
------------	---	----------------	------------------	------------

Legends: Y = Yes, P = Partial, N = No

Inspection Date: 20-October-2015



Stream A Outfall: pumped muddy water and discharged after treatment.



Stream B Pit 1: in normal condition.



Stream B Pit 2: Treated water was directly discharged to downstream bypass.



Stream B Outfall: Cascade step channel condition



Stream B Outfall: Cascade was in normal condition.



MH5 Cascade: No water is discharging.





East Portal Cascade: No water is discharged.

East Portal Cascade condition





Outfall 1: No water is discharging.

Outfall 1: No water is discharging.



Inspection Date:

Contract No. HY/2013/12

Tuen Mun - Chek Lap Kok Link Northern Connection Toll Plaza and Associated Works

East Portal, Stream A &B,

Inspection Checklist for vulnerable to contaminated water discharge

Location:

						Outfall 1
Name of Inspector: Melody Tong			Position	n of Ins	pector:	ES
			Pleas	se put	a tick	on the appropriate box.
	Item Des	cription	Y	P	N	Remarks
1	Exposed slope 1	protected?	√			
2	Adequacy of war	astewater treatment ed?	√			
3	Sandbags provi top of side wall	ded at each step and s?	V			
4	Is silt screen macondition?	intained in good	√			
5	Remove debris, the drainage sys	grit and silt inside stem?	V			
6	Contaminated v discharge point avoided?	vater discharge at / drainage inlet	V			
7	General housek in good condition	eeping / site tidiness	V			

Checked by	:	(CKJV) HY Tang	<u> </u>	Inspection Date:	2015-10-22
------------	---	----------------	----------	------------------	------------

Legends: Y = Yes, P = Partial, N = No

Inspection Date: 22-October-2015



Stream A Outfall: pumped muddy water and discharged after treatment.



Stream B Pit 1: in normal condition.



Stream B Pit 2: Treated water was directly discharged to downstream bypass.



Stream B Outfall: Cascade step channel condition



Stream B Outfall: Cascade was in normal condition.



MH5 Cascade: No water is discharging.



East Portal Cascade: No water is discharged.



East Portal Cascade condition



Outfall 1: No water is discharging.



Outfall 1: No water is discharging.



Inspection Date:

Contract No. HY/2013/12

Tuen Mun - Chek Lap Kok Link Northern Connection Toll Plaza and Associated Works

East Portal, Stream A &B,

Inspection Checklist for vulnerable to contaminated water discharge


Location:

						Outfall 1
Name	Name of Inspector: Melody Tong		Position	n of Ins	pector:	ES
		Pleas	se put	a tick \	on the appropriate box.	
	Item	Description	Y	P	N	Remarks
1	Exposed slo	ope protected?	V			
2	Adequacy of facilities pro	of wastewater treatment ovided?	V			
3	Sandbags p	rovided at each step and walls?	V			
4	Is silt screen condition?	n maintained in good	V			
5	Remove del	bris, grit and silt inside e system?	V			
6		ed water discharge at oint / drainage inlet	V			
7	General hou	usekeeping / site tidiness idition?	V			

Checked by	:	(CKJV) HY Tang	<u></u>	nspection Date:	2015-10-23
			v		

Legends: Y = Yes, P = Partial, N = No

Inspection Date: 23-October-2015



Stream A Outfall: pumped muddy water and discharged after treatment.



Stream B Pit 1: in normal condition.



Stream B Pit 2: Treated water was directly discharged to downstream bypass.



Stream B Outfall: Cascade step channel condition



Stream B Outfall: Cascade was in normal condition.



MH5 Cascade: No water is discharging.





Outfall 1: No water is discharging.



Inspection Date:

Contract No. HY/2013/12

Tuen Mun - Chek Lap Kok Link Northern Connection Toll Plaza and Associated Works

East Portal, Stream A &B,

Inspection Checklist for vulnerable to contaminated water discharge

Location:

1					Outfall 1	
Name	Name of Inspector: Melody Tong		Position of Inspector: ES			
		se put	a tick v	on the appropriate box.		
	Item Description	Y	P	N	Remarks	
1	Exposed slope protected?	V				
2	Adequacy of wastewater treatment facilities provided?	V				
3	Sandbags provided at each step and top of side walls?	V				
4	Is silt screen maintained in good condition?	V				
5	Remove debris, grit and silt inside the drainage system?	V				
6	Contaminated water discharge at discharge point / drainage inlet avoided?	√				

Checked by	:	(CKJV) HY Tang	<u> </u>	Inspection Date:	2015-10-24
------------	---	----------------	----------	------------------	------------

Legends: Y = Yes, P = Partial, N = No

in good condition?

7

General housekeeping / site tidiness

Inspection Date: 24-October-2015



Stream A Outfall: pumped muddy water and discharged after treatment.



Stream B Pit 1: in normal condition.



Stream B Pit 2: Treated water was directly discharged to downstream bypass.




Stream B Outfall: Cascade step channel condition



Stream B Outfall: Cascade was in normal condition.



MH5 Cascade: No water is discharging.





East Portal Cascade condition





Outfall 1: No water is discharging.

Outfall 1: No water is discharging.



Melody Tong

Remove debris, grit and silt inside

Contaminated water discharge at discharge point / drainage inlet

General housekeeping / site tidiness

the drainage system?

in good condition?

avoided?

Inspection Date:

5

6

7

Name of Inspector:

Contract No. HY/2013/12

Tuen Mun - Chek Lap Kok Link Northern Connection Toll Plaza and Associated Works

East Portal, Stream A &B,

Outfall 1

ES

Inspection Checklist for vulnerable to contaminated water discharge

Location:

Position of Inspector:

		Please put a tick √ on the appropriate bo					
	Item Description	Y	P	N	Remarks		
1	Exposed slope protected?	√					
2	Adequacy of wastewater treatment facilities provided?	V					
3	Sandbags provided at each step and top of side walls?	V					
4	Is silt screen maintained in good condition?	√					

 $\sqrt{}$

Checked by	:	(CKJV) HY Tang	Inspection Date:	2015-10-26

Legends: Y = Yes, P = Partial, N = No

Inspection Date: 26-October-2015



Stream A Outfall: pumped muddy water and discharged after treatment.



Stream B Pit 1: in normal condition.



Stream B Pit 2: Treated water was directly discharged to downstream bypass.



Stream B Outfall: Cascade step channel condition



Stream B Outfall: Cascade was in normal condition.



MH5 Cascade: No water is discharging.





Inspection Date:

Contract No. HY/2013/12

Tuen Mun - Chek Lap Kok Link Northern Connection Toll Plaza and Associated Works

East Portal, Stream A &B,

Inspection Checklist for vulnerable to contaminated water discharge

Location:

					Outfall 1	
Name	Name of Inspector: Melody Tong		n of Ins	spector:	ES	
		Pleas	se put	a tick \	on the appropriate box.	
	Item Description	Y	P	N	Remarks	
1	Exposed slope protected?	V				
2	Adequacy of wastewater treatment facilities provided?	V				
3	Sandbags provided at each step and top of side walls?	√ √				
4	Is silt screen maintained in good condition?	V				
5	Remove debris, grit and silt inside the drainage system?	V				
6	Contaminated water discharge at discharge point / drainage inlet avoided?	V				

Checked by	:	(CKJV) HY Tang	<u> </u>	Inspection Date:	2015-10-27
------------	---	----------------	----------	------------------	------------

Legends: Y = Yes, P = Partial, N = No

in good condition?

7

General housekeeping / site tidiness

Inspection Date: 27-October-2015



Stream A Outfall: pumped muddy water and discharged after treatment.



Stream B Pit 1: in normal condition.



Stream B Pit 2: Treated water was directly discharged to downstream bypass.




Stream B Outfall: Cascade step channel condition



Stream B Outfall: Cascade was in normal condition.



MH5 Cascade: No water is discharging.



Outfall 1: No water is discharging.

Outfall 1: No water is discharging.



Inspection Date:

Contract No. HY/2013/12

Tuen Mun - Chek Lap Kok Link Northern Connection Toll Plaza and Associated Works

East Portal, Stream A &B,

Outfall 1

Inspection Checklist for vulnerable to contaminated water discharge

Location:

Name of Inspector: Melody Tong			Position of Inspector: ES						
		Pleas	se put	a tick	v on the appropriate box.				
	Item Description	Y	P	N	Remarks				
1	Exposed slope protected?	V							
2	Adequacy of wastewater treatment facilities provided?	V							
3	Sandbags provided at each step and top of side walls?	V							
4	Is silt screen maintained in good condition?	V							
5	Remove debris, grit and silt inside the drainage system?	√							

Checked by	:	(CKJV) HY Tang	Inspection Date:	2015-10-28
------------	---	----------------	------------------	------------

Legends: Y = Yes, P = Partial, N = No

in good condition?

6

7

avoided?

Contaminated water discharge at discharge point / drainage inlet

General housekeeping / site tidiness

Inspection Date: 28-October-2015



Stream A Outfall: pumped muddy water and discharged after treatment.



Stream B Pit 1: in normal condition.



Stream B Pit 2: Treated water was directly discharged to downstream bypass.



Stream B Outfall: Cascade step channel condition



Stream B Outfall: Cascade was in normal condition.



MH5 Cascade: No water is discharging.

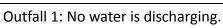




East Portal Cascade: No water is discharged.

East Portal Cascade condition







Outfall 1: No water is discharging.



Inspection Date:

Contract No. HY/2013/12

Tuen Mun - Chek Lap Kok Link Northern Connection Toll Plaza and Associated Works

East Portal, Stream A &B,

Inspection Checklist for vulnerable to contaminated water discharge

Location:

					Outfall I
Name	of Inspector: Melody Tong	Positio	n of Ins	spector:	ES
		Pleas	se put	a tick ^	on the appropriate box.
	Item Description	Y	P	N	Remarks
1	Exposed slope protected?	√			
2	Adequacy of wastewater treatment facilities provided?	V			
3	Sandbags provided at each step and top of side walls?	V			
4	Is silt screen maintained in good condition?	V			
5	Remove debris, grit and silt inside the drainage system?	V			
6	Contaminated water discharge at discharge point / drainage inlet avoided?	√			
7	General housekeeping / site tidiness	V			

Checked by	:	(CKJV) HY Tang	<u> </u>	Inspection Date:	2015-10-29
------------	---	----------------	----------	------------------	------------

Legends: Y = Yes, P = Partial, N = No

in good condition?

7

Inspection Date: 29-October-2015



Stream A Outfall: pumped muddy water and discharged after treatment.



Stream B Pit 1: in normal condition.



Stream B Pit 2: Treated water was directly discharged to downstream bypass.



Stream B Outfall: Cascade step channel condition



Stream B Outfall: Cascade was in normal condition.



MH5 Cascade: No water is discharging.





Contract No. HY/2013/12

Tuen Mun - Chek Lap Kok Link Northern Connection Toll Plaza and Associated Works

Inspection Checklist for vulnerable to contaminated water discharge

Inspec	Inspection Date: 2015-10-30		Locatio	on:		East Portal, Stream A &B, Outfall 1		
Name	Name of Inspector: Melody Tong		Positio	n of Ins	spector:	ES		
			Pleas	se put	a tick √	on the appropriate box.		
	Item	Description	Y	P	N	Remarks		
1	Exposed slo	ope protected?	√					
2	Adequacy of facilities pro	of wastewater treatment ovided?	1					
3	Sandbags p	rovided at each step and walls?	V					
4	Is silt screen condition?	n maintained in good	V					
5	Remove del	1						
6	Contaminated water discharge at discharge point / drainage inlet avoided?							
7	General hou	usekeeping / site tidiness	V					

Checked by	:	(CKJV) HY Tang	<u> </u>	Inspection Date:	2015-10-30
------------	---	----------------	----------	------------------	------------

Legends: Y = Yes, P = Partial, N = No

Inspection Date: 30-October-2015



Stream A Outfall: pumped muddy water and discharged after treatment.



Stream B Pit 1: in normal condition.



Stream B Pit 2: Treated water was directly discharged to downstream bypass.



Stream B Outfall: Cascade step channel condition



Stream B Outfall: Cascade was in normal condition.



MH5 Cascade: No water is discharging.





Contract No. HY/2013/12

Tuen Mun - Chek Lap Kok Link Northern Connection Toll Plaza and Associated Works

Inspection Checklist for vulnerable to contaminated water discharge

Inspection Date:		2015-10-31	Location:			East Portal, Stream A &B, Outfall 1	
Name of Inspector: Melody To		Melody Tong	Position of Inspector:			ES	
			Pleas	se put	a tick v	on the appropriate box.	
Item Description			Y	P	N	Remarks	
1	Exposed slope protected?		1				
2	Adequacy of wastewater treatment facilities provided?		V				
3	Sandbags p top of side	V					
4	Is silt screen maintained in good condition?		V				
5	Remove de the drainage	V					
6	Contaminated water discharge at discharge point / drainage inlet avoided?						
7	General housekeeping / site tidiness in good condition?						

Checked by	:	(CKJV) HY Tang	<u>5.</u>	Inspection Date:	2015-10-31
			v		

Legends: Y = Yes, P = Partial, N = No

Inspection Date: 31-October-2015



Stream A Outfall: pumped muddy water and discharged after treatment.



Stream B Pit 1: in normal condition.



Stream B Pit 2: Treated water was directly discharged to downstream bypass.



Stream B Outfall: Cascade step channel condition



Stream B Outfall: Cascade was in normal condition.



East Portal Cascade: No water is discharged.





East Portal Cascade condition

Outfall 1: No water is discharging.