

Entrusted Portion of Widening of Tolo Highway / Fanling Highway between Island House Interchange and Fanling Stage 2

Monthly EM&A Report

November 2016

#### Meinhardt Infrastructure and Environment Limited

# Entrusted Portion of Widening of Tolo Highway / Fanling Highway between Island House Interchange and Fanling Stage 2

### Monthly EM&A Report

(November 2016)

Certified by:	Fredrick Leong
Position:	Environmental Team Leader
Date:	<u>13 December 2016</u>



Hyder-Arup-Black & Veatch Joint Venture c/o Arcadis 20/F, AXA Tower, Landmark East, 100 How Ming Street, Kwun Tong, Hong Kong Attn: Mr. James Penny

#### Your Reference

Our Reference JFP/EC/ST/pl/T329380/22 .05/L-0147

20/F AIA Kowloon Tower Landmark East 100 How Ming Street Kwun Tong Kowloon Hong Kong

T +852 2828 5757 F +852 2827 1823 mottmac.hk Environmental Monitoring and Audit (EM&A) for Widening of Tolo Highway/Fanling Highway between Island House Interchange and Fanling Stage 2 (between Tai Hang to Wo Hop Shek Interchange) – Entrusted Works Environmental Permit No. EP-324/2008/D Condition 3.3 – Submission of Monthly EM&A Report – November 2016 for the portion of Stage 2 works entrusted to Civil Engineering and Development Department (CEDD) under Contract No. CV/2012/09

9 December 2016 By Fax (2805 5028) & Hand

We refer to the revised Monthly EM&A Report – November 2016 received on 9 December 2016 submitted by the Environmental Team via email. Pursuant to Environmental Permit Condition 3.3, I hereby verify the Monthly EM&A Report – November 2016 (Rev. 0) for the portion of works under Stage 2 of the captioned Project which is entrusted to CEDD under Contract No. CV/2012/09.

Yours faithfully for MOTT MACDONALD HONG KONG LIMITED

Steven Tang

Independent Environmental Checker

C.C.

 HyD
 Mr. Chung Lok Chin
 By Fax (2714 5198)

 CEDD/BCP
 Mr. Desmond Lam
 By Fax (3547 1659)

 AECOM
 Mr. Alan Lee
 By Fax (3922 9797)

 Meinhardt
 Mr. Fredrick Leong
 By Fax (2559 1613)



Date	Revision	Prepared By	Checked By	Approved By
13 December 2016	0	WK CHIU Vanessa HO	Fredrick LEONG	Helen COCHRANE
	No	NUSSA	M	
			<b>J</b>	
			1	



#### **Contents**

			Page
EXE	CUTIVI	E SUMMARY	i
1	INTRO	DDUCTION	1
	1.2	Purpose of the Report	1
	1.3	Report Structure	1
2	PROJ	ECT INFORMATION	2
	2.1	Background	2
	2.2	Site Description	3
	2.3	Construction Programme and Activities	3
	2.4	Project Organisation	4
3	STAT	US OF ENVIRONMENTAL LICENSES, NOTIFICATION AND PERMITS	5
4	AIR Q	UALITY MONITORING	8
	4.1	Monitoring Requirement	8
	4.2	Monitoring Equipment	8
	4.3	Monitoring Location	8
	4.4	Monitoring Parameters, Frequency and Duration	8
	4.5	Monitoring Methodology	9
	4.6	Monitoring Schedule for the Reporting month	9
	4.7	Monitoring Results	9
5	NOISE	MONITORING	11
	5.1	Monitoring Requirements	11
	5.2	Monitoring Equipment	11
	5.3	Monitoring Locations	11
	5.4	Monitoring Parameters, Frequency and Duration	11
	5.5	Monitoring Methodology	12
	5.6	Monitoring Schedule for the Reporting Month	12
	5.7	Monitoring Results	12
6	WATE	R MONITORING	14
7	WAST	E MANAGEMENT	15
8	ENVIF	RONMENTAL SITE INSPECTION AND AUDIT	16
	8.1	Site Inspection	16
9	IMPLE	EMENTATION STATUS OF ENVIRONMENTAL MITIGATION MEASURES	17
10	SUMN	MARY OF EP SUBMISSION IN THE REPORTING MONTH	18
11	ENVIF	RONMENTAL NON-CONFORMANCE	19
	11.1	Summary of Monitoring Exceedances	19



	11.2	Summary of Environmental Non-Compliance
	11.3	Summary of Environmental Complaints
	11.4	Summary of Environmental Summon and Successful Prosecutions
12	FUTI	JRE KEY ISSUES 20
	12.1	Construction Programme for the Next Month
	12.2	Key Issues for the Coming Month20
	12.3	Monitoring Schedule for the Next Month21
13		CLUSIONS AND RECOMMENDATIONS 22
	13.1	Conclusions
	13.2	Recommendations
	13.2	Recommendations
List	of Tal	oles
	le 2.1	Contact Information of Key Personnel
	le 3.1	Status of Environmental Licenses, Notifications and Permits
	le 4.1 le 4.2	Air Quality Monitoring Equipment  Location of Air Quality Monitoring
	le 4.3	Air Quality Monitoring Parameters, Frequency and Duration
	le 4.4	Summary of 1-hr TSP Monitoring Results
	le 4.5	Summary of 24-hr TSP Monitoring Results
	le 5.1	Noise Monitoring Equipment
	le 5.2 le 5.3	Location of Noise Monitoring Noise Monitoring Parameters, Frequency and Duration
	le 5.4	Summary of Noise Monitoring Results
	le 8.1	Observations and Recommendations of Site Audit
Tab	le 10.1	Status of Required Submission under Environmental Permit
List	of Fig	ures
	re 1	Demarcation of Entrusted Portion of Widening of Tolo Highway / Fanling Highway
		between Island House Interchange and Fanling – Stage 2
Figu	re 2	Air and Noise Monitoring Locations
List	of Ap	pendices
		A Construction Programme
		Project Organization Structure
		C Calibration Certificates of Monitoring Equipment
		D EM&A Monitoring Schedules  E Meteorological Data Extracted from Hong Kong Observatory
		Air Quality Monitoring Results and their Graphical Presentation
		G Summary of Event and Action Plan
App	endix l	H Noise Monitoring Results and their Graphical Presentation
		Not Used
		J Not Used  Wasto Flow Table
		<ul> <li>Waste Flow Table</li> <li>Implementation Schedule of Environmental Mitigation Measures (EMIS)</li> </ul>
		M Not Used

Appendix N Statistics on Complaints, Notifications of Summons and Successful Prosecutions



#### **EXECUTIVE SUMMARY**

The Entrusted Portion of Widening of Tolo Highway / Fanling Highway between Island House Interchange and Fanling Stage 2 (hereafter called "the Project") covers part of the construction of the widening of Tolo Highway / Fanling Highway between Island House Interchange and Fanling which aimed to widen Tolo Highway and Fanling Highway to dual 4-lane carriageway in order to alleviate the current traffic congestion problems and to cope with the increasing transport demands to and from the urban areas and also cross boundary traffic. The Project covers construction activities at Yuen Leng along the existing Fanling Highway.

The impact EM&A for the Project includes air quality, noise and water quality monitoring. The EM&A programme commenced on 5 November 2013.

This report documents the findings of EM&A works conducted in November 2016. As informed by the Contractor, the major activities in the reporting month were:

- Cable Detection and Trial Trenches:
- Demolition of Existing Vehicular Bridge;
- Footbridge Construction;
- Storm Drains Laying:
- Noise Barrier Construction;
- Pier / Pier Table Construction;
- Pile Cap Works;
- Portal Beam Construction;
- Retaining Wall Construction;
- Road Works;
- Sewer Works;
- Utilities Duct Laying;
- Viaduct Segment Erection; and
- Water Main Laying.

Breach of Action and Limit Levels for Air Quality

No exceedance of Action and Limit Level was recorded for 24-hour TSP monitoring at the monitoring location AM1(SR77) in the reporting month.

No exceedance of Action and Limit Level was recorded for 1-hour TSP monitoring at the monitoring location AM1(SR77) in the reporting month.



#### Breach of Action and Limit Levels for Noise

No noise complaint was received in the reporting month, so no Action Level exceedance was recorded. Also, no Limit Level exceedance of noise monitoring was recorded in the reporting month.

#### Breach of Action and Limit Levels for Water Quality

The box culvert works have been partially completed by the end of March 2014 except the last construction activity, installation of a base slab at Box Culvert ID4. Due to the loading requirement of a fresh water main under the box culvert, installation of the base slab at Box Culvert ID4 has been scheduled to be commenced in December 2016.

The construction works are temporarily suspended until the utilities diversion works complete. The 4-week post construction water quality monitoring will be commenced after the installation of the base slab finishes, hence the completion of the box culvert works.

#### Complaint, Notification of Summons and Successful Prosecution

No complaint, notification of summons and successful prosecution was received in the reporting month.

#### Future Key Issues

The major construction works in the coming reporting month are anticipated to include:

- Boundary Wall for Pumping Station;
- Cable Detection and Trial Trenches;
- Construction of Remaining Slab of Box Culvert ID05;
- Demolition of Valve Control House:
- Footbridge Construction;
- Gabion wall construction;
- Re-provisioning of Kiu Tau Footbridge;
- Storm Drains Laying;
- Noise Barrier Construction;
- Pier / Pier Table Construction;
- Pile Cap Works;
- Portal Beam Construction;
- Retaining Wall Construction;
- Road Works;



- · Sewer Works;
- Slope Reinstatement Works near Bridge E;
- Utilities Duct Laying;
- Viaduct Segment Erection; and
- Water Main Laying.

Potential environmental impacts arising from the above construction activities are anticipated to be mainly associated with construction dust, noise, water quality and waste management.



#### 1 INTRODUCTION

1.1.1 Chun Wo Construction & Engineering Co Ltd (Chun Wo) was commissioned by the Civil Engineering and Development Department (CEDD) as the Civil Contractor for the Entrusted Portion of Widening of Tolo Highway / Fanling Highway between Island House Interchange and Fanling Stage 2. Meinhardt Infrastructure & Environment Ltd (MIEL) has been appointed by Chun Wo as the Environmental Team (ET) to fulfill the corresponding EM&A requirements pursuant to Environmental Permit No. EP-324/2008/D in accordance with the Updated EM&A Manual (dated October 2013) for Widening of Tolo Highway/Fanling Highway between Island House Interchange and Fanling Stage 2. The EM&A programme commenced in 5 November 2013.

#### 1.2 Purpose of the Report

1.2.1 This is the monthly EM&A Report which summaries the impact monitoring results and audit findings for the Project during the reporting month of November 2016.

#### 1.3 Report Structure

- 1.3.1 This monthly EM&A Report comprises the following sections:
  - Section 1: Introduction
  - Section 2: Project Information
  - Section 3: Status of Environmental Licenses, Notifications and Permits
  - Section 4: Air Quality Monitoring
  - Section 5: Noise Monitoring
  - Section 6: Water Monitoring
  - Section 7: Waste Management
  - Section 8: Environmental Site Inspection and Audit
  - Section 9: Implementation Status of Environmental Mitigation Measures
  - Section 10: Summary of EP Submission in the Reporting Month
  - Section 11: Environmental Non-Conformance
  - Section 12: Future Key Issues
  - Section 13: Conclusions and Recommendations



#### 2 PROJECT INFORMATION

#### 2.1 Background

- 2.1.1 Tolo Highway and Fanling Highway are expressways in the North East New Territories connecting Sha Tin, Tai Po and Fanling. These highways form a vital part of the strategic Route 1, which links Hong Kong Island to Shenzhen. At present, this section of Route 1 is a dual 3-lane carriageway. However, at several major interchanges along this section of Route 1, the highway is only dual-2 lane. Severe congestion is a frequent occurrence during peak periods, particularly in the Kowloon bound direction.
- 2.1.2 The objective of the Widening of Tolo Highway / Fanling Highway between Island House Interchange and Fanling is to widen Tolo Highway and Fanling Highway to dual 4-lane carriageway in order to alleviate the current traffic congestion problems and to cope with the increasing transport demands to and from the urban areas and also cross boundary traffic.
- 2.1.3 The construction works for the Widening of Tolo Highway / Fanling Highway between Island House Interchange and Fanling are to be delivered in 2 stages:
  - Stage 1 Construction works between Island House Interchange and Tai Hang;
     and
  - Stage 2 Construction works between Tai Hang and Wo Hop Shek Interchange.
- 2.1.4 The construction works of Stage 1 under the EP commenced in November 2009 and was planned to be completed in December 2013 tentatively. The works of Stage 2 was planned to commence in November 2013 and complete by end of 2016. Hyder-Arup-Black and Veatch Joint Venture (HABVJV) was appointed by the Highways Department (HyD) as the consultants for the design and construction assignment for the Project. Mott MacDonald Hong Kong Ltd is the Independent Environmental Checker (IEC) of both Stage 1 and Stage 2 works.
- 2.1.5 A portion of Stage 2 works of Widening of Tolo Highway / Fanling Highway between Island House Interchange and Fanling (hereafter called "the Project") is entrusted to the contractor of Contract No. CV/2012/09 Liantang / Heung Yuen Wai Boundary Control Point Site Formation and Infrastructure Works Contract 3, i.e. Chun Wo. AECOM Asia Co Ltd was appointed by the CEDD as the consultant for the design and construction assignment for the Liantang development.
- 2.1.6 The Project is a Designated Project under the Environmental Impact Assessment Ordinance (EIAO) (Cap. 499). An Environmental Impact Assessment (EIA) Report together with an Environmental Monitoring and Audit (EM&A) Manual were approved on 14 July 2000 (Register Number: EIA-043/2000). The Project is governed by an Environmental Permit (EP) (EP-324/2008) which was granted on 23 December 2008. A variation of EP (VEP) was applied and the VEP (EP-324/2008/A) was subsequently granted on 31 January 2012. An additional VEP has been applied on 24 February 2014 and the VEP (EP-324/2008/B) was subsequently granted on 17 March 2014. Furthermore, an additional VEP has been applied on 9 March 2015 and the VEP (EP-324/2008/C) was subsequently granted on 27 March 2015. The current VEP (EP-324/2008/D) was granted on 27 August 2015.



#### 2.2 Site Description

- 2.2.1 The major construction activities under the Entrusted Portion of Widening of Tolo Highway / Fanling Highway between Island House Interchange and Fanling Stage 2 include:
  - At-Grade Road Works Temporary and permanent road formation, pipe laying, road drainage, footpath and noise barrier construction;
  - Demolition of existing Kiu Tau Footbridge and Footbridge Reprovision; and
  - Box Culvert Extension Flow diversion of existing stream, excavation, sub-base and blinding, base, wall and top slab construction.
- 2.2.2 **Figure 1** shows the works areas for the Entrusted Portion of Widening of Tolo Highway / Fanling Highway between Island House Interchange and Fanling Stage 2.

#### 2.3 Construction Programme and Activities

- 2.3.1 The major construction activities undertaken in the reporting month are summarized below:
  - Cable Detection and Trial Trenches;
  - Demolition of Existing Vehicular Bridge;
  - Footbridge Construction;
  - Storm Drains Laying;
  - Noise Barrier Construction;
  - Pier/ Pier Table Construction;
  - Pile Cap Works;
  - Portal Beam Construction;
  - Retaining Wall Construction;
  - Road Works;
  - Sewer Works;
  - Utilities Duct Laying;
  - Viaduct Segment Erection; and
  - Water Main Laying.
- 2.3.2 The construction programme is presented in **Appendix A**.



#### 2.4 Project Organisation

2.4.1 The project organization structure is shown in **Appendix B**. The key personnel contact names and numbers for the Project are summarised in **Table 2.1**.

Table 2.1 Contact Information of Key Personnel

Party	Role	Position	Name	Telephone	Fax
AECOM	Engineer's	Senior Resident Engineer	Mr. Alan Lee	2171 3303	2171 3498
AECOIVI	Representative	Resident Engineer (Environmental)	Mr. Perry Yam	2171 3350	2171 3490
Mott MacDonald	Independent Environmental Checker (IEC)	IEC	Mr. Steven Tang	2828 5920	2827 1823
Chun Wa	Contractor	Site Agent	Mr. Daniel Ho	2638 6144	2620 7077
Chun Wo Contractor		Environmental Officer	Mr. Victor Huang	2638 6181	2638 7077
Meinhardt	Environmental Team (ET)	ET Leader	Mr. Fredrick Leong	2859 1739	2540 1580



## 3 STATUS OF ENVIRONMENTAL LICENSES, NOTIFICATION AND PERMITS

3.1.1 The relevant environmental licenses, permits and/or notifications on environmental protection for this Project and valid in the reporting month are summarized in **Table 3.1**.

Table 3.1 Status of Environmental Licenses, Notifications and Permits

Permit / License No. / Notification /	Valid I	Period	Status	Domonico
Reference No.	From	То	Status	Remarks
Environmental Permi	•			
EP-324/2008/D	27 Aug 2015		Granted on 27 Aug 2015	
Construction Noise P	ermit		T.	
GW-RN0414-16	18 Jun 2016	17 Dec 2016	Valid	For road diversion and maintenance of Fanling Highway Southbound
GW-RN0434-16	22 Jun 2016	21 Dec 2016	Valid	For general works at the southward of site office
GW-RN0525-16	20 Jul 2016	7 Jan 2017	Cancelled on 15 Nov 2016	For loading and unloading along Fanling Highway both bounds
GW-RN0541-16	5 Aug 2016	4 Nov 2016	Valid	For falsework dismantling of Pier AD12
GW-RN0549-16	30 Jul 2016	9 Jan 2017	Valid	For road resurfacing of Fanling Highway Southbound
GW-RN0561-16	16 Aug 2016	11 Feb 2017	Valid	For road diversion and maintenance of Fanling Highway Northbound
GW-RN0581-16	25 Aug 2016	24 Feb 2017	Valid	For segment Delivery to Kiu Tau
GW-RN0580-16	25 Aug 2016	24 Feb 2017	Valid	For general works at the northward of site office
GW-RN0596-16	17 Aug 2016	15 Feb 2017	Valid	For fuel delivery entering the construction site next to MTRC's East Rail Line at Tong Hang Tung



Permit / License No.	ermit / License No. Valid Period / Notification /		Status	Domorko
Reference No.	From	То	Status	Remarks
GW-RN0619-16	22 Aug 2016	14 Feb 2017	Valid	For tractor with trailer entering the Construction Site next to MTRC's East Rail Line at Tong Hang Tung
GW-RN0646-16	10 Sep 2016	9 Mar 2017	Valid	For segment erection of pier AA4, AB6, AD7 and AA18
GW-RN0649-16	3 Sep 2016	7 Jan 2017	Valid	For traffic road works at a section of Fanling Highway both bounds
GW-RN0653-16	11 Sep 2016	10 Mar 2017	Valid	For segment erection AB7 to AB10
GW-RN0654-16	15 Sep 2016	14 Mar 2017	Valid	For segment erection crossing over MTRC's Rail Track of Pier AB11 and AD12 (1900-2300)
GW-RN0708-16	8 Oct 2016	26 Jan 2017	Valid	For demolition of vehicular bridge at Fanling Highway both bounds
GW-RN0711-16	1 Oct 2016	13 Jan 2017	Valid	For installation of temporary support system of existing vehicular flyover linking at Fanling Highway both bounds
GW-RN0720-16	4 Oct 2016	31 Mar 2017	Valid	For segment erection of spans AA5, AA6, AA7, AB3 and AB4 across Fanling Highway
GW-RN0729-16	5 Oct 2016	31 Mar 2017	Valid	Fpr segment erection of spans AA11, AA12, AC3 and AC4 across Fanling Highway
GW-RN0756-16	18 Oct 2016	13 Apr 2017	Cancelled on 13 Nov 2016	For segment erection crossing over MTRC's Rail Track of Pier AB11 and AD12 (0115-0500)



Permit / License No.	Permit / License No. Valid Period / Notification /		Ctatura	Remarks
Reference No.	From	То	Status	Kemarks
GW-RN0795-16	5 Nov 2016	29 Apr 2017	Valid	For falsework modification of pier AD12
GW-RN0816-16	13 Nov 2016	27 Mar 2017	Valid	For lane shifting work at Fanling Highway Northbound
GW-RN0833-16	13 Nov 2016	10 May 2017	Valid	For segment erection crossing over MTRC's Rail Track of Pier AB11 and AD12 (0115-0500)
GW-RN0843-16	18 Nov 2016	17 May 2016	Valid	For segment erection of Pier AB11
GW-RN0836-16	15 Nov 2016	31 Mar 2017	Valid	For segment erection at AC1 end span
GW-RN0856-16	17 Nov 2016	7 Jan 2017	Valid	For loading and unloading along Fanling Highway both bounds
GW-RN0871-16	29 Nov 2016	20 May 2017	Valid	For segment stitches concreting between AA11 and AA12 crossing over Fanling Highway
GW-RN0872-16	29 Nov 2016	20 May 2017	Valid	For segment stitches concreting from AB3 to AB5 crossing over Fanling Highway
GW-RN0870-16	30 Nov 2016	13 May 2017	Valid	Road marking works in Fanling Highway bothbounds
Wastewater Discharg	e License		1	
WT00016832-2013	28 Aug 2013	31 Aug 2018	Valid	
Chemical Waste Prod	ucer Registration	on		
5113-634-C3817-01	7 Oct 2013		Valid	
Billing Account for Co	onstruction Wa	ste Disposal		
7017914	2 Aug 2013		Account Active	
Notification Under Air	Pollution Cont	trol (Construction	on Dust) Regulati	ion
	31 Jul 2013	30 Jul 2019	Notified	



#### 4 AIR QUALITY MONITORING

#### 4.1 Monitoring Requirement

4.1.1 In accordance with the Updated EM&A Manual, 1-hr and 24-hr total suspended particulate (TSP) levels at the designated air quality monitoring station are required. Impact 24-hour TSP monitoring should be carried out for at least once every 6 days. For the 1-hr TSP impact monitoring, the sampling frequency of at least three times in every 6 days should be undertaken when the highest dust impact occurs.

#### 4.2 Monitoring Equipment

4.2.1 The 1hr- TSP and 24-hr TSP air quality monitoring were performed using a High Volume Sampler (HVS), of which its location and operation satisfy, as far as practicable, all the requirements as specified in the Updated EM&A Manual. The brand and model of the equipment are given in **Table 4.1**.

Table 4.1 Air Quality Monitoring Equipment

Equipment	Brand and Model	Quantity	Serial Number
High Volume	Tisch Total Suspended Particulate		
Sampler	Mass Flow Controlled High Volume	4	2250
(1-hr TSP and	Air Sampler (Model No. TE-5170	ı	2359
24-hr TSP)	MFC)		

- 4.2.2 The HVS and its accessories were maintained in good working condition, such as replacing motor brushes routinely and checking electrical wiring to ensure a continuous power supply.
- 4.2.3 Calibration of the HVS (five point calibration) using Calibration Kit was carried out every two months. The HVS calibration orifice will be calibrated annually. Calibration certificate of the TE-5025A Calibration Kit and the HVS are provided in **Appendix C**.

#### 4.3 Monitoring Location

4.3.1 Air quality monitoring was conducted at the location specified in the Updated EM&A Manual. **Table 4.2** describes the details of the air quality monitoring station with its location as shown in **Figure 2**.

Table 4.2 Location of Air Quality Monitoring

Air Monitoring Station ID	Monitoring Location	Description
AM1(SR77) *	Yuen Leng 2 *	Residential, Ground floor

Remark:

#### 4.4 Monitoring Parameters, Frequency and Duration

**Table 4.3** summarizes the monitoring parameters, frequency and duration of impact TSP monitoring.

Location and Station / ASR ID as identified in Updated EM&A Manual / EIA Report for Widening of Tolo Highway/Fanling Highway between Island House Interchange and Fanling



Table 4.3 Air Quality Monitoring Parameters, Frequency and Duration

Parameter	Frequency and Duration
1-hour TSP	At least three times in every 6 days should be undertaken when the highest dust impact occur
24-hour TSP	Once every 6 days

#### 4.5 Monitoring Methodology

1-hr and 24-hr TSP Monitoring

- 4.5.1 With the consideration of criteria stated in the Updated EM&A Manual, the HVS was installed in the vicinity of the air sensitive receivers.
- 4.5.2 The relevant data including temperature, pressure, weather conditions, elapsed-time meter reading for the start and stop of the sampler, identification and weight of the filter paper, and any special phenomena observed were recorded. The weather information was referenced from Hong Kong Observatory (<a href="http://www.weather.gov.hk/wxinfo/pastwx/extractc.htm">http://www.weather.gov.hk/wxinfo/pastwx/extractc.htm</a>).
- 4.5.3 A HOKLAS accredited laboratory with constant temperature and humidity control, and equipped with necessary measuring and conditioning instruments, to handle the 24-hr TSP samples, was employed for sample analysis.
- 4.5.4 Filter papers of size 8"x10" were labelled before sampling. They were inspected to be clean with no pin holes and conditioned in a humidity controlled chamber for over 24-hr and were pre-weighed before use for the sampling.
- 4.5.5 The 24-hr TSP levels were measured by following the standard high volume sampling method for TSP as set out in the Title 40 of the United States Code of Federal Regulations, Chapter 1 (Part 50), Appendix B. TSP was sampled by drawing air through a conditioned, pre-weighted filter paper inside the HVS at a controlled air flow rate. After 24-hr sampling, the filter papers loaded with dust were kept in a clean and tightly sealed plastic bag, and then returned to the laboratory for reconditioning in the humidity controlled chamber followed by accurate weighing by an electronic balance with a readout down to 0.1 mg.
- 4.5.6 All the collected samples were kept in a good condition for 6 months before disposal.
- 4.5.7 For 1-hr TSP monitoring, monitoring methodology is the same as 24-hr TSP monitoring which has been presented in **Section 4.5.1** to **Section 4.5.6**, but with sampling period changed to 1 hour.

#### 4.6 Monitoring Schedule for the Reporting month

4.6.1 The schedule for environmental monitoring for the reporting month is provided in **Appendix D**. Meteorological data extracted from Hong Kong Observatory for the reporting month is provided in **Appendix E**.

#### 4.7 Monitoring Results

4.7.1 The monitoring results for 1-hr and 24-hr TSP are summarised in **Table 4.4** and **Table 4.5** respectively. Detailed air quality monitoring results and the graphical presentation



of air quality monitoring data for the current and past three reporting months are presented in **Appendix F**.

Table 4.4 Summary of 1-hr TSP Monitoring Results

ASR ID	Average (μg/m³)	Range (μg/m³)	Action Level (μg/m³)	Limit Level (μg/m³)
AM1(SR77) *	125.8	83.1 –148.9	292.7	500

#### Remark:

Table 4.5 Summary of 24-hr TSP Monitoring Results

ASR ID	Average (μg/m³) Range (μg/m³)		Action Level (μg/m³)	Limit Level (μg/m³)	
AM1(SR77) *	75.0	47.6 – 97.9	170.3	260	

#### Remark:

- 4.7.2 No exceedance of Action and Limit Level was recorded for 24-hour TSP monitoring at the monitoring location AM1(SR77) in the reporting month.
- 4.7.3 No exceedance of Action and Limit Level was recorded for 1-hour TSP monitoring at the monitoring location AM1(SR77) in the reporting month.
- 4.7.4 The Event and Action Plan for the occurrence of non-compliance of the air quality criteria is annexed in **Appendix G**.

<sup>\*</sup> Station / ASR ID as identified in Updated EM&A Manual / EIA Report for Widening of Tolo Highway/Fanling Highway between Island House Interchange and Fanling

Station / ASR ID as identified in Updated EM&A Manual / EIA Report for Widening of Tolo Highway/Fanling Highway between Island House Interchange and Fanling



#### 5 NOISE MONITORING

#### 5.1 Monitoring Requirements

5.1.1 In accordance with the Updated EM&A Manual, the impact noise monitoring frequency shall depend on the scale of the construction activities. An initial guide on the regular monitoring frequency should be at least once per week when noise generating activities are underway.

#### 5.2 Monitoring Equipment

5.2.1 Noise monitoring was performed using a sound level meter at the monitoring station. The sound level meter deployed complies with the International Electrotechnical Commission Publications 651:1979 (Type 1) and 804:1985 (Type 1) specifications. An acoustic calibrator was deployed to check the sound level meter at a known sound pressure level. The brand and model of the equipment is given in **Table 5.1**.

Table 5.1 Noise Monitoring Equipment

Equipment	Brand and Model	Quantity	Serial Number		
Sound Level Calibrator	Rion (Model No. NC-74)	1	34857296		
Sound Level Meter	B&K (Model No. 2238)	1	2694908		

5.2.2 The sound level calibrator and sound level meter were verified by a certified laboratory every year. Calibration certificates of the sound level meter and acoustic calibrator are provided in **Appendix C**.

#### 5.3 Monitoring Locations

5.3.1 Impact noise monitoring was conducted at the location specified in the Updated EM&A Manual. **Table 5.2** describes the details of the noise monitoring station with its location as shown in **Figure 2**.

Table 5.2 Location of Noise Monitoring

NSR ID	Monitoring Location	Description		
M1(SR77) *	Yuen Leng 2 *	Residential, Ground floor		

Remark:

#### 5.4 Monitoring Parameters, Frequency and Duration

**Table 5.3** summarizes the monitoring parameters, frequency and duration of impact noise monitoring.

Location and Station / NSR ID as identified in Updated EM&A Manual / EIA Report for Widening of Tolo Highway/Fanling Highway between Island House Interchange and Fanling



Table 5.3 Noise Monitoring Parameters, Frequency and Duration

Parameter and Duration	Frequency		
30-mins measurement at between 0700 and 1900 on normal weekdays. Leq, L10 and L90 would be recorded.	At least once per week		

#### 5.5 Monitoring Methodology

- 5.5.1 The monitoring procedures are summarised as follows:
  - The sound level meter was set on a tripod at a height of 1.2 m above the ground for free-field measurements at monitoring station SR77:
  - The battery condition was checked to ensure good functioning of the meter;
  - Parameters such as frequency weighting, the time weighting and the measurement time were set as follows:
  - Frequency weighting: A
  - Time weighting: Fast
  - Parameters: Leq, L10 and L90
  - Time measurement: Leq(30-minutes) during non-restricted hours i.e. 07:00 19:00 hrs on normal weekdays
  - Prior to and after each noise measurement, the meter was calibrated using the acoustic calibrator for 94dB(A) at 1000 Hz. If the difference in the calibration level before and after measurement was more than 1dB(A), the measurement would be considered invalid and repeat of noise measurement would be required after recalibration or repair of the equipment.
  - At the end of the monitoring period, the Leq, L10 and L90 were recorded. In addition, site conditions and noise sources were recorded on a standard record sheet.
  - A façade correction of +3dB (A) shall be made to the noise parameter obtained by free field measurement.

#### 5.6 Monitoring Schedule for the Reporting Month

5.6.1 The schedule for environmental monitoring for the reporting month is provided in **Appendix D**. Meteorological data extracted from Hong Kong Observatory for the reporting month is provided in **Appendix E**.

#### 5.7 Monitoring Results

5.7.1 The monitoring results for noise are summarized in **Table 5.4** and the monitoring results and the graphical presentation of noise level for the current and past three reporting months are presented in **Appendix H**.



Table 5.4 Summary of Noise Monitoring Results

Noise Monitoring Station ID	Average, dB(A), Leq (30min) <sup>(2)</sup>	Range, dB(A), Leq (30min) <sup>(2)</sup>	Action Level	Limit Level, dB(A)
M1(SR77) <sup>(1)</sup>	64.8	59.0 – 67.0	When one documented valid complaint is received	75

#### Remark:

- (1) Station / NSR ID as identified in Updated EM&A Manual / EIA Report for Widening of Tolo Highway/Fanling Highway between Island House Interchange and Fanling
- (2) +3dB(A) façade correction included
- 5.7.2 Major noise sources during the noise monitoring included construction activities of the Project and that along Tai Wo Service Road East, and nearby traffic noise.
- 5.7.3 No noise complaint was received in the reporting month, so no Action Level exceedance was recorded. Also, no Limit Level exceedance of noise monitoring was recorded in the reporting month.
- 5.7.4 The Event and Action Plan for the occurrence of non-compliance of the noise criteria is annexed in **Appendix G**.



#### **6 WATER MONITORING**

- 6.1.1 The box culvert works have been partially completed by the end of March 2014 except the last construction activity, installation of a base slab at Box Culvert ID4. Due to the loading requirement of a fresh water main under the box culvert, installation of the base slab at Box Culvert ID4 has been scheduled to be commenced in December 2016.
- 6.1.2 The construction works are temporarily suspended until the utilities diversion works complete. The 4-week post construction water quality monitoring will be commenced after the installation of the base slab finishes, hence the completion of the box culvert works.



#### 7 WASTE MANAGEMENT

- 7.1.1 The Contractor has registered as a chemical waste producer of the Project. The C&D materials and waste sorting were carried out on-site. Receptacles were provided for general refuse collection.
- 7.1.2 As advised by the Contractor, a total of 748m³ of excavated material has been generated. 407m³ of inert C&D materials was disposed of at public fill to Tuen Mun Area 38. 201m³ inert C&D materials were reused on site. 125m³ of general refuse was disposed of at North East New Territories (NENT) Landfill. 1m³ of plastics was collected by recycling contractor in the reporting month. No paper/cardboard packaging was collected by recycling contractor in the reporting month. 1m³ of metals was collected by recycling contractor in the reporting month. No chemical waste was collected by licensed contractor in the reporting period. Details of the waste management data are presented in **Appendix K**.



#### 8 ENVIRONMENTAL SITE INSPECTION AND AUDIT

#### 8.1 Site Inspection

- 8.1.1 Site inspections were carried out on a weekly basis to monitor the implementation of proper environmental pollution control and mitigation measures for the Project. A summary of the site inspection is provided in **Appendix L**.
- 8.1.2 In the reporting month, 4 site inspections were carried out on 7, 16, 21 and 28 November 2016. The one held on 28 November 2016 was a joint inspection with the IEC, ER, ET and Contractor. No site inspection was conducted by the EPD during the reporting month. No non-compliance was recorded during the site inspection. A summary of the reminders and observations recorded during the site inspections are presented in **Table 8.1**.

Table 8.1 Observations and Recommendations of Site Audit

Parameters	Date	Observations and Recommendations	Follow-up
Water Quality	N/A	N/A	N/A
Air Quality	N/A	N/A	N/A
Noise	N/A	N/A	N/A
Waste / Chemical Managem- ent	N/A	N/A	N/A
Landscape & Visual	N/A	N/A	N/A
Permits / Licenses	N/A	N/A	N/A



## 9 IMPLEMENTATION STATUS OF ENVIRONMENTAL MITIGATION MEASURES

9.1.1 The Contractor has implemented the relevant environmental mitigation measures as specified in the EIA Reports, EPs and updated EM&A Manual. The implementation status of environmental mitigation measures during the reporting period is summarized in **Appendix L**.



#### 10 SUMMARY OF EP SUBMISSION IN THE REPORTING MONTH

10.1.1 The status of the required submission under the EP during the reporting period is summarized in **Table 10.1**.

Table 10.1 Status of Required Submission under Environmental Permit

EP Condition	Submission	Submission Date
Condition 3.3	Monthly EM&A Report for October 2016	14 November 2016



#### 11 ENVIRONMENTAL NON-CONFORMANCE

#### 11.1 Summary of Monitoring Exceedances

- 11.1.1 No exceedance of Action and Limit Level was recorded for 24-hour TSP monitoring at the monitoring location AM1(SR77) in the reporting month.
- 11.1.2 No exceedance of Action and Limit Level was recorded for 1-hour TSP monitoring at the monitoring location AM1(SR77) in the reporting month.
- 11.1.3 No noise complaint was received in the reporting month, so no Action Level exceedance was recorded. Also, no Limit Level exceedance of noise monitoring was recorded in the reporting month.

#### 11.2 Summary of Environmental Non-Compliance

11.2.1 No environmental non-compliance was recorded in the reporting month. The cumulative statistics are provided in **Appendix N**.

#### 11.3 Summary of Environmental Complaints

11.3.1 No environmental complaints were received in the reporting month. The cumulative statistics are provided in **Appendix N**.

#### 11.4 Summary of Environmental Summon and Successful Prosecutions

11.4.1 No environmental related prosecution or notification of summons was received in the reporting month. The cumulative statistics are provided in **Appendix N**.



#### 12 FUTURE KEY ISSUES

#### 12.1 Construction Programme for the Next Month

- 12.1.1 The major construction works in the coming reporting month are anticipated to include:
  - Boundary Wall for Pumping Station;
  - Cable Detection and Trial Trenches;
  - Construction of Remaining Slab of Box Culvert ID05;
  - Demolition of Valve Control House;
  - Footbridge Construction;
  - Gabion wall construction;
  - Re-provisioning of Kiu Tau Footbridge;
  - Storm Drains Laying;
  - Noise Barrier Construction;
  - Pier / Pier Table Construction;
  - Pile Cap Works;
  - Portal Beam Construction;
  - Retaining Wall Construction;
  - Road Works;
  - Sewer Works;
  - Slope Reinstatement Works near Bridge E;
  - Utilities Duct Laying;
  - Viaduct Segment Erection; and
  - · Water Main Laying.

#### 12.2 Key Issues for the Coming Month

- 12.2.1 Key issues to be considered in the coming month are anticipated to include:
  - Site discharges should be properly collected and treated prior to discharge;
  - Properly maintain all drainage facilities and wheel washing facilities on site;
  - Expose slopes and dusty stockpile should be covered up properly if no work will be conducted;



- Operation of construction plant should be sequenced where practicable;
- Good housekeeping should be maintained and general refuse should be removed regularly;
- Chemical waste should be stored, handled and disposed of properly;
- Properly store and label oils and chemicals on site; and
- A spill response procedure shall be in place and absorption material available for minor spillages.

#### 12.3 Monitoring Schedule for the Next Month

12.3.1 The tentative schedule for environmental monitoring for the coming month is provided in **Appendix D**.



#### 13 CONCLUSIONS AND RECOMMENDATIONS

#### 13.1 Conclusions

- 13.1.1 The construction phase EM&A programme of the Project commenced on 5 November 2013.
- 13.1.2 The 1-hr TSP, 24-hr TSP and noise monitoring were carried out in the reporting period.
- 13.1.3 No exceedance of Action and Limit Level was recorded for 24-hour TSP monitoring at the monitoring location AM1(SR77) in the reporting month.
- 13.1.4 No exceedance of Action and Limit Level was recorded for 1-hour TSP monitoring at the monitoring location AM1(SR77) in the reporting month.
- 13.1.5 No noise complaint was received in the reporting month, so no Action Level exceedance was recorded. Also, no Limit Level exceedance of noise monitoring was recorded in the reporting month.
- 13.1.6 Four (4) environmental site inspections were carried out in the reporting month. Recommendations on remedial actions were given to the Contractors for the deficiencies identified during the site audit.
  - Temporary Suspension of Box Culvert Works and Water Quality Monitoring
- 13.1.7 The box culvert works have been partially completed by the end of March 2014 except the last construction activity, installation of a base slab at Box Culvert ID4. Due to the loading requirement of a fresh water main under the box culvert, installation of the base slab at Box Culvert ID4 has been scheduled to be commenced in December 2016.
- 13.1.8 The construction works are temporarily suspended until the utilities diversion works complete. The 4-week post construction water quality monitoring will be commenced after the installation of the base slab finishes, hence the completion of the box culvert works.

#### 13.2 Recommendations

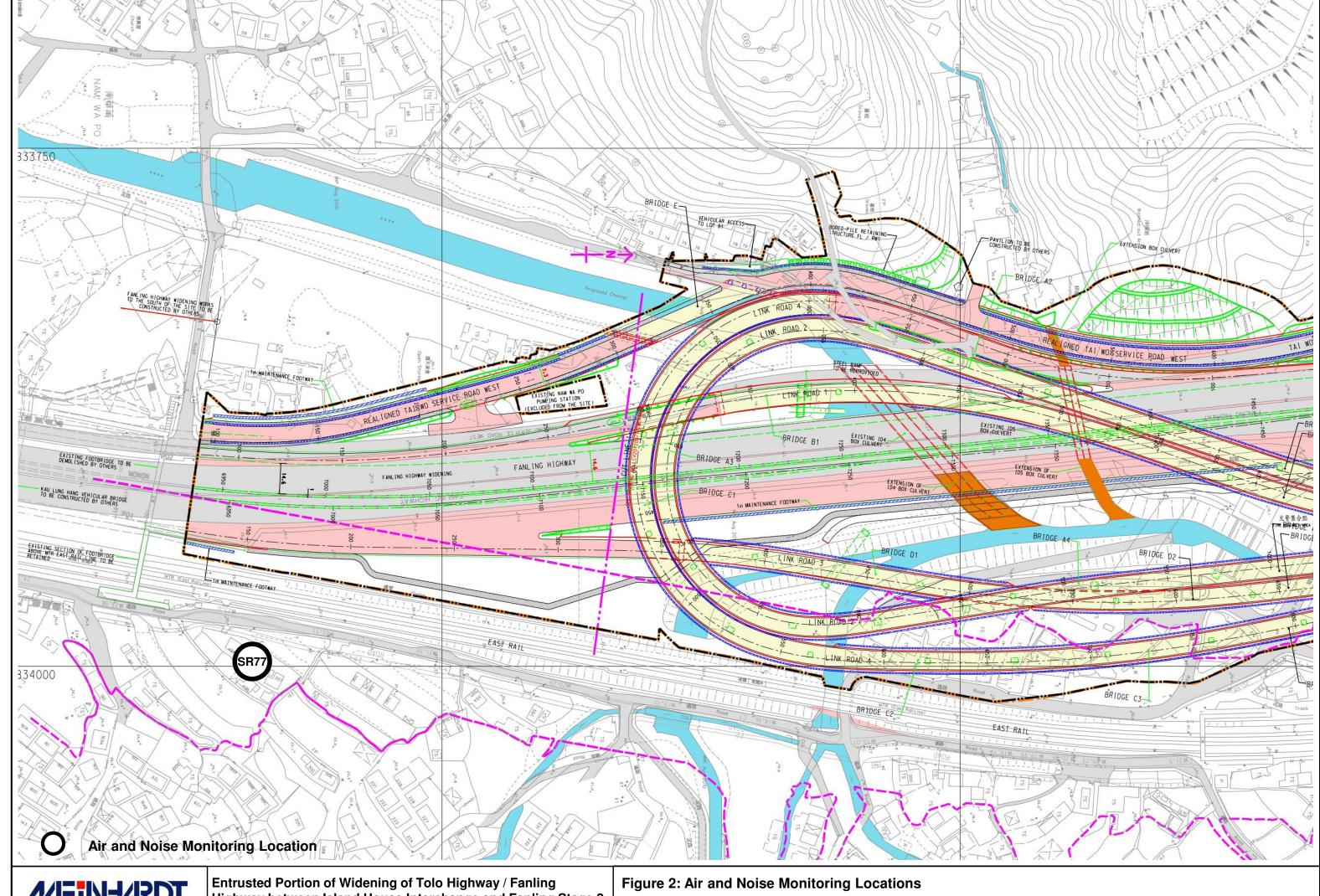
13.2.1 According to the environmental site inspections performed in the reporting month, there was no recommendation.



## **Figure**

Contract No. CV/2012/09 **俊和建築工程有限公司** Liantang / Heung Yuen Wai Boundary Control Point Site Formation and Infrastructure Works - Contract 3 CHUN WO CONSTRUCTION & ENGINEERING CO., LTD. SETTING OUT POINTS 833867.6259 837368.5638 833945.6833 837375.1412 C 833721.8117 838310.5250 D 833782.3083 838375.1303 ENGLINE OF GRACES IS E TO ME COMO TRUCTED BY OTHERS Works Area for Entrusted Portion CV201209-T-CWC-SK-001g\_AD\_edit.dgn 22/1/2014 17:10:34





MEIN-ARDT

Highway between Island House Interchange and Fanling Stage 2



## Appendix A Construction Programme

ivity ID	Activity Name	OD	RD	Start	Finish	TF		2016			2017	
							Nov		Dec	Jan	Feb	Mar
	ng Programme 2016-11-21											
Key Dates (Co			_						► KD10: Stage S4 - Completion of	of road widoning of Fanling Highwa	y within SP72 and allow accord	o for HV/2012/
KD-1300	KD10: Stage S4 - Completion of road widening of Fanling Highway within SBZ2 and allow access for HY/2012/06	0	0		01-Dec-16*		)		ND 10. Stage 34 - Completion C	or load widering or Faring Fighwa	ay within 3622 and allow acces	5 101 171/2012/
•	lestones from Other Contracts								A Constitution of NID70 by ELIMO			
MS-DM04	Completion of NB70 by FHW3	0	0		01-Dec-16*	0	)		♦ Completion of NB70 by FHW3			
Related to Nor	rth Buffer Zone								!			
MS-NBZ020	Shift existing FLHN NB 3 lanes eastward [TTA no.R-4]	0	0	26-Nov-16*		-27		♦ Si	nift existing FLHN NB 3 lanes eastwa	rard [TTA no.R-4]		
Related to Sou	uth Buffer Zone											
MS-SBZ110	Shift existing FLHS SB Slow Lane to future FLH 1st Lane by FHW3 Contractor (TTA stage S10)	0	0	28-Nov-16*		C	D	•	Shift existing FLHS SB Slow Lane to	to future FLH 1st Lane by FHW3 C	Contractor (TTA stage S10)	
MS-SBZ120	Shift existing FLHS SB Middle Lane to future FLH 2nd Lane by FHW3 Contractor (TTA stage S11)	0	0	22-Jan-17*		C	Ō			♦ Shift	existing FLHS SB Middle Lane	to future FLH
MS-SBZ210	Shift existing TWSRW NB to per manent alignment by FHW3 Contractor (TTA stage	0	0	31-Jan-17*		C		-			Shift existing TWSRW N	3 to per manen
	S10)											
•	nes and Events			00.11 404	00.11 40							
MS-1050	T5: TTA to shift partial FLHN NB eastward to existing SB connecting FHW3's TTA Scheme [TTA no.R-4]	1	1	26-Nov-16*	26-Nov-16	-27		" Т:	TTA to shift partial FLHN NB east			
MS-0120	Completion of 2 nos. of piers crash with existing FLH (by 1 set)	0	0		10-Jan-17	50				◆ Completion of 2 no	os. of piers crash with existing l	LH (bý 1 set)
MS-1070A	T7a: TTA to shift FLH SB 3 Lanes to the Permanent Alignment & FLHS SB 2nd lane [TTA no.R-5]	1	1	28-Jan-17	28-Jan-17*	C					T7a: TTA to shift FLH SB 3	anes to the Ρε
Major Procure	ement & Delivery								[			
Footbridge Ste	eel Truss											
MM-3010	Fabrication Delivery of Footbridge Steel Truss (incl. KT-AB4, KT-RP3 & KT-P5), Western Side	88	24	30-Aug-16 A	17-Dec-16	21			Fabrication [	Delivery of Footbridge Steel Truss	(ind. KT-AB4, KT-RP3 & KT-P	i), Western Si
MM-3000	Fabrication Delivery of Footbridge Steel Truss (incl. KT-FB-1-1, 2A & 2B), Fanling Highway Section	73	27	30-Aug-16 A	17-Dec-16	4			Fabrication I	Delivery of Footbridge Steel Truss	(incl. KT-FB-1-1, 2A & 2B), Fa	nling Highway
MM-3020	Fabrication Delivery of Footbridge Steel Truss (incl. KT-P3, P4, KT-RP-1 & 2, KT-SC-1, KT-AB1 & AB2), Eastern Side	92	34	30-Aug-16 A	31-Dec-16	12			<u>:</u>	Fabrication Delivery of Footbr	idge Steel Truss (incl. KT-P3, F	4, KT-RP-1 &
MM-3030	On-Site Welding for Steel Truss KT-FB-1-2A & 2B	14	14	19-Dec-16	06-Jan-17	3	3 <u> </u>			On-Site Welding for Ste	eel Truss KT-FB-1-2A & 2B	
I ift for New Ki	iu Tau Footbridge											
MM-4000	Procurement, Fabrication and delivery of Lift	120	120	10-Jan-17	13-Jun-17	68	3				<u> </u>	<u> </u>
Design and Su	ubmissions											
Statutory App												
PRE-1410	Approval of Lift for BFA for new Kiu Tau Footbridge - HyD	60	40	27-Jul-16 A	09-Jan-17	68			<u></u>	Approval of Lift for	BFA for new Kiu Tau Footbridg	 e - HyD, Appro
Method Staten	ment and Design (Major) Approved by AECOM											
PRE-2030	Submission of E&M design for lighting of Kiu Tau Footbridge	60	30	05-Sep-16 A	24-Dec-16	27			Sub	mission of E&M design for lighting	of Kiju Tau Footbridge, Submis	ion of F&M de
PRE-2040	Submission of E&M design for lighting inside viaduct structures of Bridge A, B, C & D	60	30	01-Apr-16 A		102						
		60	30	01-Apr-16 A	24-Dec-16	102			Subi	mission of E&M design for lighting	inside viaduct structures of Bri	ige A, B, C &
	B - Fanling Highway Widening (KD-1 & KD-2)								ļ			
	vay South Portion between CH6935 and CH7470											
	way Zone 1 between CH6935 and CH7130 (within SBZ2)											
FHW-1130*	Pipe Laying - DN1200 Watermains (CHC) along Fanling Highway (80 m long, 4 m	182	0	20-Feb-14 A	16-Nov-16 A							
FHW-1220	depth)  Noise Barrier NB68 - Footing at central median (Bay 1 - 4, 77m)	63	56	11-Nov-16 A	27-Jan-17	2					Noise Barrier NB68 - Footing	at central me
						07			-		Noise Barrier NBoo - Footini	<u>i</u>
FHW-1150	Noise Barrier NB70 - Footing adjacent to SB lane (30m)	70	70	02-Dec-16	03-Mar-17	37						N-
	T			1			EDD 0( 111 61	110010	100	2 Month Dallin - Da	00000000000000000000000000000000000000	2 11 01
	Actual	Work				C	EDD Contract No. C	v/2012	/09		ogramme updated to 201	_
	Remai	ining W	/ork							Date Revisi		Approv
		•			Liantang	/ н	eung Yuen Wai BCP	- Site	Formation &	20-Nov-16 Rev.1	SL	
A 11 -	Summ	nary Ba	r		Liamany		_					
	中建築工程有限公司 Critica	l Rema	inina '	Work		Inf	frastructure Works, (	Contra	ct 3			+
Chun	WO CONSTRUCTION & ENGINEERING CO., LTD.		9				•					4
	◆ Milesto	one					Month Dalling Dee		_			
	Project	t Basel	line Ra	ar		•	3-Month Rolling Prog	gramm	ie			
	Flojec	n Dasel	10 00	<b>"</b>								+

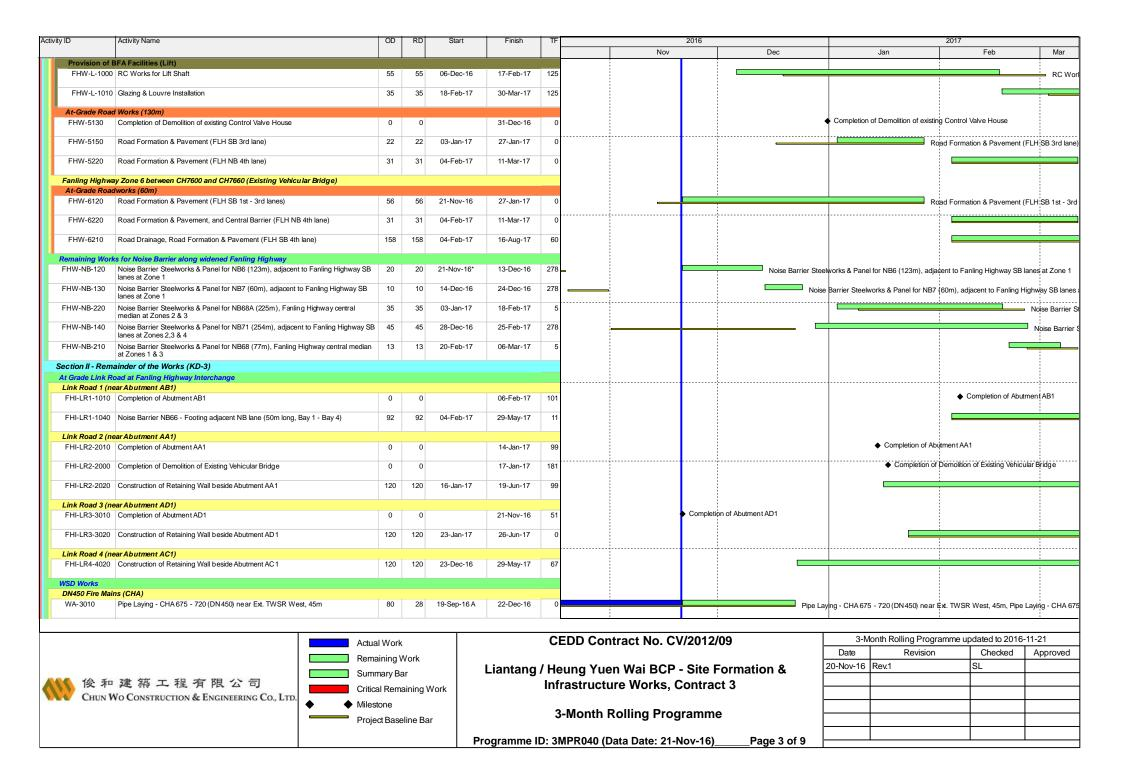
Programme ID: 3MPR040 (Data Date: 21-Nov-16)\_


\_Page 1 of 9


/ ID	Activity Name	OD	RD	Start	Finish	TF		2016	D.,		1	2017		Mai
FHW-1230	Road Formation (Middle Part: FLH NB Fast lanes), except CH.6935 - CH.7035	50	50	04-Jan-17	09-Mar-17	- 2	l N	JV	Dec		Jan	Feb		iviai
	7 0/ / 0/7/02 / 0/7/02													
At-Grade Roads	y Zone 2 between CH7130 and CH7290 works (160m)					_								
	Noise Barrier NB68A - Footing at central median (Bay 1 - 12, 141m)	70	18	27-Jul-16 A	10-Dec-16	14				<ul> <li>Noise Barrie</li> </ul>	r NB68A - Footing at ce	r ntral median (Bay 1 -	12, 141m),	, Noise E
FHW-2360	Temporary Platform for Mini-Pile Installation Works within WSD Restriction Zone	40	40	01-Dec-16*	19-Jan-17*	14						Temp	orary Platfo	orm for M
FHW-2230	Road Formation & Pavement and Central Barrier (Middle Part: FLH NB 4th lanes)	55	55	13-Dec-16	24-Feb-17	1:							,	
	Construction of opening on the existing retaining wall for piling works	35	35	20-Jan-17	08-Mar-17	1								1
		35	35	20-Jan-17	08-Mar-17	14								$\overline{}$
Fanling Highway Box Culvert Ext	y Zone 3 between CH7290 and CH7380													
ID4-3090	Bay 1 - Remaining Base Slab (To be carried out after diversion of DN1400 water mains)	95	95	21-Nov-16*	21-Mar-17	87						!		<del></del>
At-Grade Roady														
FHW-3210	Noise Barrier NB68A - Pre-drilling and Mini-Piling at central median (CSD: 20 nos)	50	21	21-May-16 A	14-Dec-16	808			Noise Barrier	NB68A - Pre-dri	lling and Mini-Pi <b>li</b> ng at ce	ntral median (CSD:	0 nos), Noi	ois e Barı
FHW-3220B	Noise Barrier NB68A - Footing at central median (Bay 14 - 18, 50m)	32	32	23-Nov-16	31-Dec-16		-		<u> </u>	N	oise Barrier NB68A - Fo	; bling at central medi	n (Bay 14 -	- 18, 50
FHW-3230	Road Formation & Central Barrier (Middle Part: FLH NB 4th lanes)	55	55	13-Dec-16	24-Feb-17	13								ــــــ
Fanling Highway	North Portion between CH7470 and CH7925						<del> </del>					<u> </u>		
	/ Zone 4 between CH7380 and CH7470													
At-Grade Road	• •													
FHW-4210	Road Drainage, Road Formation & Pavement (FLH SB 3rd lanes)	33	33	17-Dec-16	27-Jan-17	(					Ro	ad Drainage, Road	ormation 8	& Paver
FHW-4220	Road Formation & Pavement, and Central Barrier (Middle Part: FLH NB 4th lanes)	55	55	13-Dec-16	24-Feb-17	13				_		1		<u> </u>
Fanling Highway	/ Zone 5 between CH7470 and CH7600 (Provision of Kiu Tau Footbridge)											i    		
	idge Reprovision (East)													
FHW-5010B	KT-AB2 - Pile Cap, Abutment and Bearing Installation	65	13	04-Aug-16 A	05-Dec-16	29			KT-AB2 - Pile Cap, Abut	ment and Bearin	g Installation, KT-AB2 -	Pile Cap, Abutment a	nd Bearing	Installat
FHW-5010A1	KT-AB1 (North Portion) - Pile Cap, Abutment and Bearing Installation	65	13	01-Aug-16 A	05-Dec-16	29			KT-AB1 (North Portion)	- Pile Cap, Abutr	nent and Bearing Installa	tion, KT-AB1 (North	Portion) - P	ile Cap
FHW-5090	Additional BFA Facilities - Pile Cap & Sump Pit (covered by VO no. 59)	50	13	01-Aug-16 A	05-Dec-16	125			1		Pile Cap & Sump Pit (cov	1		1
FHW-5010A2	KT-AB1 (South Portion) - Pile Cap, Abutment and Bearing Installation	44	13	05-Sep-16 A	05-Dec-16	40	:				KT-AB1 (South Portion			
FHW-5030	Erection of Temporary Support and Working Platform at Central Median for Steel Truss Installation	21	21	21-Nov-16*	14-Dec-16	20			Erection of Te	mporary Suppor	t and Working Platform	¦ at Central Median for	Steel Truss	s Install:
	KT-P2 & P3 - Pier Construction	22	22	21-Nov-16	15-Dec-16				KT-P2 & P3	- Pier Construction	on			
FHW-5010D2	KT-P4 - Pier Construction	40	23	03-Sep-16 A	16-Dec-16				KT-P4 - Pie	r Construction, k	⟨T-P4 - Pier Construction	1		
FHW-5010C3	KT-P2 & P3 - RC Deck & Bearing Installation	10	10	21-Dec-16	04-Jan-17						2 & P3 - RC Deck & Bea			
	KT-P4 - RC Deck & Bearing Installation	10	10	22-Dec-16	05-Jan-17					<u></u>	P4 - RC Deck & Bearing	ļ		
								_		KI-F				
	Steel Truss Installation at TWSR East	11	11	11-Jan-17	23-Jan-17							el Truss Installation		
FHW-5040	Steel Truss Installation across Fanling Highway	16	16	10-Jan-17	27-Jan-17						St	el Truss Installation	cross Fanli	ling High
FHW-5050	Installation of Bridge Decking and Cladding	12	12	04-Feb-17	17-Feb-17	14								+
FHW-5060	Installation of Drainage and Lighting Facilities (Overall)	25	25	04-Feb-17	04-Mar-17									
							; 		i			i		
	Actua	al Work				С	EDD Contract No	CV/201	2/09		Month Rolling Progr	<del></del>		
	Rem	aining W	/ork							Date	Revision	Chec	ed A	Approv
	Sum	mary Ba	r		Liantang	/ H	eung Yuen Wai B	CP - Site	Formation &	20-Nov-16	Rev.1	SL		
	建築工程有限公司	al Rema		Work	J		rastructure Work				1			
CHUN W	O CONSTRUCTION & ENGINEERING CO., LTD.		Ü							-	+		-	
							-Month Rolling P							

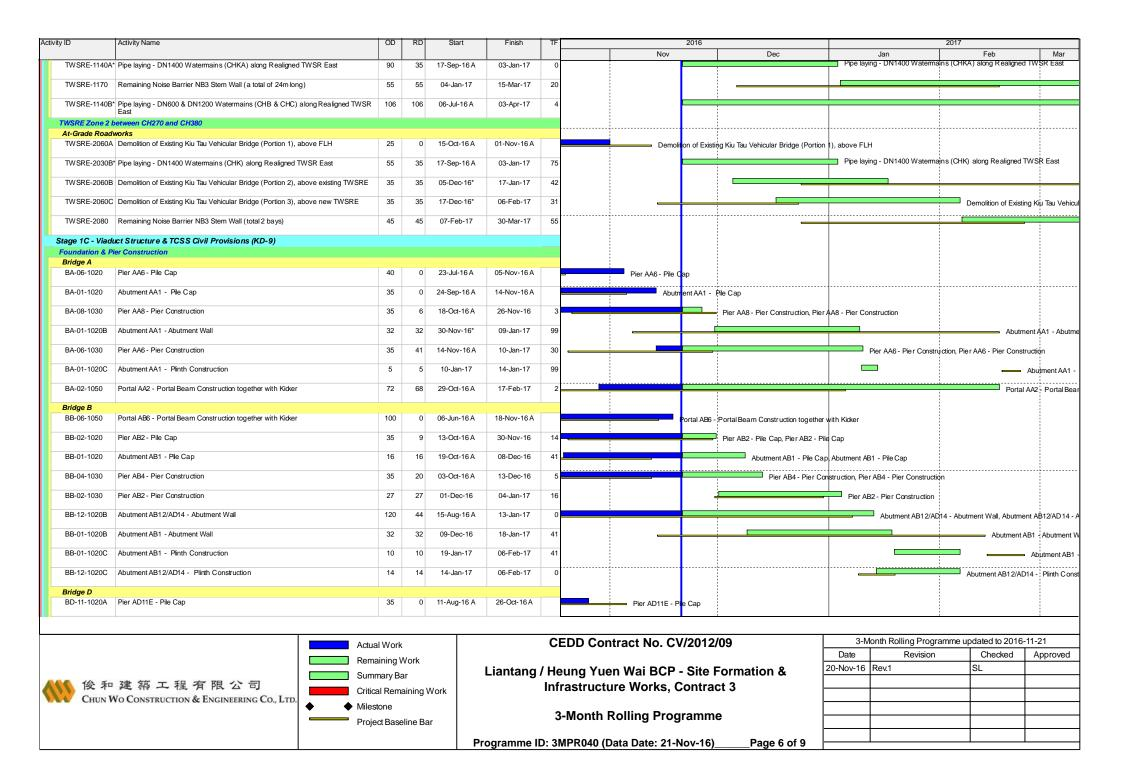
Programme ID: 3MPR040 (Data Date: 21-Nov-16)\_

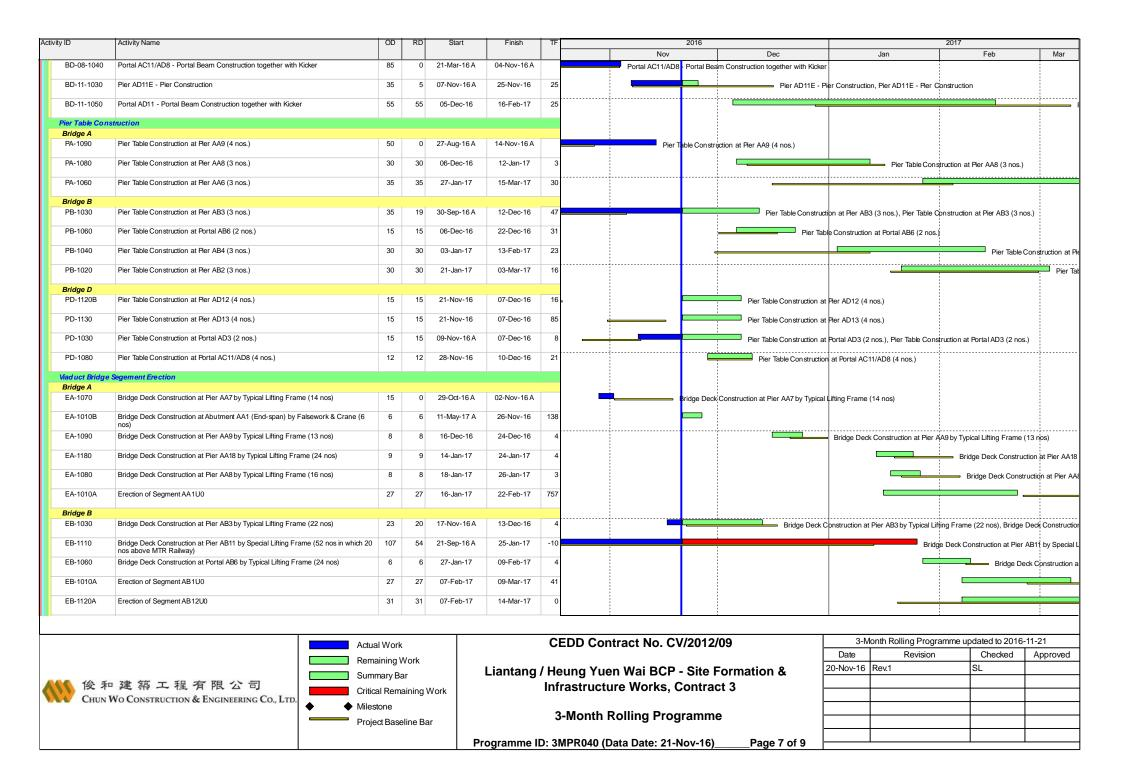
\_Page 2 of 9

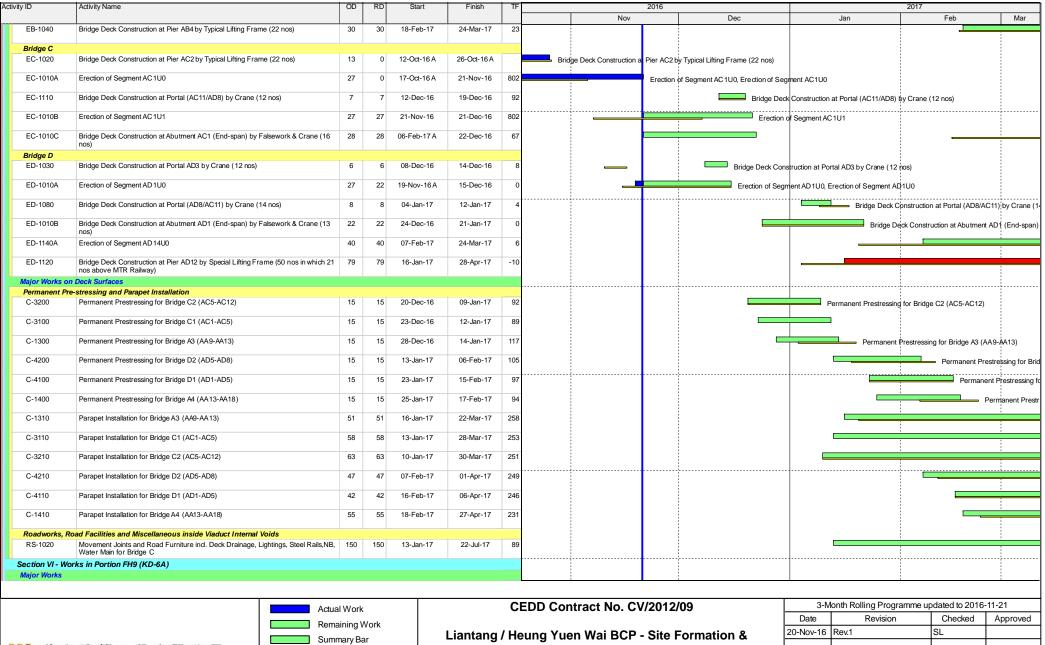
















iantang / Heung Yuen Wai BCP - Site Formation & Infrastructure Works, Contract 3

3-Month Rolling Programme

Page 8 of 9

Programme ID: 3MPR040 (Data Date: 21-Nov-16)

0	onarrioning riogrammo ap		
Date	Revision	Checked	Approved
0-Nov-16	Rev.1	SL	

Activity ID	Activity Name	OD	RD	Start	Finish	TF	F 2016				2017			
								Nov		Dec	Jan		Feb	Mar
S6-2000*	Construction of Abutment AB12/AD14 (including Piling, Pile Cap & Abutment construction)	276	58	06-Feb-15 A	06-Feb-17	0						Con	nstruction of Abutme	ht AB12/AD1
S6-4010	Falsework Erection for Installation of Bridge Deck at Abutment AB12	45	45	23-Jan-17	22-Mar-17	0								
S6-4000	Falsework Erection for Installation of Bridge Deck at Abutment AD14	45	45	08-Feb-17	31-Mar-17	0								
Landscaping &	Establishment Works (KD-4, 4A, 5, 5A, 6)													
Secton III - Rem	nainder of Landscaping Softworks Not Included in Secton IIIA													
S3-1020	Remaining Drainage Works and Land Formation at FH3, FH4, FH5	90	90	27-Jan-17	25-May-17	25								
												- 1		

俊和建築工程有限公司 CHUN Wo CONSTRUCTION & ENGINEERING Co., LTD.



CEDD Contract No. CV/2012/09

Liantang / Heung Yuen Wai BCP - Site Formation & Infrastructure Works, Contract 3

**3-Month Rolling Programme** 

Page 9 of 9

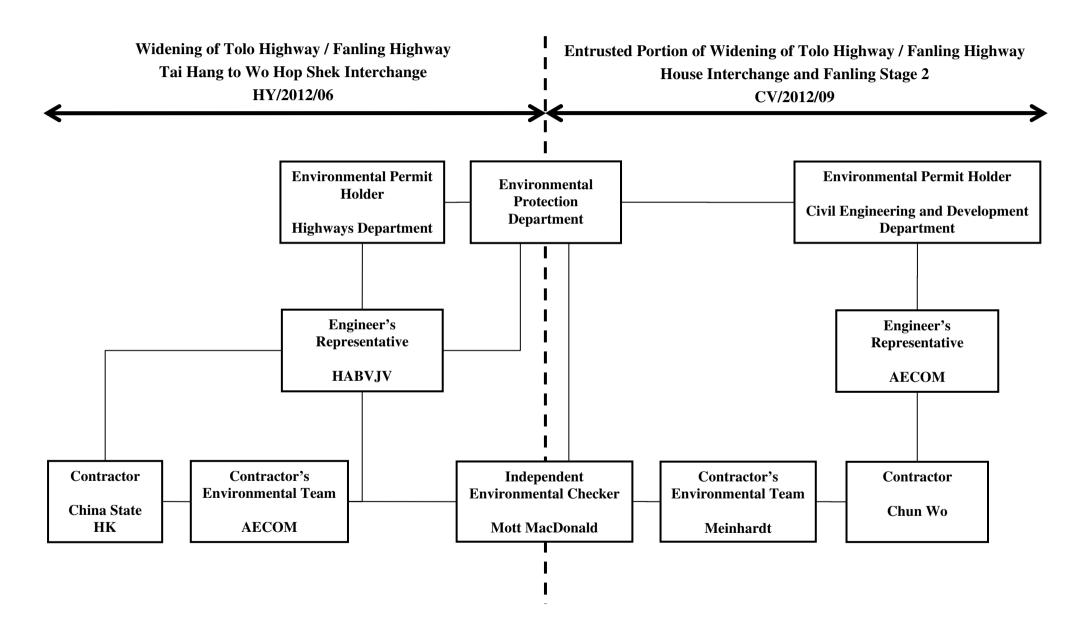
Programme ID: 3MPR040 (Data Date: 21-Nov-16)\_

3-M	onth Rolling Programme up	3-Month Rolling Programme updated to 2016-11-21							
Date	Revision	Checked	Approved						
20-Nov-16	Rev.1	SL							



# Appendix B Project Organization Structure







# Appendix C Calibration Certificates of Monitoring Equipment



TISCH ENVIRONMENTAL, INC. 145 SOUTH MIAMI AVE VILLAGE OF CLEVES, OH 45002 513.467.9000 877.263.7610 TOLL FREE 513.467.9009 FAX

#### ORIFICE TRANSFER STANDARD CERTIFICATION WORKSHEET TE-5025A

Operator		Rootsmeter Orifice I.I		438320 1612	Ta (K) - Pa (mm) -	295 - 745.49
PLATE OR Run #	VOLUME START (m3)	VOLUME STOP (m3)	DIFF VOLUME (m3)	DIFF TIME (min)	METER DIFF Hg (mm)	ORFICE DIFF H2O (in.)
1 2 3 4 5	NA NA NA NA NA	NA NA NA NA NA	1.00 1.00 1.00 1.00	1.3770 0.9710 0.8710 0.8310 0.6860	3.2 6.4 7.8 8.7 12.6	2.00 4.00 5.00 5.50 8.00

#### DATA TABULATION

Vstd	(x axis) Qstd	(y axis)		Va	(x axis) Qa	(y axis)
0.9866 0.9824 0.9804 0.9793 0.9741	0.7165 1.0117 1.1256 1.1785 1.4200	1.4078 1.9909 2.2259 2.3345 2.8155		0.9957 0.9914 0.9894 0.9883 0.9830	0.7231 1.0210 1.1360 1.1893 1.4330	0.8896 1.2581 1.4066 1.4753 1.7792
Qstd slop intercept coefficie	(b) =	2.00411 -0.03059 0.99995	n e n	Qa slope intercept coefficie	= (b) $=$	1.25494 -0.01933 0.99995
y axis =	SQRT[H20(E	Pa/760) (298/5	ra)]	y axis =	SQRT[H2O(	[a/Pa)

#### CALCULATIONS

Vstd = Diff. Vol[(Pa-Diff. Hg)/760](298/Ta)

Qstd = Vstd/Time

Va = Diff Vol [(Pa-Diff Hg)/Pa]

Qa = Va/Time

For subsequent flow rate calculations:

Qstd =  $1/m\{[SQRT(H2O(Pa/760)(298/Ta))] - b\}$ 

 $Qa = 1/m\{[SQRT H2O(Ta/Pa)] - b\}$ 

#### TSP Sampler Calibration

#### SITE

Location: Lian Tang 3
Sampler: TE-5170 MFC (Serial # : 2359) Date: November 5, 2016 Sam Wong Tech:

#### CONDITIONS Barometric Pressure (in Hg): 39.90 Corrected Pressure (mm Hg): 1013 Temperature (deg F): Temperature (deg K): 299 Average Press. (in Hg): 39.90 Corrected Average (mm Hg): 1013 Average Temp. (deg F): Average Temp. (deg K):

#### CALIBRATION ORIFICE

Make: Tisch Qstd Slope: 2.00411 Model: TE-5025A Qstd Intercept: -0.03059 Serial#: 1612 Date Certified: March 14, 2016

	CALIBRATIONS							
Plate or Test #	H2O (in)	Qstd (m3/min)	I (chart)	IC (corrected)	LINEAR REGRESSION			
1	12.00	2.009	56.0	64.61	Slope =	31.4853		
2	10.00	1.836	52.0	59.99	Intercept =	2.0532		
3	8.20	1.664	48.0	55.38	Corr. coeff.=	0.9987		
4	5.20	1.328	38.0	43.84				
5	3.20	1.045	30.0	34.61	<pre># of Observations:</pre>	5		

#### Calculations

Qstd = 1/m[Sqrt(H2O(Pa/Pstd)(Tstd/Ta))-b]

IC = I[Sqrt(Pa/Pstd)(Tstd/Ta)]

Qstd = standard flow rate

IC = corrected chart response I = actual chart response

m = calibrator Qstd slope

b = calibrator Qstd intercept

Ta = actual temperature during calibration (deg K)

Pa = actual pressure during calibration (mm Hg)

Tstd = 298 deg K

Pstd = 760 mm Hg For subsequent calculation of sampler flow:

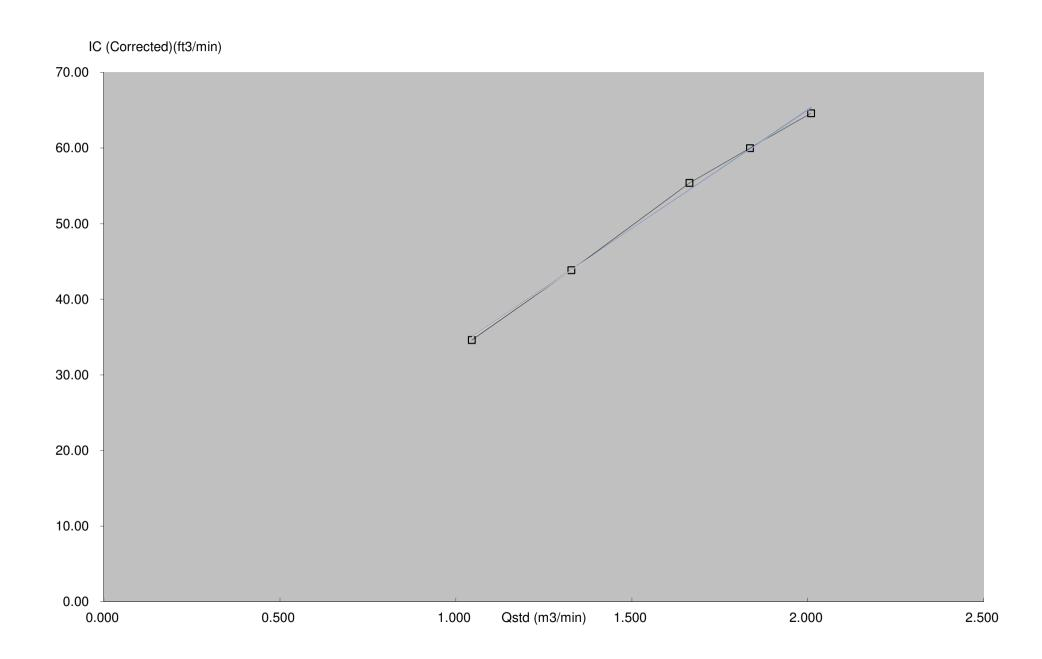
1/m((I)[Sqrt(298/Tav)(Pav/760)]-b)

= sampler slope = sampler intercept m

b

= chart response

Tav = daily average temperature Pav = daily average pressure





Certificate No. 607984

Page

2 Pages

Customer: Enovative Environmental Service Limited

Address: Flat 6, 3/F, Block E, Wah Lok Industrial Centre, 31-35 Shan Mei Street, Shatin, N.T., Hong Kong.

Order No.: Q63261

Date of receipt

6-Sep-16

#### **Item Tested**

Description : Sound Level Calibrator

Manufacturer: Rion

I.D.

: 215901

Model

: NC-74

Serial No.

: 34857296

#### **Test Conditions**

Date of Test: 23-Sep-16

Supply Voltage : --

**Ambient Temperature:** 

 $(23 \pm 3)^{\circ}C$ 

Relative Humidity: (50 ± 25) %

#### **Test Specifications**

Calibration check.

Ref. Document/Procedure: F21, Z02, IEC 60942.

#### **Test Results**

All results were within the IEC 60942 Class 1 specification.

The results are shown in the attached page(s).

Main Test equipment used:

Equipment No	o. Description	Cert. No.	Traceable to
S014	Spectrum Analyzer	605758	NIM-PRC & SCL-HKSAR
S240	Sound Level Calibrator	601604	NIM-PRC & SCL-HKSAR
S041	Universal Counter	607883	SCL-HKSAR
S206	Sound Level Meter	605757	SCL-HKSAR

The values given in this Calibration Certificate only relate to the values measured at the time of the test and any uncertainties quoted will not include allowance for the equipment long term drift, variations with environmental changes, vibration and shock during transportation, overloading, mis-handling, or the capability of any other laboratory to repeat the measurement. Hong Kong Calibration Ltd. shall not be liable for any loss or damage resulting from the use of the equipment.

The test equipment used for calibration are traceable to International System of Units (SI), or by reference to a natural constant. The test results apply to the above Unit-Under-Test only

Calibrated by :

Approved by:

23-Sep-16

Alan Chu

This Certificate is issued by

Hong Kong Calibration Ltd.

Unit 8B, 24/F., Well Fung Industrial Centre, No. 58-76, Ta Chuen Ping Street, Kwai Chung, NT, Hong Kong.

Tel: 2425 8801 Fax: 2425 8646

The copyright of this certificate is owned by Hong Kong Calibration Ltd.. It may not be reproduced except in full.



Certificate No. 607984

Page 2 of 2 Pages

Results:

#### 1. Generated Sound Pressure Level

UUT Nominal Value (dB)	Measured Value (dB)	IEC 60942 Class 1 Spec.
94	94.1	± 0.4 dB

Uncertainty: ± 0.1 dB

2. Short-term Level Fluctuation: 0.0 dB

IEC 60942 Class 1 Spec. : ± 0.1 dB

Uncertainty: ± 0.01 dB

#### 3. Frequency

UUT Nominal Value (kHz)	Measured Value (kHz)	IEC 60942 Class 1 Spec.
1	1.002 1	± 1 %

Uncertainty:  $\pm 3.6 \times 10^{-6}$ 

4. Total Distortion : < 1.3 %

IEC 60942 Class 1 Spec. : < 3 % Uncertainty :  $\pm$  2.3 % of reading

Remark: 1. UUT: Unit-Under-Test

2. The uncertainty claimed is for a confidence probability of not less than 95%.

3. Atmospheric Pressure: 1018 hPa.

----- END -----



Certificate No. 608737

Page 3 Pages

Customer: Enovative Environmental Service Limited

Address: Flat 6, 3/F, Block E, Wah Lok Industrial Centre, 31-35 Shan Mei Street, Shatin, N.T., Hong Kong.

Order No.: Q63459

Date of receipt

22-Sep-16

Item Tested

**Description**: Sound Level Meter

Manufacturer: B&K

I.D.

Model

: 2238

Serial No.

: 2694908

**Test Conditions** 

Date of Test:

3-Oct-16

Supply Voltage : --

Ambient Temperature :

 $(23 \pm 3)^{\circ}C$ 

Relative Humidity: (50 ± 25) %

**Test Specifications** 

Calibration check.

Ref. Document/Procedure: Z01, IEC 651 and IEC 804.

#### **Test Results**

All results were within the IEC 651 Type1 and IEC 804 Type1 specification.

The results are shown in the attached page(s).

Main Test equipment used:

Equipment No. Description

Cert. No.

Traceable to

S017

Multi-Function Generator

C147450

SCL-HKSAR

S240

Sound Level Calibrator

601604

NIM-PRC & SCL-HKSAR

The values given in this Calibration Certificate only relate to the values measured at the time of the test and any uncertainties quoted will not include allowance for the equipment long term drift, variations with environmental changes, vibration and shock during transportation, overloading, mis-handling, or the capability of any other laboratory to repeat the measurement. Hong Kong Calibration Ltd. shall not be liable for any loss or damage resulting from the use of the equipment.

The test equipment used for calibration are traceable to International System of Units (SI), or by reference to a natural constant. The test results apply to the above Unit-Under-Test only

Calibrated by :

Kin Wong

Approved by:

This Certificate is issued by

Hong Kong Calibration Ltd.

Date: 3-Oct-16

Unit 8B, 24/F., Well Fung Industrial Centre, No. 58-76, Ta Chuen Ping Street, Kwai Chung, NT, Hong Kong. Tel: 2425 8801 Fax: 2425 8646



Certificate No. 608737

Page 2 of 3 Pages

Results:

#### 1. SPL Accuracy

	UU	Γ Setting		Applied Value	UUT Reading (dB)	
Range	Freq. Wgt.	Bandwith	Center Freq.	(dB)		
20 ~ 100	A	BB/F		94.0	94.0	
	A	BB/S			94.0	
	C	BB/F			94.0	
40 ~ 120	A	BB/F		94.0	94.0	
	A	BB/F		114.0	114.2	

IEC 60651 Type 1 Spec. :  $\pm$  0.7 dB

Uncertainty:  $\pm 0.1 \text{ dB}$ 

2. Level Stability: 0.0 dB

IEC 60651 Type 1 Spec. :  $\pm$  0.3 dB

Uncertainty: ± 0.1 dB

#### 3. Linearity

#### 3.1 Level Linearity

UUT Range	Applied	UUT Reading	Variation	IEC 60651 Type 1 Spec.
(dB)	Value (dB)	(dB)	(dB)	(Primary Indicator Range)
140	114.0	114.0	0.0	± 0.7 dB
130	104.0	104.0	0.0	
120	94.0	94.0 (Ref.)		
110	84.0	84.0	0.0	
100	74.0	74.0	0.0	
90	64.0	64.0	0.0	
80	54.0	54.0	0.0	

Uncertainty: ± 0.1 dB

#### 3.2 Differential level linearity

UUT Range (dB)	Applied Value (dB)	UUT Reading (dB)	Variation (dB)	IEC 60651 Type 1 Spec.
120	84.0	84.1	+0.1	± 0.4 dB
	94.0	93.9 (Ref.)		
	95.0	95.0	0.0	± 0.2 dB

Uncertainty:  $\pm 0.1 \text{ dB}$ 



Certificate No. 608737

Page 3 of 3 Pages

#### 4. Frequency Weighting

A weighting

Frequenc	y Attenuat	ion (dB)	EC 60651 Type 1	Spec.
31.5 H	-39	9.3	- 39.4 dB, ± 1.5	dB
63 H	-20	5.2	- 26.2 dB, ± 1.5	i dB
125 H	[z -10	5.2	- 16.1 dB, ± 1	dB
250 H	Iz -	3.7	- 8.6 dB, ± 1	dB
500 H	[z -:	3.2	- 3.2 dB, ± 1	dB
1 kF	[z	0.0 (Ref)	$0 \text{ dB}, \pm 1$	dB
2 kH	[z +	1.2	$+$ 1.2 dB, $\pm$ 1	dB
4 kF	[z +	1.0	$+ 1.0 \text{ dB}, \pm 1$	dB
8 kF	[z -	1.2 -	1.1 dB, + 1.5 dB	~ -3 dB
16 kF	[z -	5.7	6.6 dB, + 3 dB	~- ∞

Uncertainty:  $\pm 0.1 \text{ dB}$ 

#### 5. Time Averaging

Applied Burst duty Factor	Applied Leq Value (dB)	UUT Reading (dB)	IEC 60804 Type 1 Spec.
continuous	40.0	40.0	
1/10	40.0	39.9	± 0.5 dB
$1/10^2$	40.0	39.9	
$1/10^3$	40.0	39.9	± 1.0 dB
$1/10^4$	40.0	39.5	

Uncertainty: ± 0.1 dB

Remarks:

- 1. UUT: Unit-Under-Test
- 2. The uncertainty claimed is for a confidence probability of not less than 95%.
- 3. Atmospheric Pressure: 1013 hPa
- 4. The UUT was adjusted with the laboratory's sound calibrator at the reference sound pressure level before the calibration.

----- END -----



# Appendix D EM&A Monitoring Schedules

#### Entrusted Portion of Widening of Tolo Highway / Fanling Highway between Island House Interchange and Fanling Stage 2 Impact Monitoring & Site Auditing Schedule for November 2016

			November 2016	ô		
Sun	Mon	Tue	Wed	Thu	Fri	Sat
		1	2	3	24-hour TSP + 3 x 1-hour TSP, Noise (SR77)	5
6	7 ET Site Walk(09:30am – 11:00am)	8	9	10 24-hour TSP + 3 x 1-hour TSP, Noise (SR77)	11	12
13	14	15	24-hour TSP + 3 x 1-hour TSP, Noise (SR77) ET Site Walk(09:30 am – 11:00 am) with Liantang Project-wide ET and IEC + SSEMC (To be confirmed)	17	18	19
20	21 ET Site Walk(09:30am – 11:00am)	22 24-hour TSP + 3 x 1-hour TSP	23 Noise (SR77)	24	25	26
27	28 ET Site Walk(09:30am – 11:00am) with Fanling Stage 2 IEC & Liantang Project-wide ET and IEC 24-hour TSP + 3 x 1-hour TSP, Noise (SR77)	29	30		1	

# Entrusted Portion of Widening of Tolo Highway / Fanling Highway between Island House Interchange and Fanling Stage 2 Impact Monitoring & Site Auditing Schedule for December 2016

			December 2016	6		
Sun	Mon	Tue	Wed	Thu	Fri	Sat
				1	<b>2</b> Water (I5, C3a, C3b)	3 24-hour TSP + 3 x 1-hour TSP, Noise (SR77)
4	5 ET Site Walk(09:30am – 11:00am) Water (I5, C3a, C3b)	6	<b>7</b> Water (I5, C3a, C3b)	8	9 24-hour TSP + 3 x 1-hour TSP, Noise (SR77) Water (I5, C3a, C3b)	10
11	12 ET Site Walk(09:30am – 11:00am) Water (I5, C3a, C3b)	13	14 Water (I5, C3a, C3b)	15 24-hour TSP + 3 x 1-hour TSP, Noise (SR77)	16 Water (I5, C3a, C3b)	17
18	19 Water (I5, C3a, C3b)	20	21 ET Site Walk(09:30 am – 11:00 am) with Liantang Project-wide ET and IEC + SSEMC (To be confirmed) 24-hour TSP + 3 x 1-hour TSP, Noise (SR77) Water (I5, C3a, C3b)	22	<b>23</b> Water (I5, C3a, C3b)	24 24-hour TSP + 3 x 1-hour TS (SR77)
25	26 The first weekday after Christmas Day	27 The second weekday after Christmas Day	28 Water (I5, C3a, C3b)	ET Site Walk(09:30am – 11:00am) with Fanling Stage 2 IEC & Liantang Project-wide ET and IEC (To be confirmed)	30 24-hour TSP + 3 x 1-hour TSP, Noise (SR77) Water (I5, C3a, C3b)	31 Water (I5, C3a, C3b)



# Appendix E Meteorological Data Extracted from Hong Kong Observatory

### Daily Extract of Meteorological Observations, November 2016

			Ho	ng Kong O	bserva	itory			King's Park	Waglan Is	aland^
Day	Mean Pressure (hPa)	Air T Absolute Daily Max (deg. C)	emperi Mean (deg. C)	ature Absolute Daily Min (deg. C)	Mean Dew Point (deg. C)	Mean Relative Humidity (%)	Mean Amount of Cloud (%)	Total Rainfall (mm)	Total Bright Sunshine (hours)	Prevailing Wind Direction (degrees)	Mean Wind Speed (km/h)
01	1019.7	25.3	23.9	22.5	18.0	69	76	0.0	5.2	020	31.2
02	1020.3	24.8	22.8	21.0	16.6	68	63	0.0	7.2	020	31.2
03	1019.3	24.8	21.8	20.1	15.0	66	54	0.0	7.5	010	28.2
04	1015.2	25.3	22.4	19.6	16.1	68	22	0.0	10.3	010	13.3
05	1013.0	26.9	23.8	21.7	19.6	77	56	0.0	7.5	100	13.4
06	1015.1	26.9	24.2	22.4	20.4	79	44	0.0	8.0	080	19.5
07	1016.6	28.4	25.3	23.4	21.8	81	52	0.0	10.1	070	21.6
80	1017.4	28.1	24.6	22.1	20.9	80	61	4.8	3.7	070	19.5
09	1019.5	22.1	20.7	19.0	17.3	81	88	1.3	0.0	020	33.0
10	1020.1	19.0	17.7	17.0	14.6	82	88	1.9	0.0	010	28.5
11	1018.8	22.3	20.0	17.1	16.5	80	92	Trace	0.1	020	20.6
12	1017.9	25.1	23.3	21.6	20.4	84	78	0.2	4.1	070	27.4
13	1016.9	26.9	24.7	23.8	21.9	85	65	0.0	3.5	070	19.3
14	1015.4	28.1	25.4	23.3	22.3	83	38	0.0	9.0	060	9.1
15	1015.8	29.2	25.7	23.8	22.2	81	38	Trace	9.7	080	13.7
16	1017.2	26.1	24.6	23.9	21.0	81	68	Trace	3.8	080	33.1
17	1016.6	27.5	24.8	23.6	20.7	78	59	Trace	9.0	070	26.7
18	1014.2	26.8	24.8	23.5	21.6	83	81	Trace	1.5	070	26.2
19	1013.1	28.0	25.8	24.0	21.6	78	80	1.4	5.4	060	24.4
20	1012.9	26.8	25.6	25.0	21.4	78	87	Trace	2.0	070	32.6
21	1012.9	25.3	24.7	24.0	21.9	85	87	0.3	0.4	080	36.7
22	1013.3	24.5	22.7	21.6	21.9	95	95	36.5	0.0	070	40.3
23	1016.2	21.6	20.5	16.7	19.3	93	92	25.9	0.0	050	42.1
24	1018.6	19.8	17.3	15.0	13.0	76	84	Trace	3.1	020	35.5
25	1016.4	22.3	20.0	17.4	16.0	78	88	0.1	2.9	050	35.1
26	1015.9	21.1	17.6	13.3	15.7	89	88	50.3	0.0	360	36.5
27	1016.9	19.9	16.2	12.8	13.1	83	75	8.6	5.6	360	27.5
28	1020.9	20.1	18.1	16.1	12.1	68	44	0.0	8.9	010	31.9
29	1022.3	20.5	19.2	17.5	12.6	66	82	0.0	1.3	020	27.0
30	1022.3	22.0	19.7	17.4	12.7	64	31	0.0	8.5	020	25.8
Mean/Total	1017.0	24.5	22.3	20.3	18.3	79	68	131.3	138.3	070	27.0
Normalŝ	1017.7	24.1	21.8	19.8	16.0	71	54	37.6	180.1	080	27.0

<sup>^</sup> Information of wind direction and wind speed for Waglan Island are based on automatic weather station data since January 1989

Trace means rainfall less than 0.05 mm

§ 1981-2010 Climatological Normal, unless otherwise specified



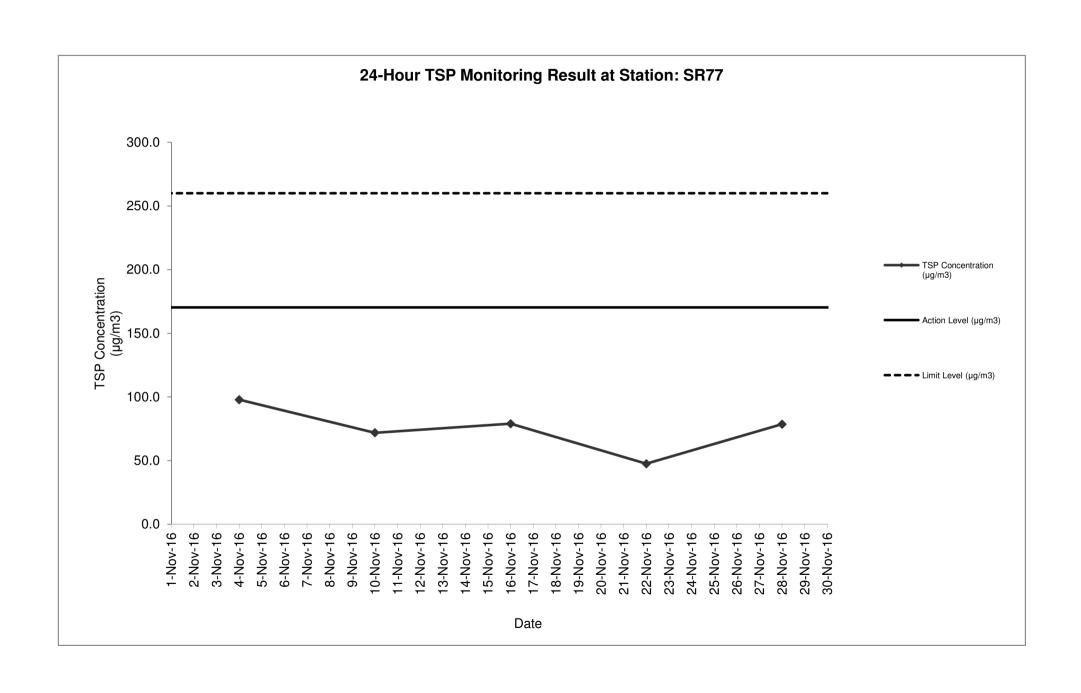
# Appendix F Air Quality Monitoring Results and their Graphical Presentation

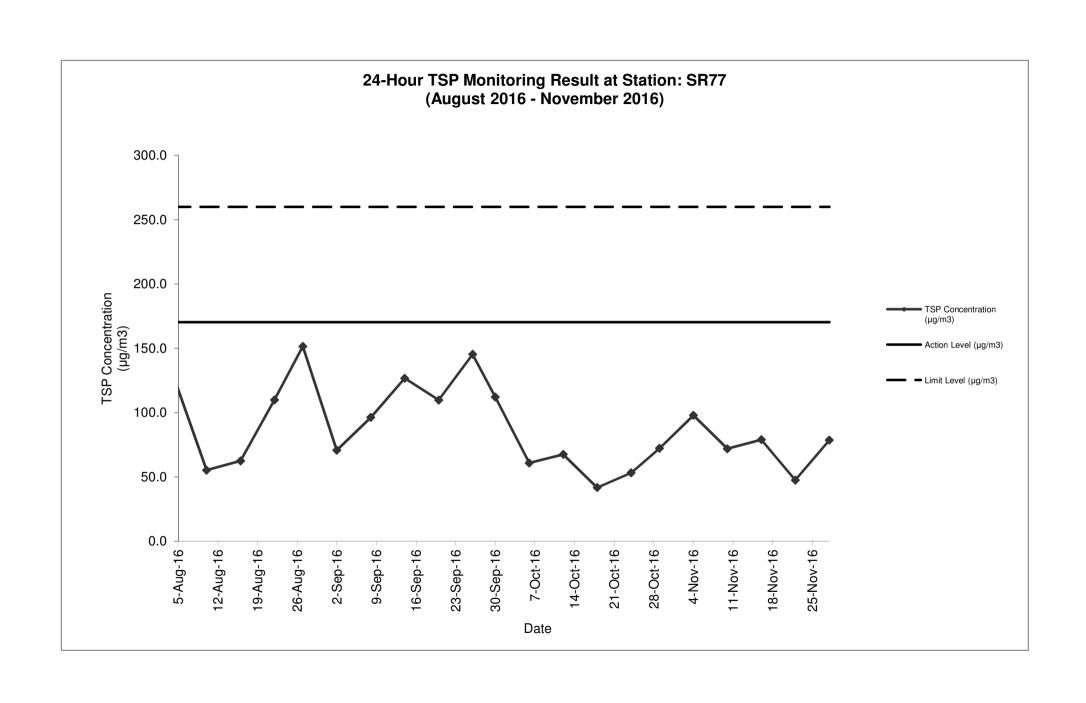
### Appendix F Air Quality Monitoring Results and their Graphical Presentation

#### 24-Hour TSP Monitoring Result at Station: SR77

Sampling Date	Weather Condition	Starting Time	Paper No.	w	Wt. of paper (g)		E			Elapse Time		Flow Rate (CFM)		Flov	v Rate (m	³/min)	Total Volume	TSP Concentratio	Action Level	Limit Level	Wind speed	Wind direction
Date	Condition	Time		Initial Wt.	Final Wt.	Wt. of Dust	Initial	Final	Sampling Hour	Initial	Final	Avg Flow Rate	Initial	Final	Avg Flow Rate	(m³)	.ι (μg/m³)	(µg/m3)	(µg/m3)	m/s	unection	
4-Nov-16	Sunny	12:10	250	2.8834	3.0870	0.2036	5548.67	5572.67	24.00	51	51	51.0	1.44	1.44	1.44	2079.59	97.9	170.3	260.0	<5	N	
10-Nov-16	Cloud	12:11	252	2.9190	3.0686	0.1496	5575.67	5599.67	24.00	51	51	51.0	1.44	1.44	1.44	2079.59	71.9	170.3	260.0	<5	N	
16-Nov-16	Sunny	12:11	254	2.8624	3.0267	0.1643	5602.67	5626.67	24.00	51	51	51.0	1.44	1.44	1.44	2079.59	79.0	170.3	260.0	<5	N	
22-Nov-16	Rainy	12:10	256	2.8370	2.9359	0.0989	5629.67	5653.67	24.00	51	51	51.0	1.44	1.44	1.44	2079.59	47.6	170.3	260.0	<5	N	
28-Nov-16	Sunny	12:11	258	2.8753	3.0388	0.1635	5656.67	5680.67	24.00	51	51	51.0	1.44	1.44	1.44	2079.59	78.6	170.3	260.0	<5	N	
																Average	75.0					

Note: No major dust source observed during the monitoring period





### Appendix F Air Quality Monitoring Results and their Graphical Presentation

#### Detailed Calculation of 1-Hour TSP Monitoring Result at Station: SR77

Sampling	Weather	Starting	Paper No.	w	t. of paper	· (g)	E	Elapse Tin	ne	Flo	ow Rate (C	FM)	Flov	v Rate (m <sup>3</sup>	/min)	Total Volume	TSP Concentratio	Action Level	Limit Level	Wind speed	Wind
Date	Condition	Time		Initial Wt.	Final Wt.	Wt. of Dust	Initial	Final	Sampling Hour	Initial	Final	Avg Flow Rate	Initial	Final	Avg Flow Rate	(m³)	(μg/m <sup>3</sup> )	(µg/m3)	(µg/m3)	m/s	direction
4-Nov-16	Sunny	09:00	249A	2.9016	2.9145	0.0129	5545.67	5546.67	1.00	51	51	51.0	1.44	1.44	1.44	86.65	148.9	292.7	500.0	<5	N
	Sunny	10:03	249B	2.8699	2.8827	0.0128	5546.67	5547.67	1.00	51	51	51.0	1.44	1.44	1.44	86.65	147.7	292.7	500.0	<5	N
	Sunny	11:06	249C	2.8761	2.8888	0.0127	5547.67	5548.67	1.00	51	51	51.0	1.44	1.44	1.44	86.65	146.6	292.7	500.0	<5	N
10-Nov-16	Cloudy	09:00	251A	2.9034	2.9106	0.0072	5572.67	5573.67	1.00	51	51	51.0	1.44	1.44	1.44	86.65	83.1	292.7	500.0	<5	N
	Cloudy	10:03	251B	2.9055	2.9131	0.0076	5573.67	5574.67	1.00	51	51	51.0	1.44	1.44	1.44	86.65	87.7	292.7	500.0	<5	N
	Cloudy	11:07	251C	2.9018	2.9091	0.0073	5574.67	5575.67	1.00	51	51	51.0	1.44	1.44	1.44	86.65	84.2	292.7	500.0	<5	N
16-Nov-16	Sunny	09:00	253A	2.8809	2.8937	0.0128	5599.67	5600.67	1.00	51	51	51.0	1.44	1.44	1.44	86.65	147.7	292.7	500.0	<5	N
	Sunny	10:04	253B	2.8661	2.8784	0.0123	5600.67	5601.67	1.00	51	51	51.0	1.44	1.44	1.44	86.65	142.0	292.7	500.0	<5	N
	Sunny	11:07	253C	2.8914	2.9041	0.0127	5601.67	5602.67	1.00	51	51	51.0	1.44	1.44	1.44	86.65	146.6	292.7	500.0	<5	N
22-Nov-16	Rainy	09:00	255A	2.8890	2.8988	0.0098	5626.67	5627.67	1.00	51	51	51.0	1.44	1.44	1.44	86.65	113.1	292.7	500.0	<5	N
	Rainy	10:03	255B	2.8754	2.8857	0.0103	5627.67	5628.67	1.00	51	51	51.0	1.44	1.44	1.44	86.65	118.9	292.7	500.0	<5	N
	Rainy	11:06	255C	2.8811	2.8911	0.0100	5628.67	5629.67	1.00	51	51	51.0	1.44	1.44	1.44	86.65	115.4	292.7	500.0	<5	N
28-Nov-16	Sunny	09:00	257A	2.856	2.8679	0.0119	5653.67	5654.67	1.00	51	51	51.0	1.44	1.44	1.44	86.65	137.3	292.7	500.0	<5	N
	Sunny	10:03	257B	2.8446	2.8563	0.0117	5654.67	5655.67	1.00	51	51	51.0	1.44	1.44	1.44	86.65	135.0	292.7	500.0	<5	N
	Sunny	11:07	257C	2.8399	2.8514	0.0115	5655.67	5656.67	1.00	51	51	51.0	1.44	1.44	1.44	86.65	132.7	292.7	500.0	<5	N
																Average	125.8				

83.1

148.9

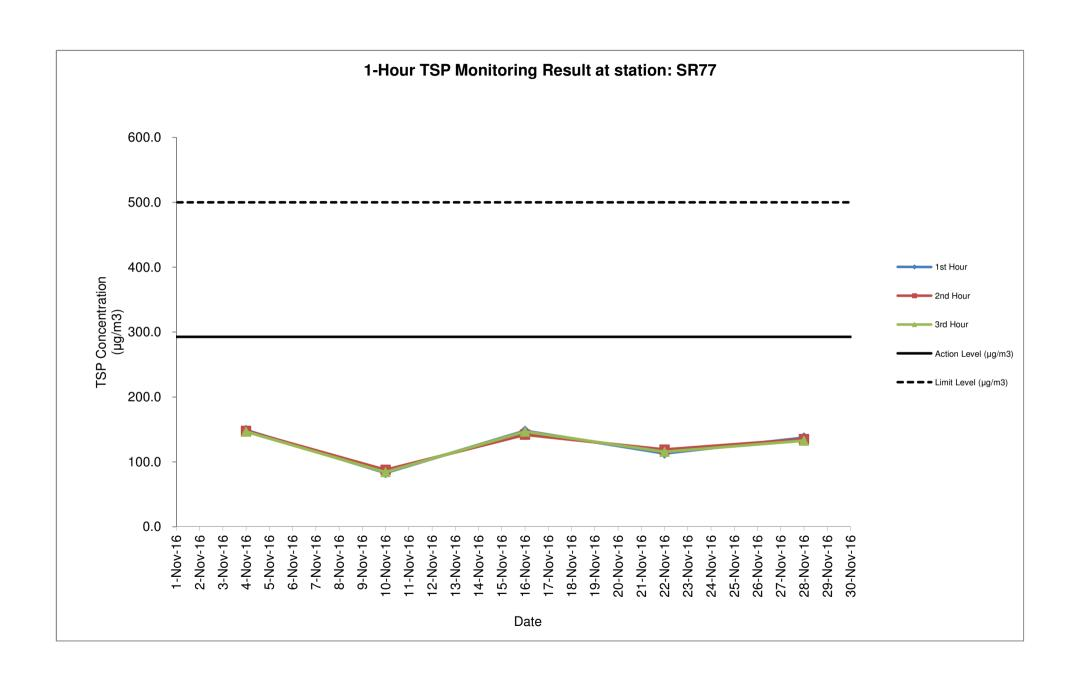
Min

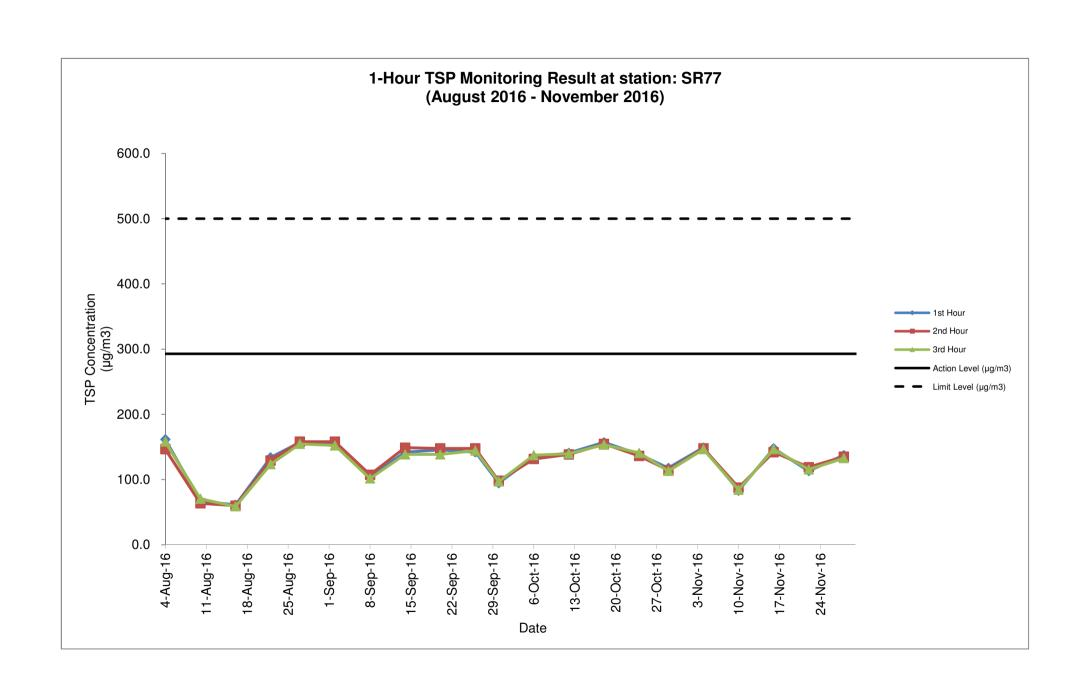
Max

No major dust source observed during the monitoring period Data in **Bold** denotes exceedanece of respective Action Level

Note:

Data in **Bold Underline** denotes exceedance of respective Limit Level







# Appendix G Summary of Event and Action Plan



**Event and Action Plan for Air Quality** 

Event	Action			
	ET Leader	IEC	ER	Contractor
Action level being	<ol> <li>Identify source;</li> </ol>	Check monitoring data submitted	<ol> <li>Notify Contractor.</li> </ol>	1. Rectify any unacceptable
exceeded by one sampling day	2. Inform IEC and ER;	by ET;		practice;
sampling day	3. Repeat measurement to confirm finding;	Check Contractor's working method.		Amend working methods if appropriate.
	4. Increase monitoring frequency to daily.			
Action level being	<ol> <li>Identify source;</li> </ol>	Check monitoring data submitted	1. Confirm receipt of notification of	
exceeded by two or more consecutive	2. Inform IEC and ER;	by ET;	failure in writing;	actions to IEC within 3 working
sampling days	3. Repeat measurements to confirm	2. Check Contractor's working	<ol><li>Notify Contractor;</li></ol>	days of notification;
	findings;	method;	3. Ensure remedial measures	Implement the agreed proposals;
	<ol> <li>Increase monitoring frequency to daily;</li> </ol>	Discuss with ET and Contractor on possible remedial measures;	properly implemented.	Amend proposal if appropriate.
	5. Discuss with IEC and Contractor on remedial actions required;	Advise the ER on the effectiveness of the proposed remedial measures;		
	6. If exceedance continues, arrange meeting with IEC and ER;	Supervise Implementation of remedial measures.		
	If exceedance stops, cease additional monitoring.			



Event	Action			
	ET Leader	IEC	ER	Contractor
Limit level being exceeded by one sampling day	Identify source;     Inform IEC, ER, Contractor and EPD:	Check monitoring data submitted by ET;     Check Contractor's working	Confirm receipt of notification of exceedance in writing;      Notific Contractor:	Take immediate action to avoid further exceedance;     Submit proposels for remadial.
	3. Repeat measurement to confirm finding;  4. Increase monitoring frequency to daily;  5. Assess effectiveness of Contractor's remedial actions and keep IEC, EPD and ER informed of the results.	<ol> <li>Check Contractor's working method;</li> <li>Discuss with ET and Contractor on possible remedial measures;</li> <li>Advise ER on the effectiveness of the proposed remedial measures;</li> <li>Supervise implementation of remedial measures.</li> </ol>	Notify Contractor;     Ensure remedial measures properly implemented.	<ol> <li>Submit proposals for remedial actions to IEC within 3 working days of notification;</li> <li>Implement the agreed proposals;</li> <li>Amend proposal if appropriate.</li> </ol>
Limit level being exceeded by two or more consecutive sampling days	<ol> <li>Notify IEC, ER, Contractor, and EPD;</li> <li>Identify source;</li> <li>Repeat measurement to confirm findings;</li> <li>Increase frequency to daily;</li> <li>Analyse Contractor's working procedures to determine possible mitigation to be;</li> <li>Arrange meeting with IEC and ER to discuss the remedial actions to be taken;</li> <li>Assess effectiveness of Contractor's remedial actions and keep IEC, EPD and ER informed of the results;</li> <li>If exceedance stops, cease additional monitoring.</li> </ol>	Discus amongst ER, ET, and Contractor on the potential remedial actions;     Review Contractor's remedial actions whenever necessary to assure their effectiveness and advise ER accordingly;     Supervise the implementation of remedial measures.	<ol> <li>Confirm receipt of notification of exceedance in writing;</li> <li>Notify Contractor;</li> <li>In consultation with the IEC, agree with the Contractor on the remedial measures to be implemented;</li> <li>Ensure remedial measures properly implemented;</li> <li>If exceedance continues, consider what portion of the work is responsible and instruct the Contractor to stop that portion of work until the exceedance is abated.</li> </ol>	<ol> <li>Take immediate action to avoid further exceedance;</li> <li>Submit proposals for remedial actions to IEC within 3 working days of notification;</li> <li>Implement the agreed proposals;</li> <li>Resubmit proposals if problem still not under control;</li> <li>Stop the relevant portion of works as determined by ER until the exceedance is abated.</li> </ol>



#### **Event and Action Plan for Noise**

Event	Action		
	ET Leader	IEC	ER Contractor
Action Level	<ol> <li>Notify IEC and the Contractor.</li> <li>Carry out investigation.</li> </ol>	Review with analysed results submitted by ET.	Confirm receipt of notification of failure in writing.     Submit noise mitigation proposation IEC.
	Report the results of investigation to IEC and the Contractor.	Review the proposed remedial measures by the Contractor and advise ER accordingly.	<ol> <li>Notify the Contractor.</li> <li>Require the Contractor to</li> <li>Implement noise mitigation proposals.</li> </ol>
	<ol><li>Discuss with the Contractor and formulate remedial measures.</li></ol>	Supervise the implement of remedial measures.	
	<ol><li>Increase monitoring frequency to check mitigation effectiveness.</li></ol>	remediai measures.	Ensure remedial measures are properly implemented.
Limit Level	Notify IEC, ER, EPD and the Contractor.	Discuss amongst ER, ET Leader and the Contractor on the	Confirm receipt of notification of failure in writing.     Take immediate action to avoing further exceedance.
	2. Identify the source.	potential remedial actions.	2. Notify the Contractor. 2. Submit proposals for remedi
2.	Repeat measurement to confirm findings.	2. Review the Contractor's remedial actions whenever necessary to	3. Require the Contractor to propose remedial measures for actions to IEC within 3 working days of notification.
	4. Increase monitoring frequency.	assure their effectiveness and advise ER accordingly.	the analysed noise problem.  3. Implement the agreed proposals
	Carry out analysis of Contractor's working procedures to determine	Supervise the implementation of remedial measures.	4. Ensure remedial measures are properly implemented.  4. Resubmit proposals if proble still not under control.
	possible mitigation to be implemented.	remedial measures.	5. If exceedance continues, consider what activity of the as determined by the ER until the
	<ol><li>Inform IEC, ER, and EPD the causes &amp; actions taken for the exceedances.</li></ol>		work is responsible and instruct the Contractor to stop that activity of work until the exceedance is abated.
	7. Assess effectiveness of the Contractor's remedial actions and keep IEC, EPD and ER informed of the results.		abated.
	8. If exceedance stops, cease additional monitoring.		



**Event and Action Plan for Water Quality** 

Event	Action			
	ET Leader	IEC	ER	Contractor
Action level being exceeded by one sampling day	Repeat in-situ measurement on next day of exceedance to confirm findings;	Check monitoring data submitted by ET & Contractor's working methods;	Confirm receipt of notification of failure in writing; Notify, Contractor	Inform the ER & confirm notification of the non-compliance in writing;
	2. Identify source(s) of impact;			2. Rectify unacceptable practice;
	3. Inform IEC, Contractor & ER;			3. Amend working methods if
	Check monitoring data, all plant, equipment & contractor's working methods;			appropriate.
Action level being exceeded by two or more consecutive	Repeat measurement on next day of exceedance to confirm findings;	Checking monitoring data submitted by ET & Contractor's working method;	Discuss with IEC on the proposed mitigation measures;     Ensure mitigation measures	Inform the Engineer & confirm notification of the non-compliance in writing;
sampling days	2. Identify source(s) of impact;	2. Discuss with ET & Contractor on	properly implemented;	2. Rectify unacceptable practice;
	3. Inform IEC, Contractor, ER & EPD;	possible remedial actions;  3. Review the proposed mitigation		consider changes of working
	4. Check monitoring data, all plant,	measures submitted by Contractor & advise the ER	measures.	methods;
	equipment & Contractor's working methods;	accordingly;		Submit proposal of mitigation measures to ER within 3 working
	5. Discuss mitigation measures with IEC, ER & Contractor;	Supervise the implementation of mitigation measures.		days of notification & discuss with ET, IEC & ER;
	Ensure mitigation measures are implemented;			Implement the agreed mitigation measures.
	7. Increase monitoring to daily until no exceedance of Action level.			



Event	Action			
	ET Leader	IEC	ER	Contractor
Limit level being exceeded by one sampling day	<ol> <li>Repeat measurement on next day of exceedance to confirm findings;</li> <li>Identify source(s) of impact;</li> <li>Inform IEC, contractor, ER &amp; EPD;</li> <li>Check monitoring data, all plant, equipment &amp; contractor's working methods;</li> <li>Discuss mitigation measures with IEC, Contractor &amp; ER.</li> </ol>	<ol> <li>Checking monitoring data submitted by ET &amp; Contractor's working method;</li> <li>Discuss with ET &amp; Contractor on the possible mitigation measures;</li> <li>Review the proposed mitigation measures submitted by Contractor &amp; advise the ER accordingly.</li> </ol>	Confirm receipt of notification of failure in writing;     Discuss with IEC, ET & Contractor on the proposed mitigation measures;     Request Contractor to review the working methods.	<ol> <li>Inform the ER &amp; confirm notification of the non-compliance in writing;</li> <li>Rectify unacceptable practice;</li> <li>Check all plant &amp; equipment &amp; consider changes of working methods;</li> <li>Submit proposal of mitigation measures to ER within 3 working days of notification &amp; discuss with ET, IEC &amp; ER.</li> </ol>
Limit level being exceeded by two or more consecutive sampling days	<ol> <li>Repeat measurement on the next day of exceedance to confirm findings;</li> <li>Identify source(s) of impact;</li> <li>Inform IEC, Contractor, ER &amp; EPD;</li> <li>Check monitoring data, all plant, equipment &amp; Contractor's working methods;</li> <li>Discuss mitigation measures within IEC, Contractor &amp; ER;</li> <li>Ensure mitigation measures are implemented;</li> <li>Increase the monitoring frequency to daily until no exceedance of Limit level for two consecutive days.</li> </ol>	<ol> <li>Checking monitoring data submitted by ET &amp; Contractor's working method;</li> <li>Discuss with ET &amp; Contractor on potential remedial actions;</li> <li>Review Contractor's mitigation measures whenever necessary to assure their effectiveness &amp; advise the ER accordingly;</li> <li>Supervise the implementation of mitigation measures.</li> </ol>	review the working methods;	<ol> <li>Take immediate action to avoid further exceedance;</li> <li>Submit proposal of mitigation measures to ER within 3 working days of notification &amp; discuss with ET, IEC &amp; ER;</li> <li>Implement the agreed mitigation measures;</li> <li>Resubmit proposals of mitigation measures if problem still not under control;</li> <li>As directed by the Engineer, to slow down or to stop all or part of the construction activities until no exceedance of Limit level.</li> </ol>



# Appendix H Noise Monitoring Results and their Graphical Presentation

Appendix H
Noise Monitoring Results and their Graphical Presentation

Noise Monitoring Result at SR77

Date	Weather	Start	End	Measured Noise Level (dB(A))*		Baseline Corrected	Baseline Noise Level	Limit Level	Exceedance	
	Condition	Time	Time	L10(30min)	L90(30min)	Leq(30min)	Level, dB(A)**	(dB(A)), Leq(30min)	dB(A)	(Y / N)
2016/11/04	Sunny	11:30	12:00	92.0	59.5	66.0	-	67.8	75.0	N
2016/11/10	Cloudy	11:30	12:00	92.0	62.0	66.0	-	67.8	75.0	N
2016/11/16	Sunny	13:30	14:00	87.0	54.0	59.0	-	67.8	75.0	N
2016/11/23	Rainy	16:30	17:00	91.0	63.0	66.0	-	67.8	75.0	N
2016/11/28	Sunny	11:30	12:00	88.0	62.5	67.0	-	67.8	75.0	N

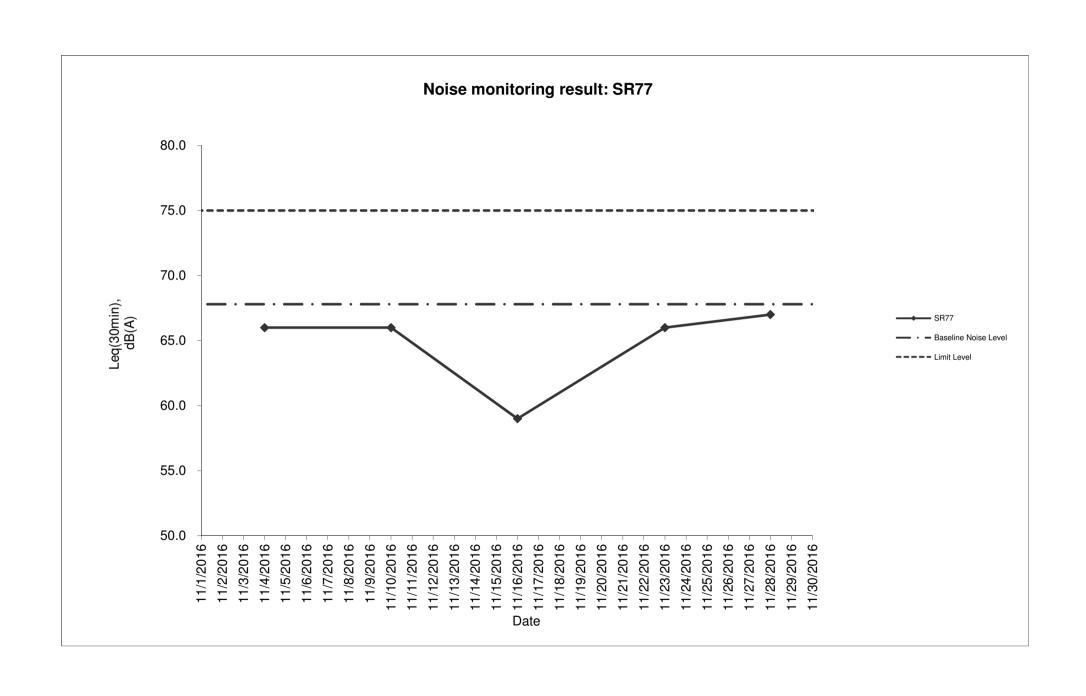
 Average
 64.8

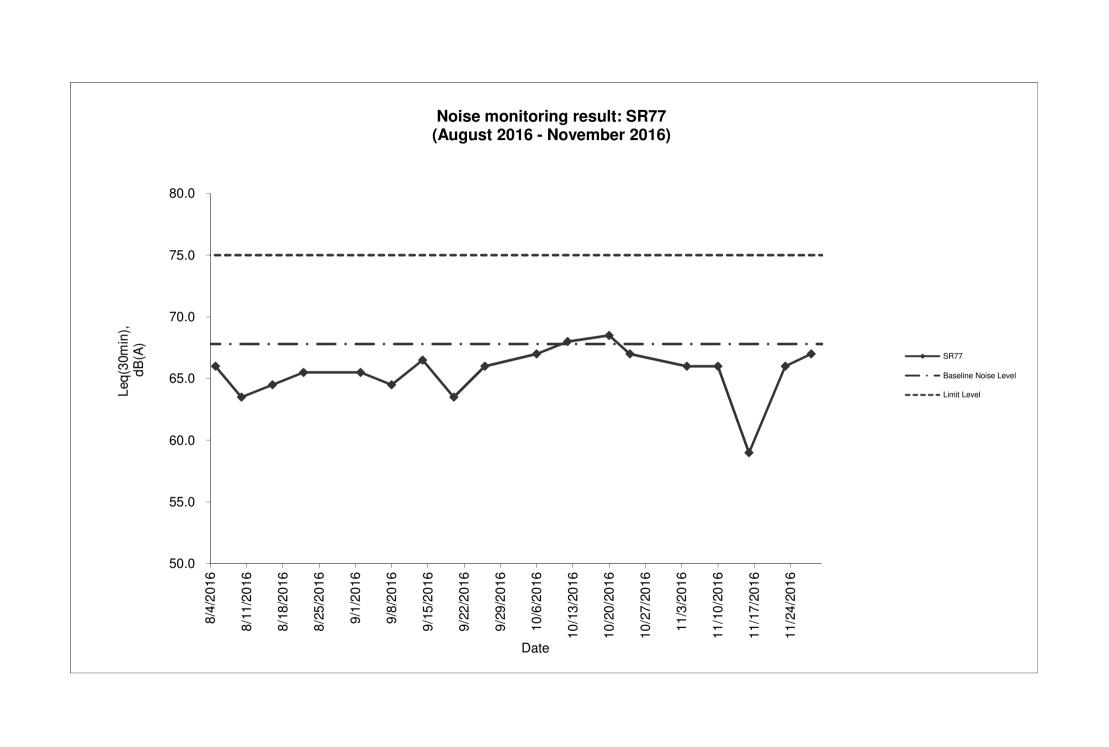
 Minimum
 59.0

 Maximum
 67.0

### Remarks

- \* +3dB(A) Façade effect correction included
- \*\* Baseline corrected level is only calculated when measured noise level (Leq) > limit level.







# Appendix K Waste Flow Table

#### **Monthly Summary Waste Flow Table**

		Actual C	Quantities of Inc	ert C&D Materi	als Generated	Monthly		Actual	Quantities of	C&D Wastes	Generated N	<b>N</b> onthly
		Hard Rock				•			Paper/			
	Total	and Large		Soil Reused	Soil Reused	Soil			cardboard			General
	Quantity	Broken		in the	in other	Disposed as			packaging		Chemical	Refuse
Month	Generated	Concrete	Soil	Contract	Projects	Public Fill	Imported Fill	Metals	(Note 3)	Plastics	Waste	(Note 2)
Unit	(in '000m <sup>3</sup> )	(in m³)	(in '000m <sup>3</sup> )									
Jan-16	2.683	0.253	2.430	0.030	ı	2.400	0.799	0.001	-	-	ı	0.115
Feb-16	1.876	0.651	1.225	0.020	ı	1.205	1.141	-	-	-	ı	0.110
Mar-16	1.501	0.417	1.084	-	ı	1.084	0.831	1	-	0.001	1	0.090
Apr-16	0.472	0.046	0.426	0.018	ı	0.408	0.647	1	-	-	1	0.135
May-16	0.488	0.013	0.475	-	ı	0.475	2.479	1	-	-	1	0.105
Jun-16	0.523	0.103	0.420	-	1	0.420	0.716	-	-	0.001	1	0.135
Sub-Total	7.543	1.483	6.060	0.068	-	5.992	6.613	0.001	-	0.002	-	0.690
Jul-16	0.565	0.019	0.546	-	1	0.546	1.407	-	0.001	0.004	1.000	0.085
Aug-16	0.582	0.088	0.494	-	ı	0.494	0.715	-	-	0.001	-	0.105
Sep-16	1.797	0.604	1.193	0.258	ı	0.935	0.038	0.001	-	0.002	1	0.090
Oct-16	1.115	0.485	0.630	0.177	-	0.453	0.395	-	-	0.002	0.800	0.120
Nov-16	0.748	0.140	0.608	0.201	-	0.407	0.714	0.001	1	0.001	-	0.125
Dec-16	-		-									
Total	12.350	2.819	9.531	0.704	-	8.827	9.882	0.003	0.001	0.012	1.800	1.215

Note:

- 1. Assume the density of soil fill is 2 ton/m<sup>3</sup>.
- 2. Assume the density of rock and broken concrete is 2.5 ton/m<sup>3</sup>.
- 3. Assume each truck of C&D wastes is 5m<sup>3</sup>.
- 4. The inert C&D materials except slurry and bentonite are disposed at Tuen Mun 38.
- 5. The slurry and bentonite are disposed at Tseung Kwun O 137.
- 6. The non-inert C&D wastes are disposed at NENT.
- 7. Assume the density of metal is 7,850 kg/m<sup>3</sup>.



# Appendix L Implementation Schedule of Environmental Mitigation Measures (EMIS)



Impact	Environmental Protection Measures	Timing	Responsibility	Implementation Status #
Air Quality				
Air Quality during Construction	Restricting heights from which materials are dropped, as far as practicable to minimize the fugitive dust arising from unloading/loading.	During Construction	Contractor	<b>✓</b>
	• All stockpiles of excavated materials or spoil of more than 50m <sup>3</sup> shall be enclosed, covered or dampened during dry or windy conditions.			✓
	Effective water sprays shall be used to control potential dust emission sources such as unpaved haul roads and active construction areas.			✓
	All spraying of materials and surfaces shall avoid excessive water usage.			✓
	Vehicles that have the potential to create dust while transporting materials shall be covered, with the cover properly secured and extended over the edges of the side and tail boards.			<b>✓</b>
	Materials shall be dampened, if necessary, before transportation.			✓
	Travelling speeds shall be controlled to reduce traffic induced dust dispersion and re-suspension within the site from the operating haul trucks.			✓
	Vehicle washing facilities shall be provided to minimise the quantity of material deposited on public roads.			✓
Air Quality during Operation	Not required	N/A	N/A	N/A
Noise		•	•	•
Noise during Construction	Use of silenced plant or plant equipped with mufflers or dampers in substitute of ordinary plant.	During Construction	Contractor	<b>√</b>
	Reduce the number of equipment and their percentage on-time.			✓
Noise during Operation	Not required	N/A	N/A	N/A
Water Quality			•	<b>,</b>
Water Quality during	Road Widening Works, Earthworks and Culvert Extension Works			
Construction	Wastewater generated from any concrete batching washdown of equipment or similar activities should be discharged into foul sewers, after the removal of settable solids, and pH adjustment as necessary. All sewage discharges from the study area should meet the TM standards and approval from EPD through the licensing process is required.	During Construction	Contractor	✓



Impact	Environmental Protection Measures	Timing	Responsibility	Implementation Status #
	Sand traps, oil interceptors and other pollution prevention installations should be provided, properly cleaned and maintained.			<b>✓</b>
	<ul> <li>Runoff from exposed working areas, unfinished slopes and from unlined temporary channels should be directed to stilling basins and/or silt traps before discharging to the drainage outfalls.</li> </ul>			<b>✓</b>
	<ul> <li>Regular inspections of stilling basins and/or silt traps is required to ensure that sediment is not conveyed into the existing drainage system.</li> </ul>			<b>✓</b>
	Open stockpiles should be covered with a tarpaulin cover.			✓
	<ul> <li>During the wet season, any exposed top soils should be covered with a tarpaulin, shotcreted or hydroseeded.</li> </ul>			<b>✓</b>
	<ul> <li>Sand and silt from wash-water from vehicle washing should be settled out before discharging into storm drains.</li> </ul>			✓
	• Fuels should be stored in bunded areas such that spillage can be easily collected.			<b>✓</b>
Water Quality during Operation	Not required	N/A	N/A	N/A
Waste Management				
Waste Management during Construction	General Waste			
Constituction	Transport of wastes off site as soon as possible.	During Construction	Contractor	✓
	Maintenance of accurate waste records.			✓
	Minimisation of waste generation for disposal (via reduction/recycling/re-use).			✓
	No on-site burning will be permitted.			✓
	Use of re-useable metal hoardings/signboards.			✓
	Vegetation from site clearance			
	Segregation of materials to facilitate disposal.	During Construction	Contractor	✓
	Mulching to reduce bulk and where possible review opportunities for the possible beneficial use within landscaping areas.			<b>✓</b>



Impact	Environmental Protection Measures	Timing	Responsibility	Implementation Status #
	<u>Demolition Wastes</u>			
	Segregation of materials to facilitate disposal.	During Construction	Contractor	✓
	Appropriate stockpile management.			✓
	Excavated Materials			
	Segregation of materials to facilitate disposal / reuse.	During Construction	Contractor	✓
	Appropriate stockpile management.			✓
	Re-use of excavated material on or off site (where possible).			✓
	Special handling and disposal procedures in the event that contaminated materials are excavated.			N/A
	Construction Wastes			
	Segregation of materials to facilitate recycling/reuse (within designated area in appropriate containers/stockpiles).	During Construction	Contractor	<b>✓</b>
	Appropriate stockpile management.			✓
	Planning to reduce over ordering and waste generation.			✓
	Recycling and re-use of materials where possible (e.g. metal, wood from formwork)			<b>✓</b>
	For material which cannot be re-used/recycled, collection should be carried out by an approved waste contractor for landfill disposal.			<b>✓</b>
	Bentonite Slurries			
	Bentonite slurries should be reused as far as possible.	During Construction	Contractor	N/A
	Disposal in accordance with Practice Note For Professional Persons ProPECC PN 1/94.			N/A
	Chemical Wastes			
	Storage within locked, covered and bunded area.	During Construction	Contractor	✓
	The storage area shall not be located adjacent to sensitive receivers e.g. drains.			<b>✓</b>
	Minimise waste production and recycle oils/solvents where possible.			✓

Notes (\*):

✓ - Compliance; Rem - Reminder; Obs - Observation; N/C - Non Compliance; N/A - Not Applicable



Impact	Environmental Protection Measures	Timing	Responsibility	Implementation Status #
	• A spill response procedure shall be in place and absorption material available for minor spillages.			<b>✓</b>
	Use appropriate and labelled containers.			✓
	Educate site workers on site cleanliness/waste management procedures.			<b>✓</b>
	• If chemical wastes are to be generated, the contractor must register with EPD as a chemical waste producer.			✓
	• The chemical wastes shall be collected by a licensed chemical waste collector.			✓
	Municipal Wastes			
	<ul> <li>Waste shall be stored within a temporary refuse collection facility, in appropriate containers prior to collection and disposal.</li> </ul>	During Construction	Contractor	✓
	Regular, daily collections are required by an approved waste collector.			<b>✓</b>
Waste Management during Operation	Not required.	N/A	N/A	N/A
Ecology				
Ecology during Construction	Accurate Delineation of Works Area			
	<ul> <li>Boundaries of proposed works areas shall be clearly identified and separated from external areas by a physical barrier to prevent encroachment of adjacent habitats.</li> </ul>	During Construction	Contractor	<b>✓</b>
	• Individual trees which fall within the works areas but which work plans show do not require removal are to be retained and fenced off to maximise protection.			<b>✓</b>
	<u>Dust generation</u>			
	There are a number of measures which shall be taken as specified in the Air Pollution Control (Construction Dust) Regulation on 'Dust Control Requirements, including the following key measures to be applied during construction:			
	<ul> <li>vehicle washing facilities to be provided at every discernible or designated vehicle exit point;</li> </ul>	During Construction	Contractor	✓



Impact	Environmental Protection Measures	Timing	Responsibility	Implementation Status #
	all temporary site access roads shall be sprayed with water to suppress dust as necessary;			<b>✓</b>
	all dusty materials should be sprayed with water immediately prior to any handling; and			<b>✓</b>
	• all debris should be covered entirely by impervious sheeting or stored in a sheltered debris collection area.			<b>✓</b>
	Surface Run-off			
	In general, mitigation measures shall be in accordance with ProPECC PN1/94 on 'Construction Site Drainage'. Key measures include:			
	Bund and cover stockpiles to avoid run-off;	During Construction	Contractor	✓
	Channel any run-off through a system of oil, grease and sediment / silt traps and reuse water on site where ever practical;			✓
	All vehicle maintenance to be undertaken within a bunded area; and			✓
	Maximise vegetation retention on-site to maximise absorption (minimise transport).			<b>✓</b>
Ecology during Operation	To conduct compensatory ecological planting as specified in the latest landscape plans approved by EPD (Clause 2.6 of the Environmental Permit refers).	During Construction and operation	Contractor (during construction) / LCSD* (during operation) (Note: * The division of vegetation planting and maintenance responsibilities shall follow the guidelines stipulated in ETWB TCW No. 2/2004.)	N/A
Landscape and Visual Landscape and Visual during	Preservation of Existing Vegetation	<u> </u>		<del>                                     </del>
Construction	Trees identified for retention within the project limit would be protected during the works	During Construction	Contractor	✓
	The tree transplanting and planting works shall be implemented by approved Landscape Contractors			<b>✓</b>

Notes (<sup>#</sup>): ✓ – Compliance; Rem – Reminder; Obs – Observation; N/C – Non Compliance; N/A – Not Applicable



Impact	Environmental Protection Measures	Timing	Responsibility	Implementation Status #
	Temporary Works Areas			
	Where feasible the works areas would be screened using hoarding and existing vegetation would be retained where possible to reduce the landscape and visual impacts arising from the construction activity. The landscape of these works areas would be restored following the completion of the construction phase.	During Construction	Contractor	<b>✓</b>
	<u>Hoarding</u>			
	A hoarding would be erected where practicable in the most visually sensitive locations to screen the temporary construction works from the local VSRs.	During Construction	Contractor	✓
	<u>Top Soils</u>			
	The works will result in disturbance to extensive areas of topsoil. Topsoil worthy of retention should be stockpiled for use following completion of the civil engineering works. It should either be temporarily vegetated with hydroseeded grass or turned over on a regular basis.	During Construction	Contractor	N/A
	Protection of Important Landscape Features			
	Important features such as temples, Island House and kilns within the study area, although remote from the proposed works retained and adequately protected.	During Construction	Contractor	N/A
Landscape and Visual during Operation	Not required.	N/A	N/A	N/A



# Appendix N Cumulative Statistics on Complaints, Notifications of Summons and Successful Prosecutions



### **Cumulative Complaint Log**

Complaint Log No.	Date of Complaint	Received From and Received By	Location of Complainant	Nature of Complaint	Outcome	Status
C131126	26, November, 2013	Mr. Tony Hung from WWF	Mat Wat River (works sites for box culvert extension)	Suspected unauthorised discharge of water from a construction site to Ma Wat River, Tai Wo Service Road East, Tai Po	It was found that the water leaving the end of the steel pipes was the diverted water from the upstream of the existing box culverts, instead of being discharged from the construction works sites.  An EM&A Programme is being undertaken to monitoring the environmental performance of the construction works, and the Contractor has also implemented appropriate mitigation measures to avoid silt-laden runoff discharging from the works sites into the river.  The complaint is considered an invalid complaint under this Project.	Completed



Complaint Log No.	Date of Complaint	Received From and Received By	Location of Complainant	Nature of Complaint	Outcome	Status
C141120	20 November, 2014	EPD	Ng Tung River and Ma Wat River nearby the site of the Liantang/ Heung Yuen Wai BCP Project (Contract Number CV/2012/09)	At Bridge NF426 in Fanling, the whole Ng Tung River showed milky and suspected illegal discharge by nearby factory has undertaken. (粉嶺近天橋編號 NF426 梧桐河整條河河水呈奶白色懷疑附近有工廠非法排放污水)	Water Supplies Department (WSD) conducted a washout procedure on 20 November 2014 at about 9:30am to flush the newly installed water pipe of diameter of 1400mm which has recently finished disinfection. It is understood that the procedure has lasted for about 1 hour and large amount of freshwater has been discharged into the Ma Wat River through a washout port.  Although water was observed seeping from the gantry switch and flew into the works sites, the area is a sump pit and the water was unlikely to run off and entered the river directly. As such, it is anticipated that only freshwater has been discharged into Ma Wat River through the washout port.  Both site inspections conducted by the ET before the complaint (19 November 2014), and after the complaint (24 November 2014) did not identify any deficiencies on environmental mitigation measures. Also, there were no rains during the period and the risk of construction site run-off is considered minimal.	Completed



Complaint Log No.	Date of Complaint	Received From and Received By	Location of Complainant	Nature of Complaint	Outcome	Status
					The water from the Ma Wat Channel adjoins the Ng Tung River before passing through the complaint location, so other pollution sources may also occur at upstream of Ng Tung River	
					The complaint is considered unlikely due to the construction works of this project.	



## Meinhardt Infrastructure and Environment Ltd

邁進基建環保工程顧問有限公司

10/F Genesis 33-35 Wong Chuk Hang Road Hong Kong 香港黃竹坑道33-35號 創協坊10樓

Tel 電話: +852 2858 0738 Fax 傳真: +852 2540 1580

mail@meinhardt.com.hk www.meinhardt-china.com www.meinhardtgroup.com