

Entrusted Portion of Widening of Tolo Highway / Fanling Highway between Island House Interchange and Fanling Stage 2

Monthly EM&A Report

February 2017

Meinhardt Infrastructure and Environment Limited

Entrusted Portion of Widening of Tolo Highway / Fanling Highway between Island House Interchange and Fanling Stage 2

Monthly EM&A Report

(February 2017)

Certified by:	Fredrick Leong
Position:	Environmental Team Leader
Date:	13 March 2017



Hyder-Arup-Black & Veatch Joint Venture c/o Arcadis 20/F, AXA Tower, Landmark East, 100 How Ming Street, Kwun Tong, Hong Kong

Your Reference

Our Reference JFP/EC/ST/pl/T329380/22 .05/L-0160

Attn: Mr. James Penny

20/F AIA Kowloon Tower Landmark East 100 How Ming Street Kwun Tong Kowloon Hong Kong

T +852 2828 5757 F +852 2827 1823 mottmac.hk Environmental Monitoring and Audit (EM&A) for Widening of Tolo Highway/Fanling Highway between Island House Interchange and Fanling Stage 2 (between Tai Hang to Wo Hop Shek Interchange) – Entrusted Works Environmental Permit No. EP-324/2008/E Condition 3.3 – Submission of Monthly EM&A Report – February 2017 for the portion of Stage 2 works entrusted to Civil Engineering and Development Department (CEDD) under Contract No. CV/2012/09

13 March 2017 By Fax (2805 5028) & Hand

We refer to the revised Monthly EM&A Report – February 2017 received on 13 March 2017 submitted by the Environmental Team via email. Pursuant to Environmental Permit Condition 3.3, I hereby verify the Monthly EM&A Report – February 2017 (Rev. 0) for the portion of works under Stage 2 of the captioned Project which is entrusted to CEDD under Contract No. CV/2012/09.

Yours faithfully for MOTT MACDONALD HONG KONG LIMITED

Steven Tang

Independent Environmental Checker

C.C.

 HyD
 Mr. Chung Lok Chin
 By Fax (2714 5198)

 CEDD/BCP
 Mr. Desmond Lam
 By Fax (3547 1659)

 AECOM
 Mr. Alan Lee
 By Fax (3922 9797)

 Meinhardt
 Mr. Fredrick Leong
 By Fax (2559 1613)



Date	Revision	Prepared By	Checked By	Approved By
13 March 2017	0	WK CHIU Vanessa HO	Fredrick LEONG	Helen OOCHRANE
		off when U		//m.
		<i></i>	/\/\	
			\	



Contents

			Page
EXE	CUTIV	E SUMMARY	
1	INTRO	DDUCTION	1
	1.2	Purpose of the Report	1
	1.3	Report Structure	1
2	PROJ	ECT INFORMATION	2
	2.1	Background	2
	2.2	Site Description	3
	2.3	Construction Programme and Activities	3
	2.4	Project Organisation	4
3	STAT	US OF ENVIRONMENTAL LICENSES, NOTIFICATION AND PERMITS	5
4	AIR Q	UALITY MONITORING	9
	4.1	Monitoring Requirement	g
	4.2	Monitoring Equipment	g
	4.3	Monitoring Location	g
	4.4	Monitoring Parameters, Frequency and Duration	g
	4.5	Monitoring Methodology	10
	4.6	Monitoring Schedule for the Reporting month	10
	4.7	Monitoring Results	10
5	NOIS	E MONITORING	12
	5.1	Monitoring Requirements	12
	5.2	Monitoring Equipment	12
	5.3	Monitoring Locations	12
	5.4	Monitoring Parameters, Frequency and Duration	12
	5.5	Monitoring Methodology	13
	5.6	Monitoring Schedule for the Reporting Month	13
	5.7	Monitoring Results	13
6	WATE	ER MONITORING	15
7	WAST	TE MANAGEMENT	18
8	ENVIF	RONMENTAL SITE INSPECTION AND AUDIT	19
	8.1	Site Inspection	19
9	IMPLE	EMENTATION STATUS OF ENVIRONMENTAL MITIGATION MEASURES	20
10	SUMN	MARY OF EP SUBMISSION IN THE REPORTING MONTH	21
11	ENVIF	RONMENTAL NON-CONFORMANCE	22
	11.1	Summary of Monitoring Exceedances	22



	11.2	Summary of Environmental Non-Compliance	22
	11.3	Summary of Environmental Complaints	22
	11.4	Summary of Environmental Summon and Successful Prosecutions	22
12	FUTU	URE KEY ISSUES	23
	12.1	Construction Programme for the Next Month	23
	12.2	Key Issues for the Coming Month	23
	12.3	Monitoring Schedule for the Next Month	24
13	CON	CLUSIONS AND RECOMMENDATIONS	25
	13.1	Conclusions	25
	13.2	Recommendations	25
Tabl Tabl Tabl Tabl Tabl Tabl Tabl Tabl	of Table 2.1 le 3.1 le 4.1 le 4.2 le 4.3 le 4.4 le 5.1 le 5.2 le 5.3 le 5.4 le 8.1 le 10.1	Contact Information of Key Personnel Status of Environmental Licenses, Notifications and Permits Air Quality Monitoring Equipment Location of Air Quality Monitoring Air Quality Monitoring Parameters, Frequency and Duration Summary of 1-hr TSP Monitoring Results Summary of 24-hr TSP Monitoring Results Noise Monitoring Equipment Location of Noise Monitoring Noise Monitoring Parameters, Frequency and Duration Summary of Noise Monitoring Results Observations and Recommendations of Site Audit Status of Required Submission under Environmental Permit	
List Figu	of Fig re 1	jures Demarcation of Entrusted Portion of Widening of Tolo Highway / Fanling Highw between Island House Interchange and Fanling – Stage 2	ay
Figu	re 2	Air and Noise Monitoring Locations	
Appo Appo Appo Appo Appo Appo Appo Appo	endix A endix E endix E endix E endix E endix I endix A endix A endix B endix B	Pendices A Construction Programme B Project Organization Structure C Calibration Certificates of Monitoring Equipment D EM&A Monitoring Schedules E Meteorological Data Extracted from Hong Kong Observatory F Air Quality Monitoring Results and their Graphical Presentation G Summary of Event and Action Plan H Noise Monitoring Results and their Graphical Presentation Laboratory Results for Water Quality J Water Quality Monitoring Results and their Graphical Presentation K Waste Flow Table L Implementation Schedule of Environmental Mitigation Measures (EMIS) M Investigation Report for Exceedances N Statistics on Complaints, Notifications of Summons and Successful Prosecution	าร



EXECUTIVE SUMMARY

The Entrusted Portion of Widening of Tolo Highway / Fanling Highway between Island House Interchange and Fanling Stage 2 (hereafter called "the Project") covers part of the construction of the widening of Tolo Highway / Fanling Highway between Island House Interchange and Fanling which aimed to widen Tolo Highway and Fanling Highway to dual 4-lane carriageway in order to alleviate the current traffic congestion problems and to cope with the increasing transport demands to and from the urban areas and also cross boundary traffic. The Project covers construction activities at Yuen Leng along the existing Fanling Highway.

The impact EM&A for the Project includes air quality, noise and water quality monitoring. The EM&A programme commenced on 5 November 2013.

This report documents the findings of EM&A works conducted in February 2017. As informed by the Contractor, the major activities in the reporting month were:

- Abutment Construction;
- Construction of Boundary Wall for DSD Pumping Station;
- Cable Detection and Trial Trenches:
- Demolition of Existing Vehicular Bridge;
- Extended Podium Construction near Bored Pile Wall;
- Footbridge Construction;
- Noise Barrier Construction;
- Pier / Pier Table Construction;
- Portal Construction:
- Construction of Remaining Base Slab of Box Culvert ID4;
- Retaining Wall Construction;
- Road Works:
- Roundabout Modification Works;
- Utilities Duct Laying;
- Viaduct Segment Erection;
- Water Main Laying;
- · Gabion Wall Construction; and
- Installation Steel Column and Panel of Noise Barrier.

Breach of Action and Limit Levels for Air Quality

No exceedance of Action and Limit Level was recorded for 24-hour TSP monitoring at the monitoring location AM1(SR77) in the reporting month.

No exceedance of Action and Limit Level was recorded for 1-hour TSP monitoring at the monitoring location AM1(SR77) in the reporting month.

- i -



Breach of Action and Limit Levels for Noise

No noise complaint was received in the reporting month, so no Action Level exceedance was recorded. Also, no Limit Level exceedance of noise monitoring was recorded in the reporting month.

Breach of Action and Limit Levels for Water Quality

One exceedance of Action Level and no exceedance of Limit Level was recorded at the monitoring location I5 in the reporting month.

Complaint, Notification of Summons and Successful Prosecution

No complaint, notification of summons and successful prosecution was received in the reporting month.

Future Key Issues

The major construction works in the coming reporting month are anticipated to include:

- Boundary Wall for Pumping Station;
- Cable Detection and Trial Trenches:
- Construction of Remaining Slab of Box Culvert ID04;
- Demolition of Existing Kiu Tau Vehicular Bridge;
- Extended Podium Construction near Bored Pile Wall;
- Gabion Wall Construction:
- Installation Steel Column and Panel of Noise Barrier:
- Footbridge Construction;
- Installation Works of Mini-pile;
- Noise Barrier Construction;
- Pier Table Construction;
- Pipe Jacking works for DN2200 Water Mains;
- Portal Construction;
- Profile Barrier Construction on Viaduct;
- · Road Works;
- Roundabout Modification Works;
- Utilities Duct Laying;
- · Viaduct Segment Erection; and
- Water Main Laying.

Potential environmental impacts arising from the above construction activities are anticipated to be mainly associated with construction dust, noise, water quality and waste management.

- ii -



1 INTRODUCTION

1.1.1 Chun Wo Construction & Engineering Co Ltd (Chun Wo) was commissioned by the Civil Engineering and Development Department (CEDD) as the Civil Contractor for the Entrusted Portion of Widening of Tolo Highway / Fanling Highway between Island House Interchange and Fanling Stage 2. Meinhardt Infrastructure & Environment Ltd (MIEL) has been appointed by Chun Wo as the Environmental Team (ET) to fulfill the corresponding EM&A requirements pursuant to Environmental Permit No. EP-324/2008/E in accordance with the Updated EM&A Manual (dated October 2013) for Widening of Tolo Highway/Fanling Highway between Island House Interchange and Fanling Stage 2. The EM&A programme commenced on 5 November 2013.

1.2 Purpose of the Report

1.2.1 This is the monthly EM&A Report which summaries the impact monitoring results and audit findings for the Project during the reporting month of February 2017.

- 1 -

1.3 Report Structure

1.3.1 This monthly EM&A Report comprises the following sections:

Section 1: Introduction

Section 2: Project Information

Section 3: Status of Environmental Licenses, Notifications and Permits

Section 4: Air Quality Monitoring

Section 5: Noise Monitoring

Section 6: Water Monitoring

Section 7: Waste Management

Section 8: Environmental Site Inspection and Audit

Section 9: Implementation Status of Environmental Mitigation Measures

Section 10: Summary of EP Submission in the Reporting Month

Section 11: Environmental Non-Conformance

Section 12: Future Key Issues

Section 13: Conclusions and Recommendations



2 PROJECT INFORMATION

2.1 Background

- 2.1.1 Tolo Highway and Fanling Highway are expressways in the North East New Territories connecting Sha Tin, Tai Po and Fanling. These highways form a vital part of the strategic Route 1, which links Hong Kong Island to Shenzhen. At present, this section of Route 1 is a dual 3-lane carriageway. However, at several major interchanges along this section of Route 1, the highway is only dual-2 lane. Severe congestion is a frequent occurrence during peak periods, particularly in the Kowloon bound direction.
- 2.1.2 The objective of the Widening of Tolo Highway / Fanling Highway between Island House Interchange and Fanling is to widen Tolo Highway and Fanling Highway to dual 4-lane carriageway in order to alleviate the current traffic congestion problems and to cope with the increasing transport demands to and from the urban areas and also cross boundary traffic.
- 2.1.3 The construction works for the Widening of Tolo Highway / Fanling Highway between Island House Interchange and Fanling are to be delivered in 2 stages:
 - Stage 1 Construction works between Island House Interchange and Tai Hang; and
 - Stage 2 Construction works between Tai Hang and Wo Hop Shek Interchange.
- 2.1.4 The construction works of Stage 1 under the EP commenced in November 2009 and was planned to be completed in December 2013 tentatively. The works of Stage 2 was planned to commence in November 2013 and complete by end of 2016. Hyder-Arup-Black and Veatch Joint Venture (HABVJV) was appointed by the Highways Department (HyD) as the consultants for the design and construction assignment for the Project. Mott MacDonald Hong Kong Ltd is the Independent Environmental Checker (IEC) of both Stage 1 and Stage 2 works.
- 2.1.5 A portion of Stage 2 works of Widening of Tolo Highway / Fanling Highway between Island House Interchange and Fanling (hereafter called "the Project") is entrusted to the contractor of Contract No. CV/2012/09 Liantang / Heung Yuen Wai Boundary Control Point Site Formation and Infrastructure Works Contract 3, i.e. Chun Wo. AECOM Asia Co Ltd was appointed by the CEDD as the consultant for the design and construction assignment for the Liantang development.
- 2.1.6 The Project is a Designated Project under the Environmental Impact Assessment Ordinance (EIAO) (Cap. 499). An Environmental Impact Assessment (EIA) Report together with an Environmental Monitoring and Audit (EM&A) Manual were approved on 14 July 2000 (Register Number: EIA-043/2000). The Project is governed by an Environmental Permit (EP) (EP-324/2008) which was granted on 23 December 2008. A variation of EP (VEP) was applied and the VEP (EP-324/2008/A) was subsequently granted on 31 January 2012. An additional VEP has been applied on 24 February 2014 and the VEP (EP-324/2008/B) was subsequently granted on 17 March 2014. Furthermore, an additional VEP has been applied on 9 March 2015 and the VEP (EP-324/2008/C) was subsequently granted on 27 March 2015. The previous VEP (EP-324/2008/D) was granted on 27 August 2015. The current VEP (EP-324/2008/E) was granted on 26 January 2017.



2.2 Site Description

2.2.1 The major construction activities under the Entrusted Portion of Widening of Tolo Highway / Fanling Highway between Island House Interchange and Fanling Stage 2 include:

At-Grade Road Works – Temporary and permanent road formation, pipe laying, road drainage, footpath and noise barrier construction;

Demolition of existing Kiu Tau Footbridge and Footbridge Reprovision; and

Box Culvert Extension – Flow diversion of existing stream, excavation, sub-base and blinding, base, wall and top slab construction.

2.2.2 **Figure 1** shows the works areas for the Entrusted Portion of Widening of Tolo Highway / Fanling Highway between Island House Interchange and Fanling Stage 2.

2.3 Construction Programme and Activities

- 2.3.1 The major construction activities undertaken in the reporting month are summarized below:
 - Abutment Construction;
 - Construction of Boundary Wall for DSD Pumping Station;
 - · Cable Detection and Trial Trenches;
 - Demolition of Existing Vehicular Bridge;
 - Extended Podium Construction near Bored Pile Wall;
 - Footbridge Construction;
 - Noise Barrier Construction;
 - Pier / Pier Table Construction;
 - Portal Construction;
 - Construction of Remaining Base Slab of Box Culvert ID4;
 - Retaining Wall Construction;
 - Road Works:
 - · Roundabout Modification Works;
 - Utilities Duct Laying;
 - Viaduct Segment Erection;
 - Water Main Laying;
 - · Gabion Wall Construction; and
 - Installation Steel Column and Panel of Noise Barrier.
- 2.3.2 The construction programme is presented in **Appendix A**.

- 3 -

March 2017



2.4 Project Organisation

2.4.1 The project organization structure is shown in **Appendix B**. The key personnel contact names and numbers for the Project are summarised in **Table 2.1**.

Table 2.1 Contact Information of Key Personnel

Party	Role	Position	Name	Telephone	Fax	
AECOM	Engineer's	Senior Resident Engineer	Mr. Alan Lee	2171 3303	2171 2400	
AECOM Representative		Resident Engineer (Environmental)	Mr. Perry Yam	2171 3350	2171 3498	
Mott MacDonald	Independent Environmental Checker (IEC)	IEC	Mr. Steven Tang	2828 5920	2827 1823	
Chun Wa	Contractor	Site Agent	Mr. Daniel Ho	2638 6144	2638 7077	
Chun Wo Contractor		Environmental Officer	Mr. Victor Huang	2638 6181	2030 /0//	
Meinhardt	Environmental Team (ET)	ET Leader	Mr. Fredrick Leong	2859 1739	2540 1580	

- 4 -



3 STATUS OF ENVIRONMENTAL LICENSES, NOTIFICATION AND PERMITS

3.1.1 The relevant environmental licenses, permits and/or notifications on environmental protection for this Project and valid in the reporting month are summarized in **Table 3.1**.

Table 3.1 Status of Environmental Licenses, Notifications and Permits

Permit / License No.	Valid I	Period	Status	Domonico
/ Notification / Reference No.	From	То	Status	Remarks
Environmental Permi	1	1	1	-
EP-324/2008/E	26 Jan 2017		Granted on 26 Jan 2017	
Construction Noise P	ermit			
GW-RN0561-16	16 Aug 2016	11 Feb 2017	Valid	For road diversion and maintenance of Fanling Highway Northbound
GW-RN0581-16	25 Aug 2016	24 Feb 2017	Valid	For segment delivery to Kiu Tau
GW-RN0580-16	25 Aug 2016	24 Feb 2017	Valid	For general works at the northward of site office
GW-RN0596-16	17 Aug 2016	15 Feb 2017	Valid	For fuel delivery entering the construction site next to MTRC's East Rail Line at Tong Hang Tung
GW-RN0619-16	22 Aug 2016	14 Feb 2017	Valid	For tractor with trailer entering the Construction Site next to MTRC's East Rail Line at Tong Hang Tung
GW-RN0646-16	10 Sep 2016	9 Mar 2017	Valid	For segment erection of pier AA4, AB6, AD7 and AA18
GW-RN0653-16	11 Sep 2016	10 Mar 2017	Valid	For segment erection AB7 to AB10
GW-RN0654-16	15 Sep 2016	14 Mar 2017	Valid	For segment erection crossing over MTRC's Rail Track of Pier AB11 and AD12 (1900-2300)



Permit / License No.			2	
/ Notification / Reference No.	From	То	Status	Remarks
GW-RN0720-16	4 Oct 2016	31 Mar 2017	Cancelled on 21 Feb 2017	For segment erection of spans AA5, AA6, AA7, AB3 and AB4 across Fanling Highway
GW-RN0729-16	5 Oct 2016	31 Mar 2017	Valid	For segment erection of spans AA11, AA12, AC3 and AC4 across Fanling Highway
GW-RN0795-16	5 Nov 2016	29 Apr 2017	Valid	For falsework modification of pier AD12
GW-RN0816-16	13 Nov 2016	27 Mar 2017	Valid	For lane shifting work at Fanling Highway Northbound
GW-RN0833-16	13 Nov 2016	10 May 2017	Valid	For segment erection crossing over MTRC's Rail Track of Pier AB11 and AD12 (0115-0500)
GW-RN0843-16	18 Nov 2016	17 May 2017	Valid	For segment erection of Pier AB11
GW-RN0836-16 GW-RN0871-16	15 Nov 2016 29 Nov 2016	31 Mar 2017 20 May 2017	Valid Valid	For segment erection at AC1 end span For segment stitches concreting between AA11 and AA12
GW-RN0872-16	29 Nov 2016	20 May 2017	Valid	crossing over Fanling Highway For segment stitches concreting from AB3 to AB5 crossing over Fanling Highway
GW-RN0870-16	30 Nov 2016	13 May 2017	Valid	Road marking works in Fanling Highway bothbounds
GW-RN0901-16	11 Dec 2016	4 Jun 2017	Valid	Demolition of Vehicular Bridge at Fanling Highway Southbound in Sunday and Public Holidays



Permit / License No.	Valid	Period	04-4	Domonto
/ Notification / Reference No.	From	То	Status	Remarks
GW-RN0939-16	22 Dec 2016	21 Jun 2017	Valid	For general works at southward of site office
GW-RN0002-17	8 Jan 2017	4 Jun 2017	Valid	For welding work of steel truss on Fanling Highway
GW-RN0004-17	13 Jan 2017	18 Feb 2017	Valid	For dismantling of catch fence within MTR Protection Zone at Tong Hang Tung Chuen
GW-RN0021-17	19 Jan 2017	8 Jul 2017	Valid	For traffic road works at a section of Fanling Highway both bounds
GW-RN0029-17	19 Jan 2017	8 Jul 2017	Valid	For loading and unloading along Fanling Highway both bounds
GW-RN0032-17	21 Jan 2017	10 Jul 2017	Cancelled on 19 Feb 2017	resurfacing of Fanling Highway Southbound
GW-RN0040-17	25 Feb 2017	24 Aug 2017	Valid	For general works at the northward of site office
GW-RN0048-17	25 Jan 2017	16 Jun 2017	Valid	For road diversion and maintenance of Fanling Highway Southbound
GW-RN0066-17	3 Feb 2017	15 Jul 2017	Valid	For installation of steel truss of Kiu Tau Footbridge at Fanling Highway Northbound
GW-RN0069-17	15 Feb 2017	14 Aug 2017	Valid	For tractor with trailer entering the Construction Site next to MTRC's East Rail Line at Tong Hang
GW-RN0070-17	3 Feb 2017	15 Jul 2017	Valid	For installation of steel truss of Kiu Tau Footbridge at Fanling Highway Southbound



Permit / License No.	Permit / License No. Valid Period / Notification /		Status	Domonko
Reference No.	From	То	Status	Remarks
GW-RN0071-17	16 Feb 2017	15 Aug 2017	Valid	For fuel delivery and tractor with trailer entering the construction site next to MTRC's East Rail Line at Tong Hang Tung
GW-RN0078-17	16 Feb 2017	21 Jun 2017	Valid	For dismantling of catch fence within MTR Protection Zone at Tong Hang Tung Chuen
GW-RN0084-17	8 Feb 2017	15 Jul 2017	Valid	For concreting slab of Kiu Tau Footbridge at Fanling Highway Both Bound
GW-RN0092-17	19 Feb 2017	30 Jul 2017	Valid	unloading along Fanling Highway both bounds on general holiday daytime
GW-RN0096-17	19 Feb 2017	10 Jul 2017	Valid	For road resurfacing of Fanling Highway Southbound
GW-RN0099-17	17 Feb 2017	12 Aug 2017	Valid	diversion and maintenance of Fanling Highway Northbound
GW-RN0103-17	24 Feb 2017	31 Mar 2017	Valid	For segment erection across Fanling Highway
GW-RN0111-17	26 Feb 2017	30 Jul 2017	Valid	For concreting the Bridge Deck of Kiu Tau Footbridge at Fanling Highway Both Bound
Wastewater Discharg				
WT00016832-2013	28 Aug 2013	31 Aug 2018	Valid	
Chemical Waste Prod		on		
5113-634-C3817-01	7 Oct 2013		Valid	
Billing Account for Construction Waste Disposal				
7017914	2 Aug 2013		Account Active	
Notification Under Air				ion
	31 Jul 2013	30 Jul 2019	Notified	



4 AIR QUALITY MONITORING

4.1 Monitoring Requirement

4.1.1 In accordance with the Updated EM&A Manual, 1-hr and 24-hr total suspended particulate (TSP) levels at the designated air quality monitoring station are required. Impact 24-hour TSP monitoring should be carried out for at least once every 6 days. For the 1-hr TSP impact monitoring, the sampling frequency of at least three times in every 6 days should be undertaken when the highest dust impact occurs.

4.2 Monitoring Equipment

4.2.1 The 1hr- TSP and 24-hr TSP air quality monitoring were performed using a High Volume Sampler (HVS), of which its location and operation satisfy, as far as practicable, all the requirements as specified in the Updated EM&A Manual. The brand and model of the equipment are given in **Table 4.1**.

Table 4.1 Air Quality Monitoring Equipment

Equipment	Brand and Model	Quantity	Serial Number
High Volume	Tisch Total Suspended Particulate		
Sampler	Mass Flow Controlled High Volume	1	2359
(1-hr TSP and	Air Sampler (Model No. TE-5170	ı	2309
24-hr TSP)	MFC)		

- 4.2.2 The HVS and its accessories were maintained in good working condition, such as replacing motor brushes routinely and checking electrical wiring to ensure a continuous power supply.
- 4.2.3 Calibration of the HVS (five point calibration) using Calibration Kit was carried out every two months. The HVS calibration orifice will be calibrated annually. Calibration certificate of the TE-5025A Calibration Kit and the HVS are provided in **Appendix C**.

4.3 Monitoring Location

4.3.1 Air quality monitoring was conducted at the location specified in the Updated EM&A Manual. **Table 4.2** describes the details of the air quality monitoring station with its location as shown in **Figure 2**.

Table 4.2 Location of Air Quality Monitoring

Air Monitoring Station ID	Monitoring Location	Description
AM1(SR77) *	Yuen Leng 2 *	Residential, Ground floor

Remark:

4.4 Monitoring Parameters, Frequency and Duration

Table 4.3 summarizes the monitoring parameters, frequency and duration of impact TSP monitoring.

- 9 -

Location and Station / ASR ID as identified in Updated EM&A Manual / EIA Report for Widening of Tolo Highway/Fanling Highway between Island House Interchange and Fanling



Table 4.3 Air Quality Monitoring Parameters, Frequency and Duration

Parameter	Frequency and Duration
1-hour TSP	At least three times in every 6 days should be undertaken when the highest dust impact occur
24-hour TSP	Once every 6 days

4.5 Monitoring Methodology

1-hr and 24-hr TSP Monitoring

- 4.5.1 With the consideration of criteria stated in the Updated EM&A Manual, the HVS was installed in the vicinity of the air sensitive receivers.
- 4.5.2 The relevant data including temperature, pressure, weather conditions, elapsed-time meter reading for the start and stop of the sampler, identification and weight of the filter paper, and any special phenomena observed were recorded. The weather information was referenced from Hong Kong Observatory (http://www.weather.gov.hk/wxinfo/pastwx/extractc.htm).
- 4.5.3 A HOKLAS accredited laboratory with constant temperature and humidity control, and equipped with necessary measuring and conditioning instruments, to handle the 24-hr TSP samples, was employed for sample analysis.
- 4.5.4 Filter papers of size 8"x10" were labelled before sampling. They were inspected to be clean with no pin holes and conditioned in a humidity controlled chamber for over 24-hr and were pre-weighed before use for the sampling.
- 4.5.5 The 24-hr TSP levels were measured by following the standard high volume sampling method for TSP as set out in the Title 40 of the United States Code of Federal Regulations, Chapter 1 (Part 50), Appendix B. TSP was sampled by drawing air through a conditioned, pre-weighted filter paper inside the HVS at a controlled air flow rate. After 24-hr sampling, the filter papers loaded with dust were kept in a clean and tightly sealed plastic bag, and then returned to the laboratory for reconditioning in the humidity controlled chamber followed by accurate weighing by an electronic balance with a readout down to 0.1 mg.
- 4.5.6 All the collected samples were kept in a good condition for 6 months before disposal.
- 4.5.7 For 1-hr TSP monitoring, monitoring methodology is the same as 24-hr TSP monitoring which has been presented in **Section 4.5.1** to **Section 4.5.6**, but with sampling period changed to 1 hour.

4.6 Monitoring Schedule for the Reporting month

4.6.1 The schedule for environmental monitoring for the reporting month is provided in **Appendix D**. Meteorological data extracted from Hong Kong Observatory for the reporting month is provided in **Appendix E**.

4.7 Monitoring Results

4.7.1 The monitoring results for 1-hr and 24-hr TSP are summarised in **Table 4.4** and **Table 4.5** respectively. Detailed air quality monitoring results and the graphical presentation



of air quality monitoring data for the current and past three reporting months are presented in **Appendix F**.

Table 4.4 Summary of 1-hr TSP Monitoring Results

ASR ID	Average (μg/m³)	Range (μg/m³)	Action Level (μg/m³)	Limit Level (µg/m³)
AM1(SR77) *	162.6	151.2 – 175.4	292.7	500

Remark

Table 4.5 Summary of 24-hr TSP Monitoring Results

ASR ID	Average (μg/m³)	Range (μg/m³)	Action Level (μg/m³)	Limit Level (μg/m³)
AM1(SR77) *	74.1	67.5 – 80.3	170.3	260

Remark:

- 4.7.2 No exceedance of Action and Limit Level was recorded for 24-hour TSP monitoring at the monitoring location AM1(SR77) in the reporting month.
- 4.7.3 No exceedance of Action and Limit Level was recorded for 1-hour TSP monitoring at the monitoring location AM1(SR77) in the reporting month.
- 4.7.4 The Event and Action Plan for the occurrence of non-compliance of the air quality criteria is annexed in **Appendix G**.

- 11 -

^{*} Station / ASR ID as identified in Updated EM&A Manual / EIA Report for Widening of Tolo Highway/Fanling Highway between Island House Interchange and Fanling

^{*} Station / ASR ID as identified in Updated EM&A Manual / EIA Report for Widening of Tolo Highway/Fanling Highway between Island House Interchange and Fanling



5 NOISE MONITORING

5.1 Monitoring Requirements

5.1.1 In accordance with the Updated EM&A Manual, the impact noise monitoring frequency shall depend on the scale of the construction activities. An initial guide on the regular monitoring frequency should be at least once per week when noise generating activities are underway.

5.2 Monitoring Equipment

5.2.1 Noise monitoring was performed using a sound level meter at the monitoring station. The sound level meter deployed complies with the International Electrotechnical Commission Publications 651:1979 (Type 1) and 804:1985 (Type 1) specifications. An acoustic calibrator was deployed to check the sound level meter at a known sound pressure level. The brand and model of the equipment is given in **Table 5.1**.

Table 5.1 Noise Monitoring Equipment

Equipment	Brand and Model	Quantity	Serial Number
Sound Level Calibrator	Rion (Model No. NC-74)	1	34857296
Sound Level Meter	B&K (Model No. 2238)	1	2694908

5.2.2 The sound level calibrator and sound level meter were verified by a certified laboratory every year. Calibration certificates of the sound level meter and acoustic calibrator are provided in **Appendix C**.

5.3 Monitoring Locations

5.3.1 Impact noise monitoring was conducted at the location specified in the Updated EM&A Manual. **Table 5.2** describes the details of the noise monitoring station with its location as shown in **Figure 2**.

Table 5.2 Location of Noise Monitoring

NSR ID	Monitoring Location	Description
M1(SR77) *	Yuen Leng 2 *	Residential, Ground floor

Remark:

5.4 Monitoring Parameters, Frequency and Duration

Table 5.3 summarizes the monitoring parameters, frequency and duration of impact noise monitoring.

- 12 -

Location and Station / NSR ID as identified in Updated EM&A Manual / EIA Report for Widening of Tolo Highway/Fanling Highway between Island House Interchange and Fanling



Table 5.3 Noise Monitoring Parameters, Frequency and Duration

Parameter and Duration	Frequency
30-mins measurement at between 0700 and 1900 on normal weekdays. Leq, L10 and L90 would be recorded.	At least once per week

5.5 Monitoring Methodology

5.5.1 The monitoring procedures are summarised as follows:

The sound level meter was set on a tripod at a height of 1.2 m above the ground for free-field measurements at monitoring station SR77;

The battery condition was checked to ensure good functioning of the meter;

Parameters such as frequency weighting, the time weighting and the measurement time were set as follows:

Frequency weighting: A

Time weighting: Fast

Parameters: Leq, L10 and L90

Time measurement: Leq(30-minutes) during non-restricted hours i.e. 07:00 - 19:00 hrs on normal weekdays

Prior to and after each noise measurement, the meter was calibrated using the acoustic calibrator for 94dB(A) at 1000 Hz. If the difference in the calibration level before and after measurement was more than 1dB(A), the measurement would be considered invalid and repeat of noise measurement would be required after re-calibration or repair of the equipment.

At the end of the monitoring period, the Leq, L10 and L90 were recorded. In addition, site conditions and noise sources were recorded on a standard record sheet.

A façade correction of +3dB (A) shall be made to the noise parameter obtained by free field measurement.

5.6 Monitoring Schedule for the Reporting Month

5.6.1 The schedule for environmental monitoring for the reporting month is provided in **Appendix D**. Meteorological data extracted from Hong Kong Observatory for the reporting month is provided in **Appendix E**.

5.7 Monitoring Results

5.7.1 The monitoring results for noise are summarized in **Table 5.4** and the monitoring results and the graphical presentation of noise level for the current and past three reporting months are presented in **Appendix H**.

- 13 -



Table 5.4 Summary of Noise Monitoring Results

Noise Monitoring Station ID	Average, dB(A), Leq (30min) ⁽²⁾	Range, dB(A), Leq (30min) ⁽²⁾	Action Level	Limit Level, dB(A)
M1(SR77) (1)	65.3	60.0 – 68.0	When one documented valid complaint is received	75

Remark:

- (1) Station / NSR ID as identified in Updated EM&A Manual / EIA Report for Widening of Tolo Highway/Fanling Highway between Island House Interchange and Fanling
- (2) +3dB(A) façade correction included
- 5.7.2 Major noise sources during the noise monitoring included construction activities of the Project and that along Tai Wo Service Road East, and nearby traffic noise.
- 5.7.3 No noise complaint was received in the reporting month, so no Action Level exceedance was recorded. Also, no Limit Level exceedance of noise monitoring was recorded in the reporting month.
- 5.7.4 The Event and Action Plan for the occurrence of non-compliance of the noise criteria is annexed in **Appendix G**.



6 WATER MONITORING

6.1 Introduction

- 6.1.1 The box culvert works have been partially completed by the end of March 2014 except the last construction activity, installation of a base slab at Box Culvert ID4. Due to the loading requirement of a fresh water main under the box culvert, installation of the base slab at Box Culvert ID4 has been commenced in December 2016.
- 6.1.2 The 4-week post construction water quality monitoring will be commenced after the installation of the base slab finishes, hence the completion of the box culvert works.
- 6.1.3 Impact monitoring for water quality were carried out twelve (12) times in the reporting month. The water quality monitoring was taken on 1, 3, 6, 8, 10, 13, 15, 17, 20, 22, 24 and 27 February 2017.

6.2 Monitoring Requirements

6.2.1 In accordance with the Updated EM&A Manual, during the course of the culvert extension works, monitoring shall be undertaken on three occasions per week. The interval between two sets of monitoring shall not be less than 36 hours except where there are exceedances of Action and/or Limit levels. The results are included in **Appendix I** and **Appendix J**.

6.3 Monitoring Equipment

6.3.1 The equipment used in the water quality monitoring programme is summarised in **Table 6.1**.

Table 6.1 Water Quality Monitoring Equipment

Equipment	Model and Make
Turbidity meter	HACH Model 2100Q is (Serial No. 13120C029845)
Multifunctional Meter (Scope of Test: Conductivity, Dissolved Oxygen, pH, Salinity and Temperature)	Professional Plus (Serial No. 10D101566)

6.3.2 The monitoring instruments were checked, calibrated and certified by a laboratory accredited under HOKLAS before use and subsequently re-calibrated at 3-monthly intervals throughout all stages of the water quality monitoring. Copies of the calibration certificates for the water quality monitoring equipment are attached in **Appendix C**.

6.4 Monitoring Parameters, Frequency and Duration

6.4.1 Measurements for each monitoring station were conducted 3 days per week for the reporting month. **Table 6.2** summarises the monitoring parameters, frequency and duration of the baseline water quality monitoring.

Table 6.2 Water Quality Monitoring Parameters, Frequency and Duration

Monitoring Stations	Parameter, unit	Frequency
Control Stations: C3a and C3b Impact Station: I5	- Depth, m - Temperature, °C - Salinity, ppt	3 days per week



Monitoring Stations	Parameter, unit	Frequency
	- pH - DO, mg/L - DO Saturation, % - Turbidity, NTU - SS, mg/L	

6.5 Monitoring Locations

6.5.1 According to the Updated EM&A Manual, measurements were taken at all impact and control stations as summarised in **Table 6.3**. The locations of the monitoring stations are shown in **Figure 3**.

Table 6.3 Locations of Water Quality Monitoring

Station	Description	Easting	Northing
15	Downstream of Ma Wat River (Yuen Leng)	833931	837859
C3a	Upstream of Ma Wat River (Nam Wa Po)	833816	837644
C3b	Upstream of Ma Wat River (Yuen Leng)	833931	837736

6.6 Monitoring Methodology

Instrumentation

6.6.1 The parameters of in-situ measurements included water depth, dissolved oxygen (DO), dissolved oxygen saturation (DOS), turbidity level, pH value and water temperature.

Operating/Analytical Procedures

- 6.6.2 Since water depths for all monitoring stations were less than 1m throughout the whole baseline measurement period, only mid-depth level was monitored.
- 6.6.3 At each monitoring station, at least duplicate readings of dissolved oxygen content and turbidity were taken. The probes were retrieved out of the water after the first measurement and then re-deployed for the second measurement.
- 6.6.4 Water samples were collected by the water sampler and filled into polyethylene bottles for laboratory determination of suspended solids. Sampling bottles were pre-rinsed with the same water samples, and filled up to the rim, capped tightly and labeled immediately. The sample bottles were then packed into a cool-box kept at 4°C, and delivered to a HOKLAS accredited laboratory, Enviro Labs Ltd. (HOKLAS no.: 128) for analysis. The results for laboratory analysis of suspended solids are presented in **Appendix I**.

6.7 Monitoring Schedule for the Reporting Month

6.7.1 The schedule for environmental monitoring for the reporting month is provided in **Appendix D**. Meteorological data extracted from Hong Kong Observatory for the reporting month is provided in **Appendix E**.

- 16 -



6.8 Monitoring Results

6.8.1 The water quality criteria, namely Action and Limit Levels, as specified in the Updated EM&A Manual are shown in **Table 6.4**.

Table 6.4 Action and Limit Levels for Water Quality Monitoring

Parameters	Action	Limit
DO in mg/L	6.7 mg/L	4 mg/L or 40% saturation at 15 degree Celsius
SS in mg/L	42.6 mg/L or 120% of upstream control station's SS of the same day	46.8 mg/L or 130% of upstream station's SS of the same day and specific sensitive receiver water quality requirements
Turbidity (Tby) in NTU	81.9NTU or 120% of upstream control station's Tby of the same day	91.9NTU or 130% of upstream control station's Tby of the same day

Notes:

For DO, non-compliance of the water quality limits occurs when monitoring result is lower than the limits. For SS and Tby, non-compliance of the water quality limits occurs when monitoring result is higher than the limits.

- 6.8.2 The detailed water quality monitoring results and the graphical presentation of water quality monitoring data for the current and past three reporting months are presented in **Appendix J**.
- 6.8.3 The possible influences in monitoring results were suspected to be natural variation.
- 6.8.4 No exceedance of Limit Level was recorded in the reporting month. One (1) exceedance of Action Level on Dissolved Oxygen was recorded at the monitoring location I5 on 8 February 2017. Investigation for the exceedance was conducted which concluded that the exceedance was not related to the project works. The investigation report is presented in **Appendix M**.
- 6.8.5 The Event and Action Plan for the occurrence of non-compliance of the water quality criteria is annexed in **Appendix G**.

- 17 -



7 WASTE MANAGEMENT

- 7.1.1 The Contractor has registered as a chemical waste producer of the Project. The C&D materials and waste sorting were carried out on-site. Receptacles were provided for general refuse collection.
- 7.1.2 As advised by the Contractor, a total of 1,160m³ of excavated material has been generated. 660m³ of inert C&D materials was disposed of at public fill to Tuen Mun Area 38. 192m³ inert C&D materials were reused on site. 140m³ of general refuse was disposed of at North East New Territories (NENT) Landfill. 1m³ of plastics was collected by recycling contractor in the reporting month. No paper/cardboard packaging was collected by recycling contractor in the reporting month. No metal was collected by recycling contractor in the reporting month. No chemical waste was collected by licensed contractor in the reporting period. Details of the waste management data are presented in **Appendix K**.

- 18 -



8 ENVIRONMENTAL SITE INSPECTION AND AUDIT

8.1 Site Inspection

- 8.1.1 Site inspections were carried out on a weekly basis to monitor the implementation of proper environmental pollution control and mitigation measures for the Project. A summary of the site inspection is provided in **Appendix L**.
- 8.1.2 In the reporting month, 5 site inspections were carried out on 2, 6, 15, 20 and 27 February 2017. The one held on 27 February 2017 was a joint inspection with the IEC, ER, ET and Contractor. No site inspection was conducted by the EPD during the reporting month. No non-compliance was recorded during the site inspection. A summary of the reminders and observations recorded during the site inspections are presented in **Table 8.1**.

Table 8.1 Observations and Recommendations of Site Audit

Parameters	Date	Observations and Recommendations	Follow-up
Water Quality	N/A	N/A	N/A
Air Quality	N/A	N/A	N/A
Noise	N/A	N/A	N/A
Water Quality	02 Feb 2017	Site surface runoff has been observed to be flowing into the Nullah (SA12)	De-silting measures have been enhanced for site surface runoff at SA 12 during the site inspection on 6 February 2017.
Waste / Chemical Managem- ent	N/A	N/A	N/A
Landscape & Visual	N/A	N/A	N/A
Permits / Licenses	N/A	N/A	N/A

- 19 -



9 IMPLEMENTATION STATUS OF ENVIRONMENTAL MITIGATION MEASURES

9.1.1 The Contractor has implemented the relevant environmental mitigation measures as specified in the EIA Reports, EPs and updated EM&A Manual. The implementation status of environmental mitigation measures during the reporting period is summarized in **Appendix L**.

- 20 -



10 SUMMARY OF EP SUBMISSION IN THE REPORTING MONTH

10.1.1 The status of the required submission under the EP during the reporting period is summarized in **Table 10.1**.

Table 10.1 Status of Required Submission under Environmental Permit

EP Condition	Submission	Submission Date
Condition 3.3	Monthly EM&A Report for January 2017	13 February 2017

10.1.2 The Quarterly EM&A Report (November 2016 to January 2017) was prepared and submitted on 27 February 2017 in accordance to Section 8.3.4 of the EM&A Manual.

- 21 -



11 ENVIRONMENTAL NON-CONFORMANCE

11.1 Summary of Monitoring Exceedances

- 11.1.1 No exceedance of Action and Limit Level was recorded for 24-hour TSP monitoring at the monitoring location AM1(SR77) in the reporting month.
- 11.1.2 No exceedance of Action and Limit Level was recorded for 1-hour TSP monitoring at the monitoring location AM1(SR77) in the reporting month.
- 11.1.3 No noise complaint was received in the reporting month, so no Action Level exceedance was recorded. Also, no Limit Level exceedance of noise monitoring was recorded in the reporting month.
- 11.1.4 One (1) exceedance of Action Level was recorded for water quality monitoring at the monitoring location I5 in the reporting month. No Limit Level exceedance of water quality monitoring was recorded in the reporting month,

11.2 Summary of Environmental Non-Compliance

11.2.1 No environmental non-compliance was recorded in the reporting month. The cumulative statistics are provided in **Appendix N**.

11.3 Summary of Environmental Complaints

11.3.1 No environmental complaints were received in the reporting month. The cumulative statistics are provided in **Appendix N**.

11.4 Summary of Environmental Summon and Successful Prosecutions

11.4.1 No environmental related prosecution or notification of summons was received in the reporting month. The cumulative statistics are provided in **Appendix N**.

- 22 -



12 FUTURE KEY ISSUES

12.1 Construction Programme for the Next Month

- 12.1.1 The major construction works in the coming reporting month are anticipated to include:
 - Boundary Wall for Pumping Station;
 - Cable Detection and Trial Trenches;
 - Construction of Remaining Slab of Box Culvert ID04;
 - Demolition of Existing Kiu Tau Vehicular Bridge;
 - Extended Podium Construction near Bored Pile Wall;
 - Gabion Wall Construction;
 - Installation Steel Column and Panel of Noise Barrier;
 - Footbridge Construction;
 - Installation Works of Mini-pile;
 - Noise Barrier Construction;
 - Pier Table Construction;
 - Pipe Jacking works for DN2200 Water Mains;
 - Portal Construction;
 - Profile Barrier Construction on Viaduct;
 - Road Works;
 - Roundabout Modification Works;
 - Utilities Duct Laying;
 - Viaduct Segment Erection; and
 - Water Main Laying.

12.2 Key Issues for the Coming Month

- 12.2.1 Key issues to be considered in the coming month are anticipated to include:
 - Site discharges should be properly collected and treated prior to discharge;
 - Properly maintain all drainage facilities and wheel washing facilities on site;
 - Expose slopes and dusty stockpile should be covered up properly if no work will be conducted;
 - Operation of construction plant should be sequenced where practicable;
 - Good housekeeping should be maintained and general refuse should be removed regularly;
 - Chemical waste should be stored, handled and disposed of properly;



- Properly store and label oils and chemicals on site; and
- A spill response procedure shall be in place and absorption material available for minor spillages.
- 12.3 Monitoring Schedule for the Next Month
- 12.3.1 The tentative schedule for environmental monitoring for the coming month is provided in **Appendix D**.

- 24 -



13 CONCLUSIONS AND RECOMMENDATIONS

13.1 Conclusions

- 13.1.1 The construction phase EM&A programme of the Project commenced on 5 November 2013.
- 13.1.2 The 1-hr TSP, 24-hr TSP, noise and water quality monitoring were carried out in the reporting period.
- 13.1.3 No exceedance of Action and Limit Level was recorded for 24-hour TSP monitoring at the monitoring location AM1(SR77) in the reporting month.
- 13.1.4 No exceedance of Action and Limit Level was recorded for 1-hour TSP monitoring at the monitoring location AM1(SR77) in the reporting month.
- 13.1.5 No noise complaint was received in the reporting month, so no Action Level exceedance was recorded. Also, no Limit Level exceedance of noise monitoring was recorded in the reporting month.
- 13.1.6 One (1) exceedance of Action Level on Dissolved Oxygen and no exceedance of Limit Level were recorded for water quality monitoring at the monitoring location I5 in the reporting month.
- 13.1.7 Five (5) environmental site inspections were carried out in the reporting month. Recommendations on remedial actions were given to the Contractors for the deficiencies identified during the site audit.

13.2 Recommendations

13.2.1 According to the environmental site inspections performed in the reporting month, the following recommendation was provided:

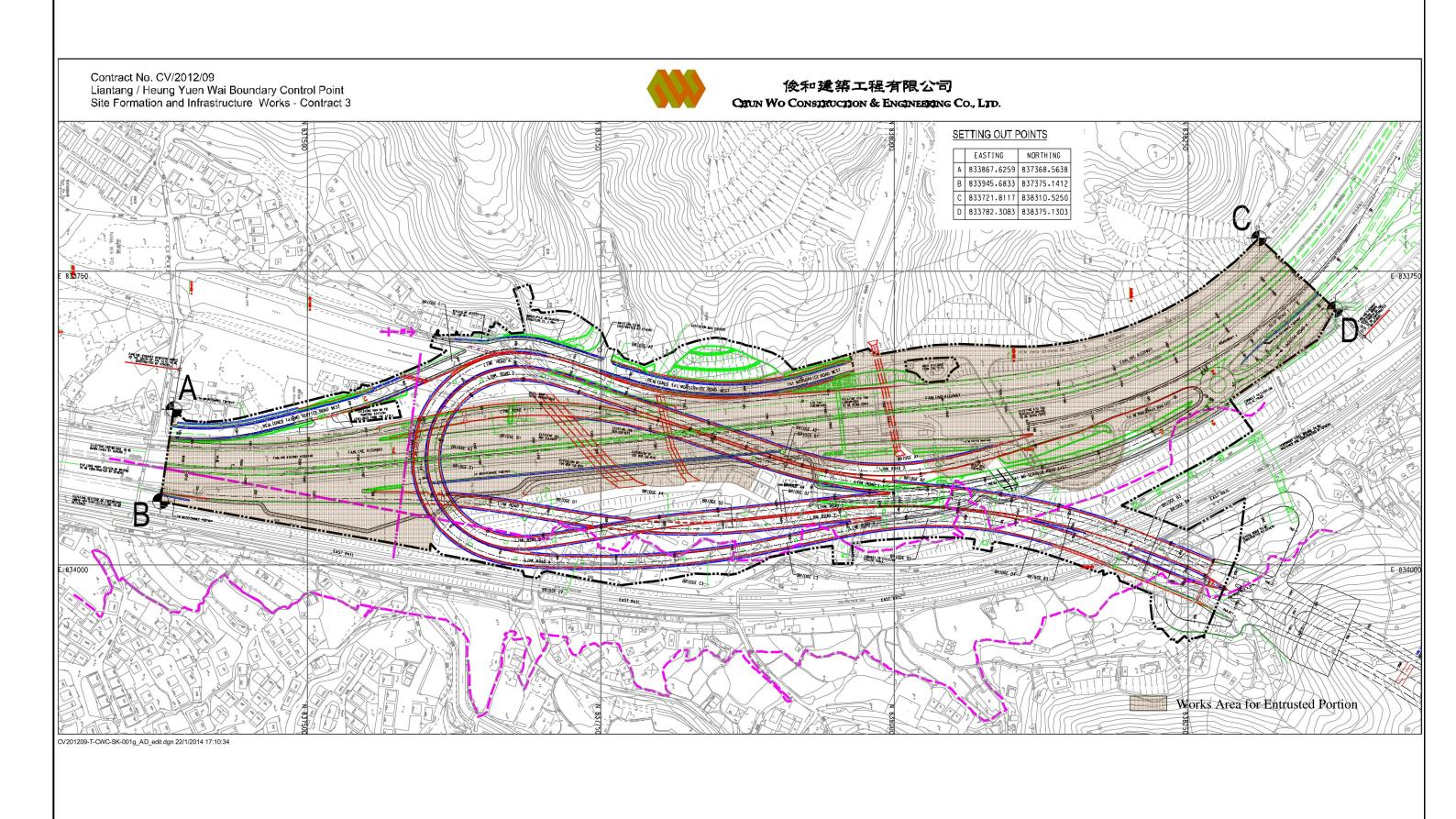
- 25 -

Water Quality

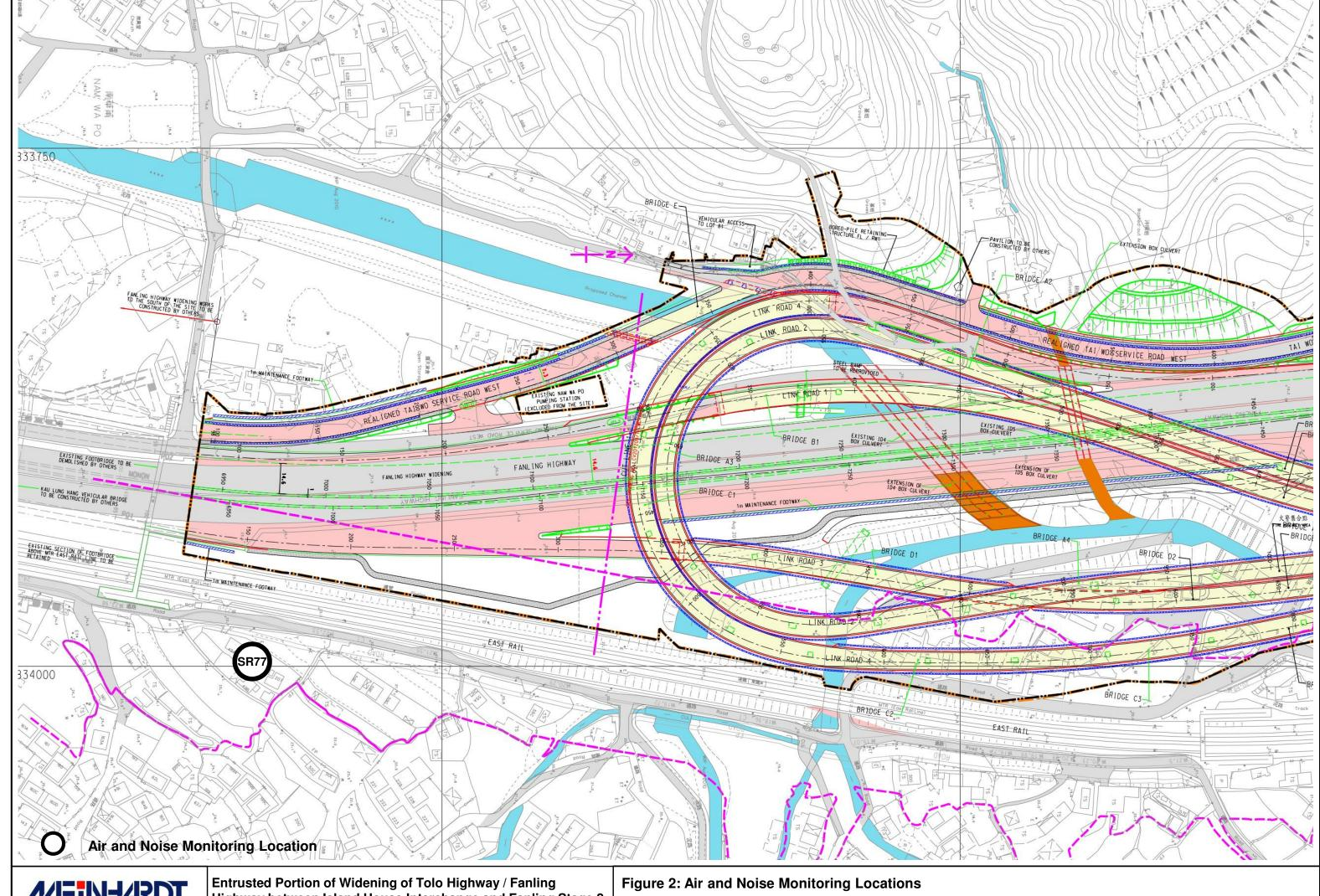
Ensure the de-silting facilities are cleared frequently



Figure







MEIN-ARDT

Highway between Island House Interchange and Fanling Stage 2

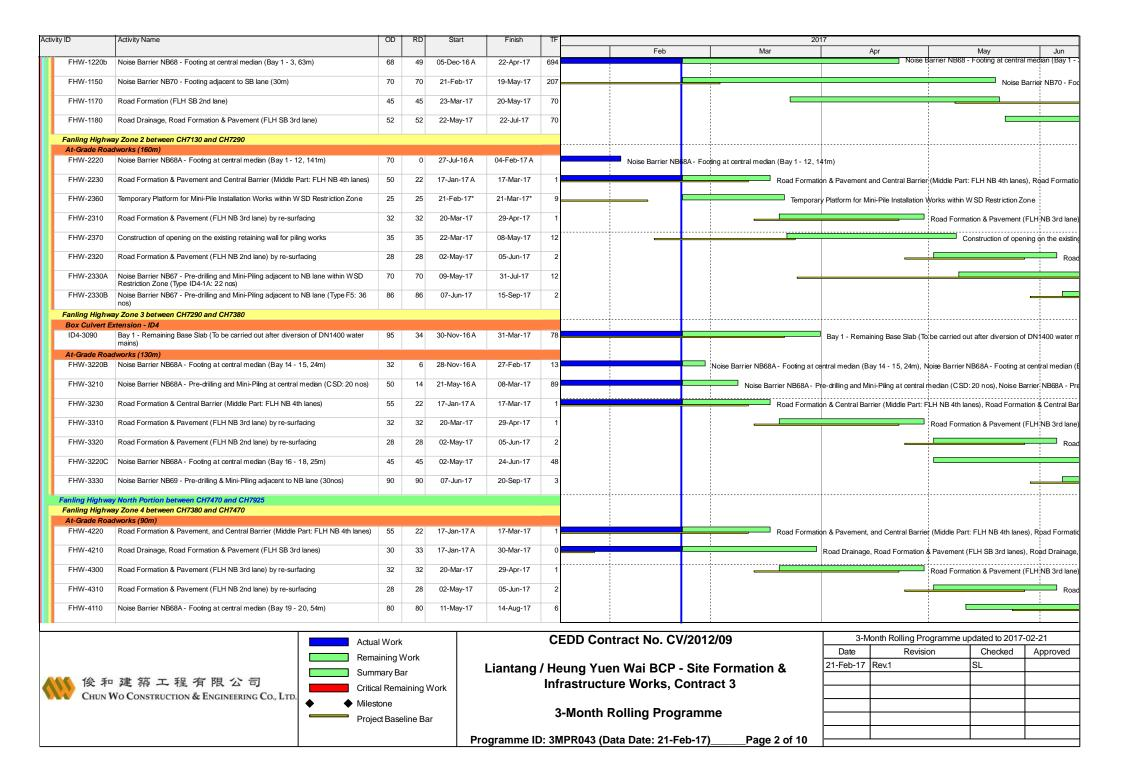


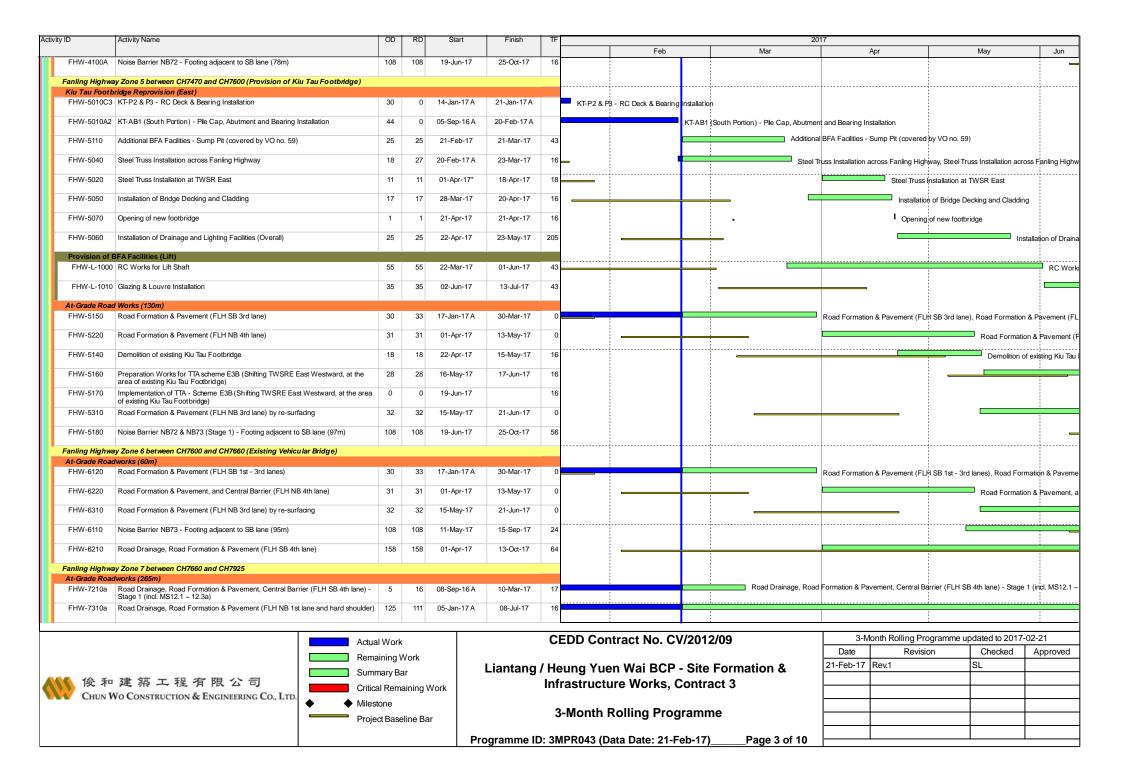
Appendix A Construction Programme

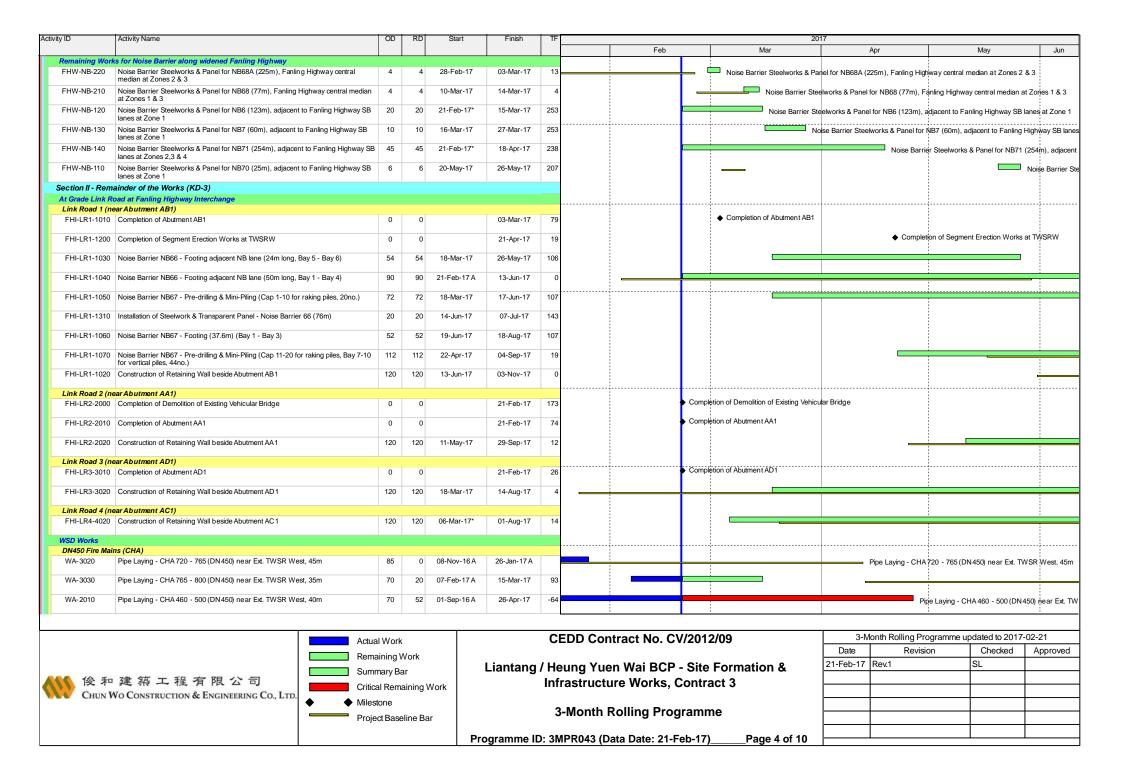
vity ID	Activity Name	OD	KD	Start	Finish	"		Feb		Mar	Api	, T	May	Jun
-Month Rollin	ng Programme 2017-02-21					_		. 55			Aþi		ividy	Juli
Key Dates (Co	• •													
KD-1300	KD10: Stage S4 - Completion of road widening of Fanling Highway within SBZ2 and allow access for HY/2012/06	0	0		21-Feb-17*	-81			► KD10:	Stage S4 - Completion of road wider	ning of Fanling High	nway within SBZ2	and allow access for HY/201	2/06
Dependent Mile	lestones from Other Contracts													
MS-DM04	Completion of NB70 by FHW3	0	0		21-Jan-17 A		◆ Completion of NB70	by FHW3						
Major Mileston	nes and Events													
MS-0120	Completion of 2 nos. of piers crash with existing FLH (by 1 set)	0	0		21-Feb-17	21			Comple	etion of 2 nos. of piers crash with exis	sting FLH (by 1 set))		
MS-1080a	T8a: TTA to shift FLH NB Fast Lane to the Permanent Alignment (4th lane) & FLHS SB 3rd Lane (South Portion)[TTA no.R-6]	1	1	18-Mar-17	18-Mar-17	2				■ T8a: TTA to sh	ift FLH NB Fast La	ane to the Permar	nent Alignment (4th lane) & F	LHS SB 3rd La
MS-1060	T6: TTA to shift FLHS SB (Slow Lane) to the Permanent Alignment (1st lane) [TTA no.R-4A]	1	1	22-Mar-17	22-Mar-17	90				1			T6: TTA to shift FLHS	SB (Slow Lane
MS-1070A	T7a: TTA to shift FLH SB 3 Lanes to the Permanent Alignment & FLHS SB 2nd lane [TTA no.R-5]	1	1	31-Mar-17	31-Mar-17	0				0	T7a: TTA to shift	FLH SB 3 Lanes	to the Permanent Alignment &	FLH\$ SB 2nd
MS-0310	Demolition of the whole Kiu Tau Vehicular Bridge	0	0		31-Mar-17*	0				••••••	Demolition of the	whole Kiu Tau Ve	hicular Bridge	
MS-1090a	T9a: TTA to shift FLH NB Middle Lane to the Permanent Alignment (3rd lane) (South Portion) [TTA no.R-7]	1	1	30-Apr-17	30-Apr-17	4						. 0	T9a: TTA to shift FLH NB Mid	idle Lane to the
MS-1080b	T8b: TTA to shift FLH NB Fast Lane to the Permanent Alignment (4th lane) & FLHS	1	1	14-May-17	14-May-17	0				•			T8b: TTA to	shift FLH NB F
MS-1070C	SB 3rd Lane (North Portion)[TTA no.R-6] Tro: TTA to shift FLH SB (Middle Lane) to the Permanent Alignment (2nd lane) [TTA pp. 9.1]	1	1	21-May-17	21-May-17	84							1	
MS-1100a	no.R-5] T10a: TTAto shift FLH NB Slow Lane to the Permanent Alignment (2nd lane) (South Portion) [TTA no.R-8]	1	1	06-Jun-17	06-Jun-17	2								. 1
Major Procure	Portion) [1 IA no.R-8]						·		ļ					
Footbridge Ste	<u> </u>													
MM-3030	On-Site Welding for Steel Truss KT-FB-1-2A & 2B	14	0	19-Jan-17 A	18-Feb-17 A				n-Site W	elding for Steel Truss KT-FB-1-2A & :	2B			
MM-3010	Fabrication Delivery of Footbridge Steel Truss (incl. KT-AB4, KT-RP3 & KT-P5),	88	6	30-Aug-16 A	27-Feb-17	737				Fabrication Delivery of Footbridge S		-AB4, KT-RP3 & k	KT-P5), Western Side, Fabric	ation Delivery o
MM-3020	Western Side Fabrication Delivery of Footbridge Steel Truss (incl. KT-P3, P4, KT-RP-1 & 2,	92	15	30-Aug-16 A	09-Mar-17	37				Fabrication Delivery of F	ootbridge Steel Tru	uss (ind. KT-P3, F	P4, KT-RP-1 & 2, KT-SC-1, KT	-AB1 & AB2), I
Life for Nove Ide	KT-SC-1, KT-AB1 & AB2), Eastern Side						į							
MM-4000	Procurement, Fabrication and delivery of Lift	120	120	21-Feb-17	19-Jul-17	38						:		
Design and Su	uhmis sions													
Statutory Appr														
PRE-1060	Submission & approval of CDIA report for temporary works on nullah for construction of new retaining wall 3SW-D/FR32	90	90	02-May-17*	17-Aug-17	61								
Method Statem	ment and Design (Major) Approved by AECOM													
PRE-2030	Submission of E&M design for lighting of Kiu Tau Footbridge	60	14	05-Sep-16 A	08-Mar-17	239				Submission of E&M desig	n for lighting of Kiu	Tau Footbridge	Submission of E&M design for	lighting of Kiu
PRE-2040	Submission of E&M design for lighting inside viaduct structures of Bridge A, B, C & D	60	14	01-Apr-16 A	08-Mar-17	48				Submission of E&M desig	n for lighting inside	viaduct structure	s of Bridge A, B, C & D, Subn	nission of E&M
Section IA & IE	B - Fanling Highway Widening (KD-1 & KD-2)													
	vay South Portion between CH6935 and CH7470													
Fanling Highv	way Zone 1 between CH6935 and CH7130 (within SBZ2)													
At-Grade Roa FHW-1220a	nadworks (195m) Noise Barrier NB68 - Footing at central median (Bay 4, 14m)	63	15	11-Nov-16 A	09-Mar-17	1				Noise Barrier NB68 - Fo	oting at central me	dian (Bay 4, 14m)), Noise Barrier NB68 - Footii	i ng at dentral me
FHW-1220a	Noise Barrier NB08 - Footing at central median (Bay 4, 14m) Road Formation (Middle Part: FLH NB Fast lanes), except CH.6935 - CH.7035	50	22			4					· ·		•	
	, , , , , , , , , , , , , , , , , , , ,			17-Jan-17 A	17-Mar-17	70				Road Formation	on (Middle Part: FL	H NB Fast lanes),	, except CH.6935 - CH.7035,	
FHW-1160	Road Formation (FLH SB 1st lane)	48	25	19-Jan-17 A	21-Mar-17	70							Road Formation (FLH	SB 1st lane), R
								N - O	110041	2/00	2 Man	oth Dalling Drag	gramme updated to 2017	7 02 24
	Actual	Work				C	EDD Contract	NO. C	1/2012	2/09				
	Remai	ining W	/ork								Date	Revision		Approved
		nary Bai			Liantang	/ He	eung Yuen Wa	i BCP	- Site	Formation &	21-Feb-17 R	ev.1	SL	
後 和	市建筑工程存限公司	•		., .	3		rastructure W							
	Wo Construction & Engineering Co., Ltd.	l Rema	aining \	/Vork			usuustui t V V	Jina, C	JUI 111 6	101 0				
CHUN	WO CONSTRUCTION & ENGINEERING CO., LTD. ♦ Milesto	one												İ
							-Month Rollin	_					I	

Programme ID: 3MPR043 (Data Date: 21-Feb-17)_

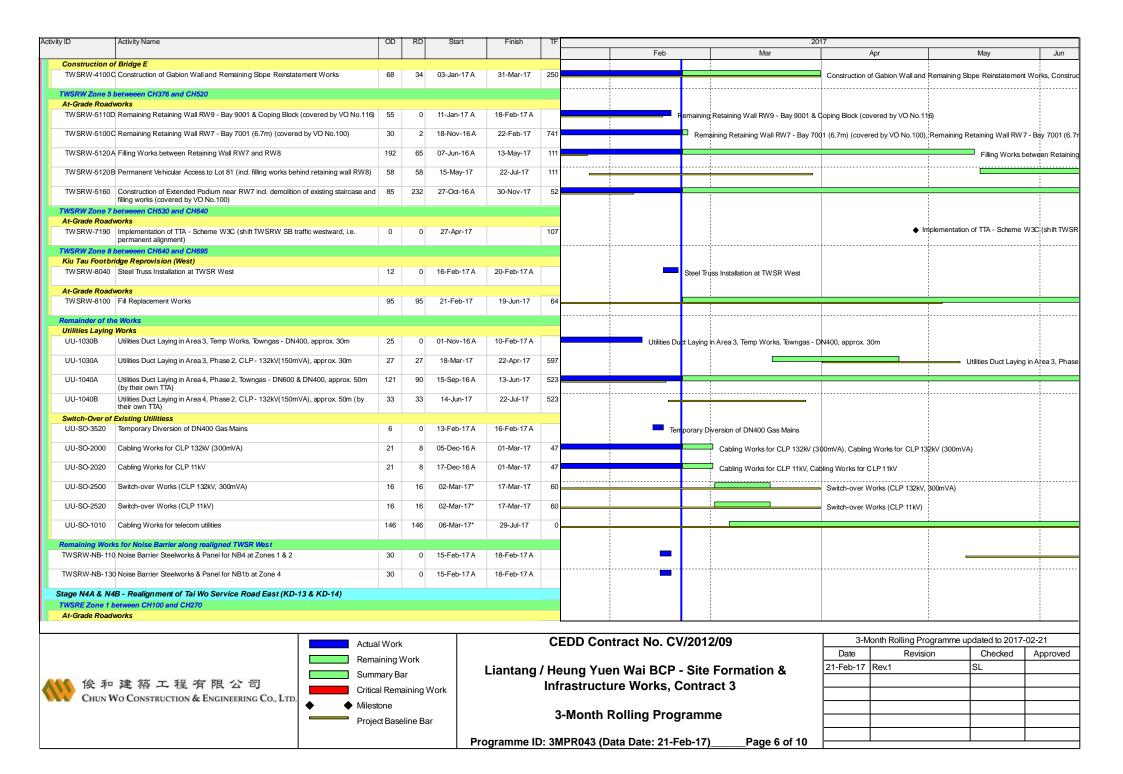
_Page 1 of 10

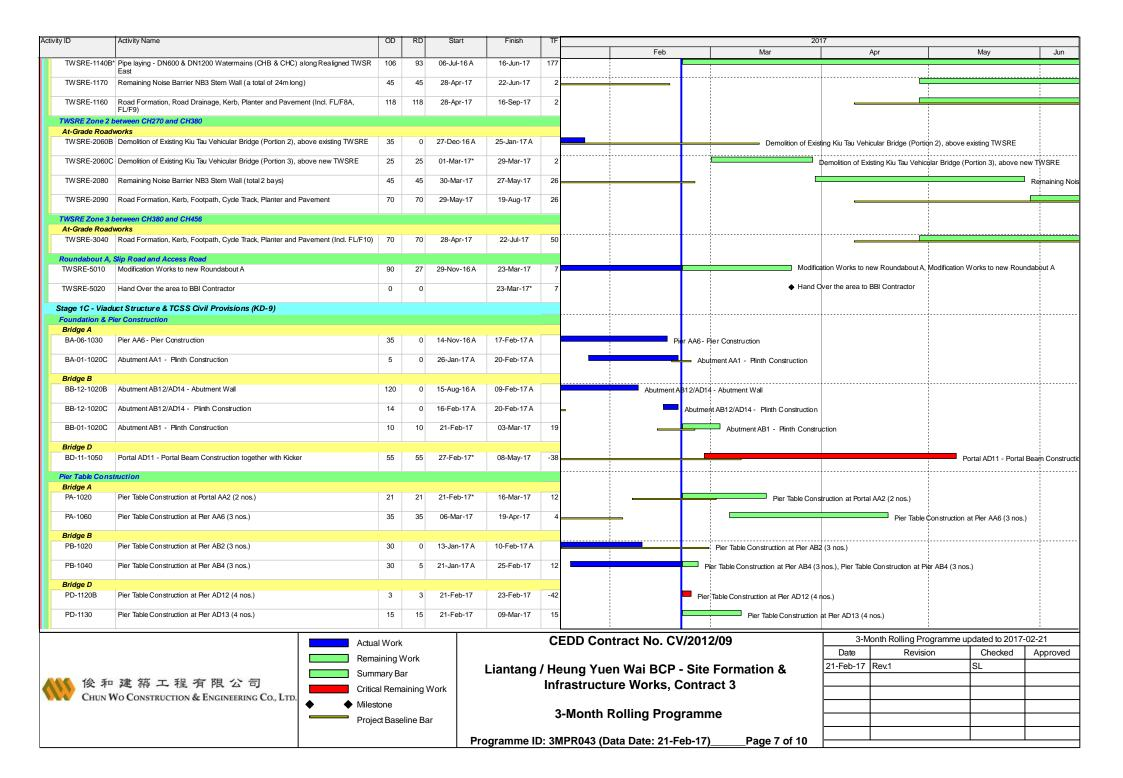


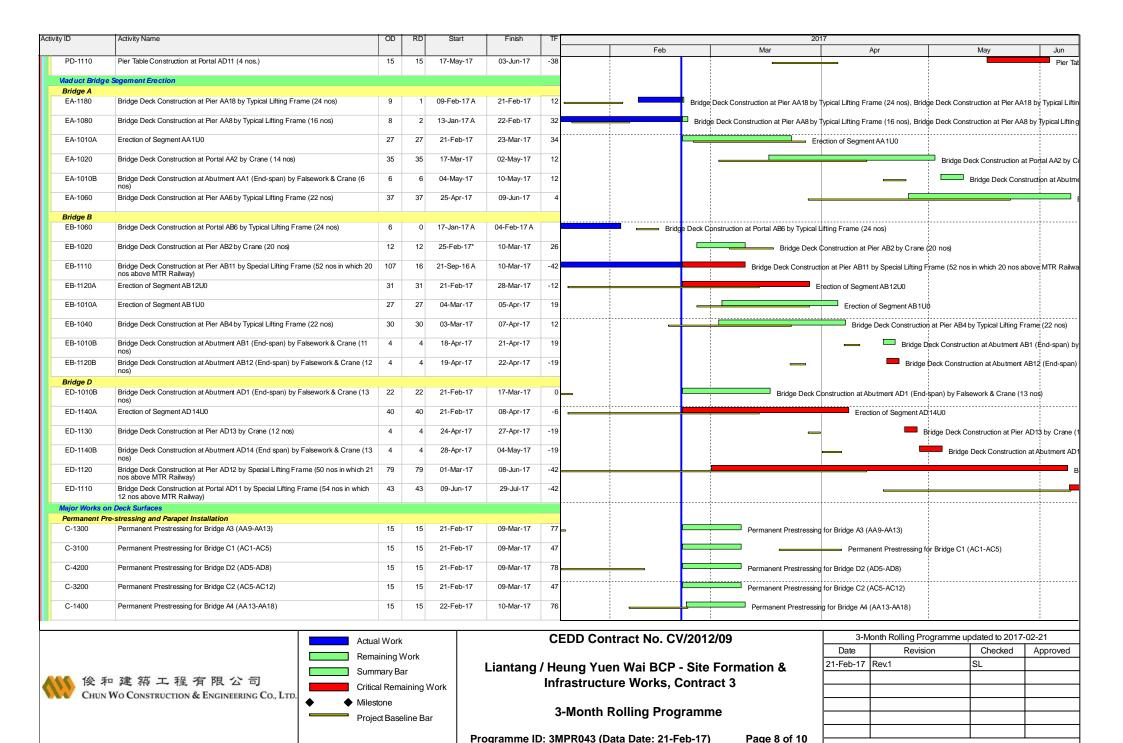




WA-1000	Pipe Laying - CHA 800 - 835 (DN450) near Ext. TWSR West, 35m	70	70	16-Mar-17	13-Jun-17	93	Feb		Mar		Apr		May	Jun
WA-1000	·	70	70	16-Mar-17	13-Jun-17	93		1						
							1							- 1
WA-2020	Pipe Laying - CHA 0 - 60 (DN450) near Ext. TWSR West, 60m	28	28	14-Jun-17	17-Jul-17	11								
525	Pipe Laying - CHA 500 - 540 (DN450) near Ext. TWSR West, 40m	70	70	27-Apr-17	21-Jul-17	-64					-			
WA-3050	Pipe Laying - CHA 835 - 880 (DN 450) near Ext. TWSR West, 45m	85	85	14-Jun-17	21-Sep-17	93								
DN600 Water Ma	ains (CHB)													
	Pipe Laying - CHB 410 - 510 (DN600) from Portal AB7/AD9/AC12 to Realigned TWSR East	35	53	01-Nov-16 A	27-Apr-17	2							CHB 410 - 510 (DN	1
WB-1030B	Pipe Laying - CHB 360 - 460 (DN600) from TWSRE to Portal AB7/AD9/AC12	40	40	28-Apr-17	16-Jun-17	172	_			<u> </u>	1			
WB-4000	Pressure Test for CHB (CHB 360 - 570)	5	5	17-Jun-17	22-Jun-17	172								
DN1200 Water M	Mains (CHC)													
WC-1090C	Pipe Laying - CHC 715 - 810 (DN1200) from Portal AB7/AD9/AC12 to Realigned TWSR East	35	37	06-Jul-16 A	05-Apr-17	18				Pipe La	aying - CHC 715 -	810 (DN1200) f	from Portal AB7/AD	9/AC12 to F
WC-1090B	Pipe Laying - CHC 615 - 715 (DN1200) from TWSRE to Portal AB7/AD9/AC12	40	40	28-Apr-17	16-Jun-17	177	_				ι			
	Pipe Laying - CHC 0 - 70 (DN1200) near Realigned TWSR West (TWSRW: CH100-155), 70m long & 3m depth	28	28	14-Jun-17	17-Jul-17	11		-						
	ater Mains (CHE & CHG)													
WE-1040	Pipe Laying - CHE & CHG 220 - 300 (Twins DN1400) from TWSRE to Portal AB7/AD9/AC12	42	42	06-Mar-17*	27-Apr-17	2	_			<u> </u>		Pipe Laying - C	CHE & CHG 220 - 3	00 (Twins D
	Pipe Laying - CHE & CHG 300 - 380 (Twins DN1400) from Portal AB7AD9/AC12 to new connection point	131	88	12-Dec-16 A	10-Jun-17	2		1				:		-
WE-3010A	Pressure Test, for CHE (Stage 2 Diversion)	3	3	12-Jun-17	14-Jun-17	7				_				
WE-3020A	Cleaning & CCTV Inspection for CHE (Stage 2 Diversion)	3	3	15-Jun-17	17-Jun-17	7								
WE-3030A	Installation of Connecting Pipe for Connection to Existing Mains (CHE)	7	7	19-Jun-17	26-Jun-17	7								
DN2200 Water M	Mains (CHF)													
	Construction of Launching Pit for DN2200 (CHF), Section 3	60	60	21-Feb-17	08-May-17	-25						C	onstruction of Laun	ching Pit for
WF-1000B	Construction of Launching Pit for DN2200 (CHF), Section 1 (near Pier AB3)	60	60	21-Feb-17	08-May-17	48						C	onstruction of Laun	ching Pit for
WF-1000A	Construction of Receiving Pit for DN2200 (CHF), Section 1 (near Pier AA8)	60	60	11-Mar-17	26-May-17	32		-						Construction
WF-1050 B	Construction of Receiving Pit for DN2200 (CHF), Section 3 (near FLH NB)	60	60	07-Jun-17	16-Aug-17	39								
	Excavation - CHF 5 - 20 (DN2200) across ext. TW SRW by Trenchless Method, 15m long	75	75	27-May-17	24-Aug-17	32						-		
	Excavation - CHF 83 - 113 (DN2200) across Box Culvert BC01 by Trenchless Method, 30m long	148	148	09-May-17	02-Nov-17	-25						_		1
DN2300 Water M	Mains and Leakage Collection System (CHJ & CHKA/CHK)													
WJ-3030	Pressure Test for CHK/CHKA	7	7	21-Feb-17	28-Feb-17	258		Pressu	ure Test for CHK/CHKA					
Existing Nam Wa	a Po Trunk Sewage Pumping Station (PST3)													
PS-1010	Construction of New Boundary Wall for Pumping Station (PST3)	80	34	25-Nov-16 A	31-Mar-17	51						Construction	of New Boundary	Wall for Pur
Stage 1A - Realig	gnment of Tai Wo Service Road West (KD-7)													
TWSRW Zone 2 b	betweeen CH155 and CH280													
At-Grade Roadw														
TWSRW-2130C	Remaining Road Formation & Pavement (above Southern Trunk Sewer)	30	0	31-Dec-16 A	20-Feb-17 A			Remaining Road	Formation & Pavement (a	bove Southern	Trunk Sewer)			
TWSRW Zone 4 b	betweeen CH315 and CH376											- !		
							EDD Contract No. C	1//2012/00		3-1	Month Rolling F	Programme ur	odated to 2017-	72-21
	Actual	I VV ork	(C	EDD Contract No. C	V/2012/09		Date	Revi		Checked	Approve
	Rema	ining \	Work							21-Feb-17		31011		Applove
	Summ	narv Ba	ar		Liantang	/ H	eung Yuen Wai BCP	- Site For	mation &	21-Feb-17	Rev.1		SL	
	建築工程有限公司	•	aining \	Nork	_	Inf	rastructure Works,	Contract 3						
CHUN W	Vo Construction & Engineering Co., Ltd.		Ū				3-Month Rolling Pro	~*******						
							S-MOORIN PAIIING PIA	uramma						
	Projec	ct Base	eline Ba	ar		•	5-World Rolling 1 10	grannie						







Activity ID	Activity Name	OD	RD	Start	Finish	TF		20	017			
							Feb	Mar	Ap	or	May	Jun
C-4100	Permanent Prestressing for Bridge D1 (AD1-AD5)	15	15	18-Mar-17	05-Apr-17	56			Permanen	t Prestressing for Bridge D1	(AD1-AD5)	
C-4210	Parapet Installation for Bridge D2 (AD5-AD8)	47	47	10-Mar-17	10-May-17	222					Parapet Installation	on for Bridge D2 (
C-2100	Permanent Prestressing for Bridge B1 (AB1-AB6)	15	15	22-Apr-17	11-May-17	29			_		Permanent Pres	tressing for Bridg
C-2200A	Permanent Prestressing for Bridge B2E (AB6-AB12)	15	15	24-Apr-17	12-May-17	28		_		_	Permanent Pre	stressing for Brid
C-2200B	Permanent Prestressing for Bridge B2W (AB6-AB12)	15	15	24-Apr-17	12-May-17	31	-	_		_	Permanent Pre	stressing for Brid
C-1310	Parapet Installation for Bridge A3 (AA9-AA13)	51	51	10-Mar-17	15-May-17	218					Parapet Ins	tallation for Bridge
C-1410	Parapet Installation for Bridge A4 (AA13-AA18)	55	55	11-Mar-17	20-May-17	213					Para	et Installation for
C-3110	Parapet Installation for Bridge C1 (AC1-AC5)	58	58	10-Mar-17	23-May-17	211						
C-1100	Permanent Prestressing for Bridge A1 (AA1-AA5)	15	15	11-May-17	27-May-17	15						Permanent Pre
C-3210	Parapet Installation for Bridge C2 (AC5-AC12)	63	63	10-Mar-17	29-May-17	206						Parapet Inst
C-4110	Parapet Installation for Bridge D1 (AD1-AD5)	42	42	06-Apr-17	31-May-17	205						Parapet Ir
C-1200	Permanent Prestressing for Bridge A2 (AA5-AA9)	15	15	10-Jun-17	27-Jun-17	4					_	
C-2210A	Parapet Installation for Bridge B2E (AB6-AB12)	60	60	13-May-17	24-Jul-17	160	-					
C-2210B	Parapet Installation for Bridge B2W (AB6-AB12)	60	60	13-May-17	24-Jul-17	160						
C-1110	Parapet Installation for Bridge A1 (AA1-AA5)	50	50	29-May-17	27-Jul-17	157	-					
C-2110	Parapet Installation for Bridge B1 (AB1-AB6)	64	64	12-May-17		157						
0 2110	Tatapat madallation of brings of (NDT 7150)				2, 00,							
Roadworks, F RS-1020	Road Facilities and Miscellaneous inside Viaduct Internal Voids Movement Joints and Road Furniture incl. Deck Drainage, Lightings, Steel Rails,NB,	150	150	10-Mar-17	09-Sep-17	47						
RS-1010	Water Main for Bridge C Movement Joints and Road Furniture incl. Deck Drainage, Lightings, Steel Rails, NB,	150	150	13-May-17	09-Nov-17	28			-			
RS-1000	Water Main for Bridge B Movement Joints and Road Furniture incl. Deck Drainage, Lightings, Steel Rails, NB,	150	150	12-Jun-17	07-Dec-17	4					_	
Section VI - W	Water Main for Bridge A forks in Portion FH9 (KD-6A)											
Major Works												
S6-2000*	Construction of Abutment AB12/AD14 (including Piling, Pile Cap & Abutment construction)	276	0	06-Feb-15	A 20-Feb-17 A							
S6-4010	Falsework Erection for Installation of Bridge Deck at Abutment AB12	45	45	21-Feb-17	18-Apr-17	-19				Falsework Erection for	Installation of Bridge	Deck at Abutme
S6-4000	Falsework Erection for Installation of Bridge Deck at Abutment AD14	45	45	02-Mar-17	27-Apr-17	-19			_	Falsework E	rection for Installatio	n of Bridge Deck
S6-5010	Key Segment and Stitch between Pier AB11 and Abutment AB12	14	14	24-Apr-17	11-May-17	-11		_			Key Segment ar	nd Stitch between
S6-5000	Key Segment and Stitch between Pier AD13 and Abutment AD14	14	14	05-May-17	20-May-17	-19					Key S	egment and Stite
S6-6010	Removal of Falsework near Abutment AB12	14	14	12-May-17	27-May-17	-11	-					Removal of Fa
S6-6000	Removal of Falsework near Abutment AD14	14	14	22-May-17	07-Jun-17	-19						R
S6-3000	Drainage Connection between Piers and Designated Manhole, Removal of plant and facilitate and Reinstatement to original	55	55	08-Jun-17	11-Aug-17	-19						
l andscaping à	& Establishment Works (KD-4, 4A, 5, 5A, 6)											
							·		-1	:		
	Actua	l Work				C	EDD Contract No. C\	//2012/09	3-Moi	nth Rolling Programme	updated to 2017	-02-21
						•			Date	Revision	Checked	Approved
		aining \			Lientena	/ Ц	oung Vuon Woi BCD	Cita Formation 9	21-Feb-17 F	Rev.1	SL	· · ·
	Sumn	nary Ba	ar		Liantang		eung Yuen Wai BCP		21100 17		102	
	中建築工程有限公司	al Rem	aining \	Nork		Int	frastructure Works, C	Contract 3				
Chun	Wo Construction & Engineering Co., Ltd.								 		+	
	♦ Milest					•	3-Month Rolling Prog	ramme	 			
	Project	ct Base	eline Ba	ar		•						
				Ι.	Due avenue - IF	n. 21	MDD042 (Dete Dete : 24 E	ab 47\				
					rogramme IL	וצ :ע	MPR043 (Data Date: 21-F	eb-17)Page 9 of 10				

Activity ID	Activity Name	OD	RD	Start	Finish	TF			20	17		
								Feb	Mar	Apr	May	Jun
Secton III - Rei	mainder of Landscaping Softworks Not Included in Secton IIIA											
S3-1020	Remaining Drainage Works and Land Formation at FH3, FH4, FH5	74	74	23-Mar-17	24-Jun-17	0	-				<u>. </u>	:
S3-1000	Transplanting along Realigned TWSR West	135	135	01-Apr-17	14-Sep-17	51			 			
S3-1010	Transplanting along Fanling Highway	140	140	05-May-17	19-Oct-17	53						

後和建築工程有限公司 CHUN WO CONSTRUCTION & ENGINEERING CO., LTD.



CEDD Contract No. CV/2012/09

Liantang / Heung Yuen Wai BCP - Site Formation & Infrastructure Works, Contract 3

3-Month Rolling Programme

_Page 10 of 10

Programme ID: 3MPR043 (Data Date: 21-Feb-17)_

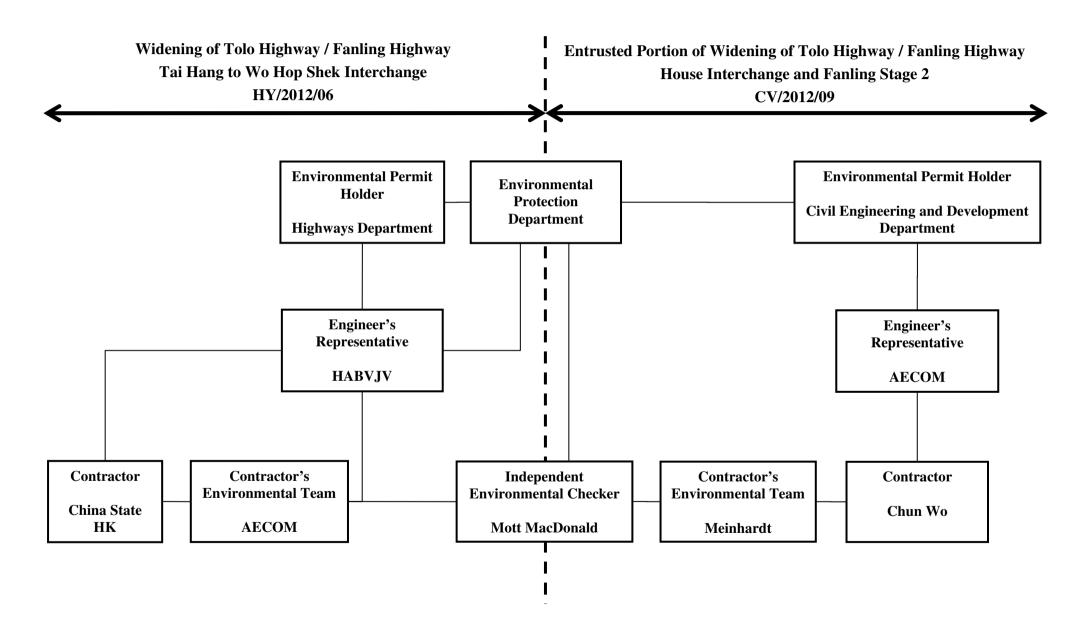
Date	Revision	Checked	Approved
21-Feb-17	Rev.1	SL	
	•	•	

3-Month Rolling Programme updated to 2017-02-21



Appendix B Project Organization Structure







Appendix C Calibration Certificates of Monitoring Equipment



TISCH ENVIRONMENTAL, INC. 145 SOUTH MIAMI AVE VILLAGE OF CLEVES, OH 45002 513.467.9000 877.263.7610 TOLL FREE 513.467.9009 FAX

ORIFICE TRANSFER STANDARD CERTIFICATION WORKSHEET TE-5025A

Operator		Rootsmeter Orifice I.I		438320 1612	Ta (K) - Pa (mm) -	295 - 745.49
PLATE OR Run #	VOLUME START (m3)	VOLUME STOP (m3)	DIFF VOLUME (m3)	DIFF TIME (min)	METER DIFF Hg (mm)	ORFICE DIFF H2O (in.)
1 2 3 4 5	NA NA NA NA NA	NA NA NA NA NA	1.00 1.00 1.00 1.00	1.3770 0.9710 0.8710 0.8310 0.6860	3.2 6.4 7.8 8.7 12.6	2.00 4.00 5.00 5.50 8.00

DATA TABULATION

Vstd	(x axis) Qstd	(y axis)		Va	(x axis) Qa	(y axis)
0.9866 0.9824 0.9804 0.9793 0.9741	0.7165 1.0117 1.1256 1.1785 1.4200	1.4078 1.9909 2.2259 2.3345 2.8155		0.9957 0.9914 0.9894 0.9883 0.9830	0.7231 1.0210 1.1360 1.1893 1.4330	0.8896 1.2581 1.4066 1.4753 1.7792
Qstd slop intercept coefficie	(b) =	2.00411 -0.03059 0.99995	n e n	Qa slope intercept coefficie	= (b) $=$	1.25494 -0.01933 0.99995
y axis =	SQRT[H20(E	Pa/760) (298/5	ra)]	y axis =	SQRT[H2O([a/Pa)

CALCULATIONS

Vstd = Diff. Vol[(Pa-Diff. Hg)/760](298/Ta)

Qstd = Vstd/Time

Va = Diff Vol [(Pa-Diff Hg)/Pa]

Qa = Va/Time

For subsequent flow rate calculations:

Qstd = $1/m\{[SQRT(H2O(Pa/760)(298/Ta))] - b\}$

 $Qa = 1/m\{[SQRT H2O(Ta/Pa)] - b\}$

TSP Sampler Calibration

SITE

Location: Lian Tang 3 Date: January 5, 2017 Sampler: TE-5170 MFC (Serial # : 2359) Tech: Sam Wong

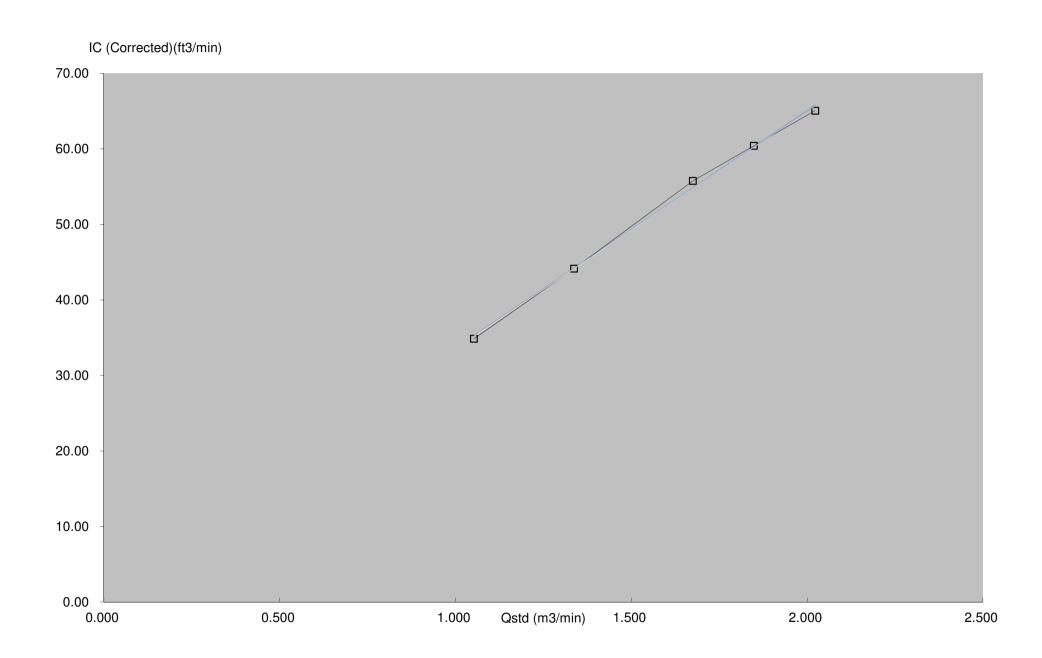
CONDITIONS Barometric Pressure (in Hg): 40.00 Corrected Pressure (mm Hg): 1016 Temperature (deg F): 72 Temperature (deg K): 295 Average Press. (in Hg): 40.00 Corrected Average (mm Hg): 1016 Average Temp. (deg F): 72 Average Temp. (deg K): 295

CALIBRATION ORIFICE Make: Tisch Qstd Slope: 2.00411 Model: TE-5025A Qstd Intercept: -0.03059 Serial#: 1612 Date Certified: March 14, 2016

	CALIBRATIONS								
Plate or Test #	H2O (in)	Qstd (m3/min)	I (chart)	IC (corrected)	LINEAR REGRESSION				
1	12.00	2.023	56.0	65.05	Slope =	31.4853			
2	10.00	1.848	52.0	60.41	Intercept =	2.0707			
3	8.20	1.675	48.0	55.76	Corr. coeff.=	0.9987			
4	5.20	1.337	38.0	44.14					
5	3.20	1.052	30.0	34.85	# of Observations:	5			

Calculations

Qstd = 1/m[Sqrt(H2O(Pa/Pstd)(Tstd/Ta))-b]IC = I[Sqrt(Pa/Pstd)(Tstd/Ta)]Qstd = standard flow rate IC = corrected chart response I = actual chart response m = calibrator Qstd slope b = calibrator Qstd intercept Ta = actual temperature during calibration (deg K) Pa = actual pressure during calibration (mm Hg) Tstd = 298 deg KPstd = 760 mm Hg For subsequent calculation of sampler flow: 1/m((I)[Sqrt(298/Tav)(Pav/760)]-b) = sampler slope = sampler intercept m b = chart response Tav = daily average temperature Pav = daily average pressure





Certificate No. 607984

Page

2 Pages

Customer: Enovative Environmental Service Limited

Address: Flat 6, 3/F, Block E, Wah Lok Industrial Centre, 31-35 Shan Mei Street, Shatin, N.T., Hong Kong.

Order No.: Q63261

Date of receipt

6-Sep-16

Item Tested

Description : Sound Level Calibrator

Manufacturer: Rion

I.D.

: 215901

Model

: NC-74

Serial No.

: 34857296

Test Conditions

Date of Test: 23-Sep-16

Supply Voltage : --

Ambient Temperature:

 $(23 \pm 3)^{\circ}C$

Relative Humidity: (50 ± 25) %

Test Specifications

Calibration check.

Ref. Document/Procedure: F21, Z02, IEC 60942.

Test Results

All results were within the IEC 60942 Class 1 specification.

The results are shown in the attached page(s).

Main Test equipment used:

Equipment No	o. Description	Cert. No.	Traceable to
S014	Spectrum Analyzer	605758	NIM-PRC & SCL-HKSAR
S240	Sound Level Calibrator	601604	NIM-PRC & SCL-HKSAR
S041	Universal Counter	607883	SCL-HKSAR
S206	Sound Level Meter	605757	SCL-HKSAR

The values given in this Calibration Certificate only relate to the values measured at the time of the test and any uncertainties quoted will not include allowance for the equipment long term drift, variations with environmental changes, vibration and shock during transportation, overloading, mis-handling, or the capability of any other laboratory to repeat the measurement. Hong Kong Calibration Ltd. shall not be liable for any loss or damage resulting from the use of the equipment.

The test equipment used for calibration are traceable to International System of Units (SI), or by reference to a natural constant. The test results apply to the above Unit-Under-Test only

Calibrated by :

Approved by:

23-Sep-16

Alan Chu

This Certificate is issued by

Hong Kong Calibration Ltd.

Unit 8B, 24/F., Well Fung Industrial Centre, No. 58-76, Ta Chuen Ping Street, Kwai Chung, NT, Hong Kong.

Tel: 2425 8801 Fax: 2425 8646

The copyright of this certificate is owned by Hong Kong Calibration Ltd.. It may not be reproduced except in full.



Certificate No. 607984

Page 2 of 2 Pages

Results:

1. Generated Sound Pressure Level

UUT Nominal Value (dB)	Measured Value (dB)	IEC 60942 Class 1 Spec.
94	94.1	± 0.4 dB

Uncertainty: ± 0.1 dB

2. Short-term Level Fluctuation: 0.0 dB

IEC 60942 Class 1 Spec. : ± 0.1 dB

Uncertainty: ± 0.01 dB

3. Frequency

UUT Nominal Value (kHz)	Measured Value (kHz)	IEC 60942 Class 1 Spec.
1	1.002 1	± 1 %

Uncertainty: $\pm 3.6 \times 10^{-6}$

4. Total Distortion : < 1.3 %

IEC 60942 Class 1 Spec. : < 3 % Uncertainty : \pm 2.3 % of reading

Remark: 1. UUT: Unit-Under-Test

2. The uncertainty claimed is for a confidence probability of not less than 95%.

3. Atmospheric Pressure: 1018 hPa.

----- END -----



Certificate No. 608737

Page 3 Pages

Customer: Enovative Environmental Service Limited

Address: Flat 6, 3/F, Block E, Wah Lok Industrial Centre, 31-35 Shan Mei Street, Shatin, N.T., Hong Kong.

Order No.: Q63459

Date of receipt

22-Sep-16

Item Tested

Description: Sound Level Meter

Manufacturer: B&K

I.D.

Model

: 2238

Serial No.

: 2694908

Test Conditions

Date of Test:

3-Oct-16

Supply Voltage : --

Ambient Temperature :

 $(23 \pm 3)^{\circ}C$

Relative Humidity: (50 ± 25) %

Test Specifications

Calibration check.

Ref. Document/Procedure: Z01, IEC 651 and IEC 804.

Test Results

All results were within the IEC 651 Type1 and IEC 804 Type1 specification.

The results are shown in the attached page(s).

Main Test equipment used:

Equipment No. Description

Cert. No.

Traceable to

S017

Multi-Function Generator

C147450

SCL-HKSAR

S240

Sound Level Calibrator

601604

NIM-PRC & SCL-HKSAR

The values given in this Calibration Certificate only relate to the values measured at the time of the test and any uncertainties quoted will not include allowance for the equipment long term drift, variations with environmental changes, vibration and shock during transportation, overloading, mis-handling, or the capability of any other laboratory to repeat the measurement. Hong Kong Calibration Ltd. shall not be liable for any loss or damage resulting from the use of the equipment.

The test equipment used for calibration are traceable to International System of Units (SI), or by reference to a natural constant. The test results apply to the above Unit-Under-Test only

Calibrated by :

Kin Wong

Approved by:

This Certificate is issued by

Hong Kong Calibration Ltd.

Date: 3-Oct-16

Unit 8B, 24/F., Well Fung Industrial Centre, No. 58-76, Ta Chuen Ping Street, Kwai Chung, NT, Hong Kong. Tel: 2425 8801 Fax: 2425 8646



Certificate No. 608737

Page 2 of 3 Pages

Results:

1. SPL Accuracy

	UU	Γ Setting		Applied Value	UUT
Range	Range Freq. Wgt.		Center Freq.	(dB)	Reading (dB)
$20 \sim 100$	A	BB/F		94.0	94.0
	A BB/S				94.0
	C	BB/F			94.0
$40 \sim 120$	A	BB/F		94.0	94.0
	A	BB/F		114.0	114.2

IEC 60651 Type 1 Spec. : \pm 0.7 dB

Uncertainty: $\pm 0.1 \text{ dB}$

2. Level Stability: 0.0 dB

IEC 60651 Type 1 Spec. : \pm 0.3 dB

Uncertainty: ± 0.1 dB

3. Linearity

3.1 Level Linearity

UUT Range	Applied	UUT Reading	Variation	IEC 60651 Type 1 Spec.
(dB)	Value (dB)	(dB)	(dB)	(Primary Indicator Range)
140	114.0	114.0	0.0	± 0.7 dB
130	104.0	104.0	0.0	
120	94.0	94.0 (Ref.)		
110	84.0	84.0	0.0	
100	74.0	74.0	0.0	
90	64.0	64.0	0.0	
80	54.0	54.0	0.0	

Uncertainty: ± 0.1 dB

3.2 Differential level linearity

UUT Range (dB)	Applied Value (dB)	UUT Reading (dB)	Variation (dB)	IEC 60651 Type 1 Spec.
120	84.0	84.1	+0.1	± 0.4 dB
	94.0	93.9 (Ref.)		
	95.0	95.0	0.0	± 0.2 dB

Uncertainty: $\pm 0.1 \text{ dB}$



Certificate No. 608737

Page 3 of 3 Pages

4. Frequency Weighting

A weighting

Frequency	Attenuation (dB)	IEC 60651 Type 1 Spec.
31.5 Hz	-39.3	- 39.4 dB, ± 1.5 dB
63 Hz	-26.2	- 26.2 dB, ± 1.5 dB
125 Hz	-16.2	- 16.1 dB, ± 1 dB
250 Hz	-8.7	- 8.6 dB, ± 1 dB
500 Hz	-3.2	- 3.2 dB, ± 1 dB
1 kHz	0.0	(Ref) $0 dB, \pm 1 dB$
2 kHz	+1.2	+ 1.2 dB, ± 1 dB
4 kHz	+1.0	+ 1.0 dB, ± 1 dB
8 kHz	-1.2	- 1.1 dB , + $1.5 \text{ dB} \sim -3 \text{ dB}$
16 kHz	-6.7	- 6.6 dB, + 3 dB \sim - ∞

Uncertainty: $\pm 0.1 \text{ dB}$

5. Time Averaging

Applied Burst duty Factor	Applied Leq Value (dB)	UUT Reading (dB)	IEC 60804 Type 1 Spec.
continuous	40.0	40.0	
1/10	40.0	39.9	± 0.5 dB
$1/10^2$	40.0	39.9	
$1/10^3$	40.0	39.9	± 1.0 dB
$1/10^4$	40.0	39.5	

Uncertainty: ± 0.1 dB

Remarks:

- 1. UUT: Unit-Under-Test
- 2. The uncertainty claimed is for a confidence probability of not less than 95%.
- 3. Atmospheric Pressure: 1013 hPa
- 4. The UUT was adjusted with the laboratory's sound calibrator at the reference sound pressure level before the calibration.

----- END -----



專業化驗有限公司

OUALITY PRO TEST-CONSULT LIMITED

Unit 10, 14/F, Wah Wai Centre, 38-40 Au Pui Wan St., Fotan, Hong Kong Email: info@qualityprotest.com; Website: www.qualityprotest.com

Tel: (852) 3956 8717; Fax: (852) 3956 3928

Report of Equipment Performance Check/Calibration

Test Report No.

AF120114a

Date of Issue

: 04 January, 2017

Page No.

: 1 of 1

PART A - CUSTOMER INFORMATION

Enovative Environmental Service Ltd.

Rm 811, Hin Pui House, Hin Keng Estate, Tai Wai New Territories, Hong Kong Attn: Mr. Thomas Wong

PART B - SAMPLE INFORMATION

Description of Samples

HACH 2100Q Protable Turbidimeter

Brand Name

HACH

Model Number

2100Q

13120C029845

Serial Number

Equipment Number Date of Received

16 Dec, 2016

Date of Calibration

16 Dec, 2016

Date of Next Calibration(a)

16 Mar, 2017

PART C - CALIBRATION REQUESTED

Parameter

Reference Method

Turbidity

APHA 21e 2130 B

PART D - RESULT(bc)

Turbidity

Expected Reading (NTU)	Displayed Reading(d) (NTU)	Tolerance(e)(%)	Results
0	0.00		Satisfactory
4	4.12	+3.0	Satisfactory
20	20.9	+4.5	Satisfactory
100	105	+5.0	Satisfactory
800	817	+2.1	Satisfactory

Tolerance limit of turbidity should be less than ± 10.0 (%)

~ END OF REPORT ~

This report supersedes the previous report no. AF120114 dated 20 December 2016.

Remark(s)

APPROVED SIGNATORY:

FUNG Yuen-ching Aries Laboratory Manager

⁽a) The "Date of Next Calibration" is recommended according to best practice principals as practiced by Quality Pro Test-Consult Ltd. or quoted form relevant international standards.

⁽b) The results relate only to the tested sample as received

⁽c) the performance of the equipment stated in this report is checked with independent reference material and results compared against a calibrated secondary

⁽d) "Displayed Reading" presents the figures shown on item under calibration/checking regardless of equipment precision or significant figures.

⁽e) The "Tolerance Limit" mentioned is the acceptance criteria applicable for similar equipment used by Quality Pro Test-Consult Ltd. or quoted form relevant international standards.



專業化驗有限公司

QUALITY PRO TEST-CONSULT LIMITED

Unit 10, 14/F, Wah Wai Centre, 38-40 Au Pui Wan St., Fotan, Hong Kong Email: info@qualityprotest.com; Website: www.qualityprotest.com Tel: (852) 3956 8717; Fax: (852) 3956 3928

Report of Equipment Performance Check/Calibration

Test Report No.

AF120113

Date of Issue

: 20 December, 2016

Page No.

: 1 of 2

PART A - CUSTOMER INFORMATION

Enovative Environmental Service Ltd.

Rm 811, Hin Pui House, Hin Keng Estate, Tai Wai New Territories, Hong Kong Attn: Mr. Thomas WONG

PART B - DESCRIPTION

Name of Equipment

YSI Professional Plus (Pro Plus) Multiparameter with sensor probe

Manufacturer

YSI (a xylem brand)

Serial Number

IOD 101566

Client's Reference Number

.

Date of Received

16 Dec, 2016

Date of Calibration

Date of Next Calibration^(a)

16 Dec, 2016 16 Mar, 2017

PART C - REFERENCE METHODS/ DOCUMENTS FOR THE CALIBRATION

<u>Parameter</u>

Reference Method

pH at 25°C Dissolved Oxygen APHA 21e 4500-H⁺ B APHA 21e 4500-O G

Conductivity at 25°C

APHA 21e 2510B

Salinity

APHA 21e 2520B

Temperature

Section 6 of international Accreditation New Zealand Technical

Guide no. 3 Second edition March 2008: Working Thermometer Calibration Procedure.

PART D - CALIBRATION RESULTS(b,c)

pH at 25°C

Target (pH unit)	Displayed Reading(d) (pH Unit)	Tolerance ^(e) (pH Unit)	Results
4.00	3.96	-0.04	Satisfactory
7,42	7.37	-0.05	Satisfactory
10.01	10.05	+0.04	Satisfactory

Tolerance of pH should be less than ±0.10 (pH unit)

~ CONTINUED ON NEXT PAGE ~

Remark(s)

(a) The "Date of Next Calibration" is recommended according to best practice principals as practiced by Quality Pro Test-Consult Ltd. or quoted form relevant international standards.

(b) The results relate only to the calibrated equipment as received

(e) The performance of the equipment stated in this report is checked with independent reference material and results compared against a calibrated secondary source.

"Displayed Reading" denotes the figure shown on item under calibration/ checking regardless of equipment precision or significant figures.

(e) The "Tolerance Limit" mentioned is the acceptance criteria applicable for similar equipment used by Quality Pro Test-Consult Ltd. or quoted form relevant international standards.

APPROVED SIGNATORY:

FUNG Yuen-ching Aries Laboratory Manager



Tel: (852) 3956 8717; Fax: (852) 3956 3928

Report of Equipment Performance Check/Calibration

Test Report No.

AF120113

Date of Issue

: 20 December, 2016

Page No.

: 2 of 2

PART D - RESULT (Cont'd)

Temperature

Reading of Ref. thermometer (°C)	Displayed Reading (°C)	Tolerance (°C)	Results
16.0	15.6	-0.4	Satisfactory
21.0	20.4	-0.6	Satisfactory
34.5	34.0	-0.5	Satisfactory

Tolerance limit of temperature should be less than ±2.0 (°C)

Dissolved Oxygen

Reading of Ref. DO (mg/L)	Displayed Reading (mg/L)	Tolerance (mg/L)	Results
0.15	0.19	+0.04	Satisfactory
3.43	3.49	+0.06	Satisfactory
8.60	8.70	+0.10	Satisfactory

Tolerance limit of dissolved oxygen should be less than ±0.20 (mg/L)

Conductivity at 25°C

Expected Reading (µS/cm)	Displayed Reading (μS/cm)	Tolerance (%)	Results
146.9	142.5	-3.0	Satisfactory
1412	1387	-1.8	Satisfactory
12890	12804	-0.7	Satisfactory
58670	57964	-1.2	Satisfactory
111900	110282	-1.4	Satisfactory

Tolerance limit of conductivity should be less than ±10.0 (%)

Salinity

Expected Reading (g/L)	Displayed Reading (g/L)	Tolerance (%)	Results
10	9.92	-0.8	Satisfactory
20	20.14	+0.7	Satisfactory
30	30.26	+0.9	Satisfactory

Tolerance limit of salinity should be less than ± 10.0 (%)



Appendix D EM&A Monitoring Schedules

Entrusted Portion of Widening of Tolo Highway / Fanling Highway between Island House Interchange and Fanling Stage 2 Impact Monitoring & Site Auditing Schedule for February 2017

			February 2017			
Sun	Mon	Tue	Wed	Thu	Fri	Sat
			1 Water (I5, C3a, C3b)	ET Site Walk(09:30am – 11:00am) 24-hour TSP + 3 x 1-hour TSP, Noise (SR77)	3 Water (I5, C3a, C3b)	4
5	6 ET Site Walk(09:30am – 11:00am) Water (I5, C3a, C3b)	7	8 24-hour TSP + 3 x 1-hour TSP, Noise (SR77) Water (I5, C3a, C3b)	9	10 Water (I5, C3a, C3b)	11
12	13 Water (I5, C3a, C3b)	14 24-hour TSP + 3 x 1-hour TSP, Noise (SR77)	15 Water (I5, C3a, C3b) ET Site Walk(09:30 am – 11:00 am) with Liantang Project-wide ET and IEC + SSEMC	16	17 Water (I5, C3a, C3b)	18
19	20 ET Site Walk(09:30am – 11:00am) 24-hour TSP + 3 x 1-hour TSP, Noise (SR77), Water (I5, C3a, C3b)	21	22 Water (I5, C3a, C3b)	23	24-hour TSP + 3 x 1-hour TSP, Water (I5, C3a, C3b)	25
26	ET Site Walk(09:30am – 11:00 am) with Fanling Stage 2 IEC & Liantang Project-wide ET and IEC Water (I5, C3a, C3b)	28				

Entrusted Portion of Widening of Tolo Highway / Fanling Highway between Island House Interchange and Fanling Stage 2 Impact Monitoring & Site Auditing Schedule for March 2017

			March 2017			
Sun	Mon	Tue	Wed	Thu	Fri	Sat
			1 Water (I5, C3a, C3b)	24-hour TSP + 3 x 1-hour TSP, Noise (SR77)	3 Water (I5, C3a, C3b)	4
5	6 ET Site Walk(09:30am – 11:00am) Water (I5, C3a, C3b)	7	8 24-hour TSP + 3 x 1-hour TSP, Noise (SR77), Water (I5, C3a, C3b)	9	10 Water (I5, C3a, C3b)	11
12	13 ET Site Walk(09:30am – 11:00am) Water (I5, C3a, C3b)	14 24-hour TSP + 3 x 1-hour TSP, Noise (SR77)	15 Water (I5, C3a, C3b)	16	17 Water (I5, C3a, C3b)	18
19	20 24-hour TSP + 3 x 1-hour TSP, Noise (SR77), Water (I5, C3a, C3b)	21	ET Site Walk(09:30 am – 11:00 am) with Liantang Project-wide ET and IEC + SSEMC (To be confirmed) Water (I5, C3a, C3b)	23	24 24-hour TSP + 3 x 1-hour TSP, Water (I5, C3a, C3b)	25
26	27 ET Site Walk(09:30am – 11:00 am) with Fanling Stage 2 IEC & Liantang Project-wide ET and IEC (To be confirmed) Water (I5, C3a, C3b)	28	29 Water (I5, C3a, C3b)	30 24-hour TSP + 3 x 1-hour TSP, Noise (SR77)	31 Water (I5, C3a, C3b)	



Appendix E Meteorological Data Extracted from Hong Kong Observatory

Daily Extract of Meteorological Observations, February 2017

			King's Park	Waglan Island^							
Day	Mean Pressure (hPa)	Air Temper Absolute Daily Max (deg. C) Mean (c)		Absolute Daily Min (deg. C)	Mean Dew Point (deg. C)	Mean Relative Humidity (%)	Mean Amount of Cloud (%)	Total Rainfall (mm)	Total Bright Sunshine (hours)	Prevailing Wind Direction (degrees)	Mean Wind Speed (km/h)
01	1021.3	22.0	18.4	16.6	14.8	80	80	Trace	6.5	060	23.9
02	1022.7	17.7	16.8	16.2	13.8	83	86	Trace	0.0	080	43.0
03	1020.3	19.6	17.1	15.4	12.7	76	87	0.0	0.4	070	31.4
04	1016.0	20.9	18.2	16.3	14.5	79	72	1.6	6.0	060	22.2
05	1013.9	22.0	19.0	16.7	16.0	83	67	3.3	4.4	020	11.0
06	1015.7	19.7	18.1	16.9	14.6	80	80	Trace	5.6	070	38.5
07	1016.9	18.7	16.7	15.9	12.1	74	83	0.0	2.9	070	47.2
08	1016.6	20.6	17.7	15.5	13.9	78	88	Trace	1.2	060	29.7
09	1020.2	16.8	14.0	11.1	5.3	56	72	Trace	6.2	010	39.9
10	1023.3	15.6	12.8	10.8	4.3	56	88	0.0	0.4	010	27.7
11	1026.3	17.9	14.0	11.5	5.4	57	32	0.0	10.0	010	22.7
12	1026.7	19.1	15.0	12.5	8.6	66	6	0.0	10.0	060	20.8
13	1027.1	20.1	16.1	13.1	9.3	65	9	0.0	10.5	060	30.3
14	1028.2	21.1	17.3	15.6	9.7	62	34	0.0	10.0	060	35.3
15	1026.1	20.9	17.4	15.3	9.7	62	20	0.0	10.6	060	28.3
16	1021.6	24.0	18.7	15.4	12.7	69	11	0.0	10.6	040	16.3
17	1020.6	25.4	20.4	17.1	15.3	74	39	0.0	10.5	030	10.5
18	1021.2	24.1	19.9	18.0	15.4	76	33	0.0	10.3	050	19.1
19	1018.0	19.1	17.9	16.4	14.7	82	88	0.3	0.0	060	30.0
20	1013.9	25.5	21.0	18.3	18.2	84	72	Trace	5.5	030	12.8
21	1017.1	21.1	18.3	16.6	16.6	90	90	4.6	0.2	060	35.5
22	1015.3	21.3	18.9	16.4	17.3	91	89	8.0	0.9	040	18.5
23	1017.4	20.2	17.9	15.0	15.8	88	95	Trace	0.0	020	18.8
24	1022.1	15.1	13.0	12.0	9.9	81	88	Trace	0.0	010	28.0
25	1020.9	13.8	12.2	10.7	9.6	85	89	0.7	0.0	010	22.4
26	1021.2	17.0	13.9	10.6	10.3	79	88	1.4	0.6	360	21.7
27	1022.5	19.8	17.0	15.4	10.3	66	77	0.0	7.1	070	33.6
28	1020.6	20.8	17.4	15.1	10.3	64	51	0.0	9.5	060	31.3
Mean/Total	1020.5	20.0	17.0	14.9	12.2	75	65	19.9	139.9	060	26.8
Normal [§]	1018.5	18.9	16.8	15.0	13.0	80	74	54.4	94.2	070	24.5

[^] Information of wind direction and wind speed for Waglan Island are based on automatic weather station data since January 1989

Trace means rainfall less than 0.05 mm

§ 1981-2010 Climatological Normal, unless otherwise specified



Appendix F Air Quality Monitoring Results and their Graphical Presentation

Appendix F Air Quality Monitoring Results and their Graphical Presentation

24-Hour TSP Monitoring Result at Station: SR77

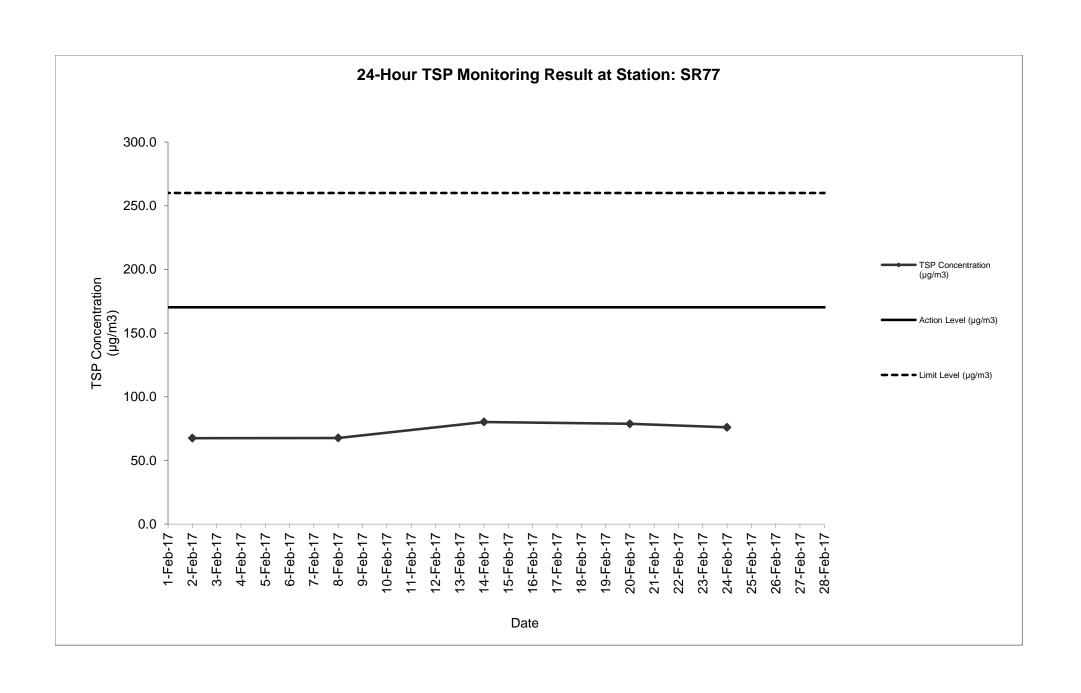
Sampling Date	Weather Condition	Starting Time	Paper No.	Wt. of paper (g)			Elapse Time			Flow Rate (CFM)			Flow Rate (m³/min)			Total Volume	TSP Concentration	Action Level	Limit Level	Wind speed	Wind direction
	Condition			Initial Wt.	Final Wt.	Wt. of Dust	Initial	Final	Sampling Hour	Initial	Final	Avg Flow Rate	Initial	Final	Avg Flow Rate	(m³)	(μg/m³)	(µg/m3)	Level g/m3) Level (μg/m3) 70.3 260.0 70.3 260.0 70.3 260.0 70.3 260.0 70.3 260.0 70.3 260.0	m/s	direction
2-Feb-17	Fine	12:11	CC6	2.8670	3.0074	0.1404	5980.67	6004.67	24.00	51	51	51.0	1.44	1.44	1.44	2079.59	67.5	170.3	260.0	<5	N
8-Feb-17	Fine	12:11	CC8	2.8619	3.0026	0.1407	6007.67	6031.67	24.00	51	51	51.0	1.44	1.44	1.44	2079.59	67.7	170.3	260.0	<5	N
14-Feb-17	Sunny	12:11	CC10	2.8398	3.0067	0.1669	6034.67	6058.67	24.00	51	51	51.0	1.44	1.44	1.44	2079.59	80.3	170.3	260.0	<5	N
20-Feb-17	Sunny	12:10	CC12	2.8563	3.0202	0.1639	6061.67	6085.67	24.00	51	51	51.0	1.44	1.44	1.44	2079.59	78.8	170.3	260.0	<5	N
24-Feb-17	Cloudy	12:09	CC14	2.8631	3.0212	0.1581	6088.67	6112.67	24.00	51	51	51.0	1.44	1.44	1.44	2079.59	76.0	170.3	260.0	<5	N
																Average	74 1				

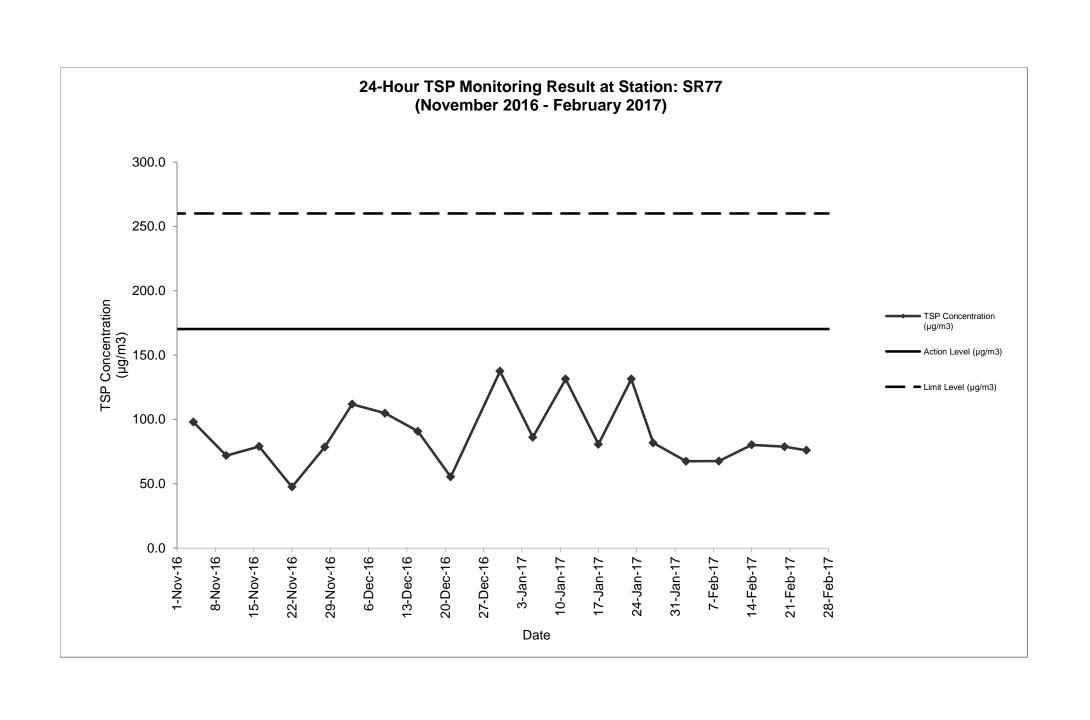
verage Min 67.5 Max 80.3

Note:

No major dust source observed during the monitoring period Data in **Bold** denotes exceedanece of respective Action Level

Data in **Bold Underline** denotes exceedance of respective Limit Level





Appendix F Air Quality Monitoring Results and their Graphical Presentation

Detailed Calculation of 1-Hour TSP Monitoring Result at Station: SR77

Sampling	Weather Condition	Starting Time	Paper No.	Wt. of paper (g)			Elapse Time			Flow Rate (CFM)			Flow Rate (m³/min)			Total Volume	TSP Concentration	Action Level	Limit Level	Wind speed	Wind
Date				Initial Wt.	Final Wt.	Wt. of Dust	Initial	Final	Sampling Hour	Initial	Final	Avg Flow Rate	Initial	Final	Avg Flow Rate	(m³)	(µg/m³)	(µg/m3)	(µg/m3)	m/s	direction
2-Feb-17	Fine	09:00	CC7A	2.8802	2.8934	0.0132	5977.67	5978.67	1.00	51	51	51.0	1.44	1.44	1.44	86.65	152.3	292.7	500.0	<5	N
	Fine	10:03	CC7B	2.8690	2.8827	0.0137	5978.67	5979.67	1.00	51	51	51.0	1.44	1.44	1.44	86.65	158.1	292.7	500.0	<5	N
	Fine	11:09	CC7C	2.8684	2.8818	0.0134	5979.67	5980.67	1.00	51	51	51.0	1.44	1.44	1.44	86.65	154.6	292.7	500.0	<5	N
8-Feb-17	Fine	09:00	CC9A	2.8547	2.8689	0.0142	6004.67	6005.67	1.00	51	51	51.0	1.44	1.44	1.44	86.65	163.9	292.7	500.0	<5	N
	Fine	10:03	CC9B	2.8529	2.8668	0.0139	6005.67	6006.67	1.00	51	51	51.0	1.44	1.44	1.44	86.65	160.4	292.7	500.0	<5	N
	Fine	11:06	CC9C	2.8551	2.8687	0.0136	6006.67	6007.67	1.00	51	51	51.0	1.44	1.44	1.44	86.65	157.0	292.7	500.0	<5	N
14-Feb-17	Sunny	09:00	CC11A	2.8835	2.8966	0.0131	6031.67	6032.67	1.00	51	51	51.0	1.44	1.44	1.44	86.65	151.2	292.7	500.0	<5	N
	Sunny	10:03	CC11B	2.8791	2.8927	0.0136	6032.67	6033.67	1.00	51	51	51.0	1.44	1.44	1.44	86.65	157.0	292.7	500.0	<5	N
	Sunny	11:07	CC11C	2.8799	2.8937	0.0138	6033.67	6034.67	1.00	51	51	51.0	1.44	1.44	1.44	86.65	159.3	292.7	500.0	<5	N
20-Feb-17	Sunny	09:00	CC13A	2.8402	2.8554	0.0152	6058.67	6059.67	1.00	51	51	51.0	1.44	1.44	1.44	86.65	175.4	292.7	500.0	<5	N
	Sunny	10:03	CC13B	2.8501	2.8651	0.0150	6059.67	6060.67	1.00	51	51	51.0	1.44	1.44	1.44	86.65	173.1	292.7	500.0	<5	N
	Sunny	11:06	CC13C	2.8469	2.8618	0.0149	6060.67	6061.67	1.00	51	51	51.0	1.44	1.44	1.44	86.65	172.0	292.7	500.0	<5	N
24-Feb-17	Cloudy	09:00	CC15A	2.8644	2.8785	0.0141	6085.67	6086.67	1.00	51	51	51.0	1.44	1.44	1.44	86.65	162.7	292.7	500.0	<5	N
	Cloudy	10:03	CC15B	2.8588	2.8738	0.0150	6086.67	6087.67	1.00	51	51	51.0	1.44	1.44	1.44	86.65	173.1	292.7	500.0	<5	N
	Cloudy	11:06	CC15C	2.8616	2.8763	0.0147	6087.67	6088.67	1.00	51	51	51.0	1.44	1.44	1.44	86.65	169.6	292.7	500.0	<5	N
																Average	162.6				
																Min	151.2	1			

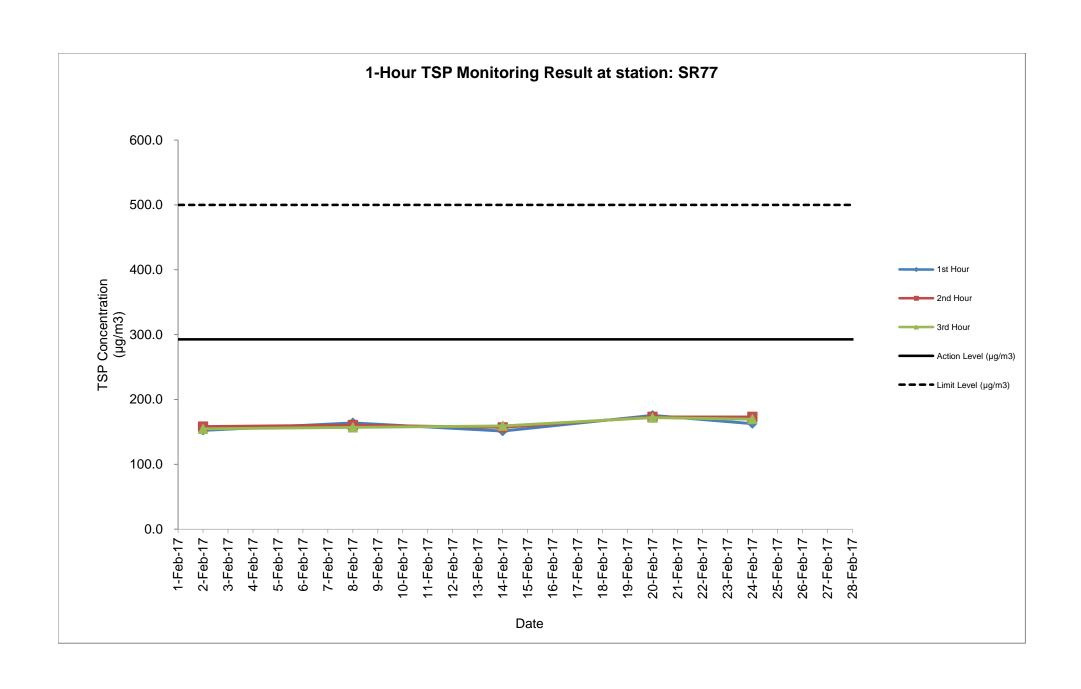
Max

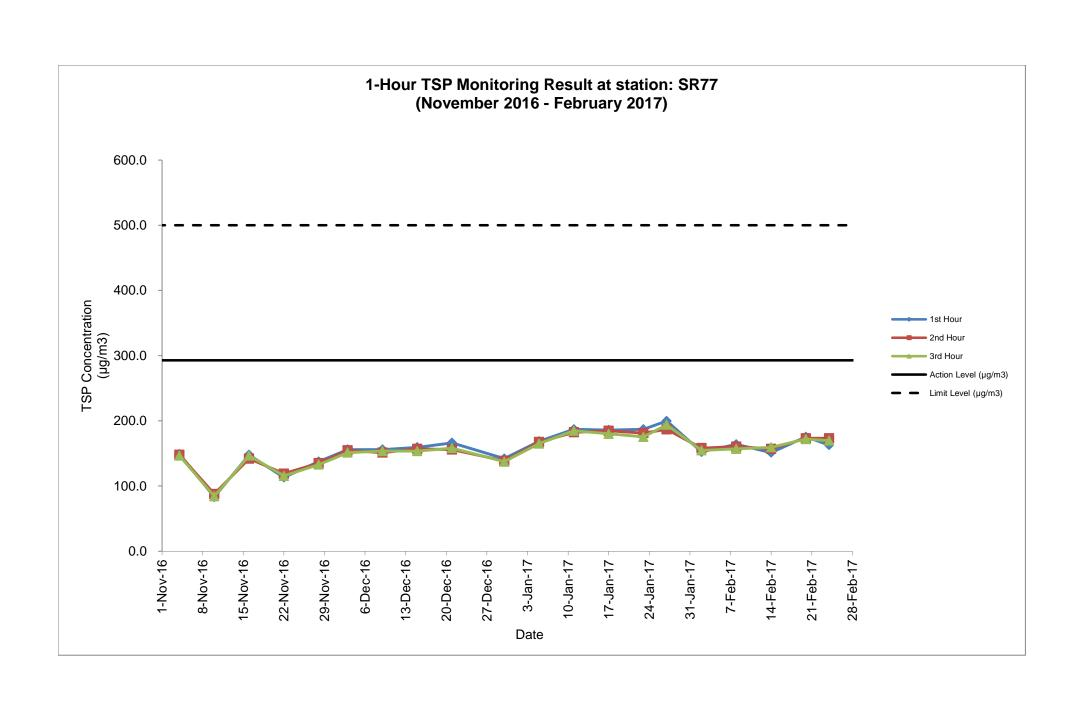
175.4

Note:

No major dust source observed during the monitoring period Data in **Bold** denotes exceedanece of respective Action Level

Data in **Bold Underline** denotes exceedance of respective Limit Level







Appendix G Summary of Event and Action Plan



Event and Action Plan for Air Quality

Event	Action			
	ET Leader	IEC	ER	Contractor
Action level being	1. Identify source;	1. Check monitoring data submitted	Notify Contractor.	1. Rectify any unacceptable
exceeded by one sampling day	2. Inform IEC and ER;	by ET;		practice;
Jampining day	3. Repeat measurement to confirm finding;	2. Check Contractor's working method.		2. Amend working methods if appropriate.
	4. Increase monitoring frequency to daily.			
Action level being	 Identify source; 	1. Check monitoring data submitted	1. Confirm receipt of notification of	1. Submit proposals for remedial
exceeded by two or more consecutive	2. Inform IEC and ER;	by ET;	failure in writing;	actions to IEC within 3 working
sampling days	3. Repeat measurements to confirm	2. Check Contractor's working	2. Notify Contractor;	days of notification;
, , ,	findings;	method;	3. Ensure remedial measures	2. Implement the agreed proposals;
	4. Increase monitoring frequency to daily;	Discuss with ET and Contractor on possible remedial measures;	properly implemented.	Amend proposal if appropriate.
	5. Discuss with IEC and Contractor on remedial actions required;	4. Advise the ER on the effectiveness of the proposed remedial measures;		
	6. If exceedance continues, arrange meeting with IEC and ER;	Supervise Implementation of remedial measures.		
	7. If exceedance stops, cease additional monitoring.			



Event	Action			
	ET Leader	IEC	ER	Contractor
Limit level being exceeded by one sampling day	Identify source; Inform IEC, ER, Contractor and	Check monitoring data submitted by ET;	Confirm receipt of notification of exceedance in writing;	Take immediate action to avoid further exceedance;
	 EPD; 3. Repeat measurement to confirm finding; 4. Increase monitoring frequency to daily; 5. Assess effectiveness of Contractor's remedial actions and keep IEC, EPD and ER informed of the results. 	 Check Contractor's working method; Discuss with ET and Contractor on possible remedial measures; Advise ER on the effectiveness of the proposed remedial measures; Supervise implementation of remedial measures. 	Notify Contractor; Ensure remedial measures properly implemented.	 Submit proposals for remedial actions to IEC within 3 working days of notification; Implement the agreed proposals; Amend proposal if appropriate.
Limit level being exceeded by two or more consecutive sampling days	 Notify IEC, ER, Contractor, and EPD; Identify source; Repeat measurement to confirm findings; Increase frequency to daily; Analyse Contractor's working procedures to determine possible mitigation to be; Arrange meeting with IEC and ER to discuss the remedial actions to be taken; Assess effectiveness of Contractor's remedial actions and keep IEC, EPD and ER informed of the results; If exceedance stops, cease additional monitoring. 	Discus amongst ER, ET, and Contractor on the potential remedial actions; Review Contractor's remedial actions whenever necessary to assure their effectiveness and advise ER accordingly; Supervise the implementation of remedial measures.	 Confirm receipt of notification of exceedance in writing; Notify Contractor; In consultation with the IEC, agree with the Contractor on the remedial measures to be implemented; Ensure remedial measures properly implemented; If exceedance continues, consider what portion of the work is responsible and instruct the Contractor to stop that portion of work until the exceedance is abated. 	 Take immediate action to avoid further exceedance; Submit proposals for remedial actions to IEC within 3 working days of notification; Implement the agreed proposals; Resubmit proposals if problem still not under control; Stop the relevant portion of works as determined by ER until the exceedance is abated.



Event and Action Plan for Noise

Event	Action											
	ET Leader	IEC	ER	Contractor								
Action Level	 Notify IEC and the Contractor. Carry out investigation. 	Review with analysed results submitted by ET.	Confirm receipt of notification of failure in writing.	Submit noise mitigation proposals to IEC.								
	 Report the results of investigation to IEC and the Contractor. Discuss with the Contractor and 2. Review the proposed remedial measures by the Contractor and advise ER accordingly. 3. Review the proposed remedial measures by the Contractor and advise ER accordingly.	 Notify the Contractor. Require the Contractor to 	Implement noise mitigation proposals.									
	Discuss with the Contractor and formulate remedial measures.	Supervise the implement of remedial measures.										
	5. Increase monitoring frequency to check mitigation effectiveness.	remediai measures.	Ensure remedial measures are properly implemented.									
Limit Level	Notify IEC, ER, EPD and the Contractor.	Discuss amongst ER, ET Leader and the Contractor on the	Confirm receipt of notification of failure in writing.	Take immediate action to avoid further exceedance.								
	2. Identify the source.	potential remedial actions.	2. Notify the Contractor.	2. Submit proposals for remedial								
	Repeat measurement to confirm findings.	Review the Contractor's remedial actions whenever necessary to	Require the Contractor to propose remedial measures for	actions to IEC within 3 working days of notification.								
	4. Increase monitoring frequency.	assure their effectiveness and advise ER accordingly.	the analysed noise problem.	3. Implement the agreed proposals.								
	Carry out analysis of Contractor's working procedures to determine	Supervise the implementation of remedial measures.	Ensure remedial measures are properly implemented.	4. Resubmit proposals if problem still not under control.								
	possible mitigation to be implemented.	remedial measures.	5. If exceedance continues, consider what activity of the	5. Stop the relevant activity of works as determined by the ER until the								
6. Inform IEC, ER, and EPD the causes & actions taken for the exceedances.	work is responsible and instruct the Contractor to stop that activity of work until the exceedance is abated.	exceedance is abated.										
	7. Assess effectiveness of the Contractor's remedial actions and keep IEC, EPD and ER informed of the results.		abated.									
	If exceedance stops, cease additional monitoring.											



Event and Action Plan for Water Quality

Event	Action			
	ET Leader	IEC	ER	Contractor
Action level being exceeded by one sampling day	Repeat in-situ measurement on next day of exceedance to confirm findings;	Check monitoring data submitted by ET & Contractor's working methods;	Confirm receipt of notification of failure in writing; Notify, Contractor	Inform the ER & confirm notification of the non-compliance in writing;
	Identify source(s) of impact;			2. Rectify unacceptable practice;
	3. Inform IEC, Contractor & ER;			3. Amend working methods if
	Check monitoring data, all plant, equipment & contractor's working methods;			appropriate.
Action level being exceeded by two or more consecutive	Repeat measurement on next day of exceedance to confirm findings;	Checking monitoring data submitted by ET & Contractor's working method;	 Discuss with IEC on the proposed mitigation measures; Ensure mitigation measures 	Inform the Engineer & confirm notification of the non-compliance in writing;
sampling days	2. Identify source(s) of impact;	2. Discuss with ET & Contractor on	properly implemented;	2. Rectify unacceptable practice;
	3. Inform IEC, Contractor, ER & EPD;	possible remedial actions; 3. Review the proposed mitigation	Assess the effectiveness of the implemented mitigation	Check all plant & equipment & consider changes of working
	4. Check monitoring data, all plant,	measures submitted by Contractor & advise the ER	measures.	methods;
	equipment & Contractor's working methods;	accordingly;		4. Submit proposal of mitigation measures to ER within 3 working
	5. Discuss mitigation measures with IEC, ER & Contractor;	 Supervise the implementation of mitigation measures. 		days of notification & discuss with ET, IEC & ER;
	Ensure mitigation measures are implemented;			Implement the agreed mitigation measures.
	7. Increase monitoring to daily until no exceedance of Action level.			



Event	Action			
	ET Leader	IEC	ER	Contractor
Limit level being exceeded by one sampling day	 Repeat measurement on next day of exceedance to confirm findings; Identify source(s) of impact; Inform IEC, contractor, ER & EPD; Check monitoring data, all plant, equipment & contractor's working methods; Discuss mitigation measures with IEC, Contractor & ER. 	 Checking monitoring data submitted by ET & Contractor's working method; Discuss with ET & Contractor on the possible mitigation measures; Review the proposed mitigation measures submitted by Contractor & advise the ER accordingly. 	Confirm receipt of notification of failure in writing; Discuss with IEC, ET & Contractor on the proposed mitigation measures; Request Contractor to review the working methods.	 Inform the ER & confirm notification of the non-compliance in writing; Rectify unacceptable practice; Check all plant & equipment & consider changes of working methods; Submit proposal of mitigation measures to ER within 3 working days of notification & discuss with ET, IEC & ER.
Limit level being exceeded by two or more consecutive sampling days	 Repeat measurement on the next day of exceedance to confirm findings; Identify source(s) of impact; Inform IEC, Contractor, ER & EPD; Check monitoring data, all plant, equipment & Contractor's working methods; Discuss mitigation measures within IEC, Contractor & ER; Ensure mitigation measures are implemented; Increase the monitoring frequency to daily until no exceedance of Limit level for two consecutive days. 	 Checking monitoring data submitted by ET & Contractor's working method; Discuss with ET & Contractor on potential remedial actions; Review Contractor's mitigation measures whenever necessary to assure their effectiveness & advise the ER accordingly; Supervise the implementation of mitigation measures. 	review the working methods;	 Take immediate action to avoid further exceedance; Submit proposal of mitigation measures to ER within 3 working days of notification & discuss with ET, IEC & ER; Implement the agreed mitigation measures; Resubmit proposals of mitigation measures if problem still not under control; As directed by the Engineer, to slow down or to stop all or part of the construction activities until no exceedance of Limit level.



Appendix H Noise Monitoring Results and their Graphical Presentation

Appendix H Noise Monitoring Results and their Graphical Presentation

Noise Monitoring Result at SR77

Date	Weather	Start	End	Measure	ed Noise Level	(dB(A))*	Baseline Corrected	Baseline Noise Level	Limit Level	Exceedance
	Condition	Time	Time	L10(30min)	L90(30min)	Leq(30min)	Level, dB(A)**	(dB(A)), Leq(30min)	dB(A)	(Y / N)
2017/02/02	Fine	11:30	12:00	87.0	65.0	68.0	-	67.8	75.0	N
2017/02/08	Fine	11:30	12:00	95.0	59.0	65.0	-	67.8	75.0	N
2017/02/14	Sunny	11:30	12:00	98.0	61.0	68.0	-	67.8	75.0	N
2017/02/20	Sunny	11:30	12:00	93.0	55.0	60.0	-	67.8	75.0	N

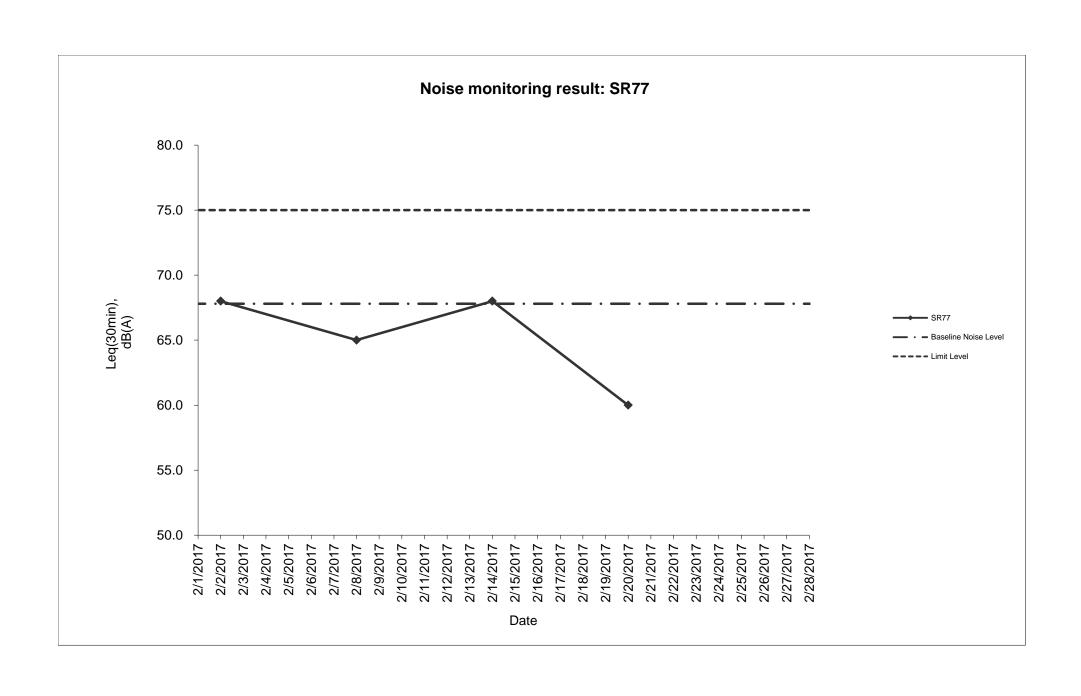
 Average
 65.3

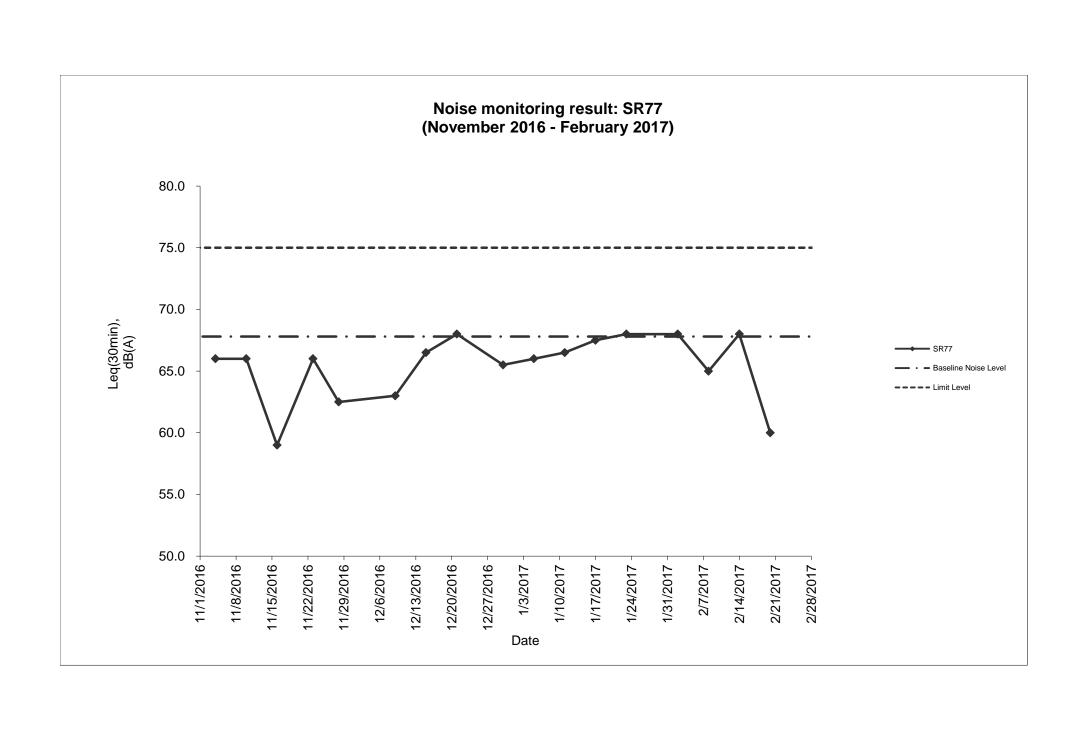
 Minimum
 60.0

 Maximum
 68.0

Remarks

- * +3dB(A) Façade effect correction included
- ** Baseline corrected level is only calculated when measured noise level (Leq) > limit level.







Appendix I Laboratory Results for Water Quality



Rm. 510 & 611-612, Hong Leong Plaza, 33 Lok Yip Rd., Fanling, N.T., H.K. Tel: (852) 2676 2983 Fax: (852) 2676 2860

e-mail: ell@envirolabs.com.hk website: http://www.envirolabs.com.hk

TEST REPORT

JOB NO.

N17020025

DATE OF ISSUE

03 February 2017

PAGE

Page 1 of 1

1. Customer

Enovative Environmental Service Limited

Room 811, Hin Pui House,

Hin Keng Estate,

Tai Wai, Shatin, N.T., Hong Kong

Attn.: Mr. Thomas Wong

2. Sample Identification

Sample Description

Six batch(es) of water samples said to be discharge water were submitted by the

customer and received at the laboratory in ambient condition.

Sampling

Conducted by the customer.

Sampling Date^a

01 Feb 2017

Received Date

01 Feb 2017

Testing Period

01 Feb 2017 to 03 Feb 2017

3. Test Methods

Parameters	Reference Methods	Limits of Reporting
Total Suspended Solids dried at 103-105°C	APHA ^b 17e 2540 D	2.5 mg/L

4. Test Results^c

Sample I.D. marked by the customer	Sample No.	Parameters	Test Results	Units
LT3 I5-1 1/2/2017	001	Total Suspended Solids	2.8	mg/L
LT3 J5-2 1/2/2017	002	Total Suspended Solids	<2.5	mg/L
LT3 C3a-1 1/2/2017	003	Total Suspended Solids	11	mg/L
LT3 C3a-2 1/2/2017	004	Total Suspended Solids	11	mg/L
LT3 C3b-1 1/2/2017	005	Total Suspended Solids	3.6	mg/L
LT3 C3b-2 1/2/2017	006	Total Suspended Solids	4.1	mg/L

--- END OF REPORT ---

° Test results relate only to the items received

APPROVED SIGNATORY:

a Information is provided by the customer

^b APHA Standard Methods for the Examination of Water and Wastewater, AWWA



Rm. 510 & 611-612, Hong Leong Plaza, 33 Lok Yip Rd., Fanling, N.T., H.K. Tel: (852) 2676 2983 Fax: (852) 2676 2860

e-mail: ell@envirolabs.com.hk website: http://www.envirolabs.com.hk

TEST REPORT

JOB NO.

N17020109

DATE OF ISSUE

07 February 2017

PAGE

Page 1 of 1

1. Customer

Enovative Environmental Service Limited

Room 811, Hin Pui House,

Hin Keng Estate,

Tai Wai, Shatin, N.T., Hong Kong

Attn.: Mr. Thomas Wong

2. Sample Identification

Sample Description

Six batch(es) of water samples said to be discharge water were submitted by the

customer and received at the laboratory in ambient condition.

Sampling

Conducted by the customer.

Sampling Date^a

03 Feb 2017

Received Date

03 Feb 2017

Testing Period

03 Feb 2017 to 07 Feb 2017

3. Test Methods

Parameters	Reference Methods	Limits of Reporting
Total Suspended Solids dried at 103-105°C	АРНА ^ь 17e 2540 D	2.5 mg/L

4. Test Results

Sample I.D. marked by the customer	Sample No.	Parameters	Test Results	Units
LT3 I5-1 3/2/2017	001	Total Suspended Solids	<2.5	mg/L
LT3 15-2 3/2/2017	002	Total Suspended Solids	2.8	mg/L
LT3 C3a-1 3/2/2017	003	Total Suspended Solids	9,1	mg/L
LT3 C3a-2 3/2/2017	004	Total Suspended Solids	17	mg/L
LT3 C3b-1 3/2/2017	005	Total Suspended Solids	3.7	mg/L
LT3 C3b-2 3/2/2017	006	Total Suspended Solids	3.6	mg/L

--- END OF REPORT ---

^o Test results relate only to the items received

APPROVED SIGNATORY:

a Information is provided by the customer

^b APHA Standard Methods for the Examination of Water and Wastewater, AWWA



Rm. 510 & 611-612, Hong Leong Plaza, 33 Lok Yip Rd., Fanling, N.T., H.K. Tel: (852) 2676 2983 Fax: (852) 2676 2860

e-mail: ell@envirolabs.com.hk website: http://www.envirolabs.com.hk

TEST REPORT

JOB NO.

: N17020134

DATE OF ISSUE

08 February 2017

PAGE

Page 1 of 1

1. Customer

Enovative Environmental Service Limited

Room 811, Hin Pui House,

Hin Keng Estate,

Tai Wai, Shatin, N.T., Hong Kong

Attn.: Mr. Thomas Wong

2. Sample Identification

Sample Description

Six batch(es) of water samples said to be discharge water were submitted by the

customer and received at the laboratory in ambient condition.

Sampling

Conducted by the customer.

Sampling Dates

06 Feb 2017

Received Date

06 Feb 2017

Testing Period

06 Feb 2017 to 08 Feb 2017

3. Test Methods

Parameters	Reference Methods	Limits of Reporting
Total Suspended Solids dried at 103-105°C	APHA ^b 17e 2540 D	2.5 mg/L
		· · · · · · · · · · · · · · · · · · ·

4. Test Results

Sample I.D. marked by the customer	Sample No.	Parameters	Test Results	Units
LT3 I5-1 6/2/2017	001	Total Suspended Solids	<2.5	mg/L.
LT3 I5-2 6/2/2017	002	Total Suspended Solids	<2.5	mg/L
LT3 C3a-1 6/2/2017	003	Total Suspended Solids	16	mg/L
LT3 C3a-2 6/2/2017	004	Total Suspended Solids	35	mg/L
LT3 C3b-1 6/2/2017	005	Total Suspended Solids	5.7	mg/L
LT3 C3b-2 6/2/2017	006	Total Suspended Solids	5.9	mg/L

--- END OF REPORT ---

^c Test results relate only to the items received

APPROVED SIGNATORY:

^a Information is provided by the customer

^b APHA Standard Methods for the Examination of Water and Wastewater, AWWA



Rm. 510 & 611-612, Hong Leong Plaza, 33 Lok Yip Rd., Fanling, N.T., H.K. Tel: (852) 2676 2983 Fax: (852) 2676 2860

e-mail; ell@envirolabs.com.hk website: http://www.envirolabs.com.hk

TEST REPORT

JOB NO.

N17020167

DATE OF ISSUE

10 February 2017

PAGE

Page 1 of 1

1. Customer

Enovative Environmental Service Limited

Room 811, Hin Pui House,

Hin Keng Estate,

Tal Wai, Shatin, N.T., Hong Kong

Attn.: Mr. Thomas Wong

2. Sample Identification

Sample Description

Six batch(es) of water samples said to be discharge water were submitted by the

customer and received at the laboratory in ambient condition.

Sampling

Conducted by the customer.

Sampling Date^a

08 Feb 2017

Received Date

08 Feb 2017

Testing Period

08 Feb 2017 to 10 Feb 2017

3. Test Methods

Parameters	Reference Methods	Limits of Reporting
Total Suspended Solids dried at 103-105°C	APHA ^b 17e 2540 D	2.5 mg/L

4. Test Results^c

Sample I.D. marked by the customer	Sample No.	Parameters	Test Results	Units
LT3 5-1 8/2/2017	001	Total Suspended Solids	3.2	mg/L
LT3 5-2 8/2/2017	002	Total Suspended Solids	3.2	mg/L
LT3 C3a-1 8/2/2017	003	Total Suspended Solids	8.9	mg/L
LT3 C3a-2 8/2/2017	004	Total Suspended Solids	27	mg/L
LT3 C3b-1 8/2/2017	005	Total Suspended Solids	6.2	mg/L
LT3 C3b-2 8/2/2017	006	Total Suspended Solids	5.3	mg/L

--- END OF REPORT ---

a Information is provided by the customer

° Test results relate only to the items received

APPROVED SIGNATORY:

^b APHA Standard Methods for the Examination of Water and Wastewater, AWWA



Rm. 510 & 611-612, Hong Leong Plaza, 33 Lok Yip Rd., Fanling, N.T., H.K. Tel: (852) 2676 2983 Fax: (852) 2676 2860

e-mail: ell@envirolabs.com.hk website: http://www.envirolabs.com.hk

TEST REPORT

JOB NO.

N17020239

DATE OF ISSUE

14 February 2017

PAGE

Page 1 of 1

1. Customer

Enovative Environmental Service Limited

Room 811, Hin Pui House,

Hin Keng Estate,

Tai Wai, Shatin, N.T., Hong Kong

Attn.: Mr. Thomas Wong

2. Sample Identification

Sample Description

Six batch(es) of water samples said to be discharge water were submitted by the

customer and received at the laboratory in ambient condition.

Sampling

Conducted by the customer.

Sampling Date^a

10 Feb 2017

Received Date

10 Feb 2017

Testing Period

10 Feb 2017 to 14 Feb 2017

3. Test Methods

Parameters	Reference Methods	Limits of Reporting
Total Suspended Solids dried at 103-105°C	АРНА ^ь 17e 2540 D	2.5 mg/L

4. Test Results^c

Sample I.D. marked by the customer	Sample No.	Parameters	Test Results	Units
LT3 I5-1 10/2/2017	001	Total Suspended Solids	5.9	mg/L
LT3 I5-2 10/2/2017	002	Total Suspended Solids	5.9	mg/L
LT3 C3a-1 10/2/2017	003	Total Suspended Solids	19	mg/L
LT3 C3a-2 10/2/2017	004	Total Suspended Solids	17	mg/L
LT3 C3b-1 10/2/2017	005	Total Suspended Solids	7.1	mg/L
LT3 C3b-2 10/2/2017	006	Total Suspended Solids	7.5	mg/L

--- END OF REPORT ---

^a Information is provided by the customer

^o Test results relate only to the items received

APPROVED SIGNATORY:

Susan, Wai-shan Ko Senior Chemist

PAPHA Standard Methods for the Examination of Water and Wastewater, AWWA



Rm. 510 & 611-612, Hong Leong Plaza, 33 Lok Yip Rd., Fanling, N.T., H.K. Tel: (852) 2676 2983 Fax: (852) 2676 2860

e-mail: ell@envirolabs.com.hk website: http://www.envirolabs.com.hk

TEST REPORT

JOB NO.

N17020257

DATE OF ISSUE

15 February 2017

PAGE

Page 1 of 1

1. Customer

Enovative Environmental Service Limited

Room 811, Hin Pui House,

Hin Keng Estate,

Tai Wai, Shatin, N.T., Hong Kong

Attn.: Mr. Thomas Wong

2. Sample Identification

Sample Description

Six batch(es) of water samples said to be discharge water were submitted by the

customer and received at the laboratory in ambient condition.

Sampling

Conducted by the customer.

Sampling Date^a

13 Feb 2017

Received Date

13 Feb 2017

Testing Period

13 Feb 2017 to 15 Feb 2017

3. Test Methods

Parameters	Reference Methods	Limits of Reporting	
Total Suspended Solids dried at 103-105°C	APHA ^b 17e 2540 D	2.5 mg/L	

4. Test Results^c

Sample I.D. marked by the customer	Sample No.	Parameters	Test Results	Units
LT3 I5-1 13/2/2017	001	Total Suspended Solids	<2.5	mg/L
LT3 I5-2 13/2/2017	002	Total Suspended Solids	<2.5	mg/L
LT3 C3a-1 13/2/2017	003	Total Suspended Solids	14	mg/L
LT3 C3a-2 13/2/2017	004	Total Suspended Solids	14	mg/L
LT3 C3b-1 13/2/2017	005	Total Suspended Solids	4.1	mg/L
LT3 C3b-2 13/2/2017	006	Total Suspended Solids	4.2	mg/L

--- END OF REPORT ---

c Test results relate only to the items received

APPROVED SIGNATORY:

^a Information is provided by the customer

^b APHA Standard Methods for the Examination of Water and Wastewater, AWWA



Rm. 510 & 611-612, Hong Leong Plaza, 33 Lok Yip Rd., Fanling, N.T., H.K. Tel: (852) 2676 2983 Fax: (852) 2676 2860

e-mail: ell@envirolabs.com.hk website: http://www.envirolabs.com.hk

TEST REPORT

JOB NO.

: N17020309

DATE OF ISSUE

17 February 2017

PAGE

Page 1 of 1

1. Customer

Enovative Environmental Service Limited

Room 811, Hin Pui House,

Hin Keng Estate,

Tai Wai, Shatin, N.T., Hong Kong

Attn.: Mr. Thomas Wong

2. Sample Identification

Sample Description

Six batch(es) of water samples said to be discharge water were submitted by the

customer and received at the laboratory in ambient condition.

Sampling

Conducted by the customer.

Sampling Date^a

15 Feb 2017

Received Date

15 Feb 2017

Testing Period

15 Feb 2017 to 17 Feb 2017

3. Test Methods

Parameters	Reference Methods	Limits of Reporting	
Total Suspended Solids dried at 103-105°C	APHA ^b 17e 2540 D	2.5 mg/L	

4. Test Results^c

Sample I.D. marked by the customer	Sample No.	Parameters	Test Results	Units
LT3 I5-1 15/2/2017	001	Total Suspended Solids	13	mg/L
LT3 I5-2 15/2/2017	002	Total Suspended Solids	17	mg/L
LT3 C3a-1 15/2/2017	003	Total Suspended Solids	30	mg/L
LT3 C3a-2 15/2/2017	004	Total Suspended Solids	39	mg/L
LT3 C3b-1 15/2/2017	005	Total Suspended Solids	16	mg/L
LT3 C3b-2 15/2/2017	006	Total Suspended Solids	13	mg/L

--- END OF REPORT ---

^c Test results relate only to the items received

APPROVED SIGNATORY:

len-

a Information is provided by the customer

APHA Standard Methods for the Examination of Water and Wastewater, AWWA



Rm. 510 & 611-612, Hong Leong Plaza, 33 Lok Yip Rd., Fanling, N.T., H.K. Tel: (852) 2676 2983 Fax: (852) 2676 2860

e-mail: ell@envirolabs.com.hk website: http://www.envirolabs.com.hk

TEST REPORT

JOB NO.

: N17020371

DATE OF ISSUE

21 February 2017

PAGE

Page 1 of 1

1. Customer

Enovative Environmental Service Limited

Room 811, Hin Pui House,

Hin Keng Estate,

Tai Wai, Shatin, N.T., Hong Kong

Attn.: Mr. Thomas Wong

2. Sample Identification

Sample Description

Six batch(es) of water samples said to be discharge water were submitted by the

customer and received at the laboratory in ambient condition.

Sampling

Conducted by the customer.

Sampling Date^a

17 Feb 2017

Received Date

17 Feb 2017

Testing Period

17 Feb 2017 to 21 Feb 2017

3. Test Methods

Parameters	Reference Methods	Limits of Reporting	
Total Suspended Solids dried at 103-105°C	APHA ^b 17e 2540 D	2.5 mg/L	

4. Test Results^c

Sample I.D. marked by the customer	Sample No.	Parameters	Test Results	Units
LT3 I5-1 17/2/2017	001	Total Suspended Solids	9.7	mg/L
LT3 I5-2 17/2/2017	002	Total Suspended Solids	11	mg/L
LT3 C3a-1 17/2/2017	003	Total Suspended Solids	17	mg/L
LT3 C3a-2 17/2/2017	004	Total Suspended Solids	16	mg/L
LT3 C3b-1 17/2/2017	005	Total Suspended Solids	10	mg/L
LT3 C3b-2 17/2/2017	006	Total Suspended Solids	11	mg/L

--- END OF REPORT ---

^c Test results relate only to the items received

APPROVED SIGNATORY:

a Information is provided by the customer

^b APHA Standard Methods for the Examination of Water and Wastewater, AWWA



Rm. 510 & 611-612, Hong Leong Plaza, 33 Lok Yip Rd., Fanling, N.T., H.K. Tel: (852) 2676 2983 Fax: (852) 2676 2860

e-mail: ell@envirolabs.com.hk website: http://www.envirolabs.com.hk

TEST REPORT

JOB NO.

: N17020406

DATE OF ISSUE

: 22 February 2017

PAGE

Page 1 of 1

1. Customer

Enovative Environmental Service Limited

Room 811, Hin Pui House,

Hin Keng Estate,

Tai Wai, Shatin, N.T., Hong Kong

Attn.: Mr. Thomas Wong

2. Sample Identification

Sample Description

Six batch(es) of water samples said to be discharge water were submitted by the

customer and received at the laboratory in ambient condition.

Sampling

Conducted by the customer.

Sampling Date^a

20 Feb 2017

Received Date

20 Feb 2017

Testing Period

20 Feb 2017 to 22 Feb 2017

3. Test Methods

Parameters	Reference Methods	Limits of Reporting	
Total Suspended Solids dried at 103-105°C	APHA ^b 17e 2540 D	2.5 mg/L	

4. Test Results^c

Sample I.D. marked by the customer	Sample No.	Parameters	Test Results	Units
LT3 I5-1 20/2/2017	001	Total Suspended Solids	4.8	mg/L
LT3 I5-2 20/2/2017	002	Total Suspended Solids	4.7	mg/L
LT3 C3a-1 20/2/2017	003	Total Suspended Solids	11	mg/L
LT3 C3a-2 20/2/2017	004	Total Suspended Solids	12	mg/L
LT3 C3b-1 20/2/2017	005	Total Suspended Solids	11	mg/L
LT3 C3b-2 20/2/2017	006	Total Suspended Solids	13	mg/L

--- END OF REPORT ---

^c Test results relate only to the items received

APPROVED SIGNATORY:

^a Information is provided by the customer

^b APHA Standard Methods for the Examination of Water and Wastewater, AWWA



Rm. 510 & 611-612, Hong Leong Plaza, 33 Lok Yip Rd., Fanling, N.T., H.K. Tel: (852) 2676 2983 Fax: (852) 2676 2860

e-mail: ell@envirolabs.com.hk website: http://www.envirolabs.com.hk

TEST REPORT

JOB NO.

: N17020479

DATE OF ISSUE

24 February 2017

PAGE

Page 1 of 1

1. Customer

Enovative Environmental Service Limited

Room 811, Hin Pui House,

Hin Keng Estate,

Tai Wai, Shatin, N.T., Hong Kong

Attn.: Mr. Thomas Wong

2. Sample Identification

Sample Description

Six batch(es) of water samples said to be discharge water were submitted by the

customer and received at the laboratory in ambient condition.

Sampling

Conducted by the customer.

Sampling Date^a

22 Feb 2017

Received Date

22 Feb 2017

Testing Period

22 Feb 2017 to 24 Feb 2017

3. Test Methods

Parameters	Reference Methods	Limits of Reporting
Total Suspended Solids dried at 103-105°C	APHA ^b 17e 2540 D	2.5 mg/L

4. Test Results^c

Sample I.D. marked by the customer	Sample No.	Parameters	Test Results	Units
LT3 I5-1 22/2/2017	001	Total Suspended Solids	14	mg/L
LT3 I5-2 22/2/2017	002	Total Suspended Solids	14	mg/L
LT3 C3a-1 22/2/2017	003	Total Suspended Solids	24	mg/L
LT3 C3a-2 22/2/2017	004	Total Suspended Solids	25	mg/L
LT3 C3b-1 22/2/2017	005	Total Suspended Solids	11	mg/L
LT3 C3b-2 22/2/2017	006	Total Suspended Solids	9.5	mg/L

--- END OF REPORT ---

° Test results relate only to the items received

APPROVED SIGNATORY:

^a Information is provided by the customer

^b APHA Standard Methods for the Examination of Water and Wastewater, AWWA



Rm. 510 & 611-612, Hong Leong Plaza, 33 Lok Yip Rd., Fanling, N.T., H.K. Tel: (852) 2676 2983 Fax: (852) 2676 2860

e-mail: ell@envirolabs.com.hk website: http://www.envirolabs.com.hk

TEST REPORT

JOB NO.

: N17020508

DATE OF ISSUE

28 February 2017

PAGE

Page 1 of 1

1. Customer

Enovative Environmental Service Limited

Room 811, Hin Pui House,

Hin Keng Estate,

Tai Wai, Shatin, N.T., Hong Kong

Attn.: Mr. Thomas Wong

2. Sample Identification

Sample Description

Six batch(es) of water samples said to be discharge water were submitted by the

customer and received at the laboratory in ambient condition.

Sampling

Conducted by the customer.

Sampling Date^a

24 Feb 2017

Received Date

24 Feb 2017

Testing Period

24 Feb 2017 to 28 Feb 2017

3. Test Methods

Parameters	Reference Methods	Limits of Reporting	
Total Suspended Solids dried at 103-105°C	APHA ^b 17e 2540 D	2.5 mg/L	

4. Test Results^c

Sample I.D. marked by the customer	Sample No.	Parameters	Test Results	Units	
LT3 I5-1 24/2/2017	001	Total Suspended Solids	5.9	mg/L	
LT3 I5-2 24/2/2017	002	Total Suspended Solids	6.0	mg/L	
LT3 C3a-1 24/2/2017	003	Total Suspended Solids	12	mg/L	
LT3 C3a-2 24/2/2017	004	Total Suspended Solids	13	mg/L	
LT3 C3b-1 24/2/2017	005	Total Suspended Solids	21	mg/L	
LT3 C3b-2 24/2/2017	006	Total Suspended Solids	22	mg/L	

--- END OF REPORT ---

^o Test results relate only to the items received

APPROVED SIGNATORY:

^a Information is provided by the customer

^b APHA Standard Methods for the Examination of Water and Wastewater, AWWA



Rm. 510 & 611-612, Hong Leong Plaza, 33 Lok Yip Rd., Fanling, N.T., H.K. Tel: (852) 2676 2983 Fax: (852) 2676 2860

e-mail: ell@envirolabs.com.hk website: http://www.envirolabs.com.hk

TEST REPORT

JOB NO.

: N17020528

DATE OF ISSUE

01 March 2017

PAGE

Page 1 of 1

1. Customer

Enovative Environmental Service Limited

Room 811, Hin Pui House,

Hin Keng Estate,

Tai Wai, Shatin, N.T., Hong Kong

Attn.: Mr. Thomas Wong

2. Sample Identification

Sample Description

Six batch(es) of water samples said to be discharge water were submitted by the

customer and received at the laboratory in ambient condition.

Sampling

Conducted by the customer.

Sampling Date^a

27 Feb 2017

Received Date

27 Feb 2017

Testing Period

27 Feb 2017 to 01 Mar 2017

3. Test Methods

Parameters	Reference Methods	Limits of Reporting		
Total Suspended Solids dried at 103-105°C	APHA ^b 17e 2540 D	2.5 mg/L		

4. Test Results^c

Sample I.D. marked by the customer	Sample No.	Parameters	Test Results	Units	
LT3 J5-1 27/2/2017	001	Total Suspended Solids	15	mg/L	
LT3 I5-2 27/2/2017	002	Total Suspended Solids	15	mg/L	
LT3 C3a-1 27/2/2017	003	Total Suspended Solids	39	mg/L	
LT3 C3a-2 27/2/2017	004	Total Suspended Solids	37	mg/L	
LT3 C3b-1 27/2/2017	005	Total Suspended Solids	8.6	mg/L	
LT3 C3b-2 27/2/2017	006	Total Suspended Solids	9.4	. mg/L	

--- END OF REPORT ---

° Test results relate only to the items received

APPROVED SIGNATORY:

John Chi-wai YAU Assistant Lab. Manager

^a Information is provided by the customer

^b APHA Standard Methods for the Examination of Water and Wastewater, AWWA



Appendix J Water Quality Monitoring Results and their Graphical Presentation

Project Name:

Contract No. CV/2012/09 Liantang / Heung Yuen Wai Boundary Control Point Site Formation and Infrastructure works - Contract 3 Entrusted Portion of Widening of Tolo Highway / Fanling Highway between Island House Interchange and Fanling - Stage 2

Date of Monitoring: 2/1/2017 Weather: Sunny

Monitoring Location	Time	Water Depth (m)	Temperature (°C) Average Value	pH Avergae Value	DO (mg/L) Average Value	DO (% saturation) Average Value	Turbidity (NTU) Average Value	Salinity (g/L) Average Value	SS (mg/L) Average Value
СЗа	11:07	<0.5	20.8	6.3	7.4	83.2	14.4	<0.1	11
C3b	11:32	<0.5	20.0	6.6	7.6	83.3	7.6	<0.1	3.85
15	11:48	< 0.5	20.8	7.0	7.9	88.6	6.3	<0.1	2.8

Date of Monitoring: 2/3/2017 Weather : Sunny

Monitoring Location	Time	Water Depth (m)	Temperature (°C) Average Value	pH Average Value	DO (mg/L) Average Value	DO (% saturation) Average Value	Turbidity (NTU) Average Value	Salinity (g/L) Average Value	SS (mg/L) Average Value
СЗа	11:08	<0.5	18.9	6.4	7.2	77.5	12.9	<0.1	13.05
C3b	11:36	<0.5	18.7	6.7	8.0	85.2	7.5	<0.1	3.65
15	11:50	<0.5	19.1	6.9	7.4	79.5	5.6	<0.1	2.8

Date of Monitoring:

2/6/2017

Weather: Sunny

Monitoring Location	Time	Water	Temperature (°C)	pН	DO (mg/L)	DO (% saturation)	Turbidity (NTU)	Salinity (g/L)	SS (mg/L)
		Depth (m)	Average Value	Average Value	Average Value	Average Value	Average Value	Average Value	Average Value
C3a	11:22	<0.5	22.2	6.4	7.7	88.2	21.4	<0.1	25.5
C3b	11:44	<0.5	20.5	6.6	7.2	80.0	7.5	<0.1	5.8
15	11:56	<0.5	21.5	6.8	6.8	77.4	5.7	<0.1	<2.5

Date of Monitoring:

2/8/2017

Weather: Cloudy

Monitoring Location	Time	Water Depth (m)	Temperature (°C) Average Value	pH Average Value	DO (mg/L) Average Value	DO (% saturation) Average Value	Turbidity (NTU) Average Value	Salinity (g/L) Average Value	SS (mg/L) Average Value
C3a	8:44	<0.5	18.4	6.3	5.7	60.3	14.3	<0.1	17.95
C3b	9:09	<0.5	18.3	6.5	6.6	70.1	7.6	<0.1	5.75
15	9:22	<0.5	18.3	6.8	5.2	55.0	6.1	<0.1	3.2

Date of Monitoring:

2/10/2017

Weather: Cloudy

Monitoring Location	Time		Temperature (°C)	pН	DO (mg/L)	DO (% saturation)	Turbidity (NTU)	Salinity (g/L)	SS (mg/L)
		Depth (m)	Average Value	Average Value	Average Value	Average Value	Average Value	Average Value	Average Value
C3a	12:26	<0.5	16.9	6.6	8.6	88.5	17.0	<0.1	18
C3b	11:50	<0.5	16.1	6.5	9.3	94.5	11.2	<0.1	7.3
15	12:01	<0.5	15.2	6.7	8.5	85.1	8.1	<0.1	5.9

Date of Monitoring:

2/13/2017

Weather: Sunny

Monitoring Location	Time	Water Depth (m)	Temperature (°C) Average Value	pH Average Value	DO (mg/L) Average Value	DO (% saturation) Average Value	Turbidity (NTU) Average Value	Salinity (g/L) Average Value	SS (mg/L) Average Value
C3a	11:17	<0.5	19.1	6.4	8.6	93.1	18.2	<0.1	14
C3b	11:46	<0.5	18.2	6.6	7.8	83.2	8.5	<0.1	4.15
15	11:56	<0.5	18.0	7.1	8.1	85.3	6.4	<0.1	<2.5

Date of Monitoring:

2/15/2017

Weather: Sunny

Monitoring Location	Time	Water Depth (m)	Temperature (°C) Average Value	pH Average Value	DO (mg/L) DO (% saturation) Average Value Average Value		Turbidity (NTU) Average Value	Salinity (g/L) Average Value	SS (mg/L) Average Value	
C3a	10:54	<0.5	18.8	6.6	9.7	103.7	24.4	<0.1	34.5	
C3b	11:10	<0.5	18.1	6.8	8.1	86.3	10.0	<0.1	14.5	
15	11:23	<0.5	18.5	7.2	7.6	80.7	11.1	<0.1	15	

Date of Monitoring:

2/17/2017

Weather: Sunny

Monitoring Location	Time	Water Depth (m)	Temperature (°C) Average Value	pH Average Value	DO (mg/L) DO (% saturation) Average Value Average Value		Turbidity (NTU) Average Value	Salinity (g/L) Average Value	SS (mg/L) Average Value	
СЗа	11:07	<0.5	21.4	6.7	8.9	101.1	17.4	<0.1	16.5	
C3b	11:31	<0.5	20.5	6.9	8.2	91.0	8.6	<0.1	10.5	
15	11:42	<0.5	21.0	7.0	8.8	98.8	12.4	<0.1	10.35	

Project Name:

Contract No. CV/2012/09 Liantang / Heung Yuen Wai Boundary Control Point Site Formation and Infrastructure works - Contract 3
Entrusted Portion of Widening of Tolo Highway / Fanling Highway between Island House Interchange and Fanling - Stage 2

Date of Monitoring:

2/20/2017

Weather: Sunny

Monitoring Location	Time	Water Depth (m)	Temperature (°C) Average Value	pH Average Value	DO (mg/L) Average Value	DO (% saturation) Average Value	Turbidity (NTU) Average Value	Salinity (g/L) Average Value	SS (mg/L) Average Value
C3a	11:28	<0.5	22.9	7.1	8.4	85.0	12.9	<0.1	11.5
C3b	11:57	<0.5	21.5	7.1	9.0	92.1	9.0	<0.1	12
15	12:08	<0.5	22.2	7.3	8.3	82.4	5.7	<0.1	4.75

Date of Monitoring:

2/22/2017

Weather: Cloudy

Monitoring Location	Time	Water Depth (m)	Temperature (°C)	pH	DO (mg/L) DO (% saturation Average Value Average Value		Turbidity (NTU)	Salinity (g/L)	SS (mg/L)
		Depth (m)	Average Value	Average Value	Average value	Average value	Average Value	Average Value	Average Value
C3a	11:27	<0.5	21.1	7.0	8.6	95.6	32.8	<0.1	24.5
C3b	11:49	<0.5	20.7	7.1	8.8	98.8	12.6	<0.1	10.25
15	12:01	<0.5	22.0	7.2	9.1	103.8	23.5	<0.1	14

Date of Monitoring:

2/24/2017

Weather: Cloudy

Monitoring Location	Time	Water Depth (m)	Temperature (°C) Average Value	pH Average Value	DO (mg/L) Average Value	DO (% saturation) Average Value	Turbidity (NTU) Average Value	Salinity (g/L) Average Value	SS (mg/L) Average Value
СЗа	11:22	<0.5	15.7	6.6	9.5	95.7	13.2	<0.1	12.5
C3b	11:46	<0.5	15.6	7.1	8.3	83.5	29.5	<0.1	21.5
15	11:59	<0.5	14.9	7.3	9.2	91.4	6.9	<0.1	5.95

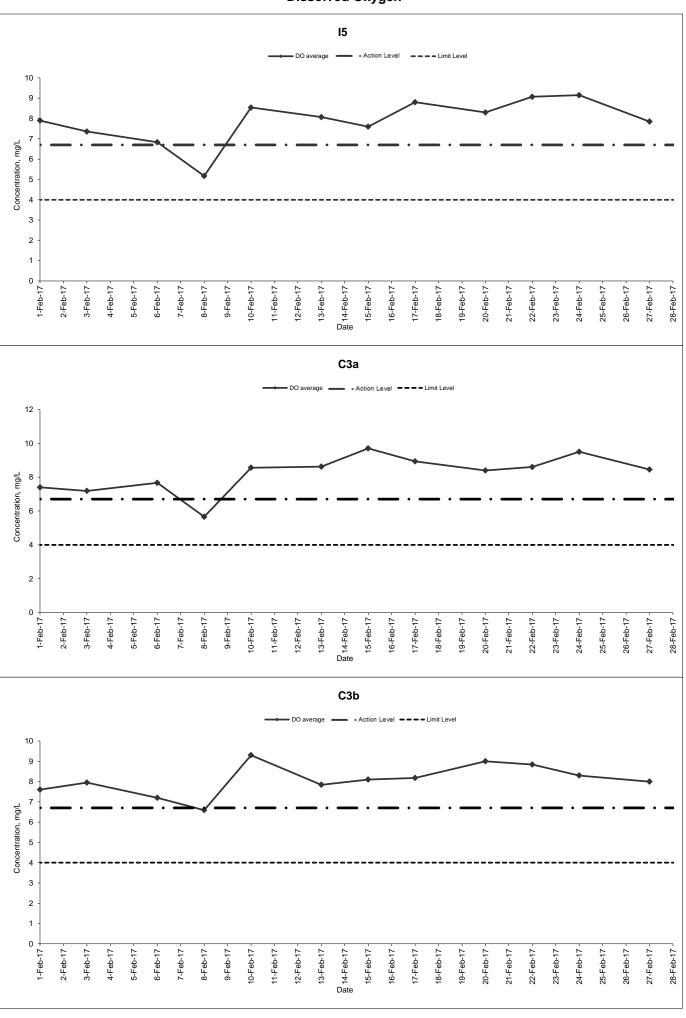
Date of Monitoring:

2/27/2017

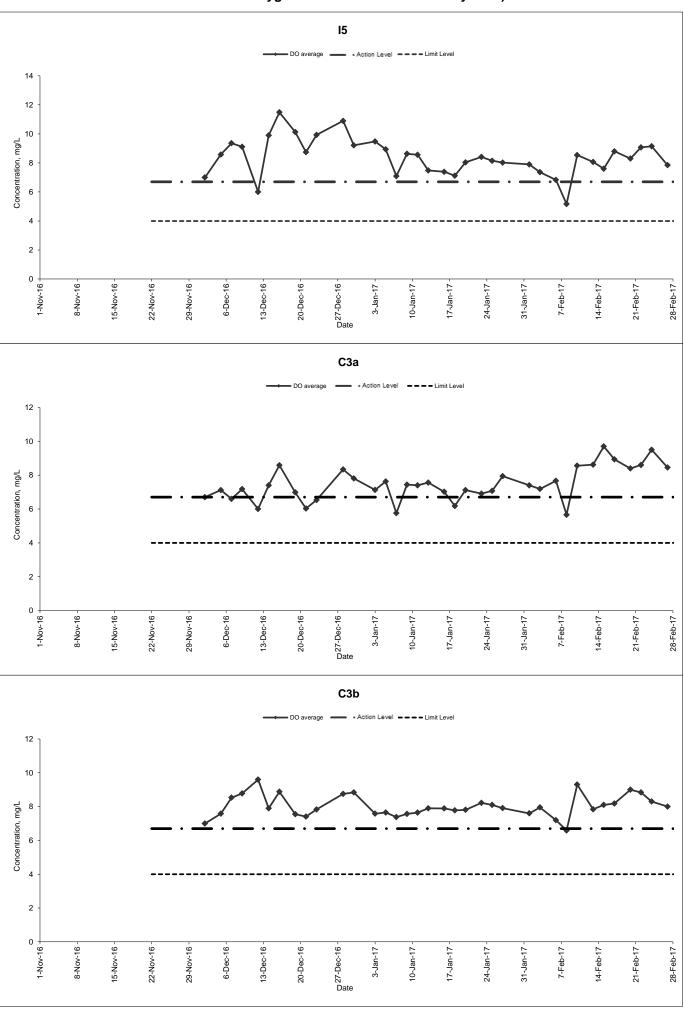
Weather: Sunny

Monitoring Location	Time	Water	Temperature (°C)	pH	DO (mg/L)	DO (% saturation)	Turbidity (NTU)	Salinity (g/L)	SS (mg/L)
		Depth (m)	Average Value	Average Value	Average Value	Average Value	Average Value	Average Value	Average Value
СЗа	11:36	<0.5	19.3	7.0	8.5	91.7	31.6	<0.1	38
C3b	11:56	<0.5	18.3	7.1	8.0	85.3	8.2	<0.1	9
15	12:09	<0.5	20.3	7.2	7.9	87.5	24.7	<0.1	15

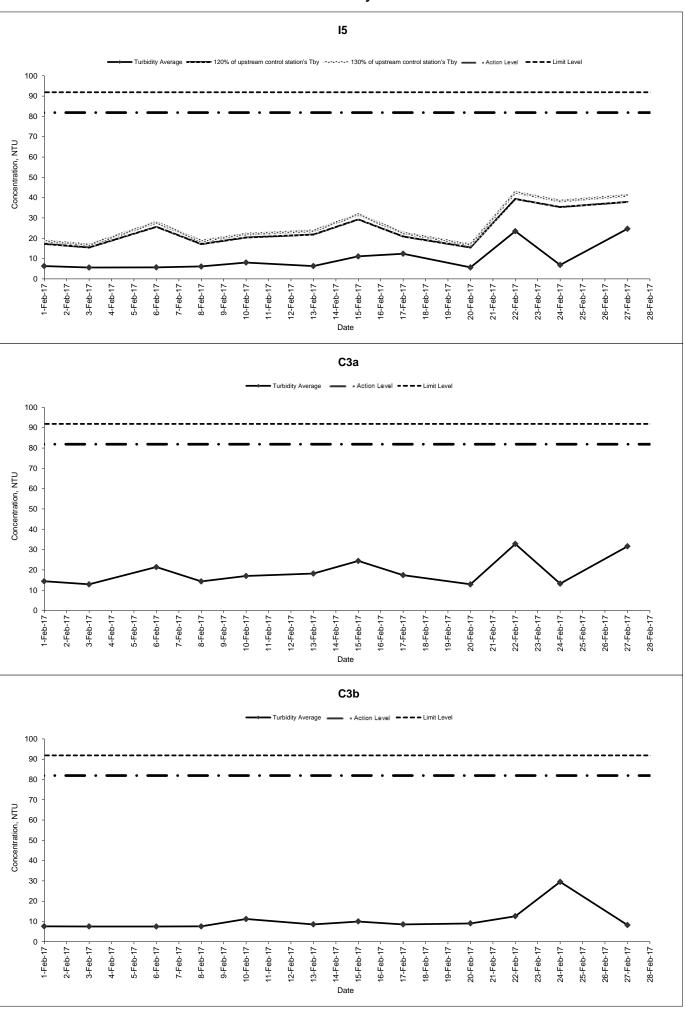
Dissolved Oxygen



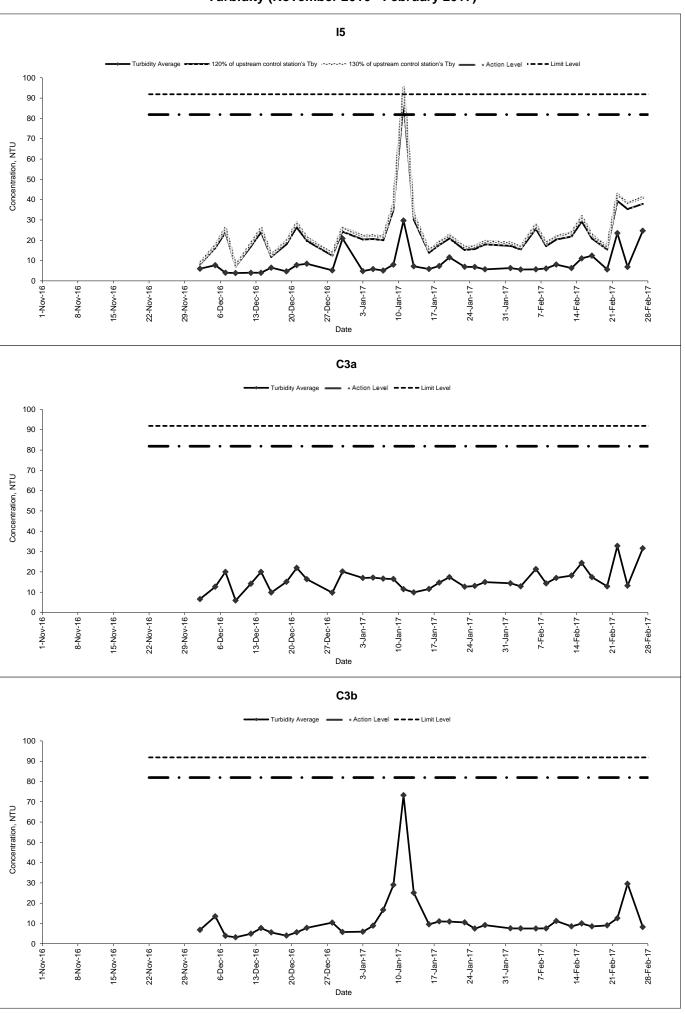
Dissolved Oxygen November 2016 - February 2017)



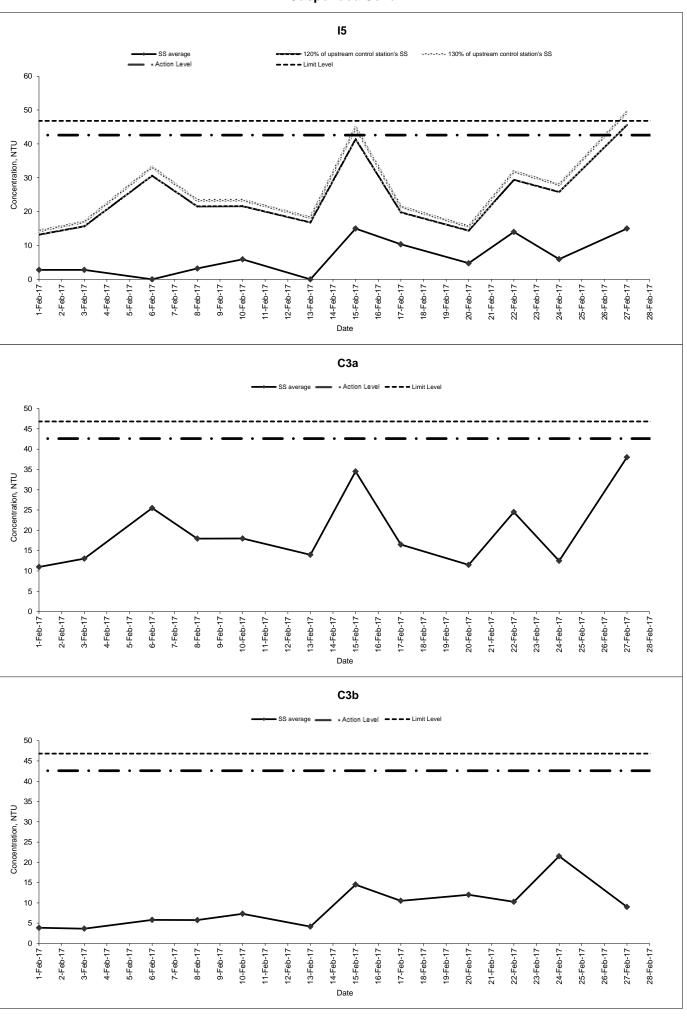
Turbidity



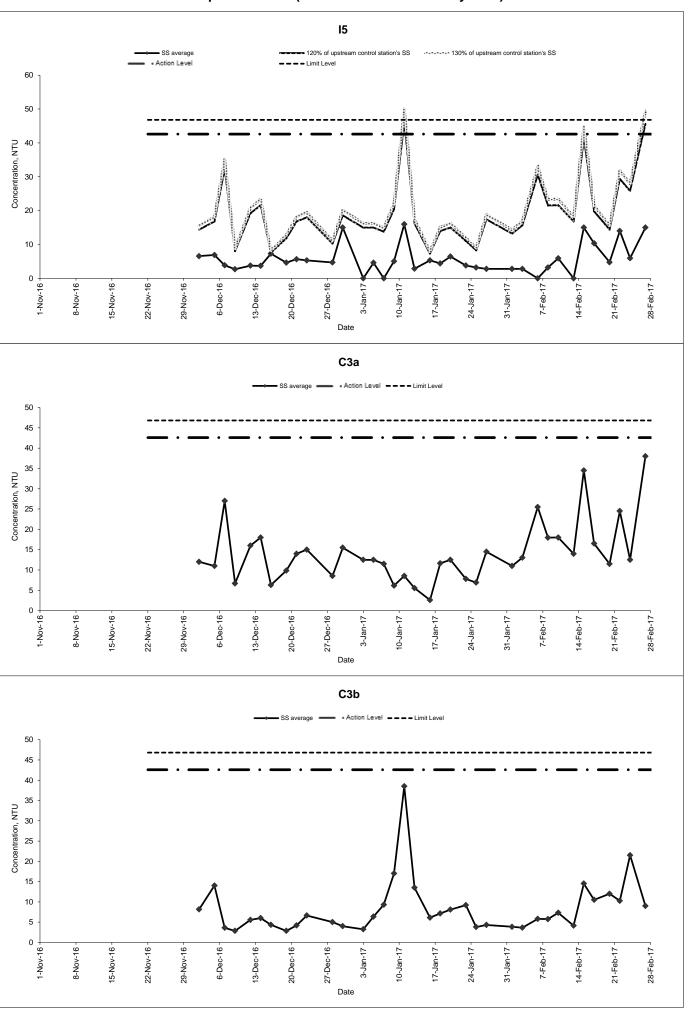
Turbidity (November 2016 - February 2017)



Suspended Solid



Suspended Solid (November 2016 - February 2017)





Appendix K Waste Flow Table

Monthly Summary Waste Flow Table

		Actual C	Quantities of Inc	ert C&D Materi	als Generated	Monthly		Actual	Quantities of	C&D Wastes	Generated N	Nonthly
		Hard Rock							Paper/			
	Total	and Large		Soil Reused	Soil Reused	Soil			cardboard			General
	Quantity	Broken		in the	in other	Disposed as			packaging		Chemical	Refuse
Month	Generated	Concrete	Soil	Contract	Projects	Public Fill	Imported Fill	Metals	(Note 3)	Plastics	Waste	(Note 2)
Unit	(in '000m ³)	(in m ³)	(in '000m ³)									
Jan-17	1.150	0.204	0.946	0.150	1	0.796	1.150	1	-	0.001	1	0.170
Feb-17	1.160	0.308	0.852	0.192	1	0.660	0.926	1	-	0.001	•	0.140
Mar-17	-		-									
Apr-17	-		-									
May-17	-		-									
Jun-17	-		-									
Sub-Total	2.310	0.512	1.798	0.342	-	1.456	2.076	-	•	0.002	•	0.310
Jul-17	-		ı									
Aug-17	-		-									
Sep-17	-		-									
Oct-17	-		-									
Nov-17	-		-									
Dec-17	-		-									
Total	2.310	0.512	1.798	0.342	-	1.456	2.076	-	-	0.002	-	0.310

Note:

- 1. Assume the density of soil fill is 2 ton/m³.
- 2. Assume the density of rock and broken concrete is 2.5 ton/m³.
- 3. Assume each truck of C&D wastes is 5m³.
- 4. The inert C&D materials except slurry and bentonite are disposed at Tuen Mun 38.
- 5. The slurry and bentonite are disposed at Tseung Kwun O 137.
- 6. The non-inert C&D wastes are disposed at NENT.
- 7. Assume the density of metal is 7,850 kg/m³.



Appendix L Implementation Schedule of Environmental Mitigation Measures (EMIS)



Impact	Environmental Protection Measures	Timing	Responsibility	Implementation Status #
Air Quality				
Air Quality during Construction	Restricting heights from which materials are dropped, as far as practicable to minimize the fugitive dust arising from unloading/loading.	During Construction	Contractor	✓
	• All stockpiles of excavated materials or spoil of more than 50m ³ shall be enclosed, covered or dampened during dry or windy conditions.			✓
	Effective water sprays shall be used to control potential dust emission sources such as unpaved haul roads and active construction areas.			✓
	All spraying of materials and surfaces shall avoid excessive water usage.			✓
	 Vehicles that have the potential to create dust while transporting materials shall be covered, with the cover properly secured and extended over the edges of the side and tail boards. 			✓
	Materials shall be dampened, if necessary, before transportation.			✓
	Travelling speeds shall be controlled to reduce traffic induced dust dispersion and re-suspension within the site from the operating haul trucks.			✓
	Vehicle washing facilities shall be provided to minimise the quantity of material deposited on public roads.			✓
Air Quality during Operation	Not required	N/A	N/A	N/A
Noise		•	•	•
Noise during Construction	Use of silenced plant or plant equipped with mufflers or dampers in substitute of ordinary plant.	During Construction	Contractor	✓
	Reduce the number of equipment and their percentage on-time.			✓
Noise during Operation	Not required	N/A	N/A	N/A
Water Quality				1
Water Quality during	Road Widening Works, Earthworks and Culvert Extension Works			
Construction	 Wastewater generated from any concrete batching washdown of equipment or similar activities should be discharged into foul sewers, after the removal of settable solids, and pH adjustment as necessary. All sewage discharges from the study area should meet the TM standards and approval from EPD through the licensing process is required. 	During Construction	Contractor	✓

Notes (*):

 $\checkmark- Compliance; Rem-Reminder; Obs-Observation; N/C-Non Compliance; N/A-Not Applicable$



Impact	Environmental Protection Measures	Timing	Responsibility	Implementation Status #
	Sand traps, oil interceptors and other pollution prevention installations should be provided, properly cleaned and maintained.			✓
	 Runoff from exposed working areas, unfinished slopes and from unlined temporary channels should be directed to stilling basins and/or silt traps before discharging to the drainage outfalls. 			Rem
	Regular inspections of stilling basins and/or silt traps is required to ensure that sediment is not conveyed into the existing drainage system.			✓
	Open stockpiles should be covered with a tarpaulin cover.			✓
	During the wet season, any exposed top soils should be covered with a tarpaulin, shotcreted or hydroseeded.			✓
	Sand and silt from wash-water from vehicle washing should be settled out before discharging into storm drains.			✓
	Fuels should be stored in bunded areas such that spillage can be easily collected.			✓
Water Quality during Operation	Not required	N/A	N/A	N/A
Waste Management				
Waste Management during Construction	General Waste			
Constituction	Transport of wastes off site as soon as possible.	During Construction	Contractor	✓
	Maintenance of accurate waste records.			✓
	Minimisation of waste generation for disposal (via reduction/recycling/re-use).			✓
	No on-site burning will be permitted.			✓
	Use of re-useable metal hoardings/signboards.			✓
	Vegetation from site clearance			
	Segregation of materials to facilitate disposal.	During Construction	Contractor	✓
	Mulching to reduce bulk and where possible review opportunities for the possible beneficial use within landscaping areas.			✓



Impact	Environmental Protection Measures	Timing	Responsibility	Implementation Status #
	<u>Demolition Wastes</u>			
	Segregation of materials to facilitate disposal.	During Construction	Contractor	✓
	Appropriate stockpile management.			✓
	Excavated Materials			
	Segregation of materials to facilitate disposal / reuse.	During Construction	Contractor	✓
	Appropriate stockpile management.			✓
	Re-use of excavated material on or off site (where possible).			✓
	Special handling and disposal procedures in the event that contaminated materials are excavated.			N/A
	Construction Wastes			
	Segregation of materials to facilitate recycling/reuse (within designated area in appropriate containers/stockpiles).	During Construction	Contractor	✓
	Appropriate stockpile management.			✓
	Planning to reduce over ordering and waste generation.			✓
	Recycling and re-use of materials where possible (e.g. metal, wood from formwork)			✓
	For material which cannot be re-used/recycled, collection should be carried out by an approved waste contractor for landfill disposal.			✓
	Bentonite Slurries			
	Bentonite slurries should be reused as far as possible.	During Construction	Contractor	N/A
	Disposal in accordance with Practice Note For Professional Persons ProPECC PN 1/94.			N/A
	Chemical Wastes			
	Storage within locked, covered and bunded area.	During Construction	Contractor	✓
	The storage area shall not be located adjacent to sensitive receivers e.g. drains.			✓
	Minimise waste production and recycle oils/solvents where possible.			✓

Notes (*):

✓ - Compliance; Rem - Reminder; Obs - Observation; N/C - Non Compliance; N/A - Not Applicable



Impact	Environmental Protection Measures	Timing	Responsibility	Implementation Status #
	A spill response procedure shall be in place and absorption material available for minor spillages.			✓
	Use appropriate and labelled containers.			✓
	Educate site workers on site cleanliness/waste management procedures.			✓
	If chemical wastes are to be generated, the contractor must register with EPD as a chemical waste producer.			✓
	The chemical wastes shall be collected by a licensed chemical waste collector.			✓
	Municipal Wastes			
	Waste shall be stored within a temporary refuse collection facility, in appropriate containers prior to collection and disposal.	During Construction	Contractor	✓
	Regular, daily collections are required by an approved waste collector.			✓
Waste Management during Operation	Not required.	N/A	N/A	N/A
Ecology				
Ecology during Construction	Accurate Delineation of Works Area			
	Boundaries of proposed works areas shall be clearly identified and separated from external areas by a physical barrier to prevent encroachment of adjacent habitats.	During Construction	Contractor	✓
	Individual trees which fall within the works areas but which work plans show do not require removal are to be retained and fenced off to maximise protection.			✓
	<u>Dust generation</u>			
	There are a number of measures which shall be taken as specified in the Air Pollution Control (Construction Dust) Regulation on 'Dust Control Requirements, including the following key measures to be applied during construction:			
	 vehicle washing facilities to be provided at every discernible or designated vehicle exit point; 	During Construction	Contractor	✓



Impact	Environmental Protection Measures	Timing	Responsibility	Implementation Status #
	all temporary site access roads shall be sprayed with water to suppress dust as necessary;			✓
	• all dusty materials should be sprayed with water immediately prior to any handling; and			✓
	• all debris should be covered entirely by impervious sheeting or stored in a sheltered debris collection area.			✓
	Surface Run-off			
	In general, mitigation measures shall be in accordance with ProPECC PN1/94 on 'Construction Site Drainage'. Key measures include:			
	Bund and cover stockpiles to avoid run-off;	During Construction	Contractor	✓
	Channel any run-off through a system of oil, grease and sediment / silt traps and reuse water on site where ever practical;			✓
	All vehicle maintenance to be undertaken within a bunded area; and			✓
	Maximise vegetation retention on-site to maximise absorption (minimise transport).			✓
Ecology during Operation	To conduct compensatory ecological planting as specified in the latest landscape plans approved by EPD (Clause 2.6 of the Environmental Permit refers).	During Construction and operation	Contractor (during construction) / LCSD* (during operation) (Note: * The division of vegetation planting and maintenance responsibilities shall follow the guidelines stipulated in ETWB TCW No. 2/2004.)	N/A
Landscape and Visual during	Proportation of Eviating Vagatation		T	T
Construction	Preservation of Existing Vegetation Trees identified for retention within the project limit would be protected during the works	During Construction	Contractor	✓
	The tree transplanting and planting works shall be implemented by approved Landscape Contractors			✓

Notes ([#]): ✓ – Compliance; Rem – Reminder; Obs – Observation; N/C – Non Compliance; N/A – Not Applicable



Impact	Environmental Protection Measures	Timing	Responsibility	Implementation Status #
	Temporary Works Areas			
	Where feasible the works areas would be screened using hoarding and existing vegetation would be retained where possible to reduce the landscape and visual impacts arising from the construction activity. The landscape of these works areas would be restored following the completion of the construction phase.	During Construction	Contractor	✓
	<u>Hoarding</u>			
	A hoarding would be erected where practicable in the most visually sensitive locations to screen the temporary construction works from the local VSRs.	During Construction	Contractor	✓
	<u>Top Soils</u>			
	The works will result in disturbance to extensive areas of topsoil. Topsoil worthy of retention should be stockpiled for use following completion of the civil engineering works. It should either be temporarily vegetated with hydroseeded grass or turned over on a regular basis.	During Construction	Contractor	N/A
	Protection of Important Landscape Features			
	Important features such as temples, Island House and kilns within the study area, although remote from the proposed works retained and adequately protected.	During Construction	Contractor	N/A
Landscape and Visual during Operation	Not required.	N/A	N/A	N/A



Appendix M Investigation Report for Exceedances

Entrusted Portion of Widening of Tolo Highway / Fanling Highway between Island House Interchange and Fanling Stage 2

Investigation Report of Environmental Quality Exceedance(s)

Ref. No.: W170208_DO

Date	8 February 2017
Time	9:22 AM
Monitoring Location	I5 - downstream of Ma Wat River at Yuen Leng
Parameter	Dissolved Oxygen
Action / Limit Levels	Action Level: 6.7 mg/L Limit Level: 4 mg/L or 40% saturation at 15 degree Celsius
Measured Level	5.2mg/L (Action level being exceeded)
Possible reason for the exceedance	The exceedance has been investigated and was considered not related to the project works as DO levels were low among all monitoring stations, including the control stations. No abnormal condition was observed during the monitoring. As such, the natural variation of water quality has been considered attributed to the low DO level.
Action taken / to be taken	As the non-compliance was non-project related, no further investigation and remedial measure(s) would be required.
Remarks	-

Site photos during water sampling (Date: 8 February 2017)



(At C3a)



(At I5)



Appendix N Cumulative Statistics on Complaints, Notifications of Summons and Successful Prosecutions



Cumulative Complaint Log

Complaint Log No.	Date of Complaint	Received From and Received By	Location of Complainant	Nature of Complaint	Outcome	Status
C131126	26, November, 2013	Mr. Tony Hung from WWF	Mat Wat River (works sites for box culvert extension)	Suspected unauthorised discharge of water from a construction site to Ma Wat River, Tai Wo Service Road East, Tai Po	It was found that the water leaving the end of the steel pipes was the diverted water from the upstream of the existing box culverts, instead of being discharged from the construction works sites. An EM&A Programme is being undertaken to monitoring the environmental performance of the construction works, and the Contractor has also implemented appropriate mitigation measures to avoid silt-laden runoff discharging from the works sites into the river. The complaint is considered an invalid complaint under this Project.	Completed



Complaint Log No.	Date of Complaint	Received From and Received By	Location of Complainant	Nature of Complaint	Outcome	Status
C141120	20 November, 2014	EPD	Ng Tung River and Ma Wat River nearby the site of the Liantang/ Heung Yuen Wai BCP Project (Contract Number CV/2012/09)	At Bridge NF426 in Fanling, the whole Ng Tung River showed milky and suspected illegal discharge by nearby factory has undertaken. (粉嶺近天橋編號 NF426 梧桐河整條河河水呈奶白色懷疑附近有工廠非法排放污水)	Water Supplies Department (WSD) conducted a washout procedure on 20 November 2014 at about 9:30am to flush the newly installed water pipe of diameter of 1400mm which has recently finished disinfection. It is understood that the procedure has lasted for about 1 hour and large amount of freshwater has been discharged into the Ma Wat River through a washout port. Although water was observed seeping from the gantry switch and flew into the works sites, the area is a sump pit and the water was unlikely to run off and entered the river directly. As such, it is anticipated that only freshwater has been discharged into Ma Wat River through the washout port. Both site inspections conducted by the ET before the complaint (19 November 2014), and after the complaint (24 November 2014) did not identify any deficiencies on environmental mitigation measures. Also, there were no rains during the period and the risk of construction site run-off is considered minimal.	Completed

- 2 -



Complaint Log No.	Date of Complaint	Received From and Received By	Location of Complainant	Nature of Complaint	Outcome	Status
					The water from the Ma Wat Channel adjoins the Ng Tung River before passing through the complaint location, so other pollution sources may also occur at upstream of Ng Tung River	
					The complaint is considered unlikely due to the construction works of this project.	



Meinhardt Infrastructure and Environment Ltd

邁進基建環保工程顧問有限公司

10/F Genesis 33-35 Wong Chuk Hang Road Hong Kong 香港黃竹坑道33-35號 劇協坊10樓

Tel 電話: +852 2858 0738 Fax 傳真: +852 2540 1580

mail@meinhardt.com.hk www.meinhardt-china.com www.meinhardtgroup.com