

Entrusted Portion of Widening of Tolo Highway / Fanling Highway between Island House Interchange and Fanling Stage 2

Monthly EM&A Report

May 2017

Meinhardt Infrastructure and Environment Limited

Entrusted Portion of Widening of Tolo Highway / Fanling Highway between Island House Interchange and Fanling Stage 2

Monthly EM&A Report
(May 2017)

Certified by:	Fredrick Leong
Position:	Environmental Team Leader
Position.	Environmental Team Leader
Date [.]	12 June 2017



Hyder-Arup-Black & Veatch Joint Venture c/o Arcadis 20/F, AXA Tower, Landmark East, 100 How Ming Street, Kwun Tong, Hong Kong Attn: Mr. James Penny

Your Reference

Our Reference JFP/EC/ST/pl/T329380/22 .05/L-0171

20/F AIA Kowloon Tower Landmark East 100 How Ming Street Kwun Tong Kowloon Hong Kong

T+852 2828 5757 F +852 2827 1823 mottmac.hk

Environmental Monitoring and Audit (EM&A) for Widening of Tolo Highway/Fanling Highway between Island House Interchange and Fanling Stage 2 (between Tai Hang to Wo Hop Shek Interchange) - Entrusted Works Environmental Permit No. EP-324/2008/E Condition 3.3 - Submission of Monthly EM&A Report - May 2017 for the portion of Stage 2 works entrusted to Civil Engineering and Development Department (CEDD) under Contract No. CV/2012/09

12 June 2017 By Fax (2805 5028) & Hand

We refer to the revised Monthly EM&A Report - May 2017 received on 12 June 2017 submitted by the Environmental Team via email. Pursuant to Environmental Permit Condition 3.3, I hereby verify the Monthly EM&A Report - May 2017 (Rev. 0) for the portion of works under Stage 2 of the captioned Project which is entrusted to CEDD under Contract No. CV/2012/09.

Yours faithfully for MOTT MACDONALD HONG KONG LIMITED

Steven Tang

Independent Environmental Checker

C.C.

HvD Mr. Chung Lok Chin By Fax (2714 5198) CEDD/BCP Mr. Lu Pei Yu By Fax (3547 1659) **AECOM** Mr. Alan Lee By Fax (3922 9797) Meinhardt Mr. Fredrick Leong By Fax (2559 1613)



Date	Revision	Prepared By	Checked By	Approved By
12 June 2017	0	WK CHIU Vanessa HO	Fredrick LEONG	Helen COCHRANE
		M		///~
		M(many gg		
			1	



Contents

			Page
EXE	CUTIV	ESUMMARY	i
1	INTRO	DDUCTION	1
	1.2	Purpose of the Report	1
	1.3	Report Structure	1
2	PROJ	ECT INFORMATION	2
	2.1	Background	2
	2.2	Site Description	3
	2.3	Construction Programme and Activities	3
	2.4	Project Organisation	4
3	STAT	US OF ENVIRONMENTAL LICENSES, NOTIFICATION AND PERMITS	5
4	AIR Q	UALITY MONITORING	9
	4.1	Monitoring Requirement	9
	4.2	Monitoring Equipment	9
	4.3	Monitoring Location	9
	4.4	Monitoring Parameters, Frequency and Duration	9
	4.5	Monitoring Methodology	10
	4.6	Monitoring Schedule for the Reporting month	10
	4.7	Monitoring Results	10
5	NOISI	E MONITORING	12
	5.1	Monitoring Requirements	12
	5.2	Monitoring Equipment	12
	5.3	Monitoring Locations	12
	5.4	Monitoring Parameters, Frequency and Duration	12
	5.5	Monitoring Methodology	13
	5.6	Monitoring Schedule for the Reporting Month	13
	5.7	Monitoring Results	13
6	WATE	R MONITORING	15
7	WAST	E MANAGEMENT	16
8	ENVIF	RONMENTAL SITE INSPECTION AND AUDIT	17
	8.1	Site Inspection	17
9	IMPLE	EMENTATION STATUS OF ENVIRONMENTAL MITIGATION MEASURES	18
10	SUMN	MARY OF EP SUBMISSION IN THE REPORTING MONTH	19
11	ENVIF	RONMENTAL NON-CONFORMANCE	20
	11.1	Summary of Monitoring Exceedances	20



	11.2	Summary of Environmental Non-Compliance20
	11.3	Summary of Environmental Complaints20
	11.4	Summary of Environmental Summon and Successful Prosecutions20
12	FUTI	JRE KEY ISSUES 21
	12.1	Construction Programme for the Next Month21
	12.2	Key Issues for the Coming Month21
	12.3	Monitoring Schedule for the Next Month22
13		CLUSIONS AND RECOMMENDATIONS 23
	13.1	Conclusions
	13.2	Recommendations
	13.2	Recommendations23
List	of Tal	bles
	le 2.1	Contact Information of Key Personnel
	le 3.1	Status of Environmental Licenses, Notifications and Permits
	le 4.1	Air Quality Monitoring Equipment
	le 4.2	Location of Air Quality Monitoring
	le 4.3 le 4.4	Air Quality Monitoring Parameters, Frequency and Duration Summary of 1-hr TSP Monitoring Results
	le 4.5	Summary of 24-hr TSP Monitoring Results
	le 5.1	Noise Monitoring Equipment
	le 5.2	Location of Noise Monitoring
Tab	le 5.3	Noise Monitoring Parameters, Frequency and Duration
	le 5.4	Summary of Noise Monitoring Results
	le 8.1	Observations and Recommendations of Site Audit
lab	le 10.1	Status of Required Submission under Environmental Permit
	of Fig	
Figu	ire 1	Demarcation of Entrusted Portion of Widening of Tolo Highway / Fanling Highway between Island House Interchange and Fanling – Stage 2
Figu	re 2	Air and Noise Monitoring Locations
ı ıgu		7 III did 11000 Monitoring Educations
		pendices
		A Construction Programme
		Project Organization Structure
		C Calibration Certificates of Monitoring Equipment D EM&A Monitoring Schedules
		Meteorological Data Extracted from Hong Kong Observatory
		Air Quality Monitoring Results and their Graphical Presentation
		G Summary of Event and Action Plan
		H Noise Monitoring Results and their Graphical Presentation
		Not Used
		J Not Used
		Waste Flow Table
		L Implementation Schedule of Environmental Mitigation Measures (EMIS) M. Not Used

Appendix N Statistics on Complaints, Notifications of Summons and Successful Prosecutions



EXECUTIVE SUMMARY

The Entrusted Portion of Widening of Tolo Highway / Fanling Highway between Island House Interchange and Fanling Stage 2 (hereafter called "the Project") covers part of the construction of the widening of Tolo Highway / Fanling Highway between Island House Interchange and Fanling which aimed to widen Tolo Highway and Fanling Highway to dual 4-lane carriageway in order to alleviate the current traffic congestion problems and to cope with the increasing transport demands to and from the urban areas and also cross boundary traffic. The Project covers construction activities at Yuen Leng along the existing Fanling Highway.

The impact EM&A for the Project includes air quality, noise and water quality monitoring. The EM&A programme commenced on 5 November 2013.

This report documents the findings of EM&A works conducted in May 2017. As informed by the Contractor, the major activities in the reporting month were:

- Boundary wall construction for DSD pumping station;
- Cable Detection and Trial Trenches;
- Footbridge Construction;
- Noise Barrier Construction;
- Pier Table Construction;
- Portal Construction;
- Roadworks;
- Viaduct Segment Erection;
- Water Main Laying Works;
- Gabion Wall Construction;
- Installation of Noise Barrier Steel Column & Panel;
- Pre-drilling for Noise Barrier;
- Pit Construction for Heading Works;
- Parapet Installation;
- Planter Wall Construction;
- Drainage Work;
- Mini-pile Installation;
- Construction of Profile Barrier on Viaduct deck;
- Stressing of External Tendon; and
- Construction of Abutment Wall.

Breach of Action and Limit Levels for Air Quality

No exceedance of Action and Limit Level was recorded for 24-hour TSP monitoring at the monitoring location AM1(SR77) in the reporting month.

No exceedance of Action and Limit Level was recorded for 1-hour TSP monitoring at the monitoring location AM1(SR77) in the reporting month.

- i -



Breach of Action and Limit Levels for Noise

No noise complaint was received in the reporting month, so no Action Level exceedance was recorded. Also, no Limit Level exceedance of noise monitoring was recorded in the reporting month.

Breach of Action and Limit Levels for Water Quality

The box culvert works have been completed in the end of March 2017. The 4-week post construction water quality monitoring has been completed in the end of April 2017 in the same manner as the impact monitoring.

Complaint, Notification of Summons and Successful Prosecution

No complaint, notification of summons and successful prosecution was received in the reporting month.

Future Key Issues

The major construction works in the coming reporting month are anticipated to include:

- Boundary Wall for Pumping Station;
- Cable Detection and Trial Trenches;
- Installation of Noise Barrier Steel Post, Steel Column and Panel;
- Footbridge Construction;
- Mini-pile Installation Works;
- Noise Barrier Construction;
- Pier Table Construction;
- Pipe Jacking Works for DN2200 Water Mains;
- Roadworks;
- Viaduct Segment Erection;
- Water Main Laying Works;
- Parapet Installation;
- Planter Wall Construction;
- Construction of Profile barrier on Viaduct Deck;
- Drainage Work;
- Stressing of External Tendon;
- Pit construction for heading works;
- Construction of abutment wall; and
- · Gabion wall construction.

Potential environmental impacts arising from the above construction activities are anticipated to be mainly associated with construction dust, noise, water quality and waste management.

- ii -



1 INTRODUCTION

1.1.1 Chun Wo Construction & Engineering Co Ltd (Chun Wo) was commissioned by the Civil Engineering and Development Department (CEDD) as the Civil Contractor for the Entrusted Portion of Widening of Tolo Highway / Fanling Highway between Island House Interchange and Fanling Stage 2. Meinhardt Infrastructure & Environment Ltd (MIEL) has been appointed by Chun Wo as the Environmental Team (ET) to fulfill the corresponding EM&A requirements pursuant to Environmental Permit No. EP-324/2008/E in accordance with the Updated EM&A Manual (dated October 2013) for Widening of Tolo Highway/Fanling Highway between Island House Interchange and Fanling Stage 2. The EM&A programme commenced on 5 November 2013.

1.2 Purpose of the Report

1.2.1 This is the monthly EM&A Report which summaries the impact monitoring results and audit findings for the Project during the reporting month of May 2017.

1.3 Report Structure

1.3.1 This monthly EM&A Report comprises the following sections:

Section 1: Introduction

Section 2: Project Information

Section 3: Status of Environmental Licenses, Notifications and Permits

Section 4: Air Quality Monitoring

Section 5: Noise Monitoring

Section 6: Water Monitoring

Section 7: Waste Management

Section 8: Environmental Site Inspection and Audit

Section 9: Implementation Status of Environmental Mitigation Measures

- 1 -

Section 10: Summary of EP Submission in the Reporting Month

Section 11: Environmental Non-Conformance

Section 12: Future Key Issues

Section 13: Conclusions and Recommendations



2 PROJECT INFORMATION

2.1 Background

- 2.1.1 Tolo Highway and Fanling Highway are expressways in the North East New Territories connecting Sha Tin, Tai Po and Fanling. These highways form a vital part of the strategic Route 1, which links Hong Kong Island to Shenzhen. At present, this section of Route 1 is a dual 3-lane carriageway. However, at several major interchanges along this section of Route 1, the highway is only dual-2 lane. Severe congestion is a frequent occurrence during peak periods, particularly in the Kowloon bound direction.
- 2.1.2 The objective of the Widening of Tolo Highway / Fanling Highway between Island House Interchange and Fanling is to widen Tolo Highway and Fanling Highway to dual 4-lane carriageway in order to alleviate the current traffic congestion problems and to cope with the increasing transport demands to and from the urban areas and also cross boundary traffic.
- 2.1.3 The construction works for the Widening of Tolo Highway / Fanling Highway between Island House Interchange and Fanling are to be delivered in 2 stages:
 - Stage 1 Construction works between Island House Interchange and Tai Hang; and
 - Stage 2 Construction works between Tai Hang and Wo Hop Shek Interchange.
- 2.1.4 The construction works of Stage 1 under the EP commenced in November 2009 and was planned to be completed in December 2013 tentatively. The works of Stage 2 was planned to commence in November 2013 and complete by end of 2016. Hyder-Arup-Black and Veatch Joint Venture (HABVJV) was appointed by the Highways Department (HyD) as the consultants for the design and construction assignment for the Project. Mott MacDonald Hong Kong Ltd is the Independent Environmental Checker (IEC) of both Stage 1 and Stage 2 works.
- 2.1.5 A portion of Stage 2 works of Widening of Tolo Highway / Fanling Highway between Island House Interchange and Fanling (hereafter called "the Project") is entrusted to the contractor of Contract No. CV/2012/09 Liantang / Heung Yuen Wai Boundary Control Point Site Formation and Infrastructure Works Contract 3, i.e. Chun Wo. AECOM Asia Co Ltd was appointed by the CEDD as the consultant for the design and construction assignment for the Liantang development.
- 2.1.6 The Project is a Designated Project under the Environmental Impact Assessment Ordinance (EIAO) (Cap. 499). An Environmental Impact Assessment (EIA) Report together with an Environmental Monitoring and Audit (EM&A) Manual were approved on 14 July 2000 (Register Number: EIA-043/2000). The Project is governed by an Environmental Permit (EP) (EP-324/2008) which was granted on 23 December 2008. A variation of EP (VEP) was applied and the VEP (EP-324/2008/A) was subsequently granted on 31 January 2012. An additional VEP has been applied on 24 February 2014 and the VEP (EP-324/2008/B) was subsequently granted on 17 March 2014. Furthermore, an additional VEP has been applied on 9 March 2015 and the VEP (EP-324/2008/C) was subsequently granted on 27 March 2015. The previous VEP (EP-324/2008/D) was granted on 27 August 2015. The current VEP (EP-324/2008/E) was granted on 26 January 2017.



2.2 Site Description

2.2.1 The major construction activities under the Entrusted Portion of Widening of Tolo Highway / Fanling Highway between Island House Interchange and Fanling Stage 2 include:

At-Grade Road Works – Temporary and permanent road formation, pipe laying, road drainage, footpath and noise barrier construction;

Demolition of existing Kiu Tau Footbridge and Footbridge Reprovision; and

Box Culvert Extension – Flow diversion of existing stream, excavation, sub-base and blinding, base, wall and top slab construction.

2.2.2 **Figure 1** shows the works areas for the Entrusted Portion of Widening of Tolo Highway / Fanling Highway between Island House Interchange and Fanling Stage 2.

2.3 Construction Programme and Activities

- 2.3.1 The major construction activities undertaken in the reporting month are summarized below:
 - · Boundary wall construction for DSD pumping station;
 - Cable Detection and Trial Trenches:
 - Footbridge Construction;
 - Noise Barrier Construction;
 - Pier Table Construction;
 - Portal Construction;
 - Roadworks:
 - Viaduct Segment Erection;
 - Water Main Laying Works;
 - Gabion Wall Construction;
 - Installation of Noise Barrier Steel Column & Panel;
 - Pre-drilling for Noise Barrier;
 - Pit Construction for Heading Works;
 - Parapet Installation;
 - Planter Wall Construction;
 - Drainage Work;
 - Mini-pile Installation;
 - Construction of Profile Barrier on Viaduct deck;
 - Stressing of External Tendon; and
 - Construction of Abutment Wall.
- 2.3.2 The construction programme is presented in **Appendix A**.

- 3 -



2.4 Project Organisation

2.4.1 The project organization structure is shown in **Appendix B**. The key personnel contact names and numbers for the Project are summarised in **Table 2.1**.

Table 2.1 Contact Information of Key Personnel

Party	Role	Position	Name	Telephone	Fax
AECOM	Engineer's	Senior Resident Engineer	Mr. Alan Lee	2171 3303	2171 2400
AECOM Representative		Resident Engineer (Environmental)	Mr. Perry Yam	2171 3350	2171 3498
Mott MacDonald	Independent Environmental Checker (IEC)	IEC	Mr. Steven Tang	2828 5920	2827 1823
Chun Wa	Contractor	Site Agent	Mr. Daniel Ho	2638 6144	2638 7077
Chun Wo Contractor		Environmental Officer	Ms. Tiffany Tsang	2638 6150	2030 /0//
Meinhardt	Environmental Team (ET)	ET Leader	Mr. Fredrick Leong	2859 1739	2540 1580

- 4 -



3 STATUS OF ENVIRONMENTAL LICENSES, NOTIFICATION AND PERMITS

3.1.1 The relevant environmental licenses, permits and/or notifications on environmental protection for this Project and valid in the reporting month are summarized in **Table 3.1**.

Table 3.1 Status of Environmental Licenses, Notifications and Permits

Permit / License No.	Permit / License No. Valid Period / Notification /		Status	Domonko
Reference No.	From	То	Status	Remarks
Environmental Permi	t			
EP-324/2008/E	26 Jan 2017		Granted on 26 Jan 2017	
Construction Noise P	ermit		ı	
GW-RN0833-16	13 Nov 2016	10 May 2017	Valid	For segment erection crossing over MTRC's Rail Track of Pier AB11 and AD12 (0115-0500)
GW-RN0871-16	29 Nov 2016	20 May 2017	Valid	For segment stitches concreting between AA11 and AA12 crossing over Fanling Highway
GW-RN0872-16	29 Nov 2016	20 May 2017	Valid	For segment stitches concreting from AB3 to AB5 crossing over Fanling Highway
GW-RN0870-16	30 Nov 2016	13 May 2017	Valid	Road marking works in Fanling Highway bothbounds
GW-RN0901-16	11 Dec 2016	4 Jun 2017	Valid	Demolition of Vehicular Bridge at Fanling Highway Southbound in Sunday and Public Holidays
GW-RN0939-16	22 Dec 2016	21 Jun 2017	Valid	For general works at southward of site office
GW-RN0002-17	8 Jan 2017	4 Jun 2017	Valid	For welding work of steel truss on Fanling Highway

- 5 -



Permit / License No.	Permit / License No. Valid Period / Notification /		Ctatus	Domonto
Reference No.	From	То	Status	Remarks
GW-RN0021-17	19 Jan 2017	8 Jul 2017	Valid	For traffic road works at a section of Fanling Highway both bounds
GW-RN0029-17	19 Jan 2017	8 Jul 2017	Valid	For loading and unloading along Fanling Highway both bounds For general
GW-RN0040-17	25 Feb 2017	24 Aug 2017	Valid	works at the northward of site office
GW-RN0048-17	25 Jan 2017	16 Jun 2017	Valid	For road diversion and maintenance of Fanling Highway Southbound For installation of
GW-RN0066-17	3 Feb 2017	15 Jul 2017	Valid	steel truss of Kiu Tau Footbridge at Fanling Highway Northbound
GW-RN0069-17	15 Feb 2017	14 Aug 2017	Valid	For tractor with trailer entering the Construction Site next to MTRC's East Rail Line at Tong Hang
GW-RN0070-17	3 Feb 2017	15 Jul 2017	Valid	For installation of steel truss of Kiu Tau Footbridge at Fanling Highway Southbound
GW-RN0071-17	16 Feb 2017	15 Aug 2017	Valid	For fuel delivery and tractor with trailer entering the construction site next to MTRC's East Rail Line at Tong Hang Tung
GW-RN0078-17	21 Feb 2017	21 Jun 2017	Valid	For dismantling of catch fence within MTR Protection Zone at Tong Hang Tung Chuen
GW-RN0084-17	8 Feb 2017	15 Jul 2017	Valid	For concreting slab of Kiu Tau Footbridge at Fanling Highway Both Bound



Permit / License No.	Valid I	Period	01-1	D
/ Notification / Reference No.	From	То	Status	Remarks
GW-RN0096-17	19 Feb 2017	10 Jul 2017	Valid	For road resurfacing of Fanling Highway Southbound
GW-RN0099-17	17 Feb 2017	12 Aug 2017	Valid	For road diversion and maintenance of Fanling Highway Northbound
GW-RN0111-17	26 Feb 2017	30 Jul 2017	Valid	For concreting the Bridge Deck of Kiu Tau Footbridge at Fanling Highway Both Bound
GW-RN0115-17	2 Mar 2017	26 Aug 2017	Valid	For concreting of stitch construction between AD12 and pier AB11R
GW-RN0161-17	1 Apr 2017	30 Sep 2017	Valid	For segment erection across Fanling Highway
GW-RN0168-17	2 Apr 2017	25 Sep 2017	Valid	For lane shifting work at Northbound of Fanling Highway
GW-RN0185-17	1 Apr 2017	30 Sep 2017	Valid	For segment erection across Fanling Highway and MTRC's East Rail Line
GW-RN0204-17	30 Mar 2017	29 Sep 2017	Valid	For operating Water Pumping in Jacking Pit on Tai Wo Service Road West
GW-RN0213-07	6 Apr 2017	9 Sep 2017	Valid	For segment erection and rectification of the missing road markings at Fanling Highway both bounds
GW-RN0219-17	31 Mar 2017	30 Sep 2017	Valid	For segment erection crossing over MTRC's Rail Track of Pier AB11 and AD12 (1900 – 2300)
GW-RN0235-17	11 Apr 2017	7 Oct 2017	Valid	For installation of parapet at AC5 to AC6



Permit / License No.	Valid	Period		
/ Notification / Reference No.	From	То	Status	Remarks
GW-RN0236-17	10 Apr 2017	16 Sep 2017	Valid	For demolition of Kiu Tau Footbridge at Fanling Highway both bounds at Tai Wo Service Road East
GW-RN0302-17	30 Apr 2017	29 Oct 2017	Valid	For segment erection and traverser stitch joints crossing above MTRC's East Rail Line
GW-RN0305-17	30 Apr 2017	30 Jul 2017	Valid	For loading and unloading along Fanling Highway both bounds on general holiday daytime
GW-RN0337-17	26 May 2017	18 Nov 2017	Valid	For segment stitches concreting and installation of parapet crossing over Fanling Highway
GW-RN0342-17	28 May 2017	20 Nov 2017	Valid	For road marking works in Fanling Highway bothbounds
Wastewater Discharge	e License		1	
WT00016832-2013	28 Aug 2013	31 Aug 2018	Valid	
Chemical Waste Producer Registration				
5113-634-C3817-01	7 Oct 2013		Valid	
Billing Account for Co	onstruction Was	ste Disposal		
7017914	2 Aug 2013		Account Active	
Notification Under Air	Pollution Cont	rol (Construction	on Dust) Regulati	on
	31 Jul 2013	30 Jul 2019	Notified	



4 AIR QUALITY MONITORING

4.1 Monitoring Requirement

4.1.1 In accordance with the Updated EM&A Manual, 1-hr and 24-hr total suspended particulate (TSP) levels at the designated air quality monitoring station are required. Impact 24-hour TSP monitoring should be carried out for at least once every 6 days. For the 1-hr TSP impact monitoring, the sampling frequency of at least three times in every 6 days should be undertaken when the highest dust impact occurs.

4.2 Monitoring Equipment

4.2.1 The 1hr- TSP and 24-hr TSP air quality monitoring were performed using a High Volume Sampler (HVS), of which its location and operation satisfy, as far as practicable, all the requirements as specified in the Updated EM&A Manual. The brand and model of the equipment are given in **Table 4.1**.

Table 4.1 Air Quality Monitoring Equipment

Equipment	Brand and Model	Quantity	Serial Number
High Volume	Tisch Total Suspended Particulate		
Sampler	Mass Flow Controlled High Volume	1	2359
(1-hr TSP and	Air Sampler (Model No. TE-5170	'	2339
24-hr TSP)	MFC)		

- 4.2.2 The HVS and its accessories were maintained in good working condition, such as replacing motor brushes routinely and checking electrical wiring to ensure a continuous power supply.
- 4.2.3 Calibration of the HVS (five point calibration) using Calibration Kit was carried out every two months. The HVS calibration orifice will be calibrated annually. Calibration certificate of the TE-5025A Calibration Kit and the HVS are provided in **Appendix C**.

4.3 Monitoring Location

4.3.1 Air quality monitoring was conducted at the location specified in the Updated EM&A Manual. **Table 4.2** describes the details of the air quality monitoring station with its location as shown in **Figure 2**.

Table 4.2 Location of Air Quality Monitoring

Air Monitoring Station ID	Monitoring Location	Description
AM1(SR77) *	Yuen Leng 2 *	Residential, Ground floor

Remark

4.4 Monitoring Parameters, Frequency and Duration

Table 4.3 summarizes the monitoring parameters, frequency and duration of impact TSP monitoring.

- 9 -

Location and Station / ASR ID as identified in Updated EM&A Manual / EIA Report for Widening of Tolo Highway/Fanling Highway between Island House Interchange and Fanling



Table 4.3 Air Quality Monitoring Parameters, Frequency and Duration

Parameter	Frequency and Duration
1-hour TSP	At least three times in every 6 days should be undertaken when the highest dust impact occur
24-hour TSP	Once every 6 days

4.5 Monitoring Methodology

1-hr and 24-hr TSP Monitoring

- 4.5.1 With the consideration of criteria stated in the Updated EM&A Manual, the HVS was installed in the vicinity of the air sensitive receivers.
- 4.5.2 The relevant data including temperature, pressure, weather conditions, elapsed-time meter reading for the start and stop of the sampler, identification and weight of the filter paper, and any special phenomena observed were recorded. The weather information was referenced from Hong Kong Observatory (http://www.weather.gov.hk/wxinfo/pastwx/extractc.htm).
- 4.5.3 A HOKLAS accredited laboratory with constant temperature and humidity control, and equipped with necessary measuring and conditioning instruments, to handle the 24-hr TSP samples, was employed for sample analysis.
- 4.5.4 Filter papers of size 8"x10" were labelled before sampling. They were inspected to be clean with no pin holes and conditioned in a humidity controlled chamber for over 24-hr and were pre-weighed before use for the sampling.
- 4.5.5 The 24-hr TSP levels were measured by following the standard high volume sampling method for TSP as set out in the Title 40 of the United States Code of Federal Regulations, Chapter 1 (Part 50), Appendix B. TSP was sampled by drawing air through a conditioned, pre-weighted filter paper inside the HVS at a controlled air flow rate. After 24-hr sampling, the filter papers loaded with dust were kept in a clean and tightly sealed plastic bag, and then returned to the laboratory for reconditioning in the humidity controlled chamber followed by accurate weighing by an electronic balance with a readout down to 0.1 mg.
- 4.5.6 All the collected samples were kept in a good condition for 6 months before disposal.
- 4.5.7 For 1-hr TSP monitoring, monitoring methodology is the same as 24-hr TSP monitoring which has been presented in **Section 4.5.1** to **Section 4.5.6**, but with sampling period changed to 1 hour.

4.6 Monitoring Schedule for the Reporting month

4.6.1 The schedule for environmental monitoring for the reporting month is provided in **Appendix D**. Meteorological data extracted from Hong Kong Observatory for the reporting month is provided in **Appendix E**.

4.7 Monitoring Results

4.7.1 The monitoring results for 1-hr and 24-hr TSP are summarised in **Table 4.4** and **Table 4.5** respectively. Detailed air quality monitoring results and the graphical presentation

- 10 -



of air quality monitoring data for the current and past three reporting months are presented in **Appendix F**.

Table 4.4 Summary of 1-hr TSP Monitoring Results

ASR ID	Average (μg/m³)	Range (μg/m³)	Action Level (μg/m³)	Limit Level (μg/m³)
AM1(SR77) *	149.0	111.9 – 198.5	292.7	500

Remark:

Table 4.5 Summary of 24-hr TSP Monitoring Results

ASR ID	Average (μg/m³)	Range (ug/m²)		Limit Level (μg/m³)	
AM1(SR77) *	64.9	39.4 – 82.7	170.3	260	

Remark:

- 4.7.2 No exceedance of Action and Limit Level was recorded for 24-hour TSP monitoring at the monitoring location AM1(SR77) in the reporting month.
- 4.7.3 No exceedance of Action and Limit Level was recorded for 1-hour TSP monitoring at the monitoring location AM1(SR77) in the reporting month.
- 4.7.4 The Event and Action Plan for the occurrence of non-compliance of the air quality criteria is annexed in **Appendix G**.

- 11 -

^{*} Station / ASR ID as identified in Updated EM&A Manual / EIA Report for Widening of Tolo Highway/Fanling Highway between Island House Interchange and Fanling

^{*} Station / ASR ID as identified in Updated EM&A Manual / EIA Report for Widening of Tolo Highway/Fanling Highway between Island House Interchange and Fanling



5 NOISE MONITORING

5.1 Monitoring Requirements

5.1.1 In accordance with the Updated EM&A Manual, the impact noise monitoring frequency shall depend on the scale of the construction activities. An initial guide on the regular monitoring frequency should be at least once per week when noise generating activities are underway.

5.2 Monitoring Equipment

5.2.1 Noise monitoring was performed using a sound level meter at the monitoring station. The sound level meter deployed complies with the International Electrotechnical Commission Publications 651:1979 (Type 1) and 804:1985 (Type 1) specifications. An acoustic calibrator was deployed to check the sound level meter at a known sound pressure level. The brand and model of the equipment is given in **Table 5.1**.

Table 5.1 Noise Monitoring Equipment

Equipment	Brand and Model	Quantity	Serial Number
Sound Level Calibrator	Rion (Model No. NC-74)	1	34857296
Sound Level Meter	B&K (Model No. 2238)	1	2694908

5.2.2 The sound level calibrator and sound level meter were verified by a certified laboratory every year. Calibration certificates of the sound level meter and acoustic calibrator are provided in **Appendix C**.

5.3 Monitoring Locations

5.3.1 Impact noise monitoring was conducted at the location specified in the Updated EM&A Manual. **Table 5.2** describes the details of the noise monitoring station with its location as shown in **Figure 2**.

Table 5.2 Location of Noise Monitoring

NSR ID	Monitoring Location	Description		
M1(SR77) *	Yuen Leng 2 *	Residential, Ground floor		

Remark:

5.4 Monitoring Parameters, Frequency and Duration

Table 5.3 summarizes the monitoring parameters, frequency and duration of impact noise monitoring.

- 12 -

Location and Station / NSR ID as identified in Updated EM&A Manual / EIA Report for Widening of Tolo Highway/Fanling Highway between Island House Interchange and Fanling



Table 5.3 Noise Monitoring Parameters, Frequency and Duration

Parameter and Duration	Frequency
30-mins measurement at between 0700 and 1900 on normal weekdays. Leq, L10 and L90 would be recorded.	At least once per week

5.5 Monitoring Methodology

- 5.5.1 The monitoring procedures are summarised as follows:
 - The sound level meter was set on a tripod at a height of 1.2 m above the ground for free-field measurements at monitoring station SR77;
 - The battery condition was checked to ensure good functioning of the meter;
 - Parameters such as frequency weighting, the time weighting and the measurement time were set as follows:
 - Frequency weighting: A
 - Time weighting: Fast
 - Parameters: Leq, L10 and L90
 - Time measurement: Leq(30-minutes) during non-restricted hours i.e. 07:00 19:00 hrs on normal weekdays
 - Prior to and after each noise measurement, the meter was calibrated using the
 acoustic calibrator for 94dB(A) at 1000 Hz. If the difference in the calibration level
 before and after measurement was more than 1dB(A), the measurement would be
 considered invalid and repeat of noise measurement would be required after recalibration or repair of the equipment.
 - At the end of the monitoring period, the Leq, L10 and L90 were recorded. In addition, site conditions and noise sources were recorded on a standard record sheet.
 - A façade correction of +3dB (A) shall be made to the noise parameter obtained by free field measurement.

5.6 Monitoring Schedule for the Reporting Month

5.6.1 The schedule for environmental monitoring for the reporting month is provided in **Appendix D**. Meteorological data extracted from Hong Kong Observatory for the reporting month is provided in **Appendix E**.

5.7 Monitoring Results

5.7.1 The monitoring results for noise are summarized in **Table 5.4** and the monitoring results and the graphical presentation of noise level for the current and past three reporting months are presented in **Appendix H**.

- 13 -



Table 5.4 Summary of Noise Monitoring Results

Noise Monitoring Station ID	Monitoring dB(A), Leq		Action Level	Limit Level, dB(A)
M1(SR77) (1)	67.0	65.0 – 68.0	When one documented valid complaint is received	75

Remark:

- (1) Station / NSR ID as identified in Updated EM&A Manual / EIA Report for Widening of Tolo Highway/Fanling Highway between Island House Interchange and Fanling
- (2) +3dB(A) façade correction included
- 5.7.2 Major noise sources during the noise monitoring included construction activities of the Project and that along Tai Wo Service Road East, and nearby traffic noise.
- 5.7.3 No noise complaint was received in the reporting month, so no Action Level exceedance was recorded. Also, no Limit Level exceedance of noise monitoring was recorded in the reporting month.
- 5.7.4 The Event and Action Plan for the occurrence of non-compliance of the noise criteria is annexed in **Appendix G**.

- 14 -



6 WATER MONITORING

6.1.1 The box culvert works had been completed in March 2017. The 4-week post-construction water quality monitoring at I5 was completed in 28 April 2017.

- 15 -



7 WASTE MANAGEMENT

- 7.1.1 The Contractor has registered as a chemical waste producer of the Project. The C&D materials and waste sorting were carried out on-site. Receptacles were provided for general refuse collection.
- 7.1.2 As advised by the Contractor, a total of 497m³ of excavated material has been generated. 372m³ of inert C&D materials was disposed of at public fill to Tuen Mun Area 38. 120m³ inert C&D materials were reused on site. 105m³ of general refuse was disposed of at North East New Territories (NENT) Landfill. No plastic was collected by recycling contractor in the reporting month. No paper/cardboard packaging was collected by recycling contractor in the reporting month. No chemical waste was collected by licensed contractor in the reporting period. Details of the waste management data are presented in **Appendix K**.

- 16 -



8 ENVIRONMENTAL SITE INSPECTION AND AUDIT

8.1 Site Inspection

- 8.1.1 Site inspections were carried out on a weekly basis to monitor the implementation of proper environmental pollution control and mitigation measures for the Project. A summary of the site inspection is provided in **Appendix L**.
- 8.1.2 In the reporting month, 5 site inspections were carried out on 2, 8, 17, 22 and 29 May 2017. The one held on 29 May 2017 was a joint inspection with the IEC, ER, ET and Contractor. No site inspection was conducted by the EPD during the reporting month. No non-compliance was recorded during the site inspection. A summary of the reminders and observations recorded during the site inspections are presented in **Table 8.1**.

Table 8.1 Observations and Recommendations of Site Audit

Parameters	Date	Observations and Recommendations	Follow-up
Water Quality	N/A	N/A	N/A
Air Quality	N/A	N/A	N/A
Noise	N/A N/A		N/A
Water Quality	N/A	N/A	N/A
Waste / Chemical Managem- ent	17 May 2017	Chemical drum should be put on drip tray.	The chemical drum has been removed from the site during 22 May 2017 site inspection.
Landscape & Visual	N/A	N/A	N/A
Permits / Licenses	N/A	N/A	N/A

- 17 -



9 IMPLEMENTATION STATUS OF ENVIRONMENTAL MITIGATION MEASURES

9.1.1 The Contractor has implemented the relevant environmental mitigation measures as specified in the EIA Reports, EPs and updated EM&A Manual. The implementation status of environmental mitigation measures during the reporting period is summarized in **Appendix L**.

- 18 -



10 SUMMARY OF EP SUBMISSION IN THE REPORTING MONTH

10.1.1 The status of the required submission under the EP during the reporting period is summarized in **Table 10.1**.

Table 10.1 Status of Required Submission under Environmental Permit

EP Condition	Submission	Submission Date	
Condition 3.3	Monthly EM&A Report for April 2017	12 May 2017	

- 19 -



11 ENVIRONMENTAL NON-CONFORMANCE

11.1 Summary of Monitoring Exceedances

- 11.1.1 No exceedance of Action and Limit Level was recorded for 24-hour TSP monitoring at the monitoring location AM1(SR77) in the reporting month.
- 11.1.2 No exceedance of Action and Limit Level was recorded for 1-hour TSP monitoring at the monitoring location AM1(SR77) in the reporting month.
- 11.1.3 No noise complaint was received in the reporting month, so no Action Level exceedance was recorded. Also, no Limit Level exceedance of noise monitoring was recorded in the reporting month.
- 11.1.4 The 4-week post-construction water quality monitoring at I5 was completed in April 2017.

11.2 Summary of Environmental Non-Compliance

11.2.1 No environmental non-compliance was recorded in the reporting month. The cumulative statistics are provided in **Appendix N**.

11.3 Summary of Environmental Complaints

11.3.1 No environmental complaints were received in the reporting month. The cumulative statistics are provided in **Appendix N**.

11.4 Summary of Environmental Summon and Successful Prosecutions

11.4.1 No environmental related prosecution or notification of summons was received in the reporting month. The cumulative statistics are provided in **Appendix N**.

- 20 -



12 FUTURE KEY ISSUES

12.1 Construction Programme for the Next Month

- 12.1.1 The major construction works in the coming reporting month are anticipated to include:
 - Boundary Wall for Pumping Station;
 - Cable Detection and Trial Trenches;
 - Installation of Noise Barrier Steel Post, Steel Column and Panel:
 - Footbridge Construction;
 - Mini-pile Installation Works;
 - Noise Barrier Construction;
 - Pier Table Construction;
 - Pipe Jacking Works for DN2200 Water Mains;
 - Roadworks;
 - Viaduct Segment Erection;
 - Water Main Laying Works;
 - Parapet Installation;
 - Planter Wall Construction;
 - Construction of Profile barrier on Viaduct Deck;
 - Drainage Work;
 - Stressing of External Tendon;
 - Pit construction for heading works;
 - Construction of abutment wall; and
 - Gabion wall construction.

12.2 Key Issues for the Coming Month

- 12.2.1 Key issues to be considered in the coming month are anticipated to include:
 - Site discharges should be properly collected and treated prior to discharge;
 - Properly maintain all drainage facilities and wheel washing facilities on site;
 - Expose slopes and dusty stockpile should be covered up properly if no work will be conducted;
 - Operation of construction plant should be sequenced where practicable;
 - Good housekeeping should be maintained and general refuse should be removed regularly;
 - Chemical waste should be stored, handled and disposed of properly;



- Properly store and label oils and chemicals on site; and
- A spill response procedure shall be in place and absorption material available for minor spillages.
- 12.3 Monitoring Schedule for the Next Month
- 12.3.1 The tentative schedule for environmental monitoring for the coming month is provided in **Appendix D**.

- 22 -



13 CONCLUSIONS AND RECOMMENDATIONS

13.1 Conclusions

- 13.1.1 The construction phase EM&A programme of the Project commenced on 5 November 2013.
- 13.1.2 The 1-hr TSP, 24-hr TSP, noise and water quality monitoring were carried out in the reporting period.
- 13.1.3 No exceedance of Action and Limit Level was recorded for 24-hour TSP monitoring at the monitoring location AM1(SR77) in the reporting month.
- 13.1.4 No exceedance of Action and Limit Level was recorded for 1-hour TSP monitoring at the monitoring location AM1(SR77) in the reporting month.
- 13.1.5 No noise complaint was received in the reporting month, so no Action Level exceedance was recorded. Also, no Limit Level exceedance of noise monitoring was recorded in the reporting month.
- 13.1.6 The 4-week post-construction water quality monitoring at I5 was completed in April 2017.
- 13.1.7 Five (5) environmental site inspections were carried out in the reporting month. Recommendations on remedial actions were given to the Contractors for the deficiencies identified during the site audit.

13.2 Recommendations

13.2.1 According to the environmental site inspections performed in the reporting month, the following recommendation was provided:

- 23 -

Waste/ Chemical Management

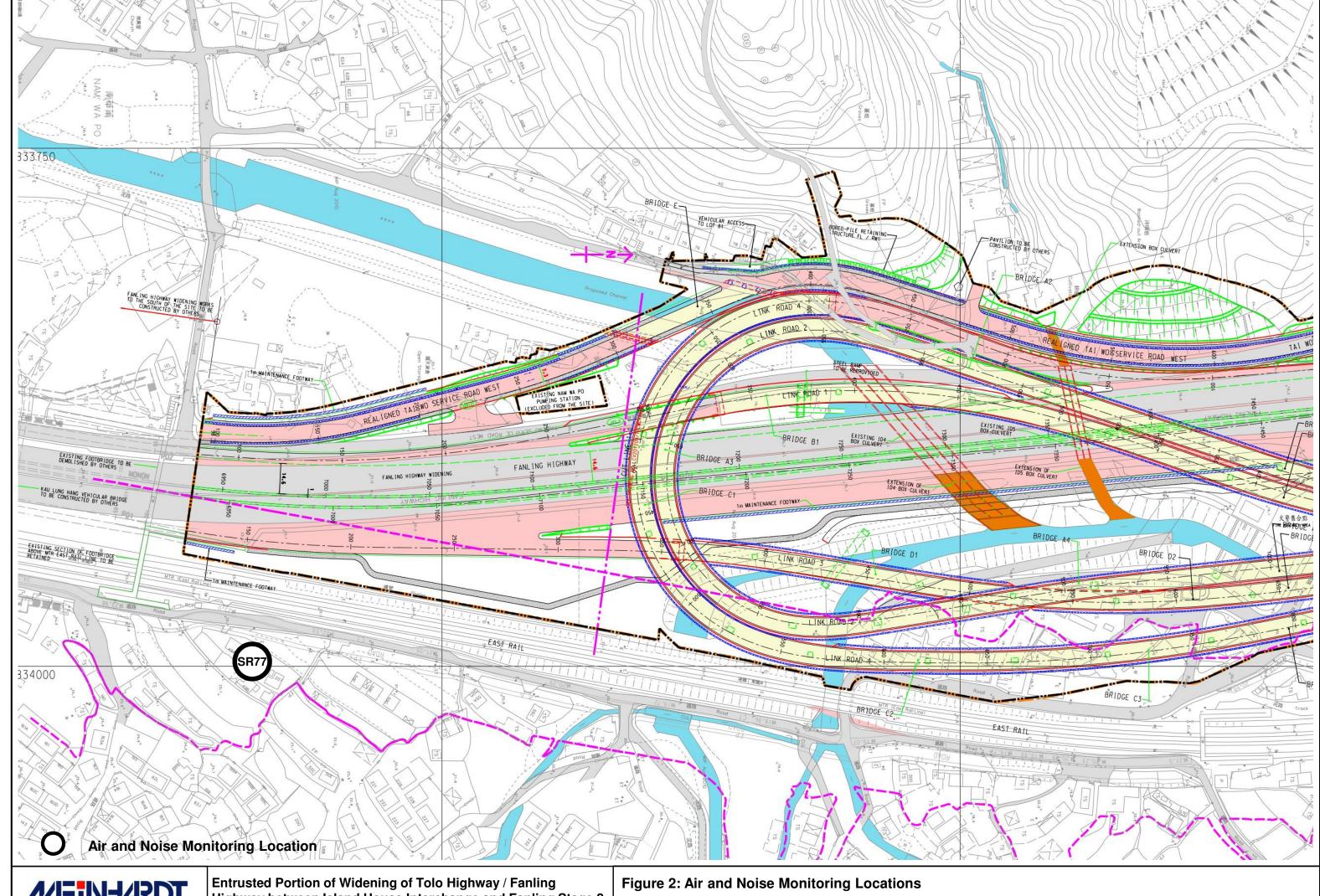
Ensure all chemical drums on site to be placed on drip tray.



Figure

Contract No. CV/2012/09 **俊和建築工程有限公司** Liantang / Heung Yuen Wai Boundary Control Point Site Formation and Infrastructure Works - Contract 3 CHUN WO CONSTRUCTION & ENGINEERING CO., LTD. SETTING OUT POINTS 833867.6259 837368.5638 833945.6833 837375.1412 C 833721.8117 838310.5250 D 833782.3083 838375.1303 CANEL SHED BY GRACES TO BE TO ME COMO TRUCTED BY OTHERS Works Area for Entrusted Portion CV201209-T-CWC-SK-001g_AD_edit.dgn 22/1/2014 17:10:34





MEIN-ARDT

Highway between Island House Interchange and Fanling Stage 2



Appendix A Construction Programme

tivity ID	Activity Name	OD	RD	Start	Finish	TF 2017							
							┰	May			Jun	Jul	Aug
3-Month Rollin	ng Programme 2017-05-21 (Based on UMP05C)												
Key Dates (Co	ontractual)												
KD-1300	KD10: Stage S4 - Completion of road widening of Fanling Highway within SBZ2 and allow access for HY/2012/06	0	0		20-May-17*	-169	9		► KD10:	Stage	64 - Completion of road widening	of Fanling Highway within SBZ2 and all	ow access for HY/2012/06
KD-0900	KD6A: Section 6 - All works in Portion FH9 of the Site but excluding works on the deck surfaces	0	0		21-Jul-17*	(õ					♦ KD6A: Se	ection 6 - All works in Portion FH9 of
KD-1200	KD9: Stage 1C - Completion of viaduct structures and associated civil provisions for TCSS and allow access for other	0	0		11-Aug-17*	()						♦ KD9: Stage 1C - Co
KD-1400	KD11: Stage N4 - Completion of road widening of Fanling Highway within NBZ1 and allow access for HY/2012/06	0	0		12-Sep-17*	(2						
Key Dates (Fo	recast)												
KD-1405	KD11: Stage N4 - Completion of road widening of Fanling Highway within NBZ1 and allow access for HY/2012/06	0	0		12-Aug-17*	(D						♦ KD11: Stage N4 - 0
KD-0905	KD6A: Section 6 - All works in Portion FH9 of the Site but excluding works on the deck surfaces	0	0		15-Sep-17	-56	ô						
Dependent Mil	lestones from Other Contracts												
Related to Sou	rth Buffer Zone						1						
MS-SBZ110	Shift existing FLHS SB 3 lanes eastward by FHW3 Contractor	0	0	20-Apr-17	A			♦ Shift existing FLHS SB 3 lanes eas	ward by F	FHW3	Contractor		
MS-SBZ220	Shift existing TWSRW SB to permanent alignment by FHW3 Contractor	0	0	31-Jul-17	•	(อ					•	Shift existing TWSRW SB to perm
MS-SBZ120	Shift existing FLHS SB Fast Lane to future FLH 4th Lane by FHW3 Contractor	0	0	11-Aug-17	*	(٥						◆ Shift existing FLHS
MS-SBZ150	Shift existing FLHS NB 3 lanes westward by FHW3 Contractor	0	0	13-Aug-17	**	(D						◆ Shift existing FLH:
MS-SBZ130	Shift existing FLHS SB Middle Lane to future FLH 3rd Lane by FHW3 Contractor	0	0	16-Sep-17	**	(D						
Major Milestor	nes and Events												
MS-1070a	T7a: TTA to shift FLHS SB eastward (shift 3 lanes), within SBZ	1	0	20-Apr-17	A 20-Apr-17 A		-	T7a: TTA to shift FLHS SB eastwar	d (shift 3 l	lanes),	within SBZ		
MS-1060a	T6a: TTA to shift FLH SB eastward (shift 2 lanes) (North Portion)	1	0	23-Apr-17	A 23-Apr-17 A		_	T6a: TTA to shift FLH SB eastv	ard (shift	t 2 lane	s) (North Portion)		
MS-1080c	T8c: TTA to shift FLH NB Slow Lane to the Permanent Alignment (2nd lane) (South Portion)	1	1	13-Jun-17	7 13-Jun-17	(ວ				■ T8c: TTA to shift I	FUH NB Slow Lane to the Permanent Ali	dnment (2nd lane) (South Portion)
MS-1060c	T6c: TTA to shift FLH SB Fast Lane eastward (North Portion)	1	1	17-Jul-17	17-Jul-17	14	4					T6c: TTA to shi	ift FLH SB Fast Lane eastward (Nort
MS-1090a	T9a: TTA to shift FLHS NB westward (shift 3 lanes), within SBZ	1	1	13-Aug-1	7 13-Aug-17	(ວ						T9a: TTA to shift f
MS-0220	Commissioning of the diverted twin DN1400 Dong Jiang Watermains (Stage 2)	0	0		05-Sep-17*	(٥						
MS-1070b	T7b: TTA to shift FLH SB Fast Lane to the Permanent Alignment (4th lane), within SBZ	1	1	05-Sep-17	7 05-Sep-17	40	D						•
MS-1180d	T8d: TTA to shift FLH NB Fast Lane to the Permanent Alignment (4th lane) (North Portion)	1	1	16-Sep-1	7 16-Sep-17	-15	5						
MS-0320	Commissioning of re-aligned TWSRE	0	0	18-Sep-1	7	(0						
Major Procure	ment & Delivery												
Lift for New Ki	u Tau Footbridge												
MM-4000	Procurement, Fabrication and delivery of Lift	120	120	04-Jun-17	7 01-Oct-17	56	ŝ						
				I.				i		i			
		110/- 1					Ē	DD Contract No. CV	/2012	2/00		3-Month Rolling Programme	e updated to 2017-05-21
	Actua	ii vvori	K			·	· -	DD Contract No. CV	12012	_,03		Data Davisian	Charles I Assessed






Liantang / Heung Yuen Wai BCP - Site Formation & Infrastructure Works, Contract 3

3-Month Rolling Programme

_Page 1 of 13

Programme ID: 3MPR046 (Data Date: 20-May-17)_

Date	Revision	Checked	Approved
21-May-17	Rev.1	SL	





ity ID	Activity Name	OD	RD	Start	Finish	TF	Έ		2017			
						\perp	4	May Jun		Jul	Au	ıg
FHW-L-1050	E&M Works including T&C	60	60	22-Jul-17	29-Sep-17	96	ò				1	
Works at exist	ting TWSRE											
FHW-5460	Preparation Works for TTA scheme E3B (Shifting TWSRE East Westward, at the	35	35	20-May-17	30-Jun-17	(o o		Prepa	aration Works for TTA scheme	E3B (Shifting TWSRI	E East Westwa
FHW-5470	area of existing Kiu Tau Footbridge) Implementation of TTA - Scheme E3B (Shifting TWSRE East Westward, at the area of existing Kiu Tau Footbridge)	0	0	03-Jul-17		(0		→ ſm	plementation of TTA - Scheme	E3B (Shifting TWSR	RE East Westw
FHW-5480A	or existing Niu rau Footorioge) Grouting Works for the existing DN1400 watermain and Removal of existing watermain	26	26	14-Sep-17	16-Oct-17	-	ð					
FHW-5480	Noise Barrier NB72 & NB73 (Stage 1) - Footing adjacent to SB lane (97m)	126	126	03-Jul-17	29-Nov-17	(อ				<u> </u>	
At-Grade Roa	d Works (130m)											
FHW-5230	Demolition of existing central divider	14	14	02-Aug-17	17-Aug-17	-13	3					Demolition
FHW-5240	Road Pavement (FLH NB 4th lane) by re-surfacing	25	25	18-Aug-17	15-Sep-17	-13	3				-	
	i i i					-10	_					
FHW-5100	Road Pavement (FLH SB 1st lane) by re-surfacing	14	14	18-Sep-17	04-Oct-17	()					
FHW-5310	Road Pavement (FLH NB 3rd lane) by re-surfacing	25	25	18-Sep-17	18-Oct-17	-13	3					
Fanling Highwa	ay Zone 6 between CH7600 and CH7660 (Existing Vehicular Bridge)											
At-Grade Roa	dworks (60m)											
FHW-6130	Implementation of TTA - Scheme 6C-1 (Shifting TWSRE East Westward, at the area near existing J-Bridge)	0	0	07-Jun-17		18	В	◆ Implementation	of TTA - Scheme 6	C-1 (Shifting TWSRE East W	estward, at the area r	near existing .
FHW-6210	Road Drainage, Road Formation & Pavement and Central Barrier (South Side) (FLH SB 4th lane)	55	47	24-Apr-17 A	15-Jul-17	-13	3			Road Drainage,	Road Formation & Pa	avement and
FHW-6120	Road Formation & Pavement (FLH SB 1st lanes)	35	35	07-Jun-17	18-Jul-17	629	9			Road Forma	ition & Pavement (FLI	H SB 1st lane
FHW-6230a	Demolition of existing central divider	14	14	17-Jul-17	01-Aug-17	-13	3				Demolition of exis	sting central di
FHW-6230b	Construction of Sign Gantry Footing (South) G33	25	25	20-Jul-17	17-Aug-17	-13	3		_		-	Construction
FHW-6240	Road Pavement (FLH NB 4th lane) by re-surfacing	25	25	18-Aug-17	15-Sep-17	-13	3					
FHW-6140	Noise Barrier NB73 - Footing adjacent to SB lane (95m)	108	108	07-Jun-17	13-Oct-17	18	В					
FHW-6310	Road Pavement (FLH NB 3rd lane) by re-surfacing	25	25	18-Sep-17	18-Oct-17	-13	3					
Remaining Work	ks for Noise Barrier along widened Fanling Highway											
FHW-NB-220	Noise Barrier Steelworks & Panel for NB68 (63m), Fanling Highway central median at Zones 1	13	13	28-Jun-17	13-Jul-17	78	В			Noise Barrier Stee	works & Panel for NB	868 (63m), Far
FHW-NB-230	Noise Barrier Steelworks & Panel for NB68A (225m), Fanling Highway central median at Zones 2 & 3	12	46	02-Mar-17 A	14-Jul-17	169	9			Noise Barrier Ste	elworks & Panel for N	B68A (225m),
FHW-NB-240	Noise Barrier Steelworks & Panel for NB68A (50m), Fanling Highway central median at Zones 4	6	6	18-Sep-17	23-Sep-17	(D					
Erection of Sign												
FHW-SG-1020	Erection of Sign Gantry G53 (i.e. Steel Portal Frame)	7	7	12-Sep-17	19-Sep-17	112	2					
Section II - Rem	lainder of the Works (KD-3)											
At Grade Link R	toad at Fanling Highway Interchange						1					
								<u> </u>			1	
	Active	al Work	,				:FI	DD Contract No. CV/2012/09	3-1	Month Rolling Programm	e updated to 2017	7-05-21
	Actua	ai VV OIF	`	ı		_			Date	Pavision	Chacked	



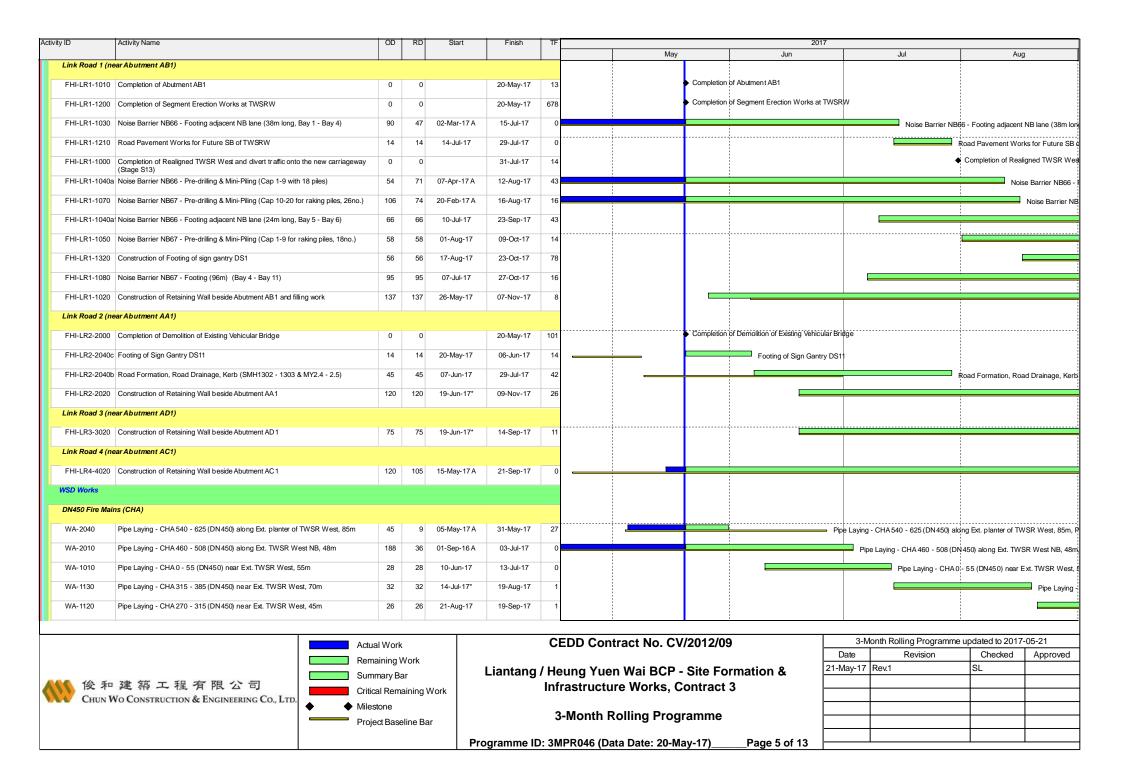


Liantang / Heung Yuen Wai BCP - Site Formation & **Infrastructure Works, Contract 3**

3-Month Rolling Programme

_Page 4 of 13

Date	Revision	Checked	Approved
21-May-17	Rev.1	SL	



ty ID	Activity Name	OD	RĎ	Start	Finish	T			2017	T	
14/4 0000	Di L i CUA SOO SAO(DALASO L S. TAVODAY LODGO			04.11.47	22.2	1	_	May	Jun	Jul	Aug
WA-2020	Pipe Laying - CHA 508 - 540 (DN 450) along Ext. TWSR West SB, 32m	75	75	04-Jul-17	28-Sep-17	'					
DN600 Water I	Mains (CHB)				1						
WB-1030B	Pipe Laying - CHB 360 - 410 (DN600), 50m, from TWSRE to IT inspection tee chamber	21	21	05-Jun-17	28-Jun-17			_		Pipe Laying - CHB 360 - 410 (DN6	00), 50m, from TWSRE to IT inspecti
WB-1060B	Pipe Laying - CHB 577 - 585 (DN600) near J-Bridge, 8m	14	14	26-Jun-17	12-Jul-17	63-			_	Pipe Laying - CHi	3 577 - 585 (DN600) near J-Bridge, 8
WB-1050	Pipe Laying - CHB 455 - 510 (DN600), 55m, from combined valve chamber to Realigned TWSR East	20	20	28-Jun-17	21-Jul-17	-			1	Pipe L	aying - CHB 455 - 510 (DN600), 55m
WB-1030C	Pipe Laying - CHB 410 - 430 (DN600), 20m, from IT inspection tee chamber to Pier AB7	25	25	29-Jun-17	28-Jul-17						Pipe Laying - CHB 410 - 430 (DN6
WB-1040	Pipe Laying - CHB 430 - 455 (DN600), 25m, from Pier AB7 to combined valve chamber	20	20	06-Jul-17	28-Jul-17	-					Pipe Laying - CHB 430 - 455 (DN6
WB-4000	Pressure Test for CHB (CHB 360 - 570)	14	14	29-Jul-17	14-Aug-17	12:					Pressure Test
WB-4010	Cleaning & Sterilization (CHB 360 - 570)	14	14	15-Aug-17	30-Aug-17	12:					
WB-4020	Water Sampling (CHB 360 - 570)	7	7	31-Aug-17	07-Sep-17	12:					
WB-4030	Functioning of Newly Laid Pipeline (CHB 360 - 570)	0	0		07-Sep-17	12:					
DN1200 Water	Mains (CHC)										
WC-1120B	Pipe Laying - CHC 835 - 850 (DN1200), underneath J-Bridge, 15m	14	14	09-Jun-17	24-Jun-17	17			Pip	e Laying - CHC 835 - 850 (DN1200)	underneath J-Bridge, 15m
WC-1090B	Pipe Laying - CHC 615 - 655 (DN1200), 40m, from TWSRE to IT inspection tee	21	21	05-Jun-17	28-Jun-17	-		_		Pipe Laying - CHC 615 - 655 (DN1	200), 40m, from TWSRE to IT inspe
WC-1000B	Pipe Laying - CHC 8 - 70 (DN1200) near Realigned TWSR West (TWSRW: CH100-155), 70m long & 3m depth	28	28	10-Jun-17	13-Jul-17	1				Pipe Laying - CH	C 8 - 70 (DN1200) near Realigned
WC-1090E	Pipe Laying - CHC 705 - 730 (DN1200), 25m, near DN1400 connection point	25	25	15-Jun-17	14-Jul-17					Pipe Laying - C	HC 705 - 730 (DN1200), 25m, near
WC-1090C	Pipe Laying - CHC 655 - 670 (DN1200), 15m, from IT inspection tee chamber to combined valve chamber	25	25	29-Jun-17	28-Jul-17						Pipe Laying - CHC 655 - 670 (DN1
WC-1010	Pipe Laying CHC 70 - 100 (DN1200) along existing TWSRW, 20m long & 3m depth	35	35	14-Jul-17	23-Aug-17	7					Pip
WC-1030	Construction of IT inspection tee chamber(s) near the Jacking Pits	50	50	24-Aug-17	23-Oct-17	7					_
Twin DN1400	Water Mains (CHE & CHG)										
WE-1060a	Pipe Laying - CHG 280 - 325 (Twin DN1400) from Portal AB7/AD9/AC12 to combined valve chamber	33	0	09-Mar-17 A	10-May-17 A			Pipe Laying - CHG 28	0 - 325 (Twin DN1400) from Portal Al	B7/AD9/AC12 to combined valve char	nber
WE-1060b	Pipe Laying - CHE 280 - 325 (Twin DN1400) from Portal AB7/AD9/AC12 to combined valve chamber	38	0	06-Apr-17 A	20-May-17 A			Pipe Layir	ng - CHE 280 - 325 (Twin DN1400) fr	om Portal AB7/AD9/AC12 to combine	d valve chamber
WE-4020	Exposure of watermain connection point near NB71	20	20	20-May-17	13-Jun-17	1		_	Exposure of wat	ermain connection point near NB71	
WE-4010	Exposure of watermain connection point near NB3	32	21	08-May-17 A	14-Jun-17	1			Exposure of wa	atermain connection point near NB3, I	xposure of watermain connection po
WE-1040	Pipe Laying - CHE & CHG 220 - 260 (Twin DN1400) near Pier AA4	24	24	23-May-17*	20-Jun-17				Pipe La	ying - CHE & CHG 220 - 260 (Twin D	N1400) near Pier AA4
WE-1050	Pipe Laying - CHE & CHG 260 - 280 (Twin DN1400) near Pier AD8	26	26	20-May-17	20-Jun-17	24			Pipe La	ying - CHE & CHG 260 - 280 (Twin D	
WE-3010A	Pipe Cleaning for CHE (Stage 2 Diversion)	12	12	21-Jun-17	05-Jul-17	-				Pipe Cleaning for CHE (St	age 2 Diversion)
WE-3020A	Pressure Test for CHE (Stage 2 Diversion)	7	7	06-Jul-17	13-Jul-17	-				Pressure Test fo	CHE (Stage 2 Diversion)
WE-3040A	CCTV Inspection and Sterilization for CHE (Stage 2 Diversion)	11	11	14-Jul-17	26-Jul-17	-					CCTV Inspection and Sterilization for
							Į.	1	T.	1	I.





CEDD Contract No. CV/2012/09

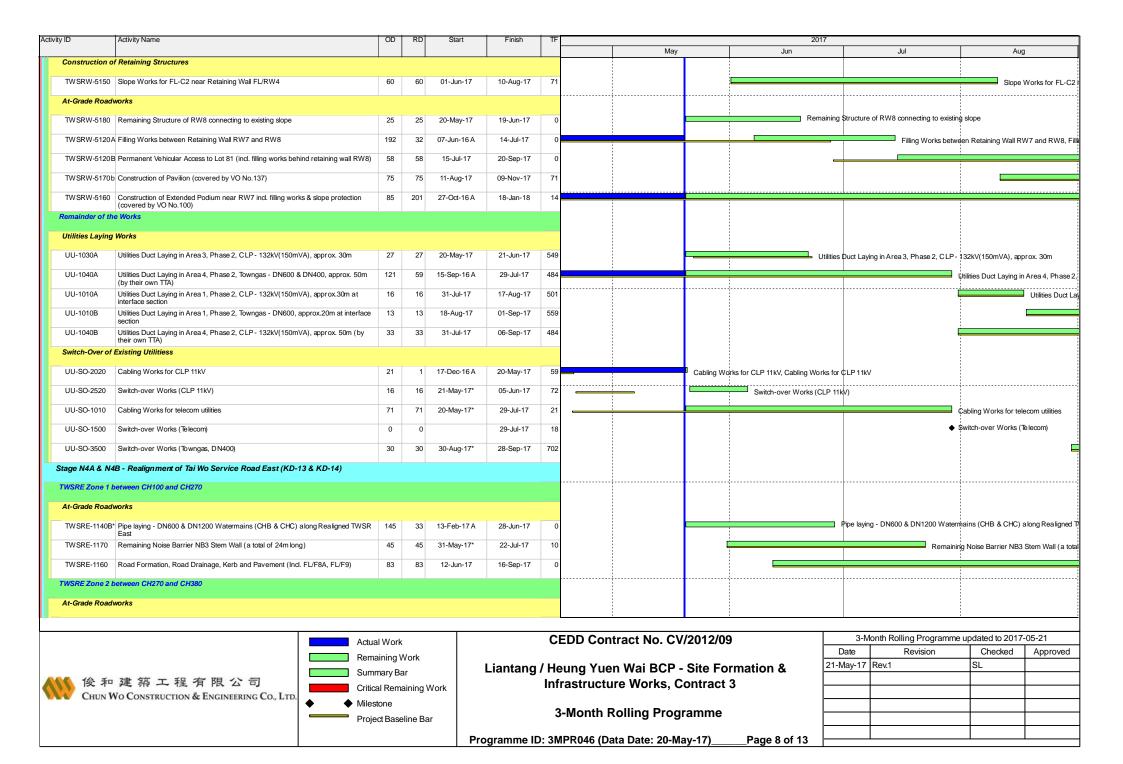
Liantang / Heung Yuen Wai BCP - Site Formation & **Infrastructure Works, Contract 3**

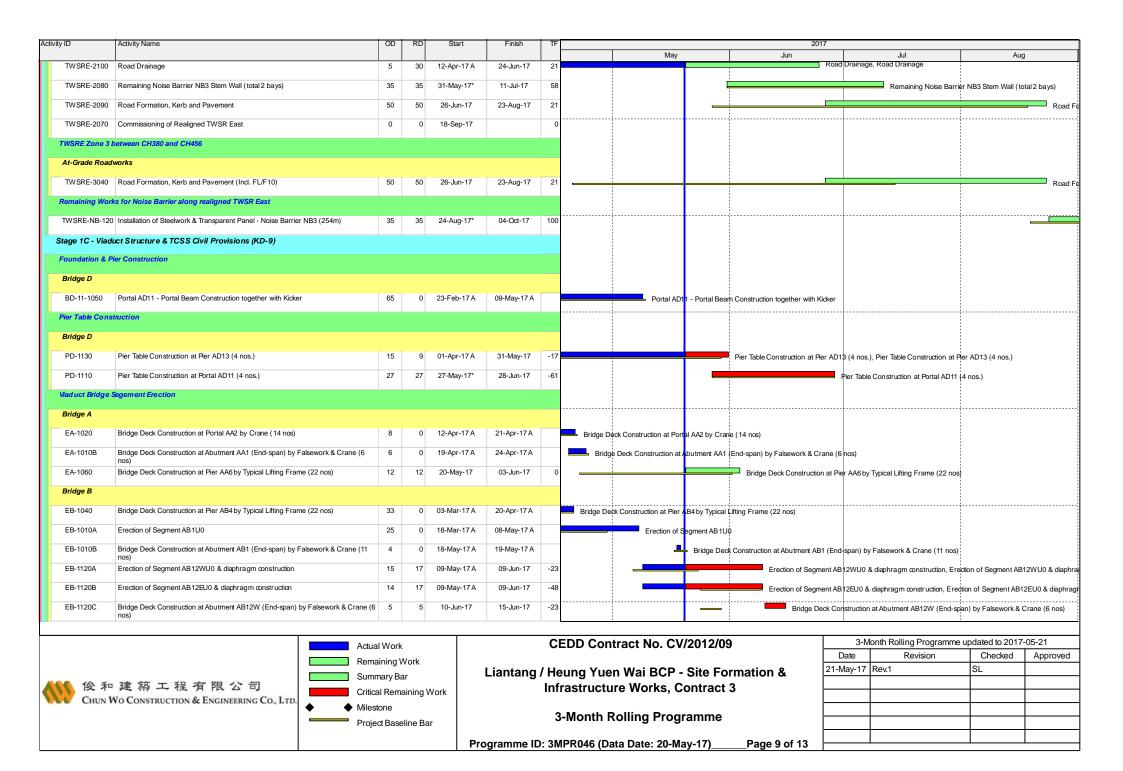
3-Month Rolling Programme

_Page 6 of 13

Date Revision Checked Approved 21-May-17 Rev.1 SL				
21-May-17 Rev.1 SL	Date	Revision	Checked	Approved
	21-May-17	Rev.1	SL	

tivity ID	Activity Name	OD	RD	Start	Finish	TF	=		2	017			
								May	Jun		Jul	Au	g
WE-1080	Construction of combined valve chamber with MBV installation	109	59	25-Jan-17 A	29-Jul-17	1	3					Construction of com	oined valve cham
WE-3050A	Connection to Existing Mains (CHE) (Stage 2 Diversion)	4	4	27-Jul-17	31-Jul-17	;	3	 				Connection to Exi	
WE-3030A	Installation of Connecting Pipe at ID5 (CHG)	4	4	01-Aug-17	04-Aug-17	;	3					Installation of	Connecting Pipe
WE-3010B	Pipe Cleaning for CHG (Stage 2 Diversion)	17	17	20-Jul-17	08-Aug-17		0					Pipe Cle	eaning for CHG (
WE-3020B	Pressure Test for CHG (Stage 2 Diversion)	7	7	09-Aug-17	16-Aug-17		D						Pressure Test f
WE-3040B	CCTV Inspection and Sterilization for CHG (Stage 2 Diversion)	12	12	17-Aug-17	30-Aug-17		0						
WE-3050B	Connection to Existing Mains (CHG) (Stage 2 Diversion)	5	5	31-Aug-17	05-Sep-17		 	! !					
DN2200 Water					,								
DN2200 Water I	mains (Only)												
WF-1050 A	Construction of Launching Pit (Pit 3) for DN2200 (CHF), Section 3 (near Pier AA7)	33	18	03-Apr-17 A	10-Jun-17	:	7		Construction of	f Launching Pit	(Pit 3) for DN2200 (CHF), S	ection 3 (near Pier AA	7), Construction of
WF-1000A	Construction of Receiving Pit (Pit 1) for DN2200 (CHF), Section 1 (near Pier AA8)	21	25	27-Mar-17 A	19-Jun-17	65	3		Co	nstruction of Re	eceiving Pit (Pit 1) for DN2200	(CHF), Section 1 (ne	ar Pier AA8), Cor
WF-1050 B	Construction of Receiving Pit (Pit 4) for DN2200 (CHF), Section 3 (near FLH NB)	30	30	25-Mar-17 A	24-Jun-17	-				Construction	n of Receiving Pit (Pit 4) for D	N2200 (CHF), Section	3 (near FLH NB
WF-1080	Trench Excavation from Pit 4 to Connection Point near FLH NB, Section 4	36	36	28-Jun-17	09-Aug-17		1	 				Trench	Excavation from
WF-1100	Expose existing DN2200 bend block	25	25	25-Jul-17	22-Aug-17	-	1					<u> </u>	Expose
WF-1060	Excavation - CHF 73 - 91 (DN2200) across Box Culvert BC01 by Trenchless	60	60	26-Jun-17	04-Sep-17		D					<u> </u>	
WF-1010	Method, 18m long Excavation - CHF 9 - 54 (DN2200) across ext. TWSRW by Trenchless Method, 45m	86	86	25-May-17*	04-Sep-17		D					i	
WF-1030	long Trench Excavation and Temporary Works to Support 132kV Cables, Section 2	30	30	12-Sep-17	18-Oct-17	;	3						
WF-1070	Pipe Laying - CHF 73 - 91 (DN2200) across Box Culvert BC01 & associated	38	38	05-Sep-17	20-Oct-17)	! !					
WF-1110	Grouting Works, 18m long Trimming existing bend block	60	60	23-Aug-17	03-Nov-17		1						
WF-1020	Pipe Laying - CHF 9 - 54 (DN2200) across ext. TWSRW & associated Grouting	54	54		09-Nov-17								
	Works, 45m long	54	54	05-Sep-17	09-NOV-17								
DN1400 Water	Mains (CHK & CHKA)												
WK-2010	Pressure Test for CHK/CHKA	7	7	06-Sep-17	13-Sep-17	10-	1						
WK-2020	Cleaning & CCTV Inspection for CHK/CHKA	8	8	14-Sep-17	22-Sep-17	10-	4						
Existing Nam W	la Po Trunk Sewage Pumping Station (PST3)												
PS-1010	Construction of New Boundary Wall for Pumping Station (PST3)	80	102	25-Nov-16 A	18-Sep-17	11:	3						
Stage 1A - Real	lignment of Tai Wo Service Road West (KD-7)												
TWSRW Zone 4	betweeen CH315 and CH376												
Construction of	of Bridge E							; ;					
TWSRW-4100	C Construction of Gabion Walland Remaining Slope Reinstatement Works	68	27	03-Jan-17 A	21-Jun-17	18	3			Construction of	Gabion Wall and Remaining	Shoe Reinstatement W	orks Construction
										50110111100110111011	Capion Transana Tronaming		orne, conon don
TWSRW Zone 5	betweeen CH376 and CH520												
	Actua	l Work	:			C	EDD Con	tract No. CV	/2012/09		Month Rolling Programs		
	Rema	aining V	Vork		_					Date	Revision	Checked	Approved
	Summ	nary Ba	ar		Liantang				Site Formation &	21-May-1	7 Rev.1	SL	+
	理 築 工 程 有 限 公 司 Critica	al Rema	aining \	Nork		In	frastructu	ıre Works, C	ontract 3	-	+		+
Chun V	Wo Construction & Engineering Co., Ltd.		3							-	+		+
			dia c P	_			3-Month F	Rolling Progi	ramme	-			1
	Proje	ct Base	eline Ba	ar				5 - 9-		-	1		1
	ı			Pr						1	1		1





ctivity ID	Activity Name	OD	RD	Start	Finish	TF	2017
							May Jun Jul Aug
EB-1120D	Bridge Deck Construction at Abutment AB12E (End-span) by Falsework & Crane (6 nos)	5	5	26-Jun-17	30-Jun-17	-22	Bridge Deck Construction at Abutment AB12E (End-span) by Falsework 8
Bridge D							
ED-1120	Bridge Deck Construction at Pier AD12 by Special Lifting Frame (50 nos in which 21 nos above MTR Railway)	82	23	09-Mar-17 A	16-Jun-17	-58	Bridge Deck Construction at Pier AD12 by Special Lifting Frame (50 nos in which 21 nos at
ED-1130	Bridge Deck Construction at Pier AD13 by Crane (12 nos)	8	8	17-Jun-17	26-Jun-17	-31	Bridge Deck Construction at Pier AD13 by Crane (12 nos)
ED-1140A	Erection of Segment AD14WU0 & diaphragm construction	24	24	10-Jun-17	08-Jul-17	-48	Erection of Segment AD14WU0 & diaphragm construction
ED-1140C	Bridge Deck Construction at Abutment AD14W (End span) by Falsework & Crane (7 nos)	3	3	18-Jul-17	20-Jul-17	-45	■ Bridge Deck Construction at Abutment AD14W
ED-1140B	Erection of Segment AD14EU0 & diaphragm construction	24	24	22-Jun-17	20-Jul-17	-48	Erection of \$egment AD 14EU0 & diaphragm co
ED-1140D	Bridge Deck Construction at Abutment AD14E (End span) by Falsework & Crane (6 nos)	3	3	29-Jul-17	01-Aug-17	-48	Bridge Deck Construction at Abu
ED-1110	Bridge Deck Construction at Portal AD11 by Special Lifting Frame (54 nos in which 12 nos above MTR Railway)	59	59	29-Jun-17	06-Sep-17	-61	
Key Segment	Erection and Stitch Casting (Wide-box Section)				1		
KS-A-1080	Erection AA8K9 and stitching works	12	0	25-Mar-17 A	24-Apr-17 A		Erection AA8K9 and stitching works
KS-A-1070	Erection AA7K8 and stitching works	12	0	08-Apr-17 A	27-Apr-17 A		Efection AA7K8 and stitching works
KS-A-1020	Erection AA2K3 and stitching works	12	0	02-May-17 A	09-May-17 A		Erection A2K3 and stitching works
KS-B-1030	Erection AB3K4 and stitching works	12	0	13-May-17 A	18-May-17 A		Erection AB3K4 and stitching works
KS-A-1010	Stitching Works between AA1 End Span and AA2	12	0	17-May-17 A	20-May-17 A		Stitching Works between AA1 End Span and AA2
KS-B-1010	Stitching Works between AB1 End Span and AB2	3	3	23-May-17*	25-May-17	8	Stitching Works between AB1 End Span and AB2
KS-B-1040	Erection AB4K5 and stitching works	12	12	20-May-17	03-Jun-17	16	Erection AB4K5 and stitching works
KS-A-1050	Erection AA5K6 and stitching works	12	12	05-Jun-17	17-Jun-17	16	Erection AA5K6 and stitching works
KS-A-1060	Erection AA6K7 and stitching works	12	12	05-Jun-17	17-Jun-17	16	Erection AA6K7 and stitching works
Key Segment	Erection and Stitch Casting (Narrow-box Section)						
KS-B-1100A	Stitching Works between AB10W and AB11W	25	0	11-Apr-17 A	05-May-17 A		Stitching Works petween AB10W and AB11W
KS-B-1100B	Stitching Works between AB10E and AB11E	21	21	20-May-17	14-Jun-17	35	Stitching Works between AB10E and AB11E
KS-B-1110A	Stitching Works between AB11W and AB12W End Span & stressing tendon	14	14	16-Jun-17	03-Jul-17	-23	Stitching Works between AB11W and AB12W End Span & stressing t
KS-B-1110B	Stitching Works between AB11E and AB12E End Span & stressing tendon	14	14	04-Jul-17	19-Jul-17	-23	Stitching Works between AB11E and AB12E End
KS-D-1130A	Stitching Works between AD13W and AD14W End Span	14	14	21-Jul-17	05-Aug-17	-45	Stitching Works between AD
KS-D-1130B	Stitching Works between AD13E and AD14E End Span	14	14	02-Aug-17	17-Aug-17	-48	Stitching Wo
KS-D-1110B	Stitching Works between AD11E and AD12E	24	24	09-Aug-17	05-Sep-17	-60	
KS-D-1100B	Erection AD10EK11 and stitching works	14	14	06-Sep-17	21-Sep-17	-33	
KS-D-1120B	Stitching Works between AD12E and AD13E	14	14	06-Sep-17	21-Sep-17	-33	
<u> </u>							i
	Actus	ıl Work	,			CF	EDD Contract No. CV/2012/09 3-Month Rolling Programme updated to 2017-05-21
	Actua	u vv Olf	`			٠.	Data Davision Charled Approve





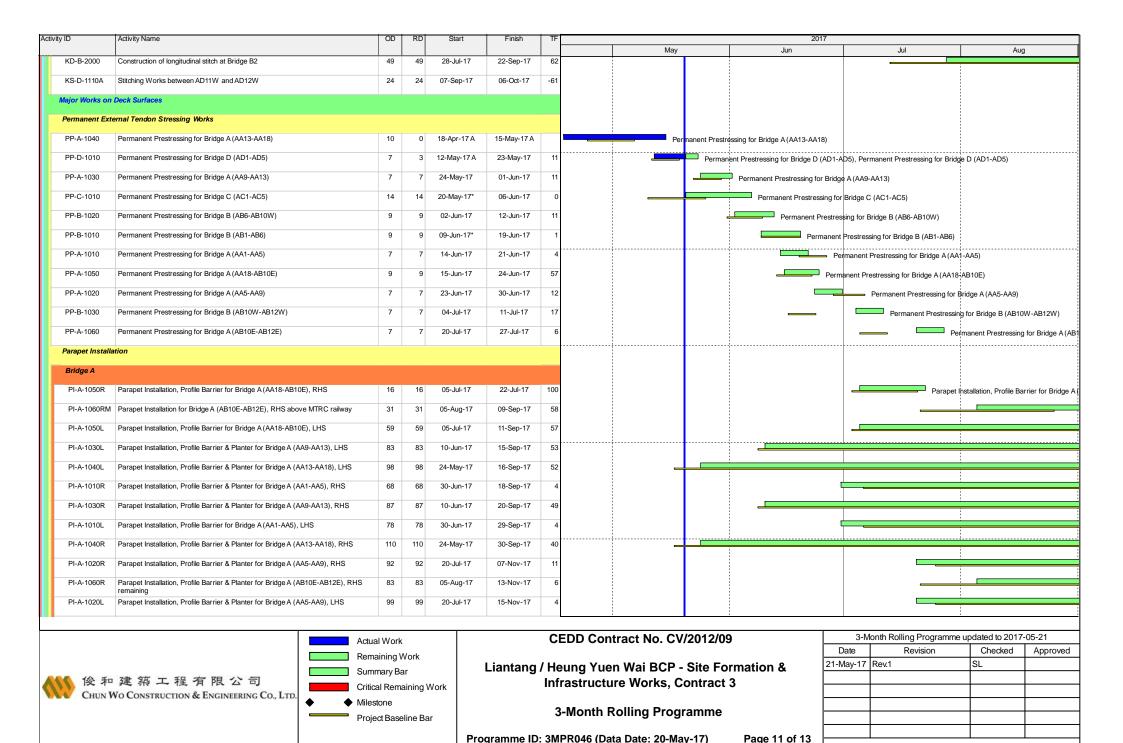
CEDD Contract No. CV/2012/09

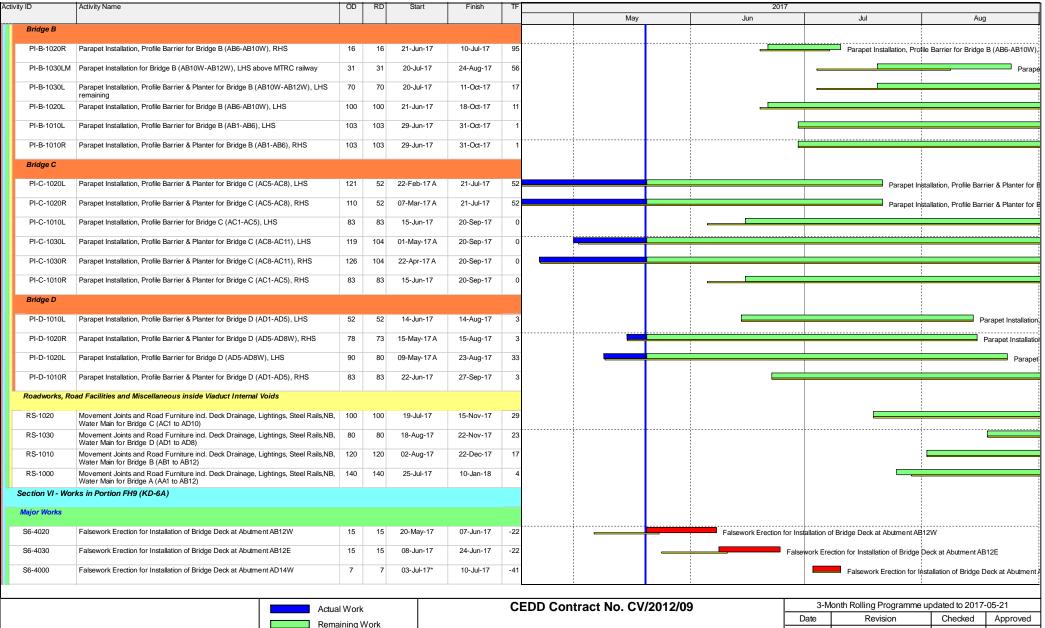
Liantang / Heung Yuen Wai BCP - Site Formation & **Infrastructure Works, Contract 3**

3-Month Rolling Programme

_Page 10 of 13

0 11	onantioning riogrammo ap		00 2 .
Date	Revision	Checked	Approved
21-May-17	Rev.1	SL	









Liantang / Heung Yuen Wai BCP - Site Formation & Infrastructure Works, Contract 3

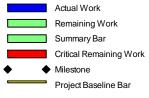
3-Month Rolling Programme

Page 12 of 13

Date Revision Checked Approved 21-May-17 Rev.1 SL				
21-May-17 Rev.1 SL	Date	Revision	Checked	Approved
	21-May-17	Rev.1	SL	

Activity ID Activity Name OD RD Start Finish TF 2017						TF		2017		
							May	Jun	Jul	Aug
S6-5020	Removal of Falsework near Abutment AB12W	7	7	04-Jul-17	11-Jul-17	-9			Removal of Falsework	near Abutment AB12W
S6-4010	Falsework Erection for Installation of Bridge Deck at Abutment AD14E	9	9	11-Jul-17	20-Jul-17	-41				rection for Installation of Bridge Deck
S6-5030	Removal of Falsework near Abutment AB12E	7	7	20-Jul-17	27-Jul-17	-23				noval of Falsework near Abutment AB
S6-5000	Removal of Falsework near Abutment AD14W	7	7	07-Aug-17	14-Aug-17	-38				Removal of Falsew
S6-5010	Removal of Falsework near Abutment AD14E	7	7	18-Aug-17	25-Aug-17	-48				Rem
S6-3000	Removal of Temp Road, Facilities and restatement the Portion FH9 to the condition as taking possession	18	18	26-Aug-17	15-Sep-17	-48				
Landscaping	& Establishment Works (KD-4, 4A, 5, 5A, 6)									
Secton III - R	emainder of Landscaping Softworks Not Included in Secton IIIA									
S3-1020	Remaining Drainage Works and Land Formation at FH3, FH4, FH5	50	50	07-Sep-17	07-Nov-17	18				
S3-1000	Transplanting along Realigned TWSR West	60	60	05-Sep-17	16-Nov-17	0				
S3-1010	Transplanting along Fanling Highway	70	70	18-Sep-17	11-Dec-17	9				

後和建築工程有限公司 Chun Wo Construction & Engineering Co., Ltd.



CEDD Contract No. CV/2012/09

Liantang / Heung Yuen Wai BCP - Site Formation & Infrastructure Works, Contract 3

3-Month Rolling Programme

_Page 13 of 13

Programme ID: 3MPR046 (Data Date: 20-May-17)_

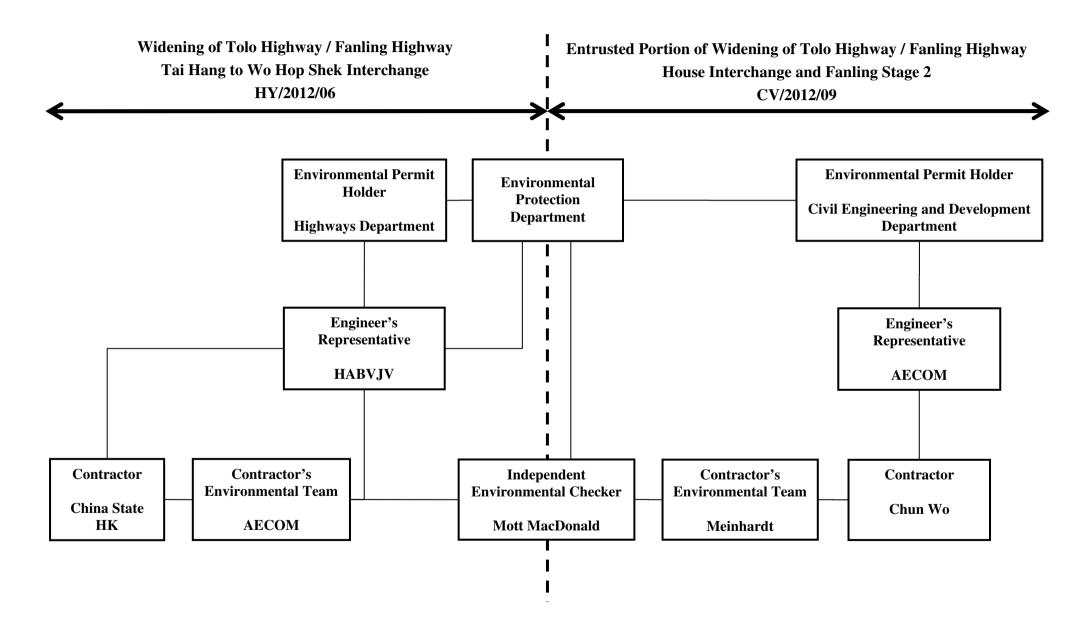
Date	Revision	Checked	Approved
21-May-17	Rev.1	SL	

3-Month Rolling Programme updated to 2017-05-21



Appendix B Project Organization Structure







Appendix C Calibration Certificates of Monitoring Equipment



TISCH ENVIRONMENTAL, INC. 145 SOUTH MIAMI AVE VILLAGE OF CLEVES, OH 45002 513.467.9000 877.263.7610 TOLL FREE 513.467.9009 FAX

ORIFICE TRANSFER STANDARD CERTIFICATION WORKSHEET TE-5025A

Date - Fe Operator		7 Rootsmeter Orifice I.I		438320 1941	Ta (K) - Pa (mm) -	294 - 750.57
PLATE OR Run #	VOLUME START (m3)	VOLUME STOP (m3)	DIFF VOLUME (m3)	DIFF TIME (min)	METER DIFF Hg (mm)	ORFICE DIFF H20 (in.)
1 2 3 4 5	NA NA NA NA NA	NA NA NA NA NA	1.00 1.00 1.00 1.00 1.00	1.4600 1.0410 0.9280 0.8840 0.7290	3.2 6.4 7.9 8.7 12.7	2.00 4.00 5.00 5.50 8.00

DATA TABULATION

Vstd	(x axis) Qstd	(y axis)		Va	(x axis) Qa	(y axis)
0.9967 0.9925 0.9904 0.9894 0.9840	0.6827 0.9534 1.0672 1.1192 1.3499	1.4149 2.0010 2.2372 2.3464 2.8299		0.9957 0.9915 0.9894 0.9884 0.9830	0.6820 0.9524 1.0661 1.1181 1.3485	0.8851 1.2517 1.3995 1.4678 1.7702
Qstd slop intercept coefficie	t (b) = ent (r) =	2.11965 -0.02696 0.99991	n e r	Qa slope intercept coefficie	t (b) = ent (r) =	1.32729 -0.01686 0.99991
y axis =	SQRT[H2O(E	Pa/760)(298/	ra)]	y axis =	SQRT[H20(Γa/Pa)]

CALCULATIONS

Vstd = Diff. Vol[(Pa-Diff. Hg)/760](298/Ta) Qstd = Vstd/Time

Va = Diff Vol [(Pa-Diff Hg)/Pa]

Qa = Va/Time

For subsequent flow rate calculations:

Qstd = $1/m\{[SQRT(H2O(Pa/760)(298/Ta))] - b\}$ $Qa = 1/m\{[SQRT H2O(Ta/Pa)] - b\}$

TSP Sampler Calibration

SITE

Location: Lian Tang 3
Sampler: TE-5170 MFC (Serial # : 2359) May 6, 2017 Sam Wong Date: Tech:

CONDITIONS Barometric Pressure (in Hg): 39.92 Corrected Pressure (mm Hg): 1014 Temperature (deg F): 88 Temperature (deg K): 304 Average Press. (in Hg): 39.92 Corrected Average (mm Hg): 1014 Average Temp. (deg F): Average Temp. (deg K): 304

CALIBRATION ORIFICE

Make: Tisch Qstd Slope: 2.11965 TE-5025A Qstd Intercept: -0.02696 Model: Serial#: Date Certified: February 28, 2017

	CALIBRATIONS									
Plate or Test #	H2O (in)	Qstd (m3/min)	I (chart)	IC (corrected)	LINEAR REGRESSION					
1	12.00	1.881	56.0	64.03	Slope =	33.3004				
2	10.00	1.719	52.0	59.46	Intercept =	2.0876				
3	8.20	1.557	48.0	54.88	Corr. coeff.=	0.9987				
4	5.20	1.243	38.0	43.45						
5	3.20	0.978	30.0	34.30	# of Observations:	5				

Calculations

Qstd = 1/m[Sqrt(H2O(Pa/Pstd)(Tstd/Ta))-b]IC = I[Sqrt(Pa/Pstd)(Tstd/Ta)]

Qstd = standard flow rate

IC = corrected chart response

I = actual chart response

m = calibrator Qstd slope b = calibrator Qstd intercept

Ta = actual temperature during calibration (deg K)

Pa = actual pressure during calibration (mm Hg)

Tstd = 298 deg K

Pstd = 760 mm Hg For subsequent calculation of sampler flow:

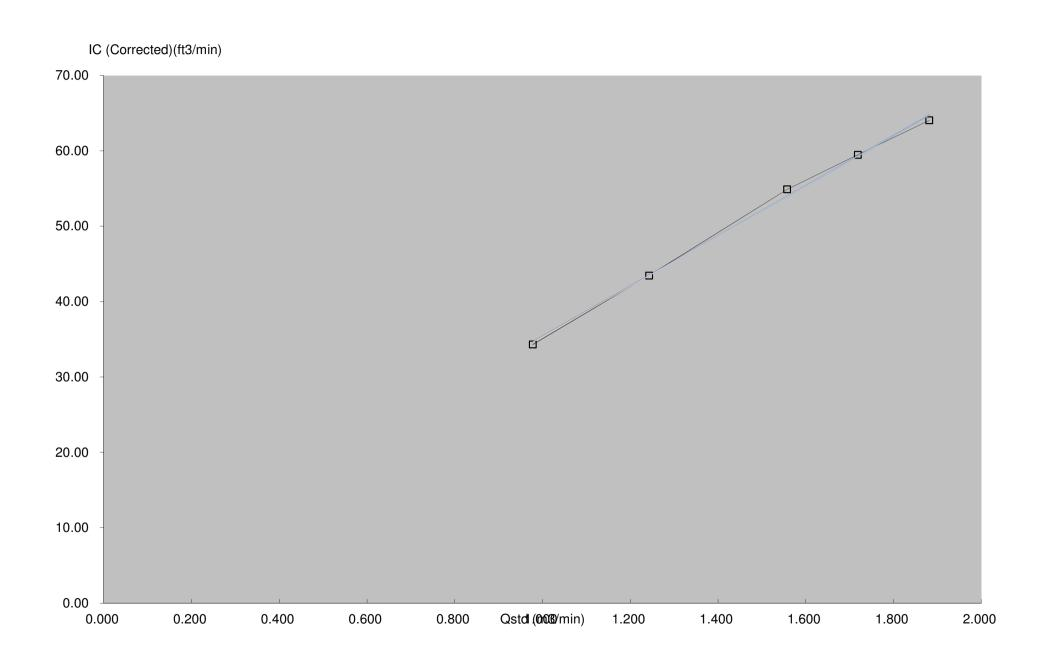
1/m((I)[Sqrt(298/Tav)(Pav/760)]-b)

= sampler slope = sampler intercept m

b

= chart response

Tav = daily average temperature Pav = daily average pressure





Certificate No. 607984

2 Pages Page

Customer: Enovative Environmental Service Limited

Address: Flat 6, 3/F, Block E, Wah Lok Industrial Centre, 31-35 Shan Mei Street, Shatin, N.T., Hong Kong.

Order No.: Q63261

Date of receipt

6-Sep-16

Item Tested

Description : Sound Level Calibrator

Manufacturer: Rion

I.D.

: 215901

: NC-74 Model

Serial No.

: 34857296

Test Conditions

Date of Test: 23-Sep-16

Supply Voltage : --

Ambient Temperature:

 $(23 \pm 3)^{\circ}C$

Relative Humidity: (50 ± 25) %

Test Specifications

Calibration check.

Ref. Document/Procedure: F21, Z02, IEC 60942.

Test Results

All results were within the IEC 60942 Class 1 specification.

The results are shown in the attached page(s).

Main Test equipment used:

Equipment No.	Description	Cert. No.	Traceable to
S014	Spectrum Analyzer	605758	NIM-PRC & SCL-HKSAR
S240	Sound Level Calibrator	601604	NIM-PRC & SCL-HKSAR
S041	Universal Counter	607883	SCL-HKSAR
S206	Sound Level Meter	605757	SCL-HKSAR

The values given in this Calibration Certificate only relate to the values measured at the time of the test and any uncertainties quoted will not include allowance for the equipment long term drift, variations with environmental changes, vibration and shock during transportation, overloading, mis-handling, or the capability of any other laboratory to repeat the measurement. Hong Kong Calibration Ltd. shall not be liable for any loss or damage resulting from the use of the equipment.

The test equipment used for calibration are traceable to International System of Units (SI), or by reference to a natural constant. The test results apply to the above Unit-Under-Test only

Calibrated by :

Approved by:

23-Sep-16

Alan Chu

This Certificate is issued by

Hong Kong Calibration Ltd.

Unit 8B, 24/F., Well Fung Industrial Centre, No. 58-76, Ta Chuen Ping Street, Kwai Chung, NT, Hong Kong.

Tel: 2425 8801 Fax: 2425 8646

The copyright of this certificate is owned by Hong Kong Calibration Ltd.. It may not be reproduced except in full.



Certificate No. 607984

Page 2 of 2 Pages

Results:

1. Generated Sound Pressure Level

UUT Nominal Value (dB)	Measured Value (dB)	IEC 60942 Class 1 Spec.
94	94.1	± 0.4 dB

Uncertainty: ± 0.1 dB

2. Short-term Level Fluctuation: 0.0 dB

IEC 60942 Class 1 Spec. : ± 0.1 dB

Uncertainty: ± 0.01 dB

3. Frequency

UUT Nominal Value (kHz)	Measured Value (kHz)	IEC 60942 Class 1 Spec.
1	1.002 1	± 1 %

Uncertainty: $\pm 3.6 \times 10^{-6}$

4. Total Distortion : < 1.3 %

IEC 60942 Class 1 Spec. : < 3 % Uncertainty : \pm 2.3 % of reading

Remark: 1. UUT: Unit-Under-Test

2. The uncertainty claimed is for a confidence probability of not less than 95%.

3. Atmospheric Pressure: 1018 hPa.

----- END -----



Certificate No. 608737

Page 3 Pages

Customer: Enovative Environmental Service Limited

Address: Flat 6, 3/F, Block E, Wah Lok Industrial Centre, 31-35 Shan Mei Street, Shatin, N.T., Hong Kong.

Order No.: Q63459

Date of receipt

22-Sep-16

Item Tested

Description: Sound Level Meter

Manufacturer: B&K

I.D.

Model

: 2238

Serial No.

: 2694908

Test Conditions

Date of Test:

3-Oct-16

Supply Voltage : --

Ambient Temperature :

 $(23 \pm 3)^{\circ}C$

Relative Humidity: (50 ± 25) %

Test Specifications

Calibration check.

Ref. Document/Procedure: Z01, IEC 651 and IEC 804.

Test Results

All results were within the IEC 651 Type1 and IEC 804 Type1 specification.

The results are shown in the attached page(s).

Main Test equipment used:

Equipment No. Description

Cert. No.

Traceable to

S017

Multi-Function Generator

C147450

SCL-HKSAR

S240

Sound Level Calibrator

601604

NIM-PRC & SCL-HKSAR

The values given in this Calibration Certificate only relate to the values measured at the time of the test and any uncertainties quoted will not include allowance for the equipment long term drift, variations with environmental changes, vibration and shock during transportation, overloading, mis-handling, or the capability of any other laboratory to repeat the measurement. Hong Kong Calibration Ltd. shall not be liable for any loss or damage resulting from the use of the equipment.

The test equipment used for calibration are traceable to International System of Units (SI), or by reference to a natural constant. The test results apply to the above Unit-Under-Test only

Calibrated by :

Kin Wong

Approved by:

This Certificate is issued by

Hong Kong Calibration Ltd.

Date:

3-Oct-16

Unit 8B, 24/F., Well Fung Industrial Centre, No. 58-76, Ta Chuen Ping Street, Kwai Chung, NT, Hong Kong. Tel: 2425 8801 Fax: 2425 8646



Certificate No. 608737

Page 2 of 3 Pages

Results:

1. SPL Accuracy

	UU	Γ Setting	Applied Value	UUT	
Range	nge Freq. Wgt. Bandwith Center		Center Freq.	(dB)	Reading (dB)
20 ~ 100	A	BB/F		94.0	94.0
	A	BB/S			94.0
	C	BB/F			94.0
$40 \sim 120$	A	BB/F		94.0	94.0
	A	BB/F		114.0	114.2

IEC 60651 Type 1 Spec. : \pm 0.7 dB

Uncertainty: ± 0.1 dB

2. Level Stability: 0.0 dB

IEC 60651 Type 1 Spec. : \pm 0.3 dB

Uncertainty: ± 0.1 dB

3. Linearity

3.1 Level Linearity

UUT Range	Applied	UUT Reading	Variation	IEC 60651 Type 1 Spec.
(dB)	Value (dB)	(dB)	(dB)	(Primary Indicator Range)
140	114.0	114.0	0.0	± 0.7 dB
130	104.0	104.0	0.0	
120	94.0	94.0 (Ref.)		
110	84.0	84.0	0.0	
100	74.0	74.0	0.0	
90	64.0	64.0	0.0	
80	54.0	54.0	0.0	

Uncertainty: ± 0.1 dB

3.2 Differential level linearity

UUT Range (dB)	Applied Value (dB)	UUT Reading (dB)	Variation (dB)	IEC 60651 Type 1 Spec.	
120	84.0	84.1	+0.1	± 0.4 dB	
	94.0	93.9 (Ref.)			
	95.0	95.0	0.0	± 0.2 dB	

Uncertainty: $\pm 0.1 \text{ dB}$



Certificate No. 608737

Page 3 of 3 Pages

4. Frequency Weighting

A weighting

Freque	ency	Attenuation (d	B)	IEC 60651 Type 1 Spec.		
31.5	Hz	-39.3		- 39.4 dB, ± 1.5	5 dB	
63	63 Hz -26.2			- 26.2 dB, ± 1.5 dB		
125	Hz	-16.2		- 16.1 dB, ± 1	dB	
250	Hz	-8.7		- 8.6 dB, ± 1	dB	
500	Hz	-3.2		- 3.2 dB, ± 1	dB	
1 1	kHz	0.0	(Ref)	$0 \text{ dB}, \pm 1$	dB	
2 1	kHz	+1.2	-	+ 1.2 dB, ± 1	dB	
4 1	kHz	+1.0		+ 1.0 dB, ± 1	dB	
8 1	kHz	-1.2		- 1.1 dB, + 1.5 dB	~ -3 dB	
16 1	kHz	-6.7		- 6.6 dB, + 3 dB	~- ∞	

Uncertainty: $\pm 0.1 \text{ dB}$

5. Time Averaging

Applied Burst duty Factor	Applied Leq Value (dB)	UUT Reading (dB)	IEC 60804 Type 1 Spec.
continuous	40.0	40.0	
1/10	40.0	39.9	± 0.5 dB
$1/10^2$	40.0	39.9	
$1/10^3$	40.0	39.9	± 1.0 dB
$1/10^4$	40.0	39.5	

Uncertainty: ± 0.1 dB

Remarks:

- 1. UUT: Unit-Under-Test
- 2. The uncertainty claimed is for a confidence probability of not less than 95%.
- 3. Atmospheric Pressure: 1013 hPa
- 4. The UUT was adjusted with the laboratory's sound calibrator at the reference sound pressure level before the calibration.

----- END -----



Appendix D EM&A Monitoring Schedules

Entrusted Portion of Widening of Tolo Highway / Fanling Highway between Island House Interchange and Fanling Stage 2 Impact Monitoring & Site Auditing Schedule for May 2017

			May 2017			
Sun	Mon	Tue	Wed	Thu	Fri	Sat
	1 Labour Day	2 ET Site Walk(02:30pm – 4:00pm)	The Birthday of the Buddha	4 24-hour TSP + 3 x 1-hour TSP, Noise (SR77)	5	6
7	8 ET Site Walk(09:30am – 11:00am)	9	10 24-hour TSP + 3 x 1-hour TSP, Noise (SR77)	11	12	13
14	15	16 24-hour TSP + 3 x 1-hour TSP, Noise (SR77)	17 ET Site Walk(09:30 am – 11:00 am) with Liantang Project-wide ET and IEC + SSEMC	18	19	20
21	22 ET Site Walk(09:30am – 11:00am) 24-hour TSP + 3 x 1-hour TSP, Noise (SR77)	23	24	25	26 24-hour TSP + 3 x 1-hour TSP	27
28	29 ET Site Walk(09:30am – 11:00 am) with Fanling Stage 2 IEC & Liantang Project-wide ET and IEC	30 Tuen Ng Festival	31		1	

Entrusted Portion of Widening of Tolo Highway / Fanling Highway between Island House Interchange and Fanling Stage 2 Impact Monitoring & Site Auditing Schedule for June 2017

			June 2017			
Sun	Mon	Tue	Wed	Thu	Fri	Sat
				24-hour TSP + 3 x 1-hour TSP, Noise (SR77)	2	3
4	5 ET Site Walk(09:30am – 11:00am)	6	7 24-hour TSP + 3 x 1-hour TSP, Noise (SR77)	8	9	10
11	12 ET Site Walk(09:30am – 11:00am)	13 24-hour TSP + 3 x 1-hour TSP, Noise (SR77)	16	14	15	16
18	19 24-hour TSP + 3 x 1-hour TSP, Noise (SR77)	20	21 ET Site Walk(09:30 am – 11:00 am) with Liantang Project-wide ET and IEC + SSEMC (To be confirmed)	22	23 24-hour TSP + 3 x 1-hour TSP	24
25	26 ET Site Walk(09:30am – 11:00 am) with Fanling Stage 2 IEC & Liantang Project-wide ET and IEC (To be confirmed)	27	28	29 24-hour TSP + 3 x 1-hour TSP, Noise (SR77)	30	



Appendix E Meteorological Data Extracted from Hong Kong Observatory

Daily Extract of Meteorological Observations , May 2017

			Но	ng Kong O	bserva	itory			King's Park	Waglan Is	sland^
Day	Mean Pressure (hPa)	Air T Absolute Daily Max (deg. C)	Mean (deg. C)	Absolute Daily Min (deg. C)	Mean Dew Point (deg. C)	Mean Relative Humidity (%)	Mean Amount of Cloud (%)	Total Rainfall (mm)	Total Bright Sunshine (hours)	Prevailing Wind Direction (degrees)	Mean Wind Speed (km/h)
01	1012.6	29.5	25.0	22.6	21.4	81	58	0.0	7.5	***	***
02	1011.9	28.1	26.1	24.3	23.3	85	83	0.0	2.4	***	***
03	1011.4	31.3	27.5	25.6	24.0	82	79	Trace	3.9	***	***
04	1011.9	27.6	24.9	22.9	23.2	90	84	42.5	0.2	***	***
05	1013.7	29.8	26.1	23.4	22.4	81	59	0.0	5.4	***	***
06	1014.8	31.1	27.5	25.3	23.4	79	65	Trace	7.1	***	***
07	1014.6	27.7	25.6	24.8	23.0	86	82	1.8	2.5	***	***
08	1012.0	28.6	25.9	23.1	22.9	83	87	9.2	5.3	***	***
09	1012.4	29.3	25.9	22.6	22.3	81	77	10.8	6.8	***	***
10	1013.8	29.6	27.1	25.3	23.5	81	84	0.0	1.3	***	***
11	1013.8	31.6	27.5	25.7	23.9	81	77	0.0	6.4	***	***
12	1010.9	30.7	27.5	26.0	22.8	76	86	Trace	5.6	***	***
13	1010.2	26.6	25.8	24.5	22.1	80	85	4.7	0.0	***	***
14	1010.4	29.5	26.7	24.8	23.9	85	76	Trace	3.1	***	***
15	1008.7	27.0	25.5	24.6	24.3	94	86	38.5	0.1	***	***
16	1007.6	26.6	25.0	23.6	22.3	85	84	3.0	1.0	***	***
17	1009.7	29.9	26.0	23.8	21.5	77	76	0.0	9.0	***	***
18	1012.0	27.4	25.5	24.3	20.5	74	86	0.1	1.4	***	***
19	1011.0	26.0	24.6	23.7	21.0	80	88	0.7	0.1	***	***
20	1008.7	24.8	23.9	22.7	21.8	88	88	0.3	0.0	***	***
21	1007.7	24.9	23.9	23.0	22.2	90	88	4.4	0.1	***	***
22	1008.1	25.2	24.6	23.8	23.4	93	88	5.6	0.1	***	***
23	1007.8	28.5	26.1	24.6	24.9	93	86	4.1	4.8	***	***
24	1006.8	26.2	25.3	24.2	24.5	95	92	273.6	0.0	***	***
25	1008.7	28.5	25.5	23.9	21.6	79	84	0.0	3.4	***	***
26	1010.2	26.8	25.0	23.9	20.3	76	72	0.0	0.1	***	***
27	1010.0	30.4	26.1	24.0	18.6	65	56	Trace	7.5	***	***
28	1009.6	30.5	26.7	24.8	20.0	68	43	0.0	11.5	***	***
29	1009.9	30.3	26.6	24.9	21.4	74	48	0.0	10.5	***	***
30	1009.4	30.9	27.0	25.1	23.2	80	70	Trace	7.4	***	***
31	1006.6	31.3	28.2	25.6	24.1	79	69	0.0	11.5	***	***
Mean/Total	1010.5	28.6	26.0	24.2	22.5	82	77	399.3	126.0	***	***
Normal [§]	1009.3	28.4	25.9	24.1	22.6	83	76	304.7	140.4	080	19.7

^{***} unavailable

[^] Information of wind direction and wind speed for Waglan Island are based on automatic weather station data since January 1989



Appendix F Air Quality Monitoring Results and their Graphical Presentation

Appendix F

Note:

Air Quality Monitoring Results and their Graphical Presentation

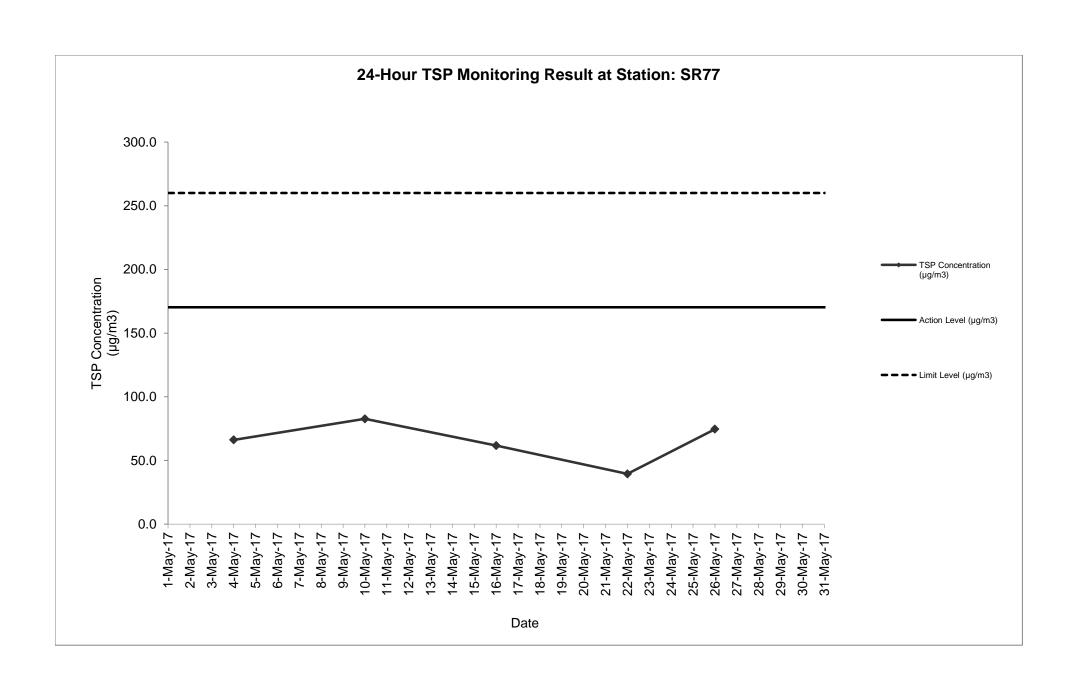
24-Hour TSP Monitoring Result at Station: SR77

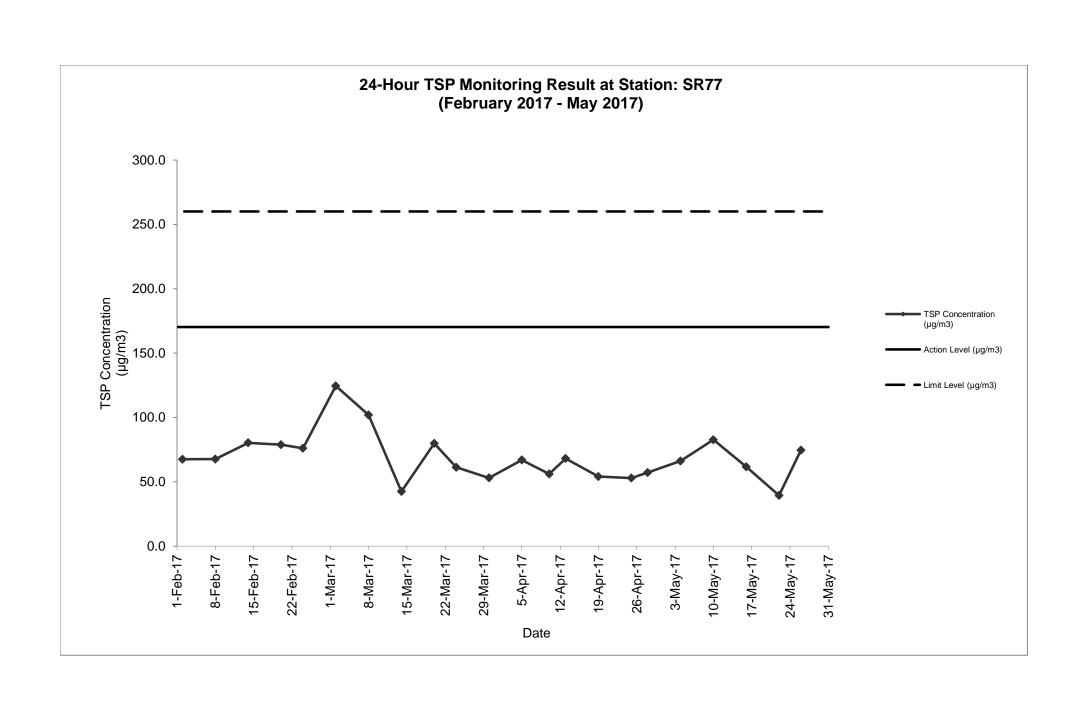
Sampling Date	Weather Condition	Starting Time	Paper No.	Wt. of paper (g)			Elapse Time			Flow Rate (CFM)			Flow Rate (m³/min)			Total Volume C	TSP Concentration	Action Level	Limit Level	Wind speed	Wind direction	NOE	IR
				Initial Wt.	Final Wt.	Wt. of Dust	Initial	Final	Sampling Hour	Initial	Final	Avg Flow Rate	Initial	Final	Avg Flow Rate	(m³)	(µg/m³)	(µg/m3)	(µg/m3)	m/s	direction		
4-May-17	Rainy	12:10	CC40	2.8544	2.9920	0.1376	6439.67	6463.67	24.00	51	51	51.0	1.44	1.44	1.44	2079.59	66.2	170.3	260.0	<5	N		
10-May-17	Cloudy	12:11	CC42	2.8358	3.0078	0.1720	6466.67	6490.67	24.00	51	51	51.0	1.44	1.44	1.44	2079.59	82.7	170.3	260.0	<5	N		
16-May-17	Cloudy	12:10	CC44	2.8647	2.9930	0.1283	6493.67	6517.67	24.00	51	51	51.0	1.44	1.44	1.44	2079.59	61.7	170.3	260.0	<5	N		
22-May-17	Cloudy	12:09	CC46	2.8895	2.9715	0.0820	6520.67	6544.67	24.00	51	51	51.0	1.44	1.44	1.44	2079.59	39.4	170.3	260.0	<5	N		
26-May-17	Fine	12:11	CC48	2.8533	3.0084	0.1551	6547.67	6571.67	24.00	51	51	51.0	1.44	1.44	1.44	2079.59	74.6	170.3	260.0	<5	N		
					_	_	_					_		_		Average	64.9			_	_	_	

Min 39.4 82.7 Max

No major dust source observed during the monitoring period Data in **Bold** denotes exceedanece of respective Action Level

Data in **Bold Underline** denotes exceedance of respective Limit Level





Appendix F

Air Quality Monitoring Results and their Graphical Presentation

Detailed Calculation of 1-Hour TSP Monitoring Result at Station: SR77

Sampling Date	Weather Condition	Starting Time	Paper No.	Wt. of paper (g)			Elapse Time			Flow Rate (CFM)			Flow Rate (m³/min)			Total Volume	TSP Concentratio	Action Level	Limit Level	Wind speed	Wind
				Initial Wt.	Final Wt.	Wt. of Dust	Initial	Final	Sampling Hour	Initial	Final	Avg Flow Rate	Initial	Final	Avg Flow Rate	(m³)	(μg/m³)	(µg/m3)	(µg/m3)	m/s	direction
4-May-17	Rainy	09:00	CC41A	2.8400	2.8502	0.0102	6436.67	6437.67	1.00	51	51	51.0	1.44	1.44	1.44	86.65	117.7	292.7	500.0	<5	N
	Rainy	10:03	CC41B	2.8371	2.8468	0.0097	6437.67	6438.67	1.00	51	51	51.0	1.44	1.44	1.44	86.65	111.9	292.7	500.0	<5	N
	Rainy	11:06	CC41C	2.8194	2.8292	0.0098	6438.67	6439.67	1.00	51	51	51.0	1.44	1.44	1.44	86.65	113.1	292.7	500.0	<5	N
10-May-17	Cloudy	09:00	CC43A	2.8696	2.8867	0.0171	6463.67	6464.67	1.00	51	51	51.0	1.44	1.44	1.44	86.65	197.3	292.7	500.0	<5	N
	Cloudy	10:03	CC43B	2.8612	2.8781	0.0169	6464.67	6465.67	1.00	51	51	51.0	1.44	1.44	1.44	86.65	195.0	292.7	500.0	<5	N
	Cloudy	11:08	CC43C	2.8578	2.8741	0.0163	6465.67	6466.67	1.00	51	51	51.0	1.44	1.44	1.44	86.65	188.1	292.7	500.0	<5	N
16-May-17	Cloudy	09:00	CC45A	2.8328	2.8496	0.0168	6490.67	6491.67	1.00	51	51	51.0	1.44	1.44	1.44	86.65	193.9	292.7	500.0	<5	N
	Cloudy	10:03	CC45B	2.8171	2.8341	0.0170	6491.67	6492.67	1.00	51	51	51.0	1.44	1.44	1.44	86.65	196.2	292.7	500.0	<5	N
	Cloudy	11:09	CC45C	2.8209	2.8381	0.0172	6492.67	6493.67	1.00	51	51	51.0	1.44	1.44	1.44	86.65	198.5	292.7	500.0	<5	N
22-May-17	Cloudy	09:00	CC47A	2.8460	2.8562	0.0102	6517.67	6518.67	1.00	51	51	51.0	1.44	1.44	1.44	86.65	117.7	292.7	500.0	<5	N
	Cloudy	10:03	CC47B	2.8314	2.8414	0.0100	6518.67	6519.67	1.00	51	51	51.0	1.44	1.44	1.44	86.65	115.4	292.7	500.0	<5	N
	Cloudy	11:07	CC47C	2.8421	2.8524	0.0103	6519.67	6520.67	1.00	51	51	51.0	1.44	1.44	1.44	86.65	118.9	292.7	500.0	<5	N
26-May-17	Fine	09:00	CC49A	2.8467	2.8575	0.0108	6544.67	6545.67	1.00	51	51	51.0	1.44	1.44	1.44	86.65	124.6	292.7	500.0	<5	N
	Fine	10:03	CC49B	2.8437	2.8541	0.0104	6545.67	6546.67	1.00	51	51	51.0	1.44	1.44	1.44	86.65	120.0	292.7	500.0	<5	N
	Fine	11:09	CC49C	2.8417	2.8527	0.0110	6546.67	6547.67	1.00	51	51	51.0	1.44	1.44	1.44	86.65	126.9	292.7	500.0	<5	N
																Average	149.0				

Min

Max

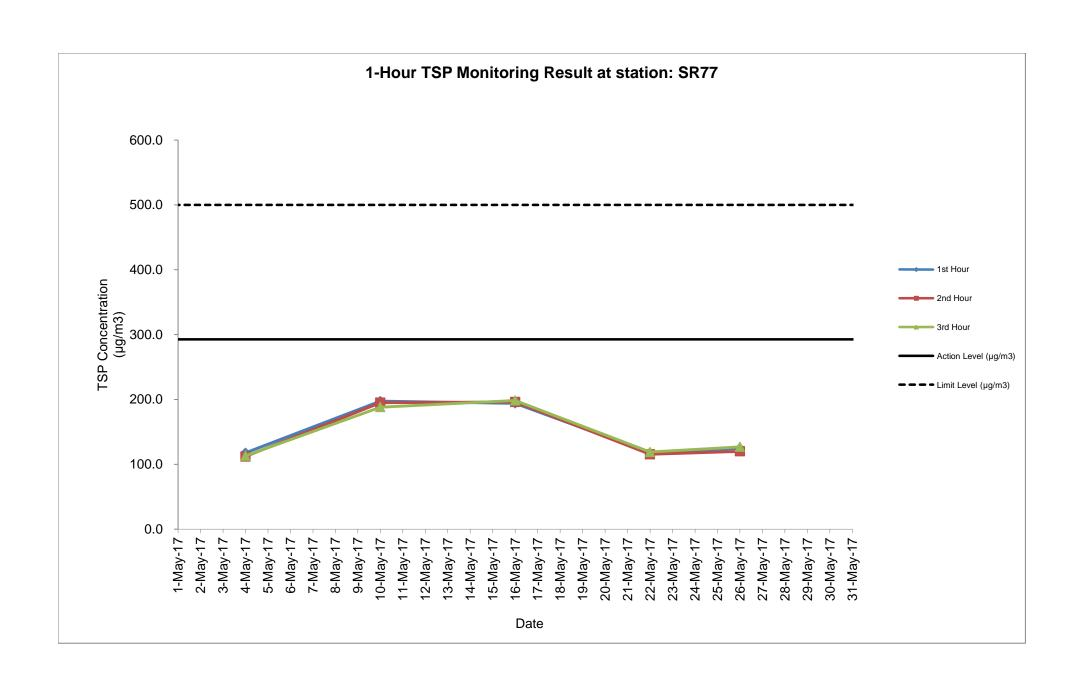
111.9

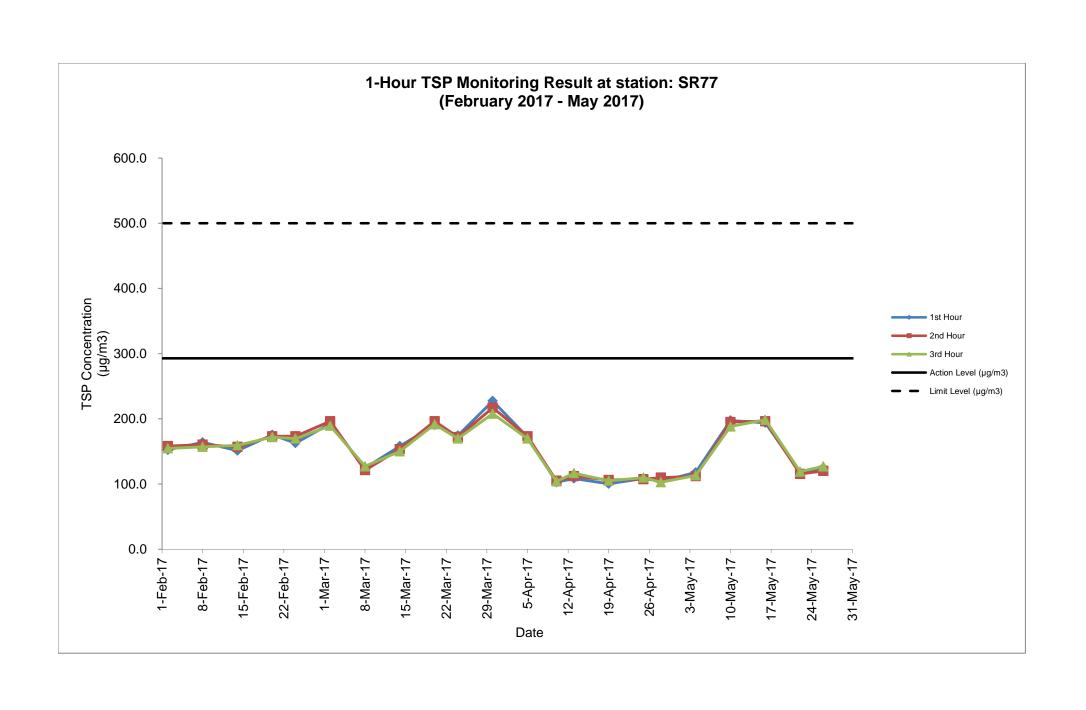
198.5

Note:

No major dust source observed during the monitoring period Data in **Bold** denotes exceedanece of respective Action Level

Data in **Bold Underline** denotes exceedance of respective Limit Level







Appendix G Summary of Event and Action Plan



Event and Action Plan for Air Quality

Event	Action			
	ET Leader	IEC	ER	Contractor
Action level being	 Identify source; 	Check monitoring data submitted	 Notify Contractor. 	1. Rectify any unacceptable
exceeded by one sampling day	2. Inform IEC and ER;	by ET;		practice;
sampling day	3. Repeat measurement to confirm finding;	Check Contractor's working method.		Amend working methods if appropriate.
	4. Increase monitoring frequency to daily.			
Action level being	 Identify source; 	Check monitoring data submitted	1. Confirm receipt of notification of	
exceeded by two or more consecutive	2. Inform IEC and ER;	by ET;	failure in writing;	actions to IEC within 3 working
sampling days	3. Repeat measurements to confirm	2. Check Contractor's working	Notify Contractor;	days of notification;
	findings;	method;	3. Ensure remedial measures	Implement the agreed proposals;
	4. Increase monitoring frequency to daily;	Discuss with ET and Contractor on possible remedial measures;	properly implemented.	Amend proposal if appropriate.
	5. Discuss with IEC and Contractor on remedial actions required;	Advise the ER on the effectiveness of the proposed remedial measures;		
	6. If exceedance continues, arrange meeting with IEC and ER;	Supervise Implementation of remedial measures.		
	If exceedance stops, cease additional monitoring.			



Event	Action			
	ET Leader	IEC	ER	Contractor
Limit level being exceeded by one sampling day	Identify source; Inform IEC, ER, Contractor and EPD:	Check monitoring data submitted by ET; Check Contractor's working	Confirm receipt of notification of exceedance in writing; Notific Contractor:	Take immediate action to avoid further exceedance; Submit proposels for remadial.
	3. Repeat measurement to confirm finding; 4. Increase monitoring frequency to daily; 5. Assess effectiveness of Contractor's remedial actions and keep IEC, EPD and ER informed of the results.	 Check Contractor's working method; Discuss with ET and Contractor on possible remedial measures; Advise ER on the effectiveness of the proposed remedial measures; Supervise implementation of remedial measures. 	Notify Contractor; Ensure remedial measures properly implemented.	 Submit proposals for remedial actions to IEC within 3 working days of notification; Implement the agreed proposals; Amend proposal if appropriate.
Limit level being exceeded by two or more consecutive sampling days	 Notify IEC, ER, Contractor, and EPD; Identify source; Repeat measurement to confirm findings; Increase frequency to daily; Analyse Contractor's working procedures to determine possible mitigation to be; Arrange meeting with IEC and ER to discuss the remedial actions to be taken; Assess effectiveness of Contractor's remedial actions and keep IEC, EPD and ER informed of the results; If exceedance stops, cease additional monitoring. 	Discus amongst ER, ET, and Contractor on the potential remedial actions; Review Contractor's remedial actions whenever necessary to assure their effectiveness and advise ER accordingly; Supervise the implementation of remedial measures.	 Confirm receipt of notification of exceedance in writing; Notify Contractor; In consultation with the IEC, agree with the Contractor on the remedial measures to be implemented; Ensure remedial measures properly implemented; If exceedance continues, consider what portion of the work is responsible and instruct the Contractor to stop that portion of work until the exceedance is abated. 	 Take immediate action to avoid further exceedance; Submit proposals for remedial actions to IEC within 3 working days of notification; Implement the agreed proposals; Resubmit proposals if problem still not under control; Stop the relevant portion of works as determined by ER until the exceedance is abated.



Event and Action Plan for Noise

Event	Action											
	ET Leader	IEC	ER	Contractor								
Action Level	 Notify IEC and the Contractor. Carry out investigation. 	Review with analysed results submitted by ET.	Confirm receipt of notification of failure in writing.	Submit noise mitigation proposals to IEC.								
	Report the results of investigation to IEC and the Contractor.	Review the proposed remedial measures by the Contractor and advise ER accordingly.	 Notify the Contractor. Require the Contractor to 	Implement noise mitigation proposals.								
	Discuss with the Contractor and formulate remedial measures.	Supervise the implement of remedial measures.	,									
	5. Increase monitoring frequency to check mitigation effectiveness.	remediai measures.	Ensure remedial measures are properly implemented.									
Limit Level 1. Notify IEC, ER, EPD and the Contractor on the Contractor. 1. Discuss amongst ER, ET Leader and the Contractor on the Contractor on the Contractor.	Confirm receipt of notification of failure in writing.	Take immediate action to avoid further exceedance.										
	2. Identify the source.	potential remedial actions.	2. Notify the Contractor.	2. Submit proposals for remedial								
	Repeat measurement to confirm findings.	Review the Contractor's remedial actions whenever necessary to	Require the Contractor to propose remedial measures for	actions to IEC within 3 working days of notification.								
	4. Increase monitoring frequency.	assure their effectiveness and advise ER accordingly.	the analysed noise problem.	3. Implement the agreed proposals.								
	Carry out analysis of Contractor's working procedures to determine		Ensure remedial measures are properly implemented.	Resubmit proposals if problem still not under control.								
	possible mitigation to be implemented.	remediai measures.	5. If exceedance continues, consider what activity of the	5. Stop the relevant activity of works as determined by the ER until the								
	Inform IEC, ER, and EPD the causes & actions taken for the exceedances.		work is responsible and instruct the Contractor to stop that activity of work until the exceedance is abated.	exceedance is abated.								
	7. Assess effectiveness of the Contractor's remedial actions and keep IEC, EPD and ER informed of the results.		abated.									
	If exceedance stops, cease additional monitoring.											



Event and Action Plan for Water Quality

Event and Action Plan								
Event	Action							
	ET Leader	IEC	ER	Contractor				
Action level being exceeded by one sampling day	Repeat in-situ measurement on next day of exceedance to confirm findings;	Check monitoring data submitted by ET & Contractor's working methods;	Confirm receipt of notification of failure in writing; Notify, Contractor	Inform the ER & confirm notification of the non-compliance in writing;				
	Identify source(s) of impact;			2. Rectify unacceptable practice;				
	3. Inform IEC, Contractor & ER;			3. Amend working methods if				
	 Check monitoring data, all plant, equipment & contractor's working methods; 			appropriate.				
Action level being exceeded by two or more consecutive	Repeat measurement on next day of exceedance to confirm findings;	Checking monitoring data submitted by ET & Contractor's working method;	 Discuss with IEC on the proposed mitigation measures; Ensure mitigation measures 	Inform the Engineer & confirm notification of the non-compliance in writing;				
sampling days	Identify source(s) of impact;	2. Discuss with ET & Contractor on	properly implemented;	2. Rectify unacceptable practice;				
	3. Inform IEC, Contractor, ER & EPD;	possible remedial actions; 3. Review the proposed mitigation	Assess the effectiveness of the implemented mitigation	Check all plant & equipment & consider changes of working				
	4. Check monitoring data, all plant,	measures submitted by Contractor & advise the ER	measures.	methods;				
	equipment & Contractor's working methods;	accordingly;		Submit proposal of mitigation measures to ER within 3 working				
	5. Discuss mitigation measures with IEC, ER & Contractor;	Supervise the implementation of mitigation measures.		days of notification & discuss with ET, IEC & ER;				
	Ensure mitigation measures are implemented;			Implement the agreed mitigation measures.				
	7. Increase monitoring to daily until no exceedance of Action level.							



Event	Action			
	ET Leader	IEC	ER	Contractor
Limit level being exceeded by one sampling day	 Repeat measurement on next day of exceedance to confirm findings; Identify source(s) of impact; Inform IEC, contractor, ER & EPD; Check monitoring data, all plant, equipment & contractor's working methods; Discuss mitigation measures with IEC, Contractor & ER. 	 Checking monitoring data submitted by ET & Contractor's working method; Discuss with ET & Contractor on the possible mitigation measures; Review the proposed mitigation measures submitted by Contractor & advise the ER accordingly. 	Confirm receipt of notification of failure in writing; Discuss with IEC, ET & Contractor on the proposed mitigation measures; Request Contractor to review the working methods.	 Inform the ER & confirm notification of the non-compliance in writing; Rectify unacceptable practice; Check all plant & equipment & consider changes of working methods; Submit proposal of mitigation measures to ER within 3 working days of notification & discuss with ET, IEC & ER.
Limit level being exceeded by two or more consecutive sampling days	 Repeat measurement on the next day of exceedance to confirm findings; Identify source(s) of impact; Inform IEC, Contractor, ER & EPD; Check monitoring data, all plant, equipment & Contractor's working methods; Discuss mitigation measures within IEC, Contractor & ER; Ensure mitigation measures are implemented; Increase the monitoring frequency to daily until no exceedance of Limit level for two consecutive days. 	 Checking monitoring data submitted by ET & Contractor's working method; Discuss with ET & Contractor on potential remedial actions; Review Contractor's mitigation measures whenever necessary to assure their effectiveness & advise the ER accordingly; Supervise the implementation of mitigation measures. 	review the working methods;	 Take immediate action to avoid further exceedance; Submit proposal of mitigation measures to ER within 3 working days of notification & discuss with ET, IEC & ER; Implement the agreed mitigation measures; Resubmit proposals of mitigation measures if problem still not under control; As directed by the Engineer, to slow down or to stop all or part of the construction activities until no exceedance of Limit level.



Appendix H Noise Monitoring Results and their Graphical Presentation

Appendix H Noise Monitoring Results and their Graphical Presentation

Noise Monitoring Result at SR77

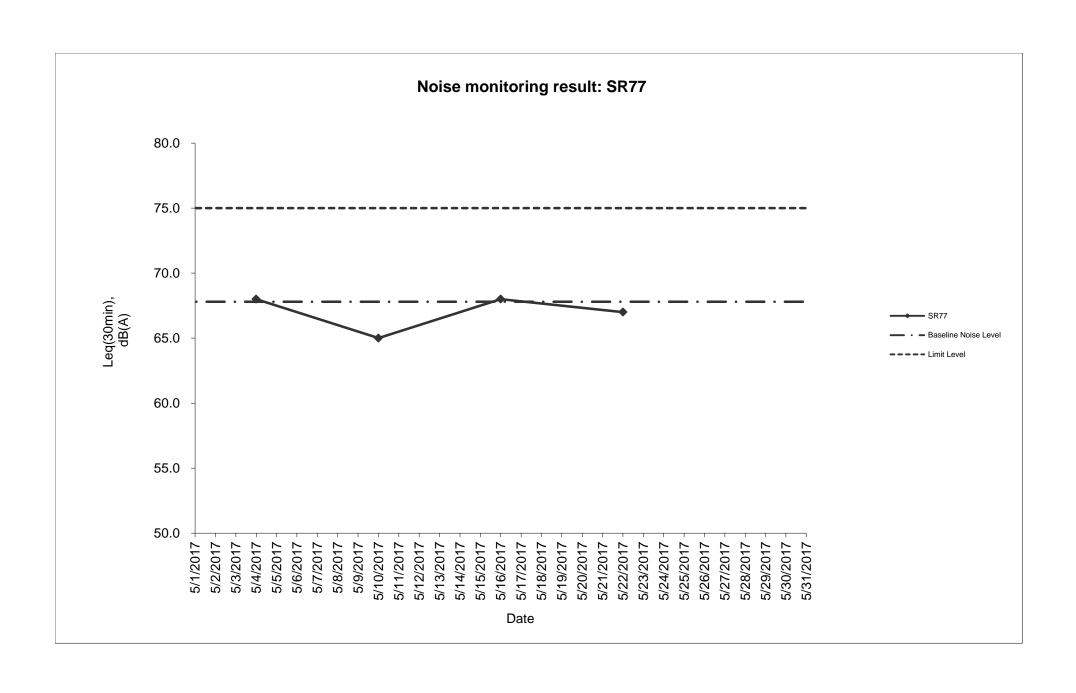
Date	Weather	Start	End	Measured Noise Level (dB(A))*		Baseline Corrected	Baseline Noise Level	Limit Level	Exceedance	
	Condition	Time	Time	L10(30min)	L90(30min)	Leq(30min)	Level, dB(A)**	(dB(A)), Leq(30min)	dB(A)	(Y / N)
2017/05/04	Rainy	11:30	12:00	88.0	66.5	68.0	-	67.8	75.0	N
2017/05/10	Cloudy	11:30	12:00	91.0	60.0	65.0	-	67.8	75.0	N
2017/05/16	Cloudy	11:30	12:00	93.0	61.5	68.0	-	67.8	75.0	N
2017/05/22	Cloudy	11:30	12:00	92.0	62.0	67.0	-	67.8	75.0	N

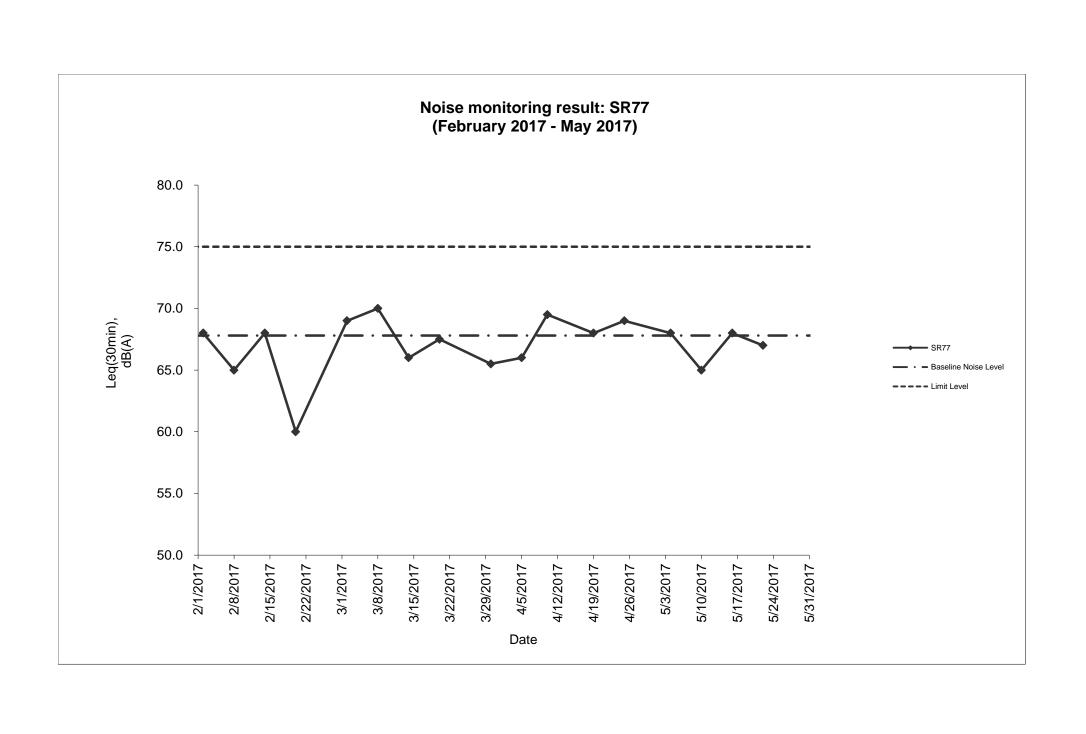
Average	67.0
Minimum	65.0
Maximum	68.0

Remarks

^{* +3}dB(A) Façade effect correction included

^{**} Baseline corrected level is only calculated when measured noise level (Leq) > limit level.







Appendix K Waste Flow Table

Monthly Summary Waste Flow Table

		Actual Quantities of Inert C&D Materials Generated Monthly						Actual	Quantities of	C&D Wastes	Generated M	onthly
		Hard Rock							Paper/			
	Total	and Large		Soil Reused	Soil Reused				cardboard			General
	Quantity	Broken		in the	in other	Soil Disposed			packaging		Chemical	Refuse
Month	Generated	Concrete	Soil	Contract	Projects	as Public Fill	Imported Fill	Metals	(Note 3)	Plastics	Waste	(Note 2)
Unit	(in '000m ³)	(in '000m ³)	(in '000m ³)	(in '000m ³)	(in '000m ³)	(in '000m ³)	(in '000m ³)	(in '000m ³)	(in '000m ³)	(in '000m ³)	(in m ³)	(in '000m ³)
Jan-17	1.150	0.204	0.946	0.150	•	0.796	1.150	-	-	0.001	ı	0.170
Feb-17	1.160	0.308	0.852	0.192	-	0.660	0.926	-	-	0.001	·	0.140
Mar-17	2.287	0.565	1.722	0.060	-	1.662	1.055	-	-	-	i	0.115
Apr-17	1.003	0.064	0.939	0.036	1	0.903	0.463	-	-	0.004	ı	0.075
May-17	0.497	0.005	0.492	0.120	-	0.372	0.050	0.767	-	-	ı	0.105
Jun-17	ı		-									
Sub-Total	6.097	1.146	4.951	0.558	•	4.393	3.644	0.767	•	0.006	•	0.605
Jul-17	-		-									
Aug-17	-		-									
Sep-17	-		-									
Oct-17	-		-									
Nov-17	-		-								-	
Dec-17	-		-									
Total	6.097	1.146	4.951	0.558	-	4.393	3.644	0.767	-	0.006	-	0.605

Note:

- 1. Assume the density of soil fill is 2 ton/m³.
- 2. Assume the density of rock and broken concrete is 2.5 ton/m³.
- 3. Assume each truck of C&D wastes is 5m³.
- 4. The inert C&D materials except slurry and bentonite are disposed at Tuen Mun 38.
- 5. The slurry and bentonite are disposed at Tseung Kwun O 137.
- 6. The non-inert C&D wastes are disposed at NENT.
- 7. Assume the density of metal is 7,850 kg/m³.



Appendix L Implementation Schedule of Environmental Mitigation Measures (EMIS)



Impact	Environmental Protection Measures	Timing	Responsibility	Implementation Status #
Air Quality				
Air Quality during Construction	Restricting heights from which materials are dropped, as far as practicable to minimize the fugitive dust arising from unloading/loading.	During Construction	Contractor	✓
	• All stockpiles of excavated materials or spoil of more than 50m ³ shall be enclosed, covered or dampened during dry or windy conditions.			✓
	Effective water sprays shall be used to control potential dust emission sources such as unpaved haul roads and active construction areas.			✓
	All spraying of materials and surfaces shall avoid excessive water usage.			✓
	Vehicles that have the potential to create dust while transporting materials shall be covered, with the cover properly secured and extended over the edges of the side and tail boards.			✓
	Materials shall be dampened, if necessary, before transportation.			✓
	Travelling speeds shall be controlled to reduce traffic induced dust dispersion and re-suspension within the site from the operating haul trucks.			✓
	Vehicle washing facilities shall be provided to minimise the quantity of material deposited on public roads.			✓
Air Quality during Operation	Not required	N/A	N/A	N/A
Noise		•	•	•
Noise during Construction	Use of silenced plant or plant equipped with mufflers or dampers in substitute of ordinary plant.	During Construction	Contractor	√
	Reduce the number of equipment and their percentage on-time.			✓
Noise during Operation	Not required	N/A	N/A	N/A
Water Quality			•	,
Water Quality during	Road Widening Works, Earthworks and Culvert Extension Works			
Construction	Wastewater generated from any concrete batching washdown of equipment or similar activities should be discharged into foul sewers, after the removal of settable solids, and pH adjustment as necessary. All sewage discharges from the study area should meet the TM standards and approval from EPD through the licensing process is required.	During Construction	Contractor	✓

Notes (*):

 \checkmark – Compliance; Rem – Reminder; Obs – Observation; N/C – Non Compliance; N/A – Not Applicable



Impact	Environmental Protection Measures	Timing	Responsibility	Implementation Status #
	 Sand traps, oil interceptors and other pollution prevention installations should be provided, properly cleaned and maintained. 			✓
	 Runoff from exposed working areas, unfinished slopes and from unlined temporary channels should be directed to stilling basins and/or silt traps before discharging to the drainage outfalls. 			✓
	 Regular inspections of stilling basins and/or silt traps is required to ensure that sediment is not conveyed into the existing drainage system. 			✓
	Open stockpiles should be covered with a tarpaulin cover.			✓
	 During the wet season, any exposed top soils should be covered with a tarpaulin, shotcreted or hydroseeded. 			✓
	 Sand and silt from wash-water from vehicle washing should be settled out before discharging into storm drains. 			✓
	 Fuels should be stored in bunded areas such that spillage can be easily collected. 			✓
Water Quality during Operation	Not required	N/A	N/A	N/A
Waste Management				
Waste Management during Construction	General Waste			
Construction	Transport of wastes off site as soon as possible.	During Construction	Contractor	✓
	Maintenance of accurate waste records.			✓
	Minimisation of waste generation for disposal (via reduction/recycling/re-use).			✓
	No on-site burning will be permitted.			✓
	Use of re-useable metal hoardings/signboards.			✓
	Vegetation from site clearance			
	Segregation of materials to facilitate disposal.	During Construction	Contractor	✓
	Mulching to reduce bulk and where possible review opportunities for the possible beneficial use within landscaping areas.			✓



Impact	Environmental Protection Measures	Timing	Responsibility	Implementation Status #
	<u>Demolition Wastes</u>			
	Segregation of materials to facilitate disposal.	During Construction	Contractor	✓
	Appropriate stockpile management.			✓
	Excavated Materials			
	Segregation of materials to facilitate disposal / reuse.	During Construction	Contractor	✓
	Appropriate stockpile management.			✓
	Re-use of excavated material on or off site (where possible).			✓
	Special handling and disposal procedures in the event that contaminated materials are excavated.			N/A
	Construction Wastes			
	• Segregation of materials to facilitate recycling/reuse (within designated area in appropriate containers/stockpiles).	During Construction	Contractor	✓
	Appropriate stockpile management.			✓
	Planning to reduce over ordering and waste generation.			✓
	Recycling and re-use of materials where possible (e.g. metal, wood from formwork)			✓
	• For material which cannot be re-used/recycled, collection should be carried out by an approved waste contractor for landfill disposal.			✓
	Bentonite Slurries			
	Bentonite slurries should be reused as far as possible.	During Construction	Contractor	N/A
	Disposal in accordance with Practice Note For Professional Persons ProPECC PN 1/94.			N/A
	Chemical Wastes			
	Storage within locked, covered and bunded area.	During Construction	Contractor	Rem.
	The storage area shall not be located adjacent to sensitive receivers e.g. drains.			✓
	Minimise waste production and recycle oils/solvents where possible.			✓

Notes (*):

✓ - Compliance; Rem - Reminder; Obs - Observation; N/C - Non Compliance; N/A - Not Applicable



Impact	Environmental Protection Measures	Timing	Responsibility	Implementation Status #
	• A spill response procedure shall be in place and absorption material available for minor spillages.			✓
	Use appropriate and labelled containers.			✓
	Educate site workers on site cleanliness/waste management procedures.			✓
	• If chemical wastes are to be generated, the contractor must register with EPD as a chemical waste producer.			✓
	• The chemical wastes shall be collected by a licensed chemical waste collector.			✓
	Municipal Wastes			
	 Waste shall be stored within a temporary refuse collection facility, in appropriate containers prior to collection and disposal. 	During Construction	Contractor	✓
	Regular, daily collections are required by an approved waste collector.			✓
Waste Management during Operation	Not required.	N/A	N/A	N/A
Ecology			-	
Ecology during Construction	Accurate Delineation of Works Area			
	 Boundaries of proposed works areas shall be clearly identified and separated from external areas by a physical barrier to prevent encroachment of adjacent habitats. 	During Construction	Contractor	✓
	• Individual trees which fall within the works areas but which work plans show do not require removal are to be retained and fenced off to maximise protection.			✓
	<u>Dust generation</u>			
	There are a number of measures which shall be taken as specified in the Air Pollution Control (Construction Dust) Regulation on 'Dust Control Requirements, including the following key measures to be applied during construction:			
	 vehicle washing facilities to be provided at every discernible or designated vehicle exit point; 	During Construction	Contractor	✓



Impact	Environmental Protection Measures	Timing	Responsibility	Implementation Status #
	all temporary site access roads shall be sprayed with water to suppress dust as necessary;			√
	all dusty materials should be sprayed with water immediately prior to any handling; and			✓
	• all debris should be covered entirely by impervious sheeting or stored in a sheltered debris collection area.			✓
	Surface Run-off			
	In general, mitigation measures shall be in accordance with ProPECC PN1/94 on 'Construction Site Drainage'. Key measures include:			
	Bund and cover stockpiles to avoid run-off;	During Construction	Contractor	✓
	Channel any run-off through a system of oil, grease and sediment / silt traps and reuse water on site where ever practical;			✓
	All vehicle maintenance to be undertaken within a bunded area; and			✓
	Maximise vegetation retention on-site to maximise absorption (minimise transport).			✓
Ecology during Operation	To conduct compensatory ecological planting as specified in the latest landscape plans approved by EPD (Clause 2.6 of the Environmental Permit refers).	During Construction and operation	Contractor (during construction) / LCSD* (during operation) (Note: * The division of vegetation planting and maintenance responsibilities shall follow the guidelines stipulated in ETWB TCW No. 2/2004.)	N/A
Landscape and Visual during	Description of Evicting Variation		T	T
Landscape and Visual during Construction	Preservation of Existing Vegetation Trees identified for retention within the project limit would be protected during the works	During Construction	Contractor	✓
	The tree transplanting and planting works shall be implemented by approved Landscape Contractors			✓

Notes ([#]): ✓ – Compliance; Rem – Reminder; Obs – Observation; N/C – Non Compliance; N/A – Not Applicable



Impact	Environmental Protection Measures	Timing	Responsibility	Implementation Status #
	Temporary Works Areas			
	Where feasible the works areas would be screened using hoarding and existing vegetation would be retained where possible to reduce the landscape and visual impacts arising from the construction activity. The landscape of these works areas would be restored following the completion of the construction phase.	During Construction	Contractor	✓
	<u>Hoarding</u>			
	A hoarding would be erected where practicable in the most visually sensitive locations to screen the temporary construction works from the local VSRs.	During Construction	Contractor	✓
	Top Soils			
	The works will result in disturbance to extensive areas of topsoil. Topsoil worthy of retention should be stockpiled for use following completion of the civil engineering works. It should either be temporarily vegetated with hydroseeded grass or turned over on a regular basis.	During Construction	Contractor	N/A
	Protection of Important Landscape Features			
	Important features such as temples, Island House and kilns within the study area, although remote from the proposed works retained and adequately protected.	During Construction	Contractor	N/A
Landscape and Visual during Operation	Not required.	N/A	N/A	N/A



Appendix N Cumulative Statistics on Complaints, Notifications of Summons and Successful Prosecutions



Cumulative Complaint Log

Complaint Log No.	Date of Complaint	Received From and Received By	Location of Complainant	Nature of Complaint	Outcome	Status
C131126	26, November, 2013	Mr. Tony Hung from WWF	Mat Wat River (works sites for box culvert extension)	Suspected unauthorised discharge of water from a construction site to Ma Wat River, Tai Wo Service Road East, Tai Po	It was found that the water leaving the end of the steel pipes was the diverted water from the upstream of the existing box culverts, instead of being discharged from the construction works sites. An EM&A Programme is being undertaken to monitoring the environmental performance of the construction works, and the Contractor has also implemented appropriate mitigation measures to avoid silt-laden runoff discharging from the works sites into the river. The complaint is considered an invalid complaint under this Project.	Completed



Complaint Log No.	Date of Complaint	Received From and Received By	Location of Complainant	Nature of Complaint	Outcome	Status
C141120	20 November, 2014	EPD	Ng Tung River and Ma Wat River nearby the site of the Liantang/ Heung Yuen Wai BCP Project (Contract Number CV/2012/09)	At Bridge NF426 in Fanling, the whole Ng Tung River showed milky and suspected illegal discharge by nearby factory has undertaken. (粉嶺近天橋編號 NF426 梧桐河整條河河水呈奶白色懷疑附近有工廠非法排放污水)	Water Supplies Department (WSD) conducted a washout procedure on 20 November 2014 at about 9:30am to flush the newly installed water pipe of diameter of 1400mm which has recently finished disinfection. It is understood that the procedure has lasted for about 1 hour and large amount of freshwater has been discharged into the Ma Wat River through a washout port. Although water was observed seeping from the gantry switch and flew into the works sites, the area is a sump pit and the water was unlikely to run off and entered the river directly. As such, it is anticipated that only freshwater has been discharged into Ma Wat River through the washout port. Both site inspections conducted by the ET before the complaint (19 November 2014), and after the complaint (24 November 2014) did not identify any deficiencies on environmental mitigation measures. Also, there were no rains during the period and the risk of construction site run-off is considered minimal.	Completed



Complaint Log No.	Date of Complaint	Received From and Received By	Location of Complainant	Nature of Complaint	Outcome	Status
					The water from the Ma Wat Channel adjoins the Ng Tung River before passing through the complaint location, so other pollution sources may also occur at upstream of Ng Tung River	
					The complaint is considered unlikely due to the construction works of this project.	



Meinhardt Infrastructure and Environment Ltd

邁進基建環保工程顧問有限公司

10/F Genesis 33-35 Wong Chuk Hang Road Hong Kong 香港黃竹坑道33-35號 劇協坊10樓

Tel 電話: +852 2858 0738 Fax 傳真: +852 2540 1580

mail@meinhardt.com.hk www.meinhardt-china.com www.meinhardtgroup.com