

Entrusted Portion of Widening of Tolo Highway / Fanling Highway between Island House Interchange and Fanling Stage 2

**Quarterly EM&A Report** 

February 2018 to April 2018

#### Meinhardt Infrastructure and Environment Limited

# Entrusted Portion of Widening of Tolo Highway / Fanling Highway between Island House Interchange and Fanling Stage 2

Quarterly EM&A Report (February 2018 to April 2018)

Certified by:	Fredrick Leong
Position:	Environmental Team Leader
Date:	16 May 2018



Hyder-Arup-Black & Veatch Joint Venture c/o Arcadis 20/F, AXA Tower, Landmark East, 100 How Ming Street, Kwun Tong, Hong Kong Attn: Mr. James Penny

#### Your Reference

Our Reference JFP/EC/ST/pl/T329380/22 .05/L-0218

20/F AIA Kowloon Tower Landmark East 100 How Ming Street Kwun Tong Kowloon Hong Kong

T +852 2828 5757 F +852 2827 1823 mottmac.hk Environmental Monitoring and Audit (EM&A) for Widening of Tolo Highway/Fanling Highway between Island House Interchange and Fanling Stage 2 (between Tai Hang to Wo Hop Shek Interchange) – Entrusted Works Environmental Permit No. EP-324/2008/E

Quarterly EM&A Summary Report for February 2018 to April 2018 for the portion of Stage 2 works entrusted to CEDD under Contract No. CV/2012/09

05 June 2018

By Fax (2805 5028) & Hand

We refer to the Quarterly EM&A Summary Report for February 2018 to April 2018 for the Project received on 29 May 2018 submitted by ET via email. We confirm we have no comment.

Yours faithfully

for MOTT MACDONALD HONG KONG LIMITED

Steven Tang

Independent Environmental Checker

C.C.

 HyD
 Mr. Chung Lok Chin
 By Fax (2116 0714)

 CEDD/BCP
 Mr. Lu Pei Yu
 By Fax (3547 1659)

 AECOM
 Mr. Alan Lee
 By Fax (2171 3498)

 Meinhardt
 Mr. Fredrick Leong
 By Fax (2540 1580)



Date	Revision	Prepared By	Checked By	Approved By
16 May 2018	0	WK CHIU Vanessa HO Bobo HUI	Fredrick LEONG	Helen COCHRANE
		W St		



		Contents	
			Page
EXI	ECUTIV	VE SUMMARY	i
1	INTR	RODUCTION AND PROJECT INFORMATION	1
	1.1	Background	1
	1.2	Construction Programme and Activities	1
	1.3	Project Organisation	2
	1.4	Purpose of the Report	2
2	SUM	IMARY OF EM&A REQUIREMENTS	3
	2.1	Monitoring Requirements	3
	2.2	Environmental Mitigation Measures	3
3	SUM	IMARY OF EM&A Monitoring Data	3
	3.1	Monitoring Data	3
	3.2	Summary of Monitoring Exceedances	4
4	WAS	STE MANAGEMENT	4
5	ENV	IRONMENTAL NON-CONFORMANCE	5
6	CON	ICLUSION, COMMENTS AND RECOMMENDATIONS	5
Tab Tab Tab	t of Tal ble 1.1 ble 2.1 ble 3.1 ble 3.2		
		2.	

#### **List of Figures**

- Figure 1 Demarcation of Entrusted Portion of Widening of Tolo Highway/Fanling Highway between Island House Interchange and Fanling - Stage 2
- **Environmental Monitoring Locations** Figure 2

#### **List of Appendices**

- Appendix A Construction Programme
- Appendix B Project Organization Structure
- Appendix C Implementation Schedule of Environmental Mitigation Measures (EMIS)
- Appendix D Meteorological Data Extracted from Hong Kong Observatory
- Appendix E Environmental Monitoring Data for Air Quality and Noise
- Appendix F Waste Flow Table
- Appendix G Statistics on Complaints, Notifications of Summons and Successful Prosecutions



#### **EXECUTIVE SUMMARY**

This report documents the findings of EM&A works conducted in the quarter between 1 February 2017 and 30 April 2018.

The impact stage EM&A programme for the Project includes air quality and noise monitoring.

The EM&A programme was carried out by the ET in accordance with the EM&A Manual requirements. It is concluded from the environmental monitoring and audit works that adequate environmental mitigation measures have been implemented by the civil works contractors where appropriate in the reporting quarter.

In the reporting quarter, no exceedance event was recorded. No necessary remedial actions have been taken.

No environmental non-compliance was recorded in the reporting quarter. No environmental complaint was received in the reporting quarter. No environmental related prosecution or notification of summons was received in the reporting quarter.

The box culvert works have been partially completed by the end of March 2014 except the last construction activity, installation of a base slab at Box Culvert ID4. The installation of the base slab at Box Culvert ID4 was commenced in December 2016 and has been completed in March 2017.

The 4-week post construction water quality monitoring has been commenced and completed in April 2017.

- i -



#### 1 INTRODUCTION AND PROJECT INFORMATION

#### 1.1 Background

- 1.1.1 The Project is a Designated Project under the Environmental Impact Assessment Ordinance (EIAO) (Cap. 499). An Environmental Impact Assessment (EIA) Report together with an Environmental Monitoring and Audit (EM&A) Manual were approved on 14 July 2000 (Register Number: EIA-043/2000). The Project is governed by an Environmental Permit (EP) (EP-324/2008) which was granted on 23 December 2008. A variation of EP (VEP) was applied and the VEP (EP-324/2008/A) was subsequently granted on 31 January 2012. An additional VEP has been applied on 24 February 2014 and the VEP (EP-324/2008/B) was subsequently granted on 17 March 2014. Furthermore, an additional VEP has been applied on 9 March 2015 and the VEP (EP-324/2008/C) was subsequently granted on 27 March 2015. The previous VEP (EP-324/2008/D) was granted on 27 August 2015. The current VEP (EP-324/2008/E) was granted on 26 January 2017.
- 1.1.2 Chun Wo Construction & Engineering Co Ltd (Chun Wo) was commissioned by the Civil Engineering and Development Department (CEDD) as the Civil Contractor for the Entrusted Portion of Widening of Tolo Highway/Fanling Highway between Island House Interchange and Fanling Stage 2. Meinhardt Infrastructure & Environment Ltd (MIEL) has been appointed by Chun Wo as the Environmental Team (ET) to fulfill the corresponding EM&A requirements pursuant to Environmental Permit No. EP-324/2008/D in accordance with the Updated EM&A Manual (dated March 2015) for Widening of Tolo Highway/Fanling Highway between Island House Interchange and Fanling Stage 2. The EM&A programme commenced in 5 November 2013.
- 1.1.3 **Figure 1** shows the works areas for the Entrusted Portion of Widening of Tolo Highway/Fanling Highway between Island House Interchange and Fanling Stage 2.

#### 1.2 Construction Programme and Activities

1.2.1 The construction programme is presented in **Appendix A**. The major construction activities undertaken in the reporting quarter are summarized below:

- 1 -

- Cable Detection and Trial Trenches;
- Remaining Works on New Footbridge;
- Noise Barrier Construction;
- Road Pavement Works;
- Viaduct segment erection;
- Demolition of Existing Kiu Tau Vehicular Bridge;
- Water main laying works (on Grade and on bridge deck);
- Installation of Noise barrier steel column & panel;
- Parapet Installation on bridge deck;



- Drainage Work;
- Mini-pile installation;
- Construction of Profile Barrier & Planter Wall on Bridge Deck;
- Stressing of External Tendon;
- Construction of Retaining Wall Behind Abutment;
- Bitumen paving on bridge deck;
- Installation of deck cell light inside the bridge deck;
- Installation of movement joint on the bridge;
- Construction of retaining wall; and
- Landscaping works.

#### 1.3 Project Organisation

1.3.1 The project organization structure is shown in **Appendix B**. The key personnel contact names and numbers for the Project, together with the general enquiry hotline, are summarised in **Table 1.1**.

Table 1.1 Contact Information of Key Personnel

Party	Role	Position	Name	Telepho ne	Fax			
	Engineer's	Senior Resident Engineer	Mr. Alan Lee	2171 3303	2171			
AECOM	Representative	Resident Engineer (Environmental)	Mr. Perry Yam	2171 3350	3498			
Mott MacDonald	Independent Environmental Checker (IEC)	IEC	Mr. Steven Tang	2828 5920	2827 1823			
Chun Wo	Contractor	Site Agent	Mr. Daniel Ho	2638 6144	2638			
Chun wo	Contractor	Environmental Officer	Ms. Tiffany Tsang	2638 6150	7077			
Meinhardt	Environmental Team (ET)	ET Leader	Mr. Fredrick Leong	2859 1739	2540 1580			
Enquiry Hotline	General Enquiry		Ms Helena Mak	6355 1731				

#### 1.4 Purpose of the Report

1.4.1 This is the Quarterly EM&A Report which summaries the impact monitoring results and audit findings for the Project during the reporting period between 1 February 2018 and 30 April 2018.

- 2 -



#### 2 SUMMARY OF EM&A REQUIREMENTS

#### 2.1 Monitoring Requirements

2.1.1 In accordance with the Updated EM&A Manual, environmental parameters including Air Quality and Noise have been monitored. The specific parameters, monitoring frequency and the respective Action and Limit Levels are given in **Table 2.1** and the location of the monitoring station is shown in the **Figure 2**.

**Table 2.1 Monitoring Parameter** 

Parameter	Unit	Action Level	Limit Level	Frequency							
Air Quality											
1-hour TSP	μ <b>g</b> /m³	292.7	500	Three times every 6 days							
24-hour TSP	μ <b>g</b> /m³	170.3	260	Once every 6 days							
		Construction	n Noise								
Leq 30min	dB(A)	When one documented valid complaint is received	75	Once every Week							

Temporary Suspension of Box Culvert Works and Water Quality Monitoring

2.1.2 The box culvert works have been completed in the end of March 2017. The 4-week post construction water quality monitoring has been completed in the end of April 2017 in the same manner as the impact monitoring.

#### 2.2 Environmental Mitigation Measures

2.2.1 Environmental mitigation measures have been recommended in the EM&A Manual and are given in **Appendix C**. The implementation status for the reporting quarter is also given in the Appendix.

#### 3 SUMMARY OF EM&A MONITORING DATA

#### 3.1 Monitoring Data

3.1.1 Monitoring has been conducted in accordance with the specification in the EM&A Manual in the reporting quarter. Meteorological data for the reporting quarter have been extracted from Hong Kong Observatory and are given in **Appendix D**. Monitoring data with graphical presentation for the reporting quarter have been given in **Appendix E**. A summary on the monitoring results has also been given in **Table 3.1**.

Table 3.1 Summary of Monitoring Data in the Reporting Quarter

Monitoring Location	Minimum	Maximum	Average							
Air Quality										
	1 hour Total Suspended Particulate									
SR77	91.2μg/m <sup>3</sup>	197.3μg/m³	137.9μg/m <sup>3</sup>							
	24 hour Total Sus	spended Particulate								
SR77	12.1μg/m <sup>3</sup>	97.1μg/m³	65.2μg/m <sup>3</sup>							
Construction Noise										
SR77	68.5dB(A)	74.5dB(A)	72.2dB(A)							

- 3 -



#### 3.2 Summary of Monitoring Exceedances

3.2.1 The number of exceedances event recorded in the reporting quarter is summarized in **Table 3.2**.

Table 3.2 Summary of Exceedance Events in the Reporting Quarter

Parameter	Criteria	Number of Exceedances Events	Number of Project Related Exceedance Events							
Air Quality										
1-hour Total Suspended	Action Level	0	0							
Particulates	Limit Level	0	0							
24-hour Total Suspended	Action Level	0	0							
Particulates	Limit Level	0	0							
	Construc	ction Noise								
	Action Level	0	0							
Leq 30min	Limit Level	0	0							
	Limit Level	0	0							

- 3.2.2 No exceedance of Action Level and Limit level for 1-hour TSP and 24-hour TSP monitoring were recorded at SR77 in the reporting quarter.
- 3.2.3 No exceedance of noise monitoring was recorded at SR77 in the reporting quarter.
- 3.2.4 The Contractor has been reminded to strengthen the mitigation measures including:

#### Air Quality

- Watering within site and vehicle washing facilities shall be enhanced.
- Stockpiling shall be covered coverage with impervious sheeting and/or sufficient water spraying for dust suppression.
- Water spraying shall be enhanced to avoid dust generation.

#### Water Quality

- Preventive measure shall be enhanced to prevent soil/ rock from engineering the WSD area.
- Enhancement to water pumping pipe at NB 67 shall be adopted.

#### Noise

NRMM label shall be provided for all relevant mobile machinery on site.

#### 4 WASTE MANAGEMENT

- 4.1.1 The Contractor has registered as a chemical waste producer of the Project. The C&D materials and waste sorting were carried out on-site. Receptacles were provided for general refuse collection.
- 4.1.2 During the reporting quarter, a total of 7,102m<sup>3</sup> of excavated material has been generated. 5,289m<sup>3</sup> of inert C&D materials was disposed of at public fill to Tuen Mun

- 4 -



Area 38, while 630m³ of inert C&D materials was reused on site. 305m³ of general refuse was disposed of at North East New Territories (NENT) Landfill. No plastics and no paper/cardboard packaging were collected by recycling contractor in the reporting quarter. No metals were collected by recycling contractor in the reporting quarter. No chemical waste was collected by licensed contractor in the reporting quarter. Details of the waste management data are presented in **Appendix F**.

#### 5 ENVIRONMENTAL NON-CONFORMANCE

5.1.1 No environmental non-compliance was recorded in the reporting quarter. No environmental complaint was received. No environmental related prosecution or notification of summons was received in the reporting quarter. The summary for the non-compliance, complaints and prosecutions is provided in **Appendix G**.

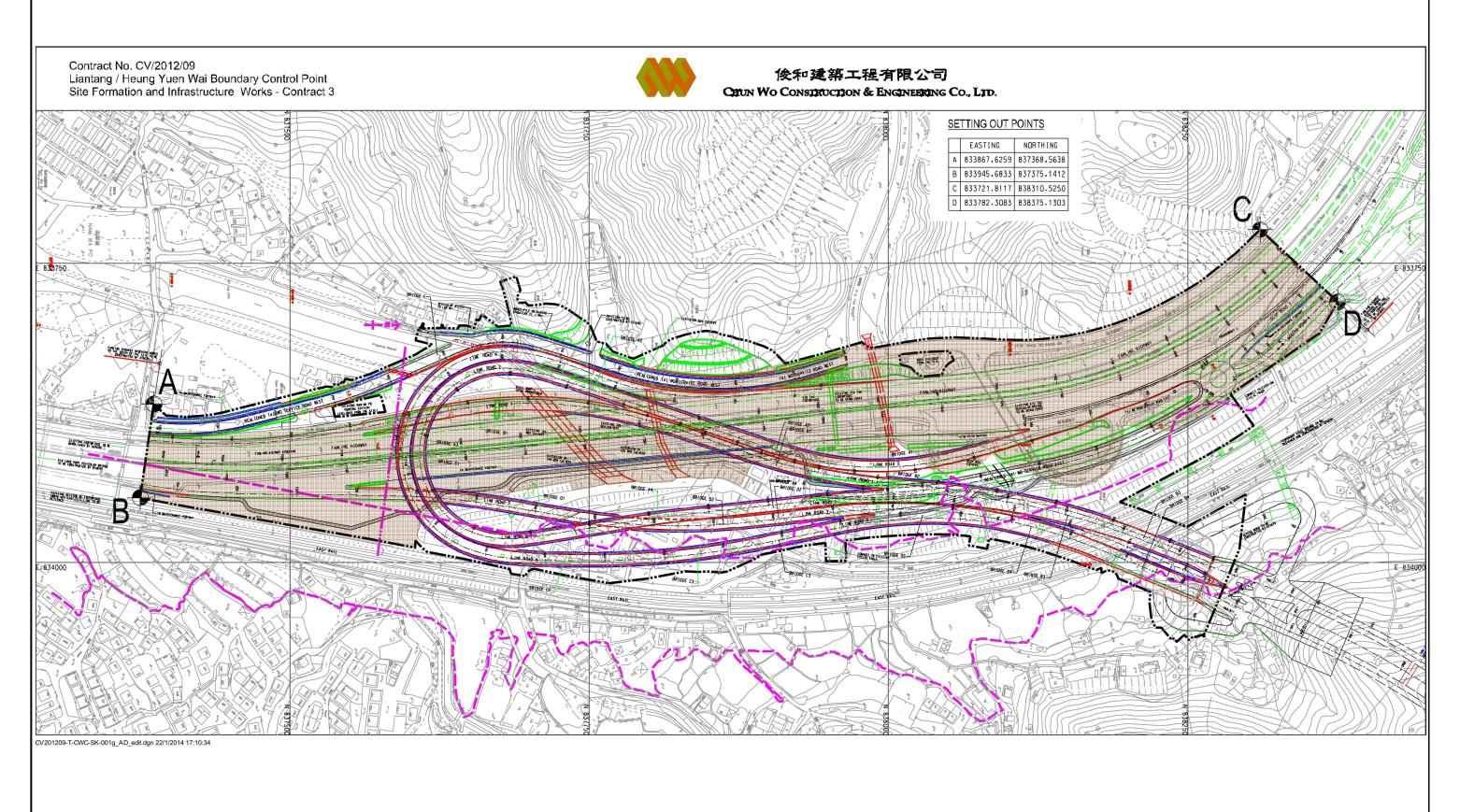
#### 6 CONCLUSION, COMMENTS AND RECOMMENDATIONS

- 6.1.1 The EM&A programme was carried out by the ET in accordance with the EM&A Manual requirements. It is concluded from the environmental monitoring and audit works that adequate environmental mitigation measures have been implemented by the civil works contractors where appropriate in the reporting quarter.
- 6.1.2 In the reporting quarter, no exceedance event was recorded.
- 6.1.3 No environmental non-compliance was recorded in the reporting quarter. No environmental complaints were received in the reporting quarter. No environmental related prosecution or notification of summons was received in the reporting quarter.
- 6.1.4 The box culvert works have been completed in the end of March 2017. The 4-week post construction water quality monitoring has been completed in the end of April 2017 in the same manner as the impact monitoring

- 5 -



### **Figure**



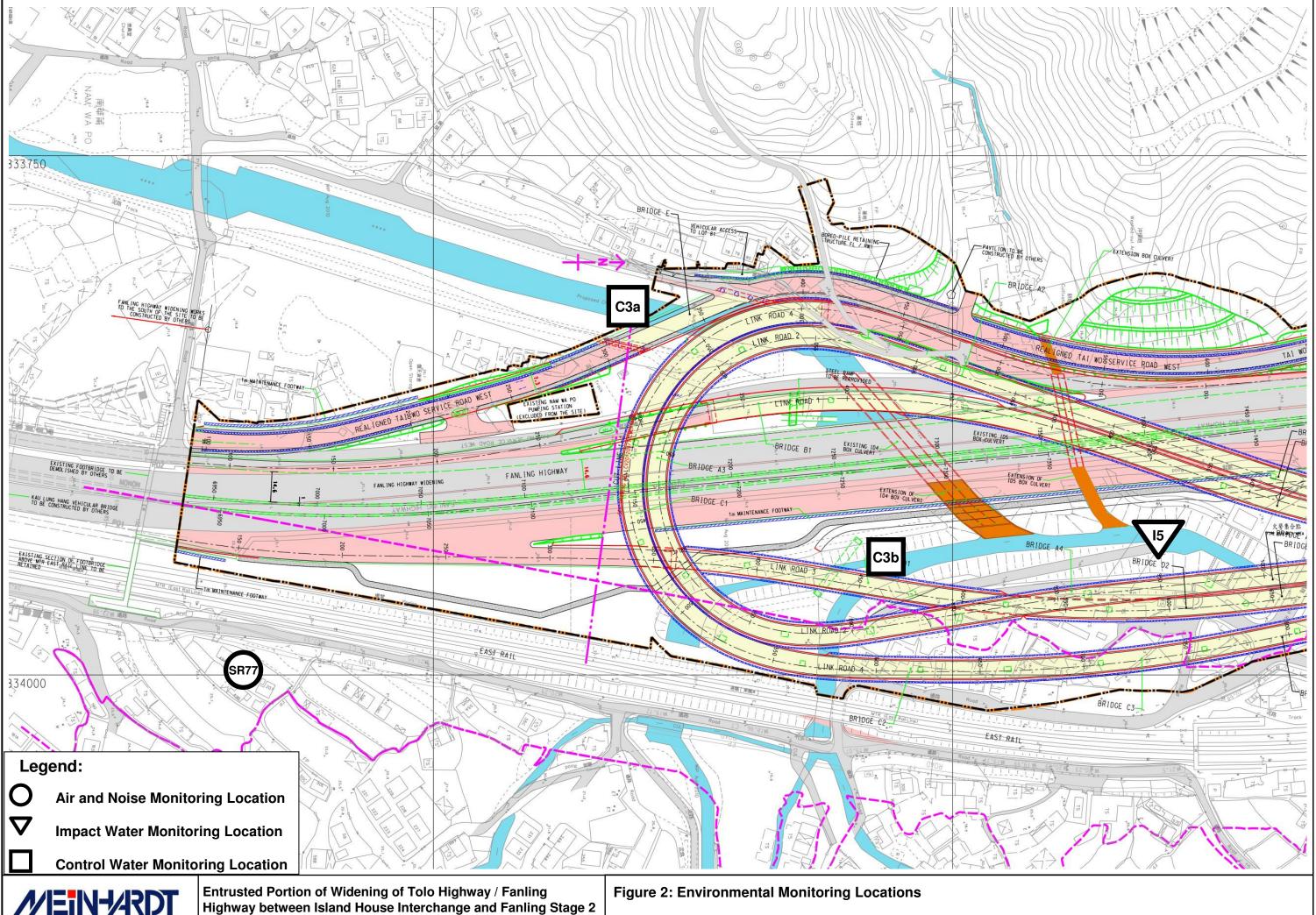
#### Legend:

Works Area for Entrusted Portion



Entrusted Portion of Widening of Tolo Highway / Fanling Highway between Island House Interchange and Fanling Stage 2

Figure 1: Demarcation of Entrusted Portion of Widening of Tolo Highway / Fanling Highway between Island House Interchange and Fanling – Stage 2



MEIN-ARDT



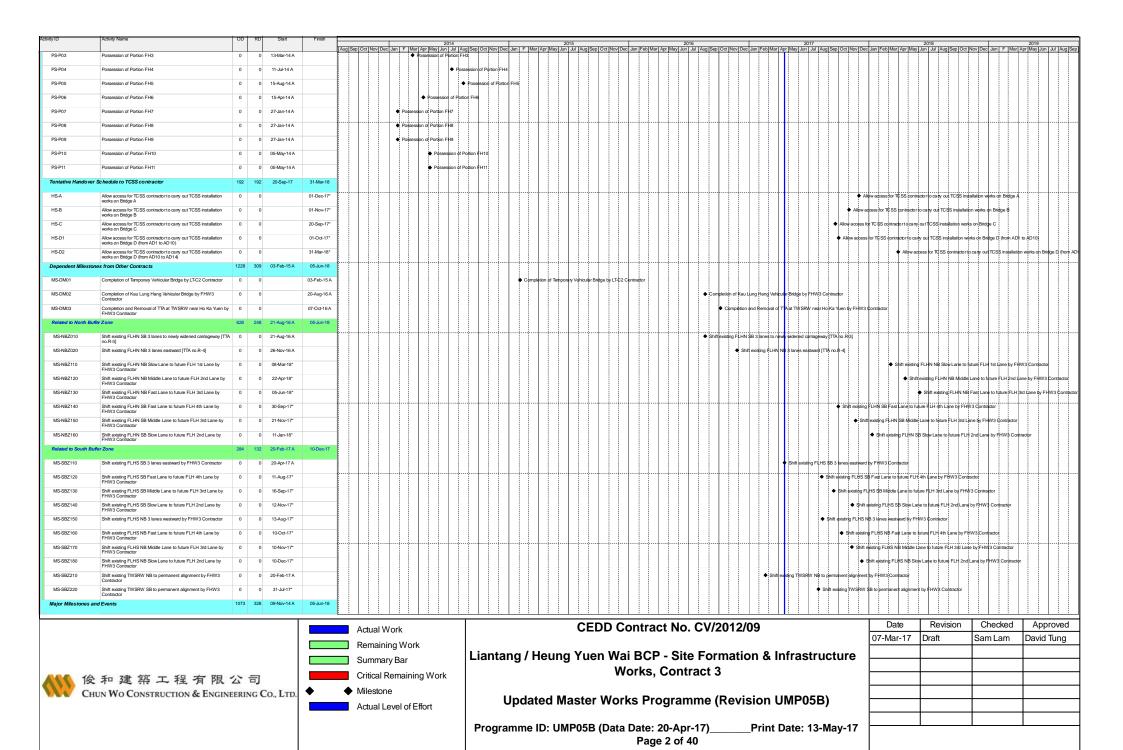
## Appendix A Construction Programme

Continue   Continue	y iD	PLANNY NEITHE	OD RE	Start	rinish	Aug Sep	DOct Nov I	Dec Jan F	F [Mar] Apr Ma	2014 ay Jun Jul	I Aug Sep	Oct Nov E	Dec Jan	F Mar Apr	2015 May Jun Ju	I Aug Sep	Oct Nov[De	c Jan Feb	Mar Apr Ma	2016 ay Jun Ju	ıl Aug Sep	Oct Nov I	Dec Jan Fe	eb[Mar] Ap	20 or May Jun	17 Jul Aug Sep	Oct Nov D	ec Jan Feb	Mar Apr May	2018 / Jun Jul A	ug Sep Oct	Nov Dec	Jan F Mar	2019 Apr May Jun Ju	il [Aug]!
Washington Company   1	dated Master Pr	rogramme (UMP05B) Data Date: 20 Apr 2017	1786 69	7 31-Jul-13 A	31-Aug-19																														
	ey Dates (Contrac	ctual)	2223 86	4 31-Jul-13 A	31-Aug-19																														
10	D-0010	Commencement of Works	0 (	0 31-Jul-13 A		♦ Comm	encement of	Works																											
Company   Comp	D-0020	Completion of Contract CV/2012/09	0 (	0	31-Aug-19*																														
************************************	D-0100		Z2 0 (	0	03-Feb-18*																							♦ KI	01: Section 1A	all HyD's en	trustment wor	rks in Zone?		uding Landscape	Softw
March   Ma	D-0200		g 0 (	0	03-Sep-18*		1				+					+						1					<del>   -</del>							ment works in NB	Z1 ex
************************************	KD-0300			0	03-Feb-18*	-																						♦ KI	03: Section 2 -	the remainde	r of the Work	r\$			
On the manufacture and content of the content of	KD-0400	KD4: Section 3 - Remainder of Landscape Softworks not include	ed 0 (	0	29-Jan-18*	-																						♦ KD	4: Section 3 -	Remainder of	Lahdscape S	Softworks no	ot included in Se	ction 3A	
A Market Marke	(D-0500			0		-																									♦ KD4A:	Section 3A	Landscabe So	twofks in NBZ1	
************************************	rn-0600			n																													KD5: Sa	tion 4 - Petablisha	ndnt 1
**************************************		under Section 3				ļļ											1															<u> </u>	1		Ţ
Part		under Section 3A																																	
************************************				0	_																										♦ KD6: Se	ction 5 - Pre	eservation and F	Protection of Tiees	
Compared Compared For Compare	D-0900	works on the deck surfaces	ing 0	0	21-Jul-17*																					◆ KD6A: S	ection 6 - All w	orks in Portio	n FHI9 of the S	Site but exclud	ng works on	the deck sur	ırfaces		
************************************	D-1000	KD6B: Section 7 - All specified geotechnical fieldworks and all associated lab tests	0	0	03-Jul-14 A					• K	KD6B: Section	n 7 - All spe	cified geate	echnical fields	orks and all a	ssociated is	ab tests																		
Appelled and Coloration and Control Coloration and Control Coloration and Col	D-1100	KD7: Stage 1A - Completion of the Realigned Tai Wo Service Road West for diversion of vehicular traffic	0	0	26-Feb-16 A													•	KD7: Stage	1A - Comp	pletion of th	e Realigned	Tai Wo Sen	vice Road \	Vest for dive	rsion of vehicu	ar traffic								
Col. Supple Common Annual Annual Common Annual Annual Common Annual	CD-1200	KD9: Stage 1C - Completion of viaduct structures and associate civil provisions for TCSS and allow access for other	d 0 (	0	11-Aug-17*																					◆ KD9:	Stage 1C -C	ompletion of	viaduct structu	res and assoc	ated civil pros	visions for Tr	CSS and allow	access for other	1
Col. Supple Common Annual Annual Common Annual Annual Common Annual	CD-1300	KD10: Stage S4 - Completion of road widening of Fanling Highwithin SBZ2 and allow access for HY/2012/06	vay 0	0	20-Apr-17*																			-	KD10: Sta	ge S4 - Comp	letion of road	widening of F	anling Highwa	y within SBZ2	and allow ac	oess for HY/	//2012/06		
************************************	(D-1400			0	12-Sep-17*																					•	KD11 Stage I	N4 - Complet	ion of road wid	lening of Fani	ng Highway v	within NBZ1	1 and allow acce	ss for HY/2012/06	j
日本の   日本	KD-1500			0	02-Jun-16 A															♦ KD13	Stage N4	A - Connectio	n of Access	Road Aar	d Slip Road	Y at Entrustme	ent Boundary (	CD							
************************************	CD-1600			0	02-Jun-16 A															♦ KD14	Stage N4	B - Commissi	oning of Ro	oundabout	Abyconnecti	ng to Slip Rd \	Access Rb A	& the realign	ed TWSRE						
Real Signal partners of Minister VI College Control VI College Cont	y Dates (Forecas		1473 600	0 03-Jul-14 A	29-Aug-19	-					+					+											<del></del>						r <del> </del>		+
**************************************	0-0105	KD1: Section 1A-all HyD's entrustment works in Zone3 and SB	Z2 0 (	0	03-Feb-18																							♦ KI	01: Section 1A	all HyD's en	trustment wo	orks in Zone	3 and SBZ2 ex	luding Landscape	Soft
Line		excluding Landscape Softworks and Establishment Works		0		-																									ND2-S	Section 1B -	all HVO's entrus	ment works in NB	71 e
1		Landscape Softworks and Establishment Works		0																										KD6: Colei	on 2 the ma	majorder of the			T
15 GOUGLO, 16   15 GOUGLO, 16   15 GOUGLO, 16   15 GOUGLO, 16 G				0																										KD8. Setti	n z - une rena	amoer or the			
************************************		in Section 3A		0																								→ KE	4: Section 3 -	Remainder of	_andscape S	oftworks not	it included in Se	ction 3A	
West District 1	D-0505	KD4A: Section 3A - Landscape Softworks in NBZ1	0	0	29-Aug-18																										♦ KD4A: S	ection 3A - I	Landscape Soft	works in NBZ1	
Wildle   Section   Framework   Section   Framework   First of the Section	D-0605	KD5: Section 4 - Establishment Works for Landscape Softworks under Section 3	0 (	0	29-Jan-19																												♦ KD5: Sec	tion 4 - Establishn	ient 1
October   Decision	D-0705	KD5A: Section 4A - Establishment Works for Landscape Softwo under Section 3A	rks 0	0	29-Aug-19																														
with con the dath values    Completion of the Residence And we designed protectional features and all control of the Residence And and a control of the Residence And	D-0805	KD6: Section 5 - Preservation and Protection of Trees	0 (	0	29-Aug-18																										♦ KD6: Se	ction 5 - Pie	eservation and F	rotection of Trees	
Wide Science 7 - A genderic genomerical blanks   Wide Science 7 - A genderic genomeric genomerical blanks   Wide Science 7 - A genderic genomerical	(D-0905	KD6A: Section 6 - All works in Portion FH9 of the Site but exclud	ing 0	0	20-Dec-17																							♦ KD6A: Se	ction 6 - All wo	nks in Portion	H9 of the Si	de but exclu	uding works on th	e deck surfaces	
20-1105	D-1005	KD6B: Section 7 - All specified geotechnical fieldworks and all	0	0	03-Jul-14 A	-	+			• к	KD6B: Section	n 7 - All spe	cified geote	echnical fields	orks and all a	stociated la	ab tests	+				1					<del>   -</del>								
## CO 15 Sep # A Completing of Vision and seasonated and seasonated of the photosopher of Vision Sep # A Completing of Figure 2 (Sep # A Figure 1) (Sep # A Figure	(D-1105		0	0	26-Feb-16 A													•	KD7: Stage	1A - Comp	pletion of th	e Realigned	Tai Wo Serv	vice Road \	Vest for dive	rsion of vehicu	ar traffic								
(20-1355	KD-1205		d 0 (	0	20-Sep-17	+																					KD9 Stage	1C - Comple	tion of viaduct	structures and	l associated d	divil provisiar	ns for TC\$S and	allow appess for o	other
### SEZZ and allow access for FV/CVI 2008 TE Segon NE-Compression of Funding Highway 0 0 0 12-Aug-17 0-10-10 0-10-10-10-10-10-10-10-10-10-10-10-10-10	CD-1305	KD10: Stage S4 - Completion of road widening of Fanling High		0	04-Nov-17*	+																					<b>♦</b> KD10	0: Stage S4	Completion of	load widenin	g of Fanling F	Highway with	thin SBZ2 and a	low access for HY	//2012
with NBZ far and above access for NPC Protection of Access Read And Gip Roady 0 0 0 0 02-Jan-16A in Entirepret Boundary CD of Commission graph Road Access Read And Gip Roady 0 0 0 0 02-Jan-16A in Entirepret Boundary CD of Commission graph Road Access Read And Gip Roady 0 0 0 0 02-Jan-16A in Entirepret Boundary CD of Commission graph Road Access Read And Gip Roady 0 0 0 02-Jan-16A in Entirepret Boundary CD of Commission graph Road Access Read And Gip Roady 0 0 0 02-Jan-16A in Entirepret Boundary CD of Commission graph Road Access Read And Gip Roady 0 0 0 02-Jan-16A in Entirepret Boundary CD of Commission graph Road Access Read And Gip Roady 0 0 0 02-Jan-16A in Entirepret Boundary CD of Commission graph Road Access Read And Gip Roady 0 0 0 02-Jan-16A in Entire Boundary CD of Commission graph Road Access Read And Gip Roady 0 0 0 02-Jan-16A in Entire Boundary CD of Commission graph Road Read And Gip Roady 0 0 0 02-Jan-16A in Entire Boundary CD of Read Read And Gip Roady CD of Commission graph Road Read Read Read Gip Roady CD of Commission graph Read Read Read Read Read Read Gip Roady CD of Commission graph Read Read Read Read Read Read Read Read		within SBZ2 and allow access for HY/2012/06  KD11: Stage N4 - Completion of road widening of Fanling High		0		+																				<b>♦</b> KD11	Stage N4:-	Completion of	f road widening	of Fanling H	ightway within	NBZ1 and	allow access for	HY/2012/06	
## Entertainer Bounday CD D105 Sage NBs Commissioning of Roundatious Aby connecting to Sky Rd A Access Rd A & the result of Work Sage NBs Commissioning of Roundatious Aby connecting to Sky Rd A Access Rd A & the result of Work Sage NBs Commissioning of Roundatious Aby connecting to Sky Rd A Access Rd A & the result of Work Sage NBs Commissioning of Roundatious Aby connecting to Sky Rd A Access Rd A & the result of Work Sage NBs Commissioning of Roundatious Aby connecting to Sky Rd A Access Rd A & the result of Work Sage NBs Commissioning of Roundatious Aby connecting to Sky Rd A Access Rd A & the result of Work Sage NBs Commissioning of Roundatious Aby connecting to Sky Rd A Access Rd A & the result of Work Sage NBs Commissioning of Roundatious Aby connecting to Sky Rd A Access Rd A & the result of Work Sage NBs Commissioning of Roundatious Aby connecting to Sky Rd A Access Rd A & the result of Work Sage NBs Commissioning of Roundatious Aby connecting to Sky Rd A Access Rd A & the result of Work Sage NBs Commissioning of Roundatious Aby connecting to Sky Rd A Access Rd A & the result of Work Sage NBs Commissioning of Roundatious Aby connecting to Sky Rd A Access Rd A & the result of Work Sage NBs Commissioning of Roundatious Aby connecting to Sky Rd A Access Rd A & the result of Work Sage NBs Commissioning of Roundatious Aby Connecting to Sky Rd A Access Rd A & the result of Work Sage NBs Connecting to Sky Rd A Access Rd A & the result of Work Sage NBs Connecting to Sky Rd A Access Rd A & the result of Work Sage NBs Connecting to Sky Rd A Access Rd A & the result of Work Sage NBs Connecting to Sky Rd A Access Rd A & the result of Work Sage NBs Connecting to Sky Rd A Access Rd A & the result of Work Sage NBs Connecting to Sky Rd A Access Rd A & the result of Work Sage NBs Connecting to Sky Rd A Access Rd A & the result of Work Sage NBs Connecting to Sky Rd A Access Rd A & the result of Work Sage NBs Connecting to Sky Rd A Access Rd A & the result of Work Sage NBs Connecting to Sky Rd A Access Rd A & the result		within NBZ1 and allow access for HY/2012/06		0	_	<b></b>						-	-		-	<b>-</b>			ļļļ	♦ KD43	Stano'N/4	Al Connecto	n of Acces	Pond & co	d Slin Rood	V at Entructor	ant Bolundeh					<b></b>	<sub> </sub>		
CEDD Contract No. CV/2012/09  Actual Work Remaining Work Summary Bar Chun Wo Construction & Engineering Co., Ltd.  Actual Work Remaining Work  Summary Bar Chun Wo Construction & Engineering Co., Ltd.  Actual Work Remaining Work  Summary Bar Critical Remaining Work  Milestone  Actual Works, Programme (Revision LIMP05R)  Light and Master Works Programme (Revision LIMP05R)		KD14: Stage N4B - Commissioning of Roundshout Aby																		Pris 4	Stanck 14	B. Commi-	oning of b	nundoha.	hyonana-	nata Sin D-1	(Access D)	& the mail	ad TWODE						
PSP01 Possession of Potion FH1, NB21, SB22 and 2ONE3 0 0 31-MF13A Possession of Potion FH2 0 0 0 27-MB-14A Possession of Potion FH2 0 0 0 0 27-MB-14A Possession of Potion FH2 0 0 0 0 27-MB-14A Possession of Potion FH2 0 0 0 0 27-MB-14A Possession of Potion FH2 0 0 0 0 27-MB-14A Possession of Potion FH2 0 0 0 0 27-MB-14A Possession of Potion FH2 0 0 0 0 27-MB-14A Possession of Potion FH2 0 0 0 0 0 27-MB-14A Possession of Potion FH2 0 0 0 0 27-MB-14A Possession of Potion FH2 0 0 0 0 0 27-MB-14A Possession of Potion FH2 0 0 0 0 0 0 0 0 0 0 0 0 0 0 0 0 0 0 0		connecting to Slip Rd Y, Access Rd A & the realigned TW SRE	0																	NL14	. quage;1941	D- Commissi	orang or Ko	ou juanqut i	wy connecti	ing dig only red .	, Augss RD A	course realigi	eu IWSRE						
Poissession of Postion FH2  O O 27-Jann-14A  Actual Work Remaining Work Summary Bar Critical Remaining Work CHUN Wo Construction & Engineering Co., Ltd.  Actual Work Remaining Work Summary Bar Critical Remaining Work  Milestone  Actual Work Remaining Work Summary Bar Critical Remaining Work  Milestone  Actual Work Remaining Work Summary Bar Critical Remaining Work  Milestone  Actual Work Remaining Work Summary Bar Critical Remaining Work  Milestone  Actual Work  Milestone  Actual Work  Milestone  Actual Work  Milestone  Actual Work  Miles			386		15-Aug-14 A																														
Actual Work Remaining Work Summary Bar Critical Remaining Work CHUN WO CONSTRUCTION & ENGINEERING CO., LTD.  Actual Work Remaining Work Summary Bar Critical Remaining Work  Milestone  Actual Work Remaining Work Summary Bar Critical Remaining Work  Milestone  Actual Work Remaining Work Summary Bar Critical Remaining Work  Milestone  Actual Work Remaining Work Summary Bar Critical Remaining Work  Milestone  Actual Work Remaining Work Summary Bar Critical Remaining Work  Milestone  Actual Work Remaining Work Summary Bar Critical Remaining Work  Milestone  Actual Work Remaining Work Summary Bar Critical Remaining Work  Milestone  Actual Work Remaining Work Summary Bar Critical Remaining Work  Milestone  Actual Work Milestone  Actual Work Milestone  Actual Work Milestone  Actual Work Milestone  Actual Work Milestone  Actual Work Mileston						Posses	ssion of Porto	on FH1, NB2																											
Remaining Work Summary Bar Works, Contract 3  Kenaining Work Summary Bar Critical Remaining Work Milestone  Liantang / Heung Yuen Wai BCP - Site Formation & Infrastructure Works, Contract 3  Liantang / Heung Yuen Wai BCP - Site Formation & Infrastructure Works, Contract 3	S-P02	Possession of Portion FH2	0	0 27-Jan-14 A				<b>♦</b> P	ossession of Po	ortion FH2																									
Remaining Work Summary Bar Works, Contract 3  Liantang / Heung Yuen Wai BCP - Site Formation & Infrastructure Works, Contract 3  Liantang / Heung Yuen Wai BCP - Site Formation & Infrastructure Works, Contract 3  Liantang / Heung Yuen Wai BCP - Site Formation & Infrastructure Works, Contract 3					i									-11		CE	DD C	- · ·		\la	CV	2042	/00	- 1				<del>                                     </del>	Date	I Rev	/ision	T Ch	necked	Appro	Ve
Remaining Work Summary Bar Critical Remaining Work Chun Wo Construction & Engineering Co., Ltd.  Remaining Work Summary Bar Critical Remaining Work  Milestone  Liantang / Heung Yuen Wai BCP - Site Formation & Infrastructure Works, Contract 3  Liantang / Heung Yuen Wai BCP - Site Formation & Infrastructure Works, Contract 3							Actual	Work								CEI	ט עע	onti	act f	<b>ч</b> О.	CV/	ZU12	709								.5,011	+ -		David Tu	
後和建築工程有限公司 Critical Remaining Work  Works, Contract 3  Works, Contract 3  Undated Master Works Programme (Revision UMP05B)							Remai	ining W	Vork					,		.,	,			<b>.</b>	_							07-10	nui 11	Diail		Toaili		David It	- iy
後和建築工程有限公司 Critical Remaining Work  Works, Contract 3  Works, Contract 3  Undated Master Works Programme (Revision UMP05B)							Summ	ary Ba	ır						<u> </u>		+		+			_													
Chun Wo Construction & Engineering Co., Ltd.   Milestone  Milestone  Milestone  Lindated Master Works Programme (Revision LIMP05B)	AA 4A	五 神 如 一 和 一 70	/\ <u>-</u>	r						ork							W	ork	s, Co	ntra	act :	3						<u> </u>		+		+-		-	_
Undated Master Works Programme (Revision IIMP05R)		경 - 명							9																					+-		+-		1	_
Actual Level of Effort   Special Medical Monks 1 109 annual (New Yorks 1 109)	Сн	un Wo Construction & Engi	NEERING	Co., LTD.	<b>  ▼</b>								Und	dated	d Ma	ster	Wor	ks F	roar	am	me i	(Rev	isio	n II	МРΛ	5B)		<u> </u>		_		+		1	_
							Actual	Level	of Effort				-pt		v.u	J.01			. Jg	w1111		,	.0.0	5	5	JJ,				1		₩			_

Programme ID: UMP05B (Data Date: 20-Apr-17)\_

Page 1 of 40

\_Print Date: 13-May-17



scenty ID	PALIFIN OD	Start Start	riish Tā	2014 Aug   Sep   Oct   Nov   Dec   Jan   F   IMarl Anri May   Jun   Ind   L	2015 2016 2017 2018   2018   2019   2018   2019   2018   2019   2018   2019   2018   2019   2018   2019   2018   2018   2019   2018   2
MS-0110	Completion of 4 nos. of piers crash with the existing FLH NB (by 2 sets)	0	20-Apr-16 A	-g Sta Nov State State I mai Apri may Juli Juli J	roug Dep Dist prior Dec. 3 ml r i med rus priory Jun 3 at rough get put the care prior pri
MS-0120	Completion of 2 nos. of piers crash with existing FLH (by 1 set) 1073	3 0 09-Nov-14 A	18-Feb-17 A		Company of a ross of general gainst Hardward (Supplementary of a ross of general gains) with ejecting FT Hardward (Supplementary of a ross of general gains) with ejecting FT Hardward (Supplementary of a ross of general gains) with ejecting FT Hardward (Supplementary of a ross of general gains) with ejecting FT Hardward (Supplementary of a ross of general gains) with ejecting FT Hardward (Supplementary of a ross of general gains) with ejecting FT Hardward (Supplementary of a ross of general gains) with ejecting FT Hardward (Supplementary of a ross of general gains) with ejecting FT Hardward (Supplementary of a ross of general gains) with ejecting FT Hardward (Supplementary of a ross of general gains) with ejecting FT Hardward (Supplementary of a ross of general gains) with ejecting FT Hardward (Supplementary of a ross of general gains) with ejecting FT Hardward (Supplementary of a ross of general gains) with ejecting FT Hardward (Supplementary of a ross of general gains) with ejecting FT Hardward (Supplementary of general gains)
MS-0210	Commissioning of the diverted twin DN1400 Dong Jiang 0 Watermains (Stage 1)	0	27-May-15 A		■ Commissioning of the dijenteig twin DN1400 Dong Jang Walermains (\$tage;1)    Commissioning of the dijenteig twin DN1400 Dong Jang Walermains (\$tage;1)
MS-0220	Commissioning of the diverted twin DN1400 Dong Jiang 0 Watermains (Stage 2)	0	05-Sep-17*		◆ Commissioning of the liverled twin DN1400 Dong Jiding Watermains (Stagle 2)
MS-0230	Commissioning of the diverted DN2300 Dong Jiang Watermains 0	0	24-Dec-15 A		● Compressioning of the disjoint ON 2000 Ford Junip Weightnamen.
MS-0310	Demolition of the whole Kiu Tau Vehicular Bridge 0	0	22-Mar-17 A		◆ Definition of the weight Tay Vertical Excellent
MS-0320	Commissioning of re-aligned TWSRE 0	0 18-Sep-17			Decimalization of contractions of the contraction of the contract
MS-0410	TTA to divert TWSRW traffic to the completed re-aligned TWSRW (excl. South Buffer Zone)	0 26-Apr-16 A	26-Apr-16 A		II TTG to de n TWSTRV raffer in the completed on edigrand T VERW (seed South Baller 25no)
MS-1010A	T1a: TTA to shift FLHS SB eastward to the widened pavement (shift 1 lane)	0 09-Nov-14 A	09-Nov-14 A		I Tha TRuban Furt SB based at the foundation promise from though
MS-1010B	T1b: TTA to shift FLHS SB eastward to the widened pavement (shift 2 lanes)	0 08-Mar-15 A	08-Mar-15 A		I Tib: TTA to shift FLHS SB 4estwent of the Middened polyvement (shift 2 lanes)
MS-1010C	T1c: TTA to shift FLHS SB eastward to the widened pavement (shift 1 3 lanes)	0 22-Mar-15 A	22-Mar-15 A		1 Tri_Tru- and Fulls Sel customatic the water consistency confidence of
MS-1020	T2: TTA to shift FLHS NB eastward 1	0 27-Jun-15 A	27-Jun-15 A		I T2:TTA to shift FLHS NB eastward:
MS-1030A	T3a: TTA to shift FLHS SB eastward to unoccupy the middle (between CH7130 & CH7470) [TTA no.R-2]	0 07-Mar-16 A	07-Mar-16 A		I T3s: TTA to shift FLHS SB easward to unoccupy the iniddle (behweel CH7130 B CH747d) (TTA no.R-2)
MS-1030B	T3b: TTA to split FLHS NB & SB with 3 Lanes in the middle unoccupied (between CH7130 & CH7470) [TTA no.R 2]	0 20-Mar-16 A	20-Mar-16 A		I   T30::TTA10 split FLHS NB & SB with 3 Lisnes in the middle unbodupied (between CH7120 & CH7470) (TTA10.R-2)
MS-1040	T4: TTA to shift partial FLHN SB eastward to Temp. Pavement connecting FHW3's TTA Scheme [TTA no.R-3]	0 21-Aug-16 A	21-Aug-16 A		1 TA: TTA to shift partial FLHN SB eathward to Temp. Pavement contecting FHW3 st TTA Schieme [TTA rib, R-3]
MS-1050	T5: TTA to shift partial FLHN NB eastward to existing SB connecting FHW3's TTA Scheme [TTA no.R-4]	0 26-Nov-16 A	26-Nov-16 A		
MS-1060a	T6a: TTA to shift FLH SB eastward (shift 2 lanes) (North Portion)	1 23-Apr-17*	23-Apr-17		Too TITA to ship File SB passions plant to be a) (North Portion)
MS-1060c	T6c: TTA to shift FLH SB Fast Lane eastward (North Portion)	1 30-Jun-17	30-Jun-17		(I TBit TUT to shift FEH SB Fast Lanie esistment (Noth Portion)
MS-1060c1	T6c1: TTA to shift FLH SB eastward (shift 3 lanes at Zone 5)	1 06-Oct-17	06-Oct-17		I Triệnt: Tặ An Quan F Euri Sa depated quốt 3 lanced az Ziọna S)
MS-1060d	T6d: TTA to shift FLH SB eastward (shift 3 Lanes) (South Portion) 1	1 22-Sep-17	22-Sep-17		I   Teal TTA jo and F. Feb State amount of sinh is Lampas) (Sozoni Pronton)
MS-1060e	T6e: TTA to shift FLH SB Fast Lane to the Permanent Alignment (4th lane) (South Portion)	1 03-Nov-17	03-Nov-17		
MS-1060f	T6f: TTA to shift FLH SB Middle Lane to the Permanent Alignment (3rd lane) (South Portion)	1 03-Dec-17	03-Dec-17		T TRE TTG to date FLH SB Medias Lines to the Premiorand Allegrands (South Fiscos)
MS-1060h	T6h: TTA to shift FLH SB Slow Lane to the Permanent Alignment (2nd lane) (South Portion)	1 05-Jan-18	05-Jan-18		II Tight: TTA to Shift FLH SB Slikw Ligne to the Permianent Alignment (2nd land) (South Portion)
MS-1070a	T7a: TTA to shift FLHS SB eastward (shift 3 lanes), within SBZ	0 20-Apr-17 A	20-Apr-17 A		T72=TTA to draft FLHS SB explanation of States, where SSZ
MS-1070b	T7b: TTA to shift FLH SB Fast Lane to the Permanent Alignment (4th lane), within SBZ	1 11-Aug-17	11-Aug-17		I the Wasiani Flat Se Figu Line th make the companied Adjamain (set) and, welfan Set 2
MS-1070c	T7c: TTA to shift FLH SB Middle Lane to the Permanent Alignment 1 (3rd lane), within SBZ	1 16-Sep-17	16-Sep-17		1 T7c: TYAto shift FLH:SB Middle Large to the Permanent Alignment (3rd lane), within SSE
MS-1070d	T7d: TTA to shift FLH SB Slow Lane to the Permanent Alignment (2nd lane), within SBZ	1 12-Nov-17	12-Nov-17		1 fizz. Tixas draini FLHESS Storu Liane to the Premiument Adjamente Cod towns, within SSZ
MS-1080a	T8a: TTA to shift FLH NB Fast Lane to the Permanent Alignment (4th lane) (South Portion)	0 24-Mar-17 A	24-Mar-17 A		Tab TTAG of the FLF1ND Face Love to the Permodern Algorithm of the Nation (Bount Protein)
MS-1080b	T8b: TTA to shift FLH NB Middle Lane to the Permanent Alignment 1 (3rd lane) (South Portion)	1 16-May-17	16-May-17		I Tiss: TTA is shall FLH ND Redding Lame to the Fernanderic Republicant Scralins in Scrali
MS-1080c	T8c: TTA to shift FLH NB Slow Lane to the Permanent Alignment (2nd lane) (South Portion)	1 11-Jun-17	11-Jun-17		I TBc: TTA to brift FLH NB Stow Line to this; Permanent Alignment (chit laine) (South Portion)
MS-1090a	T9a: TTA to shift FLHS NB westward (shift 3 lanes), within SBZ	1 13-Aug-17	13-Aug-17		I Tea: TEAts shift-FLHS NB westward shift, 3 lares), within SBZ
MS-1090b	T9b: TTA to shift FLHS NB Fast Lane to the Permanent Alignment (4th lane), within SBZ	1 10-Oct-17	10-Oct-17		I 1750: 171A to Parti FLH\$ NB Fast Lane(to the Permanent Algoment (4th Iane), within \$82
MS-1090c	T9c: TTA to shift FLHS NB Middle Lane to the Permanent Alignment (3rd lane), within SBZ	1 10-Nov-17	10-Nov-17		I TBc: TTA to shift FLH\$ NB Middle Late to the Permahent Alignihent (3rd lane), within SB2
MS-1090d	T9d: TTA to shift FLHS NB Slow Lane to the Permanent Alignment (2nd lane), within SBZ	1 10-Dec-17	10-Dec-17		I TBct TRAtoSnit FLH\$ NB SlowLand to the Permanent Algoment (2nd sine), within SB2
MS-1110a	T11a: TTA to shift FLHN NB Slow Lane to the Permanent 1 Alignment (1st lane), within NBZ	1 08-Mar-18	08-Mar-18		I T11a: T1xtg shift FLHn NB Slow Lane to the Permanent Alignment (1st laine), within/NBZ
MS-1110b	T11b: TTA to shift FLHN NB Middle Lane to the Permanent Alignment (2nd lane), within NBZ	1 22-Apr-18	22-Apr-18		1: Trits: TT/ to shift FEHN NS MiddleLane to the Pelmonient Algoment (2nd lare), within
MS-1110c	T11c: TTA to shift FLHN NB Fast Lane to the Permanent Alignment (3rd lane), within NBZ	1 05-Jun-18	05-Jun-18		js Tftc: TDA oshit FLHN NBFast Lane to the Permanent Algorithm (did laire), w
MS-1120a	T12a: TTA to shift FLHN SB Fast Lane to the Permanent 1 Alignment (4th lane), with NBZ	1 30-Sep-17	30-Sep-17		T12a:TFA1o shift FLHN SB Fast Lane to the Permanent Allorment (4th lane), with NBZ
MS-1120b	T12b: TTA to shift FLHN SB Middle Lane to the Permanent Alignment (3rd lane), with NBZ	1 21-Nov-17	21-Nov-17		I *1125: TTAto shift FLH SB Middle Land to the Permanent Algoment (Sid lake), with NBZ
MS-1120c	T12c: TTA to shift FLHN SB Slow Lane to the Permanent 1 Alignment (2nd lane), witin NBZ	1 11-Jan-18	11-Jan-18		I 1 Ti 2c: TTAth shit FLHN SB Stot Lark to the Permahent Alignment 2nd lane); witn NSZ
				Actual Work	CEDD Contract No. CV/2012/09  Date Revision Checked Approved
				Remaining Work	07-Mar-17 Draft Sam Lam David Tung
				Summary Bar	Liantang / Heung Yuen Wai BCP - Site Formation & Infrastructure
				Janinary Dar	Works Contract 2

俊和建築工程有限公司 CHUN WO CONSTRUCTION & ENGINEERING Co., LTD. ◆

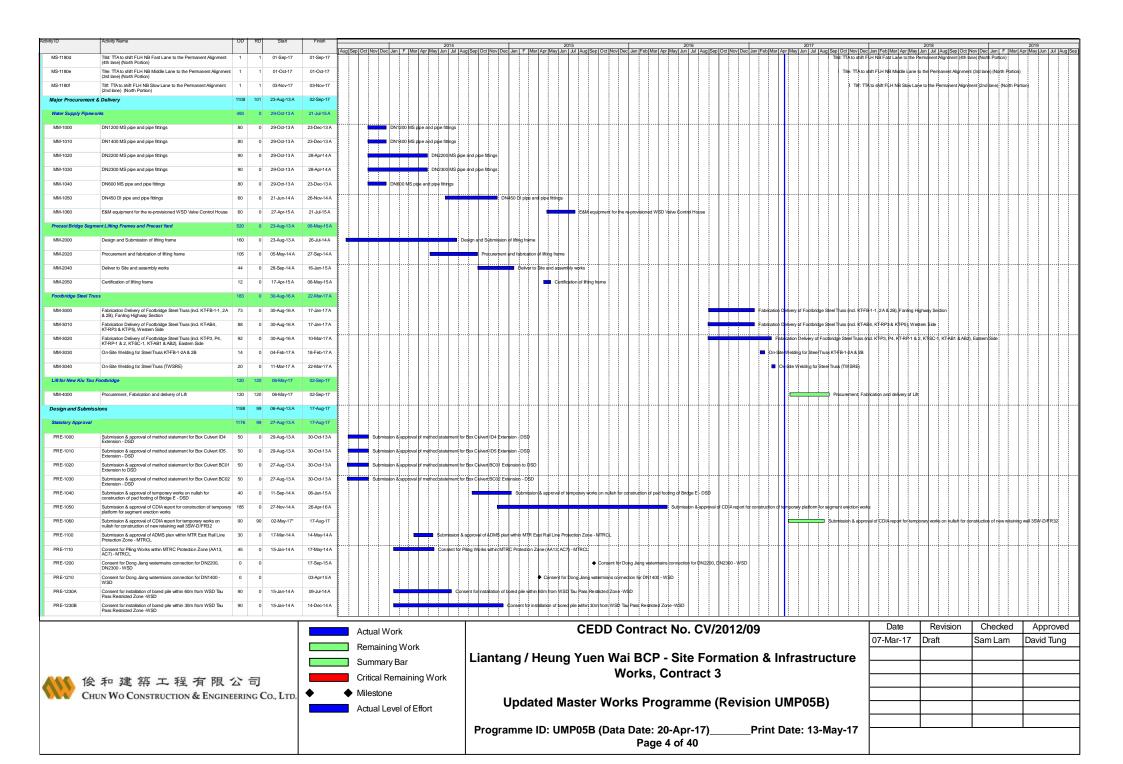
	Actual Work
	Remaining Work
	Summary Bar
	Critical Remaining Work
•	Milestone
	Actual Level of Effort


Works, Contract 3

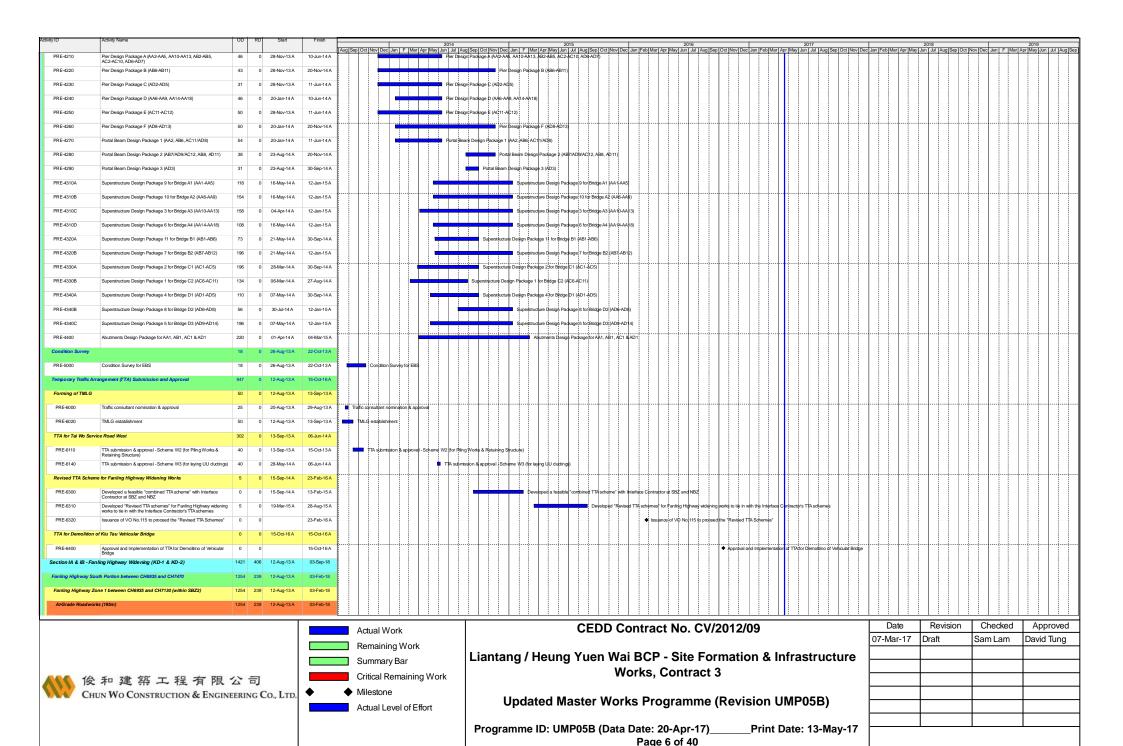
**Updated Master Works Programme (Revision UMP05B)** 

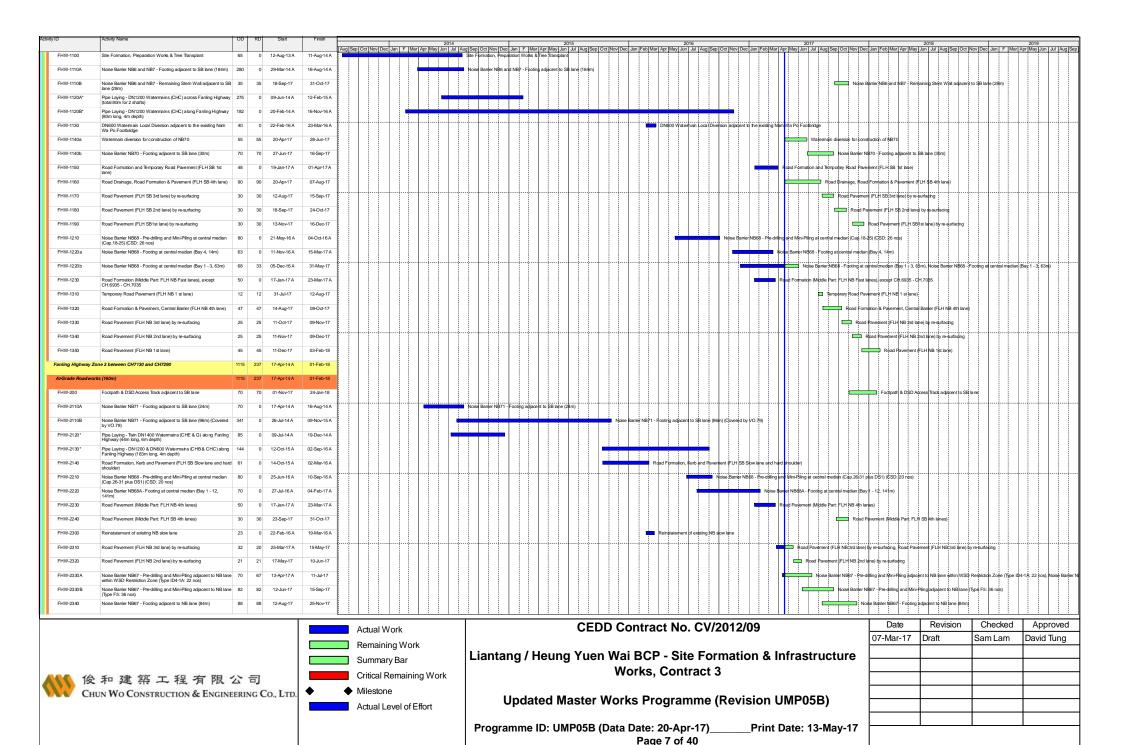
Programme ID: UMP05B (Data Date: 20-Apr-17)\_ Page 3 of 40 \_Print Date: 13-May-17

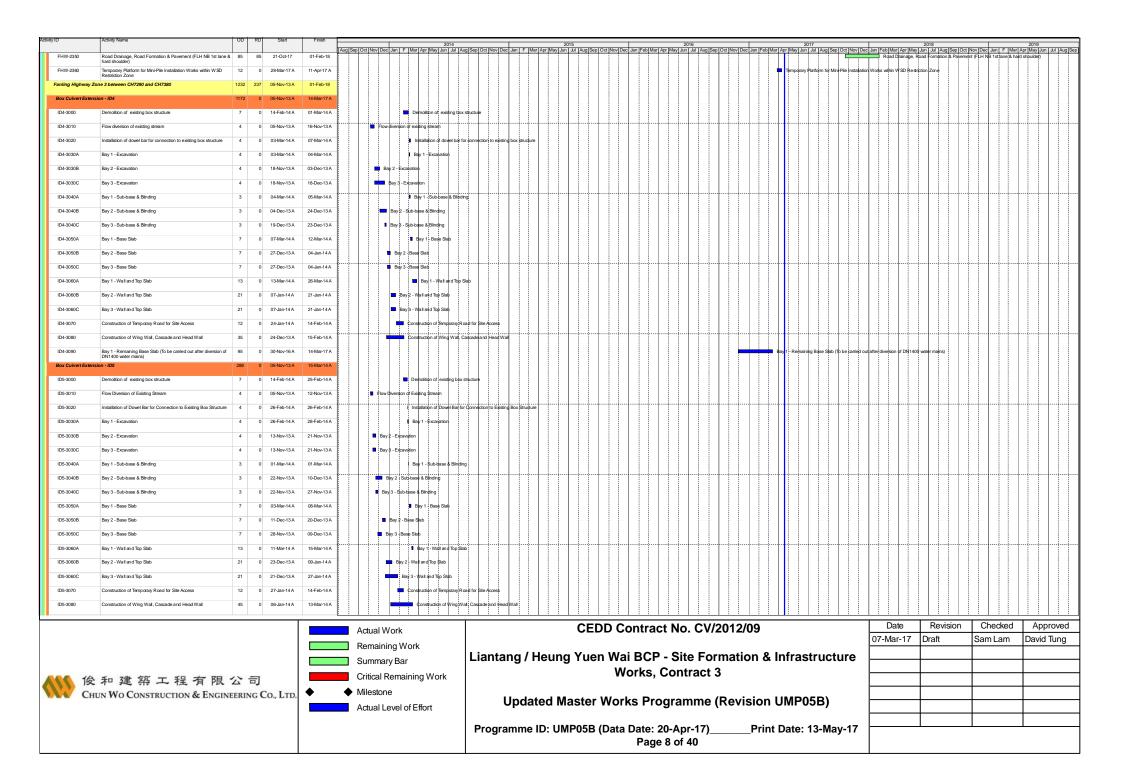
			11
7-Mar-17	Draft	Sam Lam	David Tung

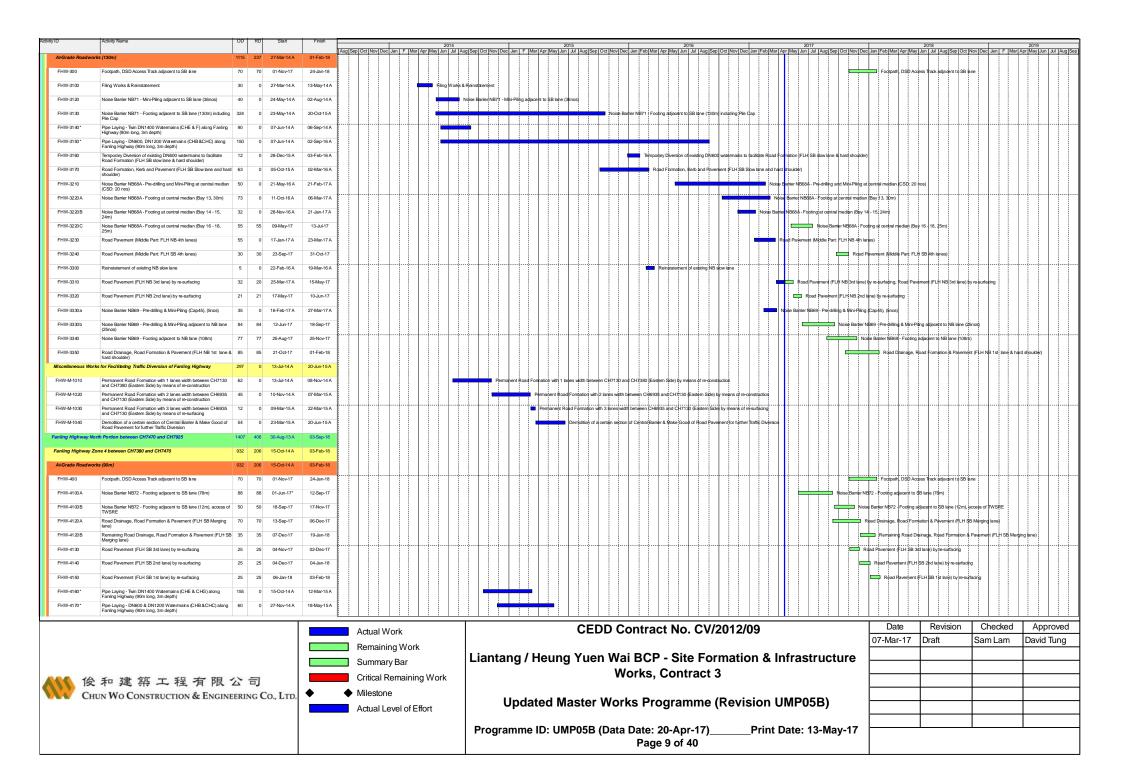


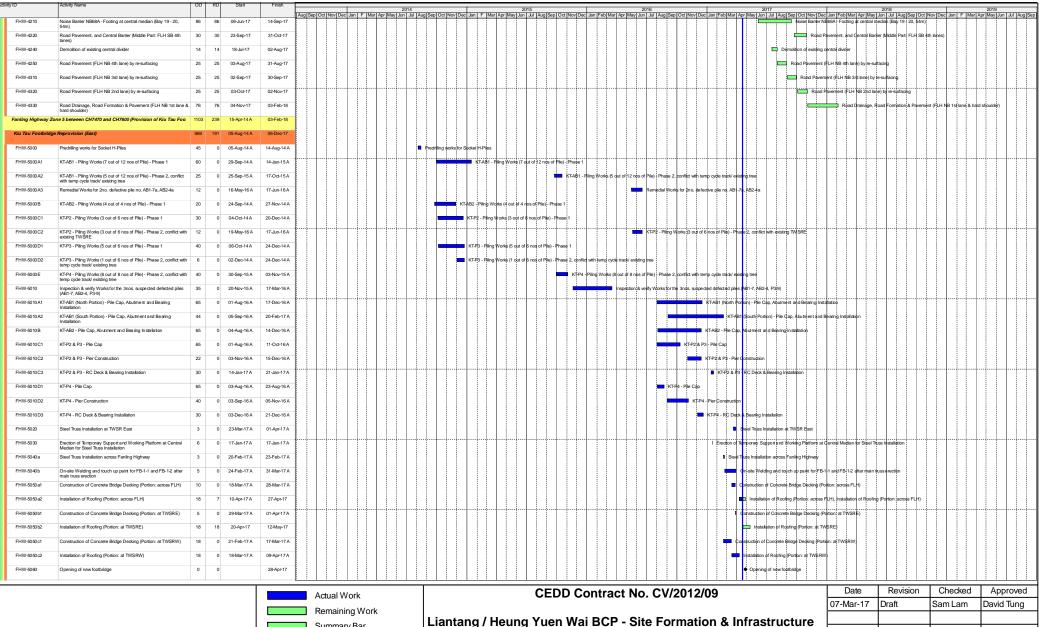

















iantang / Heung Yuen Wai BCP - Site Formation & Infrastructure.

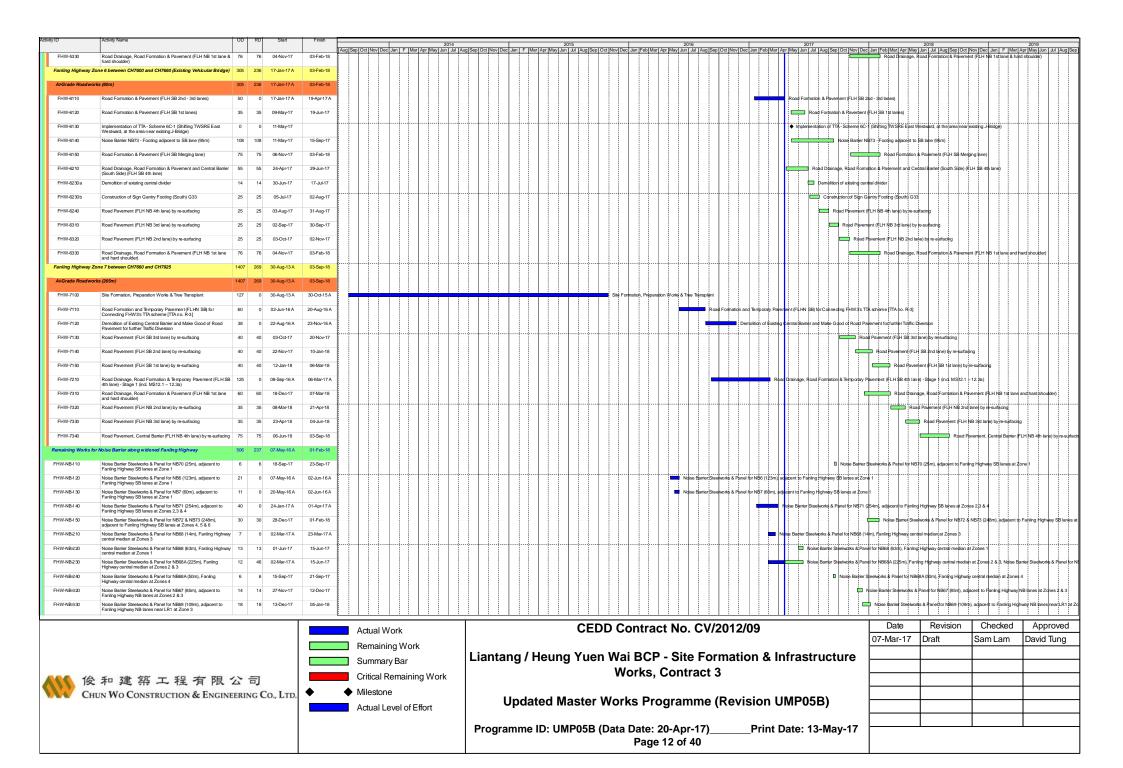
Works, Contract 3

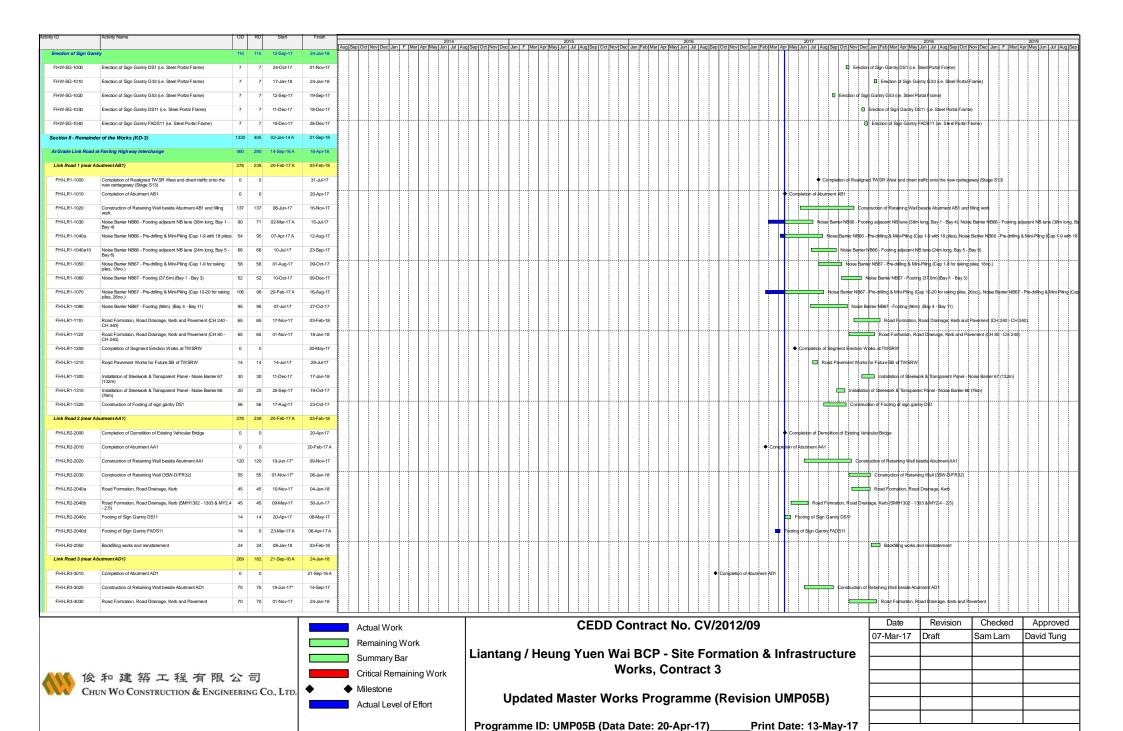
**Updated Master Works Programme (Revision UMP05B)** 

Programme ID: UMP05B (Data Date: 20-Apr-17)\_\_\_\_\_Print Date: 13-May-17
Page 10 of 40

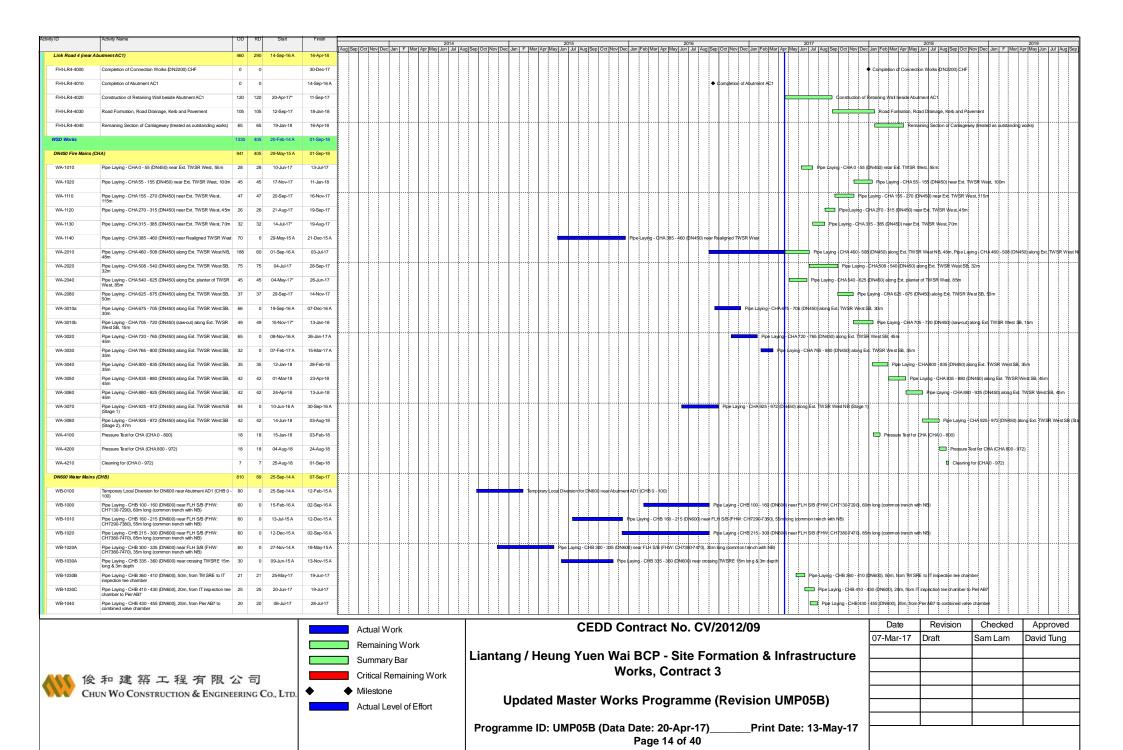
-Mar-17	Draft	Sam Lam	David Tung








Page 13 of 40









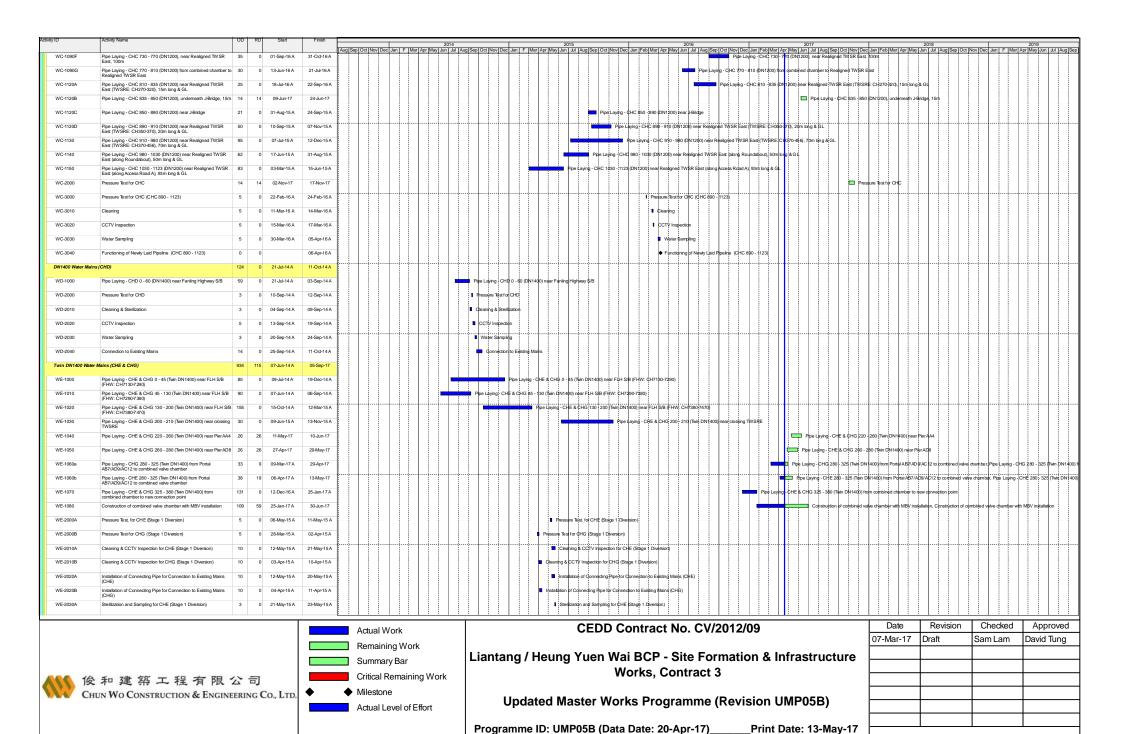
CEDD Contract No. CV/2012/09

Liantang / Heung Yuen Wai BCP - Site Formation & Infrastructure Works, Contract 3

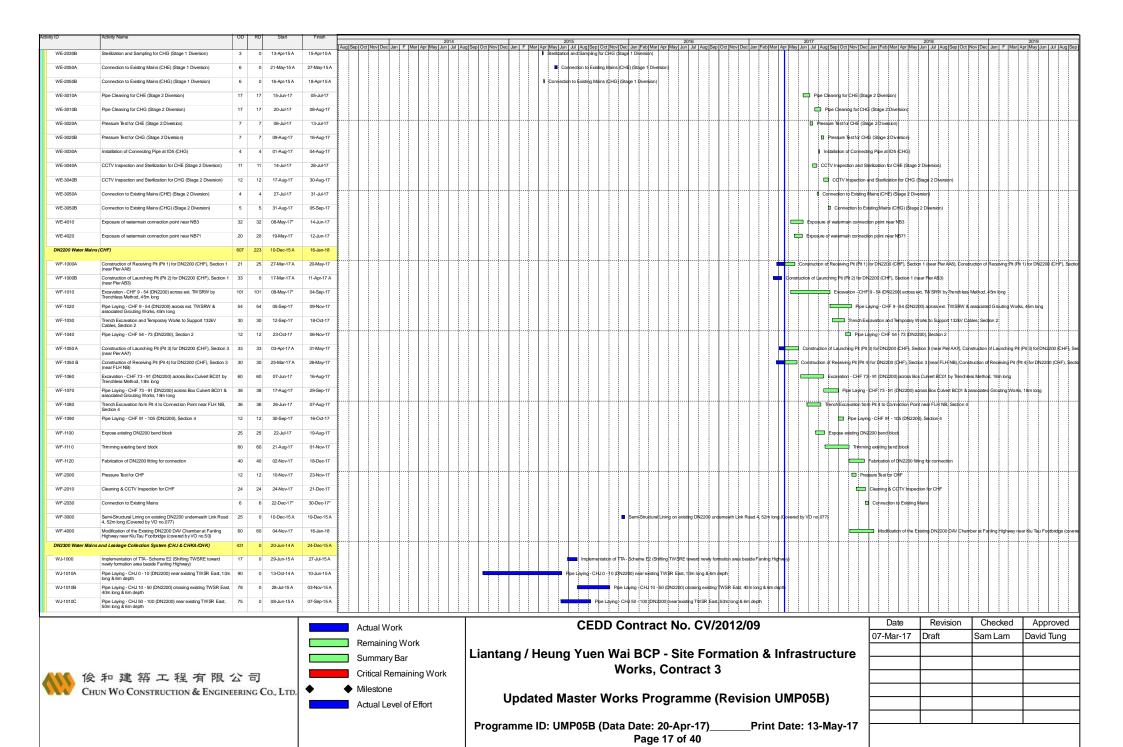
**Updated Master Works Programme (Revision UMP05B)** 

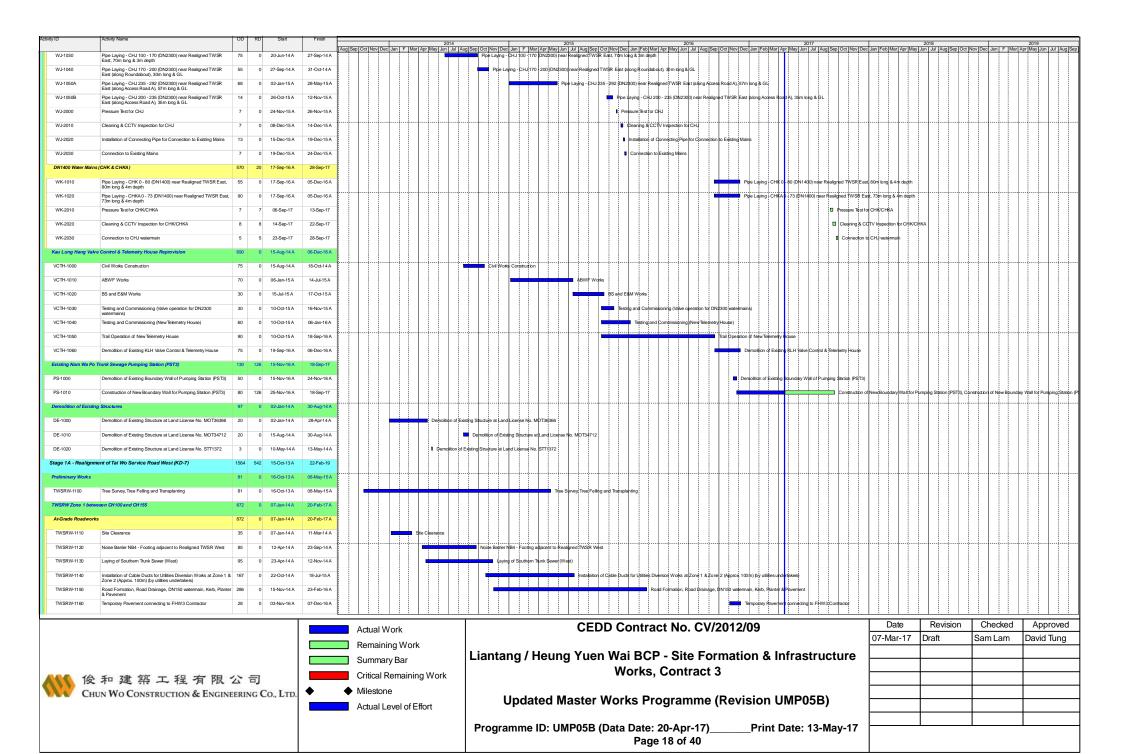
Programme ID: UMP05B (Data Date: 20-Apr-17) Print Date: 13-May-17 Page 15 of 40


			11
7-Mar-17	Draft	Sam Lam	David Tung

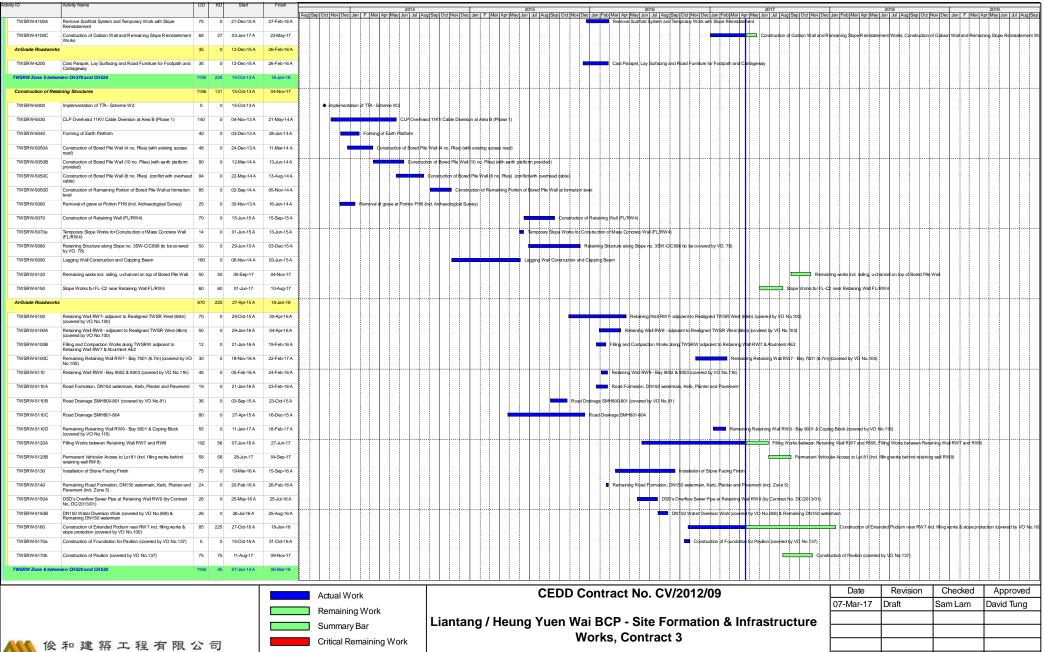


Page 16 of 40









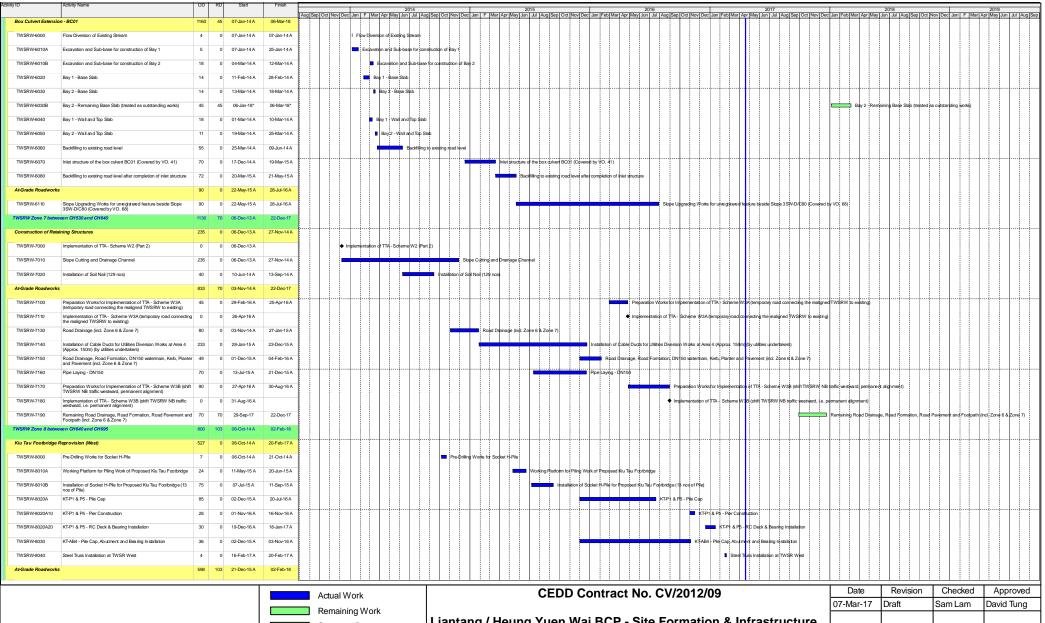
CHUN WO CONSTRUCTION & ENGINEERING CO., LTD.

 Milestone Actual Level of Effort

**Updated Master Works Programme (Revision UMP05B)** 

Programme ID: UMP05B (Data Date: 20-Apr-17) Print Date: 13-May-17 Page 20 of 40

'-Mar-17	Draft	Sam Lam	David Tung





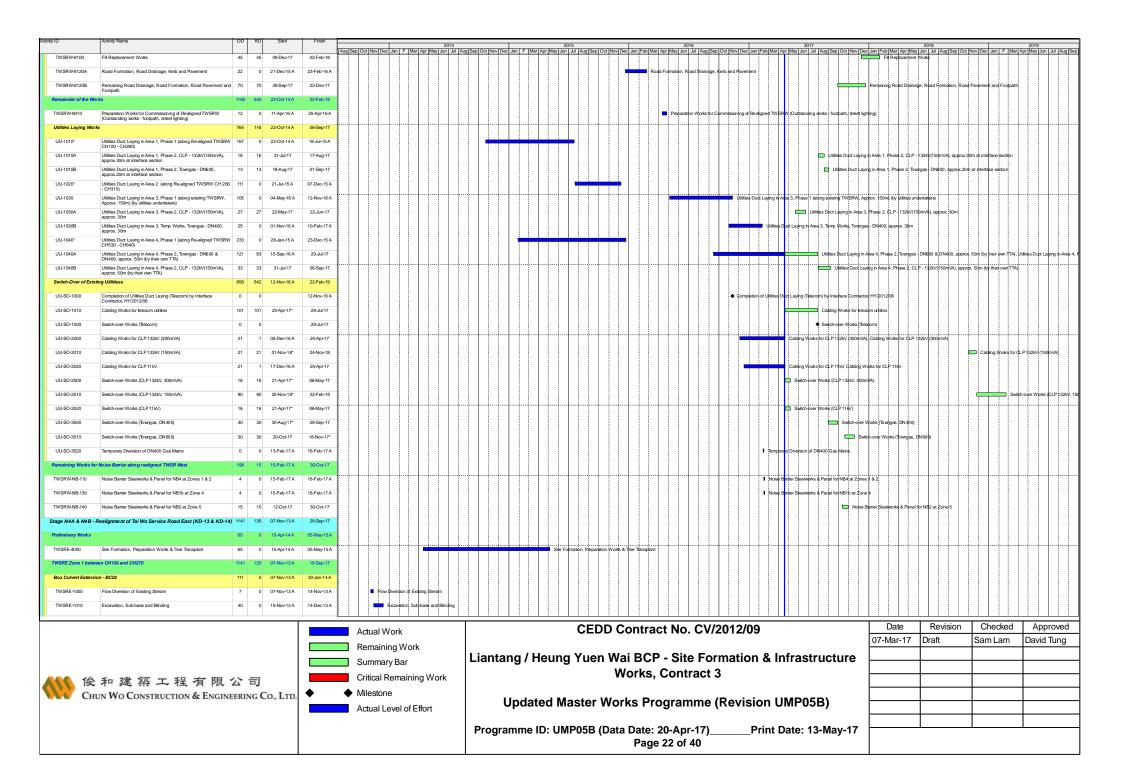


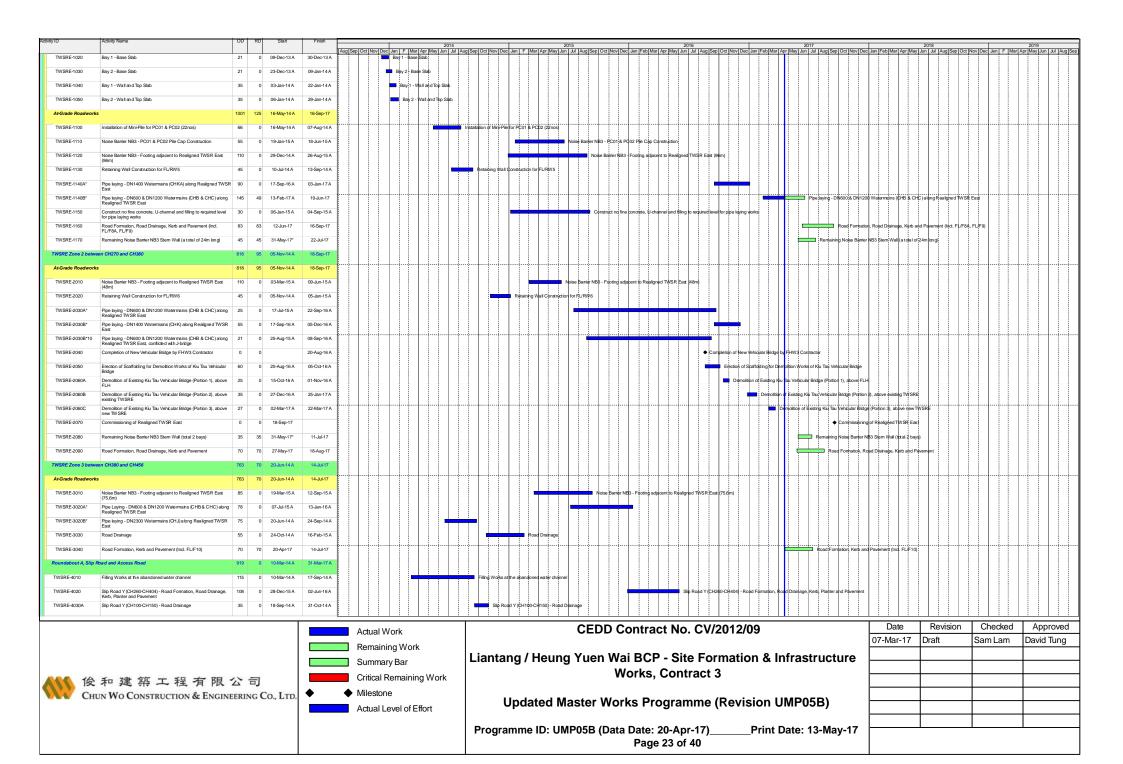
Liantang / Heung Yuen Wai BCP - Site Formation & Infrastructure Works, Contract 3


**Updated Master Works Programme (Revision UMP05B)** 

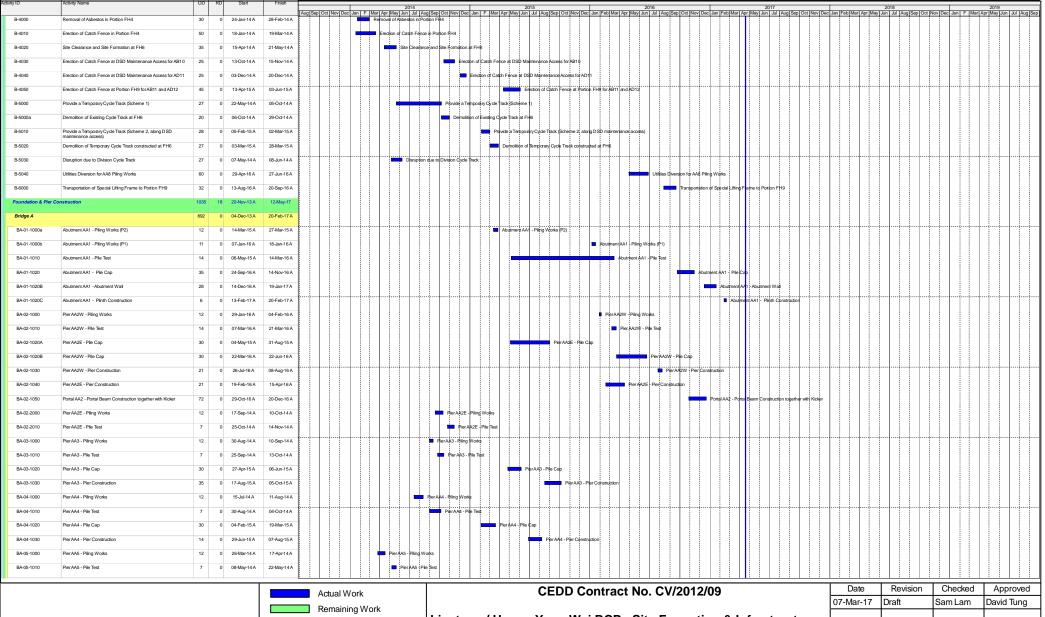
Programme ID: UMP05B (Data Date: 20-Apr-17)\_\_\_\_\_Print Date: 13-May-17
Page 21 of 40

7-Mar-17	Draft	Sam Lam	David Tung









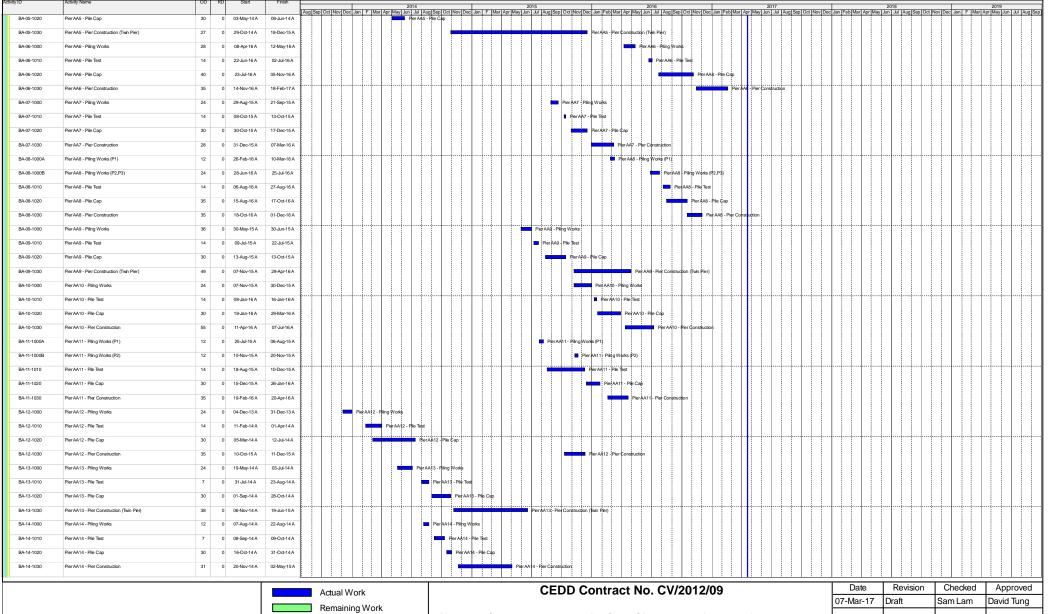




**Updated Master Works Programme (Revision UMP05B)** 

Programme ID: UMP05B (Data Date: 20-Apr-17)\_\_\_\_\_Print Date: 13-May-17 Page 25 of 40

7-Mar-17	Draft	Sam Lam	David Tung



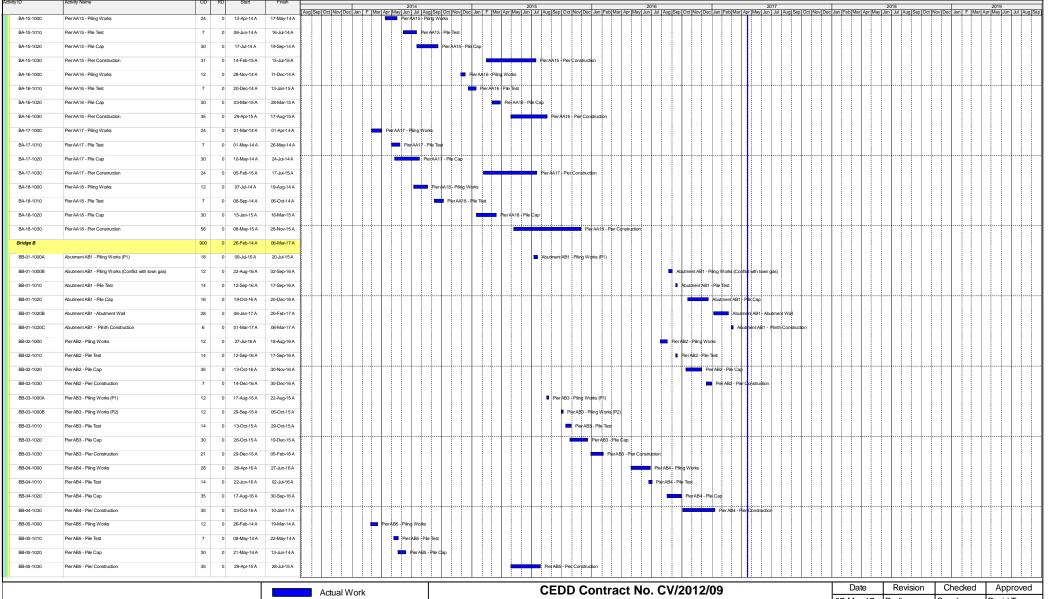




**Updated Master Works Programme (Revision UMP05B)** 

Programme ID: UMP05B (Data Date: 20-Apr-17)\_\_\_\_\_Print Date: 13-May-17 Page 26 of 40

'-Mar-17	Draft	Sam Lam	David Tung



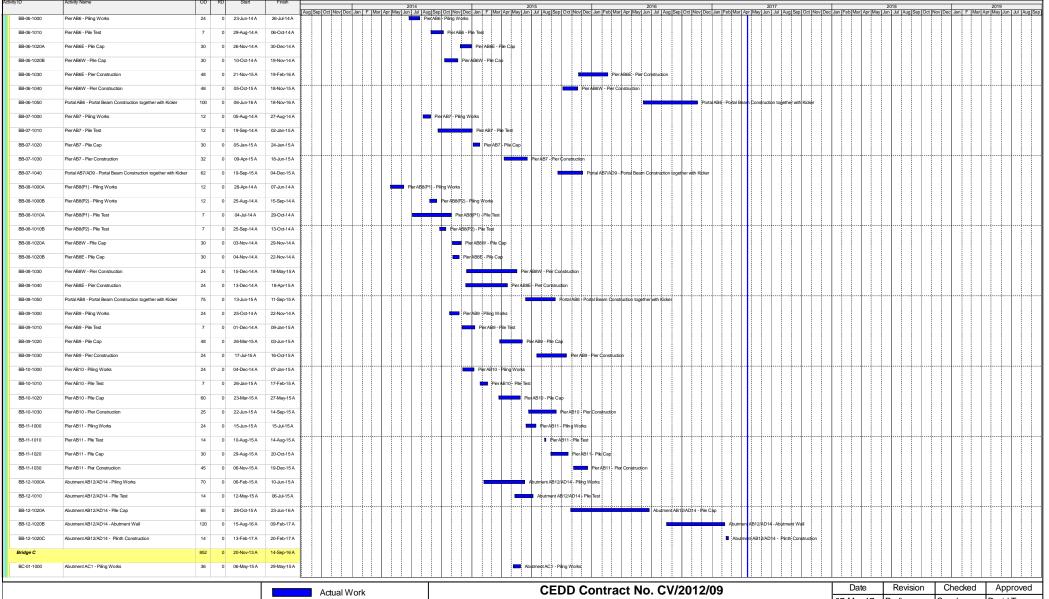




**Updated Master Works Programme (Revision UMP05B)** 

Programme ID: UMP05B (Data Date: 20-Apr-17)\_\_\_\_\_Print Date: 13-May-17 Page 27 of 40

7-Mar-17	Draft	Sam Lam	David Tung



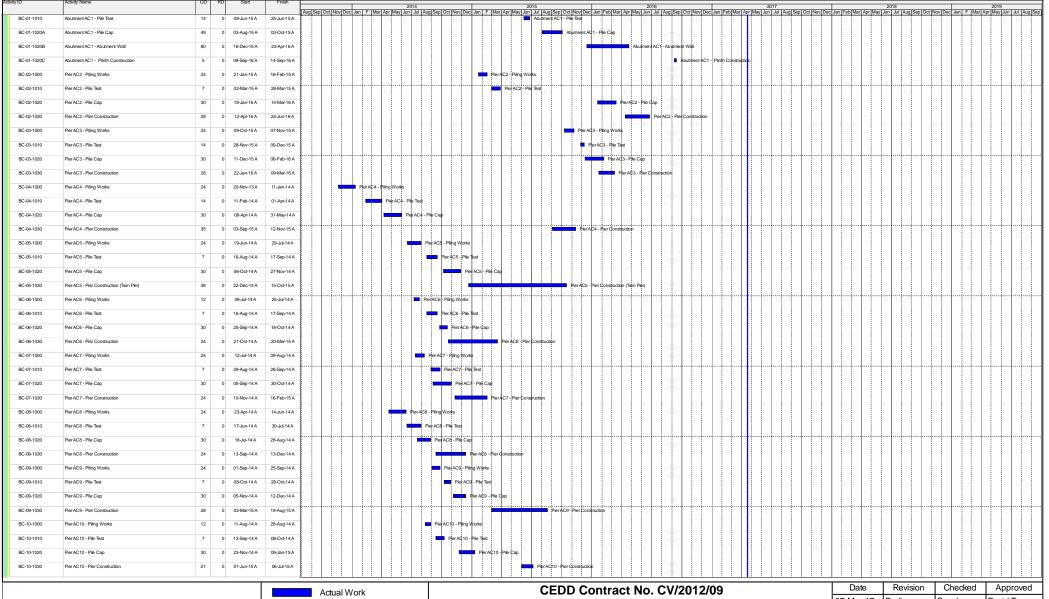




**Updated Master Works Programme (Revision UMP05B)** 

Programme ID: UMP05B (Data Date: 20-Apr-17)\_\_\_\_\_Print Date: 13-May-17 Page 28 of 40

7-Mar-17	Draft	Sam Lam	David Tung



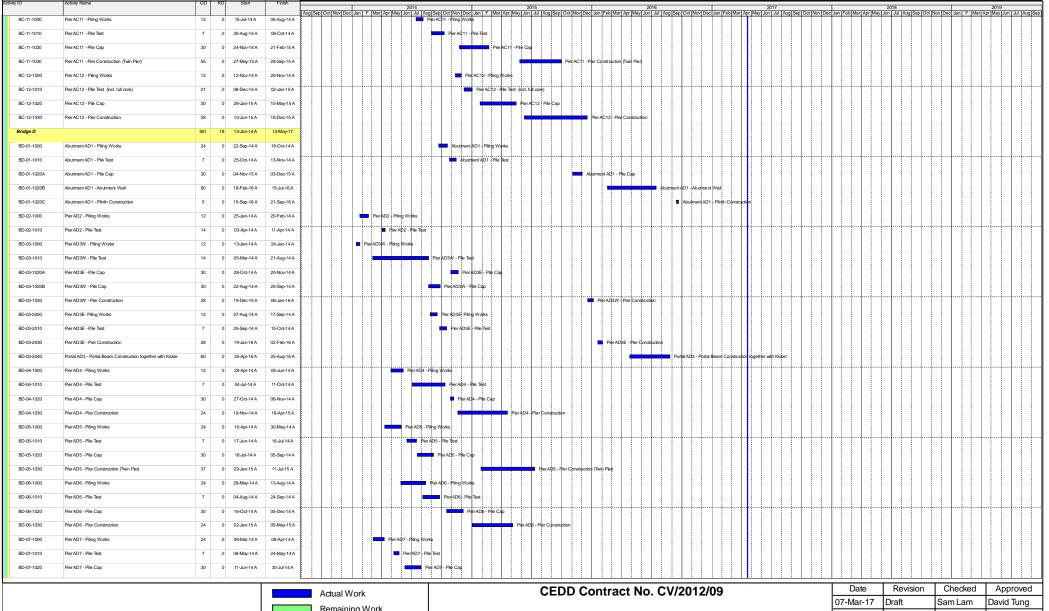




**Updated Master Works Programme (Revision UMP05B)** 

Programme ID: UMP05B (Data Date: 20-Apr-17)\_\_\_\_\_Print Date: 13-May-17
Page 29 of 40

7-Mar-17	Draft	Sam Lam	David Tung



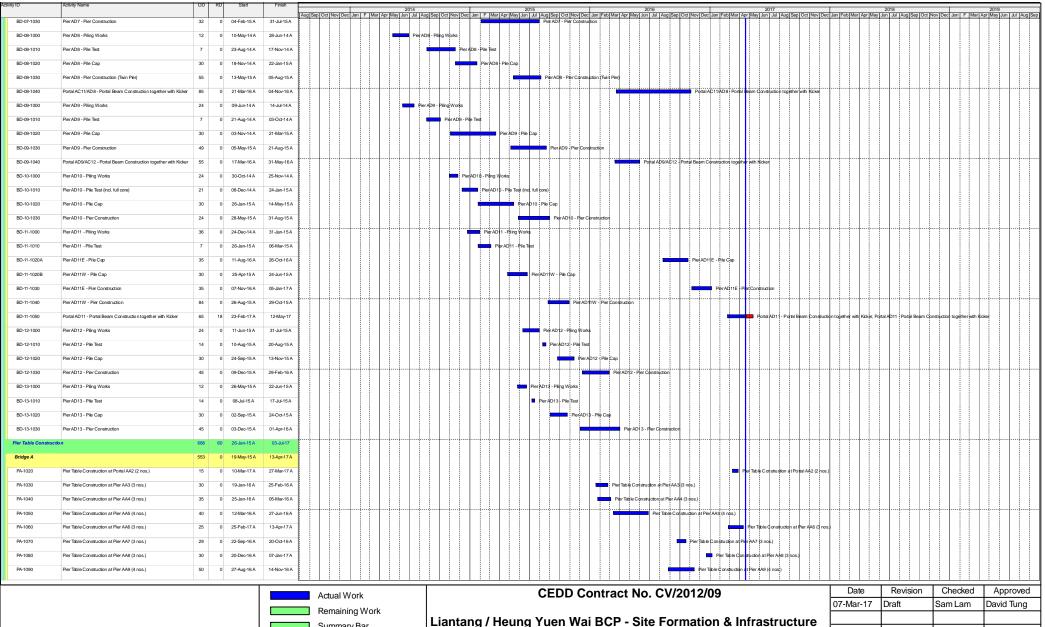




**Updated Master Works Programme (Revision UMP05B)** 

Programme ID: UMP05B (Data Date: 20-Apr-17)\_\_\_\_\_Print Date: 13-May-17
Page 30 of 40

7-Mar-17	Draft	Sam Lam	David Tung



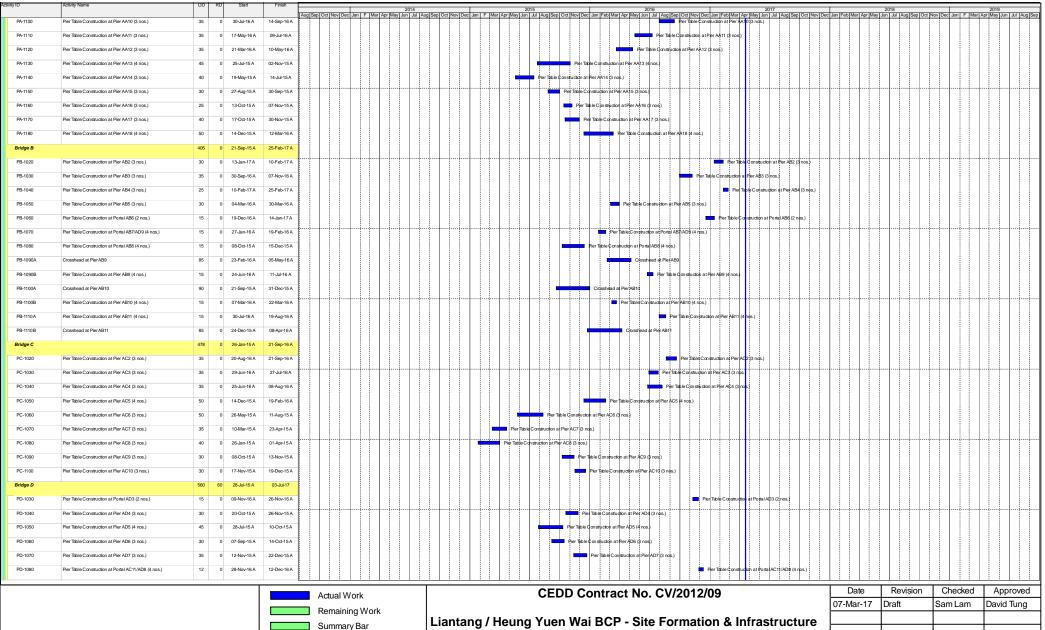




**Updated Master Works Programme (Revision UMP05B)** 

Programme ID: UMP05B (Data Date: 20-Apr-17)\_\_\_\_\_Print Date: 13-May-17 Page 31 of 40

'-Mar-17	Draft	Sam Lam	David Tung





俊和建築工程有限公司 CHUN WO CONSTRUCTION & ENGINEERING CO., LTD.

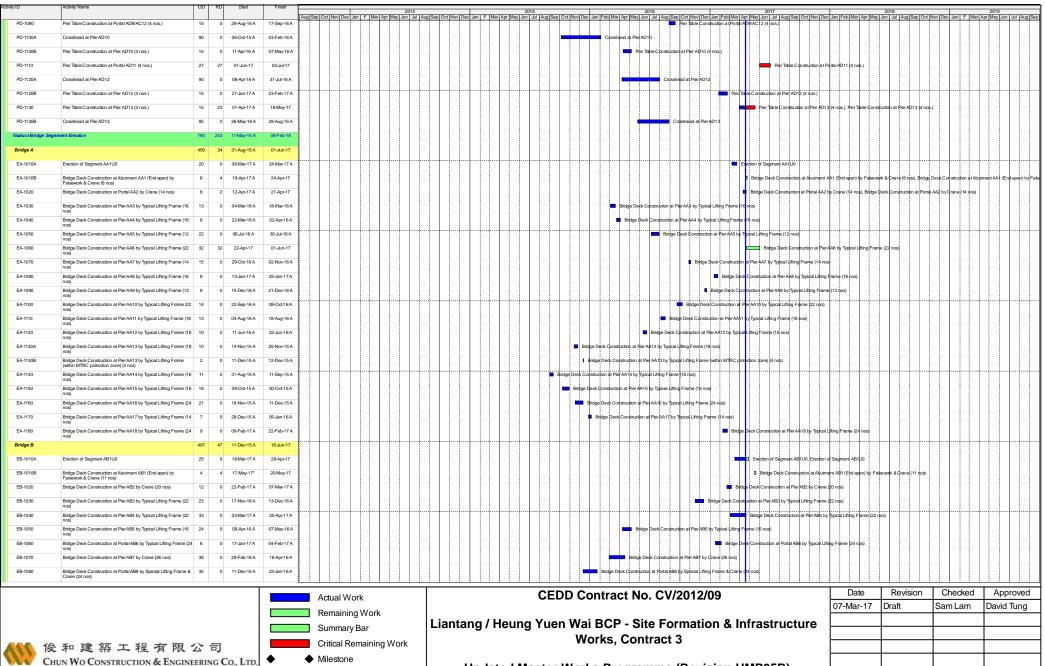


Works, Contract 3

**Updated Master Works Programme (Revision UMP05B)** 

Programme ID: UMP05B (Data Date: 20-Apr-17) Print Date: 13-May-17 Page 32 of 40

Date	IVEAISIOLL	Cileckeu	Approved
7-Mar-17	Draft	Sam Lam	David Tung
		·	
		, and the second	

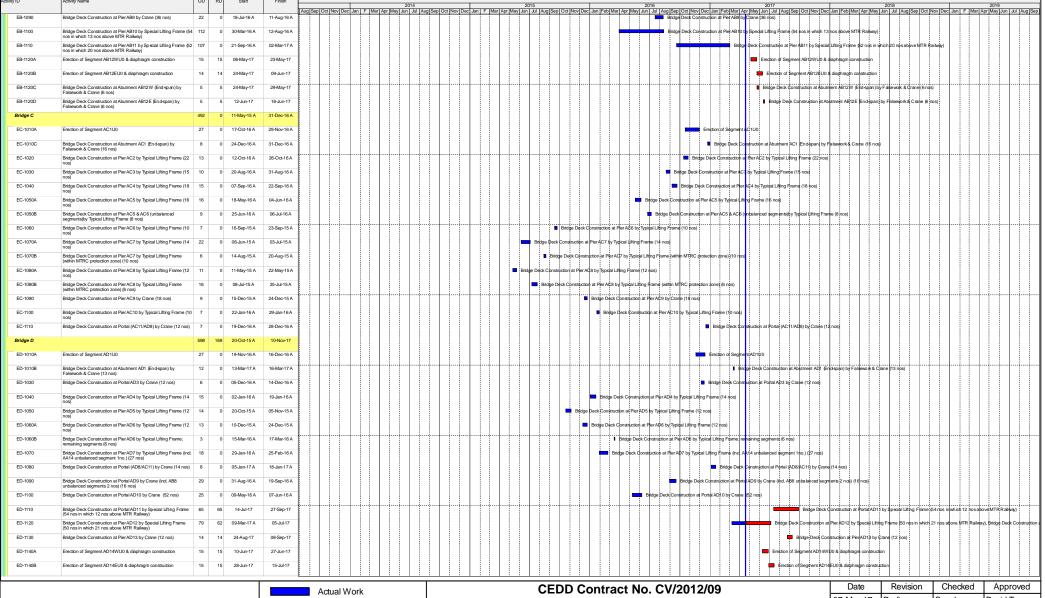


Actual Level of Effort

**Updated Master Works Programme (Revision UMP05B)** 

Programme ID: UMP05B (Data Date: 20-Apr-17) Print Date: 13-May-17 Page 33 of 40

-Mar-17	Draft	Sam Lam	David Tung



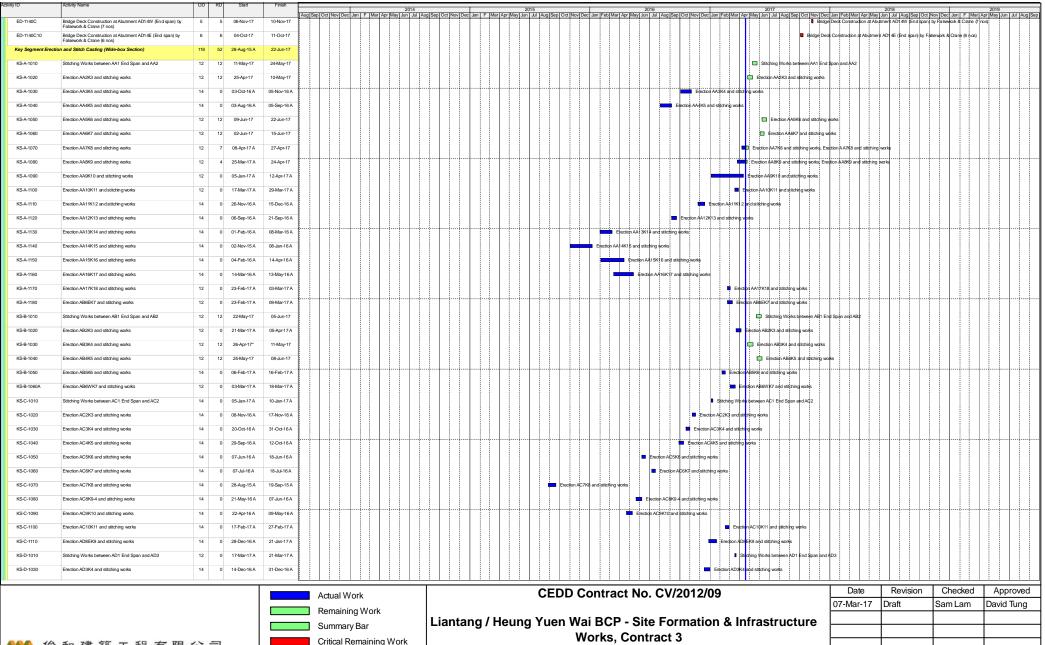




**Updated Master Works Programme (Revision UMP05B)** 

Programme ID: UMP05B (Data Date: 20-Apr-17) Print Date: 13-May-17 Page 34 of 40

Date	1101101011	Oncoroa	rippiorou
7-Mar-17	Draft	Sam Lam	David Tung



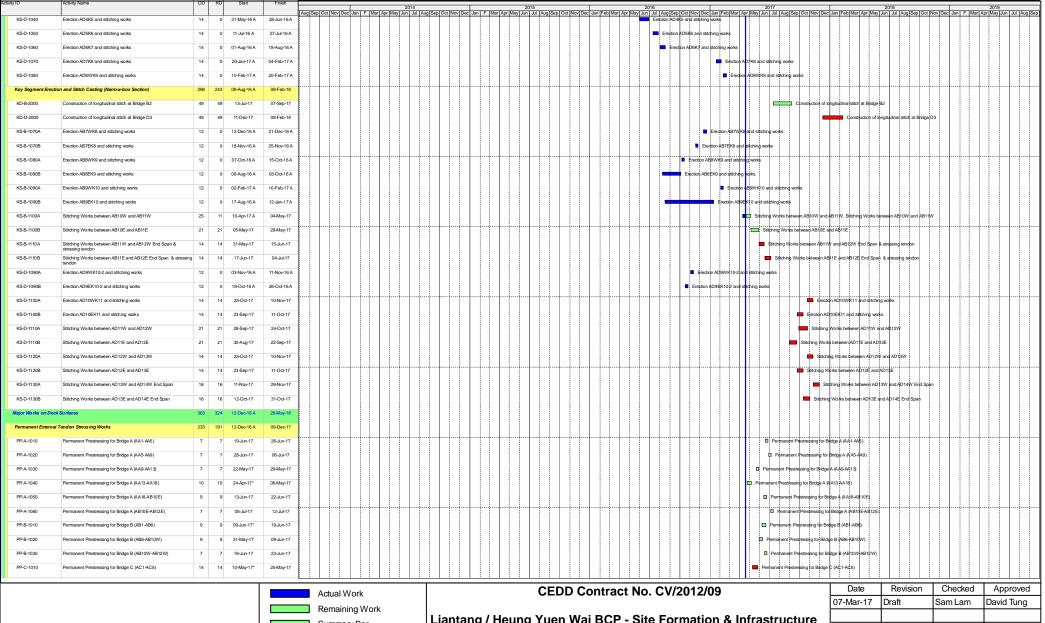
俊和建築工程有限公司 CHUN WO CONSTRUCTION & ENGINEERING CO., LTD.

Critical Remaining Work • Milestone Actual Level of Effort

**Updated Master Works Programme (Revision UMP05B)** 

Programme ID: UMP05B (Data Date: 20-Apr-17) Print Date: 13-May-17 Page 35 of 40

-Mar-17	Draft	Sam Lam	David Tung



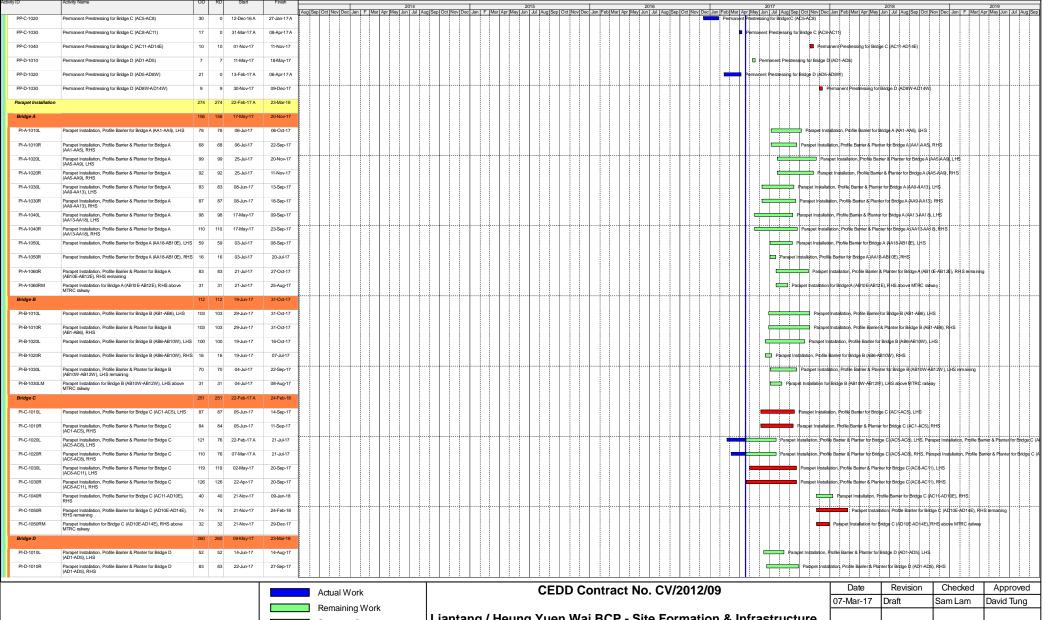


	Actual Work
	Remaining Work
	Summary Bar
	Critical Remaining Work
<b>* *</b>	Milestone
	Actual Level of Effort

**Updated Master Works Programme (Revision UMP05B)** 

Programme ID: UMP05B (Data Date: 20-Apr-17)\_\_\_\_\_Print Date: 13-May-17
Page 36 of 40

Date	1101101011	Oncoroa	rippiovou
'-Mar-17	Draft	Sam Lam	David Tung





俊和建築工程有限公司 CHUN WO CONSTRUCTION & ENGINEERING CO., LTD.

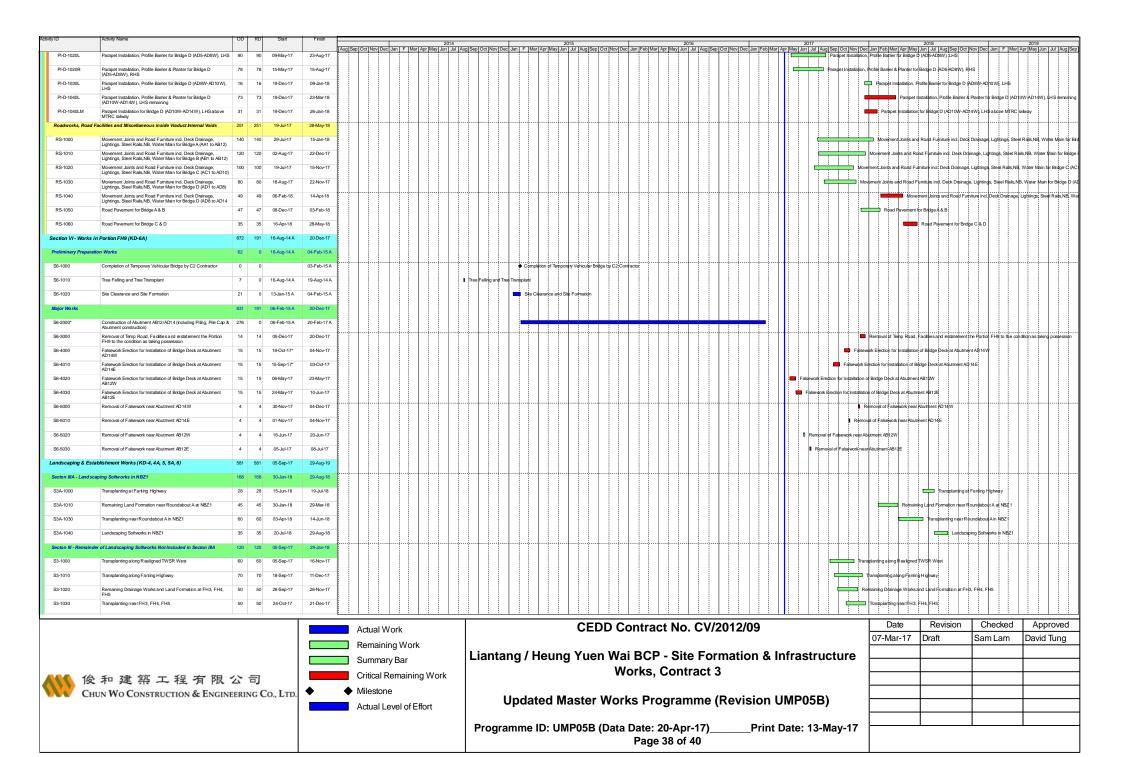
	Actual Work
	Remaining Work
	Summary Bar
	Critical Remaining Work
•	Milestone
	Actual Level of Effort

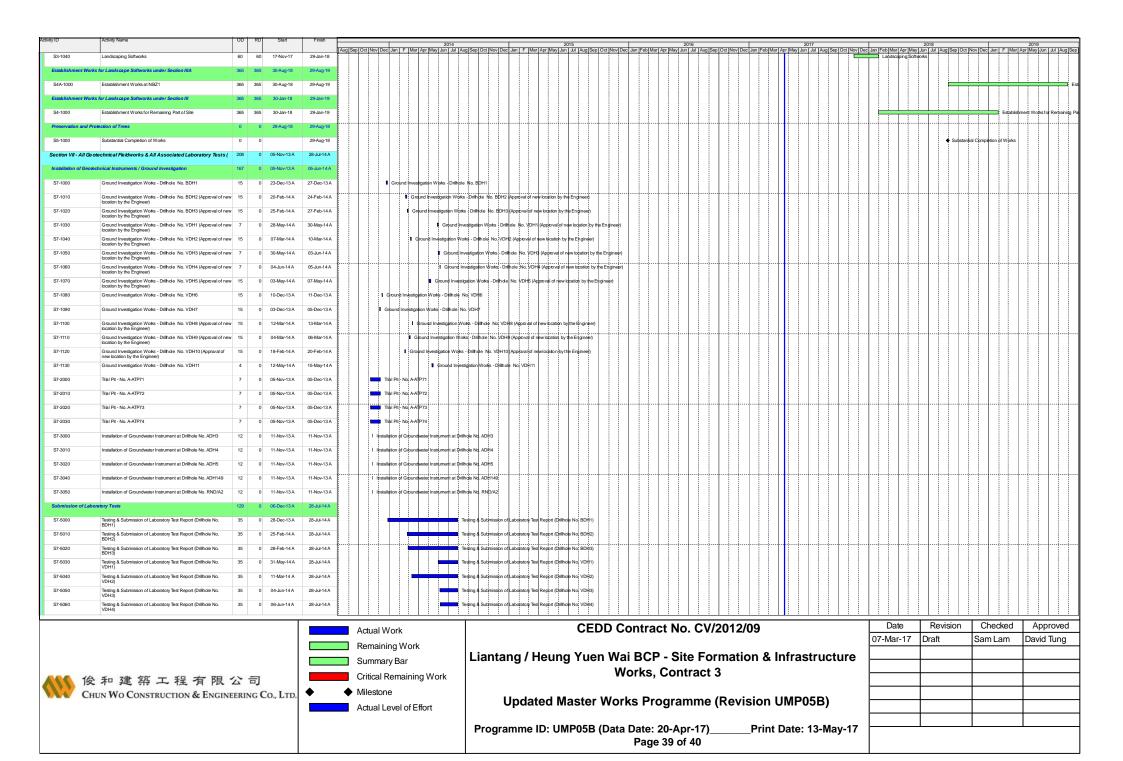
Liantang / Heung Yuen Wai BCP - Site Formation & Infrastructure Works, Contract 3

**Updated Master Works Programme (Revision UMP05B)** 

Programme ID: UMP05B (Data Date: 20-Apr-17) Print Date: 13-May-17 Page 37 of 40

Date	Revision	Checked	Approved
'-Mar-17	Draft	Sam Lam	David Tung





Activity ID	Activity Name	OD	RD Start	Finish									
							014	2015		2016	2017	2018	2019
					Aug Sep Oct Nov De	Jan F Mar Apr May Ju	Jul Aug Sep Oct Nov I	Dec Jan F Mar Apr May Jun Jul Aug Sep	Oct Nov Dec Jan Fe'	Mar Apr May Jun Jul Aug Sep Oct Nov	Dec Jan Feb Mar Apr May Jun Jul Aug Sep Oct Nov	Dec Jan Feb Mar Apr May Jun Jul Aug Sep Oct Nov I	Dec Jan F Mar Apr May Jun Jul Aug Sep
S7-5070	Testing & Submission of Laboratory Test Report (Drillhole No. VDH5)	35	0 08-May-14 A	28-Jul-14 A				n of Laboratory Test Report (Drillhole No. VDH5)					
S7-5080	Testing & Submission of Laboratory Test Report (Drillhole No. VDH6)	35	0 11-Jan-14 A	28-Jul-14 A			Testing & Submissip	n of Laboratory Test Report (Drillhole No. VDH6)					
S7-5090	Testing & Submission of Laboratory Test Report (Drillhole No. VDH7)	35	0 06-Dec-13 A	28-Jul-14 A	-		Testing & Submission	n of Laboratory Test Report (Drillhole No. VDH7)					
S7-5100	Testing & Submission of Laboratory Test Report (Drillhole No. VDH8)	35	0 14-Mar-14 A	28-Jul-14 A			Testing & Submission	n of Laboratory Test Report (Drillhole No. VDH8)					
S7-5110	Testing & Submission of Laboratory Test Report (Drillhole No. VDH9)	35	0 07-Mar-14 A	28-Jul-14 A				n of Laboratory Test Report (Drillhole No. VDH9)					
S7-5120	Testing & Submission of Laboratory Test Report (Drillhole No. VDH10)	35	0 21-Feb-14 A	28-Jul-14 A			Testing & Submissip	n of Laboratory Test Report (Drillhole No. VDH10)					
S7-5130	Final Field Work Report for A-ATP71 to A-ATP74	90	0 06-Dec-13 A	14-Apr-14 A		Final Fie	Work Report for A-ATP71 to	AATP74					

後和建築工程有限公司 CHUN Wo CONSTRUCTION & ENGINEERING Co., LTD.



CEDD Contract No. CV/2012/09

Liantang / Heung Yuen Wai BCP - Site Formation & Infrastructure Works, Contract 3

**Updated Master Works Programme (Revision UMP05B)** 

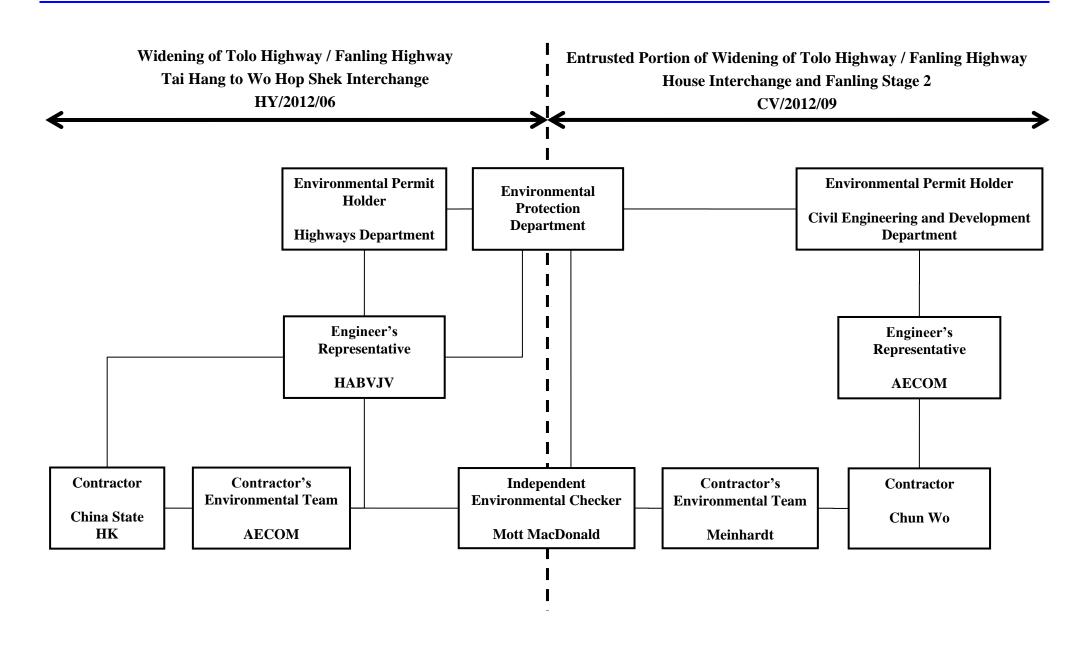
Programme ID: UMP05B (Data Date: 20-Apr-17)\_\_\_\_\_Print Date: 13-May-17
Page 40 of 40

Date	Revision	Checked	Approved
7-Mar-17	Draft	Sam Lam	David Tung



## Appendix B Project Organization Structure







## Appendix C Implementation Schedule of Environmental Mitigation Measures (EMIS)



Impact	Environmental Protection Measures	Timing	Responsibility	Implementation Status #
Air Quality				
Air Quality during Construction	Restricting heights from which materials are dropped, as far as practicable to minimize the fugitive dust arising from unloading/loading.	During Construction	Contractor	<b>√</b>
	• All stockpiles of excavated materials or spoil of more than 50m <sup>3</sup> shall be enclosed, covered or dampened during dry or windy conditions.			Rem. / Obs.
	Effective water sprays shall be used to control potential dust emission sources such as unpaved haul roads and active construction areas.			Rem. / Obs.
	All spraying of materials and surfaces shall avoid excessive water usage.			✓
	<ul> <li>Vehicles that have the potential to create dust while transporting materials shall be covered, with the cover properly secured and extended over the edges of the side and tail boards.</li> </ul>			<b>✓</b>
	Materials shall be dampened, if necessary, before transportation.			✓
	Travelling speeds shall be controlled to reduce traffic induced dust dispersion and re-suspension within the site from the operating haul trucks.			<b>✓</b>
	Vehicle washing facilities shall be provided to minimise the quantity of material deposited on public roads.			<b>✓</b>
Air Quality during Operation	Not required	N/A	N/A	N/A
Noise				
Noise during Construction	Use of silenced plant or plant equipped with mufflers or dampers in substitute of ordinary plant.	During Construction	Contractor	Obs.
	Reduce the number of equipment and their percentage on-time.			✓
Noise during Operation	Not required	N/A	N/A	N/A
Water Quality				
Water Quality during	Road Widening Works, Earthworks and Culvert Extension Works	During Construction	Contractor	
Construction	Wastewater generated from any concrete batching washdown of equipment or similar activities should be discharged into foul sewers, after the removal of settable solids, and pH adjustment as necessary. All sewage discharges from the study area should meet the TM standards and approval from EPD through the licensing process is required.			<b>✓</b>
	Sand traps, oil interceptors and other pollution prevention installations should be provided, properly cleaned and maintained.			<b>✓</b>

Notes (\*):

✓ - Compliance; Rem - Reminder; Obs - Observation; N/C - Non Compliance; N/A - Not Applicable



Impact	Environmental Protection Measures	Timing	Responsibility	Implementation Status #
	<ul> <li>Runoff from exposed working areas, unfinished slopes and from unlined temporary channels should be directed to stilling basins and/or silt traps before discharging to the drainage outfalls.</li> </ul>			<b>✓</b>
	<ul> <li>Regular inspections of stilling basins and/or silt traps is required to ensure that sediment is not conveyed into the existing drainage system.</li> </ul>			Rem.
	Open stockpiles should be covered with a tarpaulin cover.			✓
	<ul> <li>During the wet season, any exposed top soils should be covered with a tarpaulin, shotcreted or hydroseeded.</li> </ul>			✓
	<ul> <li>Sand and silt from wash-water from vehicle washing should be settled out before discharging into storm drains.</li> </ul>			✓
	• Fuels should be stored in bunded areas such that spillage can be easily collected.			✓
Water Quality during	Not required	N/A	N/A	N/A
Operation Waste Management				
Waste Management during	General Waste	During Construction	Contractor	,
Construction	Transport of wastes off site as soon as possible.			<b>✓</b>
	Maintenance of accurate waste records.			<b>✓</b>
	Minimisation of waste generation for disposal (via reduction/recycling/re-use).			✓
	No on-site burning will be permitted.			✓
	Use of re-useable metal hoardings/signboards.			✓
	Vegetation from site clearance	During Construction	Contractor	
	Segregation of materials to facilitate disposal.			<b>√</b>
	<ul> <li>Mulching to reduce bulk and where possible review opportunities for the possible beneficial use within landscaping areas.</li> </ul>			✓
	Demolition Wastes	During Construction	Contractor	
	Segregation of materials to facilitate disposal.			<b>✓</b>
	Appropriate stockpile management.			✓

- 2 -

Notes (<sup>#</sup>): ✓ – Compliance; Rem – Reminder; Obs – Observation; N/C – Non Compliance; N/A – Not Applicable



Impact	Environmental Protection Measures	Timing	Responsibility	Implementation Status #
	Excavated Materials	During Construction	Contractor	
	Segregation of materials to facilitate disposal / reuse.			✓
	Appropriate stockpile management.			✓
	Re-use of excavated material on or off site (where possible).			✓
	<ul> <li>Special handling and disposal procedures in the event that contaminated materials are excavated.</li> </ul>			N/A
	Construction Wastes	During Construction	Contractor	
	Segregation of materials to facilitate recycling/reuse (within designated area in appropriate containers/stockpiles).			✓
	Appropriate stockpile management.			✓
	Planning to reduce over ordering and waste generation.			✓
	<ul> <li>Recycling and re-use of materials where possible (e.g. metal, wood from formwork)</li> </ul>			✓
	For material which cannot be re-used/recycled, collection should be carried out by an approved waste contractor for landfill disposal.			<b>✓</b>
	Bentonite Slurries	During Construction	Contractor	
	Bentonite slurries should be reused as far as possible.			N/A
	Disposal in accordance with Practice Note For Professional Persons ProPECC PN 1/94.			N/A
	Chemical Wastes	During Construction	Contractor	
	Storage within locked, covered and bunded area.			Rem.
	• The storage area shall not be located adjacent to sensitive receivers e.g. drains.			✓
	Minimise waste production and recycle oils/solvents where possible.			✓
	<ul> <li>A spill response procedure shall be in place and absorption material available for minor spillages.</li> </ul>			✓
	Use appropriate and labelled containers.			✓

Notes (\*):

✓ - Compliance; Rem - Reminder; Obs - Observation; N/C - Non Compliance; N/A - Not Applicable



Impact	Environmental Protection Measures	Timing	Responsibility	Implementation Status #
	Educate site workers on site cleanliness/waste management procedures.			✓
	If chemical wastes are to be generated, the contractor must register with EPD as a chemical waste producer.			✓
	The chemical wastes shall be collected by a licensed chemical waste collector.			✓
	Municipal Wastes	During Construction	Contractor	
	Waste shall be stored within a temporary refuse collection facility, in appropriate containers prior to collection and disposal.			✓
	Regular, daily collections are required by an approved waste collector.			✓
Waste Management during Operation	Not required.	N/A	N/A	N/A
Ecology				
Ecology during Construction	Accurate Delineation of Works Area	During Construction	Contractor	
	Boundaries of proposed works areas shall be clearly identified and separated from external areas by a physical barrier to prevent encroachment of adjacent habitats.			<b>✓</b>
	Individual trees which fall within the works areas but which work plans show do not require removal are to be retained and fenced off to maximise protection.			<b>✓</b>
	<u>Dust generation</u>	During Construction	Contractor	
	There are a number of measures which shall be taken as specified in the Air Pollution Control (Construction Dust) Regulation on 'Dust Control Requirements, including the following key measures to be applied during construction:			
	<ul> <li>vehicle washing facilities to be provided at every discernible or designated vehicle exit point;</li> </ul>			<b>✓</b>
	all temporary site access roads shall be sprayed with water to suppress dust as necessary;			<b>✓</b>
	all dusty materials should be sprayed with water immediately prior to any handling; and			<b>✓</b>

- 4 -

Notes (\*):

✓ - Compliance; Rem - Reminder; Obs - Observation; N/C - Non Compliance; N/A - Not Applicable



Impact	Environmental Protection Measures	Timing	Responsibility	Implementation Status #
	all debris should be covered entirely by impervious sheeting or stored in a sheltered debris collection area.			<b>✓</b>
	Surface Run-off	During Construction	Contractor	
	In general, mitigation measures shall be in accordance with ProPECC PN1/94 on 'Construction Site Drainage'. Key measures include:			
	Bund and cover stockpiles to avoid run-off;			✓
	Channel any run-off through a system of oil, grease and sediment / silt traps and reuse water on site where ever practical;			<b>✓</b>
	All vehicle maintenance to be undertaken within a bunded area; and			✓
	Maximise vegetation retention on-site to maximise absorption (minimise transport).			<b>✓</b>
Ecology during Operation	To conduct compensatory ecological planting as specified in the latest landscape plans approved by EPD (Clause 2.6 of the Environmental Permit refers).	During Construction and operation	Contractor (during construction) / LCSD* (during operation)  (Note: * The division of vegetation planting and maintenance responsibilities shall follow the guidelines stipulated in ETWB TCW No. 2/2004.)	N/A
Landscape and Visual during	Draggration of Evicting Vagatation	During Construction	Contractor	<u> </u>
Landscape and Visual during Construction	Preservation of Existing Vegetation     Trees identified for retention within the project limit would be protected during the works	During Construction	Contractor	<b>✓</b>
	The tree transplanting and planting works shall be implemented by approved Landscape Contractors			<b>✓</b>



Impact	Environmental Protection Measures	Timing	Responsibility	Implementation Status <sup>#</sup>
	Temporary Works Areas	During Construction	Contractor	
	<ul> <li>Where feasible the works areas would be screened using hoarding and existing vegetation would be retained where possible to reduce the landscape and visual impacts arising from the construction activity. The landscape of these works areas would be restored following the completion of the construction phase.</li> </ul>			✓
	Hoarding	During Construction	Contractor	
	• A hoarding would be erected where practicable in the most visually sensitive locations to screen the temporary construction works from the local VSRs.			✓
	<u>Top Soils</u>	During Construction	Contractor	
	<ul> <li>The works will result in disturbance to extensive areas of topsoil. Topsoil worthy of retention should be stockpiled for use following completion of the civil engineering works. It should either be temporarily vegetated with hydroseeded grass or turned over on a regular basis.</li> </ul>			N/A
	Protection of Important Landscape Features	During Construction	Contractor	N/A
	<ul> <li>Important features such as temples, Island House and kilns within the study area, although remote from the proposed works retained and adequately protected.</li> </ul>			
Landscape and Visual during Operation	Not required.	N/A	N/A	N/A



# Appendix D Meteorological Data Extracted from Hong Kong Observatory

## Daily Extract of Meteorological Observations, February 2018

			Но	ng Kong O	bserva	itory			King's Park	Waglan Is	land^
Day	Mean Pressure (hPa)	Air T Absolute Daily Max (deg. C)	Mean (deg. C)	Absolute Daily Min (deg. C)	Mean Dew Point (deg. C)	Mean Relative Humidity (%)	Mean Amount of Cloud (%)	Total Rainfall (mm)	Total Bright Sunshine (hours)	Prevailing Wind Direction (degrees)	Mean Wind Speed (km/h)
01	1022.2	12.3	10.2	6.8	3.7	64	76	0.0	2.0	***	***
02	1024.6	12.3	11.1	9.3	4.6	64	88	Trace	0.0	***	***
03	1025.9	11.8	10.2	8.8	1.6	55	88	0.0	0.0	***	***
04	1026.1	11.7	10.2	9.2	0.4	51	88	0.0	0.0	***	***
05	1026.6	11.8	9.8	8.1	-0.9	48	79	0.0	1.7	***	***
06	1023.7	14.2	11.1	7.9	1.0	50	48	0.0	10.1	***	***
07	1021.0	15.3	12.7	10.5	3.8	56	79	0.0	1.4	***	***
08	1018.8	16.7	14.0	11.3	6.3	61	73	0.0	8.1	***	XXX
09	1016.5	17.1	15.5	13.7	11.3	76	90	0.0	1.4	***	***
10	1017.4	22.1	18.0	15.9	14.1	78	71	0.0	6.9	***	***
11	1022.7	19.7	16.1	14.5	8.8	63	78	0.0	7.1	***	***
12	1026.4	19.0	14.9	11.9	6.8	59	26	0.0	10.3	***	***
13	1023.8	18.4	15.2	12.8	8.0	64	32	0.0	10.5	***	***
14	1019.1	18.6	16.8	14.6	8.4	58	74	0.0	2.3	***	***
15	1016.0	24.0	19.8	17.2	15.4	76	57	0.0	4.7	***	***
16	1015.0	24.8	20.6	17.5	16.4	78	10	0.0	10.2	***	***
17	1016.9	20.2	17.7	16.6	15.1	85	72	Trace	2.7	***	***
18	1017.6	20.2	18.3	16.5	14.6	79	87	0.0	0.4	***	***
19	1016.0	24.4	21.4	19.5	18.0	81	82	Trace	2.8	***	***
20	1014.3	25.0	21.0	18.8	18.6	86	83	Trace	1.5	***	***
21	1014.9	19.4	18.2	16.7	15.4	84	92	Trace	0.0	***	***
22	1018.2	16.8	15.1	13.0	13.2	89	100	2.3	0.0	***	***
23	1019.9	16.5	14.8	12.8	12.2	85	87	2.0	1.4	***	***
24	1019.0	20.8	18.3	15.5	13.2	72	86	0.2	2.8	***	***
25	1018.0	23.5	20.4	18.4	16.8	80	81	Trace	4.9	***	***
26	1019.8	18.7	17.3	16.5	14.1	81	83	Trace	0.1	***	***
27	1017.3	23.2	19.1	15.8	13.6	71	83	0.0	8.5	***	***
28	1013.7	26.2	21.4	18.5	17.6	79	57	Trace	6.9	***	***
Mean/Total	1019.7	18.7	16.0	13.9	10.4	70	73	4.5	108.7	***	***
Normal <sup>§</sup>	1018.5	18.9	16.8	15.0	13.0	80	74	54.4	94.2	070	24.5

<sup>\*\*\*</sup> unavailable

Trace means rainfall less than 0.05 mm

§ 1981-2010 Climatological Normal, unless otherwise specified

<sup>^</sup> Information of wind direction and wind speed for Waglan Island are based on automatic weather station data since January 1989

## Daily Extract of Meteorological Observations , March 2018

			Ho	ng Kong O	bserva	atory			King's Park	Waglan Is	land^
Day	Mean Pressure (hPa)	Air T Absolute Daily Max (deg. C)	Mean (deg. C)	Absolute Daily Min (deg. C)	Mean Dew Point (deg. C)	Mean Relative Humidity (%)	Mean Amount of Cloud (%)	Total Rainfall (mm)	Total Bright Sunshine (hours)	Prevailing Wind Direction (degrees)	Mean Wind Speed (km/h)
01	1012.5	24.8	21.3	19.4	18.9	86	47	0.0	7.4	***	****
02	1012.1	24.7	21.3	19.5	17.3	78	80	Trace	5.4	***	****
03	1011.2	23.6	22.0	21.0	20.4	91	86	0.0	0.5	***	****
04	1011.0	27.3	24.0	21.9	22.0	89	86	Trace	0.5	***	****
05	1012.4	27.8	25.1	23.4	22.1	84	71	0.0	7.9	***	****
06	1017.2	23.5	19.8	18.3	16.7	83	82	Trace	1.8	***	****
07	1016.7	20.6	19.1	17.6	15.5	79	86	Trace	1.1	***	****
08	1019.4	20.5	14.5	12.5	11.4	82	90	20.3	0.0	***	***
09	1022.8	19.8	14.8	11.1	7.4	61	12	0.0	10.7	***	****
10	1022.1	20.3	16.7	13.7	10.0	66	12	0.0	10.8	***	****
11	1021.5	22.5	18.0	15.3	12.1	69	20	0.0	10.7	***	****
12	1019.0	23.3	19.6	16.9	13.9	71	10	0.0	10.7	***	****
13	1016.7	24.5	20.9	18.1	16.3	75	48	0.0	9.2	***	****
14	1014.8	20.8	20.2	19.4	17.1	83	88	2.4	0.0	***	****
15	1013.2	25.1	22.1	20.1	19.1	84	76	Trace	3.3	***	****
16	1014.8	26.3	22.7	20.3	19.2	81	39	0.0	9.4	***	****
17	1017.3	22.0	19.5	18.6	16.9	85	87	Trace	0.0	***	****
18	1016.0	24.1	20.8	19.2	17.7	83	85	Trace	4.9	***	****
19	1011.7	25.6	22.8	20.7	20.2	86	87	Trace	2.5	***	****
20	1013.0	25.3	21.4	16.9	15.5	70	55	Trace	6.2	***	****
21	1016.7	24.1	18.7	14.5	8.2	51	5	0.0	11.2	***	****
22	1016.9	24.1	19.5	16.2	10.6	57	9	0.0	10.7	***	****
23	1018.4	24.7	20.5	17.2	14.0	68	11	0.0	11.0	***	****
24	1018.9	23.8	21.1	19.6	16.8	77	78	Trace	4.7	***	****
25	1019.4	24.5	21.7	20.5	15.6	68	80	Trace	4.3	***	****
26	1018.3	26.5	22.6	20.4	17.0	71	69	0.0	6.8	***	****
27	1016.2	26.0	22.8	20.8	17.7	73	50	0.0	8.2	***	****
28	1014.7	26.7	22.7	21.0	18.5	77	41	0.0	8.7	***	****
29	1014.3	27.0	22.9	21.1	18.8	78	69	0.0	7.1	***	****
30	1015.4	27.9	23.5	21.2	18.8	76	46	0.0	9.9	***	***
31	1015.5	27.5	23.5	21.4	16.3	65	31	0.0	10.6	***	***
Mean/Total	1016.1	24.4	20.8	18.6	16.2	76	56	22.7	196.2	***	****
Normal <sup>§</sup>	1016.0	21.4	19.1	17.2	15.7	82	79	82.2	90.8	060	23.0

<sup>\*\*\*</sup> unavailable

Trace means rainfall less than 0.05 mm

§ 1981-2010 Climatological Normal, unless otherwise specified

<sup>^</sup> Information of wind direction and wind speed for Waglan Island are based on automatic weather station data since January 1989

#### Daily Extract of Meteorological Observations, April 2018

			Ho	ng Kong 0	bserva	itory			King's Park	Waglan Is	land^
Day	Mean Pressure (hPa)	Air To Absolute Daily Max (deg. C)	Mean (deg. C)	Absolute Daily Min (deg. C)	Mean Dew Point (deg. C)	Mean Relative Humidity (%)	Mean Amount of Cloud (%)	Total Rainfall (mm)	Total Bright Sunshine (hours)	Prevailing Wind Direction (degrees)	Mean Wind Speed (km/h)
01	1014.5	27.9	23.6	21.3	18.3	73	51	0.0	9.7	***	xxx
02	1013.6	28.7	24.3	21.5	18.4	71	22	0.0	10.4	***	***
03	1013.6	29.4	24.7	21.9	19.4	74	38	0.0	10.8	***	***
04	1012.7	28.5	24.7	22.6	20.4	78	33	0.0	10.5	***	xxx
05	1011.6	27.8	24.6	22.7	20.4	78	57	0.0	8.8	***	xxx
06	1015.1	26.6	22.3	17.5	16.5	70	71	Trace	4.2	***	***
07	1023.6	20.3	18.0	16.1	5.7	45	88	Trace	0.5	***	xxx
08	1020.7	24.9	20.1	16.3	9.9	53	22	0.0	11.1	***	***
09	1017.6	26.5	22.0	19.0	17.3	75	43	0.0	10.7	***	xxx
10	1014.7	28.5	23.8	21.1	19.7	78	48	0.0	8.0	***	xxx
11	1012.3	27.6	24.6	22.5	21.5	83	75	0.0	2.2	***	***
12	1011.1	28.1	25.6	23.9	22.1	82	84	0.0	5.3	***	xxx
13	1011.7	30.6	26.7	24.6	22.7	79	71	Trace	6.0	***	xxx
14	1011.3	29.9	26.7	25.2	22.8	79	82	Trace	2.0	***	***
15	1014.2	25.7	21.0	18.6	18.4	85	89	17.2	0.9	***	***
16	1016.5	19.4	18.5	17.5	16.4	88	93	2.0	0.0	***	xxx
17	1017.1	22.9	19.9	17.4	16.6	82	90	0.2	0.5	***	***
18	1015.8	25.6	22.5	21.1	18.3	78	89	0.1	3.1	***	***
19	1014.6	26.3	23.2	21.4	18.7	76	78	0.0	8.4	***	xxx
20	1014.1	26.2	23.2	22.5	20.2	83	88	Trace	0.5	***	***
21	1013.1	27.5	24.5	23.0	21.4	83	83	Trace	4.6	***	***
22	1011.2	29.0	25.2	23.7	22.6	86	77	Trace	4.5	***	***
23	1009.2	30.2	26.3	24.3	22.3	79	77	Trace	7.1	***	***
24	1009.9	26.7	25.2	23.9	22.5	85	85	8.2	0.4	***	***
25	1012.1	24.7	23.7	23.3	19.7	79	85	Trace	0.0	***	***
26	1013.6	24.6	23.4	22.7	20.4	84	92	0.3	0.0	***	xxx
27	1015.0	28.5	24.9	22.9	21.1	80	86	Trace	1.7	***	***
28	1015.0	26.4	24.5	23.1	21.6	84	89	0.1	0.7	***	***
29	1013.3	29.3	25.6	23.9	22.2	82	74	Trace	7.8	***	***
30	1012.9	29.2	20.1	24.0	23.4	85	83	Trace	3.1		***
Mean/Total	1014.1	26.9	23.6	21.7	19.4	78	71	28.1	143.5	***	xxx
Normal <sup>§</sup>	1012.9	25.0	22.6	20.8	19.4	83	81	174.7	101.7	070	20.9

<sup>\*\*\*</sup> unavailable

Trace means rainfall less than 0.05 mm

§ 1981-2010 Climatological Normal, unless otherwise specified

<sup>^</sup> Information of wind direction and wind speed for Waglan Island are based on automatic weather station data since January 1989

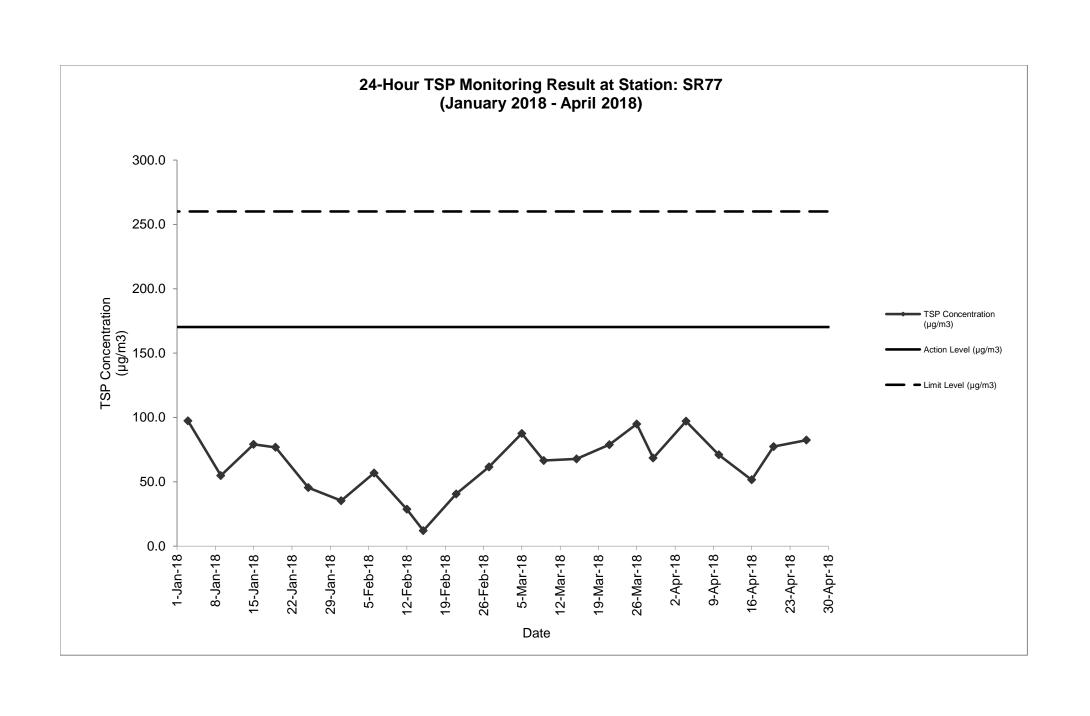


# Appendix E Environmental Monitoring Data for Air, Noise and Water Quality

## 24-Hour TSP Monitoring Result at Station: SR77

Sampling Weather Date Condition Paper No.		Paper No.	W	Wt. of paper (g)			er (g) Elapse Time			Flow Rate (CFM)		Flow Rate (m³/min)		Total Volume	TSP Concentratio	Action Level	Limit Level	Wind speed	Wind direction	
Dute	Condition		Initial Wt.	Final Wt.	Wt. of Dust	Initial	Final	Sampling Hour	Initial	Final	Avg Flow Rate	Initial	Final	Avg Flow Rate	(m³)	(μg/m³)	(µg/m3)	(µg/m3)	m/s	direction
3-Jan-18	Fine	CC128	2.8619	3.0643	0.2024	7630.67	7654.67	24.00	51	51	51.0	1.44	1.44	1.44	2079.59	97.3	170.3	260.0	<5	N
9-Jan-18	Cloudy	CC130	2.8888	3.0028	0.1140	7657.67	7681.67	24.00	51	51	51.0	1.44	1.44	1.44	2079.59	54.8	170.3	260.0	<5	N
15-Jan-18	Sunny	C484	2.8237	2.9882	0.1645	7684.67	7708.67	24.00	51	51	51.0	1.44	1.44	1.44	2079.59	79.1	170.3	260.0	<5	N
19-Jan-18	Fine	C486	2.8015	2.9612	0.1597	7711.67	7735.67	24.00	51	51	51.0	1.44	1.44	1.44	2079.59	76.8	170.3	260.0	<5	N
25-Jan-18	Fine	C488	2.8839	2.9784	0.0945	7738.67	7762.67	24.00	51	51	51.0	1.44	1.44	1.44	2079.59	45.4	170.3	260.0	<6	N
31-Jan-18	Cloudy	C490	2.8736	2.9470	0.0734	7765.67	7789.67	24.00	51	51	51.0	1.44	1.44	1.44	2079.59	35.3	170.3	260.0	<b>&lt;</b> 5	N
6-Feb-18	Sunny	C492	2.8634	2.9816	0.1182	7792.67	7816.67	24.00	51	51	51.0	1.44	1.44	1.44	2079.59	56.8	170.3	260.0	<b>&lt;</b> 5	N
12-Feb-18	Sunny	C494	2.8701	2.9297	0.0596	7819.67	7843.67	24.00	51	51	51.0	1.44	1.44	1.44	2079.59	28.7	170.3	260.0	<b>&lt;</b> 5	N
15-Feb-18	Fine	C496	2.7852	2.8103	0.0251	7846.67	7870.67	24.00	51	51	51.0	1.44	1.44	1.44	2079.59	12.1	170.3	260.0	<b>&lt;</b> 5	N
21-Feb-18	Cloudy	C498	2.8097	2.8940	0.0843	7873.67	7897.67	24.00	51	51	51.0	1.44	1.44	1.44	2079.59	40.5	170.3	260.0	<5	N
27-Feb-18	Sunny	C500	2.8026	2.9306	0.1280	7901.67	7925.67	24.00	51	51	51.0	1.44	1.44	1.44	2079.59	61.6	170.3	260.0	<6	N
5-Mar-18	Sunny	C502	2.8215	3.0035	0.1820	7928.67	7952.67	24.00	51	51	51.0	1.44	1.44	1.44	2079.59	87.5	170.3	260.0	<5	N
9-Mar-18	Sunny	C504	2.8085	2.9468	0.1383	7955.67	7979.67	24.00	51	51	51.0	1.44	1.44	1.44	2079.59	66.5	170.3	260.0	<5	N
15-Mar-18	Cloudy	C506	2.8086	2.9495	0.1409	7982.67	8006.67	24.00	51	51	51.0	1.44	1.44	1.44	2079.59	67.8	170.3	260.0	<5	N
21-Mar-18	Sunny	C508	2.8157	2.9796	0.1639	8009.67	8033.67	24.00	51	51	51.0	1.44	1.44	1.44	2079.59	78.8	170.3	260.0	<5	N
26-Mar-18	Cloudy	C510	2.8036	3.0009	0.1973	8036.67	8060.67	24.00	51	51	51.0	1.44	1.44	1.44	2079.59	94.9	170.3	260.0	<5	N
29-Mar-18	Sunny	C512	2.8105	2.9528	0.1423	8063.67	8087.67	24.00	51	51	51.0	1.44	1.44	1.44	2079.59	68.4	170.3	260.0	<5	N
4-Apr-18	Fine	C116	2.7865	2.9884	0.2019	8090.67	8114.67	24.00	51	51	51.0	1.44	1.44	1.44	2079.59	97.1	170.3	260.0	<5	N
10-Apr-18	Fine	C118	2.8056	2.9531	0.1475	8117.67	8141.67	24.00	51	51	51.0	1.44	1.44	1.44	2079.59	70.9	170.3	260.0	<5	N
16-Apr-18	Cloudy	C120	2.8095	2.9167	0.1072	8144.67	8168.67	24.00	51	51	51.0	1.44	1.44	1.44	2079.59	51.5	170.3	260.0	<5	N
20-Apr-18	Fine	C122	2.8115	2.9723	0.1608	8171.67	8195.67	24.00	51	51	51.0	1.44	1.44	1.44	2079.59	77.3	170.3	260.0	<5	N
26-Apr-18	Cloudy	C124	2.8095	2.9808	0.1713	8198.67	8222.67	24.00	51	51	51.0	1.44	1.44	1.44	2079.59	82.4	170.3	260.0	<5	N

Summary For	Summary For the Reporting Quarter									
(February 2018 - April 2018)										
Average	Average 65.2									
Minimum	12.1									
Maximun	97.1									

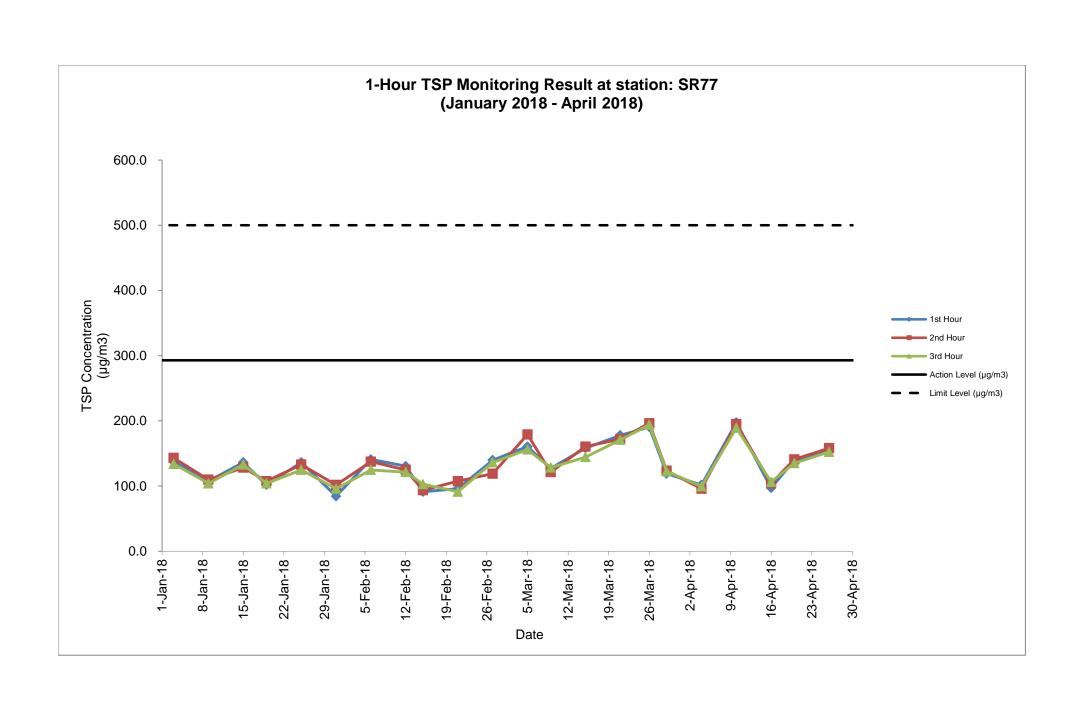


## Appendix E Air Quality Monitoring Results and their Graphical Presentation

1-Hour TSP Monitoring Result at Station: SR77

- 115di 10	-Hour 13F Worldoning Result at Station. SIV1										
Date	Weather		Time			Conc.(µg/m³)	)	Action Level	Limit Level		
Date	Condition		Tillie		1 <sup>st</sup> Hour	2 <sup>nd</sup> Hour	3 <sup>rd</sup> Hour	(µg/m3)	(µg/m3)		
3-Jan-18	Fine	9:00	-	12:08	137.3	143.1	133.9	292.7	500.0		
9-Jan-18	Cloudy	9:00	-	12:08	107.3	109.6	103.9	292.7	500.0		
15-Jan-18	Sunny	9:00	-	12:08	136.2	128.1	132.7	292.7	500.0		
19-Jan-18	Fine	9:00	-	12:08	101.6	107.3	103.9	292.7	500.0		
25-Jan-18	Fine	9:00	-	12:08	136.2	132.7	124.6	292.7	500.0		
31-Jan-18	Cloudy	9:00	-	12:08	84.2	101.6	95.8	292.7	500.0		
6-Feb-18	Sunny	9:00	-	12:08	140.8	137.3	124.6	292.7	500.0		
12-Feb-18	Sunny	9:00	-	12:08	130.4	124.6	121.2	292.7	500.0		
15-Feb-18	Fine	9:00	-	12:08	91.2	93.5	102.7	292.7	500.0		
21-Feb-18	Cloudy	9:00	-	12:09	95.8	107.3	91.2	292.7	500.0		
27-Feb-18	Sunny	9:00	-	12:09	139.6	118.9	136.2	292.7	500.0		
5-Mar-18	Sunny	9:00	-	12:08	160.4	178.9	155.8	292.7	500.0		
9-Mar-18	Sunny	9:00	-	12:08	126.9	121.2	128.1	292.7	500.0		
15-Mar-18	Cloudy	9:00	-	12:09	158.1	160.4	144.3	292.7	500.0		
21-Mar-18	Sunny	9:00	-	12:08	177.7	172.0	170.8	292.7	500.0		
26-Mar-18	Cloudy	9:00	-	12:08	190.4	196.2	193.9	292.7	500.0		
29-Mar-18	Sunny	9:00	-	12:08	118.9	123.5	122.3	292.7	500.0		
4-Apr-18	Fine	9:00	-	12:08	101.6	95.8	99.3	292.7	500.0		
10-Apr-18	Fine	9:00	-	12:09	197.3	195.0	189.3	292.7	500.0		
16-Apr-18	Cloudy	9:00	-	12:08	96.9	103.9	106.2	292.7	500.0		
20-Apr-18	Fine	9:00	-	12:09	139.6	140.8	135.0	292.7	500.0		
26-Apr-18	Cloudy	9:00	-	12:08	153.5	158.1	152.3	292.7	500.0		

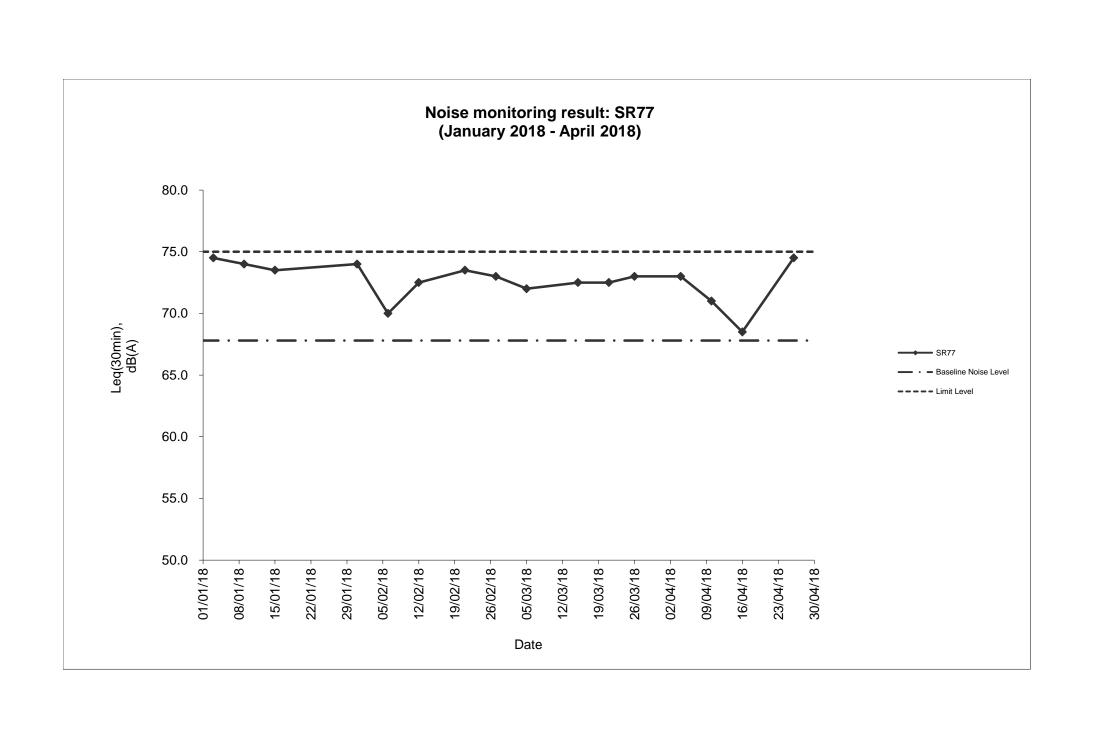
Summary For the Reporting Quarter								
(February 2018 - April 2018)								
Average	137.9							
Minimum	91.2							
Maximum	197.3							



## Noise Monitoring Result at SR77

Date	Weather	Start	End	Measure	ed Noise Level	(dB(A))*	Baseline Corrected	Baseline Noise Level	Limit Level	Exceedance
	Condition	Time	Time	L10(30min)	L90(30min)	Leq(30min)	Level, dB(A)**	(dB(A)), Leq(30min)	dB(A)	(Y / N)
2018-01-03	Fine	11:00	11:30	97.0	60.0	74.5	-	67.8	75.0	N
2018-01-09	Cloudy	11:30	12:00	91.0	63.5	74.0	-	67.8	75.0	N
2018-01-15	Sunny	11:30	12:00	93.0	61.0	73.5	-	67.8	75.0	N
2018-01-31	Cloudy	11:30	12:00	90.0	65.0	74.0	-	67.8	75.0	N
2018-02-06	Sunny	11:15	11:45	91.0	60.0	70.0	-	67.8	75.0	N
2018-02-12	Sunny	11:30	12:00	90.0	57.5	72.5	-	67.8	75.0	N
2018-02-21	Cloudy	11:30	12:00	95.5	57.5	73.5	-	67.8	75.0	N
2018-02-27	Sunny	11:20	11:50	92.0	60.0	73.0	-	67.8	75.0	N
2018-03-05	Sunny	16:15	16:45	89.0	58.5	72.0	-	67.8	75.0	N
2018-03-15	Cloudy	11:30	12:00	91.5	59.0	72.5	-	67.8	75.0	N
2018-03-21	Sunny	11:15	11:45	93.5	58.0	72.5	-	67.8	75.0	N
2018-03-26	Cloudy	11:30	12:00	92.0	59.5	73.0	-	67.8	75.0	N
2018-04-04	Sunny	11:15	11:45	92.0	58.0	73.0	-	67.8	75.0	N
2018-04-10	Fine	11:30	12:00	76.5	62.5	71.0	-	67.8	75.0	N
2018-04-16	Cloudy	11:30	12:00	75.5	65.5	68.5	-	67.8	75.0	N
2018-04-26	Cloudy	11:30	12:00	89.5	65.0	74.5	-	67.8	75.0	N

Summary For the Reporting Quarter								
(February 2018 - April 2018)								
Average	72.2							
Minimum	68.5							
Maximum	74.5							





## Appendix F Waste Flow Table

#### **Monthly Summary Waste Flow Table**

		Actual C	Quantities of In-	ert C&D Materi	als Generated	Monthly		Actual	Quantities of	C&D Wastes	Generated M	lonthly
		Hard Rock							Paper/			
	Total	and Large		Soil Reused	Soil Reused				cardboard			General
	Quantity	Broken		in the	in other	Soil Disposed			packaging		Chemical	Refuse
Month	Generated	Concrete	Soil	Contract	Projects	as Public Fill	Imported Fill	Metals	(Note 3)	Plastics	Waste	(Note 2)
Unit	(in '000m <sup>3</sup> )	(in m <sup>3</sup> )	(in '000m <sup>3</sup> )									
Feb-18	2.698	0.256	2.442	0.150	•	2.292	0.923	-	-	-	ı	0.095
Mar-18	1.524	0.141	1.383	0.120	-	1.263	1.144	-	-	-	-	0.085
Apr-18	2.880	0.786	2.094	0.360	-	1.734	0.211	-	-	-	-	0.125
Total	7.102	1.183	5.919	0.630	-	5.289	2.278	-	-	-	-	0.305

Note:

- 1. Assume the density of soil fill is 2 ton/m<sup>3</sup>.
- 2. Assume the density of rock and broken concrete is 2.5 ton/m<sup>3</sup>.
- 3. Assume each truck of C&D wastes is 5m<sup>3</sup>.
- 4. The inert C&D materials except slurry and bentonite are disposed at Tuen Mun 38.
- 5. The slurry and bentonite are disposed at Tseung Kwun O 137.
- 6. The non-inert C&D wastes are disposed at NENT.
- 7. Assume the density of metal is 7,850 kg/m<sup>3</sup>.



# Appendix G Cumulative Statistics on Complaints, Notifications of Summons and Successful Prosecutions



#### **Cumulative Complaint Log**

Complaint Log No.	Date of Complaint	Received From and Received By	Location of Complainant	Nature of Complaint	Outcome	Status
C131126	26, November, 2013	Mr. Tony Hung from WWF	Mat Wat River (works sites for box culvert extension)	Suspected unauthorised discharge of water from a construction site to Ma Wat River, Tai Wo Service Road East, Tai Po	It was found that the water leaving the end of the steel pipes was the diverted water from the upstream of the existing box culverts, instead of being discharged from the construction works sites.  An EM&A Programme is being undertaken to monitoring the environmental performance of the construction works, and the Contractor has also implemented appropriate mitigation measures to avoid silt-laden runoff discharging from the works sites into the river.  The complaint is considered an invalid complaint under this Project.	Completed



Complaint Log No.	Date of Complaint	Received From and Received By	Location of Complainant	Nature of Complaint	Outcome	Status
C141120	20 November, 2014	EPD	Ng Tung River and Ma Wat River nearby the site of the Liantang/ Heung Yuen Wai BCP Project (Contract Number CV/2012/09)	At Bridge NF426 in Fanling, the whole Ng Tung River showed milky and suspected illegal discharge by nearby factory has undertaken. (粉嶺近天橋編號 NF426 梧桐河整條河河水呈奶白色懷疑附近有工廠非法排放污水)	Water Supplies Department (WSD) conducted a washout procedure on 20 November 2014 at about 9:30am to flush the newly installed water pipe of diameter of 1400mm which has recently finished disinfection. It is understood that the procedure has lasted for about 1 hour and large amount of freshwater has been discharged into the Ma Wat River through a washout port.  Although water was observed seeping from the gantry switch and flew into the works sites, the area is a sump pit and the water was unlikely to run off and entered the river directly. As such, it is anticipated that only freshwater has been discharged into Ma Wat River through the washout port.  Both site inspections conducted by the ET before the complaint (19 November 2014), and after the complaint (24 November 2014) did not identify any deficiencies on environmental mitigation measures. Also, there were no rains during the period and the risk of construction site run-off is considered minimal.	Completed



Complaint Log No.	Date of Complaint	Received From and Received By	Location of Complainant	Nature of Complaint	Outcome	Status
					The water from the Ma Wat Channel adjoins the Ng Tung River before passing through the complaint location, so other pollution sources may also occur at upstream of Ng Tung River  The complaint is considered unlikely due to the construction works of this	
C171228	28 December, 2017	1823	Kau Lung Hang and Hong Lok Yuen	Air quality issue nearby Kau Lung Hang and Hong Lok Yuen area. Stockpiling within the Project area was observed to be uncovered, causing dust dispersion within the area. (大埔九龍坑附近的空氣港公路蓮塘口岸隧道工程經常見到沙泥沒有覆蓋,導致沙土飛揚散佈九龍坑,康樂園一帶,造成極大困擾與明顯健康風險。要求立即改善,懲罰相	project.  The Environmental Team (ET) was informed of the complaint through Chun Wo and CEDD via 1823 online-enquiry/ complaint form received on 28 December 2017 at 9:04am. Investigation was triggered in accordance with the procedures as specified in Section 7.3 of the EM&A Manual. A joint investigation by the ET and the IEC was conducted on 28 December 2017.  As advised by the Contractor, no construction works were carried out during the public holiday.  No exceedance of TSP level at the air monitoring station under this Contract was recorded in the past six months except 8 December 2017.	



Complaint Log No.	Date of Complaint	Received From and Received By	Location of Complainant	Nature of Complaint	Outcome	Status
				關建築商。附圖是該 區狀況。昨日洗車, 一日已經沙塵滿佈。)	Exceedance on 8 December 2017 was considered not project related as no major excavation works located close to the monitoring location at SR77.  Based on the routine environmental	
					site inspection and information provided by the Contractor, it is considered that dust suppression measures have been implemented to minimize dust nuisance arising from the works areas. Nonetheless, the ET and IEC will continue the auditing and reviewing of the Contractor's implementation of mitigation measures during the construction period.	



## Meinhardt Infrastructure and Environment Ltd

邁進基建環保工程顧問有限公司

10/F Genesis 33-35 Wong Chuk Hang Road Hong Kong 香港黃竹坑道33-35號 劇協坊10樓

Tel 電話: +852 2858 0738 Fax 傳真: +852 2540 1580

mail@meinhardt.com.hk www.meinhardt-china.com www.meinhardtgroup.com