Development at West Kowloon Cultural District

Monthly Environmental Monitoring and Audit (EM&A) Report for April 2021
09 May 2021

In accordance with the Environmental Permit, Condition 3.4, this Monthly EM&A Report has been certified by the Environmental Team Leader (ETL) and verified by the Independent Environmental Checker (IEC) as complying with the requirements as set out in Sections 1, 10, 11, 12 and 13 of the EM&A Manual.

0	4:6-1	h
(er	tified	UA.
~		U J.

CK Wu

Environmental Team Leader (ETL)

West Kowloon Cultural District Authority

Date

13 May 2021

Verified by:

Claudine Lee

Independent Environmental Checker (IEC)

Meinhardt Infrastructure & Environment Ltd

Date

13 May 2021

This Report Consists of:

Part-1: EM&A at Lyric Theatre Complex

and

Part-2: EM&A for Foundation, Excavation and Lateral Works for Integrated Basement and Underground Road in Zone 2A

Part-1: EM&A at Lyric Theatre Complex



Lyric Theatre Complex

Mott MacDonald 3/F International Trade Tower 348 Kwun Tong Road Kwun Tong Kowloon Hong Kong

T +852 2828 5757 mottmac.hk

Contents

Exe	ecutive	summa	ry	1
1	Intro	duction		3
	1.1	Backgro	bund	3
	1.2	_	Organisation	3
	1.3	Status c	of Construction Works in the Reporting Period	4
	1.4	Summa	ry of EM&A Requirements and Alternative Monitoring Locations	5
		1.4.1	EM&A Requirements	5
		1.4.2	Alternative Monitoring Locations	5
2	Impa	act Monit	toring Methodology	7
	2.1	Introduc	etion	7
	2.2	Air Qua	lity	7
		2.2.1	Monitoring Parameters, Frequency and Duration	7
		2.2.2	Monitoring Locations	7
		2.2.3	Monitoring Equipment	7
		2.2.4	Monitoring Methodology	8
	2.3	Noise		10
		2.3.1	Monitoring Parameters, Frequency and Duration	10
		2.3.2	Monitoring Location	10
		2.3.3	Monitoring Equipment	10
		2.3.4	Monitoring Methodology	11
	2.4	Landsca	ape and Visual	11
		2.4.1	Monitoring Program	11
3	Mon	itoring R	esults	12
	3.1	Impact I	Monitoring	12
	3.2	Air Qua	lity Monitoring	12
		3.2.1	1-hour TSP	12
		3.2.2	24-hour TSP	12
	3.3	Noise M	lonitoring	13
	3.4	Landsca	ape and Visual Impact	13
4	Site	Environr	mental Management	14
	4.1	Site Ins	pection	14
	4.2		on the Solid and Liquid Waste Management Status	15
	4.3	Status o	of Environmental Licenses and Permits	15
	4.4	Recomr	mended Mitigation Measures	16

5	Com	oliance with Environmental Permit	17
6		ort in Non-compliance, Complaints, Notification of Summons and essful Prosecutions	18
	6.1 6.2 6.3	Record on Non-compliance of Action and Limit Levels Record on Environmental Complaints Received Record on Notifications of Summons and Successful Prosecution	18 18 18
7	Futur 7.1 7.2 7.3	Construction Works for the Coming Month(s) Key Issues for the Coming Month Monitoring Schedule for the Coming Month	19 19 19 20
8	8.1 8.2	lusions and Recommendations Conclusions Recommendations	21 21 21
Figu	re 1	Site Layout Plan and Monitoring Stations	22
App	endice	S	23
A.	Proje	ct Organisation	24
B.	Tenta	ative Construction Programme	25
C.	Actio	n and Limit Levels for Construction Phase	26
D.	Even Impa	t and Action Plan for Air Quality, Noise, Landscape and Visual ct	27
E.	Moni	toring Schedule	28
F.	Calib	ration Certifications	29
G.	Grap	hical Plots of the Monitoring Results	30
Н.	Mete	orological Data Extracted from Hong Kong Observatory	31
l.	Wast	e Flow table	32
J.	Envir	onmental Mitigation Measures – Implementation Status	33

K. Cumulative Statistics on Complaints, Notifications of Summons and Successful Prosecutions

34

Executive summary

Mott MacDonald Hong Kong Limited (MMHK) was commissioned to undertake the Environmental Team (ET) services (including environmental monitoring and audit (EM&A)) for the construction of M+ Museum Main Works (Contract No.: CC/2015/3A/022) and Lyric Theatre Complex including the Foundation Works (Contract No.: CC/2015/3A/014), L1 Contract (Contract No. CC/2017/3A/030) and L2 Contract (Contract No. CC/2017/3A/031) at West Kowloon Cultural District (WKCD) (The Project) as part of the WKCD development. The Project Proponent is the West Kowloon Cultural District Authority (WKCDA). The construction works and EM&A programme for M+ Museum was commenced on 31 October 2015 and completed on 28 February 2021, and the construction works and EM&A programme for Lyric Theatre Complex was commenced on 1 March 2016.

The overall works for the WKCD fall under two separate categories of Designated Project (DP) of the Environmental Impact Assessment Ordinance (EIAO), namely an "engineering feasibility study of urban development projects with a study area covering more than 20 ha or involving a total population of more than 100 000" (Item 1 of Schedule 3) and "an underpass more than 100m in length under the built areas" (Item A.9, Part I, Schedule 2). An Environmental Permit No. EP-453/2013/B (EP) was issued with respect to the "Underpass Road and Austin Road Flyover Serving the West Kowloon Cultural District" which specifically includes the abovementioned category of DP under Item A.9, Part I, Schedule 2 of the EIAO.

This Monthly EM&A Report presents the monitoring works at Lyric Theatre Complex (L1 and L2 Contract) from 1 April to 30 April 2021.

Exceedance of Action and Limit Levels

There was no breach of Action or Limit levels for Air Quality (1-hour TSP and 24-hour TSP) and Noise in this reporting month.

Implementation of Mitigation Measures

Construction phase weekly site inspections were carried out on 7, 14, 21 and 28 April 2021 for Lyric Theatre Complex (L1 and L2 Contract) to confirm the implementation measures undertaken by the Contractors in the reporting month. The outcomes are presented in Section 4 and the status of implementation of mitigation measures in the site is shown in **Appendix J**.

Landscape and visual impact inspections were conducted as part of the above mentioned weekly site inspections during the reporting month. No adverse comment on landscape and visual aspects was made during these inspections.

Record of Complaints

Two environmental complaints (not related to Lyric Theatre Complex) were recorded in the reporting month.

Record of Notifications of Summons and Successful Prosecutions

No notifications of summons and successful prosecutions were recorded in the reporting month.

Future Key Issues

Slab construction

The major site works for L1 scheduled to be commissioned in the coming month include:

- Cutting of pipe pile wall
- Box culvert construction
- AET protection Construction of at-grade Slab
- Construction of dog house
- Column installation
- Austin Road West lay-by (PIW Works)

The major site works for L2 scheduled to be commissioned in the coming month include:

LTC construction

Structure (Slab, wall, columns and beam)

- Falsework and formwork erection
- Reinforcement work
- Concrete work

ABWF & MEP work

- ASDA and Lyric Theatre Promenade
 - Structure and BS works
- DSC cofferdam (Cofferdam A)
 - Install DCS pipes/ valve/ fittings (DN500/ DN1400) outside chamber Construction of Valve Chamber
 - Install new connection puddle flange
 - Pipe leakage tests (pre-test)
- Modification to existing pump cell
 - ABWF works
- Extended basement
 - ABWF & MEP work
 - RC Duct work
- Underpass and Associated Area
 - RC Structure (Waffle Ceiling)
- M+ Day 2 Works
 - Hoarding Work

Potential environmental impacts due to the construction activities, including air, noise, water quality, waste, landscape and visual, will be monitored or reviewed. The recommended environmental mitigation measures shall be implemented on site and regular inspections as required will be carried out to ensure that the environmental conditions are acceptable.

1 Introduction

1.1 Background

Mott MacDonald Hong Kong Limited (MMHK) was commissioned to undertake the Environmental Team (ET) services (including environmental monitoring and audit (EM&A)) for the construction of M+ Museum Main Works (Contract No.: CC/2015/3A/022) and Lyric Theatre Complex including the Foundation Works (Contract No.: CC/2015/3A/014), L1 Contract (Contract No. CC/2017/3A/030) and L2 Contract (Contract No. CC/2017/3A/031) at West Kowloon Cultural District (WKCD) (The Project) as part of the WKCD development. The Project Proponent is the West Kowloon Cultural District Authority (WKCDA). The construction works and EM&A programme for M+ Museum was commenced on 31 October 2015 and completed on 28 February 2021, and the construction works and EM&A programme for Lyric Theatre Complex was commenced on 1 March 2016.

The overall works for the WKCD fall under two separate categories of Designated Project (DP) of the Environmental Impact Assessment Ordinance (EIAO), namely an "engineering feasibility study of urban development projects with a study area covering more than 20 ha or involving a total population of more than 100 000" (Item 1 of Schedule 3) and "an underpass more than 100m in length under the built areas" (Item A.9, Part I, Schedule 2). An Environmental Permit No. EP-453/2013/B (EP) was issued with respect to the "Underpass Road and Austin Road Flyover Serving the West Kowloon Cultural District" which specifically includes the abovementioned category of DP under Item A.9, Part I, Schedule 2 of the EIAO. The captioned projects include part of the abovementioned underpass road located within the site boundary also falls under this same category.

The M+ Museum development aims to provide an iconic presence for the M+ Museum, semi-transparent vertical plane, housing education facilities, a public restaurant and museum offices. At ground and lower levels, generous access will be provided to the park and other West Kowloon Cultural District facilities, alongside a public resource centre, theatres, retail and dining, and back-of-house functions.

The 1,200-seat Lyric Theatre Complex will be Hong Kong's first world-class facility for dance performances, including ballet, contemporary and Chinese dance forms. In the run up to the opening of further major performing arts venues in the WKCD, it will also be used for a wide variety of performing arts events including drama, opera and musical performances. The Lyric Theatre Complex will act as a platform for Hong Kong's leading arts organisations and be a new major venue to show programmes from Asia and worldwide.

The Monthly EM&A Report is prepared in accordance with the Condition 3.4 of the Environmental Permit No. EP-453/2013/B. This Monthly EM&A Report presents the monitoring works at Lyric Theatre Complex (L1 and L2 Contract) from 1 April to 30 April 2021. The purpose of this report is to summarise the findings in the EM&A of the project over the reporting period.

1.2 Project Organisation

The organisation chart and lines of communication with respect to the on-site environmental management structure together with the contact information of the key personnel are shown in **Appendix A**.

1.3 Status of Construction Works in the Reporting Period

During the reporting period, construction works at L1 undertaken include:

- Slab construction
- Cutting of pipe pile wall
- Box culvert construction
- AET protection Construction of at-grade Slab
- Construction of dog house
- Column installation
- Austin Road West lay-by (PIW Works)

During the reporting period, construction works at L2 undertaken include:

LTC construction

Structure

- Falsework and formwork erection
- Reinforcement work
- Concrete work

ABWF & MEP work

ASDA and Lyric Theatre Promenade

Structure and BS works

- DSC cofferdam (Cofferdam A)
 - Remedial work to existing puddle flange in pump cell
 - Construction of valve chamber
 - Lay pipe bedding
 - Install DCS pipes/valve/fitting
 - Construct RC thrust blocks
- Modification to existing pump cell
 - ABWF works
- Extended basement
 - ABWF & MEP work

The Construction Works Programme of Lyric Theatre Complex (L1 and L2 Contract) is provided in **Appendix B**. A layout plan of the Project is provided in **Figure 1**. Please refer to **Table 4.3** and

Table 4.4 on the status of the environmental licenses.

1.4 Summary of EM&A Requirements and Alternative Monitoring Locations

The EM&A programme requires environmental monitoring of air quality, noise, landscape and visual as specified in the approved EM&A Manual.

1.4.1 EM&A Requirements

A summary of impact EM&A requirements is presented in **Table 1.1**.

Table 1.1: Summary of Impact EM&A Requirements

Parameters	Descriptions	Locations	Frequencies
Air Quality	24-Hour TSP	AM1 - International Commerce Centre	At least once every 6 days
	1-Hour TSP	AM1 - International Commerce Centre	At least 3 times every 6 days
	24-Hour TSP	AM2 - The Harbourside Tower 1	At least once every 6 days
	1-Hour TSP	AM2 - The Harbourside Tower 1	At least 3 times every 6 days
Noise	Leq, 30 minutes	NM1- The Harbourside Tower 1	Weekly
Landscape & Visual	Monitor implementation of proposed mitigation measures during the construction stage	As described in Table 9.1 and 9.2 of the EM&A Manual	Bi-weekly

1.4.2 Alternative Monitoring Locations

In the context of the monitoring activities at M+ Museum and the Lyric Complex, three monitoring stations had been considered, including AM1 (International Commerce Centre), AM2 (The Harbourside Tower 1) for air monitoring, and NM1 (The Harbourside Tower 1) for noise monitoring. Other monitoring locations (i.e. AM3 to AM5 and NM2 to NM5) were so far away from M+ Museum and the Lyric Complex and could not be representative for impact monitoring.

The Harbourside management office formally rejected our proposal of setting up air quality and noise monitoring equipment on its premises at the podium level of Tower 1 (AM2/NM1) on 10 November 2015. Nevertheless, suitable air quality monitoring location at AM2 was identified on the ground floor in front of The Harbourside Tower 1, which is at the same location as that of baseline monitoring for consistency. No management approval is required at the ground floor for conducting the air monitoring. However, the electricity supply at AM2 was suspended from 31 August 2016 and was no longer available. In order to have a more secure electricity supply, an alternative air monitoring location (AM2A) was identified at Austin Road West opposite to The Harbourside Tower 1, which is close to Lyric Theatre Complex site entrance. This alternative air monitoring location was approved by EPD on 28 September 2016. Due to works programme, the air monitoring location AM2A has been relocated to the alternative monitoring location AM2B at the 1st floor of Gammon's site office, which was approved by EPD on 21 February 2019.

Alternative noise monitoring location was identified at The Arch (NM2); however, The Arch management office formally rejected our proposal of setting up noise monitoring equipment on its premises on 23 November 2015. On the other hand, noise monitoring at G/F of Harbourside could not be representative. However, approval from the management office of the International

Commerce Centre has been granted on 29 February 2016 for conducting noise monitoring at the alternative noise monitoring location identified at the podium floor (NM1A) which is free from screening to the construction activities.

In short, 2 air quality monitoring stations and 1 noise impact monitoring station were confirmed for the impact monitoring.

The Environmental Quality Performance Limits for air quality and noise are shown in **Appendix C**.

The Event and Action Plan for air quality, construction noise, and landscape and visual are shown in **Appendix D**.

The EM&A programme followed the recommended mitigation measures in the EM&A Manual. The EM&A requirements as well as the summary of implementation status of the environmental mitigation measures are provided in **Appendix J**.

2 Impact Monitoring Methodology

2.1 Introduction

For air quality and noise, the monitoring methodology, including the monitoring locations, monitoring equipment used, monitoring parameters, and frequency and duration etc., for air quality and noise are detailed in this Section. The environmental monitoring schedules for the reporting period and the tentative monitoring Schedule for the coming month are provided in **Appendix E**.

For landscape and audit impact, the relevant EM&A monitoring requirements and details are also presented in this Section.

2.2 Air Quality

2.2.1 Monitoring Parameters, Frequency and Duration

Table 2.1 summarizes the monitoring parameters, frequency and duration of the TSP monitoring.

Table 2.1: Air Quality Monitoring Parameters, Frequency and Duration

Parameter	Frequency	Duration
24-hour TSP	At least once in every six-days	24 hours
1-hour TSP	At least 3 times every six-days	60 minutes

2.2.2 Monitoring Locations

Currently, the works under the captioned project are confined in the western part of the WKCD site. Therefore, only the monitoring stations AM1 and AM2B were set up at the proposed locations in accordance with updated EM&A Manual. Location of the monitoring station is given in **Table 2.2** and shown in **Figure 1**.

Table 2.2: Air Quality Monitoring Station

Monitoring Station	Location
AM1	International Commerce Centre (ICC)
AM2B	1st Floor of Gammon's Site Office

2.2.3 Monitoring Equipment

Continuous 24-hour TSP air quality monitoring was conducted using High Volume Sampler (HVS) (Model: TE-5170) located at the designated monitoring station. The HVS meets all the requirements stated in of the EM&A Manual. Portable direct reading dust meter was used to carry out the 1-hour TSP monitoring. **Table 2.3** summarizes the equipment used in the impact air quality monitoring. Copies of the calibration certificates for the HVS, calibration kit and portable dust meters are attached in **Appendix F**.

Table 2.3: TSP Monitoring Equipment

Equipment	Model
24-hour TSP monitoring	
High Volume Sampler	TE-5170 (Serial No.: 0767 and 8919)
Calibrator	TE-5025A (Orifice I.D.: 2454)
1-hour TSP monitoring	
Portable direct reading dust meter	Sibata LD-3B (Serial No.: 245833 and 276015)

Calibration of the HVS (five point calibration) using Calibration Kit was carried out every two months. The HVS calibration orifice will be calibrated annually. Calibration certificate of the TE-5025A Calibration Kit and the HVS are provided in **Appendix F**.

The 1-hour TSP monitoring should be determined periodically (e.g. annually) by the HVS to check the validity and accuracy of the results measured by direct reading method.

2.2.4 Monitoring Methodology

24-hour TSP Monitoring

Installation

The HVS was installed at the site boundary. The following criteria were considered in the installation of the HVS.

- A horizontal platform with appropriate support to secure the sampler against gusty wind was provided.
- The distance between the HVS and any obstacles, such as buildings, was at least twice the height that the obstacle protrudes above the HVS.
- A minimum of 2 metres separation from walls, parapets and penthouse was required for rooftop sampler.
- A minimum of 2 metres separation from any supporting structure, measured horizontally was required.
- No furnace or incinerator flues or building vent were nearby.
- Airflow around the sampler was unrestricted.
- The sampler has been more than 20 metres from any drip line.
- Permission was obtained to set up the sampler and to obtain access to the monitoring station.
- A secured supply of electricity is needed to operate the sampler.

Preparation of Filter Papers

- Glass fibre filters were labelled and sufficient filters that were clean and without pinholes were selected.
- The filters used are specified to have a minimum collection efficiency of 99 percent for 0.3 µm (DOP) particles.
- All filters were equilibrated in the conditioning environment for 24 hours before weighing. The conditioning environment temperature was around 25 °C and not variable by more than ±3 °C with relative humidity (RH) < 50% and was not variable by more than ±5 %. A convenient working RH was 40%. All preparation of filters was done by Hong Kong Laboratory Accreditation Scheme (HOKLAS) accredited laboratory.</p>

Field Monitoring Procedures

- The power supply was checked to ensure the HVS works properly.
- The filter holder and the area surrounding the filter were cleaned.
- The filter holder was removed by loosening the four bolts and a new filter, with stamped number upward, on a supporting screen was aligned carefully.
- The filter was properly aligned on the screen so that the gasket formed an airtight seal on the outer edges of the filter.
- The swing bolts were fastened to hold the filter holder down to the frame. The pressure applied should be sufficient to avoid air leakage at the edges.
- The shelter lid was closed and was secured with the aluminium strip.
- The HVS was warmed-up for about 5 minutes to establish run-temperature conditions.
- A new flow rate record sheet was set into the flow recorder.
- The flow rate of the HVS was checked and adjusted at around 1.3 m³/min. The range specified in the EM&A Manual was between 0.6-1.7 m³/min.
- The programmable timer was set for a sampling period of 24 hours, and the starting time, weather condition and the filter number were recorded.
- The initial elapsed time was recorded.
- At the end of sampling, the sampled filter was removed carefully and folded in half length so that only surfaces with collected particulate matter were in contact.
- It was then placed in a clean plastic envelope and sealed.
- All monitoring information was recorded on a standard data sheet.
- Filters were sent to a Hong Kong Laboratory Accreditation Scheme (HOKLAS) accredited laboratory for analysis.

Maintenance and Calibration

- The HVS and its accessories are maintained in good working condition, such as replacing motor brushes routinely and checking electrical wiring to ensure a continuous power supply.
- HVSs were calibrated upon installation and thereafter at bi-monthly intervals. The calibration kits were calibrated annually.
- Calibration records for HVS and calibration kit are shown in Appendix F.

1-hour TSP Monitoring

Field Monitoring

The measuring procedures of the 1-hour dust meter are in accordance with the Manufacturer's Instruction Manual as follows:

- Turn the power on.
- Close the air collecting opening cover.
- Push the "TIME SETTING" switch to [BG].
- Push "START/STOP" switch to perform background measurement for 6 seconds.
- Turn the knob at SENSI ADJ position to insert the light scattering plate.
- Leave the equipment for 1 minute upon "SPAN CHECK" is indicated in the display.
- Push "START/STOP" switch to perform automatic sensitivity adjustment. This measurement takes 1 minute.
- Pull out the knob and return it to MEASURE position.
- Setting time period of 1 hour for the 1-hour TSP measurement.
- Push "START/STOP" to start the 1-hour TSP measurement.

Regular checking of the time period setting to ensure monitoring time of 1 hour.

Maintenance and Calibration

- The 1-hour dust meter would be checked at 3-month intervals and calibrated at 1-year intervals throughout all stages of the air quality monitoring.
- Calibration records for direct dust meters are shown in Appendix F.

Weather Condition

 Meteorological data extracted from Hong Kong Observatory for the reporting month is provided in **Appendix H**.

2.3 Noise

2.3.1 Monitoring Parameters, Frequency and Duration

Table 2.4 summarizes the monitoring parameters, frequency and duration of noise monitoring. The noise in A-weighted levels L_{eq} , L_{10} and L_{90} are recorded in a 30-minute interval between 0700 and 1900 hours.

Table 2.4: Noise Monitoring Parameters, Period and Frequency

Time Period	Parameters	Frequency
Daytime on normal weekdays (0700-1900 hours)	$L_{eq}(30 \text{ min}), L_{90}(30 \text{ min}) \& L_{10} (30 \text{ min})$	Once every week

2.3.2 Monitoring Location

Currently, the works under the captioned project are confined in the western part of the WKCD site. Therefore, only the monitoring station NM1A was set up at the proposed location in accordance with updated EM&A Manual. Location of the monitoring station is given in **Table 2.5** and shown in **Figure 1**.

Table 2.5: Noise Monitoring Station

Monitoring Station	Location
NM1A	International Commerce Centre (ICC)

2.3.3 Monitoring Equipment

Integrating Sound Level Meter was used for noise monitoring. It was a Type 1 sound level meter capable of giving a continuous readout of the noise level readings including equivalent continuous sound pressure level (L_{Aeq}) and percentile sound pressure level (L_x). They comply with International Electrotechnical Commission Publications 651:1979 (Type 1) and 804:1985 (Type 1). **Table 2.6** summarizes the noise monitoring equipment model being used.

Table 2.6: Noise Monitoring Equipment

Monitoring Station	Equipment Model		
	Integrating Sound Level Meter	Calibrator	
NM1A	Rion NL-52 (Serial No. 01010406)	LARSON DAVIS CAL200 (Serial No. 11333)	

2.3.4 Monitoring Methodology

Field Monitoring

- The microphone of the Sound Level Meter was set at least 1.2 m above the ground.
- Free Field measurement was made at the monitoring locations.
- The battery condition was checked to ensure the correct functioning of the meter.
- Parameters such as frequency weighting, the time weighting and the measurement time were set as follows:
 - frequency weighting: Atime weighting: Fast
 - time measurement: 30 minutes intervals (between 0700-1900 on normal weekdays)
- Prior to and after each noise measurement, the meter was calibrated using a Calibrator for 94 dB at 1 kHz. If the difference in the calibration level before and after measurement was more than 1 dB, the measurement would be considered invalid and has to be repeated after re-calibration or repair of the equipment.
- During the monitoring period, the L_{eq}, L₁₀ and L₉₀ were recorded. In addition, any site observations and noise sources were recorded on a standard record sheet.
- A correction of +3dB(A) was made to the free field measurements.

Maintenance and Calibration

- The microphone head of the sound level meter and calibrator is cleaned with soft cloth at quarterly intervals.
- The sound level meter and calibrator are sent to the supplier or HOKLAS laboratory to check and calibrate at yearly intervals.
- Calibration records are shown in Appendix F.

Weather Condition

 Meteorological data extracted from Hong Kong Observatory for the reporting month is provided in **Appendix H**.

2.4 Landscape and Visual

2.4.1 Monitoring Program

Table 2.7 details the monitoring program (as proposed in the WKCD EIA report) for landscape and visual impact during the construction phase.

Table 2.7: Monitoring Program for Landscape and Visual Impact during Construction Phase

Stage	Monitoring Task	Frequency	Report	Approval
Construction	Monitor implementation of proposed mitigation measures during the construction stage.	Bi-weekly	ET to report on Contractor's compliance	Counter- signed by IEC

During the landscape and visual impact monitoring, any changes in relation to the landscape and visual amenity should be monitored with reference to the baseline conditions of the site. In addition, mitigation measures were proposed in the WKCD EIA report to minimise the landscape and visual impacts during the construction phase. The proposed mitigation measures as shown in Table 9.1 and Table 9.2 of the EM&A Manual should be checked for proper implementation.

3 Monitoring Results

3.1 Impact Monitoring

Construction impact monitoring for air quality, noise and landscape and visual impact was undertaken in compliance with the EM&A Manual during the reporting month.

3.2 Air Quality Monitoring

3.2.1 1-hour TSP

Results of 1-hour TSP at the monitoring location AM1 and AM2B are summarised in **Table 3.1**. Graphical plots of the monitoring results are shown in **Appendix G**.

Table 3.1: Summary of 1-hour TSP monitoring results

Monitoring	Monitoring	Start	1-ho	1-hour TSP (µg/m3)			Action	Limit
Station	Date	Time	1st Result	2nd Result		(µg/m3)	Level (µg/m3)	Level (µg/m3)
	01-Apr-21	8:22	55	44	47			500
	07-Apr-21	8:22	19	21	25	_ _ _ 19-55 2 _ _		
0.044	12-Apr-21	8:22	23	30	26		070.7	
AM1 -	16-Apr-21	8:32	32	31	39		273.7	500
	22-Apr-21	8:32	23	26	29			
	28-Apr-21	8:22	24	28	27			
	01-Apr-21	8:46	74	66	60	_		
	07-Apr-21	8:43	41	51	55			
AM2B	12-Apr-21	8:42	55	42	48	24.74	074.0	500
	16-Apr-21	8:52	66	71	58	— 34-74 274.2 — —	500	
	22-Apr-21	8:50	39	44	48			
-	28-Apr-21	8:42	34	41	42			

3.2.2 24-hour TSP

Results of 24-hour TSP at the monitoring location AM1 and AM2B are summarised in **Table 3.2**. Graphical plots of the monitoring results are shown in **Appendix G**.

Table 3.2: Summary of 24-hour TSP monitoring results

	•		•			
Monitoring Station	Monitoring Date	Start Time	Monitoring Results (µg/m³)	Range (µg/m³)	Action Level (µg/m³)	Limit Level (µg/m³)
	01-Apr-21	08:20	113			
	07-Apr-21	08:20	13			
0.844	12-Apr-21	08:20	13	10 110	440.0	000
AM1	16-Apr-21	08:30	21	13-113	143.6	260
	22-Apr-21	08:30	17			
	28-Apr-21	08:20	14			
AM2B	01-Apr-21	08:36	47	34-97	151.1	260

Monitoring Station	Monitoring Date	Start Time	Monitoring Results (µg/m³)	Range (µg/m³)	Action Level (µg/m³)	Limit Level (µg/m³)
	07-Apr-21	08:36	35			
	12-Apr-21	08:38	56			
	16-Apr-21	08:46	97			
	22-Apr-21	08:44	34			
	28-Apr-21	08:35	52			

No exceedance of 1-hour and 24-hour TSP (Action or Limit Level) was recorded in the reporting period.

3.3 Noise Monitoring

The construction noise monitoring results at the monitoring location NM1A are summarized in **Table 3.3**. Graphical plots of the monitoring data and the station set-up of a free-field measurement are shown in **Appendix G**.

Table 3.3: Summary of noise monitoring results during normal weekdays

	-	_	_	=
Monitoring Date	Start Time	End Time	L _{eq} (30 mins)*, dB(A)	Limit Level for L _{eq} (dB(A))
07-Apr-21	09:26	09:56	67	
12-Apr-21	09:24	09:54	68	7.5
22-Apr-21	08:56	09:26	69	75
28-Apr-21	09:25	09:55	69	-

Remarks:

No exceedance (Action/Limit Level) of construction noise was recorded in the reporting month.

3.4 Landscape and Visual Impact

Landscape and visual impact inspections were conducted as part of the weekly site inspections on 7 and 21 April 2021 for Lyric Theatre Complex (L1 and L2 Contract) during the reporting month. As reviewed by the registered Landscape Architect, no adverse comment on landscape and visual aspects was made during these inspections.

The landscape and visual mitigation measures were implemented during the reporting period. The summary of implementation status of the environmental mitigation measures is provided in **Appendix J**.

^{* +3}dB (A) correction was applied to free-field measurement.

4 Site Environmental Management

4.1 Site Inspection

Construction phase weekly site inspections were carried out on 7, 14, 21 and 28 April 2021 at Lyric Theatre Complex (L1 and L2 Contract). The joint site inspection with IEC, ET, ER and Contractor was held on 21 April 2021. All observations have been recorded in the site inspection checklist and passed to the Contractor together with the appropriate recommended mitigation measures where necessary.

The key observations from the site inspections and associated recommendations are summarized in **Table 4.1** and .

Table 4.1: Summary of Site Inspections and Recommendations for L1

Inspection Date	Parameter	Observation / Recommendation	Contactor's Responses / Action(s) Undertaken	Close- out (Date)
31-Mar-21	Air Quality	Dust impact was observed during unloading of materials. The contractor was reminded to increase water spraying frequency to avoid dust impact.	The contractor has increased water spraying frequency.	07-Apr-21
31-Mar-21	Noise Impact	The contractor was reminded to provide noise-insulating fabric for the breaker.	The contractor has removed the breaker.	07-Apr-21
14-Apr-21	Water Quality	The contractor was reminded to provide a suitable drip tray for the chemicals.	The chemical drums were removed.	20-Apr-21
28-Apr-21	Water Quality	Chemicals were observed without drip tray. The contractor was reminded to provide a suitable drip tray. (Location: B2-South)	/	On-going
28-Apr-21	Air Quality	The contractor was reminded to cover dusty materials when not in use. (Location B1-North)	The contractor has covered the dusty materials.	30-Apr-21

Table 4.2: Summary of Site Inspections and Recommendations for L2

Inspection Date	Parameter	Observation / Recommendation	Contactor's Responses / Action(s) Undertaken	Close- out (Date)
07-Apr-21	Water Quality	The contractor was reminded to clear the chemicals in the drip tray regularly to prevent overflow.	The contractor has cleared the chemicals in the drip tray.	13-Apr-21
14-Apr-21	Waste Management	Oil stain was observed near drip tray. The contractor was reminded to clean the oil stain.	After checking, the stain was water which came from the joint filler.	21-Apr-21
28-Apr-21	Air Quality	The contractor was reminded to cover dusty materials when not in use. (Location: B2-North)	The contractor has covered the dusty materials.	30-Apr-21

4.2 Advice on the Solid and Liquid Waste Management Status

The Contractors have been registered as a chemical waste producer for the Project. Construction and demolition (C&D) material sorting will be carried out on site. A sufficient number of receptacles were available for general refuse collection.

As advised by the Lyric Theatre Complex (L1 and L2 Contract) Contractors, 447.3 tonnes and 185.69 tonnes of inert C&D materials were disposed of as public fill to Tseung Kwan O Area 137 Public Fill and Tuen Mun Area 38 Public Fill respectively in the reporting month, while 613.0 tonnes of general refuse were disposed of at SENT and WENT landfill. 429.9 tonnes of metals, 0.0 tonne of paper/cardboard packaging, 0.0 tonne of plastics and 0.0 tonne of timber were collected by recycling contractors in the reporting month. 0.0 tonne of inert C&D material was reused on site. 0.0 tonne of inert C&D materials was reused in other projects and 0.0 tonne of inert C&D material was disposed to sorting facility and 0.0 tonne of chemical waste was collected by licensed contractors in the reporting period.

The actual amounts of different types of waste generated by the activities of construction works at Lyric Theatre Complex in the reporting month are shown in **Appendix I**.

4.3 Status of Environmental Licenses and Permits

The environmental permits, licenses, and/or notifications on environmental protection for this Project which were valid during the period are summarised in **Table 4.3** and **Table 4.4**.

Table 4.3: Status of Environmental Submissions, Licenses and Permits for L1

Permit / License	Valid	Period	Status	Remarks
No. / Notification / Reference No.	From	То		
Chemical Waste Produ	cer Registration			
WPN5213-217- G2347-39	17-Feb-16		Valid	
Billing Account Constr	uction Waste Dispos	sal		
7029925	22-Jan-18		Account Active	
Construction Noise Per	mit			
GW-RE0186-21	1-Mar-21	31-May-21	Valid	
Wastewater Discharge	License			
WT-00030694-2018	11-Apr-18	30-Apr-23	Valid	
Notification under Air F	Pollution Control (Co	nstruction Dust) Regu	ılation	
429708	16-Jan-18		Notified	

Table 4.4: Status of Environmental Submissions, Licenses and Permits for L2

Permit / License	Valid	Period	Status	Remarks	
No. / Notification / Reference No.	From	То			
Chemical Waste Produ	cer Registration				
WPN5213-217- G2347-39	17-Feb-16		Valid	This license/ permit is share with L1	
Billing Account Constr	uction Waste Dispos	al			
7032787	02-Jan-19		Account Active		
Construction Noise Per	rmit				
GW-RE0186-21	1-Mar-21	31-May-21	Valid	This license/ permit is share with L1	
Wastewater Discharge	License				
WT-00030694-2018	11-Apr-18	30-Apr-23	Valid	This license/ permit is share with L1	
Notification under Air F	Pollution Control (Co	nstruction Dust) Regi	ulation		
448474	27-Aug-19		Notified		

4.4 Recommended Mitigation Measures

The EM&A programme followed the recommended mitigation measures in the EM&A Manual. The EM&A requirements as well as the summary of implementation status of the environmental mitigation measures are provided in **Appendix J**. In particular, the following mitigation measures were brought to attention during the site inspections:

L1

Air Quality

 Dusty materials should be covered entirely by impervious sheeting to avoid dust impact.

Water Quality

 Chemicals should be placed in designated areas which have pollution prevention facilities.

L2

Air Quality

 Dusty materials should be covered entirely by impervious sheeting to avoid dust impact.

Water Quality

 Chemicals should be stored in designated areas which have pollution prevention facilities.

Waste Management

 Containers used for storage of chemical wastes should be suitable for the substance they are holding, maintained in a good condition and securely closed.

5 Compliance with Environmental Permit

The status of the required submission under the EP during the reporting period is summarized in **Table 5.1**.

Table 5.1: Status of Submissions under the Environmental Permit

EP Condition	Submission	Submission Date
Condition 3.4	Monthly EM&A Report for March 2021	13 April 2021

6 Report in Non-compliance, Complaints, Notification of Summons and Successful Prosecutions

6.1 Record on Non-compliance of Action and Limit Levels

There was no breach of Action or Limit Levels for Air Quality and Noise monitoring in the reporting month.

6.2 Record on Environmental Complaints Received

Two environmental complaints were received in the reporting month.

On 12 April 2021, West Kowloon Cultural District Authority (WKCDA) has received a complaint case referred by Home Affairs Bureau (HAB) on the noise disturbance at WKCD construction site. The complainant claimed that construction noise was heard at the construction site close to Xiqu Centre after 20:00. As the complainant specified that the noise was from the construction site next to Xiqu Centre, and Lyric Theatre Complex was far away from the concerned area, hence the complaint could not be attributable to Lyric Theatre Complex. It was concluded that the complaint was not related to Lyric Theatre Complex. However, noise mitigation measures will continue to be strictly implemented on site to reduce impacts to nearby residents.

On 18 April 2021, EPD has received a complaint from a resident of The Arch relating to WKCD construction site activities. According to email sent by EPD on 20 April 2021, the complainant claimed that there was a noise from construction site of Zone 2A, including the engine of lorry after 00:00 on 15 and 16 April 2021. As the complainant specified that the noise was from construction site of Zone 2A, and Lyric Theatre Complex was far away from the concerned area, hence the complaint could not be attributable to Lyric Theatre Complex. It was concluded that the complaint was not related to Lyric Theatre Complex construction sites. However, noise mitigation measures will continue to be strictly implemented on site to reduce impacts to nearby residents.

The cumulative statistics on complaints were provided in **Appendix K**.

6.3 Record on Notifications of Summons and Successful Prosecution

No notifications of summons or successful prosecutions were received this month. The cumulative statistics on notifications of summons and successful prosecutions were provided in **Appendix K**.

7 Future Key Issues

7.1 Construction Works for the Coming Month(s)

The major site works for L1 scheduled to be commissioned in the coming month include:

- Slab construction
- Cutting of pipe pile wall
- Box culvert construction
- AET protection Construction of at-grade Slab
- Construction of dog house
- Column installation
- Austin Road West lay-by (PIW Works)

The major site works for L2 scheduled to be commissioned in the coming month include:

LTC construction

Structure (Slab, wall, columns and beam)

- Falsework and formwork erection
- Reinforcement work
- Concrete work

ABWF & MEP work

- ASDA and Lyric Theatre Promenade
 - Structure and BS works
- DSC cofferdam (Cofferdam A)
 - Install DCS pipes/ valve/ fittings (DN500/ DN1400) outside chamber Construction of Valve Chamber
 - Install new connection puddle flange
 - Pipe leakage tests (pre-test)
- Modification to existing pump cell
 - ABWF works
- Extended basement
 - ABWF & MEP work
 - RC Duct work
- Underpass and Associated Area
 - RC Structure (Waffle Ceiling)
- M+ Day 2 Works
 - Hoarding Work

7.2 Key Issues for the Coming Month

Key issues to be considered at Lyric Theatre Complex in the coming month include:

- Generation of dust from construction works;
- Noise impact from operating equipment and machinery on-site;
- Generation of site surface runoffs and wastewater from activities on-site;
- Management of stockpiles and slopes, particularly on rainy days;
- Sorting, recycling, storage and disposal of general refuse and construction waste;
- Management of chemicals and avoidance of oil spillage on-site; and
- Operating conditions of drainage facilities.

7.3 Monitoring Schedule for the Coming Month

The environmental site inspection and environmental monitoring will be continued in the coming month. The tentative monitoring schedule for the coming month is shown in the **Appendix E**.

8 Conclusions and Recommendations

8.1 Conclusions

The EM&A programme as recommended in the EM&A Manual has been undertaken. The construction works and EM&A programme for M+ Museum was commenced on 31 October 2015 and completed on 28 February 2021, and the construction works and EM&A programme for Lyric Theatre Complex was commenced on 1 March 2016.

Monitoring of air quality and noise with respect to the Projects is underway. In particular, the 1-hour TSP, 24-hour TSP, noise level (as L_{eq} , 30 minutes) under monitoring have been checked against established Action and Limit levels. There was no breach of Action and Limit Levels for 1-hour TSP, 24-hour TSP and noise in the reporting month.

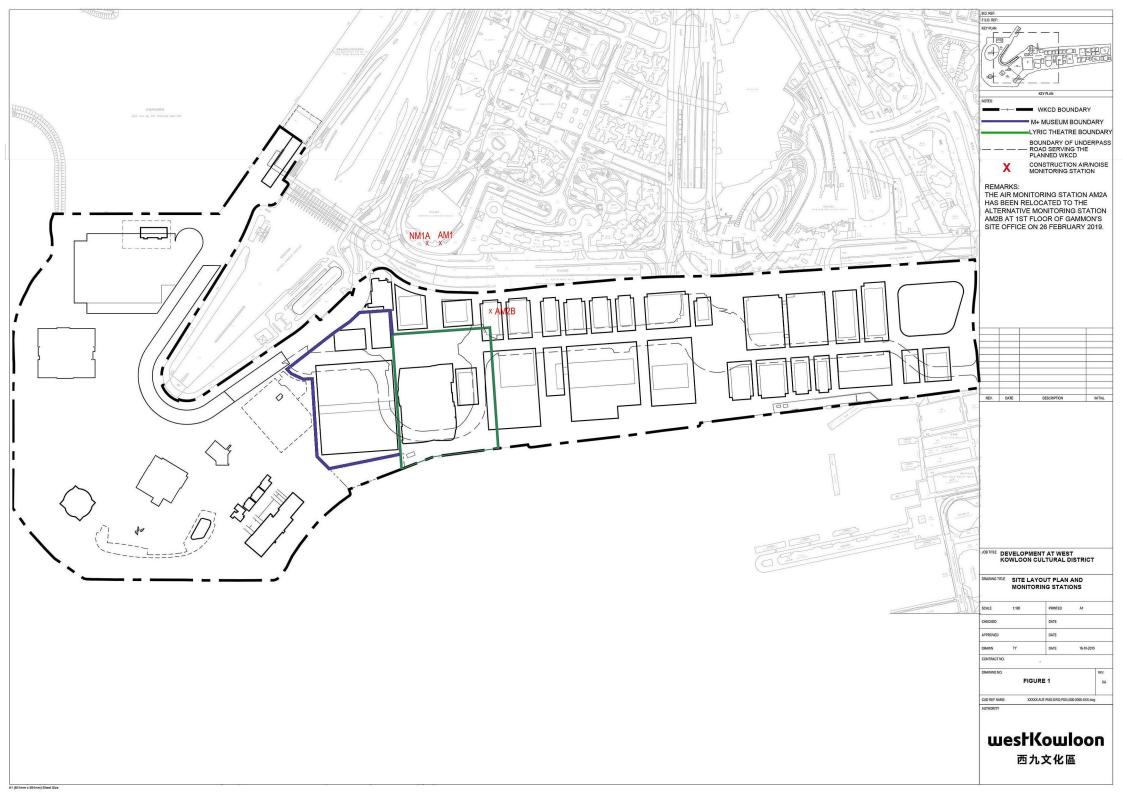
Two environmental complaints were recorded in the reporting month. No notifications of summons or successful prosecutions were received during the reporting month.

Weekly construction phase site inspections and bi-weekly landscape and visual impact inspections were conducted during the reporting month as required. It was observed that the Contractors had implemented all possible and feasible mitigation measures to mitigate the potential environmental impacts during construction phase works.

8.2 Recommendations

Potential environmental impacts due to the construction activities, including air quality, noise, water quality, waste, landscape and visual, will be monitored or reviewed. The recommended environmental mitigation measures shall be implemented on site and regular inspections as required will be carried out to ensure that the environmental conditions are acceptable.

Figure 1 Site Layout Plan and Monitoring Stations



Appendices

- A. Project Organisation
- B. Tentative Construction Programme
- C. Action and Limit Levels for Construction Phase
- D. Event and Action Plan for Air Quality, Noise, Landscape and Visual Impact
- E. Monitoring Schedule
- F. Calibration Certifications
- G. Graphical Plots of the Monitoring Results
- H. Meteorological Data Extracted from Hong Kong Observatory
- I. Waste Flow table
- J. Environmental Mitigation Measures Implementation Status
- K. Cumulative Statistics on Complaints, Notifications of Summons and Successful Prosecutions

A. Project Organisation

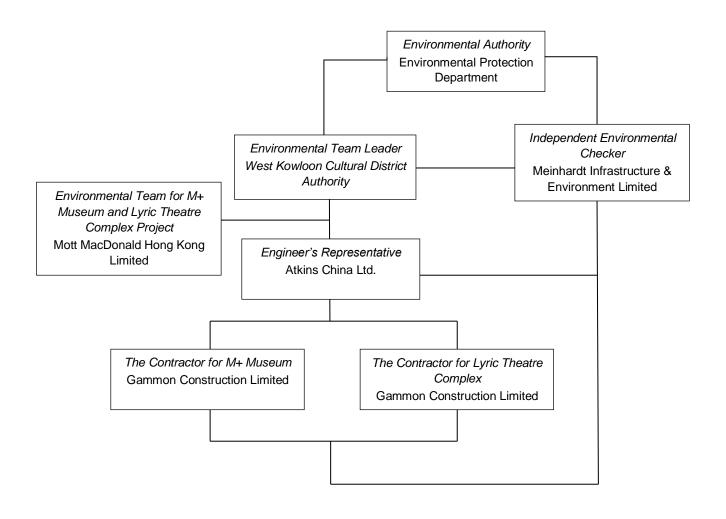


Table A-1: Contact information

Company Name	Role	Name	Telephone	Email
Atkins China Ltd.	Resident Engineer	Ms. Gloria Lui	5506 6361	gloria.lui@atkinsglobal.com
Meinhardt Infrastructure & Environment Limited	Independent Environmental Checker	Ms. Claudine Lee	2859 5409	claudinelee@meinhardt.com.hk
Gammon Construction Limited (M+ Museum)	Environmental Manager	Mr. Andy Leung	9489 0035	andy.leung@gammonconstruction.com
Gammon Construction Limited (L1)	Environmental Manager	Ms. Sammie Chan	9864 4296	sammie.chan@gammonconstruction.com
Gammon Construction Limited (L2)	Environmental Manager	Mr. Ivan Chiu	9416 1664	ivan.chiu@gammonconstruction.com
Mott MacDonald Hong Kong Ltd.	Contractor's Environmental Team Leader	Mr. Thomas Chan	2828 5757	thomas.chan@mottmac.com
West Kowloon Cultural District Authority	Senior Project Manager (Safety, Health and Environment)	Mr. C.K. Wu	5506 9178	ck.wu@wkcda.hk

B. Tentative Construction Programme

L1

tivity ID	Activity Name	Start Date	Finish Date				
•				Apr	May	Jun	Jul
				40	41	42	43
L1 Contra	ct for Lyric Theatre Complex (3MRP)						
Cost Cent	re C - Basement						
Cost Centr	e C1 - Essential Basement Structure (Excl. AE	Protection & I	Box Culvert)				
SU10000	South Basement - Central Area	30-Apr-19 A	01-Mar-21 A				
SU12000	South Basement - East Area	27-Feb-20 A	04-Mar-21 A				
SU12500	South Basement - Dog House	16-Mar-20 A	15-Sep-21				
SU13000	North Basement - North Area	12-Jun-19 A	19-Apr-21 A				
SU14000	North Basement - Area 6	01-Jun-19 A	26-Apr-21 A				
SU14500	North Basement - Dog House	11-Jan-20 A	23-Aug-21		:		
Cost Centr	e C3 - AET Protection						
SU28000	On-grade Slab between Wall Beam	25-Jan-21 A	31-Mar-21 A				
Cost Centr	e C4 - Box Culvert						
	South Section	30-Dec-20 A	29-May-21				
SU31000	North Section	22-Jun-20 A	29-May-21				
SU32000	Austin Road	29-Jun-20 A	31-Aug-21				
Cost Cent	re D - Public Infrastructure Works (PIW)						
SU40000	Utilities & Drainage Works	20-Mar-18 A	31-May-21				
SU41000	Road Works	04-Oct-18 A	31-Aug-21				
SU42000	Box Culvert Outfall	24-Nov-20 A	08-Sep-21				
Cost Cent	re E - Miscellaneous Works						
SU50000	External Works - Drainage & Sewerage Works	19-Nov-19 A	30-Jun-21				
SU51000	External Works - Watermain Works	03-May-21*	30-Jul-21				
SU52000	DCS Outfall	24-Nov-20 A	08-Sep-21				
Remaining	g Work Project ID: L13MRP-	Wa	et Kowloon C	Cultural District Autho	rity		
	emaining Work 20210430-ENV ork Layout: L1-3MRP (Env) Th i	L1 Contract fo	or Lyric Theat	re Complex & Extendence (3MRP) - Status as	ed Basement	G a	mmo

L2

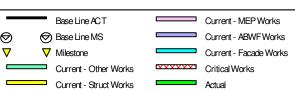
L2-CMWP-R_01_07 L2 CMWP_R01_07 Approved 29Sep20 - 7th Update DD=31Mar21

TASK filter: L2 UPD: Level 1 Summary.

Page 1 / 1

2022 Activity VAR tr 2 | Qtr 3 | Qtr 4 | Qtr 1 | Qtr 2 | Qtr 3 | Qtr 4 | Qtr 1 | Qtr 2 | Qtr 3 | Qtr 4 | Qtr 1 | Qtr 2 | Qtr 3 | Qtr 4 | Qtr 1 | Qtr 2 | 3 VAR MJJJASONDJIFMAMJJJASONDJIFMAMJJJASONDJIFMAMJJJASONDJJFMAMJJJASONDJJFMAMJJ L2 CMWP R01 07 Approved 29Sep20 - 7th Update DD=31Mar21 **GENERAL & PRELIMINARIES** Contract Significant Dates **Commencement & Completion Dates** Section Keydates KD05 PC for HO of the Remaining Works for M+ Promenade South 0 30-Dec-21* -100 -20 66 \bigcirc KD05A Complete Required Pedestrian Access Corridor and Floor Finishes at AURW 0 08-Mar-22³ ∇ Θ 66 KD05B Complete Required Pedestrian Access Corridor & associated top slab at Avenue Level [if instructed] 0 08-Mar-22* ∇ Θ KD05C PC for HO of Landscape Area at Avenue & Pedestrian level between P31 & P34 [if instructed] 66 0 08-Mar-22* 0 KD08 PC for HO Loc ICT/Risers Rms to APC for ICT Svs Instn Wrks 0 01-Mar-24* -123 -22 -123 KD10 PC for HO of ASDA, Lyric Theatre Promenade South to Authority 0 -102 -22 -123 01-Mar-24* KD09 PC for HO of RDE areas for Tenancy Fit-out Wrks 0 -123 -22 -123 01-Mar-24* KD11 PC for HO of Extended Basement for HO to Authority & HO of Carriageway to Relevant Govt Authority 0 06-May-24* -128 -17 -128 KD07 PRACTICAL COMPLETION for C'Way 3A (M+ Day 2 Works) 0 03-Jun-24* -128 -16 -128 KD13 PRACTICAL COMPLETION for Lyric Theatre, Extended Basement & C'Way 3B 0 03-Jun-24* -128 -16 -128 Stage Keyo KD01 Compl Dsgn Coor/Subm and obtn NNO for L1 Contr Bsmt constn wrks 0 20-Jul-19 A 0 0 KD06 PC for Fountain Related Plantroom(s) 0 30-Apr-22* 0 KD03 0 -22 -123 OBTAIN OP for Lyric Theatre & Extended Basement 01-Mar-24* -123 16-Mar-24* KD14 Complete U/G road and the associated plantrooms at Zone 3A&3B Integrated Basement 0 -123 -15 -123 KD02 Obtain BA14 Acknowledge from BD for M+ Day2 A&A Works 0 02-May-24* -127 -16 -127 Program - Level 1 Summan SUM10 [LoE] CC_B Lyric Theatre - Substructure RC Structural Concrete 137 06-May-20 A 09-Oct-21 -98 -4 -17 SUM14 [LoE] CC_B Lyric Theatre - ABWF Work Including Theatres (Excl. Punch List Works) -97 -13 -25 835 03-May-21 04-Mar-24 -13 -53 SUM11 [LoE] CC B Lyric Theatre - Superstructure RC Structural Concrete 400 15-Jun-21 02-Dec-22 SUM15 [LoE] CC B Lyric Theatre - MEP 1st to Final Fix (Excl. TH SYS, TH Non-FSD in Walls, etc.) 685 25-Oct-23 -38 [LoE] CC B Lyric Theatre - Structural Steel by CSD SUM41 397 08-Oct-21 15-Mar-23 -13 SUM12 [LoE] CC_B Lyric Theatre - EWS Weather Tight Type 91 308 14-Dec-21 03-Feb-23 -95 -13 SUM17 [LoE] CC_B Lyric Theatre - Theatre Specialist Systems Incl. T&C, Precom. & Commissioning 07-May-22 -13 -97 03-Jun-24 -97 610 [LoE] CC B Lyric Theatre - EWS Non-Weather Tight Type 4.1 & 4.3 SUM13 320 29-Jun-22 02-Sep-23 -90 -13 12 SUM16 [LoE] CC_B Lyric Theatre - T&C (Excluding Non-FSD ELV & Electrical) 139 13-May-23 28-Oct-23 -97 -13 -97 SUM18 [LoE] CC_B Lyric Theatre, EB, C'Way 3B - Stat. Insp. & Approval (from Form 314/501 to BD OP) 98 30-Oct-23 01-Mar-24 -97 -13 -97 SUM21 [LoE] CC C - LT EVA1 & EVA2 763 02-Feb-24 -95 -13 -79 16-Apr-21 SUM23 [LoE] CC_C - Artist SQ. Bridge (ASB_1/2/3; ASB_3; P31_2; P34_2; AS_1/2; ASB-6/P31 EVA) 719 09-Dec-23 -17 -13 -35 16-Apr-21 SUM22 [LoE] CC_C - HoR Development (P32-1, P29-1, P31-EVA) 624 10-Oct-23 13 -13 15 18-Jun-21 [LoE] CC_C - LT Promenade & Pocket Square Bridge -78 SUM20 650 20-Sep-21 01-Feb-24 SUM24 [LoE] CC_D - Remaining Works for M+ Promenade South -78 -15 -78 203 18-Feb-21 A 30-Dec-21 SUM25 [LoE] CC E - DCS Cofferdam A Works & Obtain BA14 355 26-Jul-22 -65 -14 -37 23-Jun-20 A SUM42 [LoE] CC E - DCS Outside of Cofferdam A Works (Connect DIA1,600 & Remove Temp O'fall) -138 -78 435 01-Sep-21 30-Mar-23 SUM₂₆ [LoE] CC F - Mods to Existing Pump Cell Civil & MEP Works (Excl. Options 2 Add. Pumps) 280 18-May-22 -196 82 07-May-21 -112 SUM27 [LoE] CC_G Extended Basement - ABWF Works (Incl. Deferred Areas Under Deck) 633 17-May-21 12-Jul-23 -92 -13 130 [LoE] CC_G Extended Basement - MEP 1st Fix to Final Fix (Incl. Deferred Areas Under Deck) SUM28 -92 -13 -43 590 17-Jun-21 19-Jun-23 SUM29 [LoE] CC G Extended Basement - T&C 285 -92 -13 23-Jul-22 12-Jul-23 SUM30 [LoE] CC_H - Vibration Isolation Spring System Remaining as of 30Apr2020 (AS=30Sep19) 0 09-May-20 A 10-Feb-21 A -35 [LoE] CC | Carriageway 3B - ABWF Works SUM31 453 19-Jun-21 28-Dec-22 -24 257 SUM32 [LoE] CC_I Carriageway 3B - MEP Works (1st Fix to Final Fix) 357 03-Aug-21 18-Oct-22 -37 -24 121 SUM33 [LoE] CC_I Underpass 3B & Associated Area - T&C -25 57 108 24-Oct-22 08-Mar-23 -76 SUM35 [LoE] CC_J - M+ Day 2 Works (excl. connections to M+ and SZ_1 FS Changeover) 755 18-May-21 06-Dec-23 -104 -15 SUM38 [LoE] CC J - M+ Day 2 FS Changeover in 3A SZ 1, Connections to M+, Integrated T&C 99 16-Mar-24 -97 -13 -97 13-Nov-23 SUM34 [LoE] CC J Carriageway 3A - Stat. Insp. & Approvals (from Form 314A to BA14) 56 22-Feb-24 02-May-24 -97 -13 -97 SUM39 [LoE] CC_K - Water Main at Promenade 268 27-Jul-22 21-Jul-23 -138 1 -78 451 -64 SUM40 [LoE] CC_N Lifts & Escalators 17-Jul-23 -13 29-Dec-21





L2 CMWP_R01_07 Approved 29Sep20 - 7th Update DD=31Mar21

Date	Revision	Checked	Approved
13-Apr-21	CMWP Rev_1_07 - 7th Update DD 31Mar21	NS	IH

C. Action and Limit Levels for Construction Phase

Air Quality

The Action and Limit Levels for 1-hour and 24-hour TSP for the monitoring station are presented in following tables:

Table C-1: Action and Limit Levels for 1-hour TSP

Monitoring Station	Action Level (mg/m³)	Limit Level (mg/m³)
AM1	273.7	500
AM2B	274.2	500

Table C-2: Action and Limit Levels for 24-hour TSP

Monitoring Station	Action Level (µg/m³)	Limit Level (µg/m³)
AM1	143.6	260
AM2B	151.1	260

<u>Noise</u>

The Action and Limit Levels for Noise for the monitoring stations are presented in following table:

Table C-3: Action and Limit Levels for Construction Noise

Time Period & Monitoring Locations	Action Level	Limit Level
NM1A		
0700-1900 hours on normal weekdays	When one valid documented complaint is received.	75 dB(A)

D. Event and Action Plan for Air Quality, Noise, Landscape and Visual Impact

Air Quality

In case the Action and Limit Levels are not complied during construction stage, the following Event and Action Plan should be followed:

Table D-1: Event and Action Plan for Air Quality

Event	Action						
	ET	IEC	WKCDA	Contractor			
Action Level							
Exceedance for one sample	1. Identify source, investigate the causes of exceedance and propose remedial measures;	Check monitoring data submitted by ET; Check Contractor's	1. Notify Contractor	Rectify any unacceptable practice; Amend working			
	2. Inform IEC and WKCDA;	working method.		methods if appropriate.			
	3. Repeat measurement to confirm finding;						
	4. Increase monitoring frequency to daily.						
2. Exceedance for two or more consecutive samples	 Identify source; Inform IEC and WKCDA; Advise the WKCDA on the effectiveness of the 	 Check monitoring data submitted by ET; Check Contractor's working method; Discuss with ET and 		 Submit proposals for remedial to WKCDA within three working days of notification; Implement the agreed 			
	proposed remedial measures;	Contractor on possible remedial measures;	measures properly implemented.	proposals; 3. Amend proposal if			
	4. Repeat measurements to confirm findings;	effectiveness of the		appropriate.			
	5. Increase monitoring frequency to daily;	proposed remedial measures;					
	6. Discuss with IEC and Contractor on remedial actions required;	5. Monitor the implementation of remedial measures.					
	7. If exceedance continues, arrange meeting with IEC and WKCDA;						
	8. If exceedance stops, cease additional monitoring.						
Limit Level							
1. Exceedance for one sample	Identify source, investigate the causes of exceedance and propose remedial measures; Inform WKCDA,	 Check monitoring data submitted by ET; Check Contractor's working method; Discuss with ET and 	notification of failure in writing;	action to avoid further exceedance; 2. Submit proposals for remedial actions to IEC			
	Contractor and EPD; 3. Repeat measurement to	Contractor on possible premedial measures;	measures properly implemented.	within three working days of notification;			
	confirm finding;4. Increase monitoring	4. Advise the WKCDA on the effectiveness of the	·	3. Implement the agreed proposals;			
	frequency to daily; 5. Assess effectiveness of	proposed remedial measures;		4. Amend proposal if appropriate.			
	Contractor's remedial actions and keep IEC, EPD and WKCDA informed of the results.	5. Monitor the implementation of remedial measures.					

Event Action

- two or more consecutive samples
- 2. Exceedance for 1. Notify IEC, WKCDA, Contractor and EPD;
 - 2. Identify source;
 - 3. Repeat measurement to working method; confirm findings;
 - 4. Increase monitoring frequency to daily;
 - 5. Carry out analysis of Contractor's working procedures to determine possible mitigation to be implemented;
 - 6. Arrange meeting with IEC and WKCDA to discuss the remedial actions to be taken;
 - 7. Assess effectiveness of Contractor's remedial actions and keep IEC. EPD and WKCDA informed of the results;
 - 8. If exceedance stops, cease additional monitoring.

- 1. Check monitoring data 1. Confirm receipt of 1. Take immediate submitted by ET;
- 2. Check Contractor's
- 3. Discuss amongst WKCDA, ET, and Contractor on the potential with the Contractor remedial actions;
- 4. Review Contractor's remedial actions whenever necessary to assure their effectiveness measures properly and advise the WKCDA accordingly;
- 5. Monitor the implementation of remedial measures.

- in writing;
- 2. Notify Contractor; 2. Submit proposals for
- 3. In consolidation with the IEC, agree on the remedial measures to be implemented;
- 4. Ensure remedial implemented;
- 5. If exceedance continues, consider what portion of the work is responsible and instruct the Contractor to stop that portion of work until the exceedance is abated.

- notification of failure action to avoid further exceedance;
 - remedial actions to IEC within three working days of notification;
 - 3. Implement the agreed proposals;
 - 4. Resubmit proposals if problem still not under control;
 - 5. Stop the relevant portion of works as determined by the WKCDA until the exceedance is abated.

Construction Noise

In case the Action and Limit Levels are not complied during construction stage, the following Event and Action Plan should be followed:

Table D-2: Event and Action Plan for Construction Noise

Event	Action					
	ET	IEC	WKCDA	Contractor		
Action Level	 Notify WKCDA, IEC and Contractor; Carry out investigation; Report the results of investigation to the IEC, WKCDA and Contractor; Discuss with the IEC and Contractor on remedial measures required; Increase monitoring frequency to check mitigation effectiveness. 	I1. Review the investigation results submitted by the ET; 2. Review the proposed remedial measures by the Contractor and advise the WKCDA accordingly; 3. Advise the WKCDA on the effectiveness of the proposed remedial measures.	in writing;2. Notify Contractor;	mitigation proposals to IEC and WKCDA;		
Limit Level	1. Inform IEC, WKCDA, Contractor and EPD; 2. Repeat measurements to confirm findings; 3. Increase monitoring frequency; 4. Identify source and investigate the cause of exceedance; 5. Carry out analysis of Contractor's working procedures; 6. Discuss with the IEC, Contractor and WKCDA on remedial measures required; 7. Assess effectiveness of Contractor's remedial actions and keep IEC, EPD and WKCDA informed of the results; 8. If exceedance stops, cease additional monitoring.	Discuss amongst WKCDA, ET, and Contractor on the potentia remedial actions; Review Contractor's remedial actions whenever necessary to assure their effectiveness and advise the WKCDA accordingly.	lin writing; 2. Notify Contractor; 3. In consolidation with the IEC, agree with the Contractor on the remedial measures to be implemented; 4. Supervise the implementation of remedial measures; 5. If exceedance continues, consider stopping the Contractor to	action to avoid further exceedance; 2. Submit proposals for remedial actions to IEC and WKCDA within 3 working days of notification; 3. Implement the agreed proposals; 4. Submit further proposal if problem still not under control; 5. Stop the relevant portion of works as instructed by the WKCDA until the exceedance is abated.		

Landscape and Visual Impact

In case of non-compliance of landscape and visual impacts, procedures in accordance with the Event and Action Plan should be followed:

Table D-3: Event and Action Plan for Landscape and Visual Impact

Event	Action					
	ET	IEC	WKCDA	Contractor		
Design Check	Design check to make sure the design complies with all the proposed mitigation measures in the EIA report; Prepare and submit	Check report submitted by ET; Recommend remedial design if necessary.	1. Undertake remedial design if necessary.	-		
	report.					
Non-conformity on one occasion	1. Identify source of non-conformity;	1. Check and verify source of non-conformity;	 Notify Contractor; Ensure remedial 	1. Amend working method as necessary;		
	2. Report to IEC and WKCDA;	2. Discuss remedial actions with ET and	actions are properly 2. Rectify d	2. Rectify damage and undertake necessary		
	3. Discuss remedial actions with IEC, WKCDA and Contractor;4. Monitor remedial actions until rectification has been completed.	Contractor; 3. Advise WKCDA on effectiveness of proposed remedial actions; 4. Check implementation of remedial actions.		replacement and remedial actions.		
Repeated non conformity	-1. Identify source of non-conformity; 2. Report to IEC and	Check and verify source of non-conformity; Check Contractor's	actions are properly implemented.	 Amend working method as necessary; Rectify damage and 		
	WKCDA; 3. Increase monitoring frequency;	working method; 3. Discuss remedial actions with ET and Contractor;		undertake necessary replacement and remedial actions.		
	4. Discuss remedial actions with IEC, WKCDA and Contractor;					
	5. Monitor remedial actions until rectification has been completed;					
	6. If non-conformity rectified, reduce monitoring frequency back to normal.	remedial actions.				

E. Monitoring Schedule

April 2021

Sunday	Monday	Tuesday	Wednesday	Thursday	Friday	Saturday
28	29	30	31	1 AM1, AM2B - 24hrTSP, 1hr TSP x3 NM1A - Noise Impact Monitoring	2	3
4	5	6	AM1, AM2B - 24hrTSP, 1hr TSP x3 NM1A - Noise Impact Monitoring Lyric Landscape & Visual Inspection	8	9	10
11	AM1, AM2B - 24hrTSP, 1hr TSP x3 NM1A - Noise Impact Monitoring	13	14	15	16 AM1, AM2B - 24hrTSP, 1hr TSP x3	17
18	19	20	Lyric Landscape & Visual Inspection	22 AM1, AM2B - 24hrTSP, 1hr TSP x3 NM1A - Noise Impact Monitoring	23	24
25	26	27	28 AM1, AM2B - 24hrTSP, 1hr TSP x3 NM1A - Noise Impact Monitoring	29	30	1
2		Notes: AM1 - International Com AM2B - 1st Floor of Gam NM1A - International Co	nmon's Site Office			

May 2021

Sunday	Monday	Tuesday	Wednesday	Thursday	Friday	Saturday
25	26	27	28	29	30	1
2	3	4 AM1, AM2B - 24hrTSP, 1hr TSP x3 NM1A - Noise Impact Monitoring	5	6	7	8
9	AM1, AM2B - 24hrTSP, 1hr TSP x3 NM1A - Noise Impact Monitoring	11	12	13	14 AM1, AM2B - 24hrTSP, 1hr TSP x3	15
16	17	18	19	20 AM1, AM2B - 24hrTSP, 1hr TSP x3 NM1A - Noise Impact Monitoring	21	22
23	24	25	26 AM1, AM2B - 24hrTSP, 1hr TSP x3 NM1A - Noise Impact Monitoring	27	28	29
30		Notes: AM1 - International Comr AM2B - 1st Floor of Gam NM1A - International Cor	mon's Site Office			

F. Calibration Certifications

<u>High-Volume TSP Sampler</u> <u>5-Point Calibration Record</u>

Location : AM1(ICC)
Calibrated by : K.T.Ho
Date : 19/03/2021

Sampler

Model : TE-5170 Serial Number : S/N 0767

Calibration Orifice and Standard Calibration Relationship

 Serial Number
 : 2454

 Service Date
 : 28 Jan 2021

 Slope (m)
 : 2.06072

 Intercept (b)
 : -0.01465

 Correlation Coefficient(r)
 : 0.99993

Standard Condition

Pstd (hpa) : 1013 Tstd (K) : 298.18

Calibration Condition

Pa (hpa) : 1011 Ta(K) : 300

Resistance Plate dH [green liquid]		dH [green liquid]	Z	X=Qstd	IC	Y
		(inch water)		(cubic meter/min)	(chart)	(corrected)
1	18 holes	11.2	3.332	1.624	58	57.75
2	13 holes	8.2	2.851	1.391	50	49.78
3	10 holes	6.2	2.479	1.210	42	41.82
4	7 holes	4.4	2.089	1.021	34	33.85
5	5 holes	2.6	1.605	0.786	22	21.90

Notes:Z=SQRT{dH(Pa/Pstd)(Tstd/Ta)}, X=Z/m-b, Y(Corrected Flow)=IC*{SQRT(Pa/Pstd)(Tstd/Ta)}

Sampler Calibration Relationship

Magnum Fan

Checked by: _____ Date: <u>23/03/2021</u>

<u>High-Volume TSP Sampler</u> <u>5-Point Calibration Record</u>

Location : AM2B (Gammon Office)

Calibrated by : K.T.Ho
Date : 19/03/2021

<u>Sampler</u>

Model : TE-5170 Serial Number : S/N 8919

Calibration Orifice and Standard Calibration Relationship

Serial Number : 2454

 Service Date
 :
 28 Jan 2021

 Slope (m)
 :
 2.06072

 Intercept (b)
 :
 -0.01465

 Correlation Coefficient(r)
 :
 0.99993

Standard Condition

Pstd (hpa) : 1013 Tstd (K) : 298.18

Calibration Condition

Pa (hpa) : 1011 Ta(K) : 300

Resi	istance Plate	dH [green liquid]	Z	X=Qstd	IC	Y
		(inch water)		(cubic meter/min)	(chart)	(corrected)
1	18 holes	12.4	3.506	1.709	60	59.74
2	13 holes	9.0	2.987	1.457	52	51.78
3	10 holes	6.4	2.519	1.229	44	43.81
4	7 holes	4.2	2.041	0.997	36	35.84
5	5 holes	2.2	1.477	0.724	26	25.89

 $Notes: Z = SQRT\{dH(Pa/Pstd)(Tstd/Ta)\}, X = Z/m-b, Y(Corrected\ Flow) = IC*\{SQRT(Pa/Pstd)(Tstd/Ta)\}$

Sampler Calibration Relationship

Checked by: _____ Date: <u>23/03/2021</u>

Magnum Fan





RECALIBRATION **DUE DATE:**

January 28, 2022

Pertificate d

Calibration Certification Information

Cal. Date: January 28, 2021

Rootsmeter S/N: 438320

Ta: 294

Pa: 763.5

°K

Operator: Jim Tisch Calibration Model #:

TE-5025A

Calibrator S/N: 2454

mm Hg

Vol. Init Run (m3)		Vol. Final (m3)	ΔVol. (m3)	ΔTime (min)	ΔP (mm Hg)	ΔH (in H2O)
1	1	2	1	1.4540	3.2	2.00
2	3	4	1	1.0210	6.4	4.00
3	5	6	1	0.9110	8.0	5.00
4	7	8	1	0.8730	8.8	5.50
5	9	10	1	0.7200	12.9	8.00

	Data Tabulation									
Vstd	Qstd	$\sqrt{\Delta H \left(\frac{Pa}{Pstd}\right) \left(\frac{Tstd}{Ta}\right)}$		Qa	$\sqrt{\Delta H (Ta/Pa)}$					
(m3)	(x-axis)	(y-axis)	Va	(x-axis)	(y-axis)					
1.0140	0.6974	1.4271	0.9958	0.6849	0.8776					
1.0098	0.9890	2.0182	0.9916	0.9712	1.2411					
1.0076	1.1061	2.2564	0.9895	1.0862	1.3875					
1.0066	1.1530	2.3666	0.9885	1.1323	1.4553					
1.0011	1.3904	2.8542	0.9831	1.3654	1.7551					
	m=	2.06072		m=	1.29039					
QSTD	b=	-0.01465	QA	b=	-0.00901					
	r=	0.99993		r=	0.99993					

	Calculatio	ns	
Vstd=	ΔVol((Pa-ΔP)/Pstd)(Tstd/Ta)	Va=	ΔVol((Pa-ΔP)/Pa)
Qstd=	Vstd/∆Time	Qa= Va/ΔTime	
	For subsequent flow ra	te calculatio	ns:
Qstd=	$1/m\left(\left(\sqrt{\Delta H\left(\frac{Pa}{Pstd}\right)\left(\frac{Tstd}{Ta}\right)}\right)-b\right)$	Qa=	$1/m\left(\left(\sqrt{\Delta H\left(Ta/Pa\right)}\right)-b\right)$

	Standard Conditions
Tstd:	298.15 °K
Pstd:	760 mm Hg
	Key
ΔH: calibrato	or manometer reading (in H2O)
ΔP: rootsme	ter manometer reading (mm Hg)
	solute temperature (°K)
Pa: actual ba	rometric pressure (mm Hg)
b: intercept	726
m: slope	

RECALIBRATION

US EPA recommends annual recalibration per 1998 40 Code of Federal Regulations Part 50 to 51, Appendix B to Part 50, Reference Method for the Determination of Suspended Particulate Matter in the Atmosphere, 9.2.17, page 30

Tisch Environmental, Inc. 145 South Miami Avenue Village of Cleves, OH 45002 www.tisch-env.com

TOLL FREE: (877)263-7610

FAX: (513)467-9009

ALS Technichem (HK) Pty Ltd

ALS Laboratory Group

ANALYTICAL CHEMISTRY & TESTING SERVICES



SUB-CONTRACTING REPORT

HK2045301 WORK ORDER CONTACT : MR K.W. FAN

: ENVIROTECH SERVICES CO. **CLIENT**

ADDRESS : RM113, 1/F, MY LOFT, 9 HOI WING ROAD, SUB-BATCH : 1

> DATE RECEIVED : 24-NOV-2020 TUEN MUN, N.T. HONG KONG

DATE OF ISSUE : 30-NOV-2020

PROJECT NO. OF SAMPLES : 1

CLIENT ORDER

General Comments

Sample(s) was/ were submitted by client. Sample(s) arrived laboratory in ambient condition. The result(s) related only to the item(s) tested.

- Sample information (Project name, Sample ID, Sampling date/time, etc., if any) is provided by client.
- Calibration was subcontracted to and analysed by Action United Enviro Services.

Signatories

This document has been signed by those names that appear on this report and are the authorised signatories

Signatories **Position**

Richard Fung

Managing Director

This is the Final Report and supersedes any preliminary report with this batch number.

All pages of this report have been checked and approved for release.

: HK2045301 WORK ORDER

SUB-BATCH

: 1 : ENVIROTECH SERVICES CO. CLIENT

PROJECT



ALS Lab	Client's Sample ID	Sample	Sample Date	External Lab Report No.
ID		Туре		
HK2045301-001	S/N: 245833	Equipments	24-Nov-2020	S/N: 245833

Equipment Verification Report (TSP)

Equipment Calibrated:

Type: Laser Dust monitor

Manufacturer: Sibata LD-3B

Serial No. 245833

Equipment Ref: Nil

Job Order HK2045301

Standard Equipment:

Standard Equipment: Higher Volume Sampler (TSP)

Location & Location ID: AUES office (calibration room)

Equipment Ref: HVS 018

Last Calibration Date: 8 October 2020

Equipment Verification Results:

Verification Date: 26 November 2020

Hour	Time	Mean Temp °C	Mean Pressure (hPa)	Concentration in mg/m³ (Standard Equipment)	Total Count (Calibrated Equipment)	Count/Minute (Total Count/min)
2hr01min	09:18 ~ 11:19	24.0	1019.3	0.041	4525	37.3
2hr	11:22 ~ 13:22	24.0	1019.3	0.034	3430	28.6
2hr01min	13:25 ~ 15:26	24.0	1019.3	0.044	5196	42.9

0.05

Linear Regression of Y or X

Slope (K-factor): 0.0011

Correlation Coefficient 0.9932

Date of Issue 30 November 2020

0.045 0.04 0.035 0.025 0.02 0.015 0.01 0.005 0 10 20 30 40 50

Remarks:

- 1. **Strong** Correlation (R>0.8)
- 2. Factor 0.0011 should be applied for TSP monitoring

*If R<0.5, repair or re-verification is required for the equipment

Operator : Fai So Signature : Date : 30 November 2020

QC Reviewer : Ben Tam Signature : Date : 30 November 2020

ALS Technichem (HK) Pty Ltd

ALS Laboratory Group

ANALYTICAL CHEMISTRY & TESTING SERVICES



SUB-CONTRACTING REPORT

CONTACT : MR K.W. FAN WORK ORDER : HK2045304

CLIENT : ENVIROTECH SERVICES CO.

ADDRESS : RM113, 1/F, MY LOFT, 9 HOI WING ROAD, SUB-BATCH : 1

TUEN MUN, N.T. HONG KONG

DATE RECEIVED : 24-NOV-2020

DATE OF ISSUE : 30-NOV-2020

PROJECT : --- NO. OF SAMPLES : 1

CLIENT ORDER :---

General Comments

 Sample(s) was/ were submitted by client. Sample(s) arrived laboratory in ambient condition. The result(s) related only to the item(s) tested.

- Sample information (Project name, Sample ID, Sampling date/time, etc., if any) is provided by client.
- Calibration was subcontracted to and analysed by Action United Enviro Services.

Signatories

This document has been signed by those names that appear on this report and are the authorised signatories

Signatories Position

Richard Fung

Managing Director

This is the Final Report and supersedes any preliminary report with this batch number.

All pages of this report have been checked and approved for release.

: HK2045304 WORK ORDER

SUB-BATCH

: 1 : ENVIROTECH SERVICES CO. CLIENT

PROJECT



ALS Lab	Client's Sample ID	_	Sample Date	External Lab Report No.
ID		Туре		
HK2045304-001	S/N: 276015	Equipments	24-Nov-2020	S/N: 276015

Equipment Verification Report (TSP)

Equipment Calibrated:

Type: Laser Dust monitor

Manufacturer: Sibata LD-3B

Serial No. 276015

Equipment Ref: Nil

Job Order HK2045304

Standard Equipment:

Standard Equipment: Higher Volume Sampler (TSP)

Location & Location ID: AUES office (calibration room)

Equipment Ref: HVS 018

Last Calibration Date: 8 October 2020

Equipment Verification Results:

Verification Date: 26 November 2020

Hour	Time	Mean Temp °C	Mean Pressure (hPa)	Concentration in mg/m³ (Standard Equipment)	Total Count (Calibrated Equipment)	Count/Minute (Total Count/min)
2hr01min	09:18 ~ 11:19	24.0	1019.3	0.041	4541	37.5
2hr	11:22 ~ 13:22	24.0	1019.3	0.034	3443	28.7
2hr01min	13:25 ~ 15:26	24.0	1019.3	0.044	5211	43.0

Linear Regression of Y or X

Slope (K-factor): 0.0011

Correlation Coefficient 0.9933

Date of Issue 30 November 2020

0.05 0.045 0.04 0.035 0.03 0.025 0.02 y = 0.0011x + 0.0011 0.015 $R^2 = 0.9867$ 0.01 0.005 0 10 20 40 50

Remarks:

1. **Strong** Correlation (R>0.8)

2. Factor 0.0011 should be applied for TSP monitoring

*If R<0.5, repair or re-verification is required for the equipment

Operator : Fai So Signature : Date : 30 November 2020

QC Reviewer : Ben Tam Signature : Date : 30 November 2020



Sun Creation Engineering Limited

Calibration & Testing Laboratory

Certificate of Calibration

校正證書

Certificate No.:

C203822

證書編號

ITEM TESTED / 送檢項目 (Job No. / 序引編號: IC20-1389)

Date of Receipt / 收件日期: 30 June 2020

Description / 儀器名稱

Sound Level Meter

Manufacturer/製造商

Rion

Model No. / 型號

NL-52

Serial No. / 編號

01010406

Supplied By / 委託者

Envirotech Services Co.

Room 113, 1/F, My Loft, 9 Hoi Wing Road, Tuen Mun,

New Territories, Hong Kong

TEST CONDITIONS/測試條件

Temperature / 溫度

 $(23 \pm 2)^{\circ}C$

Relative Humidity / 相對濕度 :

Line Voltage / 電壓

TEST SPECIFICATIONS / 測試規範

Calibration check

DATE OF TEST / 測試日期

9 July 2020

TEST RESULTS / 測試結果

The results apply to the particular unit-under-test only.

The results do not exceed manufacturer's specification.

The results are detailed in the subsequent page(s).

The test equipment used for calibration are traceable to National Standards via:

- The Government of The Hong Kong Special Administrative Region Standard & Calibration Laboratory
- Agilent Technologies / Keysight Technologies
- Fluke Everett Service Center, USA
- The Bruel & Kjaer Calibration Laboratory, Denmark

Tested By 測試

K P Cheuk

Assistant Engineer

Certified By 核證

Lee

Date of Issue 簽發日期

10 July 2020

The test equipment used for calibration is traceable to the National Standards as specified in this certificate. This certificate shall not be reproduced except in full, without the prior written approval of this laboratory.

本證書所載校正用之測試器材均可溯源至國際標準。局部複印本證書需先獲本實驗所書面批准。



Sun Creation Engineering Limited

Calibration & Testing Laboratory

Certificate of Calibration 校正證書

Certificate No.:

C203822

證書編號

1. The unit-under-test (UUT) was allowed to stabilize in the laboratory for over 12 hours, and switched on to warm up for over 10 minutes before the commencement of the test.

- 2. Self-calibration was performed before the test.
- 3. The results presented are the mean of 3 measurements at each calibration point.
- 4. Test equipment:

Equipment ID

Description

Certificate No.

CL280

40 MHz Arbitrary Waveform Generator

C200258

CL281

Multifunction Acoustic Calibrator

CDK1806821

- 5. Test procedure: MA101N.
- 6. Results:
- 6.1 Sound Pressure Level

6.1.1 Reference Sound Pressure Level

20.00	UUT	Setting		Applie	d Value	UUT	IEC 61672
Range (dB)	Function	Frequency Weighting	Time Weighting	Level (dB)	Freq. (kHz)	Reading (dB)	Class 1 Spec. (dB)
30 - 130	L _A	A	Fast	94.00	1	93.8	± 1.1

6.1.2 Linearity

UUT Setting				Applied	Applied Value		
Range (dB)	Function	Frequency Weighting	Time Weighting	Level (dB)	Freq. (kHz)	Reading (dB)	
30 - 130	L_A	A	Fast	94.00	1	93.8 (Ref.)	
				104.00		103.9	
				114.00		113.8	

IEC 61672 Class 1 Spec. : \pm 0.6 dB per 10 dB step and \pm 1.1 dB for overall different.

6.2 Time Weighting

UUT Setting			Applied Value		UUT	IEC 61672	
Range (dB)	Function	Frequency Weighting	Time Weighting	Level (dB)	Freq. (kHz)	Reading (dB)	Class 1 Spec. (dB)
30 - 130	L_{A}	A	Fast	94.00	1	. 93.8	Ref.
			Slow			93.8	± 0.3

The test equipment used for calibration is traceable to the National Standards as specified in this certificate. This certificate shall not be reproduced except in full, without the prior written approval of this laboratory.

本證書所載校正用之測試器材均可溯源至國際標準。局部複印本證書需先獲本實驗所書面批准。



Sun Creation Engineering Limited

Calibration & Testing Laboratory

Certificate of Calibration 校正證書

Certificate No.: C203822

證書編號

6.3 Frequency Weighting

6.3.1 A-Weighting

	UUT	Setting		Appl	ied Value	UUT	IEC 61672
Range (dB)	Function	Frequency Weighting	Time Weighting	Level (dB)	Freq.	Reading (dB)	Class 1 Spec. (dB)
30 - 130	L _A	A	Fast	94.00	63 Hz	67.5	-26.2 ± 1.5
					125 Hz	77.6	-16.1 ± 1.5
					250 Hz	85.1	-8.6 ± 1.4
					500 Hz	90.6	-3.2 ± 1.4
					1 kHz	93.8	Ref.
					2 kHz	95.1	$+1.2 \pm 1.6$
					4 kHz	94.9	$+1.0 \pm 1.6$
					8 kHz	92.8	-1.1 (+2.1; -3.1)
					12.5 kHz	89.4	-4.3 (+3.0; -6.0)

6.3.2 C-Weighting

	UUT	Setting		Appli	ed Value	UUT	IEC 61672
Range (dB)			Time Weighting	Level (dB)	Freq.	Reading (dB)	Class 1 Spec. (dB)
30 - 130			Fast	94.00	63 Hz	92.9	-0.8 ± 1.5
					125 Hz	93.6	-0.2 ± 1.5
					250 Hz	93.8	0.0 ± 1.4
					500 Hz	93.8	0.0 ± 1.4
					1 kHz	93.8	Ref.
					2 kHz	93.7	-0.2 ± 1.6
					4 kHz	93.0	- 0.8 ± 1.6
	1				8 kHz	90.9	-3.0 (+2.1; -3.1)
					12.5 kHz	87.5	-6.2 (+3.0; -6.0)

The test equipment used for calibration is traceable to the National Standards as specified in this certificate. This certificate shall not be reproduced except in full, without the prior written approval of this laboratory.

本證書所載校正用之測試器材均可溯源至國際標準。局部複印本證書需先獲本實驗所書面批准。

Tel/電話: (852) 2927 2606 Fax/傳真: (852) 2744 8986



Sun Creation Engineering Limited

Calibration & Testing Laboratory

Certificate of Calibration 校正證書

Certificate No.:

C203822

證書編號

Remarks: - UUT Microphone Model No.: UC-59 & S/N: 04871

- Mfr's Spec. : IEC 61672 Class 1

- Uncertainties of Applied Value: 94 dB : 63 Hz - 125 Hz $: \pm 0.35 \text{ dB}$

> 250 Hz - 500 Hz : $\pm 0.30 \text{ dB}$ 1 kHz $: \pm 0.20 \text{ dB}$ 2 kHz - 4 kHz $: \pm 0.35 \text{ dB}$ 8 kHz $: \pm 0.45 \text{ dB}$ 12.5 kHz $:\pm 0.70~dB$

104 dB: 1 kHz $: \pm 0.10 \text{ dB (Ref. 94 dB)}$ 114 dB: 1 kHz $: \pm 0.10 \text{ dB (Ref. 94 dB)}$

- The uncertainties are for a confidence probability of not less than 95 %.

Only the original copy or the laboratory's certified true copy is valid.

The values given in this Certificate only relate to the values measured at the time of the test and any uncertainties quoted will not include allowance for the equipment long term drift, variations with environment changes, vibration and shock during transportation, overloading, mis-handling, or the capability of any other laboratory to repeat the measurement. Sun Creation Engineering Limited shall not be liable for any loss or damage resulting from the use of the equipment.

The test equipment used for calibration is traceable to the National Standards as specified in this certificate. This certificate shall not be reproduced except in full, without the prior written approval of this laboratory

本證書所載校正用之測試器材均可溯源至國際標準。局部複印本證書需先獲本實驗所書面批准。



Sun Creation Engineering Limited

Calibration & Testing Laboratory

Certificate of Calibration 校正證書

:

Certificate No.:

C202843

證書編號

· ITEM TESTED / 送檢項目 (Job No. / 序引編號: IC20-1013)

Date of Receipt / 收件日期: 12 May 2020

Description / 儀器名稱

Precision Acoustic Calibrator

Manufacturer / 製造商

LARSON DAVIS

Model No./型號

CAL200

Serial No./編號

11333

Supplied By / 委託者

Envirotech Services Co.

Room 113, 1/F, My Loft, 9 Hoi Wing Road, Tuen Mun,

New Territories, Hong Kong

TEST CONDITIONS / 測試條件

Temperature / 溫度 : (23 ± 2)°C

Relative Humidity / 相對濕度 :

 $(50 \pm 25)\%$

Line Voltage / 電壓 : ---

TEST SPECIFICATIONS / 測試規範

Calibration check

DATE OF TEST / 測試日期

23 May 2020

TEST RESULTS / 測試結果

The results apply to the particular unit-under-test only.

The results do not exceed manufacturer's specification.

The results are detailed in the subsequent page(s).

The test equipment used for calibration are traceable to National Standards via:

- The Government of The Hong Kong Special Administrative Region Standard & Calibration Laboratory
- The Bruel & Kjaer Calibration Laboratory, Denmark
- Agilent Technologies / Keysight Technologies
- Fluke Everett Service Center, USA

Tested By

測試

H T Wong

Assistant Engineer

Certified By

核證

K C Lee

Date of Issue 簽發日期 25 May 2020

設 K ¢

Engineer

The test equipment used for calibration is traceable to the National Standards as specified in this certificate. This certificate shall not be reproduced except in full, without the prior written approval of this laboratory.

本證書所載校正用之測試器材均可溯源至國際標準。局部複印本證書需先獲本實驗所書面批准。

Sun Creation Engineering Limited – Calibration & Testing Laboratory
c/o 4F, 1 Hing On Lane, Tuen Mun, New Territories, Hong Kong
輝創工程有限公司 - 校正及檢測實驗所
c/o 香港新界屯門興安里一號四樓
Tel/電話: (852) 2927 2606 Fax/傳真: (852) 2744 8986 E-mail/電郵: callab@suncreation.com



Sun Creation Engineering Limited

Calibration & Testing Laboratory

Certificate of Calibration

Certificate No.: C202843

證書編號

The unit-under-test (UUT) was allowed to stabilize in the laboratory for over 12 hours before the commencement of the test.

2. The results presented are the mean of 3 measurements at each calibration point.

3. Test equipment:

TST150A

Equipment ID CL130 CL281

Description

Measuring Amplifier

Universal Counter Multifunction Acoustic Calibrator Certificate No. C193756

CDK1806821 C201309

Test procedure: MA100N.

5. Results:

4.

5.1 Sound Level Accuracy

UUT	Measured Value	Mfr's Spec.	Uncertainty of Measured Value
Nominal Value	(dB)	(dB)	(dB)
94 dB, 1 kHz	93.8	± 0.2	± 0.2
114 dB, 1 kHz	113.8		

Frequency Accuracy

UUT Nominal Value (kHz)	Measured Value (kHz)	Mfr's Spec.	Uncertainty of Measured Value (Hz)
1	1.000	1 kHz ± 1 %	± 1

Remark: The uncertainties are for a confidence probability of not less than 95 %.

Note:

Only the original copy or the laboratory's certified true copy is valid.

The values given in this Certificate only relate to the values measured at the time of the test and any uncertainties quoted will not include allowance for the equipment long term drift, variations with environment changes, vibration and shock during transportation, overloading, mis-handling, or the capability of any other laboratory to repeat the measurement. Sun Creation Engineering Limited shall not be liable for any loss or damage resulting from the use of the equipment.

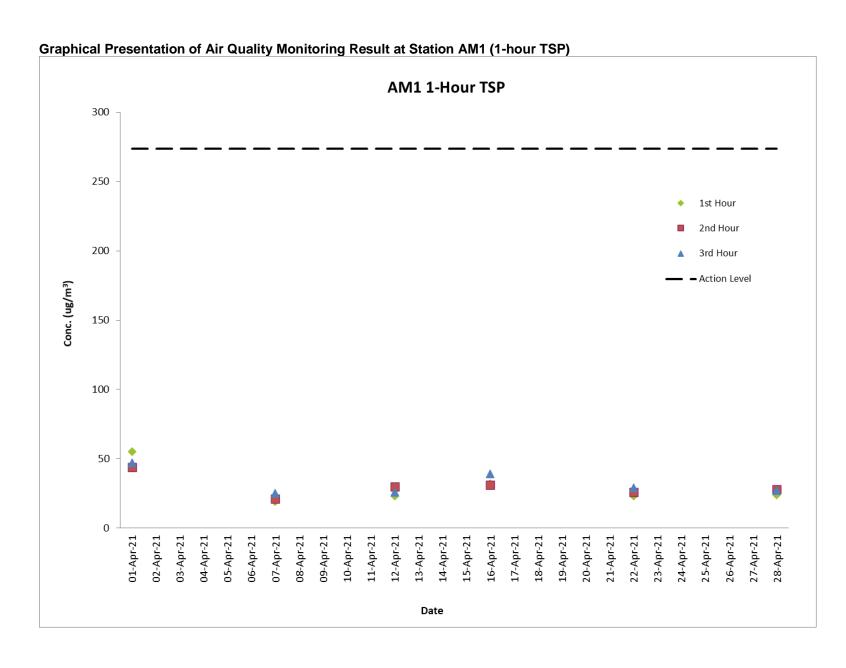
The test equipment used for calibration is traceable to the National Standards as specified in this certificate. This certificate shall not be reproduced except in full, without the prior written approval of this laboratory

本證書所載校正用之測試器材均可溯源至國際標準。局部複印本證書需先獲本實驗所書面批准。

G. Graphical Plots of the Monitoring Results

Air Quality Monitoring Result at Station AM1 (1-hour TSP)

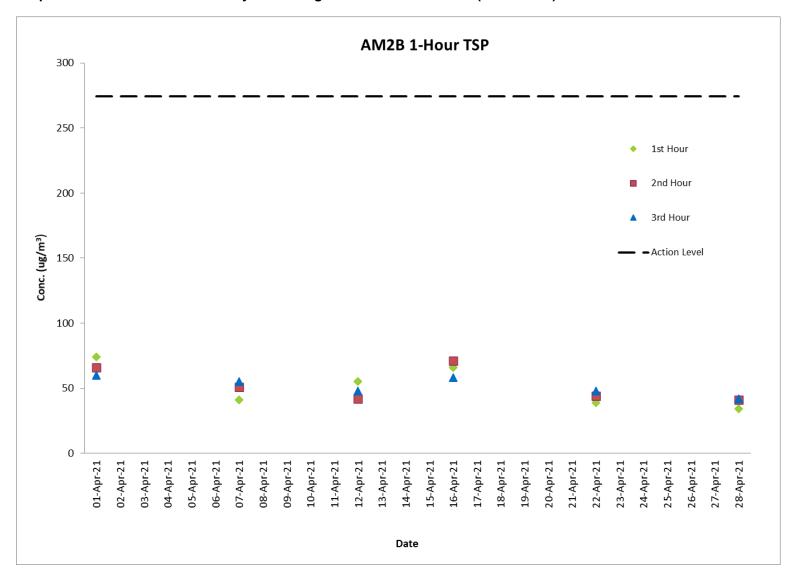
	Weather			Conc. (μg/m³	Action Level	Limit Level	
Date	Condition	Time	1 st Hour	2 nd Hour	3 rd Hour	(μg/m³)	(μg/m³)
01-Apr-21	Fine	8:22 - 11:22	55	44	47	273.7	500
07-Apr-21	Cloudy	8:22 - 11:22	19	21	25	273.7	500
12-Apr-21	Cloudy	8:22 - 11:22	23	30	26	273.7	500
16-Apr-21	Cloudy	8:32 - 11:32	32	31	39	273.7	500
22-Apr-21	Sunny	8:32 - 11:32	23	26	29	273.7	500
28-Apr-21	Cloudy	8:22 - 11:22	24	28	27	273.7	500



Air Quality Monitoring Result at Station AM2B (1-hour TSP)

	Weather			Conc. (μg/m³	Action Level	Limit Level	
Date	Condition	Time	1 st Hour	2 nd Hour	3 rd Hour	(μg/m³)	(µg/m³)
01-Apr-21	Fine	8:46 - 11:46	74	66	60	274.2	500
07-Apr-21	Cloudy	8:43 - 11:43	41	51	55	274.2	500
12-Apr-21	Cloudy	8:42 - 11:42	55	42	48	274.2	500
16-Apr-21	Cloudy	8:52 - 11:52	66	71	58	274.2	500
22-Apr-21	Sunny	8:50 - 11:50	39	44	48	274.2	500
28-Apr-21	Cloudy	8:42 - 11:42	34	41	42	274.2	500

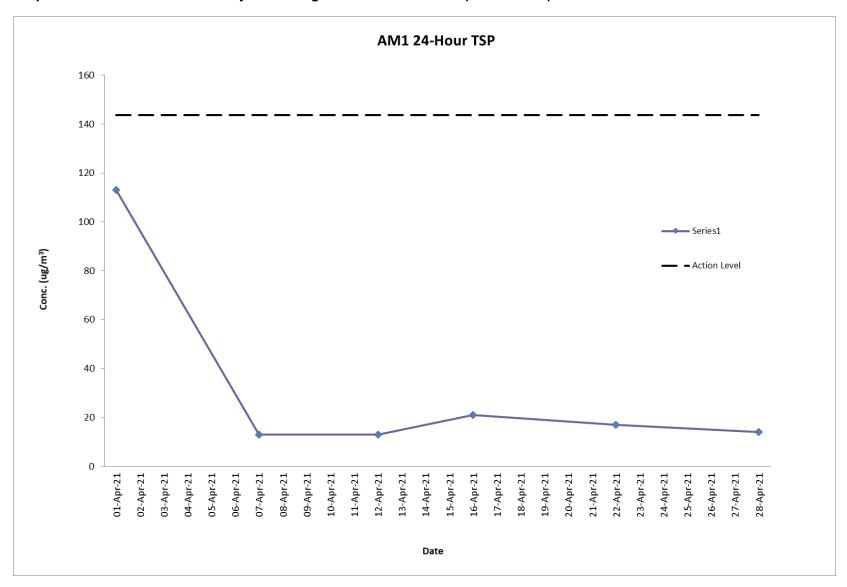
Graphical Presentation of Air Quality Monitoring Result at Station AM2B (1-hour TSP)



Air Quality Monitoring Result at Station AM1 (24-hour TSP)

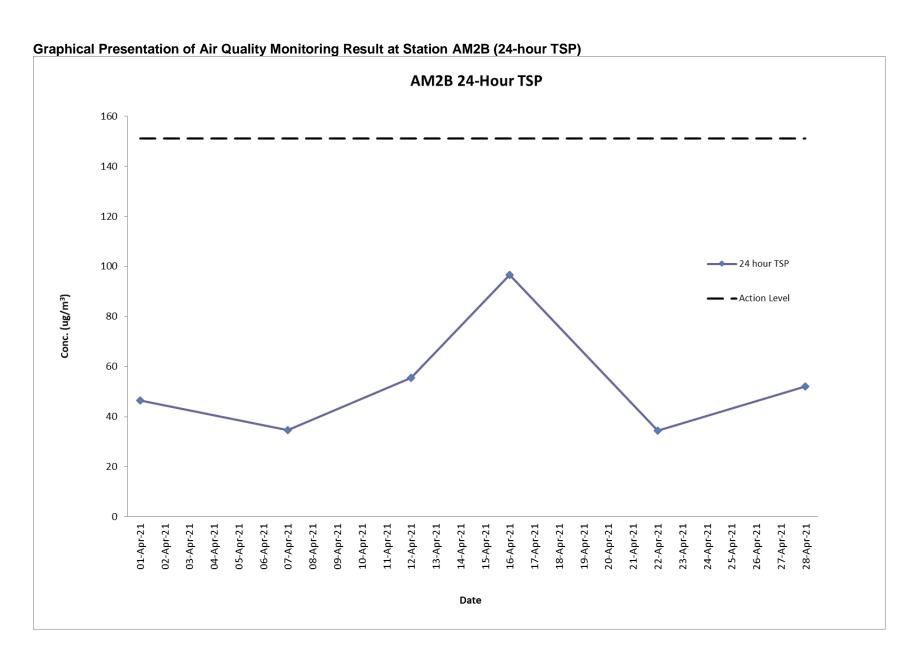
Star	rt	Finis	sh	Filter Weight (g)		Elapsed Time Reading		Sampling	Flow Rate (m ³ /min)		Conc.	Weather	Action	Limit	
Date	Time	Date	Time	Initial	Final	Initial	Final	Time (hrs)	Initial	Final	Average	(µg/m ³)	Condition	Level	Level
01-Apr-21	08:20	02-Apr-21	08:20	2.6687	2.8693	23168.38	23192.38	24	1.23	1.23	1.23	113	Fine	143.6	260
07-Apr-21	08:20	08-Apr-21	08:20	2.6653	2.6878	23192.38	23216.38	24	1.23	1.23	1.23	13	Cloudy	143.6	260
12-Apr-21	08:20	13-Apr-21	08:20	2.6722	2.6957	23216.38	23240.38	24	1.23	1.23	1.23	13	Cloudy	143.6	260
16-Apr-21	08:30	17-Apr-21	08:30	2.6783	2.7163	23240.38	23264.38	24	1.23	1.23	1.23	21	Cloudy	143.6	260
22-Apr-21	08:30	23-Apr-21	08:30	2.6770	2.7066	23264.38	23288.38	24	1.23	1.23	1.23	17	Sunny	143.6	260
28-Apr-21	08:20	29-Apr-21	08:20	2.6649	2.6892	23288.38	23312.38	24	1.23	1.23	1.23	14	Cloudy	143.6	260

Graphical Presentation of Air Quality Monitoring Result at Station AM1 (24-hour TSP)



Air Quality Monitoring Result at Station AM2B (24-hour TSP)

Star	rt	Finis	sh	Filter W	eight (g)		d Time ding	Sampling	Flow	Rate (m ³ /	min)	Conc.	Weather	Action	Limit
Date	Time	Date	Time	Initial	Final	Initial	Final	Time (hrs)	Initial	Final	Average	(µg/m ³)	Condition	Level	Level
01-Apr-21	08:36	02-Apr-21	08:36	2.6725	2.7516	22723.05	22747.05	24	1.18	1.18	1.18	47	Fine	151.1	260
07-Apr-21	08:36	08-Apr-21	08:36	2.6617	2.7204	22747.05	22771.05	24	1.18	1.18	1.18	35	Cloudy	151.1	260
12-Apr-21	08:38	13-Apr-21	08:38	2.6725	2.7669	22771.05	22795.05	24	1.18	1.18	1.18	56	Cloudy	151.1	260
16-Apr-21	08:46	17-Apr-21	08:46	2.6794	2.8436	22795.05	22819.05	24	1.18	1.18	1.18	97	Cloudy	151.1	260
22-Apr-21	08:44	23-Apr-21	08:44	2.6829	2.7414	22819.05	22843.05	24	1.18	1.18	1.18	34	Sunny	151.1	260
28-Apr-21	08:35	29-Apr-21	08:35	2.6764	2.7646	22843.05	22867.05	24	1.18	1.18	1.18	52	Cloudy	151.1	260



Noise Monitoring Result at Station NM1A

Date	Time	Measured L ₁₀ , dB(A)	Measured L ₉₀ , dB(A)	L _{eq} (30 min.)*, dB(A)
07-Apr-21	09:26	65.4	61.7	
07-Apr-21	09:31	66.0	62.4	
07-Apr-21	09:36	66.3	62.5	67
07-Apr-21	09:41	67.3	63.1	0/
07-Apr-21	09:46	65.2	61.8	
07-Apr-21	09:51	66.4	62.7	
12-Apr-21	09:24	67.4	63.5	
12-Apr-21	09:29	66.0	62.5	
12-Apr-21	09:34	66.4	62.7	68
12-Apr-21	09:39	67.2	63.6	00
12-Apr-21	09:44	66.7	62.6	
12-Apr-21	09:49	66.4	62.8	
22-Apr-21	08:56	66.0	62.2	
22-Apr-21	09:01	67.2	63.3	
22-Apr-21	09:06	68.3	64.9	69
22-Apr-21	09:11	68.4	64.5	09
22-Apr-21	09:16	67.4	63.2	
22-Apr-21	09:21	67.7	63.6	
28-Apr-21	09:25	67.4	63.3	
28-Apr-21	09:30	68.6	64.2	
28-Apr-21	09:35	68.7	64.5	69
28-Apr-21	09:40	67.7	63.0	05
28-Apr-21	09:45	67.8	63.1	
28-Apr-21	09:50	66.3	62.9	

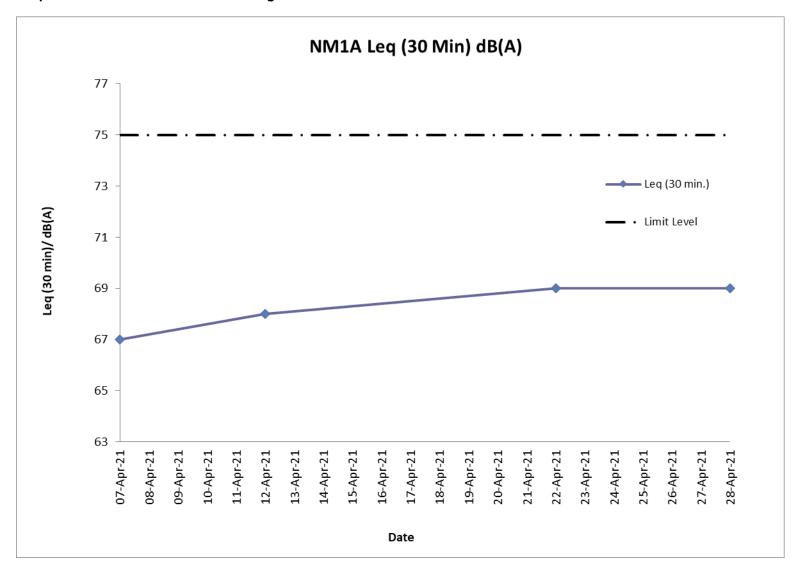
Remarks:

^{* +3}dB (A) correction was applied to free-field measurement.



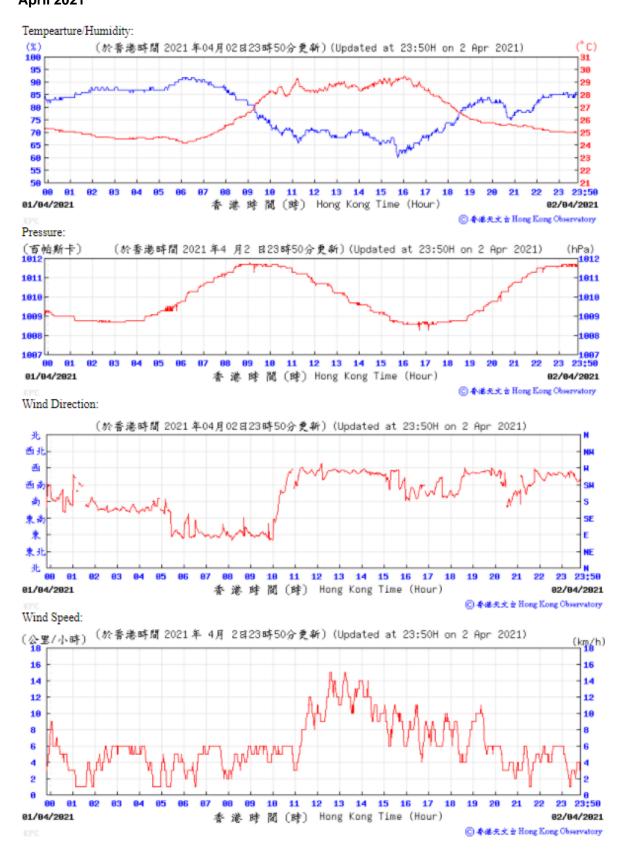
The station set-up of a free-field measurement at Station NM1A.

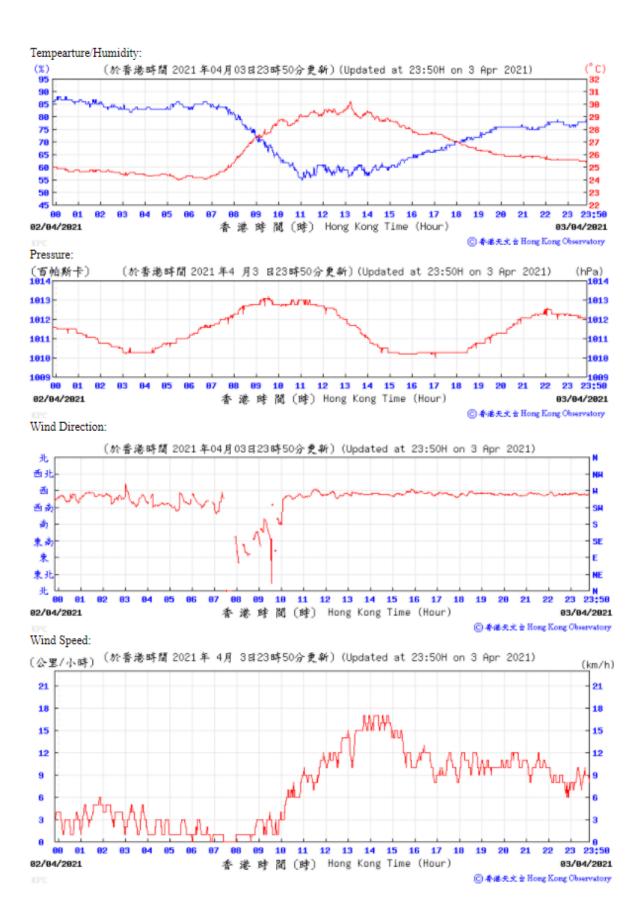
Graphical Presentation Noise Monitoring Result at Station NM1A

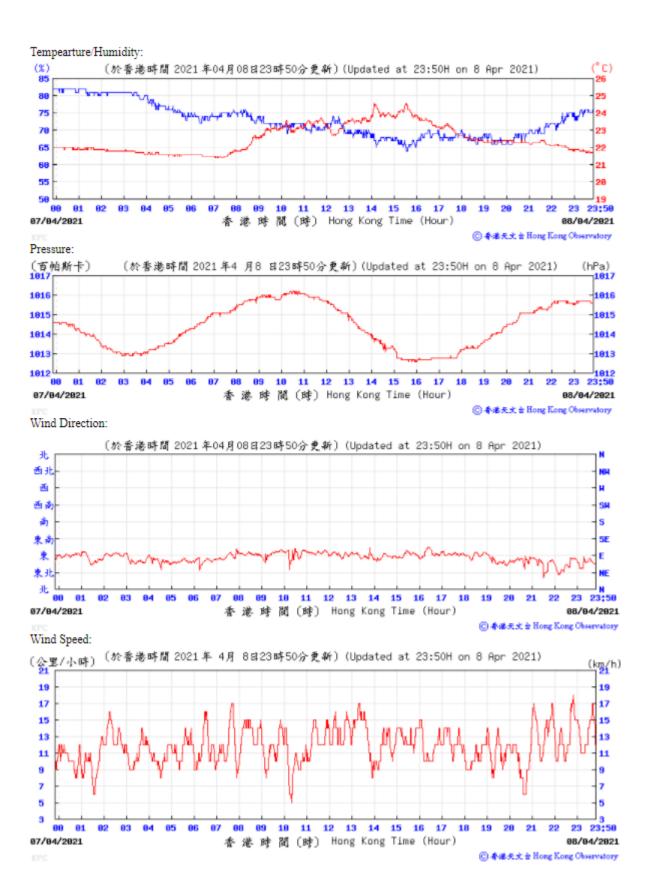



H. Meteorological Data Extracted from Hong Kong Observatory

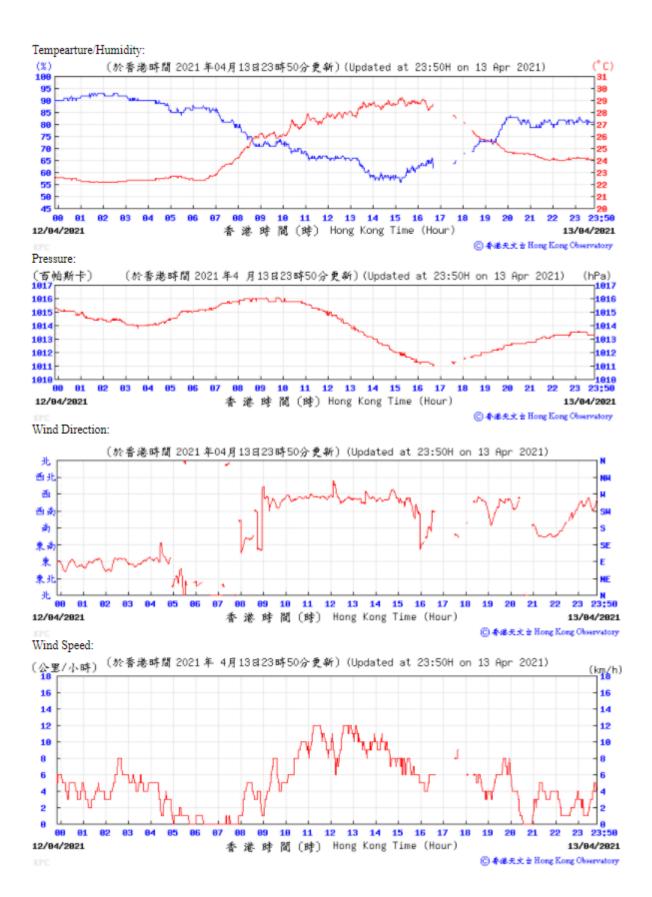
Extract of Meteorological Observations for King's Park Automatic Weather Station, April 2021

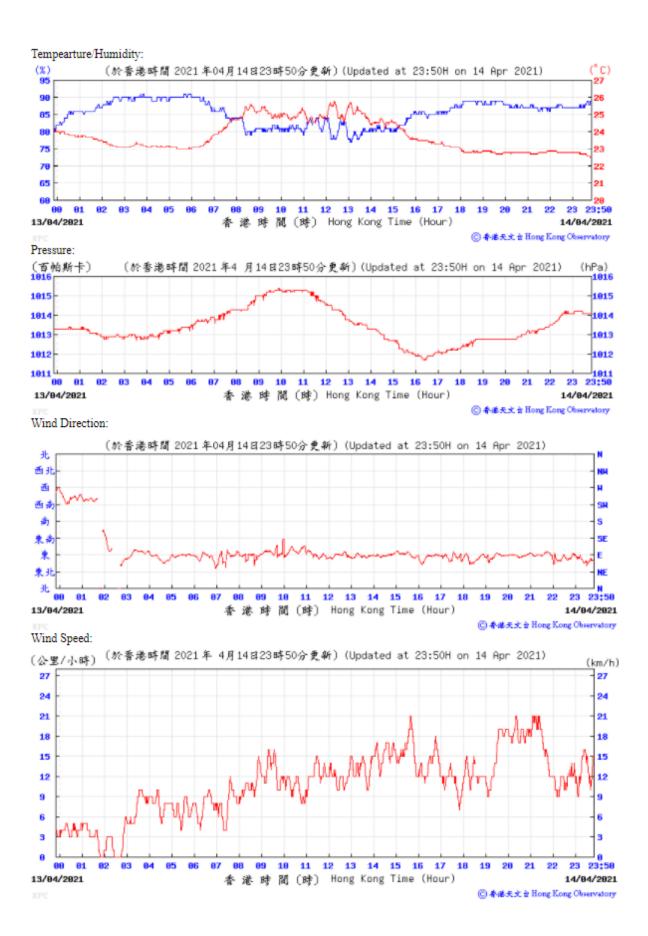


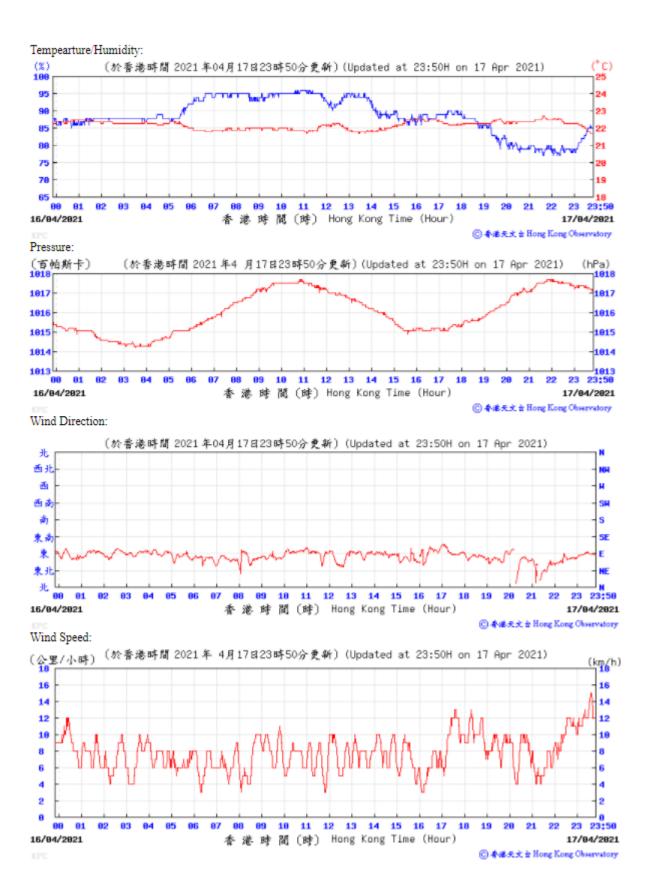


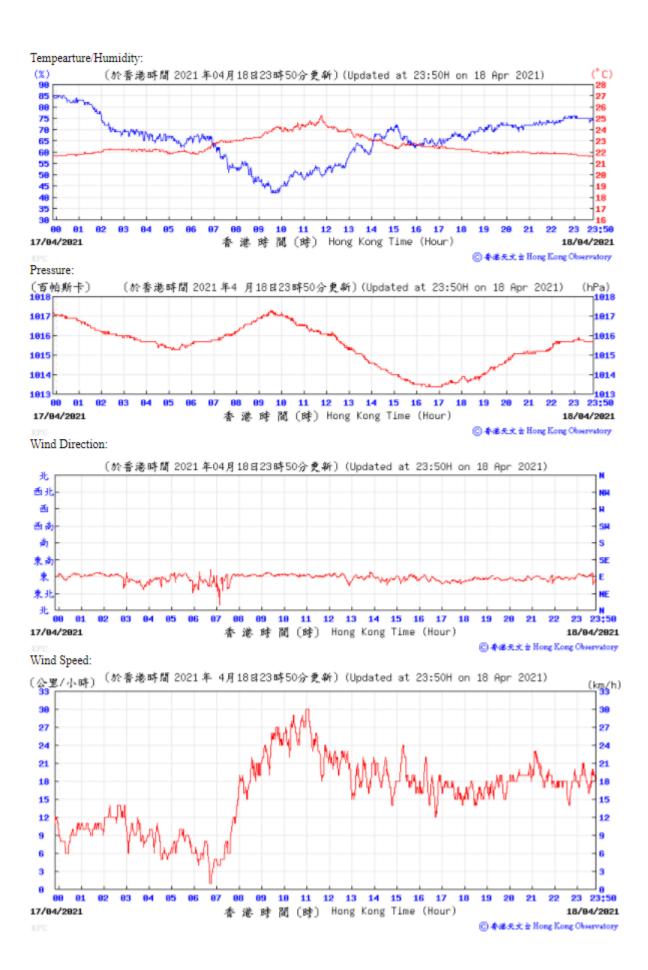


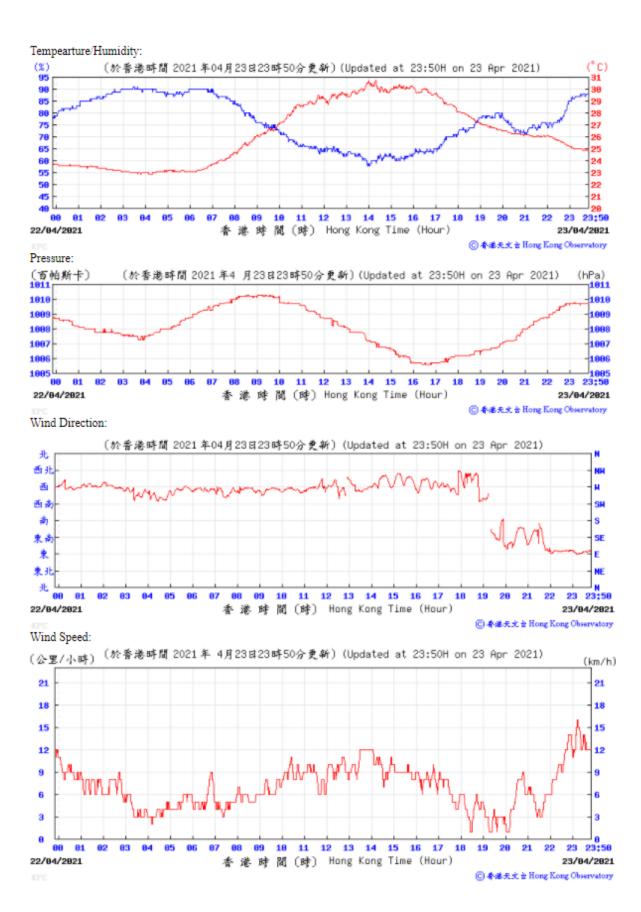


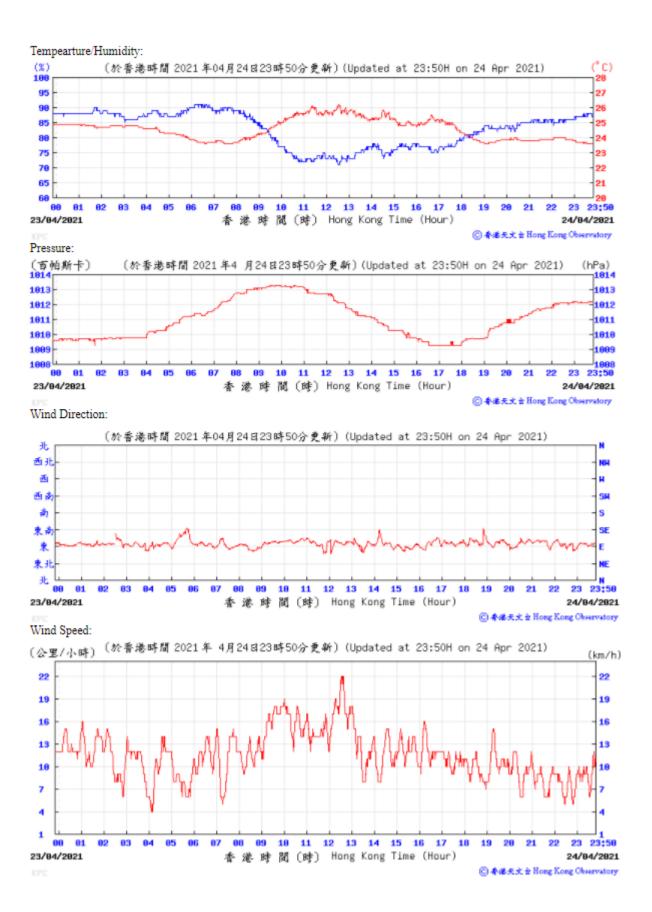


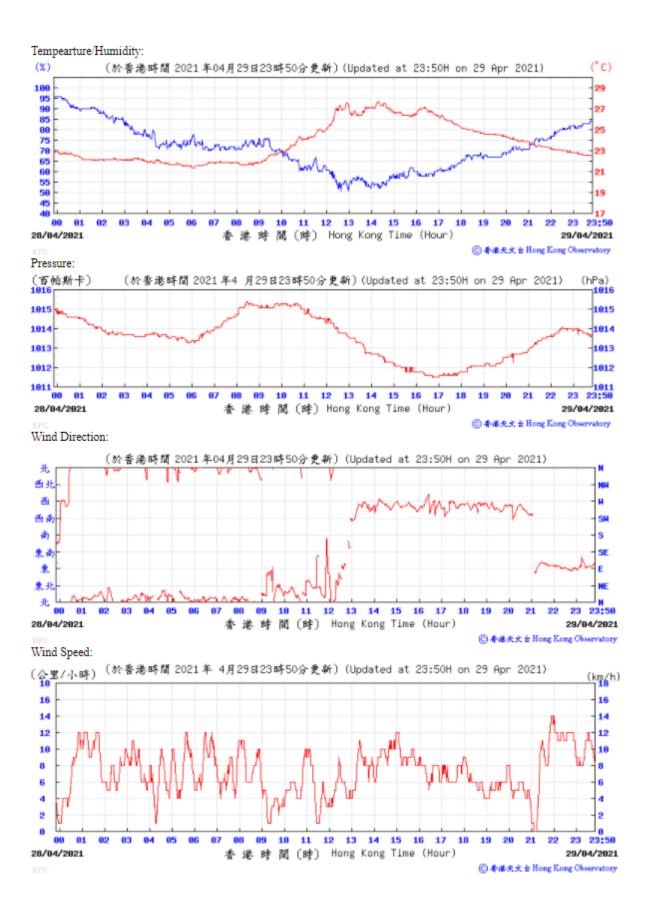


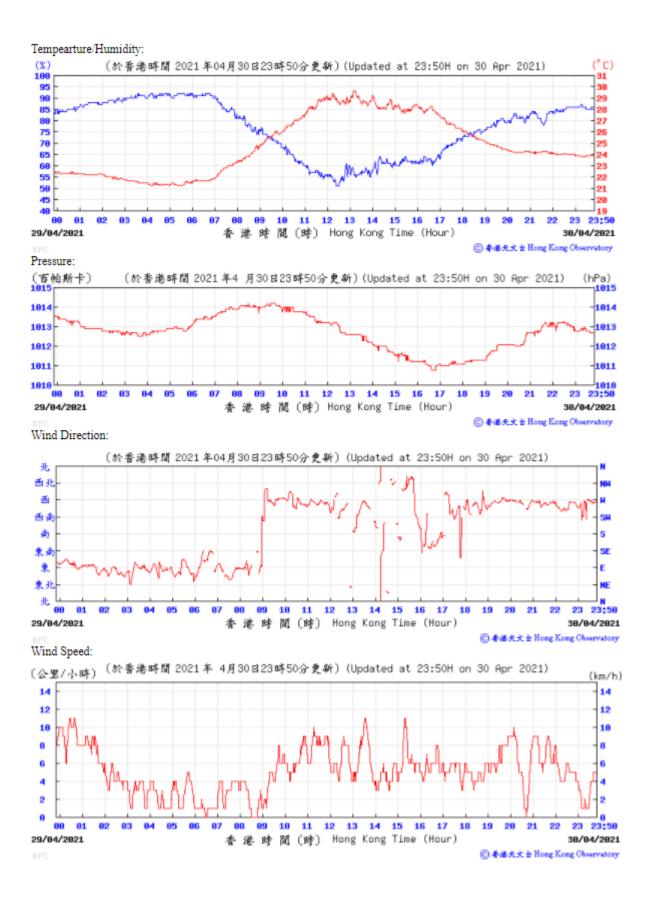












I. Waste Flow table

Table I-1: Monthly Waste Flow Table for Lyric Theatre Complex

		Actual Q	uantities of Ine	ert C&D Mater	rials Generate	d Monthly			Actual Quant	ities of C&D \	Nastes Gener	ated Monthly	
Month	Total Quantity Generated	Hard Rocks and Large Broken Concrete	Reused in the Contract	Reused in other Projects	Disposed as Public Fill	Disposed to Sorting Facilty	Imported Fill	Metals	Paper/ Cardboard Packaging	Plastics	Wood/ Timber	Chemical Waste	Others, e.g. General Refuse
	(in tonnes)	(in tonnes)	(in tonnes)	(in tonnes)	(in tonnes)	(in tonnes)	(in tonnes)	(in tonnes)	(in tonnes)	(in tonnes)	(in tonnes)	(in tonnes)	(in tonnes)
2016		-						•					
Mar	2702.1	0.0	0.0	0.0	2702.1	0.0	0.0	4.5	0.1	0.0	0.0	0.0	30.6
Apr	8631.5	0.0	0.0	0.0	8631.5	0.0	0.0	16.0	0.0	0.0	0.0	0.0	19.2
May	12487.8	0.0	0.0	0.0	12487.8	0.0	0.0	34.0	0.0	0.0	0.0	0.7	60.5
Jun	8600.8	0.0	0.0	0.0	8600.8	0.0	0.0	31.4	0.2	0.0	0.0	0.5	13.5
Jul	12624.2	0.0	0.0	0.0	12624.2	0.0	0.0	19.6	0.0	0.0	0.0	2.0	9.9
Aug	14419.9	0.0	0.0	0.0	14419.9	0.0	0.0	43.9	0.0	0.0	0.0	0.0	11.1
Sep	13671.3	0.0	0.0	0.0	13671.3	0.0	0.0	59.8	0.0	0.0	0.0	1.6	12.4
Oct	13088.9	0.0	0.0	0.0	13088.9	0.0	0.0	36.9	0.2	1.5	0.0	0.0	15.2
Nov	12424.7	0.0	0.0	0.0	12424.7	0.0	0.0	74.7	0.0	0.0	0.0	1.4	10.2
Dec	12487.6	0.0	0.0	0.0	12487.6	0.0	0.0	13.9	0.0	0.0	0.0	1.3	9.0
Sub-total (2016)	111138.8	0.0	0.0	0.0	111138.8	0.0	0.0	334.5	0.4	1.5	0.0	7.6	191.6
2017													•
Jan	9607.8	0.0	0.0	0.0	9607.8	0.0	0.0	29.5	0.0	0.0	0.0	0.0	7.3
Feb	9108.2	0.0	0.0	0.0	9108.2	0.0	0.0	50.2	0.2	0.0	0.0	0.7	9.8
Mar	11361.7	0.0	0.0	0.0	11361.7	0.0	0.0	16.1	0.0	0.0	0.0	1.4	8.5
Apr	2591.5	0.0	0.0	0.0	2591.5	0.0	0.0	35.7	0.0	0.0	0.0	0.0	4.7
May	2579.3	0.0	0.0	99.0	2480.3	0.0	0.0	20.9	0.1	0.0	0.0	0.5	10.0
Jun	476.0	0.0	0.0	341.0	129.7	5.3	0.0	0.0	0.0	0.0	0.0	0.0	7.6
Jul	3419.0	0.0	0.0	804.0	2615.0	0.0	0.0	0.0	0.0	0.0	0.0	0.0	17.8
Aug	3730.9	0.0	0.0	1377.5	2353.4	0.0	0.0	0.0	0.0	0.0	0.0	0.0	4.4
Sep	2108.2	0.0	0.0	1133.5	974.7	0.0	0.0	34.6	0.2	0.0	0.0	0.0	10.8
Oct	9159.0	0.0	0.0	7868.0	1291.0	0.0	0.0	0.0	0.0	0.0	0.0	0.7	9.3
Nov	5095.4	0.0	0.0	4352.0	725.2	18.1	0.0	0.0	0.0	0.0	0.0	0.0	38.8
Dec	3856.2	0.0	0.0	3076.0	780.2	0.0	0.0	0.0	0.2	0.0	0.0	0.4	8.4
Sub-total (2017)	63093.1	0.0	0.0	19051.0	44018.7	23.4	0.0	187.1	0.7	0.0	0.0	3.8	137.3

Table I-1: Monthly Waste Flow Table for Lyric Theatre Complex

	Actual Quantities of Inert C&D Materials Generated Monthly								Actual Quant	tities of C&D \	Nastes Gener	ated Monthly	
Month	Total Quantity Generated	Hard Rocks and Large Broken Concrete	Reused in the Contract	Reused in other Projects	Disposed as Public Fill	Disposed to Sorting Facilty	Imported Fill	Metals	Paper/ Cardboard Packaging	Plastics	Wood/ Timber	Chemical Waste	Others, e.g. General Refuse
	(in tonnes)	(in tonnes)	(in tonnes)	(in tonnes)	(in tonnes)	(in tonnes)	(in tonnes)	(in tonnes)	(in tonnes)	(in tonnes)	(in tonnes)	(in tonnes)	(in tonnes)
2018					-								
Jan	0.0	0.0	0.0	0.0	0.0	0.0	0.0	0.0	0.0	0.0	0.0	0.0	0.0
Feb	0.0	0.0	0.0	0.0	0.0	0.0	0.0	0.0	0.0	0.0	0.0	0.0	1.5
Mar	6120.2	0.0	0.0	5782.0	338.2	0.0	0.0	0.0	0.0	1.0	0.0	0.5	17.6
Apr	14460.3	0.0	0.0	12484.1	1976.3	0.0	0.0	0.0	0.0	0.2	0.0	0.0	7.6
May	59783.7	0.0	0.0	46989.0	12794.7	0.0	0.0	59.6	0.0	0.0	0.0	0.0	9.4
Jun	53117.5	0.0	0.0	37642.8	15474.7	0.0	0.0	51.5	0.2	0.0	0.0	0.0	12.8
Jul	89901.5	0.0	0.0	85317.1	4584.4	0.0	165.1	114.6	0.0	0.0	0.0	0.0	41.3
Aug	35137.3	0.0	0.0	33731.6	1405.7	0.0	214.3	148.1	0.0	0.0	0.0	0.0	48.5
Sep	4924.3	0.0	0.0	4641.2	196.1	87.0	174.6	40.0	0.0	0.0	0.0	0.0	179.2
Oct	19099.9	0.0	0.0	11301.0	7642.8	156.1	0.0	106.3	0.4	0.0	0.0	0.0	528.5
Nov	104168.0	0.0	0.0	79811.6	24351.0	5.3	0.0	54.5	0.0	0.6	0.0	0.0	31.5
Dec	62989.9	0.0	0.0	51284.4	11699.9	5.6	0.0	95.1	0.0	0.6	0.0	0.0	65.9
Sub-total (2018)	449702.6	0.0	0.0	368984.8	80463.7	254.0	553.9	669.7	0.5	2.4	0.0	0.5	943.7
2019	•	•			•						•		•
Jan	74479.1	0.0	0.0	69249.5	5229.7	0.0	318.0	326.7	0.2	0.0	0.0	0.0	76.3
Feb	21969.9	0.0	0.0	17723.9	4246.0	0.0	16.5	55.2	0.0	0.0	0.0	0.0	26.7
Mar	19311.9	0.0	0.0	8569.9	10742.0	0.0	337.8	61.5	0.0	0.0	0.0	0.0	36.3
Apr	28559.9	0.0	0.0	21280.3	7279.6	0.0	0.0	32.6	0.0	0.8	0.0	0.0	24.9
May	45418.0	0.0	0.0	11200.6	34217.4	0.0	0.0	27.4	0.2	0.5	0.0	0.0	33.7
Jun	66633.4	0.0	0.0	23874.5	42748.0	10.9	59.2	11.9	0.0	0.9	0.0	0.0	35.3
Jul	36619.6	0.0	0.0	1632.7	34960.9	26.0	64.4	120.7	0.0	0.0	0.0	0.0	57.9
Aug	2526.8	0.0	0.0	0.0	2499.0	27.8	31.9	40.2	0.0	0.8	0.0	0.0	66.3
Sep	4117.6	0.0	0.0	0.0	4088.7	28.9	95.2	19.0	0.0	0.6	0.0	0.0	127.4
Oct	6974.2	0.0	0.0	0.0	6948.1	26.1	15.9	11.4	0.2	1.0	0.0	0.6	223.6
Nov	5334.4	0.0	0.0	0.0	5304.1	30.3	0.0	8.9	0.0	0.0	0.0	0.0	151.6
Dec	6236.8	0.0	0.0	0.0	6236.8	0.0	0.0	70.6	0.0	0.0	0.0	0.0	98.9
Sub-total (2019)	318181.6	0.0	0.0	153531.3	164500.1	150.1	938.9	785.8	0.6	4.6	0.0	0.6	959.0

Table I-1: Monthly Waste Flow Table for Lyric Theatre Complex

		Actual Qu	uantities of Ine	ert C&D Mater	ials Generate	d Monthly			Actual Quan	tities of C&D \	Nastes Gener	ated Monthly	
Month	Total Quantity Generated	Hard Rocks and Large Broken Concrete	Reused in the Contract	Reused in other Projects	Disposed as Public Fill	Disposed to Sorting Facilty	Imported Fill	Metals	Paper/ Cardboard Packaging	Plastics	Wood/ Timber	Chemical Waste	Others, e.g. General Refuse
	(in tonnes)	(in tonnes)	(in tonnes)	(in tonnes)	(in tonnes)	(in tonnes)	(in tonnes)	(in tonnes)	(in tonnes)	(in tonnes)	(in tonnes)	(in tonnes)	(in tonnes)
2020													
Jan	7089.9	0.0	0.0	0.0	7089.9	0.0	0.0	10.6	0.2	0.0	0.0	0.0	65.7
Feb	16822.3	0.0	0.0	0.0	16822.3	0.0	0.0	232.2	0.1	0.0	0.0	0.0	66.3
Mar	6559.0	0.0	0.0	0.0	6559.0	0.0	110.4	63.1	0.0	0.9	0.0	0.0	138.3
Apr	4997.9	0.0	0.0	1615.7	3382.2	0.0	159.2	1123.9	1.9	0.0	0.0	0.0	113.2
May	2236.0	0.0	0.0	452.3	1783.6	0.0	0.0	406.5	0.0	0.0	0.0	0.0	188.8
Jun	1134.3	0.0	0.0	0.0	1134.3	0.0	31.5	262.6	0.2	0.6	0.0	0.0	210.6
Jul	148.8	0.0	0.0	0.0	148.8	0.0	31.5	458.5	0.5	0.0	0.0	0.0	220.0
Aug	540.7	0.0	0.0	0.0	540.7	0.0	0.0	340.8	0.0	0.0	0.0	0.0	238.3
Sep	1432.3	0.0	0.0	0.0	1432.3	0.0	0.0	750.7	0.2	0.0	0.0	0.0	291.9
Oct	1381.5	0.0	0.0	0.0	1381.5	0.0	0.0	717.9	0.2	0.0	0.0	0.0	400.2
Nov	1444.1	0.0	0.0	0.0	1437.4	6.7	475.8	473.6	0.2	0.5	0.0	0.0	377.8
Dec	793.8	0.0	0.0	0.0	793.8	0.0	0.0	478.3	0.2	0.0	0.0	0.0	435.8
Sub-total (2020)	44580.6	0.0	0.0	2068.1	42505.8	6.7	808.3	5318.7	3.7	2.0	0.0	0.0	2746.8
2021													
Jan	881.4	0.0	0.0	0.0	881.4	0.0	0.0	835.1	0.4	0.0	0.0	0.0	497.0
Feb	544.7	0.0	0.0	0.0	544.7	0.0	0.0	100.5	0.3	0.0	0.0	0.0	504.7
Mar	406.1	0.0	0.0	0.0	406.1	0.0	0.0	455.8	0.3	0.0	0.0	0.0	881.8
Apr	633.0	0.0	0.0	0.0	633.0	0.0	0.0	429.9	0.0	0.0	0.0	0.0	613.0
May	0.0	0.0	0.0	0.0	0.0	0.0	0.0	0.0	0.0	0.0	0.0	0.0	0.0
Jun	0.0	0.0	0.0	0.0	0.0	0.0	0.0	0.0	0.0	0.0	0.0	0.0	0.0
Jul	0.0	0.0	0.0	0.0	0.0	0.0	0.0	0.0	0.0	0.0	0.0	0.0	0.0
Aug	0.0	0.0	0.0	0.0	0.0	0.0	0.0	0.0	0.0	0.0	0.0	0.0	0.0
Sep	0.0	0.0	0.0	0.0	0.0	0.0	0.0	0.0	0.0	0.0	0.0	0.0	0.0
Oct	0.0	0.0	0.0	0.0	0.0	0.0	0.0	0.0	0.0	0.0	0.0	0.0	0.0
Nov	0.0	0.0	0.0	0.0	0.0	0.0	0.0	0.0	0.0	0.0	0.0	0.0	0.0
Dec	0.0	0.0	0.0	0.0	0.0	0.0	0.0	0.0	0.0	0.0	0.0	0.0	0.0
Sub-total (2021)	2465.1	0.0	0.0	0.0	2465.1	0.0	0.0	1821.2	1.0	0.0	0.0	0.0	2496.5
Total	989161.7	0.0	0.0	543635.2	445092.2	434.3	2301.1	9116.9	6.8	10.5	0.0	12.5	7474.8

Note:

- 447.3 tonnes and 185.69 tonnes of inert C&D materials were disposed of as public fill to Tseung Kwan O Area 137 Public Fill and Tuen Mun Area 38 Public Fill respectively in the reporting month.

J. Environmental Mitigation Measures – Implementation Status

Table J-1: Environmental Mitigation Measures Implementation Status (Apr 2021)

construction activity on the site or part of the site where the exposed earth lies.

		Implement	ation Stage
EM&A Ref.	Recommendation Measures	L1	L2
Air Quality	Impact (Construction)		
2.1 &	General Dust Control Measures		
10.3.1	Frequent water spraying for active construction areas (12 times a day or once every one hour), including Heavy construction activities such as construction of buildings or roads, drilling, ground excavation, cut and fill operations (i.e., earth moving)	✓	✓
2.1 &	Best Practice For Dust Control		
10.3.1	The relevant best practices for dust control as stipulated in the Air Pollution Control (construction Dust) Regulation should be adopted to further reduce the construction dust impacts from the Project. These best practices include:		
	Good Site Management		
	• Good site management is important to help reducing potential air quality impact down to an acceptable level. As a general guide, the Contractor should maintain high standard of housekeeping to prevent emission of fugitive dust. Loading, unloading, handling and storage of raw materials, wastes or by-products should be carried out in a manner so as to minimise the release of visible dust emission. Any piles of materials accumulated on or around the work areas should be cleaned up regularly. Cleaning, repair and maintenance of all plant facilities within the work areas should be carried out in a manner minimising generation of fugitive dust emissions. The material should be handled properly to prevent fugitive dust emission before cleaning.	Rem	Rem
	Disturbed Parts of the Roads		
	 Each and every main temporary access should be paved with concrete, bituminous hardcore materials or metal plates and kept clear of dusty materials; or 	✓	✓
	 Unpaved parts of the road should be sprayed with water or a dust suppression chemical so as to keep the entire road surface wet. 	✓	✓
	Exposed Earth		
	Exposed earth should be properly treated by compaction, hydroseeding, vegetation planting or seating with latex, vinyl, bitumen within six months after the last	N/A No exposed earth in this project.	N/A No exposed earth in this project.

Loading, Unloading or Transfer of Dusty Materials

EM&A Ref.	Recommendation Measures	L1	L2
	All dusty materials should be sprayed with water immediately prior to any loading or transfer operation so as to keep the dusty material wet.	√	✓
	Debris Handling		
	 Any debris should be covered entirely by impervious sheeting or stored in a debris collection area sheltered on the top and the three sides. 	✓	✓
	 Before debris is dumped into a chute, water should be sprayed so that it remains wet when it is dumped. 	✓	✓
	Transport of Dusty Materials		
	 Vehicle used for transporting dusty materials/spoils should be covered with tarpaulin or similar material. The cover should extend over the edges of the sides and tailboards. 	✓	✓
	Wheel washing		
	 Vehicle wheel washing facilities should be provided at each construction site exit. Immediately before leaving the construction site, every vehicle should be washed to remove any dusty materials from its body and wheels. 	✓	✓
	Use of vehicles		
	 The speed of the trucks within the site should be controlled to about 10km/hour in order to reduce adverse dust impacts and secure the safe movement around the site. 	✓	✓
	 Immediately before leaving the construction site, every vehicle should be washed to remove any dusty materials from its body and wheels. 	✓	✓
	 Where a vehicle leaving the construction site is carrying a load of dusty materials, the load should be covered entirely by clean impervious sheeting to ensure that the dusty materials do not leak from the vehicle. 	✓	✓
	Site hoarding		
	 Where a site boundary adjoins a road, street, service lane or other area accessible to the public, hoarding of not less than 2.4m high from ground level should be provided along the entire length of that portion of the site boundary except for a site entrance or exit. 	✓	✓

Best Practicable Means for Cement Works (Concrete Batching Plant)

EM&A Ref.	Recommendation Measures	L1	L2
2.1 & 10.3.1	The relevant best practices for dust control as stipulated in the Guidance Note on the Best Practicable Means for Cement Works (Concrete Batching Plant) BPM 3/2(93) should be followed and implemented to further reduce the construction dust impacts of the Project. These best practices include:		
	Exhaust from Dust Arrestment Plant		
	 Wherever possible the final discharge point from particulate matter arrestment plant, where is not necessary to achieve dispersion from residual pollutants, should be at low level to minimise the effect on the local community in the case of abnormal emissions and to facilitate maintenance and inspection 	N/A No concrete batching plant in this project.	N/A No concrete batching plant in this project.
	Emission Limits		
	 All emissions to air, other than steam or water vapour, shall be colourless and free from persistent mist or smoke 	N/A No concrete batching plant in this project.	N/A No concrete batching plant in this project.
	Engineering Design/Technical Requirements		
	 As a general guidance, the loading, unloading, handling and storage of fuel, raw materials, products, wastes or by-products should be carried out in a manner so as to prevent the release of visible dust and/or other noxious or offensive emissions 	N/A No concrete batching plant in this project.	N/A No concrete batching plant in this project.
	Non-Road Mobile Machinery (NRMM):		
	All NRMMs operating on-site which are subject to emission control of Air Pollution Control (Non-road Mobile Machinery) (Emission) Regulation are approved/exempted (as the case may be) and affixed with the requisite approval/exemption labels.	✓	✓
Noise Imp	act (Construction)		
3.1 &	Good Site Practice		
10.4.1	Good site practice and noise management can significantly reduce the impact of construction site activities on nearby NSRs. The following package of measures should be followed during each phase of construction:		
	 only well-maintained plant to be operated on-site and plant should be serviced regularly during the construction works; 	✓	✓
	 machines and plant that may be in intermittent use to be shut down between work periods or should be throttled down to a minimum 	✓	✓
	 plant known to emit noise strongly in one direction, should, where possible, be orientated to direct noise away from the NSRs; 	✓	✓
	 mobile plant should be sited as far away from NSRs as possible; and 	✓	✓

EM&A Ref.	Recommendation Measures	L1	L2
	 material stockpiles and other structures to be effectively utilised, where practicable, to screen noise from on-site construction activities. 	✓	✓
3.1 &	Adoption of Quieter PME		
10.4.1	The recommended quieter PME adopted in the assessment were taken from the EPD's QPME Inventory and "Sound Power Levels of Other Commonly Used PME" are presented in Table 4.26 in the EIA report. It should be noted that the silenced PME selected for assessment can be found in Hong Kong.	✓	✓
3.1 &	Use of Movable Noise Barriers		
10.4.1	Movable noise barriers can be very effective in screening noise from particular items of plant when constructing the Project. Noise barriers located along the active works area close to the noise generating component of a PME could produce at least 10 dB(A) screening for stationary plant and 5 dB(A) for mobile plant provided the direct line of sight between the PME and the NSRs is blocked.	✓	✓
3.1 &	Use of Noise Enclosure/ Acoustic Shed		
10.4.1	The use of noise enclosure or acoustic shed is to cover stationary PME such as air compressor and concrete pump. With the adoption of the noise enclosure, the PME could be completely screened, and noise reduction of 15 dB(A) can be achieved according to the EIAO Guidance Note No. 9/2010.	✓	✓
3.1 &	Use of Noise Insulating Fabric		
10.4.1	Noise insulating fabric can also be adopted for certain PME (e.g. drill rig, pilling machine etc). The fabric should be lapped such that there are no openings or gaps on the joints. According to the approved Tsim Sha Tsui Station Northern Subway EIA report (AEIAR-127/2008), a noise reduction of 10 dB(A) can be achieved for the PME lapped with the noise insulating fabric.	✓	✓
3.1 &	Scheduling of Construction Works outside School Examination Periods		
10.4.1	During construction phase, the contractor should liaise with the educational institutions (including NSRs LCS and CRGPS) to obtain the examination schedule and avoid the noisy construction activities during school examination periods.	N/A No educational institutions nearby the site.	N/A No educational institutions nearby the site.
Water Qua	lity Impact (Construction)		

Construction site runoff and drainage

L2

L1

4.1 & 10.5.1	The site practices outlined in ProPECC Note PN 1/94 should be followed as far as practicable in order to minimise surface runoff and the chance of erosion. The following measures are recommended to protect water quality and sensitive uses of the coastal area, and when properly implemented should be sufficient to adequately control site discharges so as to avoid water quality impacts:		
	 At the start of site establishment, perimeter cut-off drains to direct off-site water around the site should be constructed with internal drainage works and erosion and sedimentation control facilities implemented. Channels, earth bunds or sand bag barriers should be provided on site to direct storm water to silt removal facilities. The design of the temporary on-site drainage system should be undertaken by the WKCDA's Contractor prior to the commencement of construction; 	✓	✓
	 Sand/silt removal facilities such as sand/silt traps and sediment basins should be provided to remove sand/silt particles from runoff to meet the requirements of the TM standards under the WPCO. The design of efficient silt removal facilities should be based on the guidelines in Appendix A1 of ProPECC Note PN 1/94. Sizes may vary depending upon the flow rate. The detailed design of the sand/silt traps should be undertaken by the WKCDA's Contractor prior to the commencement of construction. 	✓	✓
	 All drainage facilities and erosion and sediment control structures should be regularly inspected and maintained to ensure proper and efficient operation at all times and particularly during rainstorms. Deposited silt and grit should be regularly removed, at the onset of and after each rainstorm to ensure that these facilities are functioning properly at all times. 	✓	✓
	 Measures should be taken to minimize the ingress of site drainage into excavations. If excavation of trenches in wet periods is necessary, they should be dug and backfilled in short sections wherever practicable. Water pumped out from foundation excavations should be discharged into storm drains via silt removal facilities. 	✓	✓
	 All vehicles and plant should be cleaned before leaving a construction site to ensure no earth, mud, debris and the like is deposited by them on roads. An adequately designed and sited wheel washing facility should be provided at construction site exit where practicable. Wash-water should have sand and silt settled out and removed regularly to ensure the continued efficiency of the process. The section of access road leading to, and exiting from, the wheel-wash bay to the public road should be paved with sufficient backfall toward the wheel-wash bay to prevent vehicle tracking of soil and silty water to public roads and drains. 	✓	

EM&A Ref. Recommendation Measures

EM&A Ref.	Recommendation Measures	L1	L2
	 Open stockpiles of construction materials or construction wastes on-site should be covered with tarpaulin or similar fabric during rainstorms. Measures should be taken to prevent the washing away of construction materials, soil, silt or debris into any drainage system. 	✓	√
	 Manholes (including newly constructed ones) should be adequately covered and temporarily sealed so as to prevent silt, construction materials or debris being washed into the drainage system and stormwater runoff being directed into foul sewers. 	✓	✓
	 Precautions should be taken at any time of the year when rainstorms are likely. Actions should be taken when a rainstorm is imminent or forecasted and actions to be taken during or after rainstorms are summarized in Appendix A2 of ProPECC Note PN 1/94. Particular attention should be paid to the control of silty surface runoff during storm events, especially for areas located near steep slopes. 	✓	✓
	 Bentonite slurries used in piling or slurry walling should be reconditioned and reused wherever practicable. Temporary enclosed storage locations should be provided on- site for any unused bentonite that needs to be transported away after all the related construction activities are completed. The requirements in ProPECC Note PN 1/94 should be adhered to in the handling and disposal of bentonite slurries. 	N/A No bentonite slurries are used in this project.	N/A No bentonite slurries are used in this project.
	Barging facilities and activities		
	Recommendations for good site practices during operation of the proposed barging point include:		
	 All vessels should be sized so that adequate clearance is maintained between vessels and the seabed in all tide conditions, to ensure that undue turbidity is not generated by turbulence from vessel movement or propeller wash; 	N/A No barging facilities in this project.	N/A No barging facilities in this project.
	 Loading of barges and hoppers should be controlled to prevent splashing of material into the surrounding water. Barges or hoppers should not be filled to a level that will cause the overflow of materials or polluted water during loading or transportation; 	N/A No barging facilities in this project.	N/A No barging facilities in this project.
	 All hopper barges should be fitted with tight fitting seals to their bottom openings to prevent leakage of material; and 	N/A No barging facilities in this project.	N/A No barging facilities in this project.
	 Construction activities should not cause foam, oil, grease, scum, litter or other objectionable matter to be present on the water within the site. 	N/A No barging facilities in this project.	N/A No barging facilities in this project.

EM&A Ref.	Recommendation Measures	L1	L2
4.1 &	Sewage effluent from construction workforce		
10.5.1	Temporary sanitary facilities, such as portable chemical toilets, should be employed onsite where necessary to handle sewage from the workforce. A licensed contractor should be employed to provide appropriate and adequate portable toilets and be responsible for appropriate disposal and maintenance.	✓	✓
4.1 &	General construction activities		
10.5.1	 Construction solid waste, debris and refuse generated on-site should be collected, handled and disposed of properly to avoid entering any nearby storm water drain. Stockpiles of cement and other construction materials should be kept covered when not being used. 	✓	✓
	 Oils and fuels should only be stored in designated areas which have pollution prevention facilities. To prevent spillage of fuels and solvents to any nearby storm water drain, all fuel tanks and storage areas should be provided with locks and be sited on sealed areas, within bunds of a capacity equal to 110% of the storage capacity of the largest tank. The bund should be drained of rainwater after a rain event. 	Rem, Obs	Rem
Waste Mar	nagement Implications (Construction)		
6.1 &	Good Site Practices		
10.7.1	Recommendations for good site practices during the construction activities include:		
	 Nomination of an approved person, such as a site manager, to be responsible for good site practices, arrangements for collection and effective disposal to an appropriate facility, of all wastes generated at the site 	✓	✓
	 Training of site personnel in proper waste management and chemical handling procedures 	✓	✓
	Provision of sufficient waste disposal points and regular collection of waste	✓	✓
	 Appropriate measures to minimise windblown litter and dust/odour during transportation of waste by either covering trucks or by transporting wastes in enclosed containers 	✓	✓
	 Provision of wheel washing facilities before the trucks leaving the works area so as to minimise dust introduction to public roads 	✓	✓
	 Well planned delivery programme for offsite disposal such that adverse environmental impact from transporting the inert or non-inert C&D materials is not anticipated 	✓	✓

EM&A Ref.	Recommendation Measures	L1	L2
6.1 &	Waste Reduction Measures		
10.7.1	Recommendations to achieve waste reduction include:		
	 Sort inert C&D material to recover any recyclable portions such as metals 	✓	✓
	 Segregation and storage of different types of waste in different containers or skips to enhance reuse or recycling of materials and their proper disposal 	✓	✓
	 Encourage collection of recyclable waste such as waste paper and aluminium cans by providing separate labelled bins to enable such waste to be segregated from other general refuse generated by the work force 	✓	✓
	 Proper site practices to minimise the potential for damage or contamination of inert C&D materials 	✓	✓
	 Plan the use of construction materials carefully to minimise amount of waste generated and avoid unnecessary generation of wastes 	✓	✓
6.1 &	Inert and Non-inert C&D Materials		
10.7.1	In order to minimise impacts resulting from collection and transportation of inert C&D material for off-site disposal, the excavated materials should be reused on-site as fill material as far as practicable. In addition, inert C&D material generated from excavation works could be reused as fill materials in local projects that require public fill for reclamation.	✓	✓
	 The surplus inert C&D material will be disposed of at the Government's PFRFs for beneficial use by other projects in Hong Kong. 	✓	✓
	 Liaison with the CEDD Public Fill Committee (PFC) on the allocation of space for disposal of the inert C&D materials at PFRF is underway. No construction work is allowed to proceed until all issues on management of inert C&D materials have been resolved and all relevant arrangements have been endorsed by the relevant authorities including PFC and EPD. 	✓	✓
	 The C&D materials generated from general site clearance should be sorted on site to segregate any inert materials for reuse or disposal of at PFRFs whereas the non-inert materials will be disposed of at the designated landfill site. 	✓	✓

Implementation Stage	е
----------------------	---

EM&A Ref.	Recommendation Measures	L1	L2
	In order to monitor the disposal of inert and non-inert C&D materials at respectively PFRFs and the designated landfill site, and to control fly-tipping, it is recommended that the Contractor should follow the Technical Circular (Works) No. 6/2010 for Trip Ticket System for Disposal of Construction & Demolition Materials issued by Development Bureau. In addition, it is also recommended that the Contractor should prepare and implement a Waste Management Plan detailing their various waste arising and waste management practices in accordance with the relevant requirements of the Technical Circular (Works) No. 19/2005 Environmental Management on Construction Site.	√	√
6.1 &	Chemical Waste		
10.7.1	• If chemical wastes are produced at the construction site, the Contractor will be required to register with the EPD as a chemical waste producer and to follow the guidelines stated in the "Code of Practice on the Packaging Labelling and Storage of Chemical Wastes". Good quality containers compatible with the chemical wastes should be used, and incompatible chemicals should be stored separately. Appropriate labels should be securely attached on each chemical waste container indicating the corresponding chemical characteristics of the chemical waste, such as explosive, flammable, oxidizing, irritant, toxic, harmful, corrosive, etc. The Contractor should use a licensed collector to transport and dispose of the chemical wastes at the approved Chemical Waste Treatment Centre or other licensed recycling facilities, in accordance with the Waste Disposal (Chemical Waste) (General) Regulation.	•	•
	 Potential environmental impacts arising from the handling activities (including storage, collection, transportation and disposal of chemical waste) are expected to be minimal with the implementation of appropriate mitigation measures as recommended. 	✓	Obs
6.1 &	General Refuse		
10.7.1	General refuse should be stored in enclosed bins or compaction units separated from inert C&D materials. A reputable waste collector should be employed by the Contractor to remove general refuse from the site, separately from inert C&D materials. Preferably an enclosed and covered area should be provided to reduce the occurrence of 'wind blown' light material.	✓	√

7.1 &

10.8.1

L1

L2

The potential for land contamination issues at the TST Fire Station due to its future relocation will be confirmed by site investigation after land acquisition. Where necessary, mitigation measures for minimising potential exposure to contaminated materials (if any) or remediation measures will be identified. If contaminated land is identified (e.g., during decommissioning of fuel oil storage tanks) after the commencement of works, mitigation measures are proposed in order to minimise the potentially adverse effects on the health and safety of construction workers and impacts arising from the disposal of potentially contaminated materials.

The following measures are proposed for excavation and transportation of contaminated material:

- To minimize the chance for construction workers to come into contact with any contaminated materials, bulk earth-moving excavation equipment should be employed;
- Contact with contaminated materials can be minimised by wearing appropriate
 clothing and personal protective equipment such as gloves and masks (especially
 when interacting directly with contaminated material), provision of washing facilities
 and prohibition of smoking and eating on site;
- Stockpiling of contaminated excavated materials on site should be avoided as far as possible:
- The use of contaminated soil for landscaping purpose should be avoided unless pretreatment was carried out:
- Vehicles containing any contaminated excavated materials should be suitably covered to reduce dust emissions and/or release of contaminated wastewater:
- Truck bodies and tailgates should be sealed to stop any discharge;

N/A

TST Fire Station is out of this project boundary, no mitigation measure is required.

N/A

TST Fire Station is out of this project boundary, no mitigation measure is required.

N/A

TST Fire Station is out of this project boundary, no mitigation measure is required.

N/A

TST Fire Station is out of this project boundary, no mitigation measure is required.

N/A

TST Fire Station is out of this project boundary, no mitigation measure is required.

N/A

TST Fire Station is out of this project boundary, no mitigation measure is required.

N/A

TST Fire Station is out of this project boundary, no mitigation measure is required.

N/A

TST Fire Station is out of this project boundary, no mitigation measure is required.

N/A

TST Fire Station is out of this project boundary, no mitigation measure is required.

N/A

TST Fire Station is out of this project boundary, no mitigation measure is required.

N/A

TST Fire Station is out of this project boundary, no mitigation measure is required.

N/A

TST Fire Station is out of this project boundary, no mitigation measure is required.

EM&A Ref.	Recommendation Measures	L1	L2
	Only licensed waste haulers should be used to collect and transport contaminated	N/A	N/A
	material to treatment/disposal site and should be equipped with tracking system to avoid fly tipping;	TST Fire Station is out of this project boundary, no mitigation measure is required.	TST Fire Station is out of this project boundary, no mitigation measure is required.
	Speed control for trucks carrying contaminated materials should be exercised;	N/A	N/A
		TST Fire Station is out of this project boundary, no mitigation measure is required.	TST Fire Station is out of this project boundary, no mitigation measure is required.
	 Observe all relevant regulations in relation to waste handling, such as Waste Disposal Ordinance (Cap. 354), Waste Disposal (Chemical Waste) (General) Regulation (Cap. 354) and obtain all necessary permits where required; and 	N/A	N/A
		TST Fire Station is out of this project boundary, no mitigation measure is required.	TST Fire Station is out of this project boundary, no mitigation measure is required.
	Maintain records of waste generation and disposal quantities and disposal	N/A	N/A
	arrangements.	TST Fire Station is out of this project boundary, no mitigation measure is required.	TST Fire Station is out of this project boundary, no mitigation measure is required.
Ecological	Impact (Construction)	·	·
	No mitigation measure is required.		
Landscape	and Visual Impact (Construction)		
Table 9.1 & 10.8 (CM1)	Trees should be retained in situ on site as far as possible. Should tree removal be unavoidable due to construction impacts, trees will be transplanted or felled with reference to the stated criteria in the Tree Removal Applications to be submitted to relevant government departments for approval in accordance to ETWB TCW No. 29/2004 and 3/2006.	✓	✓
Table 9.1	Compensatory tree planting shall be incorporated to the proposed project and maximize	N/A	N/A
& 10.8 (CM2)	the new tree, shrubs and other vegetation planting to compensate tree felled and vegetation removed. Also, implementation of compensatory planting should be of a ratio not less than 1:1 in terms of quality and quantity within the site.	Compensatory tree planting is being reviewed.	Compensatory tree planting is being reviewed.
Table 9.1	Buffer trees for screening purposes to soften the hard architectural and engineering	N/A	N/A
& 10.8 (CM3)	structures and facilities.	Roof garden is designed to be built, but it has not been completed yet.	Roof garden is designed to be built, but it has not been completed yet.

EM&A Ref.	Recommendation Measures	L1	L2
Table 9.1 & 10.8 (CM4)	Softscape treatments such as vertical green wall panel /planting of climbing and/or weeping plants, etc, to maximize the green coverage and soften the hard architectural and engineering structures and facilities.	N/A Climbing or weeping plants are designed to be planted, but proposal is being reviewed for the planting location.	N/A Climbing or weeping plants are designed to be planted, but proposal is being reviewed for the planting location.
Table 9.1 & 10.8 (CM5)	Roof greening by means of intensive and extensive green roof to maximize the green coverage and improve aesthetic appeal and visual quality of the building/structure.	N/A Roof garden is designed to be built, but it has not been completed yet.	N/A Roof garden is designed to be built, but it has not been completed yet.
Table 9.1 & 10.8 (CM6)	Sensitive streetscape design should be incorporated along all new roads and streets.	N/A Greening along the seafront is proposed, but it has not been completed yet.	N/A Greening along the seafront is proposed, but it has not been completed yet.
Table 9.1 & 10.8 (CM7)	Structure, ornamental planting shall be provided along amenity strips to enhance the landscape quality.	N/A Gardens are designed to be built, but it has not been completed yet.	N/A Gardens are designed to be built, but it has not been completed yet.
Table 9.1 & 10.8 (CM8)	Landscape design shall be incorporated to architectural and engineering structures in order to provide aesthetically pleasing designs.	N/A Roof garden is designed to be built, but it has not been completed yet.	N/A Roof garden is designed to be built, but it has not been completed yet.
Table 9.1 (CM9)	Minimize the structure of marine facilities to be built on the seabed and foreshore in order to minimize the affected extent to the waterbody	N/A No marine facilities for this project.	N/A No marine facilities for this project.
Table 9.2 & 10.9 (MCP1)	Use of decorative screen hoarding/boards	✓	✓
Table 9.2 & 10.9 (MCP2)	Early introduction of landscape treatments	N/A No landscape treatments during this stage.	N/A No landscape treatments during this stage.
Table 9.2 & 10.9 (MCP3)	Adoption of light colour for the temporary ventilation shafts for the basement during the transition period.	N/A No ventilation shafts for this project.	N/A No ventilation shafts for this project.
Table 9.2 & 10.9 (MCP4)	Control of night time lighting	✓	✓

EM&A Ref.	Recommendation Measures	L1	L2
Table 9.2	Use of greenery such as grass cover for the temporary open areas will help achieve the	N/A	N/A
& 10.9	visual balance and soften the hard edges of the structures.	No temporary open areas for this	No temporary open areas for this
(MCP5)		project.	project.
N/A -	Not Applicable		
✓ -	Implemented		

Obs - Observed Rem - Reminder

K. Cumulative Statistics on Complaints, Notifications of Summons and Successful Prosecutions

Cumulative statistics for complaints, notifications of summons and successful prosecutions for the Project account for period starting from the date of commencement of construction works to the end of the reporting month are summarised in the Table K-1 below respectively.

Table K-1: Statistics for complaints, notifications of summons and successful prosecutions for Lyric Theatre Complex

Reporting Period		Cumulative Statistic	S
	Complaints	Notifications of summons	Successful prosecutions
This reporting month	2	0	0
From 1 March 2016 to end of the reporting month (Apr 2021)	19	0	0

END OF PART-1

Part-2: EM&A for Foundation, Excavation and Lateral Works for Integrated Basement and Underground Road in Zone 2A

Foundation, Excavation and Lateral Works for Integrated Basement and Underground Road in Zone 2A

APEX TESTING & CERTIFICATION LIMITED Unit D6A, 10/F, TML Plaza, 3 Hoi Shing Road, Tsuen Wan, N.T. Hong Kong Tel: (852) 39733585 Fax: (852) 30079385

Email: info@apextestcert.com

The information supplied and contained within this report is, to the best of our knowledge, correct at time of printing

Contents

Exe	ecutive	summa	ry	1
1	Intro	duction		3
	1.1	Backgro	ound	3
	1.2	_	Organisation	3
	1.3	Constru	iction Works Status in the Reporting Period	3
	1.4	Summa	ry of EM&A Requirements and Alternative Monitoring Locations	4
		1.4.1	EM&A Requirements	4
		1.4.2	Alternative Monitoring Locations	4
2	Impa	act Monit	toring Methodology	7
	2.1	Introduc	ction	7
	2.2	Air Qua	lity	7
		2.2.1	Monitoring Parameters, Frequency and Duration	7
		2.2.2	Monitoring Locations	7
		2.2.3	Monitoring Equipment	7
		2.2.4	Monitoring Methodology	8
	2.3	Noise		10
		2.3.1	Monitoring Parameters, Frequency and Duration	10
		2.3.2	Monitoring Location	10
		2.3.3	Monitoring Equipment	10
		2.3.4	Monitoring Methodology	10
	2.4	Landsca	ape and Visual	11
		2.4.1	Monitoring Program	11
3	Mon	itoring R	esults	12
	3.1	Impact I	Monitoring	12
	3.2	Air Qua	lity Monitoring	12
		3.2.1	1-hour TSP	12
		3.2.2	24-hour TSP	12
	3.3	Noise M	Monitoring	13
	3.4	Landsca	ape and Visual Impact	14
4	Site	Environr	mental Management	15
	4.1	Site Ins	pection	15
	4.2	•	on the Solid and Liquid Waste Management Status	16
	4.3		of Environmental Licenses and Permits	17
	4.4	Recomr	mended Mitigation Measures	17

5	Com	pliance with Environmental Permit	19
6		ort in Non-compliance, Complaints, Notification of Summons and essful Prosecutions	20
	6.1 6.2 6.3	Record on Non-compliance of Action and Limit Levels Record on Environmental Complaints Received Record on Notifications of Summons and Successful Prosecution	20 20 20
7	Futur	re Key Issues	21
	7.1 7.2 7.3	Construction Works for the Coming Month(s) Key Issues for the Coming Month Monitoring Schedule for the Coming Month	21 21 21
8	Conc	clusions and Recommendations	22
	8.1 8.2	Conclusions Recommendations	22 22
Figu	re 1	Site Layout Plan and Monitoring Stations	23
App	endice	es e	24
A.	Proje	ect Organisation	25
B.	Tenta	ative Construction Programme	26
C.	Actio	n and Limit Levels for Construction Phase	27
D.	Even Impa	t and Action Plan for Air Quality, Noise, Landscape and Visual ct	28
E.	Moni	toring Schedule	29
F.	Calib	pration Certifications	30
G.	Grap	hical Plots of the Monitoring Results	31
H.	Mete	orological Data Extracted from Hong Kong Observatory	32
l.	Wast	re Flow table	33
J.	Envir	ronmental Mitigation Measures – Implementation Status	34

Cumulative Statistics on Complaints, Notifications of Summons and Successful Prosecutions

35

K.

Executive summary

Apex Testing & Certification Limited (Apex) was commissioned to undertake the Environmental Team (ET) services (including environmental monitoring and audit (EM&A)) for the construction activities in Zone 2A at WKCD, consisting of Foundation, Excavation and Lateral Support Works for Integrated Basement and Underground Road (Contract No.: GW/2020/05/073). The construction works and EM&A programme for Zone 2A commenced on 3 October 2020.

The Project Proponent is the West Kowloon Cultural District Authority (WKCDA). The overall works for the WKCD fall under two separate categories of Designated Project (DP) of the Environmental Impact Assessment Ordinance (EIAO), namely an "engineering feasibility study of urban development projects with a study area covering more than 20 ha or involving a total population of more than 100 000" (Item 1 of Schedule 3) and "an underpass more than 100m in length under the built areas" (Item A.9, Part I, Schedule 2). An Environmental Permit No. EP-453/2013/B (EP) was issued with respect to the "Underpass Road and Austin Road Flyover Serving the West Kowloon Cultural District" which specifically includes the abovementioned category of DP under Item A.9, Part I, Schedule 2 of the EIAO.

This Monthly EM&A Report presents the monitoring works at Zone 2A from 1 to 30 April 2021.

Exceedance of Action and Limit Levels

There was no breach of Action or Limit levels for Air Quality (1-hour TSP and 24-hour TSP) in this reporting month.

One Action Level exceedance due to one complaint (related to Zone 2A) with no Limit Level exceedance of construction noise was recorded in the reporting month.

Implementation of Mitigation Measures

Construction phase weekly site inspections were carried out on 1, 8, 15, 22 and 28 April 2021 for Foundation, Excavation and Lateral Support Works in Zone 2A to confirm the implementation measures undertaken by the Contractors in the reporting month. The outcomes are presented in Section 4 and the status of implementation of mitigation measures in the site is shown in **Appendix J**.

Landscape and visual impact inspections were conducted as part of the abovementioned weekly site inspections during the reporting month. No adverse comment on landscape and visual aspects was made during these inspections.

EPD site inspection was conducted at Zone 2A project on 09 April 2021.

Record of Complaints

Two environmental complaints (of which one was related to Zone 2A) were recorded in the reporting month.

Record of Notifications of Summons and Successful Prosecutions

No notifications of summons and successful prosecutions were recorded in the reporting month.

Future Key Issues

The major site works for Zone 2A scheduled to be commissioned in the coming month include:

Zone 2A-1

- Grouting Works (Trial 1)
 - Post Drilling
 - Install Pump Wells
 - Pumping Test
- Grouting Works (Trial 2)
 - Pumping Test
- ELS (Stage 1) Grouting / Pipe Pile Works
 - King Post
- Socketed H-Pile Works
 - Remaining Socket H-Pile Works
- Bored Pile Works
 - Bored Pile Construction

Zone 2A-2

- Bored Pile Works
 - Additional Bored Pile Construction
- ELS (Stage 1) Grouting / Pipe Pile Works
 - Stage 1a & 1b Grouting
 - Pipe Pile Construction

Potential environmental impacts due to the construction activities, including air, noise, water quality, waste, landscape and visual, will be monitored or reviewed. The recommended environmental mitigation measures shall be implemented on site and regular inspections as required will be carried out to ensure that the environmental conditions are acceptable.

1 Introduction

1.1 Background

Apex Testing & Certification Limited (Apex) was commissioned to undertake the Environmental Team (ET) services (including environmental monitoring and audit (EM&A)) for the construction activities in Zone 2A at WKCD, consisting of Foundation, Excavation and Lateral Support Works for Integrated Basement and Underground Road (Contract No.: GW/2020/05/073). The purpose of the development in Zone 2A is to reserve for Integrated Basement (IB) and Underground Road (UR). The Zone 2A construction activities involve the foundation, excavation and lateral support (ELS) works, road works, drainage diversion works, and temporary car parking. The construction works and EM&A programme for Zone 2A commenced on 3 October 2020.

The overall works for the WKCD fall under two separate categories of Designated Project (DP) of the Environmental Impact Assessment Ordinance (EIAO), namely an "engineering feasibility study of urban development projects with a study area covering more than 20 ha or involving a total population of more than 100 000" (Item 1 of Schedule 3) and "an underpass more than 100m in length under the built areas" (Item A.9, Part I, Schedule 2). An Environmental Permit No. EP-453/2013/B (EP) was issued with respect to the "Underpass Road and Austin Road Flyover Serving the West Kowloon Cultural District" which specifically includes the abovementioned category of DP under Item A.9, Part I, Schedule 2 of the EIAO. The captioned projects include part of the abovementioned underpass road located within the site boundary falls under this same category.

The Monthly EM&A Report is prepared in accordance with the Condition 3.4 of the Environmental Permit No. EP-453/2013/B. This Monthly EM&A Report presents the monitoring works at Zone 2A from 1 to 30 April 2021. The purpose of this report is to summarise the findings in the EM&A of the project over the reporting period.

1.2 Project Organisation

The organisation chart and lines of communication with respect to the on-site environmental management structure together with the contact information of the key personnel are shown in **Appendix A**.

1.3 Construction Works Status in the Reporting Period

During the reporting period, construction works at Zone 2A undertaken include:

Zone 2A-1

- Grouting Works (Trial 1)
 - Stage 2 Grouting
 - Post Drilling
- Grouting Works (Trial 2)
 - Install Pump Wells
- Bored Pile Works
 - Bored Pile Construction

Zone 2A-2

- Bored Pile Works
 - Additional Bored Pile Construction
- ELS (Stage 1) Grouting / Pipe Pile Works
 - Stage 1a & 1b Grouting
 - Pipe Pile Construction

The Construction Works Programme of Zone 2A is provided in **Appendix B**. A layout plan of the Project is provided in **Figure 1**. Please refer to **Table 4.2** on the status of the environmental licenses.

1.4 Summary of EM&A Requirements and Alternative Monitoring Locations

1.4.1 EM&A Requirements

The EM&A programme requires environmental monitoring of air quality, noise, landscape and visual as specified in the approved EM&A Manual.

A summary of impact EM&A requirements is presented in **Table 1.1**.

Table 1.1: Summary of Impact EM&A Requirements

Parameters	Descriptions	Locations	Frequencies
	24-Hours TSP	AM3-The Victoria Towers Tower 1	At least once every 6 days
	1-Hour TSP	AM3-The Victoria Towers Tower 1	At least 3 times every 6 days
Air Quality	24-Hours TSP	AM4-Canton Road Government Primary School	At least once every 6 days
All Quality	1-Hour TSP	AM4-Canton Road Government Primary School	At least 3 times every 6 days
	24-Hours TSP	AM5-Topside Developments at West Kowloon Terminus Site	At least once every 6 days
	1-Hour TSP	AM5-Topside Developments at West Kowloon Terminus Site	At least 3 times every 6 days
	Leq, 30 minutes	NM2-The Arch, Sun Tower	Weekly
	Leq, 30 minutes	NM3-The Victoria Towers Tower 1	Weekly
Noise	Leq, 30 minutes	NM4-Canton Road Government Primary School	Weekly
	Leq, 30 minutes	NM5-Development next to Austin Station	Weekly
Landscape & Visual	Monitor implementation of proposed mitigation measures during the construction stage	As described in Table 9.1 and 9.2 of the EM&A Manual	Bi-Weekly

1.4.2 Alternative Monitoring Locations

The EM&A programme for the Project should require 5 noise monitoring station and 5 air quality monitoring stations located closest to the Project area. With regard to the monitoring activities at M+ Museum and the Lyric Complex, three monitoring stations had been considered, including

AM1 (International Commerce Centre), AM2 (The Harbourside Tower 1) for air monitoring, and NM1 (The Harbourside Tower 1) for noise monitoring.

In the context of the construction activities in Zone 2A, all other monitoring locations including AM3 (The Victoria Towers Tower 1), AM4 (Canton Road Government Primary School), and AM5 (Topside Developments at West Kowloon Terminus Site) for air monitoring; and NM2 (The Arch, Sun Tower), NM3 (The Victoria Towers Tower 1), NM4 (Canton Road Government Primary School) and NM5 (Development next to Austin Station) for noise monitoring, have been taken into account. However, access to all these originally designated monitoring stations was declined as described below point-by-point.

The Arch management office and owners' committee have formally declined the proposal of setting up noise monitoring instrument on its premises at the podium level of Sun Tower (NM2) on 24 July 2014. Thus, alternative noise monitoring location was identified at the ground floor in front of The Arch – Sun Tower (NM2A), which is at the same location as stated in the EM&A Manual for consistency. No management approval is required at the ground floor for conducting the noise monitoring. This alternative air monitoring location was approved by EPD on 29 September 2020.

The Victoria Towers management office formally declined the proposal of setting up air quality and noise monitoring instruments on its premises at the podium area of Tower 1 (AM3/NM3) on 16 June 2020. Alternative air monitoring location was identified at ground floor at the Northeast corner of West Kowloon Station's station box (AM3A), in the same direction to the area of major construction site activities in Zone 2A. This alternative air monitoring location was approved by EPD on 29 September 2020. An alternative noise monitoring location was identified at the ground floor in front of the Xiqu Centre (NM3A), which is set closer to the construction site boundary with more direct line sight to the major site activities and higher exposure to the construction noise with no disturbance to the premises' occupants during noise monitoring activities. No management approval is required at the ground floor for conducting the noise monitoring. This alternative air monitoring location was approved by EPD on 29 September 2020.

Canton Road Government Primary School formally declined the proposal of setting up air quality and noise monitoring instruments on its premise at the podium level (AM4/NM4) on 16 June 2020. Alternative air monitoring location was identified at ground floor at the Southeast corner of West Kowloon Station's station box (AM4A), in same direction to the area of major construction site activities in Zone 2A. This alternative air monitoring location was approved by EPD on 29 September 2020. An alternative noise monitoring location was identified at the ground floor next to Tsim Sha Tsui Fire Station (NM4A), which is set closer to the construction site boundary with more direct line sight to the major site activities and higher exposure to the construction noise with no disturbance to the premises' occupants during noise monitoring activities. No management approval is required at the ground floor for conducting the noise monitoring. This alternative air monitoring location was approved by EPD on 29 September 2020.

MTR also formally declined the access to the designated AM5 location (topside developments at West Kowloon Terminus Site) on 15 July 2020. Alternative air monitoring location was identified at ground floor at the North of West Kowloon Station's station box (AM5A), in same direction to the area of major construction site activities in Zone 2A. This alternative air monitoring location was approved by EPD on 29 September 2020.

Grand Austin property management office formally declined our proposal of setting up noise monitoring instrument on its premises at the podium level (NM5) on 10 July 2020. Alternative noise monitoring location was identified at the Pedestrian road (ground floor) outside West

Kowloon Station (NM5A), which is set closer to the construction site boundary with more direct line sight to the major site activities and higher exposure to the construction noise with no disturbance to the premises' occupants during noise monitoring activities. No management approval is required at the ground floor for conducting the noise monitoring. This alternative air monitoring location was approved by EPD on 29 September 2020.

The Environmental Quality Performance Limits for air quality and noise are shown in **Appendix C**.

The Event and Action Plan for air quality, construction noise, and landscape and visual are shown in **Appendix D**.

The EM&A programme followed the recommended mitigation measures in the EM&A Manual. The EM&A requirements as well as the summary of implementation status of the environmental mitigation measures are provided in **Appendix J**.

2 Impact Monitoring Methodology

2.1 Introduction

Air quality and noise monitoring methodology, including the monitoring locations, equipment used, parameters, frequency and duration etc., are described in this Section. The environmental monitoring schedules for the reporting period and the tentative monitoring Schedule for the coming month are provided in **Appendix E**.

The relevant EM&A monitoring requirements and details for landscape and audit impact, are also presented in this Section.

2.2 Air Quality

2.2.1 Monitoring Parameters, Frequency and Duration

Table 2.1 summarizes the monitoring parameters, frequency and duration of the TSP monitoring.

Table 2.1: Air Quality Monitoring Parameters, Frequency and Duration

Parameter	Frequency	Duration
24-hour TSP	At least once in every six-days	24 hours
1-hour TSP	At least 3 times every six-days	60 minutes

2.2.2 Monitoring Locations

Monitoring stations and locations are given in Table 2.2 and shown in Figure 1.

Table 2.2: Air Quality Monitoring Station

Monitoring Station	Location Description	
AM3A	Northeast corner of West Kowloon Station's station box (G/F)	
AM4A	Southeast corner of West Kowloon Station's station box (G/F)	
AM5A	North of West Kowloon Station's station box (G/F)	

2.2.3 Monitoring Equipment

Continuous 24-hour TSP air quality monitoring was conducted using High Volume Sampler (HVS) (Model: TE-5170) located at the designated monitoring station. The HVS meets all the requirements stated in of the EM&A Manual. Portable direct reading dust meter was used to carry out the 1-hour TSP monitoring. **Table 2.3** summarizes the equipment used in the impact air quality monitoring. Copies of the calibration certificates for the HVS, calibration kit and portable dust meters are attached in **Appendix F**.

Table 2.3: TSP Monitoring Equipment

Equipment	Model
24-hour TSP monitoring	
High Volume Sampler	TE-5170 (Serial No.: 4340; 3998; 4344)
Calibrator	TE-5025A (Orifice I.D.: 3543)

Equipment	Model
1-hour TSP monitoring	
Portable direct reading dust meter	Sibata LD-3B (Serial No.: 235811, 336338, 567188)

Calibration of the HVS (five-point calibration) using Calibration Kit was carried out every two months. The HVS calibration orifice will be calibrated annually. Calibration certificate of the TE-5025A Calibration Kit and the HVS are provided in **Appendix F**.

The 1-hour TSP monitoring should be determined periodically (e.g. annually) by the HVS to check the validity and accuracy of the results measured by direct reading method.

2.2.4 Monitoring Methodology

24-hour TSP Monitoring

Installation

The HVS was installed at the site boundary. The following criteria were considered in the installation of the HVS.

- A horizontal platform with appropriate support to secure the sampler against gusty wind was provided.
- The distance between the HVS and any obstacles, such as buildings, was at least twice the height that the obstacle protrudes above the HVS.
- A minimum of 2 metres separation from walls, parapets and penthouse was required for rooftop sampler.
- A minimum of 2 metres separation from any supporting structure, measured horizontally was required.
- No furnace or incinerator flues or building vent were nearby.
- Airflow around the sampler was unrestricted.
- The sampler has been more than 20 metres from any drip line.
- Permission was obtained to set up the sampler and to obtain access to the monitoring station.
- A secured supply of electricity is needed to operate the sampler.

Preparation of Filter Papers

- Glass fibre filters were labelled and sufficient filters that were clean and without pinholes were selected.
- The filters used are specified to have a minimum collection efficiency of 99 percent for 0.3 μm (DOP) particles.
- All filters were equilibrated in the conditioning environment for 24 hours before weighing. The conditioning environment temperature was around 25 °C and not variable by more than ±3 °C with relative humidity (RH) < 50% and was not variable by more than ±5 %. A convenient working RH was 40%. All preparation of filters was done by Hong Kong Laboratory Accreditation Scheme (HOKLAS) accredited laboratory.</p>

Field Monitoring Procedures

- The power supply was checked to ensure the HVS works properly.
- The filter holder and the area surrounding the filter were cleaned.
- The filter holder was removed by loosening the four bolts and a new filter, with stamped number upward, on a supporting screen was aligned carefully.

- The filter was properly aligned on the screen so that the gasket formed an airtight seal on the outer edges of the filter.
- The swing bolts were fastened to hold the filter holder down to the frame. The pressure applied should be sufficient to avoid air leakage at the edges.
- The shelter lid was closed and was secured with the aluminium strip.
- The HVS was warmed-up for about 5 minutes to establish run-temperature conditions.
- A new flow rate record sheet was set into the flow recorder.
- The flow rate of the HVS was checked and adjusted at around 1.3 m³/min. The range specified in the EM&A Manual was between 0.6-1.7 m³/min.
- The programmable timer was set for a sampling period of 24 hours, and the starting time, weather condition and the filter number were recorded.
- The initial elapsed time was recorded.
- At the end of sampling, the sampled filter was removed carefully and folded in half length so that only surfaces with collected particulate matter were in contact.
- It was then placed in a clean plastic envelope and sealed.
- All monitoring information was recorded on a standard data sheet.
- Filters were sent to a Hong Kong Laboratory Accreditation Scheme (HOKLAS) accredited laboratory for analysis.

Maintenance and Calibration

- The HVS and its accessories are maintained in good working condition, such as replacing motor brushes routinely and checking electrical wiring to ensure a continuous power supply.
- HVSs were calibrated upon installation and thereafter at bi-monthly intervals. The calibration kits were calibrated annually.
- Calibration records for HVS and calibration kit are shown in Appendix F.

1-hour TSP Monitoring

Field Monitoring

The measuring procedures of the 1-hour dust meter are in accordance with the Manufacturer's Instruction Manual as follows:

- Turn the power on.
- Close the air collecting opening cover.
- Push the "TIME SETTING" switch to [BG].
- Push "START/STOP" switch to perform background measurement for 6 seconds.
- Turn the knob at SENSI ADJ position to insert the light scattering plate.
- Leave the equipment for 1 minute upon "SPAN CHECK" is indicated in the display.
- Push "START/STOP" switch to perform automatic sensitivity adjustment. This measurement takes 1 minute.
- Pull out the knob and return it to MEASURE position.
- Setting time period of 1 hour for the 1-hour TSP measurement.
- Push "START/STOP" to start the 1-hour TSP measurement.
- Regular checking of the time period setting to ensure monitoring time of 1 hour.

Maintenance and Calibration

- The 1-hour dust meter would be checked at 3-month intervals and calibrated at 1-year intervals throughout all stages of the air quality monitoring.
- Calibration records for direct dust meters are shown in Appendix F.

Weather Condition

 Meteorological data extracted from Hong Kong Observatory for the reporting month is provided in **Appendix H**.

2.3 Noise

2.3.1 Monitoring Parameters, Frequency and Duration

Table 2.4 summarizes the monitoring parameters, frequency and duration of noise monitoring. The noise in A-weighted levels L_{eq} , L_{10} and L_{90} are recorded in a 30-minute interval between 0700 and 1900 hours.

Table 2.4: Noise Monitoring Parameters, Period and Frequency

Time Period	Parameters	Frequency
Daytime on normal weekdays	$L_{eq}(30 \text{ min}), L_{90}(30 \text{ min}) \& L_{10}(30 \text{ min})$	Once every week
(0700-1900 hours)		

Note: *70 dB(A) for schools and 65 dB(A) during school examination periods.

If works are to be carried out during restricted hours, the conditions stipulated in the Construction Noise Permit (CNP) issued by the Noise Control Authority have to be followed.

2.3.2 Monitoring Location

Noise monitoring stations and locations are given in Table 2.5 and shown in Figure 1.

Table 2.5: Noise Monitoring Station

Monitoring Station	Location
NM2A	The Arch – Sun Tower (G/F)
NM3A	Xiqu Centre (G/F)
NM4A	Next to Tsim Sha Tsui Fire Station (G/F)
NM5A	Pedestrian road (G/F) outside West Kowloon Station

2.3.3 Monitoring Equipment

Integrating Sound Level Meter was used for noise monitoring. It was a Type 1 sound level meter capable of giving a continuous readout of the noise level readings including equivalent continuous sound pressure level (L_{Aeq}) and percentile sound pressure level (L_x). They comply with International Electrotechnical Commission Publications 651:1979 (Type 1) and 804:1985 (Type 1). **Table 2.6** summarizes the noise monitoring equipment model being used.

Table 2.6: Noise Monitoring Equipment

Equipment Model		
Integrating Sound Level Meter	Calibrator	
AWA5661 (Serial No.: 301135)	Pulsar 100B (Serial No.: 039507)	

2.3.4 Monitoring Methodology

Field Monitoring

- The microphone of the Sound Level Meter was set at least 1.2 m above the ground.
- Free Field measurement was made at NM5A monitoring location.
- The battery condition was checked to ensure the correct functioning of the meter.

- Parameters such as frequency weighting, the time weighting and the measurement time were set as follows:
 - frequency weighting: A
 - time weighting: Fast
 - time measurement: 30 minutes intervals (between 0700-1900 on normal weekdays)
- Prior to and after each noise measurement, the meter was calibrated using a Calibrator for 94 dB at 1 kHz. If the difference in the calibration level before and after measurement was more than 1 dB, the measurement would be considered invalid and has to be repeated after re-calibration or repair of the equipment.
- During the monitoring period, the L_{eq}, L₁₀ and L₉₀ were recorded. In addition, any site observations and noise sources were recorded on a standard record sheet.
- A correction of +3dB(A) was made to the free field measurements.

Maintenance and Calibration

- The microphone head of the sound level meter and calibrator is cleaned with soft cloth at quarterly intervals.
- The sound level meter and calibrator are sent to the supplier or HOKLAS laboratory to check and calibrate at yearly intervals.
- Calibration records are shown in Appendix F.

Weather Condition

 Meteorological data extracted from Hong Kong Observatory for the reporting month is provided in **Appendix H**.

2.4 Landscape and Visual

2.4.1 Monitoring Program

Table 2.7 details the monitoring program (as proposed in the WKCD EIA report) for landscape and visual impact during the construction phase.

Table 2.7: Monitoring Program for Landscape and Visual Impact during Construction Phase

Stage	Monitoring Task	Frequency	Report	Approval
Construction	Monitor implementation of proposed mitigation measures during the construction stage.	Bi-weekly	ET to report on Contractor's compliance	Counter- signed by IEC

During the landscape and visual impact monitoring, any changes in relation to the landscape and visual amenity should be monitored with reference to the baseline conditions of the site. In addition, mitigation measures were proposed in the WKCD EIA report to minimise the landscape and visual impacts during the construction phase. The proposed mitigation measures as shown in Table 9.1 and Table 9.2 of the EM&A Manual should be checked for proper implementation.

3 Monitoring Results

3.1 Impact Monitoring

Air quality, noise and landscape and visual impact monitoring was undertaken in compliance with the EM&A Manual during the reporting month.

3.2 Air Quality Monitoring

3.2.1 1-hour TSP

Results of 1-hour TSP are summarised in **Table 3.1**. Graphical plots of the monitoring results are shown in **Appendix G**.

Table 3.1:	Summary	of 1-hour	TSP monitoring result	s
I able 3. I.	Sullillial	, oi i-iioui	13F IIIOIIIIOIIIIQ 165uii	

Monitoring	Monitoring			g/m3)	Range	Action	Limit		
Station	Date	Time	1st Result	2nd Result	3rd Result	(µg/m3)	Level (µg/m3)	Level (µg/m3)	
	01-Apr-21	8:11	42	50	46				
	07-Apr-21	14:20	50	61	55				
Λ Ν 42 Λ	12-Apr-21	8:20	40	52	48	20.04	200.4	F00	
AM3A	17-Apr-21	13:55	66	64	62	30-81	280.4	500	
	23-Apr-21	8:11	81	74	77				
	29-Apr-21	14:13	34	30	38				
	01-Apr-21	8:19	40	46	51	- - 31-79 -	278.5	500	
	07-Apr-21	14:28	66	62	59				
0.844.0	12-Apr-21	8:28	55	52	63				
AM4A	17-Apr-21	14:03	68	63	70				
	23-Apr-21	8:19	75	76	79				
	29-Apr-21	14:21	31	33	36				
	01-Apr-21	8:34	44	41	58				
	07-Apr-21	14:45	61	69	55	32-82			
0 N A E O	12-Apr-21	8:43	49	56	60		075.4	F00	
AM5A	17-Apr-21	14:20	69	65	67		275.4	500	
	23-Apr-21	8:34	78	80	82				
	29-Apr-21	14:29	32	35	37	_			

3.2.2 24-hour TSP

Results of 24-hour TSP are summarised in **Table 3.2**. Graphical plots of the monitoring results are shown in **Appendix G**.

Table 3.2: Summary of 24-hour TSP monitoring results

Monitoring Station	Monitoring Date	Start Time	Monitoring Results (μg/m³)	Range (µg/m³)	Action Level (µg/m³)	Limit Level (µg/m³)
АМЗА	01-Apr-21	10:00	40.3	31.3-72.4	152.4	260

Monitoring Station	Monitoring Date	Start Time	Monitoring Results (μg/m³)	Range (µg/m³)	Action Level (µg/m³)	Limit Level (µg/m³)
	07-Apr-21	10:00	50.3			
	12-Apr-21	10:00	42.9			
	17-Apr-21	10:00	66.5			
	23-Apr-21	10:00	72.4			
	29-Apr-21	10:00	31.3			
	01-Apr-21	10:00	42.2			
	07-Apr-21	10:00	59.9		450.0	
AM4A	12-Apr-21	10:00	51.6	24 0 72 0		200
AIVI4A	17-Apr-21	10:00	61.3	31.2-73.9	152.6	260
	23-Apr-21	10:00	73.9			
	29-Apr-21	10:00	31.2			
	01-Apr-21	10:00	39.1			
	07-Apr-21	10:00	55.9	32.5-75.5		
AM5A	12-Apr-21	10:00	49.8		141.1	200
Acivia	17-Apr-21	10:00	65.0		141.1	260
	23-Apr-21	10:00	75.5			
	29-Apr-21	10:00	32.5			

No exceedance of 1-hour and 24-hour TSP (Action or Limit Level) was recorded in the reporting period.

3.3 Noise Monitoring

The construction noise monitoring results are summarized in **Table 3.3**. Graphical plots of the monitoring data and the station set-up as façade and free-field measurements are shown in **Appendix G**.

Table 3.3: Summary of noise monitoring results during normal weekdays

Monitoring Stations	Monitoring Date	Start Time	End Time	L _{eq} (30 mins) dB(A)	Limit Level for L _{eq} (dB(A))	
	01-Apr-21	08:11	3:11 08:41 59.9			
_	07-Apr-21	14:20	14:50	58.7		
NM2A -	12-Apr-21	08:20	08:50	59.8	75	
INIVIZA	17-Apr-21	13:55	14:25	59.3	75	
	23-Apr-21	08:11	08:41	60.0		
	29-Apr-21	14:13	14:43	58.6		
	01-Apr-21	09:41	10:11	71.0		
	07-Apr-21	15:53	16:23	71.7		
NM3A -	12-Apr-21	09:50	10:20	68.6	75	
INIVISA	17-Apr-21	15:28	15:58	68.7	75	
	23-Apr-21	09:41	10:11	70.4		
	29-Apr-21	15:55	16:25	69.7		
	01-Apr-21	10:16	10:46	67.8		
NINAAA	07-Apr-21	16:28	16:58	67.6	70/65^#	
NM4A -	12-Apr-21	10:25	10:55	68.2	70/00/5	
	17-Apr-21	16:03	16:33	68.8		

Monitoring Stations	Monitoring Date	Start Time	End Time	L _{eq} (30 mins) dB(A)	Limit Level for L _{eq} (dB(A))
	23-Apr-21	10:16	10:46	68.4	
	29-Apr-21	16:30	17:00	68.6	
	01-Apr-21	09:01	09:31	66.8	
	07-Apr-21	15:12	15:42	65.5	
NM5A*	12-Apr-21	09:10	09:40	66.3	75
ACIVINI	17-Apr-21	14:47	15:17	65.1	75
	23-Apr-21	09:01	09:31	66.9	
_	29-Apr-21	15:14	15:44	65.8	

Remarks:

One Action Level exceedance due to one complaint (related to Zone 2A) with no Limit Level exceedance of construction noise was recorded in the reporting month.

Construction works were extended to 1900-2200 hours on 01, 07 to 10, 12 to 17, 19 to 24 and 26 to 30 April 2021; and to holidays 0900-1900 hours on 02 to 03, 06, 18 and 25 April 2021. In accordance with the EM&A Manual, additional monitoring was carried out during the restricted hours on 01, 03, 06, 07, 12, 17, 18, 23, 25 and 29 April 2021. The L_{eq} (5 mins) is in the range of 52.3-69.8 dB(A). Construction Noise Permits for the works carried out during restricted hours were obtained and listed in **Table 4.2**.

3.4 Landscape and Visual Impact

Landscape and visual impact inspections were conducted as part of the weekly site inspections on 01, 15 and 29 April 2021 for Zone 2A during the reporting month. As reviewed by the registered Landscape Architect, no adverse comment on landscape and visual aspects was made during these inspections.

The landscape and visual mitigation measures were implemented during the reporting period. The summary of implementation status of the environmental mitigation measures is provided in **Appendix J**.

^{* +3}dB (A) correction was applied to free-field measurement.

^{^ 70} dB(A) for schools and 65 dB(A) during school examination periods.

^{*} No school examination was during the reporting period.

4 Site Environmental Management

4.1 Site Inspection

Construction phase weekly site inspections were carried out on 01, 08, 15, 22 and 28 April 2021. The joint site inspection with IEC, ET, ER and Contractor was held on 15 April 2021. All observations have been recorded in the site inspection checklist and passed to the Contractor together with the appropriate recommended mitigation measures where necessary.

EPD inspection was conducted at Zone 2A project on 09 April 2021. No adverse comment in general. Verbal advise had been given to contractor as below:

- 1. Final water tank should be cleaned properly to ensure water in good quality before discharge.
- 2. Final water tank should cover with tarpaulin sheet to avoid contamination.

Follow-up actions has been taken by contractor to ensure good water quality at final water tank before discharge.

The key observations from the site inspections and associated recommendations are summarized in **Table 4.1**.

Table 4.1: Summary of Site Inspections and Recommendations for Zone 2A

Inspection Date	Parameter	Observation / Recommendation	Contactor's Responses / Action(s) Undertaken	Close-out (Date)
01-Apr-21	Air Quality	The contractor was reminded that the stockpile should be fully covered / removed from site when not in use.	The stockpile was removed from the site.	07-Apr-21
01-Apr-21	Water Quality	The contractor was reminded the U-channel should maintain well to ensure proper function.	The contractor has cleaned and maintained the U-channel to ensure proper function.	07-Apr-21
01-Apr-21	Noise	The contractor was reminded to erect noise screen at the side facing the noise sensitive receiver to minimise noise impact.	The contractor has erected the noise screen properly to screen noise effectively.	03-Apr-21
01-Apr-21	Water Quality	The contractor was suggested to provide extra pump and drainage pipe to direct water to treatment facility.	The contractor has provided extra pump to direct water to treatment facility.	07-Apr-21
08-Apr-21	Waste Management	The contractor was reminded to clean the drip tray regularly to prevent chemical leakage to the ground.	The contractor has cleaned the drip tray.	09-Apr-21
08-Apr-21	Air Quality	The contractor was reminded to check/maintain the plant regularly to minimize generation of dark smoke emission.	The contractor has checked the plant and changed the diesel filter to minimize generation of dark smoke emission.	09-Apr-21
08-Apr-21	Water Quality	The contractor was reminded the U-channel should maintain well to ensure proper function.	The contractor has improved the U-channel condition to ensure proper function.	10-Apr-21

Inspection Date	Parameter	Observation / Recommendation	Contactor's Responses / Action(s) Undertaken	Close-out (Date)
15-Apr-21	Water Quality	The contractor was reminded the drainage system and wastewater treatment facility should be well-maintained to ensure proper function.	The contractor has cleaned the drainage channel and provide regularly cleaning for wastewater treatment facility.	19-Apr-21
15-Apr-21	Air Quality	The contractor was reminded that the stockpile should be fully covered / removed from site when not in use.	The stockpile was fully covered.	15-Apr-21
22-Apr-21	Noise	The contractor was reminded to erect noise screen at proper direction to minimise noise impact to the noise sensitive receiver.	The contractor has erected the noise screen properly at proper direction (which facing the noise sensitive receiver).	24-Apr-21
28-Apr-21	Waste Management	The contractor was reminded to clean the drip tray regularly to prevent chemical leakage to the ground.	The contractor has cleaned the drip tray.	29-Apr-21
28-Apr-21	Air Quality	The contractor was reminded the cement bags which over 20 bags should fully cover with tarpaulin	The contractor has fully covered the cement bags with tarpaulin.	28-Apr-21
28-Apr-21	Air Quality	The contractor was reminded to check/maintain the plant regularly to minimize generation of dark smoke emission.	The contractor has checked the plant and changed the diesel filter to minimize generation of dark smoke emission.	29-Apr-21
28-Apr-21	Water Quality	The contractor was reminded to keep the dusty stockpile away from the U-channel to prevent dusty materials wash into the U-channel.	The contractor has moved away the dusty stockpile from the U-channel.	30-Apr-21

4.2 Advice on the Solid and Liquid Waste Management Status

The Contractors have been registered as a chemical waste producer for the Project. Construction and demolition (C&D) material sorting will be carried out on site. A sufficient number of receptacles were available for general refuse collection.

As advised by the Contractor, 307.23 tonnes, 5791.48 tonnes of inert C&D material were disposed of as public fill to Tseung Kwan O Area 137 Public Fill, and Tuen Mun Area 38 Public Fill respectively, while 19.29 tonnes of general refuse were disposed of at SENT landfill. 0.00 tonne of metals, 0.0 tonne of paper/cardboard packaging, 0.0 tonne of plastics and 0.0 tonne of timber was collected by recycling contractors in the reporting month. 0.0 tonnes of inert C&D material were reused on site. 1109.51 tonne of inert C&D material were reused in other projects and 0.0 tonnes of inert C&D material was imported for reuse at site in the reporting month. 0.0 tonne of inert C&D material was disposed to sorting facility and 0.40 tonnes of chemical waste was collected by licensed contractors in the reporting period.

The cumulative waste generation records for Zone 2A are shown in **Appendix I**.

4.3 Status of Environmental Licenses and Permits

The environmental permits, licenses, and/or notifications on environmental protection for this Project which were valid during the period are summarised in **Table 4.2**.

Table 4.2: Status of Environmental Submissions, Licenses and Permits for Zone 2A

Permit / License	Valid	Period	Status	Remarks
No. / Notification / Reference No.	From	То	_	
Chemical Waste Produ	cer Registration	-	-	
WPN5113-256- B2597-01	10-Sep-20		Valid	
Billing Account Constr	uction Waste Dispos	al		
7037500	09-Jun-20		Account Active	
Construction Noise Pe	rmit			
GW-RE-0159-21	11-Mar-21	10-Jul-21	Valid	Piling Works
Wastewater Discharge	License			
WT00037344-2021	01-Feb-21	28-Feb-26	Valid	
Notification under Air I	Pollution Control (Co	nstruction Dust) Regu	ulation	
456376	21-May-20		Notified	
Permit to Dump Materi	al at sea under Dump	ing at Sea Ordinance		
461895			Under EPD Approval	

4.4 Recommended Mitigation Measures

The EM&A programme followed the recommended mitigation measures in the EM&A Manual. The EM&A requirements as well as the summary of implementation status of the environmental mitigation measures are provided in **Appendix J**. In particular, the following mitigation measures were brought to attention during the site inspections:

Air Quality

- Maintain water spraying for active construction area and main haul road.
- Stockpile should be fully covered when not in use or removed from the site.
- Plant/equipment shall check regularly to minimise dark smoke emission.

Noise Control

- Provide more noise barrier to cover the plant as far as possible to minimise construction noise impact.
- Noise barrier shall be set at proper direction to minimise noise impact to the nearby noise sensitive receiver.

Temporary Water Drainage System & Water Quality

- The temporary drainage system should be well managed and updated with the site condition.
- U-channel should be cleaned regularly.
- The water treatment facilities should be cleaned regularly to maintain proper function.
- Dusty stockpile should keep away from U-channel to prevent dusty material wash into the drainage system.

- The drip tray should be cleaned regularly to prevent chemical leakage to the ground.

5 Compliance with Environmental Permit

The status of the required submission under the EP during the reporting period is summarized in **Table 5.1**.

Table 5.1: Status of Submissions under the Environmental Permit

EP Condition	Submission	Submission Date
Condition 3.4	Monthly EM&A Report for February 2021	13 April 2021

6 Report in Non-compliance, Complaints, Notification of Summons and Successful Prosecutions

6.1 Record on Non-compliance of Action and Limit Levels

There was no breach of Action or Limit Levels for Air Quality in the reporting month.

One Action Level exceedance due to one complaint (related to Zone 2A) with no Limit Level exceedance of construction noise was recorded in the reporting month.

6.2 Record on Environmental Complaints Received

Two environmental complaint was recorded in the reporting month.

One environmental complaint case referred by Home Affair Bureau (HAB) on the noise disturbance at WKCD construction site was received on 12 April 2021. The complainant claimed that construction noise was heard at the construction site close to Xiqu Centre after 20:00.

After carrying out the investigation with the contractor, it is deemed that the noise source could be from the RCD machine and associated power pack set on Zone 2A-2 site. Thus, the complaint could be attributable to Zone 2A site. During the construction works at night (i.e. 19:00 to 22:00) on 7 to 10 April and 12 April, one single group process was used and all work process complied with the permitted time (19:00 - 23:00). Prompt actions have been taken to enhance the noise control measures after reception of the complaint. Moreover, existing noise control measures have been properly maintained on site (through trainings, noise barrier erection, noise measurement and monitoring with no exceedance). However, the Contractor is recommended to maintain good practices for site management and continual improvement of noise control measures in order to minimize disturbance to site neighbours.

The other environmental complaint was referred by EPD. On 18 April 2021, EPD has received a complaint from a resident of The Arch relating to WKCD construction site activities. According to email sent by EPD on 20 April 2021, the complainant claimed that there was a noise from construction site of Zone 2A, including the engine of lorry after 00:00 hrs on 15 and 16 April 2021.

After carrying out the investigation with the contractors, it is revealed that only RCD works had been found out and conducted in night from 19:00 to 22:00 within the Zone 2A site on 15 and 16 April 2021. Construction activity, material transportation / delivery or lorry traffic could not be found out after midnight (after 00:00) within the Zone 2A site on 15 and 16 April 2021. Thereby, the complaint might not be attributable to the Zone 2A site. However, the Contractor has been reminded to properly maintain noise mitigation measures on site to avoid disturbance to nearby residents.

The cumulative statistics on complaints were provided in **Appendix K**.

6.3 Record on Notifications of Summons and Successful Prosecution

No notifications of summons or successful prosecutions were received this month. The cumulative statistics on notifications of summons and successful prosecutions were provided in **Appendix K**.

7 Future Key Issues

7.1 Construction Works for the Coming Month(s)

Zone 2A-1

- Grouting Works (Trial 1)
 - Post Drilling
 - Install Pump Wells
 - Pumping Test
- Grouting Works (Trial 2)
 - Pumping Test
- ELS (Stage 1) Grouting / Pipe Pile Works
 - King Post
- Socketed H-Pile Works
 - Remaining Socket H-Pile Works
- Bored Pile Works
 - Bored Pile Construction

Zone 2A-2

- Bored Pile Works
 - Additional Bored Pile Construction
- ELS (Stage 1) Grouting / Pipe Pile Works
 - Stage 1a & 1b Grouting
 - Pipe Pile Construction

7.2 Key Issues for the Coming Month

Key issues to be considered in the coming month include:

- Generation of dust from construction works;
- Noise impact from piling works;
- Generation of site surface runoffs and wastewater from activities on-site;
- The temporary drainage system should be well managed and updated with the site condition, particularly on rainy days;
- Management of stockpiles and slopes, particularly on rainy days;
- Sorting, recycling, storage and disposal of general refuse and construction waste; and
- Management of chemicals and avoidance of oil spillage on-site.

7.3 Monitoring Schedule for the Coming Month

The environmental site inspection and environmental monitoring will be continued in the coming month. Impact monitoring for air quality and noise in accordance with the approved EM&A Manual has commenced since 3 October 2020 for Zone 2A. The tentative monitoring schedule for the coming month is shown in the **Appendix E**.

8 Conclusions and Recommendations

8.1 Conclusions

The EM&A programme as recommended in the EM&A Manual has been undertaken with the commencement of the construction activities at Zone 2A on 3 October 2020.

Monitoring of air quality and noise with respect to the Projects is underway. In particular, the 1-hour TSP, 24-hour TSP, noise level (as L_{eq} , 30 minutes) under monitoring have been checked against established Action and Limit levels. There was no breach of Action or Limit levels for Air Quality (1-hour TSP and 24-hour TSP) in this reporting month. One Action Level exceedance due to one complaint with no Limit Level exceedance of construction noise was recorded in the reporting month.

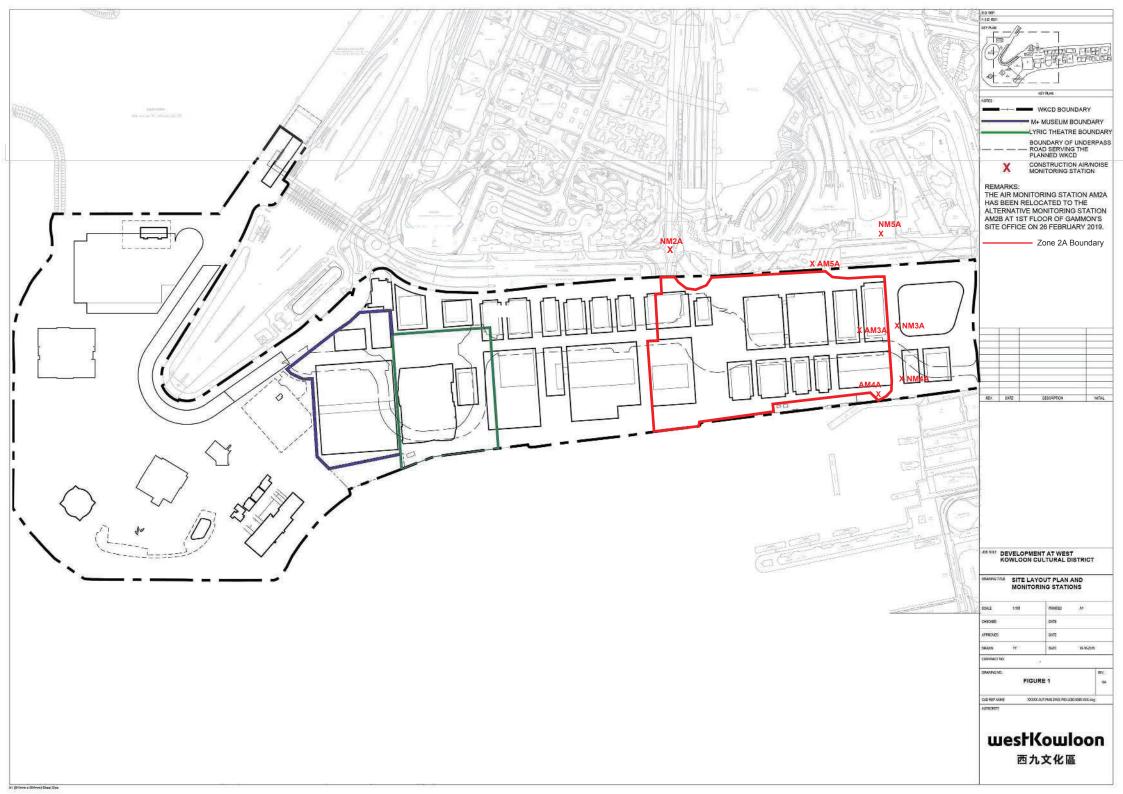
Two environmental complaint was recorded in the reporting month. No notifications of summons or successful prosecutions were received during the reporting month.

Weekly construction phase site inspections and bi-weekly landscape and visual impact inspections were conducted during the reporting month as required. It was observed that the Contractors had implemented all possible and feasible mitigation measures to mitigate the potential environmental impacts during construction phase works.

8.2 Recommendations

Potential environmental impacts due to the construction activities, including air quality, noise, water quality, waste, landscape and visual, will be monitored or reviewed. The recommended environmental mitigation measures shall be implemented on site and regular inspections as required will be carried out to ensure that the environmental conditions are acceptable.

Figure 1 Site Layout Plan and Monitoring Stations



Appendices

- A. Project Organisation
- B. Tentative Construction Programme
- C. Action and Limit Levels for Construction Phase
- D. Event and Action Plan for Air Quality, Noise, Landscape and Visual Impact
- E. Monitoring Schedule
- F. Calibration Certifications
- G. Graphical Plots of the Monitoring Results
- H. Meteorological Data Extracted from Hong Kong Observatory
- I. Waste Flow table
- J. Environmental Mitigation Measures Implementation Status
- K. Cumulative Statistics on Complaints, Notifications of Summons and Successful Prosecutions

A. Project Organisation

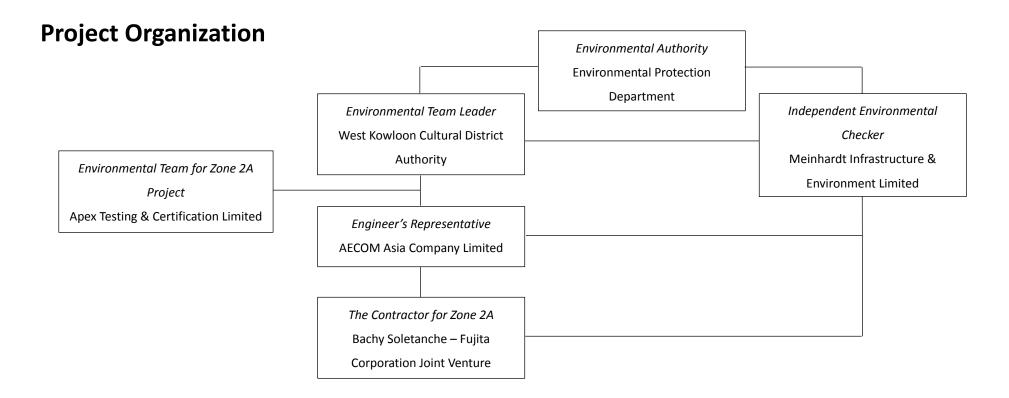


Table A-1: Contract Information

Company Name	Role	Name	Telephone	Email
West Kowloon Cultural District Authority	WKCDA Representative & Project ETL	Mr. C.K. WU	5506 9178	ck.wu@wkcda.hk
Meinhardt Infrastructure & Environment Limited	Independent Environmental Checker	Ms. Claudine LEE	2859 5409	caludinelee@meinhardt.com.hk
AECOM Asia Company Limited	Resident Engineer	Mr. Alex GBAGUIDI	3619 6287	alex.gbaguidi@aecom.com
Bachy Soletanche – Fujita Corporation Joint	Quality, Safety, Health &	Mr. Vincent CHAN	9733 7310	Chuen.Kwok.CHAN@soletanche-
Venture	Environmental Manager			bachy.com
Bachy Soletanche – Fujita Corporation Joint	Environmental Engineer	Mr. William CHAN	54083045	william-hou.chan@soletanche-
Venture				bachy.com
Apex Testing & Certification Limited	Contractor's Environmental Team Leader	Mr. Calvin LUI	9629 9718	calvinlui@apextestcert.com

B. Tentative Construction Programme

3-Month Rolling Programme

	Duration (Cal. Day)	Start Date	Finish Date	2021										
Activity Description				Apr 2 9 16 23 3			30	May 0 7 14 21			28 4		25	
	(Cal. Day)							W52 W				11 18 /57 W58		
Zone 2A-1 Foundation, ELS Works and Blinding to Formation (KD01)														
Grouting Works (Trial 1)														
Re-drill grout hole (24/24 Nos Completed)	19	1-Mar-21	19-Mar-21											
Stage 2 grouting (4/24 Nos Completed)	29	24-Mar-21	21-Apr-21											
Post Drilling	16	26-Apr-21	7-May-21											
Install Pump Wells	8	8-May-21	15-May-21											
Pumping Test	7	16-May-21	22-May-21											
Grouting Works (Trial 2)														
Post Drilling	43	22-Jan-21	5-Mar-21											
Install Pump Wells	34	10-Mar-21	12-Apr-21											
Pumping Test	7	24-Apr-21	30-Apr-21											
ELS (Stage 1) - Grouting / Pipe Pile Works														
King Post (0/65 Nos Completed)	75	15-Jun-21	28-Aug-21											
Socketed H-Pile Works														
Remaining Socketed H-Pile Works (0/53 Nos completed)	101	12-Jun-21	20-Sep-21											
Bored Pile Works														
Bored Pile Construction (Total 32 Nos. 2~4 Workfront)														
BP31L, BP33L, BP34I1, BP34G, BP31P, BP36F1, BP31R, BP33G, BP31M, BP36E1, BP31Q, BP33J, BP33M, BP32P, BP34F, BP35F1, BP33P, BP34K, BP34P (15 Nos. Cast; 1 Nos. completed RCD; 2 Nos. RCD in progress)	250	9-Nov-20	16-Jul-21											
Zone 2A-2 Foundation, ELS Works and Blinding to Formation (KD02)					•	'		1	•	•			_•	
Bored Pile Works														
Predrill (23/23 Nos Completed)	84	8-Dec-20	1-Mar-21											
Additional Bored Pile Construction (Total 16 Nos.) BP15Y, BP16TA (0 Nos. Cast; 1 Nos. completed RCD; 1 Nos. RCD in progress)	200	23-Mar-21	8-Oct-21											
ELS (Stage 1) - Grouting / Pipe Pile Works														
King Post (0/86 Nos Completed)	104	14-Jul-21	25-Oct-21											
Stage 1a & 1b grouting (584/1054 Nos Completed)	330	22-Oct-20	16-Sep-21											
Pipe Pile Construction (41/523 Nos Completed)	374	17-Nov-20	25-Nov-21											

- Actual

- Remaining Works

- Critical Remaining Works

C. Action and Limit Levels for Construction Phase

Air Quality

The Action and Limit Levels for 1-hour and 24-hour TSP for the monitoring stations are presented in following tables:

Table C-1: Action and Limit Levels for 1-hour TSP

Monitoring Station	Action Level (µg/m3)	Limit Level (µg/m3)
АМЗА	280.4	500
AM4A	278.5	500
AM5A	275.4	500

Table C-2: Action and Limit Levels for 24-hour TSP

Monitoring Station	Action Level (µg/m3)	Limit Level (µg/m3)
AM3A	152.4	260
AM4A	152.6	260
AM5A	141.1	260

Noise

The Action and Limit Levels for Noise for the monitoring stations are presented in following table:

Table C-3: Action and Limit Levels for Construction Noise

Time Period & Monitoring Locations	Action Level	Limit Level
NM2A, NM3A, NM4A and NM5A		
0700-1900 hours on normal weekdays	When one valid documented complaint is	75
	received from any one of the sensitive receiver	

Note:

^{*}Reduce to 70dB(A) for school and 65 dB(A) during school examination period.

D. Event and Action Plan for Air Quality, Noise, Landscape and Visual Impact

Air Quality

In case the Action and Limit Levels are not complied during construction stage, the following Event and Action Plan should be followed:

Table D-1: Typical Event and Action Plan for Air Quality

Front	Action					
Event	ET	IEC	WKCDA	Contractor		
Action Level						
1. Exceedance for one sample	 Identify source, investigate the causes of exceedance and propose remedial measures; Inform IEC and WKCDA; Repeat measurement to confirm finding; Increase monitoring frequency to daily. 	 Check monitoring data submitted by ET; Check Contractor's working method. 	1. Notify Contractor	 Rectify any unacceptable practice; Amend working methods if appropriate. 		
2. Exceedance for two or more consecutive samples	1. Identify source; 2. Inform IEC and WKCDA; 3. Advise the WKCDA on the effectiveness of the proposed remedial measures; 4. Repeat measurements to confirm findings; 5. Increase monitoring frequency to daily; 6. Discuss with IEC and Contractor on remedial actions required; 7. If exceedance continues, arrange meeting with IEC and WKCDA; 8. If exceedance stops, cease additional	1. Check monitoring data submitted by ET; 2. Check Contractor's working method; 3. Discuss with ET and Contractor on possible remedial measures; 4. Advise the ET on the effectiveness of the proposed remedial measures; 5. Monitor the implementation of remedial measures.	 Confirm receipt of notification of failure in writing; Notify Contractor; Ensure remedial measures properly implemented. 	1. Submit proposals for remedial to WKCDA within three working days of notification; 2. Implement the agreed proposals; 3. Amend proposal if appropriate.		

	ET	IEC	WKCDA	Contractor
Limit Level				
1. Exceedance for one sample	1. Identify source, investigate the causes of exceedance and propose remedial measures; 2. Inform WKCDA, Contractor and EPD; 3. Repeat measurement to confirm finding; 4. Increase monitoring frequency to daily; 5. Assess effectiveness of Contractor's remedial actions and keep IEC, EPD and WKCDA informed of the results.	1. Check monitoring data submitted by ET; 2. Check Contractor's working method; 3. Discuss with ET and Contractor on possible remedial measures; 4. Advise the WKCDA on the effectiveness of the proposed remedial measures; 5. Monitor the implementation of remedial measures.	 Confirm receipt of notification of failure in writing; Notify Contractor; Ensure remedial measures properly implemented. 	1. Take immediate action to avoid further exceedance; 2. Submit proposals for remedial actions to IEC within three working days of notification; 3. Implement the agreed proposals; 4. Amend proposal if appropriate.
2. Exceedance for two or more consecutive samples	1. Notify IEC, WKCDA, Contractor and EPD; 2. Identify source; 3. Repeat measurement to confirm findings; 4. Increase monitoring frequency to daily; 5. Carry out analysis of Contractor's working procedures to determine possible mitigation to be implemented; 6. Arrange meeting with IEC and WKCDA to discuss the remedial actions to be taken; 7. Assess effectiveness of Contractor's remedial actions and keep IEC, EPD and WKCDA informed of the results; 8. If exceedance stops, cease additional monitoring.		1. Confirm receipt of notification of failure in writing; 2. Notify Contractor; 3. In consolidation with the IEC, agree with the Contractor on the remedial measures to be implemented; 4. Ensure remedial measures properly implemented; 5. If exceedance continues, consider what portion of the work is responsible and instruct the Contractor to stop that portion of work until the exceedance is abated.	1. Take immediate action to avoid further exceedance; 2. Submit proposals for remedial actions to IEC within three working days of notification; 3. Implement the agreed proposals; 4. Resubmit proposals if problem still not under control; 5. Stop the relevant portion of works as determined by the WKCDA until the exceedance is abated.

Construction Noise

In case the Action and Limit Levels are not complied during construction stage, the following Event and Action Plan should be followed:

Table D-2: Event and Action Plan for Construction Noise

Frant	Action					
Event	ET	IEC	WKCDA	Contractor		
Action Level	1. Notify WKCDA, IEC and Contractor; 2. Carry out investigation; 3. Report the results of investigation to the IEC, WKCDA and Contractor; 4. Discuss with the IEC and Contractor on remedial measures required; 5. Increase monitoring frequency to check mitigation effectiveness.	1. Review the investigation results submitted by the ET; 2. Review the proposed remedial measures by the Contractor and advise the WKCDA accordingly; 3. Advise the WKCDA on the effectiveness of the proposed remedial measures.	 Confirm receipt of notification of failure in writing; Notify Contractor; In consolidation with the IEC, agree with the Contractor on the remedial measures to be implemented; Supervise the implementation of remedial measures. 	 Submit noise mitigation proposals to IEC and WKCDA; Implement noise mitigation proposals. 		
Limit Level	1. Inform IEC, WKCDA, Contractor and EPD; 2. Repeat measurements to confirm findings; 3. Increase monitoring frequency; 4. Identify source and investigate the cause of exceedance; 5. Carry out analysis of Contractor's working procedures; 6. Discuss with the IEC, Contractor and WKCDA on remedial measures required; 7. Assess effectiveness of Contractor's remedial actions and keep IEC, EPD and WKCDA informed of the results; 8. If exceedance stops, cease additional monitoring.	1. Discuss amongst WKCDA, ET, and Contractor on the potential remedial actions; 2. Review Contractor's remedial actions whenever necessary to assure their effectiveness and advise the WKCDA accordingly.	1. Confirm receipt of notification of failure in writing; 2. Notify Contractor; 3. In consolidation with the IEC, agree with the Contractor on the remedial measures to be implemented; 4. Supervise the implementation of remedial measures; 5. If exceedance continues, consider stopping the Contractor to continue working on that portion of work which causes the exceedance until the exceedance is abated.	1. Take immediate action to avoid further exceedance; 2. Submit proposals for remedial actions to IEC and WKCDA within 3 working days of notification; 3. Implement the agreed proposals; 4. Submit further proposal if problem still not under control; 5. Stop the relevant portion of works as instructed by the WKCDA until the exceedance is abated.		

Landscape and Visual Impact

In case of non-compliance of landscape and visual impacts, procedures in accordance with the Event and Action Plan should be followed:

Table D-3: Event and Action Plan for Landscape and Visual Impact

Frant	Action					
Event	Action	Event	Action	Event		
Design Check	1. Design check to make sure the design complies with all the proposed mitigation measures in the EIA report; 2. Prepare and submit report.	Check report submitted by ET; Recommend remedial design if necessary.	1. Undertake remedial design if necessary.	-		
Non-conformity on one occasion	 Identify source of non-conformity; Report to IEC and WKCDA; Discuss remedial actions with IEC, WKCDA and Contractor; Monitor remedial actions until rectification has been completed. 	1. Check and verify source of non-conformity; 2. Discuss remedial actions with ET and Contractor; 3. Advise WKCDA on effectiveness of proposed remedial actions; 4. Check implementation of remedial actions.	Notify Contractor; Ensure remedial actions are properly implemented.	 Amend working method as necessary; Rectify damage and undertake necessary replacement and remedial actions. 		
Repeated non-conformity	1. Identify source of non-conformity; 2. Report to IEC and WKCDA; 3. Increase monitoring frequency; 4. Discuss remedial actions with IEC, WKCDA and Contractor; 5. Monitor remedial actions until rectification has been completed; 6. If non-conformity rectified, reduce monitoring frequency back to normal.	1. Check and verify source of non-conformity; 2. Check Contractor's working method; 3. Discuss remedial actions with ET and Contractor; 4. Advise WKCDA on effectiveness of proposed remedial actions; 5. Supervise implementation of remedial actions.	Notify Contractor; Ensure remedial actions are properly implemented.	1. Amend working method as necessary; 2. Rectify damage and undertake necessary replacement and remedial actions.		

E. Monitoring Schedule

Notes:

AM3A - Northeast corner of West Kowloon Station's station box (G/F)

AM4A - Southeast corner of West Kowloon Station's station box (G/F)

AM5A - North of West Kowloon Station's station box (G/F)

NM2A - The Arch - Sun Tower (G/F)

NM3A - Xiqu Centre (G/F)

NM4A - Next to Tsim Sha Tsui Fire Station (G/F)

NM5A - Pedestrian road (G/F) outside West Kowloon Station

April 2021 (Hong Kong)

Sun	Mon	Tue	Wed	Thu	Fri	Sat
28	29	30	31	1	2 • Good Friday	3 • Holy Saturday
				AM3A,AM4A,AM5A - 24-hr TSP, 1-hr TSP X 3 NM2A,NM3A,NM4A,NM5A - Noise Impact Monitoring		
4 Easter Sunday	5 • Easter Monday • Tomb Sweeping Day	6	AM3A,AM4A,AM5A - 24-hr TSP, 1-hr TSP X 3 NM2A,NM3A,NM4A,NM5A - Noise Impact Monitoring	8	9	10
11	AM3A,AM4A,AM5A - 24-hr TSP, 1-hr TSP X 3 NM2A,NM3A,NM4A,NM5A - Noise Impact Monitoring	13	14	15	16	AM3A,AM4A,AM5A - 24-hr TSP, 1-hr TSP X 3 NM2A,NM3A,NM4A,NM5A - Noise Impact Monitoring
18	19	20	21	22	AM3A,AM4A,AM5A - 24-hr TSP, 1-hr TSP X 3 NM2A,NM3A,NM4A,NM5A - Noise Impact Monitoring	24
25	26	27	28	AM3A,AM4A,AM5A - 24-hr TSP, 1-hr TSP X 3 NM2A,NM3A,NM4A,NM5A - Noise Impact Monitoring	30	1 • Labour Day

Notes:

AM3A - Northeast corner of West Kowloon Station's station box (G/F)

AM4A - Southeast corner of West Kowloon Station's station box (G/F)

AM5A - North of West Kowloon Station's station box (G/F)

NM2A - The Arch - Sun Tower (G/F)

NM3A - Xiqu Centre (G/F)

NM4A - Next to Tsim Sha Tsui Fire Station (G/F)

NM5A - Pedestrian road (G/F) outside West Kowloon Station

May 2021 (Hong Kong)

Sun	Mon	Tue	Wed	Thu	Fri	Sat
25	26	27	28	29	30	1 • Labour Day
2	3	4	5 AM3A,AM4A,AM5A - 24-hr TSP, 1-hr TSP X 3 NM2A,NM3A,NM4A,NM5A - Noise Impact Monitoring	6	7	8
9 Mother's Day	10	11 AM3A,AM4A,AM5A - 24-hr TSP, 1-hr TSP X 3 NM2A,NM3A,NM4A,NM5A - Noise Impact Monitoring	12	13	14	15
16	17 AM3A,AM4A,AM5A - 24-hr TSP, 1-hr TSP X 3 NM2A,NM3A,NM4A,NM5A - Noise Impact Monitoring	18	19 • Buddha's Birthday	20	21	AM3A,AM4A,AM5A - 24-hr TSP, 1-hr TSP X 3 NM2A,NM3A,NM4A,NM5A - Noise Impact Monitoring
23	24	25	26	27	28 AM3A,AM4A,AM5A - 24-hr TSP, 1-hr TSP X 3 NM2A,NM3A,NM4A,NM5A - Noise Impact Monitoring	29
30	31	1	2	3	4	5

F. Calibration Certifications





RECALIBRATION DUE DATE:

November 2, 2021

Certificate of Calibration

Calibration Certification Information

Cal. Date: November 2, 2020

Rootsmeter S/N: 438320

Ta: 294 Pa: 756.7 °K

Operator: Jim Tisch
Calibration Model #:

TE-5025A

Calibrator S/N: 3543

mm Hg

Run	Vol. Init (m3)	Vol. Final (m3)	ΔVol. (m3)	ΔTime (min)	ΔP (mm Hg)	ΔH (in H2O)
1	1	2	1	1.4310	3.2	2.00
2	3	4	1	1.0110	6.4	4.00
3	5	6	1	0.9000	8.0	5.00
4	7	8	1	0.8560	8.9	5.50
5	9	10	1	0.7100	12.9	8.00

	Data Tabulation							
Vstd	Qstd	$\sqrt{\Delta H \left(\frac{Pa}{Pstd}\right) \left(\frac{Tstd}{Ta}\right)}$		Qa	$\sqrt{\Delta H(Ta/Pa)}$			
(m3)	(x-axis)	(y-axis)	Va	(x-axis)	(y-axis)			
1.0049	0.7022	1.4207	0.9958	0.6959	0.8815			
1.0006	0.9897	2.0091	0.9915	0.9808	1.2467			
0.9985	1.1094	2.2463	0.9894	1.0994	1.3938			
0.9973	1.1651	2.3559	0.9882	1.1545	1.4619			
0.9920	1.3971	2.8414	0.9830	1.3844	1.7631			
	m=	2.03936		m=	1.27701			
QSTD[b=	-0.01298	QA [b=	-0.00805			
`	r=	0.99995		r=	0.99995			

Calculations				
Vstd= ΔVol((Pa-ΔP)/Pstd)(Tstd/Ta)	Va= ΔVol((Pa-ΔP)/Pa)			
Qstd= Vstd/ΔTime	Qa= Va/ΔTime			
For subsequent flow rate calculations:				
Qstd= $1/m\left(\left(\sqrt{\Delta H\left(\frac{Pa}{Pstd}\right)\left(\frac{Tstd}{Ta}\right)}\right)-b\right)$ Qa= $1/m\left(\left(\sqrt{\Delta H\left(Ta/Pa\right)}\right)-b\right)$				

	Standard Conditions
Tstd:	298.15 °K
Pstd:	760 mm Hg
	Key
ΔH: calibrator	manometer reading (in H2O)
ΔP: rootsmete	er manometer reading (mm Hg
Ta: actual abs	olute temperature (°K)
Pa: actual bar	ometric pressure (mm Hg)
b: intercept	
m: slope	

RECALIBRATION

US EPA recommends annual recalibration per 1998 40 Code of Federal Regulations Part 50 to 51, Appendix B to Part 50, Reference Method for the Determination of Suspended Particulate Matter in the Atmosphere, 9.2.17, page 30



Site Information

Zones 2A at West

Location: AM3A Site ID: Kowloon Cultural Date: 5-Mar-21

Sampler: TE-5170 Serial No: 4340 Tech: CS Tang

Site Conditions

Barometric Pressure (in Hg): 30.00

Corrected Pressure (mm Hg): 762

Temperature (deg F): 70

Average Press. (in Hg): 30.00

Average Temp. (deg F): 70

Corrected Average (mm Hg): 762

Average Temp. (deg F): 294

Calibration Orifice

Make: Tisch

Model: TE-5025A

Serial#: 3543

Qstd Slope: 2.03936

Qstd Intercept: -0.01298

Date Certified: 2-Nov-20

Calibration Information

Plate or	H2O	Qstd	I	IC	
Test #	(in)	(m3/min)	(chart)	(corrected)	Linear Regression
1	12.40	1.747	53.0	53.43	Slope: 30.3475
2	10.60	1.616	48.0	48.39	Intercept: 0.3038
3	7.00	1.314	41.0	41.33	Corr. Coeff: 0.9978
4	4.70	1.078	33.0	33.27	
5	2.40	0.772	23.0	23.19	# of Observations: 5

Calculations

Qstd = 1/m[Sqrt(H2O(Pa/Pstd)(Tstd/Ta))-b]

IC = I[Sqrt(Pa/Pstd)(Tstd/Ta)]

Qstd = standard flow rate

IC = corrected chart response

I = actual chart response

m = calibrator Qstd slope

b = calibrator Qstd intercept

Ta = actual temperature during calibration (deg K)

Pa = actual pressure during calibration (mm Hg)

Tstd = 298 deg K

Pstd = 760 mm Hg

For subsequent calculation of sampler flow:

1/m((I)[Sqrt(298/Tav)(Pav/760)]-b)

m = sampler slope

b = sampler intercept

I = chart response

Tav = daily average temperature

Pav = daily average pressure

Average I (chart): 40

Average Flow Calculation m3/min

1.305448932

Average Flow Calculation in CFM

46.09540178

Sample Time (Hrs): 1.0

Total Flow in m3/min

78.3269359

Total Flow in CFM

2765.724107

NOTE: Ensure calibration orifice has been certified within 12 months of use



Site Information

Zones 2A at West

Location: AM4A Site ID: Kowloon Cultural Date: 5-Mar-21

Sampler: TE-5170 Serial No: 3998 Tech: CS Tang

Site Conditions

Barometric Pressure (in Hg): 30.00

Temperature (deg F): 70

Average Press. (in Hg): 30.00

Average Temp. (deg F): 70

Corrected Pressure (mm Hg): 762

Corrected Average (mm Hg): 762

Average Temp. (deg F): 70

Average Temp. (deg K): 294

Calibration Orifice

Make: Tisch

Model: TE-5025A

Serial#: 3543

Qstd Slope: 2.03936

Qstd Intercept: -0.01298

Date Certified: 2-Nov-20

Calibration Information

Plate or	H2O	Qstd	I	IC	
Test #	(in)	(m3/min)	(chart)	(corrected)	Linear Regression
1	12.40	1.747	53.0	53.42	Slope: 30.1729
2	10.10	1.577	48.0	48.38	Intercept: 0.6595
3	7.70	1.378	41.0	41.32	Corr. Coeff: 0.9968
4	4.30	1.031	33.0	33.26	
5	2.40	0.772	23.0	23.18	# of Observations: 5

Calculations

Qstd = 1/m[Sqrt(H2O(Pa/Pstd)(Tstd/Ta))-b]

IC = I[Sqrt(Pa/Pstd)(Tstd/Ta)]

Qstd = standard flow rate

IC = corrected chart response

I = actual chart response

m = calibrator Qstd slope

b = calibrator Qstd intercept

Ta = actual temperature during calibration (deg K)

Pa = actual pressure during calibration (mm Hg)

Tstd = 298 deg K

Pstd = 760 mm Hg

For subsequent calculation of sampler flow:

1/m((I)[Sqrt(298/Tav)(Pav/760)]-b)

m = sampler slope

b = sampler intercept

I = chart response

Tav = daily average temperature

Pav = daily average pressure

Average I (chart): 40

Average Flow Calculation m3/min

1.300964753

Average Flow Calculation in CFM

45.93706542

Sample Time (Hrs): 1.0

Total Flow in m3/min

78.05788516

Total Flow in CFM

2756.223925

NOTE: Ensure calibration orifice has been certified within 12 months of use



Site Information

Zones 2A at West

Location: AM5A Site ID: Kowloon Cultural Date: 5-Mar-21

Sampler: TE-5170 Serial No: 4344 Tech: CS Tang

Site Conditions

Barometric Pressure (in Hg): 30.00

Corrected Pressure (mm Hg): 762

Temperature (deg F): 70

Average Press. (in Hg): 30.00

Average Temp. (deg F): 70

Corrected Average (mm Hg): 762

Average Temp. (deg K): 294

Calibration Orifice

 Make: Tisch
 Qstd Slope: 2.03936

 Model: TE-5025A
 Qstd Intercept: -0.01298

 Serial#: 3543
 Date Certified: 2-11-2020

Calibration Information

Plate or	H2O	Qstd	I	IC	
Test #	(in)	(m3/min)	(chart)	(corrected)	Linear Regression
1	12.30	1.740	53.0	53.42	Slope: 29.0366
2	10.40	1.600	48.0	48.38	Intercept: 2.5832
3	7.30	1.342	41.0	41.32	Corr. Coeff: 0.9971
4	4.10	1.007	33.0	33.26	
5	2.20	0.739	23.0	23.18	# of Observations: 5

Calculations

Qstd = 1/m[Sqrt(H2O(Pa/Pstd)(Tstd/Ta))-b]

IC = I[Sqrt(Pa/Pstd)(Tstd/Ta)]

Qstd = standard flow rate

IC = corrected chart response

I = actual chart response

m = calibrator Qstd slope

b = calibrator Qstd intercept

Ta = actual temperature during calibration (deg K)

Pa = actual pressure during calibration (mm Hg)

Tstd = 298 deg K

Pstd = 760 mm Hg

For subsequent calculation of sampler flow:

1/m((I)[Sqrt(298/Tav)(Pav/760)]-b)

m = sampler slope

b = sampler intercept

I = chart response

Tav = daily average temperature

Pav = daily average pressure

Average I (chart): 40

Average Flow Calculation m3/min

1.285627539

Average Flow Calculation in CFM

45.3955084

Sample Time (Hrs): 1.0

Total Flow in m3/min

77.13765234

Total Flow in CFM

2723.730504

NOTE: Ensure calibration orifice has been certified within 12 months of use



CERTIFICATE OF ACCREDITATION

This is to attest that

AQUALILTY TESTCONSULT LIMITED

11A&B, KAI FONG GARDEN, PING CHE ROAD FANLING, HONG KONG

Calibration Laboratory CL-207

has met the requirements of AC204, *IAS Accreditation Criteria for Calibration Laboratories*, and has demonstrated compliance with ISO/IEC Standard 17025:2017, *General requirements for the competence of testing and calibration laboratories*. This organization is accredited to provide the services specified in the scope of accreditation.

Effective Date October 19, 2020

Expiration Date December 1, 2021



President

International Accreditation Service, Inc.

3060 Saturn Street, Suite 100, Brea, California 92821, U.S.A. I www.iasonline.org

AQUALILTY TESTCONSULT LIMITED

www.aqtlgroup.com

Contact Name Lee Mei Yee Julia

Contact Phone + 852-6309-2280

Accredited to ISO/IEC 17025:2017

Effective Date October 19, 2020

CALIBRATION AND MEASUREMENT CAPABILITY (CMC)*

MEASURED QUANTITY or DEVICE TYPE CALIBRATED	RANGE	UNCERTAINTY ^{1,2} (±)	CALIBRATION PROCEDURE AND/OR STANDARD EQUIPMENT USED
	Dimensio	nal	
Caliper -Vernier, Dial & Electronic ³	0 mm to 300 mm	30 µm	Checker by comparison method (BS 887:1982)
Steel Ruler ³	1 mm to 1000 mm	280 μm	Reference Steel Rule by comparison method (BS 4372:1968)
Dial Indicator / Gauge (Plunger) ³	0 mm to 50 mm	8 μm	Reference micrometer head by comparison method (BS 907:2008)
Feeler Gauge ³	0.01 mm to 1 mm	8 μm	Reference Dial Gauge by comparison method (BS BS957-2008)
Measuring tape ³	0 m to 1.5 m	1200 µm	Reference steel ruler by comparison method (BS 4035:1966)
Engineering Square ³	Length 0 mm to 160 mm	20 μm	Reference engineering square and Feeler Gauge (BS 939:2007)
Slump cone ³	Diameter = 0 mm to 200 mm Thickness = 1.5 mm Height = 0 mm to 300 mm	560 μm 100 μm 560 μm	Reference Caliper & Reference Steel ruler by direct measurement (Verification in accordance with in-house method for the dimensional requirements as specified CS1:1990 Vol.1 A4; CS1: 2010 Vol. 1, A5)
Tamping rod ³	Diameter = 0 mm to 16 mm Length = 600 mm	600 μm 950 μm	Reference steel ruler & Reference Caliper by direct measurement (Verification in accordance with in-house method for the dimensional

^{*} If information in this CMC is presented in non-SI units, the conversion factors stated in NIST Special Publication 811 "Guide for the Use of the International System of Units (SI)" apply.





International Accreditation Service, Inc.

3060 Saturn Street, Suite 100, Brea, California 92821, U.S.A. | www.iasonline.org

MEASURED QUANTITY or DEVICE TYPE CALIBRATED	RANGE	UNCERTAINTY ^{1,2} (±)	CALIBRATION PROCEDURE AND/OR STANDARD EQUIPMENT USED
			requirements as specified CS1:1990 Vol.1 A5;CS1: 2010 Vol. 1, A6)
Cube mould ³	(Max dimensions 150 mm per side) Dimension Flatness Perpendicularity Parallelism	50 μm 10 μm 10 μm 50 μm	Reference Caliper, straight edge & feeler gauge by direct measurement. (Verification in accordance with in-house method for the dimensional requirements as specified in BS1881: Part 108:1983; CS1:1990 Vol1, A21; CS1:2010 Vol 1, A25; BS EN 12390-2:2000)
Compacting Bar ³	Ramming Face = 25 mm Length = 380 mm Weight = 1.8 kg	100 μm 560 μm 1 g	Reference Caliper & Steel ruler by direct measurement. (Verification in accordance with in-house method for the dimensional & mass requirements as specified in BS1881: Part 105:1984 Cl 3.3; CS1:1990 Vol 2, E3 CS1:2010 Vol 1, A15.3; BS EN 12350 -5:2000 Cl 4.3.)
Covermeter	20 mm to 103 mm	2.9 mm	Reference concrete block (Verification in accordance with in-house method for the dimensional requirements as specified in BS 1881:Part 204:1988 Cl.6.4- Method C)
Flow table ³	15 kg to 17 kg 1 mm to 71 mm	12 g 600 μm	Weighing Balance, Reference caliper & Reference steel ruler by direct measurement
Test Sieve ³	4 mm to 50 mm	50 μm	Reference Caliper bydirect measurement
	Mechanic	eal	
Force Measuring Machine ³ (Compression Mode)	1 kN to 3000 kN	0.4 %	Ref. Load cell by direct measurement BS 1610: Part 1:1985; BS 1610: Part 1:1992; BS EN ISO 12390-4:2000 Annex B; BS EN ISO 7500-1:2004
Laser Dust Meter ³	Dust particles 0.001 mg/m³ to 10.00 mg/m³	0.9 mg/m ³	By comparison method by using reference laser dust meter



International Accreditation Service, Inc.

3060 Saturn Street, Suite 100, Brea, California 92821, U.S.A. | www.iasonline.org

MEASURED QUANTITY or DEVICE TYPE CALIBRATED	RANGE	UNCERTAINTY ^{1,2} (±)	CALIBRATION PROCEDURE AND/OR STANDARD EQUIPMENT USED
Rebound Hammer ³	80 unit (hardness)	1.6 rebound count	Reference Rebound count by comparison method. BS1881: Part 202:1986; BS EN 12504-2:2001; BS EN 12504-2:2012
Mass (F2 class and coarser)	1 g to 200 g 200 g to 5 kg 5 kg to 10 kg 10 kg to 50 kg	1.3 mg 0.5 g 1 g 7 g	Standard Weight E2/ F1 Class & Weighing Balances by comparison method (OIMLR111)
Weighing Scale & Balance ³	1 g to 200 g 200 g to 5 kg 5 kg to 50 kg	1 mg 1 g 15 g	Standard weight of E2/F1 Grade by direct measurement
Volumetric Glassware	1 mL to 100 mL 100 mL to 1000 mL	0.004 mL 0.09 mL	Standard weight E2 Class, Weighing Balances & Distilled water by gravimetric method
	Therma	I	
Digital/Liquid in Glass Thermometers & <i>RTD/</i> Thermocouples with or without Indicators	15 °C to 55°C 55°C to 95°C	0.4 °C 0.9 °C	Water Baths, Reference Sensor and Indictor by Comparison Method (OIML R133)
Curing Tank ³	(Calibration at 20 °C & 27 °C @ 30 min) 20 °C Temperature distribution 27 °C Temperature distribution Efficiency of circulation	0.4 °C 0.8 °C 5 s	Reference Temperature datalogger by Mapping Method & Reference Stop Watch (Verification in accordance with in-house method for the Temp & Time requirements as specified in BS1881-111:1983 CS1:1990 Vol 1 App A24 CS1:2010 Vol 1 App A28 BE EN 12390-2:2000
Oven ³	40.0 °C to 180.0 °C	1.5 °C	Reference Temperature datalogger by Mapping Method (AS 2853:1986)
Furnace ³	200 °C to 1300 °C	6°C	Reference Thermocouple with Indicator By single point Calibration (AS 2853:1986)
Water bath ³	15 °C to 95 °C	0.2 °C	Reference Temperature datalogger by Mapping Method (AS 2853:1986)
	Time and Fred	quency	
Stop Watch/ Timer ³	10 s to 3600 s	0.2 s	Reference stop watch



International Accreditation Service, Inc.

3060 Saturn Street, Suite 100, Brea, California 92821, U.S.A. | www.iasonline.org

MEASURED QUANTITY or DEVICE TYPE CALIBRATED	RANGE	(±)	CALIBRATION PROCEDURE AND/OR STANDARD EQUIPMENT USED
Grout Flow Cone ³	7 s to 9 s		Reference stop watch by direct method (ASTM C939-10 Cl.9)

¹The uncertainty covered by the Calibration and Measurement Capability (CMC) is expressed as the expanded uncertainty having a coverage probability of approximately 95 %. It is the smallest measurement uncertainty that a laboratory can achieve within its scope of accreditation when performing calibrations of a best existing device. The measurement uncertainty reported on a calibration certificate may be greater than that provided in the CMC due to the behavior of the calibration item and other factors that may contribute to the uncertainty of a specific calibration.



²When uncertainty is stated in relative terms (such as percent, a multiplier expressed as a decimal fraction or in scientific notation), it is in relation to instrument reading or instrument output, as appropriate, unless otherwise indicated.

³Also available as site calibration. Note that actual measurement uncertainties achievable at a customer's site can normally be expected to be larger than the uncertainties listed on this Scope of Accreditation.

FAQ / Information

Mutual Recognition Arrangements (MRA) / Multilateral Recognition Arrangements (MLA)

Mutual Recognition Arrangement (MRA) Partners for HOKLAS ^

Every effort is made to promote acceptance of test data from accredited laboratories, both internationally and locally. HKAS has concluded mutual recognition arrangements with accreditation bodies listed below by being one of the signatories of the <u>International Laboratory Accreditation Cooperation Mutual Recognition Arrangement (ILAC MRA)</u> and the <u>Asia Pacific Accreditation Cooperation Mutual Recognition Arrangement (APAC MRA)</u> for testing, calibration, medical testing, Proficiency Testing Providers (PTP) and Reference Material Producers (RMP). Click <u>here</u> to view the up-to-date signatories of ILAC and <u>here</u> to access the up-to-date signatories of APAC.

Visitors checking the names, logos and accreditation symbols shown on an endorsed certificate or report should note that some of our MRA partners may have their names, logos or accreditation symbols changed recently and test reports or certificates endorsed by displaying their old accreditation symbols may still be valid during the change-over period. For details, please visit their websites or contact them directly.

» Mutual Recognition Arrangement (MRA) Partners for HOKLAS

HKAS MRA partners will recognise HOKLAS endorsed test certificates as having the same technical validity as certificates endorsed by their respective schemes.

Multilateral Recognition Arrangements (MLA) for HKCAS ^

HKAS has been a signatory of <u>Asia Pacific Accreditation Cooperation Mutual Recognition Arrangement (APAC MRA)</u> for Quality Management System (QMS), Environmental Management System (EMS), Food Safety Management System (FSMS), Energy Management System (EnMS), Occupational Health and Safety Management System (OHSMS) certifications, product certifications, and Greenhouse Gas (GHG) validation and verification.

HKAS has also been a signatory of the <u>International Accreditation Forum Multilateral Recognition Arrangement (IAF MLA)</u> for Quality Management System (QMS), Environmental Management System (EMS), Food Safety Management System (FSMS), Energy Management System (EnMS), Occupational Health and Safety Management System (OHSMS) certifications, product certifications, and Greenhouse Gas (GHG) validation and verification.

Click <u>here</u> to view the up-to-date signatories of IAF and <u>here</u> to access the up-to-date signatories of APAC.

» Mutual / Multilateral Recognition Arrangements (MRA / MLA) Partners for HKCAS

HKAS has concluded mutual recognition arrangements with accreditation bodies listed below by being one of the signatories of the <u>International Laboratory Accreditation Cooperation Mutual Recognition Arrangement (ILAC MRA)</u> and <u>Asia Pacific Accreditation Cooperation Mutual Recognition Arrangement (APAC MRA)</u> for inspection. Click <u>here</u> to view the up-to-date signatories of ILAC and <u>here</u> to access the up-to-date signatories of APAC.

HKAS MRA partners will recognise HKIAS endorsed inspection reports or certificates having the same technical validity as reports or certificates endorsed by their respective schemes.

» Mutual Recognition Arrangement (MRA) Partners for HKIAS



Hong Kong Laboratory Accreditation Scheme (HOKLAS) - Mutual Recognition Arrangement (MRA) Partners

Economy	Logo	Name of Partner	URL	Test Area
United Kingdom of Great Britain and Northern Ireland	UKAS SAUCION SAUCION MACESTAN	United Kingdom Accreditation Service (UKAS)	http://www.ukas.com	Calibration, Medical Testing, Proficiency Testing Provider, Reference Material Producer, Non-medical Testing
United States of America		AIHA Laboratory Accreditation Programs, LLC (AIHA-LAP, LLC)	http://www.aihaaccreditedlabs.org/	Non-medical Testing
United States of America		American Association for Laboratory Accreditation (A2LA)	http://www.a2la.org/	Calibration, Medical Testing, Proficiency Testing Provider, Reference Material Producer, Non-medical Testing
United States of America		ANSI-ASQ National Accreditation Board (ANAB)	https://www.ansi.org/accr editation/Default	Calibration, Medical Testing, Proficiency Testing Provider, Reference Material Producer, Non-medical Testing
United States of America	METANAL CANAL ACCIDINATION SERVICE CONTROL CON	International Accreditation Service Inc. (IAS)	http://www.iasonline.org/	Calibration, Non-medical Testing
United States of America	ğalvn	National Voluntary Laboratory Accreditation Program (NVLAP)	http://www.nist.gov/nvlap	Calibration, Non-medical Testing

9-Nov-2020 14 / 15



東恒測試顧問有限公司 AQUALITY TESTCONSULT LIMITED

香港新界粉嶺坪崙路啟芳園11A&11B號

No. 11A&B, KAI FONG GARDEN, PING CHE ROAD, FANLING, NEW TERRITORIES, HONG KONG

TEL: 852-3582-9589 FAX: 852-2674-1177 EMAIL: cal.aqtl@gmail.com WEBSITE: www.aqtlgroup.com

CERTIFICATE OF CALIBRATION

Report Number : 201108MCA-126F

Date of Report : 12-Nov-20 Page Number : 1 of 2

Customer * : Apex Testing & Certification Ltd.

Customer Address* : Unit D6A, 10/F, TML Tower, 3 Hoi Shing Road, Tsuen Wan, N.T., HK

Customers Ref. * : A005

Item Under Calibration (IUC)*

Equipment No. : N/A

Manufacturer : Sibata Scientific Technology Ltd

Model No. : LD-3B Serial No. : 235811

Scale Division : 0.001 mg/m3 Range : 0.001 to 1 mg/m3

Condition of Item : Normal

Date Item Received : 8-Nov-20 Date Calibrated : 8-Nov-20

Calibration Location : AQuality Calibration Lab.

Date of Next Calibration : 7-Nov-21 Calibrated By : Jessica Liu

Test Environment

Ambient Temperature : 27.5 °C to 23.9 °C Relative Humidity : 51 % to 83 %

Calibration Results

Reference True Reading (mg/m3)	Average IUC Reading (mg/m³)	Correction (mg/m ³)	Error of IUC Reading (%)	Expanded Uncertainty (mg/m³)	Coverage Factor K
0.158	0.167	-0.008	5.1%	0.020	2.0
5.164	5.647	-0.484	8.5%	0.463	2.0
10.100	11.141	-1.041	9.3%	0.904	2.0

Remarks

- 1. * Denotes information supplied by customer.
- 2. The results relate only to the items calibrated.
- 3. The results apply to the items as received.
- 4. Correction = Average of (Ref reading IUC reading)
- 5. The technical requirement of laser dust meter. +/- 20% error for the particles concentration.

Approved by:

LEE Mei Yee, Julia Managing Director 香港新界粉嶺坪崙路啟芳園11A&11B號

No. 11A&11B, KAI FONG GARDEN, PING CHE ROAD, FANLING, NEW TERRITORIES, HONG KONG

TEL: 852-3582-9589 FAX: 852-2674-1177 EMAIL: cal.aqtl@gmail.com WEBSITE: www.aqtlgroup.com

CERTIFICATE OF CALIBRATION

Report Number : 201108MCA-126F

Date of Report : 12-Nov-20 Page Number : 2 of 2

Customer * : Apex Testing & Certification Ltd.

Customers Ref. * : A005

Details of Calibration

- 1. The calibration was performed in accordance with AQuality Testconsult Procedure Number ENV-L-003 (in-house method), by comparison with the laboratory's reference equipment which have traceable international standards of measurement.
- 2. The item under calibration (IUC) was allowed to stabilize in the laboratory for 0.25 hour before commencement of calibration.
- 3. A set of readings were made at each calibration concentration. The values quoted in the results are the average of each set of readings.
- 4. The values given in this calibration certificate only relate to the values measured at the time of calibration. Any uncertainties quoted do not include allowance for the capability of any other laboratory to repeat the measurement. The uncertainty quoted relate only to item at time of calibration. AQuality Testconsult Limited is not liable for any loss or damage resulting from the use of this equipment.
- 5. The identification, calibration certificate numbers for the reference equipment used were as follows:

Equipment Number	Certificate Number	Description
CH-LDM-1	HBW202001563	粉尘测试仪

6. Copies of the Calibration certificates of the reference equipment used in this calibration may be obtained from AQuality Testconsult Limited, if necessary.

- End of Report -



東恒測試顧問有限公司

AQUALITY TESTCONSULT LIMITED

香港新界粉嶺坪輋路啟芳園11A&11B號

TEL: 852-3582-9589 FAX: 852-2674-1177 EMAIL: cal.aqtl@gmail.com WEBSITE: www.aqtlgroup.com

No. 11A&11B, KAI FONG GARDEN, PING CHE ROAD, FANLING, N.T., HONG KONG

CERTIFICATE OF CALIBRATION

Apex Testing & Certification Ltd.	Test Report No.	201108MCA-126F
Hait DCA 10/E TMI Tarray 2 Hai Ghina	Date of Issue	12-Nov-20
Unit D6A, 10/F, TML Tower, 3 Hoi Shing Road, Tsuen Wan, N.T., HK	Date of Testing	8-Nov-20
	Page	1 of 1

Item for Calibration

Description : Laser Dust Monitor

Sibata Scientific Technology Ltd Manufacturer

Model No. : LD-3B Serial No. 235811

Standard Equipment

: High Volume Sampler / Calibration Orifice Description

Manufacturer : Tisch Environmental, Inc.

Model No. TE-5170 / TE-5025A

4344 / 3543 Serial No.

Last Calibration : 8-Nov-20 / 2-Nov-20

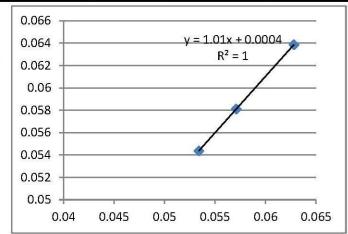
		Mean Temp	Mean	Concentration	Concentration
Data	Date Time		5350	Standard	Calibrated
Date			Pressure	Equipment	Equipment
		(°C)	(hPa)	(mg/m3)	(mg/m3)
8-Nov-20	20:15	25.7	1017.2	0.0628	0.0639
8-Nov-20	21:20	25.7	1017.2	0.0534	0.0544
8-Nov-20	22:25	25.7	1017.2	0.0571	0.0581

By Linear Regression of Y or X

Slope (K-factor) 1.0100

Correlation Coefficient: 1.0000

Validity of Calibration: 7-Nov-21



Recorded by Signature: 8-Nov-20 Jessica Liu

Checked by S Tang Signature: 8-Nov-20 Date:



東恒測試顧問有限公司 AQUALITY TESTCONSULT LIMITED

香港新界粉嶺坪崙路啟芳園11A&11B號

No. 11A&B, KAI FONG GARDEN, PING CHE ROAD, FANLING, NEW TERRITORIES, HONG KONG

TEL: 852-3582-9589 FAX: 852-2674-1177 EMAIL: cal.aqtl@gmail.com WEBSITE: www.aqtlgroup.com

CERTIFICATE OF CALIBRATION

Report Number : 201108MCA-123F

Date of Report : 12-Nov-20 Page Number : 1 of 2

Customer * : Apex Testing & Certification Ltd.

Customer Address* : Unit D6A, 10/F, TML Tower, 3 Hoi Shing Road, Tsuen Wan, N.T., HK

Customers Ref. * : A005

Item Under Calibration (IUC)*

Equipment No. : N/A

Manufacturer : Sibata Scientific Technology Ltd

Model No. : LD-3B Serial No. : 336338

Scale Division : 0.001 mg/m3 Range : 0.001 to 1 mg/m3

Condition of Item : Normal

Date Item Received : 8-Nov-20 Date Calibrated : 8-Nov-20

Calibration Location : AQuality Calibration Lab.

Date of Next Calibration : 7-Nov-21 Calibrated By : Jessica Liu

Test Environment

Ambient Temperature : 27.5 °C to 23.9 °C Relative Humidity : 51 % to 83 %

Calibration Results

Reference True Reading (mg/m3)	Average IUC Reading (mg/m³)	Correction (mg/m ³)	Error of IUC Reading (%)	Expanded Uncertainty (mg/m³)	Coverage Factor K
0.158	0.168	-0.010	5.7%	0.026	2.0
5.164	5.562	-0.398	7.1%	0.462	2.0
10.100	10.936	-0.837	7.6%	0.905	2.0

Remarks :

- 1. * Denotes information supplied by customer.
- 2. The results relate only to the items calibrated.
- 3. The results apply to the items as received.
- 4. Correction = Average of (Ref reading IUC reading)
- 5. The technical requirement of laser dust meter. +/- 20% error for the particles concentration.

Approved by:

LEE Mei Yee, Julia Managing Director 香港新界粉嶺坪崙路啟芳園11A&11B號

No. 11A&11B, KAI FONG GARDEN, PING CHE ROAD, FANLING, NEW TERRITORIES, HONG KONG

TEL: 852-3582-9589 FAX: 852-2674-1177 EMAIL: cal.aqtl@gmail.com WEBSITE: www.aqtlgroup.com

CERTIFICATE OF CALIBRATION

Report Number : 201108MCA-123F

Date of Report : 12-Nov-20 Page Number : 2 of 2

Customer * : Apex Testing & Certification Ltd.

Customers Ref. * : A005

Details of Calibration

- 1. The calibration was performed in accordance with AQuality Testconsult Procedure Number ENV-L-003 (in-house method), by comparison with the laboratory's reference equipment which have traceable international standards of measurement.
- 2. The item under calibration (IUC) was allowed to stabilize in the laboratory for 0.25 hour before commencement of calibration.
- 3. A set of readings were made at each calibration concentration. The values quoted in the results are the average of each set of readings.
- 4. The values given in this calibration certificate only relate to the values measured at the time of calibration. Any uncertainties quoted do not include allowance for the capability of any other laboratory to repeat the measurement. The uncertainty quoted relate only to item at time of calibration. AQuality Testconsult Limited is not liable for any loss or damage resulting from the use of this equipment.
- 5. The identification, calibration certificate numbers for the reference equipment used were as follows:

Equipment Number	Certificate Number	Description
CH-LDM-1	HBW202001563	粉尘测试仪

6. Copies of the Calibration certificates of the reference equipment used in this calibration may be obtained from AQuality Testconsult Limited, if necessary.

- End of Report -



東恒測試顧問有限公司

AQUALITY TESTCONSULT LIMITED

香港新界粉嶺坪輋路啟芳園11A&11B號

TEL: 852-3582-9589 FAX: 852-2674-1177 EMAIL: cal.aqtl@gmail.com

WEBSITE: www.aqtlgroup.com

No. 11A&11B, KAI FONG GARDEN, PING CHE ROAD, FANLING, N.T., HONG KONG

CERTIFICATE OF CALIBRATION

Apex Testing & Certification Ltd.	Test Report No.	201108MCA-123F
List DCA 10/E TMI Tarray 2 Hai Glaina	Date of Issue	12-Nov-20
Unit D6A, 10/F, TML Tower, 3 Hoi Shing Road, Tsuen Wan, N.T., HK	Date of Testing	8-Nov-20
	Page	1 of 1

Item for Calibration

Description : Laser Dust Monitor

Manufacturer : Sibata Scientific Technology Ltd

Model No. : <u>LD-3B</u> Serial No. : <u>336338</u>

Standard Equipment

Description : High Volume Sampler / Calibration Orifice

Manufacturer : Tisch Environmental, Inc.

Model No. : TE-5170 / TE-5025A

Serial No. 4344 / 3543

Last Calibration : 8-Nov-20 / 2-Nov-20

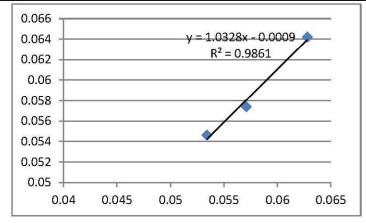
			Mean	Concentration	Concentration
Date	Time	Mean Temp	Pressure	Standard	Calibrated
Date	Time		riessure	Equipment	Equipment
		(°C)	(hPa)	(mg/m3)	(mg/m3)
8-Nov-20	20:15	25.7	1017.2	0.0628	0.0642
8-Nov-20	21:20	25.7	1017.2	0.0534	0.0546
8-Nov-20	22:25	25.7	1017.2	0.0571	0.0574

By Linear Regression of Y or X

Slope (K-factor) : 1.0328

Correlation Coefficient: 0.9861

Validity of Calibration: 7-Nov-21



Recorded by : Jessica Liu Signature: Date: 8-Nov-20

Checked by : S Tang Signature: Date: 8-Nov-20



東恒測試顧問有限公司 AQUALITY TESTCONSULT LIMITED

香港新界粉嶺坪崙路啟芳園11A&11B號

No. 11A&B, KAI FONG GARDEN, PING CHE ROAD, FANLING, NEW TERRITORIES, HONG KONG

TEL: 852-3582-9589 FAX: 852-2674-1177 EMAIL: cal.aqtl@gmail.com WEBSITE: www.aqtlgroup.com

CERTIFICATE OF CALIBRATION

Report Number : 201108MCA-125F

Date of Report : 12-Nov-20 Page Number : 1 of 2

Customer * : Apex Testing & Certification Ltd.

Customer Address* : Unit D6A, 10/F, TML Tower, 3 Hoi Shing Road, Tsuen Wan, N.T., HK

Customers Ref. * : A005

Item Under Calibration (IUC)*

Equipment No. : N/A

Manufacturer : Sibata Scientific Technology Ltd

Model No. : LD-3B Serial No. : 567188

Scale Division : 0.001 mg/m3 Range : 0.001 to 1 mg/m3

Condition of Item : Normal

Date Item Received : 8-Nov-20 Date Calibrated : 8-Nov-20

Calibration Location : AQuality Calibration Lab.

Date of Next Calibration : 7-Nov-21 Calibrated By : Jessica Liu

Test Environment

Ambient Temperature : 27.5 °C to 23.9 °C Relative Humidity : 51 % to 83 %

Calibration Results

Reference True Reading (mg/m3)	Average IUC Reading (mg/m³)	Correction (mg/m ³)	Error of IUC Reading (%)	Expanded Uncertainty (mg/m³)	Coverage Factor K
0.158	0.167	-0.008	4.9%	0.023	2.0
5.164 10.100	5.693 11.045	-0.530 -0.945	9.3% 8.6%	0.463 0.905	2.0

Remarks

- 1. * Denotes information supplied by customer.
- 2. The results relate only to the items calibrated.
- 3. The results apply to the items as received.
- 4. Correction = Average of (Ref reading IUC reading)
- 5. The technical requirement of laser dust meter. +/- 20% error for the particles concentration.

Approved by:

LEE Mei Yee, Julia Managing Director 香港新界粉嶺坪崙路啟芳園11A&11B號

No. 11A&11B, KAI FONG GARDEN, PING CHE ROAD, FANLING, NEW TERRITORIES, HONG KONG

TEL: 852-3582-9589 FAX: 852-2674-1177 EMAIL: cal.aqtl@gmail.com WEBSITE: www.aqtlgroup.com

CERTIFICATE OF CALIBRATION

Report Number : 201108MCA-125F

Date of Report : 12-Nov-20 Page Number : 2 of 2

Customer * : Apex Testing & Certification Ltd.

Customers Ref. * : A005

Details of Calibration

- 1. The calibration was performed in accordance with AQuality Testconsult Procedure Number ENV-L-003 (in-house method), by comparison with the laboratory's reference equipment which have traceable international standards of measurement.
- 2. The item under calibration (IUC) was allowed to stabilize in the laboratory for 0.25 hour before commencement of calibration.
- 3. A set of readings were made at each calibration concentration. The values quoted in the results are the average of each set of readings.
- 4. The values given in this calibration certificate only relate to the values measured at the time of calibration. Any uncertainties quoted do not include allowance for the capability of any other laboratory to repeat the measurement. The uncertainty quoted relate only to item at time of calibration. AQuality Testconsult Limited is not liable for any loss or damage resulting from the use of this equipment.
- 5. The identification, calibration certificate numbers for the reference equipment used were as follows:

Equipment Number	Certificate Number	Description
CH-LDM-1	HBW202001563	粉尘测试仪

6. Copies of the Calibration certificates of the reference equipment used in this calibration may be obtained from AQuality Testconsult Limited, if necessary.

- End of Report -



東恒測試顧問有限公司

AQUALITY TESTCONSULT LIMITED

香港新界粉嶺坪輋路啟芳園11A&11B號

TEL : 852-3582-9589 FAX : 852-2674-1177 EMAIL : cal.aqtl@gmail.com

WEBSITE: www.aqtlgroup.com

CERTIFICATE OF CALIBRATION

No. 11A&11B, KAI FONG GARDEN, PING CHE ROAD, FANLING, N.T., HONG KONG

Apex Testing & Certification Ltd.	Test Report No.	201108MCA-125F
II. A DCA 10/E TMI T 2 II.	Date of Issue	12-Nov-20
Unit D6A, 10/F, TML Tower, 3 Hoi	Date of Testing	8-Nov-20
Shing Road, Tsuen Wan, N.T., HK	Page	1 of 1

Item for Calibration

Description : Laser Dust Monitor

Manufacturer : Sibata Scientific Technology Ltd

Model No. : <u>LD-3B</u> Serial No. : <u>567188</u>

Standard Equipment

Description : High Volume Sampler / Calibration Orifice

Manufacturer : Tisch Environmental, Inc.

Model No. : TE-5170 / TE-5025A

Serial No. 4344 / 3543

Last Calibration : 8-Nov-20 / 2-Nov-20

Date	Time	Mean Temp	Mean Pressure	Concentration Standard Equipment	Concentration Calibrated Equipment
		(°C)	(hPa)	(mg/m3)	(mg/m3)
8-Nov-20	20:15	25.7	1017.2	0.0628	0.0642
8-Nov-20	21:20	25.7	1017.2	0.0534	0.0552
8-Nov-20	22:25	25.7	1017.2	0.0571	0.0581

By Linear Regression of Y or X

Slope (K-factor) : 0.9726

Correlation Coefficient: 0.9948

Validity of Calibration: 7-Nov-21

		y =	0.9726x	+ 0.003/	*
0.06		(12)	$R^2 = 0.99$		
			1		
0.055			1		 :
0.05	Y		r		
0.04	0.045	0.05	0.055	0.06	0.065

Recorded by : __Jessica Liu__ Signature: _____ Date: __8-Nov-20_

Checked by : S Tang Signature: Date: 8-Nov-20



香港新界葵涌永基路22-24號好爸爸創科大廈 Good Ba Ba Hitech Building, Nos. 22-24 Wing Kei Road, Kwai Chung, New Territories, Hong Kong Tel: (852) 2873 6860 Fax: (852) 2555 7533 E-mail: smec@cigismec.com Website: www.cigismec.com





CERTIFICATE OF CALIBRATION

Certificate No.:

20CA1005 01-05

Page

of

2

Item tested

Description:

Sound Level Meter (Class 1)

Microphone

Manufacturer:

Hangzhou Aihua Instruments Co., Ltd

Type/Model No.:

AWA5661

AWA14425

Serial/Equipment No.:

301135

15338

Adaptors used: Item submitted by

Customer Name:

Apex Testing & Certification Ltd.

Address of Customer:

Unit D6A, 10/F, TML Tower, 3 Hoi Shing Road, Tsuen Wan, N.T.

Request No .: Date of receipt:

05-Oct-2020

Date of test:

09-Oct-2020

Reference equipment used in the calibration

Description:

Model:

Serial No.

Expiry Date:

Traceable to:

Multi function sound calibrator Signal generator

B&K 4226

2288444

23-Aug-2021

CIGISMEC

DS 360

61227

24-Dec-2020

CEPREI

Ambient conditions

Temperature:

22 ± 1 °C 55 ± 10 %

Relative humidity: Air pressure:

1005 ± 5 hPa

Test specifications

The Sound Level Meter has been calibrated in accordance with the requirements as specified in BS 7580: Part 1: 1997 1, and the lab calibration procedure SMTP004-CA-152.

The electrical tests were performed using an electrical signal substituted for the microphone which was removed and 2, replaced by an equivalent capacitance within a tolerance of ±20%.

The acoustic calibration was performed using an B&K 4226 sound calibrator and corrections was applied for the difference 3, between the free-field and pressure responsess of the Sound Level Meter.

Test results

This is to certify that the Sound Level Meter conforms to BS 7580: Part 1: 1997 for the conditions under which the test

Details of the performed measurements are presented on page 2 of this certificate.

Actual Measurement data are documented on worksheets.

Feng Junqi

Approved Signatory:

Date:

10-Oct-2020

Company Chop:

The results reported in this certificate refer to the condition of the instrument on the date of calibration and carry no implication regarding the long-term stability of the instrument. The results apply to the item as received.

© Soils & Materials Engineering Co., Ltd.

Form No.CARP152-1/Issue 1/Rev.C/01/02/2007



香港新界葵涌永基路22-24號好爸爸創科大廈 Good Ba Ba Hitech Building, Nos. 22-24 Wing Kei Road, Kwai Chung, New Territories, Hong Kong Tel: (852) 2873 6860 Fax: (852) 2555 7533 E-mail: smec@cigismec.com Website: www.cigismec.com





CERTIFICATE OF CALIBRATION

(Continuation Page)

Certificate No.:

20CA1005 01-05

Page

of

2

2

1, Electrical Tests

The electrical tests were performed using an equivalent capacitance substituted for the microphone. The results are given in below with test status and the estimated uncertainties. The "Pass" means the result of the test is inside the tolerances stated in the test specifications. The "-" means the result of test is outside these tolerances.

Test:	Subtest:	Status:	Expanded Uncertanity (dB)	Coverage Factor
		_		
Self-generated noise	A	Pass	0.3	
	С	Pass	0.8	2.1
	Lin	Pass	1.6	2.2
Linearity range for Leq	At reference range , Step 5 dB at 4 kHz	Pass	0.3	
	Reference SPL on all other ranges	Pass	0.3	
	2 dB below upper limit of each range	Pass	0.3	
	2 dB above lower limit of each range	Pass	0.3	
Linearity range for SPL	At reference range, Step 5 dB at 4 kHz	Pass	0.3	
Frequency weightings	A	Pass	0.3	
	С	Pass	0.3	
	Lin	Pass	0.3	
Time weightings	Single Burst Fast	Pass	0.3	
	Single Burst Slow	Pass	0.3	
Peak response	Single 100µs rectangular pulse	Pass	0.3	
R.M.S. accuracy	Crest factor of 3	Pass	0.3	
Time weighting I	Single burst 5 ms at 2000 Hz	Pass	0.3	
	Repeated at frequency of 100 Hz	Pass	0.3	
Time averaging	1 ms burst duty factor 1/103 at 4kHz	Pass	0.3	
	1 ms burst duty factor 1/104 at 4kHz	Pass	0.3	
Pulse range	Single burst 10 ms at 4 kHz	Pass	0.4	
Sound exposure level	Single burst 10 ms at 4 kHz	Pass	0.4	
Overload indication	SPL	Pass	0.3	
	Leq	Pass	0.4	

2, Acoustic tests

The complete sound level meter was calibrated on the reference range using a B&K 4226 acoustic calibrator with 1000Hz and SPL 94 dB. The sensitivity of the sound level meter was adjusted. The test result at 125 Hz and 8000 Hz are given in below with test status and the estimated uncertainties.

Test:	Subtest	Status	Expanded Uncertanity (dB)	Coverage Factor
Acoustic response	Weighting A at 125 Hz	Pass	0.3	
	Weighting A at 8000 Hz	Pass	0.5	

3, Response to associated sound calibrator

N/A

The expanded uncertainties have been calculated in accordance with the ISO Publication "Guide to the expression of uncertainty in measurement", and gives an interval estimated to have a level of confidence of 95%. A coverage factor of 2 is assumed unless explicitly stated.

Calibrated by:

Date:

09-Oct-2020

Fung Chi Yip

End -

Checked by:

Date:

Feng Junqi 10-Oct-2020

The standard(s) and equipment used in the calibration are traceable to national or international recognised standards and are calibrated on a schedule to maintain the required accuracy level.

© Soils & Materials Engineering Co., Ltd.

Form No.CARP152-2/Issue 1/Rev.C/01/02/2007



SMECLab

香港新界葵涌永基路22-24號好爸爸創科大廈 Good Ba Ba Hitech Building, Nos. 22-24 Wing Kei Road, Kwai Chung, New Territories, Hong Kong Tel: (852) 2873 6860 Fax: (852) 2555 7533 E-mail: smec@cigismec.com Website: www.cigismec.com

Test Data for Sound Level Meter

Page 1 of 5

Sound level meter type:

Microphone

AWA5661 AWA14425 Serial No. Serial No. 301135 15338 Date 09-Oct-2020

Report: 20CA1005 01-05

SELF GENERATED NOISE TEST

The noise test is performed in the most sensitive range of the SLM with the microphone replaced by an equivalent impedance.

Noise level in A weighting 12.3 dB Noise level in C weighting 13.6 dB Noise level in Lin 18.2 dB

LINEARITY TEST

The linearity is tested relative to the reference sound pressure level using a continuous sinusoidal signal of frequency 4 kHz. The measurement is made on the reference range for indications at 5 dB intervals starting from the 94 dB reference sound pressure level. And until within 5 dB of the upper and lower limits of the reference range, the measurements shall be made at 1 dB intervals.(SLM set to LEQ/SPL)

Reference/Expected level	Actua	l level	Tolerance	Devia	Deviation		
Reference/Expected level	non-integrated	integrated		non-integrated	integrated		
dB	dB	dB	+/- dB	dB	dB		
94.0	94.0	94.0	0.7	0.0	0.0		
99.0	98.9	98.9	0.7	-0.1	-0.1		
104.0	103.9	103.9	0.7	-0.1	-0.1		
109.0	108.9	108.9	0.7	-0.1	-0.1		
114.0	113.9	113.9	0.7	-0.1	-0.1		
115.0	114.9	114.9	0.7	-0.1	-0.1		
116.0	115.9	115.9	0.7	-0.1	-0.1		
117.0	116.9	116.9	0.7	-0.1	-0.1		
118.0	117.9	117.9	0.7	-0.1	-0.1		
119.0	118.9	118.9	0.7	-0.1	-0.1		
120.0	119.9	119.9	0.7	-0.1	-0.1		
89.0	89.0	89.0	0.7	0.0	0.0		
84.0	84.0	84.0	0.7	0.0	0.0		
79.0	79.0	79.0	0.7	0.0	0.0		
74.0	74.0	74.0	0.7	0.0	0.0		
69.0	69.0	69.0	0.7	0.0	0.0		
64.0	64.0	64.0	0.7	0.0	0.0		
59.0	59.0	59.0	0.7	0.0	0.0		
54.0	54.1	54.1	0.7	0.1	0.1		
49.0	49.0	49.0	0.7	0.0	0.0		
44.0	44.0	44.0	0.7	0.0	0.0		
39.0	39.0	39.0	0.7	0.0	0.0		
34.0	34.0	34.0	0.7	0.0	0.0		
29.0	29.0	29.0	0.7	0.0	0.0		
28.0	28.0	28.0	0.7	0.0	0.0		

Form No.: CAWS 152/Issue 1/Rev. B/01/02/2007



香港新界葵涌永基路22-24號好爸爸創科大廈 Good Ba Ba Hitech Building, Nos. 22-24 Wing Kei Road, Kwai Chung, New Territories, Hong Kong Tel: (852) 2873 6860 Fax: (852) 2555 7533 E-mail: smec@cigismec.com Website: www.cigismec.com

27.1



Test Data for Sound Level Meter

Page 2 of 5

Sound level meter type:

AWA5661

Serial No.

301135

Date 09-Oct-2020

Microphone

type:

AWA14425

Serial No. 15338

0.7

Report: 20CA1005 01-05

27.0

27.1

0.1 0.1

Measurements for an indication of the reference SPL on all other ranges which include it

Other ranges	Expected level	Actual level	Tolerance	Deviation
dB	dB	dB	+/- dB	dB
27-120	94.0	94.0	0.7	0.0
45-140	94.0	93.9	0.7	-0.1

Measurements on all level ranges for indications 2 dB below the upper limit and 2 dB above the lower limit

				D ' 1'
Ranges	Reference/Expected level	Actual level	Tolerance	Deviation
dB	dB	dB	+/- dB	dB
07.100	29.0	29.0	0.7	0.0
27-120	118.0	117.9	0.7	-0.1
45.440	47.0	47.1	0.7	0.1
45-140	138.0	137.8	0.7	-0.2

FREQUENCY WEIGHTING TEST

The frequency response of the weighting netwoks are tested at octave intervals over the frequency ranges 31.5 Hz to 12500 Hz. The signal level at 1000 Hz is set to give an indication of the reference SPL.

Frequency weighting A:

	1 , 0 0					
Frequency	Ref. level	Expected level	Actual level	Tolerar	nce(dB)	Deviation
Hz	dB	dB	dB	+	-	dB
1000.0	94.0	94.0	94.0	0.0	0.0	0.0
31.6	94.0	54.6	54.4	1.5	1.5	-0.2
63.1	94.0	67.8	67.7	1.5	1.5	-0.1
125.9	94.0	77.9	77.8	1.0	1.0	-0.1
251.2	94.0	85.4	85.3	1.0	1.0	-0.1
501.2	94.0	90.8	90.7	1.0	1.0	-0.1
1995.0	94.0	95.2	95.3	1.0	1.0	0.1
3981.0	94.0	95.0	95.3	1.0	1.0	0.3
7943.0	94.0	92.9	93.6	1.5	3.0	0.7
12590.0	94.0	89.7	89.4	3.0	6.0	-0.3

Frequency weighting C:

Frequency weigr	iting G.					
Frequency	Ref. level	Expected level	Actual level	Tolerar	rce(dB)	Deviation
Hz	dB	dB	dB	+	-	dB
1000.0	94.0	94.0	94.0	0.0	0.0	0.0
31.6	94.0	91.0	90.9	1.5	1.5	-0.1
63.1	94.0	93.2	93.1	1.5	1.5	-0.1
125.9	94.0	93.8	93.8	1.0	1.0	0.0
251.2	94.0	94.0	94.0	1.0	1.0	0.0
501.2	94.0	94.0	94.0	1.0	1.0	0.0

(c)Soils Materials Eng. Co., Ltd.

Form No.: CAWS 152/Issue 1/Rev. B/01/02/2007



SMECLab

香港新界葵涌永基路22-24號好爸爸創科大廈 Good Ba Ba Hitech Building, Nos. 22-24 Wing Kei Road, Kwai Chung, New Territories, Hong Kong Tel: (852) 2873 6860 Fax: (852) 2555 7533 E-mail: smec@cigismec.com Website: www.cigismec.com

Test Data for Sound Level Meter

Page 3 of 5

ound level mete icrophone	,	WA5661 WA14425	Serial No. Serial No.	301 153		Date 09- Report: 200	Oct-2020 A1005 01-05
1995.0	94.0	93.8	93.9	1.0	1.0	0.1	
3981.0	94.0	93.2	93.5	1.0	1.0	0.3	
7943.0	94.0	91.0	91.7	1.5	3.0	0.7	
12590.0	94.0	87.8	87.5	3.0	6.0	-0.3	

Frequency weighting Lin:

Frequency	Ref. level	Expected level	Actual level	Tolerar	nce(dB)	Deviation
Hz	dB	dB	dB	+	-	dB
1000.0	94.0	94.0	94.0	0.0	0.0	0.0
31.6	94.0	94.0	93.9	1.5	1.5	-0.1
63.1	94.0	94.0	93.9	1.5	1.5	-0.1
125.9	94.0	94.0	94.0	1.0	1.0	0.0
251.2	94.0	94.0	94.0	1.0	1.0	0.0
501.2	94.0	94.0	94.0	1.0	1.0	0.0
1995.0	94.0	94.0	94.0	1.0	1.0	0.0
3981.0	94.0	94.0	94.0	1.0	1.0	0.0
7943.0	94.0	94.0	94.0	1.5	3.0	0.0
12590.0	94.0	94.0	93.9	3.0	6.0	-0.1

TIME WEIGHTING FAST TEST

Time weighting F is tested on the reference range with a single sinusoidal burst of duration 200 ms at a frequency 2000 Hz and an amplitude which produces an indication 4 dB below the upper limit of the primary indicator range when the signal is continuous. (Weight A, Maximum hold)

Ref. level	Expected level	Actual level	Tolerance(dB)		Deviation
dB	dB	dB	+	-	dB
116.0	115.0	114.9	1.0	1.0	-0.1

TIME WEIGHTING SLOW TEST

Time weighting S is tested on the reference range with a single sinusoidal burst of duration 500 ms at a frequency 2000 Hz and an amplitude which produces an indication 4 dB below the upper limit of the primary indicator range when the signal is continuous. (Weight A, Maximum hold)

Ref. level	Expected level	Actual level	Tolerance(dB)		Deviation
dB	dB	dB	+	-	dB
116.0	111.9	111.9	1.0	1.0	0.0

PEAK RESPONSE TEST

The onset time of the peak detector is tested on the reference range by comparing the response to a 100 us rectangular test pulse with the response to a 10 ms reference pulse of the same amplitude. The amplitude of the 10 ms reference pulse is such as to produce an indication 1 dB below the upper limit of the primary indicator range. Positive polarities: (Weighting Z, set the generator signal to single, Lzpeak)

Ref. level	Response to 10 ms	Response to 100 us	Tolerance	Deviation
dB	dB	dB	+/- dB	dB
119.0	119.0	119.5	2.0	0.5

Form No.: CAWS 152/Issue 1/Rev. B/01/02/2007



香港新界葵涌永基路22-24號好爸爸創科大廈 Good Ba Ba Hitech Building, Nos. 22-24 Wing Kei Road, Kwai Chung, New Territories, Hong Kong Tel: (852) 2873 6860 Fax: (852) 2555 7533 E-mail: smec@cigismec.com Website: www.cigismec.com



Test Data for Sound Level Meter

Page 4 of 5

Sound level meter type:

AWA5661

Serial No.

301135

09-Oct-2020 Date

Microphone

type:

AWA14425

Serial No.

15338

Report: 20CA1005 01-05

Negative polarities:

Ref. level	Response to 10 ms	Response to 100 us	Tolerance	Deviation dB	
dB	dB	dB	+/- dB		
119.0	119.0	119.5	2.0	0.5	

RMS ACCURACY TEST

The RMS detector accuracy is tested on the reference range for a crest factor of 3.

Test frequency:

2000 Hz

Amplitude:

2 dB below the upper limit of the primary indicator range.

Burst repetition frequency:

11 cycles of a sine wave of frequency 2000 Hz

(Set to INT)

rone burst sig	IIIaI.	TT Cycles of a sille	wave of frequency z	2000 112. (001	to nar	
	Ref. Level	Expected level	Tone burst signal	Tolerance	Deviation dB	
Time wighting	dB	dB	indication(dB)	+/- dB		
Slow	117.0+6.6	117.0	116.6	0.5	-0.4	

TIME WEIGHTING IMPULSE TEST

Time weighting I is tested on the reference range (Set the SLM to LAImax)

Test frequency:

2000 Hz

Amplitude:

The upper limit of the primary indicator range.

Single sinusoidal burst of duration 5 ms:

Ref. Level	Single burs	t indication	Tolerance	Deviation
dB	Expected (dB)	Actual (dB)	+/- dB	dB
120.0	111.2	111.1	2.0	-0.1

Panastad at 100 Hz

Ref. Level	Repeated bu	urst indication	Tolerance	Deviation	
dB	Expected (dB)	Expected (dB) Actual (dB)		dB	
120.0	117.3	117.1	1.0	-0.2	

TIME AVERAGING TEST

This test compares the SLM reading for continuous sine signals with readings obtained from a sine tone burst sequence having the same RMS level. The test level is 30 dB below the upper limit of the linearity range and repeated for Type 1 SLM with 40 dB below the upper limit of the linearity.

Frequency of tone burst:

4000 Hz

Duration of tone burst:

1 ms

Repetition Time	Level of	Expected	Actual	Tolerance	Deviation	Remarks
	tone burst	Leq	Leq			
msec	dB	dB	dB	+/- dB	dB	
1000	90.0	90.0	89.9	1.0	-0.1	60s integ.
10000	80.0	80.0	79.9	1.0	-0.1	6min. integ.

PULSE RANGE AND SOUND EXPOSURE LEVEL TEST

The test tone burst signal is superimposed on a baseline signal corresponding to the lower limit of reference range

Test frequency:

4000 Hz

Integration time:

10 sec

(c)Soils Materials Eng. Co., Ltd.

Form No.: CAWS 152/Issue 1/Rev. B/01/02/2007



香港新界葵涌永基路22-24號好爸爸創科大厦 Good Ba Ba Hitech Building, Nos. 22-24 Wing Kei Road, Kwai Chung, New Territories, Hong Kong Tel: (852) 2873 6860 Fax: (852) 2555 7533 E-mail: smec@cigismec.com Website: www.cigismec.com



Test Data for Sound Level Meter

Page 5 of 5

Sound level meter type:

AWA5661

Serial No.

301135

Date 09-Oct-2020

Microphone

type:

AWA14425

Serial No. 15338

Report: 20CA1005 01-05

The integrating sound level meter set to Leq:

Duration	Rms level of	Expected	Actual	Tolerance	Deviation	
msec	tone burst (dB)	dB	dB	+/- dB	dB	
10	90.0	60.0	60.0	1.7	0.0	

The integrating sound level meter set to SEL:

Duration	Rms level of	Rms level of Expected		Tolerance	Deviation	
msec	tone burst (dB)	dB	dB	+/- dB	dB	
10.0	90.0	70.0	70.0	1.7	0.0	

OVERLOAD INDICATION TEST

For SLM capable of operating in a non-integrating mode.

Test frequency:

2000 Hz

Amplitude:

2 dB below the upper limit of the primary indicator range.

Burst repetition frequency:

40 Hz

Tone burst signal:

11 cycles of a sine wave of frequency 2000 Hz.

Level	Level reduced by	Further reduced	Difference	Tolerance	Deviation
at overload (dB)	1 dB	3 dB	dB	dB	dB
115.7	114.7	111.7	3.0	1.0	0.0

For integrating SLM, with the instrument indicating Leq.

For integrating SLM, with the instrument indicating Leq and set to the reference range. The test signal as following: The test tone burst signal is superimposed on a baseline signal corresponding to the lower limit of reference range

Test frequency:

4000 Hz

Integration time:

10 sec

Single burst duration:

1 msec

Rms level	Level reduced by	Expected level	Actual level	Tolerance	Deviation
at overload (dB)	1 dB	dB	dB	dB	dB
122.0	121.0	81.0	81.0	2.2	0.0

ACOUSTIC TEST

The acoustic test of the complete SLM is tested at the frequency 125 Hz and 8000 Hz using a B&K type 4226 Multifunction Acoustic Calibrator. The test is performed in A weighting.

Frequency	Expected level	Actual level	Tolerance (dB)		Deviation
Hz	dB	Measured (dB)	+	-	dB
1000	94.0	94.0	0.0	0.0	0.0
125	77.9	78.2	1.0	1.0	0.3
8000	92.9	93.6	1.5	3.0	0.7

----END-----

Form No.: CAWS 152/Issue 1/Rev. B/01/02/2007



香港黃竹坑道37號利達中心12樓 12/F., Leader Centre, 37 Wong Chuk Hang Road, Aberdeen, Hong Kong. E-mail: smec@cigismec.com Website: www.cigismec.com Tel: (852) 2873 6860 Fax: (852) 2555 7533



2



CERTIFICATE OF CALIBRATION

Certificate No.:

20CA0616 03-02

Page:

of

Item tested

Description:

Acoustical Calibrator (Class 1)

Manufacturer: Type/Model No.: Pulsar 100B

Type/Model No.: Serial/Equipment No.: Adaptors used:

039507 Yes

Item submitted by

Customer:

Apex Testing & Certification Ltd.

Address of Customer:

Unit D6A, 10/F, TML Tower, 3 Hoi Shing Road, Tsuen Wan, N.T.

Request No.: Date of receipt:

16-Jun-2020

Date of test:

20-Jun-2020

Reference equipment used in the calibration

Description: Model: Serial No. **Expiry Date:** Traceable to: Lab standard microphone B&K 4180 2412857 11-May-2021 SCL B&K 2673 Preamplifier 2743150 03-Jun-2021 **CEPREI** Measuring amplifier B&K 2610 2346941 03-Jun-2021 **CEPREI** Signal generator DS 360 33873 19-May-2021 **CEPREI** Digital multi-meter 34401A US36087050 19-May-2021 **CEPREI** Audio analyzer 8903B GB41300350 18-May-2021 **CEPREI** Universal counter 53132A MY40003662 18-May-2021 **CEPREI**

Ambient conditions

Temperature:

22 ± 1 °C

Relative humidity:

55 ± 10 %

Air pressure:

1005 ± 5 hPa

Test specifications

- The Sound Calibrator has been calibrated in accordance with the requirements as specified in IEC 60942 1997 Annex B and the lab calibration procedure SMTP004-CA-156.
- 2, The calibrator was tested with its axis vertical facing downwards at the specific frequency using insert voltage technique.
- 3, The results are rounded to the nearest 0.01 dB and 0.1 Hz and have not been corrected for variations from a reference pressure of 1013.25 hectoPascals as the maker's information indicates that the instrument is insensitive to pressure changes.

Test results

This is to certify that the sound calibrator conforms to the requirements of annex B of IEC 60942: 1997 for the conditions under which the test was performed. This does not imply that the sound calibrator meets IEC 60942 under any other conditions.

Details of the performed measurements are presented on page 2 of this certificate.

Feng Junqi

Approved Signatory:

Date:

22-Jun-2020

Company Chop:

Comments: The results reported in this certificate refer to the condition of the instrument on the date of calibration and carry no implication regarding the long-term stability of the instrument.

© Soils & Materials Engineering Co Ltd

Form No.CARP156-1/Issue 1/Rev.D/01/03/2007



香港 黄 竹 坑 道 3 7 號 利 達 中 心 1 2 樓 12/F., Leader Centre, 37 Wong Chuk Hang Road, Aberdeen, Hong Kong. E-mail: smec@cigismec.com Website: www.cigismec.com Tel: (852) 2873 6860 Fax: (852) 2555 7533



CERTIFICATE OF CALIBRATION

(Continuation Page)

Certificate No.:

20CA0616 03-02

Page:

2

2

1, Measured Sound Pressure Level

The output Sound Pressure Level in the calibrator head was measured at the setting and frequency shown using a calibrated laboratory standard microphone and insert voltage technique. The results are given in below with the estimated uncertainties.

(Output level in dB re 20 µPa)

of

Frequency	Output Sound Pressure	Measured Output	Estimated Expanded
Shown	Level Setting	Sound Pressure Level	Uncertainty
Hz	dB	dB	dB
1000	94.00	94.10	0.10

2, Sound Pressure Level Stability - Short Term Fluctuations

The Short Term Fluctuations was determined by measuring the maximum and minimum of the fast weighted DC output of the B&K 2610 measuring amplifier over a 20 second time interval as required in the standard. The Short Term Fluctuation was found to be:

At 1000 Hz

STF = 0.009 dB

Estimated expanded uncertainty

0.005 dB

3, Actual Output Frequency

The determination of actual output frequency was made using a B&K 4180 microphone together with a B&K 2673 preamplifier connected to a B&K 2610 measuring amplifier. The AC output of the B&K 2610 was taken to an universal counter which was used to determine the frequency averaged over 20 second of operation as required by the standard. The actual output frequency at 1 KHz was:

At 1000 Hz

Actual Frequency = 997.6 Hz

Estimated expanded uncertainty

0.1 Hz

Coverage factor k = 2.2

4, Total Noise and Distortion

For the Total Noise and Distortion measurement, the unfiltered AC output of the B&K 2610 measuring amplifier was connected to an Agilent Type 8903 B distortion analyser. The TND result at 1 KHz was:

At 1000 Hz

TND = 0.9 %

Estimated expanded uncertainty

0.7 %

The expanded uncertainties have been calculated in accordance with the ISO Publication "Guide to the expression of uncertainty in measurement", and gives an interval estimated to have a level of confidence of 95%. A coverage factor of 2 is assumed unless explicitly stated.

Calibrated by:

End

Cho

Date:

Fung Chi Yip 20-Jun-2020 Checked by:

Date:

Shek Kwong Tat 22-Jun-2020

The standard(s) and equipment used in the calibration are traceable to national or international recognised standards and are calibrated on a schedule to maintain the required accuracy level.

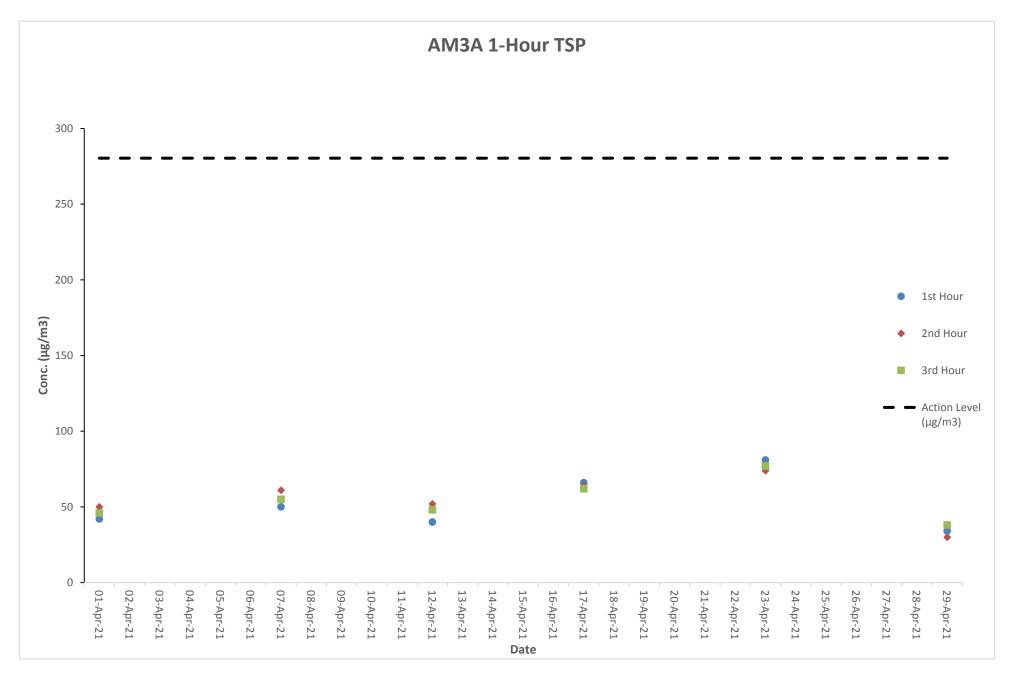
© Soils & Materials Engineering Co., Ltd.

Form No.CARP156-2/Issue 1/Rev.C/01/05/2005

G. Graphical Plots of the Monitoring Results

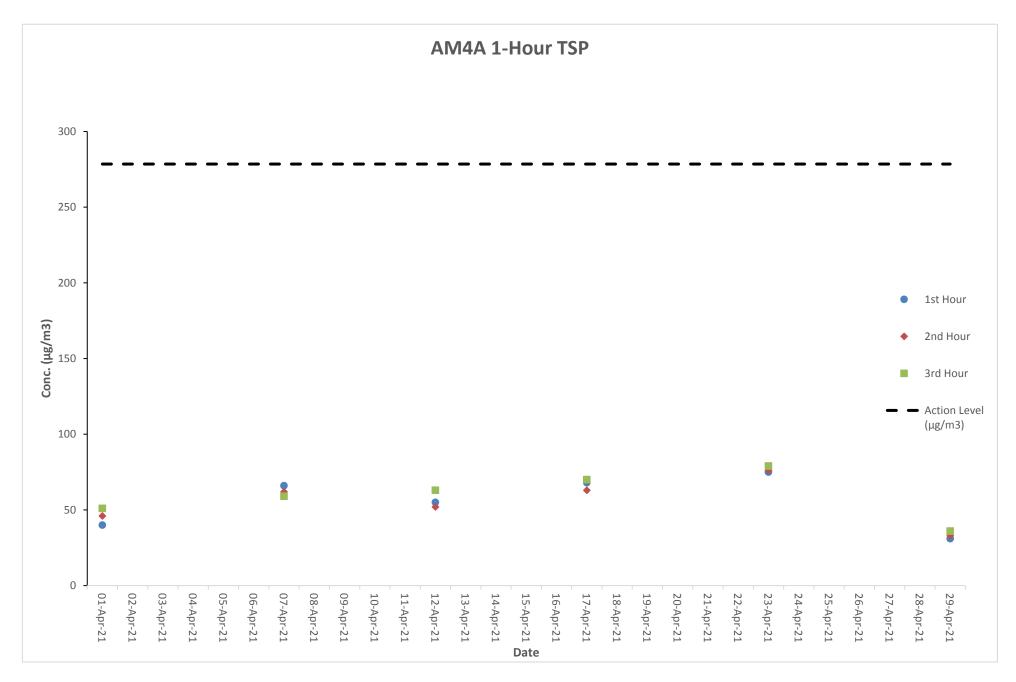
Air Quality Monitoring Result at Station AM3A (1-hour TSP)

Date	Date Weather Time			C	onc. (µg/m3	Action	Limit	
Date	Condition	Start	Finish	1st Hour	2nd Hour	3rd Hour	Level	Level
01-Apr-21	Cloudy	8:11	11:11	42	50	46	280.4	500
07-Apr-21	Fine	14:20	17:20	50	61	55	280.4	500
12-Apr-21	Cloudy	8:20	11:20	40	52	48	280.4	500
17-Apr-21	Cloudy	13:55	16:55	66	64	62	280.4	500
23-Apr-21	Fine	8:11	11:11	81	74	77	280.4	500
29-Apr-21	Cloudy	14:13	17:13	34	30	38	280.4	500



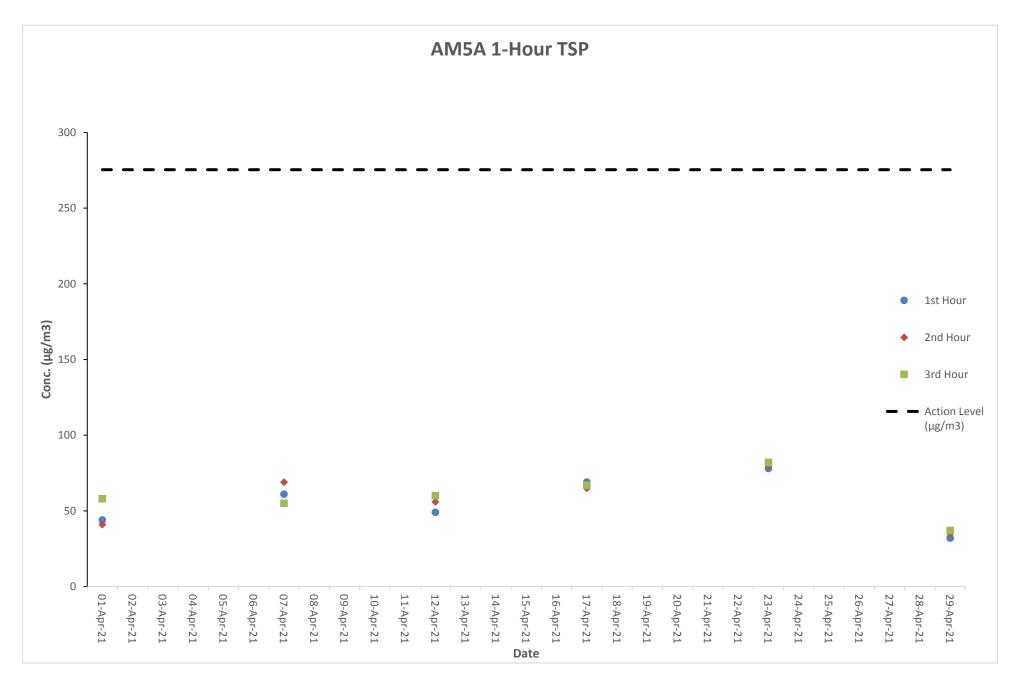
Air Quality Monitoring Result at Station AM4A (1-hour TSP)

Date	Weather	Time		C	onc. (µg/m3	3)	Action	Limit
Date	Condition	Start	Finish	1st Hour	2nd Hour	3rd Hour	Level	Level
01-Apr-21	Cloudy	8:19	11:19	40	46	51	278.5	500
07-Apr-21	Fine	14:28	17:28	66	62	59	278.5	500
12-Apr-21	Cloudy	8:28	11:28	55	52	63	278.5	500
17-Apr-21	Cloudy	14:03	17:03	68	63	70	278.5	500
23-Apr-21	Fine	8:19	11:19	75	76	79	278.5	500
29-Apr-21	Cloudy	14:21	17:21	31	33	36	278.5	500



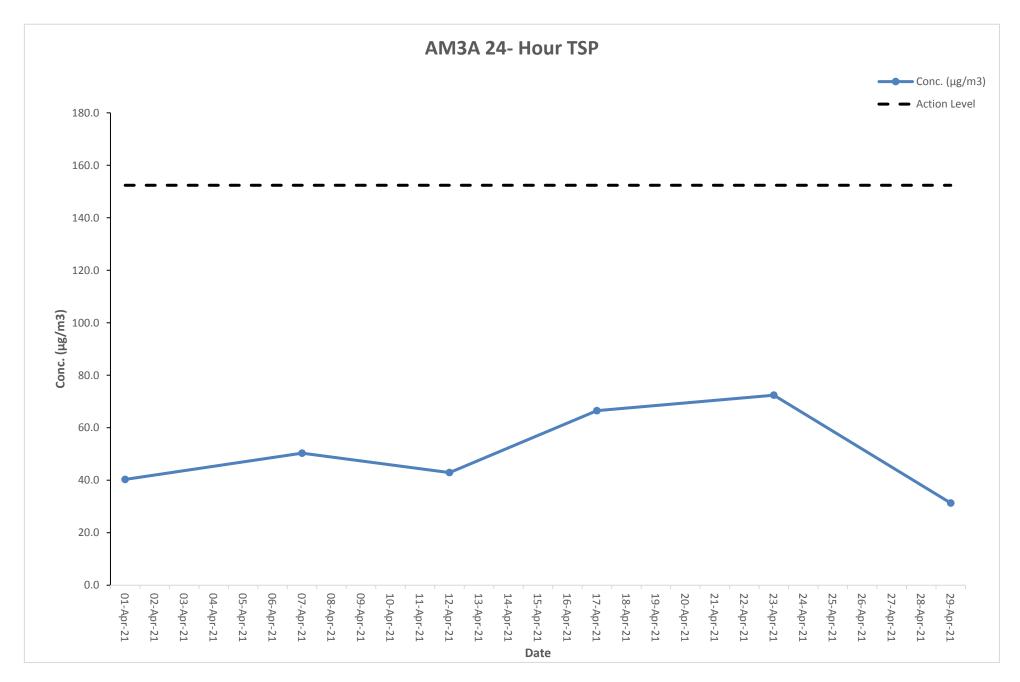
Air Quality Monitoring Result at Station AM5A (1-hour TSP)

Date	Weather	Time		C	conc. (µg/m	3)	Action	Limit
Date	Condition	Start	Finish	1st Hour	2nd Hour	3rd Hour	Level	Level
01-Apr-21	Cloudy	8:34	11:34	44	41	58	275.4	500
07-Apr-21	Fine	14:45	17:45	61	69	55	275.4	500
12-Apr-21	Cloudy	8:43	11:43	49	56	60	275.4	500
17-Apr-21	Cloudy	14:20	17:20	69	65	67	275.4	500
23-Apr-21	Fine	8:34	11:34	78	80	82	275.4	500
29-Apr-21	Cloudy	14:29	17:29	32	35	37	275.4	500



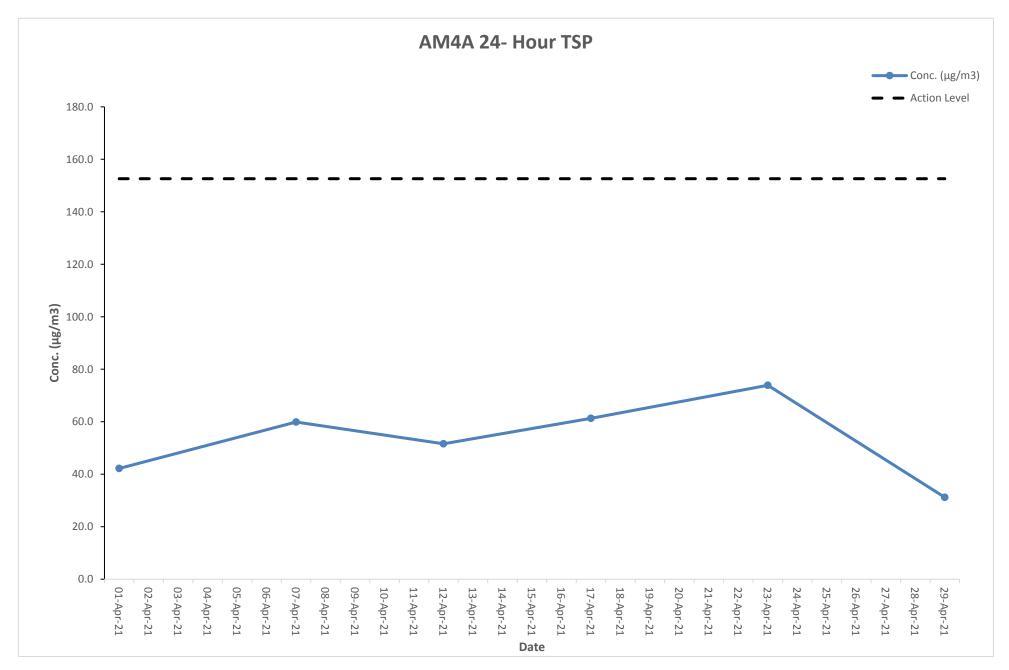
Air Quality Monitoring Result at Station AM3A (24-hour TSP)

Sta	ırt	Fini	sh	Filter W	eight (g)	Elapsed Tii	ne Reading	Sampling	Flov	v Rate (m	n³/min)	Conc.	Weather	Action	Limit
Date	Time	Date	Time	Initial	Final	Initial	Final	Time (hrs)	Initial	Final	Average	(µg/m3)	Condition	Level	Level
01-Apr-21	10:00AM	02-Apr-21	10:00AM	2.8048	2.8697	1796.8	1820.8	24	1.12	1.12	1.12	40.3	Fine	152.4	260
07-Apr-21	10:00AM	08-Apr-21	10:00AM	2.8069	2.8879	1820.8	1844.8	24	1.12	1.12	1.12	50.3	Fine	152.4	260
12-Apr-21	10:00AM	13-Apr-21	10:00AM	2.8058	2.8749	1844.8	1868.8	24	1.12	1.12	1.12	42.9	Fine	152.4	260
17-Apr-21	10:00AM	18-Apr-21	10:00AM	2.8049	2.9119	1868.8	1892.8	24	1.12	1.12	1.12	66.5	Rainy	152.4	260
23-Apr-21	10:00AM	24-Apr-21	10:00AM	2.8016	2.9181	1892.8	1916.8	24	1.12	1.12	1.12	72.4	Fine	152.4	260
29-Apr-21	10:00AM	30-Apr-21	10:00AM	2.8044	2.8547	1916.8	1940.8	24	1.12	1.12	1.12	31.3	Cloudy	152.4	260



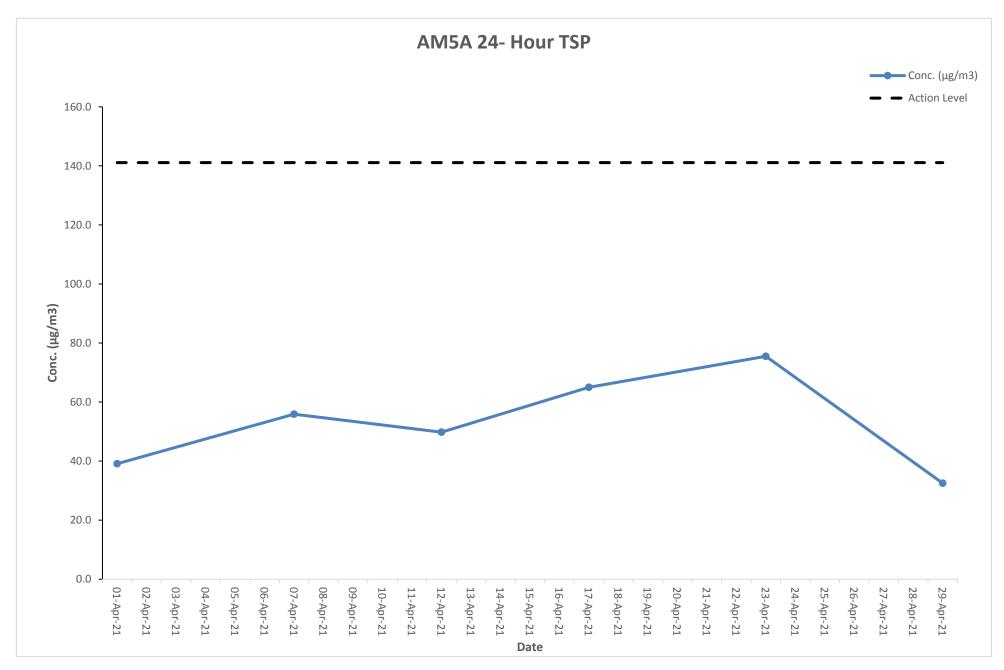
Air Quality Monitoring Result at Station AM4A (24-hour TSP)

Sta	ırt	Fini	sh	Filter W	eight (g)	Elapsed Ti	ne Reading	Sampling	Flov	v Rate (m	n³/min)	Conc.	Weather	Action	Limit
Date	Time	Date	Time	Initial	Final	Initial	Final	Time (hrs)	Initial	Final	Average	(µg/m3)	Condition	Level	Level
01-Apr-21	10:00AM	02-Apr-21	10:00AM	2.8055	2.8735	2216.4	2240.4	24	1.12	1.12	1.12	42.2	Fine	152.6	260
07-Apr-21	10:00AM	08-Apr-21	10:00AM	2.8038	2.9002	2240.4	2264.4	24	1.12	1.12	1.12	59.9	Fine	152.6	260
12-Apr-21	10:00AM	13-Apr-21	10:00AM	2.8029	2.8860	2264.4	2288.4	24	1.12	1.12	1.12	51.6	Fine	152.6	260
17-Apr-21	10:00AM	18-Apr-21	10:00AM	2.8022	2.9008	2288.4	2312.4	24	1.12	1.12	1.12	61.3	Rainy	152.6	260
23-Apr-21	10:00AM	24-Apr-21	10:00AM	2.8086	2.9276	2312.4	2336.4	24	1.12	1.12	1.12	73.9	Fine	152.6	260
29-Apr-21	10:00AM	30-Apr-21	10:00AM	2.8027	2.8529	2336.4	2360.4	24	1.12	1.12	1.12	31.2	Cloudy	152.6	260



Air Quality Monitoring Result at Station AM5A (24-hour TSP)

Sta	nrt	Fini	sh	Filter W	eight (g)	Elapsed Tir	ne Reading	Sampling	Flov	v Rate (m	n³/min)	Conc.	Weather	Action	Limit
Date	Time	Date	Time	Initial	Final	Initial	Final	Time (hrs)	Initial	Final	Average	(µg/m3)	Condition	Level	Level
01-Apr-21	10:00AM	02-Apr-21	10:00AM	2.8024	2.8653	2356.6	2380.6	24	1.12	1.12	1.12	39.1	Fine	141.1	260
07-Apr-21	10:00AM	08-Apr-21	10:00AM	2.8052	2.8951	2380.6	2404.6	24	1.12	1.12	1.12	55.9	Fine	141.1	260
12-Apr-21	10:00AM	13-Apr-21	10:00AM	2.8015	2.8816	2404.6	2428.6	24	1.12	1.12	1.12	49.8	Fine	141.1	260
17-Apr-21	10:00AM	18-Apr-21	10:00AM	2.8068	2.9114	2428.6	2452.6	24	1.12	1.12	1.12	65.0	Rainy	141.1	260
23-Apr-21	10:00AM	24-Apr-21	10:00AM	2.8023	2.9239	2452.6	2476.6	24	1.12	1.12	1.12	75.5	Fine	141.1	260
29-Apr-21	10:00AM	30-Apr-21	10:00AM	2.8027	2.8550	2476.6	2500.6	24	1.12	1.12	1.12	32.5	Cloudy	141.1	260

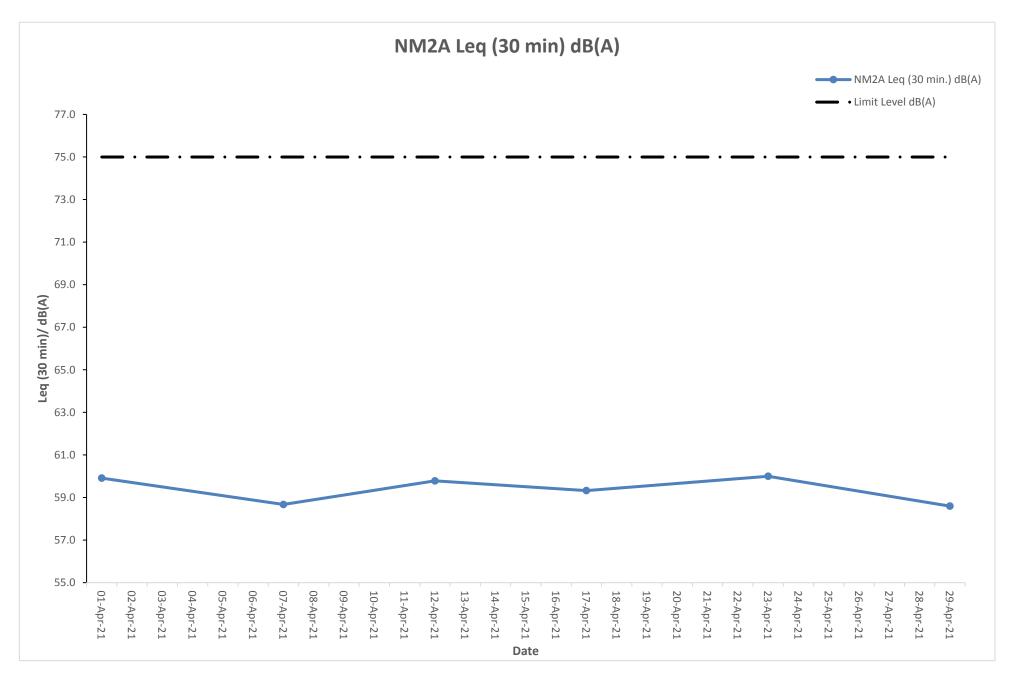


Noise Monitoring Result at Station NM2A

Date	Time	Measured L10 dB(A)	Measured L90 dB(A)	Leq (30 min.) dB(A)
01-Apr-21	8:11	66.8	59.6	
01-Apr-21	8:16	64.9	58.4	
01-Apr-21	8:21	62.3	57.5	59.9
01-Apr-21	8:26	66.3	59.1	59.9
01-Apr-21	8:31	66.5	59.2	
01-Apr-21	8:36	64.5	58.3	
07-Apr-21	14:20	62.8	57.4	
07-Apr-21	14:25	64.2	58.5	
07-Apr-21	14:30	62.9	57.4	58.7
07-Apr-21	14:35	64.6	58.4	30.7
07-Apr-21	14:40	62.4	57.6	
07-Apr-21	14:45	62.0	57.2	
12-Apr-21	8:20	61.3	58.0	
12-Apr-21	8:25	65.3	58.6	
12-Apr-21	8:30	63.3	57.6	59.8
12-Apr-21	8:35	62.4	57.3	39.0
12-Apr-21	8:40	64.6	58.1	
12-Apr-21	8:45	65.5	57.3	
17-Apr-21	13:55	64.9	57.6	
17-Apr-21	14:00	65.8	56.4	
17-Apr-21	14:05	63.5	55.4	59.3
17-Apr-21	14:10	64.7	56.7	59.5
17-Apr-21	14:15	65.0	53.2	
17-Apr-21	14:20	64.4	54.9	
23-Apr-21	8:11	64.7	54.3	
23-Apr-21	8:16	63.8	54.8	
23-Apr-21	8:21	65.2	55.9	60.0
23-Apr-21	8:26	64.9	56.7	00.0
23-Apr-21	8:31	63.3	54.6	
23-Apr-21	8:36	64.5	55.5	
29-Apr-21	14:13	66.9	56.9	
29-Apr-21	14:18	67.5	55.6	
29-Apr-21	14:23	65.2	55.6	58.6
29-Apr-21	14:28	65.3	55.1	50.0
29-Apr-21	14:33	64.0	55.3	
29-Apr-21	14:38	64.1	55.0	



The station set-up of a façade measurement at station NM2A.

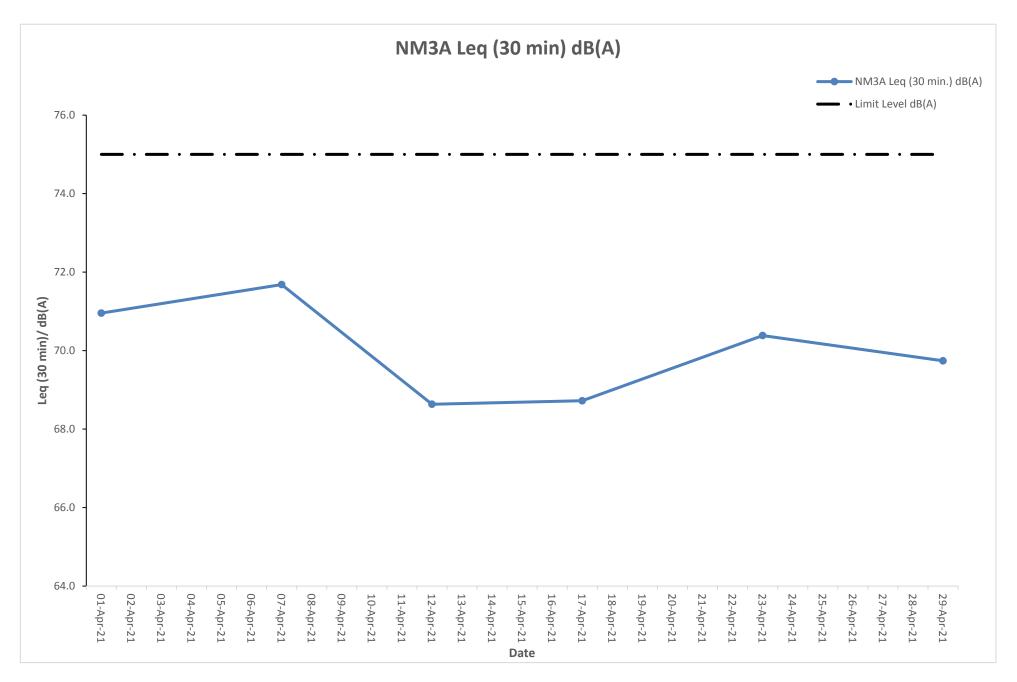


Noise Monitoring Result at Station NM3A

Date	Time	Measured L10 dB(A)	Measured L90 dB(A)	Leq (30 min.) dB(A)
01-Apr-21	9:41	75.6	70.5	• • • • • • • • • • • • • • • • • • • •
01-Apr-21	9:46	77.4	69.5	
01-Apr-21	9:51	75.2	70.5	71.0
01-Apr-21	9:56	77.3	69.2	71.0
01-Apr-21	10:01	77.8	69.2	
01-Apr-21	10:06	75.6	70.4	
07-Apr-21	15:53	78.5	69.5	
07-Apr-21	15:58	75.9	70.6	
07-Apr-21	16:03	75.6	70.4	71.7
07-Apr-21	16:08	75.2	70.2	7 1.7
07-Apr-21	16:13	75.2	70.6	
07-Apr-21	16:18	75.8	70.4	
12-Apr-21	9:50	69.7	66.2	
12-Apr-21	9:55	68.2	65.5	
12-Apr-21	10:00	70.3	66.1	68.6
12-Apr-21	10:05	69.9	66.9	00.0
12-Apr-21	10:10	68.9	67.1	
12-Apr-21	10:15	70.1	68.6	
17-Apr-21	15:28	71.2	64.2	
17-Apr-21	15:33	70.8	63.9	
17-Apr-21	15:38	71.9	62.5	68.7
17-Apr-21	15:43	72.0	63.7	00.7
17-Apr-21	15:48	70.1	64.0	
17-Apr-21	15:53	72.3	62.8	
23-Apr-21	9:41	72.8	63.5	
23-Apr-21	9:46	71.3	64.7	
23-Apr-21	9:51	71.5	63.8	70.4
23-Apr-21	9:56	72.0	64.2	70.4
23-Apr-21	10:01	71.1	65.0	
23-Apr-21	10:06	72.6	65.9	
29-Apr-21	15:55	74.4	66.8	
29-Apr-21	16:00	72.7	67.8	
29-Apr-21	16:05	71.7	65.9	69.7
29-Apr-21	16:10	72.1	67.5	09.1
29-Apr-21	16:15	74.0	64.4	
29-Apr-21	16:20	72.5	66.6	



The station set-up of a façade measurement at station NM3A.

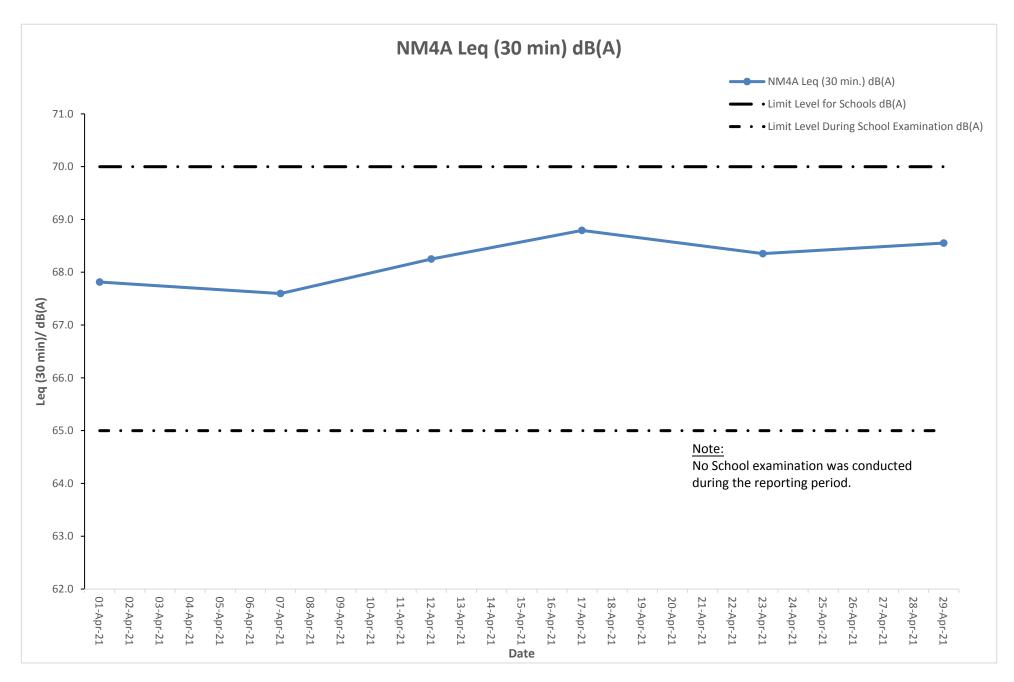


Noise Monitoring Result at Station NM4A

Date	Time	Measured L10 dB(A)	Measured L90 dB(A)	Leq (30 min.) dB(A)
01-Apr-21	10:16	69.9	66.6	
01-Apr-21	10:21	68.6	64.5	
01-Apr-21	10:26	69.2	65.6	67.8
01-Apr-21	10:31	68.3	65.4	07.0
01-Apr-21	10:36	69.2	65.2	
01-Apr-21	10:41	68.4	64.2	
07-Apr-21	16:28	69.3	66.4	
07-Apr-21	16:33	69.4	66.3	
07-Apr-21	16:38	67.2	65.3	67.6
07-Apr-21	16:43	68.5	65.5	07.0
07-Apr-21	16:48	67.8	65.5	
07-Apr-21	16:53	69.4	66.5	
12-Apr-21	10:25	69.0	64.4	
12-Apr-21	10:30	69.4	66.5	
12-Apr-21	10:35	69.9	65.9	68.2
12-Apr-21	10:40	68.6	64.7	00.2
12-Apr-21	10:45	69.2	66.8	
12-Apr-21	10:50	68.9	64.3	
17-Apr-21	16:03	69.9	65.7	
17-Apr-21	16:08	69.6	66.8	
17-Apr-21	16:13	69.4	65.2	68.8
17-Apr-21	16:18	68.5	66.1	00.0
17-Apr-21	16:23	69.5	67.3	
17-Apr-21	16:28	69.8	65.5	
23-Apr-21	10:16	68.9	64.5	
23-Apr-21	10:21	69.4	65.6	
23-Apr-21	10:26	68.8	64.8	68.4
23-Apr-21	10:31	68.9	67.2	00.4
23-Apr-21	10:36	69.2	66.3	
23-Apr-21	10:41	69.5	65.5	
29-Apr-21	16:30	69.5	65.6	
29-Apr-21	16:35	68.4	64.3	
29-Apr-21	16:40	69.6	66.2	68.6
29-Apr-21	16:45	69.3	64.8	00.0
29-Apr-21	16:50	68.1	65.7	
29-Apr-21	16:55	69.2	65.2	



The station set-up of a façade measurement at station NM4A.



Noise Monitoring Result at Station NM5A

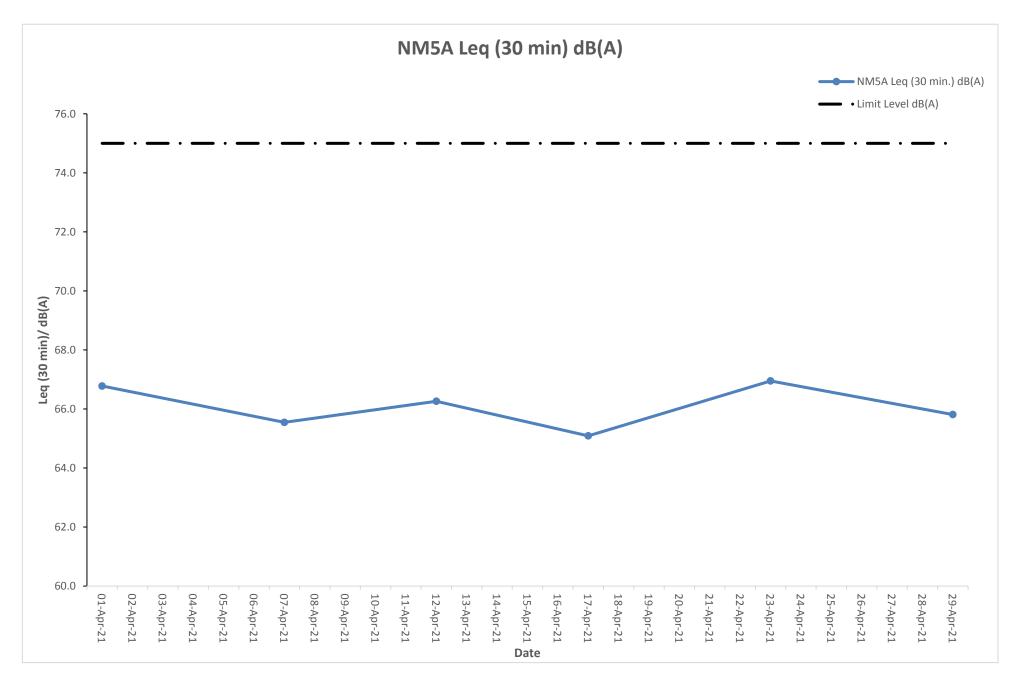
Date	Time	Measured L10 dB(A)	Measured L90 dB(A)	Leq (30 min.) dB(A)	Leq (30 min.) +3 dB(A)	
01-Apr-21	9:01	65.8	60.2	, , ,	, , ,	
01-Apr-21	9:06	64.1	59.6			
01-Apr-21	9:11	67.3	61.5	62.0	66.8	
01-Apr-21	9:16	67.8	61.8	63.8	00.8	
01-Apr-21	9:21	65.7	60.8			
01-Apr-21	9:26	65.3	60.4			
07-Apr-21	15:12	64.4	59.5			
07-Apr-21	15:17	65.3	60.3			
07-Apr-21	15:22	64.9	59.6	62.5	65.5	
07-Apr-21	15:27	64.6	59.2	62.5	65.5	
07-Apr-21	15:32	64.5	59.4			
07-Apr-21	15:37	64.2	59.2			
12-Apr-21	9:10	63.7	61.1			
12-Apr-21	9:15	64.4	59.8			
12-Apr-21	9:20	64.9	59.5	63.3	66.3	
12-Apr-21	9:25	63.9	61.2	63.3	00.3	
12-Apr-21	9:30	66.2	61.9			
12-Apr-21	9:35	65.8	60.6			
17-Apr-21	14:47	66.9	60.4			
17-Apr-21	14:52	65.8	59.1		65.1	
17-Apr-21	14:57	67.1	60.8	62.1		
17-Apr-21	15:02	66.3	59.5	62.1	65.1	
17-Apr-21	15:07	65.5	58.3			
17-Apr-21	15:12	66.7	60.0			
23-Apr-21	9:01	69.3	55.5			
23-Apr-21	9:06	70.2	56.4			
23-Apr-21	9:11	69.5	54.3	62.0	66.0	
23-Apr-21	9:16	68.8	56.2	63.9	66.9	
23-Apr-21	9:21	68.2	55.8			
23-Apr-21	9:26	67.8	56.1			
29-Apr-21	15:14	65.9	59.3			
29-Apr-21	15:19	69.3	58.1			
29-Apr-21	15:24	68.2	57.4	60.0	GE 9	
29-Apr-21	15:29	69.3	58.4	62.8	65.8	
29-Apr-21	15:34	66.2	56.9			
29-Apr-21	15:39	65.9	58.2			

Remarks:

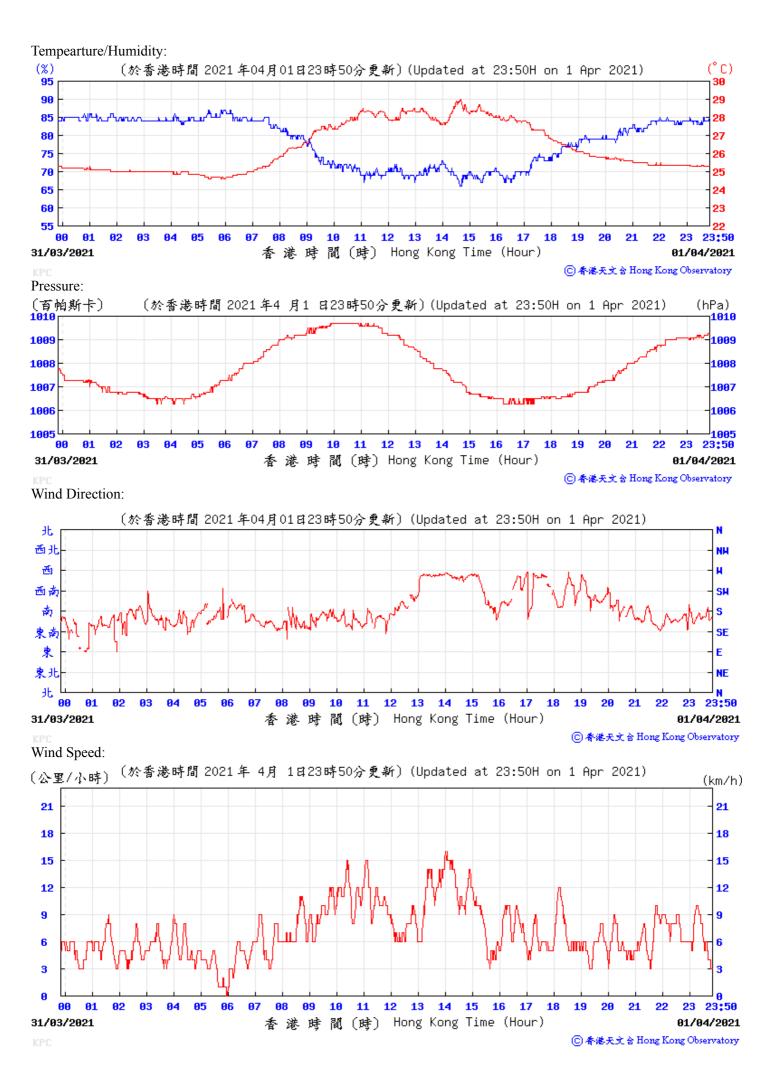
+3dB(A) correction was applied to free-field measurement.

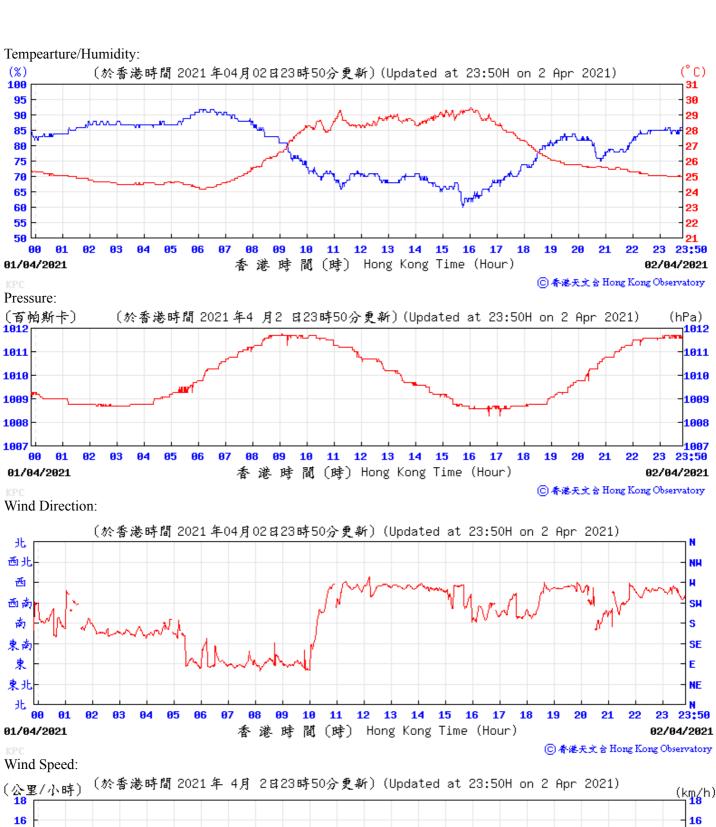


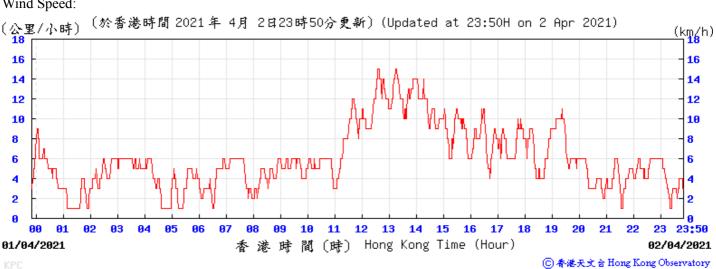
The station set-up of a free-field measurement at station NM5A.

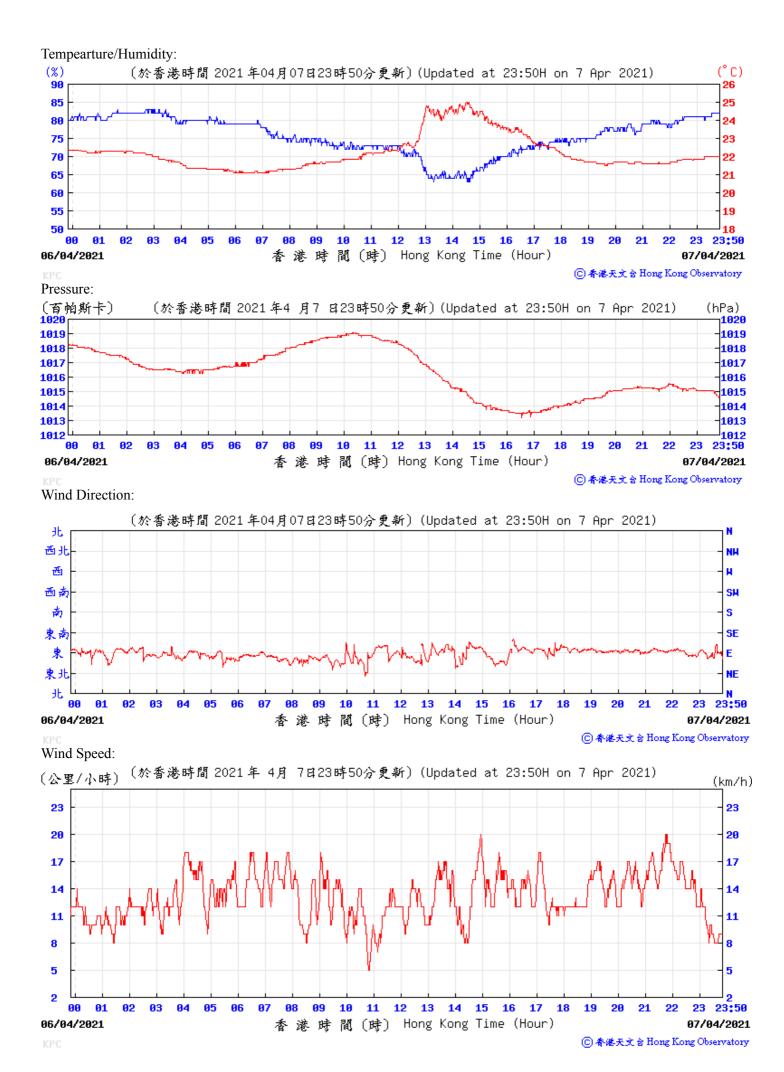


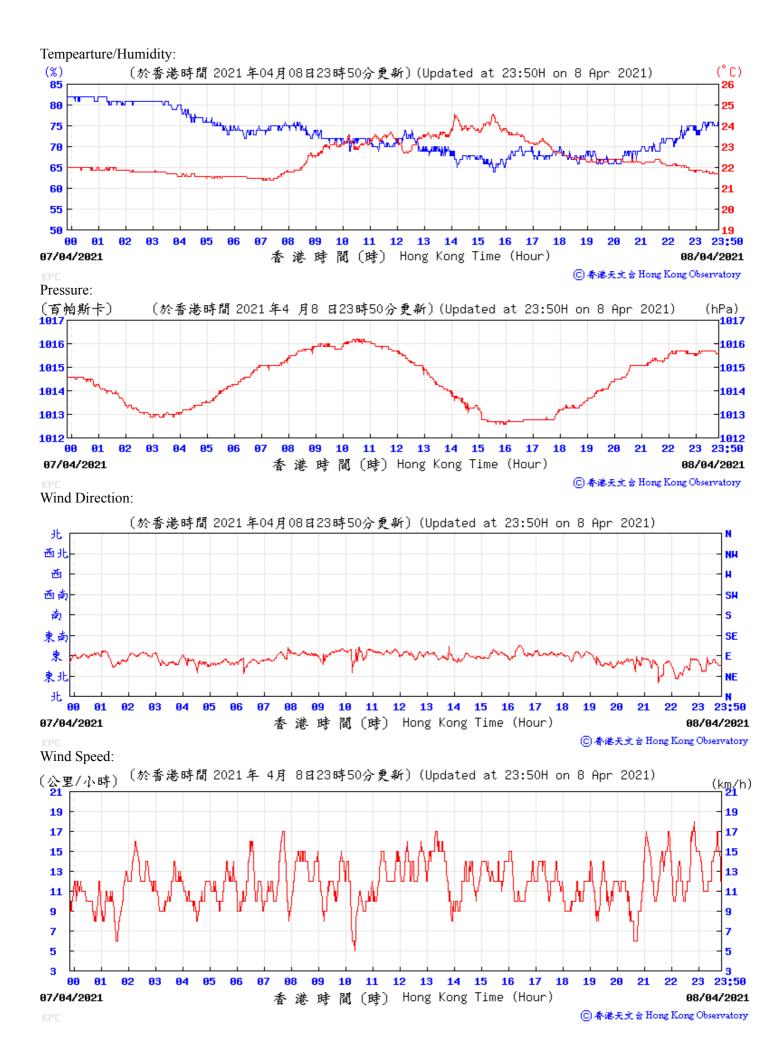
H. Meteorological Data Extracted from Hong Kong Observatory

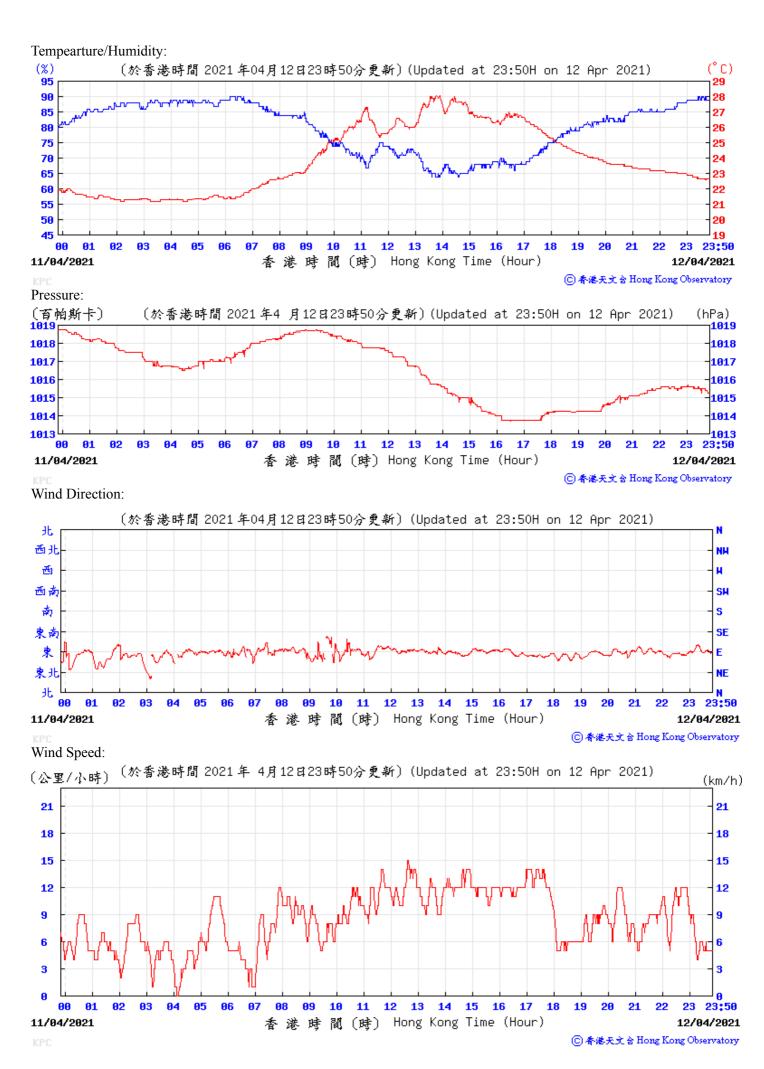


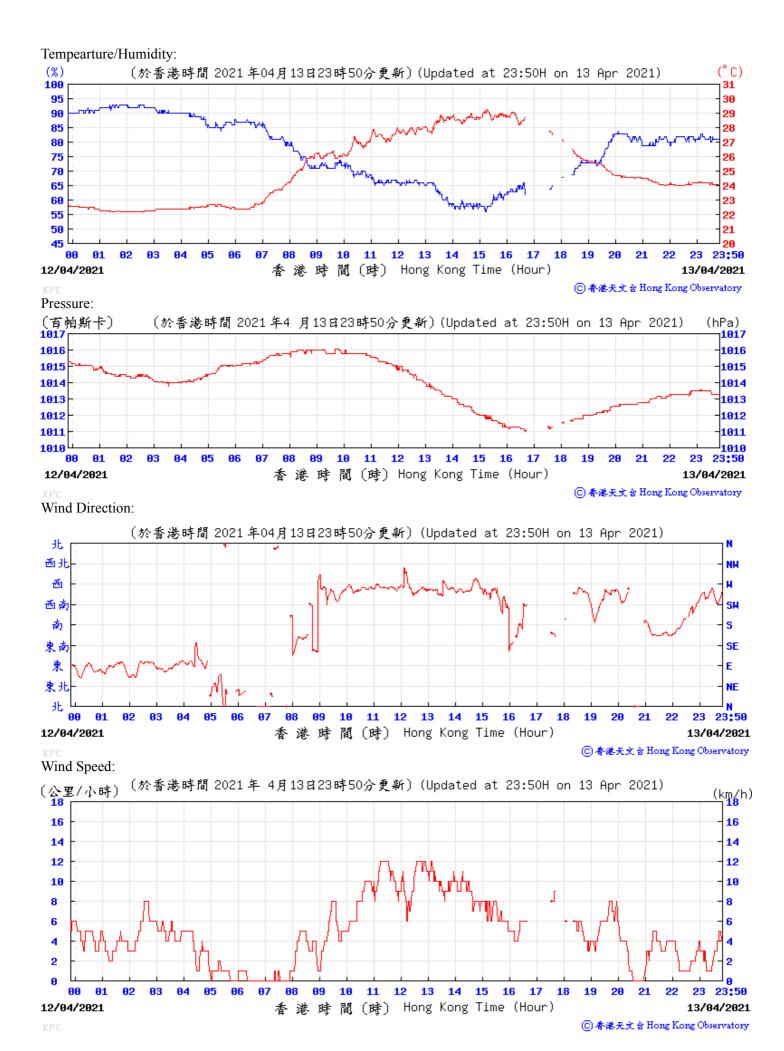


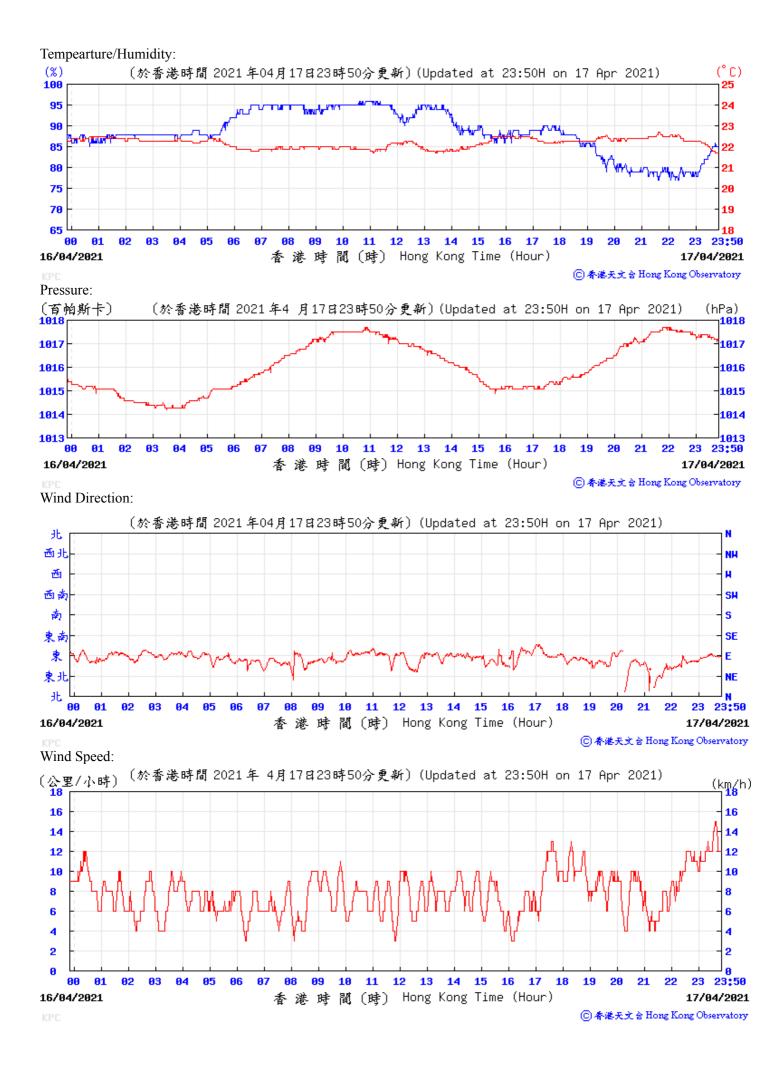


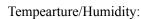






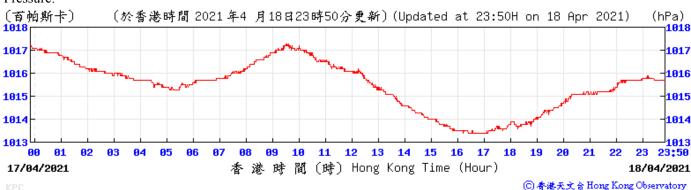




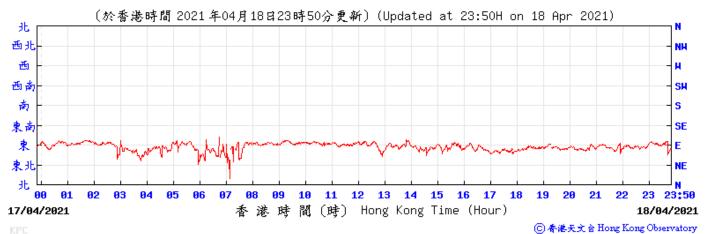




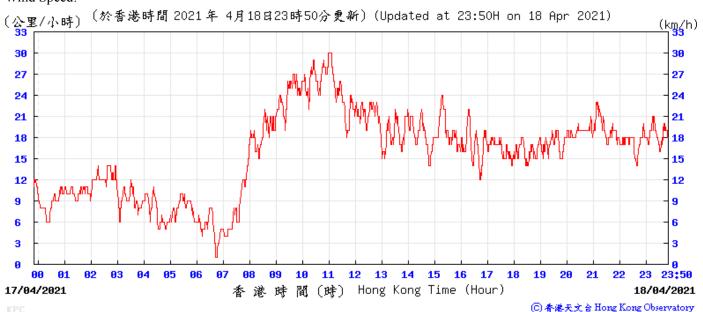
Pressure:



Wind Direction:



Wind Speed:





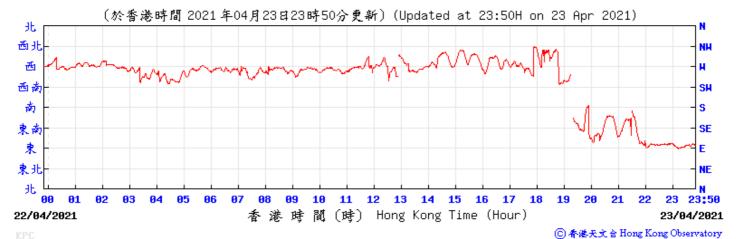
9 23:50 22/04/2021 港時間(時) Hong Kong Time (Hour) 23/04/2021 ⑥ 香港天文 含 Hong Kong Observatory

(°c)

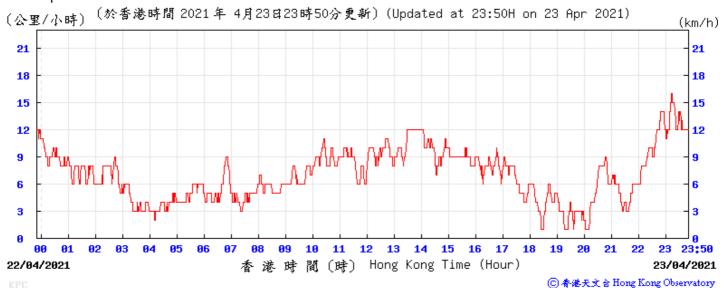
Pressure:

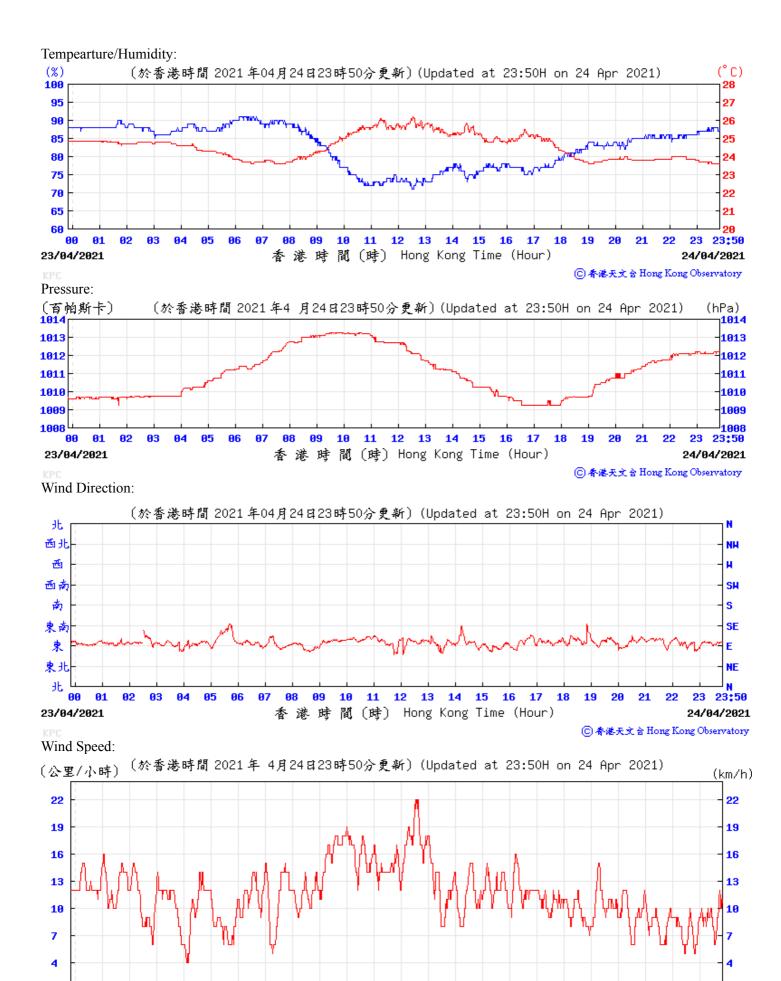


Wind Direction:



Wind Speed:





05 06 07

10

12

13

14

閻 (蛙) Hong Kong Time (Hour)

15 16

17

18

19

21

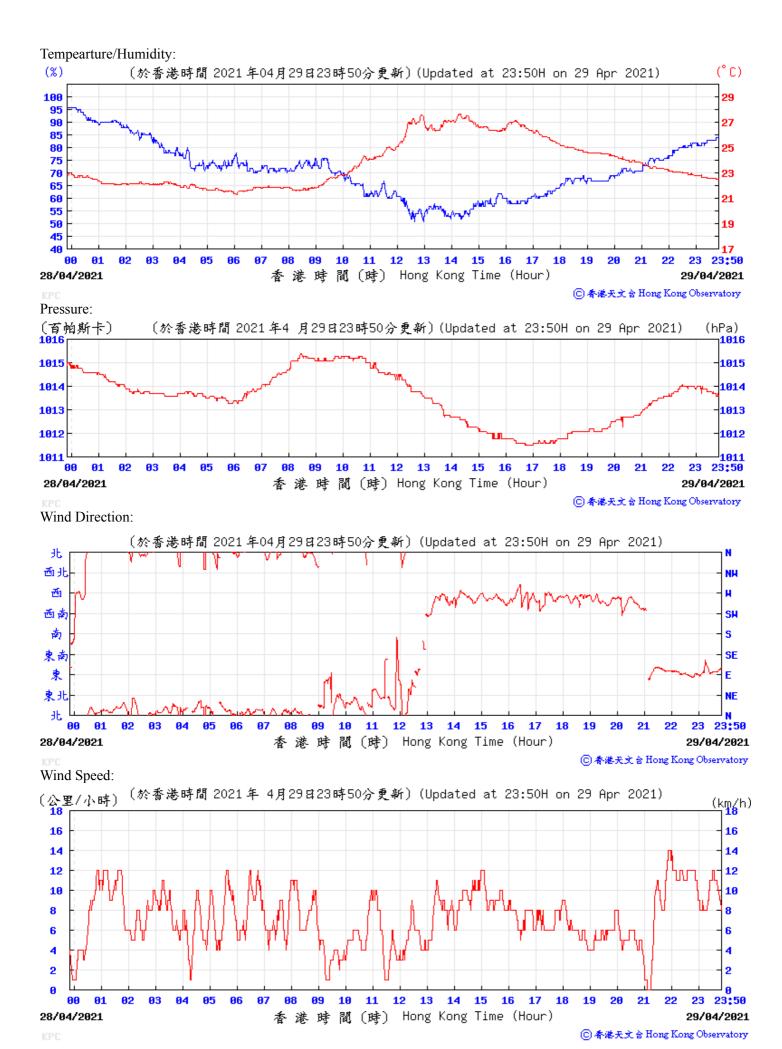
⑥ 香港天文台 Hong Kong Observatory

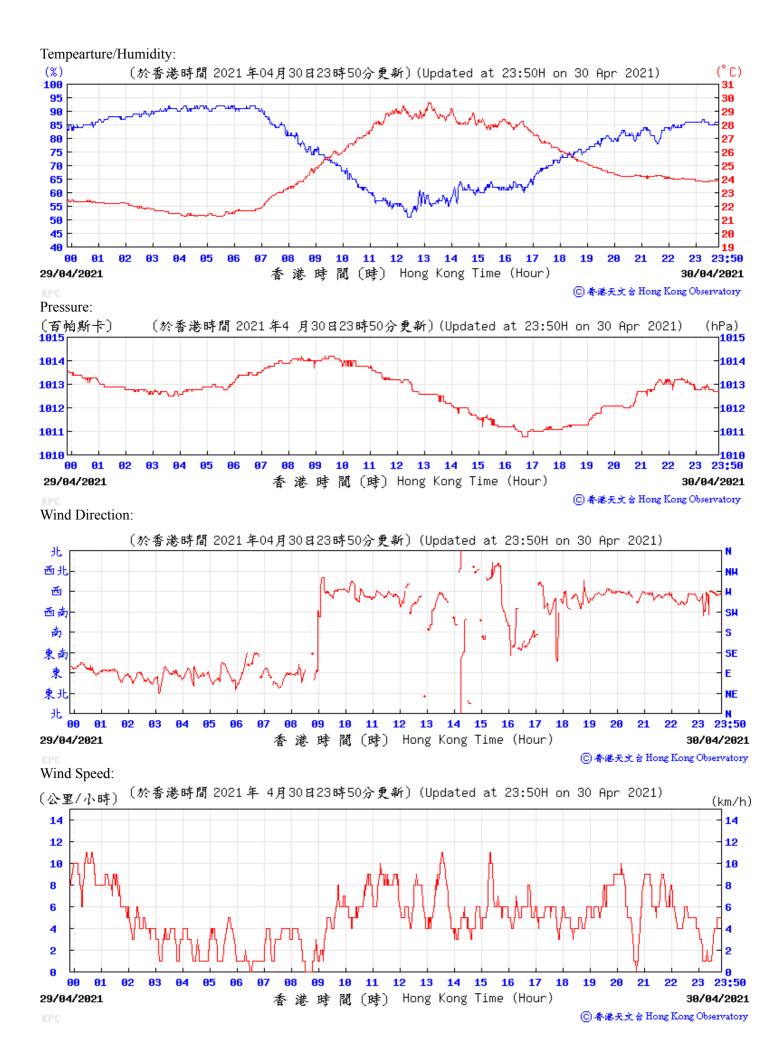
23 23:50

24/04/2021

00 01

23/04/2021





I. Waste Flow table

Table I-1: Monthly Waste Flow Table for Zone 2A

	А	ctual Quan	tities of Iner	t C&D Mate	rials Gener	ated Monthl	у	Actual Quantities of C&D Materials Generated Monthly					
Month	Total Quantity Generated	Hard Rocks and Large Broken Concrete		Reused in other Projects	Disposed as Public Fill	Disposed to Sroting Facility	Imported Fill	Metals	Paper/ Cardboard Packaging	Plastics	Wood/ Timber	Chemical Waste	Others, e.g. General Refuse
	(in tonnes)	(in tonnes)	(in tonnes)	(in tonnes)	(in tonnes)	(in tonnes)	(in tonnes)	(in tonnes)	(in tonnes)	(in tonnes)	(in tonnes)	(in tonnes)	(in tonnes)
2020													
Oct	2623.48	0.00	0.00	0.00	2623.48	0.00	0.00	0.00	0.00	0.00	0.00	0.00	21.94
Nov	8838.69	0.00	685.23	1198.56	6954.90	0.00	1194.93	0.00	0.00	0.00	0.00	0.00	17.49
Dec	8890.70	0.00	510.59	1675.21	6704.90	0.00	51.51	0.00	0.00	0.00	0.00	0.00	11.75
Sub-total (2020)	20352.87	0.00	1195.82	2873.77	16283.28	0.00	1246.44	0.00	0.00	0.00	0.00	0.00	51.18
2021													
Jan	6849.66	0.00	52.90	0.00	6796.76	0.00	0.00	0.00	0.00	0.00	0.00	0.00	19.94
Feb	4591.95	0.00	0.00	0.00	4591.95	0.00	0.00	0.00	0.00	0.00	0.00	0.00	16.11
Mar	7318.44	0.00	0.00	339.94	6978.50	0.00	0.00	75.57	0.00	0.00	0.00	0.20	15.79
Apr	7208.22	0.00	0.00	1109.51	6098.71	0.00	0.00	0.00	0.00	0.00	0.00	0.40	19.29
Sub-total (2021)	25968.27	0.00	52.90	1449.45	24465.92	0.00	0.00	75.57	0.00	0.00	0.00	0.60	71.13
Total	47567.58	0.00	1248.72	4323.22	40749.20	0.00	1246.44	75.57	0.00	0.00	0.00	0.60	122.31

Note:

- 307.23 tonnes, 5791.48 tonnes of inert C&D material were disposed of as public fill to Tseung Kwan O Area 137 Public Fill, and Tuen Mun Area 38 respectively in the reporting month.
- For inert C&D materials reused in other projects, the projects refer to (1) EcoPark at Tuen Mun.

J. Environmental Mitigation Measures – Implementation Status

Table J-1: Environmental Mitigation Measures Implementation Status (Apr 2021)

EM&A	Recommendation Measures	Implementation Stage
Ref.		
Air Quality	Impact (Construction)	
2.1	General Dust Control Measures	✓
	Frequent water spraying for active construction areas (12 times a day or once every one hour), including Heavy	
	construction activities such as construction of buildings or roads, drilling, ground excavation, cut and fill operations	
	(i.e., earth moving)	
2.1	Best Practice For Dust Control	
	The relevant best practices for dust control as stipulated in the Air Pollution Control (construction Dust) Regulation	
	should be adopted to further reduce the construction dust impacts from the Project. These best practices include:	
	Good Site Management	Obs
	Good site management is important to help reducing potential air quality impact down to an acceptable	
	level. As a general guide, the Contractor should maintain high standard of housekeeping to prevent emission	
	of fugitive dust. Loading, unloading, handling and storage of raw materials, wastes or by-products should be carried out in a manner so as to minimise the release of visible dust emission. Any piles of materials	
	accumulated on or around the work areas should be cleaned up regularly. Cleaning, repair and maintenance	
	of all plant facilities within the work areas should be carried out in a manner minimising generation of	
	fugitive dust emissions. The material should be handled properly to prevent fugitive dust emission before	
	cleaning.	
	Disturbed Parts of the Roads	✓
	 Each and every main temporary access should be paved with concrete, bituminous hardcore materials or 	•
	metal plates and kept clear of dusty materials; or	
	 Unpaved parts of the road should be sprayed with water or a dust suppression chemical so as to keep the 	✓
	entire road surface wet.	·
	Exposed Earth	N/A
	 Exposed earth should be properly treated by compaction, hydroseeding, vegetation planting or seating with 	No exposed earth in this
	latex, vinyl, bitumen within six months after the last construction activity on the site or part of the site where	•
	the exposed earth lies.	project.

	Troopininonation modelino	implementation stage
Ref.		
	Loading, Unloading or Transfer of Dusty Materials	✓
	 All dusty materials should be sprayed with water immediately prior to any loading or transfer operation so as to keep the dusty material wet. 	
	Debris Handling	✓
	 Any debris should be covered entirely by impervious sheeting or stored in a debris collection area sheltered on the top and the three sides. 	
	• Before debris is dumped into a chute, water should be sprayed so that it remains wet when it is dumped.	N/A
		No debris chute on-site
	Transport of Dusty Materials	✓
	• Vehicle used for transporting dusty materials/spoils should be covered with tarpaulin or similar material. The cover should extend over the edges of the sides and tailboards.	
	Wheel washing	✓
	 Vehicle wheel washing facilities should be provided at each construction site exit. Immediately before leaving the construction site, every vehicle should be washed to remove any dusty materials from its body and wheels. 	
	Use of vehicles	J
	• The speed of the trucks within the site should be controlled to about 10km/hour in order to reduce adverse dust impacts and secure the safe movement around the site.	·
	 Immediately before leaving the construction site, every vehicle should be washed to remove any dusty materials from its body and wheels. 	✓
	• Where a vehicle leaving the construction site is carrying a load of dusty materials, the load should be covered entirely by clean impervious sheeting to ensure that the dusty materials do not leak from the vehicle.	✓
	Site hoarding	✓
	 Where a site boundary adjoins a road, street, service lane or other area accessible to the public, hoarding of not less than 2.4m high from ground level should be provided along the entire length of that portion of the site boundary except for a site entrance or exit. 	

Implementation Stage

2.1 Best Practicable Means for Cement Works (Concrete Batching Plant)

The relevant best practices for dust control as stipulated in the Guidance Note on the Best Practicable Means for

EM&A

Recommendation Measures

All NRMMs operating on-site which are subject to emission control of Air Pollution Control (Non-road Mobile Machinery) (Emission) Regulation are approved/exempted (as the case may be) and affixed with the requisite approval/exemption labels.

Noise Impact (Construction)

3.1 **Good Site Practice**

Good site practice and noise management can significantly reduce the impact of construction site activities on nearby NSRs. The following package of measures should be followed during each phase of construction:

only well-maintained plant to be operated on-site and plant should be serviced regularly during the

N/A

No concrete batching plant in this project.

N/A

No concrete batching plant in this project.

N/A

No concrete batching plant in this project.

EM&A Ref.	Recommendation Measures	Implementation Stage
	construction works;	
	• machines and plant that may be in intermittent use to be shut down between work periods or should be	✓
	throttled down to a minimum	
	• plant known to emit noise strongly in one direction, should, where possible, be orientated to direct noise	✓
	away from the NSRs;	
	 mobile plant should be sited as far away from NSRs as possible; and 	✓
	• material stockpiles and other structures to be effectively utilised, where practicable, to screen noise from on-	✓
	site construction activities.	
3.1	Adoption of Quieter PME	✓
	The recommended quieter PME adopted in the assessment were taken from the EPD's QPME Inventory and	
	"Sound Power Levels of Other Commonly Used PME" are presented in Table 4.26 in the EIA report. It should be	
	noted that the silenced PME selected for assessment can be found in Hong Kong.	
3.1	Use of Movable Noise Barriers	Obs
	Movable noise barriers can be very effective in screening noise from particular items of plant when constructing	
	the Project. Noise barriers located along the active works area close to the noise generating component of a PME	
	could produce at least 10 dB(A) screening for stationary plant and 5 dB(A) for mobile plant provided the direct line	
	of sight between the PME and the NSRs is blocked.	
3.1	Use of Noise Enclosure/ Acoustic Shed	✓
	The use of noise enclosure or acoustic shed is to cover stationary PME such as air compressor and concrete pump.	
	With the adoption of the noise enclosure, the PME could be completely screened, and noise reduction of 15 dB(A)	
	can be achieved according to the EIAO Guidance Note No. 9/2010.	
3.1	Use of Noise Insulating Fabric	✓

Recommendation Measures Implementation Stage

Sizes may vary depending upon the flow rate. The detailed design of the sand/silt traps should be undertaken by the WKCDA's Contractor prior to the commencement of construction.

- All drainage facilities and erosion and sediment control structures should be regularly inspected and
 maintained to ensure proper and efficient operation at all times and particularly during rainstorms.
 Deposited silt and grit should be regularly removed, at the onset of and after each rainstorm to ensure that
 these facilities are functioning properly at all times.
- Measures should be taken to minimize the ingress of site drainage into excavations. If excavation of trenches in wet periods is necessary, they should be dug and backfilled in short sections wherever practicable. Water pumped out from foundation excavations should be discharged into storm drains via silt removal facilities.
- All vehicles and plant should be cleaned before leaving a construction site to ensure no earth, mud, debris and the like is deposited by them on roads. An adequately designed and sited wheel washing facility should be provided at construction site exit where practicable. Wash-water should have sand and silt settled out and removed regularly to ensure the continued efficiency of the process. The section of access road leading to, and exiting from, the wheel-wash bay to the public road should be paved with sufficient backfall toward the wheel-wash bay to prevent vehicle tracking of soil and silty water to public roads and drains.
- Open stockpiles of construction materials or construction wastes onsite should be covered with tarpaulin or similar fabric during rainstorms. Measures should be taken to prevent the washing away of construction materials, soil, silt or debris into any drainage system.
- Manholes (including newly constructed ones) should be adequately covered and temporarily sealed so as to
 prevent silt, construction materials or debris being washed into the drainage system and stormwater runoff
 being directed into foul sewers.
- Precautions should be taken at any time of the year when rainstorms are likely. Actions should be taken

Obs

1

./

Obs

_

Obs

Ref.

when a rainstorm is imminent or forecasted and actions to be taken during or after rainstorms are summarized in Appendix A2 of ProPECC Note PN 1/94. Particular attention should be paid to the control of silty surface runoff during storm events, especially for areas located near steep slopes.

• Bentonite slurries used in piling or slurry walling should be reconditioned and reused wherever practicable. Temporary enclosed storage locations should be provided on-site for any unused bentonite that needs to be transported away after all the related construction activities are completed. The requirements in ProPECC Note PN 1/94 should be adhered to in the handling and disposal of bentonite slurries.

N/A
No bentonite slurries are used
in this project.

4.1 Barging facilities and activities

Recommendations for good site practices during operation of the proposed barging point include:

- All vessels should be sized so that adequate clearance is maintained between vessels and the seabed in all tide conditions, to ensure that undue turbidity is not generated by turbulence from vessel movement or propeller wash;
- Loading of barges and hoppers should be controlled to prevent splashing of material into the surrounding water. Barges or hoppers should not be filled to a level that will cause the overflow of materials or polluted water during loading or transportation;
- All hopper barges should be fitted with tight fitting seals to their bottom openings to prevent leakage of material; and
- Construction activities should not cause foam, oil, grease, scum, litter or other objectionable matter to be present on the water within the site.

N/A

No barging facilities in this project at this stage.

N/A

No barging facilities in this project at this stage.

N/A

No barging facilities in this project at this stage.

N/A

No barging facilities in this project at this stage.

4.1 Sewage effluent from construction workforce

/

EM&A	Recommendation Measures	Implementation Stage
Ref.		
	Temporary sanitary facilities, such as portable chemical toilets, should be employed on-site where necessary to	
	handle sewage from the workforce. A licensed contractor should be employed to provide appropriate and	
	adequate portable toilets and be responsible for appropriate disposal and maintenance.	
4.1	General construction activities	
	• Construction solid waste, debris and refuse generated on-site should be collected, handled and disposed of	Obs
	properly to avoid entering any nearby storm water drain. Stockpiles of cement and other construction	
	materials should be kept covered when not being used.	
	• Oils and fuels should only be stored in designated areas which have pollution prevention facilities. To prevent	Obs
	spillage of fuels and solvents to any nearby storm water drain, all fuel tanks and storage areas should be	
	provided with locks and be sited on sealed areas, within bunds of a capacity equal to 110% of the storage	
	capacity of the largest tank. The bund should be drained of rainwater after a rain event.	
Waste Man	agement Implications (Construction)	
6.1	Good Site Practices	
	Recommendations for good site practices during the construction activities include:	
	• Nomination of an approved person, such as a site manager, to be responsible for good site practices,	✓
	arrangements for collection and effective disposal to an appropriate facility, of all wastes generated at the	
	site	
	 Training of site personnel in proper waste management and chemical handling procedures 	✓
	 Provision of sufficient waste disposal points and regular collection of waste 	✓
	Appropriate measures to minimise windblown litter and dust/odour during transportation of waste by either	✓
	covering trucks or by transporting wastes in enclosed containers	
	 Provision of wheel washing facilities before the trucks leaving the works area so as to minimise dust 	✓

EM&A Ref.	Recommendation Measures	Implementation Stage
	introduction to public roads	
	 Well planned delivery programme for offsite disposal such that adverse environmental impact from 	✓
	transporting the inert or non-inert C&D materials is not anticipated	
5.1	Waste Reduction Measures	
	Recommendations to achieve waste reduction include:	
	 Sort inert C&D material to recover any recyclable portions such as metals 	✓
	 Segregation and storage of different types of waste in different containers or skips to enhance reuse or 	✓
	recycling of materials and their proper disposal	
	 Encourage collection of recyclable waste such as waste paper and aluminium cans by providing separate 	✓
	labelled bins to enable such waste to be segregated from other general refuse generated by the work force	
	 Proper site practices to minimise the potential for damage or contamination of inert C&D materials 	✓
	 Plan the use of construction materials carefully to minimise amount of waste generated and avoid 	✓
	unnecessary generation of wastes	
.1	Inert and Non-inert C&D Materials	
	In order to minimise impacts resulting from collection and transportation of inert C&D material for off-site	
	disposal, the excavated materials should be reused on-site as fill material as far as practicable. In addition, inert	
	C&D material generated from excavation works could be reused as fill materials in local projects that require public	
	fill for reclamation.	
	• The surplus inert C&D material will be disposed of at the Government's PFRFs for beneficial use by other	✓
	projects in Hong Kong.	
	• Liaison with the CEDD Public Fill Committee (PFC) on the allocation of space for disposal of the inert C&D	✓
	materials at PFRF is underway. No construction work is allowed to proceed until all issues on management of	

- The C&D materials generated from general site clearance should be sorted on site to segregate any inert materials for reuse or disposal of at PFRFs whereas the non-inert materials will be disposed of at the designated landfill site.
- In order to monitor the disposal of inert and non-inert C&D materials at respectively PFRFs and the designated landfill site, and to control fly-tipping, it is recommended that the Contractor should follow the Technical Circular (Works) No. 6/2010 for Trip Ticket System for Disposal of Construction & Demolition Materials issued by Development Bureau. In addition, it is also recommended that the Contractor should prepare and implement a Waste Management Plan detailing their various waste arising and waste management practices in accordance with the relevant requirements of the Technical Circular (Works) No. 19/2005 Environmental Management on Construction Site.

6.1 Chemical Waste

• If chemical wastes are produced at the construction site, the Contractor will be required to register with the EPD as a chemical waste producer and to follow the guidelines stated in the "Code of Practice on the Packaging Labelling and Storage of Chemical Wastes". Good quality containers compatible with the chemical wastes should be used, and incompatible chemicals should be stored separately. Appropriate labels should be securely attached on each chemical waste container indicating the corresponding chemical characteristics of the chemical waste, such as explosive, flammable, oxidizing, irritant, toxic, harmful, corrosive, etc. The Contractor should use a licensed collector to transport and dispose of the chemical wastes at the approved Chemical Waste Treatment Centre or other licensed recycling facilities, in accordance with the Waste Disposal (Chemical Waste) (General) Regulation.

EM&A	Recommendation Measures	Implementation Stage
Ref.		,
	Potential environmental impacts arising from the handling activities (including storage, collection,	√
	transportation and disposal of chemical waste) are expected to be minimal with the implementation of	
	appropriate mitigation measures as recommended.	
6.1	General Refuse	✓
	General refuse should be stored in enclosed bins or compaction units separated from inert C&D materials. A	
	reputable waste collector should be employed by the Contractor to remove general refuse from the site,	
	separately from inert C&D materials. Preferably an enclosed and covered area should be provided to reduce the	
	occurrence of 'wind blown' light material.	
Land Cont	amination (Construction)	
7.1	The potential for land contamination issues at the TST Fire Station due to its future relocation will be confirmed by	
	site investigation after land acquisition. Where necessary, mitigation measures for minimising potential exposure	
	to contaminated materials (if any) or remediation measures will be identified. If contaminated land is identified	
	(e.g., during decommissioning of fuel oil storage tanks) after the commencement of works, mitigation measures	
	are proposed in order to minimise the potentially adverse effects on the health and safety of construction workers	
	and impacts arising from the disposal of potentially contaminated materials. The following measures are proposed	
	for excavation and transportation of contaminated material:	
	To minimize the chance for construction workers to come into contact with any contaminated materials, bulk	N/A
	earth-moving excavation equipment should be employed;	TST Fire Station is out of this
	, , , , , , , , , , , , , , , , , , ,	project boundary, no mitigation
		measure is required.
	 Contact with contaminated materials can be minimised by wearing appropriate clothing and personal 	N/A
	Contact with contaminated materials can be minimised by wearing appropriate clothing and personal	IV/A

TST Fire Station is out of this

protective equipment such as gloves and masks (especially when interacting directly with contaminated

Recommendation Measures

Implementation Stage

material), provision of washing facilities and prohibition of smoking and eating on site;

• Stockpiling of contaminated excavated materials on site should be avoided as far as possible;

- The use of contaminated soil for landscaping purpose should be avoided unless pre-treatment was carried out;
- Vehicles containing any contaminated excavated materials should be suitably covered to reduce dust emissions and/or release of contaminated wastewater;
- Truck bodies and tailgates should be sealed to stop any discharge;

 Only licensed waste haulers should be used to collect and transport contaminated material to treatment/disposal site and should be equipped with tracking system to avoid fly tipping; project boundary, no mitigation measure is required.

N/A

TST Fire Station is out of this project boundary, no mitigation measure is required.

N/A

TST Fire Station is out of this project boundary, no mitigation measure is required.

N/A

TST Fire Station is out of this project boundary, no mitigation measure is required.

N/A

TST Fire Station is out of this project boundary, no mitigation measure is required.

N/A

TST Fire Station is out of this project boundary, no mitigation measure is required.

EM&A	Recommendation Measures	Implementation Stage
Ref.		
	Speed control for trucks carrying contaminated materials should be exercised;	N/A
		TST Fire Station is out of this
		project boundary, no mitigation
		measure is required.
	• Observe all relevant regulations in relation to waste handling, such as Waste Disposal Ordinance (Cap. 354),	N/A
	Waste Disposal (Chemical Waste) (General) Regulation (Cap. 354) and obtain all necessary permits where	TST Fire Station is out of this
	required; and	project boundary, no mitigation
		measure is required.
	 Maintain records of waste generation and disposal quantities and disposal arrangements. 	N/A
		TST Fire Station is out of this
		project boundary, no mitigation
		measure is required.
Ecological I	mpact (Construction)	
	No mitigation measure is required.	
Landscape	and Visual Impact (Construction)	
Table 9.1	Trees should be retained in situ on site as far as possible. Should tree removal be unavoidable due to construction	✓
(CM1)	impacts, trees will be transplanted or felled with reference to the stated criteria in the Tree Removal Applications	
	to be submitted to relevant government departments for approval in accordance to ETWB TCW No. 29/2004 and	
	3/2006.	
Table 9.1	Compensatory tree planting shall be incorporated to the proposed project and maximize the new tree, shrubs and	N/A
(CM2)	other vegetation planting to compensate tree felled and vegetation removed. Also, implementation of	Compensatory tree planting is
	compensatory planting should be of a ratio not less than 1:1 in terms of quality and quantity within the site.	being reviewed.

EM&A	Recommendation Measures	Implementation Stage
Ref.		
Table 9.1	Buffer trees for screening purposes to soften the hard architectural and engineering structures and facilities.	N/A
(CM3)		Roof garden is designed to be
		built, but it has not been
		completed yet.
Table 9.1	Softscape treatments such as vertical green wall panel /planting of climbing and/or weeping plants, etc, to	N/A
(CM4)	maximize the green coverage and soften the hard architectural and engineering structures and facilities.	Climbing or weeping plants are
		designed to be planted, but
		proposal is being reviewed for
		the planting location.
Table 9.1	Roof greening by means of intensive and extensive green roof to maximize the green coverage and improve	N/A
(CM5)	aesthetic appeal and visual quality of the building/structure.	Roof garden is designed to be
		built, but it has not been
		completed yet.
Table 9.1	Sensitive streetscape design should be incorporated along all new roads and streets.	N/A
(CM6)		Greening along the seafront is
		proposed, and under review.
Table 9.1	Structure, ornamental planting shall be provided along amenity strips to enhance the landscape quality.	N/A
(CM7)		Gardens are designed to be
		built, and under review.
Table 9.1	Landscape design shall be incorporated to architectural and engineering structures in order to provide	N/A
(CM8)	aesthetically pleasing designs.	Roof garden is designed to be
		built, and under review.

EM&A	Recommendation Measures	Implementation Stage
Ref.		
Table 9.1	Minimize the structure of marine facilities to be built on the seabed and foreshore in order to minimize the	N/A
(CM9)	affected extent to the waterbody	No marine facilities for this
		project.
Table 9.2	Use of decorative screen hoarding/boards	✓
(MCP1)		
Table 9.2	Early introduction of landscape treatments	N/A
(MCP2)		No landscape treatments during
		this stage.
Table 9.2	Adoption of light colour for the temporary ventilation shafts for the basement during the transition period.	N/A
(MCP3)		No ventilation shafts for this
		project.
Table 9.2	Control of night time lighting	✓
(MCP4)		
Table 9.2	Use of greenery such as grass cover for the temporary open areas will help achieve the visual balance and soften	N/A
(MCP5)	the hard edges of the structures.	No temporary open areas for
		this project.

N/A - Not Applicable

✓ - Implemented

Obs - Observed

Rem - Reminder

K. Cumulative Statistics on Complaints, Notifications of Summons and Successful Prosecutions

Cumulative statistics for complaints, notifications of summons and successful prosecutions for the Project account for period starting from the date of commencement of construction works (i.e. 3 October 2020 for Zone 2A Foundation, Excavation and Lateral Support Works) to the end of the reporting month and are summarised in the Table K-1 below respectively.

Table K-1: Statistics for complaints, notifications of summons and successful prosecutions for Zone 2A Foundation, Excavation and Lateral Support Works

Reporting Period Cumulative Statistics

	Complaints	Notifications of summons	Successful prosecutions
This reporting month	2	0	0
From 03 October 2020 to		0	0
end of the reporting month	6	U	U

END OF THE REPORT