Development at West Kowloon Cultural District

Monthly Environmental Monitoring and Audit (EM&A) Report for April 2022 1**2** May 2022 In accordance with the Environmental Permit, Condition 3.4, this Monthly EM&A Report has been certified by the Environmental Team Leader (ETL) and verified by the Independent Environmental Checker (IEC) as complying with the requirements as set out in Sections 1, 10, 11, 12 and 13 of the EM&A Manual.

Certified by:

CK WU Environmental Team Leader (ETL) West Kowloon Cultural District Authority

Date

12 May 2022

Verified by:

Claudine LEE

Independent Environmental Checker (IEC)

12 May 2022

Meinhardt Infrastructure and Environment Ltd

Date

This Report Consists of:

Part-1: EM&A at Lyric Theatre Complex

and

Part-2: EM&A for Foundation and ELS Works in Zones 2A, 2B & 2C

Part-1: EM&A at Lyric Theatre Complex



Lyric Theatre Complex

Mott MacDonald 3/F International Trade Tower 348 Kwun Tong Road Kwun Tong Kowloon Hong Kong

T +852 2828 5757 mottmac.hk

Contents

Exe	ecutive	summa	ry	1	
1	Intro	duction		3	
	1.1	1.1 Background			
	1.2	Project	Organisation	3	
	1.3	Status o	of Construction Works in the Reporting Period	4	
	1.4	Summa	ry of EM&A Requirements and Alternative Monitoring Locations	4	
		1.4.1	EM&A Requirements	4	
		1.4.2	Alternative Monitoring Locations	5	
2	Impa	act Monit	oring Methodology	7	
	2.1	Introduc	tion	7	
	2.2	Air Qual	lity	7	
		2.2.1	Monitoring Parameters, Frequency and Duration	7	
		2.2.2	Monitoring Locations	7	
		2.2.3	Monitoring Equipment	7	
		2.2.4	Monitoring Methodology	8	
	2.3	Noise		11	
		2.3.1	Monitoring Parameters, Frequency and Duration	11	
		2.3.2	Monitoring Location	11	
		2.3.3	Monitoring Equipment	11	
		2.3.4	Monitoring Methodology	11	
	2.4	Landsca	ape and Visual	12	
		2.4.1	Monitoring Program	12	
3	Mon	itoring R	esults	13	
	3.1	Impact I	Monitoring	13	
	3.2	•	lity Monitoring	13	
		3.2.1	1-hour TSP	13	
		3.2.2	24-hour TSP	13	
	3.3	Noise M	lonitoring	14	
	3.4	Landsca	ape and Visual Impact	14	
4	Site	Environr	mental Management	15	
	4.1	Site Insp	pection	15	
	4.2				
	4.3	1 5			
	4.4	Recomr	nended Mitigation Measures	16 17	

5	Compliance with Environmental Permit 1					
6	Report in Non-compliance, Complaints, Notification of Summons and Successful Prosecutions					
	6.1	Record on Non-compliance of Action and Limit Levels	19			
	6.2 6.3	Record on Environmental Complaints Received Record on Notifications of Summons and Successful Prosecution	19 20			
7	Futur	e Key Issues	21			
	7.1 7.2	Construction Works for the Coming Month(s) Key Issues for the Coming Month	21 21			
	7.3	Monitoring Schedule for the Coming Month	22			
8	Conc	lusions and Recommendations	23			
	8.1 8.2	Conclusions Recommendations	23 23			
Figu	ro 1	Site Layout Plan and Monitoring Stations	24			
rigu		one Layout Fian and Monitoring Otations	27			
App	endice	S	25			
A.	Proje	ct Organisation	26			
В.	Tenta	ative Construction Programme	27			
C.	Actio	n and Limit Levels for Construction Phase	28			
D.		t and Action Plan for Air Quality, Noise, Landscape and Visual				
	Impa	Ct	29			
E.	Monitoring Schedule					
F.	Calibration Certifications					
G.	Graphical Plots of the Monitoring Results					
Н.	Meteorological Data Extracted from Hong Kong Observatory					
I.	Wast	e Flow table	34			
J.	Environmental Mitigation Measures – Implementation Status					

K. Cumulative Statistics on Complaints, Notifications of Summons and Successful Prosecutions

Executive summary

Mott MacDonald Hong Kong Limited (MMHK) was commissioned to undertake the Environmental Team (ET) services (including environmental monitoring and audit (EM&A)) for the construction of M+ Museum Main Works (Contract No.: CC/2015/3A/022) and Lyric Theatre Complex including the Foundation Works (Contract No.: CC/2015/3A/014), L1 Contract (Contract No. CC/2017/3A/030) and L2 Contract (Contract No. CC/2017/3A/031) at West Kowloon Cultural District (WKCD) (The Project) as part of the WKCD development. The Project Proponent is the West Kowloon Cultural District Authority (WKCDA). The construction works and EM&A programme for M+ Museum was commenced on 31 October 2015 and completed on 28 February 2021; while the construction works and EM&A programme for Lyric Theatre Complex (L1 and L2 Contracts) was commenced on 1 March 2016, and the EM&A programme for L1 Contract was completed on 30 June 2021.

The overall works for the WKCD fall under two separate categories of Designated Project (DP) of the Environmental Impact Assessment Ordinance (EIAO), namely an "engineering feasibility study of urban development projects with a study area covering more than 20 ha or involving a total population of more than 100 000" (Item 1 of Schedule 3) and "an underpass more than 100m in length under the built areas" (Item A.9, Part I, Schedule 2). An Environmental Permit No. EP-453/2013/B (EP) was issued with respect to the "Underpass Road and Austin Road Flyover Serving the West Kowloon Cultural District" which specifically includes the abovementioned category of DP under Item A.9, Part I, Schedule 2 of the EIAO.

This Monthly EM&A Report presents the monitoring works at Lyric Theatre Complex (L2 Contract) from 1 April to 30 April 2022.

Exceedance of Action and Limit Levels

There was no breach of Action or Limit levels for Air Quality (1-hour TSP and 24-hour TSP) and Noise in this reporting month.

Implementation of Mitigation Measures

Construction phase weekly site inspections were carried out on 6, 14, 20 and 27 April 2022 for Lyric Theatre Complex (L2 Contract) to confirm the implementation measures undertaken by the Contractor in the reporting month. The outcomes are presented in Section 4 and the status of implementation of mitigation measures in the site is shown in **Appendix J**.

Landscape and visual impact inspections were conducted as part of the abovementioned weekly site inspection during the reporting month. No adverse comment on landscape and visual aspects were made during the inspections.

Record of Complaints

Five environmental complaints were recorded in the reporting month.

Record of Notifications of Summons and Successful Prosecutions

No notifications of summons and successful prosecutions were recorded in the reporting month.

Future Key Issues

The major site works for L2 to be commissioned in the coming month include:

- LTC construction
 - Structure (Slab, wall, columns and beam)
 - Falsework and formwork erection
 - Reinforcement work
 - Concrete work

ABWF & MEP work

- ASDA and Lyric Theatre Promenade
 - Structure and BS works
- DSC cofferdam (Cofferdam A)
 - Removal of S1 strut and trim down portion of pipe pile
- Extended basement
 - ABWF & MEP work
 - RC water tank
 - Late cast RC works (top slab/ backfill sunken etc.)
 - Carpark area plaster and paint
- Underpass and Associated Area
 - RC Structure
 - ABWF & MEP work
- M+ Day 2 Works
 - Install new waterstop at ends of UCP
 - Remove Plenum Block Wall & make good opening for Louvre
- P32 Interim Development
 - Structure works (Scaffold/forms/rebar concrete)
 - Construct dog houses

Potential environmental impacts due to the construction activities, including air quality, noise, water quality, waste, landscape and visual, will be monitored or reviewed. The recommended environmental mitigation measures shall be implemented on site and regular inspections as required will be carried out to ensure that the environmental conditions are acceptable.

1 Introduction

1.1 Background

Mott MacDonald Hong Kong Limited (MMHK) was commissioned to undertake the Environmental Team (ET) services (including environmental monitoring and audit (EM&A)) for the construction of M+ Museum Main Works (Contract No.: CC/2015/3A/022) and Lyric Theatre Complex including the Foundation Works (Contract No.: CC/2015/3A/014), L1 Contract (Contract No. CC/2017/3A/030) and L2 Contract (Contract No. CC/2017/3A/031) at West Kowloon Cultural District (WKCD) (The Project) as part of the WKCD development. The Project Proponent is the West Kowloon Cultural District Authority (WKCDA). The construction works and EM&A programme for M+ Museum was commenced on 31 October 2015 and completed on 28 February 2021; while the construction works and EM&A programme for Lyric Theatre Complex (L1 and L2 Contracts) were commenced on 1 March 2016, and the EM&A programme for L1 Contract was completed on 30 June 2021.

The overall works for the WKCD fall under two separate categories of Designated Project (DP) of the Environmental Impact Assessment Ordinance (EIAO), namely an "engineering feasibility study of urban development projects with a study area covering more than 20 ha or involving a total population of more than 100 000" (Item 1 of Schedule 3) and "an underpass more than 100m in length under the built areas" (Item A.9, Part I, Schedule 2). An Environmental Permit No. EP-453/2013/B (EP) was issued with respect to the "Underpass Road and Austin Road Flyover Serving the West Kowloon Cultural District" which specifically includes the abovementioned category of DP under Item A.9, Part I, Schedule 2 of the EIAO. The captioned projects include part of the abovementioned underpass road located within the site boundary also falls under this same category.

The M+ Museum development aims to provide an iconic presence for the M+ Museum, semitransparent vertical plane, housing education facilities, a public restaurant and museum offices. At ground and lower levels, generous access will be provided to the park and other West Kowloon Cultural District facilities, alongside a public resource centre, theatres, retail and dining, and backof-house functions.

The 1,200-seat Lyric Theatre Complex will be Hong Kong's first world-class facility for dance performances, including ballet, contemporary and Chinese dance forms. In the run up to the opening of further major performing arts venues in the WKCD, it will also be used for a wide variety of performing arts events including drama, opera and musical performances. The Lyric Theatre Complex will act as a platform for Hong Kong's leading arts organisations and be a new major venue to show programmes from Asia and worldwide.

The Monthly EM&A Report is prepared in accordance with the Condition 3.4 of the Environmental Permit No. EP-453/2013/B. This Monthly EM&A Report presents the monitoring works at Lyric Theatre Complex (L2 Contract) from 1 April to 30 April 2022. The purpose of this report is to summarise the findings in the EM&A of the project over the reporting period.

1.2 **Project Organisation**

The organisation chart and lines of communication with respect to the on-site environmental management structure together with the contact information of the key personnel are shown in **Appendix A**.

1.3 Status of Construction Works in the Reporting Period

4

During the reporting period, construction works at L2 undertaken include:

- LTC construction
 - Structure (Slab, wall, columns and beam)
 - Falsework and formwork erection
 - Reinforcement work
 - Concrete work

ABWF & MEP work

- ASDA and Lyric Theatre Promenade
 - Structure and BS works
- DSC cofferdam (Cofferdam A)
 - Removal of S1 strut and trim down portion of pipe pile
- Extended basement
 - ABWF & MEP work
 - RC water tank
 - RC duct slab (Forms/Rebar/Concrete)
 - Carpark area plaster and paint
- Underpass and Associated Area
 - RC Structure
 - ABWF & MEP work
- M+ Day 2 Works
 - Remove Plenum Block Wall & make good opening for Louvre
- P32 Interim Development
 - Structure works (Scaffold/forms/rebar concrete)

The Construction Works Programme of Lyric Theatre Complex (L2 Contract) is provided in **Appendix B**. A layout plan of the Project is provided in **Figure 1**. Please refer to **Table 4.1** on the status of the environmental licenses.

1.4 Summary of EM&A Requirements and Alternative Monitoring Locations

The EM&A programme requires environmental monitoring of air quality, noise, landscape and visual as specified in the approved EM&A Manual.

1.4.1 EM&A Requirements

A summary of impact EM&A requirements is presented in Table 1.1.

Parameters	Descriptions	Locations	Frequencies		
Air Quality	24-Hour TSP	AM1 - International Commerce Centre	At least once every 6 days		
	1-Hour TSP	AM1 - International Commerce Centre	At least 3 times every 6 days		
	24-Hour TSP	AM2 - The Harbourside Tower 1	At least once every 6 days		
	1-Hour TSP	AM2 - The Harbourside Tower 1	At least 3 times every 6 days		
Noise	Leq, 30 minutes	NM1- The Harbourside Tower 1	Weekly		
Landscape & Visual	Monitor implementation of proposed mitigation measures during the construction stage	As described in Table 9.1 and 9.2 of the EM&A Manual	Bi-weekly		

Table 1.1: Summary of Impact EM&A Requirements

1.4.2 Alternative Monitoring Locations

In the context of the monitoring activities at M+ Museum and the Lyric Theatre Complex, three monitoring stations had been considered, including AM1 (International Commerce Centre), AM2 (The Harbourside Tower 1) for air monitoring, and NM1 (The Harbourside Tower 1) for noise monitoring. Other monitoring locations (i.e. AM3 to AM5 and NM2 to NM5) were so far away from M+ Museum and the Lyric Complex and could not be representative for impact monitoring.

The Harbourside management office formally rejected our proposal of setting up air quality and noise monitoring equipment on its premises at the podium level of Tower 1 (AM2/NM1) on 10 November 2015. Nevertheless, a suitable air quality monitoring location at AM2 was identified on the ground floor in front of The Harbourside Tower 1, which is at the same location as that of baseline monitoring for consistency. No management approval is required on the ground floor for conducting the air monitoring. However, the electricity supply at AM2 was suspended from 31 August 2016. In order to have a more secure electricity supply, an alternative air monitoring location (AM2A) was identified at Austin Road West opposite to The Harbourside Tower 1, which is close to Lyric Theatre Complex site entrance. This alternative air monitoring location was approved by EPD on 28 September 2016. Due to the works programme, the air monitoring location AM2A has been relocated to the alternative monitoring location AM2B at the 1st floor of Gammon's site office, which was approved by EPD on 21 February 2019. In view of the upcoming construction works to be undertaken at the air monitoring station AM2B, AM2B was no longer available for conducting the impact air quality monitoring. Hence, an alternative air monitoring location was identified on the ground floor in front of The Harbourside Tower 1 (AM2) which is at the same location as the baseline monitoring and this previously approved monitoring location had also been used for the EM&A Programme from November 2015 to August 2016, the relocation was approved by EPD on 27 May 2021.

Alternative noise monitoring location was identified at The Arch (NM2); however, The Arch management office formally rejected our proposal of setting up noise monitoring equipment on its premises on 23 November 2015. On the other hand, noise monitoring at G/F of Harbourside could not be representative. However, approval from the management office of the International Commerce Centre has been granted on 29 February 2016 for conducting noise monitoring at the alternative noise monitoring location identified at the podium floor (NM1A) which is free from screening to the construction activities.

In short, 2 air quality monitoring stations and 1 noise impact monitoring station were confirmed for the impact monitoring.

The Environmental Quality Performance Limits for air quality and noise are shown in **Appendix C**.

The Event and Action Plan for air quality, construction noise, and landscape and visual are shown in **Appendix D**.

The EM&A programme followed the recommended mitigation measures in the EM&A Manual. The EM&A requirements as well as the summary of implementation status of the environmental mitigation measures are provided in **Appendix J**.

2 Impact Monitoring Methodology

2.1 Introduction

For air quality and noise, the monitoring methodology, including the monitoring locations, monitoring equipment used, monitoring parameters, and frequency and duration etc., for air quality and noise are detailed in this Section. The environmental monitoring schedules for the reporting period and the tentative monitoring schedule for the coming month are provided in **Appendix E**.

For landscape and visual impact, the relevant EM&A monitoring requirements and details are also presented in this Section.

2.2 Air Quality

2.2.1 Monitoring Parameters, Frequency and Duration

Table 2.1 summarizes the monitoring parameters, frequency and duration of the TSP monitoring.

	, a quality monitoring rarametero, requerey and Daration				
Parameter	Frequency	Duration			
24-hour TSP	At least once in every six-days	24 hours			
1-hour TSP	At least 3 times every six-days	60 minutes			

Table 2.1: Air Quality Monitoring Parameters, Frequency and Duration

2.2.2 Monitoring Locations

Currently, the works under the captioned project are confined in the western part of the WKCD site. Therefore, only the monitoring stations AM1 and AM2 were set up at the proposed locations in accordance with updated EM&A Manual. Location of the monitoring station is given in **Table 2.2** and shown in **Figure 1**.

Table 2.2: Air Quality Monitoring Station

Monitoring Station	Location		
AM1	International Commerce Centre (ICC)		
AM2	The Harbourside Tower 1 – Ground Floor		

2.2.3 Monitoring Equipment

For 24-hour TSP air quality monitoring, High Volume Sampler (HVS) was used at air monitoring station AM1 and portable direct reading dust meter was used at air monitoring station AM2 due to the unavailability of power supply for HVS at / in the vicinity of the AM2. The portable direct reading dust meter is capable of producing comparable results as that by the HVS method. For 1-hour TSP monitoring, portable direct reading dust meter was used for the measurement.

Table 2.3 summarizes the equipment used in the impact air quality monitoring. Copies of the calibration certificates for the calibration kit and portable dust meters are attached in **Appendix F**.

Table 2.3: TSP Monitoring Equipment

Model
TE-5170 (Serial No: 0767)
TE-5025A (Orifice I.D.: 2454)
Sibata LD-5R (Serial No.: 831656)
Sibata LD-3B (Serial No.: 276017 and 2Z6239)

Calibration of the HVS (five point calibration) using Calibration Kit was carried out every two months. The HVS calibration orifice will be calibrated annually. Calibration certificate of the TE-5025A Calibration Kit and the HVS are provided in **Appendix F**.

The portable direct reading dust meter should be determined periodically (e.g. annually) by the HVS to check the validity and accuracy of the results measured by direct reading method.

2.2.4 Monitoring Methodology

24-hour TSP Monitoring (HVS)

Installation

The HVS was installed at the site boundary. The following criteria were considered in the installation of the HVS.

- A horizontal platform with appropriate support to secure the sampler against gusty wind was provided.
- The distance between the HVS and any obstacles, such as buildings, was at least twice the height that the obstacle protrudes above the HVS.
- A minimum of 2 metres separation from walls, parapets and penthouse was required for rooftop sampler.
- A minimum of 2 metres separation from any supporting structure, measured horizontally was required.
- No furnace or incinerator flues or building vent were nearby.
- Airflow around the sampler was unrestricted.
- The sampler has been more than 20 metres from any drip line.
- Permission was obtained to set up the sampler and to obtain access to the monitoring station.
- A secured supply of electricity is needed to operate the sampler.

Preparation of Filter Papers

- Glass fibre filters were labelled and sufficient filters that were clean and without pinholes were selected.
- The filters used are specified to have a minimum collection efficiency of 99 percent for 0.3 µm (DOP) particles.
- All filters were equilibrated in the conditioning environment for 24 hours before weighing. The conditioning environment temperature was around 25 °C and not variable by more than ±3 °C with relative humidity (RH) < 50% and was not variable by more than ±5 %. A convenient working RH was 40%. All preparation of filters was done by Hong Kong Laboratory Accreditation Scheme (HOKLAS) accredited laboratory.

Field Monitoring Procedures

- The power supply was checked to ensure the HVS works properly.
- The filter holder and the area surrounding the filter were cleaned.
- The filter holder was removed by loosening the four bolts and a new filter, with stamped number upward, on a supporting screen was aligned carefully.
- The filter was properly aligned on the screen so that the gasket formed an airtight seal on the outer edges of the filter.
- The swing bolts were fastened to hold the filter holder down to the frame. The pressure applied should be sufficient to avoid air leakage at the edges.
- The shelter lid was closed and was secured with the aluminium strip.
- The HVS was warmed-up for about 5 minutes to establish run-temperature conditions.
- A new flow rate record sheet was set into the flow recorder.
- The flow rate of the HVS was checked and adjusted at around 1.3 m³/min. The range specified in the EM&A Manual was between 0.6-1.7 m³/min.
- The programmable timer was set for a sampling period of 24 hours, and the starting time, weather condition and the filter number were recorded.
- The initial elapsed time was recorded.
- At the end of sampling, the sampled filter was removed carefully and folded in half length so that only surfaces with collected particulate matter were in contact.
- It was then placed in a clean plastic envelope and sealed.
- All monitoring information was recorded on a standard data sheet.
- Filters were sent to a Hong Kong Laboratory Accreditation Scheme (HOKLAS) accredited laboratory for analysis.

Maintenance and Calibration

- The HVS and its accessories are maintained in good working condition, such as replacing motor brushes routinely and checking electrical wiring to ensure a continuous power supply.
- HVSs were calibrated upon installation and thereafter at bi-monthly intervals. The calibration kits were calibrated annually.

Weather Condition

 Meteorological data extracted from Hong Kong Observatory for the reporting month is provided in Appendix H.

24-hour TSP Monitoring (Portable direct reading dust meter)

Field Monitoring

The measuring procedures of the portable direct reading dust meter are in accordance with the Manufacturer's Instruction Manual as follows:

- Turn the power on.
- Close the air collecting opening cover.
- Push the "TIME SETTING" switch to [BG].
- Push "START/STOP" switch to perform background measurement for 6 seconds.
- Turn the knob at SENSI ADJ position to insert the light scattering plate.
- Leave the equipment for 1 minute upon "SPAN CHECK" is indicated in the display.

- Push "START/STOP" switch to perform automatic sensitivity adjustment. This measurement takes 1 minute.
- Pull out the knob and return it to MEASURE position.
- Setting time period of 24 hours for the 24-hour TSP measurement.
- Push "START/STOP" to start the 24-hour TSP measurement.
- Regular checking of the time period setting to ensure monitoring time of 24 hours.

Maintenance and Calibration

- The portable direct reading dust meter would be checked at 3-month intervals and calibrated at 1-year intervals throughout all stages of the air quality monitoring.
- Calibration records for direct dust meters are shown in Appendix F.

Weather Condition

 Meteorological data extracted from Hong Kong Observatory for the reporting month is provided in Appendix H.

1-hour TSP Monitoring

Field Monitoring

The measuring procedures of the 1-hour dust meter are in accordance with the Manufacturer's Instruction Manual as follows:

- Turn the power on.
- Close the air collecting opening cover.
- Push the "TIME SETTING" switch to [BG].
- Push "START/STOP" switch to perform background measurement for 6 seconds.
- Turn the knob at SENSI ADJ position to insert the light scattering plate.
- Leave the equipment for 1 minute upon "SPAN CHECK" is indicated in the display.
- Push "START/STOP" switch to perform automatic sensitivity adjustment. This measurement takes 1 minute.
- Pull out the knob and return it to MEASURE position.
- Setting time period of 1 hour for the 1-hour TSP measurement.
- Push "START/STOP" to start the 1-hour TSP measurement.
- Regular checking of the time period setting to ensure monitoring time of 1 hour.

Maintenance and Calibration

- The 1-hour dust meter would be checked at 3-month intervals and calibrated at 1-year intervals throughout all stages of the air quality monitoring.
- Calibration records for direct dust meters are shown in Appendix F.

Weather Condition

 Meteorological data extracted from Hong Kong Observatory for the reporting month is provided in Appendix H.

2.3 Noise

2.3.1 Monitoring Parameters, Frequency and Duration

Table 2.4 summarizes the monitoring parameters, frequency and duration of noise monitoring. The noise in A-weighted levels L_{eq} , L_{10} and L_{90} are recorded in a 30-minute interval between 0700 and 1900 hours.

Table 2.4: Noise Monitoring Parameters, Period and Frequency

Time Period	Parameters	Frequency
Daytime on normal weekdays (0700-1900 hours)	$L_{eq}(30~min),~L_{90}(30~min)$ & L_{10} (30 min)	Once every week

2.3.2 Monitoring Location

Currently, the works under the captioned project are confined in the western part of the WKCD site. Therefore, only the monitoring station NM1A was set up. Location of the monitoring station is given in **Table 2.5** and shown in **Figure 1**.

Table 2.5: Noise Monitoring Station

Monitoring Station	Location
NM1A	International Commerce Centre (ICC)

2.3.3 Monitoring Equipment

Integrating Sound Level Meter was used for noise monitoring. It was a Type 1 sound level meter capable of giving a continuous readout of the noise level readings including equivalent continuous sound pressure level (L_{Aeq}) and percentile sound pressure level (L_x). They comply with International Electrotechnical Commission Publications 651:1979 (Type 1) and 804:1985 (Type 1). **Table 2.6** summarizes the noise monitoring equipment model being used.

Table 2.6: Noise Monitoring Equipment

Monitoring Station Equipment Model		
	Integrating Sound Level Meter	Calibrator
NM1A	Rion NL-52 (Serial No. 00131627)	LARSON DAVIS CAL200 (Serial No.10227)

2.3.4 Monitoring Methodology

Field Monitoring

- The microphone of the Sound Level Meter was set at least 1.2 m above the ground.
- Free Field measurement was made at the monitoring locations.
- The battery condition was checked to ensure the correct functioning of the meter.
- Parameters such as frequency weighting, the time weighting and the measurement time were set as follows:
 - frequency weighting: A
 - time weighting: Fast
 - time measurement: 30 minutes intervals (between 0700-1900 on normal weekdays)
- Prior to and after each noise measurement, the meter was calibrated using a Calibrator for 94 dB at 1 kHz. If the difference in the calibration level before and after measurement

was more than 1 dB, the measurement would be considered invalid and has to be repeated after re-calibration or repair of the equipment.

- During the monitoring period, the L_{eq}, L₁₀ and L₉₀ were recorded. In addition, any site observations and noise sources were recorded on a standard record sheet.
- A correction of +3dB(A) was made to the free field measurements.

Maintenance and Calibration

- The microphone head of the sound level meter and calibrator is cleaned with soft cloth at quarterly intervals.
- The sound level meter and calibrator are sent to the supplier or HOKLAS laboratory to check and calibrate at yearly intervals.
- Calibration records are shown in Appendix F.

Weather Condition

 Meteorological data extracted from Hong Kong Observatory for the reporting month is provided in Appendix H.

2.4 Landscape and Visual

2.4.1 Monitoring Program

Table 2.7 details the monitoring program (as proposed in the WKCD EIA report) for landscape and visual impact during the construction phase.

Table 2.7:Monitoring Program for Landscape and Visual Impact during ConstructionPhase

Stage	Monitoring Task	Frequency	Report	Approval
Construction	Monitor implementation of proposed mitigation measures during the construction stage.	Bi-weekly	ET to report on Contractor's compliance	Counter- signed by IEC

During the landscape and visual impact monitoring, any changes in relation to the landscape and visual amenity should be monitored with reference to the baseline conditions of the site. In addition, mitigation measures were proposed in the WKCD EIA report to minimise the landscape and visual impacts during the construction phase. The proposed mitigation measures as shown in Table 9.1 and Table 9.2 of the EM&A Manual should be checked for proper implementation.

3 Monitoring Results

3.1 Impact Monitoring

Construction impact monitoring for air quality, noise and landscape and visual impact was undertaken in compliance with the EM&A Manual during the reporting month.

3.2 Air Quality Monitoring

3.2.1 1-hour TSP

Results of 1-hour TSP at the monitoring location AM1 and AM2 are summarised in **Table 3.1**. Graphical plots of the monitoring results are shown in **Appendix G**.

And the state of the state	All strends	011	4.1.	TOD	(D		1.1.1.1
Monitoring	Monitoring	Start Time	1-hour TSP (µg/m3)			Range	Action	
Station	Date		1st Result	2nd Result	3rd Result	(µg/m3)	Level (µg/m3)	Level (µg/m3)
	02-Apr-22	8:32	24	21	19		070 7	500
	08-Apr-22	8:33	24	31	28			
0.044	13-Apr-22	8:28	24	21	19	- 19-74 -		
AM1	19-Apr-22	8:23	24	21	20		273.7	
	23-Apr-22	8:23	67	74	70			
	27-Apr-22	8:23	34	31	29			
	02-Apr-22	8:45	30	28	35			
	08-Apr-22	8:47	35	32	40	26-82 274.2		
1140	13-Apr-22	8:41	31	28	27			
AM2	19-Apr-22	8:38	31	26	35		500	
	23-Apr-22	8:37	82	69	75			
	27-Apr-22	8:36	36	41	40			

Table 3.1: Summary of 1-hour TSP monitoring results

3.2.2 24-hour TSP

Results of 24-hour TSP at the monitoring location AM1 and AM2 are summarised in **Table 3.2**. Graphical plots of the monitoring results are shown in **Appendix G**.

Table 3.2:	Summary of 24-hour TSP monitoring results
------------	---

Monitoring Station	Monitoring Date	Start Time	Monitoring Results (µg/m³)	Range (µg/m³)	Action Level (µg/m³)	Limit Level (µg/m³)
AM1	02-Apr-22	08:30	26			
	08-Apr-22	08:30	14			
	13-Apr-22	08:25	20	4 4 45	4.40.0	000
	19-Apr-22	08:20	15	14-45	143.6	260
	23-Apr-22	08:20	45	-		
	27-Apr-22	08:20	32	-		

Monitoring Station	Monitoring Date	Start Time	Monitoring Results (µg/m³)	Range (µg/m³)	Action Level (µg/m³)	Limit Level (µg/m³)
	02-Apr-22	08:42	30			
	08-Apr-22	08:44	22	-		
4140	13-Apr-22	08:38	23	40.40	454.4	200
AM2	19-Apr-22	08:35	19	19-49	151.1	260
	23-Apr-22	08:34	49	-		
	27-Apr-22	08:34	33	-		

No exceedance of 1-hour and 24-hour TSP (Action or Limit Level) was recorded in the reporting period.

3.3 Noise Monitoring

The construction noise monitoring results at the monitoring location NM1A are summarized in **Table 3.3**. Graphical plots of the monitoring data and the station set-up of a free-field measurement are shown in **Appendix G**.

Start Time	End Time	L _{eq} (30 mins)*, dB(A)	Limit Level for L _{eq} (dB(A))
09:30	10:00	67	
09:24	09:54	68	75
09:21	09:51	67	75
09:26	09:56	67	-
	Time 09:30 09:24 09:21	Time Time 09:30 10:00 09:24 09:54 09:21 09:51	TimeTimedB(A)09:3010:006709:2409:546809:2109:5167

 Table 3.3:
 Summary of noise monitoring results during normal weekdays

Remarks:

* +3dB (A) correction was applied to free-field measurement.

No exceedance (Action/Limit Level) of construction noise was recorded in the reporting month.

3.4 Landscape and Visual Impact

Landscape and visual impact inspections were conducted as part of the weekly site inspection on 6 & 20 April 2022 for Lyric Theatre Complex (L2 Contract) during the reporting month. As reviewed by the registered Landscape Architect, no adverse comment on landscape and visual aspects was made during this inspection.

The landscape and visual mitigation measures were implemented during the reporting period. The summary of implementation status of the environmental mitigation measures is provided in **Appendix J**.

4 Site Environmental Management

4.1 Site Inspection

Construction phase weekly site inspections were carried out on 6, 14, 20 and 27 April 2022 at Lyric Theatre Complex (L2 Contract). While the site environmental management committee meeting with IEC, ET, ER and Contractor was held on 20 April 2022. All observations have been recorded in the site inspection checklist and passed to the Contractor together with the appropriate recommended mitigation measures where necessary.

The key observations from the site inspections and associated recommendations are summarized in **Table 4.1.**

Inspection Date	Parameter	Observation / Recommendation	Contactor's Responses / Action(s) Undertaken	Close- out (Date)
30-Mar-22	Noise	Broken noise insulating fabric was observed, the contractor was reminded to replace a suitable noise insulating fabric for the breaker.	The contractor has replaced a suitable noise insulating fabric for the breaker.	01-Apr-22
30-Mar-22	Waste Management	The contractor should clean up the waste regularly.	The contractor has cleaned up the waste regularly.	01-Apr-22
06-Apr-22	Air Quality	Dust impact was observed when undertaking works, the contractor was reminded to increase water spraying frequency to avoid dust impact.		06-Apr-22
06-Apr-22	Waste Management	General refuse should be regularly cleaned up and properly stored.	The contractor has cleaned up the waste and provided a proper storage for general refuse.	06-Apr-22
14-Apr-22	Air Quality	Opened cement bags were observed, the contractor was reminded to cover the opened cement bags.	The contractor has covered and removed the cement bags.	19-Apr-22
14-Apr-22	Water Quality	Paint was observed on ground, the The contractor has clear up the paint. the paint.		19-Apr-22
14-Apr-22	Waste Management	General refuse should be cleaned up regularly.	The contractor has cleaned up the general refuse.	14-Apr-22
20-Apr-22	Water Quality	The contractor should enhance the setup of the chemical storage area at the steel deck.	The contractor has enhanced the setup of the chemical storage area and provided a suitable drip tray for the chemicals.	27-Apr-22
20-Apr-22	Water Quality	The contractor should remove or The contractor has remove provide a suitable drip tray for the the chemicals. chemicals.		25-Apr-22
27-Apr-22	Water Quality	Stagnant water was observed at the drip tray of the generator, the contractor should maintain good	-	On-going

Table 4.1: Summary of Site Inspections and Recommendations for L2

Inspection Date	Parameter	Observation / Recommendation	Contactor's Responses / Action(s) Undertaken	Close- out (Date)
		condition of the drip tray to prevent overflow.		
27-Apr-22	Water Quality	Precautions should be undertaken to avoid potential chemical leakage when undertaking maintenance works.	The contractor has provided tarpaulin sheet when undertaking maintenance works.	27-Apr-22

4.2 Advice on the Solid and Liquid Waste Management Status

The Contractor has been registered as a chemical waste producer for the Project. Construction and demolition (C&D) material sorting will be carried out on site. A sufficient number of receptacles were available for general refuse collection.

As advised by the Lyric Theatre Complex (L2 Contract) Contractor, 251.1 tonnes, 139.1 tonnes and 0.0 tonne of inert C&D materials were disposed of as public fill to Tseung Kwan O Area 137 Public Fill, Tuen Mun Area 38 Public Fill and Chai Wan Public Fill Barging Point respectively in the reporting month, while 390.9 tonnes of general refuse were disposed of at SENT and WENT landfill. 24.8 tonnes of metals, 0.0 tonne of paper/cardboard packaging, 0.0 tonne of plastics and 0.0 tonne of timber were collected by recycling contractors in the reporting month. 0.0 tonne of inert C&D material was reused on site. 0.0 tonne of inert C&D material was reused in other projects and 0.0 tonne of inert C&D material was imported for reuse at site. 0.0 tonne of inert C&D material was disposed to sorting facility and 0.0 tonne of chemical waste was collected by licensed contractors in the reporting period.

The actual amounts of different types of waste generated by the activities of construction works at Lyric Theatre Complex in the reporting month are shown in **Appendix I**.

4.3 Status of Environmental Licenses and Permits

The environmental permits, licenses, and/or notifications on environmental protection for this Project which were valid during the period are summarised in **Table 4.2**.

Permit / License No. /	Valid F	Period	Status	Remarks				
Notification / Reference No.	From	То						
Chemical Waste Producer Re	egistration							
WPN:5213-217-G2347-39	13-Sep-21	-	Valid					
Billing Account Construction Waste Disposal								
7032787	02-Jan-19	-	Account Active					
Construction Noise Permit								
GW-RE1065-21	29-Oct-21	24-Apr-22	Superseded					
GW-RE0321-22	25-Apr-22	24-Jun-22	Valid					
Wastewater Discharge Licen	Wastewater Discharge License							
WT-00030694-2018	11-Apr-18	30-Apr-23	Valid					
Notification under Air Polluti	Notification under Air Pollution Control (Construction Dust) Regulation							
448474	27-Aug-19	-	Notified					

Table 4.2: Status of Environmental Submissions, Licenses and Permits for L2

4.4 Recommended Mitigation Measures

The EM&A programme followed the recommended mitigation measures in the EM&A Manual. The EM&A requirements as well as the summary of implementation status of the environmental mitigation measures are provided in **Appendix J**. In particular, the following mitigation measures were brought to attention during the site inspections:

Air Quality

- Water spraying shall be undertaken for active construction areas
- High standard of housekeeping shall be maintained to prevent emission of fugitive dust

Water Quality

- Oils and fuels shall be stored in designated areas which have pollution prevention facilities
- Precautions should be taken at any time of the year when rainstorms are likely

Waste Management

- All waste generated at site shall be collected and disposed regularly
- General refuse should be sorted in enclosed bins or compaction units separated from inert C&D materials

5 Compliance with Environmental Permit

The status of the required submission under the EP during the reporting period is summarized in **Table 5.1**.

Table 5.1: Status of Submissions under the Environmental Permit

EP Condition	Submission	Submission Date
Condition 3.4	Monthly EM&A Report for March 2022	14 April 2022

6 Report in Non-compliance, Complaints, Notification of Summons and Successful Prosecutions

6.1 Record on Non-compliance of Action and Limit Levels

There was no breach of Action or Limit Levels for Air Quality and Noise monitoring in the reporting month.

6.2 Record on Environmental Complaints Received

Five environmental complaints were received in the reporting month.

On 4 April 2022, Environmental Protection Department (EPD) has received a complaint regarding construction noise at WKCD construction site and the complaint was referred by EPD on the same day. The complainant claimed that the construction site at the WKCD produced construction noise at daytime. Based on the investigation findings together with the noise monitoring results, it was found that no construction activities were undertaken before 8 am from 1 to 4 April, while the construction activities carried out from 8 am to 7 pm were within compliance and with proper mitigation measures deployed. The noise monitoring results in March 2022 also show that the noise levels were well below the corresponding limit levels. Therefore, the complaint could not be attributable to Lyric Theatre Complex (L2 Contract).

On 6 April 2022, EPD received a complaint from a public regarding construction dust issue at WKCD construction site and referred the case on the same day. The complainant claimed that debris and dust were observed at the Gammon construction site near to the Museum Drive M+ Park entrance, and the complainant's car was scratched. The complainant requested the cleaning of the road near to the Museum Drive M+ Park entrance, and enquired if compensation could be made in the case of the car getting scratched. Photos were provided by the complainant showing the concerned location. Based on the investigation, it was found that the concerned location was not within the site boundary of Lyric Theatre Complex (L2 Contract). In spite of that, proper dust mitigation measures have been actively carried out by the contractor of Lyric Theatre Complex (L2 Contract), including the concrete-paved haul road at the vehicle gate entrance, proper wheel washing facility with designated personnel to ensure all vehicle wheels are washed, and the mechanical cover of dump trucks are properly closed before leaving the construction site. Therefore, the complaint could not be attributable to Lyric Theatre Complex (L2 Contract).

On 21 April 2022, EPD has received a complaint regarding construction noise at WKCD construction site and the complaint was referred by EPD on the same day. The complainant claimed that the construction site opposite to The Harbourside generated construction noise from around 6 am to 11 pm. The complainant also acknowledged that the construction site holds valid construction noise permit. Based on the investigation findings together with the noise monitoring results, it was found that no construction activities were undertaken before 8 am, and all generators for construction works were turned off after 7 pm, while the construction activities carried out from 8 am to 7 pm were within compliance and with proper mitigation measures deployed. The noise monitoring results in April 2022 also show that the noise levels were well below the corresponding limit levels. Therefore, the complaint could not be attributable to Lyric Theatre Complex (L2 Contract).

On 24 April 2022, EPD received a complaint from a public regarding construction noise at WKCD construction site, the complaint was referred by EPD on 25 April 2022. The complainant claimed that there were construction works even it was a Sunday (24 April 2022), and a video clip was provided by the complainant. As confirmed by the Contractor, no construction works were carried out on 24 April 2022 (Sunday), such that there was no possible noise source that would generate construction noise. Moreover, as from the video provided by the complainant, the concerned area was not within the boundary of Lyric Theatre Complex (L2 Contract), hence it could not directly imply the complaint was attributable to Lyric Theatre Complex.

On 27 April 2022, EPD and West Kowloon Cultural District Contact Centre have received a complaint regarding construction noise at WKCD construction site. The complainant claimed that there was serious noise problem in recent months from the WKCD construction site, which is in close proximity to The Harbourside, and construction noise was also heard in early morning and on public holidays. The complainant demanded higher standard of mitigation measures, which include rescheduling of construction works, no undertaking of construction works during public holidays, regular noise monitoring, and implementation of further sound-proofing equipment. Based on the investigation findings, it was found that no construction activities were undertaken on public holidays. For weekdays (except public holidays), no construction activities were undertaken before 8:00 a.m., and all generators for construction works were turned off after 7:00 p.m., while the construction activities carried out from 8:00 a.m. to 7:00 p.m. were within compliance and with proper mitigation measures deployed. The noise monitoring results in April 2022 also show that the noise levels were well below the corresponding limit levels. Therefore, the complaint could not be attributable to Lyric Theatre Complex (L2 Contract).

Although the above complaints may not be attributable to Lyric Theatre Complex, dust and noise mitigation measures will continue to be strictly implemented on site. Nevertheless, the contractors are reminded to strengthen the implementation of the recommendations for dust and noise mitigation measures to reduce impacts to the nearby residents.

The cumulative statistics on complaints were provided in **Appendix K**.

6.3 Record on Notifications of Summons and Successful Prosecution

No notifications of summons or successful prosecutions were received this month. The cumulative statistics on notifications of summons and successful prosecutions were provided in **Appendix** K.

7 Future Key Issues

7.1 Construction Works for the Coming Month(s)

The major site works for L2 to be commissioned in the coming month include:

LTC construction

Structure (Slab, wall, columns and beam)

- Falsework and formwork erection
- Reinforcement work
- Concrete work

ABWF & MEP work

- ASDA and Lyric Theatre Promenade
 - Structure and BS works
- DSC cofferdam (Cofferdam A)
 - Removal of S1 strut and trim down portion of pipe pile
- Extended basement
 - ABWF & MEP work
 - RC water tank
 - Late cast RC works (top slab/ backfill sunken etc.)
 - Carpark area plaster and paint
- Underpass and Associated Area
 - RC Structure
 - ABWF & MEP work
- M+ Day 2 Works
 - Install new waterstop at ends of UCP
 - Remove Plenum Block Wall & make good opening for Louvre
- P32 Interim Development
 - Structure works (Scaffold/forms/rebar concrete)
 - Construct dog houses

7.2 Key Issues for the Coming Month

Key issues to be considered at Lyric Theatre Complex in the coming month include:

- Generation of dust from construction works;
- Noise impact from operating equipment and machinery on-site;
- Generation of site surface runoffs and wastewater from activities on-site;
- Management of stockpiles and slopes, particularly on rainy days;
- Sorting, recycling, storage and disposal of general refuse and construction waste;
- Management of chemicals and avoidance of oil spillage on-site; and
- Operating conditions of drainage facilities.

7.3 Monitoring Schedule for the Coming Month

The environmental site inspection and environmental monitoring will be continued in the coming month. The tentative monitoring schedule for the coming month is shown in the **Appendix E**.

8 Conclusions and Recommendations

8.1 Conclusions

The EM&A programme as recommended in the EM&A Manual has been undertaken. The construction works and EM&A programme for M+ Museum was commenced on 31 October 2015 and completed on 28 February 2021; while the construction works and EM&A programme for Lyric Theatre Complex (L1 and L2 Contracts) was commenced on 1 March 2016, and the EM&A programme for L1 Contract was completed on 30 June 2021.

Monitoring of air quality and noise with respect to the Project is underway. In particular, the 1-hour TSP, 24-hour TSP, noise level (as L_{eq} , 30 minutes) under monitoring have been checked against established Action and Limit levels. There was no breach of Action and Limit Levels for 1-hour TSP, 24-hour TSP and noise in the reporting month.

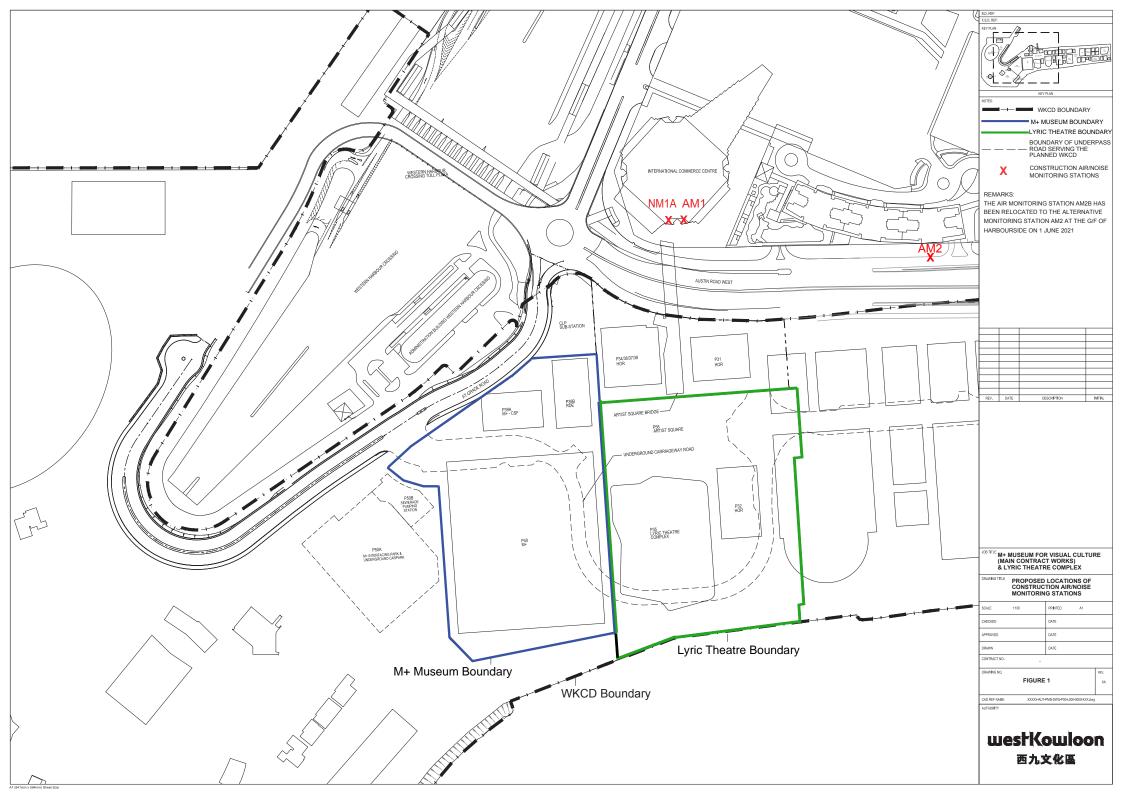
Five environmental complaints were recorded in the reporting month. No notifications of summons or successful prosecutions were received during the reporting month.

Weekly construction phase site inspections and bi-weekly landscape and visual impact inspections were conducted during the reporting month as required. It was observed that the Contractors had implemented all possible and feasible mitigation measures to mitigate the potential environmental impacts during construction phase works.

8.2 Recommendations

Potential environmental impacts due to the construction activities, including air quality, noise, water quality, waste, landscape and visual, will be monitored or reviewed. The recommended environmental mitigation measures shall be implemented on site and regular inspections as required will be carried out to ensure that the environmental conditions are acceptable.

Figure 1 Site Layout Plan and Monitoring Stations



Appendices

- A. Project Organisation
- B. Tentative Construction Programme
- C. Action and Limit Levels for Construction Phase
- D. Event and Action Plan for Air Quality, Noise, Landscape and Visual Impact
- E. Monitoring Schedule
- F. Calibration Certifications
- G. Graphical Plots of the Monitoring Results
- H. Meteorological Data Extracted from Hong Kong Observatory
- I. Waste Flow table
- J. Environmental Mitigation Measures Implementation Status
- K. Cumulative Statistics on Complaints, Notifications of Summons and Successful Prosecutions

A. Project Organisation

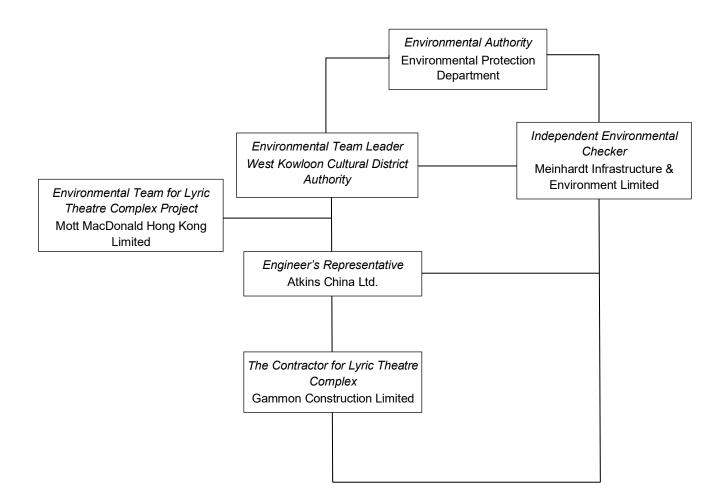


Table A-1: Contact information

Company Name	Role	Name	Telephone	Email
Atkins China Ltd.	Resident Engineer	Ms. Gloria Lui	5506 6361	gloria.lui@atkinsglobal.com
Meinhardt Infrastructure & Environment Limited	Independent Environmental Checker	Ms. Claudine Lee	2859 5409	claudinelee@meinhardt.com.hk
Gammon Construction Limited (L2)	Environmental Manager	Mr. Ivan Chiu	9416 1664	ivan.chiu@gammonconstruction.com
Mott MacDonald Hong Kong Ltd.	Contractor's Environmental Team Leader	Mr. Thomas Chan	2828 5757	thomas.chan@mottmac.com
West Kowloon Cultural District Authority	Senior Project Manager (Safety, Health and Environment)	Mr. C.K. Wu	5506 9178	ck.wu@wkcda.hk

B. Tentative Construction Programme

TASK filter: L2 UPD: Level 1 Summary (after compres.).


Page 1 / 1

	Activity		BL1 Finish	R_1 BL Start	R_1 BL Finish	CURR Start	CURR Finish	LoE SUMM TF (approx,	R_0 BL	R_1 BL	2020 Q Q	Q		2021 Q Q	Q)22 Q (Q Q	2023 Q Q	Q		2024 Q Q	ŧΤ
	R01 17 Approved 29Sep 20 - 17th Update DD=31 Jan 2022							not for use)	VAR	VAR	J J J J.		111	111	<u> </u>		11		. J J.		ЩĽ		Ц
_																							i-Ì
NER	AL & PRELIMINARIES													Шİ		ШЦ.]]]]]]				ШĽ	IUI.	ú
ontra	ct Significant Dates																						4
ommei	ncement & Completion Dates - CMWP_Rev_01		-								1111		THE	1111	'iiit	TTT:	1111	i i li i i	THE	TTT -	1111	i ti ti	Ť
	Keydates										付付			1111			1	11-1-1-1	*****		*****		đ
	Complete Required Pedestrian Access Corridor and Floor Finishes at AURW	0	12-Nov-21		13-May-22		12-Nov-21 A		0	183					X	⊘							÷
	Complete Required Pedestrian Access Corridor & associated top slab at Avenue Level [if instructed]		12-Nov-21		13-May-22		12-Nov-21 A		0	183	111		1111	1111	×	Ø		11-11-	111111		1111	1111	i li
	PC for HO of Landscape Area at Avenue & Pedestrian level between P31 & P34 [if instructed]		03-Sep-22		13-May-22		05-Oct-22*	-145	-32	-145			1111	11-1-1		Ø	₽		*****	1111	11111		đ
	PC for HO of the Remaining Works for M+ Promenade South	0	07-Nov-22		21-Sep-21		13-Jan-23*	-478	-67	-479		-		(Ð		11112	▲ 🗸		111	1-1-1-1-1	1-1-1-1-	đ
KD08	PC for HO Loc ICT/Risers Rms to APC for ICT Sys Instn Wrks	0	10-Sep-24		30-Oct-23		10-Sep-24*	-316	0	-316	1111		SET	1311	1111		11111		111111	Ø	TTTT 1	X	Z
KD10	PC for HO of ASDA, Lyric Theatre Promenade South to Authority	0	10-Sep-24		30-Oct-23		10-Sep-24*	-316	0	-316										Ø		X	2
KD09	PC for HO of RDE areas for Tenancy Fit-out Wrks	0	10-Sep-24		30-Oct-23		10-Sep-24*	-316	0	-316										Ø		X	2
KD11	PC for HO of Extended Basement for HO to Authority & HO of Carriageway to Relevant Govt Authority	0	12-Nov-24		30-Dec-23		12-Nov-24*	-318	0	-318				1311						Ø	1000		ď.
KD07	PRACTICAL COMPLETION for C'Way 3A (M+ Day 2 Works)	0	09-Dec-24		27-Jan-24		09-Dec-24*	-317	0	-317			199	1311					111111		9::::		1
KD13	PRACTICAL COMPLETION for Lyric Theatre, Extended Basement & C'Way 3B (Excl. PPE License)	0	09-Dec-24		27-Jan-24		09-Dec-24*	-317	0	-317										€	Ð		1
stage K	eydates																						i Î
KD01	Compl Dsgn Coor/Subm and obtn NNO for L1 Contr Bsmt constn wrks	0	20-Jul-19		20-Jul-19		20-Jul-19 A		0	0		1111	1111	1111		1111	1 1 1 1 1				1111	11111	Ű.
<d06< td=""><td>PC for Fountain Related Plantroom(s) (allow access to Project Contractor)</td><td>0</td><td>07-Jun-22</td><td></td><td>30-Apr-22</td><td></td><td>07-Jun-22*</td><td>-38</td><td>0</td><td>-38</td><td></td><td></td><td></td><td></td><td>1</td><td>ØX</td><td></td><td></td><td></td><td></td><td></td><td></td><td>1</td></d06<>	PC for Fountain Related Plantroom(s) (allow access to Project Contractor)	0	07-Jun-22		30-Apr-22		07-Jun-22*	-38	0	-38					1	ØX							1
<d03< td=""><td>OBTAIN OP for Lyric Theatre & Extended Basement</td><td>0</td><td>10-Sep-24</td><td></td><td>30-Oct-23</td><td></td><td>10-Sep-24*</td><td>-316</td><td>0</td><td>-316</td><td></td><td></td><td>· · ·</td><td></td><td></td><td></td><td></td><td></td><td></td><td>Ø</td><td></td><td>X </td><td></td></d03<>	OBTAIN OP for Lyric Theatre & Extended Basement	0	10-Sep-24		30-Oct-23		10-Sep-24*	-316	0	-316			· · ·							Ø		X	
<d14< td=""><td>Complete U/G road and the associated plantrooms at Zone 3A&3B Integrated Basement</td><td>0</td><td>26-Sep-24</td><td></td><td>14-Nov-23</td><td></td><td>26-Sep-24*</td><td>-317</td><td>0</td><td>-317</td><td></td><td></td><td>180</td><td>13110</td><td>181</td><td></td><td></td><td>0.010</td><td></td><td>Ø</td><td></td><td> X</td><td>X</td></d14<>	Complete U/G road and the associated plantrooms at Zone 3A&3B Integrated Basement	0	26-Sep-24		14-Nov-23		26-Sep-24*	-317	0	-317			180	13110	181			0.010		Ø		 X	X
<d02< td=""><td>Obtain BA14 Acknowledge from BD for M+ Day2 A&A Works</td><td>0</td><td>08-Nov-24</td><td></td><td>27-Dec-23</td><td></td><td>08-Nov-24*</td><td>-317</td><td>0</td><td>-317</td><td></td><td></td><td></td><td></td><td></td><td></td><td></td><td></td><td></td><td>Ø</td><td></td><td></td><td>i l</td></d02<>	Obtain BA14 Acknowledge from BD for M+ Day2 A&A Works	0	08-Nov-24		27-Dec-23		08-Nov-24*	-317	0	-317										Ø			i l
IWP	Rev 01 - Summary Program - Level 1																						. 1
JM10	[LoE] CC B Lyric Theatre - Substructure RC Structural Concrete	0	22-Jan-22	02-May-20	24-May-21	06-May-20 A	22-Jan-22 A		1	-182		<u>+ -i- + -i</u>		<u>+-i-+-i</u> -							+		-i-
M30	[LoE] CC_H - Vibration Isolation Spring System Remaining as of 30Apr2020 (AS=30Sep19)		10-Feb-21	02-May-20	29-Dec-20	09-May-20 A			0	-35			-			1111		11-11			1111		÷Ť.
JM25	[LoE] CC E - DCS Cofferdam A Works & Obtain BA14	323	06-Jun-23	22-Jun-20	25-Apr-22	23-Jun-20 A	12-Apr-23	-160	39	-262				12-1-1			<u></u>		9 14144	금감감	1-1-1-1-1		đ
	[LoE] CC D - Remaining Works for M+ Promenade South		07-Nov-22	07-Nov-20	21-Sep-21	18-Feb-21 A	13-Jan-23	-361	-55	-361		<u> </u>		*****		.	*****	<mark>⇔⇔</mark> i-r	*****	1111	11111	- <u> -</u> - -	đ
	[LoE] CC C - LT EVA1 & EVA2	702	09-Sep-24	27-Oct-20	09-Oct-23	12-Apr-21 A	09-Sep-24	365	0	-252	111			<u></u>				<u> </u>	<u>i-i-i-i-i</u> -	<u></u>	<u></u>	÷÷÷	лî,
JM27	[LoE] CC G Extended Basement - ABWF Works (Incl. Deferred Areas Under Deck)	596	17-Feb-24	24-Nov-20	17-Mar-23	15-May-21 A	17-Feb-24	-47	0	-269			1111	*****				11111			×		a T
JM28	[LoE] CC G Extended Basement - MEP 1st Fix to Final Fix (Incl. Deferred Areas Under Deck)	_	20-Jan-24	04-Feb-21	24-Feb-23	17-May-21 A	20-Jan-24	-220	0	-269				*****			******		***				đ
JM14	[LoE] CC_B Lyric Theatre - ABWF Work Including Theatres (Excl. Punch List Works)	789	02-Oct-24	24-Nov-20	01-Nov-23	28-May-21 A	12-Oct-24	-205	-8	-277											*****		æ
JM35	[LoE] CC_J - M+ Day 2 Works (excl. connections to M+ and SZ_1 FS Changeover)	699	25-Jun-24	23-Mar-21	03-Aug-23	03-Jun-21 A	25-Jun-24	-233	0	-261			1111								++++++	H ill	Ê.
M23	[LoE] CC_C - Artist SQ. Bridge (ASB_1/2/3; ASB_3; P31_2; P34_2; AS_1/2; ASB-6/P31 EVA)	631	01-Jun-24	11-Feb-21	27-Oct-23	21-Jun-21 A	01-Jun-24	436	0	-167			1111	1								1 T T T	÷T
JM11	[LoE] CC_B Lyric Theatre - Superstructure RC Structural Concrete	388	12-Jul-23	08-Mar-21	26-Jul-22	02-Jul-21 A	12-Jul-23	-216	0	-262								1 1 1 1 1					
JM22	[LoE] CC_C - HoR Development (P32-1, P29-1, P31-EVA)	606	27-Apr-24	02-Nov-22	27-Oct-23	03-Aug-21 A	27-Apr-24	-140	0	-142										+::			Ĩ
JM31	[LoE] CC_I Carriageway 3B - ABWF Works	340	17-Mar-23	24-Nov-20	27-Oct-22	12-Aug-21 A	01-Apr-23	183	-13	-125							++++		11111		1111		£.
JM42	[LoE] CC_E - DCS Outside of Cofferdam A Works (Connect DIA1,600 & Remove Temp O'fall)	461	20-Sep-23	11-Jul-22	08-Oct-22	08-Sep-21 A	24-Oct-23	-223	-22	-283					111	1111	:;			*	1010		1
JM40	[LoE] CC_N Lifts & Escalators	597	19-Feb-24	23-Aug-21	28-Apr-23	14-Dec-21 A	19-Feb-24	-173	0	-238					-	1	******				5		
JM26	[LoE] CC_F - Mods to Existing Pump Cell Civil & MEP Works (Excl. Options 2 Add. Pumps)	153	26-Sep-22	30-Nov-20	31-Aug-21	01-Mar-22	26-Sep-22	-12	0	-290			<u></u>	11.1.								LLL.	L.
JM15	[LoE] CC_B Lyric Theatre - MEP 1st to Final Fix (Excl. TH SYS, TH Non-FSD in Walls, etc.)	645	16-May-2	20-Mar-21	30-May-23	04-Mar-22	16-May-24	-198	0	-282	1.11.	U.H.		i i i i	<u></u>			U.J.L.			<u></u>	1.1.1.I.	d
JM32	[LoE] CC_I Carriageway 3B - MEP Works (1st Fix to Final Fix)	278	28-Jan-23	14-May-21	02-Sep-22	04-Mar-22	13-Feb-23	23	-13	-129				\rightarrow			++++						
	[LoE] CC_B Lyric Theatre - Structural Steel by CSD	_	20-Oct-23	05-Jun-21	01-Nov-22	04-Mar-22	20-Oct-23	-216	0	-262			1							₩ 			
M20	[LoE] CC_C - LT Promenade & Pocket Square Bridge	597	23-Jul-24	08-May-21	07-Aug-23	10-Jun-22	21-Aug-24	-223	-22	-283				* -1 - * -1-	:::: 		t <mark>e bele tel</mark>						i.
M12	[LoE] CC_B Lyric Theatre - EWS Weather Tight Type	320	09-Sep-23	03-Nov-21	30-Sep-22	06-Jul-22	09-Sep-23	-66	0	-257)	11.1.1		11.11.							ı.L
M29	[LoE] CC_G Extended Basement - T&C	369	17-Feb-24	13-May-22	17-Mar-23	11-Nov-22	17-Feb-24	-220	0	-269									<u></u>		<u> </u>	<u>i.U.I.</u>	i.l.
	[LoE] CC_B Lyric Theatre - Theatre Specialist Systems Incl. T&C, Precom. & Commissioning		09-Dec-24	21-Dec-21	27-Jan-24	14-Jan-23	29-Nov-24	-246	8	-246							<u></u>	::: ::: ::::::::::::::::::::::::::::::					4 4
	[LoE] CC_B Lyric Theatre - EWS Non-Weather Tight Type 4.1 & 4.3		25-Mar-24	27-May-22	29-Apr-23	27-Mar-23	25-Mar-24	-145	0	-247							i i i i i i						i.
M33	[LoE] CC_I Underpass 3B & Associated Area - T&C	_	12-Oct-23	08-Jul-22	12-Nov-22	30-Mar-23	12-Oct-23	-120	0	-267			444									1111	
JM39	[LoE] CC_K - Water Main at Promenade	_	30-Dec-23	26-Apr-22	12-Jan-23	13-Apr-23	26-Jan-24	-223	-22	-283			44		444	11. 11.			1.1.1.1		<u>1111</u>	144	, l
	[LoE] CC_B Lyric Theatre - T&C (Excluding Non-FSD ELV & Electrical)		16-May-2	07-Jan-23	04-Jul-23	05-Dec-23	16-May-24	-254	0	-254				į., į.,		H.H.	 - - - - -					<u></u> .	÷
	[LoE] CC_B Lyric Theatre, EB, C'Way 3B - Stat. Insp. & Approval (from Form 314/501 to BD OP)	98	10-Sep-24	05-Jul-23	30-Oct-23	17-May-24	10-Sep-24	-254	0	-254							; ; ; ; ; ; {-; -; -; -;		UU 	; 			1
JM38	[LoE] CC_J - M+ Day 2 FS Changeover in 3A SZ_1, Connections to M+, Integrated T&C	_	26-Sep-24	19-Jul-23	14-Nov-23	29-Jul-24	26-Sep-24	-254	0	-254									444				
JM34	[LoE] CC J Carriageway 3A - Stat. Insp. & Approvals (from Form 314A to BA14)	56	08-Nov-24	20-Oct-23	27-Dec-23	02-Sep-24	08-Nov-24	-254	0	-254		1111	1111		111	11111	1111	::::::	111111	1 1 1	1111	:::: 🏲	تېم





L2 CMWP_R01_17 Approved 29Sep20 - 17th Update DD=31 Jan 2022



C. Action and Limit Levels for Construction Phase

Air Quality

The Action and Limit Levels for 1-hour and 24-hour TSP for the monitoring station are presented in following tables:

Table C-1:	Action and	Limit Levels for 1-hour TSP	
Monitoring	J Station	Action Level (mg/m ³)	Limit Level (mg/m ³)
AM	1	273.7	500
AM	2	274.2	500

Table C-2: Action and Limit Levels for 24-hour TSP

Monitoring Station	Action Level (µg/m³)	Limit Level (µg/m³)
AM1	143.6	260
AM2	151.1	260

<u>Noise</u>

The Action and Limit Levels for Noise for the monitoring stations are presented in following table:

Table C-3: Action and Limit Levels for Construction Noise

Time Period & Monitoring Locations	Action Level	Limit Level
NM1A		
0700-1900 hours on normal weekdays	When one valid documented complaint is received.	75 dB(A)

D. Event and Action Plan for Air Quality, Noise, Landscape and Visual Impact

Air Quality

In case the Action and Limit Levels are not complied during construction stage, the following Event and Action Plan should be followed:

Table D-1:	Event and	Action	Plan for	Air Quality
------------	-----------	--------	----------	-------------

Contractor's remedial

actions and keep IEC,

informed of the results.

EPD and WKCDA

Event	Action									
	ET	IEC	WKCDA	Contractor						
Action Level										
1. Exceedance for one sample		 Check monitoring data submitted by ET; Check Contractor's working method. 	1. Notify Contractor	 Rectify any unacceptable practice; Amend working methods if appropriate. 						
2. Exceedance for two or more consecutive samples	 Identify source; Inform IEC and WKCDA; Advise the WKCDA on the effectiveness of the proposed remedial 	 Check monitoring data submitted by ET; Check Contractor's working method; Discuss with ET and Contractor on possible remedial measures; Advise the ET on the effectiveness of the proposed remedial measures; Monitor the implementation of remedial measures. 	-	 Submit proposals for remedial to WKCDA within three working days of notification; Implement the agreed proposals; Amend proposal if appropriate. 						
Limit Level										
1. Exceedance for one sample	remedial measures; 2. Inform WKCDA, Contractor and EPD; 3. Repeat measurement to confirm finding; 4. Increase monitoring frequency to daily; 5. Assess effectiveness of	 Check Contractor's working method; Discuss with ET and Contractor on possible oremedial measures; Advise the WKCDA on the effectiveness of the proposed remedial 	notification of failure in writing;	 Take immediate action to avoid further exceedance; Submit proposals for remedial actions to IEC within three working days of notification; Implement the agreed proposals; Amend proposal if appropriate. 						

5. Monitor the

implementation of

remedial measures.

Event

Action

2. Exceedance for two or more consecutive	 Notify IEC, WKCDA, Contractor and EPD; Identify source; 	 Check monitoring data submitted by ET; Check Contractor's 		1. Take immediate action to avoid further exceedance;
samples	 Identify source, Repeat measurement to confirm findings; Increase monitoring frequency to daily; Carry out analysis of Contractor's working procedures to determine possible mitigation to be implemented; Arrange meeting with IEC and WKCDA to discuss the remedial actions to be taken; Assess effectiveness of Contractor's remedial actions and keep IEC, EPD and WKCDA informed of the results; If exceedance stops, cease additional monitoring. 	 working method; 3. Discuss amongst WKCDA, ET, and Contractor on the potentia remedial actions; 4. Review Contractor's remedial actions whenever necessary to assure their effectiveness and advise the WKCDA accordingly; 5. Monitor the implementation of 	 Notify Contractor; In consolidation with the IEC, agree alwith the Contractor on the remedial measures to be implemented; Ensure remedial 	 Submit proposals for remedial actions to IEC within three working days of notification; Implement the agreed proposals; Resubmit proposals if problem still not under control; Stop the relevant portion of works as determined by the WKCDA until the exceedance is abated.

Construction Noise

In case the Action and Limit Levels are not complied during construction stage, the following Event and Action Plan should be followed:

Event		Actior	1	
_	ET	IEC	WKCDA	Contractor
Action Level	 Notify WKCDA, IEC and Contractor; Carry out investigation; Report the results of investigation to the IEC, WKCDA and Contractor; Discuss with the IEC and Contractor on remedial measures required; Increase monitoring frequency to check mitigation effectiveness. 	investigation results	in writing; 2. Notify Contractor;	mitigation proposals to IEC and WKCDA;
Limit Level	 Inform IEC, WKCDA, Contractor and EPD; Repeat measurements to confirm findings; Increase monitoring frequency; Identify source and investigate the cause of exceedance; Carry out analysis of Contractor's working procedures; Discuss with the IEC, Contractor and WKCDA on remedial measures required; Assess effectiveness of Contractor's remedial actions and keep IEC, EPD and WKCDA informed of the results; If exceedance stops, cease additional monitoring. 	 Discuss amongst WKCDA, ET, and Contractor on the potentia remedial actions; Review Contractor's remedial actions whenever necessary to assure their effectiveness and advise the WKCDA accordingly. 	 lin writing; Notify Contractor; In consolidation with the IEC, agree with the Contractor on the remedial measures to be implemented; Supervise the implementation of remedial measures; If exceedance continues, consider stopping the Contractor to 	 action to avoid further exceedance; 2. Submit proposals for remedial actions to IEC and WKCDA within 3 working days of notification; 3. Implement the agreed proposals; 4. Submit further proposal if problem still not under control; 5. Stop the relevant portion of works as instructed by the WKCDA until the exceedance is abated.

 Table D-2:
 Event and Action Plan for Construction Noise

Landscape and Visual Impact

In case of non-compliance of landscape and visual impacts, procedures in accordance with the Event and Action Plan should be followed:

Event	Action										
	ET	IEC	WKCDA	Contractor							
Design Check	1. Design check to make sure the design complies with all the proposed mitigation measures in the EIA report;	 Check report submitted by ET; Recommend remedial design if necessary. 	1. Undertake remedial design if necessary.	-							
	2. Prepare and submit report.										
Non-conformity on one occasion	 Identify source of non- conformity; Report to IEC and 	 Check and verify source of non-conformity; Discuss remedial 	 Notify Contractor; Ensure remedial actions are properly 	 Amend working method as necessary; Rectify damage and 							
	WKCDA;	actions with ET and Contractor;	implemented.	undertake necessary							
	3. Discuss remedial actions with IEC, WKCDA and Contractor;			replacement and remedial actions.							
	4. Monitor remedial actions until rectification has been completed.	remedial actions; 4. Check implementation of remedial actions.									
Repeated non conformity	-1. Identify source of non- conformity;	1. Check and verify source of non-conformity;	 Notify Contractor; Ensure remedial 	1. Amend working method as necessary;							
	2. Report to IEC and WKCDA;	2. Check Contractor's working method;	actions are properly implemented.	2. Rectify damage and undertake necessary							
	3. Increase monitoring frequency;	3. Discuss remedial actions with ET and		replacement and remedial actions.							
	4. Discuss remedial actions with IEC, WKCDA and Contractor;	Contractor; 4. Advise WKCDA on effectiveness of proposed									
	5. Monitor remedial actions until rectification has been completed;	remedial actions; 5. Supervise implementation of									
	6. If non-conformity rectified, reduce monitoring frequency back to normal.	remedial actions.									

Table D-3:	Event and Action	Plan for Landsc	ape and Visual Impact
------------	------------------	-----------------	-----------------------

E. Monitoring Schedule

April 2022

March '22									May '22							June '22							
S	Μ	Т	W	Т	F	S		s	Μ	Т	W	Т	F	S		s	М	Т	W	Т	F	S	
		1	2	3	4	5		1	2	3	4	5	6	7					1	2	3	4	
6	7	8	9	10	11	12		8	9	10	11	12	13	14		5	6	7	8	9	10	11	
13	14	15	16	17	18	19		15	16	17	18	19	20	21		12	13	14	15	16	17	18	
20	21	22	23	24	25	26		22	23	24	25	26	27	28		19	20	21	22	23	24	25	
27	28	29	30	31				29	30	31						26	27	28	29	30			

Sunday	Monday	Tuesday	Wednesday	Thursday	Friday	Saturday
					1	2 AM1, AM2 - 24hrTSP, 1hr TSP x3
3	4	5	6 Lyric Landscape & Visual Inspection	7	8 AM1, AM2 - 24hrTSP, 1hr TSP x3 NM1A - Noise Impact Monitoring	9
10	11	12	13 AM1, AM2 - 24hrTSP, 1hr TSP x3 NM1A - Noise Impact Monitoring	14	15	16
17	18	19 AM1, AM2 - 24hrTSP, 1hr TSP x3 NM1A - Noise Impact Monitoring	20 Lyric Landscape & Visual Inspection	21	22	23 AM1, AM2 - 24hrTSP, 1hr TSP x3
24	25	26	27 AM1, AM2 - 24hrTSP, 1hr TSP x3 NM1A - Noise Impact Monitoring	28	29	30
		AM2 - The Harbours	Commerce Centre (IC ide Tower 1 - Ground I Commerce Centre (:	Floor		

May 2022

	April '22				June '22						July '22										
S	М	Т	W	Т	F	S		S	Μ	Т	W	Т	F	S	S	Μ	Т	W	Т	F	S
					1	2					1	2	3	4						1	2
3	4	5	6	7	8	9		5	6	7	8	9	10	11	3	4	5	6	7	8	9
10	11	12	13	14	15	16		12	13	14	15	16	17	18	10	11	12	13	14	15	16
17	18	19	20	21	22	23		19	20	21	22	23	24	25	17	18	19	20	21	22	23
24	25	26	27	28	29	30		26	27	28	29	30			24	25	26	27	28	29	30
															31						

Sunday	Monday	Tuesday	Wednesday	Thursday	Friday	Saturday
1	2	3 AM1, AM2 - 24hrTSP, 1hr TSP x3 NM1A - Noise Impact Monitoring	4	5	6	7 AM1, AM2 - 24hrTSP, 1hr TSP x3
8	9	10	11	12	13 AM1, AM2 - 24hrTSP, 1hr TSP x3 NM1A - Noise Impact Monitoring	14
15	16	17	18	19 AM1, AM2 - 24hrTSP, 1hr TSP x3 NM1A - Noise Impact Monitoring	20	21
22	23	24	25 AM1, AM2 - 24hrTSP, 1hr TSP x3 NM1A - Noise Impact Monitoring	26	27	28
29	30	31 AM1, AM2 - 24hrTSP, 1hr TSP x3 NM1A - Noise Impact Monitoring				
		AM2 - The Harboursi	Commerce Centre (IC ide Tower 1 - Ground I Commerce Centre (1	Floor		

F. Calibration Certifications

ENVIROTECH SERVICES CO.

	High-Volume TSP Sampler 5-Point Calibration Record			
Location	:	AM1(ICC)		
Calibrated by	:	K.T.Ho		
Date	:	14/03/2022		
<u>Sampler</u>				
Model	:	TE-5170		
Serial Number	:	S/N0767		
Calibration Orifice and Standard C	alibratior	<u>n Relationship</u>		
Serial Number	:	2454		
Service Date	:	27 December 2021		
Slope (m)	:	2.07035		
Intercept (b)	:	-0.003737		
Correlation Coefficient(r)	:	0.99990		
Standard Condition				
Pstd (hpa)	:	1013		
Tstd (K)	:	298.18		
Calibration Condition				
Pa (hpa)	:	1010		
Ta(K)	:	299		

Resi	stance Plate	dH [green liquid]	Z	X=Qstd	IC	Y
		(inch water)		(cubic meter/min)		
					(indicated flow)	
1	18 holes	11.2	3.336	1.629	58	57.82
2	13 holes	8.2	2.855	1.397	50	49.84
3	10 holes	6.2	2.482	1.217	42	41.87
4	7 holes	4.4	2.091	1.028	34	33.89
5	5 holes	2.6	1.607	0.794	22	21.93

Notes:Z=SQRT{dH(Pa/Pstd)(Tstd/Ta)}, X=Z/m-b, Y(Corrected Flow)=IC*{SQRT(Pa/Pstd)(Tstd/Ta)}

Sampler Calibration Relationship

Slope(m):<u>42.032</u> Intercept(b):<u>-11.133</u>

Correlation Coefficient(r): 0.9972

Checked by: Magnum Fan

Date: 20/03/2022



RECALIBRATION DUE DATE: December 27, 2022

Certificate of Calibration

			Calibration	Certificati	on Informat	tion		
Cal. Date:	December	27, 2021	Roots	meter S/N:	438320	Ta:	295	°K
Operator:	Jim Tisch	h				Pa:	Pa: 740.4	
Calibration	Model #:	TE-5025A	Calil	orator S/N:	2454		-	-
		Vol. Init	Vol. Final	ΔVol.	ΔTime	ΔΡ	ΔΗ	× .
	Run	(m3)	(m3)	(m3)	(min)	(mm Hg)	(in H2O)	
	1	1	2	. 1	1.4130	3.2	2.00	1
	2	3	4	1	0.9970	6.4	4.00	
- 11	3	5	6	1	0.8950		5.00	
	4	7	8	1	0.8480	8.8	5.50	
	5	9	10	1	0.7060	12.7	8.00	l
			E	Data Tabula	tion]
	Vstd	Qstd	$\sqrt{\Delta H \left(\frac{Pa}{Pstd} \right)}$)(<u>Tstd</u>) Ta)		Qa	$\sqrt{\Delta H(Ta/Pa)}$	
	(m3)	(x-axis)	(y-ax	is)	Va	(x-axis)	(y-axis)	
	0.9799	0.6935	1.402		0.9957	0.7047	0.8927]
	0.9756	0.9786	1.984		0.9914	0.9943	1.2624	
	0.9736	1.0879	2.218		0.9893	1.1054	1.4114	
	0.9724	1.1467	2.320		0.9881	1.1652	1.4803	
	0.9673	1.3700	2.80		0.9828	1.3921	1.7853	
	OCTO		2.070		~	m=	1.29642	
	QSTD	b= r=	-0.037 0.999		QA	b=	-0.02378	
		1-	0.999			r=	0.99990]
	Vetela		/Pstd)(Tstd/Ta	Calculatio			·	
	and the second se	Vstd/ATime	/PStu/(IStu/Ia	1)	and the second se	ΔVol((Pa-Δl Va/ΔTime	~)/Pa)	
		vstu/ 4 mine	For subserv	ont flow ro	te calculatio			
		. // []				//	$\frac{1}{1}$	
	Qstd=	1/m ((√∆H(Pa (Tstd Pstd Ta	1)-b)	Qa=	1/m((√ΔF	I(Та/Ра))-b)	ð
		Conditions					e i e ande a te	
Tstd:						RECA	LIBRATION	· · · · ·
Pstd:		mm Hg (ey			US EPA reco	ommends a	nnual recalibratio	on ner 1998
AH: calibrat		ter reading (i	n H2O)				Regulations Part	•••••••••••••••••••••••••••••••••••••••
		eter reading					, Reference Meth	17.3
		perature (°K)					ended Particulat	
		ressure (mm					ere, 9.2.17, page	and the second scores
b: intercept					-01	e Adhosphe	, J.2.17, page	50
m: slope				1				

Tisch Environmental, Inc. 145 South Miami Avenue Village of Cleves, OH 45002

<u>www.tisch-env.com</u> TOLL FREE: (877)263-7610 FAX: (513)467-9009

ALS Technichem (HK) Pty Ltd

ALS Laboratory Group

ANALYTICAL CHEMISTRY & TESTING SERVICES

SUB-CONTRACTING REPORT



CONTACT	: MR K.W. FAN	WORK ORDER : HK2153962
CLIENT	: ENVIROTECH SERVICES CO.	
ADDRESS	: RM113, 1/F, MY LOFT, 9 HOI WING ROAD, TUEN MUN, N.T. HONG KONG	SUB-BATCH : 1 DATE RECEIVED : 31-DEC-2021 DATE OF ISSUE : 13-JAN-2022
PROJECT	:	NO. OF SAMPLES : 1 CLIENT ORDER

General Comments

- Sample(s) was/ were submitted by client. Sample(s) arrived laboratory in ambient condition. The result(s) related only to the item(s) tested.
- Sample information (Project name, Sample ID, Sampling date/time, etc.) is provided by client.
- Calibration was subcontracted to and analysed by Action-United Environmental Services & Consulting.

Signatories

This document has been signed by those names that appear on this report and are the authorised signatories

Signatories

Position

Kilad Jong

Richard Fung

Managing Director

This is the Final Report and supersedes any preliminary report with this batch number.

All pages of this report have been checked and approved for release.

ALS Technichem (HK) Pty Ltd Part of the ALS Laboratory Group 11/F. Chung Shun Knitting Centre 1 - 3 Wing Yip Street Kwai Chung N.T. Hong Kong Tel. +852 2610 1044 Fax. +852 2610 2021 www.alsglobal.com WORK ORDER SUB-BATCH

CLIENT

PROJECT

: HK2153962

¹ ENVIROTECH SERVICES CO. :



+ 2

ALS Lab	Client's Sample ID	Sample Type	Sample Date	External Lab Report No.	
1 11 /0 / 500 00 00 /	S/N: 831656	Equipments	31-Dec-2021	S/N: 831656	A sumeric

Equipment Verification Report (TSP)

Equipment Calibrated:

~ .

.1

Туре:	Laser Dust monitor
Manufacturer:	Sibata LD-5R
Serial No.	831656
Equipment Ref:	Nil
Job Order	HK2153962

Standard Equipment:

Standard Equipment:	Higher Volume Sampler (TSP)
Location & Location ID:	AUES office (calibration room)
Equipment Ref:	HVS 018
Last Calibration Date:	5 November 2021

Equipment Verification Results:

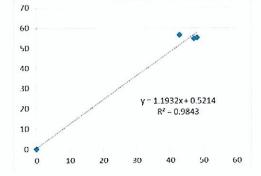
Verification Date:

7 January 2022

Hour	Time	Mean Temp °C	Mean Pressure (hPa)	Concentration in ug/m ³ (Standard Equipment)	Total Count (Calibrated Equipment)	Count/Minute (Total Count/min)
2hr	11:55 ~ 13:55	18.6	1021.6	5 <mark>5</mark> .1	5760	48.3
2hr27min	14:23 ~ 16:50	18.6	1021.6	54.8	6913	47.3
2hr09min	16:50 ~ 18:59	18.6	1021.6	56.5	5506	42.7

Linear Regression of Y or X

Slope (K-factor):	1.1932 (µg/m ³)/CPM		
Correlation Coefficient (R)	0.9921		
Date of Issue	12 January 2022		



Remarks:

1. Strong Correlation (R>0.8)

2. Factor 1.1932 (µg/m³)/CPM should be applied for TSP monitoring

*If R<0.5, repair or re-verification is required for the equipment

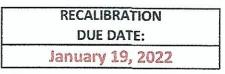
Operator :	Martin Li	Signature : _	the	Date : _	12 January 2022
QC Reviewer :	Ben Tam	Signature : _		Date : _	12 January 2022

TSP SAMPLER CALIBRATION CALCULATION SPREADSHEET

15

Location : Location I		Gold Kin Calibrati		trial Buildin n	ng, Kv	vai Ch	ung	Date of Calibration: 5-Nov-21 Next Calibration Date: 5-Feb-22
						COND	ITIONS	
	Se	a Level I Temp	Pressure perature		1	012.5 25.6		Corrected Pressure (mm Hg) 759.3 Temperature (K) 2
					CALI	BRATI	ON ORIFICE	
			Calibrat	Make-> Model-> ion Date->	502	CH 25A an-21		Qstd Slope ->2.10574Qstd Intercept ->-0.0098Expiry Date->18-Jan-2
					(CALIB	RATION	
Plate No. 18 13 10 8	(in) 6.2 5 3.9 2.5	H2O (R) (in) 6.2 5 3.9 2.5	(in) 12.4 10.0 7.8 5.0	Qstd (m3/min) 1.675 1.504 1.329 1.065	(ch 5 4 4 3	I art) 2 8 -2 -6 -8	IC corrected 51.93 47.93 41.94 35.95 27.96	LINEAR REGRESSION Slope = 24.2092 Intercept = 10.8881 Corr. coeff. = 0.9959
5 Calculatio Qstd = 1/1 IC = I[Sq	m[Sqrt(H rt(Pa/Psto	l)(Tstd/T		0.675 /Ta))-b]	2	60	0.00	FLOW RATE CHART
1920	ected cha chart res rator Qst ator Qst al temper	rt respon ponse d slope l intercep rature dur	ot ring cali	bration (de ation (mm		al chart response (0.00	
For subs 1/m((I)[100			npler flow: o)	a.		0.00	
m = sampler slope b = sampler intercept I = chart response				0.00	0.500 1.000 1.500 2.0 Standard Flow Rate (m3/min)			
Tav = dai Pav = dai	-					L		





Certificate of Calibration

			Calibration	Certificati	on Informat	ion		******
Cal. Date:	January 19	, 2021		meter S/N:			294	°K
Operator:	Jim Tisch					Pa: 755.1		mm Hg
Calibration		TE-5025A	Calik	orator S/N:	1941			
								7
		Vol. Init	Vol. Final	ΔVol.	ΔTime	ΔΡ	ΔΗ	
	Run	(m3)	(m3)	(m3)	(min)	(mm Hg)	(in H2O)	
	1	1	2	1	1.4830	3.2	2.00	
	2	3	4	1	1.0420	6.4	4.00	
	4	5	8	1	0.9290	8.0 8.8	5.00	
	5	9	10	1	0.7340	12.9	8.00	
	<u>_</u>						0.00	1
			L	Data Tabula	tion			
	Vstd	Qstd	$\sqrt{\Delta H \left(\frac{Pa}{Pstd}\right)}$)(<u>Tstd</u>)		Qa	$\sqrt{\Delta H (Ta/Pa)}$	
	(m3)	(x-axis)	(y-ax	is)	Va	(x-axis)	(y-axis)	
	1.0029	0.6762	1.419		0.9958	0.6715	0.8824	
	0.9986	0.9583	2.007		0.9915	0.9516	1.2479	
	0.9965	1.0726	2.244		0.9894	1.0650	1.3952	
	0.9954	1.1260	2.353		0.9883	1.1180	1.4633	
	0.9899	1.3487 m=	2.838		0.9829	1.3391 m=	1.7648 1.31858	
	QSTD	b=	-0.009		QA	b=	-0.00612	
	2310		0.999		QA		0.99992	
				Calculation	ns			
	Vstd=	$\Delta Vol((Pa-\Delta P))$	/Pstd)(Tstd/Ta	a)	Va=	ΔVol((Pa-Δl	P)/Pa)	
	Qstd=	Vstd/∆Time			Qa=	Va/∆Time		
			For subsequ	ent flow ra	te calculations:			
	Qstd=	1/m ((_AH(Pa Pstd (Tstd Ta))-b)	Qa=	1/m ((√∆H	І(Та/Ра))-ь)	
	Standard	Conditions						
Tstd:	298.15			I		RECA	LIBRATION	
Pstd:		mm Hg			LIS EPA reco	mmends ar	nnual recalibratio	on ner 1000
AH· calibrate		(ey er reading (i	n H2O)				Regulations Part !	-
		eter reading					Reference Meth	Sector Contraction Statements
		perature (°K)			123612		ended Particulat	
		essure (mm	Hg)	-			re, 9.2.17, page	
b: intercept								
m: slope								

Tisch Environmental, Inc.

145 South Miami Avenue Village of Cleves, OH 45002

www.tisch-env.com TOLL FREE: (877)263-7610 FAX: (513)467-9009

ALS Technichem (HK) Pty Ltd

ALS Laboratory Group

ANALYTICAL CHEMISTRY & TESTING SERVICES

SUB-CONTRACTING REPORT



CONTACT	: MR K.W. FAN	WORK ORDER : HK2117310
CLIENT	: ENVIROTECH SERVICES CO.	
ADDRESS	: RM113, 1/F, MY LOFT, 9 HOI WING ROAD,	SUB-BATCH : 1
	TUEN MUN, N.T. HONG KONG	DATE RECEIVED : 29-APR-2021 DATE OF ISSUE : 11-MAY-2021
PROJECT		NO. OF SAMPLES : 1
		CLIENT ORDER

General Comments

 Sample(s) was/ were submitted by client. Sample(s) arrived laboratory in ambient condition. The result(s) related only to the item(s) tested.

- Sample information (Project name, Sample ID, Sampling date/time, etc.) is provided by client.
- Calibration was subcontracted to and analysed by Action United Enviro Services.

Signatories

This document has been signed by those names that appear on this report and are the authorised signatories

Signatories	Position	
Kilar Jong		
Richard Fung	Managing Director	

This is the Final Report and supersedes any preliminary report with this batch number.

All pages of this report have been checked and approved for release.

ALS Technichem (HK) Pty Ltd Part of the ALS Laboratory Group

11/F Chung Shun Knitting Centre 1 - 3 Wing Yip Street Kwai Chung N.T. Hong Kong Tel. +852 2610 1044 Fax. +852 2610 2021 www.alsglobal.com WORK ORDER SUB-BATCH

.

: HK2117310

 SUB-BATCH
 : 1

 CLIENT
 : ENVIROTECH SERVICES CO.

 PROJECT
 : ---



đ.

1.12

ALS Lab	Client's Sample ID	Sample Type	Sample Date	External Lab Report No.	
HK2117310-001	S/N: 276017	Equipments	29-Apr-2021	S/N: 276017	

Equipment Verification Report (TSP)

Equipment Calibrated:

Туре:	Laser Dust monitor
Manufacturer:	Sibata LD-3B
Serial No.	276017
Equipment Ref:	Nil
Job Order	HK2117310

Standard Equipment:

Standard Equipment:	Higher Volume Sampler (TSP)	
Location & Location ID:	AUES office (calibration room)	
Equipment Ref:	HVS 018	
Last Calibration Date:	26 April 2021	

Equipment Verification Results:

Verification Date:

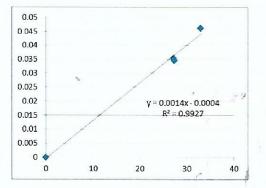
7 May 2021

Hour	Time	Mean Temp °C	Mean Pressure (hPa)	Concentration in mg/m ³ (Standard Equipment)	Total Count (Calibrated Equipment)	Count/Minute (Total Count/min)
2hr	09:30 ~ 11:30	26.6	1013.2	0.046	3951	32.9
2hr01min	11:32 ~ 13:33	26.6	1013.2	0.035	3293	27.3
2hr10min	13:35 ~ 15:45	26.6	1013.2	0.036	3519	27.2

Linear Regression of Y or X

Slope (K-factor):	
Correlation Coefficient	
Date of Issue	

_



.

Remarks:

1. Strong Correlation (R>0.8)

2. Factor 0.0014 should be applied for TSP monitoring

*If R<0.5, repair or re-verification is required for the equipment

Operator :	Fai So	_ Signature : _	<i>Sav</i>	Date :	10 May 2021	
QC Reviewer :	Ben Tam	Signature :		Date :	10 May 2021	

ALS Technichem (HK) Pty Ltd

ALS Laboratory Group

ANALYTICAL CHEMISTRY & TESTING SERVICES

SUB-CONTRACTING REPORT



CONTACT	: MR K.W. FAN	WORK ORDER HK2117311
CLIENT	: ENVIROTECH SERVICES CO.	
ADDRESS	: RM113, 1/F, MY LOFT, 9 HOI WING ROAD, TUEN MUN, N.T. HONG KONG	SUB-BATCH : 1 DATE RECEIVED : 29-APR-2021
PROJECT	· · · · ·	DATE OF ISSUE : 11-MAY-2021 NO. OF SAMPLES : 1
THOLEOT		CLIENT ORDER

General Comments

- Sample(s) was/ were submitted by client. Sample(s) arrived laboratory in ambient condition. The result(s) related only to the item(s) tested.
- Sample information (Project name, Sample ID, Sampling date/time, etc.) is provided by client.
- Calibration was subcontracted to and analysed by Action United Enviro Services.

Position

Signatories

This document has been signed by those names that appear on this report and are the authorised signatories

Sigr	natories	s

Richard Forg

Richard Fung

Managing Director

This is the Final Report and supersedes any preliminary report with this batch number.

All pages of this report have been checked and approved for release.

ALS Technichem (HK) Ptų Ltd Partof the ALS Laboratory Group

11/F. Chung Shun Knitting Centre 1 - 3 Wing Yip Street Kwai Chung N.T. Hong Kong Tel. +852 2610 1044 Fax. +852 2610 2021 www.alsglobal.com WORK ORDER SUB-BATCH : HK2117311

: 1

: 1 : ENVIROTECH SERVICES CO.

CLIENT PROJECT

.

: ENVIRO1 : ----



19.2

ALS Lab ID	Client's Sample ID	Sample Type	Sample Date	External Lab Report No.	
HK2117311-001	S/N: 2Z6239	Equipments	29-Apr-2021	S/N: 2Z6239	

Equipment Verification Report (TSP)

Equipment Calibrated:

Туре:	Laser Dust monitor
Manufacturer:	Sibata LD-3B
Serial No.	2Z6239
Equipment Ref:	Nil
Job Order	HK2117311

Standard Equipment:

Standard Equipment:	Higher Volume Sampler (TSP)	
Location & Location ID:	AUES office (calibration room)	
Equipment Ref:	HVS 018	
Last Calibration Date:	26 April 2021	

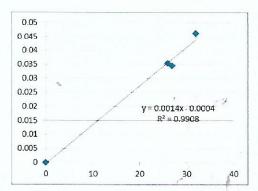
Equipment Verification Results:

Verification Date:

7 May 2021

Hour	Time	Mean Temp °C	Mean Pressure (hPa)	Concentration in mg/m ³ (Standard Equipment)	Total Count (Calibrated Equipment)	Count/Minute (Total Count/min)
2hr	09:30 ~ 11:30	26.6	1013.2	0.046	3830	31.9
2hr01min	11:32 ~ 13:33	26.6	1013.2	0.035	3245	26.9
2hr10min	13:35 ~ 15:45	26.6	1013.2	0.036	3369	26.0

Linear Regression of Y or XSlope (K-factor):0.0014Correlation Coefficient0.9954Date of Issue10 May 2021



.

Remarks:

1. **Strong** Correlation (R>0.8)

2. Factor 0.0014 should be applied for TSP monitoring

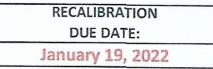
*If R<0.5, repair or re-verification is required for the equipment

Operator :	Fai So	_ Signature : _	Far	Date :	10 May 2021	
QC Reviewer :	Ben Tam	Signature :		Date :	10 May 2021	

TSP SAMPLER CALIBRATION CALCULATION SPREADSHEET

	Location :Gold King Industrial Building, Kwai ChungLocation ID :Calibration Room							Date of Calibration: 26-Apr-21 Next Calibration Date: 26-Jul-21		
						COND	ITIONS			
	Se	a Level I Temp	Pressure erature		1	013.7 23.4		Corrected Pressure (mm Hg) 760.275 Temperature (K) 296		
L					CALIE	BRATI		E		
			Calibrat	Make-> Model-> ion Date->	TIS 502 19-Ja	25A		Qstd Slope ->2.10574Qstd Intercept ->-0.00985Expiry Date->18-Jan-22		
				2114-3	C	ALIB	RATION			
Plate No.	H20 (L) (in)	H2O (R) (in)	H20 (in)	Qstd (m3/min)	I (ch:		IC corrected	LINEAR REGRESSION		
18 13 10 8 5	6.9 5.5 4.2 2.7 1.9	6.9 5.5 4.2 2.7 1.9	13.8 11.0 8.4 5.4 3.8	1.774 1.584 1.385 1.111 0.933		6 0 2 2	56.16 50.14 42.12 32.09 22.06	Slope = 39.9922 Intercept = -13.7742 Corr. coeff. = 0.9961		
Pstd = ac	m[Sqrt(H rt(Pa/Psto andard flo ected cha chart res rator Qsto al temper tual press equent ca Sqrt(298/ bler slope bler interco response	d)(Tstd/T ow rate rt respon ponse d slope intercep rature du: ure durir alculation Tav)(Pav	'a)] es ot ng calibr n of san //760)]-t	bration (de ation (mm		00 Actual chart response (IC) 00 00 01 01	.00	FLOW RATE CHART 0.500 1.000 1.500 2.000 Standard Flow Rate (m3/min) 2.000		





Certificate of Calibration

			Calibration	Certificatio	on Informat	ion		
Cal. Date:	January 19, 2021 Roo		Roots	meter S/N:	438320	Ta:	294	°K
Operator:	Jim Tisch					Pa:	755.1	mm Hg
Calibration	Model #:	TE-5025A	Cali	brator S/N:	1941			
		Vol. Init	Vol. Final	ΔVol.	ΔTime	ΔΡ	ΔΗ	Ĩ
	Run	(m3)	(m3)	(m3)	(min)	(mm Hg)	(in H2O)	
•	1	1	2	1	1.4830	3.2	2.00	1
	2	3	4	1	1.0420	6.4	4.00	
	3	5	6	1	0.9290	8.0	5.00	1
	4	7	8	<u> </u>	0.8840	8.8	5.50	1
	5	9	10	1	0.7340	12.9	8.00	Ī
			1	Data Tabula	tion			1
	Vstd	Qstd	$\sqrt{\Delta H \left(\frac{Pa}{Pstc}\right)}$)(<u>Tstd</u>)		Qa	√∆H(Ta/Pa)	
	(m3)	(x-axis)	(y-ax	(is)	Va	(x-axis)	(y-axis)	
	1.0029	0.6762	1.4192		0.9958	0.6715	0.8824	
	0.9986	0.9583	2.0071		0.9915	0.9516	1.2479	-1
	0.9965	1.0726	2.24	40	0.9894	1.0650	1.3952	
	0.9954	1.1260	2.35	35	0.9883	1.1180	1.4633	1
	0.9899	1.3487	2.83		0.9829	1.3391	1.7648	
	0000	m=	2.10	and the second se		m=	1.31858	
	QSTD	b=	-0.00	and the second se	QA	b=	-0.00612	1
		r=	0.999	992		r=	0.99992	
				Calculation	ns			7.2
	the second se	Contraction of the local division of the loc	/Pstd)(Tstd/T	a)	and the second se	= ΔVol((Pa-ΔP)/Pa)		
	Qstd=	Vstd/∆Time			1	Va/ATime		
	1.1.1		For subsequ	ent flow rat	te calculation	ns:		
	Qstd=	1/m ((\\ \DH(Pa Pstd / Tstd Ta	-))-b)	Qa=	1/m ((√∆H	(Та/Ра))-b)	
- *	Standard	Conditions	1					
Tstd	1			[RECA	IBRATION	* 1
Pstd	1	mm Hg			LIS EDA room	mmonde	nual recalibrati	
AH: calibrat	and the second se	Key ter reading (i	n H2O)				Regulations Part	
		eter reading (Reference Met	
		perature (°K)					ended Particulat	
		ressure (mm	And the second					
b: intercept					th	e Atmosphe	re, 9.2.17, page	50
m: slope			_					

Tisch Environmental, Inc. 145 South Miami Avenue Village of Cleves, OH 45002

www.tisch-env.com TOLL FREE: (877)263-7610 FAX: (513)467-9009



-

輝創工程有限公司

Sun Creation Engineering Limited

Calibration & Testing Laboratory

Certificate of Calibration 校正證書

Certificate No. : C213255 證書編號

ITEM TESTED Description / 儀器 Manufacturer / 製 Model No. / 型號 Serial No. / 編號 Supplied By / 委託	器名稱 : Sound Level Meter 製造商 : Rion 記 : NL-52 : 00131627 託者 : Envirotech Services Co.	, 9 Hoi Wing Road, Tuen Mun,	ot / 收件日期:24 May 2021
TEST CONDIT Temperature / 溫 Line Voltage / 電		Relative Humidity /	相對濕度 : (50 ± 25)%
TEST SPECIFIC . Calibration check	CATIONS / 測試規範	•	
DATE OF TEST	Г/測試日期 : 4 June 2021		
The results do no The results are de The test equipme - The Governme - Agilent Techno	S / 測試結果 to the particular unit-under-test only. texceed manufacturer's specification. etailed in the subsequent page(s). ent used for calibration are traceable to nt of The Hong Kong Special Adminis plogies / Keysight Technologies fervice Center, USA		on Laboratory
· Tested By 測試	: <u>Chenk</u> K P Cheuk Project Engineer	-	
Certified By 核證	: K¢Lee Engineer	Date of Issue : 簽發日期	9 June 2021
written approval of this laborat	alibration is traceable to the National Standards as speci tory. 材均可溯源至國際標準。 局部複印本證書需先獲本		eproduced except in full, without the prior



Sun Creation Engineering Limited

Calibration & Testing Laboratory

Certificate of Calibration 校正證書

Certificate No. : C213255 證書編號

- 1. The unit-under-test (UUT) was allowed to stabilize in the laboratory for over 12 hours, and switched on to warm up for over 10 minutes before the commencement of the test.
 - 2. Self-calibration was performed before the test.
 - 3. The results presented are the mean of 3 measurements at each calibration point.
 - 4. Test equipment :

Equipment ID	Description	Certificate No.
CL280	40 MHz Arbitrary Waveform Generator	C210084
CL281	Multifunction Acoustic Calibrator	AV210017

- 5. Test procedure : MA101N.
- 6. Results :
- 6.1 Sound Pressure Level
- 6.1.1 Reference Sound Pressure Level

	UUT	Setting		Applie	d Value	UUT	IEC 61672
Range	Function	Frequency	Time	Level	Freq.	Reading	Class 1 Spec.
(dB)		Weighting	Weighting	(dB)	(kHz)	(dB)	(dB)
30 - 130	L _A	A	Fast	94.00	- 1	94.2	± 1.1

6.1.2 Linearity

	UU	T Setting	Applie	UUT			
Range (dB)	Function	Frequency Weighting	Time Weighting	Level (dB)	Freq. (kHz)	Reading (dB)	
30 - 130	L _A	A	Fast	94.00	1	94.2 (Ref.)	
				104.00		104.2	
				114.00		114.2	

IEC 61672 Class 1 Spec. : \pm 0.6 dB per 10 dB step and \pm 1.1 dB for overall different.

6.2 Time Weighting

UUT Setting			Applied Value		UUT	IEC 61672	
Range (dB)	Function	Frequency	Time	Level	Freq.	Reading	Class 1 Spec.
30 - 130	L _A	Weighting A	Weighting Fast	(dB) 94.00	(kHz) 1	(dB) • 94.2	(dB) Ref.
			Slow			94.2	± 0.3

مر ،

The test equipment used for calibration is traceable to the National Standards as specified in this certificate. This certificate shall not be reproduced except in full, without the prior written approval of this laboratory.

本證書所載校正用之測試器材均可溯源至國際標準。局部複印本證書需先獲本實驗所書面批准。



Sun Creation Engineering Limited

Calibration & Testing Laboratory

Certificate of Calibration 校正證書

Certificate No.: C213255 證書編號

6.3 Frequency Weighting

6.3.1 A-Weighting

UUT Setting			Applied Value		UUT	IEC 61672	
Range (dB)	Function	Frequency Weighting	Time Weighting	Level (dB)	Freq.	Reading (dB)	Class 1 Spec. (dB)
30 - 130	L _A	A	Fast	94.00	63 Hz	68.0	-26.2 ± 1.5
					125 Hz	78.0	-16.1 ± 1.5
					250 Hz	85.5	-8.6 ± 1.4
					500 Hz	91.0	-3.2 ± 1.4
					1 kHz	94.2	Ref.
			*		2 kHz	95.4	$+1.2 \pm 1.6$
					4 kHz	95.2	$+1.0 \pm 1.6$
					8 kHz	93.2	-1.1 (+2.1 ; -3.1)
					16 kHz	86.2	-6.6 (+3.5 ; -17.0)

6.3.2 C-Weighting

UUT Setting			Applied Value		UUT	IEC 61672	
Range (dB)	Function	Frequency Weighting	Time Weighting	Level (dB)	Freq.	Reading (dB)	Class 1 Spec. (dB)
30 - 130	L _C	С	Fast	94.00	63 Hz	93.3	-0.8 ± 1.5
					125 Hz	94.0	-0.2 ± 1.5
					250 Hz	94.2	0.0 ± 1.4
					500 Hz	94.2	0.0 ± 1.4
					1 kHz	94.2	Ref.
					2 kHz	94.0	-0.2 ± 1.6
		8			4 kHz	93.4	-0.8 ± 1.6
					8 kHz	91.3	-3.0 (+2.1 ; -3.1)
					16 kHz	84.3	-8.5 (+3.5 ; -17.0)

The test equipment used for calibration is traceable to the National Standards as specified in this certificate. This certificate shall not be reproduced except in full, without the prior written approval of this laboratory.

本證書所載校正用之測試器材均可溯源至國際標準。局部複印本證書需先獲本實驗所書面批准。



Sun Creation Engineering Limited

Calibration & Testing Laboratory

Certificate of Calibration 校正證書

Certificate No. : C213255 證書編號

Remarks : - UUT Microphone Model No. : UC-59 & S/N : 10446

- Mfr's Spec. : IEC 61672 Class 1

- Uncertainties of Applied Value :	94 dB : 63 Hz - 125 Hz	: ± 0.35 dB
	250 Hz - 500 Hz	: ± 0.30 dB
	1 kHz	: ± 0.20 dB
	2 kHz - 4 kHz	: ± 0.35 dB
5	8 kHz	: ± 0.45 dB
	16 kHz	$\pm 0.70 \text{ dB}$
	104 dB : 1 kHz	$\pm 0.10 \text{ dB}$ (Ref. 94 dB)
	114 dB : 1 kHz	: \pm 0.10 dB (Ref. 94 dB)

- The uncertainties are for a confidence probability of not less than 95 %.

Note :

Only the original copy or the laboratory's certified true copy is valid.

The values given in this Certificate only relate to the values measured at the time of the test and any uncertainties quoted will not include allowance for the equipment long term drift, variations with environment changes, vibration and shock during transportation, overloading, mis-handling, or the capability of any other laboratory to repeat the measurement. Sun Creation Engineering Limited shall not be liable for any loss or damage resulting from the use of the equipment.

The test equipment used for calibration is traceable to the National Standards as specified in this certificate. This certificate shall not be reproduced except in full, without the prior written approval of this laboratory.

本證書所載校正用之測試器材均可溯源至國際標準。局部複印本證書需先獲本實驗所書面批准。



10

輝創工程有限公司

Sun Creation Engineering Limited

Calibration & Testing Laboratory

Certificate of Calibration 校正證書

Certificate No.: C217234 證書編號

	(Job No. / 序引編號: IC21-2432) Date of Receipt / 收件日期: 25 November 2021
Description / 儀器名稱 :	Precision Acoustic Calibrator
Manufacturer / 製造商 :	LARSON DAVIS
Model No. / 型號 :	CAL200
Serial No. / 編號 :	10227
Supplied By / 委託者 :	Envirotech Services Co.
	Room 113, 1/F, My Loft, 9 Hoi Wing Road, Tuen Mun,
	New Territories, Hong Kong

Temperature / 溫度 : (23 ± 2)°C Line Voltage / 電壓 : --- Relative Humidity / 相對濕度 : (50±25)%

TEST SPECIFICATIONS / 測試規範

Calibration check

DATE OF TEST / 測試日期 : 16 December 2021

TEST RESULTS / 測試結果

The results apply to the particular unit-under-test only. The results are detailed in the subsequent page(s).

The test equipment used for calibration are traceable to National Standards via :

- The Government of The Hong Kong Special Administrative Region Standard & Calibration Laboratory
- Agilent Technologies / Keysight Technologies
- Fluke Everett Service Center, USA

Tested By 測試

K P Cheuk Project Engineer

K C Lee Engineer

Certified By 核證

Date of Issue 簽發日期

:

16 December 2021

The test equipment used for calibration is traceable to the National Standards as specified in this certificate. This certificate shall not be reproduced except in full, without the prior written approval of this laboratory.

本證書所載校正用之測試器材均可溯源至國際標準。局部複印本證書需先獲本實驗所書面批准。



Sun Creation Engineering Limited

Calibration & Testing Laboratory

Certificate of Calibration 校正證書

Certificate No. : C217234 證書編號

- 1. The unit-under-test (UUT) was allowed to stabilize in the laboratory for over 12 hours before the commencement of the test.
- 2. The results presented are the mean of 3 measurements at each calibration point.
- 3. Test equipment :

Equipment IDDescriptionCertificate No.CL130Universal CounterC213954CL281Multifunction Acoustic CalibratorAV210017TST150AMeasuring AmplifierC201309

- 4. Test procedure : MA100N.
- 5. Results :
- 5.1 Sound Level Accuracy

UUT Nominal Value	Measured Value (dB)	Uncertainty of Measured Value (dB)
94 dB, 1 kHz	93.8	± 0.2
114 dB, 1 kHz	113.8	

5.2 Frequency Accuracy

UUT Nominal Value	Measured Value	Uncertainty of Measured Value
(kHz)	(kHz)	(Hz)
1	1.000	± 1

Remark : The uncertainties are for a confidence probability of not less than 95 %.

Only the original copy or the laboratory's certified true copy is valid.

The values given in this Certificate only relate to the values measured at the time of the test and any uncertainties quoted will not include allowance for the equipment long term drift, variations with environment changes, vibration and shock during transportation, overloading, mis-handling, or the capability of any other laboratory to repeat the measurement. Sun Creation Engineering Limited shall not be liable for any loss or damage resulting from the use of the equipment.

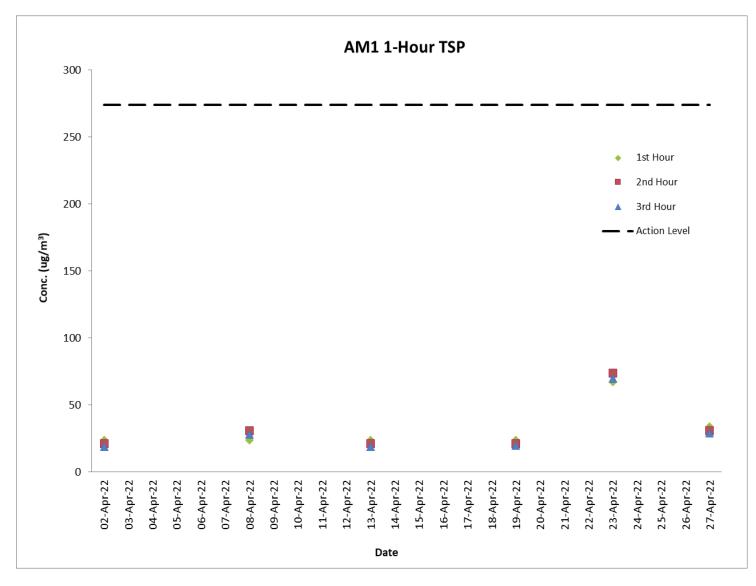
The test equipment used for calibration is traceable to the National Standards as specified in this certificate. This certificate shall not be reproduced except in full, without the prior written approval of this laboratory. 本證書所載校正用之測試器材均可溯源至國際標準。局部複印本證書需先獲本實驗所書面批准。

Note :

G. Graphical Plots of the Monitoring Results

	Weather			Conc. (µg/m ³)	Action Level	Limit Level
Date	Condition	Time	1 st Hour	2 nd Hour	3 rd Hour	(µg/m³)	(µg/m³)
02-Apr-22	Cloudy	8:32 - 11:32	24	21	19	273.7	500
08-Apr-22	Sunny	8:33 - 11:33	24	31	28	273.7	500
13-Apr-22	Cloudy	8:28 - 11:28	24	21	19	273.7	500
19-Apr-22	Cloudy	8:23 - 11:23	24	21	20	273.7	500
23-Apr-22	Fine	8:23 - 11:23	67	74	70	273.7	500
27-Apr-22	Fine	8:23 - 11:23	34	31	29	273.7	500

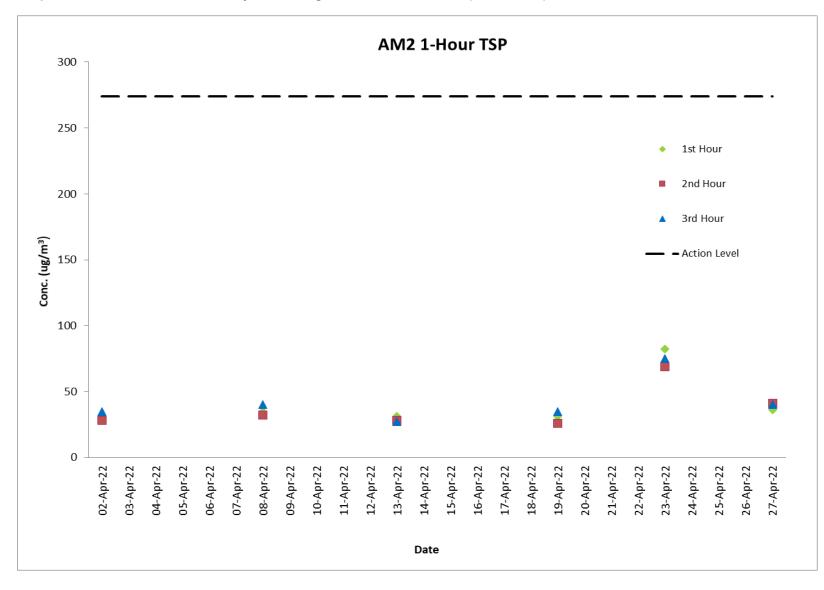
Air Quality Monitoring Result at Station AM1 (1-hour TSP)



Graphical Presentation of Air Quality Monitoring Result at Station AM1 (1-hour TSP)

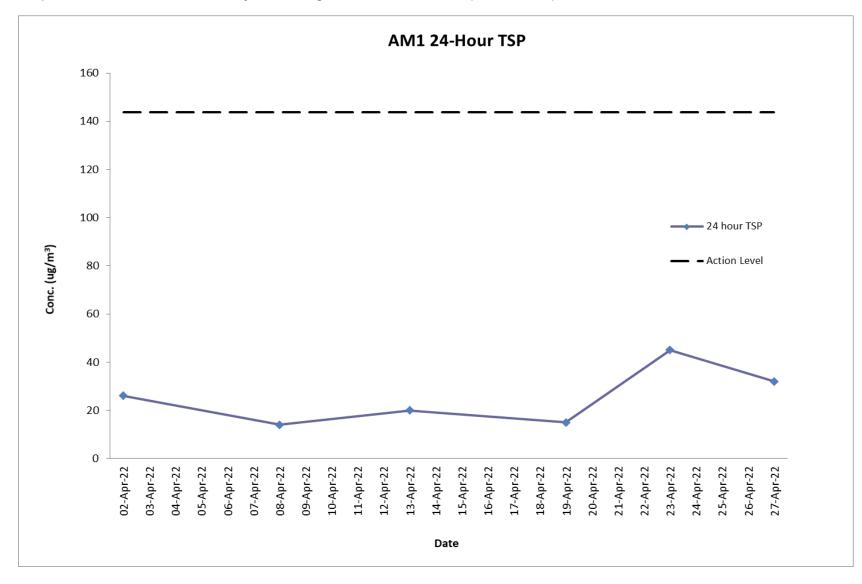
	Weather			Conc. (µg/m ³)	Action Level	Limit Level
Date	Condition	Time	1 st Hour	2 nd Hour	3 rd Hour	(µg/m³)	(µg/m³)
02-Apr-22	Cloudy	8:45 - 11:45	30	28	35	274.2	500
08-Apr-22	Sunny	8:47 - 11:47	35	32	40	274.2	500
13-Apr-22	Cloudy	8:41 - 11:41	31	28	27	274.2	500
19-Apr-22	Cloudy	8:38 - 11:38	31	26	35	274.2	500
23-Apr-22	Fine	8:37 - 11:37	82	69	75	274.2	500
27-Apr-22	Fine	8:36 - 11:36	36	41	40	274.2	500

Air Quality Monitoring Result at Station AM2 (1-hour TSP)



Graphical Presentation of Air Quality Monitoring Result at Station AM2 (1-hour TSP)

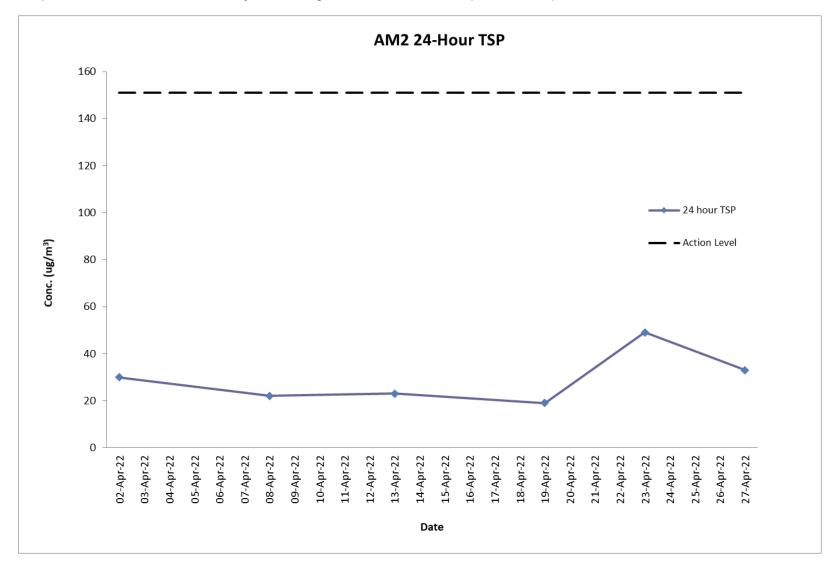
Star	rt	Finis	sh	Filter W	eight (g)		d Time ding	Sampling	Flow	Rate (m ³ /mir	ı)	Conc.	Weather	Action	Limit
Date	Time	Date	Time	Initial	Final	Initial	Final	Time (hrs)	Initial	Final	Average	(µg/m ³)	Condition	Level	Level
02-Apr-22	08:30	03-Apr-22	08:30	2.7333	2.7813	24752.38	24776.38	24	1.26	1.26	1.26	26	Cloudy	143.6	260
08-Apr-22	08:30	09-Apr-22	08:30	2.7395	2.7642	24776.38	24800.38	24	1.26	1.26	1.26	14	Sunny	143.6	260
13-Apr-22	08:25	14-Apr-22	08:25	2.7765	2.8127	24800.38	24824.38	24	1.26	1.26	1.26	20	Cloudy	143.6	260
19-Apr-22	08:20	20-Apr-22	08:20	2.7725	2.7997	24824.38	24848.38	24	1.26	1.26	1.26	15	Cloudy	143.6	260
23-Apr-22	08:20	24-Apr-22	08:20	2.7739	2.8556	24848.38	24872.38	24	1.26	1.26	1.26	45	Fine	143.6	260
27-Apr-22	08:20	28-Apr-22	08:20	2.7777	2.8350	24872.38	24896.38	24	1.26	1.26	1.26	32	Fine	143.6	260



Graphical Presentation of Air Quality Monitoring Result at Station AM1 (24-hour TSP)

Sta	rt	Finis	sh	Sampling	Conc.	Weather	Action	
Date	Time	Date	Time	Time (hrs)	(µg/m ³)	Condition	Level	Limit Level
02-Apr-22	08:42	03-Apr-22	08:42	24	30	Cloudy	151.1	260
08-Apr-22	08:44	09-Apr-22	08:44	24	22	Sunny	151.1	260
13-Apr-22	08:38	14-Apr-22	08:38	24	23	Cloudy	151.1	260
19-Apr-22	08:35	20-Apr-22	08:35	24	19	Cloudy	151.1	260
23-Apr-22	08:34	24-Apr-22	08:34	24	49	Fine	151.1	260
27-Apr-22	08:34	28-Apr-22	08:34	24	33	Fine	151.1	260

Air Quality Monitoring Result at Station AM2 (24-hour TSP)



Graphical Presentation of Air Quality Monitoring Result at Station AM2 (24-hour TSP)

Date	Time	Measured L ₁₀ , dB(A)	Measured L ₉₀ , dB(A)	L _{eq} (30 min.)* <i>,</i> dB(A)
08-Apr-22	09:30	65.0	61.6	
08-Apr-22	09:35	66.1	62.3	
08-Apr-22	09:40	66.2	62.5	67
08-Apr-22	09:45	67.5	63.7	07
08-Apr-22	09:50	65.4	61.1	
08-Apr-22	09:55	66.9	62.0	
13-Apr-22	09:24	66.0	61.1	
13-Apr-22	09:29	67.2	62.4	
13-Apr-22	09:34	65.3	60.1	68
13-Apr-22	09:39	66.5	61.4	00
13-Apr-22	09:44	66.7	61.1	
13-Apr-22	09:49	66.8	61.2	
19-Apr-22	09:21	66.7	62.0	
19-Apr-22	09:26	65.1	61.2	
19-Apr-22	09:31	66.7	62.2	67
19-Apr-22	09:36	67.3	63.8	07
19-Apr-22	09:41	66.5	62.9	
19-Apr-22	09:46	65.7	61.5	
27-Apr-22	09:26	65.9	61.8	
27-Apr-22	09:31	66.7	62.0	
27-Apr-22	09:36	67.1	63.6	67
27-Apr-22	09:41	66.3	62.1	07
27-Apr-22	09:46	65.4	61.5	
27-Apr-22	09:51	66.7	62.9	

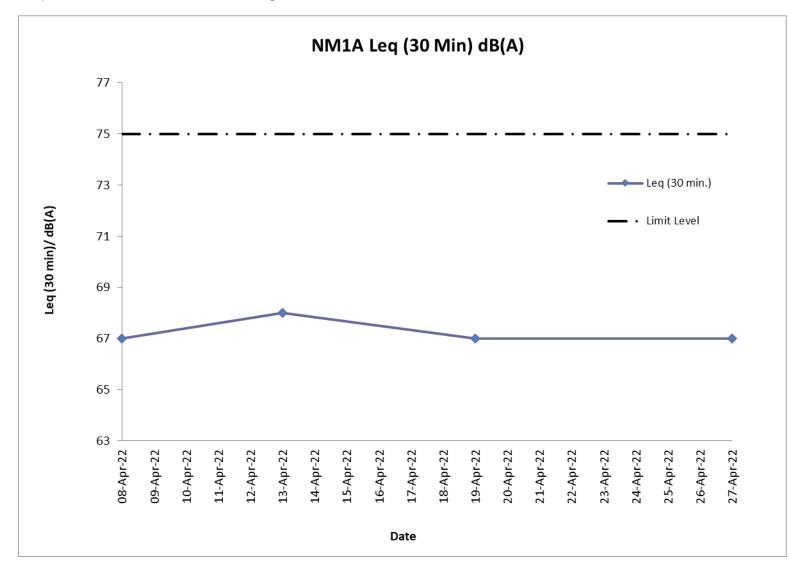
Noise Monitoring Result at Station NM1A

Remarks:

* +3dB (A) correction was applied to free-field measurement.



The station set-up of a free-field measurement at Station NM1A.

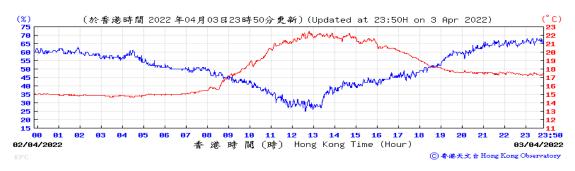


Graphical Presentation Noise Monitoring Result at Station NM1A

H. Meteorological Data Extracted from Hong Kong Observatory

Extract of Meteorological Observations for King's Park Automatic Weather Station

April 2022



Temperature/Humidity:

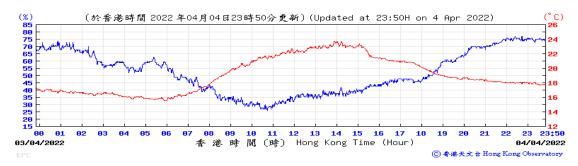
Pressure:



Wind Direction:





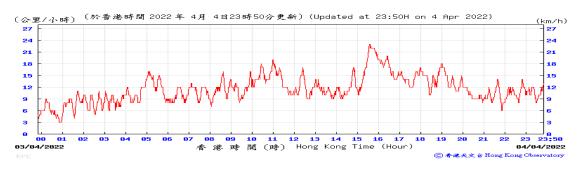


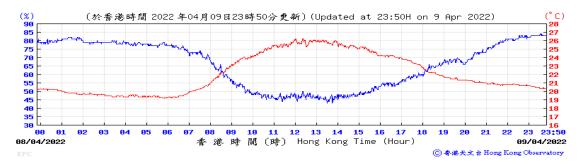
Pressure:



Wind Direction:







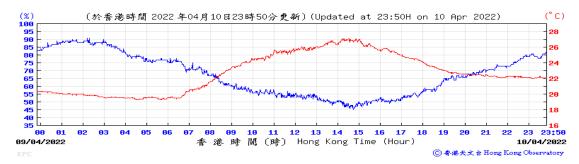
Pressure:



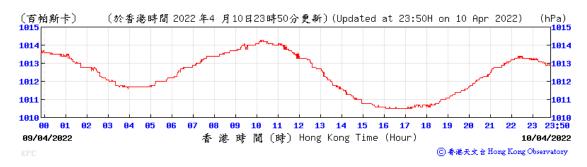
Wind Direction:







Pressure:

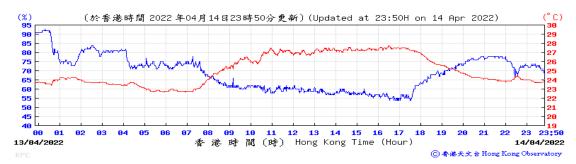


Wind Direction:





Temperature/Humidity:

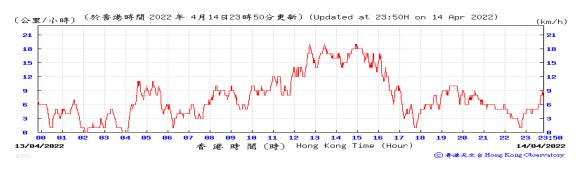


Pressure:



Wind Direction:



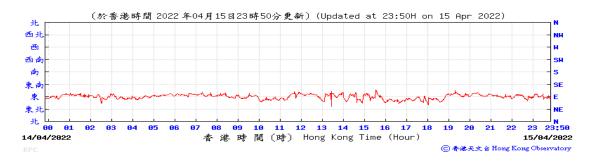




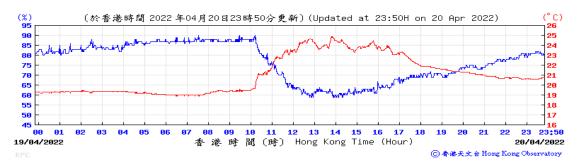
Pressure:



Wind Direction:



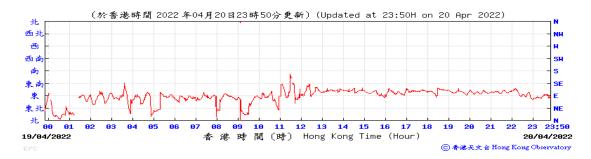




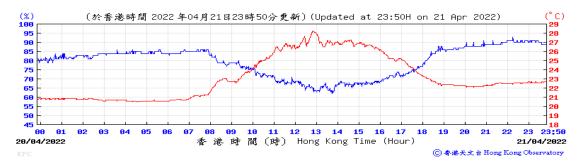
Pressure:



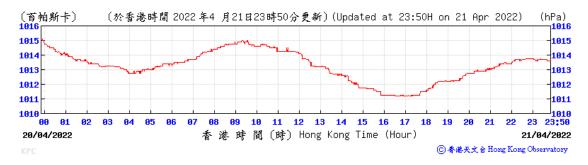
Wind Direction:







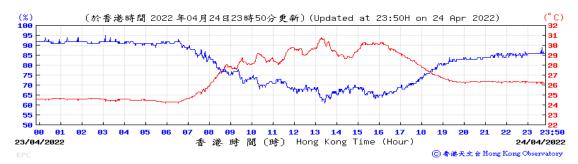
Pressure:



Wind Direction:







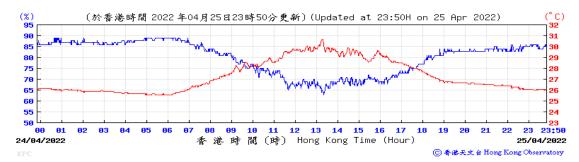
Pressure:



Wind Direction:





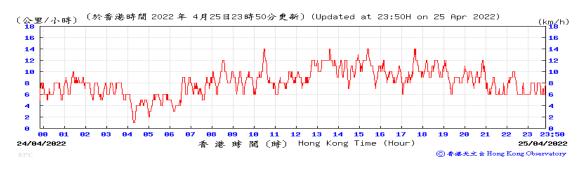


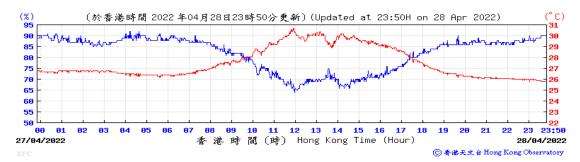
Pressure:



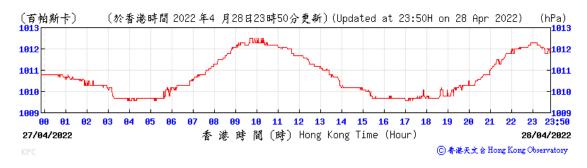
Wind Direction:







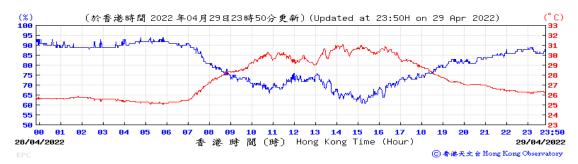
Pressure:



Wind Direction:







Pressure:



Wind Direction:





I. Waste Flow table

		Actual Qu	uantities of Ine	ert C&D Mater	ials Generate	d Monthly			Actual Quant	ities of C&D \	Nastes Gener	ated Monthly	
Month	Total Quantity Generated	Hard Rocks and Large Broken Concrete	Reused in the Contract	Reused in other Projects	Disposed as Public Fill	Disposed to Sorting Facilty	Imported Fill	Metals	Paper/ Cardboard Packaging	Plastics	Wood/ Timber	Chemical Waste	Others, e.g. General Refuse
	(in tonnes)	(in tonnes)	(in tonnes)	(in tonnes)	(in tonnes)	(in tonnes)	(in tonnes)	(in tonnes)	(in tonnes)	(in tonnes)	(in tonnes)	(in tonnes)	(in tonnes)
2016	-				-						-		
Mar	2702.1	0.0	0.0	0.0	2702.1	0.0	0.0	4.5	0.1	0.0	0.0	0.0	30.6
Apr	8631.5	0.0	0.0	0.0	8631.5	0.0	0.0	16.0	0.0	0.0	0.0	0.0	19.2
May	12487.8	0.0	0.0	0.0	12487.8	0.0	0.0	34.0	0.0	0.0	0.0	0.7	60.5
Jun	8600.8	0.0	0.0	0.0	8600.8	0.0	0.0	31.4	0.2	0.0	0.0	0.5	13.5
Jul	12624.2	0.0	0.0	0.0	12624.2	0.0	0.0	19.6	0.0	0.0	0.0	2.0	9.9
Aug	14419.9	0.0	0.0	0.0	14419.9	0.0	0.0	43.9	0.0	0.0	0.0	0.0	11.1
Sep	13671.3	0.0	0.0	0.0	13671.3	0.0	0.0	59.8	0.0	0.0	0.0	1.6	12.4
Oct	13088.9	0.0	0.0	0.0	13088.9	0.0	0.0	36.9	0.2	1.5	0.0	0.0	15.2
Nov	12424.7	0.0	0.0	0.0	12424.7	0.0	0.0	74.7	0.0	0.0	0.0	1.4	10.2
Dec	12487.6	0.0	0.0	0.0	12487.6	0.0	0.0	13.9	0.0	0.0	0.0	1.3	9.0
Sub-total (2016)	111138.8	0.0	0.0	0.0	111138.8	0.0	0.0	334.5	0.4	1.5	0.0	7.6	191.6
2017	•	•	-		•						-		
Jan	9607.8	0.0	0.0	0.0	9607.8	0.0	0.0	29.5	0.0	0.0	0.0	0.0	7.3
Feb	9108.2	0.0	0.0	0.0	9108.2	0.0	0.0	50.2	0.2	0.0	0.0	0.7	9.8
Mar	11361.7	0.0	0.0	0.0	11361.7	0.0	0.0	16.1	0.0	0.0	0.0	1.4	8.5
Apr	2591.5	0.0	0.0	0.0	2591.5	0.0	0.0	35.7	0.0	0.0	0.0	0.0	4.7
May	2579.3	0.0	0.0	99.0	2480.3	0.0	0.0	20.9	0.1	0.0	0.0	0.5	10.0
Jun	476.0	0.0	0.0	341.0	129.7	5.3	0.0	0.0	0.0	0.0	0.0	0.0	7.6
Jul	3419.0	0.0	0.0	804.0	2615.0	0.0	0.0	0.0	0.0	0.0	0.0	0.0	17.8
Aug	3730.9	0.0	0.0	1377.5	2353.4	0.0	0.0	0.0	0.0	0.0	0.0	0.0	4.4
Sep	2108.2	0.0	0.0	1133.5	974.7	0.0	0.0	34.6	0.2	0.0	0.0	0.0	10.8
Oct	9159.0	0.0	0.0	7868.0	1291.0	0.0	0.0	0.0	0.0	0.0	0.0	0.7	9.3
Nov	5095.4	0.0	0.0	4352.0	725.2	18.1	0.0	0.0	0.0	0.0	0.0	0.0	38.8
Dec	3856.2	0.0	0.0	3076.0	780.2	0.0	0.0	0.0	0.2	0.0	0.0	0.4	8.4
Sub-total (2017)	63093.1	0.0	0.0	19051.0	44018.7	23.4	0.0	187.1	0.7	0.0	0.0	3.8	137.3

		Actual Qu	antities of Ine	rt C&D Mater	ials Generate	d Monthly			Actual Quant	tities of C&D \	Wastes Gener	ated Monthly	
Month	Total Quantity Generated	Hard Rocks and Large Broken Concrete	Reused in the Contract	Reused in other Projects	Disposed as Public Fill	Disposed to Sorting Facilty	Imported Fill	Metals	Paper/ Cardboard Packaging	Plastics	Wood/ Timber	Chemical Waste	Others, e.g. General Refuse
	(in tonnes)	(in tonnes)	(in tonnes)	(in tonnes)	(in tonnes)	(in tonnes)	(in tonnes)	(in tonnes)	(in tonnes)	(in tonnes)	(in tonnes)	(in tonnes)	(in tonnes)
2018													
Jan	0.0	0.0	0.0	0.0	0.0	0.0	0.0	0.0	0.0	0.0	0.0	0.0	0.0
Feb	0.0	0.0	0.0	0.0	0.0	0.0	0.0	0.0	0.0	0.0	0.0	0.0	1.5
Mar	6120.2	0.0	0.0	5782.0	338.2	0.0	0.0	0.0	0.0	1.0	0.0	0.5	17.6
Apr	14460.3	0.0	0.0	12484.1	1976.3	0.0	0.0	0.0	0.0	0.2	0.0	0.0	7.6
May	59783.7	0.0	0.0	46989.0	12794.7	0.0	0.0	59.6	0.0	0.0	0.0	0.0	9.4
Jun	53117.5	0.0	0.0	37642.8	15474.7	0.0	0.0	51.5	0.2	0.0	0.0	0.0	12.8
Jul	89901.5	0.0	0.0	85317.1	4584.4	0.0	165.1	114.6	0.0	0.0	0.0	0.0	41.3
Aug	35137.3	0.0	0.0	33731.6	1405.7	0.0	214.3	148.1	0.0	0.0	0.0	0.0	48.5
Sep	4924.3	0.0	0.0	4641.2	196.1	87.0	174.6	40.0	0.0	0.0	0.0	0.0	179.2
Oct	19099.9	0.0	0.0	11301.0	7642.8	156.1	0.0	106.3	0.4	0.0	0.0	0.0	528.5
Nov	104168.0	0.0	0.0	79811.6	24351.0	5.3	0.0	54.5	0.0	0.6	0.0	0.0	31.5
Dec	62989.9	0.0	0.0	51284.4	11699.9	5.6	0.0	95.1	0.0	0.6	0.0	0.0	65.9
Sub-total (2018)	449702.6	0.0	0.0	368984.8	80463.7	254.0	553.9	669.7	0.5	2.4	0.0	0.5	943.7
2019													
Jan	74479.1	0.0	0.0	69249.5	5229.7	0.0	318.0	326.7	0.2	0.0	0.0	0.0	76.3
Feb	21969.9	0.0	0.0	17723.9	4246.0	0.0	16.5	55.2	0.0	0.0	0.0	0.0	26.7
Mar	19311.9	0.0	0.0	8569.9	10742.0	0.0	337.8	61.5	0.0	0.0	0.0	0.0	36.3
Apr	28559.9	0.0	0.0	21280.3	7279.6	0.0	0.0	32.6	0.0	0.8	0.0	0.0	24.9
May	45418.0	0.0	0.0	11200.6	34217.4	0.0	0.0	27.4	0.2	0.5	0.0	0.0	33.7
Jun	66633.4	0.0	0.0	23874.5	42748.0	10.9	59.2	11.9	0.0	0.9	0.0	0.0	35.3
Jul	36619.6	0.0	0.0	1632.7	34960.9	26.0	64.4	120.7	0.0	0.0	0.0	0.0	57.9
Aug	2526.8	0.0	0.0	0.0	2499.0	27.8	31.9	40.2	0.0	0.8	0.0	0.0	66.3
Sep	4117.6	0.0	0.0	0.0	4088.7	28.9	95.2	19.0	0.0	0.6	0.0	0.0	127.4
Oct	6974.2	0.0	0.0	0.0	6948.1	26.1	15.9	11.4	0.2	1.0	0.0	0.6	223.6
Nov	5334.4	0.0	0.0	0.0	5304.1	30.3	0.0	8.9	0.0	0.0	0.0	0.0	151.6
Dec	6236.8	0.0	0.0	0.0	6236.8	0.0	0.0	70.6	0.0	0.0	0.0	0.0	98.9
Sub-total (2019)	318181.6	0.0	0.0	153531.3	164500.1	150.1	938.9	785.8	0.6	4.6	0.0	0.6	959.0

		Actual Qu	antities of Ine	rt C&D Mater	ials Generate	d Monthly			Actual Quant	ities of C&D \	Nastes Gener	ated Monthly	
Month	Total Quantity Generated	Hard Rocks and Large Broken Concrete	Reused in the Contract	Reused in other Projects	Disposed as Public Fill	Disposed to Sorting Facilty	Imported Fill	Metals	Paper/ Cardboard Packaging	Plastics	Wood/ Timber	Chemical Waste	Others, e.g. General Refuse
	(in tonnes)	(in tonnes)	(in tonnes)	(in tonnes)	(in tonnes)	(in tonnes)	(in tonnes)	(in tonnes)	(in tonnes)	(in tonnes)	(in tonnes)	(in tonnes)	(in tonnes)
2020													
Jan	7089.9	0.0	0.0	0.0	7089.9	0.0	0.0	10.6	0.2	0.0	0.0	0.0	65.7
Feb	16822.3	0.0	0.0	0.0	16822.3	0.0	0.0	232.2	0.1	0.0	0.0	0.0	66.3
Mar	6559.0	0.0	0.0	0.0	6559.0	0.0	110.4	63.1	0.0	0.9	0.0	0.0	138.3
Apr	4997.9	0.0	0.0	1615.7	3382.2	0.0	159.2	1123.9	1.9	0.0	0.0	0.0	113.2
May	2236.0	0.0	0.0	452.3	1783.6	0.0	0.0	406.5	0.0	0.0	0.0	0.0	188.8
Jun	1134.3	0.0	0.0	0.0	1134.3	0.0	31.5	262.6	0.2	0.6	0.0	0.0	210.6
Jul	148.8	0.0	0.0	0.0	148.8	0.0	31.5	458.5	0.5	0.0	0.0	0.0	220.0
Aug	540.7	0.0	0.0	0.0	540.7	0.0	0.0	340.8	0.0	0.0	0.0	0.0	238.3
Sep	1432.3	0.0	0.0	0.0	1432.3	0.0	0.0	750.7	0.2	0.0	0.0	0.0	291.9
Oct	1381.5	0.0	0.0	0.0	1381.5	0.0	0.0	717.9	0.2	0.0	0.0	0.0	400.2
Nov	1444.1	0.0	0.0	0.0	1437.4	6.7	475.8	473.6	0.2	0.5	0.0	0.0	377.8
Dec	793.8	0.0	0.0	0.0	793.8	0.0	0.0	478.3	0.2	0.0	0.0	0.0	435.8
Sub-total (2020)	44580.6	0.0	0.0	2068.1	42505.8	6.7	808.3	5318.7	3.7	2.0	0.0	0.0	2746.8
2021													
Jan	881.4	0.0	0.0	0.0	881.4	0.0	0.0	835.1	0.4	0.0	0.0	0.0	497.0
Feb	544.7	0.0	0.0	0.0	544.7	0.0	0.0	100.5	0.3	0.0	0.0	0.0	504.7
Mar	406.1	0.0	0.0	0.0	406.1	0.0	0.0	455.8	0.3	0.0	0.0	0.0	881.7
Apr	633.0	0.0	0.0	0.0	633.0	0.0	0.0	429.9	0.7	0.0	0.0	0.0	613.0
May	1125.8	0.0	0.0	0.0	1125.8	0.0	0.0	355.1	0.2	0.1	0.0	0.0	355.2
Jun	877.3	0.0	0.0	0.0	877.3	0.0	0.0	98.4	0.2	0.0	0.0	0.4	420.3
Jul	8.9	0.0	0.0	0.0	0.0	8.9	0.0	43.9	2.0	0.0	0.0	0.0	278.2
Aug	1296.2	0.0	0.0	0.0	1296.2	0.0	0.0	161.5	0.0	0.0	0.0	0.0	459.1
Sep	1040.5	0.0	0.0	0.0	490.9	549.6	0.0	62.9	0.0	0.0	0.0	0.0	620.8
Oct	311.0	0.0	0.0	0.0	311.0	0.0	0.0	85.9	0.3	0.0	0.0	0.0	485.6
Nov	203.9	0.0	0.0	0.0	203.9	0.0	0.0	65.9	0.0	0.0	0.0	0.0	609.6
Dec	576.6	0.0	0.0	0.0	576.6	0.0	0.0	13.4	0.0	0.0	0.0	0.0	590.6
Sub-total (2021)	7905.3	0.0	0.0	0.0	7346.9	558.5	0.0	2708.2	4.4	0.1	0.0	0.4	6315.9

		Actual Qu	antities of Ine	rt C&D Mater	ials Generate	d Monthly			Actual Quant	ities of C&D V	Vastes Gener	ated Monthly	
Month	Total Quantity Generated	Hard Rocks and Large Broken Concrete	Reused in the Contract	Reused in other Projects	Disposed as Public Fill	Disposed to Sorting Facilty	Imported Fill	Metals	Paper/ Cardboard Packaging	Plastics	Wood/ Timber	Chemical Waste	Others, e.g. General Refuse
	(in tonnes)	(in tonnes)	(in tonnes)	(in tonnes)	(in tonnes)	(in tonnes)	(in tonnes)	(in tonnes)	(in tonnes)	(in tonnes)	(in tonnes)	(in tonnes)	(in tonnes)
2022													
Jan	579.3	0.0	0.0	0.0	579.3	0.0	0.0	23.5	0.4	0.0	0.0	0.0	565.5
Feb	58.9	0.0	0.0	0.0	58.9	0.0	0.0	0.0	0.0	0.0	0.0	0.0	172.2
Mar	412.8	0.0	0.0	0.0	412.8	0.0	0.0	12.4	0.3	0.0	0.0	0.0	339.8
Apr	390.2	0.0	0.0	0.0	390.2	0.0	0.0	24.8	0.0	0.0	0.0	0.0	390.9
Sub-total (2022)	1441.2	0.0	0.0	0.0	1441.2	0.0	0.0	60.7	0.7	0.0	0.0	0.0	1468.4
Total	996043.1	0.0	0.0	543635.2	451415.1	992.7	2301.1	10064.5	10.9	10.5	0.0	12.9	12762.7

Note:

- 251.07 tonnes, 139.09 tonnes and 0.0 tonne of inert C&D materials were disposed of as public fill to Tseung Kwan O Area 137 Public Fill, Tuen Mun Area 38 Public Fill and Chai Wan Public Fill Barging Point respectively in the reporting month.

J. Environmental Mitigation Measures – Implementation Status

Table J-1: Environmental Mitigation Measures Implementation Status (April 2022)

		Implementation Stage
EM&A Ref.	Recommendation Measures	L2
Air Quality	Impact (Construction)	
2.1 &	General Dust Control Measures	
10.3.1	Frequent water spraying for active construction areas (12 times a day or once every one hour), including Heavy construction activities such as construction of buildings or roads, drilling, ground excavation, cut and fill operations (i.e., earth moving)	Obs
2.1 &	Best Practice For Dust Control	
10.3.1	The relevant best practices for dust control as stipulated in the Air Pollution Control (construction Dust) Regulation should be adopted to further reduce the construction dust impacts from the Project. These best practices include:	
	Good Site Management	
	 Good site management is important to help reducing potential air quality impact down to an acceptable level. As a general guide, the Contractor should maintain high standard of housekeeping to prevent emission of fugitive dust. Loading, unloading, handling and storage of raw materials, wastes or by-products should be carried out in a manner so as to minimise the release of visible dust emission. Any piles of materials accumulated on or around the work areas should be cleaned up regularly. Cleaning, repair and maintenance of all plant facilities within the work areas should be carried out in a manner minimising generation of fugitive dust emissions. The material should be handled properly to prevent fugitive dust emission before cleaning. 	Obs
	Disturbed Parts of the Roads	
	 Each and every main temporary access should be paved with concrete, bituminous hardcore materials or metal plates and kept clear of dusty materials; or 	\checkmark
	 Unpaved parts of the road should be sprayed with water or a dust suppression chemical so as to keep the entire road surface wet. 	\checkmark
	Exposed Earth	
	• Exposed earth should be properly treated by compaction, hydroseeding, vegetation planting or seating with latex, vinyl, bitumen within six months after the last construction activity on the site or part of the site where the exposed earth lies.	N/A No exposed earth in this project.
	Loading, Unloading or Transfer of Dusty Materials	
	 All dusty materials should be sprayed with water immediately prior to any loading or transfer operation so as to keep the dusty material wet. 	\checkmark
	Debris Handling	
	 Any debris should be covered entirely by impervious sheeting or stored in a debris collection area sheltered on the top and the three sides. 	\checkmark
	Before debris is dumped into a chute, water should be sprayed so that it remains wet when it is dumped.	\checkmark

		Implementation Stage
EM&A Ref.	Recommendation Measures	L2
	Transport of Dusty Materials	
	 Vehicle used for transporting dusty materials/spoils should be covered with tarpaulin or similar material. The cover should extend over the edges of the sides and tailboards. 	\checkmark
	Wheel washing	
	 Vehicle wheel washing facilities should be provided at each construction site exit. Immediately before leaving the construction site, every vehicle should be washed to remove any dusty materials from its body and wheels. 	\checkmark
	Use of vehicles	
	 The speed of the trucks within the site should be controlled to about 10km/hour in order to reduce adverse dust impacts and secure the safe movement around the site. 	\checkmark
	 Immediately before leaving the construction site, every vehicle should be washed to remove any dusty materials from its body and wheels. 	\checkmark
	 Where a vehicle leaving the construction site is carrying a load of dusty materials, the load should be covered entirely by clean impervious sheeting to ensure that the dusty materials do not leak from the vehicle. 	\checkmark
	Site hoarding	
	 Where a site boundary adjoins a road, street, service lane or other area accessible to the public, hoarding of not less than 2.4m high from ground level should be provided along the entire length of that portion of the site boundary except for a site entrance or exit. 	✓
2.1 &	Best Practicable Means for Cement Works (Concrete Batching Plant)	
10.3.1	The relevant best practices for dust control as stipulated in the Guidance Note on the Best Practicable Means for Cement Works (Concrete Batching Plant) BPM 3/2(93) should be followed and implemented to further reduce the construction dust impacts of the Project. These best practices include:	
	Exhaust from Dust Arrestment Plant	
	 Wherever possible the final discharge point from particulate matter arrestment plant, where is not necessary to achieve dispersion from residual pollutants, should be at low level to minimise the effect on the local community in the case of abnormal emissions and to facilitate maintenance and inspection 	N/A No concrete batching plant in th project.
	Emission Limits	
	• All emissions to air, other than steam or water vapour, shall be colourless and free from persistent mist or smoke	N/A No concrete batching plant in th project.
	Engineering Design/Technical Requirements	
	• As a general guidance, the loading, unloading, handling and storage of fuel, raw materials, products, wastes or by-products should be carried out in a manner so as to prevent the release of visible dust and/or other noxious or offensive emissions	N/A No concrete batching plant in th project.

		Implementation Stage
EM&A Ref.	Recommendation Measures	L2
	Non-Road Mobile Machinery (NRMM):	
	All NRMMs operating on-site which are subject to emission control of Air Pollution Control (Non-road Mobile Machinery) (Emission) Regulation are approved/exempted (as the case may be) and affixed with the requisite approval/exemption labels.	√
Noise Impa	act (Construction)	
3.1 &	Good Site Practice	
10.4.1	Good site practice and noise management can significantly reduce the impact of construction site activities on nearby NSRs. The following package of measures should be followed during each phase of construction:	
	 only well-maintained plant to be operated on-site and plant should be serviced regularly during the construction works; 	\checkmark
	• machines and plant that may be in intermittent use to be shut down between work periods or should be throttled down to a minimum	\checkmark
	• plant known to emit noise strongly in one direction, should, where possible, be orientated to direct noise away from the NSRs;	\checkmark
	 mobile plant should be sited as far away from NSRs as possible; and 	\checkmark
	• material stockpiles and other structures to be effectively utilised, where practicable, to screen noise from on-site construction activities.	\checkmark
3.1 &	Adoption of Quieter PME	
10.4.1	The recommended quieter PME adopted in the assessment were taken from the EPD's QPME Inventory and "Sound Power Levels of Other Commonly Used PME" are presented in Table 4.26 in the EIA report. It should be noted that the silenced PME selected for assessment can be found in Hong Kong.	\checkmark
3.1 &	Use of Movable Noise Barriers	
10.4.1	Movable noise barriers can be very effective in screening noise from particular items of plant when constructing the Project. Noise barriers located along the active works area close to the noise generating component of a PME could produce at least 10 dB(A) screening for stationary plant and 5 dB(A) for mobile plant provided the direct line of sight between the PME and the NSRs is blocked.	\checkmark
3.1 &	Use of Noise Enclosure/ Acoustic Shed	
10.4.1	The use of noise enclosure or acoustic shed is to cover stationary PME such as air compressor and concrete pump. With the adoption of the noise enclosure, the PME could be completely screened, and noise reduction of 15 dB(A) can be achieved according to the EIAO Guidance Note No. 9/2010.	\checkmark
3.1 &	Use of Noise Insulating Fabric	
10.4.1	Noise insulating fabric can also be adopted for certain PME (e.g. drill rig, pilling machine etc). The fabric should be lapped such that there are no openings or gaps on the joints. According to the approved Tsim Sha Tsui Station Northern Subway EIA report (AEIAR- 127/2008), a noise reduction of 10 dB(A) can be achieved for the PME lapped with the noise insulating fabric.	4

		Implementation Stage
M&A Ref.	Recommendation Measures	L2
.1 & 0.4.1	Scheduling of Construction Works outside School Examination Periods During construction phase, the contractor should liaise with the educational institutions (including NSRs LCS and CRGPS) to obtain	N/A
	the examination schedule and avoid the noisy construction activities during school examination periods.	No educational institutions nearby the site.
later Qua	ality Impact (Construction)	
.1 &	Construction site runoff and drainage	
10.5.1	The site practices outlined in ProPECC Note PN 1/94 should be followed as far as practicable in order to minimise surface runoff and the chance of erosion. The following measures are recommended to protect water quality and sensitive uses of the coastal area, and when properly implemented should be sufficient to adequately control site discharges so as to avoid water quality impacts:	
	• At the start of site establishment, perimeter cut-off drains to direct off-site water around the site should be constructed with internal drainage works and erosion and sedimentation control facilities implemented. Channels, earth bunds or sand bag barriers should be provided on site to direct storm water to silt removal facilities. The design of the temporary on-site drainage system should be undertaken by the WKCDA's Contractor prior to the commencement of construction;	
	• Sand/silt removal facilities such as sand/silt traps and sediment basins should be provided to remove sand/silt particles from runoff to meet the requirements of the TM standards under the WPCO. The design of efficient silt removal facilities should be based on the guidelines in Appendix A1 of ProPECC Note PN 1/94. Sizes may vary depending upon the flow rate. The detailed design of the sand/silt traps should be undertaken by the WKCDA's Contractor prior to the commencement of construction.	
	• All drainage facilities and erosion and sediment control structures should be regularly inspected and maintained to ensure proper and efficient operation at all times and particularly during rainstorms. Deposited silt and grit should be regularly removed, at the onset of and after each rainstorm to ensure that these facilities are functioning properly at all times.	
	 Measures should be taken to minimize the ingress of site drainage into excavations. If excavation of trenches in wet periods is necessary, they should be dug and backfilled in short sections wherever practicable. Water pumped out from foundation excavations should be discharged into storm drains via silt removal facilities. 	
	 All vehicles and plant should be cleaned before leaving a construction site to ensure no earth, mud, debris and the like is deposited by them on roads. An adequately designed and sited wheel washing facility should be provided at construction site exit where practicable. Wash-water should have sand and silt settled out and removed regularly to ensure the continued efficiency of the process. The section of access road leading to, and exiting from, the wheel-wash bay to the public road should be paved with sufficient backfall toward the wheel-wash bay to prevent vehicle tracking of soil and silty water to public roads and drains. 	
	• Open stockpiles of construction materials or construction wastes on-site should be covered with tarpaulin or similar fabric during rainstorms. Measures should be taken to prevent the washing away of construction materials, soil, silt or debris into any drainage system.	
	 Manholes (including newly constructed ones) should be adequately covered and temporarily sealed so as to prevent silt, construction materials or debris being washed into the drainage system and stormwater runoff being directed into foul sewers. 	\checkmark

		Implementation Stage
EM&A Ref.	Recommendation Measures	L2
	 Precautions should be taken at any time of the year when rainstorms are likely. Actions should be taken when a rainstorm is imminent or forecasted and actions to be taken during or after rainstorms are summarized in Appendix A2 of ProPECC Note PN 1/94. Particular attention should be paid to the control of silty surface runoff during storm events, especially for areas located near steep slopes. 	Obs
	 Bentonite slurries used in piling or slurry walling should be reconditioned and reused wherever practicable. Temporary enclosed storage locations should be provided on-site for any unused bentonite that needs to be transported away after all the related construction activities are completed. The requirements in ProPECC Note PN 1/94 should be adhered to in the handling and disposal of bentonite slurries. 	N/A No bentonite slurries are used in this project.
	Barging facilities and activities	
	Recommendations for good site practices during operation of the proposed barging point include:	
	• All vessels should be sized so that adequate clearance is maintained between vessels and the seabed in all tide conditions, to ensure that undue turbidity is not generated by turbulence from vessel movement or propeller wash;	N/A No barging facilities in this project.
	• Loading of barges and hoppers should be controlled to prevent splashing of material into the surrounding water. Barges or hoppers should not be filled to a level that will cause the overflow of materials or polluted water during loading or transportation;	N/A No barging facilities in this project.
	All hopper barges should be fitted with tight fitting seals to their bottom openings to prevent leakage of material; and	N/A No barging facilities in this project.
	 Construction activities should not cause foam, oil, grease, scum, litter or other objectionable matter to be present on the water within the site. 	N/A No barging facilities in this project.
4.1 &	Sewage effluent from construction workforce	
10.5.1	Temporary sanitary facilities, such as portable chemical toilets, should be employed on-site where necessary to handle sewage from the workforce. A licensed contractor should be employed to provide appropriate and adequate portable toilets and be responsible for appropriate disposal and maintenance.	\checkmark
4.1 &	General construction activities	
10.5.1	• Construction solid waste, debris and refuse generated on-site should be collected, handled and disposed of properly to avoid entering any nearby storm water drain. Stockpiles of cement and other construction materials should be kept covered when not being used.	\checkmark
	 Oils and fuels should only be stored in designated areas which have pollution prevention facilities. To prevent spillage of fuels and solvents to any nearby storm water drain, all fuel tanks and storage areas should be provided with locks and be sited on sealed areas, within bunds of a capacity equal to 110% of the storage capacity of the largest tank. The bund should be drained of rainwater after a rain event. 	Obs

		Implementation Stage
EM&A Ref.	Recommendation Measures	L2
Waste Man		
6.1 &	Good Site Practices	
10.7.1	Recommendations for good site practices during the construction activities include:	
	 Nomination of an approved person, such as a site manager, to be responsible for good site practices, arrangements for collection and effective disposal to an appropriate facility, of all wastes generated at the site 	\checkmark
	 Training of site personnel in proper waste management and chemical handling procedures 	\checkmark
	 Provision of sufficient waste disposal points and regular collection of waste 	\checkmark
	 Appropriate measures to minimise windblown litter and dust/odour during transportation of waste by either covering trucks or by transporting wastes in enclosed containers 	\checkmark
	Provision of wheel washing facilities before the trucks leaving the works area so as to minimise dust introduction to public roads	\checkmark
	 Well planned delivery programme for offsite disposal such that adverse environmental impact from transporting the inert or non- inert C&D materials is not anticipated 	\checkmark
6.1 &	Waste Reduction Measures	
10.7.1	Recommendations to achieve waste reduction include:	
	 Sort inert C&D material to recover any recyclable portions such as metals 	\checkmark
	 Segregation and storage of different types of waste in different containers or skips to enhance reuse or recycling of materials and their proper disposal 	\checkmark
	 Encourage collection of recyclable waste such as waste paper and aluminium cans by providing separate labelled bins to enable such waste to be segregated from other general refuse generated by the work force 	\checkmark
	 Proper site practices to minimise the potential for damage or contamination of inert C&D materials 	\checkmark
	• Plan the use of construction materials carefully to minimise amount of waste generated and avoid unnecessary generation of wastes	\checkmark
6.1 &	Inert and Non-inert C&D Materials	
10.7.1	In order to minimise impacts resulting from collection and transportation of inert C&D material for off-site disposal, the excavated materials should be reused on-site as fill material as far as practicable. In addition, inert C&D material generated from excavation works could be reused as fill materials in local projects that require public fill for reclamation.	\checkmark
	• The surplus inert C&D material will be disposed of at the Government's PFRFs for beneficial use by other projects in Hong Kong.	\checkmark
	 Liaison with the CEDD Public Fill Committee (PFC) on the allocation of space for disposal of the inert C&D materials at PFRF is underway. No construction work is allowed to proceed until all issues on management of inert C&D materials have been resolved and all relevant arrangements have been endorsed by the relevant authorities including PFC and EPD. 	\checkmark
	 The C&D materials generated from general site clearance should be sorted on site to segregate any inert materials for reuse or disposal of at PFRFs whereas the non-inert materials will be disposed of at the designated landfill site. 	\checkmark

		Implementation Stage
EM&A Ref.	Recommendation Measures	L2
	 In order to monitor the disposal of inert and non-inert C&D materials at respectively PFRFs and the designated landfill site, and to control fly-tipping, it is recommended that the Contractor should follow the Technical Circular (Works) No. 6/2010 for Trip Ticket System for Disposal of Construction & Demolition Materials issued by Development Bureau. In addition, it is also recommended that the Contractor should prepare and implement a Waste Management Plan detailing their various waste arising and waste management practices in accordance with the relevant requirements of the Technical Circular (Works) No. 19/2005 Environmental Management on Construction Site. 	✓
6.1 &	Chemical Waste	
10.7.1	 If chemical wastes are produced at the construction site, the Contractor will be required to register with the EPD as a chemical waste producer and to follow the guidelines stated in the "Code of Practice on the Packaging Labelling and Storage of Chemical Wastes". Good quality containers compatible with the chemical wastes should be used, and incompatible chemicals should be stored separately. Appropriate labels should be securely attached on each chemical waste container indicating the corresponding chemical characteristics of the chemical waste, such as explosive, flammable, oxidizing, irritant, toxic, harmful, corrosive, etc. The Contractor should use a licensed collector to transport and dispose of the chemical wastes at the approved Chemical Waste Treatment Centre or other licensed recycling facilities, in accordance with the Waste Disposal (Chemical Waste) (General) Regulation. 	√
	 Potential environmental impacts arising from the handling activities (including storage, collection, transportation and disposal of chemical waste) are expected to be minimal with the implementation of appropriate mitigation measures as recommended. 	v
6.1 &	General Refuse	
10.7.1	General refuse should be stored in enclosed bins or compaction units separated from inert C&D materials. A reputable waste collector should be employed by the Contractor to remove general refuse from the site, separately from inert C&D materials. Preferably an enclosed and covered area should be provided to reduce the occurrence of 'wind blown' light material.	Obs
Land Conta	amination (Construction)	
7.1 & 10.8.1	The potential for land contamination issues at the TST Fire Station due to its future relocation will be confirmed by site investigation after land acquisition. Where necessary, mitigation measures for minimising potential exposure to contaminated materials (if any) or remediation measures will be identified. If contaminated land is identified (e.g., during decommissioning of fuel oil storage tanks) after the commencement of works, mitigation measures are proposed in order to minimise the potentially adverse effects on the health and safety of construction workers and impacts arising from the disposal of potentially contaminated materials. The following measures are proposed for excavation and transportation of contaminated material: To minimize the chance for construction workers to come into contact with any contaminated materials, bulk earth-moving 	N/A
	excavation equipment should be employed;	TST Fire Station is out of this project boundary, no mitigation measure is required.

Implementation Stage

EM&A Ref.	Rec	ommendation Measures	L2
		Contact with contaminated materials can be minimised by wearing appropriate clothing and personal protective equipment such as gloves and masks (especially when interacting directly with contaminated material), provision of washing facilities and prohibition of smoking and eating on site;	N/A TST Fire Station is out of this project boundary, no mitigation measure is required.
	•	Stockpiling of contaminated excavated materials on site should be avoided as far as possible;	N/A TST Fire Station is out of this project boundary, no mitigation measure is required.
	•	The use of contaminated soil for landscaping purpose should be avoided unless pre-treatment was carried out;	N/A TST Fire Station is out of this project boundary, no mitigation measure is required.
		Vehicles containing any contaminated excavated materials should be suitably covered to reduce dust emissions and/or release of contaminated wastewater;	N/A TST Fire Station is out of this project boundary, no mitigation measure is required.
	•	Truck bodies and tailgates should be sealed to stop any discharge;	N/A TST Fire Station is out of this project boundary, no mitigation measure is required.
		Only licensed waste haulers should be used to collect and transport contaminated material to treatment/disposal site and should be equipped with tracking system to avoid fly tipping;	N/A TST Fire Station is out of this project boundary, no mitigation measure is required.
	•	Speed control for trucks carrying contaminated materials should be exercised;	N/A TST Fire Station is out of this project boundary, no mitigation measure is required.
		Observe all relevant regulations in relation to waste handling, such as Waste Disposal Ordinance (Cap. 354), Waste Disposal (Chemical Waste) (General) Regulation (Cap. 354) and obtain all necessary permits where required; and	N/A TST Fire Station is out of this project boundary, no mitigation measure is required.

Implementation Stage

EM&A Ref.	Recommendation Measures	L2
	Maintain records of waste generation and disposal quantities and disposal arrangements.	N/A TST Fire Station is out of this project boundary, no mitigation measure is required.
Ecological	Impact (Construction)	
	No mitigation measure is required.	
Landscape	and Visual Impact (Construction)	
Table 9.1 & 10.8 (CM1)	Trees should be retained in situ on site as far as possible. Should tree removal be unavoidable due to construction impacts, trees will be transplanted or felled with reference to the stated criteria in the Tree Removal Applications to be submitted to relevant government departments for approval in accordance to ETWB TCW No. 29/2004 and 3/2006.	✓
Table 9.1 & 10.8 (CM2)	Compensatory tree planting shall be incorporated to the proposed project and maximize the new tree, shrubs and other vegetation planting to compensate tree felled and vegetation removed. Also, implementation of compensatory planting should be of a ratio not less than 1:1 in terms of quality and quantity within the site.	N/A Compensatory tree planting is being reviewed.
Table 9.1 & 10.8 (CM3)	Buffer trees for screening purposes to soften the hard architectural and engineering structures and facilities.	N/A Roof garden is designed to be built, but it has not been completed yet.
Table 9.1 & 10.8 (CM4)	Softscape treatments such as vertical green wall panel /planting of climbing and/or weeping plants, etc, to maximize the green coverage and soften the hard architectural and engineering structures and facilities.	N/A Climbing or weeping plants are designed to be planted, but proposal is being reviewed for the planting location.
Table 9.1 & 10.8 (CM5)	Roof greening by means of intensive and extensive green roof to maximize the green coverage and improve aesthetic appeal and visual quality of the building/structure.	N/A Roof garden is designed to be built, but it has not been completed yet.
Table 9.1 & 10.8 (CM6)	Sensitive streetscape design should be incorporated along all new roads and streets.	N/A Greening along the seafront is proposed, but it has not been completed yet.
Table 9.1 & 10.8 (CM7)	Structure, ornamental planting shall be provided along amenity strips to enhance the landscape quality.	N/A Gardens are designed to be built, but it has not been completed yet.

Implementation Stage

EM&A Ref.	Recommendation Measures	L2
Table 9.1 & 10.8 (CM8)	Landscape design shall be incorporated to architectural and engineering structures in order to provide aesthetically pleasing designs.	N/A Roof garden is designed to be built, but it has not been completed yet.
Table 9.1 (CM9)	Minimize the structure of marine facilities to be built on the seabed and foreshore in order to minimize the affected extent to the waterbody	N/A No marine facilities for this project.
Table 9.2 & 10.9 (MCP1)	Use of decorative screen hoarding/boards	4
Table 9.2 & 10.9 (MCP2)	Early introduction of landscape treatments	N/A No landscape treatments during this stage.
Table 9.2 & 10.9 (MCP3)	Adoption of light colour for the temporary ventilation shafts for the basement during the transition period.	N/A No ventilation shafts for this project.
Table 9.2 & 10.9 (MCP4)	Control of night time lighting	4
Table 9.2 & 10.9 (MCP5)	Use of greenery such as grass cover for the temporary open areas will help achieve the visual balance and soften the hard edges of the structures.	N/A No temporary open areas for this project.

N/A - Not Applicable

 \checkmark - Implemented

Obs - Observed

Rem - Reminder

K. Cumulative Statistics on Complaints, Notifications of Summons and Successful Prosecutions

Cumulative statistics for complaints, notifications of summons and successful prosecutions for the Project account for period starting from the date of commencement of construction works to the end of the reporting month are summarised in the **Table K-1** below respectively.

Table K-1: Statistics for complaints, notifications of summons and successful prosecutions for Lyric Theatre Complex

Reporting Period	Cumulative Statistics		
	Complaints	Notifications of summons	Successful prosecutions
This reporting month	5	0	0
From 1 March 2016 to end of the reporting month (Apr 2022)	41	0	0

END OF PART-1

Part-2: EM&A for Foundation and ELS Works in Zones 2A, 2B & 2C



Foundation and ELS Works in Zones 2A, 2B & 2C

APEX TESTING & CERTIFICATION LIMITED Unit D6A, 10/F, TML Plaza, 3 Hoi Shing Road, Tsuen Wan, N.T. Hong Kong Tel: (852) 39733585 Fax: (852) 30079385 Email: info@apextestcert.com

The information supplied and contained within this report is, to the best of our knowledge, correct at time of printing

Development at West Kowloon Cultural District Monthly Environmental Monitoring and Audit (EM&A) Report for April 2022

Contents

Exe	ecutive	summary	1		
1	Intro	duction	4		
	1.1	Background	4		
	1.2	Project Organisation	4		
	1.3	Construction Works Status in the Reporting Period	4		
	1.4	Summary of EM&A Requirements and Alternative Monitoring Locations	5		
		1.4.1 EM&A Requirements	5		
		1.4.2 Alternative Monitoring Locations	6		
2	Impa	act Monitoring Methodology	8		
	2.1	Introduction	8		
	2.2	Air Quality	8		
		2.2.1 Monitoring Parameters, Frequency and Duration	8		
		2.2.2 Monitoring Locations	8		
		2.2.3 Monitoring Equipment	8		
		2.2.4 Monitoring Methodology	9		
	2.3	Noise	11		
		2.3.1 Monitoring Parameters, Frequency and Duration	11		
		2.3.2 Monitoring Location	11		
		2.3.3 Monitoring Equipment	11		
		2.3.4 Monitoring Methodology	12		
	2.4	Landscape and Visual	12		
		2.4.1 Monitoring Program	12		
3	Mon	itoring Results	13		
	3.1	Impact Monitoring			
	3.2	Air Quality Monitoring	13		
		3.2.1 1-hour TSP	13		
		3.2.2 24-hour TSP	13		
	3.3	Noise Monitoring	14		
	3.4	Landscape and Visual Impact	15		
4	Site	Environmental Management	16		
	4.1	Site Inspection	16		
		4.1.1 Zone 2A	16		
		4.1.2 Zone 2B & 2C	16		
	4.2	Advice on the Solid and Liquid Waste Management Status	17		
		4.2.1 Zone 2A	17		
		4.2.2 Zone 2B & 2C	18		

	4.3	Status c	of Environmental Licenses and Permits	18
		4.3.1	Zone 2A	18
		4.3.2	Zone 2B & 2C	18
	4.4	Recomr	nended Mitigation Measures	19
		4.4.1	Zone 2A	19
		4.4.2	Zone 2B & 2C	19
5	Com	pliance	with Environmental Permit	20
6			n-compliance, Complaints, Notification of Summons and Prosecutions	21
	6.1		on Non-compliance of Action and Limit Levels	21
	6.2		on Environmental Complaints Received	21
	6.3		on Notifications of Summons and Successful Prosecution	23
7	Futu	re Key Is	SSUES	24
	7.1		ction Works for the Coming Month(s)	24
	7.2		ues for the Coming Month	24
		7.2.1	Zone 2A	25
		7.2.2	Zone 2B & 2C	25
	7.3	Monitori	ing Schedule for the Coming Month	25
8	Cond	lusions	and Recommendations	26
	8.1	Conclus	sions	26
	8.2	Recomr	nendations	26
Figu	re 1	Site La	ayout Plan and Monitoring Stations	27
Арр	endice	es		28
A.	Proje	ect Orga	nisation	29
B.	Tenta	ative Co	nstruction Programme	30
C.	Action and Limit Levels for Construction Phase		31	
D.	Even	t and A	ction Plan for Air Quality, Noise, Landscape and Visual	
۵.	Impa		storr rar to 7 in Quanty, Noise, Eanuscape and Visual	32
E.	Moni	toring S	chedule	33
F.	Calibration Certifications			34

G.	Graphical Plots of the Monitoring Results	35
Н.	Meteorological Data Extracted from Hong Kong Observatory	36
I.	Waste Flow table	37
J.	Environmental Mitigation Measures – Implementation Status	38
K.	Cumulative Statistics on Complaints, Notifications of Summons and Successful Prosecutions	39

Executive summary

Apex Testing & Certification Limited (Apex) was commissioned to undertake the Environmental Team (ET) services (including environmental monitoring and audit (EM&A)) for the construction activities in Zone 2A, consisting of Foundation, Excavation and Lateral Support Works for Integrated Basement and Underground Road (Contract No.: GW/2020/05/073); and Zone 2B & 2C consisting of Piling Works for Integrated Basement and Underground Road (Contract No.: CC/2020/2B/088) at WKCD. The major construction works and EM&A programme for Zone 2A and Zone 2B & 2C commenced on 03 October 2020 and 30 September 2021 respectively.

The Project Proponent is the West Kowloon Cultural District Authority (WKCDA). The overall works for the WKCD fall under two separate categories of Designated Project (DP) of the Environmental Impact Assessment Ordinance (EIAO), namely an "engineering feasibility study of urban development projects with a study area covering more than 20 ha or involving a total population of more than 100 000" (Item 1 of Schedule 3) and "an underpass more than 100m in length under the built areas" (Item A.9, Part I, Schedule 2). An Environmental Permit No. EP-453/2013/B (EP) was issued with respect to the "Underpass Road and Austin Road Flyover Serving the West Kowloon Cultural District" which specifically includes the abovementioned category of DP under Item A.9, Part I, Schedule 2 of the EIAO.

This Monthly EM&A Report presents the monitoring works at Zone 2A and Zone 2B & 2C from 01 to 30 April 2022.

Exceedance of Action and Limit Levels

There was no breach of Action or Limit levels for Air Quality (1-hour TSP and 24-hour TSP) in this reporting month.

Four Action Level exceedances due to four complaints with no Limit Level exceedance of construction noise was recorded in the reporting month.

Implementation of Mitigation Measures

Construction phase weekly site inspections were carried out on 07, 14, 21 and 28 April 2022 for Foundation, Excavation and Lateral Support Works in Zone 2A and on 07, 12, 19 and 26 April 2022 for Piling Works in Zone 2B & 2C to confirm the implementation measures undertaken by the Contractors in the reporting month. The outcomes are presented in Section 4 and the status of implementation of mitigation measures in the site is shown in **Appendix J**.

Landscape and visual impact inspections were conducted as part of the abovementioned weekly site inspections during the reporting month. No adverse comment on landscape and visual aspects was made during these inspections.

FEHD inspection was conducted at Zone 2A and Zone 2B & 2C on 06 April 2022.

EPD inspection was conducted at Zone 2B & 2C on 25 April 2022.

Record of Complaints

Five environmental complaints were recorded in the reporting month.

Record of Notifications of Summons and Successful Prosecutions

No notifications of summons and successful prosecutions were recorded in the reporting month.

Future Key Issues

The major site works for Zone 2A scheduled to be commissioned in the coming month include: Zone 2A-1

- ELS (Stage 1) Grouting / Pipe Pile Works
 - King Post & Erection of Steel Column for Working Platform
 - Stage 2 Grouting
- Pumping Test
 - Installation of Pump Wells

Zone 2A-2

- ELS (Stage 1) Grouting / Pipe Pile Works
 - King Post & Erection of Steel Column for Working Platform
 - Pipe Pile Construction
 - Stage 2 Grouting
- Pumping Test
 - Installation of Pump Wells
 - Baseline Monitoring
 - Pumping Test

The major site works for Zone 2B & 2C scheduled to be commissioned in the coming month include:

KD01 (Stage 1-1)

- Bored Pile Works
 - RCD Drilling, Airlifting, Cage Installation & Concreting and Excavation

KD02 (Stage 5-1), KD03 (Stage 3-1) and KD04 (Stage 4-1)

- Bored Pile Works
 - RCD Drilling and Excavation

KD05 (Section 1), KD06 (Section 2)

- Predrilling
- Bored Pile Works
 - RCD Drilling, Airlifting, Cage Installation & Concreting and Excavation
- KD07 (Section 3)
- Predrilling
- Trial Pile Works
 - RCD Drilling
- Bored Pile Works
 - RCD Drilling, Airlifting, Cage Installation & Concreting and Excavation

KD08 (Section 4)

- Bored Pile Works
 - RCD Drilling, Airlifting, Cage Installation & Concreting and Excavation
- Socketed Steel H Piling

KD09 (Section 5)

- Predrilling
- Bored Pile Works
 - RCD Drilling, Airlifting, Cage Installation & Concreting and Excavation
- Socketed Steel H Piling

Potential environmental impacts due to the construction activities, including air, noise, water quality, waste, landscape and visual, will be monitored or reviewed. The recommended environmental mitigation measures shall be implemented on site and regular inspections as required will be carried out to ensure that the environmental conditions are acceptable.

1 Introduction

1.1 Background

Apex Testing & Certification Limited (Apex) was commissioned to undertake the Environmental Team (ET) services (including environmental monitoring and audit (EM&A)) for the construction activities in Zone 2A, consisting of Foundation, Excavation and Lateral Support Works for Integrated Basement and Underground Road (Contract No.: GW/2020/05/073) ; and Zone 2B & 2C consisting of Piling Works for Integrated Basement and Underground Road (Contract No.: GW/2020/05/073) ; and Zone 2B & 2C consisting of Piling Works for Integrated Basement and Underground Road (Contract No.: CC/2020/2B/088) at WKCD. The purpose of the development in Zone 2A and Zone 2B & 2C is to reserve for Integrated Basement (IB) and Underground Road (UR). The Zone 2A construction activities involve the foundation, excavation and lateral support (ELS) works, road works, drainage diversion works, and temporary car parking. The Zone 2B & 2C construction activities involve the piling works. The major construction works and EM&A programme for Zone 2A and Zone 2B & 2C commenced on 03 October 2020 and 30 September 2021 respectively.

The overall works for the WKCD fall under two separate categories of Designated Project (DP) of the Environmental Impact Assessment Ordinance (EIAO), namely an "engineering feasibility study of urban development projects with a study area covering more than 20 ha or involving a total population of more than 100 000" (Item 1 of Schedule 3) and "an underpass more than 100m in length under the built areas" (Item A.9, Part I, Schedule 2). An Environmental Permit No. EP-453/2013/B (EP) was issued with respect to the "Underpass Road and Austin Road Flyover Serving the West Kowloon Cultural District" which specifically includes the abovementioned category of DP under Item A.9, Part I, Schedule 2 of the EIAO. The captioned projects include part of the abovementioned underpass road located within the site boundary falls under this same category.

The Monthly EM&A Report is prepared in accordance with the Condition 3.4 of the Environmental Permit No. EP-453/2013/B. This Monthly EM&A Report presents the monitoring works at Zone 2A and Zone 2B & 2C from 01 to 30 April 2022. The purpose of this report is to summarise the findings in the EM&A of the project over the reporting period.

1.2 **Project Organisation**

The organisation chart and lines of communication with respect to the on-site environmental management structure together with the contact information of the key personnel are shown in **Appendix A**.

1.3 Construction Works Status in the Reporting Period

During the reporting period, construction works at Zone 2A undertaken include:

Zone 2A-1

- ELS (Stage 1) Grouting / Pipe Pile Works
 - King Post & Erection of Steel Column for Working Platform
 - Stage 2 Grouting

Zone 2A-2

- ELS (Stage 1) Grouting / Pipe Pile Works
 - King Post & Erection of Steel Column for Working Platform

- Pipe Pile Construction
- Stage 2 Grouting
- Pumping Test
 - Installation of Pump Wells

During the reporting period, construction works at Zone 2B & 2C undertaken include:

KD01 (Stage 1-1)

Bored Pile Works

 RCD Drilling, Airlifting, Cage Installation & Concreting and Excavation KD02 (Stage 5-1), KD03 (Stage 3-1) and KD04 (Stage 4-1)

Bored Pile Works

RCD Drilling and Excavation

KD05 (Section 1), KD06 (Section 2)

- Predrilling
- Bored Pile Works

- RCD Drilling, Airlifting, Cage Installation & Concreting and Excavation

KD07 (Section 3)

- Predrilling
- Trial Pile Works

RCD Drilling

- Bored Pile Works
 - RCD Drilling, Airlifting, Cage Installation & Concreting and Excavation

KD08 (Section 4)

- Bored Pile Works
 - RCD Drilling, Airlifting, Cage Installation & Concreting and Excavation
- Socketed Steel H Piling

KD09 (Section 5)

- Predrilling
- Bored Pile Works
 - RCD Drilling, Airlifting, Cage Installation & Concreting and Excavation

Socketed Steel H Piling

The Construction Works Programme of Zone 2A and Zone 2B & 2C is provided in **Appendix B**. A layout plan of the Project is provided in **Figure 1**. Please refer to **Table 4.3** and **Table 4.4** on the status of the environmental licenses.

1.4 Summary of EM&A Requirements and Alternative Monitoring Locations

1.4.1 EM&A Requirements

The EM&A programme requires environmental monitoring of air quality, noise, landscape and visual as specified in the approved EM&A Manual.

Parameters	Descriptions	Locations	Frequencies
	24-Hours TSP	AM3-The Victoria Towers Tower 1	At least once every 6 days
	1-Hour TSP	AM3-The Victoria Towers Tower 1	At least 3 times every 6 days
Air Quality	24-Hours TSP	AM4-Canton Road Government Primary School	At least once every 6 days
Air Quality	1-Hour TSP	AM4-Canton Road Government Primary School	At least 3 times every 6 days
	24-Hours TSP	AM5-Topside Developments at West Kowloon Terminus Site	At least once every 6 days
	1-Hour TSP	AM5-Topside Developments at West Kowloon Terminus Site	At least 3 times every 6 days
	Leq, 30 minutes	NM2-The Arch, Sun Tower	Weekly
	Leq, 30 minutes	NM3-The Victoria Towers Tower 1	Weekly
Noise	Leq, 30 minutes	NM4-Canton Road Government Primary School	Weekly
	Leq, 30 minutes	NM5-Development next to Austin Station	Weekly
Landscape & Visual	Monitor implementation of proposed mitigation measures during the construction stage	As described in Table 9.1 and 9.2 of the EM&A Manual	Bi-Weekly

A summary of impact EM&A requirements is presented in **Table 1.1**.

Table 1.1: Summary of Impact EM&A Requirements

1.4.2 Alternative Monitoring Locations

The EM&A programme for the Project should require 5 noise monitoring station and 5 air quality monitoring stations located closest to the Project area. With regard to the monitoring activities at M+ Museum and the Lyric Complex, three monitoring stations had been considered, including AM1 (International Commerce Centre), AM2 (The Harbourside Tower 1) for air monitoring, and NM1 (The Harbourside Tower 1) for noise monitoring.

In the context of the construction activities in Zone 2A and Zone 2B & 2C, all other monitoring locations including AM3 (The Victoria Towers Tower 1), AM4 (Canton Road Government Primary School), and AM5 (Topside Developments at West Kowloon Terminus Site) for air monitoring; and NM2 (The Arch, Sun Tower), NM3 (The Victoria Towers Tower 1), NM4 (Canton Road Government Primary School) and NM5 (Development next to Austin Station) for noise monitoring, have been taken into account. However, access to all these originally designated monitoring stations was declined as described below point-by-point.

The Arch management office and owners' committee have formally declined the proposal of setting up noise monitoring instrument on its premises at the podium level of Sun Tower (NM2) on 24 July 2014. Thus, alternative noise monitoring location was identified at the ground floor in front of The Arch – Sun Tower (NM2A), which is at the same location as stated in the EM&A Manual for consistency. No management approval is required at the ground floor for conducting the noise monitoring. This alternative air monitoring location was approved by EPD on 29 September 2020.

The Victoria Towers management office formally declined the proposal of setting up air quality and noise monitoring instruments on its premises at the podium area of Tower 1 (AM3/NM3) on 16 June 2020. Alternative air monitoring location was identified at ground floor at the Northeast corner of West Kowloon Station's station box (AM3A), in the same direction to the area of major construction site activities in Zone 2A. This alternative air monitoring location was identified at the ground floor in front of the Xiqu Centre (NM3A), which is set closer to the construction site boundary with more direct line sight to the major site activities and higher exposure to the construction noise with no disturbance to the premises' occupants during noise monitoring activities. No management approval is required at the ground floor for conducting the noise monitoring. This alternative air monitoring location was approved by EPD on 29 September 2020.

Canton Road Government Primary School formally declined the proposal of setting up air quality and noise monitoring instruments on its premise at the podium level (AM4/NM4) on 16 June 2020. Alternative air monitoring location was identified at ground floor at the Southeast corner of West Kowloon Station's station box (AM4A), in same direction to the area of major construction site activities in Zone 2A. This alternative air monitoring location was approved by EPD on 29 September 2020. An alternative noise monitoring location was identified at the ground floor next to Tsim Sha Tsui Fire Station (NM4A), which is set closer to the construction site boundary with more direct line sight to the major site activities and higher exposure to the construction noise with no disturbance to the premises' occupants during noise monitoring activities. No management approval is required at the ground floor for conducting the noise monitoring. This alternative air monitoring location was approved by EPD on 29

MTR also formally declined the access to the designated AM5 location (topside developments at West Kowloon Terminus Site) on 15 July 2020. Alternative air monitoring location was identified at ground floor at the North of West Kowloon Station's station box (AM5A), in same direction to the area of major construction site activities in Zone 2A. This alternative air monitoring location was approved by EPD on 29 September 2020.

Grand Austin property management office formally declined our proposal of setting up noise monitoring instrument on its premises at the podium level (NM5) on 10 July 2020. Alternative noise monitoring location was identified at the Pedestrian road (ground floor) outside West Kowloon Station (NM5A), which is set closer to the construction site boundary with more direct line sight to the major site activities and higher exposure to the construction noise with no disturbance to the premises' occupants during noise monitoring activities. No management approval is required at the ground floor for conducting the noise monitoring. This alternative air monitoring location was approved by EPD on 29 September 2020.

The Environmental Quality Performance Limits for air quality and noise are shown in **Appendix C**.

The Event and Action Plan for air quality, construction noise, and landscape and visual are shown in **Appendix D**.

The EM&A programme followed the recommended mitigation measures in the EM&A Manual. The EM&A requirements as well as the summary of implementation status of the environmental mitigation measures are provided in **Appendix J**.

2 Impact Monitoring Methodology

2.1 Introduction

Air quality and noise monitoring methodology, including the monitoring locations, equipment used, parameters, frequency and duration etc., are described in this Section. The environmental monitoring schedules for the reporting period and the tentative monitoring Schedule for the coming month are provided in **Appendix E**.

The relevant EM&A monitoring requirements and details for landscape and audit impact, are also presented in this Section.

2.2 Air Quality

2.2.1 Monitoring Parameters, Frequency and Duration

Table 2.1 summarizes the monitoring parameters, frequency and duration of the TSP monitoring.

	, a caulty memory i a amore e, i requ	
Parameter	Frequency	Duration
24-hour TSP	At least once in every six-days	24 hours
1-hour TSP	At least 3 times every six-days	60 minutes

Table 2.1: Air Quality Monitoring Parameters, Frequency and Duration

2.2.2 Monitoring Locations

Monitoring stations and locations are given in Table 2.2 and shown in Figure 1.

Table 2.2: Air Quality Monitoring Station

Monitoring Station	Location Description	
АМЗА	Northeast corner of West Kowloon Station's station box (G/F)	
AM4A	Southeast corner of West Kowloon Station's station box (G/F)	
AM5A	North of West Kowloon Station's station box (G/F)	

2.2.3 Monitoring Equipment

Continuous 24-hour TSP air quality monitoring was conducted using High Volume Sampler (HVS) (Model: TE-5170) located at the designated monitoring station. The HVS meets all the requirements stated in of the EM&A Manual. Portable direct reading dust meter was used to carry out the 1-hour TSP monitoring. **Table 2.3** summarizes the equipment used in the impact air quality monitoring. Copies of the calibration certificates for the HVS, calibration kit and portable dust meters are attached in **Appendix F**.

Table 2.3: TSP Monitoring Equipment

Equipment	Model	
24-hour TSP monitoring		
High Volume Sampler	TE-5170 (Serial No.: 4340; 3998; 4344)	

Equipment	Model	
Calibrator	TE-5025A (Orifice I.D.: 3543)	
1-hour TSP monitoring		
Portable direct reading dust meter	Sibata LD-3B (Serial No.: 235811, 336338, 567188)	

Calibration of the HVS (five-point calibration) using Calibration Kit was carried out every two months. The HVS calibration orifice will be calibrated annually. Calibration certificate of the TE-5025A Calibration Kit and the HVS are provided in **Appendix F**.

The 1-hour TSP monitoring should be determined periodically (e.g. annually) by the HVS to check the validity and accuracy of the results measured by direct reading method.

2.2.4 Monitoring Methodology

24-hour TSP Monitoring

Installation

The HVS was installed at the site boundary. The following criteria were considered in the installation of the HVS.

- A horizontal platform with appropriate support to secure the sampler against gusty wind was provided.
- The distance between the HVS and any obstacles, such as buildings, was at least twice the height that the obstacle protrudes above the HVS.
- A minimum of 2 metres separation from walls, parapets and penthouse was required for rooftop sampler.
- A minimum of 2 metres separation from any supporting structure, measured horizontally was required.
- No furnace or incinerator flues or building vent were nearby.
- Airflow around the sampler was unrestricted.
- The sampler has been more than 20 metres from any drip line.
- Permission was obtained to set up the sampler and to obtain access to the monitoring station.
- A secured supply of electricity is needed to operate the sampler.

Preparation of Filter Papers

- Glass fibre filters were labelled and sufficient filters that were clean and without pinholes were selected.
- The filters used are specified to have a minimum collection efficiency of 99 percent for 0.3 µm (DOP) particles.
- All filters were equilibrated in the conditioning environment for 24 hours before weighing. The conditioning environment temperature was around 25 °C and not variable by more than ±3 °C with relative humidity (RH) < 50% and was not variable by more than ±5 %. A convenient working RH was 40%. All preparation of filters was done by Hong Kong Laboratory Accreditation Scheme (HOKLAS) accredited laboratory.

Field Monitoring Procedures

- The power supply was checked to ensure the HVS works properly.
- The filter holder and the area surrounding the filter were cleaned.

- The filter holder was removed by loosening the four bolts and a new filter, with stamped number upward, on a supporting screen was aligned carefully.
- The filter was properly aligned on the screen so that the gasket formed an airtight seal on the outer edges of the filter.
- The swing bolts were fastened to hold the filter holder down to the frame. The pressure applied should be sufficient to avoid air leakage at the edges.
- The shelter lid was closed and was secured with the aluminium strip.
- The HVS was warmed-up for about 5 minutes to establish run-temperature conditions.
- A new flow rate record sheet was set into the flow recorder.
- The flow rate of the HVS was checked and adjusted at around 1.3 m³/min. The range specified in the EM&A Manual was between 0.6-1.7 m³/min.
- The programmable timer was set for a sampling period of 24 hours, and the starting time, weather condition and the filter number were recorded.
- The initial elapsed time was recorded.
- At the end of sampling, the sampled filter was removed carefully and folded in half length so that only surfaces with collected particulate matter were in contact.
- It was then placed in a clean plastic envelope and sealed.
- All monitoring information was recorded on a standard data sheet.
- Filters were sent to a Hong Kong Laboratory Accreditation Scheme (HOKLAS) accredited laboratory for analysis.

Maintenance and Calibration

- The HVS and its accessories are maintained in good working condition, such as replacing motor brushes routinely and checking electrical wiring to ensure a continuous power supply.
- HVSs were calibrated upon installation and thereafter at bi-monthly intervals. The calibration kits were calibrated annually.
- Calibration records for HVS and calibration kit are shown in Appendix F.

1-hour TSP Monitoring

Field Monitoring

The measuring procedures of the 1-hour dust meter are in accordance with the Manufacturer's Instruction Manual as follows:

- Turn the power on.
- Close the air collecting opening cover.
- Push the "TIME SETTING" switch to [BG].
- Push "START/STOP" switch to perform background measurement for 6 seconds.
- Turn the knob at SENSI ADJ position to insert the light scattering plate.
- Leave the equipment for 1 minute upon "SPAN CHECK" is indicated in the display.
- Push "START/STOP" switch to perform automatic sensitivity adjustment. This measurement takes 1 minute.
- Pull out the knob and return it to MEASURE position.
- Setting time period of 1 hour for the 1-hour TSP measurement.
- Push "START/STOP" to start the 1-hour TSP measurement.
- Regular checking of the time period setting to ensure monitoring time of 1 hour.

Maintenance and Calibration

- The 1-hour dust meter would be checked at 3-month intervals and calibrated at 1-year intervals throughout all stages of the air quality monitoring.
- Calibration records for direct dust meters are shown in **Appendix F**.

Weather Condition

 Meteorological data extracted from Hong Kong Observatory for the reporting month is provided in Appendix H.

2.3 Noise

2.3.1 Monitoring Parameters, Frequency and Duration

Table 2.4 summarizes the monitoring parameters, frequency and duration of noise monitoring. The noise in A-weighted levels L_{eq} , L_{10} and L_{90} are recorded in a 30-minute interval between 0700 and 1900 hours.

Table 2.4: Noise Monitoring Parameters, Period and Frequency

A second sec

Time Period	Parameters	Frequency		
Daytime on normal weekdays	L _{eq} (30 min), L ₉₀ (30 min) & L ₁₀ (30 min)	Once every week		
(0700-1900 hours)				
Note: $\frac{1}{2}$ dD(A) for echaple and CE dD(A) during echapt exemination parieds				

Note: *70 dB(A) for schools and 65 dB(A) during school examination periods.

If works are to be carried out during restricted hours, the conditions stipulated in the Construction Noise Permit (CNP) issued by the Noise Control Authority have to be followed.

2.3.2 Monitoring Location

Manifestine Official

Noise monitoring stations and locations are given in Table 2.5 and shown in Figure 1.

Table 2.5: Noise Monitoring Station

Monitoring Station	Location
NM2A	The Arch – Sun Tower (G/F)
NM3A	Xiqu Centre (G/F)
NM4A	Next to Tsim Sha Tsui Fire Station (G/F)
NM5A	Pedestrian road (G/F) outside West Kowloon Station

2.3.3 Monitoring Equipment

Integrating Sound Level Meter was used for noise monitoring. It was a Type 1 sound level meter capable of giving a continuous readout of the noise level readings including equivalent continuous sound pressure level (L_{Aeq}) and percentile sound pressure level (L_x). They comply with International Electrotechnical Commission Publications 651:1979 (Type 1) and 804:1985 (Type 1). **Table 2.6** summarizes the noise monitoring equipment model being used.

Table 2.6: Noise Monitoring Equipment

Equipment Model	
Integrating Sound Level Meter	Calibrator
AWA5661 (Serial No.: 301135)	Pulsar 100B (Serial No.: 039507)

2.3.4 Monitoring Methodology

Field Monitoring

- The microphone of the Sound Level Meter was set at least 1.2 m above the ground.
- Free Field measurement was made at NM5A monitoring location.
- The battery condition was checked to ensure the correct functioning of the meter.
- Parameters such as frequency weighting, the time weighting and the measurement time were set as follows:
 - frequency weighting: A
 - time weighting: Fast
 - time measurement: 30 minutes intervals (between 0700-1900 on normal weekdays)
- Prior to and after each noise measurement, the meter was calibrated using a Calibrator for 94 dB at 1 kHz. If the difference in the calibration level before and after measurement was more than 1 dB, the measurement would be considered invalid and has to be repeated after re-calibration or repair of the equipment.
- During the monitoring period, the L_{eq}, L₁₀ and L₉₀ were recorded. In addition, any site observations and noise sources were recorded on a standard record sheet.
- A correction of +3dB(A) was made to the free field measurements.

Maintenance and Calibration

- The microphone head of the sound level meter and calibrator is cleaned with soft cloth at quarterly intervals.
- The sound level meter and calibrator are sent to the supplier or HOKLAS laboratory to check and calibrate at yearly intervals.
- Calibration records are shown in **Appendix F**.

Weather Condition

 Meteorological data extracted from Hong Kong Observatory for the reporting month is provided in Appendix H.

2.4 Landscape and Visual

2.4.1 Monitoring Program

Table 2.7 details the monitoring program (as proposed in the WKCD EIA report) for landscape and visual impact during the construction phase.

Table 2.7:Monitoring Program for Landscape and Visual Impact during ConstructionPhase

Stage	Monitoring Task	Frequency	Report	Approval
Construction	Monitor implementation of proposed mitigation measures during the construction stage.	Bi-weekly	ET to report on Contractor's compliance	Counter- signed by IEC

During the landscape and visual impact monitoring, any changes in relation to the landscape and visual amenity should be monitored with reference to the baseline conditions of the site. In addition, mitigation measures were proposed in the WKCD EIA report to minimise the landscape and visual impacts during the construction phase. The proposed mitigation measures as shown in Table 9.1 and Table 9.2 of the EM&A Manual should be checked for proper implementation.

3 Monitoring Results

3.1 Impact Monitoring

Air quality, noise and landscape and visual impact monitoring was undertaken in compliance with the EM&A Manual during the reporting month.

3.2 Air Quality Monitoring

3.2.1 1-hour TSP

Results of 1-hour TSP are summarised in **Table 3.1**. Graphical plots of the monitoring results are shown in **Appendix G**.

Monitoring	Monitoring	Start	1-ho	ur TSP (µ	g/m3)	Range	Action	Limit
Station	Date	Time	1st Result	2nd Result	3rd Result	(µg/m3)	Level (µg/m3)	Level (µg/m3)
	02-Apr-22	08:03	41	35	41			
	08-Apr-22	14:09	70	73	67			
41404	14-Apr-22	08:07	85	80	77	25.05	000.4	500
AM3A	20-Apr-22	14:04	52	54	54	35-85	280.4	500
	26-Apr-22	08:15	39	41	43			
	29-Apr-22	14:13	50	52	48	•		
	02-Apr-22	08:11	41	36	32		278.5	500
	08-Apr-22	14:17	69	75	75			
	14-Apr-22	08:15	83	79	79	00.00		
AM4A	20-Apr-22	14:12	61	52	56	32-83		
	26-Apr-22	08:23	36	43	41			
	29-Apr-22	14:21	43	48	47			
	02-Apr-22	08:26	33	41	32			
	08-Apr-22	14:34	74	73	68	-		
	14-Apr-22	08:30	77	85	85	00.05	075 4	500
AM5A	20-Apr-22	14:29	61	58	59	32-85	275.4	500
	26-Apr-22	08:38	35	41	37			
	29-Apr-22	14:29	52	46	47			

Table 3.1: Summary of 1-hour TSP monitoring results

3.2.2 24-hour TSP

Results of 24-hour TSP are summarised in **Table 3.2**. Graphical plots of the monitoring results are shown in **Appendix G**.

Table 3.2:	Table 3.2: Summary of 24-nour TSP monitoring results							
Monitoring Station	Monitoring Date	Start Time	Monitoring Results (µg/m³)	Range (µg/m³)	Action Level (µg/m³)	Limit Level (µg/m³)		
AM3A	02-Apr-22	10:00	38.4	38.4-76.6	152.4	260		

Table 3.2: Summary of 24-hour TSP monitoring results

Monitoring Station	Monitoring Date	Start Time	Monitoring Results (µg/m³)	Range (µg/m³)	Action Level (μg/m ³)	Limit Level (µg/m³)
	08-Apr-22	10:00	66.3			
	14-Apr-22	10:00	76.6			
	20-Apr-22	10:00	50.2			
	26-Apr-22	10:00	41.5			
	29-Apr-22	10:00	48.6			
	02-Apr-22	10:00	36.1			
	08-Apr-22	10:00	75.6			
AM4A	14-Apr-22	10:00	75.6	35.6-75.6	152.6	260
AIVI4A	20-Apr-22	10:00	49.9	30.0-70.0	152.6	260
	26-Apr-22	10:00	35.6			
	29-Apr-22	10:00	46.6			
	02-Apr-22	10:00	36.5			
	08-Apr-22	10:00	70.7			
AM5A	14-Apr-22	10:00	79.1	32.5-79.1	141.1	260
ACIVIA	20-Apr-22	10:00	60.3	32.3-79.1	141.1	260
	26-Apr-22	10:00	32.5			
	29-Apr-22	10:00	48.8			

No exceedance of 1-hour and 24-hour TSP (Action or Limit Level) was recorded in the reporting period.

3.3 Noise Monitoring

The construction noise monitoring results are summarized in **Table 3.3**. Graphical plots of the monitoring data and the station set-up as façade and free-field measurements are shown in **Appendix G**.

Monitoring Stations	Monitoring Date	Start Time	End Time	L _{eq} (30 mins) dB(A)	Limit Level for L _{eq} (dB(A))
	02-Apr-22	08:33	09:03	59.9	
-	08-Apr-22	14:39	15:09	60.4	
	14-Apr-22	08:37	09:07	61.0	75
NM2A -	20-Apr-22	14:34	15:04	60.5	75
_	26-Apr-22	08:45	09:15	61.6	
	29-Apr-22	14:13	14:43	62.1	
	02-Apr-22	10:03	10:33	69.4	
	08-Apr-22	16:12	16:42	69.7	
NM3A -	14-Apr-22	10:07	10:37	68.0	75
NW3A -	20-Apr-22	16:07	16:37	67.9	75
	26-Apr-22	10:15	10:45	64.8	
	29-Apr-22	15:55	16:25	65.0	
_	02-Apr-22	10:38	11:08	68.1	
NM4A -	08-Apr-22	16:47	17:17	68.1	70/65^#
INIVI4A	14-Apr-22	10:42	11:12	66.5	
	20-Apr-22	16:42	17:12	66.5	

Table 3.3: Summary of noise monitoring results during normal weekdays

Monitoring Stations	Monitoring Date	Start Time	End Time	L _{eq} (30 mins) dB(A)	Limit Level for L _{eq} (dB(A))
	26-Apr-22	10:50	11:20	64.1	
-	29-Apr-22	16:30	17:00	63.7	
	02-Apr-22	09:23	09:53	65.2	
	08-Apr-22	15:31	16:01	65.7	
NM5A* -	14-Apr-22	09:27	09:57	66.0	75
	20-Apr-22	15:26	15:56	65.8	75
-	26-Apr-22	09:35	10:05	64.3	
_	29-Apr-22	15:14	15:44	64.5	

Remarks:

* +3dB (A) correction was applied to free-field measurement.

^ 70 dB(A) for schools and 65 dB(A) during school examination periods.

[#] School examination was conducted on 22 to 23 and 25 to 29 April 2022 in the reporting period.

Four Action Level exceedances due to four complaints with no Limit Level exceedance of construction noise was recorded in the reporting month.

Construction works were extended to 1900-2300 hours on 01 to 02, 04, 06 to 09, 11 to 14, 19 to 23 and 25 to 30 April 2022; and to holidays 0900-1800 hours on 03, 10 and 24 April 2022; to holidays 0900-1900 hours on 15 to 18 April 2022. In accordance with the EM&A Manual, additional monitoring was carried out during the restricted hours on 02, 03, 08, 10, 14, 17, 20, 24, 26 and 29 April 2022. The L_{eq} (5 mins) is in the range of 56.1-66.0 dB(A). Construction Noise Permits for the works carried out during restricted hours were obtained and listed in Table 4.3 and **Table 4.4**.

3.4 Landscape and Visual Impact

Landscape and visual impact inspections were conducted as part of the weekly site inspections on 07 and 21 April 2022 for Zone 2A and 07 and 19 April 2022 for Zone 2B & 2C during the reporting month. As reviewed by the registered Landscape Architect, no adverse comment on landscape and visual aspects was made during these inspections.

The landscape and visual mitigation measures were implemented during the reporting period. The summary of implementation status of the environmental mitigation measures is provided in **Appendix J**.

4 Site Environmental Management

4.1 Site Inspection

4.1.1 Zone 2A

Construction phase weekly site inspections were carried out on 07, 14, 21 and 28 April 2022 at Zone 2A. The joint site inspection with IEC, ET, ER and Contractor for Zone 2A was held on 21 April 2022. All observations have been recorded in the site inspection checklist and passed to the Contractor together with the appropriate recommended mitigation measures where necessary.

FEHD inspection was carried out on 06 April 2022 at Zone 2A site. No adverse comments or prosecution was given. Reminder was given by the FEHD inspector that mosquito control measures to be maintained during rainy season.

The key observations from the site inspections and associated recommendations are summarized in **Table 4.1**.

Inspection Date	Parameter	Observation / Recommendation	Contactor's Responses / Action(s) Undertaken	Close-out (Date)
07-Apr-22	Water Quality	The contractor was reminded that the idle stockpile shall be fully covered with tarpaulin or removed.	The contractor has removed the idle stockpile.	08-Apr-22
28-Apr-22	Water Quality	The contractor was reminded that the idle stockpile shall be fully covered with tarpaulin or removed.	The contractor has fully covered the idle stockpile with tarpaulin.	28-Apr-22

Table 4.1: Summary of Site Inspections and Recommendations for Zone 2A

4.1.2 Zone 2B & 2C

Construction phase weekly site inspections were carried out on 07, 12, 19 and 26 April 2022 at Zone 2B & 2C. The joint site inspection with IEC, ET, ER and Contractor for Zone 2B & 2C was held on 12 April 2022. All observations have been recorded in the site inspection checklist and passed to the Contractor together with the appropriate recommended mitigation measures where necessary.

FEHD inspection was carried out on 06 April 2022 at 09:30 at Zone 2B & 2C site. No adverse comments or prosecution was given. The main purpose of the inspection was to remind the onsite mosquito control before raining season. The area easily accumulate stagnant water was inspected. The FEHD officer reminded the contractor that cover of water barriers should be properly seal and broken water barriers should be repaired or replaced to prevent accumulating stagnant water, material tank should be checked to prevent water accumulated inside, water accumulated on the tarpaulin sheet should be removed and proper site cleaning should be maintain to reduce the chance of stagnant water.

FEHD inspection was carried out on 06 April 2022 at 14:45 at Zone 2B & 2C site. No adverse comments or prosecution was given. The main purpose of the inspection was to inspect the condition of on-site dust control in preventing dirt on public road. The condition of wheel washing

and road cleaning had been inspected. The FEHD officer reminded the contractor to maintain well wheel washing, regular cleaning of public road and be caution to the dirt drop from the body of the dump truck.

EPD inspection was conducted on 25 April 2022 at Zone 2B & 2C. No adverse comments or prosecution was given. The main purpose of the inspection was to inspect the sound level of the RCD on site. EPD officers mentioned that a complaint was received about the construction noise on 24 April 2022. EPD officers enquired about the RCD used on 24 April 2022 and measured the sound level of two other operating RCD. For information, the RCD measured were not the RCD used in 24 April 2022 since those RCD used in 24 April 2022 were not in drilling operation at the moment of inspection.

The key observations from the site inspections and associated recommendations are summarized in **Table 4.2**.

Inspection Date	Parameter	Observation / Recommendation	Contactor's Responses / Action(s) Undertaken	Close-out (Date)
07-Apr-22	Noise impact	The contractor was reminded to properly set up the noise barriers to minimize noise impact.	The contractor has properly set up the noise barriers to minimize noise impact.	08-Apr-22
07-Apr-22	Water Quality	The contractor was reminded that the idle stockpile shall be fully covered with tarpaulin or removed.	The contractor has fully covered the idle stockpile with tarpaulin.	08-Apr-22
12-Apr-22	Water Quality	The contractor was reminded that stockpiles of cement shall be fully covered when not being used.	The contractor has fully covered the stockpiles of cement.	13-Apr-22
12-Apr-22	Waste Management	The contractor was reminded to properly place the chemicals with drip trays/remove to storage area to prevent chemical spillage.	The contractor has removed the chemicals to chemical storage to prevent chemical spillage.	13-Apr-22
19-Apr-22	Water Quality	The contractor was reminded that earth bunds and sandbags barriers shall be provided on site to direct storm water to water treatment facilities.	The contractor has provided earth bunds and sandbags barriers on site to direct storm water.	26-Apr-22
26-Apr-22	Noise impact	The contractor was reminded to properly set up the noise barriers to minimize noise impact.	The contractor has properly set up the noise barriers to minimize noise impact.	27-Apr-22

Table 4.2: Summary of Site Inspections and Recommendations for Zone 2B & 2C

4.2 Advice on the Solid and Liquid Waste Management Status

The Contractors have been registered as a chemical waste producer for the Project. Construction and demolition (C&D) material sorting will be carried out on site. A sufficient number of receptacles were available for general refuse collection.

4.2.1 Zone 2A

As advised by the Zone 2A Contractor, 11.07 tonnes, 293.53 tonnes and 374.78 tonnes of inert C&D material were disposed of as public fill to Chai Wan Public Fill Barging Point, Tseung Kwan O Area 137 Public Fill and Tuen Mun Area 38 Public Fill respectively, while 7.69 tonnes of general refuse were disposed of at SENT landfill respectively. 2.00 tonnes of metals, 0.0 tonne of paper/cardboard packaging, 0.0 tonne of plastics and 0.0 tonne of timber was collected by

recycling contractors in the reporting month. 0.0 tonne of inert C&D material was reused on site. 194.65 tonnes of inert C&D material were reused in other projects and 0.0 tonne of inert C&D material was imported for reuse at site in the reporting month. 0.0 tonne of inert C&D material was disposed to sorting facility and 0.40 tonnes of chemical waste was collected by licensed contractors in the reporting period.

4.2.2 Zone 2B & 2C

As advised by the Zone 2B & 2C Contractor,3080.75 tonnes and 4865.96 tonnes of inert C&D material were disposed of as public fill to Tseung Kwan O Area 137 Public Fill and Tuen Mun Area 38 Public Fill respectively, while 16.79 tonnes of general refuse were disposed of at SENT landfill. 00.00 tonne of metals, 0.0 tonne of paper/cardboard packaging, 0.0 tonne of plastics and 0.0 tonne of timber was collected by recycling contractors in the reporting month. 2409.00 tonnes of inert C&D material were reused on site. 22393.87 tonnes of inert C&D material were reused in other projects and 0.0 tonne of inert C&D material was imported for reuse at site in the reporting month. 0.0 tonne of inert C&D material was disposed to sorting facility and 0.0 tonne of chemical waste was collected by licensed contractors in the reporting period.

The cumulative waste generation records for Zone 2A and Zone 2B & 2C are shown in **Appendix** I.

4.3 Status of Environmental Licenses and Permits

The environmental permits, licenses, and/or notifications on environmental protection for this Project which were valid during the period are summarised in **Table 4.3**.

4.3.1 Zone 2A

Permit / License	Valid I	Period	Status	Remarks
No. / Notification / Reference No.	From	То	_	
Chemical Waste Produ	cer Registration			
WPN5113-256- B2597-01	10-Sep-20		Valid	
Billing Account Constr	uction Waste Dispos	al		
7037500	09-Jun-20		Account Active	
Construction Noise Pe	rmit			
GW-RE-0096-22	11-Feb-22	10-May-22	Valid	Piling Works
Wastewater Discharge	License			
WT00037344-2021	01-Feb-21	28-Feb-26	Valid	
Notification under Air I	Pollution Control (Co	nstruction Dust) Reg	ulation	
456376	21-May-20		Notified	

Table 4.3: Status of Environmental Submissions, Licenses and Permits for Zone 2A

4.3.2 Zone 2B & 2C

The environmental permits, licenses, and/or notifications on environmental protection for this Project which were valid during the period are summarised in **Table 4.4**.

18

Table 4.4:Status of Environmental Submissions, Licenses and Permits for Zone 2B& 2C

Permit / License	Valid	Period	Status Rei		
No. / Notification / Reference No.	From	То	_		
Chemical Waste Produ	cer Registration	-			
WPN5113-256- V2302-01	17-Aug-21		Valid		
Billing Account Constr	uction Waste Dispos	al			
7041264	11-Aug-21		Account Active		
Construction Noise Pe	rmit				
GW-RE0148-22	22-Feb-22	21-May-22	Valid		
Wastewater Discharge	License				
WT00039734-2021	25-Nov-21	30-Nov-26	Valid		
Notification under Air F	Pollution Control (Co	nstruction Dust) Regu	ulation		
470022	29-Jul-21		Notified		

4.4 Recommended Mitigation Measures

The EM&A programme followed the recommended mitigation measures in the EM&A Manual. The EM&A requirements as well as the summary of implementation status of the environmental mitigation measures are provided in **Appendix J**. In particular, the following mitigation measures were brought to attention during the site inspections:

4.4.1 Zone 2A

Temporary Water Drainage System & Water Quality

 Idle stockpile should be fully covered with tarpaulin when not being used or removed from the site.

4.4.2 Zone 2B & 2C

Noise Impact

- Noise barriers should be properly set up to minimize Noise impact to NSRs.

Waste Management

 Chemical wastes should be properly placed with drip trays/removed to storage area to prevent chemical spillage.

Water Quality

- Idle stockpile of dusty materials should be fully covered with tarpaulin when not being used or removed from the site.
- Sandbags barriers and earth bunds shall be provided on site to direct storm water to water treatment facilities.

5 Compliance with Environmental Permit

The status of the required submission under the EP during the reporting period is summarized in **Table 5.1**.

	Table 5.1:	Status of Submissions under the Environmental Permit
--	------------	--

EP Condition	Submission	Submission Date
Condition 3.4	Monthly EM&A Report for March 2022	14 April 2022

6 Report in Non-compliance, Complaints, Notification of Summons and Successful Prosecutions

6.1 Record on Non-compliance of Action and Limit Levels

There was no breach of Action or Limit Levels for Air Quality (1-hour TSP and 24-hour TSP) in the reporting month.

Four Action Level exceedances due to four complaints with no Limit Level exceedance of construction noise was recorded in the reporting month.

6.2 Record on Environmental Complaints Received

Five environmental complaints were received in the reporting month.

On 04 April 2022, EPD has received a complaint regarding construction noise at WKCD construction site and the complaint was referred by EPD on the same day. The complainant has expressed concern about the construction noise was being generated from WKCD construction site during daytime. In addition, the complainant requested EPD to reply and report any findings of WKCD construction site. Investigation revealed that the identified noise by the complainant might possibly come from WKCD Zone 2B & 2C site. Thereby, the complaint might possibly attributable to the Zone 2B & 2C site. No construction activities were undertaken before 8am at Zone 2A site, while the construction activities carried out from 8am to 7pm were within compliance. However, noise mitigation measures have already been implemented and maintained on both Zone 2A and 2B & 2C sites. Moreover, noise measurement and monitoring were carried out with no exceedance. Nonetheless, the Contractors are reminded maintain good practices on site, and strengthen the implementation of noise mitigation measures to reduce impact to the nearby neighbors.

On 06 April 2022, EPD has received a complaint from a public regarding construction dust pollution at WKCD construction site and the complaint was referred by EPD on the same day. The complainant claimed that dust and debris were observed at the Gammon construction site near the Museum Drive M+ Park entrance, and the complainant' s car was scratched while he passed the road every day. The complainant requested the cleaning of the road near to the Museum Drive M+ Park entrance, and enquired if compensation could be made in the case of the car getting scratched. Photos were also provided by the complainant showing the concerned location. Investigation revealed that the identified location (Gammon construction site near the Museum Drive M+ Park entrance) was not related to WKCD Zone 2A and 2B & 2C sites (Zone 2 sites). Also, there was no dust pollution on Zone 2 sites during the concerned period. Moreover, dust monitoring is regularly conducted at the site boundary with no exceedance. Thereby, the complaint might not be attributable to Zone 2 sites. However, as the public road at the site boundary is also used by on-road construction trucks of Zone 2B & 2C project, regular cleaning of the public road (daily basis) has been implemented and properly maintained at Zone 2B & 2C site boundary. In addition, wheel washing system has been set and properly maintained at Zone 2B & 2C site entrance to prevent debris and sand spreading on the nearby public road. Moreover, after notification of the complaint, further action has been taken to enhance the road cleaning along Zone 2B & 2C site boundary. Nonetheless, the Contractors are recommended to maintain good practice on site, and strengthen the implementation of mitigation measures to reduce impacts to the nearby neighbors.

On 21 April 2022, EPD has received a complaint regarding construction noise at WKCD construction site and the complaint was referred to WKCDA on the same day. The complainant has expressed concern about the construction noise during restricted hours and claimed that construction noise was observed from about 6am to 11pm. Knowing that CNP has been issued to WKCD construction sites, however the complainant did not understand why EPD would issue the CNPs that caused serious noise disturbance. In addition, the complainant requested a reply and follow-up of this case. Investigation revealed that based on the investigation of site activities on 20 and 21 April 2022, no construction works were carried out during restricted hours on WKCD Zone 2A site. Some noise emissions might be possibly related to construction works on Zone 2B & 2C site. However, these construction activities were in compliance with the permitted nighttime working hours. No construction activities were carried out on site before 7am and after 9pm over the concerned period. The nighttime works (19:00-21:00) were carried out in compliance with the CNP No: GWRE0148-22 on Zone 2B & 2C site. Noise mitigation measures on Zone 2 sites have been also implemented and properly maintained to reduce the noise impact to the neighbors. Moreover, after notification of the complaint, actions have been promptly taken to further adjust and enhance the noise mitigation measures with self-monitoring of construction in night (with no exceedance) on Zone 2B & 2C site. Regular statutory noise measurements were also carried out with no exceedance. Nonetheless, the Contractor is recommended to maintain good practice on site, and strengthen the implementation of mitigation measures to reduce impacts to the nearby neighbors.

On 25 April 2022, WKCDA has received a complaint referred by EPD regarding construction noise at WKCD construction site on 24 April 2022. A video was recorded by complainant and reported that construction work was conducted on Sunday. The complainant requested to provide findings of investigation and reasons why construction could be conducted during holiday. Further to the complaint email dated 25 April 2022 referred by EPD, investigation was carried out at WKCD Zone 2A, 2B & 2C (Zone 2) sites. Investigation revealed that no construction work was conducted on WKCD Zone 2A site on 24 April 2022 (Sunday). Some noise emissions might be possibly related to drilling and maintenance works on Zone 2B & 2C site. However, these construction activities on Zone 2B & 2C site were in compliance with the permitted working hours on Sundays in accordance with the CNP No: GW-RE0148-22. Moreover, noise mitigation measures have been implemented and properly maintained on Zone 2B & 2C site on 24 April 2022 with selfmonitoring of construction noise in order to reduce the noise impact to the neighbors. In addition, after notification of the complaint, actions have been promptly taken to further adjust and enhance the noise mitigation measures on Zone 2B & 2C site. Regular statutory noise measurements were also carried out with no exceedance. Nonetheless, the Contractor is recommended to maintain good practice on site, and strengthen the implementation of mitigation measures to reduce impacts to the nearby neighbors.

Environmental Protection Department (EPD) and West Kowloon Cultural District (WKCD) Contact Centre have received the same complaint regarding construction noise at WKCD construction site on 26 and 27 April 2022 respectively, and the complaint was referred on 27 April 2022. The complainant (Ms Chung) has expressed concern about the construction noise during restricted hours and public holidays. Noise generated from WKCD construction site at 7am has seriously disturbed the sleep quality of the complainant, especially on public holiday (i.e. 15 April 2022). The complainant suggested the Contractors to implement further sound proof equipment to reduce the noise level to a minimum. Knowing that CNP has been issued to WKCD construction sites, however the complainant queried about the reason that EPD could grant CNP to the Contractors and allowed construction works to be conducted early in the morning and on public holidays. In addition, the complainant requested EPD to monitor the Contractors and ensured that the abovementioned issues will not happen again on a public holiday. The complainant urged that the Contractors should take more consideration to the neighborhood and look forward to a reply and improvement actions soon.

Based on site investigation relating to the complaint dated 27 April 2022 referred by EPD, possible noise emission from Zone 2A site might due to drilling / piling activities. However, these construction activities were in compliance with the statutory weekdays working hours. In addition, the drilling / piling machine has been set with noise insulating fabric and enclosure to reduce the noise in accordance with the EIA requirements. No construction activity was undertaken on Zone 2A site during nighttime hours, general holidays and Sundays in April 2022. On the other hand, the investigation also highlighted that some noise emissions might be possibly related to construction activities carried out on Zone 2B & 2C site. However, these construction activities were in compliance with the statutory working hours on weekdays (7:00-19:00) and the CNP No: GW-RE0148-22 (for nighttime, public holidays and Sundays). No construction activities were carried out before 9am on 15 April 2022 (public holiday) on Zone 2B & 2C site. Moreover, noise mitigation measures have been implemented and properly maintained on Zone 2B & 2C site over the concerned period with self-monitoring of construction noise in order to reduce the noise impact to the neighbors. In addition, after notification of the complaint, actions have been promptly taken to enhance the noise mitigation measures on Zone 2B & 2C site. Regular statutory noise measurements were also carried out with no exceedance. Nonetheless, the Contractor is recommended to maintain good practice on site, and strengthen the implementation of mitigation measures to reduce impacts to the nearby neighbors.

The cumulative statistics on complaints were provided in Appendix K.

6.3 Record on Notifications of Summons and Successful Prosecution

No notifications of summons or successful prosecutions were received this month. The cumulative statistics on notifications of summons and successful prosecutions were provided in **Appendix** K.

7 Future Key Issues

7.1 Construction Works for the Coming Month(s)

The major site works for Zone 2A scheduled to be commissioned in the coming month include: Zone 2A-1

- ELS (Stage 1) Grouting / Pipe Pile Works
 - King Post & Erection of Steel Column for Working Platform
 - Stage 2 Grouting
- Pumping Test
 - Installation of Pump Wells

Zone 2A-2

- ELS (Stage 1) Grouting / Pipe Pile Works
 - King Post & Erection of Steel Column for Working Platform
 - Pipe Pile Construction
 - Stage 2 Grouting
- Pumping Test
 - Installation of Pump Wells
 - Baseline Monitoring
 - Pumping Test

The major site works for Zone 2B & 2C scheduled to be commissioned in the coming month include:

KD01 (Stage 1-1)

- Bored Pile Works
- RCD Drilling, Airlifting, Cage Installation & Concreting and Excavation KD02 (Stage 5-1), KD03 (Stage 3-1) and KD04 (Stage 4-1)
- Bored Pile Works
 - RCD Drilling and Excavation

KD05 (Section 1), KD06 (Section 2)

- Predrilling
- Bored Pile Works

- RCD Drilling, Airlifting, Cage Installation & Concreting and Excavation

KD07 (Section 3)

- Predrilling
- Trial Pile Works
 - RCD Drilling
- Bored Pile Works
 - RCD Drilling, Airlifting, Cage Installation & Concreting and Excavation

KD08 (Section 4)

Bored Pile Works

- RCD Drilling, Airlifting, Cage Installation & Concreting and Excavation
- Socketed Steel H Piling

KD09 (Section 5)

- Predrilling
- Bored Pile Works
 - RCD Drilling, Airlifting, Cage Installation & Concreting and Excavation
- Socketed Steel H Piling

7.2 Key Issues for the Coming Month

7.2.1 Zone 2A

Key issues to be considered in the coming month include:

- Generation of dust from construction works;
- Noise impact from piling works;
- Generation of site surface runoffs and wastewater from activities on-site;
- The temporary drainage system should be well managed and updated with the site condition, particularly on rainy days;
- Management of stockpiles and slopes, particularly on rainy days;
- Management of chemicals and avoidance of oil spillage on-site.
- Sorting, recycling, storage and disposal of general refuse and construction waste; and

7.2.2 Zone 2B & 2C

Key issues to be considered in the coming month include:

- Generation of dust from construction works;
- Noise impact from piling works;
- Generation of site surface runoffs and wastewater from activities on-site;
- Management of stockpiles and slopes, particularly on rainy days;
- Sorting, recycling, storage and disposal of general refuse and construction waste; and
- Management of chemicals and avoidance of oil spillage on-site.

7.3 Monitoring Schedule for the Coming Month

The environmental site inspection and environmental monitoring will be continued in the coming month. Impact monitoring for air quality and noise for Zone 2A and Zone 2B & 2C in accordance with the approved EM&A Manual has commenced since 03 October 2020 and 30 September 2021 respectively. The tentative monitoring schedule for the coming month is shown in the **Appendix E**.

8 Conclusions and Recommendations

8.1 Conclusions

The EM&A programme as recommended in the EM&A Manual has been undertaken with the commencement of the construction activities at Zone 2A on 03 October 2020, and the major construction works of Zone 2B & 2C commenced on 30 September 2021.

Monitoring of air quality and noise with respect to the Projects is underway. In particular, the 1-hour TSP, 24-hour TSP, noise level (as L_{eq} , 30 minutes) under monitoring have been checked against established Action and Limit levels. There was no breach of Action or Limit levels for Air Quality (1-hour TSP and 24-hour TSP) in this reporting month. Four Action Level exceedances due to four complaints with no Limit Level exceedance of Construction Noise was recorded in the reporting month.

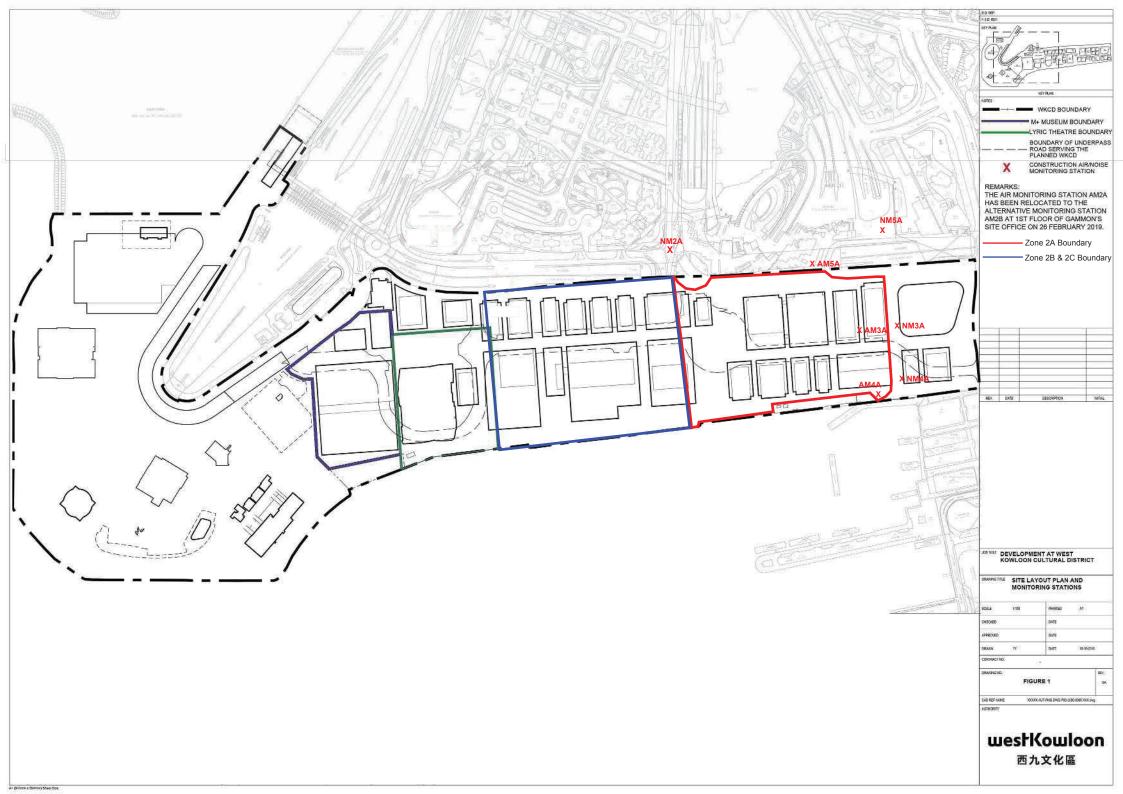
Five environmental complaints were recorded in the reporting month. No notifications of summons or successful prosecutions were received during the reporting month.

Weekly construction phase site inspections and bi-weekly landscape and visual impact inspections were conducted during the reporting month as required. It was observed that the Contractors had implemented all possible and feasible mitigation measures to mitigate the potential environmental impacts during construction phase works.

8.2 Recommendations

Potential environmental impacts due to the construction activities, including air quality, noise, water quality, waste, landscape and visual, will be monitored or reviewed. The recommended environmental mitigation measures shall be implemented on site and regular inspections as required will be carried out to ensure that the environmental conditions are acceptable.

Figure 1 Site Layout Plan and Monitoring Stations



Appendices

- A. Project Organisation
- B. Tentative Construction Programme
- C. Action and Limit Levels for Construction Phase
- D. Event and Action Plan for Air Quality, Noise, Landscape and Visual Impact
- E. Monitoring Schedule
- F. Calibration Certifications
- G. Graphical Plots of the Monitoring Results
- H. Meteorological Data Extracted from Hong Kong Observatory
- I. Waste Flow table
- J. Environmental Mitigation Measures Implementation Status
- K. Cumulative Statistics on Complaints, Notifications of Summons and Successful Prosecutions

A. Project Organisation

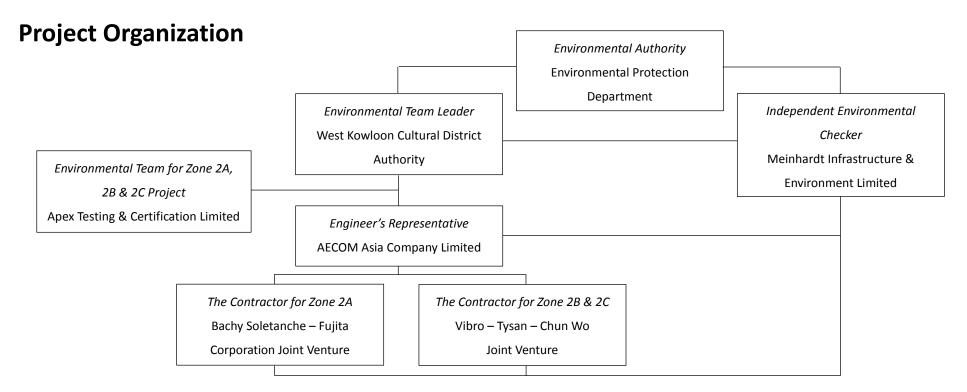


Table A-1: Contract Information

Company Name	Role	Name	Telephone	Email
West Kowloon Cultural District Authority	WKCDA Representative & Project ETL	Mr. C.K. WU	5506 9178	ck.wu@wkcda.hk
Meinhardt Infrastructure & Environment Limited	Independent Environmental Checker	Ms. Claudine LEE	2859 5409	caludinelee@meinhardt.com.hk
AECOM Asia Company Limited	Resident Engineer	Mr. Alex GBAGUIDI	3619 6287	alex.gbaguidi@aecom.com
Bachy Soletanche – Fujita Corporation Joint	Interface & Environmental Manager	Mr. Philip CHAN	9668 8403	philip.chan@soletanche-bachy.com
Venture				
Bachy Soletanche – Fujita Corporation Joint	Environmental Engineer	Mr. William CHAN	54083045	william-hou.chan@soletanche-
Venture				bachy.com
Vibro – Tysan – Chun Wo Joint Venture	Environmental Sustainability Manager	Mr. Tony YAM	2137 5586	tony_yam@vibro.com.hk
Apex Testing & Certification Limited	Contractor's Environmental Team Leader	Mr. Calvin LUI	9629 9718	calvinlui@apextestcert.com

B. Tentative Construction Programme

Zone 2A

Project Name: Foundation and ELS Works for Integrated Basement and Underground Road in Zone 2A of the West Kowloon Cultural District

3-Month Rolling Programme

									2022				 		٦
Activity Description	Duration	Start Date	Finish Date		 April	 	M	-			June		July	-	_
	(Cal. Day)			1 W99				20 W106			10 17 109 W1		8 W113 W	15 22 N114 W11	
Zone 2A-1 Foundation, ELS Works and Blinding to Formation (KD01)	·							•			•	•			
ELS (Stage 1) - Grouting / Pipe Pile Works															
King Post (8/64 Nos Completed) & Erection of Steel Column for Working Platform (11/41 Nos completed)	446	15-May-21	3-Aug-22												
Stage 2 grouting (221/314 Nos Completed)	345	28-Sep-21	7-Sep-22												
Pumping Test															
Installation of Pump Wells (0/24 Nos completed)	61	4-Jun-22	3-Aug-22												
Zone 2A-2 Foundation, ELS Works and Blinding to Formation (KD02)			•					•	·		•	•			
ELS (Stage 1) - Grouting / Pipe Pile Works															
King Post (0/86 Nos Completed) & Erection of Steel Column for Working Platform (0/65 Nos Completed)	185	23-Apr-22	24-Oct-22										-		
Pipe Pile Construction (452/461 Nos Completed)	540	17-Nov-20	10-May-22												
Stage 2 grouting (405/475 Nos Completed)	292	2-Oct-21	20-Jul-22												
Pumping Test															
Installation of Pump Wells (3/102 Nos completed)	57	11-Apr-22	6-Jun-22												
Baseline Monitoring	1	7-Jun-22	7-Jun-22												
Pumping Test	14	21-Jul-22	3-Aug-22												



- Remaining Works

- Critical Remaining Works

Zone 2B & 2C

Activity ID	Activity Name	CMWP Rev.0	CMWP Rev.0	Dur		Forecast / Actual	Total Float			April		May	June	July
		Start	Finish		Start	Finsih		Complete	25	01 08 15	22 29		27 03 10 17 24	4 01 08 15 2
Piling for Integrated	Basement and U/G Road in Zone 2B & 2C				_									
Contract Dates														
Key Dates														
KD for Zone 2B											1			
KD01	KD01 (Stage 1-1) - 300 days after Commencement (18 May 2022)		18-May-22	0		24-Jun-22*	-37	0%				\$	•	
Optional Works su	bjected to CA's Instruction													
СОЗА	Last CAI date for Optional Works Item No.3 (within 280 Days after Commencement)	28-Apr-22		0	28-Apr-22		2	0%			\$			
Access Dates of S	ite Portion													
120 days after Comr	nencement													
ACB10	Access to Site Portion B10	19-Nov-21		0	23-Apr-22		-93	0%						
270 days after Comm	nencement													
ACB12	Access to Site Portion B12	18-Apr-22		0	23-Apr-22		24	0%		\$				
ACB35	Access to Site Portion B35 (To be agreed with the Zone 2A contractor)	18-Apr-22		0	23-Apr-22		24	0%	-	*	>			
Mobilization Stage														
Site Mobilization V	Vorks													
Pre-Construction W	orks before Piling Commencement													
MOBP.10.1300	Trial Pit for Drillholes & Removal of Existing Substructures / Ground Slab [503 nos]	19-Aug-21	30-Apr-22	262	19-Aug-21 A	07-May-22	130	87%	\mathbf{H}					
Construction Stage	•					<u></u>					1			
Pile Construction											1			
Predrilling														
PD.1000	Predrilling for BP in KD01 [8 nos.]	30-Sep-21	30-Mar-22	143	30-Sep-21 A	25-Mar-22 A		100%						
PD.1040	Predrilling for BP in KD03 [5 nos.]	20-Oct-21	06-May-22	128	20-Oct-21 A	25-Mar-22 A		100%				-		
PD.1080	Predrilling for BP in KD05 [76 nos.]	30-Sep-21	30-Mar-22	172	30-Sep-21 A	03-May-22	6	58%						
PD.1100	Predrilling for BP in KD06 [95 nos.] incl. 5 additional nos.	30-Sep-21	23-May-22	203	30-Sep-21 A	11-Jun-22	103	55%						
PD.1120	Predrilling for BP in KD07 [90 nos.] incl. 2 additional nos.	30-Sep-21	23-May-22	200	30-Sep-21 A	11-Jun-22	195	85%						
PD.1160	Predrilling for BP in KD09 [149 nos.] incl. 4 additional nos.	30-Sep-21	30-Mar-22	175	30-Sep-21 A	05-May-22	131	70%						
ID: 2B2C-20220422_bw Data Date: 23-Apr-22 Print Date: 25-Apr-22_14:33 Page 1 of 21	Planned Bar Milestone Critical Bar Critical MS Baseline Baseline MS	Piling for I	ntegrated Ba onth Rolling	asemer Progra	ural District A at and U/G Ro amme as of 22 CMWP Rev.0	ad in Zone 2B	8 2C	V		RO	H (A-Mar-22		adked Approved B

Activity ID	Activity Name	CMWP Rev.0 Start	CMWP Rev.0 Finish	Dur		Forecast / Actual	Total Float			April 1	May 2	June	July
		Start	Finish		Start	Finsih		Complete	25 01 0	8 15 22	29 06 13	20 27 03 10 17 2	4 01 08 15 <u>2</u>
KD01 (Stage 1-1)													
Bored Piles								-					
CBA-BP04.10	BP - Excavation	12-Apr-22	22-Apr-22	7	12-May-22	19-May-22	-21	0%					
CBA-BP04.20	BP - RCD Drilling	23-Apr-22	11-May-22	14	20-May-22	06-Jun-22	-21	0%					
CBA-BP04.30	BP - Airlift, Cage Install and Concrete	12-May-22	18-May-22	6	07-Jun-22	13-Jun-22	-21	0%	5 5 5				
CBA-BPC41Jb.10	BP - Excavation	13-Apr-22	22-Apr-22	6	31-May-22	07-Jun-22	-31	0%	-	\leftarrow	3 3 3		
CBA-BPC41Jb.20	BP - RCD Drilling	23-Apr-22	05-May-22	10	08-Jun-22	18-Jun-22	-31	0%	-				
CBA-BPC41Jb.30	BP - Airlift, Cage Install and Concrete	06-May-22	12-May-22	5	20-Jun-22	24-Jun-22	-31	0%	-				
P22&P19-BP11.10	BP - Excavation	24-Jan-22	29-Jan-22	8	17-Mar-22 A	26-Mar-22 A		100%]				
P22&P19-BP11.20	BP - RCD Drilling	31-Jan-22	24-Feb-22	8	28-Mar-22 A	07-Apr-22 A		100%					
P22&P19-BP11.30	BP - Airlift, Cage Install and Concrete	25-Feb-22	05-Mar-22	39	08-Apr-22 A	28-May-22	-9	0%					
P22&P19-BP21.10	BP - Excavation	18-Feb-22	24-Feb-22	15	22-Mar-22 A	09-Apr-22 A		100%					
P22&P19-BP21.20	BP - RCD Drilling	25-Feb-22	18-Mar-22	4	11-Apr-22 A	19-Apr-22 A		100%					
P22&P19-BP21.30	BP - Airlift, Cage Install and Concrete	19-Mar-22	28-Mar-22	11	20-Apr-22 A	03-May-22	12	0%					
KD02 (Stage 5-1)											·		
Bored Piles											8 8 8		
P23-BP117.10	BP - Excavation	03-Dec-21	09-Dec-21	80	10-Jan-22 A	21-Apr-22 A		100%					
P23-BP117.20	BP - RCD Drilling	10-Dec-21	10-Jan-22	25	22-Apr-22 A	23-May-22	36	0%	8 8 8 8 8 8 8 8 8 8 8 8 8 8 8 8 8 8 8				
P23-BP117.30	BP - Airlift, Cage Install and Concrete	20-Jan-22	28-Jan-22	8	24-May-22	01-Jun-22	180	0%	-				
KD03 (Stage 3-1)													
Bored Piles													
CBA-BPC54Jb.10	BP - Excavation	26-Feb-22	04-Mar-22	6	23-Apr-22	29-Apr-22	-44	0%	-				
CBA-BPC54Jb.20	BP - RCD Drilling	05-Mar-22	11-Apr-22	31	30-Apr-22	08-Jun-22	-44	0%	-		:		
CBA-BPC54Jb.30	BP - Airlift, Cage Install and Concrete	12-Apr-22	· ·	6	09-Jun-22	15-Jun-22	55	0%					
CBA-BPC54Ka.10	BP - Excavation	04-Apr-22	11-Apr-22	6	28-Jun-22	05-Jul-22	-66	0%					
CBA-BPC54Ka.20	BP - RCD Drilling	12-Apr-22	25-May-22	33	06-Jul-22	12-Aug-22	-66	0%				_	
P28&29-BP08.10	BP - Excavation	18-Mar-22	24-Mar-22	24	21-Mar-22 A	22-Apr-22 A		100% -	-	>			
P28&29-BP08.20	BP - RCD Drilling	25-Mar-22	12-Apr-22	15	23-Apr-22	12-May-22	82	0%					
P28&29-BP08.30	BP - Airlift, Cage Install and Concrete	13-Apr-22	23-Apr-22	7	13-May-22	20-May-22	82	0%					
ID: 2B2C-20220422_bw Data Date: 23-Apr-22 Print Date: 25-Apr-22_14:33 Page 2 of 21	Planned Bar Milestone Critical Bar Critical MS Baseline Baseline MS	Piling for I	Integrated Ba Ionth Rolling	asemei Progra	ural District A nt and U/G Ro amme as of 22 CMWP Rev.0	ad in Zone 2E	B 2C	V	BRO	ĪÅ	-	Date Revision Cl -Mar-22 Rev.0 KL	ecked Approved B

Activity ID	Activity Name	CMWP Rev.0	CMWP Rev.0	Dur		Forecast / Actual	Total Float	Activity %		4	vpril 1		May	June	July 4	
		Start	Finish		Start	Finsih		Complete	25	01 08	15 22	29 06	13 20 2			
P28&29-BP29.10	BP - Excavation	19-Jan-22	25-Jan-22	6	23-Apr-22	29-Apr-22	-65	0%								
P28&29-BP29.20	BP - RCD Drilling	26-Jan-22	15-Feb-22	15	30-Apr-22	19-May-22	-65	0%				1			1	
P28&29-BP29.30	BP - Airlift, Cage Install and Concrete	16-Feb-22	23-Feb-22	7	20-May-22	27-May-22	6	0%				1				
KD04 (Stage 4-1)												1				
Bored Piles												1				
CBA-BPC54V.10	BP - Excavation	08-Apr-22	14-Apr-22	6	23-Apr-22	29-Apr-22	-10	0%				•				
CBA-BPC54V.20	BP - RCD Drilling	19-Apr-22	29-Apr-22	10	30-Apr-22	13-May-22	-10	0%				, ,			1 1 1	
CBA-BPC54V.30	BP - Airlift, Cage Install and Concrete	30-Apr-22	06-May-22	5	14-May-22	19-May-22	83	0%								
P30-BP06.10	BP - Excavation	31-May-22	07-Jun-22	6	06-Jun-22	11-Jun-22	31	0%				1				
P30-BP06.20	BP - RCD Drilling	08-Jun-22	29-Jun-22	19	13-Jun-22	05-Jul-22	31	0%				1 1 1				
P30-BP06.30	BP - Airlift, Cage Install and Concrete	30-Jun-22	09-Jul-22	8	06-Jul-22	14-Jul-22	37	0%								
KD05 (Section 1)						1						1				
Bored Piles												1 1 1				
CBA-BP01.10	BP - Excavation	25-Mar-22	01-Apr-22	7	23-Apr-22	30-Apr-22	-21	0%								
CBA-BP01.20	BP - RCD Drilling	02-Apr-22	22-Apr-22	14	03-May-22	19-May-22	-21	0%								
CBA-BP01.30	BP - Airlift, Cage Install and Concrete	23-Apr-22	29-Apr-22	6	20-May-22	26-May-22	-13	0%								
CBA-BP02.10	BP - Excavation	11-May-22	18-May-22	7	23-Jun-22	30-Jun-22	37	0%					_			
CBA-BP02.20	BP - RCD Drilling	19-May-22	04-Jun-22	14	02-Jul-22	18-Jul-22	37	0%								
CBA-BP02.30	BP - Airlift, Cage Install and Concrete	06-Jun-22	11-Jun-22	6	19-Jul-22	25-Jul-22	51	0%				1				
CBA-BP 02.30	BP - Excavation	16-May-22	23-May-22	7	10-Jun-22	17-Jun-22	67	0%				1				
CBA-BP03.10	BP - RCD Drilling	24-May-22	09-Jun-22	14	18-Jun-22	05-Jul-22	67	0%								
CBA-BP03.20	BP - Airlift, Cage Install and Concrete	10-Jun-22	16-Jun-22	6	06-Jul-22	12-Jul-22	67	0%				8				1
CBA-BP03.30 CBA-BP05.10	BP - Annit, Cage Install and Concrete BP - Excavation	28-May-22	04-Jun-22		12-Jul-22	12-Jul-22 18-Jul-22	37	0%				1				
CBA-BP05.10 CBA-BP05.20		06-Jun-22	16-Jun-22	6	12-Jul-22 19-Jul-22	29-Jul-22	37	0%								
	BP - RCD Drilling BP - Excavation			10				0%				1				
CBA-BP06.10		04-May-22	11-May-22	6	30-May-22	06-Jun-22	67									
CBA-BP06.20	BP - RCD Drilling	12-May-22	23-May-22	10	07-Jun-22	17-Jun-22	67	0%								
CBA-BP06.30	BP - Airlift, Cage Install and Concrete	24-May-22	28-May-22	5	18-Jun-22	23-Jun-22	76	0%				1				
CBA-BPC38Ja.30	BP - Airlift, Cage Install and Concrete	20-Dec-21	24-Dec-21	7	16-Mar-22 A	24-Mar-22 A		100%				1				
CBA-BPC38Jb.10	BP - Excavation	04-Feb-22	10-Feb-22	6	19-May-22	25-May-22	91	0%				1				
CBA-BPC38Jb.20	BP - RCD Drilling	11-Feb-22	22-Feb-22	10	26-May-22	07-Jun-22	91	0%				1 1 1			8 8 8	
CBA-BPC38Jb.30	BP - Airlift, Cage Install and Concrete	23-Feb-22	28-Feb-22	5	08-Jun-22	13-Jun-22	91	0%				· · · · · · · · · · · · · · · · · · ·				
CBA-BPC38Ka.10	BP - Excavation	16-Feb-22	22-Feb-22	27	25-Mar-22 A	29-Apr-22	111	0%								
								0,0				1				
CBA-BPC38Ka.20	BP - RCD Drilling	23-Feb-22	05-Mar-22	10	30-Apr-22	13-May-22	111	0%				1 1 1				
CBA-BPC38Ka.30	BP - Airlift, Cage Install and Concrete	07-Mar-22	11-Mar-22	5	14-May-22	19-May-22	111	0%								

ID: 2B2C-20220422_bw Data Date: 23-Apr-22 Print Date: 25-Apr-22_14:33 Page 3 of 21

 \diamond

Baseline MS

Baseline

West Kowloon Cultural District Authority Piling for Integrated Basement and U/G Road in Zone 2B 2C 3 Month Rolling Programme as of 22 Apr 2022 Based on CMWP Rev.0

VIBRO 🕂 Ѡ

Activit	y ID	Activity Name	CMWP Rev.0	CMWP Rev.0	Dur		Forecast / Actual	Total Float			Apr	il		Мау	June		July
			Start	Finish		Start	Finsih		Complete	25	1 01 08 1	5 22	29 06	2 13 20 2	3 27 03 10 1	7 24 0	4 01 08 15 2
	CBA-BPC39Jb.10	BP - Excavation	20-Jan-22	26-Jan-22	29	04-Apr-22 A	13-May-22	91	0%				1 1 1 1				
	CBA-BPC39Jb.20	BP - RCD Drilling	27-Jan-22	10-Feb-22	10	14-May-22	25-May-22	91	0%								
	CBA-BPC39Jb.30	BP - Airlift, Cage Install and Concrete	11-Feb-22	16-Feb-22	5	26-May-22	31-May-22	96	0%				1				
	CBA-BPC39K.10	BP - Excavation	06-Jun-22	11-Jun-22	7	22-Apr-22 A	29-Apr-22	111	0%							1 1 1 1	
	CBA-BPC39K.20	BP - RCD Drilling	13-Jun-22	23-Jun-22	10	30-Apr-22	13-May-22	111	0%								
	CBA-BPC39K.30	BP - Airlift, Cage Install and Concrete	24-Jun-22	29-Jun-22	5	18-Jun-22	23-Jun-22	82	0%				1				
	CBA-BPC40Ja.10	BP - Excavation	03-Mar-22	09-Mar-22	15	31-Mar-22 A	22-Apr-22 A		100%			7	1 1 1 1 1 1 1 1 1 1 1 1 1 1 1 1 1 1 1				
	CBA-BPC40Ja.20	BP - RCD Drilling	10-Mar-22	21-Mar-22	26	23-Apr-22 A	25-May-22	-31	0%				- - - - - - - - - - - - - - - - - - -			8	
	CBA-BPC40Ja.30	BP - Airlift, Cage Install and Concrete	22-Mar-22	26-Mar-22	5	26-May-22	31-May-22	96	0%				1			1 1 1	
	CBA-BPC40K.20	BP - RCD Drilling	07-Mar-22	17-Mar-22	4	21-Mar-22 A	25-Mar-22 A		100%				1 1 1 1 1 1 1 1			8	
	CBA-BPC40K.30	BP - Airlift, Cage Install and Concrete	18-Mar-22	23-Mar-22	6	26-Mar-22 A	02-Apr-22 A		100%				- - - - - - - - - - - - - - - - - - -			, , , , , , , , , , , , , , , , , , ,	
	CBA-BPC40Ka.10	BP - Excavation	10-Jun-22	16-Jun-22	20	16-Mar-22 A	09-Apr-22 A		100%				4				
	CBA-BPC40Ka.20	BP - RCD Drilling	17-Jun-22	28-Jun-22	1	09-Apr-22 A	11-Apr-22 A		100%						_		
	CBA-BPC40Ka.30	BP - Airlift, Cage Install and Concrete	29-Jun-22	05-Jul-22	12	12-Apr-22 A	28-Apr-22	127	0%				5 5 5 5 5 5				-
	CBA-BPC40M.10	BP - Excavation	24-Dec-21	03-Jan-22	14	14-Mar-22 A	30-Mar-22 A		100%							8	
	CBA-BPC40M.20	BP - RCD Drilling	04-Jan-22	14-Jan-22	0	31-Mar-22 A	31-Mar-22 A		100%	I			- - - - - - - - - - - - - - - - - - -			8 8 8 8 8 8 8 8 8 8 8 8 8 8 8 8 8 8 8	
	CBA-BPC40M.30	BP - Airlift, Cage Install and Concrete	15-Jan-22	20-Jan-22	9	01-Apr-22 A	13-Apr-22 A		100%				1 1 1 1 1 1				
	CBA-BPC40Na.10	BP - Excavation	12-May-22	18-May-22	6	12-May-22	18-May-22	82	0%							1	
	CBA-BPC40Na.20	BP - RCD Drilling	19-May-22	30-May-22	10	19-May-22	30-May-22	82	0%				8			1	
	CBA-BPC40Na.30	BP - Airlift, Cage Install and Concrete	31-May-22	06-Jun-22	5	31-May-22	06-Jun-22	87	0%				1			1	
	CBA-BPC400.10	BP - Excavation	08-Jan-22	14-Jan-22	6	23-Apr-22	29-Apr-22	91	0%				1			1	
	CBA-BPC400.20	BP - RCD Drilling	15-Jan-22	26-Jan-22	10	30-Apr-22	13-May-22	91	0%				<u>.</u>				
	CBA-BPC400.30	BP - Airlift, Cage Install and Concrete	27-Jan-22	04-Feb-22	5	14-May-22	19-May-22	101	0%				1			1	
	CBA-BPC42K.10	BP - Excavation	15-Mar-22	21-Mar-22	6	19-May-22	25-May-22	-31	0%				1		1 1 1	1	
	CBA-BPC42K.20	BP - RCD Drilling	22-Mar-22	01-Apr-22	10	26-May-22	07-Jun-22	-31	0%				1			1	
	CBA-BPC42K.30	BP - Airlift, Cage Install and Concrete	02-Apr-22	08-Apr-22	5	08-Jun-22	13-Jun-22	91	0%				1			, , , ,	
	CBA-BPC43J.10	BP - Excavation	28-Apr-22	05-May-22	52	13-Apr-22 A	18-Jun-22	37	0%			7	1				
 [1]			1							· · ·					ji.		

- ID: 2B2C-20220422_bw Data Date: 23-Apr-22 Print Date: 25-Apr-22_14:33 Page 4 of 21
- Planned Bar
 Image: Milestone

 Critical Bar
 Image: Critical MS

 \diamond

Baseline MS

Baseline

West Kowloon Cultural District Authority Piling for Integrated Basement and U/G Road in Zone 2B 2C 3 Month Rolling Programme as of 22 Apr 2022 Based on CMWP Rev.0 Date

4-Mar-22

VIBRO 🕂 Ѡ

Revision

KL

Rev.0

Checked Approved

ctivity ID	Activity Name	CMWP Rev.0	CMWP Rev.0	Dur		Forecast / Actual	Total Float			Apri	I	1	May	June	July
		Start	Finish		Start	Finsih		Complete	25	01 08 1	5 22	29 06	13 20		4 01 08 15
CBA-BPC43J.20	BP - RCD Drilling	06-May-22	18-May-22	10	20-Jun-22	30-Jun-22	37	0%			1				
CBA-BPC43J.30	BP - Airlift, Cage Install and Concrete	19-May-22	24-May-22	5	02-Jul-22	07-Jul-22	60	0%							
CBA-BPC43K.10	BP - Excavation	31-Jan-22	09-Feb-22	6	23-Apr-22	29-Apr-22	-31	0%							1 1 1
CBA-BPC43K.20	BP - RCD Drilling	10-Feb-22	21-Feb-22	10	30-Apr-22	13-May-22	-31	0%							
CBA-BPC43K.30	BP - Airlift, Cage Install and Concrete	22-Feb-22	26-Feb-22	5	14-May-22	19-May-22	101	0%							
CBA-BPC44K.10	BP - Excavation	25-Mar-22	01-Apr-22	17	07-Mar-22 A	26-Mar-22 A		100%							
CBA-BPC44K.20	BP - RCD Drilling	02-Apr-22	22-Apr-22	3	28-Mar-22 A	31-Mar-22 A		100%			-	8 8 8 8 8			1 1 1 1
CBA-BPC44K.30	BP - Airlift, Cage Install and Concrete	23-Apr-22	29-Apr-22	7	01-Apr-22 A	11-Apr-22 A		100%			-	•			
P17-BP01.10	BP - Excavation	30-Apr-22	07-May-22	6	06-Jun-22	11-Jun-22	31	0%							
P17-BP01.20	BP - RCD Drilling	10-May-22	26-May-22	15	13-Jun-22	29-Jun-22	31	0%							
P17-BP01.30	BP - Airlift, Cage Install and Concrete	27-May-22	04-Jun-22	7	30-Jun-22	08-Jul-22	54	0%				1	-		
P17-BP02.10	BP - Excavation	11-Mar-22	17-Mar-22	6	12-Jul-22	18-Jul-22	-35	0%				8 8 8			
P17-BP02.20	BP - RCD Drilling	18-Mar-22	04-Apr-22	15	19-Jul-22	04-Aug-22	-35	0%		-		1			l
P17-BP03.10	BP - Excavation	24-Nov-21	30-Nov-21	6	23-Apr-22	29-Apr-22	-35	0%							
P17-BP03.20	BP - RCD Drilling	01-Dec-21	17-Dec-21	15	30-Apr-22	19-May-22	-35	0%							
P17-BP03.30	BP - Airlift, Cage Install and Concrete	18-Dec-21	28-Dec-21	7	20-May-22	27-May-22	97	0%				8			
P17-BP05.10	BP - Excavation	06-Jan-22	12-Jan-22	6	23-Apr-22	29-Apr-22	-9	0%							
P17-BP05.20	BP - RCD Drilling	13-Jan-22	29-Jan-22	15	30-Apr-22	19-May-22	-9	0%							
P17-BP05.30	BP - Airlift, Cage Install and Concrete	31-Jan-22	10-Feb-22	7	20-May-22	27-May-22	104	0%				1 1 1			
P17-BP07.10	BP - Excavation	15-Jul-22	21-Jul-22	6	15-Jul-22	21-Jul-22	0	0%				1			
P17-BP07.20	BP - RCD Drilling	22-Jul-22	08-Aug-22	15	22-Jul-22	08-Aug-22	0	0%				8			
P17-BP09.10	BP - Excavation	20-May-22	26-May-22	6	23-Jun-22	29-Jun-22	31	0%				1			
P17-BP09.20	BP - RCD Drilling	27-May-22	18-Jun-22	19	30-Jun-22	22-Jul-22	31	0%					-		
P17-BP10.10	BP - Excavation	10-Jan-22	15-Jan-22	10	28-Mar-22 A	09-Apr-22 A		100%							
P17-BP10.20	BP - RCD Drilling	17-Jan-22	05-Feb-22	4	11-Apr-22 A	19-Apr-22 A		100%			_				
P17-BP10.30	BP - Airlift, Cage Install and Concrete	07-Feb-22	14-Feb-22	10	20-Apr-22 A	30-Apr-22	125	0%							
P17-BP12.10	BP - Excavation	20-Dec-21	28-Dec-21	6	13-May-22	19-May-22	-35	0%	5 5 5 5 5						
P17-BP12.20	BP - RCD Drilling	29-Dec-21	15-Jan-22	15	20-May-22	07-Jun-22	-35	0%							
P17-BP12.30	BP - Airlift, Cage Install and Concrete	17-Jan-22	24-Jan-22	7	08-Jun-22	15-Jun-22	89	0%				1 1			
P17-BP14.10	BP - Excavation	27-Jan-22	05-Feb-22	6	31-May-22	07-Jun-22	-35	0%							
P17-BP14.20	BP - RCD Drilling	07-Feb-22	28-Feb-22	19	08-Jun-22	29-Jun-22	-35	0%							
P17-BP14.30	BP - Airlift, Cage Install and Concrete	01-Mar-22	09-Mar-22	8	30-Jun-22	09-Jul-22	20	0%				4 4 4			1 1

ID: 2B2C-20220422_bw
Data Date: 23-Apr-22
Print Date: 25-Apr-22_14:33
Page 5 of 21

 \diamond

Baseline MS

Baseline

West Kowloon Cultural District Authority Piling for Integrated Basement and U/G Road in Zone 2B 2C 3 Month Rolling Programme as of 22 Apr 2022 Based on CMWP Rev.0

VIBRO 🕂 Ѡ

Activity ID		Activity Name	CMWP Rev.0	CMWP Rev.0	Dur		Forecast / Actual	Total Float			April		May	June	July
			Start	Finish		Start	Finsih		Complete	25	01 08 15	5 22	29 06 13 20 27	<u>3</u> `	4 01 08 15 2
P17-	-BP15.10	BP - Excavation	27-Jun-22	04-Jul-22	6	27-Jun-22	04-Jul-22	0	0%						
P17-	-BP15.20	BP - RCD Drilling	05-Jul-22	21-Jul-22	15	05-Jul-22	21-Jul-22	0	0%				: : :	: : : /	
P17-	-BP15.30	BP - Airlift, Cage Install and Concrete	22-Jul-22	29-Jul-22	7	22-Jul-22	29-Jul-22	24	0%			_	1 1 1	1 1 1 1	E
P17-	-BP16.10	BP - Excavation	22-Feb-22	28-Feb-22	6	23-Jun-22	29-Jun-22	-35	0%				1 1 1		
P17-	-BP16.20	BP - RCD Drilling	01-Mar-22	17-Mar-22	15	30-Jun-22	18-Jul-22	-35	0%				1	1 1 1	
P17-	-BP16.30	BP - Airlift, Cage Install and Concrete	18-Mar-22	25-Mar-22	7	19-Jul-22	26-Jul-22	13	0%					1 1 1 1	
P17-	-BP17.10	BP - Excavation	09-Jun-22	15-Jun-22	6	09-Jun-22	15-Jun-22	0	0%			-			
P17-	-BP17.20	BP - RCD Drilling	16-Jun-22	04-Jul-22	15	16-Jun-22	04-Jul-22	0	0%				1		
P17-	-BP17.30	BP - Airlift, Cage Install and Concrete	05-Jul-22	12-Jul-22	7	05-Jul-22	12-Jul-22	32	0%				3 3 4 3	1 1 1 1	
P18-	-BP01.10	BP - Excavation	18-May-22	24-May-22	6	18-May-22	24-May-22	32	0%					- 1 1 1	
P18-	-BP01.20	BP - RCD Drilling	25-May-22	16-Jun-22	19	25-May-22	16-Jun-22	32	0%					1	
P18-	-BP01.30	BP - Airlift, Cage Install and Concrete	17-Jun-22	25-Jun-22	8	17-Jun-22	25-Jun-22	58	0%			_	* 1 1 1		
P18-	-BP02.10	BP - Excavation	17-Feb-22	23-Feb-22	6	07-Jul-22	13-Jul-22	-76	0%						
P18-	-BP02.20	BP - RCD Drilling	24-Feb-22	12-Mar-22	15	14-Jul-22	30-Jul-22	-76	0%				1 1 1	1 1 1 1	
P18-	-BP08.10	BP - Excavation	10-Jun-22	16-Jun-22	6	10-Jun-22	16-Jun-22	32	0%			_	1 1 1		
P18-	-BP08.20	BP - RCD Drilling	17-Jun-22	09-Jul-22	19	17-Jun-22	09-Jul-22	32	0%				1		
P18-	-BP08.30	BP - Airlift, Cage Install and Concrete	11-Jul-22	19-Jul-22	8	11-Jul-22	19-Jul-22	47	0%			_	1 1 1	1 1 1 1	
P18-	-BP10.10	BP - Excavation	19-Nov-21	25-Nov-21	6	23-Apr-22	29-Apr-22	-76	0%						
P18-	-BP10.20	BP - RCD Drilling	26-Nov-21	13-Dec-21	15	30-Apr-22	19-May-22	-76	0%						
P18-	-BP10.30	BP - Airlift, Cage Install and Concrete	14-Dec-21	21-Dec-21	7	20-May-22	27-May-22	11	0%					• 1 1 1	
P228	&P19-BP10.10	BP - Excavation	29-Mar-22	04-Apr-22	7	22-Apr-22 A	29-Apr-22	80	0%		-			1 1 1 1	
P228	&P19-BP10.20	BP - RCD Drilling	06-Apr-22	30-Apr-22	19	30-Apr-22	24-May-22	80	0%		<u> </u>			1 1 1 1 1	
	&P19-BP10.30	BP - Airlift, Cage Install and Concrete	03-May-22	12-May-22	8	25-May-22	02-Jun-22	99	0%						
	&P19-BP15.10	BP - Excavation	12-Mar-22	18-Mar-22	6	13-May-22	19-May-22	31	0%					, 1 1 1	
	&P19-BP15.20	BP - RCD Drilling	19-Mar-22	11-Apr-22	19	20-May-22	11-Jun-22	31	0%						
	&P19-BP15.30	BP - Airlift, Cage Install and Concrete	12-Apr-22	23-Apr-22	8	13-Jun-22	21-Jun-22	84	0%	7					
	&P19-BP16.10	BP - Excavation	13-Jun-22	18-Jun-22	6	16-Jul-22	22-Jul-22	31	0%				1 1 1		
	&P19-BP17.10	BP - Excavation	25-Apr-22	30-Apr-22	6	18-May-22	24-May-22	80	0%						
	&P19-BP17.20	BP - RCD Drilling	03-May-22	25-May-22	19	25-May-22	16-Jun-22	80	0%						
	&P19-BP17.30	BP - Airlift, Cage Install and Concrete	26-May-22	04-Jun-22	8	17-Jun-22	25-Jun-22	80	0%						
	&P19-BP25.10	BP - Excavation	07-Mar-22	12-Mar-22	6	22-Jun-22	28-Jun-22	51	0%						
	&P19-BP25.20	BP - RCD Drilling	14-Mar-22	04-Apr-22	19	29-Jun-22	20 Jul-22	51	0%		_		1	[1
	&P19-BP25.30	BP - Airlift, Cage Install and Concrete	06-Apr-22	14-Apr-22	8	22-Jul-22	30-Jul-22	51	0%				1 1 1 1	, ,	
	&P19-BP26.10	BP - Excavation	06-Jan-22	12-Jan-22	6	23-Apr-22	29-Apr-22	51	0%					, 1 1 1	
	&P19-BP26.20	BP - RCD Drilling	13-Jan-22	12-5an-22 18-Feb-22	29	30-Apr-22	29-Api-22 06-Jun-22	51	0%						
	&P19-BP26.30	BP - Airlift, Cage Install and Concrete	19-Feb-22	28-Feb-22	8	07-Jun-22	15-Jun-22	73	0%				1 1 1 1		
1 220			10100-22	20100-22	0			70	0.0				· ·		
	0220422_bw	Planned Bar \blacklozenge Milestone				ural District A			-		-	•	Date 4-Mar-22	Revision Cher Rev.0 KL	ked Approved B
Data Date: 2 Print Date: 2	23-Apr-22 25-Apr-22_14:33	Critical Bar \blacklozenge Critical MS Baseline \diamondsuit Baseline MS				amme as of 22	ad in Zone 2B 2 Apr 2022	5 ZU			RO	H.	4-Mar-22		
Page 6 of 21						CMWP Rev.0	-								

ivity ID	Activity Name	CMWP Rev.0 Start	CMWP Rev.0 Finish	Dur	Forecast / Actual Start	Forecast / Actual Finsih	Total Float	Activity % Complete	April 1		May 2		June	June	June
		Start	Finish		Start	Finsin			25 01 08 15	22 29 0	6 1	2 3 20 27	3 20 27 03 10 1	3 20 27 03 10 17	3 20 27 03 10 17 24 0
P23-BP20.10	BP - Excavation	11-Jan-22	17-Jan-22	6	23-Apr-22	29-Apr-22	104	0%							
P23-BP20.20	BP - RCD Drilling	18-Jan-22	07-Feb-22	15	30-Apr-22	19-May-22	104	0%							
P23-BP20.30	BP - Airlift, Cage Install and Concrete	08-Feb-22	15-Feb-22	7	20-May-22	27-May-22	104	0%	8	1					
P23-BP21.20	BP - RCD Drilling	08-Jul-22	25-Jul-22	7	19-Mar-22 A	28-Mar-22 A		100%							
P23-BP21.30	BP - Airlift, Cage Install and Concrete	26-Jul-22	02-Aug-22	16	29-Mar-22 A	21-Apr-22 A		100%							
P23-BP31.10	BP - Excavation	13-Jun-22	18-Jun-22	6	18-May-22	24-May-22	85	0%	8						
P23-BP31.20	BP - RCD Drilling	20-Jun-22	07-Jul-22	15	25-May-22	11-Jun-22	85	0%							
P23-BP31.30	BP - Airlift, Cage Install and Concrete	08-Jul-22	15-Jul-22	7	13-Jun-22	20-Jun-22	85	0%							
Optional Item no. 3				<u> </u>											
CBA-BPC36Jb.10	BP (Optional Item no.3) - Excavation	28-Apr-22	05-May-22	6	28-Apr-22	05-May-22	82	0%							
CBA-BPC36Jb.20	BP (Optional Item no.3) - RCD Drilling	06-May-22	18-May-22	10	06-May-22	18-May-22	82	0%							
CBA-BPC36Jb.30	BP (Optional Item no.3) - Airlift, Cage Install and Concrete	19-May-22	24-May-22	5	19-May-22	24-May-22	92	0%					-		
CBA-BPC36Ka.10	BP (Optional Item no.3) - Excavation	24-May-22	30-May-22	6	24-May-22	30-May-22	82	0%							
CBA-BPC36Ka.20	BP (Optional Item no.3) - RCD Drilling	31-May-22	11-Jun-22	10	31-May-22	11-Jun-22	82	0%	8						
CBA-BPC36Ka.30	BP (Optional Item no.3) - Airlift, Cage Install and Concrete	13-Jun-22	17-Jun-22	5	13-Jun-22	17-Jun-22	82	0%			8 8 8 8 8 8 8 8				
P17-BP18.10	BP (Optional Item no.3) - Excavation	21-May-22	27-May-22	6	21-May-22	27-May-22	0	0%	8		1			-	-
P17-BP18.20	BP (Optional Item no.3) - RCD Drilling	28-May-22	15-Jun-22	15	28-May-22	15-Jun-22	0	0%							
P17-BP18.30	BP (Optional Item no.3) - Airlift, Cage Install and Concrete	16-Jun-22	23-Jun-22	7	16-Jun-22	23-Jun-22	40	0%			- 		-	-	-
P17-BP22.10	BP (Optional Item no.3) - Excavation	03-May-22	10-May-22	6	03-May-22	10-May-22	0	0%							
P17-BP22.20	BP (Optional Item no.3) - RCD Drilling	11-May-22	27-May-22	15	11-May-22	27-May-22	0	0%			1				
P17-BP22.30	BP (Optional Item no.3) - Airlift, Cage Install and Concrete	28-May-22	06-Jun-22	7	28-May-22	06-Jun-22	48	0%							
P18-BP04.10	BP (Optional Item no.3) - Excavation	04-Jul-22	09-Jul-22	6	04-Jul-22	09-Jul-22	32	0%		1					· · · · · · · · · · · · · · · · · · ·
P18-BP04.20	BP (Optional Item no.3) - RCD Drilling	11-Jul-22	27-Jul-22	15	11-Jul-22	27-Jul-22	32	0%			1	1 1 1			
P18-BP11.10	BP (Optional Item no.3) - Excavation	21-Jul-22	27-Jul-22	6	21-Jul-22	27-Jul-22	32	0%			1				
D06 (Section 2)					·						1 1 1				
Bored Piles											1	1 1 1 1			
CBA-BPC45K.30	BP - Airlift, Cage Install and Concrete	08-Dec-22	14-Dec-22	12	11-Mar-22 A	25-Mar-22 A		100%		1					
CBA-BPC47K.10	BP - Excavation	02-Jun-22	10-Jun-22	7	02-Jun-22	10-Jun-22	35	0%			8				-
CBA-BPC47K.20	BP - RCD Drilling	11-Jun-22	27-Jun-22	14	11-Jun-22	27-Jun-22	35	0%			1	1			
CBA-BPC47K.30	BP - Airlift, Cage Install and Concrete	28-Jun-22	05-Jul-22	6	28-Jun-22	05-Jul-22	159	0%							
CBA-BPC48J.10	BP - Excavation	04-Jul-22	11-Jul-22	7	08-Jul-22	15-Jul-22	48	0%							
CBA-BPC48J.10 B2C-20220422_bw Date: 23-Apr-22	BP - Excavation Planned Bar Milestone Citical Bar Citical Bar	 	West Kowloo		08-Jul-22 ural District A nt and U/G Ro	uthority		0%				Date 4-Mar-22			Date Revision Checked

ID: 2B2C-20220422_bw Data Date: 23-Apr-22 Print Date: 25-Apr-22_14:33 Page 7 of 21

Milestone Planned Bar 🔷 🔷 Critical MS Critical Bar • Baseline

 \diamond

Baseline MS

West Kowloon Cultural District Authority Piling for Integrated Basement and U/G Road in Zone 2B 2C 3 Month Rolling Programme as of 22 Apr 2022 Based on CMWP Rev.0

VIBRO 🕂 Ѡ

ctivity ID	Activity Name	CMWP Rev.0	CMWP Rev.0	Dur		Forecast / Actual	Total Float	Activity %	April		Мау	June	July
		Start	Finish		Start	Finsih		Complete	1 25 01 08 15	22 29	2 06 13 20 27	<u>3</u> 03 10 17 2	4 24 01 08 15 2
CBA-BPC48J.20	BP - RCD Drilling	12-Jul-22	27-Jul-22	14	16-Jul-22	01-Aug-22	48	0%					
CBA-BPC49J.10	BP - Excavation	19-Apr-22	25-Apr-22	6	23-Apr-22	29-Apr-22	48	0%				1 1 1 1	
CBA-BPC49J.20	BP - RCD Drilling	26-Apr-22	02-Jun-22	31	30-Apr-22	08-Jun-22	48	0%		,			
CBA-BPC49J.30	BP - Airlift, Cage Install and Concrete	04-Jun-22	10-Jun-22	6	09-Jun-22	15-Jun-22	193	0%					
CBA-BPC49K.10	BP - Excavation	20-Jun-22	27-Jun-22	7	20-Jun-22	27-Jun-22	35	0%					
CBA-BPC49K.20	BP - RCD Drilling	28-Jun-22	14-Jul-22	14	28-Jun-22	14-Jul-22	35	0%				,	
CBA-BPC49K.30	BP - Airlift, Cage Install and Concrete	15-Jul-22	21-Jul-22	6	15-Jul-22	21-Jul-22	151	0%				1 1 1 1	
CBA-BPC50Ja.10	BP - Excavation	27-May-22	02-Jun-22	6	01-Jun-22	08-Jun-22	48	0%					
CBA-BPC50Ja.20	BP - RCD Drilling	04-Jun-22	11-Jul-22	31	09-Jun-22	15-Jul-22	48	0%					
CBA-BPC50Ja.30	BP - Airlift, Cage Install and Concrete	12-Jul-22	18-Jul-22	6	16-Jul-22	22-Jul-22	168	0%				1 1 1 1	
CBA-BPC50Ka.10	BP - Excavation	08-Jul-22	14-Jul-22	6	08-Jul-22	14-Jul-22	35	0%					
CBA-BPC50Ka.20	BP - RCD Drilling	15-Jul-22	19-Aug-22	31	15-Jul-22	19-Aug-22	35	0%				1 1 1 1	
P22&P19-BP03.20	BP - RCD Drilling	18-Jun-22	11-Jul-22	8	14-Mar-22 A	23-Mar-22 A		100%					
												1 1 1 1	
P22&P19-BP03.30	BP - Airlift, Cage Install and Concrete	12-Jul-22	20-Jul-22	19	24-Mar-22 A	20-Apr-22 A		100%				1 1 1 1	
P22&P19-BP06.10	BP - Excavation	26-Mar-22	01-Apr-22	6	21-Jul-22	27-Jul-22	-73	0%				1 1 1	
			•	6			-73					1 1 4	
P22&P19-BP09.10	BP - Excavation	19-May-22	25-May-22	14	10-Mar-22 A	26-Mar-22 A		100%				1 1 1	
P22&P19-BP09.20	BP - RCD Drilling	26-May-22	17-Jun-22	3	28-Mar-22 A	31-Mar-22 A		100%					
												1 1 1 1	
P22&P19-BP09.30	BP - Airlift, Cage Install and Concrete	18-Jun-22	27-Jun-22	23	01-Apr-22 A	03-May-22	252	0%					
P22&P19-BP14.10	BP - Excavation	05-Jul-22	11-Jul-22	6	10-Jun-22	16-Jun-22	189	0%					
	BP - RCD Drilling	12-Jul-22	02-Aug-22	19	17-Jun-22	09-Jul-22	189	0%					
	BP - Airlift, Cage Install and Concrete	03-Aug-22	11-Aug-22	8	11-Jul-22	19-Jul-22	189	0%			_	1 1 1	
P22&P19-BP22.10	BP - Excavation	15-Jan-22	21-Jan-22	6	13-May-22	19-May-22	-73	0%		8		1 1 1 1	
	BP - RCD Drilling	22-Jan-22	16-Feb-22	19	20-May-22	11-Jun-22	-73	0%					
	BP - Airlift, Cage Install and Concrete	17-Feb-22	25-Feb-22	8	13-Jun-22	21-Jun-22	84	0%		1			
P22&P19-BP23.10	BP - Excavation	10-Feb-22	16-Feb-22	6	06-Jun-22	11-Jun-22	-73	0%				, 	
P22&P19-BP23.20	BP - RCD Drilling	17-Feb-22	10-Mar-22	19	13-Jun-22	05-Jul-22	-73	0%					
P22&P19-BP23.30	BP - Airlift, Cage Install and Concrete	11-Mar-22	19-Mar-22	8	06-Jul-22	14-Jul-22	73	0%				1 1 1 1	
P22&P19-BP24.10	BP - Excavation	12-Feb-22	18-Feb-22	6	30-May-22	06-Jun-22	51	0%					
P22&P19-BP24.20	BP - RCD Drilling	19-Feb-22	12-Mar-22	19	07-Jun-22	28-Jun-22	51	0%					
P22&P19-BP24.30	BP - Airlift, Cage Install and Concrete	14-Mar-22	22-Mar-22	8	29-Jun-22	08-Jul-22	62	0%		1		 	
P22&P19-BP28.10	BP - Excavation	04-Mar-22	10-Mar-22	6	28-Jun-22	05-Jul-22	-73	0%		1		 	
P22&P19-BP28.20	BP - RCD Drilling	11-Mar-22	01-Apr-22	19	06-Jul-22	27-Jul-22	-73	0%				- 1 1 1	
P23-BP07.10	BP - Excavation	15-Jun-22	21-Jun-22	6	15-Jun-22	21-Jun-22	22	0%					
ID: 2B2C-20220422 bw	Planned Bar 🔶 🍐 Millestone		Wast Kowloo		ural District A	uth a vite					Date	Revision C	hecked Approved

ID: 2B2C-20220422_bw Data Date: 23-Apr-22 Print Date: 25-Apr-22_14:33 Page 8 of 21
 Planned Bar
 Milestone

 Critical Bar
 Critical MS

 \diamond

Baseline MS

Baseline

West Kowloon Cultural District Authority Piling for Integrated Basement and U/G Road in Zone 2B 2C 3 Month Rolling Programme as of 22 Apr 2022 Based on CMWP Rev.0

4-Mar-22

Rev.0

KL

VIBRO 🕂 Ѡ

Activity I	ID	Activity Name	CMWP Rev.0	CMWP Rev.0	Dur		Forecast / Actual	Total Float			April		May	June	July
			Start	Finish		Start	Finsih		Complete	25	01 08 15	22 29 0	2 06 13 20 27	03 10 17 24	4 01 08 15 2
	P23-BP07.20	BP - RCD Drilling	22-Jun-22	14-Jul-22	19	22-Jun-22	14-Jul-22	22	0%						;
	P23-BP07.30	BP - Airlift, Cage Install and Concrete	15-Jul-22	23-Jul-22	8	15-Jul-22	23-Jul-22	137	0%						
	P23-BP10.20	BP - RCD Drilling	23-Dec-21	17-Jan-22	14	17-Mar-22 A	02-Apr-22 A		100%						
	P23-BP10.30	BP - Airlift, Cage Install and Concrete	18-Jan-22	26-Jan-22	8	23-Apr-22	03-May-22	236	0%						
	P23-BP12.10	BP - Excavation	29-Jun-22	06-Jul-22	6	22-Jun-22	28-Jun-22	35	0%						
	P23-BP12.20	BP - RCD Drilling	07-Jul-22	28-Jul-22	19	29-Jun-22	21-Jul-22	35	0%						
	P23-BP12.30	BP - Airlift, Cage Install and Concrete	29-Jul-22	06-Aug-22	8	22-Jul-22	30-Jul-22	179	0%						
	P23-BP13.10	BP - Excavation	09-Jan-23	14-Jan-23	14	11-Apr-22 A	29-Apr-22	232	0%						
	P23-BP13.20	BP - RCD Drilling	16-Jan-23	04-Feb-23	15	30-Apr-22	19-May-22	232	0%			1			
	P23-BP13.30	BP - Airlift, Cage Install and Concrete	06-Feb-23	13-Feb-23	7	20-May-22	27-May-22	232	0%					1	1 1 1
	P23-BP14.10	BP - Excavation	16-Jun-22	22-Jun-22	6	22-Jun-22	28-Jun-22	64	0%						1
	P23-BP14.20	BP - RCD Drilling	23-Jun-22	15-Jul-22	19	29-Jun-22	21-Jul-22	64	0%					_	
	P23-BP14.30	BP - Airlift, Cage Install and Concrete	16-Jul-22	25-Jul-22	8	22-Jul-22	30-Jul-22	155	0%					,,,,,,,,,,,,,,,,,,,,,,,,,,,,,,,,,,,,,,	
	P23-BP15.10	BP - Excavation	05-Feb-22	11-Feb-22	6	18-May-22	24-May-22	64	0%						
	P23-BP15.20	BP - RCD Drilling	12-Feb-22	17-Mar-22	29	25-May-22	28-Jun-22	64	0%						1
	P23-BP15.30	BP - Airlift, Cage Install and Concrete	18-Mar-22	26-Mar-22	8	29-Jun-22	08-Jul-22	198	0%						
	P23-BP17.30	BP - Airlift, Cage Install and Concrete	11-Apr-22	22-Apr-22	13	08-Mar-22 A	23-Mar-22 A		100%						
	P23-BP18.10	BP - Excavation	27-Sep-22	05-Oct-22	11	26-Mar-22 A	09-Apr-22 A		100%						
	P23-BP18.20	BP - RCD Drilling	06-Oct-22	27-Oct-22	27	11-Apr-22 A	17-May-22	233	0%						
	P23-BP18.30	BP - Airlift, Cage Install and Concrete	28-Oct-22	05-Nov-22	8	18-May-22	26-May-22	233	0%						
	P23-BP25.10	BP - Excavation	11-Jan-22	17-Jan-22	6	23-Apr-22	29-Apr-22	64	0%						
	P23-BP25.20	BP - RCD Drilling	18-Jan-22	11-Feb-22	19	30-Apr-22	24-May-22	64	0%						
	P23-BP25.30	BP - Airlift, Cage Install and Concrete	12-Feb-22	21-Feb-22	8	25-May-22	02-Jun-22	219	0%						
	P23-BP26.10	BP - Excavation	09-Jul-22	15-Jul-22	6	15-Jul-22	21-Jul-22	64	0%						
	P23-BP26.20	BP - RCD Drilling	16-Jul-22	18-Aug-22	29	22-Jul-22	24-Aug-22	64	0%						
	P24&27-BP06.10	BP - Excavation	08-Jul-22	14-Jul-22	6	08-Jul-22	14-Jul-22	51	0%						
	P24&27-BP06.20	BP - RCD Drilling	15-Jul-22	17-Aug-22	29	15-Jul-22	17-Aug-22	51	0%						
	P24&27-BP09.10	BP - Excavation	23-Jul-22	29-Jul-22	6	04-Jul-22	09-Jul-22	54	0%					/ 	
	P24&27-BP09.20	BP - RCD Drilling	30-Jul-22	01-Sep-22	29	11-Jul-22	12-Aug-22	54	0%						
	P24&27-BP27.10	BP - Excavation	24-Feb-22	02-Mar-22	6	30-May-22	06-Jun-22	-55	0%						
	P24&27-BP27.20	BP - RCD Drilling	03-Mar-22	24-Mar-22	19	07-Jun-22	28-Jun-22	-55	0%						I
	P24&27-BP27.30	BP - Airlift, Cage Install and Concrete	25-Mar-22	02-Apr-22	8	29-Jun-22	08-Jul-22	134	0%		1			1 1 1 1	
	P24&27-BP28.10	BP - Excavation	18-Mar-22	24-Mar-22	6	22-Jun-22	28-Jun-22	-55	0%	•					•
Data Print	B2C-20220422_bw Date: 23-Apr-22 Date: 25-Apr-22_14:33 e 9 of 21	Planned Bar Milestone Critical Bar Critical MS Baseline Baseline MS	Piling for I	integrated Ba lonth Rolling	asemer Progra	ural District A nt and U/G Ro amme as of 22 CMWP Rev.0	ad in Zone 2B	3 2C	V	B	RO -	H- 🔇	4-Mar-22	Revision Ch Rev.0 KL	ecked Approved B

- ID: 2B2C-20220422_bw Data Date: 23-Apr-22 Print Date: 25-Apr-22_14:33 Page 9 of 21
- Critical MS Critical Bar •

Activit	y ID	Activity Name	CMWP Rev.0	CMWP Rev.0	Dur		Forecast / Actual	Total Float			April		May	June	July
			Start	Finish		Start	Finsih		Complete	25	01 08 15	22 29	2 06 13 20 2	7 03 10 17 24	4 01 08 15 2
	P24&27-BP28.20	BP - RCD Drilling	25-Mar-22	20-Apr-22	19	29-Jun-22	21-Jul-22	-55	0%						
	P24&27-BP28.30	BP - Airlift, Cage Install and Concrete	21-Apr-22	29-Apr-22	8	22-Jul-22	30-Jul-22	123	0%						
	P24&27-BP30.10	BP - Excavation	28-Dec-21	04-Jan-22	6	23-Apr-22	29-Apr-22	-73	0%						
	P24&27-BP30.20	BP - RCD Drilling	05-Jan-22	21-Jan-22	15	30-Apr-22	19-May-22	-73	0%					1 1 1	: : : :
	P24&27-BP30.30	BP - Airlift, Cage Install and Concrete	22-Jan-22	29-Jan-22	7	20-May-22	27-May-22	96	0%			1			
	P24&27-BP36.10	BP - Excavation	08-Jul-22	14-Jul-22	6	08-Jul-22	14-Jul-22	22	0%			-			
	P24&27-BP36.20	BP - RCD Drilling	15-Jul-22	05-Aug-22	19	15-Jul-22	05-Aug-22	22	0%						
	KD07 (Section 3)														
	Trial Pile (P30-BP76)											1			
	P30-BP76.10	BP (Trial Pile for Schedule 1) - Excavation	29-Dec-21	05-Jan-22	53	17-Jan-22 A	23-Mar-22 A		100%						
	P30-BP76.20	BP (Trial Pile for Schedule 1) - RCD Drilling	06-Jan-22	01-Mar-22	66	24-Mar-22 A	16-Jun-22	-66	0%						
	P30-BP76.30	BP (Trial Pile for Schedule 1) - Airlift, Cage Install and Concrete	02-Mar-22	11-Mar-22	9	17-Jun-22	27-Jun-22	-66	0%	5 5 5 5 5 5 5 5 5 5 5 5 5 5 5 5 5 5 5					
	Trial Pile (P24&P27-B	3P34)										8			
	P24&27-BP34.30	BP (Trial Pile for Schedule 2) - Airlift, Cage Install and Concrete	19-Feb-22	28-Feb-22	8	19-Mar-22 A	29-Mar-22 A		100%						
	Bored Piles			1	·	,	,	1	·						1
	CBA-BPC52Ka.10	BP - Excavation	05-Oct-22	11-Oct-22	30	22-Mar-22 A	29-Apr-22	309	0%	-					
	CBA-BPC52Ka.20	BP - RCD Drilling	12-Oct-22	16-Nov-22	31	30-Apr-22	08-Jun-22	309	0%			ļ			
	CBA-BPC52Ka.30	BP - Airlift, Cage Install and Concrete	17-Nov-22	23-Nov-22	6	09-Jun-22	15-Jun-22	309	0%						
	P24&27-BP01.10	BP - Excavation	26-Aug-22	01-Sep-22	96	19-Apr-22 A	12-Aug-22	54	0%		ſ				
	P24&27-BP08.10	BP - Excavation	12-Feb-22	18-Feb-22	6	23-Apr-22	29-Apr-22	129	0%						
	P24&27-BP08.20	BP - RCD Drilling	19-Feb-22	24-Mar-22	29	30-Apr-22	06-Jun-22	129	0%						1 1 1
	P24&27-BP08.30	BP - Airlift, Cage Install and Concrete	25-Mar-22	02-Apr-22	8	07-Jun-22	15-Jun-22	309	0%						
	P24&27-BP14.10	BP - Excavation	16-May-22	21-May-22	23	30-Mar-22 A	29-Apr-22	54	0%						
	P24&27-BP14.20	BP - RCD Drilling	23-May-22	14-Jun-22	19	30-Apr-22	24-May-22	54	0%						
	P24&27-BP14.30	BP - Airlift, Cage Install and Concrete	15-Jun-22	23-Jun-22	8	25-May-22	02-Jun-22	171	0%					-	
	P24&27-BP19.10	BP - Excavation	11-Apr-22	20-Apr-22	6	15-Jul-22	21-Jul-22	-55	0%		\leftarrow				
	P24&27-BP19.20	BP - RCD Drilling	21-Apr-22	26-May-22	29	22-Jul-22	24-Aug-22	-55	0%						•
	P24&27-BP25.10	BP - Excavation	18-Jan-22	24-Jan-22	6	23-Apr-22	29-Apr-22	-55	0%						
	P24&27-BP25.20	BP - RCD Drilling	25-Jan-22	02-Mar-22	29	30-Apr-22	06-Jun-22	-55	0%						
	P24&27-BP25.30	BP - Airlift, Cage Install and Concrete	03-Mar-22	11-Mar-22	8	07-Jun-22	15-Jun-22	145	0%	i					
	P26-BP01.10	BP - Excavation	16-May-22	21-May-22	6	05-Jul-22	11-Jul-22	129	0%					1 1 1 1	
Dat Prir	2B2C-20220422_bw a Date: 23-Apr-22 nt Date: 25-Apr-22_14:33 ge 10 of 21	Planned Bar Milestone Critical Bar Critical MS Baseline Baseline MS	Piling for I	integrated Ba lonth Rolling	asemer Progra	ural District A nt and U/G Ro amme as of 2 CMWP Rev.0	ad in Zone 2B	3 2C	V	B	RO	ŧ⊦ (4-Mar-22	Revision Cher Rev.0 KL	ked Approved B

- Data Date: 23-Apr-22 Print Date: 25-Apr-22_14:33 Page 10 of 21
- Critical MS Critical Bar •

ctivity ID	Activity Name	CMWP Rev.0	CMWP Rev.0	Dur	Forecast / Actual		Total Float	Activity %	April May June July
		Start	Finish		Start	Finsih		Complete	1 2 3 4 25 01 08 15 22 29 06 13 20 27 03 10 17 24 01 08 15
P26-BP01.20	BP - RCD Drilling	23-May-22	14-Jul-22	44	12-Jul-22	31-Aug-22	129	0%	
P26-BP03.10	BP - Excavation	06-Apr-22	12-Apr-22	6	30-May-22	06-Jun-22	129	0%	
P26-BP03.20	BP - RCD Drilling	13-Apr-22	21-May-22	29	07-Jun-22	11-Jul-22	129	0%	
P26-BP03.30	BP - Airlift, Cage Install and Concrete	23-May-22	31-May-22	8	12-Jul-22	20-Jul-22	233	0%	
P26-BP06.10	BP - Excavation	22-Jul-22	28-Jul-22	6	15-Jul-22	21-Jul-22	35	0%	
P26-BP06.20	BP - RCD Drilling	29-Jul-22	31-Aug-22	29	22-Jul-22	24-Aug-22	35	0%	
P26-BP08.30	BP - Airlift, Cage Install and Concrete	20-Apr-22	28-Apr-22	17	14-Mar-22 A	02-Apr-22 A		100%	
P26-BP10.10	BP - Excavation	29-Sep-22	07-Oct-22	18	06-Apr-22 A	29-Apr-22	203	0%	
P26-BP10.20	BP - RCD Drilling	08-Oct-22	29-Oct-22	19	30-Apr-22	24-May-22	203	0%	
P26-BP10.30	BP - Airlift, Cage Install and Concrete	31-Oct-22	08-Nov-22	8	25-May-22	02-Jun-22	203	0%	
P26-BP11.10	BP - Excavation	19-May-22	25-May-22	6	30-May-22	06-Jun-22	35	0%	
P26-BP11.20	BP - RCD Drilling	26-May-22	17-Jun-22	19	07-Jun-22	28-Jun-22	35	0%	
P26-BP11.30	BP - Airlift, Cage Install and Concrete	18-Jun-22	27-Jun-22	8	29-Jun-22	08-Jul-22	290	0%	
P28&29-BP01.10	BP - Excavation	16-Mar-22	22-Mar-22	6	08-Jun-22	14-Jun-22	-65	0%	
P28&29-BP01.20	BP - RCD Drilling	23-Mar-22	09-Apr-22	15	15-Jun-22	02-Jul-22	-65	0%	
P28&29-BP01.30	BP - Airlift, Cage Install and Concrete	11-Apr-22	21-Apr-22	7	04-Jul-22	11-Jul-22	-9	0%	
P28&29-BP03.10	BP - Excavation	26-Feb-22	04-Mar-22	6	20-May-22	26-May-22	-65	0%	
P28&29-BP03.20	BP - RCD Drilling	05-Mar-22	22-Mar-22	15	27-May-22	14-Jun-22	-65	0%	
P28&29-BP03.30	BP - Airlift, Cage Install and Concrete	23-Mar-22	30-Mar-22	7	15-Jun-22	22-Jun-22	-1	0%	
P28&29-BP05.10	BP - Excavation	08-Jun-22	14-Jun-22	6	18-May-22	24-May-22	54	0%	
P28&29-BP05.20	BP - RCD Drilling	15-Jun-22	07-Jul-22	19	25-May-22	16-Jun-22	54	0%	
P28&29-BP05.30	BP - Airlift, Cage Install and Concrete	08-Jul-22	16-Jul-22	8	17-Jun-22	25-Jun-22	160	0%	
P28&29-BP09.10	BP - Excavation	30-Jun-22	07-Jul-22	6	10-Jun-22	16-Jun-22	54	0%	
P28&29-BP09.20	BP - RCD Drilling	08-Jul-22	29-Jul-22	19	17-Jun-22	09-Jul-22	54	0%	
P28&29-BP09.30	BP - Airlift, Cage Install and Concrete	30-Jul-22	08-Aug-22	8	11-Jul-22	19-Jul-22	149	0%	
P28&29-BP11.10	BP - Excavation	09-Feb-22	15-Feb-22	6	30-Apr-22	07-May-22	-65	0%	
P28&29-BP11.20	BP - RCD Drilling	16-Feb-22	04-Mar-22	15	10-May-22	26-May-22	-65	0%	
P28&29-BP11.30	BP - Airlift, Cage Install and Concrete	05-Mar-22	12-Mar-22	7	28-May-22	06-Jun-22	6	0%	
P28&29-BP13.10	BP - Excavation	25-Apr-22	30-Apr-22	6	14-Jul-22	20-Jul-22	-65	0%	
P28&29-BP13.20	BP - RCD Drilling	03-May-22	20-May-22	15	21-Jul-22	06-Aug-22	-65	0%	
P28&29-BP15.10	BP - Excavation	02-Apr-22	09-Apr-22	6	25-Jun-22	02-Jul-22	-65	0%	
P28&29-BP15.20	BP - RCD Drilling	11-Apr-22	30-Apr-22	15	04-Jul-22	20-Jul-22	-65	0%	
P28&29-BP15.30	BP - Airlift, Cage Install and Concrete	03-May-22	11-May-22	7	21-Jul-22	28-Jul-22	-17	0%	
P30-BP57.10	BP - Excavation	25-Oct-22	31-Oct-22	22	11-Mar-22 A	07-Apr-22 A		100%	
		1			1	1	1	1	

ID: 2B2C-20220422_bw Data Date: 23-Apr-22 Print Date: 25-Apr-22_14:33 Page 11 of 21

Milestone Planned Bar 🛛 🔷 Critical Bar 🛛 🔶 Critical MS \diamond

Baseline MS

Baseline

West Kowloon Cultural District Authority Piling for Integrated Basement and U/G Road in Zone 2B 2C 3 Month Rolling Programme as of 22 Apr 2022 Based on CMWP Rev.0

Date

4-Mar-22

VIBRO 🕂 Ѡ

Revision

KL

Rev.0

Checked Approved

Activit	yID	Activity Name	CMWP Rev.0 Start	CMWP Rev.0 Finish	Dur	Forecast / Actual Start	Forecast / Actual Finsih	Total Float	Activity % Complete		April 1	May 2	June 3	July 4
									<u> </u>	25 01	08 15 22	29 06 13 20 2	7 03 10 17 24	01 08 15
	P30-BP57.20	BP - RCD Drilling	01-Nov-22	03-Dec-22	39	08-Apr-22 A	28-May-22	315	0%					
	P30-BP57.30	BP - Airlift, Cage Install and Concrete	05-Dec-22	13-Dec-22	8	30-May-22	08-Jun-22	315	0%					
	P30-BP59.10	BP - Excavation	23-Feb-22	01-Mar-22	91	06-Jan-22 A	29-Apr-22	-15	0%					
	P30-BP59.20	BP - RCD Drilling	02-Mar-22	04-Apr-22	29	30-Apr-22	06-Jun-22	-15	0%			1 		
	P30-BP59.30	BP - Airlift, Cage Install and Concrete	06-Apr-22	14-Apr-22	8	07-Jun-22	15-Jun-22	177	0%			1 1 1		
	P30-BP66.10	BP - Excavation	21-Mar-22	26-Mar-22	6	31-May-22	07-Jun-22	9	0%					
	P30-BP66.20	BP - RCD Drilling	28-Mar-22	14-Apr-22	15	08-Jun-22	24-Jun-22	9	0%			1 1 1		
	P30-BP66.30	BP - Airlift, Cage Install and Concrete	19-Apr-22	26-Apr-22	7	25-Jun-22	04-Jul-22	151	0%					—
	P30-BP67.20	BP - RCD Drilling	21-Sep-22	10-Oct-22	15	14-Mar-22 A	31-Mar-22 A		100%					
	P30-BP67.30	BP - Airlift, Cage Install and Concrete	11-Oct-22	18-Oct-22	12	01-Apr-22 A	20-Apr-22 A		100%					
	P30-BP72.10	BP - Excavation	04-Aug-22	10-Aug-22	54	07-Feb-22 A	12-Apr-22 A		100%	. I I I I I				
	P30-BP72.20	BP - RCD Drilling	11-Aug-22	27-Aug-22	21	13-Apr-22 A	12-May-22	120	0%					
	P30-BP72.30	BP - Airlift, Cage Install and Concrete	29-Aug-22	05-Sep-22	7	13-May-22	20-May-22	322	0%					
	P30-BP73.10	BP - Excavation	08-Apr-22	14-Apr-22	52	22-Apr-22 A	24-Jun-22	9	0%					
	P30-BP73.20	BP - RCD Drilling	19-Apr-22	06-May-22	15	25-Jun-22	13-Jul-22	9	0%			· - 1 ·		
	P30-BP73.30	BP - Airlift, Cage Install and Concrete	07-May-22	16-May-22	7	14-Jul-22	21-Jul-22	143	0%					
	KD08 (Section 4)								,			1 1 1		
	Bored Piles									-		1 1 1		
П	CBA-BPC52Va.10	BP - Excavation	23-Apr-22	29-Apr-22	6	06-May-22	13-May-22	-10	0%					
	CBA-BPC52Va.20	BP - RCD Drilling	30-Apr-22	13-May-22	10	14-May-22	25-May-22	-10	0%			···;·····		
	CBA-BPC52Va.30	BP - Airlift, Cage Install and Concrete	14-May-22	19-May-22	5	26-May-22	31-May-22	138	0%					
	P26-BP12.10	BP - Excavation	09-Apr-22	19-Apr-22	6	23-Apr-22	29-Apr-22	35	0%					
	P26-BP12.20	BP - RCD Drilling	20-Apr-22	25-May-22	29	30-Apr-22	06-Jun-22	35	0%					
	P26-BP12.30	BP - Airlift, Cage Install and Concrete	26-May-22	04-Jun-22	8	07-Jun-22	15-Jun-22	201	0%			_		
	P26-BP15.10	BP - Excavation	19-May-22	25-May-22	6	31-May-22	07-Jun-22	-10	0%					
	P26-BP15.20	BP - RCD Drilling	26-May-22	02-Jul-22	31	08-Jun-22	14-Jul-22	-10	0%			_		
	P26-BP15.30	BP - Airlift, Cage Install and Concrete	04-Jul-22	09-Jul-22	6	15-Jul-22	21-Jul-22	107	0%					
	P26-BP16.10	BP - Excavation	24-Jun-22	02-Jul-22	7	07-Jul-22	14-Jul-22	-10	0%			1 1 1	_	<u> </u>
	P26-BP16.20	BP - RCD Drilling	04-Jul-22	19-Jul-22	14	15-Jul-22	30-Jul-22	-10	0%	1		1 1 1		
	P30-BP02.10	BP - Excavation	23-Jun-22	29-Jun-22	6	28-Jun-22	05-Jul-22	31	0%			· · · · · · · · · · · · · · · · · · ·		
	P30-BP02.20	BP - RCD Drilling	30-Jun-22	18-Jul-22	15	06-Jul-22	22-Jul-22	31	0%			1 1 1 1		
ID:	2B2C-20220422_bw	Planned Bar Milestone				ural District A]		0,0				e Revision Chu	ecked Ap

ID: 2B2C-20220422_bw Data Date: 23-Apr-22 Print Date: 25-Apr-22_14:33 Page 12 of 21

 Planned Bar
 Milestone

 Critical Bar
 Critical MS

 \diamond

Baseline MS

Baseline

West Kowloon Cultural District Authority Piling for Integrated Basement and U/G Road in Zone 2B 2C 3 Month Rolling Programme as of 22 Apr 2022 Based on CMWP Rev.0

4-Mar-22

Rev.0

KL

VIBRO 🕂 Ѡ

Activit	y ID	Activity Name	CMWP Rev.0 Start	CMWP Rev.0 Finish	Dur	Forecast / Actual Start	Forecast / Actual Finsih	Total Float	t Activity % Complete		April 1		May 2	June	July
									<u> </u>	25	01 08 15	22 29	06 13 20	27 03 10 17	24 01 08 15 2
	P30-BP03.10	BP - Excavation	10-Mar-22	16-Mar-22	16	08-Apr-22 A	29-Apr-22	31	0%						
	P30-BP03.20	BP - RCD Drilling	17-Mar-22	02-Apr-22	15	30-Apr-22	19-May-22	31	0%		1	1			
	P30-BP03.30	BP - Airlift, Cage Install and Concrete	04-Apr-22	12-Apr-22	7	20-May-22	27-May-22	45	0%						
	P30-BP07.10	BP - Excavation	03-Aug-22	09-Aug-22	9	23-Mar-22 A	02-Apr-22 A		100%						
	P30-BP07.20	BP - RCD Drilling	10-Aug-22	26-Aug-22	4	04-Apr-22 A	09-Apr-22 A		100%						
	P30-BP07.30	BP - Airlift, Cage Install and Concrete	27-Aug-22	03-Sep-22	15	11-Apr-22 A	30-Apr-22	237	0%						
	P30-BP11.10	BP - Excavation	07-May-22	14-May-22	6	13-May-22	19-May-22	31	0%						
	P30-BP11.20	BP - RCD Drilling	16-May-22	07-Jun-22	19	20-May-22	11-Jun-22	31	0%						
	P30-BP11.30	BP - Airlift, Cage Install and Concrete	08-Jun-22	16-Jun-22	8	13-Jun-22	21-Jun-22	48	0%						
	P30-BP17.10	BP - Excavation	06-Jan-23	12-Jan-23	37	20-Apr-22 A	04-Jun-22	183	0%						
	P30-BP17.20	BP - RCD Drilling	13-Jan-23	07-Feb-23	19	06-Jun-22	27-Jun-22	183	0%						
	P30-BP17.30	BP - Airlift, Cage Install and Concrete	08-Feb-23	16-Feb-23	8	28-Jun-22	07-Jul-22	183	0%						
	P30-BP18.10	BP - Excavation	12-Jul-22	18-Jul-22	6	16-Jul-22	22-Jul-22	31	0%						
	P30-BP19.10	BP - Excavation	16-Dec-21	22-Dec-21	6	23-Apr-22	29-Apr-22	-19	0%						
	P30-BP19.20	BP - RCD Drilling	23-Dec-21	28-Jan-22	29	30-Apr-22	06-Jun-22	-19	0%						
	P30-BP19.30	BP - Airlift, Cage Install and Concrete	29-Jan-22	10-Feb-22	8	07-Jun-22	15-Jun-22	178	0%						
	P30-BP24.10	BP - Excavation	22-Jan-22	28-Jan-22	44	09-Apr-22 A	06-Jun-22	-19	0%						
	P30-BP24.20	BP - RCD Drilling	29-Jan-22	23-Feb-22	19	07-Jun-22	28-Jun-22	-19	0%						
	P30-BP24.30	BP - Airlift, Cage Install and Concrete	24-Feb-22	04-Mar-22	8	29-Jun-22	08-Jul-22	167	0%						
	P30-BP26.10	BP - Excavation	08-Aug-22	13-Aug-22	15	15-Mar-22 A	01-Apr-22 A		100%						
	P30-BP26.20	BP - RCD Drilling	15-Aug-22	31-Aug-22	9	02-Apr-22 A	14-Apr-22 A		100%						
	P30-BP26.30	BP - Airlift, Cage Install and Concrete	01-Sep-22	08-Sep-22	11	19-Apr-22 A	30-Apr-22	237	0%						
	P30-BP31.10	BP - Excavation	17-Feb-22	23-Feb-22	6	22-Jun-22	28-Jun-22	-19	0%						–
	P30-BP31.20	BP - RCD Drilling	24-Feb-22	29-Mar-22	29	29-Jun-22	02-Aug-22	-19	0%						
	P30-BP33.20	BP - RCD Drilling	21-Apr-22	10-May-22	17	08-Mar-22 A	28-Mar-22 A		100%						
	P30-BP33.30	BP - Airlift, Cage Install and Concrete	11-May-22	18-May-22	8	29-Mar-22 A	08-Apr-22 A		100%						
	P30-BP41.10	BP - Excavation	19-Jan-22	25-Jan-22	64	10-Feb-22 A	29-Apr-22	9	0%						
	P30-BP41.20	BP - RCD Drilling	26-Jan-22	15-Feb-22	15	30-Apr-22	19-May-22	9	0%						
Dat Prir	2B2C-20220422_bw ta Date: 23-Apr-22 nt Date: 25-Apr-22_14:33 ge 13 of 21	Planned Bar Milestone Critical Bar Critical MS Baseline Baseline MS	Piling for 1	Integrated Ba Ionth Rolling	asemei Progra	ural District A nt and U/G Ro amme as of 22 CMWP Rev.0	ad in Zone 2B	3 2C	V	IB	RO -	H- 🔇	4-Mar-22		Checked Approved B

Activi	ty ID	Activity Name	CMWP Rev.0	CMWP Rev.0	Dur		Forecast / Actual	Total Float			April 1		May	June	July
			Start	Finish		Start	Finsih		Complete	25 01	08 15	22 29	06 13 20	27 03 10 17 2	4 01 08 15 <u>2</u>
	P30-BP41.30	BP - Airlift, Cage Install and Concrete	16-Feb-22	23-Feb-22	7	20-May-22	27-May-22	209	0%			1			
	P30-BP44.10	BP - Excavation	29-Mar-22	04-Apr-22	6	30-May-22	06-Jun-22	-15	0%			8			
	P30-BP44.20	BP - RCD Drilling	06-Apr-22	14-May-22	29	07-Jun-22	11-Jul-22	-15	0%			1			
	P30-BP44.30	BP - Airlift, Cage Install and Concrete	16-May-22	24-May-22	8	12-Jul-22	20-Jul-22	156	0%						
	P30-BP47.10	BP - Excavation	09-Feb-22	15-Feb-22	6	13-May-22	19-May-22	9	0%						
	P30-BP47.20	BP - RCD Drilling	16-Feb-22	04-Mar-22	15	20-May-22	07-Jun-22	9	0%			-			
	P30-BP47.30	BP - Airlift, Cage Install and Concrete	05-Mar-22	12-Mar-22	7	08-Jun-22	15-Jun-22	201	0%			8 8 8			
	P30-BP50.10	BP - Excavation	07-May-22	14-May-22	6	05-Jul-22	11-Jul-22	-15	0%						
	P30-BP50.20	BP - RCD Drilling	16-May-22	07-Jun-22	19	12-Jul-22	02-Aug-22	-15	0%						
	P30-BP54.10	BP - Excavation	12-Jan-23	18-Jan-23	29	23-Mar-22 A	29-Apr-22	216	0%	1					
	P30-BP54.20	BP - RCD Drilling	19-Jan-23	08-Feb-23	15	30-Apr-22	19-May-22	216	0%						
	P30-BP54.30	BP - Airlift, Cage Install and Concrete	09-Feb-23	16-Feb-23	7	20-May-22	27-May-22	216	0%						
	P30-BP58.10	BP - Excavation	26-Feb-22	04-Mar-22	34	23-Feb-22 A	04-Apr-22 A		100%						
	P30-BP58.20	BP - RCD Drilling	05-Mar-22	26-Mar-22	31	06-Apr-22 A	17-May-22	217	0%	-					
	P30-BP58.30	BP - Airlift, Cage Install and Concrete	28-Mar-22	06-Apr-22	8	18-May-22	26-May-22	217	0%	:	•	1		1	
	P30-BP62.10	BP - Excavation	29-Apr-22	06-May-22	6	07-Jul-22	13-Jul-22	9	0%]		
	P30-BP62.20	BP - RCD Drilling	07-May-22	25-May-22	15	14-Jul-22	30-Jul-22	9	0%						
	Socketed Steel H- Pil	es													
	Socketed Steel H- Pile Const	ruction													
	SHP-BW-52Y1a-P1	Socketed Steel H Piling	13-Apr-22	26-Apr-22	13	23-Mar-22 A	08-Apr-22 A		100%						
	SHP-BW-52Y1a-P2	Socketed Steel H Piling	21-Apr-22	30-Apr-22	9	30-Apr-22	12-May-22	78	0%						
	SHP-BW-53Y1-P1	Socketed Steel H Piling	26-Apr-22	06-May-22	11	28-Mar-22 A	11-Apr-22 A		100%				1		
	SHP-BW-53Y1-P2	Socketed Steel H Piling	30-Apr-22	12-May-22	9	13-May-22	23-May-22	78	0%			-			
	SHP-BW-54Y1b-P1	Socketed Steel H Piling	06-May-22	17-May-22	10	01-Apr-22 A	14-Apr-22 A		100%						
	SHP-BW-54Y1b-P2	Socketed Steel H Piling	12-May-22	21-May-22	9	24-May-22	02-Jun-22	78	0%						
	SHP-C52Wa-P1	Socketed Steel H Piling	17-May-22	26-May-22	9	28-May-22	08-Jun-22	78	0%					, 	
	SHP-C52Wa-P2	Socketed Steel H Piling	21-May-22		9	02-Jun-22	13-Jun-22	78	0%						
	SHP-C52Wa-P3	Socketed Steel H Piling	26-May-22	06-Jun-22	49	19-Apr-22 A	17-Jun-22	78	0%				>		
	SHP-C52Wa-P4	Socketed Steel H Piling	31-May-22	10-Jun-22	11	19-Mar-22 A	01-Apr-22 A		100%						
	SHP-C52Wa-P5	Socketed Steel H Piling	06-Jun-22	15-Jun-22	9	18-Jun-22	28-Jun-22	78	0%	-					
	SHP-C52Wa-P6	Socketed Steel H Piling	10-Jun-22	20-Jun-22	9	23-Jun-22	04-Jul-22	78	0%						
Da Pri	2B2C-20220422_bw ta Date: 23-Apr-22 nt Date: 25-Apr-22_14:33 ge 14 of 21	Planned Bar Milestone Critical Bar Critical Bar Critical MS Baseline Baseline MS 	Piling for I	integrated Ba lonth Rolling	isemei Progra	ural District A nt and U/G Ro amme as of 22 CMWP Rev.0	ad in Zone 2B	3 2C	V	B	10	H- (4-Mar-		ecked Approved B

Activi	ty ID	Activity Name	CMWP Rev.0	CMWP Rev.0	Dur		Forecast / Actual	Total Float			April 1			May 2	June 3		July
			Start	Finish		Start	Finsih		Complete	25	01 08 1	5 22	29 06	13 20 27		17 24 01	08 15 2
	SHP-C52Xb-P1	Socketed Steel H Piling	15-Jun-22	24-Jun-22	9	28-Jun-22	08-Jul-22	78	0%	_			1	1			
	SHP-C52Xb-P2	Socketed Steel H Piling	20-Jun-22	29-Jun-22	9	04-Jul-22	13-Jul-22	78	0%				1 1 1	1			
	SHP-C52Xb-P3	Socketed Steel H Piling	24-Jun-22	05-Jul-22	9	08-Jul-22	18-Jul-22	78	0%				1 1 1	1 1 1 1			
	SHP-C52Xb-P4	Socketed Steel H Piling	29-Jun-22	09-Jul-22	12	22-Mar-22 A	06-Apr-22 A		100%								-
	SHP-C52Xb-P5	Socketed Steel H Piling	05-Jul-22	14-Jul-22	9	19-Jul-22	28-Jul-22	78	0%				1	1		-	
	SHP-C52Xc-P4	Socketed Steel H Piling	28-Jul-22	06-Aug-22	15	13-Apr-22 A	04-May-22	169	0%							8 8 8 8 8 8	
	SHP-C53W-P4	Socketed Steel H Piling	25-Aug-22	03-Sep-22	16	12-Apr-22 A	04-May-22	194	0%	_							
	SHP-C53X-P4	Socketed Steel H Piling	23-Sep-22	05-Oct-22	12	25-Mar-22 A	09-Apr-22 A		100%								
	SHP-C53Xa-P3	Socketed Steel H Piling	27-Jun-22	07-Jul-22	9	27-Jun-22	07-Jul-22	75	0%	-			1 1 1	1			
	SHP-C53Xa-P4	Socketed Steel H Piling	02-Jul-22	12-Jul-22	10	30-Mar-22 A	12-Apr-22 A		100%								
	SHP-C53Xa-P5	Socketed Steel H Piling	07-Jul-22	16-Jul-22	9	08-Jul-22	18-Jul-22	75	0%	-			1	1			
	SHP-C53Xa-P6	Socketed Steel H Piling	12-Jul-22	21-Jul-22	9	13-Jul-22	22-Jul-22	75	0%	-			-				
	SHP-C54Wa-P4	Socketed Steel H Piling	05-Aug-22	15-Aug-22	18	09-Apr-22 A	04-May-22	162	0%	_							
	SHP-C54Xa-P4	Socketed Steel H Piling	02-Sep-22	13-Sep-22	20	07-Apr-22 A	04-May-22	486	0%	_							
	SHP-C54Xb-P4	Socketed Steel H Piling	03-Oct-22	13-Oct-22	12	04-Apr-22 A	22-Apr-22 A		100%								
	KD09 (Section 5)						, , , , , , , , , , , , , , , , , , ,						1	1			
	Trial Piles (P23-BP68												1	1			
	P23-BP68.30	BP (Trial Pile for Schedule 4) - Airlift, Cage Install and Concrete	27-Jan-22	08-Feb-22	8	22-Mar-22 A	31-Mar-22 A		100%	-			1 1 1 1 1 1 1 1				
	Bored Piles						J J							1		1	
	CBA-BPC40P.10	BP - Excavation	17-Jun-22	23-Jun-22	6	06-Jun-22	11-Jun-22	152	0%						····		
	CBA-BPC40P.20	BP - RCD Drilling	24-Jun-22	06-Jul-22	10	13-Jun-22	23-Jun-22	152	0%	-			1 1 1	1			
	CBA-BPC40P.30	BP - Airlift, Cage Install and Concrete	07-Jul-22	12-Jul-22	5	24-Jun-22	29-Jun-22	182	0%	-			1	, , , ,			
	CBA-BPC40Pa.10	BP - Excavation	02-Aug-22	08-Aug-22	6	21-Jul-22	27-Jul-22	152	0%	-			1 1 1	1 1 1		1	
	CBA-BPC40Q.10	BP - Excavation	28-Jun-22	06-Jul-22	7	16-Jun-22	23-Jun-22	152	0%	-				1			
	CBA-BPC40Q.20	BP - RCD Drilling	07-Jul-22	22-Jul-22	14	24-Jun-22	11-Jul-22	152	0%								
	CBA-BPC40Q.30	BP - Airlift, Cage Install and Concrete	23-Jul-22	29-Jul-22	6	12-Jul-22	18-Jul-22	173	0%	-			1	1			
	CBA-BPC40S.10	BP - Excavation	15-Jul-22	22-Jul-22	7	04-Jul-22	11-Jul-22	152	0%	-			1	1			
	CBA-BPC40S.20	BP - RCD Drilling	23-Jul-22	08-Aug-22	14	12-Jul-22	27-Jul-22	152	0%	-			8	- - - - - - - - - - - - - - - - - - -			
	CBA-BPC52U.10	BP - Excavation	06-May-22	13-May-22	6	19-May-22	25-May-22	-10	0%	-				, 💻			
	CBA-BPC52U.20	BP - RCD Drilling	14-May-22	25-May-22	10	26-May-22	07-Jun-22	-10	0%								
			-									_	1	Date	Revision	Checked	Approved
Da Pri	2B2C-20220422_bw ta Date: 23-Apr-22 nt Date: 25-Apr-22_14:33 ge 15 of 21	Planned Bar Image: Critical Bar Image: Critical Bar Image: Critical MS Critical Bar Image: Critical Bar Image: Critical MS Baseline Image: Critical MS	Piling for I	ntegrated Ba onth Rolling	asemer Progra	ural District A nt and U/G Ro amme as of 22 CMWP Rev.0	ad in Zone 2B	2C	V	R	RO	H			Rev.0	KL	B

Activity	ID	Activity Name	CMWP Rev.0	CMWP Rev.0	Dur		Forecast / Actual	Total Float		April		May	June	July
			Start	Finish		Start	Finsih		Complete	25 01 08 15	22 29 06	2	3 03 10 17 24	4 01 08 15 2
	CBA-BPC52U.30	BP - Airlift, Cage Install and Concrete	26-May-22	31-May-22	5	08-Jun-22	13-Jun-22	133	0%		J			
	P18-BP16.10	BP - Excavation	20-Dec-21	28-Dec-21	6	13-May-22	19-May-22	-76	0%					
	P18-BP16.20	BP - RCD Drilling	29-Dec-21	15-Jan-22	15	20-May-22	07-Jun-22	-76	0%	8 8 8	1	1		
	P18-BP16.30	BP - Airlift, Cage Install and Concrete	17-Jan-22	24-Jan-22	7	08-Jun-22	15-Jun-22	3	0%					
	P18-BP19.10	BP - Excavation	16-Jul-22	22-Jul-22	6	16-Jul-22	22-Jul-22	140	0%	1	-	1		
	P18-BP21.10	BP - Excavation	27-Jan-22	05-Feb-22	6	18-Jun-22	24-Jun-22	-76	0%					
	P18-BP21.20	BP - RCD Drilling	07-Feb-22	23-Feb-22	15	25-Jun-22	13-Jul-22	-76	0%					
	P18-BP21.30	BP - Airlift, Cage Install and Concrete	24-Feb-22	03-Mar-22	7	14-Jul-22	21-Jul-22	-13	0%	8 8 8		1		
	P18-BP23.10	BP - Excavation	10-Jan-22	15-Jan-22	6	31-May-22	07-Jun-22	-76	0%					
	P18-BP23.20	BP - RCD Drilling	17-Jan-22	05-Feb-22	15	08-Jun-22	24-Jun-22	-76	0%		1	1		
	P18-BP23.30	BP - Airlift, Cage Install and Concrete	07-Feb-22	14-Feb-22	7	25-Jun-22	04-Jul-22	-5	0%					
	P18-BP27.10	BP - Excavation	18-May-22	24-May-22	6	18-May-22	24-May-22	140	0%					
	P18-BP27.20	BP - RCD Drilling	25-May-22	11-Jun-22	15	25-May-22	11-Jun-22	140	0%	8		1		
	P18-BP27.30	BP - Airlift, Cage Install and Concrete	13-Jun-22	20-Jun-22	7	13-Jun-22	20-Jun-22	182	0%					
	P18-BP28.10	BP - Excavation	11-Mar-22	17-Mar-22	6	12-Jul-22	18-Jul-22	-22	0%		1			
	P18-BP28.20	BP - RCD Drilling	18-Mar-22	04-Apr-22	15	19-Jul-22	04-Aug-22	-22	0%	1	1	 		
	P18-BP33.10	BP - Excavation	22-Feb-22	28-Feb-22	6	23-Jun-22	29-Jun-22	-22	0%					
	P18-BP33.20	BP - RCD Drilling	01-Mar-22	17-Mar-22	15	30-Jun-22	18-Jul-22	-22	0%	- 	1		I	
	P18-BP33.30	BP - Airlift, Cage Install and Concrete	18-Mar-22	25-Mar-22	7	19-Jul-22	26-Jul-22	93	0%					
	P18-BP35.10	BP - Excavation	28-Jun-22	05-Jul-22	6	28-Jun-22	05-Jul-22	140	0%					
	P18-BP35.20	BP - RCD Drilling	06-Jul-22	22-Jul-22	15	06-Jul-22	22-Jul-22	140	0%			 		
	P18-BP36.10	BP - Excavation	20-Dec-21	28-Dec-21	6	23-Apr-22	29-Apr-22	-22	0%					
	P18-BP36.20	BP - RCD Drilling	29-Dec-21	15-Jan-22	15	30-Apr-22	19-May-22	-22	0%					
	P18-BP36.30	BP - Airlift, Cage Install and Concrete	17-Jan-22	24-Jan-22	7	20-May-22	27-May-22	120	0%					
	P18-BP37.10	BP - Excavation	06-Jun-22	11-Jun-22	6	06-Jun-22	11-Jun-22	140	0%					
	P18-BP37.20	BP - RCD Drilling	13-Jun-22	05-Jul-22	19	13-Jun-22	05-Jul-22	140	0%	8 8 8		1 1 1		
	P18-BP37.30	BP - Airlift, Cage Install and Concrete	06-Jul-22	14-Jul-22	8	06-Jul-22	14-Jul-22	170	0%	8 8 8				
	P18-BP38.10	BP - Excavation	27-Jan-22	05-Feb-22	6	31-May-22	07-Jun-22	-22	0%					
	P18-BP38.20	BP - RCD Drilling	07-Feb-22	28-Feb-22	19	08-Jun-22	29-Jun-22	-22	0%	8				
	P18-BP38.30	BP - Airlift, Cage Install and Concrete	01-Mar-22	09-Mar-22	8	30-Jun-22	09-Jul-22	100	0%				[
	P18-BP40.10	BP - Excavation	10-Jan-22	15-Jan-22	6	13-May-22	19-May-22	-22	0%		1			
	P18-BP40.20	BP - RCD Drilling	17-Jan-22	05-Feb-22	15	20-May-22	07-Jun-22	-22	0%					
	P18-BP40.30	BP - Airlift, Cage Install and Concrete	07-Feb-22	14-Feb-22	7	08-Jun-22	15-Jun-22	112	0%	8				
	P18-BP48.10	BP - Excavation	20-Dec-21	28-Dec-21	6	23-Apr-22	29-Apr-22	7	0%					
	P18-BP48.20	BP - RCD Drilling	29-Dec-21	15-Jan-22	15	30-Apr-22	19-May-22	7	0%	· · · · · · · · · · · · · · · · · · ·	1			
	P18-BP48.30	BP - Airlift, Cage Install and Concrete	17-Jan-22	24-Jan-22	7	20-May-22	27-May-22	137	0%	1 1 1	1			
	P18-BP60.10	BP - Excavation	10-Jan-22	15-Jan-22	6	13-May-22	19-May-22	7	0%					
Data Print	B2C-20220422_bw Date: 23-Apr-22 Date: 25-Apr-22_14:33 16 of 21	Planned Bar Milestone Critical Bar Critical MS Baseline Baseline MS	Piling for I	ntegrated Ba onth Rolling	semer Progra	ural District Ant and U/G Ro amme as of 22 CMWP Rev.0	ad in Zone 2E	3 2C	V	IBRO -	H- 📢	4-Mar-22	Revision Ched Rev.0 KL	ked Approved B

Activity ID		Activity Name	CMWP Rev.0	CMWP Rev.0	Dur		Forecast / Actual	Total Float			April	May	June	July
			Start	Finish		Start	Finsih		Complete	25	01 08 15 2	2 29 06 13 20	27 03 10 17 2	4 01 08 15 2
	8-BP60.20	BP - RCD Drilling	17-Jan-22	10-Feb-22	19	20-May-22	11-Jun-22	7	0%					
	8-BP60.30	BP - Airlift, Cage Install and Concrete	11-Feb-22	19-Feb-22	8	13-Jun-22	21-Jun-22	125	0%			1 1 1 1		1
P18	8-BP61.10	BP - Excavation	21-Mar-22	26-Mar-22	6	21-Jul-22	27-Jul-22	7	0%					
P18	8-BP62.10	BP - Excavation	26-Feb-22	04-Mar-22	6	28-Jun-22	05-Jul-22	7	0%					
P18	8-BP62.20	BP - RCD Drilling	05-Mar-22	26-Mar-22	19	06-Jul-22	27-Jul-22	7	0%			8 8 8		
P18	8-BP63.10	BP - Excavation	04-Feb-22	10-Feb-22	6	06-Jun-22	11-Jun-22	7	0%					
P18	8-BP63.20	BP - RCD Drilling	11-Feb-22	04-Mar-22	19	13-Jun-22	05-Jul-22	7	0%					
P18	8-BP63.30	BP - Airlift, Cage Install and Concrete	05-Mar-22	14-Mar-22	8	06-Jul-22	14-Jul-22	114	0%					
P23	3-BP101.10	BP - Excavation	20-Jan-22	26-Jan-22	6	23-Apr-22	29-Apr-22	17	0%		-			
P23	3-BP101.20	BP - RCD Drilling	27-Jan-22	21-Feb-22	19	30-Apr-22	24-May-22	17	0%					
P23	3-BP101.30	BP - Airlift, Cage Install and Concrete	22-Feb-22	02-Mar-22	8	25-May-22	02-Jun-22	187	0%					
P23	3-BP102.10	BP - Excavation	22-Aug-22	27-Aug-22	6	15-Jul-22	21-Jul-22	122	0%					
P23	3-BP102.20	BP - RCD Drilling	29-Aug-22	20-Sep-22	19	22-Jul-22	12-Aug-22	122	0%			· · · · · · · · · · · · · · · · · · ·		e e
P23	3-BP107.10	BP - Excavation	04-Jan-22	10-Jan-22	6	17-May-22	23-May-22	94	0%					
P23	3-BP107.20	BP - RCD Drilling	11-Jan-22	04-Feb-22	19	24-May-22	15-Jun-22	94	0%					
P23	3-BP107.30	BP - Airlift, Cage Install and Concrete	05-Feb-22	14-Feb-22	8	16-Jun-22	24-Jun-22	169	0%			- - 		
P23	3-BP108.10	BP - Excavation	26-Jan-22	04-Feb-22	6	17-May-22	23-May-22	36	0%					
P23	3-BP108.20	BP - RCD Drilling	05-Feb-22	10-Mar-22	29	24-May-22	27-Jun-22	36	0%					
P23	3-BP108.30	BP - Airlift, Cage Install and Concrete	11-Mar-22	19-Mar-22	8	28-Jun-22	07-Jul-22	143	0%					
P23	3-BP109.10	BP - Excavation	09-Mar-22	15-Mar-22	6	10-Jun-22	16-Jun-22	17	0%					
P23	3-BP109.20	BP - RCD Drilling	16-Mar-22	07-Apr-22	19	17-Jun-22	09-Jul-22	17	0%					
P23	3-BP109.30	BP - Airlift, Cage Install and Concrete	08-Apr-22	20-Apr-22	8	11-Jul-22	19-Jul-22	165	0%			1 1 1		
P23	3-BP110.10	BP - Excavation	15-Feb-22	21-Feb-22	31	13-Apr-22 A	24-May-22	17	0%			· · · · · · · · · · · · · · · · · · ·		
P23	3-BP110.20	BP - RCD Drilling	22-Feb-22	15-Mar-22	19	25-May-22	16-Jun-22	17	0%					
P23	3-BP110.30	BP - Airlift, Cage Install and Concrete	16-Mar-22	24-Mar-22	8	17-Jun-22	25-Jun-22	176	0%	•				
P23	3-BP111.10	BP - Excavation	26-Mar-22	01-Apr-22	6	18-May-22	24-May-22	25	0%		1			
P23	3-BP111.20	BP - RCD Drilling	02-Apr-22	28-Apr-22	19	25-May-22	16-Jun-22	25	0%			-		
P23	3-BP111.30	BP - Airlift, Cage Install and Concrete	29-Apr-22	10-May-22	8	17-Jun-22	25-Jun-22	152	0%					
P23	3-BP113.10	BP - Excavation	04-Mar-22	10-Mar-22	20	02-Apr-22 A	29-Apr-22	25	0%					
			44.14 - 55	04.4 55	4.6	00.1	0414 55	~ -						
	3-BP113.20	BP - RCD Drilling	11-Mar-22	01-Apr-22	19	30-Apr-22	24-May-22	25	0%		1			
	3-BP113.30	BP - Airlift, Cage Install and Concrete	02-Apr-22	12-Apr-22	8	25-May-22	02-Jun-22	163	0%					
P23	3-BP115.10	BP - Excavation	04-Jan-22	10-Jan-22	12	10-Mar-22 A	24-Mar-22 A		100%					
	3-BP115.20	BP - RCD Drilling	11-Jan-22	04-Feb-22	9	25-Mar-22 A	06-Apr-22 A		100%					
FZC	J-DF 11J.20		11-Jd11-22	04-1 CD-22	9	2J-IVIAI-22 A	00-Api-22 A		10070			- - 		
		ļ							1			1	1	ı
10.0000												[Date Revision Ch	necked Approved
	20220422_bw : 23-Apr-22	Planned Bar \blacklozenge Milestone Critical Bar \blacklozenge \diamondsuit Critical MS				iral District A it and U/G Ro	uthority ad in Zone 2B	3 2C				- 4-Mar:		В
Print Date:	: 25-Apr-22_14:33	Baseline S Baseline MS		onth Rolling	Progra	mme as of 22			V	R	RO Ŧ	- (\\)		
Page 17 of	f 21			Bas	ed on	CMWP Rev.0								

Activity ID	Activity Name	CMWP Rev.0	CMWP Rev.0	Dur	Forecast / Actual		Total Float			April 1		May	June	July
		Start	Finish		Start	Finsih		Complete	25	01 08 15	22 29 06	2		01 08 15 2
P23-BP115.30	BP - Airlift, Cage Install and Concrete	05-Feb-22	14-Feb-22	9	07-Apr-22 A	21-Apr-22 A		100%						
P23-BP33.10	BP - Excavation	11-Jun-22	17-Jun-22	25	04-Mar-22 A	02-Apr-22 A		100%						
P23-BP33.20	BP - RCD Drilling	18-Jun-22	06-Jul-22	11	04-Apr-22 A	21-Apr-22 A		100%						
P23-BP33.30	BP - Airlift, Cage Install and Concrete	07-Jul-22	14-Jul-22	8	22-Apr-22 A	30-Apr-22	253	0%						
P23-BP37.10	BP - Excavation	21-Dec-21	29-Dec-21	6	23-Apr-22	29-Apr-22	1	0%					 	
P23-BP37.20	BP - RCD Drilling	30-Dec-21	05-Feb-22	29	30-Apr-22	06-Jun-22	1	0%			1			1 1 1
P23-BP37.30	BP - Airlift, Cage Install and Concrete	07-Feb-22	15-Feb-22	8	07-Jun-22	15-Jun-22	209	0%						
P23-BP39.10	BP - Excavation	05-Mar-22	11-Mar-22	10	18-Mar-22 A	30-Mar-22 A		100%						
P23-BP39.20	BP - RCD Drilling	12-Mar-22	02-Apr-22	7	31-Mar-22 A	09-Apr-22 A		100%						1 1 1 1 1 1
P23-BP39.30	BP - Airlift, Cage Install and Concrete	04-Apr-22	13-Apr-22	16	11-Apr-22 A	03-May-22	252	0%						
P23-BP40.10	BP - Excavation	23-Feb-22	01-Mar-22	6	06-Jun-22	11-Jun-22	198	0%						
P23-BP40.20	BP - RCD Drilling	02-Mar-22	18-Mar-22	15	13-Jun-22	29-Jun-22	198	0%			1			
P23-BP40.30	BP - Airlift, Cage Install and Concrete	19-Mar-22	26-Mar-22	7	30-Jun-22	08-Jul-22	198	0%			1			Ļ
P23-BP41.10	BP - Excavation	13-Jun-22	18-Jun-22	12	13-Apr-22 A	29-Apr-22	232	0%						
P23-BP41.20	BP - RCD Drilling	20-Jun-22	07-Jul-22	15	30-Apr-22	19-May-22	232	0%						· · · · · · · · · · · · · · · · · · ·
P23-BP41.30	BP - Airlift, Cage Install and Concrete	08-Jul-22	15-Jul-22	7	20-May-22	27-May-22	232	0%						
P23-BP42.30	BP - Airlift, Cage Install and Concrete	26-Jul-22	02-Aug-22	15	18-Mar-22 A	06-Apr-22 A		100%						
P23-BP48.10	BP - Excavation	27-Jan-22	05-Feb-22	6	30-May-22	06-Jun-22	1	0%				[
P23-BP48.20	BP - RCD Drilling	07-Feb-22	11-Mar-22	29	07-Jun-22	11-Jul-22	1	0%						
P23-BP48.30	BP - Airlift, Cage Install and Concrete	12-Mar-22	21-Mar-22	8	12-Jul-22	20-Jul-22	188	0%						
P23-BP50.10	BP - Excavation	28-Mar-22	02-Apr-22	6	05-Jul-22	11-Jul-22	1	0%		1				
P23-BP50.20	BP - RCD Drilling	04-Apr-22	29-Apr-22	19	12-Jul-22	02-Aug-22	1	0%						
P23-BP52.10	BP - Excavation	20-May-22	26-May-22	6	23-Apr-22	29-Apr-22	85	0%						
P23-BP52.20	BP - RCD Drilling	27-May-22	18-Jun-22	19	30-Apr-22	24-May-22	85	0%			1			
P23-BP52.30	BP - Airlift, Cage Install and Concrete	20-Jun-22	28-Jun-22	8	25-May-22	02-Jun-22	92	0%					-	1 1 1
P23-BP53.10	BP - Excavation	28-Jan-22	07-Feb-22	6	13-May-22	19-May-22	198	0%						
P23-BP53.20	BP - RCD Drilling	08-Feb-22	01-Mar-22	19	20-May-22	11-Jun-22	198	0%						
P23-BP53.30	BP - Airlift, Cage Install and Concrete	02-Mar-22	10-Mar-22	8	13-Jun-22	21-Jun-22	205	0%						
P23-BP54.30	BP - Airlift, Cage Install and Concrete	17-Aug-22	25-Aug-22	18	12-Mar-22 A			100%						
ID: 2B2C-20220422 bw	Planned Bar 🔶 🌢 Milestone		West Kowloo	on Cult	ural District A	uthority	J		L;			Date	Revision Che	cked Approved

ID: 2B2C-20220422_bw Data Date: 23-Apr-22 Print Date: 25-Apr-22_14:33 Page 18 of 21
 Planned Bar
 Milestone

 Critical Bar
 Critical MS

Critical Bar Baseline

 Critical Bar
 Critical MS

 Baseline
 Baseline MS

West Kowloon Cultural District Authority Piling for Integrated Basement and U/G Road in Zone 2B 2C 3 Month Rolling Programme as of 22 Apr 2022 Based on CMWP Rev.0

4-Mar-22

Rev.0

KL

VIBRO 🕂 Ѡ

Activit	ly ID	Activity Name	CMWP Rev.0	CMWP Rev.0	Dur			Total Float		April 1		May	June	
			Start	Finish		Start	Finsih		Complete	25 01 08 15	5 22 2	2 9 06 13 20 2	27 03 10 17 24	01 08 15 2
	P23-BP57.10	BP - Excavation	14-Jun-22	20-Jun-22	7	22-Apr-22 A	29-Apr-22	217	0%					
	P23-BP57.20	BP - RCD Drilling	21-Jun-22	25-Jul-22	29	30-Apr-22	06-Jun-22	217	0%					
	P23-BP57.30	BP - Airlift, Cage Install and Concrete	26-Jul-22	03-Aug-22	8	07-Jun-22	15-Jun-22	217	0%	2 2 2				1
	P23-BP58.10	BP - Excavation	28-May-22	04-Jun-22	6	15-Jul-22	21-Jul-22	25	0%	8 8 8		c		
	P23-BP58.20	BP - RCD Drilling	06-Jun-22	09-Jul-22	29	22-Jul-22	24-Aug-22	25	0%					
	P23-BP60.10	BP - Excavation	15-Jul-22	21-Jul-22	10	19-Apr-22 A	29-Apr-22	217	0%	l				
	P23-BP60.20	BP - RCD Drilling	22-Jul-22	24-Aug-22	29	30-Apr-22	06-Jun-22	217	0%					c
	P23-BP60.30	BP - Airlift, Cage Install and Concrete	25-Aug-22	02-Sep-22	8	07-Jun-22	15-Jun-22	217	0%	8 8 8				1 1 1
	P23-BP62.10	BP - Excavation	20-May-22	26-May-22	19	04-Apr-22 A	29-Apr-22	227	0%					
	P23-BP62.20	BP - RCD Drilling	27-May-22	18-Jun-22	19	30-Apr-22	24-May-22	227	0%	8				
	P23-BP62.30	BP - Airlift, Cage Install and Concrete	20-Jun-22	28-Jun-22	8	25-May-22	02-Jun-22	227	0%					J
	P23-BP63.30	BP - Airlift, Cage Install and Concrete	27-May-22	06-Jun-22	32	23-Feb-22 A	01-Apr-22 A		100%			=		
	P23-BP64.10	BP - Excavation	26-Apr-22	03-May-22	18	06-Apr-22 A	29-Apr-22	227	0%			-		
	P23-BP64.20	BP - RCD Drilling	04-May-22	26-May-22	19	30-Apr-22	24-May-22	227	0%	2 2 2				
	P23-BP64.30	BP - Airlift, Cage Install and Concrete	27-May-22	06-Jun-22	8	25-May-22	02-Jun-22	227	0%	5 5 5				
	P23-BP67.10	BP - Excavation	19-Jul-22	25-Jul-22	6	10-Jun-22	16-Jun-22	122	0%					
	P23-BP67.20	BP - RCD Drilling	26-Jul-22	27-Aug-22	29	17-Jun-22	21-Jul-22	122	0%					
	P23-BP67.30	BP - Airlift, Cage Install and Concrete	29-Aug-22	06-Sep-22	8	22-Jul-22	30-Jul-22	155	0%	5 5				
	P23-BP70.10	BP - Excavation	30-Nov-22	06-Dec-22	20	19-Mar-22 A	13-Apr-22 A		100%					
	P23-BP70.20	BP - RCD Drilling	07-Dec-22	12-Jan-23	34	14-Apr-22 A	28-May-22	223	0%					
	P23-BP70.30	BP - Airlift, Cage Install and Concrete	13-Jan-23	21-Jan-23	8	30-May-22	08-Jun-22	223	0%					
	P23-BP71.10	BP - Excavation	04-Mar-22	10-Mar-22	6	23-Apr-22	29-Apr-22	47	0%					
	P23-BP71.20	BP - RCD Drilling	11-Mar-22	14-Apr-22	29	30-Apr-22	06-Jun-22	47	0%	-	Ļ			1
	P23-BP71.30	BP - Airlift, Cage Install and Concrete	19-Apr-22	27-Apr-22	8	07-Jun-22	15-Jun-22	168	0%					
	P23-BP73.10	BP - Excavation	21-Feb-22	26-Feb-22	6	02-Jul-22	08-Jul-22	94	0%					
	P23-BP73.20	BP - RCD Drilling	28-Feb-22	21-Mar-22	19	09-Jul-22	30-Jul-22	94	0%					
	P23-BP74.10	BP - Excavation	04-Mar-22	10-Mar-22	6	21-Jun-22	27-Jun-22	36	0%	2 2 2				
	P23-BP74.20	BP - RCD Drilling	11-Mar-22	01-Apr-22	19	28-Jun-22	20-Jul-22	36	0%					
	P23-BP74.30	BP - Airlift, Cage Install and Concrete	02-Apr-22	12-Apr-22	8	21-Jul-22	29-Jul-22	132	0%				1 1 1	
	P23-BP75.10	BP - Excavation	26-Jan-22	04-Feb-22	6	09-Jun-22	15-Jun-22	94	0%					
	P23-BP75.20	BP - RCD Drilling	05-Feb-22	26-Feb-22	19	16-Jun-22	08-Jul-22	94	0%					
	P23-BP75.30	BP - Airlift, Cage Install and Concrete	28-Feb-22	08-Mar-22	8	09-Jul-22	18-Jul-22	158	0%			Dat	e Revision Chec	
Dat Prir	2B2C-20220422_bw a Date: 23-Apr-22 nt Date: 25-Apr-22_14:33 ge 19 of 21	Planned Bar Milestone Critical Bar Critical MS Baseline Baseline MS	Piling for 1	Integrated Ba Ionth Rolling	asemei Progra	ural District An nt and U/G Ro amme as of 22 CMWP Rev.0	ad in Zone 2E	3 2C	V	BRO	Ĥ	4 Mar 22		ked Approved B

Activit	y ID	Activity Name	CMWP Rev.0	CMWP Rev.0	Dur			Total Float			April	May	June	July
			Start	Finish		Start	Finsih		Complete	25 01	08 15 22	2 29 06 13 2	0 27 03 10 17	24 01 08 15 2
	P23-BP78.10	BP - Excavation	25-Jun-22	02-Jul-22	6	18-May-22	24-May-22	122	0%	-				
	P23-BP78.20	BP - RCD Drilling	04-Jul-22	25-Jul-22	19	25-May-22	16-Jun-22	122	0%					
	P23-BP78.30	BP - Airlift, Cage Install and Concrete	26-Jul-22	03-Aug-22	8	17-Jun-22	25-Jun-22	176	0%					
	P23-BP83.10	BP - Excavation	08-Apr-22	14-Apr-22	6	30-May-22	06-Jun-22	47	0%	:	$\boldsymbol{\leftarrow}$	1 1 1		1 1 1 1
	P23-BP83.20	BP - RCD Drilling	19-Apr-22	24-May-22	29	07-Jun-22	11-Jul-22	47	0%				•	
	P23-BP83.30	BP - Airlift, Cage Install and Concrete	25-May-22	02-Jun-22	8	12-Jul-22	20-Jul-22	147	0%					
	P23-BP84.10	BP - Excavation	26-Mar-22	01-Apr-22	6	14-Jul-22	20-Jul-22	36	0%			1 1 1		
	P23-BP84.20	BP - RCD Drilling	02-Apr-22	12-May-22	29	21-Jul-22	23-Aug-22	36	0%			<u>.</u>		
	P23-BP92.10	BP - Excavation	22-Apr-22	28-Apr-22	6	10-Jun-22	16-Jun-22	25	0%			-		
	P23-BP92.20	BP - RCD Drilling	29-Apr-22	04-Jun-22	29	17-Jun-22	21-Jul-22	25	0%			1 1 1		1
	P23-BP92.30	BP - Airlift, Cage Install and Concrete	06-Jun-22	14-Jun-22	8	22-Jul-22	30-Jul-22	131	0%					
	P23-BP93.10	BP - Excavation	18-May-22	24-May-22	6	05-Jul-22	11-Jul-22	47	0%			_	-	
	P23-BP93.20	BP - RCD Drilling	25-May-22	28-Jun-22	29	12-Jul-22	13-Aug-22	47	0%	-		1 1 1		
	P23-BP94.10	BP - Excavation	26-Jan-22	04-Feb-22	55	18-Jan-22 A	26-Mar-22 A		100%					
	P23-BP94.20	BP - RCD Drilling	05-Feb-22	10-Mar-22	2	28-Mar-22 A	30-Mar-22 A		100%					
	P23-BP94.30	BP - Airlift, Cage Install and Concrete	11-Mar-22	19-Mar-22	9	31-Mar-22 A	12-Apr-22 A		100%		- L			
	P23-BP98.10	BP - Excavation	02-Jun-22	09-Jun-22	87	11-Jan-22 A	29-Apr-22	122	0%					
	P23-BP98.20	BP - RCD Drilling	10-Jun-22	02-Jul-22	19	30-Apr-22	24-May-22	122	0%					
	P23-BP98.30	BP - Airlift, Cage Install and Concrete	04-Jul-22	12-Jul-22	8	25-May-22	02-Jun-22	187	0%			1 1 1		
	P23-BP99.10	BP - Excavation	31-Mar-22	07-Apr-22	6	04-Jul-22	09-Jul-22	17	0%	-		1 1 1		
	P23-BP99.20	BP - RCD Drilling	08-Apr-22	04-May-22	19	11-Jul-22	01-Aug-22	17	0%					
	Optional Item no. 3													
	- P18-BP18.10	BP (Optional Item no.3) - Excavation	28-Apr-22	05-May-22	6	28-Apr-22	05-May-22	32	0%					
	P18-BP18.20	BP (Optional Item no.3) - RCD Drilling	06-May-22	24-May-22	15	06-May-22	24-May-22	32	0%					
	P18-BP18.30	BP (Optional Item no.3) - Airlift, Cage Install and Concrete	25-May-22	01-Jun-22	7	25-May-22	01-Jun-22	70	0%				-	
	P18-BP30.10	BP (Optional Item no.3) - Excavation	28-Apr-22	05-May-22	6	28-Apr-22	05-May-22	140	0%					
	P18-BP30.20	BP (Optional Item no.3) - RCD Drilling	· · ·	24-May-22	15	06-May-22	24-May-22	140	0%	-				1 1 1
	P18-BP30.30	BP (Optional Item no.3) - Airlift, Cage Install and Concrete	25-May-22	01-Jun-22	7	25-May-22	01-Jun-22	190	0%					
	Socketed Steel H- Pil						<u> </u>			·				
	Trial Pile									-				
	KD09.SSHP.0000	Test Installation of Pile (SHP-C52Xa-P6)	17-Jan-22	26-Jan-22	34	15-Feb-22 A	26-Mar-22 A		100%					
Dat Prir	2B2C-20220422_bw a Date: 23-Apr-22 nt Date: 25-Apr-22_14:33 je 20 of 21	Planned Bar Milestone Critical Bar Critical MS Baseline Baseline MS	Piling for I	ntegrated Ba onth Rolling	asemer Progra	ural District A nt and U/G Ro amme as of 2 CMWP Rev.0	ad in Zone 2B	2C	V	BF	TO #	- ()	Date Revision lar-22 Rev.0 KI	Checked Approved

| y ID | Activity Name | CMWP Rev.0

 | CMWP Rev.0 | Dur | Forecast / Actual | Forecast / Actual | |
 |
 | April |
 |
 | Мау | J | une | July |
|------------------------------|---
--
--
---|--|---|--|--|---
--
--
--|--

---|---|--|---|
| | | Start

 | Finish | | Start | Finsih | | Complete
 | 25
 | 1 | 22 2
 | 9 06
 | 2 | 27 03 10 | $\frac{3}{17}$ | 4 |
| KD09.SSHP.0020 | Submission and Approval of Installation Report by BD | 27-Jan-22

 | 02-Feb-22 | 7 | 23-Apr-22 | 29-Apr-22 | -60 | 0%
 |
 | |
 | 5 00 1
 | | 2/ 03 10 | , 11 24 | |
| Socketed Steel H- Pile Const | ruction |

 | · / | | , | 1 | JJ |
 |
 | | 1
 |
 | | | 1
1
1
1 | |
| SHP-BW-52Y1b-P1 | Socketed Steel H-Piling | 04-Feb-22

 | 12-Feb-22 | 17 | 15-Mar-22 A | 04-Apr-22 A | | 100%
 |
 | |
 |
 | | | | |
| SHP-BW-52Y1b-P2 | Socketed Steel H-Piling | 08-Feb-22

 | 16-Feb-22 | 8 | 30-Apr-22 | 11-May-22 | 426 | 0%
 |
 | |
 |
 | | | 1 | |
| SHP-C52W-P1 | Socketed Steel H-Piling | 11-Feb-22

 | 19-Feb-22 | 8 | 05-May-22 | 14-May-22 | 426 | 0%
 |
 | |
 |
 | | | 1 | |
| SHP-C52W-P2 | Socketed Steel H-Piling | 15-Feb-22

 | 23-Feb-22 | 8 | 10-May-22 | 18-May-22 | 426 | 0%
 |
 | |
 |
 | | | 1 | |
| SHP-C52W-P3 | Socketed Steel H-Piling | 18-Feb-22

 | 26-Feb-22 | 26 | 20-Apr-22 A | 21-May-22 | 426 | 0%
 |
 | I |
 |
 | | | | |
| SHP-C52W-P4 | Socketed Steel H-Piling | 22-Feb-22

 | 02-Mar-22 | 12 | 17-Mar-22 A | 31-Mar-22 A | | 100%
 |
 | |
 |
 | | | | |
| SHP-C52W-P5 | Socketed Steel H-Piling | 25-Feb-22

 | 05-Mar-22 | 8 | 23-May-22 | 31-May-22 | 426 | 0%
 |
 | |
 |
 | | | 1
1
1 | |
| SHP-C52W-P6 | Socketed Steel H-Piling | 01-Mar-22

 | 09-Mar-22 | 8 | 26-May-22 | 04-Jun-22 | 426 | 0%
 |
 | | 1
 |
 | | | 1
1
1
1 | |
| SHP-C52X-P1 | Socketed Steel H-Piling | 04-Mar-22

 | 12-Mar-22 | 8 | 30-May-22 | 08-Jun-22 | 426 | 0%
 |
 | |
 |
 | | | ,
,
,
,
, | |
| SHP-C52X-P2 | Socketed Steel H-Piling | 08-Mar-22

 | 16-Mar-22 | 8 | 02-Jun-22 | 11-Jun-22 | 426 | 0%
 |
 | |
 |
 | | | 1 | |
| SHP-C52X-P3 | Socketed Steel H-Piling | 11-Mar-22

 | 19-Mar-22 | 45 | 21-Apr-22 A | 15-Jun-22 | 426 | 0%
 |
 | |
 |
 | | | | |
| SHP-C52X-P4 | Socketed Steel H-Piling | 15-Mar-22

 | 23-Mar-22 | 14 | 12-Mar-22 A | 29-Mar-22 A | | 100%
 |
 | > |
 |
 | | | | |
| SHP-C52X-P5 | Socketed Steel H-Piling | 18-Mar-22

 | 26-Mar-22 | 8 | 16-Jun-22 | 24-Jun-22 | 426 | 0%
 |
 | |
 |
 | | | | |
| SHP-C52X-P6 | Socketed Steel H-Piling | 22-Mar-22

 | 30-Mar-22 | 8 | 20-Jun-22 | 28-Jun-22 | 426 | 0%
 |
 | | 1
 |
 | | | | |
| SHP-C52Xa-P1 | Socketed Steel H-Piling | 25-Mar-22

 | 02-Apr-22 | 8 | 23-Jun-22 | 02-Jul-22 | 426 | 0%
 |
 | - |
 |
 | | | | |
| SHP-C52Xa-P2 | Socketed Steel H-Piling | 29-Mar-22

 | 07-Apr-22 | 8 | 27-Jun-22 | 06-Jul-22 | 426 | 0%
 |
 | |
 |
 | | | | |
| SHP-C52Xa-P3 | Socketed Steel H-Piling | 01-Apr-22

 | 11-Apr-22 | 8 | 30-Jun-22 | 09-Jul-22 | 426 | 0%
 |
 | | 1
 |
 | | | Ĺ | |
| SHP-C52Xa-P4 | Socketed Steel H-Piling | 06-Apr-22

 | 14-Apr-22 | 8 | 05-Jul-22 | 13-Jul-22 | 426 | 0%
 |
 | | 1
 |
 | | | -
-
-
-
- | |
| SHP-C52Xa-P5 | Socketed Steel H-Piling | 09-Apr-22

 | 21-Apr-22 | 8 | 08-Jul-22 | 16-Jul-22 | 426 | 0%
 |
 | |
 |
 | | | 1
5
1
1
1 | |
| | KD09.SSHP.0020 Socketed Steel H- Pile Const SHP-BW-52Y1b-P1 SHP-BW-52Y1b-P2 SHP-C52W-P1 SHP-C52W-P1 SHP-C52W-P3 SHP-C52W-P3 SHP-C52W-P4 SHP-C52W-P5 SHP-C52W-P6 SHP-C52X-P1 SHP-C52X-P2 SHP-C52X-P3 SHP-C52X-P3 SHP-C52X-P4 SHP-C52X-P4 SHP-C52X-P4 SHP-C52X-P5 SHP-C52X-P6 SHP-C52X-P6 SHP-C52Xa-P1 SHP-C52Xa-P1 SHP-C52Xa-P2 SHP-C52Xa-P3 SHP-C52Xa-P3 SHP-C52Xa-P3 SHP-C52Xa-P3 SHP-C52Xa-P3 | KD09.SSHP.0020Submission and Approval of Installation Report by BDSocketed Steel H-Pile ConstructionSHP-BW-52Y1b-P1Socketed Steel H-PilingSHP-BW-52Y1b-P2Socketed Steel H-PilingSHP-C52W-P1Socketed Steel H-PilingSHP-C52W-P2Socketed Steel H-PilingSHP-C52W-P3Socketed Steel H-PilingSHP-C52W-P4Socketed Steel H-PilingSHP-C52W-P5Socketed Steel H-PilingSHP-C52W-P6Socketed Steel H-PilingSHP-C52W-P5Socketed Steel H-PilingSHP-C52W-P6Socketed Steel H-PilingSHP-C52X-P1Socketed Steel H-PilingSHP-C52X-P1Socketed Steel H-PilingSHP-C52X-P3Socketed Steel H-PilingSHP-C52X-P4Socketed Steel H-PilingSHP-C52X-P3Socketed Steel H-PilingSHP-C52X-P4Socketed Steel H-Piling <td>KD09.SSHP.0020Submission and Approval of Installation Report by BDStartSocketed Steel H-Pile Construction27-Jan-22SHP-BW-52Y1b-P1Socketed Steel H-Piling04-Feb-22SHP-BW-52Y1b-P2Socketed Steel H-Piling08-Feb-22SHP-C52W-P1Socketed Steel H-Piling11-Feb-22SHP-C52W-P2Socketed Steel H-Piling15-Feb-22SHP-C52W-P3Socketed Steel H-Piling15-Feb-22SHP-C52W-P3Socketed Steel H-Piling22-Feb-22SHP-C52W-P4Socketed Steel H-Piling25-Feb-22SHP-C52W-P5Socketed Steel H-Piling01-Mar-22SHP-C52W-P6Socketed Steel H-Piling01-Mar-22SHP-C52W-P6Socketed Steel H-Piling04-Mar-22SHP-C52W-P6Socketed Steel H-Piling04-Mar-22SHP-C52X-P1Socketed Steel H-Piling08-Mar-22SHP-C52X-P2Socketed Steel H-Piling08-Mar-22SHP-C52X-P3Socketed Steel H-Piling11-Mar-22SHP-C52X-P4Socketed Steel H-Piling15-Mar-22SHP-C52X-P5Socketed Steel H-Piling12-Mar-22SHP-C52X-P4Socketed Steel H-Piling22-Mar-22SHP-C52X-P5Socketed Steel H-Piling22-Mar-22SHP-C52X-P4Socketed Steel H-Piling25-Mar-22SHP-C52X-P5Socketed Steel H-Piling22-Mar-22SHP-C52X-P4Socketed Steel H-Piling25-Mar-22SHP-C52X-P5Socketed Steel H-Piling25-Mar-22SHP-C52X-P4Socketed Steel H-Piling25-Mar-22SHP-C52X-P4Socketed</td> <td>KD09.SSHP.0020Submission and Approval of Installation Report by BD27.Jan-2202.Feb-22Socketed Steel H-Pile Construction04.Feb-2212.Feb-22SHP-BW-52Y1b-P1Socketed Steel H-Piling04.Feb-2212.Feb-22SHP-BW-52Y1b-P2Socketed Steel H-Piling08.Feb-2216.Feb-22SHP-C52W-P1Socketed Steel H-Piling11.Feb-2219.Feb-22SHP-C52W-P2Socketed Steel H-Piling15.Feb-2223.Feb-22SHP-C52W-P3Socketed Steel H-Piling18.Feb-2226.Feb-22SHP-C52W-P4Socketed Steel H-Piling22.Feb-2202.Mar-22SHP-C52W-P5Socketed Steel H-Piling25.Feb-2209.Mar-22SHP-C52W-P4Socketed Steel H-Piling01.Mar-2209.Mar-22SHP-C52W-P5Socketed Steel H-Piling04.Mar-2212.Mar-22SHP-C52W-P5Socketed Steel H-Piling04.Mar-2212.Mar-22SHP-C52W-P6Socketed Steel H-Piling04.Mar-2214.Mar-22SHP-C52X-P1Socketed Steel H-Piling04.Mar-2219.Mar-22SHP-C52X-P3Socketed Steel H-Piling11.Mar-2219.Mar-22SHP-C52X-P4Socketed Steel H-Piling11.Mar-2223.Mar-22SHP-C52X-P5Socketed Steel H-Piling22.Mar-2230.Mar-22SHP-C52X-P4Socketed Steel H-Piling22.Mar-2230.Mar-22SHP-C52X-P5Socketed Steel H-Piling25.Mar-2230.Mar-22SHP-C52X-P4Socketed Steel H-Piling25.Mar-2230.Mar-22SHP-C52X-P5Socketed Steel H-Piling25.Mar-</td> <td>ImageImageImageKD09.SSHP.0020Submission and Approval of Installation Report by BD27-Jan-2202-Feb-227Socketed Steel H-Pile Construction512-Feb-2212-Feb-2217SHP-BW-52Y1b-P1Socketed Steel H-Piling04-Feb-2212-Feb-228SHP-C52W-P1Socketed Steel H-Piling08-Feb-2216-Feb-228SHP-C52W-P2Socketed Steel H-Piling11-Feb-2219-Feb-228SHP-C52W-P3Socketed Steel H-Piling15-Feb-2223-Feb-228SHP-C52W-P4Socketed Steel H-Piling18-Feb-2226-Feb-2226SHP-C52W-P4Socketed Steel H-Piling18-Feb-2202-Mar-2212SHP-C52W-P4Socketed Steel H-Piling25-Feb-2209-Mar-228SHP-C52W-P5Socketed Steel H-Piling01-Mar-2209-Mar-228SHP-C52W-P6Socketed Steel H-Piling01-Mar-2212-Mar-228SHP-C52X-P1Socketed Steel H-Piling04-Mar-2212-Mar-228SHP-C52X-P2Socketed Steel H-Piling08-Mar-2216-Mar-228SHP-C52X-P3Socketed Steel H-Piling11-Mar-2219-Mar-2214SHP-C52X-P4Socketed Steel H-Piling18-Mar-2226-Mar-228SHP-C52X-P4Socketed Steel H-Piling25-Mar-2230-Mar-228SHP-C52X-P5Socketed Steel H-Piling18-Mar-2226-Mar-228SHP-C52X-P4Socketed Steel H-Piling25-Mar-2200-Mar-228SHP-C52X-P5<</td> <td>Number of the text of the text of text</td> <td>Image Start Finith Image Start Finith KD09.SSHP.0020 Submission and Approval of Installation Report by BD 27-Jan-22 02-Feb-22 7 23-Apr-22 29-Apr-22 Socketed Steel H-Pile Constructor SthP-BW-52Y1b-P1 Socketed Steel H-Piling 04-Feb-22 12-Feb-22 8 30-Apr-22 11-May-22 A SHP-BW-52Y1b-P2 Socketed Steel H-Piling 01-Feb-22 19-Feb-22 18 05-May-22 14-May-22 SHP-CS2W-P1 Socketed Steel H-Piling 11-Feb-22 23-Feb-22 8 10-May-22 14-May-22 SHP-CS2W-P3 Socketed Steel H-Piling 18-Feb-22 26-Feb-22 26 20-Apr-22 A 21-May-22 SHP-C52W-P4 Socketed Steel H-Piling 18-Feb-22 02-Mar-22 14 31-Mar-22 A SHP-C52W-P5 Socketed Steel H-Piling 01-Mar-22 02-Mar-22 8 20-Mar-22 31-Mar-22 A SHP-C52W-P6 Socketed Steel H-Piling 01-Mar-22 09-Mar-22 8 00-Jun-22 SHP-C52W-P6 Socketed Steel H-Piling 08-Mar-22 16-Mar-22</td> <td>Image: constraint of the stand s</td> <td>ImageNumberStartFinishFinishStartFinishFinishFinishFinishFinishCompleteKD09.SSHP.0020Submission and Approval of Installation Report by BD27.Jan-2202.Feb-22723.Apr-2229.Apr-222.9.00Scheted Steel H-Piling04.Feb-2212.Feb-221715.Mar-22A04.Apr-22A110%SHP-BW-52Y1b-P2Socketed Steel H-Piling08.Feb-2216.Feb-22830.Apr-2211.May-224260%SHP-C52W-P1Socketed Steel H-Piling11-Feb-2219.Feb-22810.May-2214.May-224260%SHP-C52W-P3Socketed Steel H-Piling15.Feb-2223.Feb-22810.May-2211.May-224260%SHP-C52W-P3Socketed Steel H-Piling12.Feb-2202.Mar-2211.May-224260%SHP-C52W-P4Socketed Steel H-Piling22.Feb-2202.Mar-2211.May-224260%SHP-C52W-P5Socketed Steel H-Piling01.Mar-2212.Mar-22830.May-2204.Jun-224260%SHP-C52W-P5Socketed Steel H-Piling04.Mar-2212.Mar-22830.May-2211.Jun-224260%SHP-C52W-P5Socketed Steel H-Piling08.Mar-2216.Mar-22830.May-2204.Jun-224260%SHP-C52W-P5Socketed Steel H-Piling08.Mar-2216.Mar-22821.Apr-2211.Jun-224260%SHP-C52W-P5Socketed Steel H-Piling<!--</td--><td>Image: Normal and periods of the stant stant sta</td><td>Image Image <th< td=""><td>Image Image <th< td=""><td>Image: Note of the state of the st</td><td>Image: Note of the second se</td><td>Image: Note: Image: Note:<</td><td>Image Image <th< td=""></th<></td></th<></td></th<></td></td> | KD09.SSHP.0020Submission and Approval of Installation Report by BDStartSocketed Steel H-Pile Construction27-Jan-22SHP-BW-52Y1b-P1Socketed Steel H-Piling04-Feb-22SHP-BW-52Y1b-P2Socketed Steel H-Piling08-Feb-22SHP-C52W-P1Socketed Steel H-Piling11-Feb-22SHP-C52W-P2Socketed Steel H-Piling15-Feb-22SHP-C52W-P3Socketed Steel H-Piling15-Feb-22SHP-C52W-P3Socketed Steel H-Piling22-Feb-22SHP-C52W-P4Socketed Steel H-Piling25-Feb-22SHP-C52W-P5Socketed Steel H-Piling01-Mar-22SHP-C52W-P6Socketed Steel H-Piling01-Mar-22SHP-C52W-P6Socketed Steel H-Piling04-Mar-22SHP-C52W-P6Socketed Steel H-Piling04-Mar-22SHP-C52X-P1Socketed Steel H-Piling08-Mar-22SHP-C52X-P2Socketed Steel H-Piling08-Mar-22SHP-C52X-P3Socketed Steel H-Piling11-Mar-22SHP-C52X-P4Socketed Steel H-Piling15-Mar-22SHP-C52X-P5Socketed Steel H-Piling12-Mar-22SHP-C52X-P4Socketed Steel H-Piling22-Mar-22SHP-C52X-P5Socketed Steel H-Piling22-Mar-22SHP-C52X-P4Socketed Steel H-Piling25-Mar-22SHP-C52X-P5Socketed Steel H-Piling22-Mar-22SHP-C52X-P4Socketed Steel H-Piling25-Mar-22SHP-C52X-P5Socketed Steel H-Piling25-Mar-22SHP-C52X-P4Socketed Steel H-Piling25-Mar-22SHP-C52X-P4Socketed | KD09.SSHP.0020Submission and Approval of Installation Report by BD27.Jan-2202.Feb-22Socketed Steel H-Pile Construction04.Feb-2212.Feb-22SHP-BW-52Y1b-P1Socketed Steel H-Piling04.Feb-2212.Feb-22SHP-BW-52Y1b-P2Socketed Steel H-Piling08.Feb-2216.Feb-22SHP-C52W-P1Socketed Steel H-Piling11.Feb-2219.Feb-22SHP-C52W-P2Socketed Steel H-Piling15.Feb-2223.Feb-22SHP-C52W-P3Socketed Steel H-Piling18.Feb-2226.Feb-22SHP-C52W-P4Socketed Steel H-Piling22.Feb-2202.Mar-22SHP-C52W-P5Socketed Steel H-Piling25.Feb-2209.Mar-22SHP-C52W-P4Socketed Steel H-Piling01.Mar-2209.Mar-22SHP-C52W-P5Socketed Steel H-Piling04.Mar-2212.Mar-22SHP-C52W-P5Socketed Steel H-Piling04.Mar-2212.Mar-22SHP-C52W-P6Socketed Steel H-Piling04.Mar-2214.Mar-22SHP-C52X-P1Socketed Steel H-Piling04.Mar-2219.Mar-22SHP-C52X-P3Socketed Steel H-Piling11.Mar-2219.Mar-22SHP-C52X-P4Socketed Steel H-Piling11.Mar-2223.Mar-22SHP-C52X-P5Socketed Steel H-Piling22.Mar-2230.Mar-22SHP-C52X-P4Socketed Steel H-Piling22.Mar-2230.Mar-22SHP-C52X-P5Socketed Steel H-Piling25.Mar-2230.Mar-22SHP-C52X-P4Socketed Steel H-Piling25.Mar-2230.Mar-22SHP-C52X-P5Socketed Steel H-Piling25.Mar- | ImageImageImageKD09.SSHP.0020Submission and Approval of Installation Report by BD27-Jan-2202-Feb-227Socketed Steel H-Pile Construction512-Feb-2212-Feb-2217SHP-BW-52Y1b-P1Socketed Steel H-Piling04-Feb-2212-Feb-228SHP-C52W-P1Socketed Steel H-Piling08-Feb-2216-Feb-228SHP-C52W-P2Socketed Steel H-Piling11-Feb-2219-Feb-228SHP-C52W-P3Socketed Steel H-Piling15-Feb-2223-Feb-228SHP-C52W-P4Socketed Steel H-Piling18-Feb-2226-Feb-2226SHP-C52W-P4Socketed Steel H-Piling18-Feb-2202-Mar-2212SHP-C52W-P4Socketed Steel H-Piling25-Feb-2209-Mar-228SHP-C52W-P5Socketed Steel H-Piling01-Mar-2209-Mar-228SHP-C52W-P6Socketed Steel H-Piling01-Mar-2212-Mar-228SHP-C52X-P1Socketed Steel H-Piling04-Mar-2212-Mar-228SHP-C52X-P2Socketed Steel H-Piling08-Mar-2216-Mar-228SHP-C52X-P3Socketed Steel H-Piling11-Mar-2219-Mar-2214SHP-C52X-P4Socketed Steel H-Piling18-Mar-2226-Mar-228SHP-C52X-P4Socketed Steel H-Piling25-Mar-2230-Mar-228SHP-C52X-P5Socketed Steel H-Piling18-Mar-2226-Mar-228SHP-C52X-P4Socketed Steel H-Piling25-Mar-2200-Mar-228SHP-C52X-P5< | Number of the text of the text of text | Image Start Finith Image Start Finith KD09.SSHP.0020 Submission and Approval of Installation Report by BD 27-Jan-22 02-Feb-22 7 23-Apr-22 29-Apr-22 Socketed Steel H-Pile Constructor SthP-BW-52Y1b-P1 Socketed Steel H-Piling 04-Feb-22 12-Feb-22 8 30-Apr-22 11-May-22 A SHP-BW-52Y1b-P2 Socketed Steel H-Piling 01-Feb-22 19-Feb-22 18 05-May-22 14-May-22 SHP-CS2W-P1 Socketed Steel H-Piling 11-Feb-22 23-Feb-22 8 10-May-22 14-May-22 SHP-CS2W-P3 Socketed Steel H-Piling 18-Feb-22 26-Feb-22 26 20-Apr-22 A 21-May-22 SHP-C52W-P4 Socketed Steel H-Piling 18-Feb-22 02-Mar-22 14 31-Mar-22 A SHP-C52W-P5 Socketed Steel H-Piling 01-Mar-22 02-Mar-22 8 20-Mar-22 31-Mar-22 A SHP-C52W-P6 Socketed Steel H-Piling 01-Mar-22 09-Mar-22 8 00-Jun-22 SHP-C52W-P6 Socketed Steel H-Piling 08-Mar-22 16-Mar-22 | Image: constraint of the stand s | ImageNumberStartFinishFinishStartFinishFinishFinishFinishFinishCompleteKD09.SSHP.0020Submission and Approval of Installation Report by BD27.Jan-2202.Feb-22723.Apr-2229.Apr-222.9.00Scheted Steel H-Piling04.Feb-2212.Feb-221715.Mar-22A04.Apr-22A110%SHP-BW-52Y1b-P2Socketed Steel H-Piling08.Feb-2216.Feb-22830.Apr-2211.May-224260%SHP-C52W-P1Socketed Steel H-Piling11-Feb-2219.Feb-22810.May-2214.May-224260%SHP-C52W-P3Socketed Steel H-Piling15.Feb-2223.Feb-22810.May-2211.May-224260%SHP-C52W-P3Socketed Steel H-Piling12.Feb-2202.Mar-2211.May-224260%SHP-C52W-P4Socketed Steel H-Piling22.Feb-2202.Mar-2211.May-224260%SHP-C52W-P5Socketed Steel H-Piling01.Mar-2212.Mar-22830.May-2204.Jun-224260%SHP-C52W-P5Socketed Steel H-Piling04.Mar-2212.Mar-22830.May-2211.Jun-224260%SHP-C52W-P5Socketed Steel H-Piling08.Mar-2216.Mar-22830.May-2204.Jun-224260%SHP-C52W-P5Socketed Steel H-Piling08.Mar-2216.Mar-22821.Apr-2211.Jun-224260%SHP-C52W-P5Socketed Steel H-Piling </td <td>Image: Normal and periods of the stant stant sta</td> <td>Image Image <th< td=""><td>Image Image <th< td=""><td>Image: Note of the state of the st</td><td>Image: Note of the second se</td><td>Image: Note: Image: Note:<</td><td>Image Image <th< td=""></th<></td></th<></td></th<></td> | Image: Normal and periods of the stant stant sta | Image Image <th< td=""><td>Image Image <th< td=""><td>Image: Note of the state of the st</td><td>Image: Note of the second se</td><td>Image: Note: Image: Note:<</td><td>Image Image <th< td=""></th<></td></th<></td></th<> | Image Image <th< td=""><td>Image: Note of the state of the st</td><td>Image: Note of the second se</td><td>Image: Note: Image: Note:<</td><td>Image Image <th< td=""></th<></td></th<> | Image: Note of the state of the st | Image: Note of the second se | Image: Note: Image: Note:< | Image Image <th< td=""></th<> |

ID: 2B2C-20220422_bw Data Date: 23-Apr-22 Print Date: 25-Apr-22_14:33 Page 21 of 21
 Planned Bar
 Milestone

 Critical Bar
 Critical MS

Baseline Saseline MS

West Kowloon Cultural District Authority Piling for Integrated Basement and U/G Road in Zone 2B 2C 3 Month Rolling Programme as of 22 Apr 2022 Based on CMWP Rev.0 VIBRO 1 4Mar-22

Revision

KL

Rev.0

Checked Approved

C. Action and Limit Levels for Construction Phase

Air Quality

The Action and Limit Levels for 1-hour and 24-hour TSP for the monitoring stations are presented in following tables:

Table C-1: Action and Limit Levels for 1-hour TSP

Monitoring Station	Action Level (µg/m3)	Limit Level (µg/m3)
АМЗА	280.4	500
AM4A	278.5	500
AM5A	275.4	500

Table C-2: Action and Limit Levels for 24-hour TSP

Monitoring Station	Action Level (µg/m3)	Limit Level (μg/m3)
AM3A	152.4	260
AM4A	152.6	260
AM5A	141.1	260

<u>Noise</u>

The Action and Limit Levels for Noise for the monitoring stations are presented in following table:

Table C-3: Action and Limit Levels for Construction Noise

Time Period & Monitoring Locations	Action Level	Limit Level
NM2A, NM3A, NM4A and NM5A		
0700-1900 hours on normal weekdays	When one valid documented complaint is 75	
	received from any one of the sensitive receiver	

Note:

*Reduce to 70dB(A) for school and 65 dB(A) during school examination period.

D. Event and Action Plan for Air Quality, Noise, Landscape and Visual Impact

Air Quality

In case the Action and Limit Levels are not complied during construction stage, the following Event and Action Plan should be followed:

Event	Action			
Event	ET	IEC	WKCDA	Contractor
Action Level				
1. Exceedance for one sample	 Identify source, investigate the causes of exceedance and propose remedial measures; Inform IEC and WKCDA; Repeat measurement to confirm finding; Increase monitoring frequency to daily. 	 Check monitoring data submitted by ET; Check Contractor's working method. 	1. Notify Contractor	 Rectify any unacceptable practice; Amend working methods if appropriate.
2. Exceedance for two or more consecutive samples	 Identify source; Inform IEC and WKCDA; Advise the WKCDA on the effectiveness of the proposed remedial measures; Repeat measurements to confirm findings; Increase monitoring frequency to daily; Discuss with IEC and Contractor on remedial actions required; If exceedance continues, arrange meeting with IEC and WKCDA; If exceedance stops, cease additional monitoring. 	 Check monitoring data submitted by ET; Check Contractor's working method; Discuss with ET and Contractor on possible remedial measures; Advise the ET on the effectiveness of the proposed remedial measures; Monitor the implementation of remedial measures. 	 Confirm receipt of notification of failure in writing; Notify Contractor; Ensure remedial measures properly implemented. 	 Submit proposals for remedial to WKCDA within three working days of notification; Implement the agreed proposals; Amend proposal in appropriate.

Table D-1: Typical Event and Action Plan for Air Quality

Friend	Action			
Event	ET	IEC	WKCDA	Contractor
Limit Level				
1. Exceedance for one sample	 Identify source, investigate the causes of exceedance and propose remedial measures; Inform WKCDA, Contractor and EPD; Repeat measurement to confirm finding; Increase monitoring frequency to daily; Assess effectiveness of Contractor's remedial actions and keep IEC, EPD and WKCDA informed of the results. 	 Check monitoring data submitted by ET; Check Contractor's working method; Discuss with ET and Contractor on possible remedial measures; Advise the WKCDA on the effectiveness of the proposed remedial measures; Monitor the implementation of remedial measures. 	 Confirm receipt of notification of failure in writing; Notify Contractor; Ensure remedial measures properly implemented. 	 Take immediate action to avoid furthe exceedance; Submit proposals for remedial actions to IEC within three working days of notification; Implement the agreed proposals; Amend proposal if appropriate.
2. Exceedance for two or more consecutive samples	 Notify IEC, WKCDA, Contractor and EPD; Identify source; Repeat measurement to confirm findings; Increase monitoring frequency to daily; Carry out analysis of Contractor's working procedures to determine possible mitigation to be implemented; Arrange meeting with IEC and WKCDA to discuss the remedial actions to be taken; Assess effectiveness of Contractor's remedial actions and keep IEC, EPD and WKCDA informed of the results; If exceedance stops, cease additional 	 Check monitoring data submitted by ET; Check Contractor's working method; Discuss amongst WKCDA, ET, and Contractor on the potential remedial actions; Review Contractor's remedial actions whenever necessary to assure their effectiveness and advise the WKCDA accordingly; Monitor the implementation of remedial measures. 	 Confirm receipt of notification of failure in writing; Notify Contractor; In consolidation with the IEC, agree with the Contractor on the remedial measures to be implemented; Ensure remedial measures properly implemented; If exceedance continues, consider what portion of the work is responsible and instruct the Contractor to stop that portion of work until the exceedance is abated. 	 Take immediate action to avoid further exceedance; Submit proposals

Construction Noise

In case the Action and Limit Levels are not complied during construction stage, the following Event and Action Plan should be followed:

Table D-2: Event and Action Plan for Construction Noise

Event		Actio	on	
Event	ET	IEC	WKCDA	Contractor
Action Level	 Notify WKCDA, IEC and Contractor; Carry out investigation; Report the results of investigation to the IEC, WKCDA and Contractor; Discuss with the IEC and Contractor on remedial measures required; Increase monitoring frequency to check mitigation effectiveness. 	 Review the investigation results submitted by the ET; Review the proposed remedial measures by the Contractor and advise the WKCDA accordingly; Advise the WKCDA on the effectiveness of the proposed remedial measures. 	 Confirm receipt of notification of failure in writing; Notify Contractor; In consolidation with the IEC, agree with the Contractor on the remedial measures to be implemented; Supervise the implementation of remedial measures. 	 Submit noise mitigation proposals to IEC and WKCDA; Implement noise mitigation proposals
Limit Level	 Inform IEC, WKCDA, Contractor and EPD; Repeat measurements to confirm findings; Increase monitoring frequency; Identify source and investigate the cause of exceedance; Carry out analysis of Contractor's working procedures; Discuss with the IEC, Contractor and WKCDA on remedial measures required; Assess effectiveness of Contractor's remedial actions and keep IEC, EPD and WKCDA informed of the results; If exceedance stops, cease additional 	 Discuss amongst WKCDA, ET, and Contractor on the potential remedial actions; Review Contractor's remedial actions whenever necessary to assure their effectiveness and advise the WKCDA accordingly. 	 Confirm receipt of notification of failure in writing; Notify Contractor; In consolidation with the IEC, agree with the Contractor on the remedial measures to be implemented; Supervise the implementation of remedial measures; If exceedance continues, consider stopping the Contractor to continue working on that portion of work which causes the exceedance until the exceedance is abated. 	 Take immediate action to avoid further exceedance, Submit proposals for remedial actions to IEC and WKCDA within 3 working days of notification; Implement the agreed proposals; Submit further proposal if problem still not under control; Stop the relevant portion of works as instructed by the WKCDA until the exceedance is abated.

Landscape and Visual Impact

In case of non-compliance of landscape and visual impacts, procedures in accordance with the Event and Action Plan should be followed:

	Action			
Event	Action	Event	Action	Event
Design Check	 Design check to make sure the design complies with all the proposed mitigation measures in the EIA report; Prepare and submit report. 	 Check report submitted by ET; Recommend remedial design if necessary. 	1. Undertake remedial design if necessary.	-
Non-conformity on one occasion	 Identify source of non-conformity; Report to IEC and WKCDA; Discuss remedial actions with IEC, WKCDA and Contractor; Monitor remedial actions until rectification has been completed. 	 Check and verify source of non- conformity; Discuss remedial actions with ET and Contractor; Advise WKCDA on effectiveness of proposed remedial actions; Check implementation of remedial actions. 	 Notify Contractor; Ensure remedial actions are properly implemented. 	 Amend working method as necessary; Rectify damage and undertake necessary replacement and remedial actions.
Repeated non- conformity	 Identify source of non-conformity; Report to IEC and WKCDA; Increase monitoring frequency; Discuss remedial actions with IEC, WKCDA and Contractor; Monitor remedial actions until rectification has been completed; If non-conformity rectified, reduce monitoring frequency back to normal. 	 Check and verify source of non- conformity; Check Contractor's working method; Discuss remedial actions with ET and Contractor; Advise WKCDA on effectiveness of proposed remedial actions; Supervise implementation of remedial actions. 	 Notify Contractor; Ensure remedial actions are properly implemented. 	 Amend working method as necessary; Rectify damage and undertake necessary replacement and remedial actions.

Table D-3: Event and Action Plan for Landscape and Visual Impact

E. Monitoring Schedule

Notes:

AM3A - Northeast corner of West Kowloon Station's station box (G/F)

AM4A - Southeast corner of West Kowloon Station's station box (G/F)

AM5A - North of West Kowloon Station's station box (G/F)

NM2A - The Arch – Sun Tower (G/F)

NM3A - Xiqu Centre (G/F)

NM4A - Next to Tsim Sha Tsui Fire Station (G/F)

NM5A - Pedestrian road (G/F) outside West Kowloon Station

April 2022 (Hong Kong)

Sun	Mon	Tue	Wed	Thu	Fri	Sat
27	28	29	30	31	1	2 AM3A,AM4A,AM5A - 24-hr TSP, 1-hr TSP X 3 NM2A,NM3A,NM4A,NM5A - Noise Impact Monitoring
3	4	5 • Tomb Sweeping Day	6	Z Landscape & Visual Inspection Zone 2B & 2C Landscape & Visual Inspection Zone 2A	8 AM3A,AM4A,AM5A - 24-hr TSP, 1-hr TSP X 3 NM2A,NM3A,NM4A,NM5A - Noise Impact Monitoring	9
10	11	12	13	14 AM3A,AM4A,AM5A - 24-hr TSP, 1-hr TSP X 3 NM2A,NM3A,NM4A,NM5A - Noise Impact Monitoring	15 • Good Friday	16 • Holy Saturday
17 Easter Sunday	18 • Easter Monday	19 Landscape & Visual Inspection Zone 2B & 2C	20 AM3A,AM4A,AM5A - 24-hr TSP, 1-hr TSP X 3 NM2A,NM3A,NM4A,NM5A - Noise Impact Monitoring	21 Landscape & Visual Inspection Zone 2A	22	23
24	25	26 AM3A,AM4A,AM5A - 24-hr TSP, 1-hr TSP X 3 NM2A,NM3A,NM4A,NM5A - Noise Impact Monitoring	27	28	29 AM3A,AM4A,AM5A - 24-hr TSP, 1-hr TSP X 3 NM2A,NM3A,NM4A,NM5A - Noise Impact Monitoring	30

Notes:

AM3A - Northeast corner of West Kowloon Station's station box (G/F)

AM4A - Southeast corner of West Kowloon Station's station box (G/F)

AM5A - North of West Kowloon Station's station box (G/F)

NM2A - The Arch – Sun Tower (G/F)

NM3A - Xiqu Centre (G/F)

NM4A - Next to Tsim Sha Tsui Fire Station (G/F)

NM5A - Pedestrian road (G/F) outside West Kowloon Station

May 2022 (Hong Kong)

Sun	Mon	Tue	Wed	Thu	Fri	Sat
1 • Labour Day	2 • 'Labour Day' observed	3 Landscape & Visual Inspection Zone 2B & 2C	4	5 Landscape & Visual Inspection Zone 2A AM3A,AM4A,AM5A - 24-hr TSP, 1-hr TSP X 3 NM2A,NM3A,NM4A,NM5A - Noise Impact Monitoring	6	7 AM3A,AM4A,AM5A - 24-hr TSP, 1-hr TSP X 3 NM2A,NM3A,NM4A,NM5A - Noise Impact Monitoring
8 • Buddha's Birthday Mother's Day	9 • Day following Buddha's Birthday	10	11	12	13 AM3A,AM4A,AM5A - 24-hr TSP, 1-hr TSP X 3 NM2A,NM3A,NM4A,NM5A - Noise Impact Monitoring	14
15	16	17 Landscape & Visual Inspection Zone 2B & 2C	18	19 Landscape & Visual Inspection Zone 2A AM3A,AM4A,AM5A - 24-hr TSP, 1-hr TSP X 3 NM2A,NM3A,NM4A,NM5A - Noise Impact Monitoring	20	21
22	23	24	25 AM3A,AM4A,AM5A - 24-hr TSP, 1-hr TSP X 3 NM2A,NM3A,NM4A,NM5A - Noise Impact Monitoring	26	27	28
29	30	31 AM3A,AM4A,AM5A - 24-hr TSP, 1-hr TSP X 3 NM2A,NM3A,NM4A,NM5A - Noise Impact Monitoring Landscape & Visual Inspection Zone 2B & 2C	1	2	 Boat Festival 	4

Federal Holidays
 Local Holidays
 Multiple Events

F. Calibration Certifications



RECALIBRATION **DUE DATE:**

October 20, 2022

Certificate of Calibration

					on Informat	· ·		°K		
Cal. Date:	October 20), 2021	Roots	meter S/N:	438320	Ta:	Ta: 295			
Operator:	Jim Tisch					Pa:	Pa: 753.9			
Calibration	Model #:	TE-5025A	Calil	orator S/N:	3543					
		No.1 Justa	Mal Pinal		A 771			1		
	Run	Vol. Init (m3)	Vol. Final (m3)	ΔVol. (m3)	ΔTime (min)	ΔP (mm Ha)	ΔH (i= 1120)			
	1	<u>(ms)</u>	2	1		(mm Hg) 3.2	(in H2O) 2.00			
	2	3	4	1	1.0060	6.4	4.00			
	3	5	6	1	0.8990	7.9	5.00			
	4	7	8	1	0.8550	8.8	5.50			
	5	9	10	1	0.7050	12.8	8.00			
			<u> </u>	Data Tabula	tion			1		
				V Tetal			[
	Vstd	Qstd	$\sqrt{\Delta H \left(\frac{Pa}{Pstd} \right)}$	<u>)(Tstd</u>) Ta		Qa	√∆H(Ta/Pa)			
	(m3)	(x-axis)	(y-ax	is)	Va	(x-axis)	(y-axis)			
	0.9978	0.6977	1.41		0.9958	0.6963	0.8847			
	0.9935	0.9876	2.002	20	0.9915	0.9856	1.2511			
	0.9915	1.1029	2.238		0.9895	1.1007	1.3988			
	0.9903	1.1583	2.34		0.9883	1.1559	1.4670			
	0.9850	1.3972	2.83			1.3944	1.7693			
	QSTD	b=	2.024			<u>m=</u> b=	1.26761 0.00217			
	QJID	r=	1.000		QA	r=	1.00000			
		·····		Calculatio	nc					
	Vstd=	ΔVol((Pa-ΔP)	/Pstd)(Tstd/Ta	Calculations a) Va= ΔVol((Pa-Δ			P)/Pa)			
		Vstd/∆Time	// 500/(1500/ /2	·,		Va/ΔTime				
			For subsequ	ent flow ra	te calculation					
	Qstd=	1/m ((\\ \ \ \ \ \ \ \ \ \ \ \ \ \ \ \ \	Pa <u>Tstd</u> Pstd Ta))-b)	Qa=	1/m ((√∆⊦	(Ta/Pa))-b)			
	Standard	Conditions								
						RECA	IBRATION			
Tstd:	298.15		760 mm Hg				US EPA recommends annual recalibration per 1998			
Tstd: Pstd:	760	mm Hg			US EPA reco	mmonds a	nual recalibratio	n nor 100		
Pstd:	760 K	mm Hg Cey	n H2O)					-		
Pstd: AH: calibrate	760 K pr manomet	mm Hg C ey er reading (ii			40 Code	of Federal F	egulations Part 5	50 to 51,		
Pstd: ΔH: calibrato ΔP: rootsme	760 K or manomet ter manome	mm Hg Cey			40 Code Appendix E	of Federal F 8 to Part 50,	egulations Part 5 Reference Meth	50 to 51, od for the		
Pstd: ΔΗ: calibrato ΔΡ: rootsme Γa: actual ab	760 K or manomet ter manome solute temp	mm Hg er reading (ii eter reading ((mm Hg)		40 Code Appendix E Determinat	of Federal F 8 to Part 50, ion of Susp	egulations Part 5	50 to 51, od for the Matter in		

Tisch Environmental, Inc.

145 South Miami Avenue Village of Cleves, OH 45002

www.tisch-env.com TOLL FREE: (877)263-7610 FAX: (513)467-9009



$\begin{tabular}{ c c c c c c c c c c c c c c c c c c c$				Site Ir	nformation		
Barometric Pressure (in Hg): 30.03Corrected Pressure (mm Hg): 763 Temperature (deg F): 59Temperature (deg F): 59Temperature (deg K): 288 Average Temp. (deg F): 59Average Temp. (deg F): 59Average Temp. (deg K): 288Calibration OrificeCalibration OrificeCalibration OrificeCalibration InformationPlate or H2O QstdQstdICalibration InformationPlate or H2O QstdQstdIICalibration InformationPlate or H2O QstdQstdIIICalibration InformationPlate or H2O QstdQstdIIICalibration InformationICalibration InformationICalibration InformationIIIICalibration InformationIIIIIIIIIIII <th></th> <th colspan="2"></th> <th>Site ID:</th> <th>Kowloon Cu</th> <th></th> <th></th>				Site ID:	Kowloon Cu		
Temperature (deg F): 59Temperature (deg K): 288Average Press. (in Hg): 30.03Corrected Average (mm Hg): 763Average Temp. (deg F): 59Average Temp. (deg K): 288Calibration OrificeCalibration OrificeMake: TischQstd Slope: 2.02434Model: TE-5025AQstd Intercept: 0.00347Serial#: 3543Date Certified: 20-0ct-21Calibration InformationPlate orH2OQstdII12.601.78553.054.01Sorial#: 3543Sorial#: 3543Corrected)Linear Regression112.601.78553.054.01Sorial#: 3543Sorial#: 35.054.01Slope: 31.3098210.901.66048.048.91Intercept: -2.074137.501.37741.041.78Corr. Coeff: 0.9975444.901.11333.033.63CalculationsMetal chart responseI = actual chart responseI = actual chart responseTax = daily average temperatureI = actual chart responseTax = daily average pressureAverage Flow Calculation m3/minTax = actual temperature during calibration (deg K)Pa = actual pressure during calibration (deg K)Average Flow Calculation m3/minTax = actual temperature during calibration (deg K)Pa = actual pressure during calibration (mm Hg) </td <td></td> <td></td> <td></td> <td>Site C</td> <td>Conditions</td> <td></td> <td></td>				Site C	Conditions		
Make: Tisch Model: TE-5025A Serial#: 3543Qstd Slope: 2.02434 Qstd Intercept: 0.00347 Date Certified: $20-Oct-21$ Calibration InformationPlate or Test #H2O (in) (m3/min) (chart)Qstd (corrected)Linear Regression1 12.60 1.785 53.0 54.01 Slope: 31.3098 2 10.90 1.660 48.0 48.91 Intercept: -2.0741 3 7.50 1.377 41.0 41.78 Corr. Coeff: 0.9975 4 4.90 1.113 33.0 33.63 CalculationsCalculationsQstd = 1/m[Sqrt(H2O(Pa/Pstd)(Tstd/Ta))-b]IC = u[Sqrt(Pa/Pstd)(Tstd/Ta))-b]m = sampler slopeb $=$ sandard flow rateTa = actual chart responseI = actual chart responsem = calibrator Qstd interceptI = actual pressure during calibration (deg K)Pa = actual pressure during calibration (deg K)Pa = actual pressure during calibration (mm Hg)Tstd = 298 deg KPstd = 760 mm HgFor subsequent calculation of sampler flow:		rature (deg F): 5 Press. (in Hg): 3	9 0.03		Tempe Corrected Ave	rature (deg K): 288 rage (mm Hg): 763	
Model:TE-5025A Serial#:Qstd Intercept: 0.00347 Date Certified:20-Oct-21Calibration InformationPlate orH2O (in)QstdIIC (corrected)112.601.78553.054.01Slope:31.3098210.901.66048.048.91Intercept:-2.074137.501.37741.041.78Corr. Coeff:0.997544.901.11333.033.635CalculationsQstd = I/m[Sqrt(H2O(Pa/Pstd)(Tstd/Ta))-b]IC = I[Sqrt(Pa/Pstd)(Tstd/Ta)]-b]m = sampler slopeIC = I[Sqrt(Pa/Pstd)(Tstd/Ta)]m = sampler slopeVar = actual chart responseTav = daily average temperatureI = actual chart responseTav = daily average temperatureI = actual pressure during calibration (deg K)Average I (chart): 40A verage I (chart):40.84957709Stat = 298 deg K47.84957709For subsequent calculation of sampler flow:Sample Time (Hrs): 1.0For subsequent calculation of sampler flow:Total Flow in m3/min				Calibra	tion Orifice		
Plate orH2OQstdIICTest #(in)(m3/min)(chart)(corrected)Linear Regression112.60 1.785 53.0 54.01 Slope: 31.3098 2 10.90 1.660 48.0 48.91 Intercept: -2.0741 3 7.50 1.377 41.0 41.78 Corr. Coeff: 0.9975 4 4.90 1.113 33.0 33.63 5 2.80 0.841 23.0 23.44 # of Observations: 5 CalculationsQstd = 1/m[Sqrt(H2O(Pa/Pstd)(Tstd/Ta))-b]IC = I[Sqrt(Pa/Pstd)(Tstd/Ta)]m = sampler slopeb = calibrator Qstd (InterceptTa = actual tresponseTav = daily average temperatureI = actual pressure during calibration (deg K)Pa = actual pressure during calibration (deg K)Average Flow Calculation m3/minTst = 298 deg K 47.84957709 Sample Time (Hrs): 1.0 For subsequent calculation of sampler flow:Total Flow in m3/min	Model: TE-5025A					Qstd Intercept: 0	0.00347
Test #(in)(m3/min)(chart)(corrected)Linear Regression112.60 1.785 53.0 54.01 Slope: 31.3098 2 10.90 1.660 48.0 48.91 Intercept: -2.0741 3 7.50 1.377 41.0 41.78 Corr. Coeff: 0.9975 4 4.90 1.113 33.0 33.63 5 2.80 0.841 23.0 23.44 # of Observations: 5 CalculationsQstd = 1/m[Sqrt(H2O(Pa/Pstd)(Tstd/Ta))-b]m = sampler slopeIC = I[Sqrt(Pa/Pstd)(Tstd/Ta)]b = sampler interceptI = actual flow rateTav = daily average temperatureI = actual chart responseTav = daily average temperatureI = actual chart responsePav = daily average temperatureI = actual temperature during calibration (deg K)Pa = actual pressure during calibration (deg K)Pa = actual pressure during calibration (mm Hg)Average Flow Calculation m3/minTstd = 298 deg K47.84957709Pstd = 760 mm HgSample Time (Hrs): 1.0For subsequent calculation of sampler flow:Total Flow in m3/min				Calibratic	on Informatic	n	
CalculationsQstd = 1/m[Sqrt(H2O(Pa/Pstd)(Tstd/Ta))-b]m = sampler slopeIC = I[Sqrt(Pa/Pstd)(Tstd/Ta)]b = sampler interceptI = chart responseI = chart responseQstd = standard flow rateTav = daily average temperatureIC = corrected chart responsePav = daily average pressureI = actual chart responsePav = daily average I (chart): 40M erage I (chart): 40Average Flow Calculation m3/minTa = actual temperature during calibration (deg K)1.35512821Pa = actual pressure during calibration (mm Hg)Average Flow Calculation in CFMTstd = 298 deg K47.84957709Pstd = 760 mm HgSample Time (Hrs): 1.0For subsequent calculation of sampler flow:Total Flow in m3/min	Test # 1 2 3 4	(in) 12.60 10.90 7.50 4.90	(m3/min) 1.785 1.660 1.377 1.113	(chart) 53.0 48.0 41.0 33.0	(corrected) 54.01 48.91 41.78 33.63	# o	Slope: 31.3098 Intercept: -2.0741 Corr. Coeff: 0.9975
Qstd = 1/m[Sqrt(H2O(Pa/Pstd)(Tstd/Ta))-b]m = sampler slopeIC = I[Sqrt(Pa/Pstd)(Tstd/Ta)]b = sampler interceptI = chart responseI = chart responseQstd = standard flow rateTav = daily average temperatureIC = corrected chart responsePav = daily average pressureI = actual chart responsePav = daily average pressureI = actual chart responseAverage I (chart): 40b = calibrator Qstd slopeAverage Flow Calculation m3/minb = calibrator Qstd intercept1.35512821Ta = actual pressure during calibration (deg K)Average Flow Calculation in CFMPa = actual pressure during calibration (mm Hg)47.84957709Tstd = 298 deg K47.84957709Pstd = 760 mm HgSample Time (Hrs): 1.0For subsequent calculation of sampler flow:Total Flow in m3/min	-						
b = calibrator Qstd interceptAverage Flow Calculation m3/minTa = actual temperature during calibration (deg K)1.35512821Pa = actual pressure during calibration (mm Hg)Average Flow Calculation in CFMTstd = 298 deg K47.84957709Pstd = 760 mm HgSample Time (Hrs): 1.0For subsequent calculation of sampler flow:Total Flow in m3/min	IC = I[Sqrt(Pa/Pst Qstd = standard f IC = corrected ch	td)(Tstd/Ta)] low rate art response	td/Ta))-b]		nculations	b = sampler interI = chart responsTav = daily average	rcept Se ge temperature
NOTE: Ensure calibration orifice has been certified within 12 months of use	m = calibrator Qa b = calibrator Qs Ta = actual tempe Pa = actual pressu Tstd = 298 deg K Pstd = 760 mm H For subsequent ca 1/m((I)[Sqrt(298/	std slope ttd intercept erature during calibra ure during calibra Ig alculation of samj Tav)(Pav/760)]-b	tion (mm Hg) pler flow:))			Averag Averag Sam T	e Flow Calculation m3/min 1.35512821 e Flow Calculation in CFM 47.84957709 ple Time (Hrs): 1.0 Fotal Flow in m3/min 81.30769259 Total Flow in CFM



			Site I	nformation				
Teetien			Cite TD:	Zones 2A a		Deter 12 Apre 22		
Location:				Kowloon Cu	litural	Date: 13-Apr-22		
Sampler: TE-5170			Serial No:	4340		Tech: CS Tang		
			Site (Conditions				
	Barometric Pre	essure (in Hg): 2	9.73		Corrected Pres	ssure (mm Hg): 755		
Temperature (deg F): 77					Temperature (deg K): 298			
Average Press. (in Hg): 29.73						erage (mm Hg): 755		
	Average	Temp. (deg F): 7	7		Average	Temp. (deg K): 298		
			Calibra	tion Orifice				
	Make:				Qstd Slope:			
Model: TE-5025A					Qstd Intercept:			
	Serial#:	3543			Date Certified:	20-Oct-21		
			Calibratio	on Informatic	on			
Plate or	H2O	Qstd	I	IC				
Test #	(in)	(m3/min)	(chart)	(corrected)		Linear Regression		
1	12.50	1.739	53.0	52.83		Slope: 31.3621		
2 3	10.70 7.70	1.609 1.365	48.0 41.0	47.85 40.87		Intercept: -1.9304 Corr. Coeff: 0.9971		
3 4	4.70	1.365	41.0 33.0	40.87				
5	2.80	0.822	23.0	22.93	# of Observations: 5			
			С	alculations				
std = 1/m[Sqrt(H2O(Pa/Pstd)(Ts	std/Ta))-b]	_		m = sampler slo	pe		
= I[Sqrt(Pa/Ps	std)(Tstd/Ta)]				b = sampler inte	ercept		
					I = chart response	se		
td = standard f	low rate				Tav = daily avera	age temperature		
= corrected ch	art response				Pav = daily avera	ge pressure		
actual chart re	esponse							
actual chall I						verage I (chart): 40		
= calibrator Q	= calibrator Qstd intercept					ge Flow Calculation m3/min		
= calibrator Q = calibrator Qs								
= calibrator Q = calibrator Qs = actual tempo	erature during cal			a = actual pressure during calibration (mm Hg)				
= calibrator Q = calibrator Qs = actual tempo = actual press	erature during cal ure during calibra				-	1.320179067 re Flow Calculation in CFM		
= calibrator Q = calibrator Qs = actual tempo = actual press td = 298 deg K	erature during cal ure during calibra K				-	te Flow Calculation in CFM 46.61552284		
= calibrator Q = calibrator Qs = actual temporest = actual pressont td = 298 deg K td = 760 mm H	erature during cal ure during calibra K Ig	ation (mm Hg)			Sam	te Flow Calculation in CFM 46.61552284 ple Time (Hrs): 1.0		
= calibrator Q = calibrator Qs = actual tempo = actual pressi td = 298 deg K td = 760 mm H r subsequent ca	erature during cal ure during calibra K Ig alculation of sam	ation (mm Hg) upler flow:			Sam	te Flow Calculation in CFM 46.61552284 ple Time (Hrs): 1.0 Total Flow in m3/min		
= calibrator Q = calibrator Qs = actual tempo = actual pressi td = 298 deg K td = 760 mm H or subsequent ca	erature during cal ure during calibra K Ig	ation (mm Hg) upler flow:			Sam	te Flow Calculation in CFM 46.61552284 ple Time (Hrs): 1.0 Total Flow in m3/min 79.210744		
= calibrator Q = calibrator Qs = actual tempo = actual pressi td = 298 deg K td = 760 mm H or subsequent ca	erature during cal ure during calibra K Ig alculation of sam	ation (mm Hg) upler flow:			Sam	te Flow Calculation in CFM 46.61552284 ple Time (Hrs): 1.0 Total Flow in m3/min		



			Site Ir	formation	
Locations	7 M 4 7			Zones 2A a	
Location:				Kowloon Cu 2009	
Sampler: TE-5170			Serial No:	5990	Tech: CS Tang
			Site C	Conditions	
	Barometric Pre	essure (in Hg): 3	0.03		Corrected Pressure (mm Hg): 763
	-	rature (deg F): 5			Temperature (deg K): 288
		Press. (in Hg): 3	0.03		Corrected Average (mm Hg): 763
	Average	Temp. (deg F): 5	9		Average Temp. (deg K): 288
			Calibra	tion Orifice	
	Make:	Tisch			Qstd Slope: 2.02434
		TE-5025A			Qstd Intercept: 0.00347
	Serial#:	3543			Date Certified: 20-Oct-21
			Calibratio	n Informatic	n
Plate or	H2O	Qstd	Ι	IC	
Test #	(in)	(m3/min)	(chart)	(corrected)	Linear Regression
1	12.60	1.785	53.0	54.01	Slope: 31.7800
2	10.70	1.645	48.0	48.91	Intercept: -2.5774
3	7.40	1.368	41.0	41.78	Corr. Coeff: 0.9964
4	4.80	1.101	33.0	33.63	
4 5	4.80 2.90	0.856	33.0 23.0	33.63 23.44	# of Observations: 5
			23.0		# of Observations: 5
5 d = 1/m[Sqrt(2.90 H2O(Pa/Pstd)(Ts	0.856	23.0	23.44	m = sampler slope
5 :d = 1/m[Sqrt(2.90 H2O(Pa/Pstd)(Ts	0.856	23.0	23.44	m = sampler slope b = sampler intercept
5 d = 1/m[Sqrt(= I[Sqrt(Pa/Ps	2.90 H2O(Pa/Pstd)(Ts td)(Tstd/Ta)]	0.856	23.0	23.44	 m = sampler slope b = sampler intercept I = chart response
5 d = 1/m[Sqrt(= I[Sqrt(Pa/Ps d = standard f	2.90 H2O(Pa/Pstd)(Ts std)(Tstd/Ta)] flow rate	0.856	23.0	23.44	 m = sampler slope b = sampler intercept I = chart response Tav = daily average temperature
5 d = 1/m[Sqrt(= I[Sqrt(Pa/Ps d = standard f = corrected ch	2.90 H2O(Pa/Pstd)(Ts std)(Tstd/Ta)] flow rate nart response	0.856	23.0	23.44	 m = sampler slope b = sampler intercept I = chart response
5 d = 1/m[Sqrt(= I[Sqrt(Pa/Ps d = standard f = corrected ch actual chart re	2.90 H2O(Pa/Pstd)(Ts std)(Tstd/Ta)] flow rate hart response esponse	0.856	23.0	23.44	 m = sampler slope b = sampler intercept I = chart response Tav = daily average temperature Pav = daily average pressure
5 d = 1/m[Sqrt(= I[Sqrt(Pa/Ps d = standard f = corrected ch actual chart re = calibrator Q	2.90 H2O(Pa/Pstd)(Ts std)(Tstd/Ta)] flow rate hart response esponse lstd slope	0.856	23.0	23.44	 m = sampler slope b = sampler intercept I = chart response Tav = daily average temperature Pav = daily average pressure Average I (chart): 40
5 td = 1/m[Sqrt(= I[Sqrt(Pa/Ps td = standard f = corrected ch actual chart re = calibrator Q = calibrator Q	2.90 H2O(Pa/Pstd)(Ts std)(Tstd/Ta)] flow rate hart response esponse lostd slope std slope std intercept	0.856 td/Ta))-b]	23.0	23.44	 m = sampler slope b = sampler intercept I = chart response Tav = daily average temperature Pav = daily average pressure Average I (chart): 40 Average Flow Calculation m3/min
5 td = 1/m[Sqrt(= I[Sqrt(Pa/Ps td = standard f = corrected ch actual chart re = calibrator Q = calibrator Q = actual tempo	2.90 H2O(Pa/Pstd)(Ts std)(Tstd/Ta)] flow rate hart response esponse pstd slope std slope std intercept erature during cal	0.856 td/Ta))-b] libration (deg K)	23.0	23.44	m = sampler slope b = sampler intercept I = chart response Tav = daily average temperature Pav = daily average pressure Average I (chart): 40 Average Flow Calculation m3/min 1.350916375
5 td = 1/m[Sqrt(= I[Sqrt(Pa/Ps td = standard f = corrected ch actual chart rc = calibrator Q = calibrator Q = actual temp = actual press	2.90 H2O(Pa/Pstd)(Ts std)(Tstd/Ta)] flow rate hart response esponse lystd slope std intercept erature during calibra	0.856 td/Ta))-b] libration (deg K)	23.0	23.44	 m = sampler slope b = sampler intercept I = chart response Tav = daily average temperature Pav = daily average pressure Average I (chart): 40 Average Flow Calculation m3/min 1.350916375 Average Flow Calculation in CFM
5 d = 1/m[Sqrt(= I[Sqrt(Pa/Ps d = standard f = corrected ch actual chart re = calibrator Qs = actual temp = actual press d = 298 deg K	2.90 H2O(Pa/Pstd)(Ts std)(Tstd/Ta)] flow rate hart response esponse estd slope std slope std intercept erature during calibra c	0.856 td/Ta))-b] libration (deg K)	23.0	23.44	m = sampler slope b = sampler intercept I = chart response Tav = daily average temperature Pav = daily average pressure Average I (chart): 40 Average Flow Calculation m3/min 1.350916375 Average Flow Calculation in CFM 47.70085721
5 id = 1/m[Sqrt(= I[Sqrt(Pa/Ps id = standard f = corrected ch actual chart re = calibrator Qs = actual temp = actual press d = 298 deg K d = 760 mm H	2.90 H2O(Pa/Pstd)(Ts std)(Tstd/Ta)] flow rate hart response esponse estd slope std slope std intercept erature during calibra K Ig	0.856 td/Ta))-b] libration (deg K) ation (mm Hg)	23.0	23.44	 m = sampler slope b = sampler intercept I = chart response Tav = daily average temperature Pav = daily average pressure Average I (chart): 40 Average Flow Calculation m3/min 1.350916375 Average Flow Calculation in CFM
5 td = 1/m[Sqrt(= I[Sqrt(Pa/Ps td = standard f = corrected ch actual chart re = calibrator Q = calibrator Q = actual temp = actual press d = 298 deg K d = 760 mm H	2.90 H2O(Pa/Pstd)(Ts std)(Tstd/Ta)] flow rate hart response esponse std slope std slope std intercept erature during calibra G Ig alculation of sam	0.856 td/Ta))-b] libration (deg K) ation (mm Hg) pler flow:	23.0	23.44	m = sampler slope b = sampler intercept I = chart response Tav = daily average temperature Pav = daily average pressure Average I (chart): 40 Average Flow Calculation m3/min 1.350916375 Average Flow Calculation in CFM 47.70085721 Sample Time (Hrs): 1.0 Total Flow in m3/min
5 td = 1/m[Sqrt(= I[Sqrt(Pa/Ps td = standard f = corrected ch = calibrator Q = calibrator Q = actual temp = actual temp = actual press td = 298 deg K cd = 760 mm H	2.90 H2O(Pa/Pstd)(Ts std)(Tstd/Ta)] flow rate hart response esponse estd slope std slope std intercept erature during calibra K Ig	0.856 td/Ta))-b] libration (deg K) ation (mm Hg) pler flow:	23.0	23.44	m = sampler slope b = sampler intercept I = chart response Tav = daily average temperature Pav = daily average pressure Average I (chart): 40 Average Flow Calculation m3/min 1.350916375 Average Flow Calculation in CFM 47.70085721 Sample Time (Hrs): 1.0 Total Flow in m3/min 81.05498252
5 td = 1/m[Sqrt(= I[Sqrt(Pa/Ps td = standard f = corrected ch = calibrator Q = calibrator Q = actual temp = actual temp = actual press td = 298 deg K cd = 760 mm H	2.90 H2O(Pa/Pstd)(Ts std)(Tstd/Ta)] flow rate hart response esponse std slope std slope std intercept erature during calibra G Ig alculation of sam	0.856 td/Ta))-b] libration (deg K) ation (mm Hg) pler flow:	23.0	23.44	m = sampler slope b = sampler intercept I = chart response Tav = daily average temperature Pav = daily average pressure Average I (chart): 40 Average Flow Calculation m3/min 1.350916375 Average Flow Calculation in CFM 47.70085721 Sample Time (Hrs): 1.0 Total Flow in m3/min



			Site li	nformation				
Location: AM4A Sampler: TE-5170			Zones 2A a Kowloon Cu 3998		-			
			Site (Conditions				
	Barometric Pro	essure (in Hg): 2	9.73		Corrected Pressure (mm Hg): 755			
	Tempe	erature (deg F): 7	7		Temperature (deg K): 298			
	Average	Press. (in Hg): 2	9.73					
	Average	Temp. (deg F): 7	7		Average Temp. (deg K): 298			
			Calibra	tion Orifice				
Make: Tisch					Qstd Slope: 2.02434			
		TE-5025A			Qstd Intercept: 0.00347			
	Serial#:	3543			Date Certified: 20-Oct-21			
			Calibratic	n Informatic	n			
Plate or	H2O	Qstd	I	IC				
Test #	(in)	(m3/min)	(chart)	(corrected)	Linear Regres			
1	12.60	1.746	53.0	52.83	Slope: 30.0			
2 3	10.80 7.50	1.616 1.347	48.0	47.85 40.87	Intercept: 0.16 Corr. Coeff: 0.99			
2	7.50	1.347	41.0	40.07		65		
Δ	4 50	1 043	22 0	32 89				
4 5	4.50 2.60	1.043 0.792	33.0 23.0	32.89 22.93				
			23.0	22.93	# of Observations: 5			
5	2.60	0.792	23.0		# of Observations: 5			
5 td = 1/m[Sqrt(2	2.60 (H2O(Pa/Pstd)(Ts	0.792	23.0	22.93	# of Observations: 5 m = sampler slope			
5 td = 1/m[Sqrt(2	2.60 (H2O(Pa/Pstd)(Ts	0.792	23.0	22.93	<pre># of Observations: 5 m = sampler slope b = sampler intercept</pre>			
5 d = 1/m[Sqrt() = I[Sqrt(Pa/Ps	2.60 H2O(Pa/Pstd)(Ts std)(Tstd/Ta)]	0.792	23.0	22.93	# of Observations: 5 m = sampler slope			
5 td = 1/m[Sqrt() = I[Sqrt(Pa/Ps td = standard f	2.60 H2O(Pa/Pstd)(Ts std)(Tstd/Ta)] flow rate	0.792	23.0	22.93	<pre># of Observations: 5 m = sampler slope b = sampler intercept I = chart response</pre>			
5 td = 1/m[Sqrt() = I[Sqrt(Pa/Ps td = standard f = corrected ch	2.60 (H2O(Pa/Pstd)(Ts std)(Tstd/Ta)] flow rate nart response	0.792	23.0	22.93	<pre># of Observations: 5 m = sampler slope b = sampler intercept I = chart response Tav = daily average temperature</pre>			
5 td = 1/m[Sqrt(= I[Sqrt(Pa/Ps td = standard f = corrected ch actual chart re	2.60 (H2O(Pa/Pstd)(Ts std)(Tstd/Ta)] flow rate hart response esponse	0.792	23.0	22.93	<pre># of Observations: 5 m = sampler slope b = sampler intercept I = chart response Tav = daily average temperature</pre>			
5 td = 1/m[Sqrt() = I[Sqrt(Pa/Ps td = standard f = corrected ch actual chart re = calibrator Q	2.60 (H2O(Pa/Pstd)(Ts std)(Tstd/Ta)] flow rate hart response esponse lstd slope	0.792	23.0	22.93	# of Observations: 5 m = sampler slope b = sampler intercept I = chart response Tav = daily average temperature Pav = daily average pressure	/min		
5 td = 1/m[Sqrt() = I[Sqrt(Pa/Ps td = standard f = corrected ch actual chart re = calibrator Q = calibrator Qs	2.60 (H2O(Pa/Pstd)(Ts std)(Tstd/Ta)] flow rate hart response esponse lstd slope	0.792 std/Ta))-b]	23.0	22.93	<pre># of Observations: 5 m = sampler slope b = sampler intercept I = chart response Tav = daily average temperature Pav = daily average pressure Average I (chart): 40 Average Flow Calculation m3/ 1.308912086</pre>			
5 td = 1/m[Sqrt() = I[Sqrt(Pa/Ps td = standard f = corrected ch actual chart re = calibrator Q = calibrator Q = actual tempo = actual presso	2.60 (H2O(Pa/Pstd)(Ts std)(Tstd/Ta)] flow rate hart response esponse ostd slope std slope std intercept erature during calibra	0.792 std/Ta))-b] libration (deg K)	23.0	22.93	<pre># of Observations: 5 m = sampler slope b = sampler intercept I = chart response Tav = daily average temperature Pav = daily average pressure Average I (chart): 40 Average Flow Calculation m3/ 1.308912086 Average Flow Calculation in C</pre>			
5 id = 1/m[Sqrt() = I[Sqrt(Pa/Ps) id = standard f = corrected ch actual chart re = calibrator Q = calibrator Qs = actual tempo = actual pressi d = 298 deg K	2.60 (H2O(Pa/Pstd)(Ts std)(Tstd/Ta)] flow rate hart response esponse 0std slope std slope std intercept erature during calibra X	0.792 std/Ta))-b] libration (deg K)	23.0	22.93	<pre># of Observations: 5 m = sampler slope b = sampler intercept I = chart response Tav = daily average temperature Pav = daily average pressure Average I (chart): 40 Average Flow Calculation m3/ 1.308912086 Average Flow Calculation in C 46.21768576</pre>			
5 id = 1/m[Sqrt() = I[Sqrt(Pa/Ps id = standard f = corrected ch actual chart re = calibrator Q = calibrator Qs = actual tempo = actual pressi d = 298 deg K d = 760 mm H	2.60 (H2O(Pa/Pstd)(Ts std)(Tstd/Ta)] flow rate hart response esponse 0std slope std slope std intercept erature during calibra X Hg	0.792 std/Ta))-b] libration (deg K) ation (mm Hg)	23.0	22.93	<pre># of Observations: 5 m = sampler slope b = sampler intercept I = chart response Tav = daily average temperature Pav = daily average pressure Average I (chart): 40 Average Flow Calculation m3/ 1.308912086 Average Flow Calculation in C 46.21768576 Sample Time (Hrs): 1.0</pre>			
5 td = 1/m[Sqrt() = I[Sqrt(Pa/Ps td = standard f = corrected ch actual chart re = calibrator Q = calibrator Q = actual tempo = actual press d = 298 deg K d = 760 mm H r subsequent ca	2.60 (H2O(Pa/Pstd)(Ts std)(Tstd/Ta)] flow rate hart response esponse lstd slope std slope std intercept erature during calibra K Ig alculation of sam	0.792 std/Ta))-b] libration (deg K) ation (mm Hg) pler flow:	23.0	22.93	<pre># of Observations: 5 m = sampler slope b = sampler intercept I = chart response Tav = daily average temperature Pav = daily average pressure Average I (chart): 40 Average Flow Calculation m3/ 1.308912086 Average Flow Calculation in O 46.21768576 Sample Time (Hrs): 1.0 Total Flow in m3/min</pre>			
5 td = 1/m[Sqrt() = I[Sqrt(Pa/Ps td = standard f = corrected ch actual chart re = calibrator Q = calibrator Q = actual tempo = actual press d = 298 deg K d = 760 mm H r subsequent ca	2.60 (H2O(Pa/Pstd)(Ts std)(Tstd/Ta)] flow rate hart response esponse 0std slope std slope std intercept erature during calibra X Hg	0.792 std/Ta))-b] libration (deg K) ation (mm Hg) pler flow:	23.0	22.93	<pre># of Observations: 5 m = sampler slope b = sampler intercept I = chart response Tav = daily average temperature Pav = daily average pressure Average I (chart): 40 Average Flow Calculation m3/ 1.308912086 Average Flow Calculation in O 46.21768576 Sample Time (Hrs): 1.0 Total Flow in m3/min 78.53472517</pre>			
5 td = 1/m[Sqrt() = I[Sqrt(Pa/Ps td = standard f = corrected ch = calibrator Q = calibrator Q = actual chart re = actual tempo = actual press td = 298 deg K td = 760 mm H	2.60 (H2O(Pa/Pstd)(Ts std)(Tstd/Ta)] flow rate hart response esponse lstd slope std slope std intercept erature during calibra K Ig alculation of sam	0.792 std/Ta))-b] libration (deg K) ation (mm Hg) pler flow:	23.0	22.93	<pre># of Observations: 5 m = sampler slope b = sampler intercept I = chart response Tav = daily average temperature Pav = daily average pressure Average I (chart): 40 Average Flow Calculation m3/ 1.308912086 Average Flow Calculation in O 46.21768576 Sample Time (Hrs): 1.0 Total Flow in m3/min</pre>			



			Site I	nformation			
Location: Sampler:				Zones 2A a Kowloon Cu 4344		Date: 19-Feb-22 Tech: CS Tang	
			Site (Conditions			
		essure (in Hg): 3 erature (deg F): 5	0.03			sure (mm Hg): 763 erature (deg K): 288	
	-	Press. (in Hg): 3			Corrected Average (mm Hg): 763		
Average Temp. (deg F): 59					Average	Temp. (deg K): 288	
			Calibra	tion Orifice			
	Make:				Qstd Slope: 2		
Model: TE-5025A Serial#: 3543					Qstd Intercept: 0 Date Certified: 2		
			Calibratic	on Informatic	n		
Plate or	H2O	Qstd	I	IC			
Test #	(in)	(m3/min)	(chart)	(corrected)		Linear Regression	
1	12.60	1.785	53.0	54.01		Slope: 29.6997	
2	10.90	1.660	48.0	48.91		Intercept: 0.5350	
3	7.60	1.386	41.0	41.78		Corr. Coeff: 0.9977	
4 5	4.60 2.50	1.078 0.794	33.0 23.0	33.63 23.44	# o	f Observations: 5	
			C	alculations			
std = 1/m[Sart(H2O(Pa/Pstd)(Ts	std/Ta))-b]		liouiutions	m = sampler slop	pe	
C = I[Sqrt(Pa/Ps)]		// 1			b = sampler inter		
					I = chart response		
std = standard f	low rate				Tav = daily average	ge temperature	
C = corrected ch	art response				Pav = daily average	ge pressure	
= actual chart re	esponse						
= calibrator Q	std slope				Av	verage I (chart): 40	
= calibrator Qs					Average	e Flow Calculation m3/min	
		libration (deg K)				1.34074924	
-	ure during calibra	ation (mm Hg)				e Flow Calculation in CFM	
$F_{\rm std} = 298 \text{deg K}$						47.34185566	
		1 (1			-	ple Time (Hrs): 1.0	
std = 760 mm H	For subsequent calculation of sampler flow:					Fotal Flow in m3/min	
std = 760 mm H or subsequent ca	or subsequent calculation of sampler flow: /m((I)[Sqrt(298/Tav)(Pav/760)]-b)					<u>00 4440544</u>	
std = 760 mm H or subsequent ca						80.4449544 Total Flow in CEM	
std = 760 mm H or subsequent ca						80.4449544 Total Flow in CFM 2840.51134	



			Site I	nformation				
Location: 2	λΜΕΛ		Site ID:	Zones 2A a Kowloon Cu		Date: 13-Apr-22		
			Serial No:		illurar	Tech: CS Tang		
Sampler: TE-5170						Tech: Co Tang		
				Conditions				
		essure (in Hg): 2				sure (mm Hg): 755		
Temperature (deg F): 77 Average Press. (in Hg): 29.73					Temperature (deg K): 298 Corrected Average (mm Hg): 755			
Average Temp. (deg F): 77								
	Average	Temp. (deg F): /	/		Average	Temp. (deg K): 298		
			Calibra	tion Orifice				
	Make:				Qstd Slope: 2			
		TE-5025A			Qstd Intercept:			
	Serial#:	3543			Date Certified: 2	20-Oct-21		
			Calibratic	n Informatic	n			
Plate or	H2O	Qstd	Ι	IC				
Test #	(in)	(m3/min)	(chart)	(corrected)		Linear Regression		
1	12.50	1.739	53.0	52.83		Slope: 30.8323		
2	10.80	1.616	48.0	47.85		Intercept: -1.2402		
3	7.80	1.374	41.0	40.87		Corr. Coeff: 0.9974		
4 5	4.70 2.70	1.066 0.807	33.0 23.0	32.89 22.93	# ~	f Observations: 5		
J	2.70	0.807			π 0.			
			Ca	alculations				
	H2O(Pa/Pstd)(Ts	std/Ta))-b]			m = sampler slop			
= I[Sqrt(Pa/Ps	td)(Tstd/Ta)]				b = sampler inter			
	a				I = chart response			
td = standard f					Tav = daily average			
= corrected ch					Pav = daily average	ge pressure		
actual chart re	-							
n = calibrator Qstd slope						rerage I (chart): 40		
-	-	111 (1 17)			Average	e Flow Calculation m3/min		
= calibrator Qs	a = actual temperature during calibration (deg K)					1.320480237 e Flow Calculation in CFM		
= calibrator Qs = actual tempe			Average	е вюж сяклияной ій СНИ				
= calibrator Qs = actual tempe = actual pressu	ure during calibra	ation (mm Hg)		std = 298 deg K				
= calibrator Qs = actual tempe = actual pressu td = 298 deg K	ure during calibra	ation (mm Hg)				46.62615715		
= calibrator Qs = actual tempe = actual pressu td = 298 deg K td = 760 mm H	ure during calibra K Ig				Sam	46.62615715 ple Time (Hrs): 1.0		
= calibrator Qs = actual tempe = actual pressu td = 298 deg K td = 760 mm H r subsequent ca	ure during calibra K Ig alculation of sam	pler flow:			Sam	46.62615715 ple Time (Hrs): 1.0 Fotal Flow in m3/min		
= calibrator Qs = actual tempe = actual pressu td = 298 deg K td = 760 mm H r subsequent ca	ure during calibra K Ig	pler flow:			Sam <u>r</u> T	46.62615715 ple Time (Hrs): 1.0 Cotal Flow in m3/min 79.22881419		
= calibrator Qs = actual tempe = actual pressu td = 298 deg K td = 760 mm H r subsequent ca	ure during calibra K Ig alculation of sam	pler flow:			Sam <u>r</u> T	46.62615715 ple Time (Hrs): 1.0 Fotal Flow in m3/min		



CERTIFICATE OF ACCREDITATION

This is to attest that

AQUALITY TESTCONSULT LIMITED

11A&B, KAI FONG GARDEN, PING CHE ROAD FANLING, HONG KONG

Calibration Laboratory CL-207

has met the requirements of AC204, *IAS Accreditation Criteria for Calibration Laboratories*, and has demonstrated compliance with ISO/IEC Standard 17025:2017, *General requirements for the competence of testing and calibration laboratories*. This organization is accredited to provide the services specified in the scope of accreditation.

Effective Date December 17, 2021

Expiration Date December 1, 2022



President

Visit www.iasonline.org for current accreditation information.

International Accreditation Service, Inc. 3060 Saturn Street, Suite 100, Brea, California 92821, U.S.A. | www.iasonline.org

AQUALITY TESTCONSULT LIMITED

Contact Name Lee Mei Yee

Contact Phone + 852-6309-2280

Accredited to ISO/IEC 17025:2017

Effective Date December 17, 2021

LIBRATION AND MEASURE	MENT CAPABILITY	(CMC)*
RANGE	UNCERTAINTY ^{1,2} (±)	CALIBRATION PROCEDURE AND/OR STANDARD EQUIPMENT USED
Dimens	ional	
0 mm to 300 mm	30 µm	Checker by comparison method (BS 887:1982)
1 mm to 1000 mm	280 µm	Reference Steel Rule by comparison method (BS 4372:1968)
0 mm to 50 mm	8 µm	Reference micrometer head by comparison method (BS 907:2008)
0.01 mm to 1 mm	8 µm	Reference Dial Gauge by comparison method (BS 957: 2008)
0 m to 5 m	1200 µm	Reference steel ruler by comparison method (BS 4035:1966)
Length: 0 mm to 160 mm	20 µm	Reference engineering square and Feeler Gauge (BS 939:2007)
Diameter: 0 mm to 200 mm Thickness: 1.5 mm Height: 0 mm to 300 mm	560 μm 100 μm 560 μm	Reference Caliper & Reference Steel ruler by direct measurement (Verification in accordance with in-house method for the dimensional requirements as specified CS1:1990 Vol.1 A4; CS1: 2010 Vol. 1, A5)
	RANGE Dimense 0 mm to 300 mm 1 mm to 1000 mm 1 mm to 50 mm 0 mm to 50 mm 0.01 mm to 1 mm 0.01 mm to 1 mm 0 m to 5 m Length: 0 mm to 160 mm Diameter: 0 mm to 200 mm Thickness: 1.5 mm	Length: Ο mm to 300 mm 30 μm 0 mm to 300 mm 30 μm 1 mm to 1000 mm 280 μm 0 mm to 50 mm 8 μm 0.01 mm to 1 mm 8 μm 0 m to 5 m 1200 μm Diameter: 0 mm to 160 mm Diameter: 560 μm Thickness: 1.5 mm 100 μm

* If information in this CMC is presented in non-SI units, the conversion factors stated in NIST Special Publication 811 "Guide for the Use of the International System of Units (SI)" apply.





Effective Date December 17, 2021 Page 2 of 5 IAS/CL/100-3

International Accreditation Service, Inc.

3060 Saturn Street, Suite 100, Brea, California 92821, U.S.A. | www.iasonline.org

MEASURED QUANTITY or DEVICE TYPE CALIBRATED	RANGE	UNCERTAINTY ^{1,2} (±)	CALIBRATION PROCEDURE AND/OR STANDARD EQUIPMENT USED
Tamping rod ³	Diameter: 0 mm to 16 mm	600 µm	Reference steel ruler & Reference Caliper by direct
	Length: 600 mm	950 µm	measurement (Verification in accordance with in-house method for the dimensional requirements as specified CS1:1990 Vol.1 A5; CS1: 2010 Vol. 1, A6)
Cube mould ³	(Max dimensions 150 mm per side)		Reference Caliper, straight edge & feeler gauge by
	Dimension	50 µm	direct measurement. (Verification in accordance with in-house method for the
	Flatness	10 µm	dimensional requirements as specified in BS1881: Part
	Perpendicularity	10 µm	108:1983; CS1:1990 Vol1, A21; CS1:2010 Vol 1, A25;
	Parallelism	50 µm	BS EN 12390-2:2000)
Compacting Bar ³	Ramming Face: 25 mm	100 µm	Reference Caliper & Steel ruler by direct measurement.
	Length: 380 mm	560 µm	(Verification in accordance with in-house method for the
	Weight: 1.8 kg	1 g	dimensional & mass requirements as specified in BS 1881: Part 105:1984 Cl 3.3; CS1:1990 Vol 2, E3 CS1:2010 Vol 1, A15.3; BS EN 12350 -5:2000 Cl 4.3.)
Covermeter	20 mm to 103 mm	2.9 mm	Reference concrete block (Verification in accordance with in-house method for the dimensional requirements as specified in BS 1881- 204:1988 CI.6.4- Method C)
Flow table ³	15 kg to 17 kg 1 mm up to 71 mm	12 g 600 μm	Weighing Balance, Reference caliper & Reference steel ruler by direct measurement
Test Sieve ³	4 mm to 50 mm	50 µm	Reference Caliper by direct measurement
	Mechar	nical	
Force Measuring Machine ³ (Compression Mode)		0.4 %	Reference Load cell by direct measurement BS 1610: Part 1:1985; BS 1610: Part 1:1992; BS EN ISO 12390-4:2000 Annex B; BS EN ISO 7500-1:2004





Effective Date December 17, 2021 Page 3 of 5 IAS/CL/100-3

International Accreditation Service, Inc.

3060 Saturn Street, Suite 100, Brea, California 92821, U.S.A. | www.iasonline.org

MEASURED QUANTITY or DEVICE TYPE CALIBRATED	RANGE	UNCERTAINTY ^{1,2} (±)	CALIBRATION PROCEDURE AND/OR STANDARD EQUIPMENT USED
Laser Dust Meter ³	Dust particles 0.001 mg/m ³ to 10.00 mg/m ³	0.9 mg/m³	By comparison method by using reference laser dust meter
Rebound Hammer ³	80 unit (hardness)	1.6 rebound count	Reference Rebound count by comparison method. BS1881: Part 202:1986; BS EN 12504-2:2001; BS EN 12504-2:2012
Mass (F2 class and coarser)	0 g to 200 g 200 g to 5 kg 5 kg to 10 kg 10 kg to 50 kg	1.3 mg 0.5 g 0.88 g 3 g	Standard Weight E2/ F1 Class & Weighing Balances by comparison method (OIML-R-111)
Weighing Scale & Balance ³	0 g to 200 g 0 kg to 5 kg 0 kg to 50 kg	0.8 mg 0.13 g 7.7 g	Standard weight of E2/F1 Grade by direct measurement (OIML-R-111)
Volumetric Glassware	1 mL to 100 mL 100 mL to 1000 mL	0.004 mL 0.09 mL	Standard weight E2 Class, Weighing Balances & Distilled water by gravimetric method
	Ther	mal	
Digital/Liquid in Glass Thermometers & RTD/ Thermocouples with or without Indicators	15 °C to 55 °C 55 °C to 95 °C	0.4 °C 0.9 °C	Water Baths, Reference Sensor and Indictor by Comparison Method (OIML R133)
Curing Tank ³	(Calibration at 20 °C & 27 °C @ 30 min) 20 °C Temperature distribution 27 °C Temperature distribution Efficiency of circulation	0.4 °C 0.8 °C 5 s	Reference Temperature datalogger by Mapping Method & Reference Stop Watch (Verification in accordance with in-house method for the Temp & Time requirements as specified in BS1881-111:1983 CS1:1990 Vol 1 App A24 CS1:2010 Vol 1 App A28 BE EN 12390-2:2000
Oven ³	40.0 °C to 180.0 °C	1.5 °C	Reference Temperature datalogger by Mapping Method (AS 2853:1986)
Furnace ³	200 °C to 1300 °C	6 °C	Reference Thermocouple with Indicator By single point Calibration (AS 2853:1986)
Water bath ³	15 °C to 95 °C	0.2 °C	Reference Temperature datalogger by Mapping Method (AS 2853:1986)





International Accreditation Service, Inc.

3060 Saturn Street, Suite 100, Brea, California 92821, U.S.A. | www.iasonline.org

MEASURED QUANTITY or DEVICE TYPE CALIBRATED	RANGE	UNCERTAINTY ^{1,2} (±)	CALIBRATION PROCEDURE AND/OR STANDARD EQUIPMENT USED
	Time and Fi	requency	
Stop Watch / Timer ³	0 s to 3600 s 0 s to 21600 s (6 hours) 0 s to 86400 s (24 hours)	0.2 s 0.6 s 0.61 s	Reference stop watch
Grout Flow Cone ³	7 s to 9 s	0.2 s	Reference stop watch by direct method (ASTM C939-10 Cl.9)

¹The uncertainty covered by the Calibration and Measurement Capability (CMC) is expressed as the expanded uncertainty having a coverage probability of approximately 95 %. It is the smallest measurement uncertainty that a laboratory can achieve within its scope of accreditation when performing calibrations of a best existing device. The measurement uncertainty reported on a calibration certificate may be greater than that provided in the CMC due to the behavior of the calibration item and other factors that may contribute to the uncertainty of a specific calibration.

²When uncertainty is stated in relative terms (such as percent, a multiplier expressed as a decimal fraction or in scientific notation), it is in relation to instrument reading or instrument output, as appropriate, unless otherwise indicated.

³Also available as site calibration. Note that actual measurement uncertainties achievable at a customer's site can normally be expected to be larger than the uncertainties listed on this Scope of Accreditation





FAQ / Information

Mutual Recognition Arrangements (MRA) / Multilateral Recognition Arrangements (MLA)

Mutual Recognition Arrangement (MRA) Partners for HOKLAS 🔨

Every effort is made to promote acceptance of test data from accredited laboratories, both internationally and locally. HKAS has concluded mutual recognition arrangements with accreditation bodies listed below by being one of the signatories of the <u>International Laboratory Accreditation</u> <u>Cooperation Mutual Recognition Arrangement (ILAC MRA)</u> and the <u>Asia Pacific Accreditation Cooperation</u> <u>Mutual Recognition Arrangement (APAC MRA)</u> for testing, calibration, medical testing, Proficiency Testing Providers (PTP) and Reference Material Producers (RMP). Click <u>here</u> to view the up-to-date signatories of ILAC and <u>here</u> to access the up-to-date signatories of APAC.

Visitors checking the names, logos and accreditation symbols shown on an endorsed certificate or report should note that some of our MRA partners may have their names, logos or accreditation symbols changed recently and test reports or certificates endorsed by displaying their old accreditation symbols may still be valid during the change-over period. For details, please visit their websites or contact them directly.

» Mutual Recognition Arrangement (MRA) Partners for HOKLAS

HKAS MRA partners will recognise HOKLAS endorsed test certificates as having the same technical validity as certificates endorsed by their respective schemes.

Multilateral Recognition Arrangements (MLA) for HKCAS 🔨

HKAS has been a signatory of <u>Asia Pacific Accreditation Cooperation Mutual Recognition Arrangement</u> (<u>APAC MRA</u>) for Quality Management System (QMS), Environmental Management System (EMS), Food Safety Management System (FSMS), Energy Management System (EnMS), Occupational Health and Safety Management System (OHSMS) certifications, product certifications, and Greenhouse Gas (GHG) validation and verification.

HKAS has also been a signatory of the <u>International Accreditation Forum Multilateral Recognition</u> <u>Arrangement (IAF MLA)</u> for Quality Management System (QMS), Environmental Management System (EMS), Food Safety Management System (FSMS), Energy Management System (EnMS), Occupational Health and Safety Management System (OHSMS) certifications, product certifications, and Greenhouse Gas (GHG) validation and verification.

Click <u>here</u> to view the up-to-date signatories of IAF and <u>here</u> to access the up-to-date signatories of APAC.

» Mutual / Multilateral Recognition Arrangements (MRA / MLA) Partners for HKCAS

Mutual Recognition Arrangement (MRA) Partners for HKIAS <

HKAS has concluded mutual recognition arrangements with accreditation bodies listed below by being one of the signatories of the International Laboratory Accreditation Cooperation Mutual Recognition Arrangement (ILAC MRA) and Asia Pacific Accreditation Cooperation Mutual Recognition Arrangement (APAC MRA) for inspection. Click here to view the up-to-date signatories of ILAC and here to access the up-to-date signatories of APAC.

HKAS MRA partners will recognise HKIAS endorsed inspection reports or certificates having the same technical validity as reports or certificates endorsed by their respective schemes.

» Mutual Recognition Arrangement (MRA) Partners for HKIAS

🕤 back

Economy	Logo	Name of Partner	URL	Test Area
United States of America	IAS INTERNATIONAL ACCREDITATION SERVICE*	International Accreditation Service Inc. (IAS)	www.iasonline.org	Calibration, Non-medical Testing
United States of America	galvn	National Voluntary Laboratory Accreditation Program (NVLAP)	www.nist.gov/nvlap	Calibration, Non-medical Testing
United States of America	PILA	Perry Johnson Laboratory Accreditation, Inc. (PJLA)	www.pjlabs.com	Calibration, Medical Testing, Reference Material Producer, Non-medical Testing
Uruguay	ORGANISMO URUGUANO DE ACREDITACION	Organismo Uruguayo de Acreditación (OUA)	www.organismouruguayo deacreditacion.org	Calibration, Non-medical Testing
Viet Nam		Accreditation Office for Standards Conformity Assessment Capacity (AOSC)	aosc.vn/	Calibration, Medical Testing, Non-medical Testing
Viet Nam		Bureau of Accreditation (BoA)	www.boa.gov.vn	Calibration, Medical Testing, Non-medical Testing

Hong Kong Laboratory Accreditation Scheme (HOKLAS) - Mutual Recognition Arrangement (MRA) Partners

AQuality

東恒測試顧問有限公司

AQUALITY TESTCONSULT LIMITED

香港新界粉嶺坪董路啟芳園11A&11B號

No. 11A&B, KAI FONG GARDEN, PING CHE ROAD, FANLING, NEW TERRITORIES, HONG KONG TEL : 852-3582-9589 FAX : 852-2674-1177 EMAIL : cal.aqtl@gmail.com WEBSITE: www.aqtlgroup.com

	CERTIFICATE OF CALIBRATION
Report Number	: 210918MCA-126F
Date of Report	: 21-Sep-21
Page Number	: 1 of 2
Customer *	: Apex Testing & Certification Ltd.
Customer Address*	: Unit D6A, 10/F, TML Tower, 3 Hoi Shing Road, Tsuen Wan, N.T., HK
Customers Ref. *	: A005
Item Under Calibration (IUC)	*
Equipment No.	: N/A
Manufacturer	· Sibata Scientific Technology Ltd

Equipment No.	$\cdot 1$ V/A
Manufacturer	: Sibata Scientific Technology Ltd
Model No.	: LD-3B
Serial No.	: 235811
Scale Division	: 0.001 mg/m3
Range	: 0.001 to 1 mg/m3
Condition of Item	: Normal
- Dessired	. 10 Car 01

Date Item Received	: 18	8-Sep-21		
Date Calibrated	: 18	8-Sep-21		
Calibration Location	: A	Quality Ca	alibration Lab.	
Date of Next Calibration	:17	-Sep-22		
Calibrated By	: Je	ssica Liu		
Test Environment				
Ambient Temperature	:	28.3	°C to	33.2
Relative Humidity	:	55	% to	79

Calibration Results

Reference True Reading (mg/m3)	Average IUC Reading (mg/m^3)	Correction (mg/m ³)	Error of IUC Reading (%)	Expanded Uncertainty (mg/m ³)	Coverage Factor K
0.158	0.167	-0.008	5.1%	0.020	2.0
5.164	5.647	-0.484	8.5%	0.463	2.0
10.100	11.141	-1.041	9.3%	0.904	2.0

<u>Remarks</u>

- 1. * Denotes information supplied by customer.
- 2. The results relate only to the items calibrated.
- 3. The results apply to the items as received.

:

- 4. Correction = Average of (Ref reading IUC reading)
- 5. The technical requirement of laser dust meter. +/- 20% error for the particles concentration.

°C %

Approved by:

LEE Mei Yee, Julia Managing Director

The results shown in this certificate are metrologically traceable to the International System of Units (SI) or recognised measurement standards. The certificate shall not be reproduced except in full without approval of the laboratory.



AQuality AQUALITY TESTCONSULT LIMITED

香港新界粉嶺坪黃路啟芳園11A&11B號

No. 11A&11B, KAI FONG GARDEN, PING CHE ROAD, FANLING, NEW TERRITORIES, HONG KONG TEL: 852-3582-9589 FAX: 852-2674-1177 EMAIL: cal.aqtl@gmail.com WEBSITE: www.aqtlgroup.com

|--|

Report Number	: 210918MCA-126F
Date of Report	: 21-Sep-21
Page Number	: 2 of 2
Customer *	: Apex Testing & Certification Ltd.
Customers Ref. *	: A005

Details of Calibration

- 1. The calibration was performed in accordance with AQuality Testconsult Procedure Number ENV-L-003 (in-house method), by comparison with the laboratory's reference equipment which have traceable international standards of measurement.
- 2. The item under calibration (IUC) was allowed to stabilize in the laboratory for 0.25 hour before commencement of calibration.
- 3. A set of readings were made at each calibration concentration. The values quoted in the results are the average of each set of readings.
- 4. The values given in this calibration certificate only relate to the values measured at the time of calibration. Any uncertainties quoted do not include allowance for the capabiliy of any other laboratory to repeat the measurement. The uncertainty quoted relate only to item at time of calibration. AQuality Testconsult Limited is not liable for any loss or damage resulting from the use of this equipment.
- 5. The identification, calibration certificate numbers for the reference equipment used were as follows :

Equipment Number	Certificate Number	Description
CH-LDM-1	HBW202001563	粉尘测试仪

6. Copies of the Calibration certificates of the reference equipment used in this calibration may be obtained from AQuality Testconsult Limited, if necessary.

- End of Report -



東恒測試顧問有限公司 AQUALITY TESTCONSULT LIMITED 香港新界粉嶺坪輋路啟芳園11A&11B號

No. 11A&11B, KAI FONG GARDEN, PING CHE ROAD, FANLING, N.T., HONG KONG

CERTIFICATE OF CALIBRATION

Apex Testing & Certification Ltd.	Test Report No.	210918MCA-126F
Unit D6A 10/E TML Tower 2 Hoi Shing	Date of Issue	21-Sep-21
Unit D6A, 10/F, TML Tower, 3 Hoi Shing	Date of Testing	18-Sep-21
Road, Tsuen Wan, N.T., HK	Page	1 of 1

Item for Calibration

Description	: Laser Dust Monitor
Manufacturer	: Sibata Scientific Technology Ltd
Model No.	: LD-3B
Serial No.	: 235811

Standard Equipment

Description	:	High Volume Sampler / Calibration Orifice
Manufacturer	:	Tisch Environmental, Inc.
Model No.	:	TE-5170 / TE-5025A
Serial No.		3476 / 3543
Last Calibration	:	17-SEP-21 / 2-Nov-20

	T: Mean Temp Mean		Concentration Standard	Concentration Calibrated	
Date	Time	Ĩ	Pressure	Equipment	Equipment
		(°C) (hPa)	(mg/m3)	(mg/m3)	
18-Sep-21	19:00	30.8	1011.1	0.0613	0.0616
18-Sep-21	20:05	30.8	1011.1	0.0587	0.0586
18-Sep-21	21:10	30.8	1011.1	0.0596	0.0600

By Linear Regression of	Y or X	0.064				
Slope (K-factor)	: 1.1031	0.062		y = 1.1031x R ² = 0.9		
Correlation Coefficient	: 0.9804	0.06		K = 0.9		
Validity of Calibration	: 17-Sep-22	0.058			•	
·		0.056				
		0.054				
		0.052				
		0.05	0.045 0	0.05 0.055	5 0.06	0.065
Recorded by	: Jessica Liu	Signature	Jessin Mary	I	Date: <u>18</u>	3-Sep-21

Checked by

Signature:

S Tang

:

Date: 18-Sep-21

AQuality

東恒測試顧問有限公司

AQUALITY TESTCONSULT LIMITED

香港新界粉嶺坪董路啟芳園11A&11B號

No. 11A&B, KAI FONG GARDEN, PING CHE ROAD, FANLING, NEW TERRITORIES, HONG KONG TEL : 852-3582-9589 FAX : 852-2674-1177 EMAIL : cal.aqtl@gmail.com WEBSITE: www.aqtlgroup.com

	CERTIFICATE OF CALIBRATION
Report Number	: 210918MCA-123F
Date of Report	: 21-Sep-21
Page Number	: 1 of 2
Customer *	: Apex Testing & Certification Ltd.
Customer Address*	: Unit D6A, 10/F, TML Tower, 3 Hoi Shing Road, Tsuen Wan, N.T., HK
Customers Ref. *	: A005
Item Under Calibration (IUC)	*
Equipment No.	: N/A
Manufacturer	: Sibata Scientific Technology Ltd
Model No.	: LD-3B
Serial No.	: 336338
Scale Division	: 0.001 mg/m3

Condition of Item	: No	rmal			
Date Item Received Date Calibrated Calibration Location Date of Next Calibration Calibrated By	: 18-Sep-21 : 18-Sep-21 : AQuality Calibration Lab. : 17-Sep-22 : Jessica Liu				
Test Environment					
Ambient Temperature	:	28.3	°C to	33.2	°C
Relative Humidity	:	55	% to	79	%

: 0.001 to 1 mg/m3

Calibration Results

Range

Reference True Reading (mg/m3)	Average IUC Reading (mg/m^3)	Correction (mg/m ³)	Error of IUC Reading (%)	Expanded Uncertainty (mg/m ³)	Coverage Factor K
0.158	0.168	-0.010	5.7%	0.026	2.0
5.164	5.562	-0.398	7.1%	0.462	2.0
10.100	10.936	-0.837	7.6%	0.905	2.0

Remarks

- 1. * Denotes information supplied by customer.
- 2. The results relate only to the items calibrated.
- 3. The results apply to the items as received.

:

- 4. Correction = Average of (Ref reading IUC reading)
- 5. The technical requirement of laser dust meter. +/- 20% error for the particles concentration.

Approved by:

LEE Mei Yee, Julia Managing Director

The results shown in this certificate are metrologically traceable to the International System of Units (SI) or recognised measurement standards. The certificate shall not be reproduced except in full without approval of the laboratory.



AQuality AQUALITY TESTCONSULT LIMITED

香港新界粉嶺坪黃路啟芳園11A&11B號

No. 11A&11B, KAI FONG GARDEN, PING CHE ROAD, FANLING, NEW TERRITORIES, HONG KONG TEL: 852-3582-9589 FAX: 852-2674-1177 EMAIL: cal.aqtl@gmail.com WEBSITE: www.aqtlgroup.com

CERTIFICATE OF	CALIBRATION

Report Number	: 210918MCA-123F
Date of Report	: 21-Sep-21
Page Number	: 2 of 2
Customer *	: Apex Testing & Certification Ltd.
Customers Ref. *	: A005

Details of Calibration

- 1. The calibration was performed in accordance with AQuality Testconsult Procedure Number ENV-L-003 (in-house method), by comparison with the laboratory's reference equipment which have traceable international standards of measurement.
- 2. The item under calibration (IUC) was allowed to stabilize in the laboratory for 0.25 hour before commencement of calibration.
- 3. A set of readings were made at each calibration concentration. The values quoted in the results are the average of each set of readings.
- 4. The values given in this calibration certificate only relate to the values measured at the time of calibration. Any uncertainties quoted do not include allowance for the capabiliy of any other laboratory to repeat the measurement. The uncertainty quoted relate only to item at time of calibration. AQuality Testconsult Limited is not liable for any loss or damage resulting from the use of this equipment.
- 5. The identification, calibration certificate numbers for the reference equipment used were as follows :

Equipment Number	Certificate Number	Description
CH-LDM-1	HBW202001563	粉尘测试仪

6. Copies of the Calibration certificates of the reference equipment used in this calibration may be obtained from AQuality Testconsult Limited, if necessary.

- End of Report -



東恒測試顧問有限公司 AQUALITY TESTCONSULT LIMITED 香港新界粉嶺坪輋路啟芳園11A&11B號

No. 11A&11B, KAI FONG GARDEN, PING CHE ROAD, FANLING, N.T., HONG KONG

CERTIFICATE OF CALIBRATION

Apex Testing & Certification Ltd.	Test Report No.	210918MCA-123F
Unit DCA 10/E TMU Towar 2 Uni Shina	Date of Issue	21-Sep-21
Unit D6A, 10/F, TML Tower, 3 Hoi Shing	Date of Testing	18-Sep-21
Road, Tsuen Wan, N.T., HK	Page	1 of 1

Item for Calibration

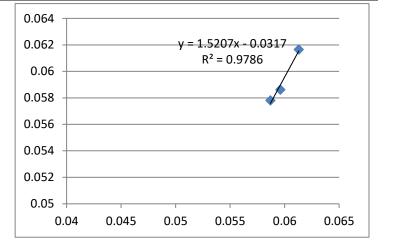
Description	: Laser Dust Monitor	
Manufacturer	Sibata Scientific Technology Ltd	
Model No.	: LD-3B	
Serial No.	: 336338	

Standard Equipment

Description	: High Volume Sampler / Calibration Orifice
Manufacturer	: Tisch Environmental, Inc.
Model No.	: TE-5170 / TE-5025A
Serial No.	3476 / 3543
Last Calibration	: 17-SEP-21 / 2-Nov-20
Lust Cultorution	

Date	Time	Mean Temp	Mean Pressure	Concentration Standard Equipment	Concentration Calibrated Equipment
		(°C)	(hPa)	(mg/m3)	(mg/m3)
18-Sep-21	19:00	30.8	1011.1	0.0613	0.0617
18-Sep-21	20:05	30.8	1011.1	0.0587	0.0578
18-Sep-21	21:10	30.8	1011.1	0.0596	0.0586

By Linear Regression of Y or X					
Slope (K-factor) :	1.5207				
Correlation Coefficient :	0.9786				
Validity of Calibration :	17-Sep-22				



Recorded by	:	Jessica Liu	Signature:	Jeasin	Date:	18-Sep-21
Checked by	:	S Tang	Signature:	Trug	Date:	18-Sep-21

AQuality

東恒測試顧問有限公司

AQUALITY TESTCONSULT LIMITED

香港新界粉嶺坪輩路啟芳園11A&11B號

No. 11A&B, KAI FONG GARDEN, PING CHE ROAD, FANLING, NEW TERRITORIES, HONG KONG TEL : 852-3582-9589 FAX : 852-2674-1177 EMAIL : cal.aqtl@gmail.com WEBSITE: www.aqtlgroup.com

	CERTIFICATE OF CALIBRATION
Report Number	: 210918MCA-125F
Date of Report	: 21-Sep-21
Page Number	: 1 of 2
Customer *	: Apex Testing & Certification Ltd.
Customer Address*	: Unit D6A, 10/F, TML Tower, 3 Hoi Shing Road, Tsuen Wan, N.T., HK
Customers Ref. *	: A005
Item Under Calibration (IUC) ³	*
Equipment No.	: N/A
Manufacturer	: Sibata Scientific Technology Ltd
Model No.	: LD-3B
Serial No.	: 567188
Scale Division	: 0.001 mg/m3
Range	: 0.001 to 1 mg/m3

Condition of Item	: No	ormal	-		
Date Item Received Date Calibrated Calibration Location Date of Next Calibration	: 18 : A	8-Sep-21 8-Sep-21 Quality Ca 7-Sep-22	alibration Lab.		
Calibrated By	: Je	ssica Liu			
Test Environment					
Ambient Temperature	:	28.3	°C to	33.2	°C
Relative Humidity	:	55	% to	79	%

Calibration Results

Referen True Rea (mg/m	ading	Average IUC Reading (mg/m^3)	Correction (mg/m ³)	Error of IUC Reading (%)	Expanded Uncertainty (mg/m ³)	Coverage Factor K
0.158		0.167	-0.008	4.9%	0.023	2.0
5.164		5.693	-0.530	9.3%	0.463	2.0
10.100)	11.045	-0.945	8.6%	0.905	2.0

Remarks

- 1. * Denotes information supplied by customer.
- 2. The results relate only to the items calibrated.
- 3. The results apply to the items as received.

:

- 4. Correction = Average of (Ref reading IUC reading)
- 5. The technical requirement of laser dust meter. +/- 20% error for the particles concentration.

Approved by:

LEE Mei Yee, Julia Managing Director

The results shown in this certificate are metrologically traceable to the International System of Units (SI) or recognised measurement standards. The certificate shall not be reproduced except in full without approval of the laboratory.



AQuality AQUALITY TESTCONSULT LIMITED

香港新界粉嶺坪黃路啟芳園11A&11B號

No. 11A&11B, KAI FONG GARDEN, PING CHE ROAD, FANLING, NEW TERRITORIES, HONG KONG TEL: 852-3582-9589 FAX: 852-2674-1177 EMAIL: cal.aqtl@gmail.com WEBSITE: www.aqtlgroup.com

|--|

Report Number	: 210918MCA-125F
Date of Report	: 21-Sep-21
Page Number	: 2 of 2
Customer *	: Apex Testing & Certification Ltd.
Customers Ref. *	: A005

Details of Calibration

- 1. The calibration was performed in accordance with AQuality Testconsult Procedure Number ENV-L-003 (in-house method), by comparison with the laboratory's reference equipment which have traceable international standards of measurement.
- 2. The item under calibration (IUC) was allowed to stabilize in the laboratory for 0.25 hour before commencement of calibration.
- 3. A set of readings were made at each calibration concentration. The values quoted in the results are the average of each set of readings.
- 4. The values given in this calibration certificate only relate to the values measured at the time of calibration. Any uncertainties quoted do not include allowance for the capabiliy of any other laboratory to repeat the measurement. The uncertainty quoted relate only to item at time of calibration. AQuality Testconsult Limited is not liable for any loss or damage resulting from the use of this equipment.
- 5. The identification, calibration certificate numbers for the reference equipment used were as follows :

Equipment Number	Certificate Number	Description
CH-LDM-1	HBW202001563	粉尘测试仪

6. Copies of the Calibration certificates of the reference equipment used in this calibration may be obtained from AQuality Testconsult Limited, if necessary.

- End of Report -



東恒測試顧問有限公司 AQUALITY TESTCONSULT LIMITED 香港新界粉嶺坪輋路啟芳園11A&11B號

No. 11A&11B, KAI FONG GARDEN, PING CHE ROAD, FANLING, N.T., HONG KONG

CERTIFICATE OF CALIBRATION

Apex Testing & Certification Ltd.	Test Report No.	210918MCA-125F
Unit D6A 10/E TML Tower 2 Hoi	Date of Issue	21-Sep-21
Unit D6A, 10/F, TML Tower, 3 Hoi Shing Road, Tsuen Wan, N.T., HK	Date of Testing	18-Sep-21
	Page	1 of 1

Item for Calibration

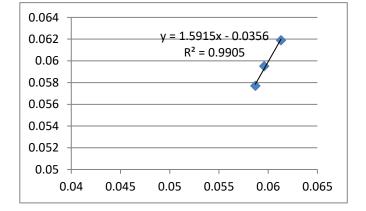
Description	: Laser Dust Monitor
Manufacturer	: Sibata Scientific Technology Ltd
Model No.	: LD-3B
Serial No.	: 567188


Standard Equipment

Description	: High Volume Sampler / Calibration Orifice
Manufacturer	: Tisch Environmental, Inc.
Model No.	: TE-5170 / TE-5025A
Serial No.	3476 / 3543
Last Calibration	: 17-SEP-21 / 2-Nov-20

Date	Time	Mean Temp	Mean Pressure	Concentration Standard Equipment	Concentration Calibrated Equipment
		(°C)	(hPa)	(mg/m3)	(mg/m3)
18-Sep-21	19:00	30.8	1011.1	0.0613	0.0619
18-Sep-21	20:05	30.8	1011.1	0.0587	0.0577
18-Sep-21	21:10	30.8	1011.1	0.0596	0.0595

By Linear Regression of Y or X							
Slope (K-factor) :	1.5915						
Correlation Coefficient :	0.9905						
Validity of Calibration :	17-Sep-22						







综合試驗有限公司 SOILS & MATERIALS ENGINEERING CO., LTD. 香港新界葵涌水基路22-24號好爸爸創科大廈



Good Ba Ba Hitech Building, Nos. 22-24 Wing Kei Road, Kwai Chung, New Territories, Hong Kong Tel: (852) 2873 6860 Fax: (852) 2555 7533 E-mail: smec@cigismec.com Website: www.cigismec.com

CERTIFICATE OF CALIBRATION

Certificate No.:	21CA0928 03-05		Page	1	of	2
Item tested						
Description: Manufacturer: Type/Model No.: Serial/Equipment No.: Adaptors used:	Sound Level Mete Hangzhou Aihua I AWA5661 301135 -	er (Class 1) , Instruments Co., Ltd , , ,	Microphone - AWA14425 15338 -			
Item submitted by						
Customer Name: Address of Customer: Request No.: Date of receipt:	Apex Testing & C Unit D6A, 10/F, T - 28-Sep-2021		g Road, Tsuen Wan, N.T.			
Date of test:	04-Oct-2021					
Reference equipment	used in the calib	oration				
Description: Multi function sound calibrator Signal generator	Model: B&K 4226 DS 360	Serial No. 2288444 61227	Expiry Date: 23-Aug-2022 31-Dec-2021		Traceal CIGISME CEPREI	
Ambient conditions						
Temperature: Relative humidity:	22 ± 1 °C 55 ± 10 % 1005 ± 5 hPa					

- 1, The Sound Level Meter has been calibrated in accordance with the requirements as specified in BS 7580: Part 1: 1997 and the lab calibration procedure SMTP004-CA-152.
- 2, The electrical tests were performed using an electrical signal substituted for the microphone which was removed and replaced by an equivalent capacitance within a tolerance of ±20%.
- 3, The acoustic calibration was performed using an B&K 4226 sound calibrator and corrections was applied for the difference between the free-field and pressure responsess of the Sound Level Meter.

Test results

This is to certify that the Sound Level Meter conforms to BS 7580: Part 1: 1997 for the conditions under which the test was performed.

Details of the performed measurements are presented on page 2 of this certificate.

Actual Measurement data are documented on worksheets.

Approved Signatory: 06-Oct-2021 **Company Chop:** 0 Date: Feng Junqi

Comments: The results reported in this certificate refer to the condition of the instrument on the date of calibration and carry no implication regarding the long-term stability of the instrument. The results apply to the item as received.

© Soils & Materials Engineering Co., Ltd.

Form No.CARP152-1/Issue 1/Rev.C/01/02/2007

HKAS has accredited this laboratory (Reg. No. HOKLAS 028) under HOKLAS for specific calibration activities as listed in the HOKLAS directory of accredited laboratories. The results shown in this certificate are traceable to the International System of Units (SI) or recognised measurement standards. The results relate only to the item(s) calibrated. This certificate shall not be reproduced except in full without approval of the laboratory.



綜合試驗有限公司 SOILS&MATERIALS ENGINEERING CO., LTD.

香港新界葵涌永基路22-24號好爸爸創科大廈



Good Ba Ba Hitech Building, Nos. 22-24 Wing Kei Road, Kwai Chung, New Territories, Hong Kong Tel: (852) 2873 6860 Fax: (852) 2555 7533 E-mail: smec@cigismec.com Website: www.cigismec.com

CERTIFICATE OF CALIBRATION

(Continuation Page)

 Certificate No.:
 21CA0928 03-05
 Page
 2
 of
 2

1, Electrical Tests

The electrical tests were perfomed using an equivalent capacitance substituted for the microphone. The results are given in below with test status and the estimated uncertainties. The "Pass" means the result of the test is inside the tolerances stated in the test specifications. The "-" means the result of test is outside these tolerances.

Test:	Subtest:	Status:	Expanded Uncertanity (dB)	Coverage Factor
Self-generated noise	Α	Pass	0.3	
	С	Pass	0.8	2.1
	Lin	Pass	1.6	2.2
Linearity range for Leq	At reference range , Step 5 dB at 4 kHz	Pass	0.3	
	Reference SPL on all other ranges	Pass	0.3	
	2 dB below upper limit of each range	Pass	0.3	
	2 dB above lower limit of each range	Pass	0.3	
Linearity range for SPL	At reference range , Step 5 dB at 4 kHz	Pass	0.3	
Frequency weightings	A	Pass	0.3	
	С	Pass	0.3	
	Lin	Pass	0.3	
Time weightings	Single Burst Fast	Pass	0.3	
	Single Burst Slow	Pass	0.3	
Peak response	Single 100µs rectangular pulse	Pass	0.3	
R.M.S. accuracy	Crest factor of 3	Pass	0.3	
Time weighting I	Single burst 5 ms at 2000 Hz	Pass	0.3	
	Repeated at frequency of 100 Hz	Pass	0.3	
Time averaging	1 ms burst duty factor 1/10 ³ at 4kHz	Pass	0.3	
	1 ms burst duty factor 1/10 ⁴ at 4kHz	Pass	0.3	
Pulse range	Single burst 10 ms at 4 kHz	Pass	0.4	
Sound exposure level	Single burst 10 ms at 4 kHz	Pass	0.4	
Overload indication	SPL	Pass	0.3	
	Leq	Pass	0.4	

2, Acoustic tests

The complete sound level meter was calibrated on the reference range using a B&K 4226 acoustic calibrator with 1000Hz and SPL 94 dB. The sensitivity of the sound level meter was adjusted. The test result at 125 Hz and 8000 Hz are given in below with test status and the estimated uncertainties.

Test:	Subtest	Status	Expanded Uncertanity (dB)	Coverage Factor
Acoustic response	Weighting A at 125 Hz	Pass	0.3	
	Weighting A at 8000 Hz	Pass	0.5	

3, Response to associated sound calibrator

N/A

The expanded uncertainties have been calculated in accordance with the ISO Publication "Guide to the expression of uncertainty in measurement", and gives an interval estimated to have a level of confidence of 95%. A coverage factor of 2 is assumed unless explicitly stated.

End Calibrated by: Checked by: Chan Yuk Yiu ina Chi Yip 06-Oct-2021 Date: 04 Oct-2021 Date:

The standard(s) and equipment used in the calibration are traceable to national or international recognised standards and are calibrated on a schedule to maintain the required accuracy level.

© Soils & Materials Engineering Co., Ltd.

Form No.CARP152-2/Issue 1/Rev.C/01/02/2007

HKAS has accredited this laboratory (Reg. No. HOKLAS 028) under HOKLAS for specific calibration activities as listed in the HOKLAS directory of accredited laboratories. The results shown in this certificate are traceable to the International System of Units (SI) or recognised measurement standards. The results relate only to the item(s) calibrated. This certificate shall not be reproduced except in full without approval of the laboratory.



綜合試驗有限公司 SOILS & MATERIALS ENGINEERING CO., LTD.

香港新界葵涌永基路22-24號好爸爸創科大廈 Good Ba Ba Hitech Building, Nos. 22-24 Wing Kei Road, Kwai Chung, New Territories, Hong Kong Tel: (852) 2873 6860 Fax: (852) 2555 7533 E-mail: smec@cigismec.com Website: www.cigismec.com



Test Data for Sound Level Meter						Page 1 of 5
Sound level me	eter type:	AWA5661	Serial No.	301135	Date	04-Oct-2021
Microphone	type:	AWA14425	Serial No.	15338	Report	: 21CA0928 03-05

SELF GENERATED NOISE TEST

The noise test is performed in the most sensitive range of the SLM with the microphone replaced by an equivalent impedance.

Noise level in A weighting	11.7	dB
Noise level in C weighting	12.5	dB
Noise level in Lin	16.7	dB

LINEARITY TEST

The linearity is tested relative to the reference sound pressure level using a continuous sinusoidal signal of frequency 4 kHz. The measurement is made on the reference range for indications at 5 dB intervals starting from the 94 dB reference sound pressure level. And until within 5 dB of the upper and lower limits of the reference range, the measurements shall be made at 1 dB intervals.(SLM set to LEQ/SPL)

Reference/Expected level	Actua	l level	Tolerance	Devia	ation
Neierence/Expected level	non-integrated	integrated		non-integrated	integrated
dB	dB	dB	+/- dB	dB	dB
94.0	94.0	94.0	0.7	0.0	0.0
99.0	99.0	99.0	0.7	0.0	0.0
104.0	104.0	104.0	0.7	0.0	0.0
109.0	109.0	109.0	0.7	0.0	0.0
114.0	114.0	114.0	0.7	0.0	0.0
115.0	115.0	115.0	0.7	0.0	0.0
116.0	116.0	116.0	0.7	0.0	0.0
117.0	117.0	117.0	0.7	0.0	0.0
118.0	118.0	118.0	0.7	0.0	0.0
119.0	119.0	119.0	0.7	0.0	0.0
120.0	120.0	120.0	0.7	0.0	0.0
89.0	89.1	89.1	0.7	0.1	0.1
84.0	84.1	84.1	0.7	0.1	0.1
79.0	79.1	79.1	0.7	0.1	0.1
74.0	74.1	74.1	0.7	0.1	0.1
69.0	69.1	69.1	0.7	0.1	0.1
64.0	64.1	64.1	0.7	0.1	0.1
59.0	59.1	59.1	0.7	0.1	0.1
54.0	54.1	54.1	0.7	0.1	0.1
49.0	49.1	49.1	0.7	0.1	0.1
44.0	44.0	44.0	0.7	0.0	0.0
39.0	39.0	39.0	0.7	0.0	0.0
34.0	34.0	34.0	0.7	0.0	0.0
29.0	29.1	29.1	0.7	0.1	0.1
28.0	28.1	28.1	0.7	0.1	0.1

(c)Soils Materials Eng. Co., Ltd.



綜合試驗有限公司 SOILS & MATERIALS ENGINEERING CO., LTD.

香港新界葵涌永基路22-24號好爸爸創科大廈 Good Ba Ba Hitech Building, Nos. 22-24 Wing Kei Road, Kwai Chung, New Territories, Hong Kong Tel: (852) 2873 6860 Fax: (852) 2555 7533 E-mail: smec@cigismec.com Website: www.cigismec.com



Page 2 of 5

Test Data for Sound Level Meter

Sound level meter type: Microphone type:	AWA5661 AWA14425			301135 15338	Date	e 04-Oct-2	
27.0	27.1	27.1	0.7		0.1	0.1	
26.0	26.2	26.2	0.7		0.2	0.2	
25.0	25.3	25.3	0.7		0.3	0.3	

Measurements for an indication of the reference SPL on all other ranges which include it

Other ranges	Expected level	Actual level	Tolerance	Deviation
dB	dB	dB	+/- dB	dB
25-120	94.0	94.0	0.7	0.0
45-140	94.0	93.9	0.7	-0.1

Measurements on all level ranges for indications 2 dB below the upper limit and 2 dB above the lower limit

Ranges	Reference/Expected level	ence/Expected level Actual level Tolerance		Deviation
dB	dB dB		+/- dB	dB
25-120	25 120 27.0		0.7	0.1
	118.0	118.0	0.7	0.0
45 140	47.0	47.0	0.7	0.0
45-140	138.0	137.7	0.7	-0.3

FREQUENCY WEIGHTING TEST

The frequency response of the weighting netwoks are tested at octave intervals over the frequency ranges 31.5 Hz to 12500 Hz. The signal level at 1000 Hz is set to give an indication of the reference SPL. Frequency weighting A:

Frequency	Ref. level	Expected level	Actual level	Tolerar	nce(dB)	Deviation
Hz	dB	dB	dB	+	-	dB
1000.0	94.0	94.0	94.0	0.0	0.0	0.0
31.6	94.0	54.6	54.3	1.5	1.5	-0.3
63.1	94.0	67.8	67.7	1.5	1.5	-0.1
125.9	94.0	77.9	77.8	1.0	1.0	-0.1
251.2	94.0	85.4	85.3	1.0	1.0	-0.1
501.2	94.0	90.8	90.7	1.0	1.0	-0.1
1995.0	94.0	95.2	95.2	1.0	1.0	0.0
3981.0	94.0	95.0	95.2	1.0	1.0	0.2
7943.0	94.0	92.9	93.5	1.5	3.0	0.6
12590.0	94.0	89.7	89.4	3.0	6.0	-0.3

Frequency weighting C:

ricqueries weigi	iting 0.					
Frequency	Ref. level	Expected level	Actual level	Tolerance(dB)		Deviation
Hz	dB	dB	dB	+	-	dB
1000.0	94.0	94.0	94.0	0.0	0.0	0.0
31.6	94.0	91.0	90.8	1.5	1.5	-0.2
63.1	94.0	93.2	93.1	1.5	1.5	-0.1
125.9	94.0	93.8	93.8	1.0	1.0	0.0

(c)Soils Materials Eng. Co., Ltd.



綜 合 試 驗 有 限 公 司 SOILS & MATERIALS ENGINEERING CO., LTD.

香港新界葵涌永基路22-24號好爸爸創科大廈 Good Ba Ba Hitech Building, Nos. 22-24 Wing Kei Road, Kwai Chung, New Territories, Hong Kong Tel: (852) 2873 6860 Fax: (852) 2555 7533 E-mail: smec@cigismec.com Website: www.cigismec.com



Page 3 of 5

Test Data for Sound Level Meter

Sound level mete Microphone		A5661 A14425	Serial No. Serial No.	301 153		Date 04-0 Report: 21C	Dct-2021 A0928 03-05
251.2	94.0	94.0	93.9	1.0	1.0	-0.1	
501.2	94.0	94.0	94.0	1.0	1.0	0.0	
1995.0	94.0	93.8	93.1	1.0	1.0	-0.7	
3981.0	94.0	93.2	93.4	1.0	1.0	0.2	
7943.0	94.0	91.0	91.6	1.5	3.0	0.6	
12590.0	94.0	87.8	87.5	3.0	6.0	-0.3	
Frequency weigh	nting Lin:						
Frequency	Ref. level	Expected level	Actual level	Tolerar	nce(dB)	Deviation	
Hz	dB	dB	dB	+	-	dB	
1000.0	94.0	94.0	94.0	0.0	0.0	0.0	
31.6	94.0	94.0	93.9	1.5	1.5	-0.1	
63.1	94.0	94.0	94.0	1.5	1.5	0.0	
125.9	94.0	94.0	94.0	1.0	1.0	0.0	
251.2	94.0	94.0	94.0	1.0	1.0	0.0	
501.2	94.0	94.0	94.0	1.0	1.0	0.0	
1995.0	94.0	94.0	94.0	1.0	1.0	0.0	
3981.0	94.0	94.0	94.0	1.0	1.0	0.0	
7943.0	94.0	94.0	94.0	1.5	3.0	0.0	
12590.0	94.0	94.0	93.9	3.0	6.0	-0.1	

TIME WEIGHTING FAST TEST

Time weighting F is tested on the reference range with a single sinusoidal burst of duration 200 ms at a frequency 2000 Hz and an amplitude which produces an indication 4 dB below the upper limit of the primary indicator range when the signal is continuous. (Weight A, Maximum hold)

			T		
Ref. level	Expected level	Actual level	Tolerance(dB)		Deviation
dB	dB	dB	+	-	dB
116.0	115.0	115.0	1.0	1.0	0.0

TIME WEIGHTING SLOW TEST

Time weighting S is tested on the reference range with a single sinusoidal burst of duration 500 ms at a frequency 2000 Hz and an amplitude which produces an indication 4 dB below the upper limit of the primary indicator range when the signal is continuous. (Weight A. Maximum hold)

5	1 0 1				
Ref. level	Expected level	Actual level	Tolerance(dB)		Deviation
dB	dB	dB	+	-	dB
116.0	111.9	111.9	1.0	1.0	0.0

PEAK RESPONSE TEST

The onset time of the peak detector is tested on the reference range by comparing the response to a 100 us rectangular test pulse with the response to a 10 ms reference pulse of the same amplitude. The amplitude of the 10 ms reference pulse is such as to produce an indication 1 dB below the upper limit of the primary indicator range. Positive polarities: (Weighting Z, set the generator signal to single, Lzpeak)

r ositive polarities.	(Weighting E, oet the gen	ierater eignar te en	igio, Espoury	
Ref. level	Response to 10 ms	Response to 100 us	Tolerance	Deviation

(c)Soils Materials Eng. Co., Ltd.



綜合試驗有限公司 SOILS & MATERIALS ENGINEERING CO., LTD.

香港新界葵涌永基路22-24號好爸爸創科大廈 Good Ba Ba Hitech Building, Nos. 22-24 Wing Kei Road, Kwai Chung, New Territories, Hong Kong Tel: (852) 2873 6860 Fax: (852) 2555 7533 E-mail: smec@cigismec.com Website: www.cigismec.com



Fest Data for Sound Level MeterPage 4 of 5								
Sound level meter type: Microphone type:	AWA5661 AWA14425	Serial No. Serial No.	301135 15338	Date 04-0 Report: 21C	Oct-2021 A0928 03-05			
dB	dB	dB	+/- dB	dB				
119.0	119.0	119.3	2.0	0.3				
Negative polarities:								
Ref. level	Response to 10 ms	Response to 100 us	Tolerance	Deviation				
dB	dB	dB	+/- dB	dB				
119.0	119.0	119.3	2.0	0.3				

RMS ACCURACY TEST

The RMS detector accuracy is tested on the reference range for a crest factor of 3. 2000 Hz Test frequency: Amplitude: 2 dB below the upper limit of the primary indicator range. Burst repetition frequency: 40 Hz 11 cycles of a sine wave of frequency 2000 Hz. (Set to INT) Tone burst signal: Deviation Ref. Level Expected level Tone burst signal Tolerance dB indication(dB) +/- dB dB Time wighting dB Slow 116.0 115.8 0.5 -0.2 116.0+6.6

TIME WEIGHTING IMPULSE TEST

Time weighting I is tested on	the reference range	(Set the SLM to LAImax)
Test frequency:	2000 Hz	
Amplitude:	The upper limit of the	e primary indicator range.
Single sinusoidal burst of duration	n 5 ms:	

Ref. Level	Single burs	t indication	Tolerance	Deviation
dB	Expected (dB)	Actual (dB)	+/- dB	dB
120.0	111.2	111.1	2.0	-0.1

Repeated at 100 Hz

Ref. Level	Repeated bu	irst indication	Tolerance	Deviation
dB	Expected (dB)	Actual (dB)	+/- dB	dB
120.0	117.3	117.1	1.0	-0.2

TIME AVERAGING TEST

This test compares the SLM reading for continuous sine signals with readings obtained from a sine tone burst sequence having the same RMS level. The test level is 30 dB below the upper limit of the linearity range and repeated for Type 1 SLM with 40 dB below the upper limit of the linearity.

Frequency of tone burst: 4000 Hz

riequency of tone burst.	4000112					
Duration of tone burst:	1 ms					
Repetition Time	Level of	Expected	Actual	Tolerance	Deviation	Remarks
	tone burst	Leq	Leq			
msec	dB	dB	dB	+/- dB	dB	
1000	90.0	90.0	89.8	1.0	-0.2	60s integ.
10000	80.0	80.0	79.8	1.0	-0.2	6min. integ.

PULSE RANGE AND SOUND EXPOSURE LEVEL TEST

The test tone burst signal is superimposed on a baseline signal corresponding to the lower limit of reference range

(c)Soils Materials Eng. Co., Ltd.



综合試驗有限公司 SOILS & MATERIALS ENGINEERING CO., LTD.

香港新界葵涌永基路22-24號好爸爸創科大廈 Good Ba Ba Hitech Building, Nos. 22-24 Wing Kei Road, Kwai Chung, New Territories, Hong Kong Tel: (852) 2873 6860 Fax: (852) 2555 7533 E-mail: smec@cigismec.com Website: www.cigismec.com



Test Data for Sound Level MeterPage 5 of 5							
Sound level met Microphone		/A5661 /A14425	Serial No. Serial No.	301135 15338		-Oct-2021 CA0928 03-05	
Test frequency:	400	00 Hz					
Integration time:	10	sec					
The integrating s	sound level meter	set to Leq:					
Duration	Rms level of	Expected	Actual	Tolerance	Deviation		
msec	tone burst (dB)	dB	dB	+/- dB	dB		
10	90.0	60.0	59.8	1.7	-0.2		
T I							

The integrating sound level meter set to SEL:

Duration	Rms level of	Expected	Actual	Tolerance	Deviation
msec	tone burst (dB)	dB	dB	+/- dB	dB
10.0	90.0	70.0	70.0	1.7	0.0

OVERLOAD INDICATION TEST

For SLM capable of operating in a non-integrating mode.

of open open and the management of the open and the open							
Test frequency: 2000 Hz							
Amplitude:		2 dB below the upper limit of the primary indicator range.					
Burst repetit	ion frequency:	40 Hz					
Tone burst signal: 11 cycles of a sine wave of frequency 2000 Hz.							
Level	Level reduced by	Further reduced	Difference	Tolerance	Deviation		
at overload (dB)	1 dB	3 dB	dB	dB	dB		
115.6	114.6	111.6	3.0	1.0	0.0		

For integrating SLM, with the instrument indicating Leq.

For integrating SLM, with the instrument indicating Leq and set to the reference range. The test signal as following:
The test tone burst signal is superimposed on a baseline signal corresponding to the lower limit of reference range
Test frequency:
4000 Hz
Integration time:4000 Hz

Single burst duration: 1 msec

Rms level	Level reduced by	Expected level	Actual level	Tolerance	Deviation
at overload (dB)	1 dB	dB	dB	dB	dB
121.9	120.9	80.9	80.7	2.2	-0.2

ACOUSTIC TEST

The acoustic test of the complete SLM is tested at the frequency 125 Hz and 8000 Hz using a B&K type 4226 Multifunction Acoustic Calibrator. The test is performed in A weighting.

Frequency	Expected level	evel Actual level		Tolerance (dB)		
Hz	dB	Measured (dB)	+	-	dB	
1000	94.0	94.0	0.0	0.0	0.0	
125	77.9	78.2	1.0	1.0	0.3	
8000	92.9	93.6	1.5	3.0	0.7	

-----END------

(c)Soils Materials Eng. Co., Ltd.



综合試驗 有限公司 SOILS & MATERIALS ENGINEERING CO., LTD. 香港新界葵涌永基路 2 2 - 2 4 號好爸爸創科大廈

官 福 新 好 奕 福 太 桽 邱 2 2 - 2 4 號 好 巴 巴 葡 杆 八 度 Good Ba Ba Hitech Building, Nos. 22-24 Wing Kei Road, Kwai Chung, New Territories, Hong Kong Tel: (852) 2873 6860 Fax: (852) 2555 7533 E-mail: smec@cigismec.com Website: www.cigismec.com



CERTIFICATE OF CALIBRATION

Certificate No.:	21CA0616 01-02		Page:	1	of	2
Item tested						
Description:	Acoustical Calib	rator (Class 1)				
Manufacturer:	Pulsar					
Type/Model No.:	100B					
Serial/Equipment No.:	039507					
Adaptors used:	Yes					
Item submitted by						
Customer:	Apex Testing & Certification Ltd.					
Address of Customer:	Unit D6A, 10/F, TML Tower, 3 Hoi Shing Road, Tsuen Wan, N.T.					
Request No.:	-					
Date of receipt:	16-Jun-2021					
Date of test:	18-Jun-2021					
Reference equipment	used in the cali	bration	2			
Description:	Model:	Serial No.	Expiry Date:		Traceab	le to:
Lab standard microphone	B&K 4180	2341427	04-May-2022		SCL	
Preamplifier	B&K 2673	2239857	31-May-2022		CEPREI	
Measuring amplifier	B&K 2610	2346941	01-Jun-2022		CEPREI	
Signal generator	DS 360	33873	27-May-2022		CEPREI	
Digital multi-meter	34401A	US36087050	27-May-2022		CEPREI	
Audio analyzer	8903B	GB41300350	28-May-2022		CEPREI	
Universal counter	53132A	MY40003662	02-Jun-2022		CEPREI	
Ambient conditions						
Temperature:	22 ± 1 °C					
Relative humidity:	55 ± 10 %					

Test specifications

Air pressure:

- 1, The Sound Calibrator has been calibrated in accordance with the requirements as specified in IEC 60942 1997 Annex B and the lab calibration procedure SMTP004-CA-156.
- 2, The calibrator was tested with its axis vertical facing downwards at the specific frequency using insert voltage technique.
- 3, The results are rounded to the nearest 0.01 dB and 0.1 Hz and have not been corrected for variations from a reference pressure of 1013.25 hectoPascals as the maker's information indicates that the instrument is insensitive to pressure changes.

Test results

This is to certify that the sound calibrator conforms to the requirements of annex B of IEC 60942: 1997 for the conditions under which the test was performed. This does not imply that the sound calibrator meets IEC 60942 under any other conditions.

Details of the performed measurements are presented on page 2 of this certificate.

Approved Signatory:

Feng Junqi

1010 ± 5 hPa

19-Jun-2021 Company Chop:



Comments: The results reported in this certificate refer to the conditon of the instrument on the date of calibration and carry no implication regarding the long term stability of the instrument. The results apply to the item as received.

Date:

© Soils & Materials Engineering Co., Ltd.

Form No.CARP156-1/Issue 1/Rev.D/01/03/2007

HKAS has accredited this laboratory (Reg. No. HOKLAS 028) under HOKLAS for specific calibration activities as listed in the HOKLAS directory of accredited laboratories. The results shown in this certificate are traceable to the International System of Units (SI) or recognised measurement standards. The results relate only to the item(s) calibrated. This certificate shall not be reproduced except in full without approval of the laboratory.



綜合試驗有限公司 SOILS & MATERIALS ENGINEERING CO., LTD.

21CA0616 01-02

香港新界葵涌永基路22-24號好爸爸創科大廈 Good Ba Ba Hitech Building, Nos. 22-24 Wing Kei Road, Kwai Chung, New Territories, Hong Kong Tel: (852) 2873 6860 Fax: (852) 2555 7533 E-mail: smec@cigismec.com Website: www.cigismec.com



CERTIFICATE OF CALIBRATION

(Continuation Page)

Certificate No.:

Page: 2 of 2

1, Measured Sound Pressure Level

The output Sound Pressure Level in the calibrator head was measured at the setting and frequency shown using a calibrated laboratory standard microphone and insert voltage technique. The results are given in below with the estimated uncertainties.

Frequency	Output Sound Pressure	Measured Output	Estimated Expanded
Shown		Sound Pressure Level	Uncertainty
	Level Setting		
Hz	dB	dB	dB
1000	94.00	94.15	0.10

2, Sound Pressure Level Stability - Short Term Fluctuations

The Short Term Fluctuations was determined by measuring the maximum and minimum of the fast weighted DC output of the B&K 2610 measuring amplifier over a 20 second time interval as required in the standard. The Short Term Fluctuation was found to be:

At 1000 Hz	STF = 0.019 dB

Estimated expanded uncertainty

3, Actual Output Frequency

The determination of actual output frequency was made using a B&K 4180 microphone together with a B&K 2673 preamplifier connected to a B&K 2610 measuring amplifier. The AC output of the B&K 2610 was taken to an universal counter which was used to determine the frequency averaged over 20 second of operation as required by the standard. The actual output frequency at 1 KHz was:

0.005 dB

At 1000 Hz	Actual Frequency = 999.86 Hz	
Estimated expanded uncertainty	0.1 Hz	Coverage factor k = 2.2

4, Total Noise and Distortion

For the Total Noise and Distortion measurement, the unfiltered AC output of the B&K 2610 measuring amplifier was connected to an Agilent Type 8903 B distortion analyser. The TND result at 1 KHz was:

At 1000 Hz	TND = 0.9 %
Estimated expanded uncertainty	0.7 %

The expanded uncertainties have been calculated in accordance with the ISO Publication "Guide to the expression of uncertainty in measurement", and gives an interval estimated to have a level of confidence of 95%. A coverage factor of 2 is assumed unless explicitly stated.

	Λ	- End -	1 [
Calibrated by:	1 - ()-	Checked by:	Joele
Date:	Fung Chi Yip 18-Jun-2021	Date:	Chan Yuk Yiu 19-Jun-2021

The standard(s) and equipment used in the calibration are traceable to national or international recognised standards and are calibrated on a schedule to maintain the required accuracy level.

© Soils & Materials Engineering Co., Ltd.

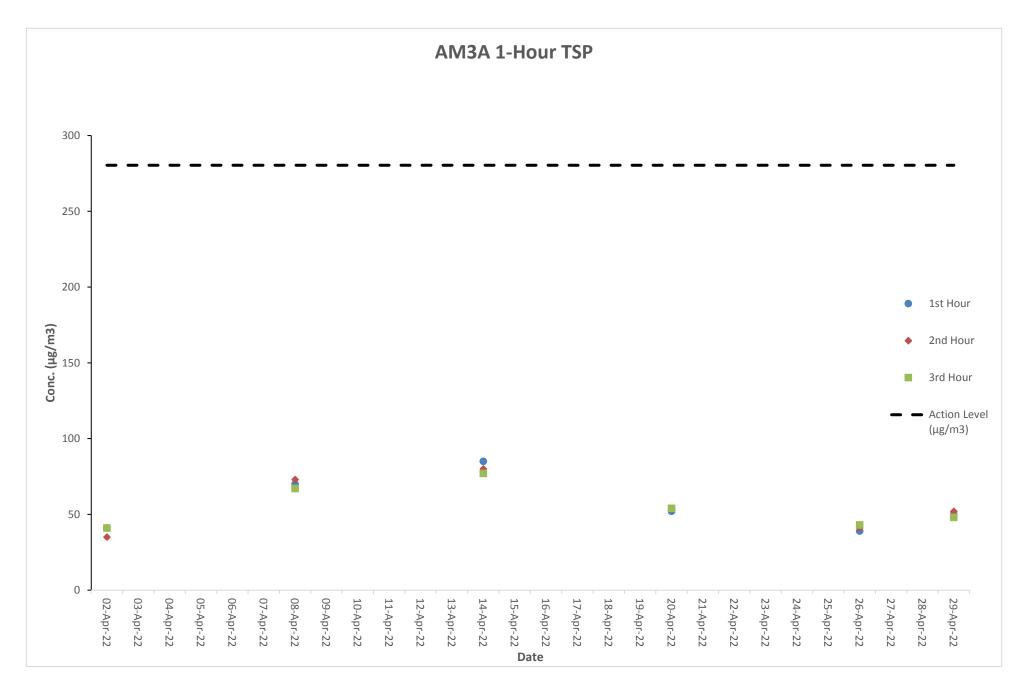
Form No.CARP156-2/Issue 1/Rev.C/01/05/2005

HKAS has accredited this laboratory (Reg. No. HOKLAS 028) under HOKLAS for specific calibration activities as listed in the HOKLAS directory of accredited laboratories. The results shown in this certificate are traceable to the International System of Units (SI) or recognised measurement standards. The results relate only to the item(s) calibrated. This certificate shall not be reproduced except in full without approval of the laboratory.

G. Graphical Plots of the Monitoring Results

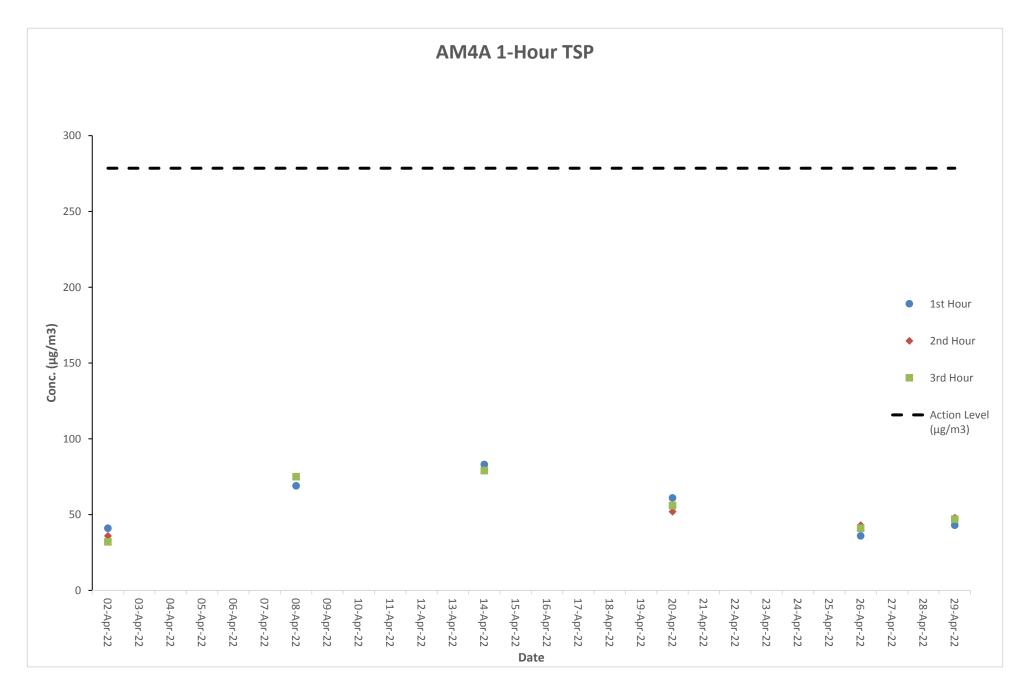
Air Quality Monitoring Result at Station AM3A (1-hour TSP)

Date	Weather	Time		C	onc. (µg/m3	3)	Action	Limit
Date	Condition	Start	Finish	1st Hour	2nd Hour	3rd Hour	Level	Level
02-Apr-22	Cloudy	8:03	11:03	41	35	41	280.4	500
08-Apr-22	Fine	14:09	17:09	70	73	67	280.4	500
14-Apr-22	Cloudy	8:07	11:07	85	80	77	280.4	500
20-Apr-22	Cloudy	14:04	17:04	52	54	54	280.4	500
26-Apr-22	Cloudy	8:15	11:15	39	41	43	280.4	500
29-Apr-22	Fine	14:13	17:13	50	52	48	280.4	500



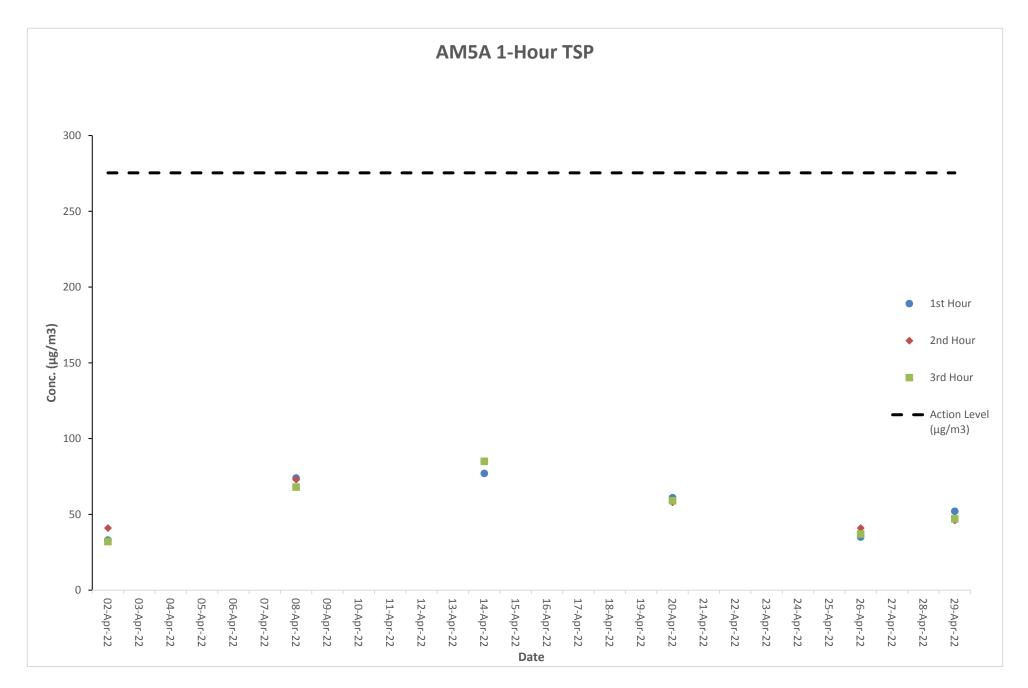
Air Quality Monitoring Result at Station AM4A (1-hour TSP)

Date	Weather	Tir	ne	C	onc. (µg/m3	3)	Action	Limit
Date	Condition	Start	Finish	1st Hour	2nd Hour	3rd Hour	Level	Level
02-Apr-22	Cloudy	8:11	11:11	41	36	32	278.5	500
08-Apr-22	Fine	14:17	17:17	69	75	75	278.5	500
14-Apr-22	Cloudy	8:15	11:15	83	79	79	278.5	500
20-Apr-22	Cloudy	14:12	17:12	61	52	56	278.5	500
26-Apr-22	Cloudy	8:23	11:23	36	43	41	278.5	500
29-Apr-22	Fine	14:21	17:21	43	48	47	278.5	500



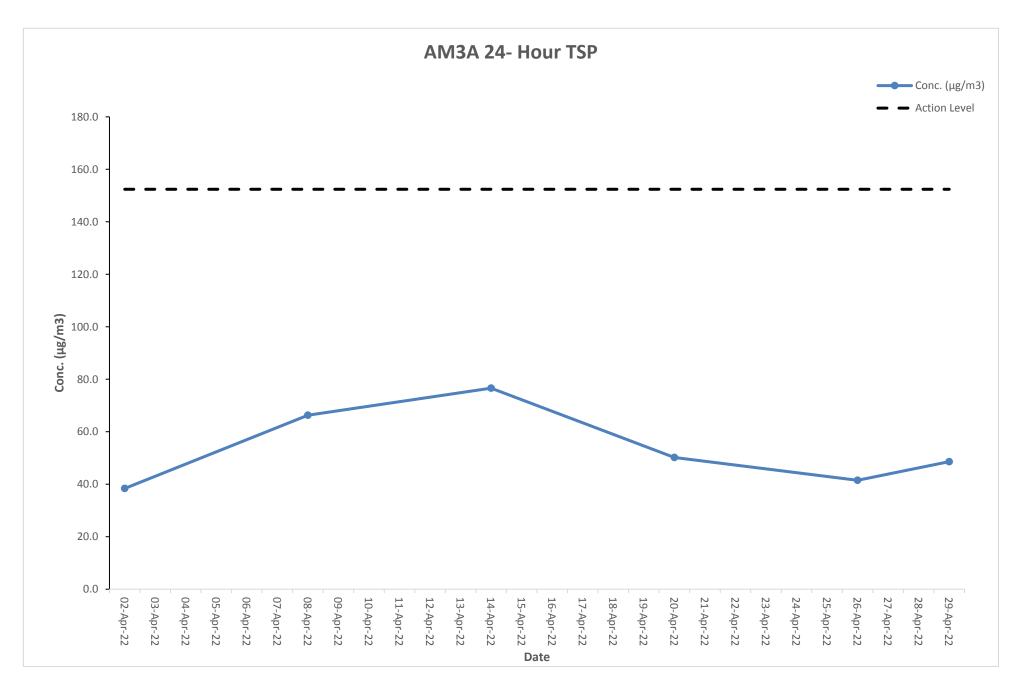
Air Quality Monitoring Result at Station AM5A (1-hour TSP)

Date	Weather	Tir	ne	C	onc. (µg/m	3)	Action	Limit
Date	Condition	Start	Finish	1st Hour	2nd Hour	3rd Hour	Level	Level
02-Apr-22	Cloudy	8:26	11:26	33	41	32	275.4	500
08-Apr-22	Fine	14:34	17:34	74	73	68	275.4	500
14-Apr-22	Cloudy	8:30	11:30	77	85	85	275.4	500
20-Apr-22	Cloudy	14:29	17:29	61	58	59	275.4	500
26-Apr-22	Cloudy	8:38	11:38	35	41	37	275.4	500
29-Apr-22	Fine	14:29	17:29	52	46	47	275.4	500



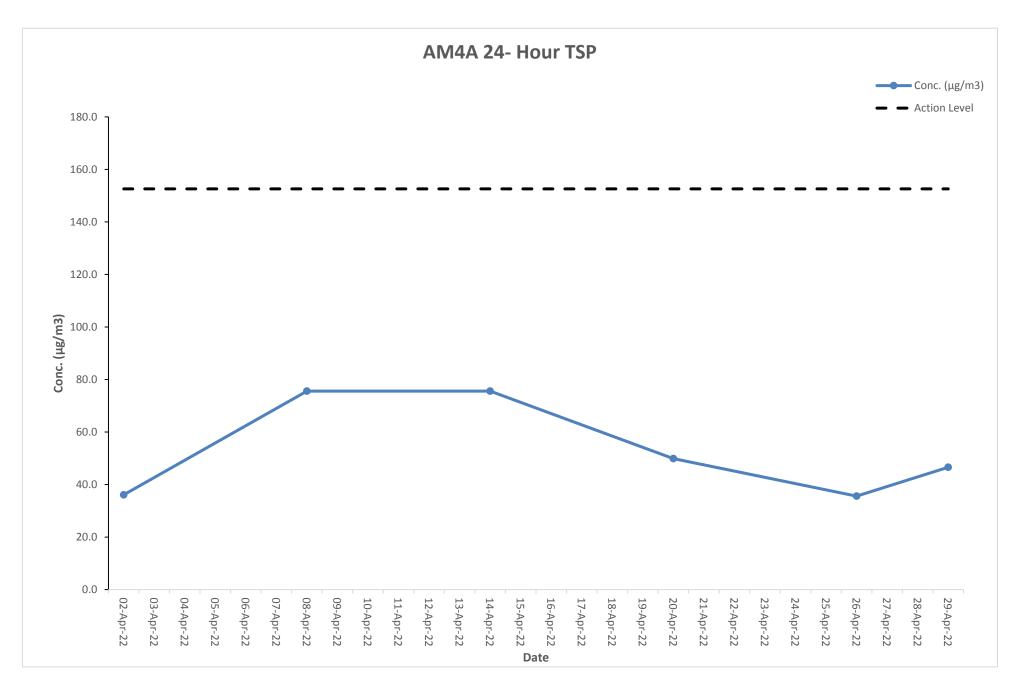
Air Quality Monitoring Result at Station AM3A (24-hour TSP)

Sta	ırt	Fini	sh	Filter W	eight (g)	Elapsed Tir	me Reading	Sampling	Flow Rate (m ³ /min)		Conc. Weat		Action	Limit	
Date	Time	Date	Time	Initial	Final	Initial	Final	Time (hrs)	Initial	Final	Average	(µg/m3)	Condition	Level	Level
02-Apr-22	10:00AM	03-Apr-22	10:00AM	2.8071	2.8690	3385.8	3409.8	24	1.12	1.12	1.12	38.4	Rainy	152.4	260
08-Apr-22	10:00AM	09-Apr-22	10:00AM	2.8034	2.9102	3409.8	3433.8	24	1.12	1.12	1.12	66.3	Sunny	152.4	260
14-Apr-22	10:00AM	15-Apr-22	10:00AM	2.8022	2.9255	3433.8	3457.8	24	1.12	1.12	1.12	76.6	Fine	152.4	260
20-Apr-22	10:00AM	21-Apr-22	10:00AM	2.8033	2.8841	3457.8	3481.8	24	1.12	1.12	1.12	50.2	Sunny	152.4	260
26-Apr-22	10:00AM	27-Apr-22	10:00AM	2.8066	2.8735	3481.8	3505.8	24	1.12	1.12	1.12	41.5	Sunny	152.4	260
29-Apr-22	10:00AM	30-Apr-22	10:00AM	2.8025	2.8808	3505.8	3529.8	24	1.12	1.12	1.12	48.6	Sunny	152.4	260



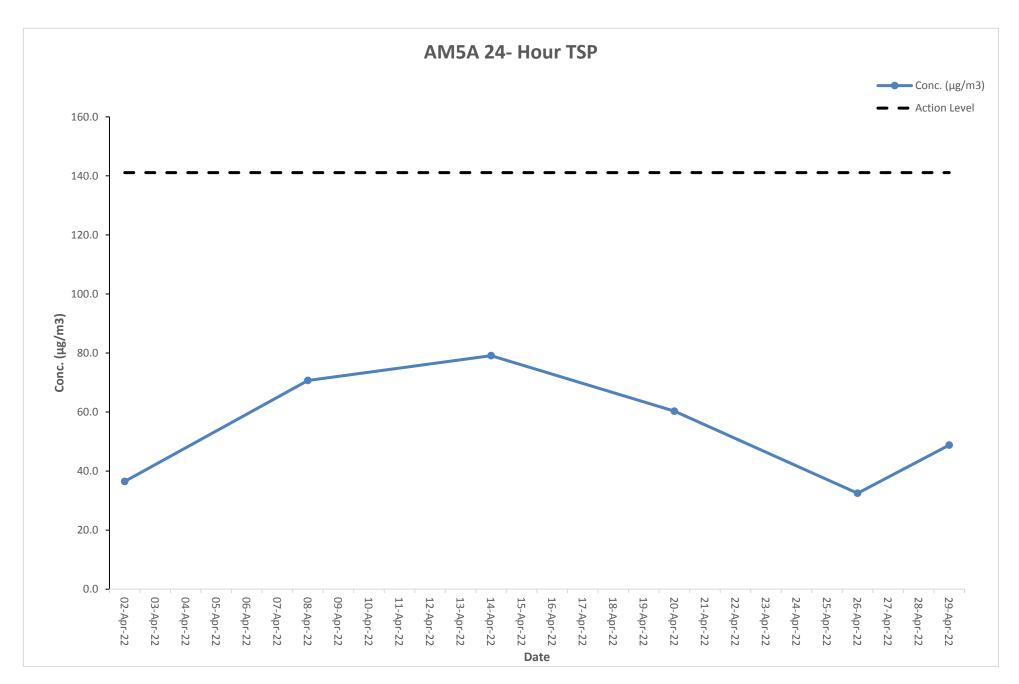
Air Quality Monitoring Result at Station AM4A (24-hour TSP)

Sta	ırt	Fini	sh	Filter W	eight (g)	Elapsed Tir	me Reading	Sampling	Flow Rate (m ³ /min)) Conc. Wea		Action	Limit	
Date	Time	Date	Time	Initial	Final	Initial	Final	Time (hrs)	Initial	Final	Average	(µg/m3)	Condition	Level	Level
02-Apr-22	10:00AM	03-Apr-22	10:00AM	2.8068	2.8650	3805.4	3829.4	24	1.12	1.12	1.12	36.1	Rainy	152.6	260
08-Apr-22	10:00AM	09-Apr-22	10:00AM	2.8011	2.9228	3829.4	3853.4	24	1.12	1.12	1.12	75.6	Sunny	152.6	260
14-Apr-22	10:00AM	15-Apr-22	10:00AM	2.8059	2.9276	3853.4	3877.4	24	1.12	1.12	1.12	75.6	Fine	152.6	260
20-Apr-22	10:00AM	21-Apr-22	10:00AM	2.8046	2.8850	3877.4	3901.4	24	1.12	1.12	1.12	49.9	Sunny	152.6	260
26-Apr-22	10:00AM	27-Apr-22	10:00AM	2.8086	2.8660	3901.4	3925.4	24	1.12	1.12	1.12	35.6	Sunny	152.6	260
29-Apr-22	10:00AM	30-Apr-22	10:00AM	2.8056	2.8805	3925.4	3949.4	24	1.12	1.12	1.12	46.6	Sunny	152.6	260



Air Quality Monitoring Result at Station AM5A (24-hour TSP)

Sta	ırt	Fini	sh	Filter W	eight (g)	Elapsed Tir	me Reading	Sampling	Flow Rate (m ³ /min)		Conc. Weath		Action	Limit	
Date	Time	Date	Time	Initial	Final	Initial	Final	Time (hrs)	Initial	Final	Average	(µg/m3)	Condition	Level	Level
02-Apr-22	10:00AM	03-Apr-22	10:00AM	2.8048	2.8635	3945.6	3969.6	24	1.12	1.12	1.12	36.5	Rainy	141.1	260
08-Apr-22	10:00AM	09-Apr-22	10:00AM	2.8071	2.9209	3969.6	3993.6	24	1.12	1.12	1.12	70.7	Sunny	141.1	260
14-Apr-22	10:00AM	15-Apr-22	10:00AM	2.8032	2.9305	3993.6	4017.6	24	1.12	1.12	1.12	79.1	Fine	141.1	260
20-Apr-22	10:00AM	21-Apr-22	10:00AM	2.8071	2.9042	4017.6	4041.6	24	1.12	1.12	1.12	60.3	Sunny	141.1	260
26-Apr-22	10:00AM	27-Apr-22	10:00AM	2.8057	2.8580	4041.6	4065.6	24	1.12	1.12	1.12	32.5	Sunny	141.1	260
29-Apr-22	10:00AM	30-Apr-22	10:00AM	2.8067	2.8853	4065.6	4089.6	24	1.12	1.12	1.12	48.8	Sunny	141.1	260

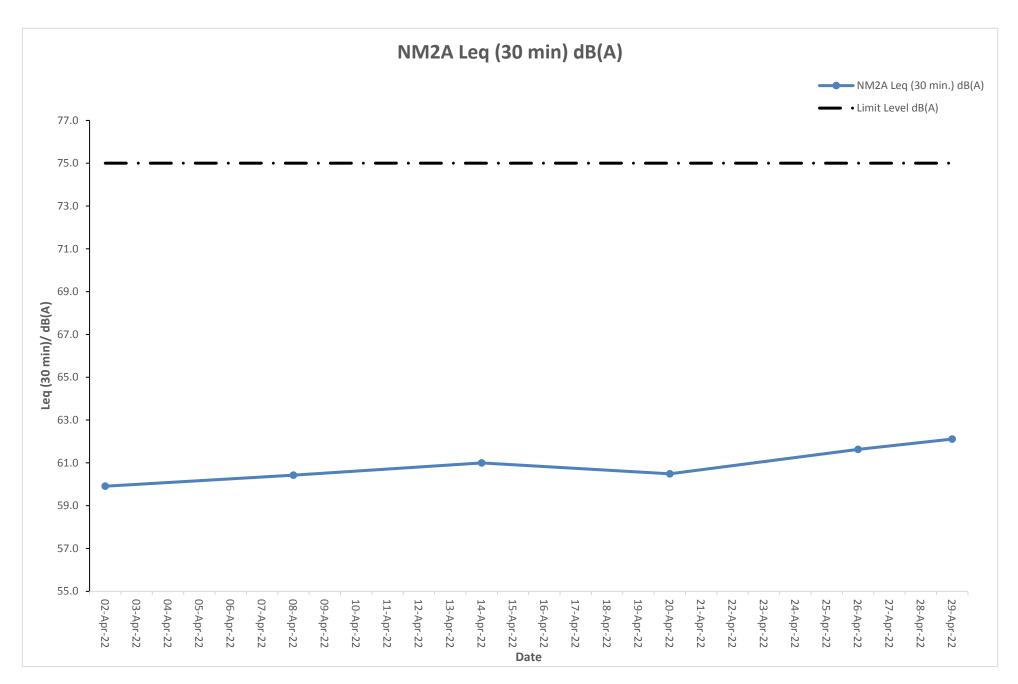


Noise Monitoring Result at Station NM2A

Date	Time	Measured L10 dB(A)	Measured L90 dB(A)	Leq (30 min.) dB(A)
02-Apr-22	8:33	67.4	56.4	
02-Apr-22	8:38	66.3	57.9	
02-Apr-22	8:43	67.1	57.6	59.9
02-Apr-22	8:48	66.7	57.6	59.9
02-Apr-22	8:53	65.7	57.2	
02-Apr-22	8:58	65.8	58.0	
08-Apr-22	14:39	67.3	57.8	
08-Apr-22	14:44	66.4	57.1	
08-Apr-22	14:49	65.6	58.1	60.4
08-Apr-22	14:54	67.3	57.7	00.4
08-Apr-22	14:59	65.8	58.3	
08-Apr-22	15:04	66.0	58.4	
14-Apr-22	8:37	66.3	58.1	
14-Apr-22	8:42	65.8	58.3	
14-Apr-22	8:47	66.0	58.4	61.0
14-Apr-22	8:52	65.7	57.9	61.0
14-Apr-22	8:57	65.7	57.2	
14-Apr-22	9:02	66.1	58.5	
20-Apr-22	14:34	66.9	56.8	
20-Apr-22	14:39	67.7	58.0	
20-Apr-22	14:44	67.7	57.3	60.5
20-Apr-22	14:49	66.5	58.4	00.5
20-Apr-22	14:54	65.7	57.0	
20-Apr-22	14:59	68.1	58.4	
26-Apr-22	8:45	62.9	58.7	
26-Apr-22	8:50	63.2	59.6	
26-Apr-22	8:55	63.7	59.5	61.6
26-Apr-22	9:00	62.8	60.3	01.0
26-Apr-22	9:05	63.5	60.2	
26-Apr-22	9:10	63.2	58.8	
29-Apr-22	14:13	64.2	60.1	
29-Apr-22	14:18	63.7	59.0	
29-Apr-22	14:23	64.3	59.0	62.1
29-Apr-22	14:28	62.8	59.6	02.1
29-Apr-22	14:33	64.6	59.7	
29-Apr-22	14:38	64.3	58.8	



The station set-up of a façade measurement at station NM2A.

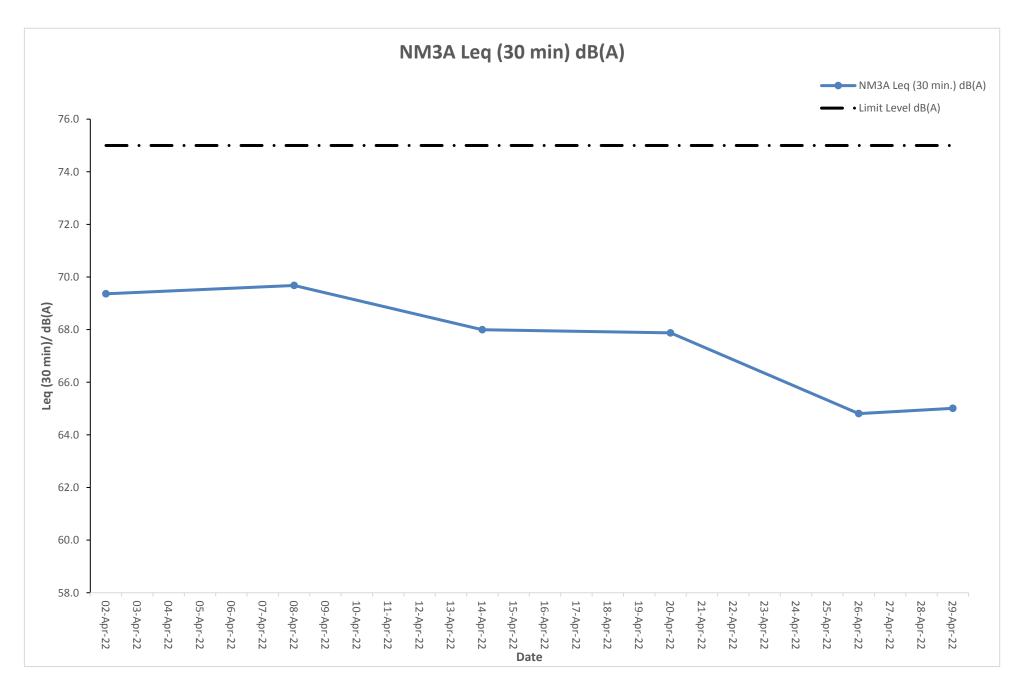


Noise Monitoring Result at Station NM3A

Date	Time	Measured L10 dB(A)	Measured L90 dB(A)	Leq (30 min.) dB(A)	
02-Apr-22	10:03	74.2	66.7	,, , , , , , , , , , , , , , ,	
02-Apr-22	10:08	74.2	65.3	69.4	
02-Apr-22	10:13	74.1	65.2		
02-Apr-22	10:18	73.2	65.8	09.4	
02-Apr-22	10:23	74.3	65.5		
02-Apr-22	10:28	74.0	64.2		
08-Apr-22	16:12	73.3	65.7		
08-Apr-22	16:17	73.0	66.2		
08-Apr-22	16:22	72.6	66.8	69.7	
08-Apr-22	16:27	72.7	64.7	09.7	
08-Apr-22	16:32	72.8	66.0		
08-Apr-22	16:37	73.4	65.3		
14-Apr-22	10:07	71.4	62.4		
14-Apr-22	10:12	71.5	62.2	68.0	
14-Apr-22	10:17	71.2	64.8		
14-Apr-22	10:22	71.1	62.9		
14-Apr-22	10:27	71.7	62.2		
14-Apr-22	10:32	71.9	64.1		
20-Apr-22	16:07	70.8	64.2	67.9	
20-Apr-22	16:12	71.3	65.0		
20-Apr-22	16:17	70.6	64.3		
20-Apr-22	16:22	72.2	62.4		
20-Apr-22	16:27	70.6	64.9		
20-Apr-22	16:32	72.2	62.5		
26-Apr-22	10:15	66.0	61.7		
26-Apr-22	10:20	65.7	61.0	64.8	
26-Apr-22	10:25	66.2	62.0		
26-Apr-22	10:30	65.4	61.3		
26-Apr-22	10:35	65.8	61.1		
26-Apr-22	10:40	66.0	61.5		
29-Apr-22	15:55	67.7	61.5		
29-Apr-22	16:00	67.6	61.2		
29-Apr-22	16:05	67.1	62.1	65.0	
29-Apr-22	16:10	67.3	60.6	03.0	
29-Apr-22	16:15	66.9	62.1		
29-Apr-22	16:20	67.4	61.7		



The station set-up of a façade measurement at station NM3A.

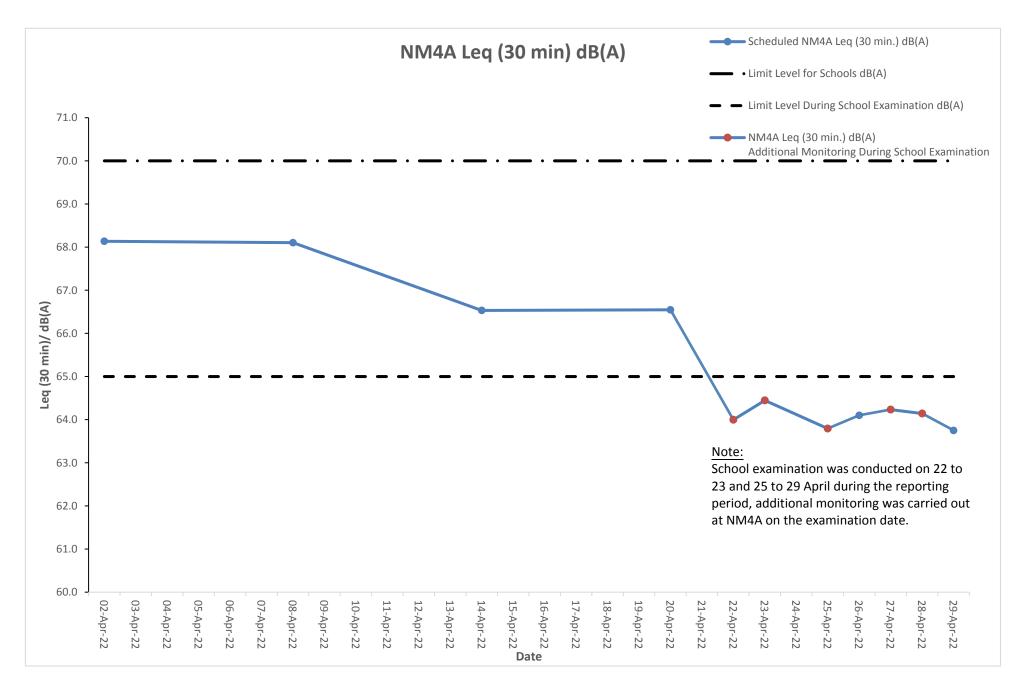


Noise Monitoring Result at Station NM4A

Date	Time	Measured L10 dB(A)	Measured L90 dB(A)	Leq (30 min.) dB(A)
02-Apr-22	10:38	70.0	65.9	68.1
02-Apr-22	10:43	69.6	65.2	
02-Apr-22	10:48	71.9	64.8	
02-Apr-22	10:53	71.3	65.1	
02-Apr-22	10:58	70.1	65.9	
02-Apr-22	11:03	71.2	64.9	
08-Apr-22	16:47	69.8	65.6	
08-Apr-22	16:52	71.1	64.9	
08-Apr-22	16:57	69.9	64.2	68.1
08-Apr-22	17:02	69.6	63.9	08.1
08-Apr-22	17:07	69.7	64.6	
08-Apr-22	17:12	69.6	65.6	
14-Apr-22	10:42	68.1	61.1	
14-Apr-22	10:47	67.3	62.6	66.5
14-Apr-22	10:52	68.5	63.4	
14-Apr-22	10:57	69.7	62.5	
14-Apr-22	11:02	67.9	62.8	
14-Apr-22	11:07	67.6	63.3	
20-Apr-22	16:42	67.4	63.5	66.5
20-Apr-22	16:47	70.0	61.2	
20-Apr-22	16:52	67.9	63.7	
20-Apr-22	16:57	69.3	62.9	
20-Apr-22	17:02	67.4	61.1	
20-Apr-22	17:07	69.2	63.0	
26-Apr-22	10:50	64.7	63.0	64.1
26-Apr-22	10:55	64.5	62.8	
26-Apr-22	11:00	64.9	61.0	
26-Apr-22	11:05	65.0	62.4	
26-Apr-22	11:10	64.0	61.5	
26-Apr-22	11:15	65.3	62.4	
29-Apr-22	16:30	65.4	63.0	
29-Apr-22	16:35	65.5	61.5	
29-Apr-22	16:40	65.4	63.2	63.7
29-Apr-22	16:45	65.4	62.1	63.7
29-Apr-22	16:50	65.5	62.5	
29-Apr-22	16:55	65.4	63.0	



The station set-up of a façade measurement at station NM4A.



Noise Monitoring Result at Station NM5A

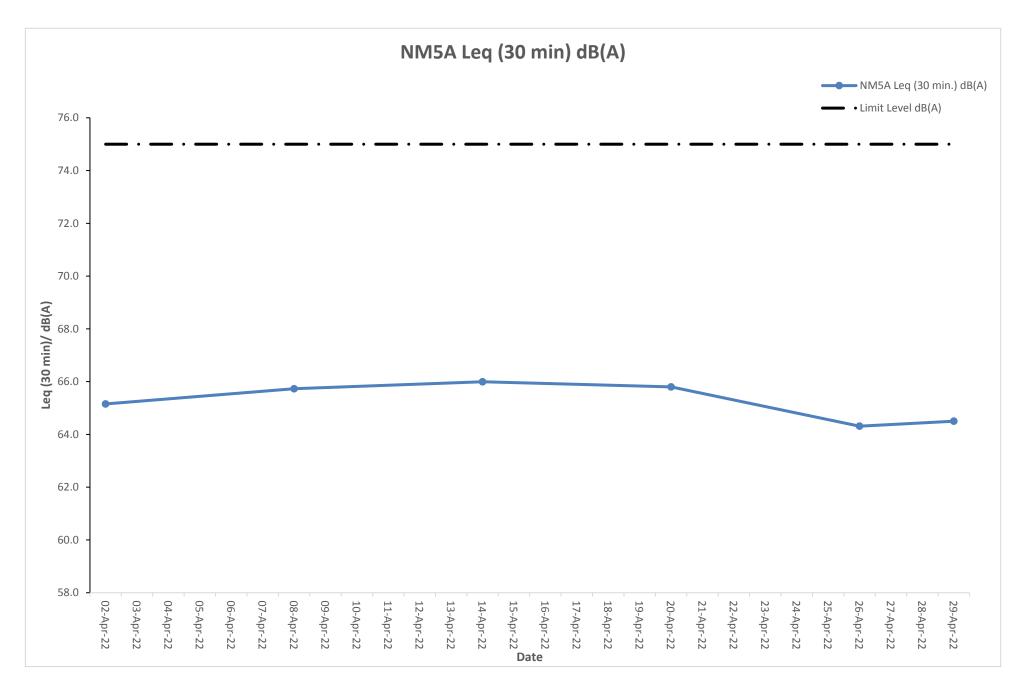
Date	Time	Measured L10 dB(A)	Measured L90 dB(A)	Leq (30 min.) dB(A)	Leq (30 min.) +3 dB(A)
02-Apr-22	9:23	65.5	56.5		65.2
02-Apr-22	9:28	66.9	57.0		
02-Apr-22	9:33	64.7	58.0	62.2	
02-Apr-22	9:38	65.6	58.3	02.2	03.2
02-Apr-22	9:43	65.9	58.3		
02-Apr-22	9:48	65.9	56.4		
08-Apr-22	15:31	67.0	59.0		
08-Apr-22	15:36	66.2	57.7		65.7
08-Apr-22	15:41	65.1	56.9	62.7	
08-Apr-22	15:46	64.8	56.1	02.7	
08-Apr-22	15:51	64.4	58.1		
08-Apr-22	15:56	64.9	58.7		
14-Apr-22	9:27	64.9	56.2		
14-Apr-22	9:32	64.8	58.6	63.0	
14-Apr-22	9:37	65.4	56.4		66.0
14-Apr-22	9:42	65.9	57.9		00.0
14-Apr-22	9:47	64.6	57.6		
14-Apr-22	9:52	66.5	56.1		
20-Apr-22	15:26	65.3	58.2	62.8	65.8
20-Apr-22	15:31	65.1	56.1		
20-Apr-22	15:36	65.1	57.1		
20-Apr-22	15:41	65.1	57.0		
20-Apr-22	15:46	65.0	58.7		
20-Apr-22	15:51	66.1	58.6		
26-Apr-22	9:35	62.1	59.1	61.3	64.3
26-Apr-22	9:40	61.5	59.0		
26-Apr-22	9:45	61.9	57.6		
26-Apr-22	9:50	62.4	58.6		
26-Apr-22	9:55	61.7	59.1		
26-Apr-22	10:00	63.6	59.0		
29-Apr-22	15:14	62.9	59.1	61.5	64.5
29-Apr-22	15:19	64.2	59.2		
29-Apr-22	15:24	62.5	59.1		
29-Apr-22	15:29	63.5	59.7		
29-Apr-22	15:34	62.3	58.7		
29-Apr-22	15:39	63.3	58.3		

Remarks:

+3dB(A) correction was applied to free-field measurement.

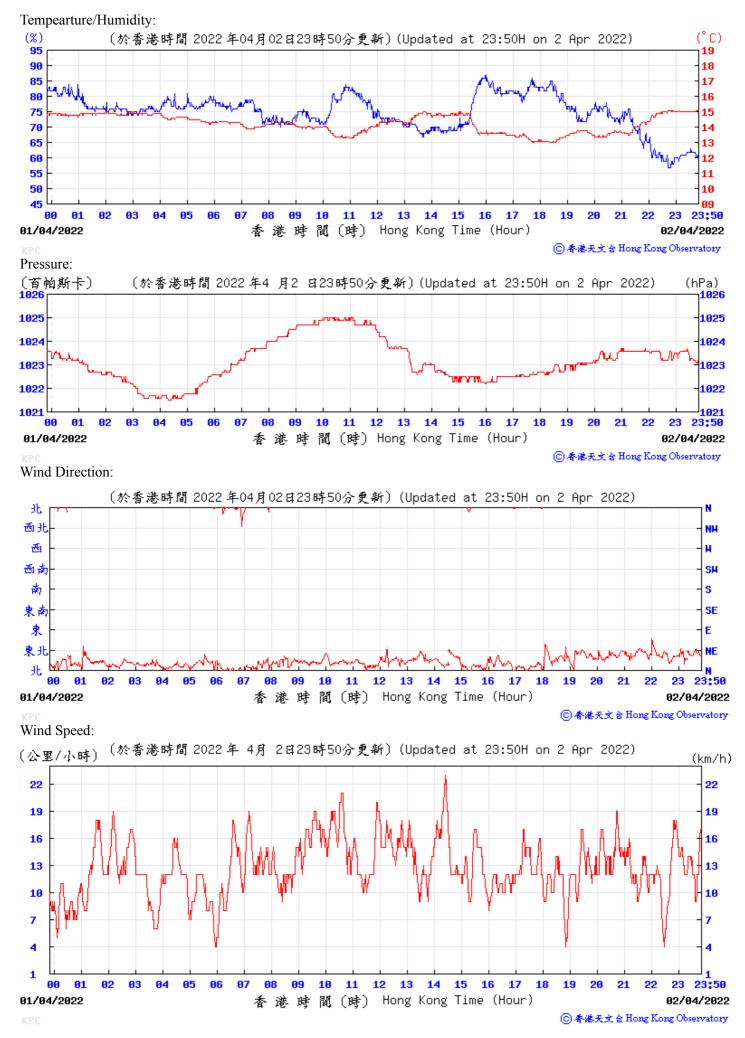


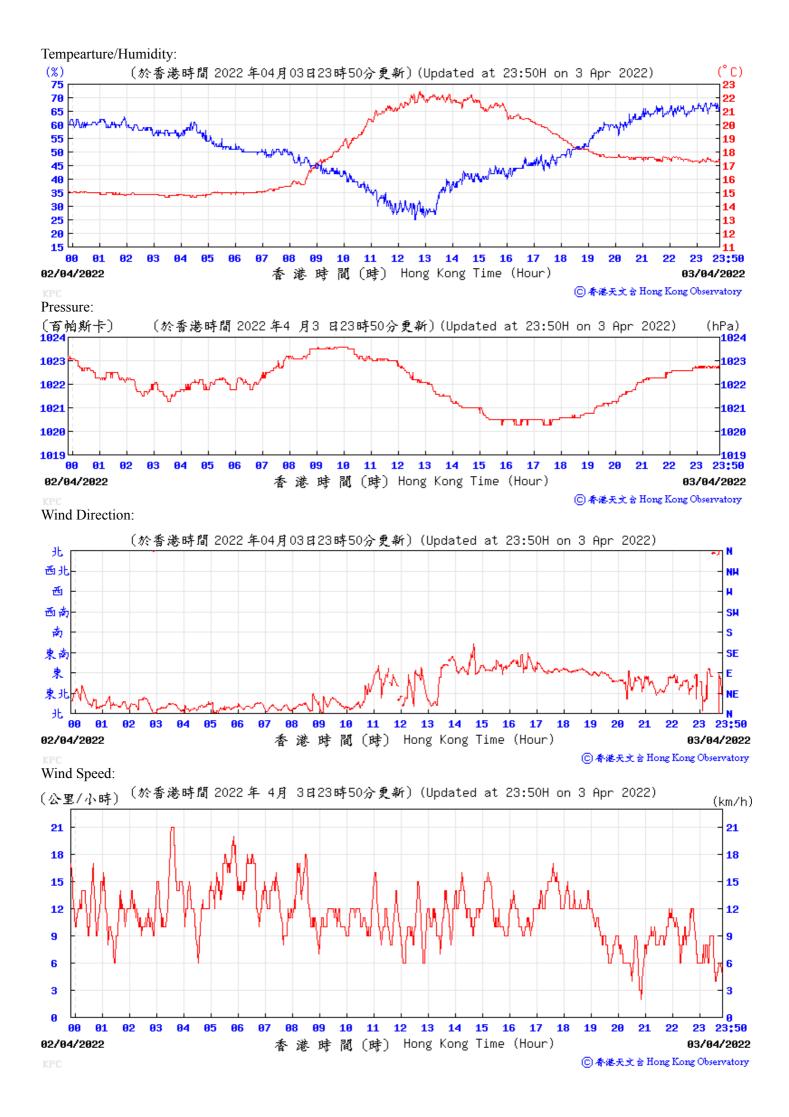
The station set-up of a free-field measurement at station NM5A.

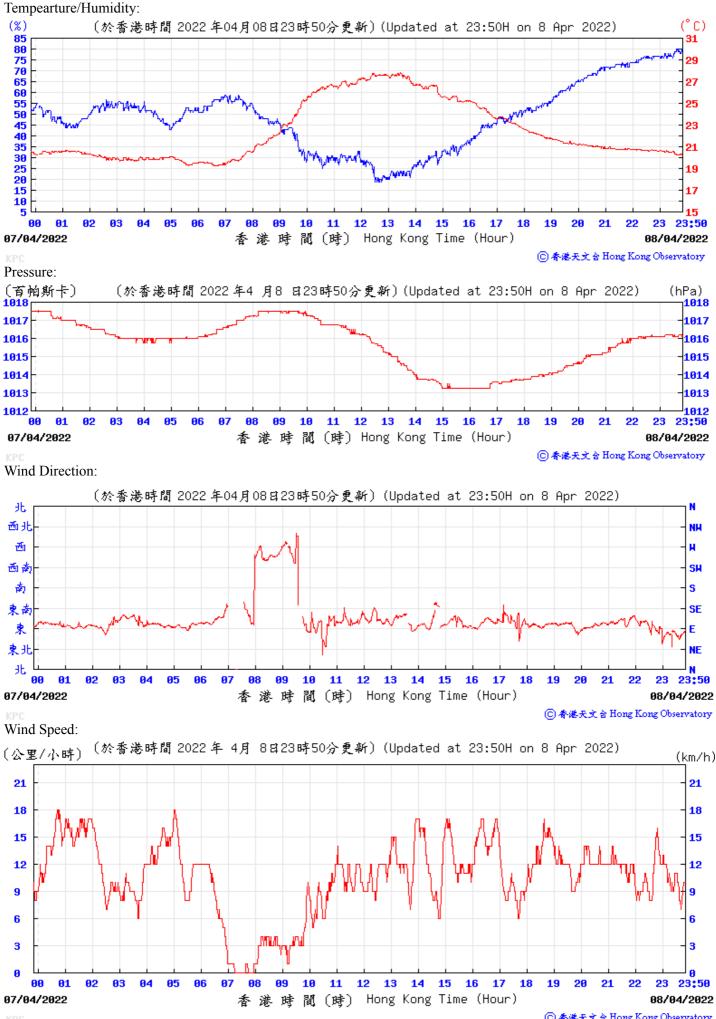


H. Meteorological Data Extracted from Hong Kong Observatory

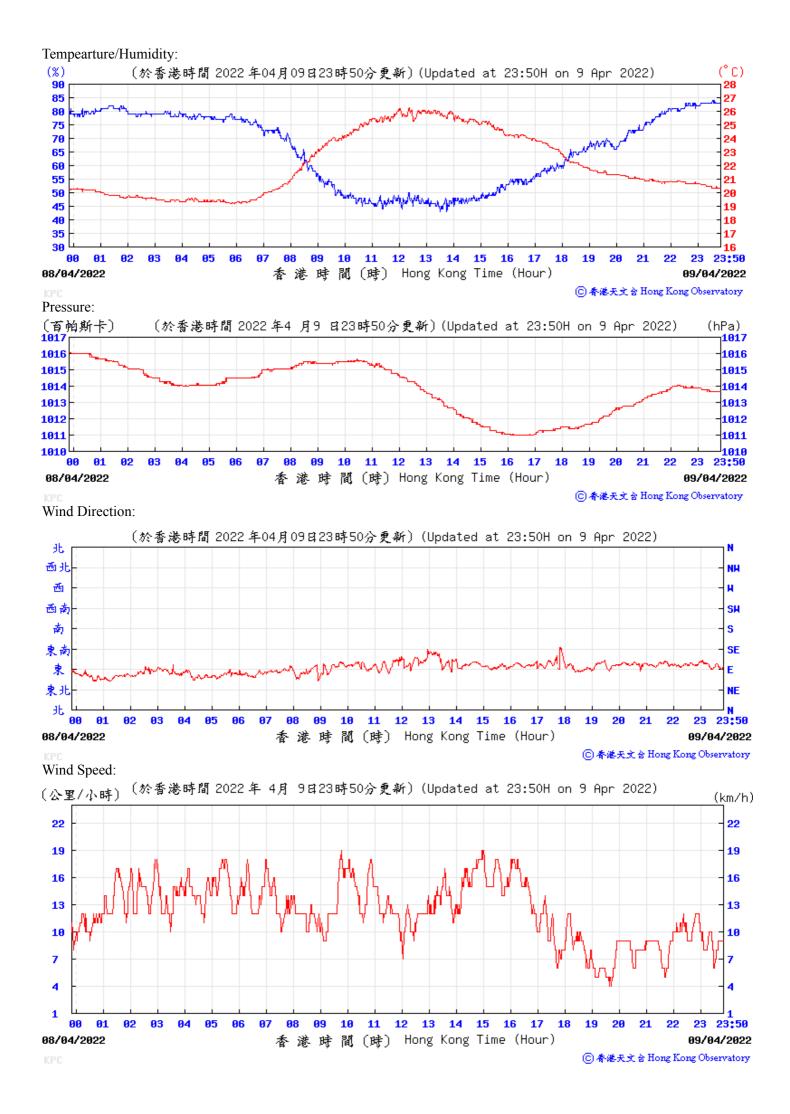
Extract of Meteorological Observations for King's Park Automatic Weather Station, April 2022

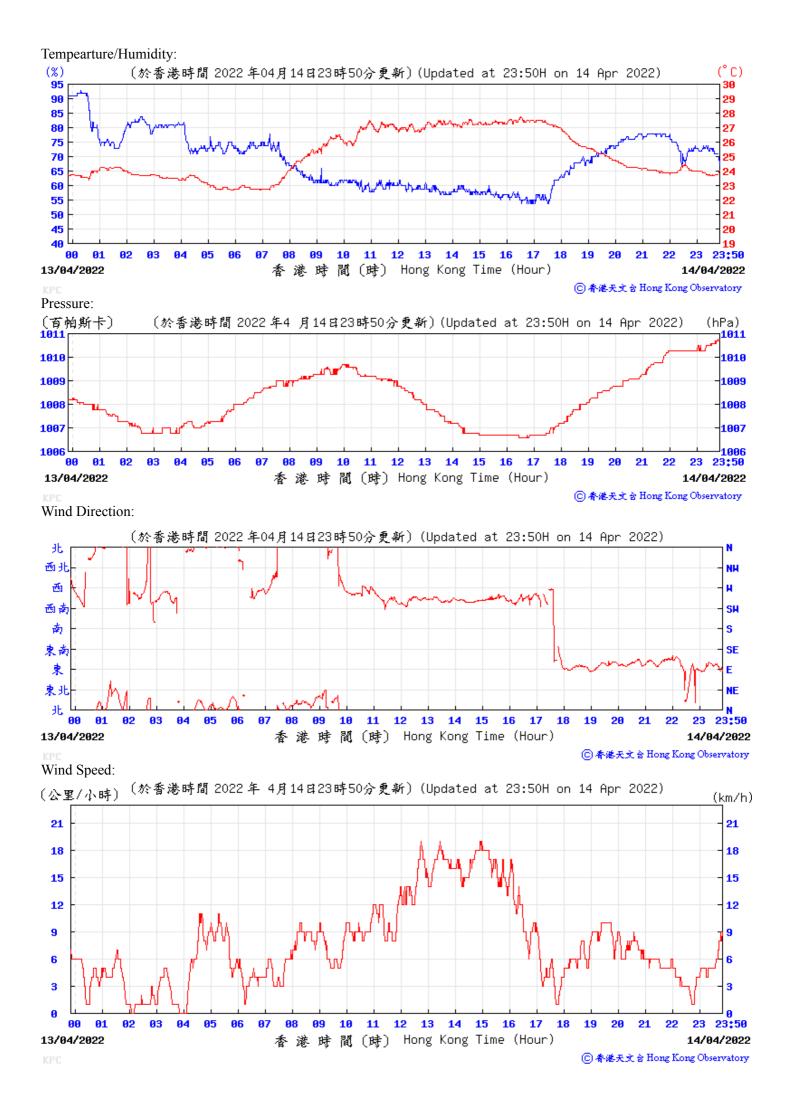


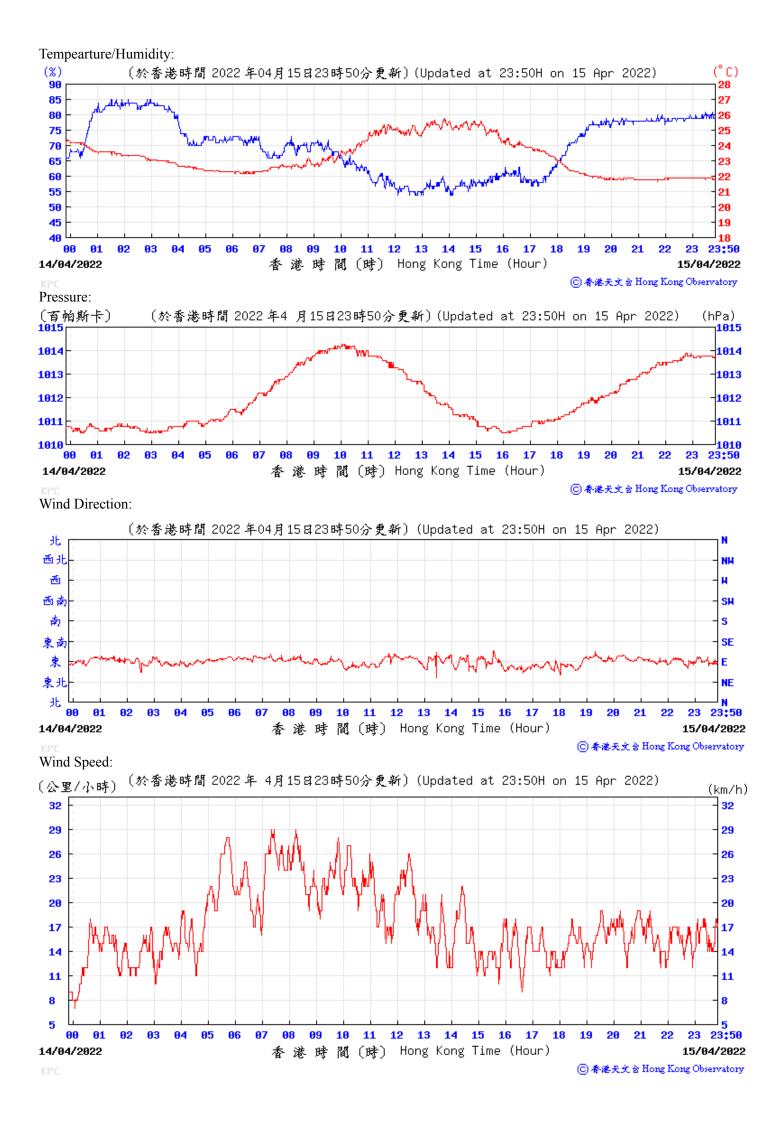


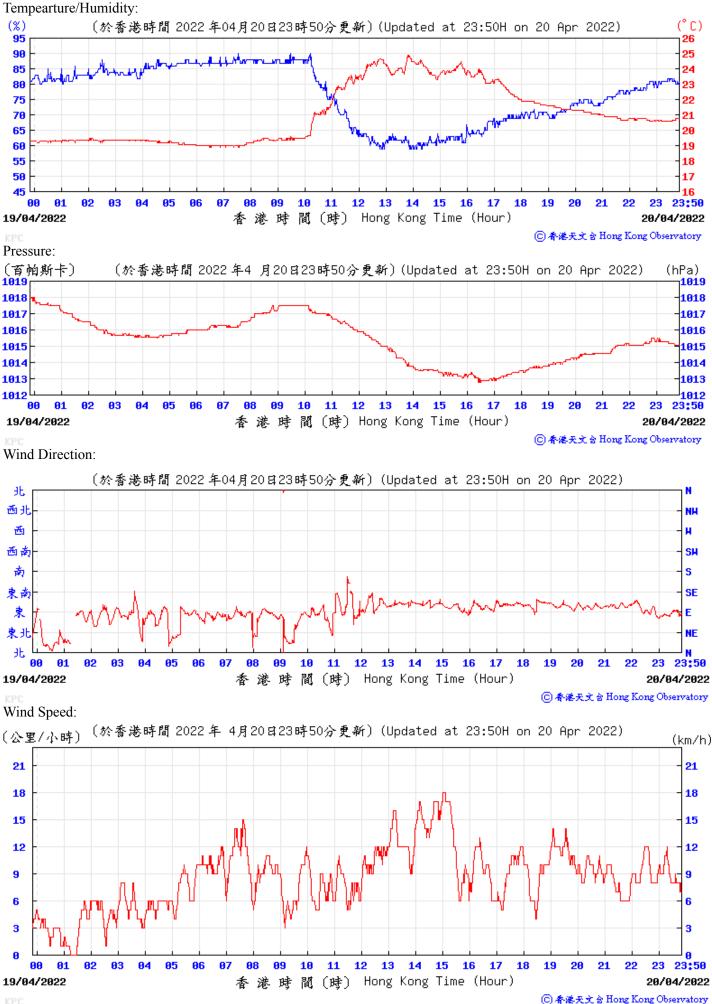


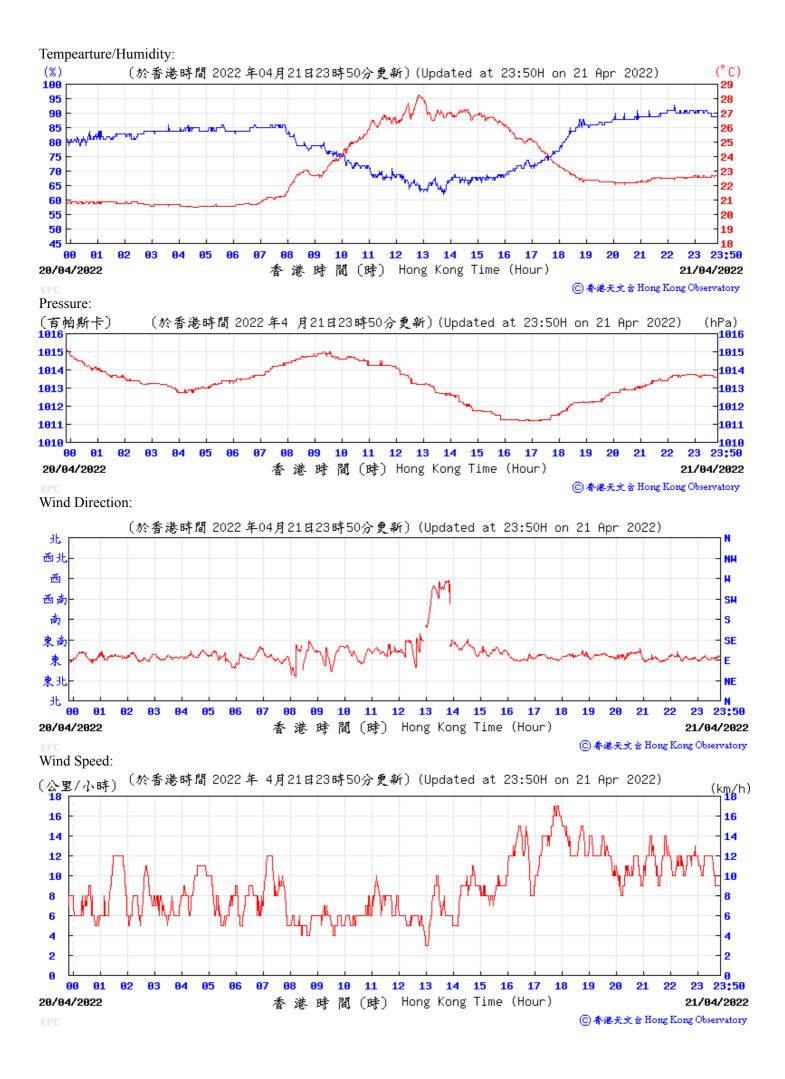
⑦ 香港天文 含 Hong Kong Observatory

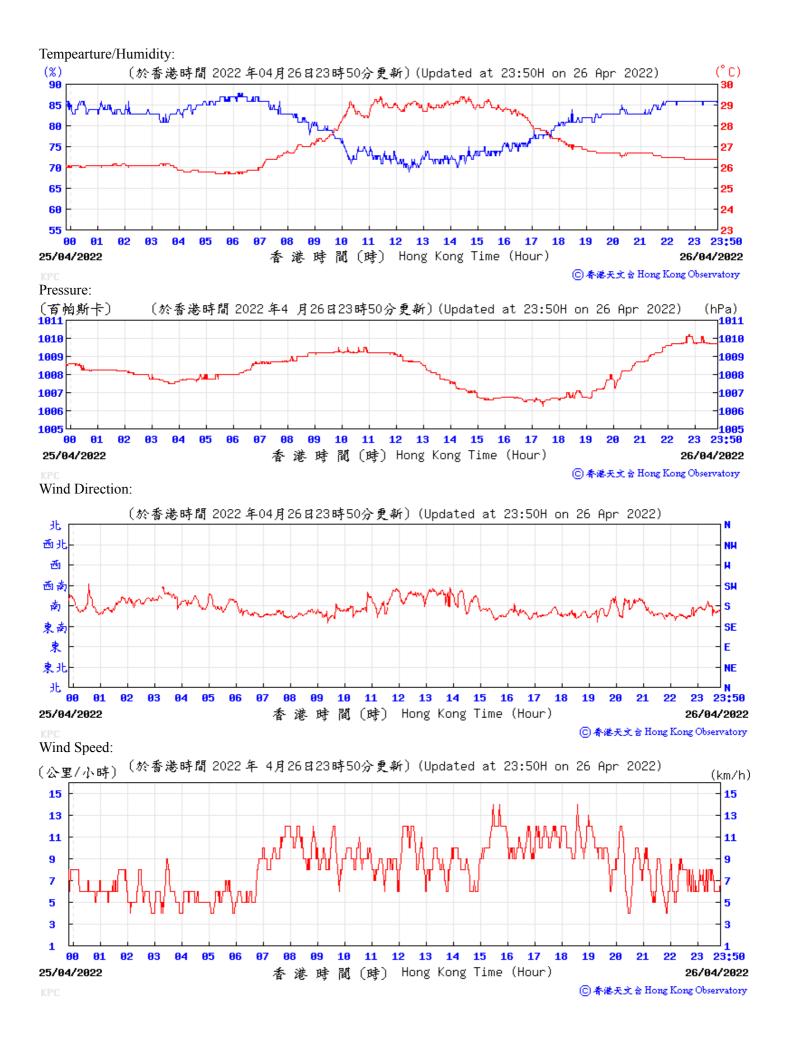


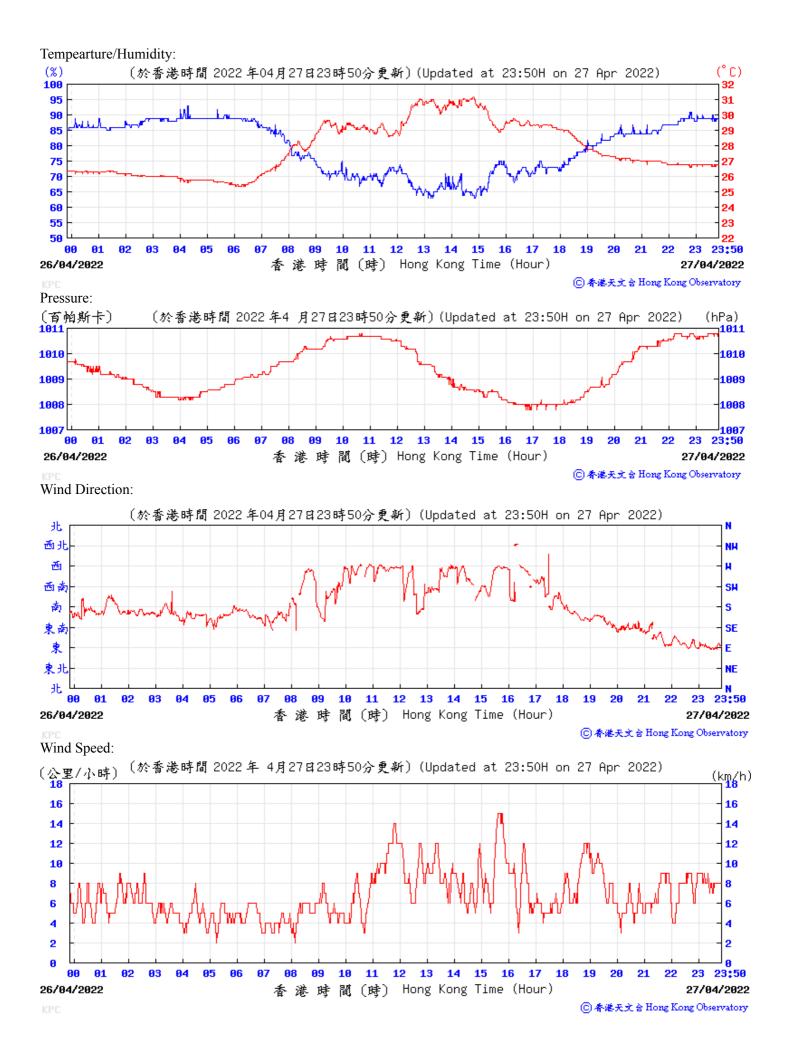


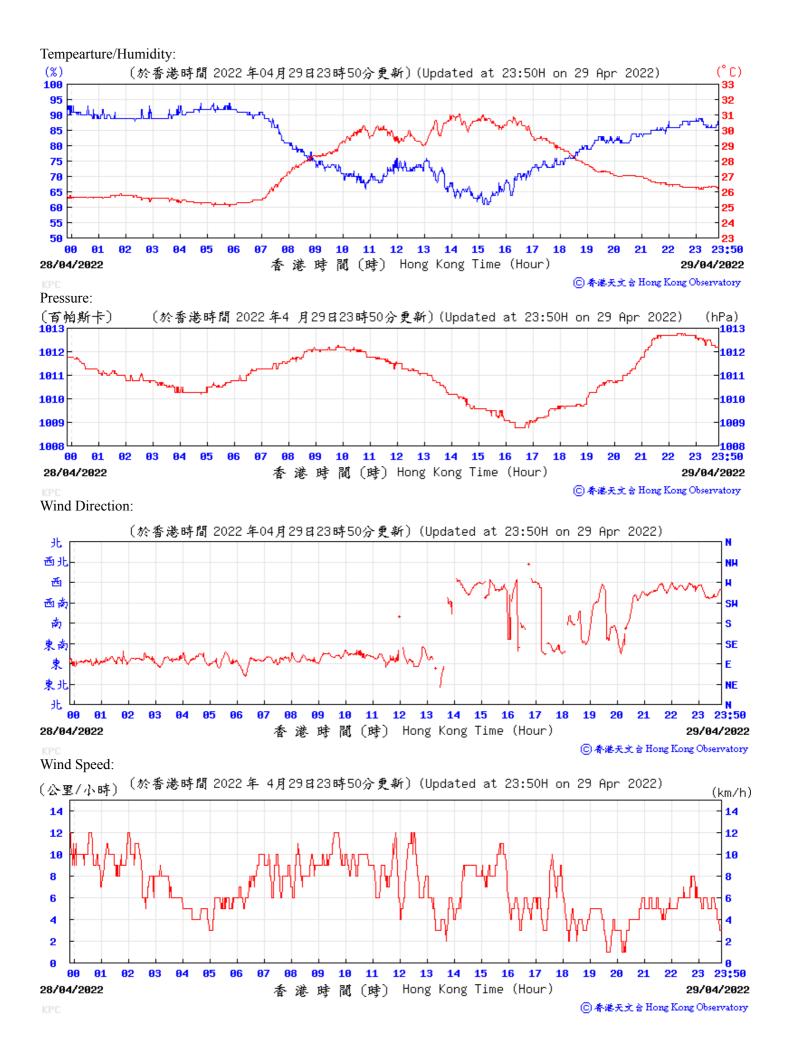


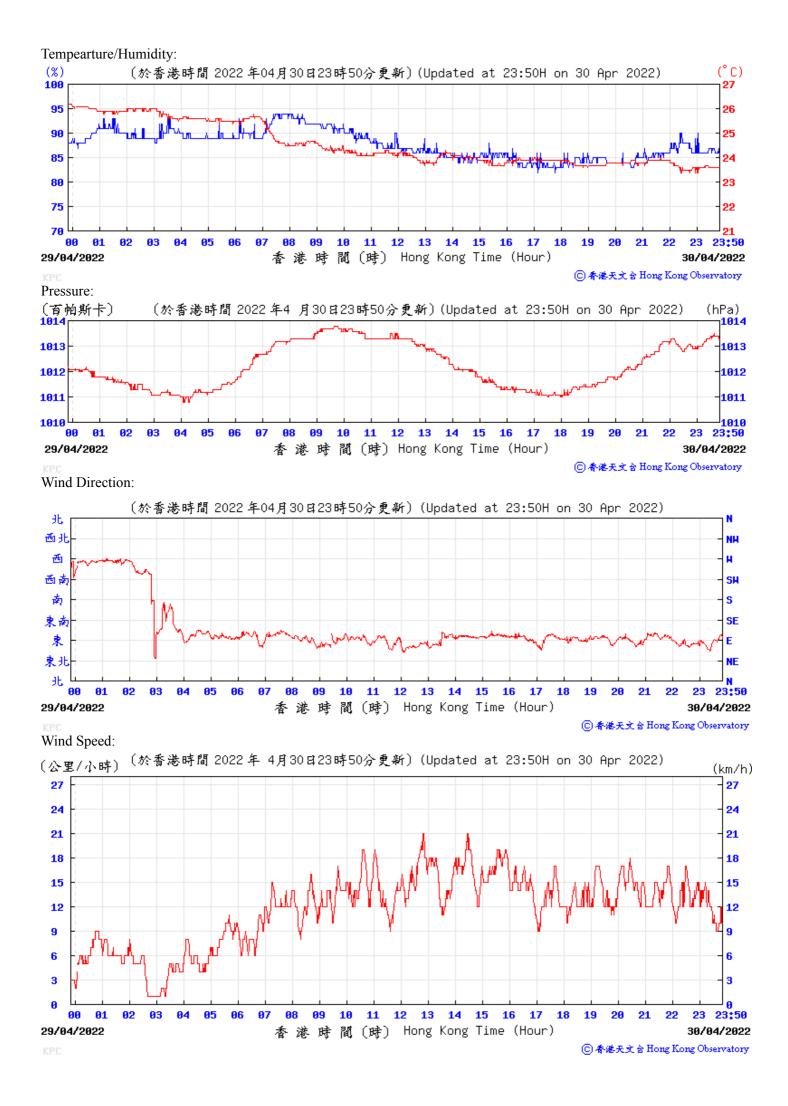












I. Waste Flow table

Zone 2A

Table I-1: Monthly Waste Flow Table for Zone 2A

	Ą	ctual Quant	tities of Iner	t C&D Mate	rials Gener	ated Monthl	у	Actu	ual Quantitie	s of C&D N	laterials Ge	nerated Mor	nthly
Month	Total Quantity Generated	Hard Rocks and Large Broken Concrete		Reused in other Projects	Disposed as Public Fill	Disposed to Sroting Facility	Imported Fill	Metals	Paper/ Cardboard Packaging	Plastics	Wood/ Timber	Chemical Waste	Others, e.g. General Refuse
	(in tonnes)	(in tonnes)	(in tonnes)	(in tonnes)	(in tonnes)	(in tonnes)	(in tonnes)	(in tonnes)	(in tonnes)	(in tonnes)	(in tonnes)	(in tonnes)	(in tonnes)
2020													
Oct	2623.48	0.00	0.00	0.00	2623.48	0.00	0.00	0.00	0.00	0.00	0.00	0.00	21.94
Nov	8838.69	0.00	685.23	1198.56	6954.90	0.00	1194.93	0.00	0.00	0.00	0.00	0.00	17.49
Dec	8890.70	0.00	510.59	1675.21	6704.90	0.00	51.51	0.00	0.00	0.00	0.00	0.00	11.75
Sub-total (2020)	20352.87	0.00	1195.82	2873.77	16283.28	0.00	1246.44	0.00	0.00	0.00	0.00	0.00	51.18
2021									•				
Jan	6849.66	0.00	52.90	0.00	6796.76	0.00	0.00	0.00	0.00	0.00	0.00	0.00	19.94
Feb	4591.95	0.00	0.00	0.00	4591.95	0.00	0.00	0.00	0.00	0.00	0.00	0.00	16.11
Mar	7318.44	0.00	0.00	339.94	6978.50	0.00	0.00	75.57	0.00	0.00	0.00	0.20	15.79
Apr	7208.22	0.00	0.00	1109.51	6098.71	0.00	0.00	0.00	0.00	0.00	0.00	0.40	19.29
May	7976.23	0.00	0.00	1853.51	6122.72	0.00	0.00	125.49	0.00	0.00	0.00	0.20	18.43
Jun	7741.45	0.00	0.00	1989.41	5752.04	0.00	0.00	4.53	0.00	0.00	0.00	0.00	18.65
Jul	8067.17	0.00	0.00	1289.08	6778.09	0.00	0.00	4.11	0.00	0.00	0.00	0.20	147.95
Aug	6530.27	0.00	0.00	1082.63	5447.64	0.00	0.00	10.70	0.00	0.00	0.00	0.40	18.85
Sep	3645.12	0.00	0.00	192.81	3452.31	0.00	0.00	0.00	0.00	0.00	0.00	0.40	16.81
Oct	2158.48	0.00	0.00	0.32	2158.16	0.00	0.00	0.00	0.00	0.00	0.00	0.20	13.30
Nov	3682.03	0.00	0.00	0.00	3682.03	0.00	0.00	0.00	0.00	0.00	0.00	0.20	20.87
Dec	2434.31	0.00	24.00	0.00	2410.31	0.00	0.00	0.00	0.00	0.00	0.00	0.40	12.35
Sub-total (2021)	68203.33	0.00	76.90	7857.21	60269.22	0.00	0.00	220.40	0.00	0.00	0.00	2.60	338.34
2022													
Jan	1868.21	0.00	120.00	0.00	1748.21	0.00	0.00	0.00	0.00	0.00	0.00	0.40	16.33
Feb	1594.19	0.00	0.00	395.98	1198.21	0.00	0.00	13.41	0.00	0.00	0.00	0.00	6.41
Mar	2369.83	0.00	0.00	487.20	1882.63	0.00	0.00	4.47	0.00	0.00	0.00	0.00	10.92
Apr	874.03	0.00	0.00	194.65	679.38	0.00	0.00	2.00	0.00	0.00	0.00	0.40	7.69
May													
Jun													
Jul													

Table I-1: Monthly Waste Flow Table for Zone 2A

	А	ctual Quant	tities of Iner	t C&D Mate	rials Genera	ated Monthl	у	Actu	al Quantitie	s of C&D N	laterials Gei	nerated Mor	nthly
Month	Total Quantity Generated	Hard Rocks and Large Broken Concrete		Reused in other Projects	Disposed as Public Fill		Imported Fill	Metals	Paper/ Cardboard Packaging		Wood/ Timber	Chemical Waste	Others, e.g. General Refuse
	(in tonnes)	(in tonnes)	(in tonnes)	(in tonnes)	(in tonnes)	(in tonnes)	(in tonnes)	(in tonnes)	(in tonnes)	(in tonnes)	(in tonnes)	(in tonnes)	(in tonnes)
Aug													
Sep													
Oct													
Nov													
Dec													
Sub-total (2022)	6706.26	0.00	120.00	1077.83	5508.43	0.00	0.00	19.88	0.00	0.00	0.00	0.80	41.35
Total	95262.46	0.00	1392.72	11808.81	82060.93	0.00	1246.44	240.28	0.00	0.00	0.00	3.40	430.87

Note:

- 11.07 tonnes, 293.53 tonnes and 374.78 tonnes of inert C&D material were disposed of as public fill to Chai Wan Public Fill Barging Point, Tseung Kwan O Area 137 Public Fill, and Tuen Mun Area 38 respectively in the reporting month.

- For inert C&D materials reused in other projects, the project refers to (1) Green Valley.

Zone 2B & 2C

Table I-1: Monthly Waste Flow Table for Zone 2B & 2C

	A	ctual Quan	tities of Iner	t C&D Mate	rials Gener	ated Month	У	Actu	ual Quantitie	s of C&D N	laterials Ge	nerated Mo	nthly
Month	Total Quantity Generated	Hard Rocks and Large Broken Concrete		Reused in other Projects	Disposed as Public Fill	Disposed to Sroting Facility	Imported Fill	Metals	Paper/ Cardboard Packaging		Wood/ Timber	Chemical Waste	Others, e.g. General Refuse
	(in tonnes)		(in tonnes)	(in tonnes)	(in tonnes)	(in tonnes)	(in tonnes)	(in tonnes)	(in tonnes)	(in tonnes)	(in tonnes)	(in tonnes)	(in tonnes)
2021			· · · · ·					· · · · ·					
Sep	0.00	0.00	0.00	0.00	0.00	0.00	0.00	0.00	0.00	0.00	0.00	0.00	0.00
Oct	22.58	22.58	0.00	0.00	0.00	0.00	0.00	0.00	0.00	0.00	0.00	0.00	13.19
Nov	9265.04	10.45	125.93	0.00	9128.66	0.00	0.00	0.00	0.00	0.00	0.00	0.00	17.12
Dec	13462.30	62.94	1041.17	0.00	12358.19	0.00	0.00	0.00	0.00	0.00	0.00	0.00	13.62
Sub-total (2021)	22749.92	95.97	1167.10	0.00	21486.85	0.00	0.00	0.00	0.00	0.00	0.00	0.00	43.93
2022		-	-			-	-	-			-	-	
Jan	17427.64	0.00	2091.32	100.04	15236.28	0.00	0.00	0.00	0.00	0.00	0.00	0.00	7.60
Feb	18230.98	0.00	991.53	1719.99	15519.46	0.00	0.00	0.00	0.00	0.00	0.00	0.00	6.90
Mar	24777.12	0.00	2176.32	11721.21	10879.59	0.00	0.00	0.00	0.00	0.00	0.00	1.40	16.15
Apr	32749.58	0.00	2409.00	22393.87	7946.71	0.00	0.00	0.00	0.00	0.00	0.00	0.00	16.79
May													
Jun													
Jul													
Aug													
Sub-total (2022)	93185.31	0.00	7668.16	35935.11	49582.04	0.00	0.00	0.00	0.00	0.00	0.00	1.40	47.44
Total	115935.23	95.97	8835.26	35935.11	71068.89	0.00	0.00	0.00	0.00	0.00	0.00	1.40	91.37

Note:

- 3080.75 tonnes and 4865.96 tonnes of inert C&D material were disposed of as public fill toTseung Kwan O Area 137 Public Fill and Tuen Mun Area 38 respectively in the reporting month.

- 3301.57 tons, 6340.00 tons, 7337.31 tons and 5414.99 tons of inert C&D material were reused of as Ting On Street, Sai Sha (Site B), Poly U and Tung Chung respectively in the reporting month.

J. Environmental Mitigation Measures – Implementation Status

Table J-1: Environmental Mitigation Measures Implementation Status (April 2022)

		Implement	ation Stage
EM&A Ref.	Recommendation Measures	Zone 2A	Zone 2B & 2C
Air Quality In	npact (Construction)		
2.1	General Dust Control Measures Frequent water spraying for active construction areas (12 times a day or once every one hour), including Heavy construction activities such as construction of buildings or roads, drilling, ground excavation, cut and fill operations (i.e., earth moving)	1	✓
2.1	 Best Practice For Dust Control The relevant best practices for dust control as stipulated in the Air Pollution Control (construction Dust) Regulation should be adopted to further reduce the construction dust impacts from the Project. These best practices include: Good Site Management Good site management is important to help reducing potential air quality impact down to an acceptable level. As a general guide, the Contractor should maintain high standard of housekeeping to prevent emission of fugitive dust. Loading, unloading, handling and storage of raw materials, wastes or by-products should be carried out in a manner so as to minimise the release of visible dust emission. Any piles of materials accumulated on or around the work areas should be cleaned up regularly. Cleaning, repair and maintenance of all plant facilities within the work areas should be carried out in a manner minimising generation of fugitive dust emissions. The material should be handled properly to prevent 	Obs	\$
	 fugitive dust emission before cleaning. Disturbed Parts of the Roads Each and every main temporary access should be paved with concrete, bituminous hardcore materials or metal plates and kept clear of dusty materials; or 	1	1
	 Unpaved parts of the road should be sprayed with water or a dust suppression chemical so as to keep the entire road surface wet. 		✓ ►\(A
	 Exposed Earth Exposed earth should be properly treated by compaction, hydroseeding, vegetation planting or seating with latex, vinyl, bitumen within six months after the last construction 	N/A No exposed earth in this project.	N/A No exposed earth in th project.

EM&A Ref.	Recommendation Measures	Zone 2A	Zone 2B & 2C
	activity on the site or part of the site where the exposed earth lies.		
	Loading, Unloading or Transfer of Dusty Materials	\checkmark	✓
	• All dusty materials should be sprayed with water immediately prior to any loading or		
	transfer operation so as to keep the dusty material wet.		
	Debris Handling	Obs	\checkmark
	• Any debris should be covered entirely by impervious sheeting or stored in a debris		
	collection area sheltered on the top and the three sides.		
	• Before debris is dumped into a chute, water should be sprayed so that it remains wet	N/A	N/A
	when it is dumped.	No debris chute on-site	No debris chute on-site
	Transport of Dusty Materials	1	1
	• Vehicle used for transporting dusty materials/spoils should be covered with tarpaulin or		
	similar material. The cover should extend over the edges of the sides and tailboards.		
	Wheel washing	1	✓
	• Vehicle wheel washing facilities should be provided at each construction site exit.		
	Immediately before leaving the construction site, every vehicle should be washed to		
	remove any dusty materials from its body and wheels.		
	Use of vehicles	1	1
	• The speed of the trucks within the site should be controlled to about 10km/hour in order		
	to reduce adverse dust impacts and secure the safe movement around the site.		
	• Immediately before leaving the construction site, every vehicle should be washed to	\checkmark	\checkmark
	remove any dusty materials from its body and wheels.		
	• Where a vehicle leaving the construction site is carrying a load of dusty materials, the load	\checkmark	\checkmark
	should be covered entirely by clean impervious sheeting to ensure that the dusty		
	materials do not leak from the vehicle.		
	Site hoarding	\checkmark	\checkmark
	• Where a site boundary adjoins a road, street, service lane or other area accessible to the		
	public, hoarding of not less than 2.4m high from ground level should be provided along		
	the entire length of that portion of the site boundary except for a site entrance or exit.		

		Implemen	tation Stage
EM&A Ref.	Recommendation Measures	Zone 2A	Zone 2B & 2C
2.1	Best Practicable Means for Cement Works (Concrete Batching Plant)		
	The relevant best practices for dust control as stipulated in the Guidance Note on the Best		
	Practicable Means for Cement Works (Concrete Batching Plant) BPM 3/2(93) should be followed		
	and implemented to further reduce the construction dust impacts of the Project. These best		
	practices include:		
	Exhaust from Dust Arrestment Plant	N/A	N/A
	• Wherever possible the final discharge point from particulate matter arrestment plant,	No concrete batching plant in	No concrete batching plant in in
	where is not necessary to achieve dispersion from residual pollutants, should be at low	this project.	this project.
	level to minimise the effect on the local community in the case of abnormal emissions and		
	to facilitate maintenance and inspection		
	Emission Limits	N/A	N/A
	• All emissions to air, other than steam or water vapour, shall be colourless and free from	No concrete batching plant in	No concrete batching plant in in
	persistent mist or smoke	this project.	this project.
	Engineering Design/Technical Requirements	N/A	N/A
	• As a general guidance, the loading, unloading, handling and storage of fuel, raw materials,	No concrete batching plant in	No concrete batching plant in
	products, wastes or by-products should be carried out in a manner so as to prevent the	this project.	this project.
	release of visible dust and/or other noxious or offensive emissions		
	Non-Road Mobile Machinery (NRMM):	✓	✓
	All NRMMs operating on-site which are subject to emission control of Air Pollution Control (Non-		
	road Mobile Machinery) (Emission) Regulation are approved/exempted (as the case may be)		
	and affixed with the requisite approval/exemption labels.		
Noise Impact	(Construction)		

		Implemen	tation Stage
EM&A Ref.	Recommendation Measures	Zone 2A	Zone 2B & 2C
3.1	Good Site Practice		
	Good site practice and noise management can significantly reduce the impact of construction		
	site activities on nearby NSRs. The following package of measures should be followed during		
	each phase of construction:		
	• only well-maintained plant to be operated on-site and plant should be serviced regularly	1	1
	during the construction works;		
	• machines and plant that may be in intermittent use to be shut down between work	1	1
	periods or should be throttled down to a minimum		
	• plant known to emit noise strongly in one direction, should, where possible, be orientated	1	1
	to direct noise away from the NSRs;		
	 mobile plant should be sited as far away from NSRs as possible; and 	1	1
	• material stockpiles and other structures to be effectively utilised, where practicable, to	1	1
	screen noise from on-site construction activities.		
3.1	Adoption of Quieter PME	1	1
	The recommended quieter PME adopted in the assessment were taken from the EPD's QPME		
	Inventory and "Sound Power Levels of Other Commonly Used PME" are presented in Table 4.26		
	in the EIA report. It should be noted that the silenced PME selected for assessment can be found		
	in Hong Kong.		
3.1	Use of Movable Noise Barriers	1	Obs
	Movable noise barriers can be very effective in screening noise from particular items of plant		
	when constructing the Project. Noise barriers located along the active works area close to the		
	noise generating component of a PME could produce at least 10 dB(A) screening for stationary		

		Implemer	ntation Stage
EM&A Ref.	Recommendation Measures	Zone 2A	Zone 2B & 2C
	plant and 5 dB(A) for mobile plant provided the direct line of sight between the PME and the		
	NSRs is blocked.		
3.1	Use of Noise Enclosure/ Acoustic Shed	\checkmark	✓
	The use of noise enclosure or acoustic shed is to cover stationary PME such as air compressor		
	and concrete pump. With the adoption of the noise enclosure, the PME could be completely		
	screened, and noise reduction of 15 dB(A) can be achieved according to the EIAO Guidance Note		
	No. 9/2010.		
3.1	Use of Noise Insulating Fabric	\checkmark	1
	Noise insulating fabric can also be adopted for certain PME (e.g. drill rig, pilling machine etc).		
	The fabric should be lapped such that there are no openings or gaps on the joints. According to		
	the approved Tsim Sha Tsui Station Northern Subway EIA report (AEIAR-127/2008), a noise		
	reduction of 10 dB(A) can be achieved for the PME lapped with the noise insulating fabric.		
3.1	Scheduling of Construction Works outside School Examination Periods	✓	✓
	During construction phase, the contractor should liaise with the educational institutions		
	(including NSRs LCS and CRGPS) to obtain the examination schedule and avoid the noisy		
	construction activities during school examination periods.		
Water Qualit	y Impact (Construction)		
4.1	Construction site runoff and drainage		
	The site practices outlined in ProPECC Note PN 1/94 should be followed as far as practicable in		
	order to minimise surface runoff and the chance of erosion. The following measures are		
	recommended to protect water quality and sensitive uses of the coastal area, and when properly		
	implemented should be sufficient to adequately control site discharges so as to avoid water		

		Implementation Stage			
M&A Ref.	Recommendation Measures	Zone 2A	Zone 2B & 2C		
	quality impacts:				
	• At the start of site establishment, perimeter cut-off drains to direct off-site water around	1	Obs		
	the site should be constructed with internal drainage works and erosion and				
	sedimentation control facilities implemented. Channels, earth bunds or sand bag barriers				
	should be provided on site to direct storm water to silt removal facilities. The design of				
	the temporary on-site drainage system should be undertaken by the WKCDA's Contractor				
	prior to the commencement of construction;				
	Sand/silt removal facilities such as sand/silt traps and sediment basins should be provided	1	1		
	to remove sand/silt particles from runoff to meet the requirements of the TM standards				
	under the WPCO. The design of efficient silt removal facilities should be based on the				
	guidelines in Appendix A1 of ProPECC Note PN 1/94. Sizes may vary depending upon the				
	flow rate. The detailed design of the sand/silt traps should be undertaken by the WKCDA's				
	Contractor prior to the commencement of construction.				
	All drainage facilities and erosion and sediment control structures should be regularly	1	\checkmark		
	inspected and maintained to ensure proper and efficient operation at all times and				
	particularly during rainstorms. Deposited silt and grit should be regularly removed, at the				
	onset of and after each rainstorm to ensure that these facilities are functioning properly				
	at all times.				
	• Measures should be taken to minimize the ingress of site drainage into excavations. If	1	1		
	excavation of trenches in wet periods is necessary, they should be dug and backfilled in				
	short sections wherever practicable. Water pumped out from foundation excavations				
	should be discharged into storm drains via silt removal facilities.				
	• All vehicles and plant should be cleaned before leaving a construction site to ensure no	1	1		

		Implementation Stage			
M&A Ref. Re	commendation Measures	Zone 2A	Zone 2B & 2C		
	earth, mud, debris and the like is deposited by them on roads. An adequately designed				
	and sited wheel washing facility should be provided at construction site exit where				
	practicable. Wash-water should have sand and silt settled out and removed regularly to				
	ensure the continued efficiency of the process. The section of access road leading to, and				
	exiting from, the wheel-wash bay to the public road should be paved with sufficient				
	backfall toward the wheel-wash bay to prevent vehicle tracking of soil and silty water to				
	public roads and drains.				
•	Open stockpiles of construction materials or construction wastes onsite should be covered	Obs	Obs		
	with tarpaulin or similar fabric during rainstorms. Measures should be taken to prevent				
	the washing away of construction materials, soil, silt or debris into any drainage system.				
•	Manholes (including newly constructed ones) should be adequately covered and	\checkmark	\checkmark		
	temporarily sealed so as to prevent silt, construction materials or debris being washed				
	into the drainage system and stormwater runoff being directed into foul sewers.				
•	Precautions should be taken at any time of the year when rainstorms are likely. Actions	\checkmark	\checkmark		
	should be taken when a rainstorm is imminent or forecasted and actions to be taken				
	during or after rainstorms are summarized in Appendix A2 of ProPECC Note PN 1/94.				
	Particular attention should be paid to the control of silty surface runoff during storm				
	events, especially for areas located near steep slopes.				
•	Bentonite slurries used in piling or slurry walling should be reconditioned and reused	N/A	N/A		
	wherever practicable. Temporary enclosed storage locations should be provided on-site	No bentonite slurries are used	No bentonite slurries are use		
	for any unused bentonite that needs to be transported away after all the related	in this project.	in this project.		
	construction activities are completed. The requirements in ProPECC Note PN 1/94 should				
	be adhered to in the handling and disposal of bentonite slurries.				

EM&A Ref.	Recommendation Measures	Zone 2A	Zone 2B & 2C
4.1	Barging facilities and activities		
	Recommendations for good site practices during operation of the proposed barging point		
	include:		
	• All vessels should be sized so that adequate clearance is maintained between vessels and	N/A	N/A
	the seabed in all tide conditions, to ensure that undue turbidity is not generated by	No barging facilities in this	No barging facilities in this
	turbulence from vessel movement or propeller wash;	project at this stage.	project at this stage.
	• Loading of barges and hoppers should be controlled to prevent splashing of material into	N/A	N/A
	the surrounding water. Barges or hoppers should not be filled to a level that will cause the	No barging facilities in this	No barging facilities in this
	overflow of materials or polluted water during loading or transportation;	project at this stage.	project at this stage.
	• All hopper barges should be fitted with tight fitting seals to their bottom openings to	N/A	N/A
	prevent leakage of material; and	No barging facilities in this	No barging facilities in this
		project at this stage.	project at this stage.
	Construction activities should not cause foam, oil, grease, scum, litter or other	N/A	N/A
	objectionable matter to be present on the water within the site.	No barging facilities in this	No barging facilities in this
		project at this stage.	project at this stage.
l.1	Sewage effluent from construction workforce	✓	1
	Temporary sanitary facilities, such as portable chemical toilets, should be employed on-site		
	where necessary to handle sewage from the workforce. A licensed contractor should be		
	employed to provide appropriate and adequate portable toilets and be responsible for		
	appropriate disposal and maintenance.		
4.1	General construction activities		
	• Construction solid waste, debris and refuse generated on-site should be collected,	Obs	Obs

		Implemen	tation Stage
EM&A R	ef. Recommendation Measures	Zone 2A	Zone 2B & 2C
	handled and disposed of properly to avoid entering any nearby storm water drain.		
	handled and disposed of properly to avoid entering any nearby storm water drain. Stockpiles of cement and other construction materials should be kept covered when not being used. Oils and fuels should only be stored in designated areas which have pollution prevention facilities. To prevent spillage of fuels and solvents to any nearby storm water drain, all fuel tanks and storage areas should be provided with locks and be sited on sealed areas, within bunds of a capacity equal to 110% of the storage capacity of the largest tank. The bund should be drained of rainwater after a rain event. nt Implications (Construction)		
	being used.		
	 handled and disposed of properly to avoid entering any nearby storm water drain. Stockpiles of cement and other construction materials should be kept covered when not being used. Oils and fuels should only be stored in designated areas which have pollution prevention facilities. To prevent spillage of fuels and solvents to any nearby storm water drain, all fuel tanks and storage areas should be provided with locks and be sited on sealed areas, within bunds of a capacity equal to 110% of the storage capacity of the largest tank. The bund should be drained of rainwater after a rain event. Good Site Practices Recommendations for good site practices during the construction activities include: Nomination of an approved person, such as a site manager, to be responsible for good site practices, arrangements for collection and effective disposal to an appropriate facility, of all wastes generated at the site Training of site personnel in proper waste management and chemical handling procedures Provision of sufficient waste disposal points and regular collection of waste Appropriate measures to minimise windblown litter and dust/odour during transportation of waste by either covering trucks or by transporting wastes in enclosed containers Provision of wheel washing facilities before the trucks leaving the works area so as to minimise dust introduction to public roads Well planned delivery programme for offsite disposal such that adverse environmental 	1	1
	facilities. To prevent spillage of fuels and solvents to any nearby storm water drain, all fuel		
	tanks and storage areas should be provided with locks and be sited on sealed areas, within		
	bunds of a capacity equal to 110% of the storage capacity of the largest tank. The bund		
	should be drained of rainwater after a rain event.		
Vaste Ma	nagement Implications (Construction)		
5.1	Good Site Practices		
	Recommendations for good site practices during the construction activities include:		
	• Nomination of an approved person, such as a site manager, to be responsible for good site	1	1
	practices, arrangements for collection and effective disposal to an appropriate facility, of		
	all wastes generated at the site		
	Training of site personnel in proper waste management and chemical handling procedures	1	\checkmark
	Provision of sufficient waste disposal points and regular collection of waste	1	\checkmark
	Appropriate measures to minimise windblown litter and dust/odour during transportation	\checkmark	1
	of waste by either covering trucks or by transporting wastes in enclosed containers		
	• Provision of wheel washing facilities before the trucks leaving the works area so as to	1	1
	minimise dust introduction to public roads		
	• Well planned delivery programme for offsite disposal such that adverse environmental	1	1
	impact from transporting the inert or non-inert C&D materials is not anticipated		

		Implementation Stage	
EM&A Ref.	Recommendation Measures	Zone 2A	Zone 2B & 2C
6.1	Waste Reduction Measures		
	Recommendations to achieve waste reduction include:		
	• Sort inert C&D material to recover any recyclable portions such as metals	1	1
	• Segregation and storage of different types of waste in different containers or skips to	1	1
	enhance reuse or recycling of materials and their proper disposal		
	• Encourage collection of recyclable waste such as waste paper and aluminium cans by	1	1
	providing separate labelled bins to enable such waste to be segregated from other general		
	refuse generated by the work force		
	• Proper site practices to minimise the potential for damage or contamination of inert C&D	1	\checkmark
	materials		
	• Plan the use of construction materials carefully to minimise amount of waste generated	1	\checkmark
	and avoid unnecessary generation of wastes		
6.1	Inert and Non-inert C&D Materials		
	In order to minimise impacts resulting from collection and transportation of inert C&D material		
	for off-site disposal, the excavated materials should be reused on-site as fill material as far as		
	practicable. In addition, inert C&D material generated from excavation works could be reused		
	as fill materials in local projects that require public fill for reclamation.		
	• The surplus inert C&D material will be disposed of at the Government's PFRFs for	1	\checkmark
	beneficial use by other projects in Hong Kong.		
	• Liaison with the CEDD Public Fill Committee (PFC) on the allocation of space for disposal	1	\checkmark
	of the inert C&D materials at PFRF is underway. No construction work is allowed to		
	proceed until all issues on management of inert C&D materials have been resolved and all		
	relevant arrangements have been endorsed by the relevant authorities including PFC and		

		Implementation Stage	
EM&A Ref.	Recommendation Measures	Zone 2A	Zone 2B & 2C
	EPD.		
	• The C&D materials generated from general site clearance should be sorted on site to	✓	\checkmark
	segregate any inert materials for reuse or disposal of at PFRFs whereas the non-inert		
	materials will be disposed of at the designated landfill site.		
	• In order to monitor the disposal of inert and non-inert C&D materials at respectively PFRFs	\checkmark	\checkmark
	and the designated landfill site, and to control fly-tipping, it is recommended that the		
	Contractor should follow the Technical Circular (Works) No. 6/2010 for Trip Ticket System		
	for Disposal of Construction & Demolition Materials issued by Development Bureau. In		
	addition, it is also recommended that the Contractor should prepare and implement a		
	Waste Management Plan detailing their various waste arising and waste management		
	practices in accordance with the relevant requirements of the Technical Circular (Works)		
	No. 19/2005 Environmental Management on Construction Site.		
6.1	Chemical Waste		

1

1

- chemical waste
 - If chemical wastes are produced at the construction site, the Contractor will be required • to register with the EPD as a chemical waste producer and to follow the guidelines stated in the "Code of Practice on the Packaging Labelling and Storage of Chemical Wastes". Good quality containers compatible with the chemical wastes should be used, and incompatible chemicals should be stored separately. Appropriate labels should be securely attached on each chemical waste container indicating the corresponding chemical characteristics of the chemical waste, such as explosive, flammable, oxidizing, irritant, toxic, harmful, corrosive, etc. The Contractor should use a licensed collector to transport and dispose of the chemical wastes at the approved Chemical Waste Treatment Centre or other licensed recycling facilities, in accordance with the Waste Disposal (Chemical Waste) (General)

		Implementation Stage	
EM&A Ref.	Recommendation Measures	Zone 2A	Zone 2B & 2C
	Regulation.		
	• Potential environmental impacts arising from the handling activities (including storage,	\checkmark	Obs
	collection, transportation and disposal of chemical waste) are expected to be minimal		
	with the implementation of appropriate mitigation measures as recommended.		
6.1	General Refuse	✓	✓
	General refuse should be stored in enclosed bins or compaction units separated from inert C&D		
	materials. A reputable waste collector should be employed by the Contractor to remove general		
	refuse from the site, separately from inert C&D materials. Preferably an enclosed and covered		
	area should be provided to reduce the occurrence of 'wind blown' light material.		
Land Contam	ination (Construction)		
7.1	The potential for land contamination issues at the TST Fire Station due to its future relocation		
	will be confirmed by site investigation after land acquisition. Where necessary, mitigation		
	measures for minimising potential exposure to contaminated materials (if any) or remediation		
	measures will be identified. If contaminated land is identified (e.g., during decommissioning of		
	fuel oil storage tanks) after the commencement of works, mitigation measures are proposed in		
	order to minimise the potentially adverse effects on the health and safety of construction		
	workers and impacts arising from the disposal of potentially contaminated materials. The		
	following measures are proposed for excavation and transportation of contaminated material:		
	• To minimize the chance for construction workers to come into contact with any	N/A	N/A
	contaminated materials, bulk earth-moving excavation equipment should be employed;	TST Fire Station is out of this	TST Fire Station is out of this
		project boundary, no mitigation	project boundary, no mitigatio
		measure is required.	measure is required.

EM&A Ref.	Red	commendation Measures	Zone 2A	Zone 2B & 2C
	•	Contact with contaminated materials can be minimised by wearing appropriate clothing	N/A	N/A
		and personal protective equipment such as gloves and masks (especially when interacting	TST Fire Station is out of this	TST Fire Station is out of this
		directly with contaminated material), provision of washing facilities and prohibition of	project boundary, no mitigation	project boundary, no mitigation
		smoking and eating on site;	measure is required.	measure is required.
	•	Stockpiling of contaminated excavated materials on site should be avoided as far as	N/A	N/A
		possible;	TST Fire Station is out of this	TST Fire Station is out of this
			project boundary, no mitigation	project boundary, no mitigation
			measure is required.	measure is required.
	•	The use of contaminated soil for landscaping purpose should be avoided unless pre-	N/A	N/A
		treatment was carried out;	TST Fire Station is out of this	TST Fire Station is out of this
			project boundary, no mitigation	project boundary, no mitigation
			measure is required.	measure is required.
	•	Vehicles containing any contaminated excavated materials should be suitably covered to	N/A	N/A
		reduce dust emissions and/or release of contaminated wastewater;	TST Fire Station is out of this	TST Fire Station is out of this
			project boundary, no mitigation	project boundary, no mitigation
			measure is required.	measure is required.
	•	Truck bodies and tailgates should be sealed to stop any discharge;	N/A	N/A
			TST Fire Station is out of this	TST Fire Station is out of this
			project boundary, no mitigation	project boundary, no mitigation
			measure is required.	measure is required.
	•	Only licensed waste haulers should be used to collect and transport contaminated	N/A	N/A
		material to treatment/disposal site and should be equipped with tracking system to avoid	TST Fire Station is out of this	TST Fire Station is out of this
		fly tipping;	project boundary, no mitigation	project boundary, no mitigation

			•
EM&A Ref	. Recommendation Measures	Zone 2A	Zone 2B & 2C
		measure is required.	measure is required.
	 Speed control for trucks carrying contaminated materials should be exercised; 	N/A	N/A
		TST Fire Station is out of this	TST Fire Station is out of this
		project boundary, no mitigation	project boundary, no mitigatio
		measure is required.	measure is required.
	• Observe all relevant regulations in relation to waste handling, such as Waste Disposal	N/A	N/A
	Ordinance (Cap. 354), Waste Disposal (Chemical Waste) (General) Regulation (Cap. 354)	TST Fire Station is out of this	TST Fire Station is out of this
	and obtain all necessary permits where required; and	project boundary, no mitigation	project boundary, no mitigatic
		measure is required.	measure is required.
	• Maintain records of waste generation and disposal quantities and disposal arrangements.	N/A	N/A
		TST Fire Station is out of this	TST Fire Station is out of this
		project boundary, no mitigation	project boundary, no mitigatio
		measure is required.	measure is required.
cological In	npact (Construction)		
	No mitigation measure is required.		
andscape a	nd Visual Impact (Construction)		
able 9.1	Trees should be retained in situ on site as far as possible. Should tree removal be unavoidable	✓	\checkmark
CM1)	due to construction impacts, trees will be transplanted or felled with reference to the stated		
	criteria in the Tree Removal Applications to be submitted to relevant government departments		
	for approval in accordance to ETWB TCW No. 29/2004 and 3/2006.		
able 9.1	Compensatory tree planting shall be incorporated to the proposed project and maximize the	N/A	N/A
CM2)	new tree, shrubs and other vegetation planting to compensate tree felled and vegetation	Compensatory tree planting is	Compensatory tree planting i

EM&A Ref.	Recommendation Measures	Zone 2A	Zone 2B & 2C
	removed. Also, implementation of compensatory planting should be of a ratio not less than 1:1	being reviewed.	being reviewed.
	in terms of quality and quantity within the site.		
Table 9.1	Buffer trees for screening purposes to soften the hard architectural and engineering structures	N/A	N/A
(CM3)	and facilities.	Roof garden is designed to be	Roof garden is designed to be
		built, but it has not been	built, but it has not been
		completed yet.	completed yet.
Table 9.1	Softscape treatments such as vertical green wall panel /planting of climbing and/or weeping	N/A	N/A
(CM4)	plants, etc, to maximize the green coverage and soften the hard architectural and engineering	Climbing or weeping plants are	Climbing or weeping plants are
	structures and facilities.	designed to be planted, but	designed to be planted, but
		proposal is being reviewed for	proposal is being reviewed for
		the planting location.	the planting location.
Table 9.1	Roof greening by means of intensive and extensive green roof to maximize the green coverage	N/A	N/A
(CM5)	and improve aesthetic appeal and visual quality of the building/structure.	Roof garden is designed to be	Roof garden is designed to be
		built, but it has not been	built, but it has not been
		completed yet.	completed yet.
Table 9.1	Sensitive streetscape design should be incorporated along all new roads and streets.	N/A	N/A
(CM6)		Greening along the seafront is	Greening along the seafront is
		proposed, and under review.	proposed, and under review.
Table 9.1	Structure, ornamental planting shall be provided along amenity strips to enhance the landscape	N/A	N/A
(CM7)	quality.	Gardens are designed to be	Gardens are designed to be
		built, and under review.	built, and under review.
Table 9.1	Landscape design shall be incorporated to architectural and engineering structures in order to	N/A	N/A

EM&A Ref.	Recommendation Measures	Zone 2A	Zone 2B & 2C
(CM8)	provide aesthetically pleasing designs.	Roof garden is designed to be	Roof garden is designed to be
		built, and under review.	built, and under review.
Table 9.1	Minimize the structure of marine facilities to be built on the seabed and foreshore in order to	N/A	N/A
(CM9)	minimize the affected extent to the waterbody	No marine facilities for this	No marine facilities for this
		project.	project.
Table 9.2	Use of decorative screen hoarding/boards	✓	\checkmark
(MCP1)			
Table 9.2	Early introduction of landscape treatments	N/A	N/A
(MCP2)		No landscape treatments during	No landscape treatments during
		this stage.	this stage.
Table 9.2	Adoption of light colour for the temporary ventilation shafts for the basement during the	N/A	N/A
(MCP3)	transition period.	No ventilation shafts for this	No ventilation shafts for this
		project.	project.
Table 9.2	Control of night time lighting	✓	\checkmark
(MCP4)			
Table 9.2	Use of greenery such as grass cover for the temporary open areas will help achieve the visual	N/A	N/A
(MCP5)	balance and soften the hard edges of the structures.	No temporary open areas for	No temporary open areas for
		this project.	this project.

N/A - Not Applicable

Implemented

Obs - Observed

Rem - Reminder

K. Cumulative Statistics on Complaints, Notifications of Summons and Successful Prosecutions

Cumulative statistics for complaints, notifications of summons and successful prosecutions for the Project account for period starting from the date of commencement of construction works (i.e. 3 October 2020 for Zone 2A Foundation, Excavation and Lateral Support Works; 30 September 2021 for Zone 2B & 2C Piling Works) to the end of the reporting month and are summarised in the Table K-1 and Table K-2 below respectively.

Table K-1: Statistics for complaints, notifications of summons and successful prosecutions for Zone2A Foundation, Excavation and Lateral Support Works

Reporting Period		Cumulative Statistics		
	Complaints	Notifications of summons	Successful prosecutions	
This reporting month	5	0	0	
From 03 October 2020 to	29	0	0	
end of the reporting month	28	0	0	

Table K-2: Statistics for complaints, notifications of summons and successful prosecutions for Zone2B & 2C Piling Works

Reporting Period	Cumulative Statistics			
	Complaints	Notifications of summons	Successful prosecutions	
This reporting month	5	0	0	
From 30 September 2021 to		0	٥	
end of the reporting month	13	0	0	

END OF THE REPORT