# **Civil Engineering and Development Department**

Service Contract No. NDO 04/2019
Environmental Team for Environmental
Monitoring and Audit Works in
Construction Phase for the First Phase
Development of Kwu Tung North and
Fanling North New Development Areas

# Monthly Environmental Monitoring and Audit Report for February 2020

(Version 2.0)

Certified By

Dr. Priscilla Cho

(Environmental Team Leader)

# REMARKS:

The information supplied and contained within this report is, to the best of our knowledge, correct at the time of printing.

WELLAB accepts no responsibility for changes made to this report by third parties.

#### **WELLAB LIMITED**

Room 1701, Technology Park, 18 On Lai Street, Shatin, NT, Hong Kong Tel: (852) 2898 7388 Fax: (852) 2898 7076 Website: www.wellab.com.hk



Civil Engineering and Development Department

North Development Office

Unit 1501, Level 15, Tower I, Metroplaza

223 Hing Fong Road

Kwai Fong

**New Territories** 

Your reference:

Our reference:

HKCEDD14/50/106385

Date:

17 March 2020

Attention: Mr Ryan Chau

BY EMAIL & POST

(email: hlchau@cedd.gov.hk)

Dear Sirs

Agreement No.: NDO 16/2018

Independent Environmental Checker for

Pre-construction Environmental Monitoring and Audit Works for the Advance and First Stage Works of Kwu Tung North and Fanling North New Development Areas Monthly Environmental Monitoring and Audit Report No.4 (February 2020) (revised)

We refer to email of 17 March 2020 attaching the Monthly Environmental Monitoring and Audit Report No.4 (revised) prepared by the Environmental Team (ET) of the captioned.

We have no further comment and hereby verify the Monthly Environmental Monitoring and Audit Report No.4 (February 2020) (revised) in accordance with Clause 3.4 of the Environmental Permit no. EP-466/2013, EP-467/2013/A, EP-468/2013/A, EP-469/2013, EP-470/2013, EP-473/2013/A and EP-475/2013/A.

Should you have any queries, please do not hesitate to contact the undersigned or our Ms Katherine Chu on 2618 2831.

Yours faithfully
ANEWR CONSULTING LIMITED

k lj

James Choi Independent Environmental Checker

CPSJ/LYMA/CWKK/csym

AECOM – Mr Chris Ho (email: chris.ho@aecom.com)
Fugro – Mr Calvin Leung (email: c.leung@fugro.com)

**ANewR Consulting Limited** 

Unit 1818, 18/F, Tower A, Regent Centre 63 Wo Yi Hop Road, Kwai Chung, Hong Kong Tel: (852) 2618 2831 Fax: (852) 3007 8648

Email: info@anewr.com Web: www.anewr.com



# TABLE OF CONTENTS

	Page
EXECUTIVE SUMMARY	
Introduction	
Environmental Monitoring and Audit Progress	
Breaches of Action and Limit Levels	
Construction Noise	
Complaint Log	
Notification of Summons and Successful Prosecutions	
Reporting Changes	
Future Key Issues	2
1 INTRODUCTION	3
Purpose of the report	3
Structure of the report	3
2 PROJECT INFORMATION	4
Background	
Project Organization	
Summary of Construction Works Undertaken During Reporting Month	
Construction Programme	
Status of Environmental Licences, Notifications and Permits	
3 NOISE MONITORING	
Monitoring Requirements	
Monitoring Location	
Monitoring Equipment	
Monitoring Parameters, Frequency and Duration	
Monitoring Methodology and QA/QC Procedures	
Maintenance and Calibration	
Results and Observations	
Event and Action Plan	10
4 ENVIRONMENTAL SITE INSPECTION	11
Site Audits	
Implementation Status of Environmental Mitigation Measures	
Solid and Liquid Waste Management Status	12
5 ENVIRONMENTAL NON-CONFORMANCE	13
Summary of Exceedances	
Summary of Environmental Non-Compliance	
Summary of Environmental Complaint	
Summary of Environmental Summon and Successful Prosecution	
•	
6 FUTURE KEY ISSUES	
Monitoring Schedule for the Next Month	
Construction Programme for the Next Month	
-	
7 CONCLUSIONS AND RECOMMENDATIONS	
Conclusions	
Recommendations	15

# LIST OF TABLES

Table I	Summary Table for Monitoring Activities in the Reporting Month
Table II	Summary Table for Events Recorded in the Reporting Month
Table 2.1	Key Contacts of the Contract
Table 2.2	Status of Environmental Licenses, Notifications and Permits
Table 3.1	Location for Noise Monitoring Locations
Table 3.2	Noise Monitoring Equipment
Table 3.3	Noise Monitoring Parameters, Duration and Frequency
Table 3.4	Summary Table of Noise Monitoring Results during the Reporting Month
Table 3.5	Observation at Noise Monitoring Stations
Table 4.1	Observations and Recommendations of Site Audit
Table 4.2	Photographic Records of Measures

# LIST OF DRAWINGS

Drawing no. 60335576/C6/C00/1041 Site Layout Plan (Contract No. ND/2019/06)

# **LIST OF FIGURES**

Figure 1 Location of Noise Monitoring Stations

# LIST OF APPENDICES

Appendix A	Construction Programme
Appendix B	Action and Limit Levels
Appendix C	Copies of Calibration Certificates
Appendix D	Environmental Monitoring Schedules
Appendix E	Noise Monitoring Results
Appendix F	Weather Conditions
Appendix G	Event Action Plans
Appendix H	Summary of Exceedance
Appendix I	Site Audit Summary
Appendix J	Updated Environmental Mitigation Implementation Schedule
Appendix K	Waste Generation in the Reporting Month
Appendix L	Complaint Log
Appendix M	Summary of Successful Prosecutions

#### **EXECUTIVE SUMMARY**

#### Introduction

- 1. This is the 4th monthly Environmental Monitoring and Audit (EM&A) Report prepared by Wellab Limited for First Phase Development of Kwu Tung North (KTN) and Fanling North (FLN) New Development Areas (NDAs) (the Project) under "Service Contract No. NDO 04/2019 Environmental Team for Environmental Monitoring and Audit Works in Construction Phase for the First Phase Development of Kwu Tung North and Fanling North New Development Areas" (hereinafter called the "Service Contract"). This report documents the findings of Environmental Monitoring and Audit (EM&A) work conducted in February 2020.
- 2. During the reporting month, the following Works Contract was undertaken for the Project:
  - Contract No. ND/2019/06 Fanling North New Development Area, Phase 1: Re-provisioning of North District Temporary Wholesale Market for Agricultural Products

# **Environmental Monitoring and Audit Progress**

3. A summary of the monitoring activities in this reporting month is listed in **Table I** below:

**Table I** Summary Table for Monitoring Activities in the Reporting Month

Parameter	Date
Noise Monitoring	5 <sup>th</sup> , 14 <sup>th</sup> , 17 <sup>th</sup> , 26 <sup>th</sup> February 2020
Environmental Site Inspection	6 <sup>th</sup> , 12 <sup>th</sup> , 20 <sup>th</sup> , 27 <sup>th</sup> February 2020

#### **Breaches of Action and Limit Levels**

4. Summary of the environmental exceedances of the reporting month is tabulated in **Table II**.

Table II Summary Table for Events Recorded in the Reporting Month

Environmental Monitoring	Parameter	Excecuances		Total No. of non-project Construction Works of the Contract		Total No. of Exceedance related to the Construction	
J		Action Level	Limit Level	Exceedances	Action Level	Limit Level	Works of the Contract
Noise	L <sub>eq(30min)</sub>	0	0	0	0	0	0

#### **Construction Noise**

5. All construction noise monitoring was conducted as scheduled in the reporting month. No Action/Limit Level exceedance was recorded.

# **Complaint Log**

6. No environmental complaint was received in the reporting month.

#### **Notification of Summons and Successful Prosecutions**

7. No notification of summons or successful prosecution was received in the reporting month.

# **Reporting Changes**

8. This report has been prepared in compliance with the reporting requirements for the subsequent monthly EM&A Report as required by the Updated EM&A Manual for Advance and First Stage Works of KTN and FLN NDAs (Updated EM&A Manual).

# **Future Key Issues**

# Contract No. ND/2019/06

- 9. Major site activities for the coming reporting month will include:
  - (a) Breaking up the remaining concrete surface and disposal of C&D material off site at Portion 1;
  - (b) Installation of road kerbs for interim stage;
  - (c) Drainage works for interim stage including construction of U-channel and manhole for interim stage;
  - (d) Construction of road surface for interim stage; and
  - (e) Construction of footing of lighting for interim stage;
- 10. The commencement of construction works for the Contract No. ND/2019/01 Kwu Tung North New Development Area, Phase 1: Site Formation and Infrastructure Works Contract 1 is scheduled for 23 March 2020 under Environmental Permit EP-470/2013.

#### 1 INTRODUCTION

1.1 Wellab Limited was commissioned by Civil Engineering and Development Department (CEDD) as the Environmental Team to undertake the Environmental Monitoring and Audit (EM&A) services for the Works Contracts involved in the implementation of First Phase Development of Kwu Tung North (KTN) and Fanling North (FLN) New Development Areas (NDAs) Project to ensure that the environmental performance of the Works Contracts comply with the requirements specified in the Environmental Permits (EPs), Environmental Monitoring & Audit (EM&A) Manual, Environmental Impact Assessment (EIA) Report of the KTN FLN NDAs project and other relevant statutory requirements. This is the 4<sup>th</sup> Monthly EM&A report summarizing the EM&A works for the Project in February 2020.

#### Purpose of the report

1.2 This is the 4<sup>th</sup> EM&A Report which summarises the impact monitoring results and audit findings for the EM&A programme in February 2020.

# Structure of the report

- 1.3 The structure of the report is as follows:
  - Section 1: **Introduction -** purpose and structure of the report.
  - Section 2: **Project Information** summarises background and scope of the Project, site description, project organisation and contact details, construction programme, the construction works undertaken and the status of Environmental Permits/Licences during the reporting month.
  - Section 3: **Noise Monitoring** summarises the monitoring parameters, monitoring programmes, monitoring methodologies, monitoring frequencies, monitoring locations, Action and Limit Levels, monitoring results and Event / Action Plans.
  - Section 4: **Environmental Site Inspection -** summarises the audit findings of the weekly site inspections undertaken within the reporting month.
  - Section 5: **Environmental Non-conformance** summarises any monitoring exceedance, environmental complaints, environmental summons and successful prosecutions within the reporting month.
  - Section 6: **Future Key Issues -** summarises the impact forecast and monitoring schedule for the next three months.

#### **Section 7: Conclusions and Recommendations**

#### 2 PROJECT INFORMATION

# **Background**

- 2.1 The Kwu Tung North (KTN) and Fanling North (FLN) New Development Areas (NDAs) are one of the important sources of land and housing supply in the medium and long term. The development of the KTN and FLN NDAs will be implemented in phase for full completion by 2031. The Phase 1 of the NDAs development, comprising the Advance Works and First Stage Works, is targeted to be implemented from the second half of 2019 progressively. The Advance and First Stage Works would include site formation, engineering infrastructure works (including roads, drainage, sewerage, waterworks, landscaping works, pumping stations, and fresh water and flushing water service reservoirs), soil remediation, reprovisioning of North District Temporary Wholesale Market, development of a nature park at Long Valley and implementation of environmental mitigation measures.
- 2.2 The scope of works under the Advance and First Stage Works comprises the following:
  - a) The Advance Works (PWP item No. 7747CL-2) consist of:
    - i) site formation of land (including soil remediation) in KTN and FLN NDAs for housing, community facilities and engineering infrastructure;
    - ii) construction of roads including the eastern section of Fanling Bypass (FLBP(E)) connecting the FLN NDA to Fanling Highway and other roads with footpaths and cycle tracks, and associated junction/ road improvements;
    - iii) engineering infrastructure works including drainage. Sewerage (including two sewage pumping stations), waterworks (including a fresh water service reservoir and a flushing water service reservoir in the KTN NDA), landscape works and slopeworks;
    - iv) part expansion and upgrading of Shek Wu Hui Sewage Treatment Works (SWHSTW);
    - v) reprovisioning works; and
    - vi) implementation of environmental mitigation measures and environmental monitoring and audit (EM&A) programme for the works mentioned in (i) to (v) above.
  - b) The First Stage Works (PWP item No. 7759CL) consist of:
    - i) development of a nature park at Long Valley including provision of a visitor centre and a footbridge spanning across Sheung Yue River for connection between these two facilities;
    - ii) reprovisioning of two egretry sites in the FLN NDA and enhancement works to an existing egretry site in the KTN NDA;
    - iii) site formation of land for a village resite area and a district police station in the KTN NDA;
    - iv) engineering infrastructure works including roads, drainage, sewerage, waterbirds, and landscape works; and
    - v) implementation of environmental mitigation measures and environmental monitoring and audit (EM&A) programme for the works mentioned in (i) to (iv) above.

- 2.3 The Project which covers KTN and FLN NDAs is a designated project (DP) under Schedule 3 of the Environmental Impact Assessment (EIA) Ordinance (Cap. 499). In October 2013, the EIA Report (AEIAR-175/2013) for the Project was approved by the Director of Environmental Protection pursuant to the EIA Ordinance. The First Phase Development of the Project is governed by Environmental Permits (EPs) (EP-466/2013, EP-467/2013/A, EP-468/2013/A, EP-469/2013, EP-470/2013, EP-473/2013/A, EP-474/2013, FEP-02/474/2013, EP-475/2013/A and EP-546/2017) under seven Contracts (Works Contracts No.: ND/2019/01, ND/2019/02, ND/2019/03, ND/2019/04, ND/2019/05, ND/2019/06 and ND/2019/07).
- 2.4 During the reporting month, the following Works Contract was undertaken for First Phase Development of Kwu Tung North (KTN) and Fanling North (FLN) New Development Areas (NDAs) (the Project):

# **Environmental Permit EP-475/2013A**

- Contract No. ND/2019/06 Fanling North New Development Area, Phase 1: Re-provisioning of North District Temporary Wholesale Market for Agricultural Products
- 2.5 The site layout plan for the Contract No. ND/2019/06 is shown in **Drawing no.** 60335576/C6/C00/1041.

# **Project Organization**

- 2.6 Different parties with different levels of involvement in the Project organization include:
  - Project Proponent Civil Engineering and Development Department (CEDD)
  - Supervisor / Supervisor's Representative AECOM
  - Environmental Team (ET) Wellab Limited
  - Independent Environmental Checker (IEC) ANewR Consulting Limited (ANewR)
- 2.7 The key personnel contact names and numbers are summarised in **Table 2.1**.

**Table 2.1** Key Contacts of the Project

Party	Role	<b>Contact Person</b>	Phone No.	Fax No.
Civil Engineering and Development Department, HKSAR (CEDD)	Project Proponent	Mr. Lai Cheuk Ho	3547 1608	3547 1658
Supervisor / Supervisor's Representative (AECOM)	Resident Engineer	Mr. Leo Mak	6398 0379	3922 9797
Environmental Team (Wellab Limited)	Environmental Team Leader	Dr. Priscilla Choy	2898 7388	2898 7076
Independent Environmental Checker (ANEWR)  Independent Environmental Checker		Mr. James Choi	2618 2836	3007 8648
	Site Agent	Mr. Anson Chan	9349 1320	
Contract No. ND/2019/06 Contractor (New Concepts Engineering Development	Environmental Officer	Mr. Alex Choy	9409 9608	2363 2162
Ltd.)	Environmental Coordinator	Ms. Hei Ling Chan	9571 8654	

# **Summary of Construction Works Undertaken During Reporting Month**

# Contract No. ND/2019/06

- 2.8 The major site activities undertaken in the reporting month included:
  - (a) Breaking up the concrete surface and disposal of C&D material off site at Portion 1;
  - (b) Installation of road kerbs for interim stage;
  - (c) Drainage works for interim stage including construction of U-channel and manhole for interim stage;
  - (d) Erection of formwork and concreting for concrete carriageway; and
  - (e) Ground investigation works at Trial Pit;

# **Construction Programme**

2.9 A copy of Contractor's construction programme is provided in **Appendix A**.

# Status of Environmental Licences, Notifications and Permits

2.10 A summary of the relevant permits, licences, and/or notifications on environmental protection for the Contract No. ND/2019/06 is presented in **Table 2.2**.

Service Contract No. NDO 04/2019 Environmental Team for EM&A Works in Construction Phase for the First Phase Development of KTN and FLN NDAs Monthly EM&A Report – February 2020

Table 2.2 Status of Environmental Licences, Notifications and Permits

D	Valid	Period	C4-4				
Permit / Licence No.	From	То	Status				
<b>Environmental Permit (EP)</b>							
EP-475/2013/A	13/01/2017	N/A	Valid				
<b>Construction Noise Permit (C)</b>	NP)						
GW-RN0921-19	25/12/2019	24/2/2020	Expired				
GW-RN0113-20	25/02/2020	24/08/2020	Valid				
Notification pursuant to Air P	ollution Control (Co	nstruction Dust) Reg	ulation				
449369	24/09/2019	N/A	Receipt acknowledged by EPD				
<b>Billing Account for Constructi</b>	on Waste Disposal						
7035473	17/10/2019	N/A	Valid				
Registration of Chemical Was	Registration of Chemical Waste Producer						
5213-625-N2716-01	02/10/2019	N/A	Valid				
Effluent Discharge Licence under Water Pollution Control Ordinance							
450687							

#### 3 NOISE MONITORING

# **Monitoring Requirements**

3.1 In accordance with Updated EM&A Manual, construction noise monitoring was conducted in terms of the A-weighted equivalent continuous sound pressure level (Leq) to monitor the construction noise arising from the construction activities. The regular monitoring frequency for each monitoring station shall be on a weekly basis and conduct one set of measurements between 0700 and 1900 hours on normal weekdays. **Appendix B** shows the established Action and Limit Levels for the environmental monitoring works.

#### **Monitoring Location**

3.2 Impact noise monitoring was conducted at the monitoring station under the Contract No. ND/2019/06, as shown in **Figure 2** according to Table 1.1 of Updated EM&A Manual. **Table 3.1** describes the locations of the noise monitoring stations.

**Table 3.1** Location of Noise Monitoring Stations

Contract No.	Monitoring Station	Location
ND/2019/06	CP-FLN-NMS1	Belair Monte

# **Monitoring Equipment**

3.3 Integrating Sound Level Meter was used for impact noise monitoring. The meters are Type 1 sound level meter capable of giving a continuous readout of the noise level readings including equivalent continuous sound pressure level (Leq) and percentile sound pressure level (Lx) that also complied with International Electrotechnical Commission Publications 651:1979 (Type 1) and 804:1985 (Type 1) specifications. **Table 3.2** summarizes the noise monitoring equipment being used. Copies of calibration certificates are attached in **Appendix C**.

**Table 3.2 Noise Monitoring Equipment** 

Equipment	Model	Quantity
Integrating Sound Level Meter	SVAN957	1
	SVAN977	1
Calibrator	SV 30A	1

# **Monitoring Parameters, Frequency and Duration**

3.4 **Table 3.3** summarises the monitoring parameters, frequency and total duration of monitoring. The noise monitoring schedule is shown in **Appendix D**.

Table 3.3	<b>Noise Monitoring Parameters, Duration and Frequency</b>

Contract No.	Monitoring Stations	Parameter	Duration	Frequency	Measurement
ND/2019/06	CP-FLN- NMS1	$\begin{array}{c} L_{10(30\text{ min.})}dB(A)\\ L_{90(30\text{ min.})}dB(A)\\ L_{eq(30\text{ min.})}dB(A)\\ \text{(as six consecutive}\\ L_{eq,5\text{min}}\text{readings)} \end{array}$	0700-1900 hrs on normal weekdays	Once per week	Façade

#### Remarks:

A-weighted equivalent continuous sound pressure level (Leq). It is the constant noise level which, under a given situation and time period, contains the same acoustic energy as the actual time-varying noise level.

 $L_{10}$  is the level exceeded for 10% of the time. For 10% of the time, the sound or noise has a sound pressure level above  $L_{10}$ .  $L_{90}$  is the level exceeded for 90% of the time. For 90% of the time, the noise level is above this level.

# Monitoring Methodology and QA/QC Procedures

- The microphone head of the sound level meter was positioned at 1m from the exterior of the noise sensitive facade and lowered sufficiently so that the building's external wall acted as a reflecting surface;
- The battery condition was checked to ensure the correct functioning of the meter;
- Parameters such as frequency weighting, the time weighting and the measurement time were set as follows:

frequency weighting : Atime weighting : Fast

 $\perp$  time measurement : L<sub>eq</sub>(30 min.) dB(A)

(as six consecutive  $L_{eq, 5min}$  readings) during non-restricted hours (i.e. 0700-1900 hrs on normal weekdays)

- Prior to and after each noise measurement, the meter was calibrated using a Calibrator for 94.0 dB at 1000 Hz. If the difference in the calibration level before and after measurement was more than 1.0 dB, the measurement would be considered invalid and repeat of noise measurement would be required after re- calibration or repair of the equipment;
- During the monitoring period, the L<sub>eq</sub>, L<sub>90</sub> and L<sub>10</sub> were recorded. In addition, site conditions and noise sources were recorded on a standard record sheet;
- Noise measurement was paused temporarily during periods of high intrusive noise (e.g. dog barking, helicopter noise) if possible and observation record during measurement period should be provided; and
- Noise monitoring was cancelled in the presence of fog, rain, and wind with a steady speed exceeding 5 m/s, or wind with gusts exceeding 10 m/s. The wind speed should be checked with a portable wind speed meter capable of measuring the wind speed in m/s.

# **Maintenance and Calibration**

- 3.5 The microphone head of the sound level meter and calibrator were cleaned with a soft cloth at quarterly intervals.
- 3.6 The sound level meter and calibrator were checked and calibrated at yearly intervals.

Service Contract No. NDO 04/2019 Environmental Team for EM&A Works in Construction Phase for the First Phase Development of KTN and FLN NDAs Monthly EM&A Report – February 2020

3.7 Immediately prior to and following each noise measurement, the accuracy of the sound level meter should be checked using an acoustic calibrator generating a known sound pressure level at a known frequency. Measurements would be accepted as valid only if the calibration levels before and after the noise measurement agreed to within 1.0 dB.

#### **Results and Observations**

3.8 The noise monitoring results are summarised in **Table 3.4**. Detailed monitoring results and graphical presentations of noise monitoring are shown in **Appendix E**. The weather information for the reporting month is summarized in **Appendix F**.

Table 3.4 Summary Table of Noise Monitoring Results during the Reporting Month

Contract No	o. Monitoring Station	Construction Noise Level Leq (30 min), dB(A)	Baseline Level,	Limit Level, dB(A)
ND/2019/06	CP-FLN-NMS1	65.2-67.0	69.9	75

- 3.9 All noise monitoring was conducted as scheduled in the reporting month. No complaint was received during the reporting. No Action/Limit Level exceedance was recorded. The summary of exceedance record in reporting month is shown in **Appendix H**.
- 3.10 According to our field observations, the major noise source identified at the designated noise monitoring stations in the reporting month are as follows:

**Table 3.5 Observation at Noise Monitoring Stations** 

Contract No.	act No.   Monitoring Station   Location		Major Noise Source	
ND/2019/06	CP-FLN-NMS1	Belair Monte	Road Traffic at Ma Sik Road	

# **Event and Action Plan**

3.11 Should any project related non-compliance of the criteria occur, action in accordance with the Action Plan in **Appendix G** shall be carried out.

Wellab

#### 4 ENVIRONMENTAL SITE INSPECTION

#### **Site Audits**

- 4.1 Site audits were carried out by ET on weekly basis to monitor the timely implementation of proper environmental management practices and mitigation measures on the Contract site. The summaries of site audits are attached in **Appendix I**.
- 4.2 Site audits were conducted on 6<sup>th</sup>, 12<sup>th</sup>, 20<sup>th</sup>, 27<sup>th</sup> February 2020 by ET after the commencement of construction works for the Contract No. ND/2019/06. A joint site audit with the representative of the *Supervisor's* Representative, the Contractor, IEC and ET was carried out on 12<sup>th</sup> February 2020. The details of observations during site audit are shown in **Table 4.1**.
- 4.3 During site inspections in the reporting month, no non-conformance was identified. The observations and recommendations made during the audit sessions are summarised in **Table 4.1**.

**Table 4.1** Observations and Recommendations of Site Audit

Parameters	Date	Observations and Recommendations	Follow-up
Air Quality	27/02/2020	The excavated or stockpile of dusty materials should be covered entirely by impervious sheeting or sprayed with water.  Valid Non-road Mobile Machinery (NRMM) labels should be displayed on regulated machines (RO-04) and (EX-14).	Follow up action will be reported in next reporting month.
06/02/2020		Waste was found in temporary ditch for runoff discharge into appropriate watercourse. The Contractor should clean the channel at the site regularly at the site exit.	Improvement/ Rectification was observed during follow-up audit session on 12 February 2020.
Water Quality	12/02/2020	Sandbag should be placed along the U-channel to prevent direct discharge into nearby watercourse from site.	Improvement/Rectification was observed during follow- up audit session on 20 February 2020.
	20/02/2020	Muddy water at the cut-off drain at the site entrance was observed overflow. The Contractor was reminded to review the capacity of the drain and rectify it ASSP.	Improvement/ Rectification was observed during follow-up audit session on 27 February 2020.
Waste /	06/02/2020	Chemical waste, waste oil are not stored properly in the designated place. The Contractor should provide suitable area for temporary storage of chemical waste.	Improvement/ Rectification was observed during follow- up audit session on 12 February 2020.
Chemical Management	20/02/2020	The Contractor should store the chemical waste container properly at the chemical waste storage area before disposal.	Improvement/ Rectification was observed during follow- up audit session on 27 February 2020.

Service Contract No. NDO 04/2019 Environmental Team for EM&A Works in Construction Phase for the First Phase Development of KTN and FLN NDAs

Monthly	EM&A	Report –	February	2020

Parameters	Date	Observations and Recommendations	Follow-up	
	27/02/2020	The excavated or stockpile of dusty materials should be covered entirely by impervious sheeting or sprayed with water.	Follow up action will be reported in next reporting month.	
Landscape & 20/02/2020 Visual Impact		The Contractor should clear the construction materials/wastes properly within the tree protection zone.	Improvement/ Rectification was observed during follow- up audit session on 27 February 2020.	

# **Implementation Status of Environmental Mitigation Measures**

4.4 According to the EIA Report, EP and the EM&A Manual, the mitigation measures detailed in the documents are recommended to be implemented during the construction phase. An updated summary of the Environmental Mitigation Implementation Schedule is provided in **Appendix J**. The photographic records of measures to mitigate environmental impacts are presented in **Table 4.2**.

**Table 4.2** Photographic Records of Measures



# Environmental Permit No. EP-475/2013 Condition 2.7

To minimise adverse impacts on habitats of ecological importance in the vicinity of the Project, 2m high solid dull green site barrier fences have be erected around all active works areas

#### **Solid and Liquid Waste Management Status**

- 4.5 Waste generated from Contract No. ND/2019/06 includes inert construction and demolition (C&D) materials and non-inert C&D wastes.
- 4.6 The amount of wastes generated by the construction works of the Contract No. ND/2019/06 during the reporting month is shown in **Appendix K**.
- 4.7 The Contractors are advised to minimize the wastes generated through the recycling or reusing. All mitigation measures stipulated in the Updated EM&A Manual and waste management plans shall be fully implemented. The status of implementation of waste management and reduction measures are summitted in **Appendix J**.

#### 5 ENVIRONMENTAL NON-CONFORMANCE

# **Summary of Exceedances**

- 5.1 No exceedance of Action and Limit Levels of construction noise in the reporting month. The summary of exceedance record in reporting month is shown in **Appendix H**.
- 5.2 Should the monitoring results of the environmental monitoring parameters at any designated monitoring stations indicate that the Action / Limit Levels are exceeded, the actions in accordance with the Event and Action Plans in **Appendix G** be carried out.

# **Summary of Environmental Non-Compliance**

5.3 No environmental non-compliance was recorded in the reporting month.

#### **Summary of Environmental Complaint**

5.4 No environmental complaints were received in the reporting month. The Cumulative Complaint Log since the commencement of the Project is presented in **Appendix L**.

# **Summary of Environmental Summon and Successful Prosecution**

5.5 There was no successful environmental prosecution or notification of summons received since the Project commencement. The Cumulative Log for environmental summon and successful prosecution since the commencement of the Project is presented in **Appendix M**.

#### **6** FUTURE KEY ISSUES

# **Key Issues in the Coming Month**

# Contract No. ND/2019/06

- 6.1 Major site activities for the coming reporting month will include:
  - (a) Breaking up the remaining concrete surface and disposal of C&D material off site at Portion 1;
  - (b) Installation of road kerbs for interim stage;
  - (c) Drainage works for interim stage including construction of U-channel and manhole for interim stage;
  - (d) Construction of road surface for interim stage; and
  - (e) Construction of footing of lighting for interim stage.
- 6.2 The commencement of construction works for the Contract No. ND/2019/01 Kwu Tung North New Development Area, Phase 1: Site Formation and Infrastructure Works Contract 1 is scheduled for 23 March 2020 under Environmental Permit EP-470/2013.

# Monitoring Schedule for the Next Month

6.3 The tentative environmental monitoring schedule for the next month is shown in **Appendix D**.

# **Construction Programme for the Next Month**

6.4 A tentative construction programme is provided in **Appendix A**.

#### 7 CONCLUSIONS AND RECOMMENDATIONS

#### **Conclusions**

- 7.1 The EM&A Report presents the EM&A work undertaken in February 2020 in accordance with Updated EM&A Manual.
- 7.2 No Action/Limit Level exceedance was recorded for construction noise.
- 7.3 Environmental site inspections were conducted on 6<sup>th</sup>, 12<sup>th</sup>, 20<sup>th</sup>, 27<sup>th</sup> February 2020 by ET in the reporting month.
- 7.4 There was no environmental complaint, no notification of summons or successful prosecution received in the reporting month.
- 7.5 The ET would keep track on the EM&A programme to ensure compliance of environmental requirements and the proper implementation of all necessary mitigation measures.

#### Recommendations

7.6 According to the environmental audit performed in the reporting month, the following recommendations were made:

Air Quality Impact

- To enhance the dust suppression measures such as water spraying on all haul roads and expose work site area; and
- To maintain the impervious material to cover the stockpile of dusty materials; and
- To ensure all regulated machines with valid Non-road Mobile Machinery (NRMM) labels.

#### Water Impact

- To prevent any surface runoff discharge into nearby drainage or stream;
- To divert all the water generated from construction site to de-silting facilities with enough handling capacity before discharge; and
- To ensure the drainage facilities would not be clogged with waste to avoid overflow.

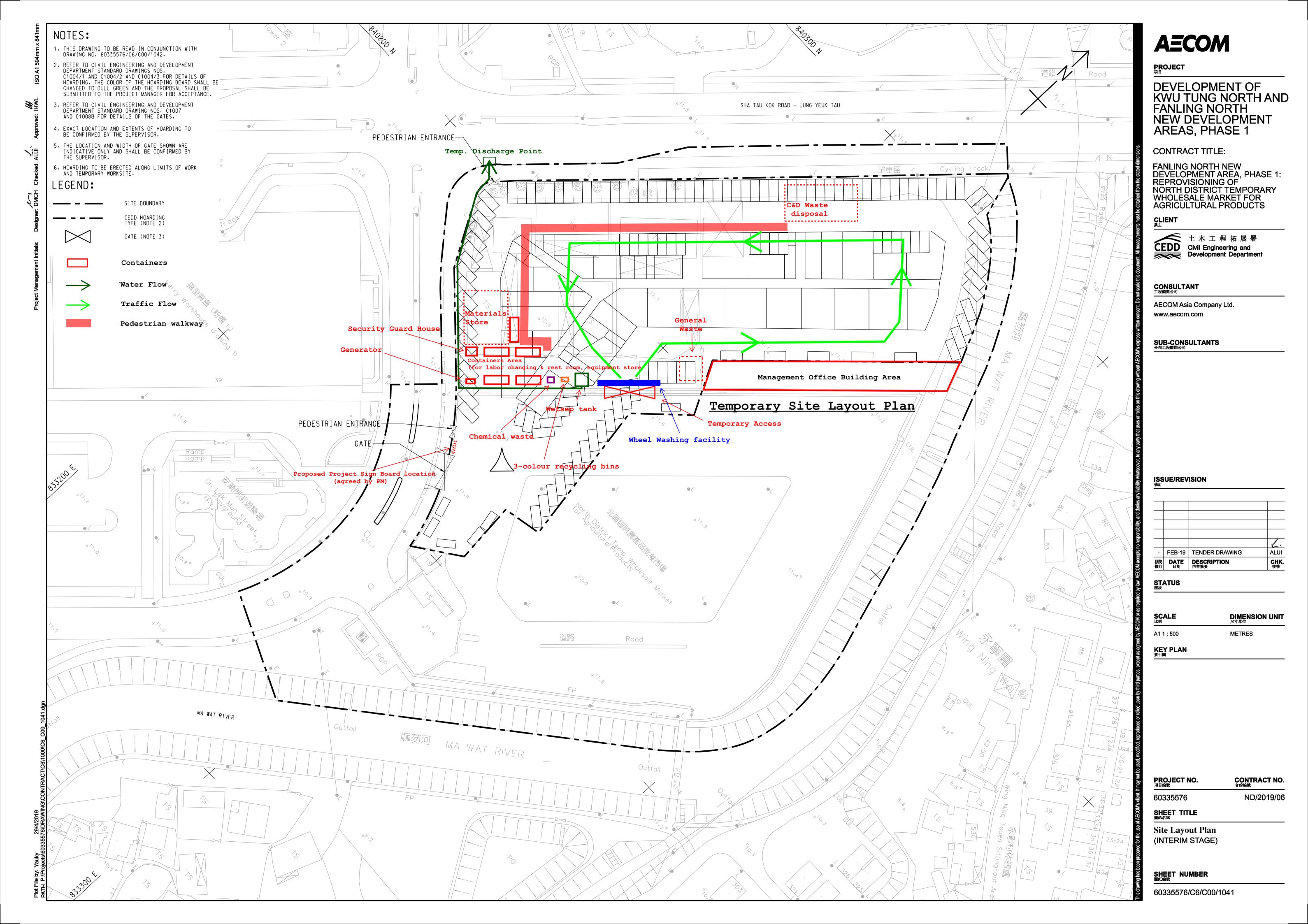
# Waste/Chemical Management

- To avoid improper handling, storage and dispose of oil drums or chemical containers on site; and
- To store chemical waste/waste oil properly in the designated place before disposal.

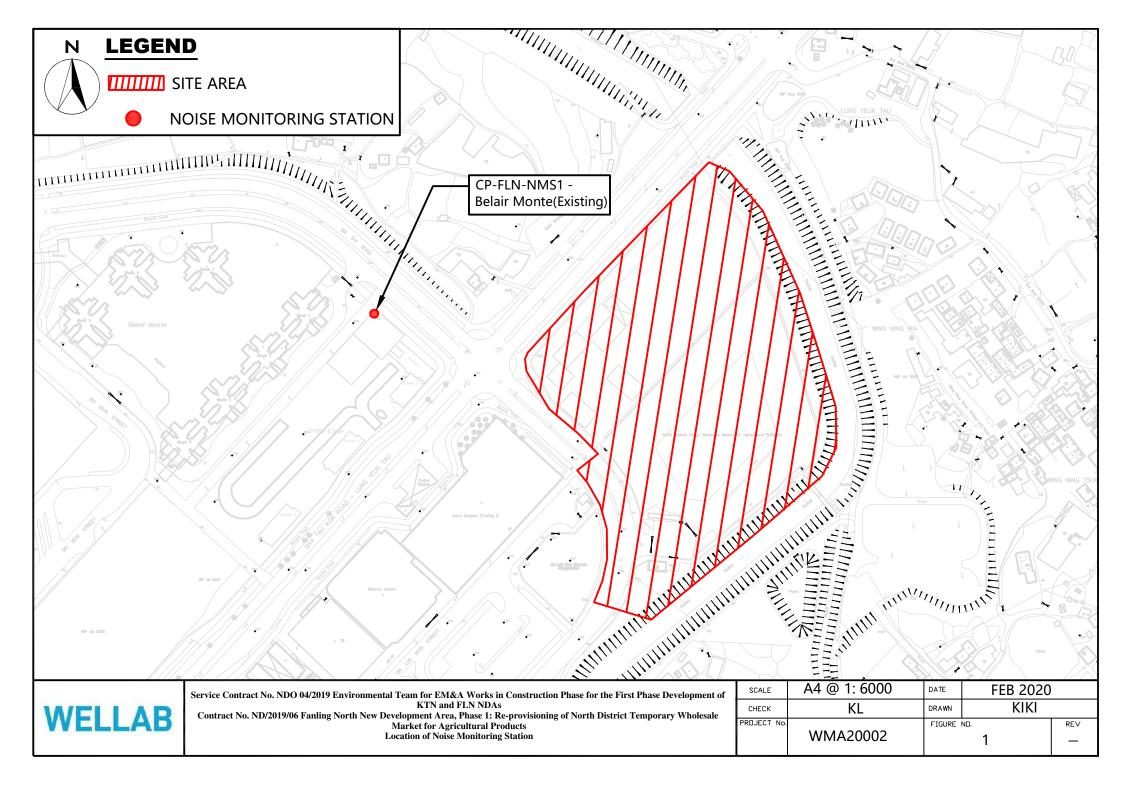
# Landscape & Visual Impact

• To clear the construction materials/wastes properly within the tree protection zone.

**DRAWING(S)** 



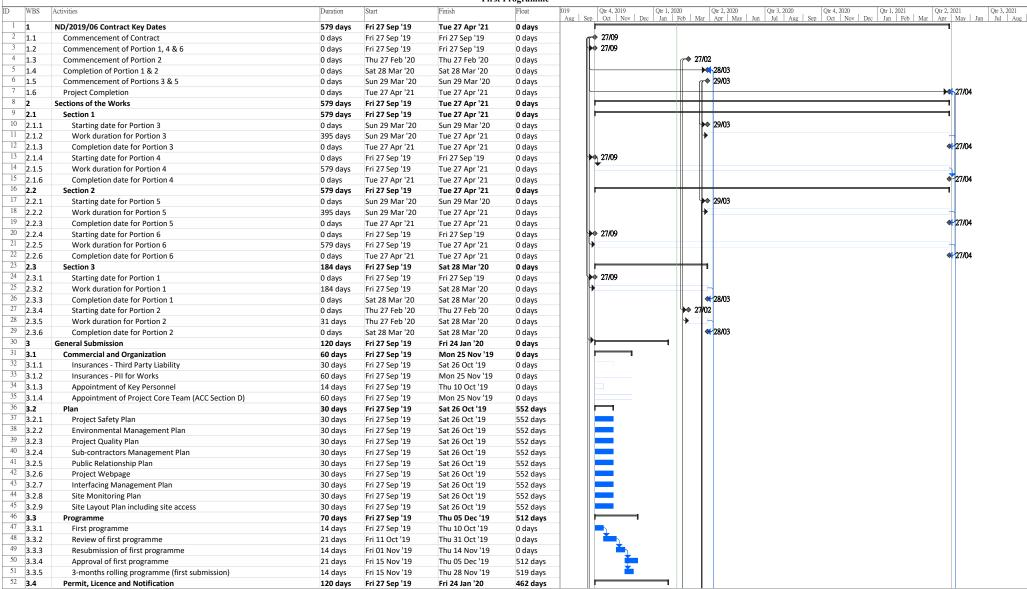
FIGURE(S)



# APPENDIX A CONSTRUCTION PROGRAMME


#### Contract No. ND/2019/06 Fanling North New Development Area, Phase 1: Reprovisioning of North District Temporary Wholesale Market for Agricultural Products First Programme

Ref: FP-01 rev 4



#### Contract No. ND/2019/06 Fanling North New Development Area, Phase 1: Reprovisioning of North District Temporary Wholesale Market for Agricultural Products First Programme

Ref: FP-01 rev 4




創業集團(拉股)有限公司 New Concepts Holdings Limited

Remarks: Health and safety requirements has all been included in this programme

# Contract No. ND/2019/06 Fanling North New Development Area, Phase 1: Reprovisioning of North District Temporary Wholesale Market for Agricultural Products First Programme on Start Finish Float O19 Aug Sep Oct Nov Dec Jan Feb M rys Fri 27 Sep '19 Wed 25 Dec '19 O days

Ref: FP-01 rev 4





# APPENDIX B ACTION AND LIMIT LEVELS

# Appendix B - Action and Limit Levels

# <u>Contract No. ND/2019/06 Fanling North New Development Area, Phase 1: Re-provisioning of North District Temporary Wholesale Market for Agricultural Products</u>

Table B-1 Action and Limit Levels for Construction Noise

Time Period	Action Level	Limit Level	
0700-1900 hrs on normal weekdays	When one documented complaint is received	75 dB(A) *	

#### Noted:

If works are to be carried during restricted hours, the conditions stipulated in the construction noise permit issued by the Noise Control Authority have to be followed.

(\*) reduce to 70 dB(A) for schools and 65 dB(A) during school examination periods.

# APPENDIX C COPIES OF CALIBRATION CERTIFCATES



WELLAB LIMITED

Rms 1214, 1502, 1516, 1701 & 1716, Technology Park, 18 On Lai Street, Shatin, N.T., Hong Kong. Tel: 2898 7388 Fax: 2898 7076 Website: www.wellab.com.hk

# TEST REPORT

APPLICANT: Wellab Limited

(EM&A Department)

Room 1701, Technology Park,

18 On Lai Street,

Shatin, NT, Hong Kong

Test Report No.:	31950A	-
Date of Issue:	2019-08-14	
Date Received:	2019-08-12	
Date Tested:	2019-08-12	
Date Completed:	2019-08-14	
Nevt Due Date:	2020-08-13	

Page:

1 of 1

ATTN:

Mr. W. K. Tang

# **Certificate of Calibration**

#### Item for Calibration:

Description

: 'SVANTEK' Integrating Sound Level

Meter

Manufacturer: SVANTEKModel No.: SVAN 957Serial No.: 21460Microphone No.: 43679

Equipment No.

: N-08-09

**Test Conditions:** 

Room Temperatre

: 17-22 degree Celsius

Relative Humidity

: 40-70%

# **Test Specifications**

Performance checking at 94 and 114 dB

# Methodology:

In-house method, according to manufacturer instruction manual

#### Results:

restrict.	
Reference Set Point, dB	Instrument Reading, dB
94	94.0
114	114.0

PREPARED AND CHECKED BY:

For and On Behalf of WELLAB Ltd.

PATRICK TSE

Laboratory Manager



WELLAB LIMITED

Rms 1214, 1502, 1516, 1701 & 1716, Technology Park, 18 On Lai Street, Shatin, N.T., Hong Kong. Tel: 2898 7388 Fax: 2898 7076 Website: www.wellab.com.hk

# TEST REPORT

APPLICANT: Wellab Limited

(EM&A Department)

Room 1701, Technology Park,

18 On Lai Street,

Shatin, NT, Hong Kong

Test Report No.:	32049A	Croim.
Date of Issue:	2019-09-16	
Date Received:	2019-09-13	
Date Tested:	2019-09-13	
Date Completed:	2019-09-16	
Next Due Date:	2020-09-15	

Page:

1 of 1

ATTN:

Mr. W. K. Tang

# **Certificate of Calibration**

#### Item for calibration:

Description

: 'SVANTEK' Integrating Sound Level Meter

Manufacturer Model No.

: SVANTEK : SVAN 977

Serial No.
Microphone No.

: 45467 : 62838

Equipment No.

: N-08-13

#### **Test conditions:**

Room Temperatre

: 17-22 degree Celsius

Relative Humidity

: 40-70%

# **Test Specifications:**

Performance checking at 94 and 114 dB

# Methodology:

In-house method, according to manufacturer instruction manual

#### Results:

Reference Set Point, dB	Instrument Readings, dB	
94	94.0	
114	114.0	

PREPARED AND CHECKED BY:

For and On Behalf of WELLAB Ltd.

PATRICK TSE General Manager



WELLAB LIMITED

Rms 1214, 1502, 1516, 1701 & 1716, Technology Park, 18 On Lai Street, Shatin, N.T., Hong Kong. Tel: 2898 7388 Fax: 2898 7076 Website: www.wellab.com.hk

# TEST REPORT

APPLICANT: Wellal

Wellab Limited

(EM&A Department)

Room 1701, Technology Park,

18 On Lai Street,

Shatin, NT, Hong Kong

Test Report No.:	32243A
Date of Issue:	2019-09-30
Date Received:	2019-09-27
Date Tested:	2019-09-27
Date Completed:	2019-09-30

Page:

Next Due Date:

1 of 1

2020-09-29

ATTN:

Mr. W. K. Tang

# **Certificate of Calibration**

# Item for calibration:

Description

: Acoustical Calibrator

Manufacturer

: SVANTEK

Model No.

: SV30A

Serial No.

: 24780

Equipment No.

: N-09-05

#### **Test conditions:**

Room Temperatre

: 17-22 degree Celsius

Relative Humidity

: 40-70%

# Methodology:

The Sound Level Calibrator has been calibrated in accordance with the documented procedures and using standard(s) and instrument(s) which are recommended by the manufacturer, or equivalent.

#### Results:

Sound Pressure Level (1kHz)	Measured SPL	Tolerance	
At 94 dB SPL	94.0	94.0 ± 0.1 dB	
At 114 dB SPL	114.0	114.0 ± 0.1 dB	

PREPARED AND CHECKED BY:

For and On Behalf of WELLAB Ltd.

PATRICK TSE General Manager

# APPENDIX D ENVIRONMENTAL MONITORING SCHEDULES

# Contract No. NDO 04/2019

# Advance and First Stage Works of Kwu Tung North and Fanling North New Development Areas Impact Noise Monitoring for February 2020

Sunday	Monday	Tuesday	Wednesday	Thursday	Friday	Saturday
						1-Feb
2-Feb	3-Feb	4-Feb	5-Feb	6-Feb	7-Feb	8-Feb
			Noise (CP-FLN-NMS1)			
9-Feb	10-Feb	11-Feb	12-Feb	13-Feb	14-Feb	15-Feb
<i>y</i> -1 co	10-1 60	11-100	12-1 00	15-1 00	14-1 60	13-100
					Noise (CP-FLN-NMS1)	
16-Feb	17-Feb	18-Feb	19-Feb	20-Feb	21-Feb	22-Feb
	Noise (CP-FLN-NMS1)					
	(					
23-Feb	24-Feb	25-Feb	26-Feb	27-Feb	28-Feb	29-Feb
			Noise (CP-FLN-NMS1)			

ND/2019/06 - Fanling North New Development Area, Phase 1: Reprovisioning of North District Temporary Wholesale Market for Agricultural Products

Noise Monitoring Station

CP-FLN-NMS1 (Belair Monte)

# Contract No. NDO 04/2019

# Advance and First Stage Works of Kwu Tung North and Fanling North New Development Areas **Tentative Impact Noise Monitoring for March 2020**

Sunday	Monday	Tuesday	Wednesday	Thursday	Friday	Saturday
1-Mar	2-Mar	3-Mar	4-Mar	5-Mar	6-Mar	7-Mar
		Noise (CP-FLN-NMS1)				
8-Mar	9-Mar	10-Mar	11-Mar	12-Mar	13-Mar	14-Mar
		Noise (CP-FLN-NMS1)				
15-Mar	16-Mar	17-Mar	18-Mar	19-Mar	20-Mar	21-Mar
	Noise (CP-FLN-NMS1)					
22-Mar	23-Mar	24-Mar	25-Mar	26-Mar	27-Mar	28-Mar
	Noise (CP-FLN-NMS1)					
29-Mar	30-Mar	31-Mar				
	Noise (CP-FLN-NMS1)					

The schedule may be changed due to unforeseen circumstances (adverse weather, etc)

ND/2019/06 - Fanling North New Development Area, Phase 1: Reprovisioning of North District Temporary Wholesale Market for Agricultural Products Noise Monitoring Station
CP-FLN-NMS1 Belair Monte (Existing)

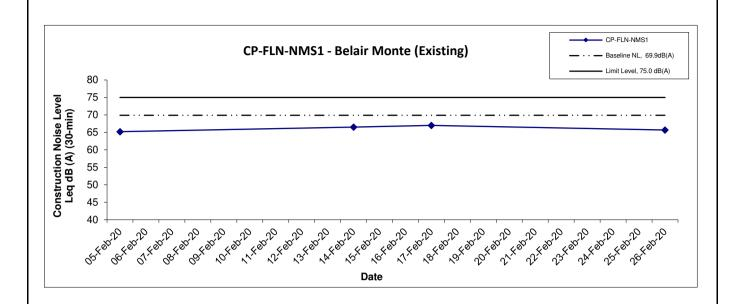
#### APPENDIX E NOISE MONITORING RESULTS AND GRAPHICAL PRESENTATION

#### Appendix E - Noise Monitoring Results

ocation CP-F	LN-NMS1 - B	elair Monte	(Existing)						
Date Wea	Weather	Time	Unit: dB (A) (5-min)		Average	Baseline Level	Construction Noise Level		
			L eq	L <sub>10</sub>	L 90	L <sub>eq</sub>	L <sub>eq</sub>	L <sub>eq</sub>	
		9:35	64.9	68.8	52.4				
		9:40	64.7	68.7	53.9				
5-Feb-20	Cloudy	9:45	65.1	68.8	52.5	65.2		65.2 Measured ≤ Baseline	
5-Feb-20	Cloudy	9:50	66.1	69.9	58.0	05.2		00.2 Measured \( \subseteq  \text{Daseline}	
		9:55	65.6	69.8	53.3				
		10:00	64.5	68.7	53.7				
		10:20	66.7	71.0	56.6				
		10:25	67.4	70.6	56.7			$66.5 \ \text{Measured} \leqq \text{Baseline}$	
14-Feb-20	Cloudy	10:30	67.3	70.6	55.4	66.5			
14-160-20	Cloudy	10:35	65.2	69.3	54.5				
		10:40	65.6	68.9	58.0				
		10:45	66.5	69.4	56.8				
		9:30	65.2	68.7	54.9		69.9		
		9:35	66.8	70.1	57.4				
17-Feb-20	Sunny	9:40	66.5	69.8	57.5	67.0		67.0 Manager of Constitution	
17-Feb-20	Suring	9:45	66.8	68.9	55.0	67.0		67.0 Measured ≦ Baseline	
		9:50	69.2	73.0	55.2				
		9:55	66.7	70.2	56.6				
		15:35	64.7	68.8	55.2				
		15:40	66.6	70.4	56.2				
26-Feb-20	Cuppu	15:45	65.6	69.6	54.3	65.7		65.7 Measured ≤ Baseline	
∠0-reD-20	Sunny	15:50	65.8	69.5	53.7	03.7		ob. / ivieasured ≦ Baseline	
		15:55	64.6	68.2	55.8				
		16:00	66.3	70.1	55.6				

WMA20002 - Noise Results Wellab

#### **Noise Levels**



Title CEDD NDO 042019 ET Construction 1 Ph Dev Kwu Tung Fanling North

Graphical Presentation of Construction Noise Monitoring Results

Scale No. WMA20002

Date Feb 20 F

# APPENDIX F WEATHEER CONDITION

APPENDIX F – GENERAL WEATHER CONDITIONS DURING THE MONITORING PERIOD

Date	Mean Air Temperature (°C)	Mean Relative Humidity (%)	Precipitation (mm)
1 February 2020	16.0	72	0.0
2 February 2020	17.1	77	0.0
3 February 2020	18.1	78	Trace
4 February 2020	17.3	84	0.8
5 February 2020	17.5	83	1.0
6 February 2020	17.1	77	Trace
7 February 2020	18.7	82	0.0
8 February 2020	17.8	76	0.0
9 February 2020	16.5	77	Trace
10 February 2020	16.9	76	0.0
11 February 2020	17.6	86	0.8
12 February 2020	20.6	89	0.0
13 February 2020	19.6	94	41.6
14 February 2020	20.4	94	9.7
15 February 2020	21.0	95	Trace
16 February 2020	14.2	82	25.5

Service Contract No. NDO 04/2019 Environmental Team for EM&A Works in Construction Phase for the First Phase Development of KTN and FLN NDAs Monthly Report – February 2020

Date	Mean Air Temperature (°C)	Mean Relative Humidity (%)	Precipitation (mm)
17 February 2020	13.6	53	0.0
18 February 2020	14.7	57	0.0
19 February 2020	16.3	69	0.0
20 February 2020	17.7	70	0.0
21 February 2020	18.9	73	0.0
22 February 2020	20.1	73	0.0
23 February 2020	19.4	71	0.0
24 February 2020	19.6	76	0.0
25 February 2020	21.8	84	Trace
26 February 2020	23.3	82	0.0
27 February 2020	20.5	84	0.4
28 February 2020	20.8	78	0.0
29 February 2020	22.5	80	0.0

<sup>\*</sup> The above information was extracted from the daily weather summary by Hong Kong Observatory.

#### APPENDIX G EVENT ACTION PLANS

Appendix G: Event / Action Plan for Construction Noise

EVENT	ndix G: Event/ Action Pia		ACTION				
	ET	IEC	ER	CONTRACTOR			
Action Level	<ol> <li>Notify IEC, ER and         Contractor;</li> <li>Carry out investigation;</li> <li>Report the results of         investigation to the IEC,         ER and Contractor;</li> <li>Discuss jointly with the         Contractor and formulate         remedial measures;</li> <li>Increase monitoring         frequency to check         mitigation effectiveness.</li> </ol>	1. Review the monitoring data submitted by the ET;  2. Review the construction methods and proposed remedial measures by the Contractor, and advise the ET and ER if the proposed remedial measures would be sufficient;  3. Supervise the implementation of remedial measures.	1. Confirm receipt of notification of failure in writing;  2. Notify the Contractor;  3. Require Contractor to propose remedial measures for the analysed noise problem;  4. Ensure remedial measures are properly implemented	1. Submit noise mitigation proposals to ER and copy to the IEC and ET;  2. Implement noise mitigation proposals.			
Limit Level	<ol> <li>Identify source;</li> <li>Inform IEC, ER and         Contractor;</li> <li>Repeat measurements to         confirm findings;</li> <li>Increase the monitoring         frequency;</li> <li>Carry out analysis of         Contractor's working         procedures with the ER and         Contractor to determine         possible mitigation to be         implemented;</li> <li>Inform IEC, ER and         Contractor the causes and         actions taken for</li> </ol>	1. Discuss amongst the ER, ET, and Contractor on the potential remedial actions;  2. Review the Contractor's remedial actions whenever necessary to assure their effectiveness and advise the ER accordingly;  3. Supervise the implementation of remedial measures.	<ol> <li>Confirm receipt of notification of exceedance in writing;</li> <li>Notify the Contractor;</li> <li>Require the Contractor to propose remedial measures for the analysed noise problem;</li> <li>Ensure remedial measures are properly implemented;</li> <li>If exceedance continues, consider what portion of the work is responsible</li> </ol>	<ol> <li>Take immediate         action to avoid         further exceedance;</li> <li>Submit proposals for         remedial actions to         the ER and copy to         the ET and         IEC within 3         working days of         notification;</li> <li>Implement the         agreed proposals;</li> <li>Resubmit proposals         if problems still not         under control;</li> <li>Stop the relevant</li> </ol>			

EVENT	ACTION						
	ET	IEC	ER	CONTRACTOR			
	the exceedances;		and instruct the	portion of works as			
	7. Assess effectiveness of		Contractor to stop that	determined by the			
	Contractor's remedial		portion of work until	ER until			
	actions and keep IEC		the exceedance is	the exceedance is			
	informed of the results;		abated.	abated.			
	8. If exceedance stops, cease						
	additional monitoring.						

Abbreviations: ET – Environmental Team, IEC – Independent Environmental Checker, ER – Engineer's Representative

#### APPENDIX H SUMMARY OF EXCEEDANCE

#### **Appendix H: Exceedance Report**

## (A) Exceedance Report for Construction Noise

Environmental Manitaring	Parameter	No. of non-project related Exceedance		No. of Exceedance related to the Construction Activities of this Contract	
Monitoring		Action Level	Limit Level	Action Level	Limit Level
Noise	L <sub>eq(30 min.)</sub> dB(A)	0	0	0	0

#### APPENDIX I SITE AUDIT SUMMARY

ND/2019/06 – Fanling North New Development Area, Phase 1: Reprovisioning of North District Temporary Wholesale Market for Agricultural Products

Checklist Reference Number	200206
Date	6 February 2020 (Thursday)
Time	10:00-10:45

		Related
Ref. No.	Non-Compliance	Item No.
-	None identified	=
		Related
Ref. No.	Remarks/Observations	Item No.
	B. Air Quality	
	No environmental deficiency was identified during site inspection.	
	C. Noise	
	No environmental deficiency was identified during site inspection.	
	D. Water Quality	
200206-R02	• Regular clear the channel at the site exit so that the wheel washing water can be directed to silt removal facilities.	D6
	E. Waste / Chemical Management	
200206-R01	Provision of suitable area for temporary storage of chemical waste, if any.	E2i.
	F. Landscape and Visual	
	No environmental deficiency was identified during site inspection.	
	G. Ecology	
	No environmental deficiency was identified during site inspection.	
	H. Permits/Licences	
	No environmental deficiency was identified during site inspection.	
	I. Others	
	• Follow-up on previous site audit conducted by previous Environmental Team (Fugro Technical Services Limited) on 23/1/2020, all identified environmental deficiency was	
	observed improved/rectified by the Contractor.	

	Name	Signature	Date
Recorded by	Ivy Tam	Jun	6 February 2020
Checked by	Dr. Priscilla Choy	Wit	6 February 2020

ND/2019/06 – Fanling North New Development Area, Phase 1: Reprovisioning of North District Temporary Wholesale Market for Agricultural Products

Checklist Reference Number	200212
Date	12 February 2020 (Wednesday)
Time	14:00-15:00

Ref. No.	Non-Compliance	Related Item No.
_	None identified	_
Ref. No.	Remarks/Observations	Related Item No.
	B. Air Quality	
	No environmental deficiency was identified during site inspection.	
	C. Noise	
	No environmental deficiency was identified during site inspection.	
	D. Water Quality	
200212-O01	Sand bag should be placed along the U-channel to prevent direct discharge into nearby watercourse from site.	D3
	E. Waste / Chemical Management	
	No environmental deficiency was identified during site inspection.	
	F. Landscape and Visual	
	No environmental deficiency was identified during site inspection.	
101100	G. Ecology	
	No environmental deficiency was identified during site inspection.	
	H. Permits/Licences	
	No environmental deficiency was identified during site inspection.	
	I. Others	
	Follow-up on previous audit section (Ref. No.:200206), all identified environmental deficiency was observed improved/rectified by the Contractor.	

	Name	Signature	Date
Recorded by	Kenneth Leung	Leany	13 February 2020
Checked by	Ms. Ivy Tam	Tus	13 February 2020

ND/2019/06 – Fanling North New Development Area, Phase 1: Reprovisioning of North District Temporary Wholesale Market for Agricultural Products

Checklist Reference Number	200220
Date	20 February 2020 (Thursday)
Time	10:00-10:45

		Related
Ref. No.	Non-Compliance	Item No.
=	None identified	=
		Related
Ref. No.	Remarks/Observations	Item No.
	B. Air Quality	
	No environmental deficiency was identified during site inspection.	
	C. Noise	
	No environmental deficiency was identified during site inspection.	
	D. Water Quality	
200220-O01	Muddy water at the cut-off drain at the site entrance was observed overflow. The Contractor      The contractor of the provided the contractor of the drain and the contractor of the contractor.	D1, D2i.
	was reminded to review the capacity of the drain and rectify it ASAP.	
	E. Waste / Chemical Management	
200220-R03	• Properly store the chemical waste containers at the chemical waste storage area before	E2i.
	disposal.	E21.
	F. Landscape and Visual	
200220-R02	Properly clear the construction materials / wastes within the tree protection zone.	F1
	G. Ecology	
	No environmental deficiency was identified during site inspection.	
	H. Permits/Licences	
	No environmental deficiency was identified during site inspection.	
	• 100 chynomichiai deficiency was identified during site hispection.	
	I. Others	
	• Follow-up on previous audit section (Ref. No.:200212), all identified environmental	
	deficiency was observed improved/rectified by the Contractor.	

	Name	Signature	Date
Recorded by	Ivy Tam	Lun	20 February 2020
Checked by	Dr. Priscilla Choy	Wit	20 February 2020

ND/2019/06 – Fanling North New Development Area, Phase 1: Reprovisioning of North District Temporary Wholesale Market for Agricultural Products

Checklist Reference Number	200227	
Date	27 February 2020 (Thursday)	
Time	10:00-11:00	

and a section		Related
Ref. No.	Non-Compliance	Item No.
<b>#</b> 3	None identified	20
Ref. No.	Remarks/Observations	Related Item No.
	B. Air Quality	
200227-R01	• The excavated or stockpile of dusty materials should be covered entirely by impervious sheeting or sprayed with water.	B2
200227-R02	Valid Non-road Mobile Machinery (NRMM) labels should be displayed on regulated machines (RO-04) and (EX-14).	B24
	C. Noise	
	No environmental deficiency was identified during site inspection.	
	D. Water Quality	
	No environmental deficiency was identified during site inspection.	
	E. Waste / Chemical Management	
	No environmental deficiency was identified during site inspection.	
	F. Landscape and Visual	
	No environmental deficiency was identified during site inspection.	
	G. Ecology	
	No environmental deficiency was identified during site inspection.	
	H. Permits/Licences	
	No environmental deficiency was identified during site inspection.	
	I. Others	
	Follow-up on previous audit section (Ref. No.:200220), all identified environmental deficiency was observed improved/rectified by the Contractor.	

	Name	Signature	Date
Recorded by	Ivy Tam	Tux	27 February 2020
Checked by	Dr. Priscilla Choy	WF	27 February 2020

APPENDIX J ENVIRONMENTAL MITIGATION IMPLEMENTATION SCHEDULE (EMIS)

EIA Ref.	EM&A	Recommended Mitigation Measures	Objectives of the	Who to	Location of the	When to	Implementation
	Log		recommended	implement	measures	Implement the	Status
	Ref		Measures & Main	the		measures?	
			Concerns to address	measures?			
Construc	ction Dus	t Impact					
S3.8	D1	Mitigation measures in form of regular watering under a good site practice should be adopted. Watering once per hour on exposed worksites and haul road is proposed to achieve dust removal efficiency of 92.1%. While the above watering frequencies are to be followed, the extent of watering may vary depending on actual site conditions but should be sufficient to maintain an equivalent	Minimize dust impact at the nearby sensitive receivers	Contractor	All construction sites	Construction phase	*
S3.8	D2	intensity of no less than 1.7 L/m2 to achieve the respective dust removal efficiencies  The Contractor shall follow the procedures and requirements given in the Air Pollution Control (Construction Dust) Regulation.	Minimize dust impact at the nearby sensitive receivers	Contractor	All construction sites	Construction phase	*
\$3.8	D3	<ul> <li>Following dust suppression measures should also be incorporated by the Contractor to control the dust nuisance throughout the construction Phase</li> <li>Any excavated or stockpile of dusty material should be covered entirely by impervious sheeting or sprayed with water to maintain the entire surface wet and then removed or backfilled or reinstated where practicable within 24 hours of the excavation or unloading;</li> <li>Any dusty materials remaining after a stockpile is removed should be wetted with water and cleared from the surface of roads;</li> <li>A stockpile of dusty material should not be extend beyond the pedestrian barriers, fencing or traffic cones;</li> <li>The load of dusty materials on a vehicle leaving a construction site should be covered entirely by impervious sheeting to ensure that the dusty materials do not leak from the vehicle;</li> <li>Where practicable, vehicle washing facilities with high pressure water jet should be provided at every discernible</li> </ul>	Minimize dust impact at the nearby sensitive receivers	Contractor	All construction sites	Construction phase	*

EIA Ref.	EM&A	Recommended Mitigation Measures	Objectives of the	Who to	Location of the	When to	Implementation
	Log		recommended	implement	measures	Implement the	Status
	Ref		Measures & Main	the		measures?	
			Concerns to address	measures?			
		or designated vehicle exit point. The area where vehicle washing takes place and the road section between the washing facilities and the exit point should be paved with concrete, bituminous materials or hardcores;  • When there are open excavation and reinstatement works, hoarding of not less than 2.4m high should be provided as far as practicable along the site boundary with provision					۸
		for public crossing. Good site practice shall also be adopted by the Contractor to ensure the conditions of the hoardings are properly maintained throughout the construction period.					
		The portion of any road leading only to construction site that is within 30m of a vehicle entrance or exit should be					۸
		<ul> <li>kept clear of dusty materials;</li> <li>Surfaces where any pneumatic or power-driven drilling, cutting, polishing or other mechanical breaking operation takes place should be sprayed with water or a dust suppression chemical continuously;</li> </ul>					۸
		Any area that involves demolition activities should be sprayed with water or a dust suppression chemical immediately prior to, during and immediately after the activities so as to maintain the entire surface wet;					۸
		<ul> <li>Where a scaffolding is erected around the perimeter of a building under construction, effective dust screens, sheeting or netting should be provided to enclose the scaffolding from the ground floor level of the building, or a canopy should be provided from the first floor level up to</li> </ul>					۸
		<ul><li>the highest level of the scaffolding;</li><li>Any skip hoist for material transport should be totally</li></ul>					NA
		<ul> <li>enclosed by impervious sheeting;</li> <li>Every stock of more than 20 bags of cement or dry pulverised fuel ash (PFA) should be covered entirely by</li> </ul>					NA
		<ul><li>impervious sheeting or placed in an area sheltered on the top and the 3 sides;</li><li>Cement or dry PFA delivered in bulk should be stored in a</li></ul>					NA

EIA Ref.	EM&A	Recommended Mitigation Measures	Objectives of the	Who to	Location of the	When to	Implementation
	Log		recommended	implement	measures	Implement the	Status
	Ref		Measures & Main	the		measures?	
			Concerns to address	measures?			
		<ul> <li>closed silo fitted with an audible high level alarm which is interlocked with the material filling line and no overfilling is allowed;</li> <li>Loading, unloading, transfer, handling or storage of bulk cement or dry PFA should be carried out in a totally enclosed system or facility, and any vent or exhaust should be fitted with an effective fabric filter or equivalent air pollution control system; and</li> <li>Exposed earth should be properly treated by compaction, turfing, hydroseeding, vegetation planting or sealing with latex, vinyl, bitumen, shortcrete or other suitable surface stabiliser within six months after the last construction activity on the construction site or part of the construction site where the exposed earth lies.</li> </ul>					NA NA
S3.8	D4	Implement regular dust monitoring under EM&A programme during the construction stage.	Monitoring of dust impact	Contractor	Selected representative dust monitoring station	Construction phase	۸
Noise Imp	oact (Cons	truction Phase)			]		
S4.9	N1	<ul> <li>Implement the following good site management practices:         <ul> <li>Only well-maintained plant should be operated on-site and plant should be serviced regularly during the construction programme;</li> <li>Machines and plant (such as trucks, cranes) that may be in intermittent use should be shut down between work periods or should be throttled down to a minimum;</li> <li>Plant known to emit noise strongly in one direction, where possible, be orientated so that the noise is directed away from nearby NSRs; silencers or mufflers on construction</li> </ul> </li> </ul>	Control construction airborne noise	Contractor	All construction sites	Construction phase	^ ^

EIA Ref.	EM&A	Recommended Mitigation Measures	Objectives of the	Who to	Location of the	When to	Implementation
	Log		recommended	implement	measures	Implement the	Status
	Ref		Measures & Main	the		measures?	
			Concerns to address	measures?			
		<ul> <li>the construction works;</li> <li>Mobile plant should be sited as far away from NSRs as possible and practicable;</li> <li>Material stockpiles, mobile container site office and other structures should be effectively utilised, where practicable, to screen noise from on-site construction activities.</li> </ul>					٨
S4.9	N2	Install temporary site hoarding (approx 2.4m high) located on the	Reduce the construction	Contractor	All construction	Construction	۸
		site boundaries between noisy construction activities and NSRs.  The conditions of the hoardings shall be properly maintained	noise levels at low-level		sites where	phase	
		throughout the construction period.	zone of NSRs through		practicable		
			partial screening.				
S4.9	N3	Install movable noise barriers and full enclosure and acoustic	Screen the noisy plant items	Contractor	All construction	Construction	٨
		mat, screen the noisy plants including air compressor and generator.	to be used at all construction		sites where	phase	
			sites		practicable		
S4.9	N4	Use of "Quiet" Plant and Working Methods	Reduce the noise levels of	Contractor	All construction	Construction	NA
			plant items		sites where	phase	
					practicable		
S4.9	N5	Sequencing operation of construction plants where practicable.	Operate sequentially within	Contractor	All construction	Construction	۸
			the same work site to reduce		sites where	phase	
			the construction airborne		practicable		
			noise				
S4.9	N6	Implement a noise monitoring under EM&A programme.	Monitor the construction	Contractor	Selected	Construction	۸
			noise levels at the selected		representative	phase	
			representative locations		noise monitoring		
					stations		

EIA Ref.	EM&A	Recommended Mitigation Measures	Objectives of the	Who to	Location of the	When to	Implementation
	Log		recommended	implement	measures	Implement the	Status
	Ref		Measures & Main	the		measures?	
			Concerns to address	measures?			
Water Qua	ality Impac	t (Construction Phase)					
S5.7	W1	Construction Runoff and Site Drainage In accordance with the Practice Note for Professional Persons on Construction Site Drainage, Environmental Protection Department, 1994 (ProPECC PN 1/94), construction phase mitigation measures should be provided and the Storm Water Pollution Control Plan is given below. where appropriate, should include the following:  Stormwater Pollution Control Plan  • At the start of site establishment, perimeter cut-off drains to direct off-site water around the site should be constructed with internal drainage works and erosion and sedimentation control facilities implemented. Channels (both temporary and permanent drainage pipes and culverts), earth bunds or sand bag barriers should be provided on site to direct stormwater to silt removal facilities. The design of the temporary on-site drainage system will be undertaken by the Contractor prior to the commencement of construction.  • Diversion of natural stormwater should be provided as far as possible. The design of temporary on-site drainage should prevent runoff going through site surface, construction machinery and equipments in order to avoid or minimize polluted runoff. Sedimentation tanks with sufficient capacity, constructed from pre-formed individual cells of approximately 6 to 8m3 capacities, are recommended as a general mitigation measure which can be used for settling surface runoff prior to disposal. The system capacity shall be flexible and able to handle multiple inputs from a variety of sources and suited to	Control construction runoff	Contractor	All construction sites	Construction phase	*

EIA Ref.	EM&A	Recommended Mitigation Measures	Objectives of the	Who to	Location of the	When to	Implementation
	Log		recommended	implement	measures	Implement the	Status
	Ref		Measures & Main	the		measures?	
			Concerns to address	measures?			
		<ul> <li>applications where the influent is pumped.</li> <li>The dikes or embankments for flood protection should be implemented around the boundaries of earthwork areas.         Temporary ditches should be provided to facilitate the runoff discharge into an appropriate watercourse, through a silt/sediment trap. The silt/sediment traps should be incorporated in the permanent drainage channels to enhance deposition rates.     </li> <li>The design of efficient silt removal facilities should be based on the guidelines in Appendix A1 of ProPECC PN 1/94. The detailed design of the sand/silt traps should be</li> </ul>					٨
		<ul> <li>undertaken by the contractor prior to the commencement of construction.</li> <li>Construction works should be programmed to minimize surface excavation works during the rainy seasons (April to September). All exposed earth areas should be completed and vegetated as soon as possible after earthworks have been completed. If excavation of soil cannot be avoided during the rainy season, or at any time of year when rainstorms are likely, exposed slope surfaces should be covered by tarpaulin or other</li> </ul>					NA
		<ul> <li>All drainage facilities and erosion and sediment control structures should be regularly inspected and maintained to ensure proper and efficient operation at all times and particularly following rainstorms. Deposited silt and grit should be removed regularly and disposed of by spreading evenly over stable, vegetated areas.</li> <li>Measures should be taken to minimise the ingress of site drainage into excavations. If the excavation of trenches in</li> </ul>					٨

EIA Ref. EM&	Recommended Mitigation Measures	Objectives of the	Who to	Location of the	When to	Implementation
Log		recommended	implement	measures	Implement the	Status
Ref		Measures & Main	the		measures?	
		Concerns to address	measures?			
	wet periods is necessary, it should be dug and backfilled in short sections wherever practicable. Water pumped or from trenches or foundation excavations should be discharged into storm drains via silt removal facilities.  • All open stockpiles of construction materials (for example aggregates, sand and fill material) of more than 50m3 should be covered with tarpaulin or similar fabric during rainstorms. Measures should be taken to prevent the washing away of construction materials, soil, silt or debri into any drainage system.  • Manholes (including newly constructed ones) should always be adequately covered and temporarily sealed so as to prevent silt, construction materials or debris being washed into the drainage system and storm runoff being directed into foul sewers.  • Precautions to be taken at any time of year when rainstorms are likely, actions to be taken when a rainstorm is imminent or forecasted, and actions to be taken during or after rainstorms are summarized in Appendix A2 of ProPECC PN 1/94. Particular attention should be paid to the control of silty surface runoff during storm events.  • All vehicles and plant should be cleaned before leaving a construction site to ensure no earth, mud, debris and the like is deposited by them on roads. An adequately designed and sited wheel washing facilities should be provided at every construction site exit where practicable		measures?			*

EIA Ref.	EM&A	Recommended Mitigation Measures	Objectives of the	Who to	Location of the	When to	Implementation
	Log		recommended	implement	measures	Implement the	Status
	Ref		Measures & Main	the		measures?	
			Concerns to address	measures?			
		<ul> <li>access road leading to, and exiting from, the wheel-wash bay to the public road should be paved with sufficient backfall toward the wheel-wash bay to prevent vehicle tracking of soil and silty water to public roads and drains.</li> <li>Oil interceptors should be provided in the drainage system downstream of any oil/fuel pollution sources. The oil interceptors should be emptied and cleaned regularly to prevent the release of oil and grease into the storm water drainage system after accidental spillage. A bypass should be provided for the oil interceptors to prevent flushing during heavy rain.</li> <li>Construction solid waste, debris and rubbish on site should be collected, handled and disposed of properly to avoid water quality impacts.</li> <li>All fuel tanks and storage areas should be provided with locks and sited on sealed areas, within bunds of a capacity equal to 110% of the storage capacity of the largest tank to prevent spilled fuel oils from reaching water sensitive receivers nearby.</li> <li>Regular environmental audit on the construction site should be carried out in order to prevent any malpractices. Notices should be posted at conspicuous locations to remind the workers not to discharge any sewage or wastewater into the meander, wetlands and fish ponds.</li> </ul>					NA ^
S5.7	W2	Stream Diversion	Minimize water quality	Contractor	All streams that	Construction	
		In order to prevent sediment transport during riverbank	impact due to stream		required diversion	phase	NA

EIA Ref.	EM&A	Recommended Mitigation Measures	Objectives of the	Who to	Location of the	When to	Implementation
	Log		recommended	implement	measures	Implement the	Status
	Ref		Measures & Main	the		measures?	
			Concerns to address	measures?			
		works, deployment of silt curtain should be implemented,	diversion				
		especially when construction works encroach or occur in					
		close distance to water body. It is recommended to carry					
		out all the riverbank works and diversion works within a					
		cofferdam or diaphragm wall and the work areas on					
		riverbed should be kept in dry condition.					
S5.7	W3	Groundwater from Contaminated Area	Minimize water quality	Contractor	All identified	Construction	
		For other inaccessible sites, site investigation is required	impact due to potential		groundwater-	phase	NA
		when they are resumed and handed over to the Project	groundwater from		contaminated		
		Proponent to identify if contaminated groundwater is	contaminated area		areas		
		found.					
		If the investigation results indicated that the groundwater					NA
		to be generated from construction works would be					
		contaminated, the contaminated groundwater should be					
		either discharged into recharged wells, or properly treated					
		in compliance with the requirements of Technical					
		Memorandum on Standards for Effluents Discharged into					
		Drainage on Sewerage Systems, Inland and Coastal					
		Waters.					
		If recharged well method were used, the groundwater					NA
		quality in the recharged well should not be affected by					
		recharging operation, i.e. the pollution levels of the					
		recharged groundwater should not be higher than that in					

EIA Ref.	EM&A	Recommended Mitigation Measures	Objectives of the	Who to	Location of the	When to	Implementation
	Log		recommended	implement	measures	Implement the	Status
	Ref		Measures & Main	the		measures?	
			Concerns to address	measures?			
		the recharging wells.					
		If treatment and discharge method were used, the design					NA
		of wastewater treatment facilities, such as active carbon					
		and petrol interceptor, should be submitted to the EPD and					
		a discharge license should be obtained under the WPCO					
		through the Regional Offices of EPD.					
S5.7	W4	Sewage from Workforce	Handling of site sewage	Contractor	All construction	Construction	
		Portable chemical toilets and sewage holding tanks should be			sites	Phase	
		provided for handling the construction sewage generated by the					۸
		workforce. A licensed Contractor should be employed to provide					
		appropriate and adequate portable toilets and be responsible for					
		appropriate disposal and maintenance.					
		Notices should be posted at conspicuous locations to remind the					
		workers not to discharge any sewage or wastewater into the					
		nearby environment during the construction phase of the Project.					
		Regular environmental audit on the construction site should be					
		conducted in order to provide an effective control of any					
		malpractices and achieve continual improvement of					
		environmental performance on site. It is anticipated that sewage					
		generation during the construction phase of the Project would not					
		cause water quality impact after undertaking all required					
		measures.					

EIA Ref.	EM&A	Recommended Mitigation Measures	Objectives of the	Who to	Location of the	When to	Implementation
	Log		recommended	implement	measures	Implement the	Status
	Ref		Measures & Main	the		measures?	
			Concerns to address	measures?			
Waste Ma	nagement	(Construction Waste)					
S7.6	WM1	Waste Reduction Measures	Reduce waste generation	Contractor	All construction	Prior to the	
		Waste reduction is best achieved at the planning and design			sites where	commencement of	
		phase, as well as by ensuring the implementation of good site practices. The following recommendations are proposed to			practicable	construction	
		achieve reduction:					
		segregate and store different types of waste in different					۸
		containers, skip or stockpiles to enhance reuse or recycling					
		of materials and their proper disposal;					
		proper storage and site practices to minimize the potential					٨
		for damage and contamination of construction materials;					
		plan and stock construction materials carefully to minimize					
		amount of waste generated and avoid unnecessary					
		generation of waste;					
		sort out demolition debris and excavated materials from					۸
		demolition works to recover reusable/recyclable portions					,
		(i.e. soil, broken concrete, metal etc);					
		provide training to workers on the importance of appropriate					
		waste management procedures, including waste reduction,					N/A
		reuse and recycling.					NA
							۸
S7.6	WM2	Prepare Waste Management Plan and submit to the Engineer	Minimize waste generation	Contractor	All construction	Construction	N/A

EIA Ref.	EM&A	Recommended Mitigation Measures	Objectives of the	Who to	Location of the	When to	Implementation
	Log		recommended	implement	measures	Implement the	Status
	Ref		Measures & Main	the		measures?	
			Concerns to address	measures?			
		for approval	during construction		sites	phase	
S7.6	WM3	Good Site Practice	Minimize waste generation	Contractor	All construction	Construction	
		The following good site practices are recommended throughout the construction activities:	during construction		sites	phase	
		Nomination of an approved personnel, such as a site					۸
		manager, to be responsible for the implementation of good					
		site practices, arrangements for collection and effective					
		disposal to an appropriate facility, of all wastes generated					
		at the site;					
		Training of site personnel in site cleanliness, appropriate					۸
		waste management procedures and concepts of waste					
		reduction, reuse and recycling;					
		Provision of sufficient waste disposal points and regular					۸
		collection for disposal;					
		Appropriate measures to minimise windblown litter and					۸
		dust during transportation of waste by either covering					
		trucks or by transporting wastes in enclosed containers;					٨
		Regular cleaning and maintenance programme for					,
		drainage systems, sumps and oil interceptors;					

EIA Ref.	EM&A	Recommended Mitigation Measures	Objectives of the	Who to	Location of the	When to	Implementation
	Log		recommended	implement	measures	Implement the	Status
	Ref		Measures & Main	the		measures?	
			Concerns to address	measures?			
S7.6	WM4	Storage of Waste	Minimize waste impacts	Contractor	All construction	Construction	
		The following recommendation should be implemented to minimize the impacts:	from storage		sites	phase	
		Waste such as soil should be handled and stored well to					۸
		ensure					
		secure containment;					
		Stockpiling area should be provided with covers and water					۸
		spraying system to prevent materials from wind-blown or					٨
		being washed away;					
		Different locations should be designated to stockpile each					
		material to enhance reuse;					^
S7.6	WM5	Collection and Transportation of Waste	Minimize waste impact from	Contractor	All construction	Construction	
		The following recommendation should be implemented to minimize the impacts:	storage		sites	phase	٨
		Remove waste in timely manner;					
		Employ the trucks with cover or enclosed containers for					۸
		waste transportation;					
		Obtain relevant waste disposal permits from the					۸
		appropriate authorities; and					
		Disposal of waste should be done at licensed waste					۸
		disposal facilities.					
S7.6	WM6	Excavated and C&D Material	Minimize waste impacts	Contractor	All construction	Construction	
		Wherever practicable, C&D materials should be segregated from other wastes to avoid contamination and ensure acceptability at	from excavated and C&D		sites	phase	۸

EIA Ref.	EM&A	Recommended Mitigation Measures	Objectives of the	Who to	Location of the	When to	Implementation
	Log		recommended	implement	measures	Implement the	Status
	Ref		Measures & Main	the		measures?	
			Concerns to address	measures?			
		Public Fill Reception Facilities areas or reclamation sites. The following mitigation measures should be implemented in handling the excavated and C&D materials:	material				
		Maintain temporary stockpiles and reuse excavated fill					٨
		material for backfilling;					
		Carry out on-site sorting;					NA
		Deliver surplus artificial hard materials to Tuen Mun Area					NA
		38 recycling plant or its successor for recycling into					
		subsequent useful products;					
		Make provisions in the Contract documents to allow and					NA
		promote the use of recycled aggregates where					
		appropriate; and					
		Implement a recording system for the amount of waste					۸
		generated, recycled and disposed of for checking;					
		Standard formwork should be used as far as practicable in order					NA
		to minimize the arising of C&D waste. The use of more durable					
		formwork (e.g. metal hoarding) or plastic facing should be					
		encouraged in order to enhance the possibility of recycling. The					
		purchasing of construction materials should be carefully planned					
		in order to avoid over ordering and wastage.					
		Wheel wash facilities have to be provided at the site entrance					
		before the trucks leaving the works area.					۸

EIA Ref.	EM&A	Recommended Mitigation Measures	Objectives of the	Who to	Location of the	When to	Implementation
	Log		recommended	implement	measures	Implement the	Status
	Ref		Measures & Main	the		measures?	
			Concerns to address	measures?			
S7.6	WM7	Contaminated Soil	Remediate contaminated	Contractor	All construction	Construction	
		As a precaution, it is recommended that standard good site	soil		sites where	phase	۸
		practice should be implemented during the construction phase			applicable		
		to minimize any potential exposure to contaminated soils or					
		groundwater. The details of mitigation measures to minimize					
		the potential environmental implications arising from the					
		handling of contaminated materials refer to Land					
		Contamination Section.					
S7.6	WM8	Chemical Waste	Control the chemical waste	Contractor	All construction	Construction	
		If chemical wastes are produced at the construction site, the	and ensure proper storage,		sites	phase	*
		Contractors should register with EPD as chemical waste	handling and disposal				
		producers. Chemical wastes should be stored in appropriate					
		containers and collected by a licensed chemical waste					
		Contractor. Chemical wastes (e.g. spent lubricant oil) should be					
		recycled at an appropriate facility as far as possible, while the					
		chemical waste that cannot be recycled should be disposed of					
		at either the Chemical Waste Treatment Centre, or another					
		licensed facility, in accordance with the Waste Disposal					
		(Chemical Waste) (General) Regulation.					
S7.6	WM9	General Waste	Minimize production of the	Contractor	All construction	Construction	
		General refuse should be stored in enclosed bins	general refuse and avoid		sites	phase	NA
		separately from construction and chemical wastes.	odour, pest and litter impacts				
		Recycling bins should also be placed to encourage					

EIA Ref.	EM&A	Recommended Mitigation Measures	Objectives of the	Who to	Location of the	When to	Implementation
	Log		recommended	implement	measures	Implement the	Status
	Ref		Measures & Main	the		measures?	
			Concerns to address	measures?			
		recycling.					
		Preferably enclosed and covered areas should be					٨
		provided for general refuse collection and routine cleaning					
		for these areas should also be implemented to keep areas					
		clean.					
		A reputable waste collector should be employed to remove					NA
		general refuse on a daily basis.					
S7.6	WM10	<u>Sewage</u>	Minimize production of	Contractor	All construction	Construction	
		The WMP should document the locations and number of	sewage impacts		sites	phase	NA
		portable chemical toilets depending on the number of					
		workers, land availability, site condition and activities.					
		Regularly collection by licensed collectors should be					NA
		arranged to minimize potential environmental impacts.					
S7.6	WM11	Topsoil reuse - Topsoil, where identified, should be stripped and	Good site practice	Contractor/	Onsite	Construction	NA
		stored for re-use in the construction of the soft landscape works,		Project		phase	
		where practical. This is considered a general measure for good		Proponent			
		site practice.					
Cultural H	leritage (P	re-construction Phase)					
S11.6.1	CH1	Undertaking Further Archaeological Survey to Cover the	To confirm and verify the	Project	In the not-yet-	After land	NA
		Outstanding Areas	findings of the EIA	Proponent/	surveyed-areas	resumption but	
		Further archaeological surveys to cover the outstanding areas of		Contractor/	with medium	before construction	
		the not-yet-surveyed-area with medium archaeological potential		Qualified	archaeological		
		located in the areas with proposed development as presented in		Archaeologist	potential located		

EIA Ref.	EM&A	Recommended Mitigation Measures	Objectives of the	Who to	Location of the	When to	Implementation
	Log		recommended	implement	measures	Implement the	Status
	Ref		Measures & Main	the		measures?	
			Concerns to address	measures?			
		Figure 11.9 should be implemented after land resumption to			in the areas within		
		confirm and verify the findings of the EIA. The survey should			Areas D1-11, A3-		
		be conducted by a professional archaeologist and prior to			5, A3-6, B1-1, and		
		fieldwork commencement, the archaeologist should obtain a			B1-7,		
		Licence to Excavate and Search for Antiquities from the					
		Authority under the AM Ordinance. It should be noted that the					
		scope of further archaeological survey is based on the current					
		proposed alignment. Any additional works areas which have					
		not been covered by the current archaeological impact					
		assessment should be covered as soon as possible. Subject					
		to the findings of the archaeological survey to be conducted after					
		land resumption, additional mitigation measures would be					
		designed and implemented before the commencement of					
		construction works to mitigate the adverse impact.					
S11.6.1	CH2	Undertaking Survey-cum-Rescue Excavation	To define the precise	Project	In KTN NDA, for	After land	NA
		A Survey-cum-Rescue Excavation should be conducted after	archaeological deposits	Proponent/	Site 3 and In FLN	resumption but	
		land resumption and before the commencement of construction	extent and to preserve the	Contractor/	NDA for Site 5.	before construction	
		works to define the precise archaeological deposits extent and to	archaeological resources as	Qualified		commencement	
		preserve the archaeological resources by record. The	far as possible	Archaeologist		of the zone	
		excavation should be conducted by a professional archaeologist					
		and prior to fieldwork commencement, the archaeologist should					
		obtain a Licence to Excavate and Search for Antiquities from the					
		Authority under the AM Ordinance.					

EIA Ref.	EM&A	Recommended Mitigation Measures	Objectives of the	Who to	Location of the	When to	Implementation
	Log		recommended	implement	measures	Implement the	Status
	Ref		Measures & Main	the		measures?	
			Concerns to address	measures?			
S11.6.1	СНЗ	Undertaking Preservation in-situ for Site 7	To preserve the	Project	Site 7 in FLN NDA	After land	NA
		Preservation in-situ of the cultivation deposits in Site 7 is	archaeological resources as	Proponent/		resumption prior to	
		proposed. If disturbance to the site by the design of the Central	far as possible.	Contractor/		preconstruction	
		Park is unavoidable, further archaeological survey should be		Qualified		stage of the	
		conducted after land resumption prior to the pre-construction		Archaeologist		proposed Central	
		stage to assess the feasibility to incorporate Site 7 into the				Park (Area C2-8,	
		design of the development plan of the proposed zone.				Zoning O)	
		Appropriate followup actions, including preservation of the					
		significant archaeological deposits in-situ in the Central Park,					
		would then be considered with the consent of AMO.					
		The recommended mitigation measure of preservation in-situ					
		with further archaeological survey should be conducted by a					
		professional archaeologist and prior to fieldwork					
		commencement, the archaeologist should obtain a Licence to					
		Excavate and Search for Antiquities from the Authority under the					
		AM Ordinance.					
S11.6.1	CH4	Undertaking Induction Training	To preserve the	Project	Spots A, D, F to	Before the	NA
		Induction training should be provided to the construction	archaeological resources as	Proponent/	Н	commencement of	
		Contractor before the commencement of the excavation works in	far as possible	Contractor/		the excavation	
		Spots A, D, F to H. An induction will be conducted as part of		Qualified		works and before	
		the environmental health and safety induction programme to all		Archaeologist		site staff are	
		site staff before they are deployed on site. The induction will				deployed on site	

EIA Ref.	EM&A	Recommended Mitigation Measures	Objectives of the	Who to	Location of the	When to	Implementation
	Log		recommended	implement	measures	Implement the	Status
	Ref		Measures & Main	the		measures?	
			Concerns to address	measures?			
		include an introduction on the historical development of the Site,					
		the possible archaeological remains that may be encountered					
		during ground excavation works as well as the reporting					
		procedures in case suspected archaeological remains are					
		identified. A set of the presentation material (in the form of					
		power point presentation) with content details will be prepared					
		by an archaeologist and submitted to AMO for reference and					
		record purpose. The first induction briefing will be video recorded					
		and it will be used as induction briefing material for new site					
		staff.					
S11.6.1	CH5	Undertaking Archaeological Impact Assessment before	To define the precise	Project	Area B1-8 and	After land	NA
		Construction at A1	archaeological deposits	Proponent/	B1-9 zoned as R4	resumption but	
			extent and to preserve the	Contractor/	and R3 in A1	before construction	
		It is recommended that an Archaeological Impact Assessment to	archaeological resources as	Qualified			
		be conducted in the impacted area in Area B1-8 and B1-9 at A1	far as possible	Archaeologist			
		(Sheung Shui Wa Shan Site of Archaeological Interest) after land					
		resumption and before construction when detail construction					
		work information is available to determine the need for further					
		archaeological follow up actions.					

EIA Ref.	EM&A	Recommended Mitigation Measures	Objectives of the	Who to	Location of the	When to	Implementation
	Log		recommended	implement	measures	Implement the	Status
	Ref		Measures & Main	the		measures?	
			Concerns to address	measures?			
S11.6.1	CH6	Undertaking Archaeological Impact Assessment before	To define the precise	Project	Area within A1	After land	NA
		Construction within A1 but except Area B1-8 and B1-9	archaeological deposits	Proponent/	except Area B1-8	resumption but	
		Should there be any development work within the Sheung Shui	extent and to preserve the	Contractor/	and B1-9 in R4	before construction	
		Wa Shan Site of Archaeological Interest, it is recommended that	archaeological resources as	Qualified	&R3 zoning		
		an Archaeological Impact Assessment is required after land	far as possible.	Archaeologist			
		resumption and before construction when detail construction					
		work information is available to determine the need for further					
		archaeological follow up actions.					
S11.6.2	CH7	Undertaking baseline condition survey and baseline vibration	To minimize the vibration	Project	G303 and G308	Preconstruction	NA
		impact assessment	impacts during	Proponent/		stage before	
		In case any potential vibration impact on any nearby built	preconstruction stage on	Contractor		commencement of	
		heritage features are identified during the pre-construction stage	any identified potential			construction works	
		of the Project, prior to commencement of construction works, a	vibration impacted built			during Schedule 3	
		baseline condition survey and baseline vibration impact	heritage features			study	
		assessment should be conducted by a qualified building					
		surveyor or a qualified structural engineer to define the vibration					
		limit (a vibration limit at 7.5mm/s could be adopted for graded					
		historic buildings) and to evaluate if construction vibration					
		monitoring and structural strengthening measures are required					
		during construction phase so as to ensure the construction					
		performance meets with the vibration standard stated in the EIA					
		report. The condition survey of graded historic building should					
		be submitted to AMO for information.					

EIA Ref.	EM&A	Recommended Mitigation Measures	Objectives of the	Who to	Location of the	When to	Implementation
	Log		recommended	implement	measures	Implement the	Status
	Ref		Measures & Main	the		measures?	
			Concerns to address	measures?			
S11.6.2	CH8	Undertaking baseline condition survey and baseline vibration	To minimize the vibration	Project	KT57, FL05,	Preconstruction	NA
		impact assessment_	impacts during	Proponent/	FL18, and FL2	stage before	
		In case any potential vibration impact on any nearby built	preconstruction stage on	Contractor		commenceme nt of	
		heritage features are identified during the pre-construction stage	any identified potential			construction works	
		of the Project, prior to commencement of construction works, a	vibration impacted built				
		baseline condition survey and baseline vibration impact	heritage features				
		assessment should be conducted by a qualified building					
		surveyor or a qualified structural engineer to define the vibration					
		limit (a vibration limit at 7.5mm/s and 15mm/s could be adopted					
		for graded historic buildings and historic buildings respectively)					
		and to evaluate if construction vibration monitoring and structural					
		strengthening measures are required during construction phase					
		so as to ensure the construction performance meets with the					
		vibration standard stated in the EIA report. The condition					
		survey of graded historic building should be submitted to AMO					
		for information.					
S11.6.2	СН9	Conducting Photographic and Cartographic Records Prior to	To preserve the directly	Project	Ancillary	Prior to Removal /	NA
		Removal/Relocation of Impacted Built Heritages	impacted sites by record	Proponent/	structures of	Relocation of	
		Prior to removal/relocation of the directly impacted historical	prior to their removal /	Contractor	G303, HKT01,	features before	
		buildings and cultural/historical landscape features, photographic	relocation		HKT02, Entrance	commenceme nt of	
		and cartographic records should be conducted to preserve them			Gate of HKT03,	construction works	
		by record. Liaison with and obtaining agreement from the			HKT04, KT01 to	during Schedule 3	
		descendants of these features will be carried out the Project			KT10, KT13,	study	

EIA Ref.	EM&A	Recommended Mitigation Measures	Objectives of the	Who to	Location of the	When to	Implementation
	Log		recommended	implement	measures	Implement the	Status
	Ref		Measures & Main	the		measures?	
			Concerns to address	measures?			
		Proponent.			KT36, KT39,		
					KT40, KT41,		
					KT43, KT45,		
					KT47, KT50,		
1					KT54, KT62 to		
					KT63, KT69,		
					FL01, FL16, and		
					FL35		
S11.6.2	CH10	Conducting Photographic and Cartographic Records Prior to	To preserve the directly	Project	KT12 and KT61	Prior to Removal /	NA
		Removal/Relocation of Impacted Built Heritages	impacted sites by record	Proponent/		Relocation of	
		Prior to removal/relocation of the directly impacted historical	prior to their removal /	Contractor		features before	
		buildings and cultural/historical landscape features, photographic	relocation			commencement of	
		and cartographic records should be conducted to preserve them				construction works	
		by record. Liaison with and obtaining agreement from the					
		descendants of these features will be carried out by the Project					
		Proponent.					
S11.6.2	CH11	Relocation of Built Heritages Relocation of built heritages to a	To preserve the directly	Project	HKT01, HKT02,	After the	NA
		reasonable location nearby may be required.	impacted sites by relocation	Proponent/	Entrance Gate of	photographic and	
				Contractor	HKT03	cartographic	
						records and before	
						commencement of	
						construction works	

EIA Ref.	EM&A	Recommended Mitigation Measures	Objectives of the	Who to	Location of the	When to	Implementation
	Log		recommended	implement	measures	Implement the	Status
	Ref		Measures & Main	the		measures?	
			Concerns to address	measures?			
S11.6.2	CH12	Drainage System and Access Route Design For the retained	To prevent the persevered	Contractor	The retained built	Pre-construction	NA
		built heritage items in developable area, drainage system and	flooding and maintain the	/Detailed Design	heritage items	phase	
		access route would be designed to prevent the persevered	accessibility to the built	consultant			
		flooding and maintain the accessibility to the built heritage.	heritage				
Cultural H	leritage (C	construction Phase)					
S11.6.1	CH13	Inform Upon Archaeological Discovery	Special attention should be	Contractor	All soil excavation	Immediately upon	
		Pursuant to the Antiquities and Monuments Ordinance, the	given to areas evaluated to		works	discovery during	NA
		construction Contractor should inform the AMO immediately in	have archaeological			excavation works	
		case of discovery of antiquities or supposed antiquities in the	potential or significance.				
		course of excavation works in construction phase.					
S11.6.2	CH14	Watertable Monitoring	To minimize the potential	Contractor	Within NDAs	Construction	
		Since the construction works and development activities may	impacts to the built heritage			phase	NA
		induce change in the watertable. It is recommended the	items by the change of				
		Contractor should ensure that the change of watertable induced	watertable induced by the				
		by the construction works and development activities will not	works during the				
		result in settlement of built heritage.	Construction phase				
S11.6.2	CH15	Conducting Construction Vibration Monitoring and Structural	To minimize the potential	Contractor	Identified potential	Construction	
		Strengthening Measures	impacts during Construction		vibration impacted	phase, with details	NA
		Construction vibration monitoring and structural strengthening	phase on any identified		built heritage	specified in	
		measures should be conducted during Construction phase based	potential vibration impacted		features	baseline condition	
		on the assessment result of baseline condition survey and	built heritage features			survey and	
		baseline vibration impact assessment, so as to ensure the				baseline vibration	
		construction performance meets with the vibration standard				impact	

EIA Ref.	EM&A	Recommended Mitigation Measures	Objectives of the	Who to	Location of the	When to	Implementation
	Log		recommended	implement	measures	Implement the	Status
	Ref		Measures & Main	the		measures?	
			Concerns to address	measures?			
		stated in the EIA report.				assessment	
Landscap	e and Visu	ual Impact (Detailed Design, Prior to Construction, Construction	and Operation Phases)				
S.12.9	LV1	General Good Practice Measures - For areas unavoidably		Detailed design	Throughout	Prior to	
I		disturbed by the Project on a short term basis e.g. works areas,		consultant/	NDAs,	Construction,	
		the general principle to try and restore these to their former state		Contractor		Construction & for	NA
		to suit future land use, should be adhered to.				all planting, this	
		With regard to topsoil, where identified, it should be stripped,				should be installed	
		treated appropriately, and where suitable and practical stored for				as the areas	
		re-use in the construction of the soft landscape works such as				become available,	
		roadside amenity strips, and open space sites.				to achieve early	
						establishment	
S.12.9	LV2	Minimum Topographical Change -To minimize landscape and	Reduce topographical	Government /	Throughout	Prior to	NA
MM1		visual impacts, the footprint and elevation of such elements	changes and minimize land	Detailed Design	NDAs, particularly	Construction	
		should be optimized to reduce topographical/ landform changes,	resumption	Consultant/	for reservoirs		
		as well as reduce land take and interference with natural terrain.		Contractor			
		Where there is a need to significantly cut into the existing					
		landform, retaining walls should be considered as well as cut					
		slopes, to minimize landform changes and land resumption, while					
		also considering visual amenity. Earthworks and engineered					
		slopes should be designed to be a visually interesting landform,					
		compatible with the surrounding landscape and to mimic the					
		natural contouring and terrain e.g. introduction and continuation					
		of natural features such as spurs and ridges where appropriate,					

EIA Ref.	EM&A	Recommended Mitigation Measures	Objectives of the	Who to	Location of the	When to	Implementation
	Log		recommended	implement	measures	Implement the	Status
	Ref		Measures & Main	the		measures?	
			Concerns to address	measures?			
		to support assimilation with the hillside setting.					
S.12.9	LV3	Detailed Design (Visual) -The footprint and massing of	Improve visual amenity of	Detailed Design	Throughout NDAs	Prior to	NA
MM2		development components and the works area should also be	the new buildings, NDAs in	Consultant		Construction	
		kept to a practical minimum and the detailed design of	general and integrate as				
		development components for Construction phase should	best possible into the				
		follow the Sustainable Building Design Guidelines. The	surrounding landscape				
		form, textures, finishes and colours of the proposed					
		development components should aim to be compatible with					
		the existing surroundings. To improve visual amenity					
		designs should be aesthetically pleasing and treatment of					
		structures also improve visual amenity. For example,					
		natural building materials such as stone and timber, should					
		be considered for architectural features, and light earthy tone					
		colours such as shades of green, shades of grey, shades of					
		brown and off-white should also be considered to reduce the					
		visibility of the development components, including all					
		roadwork, buildings and noise barriers. In addition, the					
		design of structures should consider green roofs were					
		feasible, following stated guidelines. All Noise barriers,					
		particularly noise barriers but also any barriers proposed for					
		ecological impact mitigation, should be kept to a practical					
		minimum, and be of such a designed as to integrate as well					
		as possible into the surrounding visual context and be as low					

EIA Ref.	EM&A	Recommended Mitigation Measures	Objectives of the	Who to	Location of the	When to	Implementation
	Log		recommended	implement	measures	Implement the	Status
	Ref		Measures & Main	the		measures?	
			Concerns to address	measures?			
		as practical to minimize blocking views. Noise barrier					
		design, including vertical, cantilever or curved, and noise					
		enclosures including semi-enclosure and full enclosure, at					
		grade and/ or elevated, should follow the guidelines stated.					
		Construction time frame should also be considered and					
		designs seek to keep it to a practical minimum.					
S12.9	LV 4	Avoid affecting Watercourses - In the detailed design,	Avoid direct impacts to	Detailed Design	All watercourses,	Prior to	NA
MM14.4		consideration should be made of watercourses, to minimize	watercourses	Consultant/	particularly the	Construction and	
		any impacts e.g. at new bridge crossings, viaducts, road		Contractor	stream at Siu	Construction	
		alignment etc. Guidelines stated should be followed.			Hang San Tsuen	Phase	
		For example, for the stream at Siu Hang San Tsuen in FLN			that will flow under		
		NDA, much of the stream is located underneath the viaduct			the Fanling		
		for the proposed Fanling Bypass. In order to avoid impacts to			Bypass Eastern		
		the stream, the detailed final design of the viaduct should			Section		
		follow guidelines and ensure that no viaduct footings or other					
		structures are placed in the stream.					
		Bridges and box culverts should also be used to minimize the					
		necessity of watercourse modification and protect the					
		watercourses where necessary.					
Landscap	e and Visu	ual (Construction)					

EIA Ref.	EM&A	Recommended Mitigation Measures	Objectives of the	Who to	Location of the	When to	Implementation
	Log		recommended	implement	measures	Implement the	Status
	Ref		Measures & Main	the		measures?	
			Concerns to address	measures?			
S.12.9	LV5	Open Space Provision - the principles adopted in the RODP	Reprovision of open space.	Government	Onsite as	Prior to	NA
ММЗ		planning ensure that public open space systems are	Enhance visual amenity of	Developer/	stipulated in the	Construction and	
		incorporated. All requirements for open space areas	the area and improve the	Detailed Design	planning	Construction Phas	
		stipulated in the planning documents for the formulation of	overall landscape character	Consultant/	documents for the		
		the Preliminary Layout Plan should be adhered to.		Contractor/	formulation of the		
					Preliminary		
					Layout Plan		
S.12.9	LV6	Tree Protection & Preservation – Exiting trees to be retained	Protect and Preserve Trees	Government /	Onsite	Prior to	NA
MM4		within the Project Site should be carefully protected during		Detailed Design		Construction and	
		construction. In particular OVTs will be preserved according		Consultant/		Construction	
		to ETWB Technical Circular (Works) No. 29/2004. Detailed		Contractor		Phase	
		Tree Protection Specification shall be provided in the					
		Contract Specification. Under this specification, the					
		Contractor shall be required to submit, for approval, a					
		detailed working method statement for the protection of trees					
		prior to undertaking any works adjacent to all retained trees,					
		including trees in Contractor's works areas.					
		A detailed tree survey will be carried out for the Tree Removal					
		Application (TRA) process which will be carried out at the					
		later detailed design stage of the Project. The detailed tree					
		survey will propose which trees should be retained,					
		transplanted or felled and will include details of tree					

EIA Ref.	EM&A	Recommended Mitigation Measures	Objectives of the	Who to	Location of the	When to	Implementation
	Log		recommended	implement	measures	Implement the	Status
	Ref		Measures & Main	the		measures?	
			Concerns to address	measures?			
		protection measures for those trees to be retained					
S.12.9	LV7	Tree Transplantation - Trees unavoidably affected by the	Transplant Trees where	Government /	Onsite where	Prior to	NA
MM5		Project works should be transplanted where practical. Trees	suitable for transplantation	Detailed Design	possible.	Construction,	
		should be transplanted straight to their final receptor site and		Consultant/	Otherwise	Construction	
		not held in a temporary nursery as far as possible.		Contractor	consider offsite	Phase &	
					locations	Maintenance in	
		A detailed Tree Transplanting Specification shall be provided				Operation Phase	
		in the Contract Specification, where applicable. Sufficient time					
		for necessary tree root and crown preparation periods shall					
		be allowed in the project programme.					
		A detailed transplanting proposal will be submitted to relevant					
		government departments for approval in accordance with					
		ETWBTC 2/2004 and 3/2006 and final locations of					
		transplanted trees should be agreed prior to commencement					
		of the work.					
		For trees associated with highways e.g. roadside planting					
		along highways, that are unavoidably affected and should be					
		transplanted, HyD HQ/GN/13 'Interim Guidelines for Tree					
		Transplanting Works under Highways Department's					
		Vegetation Maintenance Ambit' should be referred to.					
S.12.9	LV8	Slope Landscaping – Site formation should be reduced as far	To avoid substantial slope	Government /	Onsite	Prior to	NA
MM6		as possible. Seeding of modified slopes should be done as	cutting and fill slopes.	Detailed Design		Construction,	

EIA Ref.	EM&A	Recommended Mitigation Measures	Objectives of the	Who to	Location of the	When to	Implementation
	Log		recommended	implement	measures	Implement the	Status
	Ref		Measures & Main	the		measures?	
			Concerns to address	measures?			
		soon as grading works are completed to prevent erosion and	To prevent erosion and	Consultant/		Construction	
		subsequent loss of landscape resources and character.	subsequent loss of	Contractor		Phase &	
		Woodland tree seedlings and/ or shrubs should be planted	landscape resources and			Maintenance in	
		where slope gradient and site conditions allow.	character.			Operation Phase	
			To ensure man-made slopes				
		In addition, landscape planting should be provided for the	are as visually amenable as				
		retaining structures associated with modified slopes where	possible.				
		conditions allow. All slope landscaping works should comply					
		with GEO Publication No. 1/2011-Technical Guidelines on					
		Landscape Treatment for Slopes.					
S.12.9	LV9	Compensatory Planting - Compensatory tree planting for	Compensate for trees and	Government /	Onsite where	Prior to	NA
MM7		felled trees shall be provided to the satisfaction of relevant	shrubs lost due to the	Detailed Design	possible.	Construction,	
		Government departments. Required numbers and locations	Project.	Consultant/	Otherwise	Construction	
		of compensatory trees shall be determined and agreed		Contractor	consider offsite	Phase &	
		separately with Government during the Tree Removal			locations	Maintenance in	
		Application process under ETWBTC 3/2006.				Operation Phase	
		Compensatory planting is proposed at the potential open					
		areas such as open spaces, amenity areas, open areas of the					
		streetscapes, as well as the open areas within development					
		lots.					
		Compensatory planting for shrubs should be considered in					
		suitable locations. Native species such as Melastoma					

EIA Ref.	EM&A	Recommended Mitigation Measures	Objectives of the	Who to	Location of the	When to	Implementation
	Log		recommended	implement	measures	Implement the	Status
	Ref		Measures & Main	the		measures?	
			Concerns to address	measures?			
		malabathricum, Diospyros vaccinioides, Gardenia					
		jasminoides, Ixora chinensis, Ligustrum sinense, Litsea					
		rotundifolia, Melastoma dodecandrum, Atalantia buxifolia,					
		Rhodomyrtus tomentosa, Rhaphiolepis indica, and					
		Rhododendron simsii are suggested.					
S.12.9	LV10	Woodland Compensatory Planting -Specific Woodland					NA
MM8		compensatory planting is proposed for any areas of quality					
		woodland that are unavoidably affected by the Project. The					
		location and design of the woodland compensatory planting					
		will principally be within habitats of lower value such as upland					
		grassland. The proposed locations are identified, for example,					
		on the foothills of Tai Shek Mo, and on the higher ground of					
		Fung Kong Shan in KTN NDA; along Fanling Bypass; and a					
		small area in the northern FLN NDA.					
		The intention of the compensatory woodland will be to					
		recreate areas of quality woodland, not necessarily to					
		compensate for loss of trees on a like for like basis (See E18					
		& E27 also).					
		Native tree species are suggested for planting in the					

EIA Ref.	EM&A	Recommended Mitigation Measures	Objectives of the	Who to	Location of the	When to	Implementation
	Log		recommended	implement	measures	Implement the	Status
	Ref		Measures & Main	the		measures?	
			Concerns to address	measures?			
		appropriate locations, including Ailanthus fordii, Bischofia					
		javanica, Castanopsis fissa, Celtis sinensis, Cinnamomum					
		burmannii, Cinnamomum camphora, Xanthoxlyum					
		avicennaeHibiscus tiliaceus, Liquidambar formosana,					
		Sapium discolor, Schefflera heptaphylla and llex rotunda. In					
		addition some understory vegetation may be planted					
		including shrubs such as Atalantia buxifolia, Diospyros					
		vaccinioides, Gardenia jasminoides, Ixora chinensis,					
		Ligustrum sinense, Litsea rotundifolia, Melastoma					
		malabathricum, Melastoma dodecandrum, Rhodomyrtus					
		tomentosa, Rhaphiolepis indica, and Rhododendron simsii.					
		The area allocated for compensatory woodland planting					
		allows in part for the fact that it will take some time for the					
		compensatory planting to achieve the landscape and					
		ecological function and value of the area to be lost. In addition,					
		it allows for the fact that not all of the areas identified for					
		planting will prove to be plantable, by virtue of topography and					
		ground conditions and, especially, because though the areas					
		identified are largely grassland it is inevitable that these areas					
		will already support some patches of trees and shrubs which					
		would be inappropriate for further planting.					

EIA Ref.	EM&A	Recommended Mitigation Measures	Objectives of the	Who to	Location of the	When to	Implementation
	Log		recommended	implement	measures	Implement the	Status
	Ref		Measures & Main	the		measures?	
			Concerns to address	measures?			
S.12.9	LV11	Vertical Greening – Planting of climbers to grow up vertical	Soften hard surfaces and	Government /	On appropriate	Prior to	NA
MM9		surfaces were appropriate (e.g. building edges, piers).	facilities	Developer/	structures	Construction,	
				Detailed Design		Construction	
				Consultant/		Phase &	
				Contractor		Maintenance in	
						Operation Phase	
S.12.9	LV12	Green Roof - Roof greening where appropriate should be	Reduce exposure to	Government /	On appropriate	Prior to	NA
MM10		established on proposed buildings as per the guidelines	untreated concrete surfaces	Developer/	buildings	Construction,	
		stated. These guidelines provide further details including	and particularly mitigate	Detailed Design		Construction	
		information regarding structural loading, design,	visual impact to VSRs at	Consultant/		Phase &	
		maintenance, etc. considerations as well as providing	high levels. Provide	Contractor		Maintenance in	
		information on what types of plants might be suitable.	greening.			Operation Phase	
]							

EIA Ref.	EM&A	Recommended Mitigation Measures	Objectives of the	Who to	Location of the	When to	Implementation
	Log		recommended	implement	measures	Implement the	Status
	Ref		Measures & Main	the		measures?	
			Concerns to address	measures?			
S.12.9	LV13	Screen Planting - Tall screen/buffer trees and shrubs should be	To screen proposed	Government /	Along roads,	Prior to	NA
MM11		planted. This measure may additionally form part of the	structures such as roads	Detailed Design	around suitable	Construction,	
		compensatory planting.	and buildings. Improve	Consultant/	built structures, or	Construction	
			compatibility with the	Contractor	around VSRs to	Phase &	
			surrounding environment		contain their view	Maintenance in	
			and create a pleasant		out to the NDA	Operation Phase	
			pedestrian environment		structures.		
S.12.9	LV14	Road Greening -For viaducts, soft landscaping should be	To soften the hard, straight	Government /	On viaducts or	Prior to	NA
MM12		provided to soften the hard, straight edges (for climbers used to	edges and provide greening	Developer/	along roads	Construction,	
		cover the vertical, hard surfaces of the piers - see MM9 Vertical	along roads.	Detailed Design		Construction	
		Greening) and shade tolerant plants should be planted, where		Consultant/		Phase &	
		light is sufficient, to improve aesthetic value of areas under		Contractor		Maintenance in	
		viaducts. Both at grade planting and use of elevated planters				Operation Phase	
		should be considered for the soft landscaping of viaducts, taking					
		into account the preference to minimize the overall viaduct bulk					
		and integrate architectural forms and textural finishes which					
		improve aesthetics.					
		For at grade roads, planting should be considered along central					

EIA Ref.	EM&A	Recommended Mitigation Measures	Objectives of the	Who to	Location of the	When to	Implementation
	Log		recommended	implement	measures	Implement the	Status
	Ref		Measures & Main	the		measures?	
			Concerns to address	measures?			
		dividers and on road islands e.g. in the middle of roundabouts.					
		(Roadside planting i.e. at the road edge and not in the central					
		divider or road island, is considered part of Screen Planting)					
S.12.9	LV15	Marsh/Wetland Compensation –The proposed Long Valley	Compensate for Marsh/	Project	Onsite where	Prior to	NA
MM13 &		Nature Park (LVNP) will be designed and implemented to	Wetland lost due to the	Proponent/	possible.	Construction,	
EIA Annex		enhance on- wetland areas within the LVNP. (See E4,E15 and	Project.	Detailed Design	Otherwise	Construction	
13		E25 also)		Consultant/	consider offsite	Phase &	
		Also see LV16, LV17, and LV18 as wetland planting should be		Contractor/	locations	Maintenance in	
		provided along the embankments and beds of modified/		Maintenance		Operation Phase	
		reprovisioned watercourses.		Authority			

EIA Ref.	EM&A	Recommended Mitigation Measures	Objectives of the	Who to	Location of the	When to	Implementation
	Log		recommended	implement	measures	Implement the	Status
	Ref		Measures & Main	the		measures?	
			Concerns to address	measures?			
S.12.9	LV16	Reprovision of Natural Stream – Where natural streams are	Achieve a natural stream,	Government /	Streams and	Prior to	NA
MM14.1		unavoidably affected along some of their length, they can be	similar to existing, including	Developer/	channelized	Construction,	
		diverted to avoid the proposed new developments and retain the	wetland planting provision	Detailed Design	watercourses	Construction	
		integrity of the whole stream. Detailed design of any stream	for embankments	Consultant/	e.g. a Ma Tso	Phase &	
		diversion should follow the Guidelines in ETWB Technical		Contractor	Lung and Siu Han	Maintenance in	
		Circular (Works) No. 5/2005 (Protection of natural streams/rivers			San Tsuen	Operation Phase	
		from adverse impacts arising from construction works) and					
		appropriate construction methods should be used.					
		Two short stretches of the Ma Tso Lung Stream will be affected					
		by Project in the KTN NDA; by the LMC Eastern Connection					
		Road on the western border of Site F1-3 and further upstream					
		by Site E-2.					
		At both these locations, the stream will be reprovisioned and					
		maintain the flow between unaffected sections of the stream.					
		The reprovisioned stream will be provided with a natural bed and					
		banks, as well as having an area of marsh/ pool next to it and					
		trees and shrubs further from the banks. (See E2, E14 and E24					
		also)					

EIA Ref.	EM&A	Recommended Mitigation Measures	Objectives of the	Who to	Location of the	When to	Implementation
	Log		recommended	implement	measures	Implement the	Status
	Ref		Measures & Main	the		measures?	
			Concerns to address	measures?			
S12.9	LV17	Stream Buffer Planting -Providing a minimum 10 m buffer with	Protect natural streams	Government /	Streams and	Prior to	NA
MM14.2		planting (where there is a general presumption against any		Developer/	channelized	Construction,	
		development taking place) along streams where they flow close		Detailed Design	watercourses	Construction	
		to developments, confers a degree of protection to the stream		Consultant/	e.g. a Ma Tso	Phase &	
		course and its associated vegetation.		Contractor	Lung and Siu Han	Maintenance in	
					San Tsuen	Operation Phase	
		For the stream at Ma Tso Lung in KTN NDA, the middle and					
		upper sections will be designated as Green Belt zone where					
		there is a general presumption against development as buffer to					
		the stream.					
		For the stream at Siu Hang San Tsuen in FLN NDA, within the					
		NDA boundary much of the stream would be located underneath					
		the viaduct for the proposed Fanling Bypass. To the south of the					
		viaduct the stream flows through an Open Space area D1-3. In					
		this Open Space zone a 10m buffer is proposed in which natural					
		vegetation will be retained and enhanced and human activities					
		will be limited in order to avoid direct impacts to the stream bed					
		and to minimize potential indirect impacts to the stream and					
		riparian corridor. (See E3 also)					

EIA Ref.	EM&A	Recommended Mitigation Measures	Objectives of the	Who to	Location of the	When to	Implementation
	Log		recommended	implement	measures	Implement the	Status
	Ref		Measures & Main	the		measures?	
			Concerns to address	measures?			
S12.9	LV18	Enhancement Planting along Embankment - For channelized	Minimize the necessity of	Government /	Channelized	Prior to	NA
MM14.3		watercourses, if these are modified, the Drainage Services	watercourse modification,	Developer/	watercourse,	Construction,	
		Department Practice Note No.1/2005 – Guidelines on	protect watercourses where	Detailed Design	particularly the Ma	Construction	
		Environmental Considerations for River Channel Design, should	possible and enhance	Consultant/	Wat River	Phase &	
		be considered and appropriate mitigation measures included	channelized watercourses	Contractor	Channel Diversion	Maintenance in	
		ensuring the new watercourses match the existing as far as				Operation Phase	
		possible. Measures can include enhancement planting to					
		upgrade the channels as appropriate, including consideration of					
		wetland planting along embankments where appropriate; as well					
		as consideration of the best materials for the channel lining (e.g.					
		gabion). All measures must also ensure any necessary					
		maintenance work can be carried out and that the channel					
		meets all its requirements for water flow, etc.					
		For example, a stretch of the Ma Wat River Channel in the south					
		of FLN NDA will have to be diverted for the construction of the					
		Fanling Bypass Eastern Section. This measure will be					
		particularly relevant in this area.					

EIA Ref.	EM&A	Recommended Mitigation Measures	Objectives of the	Who to	Location of the	When to	Implementation
	Log		recommended	implement	measures	Implement the	Status
	Ref		Measures & Main	the		measures?	
			Concerns to address	measures?			
S12.9	LV19	Pond Replacement –Principles adopted in the design of the	Reprovision for ponds lost	Project	E1-7 and C1-9	Prior to	NA
MM15		NDAs ensure that they incorporate ponds within the RODPs.	due to the Project.	Proponent/	(LVNP) in KNT	Construction,	
				Detailed Design	NDA and	Construction	
		All requirements for ponds stipulated in the planning documents		Consultant/	generally	Phase	
		for the formulation of the Preliminary Layout Plan (e.g. at Fung		Contractor/	throughout NDA	Maintenance in	
		Kong Shan Park in E1-7 of KNT ND) should be adhered to.		Maintenance		Operation Phase	
				Authority			
S.12.9	LV20	Screen Hoarding -Screen hoarding shall be erected along areas	To screen undesirable views	Contractor	Throughout NDAs	Construction	NA
MM16		of the construction works site boundary where the works site	of the works site.			Phase	
		borders publically accessible routes and/or is close to visually					
		sensitive receivers (VSRs). It is proposed that the screening be					
		compatible with the surrounding environment and where					
		possible, non- reflective, recessive colours be used.					
		Any works areas near the ecological sensitive areas should					
		erect 2m high dull green site boundary fence. Details can refer to					
		the ecological impact assessment (Chapter 13 of the EIA report).					
S.12.9	LV21	Light Control – Construction day and night time lighting should	To minimize glare impact to	Government /	Throughout NDAs	Construction and	NA
MM17		be controlled to minimize glare impact to adjacent VSRs during	adjacent VSRs	Developer/		Operation Phases	
		the Construction phase.		Contractor			
		Street and night time lighting shall also be controlled to minimize					

EIA Ref.	EM&A	Recommended Mitigation Measures	Objectives of the	Who to	Location of the	When to	Implementation
	Log		recommended	implement	measures	Implement the	Status
	Ref		Measures & Main	the		measures?	
			Concerns to address	measures?			
		glare impact to adjacent VSRs during the operation phase.					
Ecology (	⊥ ′Prior to Co	nstruction Phase or throughout the project)	<u> </u>		<u> </u>	<u> </u>	
S. 13.9	E1	Egretry Habitat Creation & Management Plan (EHCMP) and	Compensate for loss of Man	Project	FLN area A1-7	Detailed design	NA
		Woodland Planting and Management Plan (WPMP)	Kam To Road egretry.	Proponent/	(egretry	phase	
			Compensate for loss of	Detailed Design	compensation).		
			secondary woodland and	Consultant	KTN areas E1-8		
			hillside plantation of	(EHCMP and	and G1-3		
			ecological significance.	WPMP).	(woodland		
					compensation).		

# $\label{poly} \textbf{App J-IMPLEMENTATION SCHEDULE AND RECOMMENDED MITIGATION MEASURES}$

EIA Ref.	EM&A	Recommended Mitigation Measures	Objectives of the	Who to	Location of the	When to	Implementation
	Log		recommended	implement	measures	Implement the	Status
	Ref		Measures & Main	the		measures?	
			Concerns to address	measures?			
S. 13.9	E2	Detailed design of development along lower reaches of Ma Tso	Minimize impacts on Ma Tso	Project	KTN areas F1-2	Detailed design	NA
		Lung Stream and Ma Tso Lung San Tsuen Stream in OU zones	Lung Stream and Ma Tso	Proponent/	and F1-3 and	and construction	
		F1-2 and F1-3 and detailed design of LMC Loop Eastern	Lung San Tsuen Stream and	Detailed Design	LMC Loop	phases.	
		Connection Road with restoration of diverted stream and riparian	riparian corridor of	Consultant.	Eastern		
		corridor, permanent barrier and underpass on the at-grade	importance to species of	(design of Ma	Connection Road.		
		section	conservation significance.	Tso Lung			
				Stream diversion			
		Compensation for the loss of seasonally wet grassland at Ma		and buffer zone			
		Tso Lung by habitat restoration and enhancement along diverted		habitat			
		section of Ma Tso Lung Stream		restoration			
				measures)			
S13.9	E3	Detailed design, implementation and management of Siu Hang	Minimize impacts on Siu	PlanD, Project	FLN area D1-3.	Detailed design,	NA
		San Tsuen Stream to have 10m wide vegetated buffer in Open	Hang San Tsuen Stream and	Proponent/		construction and	
		Space zone D1-3, Fanling Bypass to cross stream on viaduct.	stream fauna.	Detailed Design		operation phases.	
				Consultant/			
				Contractor/			
				Maintenance			
				Authority			
S.13.9	E4	Long Valley Nature Park (LVNP) designation, design and	Compensate for wetland	Project	Long Valley KTN	Detailed design	NA
		implementation.	loss arising from the project	Proponent/	area C1-9 and	phase	
			and protection of Long	Detailed Design	any suitable areas		
			Valley from adverse	Consultant	to be identified		
		Enhancement of non-wetland habitats in LVNP. Planning for the	ecological impacts including	(Long Valley	during the		

EIA Ref.	EM&A	Recommended Mitigation Measures	Objectives of the	Who to	Location of the	When to	Implementation
	Log		recommended	implement	measures	Implement the	Status
	Ref		Measures & Main	the		measures?	
			Concerns to address	measures?			
		advanced provision of alternative foraging habitat along main	provision of	Nature Park	planning stage		
		river channels for large waterbirds.	additional/alternative habitat	Habitat Creation			
			for large waterbirds using Ng	& Management			
			Tung, Sheung Yue and Shek	Plan)			
			Sheung River channels.				
S13.9	E5	Stringent planning control requirements in Long Valley north and	Protect these wetland areas	PlanD.	KTN areas C2-1	Detailed design	NA
		west of Sheung Yue River, including Ho Sheung Heung egretry.	from indirect impacts to		and C2-2 , Ho	phase	
			habitats and fauna		Sheung Heung		
			especially breeding ardeids		egretry and areas		
			foraging in these areas and		north of Long		
			utilizing flight-lines from Ho		Valley along the		
			Sheung Heung egretry.		Ng Tung River to		
					the Shenzhen		
			Avoid habitat loss and		River		
			disturbance to fauna of				
			conservation significance,				
			especially nesting ardeids				
			Maintenance of ecological				
			linkages with Deep Bay				
			ecosystem and avoidance of				
1			severance of these linkages,				
I			especially for waterbirds				

EIA Ref.	EM&A	Recommended Mitigation Measures	Objectives of the	Who to	Location of the	When to	Implementation
	Log		recommended	implement	measures	Implement the	Status
	Ref		Measures & Main	the		measures?	
			Concerns to address	measures?			
S13.9	E6	Planning for creation of Green Corridors along the Sheung Yue,	Minimize disturbance to	Project	Area along Ng	Detailed design,	NA
		Ng Tung and Shek Sheung Rivers, retention and provision of	large waterbirds using Ng	Proponent/	Tung, Sheung Yue	construction and	
		screen plantings where feasible; and detailed design of Open	Tung, Sheung Yue and Shek	Detailed Design	and Shek Sheung	operational	
		Space areas and development areas along river corridors.	Sheung River channels.	Consultant/	River	phases.	
				Contractor/			
			Maintain ecological linkages	Maintenance			
			within NDA Project Area and	Authority			
			between Project Area and				
			Deep Bay ecosystem,				
			especially for Long Valley				
			and waterbirds.				
S13.9	E7	Building setback and mounding in locations near Long Valley.	Minimization of disturbance	PlanD	KTN area B3-12	Detailed design	NA
			impacts to fauna using Long		(30m setback	phase	
		KTN area B3-12 (30m setback from road D3) and KTN area C1-	Valley.		from road D3) and		
		1 (15m setback and mounding along northern and northeastern			KTN area C1-1		
		boundaries).			(15m setback and		
					mounding along		
					northern and		
					northeastern		
					boundaries.		
S13.9	E8	Preparation and implementation of Guidelines for building design	Minimize mortality and	PlanD/ Project	Near Long Valley	Detailed design	NA
		measures to minimize mortality and light and glare impacts to	disturbance impacts on	Proponent/		phase	
		fauna. Guidelines to address the following measures:	fauna, especially mammals	Developer/			

EIA Ref.	EM&A	Recommended Mitigation Measures	Objectives of the	Who to	Location of the	When to	Implementation
	Log		recommended	implement	measures	Implement the	Status
	Ref		Measures & Main	the		measures?	
			Concerns to address	measures?			
		Use opaque, non-transparent, non-reflective noise barriers for all	and birds.	Detailed Design			
		developments associated with the Project.		Consultant			
		Measures to include the following:					
		Fritting, or the placement of ceramic lines or dots on glass,					
		which creates a visual barrier to birds and reduces air					
		conditioning loads by lowering heat gain, while still					
		allowing light transmission for interior spaces. It is most					
		successful when the frits are applied on the outside					
		surface. Frosted glass has similar effects;					
		Angled glass to be used only for smaller panes in buildings					
		with a limited amount of glass;					
		The use of glass that reflects UV light (primarily visible to					
		birds, but not to humans) to reduce collisions;					
		Film and art treatment allow glass surfaces to be used a					
		medium of expression, often related to the nature and use					
		of the building, as well indicating to birds their					
		impenetrability;					
		Lightweight external screens can be added to windows or					
		become a façade element of larger buildings, and are					
		suitable where non-operable windows are prevalent, which					
		is often the case in modern buildings in HK					

EIA Ref.	EM&A	Recommended Mitigation Measures	Objectives of the	Who to	Location of the	When to	Implementation
	Log		recommended	implement	measures	Implement the	Status
	Ref		Measures & Main	the		measures?	
			Concerns to address	measures?			
	E9	Not used					NA
S13.8	E10	Review development footprint and layout of proposed	Minimize loss of secondary	Project	KTN areas D1-	Detailed design	NA
		developments in KTN areas D1-11a and G1-5 to avoid/minimize	woodland and shrubland of	Proponent/Detail	11a and G1-5 to	phase	
		direct and indirect impacts on secondary woodland at Ho	ecological value.	ed Design	avoid/minimize		
		Sheung Heung and shrubland at Crest Hill.		Consultant	direct and indirect		
					impacts on		
					secondary		
					woodland at Ho		
					Sheung Heung		
					and		
					Crest Hill		
S13.9	E11	No construction during ardeid breeding season (1 March to 31	Minimize disturbance	Project	Along and within	Detailed design/	NA
		July) along Sheung Yue River north or east of KTN D1-5 and	impacts (including	Proponent/Detail	Sheung Yue and	construction	
		east of D1-9 and C2-3, construction hours restricted to 09.00 to	cumulative impacts with	ed Design	Ng Tung Rivers,	phase.	
		17.30 during 1 March to 31 July on new pedestrian bridge over	cycle track project) to	Consultant.Contr	Long Valley, Long		
		the Sheung Yue River, new pedestrian bridge over the tidal	flightlines of breeding	actor	Valley and		
		section of the Ng Tung River and existing bridge between KTN	ardeids		watercourse		
		areas C2-2 and C1-8.			upstream areas		
					including KTN		
		Review Design and construction methods for all bridges			area B3-12		
		especially those on the Sheung Yue and tidal Ng Tung Rivers					
		and adopt methods which minimize impacts on Long Valley and					
		the rivers, and disturbance and fragmentation impacts on fauna.					

EIA Ref.	EM&A	Recommended Mitigation Measures	Objectives of the	Who to	Location of the	When to	Implementation
	Log		recommended	implement	measures	Implement the	Status
	Ref		Measures & Main	the		measures?	
			Concerns to address	measures?			
		No overlap in construction of bridges over main river channels.					
		Measures to ensure no hydrological disruption to Long Valley					
		Watercourse and water supply to Long Valley to be designed at					
		the detailed design stage for the rechannelisation of the Long					
		Valley Watercourse and the development of areas through which					
		it passes, including KTN area B3-12. Contingency plan to					
		address any disruption to be included in LVNP HCMP. Avoid					
		removal or interference with screen planting undertaken under					
		the Construction of Cycle Tracks and Associated Supporting					
		Facilities from Sha Po Tsuen to Shek Sheung project.					
Ecology (0	Constructi	on Phase)					
S13.9	E12	Compensatory egretry habitat provision and establishment.	Compensate for loss of Man	Project	FLN area A1-7	Construction	NA
			Kam To Road egretry	Proponent/	500m from Man	phase.	
		Review condition and location of egretries before	habitat.	Detailed Design	Kam To Road		
		commencement of works. Formulate and implement additional		Consultant/	Egretry.		
		mitigation measures as appropriate.	Avoid mortality of breeding	Contractor			
			egrets				
		Phasing of works near and within Man Kam To Road Egretry					
		outside breeding season					

EIA Ref.	EM&A	Recommended Mitigation Measures	Objectives of the	Who to	Location of the	When to	Implementation
	Log		recommended	implement	measures	Implement the	Status
	Ref		Measures & Main	the		measures?	
			Concerns to address	measures?			
S13.9	E13	Review design and construction methods for bridges, especially	Minimize impacts on rivers	Project	Along and within	Detailed design	NA
		those on the Sheung Yue and tidal Ng Tung Rivers, and adopt	and disturbance and	Proponent/	the Sheung Yue,	and construction	
		measures which minimize impacts on rivers and disturbance and	fragmentation impacts on	Detailed Design	Ng Tung and	phases	
		fragmentation impacts on fauna.	fauna	Consultant/	Shek Sheung		
				Contractor	Rivers		
		No construction during ardeid breeding season (1 March to 31					
		July) along Sheung Yue River north and east of KTN area D1-5					
		and east of D1-9 and C2-3 and restriction of working hours on					
		new pedestrian bridges over the Sheung Yue River and tidal Ng					
		Tung River to 09.00 to 17.30 during the ardeid breeding season					
		(1 March to 31 July)					
		Provision of alternative foraging habitat along main river					
		channels for large waterbirds.					
S13.9	E14	Buffer zone of 15-30m as appropriate on both sides (not less	Minimize impacts direct and	PlanD/ Project	KTN areas H1-1,	Detailed design	NA
		than 45m total width) of Ma Tso Lung Stream north of the point	indirect impacts of habitat	Proponent/	F12 and F1-3 and	and construction	
		where it is crossed by the LMC Loop Eastern Connection Road,	loss, disturbance, pollution	Developer/	Lok Ma Chau	phases.	
		and Ma Tso Lung Stream diversion during construction of the	and fragmentation on Ma	Detailed Design	Loop Eastern		
		LMC Loop Eastern Connection Road; development along lower	Tso Lung Stream and marsh	Consultant/	Connection Road.		
		reaches of Ma Tso Lung Stream and Ma Tso Lung San Tsuen	and riparian corridor of	Contractor.			
		Stream in OU zones in KTN areas F1-2 and F1-3 to be set back	importance to species of	(Design of Ma			
		beyond buffer.	conservation significance.	Tso Lung			
				Stream diversion			

EIA Ref.	EM&A	Recommended Mitigation Measures	Objectives of the	Who to	Location of the	When to	Implementation
	Log		recommended	implement	measures	Implement the	Status
	Ref		Measures & Main	the		measures?	
			Concerns to address	measures?			
		Construction and maintenance of permanent 1.2m high solid		and buffer zone			
		faunal barrier at all at-grade sections of LMC Loop eastern		habitat			
1		connection Road north of junction with road D4 within 15-30m as		restoration			
1		appropriate of Ma Tso Lung Stream buffer and construction of		measures)			
		faunal underpass beneath road.					
		Compensation for the loss of seasonally wet grassland at Ma					
		Tso Lung by habitat restoration and enhancement along diverted					
		section of Ma Tso Lung Stream.					
S.13.9	E15	Creation and enhancement of proposed Long Valley Nature Park	Compensate for wetland	Project	Long Valley, (KTN	Construction	NA
		and creation and enhancement of wetland and buffer planting	loss arising from the project	Proponent/	area C1-9).	phase.	
		within LVNP.		Contractor			
				(LVNP Detailed			
				Habitat Creation			
				& Management			
				Plan)			
I							
1							

EIA Ref.	EM&A	Recommended Mitigation Measures	Objectives of the	Who to	Location of the	When to	Implementation
	Log		recommended	implement	measures	Implement the	Status
	Ref		Measures & Main	the		measures?	
			Concerns to address	measures?			
S13.9	E16	Creation of Green Corridors along the Sheung Yue, Ng Tung	Minimize disturbance to	Detailed Design	Ng Tung, Sheung	Detailed design	NA
		and Shek Sheung Rivers, retention and provision of screen	waterbirds using Ng Tung,	Consultant/	Yue and Shek	and Construction	
		plantings where feasible; provision of Open Space areas and	Sheung Yue and Shek	Contractor	Sheung Rivers	phases.	
		development areas along river corridors;	Sheung River channels.				
		Design and erection of 2m high solid dull green site barrier					
		fence between river channel and any active works area along or					
		adjacent to Ng Tung, Sheung Yue and Shek Sheung Rivers.					
		Ng Tung, Sheung Yue and Shek Sheung Rivers screen planting.					
S13.9	E17	Design and erection of 2m high solid dull green site barrier fence	Minimize dust, disturbance,	Contractor	Interface	Construction	NA
		between active works areas and all areas/habitats of ecological	mortality and other adverse		between	phase.	
		importance on edge of development areas, including along any	ecological impacts on		areas/habitats/		
		roads adjacent to or penetrating into areas/habitats of ecological	habitats, flora and fauna.		fauna/ flora of		
		importance.	Measures to minimize flight-		ecological		
			line impacts to birds,		importance (e.g.		
		Erection of a 2m high dull green site barrier fence at the edge of	especially breeding ardeids.		KTN areas B1-3,		
		the works area or 30m from Ma Tso Lung Stream and tributaries,			C1-5, C1-6, C1-		
		whichever distance is the greater.			9, C2-2, C2-4,		
					C2-5, D1-8, E1-8,		
					G1- 3, H1-1, Ma		
					Tso Lung Stream		
					and tributaries;		

EIA Ref.	EM&A	Recommended Mitigation Measures	Objectives of the	Who to	Location of the	When to	Implementation
	Log		recommended	implement	measures	Implement the	Status
	Ref		Measures & Main	the		measures?	
			Concerns to address	measures?			
					FLN areas A1-3,		
					A1-7 and A1-9)		
					and works areas;		
					and around any		
					works areas north		
					of the Fanling		
					Bypass and north		
					of the Ng Tung		
					River west of the		
					western terminus		
					of the Fanling		
					Bypass.		
					Riparian corridor		
					of Ma Tso Lung		
					Stream and		
					tributaries.		
S13.9	E18	Compensatory woodland planting, management and	Compensate for loss of	Project	KTN areas E1-8	Construction	NA
		maintenance.	secondary woodland and	Proponent/	and G1-3.	phase.	
			hillside plantation of	Contractor			
			ecological significance.				

EIA Ref.	EM&A	Recommended Mitigation Measures	Objectives of the	Who to	Location of the	When to	Implementation
	Log		recommended	implement	measures	Implement the	Status
	Ref		Measures & Main	the		measures?	
			Concerns to address	measures?			
S13.9	E19	Use opaque, non-transparent, non-reflective noise barriers for all	Minimize mortality impacts	Contractor	All construction	Construction	NA
		construction sites.	on birds.		sites	phase.	
		Unnecessary lighting should be avoided.					
S13.9	E20	Pre-site clearance check for presence of flora or fauna of	Minimize impacts to flora	Government/	All construction	Prior to clearance	NA
		conservation significance and bat roosts. If any are found,	and fauna of conservation	Developer/	sites.	of vegetation and	
		measures should be proposed and implemented to avoid,	significance. Minimize	Contractor/		structures.	
		minimize and/or compensate for impacts; including adjustments	impacts to protected fauna	Ecologist			
		to design, timing of works, transplantation and translocation.	and flora species. Formulate				
		Seek agreement of relevant authorities including AFCD in	and implement mitigation				
		respect of proposed measures, then implement.	measures to avoid, minimize				
			and/or compensate for				
		Pre-site clearance check on all construction sites and pre –	impacts; including				
		works commencement check on watercourses to be physically	adjustments to design,				
		and/or hydrologically impacted by construction activities for	timing of works,				
		presence of protected plant species/specimens of conservation	transplantation and				
		significance. If any are found consider adjustments to avoid,	translocation.				
		minimize and/or compensate for impacts; including adjustments					
		to design, timing of works,					
		Pre-site clearance of construction sites in Crest Hill area, KTN					
		areas D1-7, D1-11 and G1-5 (where Eurasian Hobby was					

EIA Ref.	EM&A	Recommended Mitigation Measures	Objectives of the	Who to	Location of the	When to	Implementation
	Log		recommended	implement	measures	Implement the	Status
	Ref		Measures & Main	the		measures?	
			Concerns to address	measures?			
		recorded) and on Cheung Po Tau, FLN area A3-1 (where Grey					
		Nightjar was recorded) for presence of any breeding					
		birds/breeding sites. If any are found consider adjustments to					
		avoid, minimize and/or compensate for impacts; including					
		adjustments to design, timing of works, transplantation and					
		translocation. Seek agreement of relevant authorities including					
		AFCD in respect of proposed measures, then implement.					
		Pre-site clearance check on all construction sites for presence of					
		Chinese Bullfrog, translocation to suitable areas including LVNP.					
S13.9	E21	Pre-works commencement check on watercourses to be	Minimize impacts to flora	Government/	All construction	Prior to clearance	NA
		physically and/or hydrologically impacted by construction	and fauna of conservation	Developer/	sites.	of vegetation and	
		activities for presence of flora or fauna of conservation	significance. Minimize	Contractor/		structures.	
		significance and bat roosts. If any are found consider	impacts to protected fauna	Ecologist			
		adjustments to avoid, minimize and/or compensate for impacts;	and flora species. Consider				
		including adjustments to design, timing of works, transplantation	and implement adjustments				
		and translocation. Seek agreement of relevant authorities	to avoid, minimize or				
		including AFCD in respect of proposed measures, then	compensate for impacts;				
		implement.	including adjustments to				
			design, timing of works,				
		Pre-site clearance check on all construction sites for presence of	transplantation and				
		reptile species of conservation significance, capture and	translocation				
		translocate to receptor site; review translocation options in					
		respect to species in Ma Tso Lung area and determine whether					

#### February 2020

EIA Ref.	EM&A	Recommended Mitigation Measures	Objectives of the	Who to	Location of the	When to	Implementation
	Log		recommended	implement	measures	Implement the	Status
	Ref		Measures & Main	the		measures?	
			Concerns to address	measures?			
		release locally or elsewhere is appropriate. Seek agreement of					
		relevant authorities including AFCD in respect of proposed					
		measures then implement					
		Pre-works commencement check on watercourses to be					
		physically and/or hydrologically impacted by construction					
		activities for presence of Small Snakehead and					
		Sommaniathelphusa zanklon. Capture any Sommaniathelphusa					
		zanklon found and translocate to Ma Tso Lung Stream/ other					
		suitable areas including LVNP					
S13.9	E22	Prevention of dust, run-off and pollutants impacting Deep Bay	Avoid increase to pollution	Contractor	All construction	Construction	NA
		catchment area and areas of ecological importance.	entering ecologically		sites.		
			sensitive Deep Bay				
			ecosystem.				
		Specific Mitigation	on Measures for Designate	d Projects			

DP12-Reprovision of temporary wholesale market in FLN NDA

Landscape and Visual (Detailed Design, Prior to Construction, Construction and Operational Phases)

EIA Ref.	EM&A	Recommended Mitigation Measures	Objectives of the	Who to	Location of the	When to	Implementation
	Log		recommended	implement	measures	Implement the	Status
	Ref		Measures & Main	the		measures?	
			Concerns to address	measures?			
S.12.D9	LV1-	General Good Practice Measures - For areas unavoidably		Detailed design	Throughout	Prior to	NA
	DP12	disturbed by the Project on a short term basis e.g. works areas,		consultant/	NDAs,	Construction,	
		the general principle to try and restore these to their former state		Contractor		Construction & for	
		to suit future land use, should be adhered to.				all planting, this	
		With regard to topsoil, where identified, it should be stripped,				should be installed	
		treated appropriately, and where suitable and practical stored for				as soon as the	
		re-use in the construction of the soft landscape works such as				areas become	
		roadside amenity strips, and open space sites.				available, to	
						achieve early	
						establishment	
S.12.D9	LV2-	Minimum Topographical Change -To minimize landscape and	Reduce topographical	Government /	Throughout	Prior to	NA
MM1	DP12	visual impacts, the footprint and elevation of such elements	changes and minimize land	Detailed Design	NDAs, particularly	Construction	
		should be optimized to reduce topographical/ landform changes,	resumption	Consultant/	for reservoirs		
		as well as reduce land take and interference with natural terrain.		Contractor			
		Where there is a need to significantly cut into the existing					
		landform, retaining walls should be considered as well as cut					
		slopes, to minimize landform changes and land resumption,					
		while also considering visual amenity. Earthworks and					
		engineered slopes should be designed to be a visually					
		interesting landform, compatible with the surrounding landscape					
		and to mimic the natural contouring and terrain e.g. introduction					
		and continuation of natural features such as spurs and ridges					
		where appropriate, to support assimilation with the hillside					

EIA Ref.	EM&A	Recommended Mitigation Measures	Objectives of the	Who to	Location of the	When to	Implementation
	Log		recommended	implement	measures	Implement the	Status
	Ref		Measures & Main	the		measures?	
			Concerns to address	measures?			
		setting.					
S.12.D9	LV3-	Detailed Design (Visual) -The footprint and massing of	Improve visual amenity of	Detailed Design	Throughout NDAs	Prior to	NA
MM2	DP12	development components and the works area should also be	the new buildings, NDAs in	Consultant		Construction	
		kept to a practical minimum and the detailed design of	general and integrate as				
		development components for Construction phase should follow	best possible into the				
		the Sustainable Building Design Guidelines. The form,	surrounding landscape				
		textures, finishes and colours of the proposed development					
		components should aim to be compatible with the existing					
		surroundings. To improve visual amenity designs should be					
		aesthetically pleasing and treatment of structures also improve					
		visual amenity. For example, natural building materials such as					
		stone and timber, should be considered for architectural					
		features, and light earthy tone colours such as shades of green,					
		shades of grey, shades of brown and off-white should also be					
		considered to reduce the visibility of the development					
		components, including all roadwork, buildings and noise barriers.					
		In addition, the design of structures should consider green roofs					
		were feasible, following stated guidelines.					
		All Noise barriers, particularly noise barriers but also any barriers					
		proposed for ecological impact mitigation, should be kept to a					

EIA Ref.	EM&A	Recommended Mitigation Measures	Objectives of the	Who to	Location of the	When to	Implementation
	Log		recommended	implement	measures	Implement the	Status
	Ref		Measures & Main	the		measures?	
			Concerns to address	measures?			
		practical minimum, and be of such a designed as to integrate					
		as well as possible into the surrounding visual context and be as					
		low as practical to minimize blocking views. Noise barrier					
		design, including vertical, cantilever or curved, and noise					
		enclosures including semi-enclosure and full enclosure, at grade					
		and/ or elevated, should follow the guidelines stated.					
		Construction time frame should also be considered and designs					
		seek to keep it to a practical minimum.					
S.12.D9	LV4-	Tree Protection & Preservation – Exiting trees to be retained	Protect and Preserve Trees	Government /	Onsite	Prior to	NA
MM4	DP12	within the Project Site should be carefully protected during		Detailed Design		Construction and	
		construction. In particular OVTs will be preserved according to		Consultant/		Construction	
		ETWB Technical Circular (Works) No. 29/2004. Detailed Tree		Contractor		Phase	
		Protection Specification shall be provided in the Contract					
		Specification. Under this specification, the Contractor shall be					
		required to submit, for approval, a detailed working method					
		statement for the protection of trees prior to undertaking any					
		works adjacent to all retained trees, including trees in					
		Contractor's works areas.					
		A detailed tree gumen will be provided out for the Tree Decrees.					
		A detailed tree survey will be carried out for the Tree Removal					
		Application (TRA) process which will be carried out at the later					
		detailed design stage of the Project. The detailed tree survey					

EIA Ref.	EM&A	Recommended Mitigation Measures	Objectives of the	Who to	Location of the	When to	Implementation
	Log		recommended	implement	measures	Implement the	Status
	Ref		Measures & Main	the		measures?	
			Concerns to address	measures?			
		will propose which trees should be retained, transplanted or					
		felled and will include details of tree protection measures for					
		those trees to be retained.					
S.12.D9	LV5-	Tree Transplantation – Trees unavoidably affected by the Project	Transplant Trees where	Government /	Onsite where	Prior to	NA
MM5	DP12	works should be transplanted where practical. Trees should be	suitable for transplantation	Detailed Design	possible.	Construction,	
		transplanted straight to their final receptor site and not held in a		Consultant/	Otherwise	Construction	
		temporary nursery as far as possible. A detailed Tree		Contractor	consider offsite	Phase &	
		Transplanting Specification shall be provided in the Contract			locations	Maintenance in	
		Specification, where applicable. Sufficient time for necessary				Operation Phase	
		tree root and crown preparation periods shall be allowed in the					
		project programme.					
		A detailed transplanting proposal will be submitted to relevant					
		government departments for approval in accordance with					
		ETWBTC 2/2004 and 3/2006 and final locations of transplanted					
		trees should be agreed prior to commencement of the work.					
		For trees associated with highways e.g. roadside planting along					
		highways, that are unavoidably affected and should be					
		transplanted, HyD HQ/GN/13 'Interim Guidelines for Tree					
		Transplanting Works under Highways Department's Vegetation					
		Maintenance Ambit' should be referred to.					
S.12.D9	LV6-	Slope Landscaping – Site formation should be reduced as far as	To avoid substantial slope	Government /	Onsite	Prior to	NA

EIA Ref.	EM&A	Recommended Mitigation Measures	Objectives of the	Who to	Location of the	When to	Implementation
	Log		recommended	implement	measures	Implement the	Status
	Ref		Measures & Main	the		measures?	
			Concerns to address	measures?			
MM6	DP12	possible. Seeding of modified slopes should be done as soon	cutting and fill slopes.	Detailed Design		Construction,	
		as grading works are completed to prevent erosion and	To prevent erosion and	Consultant/		Construction	
		subsequent loss of landscape resources and character.	subsequent loss of	Contractor		Phase &	
		Woodland tree seedlings and/ or shrubs should be planted	landscape resources and			Maintenance in	
		where slope gradient and site conditions allow.	character.			Operation Phase	
			To ensure man-made slopes				
		In addition, landscape planting should be provided for the	are as visually amenable as				
		retaining structures associated with modified slopes where	possible.				
		conditions allow. All slope landscaping works should comply					
		with GEO Publication No. 1/2011-Technical Guidelines on					
		Landscape Treatment for Slopes.					
S.12.D9	LV7-	Compensatory Planting – Compensatory tree planting for felled	Compensate for trees and	Government /	Onsite where	Prior to	NA
MM7	DP12	trees shall be provided to the satisfaction of relevant	shrubs lost due to the	Detailed Design	possible.	Construction,	
		Government departments. Required numbers and locations of	Project.	Consultant/	Otherwise	Construction	
		compensatory trees shall be determined and agreed separately		Contractor	consider offsite	Phase &	
		with Government during the Tree Removal Application process			locations	Maintenance in	
		under ETWBTC 3/2006.				Operation Phase	
		Compensatory planting is proposed at the potential open areas					
		such as open spaces, amenity areas, open areas of the					
		streetscapes, as well as the open areas within development lots.					
		Compensatory planting for shrubs should be considered in					

#### February 2020

EIA Ref.	EM&A	Recommended Mitigation Measures	Objectives of the	Who to	Location of the	When to	Implementation
	Log		recommended	implement	measures	Implement the	Status
	Ref		Measures & Main	the		measures?	
			Concerns to address	measures?			
		suitable locations. Native species such as Melastoma					
		malabathricum, Diospyros vaccinioides, Gardenia jasminoides,					
		Ixora chinensis, Ligustrum sinense, Litsea rotundifolia,					
		Melastoma dodecandrum, Atalantia buxifolia, Rhodomyrtus					
		tomentosa, Rhaphiolepis indica, and Rhododendron simsii are					
		suggested.					
S.12.D9	LV8-	Screen Planting – Tall screen/buffer trees and shrubs should be	To screen proposed	Government /	Along roads,	Prior to	NA
MM11	DP12	planted. This measure may additionally form part of the	structures such as roads	Detailed Design	around suitable	Construction,	
		compensatory planting	and buildings. Improve	Consultant/	built structures, or	Construction	
			compatibility with the	Contractor	around VSRs to	Phase &	
			surrounding environment		contain their view	Maintenance in	
			and create a pleasant		out to the NDA	Operation Phase	
			pedestrian environment		structures.		

Landscape and Visual (Construction)

EIA Ref.	EM&A	Recommended Mitigation Measures	Objectives of the	Who to	Location of the	When to	Implementation
	Log		recommended	implement	measures	Implement the	Status
	Ref		Measures & Main	the		measures?	
			Concerns to address	measures?			
S.12.D9	LV9-	Screen Hoarding –Screen hoarding shall be erected along areas	To screen undesirable views	Contractor	Throughout NDAs	Construction	NA
MM16	DP12	of the construction works site boundary where the works site	of the works site.			Phase	
		borders publically accessible routes and/or is close to visually					
		sensitive receivers (VSRs). It is proposed that the screening be					
		compatible with the surrounding environment and where					
		possible, nonreflective, recessive colours be used.					
		Any works areas near the ecological sensitive areas should					
		erect 2m high dull green site boundary fence. Details can refer					
		to the ecological impact assessment (Chapter 13 of the EIA					
		report).					
S.12.D9	LV10-	Light Control – Construction day and night time lighting should	To minimize glare impact to	Government /	Throughout NDAs	Construction and	NA
MM17	DP12	be controlled to minimize glare impact to adjacent VSRs during	adjacent VSRs	Contractor		Operation Phases	
		the Construction phase.					
		Street and night time lighting shall also be controlled to minimize					
		glare impact to adjacent VSRs during the operation phase.					

#### **Implementation status:** ^

- ^ Mitigation measure was fully implemented
- \* Observation/reminder was made during site audit but improved/rectified by the contractor
- # Observation/reminder was made during site audit but not yet improved/rectified by the contractor
- X Non-compliance of mitigation measure
- Non-compliance but rectified by the contractor

N/A Not Applicable at this stage as no such site activities were conducted in the reporting period

APPENDIX K
WASTE GENERATION IN THE
REPORTING MONTH

Name of Department: CEDD Contract No.:ND/2019/06

#### Monthly Summary Waste Flow Table for 2019 (year)

	Act	ual Quantities	of Inert C&D Mat	erials Generat	ed Monthly	Sec. 3	Actu	al Quantities	of C&D Wastes	Generated N	tonthly
Month	Total Quantity Generated	Hard Rock and Large Broken Concrete	Reused in the Contract	Reused in the other Projects	Disposed as Public Fill	Imported Fill	Metals	Paper/ cardboard packaging	Plastic (see Note 3)	Chemical Waste	Others, e.g general refuse
	in '000m3	in '000m3	in '000m3	in '000m3	in '000m3	in '000m3	in '000kg	in '000kg	in '000kg	in '000kg	in '000m3
Jan											
Feb											
Mar											
Apr											
May											
June											
Sub-											
total											
July											
Aug											
Sept											
Oct											
Nov	0	0	0	0	0.927	0	0	0	0	0	0.008
Dec	0	0	0	0	0.428	0	0	0	0	0	0.071
Total	0	0	0	0	1.355	0	0	0	0	0	0.079

#### Monthly Summary Waste Flow Table for 2020 (year)

	Acti	ual Quantities	of Inert C&D Mate	rials Generate	ed Monthly		Actu	al Quantities	of C&D Wastes	Generated M	tonthly
Month	Total Quantity Generated	Hard Rock and Large Broken Concrete	Reused in the Contract	Reused in the other Projects	Disposed as Public Fill	Imported Fill	Metals	Paper/ cardboard packaging	Plastic (see Note 3)	Chemical Waste	Others, e.g general refuse
	in '000m3	in '000m3	in '000m3	in '000m3	in '000m3	in '000m3	in '000kg	in '000kg	in '000kg	in '000kg	in '000m3
Jan	0	0	0	0	1.558	0	0	0	0	0	0.038
Feb	0	0	0	0	0.548	0	0	0	0	0	0.011
Mar											
Apr										3	
May		9					8			1	
June											
Sub-			7								
total											
July											
Aug						3	8	3	- 1		
Sept							M.				
Oct						8	8		3	1	
Nov											
Dec											
Total	0.0	0.0	0.0	0.0	2.105	0.0	0.0	0.0	0.0	0.0	0.048

Notes: (1) The performance targets are given in PS Clause 1.102(14).

- (2) The waste flow table shall also include C&D materials that are specified in the Contract to be imported for use at the Site.
- (3) Plastics refer to plastic bottles/containers, plastic sheets/foam from packaging material

\*(4) The Contractor shall also submit the latest forecast of the total amount of C&D materials expected to be generated from the works, together with a breakdown of the nature where the amount of C&D materials expected to be generated from the works is equal to or exceeding 50,000m3. [Delete Note (4) and the table above on the forecast, where inapplicable].

Note:  $volume(m^3) = \frac{weight(kg)}{density(kg/m^3)}$ 

density of inert materials:  $2000kg/m^3$  density of general refuse:  $1000kg/m^3$ 

#### APPENDIX L COMPLAINT LOG

#### Appendix L - Complaint Log

Log Ref.	Location	Received Date	Details of Complaint	Investigation/ Mitigation Action	Status
			-		

#### APPENDIX M SUMMARY OF SUCCESSFUL PROSECUTION

#### **Appendix M - Summary of Successful Prosecution**

Date of Successful Prosecution	Details of the Successful Prosecution	Status	Follow Up