AECOM

Environmental Protection Department

Contract No. HY/2012/06

Widening of Fanling Highway - Tai Hang to Wo Hop Shek Interchange

Monthly EM&A Report For April 2020

[05/2020]

	Name	Signature
Prepared & Checked:	Alex Chan	Ale
Reviewed & Approved:	Y W Fung	Y

Version:	Rev. 0	Date:	13 May 2020

Disclaimer

This report is prepared for Environmental Protection Department and is given for its sole benefit in relation to and pursuant to Contract No. HY/2012/06 and may not be disclosed to, quoted to or relied upon by any person other than Environmental Protection Department without our prior written consent. No person (other than Environmental Protection Department) into whose possession a copy of this report comes may rely on this report without our express written consent and Environmental Protection Department may not rely on it for any purpose other than as described above.

AECOM Asia Co. Ltd. 12/F, Grand Central Plaza, Tower 2, 138 Shatin Rural Committee Road, Shatin, NT, Hong Kong Tel: (852) 3922 9000 Fax: (852) 2317 7609 www.aecom.com



Hyder-Arup-Black & Veatch Joint Venture c/o Arcadis 17/F, Two Harbour Square, 180 Wai Yip Street, Kwun Tong, Hong Kong Attn: Mr. James Penny

Your Reference

Our Reference AFK/EC/ST/cy/T329380/2 2.05/L-0318

3/F International Trade Tower 348 Kwun Tong Road Kowloon Hong Kong

T +852 2828 5757 F +852 2827 1823 mottmac.hk Environmental Monitoring and Audit (EM&A) for Widening of Tolo Highway/Fanling Highway between Island House Interchange and Fanling Stage 2 (between Tai Hang to Wo Hop Shek Interchange) Environmental Permit No. EP-324/2008/E Condition 3.3 – Submission of Monthly EM&A Report – April 2020 for the portion of Stage 2 works under Contract No. HY/2012/06

8 May 2020 By Fax (2805 5028) & Hand

We refer to the Monthly EM&A Report – April 2020 received on 7 May 2020 submitted by the Environmental Team via email. Pursuant to Environmental Permit Condition 3.3, I hereby verify the Monthly EM&A Report – April 2020 for the portion of works under Stage 2 of the captioned Project which is managed under Contract No. HY/2012/06.

Yours faithfully for MOTT MACDONALD HONG KONG LIMITED

Steven Tang Independent Environmental Checker

c.c. HyD AECOM

Mr. Ricky Yeung Mr. Y W Fung By Fax (2714 5198) By Fax (3922 9797)

TABLE OF CONTENTS

			Page
EXEC	CUTIV	VE SUMMARY	3
1 I	INTR	ODUCTION	5
	1.3	Project Organization	5 6 7 7
2	AIR C	QUALITY MONITORING	8
	2.1 2.2 2.3 2.4 2.5 2.6 2.7	Monitoring Requirements Monitoring Equipment Monitoring Locations Monitoring Parameters and Frequency Monitoring Methodology Monitoring Schedule for the Reporting period Results and Observations	8 8 8 9 10 11
3 I	NOIS	E MONITORING	12
		Monitoring Requirements Monitoring Equipment Monitoring Locations Monitoring Parameters and Frequency Monitoring Methodology Monitoring Schedule for the Reporting period Monitoring Results	12 12 12 13 13 13
4 I	ENVI	RONMENTAL SITE INSPECTION AND AUDIT	15
-	4.1 4.2 4.3 4.4 4.5 4.6	Site Inspection Advice on the Solid and Liquid Waste Management Status Environmental Licenses and Permits Implementation Status of Environmental Mitigation Measures Summary of Exceedances of the Environmental Quality Performance Limit Summary of Complaints, Notification of Summons and Successful Prosecutions	15 16 17 19 19 19
5 I	FUTL	JRE KEY ISSUES	20
ł	5.1 5.2 5.3	Construction Programme for the Coming Months Key Issues for the Coming Month Monitoring Schedule for the Coming Month	20 20 20
6 (CON	CLUSIONS AND RECOMMENDATIONS	21
	6.1 6.2	Conclusions Recommendations	21 21

1

List of Tables

- Table 1.1Contact Information of Key Personnel
- Table 2.1Air Quality Monitoring Equipment
- Table 2.2 Locations of Impact Air Quality Monitoring Station
- Table 2.3 Air Quality Monitoring Parameters and Frequency
- Table 2.4
 Summary of 1-hour TSP Monitoring Results in the Reporting Period
- Table 2.5 Summary of 24-hour TSP Monitoring Results in the Reporting Period
- Table 3.1 Noise Monitoring Equipment
- Table 3.2
 Locations of Impact Noise Monitoring Stations
- Table 3.3
 Noise Monitoring Parameters, Frequency and Duration
- Table 3.4 Summary of Construction Noise Monitoring Results in the Reporting Period
- Table 4.1 Summary of Waste Flow Table for Contract No. HY/2012/06
- Table 4.2
 Summary of Environmental Licensing and Permit Status

Figures

- Figure 1.1 General Project Layout Plan of Contract No. HY/2012/06
- Figure 1.2 General Project Layout Plan of Contract No. 02/HY/2015 (Works Order Nos. CB128520-5 and CB128519-0)
- Figure 1.3a-b Locations of Monitoring Station
- Figure 4.1 Environmental Complaint Handling Procedures

List of Appendices

- Appendix A Project Organization Structure
- Appendix B Construction Programme
- Appendix C Implementation Schedule of Environmental Mitigation Measures (EMIS)
- Appendix D Summary of Action and Limit Levels
- Appendix E Calibration Certificates of Monitoring Equipments
- Appendix F EM&A Monitoring Schedules
- Appendix G Impact Air Quality Monitoring Results and their Graphical Presentation
- Appendix H Meteorological Data for the Reporting period
- Appendix I Impact Daytime Construction Noise Monitoring Results and their Graphical Presentation
- Appendix J Event Action Plan
- Appendix K Site Inspection Summaries
- Appendix L Statistics on Complaints, Notifications of Summons and Successful Prosecutions

EXECUTIVE SUMMARY

The proposed widening of Tolo Highway and Fanling Highway between Island House Interchange and Fanling (the Project) is a Designated Project under the Environmental Impact Assessment Ordinance (Cap. 499) (EIAO). An Environmental Impact Assessment (EIA) Report (the approved EIA Report) together with an Environmental Monitoring and Audit (EM&A) Manual (the approved EM&A Manual) were completed and approved under the EIAO on 14 July 2000 (Register Number: EIA-043/2000).

The objective of the Project "Widening of Tolo Highway / Fanling Highway between Island House Interchange and Fanling" is to widen Tolo Highway and Fanling Highway to dual 4-lane carriageway in order to alleviate the current traffic congestion problems and to cope with the increasing transport demands to and from the urban areas and also cross boundary traffic.

The Project is a designated project and governed by an Environmental Permit (EP-324/2008) issued by the EPD on 23 December 2008. Subsequently, the EPD issued Variation of Environmental Permits of EP-324/2008/A, EP-324/2008/B, EP-324/2008/C and EP-324/2008/D on 31 January 2012, 17 March 2014, 27 March 2015 and 27 August 2015 respectively. The current valid VEP was applied on 29 December 2016 and the VEP (EP-324/2008/E) was subsequently granted on 26 January 2017.

The construction works for this Project are delivered in 2 stages i.e. Stage 1 (between Island House Interchange and Tai Hang) and Stage 2 (between Tai Hang and Wo Hop Shek Interchange). Stage 2 would be implemented under three works contracts. Contract No. HY/2012/06 "Widening of Fanling Highway – Tai Hang to Wo Hop Shek Interchange" and the entrusted portion to CEDD under Contract No. CV/2012/09 "Liantang/Heung Yuen Wai Boundary Control Point Site Formation and Infrastructure Works – Contract 3". In addition, Contract No. "Provision of Bus-Bus Interchange on Fanling Highway Kowloon Bound" was carried out within the site boundary of Contract No. 02/HY/2015. This report focuses on Contract No. HY/2012/06 "Widening of Fanling Highway – Tai Hang to Wo Hop Shek Interchange" in Stage 2 of the Project and "Provision of Bus-Bus Interchange on Fanling Highway Kowloon Bound" under Works Order Nos. CB128520-5 and CB128519-0 in Contract No. 02/HY/2015 "Highway Department Term Contract (Management and Maintenance of Roads in Tai Po and North District excluding High Speed Roads 2016-2022)". The construction works of Works Order Nos. CB128520-5 and CB128519-0 under Contract No. 02/HY/2015 have been completed on 23 May 2018.

Pursuant to the EP (EP-324/2008/E) Condition 2.7, the Capture Survey Trip Report for Ma Wat River Northern Meander (Version 2) for the Project was submitted on 24 December 2013 by the Environmental Team (ET) and verified by the Independent Environmental Checker (IEC) on 6 January 2014.

The construction phase of the Contract under the EP and the Environmental Monitoring and Audit (EM&A) programme of the contract commenced on 21 November 2013. The impact environmental monitoring and audit includes air quality and noise monitoring.

This report documents the findings of EM&A works conducted in the period between 1 and 30 April 2020. As informed by the Contractor, construction activities of Contract No. HY/2012/06 in the reporting period were:

- Site clearance
- Excavation
- Backfilling
- Road resurfacing
- Landscape works

Reporting Change

There was no reporting change required in the reporting period.

Breaches of Action and Limit Levels for Air Quality

No exceedance of Action and Limit Level was recorded for 1-hour and 24-hour TSP monitoring in the reporting period.

Breaches of Action and Limit Levels for Noise

No Action or Limit Level exceedance of construction noise was recorded in the reporting month. No noise complaints related to 0700 – 1900 hours on normal weekdays was received and followed by Environmental Team in the reporting month.

Complaint, Notification of Summons and Successful Prosecution

No complaint, notification of summons and successful prosecution was received in the reporting period.

Future Key Issues

Key issues to be considered in the coming month include:

- Properly store and label oils and chemicals on site;
- Chemical, chemical waste and waste management;
- Collection of construction waste should be carried out regularly;
- Properly maintain all drainage facilities and wheel washing facilities on site;
- Exposed slopes should be covered up properly if no temporary work will be conducted;
- Quieter powered mechanical equipment should be used;
- Suppress dust generated from excavation activities and haul road traffic; and
- Tree protective measures for all retained trees should be well maintained.

1 INTRODUCTION

1.1 Background

- 1.1.1. Tolo Highway and Fanling Highway are the expressways in the North East New Territories (NENT) connecting Sha Tin, Tai Po and Fanling. These highways form a vital part of the strategic Route 9, which links Hong Kong Island to the boundary at Shenzhen. At present, this section of Route 9 is a dual 3-lane carriageway. However, at several major interchanges along this section of Route 9, the highway is a dual-2 lane carriageway only. Severe congestion is a frequent occurrence during the peak periods, particularly in the Kowloon-bound direction.
- 1.1.2. The objective of the Project "Widening of Tolo Highway / Fanling Highway between Island House Interchange and Fanling" is to widen Tolo Highway and Fanling Highway to dual 4-lane carriageway in order to alleviate the current traffic congestion problems and to cope with the increasing transport demands to and from the urban areas and also cross boundary traffic.
- 1.1.3. The Project is a designated project and governed by an Environmental Permit (EP-324/2008) issued by the EPD on 23 December 2008. Subsequently, the EPD issued Variation of Environmental Permits of EP-324/2008/A, EP-324/2008/B, EP-324/2008/C and EP-324/2008/D on 31 January 2012, 17 March 2014, 27 March 2015 and 27 August 2015 respectively. The current valid VEP was applied on 29 December 2016 and the VEP (EP-324/2008/E) was subsequently granted on 26 January 2017.
- 1.1.4. The scope of the Project comprises mainly:
 - (i) Widening of a 5.7 km section of Tolo Highway and 3.0 km section of Fanling Highway between Island House Interchange and Wo Hop Shek Interchange from the existing dual 3-lane to dual 4-lane, including construction of new vehicular bridges;
 - Widening of interchange sections at Island House Interchange, Tai Po North Interchange, and Lam Kam Road Interchange from dual 2-lane to dual 3-lane, except Sha Tin bound carriageway at Tai Po North Interchange, which is widened from 3-lane to 4-lane, including realignment of various slip roads;
 - (iii) Modification and reconstruction of highways, vehicular bridges, underpasses and footbridges.
- 1.1.5. The construction works for this Project will be delivered in 2 stages i.e. Stage 1 (between Island House Interchange and Tai Hang) and Stage 2 (between Tai Hang and Wo Hop Shek Interchange). Stage 2 would be implemented under two works contracts. Contract No. HY/2012/06 "Widening of Fanling Highway Tai Hang to Wo Hop Shek Interchange" and the entrusted portion to CEDD under Contract No. CV/2012/09 "Liantang/Heung Yuen Wai Boundary Control Point Site Formation and Infrastructure Works Contract 3". In addition, Contract No. "Provision of Bus-Bus Interchange on Fanling Highway Kowloon Bound" was carried out within the site boundary of Contract No. 02/HY/2015. This report focuses on Contract No. HY/2012/06 "Widening of Fanling Highway Tai Hang to Wo Hop Shek Interchange" in Stage 2 of the Project and "Provision of Bus-Bus Interchange on Fanling Highway Kowloon Bound" under Works Order Nos. CB128520-5 and CB128519-0 in Contract No. 02/HY/2015 "Highway Department Term Contract (Management and Maintenance of Roads in Tai Po and North District excluding High Speed Roads 2016-2022)".
- 1.1.6. Hyder-Arup-Black and Veatch Joint Venture (HABVJV) are appointed by Highways Department (HyD) as the consultants for the design and construction assignment for the Tolo project under Agreement No. CE 58/2000 Supplementary Agreement No. 3 (SA3) (i.e. the Engineer for Contract No. HY/2012/06).
- 1.1.7. China State Construction Engineering (Hong Kong) Ltd. (CSHK) was commissioned as the Contractor of Contract No. HY/2012/06. Chiu Hing Construction & Transportation Company Limited (Chiu Hing) was commissioned as the Contractor of Contract No. 02/HY/2015. The construction works of Works Order Nos. CB128520-5 and CB128519-0 under Contract No. 02/HY/2015 have been completed on 23 May 2018.

- 1.1.8. AECOM Asia Co. Ltd. was commissioned by China State Construction Engineering (Hong Kong) Limited as the Environmental Team (ET) to undertake the Environmental Monitoring and Audit (EM&A) works for the Contract and Mott MacDonald Hong Kong Ltd. acts as the Independent Environmental Checker (IEC) for the Contract.
- 1.1.9. The construction phase of the Contract under the EP commenced on 21 November 2013.
- 1.1.10. According to the updated EM&A Manual of Stage 2 of the Project, there is a need of an EM&A programme including air quality and noise monitoring. The EM&A programme for Stage 2 of the Project commenced on 21 November 2013.

1.2 Scope of Report

1.2.1 This is the seventy-ninth monthly EM&A Report under the Contract No. HY/2012/06 "Widening of Fanling Highway – Tai Hang to Wo Hop Shek Interchange. This report presents a summary of the environmental monitoring and audit works, list of activities and mitigation measures proposed by the ET for the Contract in April 2020.

1.3 Project Organization

1.3.1 The project organization structure is shown in Appendix A. The key personnel contact names and numbers are summarized in Table 1.1.

Party	Position	Name	Telephone	Fax
ER (Hyder-Arup-Black & Veatch Joint Venture)	Chief Resident Engineer	Edwin Chung	6115 0818	2638 0950
IEC (Mott MacDonald Hong Kong Limited)	Independent Environmental Checker	Steven Tang	2828 5920	2827 1823
Contractor of [HY/2012/06]	F	Michael Tsang	9277 4956	2672 2501
(China State Construction Engineering (Hong Kong) Limited)	Environmental Officer	C C Chow	9679 6315	2672 2501
Contractor of [02/HY/2015] (Chiu Hing Construction & Transportation Company Limited)	Safety Officer	Marty Tai	9106 5318	-

Table 1.1 Contact Information of Key Personnel

Party	Position	Name	Telephone	Fax
ET (AECOM Asia Company Limited)	ET Leader	Y W Fung	3922 9393	3922 9797

1.4 Summary of Construction Works

- 1.4.1 The construction phase for the Contract under the EP commenced on 21 November 2013.
- 1.4.2 Details of the construction works of Contract No. HY/2012/06 carried out by the Contractor in this reporting period are listed below:
 - Site clearance
 - Excavation
 - Backfilling
 - Road resurfacing
 - Landscape works
- 1.4.3 The Construction Programme is shown in Appendix B.
- 1.4.4 The general layout plan of the Project site of Contract No. HY/2012/06 and Works Order Nos. CB128520-5 and CB128519-0 under 02/HY/2015 showing the contract areas are shown in Figure 1.1 and Figure 1.2 respectively.
- 1.4.5 The environmental mitigation measures implementation schedule are presented in Appendix C .

1.5 Summary of EM&A Programme Requirements

- 1.5.1 The EM&A programme required environmental monitoring for air quality, noise and environmental site inspections for air quality, water quality, noise, waste management, ecology, and landscape and visual impact. The EM&A requirements for each parameter described in the following sections include:-
 - All monitoring parameters;
 - Monitoring schedules for the reporting period and forthcoming months;
 - Action and Limit levels for all environmental parameters;
 - Event / Action Plan;
 - Environmental mitigation measures, as recommended in the Project EIA study final report; and
 - Environmental requirement in contract documents.

2 AIR QUALITY MONITORING

2.1 Monitoring Requirements

2.1.1 In accordance with the updated EM&A Manual, baseline 1-hour and 24-hour TSP levels at one air quality monitoring station was established. Impact 1-hour TSP monitoring was conducted for at least three times every 6 days, while impact 24-hour TSP monitoring was carried out for at least once every 6 days. The Action and Limit level of the air quality monitoring is provided in Appendix D.

2.2 Monitoring Equipment

2.2.1 24-hour TSP air quality monitoring was performed using High Volume Sampler (HVS) located at each designated monitoring station. The HVS meets all the requirements of the updated EM&A Manual. Portable direct reading dust meters were used to carry out the 1-hour TSP monitoring. Brand and model of the equipment is given in Table 2.1.

Table 2.1Air Quality Monitoring Equipment

Equipment	Brand and Model
Portable direct reading dust meter (1-hour TSP)	Sibata Digital Dust Monitor (Model No. LD-3)
High Volume Sampler (24-hour TSP)	Tisch Total Suspended Particulate Mass Flow Controlled High Volume Air Sampler (Model No. TE-5170)

2.3 Monitoring Locations

2.3.1 The monitoring station was set up at the proposed location in accordance with updated EM&A Manual. Table 2.2 describes details of the monitoring station. The locations are shown in Figure 1.3a.

Table 2.2 Locations of Impact Air Quality Monitoring Station

Location	Monitoring Station
AM2 (SR2)	Fanling Government Secondary School

2.4 Monitoring Parameters and Frequency

2.4.1 Table 2.3 summarizes the monitoring parameters, frequency and duration of impact TSP monitoring.

Table 2.3 Air Quality Monitoring Parameters and Frequency

Parameter	Frequency
24-hour TSP	Once every 6 days
1-hour TSP	3 times every 6 days while the highest dust impact was expected

2.5 Monitoring Methodology

- 2.5.1 24-hour TSP Monitoring
 - (a) The HVS was installed in the vicinity of the air sensitive receivers. The following criteria were considered in the installation of the HVS.
 - (i) A horizontal platform with appropriate support to secure the sampler against gusty wind was provided.
 - (ii) The distance between the HVS and any obstacles, such as buildings, was at least twice the height that the obstacle protrudes above the HVS.
 - (iii) A minimum of 2 meters separation from walls, parapets and penthouse for rooftop sampler.
 - (iv) A minimum of 2 meters separation from any supporting structure, measured horizontally.
 - (v) No furnace or incinerator flues nearby.
 - (vi) Airflow around the sampler was unrestricted.
 - (vii) Permission was obtained to set up the samplers and access to the monitoring stations.
 - (viii) A secured supply of electricity was obtained to operate the samplers.
 - (ix) The sampler was located more than 20 meters from any dripline.
 - (x) Any wire fence and gate, required to protect the sampler, did not obstruct the monitoring process.
 - (xi) Flow control accuracy was kept within ±2.5% deviation over 24-hour sampling period.
 - (b) Preparation of Filter Papers
 - (i) Glass fibre filters, G810 were labelled and sufficient filters that were clean and without pinholes were selected.
 - (ii) All filters were equilibrated in the conditioning environment for 24 hours before weighing. The conditioning environment temperature was around 25 °C and not variable by more than ±3 °C; the relative humidity (RH) was < 50% and not variable by more than ±5%. A convenient working RH was 40%.</p>
 - (iii) All filter papers were prepared and analysed by ALS Technichem (HK) Pty Ltd., which is a HOKLAS accredited laboratory and has comprehensive quality assurance and quality control programmes.
 - (c) Field Monitoring
 - (i) The power supply was checked to ensure the HVS works properly.
 - (ii) The filter holder and the area surrounding the filter were cleaned.
 - (iii) The filter holder was removed by loosening the four bolts and a new filter, with stamped number upward, on a supporting screen was aligned carefully.
 - (iv) The filter was properly aligned on the screen so that the gasket formed an airtight seal on the outer edges of the filter.
 - (v) The swing bolts were fastened to hold the filter holder down to the frame. The pressure applied was sufficient to avoid air leakage at the edges.
 - (vi) Then the shelter lid was closed and was secured with the aluminum strip.
 - (vii) The HVS was warmed-up for about 5 minutes to establish run-temperature conditions.
 - (viii) A new flow rate record sheet was set into the flow recorder.
 - (ix) On site temperature and atmospheric pressure readings were taken and the flow rate of the HVS was checked and adjusted at around 1.1 m³/min, and complied with the range specified in the updated EM&A Manual (i.e. 0.6-1.7 m³/min).
 - (x) The programmable digital timer was set for a sampling period of 24 hrs, and the starting time, weather condition and the filter number were recorded.
 - (xi) The initial elapsed time was recorded.
 - (xii) At the end of sampling, on site temperature and atmospheric pressure readings were taken and the final flow rate of the HVS was checked and recorded.
 - (xiii) The final elapsed time was recorded.

- (xiv) The sampled filter was removed carefully and folded in half length so that only surfaces with collected particulate matter were in contact.
- (xv) It was then placed in a clean plastic envelope and sealed.
- (xvi) All monitoring information was recorded on a standard data sheet.
- (xvii) Filters were then sent to ALS Technichem (HK) Pty Ltd. for analysis.
- (d) Maintenance and Calibration
 - (i) The HVS and its accessories were maintained in good working condition, such as replacing motor brushes routinely and checking electrical wiring to ensure a continuous power supply.
 - (ii) 5-point calibration of the HVS was conducted using TE-5025A Calibration Kit prior to the commencement of baseline monitoring. Bi-monthly 5-point calibration of the HVS will be carried out during impact monitoring.
 - (iii) Calibration certificate of the HVSs are provided in Appendix E.
- 2.5.2 1-hour TSP Monitoring
 - (a) Measuring Procedures

The measuring procedures of the 1-hour dust meter were in accordance with the Manufacturer's Instruction Manual as follows:

- (i) Turn the power on.
- (ii) Close the air collecting opening cover.
- (iii) Push the "TIME SETTING" switch to [BG].
- (iv) Push "START/STOP" switch to perform background measurement for 6 seconds.
- (v) Turn the knob at SENSI ADJ position to insert the light scattering plate.
- (vi) Leave the equipment for 1 minute upon "SPAN CHECK" is indicated in the display.
- (vii) Push "START/STOP" switch to perform automatic sensitivity adjustment. This measurement takes 1 minute.
- (viii) Pull out the knob and return it to MEASURE position.
- (ix) Push the "TIME SETTING" switch the time set in the display to 3 hours.
- (x) Lower down the air collection opening cover.
- (xi) Push "START/STOP" switch to start measurement.
- (b) Maintenance and Calibration
 - The 1-hour TSP meter was calibrated at 1-year intervals against a continuous particulate TEOM Monitor, Series 1400ab. Calibration certificates of the Laser Dust Monitors are provided in Appendix E.
 - (ii) 1-hour validation checking of the TSP meter against HVS is carried out yearly at the air quality monitoring locations.

2.6 Monitoring Schedule for the Reporting period

2.6.1 The schedule for environmental monitoring in April 2020 is provided in Appendix F.

2.7 Results and Observations

2.7.1 The monitoring results for 1-hour TSP and 24-hour TSP are summarized in Table 2.4 and 2.5 respectively. Detailed impact air quality monitoring results are presented in Appendix G.

Table 2.4	Summary of 1-hour TSP Monitoring Results in the Reporting Period
-----------	--

Location	Average (μg/m³)	Range (µg/m³)	Action Level (μg/m³)	Limit Level (µg/m³)
AM2 (Fanling Government Secondary School)	62.6	56.7 – 69.1	317.8	500

Table 2.5 Summary of 24-hour TSP Monitoring Results in the Reporting Period

Location	Average (μg/m³)	Range (µg/m³)	Action Level (μg/m³)	Limit Level (µg/m ³)
AM2 (Fanling Government Secondary School)	24.3	13.5 – 39.1	200.7	260

- 2.7.2 The major dust source during the monitoring was mainly from nearby traffic emission.
- 2.7.3 All 1-hour and 24-hour TSP results were below the Action and Limit Level at all monitoring locations in the reporting period.
- 2.7.4 The event action plan is annexed in Appendix J.
- 2.7.5 Weather information including wind speed and wind direction is annexed in Appendix H. The information was obtained from the Hong Kong Observatory Tai Po and Tai Mei Tuk Automatic Weather Stations.

3 NOISE MONITORING

3.1 Monitoring Requirements

3.1.1 In accordance with the EM&A Manual, impact noise monitoring was conducted for at least once per week during the construction phase of the Contract. The Action and Limit level of the noise monitoring is provided in Appendix D.

3.2 Monitoring Equipment

3.2.1 Noise monitoring was performed using sound level meter at each designated monitoring station. The sound level meters deployed comply with the International Electrotechnical Commission Publications (IEC) 651:1979 (Type 1) and 804:1985 (Type 1) specifications. Acoustic calibrator was deployed to check the sound level meters at a known sound pressure level. Brand and model of the equipment is given in Table 3.1.

 Table 3.1
 Noise Monitoring Equipment

Equipment	Brand and Model
Integrated Sound Level Meter	B&K 2238 / 2250-L
Acoustic Calibrator	B&K 4231

3.3 Monitoring Locations

3.3.1 Monitoring stations M2 and M3 were set up at the proposed locations in accordance with updated EM&A Manual. Figure 1.3a-b shows the locations of the monitoring stations. Table 3.2 describes the details of the monitoring stations.

Table 3.2 Locations of Impact Noise Monitoring
--

Monitoring Station	Location	Description
M2	West Tai Wo	1.2m from the ground floor free-field of the Residential
M3	Fanling Government Secondary School	1m from the exterior of the roof top façade of the school

3.4 Monitoring Parameters and Frequency

3.4.1 Table 3.3 summarizes the monitoring parameters, frequency and duration of impact noise monitoring.

Table 3.3 Noise Monitoring Parameters, Frequency and Duration

Parameter	Frequency
30-mins measurement at each monitoring station between 0700 and 1900 on normal weekdays. L_{eq} , L_{10} and L_{90} would be recorded.	At least once per week

3.5 Monitoring Methodology

3.5.1 Monitoring Procedure

- (a) Façade measurement was made at monitoring station M3, while free-field measurement was made at monitoring station M2.
- (b) The sound level meter was set on a tripod at a height of 1.2 m above the ground for free-field measurements at monitoring station M2.
- (c) The battery condition was checked to ensure the correct functioning of the meter.
- (d) Parameters such as frequency weighting, the time weighting and the measurement time were set as follows:
 - (i) frequency weighting: A
 - (ii) time weighting: Fast
 - (iii) time measurement: L_{eq(30-minutes)} during non-restricted hours i.e. 07:00 1900 on normal weekdays; L_{eq(5-minutes)} during restricted hours i.e. 19:00 – 23:00 and 23:00 – 07:00 of normal weekdays, whole day of Sundays and Public Holidays
- (e) Prior to and after each noise measurement, the meter was calibrated using the acoustic calibrator for 94dB(A) at 1000 Hz. If the difference in the calibration level before and after measurement was more than 1 dB(A), the measurement would be considered invalid and repeat of noise measurement would be required after re-calibration or repair of the equipment.
- (f) During the monitoring period, the L_{eq}, L₁₀ and L₉₀ were recorded. In addition, site conditions and noise sources were recorded on a standard record sheet.
- (g) Noise measurement was paused during periods of high intrusive noise (e.g. dog barking, helicopter noise) if possible. Observations were recorded when intrusive noise was unavoidable.
- (h) Noise monitoring was cancelled in the presence of fog, rain, wind with a steady speed exceeding 5m/s, or wind with gusts exceeding 10m/s.
- 3.5.2 Maintenance and Calibration
 - (a) The microphone head of the sound level meter was cleaned with soft cloth at regular intervals.
 - (b) The meter and calibrator were sent to the supplier or HOKLAS laboratory to check and calibrate at yearly intervals.
 - (c) Calibration certificates of the sound level meters and acoustic calibrators are provided in Appendix E.

3.6 Monitoring Schedule for the Reporting period

3.6.1 The schedule for environmental monitoring in April 2020 is provided in Appendix F.

3.7 Monitoring Results

3.7.1 The monitoring results for construction noise are summarized in Table 3.4 and the monitoring data is provided in Appendix I.

 Table 3.4
 Summary of Construction Noise Monitoring Results in the Reporting Period

Location	Average, dB(A),	Range, dB(A),	Limit Level, dB(A),
	Leq (30 mins)	L _{eq (30 mins)}	Leq (30 mins)
M2* (West Tai Wo)	67.5	64.7 - 68.8	75
M3 [#] (Fanling Government Secondary School)	62.8	60.2 - 65.0	65/70

*+3dB(A) Façade correction included

Limit Level of 70dB(A) applies to education institutes while 65dB(A) applies during school examination period.

- 3.7.2 No Action or Limit Level exceedance of construction noise was recorded in the reporting month. No noise complaints related to 0700 1900 hours on normal weekdays was received and followed by Environmental Team in the reporting month.
- 3.7.3 Major noise sources during noise monitoring in the reporting period were mainly road traffic noise.
- 3.7.4 The event action plan is annexed in Appendix J.

4 ENVIRONMENTAL SITE INSPECTION AND AUDIT

4.1 Site Inspection

- 4.1.1 Site Inspections were carried out on a weekly basis to monitor the implementation of proper environmental pollution control and mitigation measures for the Contract. In the reporting period, 4 site inspections were carried out respectively on 7, 14, 21 and 28 April 2020 for the Contract. While no specific observation was recorded, recommendations on remedial actions were given to the Contractor for precautionary purpose.
- 4.1.2 The environmental site inspections summaries are provided in Appendix K.
- 4.1.3 Particular observations during the site inspections are described below:

Contract No. HY/2012/06

Air Quality

- 4.1.4 The Contractor was reminded to provide NRMM label to the excavator at SA340.
- 4.1.5 Stockpile stored without cover was observed at SA 340. The Contractor was advised to cover the stockpile with imperious sheeting.
- 4.1.6 Dust spraying was observed during excavation at SA340. The Contractor was advised to implement watering for dusty work.

Noise

4.1.7 No adverse observation was identified in the reporting period.

Water Quality

4.1.8 The Contractor was reminded to remove the soil water at SA340 and treat it properly.

Chemical and Waste Management

4.1.9 No adverse observation was identified in the reporting period.

Landscape and Visual Impact

4.1.10 No adverse observation was identified in the reporting period.

Miscellaneous

4.1.11 No adverse observation was identified in the reporting period.

4.2 Advice on the Solid and Liquid Waste Management Status

- 4.2.1 Contract No. HY/2012/06 has registered as chemical waste producers for the Contract. C&D material sorting was carried out on site. Sufficient numbers of receptacles were available for general refuse collection.
- 4.2.2 As advised by the Contractor of Contract No. HY/2012/06, 452 m³ of inert C&D material was generated in the reporting month (318 m³ disposed of as public fill to Tuen Mun 38, 56 m³ of inert C&D materials was reused on site, 0 m³ of inert C&D materials was reused in other projects and 78 m³ was broken concrete). For C&D wastes, 75 m³ of general refuse was disposed of at NENT landfill, 0 kg of paper/cardboard packaging, 0 kg of plastics and 0 kg of metals were collected by recycling Contractors, and 0 kg of chemical wastes was collected by licensed Contractors in the reporting period.
- 4.2.3 The actual amounts of different types of waste generated by the activities of the Project in the reporting period are shown in Table 4.1.

Waste Type	Actual Amount	Disposal/Reuse Locations
Inert C&D materials disposed as public fill	318 m ³	Tuen Mun 38
Broken concrete	78 m ³	Tuen Mun 38
C&D wastes disposed as general refuse	75 m ³	NENT Landfill
Paper/cardboard packaging	0 kg	Recycling Facilities
Plastics	0 kg	Recycling Facilities
Metals	0 kg	Recycling Facilities
C&D materials reused on site	56 m ³	Site Area
C&D materials reused in other projects	0 m ³	Other projects
Chemical wastes	0 kg	Licensed Contractors

Table 4.1 Summary of Waste Flow Table for Contract No. HY/2012/06

4.2.4 The Contractors were advised to maintain on-site waste sorting and recording system and maximize reuse / recycle of C&D wastes.

4.3 Environmental Licenses and Permits

4.3.1 The environmental licenses and permits for Stage 2 of the Project and valid in the reporting period is summarized in Table 4.2.

Statutory	License/	License or	Valid	Period	License / Permit	Demerke	
Reference	Permit	Permit No.	From	То	Holder	Remarks	
EIAO	Environment al Permit	EP-324/2008/E	26/01/2017	N/A	HyD		
MDCO	Discharge	WT-00031556- 2018	20/09/2018	30/09/2023	CSHK		
WPCO	License (Site)	WT00027968- 2017	22/05/2017	31/05/2022	Chiu Hing		
WDO	Chemical Waste Producer Registration	5213-722- C3822-01	05/09/2013	N/A	CSHK	Chemical waste produced in Contract HY/2012/06	
WDO	Billing Account for Disposal of	7017860	N/A	N/A	СЅНК	Waste disposal in Contract HY/2012/06	
	Construction Waste	7024392	N/A	N/A	Chiu Hing	Waste disposal in Contract 02/HY/2015	
	Notification Under Air Pollution	361991	15/07/2013	N/A	CSHK		
APCO	Control (Constructio n Dust) Regulation	414360	08/03/2017	N/A	Chiu Hing		
		GW-RN0145-20	12/03/2020	16/05/2020	CSHK	Zone 4 Road Resurfacing at Fanling Highway between CH23.4 and CH24.3	
NCO	Construction Noise Permit	GW-RN0157-20	17/03/2020	11/06/2020	CSHK	Zone 1 & 2 Tai Wai Service Road West near Fanling Highway between CH21.5 and CH22.5	
		GW-RN0171-20	24/03/2020	12/05/2020	CSHK	Near Hong Lok Yuen Roundabout	

 Table 4.2
 Summary of Environmental Licensing and Permit Status

Statutory	License/	License or	Valid	Period	License / Permit	Remarks
Reference	Permit	Permit No.	From	То	Holder	
						Fanling Highway between C20.6 and
						CH21.7 Road Resurfacing
		GW-RN0216-20	28/03/2020	12/05/2020	CSHK	Zone 4 Pak Wo Road
		GW-RN0161-20	23/03/2020	27/05/2020	CSHK	Zone 4 Fanling Highway between CH23.5 to CH24.2
		GW-RN0264-20	12/04/2020	05/06/2020	CSHK	Zone 1 & 2 Road Resurfacing at Fanling Highway between CH21.2 & CH22.5
		GW-RN0280-20	20/04/2020	19/05/2020	CSHK	Zone 4 Road Stud & Profile Barrier
		GW-RN0145-20	12/03/2020	16/05/2020	CSHK	Zone 1 & 2 Road Resurfacing for Tai Wo Service Road West
		GW-RN0157-20	17/03/2020	11/06/2020	CSHK	Zone 4 Installation of Directional Sign at PWR

4.4 Implementation Status of Environmental Mitigation Measures

4.4.1 A summary of the Implementation Schedule of Environmental Mitigation Measures (EMIS) is presented in Appendix C.

4.5 Summary of Exceedances of the Environmental Quality Performance Limit

- 4.5.1 All 1-hour and 24-hour TSP monitoring results complied with the Action / Limit Levels in the reporting period.
- 4.5.2 No Action or Limit Level exceedance of construction noise was recorded in the reporting month. No noise complaints related to 0700 1900 hours on normal weekdays was received and followed by Environmental Team in the reporting month.

4.6 Summary of Complaints, Notification of Summons and Successful Prosecutions

- 4.6.1 The Environmental Complaint Handling Procedure is annexed in Figure 4.1.
- 4.6.2 No complaint, notification of summons and successful prosecution was received in the reporting period.
- 4.6.3 Statistics on complaints, notifications of summons and successful prosecutions are summarized in Appendix L.

5 FUTURE KEY ISSUES

5.1 Construction Programme for the Coming Months

- 5.1.1 The major construction works for Contract No. HY/2012/06 in May 2020 will be:
 - Site clearance
 - Excavation
 - Backfilling
 - Road resurfacing
 - Landscape works

5.2 Key Issues for the Coming Month

- 5.2.1 Key issues to be considered in May 2020:
 - Properly store and label oils and chemicals on site;
 - Chemical, chemical waste and waste management;
 - Collection of construction waste should be carried out regularly;
 - Properly maintain all drainage facilities and wheel washing facilities on site;
 - Exposed slopes should be covered up properly if no temporary work will be conducted;
 - Quieter powered mechanical equipment should be used;
 - Suppress dust generated from excavation activities and haul road traffic; and
 - Tree protective measures for all retained trees should be well maintained.

5.3 Monitoring Schedule for the Coming Month

5.3.1 The tentative schedule for environmental monitoring in May 2020 is provided in Appendix F.

6 CONCLUSIONS AND RECOMMENDATIONS

6.1 Conclusions

- 6.1.1 The construction phase and EM&A programme of the Contract commenced on 21 November 2013.
- 6.1.2 All 1-hour and 24-hour TSP monitoring results complied with the Action / Limit Levels in the reporting period.
- 6.1.3 No Action or Limit Level exceedance of construction noise was recorded in the reporting month. No noise complaints related to 0700 1900 hours on normal weekdays was received and followed by Environmental Team in the reporting month.
- 6.1.4 4 environmental site inspections were carried out in April 2020. Recommendations on remedial actions were given to the Contractors for the deficiencies identified during the site audits.
- 6.1.5 No complaint, notification of summons and successful prosecution was received in the reporting period.

6.2 Recommendations

6.2.1 According to the environmental site inspections performed in the reporting period, the following recommendations on remedial actions were provided to the Contractor for precautionary purpose:

Contract No. HY/2012/06

Air Quality

- 6.2.2 The Contractor was reminded to provide NRMM label to the excavator.
- 6.2.3 The Contractor was advised to cover the stockpile with imperious sheeting.
- 6.2.4 The Contractor was advised to implement watering for dusty work.

Noise

6.2.5 No adverse observation was identified in the reporting period.

Water Quality

6.2.6 The Contractor was reminded to remove the soil water and treat it properly.

Chemical and Waste Management

6.2.7 No adverse observation was identified in the reporting period.

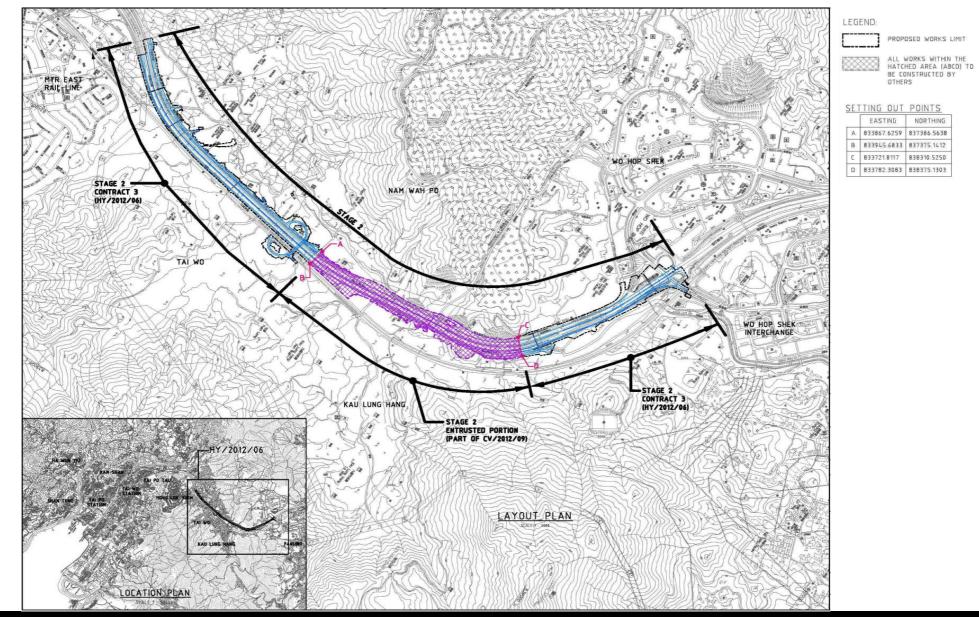
Landscape and Visual Impact

6.2.8 No adverse observation was identified in the reporting period.

Miscellaneous

6.2.9 No adverse observation was identified in the reporting period.

FIGURES

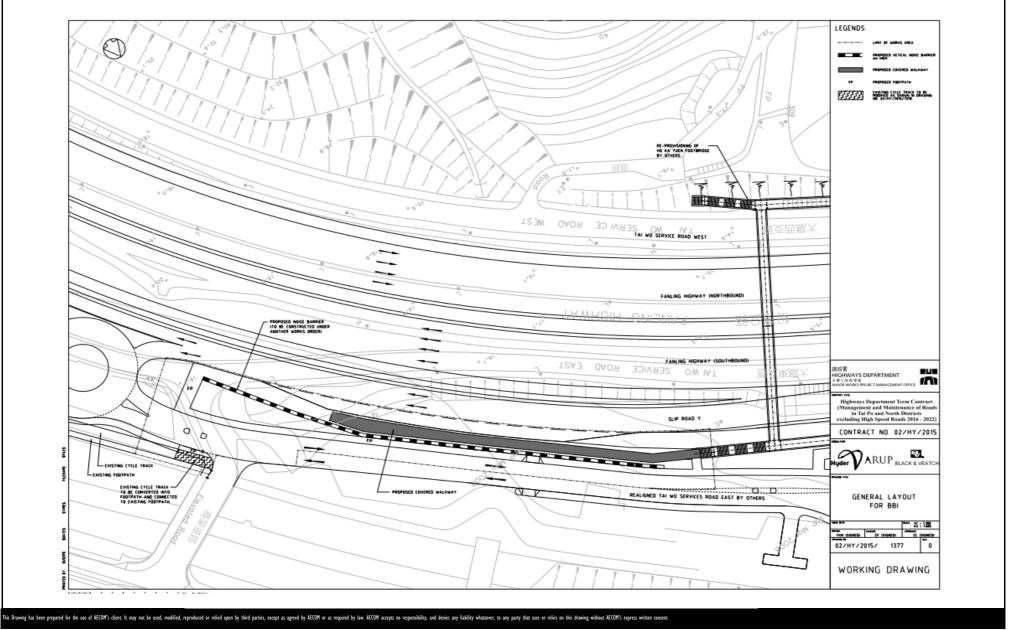


This Drawing has been prepared for the use of AECON's client. It may not be used, modified, reproduced or relied upon by third parties, except as agreed by AECON or as required by law, AECON accepts no responsibility, and denies any liability whatover, to any party that uses or relies on this drawing without AECON's centers.

CONTRACT NO. HY/2012/06 WIDENING OF FANLING HIGHWAY - TAI HANG TO WO HOP SHEK INTERCHANGE



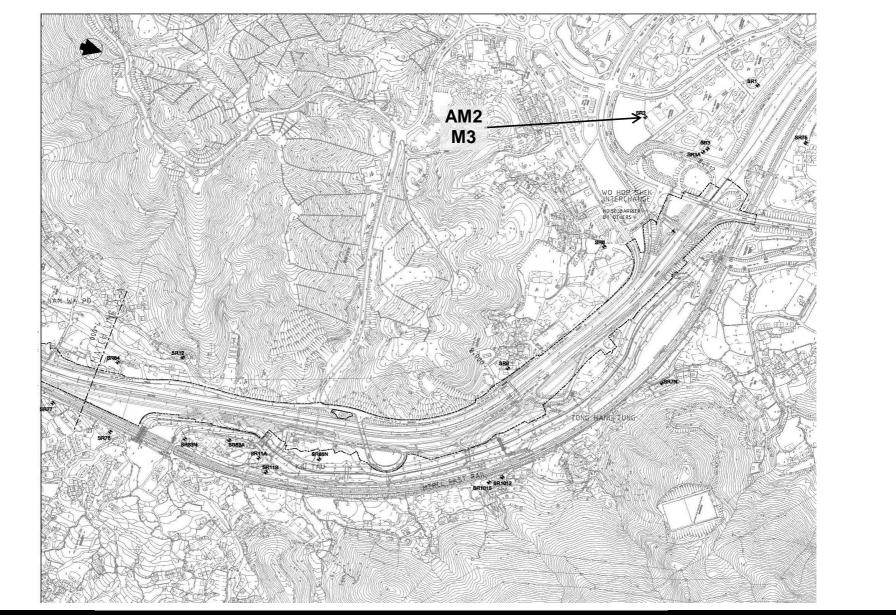
Layout Plan



CONTRACT NO. 02/HY/2015

PROVISION OF BUS-BUS INTERCHANGE ON FANLING HIGHWAY KOWLOON BOUND



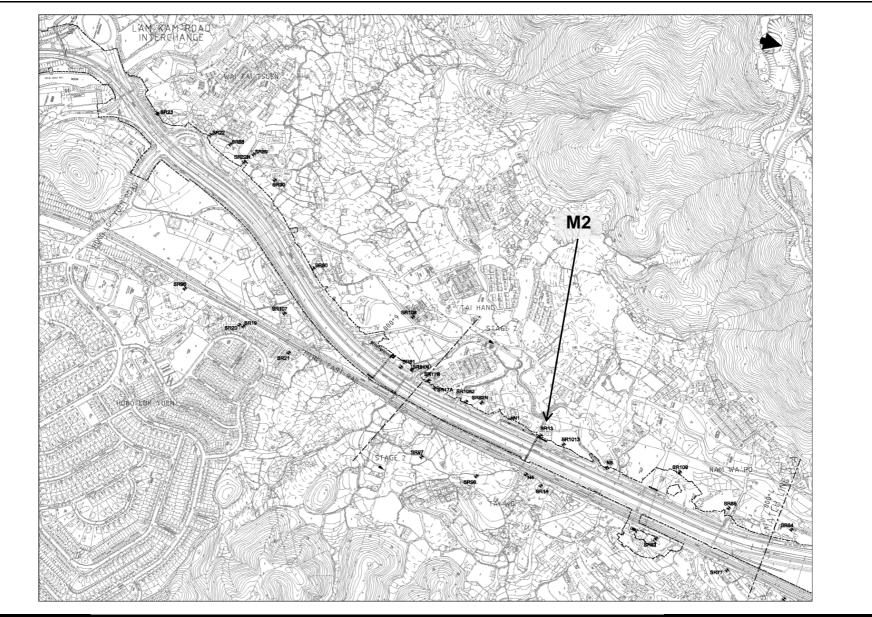


This Drawing has been prepared for the use of AECOM's client. It may not be used, modified, reproduced or relied upon by third pariet, except as agreed by AECOM or as required by law, AECOM accepts no responsibility, and denies any lability whatover, to any party that uses or relies on this drawing without AECOM's express written consent.

CONTRACT NO. HY/2012/06 WIDENING OF FANLING HIGHWAY - TAI HANG TO WO HOP SHEK INTERCHANGE



Locations of Monitoring Station

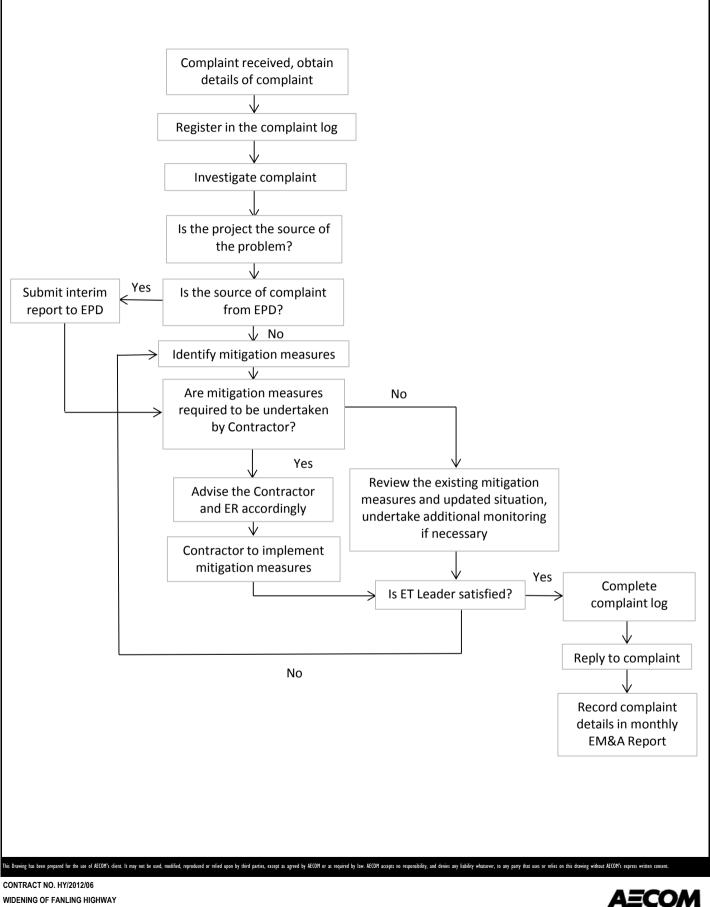


This Drawing has been prepared for the use of AECOM's client. It may not be used, modified, reproduced or relied upon by third parties, except as agreed by AECOM or as required by law. AECOM accepts no responsibility, and denies any liability whatsover, to any party that uses or relies on this drawing without AECOM's capress written consent.

CONTRACT NO. HY/2012/06 WIDENING OF FANLING HIGHWAY - TAI HANG TO WO HOP SHEK INTERCHANGE

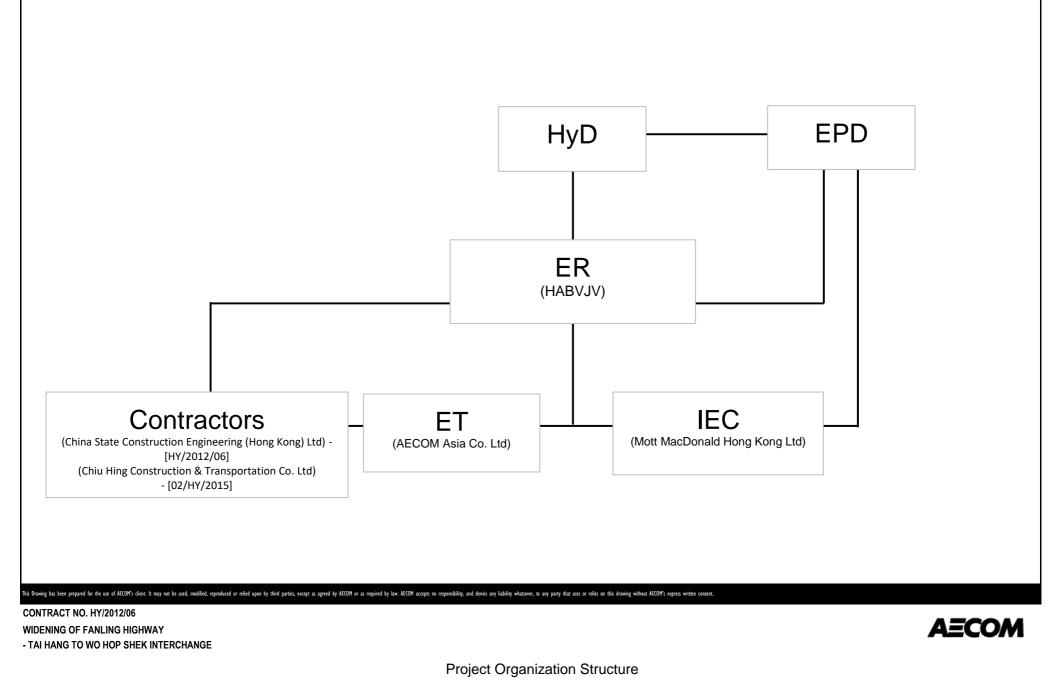


Locations of Monitoring Station



- TAI HANG TO WO HOP SHEK INTERCHANGE

APPENDIX A PROJECT ORGANIZATION STRUCTURE



APPENDIX B CONSTRUCTION PROGRAMMES

Rev. 8 (Progress	Update)(20-Nov-19)	Dur.%	3 N em. Duration	/Ionth Ro	olling Program	Finish	Total	Page 1 of 3 (22	-1100
		Complete		Duration			Float	2019 2020 Nov Dec Jan	Fe
ONE 1 (Ch.	5640 to 5880)		<u>_</u>						
Other Works									
VO189 - Irrigati	on System in Zone 1 and Zone 2								
VO189 - Irriga	tion System in Zone 1 and Zone 2								
IS0120	Irrigation system installation in Zone 1	0%	30	30	20-Nov-19*	24-Dec-19	252		
Establishment V	Works		I						
Establishmen	t Works								
Z1.EW.1000	Establishment work Zone1	44.38%	203	365	11-Jun-19 A	09-Jun-20	0		
ONE 2 (Ch.	5880 to 6930)								
Seneral		<u></u>	<u></u>		<u></u>	<u></u>			-
DRM Proposal									-
DRM Proposa	l l								
ADVZ20300	TWSR-W lane 2 construction	0%	30	30	27-Dec-19	03-Feb-20	222		▼
loise Barrier	Along Fanling Highway N/B								-
	0-6060)-FH N/B Side								-
Noise Barrier	· · · · · · · · · · · · · · · · · · ·								-
NB03340	Relocate Bus Shelter installation - VO86	0%	11	11	16-Dec-19*	30-Dec-19	249		
Jnderground Ut	tility Works								-
Underground	•								-
UU0110	Towngas duct laying and associated work before backfill in Zone 1 & 2	92.72%	41	563	20-Apr-18A	30-Dec-19	187		
UU0130	TTA, duct laving and Road reinstatement by	0%	120	120	31-Dec-19	28-Apr-20	187		_
ridge Const	Towngas in Zone 1 & 2 (if required)								+
ridge Const New Tai Hang F									
General	ootonago								⊢
THBF0655	Tai Hang Footbridge Complete	0%	0	0		31-Dec-19	248	31-Dec-19 🔶 Tai Hang Footbridg	e Corr
TWSR-Fact F	L Highway S/B Side Section								┣─
THBF0640	Finishes Work	0%	34	30	25-Sep-19 A	31-Dec-19	248		
THBF0645	Bridge Structure complete (THFB-TWSR-E side)	0%	0	0		31-Dec-19	248	31-Dec-19 ♦ Bridge Structure co	mnlet
THBF0800	ABWF work	0%	34	30	25-Sep-19 A	31-Dec-19	240		
		0%	34	30	25-Sep-19 A	31-Dec-19	248		
Lift at TWSR-					_	01.5 10	0.10		
L1800	THFB Completion Date	0%	0	0		31-Dec-19	248	31-Dec-19	Date
Lift at FLHY S									
L1400	Roof cover for RC Platform	0%	33	30	25-Sep-19 A	30-Dec-19	249		
L1430	EMSD inspection & approval	60.71%	11	28	21-Oct-19A	30-Nov-19	292		
L1440	E&M and Finishes work	0%	35	35	02-Dec-19	14-Jan-20	237		
L1460	Lift available - NF78	0%	0	0		14-Jan-20	237	14-Jan-20 ♦ Lift availa	ible - N
L1490	THFB Completion Date	0%	0	0		31-Dec-19	248	31-Dec-19 🔶 THFB Completion I	Date
New Tai Wo Fo	othridge								-
General									-
TWFB1110	Tai Wo Footbridge Complete	0%	0	0		30-Dec-19	235	30-Dec-19 🔶 Tai Wo Footbridge C	Jomple
Crossing Fan	ling Highway Section								-
TWFB1460	Finishes Work	80.36%	33	168	06-Apr-19A	30-Dec-19	235		
TWFB1470	Bridge Structure complete (TWFB-Cross fanling	0%	0	0		30-Dec-19	235	30-Dec-19 ♦ Bridge Structure cor	mplete
	highway)								
Lift at TWSR-	W Side EMSD inspection & approval	71.43%	8	28	31-Oct-19A	27-Nov-19	322		
									.
L1770	E&M and Finishes work	93.33%	10	150	23-Apr-19A	30-Nov-19	258		
L1790	Lift available - NF116-Lift 1	0%	0	0		30-Nov-19	258	30-Nov-19 ♦ Lift available - NF116-Lift 1	
L1810	New Tai Wo footbridge completion	0%	0	0		30-Dec-19	249	30-Dec-19 🔶 New Tai Wo footbrid	lge coi
ignalized Ju	nction								
New Tai Hang F	Footbridge								
	FL Highway N/B Side Section								
THBF0630	Installation of Trafic Signal Poles at TWSR-W N/B (Tai hang Junction)	0%	21	21	18-Jan-20	13-Feb-20	192		<u> </u>
THBF0650	Ducting & Cable Draw Installation (Tai hang Junction)	79.39%	27	131	08-May-19 A	20-Dec-19	192		
THBF0660	Installation of Traffic Signal Poles at TWSR-W S/B	0%	21	21	21-Dec-19	17-Jan-20	192		
THBF0670	(Tai hang Junction) E-prom ordering by EMSD (Tai hang Junction)	82.93%	56	328	20-Nov-18 A	14-Jan-20	302		
THBF0680	Ducting & cable draw inspection by EMSD (Tai	0%	6	6	15-Jan-20	21-Jan-20	213		
	hang Junction) Ducting & cable draw inspection by ENSD (name								_
THBF0690	Junction)	0%	12	12	22-Jan-20	06-Feb-20	213		.
THBF0692	PCCW cable installation & connection (Tai hang Junction)	0%	6	6	14-Feb-20	20-Feb-20	207		
THBF0694	EMSD cable & equipment installation (Tai hang Junction)	0%	21	21	14-Feb-20	09-Mar-20	192		
WSR-West C	Construction				·	, 			
Drainage & Roa	ad Works								
Ch 5880-6740									
	vel o Project ID:WP Rev 08 (1911)			Contra	ct No. HY/2		_	Date Revisi	
Remaining Lev									
		Videning of Fa						ZO-IVIAI-TO WF Key	
Remaining Lev Actual Level of Actual Work Remaining Wo	f Effort Layout: 3 Month Rolling Program ork Page 1 of 3	Videning of Fa			· Tai Hang to ing Program			27-Nov-18 WP Rev	v 6A
Remaining Level of Actual Level of Actual Work	f Effort Layout: 3 Month Rolling Program ork Page 1 of 3	Videning of Fa						ZO-IVIAI-TO WF Key	v 6A v 7

	ActivityName	Dur.%	Rem. Duration	Original	Iling Program	Finish	Total				
		Complete		Duration			Float	2019 Nov	Dec	2020 Jan	Fe
RDZ20140	Z2 (CH5880-6930) : New TWSR-West Road works (2 lanes) complete	0%	0	0		03-Feb-20	222			03-Feb-20	♦ Z2
RDZ20170	Z2 : New TWSR-Westroad Works (lane 2)	0%	30	30	27-Dec-19	03-Feb-20	222				•
Other Works											
TCSS Works											
Civil Provisio	on for TCSS Works										
TCSS2140	M10 for CCTV	0%	14	14	31-Dec-19	16-Jan-20	235				
TCSS2180	Pillar box, isolator & associated duct work - PL204 for G30 & G55	0%	16	16	20-Nov-19	07-Dec-19	266				
TCSS2190	Pillar box, isolator & associated duct work - PL205	0%	16	16	20-Nov-19	07-Dec-19	266				
TCSS2200	for G54 & M10 Pillar box, isolator & associated duct work - PL206	0%	16	16	20-Nov-19	07-Dec-19	266				
TCSS2270	for G32 Civil Provision for TCSS works available (Zone 2)	0%	0	0		07-Dec-19	266	07-Dec-1	9 🔶 Civil Provisio	for TCSS works avai	ilable (2
		070				01 200 10	200	07-Dec-1			
	ion System in SA328 and SA329										
IS0140	ation System in SA328 and SA329 Irrigation system installation in SA328 and SA329	34.69%	32	49	04-Sep-19 A	28-Dec-19	250				
		0 1100 / 0		10		20 2 00 10	200				
<u></u>	ion System in Zone 1 and Zone 2										
IS0130	Irrigation system in Zone 1 and Zone 2	4.08%	47	49	04-Sep-19 A	16-Jan-20	235				
		1.0070		-10		10 0011 20	200				
_andscape Sof									 		
Landscape W Z2.LW.1000	Landscape soft work Zone2	0%	47	32	25-Sep-19 A	16-Jan-20	235				
		076	47	JZ	_s coprisit		200				<u> </u>
Establishment											-
Establishmer Z2.EW.1000	nt Works Establishment work Zone2	4.66%	348	365	02-Nov-19 A	01-Nov-20	0				
		-+.U0 %	340	505	5_ 110V-13 A	51 1107-20					
	i Hang (VO126)										
	i Hang (VO126)										
Pai Lau in Tai H	U U										
	i Hang (VO126)	0 1 0001	10			00.11 (0					
PL01050	Pai Lau Superstructure	84.62%	10	65	07-Oct-19A	30-Nov-19	231				
PL01080	Material Order & delivery on site	0%	45	45	20-Nov-19	14-Jan-20	196				
PL01090	Finishes works	0%	41	41	15-Jan-20	04-Mar-20	196				
Kau Lung Hang KLH Bridge -	g Vehicular Bridge <mark>West Ramp</mark>										
KLH.1290	West Ramp - Planting	0%	34	34	20-Nov-19*	31-Dec-19	248]	
KLH.1290 KLH Bridge - KLH.3430		0%	34	34 34	20-Nov-19*	31-Dec-19 31-Dec-19	248 248 248			 	
<mark>KLH Bridge -</mark> KLH.3430	Deck 1 Deck 1 - Planting										
<mark>KLH Bridge -</mark> KLH.3430	Deck 1 Deck 1 - Planting										
KLH Bridge - KLH.3430 KLH Bridge - KLH.3500	Deck 1 Deck 1 - Planting Deck 3 Deck 3 - Planting	0%	34	34	20-Nov-19	31-Dec-19	248				
KLH Bridge - KLH.3430 KLH Bridge - KLH.3500	Deck 1 Deck 1 - Planting Deck 3 Deck 3 - Planting	0%	34	34	20-Nov-19	31-Dec-19	248				· · · · · ·
KLH Bridge - KLH.3430 KLH Bridge - KLH.3500 KLH Bridge - KLH.3590	Deck 1 Deck 1 - Planting Deck 3 Deck 3 - Planting East Ramp East Ramp - Planting	0%	34 34	34 34	20-Nov-19 20-Nov-19	31-Dec-19 31-Dec-19	248				
KLH Bridge - KLH.3430 KLH Bridge - KLH.3500 KLH Bridge -	Deck 1 Deck 1 - Planting Deck 3 Deck 3 - Planting East Ramp East Ramp - Planting	0%	34 34	34 34	20-Nov-19 20-Nov-19	31-Dec-19 31-Dec-19	248				· · · · · ·
KLH Bridge - KLH.3430 KLH Bridge - KLH.3500 KLH Bridge - KLH.3590 KLH Bridge - Z2.KLH.1500	Deck 1 Deck 1 - Planting Deck 3 Deck 3 - Planting East Ramp East Ramp - Planting Staircase S1 S1 - Roof steel frame installation	0% 0% 0% 75.61%	34 34 34 10	34 34 34 41	20-Nov-19 20-Nov-19 20-Nov-19 20-Nov-19 11-Sep-19 A	31-Dec-19 31-Dec-19 31-Dec-19 31-Dec-19 30-Nov-19	248 248 248 248 248				
KLH Bridge - KLH.3430 KLH Bridge - KLH.3500 KLH Bridge - KLH.3590 KLH Bridge - Z2.KLH.1500 Z2.KLH.1750	Deck 1 Deck 1 - Planting Deck 3 Deck 3 - Planting East Ramp East Ramp - Planting Staircase S1 S1 - Roof steel frame installation S1 - Corrugated steel roof	0% 0% 0% 75.61% 0%	34 34 34 34 10 18	34 34 34 41 18	20-Nov-19 20-Nov-19 20-Nov-19 20-Nov-19 11-Sep-19 A 02-Dec-19	31-Dec-19 31-Dec-19 31-Dec-19 30-Nov-19 21-Dec-19	248 248 248 248 248 248 242 242				
KLH Bridge - KLH.3430 KLH Bridge - KLH Bridge - KLH Bridge - Z2.KLH.1500 Z2.KLH.1750 Z2.KLH.1760	Deck 1 Deck 1 - Planting Deck 3 Deck 3 - Planting East Ramp East Ramp - Planting Staircase S1 S1 - Roof steel frame installation S1 - Corrugated steel roof S1 - Handrail	0% 0% 0% 75.61% 0%	34 34 34 10 18 12	34 34 34 41 18 12	20-Nov-19 20-Nov-19 20-Nov-19 20-Nov-19 11-Sep-19 A 02-Dec-19 23-Dec-19	31-Dec-19 31-Dec-19 31-Dec-19 31-Dec-19 30-Nov-19 21-Dec-19 08-Jan-20	248 248 248 248 248 248 242 242 242				
KLH Bridge - KLH.3430 KLH Bridge - KLH.3500 KLH.3590 KLH Bridge - KLH.3590 KLH Bridge - Z2.KLH.1500 Z2.KLH.1750 Z2.KLH.1770	Deck 1 Deck 1 - Planting Deck 3 Deck 3 - Planting East Ramp East Ramp - Planting Staircase S1 S1 - Roof steel frame installation S1 - Corrugated steel roof S1 - Handrail S1 - Lighting & finishes works	0% 0% 0% 75.61% 0%	34 34 34 34 10 18	34 34 34 41 18	20-Nov-19 20-Nov-19 20-Nov-19 20-Nov-19 11-Sep-19 A 02-Dec-19	31-Dec-19 31-Dec-19 31-Dec-19 30-Nov-19 21-Dec-19	248 248 248 248 248 248 242 242				
KLH Bridge - KLH.3430 KLH Bridge - KLH.3590 KLH Bridge - KLH Bridge - Z2.KLH.1500 Z2.KLH.1750 Z2.KLH.1760 Z2.KLH.1770	Deck 1 Deck 1 - Planting Deck 3 Deck 3 - Planting East Ramp East Ramp - Planting Staircase S1 S1 - Roof steel frame installation S1 - Corrugated steel roof S1 - Handrail S1 - Lighting & finishes works Work	0% 0% 75.61% 0% 0%	34 34 34 10 18 12 12	34 34 34 41 18 12 12	20-Nov-19 20-Nov-19 20-Nov-19 20-Nov-19 11-Sep-19 A 02-Dec-19 23-Dec-19 23-Dec-19	31-Dec-19 31-Dec-19 31-Dec-19 31-Dec-19 30-Nov-19 21-Dec-19 08-Jan-20 08-Jan-20	248 248 248 248 248 242 242 242 242 242				
KLH Bridge - KLH.3430 KLH Bridge - KLH.3500 KLH Bridge - KLH.3590 KLH Bridge - Z2.KLH.1750 Z2.KLH.1750 Z2.KLH.1770 Bridge Road Z2.KLH.2040	Deck 1 Deck 1 - Planting Deck 3 Deck 3 - Planting East Ramp East Ramp - Planting Staircase S1 S1 - Roof steel frame installation S1 - Corrugated steel roof S1 - Handrail S1 - Lighting & finishes works Work Landscape work of KLHVB	0% 0% 0% 75.61% 0%	34 34 34 10 18 12	34 34 34 41 18 12	20-Nov-19 20-Nov-19 20-Nov-19 20-Nov-19 11-Sep-19 A 02-Dec-19 23-Dec-19	31-Dec-19 31-Dec-19 31-Dec-19 31-Dec-19 30-Nov-19 21-Dec-19 08-Jan-20	248 248 248 248 248 248 242 242 242				
KLH Bridge - KLH.3430 KLH Bridge - KLH.3500 KLH Bridge - KLH.3590 KLH Bridge - Z2.KLH.1750 Z2.KLH.1750 Z2.KLH.1760 Z2.KLH.1770 Bridge Road Z2.KLH.2040	Deck 1 Deck 1 - Planting Deck 3 Deck 3 - Planting East Ramp East Ramp - Planting Staircase S1 S1 - Roof steel frame installation S1 - Corrugated steel roof S1 - Lighting & finishes works Work Landscape work of KLHVB Inction	0% 0% 75.61% 0% 0%	34 34 34 10 18 12 12	34 34 34 41 18 12 12	20-Nov-19 20-Nov-19 20-Nov-19 20-Nov-19 11-Sep-19 A 02-Dec-19 23-Dec-19 23-Dec-19	31-Dec-19 31-Dec-19 31-Dec-19 31-Dec-19 30-Nov-19 21-Dec-19 08-Jan-20 08-Jan-20	248 248 248 248 248 242 242 242 242 242				
KLH Bridge - KLH.3430 KLH Bridge - KLH.3500 KLH Bridge - KLH.3590 KLH Bridge - Z2.KLH.1750 Z2.KLH.1750 Z2.KLH.1770 Bridge Road Z2.KLH.2040	Deck 1 Deck 1 - Planting Deck 3 Deck 3 - Planting East Ramp East Ramp - Planting Staircase S1 S1 - Roof steel frame installation S1 - Corrugated steel roof S1 - Lighting & finishes works Work Landscape work of KLHVB Inction y Vehicular Bridge	0% 0% 75.61% 0% 0%	34 34 34 10 18 12 12	34 34 34 41 18 12 12	20-Nov-19 20-Nov-19 20-Nov-19 20-Nov-19 11-Sep-19 A 02-Dec-19 23-Dec-19 23-Dec-19	31-Dec-19 31-Dec-19 31-Dec-19 31-Dec-19 30-Nov-19 21-Dec-19 08-Jan-20 08-Jan-20	248 248 248 248 248 242 242 242 242 242				
KLH Bridge - KLH.3430 KLH Bridge - KLH.3500 KLH Bridge - KLH.3590 KLH Bridge - Z2.KLH.1750 Z2.KLH.1750 Z2.KLH.1770 Bridge Road Z2.KLH.2040 Signalized Ju KLH Bridge -	Deck 1 Deck 1 - Planting Deck 3 Deck 3 - Planting East Ramp East Ramp - Planting Staircase S1 S1 - Roof steel frame installation S1 - Corrugated steel roof S1 - Lighting & finishes works Work Landscape work of KLHVB Inction Vehicular Bridge West Ramp	0% 0% 0% 75.61% 0% 0% 71.95%	34 34 34 10 18 12 12 46	34 34 34 41 18 12 12 12 164	20-Nov-19 20-Nov-19 20-Nov-19 20-Nov-19 20-Nov-19 11-Sep-19 A 02-Dec-19 23-Dec-19 23-Dec-19 23-Dec-19 23-Apr-19A	31-Dec-19 31-Dec-19 31-Dec-19 31-Dec-19 30-Nov-19 21-Dec-19 08-Jan-20 08-Jan-20 15-Jan-20	248 248 248 248 242 242 242 242 242 242				
KLH Bridge - KLH.3430 KLH Bridge - KLH.3500 KLH Bridge - KLH.3590 KLH Bridge - Z2.KLH.1750 Z2.KLH.1750 Z2.KLH.1770 Bridge Road Z2.KLH.2040 ignalized Ju (au Lung Hang KLH Bridge - Z2.KLH.1032	Deck 1 Deck 1 - Planting Deck 3 Deck 3 - Planting East Ramp East Ramp - Planting Staircase S1 S1 - Roof steel frame installation S1 - Corrugated steel roof S1 - Lighting & finishes works Work Landscape work of KLHVB Inction Vehicular Bridge West Ramp Installation of Traffic Signal Poles at TWSR-W N/B (KLHVB)	0% 0% 75.61% 0% 71.95%	34 34 34 34 10 18 12 12 12 46 34	34 34 34 41 18 12 12 12 164 21	20-Nov-19 20-Nov-19 20-Nov-19 20-Nov-19 11-Sep-19 A 02-Dec-19 23-Dec-19 23-Dec-19 23-Dec-19 23-Apr-19 A	31-Dec-19 31-Dec-19 31-Dec-19 30-Nov-19 21-Dec-19 08-Jan-20 08-Jan-20 15-Jan-20	248 248 248 248 248 242 242 242 242 242				
KLH Bridge - KLH.3430 KLH Bridge - KLH.3500 KLH Bridge - KLH.3590 KLH Bridge - Z2.KLH.1750 Z2.KLH.1750 Z2.KLH.1770 Bridge Road Z2.KLH.2040 Signalized Ju KLH Bridge -	Deck 1 Deck 1 - Planting Deck 3 Deck 3 - Planting East Ramp East Ramp - Planting Staircase S1 S1 - Roof steel frame installation S1 - Corrugated steel roof S1 - Lighting & finishes works Work Landscape work of KLHVB Inction Vehicular Bridge West Ramp Installation of Trafic Signal Poles at TWSR-W N/B	0% 0% 0% 75.61% 0% 0% 71.95%	34 34 34 10 18 12 12 46	34 34 34 41 18 12 12 12 164	20-Nov-19 20-Nov-19 20-Nov-19 20-Nov-19 20-Nov-19 11-Sep-19 A 02-Dec-19 23-Dec-19 23-Dec-19 23-Dec-19 23-Apr-19A	31-Dec-19 31-Dec-19 31-Dec-19 31-Dec-19 30-Nov-19 21-Dec-19 08-Jan-20 08-Jan-20 15-Jan-20	248 248 248 248 242 242 242 242 242 242				
KLH Bridge - KLH.3430 KLH Bridge - KLH.3500 KLH Bridge - KLH.3590 KLH Bridge - Z2.KLH.1750 Z2.KLH.1750 Z2.KLH.1760 Z2.KLH.1770 Bridge Road Z2.KLH.2040 Gignalized Ju Kau Lung Hang KLH Bridge - Z2.KLH.1032	Deck 1 Deck 1 - Planting Deck 3 Deck 3 - Planting East Ramp East Ramp - Planting Staircase S1 S1 - Roof steel frame installation S1 - Corrugated steel roof S1 - Lighting & finishes works Work Landscape work of KLHVB Inction Vehicular Bridge West Ramp Installation of Traffic Signal Poles at TWSR-W N/B (KLHVB)	0% 0% 75.61% 0% 71.95%	34 34 34 34 10 18 12 12 12 46 34	34 34 34 41 18 12 12 12 164 21	20-Nov-19 20-Nov-19 20-Nov-19 20-Nov-19 11-Sep-19 A 02-Dec-19 23-Dec-19 23-Dec-19 23-Dec-19 23-Apr-19 A	31-Dec-19 31-Dec-19 31-Dec-19 30-Nov-19 21-Dec-19 08-Jan-20 08-Jan-20 15-Jan-20	248 248 248 248 248 242 242 242 242 242				
KLH Bridge - KLH.3430 KLH Bridge - KLH.3500 KLH Bridge - KLH.3590 KLH Bridge - Z2.KLH.1750 Z2.KLH.1750 Z2.KLH.1770 Bridge Road Z2.KLH.2040 Gignalized Ju Kau Lung Hang KLH Bridge - Z2.KLH.1032 Z2.KLH.1082	Deck 1 Deck 1 - Planting Deck 3 Deck 3 - Planting East Ramp East Ramp - Planting Staircase S1 S1 - Roof steel frame installation S1 - Corrugated steel roof S1 - Lighting & finishes works Work Landscape work of KLHVB Inction Vehicular Bridge West Ramp Installation of Trafic Signal Poles at TWSR-W N/B (KLHVB) Ducting & cable draw rectification (KLHVB)	0% 0% 75.61% 0% 0% 71.95%	34 34 34 34 10 10 18 12 12 12 46 46 34 34 22	34 34 34 41 18 12 12 12 164 21 21 12	20-Nov-19 20-Nov-19 20-Nov-19 20-Nov-19 20-Nov-19 11-Sep-19 A 02-Dec-19 23-Dec-19 23-Dec-19 23-Dec-19 23-Apr-19A	31-Dec-19 31-Dec-19 31-Dec-19 30-Nov-19 21-Dec-19 08-Jan-20 08-Jan-20 08-Jan-20 08-Jan-20 31-Dec-19 31-Dec-19	248 248 248 248 248 242 242 242 242 242				
KLH Bridge - KLH.3430 KLH Bridge - KLH.3500 KLH Bridge - KLH.3590 KLH Bridge - KLH.3590 KLH Bridge - Z2.KLH.1500 Z2.KLH.1750 Z2.KLH.1760 Z2.KLH.1770 Bridge Road Z2.KLH.2040 ignalized Ju Kau Lung Hang KLH Bridge - Z2.KLH.1032 Z2.KLH.1032	Deck 1 Deck 3 Deck 3 - Planting East Ramp East Ramp - Planting Staircase S1 S1 - Roof steel frame installation S1 - Corrugated steel roof S1 - Lighting & finishes works Work Landscape work of KLHVB Inction Vehicular Bridge West Ramp Installation of Trafic Signal Poles at TWSR-W N/B (KLHVB) Ducting & cable draw rectification (KLHVB) PCCW cable installation & connection (KLHVB)	0% 0% 0% 75.61% 0% 0% 71.95%	34 34 34 34 10 18 12 12 12 46 34 34 22 6	34 34 34 41 18 12 12 164 21 21 12 6	20-Nov-19 20-Nov-19 20-Nov-19 20-Nov-19 20-Nov-19 11-Sep-19 A 02-Dec-19 23-Dec-19 23-Dec-19 23-Dec-19 23-Apr-19 A 23-Apr-19 A 19-Oct-19 A 19-Oct-19 A	31-Dec-19 31-Dec-19 31-Dec-19 30-Nov-19 21-Dec-19 08-Jan-20 08-Jan-20 08-Jan-20 31-Dec-19 31-Dec-19 31-Dec-19 31-Dec-19 08-Jan-20	248 248 248 248 242 242 242 242 242 242			28-Jan-20 ◆	
KLH Bridge - KLH.3430 KLH Bridge - KLH.3590 KLH Bridge - KLH.3590 KLH Bridge - Z2.KLH.1500 Z2.KLH.1750 Z2.KLH.1760 Z2.KLH.1770 Bridge Road Z2.KLH.1020 ignalized Ju (Au Lung Hange) KLH Bridge - Z2.KLH.1082 Z2.KLH.1092 Z2.KLH.1102 Z2.KLH.1112	Deck 1 Deck 3 Deck 3 - Planting East Ramp East Ramp - Planting Staircase S1 S1 - Roof steel frame installation S1 - Corrugated steel roof S1 - Corrugated steel roof S1 - Lighting & finishes works Work Landscape work of KLHVB Inction Vehicular Bridge West Ramp Installation of Trafic Signal Poles at TWSR-W N/B (KLHVB) Ducting & cable draw rectification (KLHVB) PCCW cable installation & connection (KLHVB) EMSD cable & equipment installation (KLHVB) Trafic Signal hstallation complete (KLHVB)	0% 0% 0% 75.61% 0% 71.95% 71.95%	34 34 34 10 10 18 12 12 12 46 46 34 22 6 21 0	34 34 34 41 18 12 12 12 164 21 21 6 21 0	20-Nov-19 20-Nov-19 20-Nov-19 20-Nov-19 20-Nov-19 11-Sep-19 A 02-Dec-19 23-Dec-19 23-Dec-19 23-Dec-19 23-Apr-19 A 23-Apr-19 A 19-Oct-19 A 19-Oct-19 A	31-Dec-19 31-Dec-19 31-Dec-19 30-Nov-19 21-Dec-19 08-Jan-20 08-Jan-20 08-Jan-20 31-Dec-19 15-Jan-20 31-Dec-19 14-Dec-19 08-Jan-20 28-Jan-20	248 248 248 248 248 242 242 242 242 242				
KLH Bridge - KLH.3430 KLH.Bridge - KLH.3500 KLH Bridge - KLH.3590 KLH Bridge - Z2.KLH.1750 Z2.KLH.1760 Z2.KLH.1770 Bridge Road Z2.KLH.2040 Ganalized Ju KLH Bridge - Z2.KLH.1032 Z2.KLH.1032 Z2.KLH.1032 Z2.KLH.1032 Z2.KLH.1032 Z2.KLH.1032 Z2.KLH.1102 Z2.KLH.1112	Deck 1 Deck 3 Deck 3 - Planting East Ramp East Ramp - Planting Staircase S1 S1 - Roof steel frame installation S1 - Corrugated steel roof S1 - Lighting & finishes works Work Landscape work of KLHVB Inction Vehicular Bridge West Ramp Installation of Trafic Signal Poles at TWSR-W N/B (KLHVB) Ducting & cable draw rectification (KLHVB) PCCW cable installation & connection (KLHVB) EMSD cable & equipment installation (KLHVB) Trafic Signal hstalation complete (KLHVB)	0% 0% 0% 75.61% 0% 71.95% 71.95%	34 34 34 10 10 18 12 12 12 46 46 34 22 6 21 0	34 34 34 41 18 12 12 12 164 21 21 6 21 0	20-Nov-19 20-Nov-19 20-Nov-19 20-Nov-19 20-Nov-19 11-Sep-19 A 02-Dec-19 23-Dec-19 23-Dec-19 23-Dec-19 23-Apr-19 A 23-Apr-19 A 19-Oct-19 A 19-Oct-19 A	31-Dec-19 31-Dec-19 31-Dec-19 30-Nov-19 21-Dec-19 08-Jan-20 08-Jan-20 08-Jan-20 31-Dec-19 15-Jan-20 31-Dec-19 14-Dec-19 08-Jan-20 28-Jan-20	248 248 248 248 248 242 242 242 242 242				
KLH Bridge - KLH.3430 KLH Bridge - KLH.3500 KLH Bridge - KLH.3590 KLH Bridge - Z2.KLH.1750 Z2.KLH.1760 Z2.KLH.1760 Z2.KLH.1770 Bridge Road Z2.KLH.2040 Signalized Ju (au Lung Hang KLH Bridge - Z2.KLH.1032 Z2.KLH.1032 Z2.KLH.1082 Z2.KLH.1082 Z2.KLH.1082 Z2.KLH.1082 Z2.KLH.1082 Z2.KLH.1082 Z2.KLH.1082 Z2.KLH.1082 Z2.KLH.1082 Z2.KLH.1082 Z2.KLH.1082 Z2.KLH.1082 Z2.KLH.1082	Deck 1 Deck 3 Deck 3 - Planting East Ramp East Ramp - Planting Staircase S1 S1 - Roof steel frame installation S1 - Corrugated steel roof S1 - Handrail S1 - Lighting & finishes works Work Landscape work of KLHVB Inction Vehicular Bridge West Ramp Installation of Trafic Signal Poles at TWSR-W N/B (KLHVB) Ducting & cable draw rectification (KLHVB) PCCW cable installation & connection (KLHVB) EMSD cable & equipment installation (KLHVB) Trafic Signal hstallation complete (KLHVB) Zone 2 (NBZ2) (within Zone 4	0% 0% 0% 75.61% 0% 71.95% 71.95%	34 34 34 10 10 18 12 12 12 46 46 34 22 6 21 0	34 34 34 41 18 12 12 12 164 21 21 6 21 0	20-Nov-19 20-Nov-19 20-Nov-19 20-Nov-19 20-Nov-19 11-Sep-19 A 02-Dec-19 23-Dec-19 23-Dec-19 23-Dec-19 23-Apr-19 A 23-Apr-19 A 19-Oct-19 A 19-Oct-19 A	31-Dec-19 31-Dec-19 31-Dec-19 30-Nov-19 21-Dec-19 08-Jan-20 08-Jan-20 08-Jan-20 31-Dec-19 15-Jan-20 31-Dec-19 14-Dec-19 08-Jan-20 28-Jan-20	248 248 248 248 248 242 242 242 242 242				
KLH Bridge - KLH.3430 KLH.3500 KLH.3500 KLH Bridge - KLH.3590 KLH Bridge - KLH.3590 KLH Bridge - Z2.KLH.1750 Z2.KLH.1760 Z2.KLH.1770 Bridge Road Z2.KLH.2040 Gignalized Jut KLH Bridge - Z2.KLH.2040 KLH Bridge Road Z2.KLH.2040 Grant Lung Hange KLH Bridge - Z2.KLH.1032 Z2.KLH.1032 <tr< td=""><td>Deck 1 Deck 3 Deck 3 - Planting East Ramp East Ramp - Planting Staircase S1 S1 - Roof steel frame installation S1 - Corrugated steel roof S1 - Lighting & finishes works Work Landscape work of KLHVB Inction Vehicular Bridge West Ramp Installation of Trafic Signal Poles at TWSR-W N/B (KLHVB) Ducting & cable draw rectification (KLHVB) PCCW cable installation & connection (KLHVB) EMSD cable & equipment installation (KLHVB) Trafic Sign al hstallation complete (KLHVB) Trafic Sign al hstallation complete (KLHVB) Frafic Sign al hstallation complete (KLHVB)</td><td>0% 0% 0% 75.61% 0% 71.95% 71.95%</td><td>34 34 34 10 10 18 12 12 12 46 46 34 22 6 21 0</td><td>34 34 34 41 18 12 12 12 164 21 21 6 21 0</td><td>20-Nov-19 20-Nov-19 20-Nov-19 20-Nov-19 20-Nov-19 11-Sep-19 A 02-Dec-19 23-Dec-19 23-Dec-19 23-Dec-19 23-Apr-19 A 23-Apr-19 A 19-Oct-19 A 19-Oct-19 A</td><td>31-Dec-19 31-Dec-19 31-Dec-19 30-Nov-19 21-Dec-19 08-Jan-20 08-Jan-20 08-Jan-20 31-Dec-19 15-Jan-20 31-Dec-19 14-Dec-19 08-Jan-20 28-Jan-20</td><td>248 248 248 248 248 242 242 242 242 242</td><td></td><td></td><td></td><td></td></tr<>	Deck 1 Deck 3 Deck 3 - Planting East Ramp East Ramp - Planting Staircase S1 S1 - Roof steel frame installation S1 - Corrugated steel roof S1 - Lighting & finishes works Work Landscape work of KLHVB Inction Vehicular Bridge West Ramp Installation of Trafic Signal Poles at TWSR-W N/B (KLHVB) Ducting & cable draw rectification (KLHVB) PCCW cable installation & connection (KLHVB) EMSD cable & equipment installation (KLHVB) Trafic Sign al hstallation complete (KLHVB) Trafic Sign al hstallation complete (KLHVB) Frafic Sign al hstallation complete (KLHVB)	0% 0% 0% 75.61% 0% 71.95% 71.95%	34 34 34 10 10 18 12 12 12 46 46 34 22 6 21 0	34 34 34 41 18 12 12 12 164 21 21 6 21 0	20-Nov-19 20-Nov-19 20-Nov-19 20-Nov-19 20-Nov-19 11-Sep-19 A 02-Dec-19 23-Dec-19 23-Dec-19 23-Dec-19 23-Apr-19 A 23-Apr-19 A 19-Oct-19 A 19-Oct-19 A	31-Dec-19 31-Dec-19 31-Dec-19 30-Nov-19 21-Dec-19 08-Jan-20 08-Jan-20 08-Jan-20 31-Dec-19 15-Jan-20 31-Dec-19 14-Dec-19 08-Jan-20 28-Jan-20	248 248 248 248 248 242 242 242 242 242				
KLH Bridge - KLH.3430 KLH Bridge - KLH.3500 KLH Bridge - KLH Bridge - KLH.3590 KLH Bridge - Z2.KLH.1750 Z2.KLH.1750 Z2.KLH.1770 Bridge Road Z2.KLH.2040 ignalized Ju KLH Bridge - Z2.KLH.1032 Z2.KLH.104 Z2.KLH.105	Deck 1 Deck 3 Deck 3 - Planting East Ramp East Ramp - Planting Staircase S1 S1 - Roof steel frame installation S1 - Corrugated steel roof S1 - Handrail S1 - Lighting & finishes works Work Landscape work of KLHVB Inction Vehicular Bridge West Ramp Installation of Trafic Signal Poles at TWSR-W N/B (KLHVB) Ducting & cable draw rectification (KLHVB) PCCW cable installation & connection (KLHVB) EMSD cable & equipment installation (KLHVB) Trafic Signal hstallation complete (KLHVB) Zone 2 (NBZ2) (within Zone 4	0% 0% 0% 75.61% 0% 71.95% 71.95%	34 34 34 10 10 18 12 12 12 46 46 34 22 6 21 0	34 34 34 41 18 12 12 12 164 21 21 6 21 0	20-Nov-19 20-Nov-19 20-Nov-19 20-Nov-19 20-Nov-19 11-Sep-19 A 02-Dec-19 23-Dec-19 23-Dec-19 23-Dec-19 23-Apr-19 A 23-Apr-19 A 19-Oct-19 A 19-Oct-19 A	31-Dec-19 31-Dec-19 31-Dec-19 30-Nov-19 21-Dec-19 08-Jan-20 08-Jan-20 08-Jan-20 31-Dec-19 15-Jan-20 31-Dec-19 14-Dec-19 08-Jan-20 28-Jan-20	248 248 248 248 248 242 242 242 242 242				
KLH Bridge - KLH.3430 KLH Bridge - KLH.3500 KLH Bridge - KLH.3590 KLH Bridge - Z2.KLH.1750 Z2.KLH.1750 Z2.KLH.1770 Bridge Road Z2.KLH.2040 Gau Lung Hang KLH Bridge - Z2.KLH.2040 C22.KLH.1032 Z2.KLH.	Deck 1 Deck 3 Deck 3 - Planting East Ramp East Ramp - Planting Staircase S1 S1 - Roof steel frame installation S1 - Corrugated steel roof S1 - Lighting & finishes works Work Landscape work of KLHVB Inction Vehicular Bridge West Ramp Installation of Trafic Signal Poles at TWSR-W N/B (KLHVB) Ducting & cable draw rectification (KLHVB) PCCW cable installation & connection (KLHVB) EMSD cable & equipment installation (KLHVB) Trafic Signal hstallation complete (KLH VB) Trafic Signal hstallation complete (KLH VB) FL Highway N/B Side Section VO11 - slope improvement work	0% 0% 0% 75.61% 0% 0% 0% 0% 0%	34 34 34 10 18 12 12 46 46 34 22 6 21 0 25 to 8100	34 34 34 41 18 12 12 12 164 21 12 6 21 0	20-Nov-19 20-Nov-19 20-Nov-19 20-Nov-19 11-Sep-19 A 02-Dec-19 23-Dec-19 23-Dec-19 23-Dec-19 23-Apr-19 A 23-Apr-19 A 19-Oct-19 A 19-Oct-19 A 19-Oct-19 A 19-Oct-19 A 19-Oct-19 A	31-Dec-19 31-Dec-19 31-Dec-19 31-Dec-19 21-Dec-19 08-Jan-20 08-Jan-20 15-Jan-20 14-Dec-19 08-Jan-20 21-Dec-19 22-Dec-19 23-Dar-20 23-Dar-20 23-Dar-20 24-Dar-20 25-Dar-20 28-Jan-20 28-Jan-20	248 248 248 248 248 242 244 236 227 248 227 227 227 227				
KLH Bridge - KLH.3430 KLH Bridge - KLH.3500 KLH Bridge - Z.KLH.1500 Z2.KLH.1750 Z2.KLH.1760 Z2.KLH.1770 Bridge Road Z2.KLH.1770 Bridge Road Z2.KLH.102 Z2.KLH.1032 Z2.KLH.0032 Z2.KLH.1032	Deck 1 Deck 3 Deck 3 - Planting East Ramp East Ramp - Planting Staircase S1 S1 - Roof steel frame installation S1 - Corrugated steel roof S1 - Corrugated steel roof S1 - Lighting & finishes works Work Landscape work of KLHVB Inction Vehicular Bridge West Ramp Installation of Trafic Signal Poles at TWSR-W N/B (KLHVB) Ducting & cable draw rectification (KLHVB) PCCW cable installation & connection (KLHVB) PCCW cable installation complete (KLHVB) Trafic Signal hstallation complete (KLHVB) Trafic Signal hstallation complete (KLHVB) Verticion en Footbridge FL Highway N/B Side Section VO11 - slope improvement work 7925 to 8700)	0% 0% 0% 75.61% 0% 0% 0% 0% 0%	34 34 34 10 18 12 12 46 46 34 22 6 21 0 25 to 8100	34 34 34 41 18 12 12 12 164 21 12 6 21 0	20-Nov-19 20-Nov-19 20-Nov-19 20-Nov-19 11-Sep-19 A 02-Dec-19 23-Dec-19 23-Dec-19 23-Dec-19 23-Apr-19 A 23-Apr-19 A 19-Oct-19 A 19-Oct-19 A 19-Oct-19 A 19-Oct-19 A 19-Oct-19 A	31-Dec-19 31-Dec-19 31-Dec-19 31-Dec-19 21-Dec-19 08-Jan-20 08-Jan-20 15-Jan-20 14-Dec-19 08-Jan-20 21-Dec-19 22-Dec-19 23-Dar-20 23-Dar-20 23-Dar-20 24-Dar-20 25-Dar-20 28-Jan-20 28-Jan-20	248 248 248 248 248 242 244 236 227 248 227 227 227 227				
KLH Bridge - KLH.3430 KLH Bridge - KLH.3500 KLH Bridge - KLH.3590 Z2.KLH.1750 Z2.KLH.1750 Z2.KLH.1760 Z2.KLH.1770 Bridge Road Z2.KLH.2040 Signalized Ju Kau Lung Hang KLH Bridge - Z2.KLH.1032 Z2.KLH.20 Z2.	Deck 1 Deck 3 Deck 3 - Planting East Ramp East Ramp - Planting Staircase S1 S1 - Roof steel frame installation S1 - Corrugated steel roof S1 - Handrail S1 - Lighting & finishes works Work Landscape work of KLHVB Inction Vehicular Bridge West Ramp Installation of Trafic Signal Poles at TWSR-W N/B (KLHVB) Ducting & cable draw rectification (KLHVB) PCCW cable installation & connection (KLHVB) EMSD cable & equipment installation (KLHVB) Trafic Signal hstallation complete (KLHVB) Trafic Signal hstallation complete (KLHVB) VO11 - slope improvement work 7925 to 8700)	0% 0% 0% 75.61% 0% 0% 0% 0% 0%	34 34 34 10 18 12 12 46 46 34 22 6 21 0 25 to 8100	34 34 34 41 18 12 12 12 164 21 12 6 21 0	20-Nov-19 20-Nov-19 20-Nov-19 20-Nov-19 11-Sep-19 A 02-Dec-19 23-Dec-19 23-Dec-19 23-Dec-19 23-Apr-19 A 23-Apr-19 A 19-Oct-19 A 19-Oct-19 A 19-Oct-19 A 19-Oct-19 A 19-Oct-19 A	31-Dec-19 31-Dec-19 31-Dec-19 31-Dec-19 21-Dec-19 08-Jan-20 08-Jan-20 15-Jan-20 14-Dec-19 08-Jan-20 21-Dec-19 22-Dec-19 23-Dar-20 23-Dar-20 23-Dar-20 24-Dar-20 25-Dar-20 28-Jan-20 28-Jan-20	248 248 248 248 248 242 244 236 227 248 227 227 227 227				
KLH Bridge - KLH.3430 KLH Bridge - KLH.3500 KLH Bridge - Z2.KLH.1750 Z2.KLH.1750 Z2.KLH.1760 Z2.KLH.1770 Bridge Road Z2.KLH.1770 Bridge Road Z2.KLH.170 Signalized Ju Kau Lung Hang KLH Bridge - Z2.KLH.1032 Z2.KLH.1032 Z2.KLH.1032 Z2.KLH.1032 Z2.KLH.1092 Z2.KL	Deck 1 Deck 3 Deck 3 - Planting East Ramp East Ramp - Planting Staircase S1 S1 - Roof steel frame installation S1 - Corrugated steel roof S1 - Corrugated steel roof S1 - Lighting & finishes works Work Landscape work of KLHVB Inction Vehicular Bridge West Ramp Installation of Trafic Signal Poles at TWSR-W N/B (KLHVB) Ducting & cable draw rectification (KLHVB) PCCW cable installation & connection (KLHVB) PCCW cable installation complete (KLHVB) Trafic Signal hstallation complete (KLHVB) Trafic Signal hstallation complete (KLHVB) Verticion en Footbridge FL Highway N/B Side Section VO11 - slope improvement work 7925 to 8700)	0% 0% 0% 75.61% 0% 0% 0% 0% 0%	34 34 34 10 18 12 12 46 46 34 22 6 21 0 25 to 8100	34 34 34 41 18 12 12 12 164 21 12 6 21 0	20-Nov-19 20-Nov-19 20-Nov-19 20-Nov-19 11-Sep-19 A 02-Dec-19 23-Dec-19 23-Dec-19 23-Dec-19 23-Apr-19 A 23-Apr-19 A 19-Oct-19 A 19-Oct-19 A 19-Oct-19 A 19-Oct-19 A 19-Oct-19 A	31-Dec-19 31-Dec-19 31-Dec-19 31-Dec-19 21-Dec-19 08-Jan-20 08-Jan-20 15-Jan-20 14-Dec-19 08-Jan-20 21-Dec-19 22-Dec-19 23-Dar-20 23-Dar-20 23-Dar-20 24-Dar-20 25-Dar-20 28-Jan-20 28-Jan-20	248 248 248 248 248 242 244 236 227 248 227 227 227 227				
KLH Bridge - KLH.3430 KLH Bridge - KLH.3500 KLH Bridge - KLH.3590 XLH Bridge - Z2.KLH.1750 Z2.KLH.1750 Z2.KLH.1770 Bridge Road Z2.KLH.2040 Signalized Ju Kau Lung Hang KLH Bridge - Z2.KLH.1032 Z2.KLH.20 Z2.KLH	Deck 1 Deck 3 Deck 3 - Planting East Ramp East Ramp - Planting Staircase S1 S1 - Roof steel frame installation S1 - Corrugated steel roof S1 - Handrail S1 - Lighting & finishes works Work Landscape work of KLHVB Inction Vehicular Bridge West Ramp Installation of Trafic Signal Poles at TWSR-W N/B (KLHVB) Ducting & cable draw rectification (KLHVB) PCCW cable installation & connection (KLHVB) PCCW cable installation complete (KLHVB) Trafic Signal hstallation complete (KLHVB) Trafic Signal hstallation complete (KLHVB) VOI1 - slope improvement work 7925 to 8700) truction shek Pedstrian & Cycle Bridge	0% 0% 0% 75.61% 0% 0% 0% 0% 0%	34 34 34 10 18 12 12 46 46 34 22 6 21 0 25 to 8100	34 34 34 41 18 12 12 12 164 21 12 6 21 0	20-Nov-19 20-Nov-19 20-Nov-19 20-Nov-19 11-Sep-19 A 02-Dec-19 23-Dec-19 23-Dec-19 23-Dec-19 23-Apr-19 A 23-Apr-19 A 19-Oct-19 A 19-Oct-19 A 19-Oct-19 A 19-Oct-19 A 19-Oct-19 A	31-Dec-19 31-Dec-19 31-Dec-19 31-Dec-19 21-Dec-19 08-Jan-20 08-Jan-20 15-Jan-20 14-Dec-19 08-Jan-20 21-Dec-19 22-Dec-19 23-Dar-20 23-Dar-20 23-Dar-20 24-Dar-20 25-Dar-20 28-Jan-20 28-Jan-20	248 248 248 248 248 242 244 236 227 248 227 227 227 227		31-Dec-10	28-Jan-20 ◆	
KLH Bridge - KLH.3430 KLH Bridge - KLH.3500 KLH Bridge - Z2.KLH.1500 Z2.KLH.1750 Z2.KLH.1760 Z2.KLH.1770 Bridge Road Z2.KLH.2040 Signalized Ju Kau Lung Hang KLH Bridge - Z2.KLH.1032 Z3.KLH.1032 Z3.K	Deck 1 Deck 3 Deck 3 - Planting East Ramp East Ramp - Planting Staircase S1 S1 - Roof steel frame installation S1 - Corrugated steel roof S1 - Lighting & finishes works Work Landscape work of KLHVB Installation of Trafic Signal Poles at TWSR-W N/B (KLHVB) Ducting & cable draw rectification (KLHVB) PCCW cable installation & connection (KLHVB) PCCW cable installation complete (KLHVB) Installation of Trafic Signal Poles at TWSR-W N/B (KLHVB) Ducting & cable draw rectification (KLHVB) PCCW cable installation & connection (KLHVB) PCCW cable installation complete (KLHVB) Trafic Signal hstallation complete (KLHVB) Trafic Signal hstallation complete (KLHVB) Trafic Signal hstallation complete (KLHVB) POOTOPICIDE Turction en Footbridge FL Highway N/B Side Section VO11 - slope improvement work 7925 to 8700) truction Wo Hop Shek Bridge Complete	0% 0% 0% 0% 0% 0% 0% 0% 0% 0% 0% 0% 0% 0	34 34 34 34 10 18 12 12 46 46 21 0 25 to 8100	34 34 34 41 18 12 12 164 21 164 21 21 21 21 21 21 21 21 21 21 21 21 21	20-Nov-19 20-Nov-19 20-Nov-19 20-Nov-19 11-Sep-19 A 02-Dec-19 23-Dec-19 23-Dec-19 23-Dec-19 23-Apr-19 A 23-Apr-19 A 19-Oct-19 A 19-Oct-19 A 19-Oct-19 A 19-Oct-19 A 19-Oct-19 A	31-Dec-19 31-Dec-19 31-Dec-19 31-Dec-19 21-Dec-19 08-Jan-20 08-Jan-20 15-Jan-20 14-Dec-19 28-Jan-20 28-Jan-20 14-Jan-20	248 248 248 248 242 2436 227 248 236 227 236 227 236 227 236 237 237		31-Dec-19		
KLH Bridge - KLH.3430 KLH Bridge - KLH.3500 KLH Bridge - Z2.KLH.1500 Z2.KLH.1750 Z2.KLH.1760 Z2.KLH.1770 Bridge Road Z2.KLH.2040 Signalized Ju Kau Lung Hang KLH Bridge - Z2.KLH.1032 Z3.KLH.1032 Z3.K	Deck 1 Deck 3 Deck 3 - Planting East Ramp East Ramp - Planting Staircase S1 S1 - Roof steel frame installation S1 - Corrugated steel roof S1 - Handrail S1 - Lighting & finishes works Work Landscape work of KLHVB Inction Vehicular Bridge West Ramp Installation of Trafic Signal Poles at TWSR-W N/B (KLHVB) Ducting & cable draw rectification (KLHVB) PCCW cable installation & connection (KLHVB) PCCW cable installation complete (KLHVB) Trafic Signal hstallation complete (KLHVB) Trafic Signal hstallation complete (KLHVB) VOI1 - slope improvement work 7925 to 8700) truction shek Pedstrian & Cycle Bridge	0% 0% 0% 0% 0% 0% 0% 0% 0% 0% 0% 0% 0% 0	34 34 34 34 10 18 12 12 46 46 21 0 25 to 8100	34 34 34 41 18 12 12 164 21 164 21 21 21 21 21 21 21 21 21 21 21 21 21	20-Nov-19 20-Nov-19 20-Nov-19 20-Nov-19 11-Sep-19 A 02-Dec-19 23-Dec-19 23-Dec-19 23-Dec-19 23-Apr-19 A 23-Apr-19 A 19-Oct-19 A 19-Oct-19 A 19-Oct-19 A 19-Oct-19 A 19-Oct-19 A	31-Dec-19 31-Dec-19 31-Dec-19 31-Dec-19 21-Dec-19 08-Jan-20 08-Jan-20 15-Jan-20 14-Dec-19 28-Jan-20 28-Jan-20 14-Jan-20	248 248 248 248 242 2436 227 248 236 227 236 227 236 227 236 237 237		31-Dec-19	28-Jan-20 ◆	

		Dur.% Complete	Rem. Duration	Original Duration	Start	Finish	Total Float	2019 2020
							1 loat	Nov Dec Jan Fe
	nal Retaining Wall in Zone 4 Near at	Grade Cycle	Track and F	ootpath	at WHS Brid	lge		
Cycle Track WHS1560	Retaining Wall construction	0%	34	24	14-Nov-19 A	31-Dec-19	101	
WHS1570	Concrete Footing for railing	0%	10	10	02-Jan-20	13-Jan-20	101	
WHS1580	Concrete Footing for Expressway boundary fence	0%	10	10	14-Jan-20	24-Jan-20	101	
WHS1590	300 U-channel	0%	12	12	28-Jan-20	10-Feb-20	149	
WHS1600	backfill	0%	3	3	11-Feb-20	13-Feb-20	149	
WHS1610	Cycle Track sub-base & wearing course	0%	6	6	14-Feb-20	20-Feb-20	149	
Footpath								
WHS2150	Concrete Footing for railing	0%	15	15	28-Jan-20	13-Feb-20	101	
WHS2160	Concrete Footing for Expressway boundary fence	0%	15	15	14-Feb-20	02-Mar-20	101	 <u> </u>
WSR-West C	Construction							
Drainage & Roa								
	L Highway N/B Side Section							
RDZ41180	TWSR -W Road Works rectification	0%	18	18	20-Nov-19	10-Dec-19	264	
ther Works								
TCSS Works								
	struction Works							
TCSS0180	Sign Gantry Factory production - FVMS1 (Deleted)	0%	0	0	20-Nov-19	20-Nov-19	282	 ·····
Civil Provision	n for TCSS Works							
TCSS2150	M12 for CCTV	0%	14	14	02-Jan-20*	17-Jan-20	234	
TCSS2160	P51 for VSLS	0%	14	14	02-Dec-19*	17-Dec-19	168	
TCSS2170	P52 for VSLS	0%	14	14	02-Dec-19*	17-Dec-19	168	
								 ······
TCSS2210	Pillar box, isolator & associated duct work - PL207 for G34 & G35	0%	30	30	18-Dec-19*	24-Jan-20	168	
TCSS2230	Pillar box, isolator & associated duct work - PL251 for G51	0%	30	30	28-Jan-20	02-Mar-20	168	
DS50								
TCSS1850	Sign Gantry Erection - DS50 (Z4) (Deleted by Verbal instruction, VO is pending)	0%	0	0	20-Nov-19	20-Nov-19	282	1
TCSS Hub Roo	om							
TCSS1920	TCSS Hub Room BS provision	24.44%	34	45	29-Oct-19A	31-Dec-19	248	
VO190 - Irrigatio	on System near Ho Ka Yuen Footbrid	ge			·			
VO190 - Irrigat	tion System near Ho Ka Yuen Foot	bridge						
IS160	Irrigation system installation near Ho Ka Yuen Footbridge	73.91%	6	23	04-Sep-19 A	26-Nov-19	276	
_andscape Soft	work							
Landscape Wo							_	
Z4.LW.1000	Landscape soft work Zone4	73.91%	6	23	04-Sep-19 A	26-Nov-19	276	
Establishment V								
Establishment							-	
Establishment Z3.EW.1000	Establishment work Zone4	13.15%	317	365	02-Oct-19A	01-Oct-20	0	
Establishment Z3.EW.1000 VO Relocation o	Establishment work Zone4 of Traffic Sign at Pak Wo Road & Joo	key Club Ro	ad	365	02-Oct-19A	01-Oct-20	0	
Establishment Z3.EW.1000 VO Relocation of VO Relocation	Establishment work Zone4 of Traffic Sign at Pak Wo Road & Joo of Traffic Sign at Pak Wo Road &	key Club Ro Jockey Clul	ad <mark>o Road</mark>					
Establishment Z3.EW.1000 VO Relocation of VO Relocation TS01030	Establishment work Zone4 of Traffic Sign at Pak Wo Road & Joc of Traffic Sign at Pak Wo Road & TTA submission & approval	key Club Ro Jockey Clul ^{0%}	o <mark>ad</mark> D Road 40	34	02-Sep-19 A	08-Jan-20	125	
Establishment ^{Z3.EW.1000} /O Relocation of VO Relocation	Establishment work Zone4 of Traffic Sign at Pak Wo Road & Joo of Traffic Sign at Pak Wo Road &	key Club Ro Jockey Clul	ad <mark>o Road</mark>					
Establishment Z3.EW.1000 /O Relocation of VO Relocation TS01030	Establishment work Zone4 of Traffic Sign at Pak Wo Road & Joc of Traffic Sign at Pak Wo Road & TTA submission & approval	key Club Ro Jockey Clul ^{0%}	o <mark>ad</mark> D Road 40	34	02-Sep-19 A	08-Jan-20	125	
Establishment Z3.EW.1000 /O Relocation of VO Relocation TS01030 TS01040	Establishment work Zone4 of Traffic Sign at Pak Wo Road & Joo of Traffic Sign at Pak Wo Road & TTA submission & approval TTA	key Club Ro Jockey Clul 0%	ad D Road 40 2	34 2	02-Sep-19 A 09-Jan-20	08-Jan-20 10-Jan-20	125	
Establishment Z3.EW.1000 /O Relocation of VO Relocation TS01030 TS01040 TS01050	Establishment work Zone4 of Traffic Sign at Pak Wo Road & Joo of Traffic Sign at Pak Wo Road & TTA submission & approval TTA Sheet piling & excavation	key Club Ro Jockey Clul 0% 0%	2 Road 40 2 18	34 2 18	02-Sep-19 A 09-Jan-20 11-Jan-20	08-Jan-20 10-Jan-20 03-Feb-20	125 125 125	
Establishment Z3.EW.1000 /O Relocation of VO Relocation TS01030 TS01040 TS01050 TS01060	Establishment work Zone4 of Traffic Sign at Pak Wo Road & Joo of Traffic Sign at Pak Wo Road & TTA submission & approval TTA Sheet piling & excavation Footing (FL02, ADS 52)	ckey Club Ro Jockey Clul 0% 0% 0%	ad 2 Road 40 2 18 45	34 2 18 45	02-Sep-19 A 09-Jan-20 11-Jan-20 04-Feb-20	08-Jan-20 10-Jan-20 03-Feb-20 26-Mar-20	125 125 125 125 125	
Establishment Z3.EW.1000 /O Relocation of VO Relocation TS01030 TS01040 TS01050 TS01060 TS1160	Establishment work Zone4 of Traffic Sign at Pak Wo Road & Joo of Traffic Sign at Pak Wo Road & TTA submission & approval TTA Sheet piling & excavation Footing (FL02, ADS 52) XP application period - Jockey Club Road	key Club Ro Jockey Clul 0% 0% 0% 62.04%	ad D Road 40 2 18 45 41	34 2 18 45 108	02-Sep-19 A 09-Jan-20 11-Jan-20 04-Feb-20 08-Aug-19 A	08-Jan-20 10-Jan-20 03-Feb-20 26-Mar-20 30-Dec-19	125 125 125 125 125 125 125	
Establishment Z3.EW.1000 /O Relocation of VO Relocation TS01030 TS01040 TS01050 TS01060 TS1160 TS1180 TS1190	Establishment work Zone4 of Traffic Sign at Pak Wo Road & Joo of Traffic Sign at Pak Wo Road & TTA submission & approval TTA Sheet piling & excavation Footing (FL02, ADS 52) XP application period - Jockey Club Road TTA Sheet piling & excavation	key Club Ro Jockey Clul 0% 0% 0% 62.04% 0%	ad 2 Road 40 2 18 45 41 2 18 18	34 2 18 45 108 2 18	02-Sep-19 A 09-Jan-20 11-Jan-20 04-Feb-20 08-Aug-19 A 31-Dec-19 03-Jan-20	08-Jan-20 10-Jan-20 03-Feb-20 26-Mar-20 30-Dec-19 02-Jan-20 23-Jan-20	125 125 125 125 125 164 132 132	
Establishment Z3.EW.1000 VO Relocation of VO Relocation TS01030 TS01040 TS01050 TS01060 TS1160 TS1180 TS1190 TS1200	Establishment work Zone4 of Traffic Sign at Pak Wo Road & Joc of Traffic Sign at Pak Wo Road & TTA submission & approval TTA Sheet piling & excavation Footing (FL02, ADS 52) XP application period - Jockey Club Road TTA Sheet piling & excavation Footing (DS53, FL01)	key Club Ro Jockey Clul 0% 0% 0% 62.04% 0% 0%	ad 2 Road 40 2 18 45 41 2	34 2 18 45 108 2	02-Sep-19 A 09-Jan-20 11-Jan-20 04-Feb-20 08-Aug-19 A 31-Dec-19	08-Jan-20 10-Jan-20 03-Feb-20 26-Mar-20 30-Dec-19 02-Jan-20	125 125 125 125 125 125 164 132	
Establishment Z3.EW.1000 /O Relocation of VO Relocation TS01030 TS01040 TS01050 TS01060 TS1160 TS1180 TS1190 TS1200 Ducting Works i	Establishment work Zone4 of Traffic Sign at Pak Wo Road & Joo of Traffic Sign at Pak Wo Road & TTA submission & approval TTA Sheet piling & excavation Footing (FL02, ADS 52) XP application period - Jockey Club Road TTA Sheet piling & excavation Footing (DS53, FL01) Traffic Signalized Junction at Pak	key Club Ro Jockey Clul 0% 0% 0% 62.04% 0% 0%	ad 2 Road 40 2 18 45 41 2 18 18	34 2 18 45 108 2 18	02-Sep-19 A 09-Jan-20 11-Jan-20 04-Feb-20 08-Aug-19 A 31-Dec-19 03-Jan-20	08-Jan-20 10-Jan-20 03-Feb-20 26-Mar-20 30-Dec-19 02-Jan-20 23-Jan-20	125 125 125 125 125 164 132 132	
Establishment Z3.EW.1000 /O Relocation of VO Relocation TS01030 TS01040 TS01050 TS01060 TS1160 TS1180 TS1180 TS1190 TS1200 Ducting Works i WHS Interchar	Establishment work Zone4 of Traffic Sign at Pak Wo Road & Joc of Traffic Sign at Pak Wo Road & TTA submission & approval TTA Sheet piling & excavation Footing (FL02, ADS 52) XP application period - Jockey Club Road TTA Sheet piling & excavation Footing (DS53, FL01) n Traffic Signalized Junction at Pak	key Club Ro Jockey Clul 0% 0% 0% 62.04% 0% 0% 0%	ad 2 Road 40 2 18 45 41 2 18 45 41 2 18 45	34 2 18 45 108 2 18 45	02-Sep-19 A 09-Jan-20 11-Jan-20 04-Feb-20 08-Aug-19 A 31-Dec-19 03-Jan-20 24-Jan-20	08-Jan-20 10-Jan-20 03-Feb-20 26-Mar-20 30-Dec-19 02-Jan-20 23-Jan-20 18-Mar-20	125 125 125 125 125 164 132 132 132	
Establishment Z3.EW.1000 /O Relocation of VO Relocation TS01030 TS01040 TS01050 TS01060 TS1160 TS1180 TS1190 TS1200 Ducting Works i WHS Interchar TSJ01050	Establishment work Zone4 of Traffic Sign at Pak Wo Road & Joo of Traffic Sign at Pak Wo Road & TTA submission & approval TTA Sheet piling & excavation Footing (FL02, ADS 52) XP application period - Jockey Club Road TTA Sheet piling & excavation Footing (DS53, FL01) Traffic Signalized Junction at Pak DuctLaying (Road Crossing) - Pak Wo Road	key Club Ro Jockey Clul 0% 0% 0% 62.04% 0% 0%	ad 2 Road 40 2 18 45 41 2 18 18	34 2 18 45 108 2 18	02-Sep-19 A 09-Jan-20 11-Jan-20 04-Feb-20 08-Aug-19 A 31-Dec-19 03-Jan-20	08-Jan-20 10-Jan-20 03-Feb-20 26-Mar-20 30-Dec-19 02-Jan-20 23-Jan-20	125 125 125 125 125 164 132 132	
Establishment Z3.EW.1000 /O Relocation of VO Relocation TS01030 TS01040 TS01050 TS01060 TS1160 TS1180 TS1190 TS1200 Ducting Works i WHS Interchar TSJ01050 Pak Wo Road	Establishment work Zone4 of Traffic Sign at Pak Wo Road & Joc of Traffic Sign at Pak Wo Road & TTA submission & approval TTA Sheet piling & excavation Footing (FL02, ADS 52) XP application period - Jockey Club Road TTA Sheet piling & excavation Footing (DS53, FL01) Traffic Signalized Junction at Pak Duct Laying (Road Crossing) - Pak Wo Road and Jockey Club Road Junction	key Club Ro Jockey Clul 0% 0% 0% 62.04% 62.04% 0% 0% 0%	ad 2 Road 40 2 18 45 41 2 18 45 41 2 18 45 41 2 18 45 41 2 18 45 41 2 18 45 41 45 41 45 41 45 41 45 41 42 42 42 42 42 42 42 42 42 42	34 2 18 45 108 2 18 45 45	02-Sep-19 A 09-Jan-20 11-Jan-20 04-Feb-20 08-Aug-19 A 31-Dec-19 03-Jan-20 24-Jan-20 17-Sep-19 A	08-Jan-20 10-Jan-20 03-Feb-20 26-Mar-20 30-Dec-19 02-Jan-20 23-Jan-20 18-Mar-20	125 125 125 125 125 164 132 132 132 240	
Establishment Z3.EW.1000 VO Relocation of VO Relocation TS01030 TS01040 TS01050 TS01060 TS1160 TS1180 TS1180 TS1190 TS1200 Ducting Works i WHS Interchar TSJ01050 Pak Wo Road TSJ01260	Establishment work Zone4 of Traffic Sign at Pak Wo Road & Joc of Traffic Sign at Pak Wo Road & TTA submission & approval TTA Sheet piling & excavation Footing (FL02, ADS 52) XP application period - Jockey Club Road TTA Sheet piling & excavation Footing (DS53, FL01) n Traffic Signalized Junction at Pak nge DuctLaying (Road Crossing) - Pak Wo Road and Jockey Club Road Junction Existing MJ modified by HyD structure	Skey Club Ro Jockey Clul 0% <td>ad 5 Road 40 2 18 45 41 2 18 45 41 42 42 40</td> <td>34 2 18 45 108 2 18 45 45 46 61</td> <td>02-Sep-19 A 09-Jan-20 11-Jan-20 04-Feb-20 08-Aug-19 A 31-Dec-19 03-Jan-20 24-Jan-20 17-Sep-19 A</td> <td>08-Jan-20 10-Jan-20 10-Jan-20 26-Mar-20 26-Mar-20 20-Dec-19 02-Jan-20 23-Jan-20 18-Mar-20 10-Jan-20 08-Jan-20</td> <td>125 125 125 125 125 125 164 132 132 132 132 240</td> <td></td>	ad 5 Road 40 2 18 45 41 2 18 45 41 42 42 40	34 2 18 45 108 2 18 45 45 46 61	02-Sep-19 A 09-Jan-20 11-Jan-20 04-Feb-20 08-Aug-19 A 31-Dec-19 03-Jan-20 24-Jan-20 17-Sep-19 A	08-Jan-20 10-Jan-20 10-Jan-20 26-Mar-20 26-Mar-20 20-Dec-19 02-Jan-20 23-Jan-20 18-Mar-20 10-Jan-20 08-Jan-20	125 125 125 125 125 125 164 132 132 132 132 240	
Establishment Z3.EW.1000 VO Relocation of VO Relocation TS01030 TS01040 TS01050 TS01060 TS1160 TS1180 TS1180 TS1190 TS1200 Ducting Works i WHS Interchar TSJ01050 Pak Wo Road TSJ01270	Establishment work Zone4 of Traffic Sign at Pak Wo Road & Joc of Traffic Sign at Pak Wo Road & TTA submission & approval TTA Sheet piling & excavation Footing (FL02, ADS 52) XP application period - Jockey Club Road TTA Sheet piling & excavation Footing (DS53, FL01) n Traffic Signalized Junction at Pak nge DuctLaying (Road Crossing) - Pak Wo Road and Jockey Club Road Junction Existing MJ modified by HyD structure Road Construction & reinstatement (new 2nd stage after MJ modification by HyD)	Key Club Ro Jockey Clul 0% 34.43% 0%	ad 2 Road 40 2 18 45 41 2 18 45 41 2 18 45 41 2 18 45 41 2 18 45 41 2 18 45 41 45 41 45 41 45 41 45 41 42 42 42 42 42 42 42 42 42 42	34 2 18 45 108 2 18 45 45	02-Sep-19 A 09-Jan-20 11-Jan-20 04-Feb-20 08-Aug-19 A 31-Dec-19 03-Jan-20 24-Jan-20 17-Sep-19 A	08-Jan-20 10-Jan-20 03-Feb-20 26-Mar-20 30-Dec-19 02-Jan-20 23-Jan-20 18-Mar-20	125 125 125 125 125 164 132 132 132 240	
Establishment Z3.EW.1000 /O Relocation of VO Relocation TS01030 TS01040 TS01050 TS01060 TS1160 TS1180 TS1180 TS1190 TS1200 Ducting Works i WHS Interchar TSJ01050 Pak Wo Road TSJ01270	Establishment work Zone4 of Traffic Sign at Pak Wo Road & Joc of Traffic Sign at Pak Wo Road & TTA submission & approval TTA Sheet piling & excavation Footing (FL02, ADS 52) XP application period - Jockey Club Road TTA Sheet piling & excavation Footing (DS53, FL01) n Traffic Signalized Junction at Pak Oge Duct Laying (Road Crossing) - Pak Wo Road and Jockey Club Road Junction Existing MJ modified by HyD structure Road Construction & reinstatement (new 2nd	Key Club Ro Jockey Clul 0% 34.43% 0%	ad 5 Road 40 2 18 45 41 2 18 45 41 42 42 40	34 2 18 45 108 2 18 45 45 46 61	02-Sep-19 A 09-Jan-20 11-Jan-20 04-Feb-20 08-Aug-19 A 31-Dec-19 03-Jan-20 24-Jan-20 17-Sep-19 A	08-Jan-20 10-Jan-20 10-Jan-20 26-Mar-20 26-Mar-20 20-Dec-19 02-Jan-20 23-Jan-20 18-Mar-20 10-Jan-20 08-Jan-20 08-Jan-20	125 125 125 125 125 125 164 132 132 132 132 240	

APPENDIX C IMPLEMENTATION SCHEDULE OF ENVIRONMENTAL MITIGATION MEASURES (EMIS)

Appendix C - Implementation Schedule of Environmental Mitigation Measures (EMIS)

Air Quality – Schedule of Recommended Mitigation Measures

Impact	Mitigation Measures	Timing	Implementation Status
Air Quality during construction	Restricting heights from which materials are dropped, as far as practicable to minimize the fugitive dust arising from unloading/loading.	During construction	V
	All stockpiles of excavated materials or spoil of more than 50m ³ shall be enclosed, covered or dampened during dry or windy conditions.		@
	Effective water sprays shall be used to control potential dust emission sources such as unpaved haul roads and active construction areas.		@
	All spraying of materials and surfaces shall avoid excessive water usage.		V
	Vehicles that have the potential to create dust while transporting materials shall be covered, with the cover properly secured and extended over the edges of the side and tail boards.		V
	Materials shall be dampened, if necessary, before transportation.		V
	Travelling speeds shall be controlled to reduce traffic induced dust dispersion and re-suspension within the site from the operating haul trucks.		V
	Vehicle washing facilities shall be provided to minimize the quantity of material deposited on public roads.		V

Noise – Schedule of Recommended Mitigation Measures

Impact	Mitigation Measures	Timing	Implementation Status
Noise during construction	Use of silenced plant or plant equipped with mufflers or dampers in substitute of ordinary plant.	During construction	V
	Reduce the number of equipment and their percentage on-time.		V
	3.5 m and 5.5 m high temporary noise barrier at culvert construction work area (Figure 2a of the Environmental Permit).		V*
	3 m high temporary noise barrier along the northern edge of Bridge 12 at ground level (Figure 2b of the Environmental Permit).		V*
	2 m high temporary noise barrier along the northern edge of Bridge 12 at bridge level (Figure 2b of the Environmental Permit).		V*
	2.5 m high temporary noise barrier along Tai Wo Service Road West (Figure 2c of the Environmental Permit).		V*
	3.5m and 7m high temporary noise barrier along Tai Wo Services Road West near Tai Hang (Figure 2c of the Environmental Permit).		V*
	7 m high temporary noise barrier along Tai Wo Service Road West near Tai Wo Footbridge work area (Figure 2d of the Environmental Permit).		V*
	7 m high temporary noise barrier near Kiu Tau Footbridge work area (Figure 2d of the Environmental Permit).		V*
	2.5 m high temporary noise barrier near river diversion work area (Figure 2e of the Environmental Permit).		V*
Noise during operation	Various type of barriers of varying heights as shown in Figures 4a to 4e – Layout of Noise Barriers of the Environmental Permit	Review of required noise barrier layout during the design stage	V*

* Permanent noise barriers have been erected.

Water Quality – Schedule of Recommended Mitigation Measures

Impact	Mitigation Measures	Timing	Implementation Status
Impact Water quality during construction	 Demolition and reconstruction of bridges Prevent off-site migration through use of sheet piles. Minimise duration of works as far as practical. All sewer and drainage connections should be sealed to prevent debris, soil, sand, etc, from entering public sewers/drains. Site surface runoff should be settled to remove sand/silt before it is discharged into the existing storm drains. Road Widening Works, Earthworks and Culvert Extension Works Wastewater generated from any concrete batching washdown of equipment or similar activities should be discharged into foul sewers, after the removal of settable solids, and pH adjustment as necessary. All sewage discharges from the study area should meet the TM standards and approval from EPD through the licensing process is required. Sand traps, oil interceptors and other pollution prevention installations should be provided, properly cleaned and maintained. Runoff from exposed working areas, unfinished slopes and from unlined temporary channels should be directed to stilling basins and/or silt traps before discharging to the drainage outfalls. 	During construction	Implementation Status V @
	 Regular inspections of stilling basins and/or silt traps are required to ensure that sediment is not conveyed into the existing drainage system. Open stockpiles should be covered with a tarpaulin cover. During the wet season, any exposed top soils should be covered with a tarpaulin, shotcreted or hydroseeded. Sand and silt from wash-water from vehicle washing should be settled out before discharging into storm drains. Fuels should be stored in bunded areas such that spillage can be easily collected. 		

Waste – Schedule of Recommended Mitigation Measures

Impact	Mitigation Measures	Timing	Implementation Status
Waste management during construction	 General Waste Transport of wastes off site as soon as possible. Maintenance of accurate waste records. Minimisation of waste generation for disposal (via reduction/recycling/re-use). No on-site burning will be permitted. Use of re-useable metal hoardings/signboards. 	During construction	V
	 Vegetation from site clearance Segregation of materials to facilitate disposal. Mulching to reduce bulk and where possible review opportunities for the possible beneficial use within landscaping areas. 		V
	Demolition Wastes - Segregation of materials to facilitate disposal Appropriate stockpile management.		V
	 Excavated Materials Segregation of materials to facilitate disposal / reuse. Appropriate stockpile management. Re-use of excavated material on or off site (where possible). Special handling and disposal procedures in the event that contaminated materials are excavated. 		V
	 Construction Wastes Segregation of materials to facilitate recycling/reuse (within designated area in appropriate containers/stockpiles). Appropriate stockpile management. Planning to reduce over ordering and waste generation. Recycling and re-use of materials where possible (e.g. metal, wood from formwork) For material which cannot be re-used/recycled, collection should be carried out by an approved waste contractor for landfill disposal. 		V
	 Bentonite Slurries Bentonite slurries should be reused as far as possible. Disposal in accordance with Practice Note For Professional Persons ProPECC PN 1/94. 		#

 Chemical Wastes Storage within locked, covered and bunded area. The storage area shall not be located adjacent to sensitive receivers e.g. drains. Minimise waste production and recycle oils/solvents where possible. A spill response procedure shall be in place and absorption material available for minor spillages. Use appropriate and labelled containers. Educate site workers on site cleanliness/waste management procedures. If chemical wastes are to be generated, the contractor must register with EPD as a chemical waste shall be collected by a licensed chemical waste collector. 	V
 Municipal Wastes Waste shall be stored within a temporary refuse collection facility, in appropriate containers prior to collection and disposal. Regular, daily collections are required by an approved waste collector. 	V

Ecology – Schedule of Recommended Mitigation Measures

Impact	Mitigation Measures	Timing	Implementation Status
Ecology during construction	 Accurate Delineation of Works Area Boundaries of proposed works areas shall be clearly identified and separated from external areas by a physical barrier to prevent encroachment of adjacent habitats. Individual trees which fall within the works areas but which work plans do not require removal are to be retained and fenced off to maximize protection. 	During construction	V
	 Vegetation Clearance No fires shall be lit within the works area for the purpose of burning cleared vegetation. The Contractor shall give consideration to mulching the cleared vegetation for recycling within the works area / adjacent land. 		V
	 Dust generation There are a number of measures which shall be taken as specified in the Air Pollution Control (Construction Dust) Regulation on 'Dust Control Requirements, including the following key measures to be applied during construction: Vehicle washing facilities to be provided at every discernible or designated vehicle exit point; All temporary site access roads shall be sprayed with water to suppress dust as necessary; All dusty materials should be sprayed with water immediately prior to any handling; and All debris should be covered entirely by impervious sheeting or stored in a sheltered debris collection area. 		V
	 Surface Run-off In general, mitigation measures shall be in accordance with ProPECC PN1/94 on 'Construction Site Drainage'. Key measures include: Bund and cover stock piles to avoid run-off; Channel any run-off through a system of oil, grease and sediment / silt traps and reuse water on site where ever practical; All vehicle maintenance to be undertaken within a bunded area; and Maximise vegetation retention on-site to maximise absorption (minimise transport). 		V

Landscape and Visual Impact – Schedule of Recommended Mitigation Measures

Impact	Mitigation Measures	Timing	Responsibility
Landscape & Visual during construction	 Preservation of Existing Vegetation Trees identified for retention within the project limit would be protected during the works; The tree transplanting and planting works shall be implemented by approved Landscape Contractors. 	During construction	V
	 Temporary Works Areas Where feasible the works areas would be screened using hoarding and existing vegetation would be retained where possible to reduce the landscape and visual impacts arising from the construction activity. The landscape of these works areas would be restored following the completion of the construction phase. 		V
	 Hoarding A hoarding would be erected where practicable in the most visually sensitive locations to screen the temporary construction works from the local VSRs. 		V
	 Top Soils The works will result in disturbance to extensive areas of topsoil. Topsoil worthy of retention should be stockpiled for use following completion of the civil engineering works. It should either be temporarily vegetated with hydroseeded grass or turned over on a regular basis. 		#
	 Protection of Important Landscape Features Important features such as temples, Island House and kilns within the study area, although remote from the proposed works retained and adequately protected. 		V

Legend:

V = implemented;

x = not implemented;

@ = partially implemented;

+ = recommended and immediately implemented during the site inspection by the Contractor;

N/A = not applicable - No such work was undertaken or no such material was used on site;

= to be implemented.

APPENDIX D SUMMARY OF ACTION AND LIMIT LEVELS

Appendix D - Summary of Action and Limit Levels

Table 1 –	Action	and	l imit	l evels	for	1-hour	TSP
	ACTION	anu		LEVEIS	101	1-nour	101

Location	Action Level	Limit Level
AM2	317.8 μg/m3	500 μg/m3

Table 2 – Action and Limit Levels for 24-hour TSP

Location	Action Level	Limit Level
AM2	200.7 μg/m3	260 μg/m3

Table 3 – Action and Limit Levels for Construction Noise (0700-1900 hrs of normal weekdays)

Location	Action Level	Limit Level
M2	When one documented	75 dB(A)
	complaint, related to 0700 -	
	1900 hours on normal	
M3*	weekdays, is received	65/70 dB(A)
	from any one of the sensitive	
	receivers	

*Daytime noise Limit Level of 70 dB(A) applies to education institutions, while 65dB(A) applies during school examination period

APPENDIX E CALIBRATION CERTIFICATES OF MONITORING EQUIPMENTS



RECALIBRATION DUE DATE:

June 6, 2020

Certificate of Calibration

			Calibration	Certificati	ion Informat	tion		
Cal. Date:	June 6, 20	19		meter S/N:			205	°K
Operator:	Jim Tisch					Ta: 295		
Calibration		TE-5025A	Cali	brator S/N:	0000	Pa:	748.0	mm Hg
canoration	WOULT #.	TE-SUZSA	Calif	prator S/N:	0988			
		Vol. Init	Vol. Final	ΔVol.	ΔTime	ΔΡ	ΔΗ	1
	Run	(m3)	(m3)	(m3)	(min)	(mm Hg)	(in H2O)	
	1	1	2	1		3.2		
	2	3	4	1	0.9680	6.3	4.00	
	3	5	6	1	0.8680	7.8	5.00	
	4	7	8	1	0.8250	8.7	5.50	
	5	9	10	1	0.6800	12.6		
			D	ata Tabula	tion			
			r					
	Vstd	Qstd	√∆H(<u>Pa</u> Pstd)(<u>Tstd</u>) Ta)		Qa	√∆H(Ta/Pa)	
	(m3)	(x-axis)	(y-axi	s)	Va	(x-axis)	(y-axis)	
	0.9900 0.7258 1.4101)1	0.9957	0.7300	0.8881		
	0.9859	59 1.0185 1.9943 0.	and the second		0.9916		1.2560	
	0.9839	1.1335	2.229	6	0.9896	1.1401	1.4042	
	0.9827	1.1911	2.338		0.9884	1.1980	1.4728	
	0.9775	1.4375	2.820		0.9832	1.4458	1.7762	
	0070	m=	1.983			m= 1.24207		
	QSTD	b=	-0.025		QA [b=	-0.01633	
l		r=	0.9999	96		r=	0.99996	
				Calculation	าร			
	and so that is not set of the set	and the second se	/Pstd)(Tstd/Ta)) [Va= /	∆Vol((Pa-∆P	P)/Pa) 🥢	A DI
	Qstd=	/std/∆Time			the second se	/a/∆Time	Ve.	JFY.
ļ			For subseque	ent flow rat	e calculation	s:		
	Qstd=	1/m((√∆H(-	Pa Pstd (<u>Tstd</u>))-b)	Qa=	1/m ((√∆H	(Ta/Pa))-b)	
		Conditions					· · ·	
Tstd:	298.15 •	and the state of t		Г		RECAL	IBRATION	
Pstd:		nm Hg		ľ				
H: calibrato		ey or reading (in	1120)		US EPA recor	nmends an	nual recalibration	n per 1998
P: rootsmet	er manomer	er reading (in ter reading (i	H2U)				egulations Part 50	
a: actual abs	solute temp	erature (°K)	initi ng)		Appendix B	to Part 50,	Reference Metho	d for the
a: actual bar	rometric pre	essure (mm F	lg)				nded Particulate	
				1	the	Atmospher	e, 9.2.17, page 30	
: intercept								

Tisch Environmental, Inc.

145 South Miami Avenue

Village of Cleves, OH 45002

<u>www.tisch-env.com</u> TOLL FREE: (877)263-7610 FAX: (513)467-9009

AECOM

<u>Total Suspended Particulates (TSP) Sampler</u> <u>Field Calibration Report</u>

Station	Fanling Government Secondary School (AM	2) Operator:	Choi Wing Ho
Date:	03-Mar-20	Next Due Date:	03-May-20
Model No:	TE-5170	Verified Against:	O.T.S 988
Equipment No.:	A-001-74T	Expiration Date:	6-Jun-20
	A .	mbient Condition	

Temperature, Ta	294.0	Kelvin	Pressure, Pa	762.4	mmH
-----------------	-------	--------	--------------	-------	-----

Orifice Transfer Standard Information							
Equipment No.: 988 Slope, mc 1.98356 Intercept, bc -0.0259							
Last Calibration Date:	6 Jun 2019						
Next Calibration Date:	6 Jun 2020	mc x Qstd + bc = [H x (Pa/760) x (298/Ta)] ^{1/2}					

		Calibration of	TSP Sampler		
Calibration Point	H in. of water	[H x (Pa/760) x (298/Ta)] ^{1/2}	Qstd (m ³ /min) X - axis	W in. of oil	$\begin{bmatrix} \Delta W \ x \ (Pa/760) \ x \ (298/Ta) \end{bmatrix}^{1/2} \\ Y-axis$
1	7.0	2.67	1.36	5.4	2.34
2	5.4	2.34	1.19	4.2	2.07
3	4.3	2.09	1.07	3.1	1.78
4	3.5	1.89	0.96	2.4	1.56
5	2.3	1.53	0.78	1.5	1.23
y Linear Regr	ession of Y on X				
Slope, mw =	1.9557		Intercept, bw =		-0.3005
Correlation Coefficient* =		0.9982			

Set Point Calculation

From the TSP Field Calibration Curve, take $Qstd = 1.21 \text{ m}^3/\text{min}$ (43 CFM)

From the Regression Equation, the "Y" value according to

m x Qstd + b = $[W x (Pa/760) x (298/Ta)]^{1/2}$

Therefore, Set Point W =
$$(m x \text{ Qstd} + b)^2 x (760 / Pa) x (Ta / 298) =$$

*If Correlation Coefficient < 0.990, check and recalibrate again.

Remarks	;
---------	---

OC Reviewer	615	CMAN	Signature:	RI	Date: 03 /2	12020
QUINEVIEWEL.			Signature.	-1	Date: V > / S	1 www

4.20

EQUIPMENT CALIBRATION RECORD

Туре:	Laser Dust Monitor
Manufacturer/Brand:	SIBATA
Model No.:	LD-3
Equipment No.:	A.005.07a
Sensitivity Adjustment Scale Setting:	557 CPM

Operator:

Mike Shek (MSKM)

Standard Equipment

Equipment:	Rupprecht	& Patashnick TEOM®				
Venue:	Cyberport (Pui Ying Secondary School)					
Model No.:	Series 140	OAB				
Serial No:	Control:	140AB219899803				
	Sensor:	1200C143659803	Ko:	12500		
Last Calibration Date*:	2 May 201	9				

*Remarks: Recommended interval for hardware calibration is 1 year

Calibration Result

Sensitivity Adjustment Scale Setting (Before Calibration): Sensitivity Adjustment Scale Setting (After Calibration): 557 CPM 557 CPM

Hour	Date (dd-mm-yy)	Time			bient dition	Concentration ¹ (mg/m ³)	Total Count ²	Count/ Minute ³	
					Temp (°C)	R.H. (%)	Y-axis		X-axis
1	04-05-19	09:15	-	10:15	23.7	81	0.04765	1914	31.90
2	04-05-19	10:15	-	11:15	23.7	82	0.05036	2025	33.75
3	04-05-19	11:15	-	12:15	23.8	82	0.05251	2103	35.05
4	04-05-19	12:15	-	13:15	23.8	82	0.05587	2231	37.18

Note: 1. Monitoring data was measured by Rupprecht & Patashnick TEOM®

2. Total Count was logged by Laser Dust Monitor

3. Count/minute was calculated by (Total Count/60)

By Linear Regression of Y or X Slope (K-factor):	0.0015	
Correlation coefficient:	0.9977	

Validity of Calibration Record:

4 May 2020	

Remarks:

QC Reviewer: YW Fung	Signature:	4	Date:	06 May 2019

EQUIPMENT CALIBRATION RECORD

Туре:	Laser Dust Monitor
Manufacturer/Brand:	SIBATA
Model No.:	LD-3
Equipment No.:	A.005.09a
Sensitivity Adjustment Scale Setting:	797 CPM

Operator:

Mike Shek (MSKM)

Standard Equipment

Equipment:	Rupprecht	& Patashnick TEOM®			
Venue:	Cyberport (Pui Ying Secondary School)				
Model No.:	Series 140	OAB		1/11	
Serial No:	Control:	140AB219899803			
	Sensor:	1200C143659803	Ko:	12500	
Last Calibration Date*:	2 May 201	9			

*Remarks: Recommended interval for hardware calibration is 1 year

Calibration Result

Sensitivity Adjustment Scale Setting (Before Calibration): Sensitivity Adjustment Scale Setting (After Calibration):

797	CPM
797	CPM

Hour	Date (dd-mm-yy)	٢	Гime	9	Amb Cond	bient dition	Concentration ¹ (mg/m ³)	Total Count ²	Count/ Minute ³
					Temp (°C)	R.H. (%)	Y-axis		X-axis
1	04-05-19	09:45	-	10:45	23.7	81	0.04813	1925	32.08
2	04-05-19	10:45	-	11:45	23.7	82	0.05032	2022	33.70
3	04-05-19	11:45	-	12:45	23.8	82	0.05264	2118	35.30
4	04-05-19	12:45	-	13:45	23.8	82	0.05515	2220	37.00

1. Monitoring data was measured by Rupprecht & Patashnick TEOM® Note:

2. Total Count was logged by Laser Dust Monitor

3. Count/minute was calculated by (Total Count/60)

By Linear Regression of Y or X		
Slope (K-factor):	0.0015	
Correlation coefficient:	0.9976	
Validity of Calibration Record:	4 May 2020	

Remarks:

QC Reviewer:	YW Fung	Signature:	U/	Date:	06 May 2019





CERTIFICATE OF CALIBRATION

19CA1017 01-02	Page:	1	of	2
Acoustical Calibrator (Class 1)				
B&K				
4231				
3014024 / N004.04				
~				
AECOM ASIA CO LIMITED				
 International contraction of the second s				
-				
17-Oct-2019				
21-Oct-2019				
	Acoustical Calibrator (Class 1) B & K 4231 3014024 / N004.04 - AECOM ASIA CO LIMITED - - 17-Oct-2019	Acoustical Calibrator (Class 1) B & K 4231 3014024 / N004.04 - AECOM ASIA CO LIMITED - - 17-Oct-2019	Acoustical Calibrator (Class 1) B & K 4231 3014024 / N004.04 - - AECOM ASIA CO LIMITED - - 17-Oct-2019	Acoustical Calibrator (Class 1) B & K 4231 3014024 / N004.04 - AECOM ASIA CO LIMITED - - 17-Oct-2019

Ambient conditions

Temperature:	21 ± 1 °C
Relative humidity:	55 ± 10 %
Air pressure:	1000 ± 5 hPa

Test specifications

- The Sound Calibrator has been calibrated in accordance with the requirements as specified in IEC 60942 1997 Annex B and the lab calibration procedure SMTP004-CA-156.
- 2. The calibrator was tested with its axis vertical facing downwards at the specific frequency using insert voltage technique.
- The results are rounded to the nearest 0.01 dB and 0.1 Hz and have not been corrected for variations from a reference pressure of 1013.25 hectoPascals as the maker's information indicates that the instrument is insensitive to pressure changes.

Test results

This is to certify that the sound calibrator conforms to the requirements of annex B of IEC 60942: 1997 for the conditions under which the test was performed. This does not imply that the sound calibrator meets IEC 60942 under any other conditions.

Details of the performed measurements are presented on page 2 of this certificate.



Date: 21-Oct-2019

Company Chop:



Comments: The results reported in this certificate refer to the conditon of the instrument on the date of calibration and carry no implication regarding the long-term stability of the instrument.

© Soils & Materials Engineering Co., Ltd.

Approved Signatory:

Form No.CARP156-1/Issue 1/Rev.D/01/03/2007



综合試驗有限公司 SOILS & MATERIALS ENGINEERING CO., LTD. 香港黄竹坑道37號利達中心12樓

12/F., Leader Centre, 37 Wong Chuk Hang Road, Aberdeen, Hong Kong. E-mail: smec@cigismec.com Website: www.cigismec.com Tel: (852) 2873 6860 Fax: (852) 2555 7533



CERTIFICATE OF CALIBRATION

(Continuation Page)

Certificate No.:

19CA1017 01-02

Page: 2

of

2

1, Measured Sound Pressure Level

The output Sound Pressure Level in the calibrator head was measured at the setting and frequency shown using a calibrated laboratory standard microphone and insert voltage technique. The results are given in below with the estimated uncertainties.

Frequency	Output Sound Pressure	Measured Output	Estimated Expanded
Shown	Level Setting	Sound Pressure Level	Uncertainty
Hz	dB	dB	dB
1000	94.00	94.25	0.10

2, Sound Pressure Level Stability - Short Term Fluctuations

The Short Term Fluctuations was determined by measuring the maximum and minimum of the fast weighted DC output of the B&K 2610 measuring amplifier over a 20 second time interval as required in the standard. The Short Term Fluctuation was found to be:

At 1000 Hz	STF = 0.013 dB
Estimated expanded uncertainty	0.005 dB

3, Actual Output Frequency

The determination of actual output frequency was made using a B&K 4180 microphone together with a B&K 2673 preamplifier connected to a B&K 2610 measuring amplifier. The AC output of the B&K 2610 was taken to an universal counter which was used to determine the frequency averaged over 20 second of operation as required by the standard. The actual output frequency at 1 KHz was:

At 1000 Hz	Actual Frequency = 1000 Hz	
Estimated expanded uncertainty	0.1 Hz	Coverage factor k = 2.2

4, Total Noise and Distortion

For the Total Noise and Distortion measurement, the unfiltered AC output of the B&K 2610 measuring amplifier was connected to an Agilent Type 8903 B distortion analyser. The TND result at 1 KHz was:

At 1000 Hz	TND = 0.4 %
Estimated expanded uncertainty	0.7 %

The expanded uncertainties have been calculated in accordance with the ISO Publication "Guide to the expression of uncertainty in measurement", and gives an interval estimated to have a level of confidence of 95%. A coverage factor of 2 is assumed unless explicitly stated.

	1 /	- End -	
Calibrated by:	$ \sim $	Checked by:	
	Fung Chi Yip	Shek Kwong Tat	
Date:	21-Oct-2019	Date: 21-Oct-2019	
1			

The standard(s) and equipment used in the calibration are traceable to national or international recognised standards and are calibrated on a schedule to maintain the required accuracy level.

© Soils & Materials Engineering Co., Ltd

Form No.CARP156-2/Issue 1/Rev.C/01/05/2005



综合試驗 有限公司 SOILS & MATERIALS ENGINEERING CO., LTD. 香港黄竹坑道37號利達中心12樓 12/F., Leader Centre, 37 Wong Chuk Hang Road, Aberdeen, Hong Kong. E-mail: smec@cigismec.com Website: www.cigismec.com

Tel: (852) 2873 6860 Fax: (852) 2555 7533



CERTIFICATE OF CALIBRATION

wind Level Meter (Type 1) & K 50-L 81366 <i>M.oll.ol</i> COM ASIA CO LTD -Mar-2020	B 8 499 266	crophone & K 50 65582	Preamp B & K ZC0032 17190 -
& K 50-L 81366 .COM ASIA CO LTD -Mar-2020	B 8 499 266	& K 50	B & K ZC0032
50-L 81366 X . 0 1 1 . 0 (COM ASIA CO LTD -Mar-2020	495 266	50	ZC0032
81366 N . 0 1 1 . 0 (COM ASIA CO LTD -Mar-2020	266		
N.011.0		65582	17190 -
COM ASIA CO LTD -Mar-2020	-		-
COM ASIA CO LTD -Mar-2020			
-Mar-2020			
-Mar-2020			
l in the calibration			
odel: Serial	No. Exi	pirv Date:	Traceable to:
K 4226 228844			CIGISMEC
360 33873			CEPREI
+ 1 °C			
) 	del: Serial	del: Serial No. Ex (4226 2288444 23- 360 33873 10- ± 1 °C	del: Serial No. Expiry Date: < 4226

- 1, The Sound Level Meter has been calibrated in accordance with the requirements as specified in BS 7580: Part 1: 1997 and the lab calibration procedure SMTP004-CA-152.
- 2, The electrical tests were performed using an electrical signal substituted for the microphone which was removed and replaced by an equivalent capacitance within a tolerance of ±20%.
- 3. The acoustic calibration was performed using an B&K 4226 sound calibrator and corrections was applied for the difference between the free-field and pressure responsess of the Sound Level Meter.

Test results

This is to certify that the Sound Level Meter conforms to BS 7580: Part 1: 1997 for the conditions under which the test was performed.

Details of the performed measurements are presented on page 2 of this certificate.

Actual Measurement data are documented on worksheets.

Approved Signatory:

Feng Jungi

19-Mar-2020 Company Chop:



Comments: The results reported in this certificate refer to the condition of the instrument on the date of calibration and carry no implication regarding the long-term stability of the instrument.

Date:

© Soils & Materials Engineering Co., Ltd.

Form No.CARP152-1/Issue 1/Rev.C/01/02/2007



综合試驗有限公司 SOILS & MATERIALS ENGINEERING CO., LTD. 香港黄竹坑道 3 7號利達中心 1 2樓

12/F., Leader Centre, 37 Wong Chuk Hang Road, Aberdeen, Hong Kong. E-mail: smec@cigismec.com Website: www.cigismec.com Tel: (852) 2873 6860 Fax: (852) 2555 7533



CERTIFICATE OF CALIBRATION

(Continuation Page)

Certificate No.:

20CA0318 01

Page 2

of

2

1, Electrical Tests

The electrical tests were perfomed using an equivalent capacitance substituted for the microphone. The results are given in below with test status and the estimated uncertainties. The "Pass" means the result of the test is inside the tolerances stated in the test specifications. The "-" means the result of test is outside these tolerances.

Test:	Subtest:	Status:	Expanded Uncertanity (dB)	Coverage Factor
Calf gammated uping		5		
Self-generated noise	A	Pass	0.3	
	С	Pass	0.8	
	Lin	Pass	1.6	
Linearity range for Leq	At reference range, Step 5 dB at 4 kHz	Pass	0.3	
	Reference SPL on all other ranges	Pass	0.3	
	2 dB below upper limit of each range	Pass	0.3	
	2 dB above lower limit of each range	Pass	0.3	
Linearity range for SPL	At reference range, Step 5 dB at 4 kHz	Pass	0.3	
Frequency weightings	A	Pass	0.3	
	С	Pass	0.3	
	Lin	Pass	0.3	
Time weightings	Single Burst Fast	Pass	0.3	
(and an a first a first and an	Single Burst Slow	Pass	0.3	
Peak response	Single 100µs rectangular pulse	Pass	0.3	
R.M.S. accuracy	Crest factor of 3	Pass	0.3	
Time weighting I	Single burst 5 ms at 2000 Hz	Pass	0.3	
0 0	Repeated at frequency of 100 Hz	Pass	0.3	
Time averaging	1 ms burst duty factor 1/10 ³ at 4kHz	Pass	0.3	
	1 ms burst duty factor 1/10 ⁴ at 4kHz	Pass	0.3	
Pulse range	Single burst 10 ms at 4 kHz	Pass	0.4	
Sound exposure level	Single burst 10 ms at 4 kHz	Pass	0.4	
Overload indication	SPL	Pass	0.3	
	Leq	Pass	0.4	

2, Acoustic tests

The complete sound level meter was calibrated on the reference range using a B&K 4226 acoustic calibrator with 1000Hz and SPL 94 dB. The sensitivity of the sound level meter was adjusted. The test result at 125 Hz and 8000 Hz are given in below with test status and the estimated uncertainties.

		Expanded	Coverage
Subtest	Status	Uncertanity (dB)	Factor
Weighting A at 125 Hz	Pass	0.3	
Weighting A at 8000 Hz	Pass	0.5	
	Weighting A at 125 Hz	Weighting A at 125 Hz Pass	Subtest Status Uncertanity (dB) Weighting A at 125 Hz Pass 0.3

3, Response to associated sound calibrator

N/A

The expanded uncertainties have been calculated in accordance with the ISO Publication "Guide to the expression of uncertainty in measurement", and gives an interval estimated to have a level of confidence of 95%. A coverage factor of 2 is assumed unless explicitly stated.



The standard(s) and equipment used in the calibration are traceable to national or international recognised standards and are calibrated on a schedule to maintain the required accuracy level.

© Soils & Materials Engineering Co., Ltd.

Form No CARP152-2/issue 1/Rev C/01/02/2007



综合試驗有限公司 SOILS & MATERIALS ENGINEERING CO., LTD. 香港黄竹坑道37號利達中心12樓 12/F., Leader Centre, 37 Wong Chuk Hang Road, Aberdeen, Hong Kong. E-mail: smec@cigismec.com Website: www.cigismec.com

Tel: (852) 2873 6860 Fax: (852) 2555 7533



CERTIFICATE OF CALIBRATION

Certificate No.:	19CA0912 01		Page	1	of	2
Item tested						
Description:	Sound Level Meter (T	ype 1)	Microphone			
Manufacturer:	B&K	1				
Type/Model No.:	2238	3				
Serial/Equipment No.:	2800927	,				
Adaptors used:	-	,				
Item submitted by						
Customer Name:	AECOM ASIA CO., L	TD.				
Address of Customer:	1					
Request No.:	1					
Date of receipt:	12-Sep-2019					
Date of test:	16-Sep-2019					
Date of test.						
	used in the calibrat	ion				
Reference equipment	used in the calibrat	ion Serial No.	Expiry Date:		Traceabl	e to:
Reference equipment			Expiry Date: 23-Aug-2020		Traceabl CIGISME	
Reference equipment Description: Multi function sound calibrator Signal generator	Model:	Serial No.		1800		
Reference equipment Description: Multi function sound calibrator	Model: B&K 4226	Serial No. 2288444	23-Aug-2020	×-	CIGISME	
Reference equipment Description: Multi function sound calibrator Signal generator Ambient conditions	Model: B&K 4226	Serial No. 2288444	23-Aug-2020	<i>2</i> 0	CIGISME	
Reference equipment Description: Multi function sound calibrator Signal generator	Model: B&K 4226 DS 360	Serial No. 2288444	23-Aug-2020		CIGISME	

Test specifications

- 1, The Sound Level Meter has been calibrated in accordance with the requirements as specified in BS 7580: Part 1: 1997 and the lab calibration procedure SMTP004-CA-152.
- 2, The electrical tests were performed using an electrical signal substituted for the microphone which was removed and replaced by an equivalent capacitance within a tolerance of ±20%.
- 3, The acoustic calibration was performed using an B&K 4226 sound calibrator and corrections was applied for the difference between the free-field and pressure responsess of the Sound Level Meter.

Test results

This is to certify that the Sound Level Meter conforms to BS 7580: Part 1: 1997 for the conditions under which the test was performed.

Details of the performed measurements are presented on page 2 of this certificate.

Fena Junai

Actual Measurement data are documented on worksheets

Approved Signatory:

16-Sep-2019 Company Chop:



Comments: The results reported in this certificate refer to the condition of the instrument on the date of calibration and carry no implication regarding the long term stability of the instrument.

Date:

© Soils & Materials Engineering Co., Ltd.

Form No.CARP152-1/Issue 1/Rev.C/01/02/2007



综合試驗有限公司 SOILS & MATERIALS ENGINEERING CO., LTD. 香港黄竹坑道 3 7號利達中心 1 2樓

12/F., Leader Centre, 37 Wong Chuk Hang Road, Aberdeen, Hong Kong. E-mail: smec@cigismec.com Website: www.cigismec.com Tel: (852) 2873 6860 Fax: (852) 2555 7533



2

CERTIFICATE OF CALIBRATION

(Continuation Page)

Certificate No.:

19CA0912 01

Page 2 of

1, Electrical Tests

The electrical tests were perfomed using an equivalent capacitance substituted for the microphone. The results are given in below with test status and the estimated uncertainties. The "Pass" means the result of the test is inside the tolerances stated in the test specifications. The "-" means the result of test is outside these tolerances.

		Expanded	Coverage
Subtest:	Status:	Uncertanity (dB)	Factor
A	Pass	0.3	
С	Pass	1.0	2.1
Lin	Pass	2.0	2.2
At reference range, Step 5 dB at 4 kHz	Pass	0.3	
Reference SPL on all other ranges	Pass	0.3	
2 dB below upper limit of each range	Pass	0.3	
2 dB above lower limit of each range	Pass	0.3	
At reference range , Step 5 dB at 4 kHz	Pass	0.3	
A	Pass	0.3	
С	Pass	0.3	
Lin	Pass	0.3	
Single Burst Fast	Pass	0.3	
Single Burst Slow	Pass	0.3	
Single 100µs rectangular pulse	Pass	0.3	
Crest factor of 3	Pass	0.3	
Single burst 5 ms at 2000 Hz	Pass	0.3	
Repeated at frequency of 100 Hz	Pass	0.3	
1 ms burst duty factor 1/10 ³ at 4kHz	Pass	0.3	
	Pass	0.3	
	Pass	0.4	
9	Pass	0.4	
SPL	Pass	0.3	
Leq	Pass	0.4	
	A C Lin At reference range , Step 5 dB at 4 kHz Reference SPL on all other ranges 2 dB below upper limit of each range 2 dB above lower limit of each range 2 dB above lower limit of each range At reference range , Step 5 dB at 4 kHz A C Lin Single Burst Fast Single Burst Slow Single 100µs rectangular pulse Crest factor of 3 Single burst 5 ms at 2000 Hz Repeated at frequency of 100 Hz 1 ms burst duty factor 1/10 ³ at 4kHz 1 ms burst duty factor 1/10 ⁴ at 4kHz Single burst 10 ms at 4 kHz Single burst 10 ms at 4 kHz	APassCPassLinPassAt reference range, Step 5 dB at 4 kHzPassReference SPL on all other rangesPass2 dB below upper limit of each rangePass2 dB above lower limit of each rangePass2 dB above lower limit of each rangePassAt reference range, Step 5 dB at 4 kHzPassAPassCPassLinPassSingle Burst FastPassSingle Burst SlowPassSingle Burst SlowPassSingle burst SlowPassSingle burst 5 ms at 2000 HzPassRepeated at frequency of 100 HzPass1 ms burst duty factor 1/10 ³ at 4kHzPass1 ms burst duty factor 1/10 ⁴ at 4kHzPassSingle burst 10 ms at 4 kHzPassSingle burst 10 ms at 4 kHzPassSpLPass	Subtest:Status:Uncertanity (dB)APass 0.3 CPass 1.0 LinPass 2.0 At reference range, Step 5 dB at 4 kHzPass 0.3 Reference SPL on all other rangesPass 0.3 2 dB below upper limit of each rangePass 0.3 2 dB above lower limit of each rangePass 0.3 At reference range, Step 5 dB at 4 kHzPass 0.3 At reference range, Step 5 dB at 4 kHzPass 0.3 CPass 0.3 CPass 0.3 CPass 0.3 LinPass 0.3 Single Burst FastPass 0.3 Single Burst SlowPass 0.3 Single burst SlowPass 0.3 Single burst 5 ms at 2000 HzPass 0.3 Repeated at frequency of 100 HzPass 0.3 1 ms burst duty factor $1/10^3$ at 4kHzPass 0.3 1 ms burst duty factor $1/10^4$ at 4kHzPass 0.3 Single burst 10 ms at 4 kHzPass 0.3 Single burst 10 ms at 4 kHzPass 0.4 SpLPass 0.3

2, Acoustic tests


The complete sound level meter was calibrated on the reference range using a B&K 4226 acoustic calibrator with 1000Hz and SPL 94 dB. The sensitivity of the sound level meter was adjusted. The test result at 125 Hz and 8000 Hz are given in below with test status and the estimated uncertainties.

Test:	Subtest	Status	Expanded Uncertanity (dB)	Coverage Factor
Acoustic response	Weighting A at 125 Hz	Pass	0.3	
	Weighting A at 8000 Hz	Pass	0.5	

3, Response to associated sound calibrator

N/A

The expanded uncertainties have been calculated in accordance with the ISO Publication "Guide to the expression of uncertainty in measurement", and gives an interval estimated to have a level of confidence of 95%. A coverage factor of 2 is assumed unless explicitly stated.



The standard(s) and equipment used in the calibration are traceable to national or international recognised standards and are calibrated on a schedule to maintain the required accuracy level.

© Soils & Materials Engineering Co., Ltd.

Form No.CARP152-2/Issue 1/Rev.C/01/02/2007

APPENDIX F EM&A MONITORING SCHEDULES

Contract No. HY/2012/06 Widening of Fanling Highway – Tai Hang to Wo Hop Shek Interchange Impact Monitoring and Audit Schedule for April 2020

Sunday	Monday	Tuesday	Wednesday	Thursday	Friday	Saturday
			1-Apr	2-Apr	3-Apr	4-Apr
5-Apr	6-Apr	7-Apr	8-Apr		10-Apr	11-Apr
	1-hr TSP			1-hr TSP		
	24-hr TSP			24-hr TSP		
	Noise					
		Site Audit				
12-Apr	13-Apr	14-Apr	15-Apr	16-Apr	17-Apr	18-Apr
			1-hr TSP			
			24-hr TSP			
			Noise			
		Site Audit				
19-Apr	20-Apr	21-Apr	22-Apr	23-Apr	24-Apr	25-Apr
		1-hr TSP				1-hr TSP
		24-hr TSP				24-hr TSP
		Noise				
		Site Audit				
26-Apr	27-Apr		29-Apr	30-Apr		
			1-hr TSP			
			24-hr TSP			
			Noise			
		Site Audit				

The schedule is subject to change due to unforeseeable circumstances (e.g. adverse weather, etc)

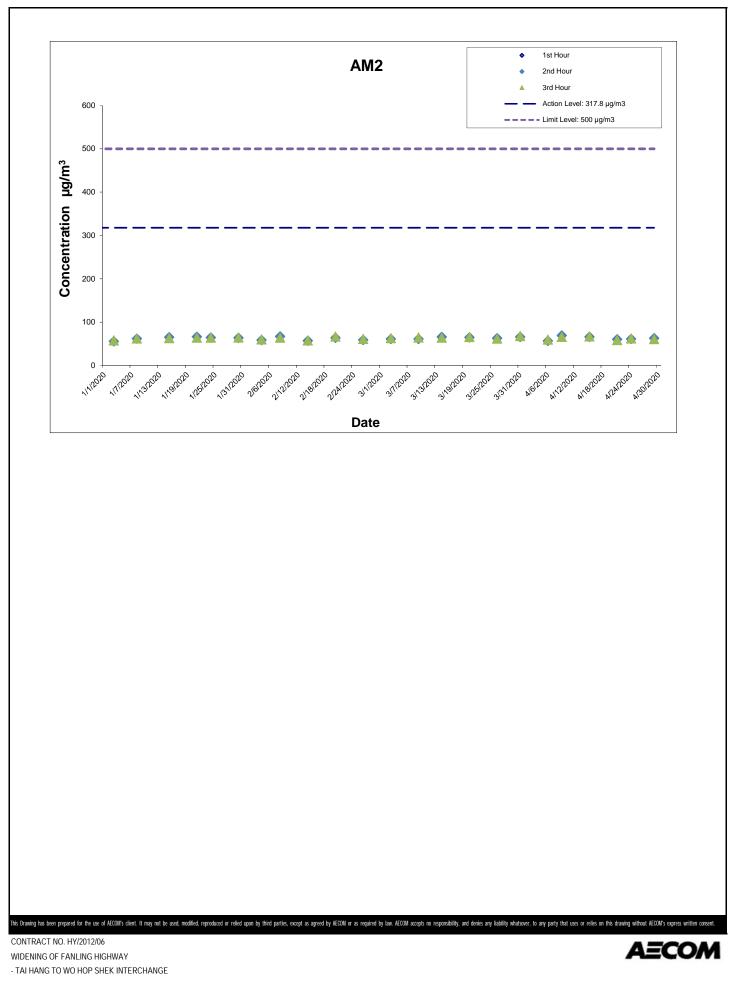
Contract No. HY/2012/06 Widening of Fanling Highway – Tai Hang to Wo Hop Shek Interchange Tentative Impact Monitoring and Audit Schedule for May 2020

Sunday	Monday	Tuesday	Wednesday	Thursday	Friday	Saturday
					1-May	2-May
3-May	4-May	5-May	6-May	7-May	8-May	9-May
		1-hr TSP				
		24-hr TSP				
		Noise				
		Site Audit				
10-May		12-May	13-May	14-May	15-May	16-May
	1-hr TSP					1-hr TSP
	24-hr TSP					24-hr TSP
	Noise					
		Site Audit				
17-May	18-May	19-May	20-May	21-May	22-May	23-May
					1-hr TSP	
					24-hr TSP	
					Noise	
				Site Audit		
24-May	25-May	26-May	27-May	28-May	29-May	30-May
				1-hr TSP		
				24-hr TSP		
				Noise		
		Site Audit				
31-May						

APPENDIX G IMPACT AIR QUALITY MONITORING RESULTS AND THEIR GRAPHICAL PRESENTATION

1-hour TSP Monitoring Results at Station AM2 (Fanling Government Secondary School)

	Start	1st Hour	2nd Hour	3rd Hour	
	Time	Conc.	Conc.	Conc.	
Date	(hh:mm)	(µg/m³)	(µg/m³)	(µg/m³)	
6-Apr-20	11:10	58.5	56.7	59.7	
9-Apr-20	10:15	66.9	69.1	65.7	
15-Apr-20	10:05	68.3	65.8	66.9	
21-Apr-20	21-Apr-20 14:00		60.2	58.6	
25-Apr-20	10:20	5-Apr-20 10:20 59	59.5	60.9	62.2
29-Apr-20	13:35	61.9	62.7	60.8	
			Average	62.6	
			Min	56.7	
			Max	69.1	

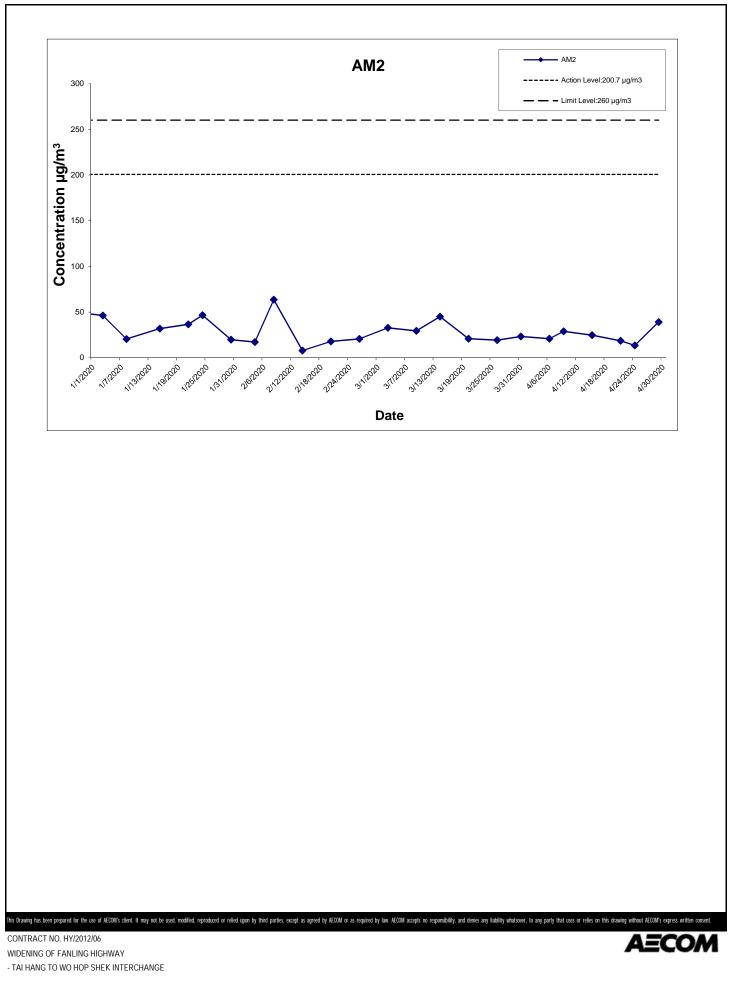


Graphical Presentation of Impact 1-hour TSP Monitoring Results

Appendix G Impact Air Quality Monitoring Results

24-hour TSP Monitoring Results at Station AM2 (Fanling Government Secondary School)

Date	Weather	Air	Atmospheric	Flow Rate	e (m³/min.)	Av. flow	Total vol.	Filter V	Veight (g)	Particulate	Elapse	e Time	Sampling	Conc.	Action Level	Limit Level
	Condition	Temp. (°C	Pressure(hPa)	Initial	Final	(m³/min)	(m°)	Initial	Final	weight(g)	Initial	Final	Time(hrs.)	(µg/m³)	(µg/m ³)	(µq/m ³)
6-Apr-20	Cloudy	17.1	1016.8	1.331	1.331	1.331	1916.6	2.7051	2.7451	0.0400	13278.02	13302.02	24.00	20.9	200.7	260
9-Apr-20	Sunny	21.6	1017.5	1.331	1.331	1.331	1916.6	2.6587	2.7140	0.0553	13302.02	13326.02	24.00	28.9	200.7	260
15-Apr-20	Sunny	22.2	1015.4	1.331	1.331	1.331	1916.6	2.6734	2.7209	0.0475	13326.02	13350.02	24.00	24.8	200.7	260
21-Apr-20	Sunny	26.7	1012.4	1.331	1.331	1.331	1916.6	2.6890	2.7248	0.0358	13350.02	13374.02	24.00	18.7	200.7	260
25-Apr-20	Sunny	20.5	1018.4	1.331	1.331	1.331	1916.6	2.6637	2.6895	0.0258	13350.02	13374.02	24.00	13.5	200.7	260
29-Apr-20	Sunny	24.2	1017.0	1.331	1.331	1.331	1916.6	2.6845	2.7594	0.0749	13374.02	13398.02	24.00	39.1	200.7	260
													Average	24.3		
													Min	13.5	1	
													Max	39.1		



Graphical Presentation of Impact 24-hour TSP Monitoring Results

APPENDIX H METEOROLOGICAL DATA FOR THE REPORTING MONTH

香港天文台 HONG KONG OBSERVATORY

分 > Climate > Climate Information Service > Daily Extract

Daily Extract

	Hong Kong Observatory							King's Park	Waglan Island^		
Day	Mean Pressure (hPa)	Air Absolute Daily Max (deg. C)	Tempera Mean (deg. C)	ture Absolute Daily Min (deg. C)	Mean Dew Point (deg. C)	Mean Relative Humidity (%)	Mean Amount of Cloud (%)	Total Rainfall (mm)	Total Bright Sunshine (hours)	Prevailing Wind Direction (degrees)	Mea Wir Spe (km)
01	1015.0	21.3	19.7	18.9	18.2	91	96	0.2	0.0	***	**
02	1017.0	20.7	19.9	19.3	17.5	86	94	0.4	0.0	***	**
03	1017.2	21.3	20.4	19.4	18.2	88	88	0.6	0.0	***	**
04	1018.0	24.1	20.8	19.7	18.9	89	89	1.1	1.2	***	**
05	1019.0	19.9	18.2	16.9	16.2	88	94	4.6	0.0	***	**
06	1016.8	17.9	17.1	16.1	15.7	92	97	21.5	0.0	***	**
07	1015.5	21.1	19.1	17.2	16.5	86	88	Trace	0.7	***	**
08	1016.5	24.0	20.6	18.7	14.8	71	83	0.0	4.3	***	**
09	1017.5	25.6	21.6	18.8	15.4	69	31	0.0	9.8	***	**
10	1018.1	24.6	21.7	19.9	16.5	73	39	0.0	10.5	***	**
11	1015.0	24.3	22.5	20.5	20.4	88	89	20.5	0.3	***	**
12	1017.3	25.6	20.8	18.1	12.0	59	45	0.4	9.5	***	**
13	1019.2	25.4	20.2	16.4	7.5	44	49	0.0	10.6	***	**
14	1017.5	24.1	21.1	19.6	14.2	65	80	0.0	3.5	***	**
15	1015.4	25.9	22.2	19.0	15.4	66	46	0.0	11.0	***	**
16	1014.5	28.3	23.3	20.0	18.8	77	41	0.0	11.1	***	**
17	1014.8	28.3	24.1	22.0	20.1	79	59	0.0	10.6	***	**
18	1013.9	27.8	24.4	22.4	20.9	81	73	Trace	5.2	***	**
19	1012.6	30.0	25.9	23.7	22.1	80	47	0.0	9.7	***	**
20	1012.5	29.4	26.4	24.6	22.7	81	53	0.0	8.7	***	**
21	1012.4	30.0	26.7	24.9	23.2	82	69	0.0	5.5	***	**
21	1012.4	25.7	20.7	19.4	21.1	94	93	25.8	0.0	***	**
22	1014.9	21.7	20.6	19.4	18.8	89	93	1.3	0.0	***	**
23	1017.2	21.7	19.4	18.1	16.6	84	94	0.6	0.0	***	**
24	1018.1	21.4	20.5	18.4	17.4	83	90	0.0	0.7	***	**
25	1018.1	22.7	20.5	10.4	17.4	75	79	0.1	7.2	***	**
20	1017.0	27.8	23.1	21.6	16.8	65	65	0.7	7.9	***	**
	1017.1									***	**
28		27.9	24.3	22.4	17.0	64	56	0.0	11.3	***	**
29 30	1017.0 1015.3	28.5 30.3	24.2 25.3	21.7 22.2	18.9 20.0	72 74	39 52	0.0	10.6	***	**
lean/Total	1016.3	25.1	22.0	20.0	17.7	78	70	77.8	160.3	***	**

*** unavailable

^ Information of wind direction and wind speed for Waglan Island are based on automatic weather station data since January 1989

Trace means rainfall less than 0.05 mm ? 1981-2010 Climatological Normal, unless otherwise specified

APPENDIX I IMPACT DAYTIME CONSTRUCTION NOISE MONITORING RESULTS AND THEIR GRAPHICAL PRESENTATION

Appendix I Impact Daytime Construction Noise Monitoring Results

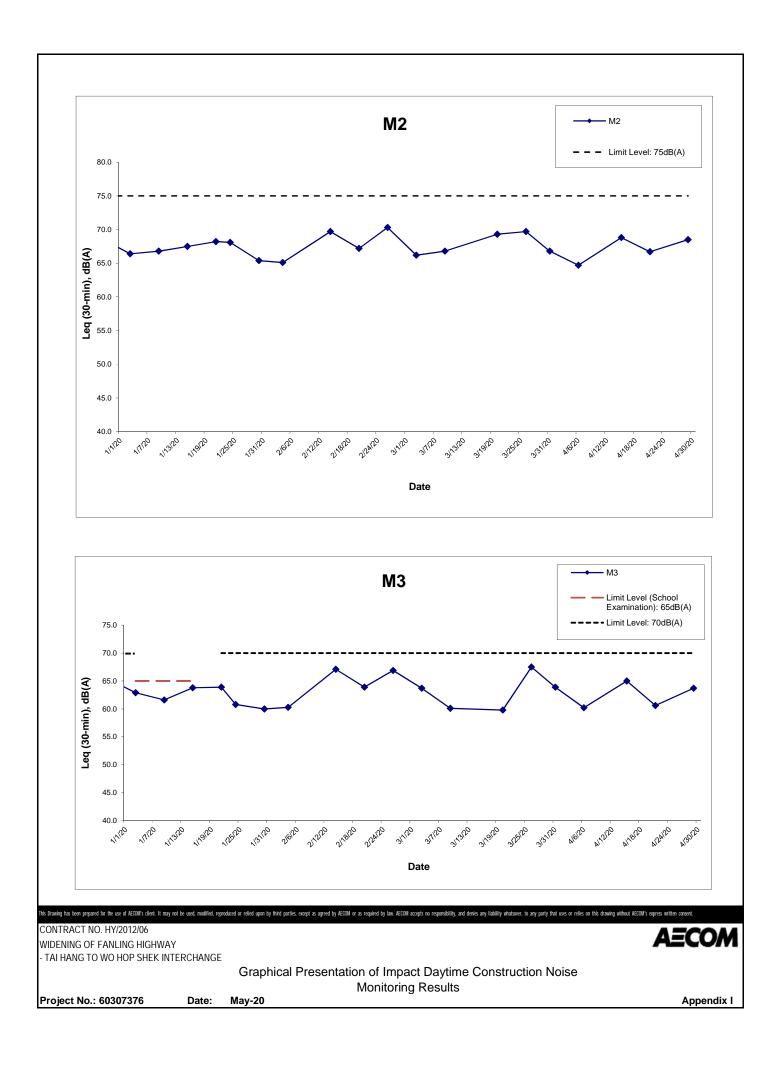
Location : M2 (West Tai Wo - Free Field) Day time 07:00-19:00 hrs Normal Weekdays Impact Noise Monitoring Results

	Meas	ured Noise Lev	Limit Level,	Exceedance		
Date	Start Time	Leq*	L10*	L90*	dB(A)	(Y/N)
6-Apr-20	13:00	64.7	66.0	62.5	75	N
15-Apr-20	11:10	68.8	70.4	68.8	75	N
21-Apr-20	13:30	66.7	67.5	64.5	75	N
29-Apr-20	15:05	68.5	69.8	66.0	75	N
	Min	64.7	66.0	62.5		
	Max	68.8	70.4	68.8		
	Average	67.5	68.8	66.1		

Location : M3 (Fanling Government Secondary School- Façade) Day time 07:00-19:00 hrs Normal Weekdays Impact Noise Monitoring Results

	Meas	ured Noise Lev	Limit Level,	Exceedance		
Date	Start Time	Leq	L10	L90	dB(A)^	(Y/N)
6-Apr-20	11:00	60.2	61.0	55.5	70	N
15-Apr-20	10:03	65.0	66.2	62.5	70	N
21-Apr-20	14:00	60.6	61.5	56.5	70	N
29-Apr-20	13:40	63.7	65.5	60.9	70	N
	Min	60.2	61.0	55.5		
	Max	65.0	66.2	62.5		
	Average	62.8	64.1	59.8		

* +3dB(A) Façade effect correction included
 ^ Limit Level of 70dB(A) applies to education institutes while 65dB(A) applies during school examination period.



APPENDIX J EVENT ACTION PLAN

Appendix J – Event Action Plan

Event / Action Plan for Air Quality

Event	Action							
	ET Leader	IEC	ER	Contractor				
Action Level	·	•		·				
Exceedance for one sample	 Identify source; Inform IEC and ER; Repeat measurement to confirm finding; Increase monitoring frequency to dailv. 	 Check monitoring data submitted by ET; Check Contractor's working method. 	1. Notify Contractor.	 Rectify any unacceptable practice; Amend working methods if appropriate. 				
Exceedance for two or more consecutive samples	 Identify source; Inform IEC and ER; Repeat measurements to confirm findings; Increase monitoring frequency to daily; Discuss with IEC and Contractor on remedial actions required; If exceedance continues, arrange meeting with IEC and ER; If exceedance stops, cease additional monitoring. 	 Check monitoring data submitted by ET; Check Contractor's working method; Discuss with ET and Contractor on possible remedial measures; Advise the ER on the effectiveness of the proposed remedial measures; Supervise Implementation of remedial measures. 	 Confirm receipt of notification of failure in writing; Notify Contractor; Ensure remedial measures properly implemented. 	 Submit proposals for remedial actions to IEC within 3 working days of notification; Implement the agreed proposals; Amend proposal if appropriate. 				

Event / Action Plan for Air Quality

Event	Action								
Action Level	ET Leader	IEC	ER	Contractor					
Limit Level	·	·	·	·					
Exceedance for one sample	 Identify source; Inform IEC, ER, Contractor and EPD; Repeat measurement to confirm finding; Increase monitoring frequency to daily; Assess effectiveness of Contractor's remedial actions and keep IEC, EPD and ER informed of the results. 	 Check monitoring data submitted by ET; Check Contractor's working method; Discuss with ET and Contractor on possible remedial measures; Advise ER on the effectiveness of the proposed remedial measures; Supervise implementation of remedial measures. 	 Confirm receipt of notification of exceedance in writing; Notify Contractor; Ensure remedial measures properly implemented. 	 Take immediate action to avoid further exceedance; Submit proposals for remedial actions to IEC within 3 working days of notification; Implement the agreed proposals; Amend proposal if appropriate. 					
Exceedance for two or more consecutive samples	 Notify IEC, ER, Contractor and EPD; Identify source; Repeat measurement to confirm findings; Increase frequency to daily; Analyse Contractor's working procedures to determine possible mitigation to be; Arrange meeting with IEC and ER to discuss the remedial actions to be taken; Assess effectiveness of Contractor's remedial actions and keep IEC, EPD and ER informed of the results; If exceedance stops, cease additional monitoring. 	 Discuss amongst ER, ET, and Contractor on the potential remedial actions; Review Contractor's remedial actions whenever necessary to assure their effectiveness and advise ER accordingly; Supervise the implementation of remedial measures. 	 Confirm receipt of notification of exceedance in writing; Notify Contractor; In consultation with the IEC, agree with the Contractor on the remedial measures to be implemented; Ensure remedial measures properly implemented; If exceedance continues, consider what portion of the work is responsible and instruct the Contractor to stop that portion of work until the exceedance is abated. 	 proposals; 4. Resubmit proposals if problem still not under control; 5. Stop the relevant portion of works as determined by ER until the exceedance is 					

Event / Action Plan for Noise Impact

Event	ent Action			
Limit Level	ET Leader	IEC	ER	Contractor
Action Level	 Notify IEC and the Contractor. Carry out investigation. Report the results of investigation to IEC and the Contractor. Discuss with the Contractor and formulate remedial measures. Increase monitoring frequency to check mitigation effectiveness. 	 Review with analysed results submitted by ET. Review the proposed remedial measures by the Contractor and advise ER accordingly. Supervise the implement of remedial measures. 	 Confirm receipt of notification of failure in writing. Notify the Contractor. Require the Contractor to propose remedial measures for the analysed noise problem. Ensure remedial measures are properly implemented. 	 Submit noise mitigation proposals to IEC. Implement noise mitigation proposals.
Limit Level	 Notify, IEC, ER, EPD and the Contractor. Identify the source. Repeat measurement to confirm findings. Increase monitoring frequency. Carry out analysis of Contractor's working procedures to determine possible mitigation to be implemented. Inform IEC, ER, and EPD the causes & actions taken for the exceedances. Assess effectiveness of the Contractor's remedial actions and keep IEC, EPD and ER informed of the results. If exceedance stops, cease additional monitoring. 	 Discuss amongst ER, ET Leader and the Contractor on the potential remedial actions. Review the Contractor's remedial actions whenever necessary to assure their effectiveness and advise ER accordingly. Supervise the implementation of remedial measures. 	 Confirm receipt of notification of failure in writing. Notify the Contractor. Require the Contractor to propose remedial measures for the analysed noise problem. 	 Take immediate action to avoid further exceedance. Submit proposals for remedial actions to IEC within 3 working days of notification. Implement the agreed proposals. Resubmit proposals if problem still not under control. Stop the relevant activity of works as determined by the ER until the exceedance is abated.

APPENDIX K SITE INSPECTION SUMMARIES



Inspection Information

Contract No.	HY/2012/06
Date:	7 April 2020
Time:	14:00
Inspection No.:	332

Non-compliance

Nil

Observations

Follow-up Observation(s)

1. The silt at SA340 was removed. (Closed)

New Observation(s)

Nil

Reminder(s)

2. The Contractor was reminded to provide NRMM label to the excavator at SA340.

Remarks

	Name	Signature	Date
Prepared by	Alex Chan	flee	7 April 2020
Checked by	Y W Fung	/	7 April 2020



Inspection Information

Contract No.	HY/2012/06
Date:	14 April 2020
Time:	14:00
Inspection No.:	333

Non-compliance

Nil

Observations

	Follow-up Observation(s)
1.	The NRMM label was provided to the excavator at SA340. (Closed)
	New Observation(a)
	New Observation(s)
	Nil
	Reminder(s)
2.	The Contractor was reminded to remove the soil water at SA340 and treat it properly.

Remarks

	Name	Signature	Date
Prepared by	Alex Chan	Alee	14 April 2020
Checked by	Y W Fung	/	14 April 2020



Inspection Information

Contract No.	HY/2012/06
Date:	21 April 2020
Time:	14:00
Inspection No.:	334

Non-compliance

Nil

Observations

	Follow-up Observation(s)
1.	The soil water at SA340 was removed. (Closed)
	New Observation(s)
2.	Stockpile stored without cover was observed at SA340. The Contractor was advised to cover the stockpile with imperious sheeting.
	Reminder(s)
	Nil

Remarks

	Name	Signature	Date
Prepared by	Alex Chan	flee	21 April 2020
Checked by	Y W Fung	/	21 April 2020



Inspection Information

Contract No.	HY/2012/06
Date:	28 April 2020
Time:	14:00
Inspection No.:	335

Non-compliance

Nil

Observations

	Follow-up Observation(s)
1.	The stockpile at SA340 was moved. (Closed)
	New Observation(s)
2.	Dust spraying was observed during excavation at SA340. The Contractor was advised to implement watering for dusty work.
	Reminder(s)
	Nil

Remarks

	Name	Signature	Date
Prepared by	Alex Chan	flee	28 April 2020
Checked by	Y W Fung	/	28 April 2020

APPENDIX L STATISTICS ON COMPLAINTS, NOTIFICATION OF SUMMONS AND SUCCESSFUL PROSECUTIONS

Appendix L

Statistics on Complaints, Notifications of Summons and Successful Prosecutions

	Date Received	Subject	Status	Total no. followed up by the ET this month	Total no. followed up by the ET since project commencement
Environmental complaints	19 December 2013	EPD referred a complaint from Lot no. 116 of Fui Sha Wai at Tai Hang of Tai Po which is concerned about the construction noise and diesel-like smell generated from construction activities nearby which caused nuisance and health problems on 19 December 2013 morning.	Closed	0	10
	24 February 2014	EPD referred an air-and-odour complaint on 24 February 2014. The complainant complained about the construction site located near the bus stop in Fui Sha Wai, Tai Hang, Tai Wo Service Road West. When construction works were carried out, odour, white smoke and dust were generated. The complainant asked for follow-up actions.	Closed		
	23 October 2014	EPD referred an air complaint on 24 October 2014. A resident complained against the excavation works of Tai Wo Service Road West between Nam Wah Po & Tai Hang Tsuen, which have piled up high stockpiles, causing serious dust nuisance to his house.	Closed		

Contract No. HY/2012/06 – Widening of Fanling Highway – Tai Hang to Wo Hop Shek Interchange

	Date Received	Subject	Status	Total no. followed up by the ET this month	Total no. followed up by the ET since project commencement
		The resident also complained that the stockpiles have not been covered and watered properly. He now requires the EPD to follow up. The location of complaint is near Lamppost Location EB5717.			
	31 December 2014	EPD referred a water complaint on 31 December 2014. The complainant complained about the muddy river outside Tai Hang Village Office on 29 December 2014. It was suspected that the muddy water was discharged from the construction works of the Project. He required the EPD to follow up.	Closed		
	25 March 2015	EPD referred a water complaint on 25 March 2015. The complainant complained about the generation of the smell of gasoline from the Widening of Fanling Highway construction site on Tai Wo Service Road West, causing serious nuisance to nearby houses. The situation has continued for a few weeks and she asked the EPD to follow up as soon as possible.	Closed		

Date Received	Subject	Status	Total no. followed up by the ET this month	Total no. followed up by the ET since project commencement
5 January 2017 (Referred by the Contractor on 13 January 2017)	A complaint was received by the 1823 enquiry and complaint hotline on 5 January 2017. The complaint was referred to the Environmental Team by the Contractor on 13 January 2017. The complainant complained against the dust emission generated by the Widening of Fanling Highway construction site on Tai Wo Service Road West near Tai Hang Village. The complainant also complained that Highway Department did not conduct road surface cleansing, which affects residents' health. He/she now requires the Highway Department to follow up.	Closed		
22 May 2017 (Referred by the Contractor on 23 May 2017)	A complaint was received by the 1823 enquiry and complaint hotline on 22 May 2017. The complaint was referred to the Environmental Team by the Contractor on 23 May 2017. A complainant complained that construction noise was caused by the erection of noise barrier on Tai Wo Service Road West near Tai Hang Village on Sunday(s). The complainant concerned about if any Construction Noise Permit is issued by the Environmental Protection Department.	Closed		

Date Received	Subject	Status	Total no. followed up by the ET this month	Total no. followed up by the ET since project commencement
25 February 2018 (Referred by the Contractor on 1 March 2018)	The 1823 enquiry and complaint hotline received a complaint on 25 February 2018. The complaint was referred to the Environmental Team by the Contractor on 1 March 2018. A complainant complained that noise nuisance was caused continuously by road construction works at Fanling Highway near Tai Hang Village during 01:30 to 04:00 on 25 February 2018. The complainant concerned that the nuisance affects residence and asked for follow-up action from the related department.	Closed		
28 September 2019 (Referred by the EPD on 28 October 2019)	The EPD received a complaint on 28 October 2019. The complaint was referred to the Environmental Team by the Contractor on 28 October 2019. The complainant was regarded to the use of powered mechanical equipment not in accordance with the conditions stipulated in the Construction Noise Permit (CNP) - GW-RN0602-19 in Pak Wo Road near Fanling Highway on 24 September 2019. The complainant concerned about if any Construction Noise Permit is issued by the Environmental Protection Department.	Closed		

	Date Received	Subject	Status	Total no. followed up by the ET this month	Total no. followed up by the ET since project commencement
	28 October 2019 (Referred by the EPD on 14 November 2019)	The Buildings Department received a complaint on 28 October 2019 through email. The complaint was referred to Environmental Team of HY/2012/06 on 14 November 2019. The complainant complained about dust and noise nuisance caused continuously by road construction works at Tai Wo Service Road West.	Closed		
Notification of summons	-	-	-	0	0
Successful Prosecutions	-	-	-	0	0

Contract No. 02/HY/2015 – Provision of Bus-Bus Interchange on Fanling Highway Kowloon Bound

	Date Received	Subject	Status	Total no. followed up by the ET this month	Total no. followed up by the ET since project commencement
Environmental complaints	-	-	-	0	0
Notification of summons	-	-	-	0	0
Successful Prosecutions	-	-	-	0	0