
Civil Engineering and Development Department

Trunk Road T2 Monthly Environmental Monitoring and Audit Report

(under EP-458/2013/C)

September 2023 (Version 1.0)



REMARKS:

The information supplied and contained within this report is, to the best of our knowledge, correct at the time of printing.

CINOTECH accepts no responsibility for changes made to this report by third parties

CINOTECH CONSULTANTS LTD

Room 1710, Technology Park, 18 On Lai Street, Shatin, NT, Hong Kong Tel: (852) 2151 2083 Fax: (852) 3107 1388 Email: info@cinotech.com.hk



Ref.: CEDKTDT2EM00_0_0498L.23

12 October 2023

By Post and Email

Hyder-Meinhardt Joint Venture 1605-12, 16/F., Two Harbour Square 180 Wai Yip Street, Kwun Tong

Kowloon, Hong Kong

Attention: Mr. Edwin Ching

Dear Mr. Ching,

Re: Agreement No. EDO 01/2019

Independent Environmental Checker for Contract No. ED/2018/04 - Trunk Road T2 and Infrastructure Works for **Developments at the Former South Apron**

Monthly EM&A Report (September 2023) for EP-458/2013/C

Reference is made to the Environmental Team's submission of the Monthly EM&A Report for September 2023 (Version 1.0) certified by the ET Leader and provided to us via email on 12 October 2023. We are pleased to inform you that we have no adverse comments on the captioned submission. We write to verify the captioned submission in accordance with Condition 4.4 of EP-458/2013/C.

Thank you for your attention. Please do not hesitate to contact the undersigned should you have any queries.

Yours sincerely, For and on behalf of Ramboll Hong Kong Limited

Y H Hui

Independent Environmental Checker

C.C.

CEDD

Attn.: Mr. Tommy Wong

By Fax: 2739 0076

BTP

Attn.: Mr. Ivan Chau

By Email

Cinotech

Attn.: Mr. K. S. Lee

By Fax: 3107 1388

 $Q:\Projects\\CEDKTDT2EM00\\02\ Proj_Mgt\\02\ Corr\\CEDKTDT2EM00_0_0498L.23.doc$

TABLE OF CONTENTS

1	EXECUTIVE SUMMARY	Page
1.		
	Introduction	
	Environmental Monitoring Works	
	Key Information in the Reporting Month	
	Reporting Changes	
	Future Key Issues	
1.	INTRODUCTION	6
	Background	6
	Purpose of the Report	
	Project Organizations Construction Activities undertaken during the Reporting Month	
	Summary of EM&A Requirements	
	Status of Environmental Licensing and Permitting	
2.	NOISE	9
	Maintenance and Calibration	
3.	WATER QUALITY	
4.	WASTE MANGEMENT	13
5.	ECOLOGY	14
6.	FISHERIES	14
7.	CULTURAL HERITAGE	14
8.	LANDSCAOPE AND VISUAL IMPACT	15
9.	LANDFILL GAS MONITORING	15
	Monitoring Requirement	15
10.	HAZARD TO LIFE	15
11.	ENVIRONEMNTAL AUDIT	16
	Site Audits	16
	Implementation Status of Environmental Mitigation Measures	
	Implementation Status of Event and Action Plans	17
12.	ENVIRONMENTAL NON-COMFORMANCE	17
	Summary of Complaint, Warning, Notification of any Summons and Successful Pros Summary of Exceedance	
13	FUTURE KEY ISSUES	17

Monitor	ring Schedule	. 18
14. CONCL	USION AND RECOMMENDATION	19
Conclus	nendations	. 19
LIST OF TA	BLES	
Table I	Non-compliance (exceedance) Record for the Project in the Reporting Month	
Table II	Monthly Complaints, Notifications of Summons and Successful Prosecutions in	the the
	Reporting Month	
Table III	Summary of Complaints Details in Reporting Month	
Table IV	Summary Table for Site Activities in the next Reporting Period	
Table 1.1	Key Project Contacts	
Table 1.2	Summary of Environmental License and Permit	
Table 2.1	Air Quality Monitoring Locations	
Table 2.2	Frequency and Parameters of Air Quality Monitoring	
Table 2.3	Air Quality Monitoring Equipment	
Table 2.4	Major Dust Source during Air Quality Monitoring	
Table 2.5	Comparison of 1-hr TSP Monitoring Data with Predictions in EIA Report	
Table 2.6	Comparison of 24-hr TSP Monitoring Data with Predictions in EIA Report	
Table 3.1	Noise Monitoring Stations	
Table 3.2	Frequency and Parameters of Noise Monitoring	
Table 3.3	Noise Monitoring Equipment	
Table 3.4	Other Noise Source Identified during Noise Monitoring	
Table 3.5	Baseline Noise Level and Noise Limit Level for Monitoring Stations	
Table 3.6	Maximum Predicted Mitigated Construction Noise Levels in EIA Report	
Table 10.1	Landfill Gas Monitoring Equipment (not used)	
Table 12.1	Observations and Recommendations of Site Audit	

LIST OF FIGURES

Figure 1	Site Layout Plan
Figure 1.2	Organizational Structure for Environmental Management
Figure 2	Locations of Air Quality and Construction Noise Monitoring Stations

LIST OF APPENDICES

Appendix A	Action and Limit Levels
Appendix B	Copies of Calibration Certificates
Appendix C	Weather Information
Appendix D	Environmental Monitoring Schedules
Appendix E	1-hour TSP Monitoring Results and Graphical Presentations
Appendix F	24-hour TSP Monitoring Results and Graphical Presentations

Appendix G
Appendix H
Appendix I
Appendix J
Environmental Mitigation Implementation Schedule (EMIS)
Appendix K
Appendix K
Appendix L
Appendix L
Appendix M
Summaries of Environmental Complaint, Warning, Summon and Notification of Successful Prosecution

Appendix N Summary of Exceedance

Appendix O Tentative Construction Programme

1. EXECUTIVE SUMMARY

Introduction

1. This is the 41st Environmental Monitoring and Audit (EM&A) Report prepared by the Environmental Team (ET), Cinotech Consultants Ltd., for Contract No. ED/2018/04 "Trunk Road T2 and Infrastructure Works for Developments at the Former South Apron". This report summarized the monitoring results and audits findings of the EM&A programme under the issued Environmental Permit (EP) No. EP-458/2013/C and in accordance with the EM&A Manual (AEIAR-173/2013) during the reporting month of September 2023.

Summary of Main Works Undertaken and Key Measures Implemented

- 2. The main works undertaken during the reporting period are as follows:
 - East Bound RC Structure Construction, Lining
 - East Ventilation Building RC Structure.
 - West Bound -RC Structure Construction, Pilot Tunnel Excavation, Lining
- 3. Implementation of the key mitigation measures during the reporting period are as follows:

Construction Noise

- Construction activities were scheduled to minimize noise nuisance to the nearby sensitive receiver
- Use of Quality Powered Mechanical Equipment (QPME) on site.
- Erected the noise barrier on site.

Air Quality

• Regularly watering on site to avoid dust generation.

Landscape and Visual

• Tree protection zones were fenced off to protect the existing trees on site.

Environmental Monitoring Works

- 4. Environmental monitoring for the Project was performed in accordance with the EM&A Manual and the monitoring results were checked and reviewed. Site Inspections/Audits were conducted once per week. The implementation of the environmental mitigation measures, Event Action Plans and environmental complaint handling procedures were also checked.
- 5. Summary of the non-compliance (exceedance) in the reporting month for the Project is tabulated in **Table I**.

Table I Non-compliance (exceedance) Record for the Project in the Reporting Month

Environment al Monitoring	No. of Non-compliance (Exceedance)		No. of Non-compliance (Exceedance) due to Construction Activities of this Project		Action Taken
	Action Level	Limit Level	Action Level	Limit Level	
Air Quality	0	0	0	0	N/A
Noise	1	0	0	0	Refer to App M
Marine Water Quality	N/A	N/A	N/A	N/A	N/A
Groundwater Level Monitoring (Piezometer Monitoring)	N/A	N/A	N/A	N/A	N/A
Ecological	N/A	N/A	N/A	N/A	N/A
Cultural Heritage	N/A	N/A	N/A	N/A	N/A
Landfill Gas	N/A ⁽¹⁾	N/A	N/A ⁽¹⁾	N/A	N/A

Note: (1): No Action Level for Landfill Gas Monitoring.

Air Quality Monitoring

- 6. No Action/Limit Level exceedance for 1-hour TSP monitoring was recorded.
- 7. No Action Level exceedance and no Limit Level exceedance was recorded for 24-hour TSP monitoring in the reporting month.

Construction Noise Monitoring

- 8. One (1) Action Level exceedance was recorded due to documented complaint in the reporting month. The Summary of Documented Complaints in the Reporting Month is tabulated in **Table III**.
- 9. No Limit Level exceedance for day time construction noise monitoring were recorded in the reporting month. Detail shall refer to **Appendix N**.

Water Quality Monitoring

- 10. Groundwater quality monitoring had been suspended since October 2019 upon the agreement by EPD. Further details should be founded at **Section 4.1**.
- 11. No marine water quality monitoring is required as no marine works will be conducted at the Cha Kwo Ling and Lam Tin areas for this project.
- 12. As the construction activity is approximately 120m away from the piezometer gate, no piezometer monitoring is required.

Waste Management

13. Wastes generated from this Project include inert construction and demolition (C&D) materials, and non-inert C&D materials. Details of waste management data is presented in **Appendix H**.

Ecological Monitoring

14. No coral monitoring is required as no marine works will be conducted at the Cha Kwo Ling and Lam Tin areas for this project.

Fisheries Impact Monitoring

15. No specific fisheries monitoring programme is required during the construction phase.

Monitoring on Cultural Heritage

16. As the construction works of Cha Kwo Ling Tunnel from the end of Trunk Road T2 to the TKOLTT at the Eastern Ventilation Building are located more than 100m away from the Cha Kwo Ling Tin Hau temple, no monitoring on cultural heritage is required.

Landscape and Visual Monitoring and Audit

17. The implementation of landscape and visual mitigation measures was checked by a registered landscape architect. Recommended follow-up actions have been discharged by the Contractor. Details of the audit findings and implementation status are presented in **Section 12**.

Landfill Gas Monitoring

18. Monitoring of landfill gases was commenced in December 2016. Since no excavation activity for this Project was carried out within the Sai Tso Wan Landfill Consultation Zone in the reporting month, no landfill gas monitoring is required

Hazard to Life Monitoring

19. No environmental monitoring and audit is required as no hazard assessment was conducted.

Environmental Site Inspection

20. Joint weekly site inspections were conducted by representatives of the Contractor, Engineer and Environmental Team. Details of the audit findings and implementation status are presented in **Section 12**.

Key Information in the Reporting Month

21. Summary of key information in the reporting month is tabulated in Table II

Table II Summary of Complaints, Notifications of Summons and Successful Prosecutions in the Reporting Month

Event	Event Details		Action Taken	Status	
Event	Number	Nature	Action Taken	Status	
Complaints Received	1	Noise	Detail refer to App M	Closed	
Notifications of any summons & prosecutions received	0		N/A	N/A	

22. Summary of complaints received in the reporting month is tabulated in **Table III.**

Table III Summary of Complaints Details in Reporting Month

Complaint Type	Investigation Findings	Follow-up Action / Mitigation Measure
Noise nuisance generated from the construction activities at Portion T1 & V (6 September 2023)	The weekly noise monitoring and additional noise assessments have verified that the noise levels remain within the set limits. Moreover, the groundborne noise measurements data suggests that the noise levels are well within the criteria outlined in the TM. According to the investigation result, the construction activities of Trunk Road T2 conducted inside the tunnel area and the construction activities of TKO-LT Tunnel conducted inside the tunnel section at Kwun Tong Side are considered as one of the potential noise source of the ground borne noise nuisance	 A valid CNP was hold and construction activities being taken were complied with the relevant CNP The contractor has taken steps to address noise concerns by implementing noise control measures such as erecting noise barriers and using a hydraulic breaker equipped with a noise muffler. In addition, the Contractor should still maintain good site practices, such as schedule noisy work to the less sensitive hours and provide regularly maintenance for PMEs. Contractor is recommended to continue to strictly follow the requirements in the relevant CNP and the approved CNMP. According to the condition 3.d point 5 of the CNP (GW-RE0973-23), the immediate remedial action shall be implemented in case adverse ground-borne noise impact on any noise sensitive receiver is received

Reporting Changes

23. No reporting change is recorded in the reporting months.

Future Key Issues

24. The key works or activities will be anticipated in the next reporting period are as follows:

Table IV Summary Table for Site Activities in the next Reporting Period

Site Activities (October 2023)	Key Environmental Issues
1. East Bound – RC Structure Construction, Lining,	
Bulkhead Construction.	
2. East Ventilation Building – RC Structure.	(A)/(B)/(C)/(D)
3. West Bound – RC Structure Construction, Pilot	
Tunnel Excavation, Lining.	

Note

- (A) Dust generation from haul road, stockpile of dusty materials, exposed site area, excavation works and rock breaking activities;
- (B) Noisy construction activity such as rock-breaking activities and piling works;
- (C) Runoff from exposed slope or site area; and
- (D) Wastewater and runoff discharge from site.

1. INTRODUCTION

Background

- 1.1 In 2009, Civil Engineering and Development Department (CEDD) commissioned a Kai Tak Development (KTD) Trunk Road T2 and Infrastructure at South Apron Investigation. The assignment covers the provision of the Trunk Road T2 and its connections with the Central Kowloon Route (CKR) at the north apron area and the Tseung Kwan O Lam Tin Tunnel (TKOLTT) to the south in the Cha Kwo Ling area.
- 1.2 The Trunk Road T2 Project is one of the designated Projects under Schedule 2 of the EIAO proposed in the KTD. CEDD submitted the Project Profile (No. PP-379/2009) on 24 March 2009 for application for an EIA study brief for the Trunk Road T2 Project under the EIAO. Accordingly, an EIA Study Brief (ESB-203/2009) for the Trunk Road T2 Project was issued on 30 April 2009. The Environmental Impact Assessment (EIA) Report for the Trunk Road T2 Project was approved under the Environmental Impact Assessment Ordinance (EIAO) on 19 September 2013. The corresponding Environmental Permit (EP) was issued on 19 September 2013 (EP no.: EP-451/2013).
- 1.3 The Contract No. ED/2018/04 is the main contract of Trunk Road T2 ("T2 Main Works") which comprises mainly the design and construction of a dual two-lane trunk road of approximately 3.0km long with about 2.7km of the trunk road in form of tunnel; ventilation and administration buildings, environmental protection and mitigation works and etc. The EM&A programme under this Contract is governed by the two EPs (EP-451/2013 and EP-458/2013/C) and two EM&A Manuals (AEIAR-174/2013 and AEIAR-173/2013). The work areas of the T2 Main Works are shown in **Figure 1** and the works to be executed under this Contract and corresponding EPs are summarized as follows:

Environmental Permit	Works Description
EP-451/2013 – Trunk Road T2	<u>Trunk Road T2</u>
	• Construction of highway and sub-sea tunnel connecting between
	Central Kowloon Route and Cha Kwo Ling Tunnel
	 Western & Eastern Ventilation Buildings
EP-458/2013/C – Tseung Kwan O –	Cha Kwo Ling Tunnel
Lam Tin Tunnel (TKOLTT) and	Construction of Cha Kwo Ling Tunnel from the end of Trunk Road T2
Associated Works	to the TKOLTT at the Eastern Ventilation Building

Monitoring Works in Lam Tin under EP-458/2013/C

1.4 Under Agreement No. CE 59/2015 (EP) – Tseung Kwan O – Lam Tin Tunnel (TKOLLT) and Associated Works, the baseline monitoring works in Lam Tin under the EM&A Manual (AEIAR-173/2013) were conducted by the Environmental Team (ET) for the Agreement No. CE 59/2015 (EP) at the approved monitoring locations, namely AM1, AM2, AM3, AM4, AM4 (A) CM1, CM2, CM3, CM4 and CM5. Impact monitoring within the Lam Tin area shall be conducted by the ET of Contract No. ED/2018/04 upon cessation of Agreement No. CE 59/2015 (EP). The data obtained from the impact monitoring works completed by the ET of Agreement No. CE 59/2015 (EP) will be adopted in this report.

Monthly EM&A Report – September 2023

Cinotech Consultants Ltd. was designated as the Environmental Team (ET) to undertake the EM&A works for "Trunk Road T2 and Infrastructure Works for Developments at the Former South Apron" (hereinafter called the "Project").

Purpose of the Report

This is the 41st Monthly EM&A Report which summarises the impact monitoring results and 1.6 audit findings for the EM&A programme during the reporting period in September 2023.

Project Organizations

- Different Parties with different levels of involvement in the Project organization include: 1.7
 - Permit Holder Civil Engineering and Development Department (CEDD)
 - Supervisor Representative Hyder-Meinhardt Joint Venture (HMJV)
 - Environmental Team (ET) Cinotech Consultants Limited (Cinotech)
 - Independent Environmental Checker (IEC) Ramboll Hong Kong Limited (Ramboll)
 - Contractor Bouygues Travaux Publics (BTP)
- The key contacts of the Project are shown in **Table 1.1**. 1.8

Table 1.1 **Key Project Contacts**

Party	Role	Contact Person	Phone No.
CEDD	Permit Holder	Mr. Wong Chi Wai, Tommy	3842 7111
HMJV	Supervisor Representative	Ms. Hazel Tang	2149 8524
Cinotech	Environmental Tana	Mr. KS Lee (ETL)	2151 2091
Cinotech	Environmental Team	Ms. Karina Chan	2157 3880
Ramboll	Independent Environmental Checker	Mr. YH Hui	3465 2850
BTP	Contractor	Mr. Roy Leung	6628 2685

The Organizational Structure for Environmental Management is shown in **Figure 1.2**. 1.9

Construction Activities undertaken during the Reporting Month

- 1.10 The major site activities undertaken in the reporting month included:
 - East Bound RC Structure Construction, Lining
 - East Ventilation Building RC Structure.
 - West Bound –RC Structure Construction, Pilot Tunnel Excavation, Lining

Summary of EM&A Requirements

- 1.11 The EM&A programme requires construction noise, air quality monitoring and environmental site audit, etc. The EM&A requirements for each parameter are described in the following sections, including:
 - All monitoring parameters;
 - Action and Limit levels for all environmental parameters;
 - Event Action Plans:
 - Environmental mitigation measures, as recommended in the Project EIA Report.
- 1.12 The advice on the implementation status of environmental protection and pollution control/mitigation measures is summarized in **Section 12** of this report.
- 1.13 This report presents the monitoring results, observations, locations, equipment, period, methodology and QA/QC procedures of the monitoring parameters of the required environmental monitoring works and audit works for the Project in September 2023.

Status of Environmental Licensing and Permitting

1.14 All permits/licenses obtained for the Project are summarized in **Table 1.2**.

Table 1.2 Summary of Environmental License and Permit

D '//Y' N	Valid Period		g, ,			
Permit / License No.	From	То	Status			
Environmental Permit (EP)	Environmental Permit (EP)					
EP-451/2013	19 Sep 2013	N/A	Valid			
EP-458/2013/C	20 Jan 2017	N/A	Valid			
Notification pursuant to Air Pollution (Cons	truction Dust) R	Regulation				
Ref. No.: 451120	20 Nov 2019	N/A	Valid			
Billing Account for Construction Waste Disp	osal					
A/C No.: 7036016	09 Dec 2019	N/A	Valid			
Construction Noise Permit						
CNP No. (For Portion Q): GW-RE0282-23	22 Mar 2023	21 Sep 2023	Expired on 21 Sep 2023			
CNP No. (For Portion U): GW-RE1003-23	21 Aug 2023	20 Nov 2023	Valid			
CNP No. (For Portion T1): GW-RE0973-23	1 Sep 2023	26 Sep 2023	Expired on 26 Sep 2023			
CNP No. (For Portion Q):GW-RE1151-23	21 Sep 2023	20 Dec 2023	Valid			
CNP No. (For Portion T1): GW-RE1182-23	27 Sep 2023	26 Dec 2023	Valid			
Wastewater Discharge License						
WT00036699-2020	14 Jan 2021	31 Jan 2026	Valid			
Chemical Waste Producer License						
WPN: 5213-286-B2557-03	09 Mar 2020	N/A	Valid			

2. NOISE

Monitoring Requirements

2.1 According to Section 3.2.1 of the EM&A Manual (AEIAR-173/2013), construction noise monitoring was conducted to monitor the construction noise arising from the construction activities. The regular monitoring frequency for each monitoring station shall be on a weekly basis and conduct one set of measurements between 0700 and 1900 hours on normal weekdays. Appendix A shows the established Action and Limit Levels for the environmental monitoring works.

Monitoring Locations

2.2 Noise monitoring was conducted at five designated monitoring stations, namely CM1, CM2, CM3, CM4 and CM5 in the reporting period. **Table 3.1** and **Figure 2** show the locations of these stations.

Table 3.1 Noise Monitoring Stations

Monitoring Stations	Location	Location of Measurement
CM1	Nga Lai House, Yau Lai Estate Phase 1, Yau Tong	Rooftop (41/F)
CM2	Bik Lai House, Yau Lai Estate Phase 1, Yau Tong	Rooftop (41/F)
CM3	Block S, Yau Lai Estate Phase 5, Yau Tong	Rooftop (40/F)
CM4	Tin Hau Temple, Cha Kwo Ling	Ground Level
CM5	CCC Kei Faat Primary School, Yau Tong	Rooftop (6/F)

Monitoring Parameters, Frequency and Duration

2.3 **Table 3.2** summarizes the monitoring parameters, frequency and total duration of monitoring. The noise monitoring schedule is shown in **Appendix D**.

Table 3.2 Frequency and Parameters of Noise Monitoring

Monitoring Stations	Time Period	Duration	Frequency	Parameter	Measurement
CM1			I (20 min)	Façade Measurement	
CM2	0500 1000 1			L ₁₀ (30 min.) dB(A)	Façade Measurement
CM3	0700-1900 hrs on normal	30 minutes	Once per week	L ₉₀ (30 min.) dB(A)	Façade Measurement
CM4	weekdays			L _{eq} (30 min.)	Façade Measurement
CM5				dB(A)	Façade Measurement

Monitoring Equipment

2.4 Integrating Sound Level Meter was used for impact noise monitoring. The meters were Type 1 sound level meter capable of giving a continuous readout of the noise level readings including equivalent continuous sound pressure level (L_{eq}) and percentile sound pressure level (L_x) that also complied with International Electrotechnical Commission Publications 651:1979 (Type 1) and 804:1985 (Type 1) specifications. **Table 3.3** summarizes the noise monitoring equipment being used by the ET for Agreement No. CE 59/2015 (EP) within the reporting period. Copies of calibration certificates are attached in **Appendix B**.

Table 3.3 Noise Monitoring Equipment

Equipment	Model	Quantity
	BSWA 308 (Serial No.: 580287,	
Integrating Cound Lavel Motor	570187,580238)	5
Integrating Sound Level Meter	SWAN 957 (Serial No.: 21455),	3
	SWAN 979 (Serial No.: 27189)	
Colibrator	ST-120 (Serial No.: 181001637)	2
Calibrator	AWA6021A (Serial no. 1023253)	2

Monitoring Methodology and QA/QC Procedure

- 2.5 The monitoring procedures are as follows:
 - The monitoring station was normally be at a point 1m from the exterior of the sensitive receivers building façade and be at a position 1.2m above the ground.
 - For free field measurement, the meter was positioned away from any nearby reflective surfaces. All records for free field noise levels were adjusted with a correction of +3 dB(A).
 - The battery condition was checked to ensure the correct functioning of the meter.
 - Parameters such as frequency weighting, the time weighting and the measurement time were set as follows:
 - Frequency weighting: A
 - Time weighting: Fast
 - Time measurement: 30 minutes
 - Prior to and after each noise measurement, the meter was calibrated using a Calibrator for 94.0 dB at 1000 Hz. If the difference in the calibration level before and after measurement was more than 1.0 dB, the measurement would be considered invalid and repeat of noise measurement would be required after re-calibration or repair of the equipment.
 - The wind speed was frequently checked with the portable wind meter.
 - At the end of the monitoring period, the L_{eq}, L₉₀ and L₁₀ were recorded. In addition, site conditions and noise sources were recorded on a standard record sheet.
 - Noise monitoring would be cancelled in the presence of fog, rain, and wind with a steady speed exceeding 5 m/s, or wind with gusts exceeding 10 m/s. Supplementary monitoring would be provided to ensure sufficient data would be obtained.

Maintenance and Calibration

2.6 The microphone head of the sound level meter and calibrator were cleaned with a soft cloth at quarterly intervals.

- 2.7 The sound level meter and calibrator were checked and calibrated at yearly intervals.
- 2.8 Immediately prior to and following each noise measurement the accuracy of the sound level meter was checked using an acoustic calibrator generating a known sound pressure level at a known frequency. Measurements were accepted as valid only if the calibration levels from before and after the noise measurement agree to within 1.0 dB.

Results and Observations

- 2.9 The data obtained from the impact monitoring works completed by the ET of Agreement No. CE 59/2015 (EP) will be adopted in this report.
- 2.10 One (1) Action Level exceedance was recorded due to the documented complaint in the reporting month.
- 2.11 No Limit Level exceedance was recorded for day-time construction noise monitoring in the reporting month.
- 2.12 Noise monitoring results and graphical presentations are shown in Appendix G.
- 2.13 According to field observations by ET for Agreement No. CE 59/2015 (EP) in the reporting period, the major noise sources identified at the noise monitoring stations are shown in Table 3.4.

Table 3.4 Other Noise Source Identified during Noise Monitoring

Monitoring Stations	Major Noise Source	
	Road Traffic near Eastern Cross Harbour Tunnel Toll Plaza, non-	
CM1	project related construction activities (i.e road paving work in	
	TKOLTT project)	
	Road Traffic near Eastern Cross Harbour Tunnel Toll Plaza, non-	
CM2	project related construction activities (i.e road paving work in	
	TKOLTT project)	
	Road Traffic near Eastern Cross Harbour Tunnel Toll Plaza non-project	
CM3	related construction activities (i.e road paving work in TKOLTT	
	project)	
CM4	Road Traffic at Cha Kwo Ling Road, non-project related construction	
CIVI4	activities (i.e underground utility work in TKOLTT project)	
CM5	Road Traffic near Eastern Cross Harbour Tunnel Toll Plaza,	
CIVIS	Road Traffic at Yau Tong Road	

Table 3.5 Baseline Noise Level and Noise Limit Level for Monitoring Stations

Monitoring Stations	Baseline Noise Level, dB (A) (at 0700 – 1900 hrs on normal weekdays)	Noise Limit Level, dB (A) (at 0700 – 1900 hrs on normal weekdays)
CM1	65.5	
CM2	63.6	75
CM3	65.6	

Monthly EM&A Report – September 2023

CM4	62.0	
CM5	68.2	70*

^(*) Noise Limit Level is 65 dB(A) during school examination periods.

Comparison of EM&A Result with EIA Prediction

2.14 The noise monitoring data was compared with the predictions in Table 4.15 of EIA Report (AEIAR-173/2013) as summarised in **Table 3.6**.

Table 3.6 Maximum Predicted Mitigated Construction Noise Levels in EIA Report

Monitoring Stations	NSR ID	Maximum Predicted Mitigated Construction Noise Levels in EIA Report (AEIAR- 173/2013), dB(A)	Maximum Construction Noise Levels in the Reporting Month (September 2023), Leq (30min) dB(A)
CM1 – Nga Lai House, Yau Lai Estate Phase 1, Yau Tong	N1102	73	68.0
CM2 – Bik Lai House, Yau Lai Estate Phase 1, Yau Tong	N1204	75	72.0
CM3 – Block S, Yau Lai Estate Phase 5, Yau Tong	N2105	75	66.0
CM4 – Tin Hau Temple, Cha Kwo Ling	N3101a	73	62.0
CM5 – CCC Kei Faat Primary School, Yau Tong	N4101	71	68.0

2.15 The results at CM1, CM2, CM3, CM4 and CM5 were lower than the maximum predicted mitigated construction noise level in EIA Report, AEIAR-173/2013 (as approved in 2013). No Limit level exceedance was recorded in the reporting period.

3. WATER QUALITY

Monitoring Requirement

Groundwater Quality

3.1 The existing groundwater quality monitoring programme has been suspended as the monitoring results had been deemed non-representative of the impact from the project justified by two major factors: (1) influence on the monitoring results from non-project related factors, such as anthropogenic activities and natural phenomenon; and (2) large separation between the monitoring stations and works area. In addition, as no alternative locations for the groundwater quality monitoring were available, the groundwater quality monitoring has been suspended since October 2019 upon the agreement by EPD.

Marine Water Quality

3.2 According to Section 4.4.3 of EM&A Manual (AEIAR-173/2013), marine water quality impact monitoring stations is carried out during marine construction for TKOLTT reclamation. Since the construction of Cha Kwo Ling Tunnel from the end of Trunk Road T2 to the TKOLTT at the Eastern Ventilation Building does not involve reclamation, the marine water quality monitoring programme stated in Section 4.4 of the EM&A Manual (AEIAR-173/2013) is therefore not applicable to Contract No. ED/2018/04.

Groundwater Level Monitoring (Piezometer Monitoring)

3.3 According to Section 4.1.2 of EM&A Manual (AEIAR-173/2013), daily piezometer monitoring will be carried out on a daily basis when any tunnel construction activities are carried out within +/- 50m of the piezometer gate in plan. As the construction works of Cha Kwo Ling Tunnel from the end of Trunk Road T2 to the TKOLTT at the Eastern Ventilation Building is approximately 120m away from the piezometer gate in plan, the piezometer monitoring programme stated in Section 4.2 of the EM&A Manual (AEIAR-173/2013) is therefore not applicable to Contract No. ED/2018/04.

4. WASTE MANGEMENT

- 4.1 According to Section 5.1.2 of the EM&A Manual (AEIAR-173/2013), Waste materials generated during construction activities, such as construction and demolition (C&D) materials and general refuse, are recommended to be audited at regular intervals (at least quarterly) to ensure that proper storage, transportation and disposal practices are being implemented by the Contractor. To fulfil this requirement, site audits are carried out on a weekly basis. The summaries of site audits are attached in Appendix I.
- 4.2 With reference to relevant handling records of this Project, the quantities of different types of waste generated in the reporting month are summarised and presented in Appendix H.

5. ECOLOGY

Post-Translocation Coral Monitoring

5.1 Post-translocation monitoring survey is recommended in Section 6.2.5 of the EM&A Manual (AEIAR-173/2013), to audit the success of coral translocation. Since the construction of Cha Kwo Ling Tunnel from the end of Trunk Road T2 to the TKOLTT at the Eastern Ventilation Building does not involve any marine works in the concerned area mentioned in Section 6.1.2 of the EM&A Manual (AEIAR-173/2013), the post-translocation monitoring survey stated in Section 6.2.5 of the EM&A Manual (AEIAR-173/2013) is therefore not applicable to Contract No. ED/2018/04.

6. FISHERIES

- 6.1 According to Section 7.1.3 of EM&A Manual (AEIAR-173/2013), no specific fisheries monitoring programme is required during the construction phase.
- 6.2 The implementation of the mitigation measures stated in the Water Quality Impact Assessment (Refer to Section 5 of EIA Report (AEIAR-173/2013)) will be audited as part of the EM&A procedures during the construction period. The summaries of site audits are attached in Appendix I.

7. CULTURAL HERITAGE

- 7.1 According to Condition 3.7 of EP-458/2013/C and Section 8.2.1 of the EM&A Manual (AEIAR-173/2013), monitoring of vibration impacts was conducted when the construction works are less than 100m from the Built Heritage in close proximity of the worksite, namely the Cha Kwo Ling Tin Hau temple. Tilting and settlement monitoring should be applied on the Cha Kwo Ling Tin Hau Temple.
- 7.2 As the construction works of Cha Kwo Ling Tunnel from the end of Trunk Road T2 to the TKOLTT at the Eastern Ventilation Building are located more than 100m away from the Cha Kwo Ling Tin Hau temple, the vibration impact monitoring stated in Section 8.3.1 of the EM&A Manual (AEIAR-173/2013) is not applicable to Contract No. ED/2018/04.

Mitigation Measures for Cultural Heritage

7.3 According to Condition 3.6 of EP-458/2013/C, to prevent damage to Cha Kwo Ling Tin Hau Temple and its Fung Shui rocks (Child-given rocks) during the construction phase, a temporarily fenced-off buffer zone (Rocks buffer zone is 5 m from the edge of Rocks and 15m from the edge of Rocks alter) with allowance for public access (minimum 1 m) around the temple and the Fung Shui rocks shall be provided. The open yard in front of the temple should be kept as usual for annual Tin Hau festival.

7.4 As there is a large buffer distance from the current works to Cha Kwo Ling Tin Hau Temple and the Fung Shui rocks (Child-given rocks), the temporarily fenced-off rocks buffer zone and from the edge of Rocks alter is not required. The fenced-off rocks buffer zone would be implemented when there is construction activities in vicinity of the cultural heritage.

8. LANDSCAOPE AND VISUAL IMPACT

- 8.1 According to Section 9.3 of the EM&A Manual (AEIAR-173/2013), landscape and visual mitigation measures during the construction phase shall be checked to ensure that they are fully realized and implemented on site.
- 8.2 Site audits were carried out on a weekly basis to monitor and audit the timely implementation of landscape and visual mitigation measures listed in "Environmental Mitigation Implementation Schedule (EMIS)" (shown in Appendix J).
- 8.3 The implementation of landscape and visual mitigation measures was checked by a registered landscape architect. No non-compliance of the landscape and visual impact was recorded in the reporting month. Details of the audit findings and implementation status are presented in Appendix I.

9. LANDFILL GAS MONITORING

Monitoring Requirement

9.1 In accordance with Section 10.1.1 of the EM&A Manual (AEIAR-173/2013), monitoring of landfill gas is required for construction works within the Sai Tso Wan Landfill Consultation Zone during the construction phase. Since no excavation activity for this Project was carried out within the Sai Tso Wan Landfill Consultation Zone in the reporting month, no landfill gas monitoring is required.

10. HAZARD TO LIFE

10.1 According to Section 11.1.1 of EM&A Manual (AEIAR-173/2013), as no overnight storage of explosive on site is required for the construction of the Project, the hazard assessment is deemed not necessary. Thus, environmental monitoring and audit is not required.

11. ENVIRONEMNTAL AUDIT

Site Audits

- 11.1 Site audits were carried out on a weekly basis to monitor the timely implementation of proper environmental management practices and mitigation measures in the Project site. The summaries of site audits are attached in Appendix I.
- 11.2 Site audits were conducted on 07, 14, 21 & 28 September 2023 in the reporting month. Site inspection of the IEC was conducted on 28 September 2023. No non-compliance was observed during the site audit.

Implementation Status of Environmental Mitigation Measures

- 11.3 According to Environmental Permits, the approved EIA Reports (Register No.: AEIAR-174/2013 and AEIAR-173/2013), and the EM&A Manuals of the Project (AEIAR-174/2013 and AEIAR-173/2013), the mitigation measures detailed in the documents are recommended to be implemented during the construction phase. An Environmental Mitigation Implementation Schedule (EMIS) is provided in Appendix J.
- 11.4 The ET weekly site inspections were carried out during the reporting month and the observations and recommendations are summarized in Table 12.1. Refer to Appendix I for the site inspection summary reports in the reporting month.

Table 12.1 Observations and Recommendations of Site Audit

Parameters	Date	Observations and Recommendations	Follow-up
	31 August 2023	Water spraying should be provided to the haul road to avoid dust generation.	The contractor had sprayed the water along the haul road to avoid dust generation.
Air Quality	7 September 2023	Water spraying should be applied when conducting dust-generating activities.	The water sprinkler installed near the unloading area of the PTBM.
	28 September 2023	Water spraying should be applied along the haul road near the site entrance (Westbound tunnel).	To be reported in the next reporting month.
Noise	N/A	There was no observation in the reporting period.	N/A
Water Quality	N/A	There was no observation in the reporting period.	N/A
Ecology	N/A	There was no observation in the reporting period.	N/A
Landscape and Visual	N/A	There was no observation in the reporting period.	N/A
Waste/ Chemical Management	21 September 2023	Drip tray should be provided for chemical containers to prevent chemical leakage.	Contractor had removed the chemical containers.

Parameters	Date	Observations and Recommendations	Follow-up
Permits /Licences	N/A	There was no observation in the reporting period.	N/A

Implementation Status of Event and Action Plans

11.5 The Event and Action Plans for air quality and construction noise monitoring, and the Limit Levels and Action Plan for landfill gas monitoring are presented in **Appendix L**.

Air Quality Monitoring

- No Action/Limit Level exceedance for 1-hour TSP monitoring was recorded in the reporting month.
- No Action Level exceedance for 24-hour TSP monitoring was recorded in the reporting month and no Limit Level exceedance for 24-hour TSP monitoring was recorded in the reporting month.

Construction Noise Monitoring

- One (1) Action Level exceedance was recorded due to the documented complaint in the reporting month.
- No Limit Level exceedance for construction noise monitoring was recorded in the reporting month.

12. ENVIRONMENTAL NON-COMFORMANCE

Summary of Complaint, Warning, Notification of any Summons and Successful Prosecution

12.1 The summaries of environmental complaint, warning, summon and notification of successful prosecution for the Project is presented in **Appendix M**.

Summary of Exceedance

12.2 The summary of exceedance record in the reporting month is shown in **Appendix N**.

13. FUTURE KEY ISSUES

- 13.1 Tentative construction programmes for the next three months are provided in **Appendix O**.
- 13.2 Major site activities undertaken for the coming months are summarized as follows:
 - East Bound RC Structure Construction, Lining, Bulkhead Construction
 - East Ventilation Building –RC Structure.
 - West Bound –RC Structure Construction, Pilot Tunnel Excavation, Lining.
- 13.3 Key environmental issues in the coming months include:
 - Make sure noise mitigation measures are implemented accordingly;

Monthly EM&A Report – September 2023

- Make sure drainage system is adequately designed to prevent flooding during periods of heavy rain; and,
- Make sure mitigation measure for dust suppression are implemented on site

Monitoring Schedule

13.4 The tentative environmental monitoring schedule for the next month is shown in **Appendix D**.

14. CONCLUSION AND RECOMMENDATION

Conclusions

14.1 This is the 41st Monthly EM&A Report which presents the EM&A works undertaken during the reporting month in accordance with the EM&A Manual (AEIAR-173/2013) and the requirement under EP.

Air Quality Monitoring

- 14.2 No Action/Limit Level exceedance was recorded for 1-hour TSP monitoring in the reporting month.
- 14.3 No Action Level exceedance for 24-hour TSP monitoring was recorded in the reporting month and no Limit Level exceedance for 24-hour TSP monitoring was recorded in the reporting month.

Construction Noise Monitoring

- 14.4 One (1) Action Level exceedance was recorded due to documented complaint in the reporting month.
- 14.5 No Limit Level exceedance for construction noise monitoring was recorded in the reporting month.

Site Audit

14.6 4 ET joint weekly environmental site inspections were conducted in the reporting month.

Complaint, Notification of Summons and Successful Prosecution

14.7 One (1) environmental complaint was received in the reporting period. No notifications of summons and successful prosecutions were received in the reporting month.

Recommendations

14.8 According to the environmental audit performed in the reporting month, the following recommendations were made:

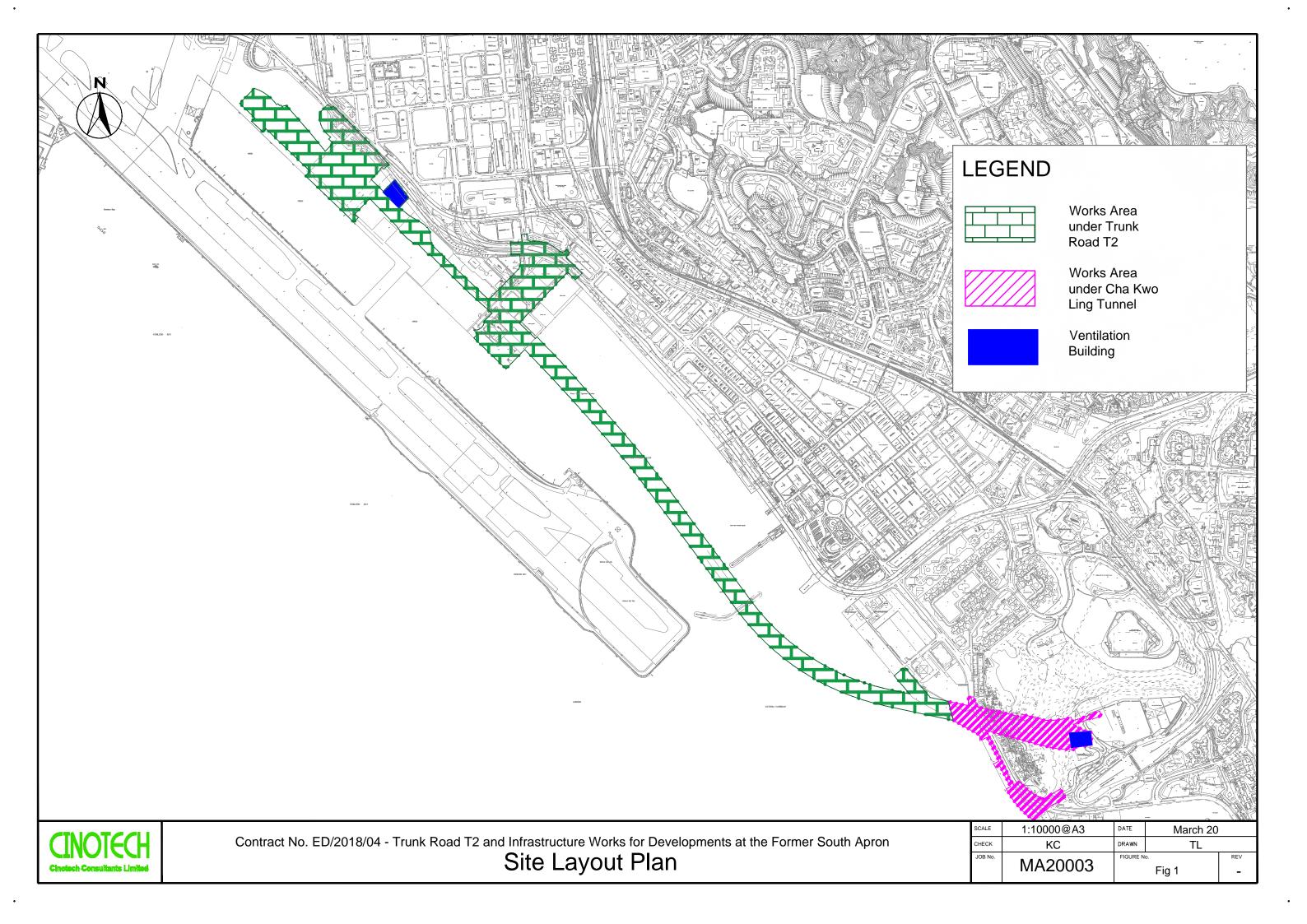
Air quality:.

• Water spraying should be applied when conducting dust-generating activities.

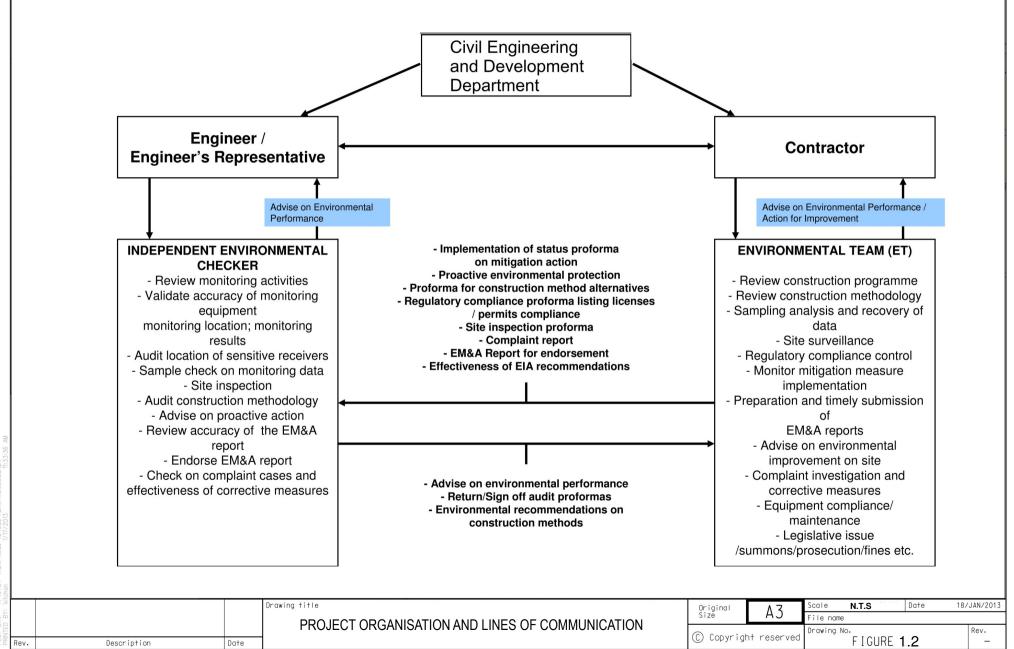
Waste/ Chemical Management.

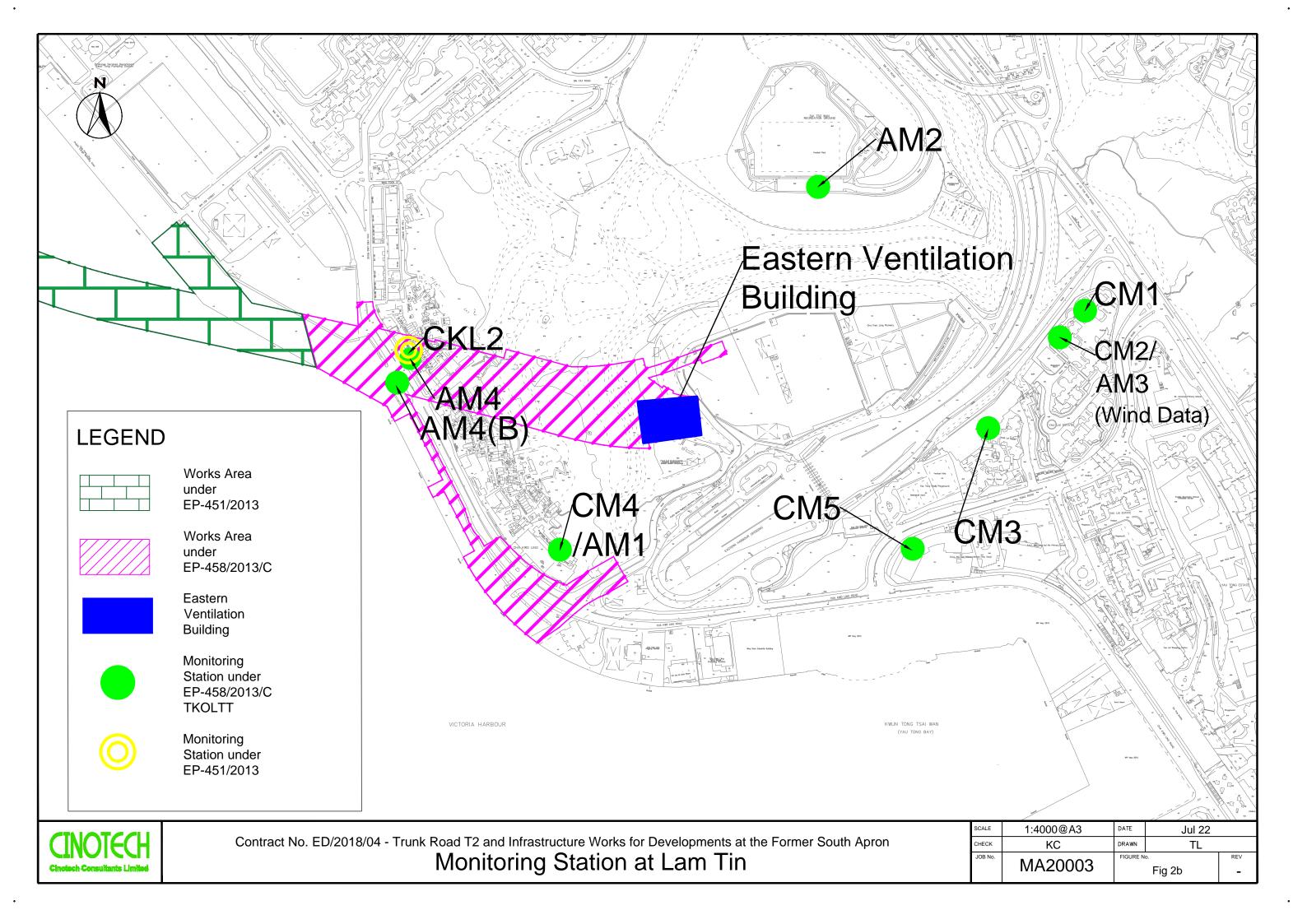
• The drip tray should be provided for the chemical container to avoid the chemical leakage.

FIGURES









APPENDIX A ACTION AND LIMIT LEVELS

APPENDIX A – Action and Limit Levels

Air Quality

1-hr TSP

Monitoring Stations	Location	Action Level, μg/m ³	Limit Level, μg/m³
AM1	Tin Hau Temple	275	
AM2	Sai Tso Wan Recreation Ground	273	500
AM3	Yau Lai Estate Bik Lai House	271	500
AM4	Sitting-out Area at Cha Kwo Ling Village	278	

24-hr TSP

Monitoring Stations	Location	Action Level, μg/m ³	Limit Level, μg/m³
AM1	Tin Hau Temple	173	
AM2	Sai Tso Wan Recreation Ground	192	
AM3	Yau Lai Estate Bik Lai House	167	260
AM4(B)	Flat 103 Cha Kwo Ling Village	210	

Noise

Time Period	Action Level	Limit Level
0700-1900 hrs on normal weekdays	When one documented complaint is received	75 dB(A) ⁽¹⁾

Landfill Gas Monitoring

Parameter	Limit Level
Oxygen	<19%
	<18%
Methane	>10% LEL (i.e. > 0.5% by volume)
	>20% LEL (i.e. > 1% by volume)
Carbon	>0.5%
Dioxide	>1.5%

 ¹ 70 dB(A) for schools and 65 dB(A) for schools during examination period.
 ² Acceptable Noise Levels for Area Sensitivity Rating of A/B/C
 ³ If works are to be carried out during restricted hours, the conditions stipulated in the construction noise permit issued by the Noise Control Authority have to be followed.

APPENDIX B COPIES OF CALIBRATION CERTIFICATES

High-Volume TSP Sampler 5-POINT CALIBRATION DATA SHEET



File No. MA16034/05/0043

Project No.	AM1 - Tin Hau	Temple						
Date:	12-Aug-23		Next Due Date:	12-Oct-23		Operator:	SK	
Equipment No.:	A-0	1-05			S2310	-	10599	
			•			·		
			Ambient C	ondition				
Temperatur	re, Ta (K)	302	Pressure, Pa (mmHg)			752.7		
		Or	ifice Transfer Star	ndard Informa	ntion			
Serial	No.	3864	Slope, mc	0.05928	Intercept	t, bc	-0.03491	
Last Calibration Date:		16-Jan-23	$mc \times Qstd + bc = [\Delta H \times (Pa/760) \times (298/Ta)]$					
Next Calibra		16-Jan-24	1/2					
			Calibration of T	ΓSP Sampler				
Calibration		Or	fice			HVS	1.0	
Point	ΔH (orifice), in. of water	[ΔH x (Pa/76	50) x (298/Ta)] ^{1/2}	Qstd (CFM) X - axis	ΔW (HVS), in. of water		60) x (298/Ta)] ^{1/2} Y-axis	
1	13.2		3.59	61.18	9.2		3.00	
2	10.6	;	3.22	54.88	7.0		2.62	
3	7.5		2.71	46.26	5.0		2.21	
4	5.5		2.32	39.70	3.0		1.71	
5	3.0		1.71	29.47	1.6	1.25		
By Linear Regr Slope, mw = Correlation of	0.0557 coefficient* =	_	.9973	Intercept, bw	-0.422	23		
			Set Point Ca	alculation				
From the Regres	sion Equation, th	·		, , ,	98/Ta)] ^{1/2} 3.99			
Remarks: Conducted by:	Wong Sh	ning Kwai	Signature:	K	<u></u>	Date:	12-Aug-23	
Checked by:	Henry	Leung	Signature:	-lem	y day	Date:	12-Aug-23	

High-Volume TSP Sampler

5-POINT CALIBRATION DATA SHEET



File No. MA16034/08/0043

Project No.	AM2 - Sai Tso V	Van Recreation	Ground			·	
Date:					Oct-23	Operator:	SK
Equipment No.:					S2310	Serial No.	1287
			Ambient C	Condition			
Temperatur	re, Ta (K)	302	Pressure, Pa			752.7	
Serial	No	3864	Slane me	ndard Informa 0.05928	Intercept	· ho	-0.03491
Last Calibra		16-Jan-23	Slope, mc			<u> </u>	
Next Calibra		16-Jan-24	mc x Qstd + bc = $[\Delta H \times (Pa/760) \times (298/Ta)]^{1/2}$ Qstd = $\{[\Delta H \times (Pa/760) \times (298/Ta)]^{1/2} - bc\} / mc$				
Next Canora	ation Date.				(1 a/ 100) X (200)	[a/] -bc// m	<u>v</u>
		•	Calibration of	TSP Sampler			
Calibration		Or	fice	_		HVS	
Calibration Point	ΔH (orifice), in. of water	[ΔH x (Pa/76	(60) x (298/Ta)] ^{1/2}	Qstd (CFM) X - axis	ΔW (HVS), in. of water	[ΔW x (Pa/760) x (298/Ta Y-axis	
1	13.3		3.61	61.41	9.0	2.97	
2	10.4		3.19	54.37	6.6	2.54	
3	7.6		2.73	46.56	4.9	2.19	
4	5.3		2.28	38.98	3.2		1.77
5	3.0		1.71	29.47	1.7	1.29	
Correlation o	coefficient* =		alibrate.	-			
		<u> </u>	Set Point C	alculation			
From the TSP Fi	eld Calibration C	urve, take Qstd					
From the Regress	sion Equation, th	e "Y" value acco	ording to				
				(D. /E(0) (0)	NO /75 > 11/2		
		mw x ($\mathbf{pstd} + \mathbf{bw} = [\mathbf{\Delta W} \ \mathbf{x}]$	x (Pa//60) x (29	98/Ta)]		
Therefore, Se	et Point; W = (m	w x Qstd + bw)	² x (760 / Pa) x (′	Γa / 298) =	4.04		
Remarks:							
					r		
Conducted by:	Wong Sh	ing Kwai	Signature:		<u></u>	Date:	12-Aug-23
Checked by:	Henry	Leung	Signature:	- lem	y day	Date:	12-Aug-23

High-Volume TSP Sampler 5-POINT CALIBRATION DATA SHEET



File No. MA16034/03/0043

Project No.	AM3 - Yau Lai	Estate, Bik Lai I	House			_	
Date:	12-Aug-23		Next Due Date:	12-	Oct-23	Operator:	SK
Equipment No.:	A-0	1-03	Model No.:	: GS2310		Serial No.	10379
			Ambient C	ondition			
Temperatur	re Ta (K)	302	Pressure, Pa		Ι	752.7	
Temperatur	ic, 1a (K)	302	Tiessuie, ra	(IIIIII Ig)		132.1	
		Or	ifice Transfer Star	ndard Informa	ation		
Serial	No.	3864	Slope, mc 0.05928 Intercept			t, bc	-0.03491
Last Calibra	ntion Date:	16-Jan-23	$mc x Qstd + bc = [\Delta H x (Pa/760)]$				
Next Calibra	ation Date:	16-Jan-24		$Qstd = \{ [\Delta H \ x] \}$	(Pa/760) x (298/7	Ta)] ^{1/2} -bc} / mo	
			Calibration of	TSP Sampler	T		
Calibration	ATT / 'C' >	Oı	fice	0.1.07		HVS	0) (000 = 1-1/2
Point	ΔH (orifice), in. of water	Δ H (orifice), in. of water [Δ H x (Pa/76)		Qstd (CFM) X - axis	ΔW (HVS), in. of water		0) x (298/Ta)] ^{1/2} -axis
1	12.9		3.55	60.48	8.6	2	2.90
2	10.2		3.16	53.85	6.4	2	2.50
3	8.2		2.83		4.6	2	2.12
4	5.2	2.25		38.62	2.9	1	.68
5	2.8	1.65 28.49 1.7			1	.29	
By Linear Regr	ession of Y on Y	X					
Slope, mw =]	Intercept, bw :	-0.210	00	
Correlation of	coefficient* =		.9934	- '			
*If Correlation C	Coefficient < 0.99	90, check and rec	calibrate.	•			
			Set Point Ca	alculation			
From the TSP Fi	eld Calibration (Curve, take Qstd					
From the Regress							
				(D. /E(0)) (2)	20/75 \11/2		
		mw x ($\mathbf{Qstd} + \mathbf{bw} = [\mathbf{\Delta W} \ \mathbf{x}]$	(Pa//60) x (29	98/Ta)]		
Therefore, Se	et Point; W = (m	nw x Qstd + bw)	² x (760 / Pa) x (7	Γa / 298) =	3.89	<u> </u>	
Remarks:							
·							
					1		
Conducted by:	Wong St	ning Kwai	Signature:	X	<u> </u>	Date:	12-Aug-23
Checked by:	Henry	Leung	Signature:	\-lem	y day	Date:	12-Aug-23

High-Volume TSP Sampler

5-POINT CALIBRATION DATA SHEET



File No. MA20003/55/020

Project No.	CKL 2 - Flat 10	3 Cha Kwo Ling	Village				
Date:	4-Jul-23		Next Due Date: 4-Sep-2		Sep-23	Operator:	SK
Equipment No.:	Equipment No.: A-0				TE 5170		1956
			Ambient C				
Temperatur	re, Ta (K)	302.3	Pressure, Pa	(mmHg)		756.6	
		Or	ifice Transfer Star	ndard Informa	ation		
Serial	No.	3864	Slope, mc	0.05928	Intercept	t. bc	-0.03491
Last Calibration Date:		16-Jan-23			$c = [\Delta H \times (Pa/760)]$		
Next Calibra		16-Jan-24			(Pa/760) x (298/		
			Calibration of	TSP Sampler			
Calibration		Oı	fice	Qstd (CFM)		HVS	10
Point	ΔH (orifice), in. of water	[ΔH x (Pa/76	[ΔH x (Pa/760) x (298/Ta)] ^{1/2}		ΔW (HVS), in. of water		60) x (298/Ta)] ^{1/2} Y-axis
1	12.9		3.56	60.61	9.8		3.10
2	10.9		3.27	55.76	7.8		2.77
3	8.8		2.94	50.16	6.0		2.43
4	5.0		2.22	37.96	2.8		1.66
5	3.0		1.72	29.53	1.7		1.29
By Linear Regressions Slope, mw = Correlation C	0.0589 coefficient* =	0	.9977	Intercept, bw	-0.505	9	
			Set Point Ca	alculation			
From the TSP Fig	eld Calibration (Turve_take Ostd		ilculation			
From the Regress							
	1		_		4/2		
		mw x Q	$\mathbf{pstd} + \mathbf{bw} = [\Delta \mathbf{W} \ \mathbf{x}]$	(Pa/760) x (29	98/Ta)] ^{1/2}		
Therefore, Se	et Point; W = (m	nw x Qstd + bw)	² x (760 / Pa) x (7	Γa / 298) =	4.18		
Remarks:							
Conducted by:	Wong Sh	ning Kwai	Signature:	K	<u></u> \.	Date:	4-Jul-23
Checked by:	Henry	Leung	Signature:	\-lan	g (Xoz	Date:	4-Jul-23

High-Volume TSP Sampler 5-POINT CALIBRATION DATA SHEET



File No. MA20003/55/021

Project No.	CKL 2 - Flat 10	3 Cha Kwo Ling	Village			•	
Date:	4-Sep-23		Next Due Date: 4-N		Jov-23 Operato		SK
Equipment No.: A-0				TE 5170			1956
			-			·	
			Ambient C	ondition			
Temperatu	ire, Ta (K)	302.9	Pressure, Pa (mmHg)			751.6	
~ .			ifice Transfer Star				0.00404
Serial No.		3864	Slope, mc 0.05928				-0.03491
Last Calibr	1	16-Jan-23	mc x Qstd + bc = $[\Delta H \times (Pa/760) \times (298/Ta)]^{1/2}$ Qstd = $\{[\Delta H \times (Pa/760) \times (298/Ta)]^{1/2} \cdot bc\} / mc$				
Next Calibi	ration Date:	16-Jan-24		$Qstd = \{ [\Delta H \ x] \}$	(Pa//60) x (298/)	[a)] -bc}/n	nc
		•	Calibration of T	TSP Sampler			
~		Or	fice	St Sumpler		HVS	
Calibration Point	ΔH (orifice), in. of water	[ΔH x (Pa/760) x (298/Ta)] ^{1/2}		Qstd (CFM) X - axis	ΔW (HVS), in. of water	[ΔW x (Pa/7	(60) x (298/Ta)] ^{1/2} Y-axis
1	13.1		3.57	60.81	9.7		3.07
2	11.1		3.29	56.03	7.7		2.74
3	8.9		2.94	50.23	5.9		2.40
4	5.2		2.25	38.53	2.7		1.62
5	3.2		1.76	30.35	1.6		1.25
By Linear Regi	ression of Y on 2	X	,	Intercept, bw =	-0.646	o.	
	coefficient* =	_	.9981	intercept, Dw -	-0.040		
	Coefficient < 0.99	-					
		, 0, 0, 0, 0, 0, 0, 0, 0, 0, 0, 0, 0, 0,					
			Set Point Ca	lculation			
From the TSP F	ield Calibration (Curve, take Qstd	= 43 CFM				
From the Regres	ssion Equation, th	ne "Y" value acco	ording to				
		mw x C	$\mathbf{pstd} + \mathbf{bw} = [\Delta \mathbf{W} \ \mathbf{x}]$	(Pa/760) x (29	98/Ta)] ^{1/2}		
Therefore, S	et Point; W = (m	nw x Qstd + bw)	² x (760 / Pa) x (7	Γa / 298) =	3.95		
Remarks:							
ixelliai ks.							
Conducted by:	Wong Sh	ning Kwai	Signature:	X	火	Date:	4-Jul-23
Checked by: Henry Leung			Signature:	1-Pa.	- X27	Date:	4-Jul-23



Certificate of Calibration

Tt is	certified that t	the item und	ler calibration b	nas heen	calibrated by	corresponding	calibrated High	Volume Sample
11 15	сеннестна г	ше пеш ша	ег санытанон г	Ias Deen	Cambrated by	COHESDOHUIUS	Cambrated migh	. voiime Jannoie

Description:	Laser Dust Mo	nitor			Date of Calibration 3		31-Jul-23
Manufacturer:	ufacturer: Sibata Scientific Technology LTD.			Validity of Calibr	ation Record	30-Sep-23	
Model No.:	LD-3B						
Serial No.:	2Y6194						
Equipment No.:	SA-01-02			Sensitivity	0.001 mg/m3		
High Volume Sa	impler No.:	A-01-03		Before Sensi	tivity Adjustment	578	
Tisch Calibration	n Orifice No.:	3864		After Sensiti	vity Adjustment	578	
			Calibra	ation of 1 hr T	SP		
Calibration		Laser Du	st Monitor			HVS	
Point	Total Count		Count / Minute		Mas	s concentration (µ	ug/m ³)
			X-axis			Y-axis	
1	4100		73.0			138.0	
2	3700		64.0			120.0	
3 Aver	3000		53.0 63.3			99.0 119.0	
By Linear Regr Slope , mw =	ression of Y on 1.94			Inter	rcept, bw =	-4.4053	
Correlation I SCF = [K=Higl		-	0.99 eter, (μg/m3)]		1.9		
In-house method The Dust Monito (CF) between the Those filter pap	or was compared e Dust Monitor	d with a calibr and High Volu	ated High Volur ame Sampler.		d The result was use	ed to generate the	Correlation Factor
Calibrated by:	cal Officer (Wor	ng Shing Kwa	i)		Approved by:	Project Manager	(Henry Leung)

Digital Dust Indicator



Date of Calibration 31-Jul-23

Certificate of Calibration

Description:

Manufacturer:	Sibata Scientif	ic Technology LTD.	_	Validity of Calibr	ation Record	30-Sep-23
Model No.:	LD-5R					
Serial No.:	8Y2373					
Equipment No.:	SA-01-05		Sensitivity	0.001 mg/m3		
High Volume Sa	mpler No.:	A-01-03	Before Sensiti	vity Adjustment	657	
Tisch Calibration	n Orifice No.:	3864	After Sensitivi	ty Adjustment	657	
		Cal	libration of 1 h	r TSP		
Calibration		Laser Dust Monitor			HVS	
Point	Ma	ass Concentration (μg/1 X-axis	m3)	Mas	s concentration (µ Y-axis	ıg/m³)
1		74.0			135.0	
2		65.0			116.0	
3		54.0			98.0	
Average		64.3			116.3	
Correlation co	oefficient* = _	0.9973	t Correlation F	actor		
Particaulate Con	centration by H	igh Volume Sampler (2	actor	116.3	
	•	ust Meter (µg/m ³)	μ <u>β</u> / ΙΙΙ)	64.3		
Measureing time	·	(1.0		60.0		
Set Correlation I	Factor, SCF					
SCF = [K=High	h Volume Sam	pler / Dust Meter, (με	g/m3)]	1.8		
The Dust Monitor Factor (CF) betw	or was compared ween the Dust M	o the instruction manual d with a calibrated Hig Ionitor and High Volumed by HOKLAS labo	th Volume Samp me Sampler.		was used to gener	rate the Correlation
Calibrated by:	al Officer (Won	g Shing Kwai)	-	Approved by: Projec	t Manager (Henry	Leung)

Digital Dust Indicator



31-Jul-23

Date of Calibration

Certificate of Calibration

Description:

•						
Manufacturer:	Sibata Scient	ific Technology LTD.	_	Validity of Calibr	ation Record	30-Sep-23
Model No.:	LD-5R					
Serial No.:	972777					
Equipment No.:	SA-01-06		Sensitivity	0.001 mg/m3		
High Volume Sa	ampler No.:	A-01-03	Before Sensiti	vity Adjustment	645	
Tisch Calibratio	n Orifice No.:	3864	After Sensitivi	ty Adjustment	645	
		Ca	alibration of 1 h	r TSP		
Calibration		Laser Dust Monito	r		HVS	
Point	N.	Mass Concentration (μg	y/m3)	Mas	s concentration (μg/m ³)
		X-axis			Y-axis	
1		71.0			137.0	
2		63.0			118.0	
3		51.0			98.0	
Average		61.7			117.7	
By Linear Regression of Y on X Slope , mw = 1.9276 Intercept, bw = -1.2039 Correlation coefficient* = 0.9950						
Slope, mw =	1.92	76		cept, bw =	-1.2039	<u> </u>
Slope, mw =	1.92	0.9950			-1.2039	<u> </u>
Slope , mw = Correlation co	1.92 pefficient* =	0.9950	0 et Correlation F		-1.2039 117.7	
Slope , mw = Correlation co	1.92 pefficient* =	0,9950 Se	0 et Correlation F			
Slope , mw = Correlation co	1.92 pefficient* = accentration by lacentration by lacentratio	0.9950 Set High Volume Sampler	0 et Correlation F		117.7	
Slope , mw = Correlation co Particaulate Con Particaulate Con	1.92 pefficient* = accentration by lacentration by lacentratio	0.9950 Set High Volume Sampler	0 et Correlation F		117.7 61.7	
Slope , mw = Correlation co Particaulate Con Particaulate Con Measureing time Set Correlation 1	ncentration by lacentration by	0.9950 Set High Volume Sampler	et Correlation F (μg/m³)		117.7 61.7	
Slope , mw = Correlation co Particaulate Con Particaulate Con Measureing time Set Correlation 1 SCF = [K=Hig	ncentration by lacentration by	0.9950 Solution Sampler Dust Meter (μg/m³)	et Correlation F (μg/m³) ug/m3)]	actor	117.7 61.7	
Slope, mw = Correlation co Particaulate Con Particaulate Con Measureing time Set Correlation I SCF = [K=Hig In-house method The Dust Monito	ncentration by lacentration by	Solution (μg/m³) The struction manual of the instruction manual of the with a calibrated History (μg/m²)	et Correlation F (μg/m³) ug/m3)] ual: igh Volume Samp	actor	117.7 61.7 60.0	
Slope, mw = Correlation co Particaulate Con Particaulate Con Measureing time Set Correlation I SCF = [K=Hig In-house method The Dust Monito Factor (CF) betw	ncentration by lacentration by	Solution High Volume Sampler Dust Meter (μg/m³) Inpler / Dust Meter, (μ to the instruction manual with a calibrated High Monitor and High Volume Sampler	et Correlation F (μg/m³) ug/m3)] ug/m3)] ual: igh Volume Sampume Sampume Sampler.	1.9	117.7 61.7 60.0	
Slope, mw = Correlation co Particaulate Con Particaulate Con Measureing time Set Correlation I SCF = [K=Hig In-house method The Dust Monito Factor (CF) betw	ncentration by lacentration by	Solution (μg/m³) The struction manual of the instruction manual of the with a calibrated History (μg/m²)	et Correlation F (μg/m³) ug/m3)] ug/m3)] ual: igh Volume Sampume Sampume Sampler.	1.9	117.7 61.7 60.0	
Slope, mw = Correlation co Particaulate Con Particaulate Con Measureing time Set Correlation I SCF = [K=Hig In-house method The Dust Monito Factor (CF) betw	ncentration by lacentration by	Solution High Volume Sampler Dust Meter (μg/m³) Inpler / Dust Meter, (μ to the instruction manual with a calibrated High Monitor and High Volume Sampler	et Correlation F (μg/m³) ug/m3)] ug/m3)] ual: igh Volume Sampume Sampume Sampler.	1.9	117.7 61.7 60.0	
Slope, mw = Correlation co Particaulate Con Particaulate Con Measureing time Set Correlation I SCF = [K=Hig In-house method The Dust Monito Factor (CF) betw	ncentration by lacentration by	Solution High Volume Sampler Dust Meter (μg/m³) Inpler / Dust Meter, (μ to the instruction manual with a calibrated High Monitor and High Volume Sampler	et Correlation F (μg/m³) ug/m3)] ug/m3)] ual: igh Volume Sampume Sampume Sampler.	1.9	117.7 61.7 60.0 was used to gene	
Slope, mw = Correlation co Particaulate Con Particaulate Con Measureing time Set Correlation I SCF = [K=Hig In-house method The Dust Monite Factor (CF) betw Those filter pap	ncentration by lacentration by	Solution High Volume Sampler Dust Meter (μg/m³) Inpler / Dust Meter, (μ to the instruction manual with a calibrated High Monitor and High Volume Sampler	et Correlation F (μg/m³) ug/m3)] ug/m3)] ual: igh Volume Sampume Sampume Sampler.	1.9 pler and The result Litimed) Approved by:	117.7 61.7 60.0 was used to gene	rate the Correlation

Digital Dust Indicator



31-Jul-23

Date of Calibration

Certificate of Calibration

Description:

Manufacturer:	Sibata Scientific Technology LTD.	Validity of Calib	ration Record 30-Sep-23		
Model No.:	LD-5R				
Serial No.:	972778				
Equipment No.:	SA-01-07	Sensitivity 0.001 mg/m3	_		
High Volume Sa	ampler No.: A-01-03	Before Sensitivity Adjustment	735 CPM		
Tisch Calibratio	n Orifice No.: 3864	After Sensitivity Adjustment	735 CPM		
	Ca	libration of 1 hr TSP			
Calibration	Laser Dust Monitor	r	HVS		
Point	Mass Concentration (μg/	/m3) Ma	ss concentration (μg/m ³)		
	X-axis		Y-axis		
1	70.0		137.0		
2	61.0		119.0		
3	50.0		98.0		
Average	60.3		118.0		
Slope , mw = Correlation co			0.4402		
D 1 1 C		et Correlation Factor	110.0		
	ncentration by High Volume Sampler	(μg/m²)	118.0		
Measureing time	centration by Dust Meter (μg/m³)		60.3		
Set Correlation 1		1	00.0		
	h Volume Sampler / Dust Meter, (μ	g/m3)]			
The Dust Monitor Factor (CF) betw	I in according to the instruction manuor was compared with a calibrated Hiween the Dust Monitor and High Volupers are weighted by HOKLAS laboration.	gh Volume Sampler and The resultume Sampler.	was used to generate the Correlation		
Calibrated by	al Officer (Wong Shing Kwai)	_ Approved by: Proje	ct Manager (Henry Leung)		

Digital Dust Indicator



Date of Calibration 31-Jul-23

Certificate of Calibration

Description:

Manufacturer:	Sibata Scient	ific Technology LTD.	_	Validity of Calib	ration Record	30-Sep-23
Model No.:	LD-5R					
Serial No.:	972779					
Equipment No.:	SA-01-08		Sensitivity	0.001 mg/m3	_	
High Volume Sa	mpler No.:	A-01-03	Before Sensiti	vity Adjustment	744 CPM	
Tisch Calibration	n Orifice No.:	3864	After Sensitiv	ity Adjustment	744 CPM	
		Ca	alibration of 1 h	r TSP		
Calibration		Laser Dust Monitor	r		HVS	
Point	N	fass Concentration (μg. X-axis	/m3)	Mas	ss concentration (µ	ıg/m³)
1		71.0			Y-axis 138.0	
2		60.0			118.0	
3		52.0			98.0	
Average		61.0			118.0	
Slope , mw = Correlation co	2.08 pefficient* =	0.9959		cept, bw =	-9.3626	
		Se	et Correlation F	actor		
		High Volume Sampler	$(\mu g/m^3)$	118.0		
	Particaulate Concentration by Dust Meter (μg/m³)			61.0		
Measureing time, (min)						
G . G . 1 .: . T	e, (min)	Dust Meter (μg/m²)			61.0	
Set Correlation I SCF = [K=Hig	e, (min) Factor, SCF	Dust Meter (µg/m²) npler / Dust Meter, (µ	.g/m3)	1.9	60.0	
SCF = [K=Hig	e, (min) Factor , SCF h Volume San			1.9	60.0	
SCF = [K=High In-house method The Dust Monitor Factor (CF) betw	Factor, SCF h Volume San l in according to was comparized the Dust I	npler / Dust Meter, (μ	al: gh Volume Sam ıme Sampler.	pler and The result	60.0	rate the Correlation
In-house method The Dust Monite Factor (CF) betw Those filter pap	Factor, SCF h Volume San l in according to was compariveen the Dust I pers are weigh	npler / Dust Meter, (µ to the instruction manu ed with a calibrated Hi Monitor and High Volu	al: gh Volume Sam ıme Sampler.	pler and The result Litimed) Approved by:	was used to gener	y Xvy

Digital Dust Indicator



Date of Calibration 31-Jul-23

Certificate of Calibration

Description:

Manufacturer:	Sibata Scient	ific Technology LTD.	_	Validity of Calib	ration Record	30-Sep-23
Model No.:	LD-5R					
Serial No.:	972780					
Equipment No.:	SA-01-09		Sensitivity	0.001 mg/m3	_	
High Volume Sa	impler No.:	A-01-03	Before Sensit	ivity Adjustment	739 CPM	
Tisch Calibration	n Orifice No.:	3864	After Sensitiv	rity Adjustment	739 CPM	
		Ca	libration of 1 l	nr TSP		
Calibration		Laser Dust Monitor	r		HVS	
Point	N	fass Concentration (μg/	/m3)	Ma	ss concentration ($\mu g/m^3$)
		X-axis			Y-axis	
2		73.0 63.0			140.0 120.0	
3		52.0			99.0	
Average		62.7			119.7	
Slope , mw = Correlation co	1.95 pefficient* =	0.9999		cept, bw = -	-2.6375	<u>; </u>
		Se	et Correlation l	Factor		
		High Volume Sampler	$(\mu g/m^3)$	119.7		
		Dust Meter (μg/m ³)		62.7		
Measureing time					60.0	
Set Correlation I SCF = [K=Higl		npler / Dust Meter, (μ	g/m3)]	1.9		
In-house method	l in according	to the instruction manua	al:			
Factor (CF) betw	veen the Dust 1	ed with a calibrated Hig Monitor and High Volunted by HOKLAS laborated	ıme Sampler.		was used to gene	rate the Correlation
Calibrated by:		ong Shing Kwai)	_	Approved by:	ct Manager (Henr	J Xmy

Digital Dust Indicator



Date of Calibration 31-Jul-23

Certificate of Calibration

Description:

Manufacturer:	Sibata Scient	ific Technology LTD.	_	Validity of Calibr	ration Record	30-Sep-23
Model No.:	LD-5R					
Serial No.:	972781					
Equipment No.:	SA-01-10		Sensitivity	0.001 mg/m3	_	
High Volume Sa	mpler No.:	A-01-03	Before Sensiti	vity Adjustment	734 CPM	
Tisch Calibration	n Orifice No.:	3864	After Sensitivi	ty Adjustment	734 CPM	
		Cal	libration of 1 h	r TSP		
Calibration		Laser Dust Monitor	•		HVS	
Point	N.	Iass Concentration (μg/	m3)	Mas	ss concentration ($\mu g/m^3$)
1		X-axis			Y-axis	
2		80.5 70.0			132.0 114.0	
3		59.0			97.0	
Average		69.8			114.3	
Slope , mw = Correlation co	1.62 pefficient* =	0.9996		cept, bw =	0.6968	<u> </u>
		Se	t Correlation F	actor		
Particaulate Con	centration by l	High Volume Sampler ($(\mu g/m^3)$		114.3	
Particaulate Con	centration by l	Dust Meter (μg/m ³)		69.8		
Measureing time				1	60.0	
Set Correlation F SCF = [K=Higl	ŕ	npler / Dust Meter, (μ	g/m3)]	1.6		
In-house method	in according t	to the instruction manua	վ։			
Factor (CF) between	veen the Dust I	ed with a calibrated Hig Monitor and High Volu ated by HOKLAS labo	me Sampler.		was used to gene	erate the Correlation
Calibrated by:	222	M-	_	Approved by:	\-len	y day
Technica						, ,





RECALIBRATION DUE DATE:

January 16, 2024

Certificate of Calibration

Calibration Certification Information

Cal. Date: January 16, 2023

Rootsmeter S/N: 438320

Ta: 293

°K

Operator: Jim Tisch
Calibration Model #:

TE-5025A Calibrator S/N: 3864

Pa: 749.0

mm Hg

ΔΗ Vol. Final ΔVol. ΔTime ΔΡ Vol. Init (in H2O) (m3)(min) (mm Hg) Run (m3)(m3)2.00 3.2 2 1.4440 1 6.4 4.00 2 3 4 1 1.0220 5.00 3 5 1 8.0 6 0.9100 5.50 4 8.8 7 8 1 0.8710 8.00 10 0.7210 12.8

	Data Tabulation							
Vstd	Qstd	$\sqrt{\Delta H \left(\frac{Pa}{Pstd}\right) \left(\frac{Tstd}{Ta}\right)}$		Qa	√∆H(Ta/Pa)			
(m3)	(x-axis)	(y-axis)	Va	(x-axis)	(y-axis)			
0.9981	0.6912	1.4159	0.9957	0.6896	0.8845			
0.9938	0.9724	2.0024	0.9915	0.9701	1.2509			
0.9917	1.0898	2.2388	0.9893	1.0872	1.3985			
0.9906	1.1373	2.3480	0.9883	1.1346	1.4668			
0.9853	1.3665	2.8318	0.9829	1.3633	1.7690			
	m=	2.09452		m=	1.31155			
QSTD[b=	-0.03493	QA	b=	-0.02182			
40.0	r=	0.99995	•	r=	0.99995			

Calculations					
Vstd=	ΔVol((Pa-ΔP)/Pstd)(Tstd/Ta)	Va=	ΔVol((Pa-ΔP)/Pa)		
Qstd=	Vstd/∆Time	Qa=	Va/ΔTime		
	For subsequent flow ra	te calculatio	ns:		
Qstd=	$1/m\left(\left(\sqrt{\Delta H\left(\frac{Pa}{Pstd}\right)\left(\frac{Tstd}{Ta}\right)}\right)-b\right)$	Qa=	$1/m\left(\left(\sqrt{\Delta H\left(Ta/Pa\right)}\right)-b\right)$		

Standard Conditions						
Tstd:						
Pstd:	760 mm Hg					
	Key					
	ΔH: calibrator manometer reading (in H2O)					
	ter manometer reading (mm Hg)					
	solute temperature (°K)					
Pa: actual ba	rometric pressure (mm Hg)					
b: intercept						
m: slope						

RECALIBRATION

US EPA recommends annual recalibration per 1998
40 Code of Federal Regulations Part 50 to 51,
Appendix B to Part 50, Reference Method for the
Determination of Suspended Particulate Matter in
the Atmosphere, 9.2.17, page 30



Certificate of Calibration - Wind Monitoring Station

Description: Yau Lai Estate, Bik Lai House

Manufacturer: <u>Davis Instruments</u>

Model No.: <u>Davis7440</u>

Serial No.: <u>MC01010A44</u>

Equipment No.: <u>SA-03-04</u>

Date of Calibration <u>18-Aug-2023</u>

Next Due Date <u>18-Feb-2024</u>

1. Performance check of Wind Speed

Wind Sp	peed, m/s	Difference D (m/s)
Wind Speed Reading (V1)	Anemometer Value (V2)	D = V1 - V2
0.0	0.0	0.0
1.5	1.5	0.0
2.5	2.4	0.1
4.0	3.9	0.1

2. Performance check of Wind Direction

Wind Direction (°)		Difference D (°)
Wind Direction Reading (W1)	Marine Compass Value (W2)	D = W1 - W2
0	0	0.0
90	90	0.0
180	180	0.0
270	270	0.0

Test Specification:

- 1. Performance Wind Speed Test The wind meter was on-site calibrated against the anemometer
- 2. Performance Wind Direction Test The wind meter was on-site calibrated against the marine compass at four direction

Calibrated by:

Wong Shing Kwai

Approved by:

Henry/Leung

Rm 1904, Technology Park 18 On Lai Street, Shatin

NT, Hong Kong

Tel: +852 3841 4388 Website: https://www.hpct.com.hk



Report No. : 00370 Issue Date : 02 May 2023

Application No. : HP00242

Certificate of Calibration

Applicant : Cinotech Consultants Limited

RM 1710, Technology Park,

18 On Lai Street,

Shatin, N.T., Hong Kong

Sample Description : Submitted equipment stated to be Integrating Sound Level Meter.

Equipment No.: : SN-01-01

Manufacturer: : SVANTEK

Other information : | Model No. | SVAN 979

Serial No. 27189
Microphone No. 25202

Date Received : 02 May 2023

Test Period : 02 May 2023 to 02 May 2023

Test Requested : Performance checking for Sound Level Meter

Test Method : The Sound Level Calibrator has been calibrated in accordance with the

documented procedures and using standard and instrument which are

recommended by the manufacturer, or equivalent.

Test conditions : Room Temperature: 22-25 degree Celsius

Relative Humidity: 35-70%

Test Result : Refer to the test result(s) on page 2.

Remark: 1. Information of the sample description provided by the Applicant.

2. The result(s) relate only to the items tested or calibrated.

For and on behalf of HIGH PRECISION CHEMICAL TESTING LIMITED

Rm 1904, Technology Park 18 On Lai Street, Shatin

NT, Hong Kong

Tel: +852 3841 4388 Website: https://www.hpct.com.hk



Report No. : 00370 Issue Date : 02 May 2023

Application No. : HP00242

Certificate of Calibration

Measuring equipment

Description	Sound Calibrator
Manufacturer	Brüel & Kjær
Model No.	TYPE 4231
Serial No.	2326353
Equipment No.	N-02-01

Test Result

Reference value, dB	Indication value, dB	Deviation, dB	Allowed deviation, dB
94.0	93.9	- 0.1	± 1.5
114.0	114.0	± 0.0	± 1.5

Note

- : 1. "Instrument Readings" presents the figures shown on item under calibration / checking regardless of equipment precision or significant figures.
 - 2. The indication value was obtained from the average of ten replicated measurement.

Rm 1904, Technology Park 18 On Lai Street, Shatin

NT, Hong Kong

Tel: +852 3841 4388 Website: https://www.hpct.com.hk



Report No. : 00319 Issue Date : 06 Jan 2023

Application No. : HP00222

Certificate of Calibration

Applicant : Cinotech Consultants Limited

RM 1710, Technology Park,

18 On Lai Street,

Shatin, N.T., Hong Kong

Sample Description : Submitted equipment stated to be Integrating Sound Level Meter.

Equipment No.: : N-08-07

Manufacturer: : SVANTEK

Other information : Model No. SVAN 957

Serial No. 21455
Microphone No. 17204

Date Received : 06 Jan 2023

Test Period : 06 Jan 2023 to 06 Jan 2023

Test Requested : Performance checking for Sound Level Meter

Test Method : The Sound Level Calibrator has been calibrated in accordance with the

documented procedures and using standard and instrument which are

recommended by the manufacturer, or equivalent.

Test conditions : Room Temperature: 22-25 degree Celsius

Relative Humidity: 35-70%

Test Result : Refer to the test result(s) on page 2.

Remark: 1. Information of the sample description provided by the Applicant.

2. The result(s) relate only to the items tested or calibrated.

For and on behalf of HIGH PRECISION CHEMICAL TESTING LIMITED

Rm 1904, Technology Park 18 On Lai Street, Shatin

NT, Hong Kong

Tel: +852 3841 4388 Website: https://www.hpct.com.hk



Application No. : HP00222

Certificate of Calibration

Measuring equipment

Description	Sound Calibrator
Manufacturer	Brüel & Kjær
Model No.	TYPE 4231
Serial No.	2326353
Equipment No.	N-02-01

Test Result

Reference value, dB	Indication value, dB	Deviation, dB	Allowed deviation, dB
94.0	95.0	± 1.0	± 1.5
114.0	114.4	+ 0.4	± 1.5

Note

- : 1. "Instrument Readings" presents the figures shown on item under calibration / checking regardless of equipment precision or significant figures.
 - 2. The indication value was obtained from the average of ten replicated measurement.

Rm 1904, Technology Park 18 On Lai Street, Shatin

NT, Hong Kong

Tel: +852 3841 4388 Website: https://www.hpct.com.hk



Report No. : 00333 Issue Date : 20 Jan 2023

Application No. : HP00212

Certificate of Calibration

Applicant : Cinotech Consultants Limited

RM 1710, Technology Park,

18 On Lai Street,

Shatin, N.T., Hong Kong

Sample Description : Submitted equipment stated to be Integrating Sound Level Meter.

Equipment No.: : N-12-02

Manufacturer: : BSWA Technology

Other information : | |

Model No.	BSWA 308
Serial No.	570187
Microphone No.	590079

Date Received : 18 Jan 2023

Test Period : 20 Jan 2023 to 20 Jan 2023

Test Requested : Performance checking for Sound Level Meter

Test Method : The Sound Level Calibrator has been calibrated in accordance with the

documented procedures and using standard and instrument which are

recommended by the manufacturer, or equivalent.

Test conditions : Room Temperature: 22-25 degree Celsius

Relative Humidity: 35-70%

Test Result : Refer to the test result(s) on page 2.

Remark: 1. Information of the sample description provided by the Applicant.

2. The result(s) relate only to the items tested or calibrated.

For and on behalf of HIGH PRECISION CHEMICAL TESTING LIMITED

Rm 1904, Technology Park 18 On Lai Street, Shatin

NT, Hong Kong

Tel: +852 3841 4388 Website: https://www.hpct.com.hk



Report No. : 00333 | Issue Date : 20 Jan 2023

Application No. : HP00212

Certificate of Calibration

Measuring equipment

Description	Sound Calibrator
Manufacturer	Brüel & Kjær
Model No.	TYPE 4231
Serial No.	2326353
Equipment No.	N-02-01

Test Result

Reference value, dB	Indication value, dB	Deviation, dB	Allowed deviation, dB
94.0	94.0	± 0.0	± 1.5
114.0	114.2	+ 0.2	± 1.5

Note

- : 1. "Instrument Readings" presents the figures shown on item under calibration / checking regardless of equipment precision or significant figures.
 - 2. The indication value was obtained from the average of ten replicated measurement.

Rm 1904, Technology Park 18 On Lai Street, Shatin

NT, Hong Kong

Tel: +852 3841 4388 Website: https://www.hpct.com.hk



Report No. : 00361 | Issue Date : 30 Mar 2023

Application No. : HP00236

Certificate of Calibration

Applicant : Cinotech Consultants Limited

RM 1710, Technology Park,

18 On Lai Street,

Shatin, N.T., Hong Kong

Sample Description : Submitted equipment stated to be Integrating Sound Level Meter.

Equipment No.: : N-12-04

Manufacturer: : BSWA Technology

Other information : N

Model No.	BSWA 308
Serial No.	580238
Microphone No.	570605

Date Received : 27 Mar 2023

Test Period : 28 Mar 2023 to 28 Mar 2023

Test Requested : Performance checking for Sound Level Meter

Test Method : The Sound Level Calibrator has been calibrated in accordance with the

documented procedures and using standard and instrument which are

recommended by the manufacturer, or equivalent.

Test conditions : Room Temperature: 22-25 degree Celsius

Relative Humidity: 35-70%

Test Result : Refer to the test result(s) on page 2.

Remark: 1. Information of the sample description provided by the Applicant.

2. The result(s) relate only to the items tested or calibrated.

For and on behalf of HIGH PRECISION CHEMICAL TESTING LIMITED

Rm 1904, Technology Park 18 On Lai Street, Shatin

NT, Hong Kong

Tel: +852 3841 4388 Website: https://www.hpct.com.hk



Report No. : 00361 Issue Date : 30 Mar 2023

Application No. : HP00236

Certificate of Calibration

Measuring equipment

Description	Sound Calibrator
Manufacturer	Brüel & Kjær
Model No.	TYPE 4231
Serial No.	2326353
Equipment No.	N-02-01

Test Result

Reference value, dB	Indication value, dB	Deviation, dB	Allowed deviation, dB
94.0	94.2	+ 0.2	± 1.5
114.0	114.3	+ 0.3	± 1.5

Note

- : 1. "Instrument Readings" presents the figures shown on item under calibration / checking regardless of equipment precision or significant figures.
 - 2. The indication value was obtained from the average of ten replicated measurement.

Rm 1904, Technology Park 18 On Lai Street, Shatin

NT, Hong Kong

Tel: +852 3841 4388 Website: https://www.hpct.com.hk



Report No. : 00364 | Issue Date : 03 Apr 2023

Application No. : HP00240

Certificate of Calibration

Applicant : Cinotech Consultants Limited

RM 1710, Technology Park,

18 On Lai Street,

Shatin, N.T., Hong Kong

Sample Description : Submitted equipment stated to be Integrating Sound Level Meter.

Equipment No.: : N-12-05

Manufacturer: : BSWA Technology

Other information :

Model No.	BSWA 308
Serial No.	580287
Microphone No.	570610

Date Received : 03 Apr 2023

Test Period : 03 Apr 2023 to 03 Apr 2023

Test Requested : Performance checking for Sound Level Meter

Test Method : The Sound Level Calibrator has been calibrated in accordance with the

documented procedures and using standard and instrument which are

recommended by the manufacturer, or equivalent.

Test conditions : Room Temperature: 22-25 degree Celsius

Relative Humidity: 35-70%

Test Result : Refer to the test result(s) on page 2.

Remark: 1. Information of the sample description provided by the Applicant.

2. The result(s) relate only to the items tested or calibrated.

For and on behalf of HIGH PRECISION CHEMICAL TESTING LIMITED

Rm 1904, Technology Park 18 On Lai Street, Shatin

NT, Hong Kong

Tel: +852 3841 4388 Website: https://www.hpct.com.hk

:



Report No. : 00364 | Issue Date : 03 Apr 2023

Application No. : HP00240

Certificate of Calibration

Measuring equipment

Description	Sound Calibrator
Manufacturer	Brüel & Kjær
Model No.	TYPE 4231
Serial No.	2326353
Equipment No.	N-02-01

Test Result

Reference value, dB	Indication value, dB	Deviation, dB	Allowed deviation, dB
94.0	94.2	+ 0.2	± 1.5
114.0	114.2	+ 0.2	± 1.5

Note

- : 1. "Instrument Readings" presents the figures shown on item under calibration / checking regardless of equipment precision or significant figures.
 - 2. The indication value was obtained from the average of ten replicated measurement.

Rm 1904, Technology Park 18 On Lai Street, Shatin

NT, Hong Kong

Tel: +852 3841 4388 Website: https://www.hpct.com.hk



Report No. : 00288 Issue Date : 10 Nov 2022

Application No. : HP00176

Certificate of Calibration

Applicant : Cinotech Consultants Limited

RM 1710, Technology Park,

18 On Lai Street,

Shatin, N.T., Hong Kong

Sample Description : Submitted equipment stated to be Sound Level Calibrator.

Equipment No.: : N-13-03

Manufacturer: : SOUNDTEK

Other information : Model No. ST-120

Serial No. 181001637

Date Received : 10 Nov 2022

Test Period : 10 Nov 2022 to 10 Nov 2022

Test Requested : Performance checking for Sound Level Calibrator

Test Method : The Sound Level Meter and Calibrator has been calibrated in accordance with

the documented procedures and using standard and instrument which are

recommended by the manufacturer, or equivalent.

Test conditions : Room Temperature: 22-25 degree Celsius

Relative Humidity: 35-70%

Test Result : Refer to the test result(s) on page 2.

Remark : 1. Information of the sample description provided by the Applicant.

2. The result(s) relate only to the items tested or calibrated.

For and on behalf of HIGH PRECISION CHEMICAL TESTING LIMITED

Rm 1904, Technology Park 18 On Lai Street, Shatin

NT, Hong Kong

Tel: +852 3841 4388 Website: https://www.hpct.com.hk



Report No. : 00288 | Issue Date : 10 Nov 2022

Application No. : HP00176

Certificate of Calibration

Measuring equipment

Description	Sound Calibrator
Manufacturer	Brüel & Kjær
Model No.	TYPE 4231
Serial No.	2326353
Equipment No.	N-02-01

Description	Sound Meter
Manufacturer	BSWA Technology
Model No.	BSWA 308
Serial No.	570183
Microphone No.	570605
Equipment No.	N-12-01

Test Result

Reference value, dB	Indication value, dB	Deviation, dB	Allowed deviation, dB
94.0	94.1	+ 0.1	± 0.3
114.0	114.2	+ 0.2	± 0.5

Note

- : 1. "Instrument Readings" presents the figures shown on item under calibration / checking regardless of equipment precision or significant figures.
 - 2. The indication value was obtained from the average of ten replicated measurement.

Rm 1904, Technology Park 18 On Lai Street, Shatin

NT, Hong Kong

Tel: +852 3841 4388 Website: https://www.hpct.com.hk



Report No. : 00389 | Issue Date : 20 Jul 2023

Application No. : HP00262

Certificate of Calibration

Applicant : Cinotech Consultants Limited

RM 1710, Technology Park,

18 On Lai Street,

Shatin, N.T., Hong Kong

Sample Description : Submitted equipment stated to be Sound Level Calibrator.

Equipment No.: : N-16-01

Manufacturer: : Hangzhou Aihua Instruments Co., Ltd.

Other information : Model No.

Model No. AWA6021A
Serial No. 1023253

Date Received : 18 Jul 2023

Test Period : 19 Jul 2023 to 19 Jul 2023

Test Requested : Performance checking for Sound Level Calibrator

Test Method : The Sound Level Meter and Calibrator has been calibrated in accordance with

the documented procedures and using standard and instrument which are

recommended by the manufacturer, or equivalent.

Test conditions : Room Temperature: 22-25 degree Celsius

Relative Humidity: 35-70%

Test Result : Refer to the test result(s) on page 2.

Remark : 1. Information of the sample description provided by the Applicant.

2. The result(s) relate only to the items tested or calibrated.

For and on behalf of HIGH PRECISION CHEMICAL TESTING LIMITED

Rm 1904, Technology Park 18 On Lai Street, Shatin

NT, Hong Kong

Tel: +852 3841 4388 Website: https://www.hpct.com.hk



Report No. : 00389 Issue Date : 20 Jul 2023

Application No. : HP00262

Certificate of Calibration

Measuring equipment

Description	Sound Calibrator
Manufacturer	Brüel & Kjær
Model No.	TYPE 4231
Serial No.	2326353
Equipment No.	N-02-01

Description	Sound Meter
Manufacturer	BSWA Technology
Model No.	BSWA 308
Serial No.	570183
Microphone No.	570605
Equipment No.	N-12-01

Test Result

Reference value, dB	Indication value, dB	Deviation, dB	Allowed deviation, dB
94.0	94.2	+ 0.2	± 0.3
114.0	114.2	+ 0.2	± 0.5

Note

- : 1. "Instrument Readings" presents the figures shown on item under calibration / checking regardless of equipment precision or significant figures.
 - 2. The indication value was obtained from the average of ten replicated measurement.

APPENDIX C WEATHER INFORMATION

Appendix C - Weather Conditions During Impact Monitoring Period

Date	Mean Air Temperature (°C) ¹	Mean Relative Humidity $(\%)^2$	Precipitation (mm) ³
1-Sep-23	26.9	81	98.9
2-Sep-23	26.2	92	80.4
3-Sep-23	29.4	76	0.1
4-Sep-23	29.9	73	Trace
5-Sep-23	29.1	73	0.4
6-Sep-23	29.4	72	0.0
7-Sep-23	27.7	89	215.7
8-Sep-23	25.7	94	425.0
9-Sep-23	26.2	92	9.8
10-Sep-23	25.8	93	67.4
11-Sep-23	26.5	93	20.5
12-Sep-23	27.0	89	0.9
13-Sep-23	27.9	88	2.5
14-Sep-23	26.9	92	103.5
15-Sep-23	27.3	89	28.5
16-Sep-23	27.1	89	4.3
17-Sep-23	28.5	85	0.0
18-Sep-23	29.2	80	0.0
19-Sep-23	29.5	79	0.0
20-Sep-23	29.6	76	0.0
21-Sep-23	30.0	77	0.0
22-Sep-23	30.2	75	Trace
23-Sep-23	30.1	74	0.0
24-Sep-23	29.9	75	0.0
25-Sep-23	29.8	76	1.5
26-Sep-23	30.0	75	0.0
27-Sep-23	30.3	72	Trace
28-Sep-23	30.3	71	0.0
29-Sep-23	29.8	78	7.7
30-Sep-23	30.0	75	0.0

(Reporting Month:September 2023)

Remarks:

Source - Hong Kong Observatory

¹⁻³Retrieved from Manned Weather Station (Hong Kong Observatory) (22°18'07" N, 114°10'27" E)

September 2023				
Wind Speed and Directions				
Date	Time	Direction	Wind Speed m-s	
1 Sep 2023	12:00 AM	S	3.9	
1 Sep 2023	1:00 AM	S	3.5	
1 Sep 2023	2:00 AM	S	3.4	
1 Sep 2023	3:00 AM	S	3.2	
1 Sep 2023	4:00 AM	S	3.1	
1 Sep 2023	5:00 AM	S	2.7	
1 Sep 2023	6:00 AM	S	2.3	
1 Sep 2023	7:00 AM	S	3.0	
1 Sep 2023	8:00 AM	S	4.2	
1 Sep 2023	9:00 AM	S	3.9	
1 Sep 2023	10:00 AM	S	3.7	
1 Sep 2023	11:00 AM	SSW	2.9	
1 Sep 2023	12:00 PM	S	3.5	
1 Sep 2023	1:00 PM	S	4.4	
1 Sep 2023	2:00 PM	S	4.3	
1 Sep 2023	3:00 PM	S	3.6	
1 Sep 2023	4:00 PM	S	4.4	
1 Sep 2023	5:00 PM	S	5.2	
1 Sep 2023	6:00 PM	S	6.6	
1 Sep 2023	7:00 PM	S	6.5	
1 Sep 2023	8:00 PM	S	9.8	
1 Sep 2023	9:00 PM	S	10.3	
1 Sep 2023	10:00 PM	S	7.6	
1 Sep 2023	11:00 PM	SW	7.1	
2 Sep 2023	12:00 AM	SSW	5.7	
2 Sep 2023	1:00 AM	SSW	3.9	
2 Sep 2023	2:00 AM	SSW	1.9	
2 Sep 2023	3:00 AM	SSW	2.2	
2 Sep 2023	4:00 AM	SW	2.9	
2 Sep 2023	5:00 AM	SSW	1.2	
2 Sep 2023	6:00 AM	SSW	3.3	
2 Sep 2023	7:00 AM	SSW	2.4	
2 Sep 2023	8:00 AM	SW	2.7	
2 Sep 2023	9:00 AM	SSW	1.2	
2 Sep 2023	10:00 AM	SSW	1.9	
2 Sep 2023	11:00 AM	SSW	1.7	
2 Sep 2023	12:00 PM	S	1.4	
2 Sep 2023	1:00 PM	S	1.5	
2 Sep 2023	2:00 PM	SSW	1.8	
2 Sep 2023	3:00 PM	SSW	2.1	
2 Sep 2023	4:00 PM	SSW	2.3	
2 Sep 2023	5:00 PM	SW	2.3	
2 Sep 2023	6:00 PM	SW	1.2	
2 Sep 2023	7:00 PM	SSW	1.3	
2 Sep 2023	8:00 PM	SSW	1.1	
2 Sep 2023	9:00 PM	SW	1.5	
2 Sep 2023	10:00 PM	SW	0.7	
2 Sep 2023	11:00 PM	SW	1.8	
3 Sep 2023	12:00 AM	SSW	1.8	
3 Sep 2023	1:00 AM	SW	1.3	
3 Sep 2023	2:00 AM	SW	1.0	
3 Sep 2023	3:00 AM	SSW	0.5	
3 Sep 2023	4:00 AM	WSW	0.6	
3 Sep 2023	5:00 AM	SW	0.7	
3 Sep 2023	6:00 AM	SSW	1.0	
3 Sep 2023	7:00 AM	S	0.8	
3 Sep 2023	8:00 AM	S	0.6	

September 2023				
Wind Speed and Directions				
Date	Time	Direction	Wind Speed m-s	
3 Sep 2023	9:00 AM	SSW	1.9	
3 Sep 2023	10:00 AM	SW	1.3	
3 Sep 2023	11:00 AM	SSW	1.4	
3 Sep 2023	12:00 PM	SW	1.2	
3 Sep 2023	1:00 PM	S	1.1	
3 Sep 2023	2:00 PM	S	1.1	
3 Sep 2023	3:00 PM	SW	1.1	
3 Sep 2023	4:00 PM	SSW	0.8	
3 Sep 2023	5:00 PM	ESE	0.8	
3 Sep 2023	6:00 PM	S	0.6	
3 Sep 2023	7:00 PM	S	0.5	
3 Sep 2023	8:00 PM	SSE	0.3	
3 Sep 2023	9:00 PM	SSE	0.2	
3 Sep 2023	10:00 PM	S	1.0	
3 Sep 2023	11:00 PM	SSW	0.3	
4 Sep 2023	12:00 AM	S	0.2	
4 Sep 2023	1:00 AM	S	0.2	
4 Sep 2023	2:00 AM	SSW	0.3	
4 Sep 2023	3:00 AM	SSW	0.3	
4 Sep 2023	4:00 AM	S	0.8	
4 Sep 2023	5:00 AM	SSW	1.1	
4 Sep 2023	6:00 AM	S	0.4	
4 Sep 2023	7:00 AM	SSE	0.9	
4 Sep 2023	8:00 AM	SSE	1.7	
4 Sep 2023	9:00 AM	S	2.1	
4 Sep 2023	10:00 AM	S	1.8	
4 Sep 2023	11:00 AM	S	2.1	
4 Sep 2023	12:00 PM	SSE	1.9	
4 Sep 2023	1:00 PM	SSE	2.0	
4 Sep 2023	2:00 PM	SE	1.0	
4 Sep 2023	3:00 PM	SE	1.1	
4 Sep 2023	4:00 PM	S	1.0	
4 Sep 2023	5:00 PM	SSE	1.3	
4 Sep 2023	6:00 PM	S	1.5	
4 Sep 2023	7:00 PM	S	1.3	
4 Sep 2023	8:00 PM	SSE	1.4	
4 Sep 2023	9:00 PM	S	0.4	
4 Sep 2023	10:00 PM	SSE	0.1	
4 Sep 2023	11:00 PM	SSE	0.3	
5 Sep 2023	12:00 AM	S	0.2	
5 Sep 2023	1:00 AM	S	0.2	
5 Sep 2023	2:00 AM	S	0.6	
5 Sep 2023	3:00 AM	S	0.5	
5 Sep 2023	4:00 AM	SE	1.1	
5 Sep 2023	5:00 AM	SSW	0.9	
5 Sep 2023	6:00 AM	SSE	1.0	
5 Sep 2023	7:00 AM	SSE	1.5	
5 Sep 2023	8:00 AM	SSE	1.7	
5 Sep 2023	9:00 AM	SSE	1.3	
5 Sep 2023	10:00 AM	S	1.6	
5 Sep 2023	11:00 AM	SSE	1.9	
5 Sep 2023	12:00 PM	SE	1.1	
5 Sep 2023	1:00 PM	SSE	1.3	
5 Sep 2023	2:00 PM	SSE	1.4	
5 Sep 2023	3:00 PM	SSE	2.3	
5 Sep 2023	4:00 PM	SSE	1.8	
5 Sep 2023	5:00 PM	S	2.3	

September 2023			
Wind Speed and Directions			
Date	Time	Direction	Wind Speed m-s
5 Sep 2023	6:00 PM	SSE	1.6
5 Sep 2023	7:00 PM	SSE	1.5
5 Sep 2023	8:00 PM	S	1.4
5 Sep 2023	9:00 PM	SSE	0.6
5 Sep 2023	10:00 PM	SSE	1.0
5 Sep 2023	11:00 PM	SSE	1.0
6 Sep 2023	12:00 AM	SE	0.8
6 Sep 2023	1:00 AM	SSE	1.0
6 Sep 2023	2:00 AM	SSE	0.9
6 Sep 2023	3:00 AM	S	0.6
6 Sep 2023	4:00 AM	SSW	0.5
6 Sep 2023	5:00 AM	SSE	1.1
6 Sep 2023	6:00 AM	S	0.8
6 Sep 2023	7:00 AM	SSE	1.2
6 Sep 2023	8:00 AM	S	1.1
6 Sep 2023	9:00 AM	SE	1.4
6 Sep 2023	10:00 AM	S	1.5
6 Sep 2023	11:00 AM	SE	1.5
6 Sep 2023	12:00 PM	SE	1.3
6 Sep 2023	1:00 PM	SE	2.2
6 Sep 2023	2:00 PM	SSE	2.0
6 Sep 2023	3:00 PM	SSE	1.4
6 Sep 2023	4:00 PM	SE	0.7
6 Sep 2023	5:00 PM	SE	0.9
6 Sep 2023	6:00 PM	SE	0.8
6 Sep 2023	7:00 PM	SSE	1.1
6 Sep 2023	8:00 PM	S	1.0
6 Sep 2023	9:00 PM	SE	0.8
6 Sep 2023	10:00 PM	S	0.4
6 Sep 2023	11:00 PM	SE	0.9
7 Sep 2023	12:00 AM	SSE	0.7
7 Sep 2023	1:00 AM	SSE	0.7
7 Sep 2023	2:00 AM	SE	0.7
7 Sep 2023	3:00 AM	SSE	0.7
7 Sep 2023	4:00 AM	SE	0.3
7 Sep 2023	5:00 AM	SSW	0.4
7 Sep 2023	6:00 AM	SW	0.6
7 Sep 2023	7:00 AM	SSE	0.5
7 Sep 2023	8:00 AM	SSE	0.7
7 Sep 2023	9:00 AM	S	0.5
7 Sep 2023	10:00 AM	SSW	0.5
7 Sep 2023	11:00 AM	SSW	0.7
7 Sep 2023	12:00 PM	S	0.9
7 Sep 2023	1:00 PM	S	1.2
7 Sep 2023	2:00 PM	SSE	1.2
7 Sep 2023	3:00 PM	SSE	1.0
7 Sep 2023	4:00 PM	S	0.8
7 Sep 2023	5:00 PM	WSW	0.6
7 Sep 2023	6:00 PM	S	0.7
7 Sep 2023	7:00 PM	WSW	1.5
7 Sep 2023	8:00 PM	SSW	0.6
7 Sep 2023	9:00 PM	SW	0.9
7 Sep 2023	10:00 PM	SSW	1.0
7 Sep 2023	11:00 PM	SSW	0.8
8 Sep 2023	12:00 AM	SSW	0.9
8 Sep 2023	1:00 AM	S	1.2
8 Sep 2023	2:00 AM	S	0.9

September 2023				
Wind Speed and Directions				
Date	Time	Direction	Wind Speed m-s	
8 Sep 2023	3:00 AM	S	1.0	
8 Sep 2023	4:00 AM	WNW	1.5	
8 Sep 2023	5:00 AM	WSW	2.2	
8 Sep 2023	6:00 AM	SW	1.2	
8 Sep 2023	7:00 AM	SSW	0.8	
8 Sep 2023	8:00 AM	SW	1.2	
8 Sep 2023	9:00 AM	SSW	1.3	
8 Sep 2023	10:00 AM	SSE	1.2	
8 Sep 2023	11:00 AM	S	1.1	
8 Sep 2023	12:00 PM	SSE	0.9	
8 Sep 2023	1:00 PM	S	1.1	
8 Sep 2023	2:00 PM	SSE	1.2	
8 Sep 2023	3:00 PM	SSE	1.0	
8 Sep 2023	4:00 PM	SSE	0.7	
8 Sep 2023	5:00 PM	S	0.5	
8 Sep 2023	6:00 PM	SSE	0.1	
8 Sep 2023	7:00 PM	SSW	0.9	
8 Sep 2023	8:00 PM	SSW	0.5	
8 Sep 2023	9:00 PM	SSE	0.4	
8 Sep 2023	10:00 PM	SSE	0.8	
8 Sep 2023	11:00 PM	SSE	0.8	
9 Sep 2023	12:00 AM	SSE	0.3	
9 Sep 2023	1:00 AM	S	0.8	
9 Sep 2023	2:00 AM	SE	0.4	
9 Sep 2023	3:00 AM	S	0.2	
9 Sep 2023	4:00 AM	WSW	0.9	
9 Sep 2023	5:00 AM	W	1.2	
9 Sep 2023	6:00 AM	SSW	0.3	
9 Sep 2023	7:00 AM	S	0.6	
9 Sep 2023	8:00 AM	SSW	1.1	
9 Sep 2023	9:00 AM	SSW	0.8	
9 Sep 2023	10:00 AM	SW	0.8	
9 Sep 2023	11:00 AM	SW	1.3	
9 Sep 2023	12:00 PM	W	1.9	
9 Sep 2023	1:00 PM	W	1.8	
9 Sep 2023	2:00 PM	SW	1.6	
9 Sep 2023	3:00 PM	S	0.6	
9 Sep 2023	4:00 PM	WNW	1.4	
9 Sep 2023	5:00 PM	W	1.5	
9 Sep 2023	6:00 PM	SW	0.9	
9 Sep 2023	7:00 PM	SW	0.5	
9 Sep 2023	8:00 PM	SSW	0.5	
9 Sep 2023	9:00 PM	W	1.2	
9 Sep 2023	10:00 PM	W	1.3	
9 Sep 2023	11:00 PM	WSW W	1.9	
10 Sep 2023 10 Sep 2023	12:00 AM		0.8	
•	1:00 AM	SW S		
10 Sep 2023	2:00 AM		0.6	
10 Sep 2023	3:00 AM	S	0.5	
10 Sep 2023	4:00 AM	WSW	0.9	
10 Sep 2023	5:00 AM	SW W	0.8 2.5	
10 Sep 2023	6:00 AM 7:00 AM	WSW	2.5	
10 Sep 2023		S	0.4	
10 Sep 2023	8:00 AM	S		
10 Sep 2023	9:00 AM		0.2	
10 Sep 2023	10:00 AM	WSW SSE	0.9	
10 Sep 2023	11:00 AM	SSE	0.4	

September 2023				
Wind Speed and Directions				
Date	Time	Direction	Wind Speed m-s	
10 Sep 2023	12:00 PM	WSW	1.0	
10 Sep 2023	1:00 PM	SE	0.5	
10 Sep 2023	2:00 PM	ESE	0.4	
10 Sep 2023	3:00 PM	SSE	0.4	
10 Sep 2023	4:00 PM	SW	1.0	
10 Sep 2023	5:00 PM	ESE	0.2	
10 Sep 2023	6:00 PM	ESE	0.3	
10 Sep 2023	7:00 PM	SSE	0.2	
10 Sep 2023	8:00 PM	SW	0.9	
10 Sep 2023	9:00 PM	S	0.2	
10 Sep 2023	10:00 PM	SSE	0.3	
10 Sep 2023	11:00 PM	W	1.1	
11 Sep 2023	12:00 AM	SW	0.8	
11 Sep 2023	1:00 AM	WSW	0.9	
11 Sep 2023	2:00 AM	W	1.1	
11 Sep 2023	3:00 AM	WNW	1.5	
11 Sep 2023	4:00 AM	W	1.3	
11 Sep 2023	5:00 AM	SSW	1.1	
11 Sep 2023	6:00 AM	SSE	0.3	
11 Sep 2023	7:00 AM	SSE	0.3	
11 Sep 2023	8:00 AM	S	0.6	
11 Sep 2023	9:00 AM	S	0.6	
11 Sep 2023	10:00 AM	W	1.8	
11 Sep 2023	11:00 AM	SW	1.8	
11 Sep 2023	12:00 PM	W	3.4	
11 Sep 2023	1:00 PM	WSW	1.5	
11 Sep 2023	2:00 PM	W	2.2	
11 Sep 2023	3:00 PM	SSW	1.1	
11 Sep 2023	4:00 PM	WSW	0.9	
11 Sep 2023	5:00 PM	SSW	0.9	
11 Sep 2023	6:00 PM	SW	0.8	
11 Sep 2023	7:00 PM	S	0.8	
11 Sep 2023	8:00 PM	WSW	1.1	
11 Sep 2023	9:00 PM	WSW	0.4	
11 Sep 2023	10:00 PM	SW	0.8	
11 Sep 2023	11:00 PM	S	1.0	
12 Sep 2023	12:00 AM	S	0.5	
12 Sep 2023	1:00 AM	S	0.4	
12 Sep 2023	2:00 AM	SSE	0.1	
12 Sep 2023	3:00 AM	WSW	0.4	
12 Sep 2023	4:00 AM	SSW	0.4	
12 Sep 2023	5:00 AM	SSE	0.1	
12 Sep 2023	6:00 AM	S	0.0	
12 Sep 2023	7:00 AM	S	0.5	
12 Sep 2023	8:00 AM	SW	1.1	
12 Sep 2023	9:00 AM	SW	1.4	
12 Sep 2023	10:00 AM	SW	1.1	
12 Sep 2023	11:00 AM	WSW	1.7	
12 Sep 2023	12:00 PM	S	1.2	
12 Sep 2023	1:00 PM	SSW	1.5	
12 Sep 2023	2:00 PM	SSW	1.5	
12 Sep 2023	3:00 PM	SW	2.3	
12 Sep 2023	4:00 PM	WSW	1.5	
12 Sep 2023	5:00 PM	W	1.4	
12 Sep 2023	6:00 PM	SW	1.0	
12 Sep 2023	7:00 PM	SSW	0.8	
12 Sep 2023	8:00 PM	SSW	1.0	

September 2023				
Wind Speed and Directions				
Date	Time	Direction	Wind Speed m-s	
12 Sep 2023	9:00 PM	SW	0.6	
12 Sep 2023	10:00 PM	SW	0.8	
12 Sep 2023	11:00 PM	S	1.1	
13 Sep 2023	12:00 AM	S	0.4	
13 Sep 2023	1:00 AM	S	0.6	
13 Sep 2023	2:00 AM	SSW	0.3	
13 Sep 2023	3:00 AM	SW	0.5	
13 Sep 2023	4:00 AM	WSW	0.5	
13 Sep 2023	5:00 AM	WSW	0.6	
13 Sep 2023	6:00 AM	SW	0.7	
13 Sep 2023	7:00 AM	S	0.5	
13 Sep 2023	8:00 AM	SSW	0.7	
13 Sep 2023	9:00 AM	WSW	1.3	
13 Sep 2023	10:00 AM	SSW	1.4	
13 Sep 2023	11:00 AM	SSW	0.9	
13 Sep 2023	12:00 PM	SSW	1.3	
13 Sep 2023	1:00 PM	SW	1.8	
13 Sep 2023	2:00 PM	SW	1.6	
13 Sep 2023	3:00 PM	SW	2.0	
13 Sep 2023	4:00 PM	SW	1.4	
13 Sep 2023	5:00 PM	WSW	1.4	
13 Sep 2023	6:00 PM	SW	1.3	
13 Sep 2023	7:00 PM	SSW	1.1	
13 Sep 2023	8:00 PM	SW	1.3	
13 Sep 2023	9:00 PM	SW	1.0	
13 Sep 2023	10:00 PM	SSW	1.1	
13 Sep 2023	11:00 PM	S	0.5	
14 Sep 2023	12:00 AM	SSW	0.9	
14 Sep 2023	1:00 AM	S	1.1	
14 Sep 2023	2:00 AM	SSW	1.1	
14 Sep 2023	3:00 AM	S	0.6	
14 Sep 2023	4:00 AM	S	0.6	
14 Sep 2023	5:00 AM	SSW	0.3	
14 Sep 2023	6:00 AM	S	0.1	
14 Sep 2023	7:00 AM	SSE	0.4	
14 Sep 2023	8:00 AM	S	0.8	
14 Sep 2023	9:00 AM	S	0.3	
14 Sep 2023	10:00 AM	S	0.9	
14 Sep 2023	11:00 AM	S	0.3	
14 Sep 2023	12:00 PM	ESE	0.2	
14 Sep 2023	1:00 PM	S	0.6	
14 Sep 2023	2:00 PM	S	0.9	
14 Sep 2023	3:00 PM	WSW	0.6	
14 Sep 2023	4:00 PM	SW	0.5	
14 Sep 2023	5:00 PM	WNW	0.9	
14 Sep 2023	6:00 PM	SSW	0.3	
14 Sep 2023	7:00 PM	SSE	0.4	
14 Sep 2023	8:00 PM	SSE	0.3	
14 Sep 2023	9:00 PM	SSW	0.6	
14 Sep 2023	10:00 PM	S	0.9	
14 Sep 2023	11:00 PM	SSW	0.3	
15 Sep 2023	12:00 AM	S	1.1	
15 Sep 2023	1:00 AM	SSE	0.8	
15 Sep 2023	2:00 AM	SSE	0.4	
15 Sep 2023	3:00 AM	S	0.2	
15 Sep 2023	4:00 AM	SSE	0.5	
15 Sep 2023	5:00 AM	SSE	0.4	

September 2023				
Wind Speed and Directions				
Date	Time	Direction	Wind Speed m-s	
15 Sep 2023	6:00 AM	S	0.4	
15 Sep 2023	7:00 AM	SSE	0.6	
15 Sep 2023	8:00 AM	SW	1.0	
15 Sep 2023	9:00 AM	W	2.1	
15 Sep 2023	10:00 AM	W	2.1	
15 Sep 2023	11:00 AM	SW	1.2	
15 Sep 2023	12:00 PM	WSW	1.5	
15 Sep 2023	1:00 PM	SSE	1.1	
15 Sep 2023	2:00 PM	S	1.3	
15 Sep 2023	3:00 PM	WSW	1.6	
15 Sep 2023	4:00 PM	WSW	1.1	
15 Sep 2023	5:00 PM	S	1.8	
15 Sep 2023	6:00 PM	S	1.3	
15 Sep 2023	7:00 PM	S	0.9	
15 Sep 2023	8:00 PM	SSW	1.6	
15 Sep 2023	9:00 PM	S	1.3	
15 Sep 2023	10:00 PM	SSE	0.6	
15 Sep 2023	11:00 PM	S	0.4	
16 Sep 2023	12:00 AM	S	1.0	
16 Sep 2023	1:00 AM	S	0.7	
16 Sep 2023	2:00 AM	SSE	1.0	
16 Sep 2023	3:00 AM	S	1.0	
16 Sep 2023	4:00 AM	S	0.6	
16 Sep 2023	5:00 AM	SSW	0.9	
16 Sep 2023	6:00 AM	SSE	0.9	
16 Sep 2023	7:00 AM	S	0.7	
16 Sep 2023	8:00 AM	S	0.8	
16 Sep 2023	9:00 AM	SSE	1.0	
16 Sep 2023	10:00 AM	S	1.4	
16 Sep 2023	11:00 AM	SSW	1.0	
16 Sep 2023	12:00 PM	S	1.0	
16 Sep 2023	1:00 PM	WSW	0.9	
16 Sep 2023	2:00 PM	SSW	1.3	
16 Sep 2023	3:00 PM	SSW	1.0	
16 Sep 2023	4:00 PM	SW	1.4	
16 Sep 2023	5:00 PM	SW	0.9	
16 Sep 2023	6:00 PM	W	1.1	
16 Sep 2023	7:00 PM	W	0.8	
16 Sep 2023	8:00 PM	SSW	0.5	
16 Sep 2023	9:00 PM	S	0.1	
16 Sep 2023	10:00 PM	SSE	0.3	
16 Sep 2023	11:00 PM	SSW	0.2	
17 Sep 2023	12:00 AM	SSE	0.3	
17 Sep 2023	1:00 AM	S	0.1	
17 Sep 2023	2:00 AM	SSE	0.4	
17 Sep 2023	3:00 AM	S	0.2	
17 Sep 2023	4:00 AM	S	0.1	
17 Sep 2023	5:00 AM	S	0.0	
17 Sep 2023	6:00 AM	S	0.0	
17 Sep 2023	7:00 AM	SSE	0.2	
17 Sep 2023	8:00 AM	S	1.4	
17 Sep 2023	9:00 AM	SW	1.2	
17 Sep 2023	10:00 AM	S	0.8	
17 Sep 2023	11:00 AM	SSW	0.8	
17 Sep 2023	12:00 PM	SSW	1.3	
17 Sep 2023	1:00 PM	SW	1.2	
17 Sep 2023	2:00 PM	S	1.3	

September 2023			
Wind Speed and Directions			
Date	Time	Direction	Wind Speed m-s
17 Sep 2023	3:00 PM	WSW	1.3
17 Sep 2023	4:00 PM	SSW	1.0
17 Sep 2023	5:00 PM	W	1.5
17 Sep 2023	6:00 PM	NW	2.1
17 Sep 2023	7:00 PM	NW	1.7
17 Sep 2023	8:00 PM	SW	0.9
17 Sep 2023	9:00 PM	WSW	0.8
17 Sep 2023	10:00 PM	WSW	1.2
17 Sep 2023	11:00 PM	SSW	0.6
18 Sep 2023	12:00 AM	SSW	0.8
18 Sep 2023	1:00 AM	S	0.4
18 Sep 2023	2:00 AM	S	0.3
18 Sep 2023	3:00 AM	S	0.2
18 Sep 2023	4:00 AM	SSE	0.3
18 Sep 2023	5:00 AM	SSE	0.0
18 Sep 2023	6:00 AM	S	0.3
18 Sep 2023	7:00 AM	S	0.5
18 Sep 2023	8:00 AM	SSW	0.7
18 Sep 2023	9:00 AM	SW	0.6
18 Sep 2023	10:00 AM	SW	0.9
18 Sep 2023	11:00 AM	S	0.7
18 Sep 2023	12:00 PM	SSW	1.3
18 Sep 2023	1:00 PM	SSW	1.3
18 Sep 2023	2:00 PM	SW	1.8
18 Sep 2023	3:00 PM	WSW	1.5
18 Sep 2023	4:00 PM	SSW	1.1
18 Sep 2023	5:00 PM	WNW	2.1
18 Sep 2023	6:00 PM	WNW	1.9
18 Sep 2023	7:00 PM	WSW	1.2
18 Sep 2023	8:00 PM	S	0.6
18 Sep 2023	9:00 PM	SSE	0.6
18 Sep 2023	10:00 PM	SSW	0.3
18 Sep 2023	11:00 PM	S	0.4
19 Sep 2023	12:00 AM	SSE	0.4
19 Sep 2023	1:00 AM	SSW	0.6
19 Sep 2023	2:00 AM	S	0.3
19 Sep 2023	3:00 AM	S	0.3
19 Sep 2023	4:00 AM	S	0.4
19 Sep 2023	5:00 AM	S	0.5
19 Sep 2023	6:00 AM	SSE	0.2
19 Sep 2023	7:00 AM	S	0.3
19 Sep 2023	8:00 AM	S	0.9
19 Sep 2023	9:00 AM	WSW	0.9
19 Sep 2023	10:00 AM	SW	0.8
19 Sep 2023	11:00 AM	SSE	1.3
19 Sep 2023	12:00 PM	SSE	1.6
19 Sep 2023	1:00 PM	SSE	1.4
19 Sep 2023	2:00 PM	SE	1.5
19 Sep 2023	3:00 PM	SSE	1.5
19 Sep 2023	4:00 PM	S	1.3
19 Sep 2023	5:00 PM	WSW	1.5
19 Sep 2023	6:00 PM	SSE	0.8
19 Sep 2023	7:00 PM	SSE	1.0
19 Sep 2023	8:00 PM	SSW	1.0
19 Sep 2023	9:00 PM	S	0.7
19 Sep 2023	10:00 PM	S	0.9
19 Sep 2023	11:00 PM	S	0.9

September 2023			
Wind Speed and Directions			
Date	Time	Direction	Wind Speed m-s
20 Sep 2023	12:00 AM	SW	1.0
20 Sep 2023	1:00 AM	SSW	0.9
20 Sep 2023	2:00 AM	W	1.3
20 Sep 2023	3:00 AM	SSW	0.3
20 Sep 2023	4:00 AM	S	0.1
20 Sep 2023	5:00 AM	SSW	0.3
20 Sep 2023	6:00 AM	S	0.4
20 Sep 2023	7:00 AM	SSW	0.7
20 Sep 2023	8:00 AM	SW	0.6
20 Sep 2023	9:00 AM	W	1.0
20 Sep 2023	10:00 AM	SW	1.2
20 Sep 2023	11:00 AM	S	1.3
20 Sep 2023	12:00 PM	S	1.3
20 Sep 2023	1:00 PM	SSW	1.4
20 Sep 2023	2:00 PM	S	1.4
20 Sep 2023	3:00 PM	WSW	2.2
20 Sep 2023	4:00 PM	SW	1.7
20 Sep 2023	5:00 PM	WSW	1.3
20 Sep 2023	6:00 PM	SW	1.0
20 Sep 2023	7:00 PM	WSW	1.5
20 Sep 2023	8:00 PM	WSW	0.6
20 Sep 2023	9:00 PM	SW	0.3
20 Sep 2023	10:00 PM	SSW	0.4
20 Sep 2023	11:00 PM	SSW	0.2
21 Sep 2023	12:00 AM	S	0.0
21 Sep 2023	1:00 AM	SSW	0.2
21 Sep 2023	2:00 AM	SSW	0.6
21 Sep 2023	3:00 AM	SSE	0.2
21 Sep 2023	4:00 AM	S	0.0
21 Sep 2023	5:00 AM	S	0.0
21 Sep 2023	6:00 AM	SSW	0.2
21 Sep 2023	7:00 AM	S	0.4
21 Sep 2023	8:00 AM	SSE	1.3
21 Sep 2023	9:00 AM	SSE	1.4
21 Sep 2023	10:00 AM	SSE	1.2
21 Sep 2023	11:00 AM	S	1.3
21 Sep 2023	12:00 PM	SSE	0.9
21 Sep 2023	1:00 PM	SSW	1.2
21 Sep 2023	2:00 PM	SSW	1.1
21 Sep 2023	3:00 PM	W	1.7
21 Sep 2023	4:00 PM	S	1.0
21 Sep 2023	5:00 PM	SE	0.7
21 Sep 2023	6:00 PM	S	0.6
21 Sep 2023	7:00 PM	S	0.4
21 Sep 2023	8:00 PM	SSW	1.0
21 Sep 2023	9:00 PM	SW	0.8
21 Sep 2023	10:00 PM	SSE	0.2
21 Sep 2023	11:00 PM	S	0.4
22 Sep 2023	12:00 AM	S	0.5
22 Sep 2023	1:00 AM	SSW	0.3
22 Sep 2023	2:00 AM	SSW	0.6
22 Sep 2023	3:00 AM	SW	0.8
22 Sep 2023	4:00 AM	SSE	0.4
22 Sep 2023	5:00 AM	SSW	0.4
22 Sep 2023	6:00 AM	SSE	0.2
22 Sep 2023	7:00 AM	SSE	0.8
22 Sep 2023	8:00 AM	S	0.8

September 2023				
Wind Speed and Directions				
Date	Time	Direction	Wind Speed m-s	
22 Sep 2023	9:00 AM	WSW	0.9	
22 Sep 2023	10:00 AM	S	0.7	
22 Sep 2023	11:00 AM	WSW	1.1	
22 Sep 2023	12:00 PM	WSW	1.5	
22 Sep 2023	1:00 PM	S	1.3	
22 Sep 2023	2:00 PM	SW	0.9	
22 Sep 2023	3:00 PM	SSW	1.3	
22 Sep 2023	4:00 PM	SSW	0.8	
22 Sep 2023	5:00 PM	W	1.2	
22 Sep 2023	6:00 PM	W	0.7	
22 Sep 2023	7:00 PM	W	0.5	
22 Sep 2023	8:00 PM	SW	0.4	
22 Sep 2023	9:00 PM	SW	0.7	
22 Sep 2023	10:00 PM	SSW	0.6	
22 Sep 2023	11:00 PM	S	0.2	
23 Sep 2023	12:00 AM	SSE	0.1	
23 Sep 2023	1:00 AM	S	0.0	
23 Sep 2023	2:00 AM	S	0.0	
23 Sep 2023	3:00 AM	S	0.1	
23 Sep 2023	4:00 AM	SSE	0.1	
23 Sep 2023	5:00 AM	S	0.1	
23 Sep 2023	6:00 AM	SSE	0.0	
23 Sep 2023	7:00 AM	SE	0.2	
23 Sep 2023	8:00 AM	SSW	1.2	
23 Sep 2023	9:00 AM	SSW	2.0	
23 Sep 2023	10:00 AM	SSW	1.8	
23 Sep 2023	11:00 AM	SSW	1.7	
23 Sep 2023	12:00 PM	WSW	1.9	
23 Sep 2023	1:00 PM	SW	2.1	
23 Sep 2023	2:00 PM	SW	2.2	
23 Sep 2023	3:00 PM	SW	1.9	
23 Sep 2023	4:00 PM	W	2.0	
23 Sep 2023	5:00 PM	NW	2.6	
23 Sep 2023	6:00 PM	W	2.6	
23 Sep 2023	7:00 PM	W	2.0	
23 Sep 2023	8:00 PM	SSW	1.0	
23 Sep 2023	9:00 PM	S	1.0	
23 Sep 2023	10:00 PM	S	0.9	
23 Sep 2023	11:00 PM	SSW	1.6	
24 Sep 2023	12:00 AM	SW	1.5	
24 Sep 2023	1:00 AM	SW	1.0	
24 Sep 2023	2:00 AM	S	1.4	
24 Sep 2023	3:00 AM	S	1.0	
24 Sep 2023	4:00 AM	S	1.1	
24 Sep 2023	5:00 AM	S	1.1	
24 Sep 2023	6:00 AM	SSW	1.0	
24 Sep 2023	7:00 AM	S	1.1	
24 Sep 2023	8:00 AM	S	1.5	
24 Sep 2023	9:00 AM	SW	2.0	
24 Sep 2023	10:00 AM	SSW	2.6	
24 Sep 2023	11:00 AM	SSW	2.4	
24 Sep 2023	12:00 PM	SSW	2.2	
24 Sep 2023	1:00 PM	SW	2.5	
24 Sep 2023	2:00 PM	SW	2.6	
24 Sep 2023	3:00 PM	SSW	2.0	
24 Sep 2023	4:00 PM	SW	1.6	
24 Sep 2023	5:00 PM	SW	1.4	

September 2023				
Wind Speed and Directions				
Date	Time	Direction	Wind Speed m-s	
24 Sep 2023	6:00 PM	W	1.9	
24 Sep 2023	7:00 PM	WSW	1.4	
24 Sep 2023	8:00 PM	SW	1.8	
24 Sep 2023	9:00 PM	SSW	1.6	
24 Sep 2023	10:00 PM	SW	1.0	
24 Sep 2023	11:00 PM	SW	1.2	
25 Sep 2023	12:00 AM	SW	1.2	
25 Sep 2023	1:00 AM	SSW	0.9	
25 Sep 2023	2:00 AM	SW	1.0	
25 Sep 2023	3:00 AM	SSW	0.9	
25 Sep 2023	4:00 AM	SW	0.7	
25 Sep 2023	5:00 AM	SSW	0.8	
25 Sep 2023	6:00 AM	SW	1.0	
25 Sep 2023	7:00 AM	SW	1.6	
25 Sep 2023	8:00 AM	SSW	2.2	
25 Sep 2023	9:00 AM	SW	2.6	
25 Sep 2023	10:00 AM	SSW	2.2	
25 Sep 2023	11:00 AM	SSW	2.6	
25 Sep 2023	12:00 PM	SSW	2.0	
25 Sep 2023	1:00 PM	SSW	1.8	
25 Sep 2023	2:00 PM	SSW	1.9	
25 Sep 2023	3:00 PM	WNW	2.8	
25 Sep 2023	4:00 PM	WNW	3.7	
25 Sep 2023	5:00 PM	WSW	1.9	
25 Sep 2023	6:00 PM	W	2.6	
25 Sep 2023	7:00 PM	WSW	1.9	
25 Sep 2023	8:00 PM	WSW	1.3	
25 Sep 2023	9:00 PM	SSW	1.8	
25 Sep 2023	10:00 PM	SW	1.6	
25 Sep 2023	11:00 PM	SSW	1.5	
26 Sep 2023	12:00 AM	SSW	1.2	
26 Sep 2023	1:00 AM	SSW	0.9	
26 Sep 2023	2:00 AM	SSW	1.2	
26 Sep 2023	3:00 AM	SSW	1.6	
26 Sep 2023	4:00 AM	SW	1.7	
26 Sep 2023	5:00 AM	WSW	1.1	
26 Sep 2023	6:00 AM	SW	2.1	
26 Sep 2023	7:00 AM	SW	2.0	
26 Sep 2023	8:00 AM	SSW	1.6	
26 Sep 2023	9:00 AM	SW	1.6	
26 Sep 2023	10:00 AM	SSW	2.1	
26 Sep 2023	11:00 AM	SSW	2.2	
26 Sep 2023	12:00 PM	S	2.1	
26 Sep 2023	1:00 PM	SW	2.4	
26 Sep 2023	2:00 PM	SW	2.0	
26 Sep 2023	3:00 PM	SW	2.5	
26 Sep 2023	4:00 PM	WSW	2.6	
26 Sep 2023	5:00 PM	W	2.2	
26 Sep 2023	6:00 PM	WNW	1.9	
26 Sep 2023	7:00 PM	WNW	2.5	
26 Sep 2023	8:00 PM	WSW	2.6	
26 Sep 2023	9:00 PM	WNW	2.4	
26 Sep 2023	10:00 PM	W	1.2	
26 Sep 2023	11:00 PM	SW	0.7	
27 Sep 2023	12:00 AM	SSW	0.8	
27 Sep 2023	1:00 AM	S	1.1	
27 Sep 2023	2:00 AM	SSW	0.9	
-		-	-	

	September 2023								
	Wind Speed	and Directions							
Date	Time	Direction	Wind Speed m-s						
27 Sep 2023	3:00 AM	SSW	0.8						
27 Sep 2023	4:00 AM	SSW	1.3						
27 Sep 2023	5:00 AM	SW	1.6						
27 Sep 2023	6:00 AM	WSW	1.7						
27 Sep 2023	7:00 AM	SSW	2.0						
27 Sep 2023	8:00 AM	SW	2.2						
27 Sep 2023	9:00 AM	S	2.1						
27 Sep 2023	10:00 AM	SW	1.8						
27 Sep 2023	11:00 AM	SW	2.4						
27 Sep 2023	12:00 PM	SSW	1.5						
27 Sep 2023	1:00 PM	SSW	1.6						
27 Sep 2023	2:00 PM	WSW	1.4						
27 Sep 2023	3:00 PM	W	2.3						
27 Sep 2023	4:00 PM	W	3.0						
27 Sep 2023	5:00 PM	W	2.2						
27 Sep 2023	6:00 PM	WNW	1.6						
27 Sep 2023	7:00 PM	W	1.2						
27 Sep 2023	8:00 PM	W	1.3						
27 Sep 2023	9:00 PM	WNW	2.3						
27 Sep 2023	10:00 PM	SW	0.6						
27 Sep 2023	11:00 PM	W	1.1						
28 Sep 2023	12:00 AM	SSW	0.9						
28 Sep 2023	1:00 AM	SW	0.5						
28 Sep 2023	2:00 AM	SSW	1.2						
28 Sep 2023	3:00 AM	SSW	1.8						
28 Sep 2023	4:00 AM	SSW	1.8						
28 Sep 2023	5:00 AM	SSW	1.6						
28 Sep 2023	6:00 AM	SSW	1.1						
28 Sep 2023	7:00 AM	SSW	1.8						
28 Sep 2023	8:00 AM	SSW	2.0						
28 Sep 2023	9:00 AM	SW	2.6						
28 Sep 2023	10:00 AM	SW	2.6						
28 Sep 2023	11:00 AM	SSW	2.4						
28 Sep 2023	12:00 PM	SSW	1.9						
28 Sep 2023	1:00 PM	SW	2.0						
28 Sep 2023	2:00 PM	SSW	2.1						

September 2023									
	Wind Speed	and Directions							
Date	Time	Direction	Wind Speed m-s						
28 Sep 2023	3:00 PM	SW	2.0						
28 Sep 2023	4:00 PM	W	2.8						
28 Sep 2023	5:00 PM	W	3.3						
28 Sep 2023	6:00 PM	W	1.3						
28 Sep 2023	7:00 PM	SSW	1.4						
28 Sep 2023	8:00 PM	WSW	1.7						
28 Sep 2023	9:00 PM	W	1.7						
28 Sep 2023	10:00 PM	SSW	1.1						
28 Sep 2023	11:00 PM	SSW	1.6						
29 Sep 2023	12:00 AM	SW	1.0						
29 Sep 2023	1:00 AM	SW	1.4						
29 Sep 2023	2:00 AM	SSW	1.2						
29 Sep 2023	3:00 AM	SSW	0.8						
29 Sep 2023	4:00 AM	SSW	1.2						
29 Sep 2023	5:00 AM	SSW	1.1						
29 Sep 2023	6:00 AM	SSW	1.6						
29 Sep 2023	7:00 AM	SW	1.5						
29 Sep 2023	8:00 AM	SSE	0.6						
29 Sep 2023	9:00 AM	SSE	1.4						
29 Sep 2023	10:00 AM	SW	1.5						
29 Sep 2023	11:00 AM	W	1.9						
29 Sep 2023	12:00 PM	WSW	1.8						
29 Sep 2023	1:00 PM	S	1.5						
29 Sep 2023	2:00 PM	SE	1.2						
29 Sep 2023	3:00 PM	SSW	1.0						
29 Sep 2023	4:00 PM	SSE	1.4						
29 Sep 2023	5:00 PM	SSE	0.9						
29 Sep 2023	6:00 PM	SE	1.0						
29 Sep 2023	7:00 PM	S	0.5						
29 Sep 2023	8:00 PM	W	1.3						
29 Sep 2023	9:00 PM	SSW	0.7						
29 Sep 2023	10:00 PM	WSW	0.6						
29 Sep 2023	11:00 PM	WSW	0.8						
30 Sep 2023	12:00 AM	WNW	1.2						
30 Sep 2023	1:00 AM	SSW	0.2						
30 Sep 2023	2:00 AM	S	0.2						
30 Sep 2023	3:00 AM	SSW	0.3						
30 Sep 2023	4:00 AM	SSE	0.0						
30 Sep 2023	5:00 AM	SSW	0.0						
30 Sep 2023 30 Sep 2023	6:00 AM	SSE SW	0.2						
30 Sep 2023 30 Sep 2023	7:00 AM 8:00 AM	SW	0.1						
•	9:00 AM	S	1.2						
30 Sep 2023 30 Sep 2023	10:00 AM	SSE	1.2						
30 Sep 2023	11:00 AM	SE	1.1						
30 Sep 2023	12:00 PM	S	1.1						
30 Sep 2023	1:00 PM	SSE	1.0						
30 Sep 2023	2:00 PM	S	1.1						
30 Sep 2023	3:00 PM	S	1.0						
30 Sep 2023	4:00 PM	SW	0.7						
30 Sep 2023	5:00 PM	ESE	0.8						
30 Sep 2023	6:00 PM	SE	0.8						
30 Sep 2023	7:00 PM	SSW	0.5						
30 Sep 2023	8:00 PM	SSE	0.4						
30 Sep 2023	9:00 PM	SE	0.5						
30 Sep 2023	10:00 PM	S	0.6						
30 Sep 2023	11:00 PM	SSE	0.7						
20 20p 2023	11.001111	551	· · · · · · · · · · · · · · · · · · ·						

APPENDIX D ENVIRONMENTAL MONITORING SCHEDULES

Contract No. ED/2018/04 Trunk Road T2 and Infrastructure Works for Developments at the Former South Apron Impact Air and Noise Monitoring Schedule (September 2023)

Sunday	Monday	Tuesday	Wednesday	Thursday	Friday	Saturday
					1-Sep	2-Sep
3-Sep	4-Sep	5-Sep	6-Sep	7-Sep	8-Sep	9-Sep
	1-hr TSP X3					(2) 1-hr TSP X3
	1-111 131 73					Noise
	24-hrs TSP			24-hrs TSP		
10 Com	11 Can	12 C	13-Sep	14-Sep	15 0	16 5
10-Sep	11-Sep	12-Sep	13-5ер	14-Sep	15-Sep	16-Sep
				1-hr TSP X3		
				Noise		
			24-hrs TSP			
17-Sep	18-Sep	19-Sep	20-Sep	21-Sep	22-Sep	23-Sep
	· i	1			1	•
			1-hr TSP X3			
		24-hrs TSP	Noise			
		24-1118 131				
24-Sep	25-Sep	` 26-Sep	27-Sep	28-Sep	29-Sep	30-Sep
		1-hr TSP X3			1-hr TSP X3	
		Noise			1-III 15P A3	
	24-hrs TSP	110150			24-hrs TSP	
	mand due to unforcesson ei					

The schedule may be changed due to unforeseen circumstances (adverse weather, safety concerns, etc.)

(1) Air monitorings on 01 September 2023 & 02 September 2023 were rescheduled to 04 September 2023 due to typhoon signal no.8.& above signal.

(2) Air and noise monitorings on 08 September 2023 were rescheduled to 09 September 2023 due to black rainstorm warning.

Air Quality Monitoring Station

1-hr TSP / 24-hrs TSP

AM1 - Tin Hau Temple

AM2 - Sai Tso Wan Recreation Ground

AM3 - Yau Lai Estate Bik Lai House

AM4⁽¹⁾ - Sitting-out Area at Cha Kwo Ling Village

AM4(A)⁽²⁾⁽³⁾ - Cha Kwo Ling Public Cargo Working Area Administrative Office

Noise Monitoring Station

CM1 - Nga Lai House, Yau Lai Estate Phase 1, Yau Tong

CM2 - Bik Lai House, Yau Lai Estate Phase 1, Yau Tong

CM3 - Block S, Yau Lai Estate Phase 5, Yau Tong

CM4 - Tin Hau Temple, Cha Kwo Ling

CM5 - CCC Kei Faat Primary School, Yau Tong

Trunk Road T2 and Infrastructure Works for Developments at the Former South Apron Tentative Impact Air and Noise Monitoring Schedule (October 2023)

Sunday	Monday	Tuesday	Wednesday	Thursday	Friday	Saturday
1-Oct	1-Oct 2-Oct 3-Oct		4-Oct	5-Oct	6-Oct	7-Oct
			24-hrs TSP	1-hr TSP X3 Noise		
8-Oct	9-Oct	10-Oct	11-Oct	12-Oct	13-Oct	14-Oct
		24-hrs TSP	1-hr TSP X3 Noise			
15-Oct	16-Oct	17-Oct	18-Oct	19-Oct	20-Oct	21-Oct
	24-hrs TSP	1-hr TSP X3 Noise			24-hrs TSP	1-hr TSP X3
22-Oct	23-Oct	24-Oct	25-Oct	26-Oct	27-Oct	28-Oct
				24-hrs TSP	1-hr TSP X3 Noise	
29-Oct	30-Oct	` 31-Oct				

The schedule may be changed due to unforeseen circumstances (adverse weather, safety concerns, etc.)

Air Quality Monitoring Station

1-hr TSP / 24-hrs TSP

AM1 - Tin Hau Temple

AM2 - Sai Tso Wan Recreation Ground

AM3 - Yau Lai Estate Bik Lai House

AM4⁽¹⁾ - Sitting-out Area at Cha Kwo Ling Village

AM4(A)⁽²⁾⁽³⁾ - Cha Kwo Ling Public Cargo Working Area Administrative Office

Noise Monitoring Station

CM1 - Nga Lai House, Yau Lai Estate Phase 1, Yau Tong

CM2 - Bik Lai House, Yau Lai Estate Phase 1, Yau Tong

CM3 - Block S, Yau Lai Estate Phase 5, Yau Tong

CM4 - Tin Hau Temple, Cha Kwo Ling

CM5 - CCC Kei Faat Primary School, Yau Tong

Notes: (1) For 1-hour TSP monitoring; (2) For 24-hours TSP monitoring; (3) Monitoring at AM4(A) is suspended and under application for relocation

Trunk Road T2 and Infrastructure Works for Developments at the Former South Apron Tentative Impact Air and Noise Monitoring Schedule (November 2023)

Sunday	Monday	Tuesday	Wednesday	Thursday	Friday	Saturday
			1-Nov	2-Nov	3-Nov	4-Nov
			24-hrs TSP	1-hr TSP X3 Noise		
5-Nov	6-Nov	7-Nov	8-Nov	9-Nov	10-Nov	11-Nov
		24-hrs TSP	1-hr TSP X3 Noise			
12-Nov	13-Nov	14-Nov	15-Nov	16-Nov	17-Nov	18-Nov
	24-hrs TSP	1-hr TSP X3 Noise			24-hrs TSP	1-hr TSP X3
19-Nov	20-Nov	21-Nov	22-Nov	23-Nov	24-Nov	25-Nov
				24-hrs TSP	1-hr TSP X3 Noise	
26-Nov	27-Nov	` 28-Nov	29-Nov	30-Nov		
			24-hrs TSP	1-hr TSP X3 Noise		

The schedule may be changed due to unforeseen circumstances (adverse weather, safety concerns, etc.)

Air Quality Monitoring Station

1-hr TSP / 24-hrs TSP

AM1 - Tin Hau Temple

AM2 - Sai Tso Wan Recreation Ground

AM3 - Yau Lai Estate Bik Lai House

AM4⁽¹⁾ - Sitting-out Area at Cha Kwo Ling Village

AM4(A)⁽²⁾⁽³⁾ - Cha Kwo Ling Public Cargo Working Area Administrative Office

Noise Monitoring Station

CM1 - Nga Lai House, Yau Lai Estate Phase 1, Yau Tong

CM2 - Bik Lai House, Yau Lai Estate Phase 1, Yau Tong

CM3 - Block S, Yau Lai Estate Phase 5, Yau Tong

CM4 - Tin Hau Temple, Cha Kwo Ling

CM5 - CCC Kei Faat Primary School, Yau Tong

Notes: (1) For 1-hour TSP monitoring; (2) For 24-hours TSP monitoring; (3) Monitoring at AM4(A) is suspended and under application for relocation

Trunk Road T2 and Infrastructure Works for Developments at the Former South Apron Tentative Impact Air and Noise Monitoring Schedule (December 2023)

Sunday	Monday	Tuesday	Wednesday	Thursday	Friday	Saturday
					1-Dec	2-Dec
3-Dec	4-Dec	5-Dec	6-Dec	7-Dec	8-Dec	9-Dec
3-1000	4-1000	24-hrs TSP	1-hr TSP X3 Noise	7-1500	8-DCC	янс
10-Dec	11-Dec	12-Dec	13-Dec	14-Dec	15-Dec	16-Dec
	24-hrs TSP	1-hr TSP X3 Noise			24-hrs TSP	1-hr TSP X3
17-Dec	18-Dec	19-Dec	20-Dec	21-Dec	22-Dec	23-Dec
				24-hrs TSP	1-hr TSP X3 Noise	
24-Dec	25-Dec	` 26-Dec	27-Dec	28-Dec	29-Dec	30-Dec
			24-hrs TSP	1-hr TSP X3 Noise		

The schedule may be changed due to unforeseen circumstances (adverse weather, safety concerns, etc.)

Air Quality Monitoring Station

1-hr TSP / 24-hrs TSP

AM1 - Tin Hau Temple

AM2 - Sai Tso Wan Recreation Ground

AM3 - Yau Lai Estate Bik Lai House

AM4⁽¹⁾ - Sitting-out Area at Cha Kwo Ling Village

AM4(A)⁽²⁾⁽³⁾ - Cha Kwo Ling Public Cargo Working Area Administrative Office

Noise Monitoring Station

CM1 - Nga Lai House, Yau Lai Estate Phase 1, Yau Tong

CM2 - Bik Lai House, Yau Lai Estate Phase 1, Yau Tong

CM3 - Block S, Yau Lai Estate Phase 5, Yau Tong

CM4 - Tin Hau Temple, Cha Kwo Ling

CM5 - CCC Kei Faat Primary School, Yau Tong

Notes: (1) For 1-hour TSP monitoring; (2) For 24-hours TSP monitoring; (3) Monitoring at AM4(A) is suspended and under application for relocation

APPENDIX E 1-HOUR TSP MONITORING RESULTS AND GRAPHICAL PRESENTATIONS

Appendix E - 1-hour TSP Monitoring Results

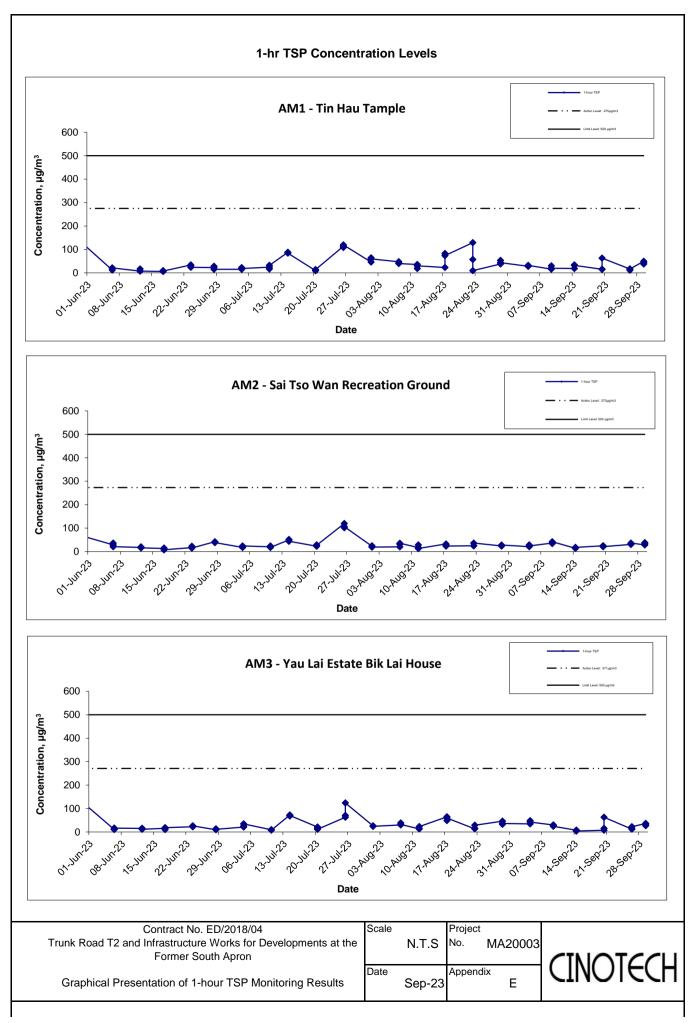
Location AM1 -	Location AM1 - Tin Hau Temple								
Date	Time	Weather	Particulate Concentration (μg/m³)						
4-Sep-23	12:38	Cloudy	28.5						
4-Sep-23	13:38	Cloudy	28.5						
4-Sep-23	14:38	Cloudy	32.3						
9-Sep-23	11:12	Cloudy	16.0						
9-Sep-23	12:12	Cloudy	30.0						
9-Sep-23	13:12	Cloudy	20.0						
14-Sep-23	9:00	Cloudy	19.0						
14-Sep-23	10:00	Cloudy	34.2						
14-Sep-23	11:00	Cloudy	32.3						
20-Sep-23	9:01	Sunny	15.2						
20-Sep-23	10:01	Sunny	15.2						
20-Sep-23	11:01	Sunny	62.7						
26-Sep-23	9:00	Sunny	17.1						
26-Sep-23	10:00	Sunny	11.4						
26-Sep-23	11:00	Sunny	17.1						
29-Sep-23	12:40	Sunny	49.4						
29-Sep-23	13:40	Sunny	43.7						
29-Sep-23	14:40	Sunny	38.0						
		Average	28.4						
		Maximum	62.7						
		Minimum	11.4						

Location AM2 -	Location AM2 - Sai Tso Wan Recreation Ground								
Date	Time	Weather	Particulate Concentration (μg/m ³)						
4-Sep-23	9:15	Cloudy	20.8						
4-Sep-23	10:15	Cloudy	28.8						
4-Sep-23	11:15	Cloudy	24.0						
9-Sep-23	10:32	Cloudy	36.1						
9-Sep-23	11:32	Cloudy	34.2						
9-Sep-23	12:32	Cloudy	41.8						
14-Sep-23	9:20	Cloudy	14.0						
14-Sep-23	10:20	Cloudy	18.0						
14-Sep-23	11:20	Cloudy	18.0						
20-Sep-23	14:44	Sunny	24.7						
20-Sep-23	15:44	Sunny	24.7						
20-Sep-23	16:44	Sunny	20.9						
26-Sep-23	9:00	Sunny	30.4						
26-Sep-23	10:00	Sunny	34.2						
26-Sep-23	11:00	Sunny	36.1						
29-Sep-23	13:30	Sunny	28.5						
29-Sep-23	14:30	Sunny	38.0						
29-Sep-23	15:30	Sunny	34.2						
		Average	28.2						
		Maximum	41.8						
		Minimum	14.0						

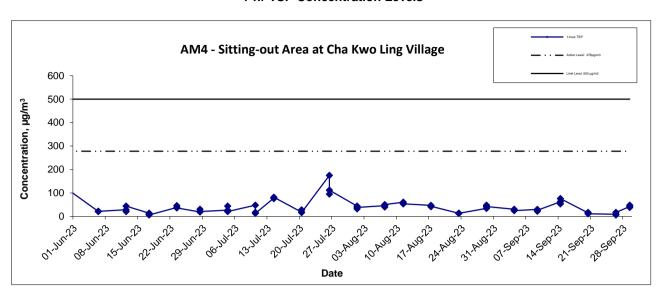
Appendix E - 1-hour TSP Monitoring Results

Location AM3 -	Location AM3 - Yau Lai Estate Bik Lai House									
Date	Time	Weather	Particulate Concentration (μg/m ³)							
4-Sep-23	9:06	Cloudy	34.2							
4-Sep-23	10:06	Cloudy	47.5							
4-Sep-23	11:06	Cloudy	41.8							
9-Sep-23	14:39	Cloudy	30.0							
9-Sep-23	15:39	Cloudy	28.0							
9-Sep-23	16:39	Cloudy	24.0							
14-Sep-23	14:02	Cloudy	7.6							
14-Sep-23	15:02	Cloudy	7.6							
14-Sep-23	16:02	Cloudy	3.8							
20-Sep-23	9:20	Sunny	7.6							
20-Sep-23	10:20	Sunny	15.2							
20-Sep-23	11:20	Sunny	62.7							
26-Sep-23	9:15	Sunny	12.0							
26-Sep-23	10:15	Sunny	14.0							
26-Sep-23	11:15	Sunny	22.0							
29-Sep-23	16:00	Sunny	36.1							
29-Sep-23	17:00	Sunny	32.3							
29-Sep-23	18:00	Sunny	26.6							
		Average	25.2							
		Maximum	62.7							
		Minimum	3.8							

Location AM4 -	Location AM4 - Sitting-out Area at Cha Kwo Ling Village								
Date	Time	Weather	Particulate Concentration (μg/m ³)						
4-Sep-23	16:00	Cloudy	38.0						
4-Sep-23	17:00	Cloudy	30.4						
4-Sep-23	18:00	Cloudy	24.7						
9-Sep-23	9:09	Cloudy	30.0						
9-Sep-23	10:09	Cloudy	22.0						
9-Sep-23	11:09	Cloudy	26.0						
14-Sep-23	11:16	Cloudy	62.7						
14-Sep-23	12:16	Cloudy	53.2						
14-Sep-23	13:16	Cloudy	76.0						
20-Sep-23	11:45	Sunny	15.2						
20-Sep-23	12:45	Sunny	17.1						
20-Sep-23	13:45	Sunny	11.4						
26-Sep-23	16:00	Sunny	9.5						
26-Sep-23	17:00	Sunny	5.7						
26-Sep-23	18:00	Sunny	17.1						
29-Sep-23	9:20	Sunny	41.8						
29-Sep-23	10:20	Sunny	38.0						
29-Sep-23	11:20	Sunny	47.5						
		Average	31.5						
		Maximum	76.0						
		Minimum	5.7						



1-hr TSP Concentration Levels



Notes:

- 1. The major activitie(s) being carried out on site during the reporting period is/are presented in Section 1.10
- 2. The weather conditions during the reporting month are presented in Appendix C.
- 3. Other factors which might affect the monitoring results are presented in Section 2.18.

Contract No. ED/2018/04

Trunk Road T2 and Infrastructure Works for Developments at the Former South Apron

Date

Graphical Presentation of 1-hour TSP Monitoring Results

N.T.S	No.	MA20003
Son 22	Append	ix
		N.T.S No. Sep-23



APPENDIX F 24-HOUR TSP MONITORING RESULTS AND GRAPHICAL PRESENTATIONS

Appendix F - 24-hour TSP Monitoring Results

Location AM1 - Tin Hau Temple

Start Date	Weather	Filter W	eight (g)	Particulate	Elaps	e Time	Sampling	Flow Ra	te (m³/min.)	Av. flow	Total vol.	Conc.
Start Date	Condition	Initial	Final	Weight (g)	Initial	Final	Time(hrs.)	Initial	Final	(m³/min)	(m ³)	(µg/m³)
4-Sep-23	Fine	3.3858	3.4388	0.0530	12258.6	12282.6	24.0	1.22	1.22	1.22	1752.9	30.2
7-Sep-23	Cloudy	3.3391	3.3819	0.0428	12282.6	12306.6	24.0	1.22	1.23	1.22	1762.7	24.3
13-Sep-23	Cloudy	3.3231	3.3575	0.0344	12306.6	12330.6	24.0	1.22	1.22	1.22	1761.1	19.5
19-Sep-23	Fine	3.3247	3.3666	0.0419	12330.6	12354.6	24.0	1.22	1.22	1.22	1759.0	23.8
25-Sep-23	Sunny	3.3450	3.3965	0.0515	12354.6	12378.6	24.0	1.22	1.22	1.22	1757.4	29.3
											Min	17.2
											Max	30.2
											Average	24.1

Location AM2 - Sai Tso Wan Recreation Ground

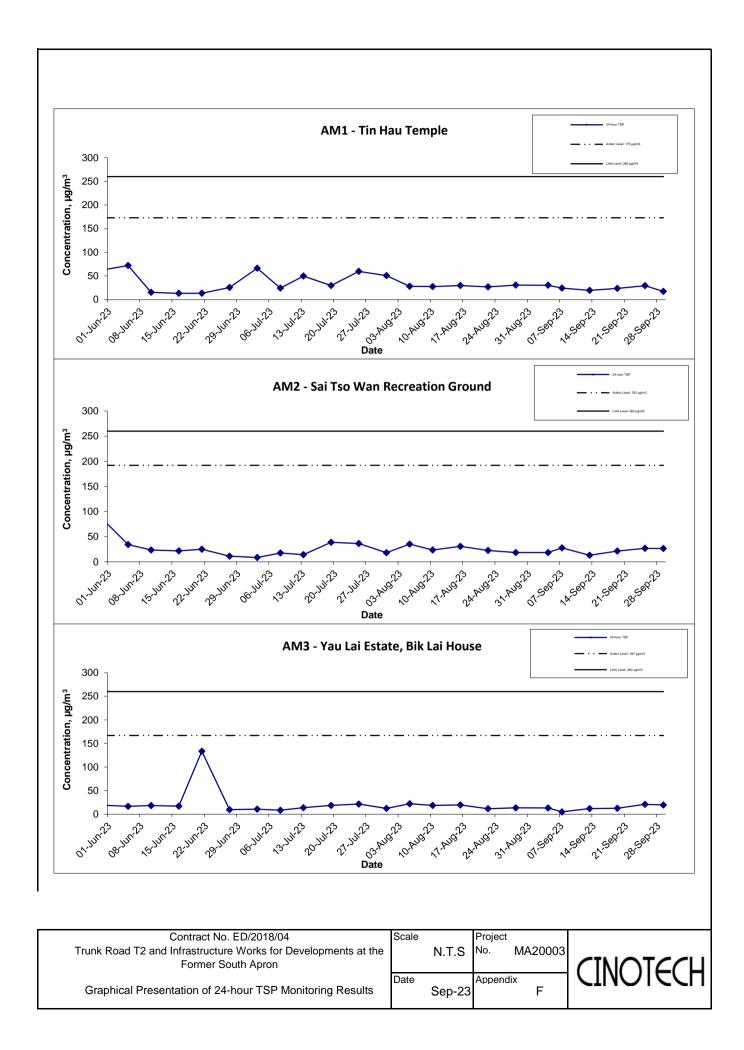
Start Date	Weather	Weather Filter Weight (g)		Particulate	Elapse Time		Sampling	Flow Ra	te (m³/min.)	Av. flow	Total vol.	Conc.
Start Date	Condition	Initial	Final	Weight (g)	Initial	Final	Time(hrs.)	Initial	Final	(m³/min)	(m ³)	(µg/m³)
4-Sep-23	Cloudy	3.3335	3.3655	0.0320	33304.7	33328.7	24.0	1.22	1.22	1.22	1752.3	18.3
7-Sep-23	Fine	3.3134	3.3622	0.0488	33328.7	33352.7	24.0	1.22	1.23	1.22	1762.9	27.7
13-Sep-23	Cloudy	3.3436	3.3666	0.0230	33376.7	33400.7	24.0	1.22	1.22	1.22	1761.1	13.1
19-Sep-23	Sunny	3.3445	3.3819	0.0374	33400.7	33424.7	24.0	1.22	1.22	1.22	1758.8	21.3
25-Sep-23	Sunny	3.4368	3.4837	0.0469	33424.7	33448.7	24.0	1.22	1.22	1.22	1757.1	26.7
											Min	13.1
											Max	27.7
											Average	22.2

Location AM3 - Yau Lai Estate, Bik Lai House

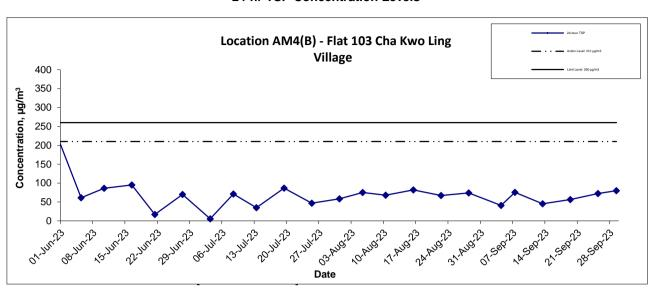
Start Date	Weather	Filter Weight (g)		Particulate	Elapse Time		Sampling	Flow Rate (m3/min.)		Av. flow	Total vol.	Conc.
Start Date	Condition	Initial	Final	Weight (g)	Initial	Final	Time(hrs.)	Initial	Final	(m³/min)	(m³)	(µg/m³)
4-Sep-23	Cloudy	3.3529	3.3759	0.0230	7581.7	7605.7	24.0	1.22	1.22	1.22	1752.4	13.1
7-Sep-23	Cloudy	3.3486	3.3572	0.0086	7605.7	7629.7	24.0	1.22	1.23	1.22	1763.2	4.9
13-Sep-23	Cloudy	3.3595	3.3806	0.0211	7629.7	7653.7	24.0	1.22	1.22	1.22	1761.3	12.0
19-Sep-23	Sunny	3.4213	3.4434	0.0221	7653.7	7677.7	24.0	1.22	1.22	1.22	1759.1	12.6
25-Sep-23	Sunny	3.3511	3.3878	0.0367	7677.7	7701.7	24.0	1.22	1.22	1.22	1757.3	20.9
											Min	4.9
											Max	20.9
											Average	13.9

Location AM4(B) - Flat 103 Cha Kwo Ling Village

Start Date	Weather	Filter W	eight (g)	Particulate	Elaps	e Time	Sampling	Flow Rat	te (m³/min.)	Av. flow	Total vol.	Conc.
Start Date	Condition	Initial	Final	Weight (g)	Initial	Final	Time(hrs.)	Initial	Final	(m³/min)	(m ³)	(µg/m³)
4-Sep-23	Fine	3.3842	3.4556	0.0714	19029.1	19053.1	24.0	1.21	1.21	1.21	1747.7	40.9
7-Sep-23	Cloudy	3.3423	3.4753	0.1330	19054.1	19078.1	24.0	1.22	1.23	1.22	1763.9	75.4
13-Sep-23	Cloudy	3.3427	3.4225	0.0798	19078.1	19102.1	24.0	1.22	1.22	1.22	1762.4	45.3
19-Sep-23	Sunny	3.3791	3.4784	0.0993	19102.1	19126.1	24.0	1.22	1.22	1.22	1760.5	56.4
25-Sep-23	Sunny	3.3463	3.4737	0.1274	19126.1	19150.1	24.0	1.22	1.22	1.22	1759.0	72.4
											Min	40.9
											Max	80.1
											Average	61.7



24-hr TSP Concentration Levels



Notes:

- 1) The major activitie(s) being carried out on site during the reporting period is/are presented in Section 1.10
- 2) The weather conditions during the reporting month are presented in Appendix C.
- 3) Other factors which might affect the monitoring results are presented in Section 2.18.

Contract No. ED/2018/04
Trunk Road T2 and Infrastructure Works for Developments at the Former South Apron
Graphical Presentation of 24-hour TSP Monitoring Results

Scale
N.T.S
Project
No. MA20003

Date
Sep-23
F

APPENDIX G NOISE MONITORING RESULTS AND GRAPHICAL PRESENTATIONS

Appendix G - Noise Monitoring Results

(0700-1900 hrs on Normal Weekdays)

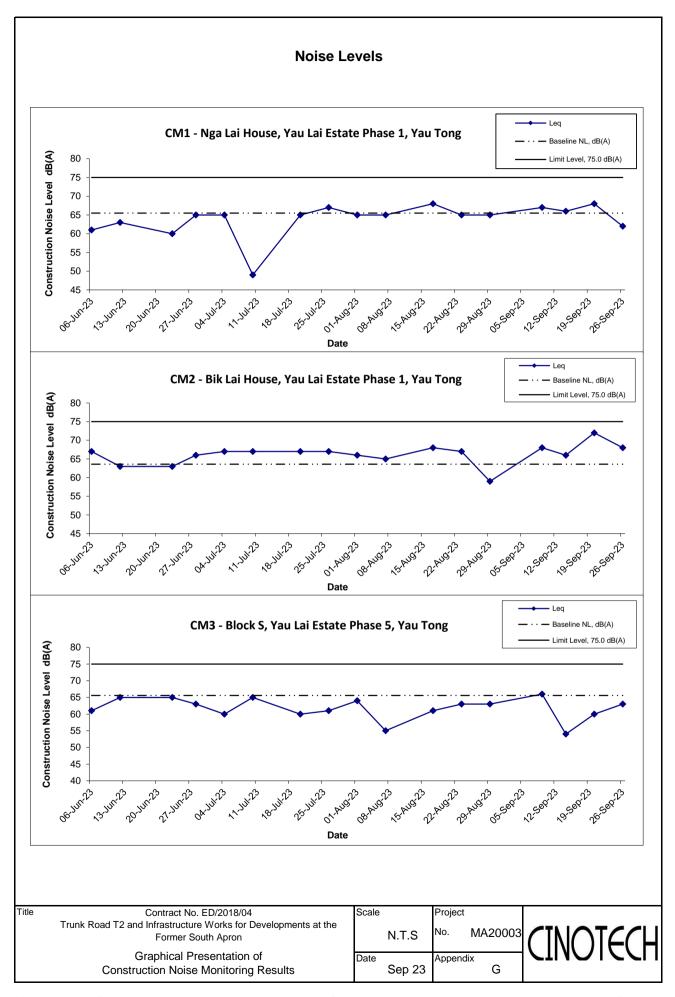
Location CM1 -	ocation CM1 - Nga Lai House, Yau Lai Estate Phase 1, Yau Tong									
					Uni	t: dB (A) (30-min)				
Date	Time	Weather	Meas	sured Noise	Level	Baseline Level	Construction Noise Level			
Date	111110	vvcatilei								
			L _{eq}	L ₁₀	L 90	L _{eq}	L _{eq}			
9 Sep 2023	16:18	Cloudy	69.5	69.8	67.9	65.5	67			
14 Sep 2023	15:20	Cloudy	68.8	69.9	67.6	65.5	66			
20 Sep 2023	10:35	Sunny	70.1	71.7	68.5	65.5	68			
26 Sep 2023	10:53	Sunny	67.2	70.5	61.2	65.5	62			

Location CM2 -	Bik Lai Ho	use, Yau Lai E	Estate Phase	1, Yau Ton	g		
					Uni	t: dB (A) (30-min)	
Date	Time	Weather	Meas	sured Noise	Level	Baseline Level	Construction Noise Level
Date	Time	Wedner	L _{eq}	L ₁₀	L 90	L _{eq}	L _{eq}
9 Sep 2023	14:39	Cloudy	69.1	69.8	68.3	63.6	68
14 Sep 2023	14:41	Cloudy	68.1	69.2	67.0	63.6	66
20 Sep 2023	10:00	Fine	72.7	73.0	72.5	63.6	72
26 Sep 2023	11:38	Sunny	69.4	71.4	66.5	63.6	68

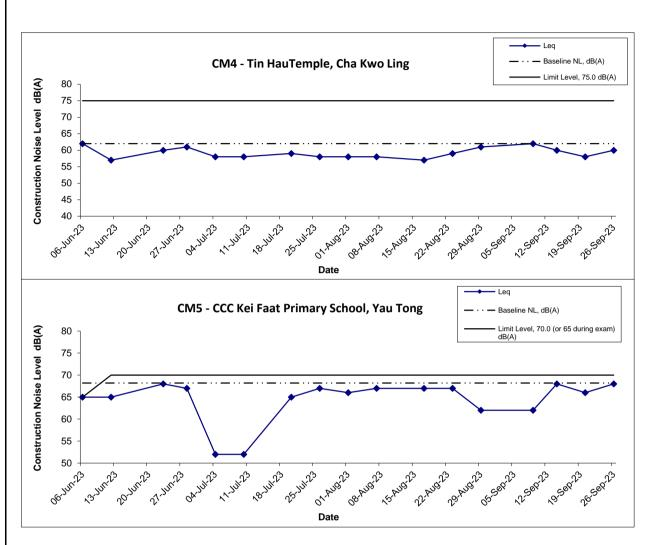
Location CM3 -	ocation CM3 - Block S, Yau Lai Estate Phase 5, Yau Tong									
					Uni	t: dB (A) (30-min)				
Date	Time	Weather	Meas	sured Noise	Level	Baseline Level	Construction Noise Level			
Dute	Time	Wedner	L _{eq}	L ₁₀	L 90	L _{eq}	L _{eq}			
9 Sep 2023	13:52	Cloudy	68.6	69.7	67.3	65.6	66			
14 Sep 2023	13:50	Cloudy	65.9	67.2	65.8	65.6	54			
20 Sep 2023	13:37	Sunny	66.6	67.6	65.5	65.6	60			
26 Sep 2023	10:07	Sunny	62.5	64.1	60.4	65.6	63 Measured ≤ Baseline			

Location CM4 -	ocation CM4 - Tin Hau Temple, Cha Kwo Ling									
			Unit: dB (A) (30-min)							
Date	Time	Weather	Meas	sured Noise	Level	Baseline Level	Construction Noise Level			
Bate	11110	Weather								
			L _{eq}	L ₁₀	L 90	L _{eq}	L _{eq}			
9 Sep 2023	10:52	Cloudy	61.7	64.7	58.2	62.0	62 Measured ≤ Baseline			
14 Sep 2023	11:47	Cloudy	59.7	61.9	54.3	62.0	60 Measured ≤ Baseline			
20 Sep 2023	12:06	Sunny	58.3	60.9	53.6	62.0	58 Measured ≤ Baseline			
26 Sep 2023	15:05	Sunny	59.7	62.6	54.0	62.0	60 Measured ≤ Baseline			

Location CM5 -	ocation CM5 - CCC Kei Faat Primary School, Yau Tong.										
				Unit: dB (A) (30-min)							
Date	Time	Weather	Meas	sured Noise I	_evel	Baseline Level	Construction Noise Level				
Date	11110	Wedner	L _{eq}	L _{eq} L ₁₀ L ₉₀ L _{eq} L _{eq}							
9 Sep 2023	13:17	Cloudy	69.2	70.8	66.4	68.2	62				
14 Sep 2023	13:01	Cloudy	67.9	70.1	63.9	68.2	68 Measured ≦ Baseline				
20 Sep 2023	12:53	Sunny	66.2	69.1	61.6	68.2	66 Measured ≤ Baseline				
26 Sep 2023	13:37	Sunny	67.6	70.5	62.2	68.2	68 Measured ≤ Baseline				



Noise Levels



Notes:

Title

- 1) The major activitie(s) being carried out on site during the reporting period is/are presented in Section 1.10
- 2) The weather conditions during the reporting month are presented in Appendix C.
- 3) Other factors which might affect the monitoring results are presented in Section 3.13.

Contract No. ED/2018/04
Trunk Road T2 and Infrastructure Works for Developments at the Former South Apron

Graphical Presentation of Construction Noise Monitoring Results

Scale

Project

N.T.S

No. MA20003

Date
Sep 23

Appendix

Sep 23

APPENDIX H
WASTE GENERATION IN THE
REPORTING MONTH



Name of Department: CEDD

Monthly Summary Waste Flow Table for 2023 (CKL)

Trunk Road T2 and Infrastructure Works for Developments at the Former South Apron Contract No. ED/2018/04

	Actu	al Quantities	of Inert C&D	Materials G	enerated Mo	Actual (Quantities of	C&D Wastes	s Generated	Monthly	
Month	a.Total Quantity Generated (a=c+d+e)	b. Hard Rock and Large Broken Concrete	c. Reused in the Contract	d. Reused in Other Projects	e. Disposed as Public Fill	f. Imported Fill	g. Metals	h. Paper / Cardboard Packaging		j. Chemical Waste	k. Others, e.g. general refuse
	(in '000m ³)	(in '000m ³)	(in '000m ³)	(in '000m ³)	(in '000m ³)	(in '000m ³)	(in '000kg)	(in '000kg)	(in '000kg)	(in '000kg)	(in '000m ³)
January	1.520	1.520	0.000	1.520	0.000	0.000	0.000	0.000	0.000	0.000	0.016
February	1.147	1.147	0.000	1.147	0.000	0.000	0.000	0.000	0.000	0.000	0.014
March	0.786	0.786	0.000	0.786	0.000	0.000	0.000	0.000	0.000	0.000	0.025
April	0.946	0.946	0.000	0.946	0.000	0.000	0.000	0.000	0.000	0.000	0.012
May	1.414	1.414	0.000	1.414	0.000	0.000	0.000	0.000	0.000	0.000	0.032
June	4.366	2.058	0.000	2.058	2.309	0.000	0.000	0.000	0.000	4.600	0.022
Sub-total	10.180	7.871	0.000	7.871	2.309	0.000	0.000	0.000	0.000	4.600	0.121
July	1.556	0.930	0.000	0.930	0.626	0.000	0.000	0.000	0.000	0.000	0.033
August	3.996	0.905	0.000	0.905	3.091	0.000	0.000	0.000	0.000	0.000	0.031
September	4.483	0.829	0.000	0.829	3.655	0.000	0.000	0.000	0.000	0.000	0.023
October											
November											
December											
Total	20.214	10.535	0.000	10.535	9.679	0.000	0.000	0.000	0.000	4.600	0.208

Monthly Summary Waste Flow Table

Notes:

- (1) The performance targets are given in ER Appendix 8I Clause 14 and the EM&A Manual(s).
- (2)The waste flow table shall also include C&D materials to be imported for use at the Site.
- (3) Plastics refer to plastic bottles/containers, plastic sheets/foam from packaging material.
- (4)The Contractor shall also submit the latest forecast of the total amount of C&D materials expected to be generated from the Works, together with a breakdown of the nature where the total amount of C&D materials expected to be generated from the Works is equal to or exceeding 50,000 m3. (ER Part 8 Clause 8.8.5 (d) (ii) refers).

APPENDIX I SITE AUDIT SUMMARY

Environmental Team for Trunk Road T2 and Infrastructure Works at the Former South Apron

Checklist Reference Number	230907
Date	7 September 2023 (Thursday)
Time	09:20 – 12:00

Ref. No.	Non-Compliance	Related Item No.
-	None identified	-

Ref. No.	Remarks/Observations	Related Item No.
	B. Water Quality	
	No environmental deficiency was identified during site inspection.	
	C. Air Quality	
230831-R1	Water spraying should be applied when conducting dust-generating activities.	C15
	D. Construction Noise Impact	
	No environmental deficiency was identified during site inspection.	
	E. Waste/Chemical Management	
	No environmental deficiency was identified during site inspection.	
	F. Visual and Landscape	
	No environmental deficiency was identified during site inspection.	
	G. Permits/Licences	
	No environmental deficiency was identified during site inspection.	
	H. Marine Ecology	
	No environmental deficiency was identified during site inspection.	
	I. Others	
	• Follow up on the previous session (Ref No.:230831), no major environmental deficiency was identified.	

	Name	Signature	Date
Recorded by	Alex Ng	M	7 September 2023
Checked by	Karina Chan	Zalle	8 September 2023

Environmental Team for Trunk Road T2 and Infrastructure Works at the Former South Apron

Checklist Reference Number	230914
Date	14 September 2023 (Thursday)
Time	09:20 – 12:00

Ref. No.	Non-Compliance	Related Item No.
-	None identified	-

Ref. No.	Remarks/Observations	Related Item No.
	B. Water Quality	
	No environmental deficiency was identified during site inspection.	
	C. Air Quality	
	No environmental deficiency was identified during site inspection.	
	D. Construction Noise Impact	
	No environmental deficiency was identified during site inspection.	
	E. Waste/Chemical Management	
	No environmental deficiency was identified during site inspection.	
	F. Visual and Landscape	
	No environmental deficiency was identified during site inspection.	
	G. Permits/Licences	
	No environmental deficiency was identified during site inspection.	
	H. Marine Ecology	
	No environmental deficiency was identified during site inspection.	
	I. Others	
	Follow up on the previous session (Ref No.:230907), no major environmental deficiency was identified.	

	Name	Signature	Date
Recorded by	Alex Ng	Alr	14 September 2023
Checked by	Karina Chan	Zalle	15 September 2023

Environmental Team for Trunk Road T2 and Infrastructure Works at the Former South Apron

Checklist Reference Number	230921
Date	21 September 2023 (Thursday)
Time	09:20 – 12:00

Ref. No.	Non-Compliance	Related Item No.
-	None identified	-

Ref. No.	Remarks/Observations	Related Item No.
	B. Water Quality	
	No environmental deficiency was identified during site inspection.	
	C. Air Quality	
	No environmental deficiency was identified during site inspection.	
	D. Construction Noise Impact	
	• No environmental deficiency was identified during site inspection.	
	E. Waste/Chemical Management	
230921-R1	Drip tray should be provided for chemical containers to prevent chemical leakage.	E9
	F. Visual and Landscape	
	• No environmental deficiency was identified during site inspection.	
	G. Permits/Licences	
	No environmental deficiency was identified during site inspection.	
	H. Marine Ecology	
	No environmental deficiency was identified during site inspection.	
	I. Others	
	• Follow up on the previous session (Ref No.:230914), no major environmental deficiency was identified.	

	Name	Signature	Date
Recorded by	Alex Ng	Alr	21 September 2023
Checked by	Karina Chan	Zalle	22 September 2023

Environmental Team for Trunk Road T2 and Infrastructure Works at the Former South Apron

Checklist Reference Number	230928
Date	28 September 2023 (Thursday)
Time	09:20 – 12:00

Ref. No.	Non-Compliance	Related Item No.
-	None identified	-

Ref. No.	Remarks/Observations	Related Item No.
	B. Water Quality	
	No environmental deficiency was identified during site inspection.	
	C. Air Quality	
230928-R1	• Water spraying should be applied along the haul road near the site entrance (Westbound tunnel).	C7
	D. Construction Noise Impact	
	No environmental deficiency was identified during site inspection.	
	E. Waste/Chemical Management	
	• No environmental deficiency was identified during site inspection.	
	F. Visual and Landscape	
	• No environmental deficiency was identified during site inspection.	
	G. Permits/Licences	
	No environmental deficiency was identified during site inspection.	
	H. Marine Ecology	
	No environmental deficiency was identified during site inspection.	
	I. Others	
	• Follow up on the previous session (Ref No.:230921), no major environmental deficiency was	
	identified.	

	Name	Signature	Date
Recorded by	Alex Ng	M	28 September 2023
Checked by	Karina Chan	Zalle	29 September 2023

APPENDIX J ENVIRONMENTAL MITIGATION IMPLEMENTATION SCHEDULE (EMIS)

App J - ENVIRONMENTAL MITIGATION IMPLEMENTATION SCHEDULE (EMIS)

✓ Observation/reminder was made during site audit but improved/rectified by the contractor in the next site audit

EIA Ref. / EP Submission	Recommended Mitigation Measures	Objectives of the recommended Measures & Main Concerns to address	Who to implement the measures?	Location of the measures	When to Implement the measures?	What requirements or standards for the measures to achieve?
Air Quality						
S3.8.1	Watering eight times a day on active works areas, exposed areas and paved haul roads	To minimize the dust impact	Contractor	All Active Work Sites	Construction phase	APCO
S3.8.1	Enclosing the unloading process at barging point by a 3-sided screen with top tipping hall / mixing area in Work Area A, provision of water spraying and flexible dust curtains	To minimize the dust impact	Contractor	Barging Points	Construction phase	APCO
S3.8.7	Every stock of more than 20 bags of cement or dry pulverised fuel ash (PFA) should be covered entirely by impervious sheeting or placed in an area sheltered on the top and the 3 sides. • Use of frequent watering for particularly dusty construction areas and areas close to ASRs • Side enclosure and covering of any aggregate or dusty material storage piles to reduce emissions. Where this is not practicable owing to frequent usage, watering shall be applied to aggregate fines. • Open stockpiles shall be avoided or covered. Where possible, prevent placing dusty material storage piles near ASRs • Tarpaulin covering of all dusty vehicle loads transported to, from and between site locations. • Establishment and use of vehicle wheel and body washing facilities at the exit points of the site. • Provision of wind shield and dust extraction units or similar dust mitigation measures at the loading area of barging point, and use of water sprinklers at the loading area where dust generation is likely during the loading process of loose material, particularly in dry seasons/ periods. • Provision of not less than 2.4m high hoarding from ground level along site boundary where adjoins a road, streets or other accessible to the public except for a site entrance or exit. • Imposition of speed controls for vehicles on site haul roads. • Where possible, routing of vehicles and positioning of construction plant should be at the maximum possible distance from ASRs • Every stock of more than 20 bags of cement or dry pulverised fuel ash (PFA) should be covered entirely by impervious sheeting or placed in an area sheltered on the top and the 3 sides. • Instigation of an environmental monitoring and auditing program to monitor the construction process in order to enforce controls and modify method of work if dusty conditions arise.		Contractor	All Construction Work Sites	Construction phase	APCO and Air Pollution Control (Construction Dust) Regulation
/	Emission from Vehicles and Plants • All vehicles shall be shut down in intermittent use. • Only well-maintained plant should be operated on-site and plant should be serviced regularly to avoid emission of black smoke. • All diesel fuelled construction plant within the works areas shall be powered by ultra low sulphur diesel fuel (ULSD)	Reduce air pollution emission from construction vehicles and plants	Contractor	All construction sites	Construction stage	APCO

EIA Ref. / EP Submission	Recommended Mitigation Measures	Objectives of the recommended Measures & Main Concerns to address	Who to implement the measures?	Location of the measures	When to Implement the measures?	What requirements or standards for the measures to achieve?
	Valid No-road Mobile Machinery (NRMM) labels should be provided to regulated machines	Reduce air pollution emission from construction vehicles and plants				APCO
Noise Mitigation Plan	Use of Temporary Noise Barriers (i.e Acoustic box, SilentUp and etc.) or Full Enclosure for PME according to the approved Noise Mitigation Plan	To minimize construction noise impact arising from the Project at the affected NSRs	Contractor	Work Sites	Construction phase	EIAO-TM, NCO
\$4.9	Good Site Practice Only well-maintained plant should be operated on-site and plant should be serviced regularly during the construction program Silencers or mufflers on construction equipment should be utilized and should be properly maintained during the construction program. Mobile plant, if any, should be sited as far away from NSRs as possible. Machines and plant (such as trucks) that may be in intermittent use should be shut down between works periods or should be throttled down to a minimum. Plant known to emit noise strongly in one direction should, wherever possible, be orientated so that the noise is directed away from the nearby NSRs. Material stockpiles and other structures should be effectively utilized, wherever practicable, in screening noise from on-site construction activities.	To minimize construction noise impact arising from the Project at the affected NSRs	Project Proponent	Work sites	Construction Period	EIAO-TM, NCO
S4.9	Scheduling of Construction Works during School Examination Period	To minimize construction noise impact arising from the Project at the affected NSRs	Contractor	Work site near school	Construction phase	EIAO-TM, NCO
Water Quality Impa	ct (Construction Phase)					
S5.6.24	The dry density of filling material for the TKO-LT Tunnel reclamation should be 1,900kg/m ³ , with fine content of 25% or less	Control potential impacts from filling activities	CEDD's Contractors	Work site	Construction Phase	EIAO-TM, WPCO
S5.8.1	Non-dredged method by constructing steel cellular caisson structure with stone column shall be adopted for construction of seawall foundation. During the stone column installation (also including the installation of seel cellular caisson), silt curtain shall be employed around the active stone column installation points.	Control potential impacts from filling activities	CEDD's Contractors	Work site	Construction Phase	EIAO-TM, WPCO
\$5.8.2	Formation of seawall enclosing the reclamation for Road P2 (notwithstanding an opening of about 50m for marine access) shall be completed prior to the filling activities. The seawall opening of about 50m wide for marine access shall be selected at a location as indicatively shown in Appendix 5.10. No more than 3 filling barge trips per day shall be made with a maximum daily rate of 3.000m³ (i.e. 1,000 m² per trip) for the filling operation at the reclamation area for Road P2. All filling works shall be carried out behind the seawall with the use of single silt curtain at the marine access.	Control potential impacts from filling activities	CEDD's Contractors	Work site	Construction Phase	EIAO-TM, WPCO
Silt Curtain Deployment Plan	Silt curtains should be deployed properly to surround the works area. Maintenance of silt curtain should be provided. Sufficient stock of silt curtain should be provided on site.	Control potential impacts from marine woroks	Contractor	NE/2015/01	Construction stage	EIAO

EIA Ref. / EP Submission	Recommended Mitigation Measures	Objectives of the recommended Measures & Main Concerns to address	Who to implement the measures?	Location of the measures	When to Implement the measures?	What requirements or standards for the measures to achieve?
	Other good site practices should be undertaken during filling operations include:					
S5.8.3	all marine works should adopt the environmental friendly construction methods as far as practically possible including the use of cofferdams to cover the construction area to separate the construction works from the sea; floating single silt curtain shall be employed for all marine works; all vessels should be sized so that adequate clearance is maintained between vessels and the seabed in all tide conditions, to ensure that undue turbidity is not generated by turbulence from vessel movement or propeller wash; all hopper barges should be fitted with tight fitting seals to their bottom openings to prevent leakage of material; excess material shall be cleaned from the decks and exposed fittings of barges before the vessel is moved; adequate freeboard shall be maintained on barges to reduce the likelihood of decks being washed by wave action; loading of barges and hoppers should be controlled to prevent splashing of filling material into the surrounding water. Barges or hoppers should not be filled to a level that will cause the overflow of materials or polluted water during loading or transportation; any pipe leakages shall be repaired quickly. Plant should not be operated with leaking pipes; construction activities should not cause foam, oil, grease, scum, litter or other objectionable matter to be present on the water within the site or dumping grounds; and before commencement of the reclamation works, the holder of Environmental Permit has to submit plans showing the phased construction of the reclamation, design and operation of the sit curtain.	Control potential impacts from filling activities and marine-based construction	CEDD's Contractors	Work site	Construction Phase	EIAO-TM, WPCO, Waste Disposal Ordinance (WDO)
S5.8.4	Site specific mitigation plan for reclamation areas using public fill materials should be submitted for EPD agreement before commencement of construction phase with due consideration of good site tractices.	Control potential impacts from filling activities and marine based construction	CEDD's Contractors	Work site	Construction Phase	ProPECC PN 1/94, EIAOTM, WPCO
ERR \$5.6.1	To minimize water quality impact arising from the dredging and filling works for Reclamation for Road P2, the following mitigation measures shall be implemented: - Before carrying out any dredging and underwater filling works, a temporary barrier shall first be constructed to a height above the high water mark to completely enclose the works site (without any opening at the barrier wall) - The temporary barrier fully enclosing the dredging and underwater filling works site shall not be removed before completion of all dredging and underwater filling works. - Water quality sampling and testing shall be carried out to demonstrate that the water quality inside the enclosed barrier is comparable to the ambient or baseline levels prior to the removal of the fully enclosed barrier. - Silt curtains shall be deployed for the installation and removal of the temporary barrier and at the double water gates marine access opening during its operation.	Control potential impacts from dredging and filling works for Reclamation for Road P2	CEDD's Contractors	Work site	Construction Phase	ProPECC PN 1/94, EIAOTM, WPCO
\$5.8.5	It is important that appropriate measures are implemented to control runoff and drainage and prevent high loading of SS from entering the marine environment. Proper site management is essential to minimise surface water runoff, soil erosion and sewage effluents.	Control potential impacts from construction site runoff and land-based construction	CEDD's Contractors	Work site	Construction Phase	ProPECC PN 1/94, EIAOTM, WPCO
S5.8.6	Any practical options for the diversion and realignment of drainage should comply with both engineering and environmental requirements in order to ensure adequate hydraulic capacity of all drains.	Control potential impacts from construction site runoff and land-based construction	CEDD's Contractors	Work site	Design Stage and Construction Phase	ProPECC PN 1/94, EIAOTM, WPCO, TM-DSS

EIA Ref. / EP Submission	Recommended Mitigation Measures	Objectives of the recommended Measures & Main Concerns to address	Who to implement the measures?	Location of the measures	When to Implement the measures?	What requirements or standards for the measures to achieve?
S5.8.7	Construction site runoff and drainage should be prevented or minimised in accordance with the guidelines stipulated in the EPD's Practice Note for Professional Persons, Construction Site Drainage (ProPECC PN 1/94). Good housekeeping and stormwater best management practices, as detailed in below, should be implemented to ensure that all construction runoff complies with WPCO standards and no unacceptable impact on the WSRs arised use to construction of the TKO LT Tunnel. All discharges from the construction site should be controlled to comply with the standards for effluents discharged into the corresponding WCZ under the TM-DSS.	Control potential impacts from construction site runoff and land-based construction	CEDD's Contractors	Work site	Construction Phase	ProPECC PN 1/94, EIAOTM, WPCO, TM-DSS
\$5.8.8 \$5.8.8 \$5.8.8	Exposed soil areas should be minimised to reduce the potential for increased siltation, contamination of runoff, and erosion. Construction runoff related impacts associated with the above ground construction activities can be readily controlled through the use of appropriate mitigation measures which include: • use of sediment traps; and • adequate maintenance of drainage systems to prevent flooding and overflow.	Control potential impacts from construction site runoff and land-based construction	CEDD's Contractors	Work site	Construction Phase	ProPECC PN 1/94, EIAOTM, WPCO
\$5.8.9	Construction site should be provided with adequately designed perimeter channel and pretreatment facilities and proper maintenance. The boundaries of critical areas of earthworks should be marked and surrounded by dykes or embankments for flood protection. Temporary ditches should be provided to facilitate runoff discharge into the appropriate watercourses, via a silt retention pond. Permanent drainage channels should incorporate sediment basins or traps and baffles to enhance deposition rates. The design of efficient silt removal facilities should be based on the guidelines in Appendix Al of ProPECC PN 1/94.	Control potential impacts from construction site runoff and land-based construction	CEDD's Contractors	Work site	Construction Phase	ProPECC PN 1/94, EIAOTM, WPCO
\$5.8.10	Ideally, construction works should be programmed to minimise surface excavation works during the rainy season (April to September). All exposed earth areas should be completed as soon as possible after earthworks have been completed, or alternatively, within 14 days of the cessation of earthworks where practicable. If excavation of soil cannot be avoided during the rainy season, or at any time of year when rainstorms are likely, exposed slope surfaces should be covered by tarpaulin or other means.	Control potential impacts from construction site runoff and land-based construction	CEDD's Contractors	Work site	Construction Phase	ProPECC PN 1/94, EIAOTM, WPCO
S5.8.11	Sedimentation tanks of sufficient capacity, constructed from pre-formed individual cells of approximately 6 to 8m ³ capacity, are recommended as a general mitigation measure which can be used for settling surface runoff prior to disposal. The system capacity is flexible and able to handle multiple inputs from a variety of sources and particularly suited to applications where the influent is pumped.	Control potential impacts from construction site runoff and land-based construction	CEDD's Contractors	Work site	Construction Phase	ProPECC PN 1/94, EIAOTM, WPCO
S5.8.12	Earthworks final surfaces should be well compacted and the subsequent permanent work or surface protection should be carried out immediately after the final surfaces are formed to prevent erosion caused by rainstorms. Appropriate drainage like intercepting channels should be provided where necessary.	Control potential impacts from construction site runoff and land-based construction	CEDD's Contractors	Work site	Construction Phase	ProPECC PN 1/94, EIAOTM, WPCO
S5.8.13	Measures should be taken to minimize the ingress of rainwater into trenches. If excavation of trenches in wet seasons is necessary, they should be dug and backfilled in short sections. Rainwater pumped out from trenches or foundation excavations should be discharged into storm drains via silt removal facilities.	Control potential impacts from construction site runoff and land-based construction	CEDD's Contractors	Work site	Construction Phase	ProPECC PN 1/94, EIAOTM, WPCO
S5.8.14	Open stockpiles of construction materials (for examples, aggregates, sand and fill material) of more than 50m ³ should be covered with tarpaulin or similar fabric during rainstorms. Measures should be taken to prevent the washing away of construction materials, soil, silt or debris into any drainaee system.	Control potential impacts from construction site runoff and land-based construction	CEDD's Contractors	Work site	Construction Phase	ProPECC PN 1/94, EIAOTM, WPCO
\$5.8.15	Manholes (including newly constructed ones) should always be adequately covered and temporarily sealed so as to prevent silt, construction materials or debris being washed into the drainage system and storm runoff being directed into foul sewers. Discharge of surface run-off into foul sewers must always be prevented in order not to unduly overload the foul sewerage system.	Control potential impacts from construction site runoff and land-based construction	CEDD's Contractors	Work site	Construction Phase	ProPECC PN 1/94, EIAOTM, WPCO
S5.8.16	Precautions to be taken at any time of year when rainstorms are likely, actions to be taken when a rainstorm is imminent or forecast, and actions to be taken during or after rainstorms are summarised in Appendix A2 of ProPECC PN 1/94. Particular attention should be paid to the control of silty surface runoff during storm events, especially for areas located near steep slopes.	Control potential impacts from construction site runoff and land-based construction	CEDD's Contractors	Work site	Construction Phase	ProPECC PN 1/94, EIAOTM, WPCO

EIA Ref. / EP Submission	Recommended Mitigation Measures	Objectives of the recommended Measures & Main Concerns to address	Who to implement the measures?	Location of the measures	When to Implement the measures?	What requirements or standards for the measures to achieve?
S5.8.17	Oil interceptors should be provided in the drainage system and regularly cleaned to prevent the release of oils and grease into the storm water drainage system after accidental spillages. The interceptor should have a bypass to prevent flushing during periods of heavy rain.	Control potential impacts from construction site runoff and land-based construction	CEDD's Contractors	Work site	Construction Phase	ProPECC PN 1/94, EIAOTM, WPCO
S5.8.18	All vehicles and plant should be cleaned before leaving a construction site to ensure no earth, mud, debris and the like is deposited by them on roads. An adequately designed and located wheel washing bay should be provided at every site exit, and washwater should have sand and silt settled out and removed at least on a weekly basis to ensure the continued efficiency of the process. The section of access road leading to, and exiting from, the wheelwash bay to the public road should be paved with sufficient backfall toward the wheel-wash bay to prevent vehicle tracking of soil and silty water to public roads and drains.	Control potential impacts from construction site runoff and land-based construction	CEDD's Contractors	Work site	Construction Phase	ProPECC PN 1/94, EIAOTM, WPCO
S5.8.19	Silt removal facilities, channels and manholes should be maintained and the deposited silt and grit should be removed regularly, at the onset of and after each rainstorm to ensure that these facilities are functioning properly at all times.	Control potential impacts from construction site runoff and land-based construction	CEDD's Contractors	Work site	Construction Phase	ProPECC PN 1/94, EIAOTM, WPCO
S5.8.20	It is recommended that on-site drainage system should be installed prior to the commencement of other construction activities. Sediment traps should be installed in order to minimise the sediment loading of the effluent prior to discharge into foul sewers. There shall be no direct discharge of effluent from the site into the sea.	Control potential impacts from construction site runoff and land-based construction	CEDD's Contractors	Work site	Construction Phase	ProPECC PN 1/94, EIAOTM, WPCO
S5.8.21	All temporary and permanent drainage pipes and culverts provided to facilitate runoff discharge should be adequately designed for the controlled release of storm flows. All sediment control measures should be regularly inspected and maintained to ensure proper and efficient operation at all times and particularly following rain storms. The temporarily diverted drainage should be reinstated to its original condition when the construction work has finished or the temporary diversion is no longer required.	Control potential impacts from construction site runoff and land-based construction	CEDD's Contractors	Work site	Construction Phase	ProPECC PN 1/94, EIAOTM, WPCO
S5.8.22	All fuel tanks and storage areas should be provided with locks and be located on sealed areas, within bunds of a capacity equal to 110% of the storage capacity of the largest tank, to prevent spilled fuel oils from reaching the coastal waters.	Control potential impacts from construction site runoff and land-based construction	CEDD's Contractors	Work site	Construction Phase	ProPECC PN 1/94, EIAOTM, WPCO
S5.8.23	Minimum distances of 100m shall be maintained between the existing or planned stormwater discharges and the existing or planned seawater intakes during construction and operational phases	Control potential impacts from construction site runoff and land-based construction	CEDD's Contractors	Work site	Construction Phase	EIAO-TM, WPCO, TMDSS
S5.8.24	Under normal circumstances, groundwater pumped out of wells, etc. for the lowering of ground water level in basement or foundation construction, and groundwater seepage pumped out of unnels or caverns under construction should be discharged into storm drains after the removal of silt in silt removal facilities.	Control potential impacts from construction site runoff and land-based construction	CEDD's Contractors	Work site	Construction Phase	ProPECC PN 1/94, EIAOTM, WPCO
\$5.8.25 - \$5.8.27 & Table 5.18	Grouting would be adopted as measure to reduce the groundwater inflow into the tunnel. During the tunnel excavation, the inflow rate of groundwater into the tunnel will be measured during the excavation. The groundwater levels above the tunnel will also be monitored by piezometers. If the inflow rate exceeds the pre-determined groundwater control criteria or the groundwater drawdown exceeds the required limit, pre-excavation grouting will be required to reduce the groundwater inflow. No significant change of groundwater levels would therefore be expected. Any chemicals/ foaming agents which would be entrained to the groundwater should be biodegradable and non-toxic throughout the tunnel construction. Potential groundwater quality impact would be minimal as the used material is non-toxic and biodegradable. No adverse groundwater quality would therefore be expected. Prescriptive measures in the form of an Action Plan with pre-emptive and re-active to preserve the groundwater levels at all times during the tunnel construction are set out in Table 5.18.	Control potential impacts from construction site runoff and land-based construction	CEDD's Contractors	Work site	Construction Phase	ProPECC PN 1/94, EIAOTM, WPCO, Buildings Ordinance
S5.8.28	Water used in ground boring and drilling for site investigation or rock / soil anchoring should as far as practicable be recirculated after sedimentation. When there is a need for final disposal, the wastewater should be discharged into storm drains via silt removal facilities.	Control potential impacts from construction site runoff and land-based construction	CEDD's Contractors	Work site	Design Stage and Construction Phas	ProPECC PN 1/94, EIAOTM, WPCO
S5.8.29 - S5.8.31	Wastewater generated from the washing down of mixing trucks and drum mixers and similar equipment should whenever practicable be recycled. The discharge of wastewater should be kept to a minimum. To prevent pollution from wastewater overflow, the pump sump of any water recycling system should be provided with an online standby pump of adequate capacity and with automatic alternating devices. Under normal circumstances, surplus wastewater may be discharged into foul sewers after treatment in silt removal and pH adjustment facilities (to within the pH range of 6 to 10). Disposal of wastewater into storm drains will require more elaborate treatment.	Control potential impacts from construction site runoff and land-based construction	CEDD's Contractors	Work site	Construction Phase	ProPECC PN 1/94, EIAOTM, WPCO

EIA Ref. / EP Submission	Recommended Mitigation Measures	Objectives of the recommended Measures & Main Concerns to address	Who to implement the measures?	Location of the measures	When to Implement the measures?	What requirements or standards for the measures to achieve?
\$5.8.32	All vehicles and plant should be cleaned before they leave a construction site to ensure no earth, mud, debris and the like is deposited by them on roads. A wheel washing bay should be provided at every site exit if practicable and wash-water should have sand and sitt settled out or removed before discharging into storm drains. The section of construction road between the wheel washing bay and the public road should be paved with backfall to reduce vehicle tracking of soil and to prevent site run-off from entering public road drains.	Control potential impacts from construction site runoff and land-based construction	CEDD's Contractors	Work site	Construction Phase	ProPECC PN 1/94, EIAOTM, WPCO
\$5.8.33	Bentonite slurries used in diaphragm wall and borepile construction should be reconditioned and reused wherever practicable. If the disposal of a certain residual quantity cannot be avoided, the used slurry may be disposed of at the marine spoil grounds subject to obtaining a marine dumping licence from EPD on a case-by-case basis.	Control potential impacts from construction site runoff and land-based construction	CEDD's Contractors	Work site	Construction Phase	ProPECC PN 1/94, EIAOTM, WPCO
S5.8.34	If the used bentonite slurry is intended to be disposed of through the public drainage system, it should be treated to the respective effluent standards applicable to foul sewer, storm drains or the receiving waters as set out in the WPCO Technical Memorandum on Effluent Standards.	Control potential impacts from construction site runoff and land-based construction	CEDD's Contractors	Work site	Construction Phase	ProPECC PN 1/94, EIAOTM, WPCO
S5.8.35	Water used in water testing to check leakage of structures and pipes should be reused for other purposes as far as practicable. Surplus unpolluted water could be discharged into storm drains.	Control potential impacts from construction site runoff and land-based construction	CEDD's Contractors	Work site	Construction Phase	ProPECC PN 1/94, EIAOTM, WPCO
S5.8.36	Sterilization is commonly accomplished by chlorination. Specific advice from EPD should be sought during the design stage of the works with regard to the disposal of the sterilizing water. The sterilizing water should be reused wherever practicable.	Control potential impacts from construction site runoff and land-based construction	CEDD's Contractors	Work site	Design Stage and Construction Phase	ProPECC PN 1/94, EIAOTM, WPCO
S5.8.37	Before commencing any demolition works, all sewer and drainage connections should be sealed to prevent building debris, soil, sand etc. from entering public sewers/drains.	Control potential impacts from construction site runoff and land-based construction	CEDD's Contractors	Work site	Construction Phase	ProPECC PN 1/94, EIAOTM, WPCO
\$5.8.38	Wastewater generated from building construction activities including concreting, plastering, internal decoration, cleaning of works and similar activities should not be discharged into the stormwater drainage system. If the wastewater is to be discharged into foul sewers, it should undergo the removal of settleable solids in a silt removal facility, and pH adjustment as necessary	Control potential impacts from construction site runoff and land-based construction	CEDD's Contractors	Work site	Construction Phase	ProPECC PN 1/94, EIAOTM, WPCO
\$5.8.39	Acidic wastewater generated from acid cleaning, etching, pickling and similar activities should be neutralized to within the pH range of 6 to 10 before discharging into foul sewers. If there is no public foul sewer in the vicinity, the neutralized wastewater should be tinkered off site for disposal into foul sewers or treated to a standard acceptable to storm drains and the receiving waters	Control potential impacts from construction site runoff and land-based construction	CEDD's Contractors	Work site	Construction Phase	ProPECC PN 1/94, EIAOTM, WPCO

EIA Ref. / EP Submission	Recommended Mitigation Measures	Objectives of the recommended Measures & Main Concerns to address	Who to implement the measures?	Location of the measures	When to Implement the measures?	What requirements or standards for the measures to achieve?
S5.8.40	Wastewater collected from canteen kitchens, including that from basins, sinks and floor drains, should be discharged into foul sewer via grease traps capable of providing at least 20 minutes retention during peak flow.	Control potential impacts from construction site runoff and land-based construction	CEDD's Contractors	Work site	Construction Phase	ProPECC PN 1/94, EIAOTM, WPCO
S5.8.41	Drainage serving an open oil filling point should be connected to storm drains via a petrol interceptor with peak storm bypass.	Control potential impacts from construction site runoff and land-based construction	CEDD's Contractors	Work site	Construction Phase	ProPECC PN 1/94, EIAOTM, WPCO
\$5.8.42	Vehicle and plant servicing areas, vehicle wash bays and lubrication bays should as far as possible be located within roofed areas. The drainage in these covered areas should be connected to foul sewers via a petrol interceptor. Oil leakage or spillage should be contained and cleaned up immediately. Waste oil should be collected and stored for recycling or disposal in accordance with the Waste Disposal Ordinance.	Control potential impacts from construction site runoff and land-based construction	CEDD's Contractors	Work site	Construction Phase	ProPECC PN 1/94, EIAOTM, WPCO
\$5.8.43	Construction work force sewage discharges on site are expected to be connected to the existing trunk sewer or sewage treatment facilities. The construction sewage may need to be handled by portable chemical toilets prior to the commission of the on-site sewer system. Appropriate numbers of portable toilets shall be provided by a licensed contractor to serve the large number of construction workers over the construction site. The Contractor shall also be responsible for waste disposal and maintenance practices.	Control potential impacts from construction site runoff and land-based construction	CEDD's Contractors	Work site	Construction Phase	ProPECC PN 1/94, EIAOTM, WPCO
\$5.8.44	Contractor must register as a chemical waste producer if chemical wastes would be produced from the construction activities. The Waste Disposal Ordinance (Cap 354) and its subsidiary regulations in particular the Waste Disposal (Chemical Waste) (General) Regulation should be observed and complied with for control of chemical wastes.	Control potential impacts from accidental spillage of chemicals	CEDD's Contractors	Work site	Construction Phase	EIAO-TM, WPCO, WDO
S5.8.45	Any service shop and maintenance facilities should be located on hard standings within a bunded area, and sumps and oil interceptors should be provided. Maintenance of vehicles and equipment involving activities with potential for leakage and spillage should only be undertaken within the areas appropriately equipped to control these discharges.	Control potential impacts from accidental spillage of chemicals	CEDD's Contractors	Work site	Construction Phase	EIAO-TM, WPCO
\$5.8.46	Disposal of chemical wastes should be carried out in compliance with the Waste Disposal Ordinance. The "Code of Practice on the Packaging, Labelling and Storage of Chemical Wastes" published under the Waste Disposal Ordinance details the requirements to deal with chemical wastes. General requirements are given as follows: • suitable containers should be used to hold the chemical wastes to avoid leakage or spillage during storage, handling and transport; • chemical waste containers should be suitably labelled, to notify and warn the personnel who are handling the wastes, to avoid accidents; and • storage area should be selected at a safe location on site and adequate space should be allocated to the storage area.	Control potential impacts from accidental spillage of chemicals	CEDD's Contractors	Work site	Construction Phase	EIAO-TM, WPCO, WDO
S5.8.47	Collection and removal of floating refuse should be performed at regular intervals on a daily basis. The contractor should be responsible for keeping the water within the site boundary and the neighbouring water free from rubbish.	Control potential impacts from floating refuse and debris	CEDD's Contractors	Work site	Construction Phase	EIAO-TM, WPCO,
Ecological Impact						
S6.8.4	Measures to Minimize Disturbance Use of Quiet Mechanical Plant during the construction phase should be adopted wherever possible. Hoarding or fencing should be erected around the works area boundaries during the construction phase. The hoarding would screen adjacent habitats from construction phase activities, reduce noise disturbance to these habitats and also to restrict access to habitats adjacent to works areas by site workers; Regular spraying of haul roads to minimize impacts of dust deposition on adjacent vegetation and habitats during the construction activities	Minimize noise, human and traffic disturbance to terrestrial habitat and wildlife; and reduce dust generation	Design Team / Contractor	Land-based works are	Construction Phase	N/A

EIA Ref. / EP Submission	Recommended Mitigation Measures	Objectives of the recommended Measures & Main Concerns to address	Who to implement the measures?	Location of the measures	When to Implement the measures?	What requirements or standards for the measures to achieve?
\$6.8.5	Standard Good Site Practice Placement of equipment or stockpile in designated works areas and access routes selected on existing disturbed land to minimise disturbance to natural habitats. Construction activities should be restricted to works areas that should be clearly demarcated. The works areas should be reinstated after completion of the works. Waste skips should be provided to collect general refuse and construction wastes. The wastes should be properly disposed off-site in a timely manner. General drainage arrangements should include sediment and oil traps to collect and control construction site run-off. Open burning on works sites is illegal, and should be strictly prohibited. Measures should also be put into place so that litter, fuel and solvents do not enter the nearby watercourses.	Reduce disturbance to surrounding habitats	Contractor	Land-based works are	Construction Phase	N/A
S6.8.6	Measure to Minimize Groundwater Inflow The drained tunnel construction method with groundwater inflow control measures would generally be adopted. During the tunnel excavation, pre-excavation grouting could be adopted to reduce the groundwater inflow and ensure that the tunnel would meet the long term water tightness requirements.	Minimize groundwater inflow	Contractor	Tunnel	Construction Phase	N/A
\$6.8.8	Measure to Minimize Impact on Corals Coral translocation It is recommended to translocate the affected coral colonies, except the locally common Oulastrea crispata, within the reclamation area and bridge footprint to the other suitable locations as far as practicable. The coral translocation should be conducted during the winter months (November-March) in order to avoid disturbance during their spawning period (i.e. July to October). A detailed coral translocation plan with a description on the methodology for pretranslocation coral survey, translocation methodology, identification/proposal of coral recipient site, monitoring methodology for posttranslocation should be prepared during the detailed design stage. The coral translocation plan should be subject to approval by relevant authorities (e.g. EPD and AFCD) before commencement of the coral translocation. All the translocation exercises should be conducted by experienced marine ecologist(s) who is/are approved by AFCD prior to commencement of coral translocation. Post translocation Monitoring A coral monitoring programme is recommended to assess any adverse and unacceptable impacts to the translocated coral communities Information gathered during each posttranslocation monitoring survey should include observations on the presence, survival, health condition and growth of the translocated coral colonies. These parameters should then be compared with the baseline results collected from the pre-translocation survey.	Minimize loss of coral	Design team, contractor, project operator	Within reclamation areas and pier footprint	Prior construction	N/A

EIA Ref. / EP Submission	Recommended Mitigation Measures	Objectives of the recommended Measures & Main Concerns to address	Who to implement the measures?	Location of the measures	When to Implement the measures?	What requirements or standards for the measures to achieve?
S6.8.9 S6.8.10	Measure to Control Water Quality Impact Deployment of silt curtains around the active stone column installation points, opening of newly installed seawall and marine works area. Diverting of the site runoff to silt trap facilities before discharging into storm drain; Proper waste and dumping management; and Standard good-site practice for land-based construction.	Control water quality impact, especially on suspended solid level; minimize the contamination of wastewater discharge, accidental chemical spillage and construction site runoff to the receiving water bodies	Design Team, contractor	Marine and landbased works area	Construction phase	wqo
S6.8.11	Compensation for Vegetation Loss • Felling of mature trees should be compensated by planting of standard or heavy standard trees within or in vicinity of the affected area as far as practicable. Such compensatory planting for trees should be provided with at least a 1:1 ratio. In addition, vegetation at the temporarily affected area should be reinstated with species similar to the existing condition.	Compensate for the vegetation loss	Design Team, contractor	Land-based works area	Construction phase	N/A
Fisheries Impact						
\$7.7.3	Measure to Control Water Quality Impact Deployment of silt curtains around the active stone column installation points, opening of newly installed seawall and marine works area.	Control water quality impact, especially on suspended solid level	Design Team / Contractor	Marine work area	Construction phase	WQO
Waste Management	(Construction Phase)			•		
\$8.6.3	Oood Site Practices and Waste Reduction Measures Nomination of an approved person, such as a site manager, to be responsible for good site practices, arrangements for collection and effective disposal to an appropriate facility, of all wastes generated at the site; Training of site personnel in site cleanliness, proper waste management and chemical handling procedures; Provision of sufficient waste disposal points and regular collection of waste; Appropriate measures to minimize windblown litter and dust during transportation of waste by either covering trucks or by transporting wastes in enclosed containers; and Regular cleaning and maintenance programme for drainage systems, sumps and oil interceptors.	To reduce waste management impacts	Contractor	All work sites	Construction Phase	Waste Disposal Ordinance (Cap. 354) Land (Miscellaneous Provisions) Ordinance (Cap. 28)
\$8.6.4	Segregation and storage of different types of waste in different containers, skips or stockpiles to enhance reuse or recycling of materials and their proper disposal; Encourage collection of aluminium cans by providing separate labelled bins to enable this waste to be segregated from other general refuse generated by the workforce; Proper storage and site practices to minimize the potential for damage or contamination of construction materials; and Plan and stock construction materials; and	To achieve waste reduction	Contractor	All work sites	Construction Phase	Waste Disposal Ordinance (Cap. 354) Land (Miscellaneous Provisions) Ordinance (Cap. 28)
S8.6.5	Good Site Practices and Waste Reduction Measures (con't) The Contractor shall prepare and implement a WMP as part of the EMP in accordance with ETWB TCW No. 19/2005 which describes the arrangements for avoidance, reuse, recovery, recycling, storage, collection, treatment and disposal of different categories of waste to be generated from the construction activities. Such a management plan should incorporate site specific factors, such as the designation of areas for segregation and temporary storage of reusable and recyclable materials. The EMP should be submitted to the Engineer for approval. The Contractor should implement the waste management practices in the EMP throughout the construction stage of the Project. The EMP should be reviewed regularly and updated by the Contractor.	To achieve waste reduction	Contractor	All work sites	Construction Phase	ETWB TCW No. 19/2005

EIA Ref. / EP Submission	Recommended Mitigation Measures	Objectives of the recommended Measures & Main Concerns to address	Who to implement the measures?	Location of the measures	When to Implement the measures?	What requirements or standards for the measures to achieve?
S8.6.6	Good Site Practices and Waste Reduction Measures (con't) C&D materials would be reused in the project and other local concurrent projects as far as possible.	To achieve waste reduction	Contractor	All work sites	Construction Phase	ETWB TCW No. 19/2005
\$8.6.7	Storage, Collection and Transportation of Waste Should any temporary storage or stockpiling of waste is required, recommendations to minimize the impacts include: • Waste, such as soil, should be handled and stored well to ensure secure containment, thus minimizing the potential of pollution; • Maintain and clean storage areas routinely; • Stockpiling area should be provided with covers and water spraying system to prevent materials from wind-blown or being washed away; and • Different locations should be designated to stockpile each material to enhance reuse.	To minimize potential adverse environmental impacts arising from waste storage	Contractor	All work sites	Construction Phase	ETWB TCW No. 19/2005
S8.6.8/ Waste Management Plan	Storage, Collection and Transportation of Waste (con't) Remove waste in timely manner; Waste collectors should only collect wastes prescribed by their permits; Impacts during transportation, such as dust and odour, should be mitigated by the use of covered trucks or in enclosed containers; Obtain relevant waste disposal permits from the appropriate authorities, in accordance with the Waste Disposal Ordinance (Cap. 354), Waste Disposal (Charges for Disposal of Construction Waste) Regulation (Cap. 345) and the Land (Miscellaneous Provisions) Ordinance (Cap. 28); Waste should be disposed of at licensed waste disposal facilities/ alternative disposal ground approved by RE and DEP; and Maintain records of quantities of waste generated, recycled and disposed.	To minimize potential adverse environmental impacts arising from waste collection and disposal	Contractor	All work sites	Construction Phase	ETWB TCW No. 19/2005
S8.6.9/ Waste Management Plan	Storage, Collection and Transportation of Waste (con't) Implementation of trip ticket system with reference to DEVB TC(W) No. 6/2010, Trip Ticket System for Disposal of Construction & Demolition Materials, to monitor disposal of waste and to control fly-tipping at PFRFs or landfills. A recording system for the amount of waste generated, recycled and disposed (including disposal sites) should be proposed.	To minimize potential adverse environmental impacts arising from waste collection and disposal	Contractor	All work sites	Construction Phase	DEVB TCW No. 6/2010
S8.6.11 - S8.6.13/ Waste Management Plan	Sorting of C&D Materials Sorting to be performed to recover the inert materials, reusable and recyclable materials before disposal off-site. Specific areas shall be provided by the Contractors for sorting and to provide temporary storage areas for the sorted materials. The C&D materials should at least be segregated into inert and non-inert materials, in which the inert portion could be reused and recycled in the reclamation as far as practicable before delivery to PFRFs. While opportunities for reusing the non-inert portion should be investigated before disposal of at designated landfills	To minimize potential adverse environmental	Contractor	All work sites	Construction Phase	DEVB TCW No. 6/2010 ETWB TCW No. 33/2002 ETWB TCW No. 19/2005
\$8.6.17 – \$8.6.20	Sediments (con't) Requirements of the Air Pollution Control (Construction Dust) Regulation, where relevant, shall be adhered to during boring, excavation, transportation and disposal of sediments or cement stabilization of sediment. A treatment area should be confined for carrying out the cement stabilization mixing and temporary stockpile. The area should be designed to prevent leachate from entering the ground. Leachate, if any, should be collected and discharged according to the Water Pollution Control Ordinance (WPCO). In order to minimise the potential odour / dust emissions during boring, excavation and transportation of the sediment, the excavated sediments should be kept wet during excavation/boring and should be properly covered when placed on barges/trucks. Loading of the excavated sediment to the barge should be controlled to avoid splashing and overflowing of the sediment shurry to the surrounding water. In order to minimise the exposure to contaminated materials, workers should, when necessary, wear appropriate personal protective equipments (PPE) when handling contaminated sediments. Adequate washing and cleaning facilities should also be provided on site.	To determine the best handling and treatment of sediment	Contractor	All works areas with sediments concern	Construction Phase	ETWB TCW No. 19/2005

EIA Ref. / EP Submission	Recommended Mitigation Measures	Objectives of the recommended Measures & Main Concerns to address	Who to implement the measures?	Location of the measures	When to Implement the measures?	What requirements or standards for the measures to achieve?
S8.6.24 - S8.6.28/ Waste Management Plan	The excavated sediments is expected to be loaded onto the barge and transported to the designated disposal sites allocated by the MFC. The excaveted sediment would be disposed of according to its determined disposal options and ETWB TC(W) No. 34/2002. Stockpiling of contaminated sediments should be avoided as far as possible. If temporary stockpiling of contaminated sediments is necessary, the excavated sediment should be covered by tarapatin and the area should be placed within earth bunds or sand bags to prevent leachate from entering the ground, nearby drains and surrounding water bodies. The stockpiling areas should be completely paved or covered by linings in order to avoid contamination to underlying soil or groundwater. Separate and clearly defined areas should be provided for stockpiling of contaminated and uncontaminated materials. Leachate, if any, should be collected and discharged according to the Water Pollution Control Ordinance (WPCO). In order to minimise the potential odour / dust emissions during boring and transportation of the sediment, the excavated sediments should be kept wet during excavation/boring and should be properly covered when placed on barges. Loading of the excavated sediment to the barge should be controlled to avoid splashing and overflowing of the sediment shurry to the surrounding water. The barge transporting the sediments to the designated disposal sites should be equipped with tight fitting seals to prevent leakage and should not be filled to a level that would cause overflow of materials or laden water during loading or transportation. In addition, monitoring of the barge loading shall be conducted to ensure that loss of material does not take place during transportation. Transport barges or vessels shall be equipped with automatic self-monitoring devices as specified by the DEP. In order to minimise the exposure to contaminated materials, workers should, when necessary, wear appropriate personal protective equipments (PPE) when handling contaminated sediments. Ade	To ensure handling of sediments are in accordance to statutory requirements	Contractor	All works areas with sediments concern	Construction Phase	ETWB TC(W) No. 34/2002 & Dumping at Sea Ordinance
S8.6.26/ Waste Management Plan	• If chemical Wastes. • If chemical wastes are produced at the construction site, the Contractor would be required to register with the EPD as a Chemical Waste Producer and to follow the guidelines stated in the Code of Practice on the Packaging, Labelling and Storage of Chemical Wastes. Good quality containers compatible with the chemical wastes should be used, and incompatible chemicals should be stored separately. Appropriate labels should be securely attached on each chemical waste container indicating the corresponding chemical characteristics of the chemical waste, such as explosive, flammable, oxidizing, irritant, toxic, harmful, corrosive, etc. The Contractor shall use a licensed collector to transport and dispose of the chemical wastes, to either the Chemical Waste Treatment Centre at Tsing Yi, or other licensed facility, in accordance with the Waste Disposal (Chemical Waste) (General) Regulation.	To ensure proper management of chemical waste	Contractor	All works sites	Construction Phase	Code of Practice on the Packaging, Labelling and Storage of Chemical Wastes Waste Disposal (Chemical Waste) (General) Regulation

EIA Ref. / EP Submission	Recommended Mitigation Measures	Objectives of the recommended Measures & Main Concerns to address	Who to implement the measures?	Location of the measures	When to Implement the measures?	What requirements or standards for the measures to achieve?
S8.6.27/ Waste Management Plan	General Refuse • General refuse should be stored in enclosed bins or compaction units separate from C&D material. A reputable waste collector should be employed by the contractor to remove general refuse from the site, separately from C&D material. Preferably an enclosed and covered area should be provided to reduce the occurrence of 'wind blown' light material.	To ensure proper management of general refuse	Contractor	All works sites	Construction Phase	Public Health and Municipal Services Ordinance (Cap. 132)
Impact on Cultural H	eritage (Construction Phase)					
S9.6.4	Dust and visual impacts • Temporarily fenced off buffer zone with allowance for public access (minimum 1 m) should be provided; • The open yard in front of the temple should be kept as usual for annual Tin Hau festival; • Monitoring of vibration impacts should be conducted when the construction works are less than 100m from the temple.	To prevent dust and visual impacts	Contractors	Work areas	Construction Phase	EIAO; GCHIA; AMO
\$9.6.4	Indirect vibration impact Vibration level is suggest to be controlled within a peak particle velocity (ppv) limit of 5mm/s measured inside the historical buildings; Monitoring of vibration should be carried out during construction phase. Tilting and settlement monitoring should will be applied on the Cha Kwo Ling Tin Hau Temple as well. A proposal with details for the mitigation measures and monitoring of impacts on built heritage shall be submitted to AMO for comments before commencement of work.	To prevent indirect vibration impact	Contractors	Work areas	Construction Phase	Vibration Limits on Heritage Buildings by CEDD; GCHIA; AMO.
Built Heritage Mitigation Plan	Established Alert, Alarm and Action Level for the monitoring parameters. To increase the instrumentation monitoring and reporting frequency. To propose detailed action plan or contingency plan for the Engineer's approval when AAA Level is reached or exceeded.	To prevent vibration impacts	NE/2015/01	Tin Hau Temple	Construction Phase	Vibration Limits on Heritage Buildings by CEDD; GCHIA; AMO.
Landscape and Visua	l Impact (Construction Phase)					
Table 10.8.1/ Landscape Mitigation Plan	CM1 - Construction area and contractor's temporary works areas to be minimised to avoid impacts on adjacent landscape.	Avoid impact on adjacent landscape areas	CEDD (via Contractor)	General	Construction planning and during construction period	N/A
Table 10.8.1/ Landscape Mitigation Plan	CM2 - Reduction of construction period to practical minimum.	Minimise duration of impact	CEDD (via Contractor)	N/A	Construction planning	N/A
Table 10.8.1/ Landscape Mitigation Plan	CM3 - Topsoil, where the soil material meets acceptable criteria and where practical, to be stripped and stored for re-use in the construction of the soft landscape works. The Contract Specification shall include storage and reuse of topsoil as appropriate.	To allow re-use of topsoil	CEDD (via Contractor)	General	Site clearance	As per the Particular Specification
Table 10.8.1/ Landscape Mitigation Plan	CM4 - Existing trees at boundary of site and retained trees within site boundary to be carefully protected during construction. Detailed Tree Protection Specification shall be provided in the Contract Specification, under which the Contractor shall be required to submit, for approval, a detailed working method statement for the protection of trees prior to undertaking any works adjacent to all retained trees, including trees in contractor's works areas. (Tree protection measures will be detailed at Tree Removal Application stage).	To minimize tree loss	CEDD (via Contractor)	As per approved Tree Removal Application(s)	Site clearance and throughout construction period	ETWB TC 3/2006 and as per tree protection measures in Particular Specification

EIA Ref. / EP Submission	Recommended Mitigation Measures			to implement the Location of the measures? measures		What requirements or standards for the measures to achieve?	
Table 10.8.1/ Landscape Mitigation Plan	CM5 - Trees unavoidably affected by the works shall be transplanted where practicable. Where possible, trees should be transplanted direct to permanent locations rather than temporary holding nurseries. A detailed tree transplanting specification shall be provided in the Contract Specification and sufficient time for preparation shall be allowed in the construction programme.	To maximize preservation of existing trees	CEDD (via Contractor)	As per approved Tree Removal Application(s)	Site clearance	ETWB TC 3/2006 and as per tree protection measures in Particular Specification	
Table 10.8.1/ Landscape Mitigation Plan	CM6 - Advance screen planting of fast growing tree and shrub species to noise barriers and hoardings. Trees shall be capable of reaching a height >10m within 10 years.	To maximize screening of the works	CEDD (via Contractor)	At Lam Tin Interchange and edge of Road P2 landscape deck, TKO	Beginning of construction period	N/A	
Table 10.8.1/ Landscape Mitigation Plan	CM7 - Hydroseeding or sheeting of soil stockpiles with visually unobtrusive material	To reduce visual intrusion	CEDD (via Contractor)	General	Throughout construction period	As per Particular Specification	
Table 10.8.1/ Landscape Mitigation Plan	CM8 - Control of night-time lighting by hooding all lights and through minimisation of night working periods.	To reduce visual intrusion	CEDD (via Contractor)	General	Throughout construction period	N/A	
Table 10.8.1/ Landscape Mitigation Plan	CM9 - Screening of works areas with hoardings with appropriate colours compatible with the surrounding area	Reduction of visual intrusion	CEDD (via Contractor) Project site Boundary		Excretion of site hoarding	N/A	
Table 10.8.1/ Landscape Mitigation Plan	CM10 - Avoidance of excessive height and bulk of site buildings and structure	Reduction of visual intrusion and integration with environment	CEDD (via Contractor)	Built structures	Design and construction stage	N/A	
Table 10.8.1/ Landscape Mitigation Plan	CM11 - Limitation of run-off into freshwater streams, ponds and sea areas	Avoidance of contamination of water courses and water bodie	CEDD (via Contractor)	TKO reclamation, TKO tunnel portal, Cha Kwo Ling roadworks	Throughout construction period	N/A	
Table 10.8.1	CM12 - Minimise area of reclamation and design the edges sensitively to tie in with adjacent coastline characte	Minimise loss of Junk Bay and integration with existing coastlin	CEDD (via Contractor)	Temporary reclamation for barging points at TKO and Lam Tin and permanent reclamation for TKO Interchange slip roads and Road P2	Construction planning and reclamation stages	N/A	
Landfill Gas Hazard	(Design and Construction Phase)						
\$11.5.9	A Safety Officer, trained in the use of gas detection equipment and landfill gas-related hazards, should be present on site throughout the groundworks phase. The Safety Officer should be provided with an intrinsically safe portable instrument, which is appropriately calibrated and able to measure the following gases in the ranges indicated below:	Protect the workers from landfill gas hazards	Contractor	Project sites within the Sai Tso Wan Landfill	Construction phase	EPD's Landfill Gas Hazard Assessment	
	Methane 0-100% LEL and 0100% √v Carbon dioxide 0-100% Oxygen 0-21%			Consultation Zone		Guidance Note	

EIA Ref. / EP Submission	Recommended Mitigation Measures	Objectives of the recommended Measures & Main Concerns to address	Who to implement the measures?	Location of the measures	When to Implement the measures?	What requirements or standards for the measures to achieve?
\$11.5.10 \$11.5.25	Safety Measures For staff who work in, or have responsibility for "at risk" area, such as all excavation workers, supervisors and engineers working within the Consultation Zone, should receive appropriate training on working in areas susceptible to landfill gas, fire and explosion hazards. An excavation procedure or code of practice to minimize landfill gas related risk should be devised and carried out. No worker should be allowed to work alone at any time in or near to any excavation. At least one other worker should be available to assist with a rescue if needed. Smoking, naked flames and all other sources of ignition should be prohibited within 15m of any excavation or ground-level confined space. "No smoking" and "No naked flame" notices should be posted prominently on the construction site and, if necessary, special areas should be designed for smoking. Welding, flame-cutting or other hot works should be confined to open areas at least 15m from any trench or excavation. Welding, flame-cutting or other hot works may only be carried out in trenches or confined spaces when controlled by a "permit to work" procedure, properly authorized by the Safety Officer (or, in the case of small developments, other appropriately qualified person). The permit to work procedure should set down clearly the requirements for continuous monitoring for methane, carbon dioxide and oxygen throughout the period during which the hot works are in progress. The procedure should also require the presence of an appropriately qualified person, in attendance outside the 'confined area', who should be responsible for reviewing the gas measurements as they are made, and who should have executive responsibility for suspending the work in the event of unacceptable or hazardous conditions. Only those workers who are appropriately trained and fully aware of the potentially hazardous conditions which may arise should be permitted to carry out hot works in confined areas. Where there are any temporary site offices, or any other buildings	Protect the workers from landfill gas hazards	Contractor	Project sites within the Sai Tso Wan Landfill Consultation Zone	Construction phase	EPD's Landfill Gas Hazard Assessment Guidance Note Labour Department's Code of Practice for Safety and Health at Work in Confined Space

EIA Ref. / EP Submission	Recommended Mitigation Measures	Objectives of the recommended Measures & Main Concerns to address	Who to implement the measures?	Location of the measures	When to Implement the measures?	What requirements or standards for the measures to achieve?
\$11.5.10 \$11.5.25	The contractor should formulate a health and safety policy, standards and instructions for site personnel to follow. All personnel who work on the site and all visitors to the site should be made aware of the possibility of ignition of gas in the vicinity of excavations. Safety notices (in Chinese and English) should be posted at prominent position around the site warning danger of the potential hazards. Service runs within the Consultation Zone should be designated as "special routes"; utilities companies should be informed of this and precautionary measures should be implemented. Precautionary measures should include ensuring that staff members are aware of the potential hazards of working in confined spaces such as manholes and service chambers, and that appropriate monitoring procedures are in place to prevent hazards due to asphyxiating atmospheres in confined spaces. Detailed guidance on entry into confined					
	spaces is given in Code of Practice on Safety and Health at Work in Confined Spaces (Labour Department, Hong Kong). • Periodically during ground-works construction within the 250m Consultation Zone, the works area should be monitored for methane, carbon dioxide and oxygen using appropriately calibrated portable gas detection equipment. The monitoring frequency and areas to be monitored should be set down prior to commencement of ground-works either by the Safety Officer or an approved and appropriately qualified person.					
S11.5.26 - S11.5.31	■ Routine monitoring should be carried out in all excavations, manholes, chambers, relocation of monitoring wells and any other confined spaces that may have been created. All measurements in excavations should be made with the extended monitoring tube located not more than 10 mm from the exposed ground surface. Monitoring should be performed properly to make sure that the area is free of landfill gas before any man enters into the area. ■ For excavations deeper than 1m, measurements should be carried out: ■ at the ground surface before excavation commences; ■ immediately before any worker enters the excavation; ■ at the beginning of each working day for the entire period the excavation remains open; and ■ periodically throughout the working day whilst workers are in the excavation. ■ For excavations between 300mm and 1m deep, measurements should be carried out: directly after the excavation has been completed; and periodically whilst the excavation remains open. ■ For excavations less than 300mm deep, monitoring may be omitted, at the discretion of the Safety Officer or other appropriately qualified person. ■ Depending on the results of the measurements, actions required will vary and should be set down by the Safety Officer or other appropriately qualified person. ■ The exact frequency of monitoring should be determined prior to the commencement of works, but should be at least once per day, and be carried out by a suitably qualified or qualified person before starting the work of the day. Measurements shall be recorded and kept as a record of safe working conditions with copies of the site diary and submitted to the Engineer for approval. The Contractor may elect to carry out monitoring via an automated monitoring system.	Protect the workers from landfill gas hazards	Contractor	Project sites within the Sai Tso Wan Landfill Consultation Zone	Construction phase	EPD's Landfill Gas Hazard Assessment Guidance Note
S11.5.32	The hazards from landfill gas during the construction stage within the Sai Tso Wan Landfill Consultation Zone should be minimized by suitable precautionary measures recommended in Chapter 8 of the Landfill Gas Hazard Assessment Guidance Note.	construction stage within the Sai Tso Wan Protect the workers from landfill gas hazards	Contractor	Project sites within the Sai Tso Wan Landfill Consultation Zone	Construction phase	EPD's Landfill Gas Hazard Assessment Guidance Note

Table II - Observation / Reminder / Non-compliance made during Site Audit

Key: ✓ Observation/reminder was made during site audit but improved/rectified by the contractor in the next site audit

X Observation/reminder was made during site audit but not yet improved/rectified by the contractor in the next site audit

Follow up action will be reported in next reporting month

* Non-compliance of mitigation measure

· Non-compliance but improved by the contractor

EIA Ref	Recommended Mitigation Measures	Details of Reminder/Observation	Recorded Date	Status
Air Quality				
S3.8.1	Water spraying should be provided to the haul road to avoid dust generation.	The haul road was dried.	31 Aug 2023	✓
S3.8.1	Water spraying should be applied when conducting dust-generating activities.	The working area near the PTBM was full of dust.	7 Sep 2023	✓
S3.8.1	Water spraying should be applied along the haul road near the site entrance (Westbound tunnel).	The haul road was dried.	28 Sep 2023	#
Construction	Noise Impact			
Water Qualit	y Impact			
	Drip tray should be provided for chemical containers to prevent chemical leakage.	The chemical containers were stored without the drip tray.	21 Sep 2023	✓
Ecological In	<u> </u>			
	Î			
Fisheries Imp	pact			•
Waste Mana	gement			
Landscape an	nd Visual Impact			
Landfill Gas	Hazards			

APPENDIX L EVENT AND ACTION PLANS

Event and Action Plan for Air Quality (Dust)

TAN ZIAN IGE		ACTION						
EVENT	ET	IEC	ER	CONTRACTOR				
Action level being exceeded by one sampling	 Identify source, investigate the causes of complaint and propose remedial measures; Inform IEC and ER; Repeat measurement to confirm finding; Increase monitoring frequency to daily. 	 Check monitoring data submitted by ET; Check Contractor's working method. 	1. Notify Contractor.	 Rectify any unacceptable practice; Amend working methods if appropriate. 				
Action level being exceeded by two or more consecutive sampling	 Identify source; Inform IEC and ER; Advise the ER on the effectiveness of the proposed remedial measures; Repeat measurements to confirm findings; Increase monitoring frequency to daily; Discuss with IEC and Contractor on remedial actions required; 	 Check monitoring data submitted by ET; Check Contractor's working method; Discuss with ET and Contractor on possible remedial measures; Advise the ET on the effectiveness of the proposed remedial measures; Supervise Implementation of remedial measures. 	 Confirm receipt of notification of exceedance in writing; Notify Contractor; Ensure remedial measures properly implemented. 	 Submit proposals for remedial actions to IEC within three working days of notification; Implement the agreed proposals; Amend proposal if appropriate. 				

Limit level being exceeded by one sampling	 If exceedance continues, arrange meeting with IEC and ER; If exceedance stops, cease additional monitoring. Identify source, investigate the causes of exceedance and propose remedial measures; Inform Contractor ,IEC, ER, and EPD; Repeat measurement to confirm finding; Increase monitoring frequency to daily; Assess effectiveness of Contractor's remedial actions and keep IEC, EPD and ER informed of the results. 	 Check monitoring data submitted by ET; Check Contractor's working method; Discuss with ET and Contractor on possible remedial measures; Advise the ER on the effectiveness of the proposed remedial measures; Supervise implementation of remedial measures. 	Confirm receipt of notification of exceedance in writing; Notify Contractor; Ensure remedial measures properly implemented.	 Take immediate action to avoid further exceedance; Submit proposals for remedial actions to IEC within three working days of notification; Implement the agreed proposals; Amend proposal if appropriate.
Limit level being exceeded by two or more consecutive sampling	 Notify IEC, ER, Contractor and EPD; Identify source; Repeat measurement to confirm findings; Increase monitoring frequency to daily; 	 Discuss amongst ER, ET, and Contractor on the potential remedial actions; Review Contractor's remedial actions whenever necessary to assure their effectiveness and advise the ER accordingly; 	 Confirm receipt of notification of exceedance in writing; Notify Contractor; In consolidation with the IEC, agree with the Contractor on the remedial measures to be implemented; 	 Take immediate action to avoid further exceedance; Submit proposals for remedial actions to IEC within three working days of notification; Implement the agreed proposals;

5. Carry out analysis of Contractor's working procedures to determine possible mitigation to be implemented;
6. Arrange meeting with IEC and ER to discuss the remedial actions to be taken;
7. Assess effectiveness of Contractor's remedial actions and

keep IEC, EPD and ER informed

If exceedance stops, cease additional monitoring.

of the results;

- 4. Ensure remedial measures properly implemented;
- If exceedance continues, consider what portion of the work is responsible and instruct the Contractor to stop that portion of work until the exceedance is abated.
- 4. Resubmit proposals if problem still not under control;
- 5. Stop the relevant portion of works as determined by the ER until the exceedance is abated.

Event and Action Plan for Construction Noise

EVENT	ACTION							
		ET		IEC		ER		CONTRACTOR
Action Level	1.	Notify IEC and Contractor;	1.	Review the analysed results submitted by the ET;	1.	Confirm receipt of notification of failure in	1.	Submit noise mitigation proposals to IEC;
	2.	Carry out investigation;	2.	Review the proposed remedial measures by the		writing;	2.	Implement noise mitigation proposals.
	3.	Report the results of investigation to the IEC, ER		Contractor and advise the ER accordingly;	2.	Notify Contractor;		
		and Contractor;	3.	Supervise the implementation of remedial	3.	Require Contractor to propose remedial measures		
	4.	Discuss with the Contractor and formulate		measures.		for the analysed noise problem;		
		remedial measures;			4.	Ensure remedial measures are properly		
	5.	Increase monitoring frequency to check mitigation				implemented.		
		effectiveness.						
Limit Level	1.	Identify source;	1.	Discuss amongst ER, ET, and Contractor on the	1.	Confirm receipt of notification of failure in	1.	Take immediate action to avoid further
	2.	Inform IEC, ER, EPD and Contractor;		potential remedial actions;		writing;		exceedance;
	3.	Repeat measurements to confirm findings;	2.	Review Contractors remedial actions whenever	2.	Notify Contractor;	2.	Submit proposals for remedial actions
	4.	Increase monitoring frequency;		necessary to assure their effectiveness and advise	3.	Require Contractor to propose remedial measures		to IEC within 3 working days of notification;
	5.	Carry out analysis of Contractor's working		the ER accordingly;		for the analysed noise problem;	3.	Implement the agreed proposals;
		procedures to determine possible mitigation to be	3.	Supervise the implementation of remedial	4.	Ensure remedial measures properly implemented;	4.	Resubmit proposals if problem still not under
		implemented;		measures.	5.	If exceedance continues, consider what portion of		control;
	6.	Inform IEC, ER and EPD the causes and actions				the work is responsible and instruct the Contractor	5.	Stop the relevant portion of works as determined
		taken for the exceedances;				to stop that portion of work until the exceedance is		by the ER until the exceedance is abated.
	7.	Assess effectiveness of Contractor's remedial				abated.		
		actions and keep IEC, EPD and ER informed of						
		the results;						
	8.	If exceedance stops, cease additional monitoring.						

Limit Levels and Action Plan for Landfill Gas

Parameter	Limit Level	Action				
	<19%	• Ventilate to restore oxygen to >19%				
Ovven		• Stop works				
Oxygen	<18%	Evacuate personnel/prohibit entry				
		• Increase ventilation to restore oxygen to >19%				
	>10% LEL (i.e. > 0.5% by volume)	Prohibit hot works				
	>10% LEL (i.e. > 0.5% by volume)	• Ventilate to restore methane to <10% LEL				
Methane		• Stop works				
	>20% LEL (i.e. > 1% by volume)	Evacuate personnel / prohibit entry				
		• Increase ventilation to restore methane to <10% LEL				
	>0.5%	• Ventilate to restore carbon dioxide to < 0.5%				
Carbon		• Stop works				
Dioxide	>1.5%	Evacuate personnel / prohibit entry				
		• Increase ventilation to restore carbon dioxide to <0.5%				

APPENDIX M SUMMARIES OF ENVIRONMENTAL COMPLAINT, WARNING, SUMMON AND NOTIFICATION OF SUCCESSFUL PROSECUTION

Trunk Road T2 and Infrastructure Works for Developments at the Former South Apron

Appendix M – Summary of Environmental Complaint, Warning, Summon and Notification of Successful Prosecution

Table M1 Summary of Environmental Complaint, Warning, Summon and Notification of Successful Prosecution Received in the Reporting Period

Log Ref.	Location	Received Date	Details of Complaint/warnin g/summon and prosecution	Nature	Investigation/Mitigation Action	Status
N11	Portion T1 & Portion V	6th September 2023	EPD received a complaint from a resident of Cha Kwo Ling Village regarding vibrations caused by the construction works of the T2 project on 5 September 2023. The complainant stated that these vibrations are affecting House No. 78 in the village.	Noise	 A valid CNP was hold and construction activities being taken were complied with the relevant CNP The weekly noise monitoring and additional noise assessments have verified that the noise levels remain within the set limits. Moreover, the groundborne noise measurements data suggests that the noise levels are well within the criteria outlined in the TM. The contractor has taken steps to address noise concerns by implementing noise control measures such as erecting noise barriers and using a hydraulic breaker equipped with a noise muffler. In addition, the Contractor should still maintain good site practices, such as schedule noisy work to the less sensitive hours and provide regularly maintenance for PMEs. Contractor is recommended to continue to strictly follow the requirements in the relevant CNP and the approved CNMP. According to the condition 3.d point 5 of the CNP (GW-RE0973-23), the immediate remedial action shall be implemented in case 	Closed

Trunk Road T2 and Infrastructure Works for Developments at the Former South Apron

Appendix M – Summary of Environmental Complaint, Warning, Summon and Notification of Successful Prosecution

Reporting Month: September 2023

Log Ref.	Location	Received Date	Details of Complaint/warnin g/summon and prosecution	Nature	Investigation/Mitigation Action	Status
					adverse ground-borne noise impact on any noise sensitive receiver is received	

Remarks: No environmental complaint and One (1) follow up complaint were received in the reporting period, no warning/ summon and prosecution were received in the reporting period.

Trunk Road T2 and Infrastructure Works for Developments at the Former South Apron

Appendix M – Summary of Environmental Complaint, Warning, Summon and Notification of Successful Prosecution

Table M2 Cumulative Log for Environmental Complaint, Warning, Summon and Notification of Successful Prosecution

Log Ref.	Location	Received Date	Details of Complaint/warning/summon and prosecution	Nature	Investigation/Mitigation Action	Status
Complaint #N02	Portion T1	10-Oct- 2020	Resident of Yau Lai Estate complained that i) an excavator operated before 7 am on 9 and 10 October 2020; and, ii) the height of noise barriers are not sufficient for noise reduction.	Noise	 Contractor was recommended to scheduled noisy works to less sensitive hours (e.g. normal weekdays between 08:00-19:00) to minimize noise nuisance. Since the complaint location stated in part II is situated out of the project boundary and within the other construction site, no investigation shall be conducted for non-project related complaint. 	Closed
	D. C	9-Feb- 2021	Resident of Cha Kwo Ling village revealed that some breaking noise was heard at his/her residence (near Cha kwo Ling Main Street) from the ground at about 20:00 on 08 Feb, 2021		The construction activities of Trunk Road T2 conducted inside the tunnel area and the construction activities of TKO-LT Tunnel conducted inside	
Complaint #N04	Portion T1	6 March 2021	The complainant informed that they continues to hear breaking noise during 3-4 a.m. and caused serious noise nuisance to the residents.	Noise	the tunnel section at Kwun Tong Side on the evening time and night-time of the date of complaint are considered as one of the potential noise source of the ground borne noise nuisance.	Closed

Trunk Road T2 and Infrastructure Works for Developments at the Former South Apron

Appendix M – Summary of Environmental Complaint, Warning, Summon and Notification of Successful Prosecution

Log Ref.	Location	Received Date	Details of Complaint/warning/summon and prosecution	Nature	Investigation/Mitigation Action	Status
					 A valid CNP was hold and the construction activities being taken were complied with the relevant CNP. Blast door was fully enclosed when construction activities were carried out within tunnel area to prevent, reduce or minimize the emission of airborne noise In addition, the Contractor should still maintain good site practices, such as schedule noisy work to the less sensitive hours and provide regularly maintenance for PMEs. Contractor is recommended to continue to strictly follow the requirements in the relevant CNP. According to the condition 3.d point 5 of the CNP (GW-RE0071-21), the immediate remedial action shall be implemented in case adverse ground-borne noise impact on any noise sensitive receiver is received. 	

Appendix M – Summary of Environmental Complaint, Warning, Summon and Notification of Successful Prosecution

Log Ref.	Location	Received Date	Details of Complaint/warning/summon and prosecution	Nature	Investigation/Mitigation Action	Status
		18 July 2021	Complainant informed that breaking noise was heard at his/her residence (near Cha Kwo Ling Main Road) from the ground during 3-4 a.m. on 17 Jul and 18 Jul 2021.		The construction activities of Trunk Road T2 conducted inside the tunnel area and the construction activities of TKO-LT Tunnel conducted inside the tunnel section at Kwun Tong Side on the evening time and night- time of the date of complaint are considered as one of the potential noise source of the ground borne	
Complaint #N05	Portion T1	27 July 2021	Complainant further informed that they continued to hear underground breaking noise during 3-5 a.m. on 27 July 2021.	Noise	 A valid CNP was hold and the construction activities being taken were complied with the relevant CNP. Blast door was fully enclosed when construction activities were carried out within tunnel area to prevent, reduce or minimize the emission of airborne noise In addition, the Contractor should still maintain good site practices, such as schedule noisy work to the less sensitive hours and provide regularly maintenance for PMEs. Contractor is recommended to 	Closed

Appendix M – Summary of Environmental Complaint, Warning, Summon and Notification of Successful Prosecution

Log Ref.	Location	Received Date	Details of Complaint/warning/summon and prosecution	Nature	Investigation/Mitigation Action	Status
					continue to strictly follow the requirements in the relevant CNP. • According to the condition 3.d point 5 of the CNP (GW-RE0399-21), the immediate remedial action shall be implemented in case adverse groundborne noise impact on any noise sensitive receiver is received.	
Complaint #N06	Portion T1	03-Nov- 2021	Complainant informed that underground breaking noise was heard at his/her residence (near Cha Kwo Ling Main Road) at about 10 p.m. on 03 Nov 2021. Also, the complainant further informed that recently they continued to hear underground breaking noise which had caused serious noise nuisance to the residents.	Noise	 No major construction noise related environmental deficiency was identified during ad-hoc inspection carried out by ET, RE and the Contractor representative on 12 November 2021. The construction activities of Trunk Road T2 conducted inside the tunnel area and the construction activities of TKO-LT Tunnel conducted inside the tunnel section at Kwun Tong Side on the evening time and night-time of the date of complaint are considered as one of the potential noise source of the ground borne noise nuisance. 	Closed

Trunk Road T2 and Infrastructure Works for Developments at the Former South Apron

Appendix M – Summary of Environmental Complaint, Warning, Summon and Notification of Successful Prosecution

Log Ref.	Location	Received Date	Details of Complaint/warning/summon and prosecution	Nature	Investigation/Mitigation Action	Status
Complaint #N06	Portion T1	25-Nov- 2021	Follow up complaint from the same complainant which informed that there was still ground bound noise nuisance after 10 p.m occasionally. The complainant further requested if the relevant works that may contribute to ground bound noise nuisance could be stopped after 10 p.m.	Noise	 A valid CNP was hold and the investigation is still undertaken in order to investigate the construction activities being taken were complied with the relevant CNP. Blast door was fully enclosed when construction activities were carried out within tunnel area to prevent, reduce or minimize the emission of airborne noise In addition, the Contractor should still maintain good site practices, such as schedule noisy work to the less sensitive hours and provide regularly maintenance for PMEs. Contractor is recommended to continue to strictly follow the requirements in the relevant CNP. According to the condition 3.d point 5 of the CNP (GW-RE1035-21), the immediate remedial action shall be implemented in case adverse ground-borne noise impact on any noise sensitive receiver is received. 	Closed

Trunk Road T2 and Infrastructure Works for Developments at the Former South Apron

Appendix M – Summary of Environmental Complaint, Warning, Summon and Notification of Successful Prosecution

Log Ref.	Location	Received Date	Details of Complaint/warning/summon and prosecution	Nature	Investigation/Mitigation Action	Status
Complaint	Portion	17-Feb- 22	Complainant informed that noise from drilling activities near Tin Hau Temple was perceived all day.		 The construction activities of Trunk Road T2 conducted inside the tunnel area and the construction activities of TKO-LT Tunnel conducted inside the tunnel section at Kwun Tong Side are considered as one of the potential noise source of the ground borne noise nuisance. A valid CNP was hold and the construction activities being taken 	Classed
#N07	Т1	24- March-22	Follow up complaint from the same complainant was received and he/she informed that the day time ground-borne noise nuisance had deteriorated this week.	Noise	 were complied with the relevant CNP. Blast door was fully enclosed when construction activities were carried out within tunnel area to prevent, reduce or minimize the emission of airborne noise In addition, the Contractor should still maintain good site practices, such as schedule noisy work to the less sensitive hours and provide 	Closed

Appendix M – Summary of Environmental Complaint, Warning, Summon and Notification of Successful Prosecution

Log Ref.	Location	Received Date	Details of Complaint/warning/summon and prosecution	Nature	Investigation/Mitigation Action	Status
		12-April- 22	3 rd complaint from the same complainant was received again, he/ she complained that his/ her family were affected by the noise from construction site of T2 at the night-time period and felt no improvement on this issues.		 regularly maintenance for PMEs. Contractor is recommended to continue to strictly follow the requirements in the relevant CNP and the approved CNMP. According to the condition 3.d point 5 of the CNP (GW-RE1201-21, GW-RE0199-22), the immediate remedial action shall be implemented in case adverse ground-borne noise impact on any noise sensitive receiver is received. 	
Complaint #N08	Portion T1	19-Oct- 22	Complainant informed that the groundborne noise was heard at his/her residence (near Cha Kwo Ling Main Road) everyday, including the public holiday. Also, the complainant further informed that recently they continued to hear groudborne noise which had caused serious noise nuisance to the residents	Noise	 A valid CNP was hold and construction activities being taken were complied with the relevant CNP Blast door was fully enclosed when construction activities were carried out within tunnel area to prevent, reduce or minimize the emission of airborne noise In addition, the Contractor should still maintain good site practices, such as schedule noisy work to the less sensitive hours and provide 	Closed

Appendix M – Summary of Environmental Complaint, Warning, Summon and Notification of Successful Prosecution

Log Ref.	Location	Received Date	Details of Complaint/warning/summon and prosecution	Nature	Investigation/Mitigation Action	Status
					 regularly maintenance for PMEs. Contractor is recommended to continue to strictly follow the requirements in the relevant CNP and the approved CNMP. According to the condition 3.d point 5 of the CNP (GW-RE0997-22), the immediate remedial action shall be implemented in case adverse ground-borne noise impact on any noise sensitive receiver is received 	
Complaint #N09	Portion T1	28-Oct- 22	Complainant informed that the underground breaking noise was heard at her residence (near Cha Kwo Ling Main Road) after the blasting work every day.	Noise	 A valid CNP was hold and construction activities being taken were complied with the relevant CNP Blast door was fully enclosed when construction activities were carried out within tunnel area to prevent, reduce or minimize the emission of airborne noise In addition, the Contractor should still maintain good site practices, such as schedule noisy work to the less sensitive hours and provide regularly maintenance for PMEs. 	Closed

Appendix M – Summary of Environmental Complaint, Warning, Summon and Notification of Successful Prosecution

Log Ref.	Location	Received Date	Details of Complaint/warning/summon and prosecution	Nature	Investigation/Mitigation Action	Status
					 Contractor is recommended to continue to strictly follow the requirements in the relevant CNP and the approved CNMP. According to the condition 3.d point 5 of the CNP (GW-RE0997-22), the immediate remedial action shall be implemented in case adverse ground-borne noise impact on any noise sensitive receiver is received 	
Complaint #N11	Portion T1 & Portion V	11th August 2023	Complainant informed that there was a noise nuisance from construction work between 8 am and 7 pm, causing an impact on the residents	Noise	 A valid CNP was hold and construction activities being taken were complied with the relevant CNP The contractor has taken steps to address noise concerns by implementing noise control measures such as erecting noise barriers and using a hydraulic breaker equipped with a noise muffler. In addition, the Contractor should still maintain good site practices, such as schedule noisy work to the less sensitive hours and provide 	Closed

Appendix M – Summary of Environmental Complaint, Warning, Summon and Notification of Successful Prosecution

Log Ref.	Location	Received Date	Details of Complaint/warning/summon and prosecution	Nature	Investigation/Mitigation Action	Status
					 regularly maintenance for PMEs. Contractor is recommended to continue to strictly follow the requirements in the relevant CNP and the approved CNMP. According to the condition 3.d point 5 of the CNP (GW-RE0603-23), the immediate remedial action shall be implemented in case adverse ground-borne noise impact on any noise sensitive receiver is received 	
		23rd August 2023	The complainant informed that there were vibrations caused by the works in CKL Tunnel on 21 August 2023. They stated that their units are temporary housing with certain risks involved and requested an explanation for the project as well as appropriate actions to be taken		 A valid CNP was hold and construction activities being taken were complied with the relevant CNP The contractor has taken steps to address noise concerns by implementing noise control measures such as erecting noise barriers and using a hydraulic breaker equipped with a noise muffler. In addition, the Contractor should still maintain good site practices, such as schedule noisy work to the 	Closed

Trunk Road T2 and Infrastructure Works for Developments at the Former South Apron

Appendix M – Summary of Environmental Complaint, Warning, Summon and Notification of Successful Prosecution

Log Ref.	Location	Received Date	Details of Complaint/warning/summon and prosecution	Nature	Investigation/Mitigation Action	Status
					 less sensitive hours and provide regularly maintenance for PMEs. Contractor is recommended to continue to strictly follow the requirements in the relevant CNP and the approved CNMP. According to the condition 3.d point 5 of the CNP (GW-RE0603-23), the immediate remedial action shall be implemented in case adverse ground-borne noise impact on any noise sensitive receiver is received 	

APPENDIX N SUMMARY OF EXCEEDANCE

Trunk Road T2 and Infrastructure Works for Developments at the Former South Apron

Appendix N – Summary of Exceedance

Reporting Period: September 2023

(A) Exceedance Report for Air Quality

No Action and no Limit Level exceedance of 24hr TSP monitoring was recorded in this reporting month.

No Action/Limit Level exceedance of 1hr TSP monitoring was recorded in this reporting month.

(B) Exceedance Report for Construction Noise

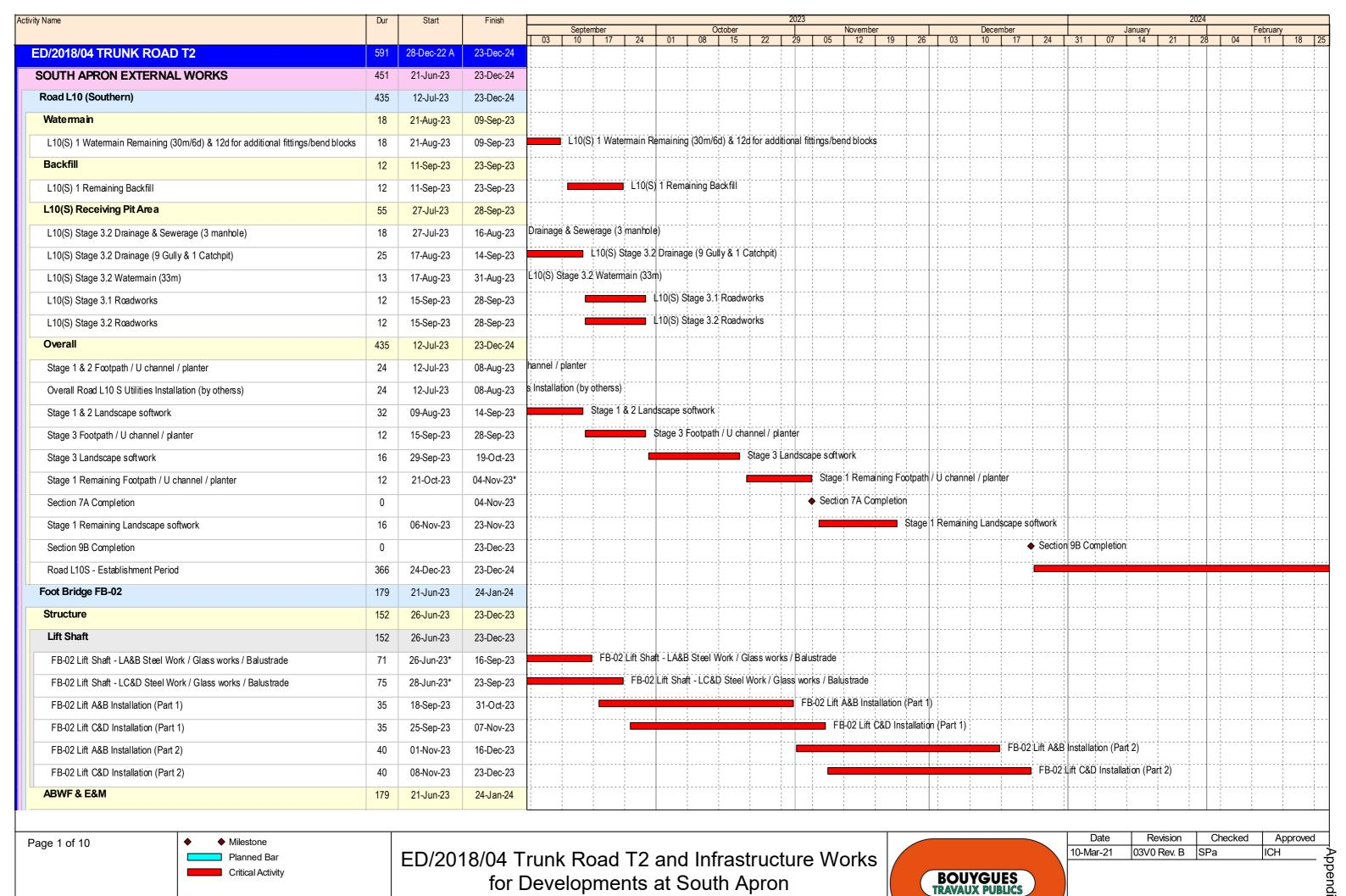
One (1) Action Level exceedance was recorded due to the documented complaint in the reporting month.

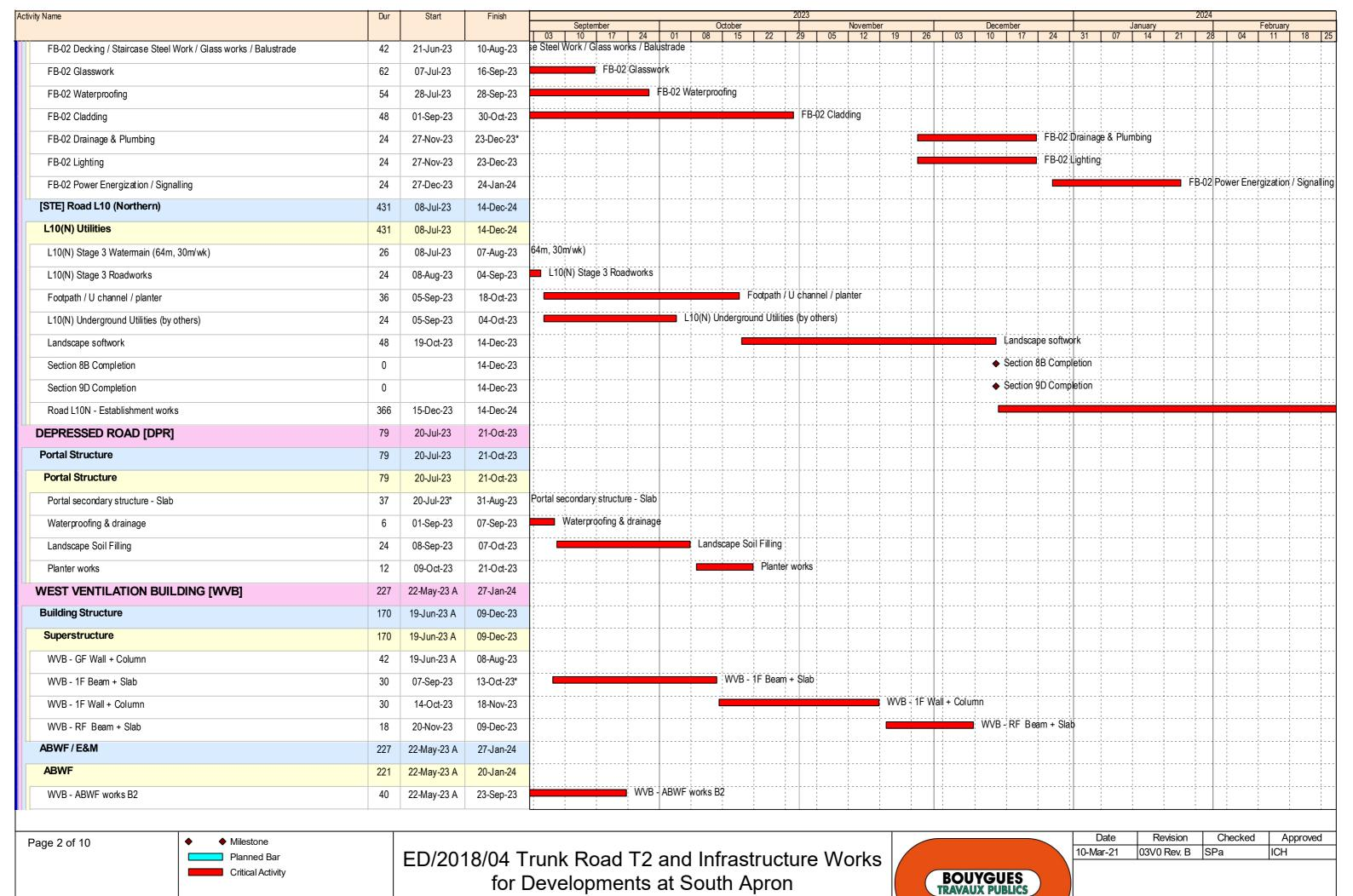
No Limit Level exceedance for construction noise monitoring was recorded in the reporting month.

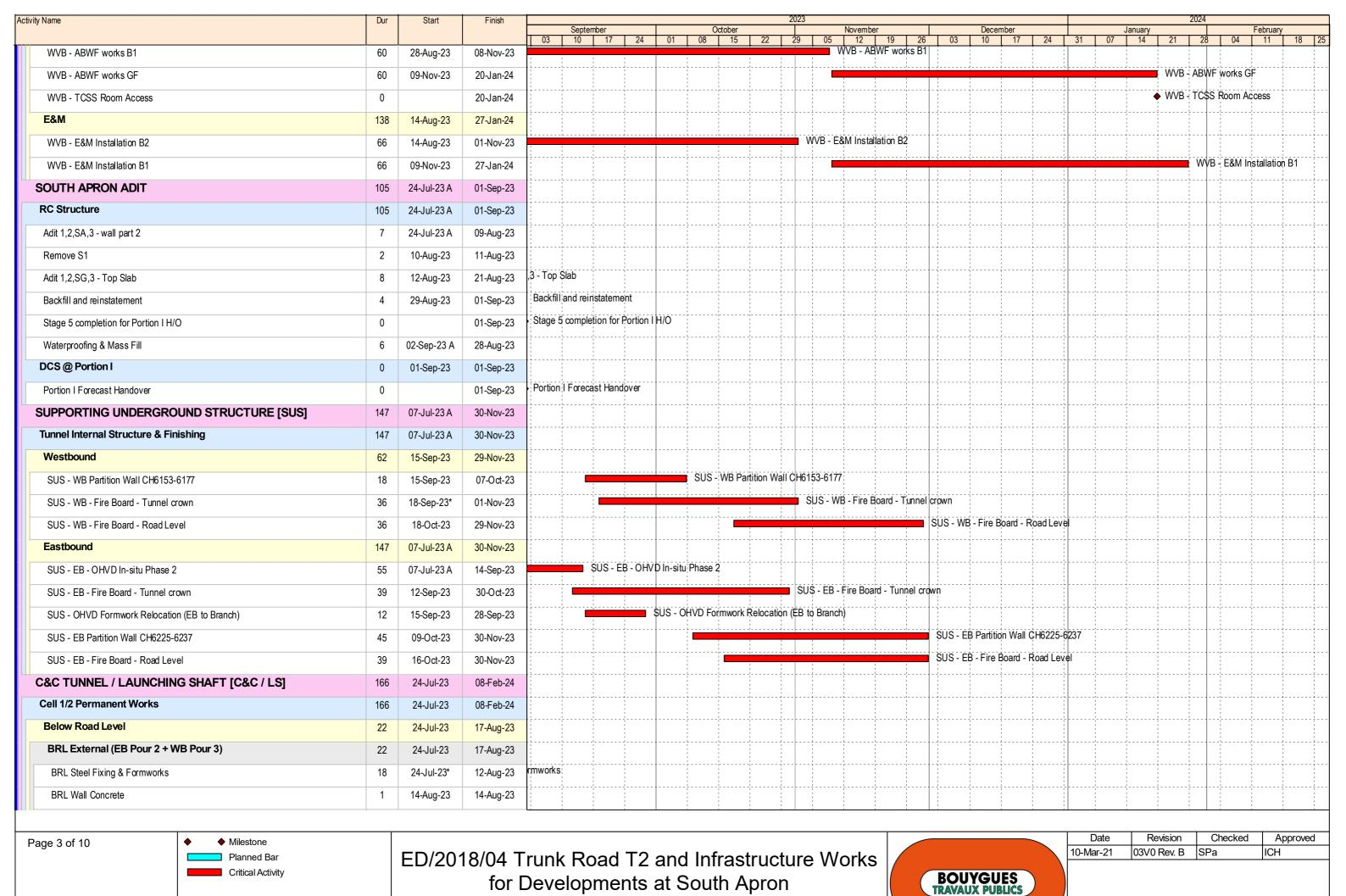
(C) Exceedance Report for Landfill Gas

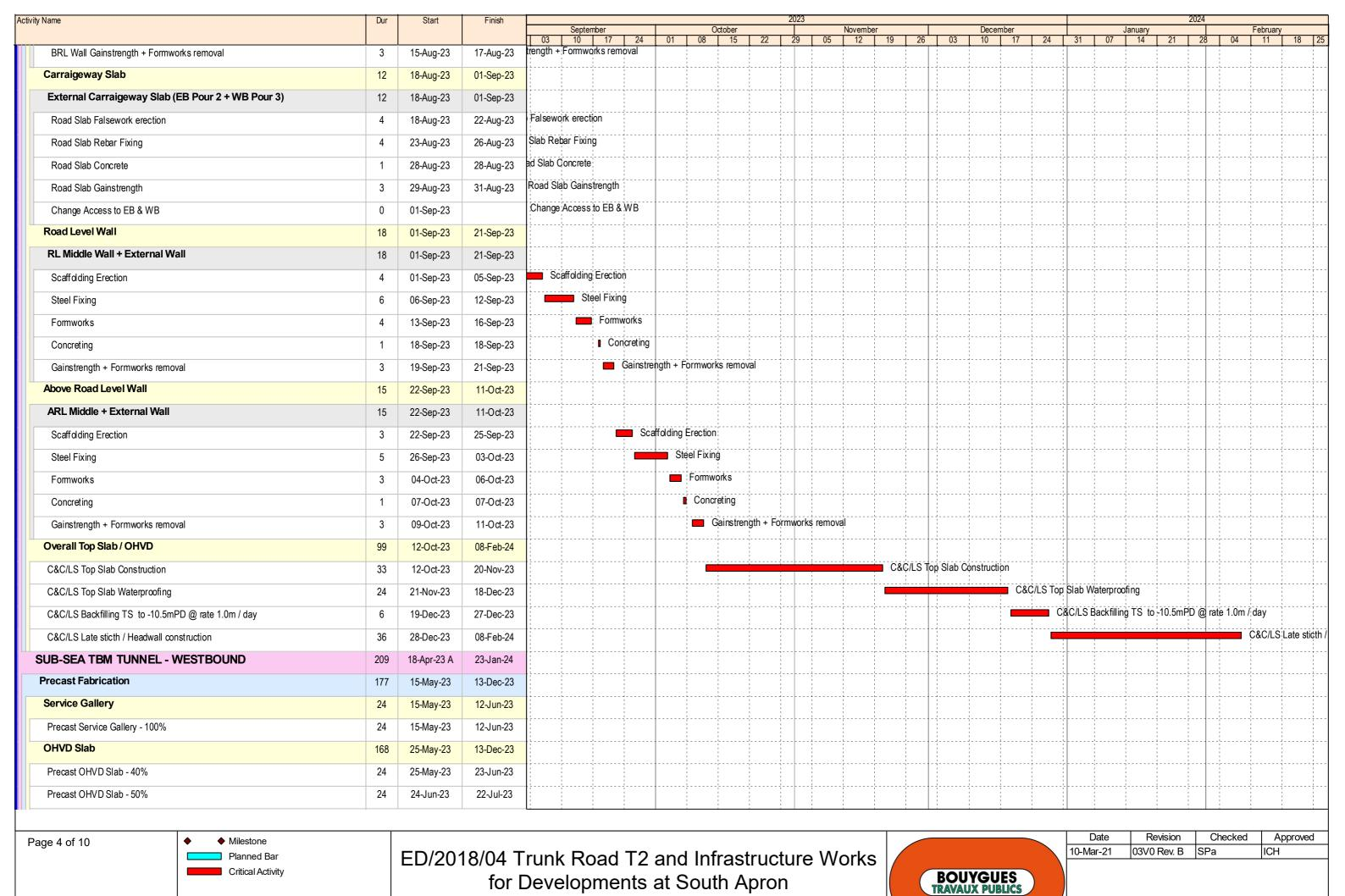
(NIL in the reporting month).

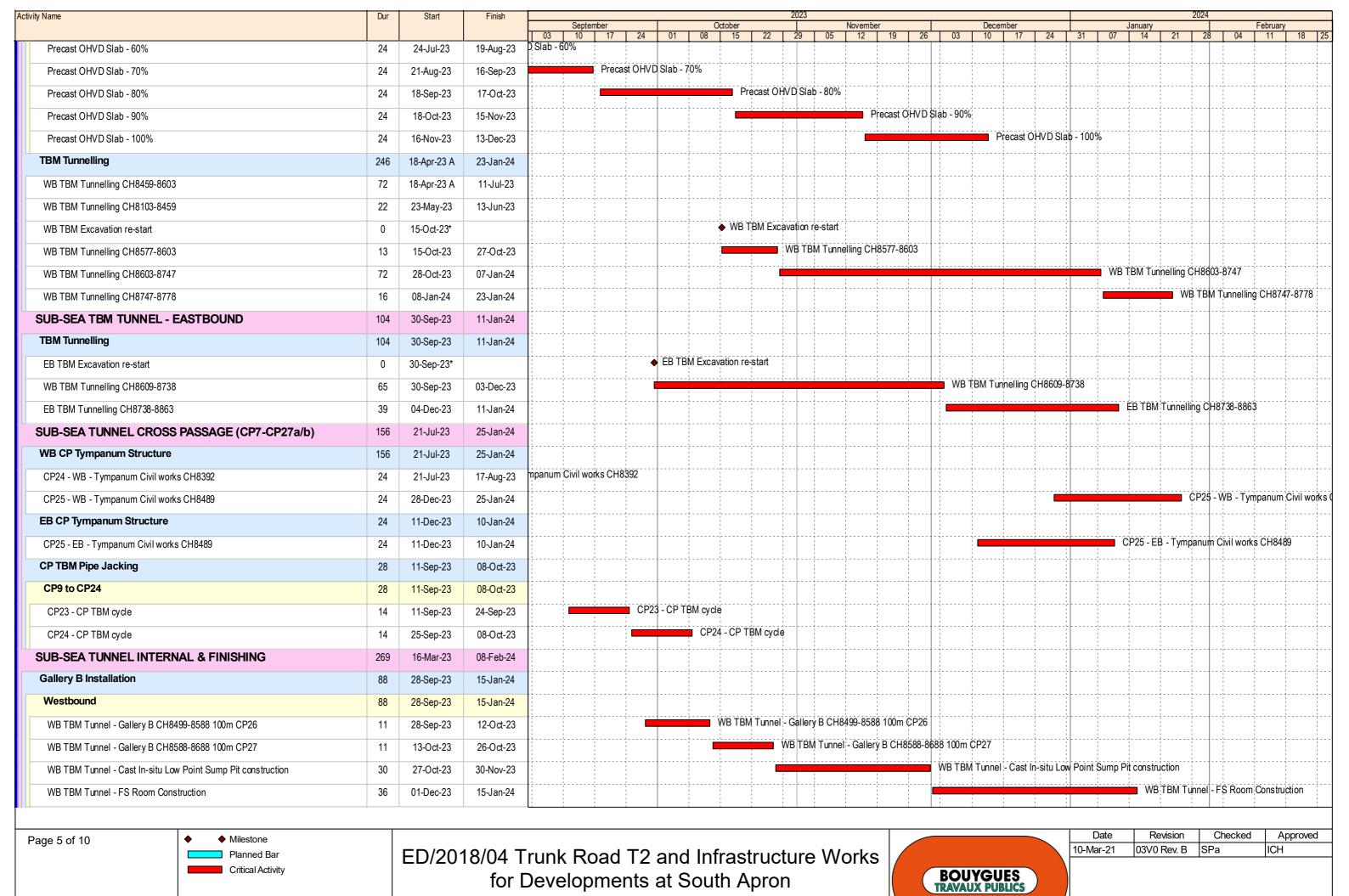
APPENDIX O TENTATIVE CONSTRUCTION PROGRAMME

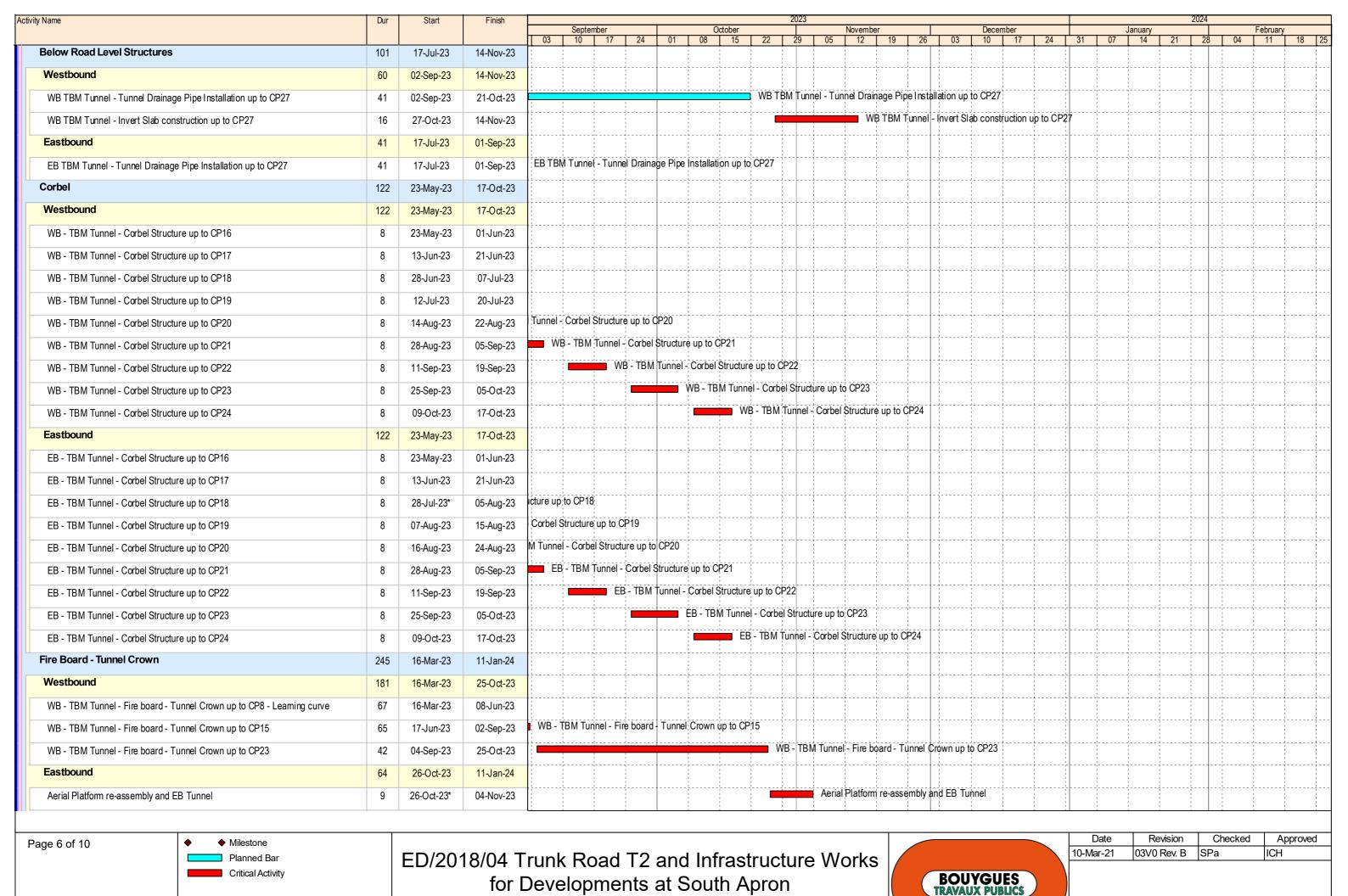


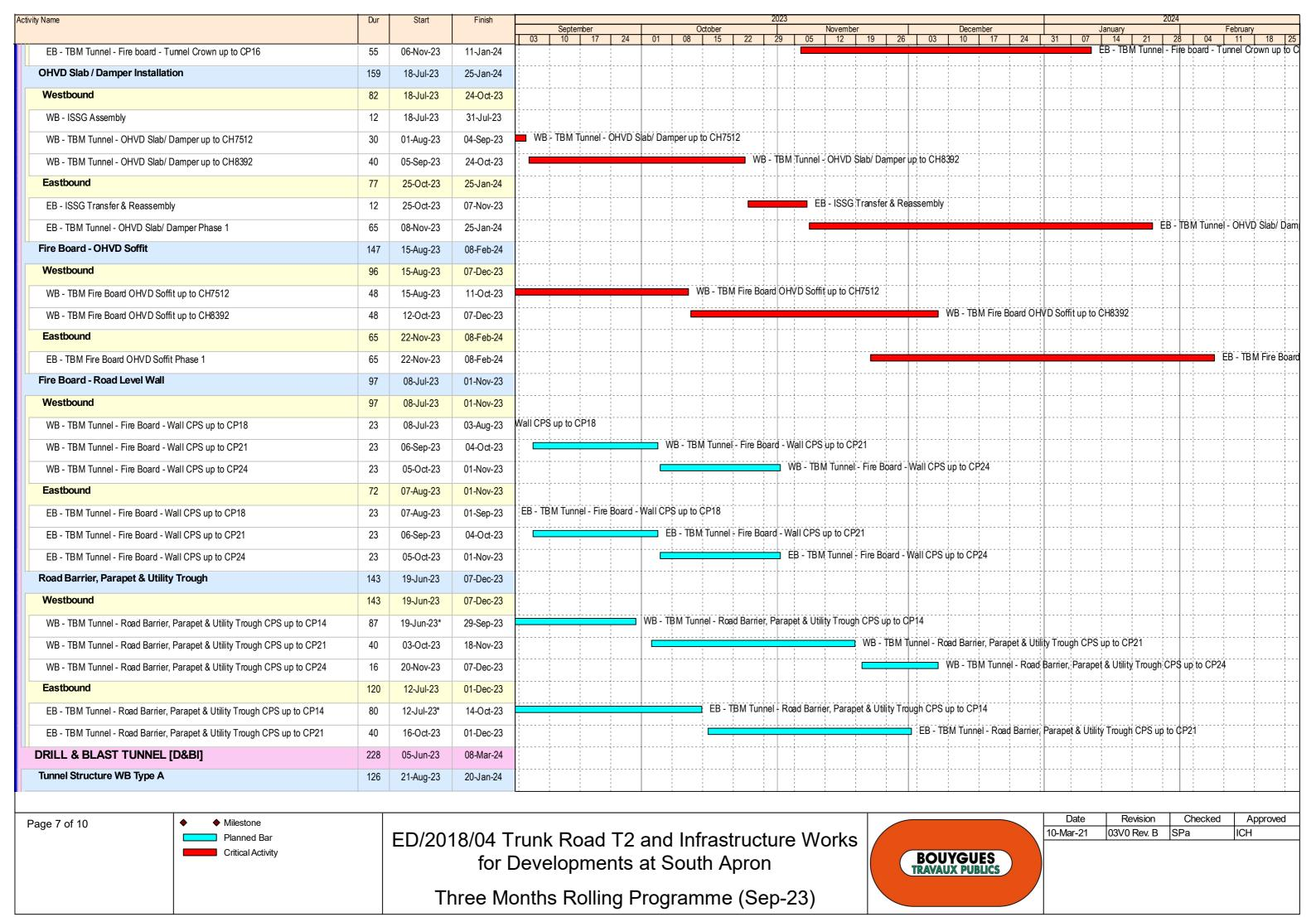


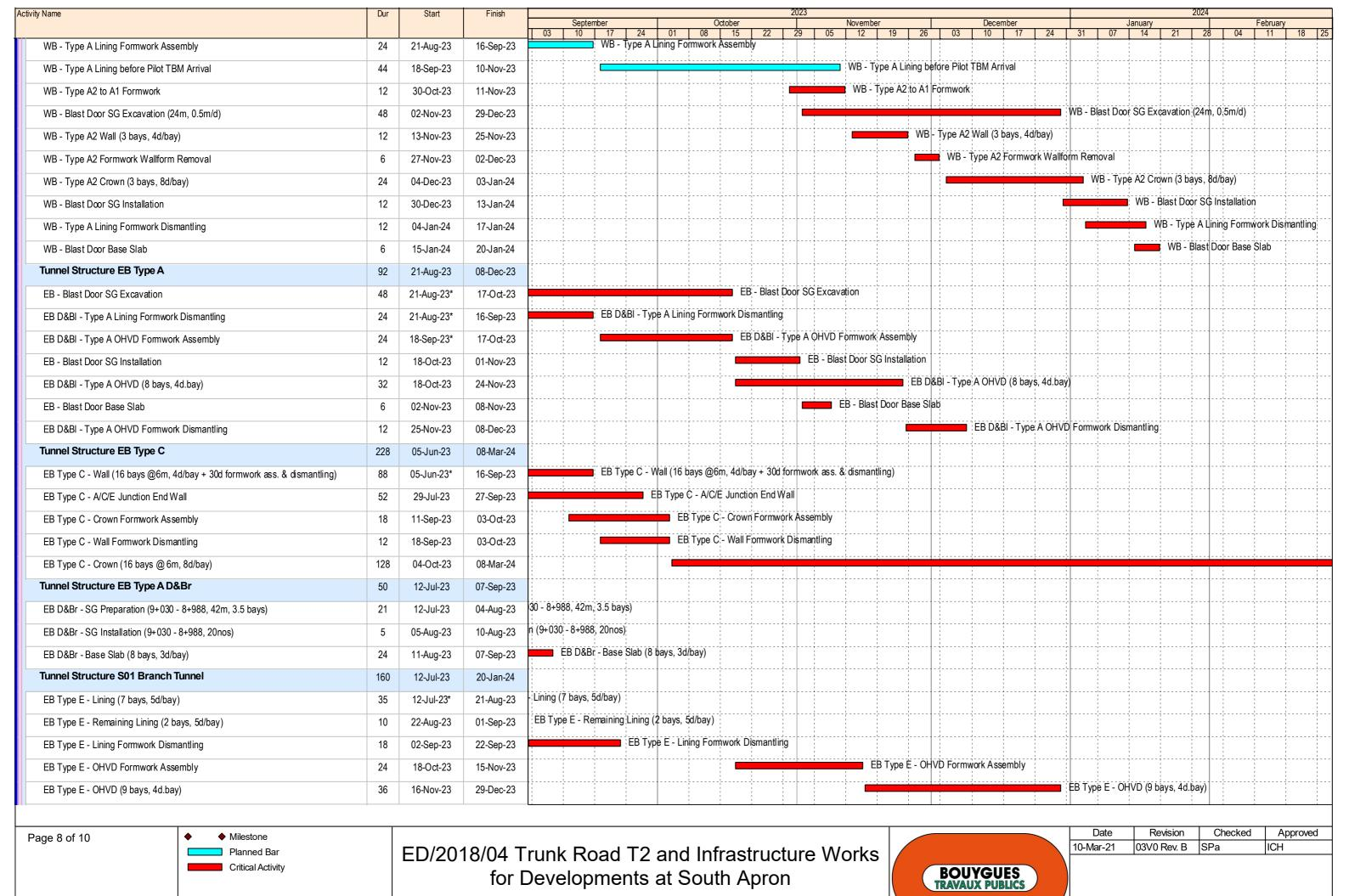


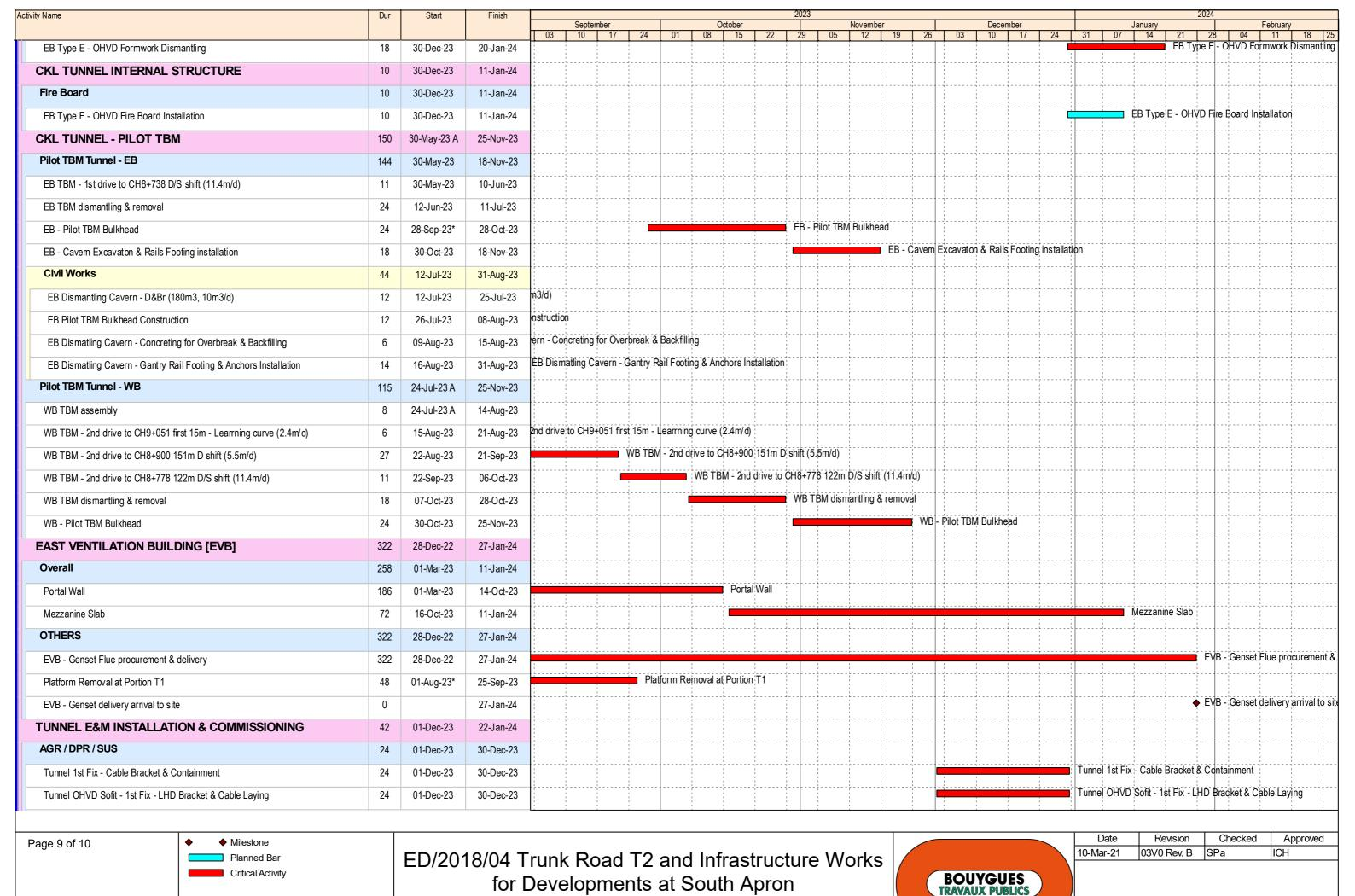












Activity Name	Dur	Start	Finish									2023													2024			
					Septe	ember			C	October				Novembe	er			Dece	mber				January				February	
				03	10	17	24	01	08	15	22	29	05	12	19	26	03	10	17	24	31	07	14	21	28	04	11	18 25
Stage 3B1 - Civil provision between AGR to SUS Tunnel for TCSS	0		30-Dec-23														1				Stage	3B1 - C	ivil provi	sion betw	veen A	SR to SUS	3 Tunnel	for TC\$S
Sub-sea Tunnel between LSCC & CP11 Including E&M at SG	24	22-Dec-23	22-Jan-24														j											
Tunnel OHVD Sofit - 1st Fix - LHD Bracket & Cable Laying	24	22-Dec-23	22-Jan-24	:															_	!			1	T un	nel OH	VD Sofit -	1st Fix -	LHD Brack

Page 10 of 10



ED/2018/04 Trunk Road T2 and Infrastructure Works for Developments at South Apron



Date	Revision	Cnecked	Approved
10-Mar-21	03V0 Rev. B	SPa	ICH