

Water Supplies Department New Works Branch Construction Division 11 Tai Yip Lane Kowloon Bay Kowloon Hong Kong Your reference:

Our reference:

HKWSD201/50/106839

Date:

19 October 2020

Attention: Mr Y M Chan

BY POST

Quotation No.: WQ/17/A071 Independent Environmental Checker for Water Supplies Department – Proposed Desalination Plant in TKO Area 137 for Contract No. 13/WSD/16 Verification of Monthly EM&A Report No.26

We refer to email of 17 October 2020 attaching Monthly EM&A Report No.26 for the captioned project prepared by the ET.

We have no comment and hereby verify the Monthly EM&A Report No.26 in accordance with Clause 3.5 of the Environmental Permit no. EP-503/2015/A.

Should you have any queries regarding the above, please do not hesitate to contact the undersigned or our Ms Reasonlie Cheung on 2618 2831.

Yours faithfully ANEWR CONSULTING LIMITED

James Choi

Independent Environmental Checker

CPSJ/LYMA/CYYR/lsmt



Email: info@anewr.com Web: www.anewr.com









Website: www.acuityhk.com



Unit C, 11/F, Ford Glory Plaza, Nos. 37-39 Wing Hong Street, Cheung Sha Wan, Kowloon.



Tel. : (852) 2698 6833 Fax.: (852) 2698 9383



Contract No. 13/WSD/16

Mainlaying in Tseung Kwan O

Monthly EM&A Report No. 26 (Period from 1 to 30 September 2020)

October 2020 (Rev. 0)

	Prepared by: Certified by:		
Name	Karen Cheung	Jacky Leung	
Position	Environmental Team	Environmental Team Leader	
Signature	d .		
Date:	16/10/2020	16/10/2020	



Revision History

0	1 st Submission	16 OCT 2020
Rev.	DESCRIPTION OF MODIFICATION	DATE



CONTENT

	Executive Summary	
1.	Basic Project Information	8
2.	Noise Monitoring	12
3.	Waste management	17
4.	Landfill gas monitoring	18
5.	Summary of Monitoring Exceedance, Complaints, Notification of Summo and Prosecutions	
6.	EM&A Site Inspection	35
7.	Future Key Issues	36
8.	Conclusion and Recommendations	39

Appendix A	Construction Programme		
Appendix B	Overview of Mainlaying in Tseung Kwan O		
Appendix C	Summary of Implementation Status of Environmental Mitigation		
Appendix D	Impact Monitoring Schedule of the Reporting Month (Blank)		
Appendix E	Noise Monitoring Equipment Calibration Certificate (Blank)		
Appendix F	Event/Action Plan for Noise Exceedance		
Appendix G	Noise Monitoring Data (Blank)		
Appendix H	Waste Flow Table		
Appendix I	Landfill Gas Monitoring Equipment Calibration Certificate		
Appendix J	Landfill Gas Monitoring Data		
Appendix K	Complaint Log and Regulatory Compliance Proforma		
Appendix L	Site Inspection Proforma		
Appendix M	Proactive Environmental Protection Proforma		
Appendix N	Impact Monitoring Schedule of Next Reporting Month (Tentative)		



EXECUTIVE SUMMARY

Introduction

- A1. Penta-Ocean Concentric Joint Venture (POCJV) is contracted to carry out the Mainlaying in Tseung Kwan O under Contract No. 13/WSD/16 (hereinafter known as "the Project").
- A2. In accordance with the Environmental Monitoring and Audit (EM&A) Manual for the Project, EM&A works should be carried out by Environmental Team (ET), Acuity Sustainability Consulting Limited (ASCL), during the construction phase of the Project.
- A3. This is the 26th Monthly EM&A Report, prepared by ASCL, for the Project summarizing the monitoring results and audit findings of the EM&A programme at and around Tseung Kwan O (TKO) during the reporting period from 1 September 2020 to 30 September 2020.
- A4. The EM&A programme for this contract has covered environmental monitoring on construction noise level at selected NSRs and Contractor's environmental performance auditing in the aspects of construction dust, construction noise, water quality, waste management, Landscape and Visual and Ecology.

Summary of Main Works Undertaken & Key Mitigation Measures Implemented

A5. Key works carried out in this reporting period for the Project included the followings:

Location	Location	Works Conducted in the reporting month	
Portion H of the	TKO 137 Fill Bank Desalination Plant & SENTX area	 Concrete end block casting for MS1200 pipe end at the proposed desalination plant location. Pipe laying and gate valve installation of the remaining NS250 pipeline. 	
Project Site	TKO 137 Pit A	Pipe pile for ELS for trenchless receiving pit was in progress.	
	TKO 137 Pit B	ELS pipe pile completed, related grouting works were in progress.	
	TKO 137 Pit C	N/A	
	Wan Po Rd – Workfront 1	Pipe trench excavation.	
	Wan Po Rd – Workfront 2	 Annulus grouting and thrust block casting was in progress. 	
Portion J of the Project Site	Wan Po Rd – Workfront 3	 Trial pit completed. Excavation and ELS works for pipe trench and IT chamber. 	
	Wan Po Rd – Pit A	Hole drilling and grout tube installation for grouting works were in progress.	



Location	Location	Works Conducted in the reporting month
	Wan Po Rd – Pit B	No progress due to underground water ingress problem.
	Wan Po Rd – Pit C	No progress due to underground water ingress problem.
	Landfill Stage 1 – Area A	Trench excavation and pipe laying.
	Landfill Stage 1 – Area B	Casting pipe concrete surround.
	Cycle Track – Workfront 1	Trench excavation and pipe laying.
	Cycle Track – Workfront 2	Trench excavation and pipe laying.
	Velodrome – Pit L	 Inspection pit was in progress.
	Velodrome – Pit M	ELS for trenchless working pit was in progress.
	Velodrome – Pit N	ELS for trenchless working pit was in progress.
	Velodrome – Pit O	Grouting works in progress.
	Velodrome – Pit P	ELS for trenchless working pit was in progress.
	Inspection Pit – Mau Wu Tsui Village	N/A

- A6. The major environmental impacts brought by the above construction works include:
 - Construction dust and noise generation saw cutting of concrete surface, mainlaying of pipes, sheet pilling, excavation works and installation works
 - Waste generation from the construction activities
- A7. The key environmental mitigation measures implemented for the Project in this reporting period associated with the above construction works include:
 - Dust suppression by regular wetting and water spraying for trial pits works and mainlaying of pipes and saw cutting of the concrete surfaces
 - Reduction of noise from equipment and machinery on-site
 - Sorting and storage of general refuse and construction waste

Summary of Exceedance & Investigation & Follow-up

A8. No noise monitoring was conducted in the reporting month due to the overly distant monitoring station from the works location. No project-related exceedance of the Action Level was recorded during the reporting period.

Complaint Handling and Prosecution

A9. No project-related environmental complaint was received during the reporting period.



A10. Neither notifications of summons nor prosecution was received for the Project.

Reporting Change

A11. There were no changes reported that may affect the on-going EM&A programme.

Summary of Upcoming Key Issues and Key Mitigation Measures

A12. Key works in October 2020 (the next reporting month) for the Project will include the followings:

	T	7
Location	Location	Forecast Works for October 2020
Portion H of the	TKO 137 Fill Bank Desalination Plant & SENTX area	 Preparation works and hydrostatic pressure testing for completed MS1200 pipeline section. Remaining valve chambers and thrust block casting of NS250 pipeline will be continued.
Project Site	TKO 137 Pit A	Pipe pile and related grouting works prior pit excavation will be completed.
	TKO 137 Pit B	Grouting for pipe pile will be completed.ELS excavation will be continued.
	TKO 137 Pit C	N/A
	Wan Po Rd – Workfront 1	Trench excavation and pipe laying will be continued.
	Wan Po Rd – Workfront 2	 Pipe mainlaying works will be continued. Road reinstatement and TTA shifting to next stage will be continued.
Portion J of the	Wan Po Rd – Workfront 3	 Excavation and ELS works for pipe trench and IT chamber will be continued. Pipe mainlaying and construction of base slab with kicker for IT chamber will be continued.
Project Site	Wan Po Rd – Pit A	Grouting works will be completed.
	Wan Po Rd – Pit B	Drill hole and grout tube installation for grouting works will be completed.
	Wan Po Rd – Pit C	Pit construction works will be completed.
	Landfill Stage 1 – Area A	Trench excavation and pipe mainlaying works will be continued.
	Landfill Stage 1 – Area B	Trench excavation and pipe mainlaying works will be continued.
	Cycle Track – Workfront 1	 Trench excavation and pipe mainlaying works will be continued.



Location	Location	Forecast Works for October 2020	
	Cycle Track – Workfront 2	Trench excavation and pipe mainlaying works will be continued.	
	Velodrome – Pit L	ELS works for trenchless working pit will be continued.	
	Velodrome – Pit M	ELS works for pit M will be continued.	
	Velodrome – Pit N	ELS works will be completed.	
	Velodrome – Pit O	Grouting will be completed and ELS works will be resumed.	
	Velodrome – Pit P	ELS works will be continued	
	Inspection Pit – Mau Wu Tsui Village	Inspection pit will be completed.	

- A13. The major environmental impacts brought by the above construction works will include:
 - Construction dust and noise generation from inspection pit excavation works, pipes mainlaying, grouting and open-trench works
 - Waste generation from construction activities
- A14. The key environmental mitigation measures for the Project in the coming reporting period associated with the above construction works will include:
 - Dust suppression by regular wetting and water spraying for inspection pit excavation works, pipes mainlaying, grouting, sheet pile driving and open-trench works
 - Reduction of noise from equipment and machinery on-site
 - Sorting and storage of general refuse and construction waste



1. BASIC PROJECT INFORMATION

- 1.1 Background
- 1.1.1 The proposed Desalination Plant at Tseung Kwan O (DPTKO) will produce potable water with an initial capacity of 135 million liters per day (MLD), expandable to an ultimate capacity of 270 MLD in the future to provide a secure and alternative fresh water resource complying with the World Health Organization (WHO) standards. The plant will adopt the Seawater Reverse Osmosis (SWRO) technology, which dominates the market due to its reliability and progressive reduction in cost as the technology advances.
- 1.1.2 Pursuant to the Environmental Impact Assessment Ordinance (EIAO), the Director of Environmental Protection granted the Variation of Environmental Permit (No. EP-503/2015/A) to Water Supplies Department (WSD) for the Project on 26 January 2018.
- 1.1.3 The scope of the Contract may be considered in brief, to consist of the laying of about 10km long 1200mm diameter fresh water mains and the associated works along the alignment of the Project as shown with the overall view in **Appendix B**.
- 1.2 The Reporting Scope
- 1.2.1 This is the 26th Monthly EM&A Report for the Project which summarizes the key findings of the EM&A programme during the reporting period from 1 September 2020 to 30 September 2020.
- 1.3 Project Organization
- 1.3.1 The Project Organization structure for Construction Phase is presented in **Figure 1.1**.



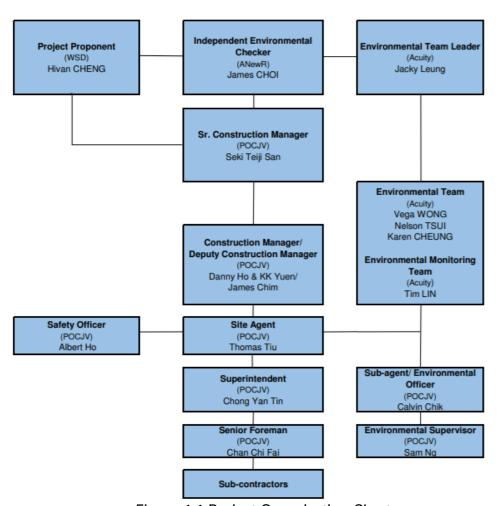


Figure 1.1 Project Organization Chart

1.3.2 Contact details of the key personnel are presented in **Table 1.1** below:

Party	Position	Name	Telephone no.	
Penta-Ocean - Concentric Joint Venture	Environmental Officer	Calvin Chik	9863 5630	
Acuity Sustainability Consulting Limited	Environmental Team Leader	Jacky Leung	2698 6833	
ANewR Consulting Limited	Independent Environmental Checker	James Choi	2618 2831	



- 1.4 Summary of Construction Works
- 1.4.1 Details of the major construction works undertaken in this reporting period are shown in Table 1.2 and the construction works locations are shown in Appendix B. The construction programme is presented in Appendix A.

Table 1.2 Summary of the Construction Works Undertaken during the Reporting Month

Progress of work activities (Completed)			
Location	Location	Works Conducted in the reporting month	
Portion H of the Project Site	TKO 137 Fill Bank Desalination Plant & SENTX area	 Concrete end block casting for MS1200 pipe end at the proposed desalination plant location. Pipe laying and gate valve installation of the remaining NS250 pipeline. 	
	TKO 137 Pit B	ELS pipe pile.	
	Wan Po Rd – Workfront 1	Pipe trench excavation.	
Portion J of the Project Site	Wan Po Rd – Workfront 3	 Trial pit completed. Excavation and ELS works for pipe trench and IT chamber. 	
	Landfill Stage 1 – Area A	Trench excavation and pipe laying.	
	Landfill Stage 1 – Area B	Casting pipe concrete surround.	

Progress of work activities (In Progress)				
Location	Location	Works Conducted in the reporting month		
Portion H of the	TKO 137 Pit A	Pipe pile for ELS for trenchless receiving pit was in progress.		
Project Site	TKO 137 Pit B	Related grouting works.		
	Wan Po Rd – Workfront 2	Annulus grouting and thrust block casting was in progress.		
	Wan Po Rd – Pit A	Hole drilling and grout tube installation for grouting works were in progress.		
	Cycle Track – Workfront 1	Trench excavation and pipe laying.		
Portion J of the	Cycle Track – Workfront 2	Trench excavation and pipe laying.		
Project Site	Velodrome – Pit L	 Inspection pit was in progress. 		
	Velodrome – Pit M	ELS for trenchless working pit was in progress.		
	Velodrome – Pit N	ELS for trenchless working pit was in progress.		
	Velodrome – Pit O	Grouting works were in progress.		
	Velodrome – Pit P	ELS for trenchless working pit was in progress.		



- 1.5 Summary of Environmental Status
- 1.5.1 A summary of the valid permits, licences, and or notifications on environmental protection for this Project is presented in **Table 1.3**.

Table 1.3 Summary of the Status of Valid Environmental Licence, Notification, Permit and Documentations

Permit/ Licences/ Notification	Reference	Validity Period	Remarks
Variation of Environmental Permit	EP no.: EP-503/2015/A	Throughout the Contract	-
Notification of Construction Works under the Air Pollution Control (Construction Dust) Regulation (Form NA)	Ref no.: 423775	Throughout the Contract	-
Chemical Waste Producer Registration	WPN: 5213-839-P3287-01	Throughout the Contract	-
Billing Account for Disposal of Construction Waste	A/C no.: 7029491	Throughout the Contract	-
Water Discharge Licence	WT00032336-2018	Until 31 Dec 2023	-
Construction Noise Permit	GW-RE0563-20	Until 28 Sep 2020	-
Construction Noise Permit	GW-RE0846-20	Until 31 Mar 2021	-
Construction Noise Permit (Hong Kong Velodrome)	GW-RE0364-20	Until 17 Nov 2020	-

1.5.2 The status for all environmental aspects is presented **Table 1.4**.

Table 1.4 Summary of Status for Key Environmental Aspects under the EM&A Manual

Parameters	Status		
	Noise		
Baseline Monitoring	The baseline noise monitoring result has been reported in Baseline Monitoring Report and submitted to EPD under VEP Condition 3.4.		
Impact Monitoring	On-going On-going		
	Waste Management		
Mitigation Measures in Waste Monitoring Plan On-going			
Landfill Gas			
Impact Monitoring	On-going On-going		
Environmental Audit			
Site Inspection	On-going On-going		

- 1.5.3 Other than the EM&A works by ET, regular environmental management meetings were conducted in order to enhance environmental awareness and closely monitor the environmental performance of the contractors.
- 1.5.4 The EM&A programme has been implemented in accordance with the recommendations presented in the approved EIA Report and the EM&A Manual. A summary of implementation status of the environmental



mitigation measures for the construction phase of the Project during the reporting period is provided in **Appendix C**.

2. Noise Monitoring

- 2.1 Monitoring Requirements
- 2.1.1 To ensure no adverse noise impact, noise monitoring is recommended to be carried out within 300m radius from the nearby noise sensitive receivers (NSRs), during construction phase. The NSRs selected as monitoring station are (i) NSR4 Creative Secondary School, (ii) NSR24 PLK Laws Foundation College, and (iii) NSR31 School of Continuing and Professional Studies CUHK respectively.
- 2.1.2 In accordance with the EM&A Manual, baseline noise level at the noise monitoring stations were established as presented in the Baseline Monitoring Report. Impact noise monitoring will be conducted once per week in the form of 30-minute measurements Leq, L10 and L90 levels recorded at each monitoring station between 0700 and 1900 on normal weekdays.
- 2.1.3 Referring to EM&A manual Section 4.1.2, the impact noise monitoring should be carried out at all the designated monitoring stations when there are project-related construction activities undertaken within a radius of 300m from the monitoring stations.
- 2.1.4 No impact monitoring for noise impact was conducted in the reporting month due to the overly distant monitoring station from the works location, where they were farther than 1 km from the closet monitoring station NSR4 to the works location.
- 2.2 Noise Monitoring Parameters, Time, Frequency
- 2.2.1 Impact noise monitoring will be conducted weekly in the reporting period between 0700-1900 on normal weekdays. No construction works were carried out during 1900-0700 in all days or any time on Sundays or general holidays during the reporting period.
- 2.2.2 Construction noise level measured in terms of the A-weighted equivalent continuous sound pressure level (LAeq). Leq 30min was used as the monitoring parameter for the time period between 0700 and 1900 on normal weekdays. Table 2.1 summarizes the monitoring parameters, frequency and duration of the impact noise monitoring. The monitoring schedule is provided in Appendix D.



Table 2.1 Noise Monitoring Parameters, Time, Frequency and Duration

Time	Frequency	Duration	Parameters
Daytime: 0700-1900	Once per week	Continuously in L _{eq 5min} /L _{eq 30min} (average of 6 consecutive L _{eq} _{5min})	L _{eq} , L ₁₀ & L ₉₀

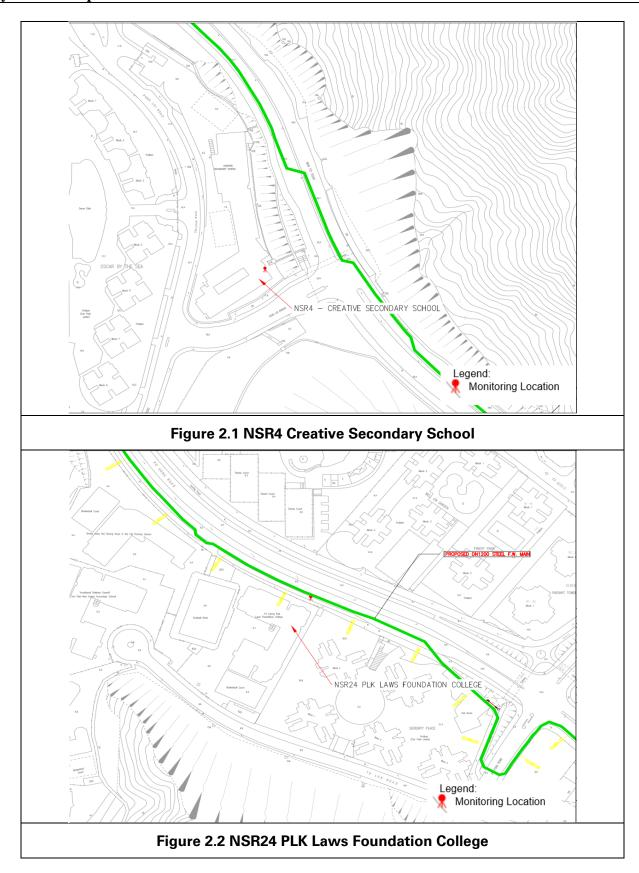
- 2.3 Noise Monitoring Locations
- 2.3.1 The monitoring locations should normally be made at a point 1m from the exterior of the NSRs building façade and be at a position 1.2m above the ground. A correction of +3dB(A) should be made to the free-field measurements.
- 2.3.2 According to the environmental findings detailed in the EIA report and Baseline Monitoring Report, the designated locations for the construction noise monitoring are listed in **Table 2.2** below.

Table 2.2 Noise Monitoring Location

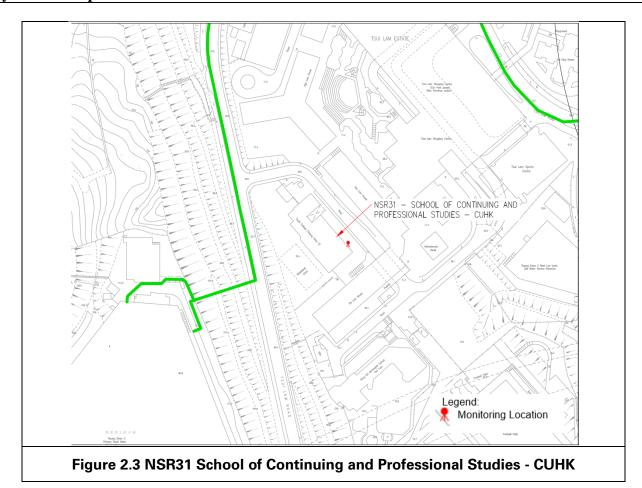
NSR ID	Noise Sensitive Receivers	Monitoring Location	Position
NSR 4	Creative Secondary School	Roof Floor	1 m from facade
NSR 24	PLK Laws Foundation College	Pedestrian Road on Ground Floor	Free-field
NSR 31	School of Continuing and Professional Studies - CUHK	Roof Floor	1 m from facade

2.3.3 Three noise monitoring locations for impact monitoring at the nearby sensitive receivers are shown in **Figure 2.1-2.3**.









2.4 Impact Monitoring Methodology

- 2.4.1 Integrated sound level meter shall be used for the noise monitoring. The meter shall be in compliance with the International Electrotechnical Commission Publications 651: 1979 (Type 1) and 804: 1985 (Type 1) specifications. Immediately prior to and following each noise measurement the accuracy of the sound level meter shall be checked using an acoustic calibrator generating a known sound pressure level at a known frequency. Measurements may be accepted as valid only if the calibration level before and after the noise measurements agree to within 1.0 dB(A). Calibration certificates of the instruments used are presented in Appendix E. Appendix E is intentionally left blank since no impact monitoring equipment was used in the reporting month.
- 2.4.2 Noise measurements shall not be made in the presence of fog, rain, wind with a steady speed exceeding 5 m/s or wind with gusts exceeding 10 m/s. The wind speed shall be checked with a portable wind speed meter capable of measuring the wind speed in m/s.



Table 2.3 Impact Noise Monitoring Equipment

Equipment	Brand and Model	Detection Limit
Sound Level Meter	Nti XL2	30-130 dB(A)
Sound Level Meter Calibrator	Rion NC-74	Nil
Pocket Wind Meter Anemometer	Kestrel 1000 Wind Meter	Nil

2.5 Action and Limit Levels

2.5.1 The Action/Limit Levels are in line with the criteria of Practice Note for Professional Persons (ProPECC PN 2/93) "Noise from Construction Activities – Non-statutory Controls" and Technical Memorandum on Environmental Impact Assessment Process issued by HKSAR Environmental Protection Department ["EPD"] under the Environmental Impact Assessment Ordinance, Cap 499, S.16 are presented in **Table 2.4**.

Table 2.4 Action and Limit Levels for Noise

Time Period	Action	Limit (dB(A))	
0700-1900 on normal weekdays	When one documented complaint is received from any one of the noise sensitive receivers	 70 dB(A) for school and 65 dB(A) during examination period 	
Notes: (a) Limits specified in the GW-TM and IND-TM for construction and operation noise, respectively.			

- 2.5.2 If exceedances were found during noise monitoring, the actions in accordance with the Event and Action Plan shall be carried out according to **Appendix F**.
- 2.6 Monitoring Results and Observations
- 2.6.1 Referring to EM&A manual Section 4.1.2, no impact monitoring for noise impact was conducted in the reporting period.
- 2.6.2 Detailed monitoring results are presented in **Appendix G**. **Appendix G** is intentionally left blank since there is no impact monitoring for noise impact in the reporting month.



3. WASTE MANAGEMENT

3.1 The waste generated from this Project includes inert construction and demolition (C&D) materials, and non-inert C&D materials. Non-inert C&D materials are made up of general refuse, vegetative wastes and recyclable wastes such as plastics and paper/cardboard packaging waste. Steel materials generated from the project are also grouped into non-inert C&D materials as the materials were not disposed of with other inert C&D materials. With reference to relevant handling records and trip tickets of this Project, the quantities of different types of waste generated in the reporting month are summarised in **Table 3.1**. Details of cumulative waste management data are presented as a waste flow table in **Appendix H**.

Table 3.1 Quantities of waste generated from the Project

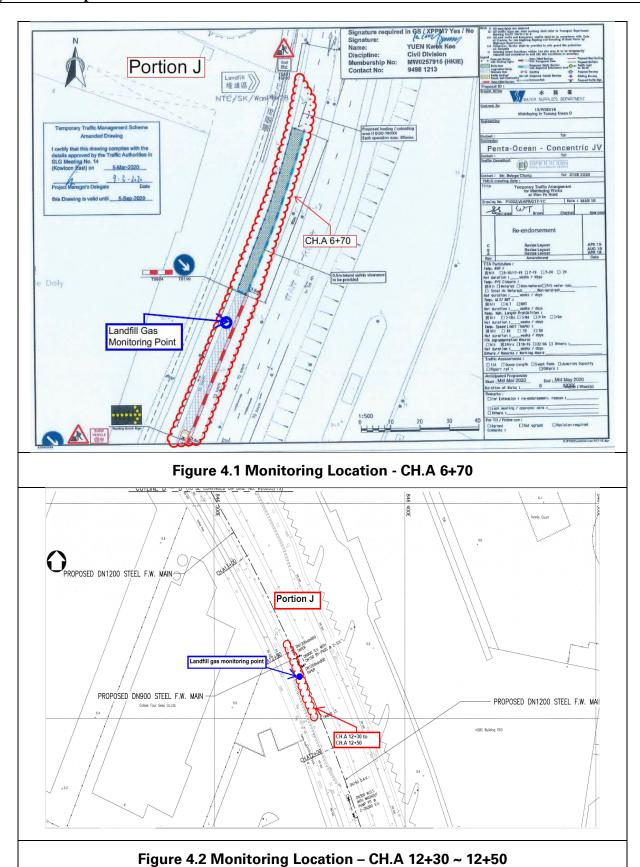
	Quantity					
			No	n-inert C&D Mater	ials	
Reporting period	Inert C&D Materials (in '000m3)	Chemical Waste (in '000kg)	aste Others, e.g. Recycled materi 000kg) General Refuse		l materials	
			disposed at Landfill (in '000m3)	Paper/card board (in '000kg)	Plastics (in '000kg)	Metals (in '000kg)
September-20	1.423	0.000	0.003	0.045	0.000	0.000



4. LANDFILL GAS MONITORING

- 4.1 Monitoring Requirement
- 4.1.1 In accordance with Section 11 of the EM&A Manual, monitoring of landfill gas is required for construction works within the 250m Consultation Zone. Part of the desalination plant and the indicative area of natural slope mitigation works fall within the SENT Landfill Extension Consultation Zone; and part of the 1,200 mm diameter fresh water mains along Wan Po Road falls within the SENT Landfill and SENT Landfill Extension Consultation Zones, TKO Stage II/III Restored Landfill and TKO Stage I Restored Landfill Consultation Zones.
- 4.2 Monitoring Location
- 4.2.1 Monitoring of oxygen, methane, carbon dioxide and barometric pressure was performed for excavations at 1m depth or more within the consultation Zone. In this reporting period, 618 times of monitoring was recorded.
- 4.2.2 During construction of works within the consultation zones, excavations of 1m depth or more was monitored:
 - At the ground surface before excavation commences;
 - Immediately before any worker enters the excavation;
 - At the beginning of each working day for the entire period the excavation remains open; and
 - Periodically through the working day whilst workers are in the excavation.
- 4.2.3 For excavations between 300mm and 1m deep, measurements should be carried out:
 - Directly after the excavation has been completed; and
 - Periodically whilst the excavation remains open.
- 4.2.4 The area required to be monitored for landfill gas in the reporting period are shown in **Figure 4.1** to **Figure 4.15**.







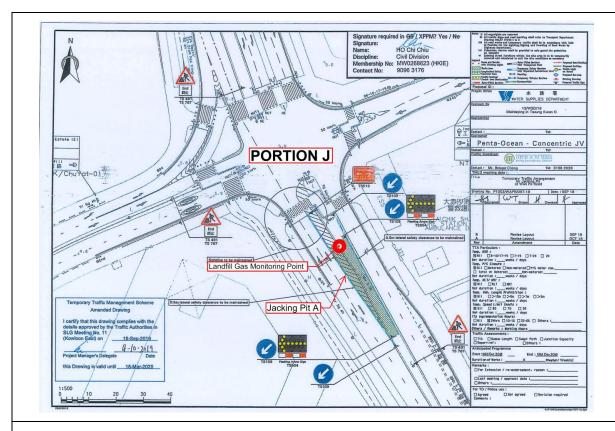


Figure 4.3 Monitoring Location – CH.A 13+50 ~ 14+00 (Pit A)

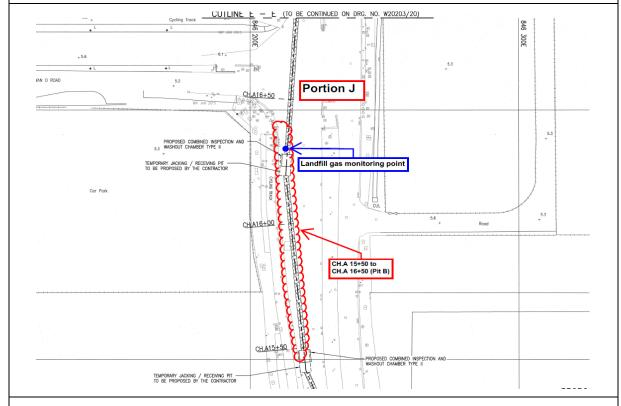
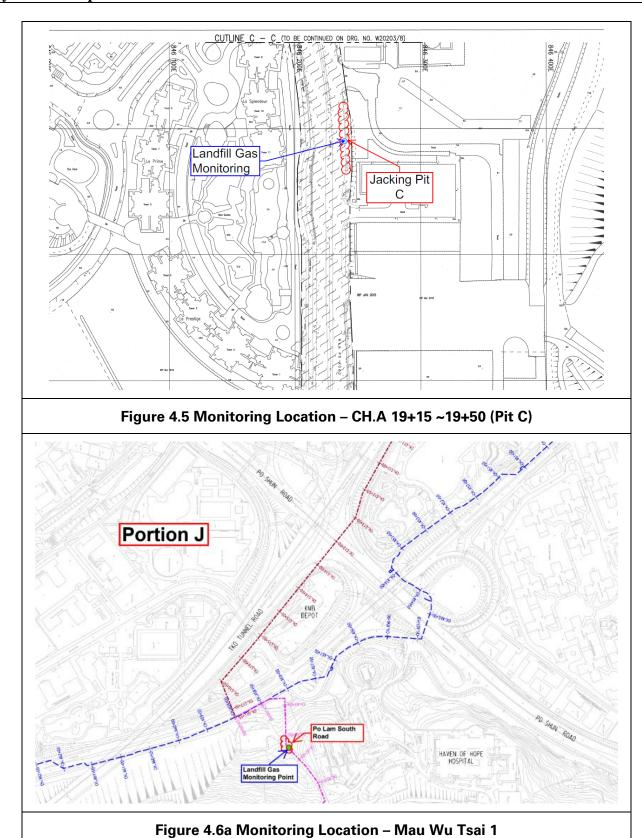


Figure 4.4 Monitoring Location – CH.A 15+50 ~16+50 (Jacking Pit B)







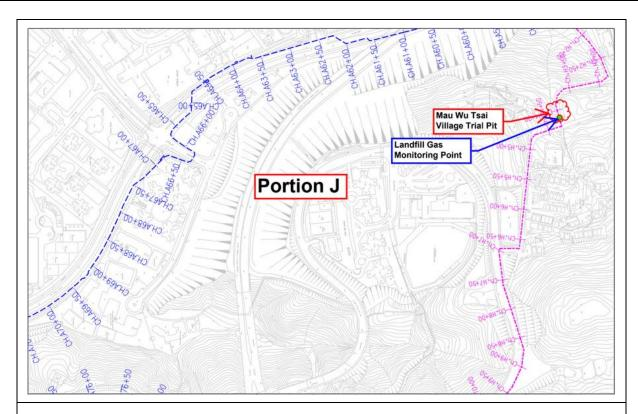


Figure 4.6b Monitoring Location – Mau Wu Tsai 2

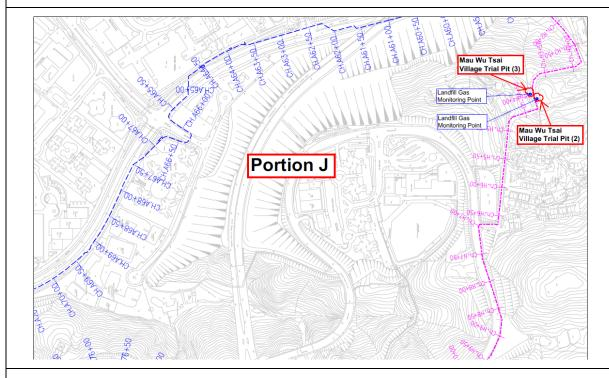


Figure 4.6c Monitoring Location – Mau Wu Tsai 3



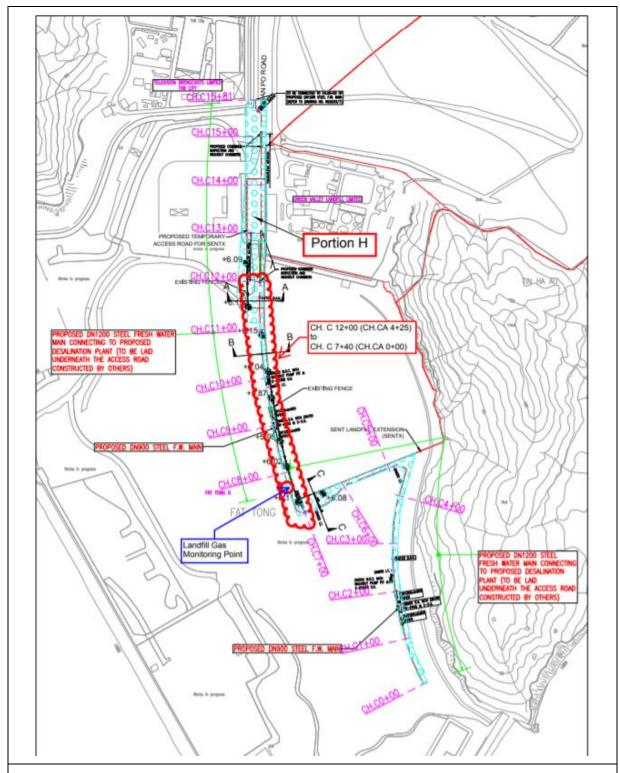


Figure 4.7 Monitoring Location -CH.CA 0+00 to CH.CA 04+25 (CH.C 7+40 ~ 12+00)



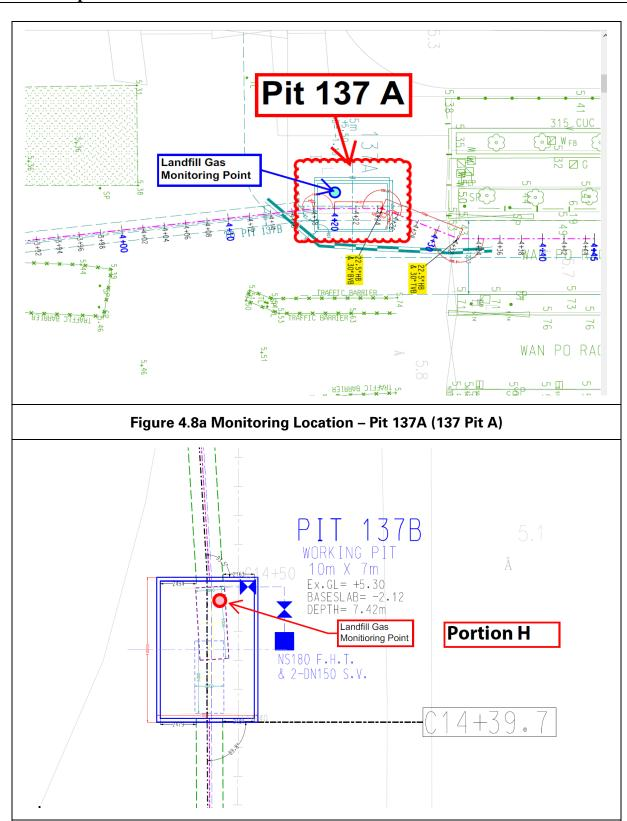


Figure 4.8b Monitoring Location – Pit 137B (137 Pit B)



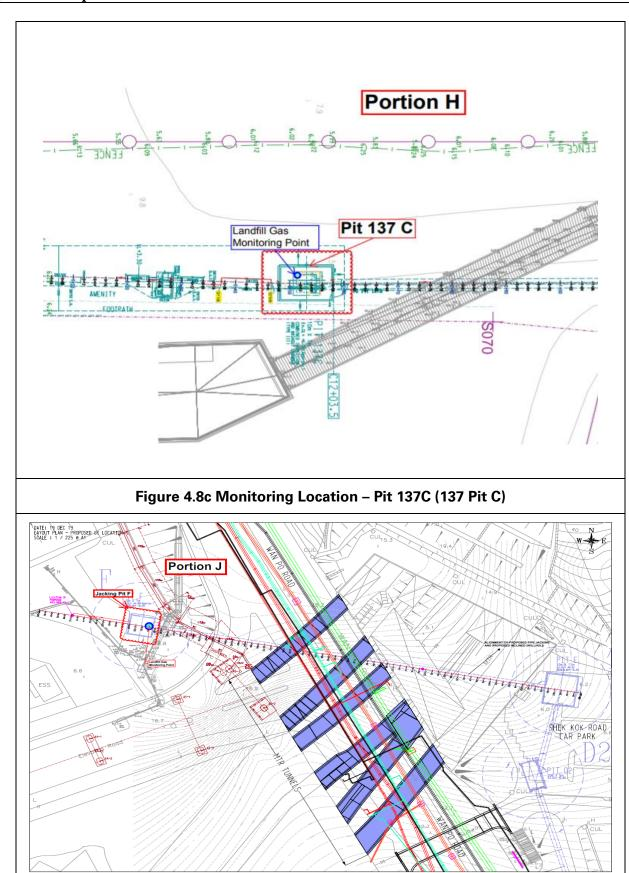


Figure 4.9 Monitoring Location - Jacking Pit F



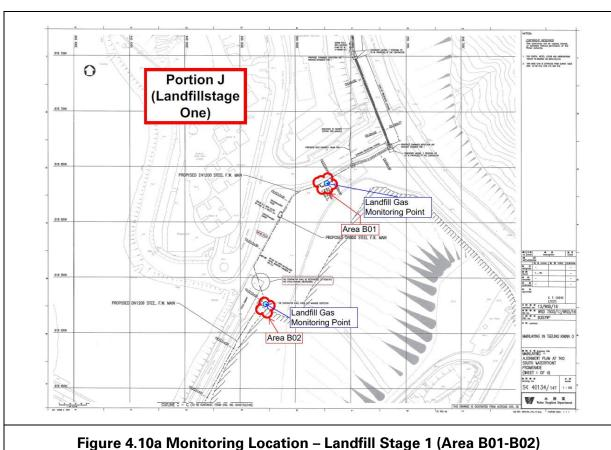


Figure 4.10a Monitoring Location – Landfill Stage 1 (Area B01-B02)

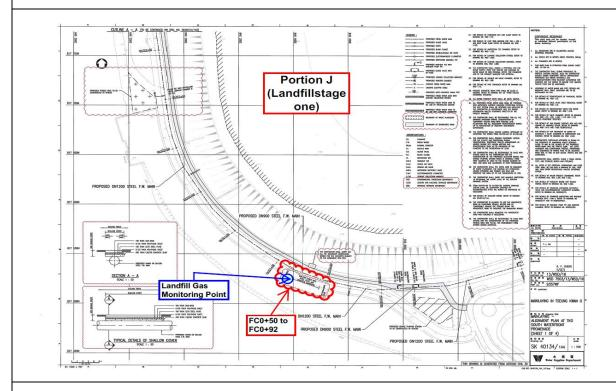
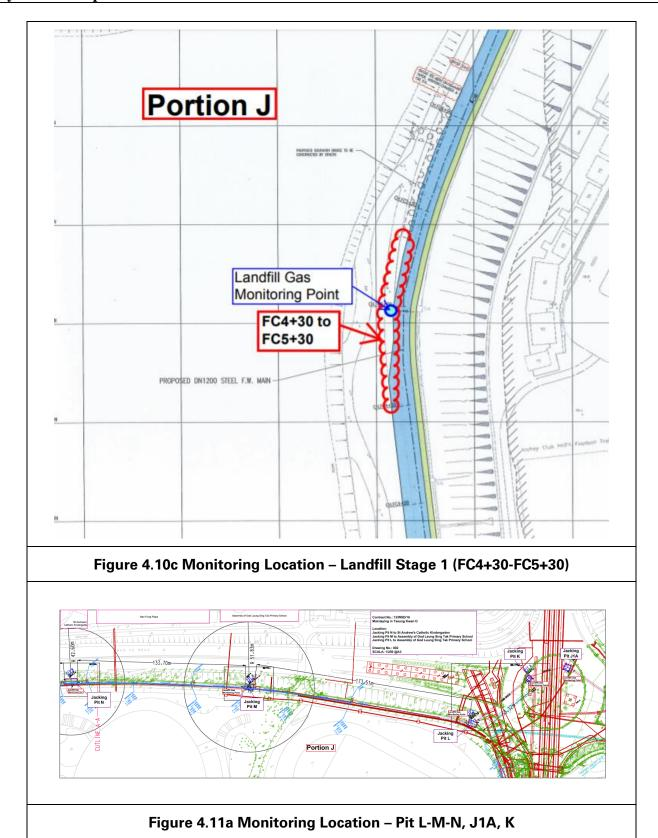


Figure 4.10b Monitoring Location – Landfill Stage 1 (FC0+50-FC0+92)







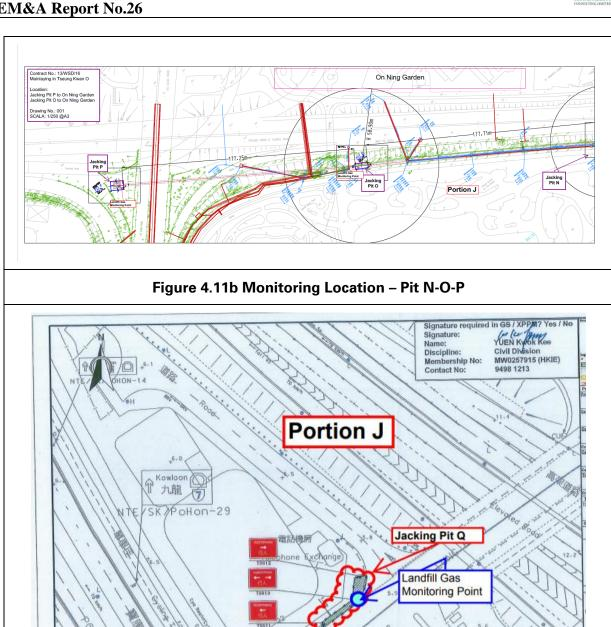


Figure 4.11c Monitoring Location – Pit Q



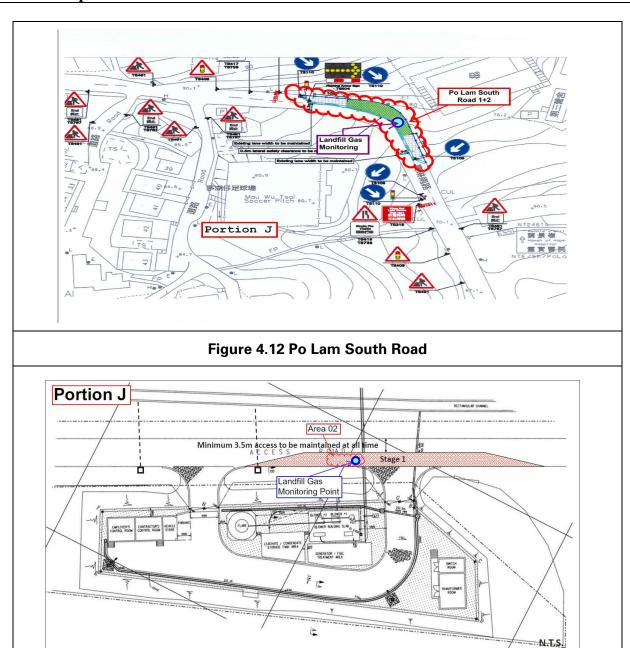
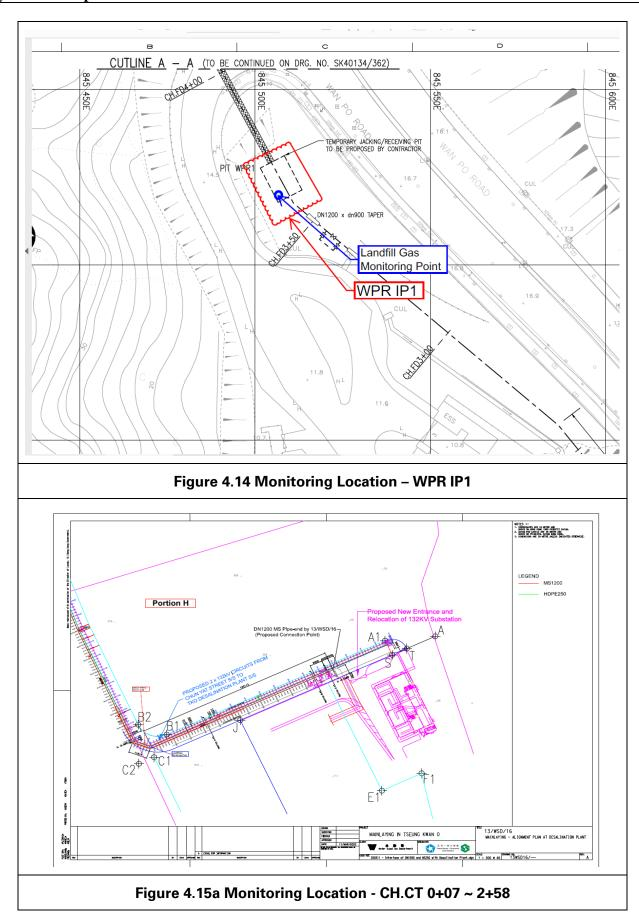
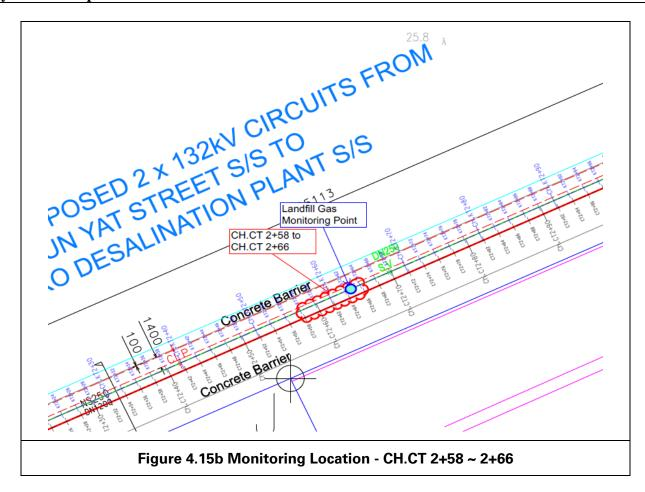


Figure 4.13 Monitoring Location – Area A02









- 4.3 Monitoring Parameters
- 4.3.1 LFG monitoring was carried out to identify any migration between the landfill and the Project and to ensure the safety of the construction, operation and maintenance personnel working on-site, visitors and any other person within the Project area.
- 4.3.2 The following parameters were monitored:
 - Methane.
 - Oxygen.
 - Carbon Dioxide.
 - Barometric Pressure.
- 4.4 Action and Limit Level
- 4.4.1 Action and Limit Level are provided in **Table 4.1**.
 - Table 4.1 Action and Limit Level for Landfill Gas Monitoring Equipment



Parameters	Action Level	Limit Level
Oxygen (O2)	<19% O2	<19% O2
Methane (CH4)	>10% LEL	>80% LEL
Carbon Dioxide (CO2)	>0.5% CO2	>1.5% CO2

4.5 Monitoring Equipment

- 4.5.1 Landfill Gas monitoring was carried out using intrinsically-safe, portable multi-gas monitoring instruments. The gas monitoring equipment is:
 - Comply with the Landfill Gas Hazard Assessment Guidance Note as intrinsically safe;
 - Capable of continuous barometric pressure and gas pressure measurements;
 - Normally operate in diffusion mode unless required for spot sampling, when it should be capable of operating by means of an aspirator or pump;
 - Have low battery, fault and over range indication incorporated;
 - Store monitoring data, and shall be capable of being down-loaded directly;
 - Measure in the following ranges:

methane	0-100% Lower Explosion Limit (LEL) and 0- 100% v/v;
oxygen	0-25% v/v;
carbon dioxide	0-100% v/v; and
barometric pressure	mBar (absolute)

• alarm (both audibly and visually) in the event that the concentrations of the following are exceeded:

methane	>10% LEL;
oxygen	>0.5% by volume; and
carbon dioxide	<19% by volume
barometric pressure	mBar (absolute)



4.5.2 Monitoring Equipment used in the reporting period are summarised in **Table 4.2.** The Landfill Gas monitoring equipment calibration certificate is presented in **Appendix I.**

Table 4.2 Landfill Gas Monitoring Equipment

Equipment	Brand and Model	Calibration Expiry Date
Portable Gas Detector	QRAE III	27 July 2021

- 4.6 Monitoring Results
- 4.6.1 In the reporting period, construction works within the consultation zones, excavations of 1m depth or more was monitored. Landfill gas monitoring was carried out by the Registered Safety Officer by the Contractor at the excavation locations for 618 times. All the measured results were presented in **Appendix J** and within the Action and Limit Levels.



5. SUMMARY OF MONITORING EXCEEDANCE, COMPLAINTS, NOTIFICATION OF SUMMONS AND PROSECUTIONS

5.1 The Environmental Complaint Handling Procedure is shown in below **Figure 5.1**:

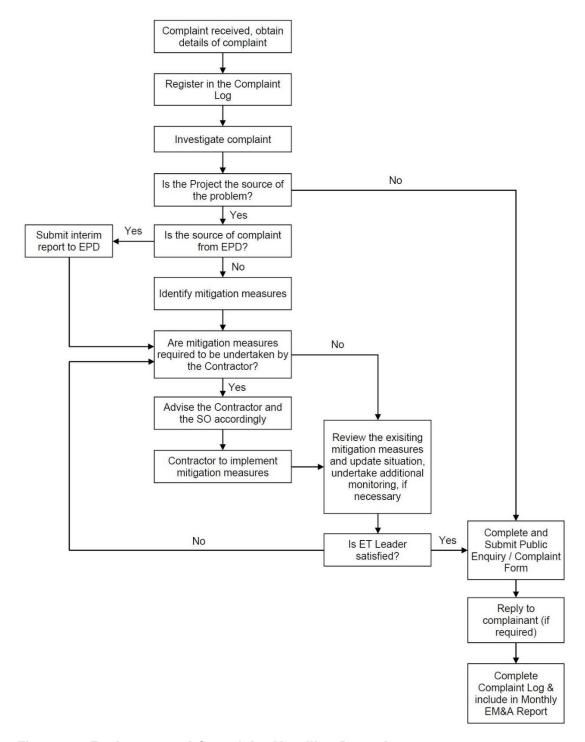


Figure 5.1 Environmental Complaint Handling Procedure



- 5.2 No noise monitoring was conducted during the reporting period since there are no project-related construction activities undertaken within a radius of 300m from the monitoring locations.
- 5.3 No project-related exceedance of the Action Level was recorded during the reporting period.
- 5.4 No notification of summons and prosecution was received in the reporting period.
- 5.5 Statistics on complaints and regulatory compliance are summarized in **Appendix K**.

6. EM&A SITE INSPECTION

6.1 Site inspections were carried out on a weekly basis to monitor the implementation of proper environmental pollution control and mitigation measures under the Contract. In the reporting period, site inspections were carried out on 3, 10, 17, 22 and 30 at the site portions list in **Table 6.1** below.

Table 6.1 Site Inspection Record

Date	Inspected Site Portion	Time
03 September 2020	Portion J	9:35am – 12:00pm
10 September 2020	Portion J and H	9:38am – 12:30pm
17 September 2020	Portion J	9:35am – 12:00pm
22 September 2020	Portion J	9:15am – 12:00pm
30 September 2020	Portion J and H	9:30am – 12:15pm

- 6.2 One joint site inspection with IEC was carried out on 22 September 2020.
- 6.3 Minor deficiencies were observed during weekly site inspection. Key observations during the site inspections are summarized in **Table 6.2**.

Table 6.2 Site Observations

Date	Environmental Observations Follow-up Status
03 September 2020	No major observations were observed on the reporting day.
10 September 2020	1. Chemical was not placed inside a drip tray at CH.FC4+70.
17 September 2020	 NRMM Label was not added on the NRMM at CHA2+14 to CHA2+66. Gully was not protected by a geo-textile at CHA6+64. NRMM label was added. Gully was fully protected by a geo-textile and sand bag.
22 September 2020	Muddy water was 1. Wastewater was treated observed at the discharge before discharge.



Date	Environmental Observations Follow-up Status
	point of the
	sedimentation tank at the
30 September 2020	 Dusty materials were observed directly next to the water barriers. It should be cleaned to prevent the escape of dusty materials from the construction site at 137 Pit A. Wastewater was observed not the sedimentation tank at 137 Pit A and CH.FC0+62. Gully was observed not protected by sandbags at 4 sides and geotextile was not added at CHA2+14-2+66. Dusty materials were observed at the site entrance/exit at CHA6+70. Dusty materials were cleaned to prevent the escape of dusty materials from the construction site at 137 Pit A. Wastewater was not discharged without sedimentation tank at 137 Pit A. Wastewater was directed to the sedimentation tank at 137 Pit A and CH.FC0+62. Gully was protected by sandbags and geotextile. Dusty materials were cleaned at the site entrance/exit at CHA6+70.

- 6.4 According to the EIA Study Report, Environmental Permit, contract documents and EM&A Manual, the mitigation measures detailed in the documents should be implemented as much as practical during the reporting period. An updated Implementation Status of Environmental Mitigation Measures (EMIS) is provided in **Appendix C**.
- 6.5 Site inspection proforma of the reporting period is provided in **Appendix L**.



7. FUTURE KEY ISSUES

7.1 Key works that will be anticipated in the next reporting period for the Project are shown in **Table 7.1**.

Table 7.1. Key works for the next reporting month

Location	Location	Forecast Works for October 2020
Portion H of the	TKO 137 Fill Bank Desalination Plant & SENTX area	 Preparation works and hydrostatic pressure testing for completed MS1200 pipeline section. Remaining valve chambers and thrust block casting of NS250 pipeline will be continued.
Project Site	TKO 137 Pit A	Pipe pile and related grouting works prior pit excavation will be completed.
	TKO 137 Pit B	Grouting for pipe pile will be completed.ELS excavation will be continued.
	TKO 137 Pit C	N/A
	Wan Po Rd – Workfront 1	Trench excavation and pipe laying will be continued.
	Wan Po Rd – Workfront 2	 Pipe mainlaying works will be continued. Road reinstatement and TTA shifting to next stage will be continued.
	Wan Po Rd – Workfront 3	 Excavation and ELS works for pipe trench and IT chamber will be continued. Pipe mainlaying and construction of base slab with kicker for IT chamber will be continued.
	Wan Po Rd – Pit A	 Grouting works will be completed.
Portion J of the	Wan Po Rd – Pit B	Drill hole and grout tube installation for grouting works will be completed.
Project Site	Wan Po Rd – Pit C	Pit construction works will be completed.
	Landfill Stage 1 – Area A	Trench excavation and pipe mainlaying works will be continued.
	Landfill Stage 1 – Area B	 Trench excavation and pipe mainlaying works will be continued.
	Cycle Track – Workfront 1	 Trench excavation and pipe mainlaying works will be continued.
	Cycle Track – Workfront 2	Trench excavation and pipe mainlaying works will be continued.
	Velodrome – Pit L	ELS works for trenchless working pit will be continued.
	Velodrome – Pit M	ELS works for pit M will be continued.
	Velodrome – Pit N	ELS works will be completed.



Location	Location	Forecast Works for October 2020
	Velodrome – Pit O	Grouting will be completed and ELS works will be resumed.
	Velodrome – Pit P	ELS works will be continued
	Inspection Pit – Mau Wu Tsui Village	Inspection pit will be completed.

- 7.2 The major environmental impacts brought by the above construction works will include:
 - Construction dust and noise generation from inspection pit excavation works, pipes mainlaying, grouting, sheet pile driving and open-trench works
 - Waste generation from construction activities
- 7.3 The key environmental mitigation measures for the Project in the coming reporting period associated with the above construction works will include:
 - Dust suppression by regular wetting and water spraying for inspection pit excavation works, pipes mainlaying, grouting, sheet pile driving and open-trench works
 - Reduction of noise from equipment and machinery on-site
 - Sorting and storage of general refuse and construction waste
- 7.4 The proactive environmental protection proforma for the next reporting month is listed in **Appendix M**.
- 7.5 Referring to EM&A Manual Section 4.1.2, the impact noise monitoring should be carried out at all the designated monitoring stations when there are project-related construction activities undertaken within a radius of 300m from the monitoring stations.
- 7.6 The tentative impact monitoring schedule for the next reporting month is attached in **Appendix N**.



8. CONCLUSION AND RECOMMENDATIONS

- 8.1 This is the 26th monthly Environmental Monitoring and Audit (EM&A) Report presenting the EM&A works undertaken during the period from 1 September 2020 to 30 September 2020, in accordance with the EM&A Manual and the requirement under EP-503/2015/A.
- 8.2 No noise monitoring was conducted in the reporting period due to the overly distant monitoring station from the works location.
- 8.3 No project-related exceedance of the Action Level was recorded during the reporting period.
- 8.4 Weekly environmental site inspection was conducted during the reporting period. Minor deficiencies were observed during site inspection and were rectified. The environmental performance of the project was therefore considered satisfactory.
- 8.5 According to the environmental site inspections performed in the reporting month, the contractor is reminded to pay attention on maintaining site tidiness, water treatment facilities, dust suppression mitigations and proper materials storage.
- 8.6 No environmental complaint was received in the reporting period.
- 8.7 No notification of summons or prosecution was received since the commencement of the Contract.
- 8.8 The ET will keep track on the construction works to confirm compliance of environmental requirements and the proper implementation of all necessary mitigation measures.



Appendix A

Construction Programme



13/WSD/16 - Mainlaying in Tseung Kwan O

Outline Construction Programme (As on 31 Aug 2018)

YEAR		LOCATION							2018					Т				201	9				Т				2	2020					Π				202	1			
MONTH	PJ-ID	ROAD	FROM	то	1	2 3	4	_	_	_	9	10	11 12	1	2 3	3 4	5		7 8	9	10	11 1	2 1	2	3	4		_	8	9	10 1	1 12	,	2	3 4	5			9	T ₁₀	11 12
	1015	Kortb			1		H	+	"	۳	ŕ	10	11.2	++		+		Ť	+ + •	ŕ	10	+	+	╫		Ť	+	+	Ť	Ť	10 1	1.2	Ĥ	_	+		Ť	+	Ť	+	1111
Section A (TKO137 to Wan Po Road)					\vdash		Н	\top	\top																												\vdash	\top	\top	\vdash	П
Section A1 (Open-trench)	-	Wan Po Road	0	362			П	T																		Т		Т											T	\Box	П
Section A2 (Pipe-Jacking)	Α	Wan Po Road	362	530	П		П	T		Т	П	П	\top	П	T	Т	П	П	\top	Т	П																П			Т	П
Section A3 (Open-trench)	-	Wan Po Road	530	1379	П		П	寸	\top	#																			П	П	Т		П	Т			П		T	Т	П
Section A4 (Pipe-Jacking)	В	Wan Po Road	1379	2268	П		П	T						П		Т							Т			Т														\Box	
Section A5 (Open-trench)	-	Wan Po Road	2268	4113	П		П	Т																													П			\Box	
					П		П	Т		Т		П	Т	П		Т	П	П			П		Т	П	П	T		Т	П	П	Т	Т	П	Т		П	П		Т	\Box	
Section B (Po Yap Road to Po Hong Road)					П		П	Т		Т																											П		Т	\Box	П
Section B1 (Pipe-Jacking)	С	Po Yap Road	4113	4200			П			Т		П	П	П		Т		П				Т	Т			П		П		П			П	П						\Box	
Section B2 (Open-trench)	-	Po Yap & Po Hong Rd	4200	5500	П		П	Т		Т																			П		Т		П			П	П			\Box	
Section B3 (Pipe-Jacking)	D1 & D2	Po Hong & Ling Hong Rd	5500	5600	П		П	Т		Т				П		Т					П		Т	П	П	T		Т	П				П			П				\Box	
Section B4 (Open-trench)	-	Ling Hong Road	5600	5799			П			Т								П								\top														\Box	
Section B5 (Pipe-Jacking)	Е	Po Hong Road	5799	5838			П			Т																		Т	П				П	Т						\Box	
Section B6 (Open-trench)	-	Po Hong Road	5838	6254	П		П	Т		Т															П	Т		Т	П				П	Т		П			Т	\Box	
Section B7 (Pipe-Jacking)	F	Po Hong Road	6254	6368										П				П																							
Section B8 (Open-trench)	-	Po Hong Road	6368	7250			П			П																										П					
					П		П	Т		Т		П	Т	П		Т		П	П	П	П		Т		П	Т		Т	П	П			П	Т		П	П				П
Section C (Po Lam Road to Tsui Lam to TKOFWPSR*)							П	Т		Т																														\Box	
Section C1 (Open-trench)	-	Po Lam Road	7250	7740			П																																	П	П
Section C2 (Pipe-Jacking)	G	Tsui Lam Road	7740	7770	П		П	T		Τ	Г		\top	П		T	П	П	$\neg \vdash$	Т	П		\top	П		T		T								Т	П			П	П
Section C3 (Open-trench)	-	Tsui Lam Road	7770	8300	\Box		П	\top		Т																														Г	\Box
Section C4 (Slope)	-	TKOFWPSR	8300	8376																																					
					П		П	Т		Τ	Π	П	Т	П		Τ	П	П		Τ	П		Т	\Box	П	T		Τ		П	Т	T	П	Т		Τ				\Box	

Commencement of works at CH.A 720 on 30 Aug 2018.

^{*}TKOFWPSR - Tseung Kwan O Fresh Water Primiary Service Reservoir

^{**}Remaining 1581m within TKO137 with site possession from Nov 2019



Appendix B

Overview of Mainlaying in Tseung Kwan O



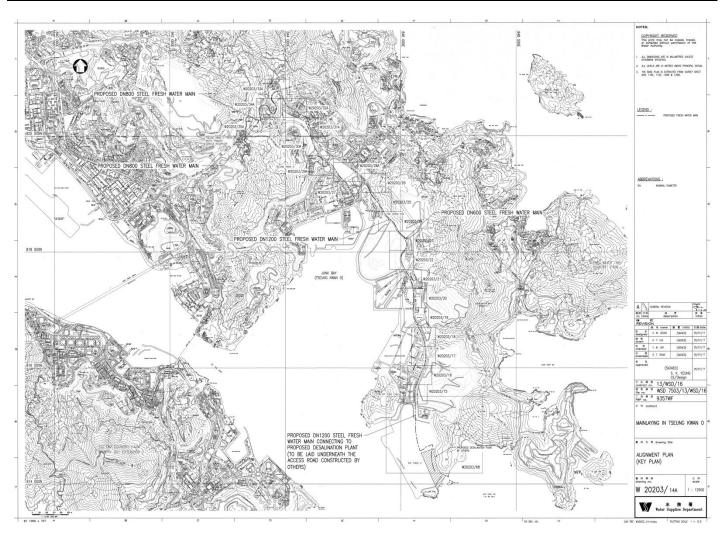


Figure B1. Overview of Mainlaying in TKO



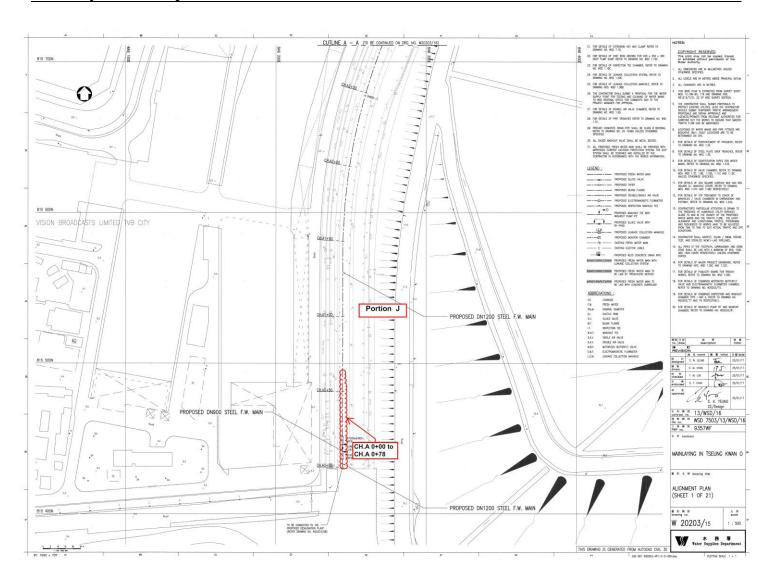


Figure B2. Location Plan for Portion J - CH.A 0+00 to CH.A 0+78



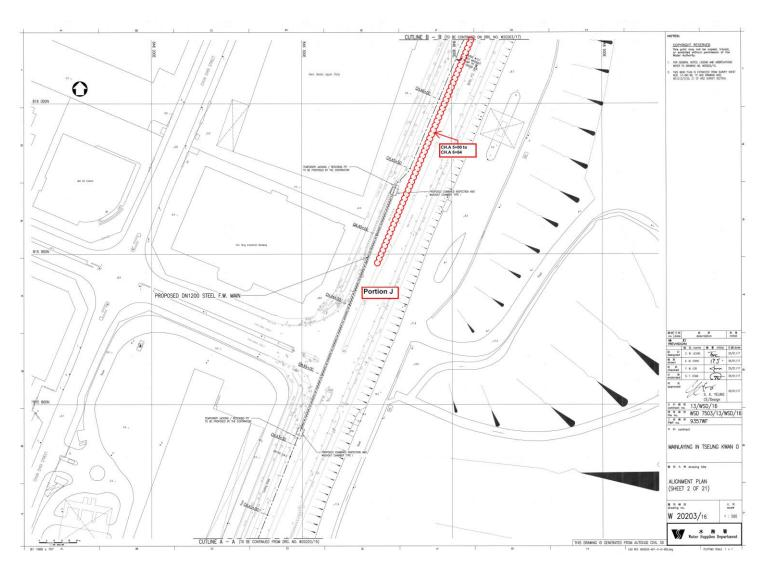
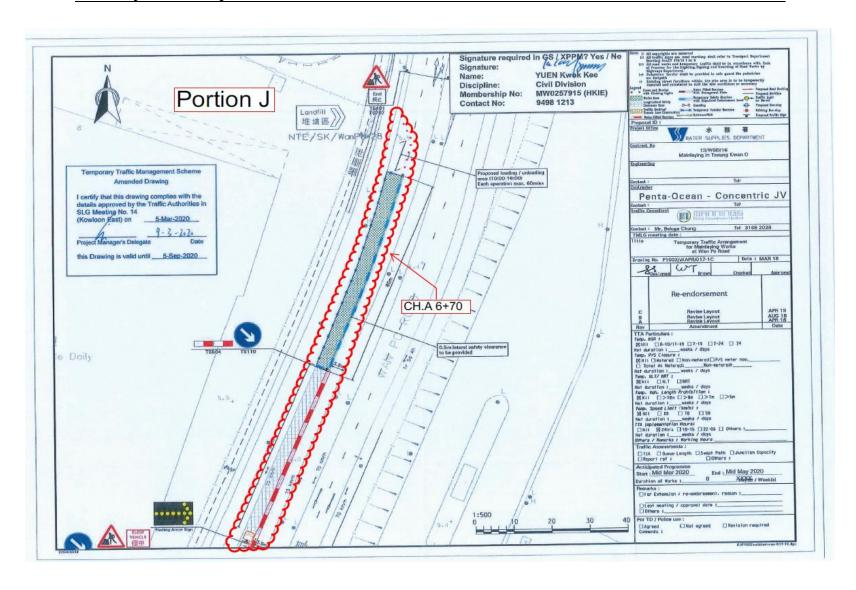


Figure B3a. Location Plan for Portion J - CH.A 5+00 to CH.A 6+64







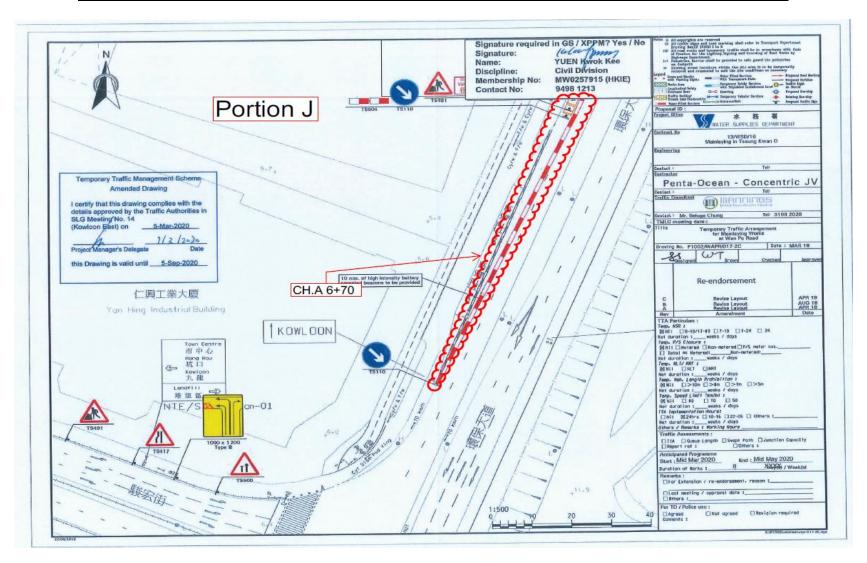


Figure B3b. Location Plan for Portion J - CH.A 6+70



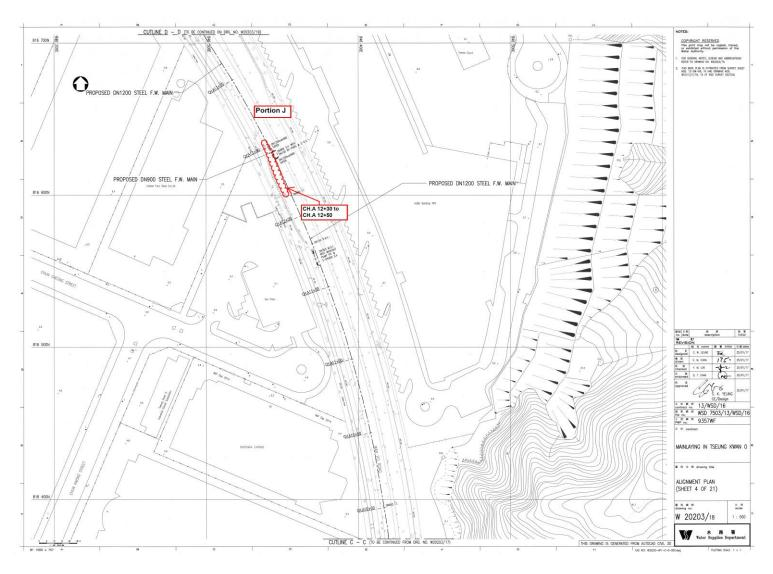


Figure B4. Location Plan for Portion J - CH.A 12+30 to CH.A 12+50



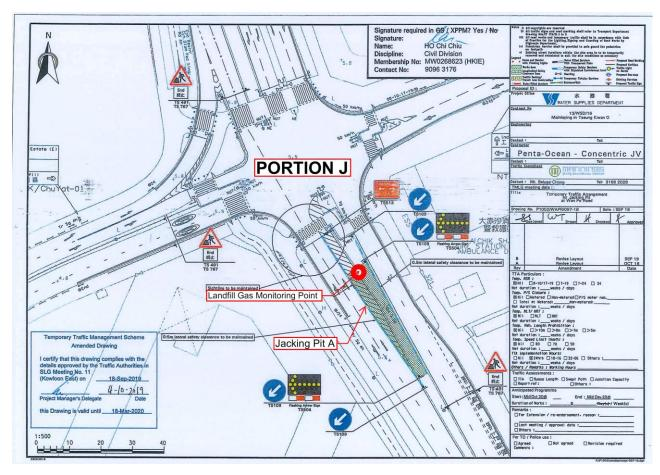


Figure B5. Location Plan for Portion J - CH. A13+50 to CH.A 14+00 (Pit A)



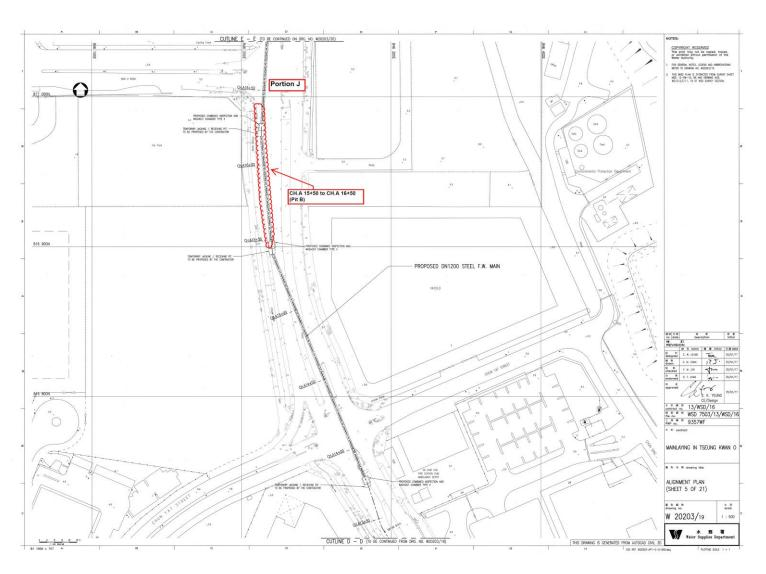


Figure B6. Location Plan for Portion J – CH. A15+50 to CH.A 16+50 (Pit B)





Figure B7. Location Plan for Portion J – CH.A 19+15 to CH.A 19+50 (Pit C)



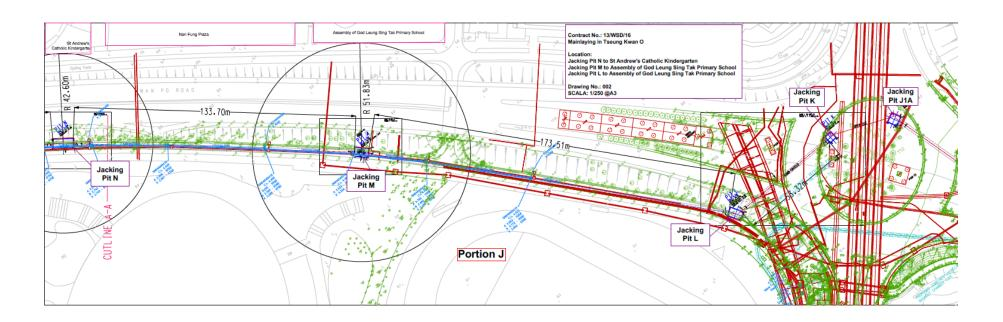


Figure B8a. Location Plan for Portion J - Pit L-M-N, K, J1A





Figure B8b. Location Plan for Portion J – Pit N-O-P



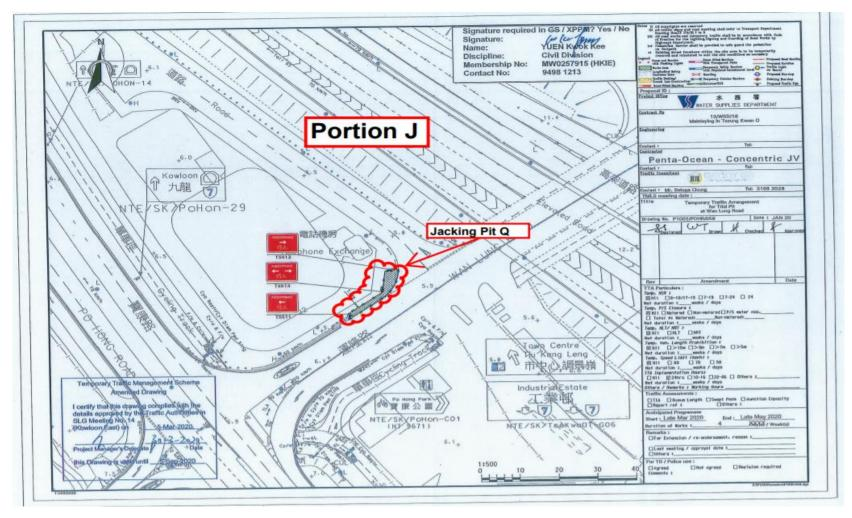


Figure B8c. Location Plan for Portion J – Pit Q



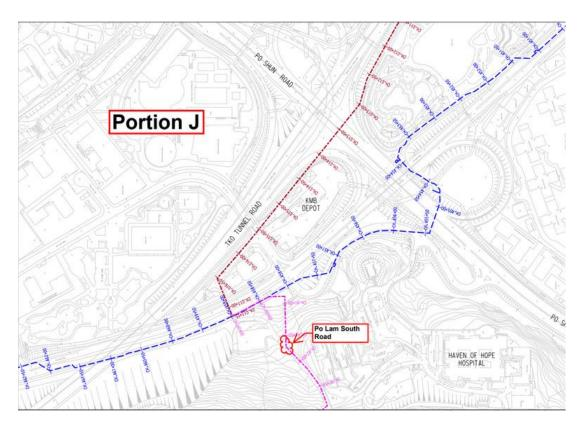


Figure B9a. Location Plan for Mau Wu Tsai 1

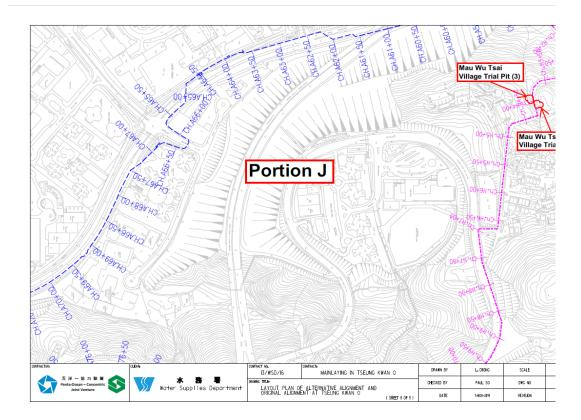


Figure B9b. Location Plan for Mau Wu Tsai 2 & 3



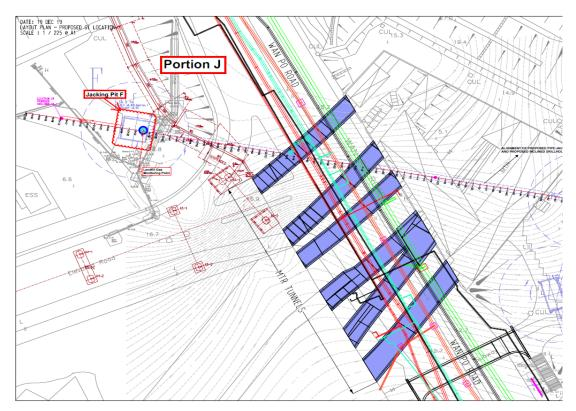


Figure B10. Location Plan for Jacking Pit F

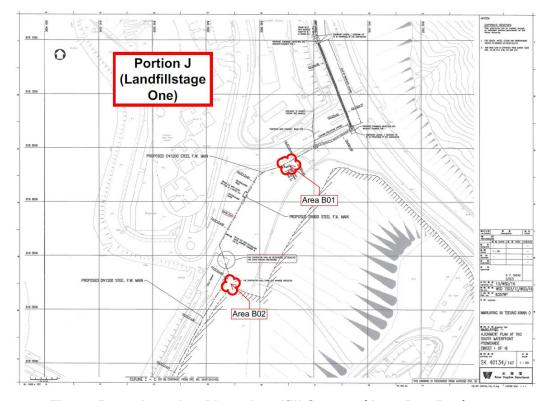


Figure B11a. Location Plan - Landfill Stage 1 (Area B01-B02)



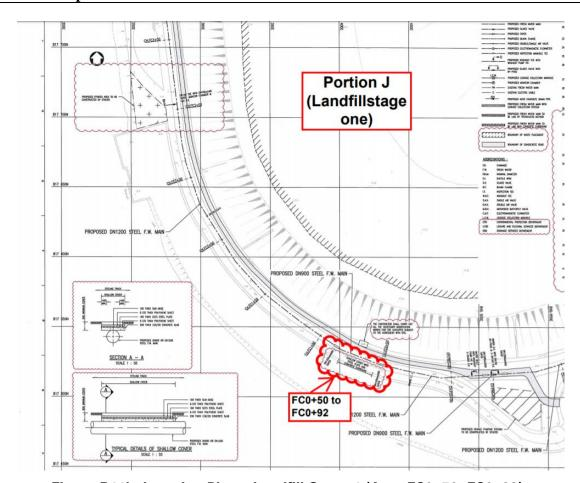


Figure B11b. Location Plan – Landfill Stage 1 (Area FC0+50 -FC0+92)

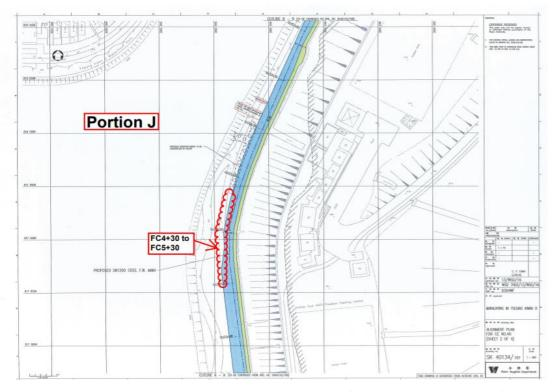


Figure B11c. Location Plan – Landfill Stage 1 (Area FC4+30 -FC5+30)





Figure B12. Monitoring Location - Po Lam South Road

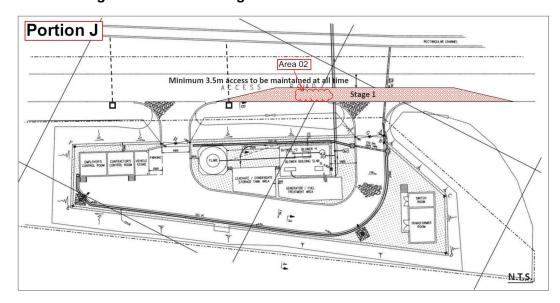


Figure B13. Monitoring Location – Area A02



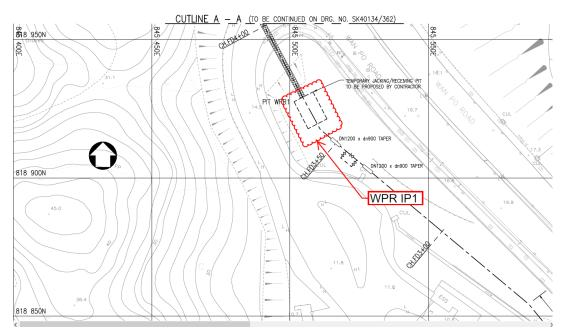


Figure B14. Location Plan for WPR IP1

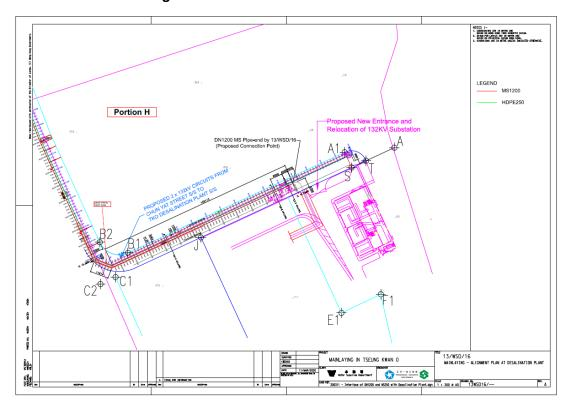


Figure B15a. Location Plan for CH.CT 0+07 - 2+58



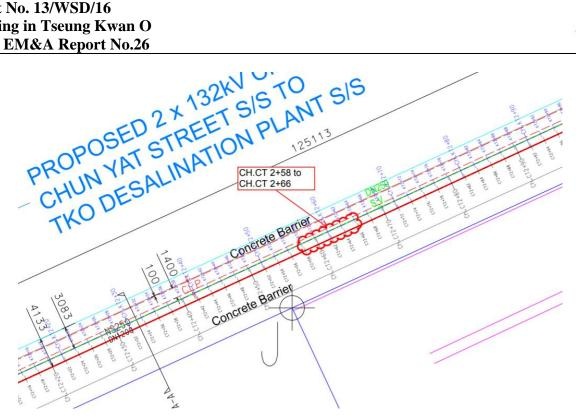


Figure B15b. Location Plan for CH.CT 2+58 - 2+66



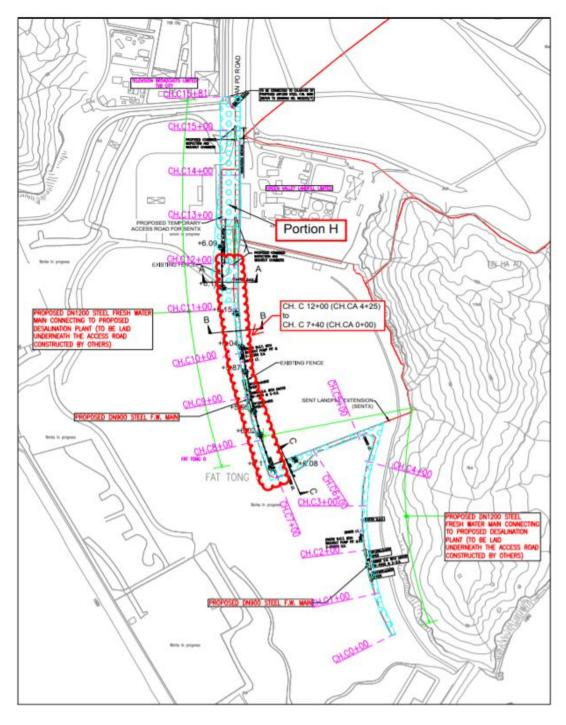


Figure B16. Location Plan for Portion H– CH.C 7+40~CH.C 12+00 (CH.CA 0+00 ~ CH.CA4+25)



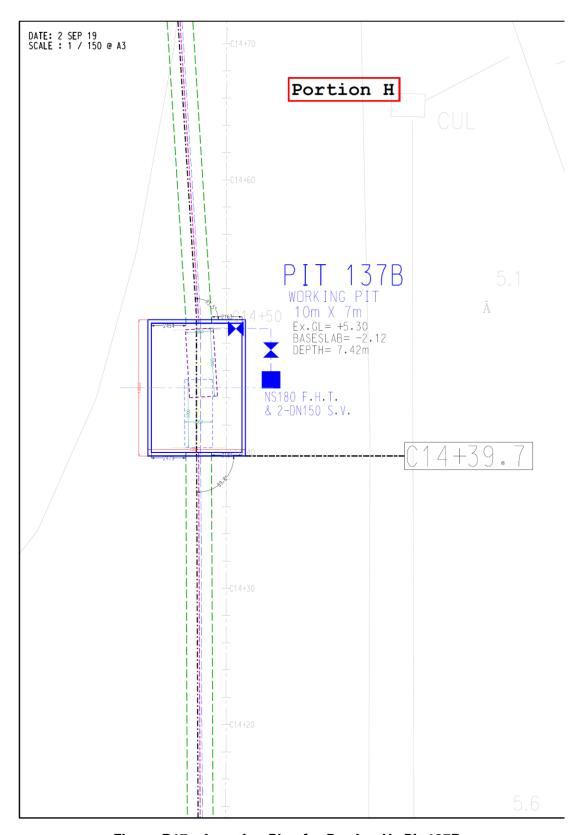


Figure B17a. Location Plan for Portion H- Pit 137B



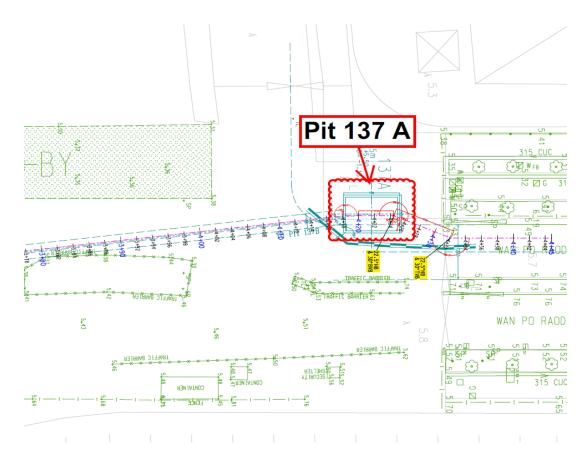


Figure B17b. Location Plan for Portion H- Pit 137A

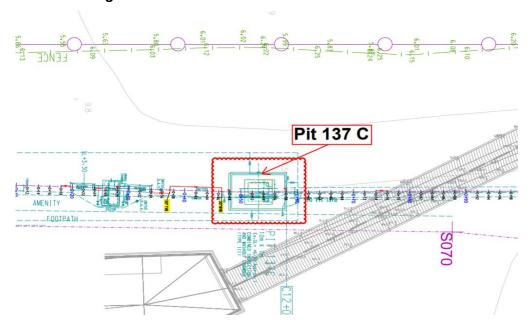


Figure B17c. Location Plan for Portion H- Pit 137C



Appendix C

Summary of Implementation Status of Environmental Mitigation



EIA Reference	Recommended Environmental Protection	Objectives of the recommended measures	Implementation	Imple: Stage	mentat	ion	Implementation	Relevant Legislation & Guidelines
LIA Helefelice	Measures/ Mitigation Measures	& main concerns to address	Agent	D	С	0	status	
Air Quality		jaca i ooc						
S4.8.1	Impervious dust screen or sheeting will be provided to enclose scaffolding from the ground floor level of building for construction of superstructure of the new buildings.	Land site/ During Construction	Contractor(s)		√		N/A	Air Pollution Control (Construction Dust)
S4.8.1	Impervious sheet will be provided for skip hoist for material transport.	Land site/ During Construction, particularly dry season	Contractor(s)		1		NA	
S4.8.1	The area where dusty work takes place should be sprayed with water or a dust suppression chemical immediately prior to, during and immediately after dusty activities as far as practicable.	Land site/ During Construction	Contractor(s)		✓		Implemented	
S4.8.1	All dusty materials should be sprayed with water or a dust suppression chemical immediately prior to any loading, unloading or transfer operation.	Land site/ During Construction	Contractor(s)		√		Implemented	
S4.8.1	Dropping heights for excavated materials should be controlled to a practical height to minimize the fugitive dust arising from unloading.	Land site/ During Construction	Contractor(s)		√		N/A	
S4.8.1	During transportation by truck, materials should not be loaded to a level higher than the side and tail boards, and should be dampened or covered before transport.	Land site/ During Construction	Contractor(s)		√		N/A	
S4.8.1	Wheel washing device should be provided at the exits of the work sites. Immediately before leaving a construction site, every vehicle shall be washed to remove any dusty material from its body and wheels as far as practicable.	Land site/ During Construction	Contractor(s)		√		N/A	



FIA D.C.	Recommended Environmental Protection	Objectives of the recommended measures	Implementation	Imple: Stage	nentat	ion	Implementation	Relevant Legislation & Guidelines	
EIA Reference	Measures/ Mitigation Measures	& main concerns to address	Agent	D	С	0	status		
S4.8.1	Road sections between vehicle-wash areas and vehicular entrance will be paved.	Land site/ During Construction	Contractor(s)		√		N/A		
S4.8.1	Hoarding of not less than 2.4m high from ground level will be provided along the length of the Project Site boundary.	Land site/ During construction	Contractor(s)	✓	√		N/A		
S4.8.1	Haul roads will be kept clear of dusty materials and will be sprayed with water so as to maintain the entire road surface wet at all times.	Land site/ During construction	Contractor(s)		√		Implemented, rectified after observation		
S4.8.1	Temporary stockpiles of dusty materials will be either covered entirely by impervious sheets or sprayed with water to maintain the entire surface wet all the time.	Land site/ During construction	Contractor(s)		✓		Implemented, rectified after observation		
S4.8.1	Stockpiles of more than 20 bags of cement, dry pulverised fuel ash and dusty construction materials will be covered entirely by impervious sheeting sheltered on top and 3-sides.	Land site/ During construction	Contractor(s)		✓		Implemented		
S4.8.1	All exposed areas will be kept wet always to minimise dust emission.	Land site/ During construction	Contractor(s)		√		Implemented		
S4.8.1	Ultra-low-sulphur diesel (ULSD) will be used for all construction plant on-site, as defined as diesel fuel containing not more than 0.005% sulphur by weight) as stipulated in Environment, Transport and Works Bureau Technical Circular (ETWB-TC(W)) No 19/2005 on Environmental Management on Construction Sites.	Land site/ During construction/ During Operation	Contractor(s)		✓	~	Implemented	Environment, Transport and Works Bureau Technical Circular (ETWB- TC(W)) No 19/2005 on Environmental Management on Construction Sites	



EIA Reference	Recommended Environmental Protection	Objectives of the recommended measures	Implementation	Impler Stage		ion	Implementation	Relevant Legislation & Guidelines
LIA Nelelelice	Measures/ Mitigation Measures	& main concerns to address	Agent	D	С	0	status	
S4.8.1	The engine of the construction equipment during idling will be switched off.	Land site/ During construction	Contractor(s)		√		Implemented	
S4.8.1	Concrete batching plant will be required on site. control measures recommended in the Guidance Note on a Best Practicable Means for Cement Works (Concrete Batching Plant) (BPM 3/2 (93)) will be implemented. The control measures recommended in the Guidance Note on a Best Practicable Means for Cement Works (Concrete Batching Plant) (BPM 3/2 (93)) will be	Land site/ During construction	Contractor(s)		✓		N/A	Guidance Note on a Best
S4.8.1	Regular maintenance of construction equipment deployed on-site will be conducted to prevent black smoke emission.	Land site/ During construction	Contractor(s)		*		Implemented	
S4.10	To ensure proper implementation of the recommended dust mitigation measures and good construction site practices during the construction phase, environmental site audits on weekly basis is recommended throughout the construction period.	Land site/ During construction	Contractor(s)/ Environmenta I Team (ET) & Independent Environmenta I Checker (IEC)		✓		Implemented	

Note: D – Design stage C – Construction O – Operation



EIA Reference	Recommended Environmental Protection Measures/ Mitigation Measures	Objectives of the recommended measures &	Implementation Agent	Impler Stage		ion	Implementation status	Relevant Legislation & Guidelines
	ivieasures/ ivilligation ivieasures	main concerns to address	Agent	D	С	0		Guidelines
Noise								
S5.7	Only well-maintained plant will be operated on-site and plant will be serviced regularly during the construction phase.	All area/ During construction	Contractor(s)		✓		Implemented	A Practical Guide for the Reduction of Noise from Construction Works,
S5.7	Silencers or mufflers on construction equipment will be utilised and will be properly maintained during the construction phase.	Noise control/ During construction	Contractor(s)		✓		N/A	A Practical Guide for the Reduction of Noise from Construction Works,
S5.7	Mobile plant, if any, will be sited as far away from NSRs as possible.	Noise control/ During construction	Contractor(s)		✓		Implemented	A Practical Guide for the Reduction of Noise from Construction Works,
S5.7	Machines and plant (such as trucks) that may be in intermittent use will be shut down between work periods or will be throttled down to a minimum.	Noise control/ During construction	Contractor(s)		✓		Implemented	A Practical Guide for the Reduction of Noise from Construction Works,
S5.7	Plants known to emit noise strongly in one direction will, wherever possible, be orientated so that the noise is directed away from the nearby NSRs.	Noise control/ During construction	Contractor(s)		✓		N/A	A Practical Guide for the Reduction of Noise from Construction Works,
S5.7	Material stockpiles and other structures will be effectively utilised, wherever practicable, in screening noise from on-site construction activities.	Noise control/ During construction	Contractor(s)		✓		N/A	A Practical Guide for the Reduction of Noise from Construction Works,
S5.7	Use of Quite Powered Mechanical Equipment (QPME).	Noise control/ During construction	Contractor(s)		√		Implemented	A Practical Guide for the Reduction of Noise from Construction Works,
S5.7	Movable noise barriers of 3m in height with skid footing should be used and located within a few metres of stationary plant and mobile plant such that the line of sight to the NSR is blocked by the barriers. The length of the barrier should be at least five times greater	Noise control/ During construction	Contractor(s)		√		N/A	A Practical Guide for the Reduction of Noise from Construction Works,



EIA Reference	Recommended Environmental Protection	Objectives of the recommended measures &	Implementation	Impler Stage	nentat	ion	Implementation status	Relevant Legislation & Guidelines
	Measures/ Mitigation Measures	main concerns to address	Agent	D	С	0		Guidelines
	than its height. The noise barrier material							
	should have a superficial surface density of at least 7 kg m ⁻² and have no openings or gaps.							
S5.7	The noise insulating sheet should be deployed such that there would be no opening or gaps on the joints.	Noise control/ During construction	Contractor(s)		✓		N/A	A Practical Guide for the Reduction of Noise from Construction Works,
S5.7	Construction activities (e.g. excavation/shoring, reinstatement (asphalt), and pipe jacking) will be planned and carried out in sequence, such that items of PME proposed for these activities will not be operated simultaneously.	Noise control/ During construction	Contractor(s)		✓		Implemented	A Practical Guide for the Reduction of Noise from Construction Works
S5.7	PMEs will not be used at the works areas near educational institutions with residual impact (ie the "influence area" within a radius of 40m) during school hours in order to reduce impact to the educational institutions.	Noise control / During construction	Contractor(s)		*		Implemented	A Practical Guide for the Reduction of Noise from Construction Works
S5.7	Noise enclosures or acoustic sheds would be used to cover stationary PME such as generators. Portable/Movable noise enclosure made of material with superficial surface density of at least 7 kg m-2 may be used for screening the noise from operation of the saw/groover, concrete.	Noise control/ Pre- construction/ During construction	Contractor(s)	*	✓		N/A	
S5.9	Sawcutting pavement, breaking up of pavement, excavation /shoring, pipe laying, backfilling, reinstatement (concrete) and pipe jacking shall be scheduled outside the examination period.	Noise control/ Pre- construction/ During construction	Contractor(s)	√	✓		N/A	



EIA Reference	Recommended Environmental Protection	Objectives of the recommended measures &	Implementation	Imple: Stage	nentat	ion	Implementation status	Relevant Legislation & Guidelines
	Measures/ Mitigation Measures	main concerns to address	Agent	D	С	0		Guideillies
S5.9	In view the duration of noise exceedance at Creative Secondary School, PLK Laws Foundation College, TKO Kei Tak Primary School and School of Continuing and Professional Studies-CUHK is limited to 8 weeks, the construction work in the influence areas near the four schools shall be scheduled during long school holidays (eg summer holiday, Easter holiday or Christmas holiday, etc) as far as practicable. Scheduling the construction work for the four schools.	Noise control/ Pre- construction/ During construction	Contractor(s)		•		N/A	
S5.10	A noise monitoring programme shall be implemented for the construction phase.	Designated monitoring stations as defined in EM&A Manual/During construction phase	Environmental Team (ET)		√		N/A	
S5.10	The effectiveness of on-site control measures could also be evaluated through the regular site audits.	All facilities/ During construction	Contractor(s)/ Environment al Team (ET) & Independent Environment al Checker (IEC)		✓		Implemented	-

Note: D – Design stage C – Construction O – Operation



EIA Reference	Recommended Environmental Protection Measures/ Mitigation Measures	Objectives of the recommended measures &	Implementati on Agent	Implen Stage	nentat	ion	Implementation status	Relevant Legislation &
	ivieasures/ iviitigation ivieasures	main concerns to address	on Agent	D	С	0		Guidennes
Water Quality								
S6.9	Dredged marine sediment will be disposed of in a gazetted marine disposal area in accordance with marine dumping permit conditions of the Dumping at Sea Ordinance (DASO).	Marine Dredging/ During construction	Contractor(s)		✓		N/A	Dumping at Sea Ordinance (DASO)
S6.9	Disposal vessels will be fitted with tight bottom seals in order to prevent leakage of material during transport.	Marine Dredging/ During construction	Contractor(s)		√		N/A	-
S6.9	Barges will be filled to a level, which ensures that material does not spill over during transport to the disposal site and that adequate freeboard is maintained to ensure that the decks are not washed by wave action.	Marine Dredging/ During construction	Contractor(s)		✓		N/A	-
S6.9	After dredging, any excess materials will be cleaned from decks and exposed fittings before the vessel is moved from the dredging area.	Marine Dredging/ During construction	Contractor(s)		✓		N/A	-
S6.9	All vessels should be well maintained and inspected before use to limit any potential discharges to the marine environment.	Marine Dredging/ During construction	Contractor(s)		✓		N/A	-
S6.9	All vessels must have a clean ballast system.	Marine Dredging/ During construction	Contractor(s)		✓		N/A	-
S6.9	No discharge of sewage/grey wastewater should be allowed. Waste water from potentially contaminated area on working vessels should be minimized and collected. These kinds of wastewater should be brought back to port and discharged at appropriate collection and treatment system.	Marine Dredging/ During construction	Contractor(s)		√		N/A	-
S6.9	No soil waste is allowed to be disposed overboard.	Marine Dredging/ During construction	Contractor(s)		✓		N/A	-



EIA Reference	Recommended Environmental Protection Measures/ Mitigation Measures	Objectives of the recommended measures &	Implementati on Agent	Impl Stag	lemen je	tation	lmplementation status	Relevant Legislation & Guidelines
	ivieasures/ iviitigation ivieasures	main concerns to address	on Agent	D			0	Guidelines
S6.9	Silt removal facilities such as silt traps or sedimentation facilities will be provided to remove silt particles from runoff to meet the requirements of the TM standard under the WPCO. The design of silt removal facilities will be based on the guidelines provided in ProPECC PN 1/94. All drainage facilities and erosion and sediment control structures will be inspected on a regular basis and maintained to confirm proper and efficient operation at all times and particularly during rainstorms. Deposited silt and grit will be removed regularly.	Land site & drainage/ During construction	Contractor(s)		•		Implemented, rectified after observation	ProPECC PN 1/94 TM Standard under the WPCO
S6.9	Earthworks to form the final surfaces will be followed up with surface protection and drainage works to prevent erosion caused by rainstorms.	Land site & drainage/ During construction	Contractor(s)		*		Implemented	-
S6.9	Appropriate surface drainage will be designed and provided where necessary.	Land site & drainage/ During construction	Contractor(s)		*		N/A	-
S6.9	The precautions to be taken at any time of year when rainstorms are likely together with the actions to be taken when a rainstorm is imminent or forecasted and actions to be taken during or after rainstorms are summarised in Appendix A2 of ProPECC PN 1/94.	Land site & drainage/ During construction	Contractor(s)		•		Implemented	ProPECC PN 1/94
S6.9	Oil interceptors will be provided in the drainage system where necessary and regularly emptied to prevent the release of oil and grease into the storm water drainage system after accidental spillages.	Land site & drainage/ During construction	Contractor(s)		*		Implemented	-
S6.9	Temporary and permanent drainage pipes and culverts provided to facilitate runoff discharge, if any, will be adequately designed for the controlled release of storm flows.	Land site & drainage/ During construction	Contractor(s)		•		N/A	-



EIA Reference	Recommended Environmental Protection Measures/ Mitigation Measures	Objectives of the recommended measures &	Implementati	lmp Sta	oleme ige	entati	ion	Implementation status	Relevant Legislation &
	ivieasures/ iviitigation ivieasures	main concerns to address	on Agent	С)	С	0		Guidelines
S6.9	The temporary diverted drainage, if any, will be reinstated to the original condition when the construction work has finished or when the temporary diversion is no longer required.	Land site & drainage/ During construction	Contractor(s)			✓		N/A	-
S6.9	Appropriate numbers of portable toilets shall be provided by a licensed contractor to serve the construction workers over the construction site to prevent direct disposal of sewage into the water environment.	Land site & drainage/ During construction	Contractor(s)			✓		Implemented	-
S6.9 and S6.12	The sterilization water should be dechlorinated with total residual chlorine (TRC) level below 1 mg/L before discharge to public sewer. In situ testing of TRC should also be conducted for the discharge of chlorinated water for pipeline disinfection to ensure sufficient dechlorination before discharge to public sewer.	Sterilization of water mains prior to commissioning	Contractor(s)			✓	√	N/A	Technical Memorandum for Effluents Discharged into Drainage and Sewerage Systems Inland and Coastal Waters
S6.9	The cleaning and flushing water should also be treated and desilted to the relevant discharge requirement stipulated in TM-DSS before discharging.	Sterilization of water mains prior to commissioning	Contractor(s)			√	√	N/A	Technical Memorandum for Effluents Discharged into Drainage and Sewerage Systems Inland and Coastal Waters
S6.9	Site drainage should be well maintained and good construction practices should be observed to ensure that oil, fuels, solvents and other chemicals are managed, stored and handled properly and do not enter the nearby water streams.	Land site & drainage/ During construction/ During operation	Contractor(s)			✓	√	Implemented, rectified after observation	-



EIA Reference	Recommended Environmental Protection Measures/ Mitigation Measures	Objectives of the recommended measures &	Implementati	Implementation Stage				Implementation status	Relevant Legislation & Guidelines
	ivieasures/ ivilligation ivieasures	main concerns to address	on Agent	D	С	0		Guideillies	
S6.12	Regular site inspections will be carried out in order to confirm that regulatory requirements are being met and that contractors are implementing the standard site practice and mitigation measures as proposed to reduce potential impacts to water quality.	During construction	Contractor(s)/ Environment al Team (ET) & Independent Environment al Checker (IEC)		✓		Implemented	-	

Note: D – Design stage C – Construction O – Operation



EIA Reference	Recommended Environmental Protection	Objectives of the recommended measures &	Implementation	Imple: Stage	mentat	ion	Implementation Status	Relevant Legislation &
	Measures/ Mitigation Measures	main concerns to address	Agent	D	С	0		Guidelines
Waste Manage								
S8.5	Nomination of approved personnel to be responsible for standard site practices, arrangements for collection and effective disposal to an appropriate facility of all wastes generated at the site.	Contract mobilisation/ During construction	Contractor(s)		✓		Implemented	-
S8.5	Training of site personnel in proper waste management and chemical handling procedures. Training will be provided to workers on the concepts of site cleanliness and appropriate waste management procedures, including waste reduction, reuse and recycling at the beginning of the construction works.	Contract mobilisation/ During construction	Contractor(s)		✓		Implemented	-
S8.5	Provision of sufficient waste disposal points and regular collection for disposal.	All area/ During construction/ During operation	Contractor(s)		√	✓	Implemented	DEVB TC(W) No. 8/2010, Enhanced Specification for Site Cleanliness and Tidiness.
S8.5	Appropriate measures to reduce windblown litter and dust transportation of waste by either covering trucks or by transporting wastes in enclosed containers.	All area/ During construction	Contractor(s)		✓		Implemented	DEVB TC(W) No. 8/2010, Enhanced Specification for Site Cleanliness and Tidiness.
S8.5	A waste management plan (WMP) as stated in the "ETWB TC(W) No. 19/2005, Environmental Management on Construction Sites" for the amount of waste generated, recycled and disposed of (including the disposal sites) will be established and implemented during the construction phase as part of the Environmental Management Plan (EMP). The Contractor will be required to prepare the EMP and submits it to the Architect/ Engineer under the Contract for approval prior to implementation.	All area/ During construction			V		Implemented	ETWB TC(W) No. 19/2005, Environmental Management on Construction Sites
S8.5	Separation of chemical wastes for special handling and appropriate treatment at the Chemical Waste Treatment Centre at Tsing Yi.	All area/ During construction	Contractor(s)		√		N/A	Chapters 2 & 3 Code of Practice on the Packaging Labelling & Storage of



EIA Reference	Recommended Environmental Protection	Objectives of the recommended measures &	Implementation	Implen Stage	nentat	ion	Implementation Status	Relevant Legislation & Guidelines
	Measures/ Mitigation Measures	main concerns to address	Agent	D	С	0	1	
								Chemical Wastes published under the Waste Disposal Ordinance (Cap 354), Section 35
S8.5	Regular cleaning and maintenance programme for drainage systems, sumps and oil interceptors.	Land site/ During construction	Contractor(s)		✓		Implemented	Waste Disposal Ordinance (Cap 354)
S8.5	A recording system for the amount of wastes generated/ recycled and disposal sites. The trip- ticket system will be included as one of the contractual requirements and implemented by the contractor(s).	Land site/ During construction	Contractor(s)		✓		Implemented	DEVB TC(W) No. 6/2010, Trip Ticket System for Disposal of Construction & Demolition Materials
S8.5	Segregation and storage of different types of waste in different containers, skips or stockpiles to enhance reuse or recycling of material and their proper disposal.	Land site/ During construction/ During operation	Contractor(s)		✓		Implemented	WBTC 32/92, The Use of Tropical Hard Wood on Construction Site
S8.5	Encourage collection of aluminium cans and waste paper by individual collectors during construction with separate labelled bins provided to segregate these wastes from other general refuse by the workforce.	Land site/ During construction	Contractor(s)		√		Implemented	ETWB TCW No. 33/2002, Management of Construction and Demolition Material Including Rock
S8.5	Any unused chemicals and those with remaining functional capacity will be recycled as far as possible.	Land site/ During construction	Contractor(s)		✓		N/A	-
S8.5	Use of reusable non-timber formwork to reduce the amount of C&D materials.	All areas/ During construction	Contractor(s)		√		N/A	WBTC 32/92, The Use of Tropical Hard Wood on Construction Site
S8.5	Prior to disposal of construction waste, wood, steel and other metals will be separated to the extent practical, for re-use and/or recycling to reduce the quantity of waste to be disposed of to landfill.	All areas/ During construction	Contractor(s)		✓		Implemented	DEVB TC(W) No. 6/2010, Trip Ticket System for Disposal of Construction & Demolition Materials
S8.5	Proper storage and site practices to reduce the potential for damage or contamination of construction materials.	All areas/ During construction	Contractor(s)		*		Implemented, rectified after observation	-



EIA Reference	Recommended Environmental Protection	Objectives of the recommended measures &	Implementation	Imple: Stage		tion	Implementation Status	Relevant Legislation &
	Measures/ Mitigation Measures	main concerns to address	Agent	D	С	0	<u> </u>	Guidelines
S8.5	Plan and stock construction materials carefully to reduce amount of waste generated and avoid unnecessary generation of waste.	All areas/ During construction	Contractor(s)		√		Implemented	-
S8.5	A Sediment Quality Report (SQR) for sampling and chemical testing of the sediment will be prepared and submitted to the EPD for approval. The approved detailed sampling and chemical testing will be carried out prior to the commencement of the dredging activities to confirm the sediment disposal method.	Marine works/ During construction	Contractor(s)		✓		N/A	ETWB TC(W) No. 34/2002 and Dumping at Sea Ordinance (DASO)
S8.5	The management of dredged/ excavated sediment management requirement from <i>ETWB TC(W) No.</i> 34/2002 will be incorporated in the Specification of the Contract Documents.	construction	WSD/ Contractor(s)		✓		Implemented	ETWB TC(W) No. 34/2002 and Dumping at Sea Ordinance (DASO)
S8.5	The contractor will open a billing account with EPD in accordance with the Waste Disposal (Charges for Disposal of Construction Waste) Regulation for the payment of disposal charges.	Contract mobilisation/ During construction	Contractor(s)		√		Implemented	Cap 354N Waste Disposal (Charges for Disposal of Construction Waste) Regulation
S8.5	A trip-ticket system will be established in accordance with DEVB TC(W) No. 6/2010 to monitor the reuse of surplus excavated materials off-site and disposal of construction waste and general refuse at transfer facilities/landfills, and to control fly-tipping.	Contract mobilisation/ During construction	Contractor(s)		✓		Implemented	DEVB TC(W) No. 6/2010, Trip Ticket System for Disposal of Construction & Demolition Materials
S8.5	The project proponent will also conduct regular inspection of the waste management measures implemented on site as described in the Waste Management Plan.	All area/ During construction	Contractor(s)/ Environmen tal Team (ET) & Independent Environmen tal Checker (IEC)		✓		Implemented	ETWB TC(W) No. 19/2005, Environmental Management on Construction Sites



EIA Reference	Recommended Environmental Protection Measures/ Mitigation Measures	Objectives of the recommended measures &	Implementation	Impler Stage	nentat	ion	Implementation Status	Relevant Legislation & Guidelines
	ivieasures/ iviitigation ivieasures	main concerns to address	Agent	D	С	0		
S8.5	A recording system (similar to summary table as shown in Annex 5 and Annex 6 of Appendix G of ETWB TC(W) No. 19/2005) for the amount of waste generated, recycled and disposed of (including the disposal sites) will be established during the construction phase.	All area/ During construction	Contractor(s)		✓		Implemented	Annex 5 and Annex 6 of Appendix G of ETWB TC(W) No. 19/2005
S8.5	Inert C&D materials (public fill) will be reused within the Project as far as practicable.	All area/ During construction	Contractor(s)		✓		N/A	-
S8.5	Public fill and construction waste shall be segregated and stored in different containers or skips to facilitate reuse or recycling of materials and their proper disposal.	All area/ During construction	Contractor(s)		✓		Implemented	-
S8.5	Specific areas of the work site will be designated for such segregation and storage if immediate use is not practicable.	All area/ During construction	Contractor(s)		✓		Implemented	-
S8.5	To reduce the potential dust and water quality impacts of site formation works, C&D materials will be wetted as quickly as possible to the extent practice after filling.	All area/ During construction	Contractor(s)		✓		Implemented	Air Pollution Control (Construction Dust) Regulation (Cap 311R); WPCO (Cap 358)
S8.5	Open stockpiles of excavated/ fill materials or construction wastes on-site should be covered with tarpaulin or similar fabric.	Land site/ During Construction, particularly dry season	Contractor(s)		√		Implemented, rectified after observation	Air Pollution Control (Construction Dust) Regulation (Cap 311R)
S8.5	Chemical waste container shall be suitable for the substance they are holding, resistant to corrosion, maintained in a good condition, and securely closed.	All area/ During construction/ During operation	Contractor(s)/ WSD		✓	✓	Implemented	Waste Disposal (Chemical Waste) (General) Regulation; Code of Practice on the Packaging, Handling and Storage of Chemical Wastes
S8.5	Chemical waste container shall have a capacity of less than 450 L unless the specifications have been approved by the EPD.	All area/ During construction/ During operation	Contractor(s)/ WSD		✓	✓	Implemented	Waste Disposal (Chemical Waste) (General) Regulation; Code of Practice on the Packaging, Handling and Storage of Chemical Wastes



EIA Reference	Recommended Environmental Protection	Objectives of the recommended measures &	Implementation	Impler Stage	nentat	ion	Implementation Status	Relevant Legislation & Guidelines
	Measures/ Mitigation Measures	main concerns to address	Agent	D	С	0		
S8.5	A label in English and Chinese shall be displayed on the chemical container in accordance with instructions prescribed in Schedule 2 of the Regulations.	All area/ During construction/ During operation	Contractor(s)/ WSD		✓	√	Implemented	Waste Disposal (Chemical Waste) (General) Regulation; Code of Practice on the Packaging, Handling and Storage of Chemical Wastes
S8.5	Storage areas for chemical waste shall be enclosed on at least 3 sides.	All area/ During construction/ During operation	Contractor(s)/ WSD		✓	•	Implemented	Waste Disposal (Chemical Waste) (General) Regulation; Code of Practice on the Packaging, Handling and Storage of Chemical Wastes
S8.5	Storage areas for chemical waste shall have an impermeable floor and bunding, of capacity to accommodate 110% of the volume of the largest container or 20% by volume of the chemical waste stored in that area, whichever is the greatest.	All area/ During construction/ During operation	Contractor(s)/ WSD		✓	✓	Implemented	Waste Disposal (Chemical Waste) (General) Regulation; Code of Practice on the Packaging, Handling and Storage of Chemical Wastes
S8.5	Storage areas for chemical waste shall have adequate ventilation.	All area/ During construction/ During operation	Contractor(s)/ WSD		✓	1	Implemented	Waste Disposal (Chemical Waste) (General) Regulation; Code of Practice on the Packaging, Handling and Storage of Chemical Wastes
S8.5	Storage areas for chemical waste shall be covered to prevent rainfall entering (water collected within the bund must be tested and disposed of as chemical waste, if necessary).	All area/ During construction/ During operation	Contractor(s)/ WSD		✓	✓	Implemented	Waste Disposal (Chemical Waste) (General) Regulation; Code of Practice on the Packaging, Handling and Storage of Chemical Wastes
S8.5	Storage areas for chemical waste shall be	All area/ During	Contractor(s)/		✓	✓	Implemented	Waste Disposal



EIA Reference	Recommended Environmental Protection	Objectives of the recommended measures &	Implementation	lmp Sta	lement ge	ation	Implementation Status	Relevant Legislation & Guidelines
	Measures/ Mitigation Measures	main concerns to address	Agent	С			0	
	arranged so that incompatible materials are appropriately separated.	construction/ During operation	WSD					(Chemical Waste) (General) Regulation; Code of Practice on the Packaging, Handling and Storage of Chemical Wastes
S8.5	General refuse will be stored in enclosed bins or compaction units separately from construction and chemical wastes.	All area/ During construction/ During operation	Contractor(s)/ WSD		✓	,	Implemented	Waste Disposal (Chemical Waste) (General) Regulation; Code of Practice on the Packaging, Handling and Storage of Chemical Wastes
S8.5	Adequate number of waste containers will be provided to avoid over-spillage of waste.	All area/ During construction/ During operation	Contractor(s)/ WSD		✓	,	Implemented	DEVB TC(W) No. 8/2010 Enhanced Specification for Site Cleanliness and Tidiness.
S8.5	A reputable waste collector will be employed by the Contractor to remove general refuse from the site, separately from construction and chemical wastes, on a daily basis to minimise odour, pest and litter impacts.	All area/ During construction/ During operation	Contractor(s)/ WSD		✓	,	N/A	-
S8.5	Recycling bins will be provided at strategic locations within the Site to facilitate recovery of recyclable materials (including aluminium can, waste paper, glass bottles and plastic bottles) from the Site. Materials recovered will be sold for recycling.	All area/ During construction/ During operation	Contractor(s)/ WSD		*	,	Implemented	-
S8.5	To avoid any odour and litter impact, accurate number of portable toilets will be provided for workers on-site.	All area/ During construction	Contractor(s)		✓		Implemented	-
S8.5	The burning of refuse on construction sites is prohibited by law.	All area/ During construction	Contractor(s)		√		Implemented	Air Pollution Control Ordinance (Cap 311)
S8.7	To facilitate monitoring and control over the contractors' performance on waste management, a waste inspection and audit	All facilities/ During construction	ET/ IEC		√		Implemented	-



EIA Reference	Recommended Environmental Protection Measures/ Mitigation Measures	Objectives of the recommended measures &	commended measures & Implementation S		commended measures & Implementation Stage Status		_ •		Relevant Legislation & Guidelines
	iviedsures/ iviitigation iviedsures	main concerns to address	Agent	D	С	0		Guideillies	
	programme will be implemented throughout								
	the construction phase.								

Note: D – Design stage C – Construction O – Operation



EIA Reference	Recommended Environmental Protection Measures/ Mitigation Measures	Objectives of the recommended measures &	Implementation Agent	Stage	mentat	tion	Implementation Status	Relevant Legislation & Guidelines
	ineasures/ initigation ineasures	main concerns to address	Agent	D	С	0		
	Ecology							
S9.7	For slope mitigation works within the Clear Water Bay Country Park, to avoid tree felling and damages to trees, the exact locations of the flexible barrier foundation plates, soil nails and rock dowels can be adjusted during detailed design, and a setback distance from existing trees is recommended to be maintained as far as practical. A detailed specification describing the exact locations of the flexible barrier foundation plates, soil nails and rock dowels will be prepared to illustrate how the setback distance from existing trees would be implemented for tree avoidance.	Slope mitigation works area/ During detailed design/ During construction	Contractor(s)				Implemented	-
S9.7	Pruning of tree canopies along the alignment of the flexible barriers shall be limited to a minimum.	Slope mitigation works area/ During construction	Contractor(s)		✓		Implemented	
S9.7	The alignment of flexible barriers shall be optimized to preserve all species of conservation interest and minimize the impact to the existing vegetation as far as practicable. All individuals of <i>Marsdenia lachnostoma</i> within the slope mitigation areas shall be retained <i>in- situ</i> , by positioning the alignment of flexible barrier at a minimum 1.5m in a radius away from these individuals.	Slope mitigation works area/ During detailed design/ During construction	Contractor(s)	~	*		N/A	-
S9.7 and 9.10	At the detailed design stage prior to the commencement of the slope mitigation works, a vegetation survey shall be carried out at the slope mitigation areas within the Clear Water Bay Country Park to assess the condition and identify the location of each individual of <i>Marsdenia lachnostoma</i> and other flora species of conservation interest that may be directly affected by the construction works.	Slope mitigation works area/ During detailed design/ During construction	Contractor(s)	~	~		N/A	-
S9.7	Temporary fencing will be installed to fence off	Slope mitigation works	Contractor(s)	1	√	1	N/A	-



EIA Reference	Recommended Environmental Protection	Objectives of the recommended measures &	Implementation	Implen Stage	nentat	ion		Relevant Legislation & Guidelines
	ivieasures/ ivitigation ivieasures	main concerns to address	Agent	D	С	0		Guidelines
	the concerned species either in groups of individually within the works area and in the close proximity to prevent from being damaged	area/ During construction						
	and disturbed during construction. A sign identifying the site shall be attached to the fence and flagging tape shall be attached to the individuals to visualize their locations.							
S9.7 and S9.10	A specification for fencing and demarcating individuals of <i>Marsdenai lachnostoma</i> (or other flora species of conservation interest, if found) adjacent to the proposed alignment of the flexible barriers will be prepared to protect the species.	Slope mitigation works area/ During construction	Contractor(s)		√		N/A	-
S9.7	Induction training shall also be provided to all site personnel in order to brief them on this flora of conservation interest including the locations and their importance.	Slope mitigation works area/ During construction	Contractor(s)		✓		N/A	-
S9.7	The resident site supervisory staff will closely monitor the conditions of concerned individuals during construction of flexible barriers in the close proximity.	Slope mitigation works area/ During construction	Contractor(s)		✓		N/A	-
S9.7	Erect fences along the boundary of the works area before the commencement of works to prevent vehicle movements and encroachment of personnel onto adjacent areas.	All area/ During construction	Contractor(s)		✓		Implemented	-
S9.7	Regularly check the work site boundaries to ensure that they are not breached and that damage does not occur to surrounding areas.	All area/ During construction	Contractor(s)/ Environmental Team (ET)		✓		Implemented	-
S9.7	Avoid any damage and disturbance, particularly those caused by filling and illegal dumping, to the surrounding habitats through proper management of waste disposal.	All area/ During construction	Contractor(s)		✓		Implemented	-



EIA Reference	Recommended Environmental Protection Measures/ Mitigation Measures	recommended measures &	Implementation Agent	Impler Stage		ion	Implementation Status	Relevant Legislation & Guidelines
	modearce, maigation modearce	main concerns to address	, igoni	D	С	0		
S9.7	Reinstate temporarily affected areas, particularly the habitats of plantation and shrubland-grassland immediately after completion of construction works, through onsite tree/shrub planting. The tree/shrub species will be chosen with reference to those in the surrounding area.	All area/ During construction	Contractor(s)		•		N/A	-
S9.7	Affected habitats within the Clear Water Bay Country Bay shall be reinstated by hydro-seeding and planting of climbers and native shrub seedlings where practical upon completion of the slope mitigation works.	All area/ During construction	Contractor(s)		✓		N/A	-

Note: D – Design stage C – Construction O – Operation



EIA Reference	Recommended Environmental Protection	Objectives of the recommended measures &	Implementation	Implementation Stage				Relevant Legislation &
	Measures/ Mitigation Measures	main concerns to address	Agent	D	С	0		Guidelines
	Landscape & Visual							
S11.10 & 11.11	The construction area and area allowed for temporary structures, such as the contractor's office, will be minimized to a practical minimum. (MM1)	All area/ Detailed design/ During construction/ During operation	WSD/ Contractor(s)	✓	*	✓	Implemented	-
S11.10 & 11.11	At the detailed design stage, the design team will seek to minimize the landscape footprint of the Project and above ground facilities, while satisfying all other requirements. (MM2)	All area/ Detailed design/ During construction/ During operation	WSD/ Contractor(s)	✓	*	✓	Implemented	-
S11.10 & 11.11	Design principles will be adopted to take into account the surrounding area, particularly Clear Water Bay Country Park behind and the nearby waterfront, with due consideration given to: - green roofs where practical (ie without equipment on the roof); - roadside planting; - aesthetic treatment of all structures; - vertical greening; screen planting along application site; and - landscape enhancement with amenity planting where practical including planting along the edge (site boundary) fence with native shrubs where feasible, - to reduce their visual impact and blend them into the surrounding landscape. (MM3)	All area/ Detailed design/ During construction/ During operation	WSD/ Contractor(s)	✓	✓	✓	Implemented	-
S11.10 & 11.11	All trees within the Project Site or the potential slope mitigation works area will be carefully protected during construction according to DEVB TCW No. 10/2013 – Tree Preservation (MM4)	All area/ Detailed design/ During construction/ During operation	WSD/ Contractor(s)	✓	✓	✓	Implemented	ETWB TCW No. 3/2006 - Tree Preservation.
S11.10 & 11.11	No tree within the Country Park will be felled. Trees within the Site unavoidably affected by the works will be transplanted where necessary and practical. For trees that need to be felled, compensatory planting will be provided to the satisfaction of relevant Government	All area/ Detailed design/ During construction/ During operation	WSD/ Contractor(s)	√	✓	√	Implemented	DEVB TC(W) No. 10/2013



EIA Reference	Recommended Environmental Protection Measures/ Mitigation Measures	Objectives of the recommended measures &	Implementation	Imple Stage	mentat	ion		Relevant Legislation & Guidelines
	ivicasures/ ivilligation ivicasures	main concerns to address	Agent	D	С	0		Guideillies
	departments. A compensatory tree planting proposal including locations of tree compensation will be submitted to seek relevant government department's approval, in accordance with DEVB TC(W) No. 10/2013. (MM5)							
S11.10 & 11.11	DEVB TC(W) No. 10/2013. (MM5) Any slope mitigation works necessary to address natural terrain hazards, will be minimized to minimize any potential environmental impact to the Country Park e.g. soil nailing and rock stabilization will aim to avoid existing trees e.g. should any restoration of vegetation be necessary, the best planting matrix with native species will be established, with the aim of resembling the existing vegetation. (MM6)	All area/ Detailed design/ During construction/ During operation	WSD/ Contractor(s)	V	V	√	N/A	
S11.10 & 11.11	Dredging works for the installation of intake structures and outfall diffusers should be minimized to avoid or reduce any potential environmental impacts to as low as reasonably practicable (ALARP). The intake and outfall structures (e.g. intake openings and diffuser heads) will be prefabricated and transferred to site for installation. (MM7)	All area/ Detailed design/ During construction/ During operation	WSD/ Contractor(s)	*	*	*	N/A	
S11.10 & 11.11	All night-time lighting will be reduced to a practical minimum both in terms of number of level and will be hooded and directional. (MM8)units and lux level and will be hooded and directional. (MM8)	All area/ Detailed design/ During construction/ During operation	WSD/ Contractor(s)	~	√	√	Implemented	-

Note: D – Design stage C – Construction O – Operation



EIA Reference	Recommended Environmental Protection Measures/ Mitigation Measures	Objectives of the recommended measures &	Implementation Agent	lmple: Stage	mentat	ion		Relevant Legislation & Guidelines
		main concerns to address	Agent	D	С	0		dudelines
	Landfill Gas Hazard			1	1 .	1		
S12.7	During all works, safety procedures should be implemented to minimise the risks of fires and explosions, asphyxiation of workers and toxicity effects resulting from contact with contaminated soil and groundwater.	All area/ Detailed design/ During construction/ During operation	Contractor(s)		*		Implemented	-
S12.7	During trenching and excavation as well as creation of confined spaces at near to or below ground level, precautions should be clearly laid down and rigidly Gas detection equipment and appropriate breathing apparatus should be available and used when entering confined spaces or trenches deeper than 1 metre.	All area/ Detailed design/ During construction/ During operation	Contractor(s)	√	✓	V	Implemented	
S12.7	The Contractor should make the workers are aware of potential hazards of working in confined spaces (any chamber, manhole or culvert which is large enough to permit access to personnel). Such work in confined spaces is controlled by the Factories and Industrial Undertakings (Confined Spaces) Regulations of the Factories and Industrial Undertakings Ordinance. Following the Safety Guide to Working in Confined Spaces ensures compliance with the above regulations.	All area/ Detailed design/ During construction/ During operation	Contractor(s)	•	*	V	Implemented	
S12.7	Safety officers, specifically trained with regard to landfill gas and leachate related hazards and the appropriate actions to take in adverse circumstances, should be present on the site throughout the works, in particular, when works are undertaken below grade.	All area/ Detailed design/ During construction/ During operation	Contractor(s)	~	√	√	Implemented	
S12.7	All personnel who work on site and all visitors to the site should be made aware of the possibility of ignition of gas in the vicinity of the works, the possible presence of contaminated water and the need to avoid physical contact with it.	All area/ Detailed design/ During construction/ During operation	Contractor(s)	✓	*	*	Implemented	



EIA Reference	Recommended Environmental Protection Measures/ Mitigation Measures	Objectives of the recommended measures &	Implementation	Imple: Stage	mentat	ion		Relevant Legislation &
		main concerns to address	Agent	D	С	0	1	Guidelines
S12.7	Monitoring for landfill gas should be undertaken in all excavations, manholes, chambers (particularly during pipe jacking) and any confined spaces through the use of an intrinsically safe portable instrument, appropriately calibrated and capable of measuring the concentrations of methane. carbon dioxide and oxygen.	All area/ Detailed design/ During construction/ During operation	Contractor(s)	*	*	*	Implemented	
S12.7	Monitoring frequency and areas to be monitored should be specified prior to commencement of groundwork, either by the Safety Officer, or by an appropriately qualified person. All measurements should be recorded and documented.	All area/ Detailed design/ During construction/ During operation	Contractor(s)	•	*	√	Implemented	
S12.7	Proceed drilling with adequate care and precautions against the potential hazards which may be encountered.	All area/ Detailed design/ During construction/ During operation	Contractor(s)	✓	✓	✓	Implemented	
S12.7	Prior to the commencement of the site works, the drilling contractor should devise a 'method-of- working' statement covering all normal and emergency procedures (including but not limited to number of operatives, experience and special skills of operatives, normal method of operations, emergency procedures, supervisors responsibilities, storage and use of safety equipment, safety procedures and signs, barriers and guarding). The site supervisor and all operatives must be familiar with this statement.	All area/ During construction/ During operation	Contractor(s)	*	*	V	Implemented	
S12.7	Where below ground service entries are necessary to the Incoming Switchgear Room, 132 kV Substation and Chlorine Store (I) and (II), the entry point should be sealed to prevent gas entry. In addition, any below grade cable trenches entering the Incoming Switchgear Room and 132 kV Substation can become the	All area/ Detailed design/ During construction/ During operation	Contractor(s)	*	✓	√	N/A	



EIA Reference	Recommended Environmental Protection Measures/ Mitigation Measures	Objectives of the recommended measures &	Implementation	Imple Stage	mentat	tion	Implementation Status	Relevant Legislation & Guidelines
	ivieasures/ iviitigation ivieasures	main concerns to address	Agent	D	С	0		Guidelines
	pathway for landfill gas and hence grilled metal covers should be used.							
S12.7	It is recommended regular landfill gas monitoring should be carried out at the Incoming Switchgear Room, 132 kV Substation and Chlorine Store (I) and (II). The monitoring frequency will be monthly for the first year of operation. If the monitoring results show no sign of landfill gas migration, reduce the monitoring frequency to once every six months.	All area/ Detailed design/ During construction/ During operation	Contractor(s)		•		N/A	
S12.7	The manholes and utility pits within the Project Site and along the fresh water mains. Each manhole/ utility pit should be monitored with two measurements (at mid depth and base). Each measurement should be monitored for a minimum of 10 minutes. A steady reading and peak reading should be recorded at each manhole/ utility pit and for each measurement. The need for venting the manhole/ utility pit and further monitoring will be reviewed after the initial monitoring.	All area/ Detailed design/ During construction/ During operation	Contractor(s)	V	V	<i>•</i>	Implemented	
S12.7	All construction, operation and maintenance personnel working on-site as well as visitors should be made aware of the hazards of landfill gas and its possible presence on-site. This should be achieved through a combination of posting warning signs in prominent places and also by access to detailed information on landfill gas hazards and the designs and procedural means by which these hazards are being minimized on-site.	All area/ Detailed design/ During construction/ During operation	Contractor(s)	•	V	*	Implemented	

Note: D – Design stage C – Construction O – Operation



Appendix D

Impact Monitoring Schedule of the Reporting Month



(BLANK)



Appendix E

Noise Monitoring Equipment Calibration Certificate



(BLANK)



Appendix F

Event/Action Plan for Noise Exceedance



Event and Action Plan for Construction Noise Monitoring

Event	Act	ion						
	ET		IEC		ER		Co	ntractor
Action Level	1.	Carry out investigation to identify the source and cause of the complaint/ exceedance(s)	1. 2.	Review the analyzed results submitted by the ET Review the proposed remedial	1.	Confirm receipt of Notification of Exceedance in writing Require Contractor to propose	1.	Submit noise mitigation proposals, if required, to the IEC and ER Implement noise mitigation
	2.	Notify IEC, ER, and Contractor and report the results of investigation		measures by the Contractor and advise the ER accordingly		remedial measures for the analysed noise problem		proposals.
		to the Contractor, ER and the IEC	3.	Supervise the implementation of	3.	Ensure remedial measures are		
	3.	Discuss with the Contractor and IEC for remedial measures required		remedial measures		properly implemented		
	4.	If the complaint is related to the Project, conduct additional monitoring for checking mitigation effectiveness and report the findings and results to the IEC, ER and the Contractor						



Appendix G

Noise Monitoring Data



(BLANK)



Appendix H

Waste Flow Table



Monthly Summary Waste Flow Table

Name of Department: WSD Contract No. / Works Order No.: 13/WSD/16

Monthly Summary Waste Flow Table for September 2020

		Actual Quantities o	f <u>Inert</u> Construction Wa	ste Generated Mo	onthly	
Month	Total Quantity Generated (see Note 4)	Hard Rock and Large Broken Concrete (see Note 3)	Reused in the Contract	Reused in other Projects	Disposed of as Public Fill	Imported Fill (see Note 1)
	(in '000m ³)	(in '000m ³)	(in '000m ³)	(in '000m ³)	(in '000m ³)	(in '000m ³)
2018	1.157	0.063	0.000	0.000	1.157	0.518
2019	5.178	0.043	2.211	0.000	2.520	3.200
Jan 2020	0.153	0.003	0.000	0.000	0.153	0.077
Feb 2020	0.186	0.010	0.000	0.000	0.186	0.170
Mar 2020	0.282	0.005	0.000	0.000	0.282	0.201
Apr 2020	0.497	0.016	0.000	0.000	0.497	0.069
May 2020	1.294	0.306	0.291	0.000	1.003	0.030
Sub-total	2.412	0.340	0.291	0.000	2.121	0.547
Jun 2020	0.948	0.076	0.000	0.000	0.948	0.200
Jul-2020	1.514	0.021	0.000	0.000	1.514	0.075
Aug-2020	1.272	0.071	0.000	0.000	1.272	0.111
Sep-2020	1.423	0.148			1.423	0.026
Total for 2020	7.569	0.656	0.291	0.000	7.278	0.959



		Actual Quantities of]	Non-inert Constructio	n Waste Generated Mo	nthly
Month	Metals	Paper/ cardboard packaging	Plastics (see Note 2)	Chemical Waste	Others, e.g. General Refuse disposed at Landfill
	(in '000kg)	(in '000kg)	(in '000kg)	(in '000kg)	(in '000m ³)
2018	0.000	0.417	0.000	0.000	0.139
2019	0.000	0.062	0.000	0.000	0.102
Jan 2020	0.000	0.055	0.000	0.000	0.002
Feb 2020	0.000	0.050	0.000	0.000	0.001
Mar 2020	0.000	0.052	0.000	0.000	0.001
April 2020	0.000	0.043	0.000	0.000	0.002
May 2020	0.000	0.058	0.000	0.000	0.020
Sub-total	0.000	0.258	0.000	0.000	0.026
Jun-2020	0.000	0.057	0.000	0.000	0.003
Jul-2020	0.000	0.050	0.000	0.000	0.001
Aug-2020	0.000	0.048	0.000	0.000	0.000
Sep-2020	0.000	0.045	0.000	0.000	0.003
Total for 2020	0.000	0.458	0.000	0.000	0.033

Notes:

- 1. The waste flow table shall also include C&D materials that are specified in the Contract to be imported for use at the Site.
- 2. Plastic refer to plastic bottles/containers, plastic sheets/foam from packaging materials.
- 3. Broken concrete for recycling into aggregate.



- 4. "Total Quantity Generated" only refers to the actual quantities of inert C&D materials generated monthly excluding those that will be recycled (Hard Rock and Large Broken Concrete, Reused in the Contract, Reused in other Projects). Imported fill will not be included in "Total Quantity Generated" as those C&D materials are not generated from this project.
- 5. C&D materials in tonnes are converted to meter cube (m³) on a scale of 0.5.
- 6. Source and types of Imported Fill in the reporting month
 - i. K. Wah Quarry Company Limited: (Soil) 25.935 m³ (51.87 tonnes/2 cars)

7. The amount of Hard Rock and Large Broken Concrete are disposed to public fill, the breakdown of C&D materials disposed to public fill is shown as below:

Type of C&D Materials	Description of C&D Materials	C&D Waste Disp osed (Volume) (m³)
	Bentonite	
	Broken Concrete	148.7
	Broken Rock	
	Mixed Construction Waste (>50% inert)	
Inert	Building Debris	
Illert	Mixed Rock and Soil	925.3
	Reclaimed Asphalt Pavement	285.15
	Slurry	20.3
	Soil	35.75
	TOTAL =	1423.20
Non-inert	TOTAL =	3.15



Appendix I

Landfill Gas
Equipment
Certificate

Monitoring Calibration





香港新界葵涌葵昌路58-70號永祥工業大廈10樓B室 Unit B, 10/F., Wing Cheung Industrial Building, 58-70 Kwai Cheong Road, Kwai Chung, New Territories, HK Tel: (852) 2751 7770 Fax: (852) 2756 2051 E-mail: rotter@rotter.com.hk

	PGM-250	0 (QRAE III) LEL/	O2/CO/H2S		
UNIT INFORMATION	<u> </u>	0			
Customer: Penta Ocean	Construction Co Ltd	Serial # : M02A01	16735 Model :	QRAE III	
		Firmware : V2.1	4 Sensor :	LEL/O2/CO/H2S	
		Cal date : 28-Jul-		Teddy	
SENSOR DATA :					
SENSOR DATA:		1 22		I 1100 (T0)	
	LEL sensor (ME)	O2 sensor	CO sensor (Tox1)	H2S sensor (Tox2)	
Calibration dates:	28-Jul-2020	28-Jul-2020	28-Jul-2020	28-Jul-2020	
After Calibration levels	50%	18.00%	50 ppm	10.1 ppm	
Alarm levels (Low):	10.00%	19.50%	35 ppm	10 ppm	
Alarm levels (High):	20.00%	23.50%	200 ppm	20 ppm	
TWA Level :			35 ppm	10 ppm	
STEL Level :	-	-	100 ppm	15 ppm	
Status:					
Pump Speed	Low	Back Light	Manual	1	
Clock	Yes	Measure	Average	1	
LEL Gas Selection	Mathana	7151	Methane	1	
LEL Calibration Gas	Methane	LEL measurement Gas LEL Custom Factor	The Control of the Control	-	
LEL Custom Gas	LEL_custom_gas	LEL Custom Factor [1.0	J	
and the same of th		CO, 10ppm H2S, 50% LE ad to proceed prior for mean		Gas lot #13333090 Cyl#	
Replaced Parts:					
Notes:					
The unit was calibrated a	and checked under good	working condition			
	N. 4		12		
"Next calibration date or	4.27.4				
(4)	(p) F)				



Appendix J

Landfill Gas Monitoring Data



Contract no. 13/WSD/16 Mainlaying in Tseung Kwan O

Penta-Ocean - Concentric Joint Venture

Landfill Gas Monitoring -Field Measurement Recording Sheet

Name of site:

13/WSD/16 - Mainlaying in Tseung Kwan O

Date of measurement:

Sampling equipment used:	Dates calibrated
PGW-2500 (QRAE III)	28 Jul 2020
	}

Date of measurement	Sampling time	Monitoring wells / Surface Gas Emission							
		Weather condition	Balance gas (%)	Flammable gas (methane %)	Carbon monoxide(%)	Oxygen (%)	Temp (°C) / Pressure (mbar)	Remark Depth (m)	
1-9-2020	0 330	Fine	0	0	0	20.9	29/1007	2.5	
1-9-2020	1330	Fire	0	0	0	20.9	34/1004	2.5	
1-9-2020	1702	Fixi	C	0	0	20.5	32/1004	2.5	
1-9-2020	c 2 4Y	Fine	0	С	0	20.9	24/1007	2.5	
	1345		0	0	0	20.9	35/1004	2.5	
1-9-2020	1647	Fine	0	0	0	20.9	32/1004	2.5	
							/		
							/		
			ļ	-			/		
	-9-2020 -9-2020 -9-2020	1-9-2020 0870 1-9-2020 1700 1-9-2020 1700 1-9-2020 1747	measurement time 1-9-2010 0870 First -9-2010 1750 First -9-2010 1700 First -9-2010 0845 Fine -9-2010 1747 Fine	measurement time	measurement time		Measurement time Weather condition Weather condition (%) Balance gas Flammable gas (methane %)		

Name & Designation

Signature

Field Operator:

Eric Man (Sub-Agent [RenoPipe])

16

1-9-2020

<u>Date</u>

Laboratory Staff:

Checked by:

ENVIRONMENTAL RESOURCES MANAGEMENT

ENVIRONMENTAL PROTECTION DEPARTMENT



Contract no. 13/WSD/16 Mainlaying in Tseung Kwan O

Penta-Ocean - Concentric Joint Venture

Landfill Gas Monitoring -Field Measurement Recording Sheet

Name of site:

13/WSD/16 - Mainlaying in Tseung Kwan O

Date of measurement:

Sampling equipment used:	Dates calibrated
PGM-2500 (QRAE III)	28 Jul 2020

Sample location	Date of measurement	Sampling time	Monitoring wells / Surface Gas Emission							
			Weather condition	Balance gas (%)	Flammable gas (methane %)	Carbon monoxide(%)	Oxygen (%)	Temp (°C) / Pressure (mbar)	Remark Depth (m)	
CH.FC4+50	1/9/2020	0822	Flac	a)	٥	9	26.5	30/1007	2.5	
	1/9/2020	1355	Fire	0	0	0	20.9	32/1004	2.5	
CH-FC 0+90	1/9/2020	0900	Fire	٥	₽ 0	g.	20.9	30/1007	2.5	
	1/9/2020	1400	5re	o	C	3	20.4	32/1004	2.5	
Pit c	1/9/2020	0915	tire	0	ξ	C	20.4	30/1007	8	
	1/9/2020	1415	Fire	a	0	0	20.9	32/ 1004	93	
137 CHCT2+66	1/9/2020	09.32	Fire	3	0	0	2.0.9	30 / 1007	3.1	
	1/9/2020	1435	Fine	C	0	0	25.4	32/1004	3.1	
137 Pitc	1/9/2020	0945	Fine	5	3	0	2-0-4	30/1007	3.5	
	1/9/2020	1442	Fine	c c	ı	c .	20.5	32/1004	3.5	
137 PHB	1/9/2020	00/22	Flac	Q	0		20.4	30/1007	ą.	
	1/9/2020	1422	Fine	Ü	C	C	25.4	32/1004	l l	
CHA 6+70		1012	Fine	- 0	0	a	20.9	31/1006	3.5	
	1/9/2020	בוצו	Fina	C	0	9	20.4	32/1004	3.35	

Name & Designation

Signature

Date

Field Operator:

Eric Man (Sub-Agent [RenoPipe])

1/9/2020

Laboratory Staff:

Checked by:

ENVIRONMENTAL RESOURCES MANAGEMENT

ENVIRONMENTAL PROTECTION DEPARTMENT



Contract no. 13/WSD/16
Mainlaying in Tseung Kwan O
Penta-Ocean - Concentric Joint Venture

Landfill Gas Monitoring -Field Measurement Recording Sheet

Name of site:

13/WSD/16 - Mainlaying in Tseung Kwan O

Date of measurement:

Sampling equipment used:	Dates calibrated
PGM-2500 (QRAE III)	28 Jul 2020

Sample location	Date of measurement	Sampling time	Monitoring wells / Surface Gas Emission							
			Weather condition	Balance gas (%)	Flammable gas (methane %)	Carbon monoxide(%)	Oxygen (%)	Temp (°C) / Pressure (mbar)	Remark Depth (m)	
Pit B	1/9/2020	[035	Fine	g g	ə	0	20.9	31/1006	3	
	1/9/2020	1535	Fire	٥	0	t	21.9	32/1004	À	
WPRIPI	1/9/2020	1050	Fine	0	Ö	0	20.4	31/1806	2	
	1/9/2020	/ZZ0	F.ne	0	¢ .	Э	20.4	32/1004	2	
								/		
								/		
								/		
	·				 	1		1,		

Name & Designation

D

Signature

Date

Field Operator:

Eric Man (Sub-Agent [RenoPipe])

1/9/2020

Laboratory Staff:

Checked by:

ENVIRONMENTAL RESOURCES MANAGEMENT

ENVIRONMENTAL PROTECTION DEPARTMENT



Contract no. 13/WSD/16
Mainlaying in Tseung Kwan O
Penta-Ocean - Concentric Joint Venture
Landfill Gas Monitoring --Field Measurement Recording Sheet

Name of site:

13/WSD/16 - Mainlaying in Tseung Kwan O

Date of measurement:

Sampling equipment used:	Dates calibrated
PGM-2500 (QRAE III)	28 Jul 2020

Sample location	Date of measurement	Sampling time	Monitoring wells / Surface Gas Emission							
			Weather condition	Balance gas (%)	Flammable gas (methane %)	Carbon monoxide(%)	Oxygen (%)	Temp (°C) / Pressure (mbar)	Remark Depth (m)	
Area A	2 -9 - 2020	0830	Fine	0	C	0	20.9	29/1007	2.5	
	2-9-2020	1330	Fine	0	0	0	20.9	32/1006	2.5	
	2-9-2020	1700	Fine	0	. 0	0	20.3	24/1008	2.5	
Area 13	2 - 9 - 2020	28 4×5	Fine	0	9	0	, 20.4	24/1007	2.3	
/.1.53	2-4-2020	1345	Fine	0	0	0	20.9	32/1006	2.5	
	2-9-2020	1645	F.'ne	0	0	0	20.9	29/1005	2.5	
								/		
								1-4		
								/		
					i					

Name & Designation

Signature

<u>Date</u>

Field Operator:

Eric Man (Sub-Agent [RenoPipe])

12

2-9-2020

Laboratory Staff:

Checked by:

ENVIRONMENTAL RESOURCES MANAGEMENT



Contract no. 13/WSD/16 Mainlaying in Tseung Kwan O Penta-Ocean - Concentric Joint Venture

Landfill Gas Monitoring –Field Measurement Recording Sheet

Name of site: Date of measurement: 13/WSD/16 - Main/aying in Tseung Kwan O

ic. (3///3D/10 - Mainaying in rec

Sampling equipment used:	Dates calibrated
PGM-2500 (QRAE III)	28 Jul 2020

Sample location	Date of measurement	Sampling time			Monitoring w	vells / Surface G	as Emission		
			Weather condition	Balance gas (%)	Flammable gas (methane %)	Carbon monoxide(%)	Oxygen (%)	Temp (°C) / Pressure (mbar)	Remark Depth (m)
CH. FC4+50	2/9/2020	0822	Fine	0	0	0	20.5	29/1007	2.5
	2/9/2020	1333	Fine	0	0	G	20.5	37/1005	2.5
CH. FC 0+90	2/9/2020	0900	Fine	· · ·	0	0	20.9	29/1207	2.5
	2/9/2020	14.00	Fine	0	D	0	يه. ه	33/1008	2.5
Pit c	2/9/2020	0915	Fine	C	C	ĹQ	2-2.4	29/1007	8
	2/9/2020	1415	Fine	0	0	0	20.9	33/1005	8
137 CHCT2+66	2/9/2020	0935	FINE	0	0	0	2 <i>0</i> .4	29/1007	3.1
	2/9/2020	(435	tire	0	G	0	7.0.9	33/1005	3.1
137 PitC	2/9/2020	0945	Fine	9	0	0	20.9	30/1007	525
	2/9/2020	1445	Fine	e e	0	C	20.4	32/1005	3.5
137 PHB	2/9/2020	00,22	F-12	0	0	0	2.0.4	30/1007	1
	2/9/2020	1422	Fine	3	C	0	20.5	31/ (065	1
CHA 6+70	2/9/2020	10 15	Fine	0	C C	0	2-8-9	30/1507	3.5
	2/9/2020	עו <i>צ</i> ן	Fire	U	0	0	20-9	29/1005	3.5

Name & Designation

Signature

<u>Date</u>

Field Operator:

Eric Man (Sub-Agent [RenoPipe])

2/9/2020

Laboratory Staff:

Checked by:

ENVIRONMENTAL RESOURCES MANAGEMENT



Contract no. 13/WSD/16 Mainlaying in Tseung Kwan O

Penta-Ocean - Concentric Joint Venture

Landfill Gas Monitoring -Field Measurement Recording Sheet

Name of site:

13/WSD/16 - Mainlaying in Tseung Kwan O

Date of measurement:

Sampling equipment used:	Dates calibrated
PGM-2500 (QRAE III)	28 Jul 2020
	1

Sample location	Date of measurement	Sampling time								
			Weather condition	Balance gas (%)	Flammable gas (methane %)	Carbon monoxide(%)	Oxygen (%)	Temp (°C) / Pressure (mbar)	Remark Depth (m)	
Pit B	2/9/2020	1035	Fine	0	0	Đ	20.4	30/1007	3	
	2/9/2020	1335	Fine	9	Č.	0	20.5	29/100r	8	
WPR IP!	2/9/2020	1920	Fire	0	3	3	20.9	30/1007	2	
	2/9/2020	1220	FINE	Ö	9	G	20,4	29/1005	2	
								/		
			-		1			 		
								 	1	
	_	<u> </u>				-		 	!	
• • •						1		1		
					-		<u> </u>	1 /		
								1 7		
								/		

Name & Designation

Signature

Date

Field Operator:

Eric Man (Sub-Agent [RenoPipe])

2/9/2020

Laboratory Staff:

Checked by:

ENVIRONMENTAL RESOURCES MANAGEMENT

ENVIRONMENTAL PROTECTION DEPARTMENT



Contract no. 13/WSD/16
Mainlaying in Tseung Kwan O
Penta-Ocean - Concentric Joint Venture
Landfill Gas Monitoring -Field Measurement Recording Sheet

Name of site:

13/WSD/16 - Mainlaying in Tseung Kwan O

Date of measurement:

Sampling equipment used:	Dates calibrated
PGM-2500 (QRAE III)	28 Jul 2020

Sample location	Date of measurement	Sampling time	Monitoring wells / Surface Gas Emission							
			Weather condition	Balance gas (%)	Flammable gas (methane %)	Carbon monoxide(%)	Oxygen (%)	Temp (°C) / Pressure (mbar)	Remark Depth (m)	
Area A	3-4-2010	0830	Fine	0	0	ð	20.5	30/1003	2.5	
	3-9-1020	1350	Fine	0	o	0	20.9	30/1009	25	
	3-9-2020	1700	Fink	0	0	0	20.9	30/1007	2.5	
Area B	3-9-2020	0345	the	0	v	0	20.5	30/1003	2.5	
11	3-9-2020	1347	Fire	9	0	0	20.9	30/1009	2.5	
	3-9-202	1697	Fine	D.	0	С	20.3	30/ 100T	2.5	
								/		
								/		
								- /	!	
	 				+	1		1 /		

Name & Designation

<u>Signature</u>

Date

Field Operator:

Eric Man (Sub-Agent [RenoP:pe])

A,

3-9-2020

Laboratory Staff:

Checked by:

ENVIRONMENTAL RESOURCES MANAGEMENT



Contract no. 13/WSD/16 Mainlaying in Tseung Kwan O Penta-Ocean - Concentric Joint Venture

Landfill Gas Monitoring -Field Measurement Recording Sheet

Name of site:

13/WSD/16 - Mainlaying in Tseung Kwan O

Date of measurement:

Sampling equipment used:	Dates calibrated
PGM-2500 (QRAE III)	28 Jul 2020

Sample location	Date of measurement	Sampling time	Monitoring wells / Surface Gas Emission							
			Weather condition	Balance gas (%)	Flammable gas (methane %)	Carbon monoxide(%)	Oxygen (%)	Temp (°C) / Pressure (mbar)	Remark Depth (m)	
CH.FC4+50	3/9/2020	0822	Fire	c c	0	0	22.4	29/10:8	2.5	
	3/9/2020	1322	Fine	0	0	0	204	29/1009	2.X	
CH. FC 0340	3/9/2020	0900	Fine	C	d d	0	20.4	29/1008	2.5	
	3/9/2020	1400	Fire	С	0	C	20.4	28/1009	2.5	
Pit c	3/9/2020	0915	Fine		0	ŷ	20.4	29/1003	8	
	3/9/2020	1415	FINE	00	0	0	20.4	27/1003	8	
137 CHCT2+66		0935	Fine	٥	0	Û	20.4	30 / 1009	3.1	
	3/9/2020	1435	FILE	0	È	2	25.9	27/1008	3.1	
137 PitC	3/9/2020	- 0945	Fine	a	C	ົນ	20.9	30/1009	3.5	
	3/9/2520	/442	Fine	0	0	0	20.9	27/1008	3-5	
137 PHB	3/9/2028	52100	Fire	0	Ū	0	20.2	30/1008)	
	3/9/2020	1422	Fine	8	Ō	Ü	20.9	28/1008	1	
CHA 6+70		10 15	Fire	0	ð	C	20.6	30/1004	3.5	
	3/9/2920	الالا	Fine	0	0	0	20.4	28/1008	3.35	

Name & Designation

Signature

Field Operator:

Eric Man (Sub-Agent [RenoPipe])

3/9/2020

<u>Date</u>

Laboratory Staff:

Checked by:

ENVIRONMENTAL RESOURCES MANAGEMENT



Contract no. 13/WSD/16 Mainlaying in Tseung Kwan O

Penta-Ocean - Concentric Joint Venture

Landfill Gas Monitoring -Field Measurement Recording Sheet

Name of site:

Field Operator:
Laboratory Staff:
Checked by:

13/WSD/16 - Mainlaying in Tseung Kwan O

Date of measurement:

Sampling equipment used:	Dates calibrated
PGM-2500 (QRAE III)	28 Jul 2020
	Ī

Sample location	Date of measurement	Sampling time			Monitoring w	vells / Surface G	as Emission		<u>-</u>
			Weather condition	Balance gas (%)	Flammable gas (methane %)	Carbon monoxide(%)	Oxygen (%)	Temp (°C) / Pressure (mbar)	
P:+ B	3/9/2020	1035	Fine	0	0	0	20.9	30/1009	3
	319/2020	1335	Fire	O	C_	G	20.6	29/1007	_ કે
								4	
							<u> </u>	1,	<u> </u>
								1	
						! 		//	
					<u> </u>				
					 			 /	

Name & Designation Signature Date

Eric Man (Sub-Agent [RenoPipe]) 3/9/2020

ENVIRONMENTAL RESCURCES MANAGEMENT

13



Contract no. 13/WSD/16 Mainlaying in Tseung Kwan O

Penta-Ocean - Concentric Joint Venture

Landfill Gas Monitoring -Field Measurement Recording Sheet

Name of site:

13/WSD/16 - Mainlaying in Tseung Kwan O

Date of measurement:

Sampling equipment used:	Dates calibrated
PGM-2500 (QRAE III)	28 Jul 2020
l	
	ľ

measurement	Sampling time	Monitoring wells / Surface Gas Emission							
		Weather condition	Balance gas (%)	Flammable gas (methane %)	Carbon monoxide(%)	Oxygen (%)	Temp (°C) / Pressure (mbar)	Remark Depth (m)	
4-9-2020	0830	Fine	0	0	0	20.9	29/1010	2.8	
4-9-2020	1330		i o	0	c	20.9	29/108	2.5	
4-9-2020	1700	Fine	0	0	0	20.4	24/1007	2.5	
4-9-2010	0845	Fine	0	0	0	20.9	29/1010	2.5	
4-9-2020	1347	Fine	0	9	C	20.9	29/1008	2.5	
4-9-2020	1643	Fige	8	0	С	20.9	29/1007	2.5	
							1		
					i		 		
		ì			!		/		
		1		<u> </u>			/		
		1							
	4-9-2020	4-9-2020 1330 4-9-2020 1700 4-9-2020 0848 4-9-2020 1348	$\begin{array}{c ccccccccccccccccccccccccccccccccccc$	condition (%) 4-9-2020	condition (%) gas (methane %)	condition (%) gas monoxide(%)	condition (%) gas monoxide(%)	condition (%) gas monoxide(%) Pressure (mbar)	

Name & Designation

Signature

Date

Field Operator:

Eric Mar. (Sub-Agent [RenoPipe])

1h

4-9-2020

Laboratory Staff:

Checked by:

ENVIRONMENTAL RESOURCES MANAGEMENT



Contract no. 13/WSD/16
Mainlaying in Tseung Kwan O
Penta-Ocean - Concentric Joint Venture

Landfill Gas Monitoring -Field Measurement Recording Sheet

Name of site:

13/WSD/16 - Mainlaying in Tseung Kwan O

Date of measurement:

Sampling equipment used:	Dates calibrated
PGM-2500 (QRAE III)	28 Jul 2020

Sample location	Date of measurement	Sampling time	Monitoring wells / Surface Gas Emission						
			Weather condition	Balance gas (%)	Flammable gas (methane %)	Carbon monoxide(%)	Oxygen (%)	Temp (°C) / Pressure (mbar)	Remark Depth (m)
CH. FC4+50	4/9/2020	0822	Fire	0	0	0	20.9	30/1010	2.5
	4/9/2020	1322	FINE	0	0	. 0	20.9	29/ [008	2.5
CH. FC 0490	4/9/2020	0900	Fine	0	0	0	203	30/1010	2.5
	4/9/2020	1400	Fine	0	0	Û	20.4	30/1002	2.5
Pit C	4/9/2020	0915	FIRE	0	0	¢	20-9	30 / 1010	B
	4/9/2020	1415	Fire	0	СС	C	20.9	50/1002	90
137 CHCT2+66		0935	7-: ne	0	6	0	20.8	30 / 1010	3.1
	4/9/2020	1435	Fine	С	. 0	C	20.9	51/(00%	3.1
137 Pitc	4/9/2020	0945	Fire	0	0	0	20.9	30 / 1010	3.5
	4/9/2020	1445	Flac	0	ð	ŋ	20.9	31./1008	3.5
137 PHB	4/9/2020	00/27	Eine	0	Q	9	20.9	30 / 1010	}
	4/9/2020	1422	Fire	e	Ą	0	20.4	31 / 1903	1
CHA 6+70		10 12	Fine	a	e	Q	20.9	31 / 1010	3.5
	4/9/2010	<u>چاجا</u>	Fine	C	. 0	0	20.5	30 / 1008	J-5

Name & Designation

Signature

Date

Field Operator:

Eric Mar. (Sub-Agent [RenoPipe])

4/9/2020

Laboratory Staff:

Checked by:

Environmenta: Resources Management



Contract no. 13/WSD/16 Mainlaying in Tseung Kwan O Penta-Ocean - Concentric Joint Venture

Landfill Gas Monitoring -Field Measurement Recording Sheet

Name of site:

13/WSD/16 - Mainlaying in Tseung Kwan O

Date of measurement:

Sampling equipment used:	Dates calibrated
PGM-2500 (QRAE III)	28 Jul 2020
	1

Sample location	Date of measurement	Sampling time	Monitoring wells / Surface Gas Emission							
			Weather condition	Balance gas (%)	Flammable gas (methane %)	Carbon monoxide(%)	Oxygen (%)	Temp (°C) / Pressure (mbar)	Remark Depth (m)	
Pit B	4/9/2020	(035	Fine	0	c c	0	20.4	31/10/2	3	
111 /	419/2020	1232	FINE	3	5	0	20.9	30/1007	8	
* - ******	<u> </u>							/-/		
		L .								
							 	 //		
								7		
								 		
								<u> </u>		
								1,		
						-		 		

Name & Designation Signature Date

Field Operator: Eric Man (Sub-Agent [RenoPipe]) 4/9/2020

Laboratory Staff:
Checked by:

ENVIRONMENTAL RISCOURDS MANAGEMENT ENVIRONMENTAL PROTECTION DEPARTMENT



Contract no. 13/WSD/16
Mainlaying in Tseung Kwan O
Penta-Ocean - Concentric Joint Venture

Landfill Gas Monitoring -Field Measurement Recording Sheet

Name of site:

13/WSD/16 - Mainlaying in Tseung Kwan O

Date of measurement:

Sampling equipment used:	Dates calibrated
PGM-2500 (QRAE III)	28 Jul 2020

Sample location	Date of measurement	Sampling time			Monitoring w	ells / Surface G	as Emission		
			Weather condition	Balance gas (%)	Flammable gas (methane %)	Carbon monoxide(%)	Oxygen (%)	Temp (°C) / Pressure (mbar)	
Area A	5 -9 - 2020	0830	Z _M in	C	0	Ð	20.9	27/1008	2.8
	5-4-2020	1330	Rain	C	.00	0	20.5	29/1007	2.5
	5-9-2020	1700	Zan	0	0	υ ·	20.9	29/ 1006	1.3
Area B	5-9-2020	242	Kerin	0	0	0	20.9	27/1008	2.5
	5-9-2020	1345	Rain	C	0	0	Zeĝ	29/1007	2.5
	5-9-2020	1642	Pain	0	0	0	20.9	29/1006	2.5
								/	
						:		- /	
								/	
								 	
			<u> </u>		ļ.,	ļ <u>-</u>			

Name & Designation

Signature

<u>Date</u>

Field Operator:

Eric Man (Sub-Agent [RenoPipe])

An

5-9-2020

Laboratory Staff:

Checked by:

ENVIRONMENTAL RESOURCES MANAGEMENT

ENVIRONMENTAL PROTECTION DEPARTMENT



Contract no. 13/WSD/16 Mainlaying in Tseung Kwan O Penta-Ocean - Concentric Joint Venture

Landfill Gas Monitoring -Field Measurement Recording Sheet

13/WSD/16 - Mainlaying in Tseung Kwan O

Date of measurement:

Sampling equipment used:	Dates calibrated
PGM-2500 (QRAE III)	28 Jul 2020

Sample location	Date of measurement	Sampling time			Monitoring v	wells / Surface G	as Emission		
I		<u></u>	Weather condition	Balance gas (%)	Flammable gas (methane %)	Carbon monoxide(%)	Oxygen (%)	Temp (°C) / Pressure (mbar)	Remark Depth (m)
CH. FC4+50	3/9/2020	0322	Rain	0	0	0	20.9	27/1009	2.5
	3/9/2020	1353	Zain	C	C)	23.4	29/ 1007	2.x
CH. FC 0+90	5/9/2070	0900	Zain.	0	. 0	Ð	20.4	26/1009	2.5
	5/9/2020	1400	29/1	Q	j j	Ü	20.6	29/1007	2.5
Pit c	5/9/2020	0915	Rain	. 0	۵	0	20.4	26/1010	8
	3/9/2028	1417	2ain	0	0	0	20.9	29/1006	8
137 04072+66	x/9/2020	0935	Pan	<u> </u>	0	0	20.4	24/1010	3.1
	×/9/2010	1435	Rain	0	6	D	20.4	29/1006	3.1
137 Pitc	x/9/2010	0945	Rain	0	0	0	25.6	24/1010	3.5
	5/9/2010	1445	Rain	۵	0	9	20.9	29/1006	3.5
137 PHB	×/9/2020	00/575	Rain	0	0	e e	22.9	24/1010	1
	×/9/2020	1422	Rain	0	0	0	20.4	24/1006	l
CHA 6+70		1012	Rain	<u>a</u>	0	0	20.4	24/1010	3.5
	5/9/2974	الال	Rain	0	6	0	20.9	24/1006	3.5

Name & Designation

Signature

<u>Date</u>

Field Operator:

Eric Man (Sub-Agent [RenoPipe])

5/9/2020

Laboratory Staff:

Checked by:

ENVIRONMENTAL RESOURCES MANAGEMENT



Contract no. 13/WSD/16
Mainlaying in Tseung Kwan O
Penta-Ocean - Concentric Joint Venture

Landfill Gas Monitoring -Field Measurement Recording Sheet

Name of site:

13/WSD/16 - Mainlaying in Tseung Kwan O

Date of measurement:

Sampling equipment used:	Dates calibrated
PGM-2500 (QRAE III)	28 Jul 2020

1	Date of measurement	Sampling time	* *								
			Weather condition	Balance gas	Flammable gas (methane %)	Carbon monoxide(%)	Oxygen (%)	Temp (°C) / Pressure (mbar)			
Pit B	5/9/2020	1035	Rain	0	0	0	20.9	24/100	8		
137	5/9/2020	1232	Rain	0	0	0	20.9	29/1006	8		
								ļ <u>/</u>			
		1						ļ <u>/</u>	ļ <u>.</u>		
								/,	ļ . 		
								· · · · · · · · · · · · · · · · · · ·	·		
	 	 						1/			
	 							1 /			
	-				-			/			
	-		1	-							
	*										
	I	<u> </u>	· ·			1		/ /			

Name & Designation

Signature

Field Operator: Eric Man (Sub-Agent [RenoPipe])

5/9/2020

<u>Date</u>

Laboratory Staff:

Checked by:

ENVIRONMENTAL RESOURCES MANAGEMENT



Contract no. 13/WSD/16 Mainlaying in Tseung Kwan O

Penta-Ocean - Concentric Joint Venture

Landfill Gas Monitoring -Field Measurement Recording Sheet

Name of site:

13/WSD/16 - Mainlaying in Tseung Kwan O

Date of measurement:

Sampling equipment used:	Dates calibrated
PGM-2500 (QRAE III)	28 Jul 2020
	1

Sample location	Date of measurement	Sampling time	Monitoring wells / Surface Gas Emission							
			Weather condition	Balance gas (%)	Flammable gas (methane %)	Carbon monoxide(%)	Oxygen (%)	Temp (°C) / Pressure (mbar)	Remark Depth (m)	
Area A	7-9-2010	0230	Fine	0	0	c	20.9	32/1253	2.8	
	7-9-2020	1330	Fine	0	0	0	20.3	31/1507	2.5	
	7-9-2020	ספרו	Fine	ð	3	0	223	29/1006	2.5	
Area B	7 - 9 -2020	0842	وړ: ۲	ē	O O	0	203	30 / 190 <u>8</u>	2.5	
	7-9-2020	1345	Fire	3	0	ű	20.3	3/1007	2.5	
	7-9-2020	(642	Fire	0	5	Ĉ .	20.9	29/10:6	2.5	
					1			1		
							İ	7		
								1		
			+	+				 		

Name & Designation

Signature

<u>Date</u>

Field Operator:

Eric Man (Sub-Agent [RenoPipe])

10

7-9-2020

Laboratory Staff:

Checked by:

ENVIRONMENTAL RESOURCES MANAGEMENT

ENVIRONMENTAL PROTECTION DEPARTMENT



Contract no. 13/WSD/16 Mainlaying in Tseung Kwan O Penta-Ocean - Concentric Joint Venture

Landfill Gas Monitoring -Field Measurement Recording Sheet

Name of site:

13/WSD/16 - Mainlaying in Tseung Kwar. O

Date of measurement:

Sampling equipment used:	Dates calibrated
PGM-2500 (QRAE III)	28 Jul 2020

Sample location	Date of measurement	Sampling time	Monitoring wells / Surface Gas Emission								
		ŧ	Weather condition	Balance gas (%)	Flammable gas (methane %)	Carbon monoxide(%)	Oxygen (%)	Temp (°C) / Pressure (mbar)	Remark Depth (m)		
CH.FC4+50	7/9/2020	5280	Fine	٥	0	0	20.9	29 / 100%	2.5		
	7/9/2020	1355	Fine	9	0	0	20.9	30/1007	2.5		
CH. FC 0+90	7/9/2070	0900	Fix	O O	D		20.9	28/100%	2.5		
	7/9/2020	1400	Fire	0	9	C	20.9	31/1007	2.5		
Pit c	7/9/2020	0915	Fine	v	J	0	20.9	28/1008	8		
	7/9/2020	14-15	Fire	0	0	0	20.9	31/1001	8		
137 CHCT2+66	7/9/2020	0935	Fire	, c	. 0	0	20.5	22/1003	3.1		
	7/9/2020	1435	Fine	С	j c	0	20.3	31/1007	3.1		
137 Pitc	7/9/2020	0945	Fine	0	0	ეე	20.9	24/1008	3-5		
	7/9/2020	1445	Fine	0	0	0	2.0.4	31/1001	3.5		
137 PHB	7/9/2028	2200	Fine	1 0	0	0	20.9	25/1008	1		
	7/9/2020	1422	Fine	0	0	! 0	20.Q	31/ 1507	1		
CHA 6+70		1012	Fire	1 0		. 0	204	28/1008	3.5		
	7/9/2920	צוצו	Fire	C	0	0	20.4	32/1007	3.35		

Name & Designation

Signature

<u>Date</u>

Field Operator:

Eric Man (Sub-Agent [RenoPipe])

7/9/2020

Laboratory Staff:

Checked by:

ENVIRONMENTAL RESOURCES MANAGEMENT



Contract no. 13/WSD/16
Mainlaying in Tseung Kwan O
Penta-Ocean - Concentric Joint Venture

Landfill Gas Monitoring -Field Measurement Recording Sheet

Name of site:

13/WSD/16 - Mainlaying in Tseung Kwan O

Date of measurement:

Sampling equipment used:	Dates calibrated
PGM-2500 (QRAE III)	28 Jul 2020

Sample location	Date of measurement	Sampling time	Monitoring wells / Surface Gas Emission						
			Weather condition	Balance gas (%)	Flammable gas (methane %)	Carbon monoxide(%)	Oxygen (%)	Temp (°C) / Pressure (mbar)	Remark Depth (m)
PH B	7/9/2020	1035	Fire	G	9	0	22.9	28/1008	8
	719/2020	1232	Fine	5	0	0	20.9	31/1007	&
		!				-		 	
								1,	
								/	
								<u> </u>	
		2.9							
								1/,	<u> </u>

Name & Designation Signature Date

Eric Man (Sub-Agent [RenoPipe]) 7/9/2020

Environmental Resources Management

Field Operator:
Laboratory Staff:
Checked by:

Environmental Protection Department



Contract no. 13/WSD/16

Mainlaying in Tseung Kwan O

Penta-Ocean - Concentric Joint Venture

Landfill Gas Monitoring -Field Measurement Recording Sheet

Name of site:

13/WSD/16 - Mainlaying in Tseung Kwan O

Date of measurement:

Sampling equipment used:	Dates calibrated
PGM-2500 (QRAE III)	28 Jul 2020

Sample location	Date of measurement	Sampling time	Monitoring wells / Surface Gas Emission							
			Weather condition	Balance gas (%)	Flammable gas (methane %)	Carbon monoxide(%)	Oxygen (%)	Temp (°C) / Pressure (mbar)	* ` `	
ASEAA	8-9-2020	0832	Rain	J	C	D	209	25/ 1512	7.5	
1.123(11	8-9-2020	1330	Zai a	С	·e	0	20.7	27/611	28	
	8-4-2020	1700	200	0	0	0	209	27/1210	2.5	
Acce B	2-9-2020	1848	7312	û	C	.0	20.9	25/1012	2.5	
	8-9-2020	345	Rain	3	0	0	20.9	27/1011	2.8	
	8-9-2020	1642	Pain	0	ů .	ζ.	209	71/ 1010	2.5	
								/		
								 		
								/		
					1			 /;		
				1	· · · · · · · · · · · · · · · · · · ·	<u> </u>		1		

Name & Designation

Signature

Date

Field Operator:

Eric Man (Sub-Agent [RenoPipe])

11-

8-91-2020

Laboratory Staff:

Checked by:

ENVIRONMENTAL RESOURCES MANAGEMENT



Contract no. 13/WSD/16
Mainlaying in Tseung Kwan O
Penta-Ocean - Concentric Joint Venture
Londfill Con Maniforning Field Measurement

Landfill Gas Monitoring –Field Measurement Recording Sheet

Name of site:

13/WSD/16 - Mainlaying in Tseung Kwar O

Date of measurement:

Sampling equipment used:	Dates calibrated
PGM-2500 (QRAE III)	23 Jul 2020

Sample location	Date of measurement	Sampling time			Monitoring w	vells / Surface G	as Emission		
			Weather condition	Balance gas (%)	Flammable gas (methane %)	Carbon monoxide(%)	Oxygen (%)	Temp (°C) / Pressure (mbar)	Remark Depth (m)
CH.FC4+50	8/9/2020	0822	Fáin	0	0	0	20.5	25/1012	2.≰
	8/9/2020	1322	Rain	D	0	0	20.9	21/1011	2.5
CH. FC 0790	8/9/2020	0900	Rain	Û	0	a	20.9	25/1612	2.5
	3/9/2020	1400	1 Rain	0	0	0	20.0	27/1011	7.5
P;+ c	8/9/2020	0915	2000	0	٥	0	20.4	27/1012	8
	8/9/2020	1415	Rain	0	8	2	20.4	27/ (010	8
137 EHCT2+66	8/9/2020	0935	Pain	3	0	0	20.4	25/1012	3.1
	3/9/2020	1435	Lain	0	3	0	20.9	27/1010	3.1
137 Pitc	8/9/2020	0945	Rain	٥	C	o	20.4	28/Joil	7.5
	8/9/2020	/44%	Rain	0	: 0	0	20.4	27/1010	3.5
137 PHB	8/9/2020	00/27	Rain	0	0	0	20.4	25/1012	1
	8/9/2020	(422	Rain	0	o	0	20.9	27/1010	1
CHA 6+70	8/9/2020	1015	L Bain	O	e	0	20.9	25/1012	3.5
	8/9/2020	גוגו	Zain	· c	0	0	20,9	27/ 1004	3.5

Name & Designation

<u>Signature</u>

<u>Date</u>

Field Operator:

Eric Man (Sub-Agent [RenoPipe])

8/9/2020

Laboratory Staff:

Checked by:

ENVIRONMENTAL RESOURCES MANAGEMENT



Contract no. 13/WSD/16
Mainlaying in Tseung Kwan O
Penta-Ocean - Concentric Joint Venture

Landfill Gas Monitoring -Field Measurement Recording Sheet

Name of site:

13/WSD/16 - Mainlaying in Tseung Kwan O

Date of measurement:

Sampling equipment used:	Dates calibrated
PGM-2500 (QRAE III)	28 Jul 2020

Sample location	Date of measurement				Monitoring wells / Surface Gas Emission							
			Weather condition	Balance gas (%)	Flammable gas (methane %)	Carbon monoxide(%)	Oxygen (%)	Temp (°C) / Pressure (mbar)	Remark Depth (m)			
P:+ B	8/9/2020	1035	Rain	Ð	0	0	20.9	25/1012	3			
	8/9/2020	1232	Rain	J	C	C	2.0.9	27/1064	8			
		i						/				
								/				
								/				
								-/-				

ENVIRONMENTAL RESOURCES MANAGEM	ent			ENVIRONMENTAL PROTECTION DEPARTMENT
Checked by:				
Laboratory Staff:				
Field Operator:	Eric Man (Sub-Agent [RenoPipe])		8/9/2020	
-	Name & Designation	Signature	Date	



Contract no. 13/WSD/16 Mainlaying in Tseung Kwan O Penta-Ocean - Concentric Joint Venture

Landfill Gas Monitoring -Field Measurement Recording Sheet

Name of site:

13/WSD/16 - Mainlaying in Tseung Kwan O

Date of measurement:

Sampling equipment used:	Dates calibrated
PGM-2500 (QRAE III)	28 Jul 2020
	,
	i

Sample location	Date of measurement	Sampling time	Monitoring wells / Surface Gas Emission						
		Weather Balanc condition (%)	Balance gas (%)	Flammable gas (methane %)	Carbon monoxide(%)	Oxygen (%)	Temp (°C) / Pressure (mbar)	Remark Depth (m)	
Area A	9-9-2020	0830	Lain	0	٥	D	20.9	27/1012	2-8
	9-9-2020	1330	Para	C	0	0	209	28/1010	2.5
_	9-9-2020	1700	Rain	o	C	G	20.9	28/100}	2 ×
AruaB	9-9-2020	0845	1200	0	a	С	20.0	27/1012	2.5
	9-9-2020	1348	, Zain	0	0	ତ	20 4	28/1010	2.5
	9-9-2020	1642	Pain	0	0	O .	20.4	2.8/ ioo8 /	2.5
								/	
								/	
			ì			-	;	/	
								/	

Name & Designation

mature

<u>Date</u>

Field Operator:

Eric Man (Sub-Agent [RenoPipe])

Pla

9-9-2020

Laboratory Staff:

Checked by:

ENVIRONMENTAL RESOURCES MANAGEMENT



Contract no. 13/WSD/16

Mainlaying in Tseung Kwan O

Penta-Ocean - Concentric Joint Venture

Landfill Gas Monitoring -Field Measurement Recording Sheet

Name of site:

13/WSD/46 - Mainlaying in Tseung Kwan O

Date of measurement:

Sampling equipment used:	Dates calibrated
PGM-2500 (QRAE III)	28 Jul 2020

Sample location	Date of measurement	Sampling time			Monitoring w	ells / Surface G	as Emission		
•			Weather condition	Balance gas (%)	Flammable gas (methane %)	Carbon monexide(%)	Oxygen (%)	Temp (°C) / Pressure (mbar)	Remark Depth (m)
CH. FC4+30	9/9/2020	0822	Rain	0	ŋ	0	20.9	27/1012	2.5
	9/9/2020	1335	Rain	J	0	٥	20.9	28/1009	2.5
CH- FC 0+90	9/9/2020	0900	Pain	С	9	0	20.9	27/1012	2.5
	9/9/2020	1400	Pain	C	0	0	20.9	22/ 1009	2.5
Pit c	9/9/2020	0915	Pain	0	0	0	20.4	21/1012	8
	9/9/2020	1415	Bain	Đ	0	0	200	28 / 1009	8
137 CHCT2+66	9/9/2020	0935	Rain	ð	c	0	20.4	27/1012	3,1
	9/9/2020	1435	1200	0	Э	0	20.4	28/1009	3.1
137 Pitc	9/9/2020	0945	Rain Rain	0	0	0	20.9	25/1012	3.5
	4/9/2020	1445	Rain	© C	O .	c	2.0.4	28/1001	3.5
137 PHB	9/9/2020	0022	2xin	Ů	0	S	25.9	23/1012	1
	9/9/2020	1422	2000	0	. 0	C	20.9	28/1002	
CHA 6+70		10 12	Pain	0	0	0	20.4	23/1011	3.5
	9/9/2920	لالدا	2000	0	٥	Đ	20.0	23/1003	3.5

Name & Designation

Signature

Date

Field Operator:

Eric Man (Sub-Agent [RenoPipe])

9/9/2020

Laboratory Staff:

Checked by:

ENVIRONMENTAL RESOURCES MANAGEMENT



Contract no. 13/WSD/16
Mainlaying in Tseung Kwan O
Penta-Ocean - Concentric Joint Venture

Landfill Gas Monitoring -Field Measurement Recording Sheet

Name of site:

13/WSD/16 - Mainlaying in Tseung Kwan O

Date of measurement:

Sampling equipment used:	Dates calibrated
PGM-2500 (QRAE III)	28 Jul 2020

Sample location	Date of measurement	Sampling time								
			Weather condition	Balance gas (%)	Flammable gas (methane %)	Carbon monoxide(%)	Oxygen (%)	Pressure (mbar)	l	
Pit B	9/9/2020	1035	Rain	ę.	0	0	20.5	28/ 1011	3	
10.0	919/2020	1232	Rain	3	0	0	20.9	28/1008	8	
								/		
						:				
			i			:				
							,			
					:					
					1			<u> </u>	ļ. <u> </u>	
								1 1		
								 		
						<u> </u>		 	· · · · · -	

	Name & Designation	Signature	Date	
Field Operator:	Eric Man (Sub-Agent [RenoPipe])		9/9/2020	
Laboratory Staff:				
Checked by:				
ENVIRONMENTAL RESOURCES MAN	AGEMENT		3	Environmental Protection Department



Contract no. 13/WSD/16

Mainlaying in Tseung Kwan O

Penta-Ocean - Concentric Joint Venture

Landfill Gas Monitoring -Field Measurement Recording Sheet

Name of site:

13/WSD/16 - Mainlaying in Tseung Kwan O

Date of measurement:

Sampling equipment used:	Dates calibrated
PGM-2500 (QRAE III)	28 Jul 2020

Sample location	Date of measurement	Sampling time	Monitoring wells / Surface Gas Emission							
			Weather condition	Balance gas (%)	Flammable gas (methane %)	Carbon monoxide(%)	Oxygen (%)	Temp (°C) / Pressure (mbar)	Remark Depth (m)	
AreaA	10-9-2020	0830	Rain	0	0	0	20.4	26/1008	2.5	
	10-9-2020	1330	Rein	ô.	0	0	20.9	31/1006	2.7	
	10-9-1010	1700	Egin	0	ę.	0	20.9	24/1005	2.5	
ALLA B	10-9-1210	0845	Rain	ű	9	0	20.9	26/1008	2.5	
147-147-147-1	10-9-2020	1345	Roin	6	ð	0	Zû-Ÿ	31 / icob	2.5	
	10-9-2020	(64Y	Penn	0	9	0	20.9	29/1006	2.5	
								1 /		
			<u> </u>					//		
			1					/		
									i	

Name & Designation

Signature

Date

Field Operator:

Eric Man (Sub-Agent [RenoPipe])

1

10-9-2020

Laboratory Staff:

Checked by:

ENVIRONMENTAL RESOURCES MANAGEMENT

ENVIRONMENTAL PROTECTION DEPARTMENT



Contract no. 13/WSD/16
Mainlaying in Tseung Kwan C
Penta-Ocean - Concentric Joint Venture
Landfill Gas Monitoring --Field Measurement Recording Sheet

Name of site:

13/WSD/16 - Mainlaying in Tseung Kwan O

Date of measurement:

Sampling equipment used:	Dates calibrated
PGM-2500 (QRAE III)	28 Jul 2020

Sample location	Date of measurement	Sampling time	Monitoring wells / Surface Gas Emission						
			Weather condition	Balance gas (%)	Flammable gas (methane %)	Carbon monoxide(%)	Oxygen (%)	Temp (°C) / Pressure (mbar)	Remark Depth (m)
CH. FC4+50	10/9/2020	0822	Rain	, 0	0	0	20.9	26/1008	2.5
	10/9/2020	1355	20.7	0	0	0	20-4	31/1006	2.5
CH. FC 0490	10/9/2020	0900	Rain	0	0	0	204	26/1083	2.5
	10/9/2020	12400	Pain	0	0	ė	29.9	71/1006	7.5
Pit c	10/9/2020	0915	Pain	0	Ð	0	20.9	26/1008	8
	19/9/2020	1415	Rain	9	a	0	20.4	31/1906	8
137 CHCT2+66	10/9/2020	0935	Rain	0	Đ	Ű	20.4	2.6 / 1503	3.1
	10/9/2020	1435	Rain	ů	0	0	20.4	3 / 1005	3.1
137 PitC	10/9/2020	0945	Bain	0	. 0	0	20.4	26/1008	3.5
	10/9/2020	1445	Zan	0	g	0	20.4	3 / 1005	3.5
137 PHB	10/9/2028	00,22	Ra:n	0	q	0	20.4	26/1008	1 .
	10/9/2020	1422	Rain	0	0	0	20.4	31 / 1005	1
CHA 6+70		1012	Pan	0	0	G	20-9	27/1008	35
	10/9/2020	لالا	Fain	0	0	0	20.4	29/1005	3.5

Name & Designation

Signature

Field Operator:

Eric Man (Sub-Agent [RenoPice])

10/9/2020

Laboratory Staff:

Checked by:

ENVIRONMENTAL RESOURCES MANAGEMENT



Contract no. 13/WSD/16 Mainlaying in Tseung Kwan O Penta-Ocean - Concentric Joint Venture

Landfill Gas Monitoring -Field Measurement Recording Sheet

Name of site:

13/WSD/16 - Mainlaying in Tseung Kwan O

Date of measurement:

Sampling equipment used:	Dates calibrated
PGM-2500 (QRAE III)	28 Jul 2020

Sample location	Date of measurement	Sampling time	Monitoring wells / Surface Gas Emission						
			Weather condition	Balance gas (%)	Flammable gas (methane %)	Carbon monoxide(%)	Oxygen (%)	Temp (°C) / Pressure (mbar)	Remark Depth (m)
Pit B	10/9/2020	(035	Rain	0	0	0	20.4	27/1003	Ġ ₃
	10/9/2020	1232	Pain	0	0	3	20.9	24/1005	8
								/	
		<u> </u>	-	-				/	
								/,	
								7	
								/	
	<u> </u>	 						7	

Name & Designation Signature Date

Eric Man (Sub-Agent [RenoPipe]) 10/9/2020

Environmental Protection Department

Environmental Resources Management

13

Field Operator:
Laboratory Staff:
Checked by:



Contract no. 13/WSD/16 Mainlaying in Tseung Kwan O

Penta-Ocean - Concentric Joint Venture

Landfill Gas Monitoring -Field Measurement Recording Sheet

13/WSD/16 - Mainlaying in Tseung Kwan O

Date of measurement:

Sampling equipment used:	Dates calibrated
PGM-2500 (QRAE III)	28 Jul 2020

Sample location	Date of Sampling Monitoring wells / Surface Gas Emission measurement time								
			Weather condition	Balance gas (%)	Flammable gas (methane %)	Carbon monoxide(%)	Oxygen (%)	Temp (°C) / Pressure (mbar)	Remark Depth (m)
Arza A	11-9-2020	0830	Fine	9	0	0	20.9	27/1004	2.5
.,, .,,	11-9-2020	1330	Fire	0	9	0	20.4	30/1008	4-)
	11-9-2020	1700	Fire	0	9	c	20-9	3=/1007	4.5
Arca B	11-9-2020	0845	Fix	û	0	C	22.4	27/1004	2.5
	11-9-2020	(34)	Flor	O O	0	0	20.9	30/100%	2.5
	11-9-2020	1645	Fine	0	C	0	26.9	30/10=7	2.5
								1	
								///	
						 		 /,	

Name & Designation

Signature

Date

Field Operator:

Eric Man (Sub-Agent [RenoPipe])

11-9-2020

Laboratory Staff:

Checked by:

ENVIRONMENTAL RESOURCES MANAGEMENT

ENVIRONMENTAL PROTECTION DEPARTMENT



Contract no. 13/WSD/16 Mainlaying in Tseung Kwan O

Penta-Ocean - Concentric Joint Venture

Landfill Gas Monitoring -Field Measurement Recording Sheet

Name of site:

13/WSD/16 - Mainlaying in Tseung Kwan O

Date of measurement:

Sampling equipment used:	Dates calibrated
PGM-2500 (QRAE III)	28 Jul 2020

Sample location	Date of measurement	Sampling time	Monitoring wells / Surface Gas Emission						
			Weather condition	Balance gas (%)	Flammable gas (methane %)	Carbon monoxide(%)	Oxygen (%)	Temp (°C) / Pressure (mb2r)	Remark Depth (m)
CH. FC 4+50	11/9/2020	0822	Fine	0	0	0	20.5	28/1024	2.5
	11/9/2020	1355	Fire	0	้า	0	24.9	30/1007	2.X
CH. FC 0490	1/9/2020	0900	Fine	D	Ō	0	2.0.4	28/1009	25
	11/9/2020	1400	Fine	J	0	J J	204	30/1007	2.5
Pit c	11/9/2020	0915	Fine	. 0	.0	0	20.9	28/1009	8
	11/9/2020	1415	Fine	0	e e	0	20.9	30/1007	8
137 CHCT2+66	11/9/2020	0935	Fire	C	0	0	23.9	29/1004	3.1
	11/9/2020	1435	Fire	0	C	0	20.3	30 / 1007	3.1
137 Pitc	11/9/2020	0945	Fine	0	į o	0	20.9	29/1009	3.5
	11/9/2010	1445	Fire	ô	0	0	20.4	30/1007	3.5
137 PHB	11/9/2020	5500	Fine	D	3	0	20.9	30/1009	ì
	1:/9/2020	1422	Fire	0	C	0	209	30/ 007	\
CHA 6+70		10 12	Fine	J	0	0	20.9	30/1004	3.5
	11/9/2020	لالاا	Fine	٥	0	0	20.3	30 / (007	3.5

Name & Designation

Signature

Date

Field Operator:

Eric Man (Sub-Agent [RenoPipe])

11/9/2020

Laboratory Staff:

Checked by:

Environmental Resources Management



Contract no. 13/WSD/16

Mainlaying in Tseung Kwan O
Penta-Ocean - Concentric Joint Venture

Landfill Gas Monitoring -Field Measurement Recording Sheet

Name of site:

13/WSD/16 - Mainlaying in Tseung Kwan O

Date of measurement:

Sampling equipment used:	Dates calibrated
PGM-2500 (QRAE III)	28 Jul 2020
	1

Sample location	Date of measurement	Sampling time	Monitoring wells / Surface Gas Emission						
			Weather condition	Balance gas (%)	Flammable gas (methane %)	Carbon monoxide(%)	Oxygen (%)	Temp (°C) / Pressure (mbæ)	
Pit B	11/9/2020	1035	Fire	0	Ū	0	20.9	30/1009	8
	11/9/2020	1232	Fine		0	0	20.9	30/1001	&
		!						/	
		L.							
								1	
								 	<u> </u>
								1,	
		<u> </u>						/	
		†						//	

	Name & Designation	Signature	<u>Date</u>		
Field Operator:	Eric Man (Sub-Agent [RenoPipe])		11/9/2020		
Laboratory Staff:					
Checked by:					
ENVIRONMENTAL RESOURCES MAN	AGEMENT	13	3	Environmental	PROTECTION DEPARTMENT



Contract no. 13/WSD/16

Mainlaying in Tseung Kwan O

Penta-Ocean - Concentric Joint Venture

Landfill Gas Monitoring -Field Measurement Recording Sheet

Name of site:

13/WSD/16 - Mainlaying in Tseung Kwan O

Date of measurement:

Sampling equipment used:	Dates calibrated
PGM-2500 (QRAE III)	28 Jul 2020
.	1

Sample location	Date of measurement	Sampling time		as Emission					
			Weather condition	Balance gas (%)	Flammable gas (methane %)	Carbon monoxide(%)	Oxygen (%)	Temp (°C) / Pressure (mbar)	Remark Depth (m)
Aces A	12 -9-200	0830	Fire	0	0	0	20.5	29/1011	2.7
	12 - 4 - 1020	1350	Fine	3	0	0	20.9	26/1011	2.8
	12-4-2020	1700	File	0	0	0	20.5	27/1010	2.5
AccaB	12 -9 - 7020	0347	Fin	a	0	0	20.4	29/1011	2.5
	12-6-2020	1345	Fine	ð	0	с	20,4	26/1011	2.5
	12-9-2020	1644	F. ve.		0	C	20.9	27/ 1010	2.5
								1,	
								1	
								/	
								1	

Name & Designation

Signature

Date

Field Operator:

Eric Man (Sub-Agent [RenoPipe])

7 12-9-2020

Laboratory Staff:

Checked by:

Environmental Resources Management



Contract no. 13/WSD/16 Mainlaying in Tseung Kwan O Penta-Ocean - Concentric Joint Venture

Landfill Gas Monitoring -Field Measurement Recording Sheet

Name of site:

13/WSD/16 - Mainlaying in Tseung Kwan O

Date of measurement:

	Sampling equipment used:	Dates calibrated	Ė
ļ	PGM-2500 (QRAE :11)	28 Jul 2020	
Į			
i			-

Sample location	Date of measurement	Sampling time	Monitoring wells / Surface Gas Emission							
			Weather condition	Balance gas (%)	Flammable gas (methane %)	Carbon monoxide(%)	Oxygen (%)	Temp (°C) / Pressure (mbar)	Remark Depth (m)	
CH.FC4+50	12/9/2020	0822	Fire	0	0	0	20.3	29/1011	2.5	
	12/0/ / 2020	1322	Fire	0	0	٥	20.9	25/10/1	2.5	
CH-FC 0790	12/9/2020	0900	Fine	0	0	0	20.4	29/1011	2.5	
	12/9/2020	1400	Fine	G	0	O.	20A	25/1011	2.5	
Pit c	12/9/2020	0915	Fine	Û	0	ତ	20.4	29/10/1	8	
	12/9/2020	1415	Fixe	0	0	С	20.9	25/10/0	8	
137 EHCT2+66	12/9/2020	0935	Fixe	0	0	C	204	30 / 1011	3.1	
	12/9/2020	1435	Fine	o .	٥	0	20.9	25/1010	3.1	
137 Pitc	12/9/2020	0945	t\c	0	0	0	20.9	30/1011	3.5	
	12/9/2010	1447	Fhe	0	0	. 0	20.9	25/10/0	3.5	
137 PHB	12/9/2020	00/27	F-Ine	כ	۰ 0	0	20.9	30 / 1011	i t	
	12/9/2020	/ 4 22	I Fine	5	Ç.	C	20.9	2 / 1010	1	
CHA 6+70	2/9/2018	10 15	Fire	0	G	٥	20.4	50/1011	3.5	
	12/9 2920	1212	Fire	0	. 0	0	20.9	26/00	3.5	

Name & Designation

Signature

Late

Field Operator:

Eric Mar. (Sub-Agent [RenoPipe])

12/9/2020

Laboratory Staff:

Checked by:

ENVIRONMENTAL RESOURCES MANAGEMENT



Contract no. 13/WSD/16 Mainlaying in Tseung Kwan O Penta-Ocean - Concentric Joint Venture

Landfill Gas Monitoring -Field Measurement Recording Sheet

Name of site:

13/WSD/16 - Mainlaying in Tseung Kwan O

Date of measurement:

Sampling equipment used:	Dates calibrated
PGM-2500 (QRAE III)	28 Jul 2020

Sample location	Date of measurement	Sampling time									
			Weather condition	Balance gas (%)	Flammable gas (methane %)	Carbon monoxide(%)	Oxygen (%)	Temp (°C) / Pressure (mbar)	Remark Depth (m)		
Pit B	12/9/2020	1035	Fine	0	0	0	20.9	30/1011	8		
	14/9/2020	1232	Fire	0	v	3	20.4	26/10[0	8		
								/,			
		<u> </u>		:				/			
		1						/			
								1			
								//			
								1			
							-	 - /,			

Date Name & Designation Signature 12/9/2020 Eric Man (Sub-Agent [RenoPipe]) ENVIRONMENTAL PROTECTION DEPARTMENT ENVIRONMENTAL RESOURCES MANAGEMENT

13

Field Operator:

Laboratory Staff: Checked by:



Contract no. 13/WSD/16 Mainlaying in Tseung Kwan O

Penta-Ocean - Concentric Joint Venture

Landfill Gas Monitoring -Field Measurement Recording Sheet

Name of site: Date of measurement: 13/WSD/16 - Mainlaying in Tseung Kwan O

Le of Bito.	10/110 - Mannaying in tosai
C	

Sampling equipment used:	Dates calibrated
PGM-2500 (QRAE III)	28 Jul 2020

				Monitoring wells / Surface Gas Emission							
		Weather condition	Balance gas (%)	Flammable gas (methane %)	Carbon monoxide(%)	Oxygen (%)	Temp (°C) / Pressure (mbar)	Remark Depth (m)			
14-9-2020	0 830	Rain	0	0	o	20.9	27/1011	2.*			
14-9-2010	1330	Rain	ô	0	0	209	23/1004	2.5			
14-9-2020	1703	Pa.a	ŷ.	d	0	26.9	29/1008	2.5			
14-9-2020		Pain	0	o	ď	709	27/1011	2.5			
14-4-2020	1245	Pain	0	٥	e	209	28/1009	2.5			
14-9-2020	1842	Rain	0	ð	5	20.9	29/1008	2.5			
							/				
							/				
							//				
_	14 - 9-2020 14 - 9-2020 14 - 9-2020	14-9-2010 1350 14-9-2020 1702 14-9-2020 0345 14-9-2020 1245	14-9-2010 1320 Rain 14-9-2010 1700 Rain 14-9-2020 0845 Rain 14-9-2010 1845 Rain	14-9-2010 1370 Rain 0 14-9-2010 1760 Rain 0 14-9-2020 0345 Rain 0 14-9-2010 1245 Rain 0	44 - 9 - 2010 0830 Rain 0 0 14 - 9 - 2010 1540 Rain 0 0 14 - 9 - 2010 1700 Rain 0 0 14 - 9 - 2010 1844 Rain 0 0 14 - 9 - 2010 1844 Rain 0 0 14 - 9 - 2010 1844 Rain 0 0 14 - 9 - 2010 1844 Rain 0 0 15 - 9 - 2010 1844 Rain 0 0 15 - 9 - 2010 1844 Rain 0 0 15 - 9 - 2010 1844 Rain 0 0 15 - 9 - 2010 1844 Rain 0 0 15 - 9 - 2010 1844 Rain 0 0 15 - 9 - 2010 1844 Rain 0 0 16 - 9 - 2010 1844 Rain 0 0 17 - 9 - 2010 1844 Rain 0 0 18 - 9 - 2010 1844 Rain 0 0 0 18 - 9 - 2010 1844 Rain 0 0 0 18 - 9 - 2010 1844 Rain 0 0 0 18 - 9 - 2010 1844 Rain 0 0 0 0 18 - 9 - 2010 1844 Rain 0 0 0 0 0 0 18 - 9 - 2010 1844 Rain 0 0 0 0 0 0 0 0 0	44 - 9 - 72018	44-9-2019 0830 Rain 0 0 0 22.9 47-9-2010 1340 Rain 0 0 0 22.9 47-9-2010 1760 Rain 0 0 0 22.9 47-9-2010 1760 Rain 0 0 0 24.9 47-9-2010 1844 Rain 0 0 0 72.9 47-9-2010 1844 Rain 0 0 0 0 22.9	44-9-2019 0\$30 Rain 0 0 0 2.99 27/1011 44-9-2010 1\$30 Rain 0 0 0 209 23/1069 44-9-2010 1763 Rain 0 0 0 209 24/1068 44-9-2010 0\$44 Rain 0 0 0 709 27/1011 44-9-2010 1\$45 Rain 0 0 0 200 22/1011			

Name & Designation

Signature

<u>Date</u>

Field Operator:

Eric Man (Sub-Agent [RenoPipe])

14-9-2020

Laboratory Staff:

Checked by:

ENVIRONMENTAL RESOURCES MANAGEMENT

ENVIRONMENTAL PROTECTION DEPARTMENT



Contract no. 13/WSD/16

Mainlaying in Tseung Kwan O

Penta-Ocean - Concentric Joint Venture

Landfill Gas Monitoring -Field Measurement Recording Sheet

Name of site:

13/WSD/16 - Mainlaying in Tseung Kwan O

Date of measurement:

Sampling equipment used:	Dates calibrated
PGM-2500 (QRAE III)	28 Jul 2020

Sample location	Date of measurement	Sampling time	Monitoring wells / Surface Gas Emission							
			Weather condition	Balance gas	Flammable gas (methane %)	Carbon monoxide(%)	Oxygen (%)	Temp (°C) / Pressure (mbar)	Remark Depth (m)	
CH.FC4+50	14/9/2020	0.822	Rain	c	0	٥	20.9	27/104	2.5	
	14/9/2020	1322	Zan	٥	0	D	20.4	123/1009	2.x	
CH. FC 0+90	14/9/2020	0900	Rain	0	0	. 0	224	27/1011	2.5	
	14/9/2020	1400	Rain	0	0	O	20.9	28/1004	2.5	
Pit C	14/9/2020	0915	P.G. 1	0	0	0	20.9	27/1011	8	
	14/9/2020	1412	Pain	э	0	a	20.9	23/1004	8	
137 CHCT2+66	14/9/2020	0935	Rain Rain	0	0	Đ	20.9	21/1011	3.1	
	14/9/2020	1435	Pain	o o	0	0	20.4	28/ [028	3.1	
137 Pitc	14/9/2020	0945	Rain	0	0	0	70.4	27/1010	7.5	
	14/9/2020	1445	Pain	0	G	0	72.9	28/1008	3.5	
137 PHB	14/9/2020	00/22	Rain	0	0	0	20.9	27/1010	1	
	14/9/2020	1422		0	0	3	70.9	28/1008	1	
WPRI	14/9/2020	1002	Pain	٥	C	0	20.9	28/1011	2.2	
	14/9/2020	1202	Rain	C	Č	0	20.9	24/1008	2.2	

Name & Designation

Signature

Date

Field Operator:

Eric Man (Sub-Agent [RenoPipe])

14/9/2020

Laboratory Staff:

Checked by:

ENVERONMENTAL RESOURCES MANAGEMENT



Contract no. 13/WSD/16 Maintaying in Tseung Kwan O Penta-Ocean - Concentric Joint Venture

Landfill Gas Monitoring -Field Measurement Recording Sheet

Name of site:

13/WSD/16 - Mainlaying in Tseung Kwan O

Date of measurement:

Sampling equipment used:	Dates calibrated
PGM-2500 (QRAE III)	28 Jul 2020
1	

Sample location	Date of measurement	Sampling time	Monitoring wells / Surface Gas Emission							
			Weather condition	Balance gas (%)	Flammable gas (methane %)	Carbon monoxide(%)	Oxygen (%)	Temp (°C) / Pressure (mbar)		
CHA 6+70	14/9/2010	1012	Rain	0	0	0	20.9	28/1010	3.5	
01.77.0.14	14/9/2020	1212	Rain	0	٥	0	20.9	28/1008	3.5	
Pit B	14/9/2010	1035		: G	Ú	0	20.3	23/10(0	ß	
	14/9/2020	1232	Pain	. 0	<u></u> ù	0	20.9	29/1008	3	
		<u> </u>		-	2.0.	ł.·		 		
								1,		
	-			 		-		-/-		
				-	-	†···-	<u></u>	1 /		
		:						/		
								/		
		i						l		

Name & Designation Signature Date

Eric Man (Sub-Agent [RenoPipe]) 14/9/2020

Field Operator:
Laboratory Staff:

Checked by:

Environmental Resources Management



Contract no. 13/WSD/16

Mainlaying in Tseung Kwan O

Penta-Ocean - Concentric Joint Venture

Landfill Gas Monitoring -Field Measurement Recording Sheet

Name of site: Date of measurement: 13/WSD/16 - Mainlaying in Tseung Kwan O

Sampling equipment used:	Dates calibrated
PGM-2500 (QRAE III)	28 Jul 2020

Sample location	Date of measurement	Sampling time			as Emission				
			Weather condition	Balance gas (%)	Flammable gas (methane %)	Carbon monoxide(%)	Oxygen (%)	Temp (°C) / Pressure (mbar)	Remark Depth (m)
Aroca A	15-9-2020	0 \$30	Rain	0	O	ø	20.9	27/1009	2.5
(-) 4 <u>224-1</u> 1	15 - 9 - 2020	1330	2000	0	3	Ç	20.9	26/ 1:08	2.5
	15 -9 - 200	1727	Zain	o	0	2	20.5	26/ 1508	2.5
ACLAB	15-9-7070	3847	Prin	0	£.	0	20.9	27/1529	2.5
1	15-9-2020	1345	Ring	0	0	ō	20.4	28/1008	2.5
	15 -9 - 2020	1645	Rain	0	- 0	0	20.4	26/ 1003	2.5
								1,	
								/	i
	-					-		 	
								1	
						-	1	7	

Name & Designation

Signature

<u>Date</u>

Field Operator:

Eric Man (Sub-Agent [RenoPipe])

1/2

15-9-2020

Laboratory Staff:

Checked by:

ENVIRONMENTAL RESOURCES MANAGEMENT

ENVIRONMENTAL PROTECTION DEPARTMENT



Contract no. 13/WSD/16

Mainlaying in Tseung Kwan O

Penta-Ocean - Concentric Joint Venture

Landfill Gas Monitoring -Field Measurement Recording Sheet

Name of site:

13/WSD/16 - Mainlaying in Tseung Kwan O

Date of measurement:

Sampling equipment used:	Dates calibrated
PGM-2500 (QRAE III)	28 Jul 2020

Sample location	Date of measurement	Sampling time	Monitoring wells / Surface Gas Emission							
			Weather condition	Balance gas (%)	Flammable gas (methane %)	Carbon monoxide(%)	Oxygen (%)	Temp (°C) / Pressure (mbar)	Remark Depth (m)	
CH. FC 4+50	15/9/2020	0 g>2	Rain	υ	0	0	2.9	27/1909	2.5	
	15/9/2020	1353	Pain	0	C	0	203	26/1008	2.5	
CH. FC 0490	15/9/2020	0900	Lein		Ò	0	2-0.4	27/1003	2.5	
	15/9/2020	1400	Fain.	U U	Ω	0	20.9	26/1008	2.5	
P, + C	15/9/2020	0915	Rein	٥	0	٥	20.5	27/1909	8	
	15/9/2020	1415	Pan	0	ð	D	20.9	26/1008	8	
137 CHCT2+66		0935	Pain	0	0	0	2-0,4	27/1008	3.1	
	15/9/2020	1435	Rah	0	3	4	20.9	26/1003	3.1	
137 Pitc	15/9/2020	09.45	Rain	0	0	0	20.9	27/1004	3.5	
	15/9/2020	1445	Rain	ę c		D	204	26/1053	3.5	
137 PHB	15/9/2020	00/2.2	Rain	0	Û	0	25 ₉	27/1009	1	
	5/9/2070	1422	Pain	0	0	0	20,9	25/1008	1	
WPRI	15/9/2020	[005	Rsin	0	0	0	2_0.9	27/1009	2.2	
	15/9/2020	1202	R4.0	0	0	0	20.9	26/1008	2,2	

Name & Designation

<u>Signature</u>

Date

Field Operator:

Eric Man (Sub-Agent [RenoPipe])

15/9/2020

Laboratory Staff:

Checked by:

ENVIRONMENTAL RESOURCES MANAGEMENT



Contract no. 13/WSD/16
Mainlaying in Tseung Kwan O
Penta-Ocean - Concentric Joint Venture
Landfill Gas Monitoring —Field Measurement Recording Sheet

Name of site: 13/W

13/WSD/16 - Mainlaying in Tseung Kwan O

Date of measurement:

Sampling equipment used:	Dates calibrated		
PGM-2500 (QRAE III)	28 Jul 2020		

Sample location	Date of measurement	Sampling time	Monitoring wells / Surface Gas Emission						
			Weather condition	Balance gas (%)	Flammable gas (methane %)	Carbon monoxide(%)	Oxygen (%)	Temp (°C) / Pressure (mbar)	Remark Depth (m)
CHA 6+70	18/9/2020	1012	Zain	0	-0	0	20.9	27/1009	3.5
9.1.72	15/9/2020	1212	L Pain	ð	0	0	20.9	26/1003	3.5
Pit B	15/9/2020	1035	Pain	٥	0	0	20.9	27/1039	3
	15/9/2020	1232	Pain Pain	. 0	0	ō	2.c. 9	16/1008	ğ
						1		/	
	-							1	
		<u> </u>						/	
								/	

ENVIRONMENTAL RESOURCES MANAGEN	ŒN,			ENVIRONMENTAL PROTECTION DEPARTMENT
Checked by:				
Laboratory Staff:				
Field Operator:	Eric Man (Sub-Agent [RenoPipe])		15/9/2020	
	Name & Designation	Signature	Date	



Contract no. 13/WSD/16 Mainlaying in Tseung Kwan O

Penta-Ocean - Concentric Joint Venture

Landfill Gas Monitoring -Field Measurement Recording Sheet

Name of site:

13/WSD/16 - Mainlaying in Tseung Kwan O

Date of measurement:

Sampling equipment used:	Dates calibrated			
PGM-2500 (QRAE III)	28 Jul 2020			
	-			

Sample location	Date of measurement	Sampling time		Monitoring wells / Surface Gas Emission						
		!	Weather condition	Balance gas (%)	Flammable gas (methane %)	Carbon monoxide(%)	Oxygen (%)	Temp (°C) / Pressure (mbar)		
Arza A	16-9-2020	0230	Fine	0	ð	O .	20.4	28/1008	2.5	
	16-9-200	1350	Fine	0	0	0	209	31/1007	2.5	
	16-9-2020	1728	Fire	c	0	0	20.9	30/1006	2.5	
ATLA B	16-9-2020	۲42ه	Fine	0	0	0	20.9	2-8/10:8	2.5	
113	16-9-2020	1348	Fine	٥	٥	0	129	71/1007	2-5	
	16-9-2020	1647	Fine	0	0	\$	20.4	32/1006 /	2.5	
							***************************************	/		
								/		
								/		

Name & Designation

Signature

<u>Date</u>

16-9-2020

Field Operator:

Eric Man (Sub-Agent [RenoPipe])

,

Laboratory Staff:

Checked by:

ENVIRONMENTAL RESOURCES MANAGEMENT



Contract no. 13/WSD/16

Mainlaying in Tseung Kwan O

Penta-Ocean - Concentric Joint Venture

Landfill Gas Monitoring -Field Measurement Recording Sheet

Name of site:

13/WSD/16 - Mainlaying in Tseung Kwan O

Date of measurement:

Sampling equipment used:	Dates calibrated
PGM-2500 (QRAE III)	28 Jul 2020

Sample Iocation	Date of measurement	Sampling time	Monitoring wells / Surface Gas Emission						
		İ	Weather condition	Balance gas (%)	Flammable gas (methane %)	Carbon monoxide(%)	Oxygen (%)	Temp (°C) / Pressure (mbar)	Remark Depth (m)
CH.FC4+50	16/9/2020	0322	Fixe	Q	0	0	20.9	24/1005	2.5
	16/9/2020	1322	Fine	0	C	3	20.3	31/1007	2.5
CH. FC 0+90	16/9/2020	0900	Ein	٥	C .	٥	2.0.4	24/100%	25
[16/9/2020	1406	Fine		; 0	0	204	31/1007	2.5
१३ ८	16/9/2020	0915	EINE	С	0	0	20.9	29/100%	8
	16/9/2020	1412	Fige	. 0	0	0	ڳ. هـ 2	31/1007	8
137 CHCT2+66		0935	File	0	٥	0	20.4	30 / 100%	3.1
ļ <u>-</u>	16/9/2010	1435	tive	G	G	0	20.9	51/1001	, i 3.1
137 Pitc	16/9/2020	0945	Fine_	0	D D	0	25.9	30/100}	3-5
	16/9/2020	1445	Fine	0	0	0 .	20.4	91/1006	3.5
137 PHB	16/9/2020	00/22	Fire	0	0	0	20.9	30/1008	Ì
	16/9/2020	1422	Fine	0	0	.0	20.9	31/ 1006	1
WPRI	16/9/2026	100%	Fine		C	0	20.9	30/1009	2.2
L	16/9/2020	1202	Fine	0	0	0	20.9	31/1006	2,2

Name & Designation

Signature

Field Operator:

Eric Man (Sub-Agent [RenoPipe])

16/9/2020

Laboratory Staff:

Checked by:

ENVIRONMENTAL RESOURCES MANAGEMENT



Contract no. 13/WSD/16
Mainlaying in Tseung Kwan O
Penta-Ocean - Concentric Joint Venture

Landfill Gas Monitoring -Field Measurement Recording Sheet

Name of site:

13/WSD/16 - Mainlaying in Tseung Kwan O

Date of measurement:

Sampling equipment used:	Dates calibrated
PGM-2500 (QRAE III)	28 Jul 2020

Sample location	Date of measurement	Sampling time	Monitoring wells / Surface Gas Emission						
		1	Weather condition	Balance gas (%)	Flammable gas (methane %)	Carbon monoxide(%)	Oxygen (%)	Temp (°C) / Pressure (mbar)	Remark Depth (m)
CHA 6+70	16/9/2020	1012	Fine	0	0	0	2.4.9	24/1009	3.5
<u> </u>	15/9/2020	1212	Fire	ő	0	0	20-9	31/1006	3.5
Pit B	16/9/2020	1035	tive	0	0	C	20.9	29/1009	8
	16/9/2020	1232	Fine	. 0	0	0	2.0.3	31 / 100 b	à
		·						//	
	-							/	
						-		/	
								/	
	 	† · ·	1		1		1	7	

	Name & Designation	Signature	<u>Date</u>	
Field Operator:	Eric Man (Sub-Agent [RenoPipe])		16/9/2020	
Laboratory Staff:				
Checked by:				
ENVIRONMENTAL RESOURCES MANAGE	EMENT			ENVERONMENTAL PROTECTION DEPARTMENT



Contract no. 13/WSD/16

Mainlaying in Tseung Kwan O

Penta-Ocean - Concentric Joint Venture

Landfill Gas Monitoring -Field Measurement Recording Sheet

Name of site:

13/WSD/16 - Mainlaying in Tseung Kwan O

Date of measurement:

Sampling equipment used:	Dates calibrated
PGM-2500 (QRAE III)	28 Jul 2020

Sample location	Date of measurement	Sampling time	ng Monitoring wells / Surface Gas Emission							
			Weather condition	Balance gas (%)	Flammable gas (methane %)	Carbon monoxide(%)	Oxygen (%)	Temp (°C) / Pressure (mbar)	Remark Depth (m)	
Area A	17 -9 -2020	0 \$ 30	Fine	0	e	0	20.9	27/1007	2.8	
	117 - 9 - 2020	17,30	Fine	G	0	٥	20.3	24/1006	2.5	
	17-9-2020	1700	Fine	o o	3	Ç	20.5	29/ Just	2.5	
Area B	17 - 9 - 2020	0 % 455	Fire	0	٥	0	2.0.å	27/10:7	2.5	
	17-9-2020	1348	Fire	٥	0	c	20.4	29/1006	2.5	
	17-9-2010	1 642	Fige	O.	0	0	20.3	29/ 1005	2.5	
								- /		
							-			
								//		
	<u> </u>				ļ <u>.</u>	 		 -/,		

Name & Designation

Signature

<u>Date</u>

Field Operator:

Eric Mar. (Sub-Agent [RenoPipe])

1

17-9-2020

Laboratory Staff:

Checked by:

ENVIRONMENTAL RESOURCES MANAGEMENT



Contract no. 13/WSD/16
Mainlaying in Tseung Kwan O

Penta-Ocean - Concentric Joint Venture

Landfill Gas Monitoring -Field Measurement Recording Sheet

Name of site:

13/WSD/16 - Mainlaying in Tseung Kwan O

Date of measurement:

Sampling equipment used:	Dates calibrated
PGM-2500 (QRAE III)	28 Jul 2020

Sample Iocation	Date of measurement	Sampling time	1 0							
			Weather condition	Balance gas (%)	Flammable gas (methane %)	Carbon monoxide(%)	Oxygen (%)	Temp (°C) / Pressure (mbar)	Remark Depth (m)	
CH. FC4+50	7/9/2020	0822	Five	D	0	0	20.9	27/1007	2.5	
	17/9/2020	1353	Fire	Ø	ĺ	0	204	29/1005	2.5	
CH. FC 0490	17/9/2020	0900	Flai	3	0	0	20.9	27/1937	2.5	
	17/9/2020	1400	Fire	0	ລ	0	20.9	30 / 1005	2.5	
१३२ ८	17/9/2020	0915	Fine	0	0	0	20.5	27/1007	8	
	17/9/2020	1417	Five	0	0		205	30/1005	3	
137 04072+66		0935	Fine	C	û	Û	204	27/1017	3.1	
	17/9/2020	1435	Fine	0	¢	0	20.4	30/1005	3.1	
137 Pit C	17/9/2020	0945	Eas	0	. 0	0	20.73	27/1007	3.5	
	17/9/2020	1445	Fine	. 0	i 0	0	20.9	30/1005	3.5	
137 PHB	17/9/2028	0012.2	Fine	O	£	0	20.9	27/1007	1	
	17/9/2020	1422	Fine	0	0	0	20.3	30/1005	1	
WPR!	17/9/2020	1002	Fine	6	C C	C	20.4	27/1007	2.1	
	17/9/2020	1202	Fine	٥	3	0	20.9	24/1005	2,2	

Name & Designation

Signature]

Field Operator:

Eric Man (Sub-Agent [RenoPipe])

17/9/2020

Laboratory Staff:

Checked by:

ENVIRONMENTAL RESCURCES MANAGEMENT



Contract no. 13/WSD/16
Mainlaying in Tseung Kwan O
Penta-Ocean - Concentric Joint Venture

Landfill Gas Monitoring -Field Measurement Recording Sheet

Name of site:

13/WSD/16 - Mainlaying in Tseung Kwan O

Date of measurement:

Sampling equipment used:	Dates calibrated
PGM-2500 (QRAE III)	28 Jul 2020
	:

Sample location	Date of measurement	Sampling time	Monitoring wells / Surface Gas Emission							
	1		Weather condition	Balance gas (%)	Flammable gas (methane %)	Carbon monoxide(%)	Oxygen (%)	Temp (°C) / Pressure (mbar)		
CHA 6+70	17/9/2020	1012	Fine	0	ô	0	20-9	28/1001	3.5	
9107 9 11-	17/9/2020	1212	Fine	0	0	0	2.9 4	29/1005	3.5	
Pit B	17/9/2020	1035	Fine	0	C	.0	20.9	28/1007	3	
	17/9/2020	1232	Fine	. 0	9	ō	20.9	29/1005	8	
								//		
	-							//		
								/		
	1							1 /		
								7 /		

Name & Designation

Signature

Date

Field Operator:

Eric Man (Sub-Agent [RenoPipe])

17/9/2020

Laboratory Staff:

Checked by:

ENVIRONMENTAL RESOURCES MANAGEMENT



Contract no. 13/WSD/16

Mainlaying in Tseung Kwan O

Penta-Ocean - Concentric Joint Venture

Landfill Gas Monitoring -Field Measurement Recording Sheet

Name of site:

13/WSD/16 - Mainlaying in Tseung Kwan O

Date of measurement:

Sampling equipment used:	Dates calibrated
PGM-2500 (QRAE III)	28 Jul 2020

Sample location	Date of measurement	Sampling time	Monitoring wells / Surface Gas Emission						
		1	Weather condition	Balance gas (%)	Flammable gas (methane %)	Carbon monoxide(%)	Oxygen (%)	Temp (°C) / Pressure (mbar)	Remark Depth (m)
Area A	18 - 9 - 2020	0830	Fire	0	0	0	205	28/1009	2.5
ţ V	18 - 9 - 2020	1330	Fine	0	0	0	20.9	29/108	2.5
	18-9-2010	Mae	Fire	e	G	ċ	20.5	29/1008	2.5
ATE B	13-9-2020	0845	Fine	2	ā	3	23.4	28/ 1009	2.7
7.1.2.	12 - 9 - 2020	(34×	Fine	C	á	٥	20.9	29/1008	2.5
	18-9-20	1645	Fine	5	3	3	20.9	29/1008	7.5
								/	
	İ							1	
	-	,						/	
	İ							1	
			i		1			1 /	l

Name & Designation

Signature

Date

Field Operator:

Eric Man (Sub-Agent [RenoPipe])

_ |

18-9-2020

Laboratory Staff:

Checked by:

ENVIRONMENTAL RESOURCES MANAGEMENT

ENVIRONMENTAL PROTECTION DEPARTMENT



Contract no. 13/WSD/16 Mainlaying in Tseung Kwan O

Penta-Ocean - Concentric Joint Venture

Landfill Gas Monitoring -Field Measurement Recording Sheet

Name of site:

13/WSD/16 - Mainlaying in Tseung Kwan O

Date of measurement:

Sampling equipment used:	Dates calibrated
PGM-2500 (QRAE III)	28 Jul 2020

Sample location	Date of measurement	Sampling time	Monitoring wells / Surface Gas Emission							
			Weather condition	Balance gas (%)	Flammable gas (methane %)	Carbon monoxide(%)	Oxygen (%)	Temp (°C) / Pressure (mbar)	Remark Depth (m)	
CH.FC4+30		0.522	Fine	0	J	C	20.9	28/1009	2.5	
	18/9/2020	13.33	Fire		0	0	20.9	24/1003	2.5	
CH. FC 0490	18/9/2020	0900	tine	J.	6	Ð	22.3	28/1004	7.>	
	18/9/2020	1400	Fire	0	0	0	20.9	24/1008	7.5	
Pit C	18/9/2020	0915	Fire	0	6	0	20.4	28/1209	8	
	18/9/2020	1415	Fire	0	, o	0	22.9	29/1707	8	
137 CHCT2+66	10/1/	0935	Fire	0	ō.	٥	204	23/1004	3.1	
	18/9/2020	1435	Fire	. 0	0	0	229	29/1007	3.1	
137 Pitc	18/9/2020	0945	Figs	0	0	Q.	203	22/1009	3.5	
	18/9/2020	1445	Fire	0	٥	0 .	20.4	24/1001	3.5	
137 PHB	18/9/2020	00/22	Fire	0	c	0	20.9	28/1004	1	
	18/9/2020	1422	Fine	Ĵ	0	0	22.9	24/1007	ì	
WPRI	18/9/2020	[005	Fine	3	0	٥	20.4	23/1009	2.2	
	18/9/2020	1202	Five	0	0	0	20.3	28/1007	2.2	

Name & Designation

Signature

Date

Field Operator:

Eric Man (Sub-Agent [RenoPipe])

18/9/2020

Laboratory Staff:

Checked by:

ENVIRONMENTAL RESOURCES MANAGEMENT



Contract no. 13/WSD/16 Mainlaying in Tseung Kwan O

Penta-Ocean - Concentric Joint Venture

Landfill Gas Monitoring -Field Measurement Recording Sheet

Name of site:

13/WSD/16 - Mainlaying in Tseung Kwan O

Date of measurement:

Sampling equipment used:	Dates calibrated
PGM-250C (QRAE III)	28 Jul 2020

Sample location	Date of measurement	Sampling time			Monitoring w	ells / Surface G	Gas Emission			
			Weather condition	Balance gas (%)	Flammable gas (methane %)	Carbon monoxide(%)	Oxygen (%)	Temp (°C) / Pressure (mbar)	i	
CHA 6+70	18/9/2020	1012	Fine	0	0	0	20.9	29/1009	3.5	
	18/9/2020	1212	Fine	0	٥	0	20.9	28/1007	3.5	
Pit B	18/9/2020	1035	Fine	0	0	C	20.6	29/1009	3	
	18/9/2020	1535	Fine	0	0	0	20.9	28/1007	3	
	-							 /		
				<u> </u>				 	<u> </u>	
								1 /		
	-							/		
								/,		
								 		
						†···		1 /	!	
				<u> </u>	1	† · · · · · · · · · · · · · · · · · · ·	İ	1 7	1	

Name & Designation

Signature

Field Operator:

Eric Man (Sub-Agent [RenoPipe])

18/9/2020

Laboratory Staff:

Checked by:

ENVIRONMENTAL RESOURCES MANAGEMENT

ENVIRONMENTAL PROTECTION DEPARTMENT



Contract no. 13/WSD/16 Mainlaying in Tseung Kwan O

Penta-Ocean - Concentric Joint Venture

Landfill Gas Monitoring -Field Measurement Recording Sheet

Name of site: Date of measurement: 13/WSD/16 - Mainlaying in Tseung Kwan O

Sampling equipment used:	Dates calibrated
PGM-2500 (QRAE III)	28 Jul 2020

Sample location	Date of measurement	Sampling time	Monitoring wells / Surface Gas Emission							
			Weather condition	Balance gas (%)	Flammable gas (methane %)	Carbon monoxide(%)	Oxygen (%)	Temp (°C) / Pressure (mbar)	Remark Depth (m)	
Area A	13 -9 - 2020	0 275	Fine	c	0	0	20.4	28/1012	2.5	
	19-9-200	1430	Fine	0	Ð	0	20.4	26/1011	2.5	
	19-9-2020	(700	Fire	0	0	c	204	26/1011	1.5	
Area B	19-9-202	0243	Fine	e	0	0	20.4	28/1012	2.5	
	19-9-2220	1547	tice	9	3	O	249	26/1011	2.5	
	19-9-2220	1642	Fine	0	0	0	209	26/1011	2.5	
					-			/		
								-/-		
								1-/-		
								1 /		

Name & Designation

Signature

<u>Date</u>

Field Operator:

Eric Man (Sub-Agent [RenoPipe])

19-9-2020

Laboratory Staff:

Checked by:

Environmental Resources Management

Environmental Protection Department



Contract no. 13/WSD/16

Mainlaying in Tseung Kwan O

Penta-Ocean - Concentric Joint Venture

Landfill Gas Monitoring -Field Measurement Recording Sheet

Name of site:

13/WSD/16 - Mainlaying in Tseung Kwan O

Date of measurement:

Sampling equipment used:	Dates calibrated
PGM-2500 (QRAE III)	28 Jul 2020

Sample location	Date of measurement	Sampling time	Monitoring wells / Surface Gas Emission						
			Weather condition	Balance gas (%)	Flammable gas (methane %)	Carbon monoxide(%)	Oxygen (%)	Temp (°C) / Pressure (mbar)	Remark Depth (m)
CH. FC 4+30	19/9/2020	08>>	Fine	Đ	0	Q	22.4	28/10:2	2.5
	19/9/2020	1322	Fire	0	0	0	20.9	26/1011	2.5
CH. FC 0+90	19/9/2020	०५००	Fine	0	0	ę	20.4	28/1012	2.5
	19/9/2020	1400	Fine	Q .	0	0	204	26/1011	7.5
Pit C	19/9/2020	0915	F:\~&	0	3	o	22.4	23/1012	В
	19/9/2020	1415	Fine	0	0	0	2-0.4	26/18/1	8
137 CHCT2+66		0935	Fire	٥	0	0	20.9	28/1012	3.1
	19/9/2020	1435	Fine	0	0	.0	20.4	26/1011	3.1
137 PHC	19/9/2020	0945	Fine	С	0	0	209	23/1012	3.5
	9/9/2020	1445	Find	J	0	0 -	204	26/1011	3.5
137 PHB	19/9/2020	0012.2	Fine	3	Û))	26.9	24/1012	i \
	19/9/2020	(422	Fine	0	8	0	۹ - شر2	26/1011	1
WPRI	19/9/2026	1007	Fine	0	0	0	20.4	24/1012	2.2
	9/9/2020	(202	Fire	0	3	0	20.9	26/1011	2.2

Name & Designation

Signature

Field Operator:

Eric Man (Sub-Agent [RenoPipe])

19/9/2020

Laboratory Staff:

Checked by:

ENVIRONMENTAL RESOURCES MANAGEMENT



Contract no. 13/WSD/16
Mainlaying in Tseung Kwan O
Penta-Ocean - Concentric Joint Venture
Landfill Gas Monitoring —Field Measurement Recording Sheet

Name of site:

13/WSD/16 - Mainlaying in Tseung Kwan O

Date of measurement:

Sampling equipment used:	Dates calibrated
PGM-2500 (QRAE III)	28 Jul 2020

Sample location	Date of measurement		Sampling time			Monitoring w	ells / Surface G	as Emission		
			Weather condition	Balance gas (%)	Flammable gas (methane %)	Carbon monoxide(%)	Oxygen (%)	Temp (°C) / Pressure (mbar)		
CHA 6+70	19/9/2020	1012	Fine	0	0	0	20.9	29/1012	3.5	
	19/9/2020	1212	Fiv2	0	C	9	20.4	26/1011	3.5	
Pit B	19/9/2020	1035	Fine	0	0	e	20.9	29/1012	}	
	19/9/2020	1232	Flor	. 0	0	٥	2 <i>0</i> . q	26/10/1	8	
· · · · · · · · · · · · · · · · · · ·		!						//		
								-/-		
****								//		
-								//		
	1							1		

Name & Designation

Signature

Date

Field Operator:

Eric Man (Sub-Agent [RenoFipe])

19/9/2020

Laboratory Staff:

Checked by:

ENVIRONMENTAL RESOURCES MANAGEMENT



Contract no. 13/WSD/16
Mainlaying in Tseung Kwan O
Penta-Ocean - Concentric Joint Venture
Landfill Gas Monitoring --Field Measurement Recording Sheet

Name of site:

13/WSD/16 - Mainlaying in Tseung Kwan O

Date of measurement:

Sampling equipment used:	Dates calibrated		
PGM-2500 (QRAE III)	28 Jul 2020		

Sample location	Date of measurement	Sampling time			as Emission				
			Weather condition	Balance gas (%)	Flammable gas (methane %)	Carbon monoxide(%)	Oxygen (%)	Temp (°C) / Pressure (mbar)	
Area A	21 -9 -200	0330	Rain	0	C	Ð	20.9	28/1011	2.8
	21-9-2020	13%	Rain	٥	6	C	20.9	27/1010	2.5
,	21-9-22	1708	Rain	G	c	ů.	20,4	26/10:4	2.5
7023	21-9-2020	0645	Poir	C	å	٥	20-9	28/1011	7.5
	21 - 9 - 2020	1345	Rain	ũ	0	0	204	27/1010	Z. 5
	21-9-2020	1645	Rain	0	0	0	Zp-9	25/1009	2.5
								-/-	
								/	
								/	

Name & Designation

Signature

<u>Date</u>

Field Operator:

Eric Man (Sub-Agent [RenoPipe])

120

21-9-2020

Laboratory Staff:

Checked by:

ENVIRONMENTAL RESOURCES MANAGEMENT



Contract no. 13/WSD/16
Mainlaying in Tseung Kwan O

Penta-Ocean - Concentric Joint Venture

Landfill Gas Monitoring –Field Measurement Recording Sheet

Name of site:

13/WSD/16 - Mainlaying in Tseung Kwan O

Date of measurement:

Sampling equipment used:	Dates calibrated
PGM-2500 (QRAE III)	28 Jul 2020

Sample location	Date of measurement	Sampling time	Monitoring wells / Surface Gas Emission						
			Weather condition	Balance gas (%)	Flammable gas (methane %)	Carbon monoxide(%)	Oxygen (%)	Temp (°C) / Pressure (mbar)	Remark Depth (m)
CH.FC4+50	21/9/2020	08>5	Rain	G	0	0	20.9	28/1011	2.5
	21/9/2020	1322	Rain	٥	0	Ð	20.9	26/10%	2.5
CH. FC 0490	21/9/2020	0900	Rain	C	0	0	20.9	28/1011	2.5
	4/9/2020	1400	Para	C	C	0	20.9	26/1010	2.5
Pit c	21/9/2020	09.15	2ain	0	C	0	20.5	18/1011	3
	24/9/2020	1415	Rain	0	0	g	20.9	26/100	8
137 CHCT2+66	1 1 1 1	0935	Rain	٤	0	3	209	28/1011	3.1
	21/9/2020	1435	Rain	0	C	C	2.0.4	26/1010	3.1
137 PitC	21/9/2020	0945	Rain	0	٥	ð	20.9	23/1011	3.5
	21/9/2020	1442	Zain	00	0	0	20.9	26/1010	3.5
137 PHB	21/9/2020	00/2.2	Pain	0	0	0	203	23/10/1	1
	21/9/2020	1422	Pain	0	ð	0	20.9	26/1010	1
WPRI	21/9/2020	100%	Pain	-0	٥	0	20.9	29/1011	2.2
	21/9/2020	1202	FAIN	ō	0	0	20.9	26/1009	2,2

Name & Designation

Signature

Field Operator:

Eric Man (Sub-Agent [RenoPice])

21/9/2020

Laboratory Staff:

Checked by:

ENVIRONMENTAL RESOURCES MAKAGEMENT

Environmental Protection Department



Contract no. 13/WSD/16
Mainlaying in Tseung Kwan O
Penta-Ocean - Concentric Joint Venture

Landfill Gas Monitoring -Field Measurement Recording Sheet

Name of site:

13/WSD/16 - Mainlaying in Tseung Kwan O

Date of measurement:

Sampling equipment used:	Dates calibrated
PGM-2500 (QRAE III)	28 Jul 2020

Sample location	Date of measurement	Sampling time	g Monitoring wells / Surface Gas Emission						
			Weather condition	Balance gas (%)	Flammable gas (methane %)	Carbon monoxide(%)	Oxygen (%)	Temp (°C) / Pressure (mbar)	
CHA 6+70	21/9/2020	1012	Rain	0	0	0	20.9	28/1011	3.5
M	21/9/2070	1212	Pain	0	0	0	20.9	26/1004	3.5
Pit B	21/9/2020	1035	Pain	0	0	0	20.9	23/10/1	8
	21/9/2020	(232	Pain	<u> </u>	0	C	20.9	26/1009	3
								//	
	-		:				1	/	V
								/	
			<u> </u>			- 		/	

Name & Designation

Signature

Date

Field Operator:

Eric Man (Sub-Agent [RenoPipe])

21/9/2020

Laboratory Staff:

Checked by:

ENVIRONMENTAL RESOURCES MANAGEMENT



Contract no. 13/WSD/16 Mainlaying in Tseung Kwan O

Penta-Ocean - Concentric Joint Venture

Landfill Gas Monitoring -Field Measurement Recording Sheet

Name of site:

13/WSD/16 - Mainlaying in Tseung Kwan O

Date of measurement:

Sampling equipment used:	Dates calibrated
PGM-2500 (QRAE III)	28 Jul 2020

Sample location	Date of measurement	Sampling time	Monitoring wells / Surface Gas Emission							
			İ		Weather condition	Balance gas (%)	Flammable gas (methane %)	Carbon monoxide(%)	Oxygen (%)	Temp (°C) / Pressure (mbar)
Area A	22-9-2020	0330	Fine	0	D	Ñ	2:-5	28/1011	2.5	
	22-9-2010	1550	Fine	C	0	G	20.9	30/1009	2.5	
	22-9-2020	1700	Fire	0	0	Ð	20.4	29/1209	2.5	
Areas	22-9-2020	૦ કેથ્પ્ર	Fine	0	0	0	20.9	28/1011	7.7	
- 11-GPL X	22 -4 -2020	1347	F.he	C	0	0	20-4	30/1004	2.5	
	12-9-2020	المنبح	Fine	0	0	Ç	20.9	24/1009	7.5	
								1,		
								/		
								/		
								1		
							1	1 /		

Name & Designation

Signature

Date

Field Operator:

Eric Man (Sub-Agent [RenoPipe])

19

22-9-2020

Laboratory Staff:

Checked by:

ENVIRONMENTAL RESOURCES MANAGEMENT

ENVIRONMENTAL PROTECTION DEPARTMENT



Contract no. 13/WSD/16 Mainlaying in Tseung Kwan O

Penta-Ocean - Concentric Joint Venture

Landfill Gas Monitoring -Field Measurement Recording Sheet

Name of site:

13/WSD/16 - Mainlaying in Tseung Kwan O

Date of measurement:

Sampling equipment used:	Dates calibrated
PGM-2500 (QRAE III)	28 Jul 2020

Sample location	Date of measurement	Sampling time			Monitoring wells / Surface Gas Emission					
			Weather condition	Balance gas (%)	Flammable gas (methane %)	Carbon monoxide(%)	Oxygen (%)	Temp (°C) / Pressure (mbar)	Remark Depth (m)	
CH. FC4+50		0822	Fire	0	0	0	20.4	28/1011	2.5	
	22/9/2020	1355	Fine.	c	0	0	20.4	30/1009	2.5	
CH. FC 0+90	22/9/2020	0900	Fine	0	0	0	2.D.A.	28/1011	2.5	
	22/9/2020	1400	Fine	Ö	Ð	0	20.4	30/ 10001	2.5	
Pit C	22/9/2020	6915	Fine	0	ð	0	20.9	24/1011	8	
	22/9/2020	1415	Fire	0	0	0	20.9	30/1009	8	
137 CHCT2+66	1 1 1 1 1 1 1 1	0935	Fine	o	C	0	20.9	29/10/1	3.1	
	22/9/2020	1435	Fine	ú	Đ.	0	26.4	30/1008	3.1	
137 PitC	22/9/2020	0945	Fine	Ú	0	Đ.	20.4	29/1011	3.5	
	22/9/2020	1445	Fine	0	0	0	20.9	30/1008	3.5	
137 PHB	22/9/2020	0012.2	Fire	0	0	0	20.9	29/1011	1	
	22/9/2020	1422	Fine	0	0	9	2.0.9	30/100%	1	
WPRI	22/9/2020	100%	Fine	O .	0	0	20.9	29/10/1	2.1	
	22/9/2020	1202	Fine	3	0	Ö	20.9	30/1008	2,2	

Name & Designation

Signature Date

Field Operator:

Eric Man (Sub-Agent [RenoPice])

24/9/2020

Laboratory Staff:

Checked by:

ENVIRONMENTAL RESOURCES MANAGEMENT

Environmental Protection Department



Contract no. 13/WSD/16 Mainlaying in Tseung Kwan O Penta-Ocean - Concentric Joint Venture

Landfill Gas Monitoring -Field Measurement Recording Sheet

Name of site:

13/WSD/16 - Mainlaying in Tseung Kwan O

Date of measurement:

Sampling equipment used:	Dates calibrated
PGM-2500 (QRAE III)	28 Jul 2020

Sample Iocation	Date of measurement	Sampling time	Monitoring wells / Surface Gas Emission							
	1		Weather condition	Balance gas (%)	Flammable gas (methane %)	Carbon monoxide(%)	Oxygen (%)	Temp (°C) / Pressure (mbar)		
CHA 6+70	22/9/2020	1012	Fine	0	0	0	20.9	29/1011	3.5	
	22/9/2020	1212	tine	0	0	٥	20.9	30/ 1008	3.5	
Pit B	22/9/2020	1035	Fine	Ü	0	0	2_9.4	29/10/1	8	
	=2/9/2020	1232	tiae	. 6	D	0	20.9	70/1008	ð	
								/		
								/		
								1,		
•								/		
			 	-	-			//		

Name & Designation Signature 22/9/2020 Eric Man (Sub-Agent [RenoPipe]) ENVIRONMENTAL RESOURCES MANAGEMENT ENVIRONMENTAL PROTECTION DEPARTMENT

13

Field Operator:

Laboratory Staff: Checked by:



Contract no. 13/WSD/16

Mainlaying in Tseung Kwan O

Penta-Ocean - Concentric Joint Venture

Landfill Gas Monitoring -Field Measurement Recording Sheet

Name of site:

13/WSD/16 - Mainlaying in Tseung Kwan O

Date of measurement:

Sampling equipment used:	Dates calibrated
PGM-2500 (QRAE III)	28 Jul 2020

Sample location	Date of measurement	Sampling time	Monitoring wells / Surface Gas Emission							
			Weather condition	Balance gas (%)	Flammable gas (methane %)	Carbon monoxide(%)	Oxygen (%)	Temp (°C) / Pressure (mbar)	Remark Depth (m)	
Acesa	27 -9 -2020	0830	Fine	- O	ð	С	20.9	29/1011	2.5	
55-(1)	24-9-2020	1330	Fine	C	0	0	<u> ي</u> دو2	30/(609	2.5	
	23 - 9 - 2020	1700	= 2	ŷ	0	0	224	29/1009	2.5	
Aceas	23-9-2020	7420	= زمو	0	0	٥	20-3	29/1011	2. ٢	
	23-9-2020	134r	Flae	C	0	0	20-9	30 / 1004	2.8	
	27-9-2020	16.42	Fine	0	0	e	20.9	29/1009	2. 5	
	:									
								1		
								/		
		<u> </u>			1			<u> </u>		

Name & Designation

Signature

Date

Field Operator:

Eric Man (Sub-Agent [RenoPipe])

1

23-9-2020

Laboratory Staff:

Checked by:

Environmental Resources Management

ENVIRONMENTAL PROTECTION DEPARTMENT



Contract no. 13/WSD/16
Mainlaying in Tseung Kwan O

Penta-Ocean - Concentric Joint Venture

Landfill Gas Monitoring -Field Measurement Recording Sheet

Name of site:

13/WSD/16 - Mainlaying in Tseung Kwan O

Date of measurement:

Sampling equipment used:	Dates calibrated
PGM-2500 (QRAE III)	28 Jul 2020

Sample location	Date of measurement	Sampling time	Monitoring wells / Surface Gas Emission							
	: !		Weather condition	Balance gas (%)	Flammable gas (methane %)	Carbon monoxide(%)	Oxygen (%)	Temp (°C) / Pressure (mbar)		
CH.FC4+50		0822	Fine	0	0	0	209	24/10/0	2.5	
	23/9/2020	1333	Fine	0	0	٥	2.0.9	30/1009	2.5	
CH. FC 0+90	24/9/2020	0900	Fixe	0	0	Ö	20.9	21/15/0	2.5	
	23/9/2020	1400	Fine	0	0	υ	2.0.4	30/1009	2.5	
P;+ c	23/9/2020	0915	Fine	0	0	a	20.0	29/10/0	8	
	23/9/2020	1415	Fine	0	O	S	20.9	30/1999	8	
137 CHCT2+66		0935	Fine	0	0	0	25.9	28/10/2	3.1	
	23/9/2010	1435	Fire	. 0	0	Q	20.0	30/1309	3.1	
137 Pitc	23/9/2020	09.45	Fine	c	0	0	20.9	23/10/0	3.5	
	23/9/2010	1445	Fine	0	0	0	20.9	50/1029	3.5	
137 PHB	23/9/2020	09,5,2	Fine	0	n	0	20.9	22/1010	1	
	23/9/2020	1422	tine	0	C	0	20.9	30/1009	1	
WPRI	23/9/2020	100%	Fine	0	٥	0	20.0	30/1011	2.2	
	23/9/2020	1202	Fine	0	0	0	20.9	30/1009	2.2	

Name & Designation

Signature

Date

Field Operator:

Eric Man (Sub-Agent [RenoPipe])

13/9/2020

Laboratory Staff:

Checked by:

Environmental Resources Management



Contract no. 13/WSD/16
Mainlaying in Tseung Kwan O

Penta-Ocean - Concentric Joint Venture

Landfill Gas Monitoring -Field Measurement Recording Sheet

Name of site:

13/WSD/16 - Mainlaying in Tseung Kwan O

Date of measurement:

Sampling equipment used:	Dates calibrated
PGM-2500 (QRAE III)	28 Jul 2020

Sample location	Date of measurement	Sampling time			Monitoring w	vells / Surface G	/ Surface Gas Emission			
			Weather condition	Balance gas (%)	Flammable gas (methane %)	Carbon monoxide(%)	Oxygen (%)	Temp (°C) / Pressure (mbar)		
CHA 6+70	23/9/2020	1012	Fire	0	. 0	: 0	20.4	30/1011	3.5	
V	23/9/2020	1212	Fine	0	0	0	20.9	30/1003	3.5	
Pit B	23/9/2020	1035	Fine	0	: 0	0	209	30/1011	8	
	23/9/2020	[232	F) re	. 8	0	0	20.9	30/1009	8	
-						:		/		
						1		/		
								-/		
								/		
				<u> </u>				/		

Name & Designation

Signature

Date

Field Operator:

Eric Man (Sub-Agent [RencPipe])

23/9/2020

Laboratory Staff:

Checked by:

Environmental Resources Management



Contract no. 13/WSD/16
Mainfaying in Tseung Kwan O

Penta-Ocean - Concentric Joint Venture

Landfill Gas Monitoring -Field Measurement Recording Sheet

Name of site:

13/WSD/16 - Mainlaying in Tseung Kwan O

Date of measurement:

Sampling equipment used:	Dates calibrated
PGM-2500 (QRAE III)	28 Jul 2020

Sample location	Date of measurement		Sampling time	Monitoring wells / Surface Gas Emission							
		<u> </u>	Weather condition	Balance gas (%)	Flammable gas (methane %)	Carbon monoxide(%)	Oxygen (%)	Temp (°C) / Pressure (mbar)			
Acrail	24-9-2020	0830	Fire	0	0	0	26.9	27 / 1011	2.5		
	2+2-9-2020	13:30	Fine	0	С	0	70.4	30/1012	2.5		
	24-9-2020	1700	Fire	٥	Û	С	70A 203	28/1009	2.5		
Aceab	24-9-2020	0કૈપુડ	F:\~_	0	3	0	20.9	27/1011	2.5		
	24-9-2010	(348	Fine	0	3	3	20.7	30/1010	2.5		
	24-9-2020	1645	Fixe	0	0	3	20.9	28/1009	2.5		
								/,			
	ļ							 			
	1							1			
	-							/			
	-	·						1 /			

Name & Designation

Signature

Date

Field Operator:

Eric Man (Sub-Agent [RenoPipe])

16

24-9-2020

Laboratory Staff:

Checked by:

Environmental Resources Management

ENVIRONMENTAL PROTECTION DEPARTMENT



Contract no. 13/WSD/16 Mainlaying in Tseung Kwan O

Penta-Ocean - Concentric Joint Venture

Landfill Gas Monitoring -Field Measurement Recording Sheet

Name of site:

13/WSD/16 - Mainlaying in Tseung Kwan O

Date of measurement:

Sampling equipment used:	Dates calibrated
PGM-2500 (QRAE III)	25 Jul 2020

Sample location	Date of measurement	Sampling time	Monitoring wells / Surface Gas Emission							
			Weather condition	Balance gas (%)	Flammable gas (methane %)	Carbon monoxide(%)	Oxygen (%)	Temp (°C) / Pressure (mbar)	Remark Depth (m)	
CH.FC4+50	24/9/2020	0822	Fine	0	С	0	203	27/1012	2.5	
	24/9/2020	1353	Fire	0	o	Ů	20.3	30/1010	2.5	
CH. FC 0490	24/9/2020	0900	Fine	0	C	0	20.9	27/1012	2.5	
<u> </u>	24/9/2020	1400	Fire	0	C	0	209	30/100	2.5	
P/+ C	24/9/2020	0915	Fine	0	0)	20.3	27/1012	8	
	24/9/2020	1415	Fine	0	Û	J	20.9	30/1009	8	
137 CHCT2+66		0935	Fire	5	0	0	204	27/1012	3.1	
	24/9/2010	1435	Fire	0	O	e	20.9	30/1004	3.1	
137 Pitc	24/9/2020	09.45	Fire	0	0	จ	20.3	21/1012	7.5	
	24/9/2020	ነዣዣን	Fin-		ð	0	20.9	30/1009	3.5	
137 PHB	24/9/2028	00/22	Fire	0	C	0	20.9	27/1012	ì	
	24/9/2020	1422	Fine	0	ů	0	22.9	52/1009	1	
WPRI	24/9/2020	[005	F.re	0	0	Q	20.4	28/1012	2.2	
	24/9/2020	1202	Fine	e	0	ď	20.3	30/1009	2.2	

Name & Designation

Signature

Field Operator:

Eric Man (Sub-Agent [RenoPipe])

24/9/2020

Laboratory Staff:

Checked by:

ENVIRONMENTAL RESCURCES MANAGEMENT



Contract no. 13/WSD/16 Mainlaying in Tseung Kwan O Penta-Ocean - Concentric Joint Venture

Landfill Gas Monitoring -Field Measurement Recording Sheet

Name of site:

13/WSD/16 - Mainlaying in Tseung Kwan O

Date of measurement:

Sampling equipment used:	Dates calibrated
PGM-2500 (QRAE III)	28 Jul 2020
	Ţ

Sample location	Date of measurement	Sampling time	Monitoring wells / Surface Gas Emission							
			Weather condition	Balance gas (%)	Flammable gas (methane %)	Carbon monoxide(%)	Oxygen (%)	Temp (°C) / Pressure (mbar)	Remark Depth (m)	
CHA 6+70	24/9/2020	1012	Fine	0	0	0	20.9	28/1012	3.5	
	24/9/2020	1212	Fink	0	0	9	20.9	30/1209	3.5	
WPR 3	24/9/2010	1025	Fine	0	0	Q	20.9	23/1012	٧, ز	
	24/9/2020	1325	Fine	. 6	0	0	29.4	29/1029	کدا	
P:十 B	24/9/2020	1035	Fine	0	0	c c	20.9	28/1012	' `	
	24/9/2020	1232	Fire	0	3	0	٦٥.६	29/1009	3	
<u></u>	-							1,		
								//	<u> </u>	
								/		

Name & Designation

Signature

Date

Field Operator:

Eric Man (Sub-Agent [RenoPipe])

24/9/2020

Laboratory Staff:

Checked by:

ENVIRONMENTAL RESOURCES MANAGEMENT

ENVIRONMENTAL PROTECTION DEPARTMENT



Contract no. 13/WSD/16 Mainlaying in Tseung Kwan O

Penta-Ocean - Concentric Joint Venture

Landfill Gas Monitoring -Field Measurement Recording Sheet

Name of site:

13/WSD/16 - Mainlaying in Tseung Kwan O

Date of measurement:

Sampling equipment used:	Dates calibrated
PGM-2500 (QRAE III)	28 Jul 2020

Date of measurement	Sampling time	Monitoring wells / Surface Gas Emission							
		Weather condition	Balance gas (%)	Flammaole gas (methane %)	Carbon monoxide(%)	Oxygen (%)	Temp (°C) / Pressure (mbar)	Remark Depth (m)	
25-9-2010	6839	Fine	0	c	Į.	20.9	28/1010	2.5	
28-9-292	1330	Fine	G	C	G	20.3	29/1008	2.5	
25-7-2020	1700		0	С	0	203	28/ 1018	2.5	
2x-9-2020	०३५४		£ C	e	C	20-4	الم الم	2.5	
25-9-2020	1345		0	0	0	20.4	28/11:3	2.3	
25-9-2020	} 6 42.	Fine	g	Ð	0	20.4	28/10,8	2.5	
							/		
					1		<i>j</i>		
	2x - 9 - 2010 2x - 9 - 2010 2x - 9 - 2010 2x - 9 - 2010 2x - 9 - 2010 2x - 9 - 2010	measurement time 25 - 4 - 2010 C830 25 - 4 - 2010 1760 25 - 4 - 2010 1760 25 - 4 - 2010 1345 25 - 9 - 2010 1345 25 - 9 - 2010 1345 25 - 9 - 2010 1345 26 - 1010 1345 27 - 1010 1345 28 - 1010 135 28 - 1010 28 - 1010 135 28 - 1010 28 - 1010 28 - 1010	The line The line Weather condition	Measurement time		Measurement time	Measurement time Weather Carbon	Temp (°C) / Pressure (mbar) Temp	

Name & Designation

Signature

Date

Field Operator:

Eric Man (Sub-Agent [RenoPipe])

25-4-2010

Laboratory Staff:

Checked by:

ENVIRONMENTAL RESOURCES MANAGEMENT



Contract no. 13/WSD/16 Mainlaying in Tseung Kwan O

Penta-Ocean - Concentric Joint Venture

Landfill Gas Monitoring -Field Measurement Recording Sheet

Name of site:

13/WSD/16 - Mainlaying in Tseung Kwan O

Date of measurement:

Sampling equipment used:	Dates calibrated
PGM-2500 (QRAE III)	28 Jul 2020
{	

Sample location	Date of measurement	Sampling time		<u> </u>	Monitoring w	vells / Surface G	as Emission		
			Weather condition	Balance gas (%)	Flammable gas (methane %)	Carbon monoxide(%)	Oxygen (%)	Temp (°C) / Pressure (mbar)	Remark Depth (m)
CH. FC 4+50	25/9/2020	0322	Fine	0	.0	a	20.4	28/1010	2.5
	25/9/2020	1355	Fine	Ð	Ċ	0	26Å	29/100}	2.5
CH- FC 0+90	25/9/2020	0900	Fine	0	0	0	20.9	28/10/0	2.5
	25/9/2020	1400	Fine	0	0	0	2.4	29/1003	2.5
Pit c	25/9/2020	0915	Fire	. c	£	C	20.5	Z8/10/0	8
	25/9/2020	1415	Fine	0	c	S	2٠.4	23/1003	8
137 CHCT2+66	25/9/2020	0935	Fini	٥	Ġ	<u> </u>	21.2	23/1510	3.1
	25/9/2010	1435	Fine	0	0	0	20.9	28/1008	3.1
137 Pitc	25/9/2020	0945	Five	٥	0	C C	20.9	Z&/1010	3.5
	25/9/2020	1445	Fire	0	0	0 .	20.9	28/1008	3.5
137 PHB	25/9/2020	00127	Fine	0	õ	O .	20-9	23/1010	1
	25/9/2020	· /422	Fine	٥	0	0	21.9	28/1008	1
WPRI	25/9/2020	100%	Fine	C	0	· · · · · ·	20.9	22/1010	2.2
	25/9/2020	1202	Fine	0	0	0	20.9	28/1008	2.2

Name & Designation

Signature

Date

Field Operator:

Eric Man (Sub-Agent [RenoPipe])

25/9/2020

Laboratory Staff:

Checked by:

Environmental Resources Management



Contract no. 13/WSD/16
Mainlaying in Tseung Kwan O
Penta-Ocean - Concentric Joint Venture

Landfill Gas Monitoring -Field Measurement Recording Sheet

Name of site:

13/WSD/16 - Mainlaying in Tseung Kwan O

Date of measurement:

Sampling equipment used:	Dates calibrated
PGM-2500 (QRAE III)	28 Jul 2020

Sample location	Date of measurement	Sampling time	Moritoring wells / Surface Gas Emission						
			Weather condition	Balance gas (%)	Flammable gas (methane %)	Carbon monoxide(%)	Oxygen (%)	Temp (°C) / Pressure (mbar)	Remark Depth (m) 3,7 3,5 i.Y i.Z 8
CHA 6+70	25/9/2020	1012	Fine	0	0	0	20.4	23/10/0	3.5
	25/9/2020	1212	Fine	0	ð	0	20.3	23/ 00%	3.5
WPR 3	25/9/2020	1025	Fine	0	. 0	0	20.9	22/10/0	7.1
	25/9/2020	1252	Fixe	. 0	Q	0	209	28/1008	۲., ۱
Pit B	25/9/2020	1035	Fine	0	c	0	20.4	22/10/0	8
,	21/9/2020	1232	F:Nº	.0	0	0	209	28/ 1008	8
							[/	
		1						1	
									:
	İ	<u> </u>			 				

Name & Designation

Signature

<u>Date</u>

Field Operator:

Eric Man (Sub-Agent [RenoPipe])

25/9/2020

Laboratory Staff:

Checked by:

ENVIRONMENTAL RESOURCES MANAGEMENT



Contract no. 13/WSD/16

Mainlaying in Tseung Kwan O

Penta-Ocean - Concentric Joint Venture

Landfill Gas Monitoring -Field Measurement Recording Sheet

Name of site:

13/WSD/16 - Mainlaying in Tseung Kwan O

Date of measurement:

Sampling equipment used:	Dates calibrated
PGM-2500 (QRAE III)	28 Jul 2020

Sample location	Date of measurement	Sampling time	Monitoring wells / Surface Gas Emission							
			Weather condition	Balance gas (%)	Flammable gas (methane %)	Carbon monoxide(%)	Oxygen (%)	Temp (°C) / Pressure (mbar)	Remark Depth (m)	
AceA	26 -9 -2020	0830	Fine	0	Ĉ	Ð	20.9	27/1010	2.3	
	26-4-2020	1330	Fine	0	0	3	20,9	28/1002	2.5	
	26-9-2010	1700	Fine	o o	0	o	20.9	27/ 1003	2.5	
ADOB	26-G-2020	0ይፋን	Fine	J	3	e e	20.8	2-7/10(0	2.3	
	20-9-2020	1345	Fise	j j	a a	0	229	28/1003	2.5	
	26-9-2020		Fine	٥	3	ŷ	2.0.9	27/1008	5.2	
								7		
						\ 		 		
								 	1	
				<u> </u>	·	 		1 /	 	

Name & Designation

Signature

<u>Date</u>

Field Operator:

Eric Man (Sub-Agent [RenoPipe])

12

26-9-2020

Laboratory Staff:

Checked by:

ENVIRONMENTAL RESOURCES MANAGEMENT



Contract no. 13/WSD/16 Mainlaying in Tseung Kwan O

Penta-Ocean - Concentric Joint Venture

Landfill Gas Monitoring -Field Measurement Recording Sheet

Name of site:

13/WSD/16 - Mainlaying in Tseung Kwan O

Date of measurement:

Sampling equipment used:	Dates calibrated
PGM-2500 (QRAE III)	28 Jul 2020

Sample Iocation	Date of measurement	Sampling time			Monitoring w	ells / Surface Gas Emission				
		:	Weather condition	Balance gas (%)	Flammable gas (methane %)	Carbon monoxide(%)	Oxygen (%)	Temp (°C) / Pressure (mbar)	Remark Depth (m)	
CH. FC4+50	26/9/2020	0822	Fine	0	0	0	20.9	27/1009	2.5	
	26/9/2020	1335	Fine	0	0	0	20.9	28/1008	2.5	
CH. FC 0490	26/9/2020	0900	Fine	C	0	8	20.9	27/10/0	2.5	
	26/9/2020	1400	Fine	٥	C	0	20.4	28/1098	2.5	
Pit C	26/9/2020	0915	Fine	2	C	ō	20:4	27/1010	8	
	26/9/2025	18415	Fine	o	0	o o	20.3	28/1008	8	
137 CHCT2+66	26/9/2020	0935	FINE	3	0	C	20.9	27/1010	3.1	
	26/9/2010	1435	F:NL	0	0	0	22.9	26/1003	3.1	
137 PHC	26/9/2020	0945	Fine	٥	0	C	20.9	27/10/3	3.5	
	26/9/2020	1445	Elv.	c	0	0 -	20.9	24/1002	3.5	
137 PHB	26/9/2020	00/27	- نماد	0	ò	Ĵ	20.4	27/1010	1	
	26/9/2020	(/ +22	Fire	0	٥	ົ່ລ	20.9	28/1003	}	
WPRI	26/9/2020	1005	Fine	<u> </u>		0	20.9	27/1010	2.1	
	26/9/2020	1202	Fai	3	0	0	2.29	28/1003	2.2	

Name & Designation

<u>Signature</u>

<u>Date</u>

Field Operator:

Eric Man (Sub-Agent [RenoPipe])

26/9/2020

Laboratory Staff:

Checked by:

ENVIRONMENTAL RESOURCES MANAGEMENT



Contract no. 13/WSD/16
Mainlaying in Tseung Kwan O
Penta-Ocean - Concentric Joint Venture

Landfill Gas Monitoring -Field Measurement Recording Sheet

Name of site:

13/WSD/16 - Mainlaying in Tseung Kwan O

Date of measurement:

Sampling equipment used:	Dates calibrated
PGM-2500 (QRAE III)	28 Jul 2020

Sample location		Date of measurement		Sampling time	Monitoring wells / Surface Gas Emission							
			Weather condition	Balance gas (%)	Flammable gas (methane %)	Carbon monoxide(%)	Oxygen (%)	Temp (°C) / Pressure (mbar)	Remark Depth (m)			
CHA 6+70	26/9/2020	10/5	Fire	0	0	0	20.9	27/10/0	3,5			
	2619/2020	1212	Fire	e	0	С	20.3	28/1098	3.5			
WPR 3	26/9/2020	(025	Fine	0	0	r c	20.5	27/1010	۲. [
	25/9/ 2020	(323	Fine	. 0	0	9	20.3	23/1008	2.)			
P; 7 B	26/9/2020	[0.75	Fine	0	0	e	20.9	21/1010	8			
-	25/9/2020	1232	Fin-	00	0	٩	203	28/ 1008	8			
	-				,			//				
								1				
												
						 		/	i			

Name & Designation

Signature

Date

Field Operator:

Eric Man (Sub-Agent [RenoPipe])

26/9/2020

Laboratory Staff:

Checked by:

ENVIRONMENTAL RESOURCES MANAGEMENT

ENVIRONMENTAL PROTECTION DEPARTMENT



Contract no. 13/WSD/16 Mainlaying in Tseung Kwan O

Penta-Ocean - Concentric Joint Venture

Landfill Gas Monitoring -Field Measurement Recording Sheet

Name of site:

13/WSD/16 - Mainlaying in Tseung Kwan O

Date of measurement:

Sampling equipment used:	Dates calibrated
FGM-2500 (QRAE III)	28 Jul 2020
	i

		as Emission	pling Monitoring wells / Surface Gas Emissio					Date of measurement	Sample location
Remark Depth (m)	Temp (°C) / Pressure (mbar)	Oxygen (%)	Carbon monoxide(%)	Flammable gas (methane %)	Balance gas (%)	Weather condition			
2.5	26/1011	20.9	0	0	0	Fine	9830	28 - 4 - 2019	Area A
Z. >	26/10:0	20.9	0	0	a	Fire	1230	28-9-2010	11.0411
2.5	26/1006	2019	0	0	o o	Fire	1700	23-9-2020	
2.5	26/1011	20.3	3	0	C	Fire	0345	28-9-2010	AREA B
2.5	26/1010	20.5	3	ø.	0	Fire	1345	28-7-2026	
2.5	26/1024	20.3	0	0_	0	Fire	1645	28-9-2020	
	//								
<u> </u>	//					-			
	/								
-	 								

Name & Designation

Signature

Field Operator:

Eric Man (Sub-Agent [RenoPipe])

28-9- 2020

Laboratory Staff:

Checked by:

ENVIRONMENTAL RESOURCES MANAGEMENT



Contract no. 13/WSD/16 Mainlaying in Tseung Kwan O

Penta-Ocean - Concentric Joint Venture

Landfill Gas Monitoring -Field Measurement Recording Sheet

Name of site:

13/WSD/16 - Mainlaying in Tseung Kwan O

Date of measurement:

Sampling equipment used:	Dates calibrated
PGM-2500 (QRAE !II)	28 Jul 2020

Sample location	Date of measurement	Sampling time		Monitoring wells / Surface Gas Emission							
	•		Weather condition	Balance gas	Flammable gas (methane %)	Carbon monoxide(%)	Oxygen (%)	Temp (°C) / Pressure (mbar)	Remark Depth (m)		
CH.FC4+30		0822	Fine	0	0	0	20.9	26/1011	2.5		
	23/9/2010	1353	Fire	0	0	0	20.5	26/1008	2.X		
CH-FC 0490	28/9/2020	0900	Fine	C	0	0	20.5	26/1011	25		
	28/9/2020	1400	Fine	0	0	0	20.9	26/1008	2.5		
Pit C	28/9/2020	0915	Five		٥	0	20.9	26/1011	В		
	28/9/2020	1415	File) 0	0	! ¢	20.5	25/1008	8		
137 84072+66		0935	tinz	0	0	O	20.9	26/1011	3.1		
	28/9/2020	1435	Fine		0	0	20.9	26/1908	3.1		
137 Pitc	23/9/2020	0945	Fire	0	0	Ü	20,4	26/1011	3.5		
	28/9/2020	1445	Fine	0	. o	0	20.4	26/1003	35		
137 PHB	23/9/2020	00785	Fire	C	0	С	20.9	26/1011	1		
	23/9/2020	1422	Fire	0	o .	C	245	26/1008	1		
WPRI	28/9/2028	(005	Fige	0	. 0	O	20.4	26/1011	2.2		
L	28/9 (2020	1202	Fire		j o	่า	20.9	26/1003	2,2		

Name & Designation

Signature

Date

Field Operator:

Eric Mar. (Sub-Agent [RenoPipe])

28/9/2020

Laboratory Staff:

Checked by:

ENVIRONMENTAL RESOURCES MANAGEMENT



Contract no. 13/WSD/16
Mainlaying in Tseung Kwan O
Penta-Ocean - Concentric Joint Venture

Landfill Gas Monitoring -Field Measurement Recording Sheet

Name of site:

13/WSD/16 - Mainlaying in Tseung Kwar. O

Date of measurement:

Sampling equipment used:	Dates calibrated
PGM-2500 (QRAE III)	28 Jul 2020

Date of measurement	Sampling time	Monitoring wells / Surface Gas Emission							
		Weather condition	Balance gas (%)	Flammable gas (methane %)	Carbon monoxide(%)	Oxygen (%)	1 ' '	Remark Depth (m)	
28/9/2020	1015	Fine	0	0	3	20.9	26/1011	3.5	
28/9/2020	1212	Fire	0	0	0	20.9	26/1001	3.5	
28/9/2020	1025	Fine	О	0	0	20.9	26/1011	1.7	
28/9/2020	1222	Fire	l. C	ð	· C	20.9	26/1003	Z.J	
28/9/2020	1035	Fal	0	0	C	26.9	26/10/1	8	
28/9/2020	1232	Fine	C	. 0	0	211.9	26/1008	Ì	
				1			//		
-	ļ			:			1 /		
							<i></i>		
							/		
							/		
	28/9/2010 28/9/2010 28/9/2010 28/9/2010 28/9/2010 28/9/2010	measurement time 28/9/2020 0 5 28/9/2020 5 5 28/9/2020 525 28/9/2020 555 28/9/2020 555 28/9/2020 555	Measurement time Weather condition	The image The	Time Weather Balance gas Flammable gas (methane %)	Weather condition Weat	Weather condition Weat	Weather condition Weat	

,	Name & Designation	Signature	Date	
Field Operator:	Eric Man (Sub-Agent [RenoPipe])		28/9/2020	,
Laboratory Staff:				
Checked by:				
ENVIRONMENTAL RESCURCES MANAGEMEN	NT	10		ENVIRONMENTAL PROTECTION DEPARTMENT



Contract no. 13/WSD/16 Mainlaying in Tseung Kwan O

Penta-Ocean - Concentric Joint Venture

Landfill Gas Monitoring -Field Measurement Recording Sheet

Name of site:

13/WSD/16 - Mainlaying in Tseung Kwan O

Date of measurement:

AC INTORNA
ze jul zuzu

Sample location	Date of measurement	Sampling time							
			Weather condition	Balance gas (%)	Flammable gas (methane %)	Carbon monoxide(%)	Oxygen (%)	Temp (°C) / Pressure (mbar)	Remark Depth (m)
ATROC A	29-4-2020	03.70	Fire	ę	Û	0	2-0.4	27/1009	2.8
7.000 7.1	29 -9-202	1330	Flax	ę.	C	0	20.9	26/100%	2.5
	29-9-2020	1759	Fire	0	9	0	20.4	27/1020	マ・ゞ
Area B	29 -9-2026	0341	Fire	0	D D	Q	22.9	27/1009	2.5
1112	29-9-2010	1345	Fine	0	ð	0	20.9	26/1008	2.5
	24-4-2020	1145	Fire	0	C	0	20.9	27/1006	2.5
		1	-					/	
								/	
-	:				<u> </u>	<u> </u>		1	<u> </u>
								/	
	:					ļ	1	ļ. <i>l,</i>	
	i								

Name & Designation

Signature

<u>Date</u>

Field Operator:

Eric Man (Sub-Agent [RenoPipe])

14

29-9-2020

Laboratory Staff:

Checked by:

ENVIRONMENTAL RESOURCES MANAGEMENT



Contract no. 13/WSD/16 Mainlaying in Tseung Kwan O

Penta-Ocean - Concentric Joint Venture

Landfill Gas Monitoring -Field Measurement Recording Sheet

Name of site: Date of measurement: 13/WSD/16 - Mainlaying in Tseung Kwan O

15/WoD/10 * Walklaying in Tseung Kwa

Sampling equipment used:	Dates calibrated
PGM-2500 (QRAE !(I)	28 Jul 2020
	,

Sample location		Date of measurement		Sampling time	Monitoring wells / Surface Gas Emission							
	\$	1	Weather condition	Balance gas (%)	Flammable gas (methane %)	Carbon monoxide(%)	Oxygen (%)	Temp (°C) / Pressure (mbar)	Remark Depth (m)			
CH. FC4+50	29/9/2020	0822	Fine	0	0	0	25.3	27/1009	2.5			
	24/9/2020	1335	Fire	0	0	0	20.4	26/1003	2.5			
CH- FC 0+90	29/9/2020	0900	Fire	ρ	.0	Ĵ	22.4	77/1009	2.5			
	29/9/2020	12400	Fire	0	0	0	20.9	26 / 1208	2.5			
Pit C	24/9/2020	0915	Fine	0	: 3	0	20.4	26/1009	В			
	22/9/2020	1415	Fine	0	0	0	209	26/1007	8			
137 011072+66	24/9/2020	0935	Fine	0	; 3	0	20-9	26/1009	3.1			
	29/9/2010	1435	Fine	. 0	0	0	2.09	26/1007	3.1			
137 Pit C	29/9/2020	0945	Fine	C	0	0	20.9	26/1009	3.5			
	29/9/2520	1445	FINE	G	ð	0 -	209	26/1008	3.5			
137 PHB	29/9/2028	00,52	Fine	ð	ð	0	20.9	26/1004	1			
	29/9/2020	1422	Fine	Ğ	S	3	2.2.4	26/1006	1			
WPRI	29/9/2025	(00)	Fige	5	В	3	20.9	26/1009	2.2			
	29/9/2020	1202	Fine	2	3	3	209	26/1006	2.2			

Name & Designation

<u>Signature</u>

Date

Field Operator:

Eric Man (Sub-Agent [RenoPipe])

19/9/2020

Laboratory Staff:

Checked by:

ENVIRONMENTAL RESOURCES MANAGEMENT



Contract no. 13/WSD/16 Mainlaying in Tseung Kwan O

Penta-Ocean - Concentric Joint Venture

Landfill Gas Monitoring -Field Measurement Recording Sheet

Name of site:

13/WSD/16 - Mainlaying in Tseung Kwar. O

Name & Designation

Date of measurement:

Sampling equipment used:	Dates calibrated
PGM-2500 (QRAE !!!)	28 Jul 2020
-	

Sample location	Date of measurement	Sampling time	Monitoring wells / Surface Gas Emission						
			Weather condition	Balance gas (%)	Flammable gas (methane %)	Carbon monoxide(%)	Oxygen (%)	Temp (°C) / Pressure (mbar)	Remark Depth (m)
CHA 6+70	29/9/2020	1012	Fine	0	0	C	20.9	26/1009	3.5
	29/9/2020	1212	Fine	0	0	0	20.9	26/1006	3.5
WPR 3	29/9/2020	1025	Fine	0	0	a	20.9	26/1909	i.Y
	29/9/ 2020	(323	Fine	. 0	0	0	229	26/1006	7.1
P; 7 B	29/9/2020	1035	Fire	C	0	8	20.9	26/1004	8
	29/9/2020	1232	tine.	C	0	! 0	20.5	26/1006	8
					`			/	
								/	
			1					/	
		· · · · · · · · · · · · · · · · · · ·	1					1 7	-

Signature

	<u></u>		
Field Operator:	Eric Mar. (Sub-Agent [RenoPipe])	29/9/2020	,
Laboratory Staff:			•
Checked by:			
ENVIRONMENTAL RESOURCES MAN	ACEMENT		Throng and The Programme The Land



Contract no. 13/WSD/16
Mainlaying in Tseung Kwan O

Penta-Ocean - Concentric Joint Venture

Landfill Gas Monitoring -Field Measurement Recording Sheet

Name of site:

13/WSD/16 - Mainlaying in Tseung Kwan O

Date of measurement:

Sampling equipment used:	Dates calibrated
PGM-2500 (QRAE III)	28 Jul 2020

Sample location	Date of measurement	Sampling time	Monitoring wells / Surface Gas Emission						
	İ		Weather condition	Balance gas (%)	Flammable gas (methane %)	Carbon monoxide(%)	Oxygen (%)	Temp (°C) / Pressure (mbar)	Remark Depth (m)
Area A	30 -9-2020	0350	Fine	Û	0	c	20.3	23/1007	2.5
	30 - 9 - 2023	1230	Fine	G G	0	3	2-0-9	27/1006	2.5
	30-9-2010	1700	Fine	0	0	g	20.9	28/ (00x	2.3
ATUK B	30-9-2020	0845	Flas	Û	0	3	2.6.4	28/1007	2-5
	30-9-2020		Fine	Ü	0	0	25.9	27/1006	2.8
	30-9-2020	(645	Fine	Ö	0	0	20-9	23/ (0f) /	5.7
								/	
		-						/	
								 	
								/	

Name & Designation

Signature

Date

Field Operator:

Eric Man (Sub-Agent [RenoPipe])

15

30-9-2020

Laboratory Staff:

Checked by:

ENVIRONMENTAL RESOURCES MANAGEMENT

ENVIRONMENTAL PROTECTION DEPARTMENT



Contract no. 13/WSD/16 Mainlaying in Tseung Kwan O

Penta-Ocean - Concentric Joint Venture

Landfill Gas Monitoring -Field Measurement Recording Sheet

Name of site:

13/WSD/16 - Mainlaying in Tseung Kwan O

Date of measurement:

Sampling equipment used:	Dates calibrated
PGM-2500 (QRAE III)	28 Jul 2020

Sample location	Date of measurement	Sampling time			Monitoring w	ells / Surface G	as Emission		
			Weather condition	Balance gas	Flammable gas (methane %)	Carbon monoxide(%)	Oxygen (%)	Temp (°C) / Pressure (mbar)	Remark Depth (m)
CH.FC4+30		0822	Fire	0	0	O	20.0	28/1003	2.5
	30/9/2020	1355	Fine	0	0	0	209	27/1006	2.5
CH-FC 0490	30/9/2020	0900	Fire	0	Ò	0	209	28/1098	2.5
	30/9/2020	1400	Fire	0	d	. 0	20.4	27/1006	2.5
Pit C	30/9/2020	0915	Fine	0	. č	0	20.9	29/1008	8
	30/9/2020	1415	Fine	0	0	Ó	209	27/1006	8
137 CHCT2+66	30/9/2020	0935	Fine	. 0	0	0	203	29/1003	3.1
	30/9/2020	1435	Fine	C	٥	D	20.9	27/1006	3.1
137 Pitc	30/9/2020	- 0945	Fint	0	0	0	20.9	24/1008	3.5
	30/9/2020	1445	Fine	. 0	С	0 .	20.9	21/1005	3.5
137 PHB	30/9/2020	03/22	Fine	û	0	0	20.59	29/1008	1
	30/9/2020	1422	Fine	c	0	0	209	21/1006	1
WPRI	30/9/2020	1002	Fine	C	٥	0	20,9	29/1003	2.2
	30 / 9 /2020	1202	Fine	С	8	Û	209	21/1005	2.2

Name & Designation

Signature

Date

Field Operator:

Eric Man (Sub-Agent [RenoPipe])

30/9/2020

Laboratory Staff:

Checked by:

ENVIRONMENTAL RESOURCES MANAGEMENT

ENVIRONMENTAL PROTECTION DEPARTMENT



Contract no. 13/WSD/16
Mainlaying in Tseung Kwan O
Penta-Ocean - Concentric Joint Venture

Landfill Gas Monitoring -Field Measurement Recording Sheet

Name of site:

13/WSD/16 - Mainlaying in Tseung Kwan O

Date of measurement:

Sampling equipment used:	Dates calibrated				
PGM-2500 (QRAE III)	28 Jul 2020				

Sample location	Date of measurement			Sampling time			Monitoring w	vells / Surface G	as Emission		
			Weather condition	Balance gas (%)	Flammable gas (methane %)	Carbor. monoxide(%)	Oxygen (%)	Temp (°C) / Pressure (mbar)	Remark Depth (m)		
CHA 6+70	30/9/2020	1012	F:NE	Û	Ç	C	20.9	29/1008	3.8		
	30/9/2020	1212	Fine	C	3	0	20.4	27/1005	3.5		
WPR 3	30/9/2020	1025	Fire	0	1 0	0	2.09	29/1008	۲. ا		
	30/9/2020	{32 ₃	·Five	0	0	0	20.9	27/1005	2.1		
Pit B	30/9/2020	1035	Fire	0	0	0	20.9	29/1008	8		
	30/9/2020	1232	Fine.	3	0	0	20.9	27 1005	8		
		1	į	· ·			<u> </u>	//	<u> </u>		
								/	·		
								 			
		ļ .		i		<u> </u>		7			

Name & Designation

Signature

Date

Field Operator:

Eric Man (Sub-Agent [RencPipe])

30/9/2020

Laboratory Staff:

Checked by:

ENVIRONMENTAL RESOURCES MANAGEMENT

ENVIRONMENTAL PROTECT: ON DEPARTMENT



Appendix K

Complaint Log and Regulatory Compliance Proforma



Statistical Summary of Environmental Complaints

Reporting Period	Environmental Complaint Statistics					
	Frequency	Cumulative	Complaint Nature			
01 September 2020 - 30 September 2020	0	0	N/A			

Statistical Summary of Environmental Summons

Reporting Period	Environmental Summons Statistics					
	Frequency	Cumulative	Details			
01 September 2020 - 30 September 2020	0	0	N/A			

Statistical Summary of Environmental Prosecution

Reporting Period	Environmental Prosecution Statistics							
	Frequency	Cumulative	Details					
01 September 2020 - 30 September 2020	0	0	N/A					



Appendix L

Site Inspection Proforma





Unit 1908, Nos. 301-305 Castle Peak Road, Kwai Chung, N.T. O: 2333-6823 | F: 2333-1316 | E: general@acuityhk.com | www.acuityhk.com

Contract no. 13/WSD/16 Mainlaying in Tseung Kwan O

WEEKLY ENVIRONMENTAL INSPECTION CHECKLIST

Inspect	ion Date: 08/09/2020 Inspected by: ET. Sharkers to Contractor. Sum Ng.	WSD.	C.K.	CHON (ח
Weath				_	
Condi		Sto	em	Hazy	
	rature Humidity High Moderal	tc Lo	w :		
Wind	Z Calm Light Breeze Strong				
		N/A	Yes	No	Photo/Remarks
				110	1 Hoto Rollidas
0.00	General				
0.01	ls the current Environmental Permit displayed conspicuously at all vehicle site				
0.02	entrances/exits for public's information at any time?				
0.02	Is ET Leader's log-book kept readily available for inspections?				
1.00	Construction Dust				
1.01	Are dusty materials, such as excavated materials, building debris and construction				Continue
	materials, and exposed earth surface properly covered to prevent dust emission?	Ш			Swellings
1.02	Are screenings, enclosures, water spraying or vacuum cleaning devices provided to dusty				-
	construction works for dust suppression?			П	sweenings
			٨		U U
1.03	Are fumes or smoke emitting plants or construction activities shielded by a screen?		/	-	
		Ded			
4.04					
1.04	Are wheel-washing facilities with high-pressure water jets provided at all site exits?				
1.05	Is wheel-washing provided to all vehicles leaving the site?		一		
			Щ	Ш	
1.06	Are road section near the site exit free from dusty material?		7	П	e e
1.07	Are all main haul roads inside the site paved or sprayed with water to minimize dust		<u> </u>		
	emission during vehicle movement?				
1.08	Are water spraying provided immediately prior to any loading or transfer of dusty		$\overline{\Box}$	$\overline{\Box}$	
	matorials?		ш		
1.09	Are covers provided to all dump trucks carrying dusty materials when entering and		П		No dunitmus
1 10	leaving the site? Are the working areas for uprooting of trees, shrubs, or vegetation or the removal of			ш.	sprivea.
	boulders, poles, pillars sprayed with water to maintain the entire surface wet?	· /			
1.11	Is exposed earth properly treated within six months after the last construction activity on			\equiv	
	site?		1		
1.12	Does the operation of plants on site free form dark smoke emission?				JNRIMIM lake
				ш	Associate fabel

03/49

Page 1 of 6





Unit 1908, Nos. 301-305 Castle Peak Road, Kwai Chung, N.T. O: 2333-6823 | F: 2333-1316 | E: general@acuityhk.com | www.acuityhk.com

	Contract no. 13/WSD/16 Mainlaying in Tseung Kwan O								
		N/A	Yes	No	Photo/Remarks				
1.13	Are vehicles travelling at speed not exceeding 15km/hr within the site?								
1.14	Are stock of more than 20 bags of cement or day PFA covered or sheltered on top and 3 sides?								
1.15	Are de-bagging, batching and mixing processes of bagged cement carried out in sheltered areas?	/							
1.16	Are hoarding of at least 2.4m high provided along the site boundary adjoining areas accessible by the public?								
1.17	is open burning prohibited?								
2.00	Construction Noise (Airborne)								
	Are quiet plants adopted on site?								
2.02	Are the PMEs operating on site well-maintained to minimize the generation of excessive niosc?								
2.03	Are plants throttled down or turned off when not in use?								
2.04	Are the plants known to emit noise strongly in one direction oriented to face away from NSRs?	/			& NO NSR.				
2.05	Are moveable barriers provided to screen NSRs from plant or noisy operations?	1)				
2.06	Are silencers, mufflers and enclosures provided to plants?				4				
2.07	Are the hoods, cover panels and inspection hatches of PMEs closed during operation?		/		-				
2.08	Are purposely-built site hoarding construction with appropriate materials provided along the site boundary?	/							
2.09	Are noisy operation properly scheduled to minimize exposure and cumulative impacts to nearby sensitive receivers?		\square						
2.10	Are valid noise emission label(s) affixed to all hand-held breakers operating on site?	N							
	Are valid noise emission label(s) affixed to all air compressors operating on site?								
	Are all construction noise permit(s) applied for percussive piling work?								
2.13	Are construction noise permit(s) applied for general construction works during restricted tours?								
2.14	Are valid construction noise permit(s) displayed at all vehicular exits?				· .				
3.00	Water Quality								
3.01	Is effluent discharge license obtained for wastewater discharge from site?		\square						
3.02	Is effluent discharged according to the effluent discharge license?		1		-				
3.03	Is wastewater discharge from site properly treated prior to discharge?								

03/09

Page **2** of **6**





Unit 1908, Nos. 301-305 Castle Peak Road, Kwai Chung, N.T. O: 2333-6823 | F: 2333-1316 | E: general@acuityhk.com | www.acuityhk.com

	Contract no. 13/WSD/16 Mainlaying in Tseung Kwan O									
		N/A	Yes	No	Photo/Remarks					
3.04	Are perimeter channels provided to intercept storm runoff from outside the site?		1							
3.05	Are sand/silt removal facilities such as sand/silt traps and sediment basins provided to				1,000,000					
	remove sand/silt particles from runoff?									
3.06	Is surface runoff diverted to sedimentation facilities?									
3.07	Is the drainage system properly maintained?		/							
3.08	Are construction works carefully programmed to minimize soil excavation works during									
	rainy scasons?	ш	1							
3.09	Are exposed soil surface protected by paving as soon as possible to reduce the potential of									
	soil crosion?	Ш	/							
3.10	Are temporary access roads protected by crushed gravel?			$\overline{}$						
				Ш						
3.11	Are exposed slope surface properly protected?									
3.12	Is trench excavation avoided in the wet season as far as practicable, or if necessary,									
	backfilled in short sections after excavation?		لنا	ш.						
3.13	Are open stockpiles of construction materials on site covered by tarpaulin or similar fabric									
	during construction?	Ш								
3.14	Is runoff from wheel-washing facilities avoided?									
3.15	is oil leakage or spillage prevented?				J drip than					
3.16	Are there any measures to prevent the release of oil and grease into the storm drainage		_	_	1					
	system?									
	Are the oil interceptors/ grease traps properly maintained?		=	_						
	see on management groups of the second									
3.18	Are debris and rubbish generated on site collected, handled and disposed of properly to	\neg		一						
	avoid them entering the streams?				- 3					
3.19	Are all fuel tunks and storage areas provided with locks and be sited on sealed areas,									
	within bunds of capacity equal to 110% of the storage capacity of the largest tank?	L		Ш						
3.20	Are tanks, containers, storage area bunded and the locations locked as far as possible from									
	the sensitive watercourse and stormwater drains?		1	Ш	-					
3.21	Arc sufficient chemical toilets provided on site to handle sewage from construction work									
	force?									
3.22	Are sewage disposal and toilet maintenance of the portable chemical toilets provided by		\Box							
	the licensed contractors?	Щ	1							
3.23	is concrete washing water properly collected and treated prior to discharge?		П							
4.00	Waste Management									
	Is a trip-ticket system implemented to monitor the disposal of C&D and solid wastes at public									
	filling facilities and landfills?									

03/09

Page 3 of 6





Unit 1908, Nos. 301-305 Castle Peak Road, Kwai Chung, N.T. O: 2333-6823 | F: 2333-1316 | E: general@acuityhk.com | www.acuityhk.com

Contract no. 13/WSD/16 Mainlaying in Tseung Kwan O is a recording system implemented to record the amount of wastes generated, recycled and disposed of? 4.03 Is the Contractor registered as a chemical waste producer? Are chemical waste separated from other waste and collected by a licensed chemical waste Are trip tickets for chemical waste disposal available for inspection? 4.06 Is chemical waste reused and recycled on site as far as practicable? 4.07 Are all containers for chemical waste properly labelled? Is chemical waste storage area used solely for storage of chemical waste and properly labelled? Are incompatible chemical wastes stored in different areas? 4.10 Is the chemical waste storage area enclosed on at least 3 sides and adequately ventilated? Is an impermeable floor and bunding, of capacity to accommodate 110% of the volume of the argest container or of 20% by volume of the chemical waste stored in that area, whichever is the reatest, provide? Are a routine cleaning and maintenance programme implemented for drainage systems, sump pits, and oil interceptors? 4.13 Are sufficient general refuse disposal/collection points provided on site? 4.14 is general refuse disposed of properly and regularly? Are appropriate measures adopted to minimize windblown litter and dust during transportation of vaste? Are individual collectors for aluminum cans, plastic bottles and packaging material and office paper provided to encourage waste segregation? Are C&D wastes sorted on site? Are C&D waste disposed of properly? 4.19 Are unused C&D materials or chemicals recycled or reused to reduce the quantity of waste? Are public fill and C&D waste reuse on site as far as practicable to avoid disposal off-site? Are the construction materials stored properly to minimize the potential for damage s a dumping license obtained to deliver public fill to public filling areas?

03/69 Page 4 of 6





Unit 1908, Nos. 301-305 Castle Peak Road, Kwai Chung, N.T. O: 2333-6823 | F: 2333-1316 | E: general@acuityhk.com | www.acuityhk.com

	Contract no. 13/WSD/16 Mainlaying in Ts	eung Kwa	ın O		
		N/A	Yes	No	Photo/Remarks
5.00	Landscape and Visual				
	Are Is site hoarding provided?	,			
		<u>/</u>			
5.02	Are vegetation disturbance minimized or soil protected to reduce potential soil erosion?			$\overline{}$	
			1		
5.03	Is construction light oriented away from the sensitive receivers?		\Box		
	*		ш		
5.04	Is grass hydroseeding provided to slopes as soon as the completion of works?		$\overline{\Box}$		
5.05	Are damages to trees outside site boundary due construction works avoided?				
	·	- Ш		ш	
5.06	Is excavation works carried out manually instead of machinery operation within 2.5m vicinity of				
	any preserved trees?				
5.07	Are the retained and transplanted tree(s) properly protected and in good conditions?				
			/		
5.08	Are surgery works carried out for damaged trees?				
			ш		
6.00	Ecology				
6.01	Is site runoff properly treated to prevent any silly runoff?		-/ 1		
6.02	Are silt trap installed and well-maintained?		$\overline{}$	$\overline{\Box}$	
	_		Ш		
6.03	Are stockpiles properly covered to avoid generating silty runoff?			$\overline{}$	
6.04	Are construction works restricted to works area which are clearly defined?				
			/	Ш	
7.00	Overall	· ·	/		
7.01	Is the EM&A properly implemented in general?				

03/09

Page 5 of 6





Unit 1908, Nos. 301-305 Castle Peak Road, Kwai Chung, N.T. O: 2333-6823 | F: 2333-1316 | E: general@acuityhk.com | www.acuityhk.com

Contract no. 13/WSD/16 Mainlaying in Tseung Kwan O

			A	
		pliance(s) of Last Weekly	A STATE OF THE PARTY OF THE PAR	- 1 - 10 - 12 - 1
Pitc - au	46+64 - ctA	6+50 - PitA.	> Piece -	Clic repolitul.
Abservation 6	i)			
	Var a Cathol		10.00	
to medor	o premarking one	nc observed to	lay	
				**
Painineller (0)				
100		7	an.	
(1) furse buy	by was womin	uned of CHIZE	80	
(v) Tramer	al doors meters	an art the en	Mires 8hortel	he cleaned contrations site
to to	note & the mile	les materials ex	come from the	contration ever
Ham	In the grames of	A CHAIL D'SO	1 0 1	
.,,,,,	Ja via gumes e			
Signatures:				
ÉT	Contractor's	WSD's	IEC's	
Representative	Representative	Representative	Representative	
- Al-	A		NA	
(Name: N MA 2200	Name: 5 Na) (Name: T.V. Cu o	(Name: 4/2)	2)
Colorica	(. miles Jam 11)	, Crame. A.K. Cut	(Miles N/	1 /

03/09

Page 6 of 6



	Contract no. 13/WSD/16 Mainlaying in Te	seung Kwan O
	WEEKLY ENVIRONMENTAL INSPECTION	N CHECKLIST
Inspect	ion Time: 09:38 - 12:30	LAI WSD: AY MAI TAK
Weaff Condi Temp		Storm
		N/A Yes No Photo:Remarks
0.00	General Is the current Environmental Permit displayed conspicuously at all vehicle site entrances/exits for public's information at any time?	
0.02	s ET Leader's log-book kept readily available for inspections?	
1.00	Construction Dust Are dusty materials, such as excavated materials, building debris and construction materials, and exposed earth surface properly covered to prevent cust emission?	Prinymole were kept
1.02	Are screenings, enclosures, water spraying or vacuum cleaning devices provided to dusty construction works for dust suppression?	Dustymana were beg
1.03	Are fumes or smake emitting plants or construction activities shie/ded by a screen?	
1.04	Are wheel-washing facilities with high-pressure water jets provided at all site exits?	
1.05	Is wheel-washing provided to all vehicles leaving the site?	
1.06	Are road section near the site exit free from dusty material?	
	Are all main haul reads inside the site paved or sprayed with water to minimize dust emission during vehicle movement?	
	Are water spraying provided immediately prior to any loading or transfer of dusty materials? Are covers provided to all dump trucks carrying dusty materials when entering and	West leave
	leaving the site?	No dwy t
1.10	Are the working areas for uprooting of trees, shrubs, or vegetation or the removal of boulders, poles, pillars sprayed with water to maintain the entire surface wet?	
1.11	Is exposed earth properly treated within six months after the last construction activity on site?	
1.12	Does the operation of plants on site free form dark smoke emission?	_ / MEANY
(0	109	Page :



	Contract no. 13/WSD/16 Mainlaying in Ts	eung Kwa N/A	n O Yes	No	Photo/Remarks
1.13	Are vehicles travelling at speed not exceeding 15km/hr within the site?				
1.14	Are stock of more than 20 bags of cement or day PFA covered or sheltered on top and 3 sides?	/			
1.15	Are de-bagging, batching and mixing processes of bagged cement carried out in sheltered areas?				
1.16	Are hoarding of at least 2.4m high provided along the site boundary adjoining areas accessible by the public?	7			
1.17	Is open burning prohibited?				
2.00	Construction Noise (Airborne)				
2.01	Are quiet plants adopted on site?				JOPME
2.02	Are the PMEs operating on site well-maintained to minimize the generation of excessive niose?				PHIES AVE Vejunity the
2.03	Are plants throtaled down or turned off when not in use?		7		
2.04	Are the plants known to emit noise strongly in one direction oriented to face away from NSRs?				(INO MEANS
2.05	Are moveable barriers provided to screen NSRs from plant or noisy operations?	1			Tivsk
2.06	Are silencers, mufflers and enclosures provided to plants?				
2.07	Are the hoods, cover panels and inspection hatches of PMEs closed during operation?		7		
2.08	Are purposely-built site hoarding construction with appropriate materials provided along the site boundary?				
2.09	Are noisy operation properly scheduled to minimize exposure and cumulative impacts to nearby sensitive receivers?		1		
2.10	Are valid noise emission label(s) affixed to all hand-held breakers operating on site?	1	П		
2.11	Are valid noise emission label(s) affixed to all air compressors operating on site?	/			
2.12	Are all construction noise permit(s) applied for percussive piling work?				W. Carlotte and Carlotte
2.13	Are construction noise permit(s) applied for general construction works during restricted hours?				-
	Are valid construction no se permit(s) displayed at all vehicular exits?				-
	Water Quality				
	ls effluent discharge license obtained for wastewater discharge from site?			Ш	
3.02	Is effluent discharged according to the effluent discharge license?				
	Is wastewater discharge from site properly treated prior to discharge?				



	Contract no. 13/WSD/16 Mainlaying in Ts	euna Kwa	n O		
Г	Contract no. 13/ w3D/ 10 Wannaying in 13	N/A	Yes	No	Photo/Remarks
3.04	Are perimeter channels provided to intercept storm runoff from outside the site?			П	
3.05	Are sand/silt removal facilities such as sand/silt traps and sediment basins provided to	H		一	
3.06	cmove sand/s) t particles from runoff? Is surface runoff diverted to sedimentation facilities?	H		\exists	
3.07	Is the drainage system properly maintained?	\exists			
3.08	Arc construction works carefully programmed to minimize soil excavation works during			븜	
2.00	rainy seasons? Are exposed soil surface protected by paving as soon as possible to reduce the potential of				
	soil erosion?	M		Ш	_
3.10	Are temporary access roads protected by crushed gravel?				-
3.11	Are exposed slope surface properly protected?				
3.12	Is trench excavation avoided in the wet season as far as practicable, or if necessary, backfilled in short sections after excavation?		1		
3.13	Are open stockpiles of construction materials on site covered by turpaulin or similar fabric during construction?				
3.14	Is runoff from wheel-washing facilities avoided?		$\overline{\Box}$	$\overline{\sqcap}$	
3.15	Is oil leakage or spillage prevented?	H		Ħ	/dvipt
3.16	Are there any measures to prevent the release of oil and grease into the storm drainage			H	(ا) نوان
3.17	system? Are the oil interceptors/ grease traps properly maintained?	\exists		一	262 (1)
3.18	Are debris and rubbish generated on site collected, handled and disposed of properly to	님			
3 19	avoid them entering the streams? Are all fuel tanks and storage areas provided with locks and be sited on sealed areas,				
	within bunds of capacity equal to 110% of the storage capacity of the largest tank?	Ш		Ц	
3.20	Are tanks, containers, storage area bunded and the locations locked as far as possible from the sensitive watercourse and stormwater drains?		7		
3.21	Are sufficient chemical toilets provided on site to handle sewage from construction work force?				
3.22	Are sewage disposal and toilet maintenance of the portable chemical toilets provided by the licensed contractors?				
3.23	Is concrete washing water properly collected and treated prior to discharge?				
4.00	Waste Management Is a trip-tricket system implemented to monitor the disposal of C&D and solid wastes at public				-
	filling facilities and landfills?			Ш	- The state of the
100					Page .

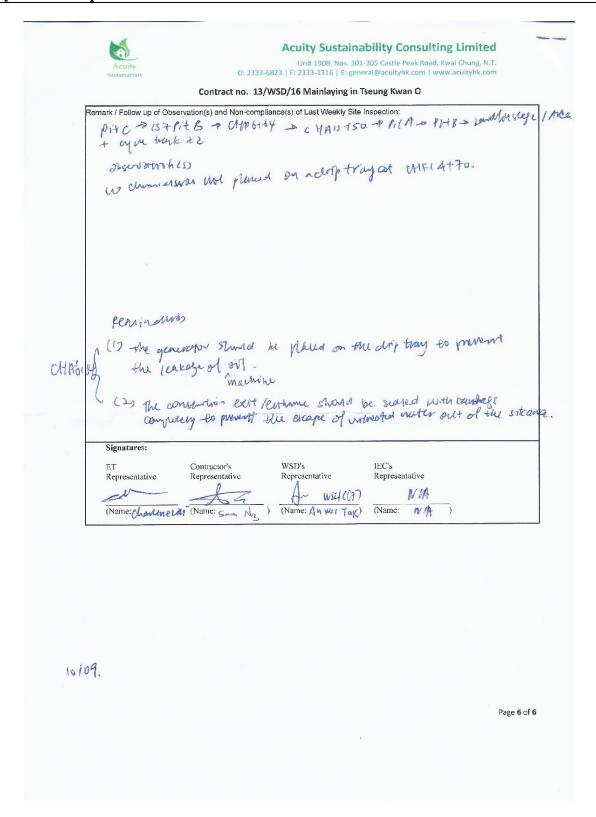


	Contract no. 13/WSD/16 Mainlaying in	Tseung Kw	an O		
		N/A	Yes	No	Photo/Rema
4.02	Is a recording system implemented to record the amount of wastes generated, recycled a disposed of?	and	1		
4.03	Is the Contractor registered as a chemical waste producer?				
4.04	Are chemical waste separated from other waste and collected by a licensed chemical wastelector?	iste /			
4.05	Are trip tickets for chemical waste disposal available for inspection?	7			
4.06	Is chemical waste reused and recycled on site as far as practicable?				
4.07	Are all containers for chemical waste properly labelled?		7		
4.08	Is chemical waste storage area used solely for storage of chemical waste and properly labelle	d?	/		
4.09	Are incompatible chemical wastes stored in different areas?	7			
4.10	Is the chemical waste storage area enclosed on at least 3 sides and adequately ventilated?		/		
4.11	Is an impermeable flour and bunding, of capacity to accommodate 110% of the volume of largest container or of 20% by volume of the chemical waste stored in that area, whichever is treatest, provide.	the like	7		
4.12	Preacts, provide: Are a routine cleaning and maintenance programme implemented for drainage systems, supplies, and oil interceptors?	ump gmi			
4.13	Are sufficient general refuse disposal/collection points provided on site?		1		
4.14	Is general refuse disposed of properly and regularly?				
4.15	5 Are appropriate measures adopted to minimize windblown litter and dust during transportation waste?	on of			
4.16	5 Are individual collectors for aluminum cans, plastic bottles and packaging material and o paper provided to encourage waste segregation?	ffice			
4.17	7 Are C&D wastes sorted on site?				
4.18	8 Are C&D waste disposed of properly?		/		_
4.1	9 Are unused C&D materials or chemicals recycled or reused to reduce the quantity of waster	7			
4.2	O Are public fill and C&D waste reuse on site as far as practicable to avoid disposal off-site?		1		
4.2	1 Are the construction materials stored properly to minimize the potential for damage contamination?	e or			
4.2	2 Is a dumping license obtained to deliver public fill to public filling areas?				
1	0/09				P



	Contract no. 13/WSD/16 Mainlaying in Ts	eung Kwa	n O		
		N/A	Yes	No	Photo/Remarks
5.00	Landscape and Visual				
5.01	Are Is site hoarding provided?	1			
	Are vegetation disturbance minimized or soil protected to reduce potential soil erosion?				
	ls construction light oriented away from the sensitive receivers?				
	Is grass hydroseeding provided to slopes as soon as the completion of works?				
	Are damages to trees outside site boundary due construction works avoided?		Z	П	
	Is exeavation works carried out manually instead of machinery operation within 2.5m vicinity of my preserved trees?				
	Are the retained and transplanted tree(s) properly protected and in good conditions? Are surgery works carried out for damaged trees?				-
	Ecology				-
	Is site runoff properly treated to prevent any stilly runoff?				
6.02	Are silt trap installed and well-maintained?				
6.03	Arc stockpiles properly covered to avoid generating silty runoff?		My.		vere kept o
6.04	Are construction works restricted to works area which are clearly defined?		N		7
and the second	Overall Is the FM&A properly implemented in general?				
10/	109				
					Page !









Unit 1908, Nos. 301-305 Castle Peak Road, Kwai Chung, N.T. O: 2333-6823 | F: 2333-1316 | E: general@acuityhk.com | www.acuityhk.com

Contract no. 13/WSD/16 Mainlaying in Tseung Kwan O

WEEKLY ENVIRONMENTAL INSPECTION CHECKLIST

	WEEKET ENVIRONMENTAL INSPECTION	N CHECK	LIGI		4
Inspect	ion Date: 17/09/2020 Inspected by: ET: OWNING ion Time: 9:33 - 12:00 Contractor: Sam prog	WSD:	C.K.	CHON C	\$
Inspect	ion Time: 4: 35 - 123 00				
Weath					
Condi	Sunny Fine Overcast Orizzle Rair.	Sto	m	Hazy	
Tempo	erature 3 C Humidity High Moderate	te Lov	v		
Wind	Calm Light Breeze Strong				
		-			
		N/A	Yes	No	Photo/Remarks
0.00	General				(3.2. 2.2.2.2.2.2.2.2.2.2.2.2.2.2.2.2.2.2
0.01	Is the current Environmental Permit displayed conspicuously at all vehicle site				
	entrances/exits for public's information at any time?			ш	
0.02	Is ET Leader's log-book kept readily available for inspections?				
1.00	Construction Dust				Misty meterory
1.01	Are dusty materials, such as excavated materials, building debris and construction				duty mitthous were kept wet
	materials, and exposed earth surface properly covered to prevent dust emission?		ш		
1.02	Are screenings, enclosures, water spraying or vacuum cleaning devices provided to dusty				Musly miteria
	construction works for dust suppression?				Were dependent
	* * *	ا ا	9	ш	
1.03	Are fumes or smoke emitting plants or construction activities shielded by a screen?				
1			\Box		
	*		·	ш	
1.04	Are wheel-washing facilities with high-pressure water jets provided at all site exits?			$\overline{}$	
			Ш	Ш	
1.05	is wheel-washing provided to all vehicles leaving the site?			П	
			Ш.		
1.06	Are road section near the site exit free from dusty material?				
1.07	Are all main haul roads inside the site paved or sprayed with water to minimize dust				Last Control of the C
1.07	emission during vehicle movement?				paned
1.08	Are water spraying provided immediately prior to any loading or transfer of dusty				during norma
	materials?	/		,	nevertiget wes
1.09	Are covers provided to all dump trucks carrying dusty materials when entering and		-W	=	a - 11/- d201/4
	leaving the site?		1		10 dungtime
1.10	Are the working areas for uprooting of trees, shrubs, or vegetation or the removal of		<u> </u>		
	boulders, poles, pillars sprayed with water to maintain the entire surface wet?		\square		-
1.11	Is exposed earth properly treated within six months after the last construction activity on		$\overline{}$	$\overline{}$	
	site?				
1.12	Does the operation of plants on site free form dark smoke emission?			$\overline{}$	10 (a. 1. 00.40)
		ш		Ш	Makes MEMIN
					obs (1)

17/09/2020

Page **1** of **6**





Unit 1908, Nos. 301-305 Castle Peak Road, Kwai Chung, N.T. O: 2333-6823 | F: 2333-1316 | E: general@acuityhk.com | www.acuityhk.com

	Contract no. 13/WSD/16 Mainlaying in Ts	eung Kwa	in O		
	·	N/A	Yes	No	Photo/Remarks
1.13	Are vehicles travelling at speed not exceeding 15km/hr within the site?				1
1.14	Are stock of more than 20 bags of cement or day PFA covered or sheltered on top and 3 sides?	7			
1.15	Are de-bagging, batching and mixing processes of bagged coment carried out in sheltered areas?				
1.16	Are hoarding of at least 2.4m high provided along the site boundary adjoining areas accessible by the public?				
1.17	ls open burning prohibited?				
2.00	Construction Noise (Airborne)				
	Are quiet plants adopted on site?				1 arme
2.02	Are the PMEs operating on site well-maintained to minimize the generation of excessive niose?		1		
2.03	Are plants throttled down or turned off when not in use?		/		
2.04	Are the plants known to emit noise strongly in one direction oriented to face away from NSRs?	/			4 No nearry
2.05	Are moveable burriers provided to screen NSRs from plant or noisy operations?	/) MK.
2.06	Are silencers, mufflers and enclosures provided to plants?				
2.07	Are the hoods, cover panels and inspection hatches of PMEs closed during operation?		Z		
2.08	Are purposely-built site hoarding construction with appropriate materials provided along the site boundary?		99		
2.09	Are noisy operation properly scheduled to minimize exposure and cumulative impacts to nearby sensitive receivers?		/		
	Are valid noise emission label(s) affixed to all hand-held breakers operating on site?				
2.11	Are valid noise emission label(s) affixed to all air compressors operating on site?	Ź			
	Are all construction noise permit(s) applied for percussive piling work?				
2.13	Are construction noise permit(s) applied for general construction works during restricted hours?				
2.14	Are valid construction noise permit(s) displayed at all vehicular exits?				
3.00	Water Quality				
	Is effluent discharge license obtained for wastewater discharge from site?		/		
	Is effluent discharged according to the effluent discharge license?				4 NO MILLY
3.03	Is wastewater discharge from site properly treated prior to discharge?				To alway bul day

17109

Page 2 of 6





Unit 1908, Nos. 301-305 Castle Peak Road, Kwai Chung, N.T. O: 2333-6823 | F: 2333-1316 | E: general@acuityhk.com | www.acuityhk.com

	Contract no. 13/WSD/16 Mainlaying in Ts	seung Kwa	ın O		
	,	N/A	Yes	No	Photo/Remarks
3.04	Are perimeter channels provided to intercept storm runoff from outside the site?				
3.05	Are sand/silt removal facilities such as sand/silt traps and sediment basins provided to				
	remove sand/sult particles from runoff?				
3.06	is surface runoff diverted to sedimentation facilities?				
3.07	is the drainage system properly maintained?		Ź		Obs (N)
3.08	Are construction works carefully programmed to minimize soil excavation works during				
	rainy seasons?	L_			
3.09	Are exposed soil surface protected by paving as soon as possible to reduce the potential of				
	soil erosion?			Ш	
3.10	Are temporary access roads protected by crushed gravel?				
3.11	Are exposed slope surface properly protected?				
		1	Sport V		
3.12	Is trench excavation avoided in the wet season as far as practicable, or if necessary,				
	backfilled in short sections after excavation?				
3.13	Are open stockpiles of construction materials on site covered by tarpaulin or similar fabric				
	during construction?	L			-
3.14	Is runoff from wheel-washing facilities avoided?				
3.15	Is oil leakage or spillage prevented?			$\overline{\Box}$	
		ш			
3.16	Are there any measures to prevent the release of oil and grease into the storm drainage		\Box	П	
	system?	ш			
3.17	Are the oil interceptors/ grease traps properly maintained?				
3.18	Are debris and rubbish generated on site collected, handled and disposed of properly to	$\overline{}$	$\overline{\Box}$	$\overline{}$	
	avoid them entering the streams?	Ш		Ш	
3.19	Are all fuel tanks and storage areas provided with locks and be sited on sealed areas,			$\overline{\Box}$	
	within bunds of capacity equal to 110% of the storage capacity of the largest tank?				-
3.20	Are tanks, containers, storage area bunded and the locations locked as far as possible from				-
	the sensitive watercourse and stormwater drains?				
3.21	Are sufficient chemical toilets provided on site to handle sewage from construction work			$\overline{}$	
	force?				
3.22	Are sewage disposal and toilet maintenance of the portable chemical toilets provided by			$\overline{}$	7
	the licensed contractors?				
3.23	Is concrete washing water properly collected and treated prior to discharge?				
4.00	Waste Management				
4.01	Is a trip-ticket system implemented to monitor the disposal of C&D and solid wastes at public		$\overline{}$	_	
	filling facilities and landfills?		/		

17(A) Page 3 of 6





Unit 1908, Nos. 301-305 Castle Peak Road, Kwai Chung, N.T. O: 2333-6823 | F: 2333-1316 | E: general@acuityhk.com | www.acuityhk.com

	Contract no. 13/WSD/16 Mainlaying in Ts	eung Kwa	n O		
	·	N/A	Yes	No	Photo/Remarks
4.02	is a recording system implemented to record the amount of wastes generated, recycled and disposed of?		\square		
4.03	is the Contractor registered as a chemical waste producer?		/		Processor Advantage Advant
4.04	Are chemical waste separated from other waste and collected by a licensed chemical waste collector?				
4.05	Are trip tickets for chemical waste disposal available for inspection?				
4.06	ls chemical waste reused and recycled on site as far as practicable?				1
4.07	Are all containers for chemical waste properly labelled?		Z		
4.08	Is chemical waste storage area used solely for storage of chemical waste and properly labelled?				
4.09	Are incompatible chemical wastes stored in different areas?	1			
4.10	is the electrical waste storage area enclosed on at least 3 sides and adequately ventilated?		1		
4.11	is an impermeable floor and bunding, of capacity to accommodate 110% of the volume of the largest container or of 20% by volume of the chemical waste stored in that area, whichever is the greatest, provide?				
	Are a rottine cleaning and maintenance programme implemented for drainage systems, sump pits, and oil interceptors?				
4.13	Are sufficient general refuse disposal/collection points provided on site?				
4.14	Is general refuse disposed of properly and regularly?				
4.15	Are appropriate measures adopted to minimize windblown litter and dust during transportation of waste?				
4.16	Are individual collectors for aluminum cans, plastic bottles and packaging material and office paper provided to encourage waste segregation?				
4.17	Arc C&D wastes sorted on site?	1	1		
4.18	Are C&D waste disposed of property?				
4.19	Are unused C&D materials or chemicals recycled or reused to reduce the quantity of waste?	/			
4.20	Are public fill and C&D waste reuse on site as far as practicable to avoid disposal off-site?				
1.21	Are the construction materials stored properly to minimize the potential for damage or contamination?		/		
4.22	is a dumping license obtained to deliver public fill to public filling areas?				

17609

Page 4 of 6





Unit 1908, Nos. 301-305 Castle Peak Road, Kwai Chung, N.T. O: 2333-6823 | F: 2333-1316 | E: general@acuityhk.com | www.acuityhk.com

Contract no. 13/WSD/16 Mainlaying in Tseung Kwan O Photo/Remarks 5.00 Landscape and Visual 5.01 Arc is site hearding provided? 5.02 Are vegetation disturbance minimized or soil protected to reduce potential soil erosion? 5.03 Is construction light oriented away from the sensitive receivers? 5.04 is grass hydroseeding provided to slopes as soon as the completion of works? 5.05 Are damages to trees outside site boundary due construction works avoided? 5.06 Is excavation works carried out manually instead of machinery operation within 2.5m vicinity of any preserved trees? Are the retained and transplanted tree(s) properly protected and in good conditions? Are surgery works carried out for damaged trees? 6.00 Ecology 6.01 is site runoff properly treated to prevent any silly runoff? 6.02 Are silt trap installed and well-maintained? 6.03 Are stockpiles properly covered to avoid generating silty runoff? 6.04 Are construction works restricted to works area which are clearly defined?

17/09

7.01 Is the EM&A properly implemented in general?

Page 5 of 6





Unit 1908, Nos. 301-305 Castle Peak Road, Kwai Chung, N.T. O: 2333-6823 | F: 2333-1316 | E: general@acuityhk.com | www.acuityhk.com

Contract no. 13/WSD/16 Mainlaying in Tseung Kwan O

nark / Follow up of Obse	rvation(s) and Non-compliants CHA 6 404	ance(s) of Last Weekly Site	Inspection: Pf & - Prog B- Dec	Unsleze
Observation (5)	laben was not a	closed on the	NRMM (CHAZTI4-66)	
(2) Guly	was stanced of	of protested by	gertestill act OHAB	e64.
2.7	e st on			
Signatures:				
ET	Contractor's	WSD's	IEC's	
Representative	Representative	Representative	Representative	
	Representative	Representative	Representative	
	159	Representative (Name: F.K.CHONO)	NA	

Page 6 of 6





Unit 1908, Nos. 301-305 Castle Peak Road, Kwai Chung, N.T. O: 2333-6823 | F: 2333-1316 | E: general@acuityhk.com | www.acuityhk.com

Contract no. 13/WSD/16 Mainlaying in Tseung Kwan O

WEEKLY ENVIRONMENTAL INSPECTION CHECKLIST

Inspection Date: 22/09/2020 Inspected by: ET: Claring Lat wsb: TSong kTu Fact Contractor: Calvin Chile IEC: Reasonate Cherne.							
Weath Condi-		Sto	-	Hazy	-		
Wind	:aim Light Breeze Strong						
		N/A	Yes	No	Photo/Remarks		
					. noto/redimins		
	General						
0.01	Is the current Environmental Permit displayed conspicuously at all vehicle site entrances/exits for public's information at any time?						
0.02	Is ET Leader's log-book kept readily available for inspections?				-		
1.00	Construction Dust				busty marinus		
1.01	Are dusty materials, such as excavated materials, building debris and construction materials, and exposed earth surface properly covered to prevent dust emission?				Werk keptwet		
1.02	Are screenings, enclosures, water spraying or vacuum cleaning devices provided to dusty construction works for dust suppression?				asty materies were lept wer		
1.03	Are funnes or smoke emitting plants or construction activities shielded by a screen?						
1.04	Are wheel-washing facilities with high-pressure water jets provided at all site exits?						
1.05	Is wheel-washing provided to all vehicles leaving the site?	V					
1.06	Are road section near the site exit free from dusty material?		\checkmark				
1.07	Are all main haul roads inside the site paved or sprayed with water to minimize dust emission during vehicle movement?		J				
1.08	Are water spraying provided immediately prior to any loading or transfer of dusty materials?	V			Dusty millerious were begin wet		
1.09	Are covers provided to all dump trucks carrying dusty materials when entering and leaving the site?	√			were observed		
1.10	Are the working areas for uprooting of trees, shrubs, or vegetation or the removal of boulders, poles, pillars sprayed with water to maintain the entire surface wet?						
1.11	Is exposed earth properly treated within six months after the last construction activity on site?		V				
1.12	Does the operation of plants on site free form dark smoke emission?		V		V MRMM LANG		

22/09

Page 1 of 6





Unit 1908, Nos. 301-305 Castle Peak Road, Kwai Chung, N.T. O: 2333-6823 | F: 2333-1316 | E: general@acuityhk.com | www.acuityhk.com

	Contract no. 13/WSD/16 Mainlaying in Ts	eung Kwa	an O		
	,	N/A	Yes	No	Photo/Remarks
1.13	Are vehicles travelling at speed not exceeding 15km/hr within the site?	J/	<u></u>		
1.14	Are stock of more than 20 bags of cement or day PFA covered or sheltered on top and 3 sides?	V			
1.15	Are de-bagging, batching and mixing processes of bagged cement carried out in sheltered areas?	V			
1.16	Are hoarding of at least 2.4m high provided along the site boundary adjoining areas accessible by the public?				
1.17	ls open burning prohibited?				
2.00	Construction Noise (Airborne)				
	Are quiet plants adopted on site?		V		V NO.à HOLEY
2.02	Are the PMEs operating on site well-maintained to minimize the generation of excessive niose?		/		Versidenanu
2.03	Are plants throttled down or turned off when not in use?		V		
2.04	Are the plants known to emit noise strongly in one direction oriented to face away from NSRs?	1			lo tvo nearby
2.05	Are moveable barriers provided to screen NSRs from plant or noisy operations?	V) NSR,
2.06	Are silencers, mufflers and enclosures provided to plants?				
2.07	Are the hoods, cover panels and inspection hatches of PMEs closed during operation?		1		
2.08	Are purposely-built site hoarding construction with appropriate materials provided along the site boundary?	V			
2.09	Are noisy operation properly scheduled to minimize exposure and cumulative impacts to nearby sensitive receivers?		/		
2.10	Are valid noise emission label(s) affixed to all hand-held breakers operating on site?				
	Are valid noise emission label(s) affixed to all air compressors operating on site?				
	Are all construction noise permit(s) applied for percussive piling work?		V		
2.13	Are construction noise permit(s) applied for general construction works during restricted hours?		V		
	Are valid construction noise permit(s) displayed at all vehicular exits?		1		
3.00	Water Quality				
	is effluent discharge license obtained for wastewater discharge from site?		\square		
	is effluent discharged according to the effluent discharge license?		V		
3.03	ls wastewater discharge from site properly treated prior to discharge?		V		obs (1)

22/09

Page 2 of 6





Unit 1908, Nos. 301-305 Castle Peak Road, Kwai Chung, N.T. O: 2333-6823 | F: 2333-1316 | E: general@acuityhk.com | www.acuityhk.com

Contract no. 13/WSD/16 Mainlaying in Tseung Kwan O Photo/Remarks 3.04 Are perimeter channels provided to intercept storm runoff from outside the site? \checkmark 3.05 Are sand/silt removal facilities such as sand/silt traps and sediment basins provided to remove sand/silt particles from runoff? Is surface runoff diverted to sedimentation facilities? Is the drainage system properly maintained? 3.08 Are construction works carefully programmed to minimize soil excavation works during ainv seasons? Are exposed soil surface protected by paving as soon as possible to reduce the potential of 3.10 Are temporary access roads protected by crushed gravel? access words 3.11 Arc exposed slope surface properly protected? V 3.12 Is trench excavation avoided in the wet season as far as practicable, or if necessary, packfilled in short sections after excavation? 3.13 Are open stockpiles of construction materials on site covered by tarpaulin or similar fabric during construction? 3.14 Is runoff from wheel-washing facilities avoided? 3.15 Is oil leakage or spillage prevented? 3.16 Are there any measures to prevent the release of oil and grease into the storm drainage system? Are the oil interceptors/ grease traps properly maintained? 3.18 Arc debris and rubbish generated on site collected, handled and disposed of properly to woid them entering the streams? 3.19 Are all fuel tanks and storage areas provided with locks and be sited on scaled areas, within bunds of capacity equal to 110% of the storage capacity of the largest tank? 3.20 Are tanks, containers, storage area bunded and the locations locked as far as possible from the sensitive watercourse and stormwater drains? 3.21 Are sufficient chemical toilets provided on site to handle sewage from construction work 3.22 Are sewage disposal and toilet maintenance of the portable chemical toilets provided by 3.23 Is concrete washing water properly collected and treated prior to discharge? 4.01 Is a trip-ticket system implemented to monitor the disposal of C&D and solid wastes at public filling facilities and landfills?

22/09

Page 3 of 6





Unit 1908, Nos 301-305 Castle Peak Road, Kwai Chung, N.T. O: 2333-6823 | F: 2333-1316 | E: generat@acuityhk.com | www.acuityhk.com

	Contract no. 13/WSD/16 Mainlaying in Tseung Kwan O									
		N/A	Yes	No	Photo/Remarks					
4.02	is a recording system implemented to record the amount of wastes generated, recycled and disposed of?		1							
4.03	Is the Contractor registered as a chemical waste producer?									
4.04	Are chemical waste separated from other waste and collected by a licensed chemical waste collector?									
4.05	Are trip tickets for chemical waste disposal available for inspection?									
4.06	Is chemical waste reused and recycled on site as far as practicable?									
4.07	Are all containers for chemical waste properly labelled?									
4.08	Is chemical waste storage area used solely for storage of chemical waste and properly labelled?									
4.09	Are incompatible chemical wastes stored in different areas?									
4.10	Is the chemical waste storage area enclosed on at least 3 sides and adequately ventilated?									
4.11	Is an impermeable floor and bunding, of capacity to accommodate 110% of the volume of the largest container or of 20% by volume of the chemical waste stored in that area, whichever is the greatest, provide?									
4.12	Are a routine cleaning and maintenance programme implemented for drainage systems, sump pits, and oil interceptors?		\square							
4.13	Are sufficient general refuse disposal/collection points provided on site?									
4.14	Is general refuse disposed of properly and regularly?									
4.15	Are appropriate measures adopted to minimize windblown litter and dust during transportation of waste?									
	Are individual collectors for aluminum cans, plastic bottles and packaging material and office paper provided to encourage waste segregation?		/							
	Are C&D wastes sorted on site?									
	Are C&D waste disposed of properly?		Z							
	Are unused C&D materials or chemicals recycled or reused to reduce the quantity of waste?									
	Are public fill and C&D waste reuse on site as far as practicable to avoid disposal off-site?				timber rosed					
	Are the construction materials stored properly to minimize the potential for damage or contamination?									
4.22	Is a dumping license obtained to deliver public fill to public filling areas?									

22/09

Page 4 of 6





Unit 1908, Nos. 301-305 Castle Peak Road, Kwai Chung, N.T. O: 2333-6823 | F: 2333-1316 | E: general@acuityhk.com | www.acuityhk.com

Contract no. 13/WSD/16 Mainlaying in Tseung Kwan O Photo/Remarks Yes No 5.00 Landscape and Visual 5.01 Are Is site hoarding provided? 5.02 Are vegetation disturbance minimized or soil protected to reduce potential soil erosion? 5.03 Is construction light oriented away from the sensitive receivers? 5.04 is grass hydroseeding provided to slopes as soon as the completion of works? 5.05 Are damages to trees outside site boundary due construction works avoided? 5.06 Is excavation works carried out manually instead of machinery operation within 2.5m vicinity of any preserved trees? 5.07 Are the retained and transplanted tree(s) properly protected and in good conditions? 5.08 Are surgery works carried out for damaged trees? 6.00 Ecology 6.01 Is site runoff properly treated to prevent any silly runoff? 6.02 Are silt trap installed and well-maintained? ourly marteness 6.03 Are stockpiles properly covered to avoid generating silty runoff? were lept wet 6.04 Are construction works restricted to works area which are clearly defined? 7.00 Overall 7.01 ls the EM&A properly implemented in general? 1

22/09

Page 5 of 6





Unit 1908, Nos. 301-305 Castle Peak Road, Kwai Chung, N.T. O: 2333-6823 | F: 2333-1316 | E: general@acuˈtyhk.com | www.acuityhk.com

Contract no. 13/WSD/16 Mainlaying in Tseung Kwan O

HK velodrome-				
observation				
(1) Muddy Sedim	water was obs intation tank	served at the clib at HK. Velodro	scharge point of the Me.	
Signatures:				
ET Representative	Contractor's Representative	WSD's Representative	IEC's Representative	
A	Representative	Representative	Lo	
(Name: Ontwere)	(Name: Calula) (Name: // // K	(Name: Reason /re)	

22/09

Page **6** of **6**





Unit 1908, Nos. 301-305 Castle Peak Road, Kwai Chung, N.T. O: 2333-6823 | F: 2333-1316 | E: general@acuityhk.com | www.acuityhk.com

Contract no. 13/WSD/16 Mainlaying in Tseung Kwan O

WEEKLY ENVIRONMENTAL INSPECTION CHECKLIST

	on Date: 30 69 / 2020 Inspected by: ET: Chay lene LOW on Time: 9:30 - 12 2 15 Contractor: Same My	WSD: 	Lai O	hi Win	d
Weath Condit Tempe Wind	Sunny Fine Overeast Orizzle Rain	Sto		IIazy	
		N/A	Yes	No	Photo/Remarks
	General				
0.01	Is the current Environmental Permit displayed conspicuously at all vehicle site entrances/exits for public's information at any time?				1
0.02	is ET Leader's log-book kept readily available for inspections?				
1.00	Construction Dust				
1.01	Are dusty materials, such as excavated materials, building debris and construction materials, and exposed earth surface properly covered to prevent dust emission?		X		N. Market
1.02	Are screenings, enclosures, water spraying or vacuum cleaning devices provided to dusty				
	construction works for dust suppression?				
1.03	Are fumes or smoke emitting plants or construction activities shielded by a screen?				
			V		
1.04	Are wheel-washing facilities with high-pressure water jets provided at all site exits?				
1.05	ts wheel-washing provided to all vehicles leaving the site?	1			
1.06	Arc road section near the site exit free from dusty material?		1		Obs(4)
1.07	Are all main haul roads inside the site paved or sprayed with water to minimize dust emission during vehicle movement?		V		paved
1.08	Are water spraying provided immediately prior to any loading or transfer of dusty materials?	V			prosey morteney
1.09	Are covers provided to all dump trucks carrying dusty materials when entering and eaving the site?	V			
1.10	Are the working areas for uprooting of trees, shrubs, or vegetation or the removal of	-			
	boulders, poles, pillars sprayed with water to maintain the entire surface wet?	_ ✓	Ш		
1.11	is exposed earth properly treated within six months after the last construction activity on site?		V		
1.12	Does the operation of plants on site free form dark smoke emission?		V		NEMM LAY
		L			

30/9.

Page 1 of 6





Unit 1908, Nos. 301-305 Castle Peak Road, Kwai Chung, N.T. O: 2333-6823 | F: 2333-1316 | E: general@acuityhk.com | www.acuityhk.com

	Contract no. 13/WSD/16 Mainlaying in Ts	eung Kwa	ın O		
		N/A	Yes	No	Photo/Remarks
1.13	Are vehicles travelling at speed not exceeding 15km/hr within the site?				
1.14	Are stock of more than 20 bags of cement or day PFA covered or sheltered on top and 3 sides?				
1.15	Are de-hagging, hatching and mixing processes of bagged cement carried out in sheltered areas?	V			
1.16	Are hoarding of at least 2.4m high provided along the site boundary adjoining areas accessible by the public?	V			
1.17	Is open burning prohibited?				
2.00	Construction Noise (Airborne)				
	Are quiet plants adopted on site?		V		vaplus laka
2.02	Are the PMEs operating on site well-maintained to minimize the generation of excessive niose?		V		V Maintenance
2.03	Are plants throttled down or turned off when not in use?		V		
2.04	Are the plants known to cmit noise strongly in one direction oriented to face away from NSRs?	V			6 MANERY ME
2.05	Are moveable barriers provided to screen NSRs from plant or noisy operations?	V			
2.06	Are silencers, mufflers and enclosures provided to plants?				
2.07	Are the hoods, cover panels and inspection hatches of PMEs closed during operation?				
2.08	Are purposely-built site hoarding construction with appropriate materials provided along the site boundary?	V			
2.09	Are noisy operation properly scheduled to minimize exposure and cumulative impacts to nearby sensitive receivers?		V		
2.10	Are valid noise emission label(s) affixed to all hand-held breakers operating on site?	V			
2.11	Are valid noise emission label(s) affixed to all air compressors operating on site?	V			
2.12	Are all construction noise permit(s) applied for percussive piling work?				
2.13	Are construction noise permit(s) applied for general construction works during restricted hours?		V		
2.14	Are valid construction noise permit(s) displayed at all vehicular exits?				
3.00	Water Quality				
3.01	Is effluent discharge license obtained for wastewater discharge from site?		1		
3.02	Is effluent discharged according to the effluent discharge license?				065(2)
3.03	Is wastewater discharge from site properly treated prior to discharge?				abs(v)

3019.

Page 2 of 6





Unit 1908, Nos. 301-305 Castle Peak Road, Kwai Chung, N.T. O: 2333-6823 | F: 2333-1316 | E: general@acuityhk.com | www.acuityhk.com

_	Contract no. 13/WSD/16 Mainlaying in Ts	seung Kwa	an O		
		N/A	Yes	No	Photo/Remarks
3.04	Are perimeter channels provided to intercept storm runoff from outside the site?		V		
3.05	Are sand/silt removal facilities such as sand/silt traps and sediment basins provided to				
	remove sand/silt particles from runoff?		9	Ш	
3.06	Is surface runoff diverted to sedimentation facilities?				Obsizo
3.07	Is the drainage system properly maintained?		X		005(3)
3.08	Are construction works carefully programmed to minimize soil excavation works during rainy seasons?		7		
3.09	Are exposed soil surface protected by paving as soon as possible to reduce the potential of				
0.00	soil erosion?		\checkmark		•
3.10	Are temporary access roads protected by crushed gravel?		1		
3.11	Are exposed slope surface properly protected?	V			
3.12	Is trench excavation avoided in the wet season as far as practicable, or if necessary, backfilled in short sections after excavation?		T		
3 13					*
3.13	Are open stockpiles of construction materials on site covered by tarpaulin or similar fabric during construction?		\checkmark		
3.14	Is runoff from wheel-washing facilities avoided?	V			3
3.15	Is oil leakage or spillage prevented?		V		
3.16	Are there any measures to prevent the release of oil and grease into the storm drainage system?		V		
3.17	Are the oil interceptors/ grease traps properly maintained?		V		
3.18	Are debris and rubbish generated on site collected, handled and disposed of properly to				
	avoid them entering the streams?		V	Ш	
t .	Are all fuel tanks and storage areas provided with locks and be sited on scaled areas, within bunds of capacity equal to 110% of the storage capacity of the largest tank?		V		
3.20	Are tanks, containers, storage area bunded and the locations locked as far as possible from the sensitive watercourse and stormwater drains?		/		***
3.21	Are sufficient chemical toilets provided on site to handle sewage from construction work				
	force?		V		
3.22	Are sewage disposal and toilet maintenance of the portable chemical toilets provided by the licensed contractors?		1		
3.23	is concrete washing water properly collected and treated prior to discharge?				
4.00	Waste Management				
	is a trip-ticket system implemented to monitor the disposal of C&D and solid wastes at public filling facilities and landfills?		V		

3019

Page 3 of 6





Unit 1908, Nos. 301-305 Castle Peak Road, Kwai Chung, N.T. O: 2333-6823 | F: 2333-1316 | E: general@acuityhk.com | www.acuityhk.com

	Contract no. 13/WSD/16 Mainlaying in Tseung Kwan O								
	·	N/A	Yes	No	Photo/Remarks				
4.02	is a recording system implemented to record the amount of wastes generated, recycled and disposed of?								
4.03	Is the Contractor registered as a chemical waste producer?								
4.04	Are chemical waste separated from other waste and collected by a licensed chemical waste collector?								
4.05	Are trip tickets for chemical waste disposal available for inspection?								
4.06	is chemical waste reused and recycled on site as far as practicable?	V							
4.07	Are all containers for chemical waste properly labelled?		V						
4.08	is chemical waste storage area used solely for storage of chemical waste and properly lubelled?		V						
4.09	Are incompatible chemical wastes stored in different areas?								
4.10	is the chemical waste storage area enclosed on at least 3 sides and adequately ventilated?		V						
4.11	is an impermeable floor and hunding, of capacity to accommodate 110% of the volume of the largest container or of 20% by volume of the chemical waste stored in that area, whichever is the greatest, provide?								
4.12	Are a routine cleaning and maintenance programme implemented for drainage systems, sump pits, and oil interceptors?		Ø		TAT VICE				
4.13	Are sufficient general refuse disposal/collection points provided on site?		7						
4.14	Is general refuse disposed of properly and regularly?								
4.15	Are appropriate measures adopted to minimize windblown litter and dust during transportation of waste?		1		***************************************				
4.16	Are individual collectors for aluminum cans, plastic bottles and packaging material and office paper provided to encourage waste segregation?								
4.17	Are C&D wastes sorted on site?	J	V						
4.18	Are C&D waste disposed of properly?								
4.19	Are unused C&D materials or chemicals recycled or reused to reduce the quantity of waste?	\square							
4.20	Are public fill and C&D waste reuse on site as far as practicable to avoid disposal off-site?		V						
4.21	Are the construction materials stored properly to minimize the potential for damage or contamination?				Obs (1)				
4.22	is a dumping license obtained to deliver public fill to public filling areas?		V						

30/09

Page 4 of 6





Unit 1908, Nos. 301-305 Castle Peak Road, Kwai Chung, N.T. O: 2333-6823 | F: 2333-1316 | E: general@acuityhk.com | www.acuityhk.com

Contract no. 13/WSD/16 Mainlaying in Tseung Kwan O Photo/Remarks 5.00 Landscape and Visual 5.01 Are Is site hoarding provided? 5.02 Are vegetation disturbance minimized or soil protected to reduce potential soil crosion? 5.03 Is construction light oriented away from the sensitive receivers? 5.04 Is grass hydroseeding provided to slopes as soon as the completion of works? 5.05 Are damages to trees outside site boundary due construction works avoided? 5.06 (s excavation works carried out manually instead of machinery operation within 2.5m vicinity of any preserved trees? 5.07 Are the retained and transplanted tree(s) properly protected and in good conditions? 5.08 Are surgery works carried out for damaged trees? 6.01 Is site runoff properly treated to prevent any silly runoff? 6.02 Are silt trap installed and well-maintained? 6.03 Arc stockpiles properly covered to avoid generating silty runoff? 6.04 Are construction works restricted to works area which are clearly defined? 7.01 Is the EM&A properly implemented in general? $\overline{}$

30/09.

Page 5 of 6





Unit 1908, Nos. 301-305 Castle Peak Road, Kwai Chung, N.T. O: 2333-6823 | F: 2333-1316 | E: general@acuityhk.com | www.acuityhk.com

Contract no. 13/WSD/16 Mainlaying in Tseung Kwan O

	Contract not 13	A AND TO IMMINISTRICAL	ISCUIR KWAII O	500
mark / Follow up of Obs	ervation(s) and Non-comp	oliance(s) of Last Weekly Site	e Inspection:	PUPA
Pit C -> 137	PITA & CHAZE	14 - 2066 - conf	164-12151	Kont B- our or 6
observation (s)				1
(1) Diven mater	riall were observed	d divery next to	the writer lan	viers, it shadeld the the strategy
he clean	ed to prevent	the escape of min	of survivis 10	in mole at PitAl
(3) Naslewat	W was observed	my weeled -	to the same	tation took at Pit #
	a sund swif prof	seled by sandhass	at 4 sides an	ad geolephie was
(3) owny w	steel at CHA27	14-2+66	60	
alla landa i	an a HAMBALL I AMANA	nauntal set the	if a trama	lexitat combite
(4) p- 69 (NO 10 1011 NOVO	Col Na I	The Eart will	at charte
Reminder 60				
or Houseless	wind was remain	roud of ntc,	PifA CJackern	8)
(2) Proplex	die de l'anne	on of away i	neterizes to	expect at
in payou	years & venu	implemented at	CH6+ 72	
40	y similar is	regreeaser (Co)		
Signatures:				
ET	Contractor's	WSD's	IEC's	
Representative	Representative	Representative	Representative	
	Añ.		NIA	
(Name: Change) (Name: Sam Ng) (Name: Wy CM WIM)	(Name: N/A.)
		Wycon		

30/09.

Page **6** of **6**



Appendix M

Proactive Environmental Protection Proforma



Proactive Environmental Protection for the Next Reporting Month

Reporting Period	Activity	Major Environmental Impact	Environmental Mitigation Measure
1 October 2020 - 31 October 2020	 Excavation of trench Mainlaying of pipe Backfilling of the trench Work fronts for open trench Work fronts for pipe jacking Trial pits works Pile sheet driving works Grouting works 	Construction dust and noise generation; constriction wastes	 Dust suppression by regular wetting and water spraying Reduction of noise from equipment and machinery on- site Sorting and storage of general refuse and construction waste



Appendix N

Impact Monitoring Schedule of Next Reporting Month (Tentative)



			Oct-20			
Sun	Mon	Tue	Wed	Thu	Fri	Sat
				1	2	3
		6				10
11	12	13	14		Impact Monitoring	17
						Impact Monitoring
25	26	27	28	29	Impact Monitoring	31