#### **CONTRACT NO: HY/2019/14**

#### **NEW WANG TONG RIVER BRIDGE**

#### **UNDER ENVIRONMENTAL PERMIT NO. EP-555/2018/A**

## **QUARTERLY ENVIRONMENTAL MONITORING & AUDIT REPORT**

**JULY - SEPTEMBER 2021** 

**CLIENTS:** 

**Highways Department** 

PREPARED BY:

**Lam Environmental Services Limited** 

19/F Remex Centre, 42 Wong Chuk Hang Road, Hong Kong

Telephone: (852) 2882-3939 Facsimile: (852) 2882-3331 E-mail: info@lamenviro.com

Website: http://www.lamenviro.com

**CERTIFIED BY:** 

Raymond Dai

Environmental Team Leader

DATE:

14 January 2022





am

1	INTROD	DUCTION	5
	1.1 1.2	Scope of the ReportStructure of the Report	
2	PROJE	CT BACKGROUND	6
	2.1 2.2 2.3	Background Project Organization and Contact Personnel Construction Activities	6
3	STATUS	OF REGULATORY COMPLIANCE	8
	3.1 3.2 3.3	Status of Environmental Licensing and Permitting under the Project Status of Submission under the EP-555/2018/A	8
4	MONITO	ORING REQUIREMENTS	10
	4.1 4.2 4.3	Noise Monitoring	12
5	MONITO	RING RESULTS	15
	5.1 5.2 5.3 5.4	Noise Monitoring Results  Air Monitoring Results  Water Quality Monitoring Results  Waste Management	15 15
6	COMPL	IANCE AUDIT1	77
	6.1 6.2 6.3 6.4 6.5 6.6	Noise Monitoring.  Air Quality Monitoring.  Water Quality Monitoring  Summary of Exceedance.  Environmental Site Audit.  Review of the Reasons for and the Implications of Non-compliance.  Summary of action taken in the event of and follow-up on non-compliance.	17 17 17 17 17
7	COMPL	AINTS, NOTIFICATION OF SUMMONS AND PROSECUTION	18
R	CONCI	IISION	10



Contract No: HY/2019/14
New Wang Tong River Bridge

Lam Environmental Services Limited
Quarterly EM&A Report (Jul 2021 - Sep 2021)

## **LIST OF TABLES**

Table 2.2	Contact Details of Key Personnel
Table 3.1	Summary of the current status on licences and/or permits on environmental protection pertinent to the Project
Table 3.2	Summary of submission status under EP-555/2018/A
Table 4.1	Noise Monitoring Station
Table 4.3	Action and Limit Level for Noise Monitoring
Table 4.4	Air Monitoring Station
Table 4.6	Action and Limit Level for Air Quality Monitoring
Table 4.7	Marine Water Quality Stations for Water Quality Monitoring
Table 4.9	Action and Limit Level for Water Quality Monitoring
Table 5.1	Summary of Quantities of Inert C&D Materials
Table 5.2	Summary of Quantities of C&D Wastes
Table 8.1	Cumulative Statistics on Complaints
Table 8.2	Cumulative Statistics on Successful Prosecutions

## **LIST OF FIGURES**

Figure 2.1	Project Layout
igure 2.2	Project Organization Chart
igure 4.1	Locations of Noise Monitoring Station
igure 4.2	Locations of Air Quality Monitoring Stations
igure 4.3	Locations of Water Quality Monitoring Stations

# **LIST OF APPENDICES**

Appendix 3.1	Implementation Schedule
Appendix 4.1	Action and Limit Level
Appendix 4.3	Wind data extracted fro HKO Automatic Weather Station
Appendix 5.2	Noise Monitoring Results and Graphical Presentations
Appendix 5.3	Air Quality Monitoring Results and Graphical Presentations
Appendix 5.4	<b>Water Quality Monitoring Results and Graphical Presentations</b>
Appendix 6.1	Event and Action Plans
Appendix 6.2	Summary for Notification of Exceedance
Appendix 8.1	Complaint Log

2 EP-555/2018/A

#### **EXECUTIVE SUMMARY**

- i. This is the Environmental Monitoring and Audit (EM&A) Quarterly Report July 2021 to September 2021 of New Wang Tong River Bridge under Environmental Permit no. EP-555/2018/A (Hereafter as "the Project"). The construction works of the Project was commenced on 12 July 2021 and the tentative completion date is Q3 2024. This is the 1<sup>st</sup> Quarter EM&A report presenting the environmental monitoring findings and information recorded during the period of 01 July 2021 to 30 September 2021.
- ii. In the reporting month, the principal work activities conducted are as follow:

July 2021	August 2021	September 2021
No major site activity was	No major site activity was	Pre-drilling Works
in-progress.	in-progress.	

#### Air Quality Monitoring

- iii. 1-hour and 24-hour Total Suspended Particulates (TSP) monitoring was conducted at two monitoring station. 24-hour TSP shall be sampled at least once in every 6 days, while sampling for 1-hour TSP shall be at least 3 times in every 6 day in the reporting period.
- iv. No action or limit level exceedance was recorded in this reporting period.

#### Noise Monitoring

- v. Noise monitoring was conducted at one noise monitoring station once per week in the reporting period.
- vi. No action or limit level exceedance was recorded in this reporting period.

#### Water Quality Monitoring

- vii. No water quality monitoring was conducted at seven monitoring stations three days per week in the reporting period due to no marine-based construction works.
- viii. Owing to accessibility and safety issues, water quality monitoring at Station W3 was cancelled with verification from the IEC in November 2020 and approval from the EPD in December 2020.

#### Site Inspections and Audit

- ix. During the reporting period, the Environmental Team (ET) conducted weekly site inspections and monthly landscape site inspections and IEC attended the joint site inspection monthly.
- x. No non-compliance was found during the site inspection while reminders on environmental measures were recommended.

## **Lam Environmental Services Limited**

Contract No: HY/2019/14 New Wang Tong River Bridge Quarterly EM&A Report (Jul 2021 - Sep 2021)

## Complaints, Notifications of Summons and Successful Prosecutions

xi. No environmental complaint, notification of summons and successful prosecution regarding the construction works was recorded in the reporting period.

## Reporting Changes

xii. There are no particular reporting changes.



#### 1 Introduction

#### 1.1 Scope of the Report

- 1.1.1. Lam Environmental Services Limited (LES) has been appointed to work as the Environmental Team (ET) under Environmental Permit (EP) no. EP-555/2018/A to implement the Environmental Monitoring and Audit (EM&A) programme as stipulated in the EM&A Manual of the approved Environmental Impact Assessment (EIA) Report for New Wang Tong River Bridge (Register No.: AEIAR-199/2016).
- 1.1.2. According to Section 10.6 of the Project EM&A Manual, the Quarterly EM&A Report should be submitted.

#### 1.2 Structure of the Report

- **Section 1** *Introduction* details the scope and structure of the report.
- **Section 2** *Project Background* summarizes background and scope of the project, site description, project organization and contact details of key personnel during the reporting period.
- **Section 3** Status of Regulatory Compliance summarizes the status of valid Environmental Permits / Licenses during the reporting period.
- **Section 4** *Monitoring Requirements* summarizes all monitoring parameters, monitoring criteria and respective event and action plan.
- **Section 5 Monitoring Results** summarizes the monitoring results obtained in the reporting period.
- **Section 6 Compliance Audit** summarizes the auditing of monitoring results, all exceedances environmental parameters.
- **Section 7** Environmental Site Audit summarizes the findings of weekly site inspections undertaken within the reporting period, with a review of any relevant follow-up actions within the reporting period.
- Section 8 Complaints, Notification of summons and Prosecution summarizes the cumulative statistics on complaints, notification of summons and prosecution

5

#### Section 9 Conclusion

#### 2 Project Background

## 2.1 Background

- 2.1.1. Silver Mine Bay is a popular bathing beach in Mui Wo, Lantau that attracted 4,550 visitors on a peak day and over 69,000 visitors utilized the beach in 2012.
- 2.1.2. In order to relieve the overcrowding problem and the road safety concern of Wang Tong Bridge (hereafter called "Old Bridge"), two bridges (pedestrian bridge and cycle bridge) are proposed to replace the Old Bridge. The new pedestrian bridge and the new cycle bridge (hereafter called "New Bridge") are also designed to align with the future amenity development on the northern side of the Old Bridge. The location of the project site is shown in <u>Figure 2.1</u>.
- 2.1.3. The Project consists of a designated project under Part I, Schedule 2 of the Environmental Impact Assessment Ordinance (EIAO) which is Item C.12 (a)...a dredging operation which is less than 500m from the nearest boundary of an existing...(iii) bathing beach...
- 2.1.4. The major components of the Project under Environmental Permit (EP) (EP No. EP-555/2018/A) comprises: (i) demolition of the existing Wang Tong River Bridge; and (ii) construction of a new twin bridge with segregation for pedestrians and cyclists.

#### 2.2 Project Organization and Contact Personnel

- 2.2.1 Highways Department is the overall project controllers for the Project. For the construction phase of the Project, Contractor(s), Environmental Team and Independent Environmental Checker are appointed to manage and control environmental issues.
- 2.2.2 The project organization and lines of communication with respect to environmental protection works are shown in <u>Figure 2.2.</u> Key personnel and contact particulars are summarized in **Table 2.2**:



## Table 2.2 Contact Details of Key Personnel

Party	Role	Post	Name	Contact No.	Contact Fax
Highways	The Engineer for the Contract	Senior Engineer	Mr. Lai Fu Keung	3903 6792	3188 3418
Department (HyD)	Engineer's Representative	Engineer	Mr. Yeung Sui Chung	3903 6813	3188 3418
Unison Construction	Contractor	Site Agent	Mr. David Chiu	2690 2232	2363 3199
Engineering Limited		Environmental Officer	Mr. Chiu Tse		
ANewR Consulting Limited	Independent Environmental Checker (IEC)	Independent Environmental Checker (IEC)	Mr. James Choi	2618 2831	3007 8648
Lam Environmental Services Limited	Environmental Team (ET)	Environmental Team Leader (ETL)	Mr. Raymond Dai	2882 3939	2882 3331

## 2.3 Construction Activities

2.3.1 In the reporting period, the principal work activities conducted are as follows.

July 2021	August 2021	September 2021
<ul> <li>No major site activity was in-progress.</li> </ul>	No major site activity was in-progress.	Pre-drilling Works

7

2.3.2 Overall layout showing work areas is shown in *Figure 2.1*.



#### 3 **Status of Regulatory Compliance**

#### 3.1 Status of Environmental Licensing and Permitting under the Project

3.1.1. A summary of the current status on licences and/or permits on environmental protection pertinent to the Project is shown in Table 3.1.

Table 3.1 Summary of the current status on licences and/or permits on environmental protection pertinent to the Project

Permits and/or Licences	Permit. No. / Account No.	Valid From	Expiry Date	Status
Notification pursuant to Air Pollution Control (Construction Dust) Regulation	Form NA submitted to EPD on 25 June 2021.			
Environmental Permit	EP-555/2018/A	16 Dec 2020	N/A	Valid
Billing Account for Disposal of Construction Waste	7038550	29 Mar 2021	End of the Project	Valid
Registration as a Chemical Waste Producer	5213-962-U2333-01	28 Jun 2021	N/A	Valid
Water Pollution Ordinance Licence	Under liaison with EPD Regional Office			
Construction Noise Permit	N/A			

#### 3.2 Status of Submission under the EP-555/2018/A

3.2.1. A summary of the current status on submission under EP-555/2018/A is shown in *Table 3.2*.

Table 3.2 Summary of submission status under EP-555/2018/A

EP Condition	Submission	Date of Latest Submission^ or Approval#
Condition 1.12	Notification of Commencement Date of Works	3 June 2021 ^
Condition 2.7	Submission of Management Organization of Main Construction Companies, the ET and the IEC	20 May 2021 ^
Condition 2.8	Submission of Construction Works Schedule and Location Plan	22 June 2021 #
Condition 2.9	Submission of Breeding Bird Survey Report	29 December 2020 #
Condition 3.3	Submission of Baseline Monitoring Report	24 June 2021 #
Condition 4.2	Setting up Dedicated Internet Website	28 April 2021 ^

## Lam Environmental Services Limited

Contract No: HY/2019/14 New Wang Tong River Bridge Quarterly EM&A Report (Jul 2021 - Sep 2021)

## 3.3 Status of Submission under the EP-555/2018/A

3.3.1 Mitigation measures according to the environmental mitigation implementation schedule and the EIA were generally implemented by the Contractor as listed and shown in *Appendix 3.1.* 

#### **Lam Environmental Services Limited**

#### 4 Monitoring Requirements

## 4.1 Noise Monitoring

#### NOISE MONITORING STATIONS

4.1.1. The noise monitoring stations for the Project are listed and shown in Table 4.1 and Figure 4.1.

Table 4.1 Noise Monitoring Station

Monitoring Station ID	Monitoring Location	Measurement Type	Level (in terms of no. of floor)
NMS1 A	1 Tung Wan Tau Road	Free-field	G/F

Remarks A: As discussed with the lot owner, a fine adjustment of location at the boundary of 1 Tung Wan Tau Road was proposed and approved in the Baseline Monitoring Report, in order to prevent access obstruction.

## NOISE MONITORING PARAMETERS, FREQUENCY AND DURATION

4.1.2. For daytime construction work on normal weekdays (0700-1900 Monday to Saturday), one set of 30-min measurement shall be carried out at each NMS every week. Measurement procedures shall be referred to the Noise Control Ordinance-TM. Construction noise level shall be measured in terms of the A-weighted equivalent continuous sound pressure level (Leq). Leq 30min shall be used as the monitoring parameter. As supplementary information for data auditing, statistical results such as L<sub>10</sub> and L<sub>90</sub> shall also be obtained for reference.

#### **EVENT AND ACTION PLAN**

4.1.3. Noise Standards for Daytime Construction Activities are specified under EIAO-TM. The Action and Limit levels for construction noise are defined in *Table 4.3* and *Appendix 4.1*. Should non-compliance of the criteria occurs, action in accordance with the Event and Action Plan in *Appendix 6.1* shall be carried out.

Table 4.3 Action and Limit Level for Noise Monitoring

Monitoring Station	Action Level	Limit Level
NMS1	When one documented complaint is received	75 dB(A)





#### 4.2 Air Monitoring

#### AIR QUALITY MONITORING STATIONS

4.2.1. The air monitoring stations for the Project are listed and shown in *Table 4.4* and *Figure 4.3*.

Table 4.4 Air Monitoring Station

Monitoring Station	Location	Level (in terms of no. of floor)
AMS1 <sup>A</sup>	Silvermine Beach Resort	G/F
AMS2 B, C	1 Tung Wan Tau Road	G/F

Remarks A: AMS1 recommended under EM&A manual is at the north of boundary wall of Silvermine Beach Resort. Positioning of HVS on a narrow road at the northern boundary wall would obstruct access of passengers. After liaison with the resort owner, HVS is located near the eastern boundary wall, which is representative and suitable for air quality monitoring. Thus, fine adjustment of location at the boundary of Silvermine Beach Resort was therefore proposed and approved in the Baseline Monitoring Report.

Remarks B: As discussed with the lot owner, a fine adjustment of location at the boundary of 1 Tung Wan Tau Road was proposed and approved in the Baseline Monitoring Report, in order to prevent access obstruction and to minimize noise nuisance induced from HVS operation.

Remarks C: As the agreement of ER and IEC, a fine adjustment of location at the boundary of 1 Tung Wan Tau Road was proposed and approved in the impact monitoring, in order to prevent the interruption of GI working area conducted by contractor.

#### AIR MONITORING PARAMETERS, FREQUENCY AND DURATION

- 4.2.2. One-hour and 24-hour TSP levels shall be measured to indicate the impacts of construction dust on air quality.
- 4.2.3. 24-hour TSP shall be sampled at least once in every 6 days, while sampling for 1-hour TSP shall be at least 3 times in every 6 days when the highest dust impact takes place.

#### WIND DATA

4.2.4. Hong Kong Observatory (HKO) meteorological information is widely accepted to be used in various environmental monitoring practices within HKSAR due to its professional quality and precision. Therefore, the daily wind data including Prevailing Wind Direction (degrees) and Mean Wind Speed (km/h) were obtained from Peng Chau Automatic Weather Station to serve as the representative data for meteorological condition during monitoring. The method was agreed by the IEC and approved by the ER on 4 December 2020. The representative wind data from Peng Chau Station were obtained covering the 1-hour and 24-hour TSP monitoring periods. The wind data were extracted and shown in Appendix 4.3.

# **EVENT AND ACTION PLAN**

4.2.5. The Action and Limit levels for construction air quality are defined in *Table 4.6* and *Appendix*4.1. Should non-compliance of the air quality criteria occur, action in accordance with the Event and Action Plan in *Appendix 6.1* shall be carried out.

Table 4.6 Action and Limit Level for Air Quality Monitoring

Parameter	Monitoring Station	Action Level (μg/m³)	Limit Level (µg/m³)
24-hour TSP Level	AMS1	176.0	260.0
24 Hour For Lever	AMS2	176.0	260.0
1-hour TSP Level	AMS1	276.5	500.0
1-110ul 13F Level	AMS2	283.7	500.0



#### 4.3 Water Quality Monitoring

#### WATER QUALITY MONITORING STATIONS

4.3.1. Water quality monitoring shall be undertaken at 7 monitoring stations in the reporting month. The proposed water quality monitoring stations of the Project are shown in *Table 4.7* and *Figure 4.3*.

Table 4.7 Marine Water Quality Stations for Water Quality Monitoring

Station	Description	Monitoring Period	Monitoring Station	Easting	Northing	
W1	Wang Tong River	Mid-Flood	Impact	817747	814519	
VVI	(Major tributary)	Mid-Ebb	Control	01//4/	014319	
W2	Wang Tong River	Mid-Flood	Impact	817775	814471	
VVZ	(Major tributary)	Mid-Ebb	Control	01///3	014471	
W3 *	Wang Tong River	Mid-Flood	Impact	017002	814537	
WS	(Minor tributary to Tai Wai Yuen)	Mid-Ebb	Control	817803		
W4	Wang Tong River	Mid-Flood	Impact	817825	814481	
VV4	(Minor tributary to Tai Wai Yuen)	Mid-Ebb	Control	01/023		
W5	Silvermine Bay	Mid-Flood	Control	817909	814452	
CVV	(Near Silvermine Bay Beach)	Mid-Ebb	Impact	617909	014452	
W6	Silvermine Bay	Mid-Flood	Control	818024	011117	
VVO	(Near Silvermine Bay Beach)	Mid-Ebb	Impact	010024	814447	
W7	Silvermine Bay	Mid-Flood	Control	818061	814277	
V V /	(Open Water)	Mid-Ebb	Impact	010001	0142//	
14/0	Silvermine Bay	Mid-Flood	Control	040004	011111	
W8	(Open Water)	Mid-Ebb	Impact	818224	814444	

Remark \*: Water quality monitoring at Station W3 was cancelled with verification from the IEC and approval from the FPD

#### WATER QUALITY PARAMETERS, FREQUENCY AND DURATION

- 4.3.2. The levels of dissolved oxygen (DO), turbidity, salinity and pH shall be measured in situ while suspended solids (SS) is determined by laboratory analysis at all the designated monitoring stations.
- 4.3.3. In association with the water quality parameters, other relevant data shall also be recorded, such as monitoring location / position, time, water temperature, DO saturation, weather conditions, and any special phenomena underway near the monitoring station.
- 4.3.4. Impact Monitoring shall be carried out 3 days per week, at mid-flood and mid-ebb tides (within ± 1.75 hour of the predicted time). The interval between two sets of monitoring shall not be less than 36 hours. The monitoring period should avoid concurrent marine project in the vicinity.
- 4.3.5. The sampling frequency of at least three days per week should be undertaken when the highest dust impact occurs. Upon completion of the construction works, the monitoring exercise at the designated monitoring locations should be continued for four weeks in the same manner as the impact monitoring. In case exceedance of Action/Limit Level is recorded, the frequency shall be increased as per the Event and Action Plan.

Lam Environmental Services Limited Quarterly EM&A Report (Jul 2021 - Sep 2021)

4.3.6. To ensure the robustness of in-situ measurement, parameters shall be measured in duplicate. In case the difference between duplicates is larger than 25%, a third set of measurement shall be carried out.

#### **EVENT AND ACTION PLAN**

4.3.7. The Action and Limit levels for construction water quality are defined in Table 4.9 and Appendix 4.1. Should the monitoring results of the water quality parameters at any designated monitoring station exceed the water quality criteria, action in accordance with the Event and Action Plan in **Appendix 6.1** shall be carried out.

Table 4.9 Action and Limit Level for Water Quality Monitoring

Monitoring		DO (m	ig/L) +	Turbidity	Turbidity (NTU) ~		ıg/L) ~			
Station	Depth	Action	Limit	Action	Limit	Action	Limit Level			
Station		Level	Level	Level	Level	Level	Lillin Level			
W1				7.7 NTU or 120% of upstream	12.4 NTU or 130% of upstream	8.9 mg/L or 120% of upstream	11.3 mg/L or 130% of upstream			
W2	Surface, Middle & Bottom	6.5	6.5	6.5	5.3	5 5.3	control station's turbidity at the same	control station's turbidity at the same	control station's SS at the same tide of the	control station's SS at the same tide
W4				tide of the same day, whichever is higher	tide of the same day, whichever is higher	same day, whichever is higher	of the same day, whichever is higher			
W5	Surface,			9.8 NTU or	10.5 NTU	12.6	15.0 mg/L			
W6	Middle &			120% of upstream	or 130% of upstream	mg/L or 120% of	or 130% of upstream			
W7	Bottom			control	control	upstream	control			
W8	Surface & Middle	5.9	5.5	station's turbidity at the same tide of the same day, whichever	station's turbidity at the same tide of the same day, whichever	control station's SS at the same tide of the same day, whichever	station's SS at the same tide of the same day, whichever			
	Bottom	5.9	5.5	is higher	is higher	is higher	is higher			

Remarks +: For DO, non-compliance occurs when monitoring results is lower than the limits. Remarks ~: For SS and Turbidity, non-compliance occurs when monitoring results is larger than the limits

> 14 EP-555/2018/A

#### 5 Monitoring Results

5.0.1 The environmental monitoring were implemented as per the environment monitoring schedules for reporting period.

## 5.1 Noise Monitoring Results

- 5.1.1 Noise monitoring results measured in this reporting period are reviewed and summarized.

  Details of noise monitoring results and graphical presentation can be referred in <u>Appendix 5.2</u>.
- 5.1.2 No action or limit level exceedance was recorded in this reporting month.

## 5.2 Air Monitoring Results

- 5.2.1 Air quality monitoring results measured in this reporting period are reviewed and summarized.

  Details of air monitoring results and graphical presentation can be referred in *Appendix* 5.3.
- 5.2.2 No action or limit level exceedance was recorded in this reporting month.

#### 5.3 Water Quality Monitoring Results

5.3.1 Due to no marine-based construction works in the reporting period, no water quality monitoring was conducted. Water quality monitoring results to be measured in the upcoming reporting period will be reviewed and summarized. Details of water quality monitoring results and graphical presentation will be referred in *Appendix 5.4*.

#### 5.4 Waste Management

5.4.1 The quantities of waste for disposal in the Reporting Period are summarized in *Table 5.1* and *Table 5.2*.



Table 5.1 Summary of Quantities of Inert C&D Materials

Waste Type	Quantity (this period)	Quantity (Project commencement to the end of the last quarter)	Cumulative Quantity-to-Date
Hard Rock and Large Broken Concrete (Inert) (in '000m³)	0	0.007	0.007
Reused in this Contract (Inert) (in '000m³)	0	0	0
Reused in other Projects (Inert) (in '000m³)	0	0	0
Disposal as Public Fill (Inert) (in '000m³)	0	0	0

Table 5.2 Summary of Quantities of C&D Wastes

Waste Type	Quantity (this quarter)	Quantity (Project commencement to the end of last quarter)	Cumulative Quantity-to-Date
Metals (in '000kg)	0 0		0
Paper / Cardboard Packing (in '000kg)	0	0	0
Plastics (in '000kg)	0	0.03	0.03
Chemical Wastes (in '000kg)	0	0	0
General Refuses (in '000m³)	0	0.014	0.014

- 6 Compliance Audit
- 6.1 Noise Monitoring.
- 6.1.1 No action or limit level exceedance was recorded in this reporting period.
- 6.2 Air Quality Monitoring
- 6.2.1 No action or limit level exceedance was recorded in this reporting period.
- 6.3 Water Quality Monitoring
- 6.3.1 Due to no marine-based construction works in the reporting period, no water quality monitoring was conducted.
- 6.4 Summary of Exceedance
- 6.4.1 The Event Action Plan for construction noise, air quality and water quality are presented in *Appendix 6.1.*
- 6.4.2 The summary of exceedance is presented in *Appendix* 6.2.
- 6.5 Environmental Site Audit
- 6.5.1 During the reporting period, the Environmental Team (ET) conducted weekly site inspections and IEC attended the joint site inspection monthly.
- 6.5.2 During this reporting month, monthly landscape site audits were conducted monthly.
- 6.5.3 No non-compliance was found during the site inspection while reminders on environmental measures were recommended.
- 6.6 Review of the Reasons for and the Implications of Non-compliance
- 6.6.1 No environmental non-compliance was recorded in the reporting period.
- 6.7 Summary of action taken in the event of and follow-up on non-compliance
- 6.7.1 There was no particular action taken since no non-compliance was recorded in the reporting period.

#### **Complaints, Notification of Summons and Prosecution** 7

- 7.0.1. No environmental complaint, notification of summons and successful prosecution regarding construction works was recorded in the reporting period.
- 7.0.2. The details of cumulative complaint log and updated summary of complaints are presented in Appendix 8.1.
- 7.0.3. Cumulative statistic on complaints and successful prosecutions are summarized in Table 8.1 and Table 8.2 respectively.

**Table 8.1 Cumulative Statistics on Complaints** 

Reporting Period	No. of Complaints
July 2021 - September 2021	0
Project commencement to the end of last reporting month	-
Total	0

Table 8.2 Cumulative Statistics on Successful Prosecutions

Environmental Parameters	Cumulative No. Brought Forward	No. of Successful Prosecutions this month (Offence Date)	Cumulative No. Project-to-Date
Air	-	0	0
Noise	-	0	0
Water	-	0	0
Waste	-	0	0
Total	-	0	0

## **Lam Environmental Services Limited**

Contract No: HY/2019/14 New Wang Tong River Bridge Quarterly EM&A Report (Jul 2021 - Sep 2021)

#### 8 Conclusion

- 8.0.1. The EM&A programme was carried out in accordance with the EM&A Manual requirements, minor alterations to the programme proposed were made in response to changing circumstances.
- 8.0.2. The EM&A programme was considered effective and no change is anticipated as reviewed for this quarter.



Figure 2.1

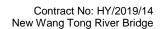
Project Layout





Figure 2.2

**Project Organization Chart** 





# **Project Organization Chart**

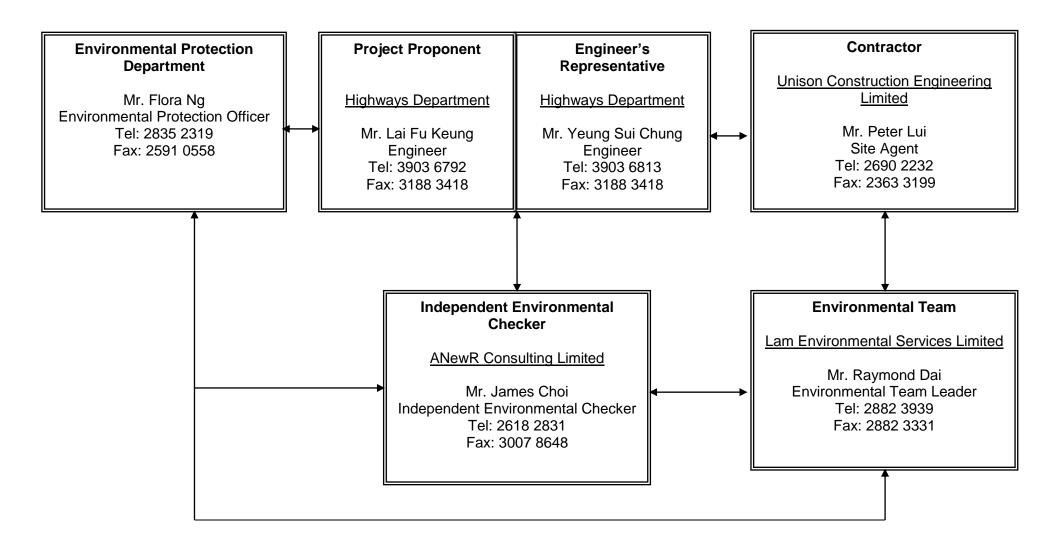
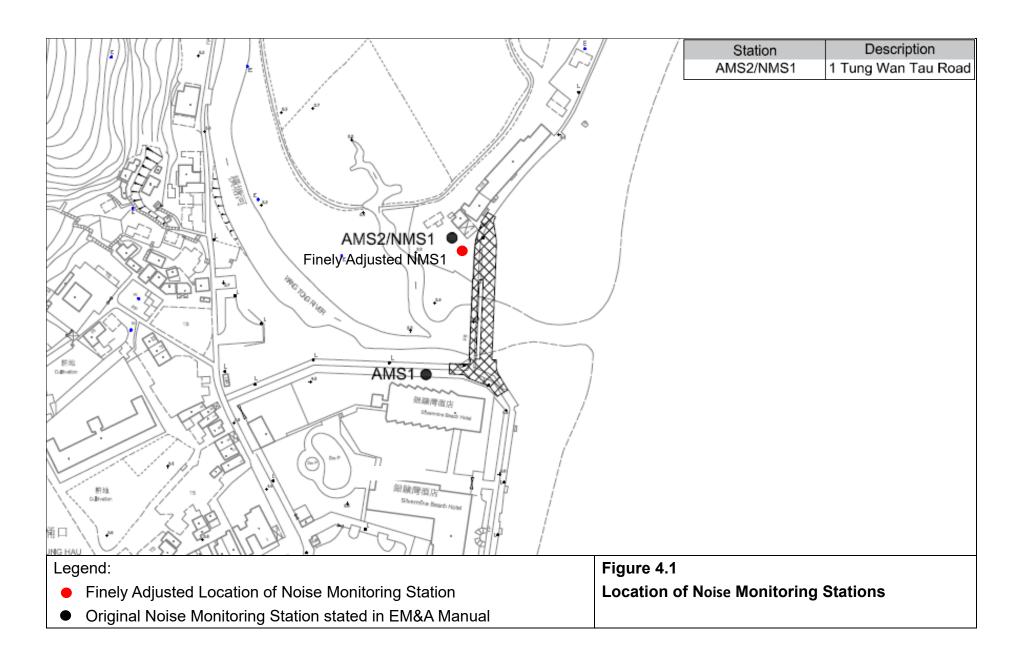
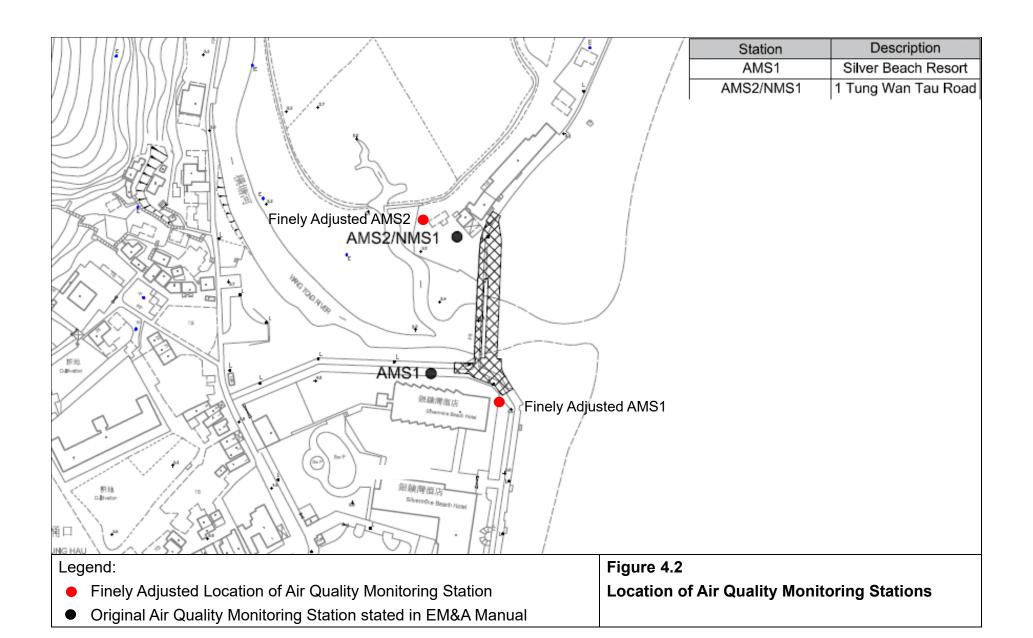


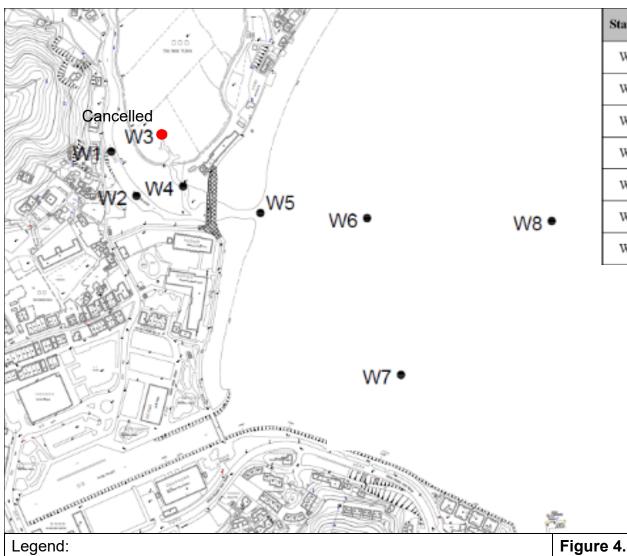


Figure 4.1 to Figure 4.3

**Locations of Monitoring Stations** 







Station	Description	Easting	Northing	
W1	Wang Tong River	817747	814519	
**1	(Major tributary)	01//4/	014212	
W2	Wang Tong River	817775	814471	
***2	(Major tributary)	017773	0144/1	
W4	Wang Tong River	817825	814481	
77.4	(Minor tributary to Tai Wai Yuen)	01/023	014401	
W5	Silvermine Bay	817909	814452	
***	(Near Silvermine Bay Beach)	017909	014472	
W6	Silvermine Bay	818024	814447	
WO	(Near Silvermine Bay Beach)	010024	014447	
W7	Silvermine Bay	818061	814277	
W/	(Open Water)	010001	0142//	
W8	Silvermine Bay	818224	814444	
wo	(Open Water)	010224	014444	

- Cancelled Water Quality Monitoring Station
- Original Water Quality Monitoring Station stated in EM&A Manual

Figure 4.3
Location of Water Quality Monitoring Stations



# Appendix 3.1

**Environmental Mitigation Implementation Schedule** 

# Appendix 3.1 - Implementation Schedule of Recommended Mitigation Measures

EM&A Ref.	Recommended Mitigation Measures	Objectives of the Recommended Measure & Main Concerns to address	Who to Implement the measure	Location of the measure	When to implement the measure	What requirements or standard for the measure to achieve
	ity Impact				•	
Construc	tion Phase					
A1	Good housekeeping to minimize dust generation, e.g. by properly handling and storing dusty materials	To minimize dust generation	HyD's Contractor	Whole construction site	Throughout construction phase	EIAO-TM, APCO
A2	Adopt dust control measures, such as dust suppression using water spray on exposed soil, in areas with dusty construction activities, and during material handling	To minimize dust generation due to erosion	HyD's Contractor	Whole construction site	Throughout construction phase	EIAO-TM, APCO
A3	Dust suppression shall be applied to the working area immediately before, during and immediately after site clearance, excavation or earth moving operation to keep the surface wet.	To minimize dust generation due to erosion	HyD's Contractor	Whole construction site	Throughout construction phase	EIAO-TM, APCO
A4	Use water spray to wet the remaining dusty materials on the floor after removing stockpile. The surface of roads or streets shall be free from dust	To minimize dust generation due to erosion	HyD's Contractor	Whole construction site	Throughout construction phase	EIAO-TM, APCO
A5	Storage of dusty materials and debris shall be either entirely covered by impervious sheeting or stored in a three-side and top enclosed area. Alternatively, it should be sprayed with water or a dust suppression chemical to maintain the entire surface wet	To minimize dust generation due to erosion	HyD's Contractor	Whole construction site	Throughout construction phase	EIAO-TM, APCO
A6	All demolished items (e.g. trees, vegetation, structures, debris and rubbish) that may dislodge dust particles shall be covered entirely by impervious sheeting or placed in a three-side and top enclosed area within a day of demolition.	To minimize dust generation	HyD's Contractor	Whole construction site	Throughout construction phase	EIAO-TM, APCO
A7	Store cement bags in shelter with 3 sides and the top covered by impervious materials if the stack exceeds 20 bags	To prevent leakage of cement	HyD's Contractor	Whole construction site	Throughout construction phase	EIAO-TM, APCO
A8	Cement bag shall be debagged, batched and mixed in a three- side and top enclosed area	To minimize dust generation	HyD's Contractor	Whole construction site	Throughout construction phase	EIAO-TM, APCO
A9	Maintain a reasonable height when dropping excavated materials to limit dust generation	To minimize dust generation during movement of excavated materials	HyD's Contractor	Whole construction site	Throughout construction phase	EIAO-TM, APCO
A10	Minimize exposed earth after completion of work in a certain area by hydroseeding, vegetating, soil compacting or paving	To minimize dust generation due to erosion	HyD's Contractor	Whole construction site	Throughout construction phase	EIAO-TM, APCO

EM&A Ref.	Recommended Mitigation Measures	Objectives of the Recommended Measure & Main Concerns to address	Who to Implement the measure	Location of the measure	When to implement the measure	What requirements or standard for the measure to achieve
A11	Cover materials on trolleys and trucks before leaving the site to prevent debris from dropping during traffic movement or being blown away by wind	To prevent falling of debris during traffic movement and by wind	HyD's Contractor	Whole construction site	Throughout construction phase	EIAO-TM, APCO
A12	Water or a dust suppression chemical shall be continuously sprayed on the surface where any pneumatic or power-driven drilling, cutting, polishing or other mechanical breaking operation is carried out, unless the process is accompanied by the operation of an effective dust extraction and filtering device	To minimize dust emission	HyD's Contractor	Whole construction site	Throughout construction phase	EIAO-TM, APCO
A13	Regular maintenance of plant equipment to prevent black smoke emission	To minimize black smoke emission	HyD's Contractor	Whole construction site	Throughout construction phase	EIAO-TM, APCO
A14	Throttle down or switch off unused machines or machine in intermittent use	To minimize unncessary emission	HyD's Contractor	Whole construction site	Throughout construction phase	EIAO-TM, APCO
A15	Minimize excavation area as far as possible	To minimize dust emission and potential release of odour from exposed ground	HyD's Contractor	Whole construction site	Throughout construction phase	EIAO-TM, APCO
A16	Cover open stockpiles of construction materials (e.g. aggregates, sand and fill materials) with impermeable materials such as tarpaulin during rainstorms.	To prevent soil erosion under rainstorm	HyD's Contractor	Whole construction site	Throughout construction phase	EIAO-TM, APCO
A17	Hoarding of not less than 2.4 m high shall be erected from ground level to surround the work area except for a site entrance or exit	To minimize dust emission	HyD's Contractor	Whole construction site	Throughout construction phase	EIAO-TM, APCO
A18	Carry out air quality monitoring throughout the construction period	To monitor construction dust level	HyD's Contractor	At representative ASRs	Prior to and throughout construction phase	EIAO-TM
A19	Carry out regular site inspection to audit the implementation of mitigation measures	To check the implemenation status and effectiveness of mitigation measures	HyD's Contractor	Whole construction site	Throughout construction phase	EIAO-TM, APCO

EM&A Ref.	Recommended Mitigation Measures	Objectives of the Recommended Measure & Main Concerns to address	Who to Implement the measure	Location of the measure	When to implement the measure	What requirements or standard for the measure to achieve
Noise In	tion Phase					
N1	Schedule noisy activities to minimise exposure of nearby NSRs to high levels of construction noise	To minimize construction noise level	HyD's Contractor	Whole construction site	Throughout construction phase	NCO, EIAO-TM
N2	Use hand-held plant equipment or manual equipment as far as possible	To minimize construction noise level	HyD's Contractor	Whole construction site	Throughout construction phase	NCO, EIAO-TM
N3	Use Quality Powered Mechanical Equipment (QPME) which produces lower noise level	To minimize construction noise level	HyD's Contractor	Whole construction site	Throughout construction phase	NCO, EIAO-TM
N4	In the direction of noise sensitive receivers, erect mobile barriers with 3m in height from a few metres of stationary plants, and from about 5m of more mobile plant such as hydraulic breaker to prevent direct view. The barrier should have skid footing and a small cantilevered upper portion. The minimum surface density of the movable noise barrier is 7 kg/m² and provide with noise absorbing material.	To lower noise transmission	HyD's Contractor	Whole construction site	Throughout construction phase	NCO, EIAO-TM
N5	Position mobile noisy equipment in location and direction away from NSR	To minimize noise transmission to NSR	HyD's Contractor	Whole construction site	Throughout construction phase	NCO, EIAO-TM
N6	Use silencer or muffler on plant equipment and should be properly maintained	To minimize noise transmission	HyD's Contractor	Whole construction site	Throughout construction phase	NCO, EIAO-TM
N7	Operate noisy plant equipment such as air compressor, generator and concrete pump within enclosure	To minimize noise transmission	HyD's Contractor	Whole construction site	Throughout construction phase	NCO, EIAO-TM
N8	Cover the noisy part of piling machine with acoustic mat	To minimize noise transmission	HyD's Contractor	Whole construction site	Throughout construction phase	NCO, EIAO-TM
N9	Throttle down or switch off unused machines or machine in intermittent use between work	To mimize noise production	HyD's Contractor	Whole construction site	Throughout construction phase	NCO, EIAO-TM
N10	Avoid carrying out noisy activities at the same time	To mimize noise production	HyD's Contractor	Whole construction site	Throughout construction phase	NCO, EIAO-TM

EM&A Ref.	Recommended Mitigation Measures	Objectives of the Recommended Measure & Main Concerns to address	Who to Implement the measure	Location of the measure	When to implement the measure	What requirements or standard for the measure to achieve
N11	Reduce the percentage on-time for some noisy PMEs	To mimize noise production	HyD's Contractor	Whole construction site	Throughout construction phase	NCO, EIAO-TM
N12	Carry out noise monitoring throughout the construction period	To monitor construction noise level	HyD's Contractor	At representative NSRs	Prior to and throughout construction phase	EIAO-TM

EM&A Ref.	Recommended Mitigation Measures	Objectives of the Recommended Measure & Main Concerns to address	Who to Implement the measure	Location of the measure	When to implement the measure	What requirements or standard for the measure to achieve		
	Water Quality Impact Construction Phase							
W1	Works in the river (excavation within highwater mark and cutting of pier of Old Bridge) shall be carried out inside the watertight cofferdam. The cofferdam can only be removed after completion of work.	To prevent the excavated materials or cuttings from falling into the water and being carried into the sea	HyD's Contractor	Whole construction site	Throughout construction phase	EIAO-TM		
W2	Install sheet piles by vibratory action.	To minimize dispersion of sand	HyD's Contractor	Whole construction site	Throughout construction phase	ProPECC PN 1/94, EIAO-TM		
W3	Erect water-tight temporary working platform that can contain falling debris above Wang Tong River. The platform shall be sheltered by tarpaulin for directing rainwater away from the working platform.	To prevent falling of debris and generation of surface runoff into the river	HyD's Contractor	Whole construction site	Throughout construction phase	ProPECC PN 1/94, EIAO-TM		
W4	Water removed from the cofferdam should be desilted before discharge.	To prevent discharge of silty water	HyD's Contractor	Whole construction site	Throughout construction phase	EIAO-TM		
W5	Set up sedimentation tank for settling suspended solids in wastewater before discharge into storm drains. Sand/silt removal facilities such as sand traps, silt traps and sedimentation basin should be provided with adequate capacity.	To reduce the amount of suspended solid in wastewater	HyD's Contractor	Whole construction site	Throughout construction phase	ProPECC PN 1/94, EIAO-TM		
W6	Maintain silt removal facilities, channels, manholes before and after rainstorm.	To prevent failure that may lead to flooding	HyD's Contractor	Whole construction site	Throughout construction phase	ProPECC PN 1/94, EIAO-TM		
W7	Remove silt and grit from silt trap at regular interval.	To prevent blockage that may lead to flooding	HyD's Contractor	Whole construction site	Throughout construction phase	ProPECC PN 1/94, EIAO-TM		
W8	Design works program carefully to minimize work areas, hence minimize soil exposure and site runoff.	To minimize surface runoff and chance of erosion	HyD's Contractor	Whole construction site	Throughout construction phase	ProPECC PN 1/94, EIAO-TM		
W9	Arrange excavation works outside rainy seasons (April to September) as far as possible. If this cannot be achieved, the following measures should be implemented:  - Cover temporary exposed slope surfaces with impermeable materials, e.g. tarpaulin	To minimize surface runoff and chance of erosion	HyD's Contractor	Whole construction site	Throughout construction phase	ProPECC PN 1/94, EIAO-TM		
	- Protect temporary access roads by crushed stone or gravel - Carry out adequate surface protection measures well before the arrival of a rainstorm							

EM&A Ref.	Recommended Mitigation Measures	Objectives of the Recommended Measure & Main Concerns to address	Who to Implement the measure	Location of the measure	When to implement the measure	What requirements or standard for the measure to achieve
W10	Minimize exposed earth after completion of work in a certain area by hydroseeding, vegetating, soil compacting or paving	To prevent soil erosion under rainstorm	HyD's Contractor	Whole construction site	Throughout construction phase	ProPECC PN 1/94, EIAO-TM
W11	Cover open stockpiles of construction materials (e.g. aggregates, sand and fill materials) with impermeable materials such as tarpaulin during rainstorms.	To prevent soil erosion under rainstorm	HyD's Contractor	Whole construction site	Throughout construction phase	ProPECC PN 1/94, EIAO-TM
W12	Cover and temporary seal manholes to prevent silt, construction materials or debris and surface runoff from entering foul sewers.	To prevent overloading of foul sewers	HyD's Contractor	Whole construction site	Throughout construction phase	ProPECC PN 1/94, EIAO-TM
W13	Placing equipment, materials and wastes away from Wang Tong River and Silver Mine Bay	To prevent water contamination	HyD's Contractor	Whole construction site	Throughout construction phase	EIAO-TM
W14	Remove waste from the site regularly.	To prevent waste accumulation	HyD's Contractor	Whole construction site	Throughout construction phase	ProPECC PN 1/94, EIAO-TM
W15	Apply discharge license for effluent discharge. Treat the discharge to comply with the requirement in TM-DSS.	To ensure compliance with effluent discharge requirement	HyD's Contractor	Whole construction site	Throughout construction phase	WPCO, TM-DSS, EIAO-TM
W16	Reuse treated effluent onsite, e.g. dust suppression and general cleaning.	To minimize wastewater generation	HyD's Contractor	Whole construction site	Throughout construction phase	Waste Disposal Ordinance, EIAO-TM
W17	Monitor effluent water quality.	To ensure compliance with effluent discharge requirement	HyD's Contractor	Whole construction site	Throughout construction phase	WPCO, EIAO-TM
W18	Register as chemical waste producer if chemical waste will be generated.	To control chemical waste	HyD's Contractor	Whole construction site	Throughout construction phase	Waste Disposal (Chemical Waste) (General) Regulation, EIAO-TM
W19	Perform maintenance of vehicles and equipment that have oil leakage and spillage potential on hard standings within a bunded area with sumps and oil interceptors.	To prevent oil leakage or spillage	HyD's Contractor	Whole construction site	Throughout construction phase	Waste Disposal (Chemical Waste) (General) Regulation, EIAO-TM
W20	Dispose chemical waste in accordance to Waste Disposal Ordinance. Follow the Code of Practice on the Packaging, Labelling and Storage of Chemical Wastes, examples as follows:  - Store chemical wastes at designated safe location with adequate space	To avoid accident in waste storage and handling	HyD's Contractor	Whole construction site	Throughout construction phase	Waste Disposal Ordinance, EIAO-TM
W21	Placing chemical toilet away from waterbodies as far as possible and on stable, impermeable surface	To minimize accidental leakage of sewage into waterbodies	HyD's Contractor	Whole construction site	Throughout construction phase	EIAO-TM

EM&A Ref.	Recommended Mitigation Measures	Objectives of the Recommended Measure & Main Concerns to address	Who to Implement the measure	Location of the measure	When to implement the measure	What requirements or standard for the measure to achieve
W22	Carry out water quality monitoring at water sensitive receivers	To identify any water quality impact due to the project	HyD's Contractor	Whole construction site	Before, throughout and after construction phase	EIAO-TM
W23	Carry out regular site inspection to audit the implementation of mitigation measures	To check the implemenation status and effectiveness of mitigation measures	HyD's Contractor	Whole construction site	Throughout construction phase	EIAO-TM, APCO

EM&A Ref.	Recommended Mitigation Measures	Objectives of the Recommended Measure & Main Concerns to address	Who to Implement the measure	Location of the measure	When to implement the measure	What requirements or standard for the measure to achieve
<b>Ecologic</b>	al Impact					
Construc	tion Phase		•	•	·	
E1	Before site clearance, the work area should be inspected by ecologist to confirm no active bird nest is present. If any active bird nest is identified, suitable size of buffer area should be established until the nest is abandoned.	To minimize direct impact on the breeding activity of Black- collared Starling	HyD's Contractor	Whole construction site	Before site clearance	EIAO-TM
E2	Erection of hoarding, fencing or provision of clear demarcation of work zones	To minimize direct impact outside work boundary	HyD's Contractor	Whole construction site	Throughout construction phase	EIAO-TM

EM&A Ref.	Recommended Mitigation Measures	Objectives of the Recommended Measure & Main Concerns to address	Who to Implement the measure	Location of the measure	When to implement the measure	What requirements or standard for the measure to achieve
	anagement					
Construc	tion Phase			ı	T	
WM1	Allocate an area for waste sorting and storage of C&D materials into the following categories for reuse, recycle or disposal if possible. Remove waste from the Site for sorting once generated if no suitable space can be identified.	To minimize wests concretion	HyD's Contractor Whole construction site	Throughout construction	Waste Disposal Ordinance, EIAO-	
	<ul> <li>excavated material suitable for reuse</li> <li>inert C&amp;D materials for reuse/disposal offsite</li> <li>non-inert C&amp;D materials for disposal at landfills</li> <li>chemical waste</li> </ul>	To minimize waste generation			phase	TM
WM2	<ul> <li>general refuse</li> <li>Adopt good site practice as follows:</li> <li>Provide training to workers on site cleanliness, waste management (waste reduction, reuse and recycle) and chemical handling procedures</li> <li>Provide sufficient waste collection points and regular removal</li> <li>Cover waste materials with tarpaulin or in enclosure during transportation</li> <li>Maintain drainage systems, sumps and oil interceptors</li> <li>Sort out chemical waste for proper handling and treatment onsite or offsite</li> </ul>	To proper handling of waste	HyD's Contractor	Whole construction site	Throughout construction phase	Waste Disposal Ordinance, EIAO- TM
WM3	Adopt waste reduction measures as follows:  - Allocate area/containers for sorting, recovering and storing waste for reuse, recycle or disposal (e.g. demolition debris and excavated materials, general refuse like aluminium cans).  Remove waste from the Site for sorting once generated if no suitable space can be identified.  - Allocate area for proper storage of construction materials to prevent contamination	To minimize waste generation	HyD's Contractor	Whole construction site	Throughout construction phase	Waste Disposal Ordinance, EIAO-TM

EM&A Ref.	Recommended Mitigation Measures	Objectives of the Recommended Measure & Main Concerns to address	Who to Implement the measure	Location of the measure	When to implement the measure	What requirements or standard for the measure to achieve	
WM4	Prepare and implement a site specific Waste Management Plan (WMP) as part of Environmental Management Plan (EMP) in accordance with ETWB TCW No. 19/25. Detail waste management method in the form of avoidance, reuse, recovery, recycling, storage, collection, treatment and disposal according to the recommendations on the EIA and EM&A Manual. It should be approved by the ER and regularly reviewed.	To provide guidance to waste management	HyD's Contractor	Whole construction site	Throughout construction phase	ETWB TCW No. 19/2005, EIAO-TM	
	Store waste materials properly as follows:						
WM5	<ul> <li>Avoid contamination by proper handling and storing waste</li> <li>Prevent erosion by covering waste</li> <li>Maintain and clean storage area regularly</li> <li>Sort and stockpile different materials at designated location to</li> </ul>	To properly store waste	HyD's Contractor	Whole construction site	Throughout construction phase	ProPECC PN 1/94, EIAO-TM	
	enhance reuse						
WM6	Apply for relevant waste disposal permits in accordance with the Waste Disposal Ordinance (Cap. 354), Waste Disposal (Charges for Disposal of Construction Waste) Regulation (Cap. 345) and the Land (Miscellaneous Provisions) Ordinance (Cap. 28).	To properly dispose waste	HyD's Contractor	Whole construction site	Throughout construction phase	Waste Disposal Ordinance (Cap. 354), Waste Disposal (Charges for Disposal of Construction Waste) Regulation (Cap. 345) and the Land (Miscellaneous Provisions) Ordinance (Cap. 28), Dumping at Sea Ordinance (Cap. 466), EIAO-TM	
WM7	Implement trip-ticket system for recording the amount of waste generated, recycled and disposed, including chemical wastes	To monitor movement of waste	HyD's Contractor	Whole construction site	Throughout construction phase	Waste Disposal (Chemical Waste) (General) Regulation, Waste Disposal Ordinance, EIAO-TM	
WM8	Reduce water content in wet spoil generated from piling work by mixing with dry materials. Only dispose treated spoil with less than 25% dry density to Public Fill Reception Facilities	To minimize load to reception facilities	HyD's Contractor	Whole construction site	Throughout construction phase	Waste Disposal Ordinance, EIAO-TM	
WM9	Dispose dry waste or waste with less than 70% water content by weight to landfill	To minimize load to reception facilities	HyD's Contractor	Whole construction site	Throughout construction phase	Waste Disposal Ordinance, EIAO- TM	

EM&A Ref.	Recommended Mitigation Measures	Objectives of the Recommended Measure & Main Concerns to address	Who to Implement the measure	Location of the measure	When to implement the measure	What requirements or standard for the measure to achieve
WM10	Follow the Code of Practice on the Packaging, Labelling and Storage of Chemical Waste as follows:  - Store chemical wastes with suitable containers. Seal and maintain the container to avoid leakage or spillage during storage, handling and transport  - Label chemical waste containers in both English and Chinese with instructions in accordance to Schedule 2 of the Waste Disposal (Chemical Waste) (General) Regulation  - The container capacity should be smaller than 450 litres unless agreed by the EPD	To avoid accident in waste storage and handling	HyD's Contractor	Whole construction site	Throughout construction phase	Waste Disposal Ordinance, EIAO-TM
W11	Comply with the requirement of the chemical storage area:  - Store only chemical waste and label clearly the chemical characters of the waste  - Have at least 3 sides enclosed and protected from rainfall with cover  - Provide sufficient ventilation  - Have impermeable floor and has bunds to contain 110% of the capacity of the largest container or 20% of the total volume of the stored waste in the area, whichever is larger  - Adequately spaced incompatible materials	To ensure proper storage of chemical waste	HyD's Contractor	Whole construction site	Throughout construction phase	Waste Disposal Ordinance, EIAO-TM
W12	Transfer used lubricants, waste oils and other chemicals to oil recycling companies, if possible, and empty oil drums for reuse or refill. No direct or indirect discharge is permitted	To ensure proper disposal of chemical waste	HyD's Contractor	Whole construction site	Throughout construction phase	Waste Disposal (Chemical Waste) (General) Regulation, EIAO-TM
W13	Hire licensed chemical waste disposal contractors for waste collection and removal. Dispose chemical waste at the approved CWTC at Tsing Yi or other licensed facility	To ensure proper disposal of chemical waste	HyD's Contractor	Whole construction site	Throughout construction phase	Waste Disposal (Chemical Waste) (General) Regulation, EIAO-TM
W14	Provide recycling bins for sorting out recyclables for collection by recycling companies. Non-recyclables should be removed to designated landfills every day by licensed collectors to prevent environmental and health nuisance.	To ensure proper recycling and disposal of general refuse	HyD's Contractor	Whole construction site	Throughout construction phase	Waste Disposal Ordinance, EIAO-TM
W15	Terminate excavation work if contaminated soil is found. Prepare Land Contamination Plan (CAP) in accordance with EPD's Guidance Note for Contaminated Land Assessment and Remediation for identifying soil and groundwater sampling locations, followed by testing and remediation where necessary.	To identify presence of contaminated soil and provide proper remediation	HyD's Contractor	Whole construction site	Throughout construction phase	Waste Disposal Ordinance, EIAO-TM

EM&A Ref.	Recommended Mitigation Measures	Objectives of the Recommended Measure & Main Concerns to address	Who to Implement the measure	Location of the measure	When to implement the measure	What requirements or standard for the measure to achieve
W16	Marine sediment shall be cement solidified and and sent to laboratory for Toxicity Characteristics Leaching Procedure (TCLP) test according to USEPA Method 1311 and 6020. The results are considered satisfactory if Universal Treatment Standards (UTS) are being met as per Table 4.6 of Practice Guide of Investigation and Remediation of Contaminated Land. The Unconfined Compressive Strength (UCS) of the solidified sediment shall also reach 1000kPa according to the above Practice Guide. If the TCLP and UCS testing results cannot meet the criteria, the sediment shall be retreated by cement solidification. After passing the tests, the solidified sediment shall be backfilled on land after the piling work (e.g. for construction of new piers and abutments). Alternatively, the solidified sediment shall be delivered to public fill reception facilities for beneficial reuse as the last resort.	To prevent leakage of contaminants to water.	HyD's Contractor	Whole construction site	Throughout construction phase	Waste Disposal Ordinance, EIAO-TM, Practice Guide of Investigation and Remediation of Contaminated Land

EM&A Ref.	Recommended Mitigation Measures	Objectives of the Recommended Measure & Main Concerns to address	Who to Implement the measure	Location of the measure	When to implement the measure	What requirements or standard for the measure to achieve	
	pe and Visual						
Construct	tion Phase						
CM1	The construction area and contractor's temporary works areas should be minimised to avoid impacts on adjacent landscape. (Measure for mitigating Landscape and Visual impacts)	To minimise landscape footprint and reduce potential for visual impact	HyD's Contractor	Adjacent to existing bridge	Construction Phase	To approved Detailed Design and RLA's Approval	
CM2	Reduction of construction period to practical minimum. (Measure for mitigating Visual impact)	To reduce duration of impacts	HyD's Contractor	N/A	Construction Phase	To approved Detailed Design and RLA's Approval	
СМЗ	Construction traffic (land and sea) including construction plant, construction vessels and barges should be kept to a practical minimum.  (Measure for mitigating Visual impact)	To minimise temporary visual impacts	HyD's Contractor	Connecting roads to site and Silver Mine Bay	Construction Phase	To approved Detailed Design and RLA's Approval	
CM4	Erection of decorative mesh screens or construction hoardings around works areas in visually unobtrusive colours.  (Measure for mitigating Visual impact)	To screen works sites and plant	HyD's Contractor	Around works areas	Construction Phase	To approved Detailed Design and RLA's Approval	
CM5	Avoidance of excessive height and bulk of site buildings and structures. (Measure for mitigating Visual impact)	To reduce temporary visual impacts	HyD's Contractor	Within works sites	Construction Phase	To approved Detailed Design and RLA's Approval	
CM6	Control of night-time lighting by hooding all lights and through minimisation of night working periods. (Measure for mitigating Visual impact)	To reduce temporary visual impacts	HyD's Contractor	Within works sites	Construction Phase	To approved Detailed Design and RLA's Approval	

EM&A Ref.	Recommended Mitigation Measures	Objectives of the Recommended Measure & Main Concerns to address	Who to Implement the measure	Location of the measure	When to implement the measure	What requirements or standard for the measure to achieve
CM7	All existing trees shall be carefully protected before, during construction and after construction. A Detailed Tree Protection Specification shall be provided in the Contract Specification. Under this specification, the Contractor shall be required to submit a detailed working method statement for the protection of trees prior to undertaking any works adjacent to all retained trees or trees to be transplanted, including trees in contractor's works areas for approval by the Registered Landscape Architect (RLA). This method statement for tree protection and transplanting shall make reference to "Guidelines on Tree Preservation during Construction" and "Guidelines on Tree Transplanting" published by GLTM of the DEVB. Early preparation of trees to be transplanted shall be undertaken to increase their likely survival rate following transplanting. (Measure for mitigating Landscape impact)	To minimise tree impacts and maximise tree preservation	HyD's Contractor	Within and adjacent to works sites	Construction Phase	To approved Detailed Design and RLA's Approval
CM8	Minimisation of Impacts to Wang Tong River through minimised and carefully controlled dredging for pile/abutment removal/construction works. (Measure for mitigating Landscape impact)	To minimise contamination of Wang Tong River	HyD's Contractor	Wang Tong River	Construction Phase	To approved Detailed Design and RLA's Approval



# Appendix 4.1

Action and Limit Level

#### **Lam Environmental Services Limited**

Contract No: HY/2019/14 New Wang Tong River Bridge

#### **Action and Limit Level**

#### Action and Limit Level for Noise Monitoring

Monitoring Station ID	Time Period Parameter Action Leve		Action Level	Limit Level dB(A)
NMS1	0700-1900 hrs on normal weekdays	Leq, 30min	When one documented complaint is received	75

# Baseline Level for Noise Monitoring (For reference and calculation of Construction Noise Levels (CNLs))

Monitoring		0700-1900 hrs on	normal weekdays
Monitoring Station ID	Monitoring Station	L <sub>eq (30min</sub>	<sub>n)</sub> , dB(A)
Station ib		Average	Range
NMS1	1 Tung Wan Tau Road	60.1	52.7 – 64.4

#### Remark:

Each of daily 30-minute sampling period includes six consecutive L<sub>eq (5min)</sub> readings.

Due to free-field measurement, a correction factor of +3 dB(A) is adopted.

All the Construction Noise Levels (CNLs) reported in this report were adjusted with the corresponding baseline level (i.e. Measured Leq - Baseline Leq = CNL), in order to facilitate the interpretation of the noise exceedance.

#### Action and Limit Level for Air Quality Monitoring

Monitoring Station	1-hour T	SP Level	24-hour TSP Level			
ID	Action Level (µg/m³)	Limit Level (µg/m³)	Action Level (μg/m³)	Limit Level (µg/m³)		
AMS1	276.5	500.0	176.0	260.0		
AMS2	283.7	500.0	176.0	260.0		

#### **Lam Environmental Services Limited**

Contract No: HY/2019/14 New Wang Tong River Bridge

#### Action and Limit Level for Water Monitoring

Monitoring		DO (m	ng/L) +	Turbidity	/ (NTU) ~	SS (m	ıg/L) ~															
Station	Depth	Action	Limit	Action	Limit	Action	Limit															
Station		Level	Level	Level	Level	Level	Level															
<b>W</b> 1				7.7 NTU or 120% of upstream control	12.4 NTU or 130% of upstream control	8.9 mg/L or 120% of upstream control	11.3 mg/L or 130% of upstream control															
W2	Middle	6.5	5.3	station's turbidity at the same tide of the same day, whichever is	station's turbidity at the same tide of the same day, whichever is	station's SS at the same tide of the same day, whichever is	station's SS at the same tide of the same day, whichever is															
W4				higher	higher	higher	higher															
W5					10.5 NTU or	_	_															
W6	Middle			9.8 NTU or 120% of	130% of	12.6 mg/L or 120% of	15.0 mg/L or 130% of															
W7				upstream	upstream	upstream	upstream															
W8	Surface & Middle	5.9	5.5	control station's turbidity at the same tide of the same day, whichever is higher  station's turbidity at the same tide of the same day, whichever is higher  control station's SS the same tide of the same day, whichever is	control station's turbidity at the same tide of the same day, whichever is higher control station's Statio	control station's turbidity at the same tide of the same day, whichever is higher control station's station's turbidity at the same tide of the same day, whichever is higher constanting con station's turbidity at the same of the day, whichever is higher	control station's turbidity at the same tide of the same day, whichever is higher station's station's turbidity at the same tide of the same day, whichever is higher	control station's turbidity at the same tide of the same day, whichever is higher station's station's turbidity at the same tide of the same day, whichever is	station's turbidity at the same tide of the same day, whichever is	control station's turbidity at the same tide of the same day, whichever is	control station's turbidity at the same tide of the same day, whichever is	control station's turbidity at the same tide of the same day, whichever is	control station's turbidity at the same tide of the same day, whichever is	control station's turbidity at the same tide of the same day, whichever is	control station's turbidity at the same tide of the same day, whichever is	control station's turbidity at the same tide of the same day, whichever is	control station's turbidity at the same tide of the same day, whichever is	control station's turbidity at the same tide of the same day, whichever is	turbidity at the same tide of the same day, whichever is	control station's turbidity at the same tide of the same day, whichever is higher control station's station's SS at the same tide of the same day, whichever is control station's SS at the same tide of the same day, whichever is higher	t the same tide of the same day, whichever is	control station's SS at the same tide of the same day, whichever is higher
	Bottom	5.9	5.5		9																	

Remarks +: For DO, non-compliance occurs when monitoring results is lower than the limits.

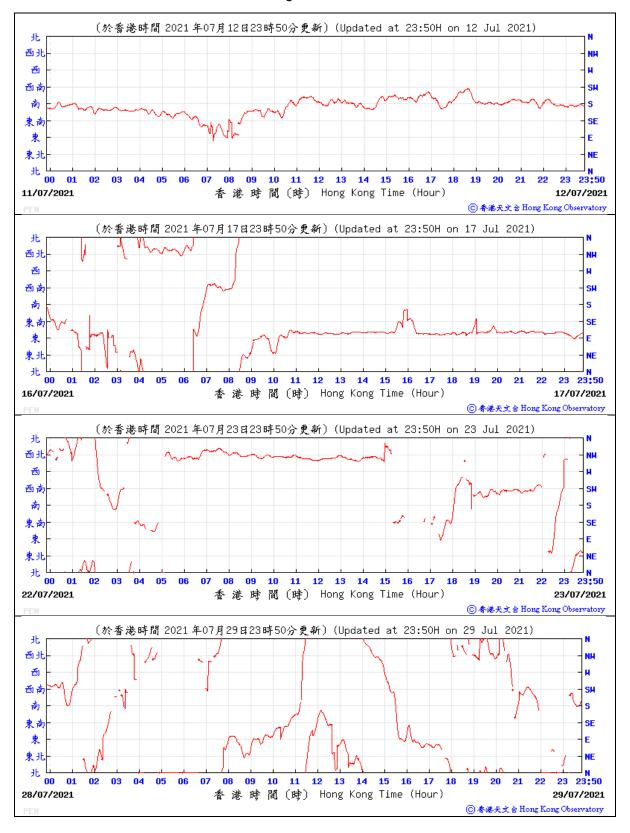
Remarks ~: For SS and Turbidity, non-compliance occurs when monitoring results is larger than the limits.



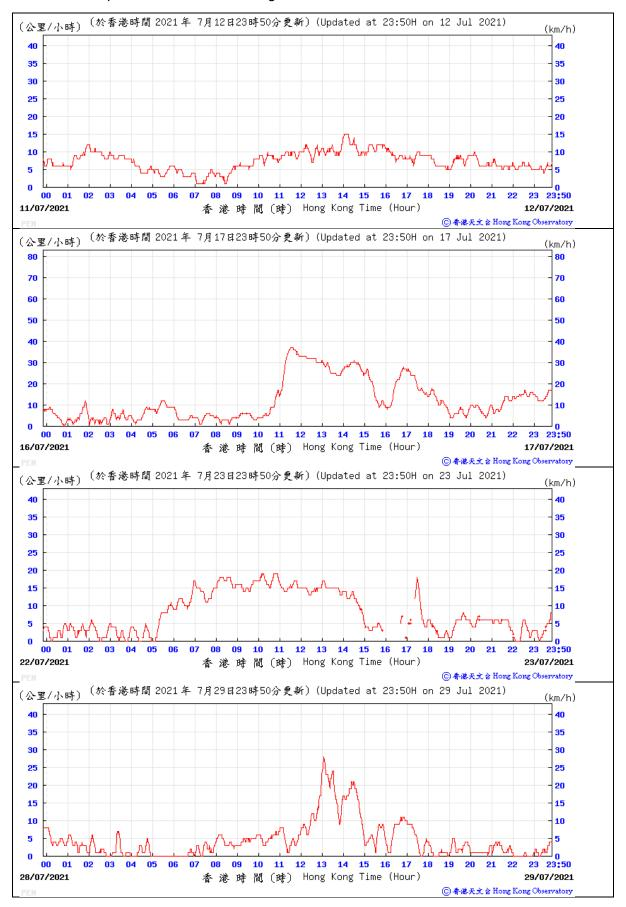
# Appendix 4.3

Wind data extracted from HKO Automatic Weather Station

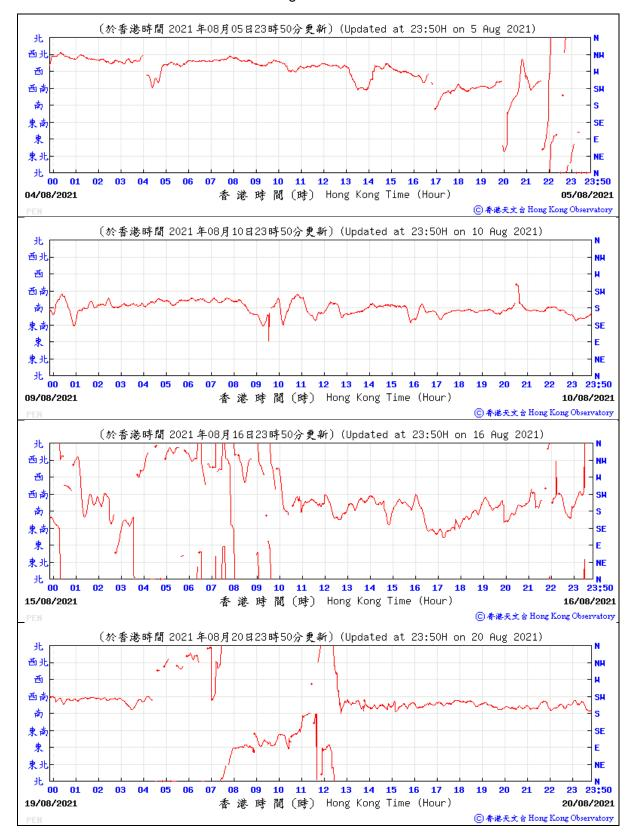
#### A. Wind Direction extracted from Peng Chau Automatic Weather Station



#### B. Wind Speed extracted from Peng Chau Automatic Weather Station

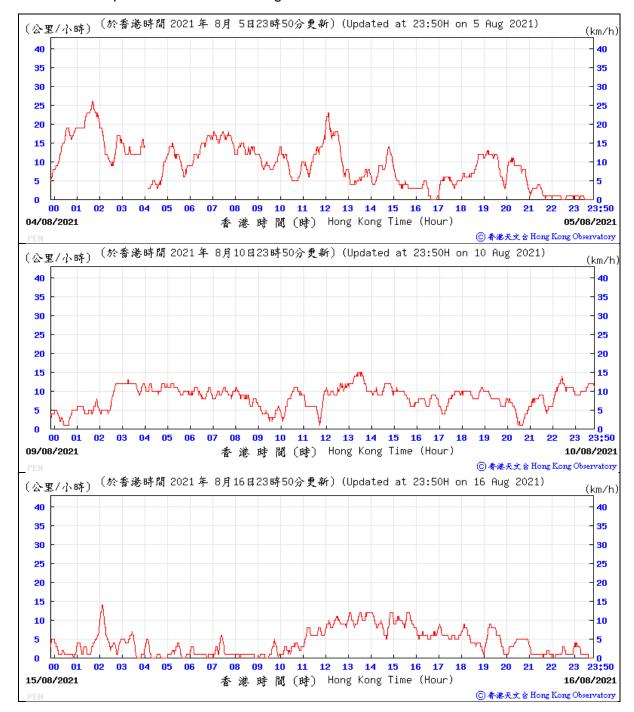


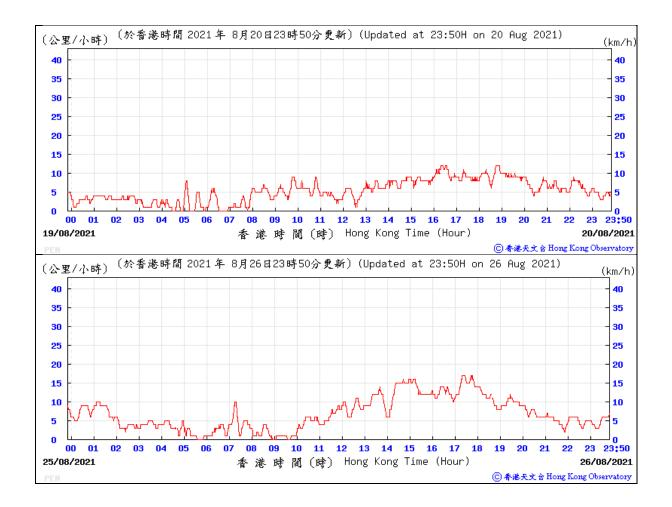
#### A. Wind Direction extracted from Peng Chau Automatic Weather Station



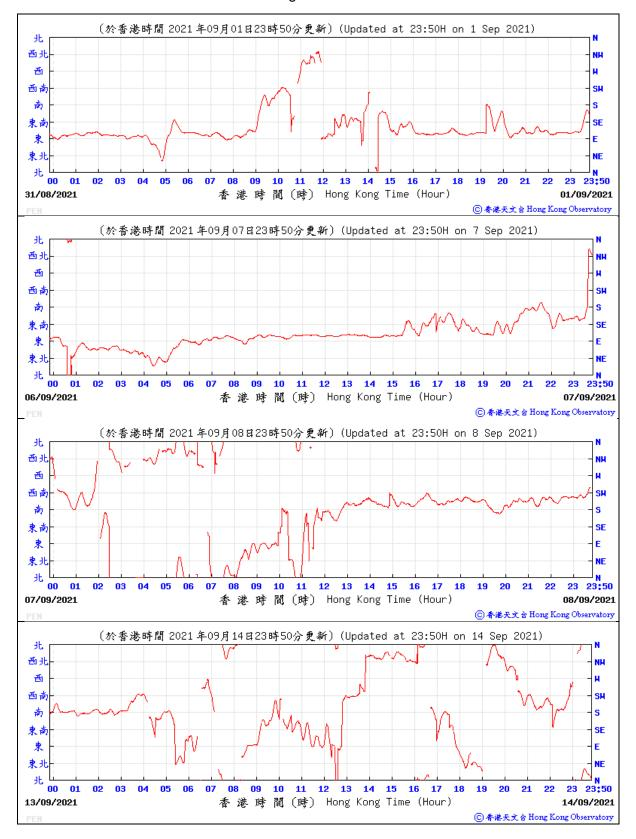


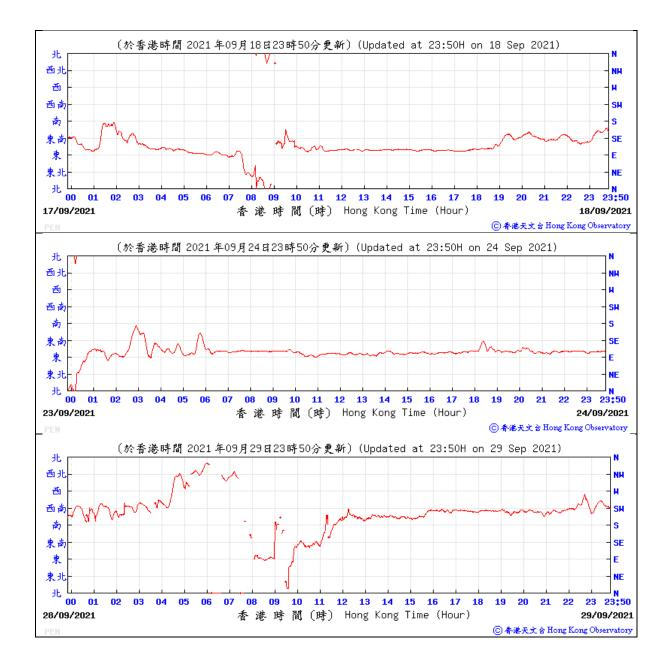
#### B. Wind Speed extracted from Peng Chau Automatic Weather Station



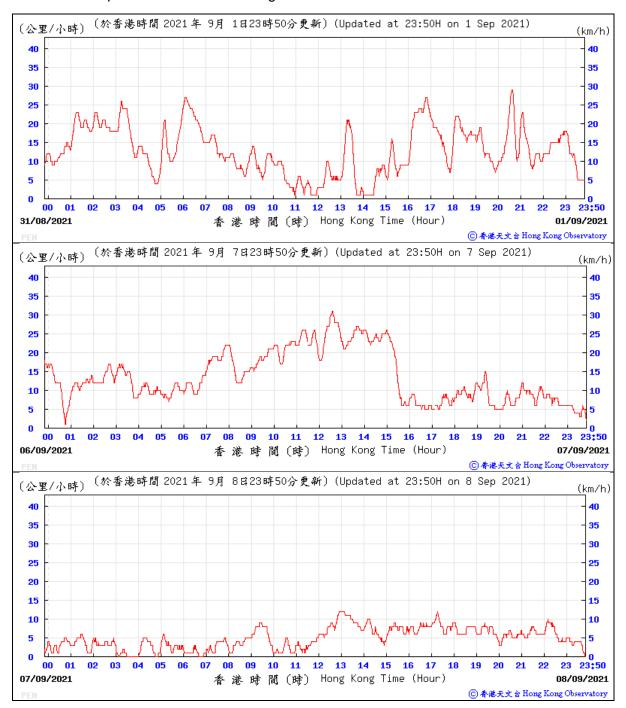


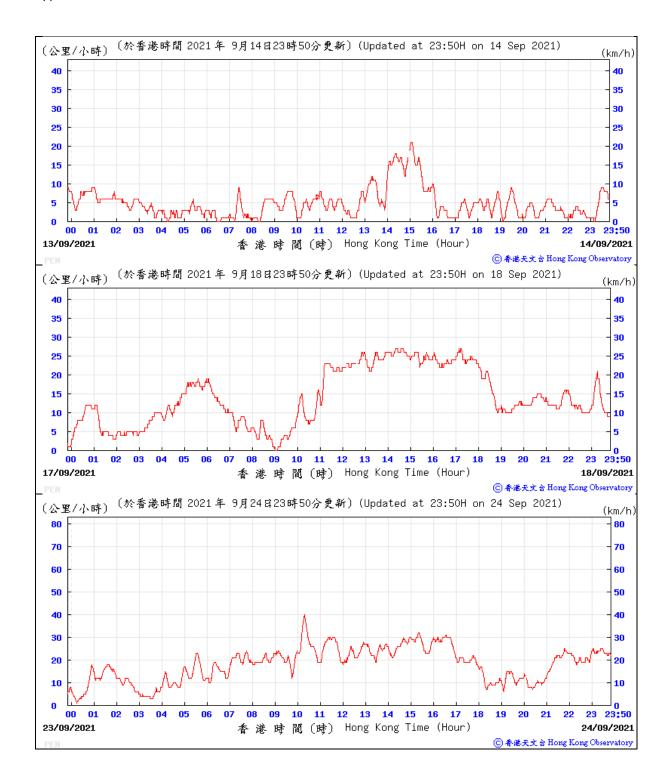
#### A. Wind Direction extracted from Peng Chau Automatic Weather Station

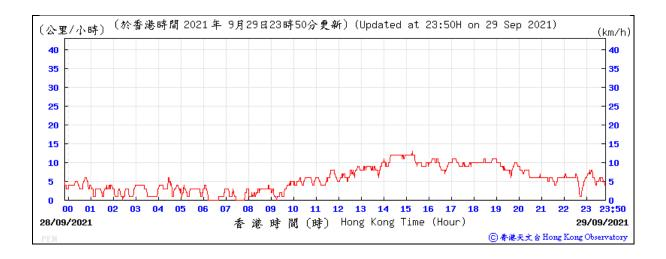




#### B. Wind Speed extracted from Peng Chau Automatic Weather Station









# Appendix 5.2

Noise Monitoring Results and Graphical Presentations



# **Noise Monitoring Result**

# Day Time (0700 - 1900hrs on normal weekdays)

Location: NMS1 - 1 Tung Wan Tau Road

			Measure	ement Noi	se Level	Average Noise Level#	Baseline Level	Construction Noise Level	Limit Level	
Date	Weather	Time	L <sub>eq</sub>	L <sub>10</sub>	L <sub>90</sub>	L <sub>eq</sub>	$L_{eq}$	$L_{eq}$	$L_{eq}$	
			Unit: dB(A), (30-min)			Unit: dB(A), (30-min)				
12 Jul 2021	Fine	13:33	61.9	65.0	54.2	64.9	60.1	57.2	75	
23 Jul 2021	Fine	11:23	62.9	63.2	53.7	65.9	60.1	59.7	75	
29 Jul 2021	Cloudy	9:52	67.9	68.1	51.4	70.9	60.1	67.1	75	



### Noise Monitoring Result

#### Day Time (0700 - 1900hrs on normal weekdays)

Location: NMS1 - 1 Tung Wan Tau Road

			Measure	ement Noi	se Level	Average Noise Level#	Baseline Level	Construction Noise Level	Limit Level
Date	Weather	Time	L <sub>eq</sub>	L <sub>10</sub>	L <sub>90</sub>	L <sub>eq</sub>	L <sub>eq</sub>	L <sub>eq</sub>	L <sub>eq</sub>
			Unit:	dB(A), (30	)-min)		Unit: dl	B(A), (30-min)	
4 Aug 2021	Fine	11:10	60.3	60.9	55.2	60.3	60.1	46.8	75
10 Aug 2021	Fine	09:05	62.7	63.1	54.8	62.7	60.1	59.2	75
16 Aug 2021	Fine	11:14	58.8	60.4	49.0	58.8	60.1	<baseline level<="" td=""><td>75</td></baseline>	75
21 Aug 2021	Fine	08:38	60.8	66.9	46.4	60.8	60.1	52.5	75
28 Aug 2021	Fine	09:07	55.4	57.1	50.5	55	60.1	<baseline level<="" td=""><td>70</td></baseline>	70



#### Noise Monitoring Result

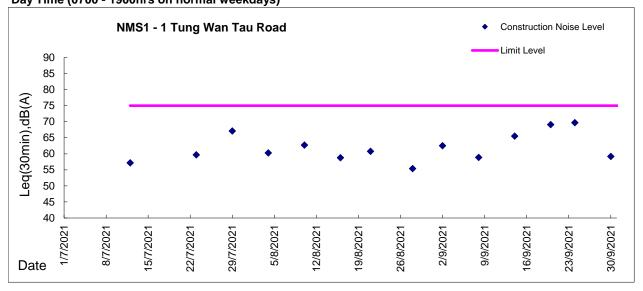
#### Day Time (0700 - 1900hrs on normal weekdays)

NMS1 - 1 Tung Wan Tau Road Location:

			Measure	ement Noi	se Level	Average Noise Level#	Baseline Level	Construction Noise Level	Limit Level	
Date	Weather	Time	L <sub>eq</sub>	L <sub>10</sub>	L <sub>90</sub>	L <sub>eq</sub>	L <sub>eq</sub>	L <sub>eq</sub>	L <sub>eq</sub>	
			Unit:	dB(A), (30	-min)		Unit: di	Unit: dB(A), (30-min)		
2 Sep 2021	Fine	14:07	62.5	62.9	48.6	62.5	60.1	58.8	75	
8 Sep 2021	Fine	13:06	58.9	61.1	50.2	58.9	60.1	<baseline level<="" td=""><td>75</td></baseline>	75	
14 Sep 2021	Fine	8:45	65.5	67.6	51.7	65.5	60.1	64.0	75	
20 Sep 2021	Fine	13:44	69.1	69.8	67.1	69.1	60.1	68.5	75	
24 Sep 2021	Fine	10:00	69.7	70.8	64.8	70	60.1	69	70	
30 Sep 2021	Fine	8:53	59.2	62.0	48.9	59	60.1	<baseline level<="" td=""><td>70</td></baseline>	70	



Graphic Presentation of Noise Monitoring Result Day Time (0700 - 1900hrs on normal weekdays)





# Appendix 5.3

Air Quality Monitoring Results and Graphical Presentations



Report on 1-hour TSP monitoring at AMS1 - Slivermine Beach Resort Action Level ( $\mu g/m^3$ ) - 276.5 Limit Level ( $\mu g/m^3$ ) - 500.0

Date	Weather Condition	Time	TSP Level (µg/m³)
12-Jul-21	Fine	13:00	66.6
12-Jul-21	Fine	14:01	67.3
12-Jul-21	Fine	15:02	56.9
17-Jul-21	Fine	8:00	30.8
17-Jul-21	Fine	9:01	14.3
17-Jul-21	Fine	10:02	22.3
23-Jul-21	Fine	10:55	92.0
23-Jul-21	Fine	13:00	137.9
23-Jul-21	Fine	14:01	142.2
29-Jul-21	Fine	9:48	32.8
29-Jul-21	Fine	10:49	25.0
29-Jul-21	Fine	13:00	31.9



Report on 1-hour TSP monitoring at AMS2 - 1 Tung Wan Tau Road Action Level ( $\mu g/m^3$ ) - 283.7 Limit Level ( $\mu g/m^3$ ) - 500.0

Date	Weather Condition	Time	TSP Level (µg/m³)
12-Jul-21	Fine	13:00	14.6
12-Jul-21	Fine	14:01	13.9
12-Jul-21	Fine	15:02	13.1
17-Jul-21	Fine	8:00	106.5
17-Jul-21	Fine	9:01	18.3
17-Jul-21	Fine	10:02	17.3
23-Jul-21	Fine	10:50	96.6
23-Jul-21	Fine	13:00	127.9
23-Jul-21	Fine	14:01	122.0
29-Jul-21	Fine	9:54	44.5
29-Jul-21	Fine	10:55	45.9
29-Jul-21	Fine	13:00	45.8



# Contract No. HY/2019/04 New Wang Tong River Bridge

	Date	Sampling	Weather	Filter namer no	Filter W	eight, g	Elapse	Time, hr	Sampling	Fle	ow Rate, m <sup>3</sup> /m	nin	Total	TSP Level,
	Date	Time	Condition	Filter paper no.	Initial	Final	Initial	Final	Time, hr	Initial, Qsi	Final, Qsf	Average	Volume, m°	μg/m <sup>3</sup>
AMS1	12/07/21	8:00	Fine	AMS1_24hr_ 005414	2.6934	2.7493	723.12	747.12	24.00	0.67	0.69	0.68	981	57.0
	17/07/21	11:00	Fine	AMS1_24hr_ 005467	2.6921	2.7723	747.15	771.15	24.00	0.52	0.95	0.74	1060	75.7
	23/07/21	8:00	Fine	AMS1_24hr_ 005466	2.6910	2.7918	771.15	795.15	24.00	0.62	0.84	0.73	1051	95.9
	29/07/21	8:00	Fine	AMS1_24hr_ 005416	2.6961	2.7614	795.15	819.15	24.00	0.56	0.92	0.74	1063	61.4
AMS2	12/07/21	8:00	Fine	AMS2_24hr_ 005413	2.6984	2.7318	1179.88	1203.88	24.00	0.71	0.51	0.61	877	38.1
	17/07/21	11:00	Fine	AMS2_24hr_ 005468	2.6680	2.7920	1203.93	1227.93	24.00	0.98	1.23	1.11	1594	77.8
	23/07/21	8:00	Fine	AMS2_24hr_ 005465	2.6905	2.8153	1227.93	1251.93	24.00	0.92	1.38	1.15	1656	75.4
	29/07/21	8:00	Fine	AMS2_24hr_ 005417	2.6939	2.7458	1251.93	1275.93	24.00	0.76	0.98	0.87	1252	41.5



Report on 1-hour TSP monitoring at AMS1 - Slivermine Beach Resort Action Level ( $\mu g/m^3$ ) - Limit Level ( $\mu g/m^3$ ) -

276.5

500.0

Date	Weather Condition	Time	TSP Level (µg/m³)
04-Aug-21	Fine	10:36	96.0
04-Aug-21	Fine	13:00	96.9
04-Aug-21	Fine	14:01	159.8
10-Aug-21	Fine	08:47	50.9
10-Aug-21	Fine	09:48	90.4
10-Aug-21	Fine	10:49	75.2
16-Aug-21	Fine	10:46	16.9
16-Aug-21	Fine	13:00	16.2
16-Aug-21	Fine	14:01	18.6
21-Aug-21	Fine	08:23	20.2
21-Aug-21	Fine	09:24	29.2
21-Aug-21	Fine	10:25	25.9
27-Aug-21	Fine	09:55	75.5
27-Aug-21	Fine	10:56	145.0
27-Aug-21	Fine	13:00	201.5



Report on 1-hour TSP monitoring at AMS2 - 1 Tung Wan Tau Road Action Level  $\,(\mu g/m^3)$  - Limit Level  $\,(\mu g/m^3)$  -

283.7

500.0

Date	Weather Condition	Time	TSP Level (µg/m³)
04-Aug-21	Fine	10:53	76.3
04-Aug-21	Fine	13:00	75.2
04-Aug-21	Fine	14:01	117.8
10-Aug-21	Fine	08:53	109.1
10-Aug-21	Fine	09:54	170.6
10-Aug-21	Fine	10:55	148.5
16-Aug-21	Fine	10:56	65.8
16-Aug-21	Fine	13:00	40.6
16-Aug-21	Fine	14:01	61.4
21-Aug-21	Fine	08:40	17.9
21-Aug-21	Fine	09:41	26.2
21-Aug-21	Fine	10:42	26.0
27-Aug-21	Fine	09:49	29.0
27-Aug-21	Fine	10:50	63.2
27-Aug-21	Fine	13:00	102.2



Contract No. HY/2019/04

New Wang Tong River Bridge

	Date	Sampling	Weather	Weather Filter paper no		/eight, g	Elapse	Time, hr	Sampling	Flo	ow Rate, m³/m	nin	Total	TSP Level,
	Date	Time	Condition	Filter paper no.	Initial	Final	Initial	Final	Time, hr	Initial, Qsi	Final, Qsf	Average	Volume, m <sup>3</sup>	μg/m³
AMS1	05/08/21	10:47	Rainy	AMS1_24hr_005418	2.7119	2.7566	832.14	856.14	24.00	0.50	0.77	0.64	915	48.9
	10/08/21	08:00	Fine	AMS1_24hr_005478	2.7047	2.7672	856.14	880.14	24.00	0.60	0.80	0.70	1006	62.1
	16/08/21	11:06	Fine	AMS1_24hr_005494	2.7070	2.7570	880.15	904.15	24.00	0.61	0.85	0.73	1051	47.6
	20/08/21	08:00	Fine	AMS1_24hr_005421	2.6978	2.7406	904.15	928.15	24.00	0.61	0.77	0.69	995	43.0
AMS2	05/08/21	10:54	Rainy	AMS2_24hr_005458	2.6818	2.7456	1288.99	1312.99	24.00	0.76	1.18	0.97	1397	45.7
	10/08/21	08:00	Fine	AMS2_24hr_005477	2.6819	2.7745	1312.99	1336.99	24.00	1.20	1.20	1.20	1731	53.5
	14/08/21	08:00	Fine	AMS2_24hr_005495	2.6940	2.7554	1337.00	1361.00	24.00	1.21	1.21	1.21	1738	35.3
	20/08/21	08:00	Fine	AMS2_24hr_005420	2.7055	2.7469	1361.01	1385.01	24.00	0.98	1.04	1.01	1455	28.5
	27/08/21	09:06	Rainy	AMS2_24hr_005422	2.7045	2.7470	1385.98	1409.98	24.00	0.91	0.97	0.94	1354	31.4

Remarks: Due to electricity interruption, AMS1 24-hr TSP monitoring was cancelled on 26 Aug 2021



Report on 1-hour TSP monitoring at AMS1 - Slivermine Beach Resort Limit Level ( $\mu g/m^3$ ) -

500.0

Date	Weather Condition	Time	TSP Level (µg/m³)
2-Sep-21	Fine	9:41	9.4
2-Sep-21	Fine	10:42	6.7
2-Sep-21	Fine	13:00	5.1
8-Sep-21	Fine	13:00	20.9
8-Sep-21	Fine	14:01	27.3
8-Sep-21	Fine	15:02	29.3
14-Sep-21	Fine	8:45	43.2
14-Sep-21	Fine	9:46	31.2
14-Sep-21	Fine	10:47	15.6
20-Sep-21	Fine	13:00	11.5
20-Sep-21	Fine	14:01	14.7
20-Sep-21	Fine	15:02	17.3
25-Sep-21	Fine	9:56	37.6
25-Sep-21	Fine	10:57	34.4
25-Sep-21	Fine	13:00	29.8
30-Sep-21	Fine	8:36	37.1
30-Sep-21	Fine	9:37	38.0
30-Sep-21	Fine	10:38	37.2



Report on 1-hour TSP monitoring at AMS2 - 1 Tung Wan Tau Road Limit Level ( $\mu g/m^3$ ) -

500.0

Date	Weather Condition	Time	TSP Level (µg/m³)
2-Sep-21	Fine	9:32	40.1
2-Sep-21	Fine	10:33	21.4
2-Sep-21	Fine	13:00	18.3
8-Sep-21	Fine	13:00	14.8
8-Sep-21	Fine	14:01	17.4
8-Sep-21	Fine	15:02	14.5
14-Sep-21	Fine	8:42	54.6
14-Sep-21	Fine	9:43	50.4
14-Sep-21	Fine	10:44	53.1
20-Sep-21	Fine	13:05	86.6
20-Sep-21	Fine	14:06	31.6
20-Sep-21	Fine	15:07	30.3
25-Sep-21	Fine	9:58	87.1
25-Sep-21	Fine	10:59	87.8
25-Sep-21	Fine	13:00	58.9
30-Sep-21	Fine	8:55	137.1
30-Sep-21	Fine	9:56	110.4
30-Sep-21	Fine	10:57	110.7



#### Contract No. HY/2019/04

**New Wang Tong River Bridge** 

													Wang rong	
	Date	Sampling	Weather	Filter paper no.	Filter W	/eight, g	Elapse	Time, hr	Sampling	FI	ow Rate, m³/n	nin	Total	TSP Level,
	Date	Time	Condition	riitei papei iio.	Initial	Final	Initial	Final	Time, hr	Initial, Qsi	Final, Qsf	Average	Volume, m <sup>3</sup>	µg/m³
AMS1	08/09/21	13:00	Fine	5429	2.6677	2.7208	928.68	952.68	24.00	0.32	0.91	0.61	885	60.0
	14/09/21	8:00	Fine	5426	2.6728	2.6962	974.96	998.96	24.00	0.33	0.17	0.25	360	65.1
	18/09/21	8:00	Fine	5457	2.6779	2.7527	998.99	1022.99	24.00	0.29	1.11	0.70	1008	74.2
	24/09/21	8:00	Fine	5482	2.7089	2.7538	1023.04	1047.04	24.00	0.31	0.40	0.36	512	87.7
	29/09/21	8:00	Fine	5483	2.6901	2.7818	1047.04	1071.04	24.00	0.33	0.95	0.64	919	99.7
AMS2	01/09/21	8:00	Fine	5422	2.7045	2.7470	1409.98	1433.98	24.00	1.21	1.22	1.22	1752	24.3
	07/09/21	8:00	Fine	5425	2.6881	2.7670	1433.98	1457.98	24.00	1.56	1.56	1.56	2249	35.1
	14/09/21	8:00	Fine	5428	2.6732	2.7429	1480.89	1504.89	24.00	1.60	1.44	1.52	2189	31.8
	18/09/21	8:00	Fine	5427	2.6875	2.7541	1504.89	1528.89	24.00	1.12	1.13	1.12	1615	41.2
	24/09/21	8:00	Fine	5481	2.7059	2.7811	1528.89	1552.89	24.00	1.63	1.63	1.63	2349	32.0
	29/09/21	8:00	Fine	5484	2.7094	2.8254	1552.89	1576.89	24.00	1.59	1.50	1.55	2226	52.1

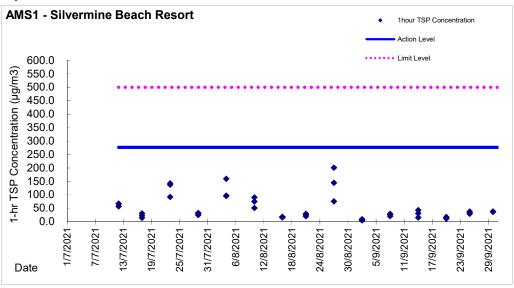
Remarks: Due to power interruption, AMS1 24-hr TSP monitoring was suspended on 01 September 2021

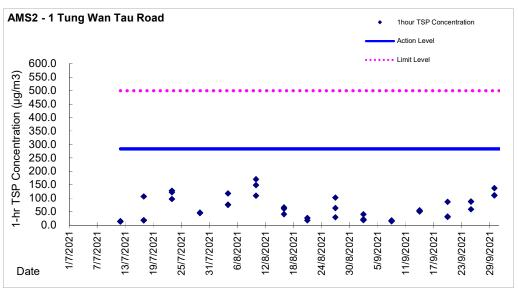
Due to power interruption, AMS1 24-hr TSP monitoring was rescheduled from 07 September 2021 to 08 September 2021.

Due to power interruption, AMS1 and AMS2 24-hr TSP monitoring were rescheduled from 13 September 2021 to 14 September 2021.

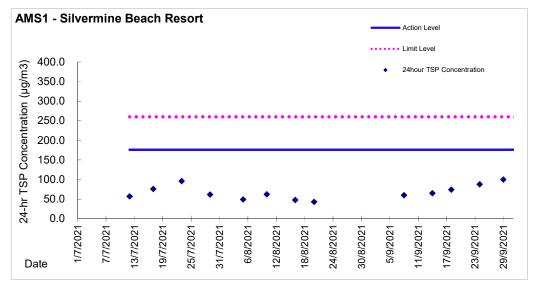


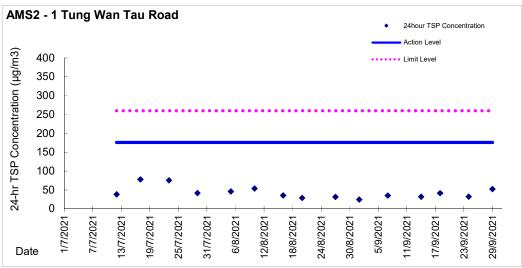






**Graphic Presentation of TSP Result** 







#### Appendix 5.4

Water Quality Monitoring Results and Graphical Presentations



### **Lam Environmental Services Limited**

Contract No: HY/2019/14 New Wang Tong River Bridge

### **Water Quality Monitoring Data**

Due to no marine-based construction works in the reporting period, no water quality monitoring was conducted. Thus, no water quality monitoring data is presented.



### Appendix 6.1

**Event Action Plans** 

# Appendix 6.1 Event and Action Plan

## **Event and Action Plan for Construction Air Quality**

EVENT		ACTIO	N	
EVENT	ET	IEC	ER	CONTRACTOR
ACTION LEVE	L			
1. Exceedance for one sample	<ol> <li>Inform IEC, ER and Contractor;</li> <li>Identify source, investigate the causes of exceedance and propose remedial measures;</li> <li>Repeat measurement to confirm finding.</li> </ol>	<ol> <li>Check monitoring data submitted by ET;</li> <li>Check Contractor's working method.</li> </ol>	1. Notify Contractor.	<ol> <li>Rectify any unacceptable practice;</li> <li>Amend working methods if appropriate.</li> </ol>
2. Exceedance for two or more consecutive samples	1. Inform IEC, ER and Contractor; 2. Identify source; 3. Advise the ER on the effectiveness of the proposed remedial measures; 4. Repeat measurements to confirm findings; 5. Increase monitoring frequency to daily; 6. Discuss with IEC, ER and Contractor on remedial actions required; 7. If exceedance continues, arrange meeting with IEC and ER; 8. If exceedance stops, cease additional monitoring.	1. Check monitoring data submitted by ET; 2. Check Contractor's working method; 3. Discuss with ET and Contractor on possible remedial measures; 4. Advise the ET/ER on the effectiveness of the proposed remedial measures; 5. Supervise Implementation of remedial measures.	Confirm receipt of notification of failure in writing;     Notify Contractor;     Ensure remedial measures properly implemented.	<ol> <li>Submit proposals for remedial to ER and IEC within 3 working days of notification;</li> <li>Implement the agreed proposals;</li> <li>Amend proposal if appropriate.</li> </ol>

# **Event and Action Plan for Construction Air Quality**

EVENT	ACTION								
E V EI V I	ET	IEC	ER	CONTRACTOR					
LIMIT LEVEL									
1.Exceedance for one sample	1. Inform IEC, ER, Contractor and EPD; 2. Identify source, investigate the causes of exceedance and propose remedial measures; 3. Repeat measurement to confirm finding; 4. Increase monitoring frequency to daily; 5. Assess effectiveness of Contractor's remedial actions and keep IEC, EPD and ER informed of the results.	1. Check monitoring data submitted by ET; 2. Check Contractor's working method; 3. Discuss with ET and Contractor on possible remedial measures; 4. Advise the ER on the effectiveness of the proposed remedial measures; 5. Supervise implementation of remedial measures.	Confirm receipt of notification of failure in writing;     Notify Contractor;     Ensure remedial measures properly implemented.	1. Take immediate action to avoid further exceedance; 2. Discuss with ET and IEC on remedial actions 3. Submit proposals for remedial actions to IEC within 3 working days of notification; 4. Implement the agreed proposals; 5. Amend proposal if appropriate.					
2.Exceedance for two or more consecutive samples	1. Notify IEC, ER, Contractor and EPD; 2. Identify source; 3. Repeat measurement to confirm findings; 4. Increase monitoring frequency to daily; 5. Carry out analysis of Contractor's working procedures to determine possible mitigation to be implemented; 6. Arrange meeting with IEC and ER and Contractor to discuss the remedial actions to be taken; 7. Assess effectiveness of Contractor's remedial actions and keep IEC, EPD and ER informed of the results; 8. If exceedance stops, cease additional monitoring.	1. Check monitoring data submitted by ET; 2. Check Contractor's working method; 3. Discuss amongst ER, ET, and Contractor on the potential remedial actions; 4. Review Contractor's remedial actions whenever necessary to assure their effectiveness and advise the ER accordingly; 5. Supervise the implementation of remedial measures.	1. Confirm receipt of notification of failure in writing; 2. Notify Contractor; 3. In consultation with the IEC, agree with the Contractor on the remedial measures to be implemented; 4. Ensure remedial measures properly implemented; 5. If exceedance continues, consider what portion of the work is responsible and instruct the Contractor to terminate that portion of work until the exceedance ceases.	1. Take immediate action to avoid further exceedance; 2. Discuss with ET and IEC on remedial actions 3. Submit proposals for remedial actions to ER and IEC within 3 working days of notification; 4. Implement the agreed proposals; 5. Resubmit proposals if problem still not under control; 6. Stop the relevant portion of works as determined by the ER until the exceedance ceases.					

### **Event and Action Plan for Construction Noise**

EVENT			ACTION	
EVENI	ET	IEC	ER	CONTRACTOR
Action Level	1. Notify IEC, ER and Contractor of exceedance; 2. Identify source 3. Investigate the causes of exceedance and propose remedial measures; 4. Report the results of investigation to the IEC, ER and Contractor; 5. Discuss with the IEC, ER and Contractor and formulate remedial measures; 6. Increase monitoring frequency to check mitigation effectiveness.	1. Review the analysed results submitted by the ET; 2. Review the proposed remedial measures by the Contractor and advise the ER accordingly; 3. Supervise the implementation of remedial measures.	Confirm receipt of notification of failure in writing;     Notify Contractor;     Require Contractor to propose remedial measures for the analysed noise problem;     Ensure remedial measures are properly implemented	Submit noise mitigation proposals to ER with copy to ET and IEC;     Implement noise mitigation proposals.
Limit Level	1. Inform IEC, ER, EPD and Contractor; 2. Identify source; 3. Repeat measurements to confirm findings; 4. Increase monitoring frequency; 5. Carry out analysis of Contractor's working procedures to determine possible mitigation to be implemented; 6. Inform IEC, ER and EPD the causes and actions taken for the exceedances; 7. Assess effectiveness of Contractor's remedial actions and keep IEC, EPD and ER informed of the results; 8. If exceedance stops, cease additional monitoring.	<ol> <li>Discuss amongst ER, ET, and Contractor on the potential remedial actions;</li> <li>Review Contractor's remedial actions whenever necessary to assure their effectiveness and advise the ER accordingly;</li> <li>Supervise the implementation of remedial measures.</li> </ol>	<ol> <li>Confirm receipt of notification of failure in writing;</li> <li>Notify Contractor;</li> <li>Require Contractor to propose remedial measures for the analysed noise problem;</li> <li>Ensure remedial measures are properly implemented;</li> <li>If exceedance continues, investigate what portion of the work is responsible and instruct the Contractor to terminate that portion of work until the exceedance ceases.</li> </ol>	1. Take immediate action to avoid further exceedance; 2. Submit proposals for remedial actions to ER with copy to ET and IEC within 3 working days of notification; 3. Implement the agreed proposals; 4. Resubmit proposals if problem still not under control; 5. Terminate the relevant portion of works as determined by the ER until the exceedance ceases.

# **Event and Action Plan for Water Quality**

ENVENVE		A	CTION	
EVENT	ET Leader	IEC	ER	Contractor
ACTION LEVEL				
Action level being exceeded by one sampling day	<ol> <li>Repeat in situ measurement on next day of exceedance to confirm findings;</li> <li>Identify source(s) of impact;</li> <li>Inform IEC, contractor and ER;</li> <li>Check monitoring data, all plant, equipment and Contractor's working methods.</li> </ol>	Check monitoring data submitted by ET and Contractor's working methods.	Confirm receipt of notification of non-compliance in writing;     Notify Contractor.	<ol> <li>Inform the ER and confirm notification of the non-compliance in writing;</li> <li>Rectify unacceptable practice;</li> <li>Amend working methods if appropriate.</li> </ol>
Action level being exceeded by two or more consecutive sampling days	<ol> <li>Repeat measurement on next day of exceedance to confirm findings;</li> <li>Identify source(s) of impact;</li> <li>Inform IEC, contractor, ER and EPD;</li> <li>Check monitoring data, all plant, equipment and Contractor's working methods;</li> <li>Discuss mitigation measures with IEC, ER and Contractor;</li> <li>Ensure mitigation measures are implemented;</li> <li>Increase the monitoring frequency to daily until no exceedance of Action level.</li> </ol>	<ol> <li>Check monitoring data submitted by ET and Contractor's working method;</li> <li>Discuss with ET and Contractor on possible remedial actions;</li> <li>Review the proposed mitigation measures submitted by Contractor and advise the ER accordingly;</li> <li>Supervise the implementation of mitigation measures.</li> </ol>	Discuss with IEC on the proposed mitigation measures;     Ensure mitigation measures are properly implemented;     Assess the effectiveness of the implemented mitigation measures.	<ol> <li>Inform the ER and confirm notification of the non-compliance in writing;</li> <li>Rectify unacceptable practice;</li> <li>Check all plant and equipment and consider changes of working methods;</li> <li>Submit proposal of additional mitigation measures to ER within 3 working days of notification and discuss with ET, IEC and ER;</li> <li>Implement the agreed mitigation measures.</li> </ol>

# **Event and Action Plan for Water Quality**

TOW / TO A / (ID	ACTION							
EVENT	ET Leader	IEC	ER	Contractor				
LIMIT LEVEL								
Limit level being exceeded by one sampling day	<ol> <li>Repeat measurement on next day of exceedance to confirm findings;</li> <li>Identify source(s) of impact;</li> <li>Inform IEC, contractor, ER and EPD;</li> <li>Check monitoring data, all plant, equipment and Contractor's working methods;</li> <li>Discuss mitigation measures with IEC, ER and Contractor.</li> </ol>	<ol> <li>Check monitoring data submitted by ET and Contractor's working method;</li> <li>Discuss with ET and Contractor on possible remedial actions;</li> <li>Review the proposed mitigation measures submitted by Contractor and advise the ER accordingly.</li> </ol>	<ol> <li>Confirm receipt of notification of failure in writing;</li> <li>Discuss with IEC, ET and Contractor on the proposed mitigation measures;</li> <li>Request Contractor to review the working methods.</li> </ol>	<ol> <li>Inform the ER and confirm notification of the non-compliance in writing;</li> <li>Rectify unacceptable practice;</li> <li>Check all plant and equipment and consider changes of working methods;</li> <li>Submit proposal of mitigation measures to ER within 3 working days of notification and discuss with ET, IEC and ER.</li> </ol>				
Limit level being exceeded by two or more consecutive sampling days	<ol> <li>Repeat measurement on next day of exceedance to confirm findings;</li> <li>Identify source(s) of impact;</li> <li>Inform IEC, contractor, ER and EPD;</li> <li>Check monitoring data, all plant, equipment and Contractor's working methods;</li> <li>Discuss mitigation measures with IEC, ER and Contractor;</li> <li>Ensure mitigation measures are implemented;</li> <li>Increase the monitoring frequency to daily until no exceedance of Limit level for two consecutive days.</li> </ol>	<ol> <li>Check monitoring data submitted by ET and Contractor's working method;</li> <li>Discuss with ET and Contractor on possible remedial actions;</li> <li>Review the Contractor's mitigation measures whenever necessary to assure their effectiveness and advise the ER accordingly;</li> <li>Supervise the implementation of mitigation measures.</li> </ol>	<ol> <li>Discuss with IEC, ET and Contractor on the proposed mitigation measures;</li> <li>Request Contractor to critically review the working methods;</li> <li>Make agreement on the mitigation measures to be implemented;</li> <li>Ensure mitigation measures are properly implemented;</li> <li>Consider and instruct, if necessary, the Contractor to slow down or to stop all or part of the construction activities until no exceedance of Limit level.</li> </ol>	<ol> <li>Take immediate action to avoid further exceedance;</li> <li>Submit proposal of mitigation measures to ER within 3 working days of notification and discuss with ET, IEC and ER;</li> <li>Implement the agreed mitigation measures;</li> <li>Resubmit proposals of mitigation measures if problem still not under control;</li> <li>As directed by the Supervising Officer, to slow down or to stop all or part of the construction activities until no exceedance of Limit level.</li> </ol>				



### Appendix 6.2

Summary for Notification of Exceedance



### **Lam Environmental Services Limited**

### Summary for Notification of Exceedance

Ref No.	Date	Location	Parameters (Unit)	Measured	Action Level	Limit Level	Follow-up Action
	-	-	-	-	-	-	-

Ref. No.	Date	Time	Location	Construction Noise Level	Parameter	Action Level	Limit Level	Follow-up action
-	-	-	-	-	-	-	-	-



Appendix 8.1

Complaint Log





## Environmental Complaints Log

Complaint Log No.	Date of Complaint	Received From and Received By	Location of Complainant	Nature of Complaint	Outcome	Status
-	-	-	-	-	-	-