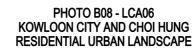


D:*Kai Tak*Drawing*Dgn*FIGURE 13-03-01.dgn

SCALE	NTS	DATE	MAY 2008	
CHECK	JC	DRAWN	FL	
JOB No.		DRAWING	No.	REV
	60022408	FIGURE 13.3.1		-











PHOTO B07 - LCA05 KWUN TONG INDUSTRIAL URBAN LANDSCAPE



D:*Kai Tak*Drawing*Dgn*FIGURE 13-03-02.dgn

PHOTO B09 - LCA06 KOWLOON CITY AND CHOI HUNG RESIDENTIAL URBAN LANDSCAPE

SCALE	NTS	DATE	MAY 2008	
CHECK	JC	DRAWN	FL	
JOB No.		DRAWING	No.	REV
	60022408	FIGURE 13.3.2		-

D:*Kai Tak*Drawing*Dgn*FIGURE 13-03-03.dgn



BASELINE LANDSCAPE CHARACTER AREAS PHOTOS (SHEET 3 OF 3)

AGREEMENT NO. CE 35/2006 (CE) KAI TAK DEVELOPMENT ENGINEERING STUDY CUM DESIGN AND CONSTRUCTION OF ADVANCE WORKS-INVESTIGATION, DESIGN AND CONSTRUCTION

PHOTO B16 - LCA10 CHA KO LING MISCELLANEOUS URBAN FRINGE LANDSCAPE





PHOTO B17 - LCA12 KOWLOON CITY MEDIUM HIGH-RISE COMMERCIAL URBAN LANDSCAPE

PHOTO B14 - LCA09 TO KWA WAN TYPHOON SHELTER LANDSCAPE

PHOTO B13 - LCA09 TO KWA WAN TYPHOON SHELTER LANDSCAPE





PHOTO B15 - LCA09 TO KWA WAN TYPHOON SHELTER LANDSCAPE

SCALE	NTS	DATE	MAY 2008	
CHECK	JC	DRAWN	FL	
JOB No.		DRAWING	No.	REV
	60022408	FIG	GURE 13.3.3	-