

ä

### **BASELINE LANDSCAPE RESOURCES PHOTOS**

AGREEMENT NO. CE 52/2007(HY) TUEN MUN - CHEK LAP KOK LINK - INVESTIGATION

PHOTO A04 - LR03 TEMPORARY RIVER TRADE GOLF WITHIN THE PLANNED CREMATORIUM, COLUMBARIUM, FUNERAL SERVICES CENTRE AND OPEN SPACE





PHOTO A05 - LR04 TALL SHRUBLAND AND DISTURBED HILLSIDE PLANTATION AREA AT PILLAR POINT



PHOTO A01 - LR01 SEAWATER BODY AND SHORELINE NEAR PILLAR POINT

PHOTO A02 - LR02 PLANTATION WITHIN THE INDUSTRIAL AREA AND SEWAGE TREATMENT PLANT AT PILLAR POINT







# PHOTO A03 - LR02 PLANTATION WITHWIN THE INDUSTRIAL AREA AND SEWAGE TREATMENT PLANT AT PILLAR POINT

# PHOTO A06 - LR04 TALL SHRUBLAND AND DISTURBED HILLSIDE PLANTATION AREA AT PILLAR POINT

SCALE	NTS	DATE	MAY 2009	9
CHECK	E.L.	DRAWN	F.L.	
JOB No.		DRAWING	No.	REV
	60044963	FIG	URE 10.2.1A	

AECOM

BASELINE LANDSCAPE RESOURCES PHOTOS

AGREEMENT NO. CE 52/2007(HY) TUEN MUN - CHEK LAP KOK LINK - INVESTIGATION

PHOTO A10 - LR06 ROADSIDE PLANTING ALONG LUNG MUN ROAD






PHOTO A11 - LR07 BUTTERFLY BEACH PARK AND BUTTERFLY BEACH





PHOTO A07 - LR05 STREAM COURSE AT PILLAR POINT PHOTO A08 - LR05 STREAM COURSE AT PILLAR POINT



#### PHOTO A09 - LR06 ROADSIDE PLANTING ALONG LUNG MUN ROAD

#### PHOTO A12 - LR07 BUTTERFLY BEACH PARK AND BUTTERFLY BEACH

SCALE	NTS	DATE	MAY 2009	)
CHECK	E.L.	DRAWN	F.L.	
JOB No.		DRAWING	No.	REV
	60044963	FIG	URE 10.2.1B	

E 52/2007(HY) LINK - INVESTIGATION

BASELINE LANDSCAPE RESOURCES PHOTOS


AGREEMENT NO. CE 52/2007(HY) TUEN MUN - CHEK LAP KOK LINK - INVESTIGATION

PHOTO A16 - LR10 ROADSIDE PLANTING ALONG NORTH LANTAU HIGHWAY AND WITHIN MTR SIU HO WAN DEPOT





PHOTO A17 - LR10 ROADSIDE PLANTING ALONG NORTH LANTAU HIGHWAY AND WITHIN MTR SIU HO WAN DEPOT





ä

AECOM

SHEET 3 OF 4

SCALE	NTS	DATE	MAY 2009	9
СНЕСК	E.L.	DRAWN	F.L.	
JOB No.		DRAWING	No.	REV
	60044963	FIG	URE 10.2.1C	




PHOTO A20 - LR11 VEGETATION AT TAI HO AND PAK MONG

AGREEMENT NO. CE 52/2007(HY) TUEN MUN - CHEK LAP KOK LINK - INVESTIGATION

### BASELINE LANDSCAPE RESOURCES PHOTOS

D:\2008278 TM-CLK\03CAD\3.1Sheets\LVIA-EMA\FIG-10-02-01-D.dgn

AECOM

SHEET 4 OF 4

## PHOTO 21 - LR12 STREAM COURSE AT PAK MONG

SCALE	NTS	DATE	MAY 2009	
CHECK	E.L.	DRAWN	F.L.	
JOB No.		DRAWING	No.	REV
	60044963	FIGURE 10.2.1D		