


Existing View from West – Po Leung Kuk Ngan Po Ling College



Notes: The future school is indicative and shown for context only (to be completed by others)

The proposed pigging station will be situated in a fenced-off area bound by solid boundary wall (3m height) on 4 sides. The entire site covers an area of approximately 662 square metres. There will be an instrument room inside the proposed gas pigging station and it is a simple structure of about 7m long x 5m wide and with height not exceeding 5m after installation of some equipment on its top such as CCTV camera, air conditioner and solar panels, etc. The instrument room itself is not exceeding 5m in height.

View from West - Po Leung Kuk Ngan Po Ling College with Proposed **Pigging Station**



THE HONG KONG AND CHINA GAS COMPANY LIMITED.



INSTALLATION OF SUBMARINE GAS PIPELINES AND ASSOCIATED FACILITIES FROM TO KWA WAN TO NORTH POINT FOR FORMER KAI TAK AIRPORT DEVELOPMENT

PHOTOMONTAGES FOR PIGGING STATION AT TO KWA WAN (1)

ale Proj	isct: D File 37926\MM+237926-P-Al.TLB-N.dgn	Status
	ject	Status
•		
g.Chk.	Approved	
EWIT	Coordination	
signed	Eng.Chk.	



Existing View from North – Hoi Sham Park



Notes: The promenade and open space are indicative and shown for context only (to be completed by others)

The proposed pigging station will be situated in a fenced-off area bound by solid boundary wall (3m height) on 4 sides. The entire site covers an area of approximately 662 square metres. There will be an instrument room inside the proposed gas pigging station and it is a simple structure of about 7m long x 5m wide and with height not exceeding 5m after installation of some equipment on its top such as CCTV camera, air conditioner and solar panels, etc. The instrument room itself is not exceeding 5m in height.

View from North – Hoi Sham Park with Proposed Pigging Station



THE HONG KONG AND CHINA GAS COMPANY LIMITED.



INSTALLATION OF SUBMARINE GAS PIPELINES AND ASSOCIATED FACILITIES FROM TO KWA WAN TO NORTH POINT FOR FORMER KAI TAK AIRPORT DEVELOPMENT

PHOTOMONTAGES FOR PIGGING **STATION AT TO KWA WAN (2)**

wing No.	CAD File J:\237926\WMH-237926-P-ALTLR-N.dgn	Rev
de	Project	Status
g.Chk.	Approved	
WII	Coordination	
bengla	Eng.Chk.	



Existing View from South – Bailey Street



Notes: The future school is indicative and shown for context only (to be completed by others)

The proposed pigging station will be situated in a fenced-off area bound by solid boundary wall (3m height) on 4 sides. The entire site covers an area of approximately 662 square metres. There will be an instrument room inside the proposed gas pigging station and it is a simple structure of about 7m long x 5m wide and with height not exceeding 5m after installation of some equipment on its top such as CCTV camera, air conditioner and solar panels, etc. The instrument room itself is not exceeding 5m in height.

View from North – Hoi Sham Park with Proposed Pigging Station




THE HONG KONG AND CHINA GAS COMPANY LIMITED.



INSTALLATION OF SUBMARINE GAS PIPELINES AND ASSOCIATED FACILITIES FROM TO KWA WAN TO NORTH POINT FOR FORMER KAI TAK AIRPORT DEVELOPMENT

PHOTOMONTAGES FOR PIGGING **STATION AT TO KWA WAN (3)**

Drawing No.	FIGURE	8.16	Rev
N-	CAD File _£\237926\WM	H-23 7926-P -Al.TLR-N.dgn	P
Icale	Project		Status
wg.Chk.		Approved	
Drawn		Coordination	
Designed		Eng.Chk.	



Existing View from South – A.B.P. Centre



Notes: The future school, promenade and open space are indicative and shown for context only (to be completed by others)

The proposed pigging station will be situated in a fenced-off area bound by solid boundary wall (3m height) on 4 sides. The entire site covers an area of approximately 662 square metres. There will be an instrument room inside the proposed gas pigging station and it is a simple structure of about 7m long x 5m wide and with height not exceeding 5m after installation of some equipment on its top such as CCTV camera, air conditioner and solar panels, etc. The instrument room itself is not exceeding 5m in height.

View from South – A.B.P. Centre with Proposed Pigging Station



THE HONG KONG AND CHINA GAS COMPANY LIMITED.




INSTALLATION OF SUBMARINE GAS PIPELINES AND ASSOCIATED FACILITIES FROM TO KWA WAN TO NORTH POINT FOR FORMER KAI TAK AIRPORT DEVELOPMENT

PHOTOMONTAGES FOR PIGGING STATION AT TO KWA WAN (4)

le Project CAD File	Approved 237926-P-Al.TLB-N.dgn	Status
	Approved	Status
J.Chk.	Approved	
MI	Coordination	
gned	Eng.Chk.	




Existing View from Southwest – Wing Wah Industrial Building



The proposed pigging station will be situated in a fenced-off area bound by boundary fence. The entire site covers a usable area of 490 square metres with additional 300mm wide landscaping strip along Hoi Yu Street. There will be an instrument room inside the proposed pigging station and it is a simple structure with height of the structure not exceeding 3m. Some equipments, such as CCTV camera, air conditioner and solar panels, etc, will be installed at the roof of the instrument room while the total height will not exceed 5m high.

View from Southwest – Wing Wah Industrial Building with Proposed Pigging Station



THE HONG KONG AND CHINA GAS COMPANY LIMITED.



INSTALLATION OF SUBMARINE GAS PIPELINES AND ASSOCIATED FACILITIES FROM TO KWA WAN TO NORTH POINT FOR FORMER KAI TAK AIRPORT DEVELOPMENT

PHOTOMONTAGES FOR PIGGING STATION AT NORTH POINT (1)

wing No.	IGURE 8.18	Rev
	CAD File _E\237926\WM+237926-P-ALTLB-N.dg	
de	Project.	Status
g.Chk.	Approved	
IWII	Coordination	
signed	Eng.Chk.	



Existing View from Southeast – Hoi Chak Street



The proposed pigging station will be situated in a fenced-off area bound by boundary fence. The entire site covers a usable area of 490 square metres with additional 300mm wide landscaping strip along Hoi Yu Street. There will be an instrument room inside the proposed pigging station and it is a simple structure with height of the structure not exceeding 3m. Some equipments, such as CCTV camera, air conditioner and solar panels, etc, will be installed at the roof of the instrument room while the total height will not exceed 5m high.

View from Southeast – Hoi Chak Street with Proposed Pigging Station



THE HONG KONG AND CHINA GAS COMPANY LIMITED.



INSTALLATION OF SUBMARINE GAS PIPELINES AND ASSOCIATED FACILITIES FROM TO KWA WAN TO NORTH POINT FOR FORMER KAI TAK AIRPORT DEVELOPMENT

PHOTOMONTAGES FOR PIGGING STATION AT NORTH POINT (2)

wing No.	CAD File _b\237926\bibi+237926-P-ALTLB-N.dgn	Rev
de	Project	Status
g.Chk.	Approved	
WII	Coordination	
bengla	Eng.Chk.	

FIGURE 8.19



Existing View from Northeast – future Promenade



The proposed pigging station will be situated in a fenced-off area bound by boundary fence. The entire site covers a usable area of 490 square metres with additional 300mm wide landscaping strip along Hoi Yu Street. There will be an instrument room inside the proposed pigging station and it is a simple structure with height of the structure not exceeding 3m. Some equipments, such as CCTV camera, air conditioner and solar panels, etc, will be installed at the roof of the instrument room while the total height will not exceed 5m high.

View from Northeast – the waterfront area with Proposed Pigging Station



THE HONG KONG AND CHINA GAS COMPANY LIMITED.



INSTALLATION OF SUBMARINE GAS PIPELINES AND ASSOCIATED FACILITIES FROM TO KWA WAN TO NORTH POINT FOR FORMER KAI TAK AIRPORT DEVELOPMENT

PHOTOMONTAGES FOR PIGGING STATION AT NORTH POINT (3)

le Proje		Status
		Status
g.c. s.	1	
g.Chk.	Approved	
wn	Coordination	
igned	Eng.Chk.	