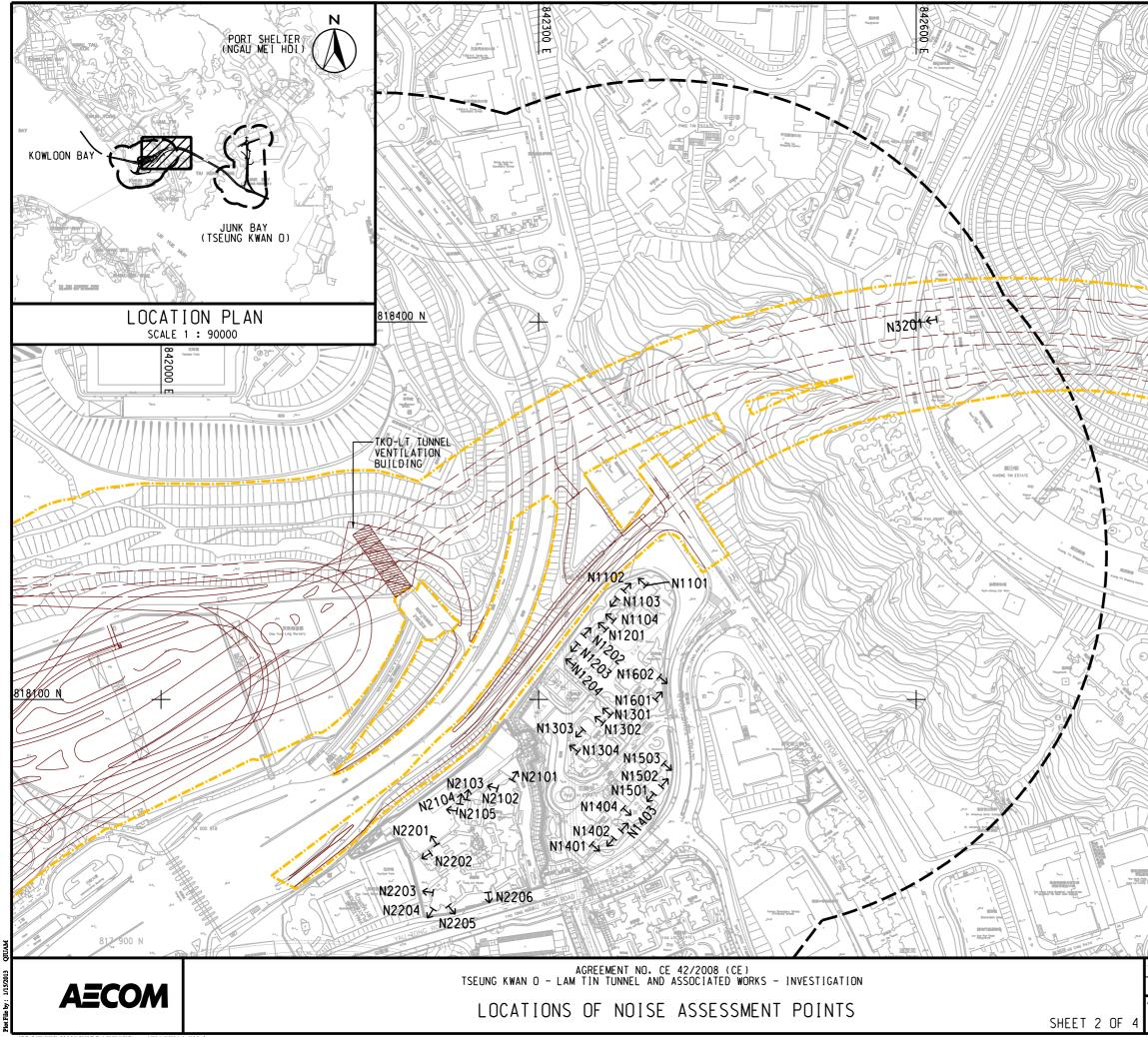
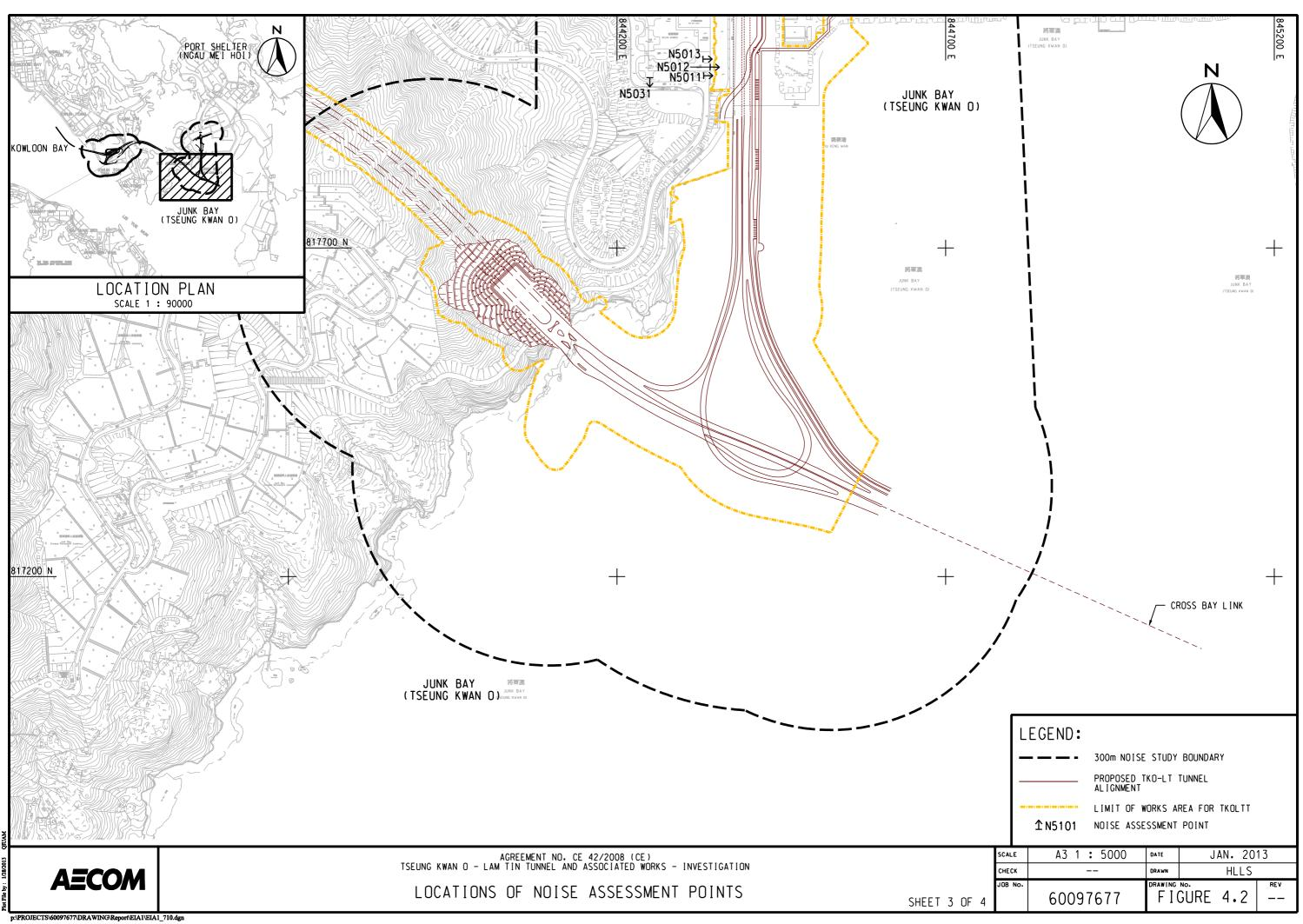
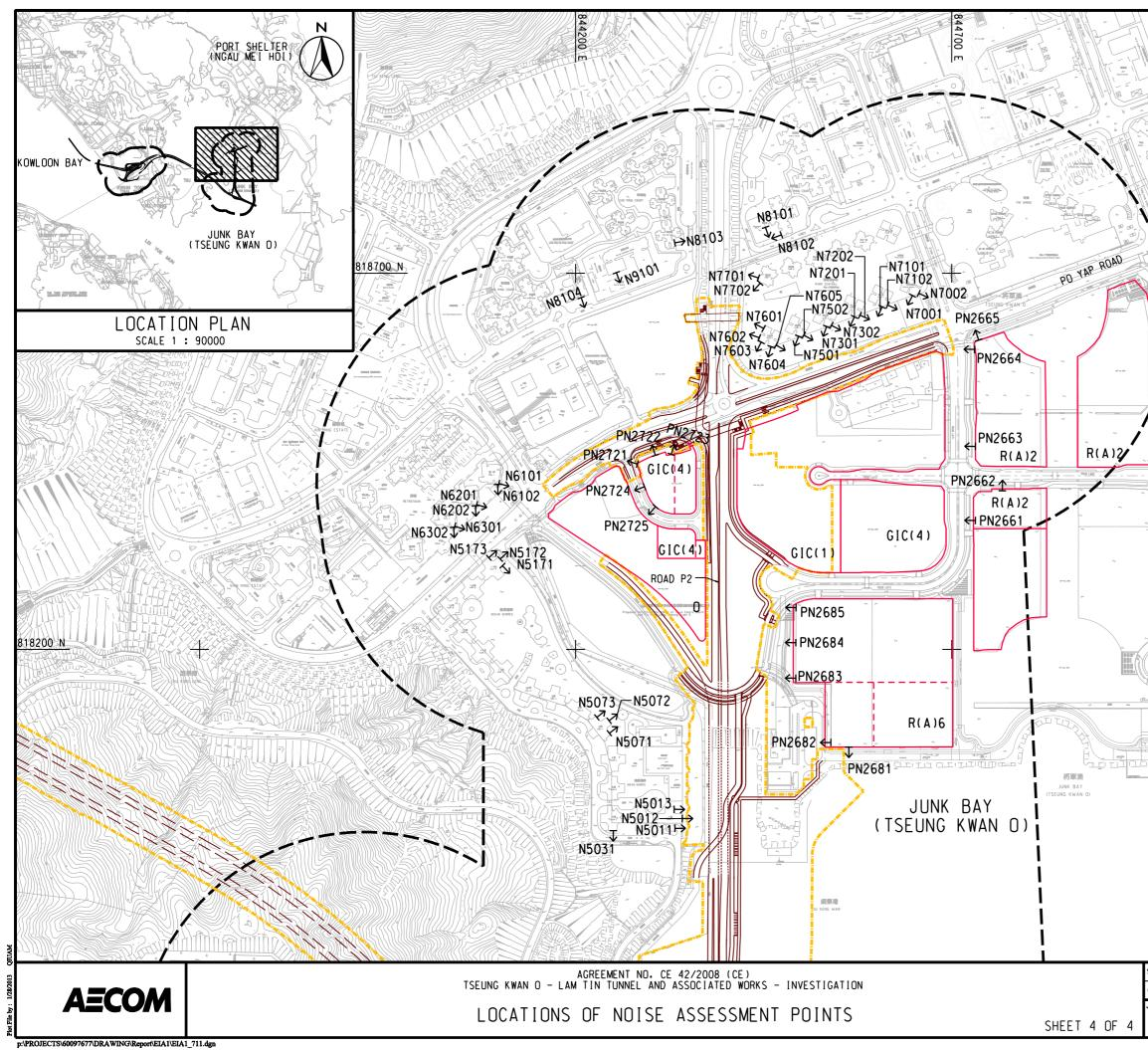


	× × × × × × × × × × × × × × × × × × ×	N1103 N1104 201 1602 1601 1301 302			
N2103 A22 N N210	√N1304 √N2101 √2102	N1503 N1502			
202	UN2206				
	L IMI PROP NOIS (RES TN1101a NOIS	T OF WO OSED TH E SENS IDENTIA E ASSES	STUDY BOUNDARY ORKS AREA FOR TKOLTT KO-LT TUNNEL ALIGNMENT ITIVE RECEIVER ALI SSMENT POINT		
SCALE CHECK	A3 1 : 3000	DATE DRAWN	JAN. 2013 HLL		
JOB NO.	60007677	DRAWING	No. REV		
	60097677 FIGURE 4.2				



		842900-E		N		
	LEGEND:		90.0 <sub>1</sub>			
And the second s						
	//		F ASSES	SSMENT P	OINT	
SCALE	<b>1 N3201</b> ► A3 1 : 3000		DATE	N	0V. 20 HLL	12





LEGEND:   PROPOSED TKO-LT TUNNEL   ALIGNMENT   LIMIT OF WORKS AREA FOR TKOLTT   PLANNED ZONING   ŶN5101   NOISE ASSESSMENT POINT   SCALE A3 1 : 5000   DATE JAN. 2013   CHECK    DRAWING NO. FIGURE 4.2			
AL IGNMENT LIMIT OF WORKS AREA FOR TKOLTT PLANNED ZONING <u><b>1</b></u> N5101 NDISE ASSESSMENT POINT SCALE A3 1 : 5000 DATE JAN. 2013 CHECK DRAWN HLLS JOB NO. DRAWING NO. REV		<b>— — — -</b> 30	DOm NOISE STUDY BOUNDARY
CHECK —— DRAWN HLLS JOB NO. DRAWING NO. REV		AL	LIGNMENT IMIT OF WORKS AREA FOR TKOLTT LANNED ZONING
JOB NO. DRAWING NO. REV	SCALE	A3 1 : 5000	
	JOB No.		DRAWING NO. REV
		וומוצטטס	1 IOUNL 4.2