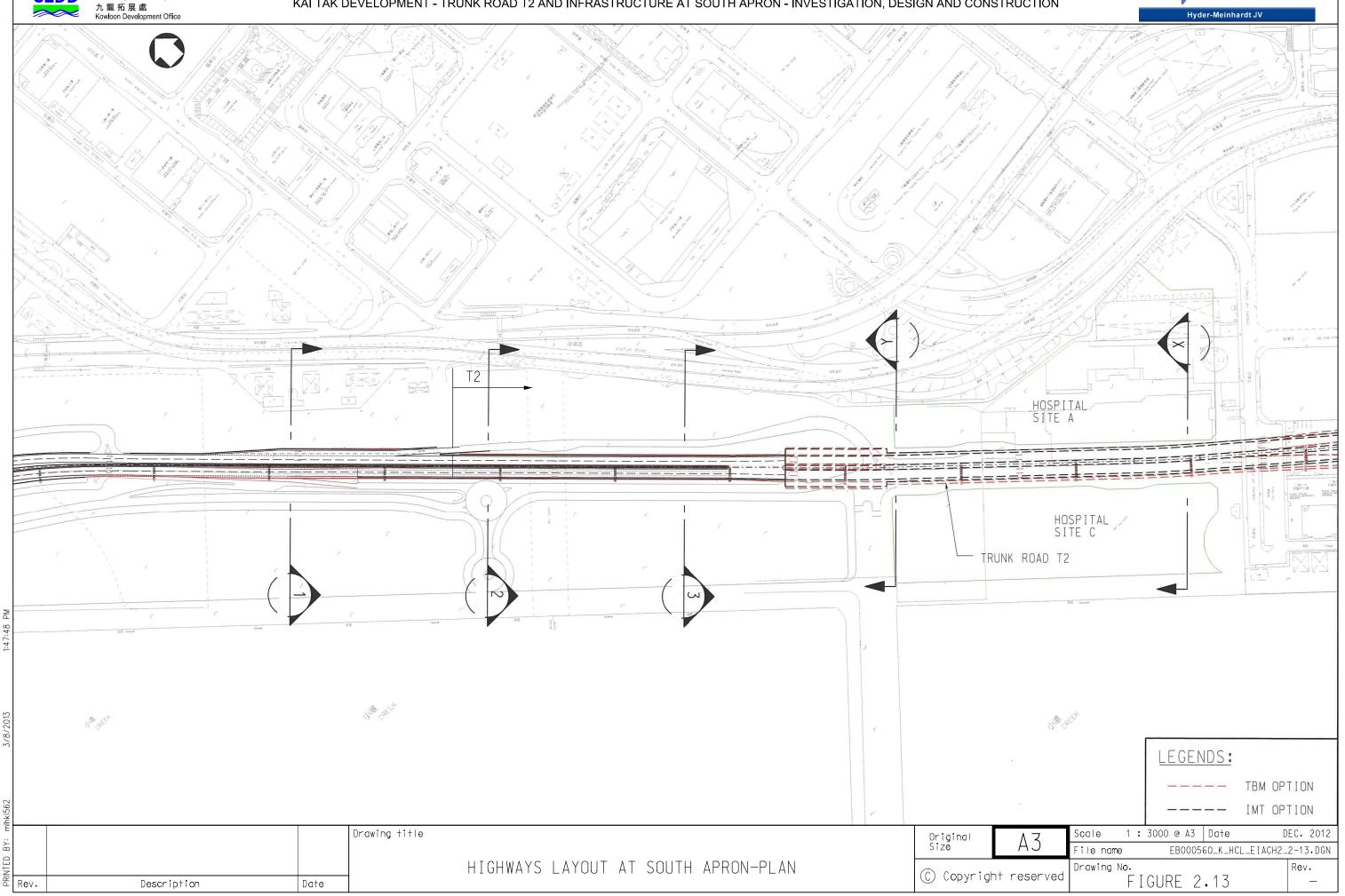
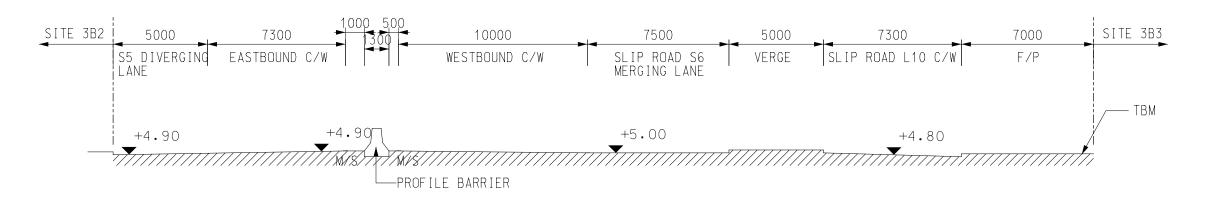
# 上木工程拓展署 Civil Engineering and Development Department 九龍拓展處 Kowloon Development Office

# AGREEMENT NO. CE 38/2008(HY) KAI TAK DEVELOPMENT - TRUNK ROAD T2 AND INFRASTRUCTURE AT SOUTH APRON - INVESTIGATION, DESIGN AND CONSTRUCTION

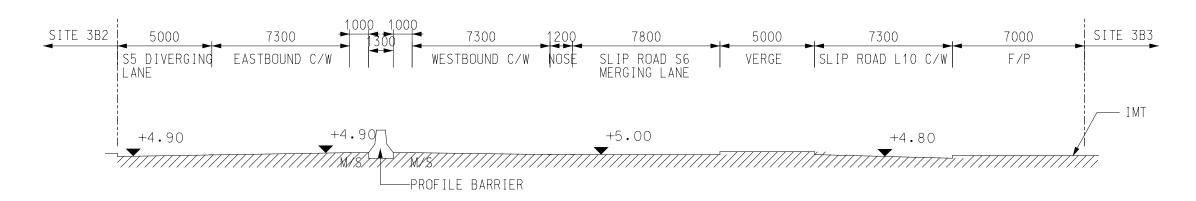








#### SECTION 1-1 (TBM OPTION)



#### SECTION 1-1 (IMT OPTION)

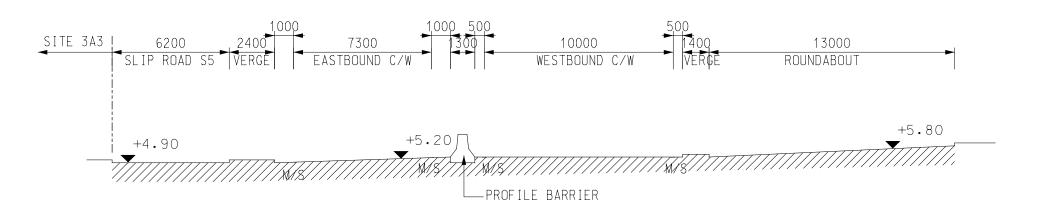
Brawing title
HIGHWAYS LAYOUT AT SOUTH APRON
MINIMUM HIGHWAY SECTIONS
Rev. Description

Drawing title
HIGHWAYS LAYOUT AT SOUTH APRON
MINIMUM HIGHWAY SECTIONS
(SHEET 1 OF 5)

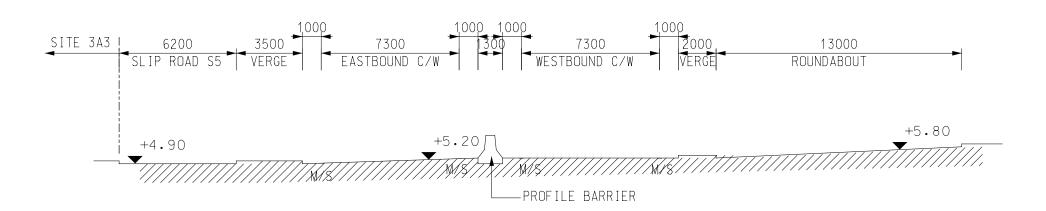
Rev. Copyright reserved
FIGURE 2.14

The control of the c





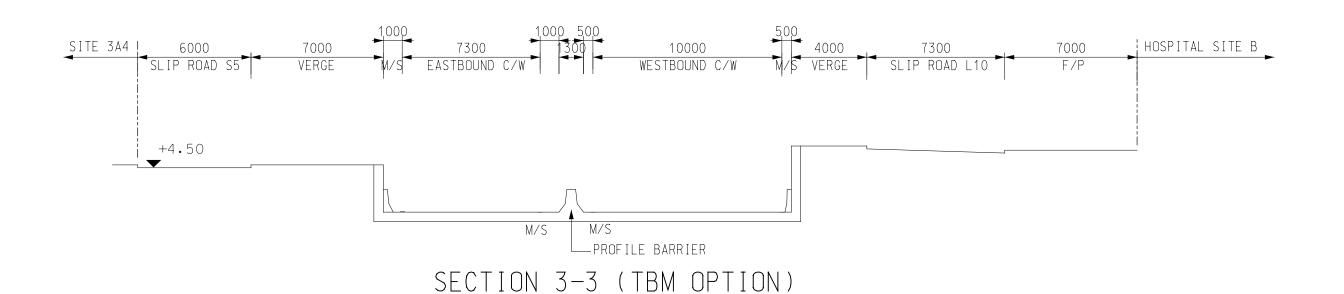
### SECTION 2-2 (TBM OPTION)

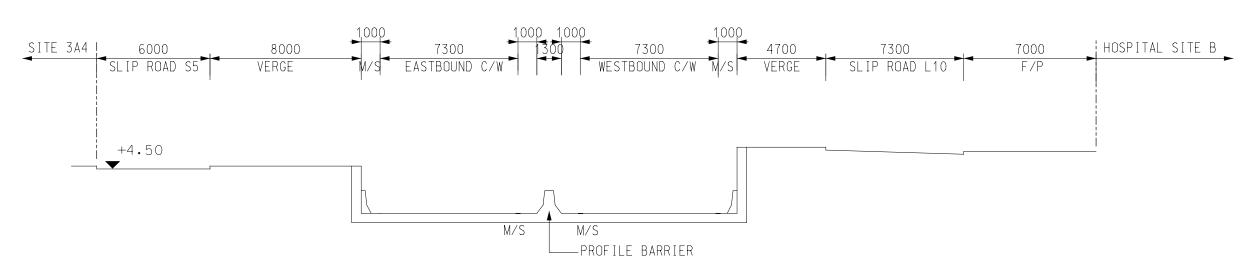


#### SECTION 2-2 (IMT OPTION)

Drawing title 1 : 200 | Date DEC. 2012 Scale Original Size HIGHWAYS LAYOUT AT SOUTH APRON File name EB000560\_K\_HCL\_EIACH2\_FIG\_2-15.DGN MINIMUM HIGHWAY SECTIONS Rev. © Copyright reserved (SHEET 2 OF 5) FIGURE 2.15

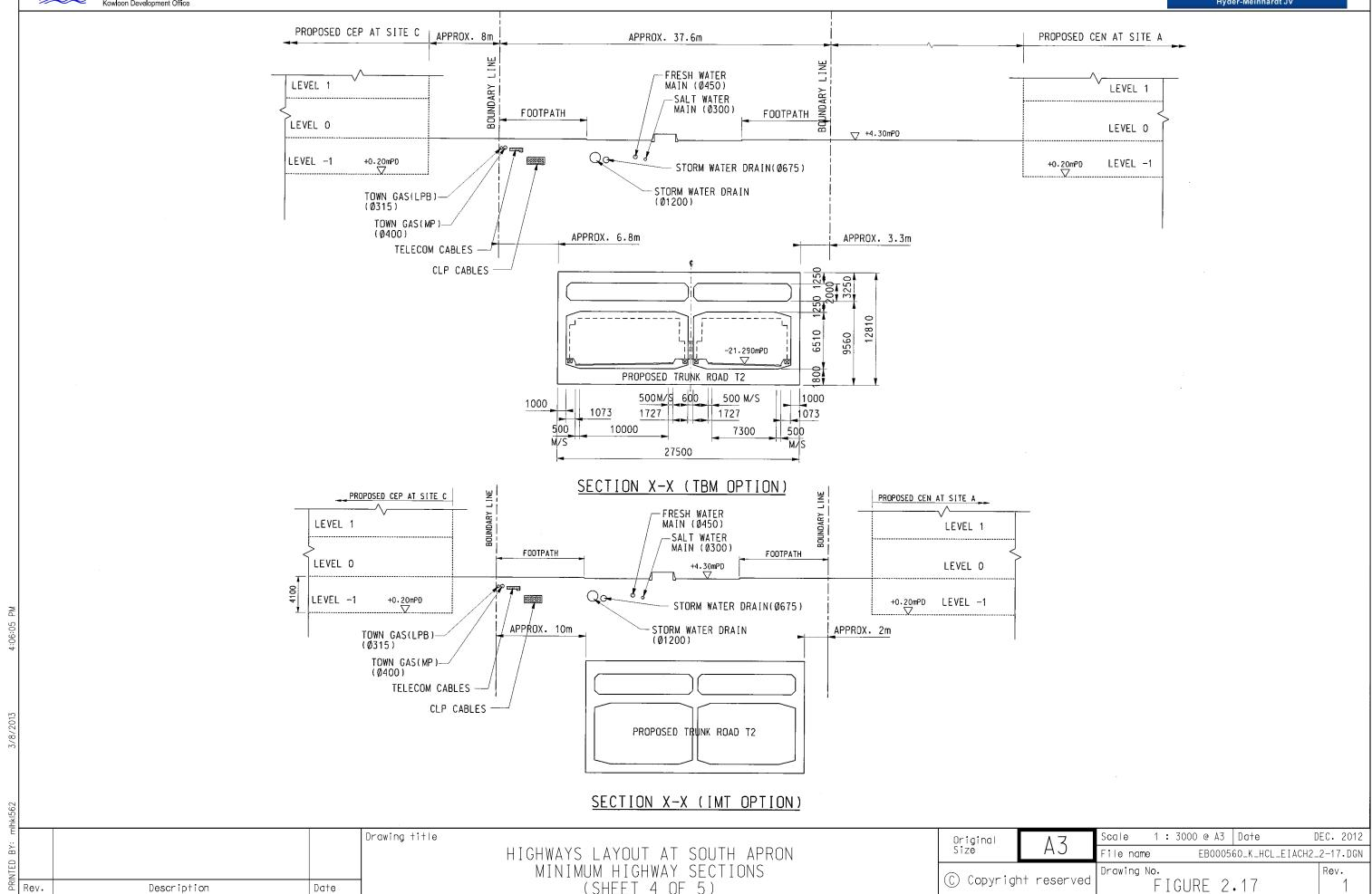


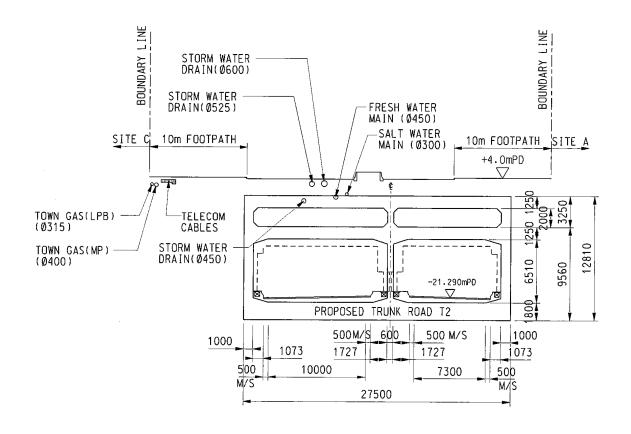


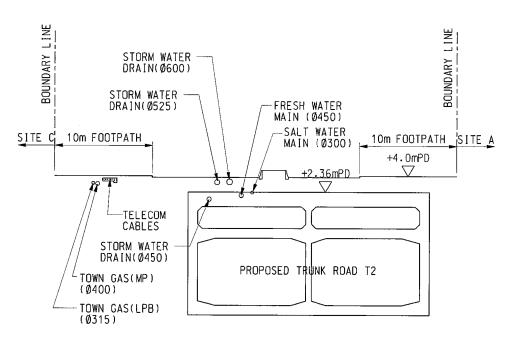


SECTION 3-3 (IMT OPTION)









SECTION Y-Y (TBM OPTION)

#### SECTION Y-Y (IMT OPTION)

E		Drawing title	Original Size	٨٦	Scale 1: 3000 @ A3 Date	DEC. 2012
β O		HIGHWAYS LAYOUT AT SOUTH APRON	Size	AJ	File name EB000560_K_HCL	L_EIACH2_2-18.DGN
H H		MINIMUM HIGHWAY SECTION	(C) Convirian	ot recerved	Drawing No.	Rev.
≝ Rev.	Description Date	(SHEET 5 OF 5)	Co copyr rgr	nt reserved	FIGURE 2.18	1