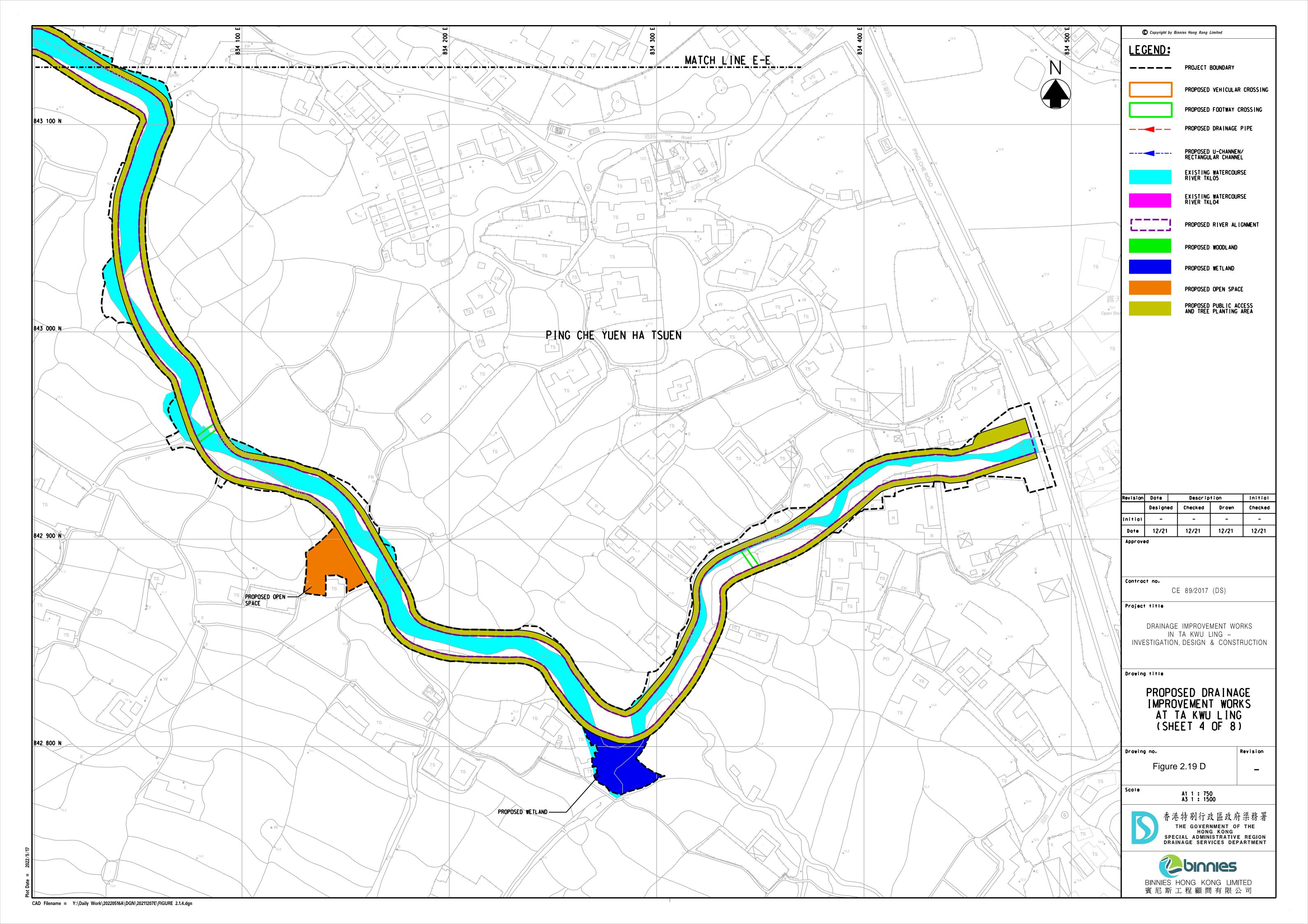
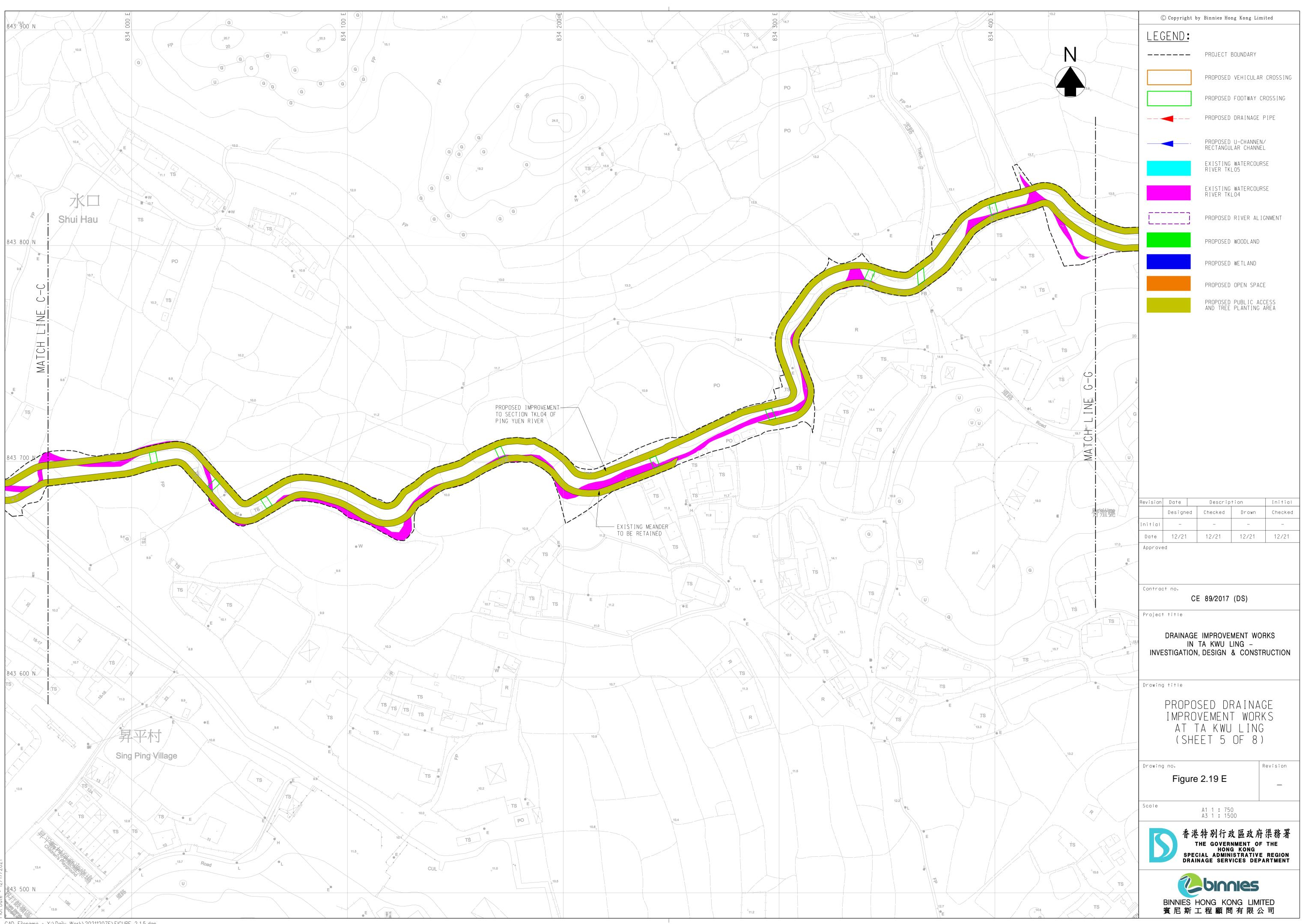
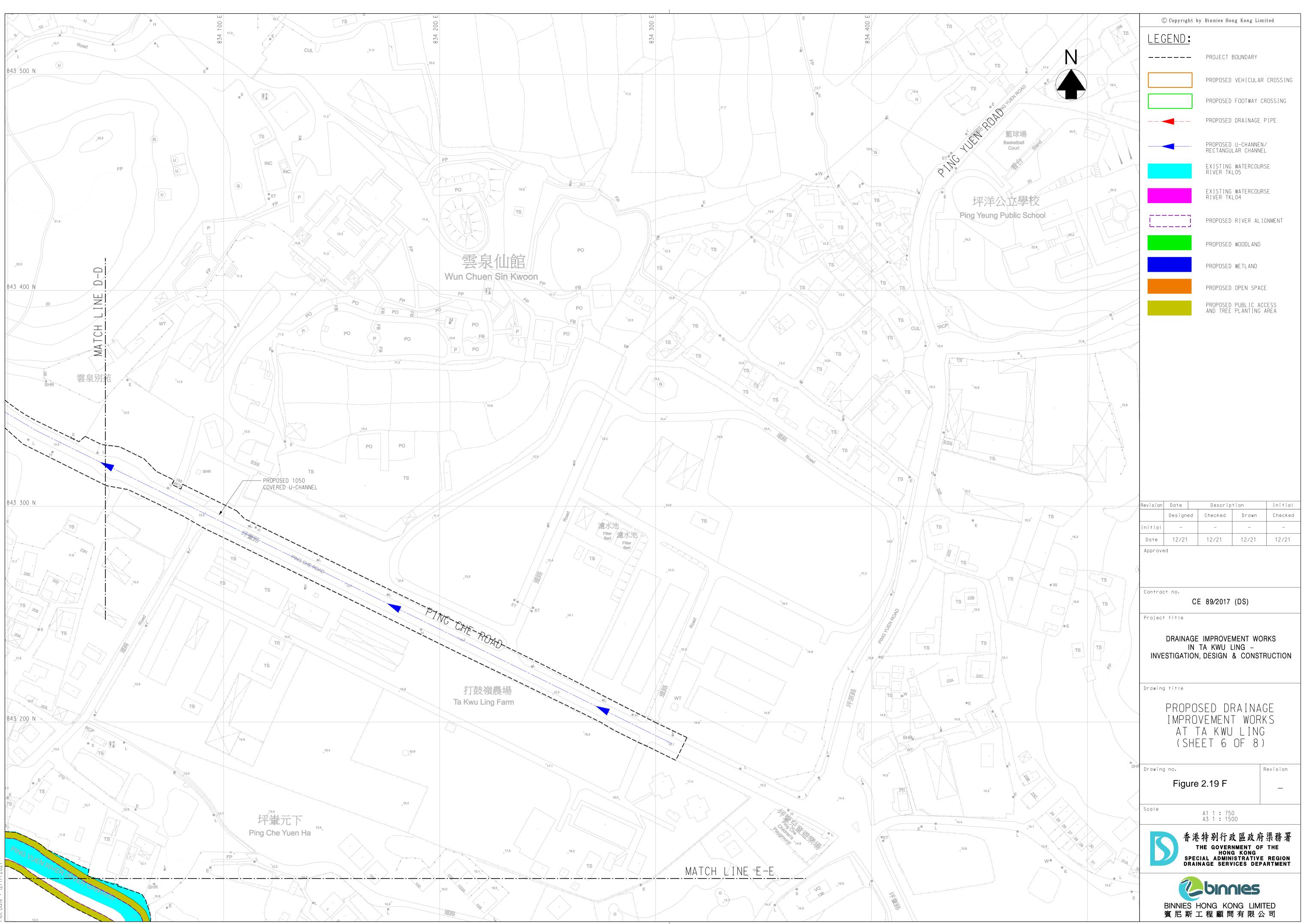


CAD Filename = Y:\Daily Work\20211207E\FIGURE 2.1.3.dgn

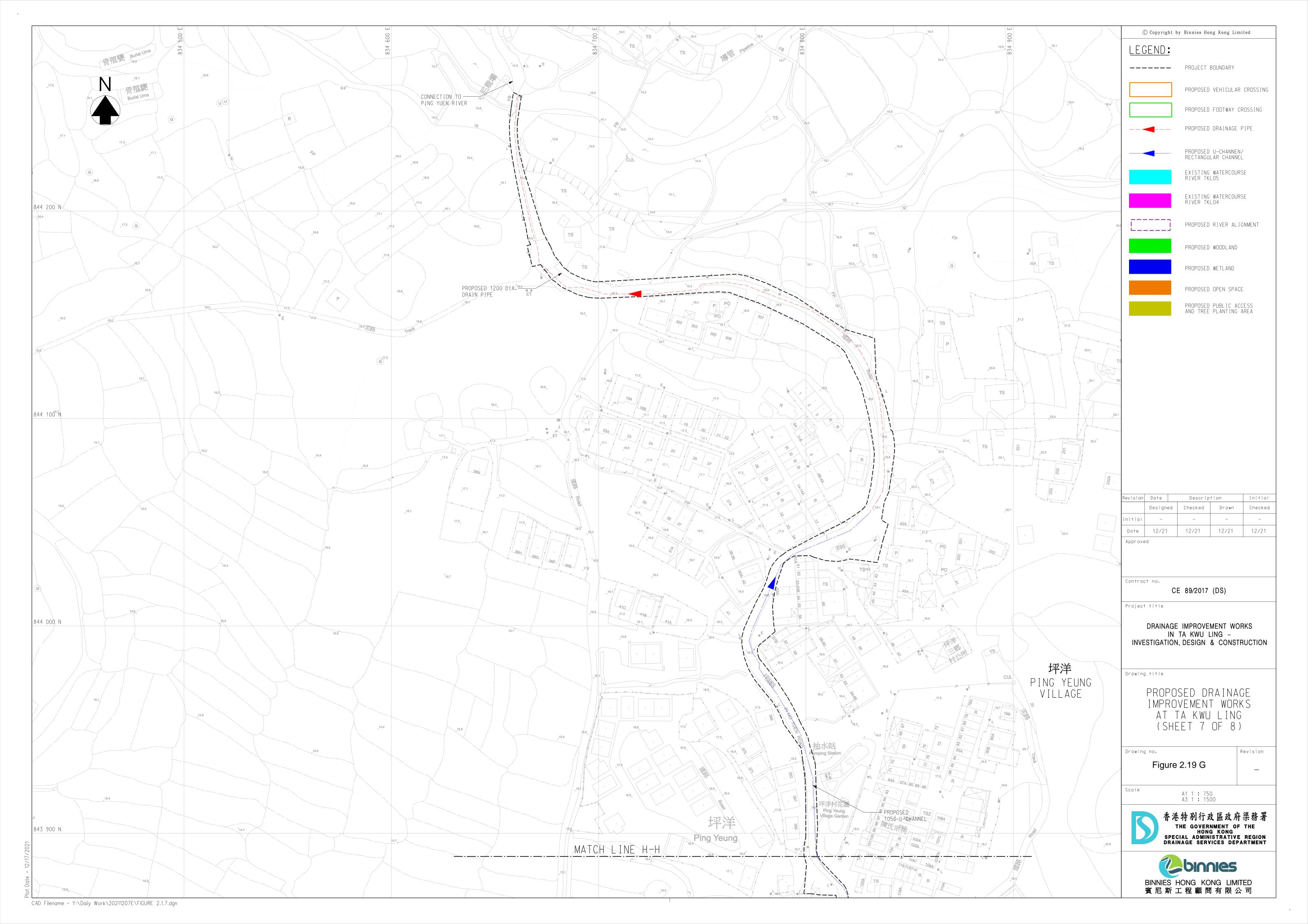


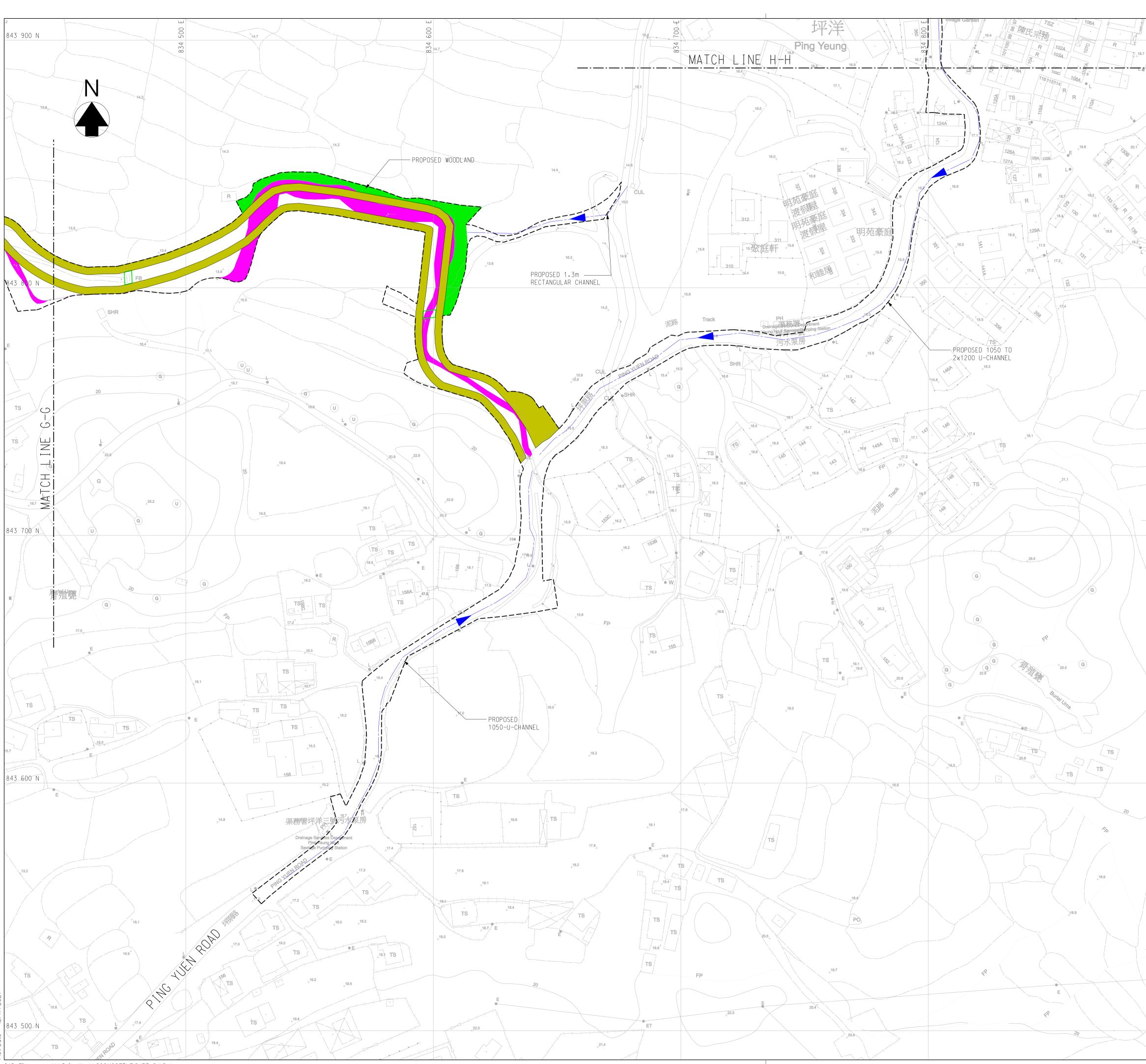


CAD Filename = Y:\Daily Work\20211207E\FIGURE 2.1.5.dgn



CAD Filename = Y:\Daily Work\20211207E\FIGURE 2.1.6.dgn





900 E			© Copyright by Binnies Hong Kong Limited					
834 90			LEG	END:				
		+22.6			PROJECT	BOUNDARY		
					PROPOSED	VEHICULAR	CROSSING	
+				PROPOSED VEHICULAR CROSSING PROPOSED FOOTWAY CROSSING				
×				<b>-</b>	PROPOSED	DRAINAGE F	PIPE	
				<b>-</b>	PROPOSED U-CHANNEN/ RECTANGULAR CHANNEL			
		18			EXISTING RIVER TK	WATERCOURS	SE	
т́s						WATERCOURS	SE	
$\sum$				RIVER TKL04				
	FP L			]	PROPOSED	RIVER ALI(	GNMENT	
		<u></u>		PROPOSED WOODLAND				
			PROPOSED WETLAND					
				PROPOSED OPEN SPACE				
Ń	18.5				PROPOSED PUBLIC ACCESS AND TREE PLANTING AREA			
					AND IREE	PLANIING /	AREA	
18.9		<						
	19.6	19.1						
FP	19.6							
		19.2						
			Revision	Date Designed	Descrip Checked	tion Drawn	Initial Checked	
	+19		Initial Date	- 12/21	- 12/21	- 12/21	- 12/21	
	20.7+		Approve	d				
				Contract no.				
		CE 89/2017 (DS) Project title DRAINAGE IMPROVEMENT WORKS IN TA KWU LING - INVESTIGATION, DESIGN & CONSTRUCTION						
					,			
G 19.			Drawing	title				
			PROPOSED DRAINAGE					
		IMPROVEMENT WORKS AT TA KWU LING						
/	+18.2				EET 8			
			Drawing	no.		F	Revision	
			Figure 2.19 H _				_	
			Scale A1 1 : 750   A3 1 : 1500   香港特别行政區政府渠務署   THE GOVERNMENT OF THE					
3.9+								
<b>F</b> p								
			D	SPEC	HON IAL ADMIN	G KONG Istrative /ices depa	REGION	
			BINNIES HONG KONG LIMITED					
						有限公		